

GOVERNMENT GAZETTE

OF THE

REPUBLIC OF NAMIBIA

R1,60

WINDHOEK — 15 September 1992

No. 479

CONTENTS

			Page
PR	OCLA	MATIONS	
No.	26	Removal of Brakwater from the operation of the Peri-Urban Development Board Ordinance, 1970, and extension of the boundaries of the Munici- pality of Windhoek	1
No.	27 V	Establishment of certain areas as the areas of Local Authorities and declaration thereof as Villages	3
No.	28 V	Establishment of certain areas as the areas of Local Authorities and declaration thereof as Towns	8

PROCLAMATIONS

by the

PRESIDENT OF THE REPUBLIC OF NAMIBIA

No. 26

1992

REMOVAL OF BRAKWATER FROM THE OPERATION OF THE PERI-URBAN DEVELOPMENT BOARD ORDINANCE, 1970, AND EXTENSION OF THE BOUNDARIES OF THE MUNICIPALITY OF WINDHOEK

Under the powers vested in me by -

 section 38 of the Peri-Urban Development Board Ordinance, 1970 (Ordinance 19 of 1970), I hereby remove the Peri-Urban Area of Brakwater, which was declared to be a peri-urban area by Proclamation 97 of 1971 in respect of the area of which the boundaries were redefined by Proclamation AG. 14 of 1988, from the operation of the said Ordinance; and

- (2) section 7(1)(b) of the Municipal Ordinance, 1963 (Ordinance 13 of 1963), I hereby -
 - (a) alter the boundaries of the Municipality of Windhoek by extending the boundaries of the said Municipality to include the area referred to in paragraph (1); and
 - (b) redefine the boundaries of the said Municipality as follows:

Beginning at the northern corner beacon of the Remainder of the farm Döbra 49; thence generally southwards along the boundaries of and excluding the farm Von Francois West 59 and the Remainder of the farm Hoffnung 66 to the northern corner beacon of the Remainder of the farm Eros 69; thence generally south-eastwards along the boundaries of and including the last-mentioned farm and the Remainder of Portion B of the farm Klein Windhoek Town and Townlands 70 to the south-eastern corner beacon of the lastmentioned farm; thence generally south-westwards, northwestwards and westwards along the boundaries of and including the last-mentioned farm and the Remainder of Portion B of the farm Windhoek Town and Townlands 31 to the western corner beacon of the last-mentioned farm; thence generally north-eastwards, northwards and eastwards along the boundaries of and including the last-mentioned farm, the Remainder of the farm Gammams 36 and the Remainder of Portion B of the farm Nubuamis 37 to the northern corner beacon of the last-mentioned farm; thence generally northwards along the boundaries of and excluding the farm Ongos 38, Portion 3 (Monte Christo Süd) of the farm Monte Christo 46 and the Remainder of the farm Monte Christo 46 to the south-western corner beacon of Portion 135 (a portion of portion A) of the farm Brakwater 48; thence generally eastwards and north-eastwards along the boundaries of and excluding the last-mentioned farm, the farm 456, State Land, the said farm 456, the Railway Reserve and the said farm 456 to the northern corner beacon of the Remainder of the farm Döbra 49, the point of beginning.

Given under my Hand and the Seal of the Republic of Namibia at Windhoek this 14th day of September, One Thousand Nine Hundred and Ninety-two.

H.G. Geingob
Acting President
BY ORDER OF THE PRESIDENT-IN-CABINET

No. 27

ESTABLISHMENT OF CERTAIN AREAS AS THE AREAS OF LOCAL AUTHORITIES AND DECLARATION THEREOF AS VILLAGES

Under the powers vested in me -

- (a) by section 3(1) of the Local Authorities Act, 1992 (Act 23 of 1992), I hereby establish the areas specified in column 3 of the Schedule as the areas of local authorities and declare such areas to be villages under the names specified in column 2 of the Schedule;
- (b) by section 3(4)(c) of the said Act, I hereby substitute the following schedule for Schedule 3 to the said Act:

"SCHEDULE 3

VILLAGES (Section 3)

Column 1	Column 2						
No.	Name of village						
1.	Aranos						
2.	Ariamsvlei						
3.	Aris						
4.	Aroab						
5.	Aus						
6.	Berseba						
7.	Bethanie						
8.	Gibeon						
9.	Gochas						
10.	Grünau						
11.	Kalkfeld						
12.	Kalkrand						
13.	Kamanjab						
14.	Kappsfarm						
15.	Koës						
16.	Leonardville						
17.	Maltahöhe						
18.	Noordoewer						
19.	Omitara						
20.	Stampriet						
21.	Summerdown						
22.	Tses						

Uis	
Warmbad	
Witvlei	
Wlotzkasbaken	"; and
	Warmbad Witvlei

(c) by section 3(4)(d)(i) of the said Act, I hereby determine that the election for members of each village council of the villages referred to in paragraph (a) shall take place on 30 November 1992 to 3 December 1992.

Given under my Hand and the Seal of the Republic of Namibia at Windhoek this 14th day of September, One Thousand Nine Hundred and Ninety-two.

H.G. Geingob Acting President

BY ORDER OF THE PRESIDENT-IN-CABINET

SCHEDULE

Column 1	Column 2	Column 3				
No.	Names of villages	Boundaries of areas				
1.	Berseba	The area bounded as follows:				
		Beginning at the north-western corner beacon of the farm Berseba Townlands 426; thence generally eastwards along the boundary of and including the said farm to the north-eastern corner beacon of the said farm; thence generally southwards along the boundary of and including the said farm to the south-eastern corner beacon of the said farm; thence generally westwards along the boundary of and including the said farm to the south-western corner beacon of the said farm; thence generally northwards along the boundary of and including the said farm to the north-western corner beacon of the said farm, the point of beginning				
2.	Gibeon	The area bounded as follows:				
		Beginning at the north-western corner beacon of the farm Gibeon				

Town and Townlands 75; thence generally north-eastwards along the boundary of and including the said farm to the north-eastern corner beacon of the said farm: thence generally southwards along the boundary of and including the said farm to the south-eastern corner beacon of the said farm; thence generally westwards along the boundary of and including the said farm to the south-western corner beacon of the said farm: thence generally northwards along the boundary of and including the said farm to the north-western corner beacon of the said farm, the point of beginning

The area bounded as follows:

Beginning at the north-western corner beacon of the farm Tses Townlands 425; thence generally eastwards along the boundary of and including the said farm to the north-eastern corner beacon of the said farm; thence generally southeastwards along the boundary of and including the said farm to the eastern corner beacon of the said farm; thence generally south-westwards along the boundary of and including the said farm to the south-eastern corner beacon of the said farm; thence generally westwards along the boundary of and including the said farm to the south-western corner beacon of the said farm; thence generally northwards along the boundary of and including the said farm to the north-western corner beacon of the said farm, the point of beginning

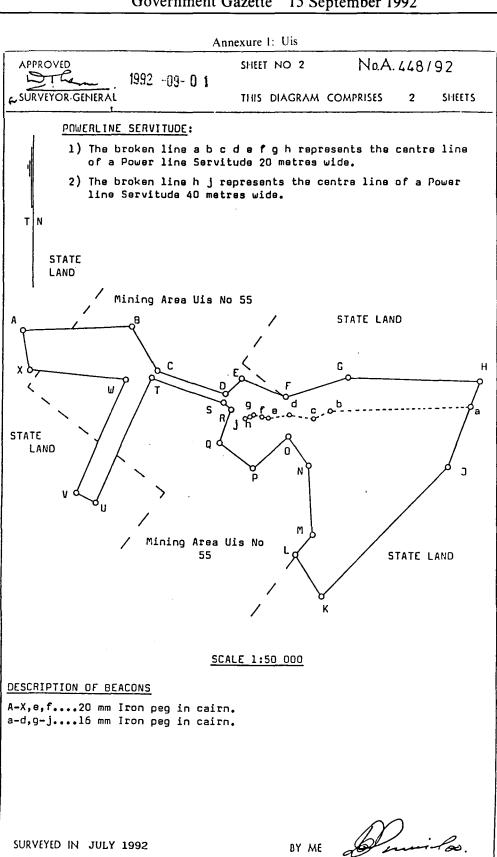
As indicated on diagram No. A.448/92 as set out in Annexure 1

3. Tses

4. | Uis

ANNEXURE 1: UIS

SIDES ANGLES OF DIRECTION CO-ORDINATES System 22/15 DESK System								
AB								
RC 816,06 330 04 55 B + 13 445,08 - 87 081,32 81ank CD 1 169,33 288 00 01 C + 13 038,06 - 86 374,01 81ank DE. 349,21 226 19 47 D + 11 925,96 - 86 012,66 KB 3 EF 782,22 291 01 27 E + 11 673,37 - 86 253,79 KB 4 FG 1 061,49 253 03 55 F + 10 943,22 - 85 973,16 MB GH 2 138,52 271 11 09 G + 9 927,76 - 86 282,35 Raai HJ 1 484,23 20 34 11 H + 7 789,70 - 86 238,09 Plak KL 804,30 149 02 14 K + 10 359,18 - 82 756,92 L 1 LM 428,31 221 50 51 L + 10 772,98 - 83 446,61 L 2 MN 1 090,83 175 47 15 M + 10 567,36 - 84 853,55 L 4 OP 792,24 48 11 37 0 + 10 891,40 - 85 334,65 L 5 QR 573,22 197 08 30 Q + 12	3. 							
WX	1 2 3							
Servitude:								
Ha 439,28 20 34 11 a + 7 944,04 - 85 826,82 Krag ab 2 274,77 87 30 58 b + 10 216,67 - 85 728,24 Krag bc 299,47 68 49 32 c + 10 495,92 - 85 620,07 Krag cd 379,34 97 58 25 d + 10 871,59 - 85 672,69 Krag de 356,34 81 03 27 e + 11 223,60 - 85 617,30 Krag fg 101,83 105 22 25 f + 11 321,78 - 85 644,31 Krag fg 143,50 102 20 57 g + 11 461,96 - 85 675,00 Krag gh 77,86 66 51 58 h + 11 533,56 - 85 644,41 Krag hj 76,87 69 45 40 j + 11 605,68 - 85 617,82 Krag.	2 3 4 5 7 3 End							
represents 985,4786 hectares of land,	eing							
the farm UIS TOWNLANDS No 215 silvate in the Registration Division C NAMIBIA								
Surveyed in July 1992 by me								
This diagram is annoxed to S.R. No. E. 91/92								
Adated Holing Plan NDN File No. C 215 Lat. 21° 14' S Long. 14° 53' E								



LAND SURVEYOR

No. 28

ESTABLISHMENT OF CERTAIN AREAS AS THE AREAS OF LOCAL AUTHORITIES AND DECLARATION THEREOF AS TOWNS

Under the powers vested in me -

- (a) by section 3(1) of the Local Authorities Act, 1992 (Act 23 of 1992), I hereby establish the areas specified in column 3 of the Schedule as the areas of local authorities and declare such areas to be towns under the names specified in column 2 of the Schedule;
- (b) by section 3(4)(a) of the said Act, I hereby determine that each town council of the towns referred to in paragraph (a) shall consist of seven members;
- (c) by section 3(4)(b) of the said Act, I hereby substitute the following schedule for Schedule 2 to the said Act:

"SCHEDULE 2

TOWNS (Section 3)

Column 1	Column 2	Column 3
No.	Name of town	Number of members of town council
1.	Arandis	7
2.	Hentiesbaai	7
3.	Katima Mulilo	7
4.	Khorixas	7
5.	Lüderitz	7
6.	Okakarara	7
7.	Ondangwa	7
8.	Ongwediva	7
9.	Opuwo	7
10.	Oshakati	7
11.	Rehoboth	7
12.	Rundu	7

"; and

(d) by section 3(4)(d)(i) of the said Act, I hereby determine that the election for members of each town council of the towns referred to in paragraph (a) shall take place on 30 November 1992 to 3 December 1992.

Given under my Hand and the Seal of the Republic of Namibia at Windhoek this 14th day of September, One Thousand Nine Hundred and Ninety-two.

H.G. Geingob
Acting President
BY ORDER OF THE PRESIDENT-IN-CABINET

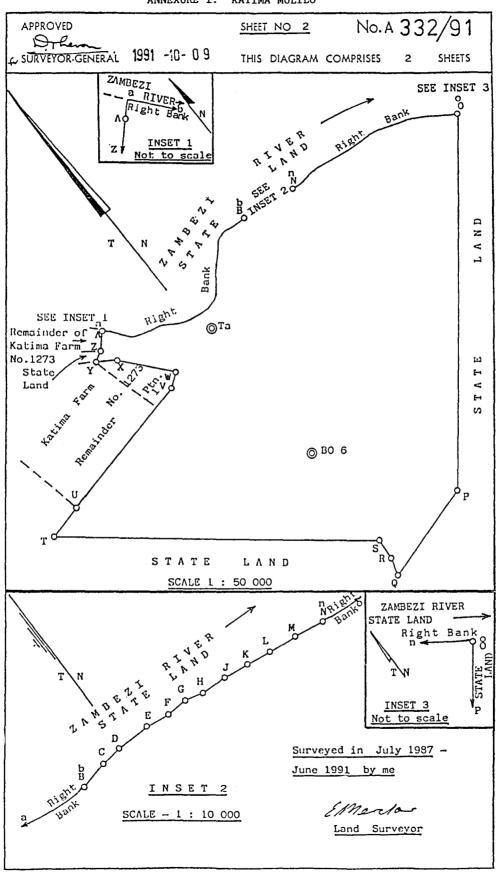
SCHEDULE

Column 1	Column 2	Column 3
No.	Names of towns	Boundaries of areas
1.	Arandis	As defined in the Schedule to Proclamation 9 of 1992
2.	Katima Mulilo	As indicated on diagram No. A.332/91 as set out in Anne-xure 1
3.	Khorixas	As indicated on diagram No. A.247/91 as set out in Annexure 2
4.	Rundu	As indicated on diagram No. A.339/91 as set out in Annexure 3

ANNEXURE 1: KATIMA MULILO

APPROVED SHEET 1 No. A 332/91								
1991 -10- 09 CSURVEYOR-GENERAL This diagram consists of 2 sheets								
	SIDES Metres	ANGLES OF DIRECTION		DESIG.				
AB 2 944,66 271 03 55 A +8 810,04 -9 641,41 AJ 8 BC 92,94 257 11 10 B +5 865,89 -9 586,67 FB 186 CD 70,86 265 37 20 C +5 775,26 -9 607,28 FB 187 DE 111,38 270 08 20 D +5 704,61 -9 612,69 FB 188 EF 80,25 275 38 00 E +5 593,23 -9 612,42 FB 190 CH 64,48 282 58 50 G +5 445,31 -9 603,59 FB 358 HJ 85,14 271 21 40 H +5 382,48 -9 589,11 FB 357 JK 85,02 278 24 00 J +5 297,36 -9 587,09 FB 358 KL 84,69 279 38 40 K +5 213,25 -9 574,67 FB 355 LM 94,36 275 32 00 L +5 129,76 -9 560,48 FB 354 MN 96,27 281 41 10 M +5 035,84 -9 551,36 FB 353 NO 2 999,53 284 06 40 N +4 941,57 -9 531,88 FB 353 OP 6 171,39 38 37 50 0 +2 032,55 -8 800,58 FB 471 PQ 1 637,80 76 27 01 P +5 885,32 -3 979,56 FB 472 QR 268,85 197 37 37 Q +7 477,54 -3 595,85 FB 473 ST 5 303,21 129 04 02 S +7 379,54 -4 183,35 FB 475 TU 579,27 257 08 27 T +11 496,99 -7 525,60 FB 476 UV 2 462,51 257 12 45 U +10 932,25 -7 654,52 AJ 3 WW 289,73 230 41 45 V +8 530,81 -8 199,57 AJ 2 WX 289,73 230 41 55 V +8 934,72 -9 107,71 JJ 12 YZ 207,71 239 39 44 Y +9 214,03 -7 290,18 AJ 1201 AA 222 22 35 BB NO DESCRIPTION A,U,V,W,X,Y,Z30mm iron pipe. B_C,E,F,20mm iron peg in concrete. D						FB 186 FB 187 FB 188 FB 190 FB 191 FB 358 FB 357 FB 356 FB 355 FB 352 FB 471 FB 472 FB 473 FB 474 FB 475 FB 476 AJ 3 AJ 2 AJ 1 AJ 12 AJ 1201 AJ 9 Ta		
т	0							
The figure Aa-right bank of Zambezi River-bBCDEFGHJKLMNn-right bank of Zambezi River-oOPQRSTUVWXYZ represents 2968,7980 hectares of land, The farm KATIMA MULILO TOWNLANDS No.1328								
ŧ	situate in Eastern Caprivi, Registration Division B, NAMIBIA							
Surveyed in July 1987 - June 1991 by me [Merila] Land Surveyor								
This diagram is annexed to S.R.E. 74/91								
T								
1	1991 11. 18. File : B 1328 Lat. 17° 31' S Long. 24° 16' E							

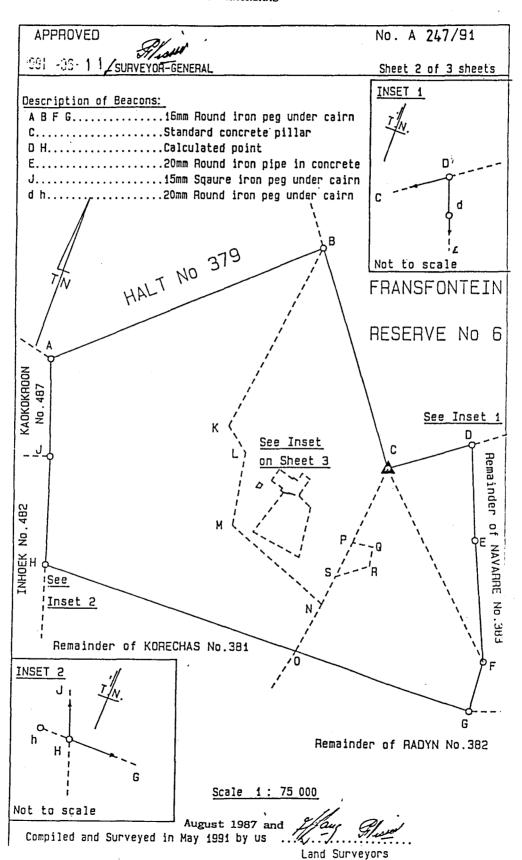
ANNEXURE 1: KATIMA MULILO



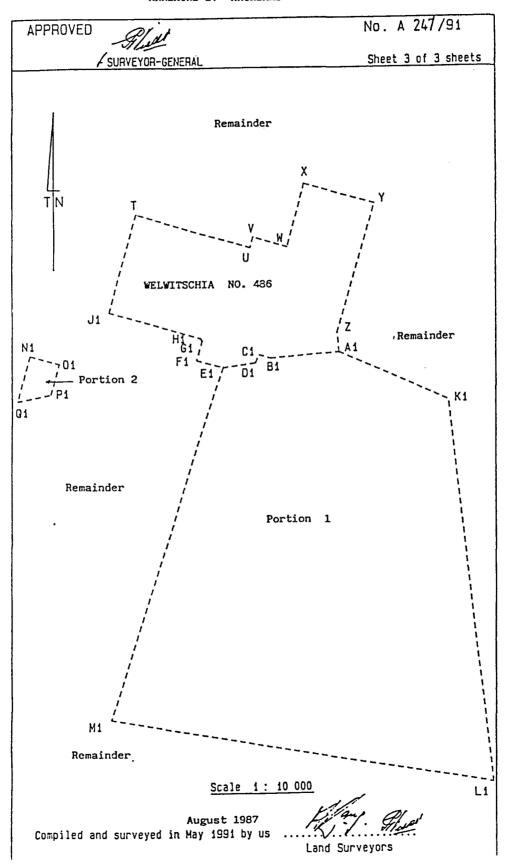
ANNEXURE 2: KHORIXAS CONSOLIDATED DIAGRAM

CONSOLIDATED DIAGRAM											
APPROVED Constant						No. A 247/91					
1991	-05-11/	RAL	ıL.					Sheet 1 of 3 sheets			
5				CO	-0A	ראאום	ES		DESIG.		
SIDES ANGLES OF Metres DIRECTION				Υ		Sy	ste	m 22/	15	X	
A B B C	7 050, 11 5 507, 91	228 05 03 322 34 42		++		287, 041,		-		254, 53 964, 27	1 '
C D	2 089, 07	234 00 30	C	+	i	694,	23		181	589, 97	A 11Buschhohe
	2 268, 56	337 43 43	D	+		3,	96	_	182	817, 65	AJ 884d
EF	2 904, 41	335 23 08	Ε	-		855,	81	- .		718, 32	
	1 236, 86					065.				077, 83	
1 1	10 848, 14					163.	45	_		844, 85	1
1 1	2 559, 86			•				1		602, 83	1
1 1	2 361, 76		1	+						035, 63	-
	ation beac		•			•	_	•			,
0 4	1, 16	337 43 43	d	+		3.	52	_	182	816, 57	AJ884D
нь	0, 52			ł			1				
'	, ,									536, 07	
			∆ 43							572, 65	
	Scale	1: 75 000		•		,				_,_,_	
The f		BCDEFG	нЈ								
	-	299, 6921 hec								n	f land, being
		IXAS TOWNLAND			884					_	
and c	omprises:										
1.The	figure A	BKLMNOI	ΗJ	rep	rese	nts	POR	TION	1 of	the far	m KORECHAS
No.	381.Vide di	iagram No. A 2	244/	91 a	nd a	nnex	ed	to			
2.The	figure C	FGONSR	g P	rep	rese	nts	POR	TION	2 of	the far	m RADYN No.382
Vid	e diagram N	lo. A 245/91	and	anne	xed	to					
3.The	figure C	DEF repres	sent:	s PO	RTIO	N 1	o f	the f	arm i	JAVARRE	No.383
Vid	e diagram N	lo. A 246/91	and i	anne	xed	to					
4.The	figure P	Q R S repres	ent:	s PO	RTIO	N 1	o f	the f	arm F	ON NYCLAF	.382
Vid	e diagram N	lo. A 404/59 a	ลกฮ์	anne	xed	to A	nen	ded T	itle	No. 313	/1961
5.The	figure B	CNMLK E	xclu	ding	the	e fi	gur	e N1,C	01,P1	,Q1 and	i
the	figure T	UVWXYZ	11 K	1 L1	L M1	E1 F	1 G	1 H1	Ji r	represen	ts
the	REMAINDER	of the farm i	WELW.	ITSC	HIA	TOWN	LAN	DS No	.415		
Vide	e diagram	No. A 630)/57	and	ann	exed	to				
		Di Ci Bi Ai						ts PO	ATION	1 1 of t	he farm
		WNLANDS No.4				•					
		lo. A 730/57 a		anne	xed	to C	ert	.of R	eg.Ti	itle No.	1521/1958
	-	01 P1 G1 re							-		
WELY	HITSCHIA TO	WNLANDS No.4	16								
Vide	e diagram N	lo. A 731/57 a	and a	anne.	xed '	to C	ert	of R	eg.Ti	tle No.	1521/1958
Vide diagram No. A 731/57 and annexed to Cert.of Reg.Title No. 1521/1958 B.The figure T U V W X Y Z A1 B1 C1 D1 E1 F1 G1 H1 J1 represents the farm WELWITSCHIA No.686.Vide diagram No. A 355/53 and annexed to Cert.of Reg.											
Gov. Title No. 835/1953											
situate in the Registration Division A Namibia											
Compiled and surveyed in August 1987 and May 1991 by us Land Surveyors											
This diagram is annexed to The original diagrams S.A. No. 49/91								/91			
No.									Gen.	Plan No	•
dated		a	re a	s s	nwor	abov	ve				
i.f.o.									Noti	ng Plan	ODN & OEN
Posistness of Posis											
	Registrar of Deeds File No. A.884									NU. A.	

ANNEXURE 2: KHORIXAS



ANNEXURE 2: KHORIXAS



ANNEXURE 3: RUNDU

APPROVED. No. A 339/91 SHEET NO. 1 There! 1991 -08- 27/SURVEYOR-GENERAL THIS DIAGRAM COMPRISES TWO SHEETS ANGLES OF DIRECTION SIDES CO-ORDINATES DESIG. System 22/19 Ketres 74 997, 13 - 455 343, 25 179 33 20 A8 14 789,79 267 58 15 ΑВ ЬВ 359 49 48 49 48 80 11 029,31 359 - 89 777,65 - 455 866,90 0005 14 733,03 - 89 B10, 40 - 444 B37, 64 0006 CD 90 25 32 С - 75 077,78 - 444 947,05 - 81 016,9 - 451 888,8 10 396,51 179 33 20 DΑ D 0007 Δ RUNDU - 67 181,0 - 436 506,5 RU-GR 0 DESCRIPTION OF BEACONS: A, B, C, D Iron fencing standard. The figure A s - right bank of Okavango River - b 8 C D represents 15 517,7202 hectares of land, being the farm RUNDU TOWNLANDS NO. 1329 situate in Registration Division 8 REPUBLIC OF NAMIBIA Surveyed in April to July 1991 by me Land Surveyor S.R. No. E. 78/91 The original diagram is Gen. Plan No. No. A annexed to Noting Plan: RI-S dated Transfer/Srant File No. B. 1329 Lat. 17 56 S

Long. 19 47 E

ANNEXURE 3: RUNDU

