

KwaZulu-Natal Province KWAZULU-NATAL PROVINSIE ISIFUNDAZWE SAKWAZULU-NATALI

Provincial Gazette · Provinsiale Koerant · Igazethi Yesifundazwe GAZETTE EXTRAORDINARY—BUITENGEWONE KOERANT—IGAZETHI EYISIPESHELI

(Registered at the post office as a newspaper) • (As 'n nuusblad by die poskantoor geregistreer) (Irejistiwee njengephephandaba eposihhovisi)


PIETERMARITZBURG,

Vol. 4

26 MARCH 2010 26 MAART 2010 26 kuNDASA 2010

No. 416

We all have the power to prevent AIDS



Prevention is the cure

AIDS HELPUNE

0800 012 322

DEPARTMENT OF HEALTH

N.B. The Government Printing Works will not be held responsible for the quality of "Hard Copies" or "Electronic Files" submitted for publication purposes





IMPORTANT NOTICE

The Government Printing Works will not be held responsible for faxed documents not received due to errors on the fax machine or faxes received which are unclear or incomplete. Please be advised that an "OK" slip, received from a fax machine, will not be accepted as proof that documents were received by the GPW for printing. If documents are faxed to the GPW it will be the sender's responsibility to phone and confirm that the documents were received in good order.

Furthermore the Government Printing Works will also not be held responsible for cancellations and amendments which have not been done on original documents received from clients.

CONTENTS		INHOUD			
No.		Page	No.		Bladsy
	GENERAL NOTICE			ALGEMENE KENNISGEWING	
33	Local Government: Municipal Structures Act (117/1998): Municipal Demarcation Board: Delimitation of municipal wards: Ubuhlebezwe Local Municipality (KZN434)	3	33	Wet op Plaaslike Regering: Munisipale Strukture (117/1998): Munisipale Afbake- ningsraad: Afbakening van munisipale wyke: Ubuhlebezwe Plaaslike Munisi- paliteit (KZN434)	8

GENERAL NOTICE—ALGEMENE KENNISGEWING

No. 33 26 March 2010

MUNICIPAL DEMARCATION BOARD DELIMITATION OF MUNICIPAL WARDS IN TERMS OF THE LOCAL GOVERNMENT: MUNICIPAL STRUCTURES ACT, 1998

Municipality: Ubuhlebezwe Local Municipality (KZN434)

In terms of Item 5(1) of Schedule 1 to the Local Government: Municipal Structures Act, 1998 (Act No.117 of 1998) ("the Act") the Municipal Demarcation Board hereby publishes its delimitation of wards for the above-mentioned municipality. Particulars of the delimitation are listed in the Schedule.

In terms of Item 5(2) of Schedule 1 to the Act, any person aggrieved by a delimitation may, within 14 days of publication of this notice, submit objections in writing to:

The Municipal Demarcation Board Private Bag X28 **Hatfield** 0028

Fax: 012-3422480

E-mail: robert@demarcation.org.za

The attached form MDB5 must please be used to object. The form is also available on www.demarcation.org.za

LANDIWE MAHLANGU CHAIRPERSON: MDB

SCHEDULE

In terms of Section 18(3) of the Local Government: Municipal Structures Act, 1998 (Act 117 of 1998) the MEC responsible for local government has determined that the municipal council consists of 24 councillors.

After having consulted the Independent Electoral Commission, The Municipal Demarcation Board has delimited the municipality into 12 wards in terms of Schedule 1 to the Act.

The number of registered voters in each ward does not vary by more than fifteen percent from the norm. The norm was determined by dividing the total number of voters on the municipal segment of the national common voters roll, namely 43849 voters on 12 February 2009, by the number of wards in the municipality.

An overview map of the boundary of the municipality, with the boundaries of the wards within the municipal boundary, and a map of each ward are attached. In case of a discrepancy between a map and this schedule, the map will prevail.

The ward numbers, the voting districts and voting stations in each ward, and the number of voters are as follows:

WARD 1 comprises of a total of 4064 registered voters

Voting District	Voting Station	Number of Voters
43771552 (Portion)	SAPPI LOADING ZONE	100
43771530 (Portion)	CARISBROOK COMBINED PRIMARY SCHOOL	50
43771653	MAHEHLE COMBINED PRIMARY SCHOOL	1709
43774353	MAHAFANA COMBINED PRIMARY SCHOOL	166
43994009	WEBBSTOWN COMBINED PRIMARY SCHOOL	457
43771642	NCAKUBANA COMBINED PRIMARY SCHOOL	752
43771620	CEKAZI COMBINED PRIMARY SCHOOL	830

WARD 2 comprises of a total of 3232 registered voters

Voting District	Voting Station	Number of Voters
43774319	SONQOBASIMUNYE COMBINED SCHOOL	326
43890015	IXOPO CORRECTIONAL CENTRE	2113
43771530 (Portion)	CARISBROOK COMBINED PRIMARY SCHOOL	447
43771552 (Portion)	SAPPI LOADING ZONE	346

WARD 3 comprises of a total of 3332 registered voters

Voting District	Voting Station	Number of Voters
43771619	BHENSELA COMBINED PRIMARY SCHOOL	543
43771563	MAGIDIGIDI COMBINED PRIMARY SCHOOL	463
43771574	MPOFINI COMBINED PRIMARY SCHOOL	1014
43771596	LUSIBA COMBINED PRIMARY SCHOOL	748
43771585	LUFAFA COMBINED SCHOOL	564

WARD 4 comprises of a total of 3295 registered voters

Voting District	Voting Station	Number of Voters
43771541	MARIATHAL COMBINED PRIMARY SCHOOL	725
43890026	FAIRVIEW HALL	2570

WARD 5 comprises of a total of 3311 registered voters

Voting District	Voting Station	Number of Voters
43993356	IZASENGWA LOWER PRIMARY SCHOOL	232
43993604	SIYAKHA CRECHE	241
43990050	SIYA VELA CRECHE	109
43990162	UKUTHULA HIGH SCHOOL	556
43990038	PHUMOBALA COMBINED PRIMARY SCHOOL	521
43990027	ESIQANDULWENI COMBINED PRIMARY SCHOOL	572
43990016	NKWELETSHENI COMBINED PRIMARY SCHOOL	376
43994324	KWABACWABILEYO METHODIST CHURCH	275
43990151	NONGENGANE COMBINED PRIMARY SCHOOL	429

WARD 6 comprises of a total of 3725 registered voters

Voting District	Voting Station	Number of Voters
43990353	ZAMAFUTHI COMBINED PRIMARY SCHOOL	1135
43990342	ST NICHOLAUS COMBINED PRIMARY SCHOOL	905
43990498	HLOKOZI HIGH SCHOOL	1685

WARD 7 comprises of a total of 3367 registered voters

Voting District	Voting Station	Number of Voters
43990386	IMPUNGA HIGH SCHOOL	2392
43990263	ST MICHEAL'S COMBINED PRIMARY SCHOOL	390
43990230	NDELA SECONDARY SCHOOL	585

WARD 8 comprises of a total of 4070 registered voters

Voting District	Voting Station	Number of Voters
43990364	BONGINDAWE COMBINED PRIMARY SCHOOL	553
43990375	LINGELETHU LOWER PRIMARY SCHOOL	559
43993985	MANTULELA COMBINED PRIMARY SCHOOL	513
43771495	FLETCHER COMBINED PRIMARY SCHOOL	252
43990409	SOMELULWAZI HIGHER PRIMARY SCHOOL	1241
43990410	LUSIBALUKHULU HIGH SCHOOL	952

WARD 9 comprises of a total of 3745 registered voters

Voting District	Voting Station	Number of Voters
43990049	SIZISIZWE HIGH SCHOOL	363
43994212	SPRING VALE MISSION SCHOOL	225
43993570	LUDLIKI LP SCHOOL	377
43771484	HIGHFLATS PUBLIC PRIMARY SCHOOL	592
43771507	KINTAIL PRIMARY SCHOOL	323
43992232	SKHUNYANE LOWER PRIMARY SCHOOL	504
43993569	MAZONGO COMBINED PRIMARY SCHOOL	1183
43771518	MEHLOMANE COMBINED PRIMARY SCHOOL	178

WARD 10 comprises of a total of 4145 registered voters

Voting District	Voting Station	Number of Voters
43993996	MASHUMI COMBINED PRIMARY SCHOOL	791
43992962	MALEZULU COMBINED PRIMARY SCHOOL	389
43992973	ZWELITHULE HIGH SCHOOL	1222
43992872	MI ILABATSI IANE MISSION	831
43993200	NHLAVANA COMBINED PRIMARY SCHOOL	206
43992456	SUKUMA HALL	332
43993772 (Portion)	SKEYI COMBINED PRIMARY SCHOOL	374

WARD 11 comprises of a total of 3563 registered voters

Voting District	Voting Station	Number of Voters
43994234	MAKHONZA COMBINED PRIMARY SCHOOL	215
43994223	MSHOBASHOBI COMBINED PRIMARY SCHOOL	370
43992377	BHEKUKUPHIWA COMBINED PRIMARY SCHOOL	366
43992399	KWAMBINGELELI COMBINED PRIMARY SCHOOL	969
43992388	MERRY HELP MISSION	179
43992322	KWADLADLA SCHOOL	255
43993075	NOKWEJA COMBINED PRIMARY SCHOOL	1209

WARD 12 comprises of a total of 4000 registered voters

Voting District	Voting Station	Number of Voters
43992197	MBAMBALALA PUBLIC SCHOOL	232
43992186	DUNGE TRADITIONAL COURT	467
43992478	NTABAKUNUKA COMBINED PRIMARY SCHOOL	698
43992175	TEMBA SUPPLY STORE	540
43994010	KHULUMA HIGHER PRIMARY SCHOOL	388
43993772 (Portion)	SKEYI COMBINED PRIMARY SCHOOL	300
43992311	AMAZABEKO HIGH SCHOOL	1375

Important: This Schedule contains the total number of registered voters on the municipality's segment of the national common voters' roll on 12 February 2009 as provided for in Government Notice No. 750 published in Government Gazette No. 32407 of 15 July 2009. The voting district numbers, the voting district boundaries, voting stations, and the number of voters may change after the registration of voters for the 2011 local elections.

FORM MDB5

WARD DELIMITATION

OBJECTION IN TERMS OF ITEM 5(2) OF SCHEDULE 1 TO THE LOCAL GOVERNMENT: MUNICIPAL STRUCTURES ACT, 1998

Name of municip	oality:		Code:	
Name of aggriev	Name of aggrieved person/institution:			
Contact person i	in case d	of an institution:		
Address:				
Tel. number:		Cell nu	mber:	
Email address:				
I hereby object to	o the de	limitation of the boundaries of the fo	ollowing wards:	
WARD NUME	BER	REA	ASON/MOTIVATION	
I request the Mu	nicipal [Demarcation Board to consider the f	ollowing alternative proposals:	
Ward number	follow dis	ne ward should comprise of the ing voting districts (Provide voting strict number and the number of voters in brackets e.g. (3456(1500)+VD345678(2500)=4000)	Motivation	
• the number	r of vote	ing districts form a contiguous ward rs in each ward fall within the minim boundaries comply, in general, with	num and maximum of voters allowed per ward;	
SIGNATURE				
NAME AND SURN	AME			
DATE				

No. 33 26 Maart 2010

MUNISIPALE AFBAKENINGSRAAD AFBAKENING VAN MUNISIPALE WYKE INGEVOLGE DIE WET OP PLAASLIKE REGERING: MUNISIPALE STRUKTURE, 1998

Munisipaliteit: Ubuhlebezwe Plaaslike Munisipaliteit (KZN434)

Ingevolge Item 5(1) van Bylae 1 van die Wet op Plaaslike Regering: Munisipale Strukture,1998 (Wet No. 117 van 1998) ("die Wet") publiseer die Munisipale Afbakeningsraad hiermee sy afbakening van wyke vir die bogenaamde munisipaliteit. Besonderhede van die afbakening is vervat in die Bylae.

Ingevolge Item 5(2) van Bylae 1 van die Wet, kan enige persoon wat gegrief is deur 'n afbakening binne 14 dae na publikasie van hierdie kennisgewing skriftelike besware voorlê aan:

Die Munisipale Afbakeningsraad Privaatsak X28

Hatfield

0028

Faks: 012-3422480

E-pos: robert@demarcation.org.za

Die aangehegte vorm MDB5 moet asseblief gebruik word om beswaar aan te teken. Die vorm is ook beskikbaar op www.demarcation.org.za

LANDIWE MAHLANGU

VOORSITTER: MUNISIPALE AFBAKENINGSRAAD

BYLAE

Ingevolge Artikel 18(3) van die Wet op Plaaslike Regering: Munisipale Strukture, 1998 (Wet 117 van 1998) het die LUR vir plaaslike regering bepaal dat die munisipale raad bestaan uit 24 raadslede.

Na oorlegpleging met die Onafhanklike Verkiesingskommissie het die Munisipale Afbakeningsraad die munisipaliteit in 12 wyke afgebaken ingevolge Bylae 1 van die Wet.

Die getal geregistreerde kiesers in elke wyk, wyk nie meer as vyftien persent van die norm af nie. Die norm is bepaal deur die getal geregistreerde kiesers op die munisipale segment van die nasionale gemeenskaplike kieserslys, naamlik 43849 kiesers op 12 Februarie 2009, deur die getal wyke in die munisipaliteit te deel.

'n Oorsigkaart van die munisipale grens met die grense van die wyke binne die munisipale grens, en 'n kaart van elke wyk, is aangeheg. Ingeval van 'n verskil tussen 'n kaart en hierdie bylae, sal die kaart geld.

Die wyknommers, die stemdistrikte en stemlokale in elke wyk, en die getal kiesers is as volg:

WYK 1 het 4064 kiesers

Stemdistrik	Stemlokaal	Getal kiesers
43774353	MAHAFANA COMBINED PRIMARY SCHOOL	166
43771552 (Gedeelte)	SAPPI LOADING ZONE	100
43771642	NCAKUBANA COMBINED PRIMARY SCHOOL	752
43771530 (Gedeelte)	CARISBROOK COMBINED PRIMARY SCHOOL	50
43771620	CEKAZI COMBINED PRIMARY SCHOOL	830
43994009	WEBBSTOWN COMBINED PRIMARY SCHOOL	457
43771653	MAHEHLE COMBINED PRIMARY SCHOOL	1709

WYK 2 het 3232 kiesers

Stemdistrik	Stemlokaal	Getal kiesers
43774319	SONQOBASIMUNYE COMBINED SCHOOL	326
43771552 (Gedeelte)	SAPPI LOADING ZONE	346
43771530 (Gedeelte)	CARISBROOK COMBINED PRIMARY SCHOOL	447
43890015	IXOPO CORRECTIONAL CENTRE	2113

WYK 3 het 3332 kiesers

Stemdistrik	Stemlokaal	Getal kiesers
43771563	MAGIDIGIDI COMBINED PRIMARY SCHOOL	463
43771574	MPOFINI COMBINED PRIMARY SCHOOL	1014
43771585	LUFAFA COMBINED SCHOOL	564
43771596	LUSIBA COMBINED PRIMARY SCHOOL	748
43771619	BHENSELA COMBINED PRIMARY SCHOOL	543

WYK 4 het 3295 kiesers

Stemdistrik	Stemlokaal	Getal kiesers
43771541	MARIATHAL COMBINED PRIMARY SCHOOL	725
43890026	FAIRVIEW HALL	2570

WYK 5 het 3311 kiesers

Stemdistrik	Stemlokaal	Getal kiesers
43990038	PHUMOBALA COMBINED PRIMARY SCHOOL	521
43990162	UKUTHULA HIGH SCHOOL	556
43993604	SIYAKHA CRECHE	241
43990050	SIYA VELA CRECHE	109
43990027	ESIQANDULWENI COMBINED PRIMARY SCHOOL	572
43990151	NONGENGANE COMBINED PRIMARY SCHOOL	429
43993356	IZASENGWA LOWER PRIMARY SCHOOL	232
43994324	KWABACWABILEYO METHODIST CHURCH	275
43990016	NKWELETSHENI COMBINED PRIMARY SCHOOL	376

WYK 6 het 3725 kiesers

Stemdistrik	Stemlokaal	Getal kiesers
43990342	ST NICHOLAUS COMBINED PRIMARY SCHOOL	905
43990353	ZAMAFUTHI COMBINED PRIMARY SCHOOL	1135
43990498	HLOKOZI HIGH SCHOOL	1685

WYK 7 het 3367 kiesers

Stemdistrik	Stemlokaal	Getal kiesers
43990386	IMPUNGA HIGH SCHOOL	2392
43990263	ST MICHEAL'S COMBINED PRIMARY SCHOOL	390
43990230	NDELA SECONDARY SCHOOL	585

WYK 8 het 4070 kiesers

Stemdistrik	Stemlokaal	Getal kiesers
43771495	FLETCHER COMBINED PRIMARY SCHOOL	252
43990364	BONGINDAWE COMBINED PRIMARY SCHOOL	553
43993985	MANTULELA COMBINED PRIMARY SCHOOL	513
43990409	SOMELULWAZI HIGHER PRIMARY SCHOOL	1241
43990410	LUSIBALUKHULU HIGH SCHOOL	952
43990375	LINGELETHU LOWER PRIMARY SCHOOL	559

WYK 9 het 3745 kiesers

Stemdistrik	Stemlokaal	Getal kiesers
43992232	SKHUNYANE LOWER PRIMARY SCHOOL	504
43990049	SIZISIZWE HIGH SCHOOL	363
43771507	KINTAIL PRIMARY SCHOOL	323
43993569	MAZONGO COMBINED PRIMARY SCHOOL	1183
43771484	HIGHFLATS PUBLIC PRIMARY SCHOOL	592
43994212	SPRINGVALE MISSION SCHOOL	225
43771518	MEHLOMANE COMBINED PRIMARY SCHOOL	178
43993570	LUDLIKI LP SCHOOL	377

WYK 10 het 4145 kiesers

Stemdistrik	Stemlokaal	Getal kiesers
43993200	NIILAVANA COMBINED PRIMARY SCHOOL	206
43993996	MASHUMI COMBINED PRIMARY SCHOOL	791
43993772 (Gedeelte)	SKEYI COMBINED PRIMARY SCHOOL	374
43992456	SUKUMA HALL	332
43992872	MHLABATSHANE MISSION	831
43992973	ZWELITHULE HIGH SCHOOL	1222
43992962	MALEZULU COMBINED PRIMARY SCHOOL	389

WYK 11 het 3563 kiesers

Stemdistrik	Stemlokaal	Getal kiesers
43992377	BHEKUKUPHIWA COMBINED PRIMARY SCHOOL	366
43994234	MAKHONZA COMBINED PRIMARY SCHOOL	215
43994223	MSHOBASHOBI COMBINED PRIMARY SCHOOL	370
43993075	NOKWEJA COMBINED PRIMARY SCHOOL	1209
43992399	KWAMBINGELELI COMBINED PRIMARY SCHOOL	969
43992388	MERRY HELP MISSION	179
43992322	KWADLADLA SCIIOOL	255

WYK 12 het 4000 kiesers

Stemdistrik	Stemlokaal	Getal kiesers
43992175	TEMBA SUPPLY STORE	540
43993772 (Gedeelte)	SKEYI COMBINED PRIMARY SCHOOL	300
43992478	NTABAKUNUKA COMBINED PRIMARY SCHOOL	698
43994010	KHULUMA HIGHER PRIMARY SCHOOL	388
43992311	AMAZABEKO HIGH SCHOOL	1375
43992186	DUNGE TRADITIONAL COURT	467
43992197	MBAMBALALA PUBLIC SCHOOL	232

Belangrik: Hierdie Bylae bevat die totale getal geregistreerde kiesers op die munisipaliteit se segment van die nasionale gemeenskaplike kieserslys op 12 Februarie 2009, waarvoor voorsiening gemaak is in Goewermentskennisgewing No. 750 gepubliseer in Staatskoerant No. 32407 van 15 Julie 2009. Die stemdistriknommers, die grense van die stemdistrikte, die stemlokale, en die getal kiesers mag verander na die registrasie van kiesers vir die 2011 plaaslike verkiesings.

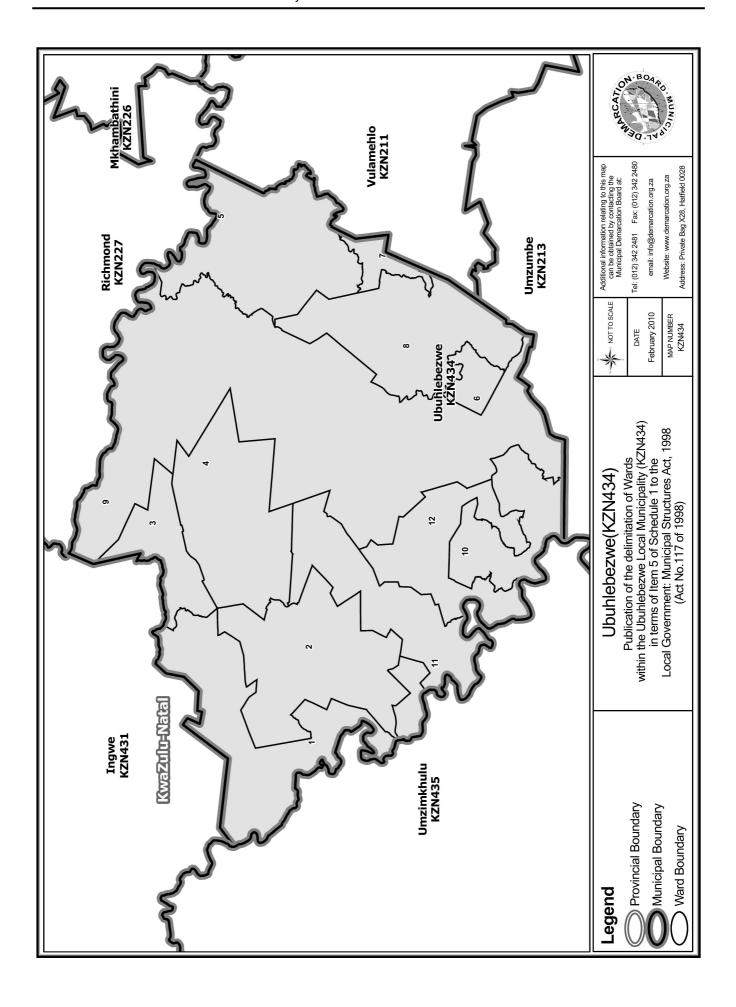
DATUM

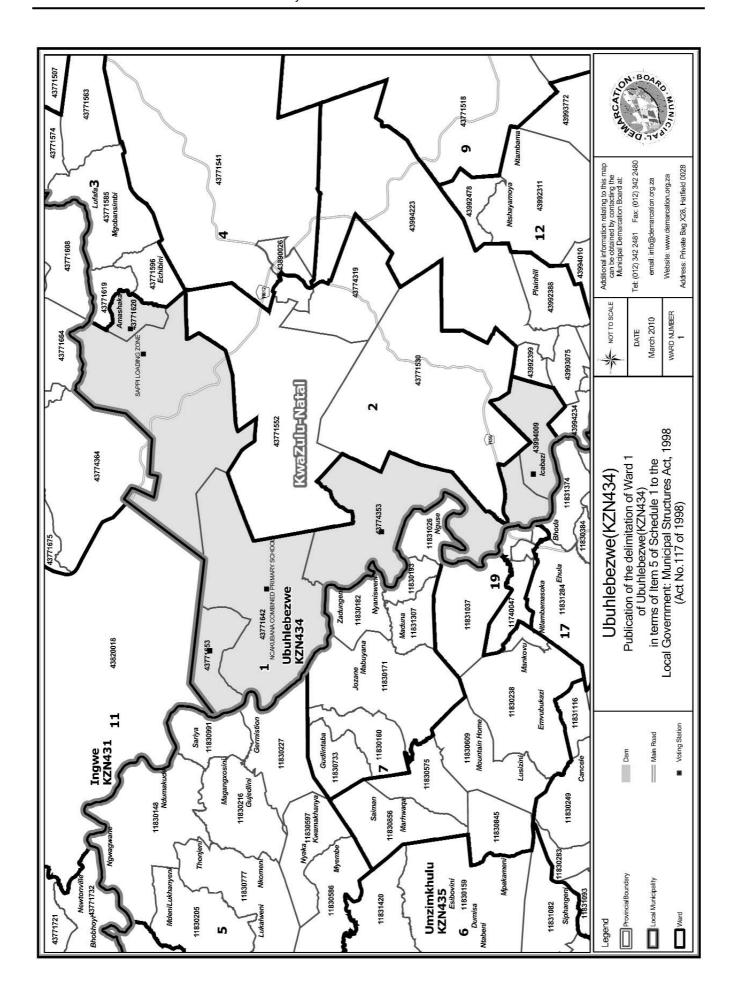
VORM MDB5

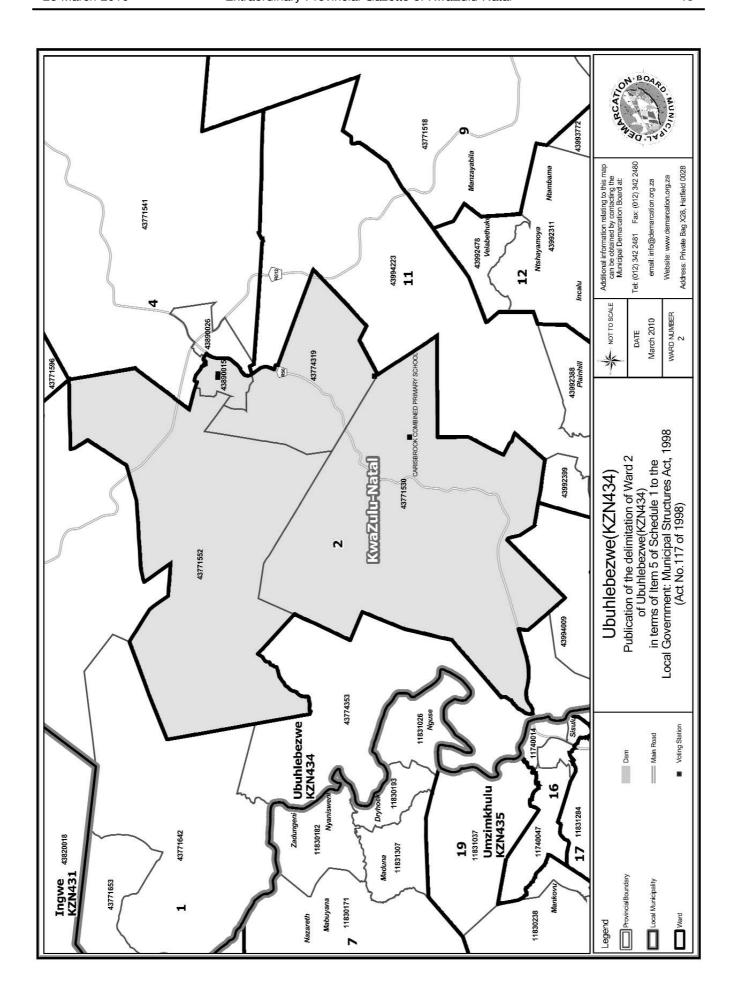
WYKSAFBAKENING

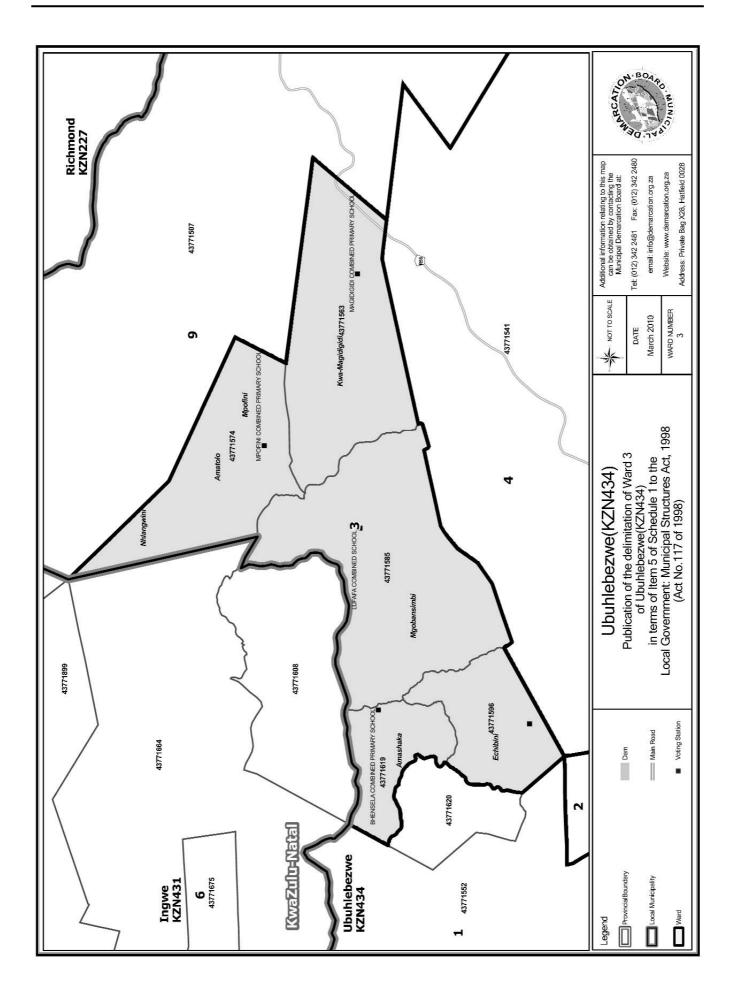
BESWAAR INGEVOLGE ITEM 5(2) VAN BYLAE 1 VAN DIE WET OP PLAASLIKE REGERING: MUNISIPALE STRUKTURE, 1998

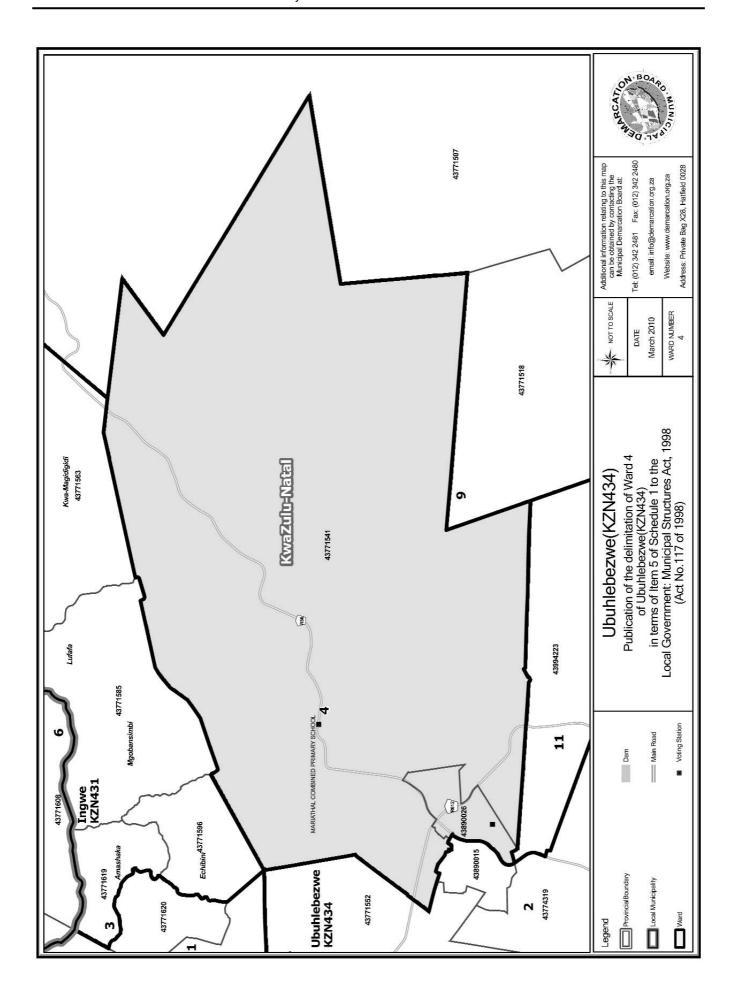
Naam van Munisipaliteit:Code:Code:						
Naam van beswaarde persoon/instelling:						
Kontak persoon in geval van 'n instelling						
Adres:						
Tel. nommer:	Tel. nommer:					
E-pos adres:						
Hiermee teken ek beswaar aan teen die afbakening van die grense van die volgende wyke						
WYK NOMMER		REDE/MOTIVERING				
Ek versoek die Munisipale Afbakeningsraad om die volgende alternatiewe voorstelle te oorweeg:						
Wyk nommer	Die wyk moet bestaan uit die volgende stemdistrikte: (Voorsien die stemdistriknommer en die getal geregistreerde kiesers as volg VD1123456(1500)+VD345678(2500)=4000)		Motivering			
die getal kie	esers in	stemdistrikte vorm 'n aaneenlopend elke wyk is binne die minimum en n yke voldoen in die algemeen aan die	naksimum getal wat per wyk toegelaat word;			
NAAM EN VAN						

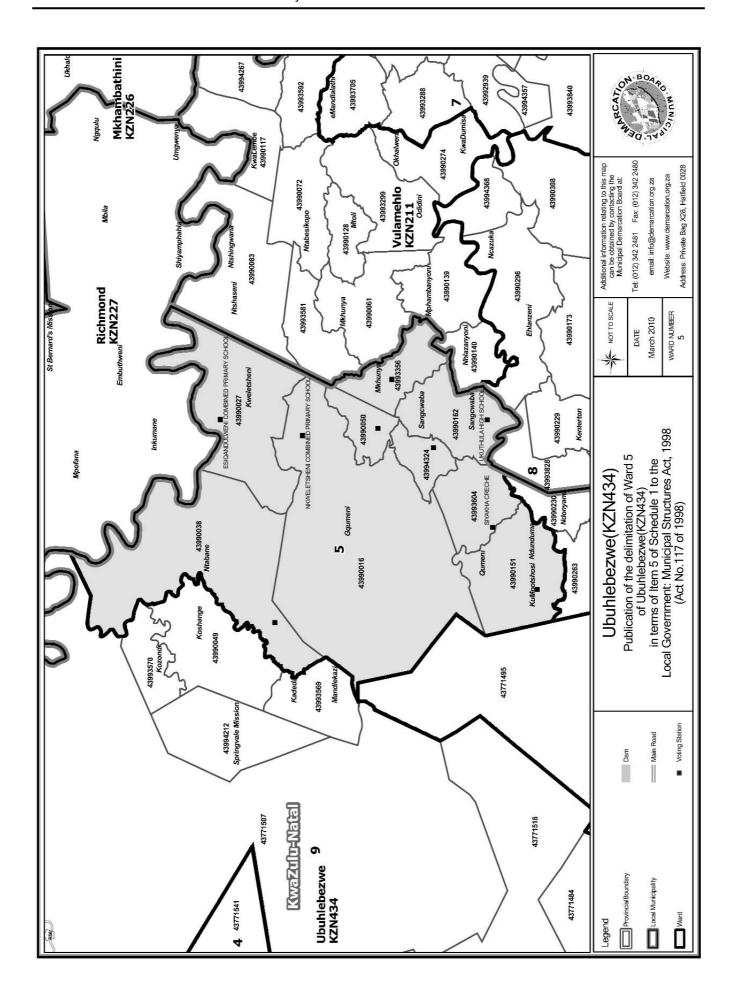


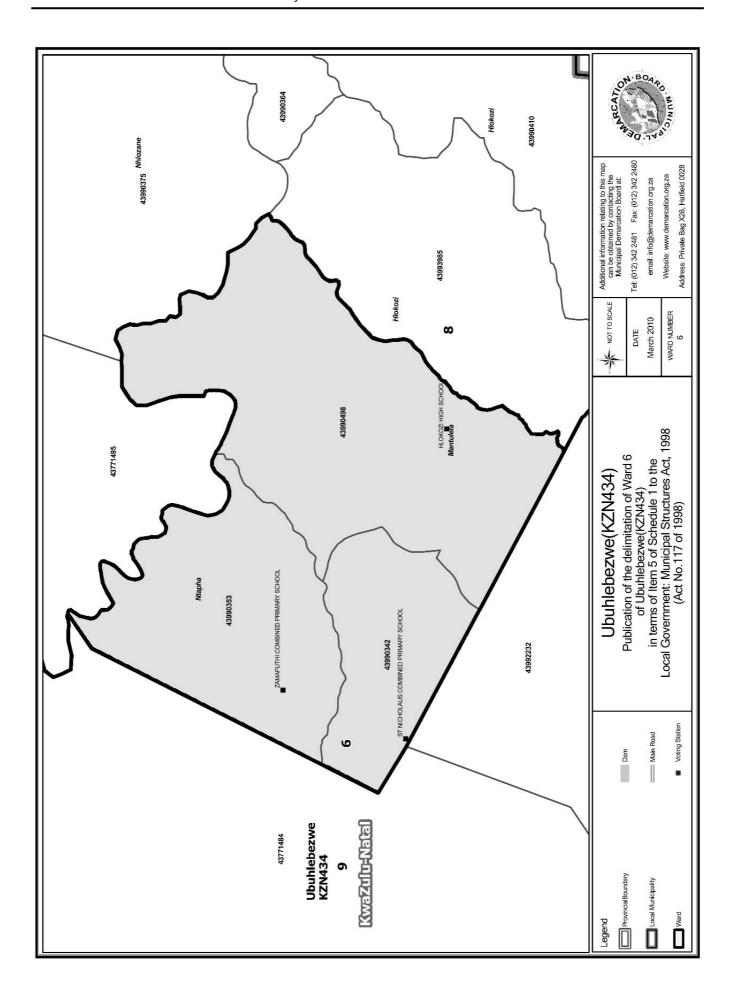


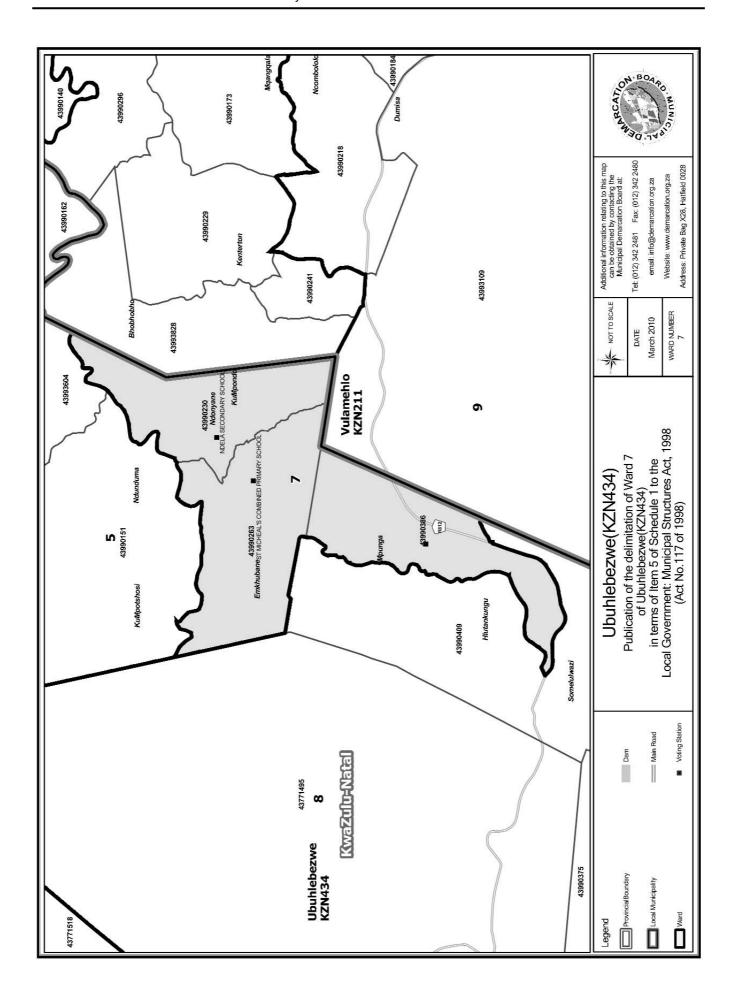


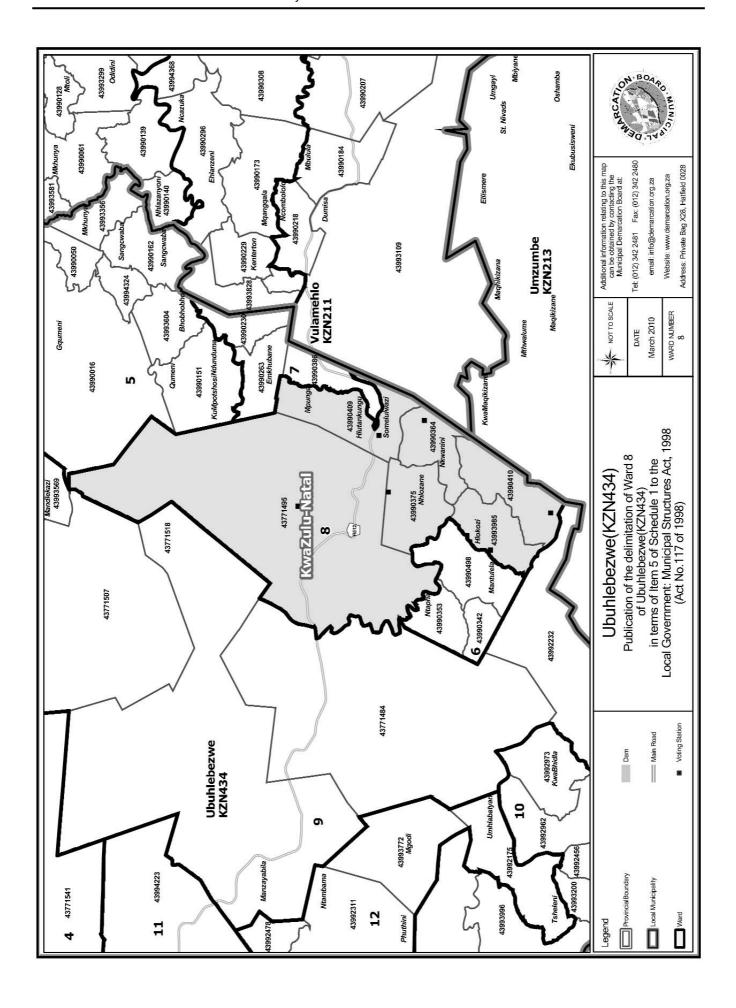


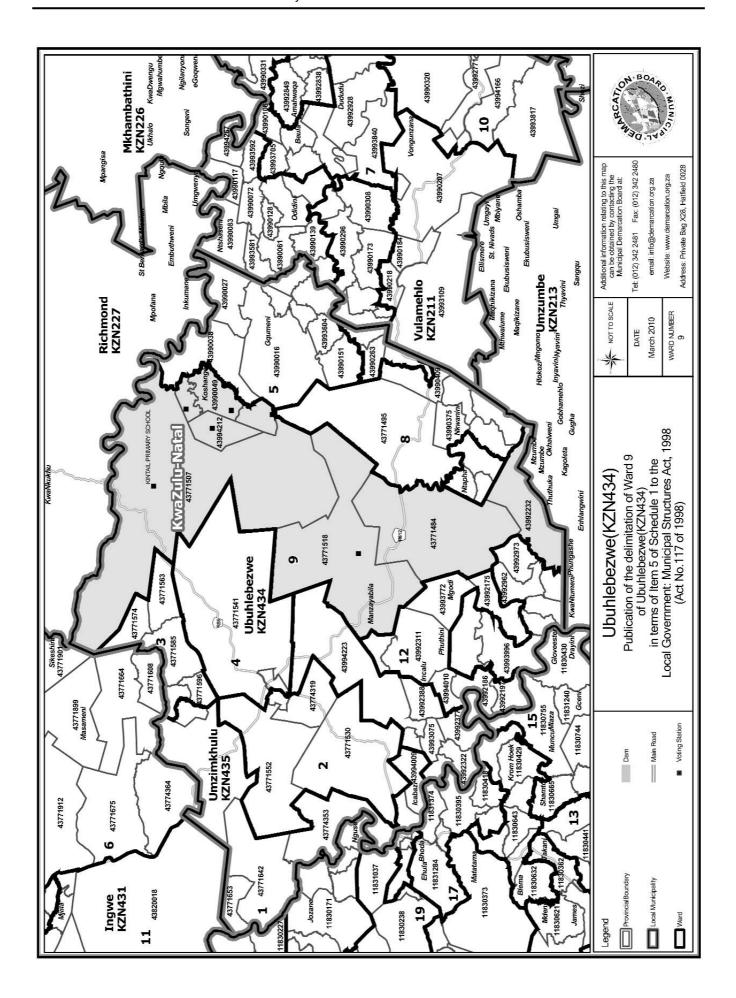


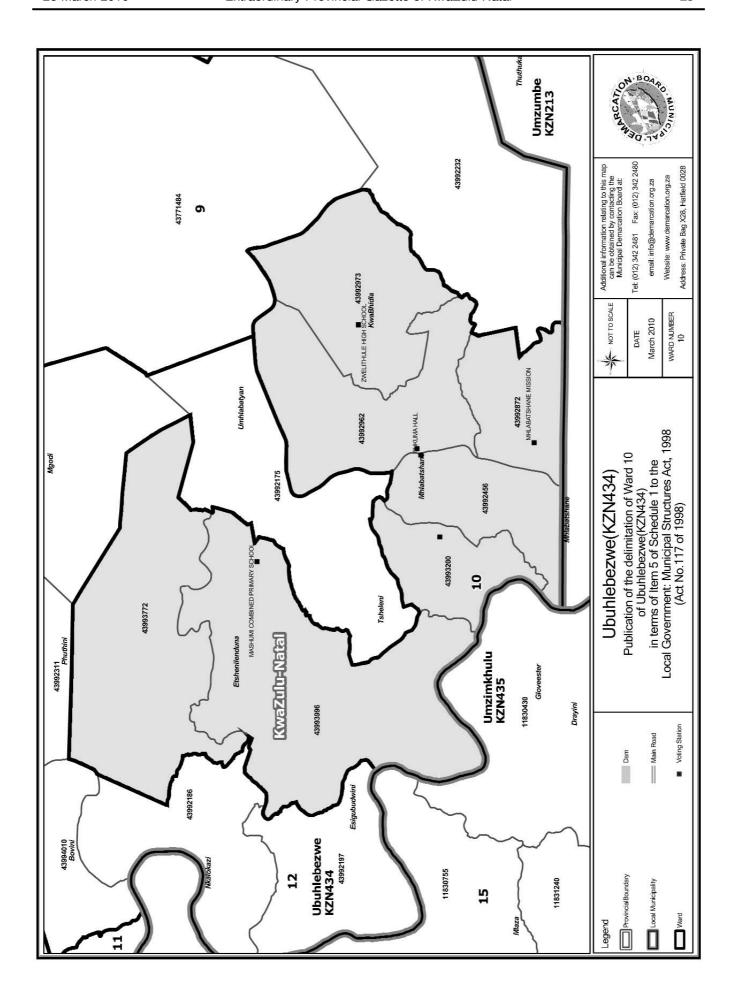


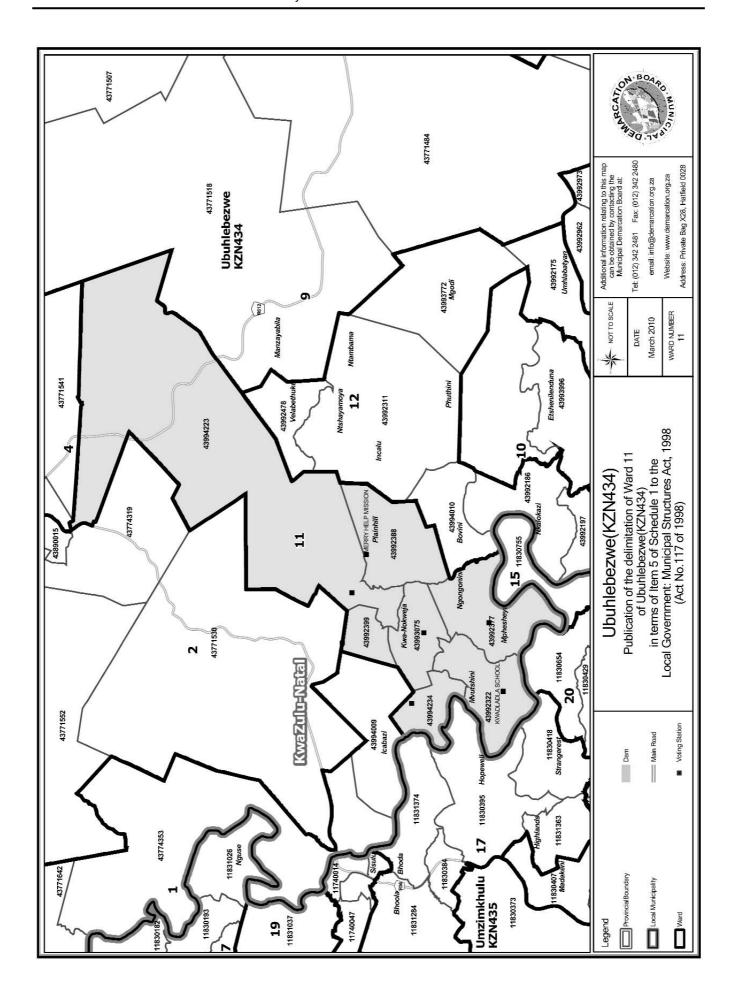


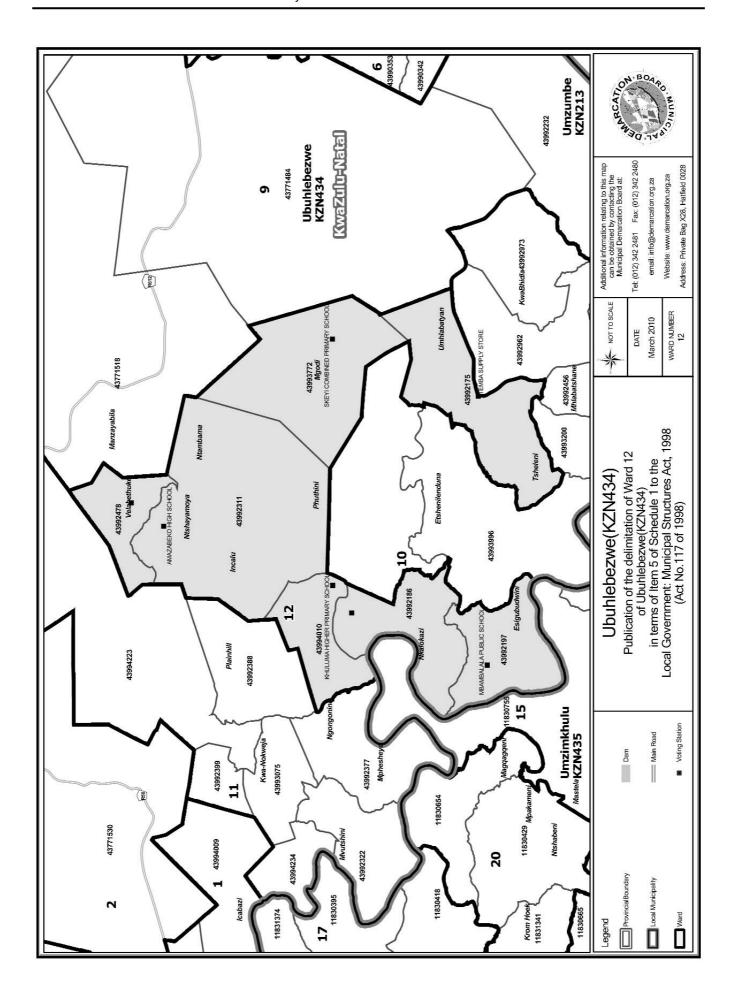












Printed by and obtainable from the Government Printer, Bosman Street, Private Bag X85, Pretoria, 0001 Publications: Tel: (012) 334-4508, 334-4509, 334-4510