SAM	K K
	ls

KWAZULU-NATAL PROVINCE KWAZULU-NATAL PROVINSIE ISIFUNDAZWE SAKWAZULU-NATALI

## Provincial Gazette · Provinsiale Koerant · Igazethi Yesifundazwe

GAZETTE EXTRAORDINARY-BUITENGEWONE KOERANT-IGAZETHI EYISIPESHELI


(Registered at the post office as a newspaper) • (As 'n nuusblad by die poskantoor geregistreer) (Irejistiwee njengephephandaba eposihhovisi)

## PIETERMARITZBURG,

Vol. 4

17 JUNE 2010 17 JUNIE 2010 17 kuNHLANGULANA 2010

No. 446



J10-179992—**A** 

#### **IMPORTANT NOTICE**

The Government Printing Works will not be held responsible for faxed documents not received due to errors on the fax machine or faxes received which are unclear or incomplete. Please be advised that an "OK" slip, received from a fax machine, will not be accepted as proof that documents were received by the GPW for printing. If documents are faxed to the GPW it will be the sender's responsibility to phone and confirm that the documents were received in good order.

Furthermore the Government Printing Works will also not be held responsible for cancellations and amendments which have not been done on original documents received from clients.

	CONTENTS			INHOUD	
No.		Page	No.		Bladsy
	GENERAL NOTICE			ALGEMENE KENNISGEWING	
47	Local Government: Municipal Structures Act (117/1998): Municipal Demarcation Board: Delimitation of municipal wards: Richmond Local Municipality (KZN227)	3	47	Wet op Plaaslike Regering: Munisipale Strukture (117/1998): Munisipale Afbake- ningsraad: Afbakening van munisipale wyke: Richmond Plaaslike Munisipaliteit (KZN227)	7

#### GENERAL NOTICE-ALGEMENE KENNISGEWING

#### No. 47

#### 17 June 2010

## MUNICIPAL DEMARCATION BOARD DELIMITATION OF MUNICIPAL WARDS IN TERMS OF THE LOCAL GOVERNMENT: MUNICIPAL STRUCTURES ACT, 1998

#### Municipality : Richmond Local Municipality (KZN227)

In terms of Item 5(1) of Schedule 1 to the Local Government: Municipal Structures Act, 1998 (Act No.117 of 1998) ("the Act") the Municipal Demarcation Board hereby publishes its delimitation of wards for the above-mentioned municipality. Particulars of the delimitation are listed in the Schedule.

In terms of Item 5(2) of Schedule 1 to the Act, any person aggrieved by a delimitation may, within 14 days of publication of this notice, submit objections in writing to:

The Municipal Demarcation Board Private Bag X28

## Hatfield

0028

Fax: 012-3422480 E-mail: robert@demarcation.org.za

The attached form MDB5 must please be used to object. The form is also available on www.demarcation.org.za

## LANDIWE MAHLANGU CHAIRPERSON: MDB

#### SCHEDULE

In terms of Section 18(3) of the Local Government: Municipal Structures Act, 1998 (Act 117 of 1998) the MEC responsible for local government has determined that the municipal council consists of 14 councillors.

After having consulted the Independent Electoral Commission, The Municipal Demarcation Board has delimited the municipality into 7 wards in terms of Schedule 1 to the Act.

The number of registered voters in each ward does not vary by more than fifteen percent from the norm. The norm was determined by dividing the total number of voters on the municipal segment of the national common voters roll, namely 28295 voters on 12 February 2009, by the number of wards in the municipality.

An overview map of the boundary of the municipality, with the boundaries of the wards within the municipal boundary, and a map of each ward are attached. In case of a discrepancy between a map and this schedule, the map will prevail.

The ward numbers, the voting districts and voting stations in each ward, and the number of voters are as follows:

-	-	
Voting District	Voting Station	Number of Voters
43770045	HARCOURT COMMUNITY HALL	507
43960024	AGRICULTURAL HALL	2435
43960080	ANGLICAN CHURCH	312
43960103	ST BENARD MIZEKI SCHOOL	518

## WARD 1 comprises of a total of 3772 registered voters

## WARD 2 comprises of a total of 4407 registered voters

Voting District	Voting Station	Number of Voters
43960046	INDALENI HIGH SCHOOL	2828
43960079	HUBA SECONDARY SCHOOL	683
43960091	LUSAKA C HALL	896

## WARD 3 comprises of a total of 3496 registered voters

Voting District	Voting Station	Number of Voters
43772542	BAYNESFIELD ESTATE/RECREATION CLUB	600
43773510	HOPEWELL COMBINED PRIMARY SCHOOL	1904
43773521	R. PRESBYTERIAN CHURCH	498
43774599	THORNVILLE PRIMARY SCHOOL	494

## WARD 4 comprises of a total of 3604 registered voters

Voting District	Voting Station	Number of Voters
43772531	ARGOSY HALL	2482
43772654	ERNSIEDELN MISSION FARM SCHOOL	648
43772687	TEMPORARY VOTING STATION (PACKHOUSE)	304
43774702	NIGEL FARM OPEN SPACE	170

## WARD 5 comprises of a total of 4625 registered voters

Voting District	Voting Station	Number of Voters
43580011	MQOLOMBENI COMBINED PRIMARY SCHOOL	709
43580022	MBUTHISWENI COMBINED PRIMARY SCHOOL	480
43580033	MPOFANA COMBINED PRIMARY SCHOOL	530
43580044	MALIZAYO SCHOOL	478
43583249	VUMUKWENZA COMMUNITY HALL	405
43583261	MTHOMBOWOLWAZI SCHOOL	275
43584206	EZULWINI COMBINED SCHOOL	162
43584217	MANTSHOLWANE SCHOOL	266
43584228	MALIPHUME SCHOOL	292
43584318	DANGAZELA PRIMARY SCHOOL	228
43772665	GABANGOLWAZI SCHOOL	400
43774409	THUTHUKISA SCHOOL	400

Voting District	Voting Station	Number of Voters
43771945	MASANGAZANA COMBINED SCHOOL	155
43772609	GENGESHE C HALL	381
43772676	PHATHENI COMBINED PRIMARY SCHOOL	1328
43772698	ROSSETTENSTEIN FARM SCHOOL	279
43774397	LINWOOD SCHOOL	572
43774601	EMOYENI PRIMARY SCHOOL	216
43960035	SIMOZOMENI SCHOOL	931

#### WARD 6 comprises of a total of 3862 registered voters

#### WARD 7 comprises of a total of 4529 registered voters

Voting District	Voting Station	Number of Voters
43960013	GAGISA PRIMARY SCHOOL	1877
43960057	MAGODA SCHOOL	1454
43960068	NDABAKHONA SCHOOL	1198

Important: This Schedule contains the total number of registered voters on the municipality's segment of the national common voters' roll on 12 February 2009 as provided for in Government Notice No. 750 published in Government Gazette No. 32407 of 15 July 2009. The voting district numbers, the voting district boundaries, voting stations, and the number of voters may change after the registration of voters for the 2011 local elections.

#### FORM MDB5

#### WARD DELIMITATION

# OBJECTION IN TERMS OF ITEM 5(2) OF SCHEDULE 1 TO THE LOCAL GOVERNMENT: MUNICIPAL STRUCTURES ACT, 1998

Name of municipality:	Code:
Name of aggrieved person/institution:	
Contact person in case of an institution:	
Address:	
Tel. number:	Cell number:
Email address:	

I hereby object to the delimitation of the boundaries of the following wards:

WARD NUMBER	REASON/MOTIVATION

I request the Municipal Demarcation Board to consider the following alternative proposals:

Ward number	The ward should comprise of the following voting districts (Provide voting district number and the number of voters in brackets e.g. VD1123456(1500)+VD345678(2500)=4000)	Motivation

I confirm that:

- each cluster of voting districts form a contiguous ward;
- the number of voters in each ward fall within the minimum and maximum of voters allowed per ward;
- the proposed ward boundaries comply, in general, with the criteria.

#### SIGNATURE

NAME AND SURNAME

6

## 17 Junie 2010

#### No. 47

## MUNISIPALE AFBAKENINGSRAAD AFBAKENING VAN MUNISIPALE WYKE INGEVOLGE DIE WET OP PLAASLIKE REGERING: MUNISIPALE STRUKTURE, 1998

#### Munisipaliteit : Richmond Plaaslike Munisipaliteit (KZN227)

Ingevolge Item 5(1) van Bylae 1 van die Wet op Plaaslike Regering: Munisipale Strukture,1998 (Wet No. 117 van 1998) ("die Wet") publiseer die Munisipale Afbakeningsraad hiermee sy afbakening van wyke vir die bogenaamde munisipaliteit. Besonderhede van die afbakening is vervat in die Bylae.

Ingevolge Item 5(2) van Bylae 1 van die Wet, kan enige persoon wat gegrief is deur 'n afbakening binne 14 dae na publikasie van hierdie kennisgewing skriftelike besware voorlê aan:

Die Munisipale Afbakeningsraad Privaatsak X28

## Hatfield

0028

Faks: 012-3422480

E-pos: robert@demarcation.org.za

Die aangehegte vorm MDB5 moet asseblief gebruik word om beswaar aan te teken. Die vorm is ook beskikbaar op www.demarcation.org.za

## LANDIWE MAHLANGU VOORSITTER: MUNISIPALE AFBAKENINGSRAAD

### BYLAE

Ingevolge Artikel 18(3) van die Wet op Plaaslike Regering: Munisipale Strukture, 1998 (Wet 117 van 1998) het die LUR vir plaaslike regering bepaal dat die munisipale raad bestaan uit 14 raadslede.

Na oorlegpleging met die Onafhanklike Verkiesingskommissie het die Munisipale Afbakeningsraad die munisipaliteit in 7 wyke afgebaken ingevolge Bylae 1 van die Wet.

Die getal geregistreerde kiesers in elke wyk, wyk nie meer as vyftien persent van die norm af nie. Die norm is bepaal deur die getal geregistreerde kiesers op die munisipale segment van die nasionale gemeenskaplike kieserslys, naamlik 28295 kiesers op 12 Februarie 2009, deur die getal wyke in die munisipaliteit te deel.

'n Oorsigkaart van die munisipale grens met die grense van die wyke binne die munisipale grens, en 'n kaart van elke wyk, is aangeheg. Ingeval van 'n verskil tussen 'n kaart en hierdie bylae, sal die kaart geld.

Die wyknommers, die stemdistrikte en stemlokale in elke wyk, en die getal kiesers is as volg:

Stemdistrik	Stemlokaal	Getal kiesers
43770045	HARCOURT COMMUNITY HALL	507
43960024	AGRICULTURAL HALL	2435
43960080	ANGLICAN CHURCH	312
43960103	ST BENARD MIZEKI SCHOOL	518

## WYK 1 het 3772 kiesers

## WYK 2 het 4407 kiesers

Stemdistrik	Stemlokaal	Getal kiesers
43960046	INDALENI HIGH SCHOOL	2828
43960079	HUBA SECONDARY SCHOOL	683
43960091	LUSAKA C HALL	896

## WYK 3 het 3496 kiesers

Stemdistrik	Stemlokaal	Getal kiesers
43772542	BAYNESFIELD ESTATE/RECREATION CLUB	600
43773510	HOPEWELL COMBINED PRIMARY SCHOOL	1904
43773521	R. PRESBYTERIAN CHURCH	498
43774599	THORNVILLE PRIMARY SCHOOL	494

## WYK 4 het 3604 kiesers

Stemdistrik	Stemlokaal	Getal kiesers
43772531	ARGOSY HALL	2482
43772654	ERNSIEDELN MISSION FARM SCHOOL	648
43772687	TEMPORARY VOTING STATION (PACKHOUSE)	304
43774702	NIGEL FARM OPEN SPACE	170

## WYK 5 het 4625 kiesers

Stemdistrik	Stemlokaal	Getal kiesers
43580011	MQOLOMBENI COMBINED PRIMARY SCHOOL	709
43580022	MBUTHISWENI COMBINED PRIMARY SCHOOL	480
43580033	MPOFANA COMBINED PRIMARY SCHOOL	530
43580044	MALIZAYO SCHOOL	478
43583249	VUMUKWENZA COMMUNITY HALL	405
43583261	MTHOMBOWOLWAZI SCHOOL	275
43584206	EZULWINI COMBINED SCHOOL	162
43584217	MANTSHOLWANE SCHOOL	266
43584228	MALIPHUME SCHOOL	292
43584318	DANGAZELA PRIMARY SCHOOL	228
43772665	GABANGOLWAZI SCHOOL	400
43774409	THUTHUKISA SCHOOL	400

Stemdistrik	Stemlokaal	Getal kiesers
43771945	MASANGAZANA COMBINED SCHOOL	155
43772609	GENGESHE C HALL	381
43772676	PHATHENI COMBINED PRIMARY SCHOOL	1328
43772698	ROSSETTENSTEIN FARM SCHOOL	279
43774397	LINWOOD SCHOOL	572
43774601	EMOYENI PRIMARY SCHOOL	216
43960035	SIMOZOMENI SCHOOL	931

## WYK 6 het 3862 kiesers

## WYK 7 het 4529 kiesers

Stemdistrik	Stemlokaal	Getal kiesers
43960013	GAGISA PRIMARY SCHOOL	1877
43960057	MAGODA SCHOOL	1454
43960068	NDABAKHONA SCHOOL	1198

Belangrik: Hierdie Bylae bevat die totale getal geregistreerde kiesers op die munisipaliteit se segment van die nasionale gemeenskaplike kieserslys op 12 Februarie 2009, waarvoor voorsiening gemaak is in Goewermentskennisgewing No. 750 gepubliseer in Staatskoerant No. 32407 van 15 Julie 2009. Die stemdistriknommers, die grense van die stemdistrikte, die stemlokale, en die getal kiesers mag verander na die registrasie van kiesers vir die 2011 plaaslike verkiesings.

#### VORM MDB5

#### WYKSAFBAKENING

#### BESWAAR INGEVOLGE ITEM 5(2) VAN BYLAE 1 VAN DIE WET OP PLAASLIKE REGERING: MUNISIPALE STRUKTURE, 1998

Naam van Munisipaliteit:	Code:
Naam van beswaarde persoon/instelling:	
Kontak persoon in geval van 'n instelling:	
Adres:	
Tel. nommer:	. Selfoonnommer:
E-pos adres:	

Hiermee teken ek beswaar aan teen die afbakening van die grense van die volgende wyke:

WYK NOMMER	REDE/MOTIVERING	

Ek versoek die Munisipale Afbakeningsraad om die volgende alternatiewe voorstelle te oorweeg:

Wyk nommer	Die wyk moet bestaan uit die volgende stemdistrikte: (Voorsien die stemdistriknommer en die getal geregistreerde kiesers as volg VD1123456(1500)+VD345678(2500)=4000)	Motivering

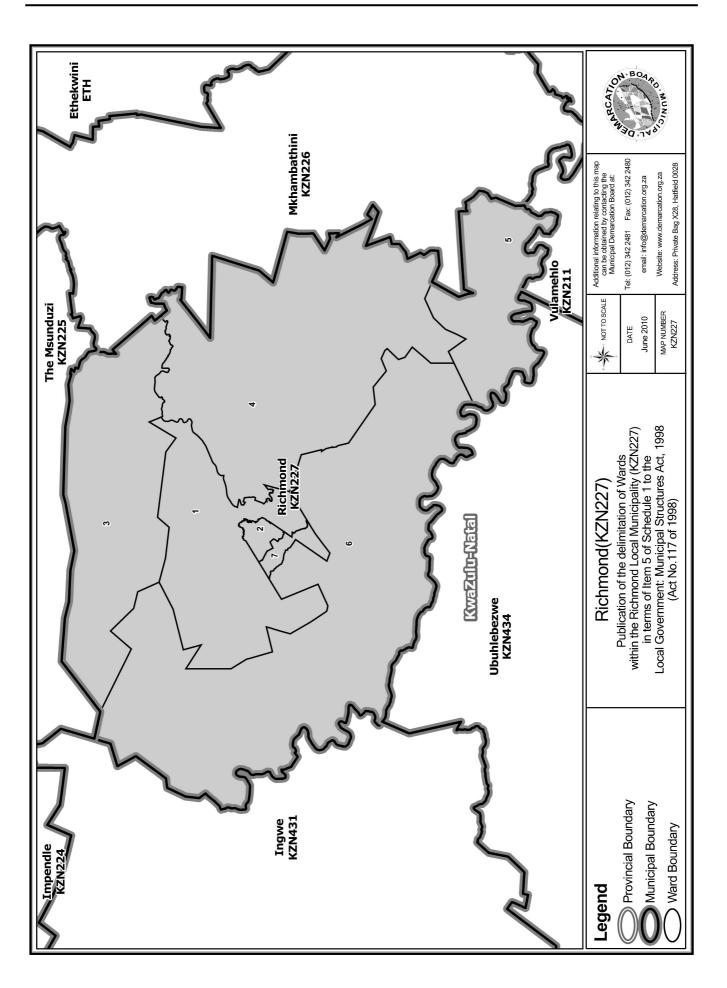
Ek bevestig dat:

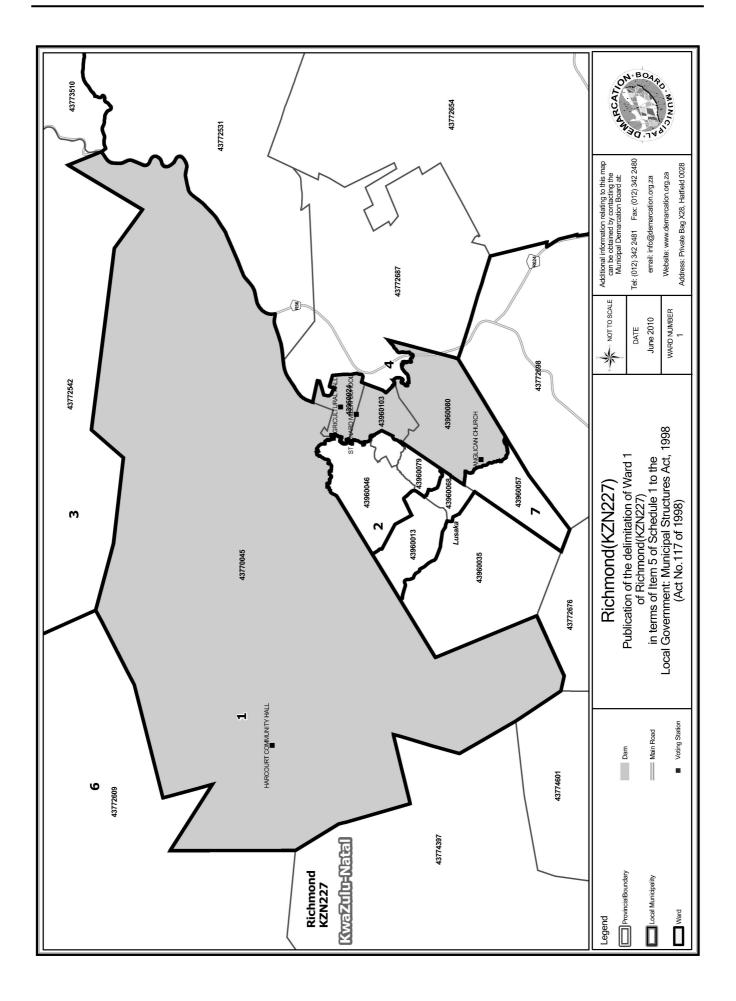
- die saamgevoegde stemdistrikte vorm 'n aaneenlopende wyk;
- die getal kiesers in elke wyk is binne die minimum en maksimum getal wat per wyk toegelaat word;
- die voorgestelde wyke voldoen in die algemeen aan die kriteria.

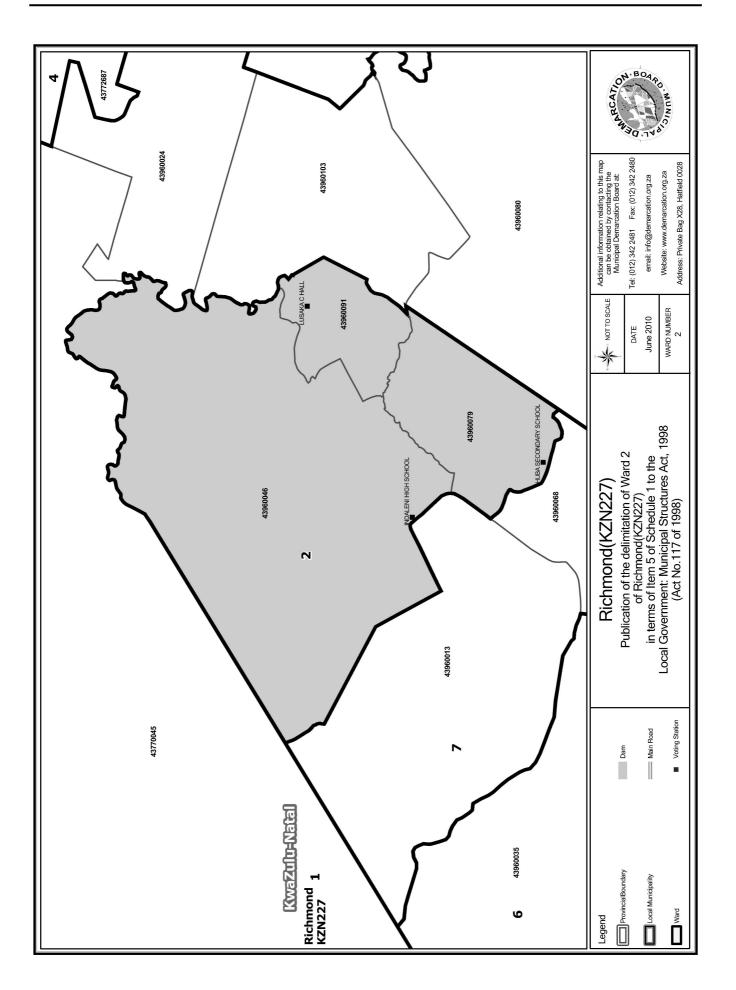
HANDTEKENING

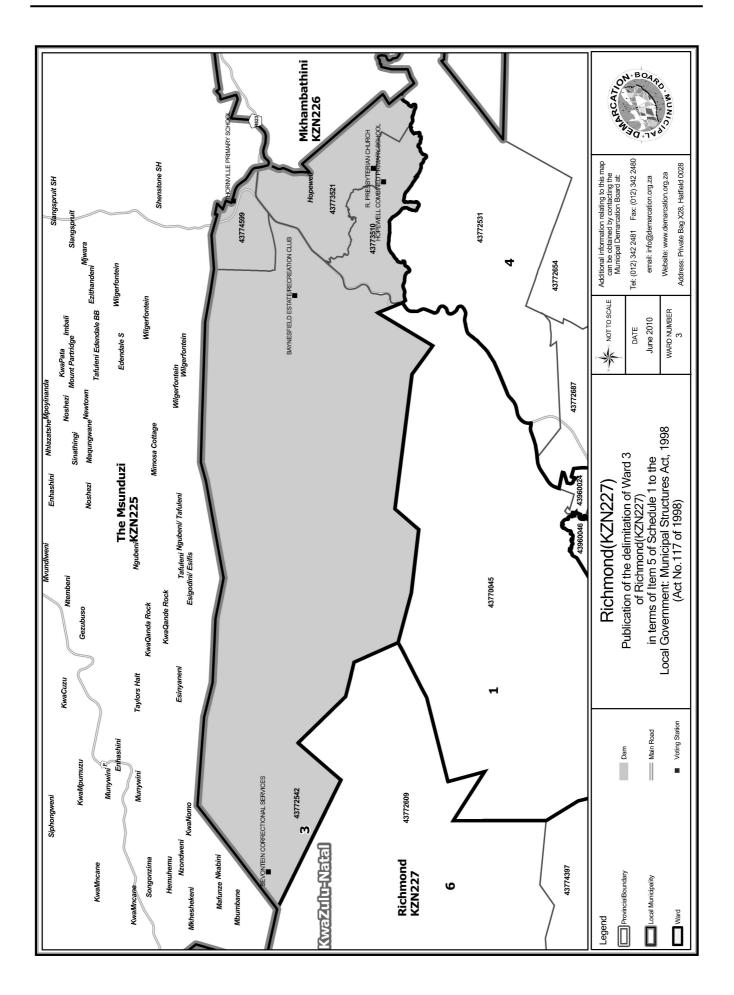
NAAM EN VAN

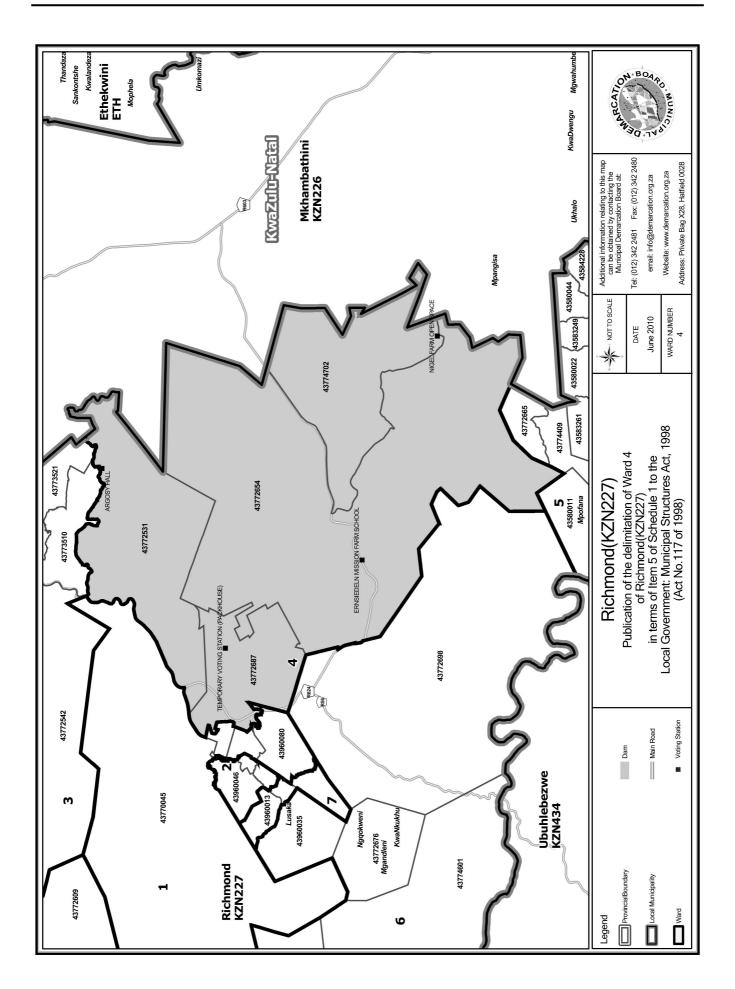
DATUM

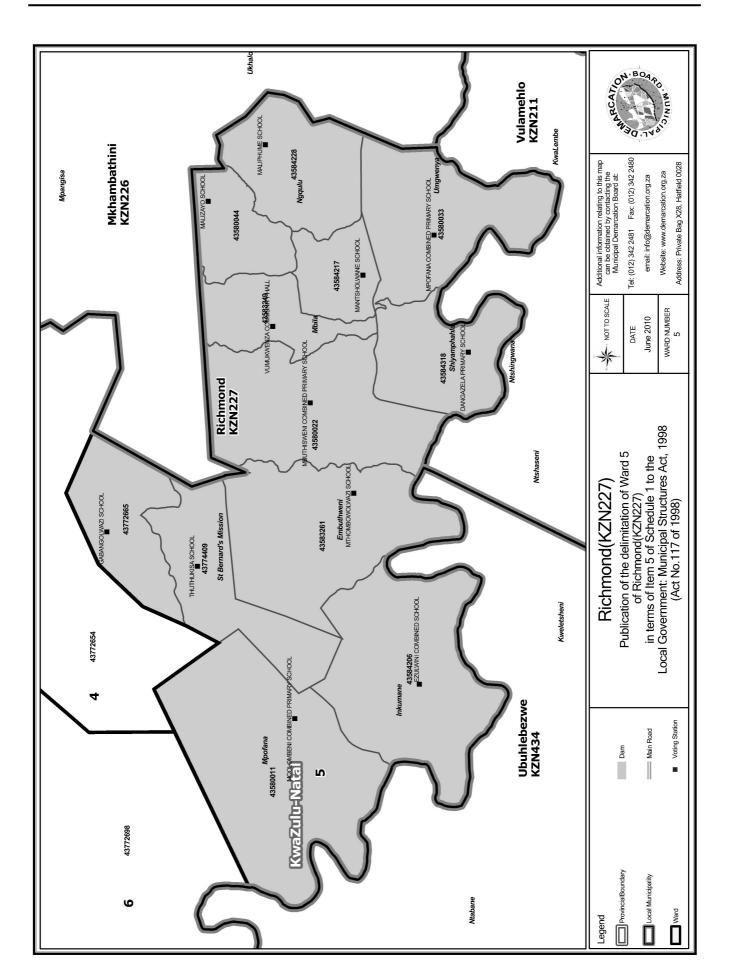


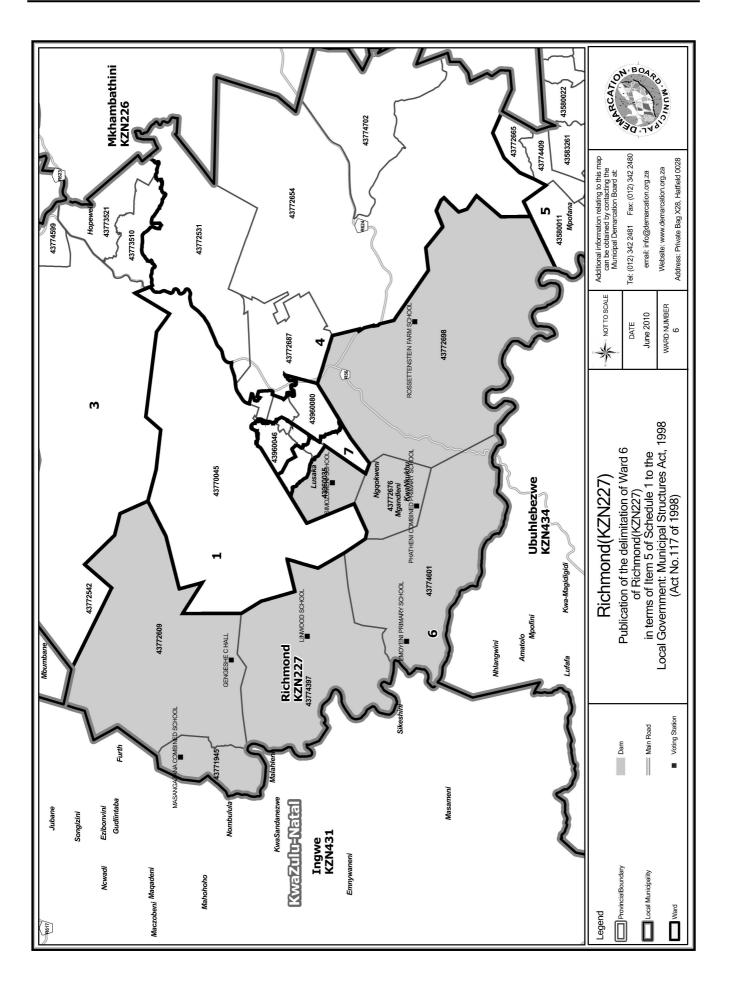


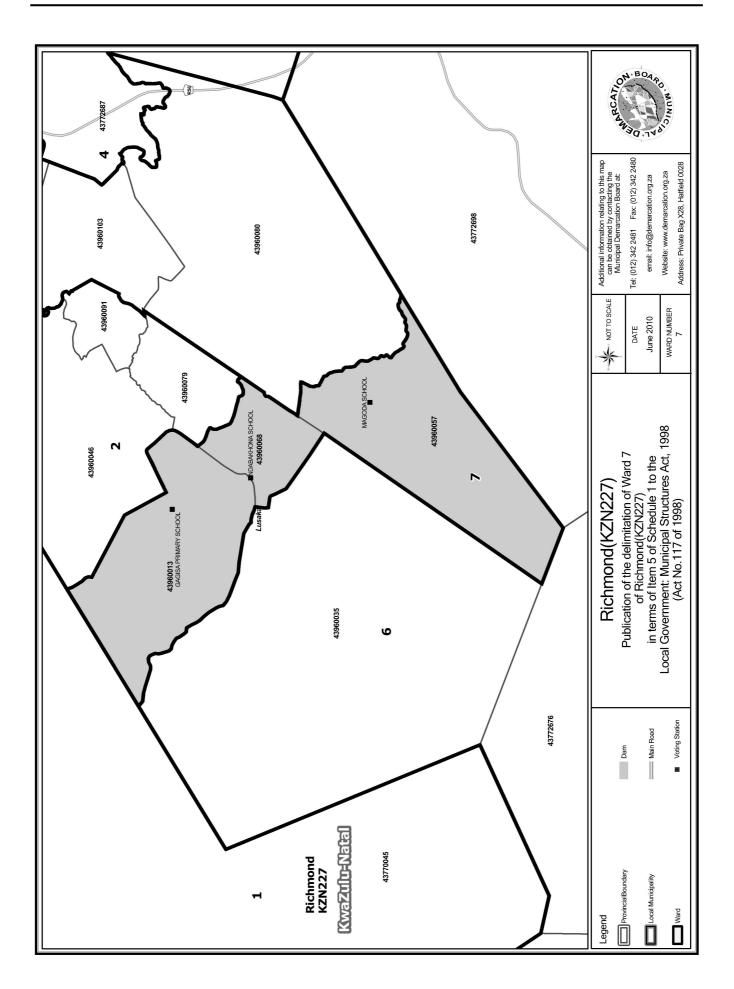












Printed by and obtainable from the Government Printer, Bosman Street, Private Bag X85, Pretoria, 0001 Publications: Tel: (012) 334-4508, 334-4509, 334-4510