

KwaZulu-Natal Province KwaZulu-Natal Provinsie

ISIFUNDAZWE SAKWAZULU-NATALI

## Provincial Gazette • Provinsiale Koerant • Igazethi Yesifundazwe

GAZETTE EXTRAORDINARY — BUITENGEWONE KOERANT — IGAZETHI EYISIPESHELI


(Registered at the post office as a newspaper) • (As 'n nuusblad by die poskantoor geregistreer) (Irejistiwee njengephephandaba eposihhovisi)

#### PIETERMARITZBURG

Vol. 10

14 APRIL 2016 14 APRIL 2016 14 KUMBASA 2016 No. 1655

PART1 OF 2



# Government Printing Works Notice submission deadlines

Government Printing Works has over the last few months implemented rules for completing and submitting the electronic Adobe Forms when you, the customer, submit your notice request.

In line with these business rules, GPW has revised the notice submission deadlines for all gazettes. Please refer to the GPW website <u>www.gpwonline.co.za</u> to familiarise yourself with the new deadlines.

## CANCELLATIONS

Cancellation of notice submissions are accepted by GPW according to the deadlines stated in the table above. Non-compliance to these deadlines will result in your request being failed. **Please pay special attention to the different deadlines for each gazette**.

#### Please note that any notices cancelled after the cancellation deadline will be published and charged at full cost.

Requests for cancellation must be sent by the original sender of the notice and must accompanied by the relevant notice reference number (N-) in the email body.

## AMENOMENTS TO NOTICES n



With effect from 01 October, GPW will not longer accept amendments to notices. The cancellation process will need to be followed and a new notice submitted thereafter for the next available publication date.

# CUSTOMER INQURIES

Many of our customers request immediate feedback/confirmation of notice placement in the gazette from our Contact Centre once they have submitted their notice – While GPW deems it one of their highest priorities and responsibilities to provide customers with this requested feedback and the best service at all times, we are only able to do so once we have started processing your notice submission.

GPW has a <u>2-working day turnaround time for processing notices</u> received according to the business rules and deadline submissions.

Please keep this in mind when making inquiries about your notice submission at the Contact Centre.

# PROOF OF PAYMENTS REMINDER

GPW reminds you that all notice submissions **MUST** be submitted with an accompanying proof of payment (PoP) or purchase order (PO). If any PoP's or PO's are received without a notice submission, it will be failed and your notice will not be processed.

When submitting your notice request to <u>submit.egazette@gpw.gov.za</u>, please ensure that a purchase order (GPW Account customer) or proof of payment (non-GPW Account customer) is included with your notice submission. All documentation relating to the notice submission must be in a single email.

A reminder that documents must be attached separately in your email to GPW. (In other words, your email should have an Adobe Form plus proof of payment/purchase order – 2 separate attachments – where notice content is applicable, it should also be a 3rd separate attachment).

### REMINDER OF THE GPW BUSINESS RULES

- □ Single notice, single email with proof of payment or purchase order.
- All documents must be attached separately in your email to GPW.
- □ 1 notice = 1 form, i.e. each notice must be on a separate form
- Please submit your notice **ONLY ONCE.**
- Requests for information, quotations and inquiries must be sent to the Contact Centre **ONLY**.
- The notice information that you send us on the form is what we publish. Please do not put any instructions in the email body.
   government



epartment:	
overnment Printing Works	
EPUBLIC OF SOUTH AFRICA	

rinting





This gazette is also available free online at www.gpwonline.co.za

#### CONTENTS

		Gazette	Page
		No.	No.
11	Road Carrier Permits: KwaZulu-Natal	1655	4

		<b>transport</b> Department: Transport		GAZETTE LGKZNG75-2016-
4	And and a state	Province of KwaZulu-Natal		MAR REGION: ALL
1)	Application	Number: APP0046488	2)	Gazette Number: LGKZNG75-2016-MAR
3)	Applicant: N ID NO. 7608 Association		4)	Applicant Address: PO BOX 37660 ESIKHAWINI 3887
5)		ence Holder: NOT APPLICABLE APPLICABLE	6)	Existing Licence Holder Address: NOT APPLICABLE
7)	Type of app	lication: NEW OPERATING LICENCE	8)	Operating Licence Number: NOT AVAILABLE
9)		: NOT AVAILABLE	10)	1 x 0 (SEATED) + 0 (STANDING)
<u> </u>	Region: UTH			
12.1	12.1 ROUTE 1. ESIKHAWINI TO RICHARDSBAY Depart Esikhawini Taxi Rank, turn left into Mthomboni Road, right into Mdlebe Mpuma (east), into Meloni (P106) carry straight down the B10 (P106), past Madlankala, turn right into R34 (John Ross Parkway), turn left West Central Arterial carry straight into Bullion Boulevard, then turn left into Taxi City Rank Richardsbay, return along the same route			it into R34 (John Ross Parkway), turn left West
12.2	<ul> <li>ROUTE 2. "         ESIKHAWINI TO RICHARDSBAY via Alton Depart Esikhawini Rank, left into Mthomboni Road, right into Mdlebe Mpuma (east), into Meloni (P106), carry straight down the B10 (P106), past Madlankala, turn right into R34 (John Ross Parkway), turn right into Alumina Allee, 100 metres away from the road, off loading at bus stop (Maringini), return back straight across Alumina Allee, off loading at Amalgamated, Engine Garage, Ikhwezi deport Bell, Shell Garage, ZCBF, Dollar Drive, turn right and left into Bullion Boulevard and turn left into Taxi Rank Richardsbay, and return along the same route     </li> </ul>			
12.3	2.3 "ROUTE 3. " ESIKHAWINI TO EMPANGENI RAIL Depart Esikhawini Rank, turn left into Mthomboni Road, carry straight into D1567, turn right into N2 (freeway), turn left into R34 (John Ross Parkway), straight into Tanner Road, off loading at Kentucky, Post Office, Emric Motors and turn left into B Rank, off loading then turn into Main Road, turn left and right Grantham Highway, back into R34, turn right into Maxwell Street, then left into Lot 63 Taxi Rank, turn right into N2 (Ngoya x Roads) straight to Empangni Circle, left into Tanner Road, then right into B-Rank, turn right into Tanner Road, turn left into R34, right into Maxwell Street, left into Lot 63, taxi rank Empangeni and return along the same route			
12.4	2.4 ROUTE 4. ESIKHAWINI TO EMPANGENI LOT 63 Depart Esikhawini Rank, turn left into Mthomboni Road, straight into D1567, turn right into N2, left into R34 (John Ross Parkway), straight into Main Road, off loading at Speedy, turn left into President Swart Avenue, off loading at Central Park, Total Garage, turn right into Maxwell Street, then left into Lot 63 Taxi Rank Empangeni and return along the same route			
12.5	<ul> <li>2.5 ROUTE 5. ESIKHAWINI (MPEMBENI) TO RICHARDSBAY Depart Esikhawini Taxi Rank, turn right into Mthomboni Road, carry straight across Mdlebe Mpuma robots along D887 to Mpembeni (Lexon tea room), turn back along D887, straight down the B10 (P106), past Madlankala, turn right into R34 (John Ross Parkway), turn left into West Central Arterial, carry straight to Bullion Boulevard, then left into Taxi City Rank Richardsbay, along the same route</li> </ul>			

	transport         Department:         Transport         Province of KwaZulu-Natal	GAZETTE LGKZNG75-2016- MAR REGION: ALL	
12.6	ROUTE 6. ESIKHAWINI (PORT DUNFORD) TO EMPANGENI Depart Esikhawini Rank to Port Dunford, along D537 to kwaMoli tea room and tur D1597, straight to Masongo X Roads, turn left into Mdlebe Mpuma, right into Mele the B10 (P106), past Madlankal, turn left into R34 (John Ross Parkway), turn left Kentucky, Post Office, Emric Motors, left into B-Rank, back into Main Road, left a turn right into Maxwell Street, then left into Lot 63 Taxi Rank Empangni, and retur	oni (P106), carry straight down into Tanner Road, offloading at nd right into Grantam Highway,	
12.7	ROUTE 7. ESIKHAWINI TO DURBAN Depart Esikhawini Rank, carry straight into D1567, turn left into N2 Freeway, carr Argyle Road, turn left into Umgeni Road, turn right into Leopold Street, off loading straight to Market Street, off loading at Berea New Market Durban, return along th	at Durban Station, carry	
12.8			

	transport         Department:         Transport         Province of KwaZulu-Natal		GAZETTE LGKZNG75-2016- MAR REGION: ALL
1)	Application Number: APP0046501	2)	Gazette Number: LGKZNG75-2016-MAR
3)	Applicant: JD DUMA ID NO. 6509075676084 Association: SIZWE TRANSPORT ASSOCIATION (LADYSMITH)	4)	Applicant Address: NO. 2058 JABULAN1 P.O BOX KWA-XUMA SOWETO 1868
5)	Existing Licence Holder: NOT APPLICABLE ID NO. NOT APPLICABLE	6)	Existing Licence Holder Address: NOT APPLICABLE
7)	Type of application: NEW OPERATING LICENCE	8)	Operating Licence Number: NOT AVAILABLE
9)	Vehicle Type: NOT AVAILABLE	10)	1 x 0 (SEATED) + 0 (STANDING)
11)	Region: UTHUKELA		
12.1	ROUTE 1LADYSMITH TO JOHANNESBURGFrom Ladysmith,Alexandra Street,via Forbes Street,Queen Street,Lyell Street,King Street,Port Street,R103 to N3,via Harrismith,Warden,Villiers,Heidelberg,drop at Vosloorus to Johannesburg,via M2 West to Harrow Road,Commissioner Street,Rissik Street to Park City Where drop and returned to the same route back to Ladysmith.		

		<b>transport</b> Department: Transport Province of KwaZulu-Natal		GAZETTE LGKZNG75-2016- MAR REGION: ALL
1)	Application N	Number: APP0046502	2)	Gazette Number: LGKZNG75-2016-MAR
3)	Applicant: NI ID NO. 67102	L GWABAVU 01005087 UMZIMKULU UNCEDO SERVICE TAXI	4)	Applicant Address: PO BOX 922 UMZIMKHULU KWA ZULU NATAL 3297
5)	Existing Lice ID NO. 65092	ence Holder: S L GWABAVU 85806083	6)	Existing Licence Holder Address: BOX 189 UMZIMKULU UMZIMKULU KWA-ZULU NATAL 2500
7)	OPERATING		8)	Operating Licence Number: LKNKZN0128653
9)		: NOT AVAILABLE	10)	1 x 15 (SEATED) + 0 (STANDING)
11) 12.1	Region: SISC	DNKE		
	DEPARTURE: UMZIMKULU (RIVERSIDE)TO DESTINATION:IXOPO From Umzimkulu Rivers Taxi Rank join T8 Road proceed and pass Malenge Saw Mill proceed and cross Ngwangwane Bridge proceed and pass Sonyongwana High School proceed and cross umzimkulu Bridge proceed and pass Mondi proceed and pass Creighton proceed and pass Mealies factory join R612 proceed and pass Treated Timber proceed and pass Eskom proceed Clover SA proceed and turn right join Margaret Road and turn left to Ixopo Taxi rank and return on the same route.NB:THERE ARE PICK-UPS AND DROP-OFFS ALONG THE WAY.			
12.2	2 ROUTE 8 DEPARTURE FROM RIVERSIDE TO DESTINATION HARDING from Umzimkulu (Riverside) Taxi Rank proceed and pass Nyanisweni location cross railway Line proceed and pass Sidikideni Location, proceed and pass Egiton Location, proceed and pass Ntsikeni proceed Malenge Bridge proceed and pass bawinile store proceed and pass Bhishobhi Tribal Authority proceed and pass Zama Store and cross Marhewini Bridge proceed and pass Nomarhanjana Location proceed and pass makangala Location,Dontsu Mlenzana proceed turn left to Singisi Forest Product pass Mphurhu Plantation ,Ngunjini,njunga,Sekelan Ncambele Kwamadlathu farm,Redsdale Location,Kwafile Location Langewaght Plantation proceed to Ngqumarheni Juction turn left join R56 proceed and pass Molantsimbi Forest and then pass Engele Forest and pass magalela Service Station turn right join N2 proceed and pass forest Plantation and pass guy SawMill proceed and pass Weza Junction proceed and turn right join Murchison proceed and cross Stop Street,cross Musgrave street proceed and turn left join Fielf Street to Harding Taxi Rank and return on the same route.NB:THERE ARE PICK UPS AND DROP OFFS ALONG THE WAY.			
12.3	3 ROUTE 10 DEPARTURE FROM UMZIMKULU:RIVERSIDE TO DESTINATION:JOHANNESBURG From Umzimkhulu Riverside Taxi Rank pass Creighton join R612 turn left proceed Donybrook turn right join R617 pass Bulwer proceed turn left join N3 pass mooi River pass Tugela Toll Plaza proceed pass Vanreneen,Mentrose Harrismith,Warden,Villiers plaza proceed and pass Grootvlei proceed and pass Dehoek Toll Plaza Heidenurg turn left to Volsorus Taxi rank.there are drop-offs proceed and join n3 proceed and turn left join M2 turn left to Citydeep.there are drop-offs proceed join Harrow road through Commissioner Street proceed and turn right join rissik street proceed turn right join Devilliers Street,Trumph Street turn right to (West gate) Selby,martin street.there are drop-offs proceed and turn left join Mtemi Piliso street proceed and join Bree street.There are drop-offs proceed turn left join rissik Street proceed turn right join Devilliers Street turn left join Vanderers Street proceed and turn left join Vanderers Street			
12.4	ROUTE 12 DEPARTURE FROM:UMZIMKULU TO DESTINATION:UMTATA From Umzimkulu Taxi rank turn right join R56 pass Clydesdale Location proceed and pass Ibisi Location proceed and pass Rietvlei Location and Hospital proceed and turn left join N2 pass Mt Ayliff pass M.T. Frere.There are drop offs,pass Qumbu .there are drop offs proceed and pass Tsolo Branch proceed pass North Crest Cross Umtata Bridge proceed and turn right join Eagle Street to Umtata Main Taxi rank and return on the same route.			



### transport

Department: Transport **Province of KwaZulu-Natal** 



**REGION: ALL** 

#### 12.5 ROUTE 22

DEPARTURE FROM:UMZIMKULU TO DESTINATION:JOHANNESBURG From Umzimkulu Taxi Rank turn left join R56 pass ixopo proceed and Richmond proceed and join Alexander Road turn left left and join Chief Albert Luthuli Street proceed join Howick Road join N3proceed join Howick Road join N3 proceed and pass Howick,Mooi River proceed and pass Tugela Plaza proceedf and pass Vanreneen proceed and pass Mentrose proceed join N5 turn right to Harrismith Taxi Rank,there are drop-offs proceed join N3 to Warden proceed and pass Villiers Joll Plaza proceed and pass Hildelburg proceed and turn left to Volsrorus Taxi Rank There are drop-offs and join N3 proceed and turn left join M2 turn left to Citydeep. there are drop-offs proceed joinharrow Road through Commisioner street proceed and turn right join Rissik Street proceed turn right join Devilliers Street,Trumph Street turn right to (West gate) Selby,Martin street.there are drop-offs proceed and turn left join Mtemi Piliso Street proceed and join Bree Street there are drop-offs proceed turn left join Rissik Street proceed turn right join Devilliers Street turn left join Wanderers Street proceed and turn left to Johannesburg Park City Taxi Rank and return on the same route.

	<b>transport</b> Department:         Transport         Province of KwaZulu-Natal		GAZETTE LGKZNG77-2016- MAR REGION: ALL
1)	Application Number: APP0045293	2)	Gazette Number: LGKZNG77-2016-MAR
3)	Applicant: ZBR NGOBESE ID NO. 7902031142086 Association: NQUTHU DISTRICT PIONEERS TAXI ASSOC.	4)	Applicant Address: P O BOX 436 NQUTHU KWA-ZULU NATAL 3135
5)	Existing Licence Holder: CB NGOBESE ID NO. 7801155392081	6)	Existing Licence Holder Address: P.O. BOX 228 NQUTHU KWAZULU-NATAL KWA-ZULU NATAL 3135
7)	Type of application: RENEWAL AND DECEASED TRANSFER	8)	Operating Licence Number: LKNKZN0121542
9)	Vehicle Type: MINIBUS	10)	1 x 14 (SEATED) + 0 (STANDING)
11) 12.1	Region: UMZINYATHI		
	FROM NQUTHU TO JOHHANNESBURG FROM NQUTHU TAXI RANK R66 PROCEED TO MNYANDU CROSSING TURN LEFT TO R33/R68 BYPASS DUNDEE ALONG VICTORIA STREET,INTO KAREL LANDMAN,JOINING R68,RIGHT INTO AND LONG N11,BY PASS NEWCASTLE AND PROCEEDING THROUGH VOLKRUST ALONG JOUBERT STREET INTO DAN PIENAAR STREET (R543) INTO AND ALONG r23 TO \$TANDERTON,PASSING THROUGH STANDERTON,ALONG BOTHA STREET,LOMBARD STREET,KROG STREET INTO R23 BY PASSING GREYLINGSTAD AND BALFOUR TOWARDS HEIDELBERG,TURN RIGHT INTO N3,PROCEED DIRECT TO VOSLOORUS TAXI RANK AND PROCEED INTO AND ALONG N17 TO GERMISTON TAXI RANK,OFF LOADING ONLY AND PROCEED DIRECT TO M2 INTO AND ALONG N12,PEASE ROAD TO BARA CITY TAXI RANK AND RETURN TO NQUTHU ALONG THE FORWARD ROUTE IN REVERSE.		
12.2	ALTERNATIVE ROUTE	assing Utre	cht,right into N11 and Proceed as in Route 1 above
12.3			
12.4	FROM NQUTHU TO EMPANGENI From Nquthu Taxi Rank along the same route as in	3above,up direct to E	o to Nkwalini along R66 at Kwalini turn left into and mpangeni Taxi Rank and return the forward route in

	<b>transport</b> Department:         Transport         Province of KwaZulu-Natal	GAZETTE LGKZNG77-2016- MAR REGION: ALL
12.5	ROUTE 29 FROM NQUTHU TO DUNDEE From Nquthu Taxi Rank,into P36/2 into R68,left into R33 into Victoria Street,right i Taxi rank and return to Nquthu along the forward route in reverse.	into Smith Street into Dundee
	<ul> <li>CONDITIONS/RESTRICTIONS</li> <li>1. The picking up and setting down of passengers on this route must be conducted strictly and in accondance with agreement between Nquthu Taxi Association and Dundee Taxi Association dated 2006.01.03.</li> <li>2. The route may only be allocated to those members and vehicle for which specifically application have been made and approved by the Board.</li> </ul>	
12.6	ROUTE 9 FROM NQUTHU TO NONDWENI From Nquthu Taxi rank to Nondweni Taxi Rank along Main Road (P36-2 and retur reverse.(picking up and setting down passengers en route.	rn along the forward route in
12.7	ROUTE 27 FROM NONDWENI TO VRYHEID From Nondweni into along P63-2,left into R48(P59-4) and proceed to Mondlo - Vr R17, turn left into R34 and proceed into and along East Street,left into Church Street	
12.8	Taxi Rank and return along forward route in reserve.         ROUTE 30         FROM NQUTHU TO ULUNDI         From Nquthu Taxi Rank to Ulundi Taxi Rank proceed along R68 to Babanango alo         P432 down to a T-Junction from Vryheid to Melmoth (R34) right into and R34,left i	
12.9	Taxi Rank and return with some passengers along the forward route in reserve.         ROUTE 31.         FROM NQUTHU TO LADYSMITH         From Nquthu Taxi Rank,into and along P36/1 (R68),left into R33 to Dundee,passin         Victoria Street,into Karel Landman Street,joining R68 and proceed along R68,byp.         N11-2 to Ladysmith.At the first Robot,turn left into Illing Road,and proceeds to Illin along the forwards route in reverse.         CONDITIONS/RESTRICTIONS         No picking up setting down of passengers enroute between Nquthu and Ladysmith	assing Glencoe.left into along Ig Road Taxi Rank and return
12.10	ROUTE 32 FROM NQUTHU TO PIETERMARITZBURG From Nquthu Taxi Rank proceed as per route 31 to Ladysmith. Upon entering lad via which becomes R33/R68 via Glencoe R1ysmith turn left at the first traffic light becoming P544,into R103 bypassing Colenso into N3 and proceed direct to Pieter Pietermaritzburg left into the church street offramp,right into Church Street and pro rank off Church Street and return along the forward route in reverse.	to Pietermaritzburg via Dundee into and along R44 into P325 rmaritzburg.Entering
12.11	ROUTE 28 FROM NQUTHU TO QHUDENI From Nquthu Taxi Rank into and along R68 and and turn right into P16/3 to P32 I to Nguthu with along the foward route in reverse.	KwaBaloyi Qhudeni and return
12.12	ROUTE 16 FROM SIBONGILE L1993 SUB RANK TO R68	
	From Sibongile along L1993 into R68 and proceed into Nquthu Taxi rank and retu	m.

	<b>transport</b> Department:         Transport         Province of KwaZulu-Natal	GAZETTE LGKZNG77-2016- MAR REGION: ALL
12.13	ROUTE 17 FROM MABULULWANE TO NQUTHU From Mabululwane Sub Taxi Rank into and along D1297 into R68 and proce	eed to Nquthu Taxi rank and return.
12.14	ROUTE 5. FROM NQUTU TO NEWCASLE From Nquthu Taxi rank into and along into and along P54 to blood River,into proceed to Newcastle,into Allen Street at the last robot turn left and right to along the forward route in reverse.	
12.15	ROUTE 6. FROM NQUTHU TO EMONDLO From Nquthu to Emondlo Taxi rank along P54,turn off at Masondo Crossing dropping off en route and return along the forward route in reverse.	y which becomes R9 picking up and
12.16	ROUTE 7. FROM NQUTHU TO VRYHEID From Nquthu into and along P54,turn off at Masondo Crossing which becom Mondlo/Gobinsimbi which becomes r14 and proceed to juction of Vryheid ar R43 and proceed to Utrecht Street in Vryheid.at the first robot,turn right and return along the forward route in reverse. RESTRICTIONS: RESTRICTED FROM PICKING UP OR SETTING DOWN AT MONDLO EIT	nd Melmoth Roads which becomes short left Vryheid Taxi Rank and
12.17	ROUTE 10 FROM ZICOLE TO NQUTHU From KwaMbatha Trading Store into and along D1347,right into P54 and pro along the forward route in reverse.	oceed to Nquthu Taxi rank and return
12.18	ROUTE 11 FROM St.AUGUSTINE'S TO NQUTHU From Augustine's School into and along D1361,right into R68 and proceed t the forward route in reserve.	to Nquthu Taxi Rank and return along
12.19	ROUTE 12 FROM SILUTSHANA TO NQUTHU From Silutshana Sub rank into and along R68 to Nquthu Taxi rank and retur	rn along the forward route in reserve
12.20	ROUTE 13 FROM HLATHI DAM TO NQUTHU From Hlathi Dam Sub Rank into and along R68 to Nquthu Taxi rank and ret	urn along the forward route in reserve.
12.21	ROUTE 14 FROM ISANDLWANA TO NQUTHU From Isandlwana Sub Rank into and along P58,turn left into R68 and proce along the forward route in reverse.	ed to Nquthu Taxi rank and return
12.22	ROUTE 8. FROM NQUTHU TO NKANDLA From Nquthu Taxi Rank into and along R68 to Fortlouis,into and along P50- return along the forward route in reverse.	-3 straight to Nkandla Taxi Rank and

	transport         Department:         Transport         Province of KwaZulu-Natal	GAZETTE LGKZNG77-2016- MAR REGION: ALL	
12.23	ROUTE 15 FROM NCEPHENI TO NQUTHU		
	From Ncepheni Sub Taxi rank into and along P58,turn into R68 and proceed to Nqu the forward route in reserve.	thu Taxi rank and return along	
12.24	ROUTE 17 FROM MABULULWANE TO NQUTHU From Mabululwane Sub Taxi Rank into and along D1297 into R68 and proceed to N	Iquthu Taxi Rank and return.	
12.25	ROUTE 18. From Hlazakazi to Nquthu From Hlazakazi Sub Taxi Rank into and along D1362, into R68 and proceed to Nqu	thu Taxi Rank and return.	
12.26	<ul> <li>ROUTE 19.</li> <li>From Mbokodweni to Nquthu</li> <li>From Mbokodwe to Nquthu into and along L1992, into R68 proceed to Nquthu Taxi Rank and return.</li> </ul>		
12.27	7 ROUTE 20. From Grace Sub Rank into and along P53 to Nquthu Taxi Rank and return.		
12.28	ROUTE 21. From Grace Sub Rank to Nzimande Mine, into and along P54, into R34, right into P Mine and return.	251 and proceed to Nzimande	
12.29	ROUTE 21. From Grace Sub Rank to Nzimande Mine, into and along P54, into R34, right into P Mine and return.	251 and proceed to Nzimande	
12.30	ROUTE 22. From Grace Sub Rank to Mondlo along P411 and return.		
12.31			
12.32			
12.33			
12.34	ROUTE 26. From Grace Sub Taxi Rank to Utrecht, into and along P54, into R34 (P41), and prod Utrecht Taxi Rank and return.	ceed to Utrecht, left into	

		<b>transport</b> Department: Transport Province of KwaZulu-Natal		GAZETTE LGKZNG77-2016- MAR REGION: ALL
12.35		0 DNS/RESTRICTIONS		
	1. Passer Bus Stops	gers may be picked up and / or set down only o 3.	lesignated Taxi Ranks or Tax	i Stops, which shall exclude
		inbound trip to Durban, Pietermaritzburg, Empa burg no passengers may be picked up enroute n rank.		
	3. On the	return trip to Nquthu, no passengers may be se	t down until reaching the Mag	gisterial District of Nquthu.
		r ranking on private property is not permitted wi n of the landlord, a copy of which must be supp		ing the operating licence
	Section 8	t having entered into an agreement with the oth 8 (2) (b) of Act 22 of 2000, picking up or setting uch agreement must be supplied to the Board.		
	6. At rank occupy th	s, whether on-street or off-street, only the taxis e rank, excess vehicles must hold elsewhere at	that can be accommodated ir designated holding arrears.	n the demarcated area may
		ermits or letters of authority must be produced v particular major towns and cities and in particu		
	8. The ve	nicle must be covered by motor vehicle insurance	ce as well as personal liability	vinsurance.
	allocated caused co	ocation of any route or portion of he route is sub in good faith and such route will be invalid shou onflict due to it having been approved based on i an error. In such instance the operating licence	Id it transpire that the route o incorrect or false information	r portion thereof will, or has supplied to the Board, or as
12.36	CHARTE FROM NO	R SERVICE QUTHU TAXI RANK TO POINT WITHIN THE P DOWN OF PASSENGERS EN ROUTE.	ROVINCE OF KZN ONLY. N	IO PICKING UP OR

		<b>transport</b> Department: Transport Province of KwaZulu-Natal		GAZETTE LGKZNG77-2016- MAR REGION: ALL
1)	Application I	Number: APP0046222	2)	Gazette Number: LGKZNG77-2016-MAR
3)	Applicant: S <sup>-</sup> ID NO. 80080 Association:		4)	Applicant Address: PO BOX 520 GINGINDLOVU
				3800
5)	Existing Lice ID NO. NOT A	ence Holder: NOT APPLICABLE APPLICABLE	6)	Existing Licence Holder Address: NOT APPLICABLE
7)	Type of appli	ication: NEW OPERATING LICENCE	8)	Operating Licence Number: LKNKZN0122124
9)	Vehicle Type	: MINIBUS	10)	1 x 15 (SEATED) + 0 (STANDING)
11)	Region: UTH	UNGULU		
12.1	1. DLANG	EZWA TO EMPANGENI		
	From Post Office Kwa-Dlangezwa Mfundo Street (pick up and drop off passengers), University of Zululand, straight to R102, cross road to Empangeni, turn right to Tanner Road, turn right to Zulumet Park, drive back to Tanner Road, turn left to Main Road, turn right to Pearce Cresent, turn left to Cormmercial Road, turn right to Biyela Road and return to Kwa-Dlangezwa.			r Road, turn right to Zulumet Park, drive back to
12.2	2. DLANG	EZWA TO ESIKHAWINI		
		From Post Office Kwa-Dlangezwa (Taxi Rank) Mfundo Street, pick up and drop off passengers, straight to cross Road R102 to Esikhawini and return to Kwa-Dlangezwa.		
12.3	3. DLANG	EZWA TO RICHARDS BAY		
	Esikhawin	From Post Office Kwa-Dlangezwa Mfundo Street, University of Zululand, to cross Road R102, straight to Esikhawini Road, turn left to join N2, turn left again to the right direction of John Ross Highway, drive straight to Richardsbay CBD or via Alton Road and return.		
12.4	<ul> <li>CONDITIONS/RESTRICTIONS 1. Passengers may be picked up and/or set down only at designated Taxi Rank or Taxi Stop, which shall exclude Bus Stops. 2 entry or ranking on private property is not permitted without permission of the Landlord, a copy of which must be supplied to the Board before issue operating license. 3. Without having entered into an agreement with other operators on a common route, as contemplated by section 88 (2) (B) of Act 22 of 2000, the picking up or setting down of passengers on such route is not permitted. A copy of such agreement must be supply to the Board. 4. At ranks, whether on street or off-street, only the taxis that can be accommodated in the demarcated area may occupy the rank, excess vehicles must hold elsewhere at designated holding areas. 5. Rank permits or letters of authority must be produced in respect off all ranks in municipality arrears, in particular major towns and cities. 6. The allocation of any route or portion of a route is subject to the condition that it has been approved and allocated in good faith and that such route will be invalid should it transpire that the route or portion thereof will, or has caused conflict due to it having been approved based on incorrect or false information supplied to the Board or as a result of an error. In such instance the operating license must be returned to the Board for correction. 7. The vehicles must be covered by motor vehicles insurance as well as personal liability insurance.</li> <li>KEATES DRIFT TO KRANSKOP FROM KEATES DRIFT TO KRANSKOP From Keates Drift taxi rank on R33 Dundee Road, on the T-Junction of Road R74 turn left and drop passengers at Mvozana, Dingwana, and proceed into Kranskop Taxi Rank and return back to Keats Drift.</li> <li>FROM KEATES DRIFT TO PIETERMARITZBURG AND RETURN, From Keates Drift Taxi Rank on R33, into Greytown Road, on the T-Junction of R33, turn into R74, turn right into Durban Road, on the second robot turn left join R33 and pass NewHarnover, Mpolweni, drop passengers, an</li></ul>			

			transport	GAZETTE		
2	E.		Department: Transport			LGKZNG77-2016- MAR
	ALL SELICION	SAUL	Province of KwaZulu-Natal			REGION: ALL
1)	Ар	plication N	Number: APP0046442	2)	Gazette Number: LG	KZNG77-2016-MAR
3)	ID	<b>NO</b> . 53102	C MAHLAMBI 10323083 KLIPRIVER TAXI ASSOCIATION	4)	Applicant Address: P O BOX 3376 LADYSMITH KWAZULU-NATAL 3370	
5)		isting Lice NO. 49033	nce Holder: SE MAHLAMBI 15477084	6)	Existing Licence Hol 208/212 JEPPE JHB JHB GAUTENG 2001	lder Address:
7)	Ту	pe of appli	cation: DECEASED TRANSFER	8)	Operating Licence N	umber: LKNKZN0118884
9)		•••	: NOT AVAILABLE	10)	1 x 15 (SEATED) + 0	(STANDING)
<u> </u>		gion: UTH				
<ul> <li>6.DRIEFONTEIN TO LADYSMITH / ILLING ROAD TAXI RANK</li> <li>Inbound:</li> <li>From Approved Taxi Rank in Mathondwane Taxi Rank to Station point in Ngogo through Driefontein Road D8 from Ngogo along Driefontein Road, D837, turn off Ranjiesvlakte, load and off load, along Driefontein Road D8 Gudlintabn turn off load and offload along Driefontein Road, turn left into Watershed and Baldaskraal, load ar load and back to Driefontein Road D837, along Driefontein Road D837, into Doornhoek, turn off load and off along DRiefontein Road D837 Mtateni, turn off, load and off load, along Driefontein Road, D837 Ntshalinsthal turn off, load and off load, along Driefontein Road, D837, turn into Newcastle Road N11, turn left into Thomps Road, along Thompson Road into Illing Road, off load and turn right into Alfred Street, turn left into Crawshaw Road into Lyell Street and turn left into Lyell Street Taxi Rank. Alternatively from Alfred Street turn left into Murchison Street, turn left into King Street, turn left into Lyell Streett, turn right into Lyell Street Taxi Rank, and back to Illing Road.</li> <li>Outbound:</li> <li>From Illing Road Taxi rank turn left into Driefontein D837 Road along Driefontein Road into Thompson Road, turn into Newcastle road, alternatively from Illing Road Taxi Rank turn right into Alfred Street along Alfred Street turn right into Newcastle Road N11, turn left into Driefontein D837 Road along Driefontein Road into Thompson Road, turn and losd and loffload into Mtatcni turn off load and offload, along Driefontein road D837 to Doornhoek turn load and offload, along Driefontein Road turn right into Watershed and Baldaskraal load and offload back to Driefontein Road, turn right into Driefontein Road and turn off to Gudlintaba load and offload, Drieforntein Roa Ranjiesvlakte turn off loand and offload into Ngogo back to Mathondwane Taxi Rank as per forward route.</li> </ul>					ong Driefontein Road D837 nd Baldaskraal, load and off ek, turn off load and off load oad, D837 Ntshalinsthali, 1, turn left into Thompson turn left into Crawshaw d Street turn left into ell Street Taxi Rank, and Alfred Street turn right into Thompson Road, turn right into Ntshalintshali turn off 0837 to Doornhoek turn off ad and offload back to offload, Drieforntein Road,	
12.2		FROM KLI	R SERVICE: PRIVER TAXI RANK TO POINTS WITHIN T JP OR SETTING DOWN OF PASSENGERS			I-NATAL ONLY. NO

		<b>transport</b> Department: Transport Province of KwaZulu-Natal		GAZETTE LGKZNG77-2016- MAR REGION: ALL
2.3	CONDITIC	NS/RESTRICTIONS		
	1. Passeno Bus Stops		down only at designated Taxi Rank or T	axi Stop, which shall exclude
			, Dundee, Colenso, Greytown no passer iver until reaching the destination rank.	ngers may be picked up
	3. On the r Klipriver.	eturn trip to KKlipriver, no passen	gers may be set down until reaching the	Magisterial District of
		ranking on private property is not d to the Board before issue opera	permitted without permission of the Lan ting licence.	dlord, a copy of which must
	88 (2) (B) (		t with other operators on a common rout or setting down of passengers on such ro Board.	
			only the taxis that can be accommodated elsewhere at designated holding areas.	d in the demarcated area may
		rmits or letters of authority must t is and cities.	be produced in respect of all ranks in mu	nicipal arrears, in particular
	allocated in has cause	n good faith and that such route w d conflict due to it having been ap	route is subject to the condition that it have vill be invalid should it transpire that the r proved based on incorrect or false inforr be operating licence must be returned to	oute or portion thereof will, or nation supplied to the Board
	9. The veh	icle must be covered by motor ve	hicle insurance as well as personal liabil	ity insurance.

			<b>transport</b> Department: Transport Province of KwaZulu-Natal			GAZETTE LGKZNG77-2016- MAR REGION: ALL
1)	Appli	cation N	Number: APP0046444	2)	Gazette Number: LG	KZNG77-2016-MAR
3)	ID NO	. 73061	B SHEZI 40474085 MBAZWANA TAXI ASSOCIATION	4)	Applicant Address: P O BOX 236 HLUHLUWE KWA-ZULU NATAL 3960	
5)			nce Holder: NOT APPLICABLE APPLICABLE	6)	Existing Licence Ho NOT APPLICABLE	lder Address:
7)	Туре	of appli	ication: NEW OPERATING LICENCE	8)	Operating Licence N	lumber: LKNKZN0141898
9)	Vehic	le Type	: NOT AVAILABLE	10)	1 x 13 (SEATED) + 0	(STANDING)
11)	Regio	n: UMK	HANYAKUDE			
12.1	Tri	un left to	FROM MBAZWANA TAXI RANK TO DUF R22 along N2 direct to turn left to M41 al 2 drop the passenger at YMCA.			t to M17 W Gray road turn
12.2			FROM MBAZWANA TAXI RANK TO MSE to R22 along turn right to D 1885 to Msele			e route 15 vehicles per day.
12.3			FROM MBAZWANA TAXI RANK TO MTU R22 along to R543 turn left to N2 and left			
12.4			FROM MBAZWANA TAXI RANK TO MAN to R22 along to Manguzi Taxi Rank and re			
12.5			IBAZWANA TAXI RANK TO HLUHLUWE FT INTO R22 ALONG HLUHLUWE TAXI I		IK :	
12.6			FROM MBAZWANA TAXI RANK TO MKH and turn left to D234 along to Mkhuze.	HUZE TAX	IRANK	
12.7	•		IBAZWANA TAXI RANK TO SODWANA T TO AN UNNUMBERED ROADTO SOL			

	<b>transport</b> Department:         Transport         Province of KwaZulu-Natal		GAZETTE LGKZNG77-2016- MAR REGION: ALL
1)	Application Number: APP0046506	2)	Gazette Number: LGKZNG77-2016-MAR
3)	Applicant: RHINO RHINO RIDGE SAFARI LODGE (PTY) LTD ID NO. 2013/059735/07 Association: NOT AVAILABLE	4)	Applicant Address: P.O. BOX 1593 ESHOWE 3815
5)	Existing Licence Holder: NOT APPLICABLE ID NO. NOT APPLICABLE	6)	Existing Licence Holder Address: NOT APPLICABLE
7)	Type of application: NEW OPERATING LICENCE	8)	Operating Licence Number: NOT AVAILABLE
9)	Vehicle Type: NOT AVAILABLE	10)	1 x 0 (SEATED) + 0 (STANDING)
11)	Region: UMKHANYAKUDE		
12.1	game drives within the hluhluwe imfolozi game reserve	- rhino	ridge lodge

		<b>transport</b> Department: Transport Province of KwaZulu-Natal		GAZETTE LGKZNG77-2016- MAR REGION: ALL
1)	Application I	Number: APP0046522	2)	Gazette Number: LGKZNG77-2016-MAR
3)	Applicant: Pl ID NO. 39101	K SELEPE	4)	Applicant Address: P.O BOX 1024 DANNHAUSER KWAZULU-NATAL 3080
5)	Existing Lice ID NO. NOT A	ence Holder: NOT APPLICABLE APPLICABLE	6)	Existing Licence Holder Address: NOT APPLICABLE
7)	Type of appl	ication: NEW OPERATING LICENCE	8)	Operating Licence Number: NOT AVAILABLE
9)	Vehicle Type	: MINIBUS	10)	1 x 15 (SEATED) + 0 (STANDING)
11)	Region: AMA			
12.1	Farm, Sha Cavan Fai Voortrekke	arpstone Lake, Kalvlakte, Mbabane, Emoyeni, i rm, KwaMathukuza join N11 via Emmasotshen	ntende i entei	ank join Road P272, Annadale Mine, Rooi Point eka, Haalboom, join P296 Nine Miles join P283, r Allen St, turn left Kirkland Street, turn right e Taxi Rank and return. Restriction ? no restriction
12.2	2 ROUTE 2MDAKANE TO NEWCASTLEFrom Mdakane approved Taxi Rank join P38 Road pick and drop Kilkee Mfundweni, Faibreeze join P296 Jokis, Springbok, Naas Farm, Kwaramlan, Mafahlawane, Ubuhlebomzinyathi, Top Rank P296, 42 Complex Offloading and loading at all points, Nine Miles join P483, Cavan Farm pick and di proceed to KwaMathukuza turn right Asiphephe Drive. Enter Industrial area pass N11 join Albert Street, turn left Kirkland Street, turn right Voortrekker St, turn left Terminus St enter Taxi Rank and return to Sutherland St, turn left York St or Hospital St and turn right Allen Street. Resctrictions ? no Restriction to and from.			
12.3	right at Vo N11, turn Proceed to	ortrekker Street, Turn left to Kirkland Street, tu left to Helpmekkar, turn right to Peters Road, T	rn righ urn rig netowr	ed Taxi Rank, proceed across Terminus St, Turn nt enter Allen Street proceed straight, turn right to ght Colenso Road, turn left to R103, Turn left to n3, n. Turn left to Alice Street Turn left to Albert Road, to Newcastle.
12.4				
12.5	ROUTE 5NEWCSATLE TO PONGOLAFrom Newcastle Taxi Rank proceed straight across Terminus Street into Voortrekker Street, turn left at Kirkland Street turn right at Allen Street (main Street) proceed straight via Arbor Park surburb, turn left enter N11 Road, proceed straight turn right into R483 via Osizweni to Utrech, turn right Utrecht Road intersection enter R34 Road proceed straight, turn left at Bloodriver Road intersection enter R33 and R34 proceed straight via Stilwater BP Garage, turn right at cross-road before reaching Vryheid proceed on R34 via Bhekuzulu Township enter R69 Road, Louwsburg, turn left at Road intersection enter R66 road via Magudu, turn left enter N2 road proceed straight enter Pongola Taxi Rank, Return same route to Newcastle.			
12.6	enter Voor		n right	roved taxi Rank proceed across Terminus Street t enter Allen Street Turn right to N11 join Crawchaw ith the same route to Newcastle.
12.7	Terminus N11, Turn right to Co	left to Helpmekkar Road, Turn right to Peters	rkland Road 1	castle approved Taxi Rank proceed across Street, Turn right enter Allen Street, Turn left to through Industrial, Turn right to peters Road Turn Street enter Pietermaritzburg approved Taxi Rank.

	<b>transport</b> Department:         Transport         Province of KwaZulu-Natal		<b>GAZETTE</b> LGKZNG77-2016- MAR REGION: ALL
1)	Application Number: APP0046526	2)	Gazette Number: LGKZNG77-2016-MAR
3)	Applicant: SA NDLOVU ID NO. 5311175668082 Association: AZALEA TAXI ASSOCIATION	4)	Applicant Address: PO BOX418202 IMBALI 3219
5)	Existing Licence Holder: ZP HLOPHE ID NO. 6202050752084	6)	Existing Licence Holder Address: 496 MKHEWANA ROAD IMBALI UNIT 1 4503
7)	Type of application: NORMAL TRANSFER	8)	Operating Licence Number:
9)	Vehicle Type: MINIBUS	10)	1 x 14 (SEATED) + 0 (STANDING)
11)	Region: UMGUNGUNDLOVU		
12.1		etween 30 and Piet	E SCHOOL / 30 / MAQINASE / POST OFFICE / ermaritzburg, Restricted from setting down on

		transport Department: Transport		GAZETTE LGKZNG77-2016- MAR			
	SAME SAME	Province of KwaZulu-Natal		REGION: ALL			
1)	Application N	umber: APP0046535	2)	Gazette Number: LGKZNG77-2016-MAR			
3)	<b>ID NO.</b> 19960	RACE CREATIONS 1975423 NOT AVAILABLE	4)	Applicant Address: P O BOX 873 AMANZIMTOTI 4125			
5)	Existing Lice ID NO. NOT A	nce Holder: NOT APPLICABLE PPLICABLE	6)	Existing Licence Holder Address: NOT APPLICABLE			
7)	Type of appli	cation: NEW OPERATING LICENCE	8)	Operating Licence Number: NOT AVAILABLE			
<del>)</del> )	Vehicle Type:	NOT AVAILABLE	10)	1 x 0 (SEATED) + 0 (STANDING)			
11)	Region: UMG	UNGUNDLOVU					
12.1	charter ser	charter service:					
		8 bunting place amanzimtoti to pre- arranged pick up points to prearranged tourist attractions within the province of kwazulu -natal and return or within rsa					

		5	<b>transport</b> Department: Transport Province of KwaZulu-Natal			GAZETTE LGKZNG77-2016- MAR REGION: ALL
1)	Applicati	on I	Number: APP0046539	2)	Gazette Number: LG	KZNG77-2016-MAR
		031 <b>on</b> :	25275086 KWAMAKHUTHA UTD TAXI OWNERS	4)	Applicant Address: P O BOX 11462 UMZINTO KWAZULU NATAL	
					4200	
			ence Holder: NOT APPLICABLE APPLICABLE	6)	Existing Licence Ho NOT APPLICABLE	lder Address:
7)	Type of a	ppl	ication: NEW OPERATING LICENCE	8)	Operating Licence N	umber: LKNKZN0130413
9)	Vehicle T	ype	: NOT AVAILABLE	10)	1 x 13 (SEATED) + 0	(STANDING)
11)	Region: N	IIN	GIZMU 1			
12.1						
12.2	<ol> <li>From Wade Road Ezimangweni turn right to Adams Road straight to Woodhouse Supermarket then turn right M35, passing Kwamakhutha Cemetery, Kwambonwa, Tioxide, Ekhlengeni Hospital, Orient Primary School in Lotus Park straight to Isipingo Pardy Road Taxi Rank direct and return.</li> </ol>					
12.3	Amanz	3. From Kwamakhutha Taxi Rank, Mthambo Road to Kwashabalala using Old Main Road (M35), turn to Amanzimtoti Road turn left to M37 proceed to Moss Kolnick Road turn left to Lavender Gate Drive to Industrial Park Aunde Factory and return along the same route in reverse.				

1)	Application	<b>transport</b> Department: Transport Province of KwaZulu-Natal Number: APP0046546	2)	GAZETTE LGKZNG77-2016- MAR REGION: ALL Gazette Number: LGKZNG77-2016-MAR	
3)	Applicant: A ID NO. 80101 Association: ASSOCIATIC	165145088 COPSVILLE ALLANDALE TAXI	4)	Applicant Address: 32 GOGAS ROAD PIETERMARITZBURG 3201	
5)	Existing Lice ID NO. 48110	ence Holder: N BHUGWANDEEN 045042088	6)	Existing Licence Holder Address: 15 EMERALD GROVE MOMBAY HEIGHTS PIETERMARITZBURG KWA-ZULU NATAL 3201	
7)	Type of appl	ication: NORMAL TRANSFER	8)	Operating Licence Number: LKNKZN0120971	
9)	Vehicle Type	: NOT AVAILABLE	10)	1 x 15 (SEATED) + 0 (STANDING)	
11)	Region: UMC	GUNGUNDLOVU			
12.1	<ul> <li>1) Region: UMGUNGUNDLOVU</li> <li>2.1 COPESVILLE ALLANDALE TAXI ASSOCIATION HANVILLE TO CITY SQUARE (VIA ORIENT HEIGHTS) ROUTE 1</li> <li>INBOUND (FORWARD) FROM (Origin: Haniville Terminus (KPR0150) Via: Haniville, Copesville, Lazarus, Triumph, Alabaster, Amethyst, Satinspar, Amethyst, Copesville, Greytown, Aquarius, Brixham, Manuel, Khan, Old Greytown, Greytown, Church TO (Destination): Freedom Square Terminal No. 2 – Off Church (KPC0001)</li> <li>OUTBOUND (RETURN) FROM (Origin) Freedom Square Terminal No. 2 – Off Church (KPC0001)</li> <li>Via: Old Market, Murphy, Church, Greytown, Old Greytown, Khan, Manuel, Brixham, Aquarius, Greytown, Copesville, Amethyst, Satinspar, Amethyst, Alabaster, Triumph, Lazarus, Copesville, Haniville TO (Destination): Haniville Terminus (KPR0150)</li> <li>ALTERNATIVE ROUTE</li> <li>INBOUND (FORWARD) FROM (Origin): Haniville Terminus (KPR0150)</li> <li>Via: Haniville, Copesville, Lazarus, Alabaster, Amethyst, Satinspar, Amethyst, Copesville, Lazarus, Alabaster, Amethyst, Satinspar, Amethyst, Copesville, Lazarus, Alabaster, Amethyst, Satinspar, Amethyst, Copesville, Greytown, Aquarius, Brixham, Plymouth, Allandale, Old Greytown, Greytown, Church TO (Destination): Freedom Square Terminal No. 2 – Off Church (KPC0001)</li> <li>Via: Haniville Copesville, Greytown, Church, Greytown, Old, Greytown, Allandale, Plymouth, Brixham, Aquarius, Greytown, Copesville, Haniville TO (Destination): Haniville Terminus (KP0150)</li> </ul>				
12.2	ROUTE 2	esville, Greytown, Aquarius, Brixham, Manuel, uare.	Khan	Road, old Greytown, Greytown Road, into church,	

		<b>transport</b> Department: Transport <b>Province of KwaZulu-Natal</b>		GAZETTE LGKZNG77-2016- MAR REGION: ALL	
1)	Application	Number: APP0046574	2)	Gazette Number: LGKZNG77-2016-MAR	
3)	Applicant: B ID NO. 4006 Association		4)	<b>Applicant Address:</b> P O BOX 471 HIGHFLATS KWAZULU NATAL	
				3306	
5)		ence Holder: NOT APPLICABLE APPLICABLE	6)	Existing Licence Holder Address: NOT APPLICABLE	
7)	Type of app	lication: NEW OPERATING LICENCE	8)	Operating Licence Number:	
9)	Vehicle Type	e: MINIBUS	10)	1 x 15 (SEATED) + 0 (STANDING)	
11)	Region: SIS	ONKE			
	untilreach until reach landlord, a operators ofpassen Permits is destinatio	hing R612.4. Entry or ranking on private proper a copy of which must be supplied to the Board. on a common route ascontemplated by sectio gers on such route is not permitted. A copy of s sued by the respectivemunicipalities must be of	return ty is n 5. With n 88(2 uch ag obtaine ranks,	trip to Highflats, nopassengers may be set down otpermitted without the written permission of the nout having entered into an agreement withother ()(B)of Act 22 of 2000, the picking up or setting down greement must be supplied to the Board 6. Rank ed and produced inrespect of all long distance whether on street or off street, only taxi that can be	
12.2	<ul> <li>ROUTE 1: HIGHFLATS TO DURBAN</li> <li>FROM HIGHFLATS TAXI RANK, TURN LEFT INTO R612 AND PROCEED TO PARK RYNIE, LEFT INTO N2 AND PROCEED TO DURBAN, ENTERING DURBAN ALONG THE (M4) SOUTHERN FREEWAY, TURN LEFT INTO MOORE ROAD AND PROCEED TO RANK 100A IN SYDNEY ROAD AND RETURN TO HIGHFLATS TAX RANK AS FOLLOWS:</li> <li>RETURN ROUTE: 1.1 FROM SYDNEY ROAD TAXI RANK, RIGHT INTO CANBERRA ROAD OR MC DONALD ROAD, RIGHT INTO GALE STREET AND PROCEED AS PER ROUTE 1 IN THE OPPOSITE DIRECTION TO HIGHFLATS TAXI RANK.</li> <li>INBOUND ROUTE 1.2 SAME AS ROUTE 1 UP TO M4 THEN: LEFT INTO SMITH STREET OR LEFT INTO MOORE ROAD, RIGHT</li> </ul>				
	INTO WA RETURN	RWICK AVENUE, LEFT INTO ETNA LANE AN SUBSTANTIALLY ALONG THE SAME ROUT	ND PR	OCEED TO ETNA ROAD TAXI RANK, AND	
12.3	ROUTE 3	: HIGHFLATS TO IXOPO			
	TAXI RAN			PO, LEFT INTO MAIN STREET TO THE IXOPO S TAXI RANK ALONG THE SAME ROUTE IN THE	

		<b>transport</b> Department: Transport Province of KwaZulu-Natal			GAZETTE LGKZNG77-2016- MAR REGION: ALL
1)	Application	Number: APP0046581	2)	Gazette Number: LG	KZNG77-2016-MAR
3)	Applicant: S ID NO. 7003 Association ASSOCIATIO	175057089 : NEWLANDS EAST TAXI OWNERS	4)	<b>Applicant Address:</b> 176 KATONKEL AVEI NEWLANDS EAST DURBAN KWA-ZULU NATAL	NUE
5)	Existing Lic ID NO. 77072	ence Holder: SC MAZIBUKO 295477080	6)	4037 Existing Licence Hol 50 TIBURON PLACE NEWLANDS EAST 4037	
7)	Type of app	lication: NORMAL TRANSFER	8)	Operating Licence N	umber:
9)	Vehicle Type		10)	1 x 13 (SEATED) + 0	(STANDING)
11) 12.1	_ <b>_</b>	EATER NORTH			
	<ul> <li>NEWLANDS TO LA LUCIA MALL</li> <li>4.1. From starting point in Newlands East, along roads in Newlands East as per file no. "18/1/10/2/3, exiting Newlands East Drive, left into Inanda Road, into Inanda Highway, into Inanda Road, into Sea Cow Lake Road, right into North Coast Road, left into Riverside Road, right onto the M4, left into La Lucia Mall off-ramp, right int Armstrong Avenue, into La Lucia Mall and return ? passengers to be dropped off en-route at the municipality's approved drop off points, and picking up only at the origins in all the above routes.</li> <li>NEWLANDS TO UMHLANGA ROCKS DRIVE</li> <li>4.2 From starting point in Newlands East, along roads in Newlands East as per file no. "18/1/10/2/3. From Johr Dory Drive, right into Newlands East Drive, right into Nandi Drive, right onto N2 north, left onto Mount Edgecom off-ramp, right onto M41,left into Umhlanga Rocks Drive business area and return - passengers to be dropped en-route at the municipality's approved drop off points, and picking up only at the origins in all the above routes</li> </ul>				to Sea Cow Lake Road, ta Mall off-ramp, right into bute at the municipality's "18/1/10/2/3. From John left onto Mount Edgecombe ssengers to be dropped off
12.2	2 APPROVED ROUTESNEWLANDS EAST TAXI ASSOCIATION 1.ROUTE 1 NEWLANDS TO WESTMEAD From starting point in Newlands East, along roads in Newlands East as per file no. 18/1/10/23, exiting Newlands East Drive, left into Inanda Road, into Inanda Highway, right into N2, then right into Umgeni Road (M19), proceeding towards St Johns Avenue, right into Old Main Road (Pinetown), into Richmond Road, right into Westmead Industrial Area - and return, passengers to be dropped off en-route at the municipality's approved drop off points, and picking up only at the origins in all the above routes.				ngeni Road (M19), nond Road, right into
12.3	ROUTE 2 NEWLANDS TO HYPERMARKERT From starting point in Newlands East, along roads in Newlands East as per file no. 18/1/110/2/3, exiting Newlands East Drive, left into Inanda Road, into Inanda Highway, into Inanda Road, into Sea Cow Lake Road, right into North Coast Road, left into Riverside Road, into Prospect Hall Road, right into Uitsig Road, right into Hypermarket and return passengers to be dropped off en-route at the municipality's approved drop off points, and picking up only at the origins in all the above routes.				
12.4					

		<b>transport</b> Department: Transport Province of KwaZulu-Natal		GAZETTE LGKZNG77-2016- MAR REGION: ALL
12.5	5. From sta 18/1/10/2/3 ALTERNA From start left into Ur Road, left Warwick A municipalit ALTERNA From start Highway, i Pine Stree Rank 53C ALTERNA From start Highway, i Right into Street, righ Rank 53C the restrict intersectio Newlands Alpine Roa 6. From Sta 18/1/10/2/3	3 to Rank 53C, Soldiers Way, E TIVELY: ing point in John Dory Drive, Ne ngeni Road (M19), left into Gob into Soldiers Way, right into P venue right into Alice Street an ty's approved drop off points, an TIVELY: ing point in John Dory Drive, Ne nto Sea Cow Lake Road, right t, right into Russell Street, left i dropping off and picking up en- TIVELY: ing point in John Dory Drive, Ne right into N2, left into Umgen R Randles Road, onto N3, along th into Russell Street, left into Lu- dropping off and picking up en- tion that on the forward journey n of Alpine Road and Stanley C East, no passengers be set dor ad and Stanley Copley Drive. arting point at John Dory Drive i 3, exiting left into Inanda Road,	n Newlands East, along roads in Newlands Durban, and return:- ewlands East, left into Inanda Road, into In le Road, right into NMR Avenue, into Wal ine Street, right into Russel Street, left into d into Rand 53C - passengers to be dropp nd picking up only at the origins in all the a ewlands East, Exiting Newlands East, left i into North Coast Road, into Umgeni Road, nto Leopold Street, right into Warwick Aver route at municipality approved drop-off an ewlands East, exiting Newlands East, left i oad (M19), right into Alpine Road, proceed Old Dutch Road, into Alice Street, right into eopold Street, right into Warwick Avenue, i n-route at municipality approved drop-off a into Durban, along Alpine/Brickfield Roads copley Drive, no passengers be picked up. wn, along Brickfield/Alpine Roads, until rea in Newlands East, along roads in Newland Into Inanda Highway, right into N2, left into bldiers Way, and into Rank 53C, passengel	handa Highway, right into N2, nut Road, right into Ordinance Leopold Street, right into ed off en-route at the bove routes. Into Inanda Road, into Inanda Into Soldiers Way, right Into nue, right into Alice Street and d pick-up points. Into Inanda Road, into Inanda ling along Brickfield Road, o Soldiers Way, right into Pine right into Alice Street and nd pick-up points. Subject to s, commencing at the On the return journey to aching the intersection of s East as per file no. o N3, travelling along Old
12.6	LEFT INTO SEA COW ROUTE AS LEFT ONT	D GOBLE ROAD, RIGHT INTO / LAKE ROAD, ONTO INANDA S PER FILE NO.18/1/10/2/3.10	5 WAY, LEFT INTO COMMERCIAL ROAD D UMGENI ROAD (R102): INTO NORTH C HIGHWAY, INTO INANDA ROAD, RIGHT .3.2. CONTINUE ALONG UMGENI ROAD INANDA ROAD, RIGHT INTO NEWLAND	COAST ROAD, LEFT INTO INTO NEWLANDS EAST, (M19), RIGHT ONTO N2,

		<b>transport</b> Department: Transport Province of KwaZulu-Natal		GAZETTE LGKZNG77-2016- MAR REGION: ALL		
1)	Application	Number: APP0046585	2)	Gazette Number: LGKZNG77-2016-MAR		
3)	Applicant: S ID NO. 7003 Association ASSOCIATIO	175057089 : NEWLANDS EAST TAXI OWNERS	4)	<b>Applicant Address:</b> 176 KATONKEL AVENUE DURBAN 4037		
5)	Existing Lic ID NO. 7707	ence Holder: SC MAZIBUKO 295477080	6)	Existing Licence Holder Address: 50 TIBURON PLACE NEWDAWN PARK DURBAN KWA-ZULU NATAL 4037		
7)	Type of app	lication: NORMAL TRANSFER	8)	Operating Licence Number: LKNKZN0130752		
9)	Vehicle Type	e: NOT AVAILABLE	10)	1 x 13 (SEATED) + 0 (STANDING)		
11)	Region: GR	EATER NORTH				
	<ul> <li>11) Region: GREATER NORTH</li> <li>12.1</li> <li>CONDITIONS/RESTRICTIONS <ol> <li>Passengers may be picked up and / or set down only designated Taxi Ranks or Taxi Stops, which shall exclude Bus Stops.</li> <li>Entry or ranking on private property is not permitted without the written permission of the landlord, a copy of which must be supplied to the Board before uplifting the operating licence.</li> <li>On the forward journey from Newlands East to the City of Durban, they can only drop-off passengers along Alpine and Brickfield Roads and not pick up passengers. On their return journey they can pickup passengers going to Newlands East along Brickfield and Alpine Roads. No taxis on the forward route are allowed to pick up passengers to Newlands Easts on the way to Durban. They can only pick up passengers on the return journey to Newlands East.</li> <li>Without having entered into an agreement with the other operators on a common route, as contemplated by Section 88 (2) (b) of Act 22 of 2000, picking up or setting down of passengers on such route is not permitted. A copy of such agreement must be supplied to the Board.</li> <li>At ranks, whether on-street or off-street, only the taxis that can be accommodated in the demarcated area may occupy the rank, excess vehicles must hold elsewhere at designated holding arrears.</li> <li>Rank permits or letters of authority must be produced when uplifting, in respect of all ranks in Municipal arrears in particular major towns and cities and in particular in respect of inter-provincial destinations.</li> <li>The vehicle must be covered by motor vehicle insurance as well as personal liability insurance.</li> <li>The allocation of any route or portion of he route is subject to the condition that has been approved and allocated in good faith and such route will be invalid should it transpire that the route or portion thereof will, or has caused conflict due to it having been approved based on incorrect of ralse information supplied to the Board, or ea a a result of an e</li></ol></li></ul>					

		<b>transport</b> Department: Transport Province of KwaZulu-Natal		GAZETTE LGKZNG77-2016- MAR REGION: ALL
12.2	NEWLAN 1. ROUTE NEWLAN From start East Drive proceedin Westmean drop off po	DS TO WESTMEAD ting point in Newlands East, alon e, left into Inanda Road, into Inan g towards St Johns Avenue, righ d Industrial Area – and return, pa oints, and picking up only at the o	g roads in Newlands East as per file no da Highway, right into N2, then right in t into Old Main Road (Pinetown), into assengers to be dropped off en-route a origins in all the above routes.	to Umgeni Road (M19), Richmond Road, right into
12.3	From star East Drive North Coa and return	DS TO HYPERMARKERT ting point in Newlands East, alon e, left into Inanda Road, into Inan ast Road, left into Riverside Road	g roads in Newlands East as per file no da Highway, into Inanda Road, into Se l, into Prospect Hall Road, right into Uit n-route at the municipality's approved o	ea Cow Lake Road, right into tsig Road, right into Hypermarket
12.4	From star East Drive North Coa Union Stre into Escor	DS TO ADDINGTON HOSPITAL ting point in Newlands East, alon e, left into Inanda Road, into Inan ast Road, into Umgeni Road (R10 eet, left into West Street, right into nbe Terrace, to Addington Hospi	g roads in Newlands East as per file no da Highway, into Inanda Road, into Se 02), left into Goble Road, right into NMF o Point Road, proceeding along Point F tal and return – passengers to be drop d picking up only at the origins in all the	ea Cow Lake Road, right into R Avenue, into Walnut Road, into Road, left into Bell Street, right ped off en-route at the
12.5	4.1. From 18/1/10/2/ Highway, onto the M passenge origins in a NEWLANI 4.2 From a 18/ Driv left into Un	DS TO LA LUCIA MALL starting point in Newlands East, '3, exiting Newlands East Drive, I into Inanda Road, into Sea Cow /4, left into La Lucia Mall off-ram rs to be dropped off en-route at t all the above routes. DS TO UMHLANGA ROCKS DR starting point in Newlands East, a 1/10/2/3. From John Dory Drive, re, right onto N2 north, left onto N mhlanga Rocks Drive business a	along roads in Newlands East as per fi eft into Inanda Road, into Inanda Laake Road, right into North Coast Ro p, right into Armstrong Avenue, into La he municipality's approved drop off poi IVE along roads in Newlands East as per fil right into Newlands East Drive, right int <i>N</i> ount Edgecombe off-ramp, right onto rea and return – passengers to be dro d picking up only at the origins in all the	ad, left into Riverside Road, right Lucia Mall and return – ints, and picking up only at the le no. to Nandi M41, opped off en-route at the

	transport         Department:         Transport         Province of KwaZulu-Natal	GAZETTE LGKZNG77-2016- MAR REGION: ALL
12.6	ROUTE 5 NEWLANDS TO DURBAN	
	5.From starting point at John Dory Drive in Newlands East, along roads in Newl. 18/1/10/2/3 to Rank 53C, Soldiers Way, Durban, and return:- ALTERNATIVELY: From starting point in John Dory Drive, Newlands East, left Highway, right into N2, left into Umgeni Road (M19), left into Goble Road, right i Road, right into Ordinance Road, left into Soldiers Way, right into Pine Street, i Street, left into Leopold Street, right into Warwick Avenue right into Alice Street to be dropped off en-route at the municipality's approved drop off points, and pic the above routes.	into Inanda Road, into Inanda into NMR Avenue , into Walnut right into Russel and into Rand 53C – passengers
	ALTERNATIVELY: From starting point in John Dory Drive, Newlands East, Exit Inanda Road, into Inanda Highway, into Sea Cow Lake Road, right into North C Road, into Umgeni Road, Into Soldiers Way, right Into Pine Street, right into Rus Street, right into Warwick Avenue, right into Alice Street and Rank 53C dropping municipality approved drop-off and pick-up points.	oast ssell Street, left into Leopold g off and picking up en-route at
	ALTERNATIVELY: From starting point in John Dory Drive, Newlands East, exi Inanda Road, into Inanda Highway, right into N2, left into Umgeni Road (M19), r along Brickfield Road, Right into Randles Road, onto N3, along Old Dutch Road Soldiers Way, right into Pine Street, right into Russell Street, left into Leopold St Avenue,right into Alice Street and Rank 53C – dropping off and picking up en-rc off and pick-up points. Subject to the restriction that on the forward journey into	right into Alpine Road, proceeding d, into Alice Street, right into treet, right into Warwick
	Durban, along Alpine/Brickfield Roads, commencing at the intersection of Alpine Road and Stanley Copley Drive, no passengers be picked up. On the return journey to Newlands East, no passengers be set down, along Brickfield/Alpine Roads, until reaching the intersection of Alpine Road and Stanley Copley Drive.	
	6.From Starting point at John Dory Drive in Newlands East, along roads in Newl 18/1/10/2/3, exiting left into Inanda Road, Into Inanda Highway, right into N2, lef Dutch Road into Alice Street, right into Soldiers Way, and into Rank 53C, passe at the municipality's approved drop off points, and picking up only at the origins 7. From a starting point at John Dory Drive in Newlands East, along roads in New no.18/1/10/2/3.From John Dory Drive, left into Marble ray Drive, left into 2nd Yelk Road, left into Centre Road, right into Ringside Place, left into Joyce Road proce Alternative 5.1:5.2 or 5.3 -passengers to be dropped off en-route at the municipal and picking up only at the origins in all the above routes.	ft into N3, travelling along Old engers to be dropped off en-route in all the above routes. wlands East as per file owfin Crescent,right into Hippo eding to Inanda Highway,using
	8. From starting point at John Dory Drive in Newlands East, along roads in Newl fileno.18/1/10/2/3.From John Dory Drive, right into Nandi Drive, left onto the N2, u passengers to be dropped off en-route at the municipality's approved drop off po origins in all the above routes.	ising alternatives 5.1,5.2,or 5.3 - oints,and picking up only at the
	10.1 Return from Rank 53C,Sldiers way,right into Pine Street,onto N3,left into B Brickfield Road,proceeding along Alpine Road,into Intersite Road,left into Lala F onto N2,left into Inanda Highway,into Inanda,right into Newlands east, route as 10.2 Return from Rank 53C,Soldiers Way,right into Pine Street,onto N3,left onto ramp,left into Newlands East Drive,route as per file no. 18/1/10/	Road,into Umgeni Road (M19),right per file no.18/1/10/2/3.
12.7	ROUTE 5(10.3) Return from Rank 53C,Soldiers Way,left into Commercial Road left into NMR Avinto Umgeni Road (R102):- 10.3.1. into North Coast Road,left into Sea Cow Lake Road,onto Inanda Highwa Newlands East,route as per file no.18/1/10/2/3. 10.3.2. Continue along Umgeni Road (M19),right onto N2,left onto Inanda Highwa Newlands East,routes as perfile no.18/1/10/2/3.	ay,into Inanda Road,right into

1		transport Department:		GAZETTE		
2		Transport		LGKZNG78-2016- MAR		
	Alsonate State	Province of KwaZulu-Natal		REGION: ALL		
1)	Application	Number: APP0042985	2)	Gazette Number: LGKZNG78-2016-MAR		
3)	ID NO. 4807	TI MTHEMBU 020481085 a: KLIPRIVER TAXI ASSOCIATION	4)	Applicant Address: P.O. BOX 04 STEADVILLE LADYSMITH KWA-ZULU NATAL 3373		
5)		ence Holder: NOT APPLICABLE APPLICABLE	6)	Existing Licence Holder Address: NOT APPLICABLE		
7)	Type of app	lication: NEW OPERATING LICENCE	8)	Operating Licence Number: LKNKZN0122361		
9)	Vehicle Typ	e: MINIBUS	10)	1 x 15 (SEATED) + 0 (STANDING)		
<u> </u>	Region: UT	HUKELA				
12.1		IONS/RESTRICTIONS				
	1. Passe Bus Stop	ngers may be picked up and/or set down only s.	at desig	gnated Taxi Rank or Taxi Stop, which shall exclude		
		2. On the inbound trip to Durban, Newcastle, Dundee, Colenso, Greytown no passengers may be picked up enroute from leaving the magisterial of Klipriver until reaching the destination rank.				
	3. On the Klipriver.	e return trip to KKlipriver, no passengers may t	oe set d	own until reaching the Magisterial District of		
		<ol> <li>Entry or ranking on private property is not permitted without permission of the Landlord, a copy of which must be supplied to the Board before issue operating licence.</li> </ol>				
	88 (2) (B	5. Without having entered into an agreement with other operators on a common route, as contemplated by section 88 (2) (B) of Act 22 of 2000, the picking up or setting down of passengers on such route is not permitted. A copy of such agreement must be supplied to the Board.				
		ks, whether on -street or off-street, only the tax he rank, excess vehicles must hold elsewhere		can be accommodated in the demarcated area may gnated holding areas.		
		permits or letters of authority must be produce vns and cities.	d in res	pect of all ranks in municipal arrears, in particular		
	allocated has caus	8. The allocation of any route or portion of a route is subject to the condition that it has been approved and allocated in good faith and that such route will be invalid should it transpire that the route or portion thereof will, or has caused conflict due to it having been approved based on incorrect or false information supplied to the Board or as a result of an error. In such instance the operating licence must be returned to the Board for correction.				
	9. The vehicle must be covered by motor vehicle insurance as well as personal liability insurance.					



### transport

Department: Transport **Province of KwaZulu-Natal**  GAZETTE LGKZNG78-2016-MAR

**REGION: ALL** 

12.2 35. EZAKHENI TO LADYSMITH/LYELL STREET TAXI RANK

#### ROUTE ONE;

A'INBOUND: From Ezakheni Taxi Rank at Shaka Street, along Shaka Street turn into P325 load and offload, along P325 turn left into Helpmekaar Road load and offload into Danskraal load and offload, along Helpmekaar Road turn left into Newcastle Road, turn left into Thompson Road into Illing Road load and offload along Illing Road turn right into Alfred Street turn left into Crawshaw Road into Lyeel Street, turnright into Lyell Street Taxi Rank.Or proceed along Alfred Street, turn left into Murchison Street offload along Murchison turn left into King Street turn left into Lyell Street turn left into Lyell Street Taxi Rank.

'BOUTBOUND; From Lyell Street Taxi rank turn left into Queen Street,turn right into Lyell Street along Lyeel Street into Crashshaw Road along Crawshaw Road into Newcastle Road along Newcastle Road turn right into Helpmekaar Road along Helpmekaar Road turn right into P323 Road along P325 Road turn right into Shaka Street in Ezakheni Taxi Rank.

ROUTE TWO

'A INBOUND : From Ezakheni D Section bus terminus Stimela Road along Stimela Road turn left into P333 turn left into Ezakheni Industrial Area(Pieters)

Boutbound: Use the same route as per forward route.

	<b>transport</b> Department: Transport Province of KwaZulu-Natal		GAZETTE LGKZNG78-2016- MAR REGION: ALL		
1) Application	Number: APP0045772	2)	Gazette Number: LGKZNG78-2016-MAR		
ID NO. 6701	NEWTOWN ABC TRANS MINIBUS	4)	Applicant Address: A83 INANDA P. O. NEWTOWN DURBAN KWA-ZULU NATAL 4309		
	ence Holder: NOT APPLICABLE APPLICABLE	6)	Existing Licence Holder Address: NOT APPLICABLE		
7) Type of appl	ication: NEW OPERATING LICENCE	8)	Operating Licence Number: NOT AVAILABLE		
9) Vehicle Type	e: MINIBUS	10)	1 x 9 (SEATED) + 0 (STANDING)		
11) Region: GRE	EATER NORTH				
NEWTOW APPROVIN NEWTOW ROUTE 1 1. INNER A. From a Newtown Market, pi to the rani B. From th Into King I Turn left a right into H Khuphuka C. From th Newtown into Sandl Sinamuva Ntuzuma	<ul> <li>9) Vehicle Type: MINIBUS</li> <li>10) 1 x 9 (SEATED) + 0 (STANDING)</li> <li>11) Region: GREATER NORTH</li> <li>12.1 APPROVED ROUTES 1,2,3,4,5 NEWTOWN ABC TRANS MINIBUS OWNERS ASSOCIATION APPROVED ROUTES 1, 2,3,4,5 NEWTOWN ABC TRANS MINIBUS OWNERS ASSOCIATION</li> <li>ROUTE 1</li> <li>1. INNER CIRCLE ROUTES WITHIN NEWTOWN A, B, &amp;C, SOWETO &amp; INANDA GLEBE</li> <li>A. From a taxi rank corner of King Bhekuzulu Road and an Access Road to Newtown "A", left into King Bhekuzulu Road, turn right proceeding along King Bhekuzulu Road, turn left before the Market, proceed along this road parallel to Soweto, proceed until intersection with King Bhekuzulu Road, proceed to the rank corner of King Bhekuzulu Road and the road to Inanda Newtown "A".</li> <li>B. From the rank in (1) above, left into King Bhekuzulu Road, left into unnamed road to Inanda Glebe. Turn left and proceed along an unnamed road until intersection with Soweto Grove, turn right into King Bhekuzulu Drive, along Sandlwana Drive into Siyaya Road, left into King Bhekuzulu Road, right into Khuphuka Grove, left into Phaphama Avenue, proceed turning left into King Bhekuzulu Road, left into King Bhekuzulu Drive, along Sandlwana Drive, into Siyaya Road, left into King Bhekuzulu Road, left into Sandlwana Drive, into Siyaya Road, right into King Bhekuzulu Road, left into Sandlwana Drive, into Siyaya Road, right into King Bhekuzulu Road, left into Sandlwana Drive, into Siyaya Road, right into King Bhekuzulu Road, left into Sandlwana Drive, into Siyaya Road, right into King Bhekuzulu Road, left into Sandlwana Drive, into Siyaya Road, right into King Bhekuzulu Road, left into Sandlwana Drive, into Siyaya Road, right into King Bhekuzulu Road, left into Nuzuma Access Road, right into M25</li> <li>D. From a Taxi Rank corner of King Bhekuzulu Road and access road to</li> </ul>				

12.2	2.1. Beste From any Ithendele and return 2.2. KwaM From any Malandela Rank and 2.3. KwaM From any 2.3.1.Nyal return alor 2.3.2. Nya	ANY OF THE ABOVE ROUTES r's taxi rank of the Inner Circle Routes abov Drive, left into Ntuzuma Access along the same route in reverse dashu crossroads of the Inner Circle Routes above Road off-ramp, right into Malan return along the same route in r dashu station of the Inner Circle Routes above a Road, proceed along Nyala Ro ng the same route in reverse.	e into M25, right proceeding along M2 dela Road, and proceed turning right everse.	King Bhekuzulu Road, left into 125, right into Bester's Taxi Rank 25 on-ramp, into M25, left into t into Kwamashu Crossroads Taxi oceed to Kwamashu Taxi Rank and
12.3	ABOVE 3. DURBA 3.1. Old N North Coa Way Taxi 3.2. Via S N2 on Rar Centenary 3.3. Via Po Along Um into Soldie (RESTRIC	RD ROUTE: FROM ANY OF THE TO: NN (AND RETURN AS PER ROU orth Coast Road st Road passes Connaught Brid Rank into Field Street, Leopold paghetti Junction mp to Spaghetti Junction along N Road Taxi Rank. oint geni Road, Argyle Road, Brickhi ers Way, right into Queens Stree CTED FROM PICKING UP OR S		ary Road Taxi Rank. Intenary Road and proceed to ranger Street, Ordnance Road, left bldier's Way Taxi Rank.
12.4	ramp, righ Crompton return alor OR 4.2. Old M Malcolm F Road, into	any of the Inner Circle Routes a t into the M19, into Shepstone F Street, right into Old Main Road ng the same route in reverse. lain Road, into Richmond Road, Road, Albert Road, Alexander Ro	above, into and along the M25, right i Road, Old Main Road, Escom Road, S , left into Anderson Road and procee into Trafford Road, Hillclimb Road, k pad to Westmed and return along Ale rson Road and proceed to Hill Street	Shepstone Road, right into ed to Hill Street Taxi Rank and Khayalami Road, Circuit Road, exander Road, left into Richmond



#### transport

Department: Transport **Province of KwaZulu-Natal**  GAZETTE LGKZNG78-2016-MAR

**REGION: ALL** 

12.5 ROUTE 5

5. RETURN ROUTES: DURBAN TO NEWTOWN A, B &C

5.1. Soldier's Way Taxi Rank

Soldier's Way Taxi Rank, into Field Street, into Albert Street, into Umgeni Road, across Connaught Bridge, into North Coast Road; onto the M25, into Ntuzuma Access Road off-ramp, left into Ntuzuma Access Road and proceed along any of the Inner Circle Routes in reverse.

5.2. Soldier's Way Taxi Rank

From Soldiers Way Taxi Rank, into Field Street, left into Leopold Street, into Canongate Road, into the Western Freeway (N3), onto the N2, along the Kwamashu Highway (M25), into Ntuzuma Access Road off-ramp, left into Ntuzuma Access Road and proceed along any of the Inner Circle Routes in reverse.

5.3. Centenary Road Taxi Rank

From Centenary Road Taxi Rank, into Market Road, left into Alice Street, left into Albert Street, into Umgeni Road, into North Coast Road, into the M25, into Ntuzuma Access Road off-ramp, left into Ntuzuma Access Road, and proceed along any of the Inner Circle Routes in reverse.

5.4. Centenary Road Taxi Rank

From Centenary Taxi Rank, into Market Road, right into Leopold Street, into Canongate Road, into the Western Freeway (N3), into the N2, along the N2, into Kwamashu Highway (M25), into Ntuzuma Access Road off-ramp, left into Ntuzuma Access Road and proceed along any of the Inner Routes in reverse.

		<b>transport</b> Department: Transport Province of KwaZulu-Natal		<b>GAZETTE</b> LGKZNG78-2016- MAR REGION: ALL
1)	Application N	lumber: APP0046483	2)	Gazette Number: LGKZNG78-2016-MAR
3)	ID NO. 2014/0	ENTERPRISES(PTY)LTD IGWAT )25000/07 NOT AVAILABLE	4)	Applicant Address: P O BOX 9687 NEWCASTLE KWAZULU-NATAL 2940
5)	Existing Lice ID NO. NOT A	nce Holder: NOT APPLICABLE APPLICABLE	6)	Existing Licence Holder Address: NOT APPLICABLE
7)	Type of appli	cation: NEW OPERATING LICENCE	8)	Operating Licence Number: NOT AVAILABLE
9)	Vehicle Type	: NOT AVAILABLE	10)	1 x 0 (SEATED) + 0 (STANDING)
11)	Region: AMA	JUBA		
12.1	2.1 FROM NO 4JUPITER STREET TO PRE- ARRANGED PICK-UP POINT TO PRE-ARRANGED TOURIST ATTRACTIONS WITHIN THE PROVINCE OF KZN AND RETURN OR WITHIN rSA.			

	<b>transport</b> Department:         Transport         Province of KwaZulu-Natal		GAZETTE LGKZNG78-2016- MAR REGION: ALL		
1)	Application Number: APP0046503	2)	Gazette Number: LGKZNG78-2016-MAR		
3)	Applicant:  RNINO RIDGE SAFARI LODGE (PTY) LTE ID NO. 2013/059735/07 Association: NOT AVAILABLE	) 4)	Applicant Address: GAME LODGE P.O. BOX 1593 ESHOWE 3815		
5)	Existing Licence Holder: NOT APPLICABLE ID NO. NOT APPLICABLE	6)	Existing Licence Holder Address: NOT APPLICABLE		
7)	Type of application: NEW OPERATING LICENCE	8)	Operating Licence Number: NOT AVAILABLE		
9)	Vehicle Type: NOT AVAILABLE	10)	1 x 0 (SEATED) + 0 (STANDING)		
11)	Region: UMKHANYAKUDE				
12.1	<b>12.1</b> game drives within the hluhluwe imfolozi game reserve (Rhino Ridge Lodge).				

		<b>transport</b> Department: Transport <b>Province of KwaZulu-Natal</b>		GAZETTE LGKZNG78-2016- MAR REGION: ALL
1)	Application N	umber: APP0046532	2)	Gazette Number: LGKZNG78-2016-MAR
3)	Applicant: BF ID NO. 660303 Association: ASSOCIATION	31085082 GREYS & CHASEVALLEY TAXIS	4)	Applicant Address: 42 CARRA ROAD PMBURG 3201
5)	Existing Licen ID NO. 310207	n <b>ce Holder</b> : NA KHUMALO 15161087	6)	Existing Licence Holder Address: 67 ALLERTON ROAD ATHLONE PIETERMARITZBURG KWA-ZULU NATAL 3201
7)	Type of applie	cation: DECEASED TRANSFER	8)	Operating Licence Number:
9)	Vehicle Type:	MINIBUS	10)	1 x 15 (SEATED) + 0 (STANDING)
11)	Region: UMG	UNGUNDLOVU		
12.1	(DESTINA FORWARE (CASCADE L.VICTORI RETURN F		NUS NO. THEW BA ARTHY, L IOF, R.CI COMES C	1-OFF LONGMARKET (KPC0007). RON, R.IRELAND, L.TOWN BUSH, L.McCARTHY .TOWN BUSH, BECOMES CHATTERTON, HURCH, L.OLD MARKET. HATTERTON, BECOMES TOWN BUSH,

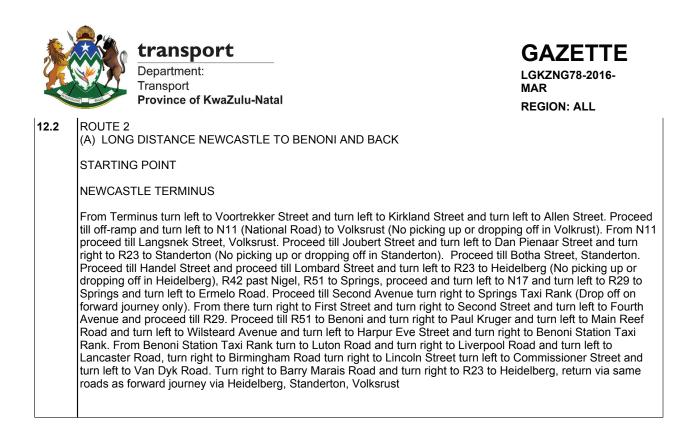
		transport		GAZETTE
K	and and a state of the state of	Transport Province of KwaZulu-Natal		MAR REGION: ALL
1)	Application	Number: APP0046591	2)	Gazette Number: LGKZNG78-2016-MAR
3)	Applicant: N ID NO. 56062	IA NKOSI 265723089 : OSIZWENI UTRECHT B.TAXI	4)	Applicant Address: P O BOX 50284 OSIZWENI KWAZULU-NATAL
		ence Holder: NOT APPLICABLE APPLICABLE	6)	2952 <b>Existing Licence Holder Address:</b> NOT APPLICABLE
7)	Type of appl	ication: INCREASE CARRYING CAPACITY	8)	Operating Licence Number:
9)	Vehicle Type	e: MIDIBUS	10)	1 x 22 (SEATED) + 0 (STANDING)
11)	Region: AMA	AJUBA		
12.1	Drakensb		t into H	o Kirkland Street, left into Allen Street, right into HJ van Eck Street, left into Aquamarine Street, right ad, right into Allen Street Taxi Rank
12.2	right into (	OSIZ 2 Street, turn left into P296 Street, turn le n left into Kirkland Street, right into Voortrekker	ft into	into OSIZ 8 Street, turn left into OSIZ5 Street, turn MR483, turn left into N11 Road, turn right into Allen et, right into Terminus Street Taxi Rank Newcastle
12.3	into P296 Harding S	Street, turn left into MR483, turn right into Albe	ert We	A 23 Street, turn right into OSIZ 2 Street, turn left ssels Street, right into Hardwick Street, left into turn right into Voortrekker Street to Terminus Street
12.4	OSIZ 1 St	rom Osizweni Post Office OSIZ3 Street, turn rig reet, turn left into MR483, turn left into N11 Ro Voortrekker Street to Terminus Street Taxi Ran	ad, rig	o OSIZ 2 Street, turn right into OB 2 Street, turn left ht into Allen Street, left into Kirkland Street, turn vcastle and return
12.5	Park), left	Albert Wessels, right Hardwick, left Allen, left k	Kirklan	
12.6	left Panor	From Newcastle Taxi Rank, right into Sutherlar ama Drive, left Boundry Road (Lennoxton), righ ht into Terminus Street Taxi Rank Newcastle a	nt into	eet, right into Kirkland Street, onto Hathorn Street, Link Street, into Hospital Street, left into Sutherland urn
12.7	Route 16			
	right into /			Street; turn left into MR483, left into N11 Road, ekker Street, right to Terminus Street Taxi Rank
12.8				right into Albert Wessels Street, right into Allen Terminus Street Taxi Rank Newcastle and return
12.9	Street, lef	t into Kirkland, right into Voortrekker Street to T	ermin	
12.10	Route 24	From Osizweni Taxi Rank, right into MR483, le	ft R34	, right to Utrecht Taxi Rank and return
12.11	left into O Wessels S Street, rig	SIZ5 Street, turn right into OSIZ2 Street, turn le Street, turn right into Hardwick Street, left into H ht into Voortrekker Street to Terminus Street Ta	eft into Iardin axi Ra	
12.12	right into I Voortrekk	Hardwick Street, left into Harding Street, right ir er Street, right into Terminus Street Taxi Rank	nto Alle Newca	astle and return
12.13		From Jakalaspan, Enyonini Church along MR4 Street, right into Voortrekker Street, right into Te		

		<b>transport</b> Department: Transport Province of KwaZulu-Natal		GAZETTE LGKZNG78-2016- MAR REGION: ALL
12.14	left into Os	iz1 Street, turn left into Osiz1 Str	osiz3 Street, turn left into OB77 Street, eet, turn left into MR483, left into N11, treet to Terminus Street Taxi Rank Ne	turn right into Allen Street, left
12.15	Hardwick S		ng MR483, turn right into Albert Wesse t, right into Allen Street, left into Kirklan Newcastle and return	
12.16			o N11 Road right into Allen Street, left i et Taxi Rank Newcastle and return	into Kirkland Street, right into
12.17	Route 15 From Osiz	weni Top Rank P209 Road to Kv	a-Mdakane Taxi Rank and return	
12.18	Route 23 From Osiz	weni Township all units to Madao	leni Township all Sections and return	
12.19			Street, turn left into MR483, left into N treet, right to Terminus Street Taxi Rai	
12.20	into Albert		urn right into P209 Road, onto P296, tu ardwick Street, left into Murchison Stre d return	
12.21	P296 Stree	et, turn left into MR483, right into	urn right OE1 Street, left OSIZ5 Street, Albert Wessels Street, turn right into A Terminus Street Taxi Rank Newcastle	llen Street, left into Kirkland
12.22	right into C right into A	SIZ8 Street, left OSIZ7 Street, tu	turn right OD17 Street, turn left OSIZ9 ırn right OSIZ5 Street, turn left into MR into Voortrekker Street, turn right to Te	483, left into N11 Road, turn
12.23	MR483, tu	rn right into Albert Wessels Stree	ng OA75, turn right into Osiz3 Street, t t, turn right into Hardwick Street, left in to Voortrekker Street to Terminus Stre	to Harding Street, right into
12.24	left into Ha		left into MR483, right into Albert Wess et, left into Kirkland Street, right into Vo eturn	
12.25	turn left OS into MR483	SIZ3 Street, turn right into OB77 3, turn right into Albert Wessels S	ng OA75 Street, turn right into OA23 S Street, turn right into OB2 Street, turn le Street, turn right into Hardwick Street, tu ht into Voortrekker Street to Terminus	eft into OSIZ1 Street, turn left urn left into Harding Street, right

		transport		GAZETTE
A		Department: Transport		LGKZNG78-2016- MAR
Lines and	NUME SAUTE	Province of KwaZulu-Natal		REGION: ALL
12.26	into Albert	nlaan Store, Mafahlawana Village ald t Wessels Street, right into Hardwick Street, right into Voortrekker Street to	Street, left into Harding Street, ri	ght into Allen Street, left into
12.27	OSIZ7 Str Street, rig	3 Shopping Centre in Osizweni along eet, turn right OSIZ5 Street, turn left ht into Allen Street, left into Kirkland vcastle and return	into MR483, turn right into N11 S	Street, turn left into Albert Wessels
12.28	turn right i	d Hpe Supermarket, Blaaubosch BR nto Hardwick Street, left into Harding rminus Street Taxi Rank Newcastle	Street, into Allen Street, into Kir	
12.29	left into M	rom BOB Shopping Centre in Osizwo R483, left into N11 Road, turn right in ht into Terminus Street Taxi Rank Ne	nto Allen Street, turn left into Kirk	
12.30	Street, tur Street, left	rom Khizani Taxi Rank in Osizweni C n left OSIZ 1 Street, turn left into MR t into Harding Street, right into Allen S Street Taxi Rank Newcastle and retu	483, turn right into Albert Wesse Street, turn left into Kirkland Stre	Is Street, turn right into Hardwick
12.31	Route 33			
	NEWCAS	TLE TO DURBAN		
	turns left i	vcastle Taxi Rank turn left into Kirklar nto N3 then turns left into Alice Stree axi Rank and return.		
12.32	Route 36			
	NEWCAS	TLE TO NONGOMA		
	turns right	vcastle Taxi Rank turn left into Kirklar : into MR483 then turns right into R34 na Taxi Rank and return.		
12.33	Route 37 NEWCAS	TLE TO PAULPIETERSBURG		
	into MR48	vcastle Taxi Rank turn left into Kirklar 33 then turn right into R34 then turn le rg and return		
12.34	Route 31			
	UTRECH	T TO NEWCASTLE		
		echt Taxi Rank into R34 then into MR n to Terminas Street Taxi Rank in N		n Street then right into Voortrekker
12.35	Route 32			
	NEWCAS	TLE TO DUNDEE		
		vcastle Taxi Rank turn left into Kirklar to R68 then in to Dundee Taxi Rank		n right into N11 then left into R621

	transport         Department:         Transport         Province of KwaZulu-Natal	GAZETTE LGKZNG78-2016- MAR REGION: ALL		
12.36	Route 34			
	NEWCASTLE TO NQUTHU			
	From Newcastle Taxi Rank turn left into Kirkland then turns right into Allen Street then turns left into N11 then turns right into MR483 then turns right into R34 onto Nkande Road to Nquthu Taxi Rank and return.			
12.37	Route 35			
	NEWCASTLE TO EMPANGENI			
	From Newcastle Taxi Rank turns left into Kirkland Street then turn right into Allen Street then turns right into MR483 then turns right into R34 then to the Taxi rank in Emange			

		<b>transport</b> Department: Transport Province of KwaZulu-Natal		GAZETTE LGKZNG78-2016- MAR REGION: ALL
1) Apr	alication N	lumber: APP0046606	2)	Gazette Number: LGKZNG78-2016-MAR
3) App ID N	olicant: M NO. 55041	ZWANE	2) 4)	Applicant Address: P O BOX 50130 OSIZWENI KWAZULU NATAL
		nce Holder: NOT APPLICABLE PPLICABLE	6)	2953 Existing Licence Holder Address: NOT APPLICABLE
9) Veh		<b>cation:</b> NEW OPERATING LICENCE : MINIBUS JUBA	8) 10)	<b>Operating Licence Number:</b> LKNKZN018171 1 x 15 (SEATED) + 0 (STANDING)
( F( S , F () PS () ti () Ft stt t	OSIZWEN ROUTE 1 (A) OSIZV STARTINC 1. From S ROUTES (a) Turn le Makhanya School Ro (b) Turn rig turn right to intersection (c) Proceed til turn left to To Newcas a) Proceed then turn ris to Newcas b) Proceed Road) and to Ladysm to Newcas	ection C Osizweni (Bob's Shopping Complex) ft to Khuzani Shopping Complex on the interse Road, proceed till intersection and turn right to ad, proceed till intersection and turn right to En the Long Homes Area, proceed and turn left o Police Station Road and on the intersection in and turn right, proceed and turn left to Empo d to Osizweni High School turn left and turn right Egagasini General Dealer, Phumla Mqashi G Empompini Area and turn left to (R34) Newca astle.	ection o Five mpom to To turn le mpini, ght to Senera stle Re wcastle left to l castle Drive urchisc te to C	turn left to Msomi, Proceed and turn right to Star Shopping Centre, turn left to Xolani High bini Centre then turn left to (R34) Newcastle Road. o Rank, proceed until Valley Café intersection and ft to Ward Six, Zamazama, proceed till Makhasana turn left to (R34) Newcastle Road. Top Rank, proceed till Valley Café intersection, I Dealer, Makhasana General Dealer, proceed and bad. e Road till N11 (National Road) turn to left to N11 Kirkland Street turn right to Voortrekker Road and Road till intersection turn right to N11 (National and proceed to the third intersection and turn right on or Kirkland Street, turn right to Voortrekker Road sizweni.



		transport         Department:         Transport         Province of KwaZulu-Natal	2)	GAZETTE LGKZNG78-2016- MAR REGION: ALL Gazette Number: LGKZNG78-2016-MAR
1) 3)	Applicant: ID NO. 3703		2) 4)	Applicant Address: P. O BOX 207 MTWALUME 4186
5)		cence Holder: NOT APPLICABLE APPLICABLE	6)	Existing Licence Holder Address: NOT APPLICABLE
7) 9) 11)		Dication: NEW OPERATING LICENCE De: MINIBUS GU-OGWINI	8) 10)	<b>Operating Licence Number:</b> NOT AVAILABLE 1 x 15 (SEATED) + 0 (STANDING)
11) 12.1	1.2 FROM M ALONG TAXI RA RIGHT 1 REYNOI PORT S -OR- ALONG NELSON MARBU 1.3 FROM M ALONG FREEW, LEFT TL INTO UM -OR- FROM M LEFT TL UMZINT RIGHT 1 SCOTTE	ITWALUME TAXI RANK TO PORT SHEPST OLD MAIN ROAD PORT SHEPSTONE AND NK DROP AND PICK UP THEN TURN LEF TURN INTO BAISLY STREET RIGHT TURN D STREET ALONG LEFT TURN INTO NEL HEPSTONE TAXI RANK. OLD MAIN ROAD, RIGHT TURN INTO ANG NMANDELA AVENUE ALONG RIGHT TURN RGH ROAD INTO FACTORIES DROP AND ITWALUME TAXI RANK TO UMZINTO OLD MAIN ROAD UMZINTO RIGHT TURN I AY LEFT TURN INTO IFAFA BEACH NO.84 JRN INTO PARK RYNIE UMZINTO 104 ALO MZINTO ALONG LEFT TURN INTO UMZINT ITWALUME TAXI RANK JRN INTO UMZINTO OLD MAIN ROAD ALO O ALONG RIGHT INTO UMZINTO MAIN RO	INTO MTY DROP AL DROP	NDELA AVENUE ALONG RIGHT TURN INTO HURCH ROAD ALONG LEFT TURN INTO ORT SHEPSTONE TAXI RANK OR ALONG CK INTO PORT SHEPSTONETAXI RANK. WALUME STATION NO.79,LEFT TURN INTO N2 ND PICK UP BACK TO N2 FREEWAY ALONG T OF PARK RYNIE TO UMZINTO, RIGHT TURN ANK.
	ALONG ALONG RIGHT 1 RIGHT 1 -OR-	LEFT TURN INTO IFAFA BEACH 84 DROP TURN ALONG MTWALUME 79 LEFT TURN TURN INTO MTWALUME TAXI RANK.	BACK IN INTO PO	NIE ROAD RIGHT TURN INTO N2 FREEWAY TO N2 FREEWAY LEFT TURN INTO UMZUMBE RT SHEPSTONE OLD MAIN ROAD ALONG RIGHT TURN INTO HIBBERDENE OLD MAIN
	ROAD A	LONG RIGHT TURNS MTWALUME TAXI R	ANK.	

	<b>transport</b> Department:         Transport         Province of KwaZulu-Natal	GAZETTE LGKZNG78-2016- MAR REGION: ALL
12.3	1.4 LOCAL ROUTES ALONG MTWALUME TAXI RANK TO HIBBERDENE LEFT TURN INTO UMZINTO TURN INTO MTWALUME STATION 79 RIGHT TURN INTO N2 FREEWAY ALONG HIBBERDENE SPAR TAXI RANK.	
12.4	1. FORWARD JOURNEY :MTWALUME TO DURBAN FROM MTWALUME TAXI RANK, TURTON, ALONG ISIPOFU ROAD UP TO THE N (ALBERT LUTHULI FREEWAY), LEFT INTO MOORE ROAD OFF-RAMP, RIGHT II LEFT INTO ETNA LANE AND PROCEED TO AN APPROVED TAXI RANK AT THE ROAD AND WARWICK AVENUE AND RETURN AS PER 1.1. RETURN JOURNEY	NTO WARWICK AVENUE,
	1.1. FROM AN APPROVED TAXI RANK AT THE CORNER OF WARWICK AVENU LEFT INTO WARWICK AVENUE, RIGHT INTO ALICE STREET, RIGHT INTO MAR MOORE ROAD, INTO M4 (ALBERT LUTHULI FREEWAY) ALONG THE M4, INTO DESCRIBED IN 1, TO THE MTWALUME TAXI RANK.	RKET ROAD, LEFT INTO
12.5	2. FROM MTWALUME TAXI RANK TO PORT SHEPSTONE FORWARD JOURNEY FROM MTWALUME TAXI RANK, ALONG ISIPOFU ROAD TO OLD MAIN ROAD (F HIBBERDENE) LEFT INTO HIBBERDENE SPAR TAXI RANK (DROP AND PICK U SHEPSTONE OLD MAIN ROAD, TURN RIGHT INTO BAISLY STREET, RIGHT INTO RANK. OR ALONG MAIN ROAD, RIGHT INTO ANGLICAN CHURCH ROAD, LEFT INTO NELS RIGHT INTO PORT SHEPSTONE TAXI RANK. OR ALONG MARBURGH ROAD INTO INDUSTRIAL AREA, DROP AND PICK AND RE SHEPSTONE TAXI RANK ALONG THE SAME ROUTE. RETURN JOURNEY ALONG NELSON MANDELA AVENUE RIGHT INTO REYNOLD STREET, LEFT IN INTO DURBAN OLD MAIN ROAD TO HIBBERDENE AND INTO ISIPOFU OLD MA MAGESTERIAL DISTRICT COURT AT TURTON INTO MTWALUME TAXI RANK. OR LEFT INTO ISIPOFU ROAD TO MABHELENI SHAYA MOYA TAXI RANK, DROP A TO MTWALUME TAXI RANK ALONG KWAHLONGWA TRIBAL AUTHORITY R SHEPSTONE OLD MAIN ROAD, RIGHT INTO BAISLY STREET, LEFT INTO ON RIGHT INTO REYNOLD STREET INTO CON RIGHT INTO REYNOLD STREET INTO CON RIGHT INTO REYNOLD STREET INTO CON RIGHT INTO REYNOLD STREET INTO PORT SHEPSTONE TAXI RANK AND RET INTO REVERSE.	P)LEFT INTO PORT TO CONNOR STREET, LEFT D PORT SHEPSTONE TAXI SON MANDELA AVENUE, TURN INTO PORT TO ACKEN STREET LEFT IN ROAD TO UMZUMBE ND PICK UP, AND RETURN OAD, RIGHT INTO PORT INOR STREET ALONG

	<b>transport</b> Department: Transport <b>Province of KwaZulu-Natal</b>		GAZETTE LGKZNG78-2016- MAR REGION: ALL
FORWAF FROM M STATION RETURN R104 WE OR FROM M LEFT INT RIGHT IN OR RIGHT IN INTO SC RETURN ALONG M LEFT INT TURN AL ROAD AL OR RETURN	TWALUME TAXI RANK ALONG NO 79, LEFT INTO N2 FREEV TO N2 FREEWAY, ALONG N2, ST, RIGHT INTO UMZINTO AN WALUME TAXI RANK O AND ALONG UMZINTO OLD TO UMZINTO MAIN ROAD ANI NTO PARK RYNIE OLD MAIN RO DTBURGH TAXI RANK, DROF JOURNEY: MAIN ROAD, R104 FROM UMZII O IFAFA BEACH, R84 DROP A ONG MTWALUME WEST SIDE ONG ISIPOFU ROAD, RIGHT II	ISIPOFU OLD MAIN ROAD TO UMZINTO VAY, LEFT INTO IFAFA BEACH, NO R84 LEFT INTO PARK RYNIE AND PROCEE D PROCEED TO UMZINTO TAXI RANK. MAIN ROAD, LEFT INTO ESPERANZA I D PROCEED RIGHT INTO UMZINTO TAX OAD AND PROCEED TO SCOTTBURGH P OFF, AND PROCEED TO SCOTTBURGH OFF, AND PROCEED ALONG THE SAM NTO, LEFT INTO PARK RYNIE ROAD RI ND RETURN INTO N2 FREEWAY, LEFT OF MTWALUME R79 LEFT INTO PORT	(DROP AND PICK UP) AND ED TO UMZINTO ALONG MAIN ROAD TO UMZINTO, XI RANK. I HOSPITAL, RIGHT TURN ME ROUTE TO UMZINTO. GHT INTO N2 FREEWAY, INTO UMZUMBE RIGHT SHESPTONE OLD MAIN

		<b>transport</b> Department: Transport Province of KwaZulu-Natal		GAZETTE LGKZNG78-2016- MAR REGION: ALL
1)	Application	Number: APP0046609	2)	Gazette Number: LGKZNG78-2016-MAR
3)	Applicant: F ID NO. 4508 Association		4)	Applicant Address: PO BOX 334 UMZINTO 4200
5)	Existing Lic ID NO. 4702	ence Holder: M CELE 165361087	6)	Existing Licence Holder Address: PO BOX10692 UMZINTO KWA ZULU-NATAL KWA-ZULU NATAL 4200
7)	Type of app TRANSFER	lication: RENEWAL AND DECEASED	8)	Operating Licence Number: LKNKZN0117586
9)	Vehicle Typ	e: MINIBUS	10)	1 x 16 (SEATED) + 0 (STANDING)
11)	Region: UG	U-OGWINI		
12.1	(FORWA Depart fro turn left ir Joyner R South Co Prince M proceed a drop off p Drive, pro into Gale (RETURI Depart fro at the into straight, t the R102	nto R6129 (Park Rynie iXopo Road), turn left oad, turn right into Jeffels Road, drop off poin bast Road, turn left into Prince Mcwayizeni Dri cwayizeni Drive, turn right into Mangosuthu H along South Coast Road, drop off point at S.J point at Merebank Railway Station, proceed al boceed to Umbilo Road drop off point at King E Street, turn left into Warwick Avenue, turn rig N JOURNEY) om the taxi rank 290-293 Warwick Avenue, D ersection with Smith Street, turn right into Sou turn left into the R100, turn right into R120, dr	into R10- nt at the ir ice, drop lighway, J. Smith H long Sou Edward E ght into th Durban, tu uthern Fri op off po Umzinto	h Road, turn left into Park Rynie – Umzinto Road, 4, then into N2 Freeway North Bound, turn left into intersection of Prospection Road, turn right into Old off point Ezimbuzini Taxi Rank, proceed along drop off point at the Umlazi Tehuis Hotel Entrance, lostel Entrance, proceed along the South Coast , th Coast Road, then turn left into Edwin Swales VC ntrance, proceed along Umbilo Road then turn right he Rank NO 2900-293 and off load passengers urn left into West Street, turn right into Park Street eeway (M4), left into the N2 South Bound, proceed int at the GJ Crookes Hospital Entrance, proclong Prison Entrance, turn right into Park Rynie Umzinto zinto Taxi Rank and off load the passengers.

	transport         Department:         Transport         Province of KwaZulu-Natal	<b>GAZETTE</b> LGKZNG78-2016- MAR REGION: ALL
12.2	4. UMZINTO TO MALANGENI AREA (FORWARD JOURNEY) Depart from the Umzinto Taxi Rank, turn left into the Umzinto Old Standard and First National Banks, turn left into Esperanza Seze Station, proceed along the same road, drop and pick up passeng passengers at Drift Store, proceed along the same road, drop and (Plangweni), proceed along the same road, drop and pick up passengers up passengers at Beneva intersection, drop and pick up passengers at Glibeni intersection, drop off and pick up passengers at Shaba and pick up at N2 on ramp, proceed into R102 road, drop off at N and pick up passengers at Old Sezela Road Intersection, drop of left into D13. Drop off and pick up at KwaShange Loading Zone, I Nkombo intersection then turn right into an unnamed road, proce KwaMngoma turn right into D13 Road. Proceed along the same School. Proceed along D13 Road until the intersection with Espe Road. Drop off and pick up at KwaThusi, drop off and pick up at N Road. Drop off and pick up at KwaMasithela, turn left into Beneva Magundenyana, drop off and pick up at KwaMthiyane. Proceed a Sezela Road intersection, turn left into Esperanza Sezela Road, o and pick up at Drift Store turn off. Proceed along the same Sugar Mill, dropp off and pick up at Somkhandi Hospital. Drop of Umzinto Old Main Road, drop off and pick up at Curry Bar, drop off Road then turn right into Umzinto Taxi Rank. (PICK UP ARE SUBJECT TO CONDITION 3 BELOW)	la Road, drop and pick up passengers at Umzinto ers at Esperanza Old Mill, drop and pick up d pick up passengers at D13 intersection sengers at Ezimangweni, drop off and pick up at Amahlubi Store (KwaHlanti), drop off and pick ers at Ndlovini , drop off and pick up passengers lala point, proceed along the same road, drop l2 Sezela off-ramp, proceed along R102, drop off f and pick up at the D13 Road Intersection, turn proceed along D13 Road, drop off and pick up at ed along the same road, drop off and pick up at Road, pick up and drop off at Mhangamkhulu ranza Sezela Road, cross over to the unnamed Mngqubuzeni Circle, proceed along the unnamed a Compound, drop off and pick up at along the unnamed Road until Beneva Esparanza drop off and pick up at Ezimangweni. Drop off on (Plangweni), drop off and pick up at Esperanza Ld f and pick up at Umzinto Station, turn right into und First National Bank. Drop off and pick up at
12.3	<ul> <li>5. UMZINTO TO KELSO STATION (FORWARD JOURNEY)</li> <li>Depart from Umzinto Taxi Rank, turn left Umzinto Old Main Road turn left into D13 Road, proceed, turn left into R102, drop off and pick up at Umdoni Park entrance, proceed at Tea Garden, drop o along R102, drop off and pick up at Kelso Clinic Shelter, proceed and pick up at the Station, proceed along the same Road at Happ pick up passengers, turn back along Station Road, turn right into off, proceed along R102, drop off and pick up at Ellingham Estate Halfway Service Station, proceed right into R612, proceed straigh passengers</li> <li>(RETURN JOURNEY)</li> <li>Depart from Park Rynie Station, turn left into R612, drop off and p Station, turn left into R102, drop off and pick up passengers at At pick up passengers at Kelso Station Road, turn off proceed along Clinic Shelter, drop off and pick up passengers at Penpington Te</li> </ul>	pick up at Selbourne Hotel Golf Club, drop and off and pick up at Aires Nursery turn off, proceed and turn right into Kelso Station Road, drop off by Wanderers Caravan Park Circle, drop off and R102, drop off and pick up at Abrams Farm, turn e Holiday Resort, proceed, drop off and pick up at ht to Park Rynie Station, drop off and pick up bick up passengers, at Park Rynie Service orams Farms, proceed along R102, drop off and g R102, drop off and pick up passengers at the
	pick up passengers at Kelso Station Road, turn off proceed along Clinic Shelter, drop off and pick up passengers at Pennington Te Road, drop off and pick up passegers at Nkombo point, proceed Sezela Esperanza Road, turn right again into Old Main Road Um	a Gardens, turn off , proceed, turn right along D13 Road, at Intersection, turn rig

	<b>transport</b> Department:         Transport         Province of KwaZulu-Natal	GAZETTE LGKZNG78-2016- MAR REGION: ALL
12.4	<ul> <li>9. UMZINTO TO PORT SHEPSTONE (FORWARD JOURNEY)</li> <li>From Umzinto Taxi Rank, turn left into Old Main Road, turn left into Espera South Boundary, turn left into R102, drop off only at Hibberdene along R10 R102 Pairview Mission Umzumbe Road, drop off only at the intersection of drop off Melville Road intersection and R102, drop off only at South Port, tu Sea Park along R102, turn right into Akien Street, turn left into Nelson Man proceed into the Rank, offload and pick up</li> <li>(RETURN JOURNEY)</li> <li>From Port Shepstone Taxi Rank, into Ryder Road, turn left into Shepstone turn right into Colley Street, turn left into Bazley Street, left again into R102 Boundary, turn left into Esperanza Sezela Raod, drop of at Burton intersec drop off at Kwa Nyuswa at Shabalala, drop off at Glibheni drop off at Kwaji Main Road, turn right into Umzinto Old Main Road, turn right into Umzinto</li> </ul>	22, drop off only, at the intersection of f R102 and Umzumbe Station Road, urn off along R102, drop off only at the idela Drive, turn right into Ryder Road, 2. Street, turn right into Reynold Street, 2. turn right again in N2 Freeway North ition of Esperanza Sezela and R102, ji junction, turn right into Umzinto Old
12.5	10. UMZINTO TO SCOTTBURGH & RETURN: Depart from Umzinto Taxi rank , turn left into Umzinto Old Main Road, turr drop off and pick up at Umzinto Secondary School point, turn left into Cour Market proced and turn left into R612 drop off and pick up at Umzinto Prisi drop off at Kwamelhloentombi point, proceed pick up and drop off at kwa S off at Ellingham Estates turn off. Proceed along R612, pick up and drop off proceed along the same road pick up and drop off at Karims Lane, pick up drop off and pick up at Café Erica and Total Garage point, drop off and pick pick up at Convent Road turn off, proceed along First Street Park rynie turr drop off and pick at the Pillay Market, proceed along Main Street at the inte and pick up at Montana Point, proceed along R102 drop off at Scottburgh I Crookes Hospital, proceed on the same road into Scottburgh Taxi Rank. (PICK UP ARE SUBJECT TO CONDITION 3 BELOW)	t Road drop off and pick up at OK Food on , Proceed along R612 pick up and Smith turn off, proceed pick up and drop f at Penny Road (Park Hill Garage) and drop off at Home Affairs turn off, k up at Railway Station , drop off and n left into Main Street, Beach Road, ersection turn right into R102 drop off
12.6	11. UMZINTO TO DUMISA (FORWARD JOURNEY) Depart from Umzinto Taxi Rank, turn right into Umzinto Old Main, turn left i up passengers at the Parking Area, proceed to the Umzinto Old Main Road drop off and pick up passengers at Temple Road, drop off and pick up pass along the Old Main Road, turn left into D153 Road, proceed along the D15 Karims, proceed along D153 Road, drop off and pick up at Oqalweni, proce and pick up passengers at Godeni, drop off and pick up passengers at Mal passengers at Kwa Makhanya, proceed along the same D153, drop off and the same road, drop off and pick up at Kwantobela Store, drop off and pick Esiqiwini, proceed along the same Road, drop and pick up passengers at K (FORWARD JOURNEY) Pick up and drop off passengers at kwaDumisa Eringini, proceed along D1 kwaMbulu Esiqiwini, proceed along the same road, pick up and drop off pa pick up and drop off passengers at kwaNgcobo Store, proceed along the s passengers at Ediphwini Rank, proceed along the same road, pick up and proceed pick up and drop off passengers at kwaMalungisa, proceed pick up and pick passengers at Karims, proceed along the same road (D153), turn up and drop off passengers at Hazelwood Store, proceed along the same at Temple Road, proceed along the Old Main Road, turn right into Riversid up passengers and return into Umzinto Old Main Road, turn left into Umzint (PICK UP ARE SUBJECT TO CONDITION 3 BELOW)	d and turn left, along the Main Road, sengers at Hazelwood Store, proceed 3 Road, then drop off and pick up at eed along the D153 Road then drop off lungisa, drop off and pick up d pick up at Kwa Ngcobo, proceed on k up passengers at KwaMvubu KwaDumisa Eringinl 53 Road, pick up and drop at assengers at kwaNtobela Store proceed, ame road, pick up and drop off drop off passengers at kwaMakhanya, p and drop off at Oqalweni, proceed right into Umzinto Old Main Road, pick road, pick up and drop off passengers le Park parking area, drop off and pick

			<b>transport</b> Department: Transport Province of KwaZulu-Nata	I			GAZETTE LGKZNG78-2016- MAR REGION: ALL
1)	Ар	plication N	umber: APP0046610		2)	Gazette Number: LG	KZNG78-2016-MAR
3)	ĪD	plicant: Cl NO. 37031 sociation:		ATION	4)	Applicant Address: P.O BOX 207 UMTWALUME 4186	
5)			<b>nce Holder:</b> NOT APPLICAE APPLICABLE	BLE	6)	Existing Licence Hol NOT APPLICABLE	der Address:
7)	Ту	pe of appli	cation: NEW OPERATING L	ICENCE	8)	Operating Licence N	umber: NOT AVAILABLE
9)	Ve	hicle Type	: MINIBUS		10)	1 x 15 (SEATED) + 0	(STANDING)
11)	Re	gion: UGU	-OGWINI				
12.1			WALUME TAXI RANK TO P				
		TAXI RAN RIGHT TU REYNOLD	LD MAIN ROAD PORT SHEI K DROP AND PICK UP THE IRN INTO BAISLY STREET F STREET ALONG LEFT TUI EPSTONE TAXI RANK.	N TURN LEFT IN RIGHT TURN INT	ITO PO	ORT SHEPSTONE OLD	D MAIN ROAD ALONG G LEFT TURN INTO
		-OR-					
		NELSON I	LD MAIN ROAD, RIGHT TUF MANDELA AVENUE ALONG GH ROAD INTO FACTORIES	<b>RIGHT TURN IN</b>	ITO PO	ORT SHEPSTONE TAX	(I RANK OR ALONG
12.2	2	1.3					
		FROM MT	WALUME TAXI RANK TO U	MZINTO			
		FREEWAY	LD MAIN ROAD UMZINTO F ( LEFT TURN INTO IFAFA B N INTO PARK RYNIE UMZII ZINTO ALONG LEFT TURN I	EACH NO.84 DR NTO 104 ALONG	OP A	ND PICK UP BACK TO T OF PARK RYNIE TO	N2 FREEWAY ALONG
		-OR-					
		FROM MT	WALUME TAXI RANK				
		UMZINTO RIGHT TU SCOTTBU	IN INTO UMZINTO OLD MAI ALONG RIGHT INTO UMZII IRN INTO PARK RYNIE OLD IRGH HOSPITAL RIGHT TUI TON DROP OFF RENISHAV	NTO MAIN ROAD MAIN ROAD AL RN INTO SCOTT	) ALON ONG S BURG	NG RIGHT TURN INTO SCOTTBURGH HOSPI H TAXI RANK DROP (	UMZINTO TAXI RANK OR TAL RIGHT TURN INTO
		RETURN	JOURNEY				
		ALONG LE RIGHT TU	AIN ROAD UMZINTO LEFT EFT TURN INTO IFAFA BEA IRN ALONG MTWALUME 79 IRN INTO MTWALUME TAXI	CH 84 DROP BA LEFT TURN INT	CK IN	TO N2 FREEWAY LEF	T TURN INTO UMZUMBE
		-OR-					
		-	FROM UMZINTO TAXI RANI ONG RIGHT TURNS MTWAI		-	RIGHT TURN INTO HI	BBERDENE OLD MAIN

	transport         Department:         Transport         Province of KwaZulu-Natal	GAZETTE LGKZNG78-2016- MAR REGION: ALL
12.3	1.4 LOCAL ROUTES ALONG MTWALUME TAXI RANK TO HIBBERDENE LEFT TURN INTO UMZINTO TURN INTO MTWALUME STATION 79 RIGHT TURN INTO N2 FREEWAY ALONG HIBBERDENE SPAR TAXI RANK.	- , - ,
12.4	1. FORWARD JOURNEY :MTWALUME TO DURBAN FROM MTWALUME TAXI RANK, TURTON, ALONG ISIPOFU ROAD UP TO THE N (ALBERT LUTHULI FREEWAY), LEFT INTO MOORE ROAD OFF-RAMP, RIGHT IN LEFT INTO ETNA LANE AND PROCEED TO AN APPROVED TAXI RANK AT THE ROAD AND WARWICK AVENUE AND RETURN AS PER 1.1. RETURN JOURNEY	NTO WARWICK AVENUE,
	1.1. FROM AN APPROVED TAXI RANK AT THE CORNER OF WARWICK AVENUE LEFT INTO WARWICK AVENUE, RIGHT INTO ALICE STREET, RIGHT INTO MAR MOORE ROAD, INTO M4 (ALBERT LUTHULI FREEWAY) ALONG THE M4, INTO DESCRIBED IN 1, TO THE MTWALUME TAXI RANK.	KET ROAD, LEFT INTO
12.5	2. FROM MTWALUME TAXI RANK TO PORT SHEPSTONE FORWARD JOURNEY FROM MTWALUME TAXI RANK, ALONG ISIPOFU ROAD TO OLD MAIN ROAD (F HIBBERDENE) LEFT INTO HIBBERDENE SPAR TAXI RANK (DROP AND PICK U) SHEPSTONE OLD MAIN ROAD, TURN RIGHT INTO BAISLY STREET, RIGHT INT INTO REYNOLD STREET, LEFT INTO NELSON MANDELA AVENUE, RIGHT INTO RANK. OR ALONG MAIN ROAD, RIGHT INTO ANGLICAN CHURCH ROAD, LEFT INTO NELS RIGHT INTO PORT SHEPSTONE TAXI RANK. OR ALONG MARBURGH ROAD INTO INDUSTRIAL AREA, DROP AND PICK AND RE SHEPSTONE TAXI RANK ALONG THE SAME ROUTE. RETURN JOURNEY ALONG NELSON MANDELA AVENUE RIGHT INTO REYNOLD STREET, LEFT IN INTO DURBAN OLD MAIN ROAD TO HIBBERDENE AND INTO ISIPOFU OLD MA MAGESTERIAL DISTRICT COURT AT TURTON INTO MTWALUME TAXI RANK. OR LEFT INTO ISIPOFU ROAD TO MABHELENI SHAYA MOYA TAXI RANK, DROP A TO MTWALUME TAXI RANK ALONG KWAHLONGWA TRIBAL AUTHORITY RO SHEPSTONE OLD MAIN ROAD, RIGHT INTO BAISLY STREET, LEFT INTO CON RIGHT INTO REYNOLD STREET INTO NOT SHEPSTONE TAXI RANK AND RET INTO MTWALUME TAXI RANK ALONG KWAHLONGWA TRIBAL AUTHORITY RO SHEPSTONE OLD MAIN ROAD, RIGHT INTO BAISLY STREET, LEFT INTO CON RIGHT INTO REYNOLD STREET INTO PORT SHEPSTONE TAXI RANK AND RET INTO REVERSE.	P)LEFT INTO PORT TO CONNOR STREET, LEFT D PORT SHEPSTONE TAXI SON MANDELA AVENUE, TURN INTO PORT TO ACKEN STREET LEFT IN ROAD TO UMZUMBE ND PICK UP, AND RETURN DAD, RIGHT INTO PORT INOR STREET ALONG

	<b>transport</b> Department: Transport Province of KwaZulu-Natal		GAZETTE LGKZNG78-2016- MAR REGION: ALL
FORWAR FROM MT STATION, RETURN R104 WES OR FROM MT LEFT INTO RIGHT IN OR RIGHT IN OR RIGHT IN OR RIGHT INTO SCC RETURN ALONG M LEFT INTO TURN ALC ROAD ALC OR RETURN	WALUME TAXI RANK TO UMZINTO D WALUME TAXI RANK ALONG ISIP NO 79, LEFT INTO N2 FREEWAY, TO N2 FREEWAY, ALONG N2, LEF ST, RIGHT INTO UMZINTO AND PR WALUME TAXI RANK D AND ALONG UMZINTO OLD MAI TO UMZINTO MAIN ROAD AND PR TO PARK RYNIE OLD MAIN ROAD DTTBURGH TAXI RANK, DROP OFI JOURNEY: AIN ROAD, R104 FROM UMZINTO D IFAFA BEACH, R84 DROP AND F DNG MTWALUME WEST SIDE OF I DNG ISIPOFU ROAD, RIGHT INTO FROM UMZINTO TAXI RANK ALON TO MTWALUME TAXI RANK.	OFU OLD MAIN ROAD TO UMZIN LEFT INTO IFAFA BEACH, NO RE T INTO PARK RYNIE AND PROCE OCEED TO UMZINTO TAXI RANK N ROAD, LEFT INTO ESPERANZA OCEED RIGHT INTO UMZINTO TA AND PROCEED TO SCOTTBURG F, AND PROCEED TO SCOTTBURG F, AND PROCEED ALONG THE SA LEFT INTO PARK RYNIE ROAD I RETURN INTO N2 FREEWAY, LEF MTWALUME R79 LEFT INTO POR MTWALUME TAXI RANK.	34 (DROP AND PICK UP) AND EED TO UMZINTO ALONG K. A MAIN ROAD TO UMZINTO, AXI RANK. GH HOSPITAL, RIGHT TURN AME ROUTE TO UMZINTO. RIGHT INTO N2 FREEWAY, T INTO UMZUMBE RIGHT T SHESPTONE OLD MAIN

			<b>transport</b> Department: Transport Province of KwaZulu-Natal		GAZET LGKZNG78-20 MAR REGION: ALL	016-
1)	Ap	plication N	umber: APP0046622	2)	Gazette Number: LGKZNG78-2016-	MAR
3)	Ap ID	<b>plicant:</b> IM <b>NO</b> . 570620	NZIMANDE	4)	Applicant Address: PO BOX 2178 PONGOLA KWA ZULU-NATAL	
5)			nce Holder: NOT APPLICABLE PPLICABLE	6)	3170 <b>Existing Licence Holder Address:</b> NOT APPLICABLE	
7)	Ту	ne of appli	cation: NEW OPERATING LICENCE	8)	Operating Licence Number: LKNKZ	'N0121139
9)			NOT AVAILABLE	10)	1 x 15 (SEATED) + 0 (STANDING)	
1		gion: ZULL			- ( - ) - ( - )	
12.1		IKHWEZI L 1. NCONT From Nco Street; turr	D DETAILED ROUTE DESCRIPTION OCAL & LONG DISTANCE TAXI ASSOCIAT SHANE TO PONGOLA tshane Taxi Rank B turn right to P343, procee or right into Pongola Taxi Rank and return.	-	Inverwacht Road, and turn right proce	ed to Naude
12.2			LA TO OVERWATCH gola Taxi Rank, turn left join Naude Street, tur	n right	t to Onverwacht and return.	
12.3			LA TO PONGOLA SUGAR MILL gola Taxi Rank, turn left join N2, proceed and	turn ri	ght to Pongola Sugar Mill and return	
12.4		From Pone Crossing, t proceed to	LA TO KWANGWANASE gola Taxi Rank, join N2 to Golela Crossing, tu urn left join N2, proceed to Inkonkoni Crossin Jozini Town, proceed to Kwaskiiemelele Cros se Taxi Rank and return.	ig (Joz	zini Turn off), turn left joining Jozini Roa	id and
12.5	<ul> <li>5. PONGOLA TO NONGOMA</li> <li>From Pngola Taxi Rank, turn left into N2 and right into R66, proceed to Magudu Town and proceed to Nongoma Town and proceed into Ulundi City Complex Taxi Rank and return.</li> </ul>				to Nongoma	
12.6		From Pon proceed to	LA TO VRYHEID gola Taxi Rank turn left into N2 and right to Ré Vryheid, R69, turn into Church Street in Vryh eet and proceed to Vryheid Taxi Rank and ret	neid, tu		
12.7		From Pon on N2, leav	LA TO DURBAN gola Taxi Rank, turn right into and along N2, to ving the N2 at Mount Edgecombe, join and pr d, turn right at the First Robots, proceed to U	oceed	along R67, turn right at the First Inters	section to

		<b>transport</b> Department: Transport Province of KwaZulu-Natal	GAZETTE LGKZNG78-2016- MAR REGION: ALL	
12.8	From Por Paulpiette		d turn left join Commondale Road, turn left into R33 to 34, proceed and turn left to Utrecht, join Madadeni Roa return.	
12.9	<ul> <li>9. PONGOLA TO PIETERMARITZBURG</li> <li>From Pongola Taxi Rank, turn right into N2, proceed to Commondale, turn left into R33, to Paulpiettersburg, Vryheid, Bloodriver, Dundee, join R68 and proceed to N11, turn left into First Robots and proceed, turn right into R74, turn left into N3, proceed to Estcourt, Mooiriver, Howick, proceed and turn off to Greytown Road, turn right to the First Robots into Pietermaritzburg City and proceed to Church Street and return</li> </ul>			
12.10		GOLA TO PEIT RETIEF ngola Taxi Rank, turn right into N2, proceed to F	Piet Retief, turn left into Piet Retief Taxi Rank and retur	rn
12.11	From Pon Kinross, L		Piet Retief, Ermelo, join N17,proceed to Bethal, Trichard proceed to M1, turn left into Rissik Street , turn right into y Taxi Rank No-2 and return	

		transport Department: Transport Province of KwaZulu-Natal		GAZETTE LGKZNG78-2016- MAR REGION: ALL
1)	••	Number: APP0046632	2)	Gazette Number: LGKZNG78-2016-MAR
3)	ID NO. 76020	R PAUCHCORIE 85128086 NOT AVAILABLE	4)	Applicant Address: 58 DRIFT ROAD LADYSMITH 3370
5)	Existing Lice ID NO. NOT A	nce Holder: NOT APPLICABLE APPLICABLE	6)	Existing Licence Holder Address: NOT APPLICABLE
7)	Type of appli	cation: NEW OPERATING LICENCE	8)	Operating Licence Number: NOT AVAILABLE
9)	Vehicle Type	: BUS	10)	1 x 64 (SEATED) + 22 (STANDING)
11)	Region: UTH	UKELA		
	TURN LEF INTO KAN CONTINU ROBOT IN ILLING RC CONTINU UP 18 SCI SCHOOL( TSAKANE AND PICK TO PICK U	T INTO AGRA ROAD. TRAVEL ALONG AG IDAHAR AVE. CONTICUE ON KANDAHAR A JE STRAIGHT ON QUEEN STREET FOR 800 ITERSECTION. CONTINUE ON LYELL STR DAD. TRAVEL ALONG ILLING ROAD FOR 6 E ON CEMETRY ROAD INTO MADIBA DRIV HOOL CHILDREN. THEN TRAVEL ALONG CORNER OF TSAKANE AND PIETERS ROA DRIVE AND THEN TURN RIGHT INTO MAD I DRIVE AND THEN TURN RIGHT INTO MAD UP 09 CHILDREN. CONTINUE ALONG MA JP 16 CHIDRENEN.	RA RC AVE F OM AN REET F SOOM A /E ANE TSAKA AD) AN DIBA D ADIBA	ND PICK UP 09 CHILDREN. TRAVEL ALONG RIVE. STOP AT 786 WHITE CITY, STEADVILLE DRIVE AND STOP AT 383 JABAVU STEADVILLE
	(STEADVI DROP OF OFF, PRC AND DRO	F, PROCEED TO MĆ VARMAN SCHOOL TO ICEED TO ALOE PARK SCHOOL DROP OF P OFF.	DREN D DRO AND F	. THEN PROCEED TO LIMIT HILL SCHOOL P OFF, PROCEED TO ML SULTAN TO DROP PROCEED TO ACACIAVALE PRIMARY SCHOOL
	ROAD INT NEWCATI AVENUE, SCHOOL HELPMAK TURN RIG MURCHIS THE LAD INTO KEA SCHOOL. TOWARD FORBED	TO THOMPSON ROAM AND THEN RIGHT IN LE ROAD AND TURN LEFT AT THE ROBOT LIMIT HILL. PROCEED TO SECOND AVEN DROP OFF 08 CHIDREN AT THIS SCHOOL. (AAR ROAD. TURN LEFT INTO NEWCATLE GHT AT THE ROBOT ONTO ALFRED STREE ON STREET. TRAVEL 2 KM ON MURCHISC (SMITH TOWN HALL. CONTINUE 600M AN TE STREET. TRAVEL 300M AND STOP AT DROP OFF 18 CHILDREN AT THIS SCHOOL HARRISMITH ROAD AND TURN LEFT. CO	NT NE\ INTO IUE AN PRO E ROAI ET. TU DN STF ID TUF 14 KE DL. TF NTINU	HELPMEKAAR ROAD. TURN LEG INTO 1ST ID STOP AT 11 SECOND AVENUE, LIMIT HILL CEED FROM LIMIT HILL SCHOOL BACK ONTO D. TRAVEL 2KM ON NEWCATLE ROAD AND

		<b>transport</b> Department: Transport Province of KwaZulu-Natal			GAZETTE LGKZNG78-2016- MAR REGION: ALL
1)	Application	Number: APP0046653	2)	Gazette Number: LG	KZNG78-2016-MAR
	Applicant: V ID NO. 7802 Association: ASSOC.		4)	Applicant Address: P.O BOX 3287 BLOODRIVER KWAZULU-NATAL 3102	
5)	Existing Lice ID NO. NOT	ence Holder: NOT APPLICABLE APPLICABLE	6)	Existing Licence Hol NOT APPLICABLE	der Address:
7)		ication: NEW OPERATING LICENCE	8)	Operating Licence N	umber: NOT AVAILABLE
1	Vehicle Type		10)	1 x 13 (SEATED) + 0 (	(STANDING)
-	Region: UM2				
12.1	FROM NO DUNDEE BY PASS PIENAAR ALONG B AND BAL TAXI RAN PROCEE	: FROM NQUTHU TO JOHANNESBURG QUTHU TAXI RANK R66 PROCEED TO MNYA ALONG VICTORIA STREET, INTO KAREL LA NEWCASTLE AND PROCEEDING THROUG STREET (R543) INTO AND ALONG R23 TO OTHA STREET, LOMBARD STREET, KROG FOUR TOWARDS HEIDELBERG, TURN RIGH IK AND PROCEED INTO AND ALONG N17 TO D DIRECT TO M2 INTO AND ALONG N12,PE, INTO NQUTHU ALONG THE FORWARD ROU	ANDM H VOL STANI STRE HT INT O GEF ASE R	AN, JOINING R68, RIG KRUST ALONG JOUB DERTON,PASSING TH ET INTO R23 BY PASS O N3, PROCEED DIRE RMISTON TAXI RANK, ( OAD INTO BARA CITY	HT INTO AND LONG N11, ERT STREET INTO DAN ROUGH STANDERTON, SING GREYLINGSTAD ECT INTO VOSLOORUS OFF LOADING ONLY AND
12.2	2 ROUTE 3 FROM NQUTHU TO DURBAN From Nquthu Taxi Rank into and along R68 to Babanango, right into R34,passing through Melmoth, right into F passing through Eshowe, proceed along R66,right into R102 to Ngingindlovu and proceed to Stanger along R102,passing through Stanger and to N2,right into R1020/N2 and proceed direct to Durban into R102 into Umngeni Road (R102) setting down at Durban Station and proceed along Umngeni Road into Soldiers Way, rig into Leopold Street, left into Market Street,right into Smith Street,right into Warwick Avenue, into University Avenue Taxi Rank and return along Warwick Avenue, right into Alice Street, left into Albert Street,right into Umngeni Road and return to Nquthu along the forward route in reverse.			ceed to Stanger along urban into R102 into oad into Soldiers Way, right enue, into University	
12.3		QUTHU TO EMPANGENI thu Taxi Rank along the same route as in 3abc	ove.up	to Nkwalini along R66 a	at Kwalini turn left into and
	along R34 reverse.	I, which becomes Main Road and proceed direct			
12.4	FROM NO From Nqu proceed to	QUTU TO NEWCASLE thu Taxi rank into and along into and along P5- o Newcastle,into Allen Street at the last robot to forward route in reverse.			
12.5		QUTHU TO EMONDLO			
		thu to Emondlo Taxi rank along P54,turn off at off en route and return along the forward route			comes R9 picking up and

	<b>transport</b> Department:         Transport         Province of KwaZulu-Natal	GAZETTE LGKZNG78-2016- MAR REGION: ALL
12.6	ROUTE 7. FROM NQUTHU TO VRYHEID From Nquthu into and along P54,turn off at Masondo Crossing which Mondlo/Gobinsimbi which becomes r14 and proceed to junction of Vry R43 and proceed to Utrecht Street in Vryheid.at the first robot, turn rig return along the forward route in reverse. RESTRICTIONS: RESTRICTED FROM PICKING UP OR SETTING DOWN AT MONDI	yheid and Melmoth Roads which becomes ht and short left Vryheid Taxi Rank and
12.7	ROUTE 8. FROM NQUTHU TO NKANDLA From Nquthu Taxi Rank into and along R68 to Fort louis,into and alon return along the forward route in reverse.	ng P50-3 straight to Nkandla Taxi Rank and

		transport Department: Transport Province of KwaZulu-Natal		GAZETTE LGKZNG78-2016- MAR REGION: ALL
1)		Number: APP0046659	2)	Gazette Number: LGKZNG78-2016-MAR
3)	Applicant: M ID NO. 74021 Association: ASSOCIATIO	25404088 KWANDENGEZI TAXI OWNERS	4)	Applicant Address: PO BOX13208 KWANDENGEZI 3607
5)	Existing Lice ID NO. 52121	nce Holder: S DLAMINI 65788080	6)	Existing Licence Holder Address: P.O BOX 2514 PINETOWN 3600
7)	Type of appli	cation: NORMAL TRANSFER	8)	Operating Licence Number:
9)	Vehicle Type	: MINIBUS	10)	1 x 15 (SEATED) + 0 (STANDING)
11)	Region: DUR	BAN WEST		
12.1	shall exclu Higginson passenger Entry or ra must be su route, as o such route	Ide Bus Stops.2. On the inbound trip to Durbat Highway or the N3, until reaching the Cannot rs may be set down until reaching Old Richmo unking on private property is not permitted with upplied to the Board.5. Without having entere- contemplated by Section ** (2) (b) of Act 22 of is not permitted. A copy of such agreement r	n, no p n gate ond Roa hout the d into a 2000,	wwn only at designated taxi ranks or stops, which bassengers may be picked up en route from entering Taxi Rank.3. On the return trip to Kwandengezi, no ad (route 2.1.) or Richmond Road (route 2.2).4. e written permission of the landlord, a copy of which in agreement with other operators on a common the picking up or setting down of passengers on e supplied to the Board.
12.2	1.1 From H Along C Left into Westme Main Ro Pinetow Along th 1.2 Kwano Rank in Road, tu Road, tu Into She The Ano Road, C return to	DENGEZI TO PINETOWN AND RETURN Kwandengezi Taxi Rank in Tom-Tom Road, ri Nd Richmond Road (MR518 which becomes I to the M1, proceed into and along Richmond R ad and back into Richmond Road, into and a bad, turn right into Anderson Street Taxi Rank gen, and return to Kwandengezi Taxi Rank gen he same route in the opposite direction. lengezi to New Germany and return: From Kw Tom-Tom Road, right into and along Old Ric urn left into the M1, proceed into and along Ri to and along Old Main Road, into Crompton bepstone Road (M32), into Eston Road and pro derson Street Taxi Rank along Crompton Stree Blenugie Road, Old Main Road into Anderson to Kwandengezi Taxi Rank generally along the n the opposite direction.	VIR468 oad, in long Ol c in erally vanden hmond ichmon Street, oceed to et, Lau Street	), turn to Id gezi Taxi d o th
12.3	2.1 FROM INTO THE INTO GRI AVENUE, RANK, AN OPPOSIT 2.2 FROM ROAD (MI ROAD TO FREEWAY QUEEN S PROCEEL	M1 WHICH BEBOMCES HIGGINSON HIGH MSBY ROAD, INTO SOUTH COAST ROAD, INTO ALICE STREET, LEFT INTO LEOPOL ID RETURN TO KWANDE-NGEZI TAXI RAN E DIRECTION. KWANDENGEZI TAXI RANK IN TOM-TOM R518 WHICH BECOMES MR468), TURN LEI THE ON-RAMP TO THE N3, TURN RIGHT Y (EAST) INTO OLD DUTCH ROAD, INTO AI TREET, INTO PINE STREET, INTO RUSSEI	IWAY I INTO I D STRI K GEN ROAD, FT INT ONTO LICE S STRE URN T	EET AND PROCEED TO CANNONGATE TAXI ERALLY ALONG THE SAME ROOUTE IN THE RIGHT INTO AND ALONG OLD RICHMOND O M1, PROCEED INTO AND ALONG RICHMOND THE N3 AND PROCEED ALONG THE WESTERN TREET, INTO SOLDIERS' WAY, RIGHT INTO ET, LEFT INTO LEOPOLD STREET AND O KWANDE-NGEZI TAXI RANK GENERALLY

		<b>transport</b> Department: Transport <b>Province of KwaZulu-Natal</b>			GAZETTE LGKZNG78-2016- MAR REGION: ALL
1)	Application I	Number: APP0046672	2)	Gazette Number: LG	KZNG78-2016-MAR
3)	Applicant: G ID NO. 71070 Association:	P GABA 050537089 IMPENDLE TAXI ASSOCIATION	4)	Applicant Address: PO BOX 30991 IMBALI UNIT 3 3201	
5)	Existing Lice ID NO. 66111	ence Holder: PK GABA 45603088	6)	Existing Licence Ho P O BOX 1770 GREYTOWN GREYTOWN KWA-ZULU NATAL 3250	lder Address:
7)	Type of appl	ication: NORMAL TRANSFER	8)	Operating Licence N	umber: LKNKZN0112832
9)	Vehicle Type	: NOT AVAILABLE	10)	1 x 22 (SEATED) + 0	(STANDING)
11)	Region: UMC	GUNGUNDLOVU			
12.	Forward F Inzinga Lc intersectio (A1890), lu proceed ti Nxamalala and (P127 Impendle Return Ro From Impe	Exaction, Emzumbe operate along (A1886), the on of (A1897, turn right into (P129), at the inter eading the Eskhaleni, proceed straight into (A Il turn right to rejoin (P129), then pass the folk a Clinic and Lagaju Secondary School, the proceed (), prior to cross Inzinga Bridge, then proceed Taxi Rank	rsectior 1887), owing lo oceed s straigh	n of (A1891) and (P129 leading to Paninkukhu boations: EmaRomeni, traight along (P129), till t into (P127) and then o right into (P130), turn i	), then proceed, turn left into and Kwa-Nzama Store, Nxamalala Tribal Court, I the intersection of (P129) operate as per route (34) to right into (P127), then

		<b>transport</b> Department: Transport Province of KwaZulu-Natal		GAZETTE LGKZNG78-2016- MAR REGION: ALL
1)	Application I	Number: APP0046673	2)	Gazette Number: LGKZNG78-2016-MAR
3)	Applicant: N ID NO. 48042 Association:		4)	Applicant Address: P.O BOX 4060 MADADENI 2951
5)	Existing Lice ID NO. NOT A	ence Holder: NOT APPLICABLE APPLICABLE	6)	Existing Licence Holder Address: NOT APPLICABLE
7)	Type of appl	ication: NEW OPERATING LICENCE	8)	Operating Licence Number: NOT AVAILABLE
9)	Vehicle Type		10)	1 x 15 (SEATED) + 0 (STANDING)
11)	Region: AMA		,	
12.1	right betwe Ingagane N11 and te	een section 5 and section 2 turn right to Majub River proceed to Matukuza robot proceed stra	a Colle ight vi	From Madadeni Checkers left to Beerwhoale turn lege pass Magistrate Office proceed to turn right at ia Railway Station Karbochem turn left enter road R103 right N3 right M2 North left to Railway Street
12.2	2 ROUTE 36FROM NEWCASTLE TO BETHALFrom Newcastle Taxi Rank exit with Voltrekker Street and turn left to R34 Kirkland Street and turn left to 31 Allen Street enter to Volkrust with Laingsnek to Ameefoort N11 enter with Scheping Street turn left to Sybrands Van Nie Kerk Street R39 to Margezon enter with R39 turn right to R17 turn right to R39 to Bethal turn left N17 Ermelo Road enter to Bethal Schweping Street turn left to Church Street turn left and turn right to Cler Street to approved Taxi Rank to Bethal and return using the same route.			
12.3	to 34 Kirkl Laingsnek	and Street and turn left to 31 Allen Street and Street Aremesfort enter with N11 road to Erm	turn le elo wi	e Taxi Rank exit with Volktrekker Street and turn left eft to join N11 Road to Volkrust enter to Volkrust with ith Kirk Street and turn right to Joubert Street and oved Ermelo Taxi Rank and return using the same
12.4	enter Voor		right e	pproved Taxi Rank proceed across Terminus Street enter Allen Street, turn right to N11 join Crawchaw th the same route to Newcastle.
12.5	Street turn			Taxi Rank exit Voltrekker Street turn left to 34 Kirk emel turn right with Eelifees Street to Approved
12.6	ROUTE 22	2		
	From Newcastle Taxi Rank enter Terminus Street, turn right at Voortrekker Street, turn left into Allen Street proceed straight. Turn left at Kirkland Street, turn left into Allen Street proceed straight, turn left near RTI Office Road proceed straight via Charlestown enter Langs Nel Street at Volkrust proceed straight, turn right at De Kock Street into R543, proceed straight via Vukuzakhe Town Ship proceed along R543 enter Van Rebeck Street at Wakkerstroom, turn left at Kruger Street proceed straight through Wakkerstroom enter R54 proceed straight via Duikers Dorp (Mablola)			
12.7	ROUTE 32	2		
	FROM NE	WCASTLE TO SECUNDA		
	Street and Street and Lombath S and turn le	l turn left to join N11 road to Volkrust enter to I turn right to Danpienaar Street Road R23 ent	/olkrus er to S d turn	right to Road R546 and turn right to A Luthuli Street

	transport         Department:         Transport         Province of KwaZulu-Natal	GAZETTE LGKZNG78-2016- MAR REGION: ALL
12.8	ROUTE 31FROM NEWCASTLE TO STANDERTONFrom Newcastle Taxi Rank ex to R34 Kirkland Street and turn left 31 Allen Street and turn to join road N11 to Vol Laingsnek Street and turn left to Joubert and turn right to Danpienaar Street road F Street turn right to Vry Street enter to approved Stranderton Taxi Rank exit with Ar return using the same route.	krust to enter Volkrust with R23enter Standerton with Botha
12.9	ROUTE 40 FROM NEWCASTLE TO VEREENIGING From Newcastle Taxi Rank exit with Volktrekker Street and turn left to 34 Kirkland Street and turn left to road R34 turn right to R103 and turn left to R51 and turn righ Vereeniging enter the Genghertzog Street turn right with Stadicity and turn left to L Beacon Field enter to Approved Vereeniging Taxi Rank and return using the same	It to road N3 and turn left R54 to Jnion Street and turn left to
12.10	ROUTE 30FROM NEWCASTLE TO VOLKRUSTFrom Newcastle Taxi Rank exit w R34 Kirkland Street and turn left to 31 Allen Street turn left to N11 road Volkrust er Street turn left to Sarel Cilliers Street and turn right into approved Volkrust Taxi Ra Street turn right to Laingsnek Street returning using the same route.	nter to Volkrust with Laingnek
12.11	ROUTE 38FROM NEWCASTLE TO VREDEFrom Newcastle Taxi Rank exit with V Kirkland Street turn left to 31 Allen Street and turn left to Vrede and turn right to R5 and turn right with Cillers Street to Approved Vrede Taxi Rank and return using the	543 turn left with Kerk Street
12.12	ROUTE 35FROM NEWCASTLE TO WITBANKFrom Newcastle Taxi Rank exit with to 34 Kirkland Street and turn left into 31 AllenStreet enter Volkrust with Laingsnek with Scheoing Street turn left to Sybrand Van Nie Kerk Street R39 to Margezon en turn left to R39 to Bethal enter with R545	Street to Amesfoort N11 enter

5		transport		GAZETTE		
		Transport		LGKZNG78-2016- MAR		
	ADDREAM SALES	Province of KwaZulu-Natal		REGION: ALL		
1)	Application	Number: APP0046674	2)	Gazette Number: LGKZNG78-2016-MAR		
	ID NO. 35081	ZAMOKUHLE TAXI ASSOCIATION	4)	Applicant Address: P O BOX 85 PAULPIETERSBURG KWAZULU NATAL		
5)	Existing Lice	ence Holder: NOT APPLICABLE	6)	3180 Existing Licence Holder Address:		
ID NO. NOT APPLICABLE NOT APPLICABLE						
		ication: NEW OPERATING LICENCE	8)	Operating Licence Number: LKNKZN0121805		
	Vehicle Type		10)	1 x 15 (SEATED) + 0 (STANDING)		
11) 12.1	Region: UTH	IUKELA				
	BHADEN From Pier		-	URG into Kruger Street into the Taxi Rank, pick and drop		
	From Pier	ATIVE ROUTE		k Street,turn left into Joubert Street,turn right into and pick passengers.		
12.2	5. From Mdv	vadlaza into Piensrand P271,turn left to join R	33,stra	ight into Mark Street turn into Joubert		
12.3	2. FROM AF	PROVED TAXI RANK AT BILANYONI TO AP	PROV	ED TAXI RANK IN PAULPIETTERSBURG		
		nsrand Road P271, via Ngwanya, turn left to jo to Kruger Street right into Taxi Rank, pick and		straight into Mark Street, turn left into High Street, assengers		
12.4	3. FROM AF	PROVED TAXI RANK AT DUMBE LOCATION	ΝΤΟΑ	PPROVED TAXI RANK IN PAULPIETTERSBURG		
		nbe Location turn right to join R33, straight into ht into the Taxi Rank, pick and drop passenge		Street, turn left into High Street, turn left into Kruger		
12.5	4. FROM AF	PROVED TAXI RANK AT NKEMBENI TO AP	PROV	ED TAXI RANK IN PAULPIETTERSBURG		
	join R33, s			om Tholakele join Piensrand Road P271, turn left to ft into Kruger Street, right into the Taxi Rank, drop		
	Alternative	e Route				
	From Piensrand Road P271, turn left to join R33, straight to Mark Street, turn into Joubert Street, turn right into Kerk Street, turn right into the Taxi Rank, pick and drop passengers					

	<b>transport</b> Department:         Transport         Province of KwaZulu-Natal	GAZETTE LGKZNG78-2016- MAR REGION: ALL
12.6	7. FROM APPROVED TAXI RANK AT LONGRIDGE TO APPROVED TAXI RANK IN PA	AULPIETTERSBURG
	From Longridge turn left to join R33, straight to Paulpiettersburg, turn left to High Stree Street, straight into the rank, drop and pick passengers	et, turn right into Kruger
12.7	8. FROM APPROVED TAXI RANK AT LUJOJWANA TO APPROVED TAXI RANK IN PA	AULPIETTERSBURG
	From Lujojwana, Piensrand Road P271, turn left to join R33, straight into Mark Street, turn right into the Taxi Rank, drop and pick passengers	turn left into Joubert Street,
12.8	9. FROM APPROVED TAXI RANK AT MANGOSUTHU TO APPROVED TAXI RANK IN	PAULPIETTERSBURG
	From Mangosuthu into Piensrans Road P271, turn left to R33, straight INTO Mark Stro turn right into Taxi Rank, drop and pick passengers	eet, turn into Joubert Street,
12.9	10. FROM APPROVED TAXI RANK AT OPHUZANE TO APPROVE DTAXI RANK IN PAI	ULPIETTERSBURG
	From Ophuzane, join Piensrand Road P271, turn left to join R33, straight into Mark St Street, turn right into Kerk Street, turn right into the Taxi Rank, drop and pick passeng	
12.10	11. FROM APPROVED TAXI RANK IN THOLAKELE TO PAULPIETERSBURG	
	Join Piensrand Road P271, turn left to join R33 straight into Mark Street, turn left into Kruger Street, into the Rank, pick and drop passengers	High Street, turn left into
12.11	12. FROM APPROVED TAXI RANK AT UBIVANYANA T APPROVED TAXI RANK IN PA	ULPIETTERSBURG
	From Uubivanyana turn left to join R33, straight to Paulpiettersburg, turn left to High S Street, straight into the rank, pick and drop passengers	treet, turn right into Kruger
12.12	  13.  FROM APPROVED TAXI RANK AT KLEMPSLUST TO APPROVED TAXI RANK IN F	PAULPIETTERSBURG
	From Klempslust turn left to join R33, straight to Pualpiettersburg, turn left to High Street, straight into the rank, drop and pick passengers	eet, turn right into Kruger
12.13	14.FROM APPROVED TAXI RANK AT LUNERBURG TO APPROVED TAXI IN PAUL	PIETTERSBURG
	From Lunerburg to join Mark Street, turn right to Middle Street, turn left straight to Krug rank, drop and pick passengers	ger Street, straight into the
12.14	n /a	
12.15	15.FROM APPROVED TAXI RANK AT LUNTHILUNYE TO APPROVED TAXI RANK	IN PAULPIETTERSBURG
	From Luthilunye to join Mark Street, turn right to Middle Street, turn left straight to Krug rank, drop and pick passengers 20	ger Street, straight into the

		<b>transport</b> Department: Transport Province of KwaZulu-Natal	GAZETTE LGKZNG78-2016- MAR REGION: ALL
12.16	From Paul High Stree Madadeni	PAULPIETTERSBURG TO NEWCASTLE lpiettersburg Taxi Rank at Kruger Street, turn right to Joubert Street, turn et, join R33, straight on with R33, turn right to R34, pass Osizweni, and dr and drop passengers, straight with Voortrekker Street, turn left with Kerk aight to Newcastle Taxi Rank, drop and pick passengers	rop passengers, pass
12.17	From Paul turn left to and drop p R33 into C	PAULPIETTERSBURG TO DURBAN Ipiettersburg Taxi Rank at Kruger Street to Durban, turn right to Joubert S High Street to join R33, pass Stilwater, straight into R33 to Dundee, turn passengers, pass Tugela Ferry Taxi Rank and drop passengers, pass Co Cokey Street, straight into the rank and drop passengers pass Colenso St New Hanover and drop passengers, pass Pietermaritzburg and drop pa	right into R33, pass Pomeroy plenso Road into R74, turn left treet into R74, turn left R33,
12.18	Plaza, into Umngeni f 18.PAULP From Paul	b N3, straight to Durban pass N3 or M4 and R102, pass North Coast, stra Road, into R102, straight into Fynn Street, through into New Durban Stati PIETTERSBURG TO JOHANNESBURG Ipiettersburg Taxi Rank turn right to Kruger Street, turn left to Joubert Stre	ight to Alice Street, turn left to ion, drop and pick passengers eet, turn right to Mark Street,
	and drop p Sluiten Str left into Oci into Schee passenger from Kingr N17 from I pass Devo Street and into the R2 to Bolton F from Beno to Boksbu Street to O turn right t Harron Ro	Piet Retief Taxi Rank and drop passengers, turn to N2 from R33, pass Ke passengers, N2 from Ermelo, turn right to Border Street, turn left into Wea reet, turn left into Joubert Street, right into Ennis Street, pass Ermelo Tax osthuizen Street, right into Bethal at Road N17, from Bethal Taxi Rank ar epers Street, right into Danwal Street, turn right and take the N17 to Trich rs, go straight with Voortrekker Streetand using the N17 go to Kingross T ross Taxi Rank use the main road and go straight to Leandra Taxi Rank a Leandra use Norda Street and go straight to Springs Taxi Rank and drop on, from Springs using the Ermelo Road, go straight to the R29, turn right to then go straight to Benoni using the R29, turn left to Main Reef Road, tu 23 using the Heidelberg Road, right at the M56 Lancaster Road, turn righ Road, turn to Liverpool Road, turn left to Luton Road to Benoni Taxi Rank oni Taxi Rank, turn right to Burmingham Road, left to the M56, Lincoln Ro rg Taxi Rank and drop passengers, turn right to Rondebult Road M46 to Germiston Taxi Rank, drop and pick passengers, from Germiston Taxi Ra to Jack Street, left into the M2 to Johannesburg, go straight on the M2 to pad using the M31 off ramp, turn left into Charles Street, turn right into En Noord and Claim Taxi Rank, drop and pick passengers	dge Wood Lane, turn right into i Rank and drop passengers, and drop passengers, go straight ard, from Trichard and drop axi Rank and drop passengers, and drop passengers using the passengers with the R29 and with R29, into Paul Kruger rm right to Main Reef Road, left t to Dagerham Road, turn left k, drop and pick passengers, ad, left into Commission Street Germiston turn right to Railway ink, go straight, Rand Road, Johannesburg and turn left into

X	<b>transport</b> Department:         Transport         Province of KwaZulu-Natal	GAZETTE LGKZNG78-2016- MAR REGION: ALL
12.19	CONDITIONS/RESTRICTIONS	
	1.Passengers may be picked up and/or set down only at designated Taxi Rank o Bus Stops.	or Taxi Stop, which shall exclude
	2.Entry or ranking on private property is not permitted without permission of the supplied to the Board before issue operating license.	Landlord, a copy of which must be
	3.Without having entered into an agreement with other operators on a common 88 (2) (B) of Act 22 of 2000, the picking up or setting down of passengers on sur of such agreement must be supplied to the Board.	
	4.At ranks, whether on -street or off-street, only the taxis that can be accommod occupy the rank, excess vehicles must hold elsewhere at designated holding are	
	5.Rank permits or letters of authority must be produced in respect of all ranks in major towns and cities.	municipal arrears, in particular
	6. The allocation of any route or portion of a route is subject to the condition that allocated in good faith and that such route will be invalid should it transpire that has caused conflict due to it having been approved based on incorrect or false in or as a result of an error. In such instance the operating license must be returned by the subject to the subject to the subject to the subject to the condition that such allocated in good faith and that such route will be invalid should it transpire that the subject to the subject to the condition that such allocated in good faith and that such route will be invalid should it transpire that the subject to the	the route or portion thereof will, or nformation supplied to the Board
	7. The vehicle must be covered by motor vehicle insurance as well as personal li	iability insurance.
12.20	6. VRYHEID From Taxi Rank Paulpietersburg to Vryheid straight to Natal Spar turn right into Vryheid.	R33 right into Taxi rank in

		<b>transport</b> Department: Transport Province of KwaZulu-Natal		GAZETTE LGKZNG79-2016- MAR REGION: ALL
1)	Application I	Number: APP0046058	2)	Gazette Number: LGKZNG79-2016-MAR
3)	ID NO. 2014/	IRIDIUM INTERACTIVE (PTY) LTD 170534/07 NOT AVAILABLE	4)	Applicant Address: P O BOX 6183 ZIMBALI 4418
5)	Existing Lice	ence Holder: NOT APPLICABLE APPLICABLE	6)	Existing Licence Holder Address: NOT APPLICABLE
7)	Type of appl	ication: NEW OPERATING LICENCE	8)	Operating Licence Number: NOT AVAILABLE
9)	Vehicle Type	: MOTORCAR	10)	1 x 4 (SEATED) + 0 (STANDING)
11)	Region: DUF	RBAN CENTRAL		
12.1			points with	nin kwazulu natal and return or within republic of

		<b>transport</b> Department: Transport Province of KwaZulu-Natal		GAZETTE LGKZNG79-2016- MAR REGION: ALL		
1)	Application I	Number: APP0046072	2)	Gazette Number: LGKZNG79-2016-MAR		
3)	ID NO. 2014/	IRIDIUM INTERACTIVE( PTY) LTD 170534/07 NOT AVAILABLE	4)	Applicant Address: P O BOX 6183 ZIMBALI 4418		
5)	Existing Lice ID NO. NOT /	ence Holder: NOT APPLICABLE APPLICABLE	6)	Existing Licence Holder Address: NOT APPLICABLE		
7)	Type of appl	ication: NEW OPERATING LICENCE	8)	Operating Licence Number: NOT AVAILABLE		
9)	Vehicle Type	: MOTORCAR	10)	1 x 4 (SEATED) + 0 (STANDING)		
11)	Region: DUR	RBAN CENTRAL				
12.1	FROM SU	CHARTER SERVICE AND THEIR PERSONAL EFFECTS: FROM SUITE 8-9 THE QUATER BALLITO TO PRE-ARRANGED PICK UP POINTS WITHIN THE PROVINCE OF KWAZULU-NATAL AND RETURN OR WITHIN REPUBLIC OF SOUTH AFRICA.				

		<b>transport</b> Department: Transport <b>Province of KwaZulu-Natal</b>		GAZETTE LGKZNG79-2016- MAR REGION: ALL
1)	Application	Number: APP0046082	2)	Gazette Number: LGKZNG79-2016-MAR
3)	ID NO. 2014/	IRIDUIM INTERACTIVE (PTY) LTD 170534/07 NOT AVAILABLE	4)	Applicant Address: P O BOX 6183 ZIMBALI 4418
5)	Existing Lice	ence Holder: NOT APPLICABLE APPLICABLE	6)	Existing Licence Holder Address: NOT APPLICABLE
7)	Type of appl	ication: NEW OPERATING LICENCE	8)	Operating Licence Number: NOT AVAILABLE
9)	Vehicle Type	: NOT AVAILABLE	10)	1 x 0 (SEATED) + 0 (STANDING)
11)	Region: DUF	RBAN CENTRAL		
12.1	charter se	rvice and their personal effects :		
		8-9 the quarter ballito to pre-arranged pick ublic of south Africa.	up points	s within the province of kwazulu-natal and return or

	transport         Department:         Transport         Province of KwaZulu-Natal		GAZETTE LGKZNG79-2016- MAR REGION: ALL			
1)	Application Number: APP0046100	2)	Gazette Number: LGKZNG79-2016-MAR			
3)	Applicant:  IRIDUIM INTERACTIVE (PTY) LTD ID NO. 2014/170534/07 Association: NOT AVAILABLE	4)	Applicant Address: P O BOX 6183 ZIMBALI 4418			
5)	Existing Licence Holder: NOT APPLICABLE ID NO. NOT APPLICABLE	6)	Existing Licence Holder Address: NOT APPLICABLE			
7)	Type of application: NEW OPERATING LICENCE	8)	Operating Licence Number: NOT AVAILABLE			
9)	Vehicle Type: NOT AVAILABLE	10)	1 x 0 (SEATED) + 0 (STANDING)			
11)	Region: DURBAN CENTRAL					
12.1	CHARTER SERVICE AND THEIR PERSONAL EFF	ECTS :				
	FROM SUITE 8-9 THE QUARTER BALLITO TO PRE-ARRANGED PICK UP POINTS WITHIN THE PROVINCE OF KWAZULU-NATAL AND RETURN OR REPUBLIC OF SOUTH AFRICA.					
	OF KWAZULU-NATAL AND RETURN OR REPUBL	IC OF SOI	JTH AFRICA.			

		<b>transport</b> Department:         Transport         Province of KwaZulu-Natal		<b>GAZETTE</b> LGKZNG79-2016- MAR REGION: ALL		
1)	Ар	plication Number: APP0046248	2)	Gazette Number: LGKZNG79-2016-MAR		
3)	ĪD	oplicant: MH MASUKU NO. 6807205587084 ssociation: NOT AVAILABLE	4)	Applicant Address: P O BOX 961 ULUNDI 3865		
5)		isting Licence Holder: NOT APPLICABLE NO. NOT APPLICABLE	E 6)	Existing Licence Holder Address: NOT APPLICABLE		
7)	Ту	pe of application: NEW OPERATING LIC	ENCE 8)	Operating Licence Number: NOT AVAILABLE		
9)	Ve	hicle Type: NOT AVAILABLE	10)	1 x 0 (SEATED) + 0 (STANDING)		
11)	Re	gion: ZULULAND				
12.1		CHARTER SERVICE:				
	FROM C1351 MUHABULANGWENYA STREET ULUNDI TO POINTS WITHIN THE PROVINCE OF KWAZULU NATAL AND RETURN.					
		FROM ULUNDI PLAZA AND POINTS WIT	HIN A RADIUS OF	(50) KILOMETRES THEREFORE AND RETURN.		

			<b>transport</b> Department: Transport Province of KwaZulu-Natal		GAZETTE LGKZNG79-2016- MAR REGION: ALL	
1)	Applic	ation N	lumber: APP0046385	2)	Gazette Number: LGKZNG79-2016-MAR	
3)	ID NO		IAN N 50050080 NOT AVAILABLE	4)	Applicant Address: 10 PEONYPLACE BUFFESDALE TONGAAT 4339	
5)		•	nce Holder: NOT APPLICABLE PPLICABLE	6)	Existing Licence Holder Address: NOT APPLICABLE	
7)	Туре о	of appli	cation: NEW OPERATING LICENCE	8)	Operating Licence Number: NOT AVAILABLE	
9)	Vehic	е Туре	: MINIBUS	10)	1 x 12 (SEATED) + 0 (STANDING)	
11)	Regio	n: UMG	UNGUNDLOVU			
12.1			10 peony place buffesdale tongaat ute: 3 amber drive belgate tongaat to 17 farlie	e road l	belvedere tongaat	
	thir	d route	: 17 farlie road belvedere tongaat to 164 sa	unders	s circle belvedere tongaat	
	fou	rth route	e : 164 saunders circle belvedere tongaat. fla	at q doo	or 3 daffodil drive chemsford heights.	
	fifth	n route	: flat q door 3 daffodil drive chemsford heig	hts.8 a	ster terrace buffesdale tongaat.	
	sixt	th route	: 8 aster terrace buffesdale tongaat. 8 high s	street fo	owdard mansions tongaat.	
		seventh route :8 high street fowdari mansions tongaat, 1 Watson street (more fresh) tongaat.				
	eig	hth rout	e:1 Watson street (more fresh) tongaat,12	high c	rescent ganhinagar dunes tongaat	
	nin	th route	: 12 hight crescent gandhinagar dunes tonga	aat , D	urban central	

		<b>transport</b> Department: Transport Province of KwaZulu-Natal		GAZETTE LGKZNG79-2016- MAR REGION: ALL	
1)	Application N	Number: APP0046406	2)	Gazette Number: LGKZNG79-2016-MAR	
3)	Applicant: V ID NO. 83061 Association:		4)	Applicant Address: 32 EAGLE DRIVE FLAMINGO HEIGHTS TONGAAT 4399	
5)	Existing Lice ID NO. NOT A	nce Holder: NOT APPLICABLE APPLICABLE	6)	Existing Licence Holder Address: NOT APPLICABLE	
7)	Type of appli	cation: NEW OPERATING LICENCE	8)	Operating Licence Number: NOT AVAILABLE	
9)	Vehicle Type	: MOTORCAR	10)	1 x 7 (SEATED) + 0 (STANDING)	
11)	Region: UMO	SUNGUNDLOVU			
12.1	first route: departure 32 eagle drive flamingo heights 4h45, turn left into dove place. second route: 24 dove place, at the four way turn into belvedere drive, turn left into sastri circle at 04;50 third route: make a u turn and turn left into belvedere drive, at the t junction turn into gemstone drive at 5h00 fourth route: make a u turn back into belvedere drive ; go to second four ways back onto belvedere drive left on the r102 fifth route: pick up by ned bank tongaat, make a u turn and turn back onto the r102 drive trough the airportm65 sixth route: left n3 left n13 eight route: turn into old main road turn right in Trafford road pinetown Westmeath at 07h00				

		<b>transport</b> Department: Transport Province of KwaZulu-Natal		GAZETTE LGKZNG79-2016- MAR REGION: ALL
1)	Application N	Number: APP0046413	2)	Gazette Number: LGKZNG79-2016-MAR
3)	Applicant: JA ID NO. 45091 Association:		4)	Applicant Address: 3 ENGELBRECHT ROAD WENTWORTH DURBAN 4052
5)	Existing Lice ID NO. NOT A	nce Holder: NOT APPLICABLE APPLICABLE	6)	Existing Licence Holder Address: NOT APPLICABLE
7)	Type of appli	cation: NEW OPERATING LICENCE	8)	Operating Licence Number: NOT AVAILABLE
9)	Vehicle Type	: NOT AVAILABLE	10)	1 x 0 (SEATED) + 0 (STANDING)
11)	Region: DUR	BAN CENTRAL		
12.1		NGELBRENCHT ROAD, WENTWORTH W TO 3 ENGELBRENCHT ROAD , WENTWC		RADIUS OF 50 (FIFTY) KILOMETERS AND

A COL		<b>transport</b> Department: Transport <b>Province of KwaZulu-Natal</b>		GAZETTE LGKZNG79-2016- MAR REGION: ALL	
1)	Application N	lumber: APP0046415	2)	Gazette Number: LGKZNG79-2016-MAR	
3)	Applicant: P ID NO. 53101 Association:		4)	Applicant Address: 21 CREST ROAD WATSONIA TONGAAT 4399	
5)	Existing Lice ID NO. NOT A	nce Holder: NOT APPLICABLE APPLICABLE	6)	Existing Licence Holder Address: NOT APPLICABLE	
7)	Type of appli	cation: NEW OPERATING LICENCE	8)	Operating Licence Number: NOT AVAILABLE	
9)	Vehicle Type	: MINIBUS	10)	1 x 11 (SEATED) + 0 (STANDING)	
11)	Region: UMO	SUNGUNDLOVU			
12.1	, , ,				

			<b>transport</b> Department: Transport Province of KwaZulu-Natal		GAZETTE LGKZNG79-2016- MAR REGION: ALL
1)	Ар	plication N	lumber: APP0046419	2)	Gazette Number: LGKZNG79-2016-MAR
3)	ĪD	plicant: O NO. 810320 sociation:		4)	Applicant Address: 93 CHITERN ROAD 4 SHIRAAZ,CLARE ESTATE DURBAN 4091
5)			nce Holder: NOT APPLICABLE PPLICABLE	6)	Existing Licence Holder Address: NOT APPLICABLE
7)	Ту	pe of appli	cation: NEW OPERATING LICENCE	8)	Operating Licence Number: NOT AVAILABLE
9)	Ve	hicle Type:	: NOT AVAILABLE	10)	1 x 0 (SEATED) + 0 (STANDING)
11)	Re	gion: DUR	BAN CENTRAL		
12.1	I	(FIFTY) KI	LOMETERS THEREFROM AND RETURN.	e, dui	RBAN TO POINTS WITHIN A RADIUS OF 50

			<b>transport</b> Department: Transport Province of KwaZulu-Natal			GAZETTE LGKZNG79-2016- MAR REGION: ALL
1)	Ap	plication N	lumber: APP0046429	2)	Gazette Number: LG	KZNG79-2016-MAR
3)	ĪD	NO. 88052	G GOVENDER 35146085 NOT AVAILABLE	4)	Applicant Address: FLAT O DOOR 4 CHELMSFORD HEIG TONGAAT 4399	HTS
5)	) Existing Licence Holder: NOT APPLICABLE ID NO. NOT APPLICABLE			6)	Existing Licence Hol NOT APPLICABLE	der Address:
7)	Ту	pe of appli	cation: NEW OPERATING LICENCE	8)	<b>Operating Licence N</b>	umber: NOT AVAILABLE
9)	Ve	hicle Type	: MINIBUS	10)	1 x 9 (SEATED) + 0 (S	STANDING)
11)		gion: UMO	SUNGUNDLOVU			
12.1		route 1 :				
		right on the	e daffodil drive . left on belvedere drive. left int	o sast	ri circle.	
		ROUTE 2:				
		same road	I			
		ROUTE 3:				
		left on belv	vedere drive, right into adalaide avenue.			
		ROUTE 4:				
		right out of	Adelaide turning into belvedere drive. right in	nto sau	inders circle then left int	o rajasthan road.
		ROUTE 5:				
		left out of r	rasthan right into mahatma Ghandi, left into be	lveder	e drive right into Chelm	sford crescent.
		ROUTE 6:				
	right out Chelmsford crescent right into rioz to springfed park.					

			<b>transport</b> Department: Transport Province of KwaZulu-Natal		GAZETTE LGKZNG79-2016- MAR REGION: ALL
1)	Ар	plication N	lumber: APP0046436	2)	Gazette Number: LGKZNG79-2016-MAR
3)	ĪD	NO. 51062	G NDLELA 35249083 NOT AVAILABLE	4)	Applicant Address: R 151 INANDA LOCATION NEWTOWN KWAZULU NATAL 4310
5)			nce Holder: NOT APPLICABLE APPLICABLE	6)	Existing Licence Holder Address: NOT APPLICABLE
7)	Ту	pe of appli	cation: NEW OPERATING LICENCE	8)	Operating Licence Number: NOT AVAILABLE
9)	Ve	hicle Type	: NOT AVAILABLE	10)	1 x 0 (SEATED) + 0 (STANDING)
11)	Re	gion: DUR	BAN CENTRAL		
12.1	1	RETURN. CONDITIC		iin 50 (Fi	FTY) KILOMETERS RADIUS THEREFROM AND

		De Tr	ransport epartment: ansport rovince of KwaZulu-Natal		GAZETTE LGKZNG79-2016- MAR REGION: ALL
1)	Ар	plication Nur	nber: APP0046437	2)	Gazette Number: LGKZNG79-2016-MAR
3)	ID I	plicant: S NA NO. 5006055 <sup>7</sup> sociation: NC		4)	Applicant Address: 12 DORIS CRESCENT NORTHDALE PIETERMARITZBURG 3201
5)		isting Licenco NO. NOT APF	e Holder: NOT APPLICABLE PLICABLE	6)	Existing Licence Holder Address: NOT APPLICABLE
7)	Тур	pe of applicat	tion: NEW OPERATING LICENCE	8)	Operating Licence Number: NOT AVAILABLE
9)	Vel	hicle Type: N	OT AVAILABLE	10)	1 x 0 (SEATED) + 0 (STANDING)
11)	Re	gion: UMGUN	IGUNDLOVU		
12.1		KILOMETER: RESTRICTIO	RIS CRESCENT,PIETERMARITZBURG T S THEREFROM AND RETURN. N: RATE WITHIN PIETERMARITZBURG CB		NTS WITHIN A RADIUS OF 50 (FIFTY)

	transport Department: Transport Province of KwaZulu-Na	al	GAZETTE LGKZNG79-2016- MAR REGION: ALL	
1)	Application Number: APP0046453	2)	Gazette Number: LGKZNG79-2016-MAR	
3)	Applicant: UGQAPHAMBILI (PTY) LT ID NO. 2015/287523/07 Association: NOT AVAILABLE	D 4)	Applicant Address: P O BOX 23510 ISIPINGO	
			4110	
5)	Existing Licence Holder: NOT APPLIC ID NO. NOT APPLICABLE	BLE 6)	Existing Licence Holder Address: NOT APPLICABLE	
7)	Type of application: NEW OPERATING	LICENCE 8)	Operating Licence Number: NOT AVAILABLE	
9)	Vehicle Type: NOT AVAILABLE	10)	1 x 0 (SEATED) + 0 (STANDING)	
11)	Region: DURBAN WEST			
12.1	TOURIST: FROM 9 PRINCE MCWAYIZENI CLOSE TO PRE -ARRANGED PICK UP POINTS TOPRE- ARRANGED TOURIST ATTRACTIONS WITHIN THE PROVICE OF KWAZULU-NATAL AND RETURN OR WITHIN PUBLIC OF SOUTH AFRICA.			

			transport			GAZETTE
9			Department: Transport			LGKZNG79-2016- MAR
~	ANSISTER OF	ALL SAUL	Province of KwaZulu-Natal			REGION: ALL
1)	Ар	plication N	Number: APP0046454	2)	Gazette Number: LG	KZNG79-2016-MAR
3)	ĪD	plicant: A NO. 64060 sociation:		4)	Applicant Address: 17 CORONATION RC NAIDOOVILLE TONGAAT 4399	DAD
5)			nce Holder: NOT APPLICABLE APPLICABLE	6)	Existing Licence Hol NOT APPLICABLE	der Address:
7)	Ту	pe of appli	cation: NEW OPERATING LICENCE	8)	Operating Licence N	umber: NOT AVAILABLE
9)	Ve	hicle Type	: MINIBUS	10)	1 x 9 (SEATED) + 0 (S	STANDING)
11)	Re	gion: UMG	GUNGUNDLOVU			
12.1		ROUTE 1:				
		reach the f	oronatin road, pass snmco service station. at t flamingo heights fourway, then turn right into m number 26 mahatma Gandhi, crescent.			
		ROUTE 2:				
			ahatma Gandhi crescent belvedere, turn left in rat number 26 azad avenue, close to belveder			avenue to fetch the second
		ROUTE 3	:			
		salinders o	n azad avenue to wards belvedere community ircle and then left into Belvedere drive continu 2 belvedere drive. belvedere tongaat.			
		ROUTE 4	:			
			o 112 belvedere drive, belvedere until I reach t diate left on watsonia drive, to fetch fourth pass			
		ROUTE 5	:			
		above 50 r	netres fetch passenger from number 83 watso	onia, di	rive, watsonia, tongaat	
		ROUTE 6	:			
		road to joir	atsonia drive watsonia tongaat travel on watso n coronation road, turn left and proceed to a se road, tongaat			
		ROUTE 7:				
		proceed towards the cbd on the main road, turn right into church street (robots) to meet high street. turn left on high street proceed to the Watson highway (m43) intersection turn right to proceed to wetbrook. turn left into westgate. fetch passenger at the intersection.execute and turn at westbrook join Watson highway (m43) around the circle proceed on the m45. to Durban post office and dropoff point for all				

		<b>transport</b> Department: Transport Province of KwaZulu-Natal		GAZETTE LGKZNG79-2016- MAR REGION: ALL
1)	Application N	lumber: APP0046473	2)	Gazette Number: LGKZNG79-2016-MAR
3)	ID NO. 20110	HAFFEUR SERVICES CC COASTAL LOTUS 1210223 NOT AVAILABLE	4)	Applicant Address: 118 LOTUS DRIVE UMKOMAAS KWAZULU NATAL 4170
5)	Existing Lice ID NO. NOT A	nce Holder: NOT APPLICABLE PPLICABLE	6)	Existing Licence Holder Address: NOT APPLICABLE
7)	Type of appli	cation: NEW OPERATING LICENCE	8)	Operating Licence Number: NOT AVAILABLE
9)	Vehicle Type	: NOT AVAILABLE	10)	1 x 0 (SEATED) + 0 (STANDING)
11)	Region: DUR	BAN WEST		
12.1	no 118 lotus drive, umkomaas to pre-arranged pick up points to pre-arranged tourist attractions within the Province of kwazulu-natal and return			

	<b>transport</b> Department:         Transport         Province of KwaZulu-Natal		GAZETTE LGKZNG79-2016- MAR REGION: ALL	
1)	Application Number: APP0046476	2)	Gazette Number: LGKZNG79-2016-MAR	
3)	Applicant:  TRIM INVESTMENT PTY LTD ID NO. 2013/098567/07 Association: NOT AVAILABLE	4)	Applicant Address: P O BOX 18501 DALBRIDGE DURBAN 4014	
5)	Existing Licence Holder: NOT APPLICABLE ID NO. NOT APPLICABLE	6)	Existing Licence Holder Address: NOT APPLICABLE	
7)	Type of application: NEW OPERATING LICENCE	8)	Operating Licence Number: NOT AVAILABLE	
9)	Vehicle Type: NOT AVAILABLE	10)	1 x 0 (SEATED) + 0 (STANDING)	
11)	Region: DURBAN CENTRAL			
12.1	1 TOURIST: FROM 57 DALTON ROAD CONGELLA DURBAN TO PRE-ARRANGED PICK UP POINTS TO PRE- ARRANGED TOURIST ATTRACTIONS WITHIN THE PROVINCE OF KWAZULU-NATAL.			

		<b>transport</b> Department: Transport Province of KwaZulu-Natal		GAZETTE LGKZNG79-2016- MAR REGION: ALL	
1)	Application N	Number: APP0046534	2)	Gazette Number: LGKZNG79-2016-MAR	
3)	ID NO. 20130	RHINO RIDGE SAFARI LODGE (PTY) LTD 5973507 NOT AVAILABLE	4)	Applicant Address: P. O. BOX 1593 ESHOWE 3815	
5)	Existing Lice	nce Holder: NOT APPLICABLE APPLICABLE	6)	Existing Licence Holder Address: NOT APPLICABLE	
7)	Type of appli	cation: NEW OPERATING LICENCE	8)	Operating Licence Number: NOT AVAILABLE	
9)	Vehicle Type	: NOT AVAILABLE	10)	1 x 0 (SEATED) + 0 (STANDING)	
11)	Region: UMK	HANYAKUDE			
12.1		from rhino ridge lodge in hluhluwe to other game drives within the hluhluwe AND mfolozi game reserve and other points within the province of kwazulu natal			

	transport Department: Transport Province of KwaZulu-Natal		GAZETTE LGKZNG79-2016- MAR REGION: ALL
1)	Application Number: APP0046536	2)	Gazette Number: LGKZNG79-2016-MAR
3)	Applicant: CRHINO RIDGE SAFARI LODGE (PTY) LTD ID NO. 201305973507 Association: NOT AVAILABLE	4)	Applicant Address: P. O. BOX 1593 ESHOWE 3815
5)	Existing Licence Holder: NOT APPLICABLE ID NO. NOT APPLICABLE	6)	Existing Licence Holder Address: NOT APPLICABLE
7)	Type of application: NEW OPERATING LICENCE	8)	Operating Licence Number: NOT AVAILABLE
9)	Vehicle Type: NOT AVAILABLE	10)	1 x 0 (SEATED) + 0 (STANDING)
11)	Region: UMKHANYAKUDE		
12.1	from rhino ridge lodge in hluhluwe to other game drives points within the province of kwazulu natal	within	the hluhluwe and mfolozi game reserve and other

		<b>transport</b> Department: Transport Province of KwaZulu-Natal		GAZETTE LGKZNG79-2016- MAR REGION: ALL
1)	Application I	Number: APP0046537	2)	Gazette Number: LGKZNG79-2016-MAR
3)	ID NO. 20130	RHINO RIDGE SAFARI LODGE (PTY) LTD 5973507 NOT AVAILABLE	4)	Applicant Address: P. O. BOX 1593 ESHOWE 3815
5)	Existing Lice ID NO. NOT A	nce Holder: NOT APPLICABLE APPLICABLE	6)	Existing Licence Holder Address: NOT APPLICABLE
7)	Type of appl	ication: NEW OPERATING LICENCE	8)	Operating Licence Number: NOT AVAILABLE
9)	Vehicle Type	: NOT AVAILABLE	10)	1 x 0 (SEATED) + 0 (STANDING)
11)	Region: UMK	HANYAKUDE		
12.1		ridge lodge in hluhluwe to other game drives in the province of kwazulu natal	within	the hluhluwe: mfolozi game reserve and other

		<b>transport</b> Department: Transport Province of KwaZulu-Natal		GAZETTE LGKZNG79-2016- MAR
				REGION: ALL
1)	••	Number: APP0046628	2)	Gazette Number: LGKZNG79-2016-MAR
3)	Applicant: S2 ID NO. 62013 Association:		4)	Applicant Address: P.O BOX 55 WEENEN KWAZULU-NATAL 3325
5)	Existing Lice ID NO. 51071	nce Holder: VP MDULI 75606084	6)	Existing Licence Holder Address: P.O BOX 55 WEENEN 3310
7)	Type of appli	cation: DECEASED TRANSFER	8)	Operating Licence Number:
9)	Vehicle Type	: MINIBUS	10)	1 x 13 (SEATED) + 0 (STANDING)
11) 12.1	Region: UTH	UKELA		
	<ol> <li>Passengers may be picked up and / or set down only designated Taxi Ranks or Taxi Stops, which shall exclu Bus Stops.</li> <li>On the inbound trip to Durban, Pietermaritzburg, Empangeni, Vereeniging, Vryheid, Ladysmith, Qwaqwa, Newcastle, and Johannesburg no passengers may be picked up en route from leaving the magisterial of Escour until reaching the destination rank.</li> <li>On the return trip to Dundee, no passengers may be set down until reaching the Magisterial District of Escour 4. Entry or ranking on private property is not permitted without the written permission of the landlord, a copy of which must be supplied to the Board before uplifting the operating license</li> <li>Without having entered into an agreement with the other operators on a common route, as contemplated by Section 88(2) (b) of Act 22 of 2000, picking up or setting down of passengers on such route is not permitted. A copy of such agreement must be supplied to the Board.</li> <li>At ranks, whether on-street or off-street, only the taxis that can be accommodated in the demarcated area ma occupy the rank, excess vehicles must hold elsewhere at designated holding arrears.</li> <li>Rank permits or letters of authority must be produced when uplifting, in respect of all ranks in Municipal arrears, in particular major towns and cities and in particular in respect of inter-provincial destinations.</li> <li>The vehicle must be covered by motor vehicle insurance as well as personal liability insurance.</li> <li>The allocation of any route or portion of the route is subject to the condition that has been approved and allocated in good faith and such route will be invalid should it transpire that the route or portion thereof will, or ha caused conflict due to it having been approved based on incorrect or false information supplied to the Board, or a result of an error. In such instance the operating license must be returned to the Board for correction.</li> </ol>			
12.2	<ul> <li>I2.2 "ROUTE 34. " ESCOURT TO VEREENIGING</li> <li>From Alexandra Street Taxi Rank loading into Loskop Road pass Ultra City into N3, left into R74 Bergville, offloading only, proceed along R74 to Harrismith, off loading only into N5, pass Kastel, to Riets along R57 to Petrus Steyn, Heilbron into R82 direct to Vereeniging, into the approved Taxi Rank and return along the forward route in reverse.</li> <li>IMPORTANT THIS ROUTE MAY NOT BE ISSUED UNLESS A RANK PERMIT FOR VEREENIGING IS PRODUCED.</li> </ul>			
12.3	ZWELITSF From appr along the v	HA TO ESCOURT roved Taxi Rank in Zwelitsha Location and turr	Marti	into P29 Ntabamhlophe Road loading and offloading in Road, Hellet Road, Richmond Road, Connor ong the forward route in reverse.

			<b>transport</b> Department: Transport Province of KwaZulu-Natal		GAZETTE LGKZNG79-2016- MAR REGION: ALL
1)	Ар	plication N	lumber: APP0046629	2)	Gazette Number: LGKZNG79-2016-MAR
3)	ID	plicant: S2 NO. 62013 sociation:		4)	Applicant Address: P.O. BOX 55 WEENEN KWAZULU-NATAL 3325
5)		isting Lice NO. 51071	nce Holder: VP MDULI 75606084	6)	Existing Licence Holder Address: P.O BOX 55 WEENEN 3310
7)	Ту	pe of appli	cation: DECEASED TRANSFER	8)	Operating Licence Number:
9)	Ve	hicle Type	: MINIBUS	10)	1 x 13 (SEATED) + 0 (STANDING)
11)	Re	gion: UTH	UKELA		
12.1	ESCOURT TO VEREENIGING From Alexandra Street Taxi Rank loading into Loskop Road pass Ultra City into N3, left into R74 Bergville, offloading only, proceed along R74 to Harrismith, off loading only into N5, pass Kastel, to Riets along R57 to Petrus Steyn, Heilbron into R82 direct to Vereeniging, into the approved Taxi Rank and return along the forward route in reverse. IMPORTANT THIS ROUTE MAY NOT BE ISSUED UNLESS A RANK PERMIT FOR VEREENIGING IS PRODUCED.				
12.3	<ul> <li>CONDITIONS/RESTRICTIONS</li> <li>1. On the inbound trip to Durban, Pietermaritzburg, Empangeni, Vereeniging, Vryheid, Ladysmith, Qwaqwa, Newcastle, and Johannesburg no passengers may be picked up enroute from leaving the magisterial of Escourt until reaching the destination rank.</li> <li>2. On the return trip to Dundee, no passengers may be set down until reaching the Magisterial District of Escourt.</li> </ul>				
12.4	.4 ROUTE 14. ESCOURT TO NEWCASTLE From approved Taxi Rank in Alexandra Street, left into Harding Street, left into Albert Street, right into Drummor left into R103, turn right into N11, into Short Street, left into Lyell Street, Crawshaw Road into Newcastle Road (N11) into approved Newcastle Taxi Rank and return along the forward route in reverse.				

			<b>transport</b> Department: Transport Province of KwaZulu-Natal		GAZETTE LGKZNG79-2016- MAR REGION: ALL
1)	Ар	plication N	lumber: APP0046693	2)	Gazette Number: LGKZNG79-2016-MAR
3)	ID İ	NO. 58090 sociation:	A NDLANGAMANDLA 75907088 MASIHAMBISANE BARA BUFFALO FLATS	4)	Applicant Address: P.O BOX 11067 AMAJUBA KWAZULU-NATAL 2952
5)			nce Holder: NOT APPLICABLE APPLICABLE	6)	Existing Licence Holder Address: NOT APPLICABLE
7)	Тур	be of appli	cation: NEW OPERATING LICENCE	8)	Operating Licence Number: NOT AVAILABLE
9)	Vel	hicle Type	: MINIBUS	10)	1 x 15 (SEATED) + 0 (STANDING)
11)	Reg	gion: AMA	JUBA		
12.1					ka, Haalboom, join P296 Nine Miles join P283, Allen St, turn left Kirkland Street, turn right Taxi Rank and return. Restriction ? no restriction
12.2	2.2 ROUTE 2MDAKANE TO NEWCASTLEFrom Mdakane approved Taxi Rank join P38 Road pick and drop Kilke. Mfundweni, Faibreeze join P296 Jokis, Springbok, Naas Farm, Kwaramlan, Mafahlawane, Ubuhlebomzinyathi, Top Rank P296, 42 Complex Offloading and loading at all points, Nine Miles join P483, Cavan Farm pick and o proceed to KwaMathukuza turn right Asiphephe Drive. Enter Industrial area pass N11 join Albert Street, turn le Kirkland Street, turn right Voortrekker St, turn left Terminus St enter Taxi Rank and return to Sutherland St, turn left York St or Hospital St and turn right Allen Street. Resctrictions ? no Restriction to and from.			Kwaramlan, Mafahlawane, Ubuhlebomzinyathi, ts, Nine Miles join P483, Cavan Farm pick and drop dustrial area pass N11 join Albert Street, turn left enter Taxi Rank and return to Sutherland St, turn	
12.3		Sharpston Farm, Kwa St, turn lef		ka, Ha Allen S Rank a	alboom, join P296 Nine Miles join P283, Cavan St, turn left Kirkland Street, turn right Voortrekker and return.
12.4		right at Vo N11, turn I Proceed to	ortrekker Street, Turn left to Kirkland Street, tu eft to Helpmekkar, turn right to Peters Road, T	rn righ urn rig netowr	ed Taxi Rank, proceed across Terminus St, Turn at enter Allen Street proceed straight, turn right to ght Colenso Road, turn left to R103, Turn left to n3, n. Turn left to Alice Street Turn left to Albert Road, to Newcastle.
12.5				n Street proceed straight via Arbor Park surburb, a Blaaubosch Osizweni to Utrecht, turn right at n left at Bloodriver enter R33 Road and cross rn right across Roads before entering Vryheid via Melmoth, turn left at Enkwalini Ndundulu Area.	
12.6		ROUTE 5NEWCSATLE TO PONGOLAFrom Newcastle Taxi Rank proceed straight across Terminus Street into Voortrekker Street, turn left at Kirkland Street turn right at Allen Street (main Street) proceed straight via Arbor Park surburb, turn left enter N11 Road, proceed straight turn right into R483 via Osizweni to Utrech, turn right Utrecht Road intersection enter R34 Road proceed straight, turn left at Bloodriver Road intersection enter R33 an R34 proceed straight via Stilwater BP Garage, turn right at cross-road before reaching Vryheid proceed on R34 via Bhekuzulu Township enter R69 Road, Louwsburg, turn left at Road intersection enter R66 road via Magudu, turn left enter N2 road proceed straight enter Pongola Taxi Rank, Return same route to Newcastle.			
12.7		Terminus S N11, Turn right to Co	left to Helpmekkar Road, Turn right to Peters	rkland Road t	astle approved Taxi Rank proceed across Street, Turn right enter Allen Street, Turn left to brough Industrial, Turn right to peters Road Turn Street enter Pietermaritzburg approved Taxi Rank.
12.8		enter Voor		n right	oved taxi Rank proceed across Terminus Street enter Allen Street Turn right to N11 join Crawchaw th the same route to Newcastle.



## transport

Department: Transport **Province of KwaZulu-Natal** 

GAZETTE LGKZNG79-2016-

MAR REGION: ALL

**12.9** ROUTE 16OSIZWENI TO KWA-MDAKANEFrom Osizweni (Top - Rank) P296 Road pass Ubuhlebomzinyathi,Mafahlawane,KwaRmlan,Naas Farm,Springbok,Jkis join P38 Road Fairbreeze,Mfundweni,Kilkeel to approved Mdakane Taxi rank.Direct and return.

	<b>transport</b> Department:         Transport         Province of KwaZulu-Natal		GAZETTE LGKZNG79-2016- MAR REGION: ALL
1)	Application Number: APP0046714	2)	Gazette Number: LGKZNG79-2016-MAR
3)	Applicant: MKHIZE SP ID NO. 8304115735084 Association: NOT AVAILABLE	4)	Applicant Address: 198 ZIBUSE VILLAGE HAMMERSDALE 3699
5)	Existing Licence Holder: NOT APPLICABLE ID NO. NOT APPLICABLE	6)	Existing Licence Holder Address: NOT APPLICABLE
7)	Type of application: NEW OPERATING LICENCE	8)	Operating Licence Number: NOT AVAILABLE
9)	Vehicle Type: NOT AVAILABLE	10)	1 x 0 (SEATED) + 0 (STANDING)
11)	Region: DURBAN CENTRAL		
12.1	FROM PRE -ARRANGED PICK UP POINTS TO PR PROVINCE OF KWAZULU-NATAL AND RETURN W		

			<b>transport</b> Department: Transport Province of KwaZulu-Natal			GAZETTE LGKZNG79-2016- MAR REGION: ALL
1)	Applic	ation N	lumber: APP0046724	2)	Gazette Number: LGP	KZNG79-2016-MAR
3)			NGUBANE	4)	Applicant Address:	
		iation:	35494087 MOPHELA ESTON TAXI OWNERS N		D1310 MPUMALANGA T/SHI KWA ZULU NATAL	P, HAMMARSDALE
5)			nce Holder: NOT APPLICABLE APPLICABLE	6)	3700 Existing Licence Hole NOT APPLICABLE	der Address:
7)	Туре о	of appli	cation: NEW OPERATING LICENCE	8)	Operating Licence N	umber: LKNKZN0127624
9)	Vehicle	е Туре	: NOT AVAILABLE	10)	1 x 15 (SEATED) + 0 (	(STANDING)
11)	Regior	ו: DUR	BAN WEST			
12.1	<ul> <li>(Inbound)</li> <li>From approved Taxi Rank at Eston (P21), into P24, turn left to R624 TO Richmond, turn right to R56 Richmond and Ixopo Main Road, turn left to Shepstone Street to Town, turn right to Chilly Street, right into Nelson Street to approved Taxi Rank in Richmond (corner of Chilly Street and Nelson Street), direct and return</li> <li>(Outbound)</li> <li>From approved Taxi Rank in Richmond (corner Chilly Street and Nelson Street), into Nelson Street, into Chilly Street, left into Shepstone Street, right into R56 Richmond and Ixopo Main Road, into P24, proceed to approved Taxi Rank in Eston (P21), direct and return</li> <li>2 2. FROM ESTON TAXI RANK (P21) TO ISIPINGO (Inbound)</li> <li>2.1 From approved Taxi Rank at Eston (P21) into Umbumbulu Road (R603), turn left at Folweni off-ramp and into</li> </ul>				right into Nelson Street to d return lelson Street, into Chilly P24, proceed to approved	
	2.2( Froi	direct and return 2.2(Outbound) From approved Taxi Rank in Isipingo (opposite Isipingo Railway Station), turn right into Isipingo intersection and proceed towards Umbumbulu Road (R603) and proceed to approved Taxi Rank at Eston (P21), direct and return				
12.3	<ul> <li>3. MOPHELA TO PIETERMARITZBURG</li> <li>3.1. From Mophela to approved Taxi Rank in Berg Street RANK No. 2 – below Retief Street (Inbound)</li> <li>From approved Taxi Rank in Mophela which is situated at the corner of Meyiwa Road and Sankotshe and Mophela Road, into P430, into P385, which becomes Uitkomst Street, cross over to van de Plank Square (pick up passengers only, no off loading passengers), back onto R103 towards Umlaas Road, turn right into R603, towards Umlaas Road and join N3, turn left into Church Street / Old Greytown Road (R33), turn right into East Street, turn left into Pietermaritz Street, turn right into Pine Street, turn right into Berg Street, to the rank at the corner of Retief and Berg Street, direct and return</li> <li>3.2. From approved Taxi Rank in Berg Street (Rank No.2) to approved Taxi Rank in Mophela (Outbound)</li> <li>From Berg Street Rank (No. 2), right into East Street, which becomes Echo Road, into and along Orthmann Road into and along N3, into P385 and into P430 and proceed to approved Taxi Rank in Mophela (at the corner of Meyiwa Road and Sankontshe and Mophela Road), direct and return</li> </ul>					

		<b>transport</b> Department: Transport Province of KwaZulu-Nata	I	GAZETTE LGKZNG79-2016- MAR REGION: ALL
12.4	(Outbound From appl Mophela T and return (Inbound) From appl	roved Taxi Rank in Eston (P2 Faxi Rank (P430), alternativel	PHELA 1), turn right into (D72) Mophela Road, v y, turn right to Meyiwa Road to Mcoyi at 430), into Mophela Road via Njobokazi,	Mpumalanga Taxi Rank, direct
12.5	(Inbound) From app Jabula Sto (Outbound	roved Taxi Rank in Eston (P2 ore and Kwa Mathikani Store, d) roved Taxi Rank in Mid Illovo,	1), turn into R603, Mid Illovo, proceed to direct and return into R603, proceed towards approved T	

		<b>transport</b> Department:         Transport         Province of KwaZulu-Natal		GAZETTE LGKZNG79-2016- MAR REGION: ALL
1)	Applic	ation Number: APP0046730	2)	Gazette Number: LGKZNG79-2016-MAR
3)	ID NO. Assoc	ant: P GAMA 6810075834081 ation: OSIZWENI UTRECHT B.TAXI CIATION	4)	Applicant Address: P.O BOX 60697 INGQAYIZIVELE MADADENI NEWCASTLE 2951
5)		<b>g Licence Holder:</b> LN MAKHUBU 5306120483082	6)	Existing Licence Holder Address: PO BOX 25581 NEWCASTLE 2940
7)	Туре о	f application: NORMAL TRANSFER	8)	Operating Licence Number:
9)	Vehicle	e Type: MINIBUS	10)	1 x 14 (SEATED) + 0 (STANDING)
11)	Regior	: AMAJUBA		
12.1		te 23 n Osizweni Township all units to Madadeni T	ownship all S	ections and return
12.2	Fro left		into Kirkland	ht into Albert Wessels Street, right into Hardwick, Street, right into Voortrekker Street, right into

	<b>transport</b> Department:         Transport         Province of KwaZulu-Natal		GAZETTE LGKZNG79-2016- MAR REGION: ALL		
1)	Application Number: APP0046731	2)	Gazette Number: LGKZNG79-2016-MAR		
3)	Applicant: JD MKHIZE ID NO. 6911295547089 Association: NDWEDWE & DISTRICT TAXI OWNERS ASSOC.	4)	Applicant Address: TEACHERS CENTRES 1006 113 ALBERT STREET DURBAN KWA-ZULU NATAL 4001		
5)	Existing Licence Holder: NOT APPLICABLE ID NO. NOT APPLICABLE	6)	Existing Licence Holder Address: NOT APPLICABLE		
7)	Type of application: NEW OPERATING LICENCE	8)	Operating Licence Number: LKNKZN0131311		
9)	Vehicle Type: NOT AVAILABLE	10)	1 x 10 (SEATED) + 0 (STANDING)		
11)	Region: GREATER NORTH				
	<ol> <li>FROM NDWENDWE AND DISTRICT TO EMTSHEBHENI (INANDA SAP) AND RETURN TO DURBAN</li> <li>1.1 ENYONI: From Enyoni D1613 to junction of P100, P100 to Mtshebheni and return</li> <li>2 EZIMPONDWENI: Road P716 junction with P100 to Mtshebheni and return</li> <li>3 GAWULA: Road D1543, Ngonweni, P100 to Mtshebheni and return</li> <li>4 KWAGOQA/MSILILI: From Kwagoqo D869 to Ezimpondweni on Road P716 to P100, along Road P100 to Mtshebheni and return</li> <li>5 KWASEME: From Kwaseme, Road D1608 to Road P100, along road P100 to Mtshebheni and return</li> <li>6 MZINYATHI: From Kwaseme Road D1608 to Mzinyathi and return</li> <li>7 MAKHULUSENI: From Makhuluseni, Unnamed Road, or, D1514 to</li> </ol>				
	<ul> <li>Mkhuze to Road P715 into Road P100 to Mtshebheni and return</li> <li>1.8 MANTOBELO: From Mantobelo Road 1538 into RoadP715 to Road P100, along Road P100 to Mtshebheni and return</li> <li>1.9 MEME: From Meme, Unknown Road becoming Road P1510, along P1510 pass Tafamasi to its junction with Road P100, along P100, along P100 to Mtshebheni and return</li> <li>1.10 NDWENDWE: From Ndwedwe, Road P715 to its junction with Road P100, along P100 to Mtshebheni and return</li> <li>1.11 NGOZA: From Ngoza to Mtata on Unnamed Road, return to Road D870, P100, along to Mtshebheni and return</li> <li>1.12 NJOBOYINYE: From Njoboyinye on Road P102, becoming Road P100, into Road D1604, becoming Road D1510, Tafamasi, becoming Road P100, along Road P100 to Mtshebheni and return</li> <li>1.13 SIMAMANE: From Simamane on Road D1513 via Mangangeni on Road D1513 becoming Road P715 into Road P100, along Road P100 to Mtshebheni and return</li> <li>1.14 KHUSANEA3827 is from D870 to Khusane and then joining D1606 at Phaphama and carries on to P100 at Manyaseni and return</li> </ul>				

		transport Department: Transport Province of KwaZulu-Natal	GAZETTE LGKZNG79-2016- MAR REGION: ALL
12.2	ROUTE 2		
		TRANSIT RANK (1.1 TO 14) AT MTSHEBHENI AND MANYASENI BAN (FORWARD JOURNEY)	
		of the above points of origin (1.1 to 1.14) to Road P100, right into M27 nu Highway)-	7, left into MR93/M25, along M25
	Umgeni Avenue, Etna La		
	Umnger	orth Coast Road (R102), pass Cannaught Bridge, into ni Road, right into Soldiers' Way, right into Queen right into Field Street and proceed to Rank No. 85	
	2.3 Into No Umnger right into Street, o Street, r	orth Coast (R102), pass Cannaught Bridge, into ni Road, into Soldiers' Way, right into Queen Street, o Field Street, proceed to Rank 85 on Field continue along Field Street, left into Leopold right into Warwick Avenue, left into Etna Lane and I to Rank No. 420 on Etna Lane.	
12.3	ROUTE 3		
	ROUTE VI	IA THE N3 (WESTERN HIGHWAY)	
	right into along M Ramp, o M25, lef passeng N2, alor join the Street, r right into	Mtshebheni or Manyaseni Transit Ranks, to Road P100, o M27, left into MR93/M25, (KwaMashu Highway), l25, left into Industrial Park Road/Bester's Off dropping off passengers, proceed to join M25, along ft into Malandela Road off-ramp to drop off gers, proceed to join M25, along M25, right into the ng eh N2, left into an on-ramp to the N3, proceed to N3, along eh N3, into Old Dutch Road, into Alice right into Market Road, right into Leopold Street, o Warwick Avenue, left into Etna Lane and proceed No. 420 on Etna Lane.	
		OR	
		Street, right into Soldiers' Way, right into Queen ight into Field Street, and proceed to Rank 85 on reet.	
	DROPPE HHLOLO PASSEN UNTIL RE	DNS: ON FORWARD JOURNEY, PASSENGERS TO BE PICKED UP ED OFF FROM THE POINT OF ORIGIN AND ALONG P100 UNTIL HHOLO IS REACHED, THEREAFTER ONLY SETTING DOWN OF GERS ALONG THE REMAINDER OF THE ROUTE, (M27, M25 R102 EACHING THE DESTINATION RANK ON THE RETURN TRIP NO GERS MAY BE SET DOWN UNTIL REACHING HHLOLOHHOLO.	

	Department: Transport Province of KwaZulu-Natal	GAZETTE LGKZNG79-2016- MAR REGION: ALL
12.4	<ul> <li>Province of KwaZulu-Natal</li> <li>RETURN ROUTE: DURBAN TO MTSHEBHENI AND MANYASENI (1.1 TO 1.14)</li> <li>4.1 From Rank 85 Field Street, into Albert Street, Umgeni Road, into North Coast Road, into KwaMashu Highway 9M25), into MR93, right into M27 pass Emtshebheni Police Station, left into Road P100 and proceed to any of destination points (1.1 to 1.14) above.</li> <li>4.2 From Rank 85 on Field Street, left into Leopold Street, into Canongate Road, into the Western Freeway (N3), right at Spaghetti Junction, int the N2, along the N2, into M27, pass Emtshebheni Police Station, left into P100 and proceed to any destination points (1.1 to 1.14) above.</li> <li>CONDITIONS 1:</li> <li>ON RETURN JOURNEY NO PASSENGERS TO BE SET DOWN ALONG THE ROUTE UNTIL HHOLOHHOLO, BUT PASSENGERS CAN BE PICKED UP ALONG THE ROUTE (R102, M25, M27, P100) UNTIL REACHING HHOLOHHOLO)</li> <li>CONDITIONS 2:</li> <li>1. PASSENGERS MAY BE PICKED UP AND/OR SET DOWN ONLY AT DESIGNATED TAXI RANK OR TAXI STOP, WHICH SHALL EXCLUDE BUS STOPS.</li> <li>2. ON THE IN BOUND TRIP DURBAN, NO PASSENGERS MAY BE PICKED UP EN ROUTE FROM ENTERING HHOLOHHOLO, UNTIL REACHING ETNA LANE OR FIELD STREET TAXI RANK.</li> <li>3. ON THE RETURN TRIP TO NDWEDWE, NO PASSENGERS MAY BE SET DOWN UNTIL REACHING HHOLOHHOLO.</li> <li>4. ENTRY OR RANKING ON PRIVATE PROPERTY IS NOT PERMITTED WITHOUT WRITTEN PERMISSION ON THE LANDLORD, A COPY OF WHICH MUST BE SUPPLIED ON THE BOARD.</li> <li>5. WITHOUT HAVING ENTERED INTO AN AGREEEMENT WITH OTHER OPERATORS ON A COMMON ROUTE, AS CONTEMPLATED BY SECTION 88(2) (B) OF ACT 22 OF 2000, THE PICKIDU P OR SETTING DOWN OF PASSENGERS ON SUCH ROUTE IS NOT PERMITTED. A COPY OF SUCH AGREEMENT MUST BE SUPPLIED TO THE BOARD.</li> <li>6. WITHOUT HAVING ENTERED INTO AN AGREEEMENT WITH OTHER OPERATORS ON A COMMON ROUTE, AS CONTEMPLATED BY SECTION 88(2) (B) OF ACT 22 O2000, THE PICKING UP OR SETTING DOWN OF PASSENGERS ON SUCH ROUTE IS NOT PERMITTED. A COPY OF SUCH AGREEMENT MUST BE SUPPLIED</li></ul>	REGION: ALL
	OCCUPY THE RANK, EXCESS VEHICLES MUST HOLD ELSWHERE AT DESIGNATED AREAS.	

		<b>transport</b> Department: Transport Province of KwaZulu-Natal	GAZETTE LGKZNG79-2016- MAR REGION: ALL
12.5		ED ROUTES VE AND DISTRICT TAXI ASSOCIATION	
	ROUTE 1		
	From Ndv	vedwe and District to Emtshebeni (Inanda SAP) and return or to	Durban
	1.1. E	nyoni: From Enyoni D1613 to junction of P100, P100 to Emtshet	heni and return.
	1.2. Ezim	pondweni: Road P716 junction with P100, along P100 to Mtsheb	heni;and return.
	1.3. Gawu	ula: Road D1543, Ngonweni, P100 to Mtshebheni; and return.	
		joqo / Msilili: From Kwagoqo D869 to Ezimpondweni on Road P7 Itshebheni; and return	16, Road P716 to P100, along Road
	1.5. Kwas	eme: From Kwaseme, Road D1608 to Road P100, along road P	100 to Mtshebheni; and return.
	1.6. Mziny	athi: From Kwaseme Road D1608 to Mzinyathi and return;	
		uluseni: From Makhuluseni, Unnamed Road, or, D1514 to Mkhu ni; and return.	kuze to Road P715 into Road P100 to
	1.8. Mante return.	obelo: From Mantobelo Road 1538 into Road P715 to Road P10	0, along Road P100 to Mtshebheni; and
		e: From Meme, Unknown Road becoming Road P1510, along P 10, along P100 to Mtshebheni; and return.	1510 pass Tafamasi to its junction with
		edwe: From Ndwedwe, Road P715 to its junction with Road P10 to Mtshebheni; and return.	0, along
	1.11. Ngo return	za: From Ngoza to Matata on unnamed road, return to Road D8	70, P100, Along to Mtshebheni; and
		ooyinye: From Njoboyinye on Road P102, becoming Road P100, afamasi, becoming Road P100, along Road P100 to Mtshebheni	
		amane: From Simamane on Road D1513 via Mangangeni on Ro 0, along Road P100 to Mtshebheni and return.	ad D1513 becoming Road P715 into
		sane: A3827 is from D870 to Khusane and then joining D1606 a ni and return.	t Phaphama and carries on to P100 at

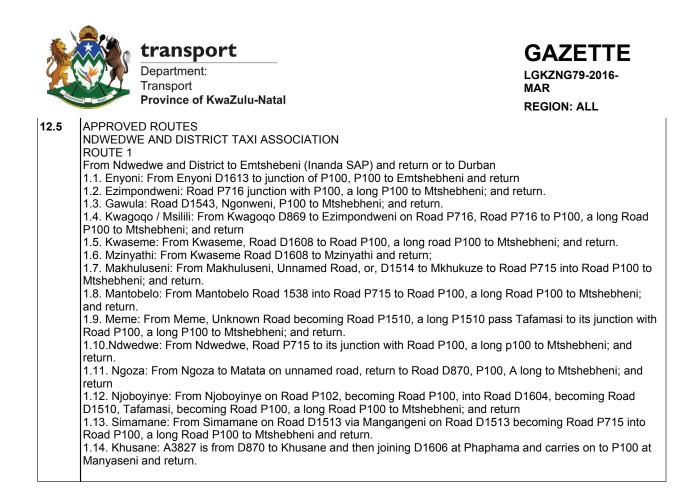
		<b>transport</b> Department: Transport Province of KwaZulu-Natal	GAZETTE LGKZNG79-2016- MAR REGION: ALL
12.6	ROUTE 2 2. FROM JOURNEY	TRANSIT RANK (1.1 TO 1.14) AT MTSHEBHENI AND MANYASENI T	O DURBAN (FORWARD
		of the above points of origin (1.1 to 1.14), to Road P100, right into M27 hua Highway) -	, left into MR93/M25, along M25
		lorth Coast Road (R102), pass Cannaught Bridge, into Umgeni Road, r Avenue, left into Etna Lane and proceed to Rank No. 420 in Etna Lane.	
		lorth Coast Road (R102), pass Cannaught Bridge, into Umgeni Road, r reet, right into Field Street and proceed to Rank No. 85 on Field Street.	
	Wa St	lorth Coast (R102), pass Cannaught Bridge, into Umgeni Road, into So ay, right into Queen Street, right in Field Street, proceed to Rank 85 on treet, continue along Field Street, left into Leopold Street, right into War enue, left into Etna Lane and proceed to Rank No. 420 on Etna Lane.	Field
12.7	ROUTE 4 4. RETUR	N ROUTE : DURBAN TO MTSHEBHENI AND MANYASENI (1.1 TO 1	.14)
	Highway (	Rank 85 on Field Street, into Albert Street, into Umgeni Road, into Nor M25), into MR93, right into M27 pass Emtshebheni Police Station, left i stination points (1.1 to 1.14) above.	
	right at Sp M25, into t	Rank 85 on Field Street, left into Leopold Street, into Canongate Road, baghetti Junction, into the N2, along the N2, left into Kwa Mashu Highwa the M93, right into M27, pass Emtshebheni Police Station, left into P100 I to 1.14) above.	ay (M25) off ramp, along the
	into Leopo along the l	Rank 420 on Etna Lane, left into Warwick Avenue, right into Alice Streed old Street, into Canongate Road, into the Western Freeway (N3), right a N2, Left into KwaMashu Highway (M25) Off-Ramp, along the M25, into eni Police Station, left into Road P100 and proceed to any of the destin	at Spaghetti Junction, into the N2, MR93, right into M27 pass
	ON RETU	ONDITIONS: RN JOURNEY NO PASSENGERS TO BE SET DOWN ALONG THE R SENGERS CAN BE PICKED UP ALONG THE ROUTE (R102, M25, M2 HOLO.	

		<b>transport</b> Department: Transport Province of KwaZulu-Natal		GAZETTE LGKZNG79-2016- MAR REGION: ALL
1)	Application N	lumber: APP0046733	2)	Gazette Number: LGKZNG79-2016-MAR
3)	Applicant: No ID NO. 65042 Association:		4)	Applicant Address: 500751 WATERFALL RD EDENDALE 3201
5)	Existing Lice ID NO. NOT A	nce Holder: NOT APPLICABLE APPLICABLE	6)	Existing Licence Holder Address: NOT APPLICABLE
7)	Type of appli	cation: NEW OPERATING LICENCE	8)	Operating Licence Number: NOT AVAILABLE
9)	Vehicle Type	: NOT AVAILABLE	10)	1 x 0 (SEATED) + 0 (STANDING)
11)	Region: UMO	GUNGUNDLOVU		
12.1		E-ARRANGED PICK UP POINTS TO PR E OF KWAZULU-NATAL AND RETURN \		GED TOURIST ATTRACTIONS WITHIN THE

		<b>transport</b> Department: Transport Province of KwaZulu-Natal		GAZETTE LGKZNG79-2016- MAR REGION: ALL
1)	Application N	lumber: APP0046737	2)	Gazette Number: LGKZNG79-2016-MAR
3)	Applicant: Z0 ID NO. 74020 Association:		4)	Applicant Address: 7 KARREL LANDMAN RD GRANG PMB 3200
5)	Existing Lice ID NO. NOT A	nce Holder: NOT APPLICABLE APPLICABLE	6)	Existing Licence Holder Address: NOT APPLICABLE
7)	Type of appli	cation: NEW OPERATING LICENCE	8)	Operating Licence Number: NOT AVAILABLE
9)	Vehicle Type	: NOT AVAILABLE	10)	1 x 0 (SEATED) + 0 (STANDING)
11)	Region: UMO	GUNGUNDLOVU		
12.1	Taxi Stop, permission 3.Without 88 (2) (B) of such ag can be acc designated municipal to the cond transpire to incorrect of license mu	which shall exclude Bus Stops. 2.Entry or rai of the Landlord, a copy of which must be su having entered into an agreement with other of Act 22 of 2000, the picking up or setting do reement must be supplied to the Board. 4.At commodated in the demarcated area may occ d holding areas. 5.Rank permits or letters of a arrears, in particular major towns and cities. 6 dition that it has been approved and allocated hat the route or portion thereof will, or has can r false information supplied to the Board or a	nking o pplied t operato own of p ranks, v cupy the authority 5. The a l in goo used co s a resu	o the Board before issue operating license. ors on a common route, as contemplated by section bassengers on such route is not permitted. A copy whether on street or off street, only the taxis that e rank, excess vehicles must hold elsewhere at y must be produced in respect of all ranks in llocation of any route or portion of a route is subject d faith and that such route will be invalid should it onflict due to it having been approved based on

		<b>transport</b> Department: Transport Province of KwaZulu-Natal		GAZETTE LGKZNG79-2016- MAR REGION: ALL
1)	Application	Number: APP0046738	2)	Gazette Number: LGKZNG79-2016-MAR
3)	Applicant: JI ID NO. 69112	D MKHIZE	4)	Applicant Address: TEACHERS CENTRES 1006 113 ALBERT STREET DURBAN KWA-ZULU NATAL 4001
5)	Existing Lice ID NO. NOT	ence Holder: NOT APPLICABLE APPLICABLE	6)	Existing Licence Holder Address: NOT APPLICABLE
7)	Type of appl	ication: NEW OPERATING LICENCE	8)	Operating Licence Number: NOT AVAILABLE
9)	Vehicle Type	: NOT AVAILABLE	10)	1 x 0 (SEATED) + 0 (STANDING)
11)		ATER NORTH		
12.1	<ul> <li>ROUTE 1: FROM NDWENDWE AND DISTRICT TO EMTSHEBHENI (INANDA SAP) AND RETURN TO DURBAN</li> <li>1.1 ENYONI: From Enyoni D1613 to junction of P100, P100 to Mtshebheni and return</li> <li>1.2 EZIMPONDWENI: Road P716 junction with P100 to Mtshebheni and return</li> <li>1.3 GAWULA: Road D1543, Ngonweni, P100 to Mtshebheni and return</li> <li>1.4 KWAGOQA/MSILILI: From Kwagoqo D869 to Ezimpondweni on Road P716 to P100, along Road P100 to Mtshebheni and return</li> <li>1.5 KWASEME: From Kwaseme, Road D1608 to Road P100, along road P100 to Mtshebheni and return</li> <li>1.6 MZINYATHI: From Kwaseme Road D1608 to Road P100, along road P100 to Mtshebheni and return</li> <li>1.7 MAKHULUSENI: From Makhuluseni, Unnamed Road, or, D1514 to Mkhuze to Road P715 into Road P100 Mtshebheni and return</li> <li>1.8 MANTOBELO: From Mantobelo Road 1538 into RoadP715 to Road P100, along Road P100 to Mtshebheni and return</li> <li>1.9 MEME: From Meme, Unknown Road becoming Road P1510, along P1510 pass Tafamasi to its junction w Road P100, along P100, along P100 to Mtshebheni and return</li> <li>1.10 NDWENDWE: From Ngoza to Mtata on Unnamed Road, return to Road D870, P100, along to Mtshebheni and return</li> <li>1.11 NGOZA: From Ngoza to Mtata on Unnamed Road, return to Road D870, P100, along to Mtshebheni and return</li> <li>1.12 NJOBOYINYE: From Njoboyinye on Road P102, becoming Road P100, into Road D1604, becoming Road D1510, Tafamasi, becoming Road P100, along Road P100, along Road P715 in Road P100, along Road P100 to Mtshebheni and return</li> <li>1.13 SIMAMANE: From Simamane on Road D1513 via Mangangeni on Road D1513 becoming Road P715 in Road P100, along Road P715 in Road P100, along Road P715 in Road P100 to Mtshebheni and return</li> </ul>			
12.2	2. FROM (FORWAF From any (KwaMash Leopold S North Coa Street, rig Cannaugh to Rank 8	nu Highway)-2.1 Into North Coast Road (R102) treet, right into WarwickAvenue, left into Etna I ist Road (R102), pass Cannaught Bridge, into ht into Field Street and proceed to Rank No. 85 It Bridge, into Umngeni Road, into Soldiers' Wa	bad P1 ), pass Lane a Umnge 5of Fie ay, righ eft into	00, right into M27, left into MR93/M25, along M25 Cannaught Bridge, into Umgeni Road, right into and proceed to Rank No. 420 in Etna Lane.2.2 Into eni Road, right into Soldiers' Way, right into Queen

	<b>transport</b> Department:         Transport         Province of KwaZulu-Natal	GAZETTE LGKZNG79-2016- MAR REGION: ALL
12.3	ROUTE 3 ROUTE VIA THE N3 (WESTERN HIGHWAY) 3.1 From Mtshebheni or Manyaseni Transit Ranks, to Road P100,right into M Highway),along M25, left into Industrial Park Road/Bester's Off Ramp, droppi M25, alongM25, left into Malandela Road off-ramp to drop off passengers, pri into theN2, along eh N2, left into an on-ramp to the N3, proceed to join the N3 into Alice Street, right into Market Road, right into Leopold Street, right into W and proceed to Rank No. 420 on Etna Lane. 3.2 Alice Street, right into Soldiers' Way, right into Queen Street, right into Fie on Field Street. CONDITIONS: On Forward Journey, Passengers To Be Picked Up And dropped Off From TI Until Hhlolohholo Is Reached, Thereafter Only Setting Down Of passengers A (M27, M25 R102) Until Reaching The Destination Rank On The Return Trip N Until Reaching Hhlolohholo.	ing off passengers, proceed to join roceed to join M25, along M25, right 3, along eh N3, into Old Dutch Road, Varwick Avenue, left into Etna Lane eld Street, and proceed to Rank 85 he Point Of Origin And Along P100 Along The Remainder Of The Route,
12.4	<ul> <li>RETURN ROUTE:</li> <li>DURBAN TO MTSHEBHENI AND MANYASENI (1.1 TO 1.14)</li> <li>4.1 From Rank 85 Field Street, into Albert Street, Umgeni Road, into North C 9M25), intoMR93, right into M27 pass Emtshebheni Police Station, left into R destination points(1.1 to 1.14) above.</li> <li>4.2 From Rank 85 on Field Street, left into Leopold Street, into Canongate Roright at Spaghetti Junction, int the N2, along the N2, into M27,pass Emtshebr proceed to any destination points (1.1 to 1.14) above.</li> <li>CONDITIONS 1:</li> <li>On Return Journey No Passengers to be Set down along The Route until Hhd picked Up Along The Route (R102, M25, M27, P100) Until reaching Hholohhd CONDITIONS 2:</li> <li>1. Passengers May Be Picked Up and/or Set down Only at designated Taxi F Exclude Bus stops.</li> <li>2. On the In Bound Trip Durban, No Passengers May Be Picked Up en Route Reaching Etna Lane or Field Street Taxi Rank.</li> <li>3. On the return Trip To Ndwedwe, No Passengers May Be Set down until Ref. Entry or Ranking On Private Property Is Not Permitted without Written Pern Which must Be Supplied On The Board.</li> <li>5. Without Having Entered Into An agreement With Other operators On A Con Section 88(2)(B) Of Act 22 Of 2000, The Picking Up Or Setting Down Of pass Permitted. A Copy of Such agreement must Be Supplied to The Board.</li> <li>6. At Ranks, whether On-Street or Off-Street, Only the taxis That Can Be Acc Area may occupy The Rank, Excess Vehicles Must Hold elsewhere at design</li> </ul>	toad P100 and proceed to any of bad, into the Western Freeway (N3), neni Police Station, left into P100 and olohholo, but Passengers Can be olo) Rank or Taxi Stop, Which Shall e from Entering Hholohholo, Until eaching Hholohholo. mission On The Landlord, A Copy Of mmon Route, As Contemplated By sengers On Such Route Is Not commodated In The Demarcated



		S	<b>transport</b> Department: Transport <b>Province of KwaZulu-Natal</b>				GAZETTE LGKZNG79-2016- MAR REGION: ALL
1)	Applicati	on I	Number: APP0046740		2)	Gazette Number: LG	KZNG79-2016-MAR
3)	ID NO. 56	071	.M. MTHETHWA 155649087 : SIZWE TAXI ASSOCIATION		4)	Applicant Address: P O BOX 1861 NEWCASTLE	
5)			ence Holder: NOT APPLICABLE APPLICABLE		6)	2940 Existing Licence Hol NOT APPLICABLE	der Address:
7)	Type of a	ppl	ication: NEW OPERATING LICE	NCE	8)	Operating Licence N	umber: NOT AVAILABLE
9)	Vehicle T	ype	: NOT AVAILABLE		10)	1 x 0 (SEATED) + 0 (S	STANDING)
11)	Region: A	MA	AJUBA				
12.1	Street,	turr	ASTLE - ERMELOFrom Newcastl n left into Allen Street,into P354T,i I to Ermelo with Kerk Street and tu	into N11-4,pa	ass Ch	arlestown,pass Volkrust	
12.2	7. NEWCASTLE TO JOHANNESBURGFrom Newcastle Taxi rank,join Voortrekker Street,left to Kirkland Street,turn left to allen Street,turn left to N11 to R23 until Pienaar Street,turn left to Allen Street,turn leftto N11 to R23 until Pienaar Street in Volkrust turn left into R23,pass Greylingstrad,Balfour,turn right into N3,turn into M2,off to Harrow,into Anderson,turn right to Rissik Street,turn right to Devilliers,turn left into Wanderers,into park City Rank.Return jouney,depart from ark City Rank, Devilliers Street,turn left Harrison Street,turn right into Commissioner Street,turn left into Simmond Street,into M2 East into N3 and then continue with same route.						
12.3	Street, Volkru Wakke	turr st,ti rstr	CASTLE - PIET RETIEFFrom New n left to Kirkland Street,turn left to urn right at De Kock Street into R5 room,turn left to Kruger Street into lidend street,turn left into Westend	Allen Street, 543,pass Vuk 0 R543,pass I	turn lef uzakh Durker	t to N11, pass Charlest e Township into Van Re s Dorp (Mapola) into Ke	orm,into Langsnek Street at beck Street at
12.4	into Al into R and re	en 1 p urr	astle to SpringFrom Sizwe Taxi Rastle to SpringFrom Sizwe Taxi Rastreet into N11 R23 Volkrus until I bassing Balfour Nigel up to Spring n on the same route.NO PICKING IG OFF EN ROUTE ON RETURN	Pienaar stree into second UP EN ROU	et, then street	left into R23 again pas then to long distance ta	sing Greylingstad, turn right xi at model transfer centre

			transport Department: Transport Province of KwaZulu-Natal			GAZETTE LGKZNG79-2016- MAR REGION: ALL
1)	Ар	plication N	lumber: APP0046767	2)	Gazette Number: LG	KZNG79-2016-MAR
3)	ID		S SIBIYA 86015084 MANDINI-SUNDUMBILI AND TUGELA TAXI	4)	Applicant Address: 37 PATREYS MANDENI 4490	
5)		isting Lice NO. 62120	nce Holder: MP NKWANYANA 55787084	6)	Existing Licence Hol 37 PARTY ROAD MANDINI KWAZULU - NATAL KWA-ZULU NATAL 4490	der Address:
7)	Ту	pe of appli	cation: NORMAL TRANSFER	8)	Operating Licence N	umber: LKNKZN0112868
9)	Ve	hicle Type	: NOT AVAILABLE	10)	1 x 13 (SEATED) + 0	(STANDING)
11)	Re	gion: ILEN	IBE			
12.1		ROUTE: 3 Mandini Ta From Man becoming Reverse R From Meln backwards	axi Rank to Melmoth Taxi Rank. dini Taxi Rank use the outward routes as state Piet Retief Street turn right into Victoria Street oute. noth Taxi Rank turn right into Victoria Street ar s to the starting point using the same forward re	ed in ro and th	oute 2 above then along then turn left into Melmot	h Taxi Rank.
12.2		ROUTE: 4 Mandini Taxi Rank to Ulundi Taxi Rank. From Mandini Taxi Rank use the outward routes as stated in route 2 above then along R66/ R34 becoming R66 which changes into King Dinizulu Highway in Ulundi turn right into Princess Magogo Street then left into Ulundi Taxi Rank Reverse Route. From Ulundi Taxi Rank turn right into Princess Magogo Street then left into King Dinizulu Highway becoming R66 then drive backwards along the same forward route.				

		<b>transport</b> Department: Transport Province of KwaZulu-Nata	I	GAZETTE LGKZNG79-2016- MAR REGION: ALL
12.3	ROUTE: 2	2 axi Rank to Eshowe Taxi Ran	k.	
	From Man also chang proceed a	ndini Taxi Rank turn left into Reges into Road No.P265, proce	oad No.P459 becoming White Street at Is eed along and turn left and join R102.Turn No.P323 becoming John Ross Highway ti	n left and
	Alternative From Man straight ar	ndini Taxi Rank turn right into I	Road No.459 turn left into Road No. 258 e along as stated above to the final desti	proceed nation.
	and proce	ng Road No.258 and turn left in ed along R66 then left turn int Drive and left into Osborne Ro	nto N2 Free Way then left into R66 Eshov o Kangela Road and left turn in to Mango oad then right into a road which leads to l	osuthu
	then drive right into N	owe Taxi Rank turn left into M backwards using the same for	ain Road then right into John Ross High rward route or from John Ross Highway nd right into Kangela Road then right into	proceed into Osborne Road, then
12.4	EXISTING	AUTHORITY IN THE CURR	ENT ROUTE NETWORK	
	ROUTE: 6			
	From Man and proce No.P237/	ed along N2 Free Way. Drive	rd routes mentioned in route 2 above the along N2 and after passing KwaMsane T a left into Riverview Road and then right i	Fownship turn right into Road
			Inkosi Mtubatuba Road the turn left into l ne forward route.	nyathi Road
12.5	ROUTE: 5	;		
	From Man becoming	King Dinizulu Highway in Ulu	ank. rds routes as stated in route 2 above the ndi which changes back to R66 after pas oute turn left into Nongoma Taxi Rank.	n along R66 sing Ulundi,
	Reverse R From Non route.		o R66 then proceed straight to the startin	g point using the same forward

		transport Department: Transport Province of KwaZulu-Natal	GAZETTE LGKZNG79-2016- MAR REGION: ALL
12.6	ROUTE: 7		
	From Man drive along towards R then left ar	axi Rank to Empangeni Taxi Rank. dini Taxi Rank either drive along Road No.P459 then join Road No.258 tow g Road No.P459 becoming White Street at Isithebe and proceed along as d 102,at Empangeni R102 becomes Grantham Highway then turn right toward nd drive along Tanner Road then right into a drive-way which leads to Empa into a Long Distance Taxi Rank.	etailed above in route 2 ds Fourth Avenue Circle
		Route. bangeni Taxi Rank join Tanner Road then turn left and drive into Fourth Aven 2, use the same forward route to drive back to the starting point.	nue Circle and proceed
12.7	ROUTE: 9		
	EXISTING	AUTHORITY IN THE CURRENT ROUTE NETWORK	
	From Man	axi Rank to Stanger Taxi Rank. dini Taxi Rank make use of outward routes as detailed in route 1 above the edale Beach in Stanger turn right into Link Street and right again joining Ba axi Rank.	
	Reverse R From Stan	Route. Iger Taxi Rank drive backwards using the same forward route.	
12.8	ROUTE: 8		
	EXISTING	AUTHORITY IN THE CURRENT ROUTE NETWORK	
	From Man	axi Rank to Mkuze Taxi Rank. dini Taxi Rank make use of outwards routes as detailed in routes 8 & 9 abo long as stated in route 14 above and arrive at Mkuze Taxi Rank.	ve, then along R102



## transport

Department: Transport **Province of KwaZulu-Natal**  GAZETTE LGKZNG79-2016-

MAR REGION: ALL

12.9

APPROVED ROUTES

MANDINI, SUNDUMBILI & TUGELA TAXI OWNERS ASSOCIATION

EXISTING AUTHORITY IN THE CURRENT ROUTE NETWORK

ROUTE: 1

Mandini Taxi Rank to Durban.

From Mandini Taxi Rank proceed along an outward road from the rank then turn right into Road No.P459, drive along then turn left into Road No.258 then proceed onto an on ramp to R102, turn left southwards along R102.At Stanger turn left into Blythedale Beach drive along R74 and then join into N2 Freeway. Proceed along N2 Freeway and turn left at Umhlanga into M41 left into M4, then proceed towards the city centre along M4 and turn right into M17W Argyle Road then left into R102 Umgeni Road. Proceed along and turn right into Leopold Street then left Market Road and then join Williams Road. Turn right into Smith Street then right into Warwick Avenue. Right into Alice Street and then left into Albert Street and park on the right into the Teacher's Centre Taxi Rank.

## Alternative Route:

From Mandini Taxi Rank proceed as stated above in route 1. Along Road No.258 turn right into N2 Freeway drive along and at E.B. Cloete Junction turn left into N3 towards East then join Old Dutch Road becoming Alice Street then right into Market Road proceed along and drop off passengers at Berea Station then proceed along Williams Road and turn right into Smit Street and proceed as stated above to the final destination.

## Reverse Route:

From Teacher's Centre Taxi Rank either right into Umgeni Road turn right into Leopold Street and join Conongate Road then proceed straight into N3 Freeway and drive backwards using the same forward route as stated above or drive along Umgeni Road then proceed as stated in the forward route above.

		<b>transport</b> Department: Transport Province of KwaZulu-Natal		GAZETTE LGKZNG79-2016- MAR REGION: ALL
1)	Application N	Number: APP0046772	2)	Gazette Number: LGKZNG79-2016-MAR
	Applicant: SE ID NO. 41060	3 KHUMALO 20260080 MONDLO & DISTRICT TAXI OWNERS	4)	Applicant Address: P.O BOX 172 EMONDLO KWAZULU-NATAL 3105
5)	Existing Lice ID NO. 47041	nce Holder: MM KHUMALO 65636088	6)	Existing Licence Holder Address: PO BOX 689 EMONDLO KWA-ZULU NATAL 3100
7)	Type of appli	cation: DECEASED TRANSFER	8)	Operating Licence Number: LKNKZN0114483
9)	Vehicle Type	: NOT AVAILABLE	10)	1 x 13 (SEATED) + 0 (STANDING)
11)	Region: ZUL	JLAND		
12.1	MONDLO Starting po pass Glucl N2, Mandi Umhlanga	kstadt to Melmoth, joining R68 to Ndundulu t ni to Ultra City stop for refreshments, start ba Rocks, right to Argyle, left to Umngeni Roac rea Road to N3, right Old Main Road to Hill \$	o Nkwa ack to N I, offload	up from all wards, joining P463, turn right to R34, lini to Eshowe, to Gingindlovu, right to Dokodweni to l2, pass Stanger, left to Ballito, right to M4, pass d passengers at Durban Station, proceed and turn inetown Taxi Rank,and back to eMondlo Taxi Rank,
12.2	MONDLO Starting Po pass Polic	TO DUNDEE pint: Mondlo Taxi Rank, left to 3rd Avenue to	I River, t	simbbi, picking up passengers, joining P411 Road, turn left to R33 to Kingsley, Tayside, proceed with passengers
12.3	MONDLO Starting Po turn left to Church Str Deputasie Utrecht Str proceeded Hospital ar	TO VRYHEID bint: Mondlo Taxi Rank, turn right to 3rd Aver R34, turn right to Crescent Street, pass Mpc reet, delivering passengers to Masons Street Street, West Street, Emnet Street, Park Street reet, turn right to Shoprite Taxi Rank, second I to East Cross South Street, Uitlander, Here	ofini Sec t, East S eet, Edw d route e n, Afrika llobane	aner, Boren, Market Street, Utrecht to Vryheid Street, Small Street, Landros Street, left to Utrecht
12.4	MONDLO Starting Po P411, righ	TO NEWCASTLE bint: Mondlo Taxi Rank, left to 3rd Avenue, ri t to P54, pass Blood River Store, cross R33	to R34,	Gobinsimbi Street, pass Police Station, proceed to turn left to R37, pass Nine Mile, left to N11, turn to axi Rank and return with passengers the same
12.5	MONDLO Starting Po	TO NQUTU bint: Mondlo Taxi Rank, left to 3rd Avenue to s Ntababomvu, turn left to P54, proceed to N		simbi, proceed to P258, pass Kwamanyathi Bottle Jrn left to Taxi Rank, return back with passengers

	transport         Department:         Transport         Province of KwaZulu-Natal	GAZETTE LGKZNG79-2016- MAR REGION: ALL
12.6	ROUTE 7. MONDLO TO NCOME PRISON From Mondlo Taxi Rank, pick up passengers, turn right to 3rd Avenue, right to 0 Police Station to P258, right P54, right to D1311, off load and load passengers, off load and load passengers, right to R34, join Church Street, left to Landros S off load passengers and load passengers, return to Mondlo Taxi Rank, the sam	back to P54 to Blood River Store, treet, right to Shoprite Taxi Rank,
12.7	ROUTE 8. MVUZINI TO VRYHEID From Mvuzini Taxi Rank, turn left to unnamed dirt road, pass Emadresini, pass proceed to 3rd Avenue to P463, picking up passengers on all Mondlo Wards, le pass Mpofini Secondary School, pass Vryheid Station, proceed to Church Stree Shoprite Taxi Rank, back to Mvuzini Taxi Rank the same routes	eft to R34, right to Crescent Street,
12.8	ROUTE 9. MONDLO TO MHLONGO FARM From Mondlo Taxi Rank, pick up passengers, turn right to 3rd Avenue, left to G D1360, left to D238, continue to Mhlongo Farm Taxi Rank, off load and load par the same routes	
12.9	ROUTE 10. MONDLO TO BLOODRIVER From Mondlo Taxi Rank, pick up passengers, turn right to 3rd Avenue, turn left Station to P258, pass Grace, right P54, left to Blood River Taxi Rank, off load a to Mondlo Taxi Rank the same route	
12.10	ROUTE 11. MONDLO TO MVUNYANE From Mondlo Taxi Rank, load passengers, right to 3rd Avenue, turn left to Gobi P199, left to D1303, turn right to D1309, left A3470 to Mvunyane, off load and lo Taxi Rank, the same routes	insimbi Street, join P258, left to oad passengers, return to Mondlo
12.11	Route 00 CHARTER SERVICE FROM MONDLO TAXI RANK TO POINT WITHIN THE PROVINCE OF KZN OI SETTING DOWN OF PASSENGERS EN ROUTE.	NLY. NO PICKING UP OR

		<b>transport</b> Department: Transport Province of KwaZulu-Natal		GAZETTE LGKZNG79-2016- MAR REGION: ALL
1)	Application	Number: APP0046773	2)	Gazette Number: LGKZNG79-2016-MAR
3)	ID NO. 73022	A MTHALANE 225309080 NOT AVAILABLE	4)	Applicant Address: 46 MAWIC RD PRESSBERY PIETERMARITZBURG 3201
5)	Existing Lice	ence Holder: NOT APPLICABLE APPLICABLE	6)	Existing Licence Holder Address: NOT APPLICABLE
7)	Type of appl	ication: NEW OPERATING LICENCE	8)	Operating Licence Number: NOT AVAILABLE
9)	Vehicle Type	: NOT AVAILABLE	10)	1 x 0 (SEATED) + 0 (STANDING)
11)	Region: UMC	GUNGUNDLOVU		
12.1	FROM 25		-	D PIETERMARITZBURG TO PRE ARRANGED PROVINCE OF KWAZULU NATAL AND RETURN

	<b>transport</b> Department:         Transport         Province of KwaZulu-Natal		GAZETTE LGKZNG79-2016- MAR REGION: ALL
1)	Application Number: APP0046775	2)	Gazette Number: LGKZNG79-2016-MAR
3)	Applicant: XA MTHALANE ID NO. 7302225309080 Association: NOT AVAILABLE	4)	Applicant Address: 46 MAWIC RD PRESSBERY PIETERMARITZBURG 3201
5)	Existing Licence Holder: NOT APPLICABLE ID NO. NOT APPLICABLE	6)	Existing Licence Holder Address: NOT APPLICABLE
7)	Type of application: NEW OPERATING LICENCE	8)	Operating Licence Number: NOT AVAILABLE
9)	Vehicle Type: NOT AVAILABLE	10)	1 x 0 (SEATED) + 0 (STANDING)
11)	Region: UMGUNGUNDLOVU		
12.1	I TOURIST AND THEIR PERSONAL EFFECTS: FROM 2526/5 OF ERF NO 2526/6 STREET ADDRE TOURIST ATTRACTIONS WITHIN THE PROVINCE AFRICA.		

	<b>transport</b> Department:         Transport         Province of KwaZulu-Natal		GAZETTE LGKZNG79-2016- MAR REGION: ALL
1)	Application Number: APP0046786	2)	Gazette Number: LGKZNG79-2016-MAR
3)	Applicant: T MGADI ID NO. 6103100741087 Association: CATO-CREST TAXI OWNERS ASSOCIATION	4)	Applicant Address: 73 COPPERFIELD NEWLANDSWEST 4091
5)	Existing Licence Holder: B A MNGADI ID NO. 6212295853084	6)	Existing Licence Holder Address: 519 ALEXANDER ROAD BIZLEY PIETERMARITZBURG KWA-ZULU NATAL 3201
7)	Type of application: DECEASED TRANSFER	8)	Operating Licence Number: LKNKZN0120273
9)	Vehicle Type: NOT AVAILABLE	10)	1 x 15 (SEATED) + 0 (STANDING)
11)	Region: DURBAN CENTRAL		
12.1	I ROUTE 1 CATO CREST TO DURBAN INBOUND (FORWARD) From approved Taxi rank in Cato Crest (Grammar R Manor,into Owen Avenue,into Bidstone Road,right irt Dutch Road,right into Market Road,right into Leopold into Warwick Avenue / Old Dutch Road Taxi Rank a OUTBOUND (RETURN) From warwick Avenue / Old Dutch Road Taxi Rank n Canongate Road,into the Western Freeway (N3) into into Bidstone Road,into Owen Avenue,into Cato Mar into Grammar Road and proceed to the Taxi rank or	nto Jan Sm d Street,rig nd return a right into A o Berea Ro nor Road,r	huts Highway (M13),into Berea Road North,into Old ht into Warwick Avenue and proceed turning left is follows. lice Street right into Market Road,right into bad South,left into Jan Smuts Highway (M13) left ight into Molver Road,left into Crompton Road,left

	Departn Transpo			<b>GAZETTE</b> LGKZNG79-2016- MAR REGION: ALL
1)	Application Number:	APP0046788	2)	Gazette Number: LGKZNG79-2016-MAR
3)	Applicant: T MGADI ID NO. 610310074108 Association: INANDA	, TAXI OWNERS ASSOCIATION	4)	Applicant Address: 73 COPPERFIELD NEWLANDS 4037
5)	Existing Licence Hold ID NO. 6212295853084		6)	Existing Licence Holder Address: 519 ALEXANDER ROAD BIZLEY PIETERMARITZBURG KWA-ZULU NATAL 3201
7)	Type of application:	ECEASED TRANSFER	8)	Operating Licence Number: LKNKZN016385
9)	Vehicle Type: NOT AV	AILABLE	10)	1 x 15 (SEATED) + 0 (STANDING)
11)	Region: GREATER NO	DRTH		
	INTO NEWLANDA CONTINUE ALONG ALONG THE ROAD TURN LEFT NEAR CONTINUE PSAAI	EXPRESS WAY (P138), ALONG F THE ROADP138, TURNING RIG TURNING RIGHT INTO OLD MA THE OLD POST OFFICE BUILDII NG VUSUKUKHANYA PRIMARY S	P138, TU GHT AFTE ACHOBEI NG AND SCHOOL	ALONG MR93 PASSING THE TRAFFIC CIRCLE IRING RIGHT AFTER PASSING EMASTEBHENI, ER PASSING EMASTEBHISINI, CONTINUE NI ROAD, ALONG OLD MACHOBENI ROAD, CONTINUE PASSING ZIMELENI STORE, AT THE T-JUNCTION WITH M27 AND EED TO EMTSHEBHENI TAXI RANK ON
12.2	FROM THE START CIRCLE, PROCEEI TURNING INTO F1 NAMIBIA, CONTINU NEWLANDS EXPR KWAMASHU HIGH CONTINUE ALONG	) STRAIGHT PASSING INANDA F 5 TREE ROAD, ALONG F16 TREI JE ALONG AN UN-NAMED ROAE ESS WAY, ALONG NEWLANDS F WAY (M25), ALONG M25, TURN 5 THE OFF-RAMP TO THE INTER	AXI RAN POLICE S E ROAD, D, TURN EXPRESS RIGHT IN RSECTIO	AMIBIA TO DURBAN IK ON M25/MR93, ALONG MR93 AROUND THE STATION, ALONG NEWLANDS EXPRESS WAY, , TURNING LEFT INTO AN UN-NAMED ROAD TO RIGHT INTO F16 TREE ROAD, RIGHT INTO S WAY, INTO MR93, ALONG MR93, INTO NTO N2, ALONG N2, LEFT INTO M21 OFF-RAMP, N WITH M19 (UMGENI ROAD), LEFT INTO M19, CONTINUE AS PER (1.4) OR (1.5) ABOVE.
12.3	FROM EMTSHEBH NEWLANDS EXPR LEFT INTO BHEKU NAMIBIA AND RET PASSING THE FIR UNTIL THE T-JUNC	ESS WAY (P138), PASSING INAN ZULU DRIVE, ALONG BHEKUZU URN TURNING TO BHEKUZULU ST LEFT, TURNING LEFT JUST E	ALONG T NDA POL ULU DRIV I DRIVE ( BEFORE E, TURN I	THE M25, PASSING THE TRAFFIC CIRCLE, INTO LICE STATION-(INTO EMASTEBHISINI OR TURN VE, TURN LEFT INTO A ROAD LEADING TO OR TURNING LEFT INTO ITHENDE DRIVE ETHEMBENI BUTCHERY, ALONG THIS ROAD LEFT INTO BHEKUZULU DRIVE, RIGHT INTO
12.4	2. EMTSHEBHENI	TO UMHLANGA ROCKS		
	ALONG THE M25, I INTO THE M41, AL	LEFT INTO THE N2, ALONG THE ONG THE M41, LEFT INTO AN O S DRIVE, INTO LIGHTHOUSE R(	E N2, LEF DFF-RAM	MR93, INTO KwaMASHU HIGHWAY (M25), T INTO AN OFF-RAMP TO THE M41, RIGHT P TO UMHLANGA ROCKS DRIVE, LEFT INTO FT INTO TANAGER WAY TO AN APPROVED

		<b>transport</b> Department: Transport Province of KwaZulu-Natal	GAZETTE LGKZNG79-2016- MAR REGION: ALL
12.5	ROUTE 2 2. EMTS	HEBHENI TO UMHLANGA ROCKS	
	Highway ramp to th Umhlanga	Emtshebheni Taxi Rank on M25/MR93, along MR93, into KwaMashu (M25), along the M25, left into the N2, along the N2, left into an off- he M41, right into the M41, along the M41, left into an off-ramp to a Rocks Drive, left into Umhlanga Rocks Drive, into Lighthouse into Tanager Way to the approved Taxi Rank in Tanager Way.	
	RETURN UMHLANG	ROUTE: GA ROCKS TO EMTSHEBHENI	
	Lighthouse left into the	an approved Taxi Rank in Tanager Way, along Tanager Way, right into Lag e Road, into Umhlanga Rocks Drive, ALTERNATE 1 : right into the on-ramp e N2, along the N2, left into the off-ramp to KwaMashu Highway (M25), righ s, into MR93, and proceed to Emtshebheni Taxi Rank on M25/MR93.	to the M41, along the M41,
		TE 2 : Rocks Drive, right into Blackburn Road, right into North Coast Road, into K M25, into MR93 and proceed to Emtshebheni Taxi Rank on M25/MR93.	waMashu Highway (M25),
		TION down of passengers on Umhlanga Rocks Drive and Blackburn Road on ret ff only on forward leg.	urn leg, passengers to be
12.6	FROM EN (OLD CAS	CO DEPORT TO DURBAN VIA MSHAYAZAFE ITSHEBHENI TAXI RANK ON M25/MR93, ALONG M25, TURN RIGHT IN SSIM STORE), PROCEED ALONG THAT ROAD, TURNING RIGHT BEFOF HE NARROW ROAD AND RETURN TURNING RIGHT INTO M25 AND PR VE.	RE DEPORT, PROCEED
12.7	1.11 PUT(	CO DEPORT/SPORTS GROUND/SAWOTI	
	MEMEOR PUTCO D PASSING	ITSHEBHENI TAXI RANK ON M25/MR93, ALONG M25, PASSING SHEME IAL/KwaMAWULA, TURN LEFT INTO A ROAD OPPOSITE THE ROAD LE EPORT, ALONG THIS ROAD TURNING LEFT JUST AFTER THE SPORT KwaSAWOTI, AT THE T-JUNCTION TURN RIGHT PROCEEDING UNTIL S WESTHAM DRIVE, TURN RIGHT PASSING THE SPORTS GROUND, T	ADING TO THE OLD S GROUND, CONTINEU THE T-JUNCTION WHICH
12.8	1.1EKUKH FROM EM CIRCLE, F RETURN ALONG M LEFT INT	HENI TO DURBAN VIA EKUKHANYENI HANYENI TO DURBAN ITSHEBHENI TAXI RANK(DESPATCHING POINT)ONM25/MR93, ALONG PROCEED AND TURNING RIGHT INTO M27, ALONG M27 AND PROCEE ALONG M27, TURNING LEFT INTO MR93, ALONG MR93, INTO KwaMAS 25, RIGHT INTO N2, ALONG THE N2, TURNING LEFT AT THE OFF-RAM O INANDA ROAD, INTO SEA COW LAKE ROAD, RIGHT INTO NORTH CO ROAD AND CONTINUE AS PER(1.4)OR(1.5)BELOW, PICKING UP AND D	D INTO EKUKHANYENI, SHU HIGHWAY(M25), IP TO M21(INANDA ROAD), DAST ROAD, INTO
12.9	FROM EM TURNING INTO MR9 LEFT INTO SEA COW	WE(SS)INANDA TO DURBAN ITSHEBHENI TAXI RANK ON MR25/MR93, ALONG MR93, AROUND THE RIGHT INTO M27, AND PROCEED TO AMATIKWE(SS), AND RETURN A 93, ALONG MR93, INTO KwaMASHU HIGHWAY(M25), ALONG M25, RIGH O INANDA ROAD(M21)OFF-RAMP, LEFT INT INTO INANDA ROAD, ALON / LAKE ROAD, RIGHT INTO NORTH COAST ROAD, INTO UMGENI ROAL 5)BELOW.	ALONG M27, TURN LEFT 1T INTO N2, ALONG N2, NG INANDA ROAD, INTO
12.10	FROM EM ALONG M RETURN (M25),ALC ROAD, AL	I THWELENYE TO DURBAN ITSHEBHENI TAXI RANK ON MR25/MR93, AROUND THE CIRCLE, TURM 27, PASSING HLOLOHOLO AND PROCEED ALONG ALONG ROAD TO M TO M27, ALONG M27, LEFT INTO MR93, ALONG MR93, INTO MR936, IN DNG M25, RIGHT INTO THE N2,LEFT INTO INANDA ROAD(M21) OFF-RA ONG INANDA ROAD, INTO SEA COW LAKE ROAD, RIGHT INTO NORTI ROAD AND CONTINUE AS PER(1.4)OR (1.5) BELOW.	NYONI THWELENYE, AND ITO KwaMASHU HIGHWAY MP, LEFT INTO INANDA

		<b>transport</b> Department: Transport Province of KwaZulu	-Natal		GAZET LGKZNG79-20 MAR REGION: ALL	
12.11	NGOQOK FROM TH CIRCLE, HIGHWAY RAMP, LE SOLDIER RIGHT IN RANK).	TURNING RIGHT INTO ((M25), TURN RIGHT IN FT INTO M21, INTO SE 'S WAY AND PROCEED TO WARWICK AVENUE	T EMTSHEBHENI TA M27, ALONG M27, L NTO N2, ALONG THE EA COW LAKE ROAI D TO SOLDIER'S WA E, INTO CENTENAR	XI RANK ON MR25/MR EFT INTO MR93/M25, A E N2, TURN LEFT INTO D, RIGHT INTO NORTH AY TAXI RANK), OR (RIC Y ROAD AND PROCEEL	ALONG M25, INTO KW THE M21 (INANDA RO COAST ROAD, -(INTO GHT INTO LEOPOLD S	aMASHU OAD)OFF- ) STREET,
12.12	CONGO T FROM TH CIRCLE, PROCEEI TURN LEI (R12), INT (RIGHT IN	TURNING RIGHT INTO D TO CONGO AND RE FT INTO MR93, ALONG O UMGENI ROAD,-(IN ITO LEOPOLD STREE D TO CENTENARY RO	T EMSTHEBHENI TA M27, ALONG M27, 1 TURN ALONG THE S MR93, INTO KwaM TO SOLDIER'S WAY T, RIGHT INTO WAR	A: XI RANK ON M25/MR93 URNING RIGHT INTO U SAME ROUTE TURNING ASHU HIGHWAY (M25), AND PROCEED TO SC WICK AVENUE, INTO C	JÑ-NAMED ROAD AN LEFT INTO M27, ALC INTO NORTH COAST DLDIER'S WAY TAXI R	D DNG M27, FROAD ANK), OR
	UMGENI I INTO BAY SOLDIER SOLDIER OR SOLDIER	ROAD,-(LEFT INTO AR 7 TERRACE, RIGHT INT 'S WAY, RIGHT INTO C 'S WAY TAXI RANK). 'S WAY,RIGHT INTO Q	TO STANGER STREE QUEEN STREET, RIG UEEN STREET, INTO	TINTO BRICKHILL ROAI ET, LEFT INTO ORDNAI BHT INTO FIELD STREE O RUSSEL STREET, LE Y ROAD AND PROCEEL	NCE ROAD, LEFT INT T AND PROCEED TO FT INOT LEOPOLD S	TREET,
	OR SOLDIER INTO WAI OR RIGHT IN	RWICK AVENUE, INTO	CENTENARY ROAD	RUSSEL STREET, LEFT ) AND PROCEED TO CE WICK AVENUE, RIGHT I I'S WAY TAXI RANK.	ENTENARY ROAD TA	XI RANK.
12.13	FROM TH CIRCLE, F (D138), AI (ETHEMB NEWLANI RETURN (M25), AL ROAD), A NORTH C	IE STARTING POINT A PROCEED STRAIGHT I LONG NEWLANDS EXF ENI)STORE TO EMEPI DS EXPRESS WAY, PF ALONG NEWLANDS E ONG M25, RIGHT INTO LONG M21, INTO SEA GAST ROAD OR PROG	T EMSTHABHENI TÀ PASSING INANDA P PRESS WAY, TURNI HENI AND RETURN ROCEED ALONG NE XPRESS WAY, INTC D N2, ALONG N2,LEF COW LAKE ROAD, F CEED ALONG THE C	INANDA)/GWALA'S HOU XI RANK ON M25/MR93 OLICE STATION, ALON NG LEFT INTO DALMEN ALONG DALMENNY RC WLANDS EXPRESS WA MR93, ALONG MR93, I T INTO M25 OFF-RAMF RIGHT INTO NORTH CC DFF-RAMP, TURN LEFT D CONTINUE AS PER (1	3, ALONG MR93,ARO G NEWLANDS EXPRI NY ROAD, CONTINUE DAD, TURNING LEFT I NY TO GWALA'S HOU NTO KWAMASHU HIC P,-(LEFT INTO M21 (IN DAST ROAD, RIGHT IN INTO M19(UMGENI F	ESS WAY PASSING NTO SE AND GHWAY NANDA NTO

		<b>transport</b> Department: Transport Province of KwaZulu-Natal		GAZETTE LGKZNG79-2016- MAR REGION: ALL
1)	Application N	Number: APP0046792	2)	Gazette Number: LGKZNG79-2016-MAR
3)	Applicant: TI ID NO. 75120	D MKHIZE 85313085 UMLAZI A B C AND W TAXI OWNERS	4)	<b>Applicant Address:</b> G27 UMLAZI TOWNSHIP NTOKOZWENI DURBAN KWA ZULU NATAL
	Existing Lice	nce Holder: NOT APPLICABLE APPLICABLE	6)	4031 Existing Licence Holder Address: NOT APPLICABLE
7)	Type of appli	cation: NEW OPERATING LICENCE	8)	Operating Licence Number: LKNKZN0128165
9)	Vehicle Type	: MINIBUS	10)	1 x 15 (SEATED) + 0 (STANDING)
11)	Region: NING	GIZMU 2		
12.1	UMLAZI A Route 1 1. FROM I ROAD, RI	ED ROUTES .B.C.D & W TAXI OWNERS ASSOCIATION EMAWELENI TAXI RANK (ON ROAD 2003), GHT INTO ROAD 336, RIGHT INTO ROAD I N MAHLANGU, LEFT INTO MANGOSUTHU	NO.304	
12.2	2. FROM I	TO ROAD NO.403 AND RETURN, RIGHT IN		NG ROAD 2003, LEFT INTO VENIYENI ROAD,
12.2	2. FROM I RIGHT IN HIGHWAY Route 3	TO ROAD NO.403 AND RETURN, RIGHT IN		NG ROAD 2003, LEFT INTO VENIYENI ROAD,
	2. FROM I RIGHT IN HIGHWAY 3. TO DUF 3. 1. FROM HIGHWAY RIGHT IN STREET, INTO PINI 3.2. TO EZ FROM EM MANGOS PROCEEL	TO ROAD NO.403 AND RETURN, RIGHT IN 	THE F R102, ALBER AY TER PROCE HE RO IYENI DAKAN	NG ROAD 2003, LEFT INTO VENIYENI ROAD, LOMON MAHLANGU, LEFT INTO MANGOSUTHU ROUTES (1) OR (2) ABOVE TO MANGOSUTHU LEFT INTO HIMALAYAS ROAD OFF – RAMP, T LUTHULI FREEWAY (M4), RIGHT INTO WEST RACE , RIGHT INTO SHEPSTONE ROAD, LEFT
	2. FROM I RIGHT IN HIGHWAY ROUTE 3 3. TO DUF 3.1. FROM HIGHWAY RIGHT IN STREET, INTO PINI 3.2. TO EZ FROM EM MANGOS PROCEEL ROUTE IN 4. RETUR	TO ROAD NO.403 AND RETURN, RIGHT IN 	THE F R102, ALBER AY TER PROCE HE RO IYENI DAKAN	NG ROAD 2003, LEFT INTO VENIYENI ROAD, LOMON MAHLANGU, LEFT INTO MANGOSUTHU LEFT INTO HIMALAYAS ROAD OFF – RAMP, T LUTHULI FREEWAY (M4), RIGHT INTO WEST RACE , RIGHT INTO SHEPSTONE ROAD, LEFT ED TO THE RANK IN RUSSELL STREET. UTES (1) OR (2) ABOVE INTO AND ALONG HOSPITAL AND RETURN, TURNING RIGHT INTO E ROAD, INTO PRINCE MCWAYIZENI ROAD,
	2. FROM I RIGHT IN HIGHWAY ROUTE 3 3. TO DUF 3.1. FROM HIGHWAY RIGHT IN STREET, INTO PINI 3.2. TO E2 FROM EM MANGOS PROCEEL ROUTE IN 4. RETUR 4.1. DURE FROM TH INTO MAF (M30) OFF	TO ROAD NO.403 AND RETURN, RIGHT IN 	THE F R102, ALBER AY TER PROCE HE RO IYENI DAKAN N TO E NG RU I FREE , RIGH	NG ROAD 2003, LEFT INTO VENIYENI ROAD, LOMON MAHLANGU, LEFT INTO MANGOSUTHU ROUTES (1) OR (2) ABOVE TO MANGOSUTHU LEFT INTO HIMALAYAS ROAD OFF – RAMP, T LUTHULI FREEWAY (M4), RIGHT INTO WEST RACE , RIGHT INTO SHEPSTONE ROAD, LEFT ED TO THE RANK IN RUSSELL STREET. UTES (1) OR (2) ABOVE INTO AND ALONG HOSPITAL AND RETURN, TURNING RIGHT INTO E ROAD, INTO PRINCE MCWAYIZENI ROAD, MAWELWENI TAXI RANK ALONG THE SAME SSELL STREET, LEFT INTO LEOPOLD STREET EWAY (M4), INTO MANGOSUTHU HIGHWAY T INTO SOLOMON MAHLANGU ROAD, AND
	2. FROM I RIGHT IN HIGHWAY ROUTE 3 3. TO DUF 3.1. FROM HIGHWAY RIGHT IN STREET, INTO PINE 3.2. TO EZ FROM EM MANGOS PROCEEL ROUTE IN 4. RETUR 4.1. DURE FROM TH INTO MAF (M30) OFF PROCEEL	TO ROAD NO.403 AND RETURN, RIGHT IN 	THE F R102, ALBER AY TER PROCE HE RO IYENI DAKAN N TO E NG RU I FREE , RIGH	NG ROAD 2003, LEFT INTO VENIYENI ROAD, LOMON MAHLANGU, LEFT INTO MANGOSUTHU ROUTES (1) OR (2) ABOVE TO MANGOSUTHU LEFT INTO HIMALAYAS ROAD OFF – RAMP, T LUTHULI FREEWAY (M4), RIGHT INTO WEST RACE , RIGHT INTO SHEPSTONE ROAD, LEFT ED TO THE RANK IN RUSSELL STREET. UTES (1) OR (2) ABOVE INTO AND ALONG HOSPITAL AND RETURN, TURNING RIGHT INTO E ROAD, INTO PRINCE MCWAYIZENI ROAD, MAWELWENI TAXI RANK ALONG THE SAME SSELL STREET, LEFT INTO LEOPOLD STREET EWAY (M4), INTO MANGOSUTHU HIGHWAY T INTO SOLOMON MAHLANGU ROAD, AND
	2. FROM I RIGHT IN HIGHWAY ROUTE 3 3. TO DUF 3.1. FROM HIGHWAY RIGHT IN STREET, INTO PINI 3.2. TO E2 FROM EM MANGOS PROCEEL ROUTE IN 4. RETUR 4.1. DURE FROM TH INTO MAF (M30) OFF PROCEEL 4.2. EZINN FROM EZ ROAD, LE	TO ROAD NO.403 AND RETURN, RIGHT IN 	THE F R102, ALBER PROCE HE RO IYENI DAKAN N TO E NG RU I FREE , RIGH EVERS	NG ROAD 2003, LEFT INTO VENIYENI ROAD, LOMON MAHLANGU, LEFT INTO MANGOSUTHU LEFT INTO HIMALAYAS ROAD OFF – RAMP, T LUTHULI FREEWAY (M4), RIGHT INTO WEST RACE, RIGHT INTO SHEPSTONE ROAD, LEFT ED TO THE RANK IN RUSSELL STREET. UTES (1) OR (2) ABOVE INTO AND ALONG HOSPITAL AND RETURN, TURNING RIGHT INTO E ROAD, INTO PRINCE MCWAYIZENI ROAD, MAWELWENI TAXI RANK ALONG THE SAME SSELL STREET, LEFT INTO LEOPOLD STREET WAY (M4), INTO MANGOSUTHU HIGHWAY T INTO SOLOMON MAHLANGU ROAD, AND E TO THE STARTING POINT.
	2. FROM I RIGHT IN HIGHWAY ROUTE 3 3. TO DUF 3.1. FROM HIGHWAY RIGHT IN STREET, INTO PINI 3.2. TO E2 FROM EM MANGOS PROCEEL ROUTE IN 4. RETUR 4.1. DURE FROM TH INTO MAF (M30) OFF PROCEEL 4.2. EZINN FROM EZ ROAD, LE	TO ROAD NO.403 AND RETURN, RIGHT IN 	THE F R102, ALBER PROCE HE RO IYENI DAKAN N TO E NG RU I FREE , RIGH EVERS	NG ROAD 2003, LEFT INTO VENIYENI ROAD, LOMON MAHLANGU, LEFT INTO MANGOSUTHU LEFT INTO HIMALAYAS ROAD OFF – RAMP, T LUTHULI FREEWAY (M4), RIGHT INTO WEST RACE, RIGHT INTO SHEPSTONE ROAD, LEFT ED TO THE RANK IN RUSSELL STREET. UTES (1) OR (2) ABOVE INTO AND ALONG HOSPITAL AND RETURN, TURNING RIGHT INTO E ROAD, INTO PRINCE MCWAYIZENI ROAD, MAWELWENI TAXI RANK ALONG THE SAME SSELL STREET, LEFT INTO LEOPOLD STREET WAY (M4), INTO MANGOSUTHU HIGHWAY T INTO SOLOMON MAHLANGU ROAD, AND E TO THE STARTING POINT.

		<b>transport</b> Department: Transport Province of KwaZulu-Natal	GAZETTE LGKZNG79-2016- MAR REGION: ALL
		E INBOUND TRIP TO DURBAN, NO PASSENGERS MAY BE PICKED UP G (M4) CHIEF ALBERT LUTHULI FREEWAY UNTIL REACHING RUSSEI	
		E RETURN TRIP TO UMLAZI, NO PASSENGERS MAY BE SET DOWN U UTHU HIGHWAY.	NTIL REACHING
		OR RANKING ON PRIVATE PROPERTY IS NOT PERMITTED WITHOUT ANDLORD, A COPY OF WHICH MUST BE SUPPLIED TO THE BOARD.	WRITTEN PERMISSION
	ROUTE, A DOWN OF	UT HAVING ENTERED INTO AN AGREEMENT WITH OTHER OPERATO AS CONTEMPLATED BY SECTION 88(2)(B) OF ACT 22 OF 2000, THE PI PASSENGERS ON SUCH ROUTE IS NOT PERMITTED. A COPY OF SU LIED TO THE BOARD.	CKING UP OR SETTING
	ACCOMO	IKS, WHETHER ON – STREET OR OFF – STREET, ONLY THE TAXIS TH DATED IN THE DEMARCATED AREA MAY OCCUPY THE RANK, EXCES ERE AT DESIGNATED HOLDING AREAS.	
	MUNICIPA	PERMITS OR LETTERS OF AUTHORITY MUST BE PRODUCED IN RESP AL AREAS, IN PARTICULAR MAJOR TOWNS AND CITIES AND IN PART IAL DESTINATIONS.	
	HAS BEEN SHOULD DUE TO IT THE BOAN	LOCATION OF ANY ROUTE OR PORTION OF A ROUTE IS SUBJECT TO N APPROVED AND ALLOCATED IN GOOD FAITH AND THAT SUCH RO IT TRANSPIRE THAT THE ROUTE OR PORTION THEREOF WILL, OR H T HAVING BEEN APPROVED BASED ON INCORRECT OR FALSE INFO RD OR AS A RESULT OF AN ERROR. IN SUCH INSTANCE THE OPERA ED TO THE BOARD FOR CORRECTION.	UTE WILL BE INVALID AS CAUSED CONFLICT RMATION SUPPLIED TO
	-	HICLE MUST BE COVERED BY MOTOR VEHICLE INSURANCE AS WE INSURANCE	LL AS PERSONAL
12.4	Route 4 4. RETUR	N JOURNEY:	
		AN TO UMLAZI (A,B,C & W) E TAXI RANK ON RUSSELL STREET, ALONG RUSSELL STREET, LEF	T INTO LEOPOLD STREET,
	INTO MAF (M30) OFF	RKET ROAD, INTO CHIEF ALBERT LUTHULI FREEWAY (M4), INTO MAN - RAMP, INTO MANGOSUTHU HIGHWAY, RIGHT INTO SOLOMON MA D ALONG ANY OF ROUTES (1) OR (2) IN REVERSE TO THE STARTING	NGOSUTHU HIGHWAY AHLANGU ROAD, AND
	4.2. EZINN	MBUZINI TO UMLAZI (A, B, C & W)	
	ROAD, LE	IMBUZINI TAXI RANK, RIGHT INTO PRINCE MCWAYIZENI ROAD, INTO FT INTO MANGOSUTHU HIGHWAY , RIGHT INTO SOLOMON MAHLAN I ROAD AND PROCEED ALONG ROUTES (1) OR (2) TO THE STARTING	GU ROAD, LEFT INTO

	transport         Department:         Transport         Province of KwaZulu-Natal	GAZETTE LGKZNG79-2016- MAR REGION: ALL
12.5	ROUTES 6	
	CONDITIONS:	
	1. PASSENGERS MAY BE PICKED UP AND/OR SET DOWN ONLY AT DESIGNA STOP, WHICH SHALL EXCLUDE BUS STOPS.	TED TAXI RANK OR TAXI
	2. ON THE INBOUND TRIP TO DURBAN, NO PASSENGERS MAY BE PICKED UI ENTERING (M4) CHIEF ALBERT LUTHULI FREEWAY UNTIL REACHING RUSSE	
	3. ON THE RETURN TRIP TO UMLAZI, NO PASSENGERS MAY BE SET DOWN U MANGOSUTHU HIGHWAY.	JNTIL REACHING
	4. ENTRY OR RANKING ON PRIVATE PROPERTY IS NOT PERMITTED WITHOU OF THE LANDLORD, A COPY OF WHICH MUST BE SUPPLIED TO THE BOARD.	
	5. WITHOUT HAVING ENTERED INTO AN AGREEMENT WITH OTHER OPERATO ROUTE, AS CONTEMPLATED BY SECTION 88(2)(B) OF ACT 22 OF 2000, THE P DOWN OF PASSENGERS ON SUCH ROUTE IS NOT PERMITTED. A COPY OF S BE SUPPLIED TO THE BOARD.	PICKING UP OR SETTING
	6. AT RANKS, WHETHER ON – STREET OR OFF – STREET, ONLY THE TAXIS T ACCOMODATED IN THE DEMARCATED AREA MAY OCCUPY THE RANK, EXCE ELSEWHERE AT DESIGNATED HOLDING AREAS.	
	7. RANK PERMITS OR LETTERS OF AUTHORITY MUST BE PRODUCED IN RES MUNICIPAL AREAS, IN PARTICULAR MAJOR TOWNS AND CITIES AND IN PAR PROVINCIAL DESTINATIONS.	
	8. THE ALLOCATION OF ANY ROUTE OR PORTION OF A ROUTE IS SUBJECT HAS BEEN APPROVED AND ALLOCATED IN GOOD FAITH AND THAT SUCH RO SHOULD IT TRANSPIRE THAT THE ROUTE OR PORTION THEREOF WILL, OR I DUE TO IT HAVING BEEN APPROVED BASED ON INCORRECT OR FALSE INFO THE BOARD OR AS A RESULT OF AN ERROR. IN SUCH INSTANCE THE OPER RETURNED TO THE BOARD FOR CORRECTION.	DUTE WILL BE INVALID HAS CAUSED CONFLICT DRMATION SUPPLIED TO
	9. THE VEHICLE MUST BE COVERED BY MOTOR VEHICLE INSURANCE AS WE LIABILITY INSURANCE	ELL AS PERSONAL

		<b>transport</b> Department: Transport <b>Province of KwaZulu-Natal</b>		GAZETTE LGKZNG79-2016- MAR REGION: ALL
1)	Application	Number: APP0046794	2)	Gazette Number: LGKZNG79-2016-MAR
3)	Applicant: T ID NO. 61031 Association:		4)	Applicant Address: 73 COPPERFIELD NEWLANDS 4001
5)	Existing Lice ID NO. 62122	ence Holder: B A MNGADI 295853084	6)	Existing Licence Holder Address: 519 ALEXANDER ROAD BIZLEY PIETERMARITZBURG KWA-ZULU NATAL 3201
7)	Type of appl	ication: DECEASED TRANSFER	8)	Operating Licence Number: LKNKZN016388
9)	Vehicle Type	: NOT AVAILABLE	10)	1 x 15 (SEATED) + 0 (STANDING)
11)	Region: GRE	EATER NORTH		
	FROM EN CIRCLE, I RETURN ALONG M LEFT INT	PROCEED AND TURNING RIGHT INTO M27 ALONG M27, TURNING LEFT INTO MR93, A	, alón Long IING LI Dad, R	EFT AT THE OFF-RAMP TO M21(INANDA ROAD), IGHT INTO NORTH COAST ROAD, INTO
12.2	FROM EM TURNING INTO MR9 LEFT INT SEA COV	93, ALONG MR93, INTO KwaMASHU HIGHW O INANDA ROAD(M21)OFF-RAMP, LEFT IN	ATIKWE /AY(M2 T INTO	6 MR93, AROUND THE CIRCLE, PROCEED E(SS), AND RETURN ALONG M27, TURN LEFT 25), ALONG M25, RIGHT INTO N2, ALONG N2, D INANDA ROAD, ALONG INANDA ROAD, INTO D, INTO UMGENI ROAD, AND CONTINUE AS PER
12.3	FROM EN ALONG M RETURN (M25),ALO ROAD, AL	127, PASSING HLOLOHOLO AND PROCEED TO M27, ALONG M27, LEFT INTO MR93, AL DNG M25, RIGHT INTO THE N2,LEFT INTO I	) alon Ong M Nand E Roai	ND THE CIRCLE, TURNING RIGHT INTO M27, NG ALONG ROAD TO NYONI THWELENYE, AND MR93, INTO MR936, INTO KwaMASHU HIGHWAY NA ROAD(M21) OFF-RAMP, LEFT INTO INANDA D, RIGHT INTO NORTH COAST ROAD, INTO DW.
12.4	NGOQOK FROM TH CIRCLE, HIGHWA RAMP, LE SOLDIER	TURNING RIGHT INTO M27, ALONG M27, LE Y(M25), TURN RIGHT INTO N2, ALONG THE EFT INTO M21, INTO SEA COW LAKE ROAD 'S WAY AND PROCEED TO SOLDIER'S WA'	EFT IN N2, TU RIGH Y TAXI	NK ON MR25/MR93,ALONG MR93 AROUND THE ITO MR93/M25, ALONG M25, INTO KwaMASHU URN LEFT INTO THE M21 (INANDA ROAD)OFF- IT INTO NORTH COAST ROAD, -(INTO I RANK), OR (RIGHT INTO LEOPOLD STREET, D AND PROCEED TO CENTENARY ROAD TAXI

		<b>transport</b> Department: Transport	GAZETTE LGKZNG79-2016- MAR
AN SOLVE	STATE -	Province of KwaZulu-Natal	REGION: ALL
12.5	CONGO T FROM TH CIRCLE, 7 PROCEEL TURN LEI (R12), INT (RIGHT IN	HEBHENI TO DURBAN VIA CONGO INANDA: O DURBAN E STARTING POINT AT EMSTHEBHENI TAXI RANK ON M25/MR93, A FURNING RIGHT INTO M27, ALONG M27, TURNING RIGHT INTO UN-1 O TO CONGO AND RETURN ALONG THE SAME ROUTE TURNING LE FT INTO MR93, ALONG MR93, INTO KwaMASHU HIGHWAY (M25), INT O UMGENI ROAD,-(INTO SOLDIER'S WAY AND PROCEED TO SOLDI ITO LEOPOLD STREET, RIGHT INTO WARWICK AVENUE, INTO CEN O TO CENTENARY ROAD TAXI RANK).	NAMED ROAD AND FT INTO M27, ALONG M27, TO NORTH COAST ROAD IER'S WAY TAXI RANK), OR
	ALTERNA	TIVELY	
	INTO BAY SOLDIER	ROAD,-(LEFT INTO ARGYLE ROAD, RIGHT INTO BRICKHILL ROAD, II 7 TERRACE, RIGHT INTO STANGER STREET, LEFT INTO ORDNANCE 8 WAY, RIGHT INTO QUEEN STREET, RIGHT INTO FIELD STREET A 8 WAY TAXI RANK).	E ROAD, LEFT INTO
	SOLDIER	S WAY,RIGHT INTO QUEEN STREET, INTO RUSSEL STREET, LEFT TO WARWICK AVENUE, INTO CENTENARY ROAD AND PROCEED TO	
	SOLDIER INTO WAI OR	S WAY, RIGHT INTO PINE STREET, INTO RUSSEL STREET, LEFT IN RWICK AVENUE, INTO CENTENARY ROAD AND PROCEED TO CENT TO LEOPOLD STREET, RIGHT INTO WARWICK AVENUE, RIGHT INTO	ENARY ROAD TAXI RANK.
	INTO SOL	DIER'S WAY AND PROCEED TO SOLDIER'S WAY TAXI RANK.	
12.6	FROM TH CIRCLE, F (D138), AI (ETHEMB NEWLANI RETURN (M25), AL ROAD), A NORTH C	HEBHENI TO DURBAN VIA EMACHOBENI(INANDA)/GWALA'S HOUSE E STARTING POINT AT EMSTHABHENI TAXI RANK ON M25/MR93, A PROCEED STRAIGHT PASSING INANDA POLICE STATION, ALONG N LONG NEWLANDS EXPRESS WAY, TURNING LEFT INTO DALMENY F ENI)STORE TO EMEPHENI AND RETURN ALONG DALMENNY ROAD DS EXPRESS WAY, PROCEED ALONG NEWLANDS EXPRESS WAY T ALONG NEWLANDS EXPRESS WAY, INTO MR93, ALONG MR93, INTO ONG M25, RIGHT INTO N2, ALONG N2,LEFT INTO M25 OFF-RAMP,-(L LONG M21, INTO SEA COW LAKE ROAD, RIGHT INTO NORTH COAS OAST ROAD OR PROCEED ALONG THE OFF-RAMP, TURN LEFT INT ROAD (R102), ALONG UMGENI ROAD, AND CONTINUE AS PER (1.4)	LONG MR93,AROUND THE IEWLANDS EXPRESS WAY ROAD, CONTINUE PASSING , TURNING LEFT INTO O GWALA'S HOUSE AND O KWAMASHU HIGHWAY LEFT INTO M21 (INANDA T ROAD, RIGHT INTO TO M19(UMGENI ROAD)-INTO
12.7	INTO NEV CONTINU ALONG T TURN LEF CONTINU PROCEEE M25/MR93	E TAXI RANK AT EMSTHEBHENI ON M25/MR93, ALONG MR93 PASS VLANDA EXPRESS WAY (P138), ALONG P138, TURING RIGHT AFTEF E ALONG THE ROADP138, TURNING RIGHT AFTER PASSING EMAS HE ROAD TURNING RIGHT INTO OLD MACHOBENI ROAD, ALONG O FT NEAR THE OLD POST OFFICE BUILDING AND CONTINUE PASSIN E PSAAING VUSUKUKHANYA PRIMARY SCHOOL. AT THE T-JUNCTI O UNTIL THE T-JUNCTION WITH M27 AND PROCEED TO EMTSHEBH 3.	R PASSING EMASTEBHENI, TEBHISINI, CONTINUE LD MACHOBENI ROAD, IG ZIMELENI STORE, ON WITH M27 AND IENI TAXI RANK ON
12.8	FROM TH CIRCLE, F TURNING NAMIBIA, NEWLANI KWAMAS CONTINU	HEBHENI TO DURBAN VIA NAMIBIA (INANDA): NAMIBIA TO DURBAN E STARTING POINT AT EMTSHEBHENI TAXI RANK ON M25/MR93, A PROCEED STRAIGHT PASSING INANDA POLICE STATION, ALONG N INTO F16 TREE ROAD, ALONG F16 TREE ROAD, TURNING LEFT IN CONTINUE ALONG AN UN-NAMED ROAD, TURN RIGHT INTO F16 TF DS EXPRESS WAY, ALONG NEWLANDS EXPRESS WAY, INTO MR93 HU HIGHWAY (M25), ALONG M25, TURN RIGHT INTO N2, ALONG N2 E ALONG THE OFF-RAMP TO THE INTERSECTION WITH M19 (UMGE GENI ROAD (R102), ALONG UMGENI ROAD AND CONTINUE AS PER	LONG MR93 AROUND THE IEWLANDS EXPRESS WAY, TO AN UN-NAMED ROAD TO REE ROAD, RIGHT INTO , ALONG MR93, INTO , LEFT INTO M21 OFF-RAMP, ENI ROAD), LEFT INTO M19,

		transport		GAZETTE
	S.A	Transport		LGKZNG79-2016- MAR
- Alisson	AUE SAUE	Province of KwaZulu-Nata	al	REGION: ALL
12.9			BHINI/NONHLANHLA'S PLACE N M25/MR93, ALONG THE M25, PASSIN	
	NEWLANI LEFT INT NAMIBIA PASSING UNTIL TH	DS EXPRESS WAY (P138), O BHEKUZULU DRIVE, ALC AND RETURN TURNING TO THE FIRST LEFT, TURNIN E T-JUNCTION WITH BHEF	N M25/MR93, ALONG THE M20, PASSIN PASSING INANDA POLICE STATION-(IN ONG BHEKUZULU DRIVE, TURN LEFT IN D BHEKUZULU DRIVE OR TURNING LEF G LEFT JUST BEFORE ETHEMBENI BUT (UZULU DRIVE, TURN LEFT INTO BHEK (IN EMTSHEBHENI ON M25/MR93.	TO EMASTEBHISINI OR TURN NTO A ROAD LEADING TO IT INTO ITHENDE DRIVE ICHERY, ALONG THIS ROAD
12.10		IEBHENI TO UMHLANGA R		
	ALONG T INTO THE UMHLANG	HE M25, LEFT INTO THE N M41, ALONG THE M41, LE	N M25/MR93, ALONG MR93, INTO KwaM 2, ALONG THE N2, LEFT INTO AN OFF-F EFT INTO AN OFF-RAMP TO UMHLANG/ GHTHOUSE ROAD, LEFT INTO TANAGE	RAMP TO THE M41, RIGHT A ROCKS DRIVE, LEFT INTO
12.11	ROUTE 2			
	2. EMTS	HEBHENI TO UMHLANGA I	ROCKS	
	Highway ramp to th Umhlanga	(M25), along the M25, left int ne M41, right into the M41, a a Rocks Drive, left into Umhla	M25/MR93, along MR93, into KwaMashu to the N2, along the N2, left into an off- long the M41, left into an off-ramp to anga Rocks Drive, into Lighthouse proved Taxi Rank in Tanager Way.	
	RETURN UMHLANG	ROUTE: GA ROCKS TO EMTSHEBH	ENI	
	Lighthouse left into the	e Road, into Umhlanga Rock e N2, along the N2, left into t	anager Way, along Tanager Way, right into s Drive, ALTERNATE 1 : right into the on- he off-ramp to KwaMashu Highway (M25), Emtshebheni Taxi Rank on M25/MR93.	ramp to the M41, along the M41,
		Rocks Drive, right into Black	kburn Road, right into North Coast Road, ir d to Emtshebheni Taxi Rank on M25/MR93	
			hlanga Rocks Drive and Blackburn Road o	n return leg, passengers to be
12.12	1.10 PUT	CO DEPORT TO DURBAN \	/IA MSHAYAZAFE	
	(OLD CAS	SSIM STORE), PROCEED A HE NARROW ROAD AND R	N M25/MR93, ALONG M25, TURN RIGH LONG THAT ROAD, TURNING RIGHT BE ETURN TURNING RIGHT INTO M25 AND	FORE DEPORT, PROCEED
12.13	1.11 PUT	CO DEPORT/SPORTS GRO	UND/SAWOTI	
	MEMEOR PUTCO D PASSING	IAL/KwaMAWULA, TURN LE EPORT, ALONG THIS ROA KwaSAWOTI, AT THE T-JU	N M25/MR93, ALONG M25, PASSING SH EFT INTO A ROAD OPPOSITE THE ROAD D TURNING LEFT JUST AFTER THE SPO INCTION TURN RIGHT PROCEEDING UN RIGHT PASSING THE SPORTS GROUN	D LEADING TO THE OLD ORTS GROUND, CONTINEU NTIL THE T-JUNCTION WHICH

		Department: Transport Province of Kv				GAZETTE LGKZNG79-2016- MAR REGION: ALL
1)	Applicat	on Number: APP00	46796	2)	Gazette Number: LG	
3)	Applicar ID NO. 7	<b>t:</b> TD MKHIZE 512085313085 <b>ion:</b> UMLAZI A B C .	AND W TAXI OWNERS	4)	Applicant Address: G27 UMLAZI TOWNS NTOKOZWENI DURBAN KWA ZULU NATAL	
5)		Licence Holder: NC OT APPLICABLE	DT APPLICABLE	6)	4031 Existing Licence Ho NOT APPLICABLE	der Address:
7)	Type of a	application: NEW O	PERATING LICENCE	8)	Operating Licence N	umber: LKNKZN0128164
, 9)		ype: MINIBUS		10)	1 x 15 (SEATED) + 0	
11)	Region:	NINGIZMU 2				·
12.1		OVED ROUTES ZI A.B.C.D & W TAX	KI OWNERS ASSOCIAT	ION		
	ROAD	OM EMAWELENI TA ), RIGHT INTO ROA	AXI RANK (ON ROAD 20 D 336, RIGHT INTO RC LEFT INTO MANGOSU	AD NO.304	, RIGHT INTO VENIYE	NTO BLESSING MABASO NI, RIGHT INTO
12.2	2. FR	OM EMAWELWENI <sup>-</sup> T INTO ROAD NO.40	TAXI RANK (ON ROAD 03 AND RETURN, RIGH			NTO VENIYENI ROAD, _EFT INTO MANGOSUTHU
12.3		3 DURBAN : (1) FOR	WARD JOURNEY			
	3.1. FROM EMAWELENI TAXI RANK ALONG ANY OF THE ROUTES (1) OR (2) ABOVE TO MANGOSUTHU HIGHWAY, ALONG MANGOSUTHU HIGHWAY, INTO R102, LEFT INTO HIMALAYAS ROAD OFF – RAMP, RIGHT INTO HIMALAYAS ROAD, LEFT INTO CHIEF ALBERT LUTHULI FREEWAY (M4), RIGHT INTO WEST STREET, RIGHT INTO POINT ROAD, RIGHT INTO BAY TERRACE, RIGHT INTO SHEPSTONE ROAD, LEFT INTO PINE STREET, INTO RUSSELL STREET, AND PROCEED TO THE RANK IN RUSSELL STREET. 3.2. TO EZIMBUZINI : FROM EMAWELWENI TAXI RANK ALONG ANY OF THE ROUTES (1) OR (2) ABOVE INTO AND ALONG MANGOSUTHU HIGHWAY, LEFT INTO PRINCE MSHIYENI HOSPITAL AND RETURN, TURNING RIGHT INTO MANGOSUTHU HIGHWAY, LEFT INTO SIBUSISO MDAKANE ROAD, INTO PRINCE MCWAYIZENI ROAD, PROCEED TO EZIMBUZINI TAXI RANK AND RETURN TO EMAWELWENI TAXI RANK ALONG THE SAME ROUTE IN REVERSE.					
		TURN JOURNEY: URBAN TO UMLAZI	I (A,B,C & W)			
	FROM THE TAXI RANK ON RUSSELL STREET, ALONG RUSSELL STREET, LEFT INTO LEOPOLD STREET, INTO MARKET ROAD, INTO CHIEF ALBERT LUTHULI FREEWAY (M4), INTO MANGOSUTHU HIGHWAY (M30) OFF – RAMP, INTO MANGOSUTHU HIGHWAY, RIGHT INTO SOLOMON MAHLANGU ROAD, AND PROCEED ALONG ANY OF ROUTES (1) OR (2) IN REVERSE TO THE STARTING POINT.					
	4.2. E	ZINMBUZINI TO UM	ILAZI (A, B, C & W)			
	ROAD	), LEFT INTO MANG	RANK, RIGHT INTO PR SOSUTHU HIGHWAY , F ROCEED ALONG ROUT	RIGHT INTO	SOLOMON MAHLANG	
	CON	DITIONS:				

TE
16-
M RANK
MISSION
ON ETTING IT MUST
JST HOLD
NKS IN
ON THAT IT /ALID NFLICT LIED TO /UST BE
L
D STREET, IWAY , AND
AKANE INTO
- ,

	transport         Department:         Transport         Province of KwaZulu-Natal	GAZETTE LGKZNG79-2016- MAR REGION: ALL
12.5	ROUTES 6	
	CONDITIONS:	
	1. PASSENGERS MAY BE PICKED UP AND/OR SET DOWN ONLY AT DESIGNA STOP, WHICH SHALL EXCLUDE BUS STOPS.	TED TAXI RANK OR TAXI
	2. ON THE INBOUND TRIP TO DURBAN, NO PASSENGERS MAY BE PICKED UI ENTERING (M4) CHIEF ALBERT LUTHULI FREEWAY UNTIL REACHING RUSSE	
	3. ON THE RETURN TRIP TO UMLAZI, NO PASSENGERS MAY BE SET DOWN UMANGOSUTHU HIGHWAY.	JNTIL REACHING
	4. ENTRY OR RANKING ON PRIVATE PROPERTY IS NOT PERMITTED WITHOU OF THE LANDLORD, A COPY OF WHICH MUST BE SUPPLIED TO THE BOARD.	
	5. WITHOUT HAVING ENTERED INTO AN AGREEMENT WITH OTHER OPERAT ROUTE, AS CONTEMPLATED BY SECTION 88(2)(B) OF ACT 22 OF 2000, THE F DOWN OF PASSENGERS ON SUCH ROUTE IS NOT PERMITTED. A COPY OF S BE SUPPLIED TO THE BOARD.	PICKING UP OR SETTING
	6. AT RANKS, WHETHER ON – STREET OR OFF – STREET, ONLY THE TAXIS T ACCOMODATED IN THE DEMARCATED AREA MAY OCCUPY THE RANK, EXCE ELSEWHERE AT DESIGNATED HOLDING AREAS.	
	7. RANK PERMITS OR LETTERS OF AUTHORITY MUST BE PRODUCED IN RES MUNICIPAL AREAS, IN PARTICULAR MAJOR TOWNS AND CITIES AND IN PAR PROVINCIAL DESTINATIONS.	
	8. THE ALLOCATION OF ANY ROUTE OR PORTION OF A ROUTE IS SUBJECT HAS BEEN APPROVED AND ALLOCATED IN GOOD FAITH AND THAT SUCH RO SHOULD IT TRANSPIRE THAT THE ROUTE OR PORTION THEREOF WILL, OR DUE TO IT HAVING BEEN APPROVED BASED ON INCORRECT OR FALSE INFO THE BOARD OR AS A RESULT OF AN ERROR. IN SUCH INSTANCE THE OPER RETURNED TO THE BOARD FOR CORRECTION.	DUTE WILL BE INVALID HAS CAUSED CONFLICT DRMATION SUPPLIED TO
	9. THE VEHICLE MUST BE COVERED BY MOTOR VEHICLE INSURANCE AS WI LIABILITY INSURANCE	ELL AS PERSONAL

	transport         Department:         Transport         Province of KwaZulu-Natal		GAZETTE LGKZNG79-2016- MAR REGION: ALL
1)	Application Number: APP0046828	2)	Gazette Number: LGKZNG79-2016-MAR
3)	Applicant: IB NKALA ID NO. 8306225208084 Association: NOT AVAILABLE	4)	Applicant Address: 1624 MTHOMBO STREET GLENCOE DUNDEE KWAZULU-NATAL 2930
5)	Existing Licence Holder: NOT APPLICABLE ID NO. NOT APPLICABLE	6)	Existing Licence Holder Address: NOT APPLICABLE
7)	Type of application: NEW OPERATING LICENCE	8)	Operating Licence Number: NOT AVAILABLE
9)	Vehicle Type: NOT AVAILABLE	10)	1 x 0 (SEATED) + 0 (STANDING)
11)	Region: UMZINYATHI		
12.1	from 1624 Mthombo street, glencoe to pre- arrange	d pick up p	point within a radius of 50 kilometer

			<b>transport</b> Department: Transport Province of KwaZulu-Natal		GAZETTE LGKZNG79-2016- MAR REGION: ALL
1)	Ар	plication I	Number: APP0046832	2)	Gazette Number: LGKZNG79-2016-MAR
3)	ID	plicant: B NO. 37031 sociation:		4)	Applicant Address: P.O BOX 207 UMTHWALUME 4186
5)			nce Holder: NOT APPLICABLE APPLICABLE	6)	Existing Licence Holder Address: NOT APPLICABLE
7)	Ту	pe of appl	cation: NEW OPERATING LICENCE	8)	Operating Licence Number: NOT AVAILABLE
9)	Ve	hicle Type	: MINIBUS	10)	1 x 15 (SEATED) + 0 (STANDING)
11)		gion: UGL		,	
12.1			WALUME TAXI RANK TO PORT SHEPSTON		
		TAXI RAN RIGHT TU REYNOLE	K DROP AND PICK UP THEN TURN LEFT IN IRN INTO BAISLY STREET RIGHT TURN INT	ITO PO	RDENE TURN LEFT INTO HIBBERDENE SPAR ORT SHEPSTONE OLD MAIN ROAD ALONG DNNOR STREET ALONG LEFT TURN INTO NDELA AVENUE ALONG RIGHT TURN INTO
		-OR-			
		NELSON	LD MAIN ROAD, RIGHT TURN INTO ANGLIC MANDELA AVENUE ALONG RIGHT TURN IN GH ROAD INTO FACTORIES DROP AND PIC	TO PO	ORT SHEPSTONE TAXI RANK OR ALONG
12.2		1.3			
		FROM MT	WALUME TAXI RANK TO UMZINTO		
		FREEWA	Y LEFT TURN INTO IFAFA BEACH NO.84 DR	OP AI	WALUME STATION NO.79,LEFT TURN INTO N2 ND PICK UP BACK TO N2 FREEWAY ALONG ST OF PARK RYNIE TO UMZINTO, RIGHT TURN RANK.
		-OR-			
		FROM MT	WALUME TAXI RANK		
		UMZINTO RIGHT TU SCOTTBU		ALON ONG S BURG	NG RIGHT TURN INTO UMZINTO TAXI RANK OR SCOTTBURGH HOSPITAL RIGHT TURN INTO GH TAXI RANK DROP OFF OR ALONG
		RETURN	JOURNEY		
		ALONG LI RIGHT TU		CK IN	NIE ROAD RIGHT TURN INTO N2 FREEWAY ITO N2 FREEWAY LEFT TURN INTO UMZUMBE ORT SHEPSTONE OLD MAIN ROAD ALONG
		-OR-			
			FROM UMZINTO TAXI RANK ALONG MAIN F ONG RIGHT TURNS MTWALUME TAXI RANH		RIGHT TURN INTO HIBBERDENE OLD MAIN

# **CONTINUES ON PAGE 130 - PART 2**

This gazette is also available free online at www.gpwonline.co.za



KwaZulu-Natal Province KwaZulu-Natal Provinsie

ISIFUNDAZWE SAKWAZULU-NATALI

## Provincial Gazette • Provinsiale Koerant • Igazethi Yesifundazwe

GAZETTE EXTRAORDINARY — BUITENGEWONE KOERANT — IGAZETHI EYISIPESHELI


(Registered at the post office as a newspaper) • (As 'n nuusblad by die poskantoor geregistreer) (Irejistiwee njengephephandaba eposihhovisi)

#### PIETERMARITZBURG

Vol. 10

14 APRIL 2016 14 APRIL 2016 14 KUMBASA 2016 No. 1655

PART2 OF 2



	<b>transport</b> Department: Transport	GAZETTE LGKZNG79-2016- MAR
	Province of KwaZulu-Natal	REGION: ALL
12.3	1.4 LOCAL ROUTES ALONG MTWALUME TAXI RANK TO HIBBERDENE LEFT TU TURN INTO MTWALUME STATION 79 RIGHT TURN INTO N HIBBERDENE SPAR TAXI RANK.	
12.4	1.7 FROM MTWALUME TAXI RANK TO UNZUMBE ALONG ISIPOFU ROAD P73 ALONG LEFT TURN INTO PEA D946, ALONG RETURN FROM KWAHLONGWA STORE STO CLINIC TAXI RANKD949 LEFT TURN INTO ETSHENI D950 F AUTHORITY TO HIBBERDENE. -OR- ALONG KWAHLONGWA TRIBAL AUTHORITY ROAD RIGHT ROAD RIGHT TURN INTO BAISLY STREET ALONG LEFT TI TURN TO REYNOLD STREET ALONG LEFT TURN TO POR RETURN JOURNEY	ORE PICK AND DROP BACK TO MORRISONS PICK AND DROP ALONG KWAHLONGWA TRIBAL TURN INTO PORT SHEPSTONE OLD MAIN JRN INTO CONNOR STREET ALONG RIGHT T SHEPSTONE TAXI RANK.
	USE THE SAME ROUTES AS ABOVE. ALL LOCAL ROUTES	DROP AND PICK UPS.
12.5	1. FORWARD JOURNEY :MTWALUME TO DURBAN FROM MTWALUME TAXI RANK, TURTON, ALONG ISIPOFU (ALBERT LUTHULI FREEWAY), LEFT INTO MOORE ROAD ( LEFT INTO ETNA LANE AND PROCEED TO AN APPROVED ROAD AND WARWICK AVENUE AND RETURN AS PER 1.1. RETURN JOURNEY	OFF-RAMP, RIGHT INTO WARWICK AVENUE, TAXI RANK AT THE CORNER OF CANONGATE
	1.1. FROM AN APPROVED TAXI RANK AT THE CORNER OF LEFT INTO WARWICK AVENUE, RIGHT INTO ALICE STREE MOORE ROAD, INTO M4 (ALBERT LUTHULI FREEWAY) AL DESCRIBED IN 1, TO THE MTWALUME TAXI RANK.	T, RIGHT INTO MARKET ROAD, LEFT INTO
12.6	2. FROM MTWALUME TAXI RANK TO PORT SHEPSTONE	
	FORWARD JOURNEY FROM MTWALUME TAXI RANK, ALONG ISIPOFU ROAD TO HIBBERDENE) LEFT INTO HIBBERDENE SPAR TAXI RANK SHEPSTONE OLD MAIN ROAD, TURN RIGHT INTO BAISLY INTO REYNOLD STREET, LEFT INTO NELSON MANDELA A RANK. OR	(DROP AND PICK ÙP)LEFT INTO PORT STREET, RIGHT INTO CONNOR STREET, LEFT VENUE, RIGHT INTO PORT SHEPSTONE TAXI
	ALONG MAIN ROAD, RIGHT INTO ANGLICAN CHURCH RO RIGHT INTO PORT SHEPSTONE TAXI RANK. IOR	AD, LEFT INTO NELSON MANDELA AVENUE,
	ALONG MARBURGH ROAD INTO INDUSTRIAL AREA, DROI SHEPSTONE TAXI RANK ALONG THE SAME ROUTE. RETURN JOURNEY	P AND PICK AND RETURN INTO PORT
	ALONG NELSON MANDELA AVENUE RIGHT INTO REYNOL INTO DURBAN OLD MAIN ROAD TO HIBBERDENE AND INT MAGESTERIAL DISTRICT COURT AT TURTON INTO MTWA IOR	O ISIPOFU OLD MAIN ROAD TO UMZUMBE
	LEFT INTO ISIPOFU ROAD TO MABHELENI SHAYA MOYA ' TO MTWALUME TAXI RANK. IOR	TAXI RANK, DROP AND PICK UP, AND RETURN
	FROM MTWALUME TAXI RANK ALONG KWAHLONGWA TR SHEPSTONE OLD MAIN ROAD, RIGHT INTO BAISLY STRE RIGHT INTO REYNOLD STREET INTO PORT SHEPSTONE INTO REVERSE.	ET, LEFT INTO CONNOR STREET ALONG

	<b>transport</b> Department: Transport <b>Province of KwaZulu-Natal</b>		GAZETTE LGKZNG79-2016- MAR REGION: ALL
FORWAR FROM MT STATION RETURN R104 WES OR FROM MT LEFT INT RIGHT IN OR RIGHT IN INTO SCO RETURN ALONG M LEFT INT TURN ALO ROAD AL OR RETURN	WALUME TAXI RANK ALONG ISIP , NO 79, LEFT INTO N2 FREEWAY, TO N2 FREEWAY, ALONG N2, LEF ST, RIGHT INTO UMZINTO AND PF WALUME TAXI RANK O AND ALONG UMZINTO OLD MAI TO UMZINTO MAIN ROAD AND PR TO PARK RYNIE OLD MAIN ROAD DTBURGH TAXI RANK, DROP OF JOURNEY: IAIN ROAD, R104 FROM UMZINTO O IFAFA BEACH, R84 DROP AND F ONG MTWALUME WEST SIDE OF ONG ISIPOFU ROAD, RIGHT INTO	OFU OLD MAIN ROAD TO UMZINTO, LEFT INTO IFAFA BEACH, NO R84 (I T INTO PARK RYNIE AND PROCEED ROCEED TO UMZINTO TAXI RANK. N ROAD, LEFT INTO ESPERANZA MA COCEED RIGHT INTO UMZINTO TAXI AND PROCEED TO SCOTTBURGH H F, AND PROCEED TO SCOTTBURGH H F, AND PROCEED ALONG THE SAME , LEFT INTO PARK RYNIE ROAD RIG RETURN INTO N2 FREEWAY, LEFT IN MTWALUME R79 LEFT INTO PORT S	DROP AND PICK UP) AND TO UMZINTO ALONG AIN ROAD TO UMZINTO, RANK. IOSPITAL, RIGHT TURN E ROUTE TO UMZINTO. HT INTO N2 FREEWAY, NTO UMZUMBE RIGHT HESPTONE OLD MAIN

		<b>transport</b> Department: Transport Province of KwaZulu-Nata	1		<b>GAZETTE</b> LGKZNG79-2016- MAR REGION: ALL
1) Applic	ation N	lumber: APP0046838		2)	Gazette Number: LGKZNG79-2016-MAR
ID NO.	2015/2	RADING(PTY) LTD MOSS BI 201302/07 NOT AVAILABLE	₹OTHERS	4)	Applicant Address: P.O BOX 1025 DUNDEE 3000
		nce Holder: NOT APPLICAE APPLICABLE	3LE	6)	Existing Licence Holder Address: NOT APPLICABLE
7) Type o	of appli	cation: NEW OPERATING L	ICENCE	8)	Operating Licence Number: NOT AVAILABLE
9) Vehicl	е Туре	: NOT AVAILABLE		10)	1 x 0 (SEATED) + 0 (STANDING)
11) Regior	n: UMZ	INYATHI			
TR, AN TIL PR UP ON TO MY SC PIC UN FO PEI STI UP GO PEI RO PIC EF SU DO STI AT FR RIC ED TO	AFFIC ( D PRO L FOUF OCEEE TWO F THE F T-JUN EZA S HOOL / K UP C TIL T-J UR WA RSON / RAIGH 03 PEC STRAI OPLE, I AD, TU K UP T FT TO F PERMA UGLAS RAIGH 13H00 OM 13 SHT TO WARD	CIRCLE AND PRECEED AN CEED STRAIGHT TO EXTER WAY STOP AND TURN RI D JUMP ONE STEET, TURN PEOPLE AND PRECEED UN OURTH STREET CORNER CTION TURN LEFT AND JU IREET TURN LEFT AND GO AND PROCEED THAT TURN 18 PEOPLE TO THE FOURT UNCTION NEXT TO HOSTE Y STOP AT COLLIERY STR AND GO STRAIGHT UNTIL I TILL FOUR WAY STOP (C DPLE AND GO STRAIGHT UNTIL I TILL FOUR WAY STOP (C DPLE AND GO STRAIGHT UNTIL I TILL FOUR WAY STOP (C DPLE AND GO STRAIGHT J IGHT AGAIN AT FOUR WAY UNTIL TWO WAY STOP (C DRESTDALE, TURN RIGHT STREET PROCEED UNTIL I UNIL TO BATTLEFIELDS V CHARD STREET I TURN LE DEACONSFIELD STREET, STREET AND PICK UP 11 F	D JUMP THREE NSION 20, HOUS GHT AND PROC RIGHT TO LINDI TIL T-JUNCTION (THANDO'S TUC MP THREE STRI ) STRAIGHT, LAI ) LEFT TO THE F H STREET UNTI L AND PICK UP EET, TO (BULWI FOUR WAY STO ORNER OF GLA UMP THE FIRST CORNER (COR DAND TURN LEF USING THE SAN T AND PROCEEL TO HIGHTWAY N FIRST LEFT TO WHERE TO DRO FT TO BROWNII JUMP OLD ACR PEOPLE (IN FRO	STREI SE NUI SEED T ELANI N, TUR K SHO EETS NGA S FIRST L TWC FOUR ER ST D FOUR ER ST D FOUR STOIP TOUR STOIP TOUR TOUR STOIP TOUR STOIP S	INDEE HIGH SCHOOL, TURN RIGHT WITH THE ETS AND TURN LEFT TO THE FOURTH STREET MBER 4409, PICK UP ONE PERSON, PRECEED FAKE ONE PERSON TO HOUSE NUMBER 465 MAIN ROAD AND AT SECOND STREET PICK IN LEFT GO STRAIGHT PASS THREE STREETS, DP) PICK UP TWO PEOPLE AND GO STRAIGHT UNTIL HE FOURTH STREET (FOUR WAY STOP) STREET TURN RIGHT TO ENDUMENI PRIMARY STREET, GO STRAIGHT JUMP 3 STREETS AND D WAY STOP, TURN RIGHT AND PROCEED R PEOPE AND TURN LEFT GO STRAIGHT UNTIL REET CORNER COLLEY) AND PICK UP ONE EN RIGHT TO MACKENZIE STREET AND GO NE STREET AND MACKENZIE STREET) PICK R WAYS (GLADSTONE AND BULWER STREET) & Gladstone) TURN RIGHT PICK UP 03 NHILL STREET) TURN RIGHT TO GREYTOWN EDISON ROAD LEFT, UNTIL THE SHOP AND DUTE UNTIL MAIN ROAD WHERE I TURNED N RIGHT GO STRAIGHT UNTIL I PASS BOXER RS AND TAKE ONE PERSON, PROCEED JUMP GSIDE AND TAKE 06 PEOPLE AND GO F ALL THE POEPLE AND TURN BACK HOME.

		<b>transport</b> Department: Transport Province of KwaZulu-Natal		GAZETTE LGKZNG79-2016- MAR		
	SAME SAME			REGION: ALL		
	••	Number: APP0046844	2)	Gazette Number: LGKZNG79-2016-MAR		
3)	ID NO. 48061	C NGWENYA 95585084 SIZWE TAXI ASSOCIATION	4)	Applicant Address: P.O BOX 1677 NEWCASTLE KWAZULU-NATAL 2940		
5)		ence Holder: NOT APPLICABLE APPLICABLE	6)	Existing Licence Holder Address: NOT APPLICABLE		
7)	Type of appl	ication: NEW OPERATING LICENCE	8)	Operating Licence Number: NOT AVAILABLE		
9)	Vehicle Type	: MINIBUS	10)	1 x 15 (SEATED) + 0 (STANDING)		
11)	Region: AMA	JUBA				
12.1	Danhause	E TO DUNDEEFrom Newcastle Taxi Rank in to Dundee Taxi Rank and return.NO PICKIN UP OR DROPPING OFF EN ROUTE ON RE	IG UP			
12.2		CASTLE - DURBANFrom Newcastle Taxi Ran to N11,bypass ladysmith,Estcourt,Mooiriver,		rekker Street turn to Kirkland Street,turn to Allen naritzburg drop passenger at Pinetown.		
12.3	right to all Utrecht,tu Stilwater E Enkwalini Rank Emp	5. NEWCASTLE - EMPANGENIFrom Newcastle Taxi Rank,into Voortrekker Street,turn left to Kirkland Street,turn right to allen Street via Arbor park surburbs,turn left into N11 Road,turn right to P486 via Blauchbosch to Utrecht,turnright to Utrecht Road,intersection enter P41(R34),turn left at Blood river on P41(R33) and R34 via Stilwater BP Garage to Vryheid,turn right at cross Roads to PP523(R34) vai-Vryheid,pass Melmoth,turn left to Enkwalini Ndundulu area,into P47(R34) into Empangeni Main Road,turn right at Boxer Shopping Centre 'A' Taxi Rank Empangeni.				
12.4	Rank and	ADYSMITHFrom Newcastle Taxi Rank into Vor return with passenger via same route.NO PIC UP OR DROPING OFF EN ROUTE ON RETU	KING	ker Street,turn Allen Street to N11,to Ladysmith Taxi UP EN ROUTE ON FORWARD JOURNEY, NO DURNEY.		
12.5	Street take		s Mooii E ON I	nto Voortrekker Street turn Kirkland Street,turn Allen river,Howick to Pitermaritzburg and return with FORWARD,JOURNEY,NO PICKING UP OR		
12.6	Street,turr P486,via ( intersection Bhekuzulu	<ul> <li>6. NEWCASTLE - PONGOLAFrom Newcastle Taxi rank,proceed straight across Terminus Street,into Voortekker Street,turn left to Kirkland Street,turn right to Allen Street,via Arbor Park Surburb,turn left to N11 turn right to P486,via Osizweni to Utrecht,turn right to Utrecht Road intersection enter P41(R34),turn left at Blood River intersection into P34-3(R33),via Stillwater BP Garage,turnright at cross Road before Vryheid into P523(R33) via Bhekuzulu Township into P46(R69),via Louwsburg,turn left at Roasd intersection into P52-3 (R66),via magudu,turn left to N2 into Pongola Taxi Rank.</li> </ul>				
12.7	Empompin Stand,Esin Utrecht ta via Makha White City RESTRIC Esibomvu Taxi Rank Osizweni Zimbuthu	ROUTE 11OSIZWENI TO UTRECHT & RETURN(a) From Osizweni Section C,D&E via Top Rank towards Empompini join P483 Road via Kubeka stand Eshlahleni Jackalaspan,Dicks turn off Mndozo School H\Khumalo Stand,Esiteshini,Rautmans Dairy Stop,Zimbuthu Area Stop,KwaCele Stop via either White City Emadaleni to Utrecht taxi Rank.Return as same as forward routeRestriction:No restriction to and from(b) From Osizweni Section via Makhanya,Ema Four P483 Road via Enyonini Stop,Emasangweni stop Dicks bus stop,Zimbutb Area via either White City or Emadeleni until Utrecht Taxi Rank.RETURN: SAME AS FORWARD ROUTE.RESTRICTION: NO RESTRICTION TO AND FROM.(c) From Osizweni C,D &E via Top Rank,Emathangini,Emaromeni Esitolo Esibomvu Xolani towards Empompini via P483 Road to Dick turn off Mndozo bus Stop to Madeleni until Utrecht Taxi Rank.RETURN: SAME AS FORWARD ROUTE.RESTRICTION:NO RESTRICTION TO AND FROM.(d)From Osizweni Section C,D &E via khuzani,Manzana & join main road to P483 dicks turn off Mndozo bus Stop Zimbuthu Area,Kwacele Stop via White City or Emadeleni until Utrecht Taxi Rank.RETURN:SAME AS ORWARD ROUTE.RESTRICTION:NORESTRICTION TO AND FROM.				
12.8		FROM OSIZWENI TO MADADENIFrom Osiz to join P483 at Empompini Teku, Khuzani then		ownship all Sections using authorised public road ght at Teku to join BR1.		
12.9	Empompir		o Mada			



### transport

Department: Transport **Province of KwaZulu-Natal** 



LGKZNG79-2016-MAR

#### **REGION: ALL**

- 12.10 ROUTE 3 OSIZWENI TO NEWCASTLE AND RETURNA. From Osizweni Section A,D&F via Top Rank,Ward Five towards Empompini and join Main Road P483 join N11 turn right into Allen Street turn left into Kirklands Street,turn into Voortrekker Street into Newcastle Taxi Rank.RETURN: SAME AS FORWARD ROUTERESTRICTION: NO RESTRICTION TO AND FROM.B. Freom Osizweni Section C.D & F Pass Makhanya Emafour, Jakkalspan and join P483 turn N11, turn right into Allen Street left into Kirkland Street, turn right into Voortrekker Street into Newcastle Taxi Rank.RETURN: SAME AS FORWARD ROUTE.RESTRICTION: NO RESTRICTION TO AND FROM.C. From Osizweni Section C,D & F Emathangini, Emaromeni, Esitolo Esitolo, Esimbomvini, Xolani towards Empompini and join P483, turn right into Hardwick Street, left into Harding Street,right into Allen Street,left into Sutherland,turnright into Voortrekker Street into Newcastle taxi rank.RETURN:SAME AS FORWARD ROUTERESTRICTION TO AND FROM.D.From Osizweni Section C,D &F pass Khuzani, Manzana, and join P483, turn right into Asiphepe Road, Albert Wessels Road, turn right into Hardwick Street,left into Murchison Street,turn right into Voortrekker Street int Newcastle taxi rank.RETURN.SAME AS FORWARD ROUTE.RESTRICTION:NO RESTRICTION TO AND FROM.E.From Mndozo via Dicks.join P483.turn right into Asiphephe Road into Albert Wessels Street,turn right into Farraday Street,right into Hardwick Street,left into Murchison Street, turn right into Voortrekker Street into Newcastle taxi rank.RETURN:SAME AS FORWARD ROUTE.RESTRICTION:NO RESTRICTION TO AND FROM. 12.11 9. NEWCASTLE TO PAULPIETERSBURGFrom Newcastle Taxi Rank join Voortrekker Street turn left into Marchison Street right into Allen Street, turn left into N11 turn right to join P483 turn right R34 turn left at Blood River to R34 towards Still Water, from Still Water turn left into Paulpietersburg Taxi Rank, return over same route. 12.12 8. NEWCASTLE TO VRYHEIDSizwe Taxi Rank in Newcastle to join Voortrkker Street turn left into Marrchison Street, right into Allen Street Continue with N11, turn right P483 Road, turn right to R34 road, turn left at Bllod River to R34 Road into Vryheid join Kerk Street up to Vryheid Station Taxi Rank and return over the same
  - route.RESTRICTION: PASSENGER TO BE PICKED AND DROPPED OF AT BLOOD RIVER ONLY.

		transport         Department:         Transport         Province of KwaZulu-Natal		GAZETTE LGKZNG79-2016- MAR REGION: ALL
1)	Applica	on Number: APP0046870	2)	Gazette Number: LGKZNG79-2016-MAR
3)	ID NO. 5	it: MA XULU 512265421088 ion: NOT AVAILABLE	4)	Applicant Address: P.O BOX 236 PAULPIETERSBURG KWAZULU-NATAL 3180
5)		Licence Holder: NOT APPLICABLE OT APPLICABLE	6)	Existing Licence Holder Address: NOT APPLICABLE
7)	Type of	application: NEW OPERATING LICENCE	8)	Operating Licence Number: NOT AVAILABLE
9)	Vehicle	Type: MINIBUS	10)	1 x 15 (SEATED) + 0 (STANDING)
11)	Region:	UMZINYATHI		
12.1	cross POIN TOW THEI AND	the bridge enter main road in phase 5 continue st TS. TURN TO MUZIWESIZWE AND DROP OFF N, GO STRAIGHT UNTIL YOU REACH TOWN AI	traight V THE LE ND PIC HT ANI NERAL	ARNERS AND ENTER THE MAIN ROAD TO K UP LEARNERS FROM TOWN TO BILANYONI D TURN TO BILANYONI DROP OFF LEARNERS DEALER AND GO BACK TO MAIN ROAD TO

		<b>transport</b> Department: Transport Province of KwaZulu-Natal		GAZETTE LGKZNG79-2016- MAR REGION: ALL
1)	Application N	Number: APP0046877	2)	Gazette Number: LGKZNG79-2016-MAR
3)	Applicant: JS ID NO. 57050 Association:		4)	Applicant Address: P.O BOX 141065 MADADENI 2951
5)	Existing Lice ID NO. 50062	nce Holder: MA SITHEBE 15255086	6)	Existing Licence Holder Address: P O BOX 14693 MADADENI KWA-ZULU NATAL 2951
7)	Type of appli	cation: NORMAL TRANSFER	8)	Operating Licence Number:
9)	Vehicle Type	: MINIBUS	10)	1 x 13 (SEATED) + 0 (STANDING)
11)	Region: AMA	JUBA		
12.1	1 ROUTE 1 From KwaHofina Canan Section new settlement housing and the riverside proceed straight on road between Section 3 and Riverside Housing at four way stop proceed straight via Methodist Church via Section 1 Clinic and Taxi Rank,turn right at Section 1 Rank proceed straight turn left at KwaMavuso Corner house proceed straight turnleft at Lutheran Church proceed straight rurn right at Embongolweni Church,via BP Garage via Amajuba District Office Ikhwezi Section and via SAPS Station Madadeni at robot turn right to Ingagane intersection,turn right at the robot crossing Ingagane River via Matukusa New Township at Keyway Motors (Mastukusa) robot proceed straight via Railway Station Karbochem,turn left enter Road N11 and turn right into Allen Street to Newcastle,via Arbor Park Town Houses, proceed on Allen Street enter Newcasle,turn left at Kirkland Street,turn right at Voortrekker Street proceed straight across Terminus Street Taxi Rank return with same route to Madadeni Township.Turn right at Keyway Motors robot into Albert Wesswls Road via Emabhodini (Newcasle Textile Industries and heavy engineering industry),proceed straight Engen Garage via Four way stop proceed straight,turn right at robot via Kardbro Testing Station,turn right enter Hardwick Street,turn left at Kings Hotel into Harding Street proceed straight,turn right into Voortrkker Street proceed straight across Terminus Street proceed straight across Terminus Street enter Newcasle approved Taxi Rank return with same route to Madadeni Township.			
12.2	2 ROUTE 4From KwaBester (turn off to Iscor), via Hostel, via Egesini, right at road intersection, right at Zenzele T-junction (between 4 and 5), via Wall to Wall shop, via Surgery, via Ezincwadini, via Mazibuye Testing Station, left of right via Amajuba College, via Magistrates Office, via Police Station, turn right at Ingagane Intersection and robot. At Keyway Moors proceed straight via Railway Station, via Karbochem, turn left or enter N11 Road, turn right at Allen Street, via Arbor Park, Police Station/Newcastle High School, turn left at Kirkland Street, turn right at Voortrekker Street proceed across Terminus Street enter approved Newcastle Taxi Rank. Return with same route to Madadeni Township." OR"From bester Stop T-disjunction (Iscor PTY LTD), turn off. Turn left at eMatsheni Amhlophe proceed straight via Old KZT Depot, via World of Praise Church, turn right at T-junction, turn left at Robot Beer Wholesale, Enter road between Section 2 East and Section 5 West, turn right proceed on road, via Section 5, Amajuba College, Magistrates Office and Police Station proceed to Ingagane T-Junction, turn right to Ingagane intersection. At Kewway Motors (Matukusa) robot proceed straight via Railway Station Karbochem, turn left enter Road 11 and turn right into Allen Street to Newcastle. Via Arbor Park Town houses, proceed on Allen Street enter approved Newcastle Taxi Rank. Return with same route to Madadeni Township.			
12.3				

		<b>transport</b> Department: Transport Province of KwaZulu-Natal		GAZETTE LGKZNG79-2016- MAR REGION: ALL
12.4	Shop, stra and via Cii Magistrate new settle via Emabh ALTERNA From Eges Primary Sc Zenzele S Circuit Offi Office and Wessels F straight, tu	ight, via Zenzele Shopping Co rcuit Office, via Amajuba Tech es Offices and Madadeni Polici ment, at Amatukusa robot, tur odini Textile and Light Industr TIVE ROUTE sini Section 7 R via Khulakahle chool, turn left at L Post Office upermarket, via Madadeni Ho ice, via Amajuba Technology, SAPS Station, proceed straig Road, via Amabhodini proceed urn left at Kirkland Street, turn	right, enter road between R-Section a omplex, via Madadeni Hospital, turn rig nology Centre, turn left enter Section 2 e Service, turn left at Ingagane interser n right into Asiphephe Road, proceed s ies. e Crèche, via Mcebowolwazi Primary S Box, turn left at House L597, turn righ spital, turn right at road intersection, via turn left, enter Section 2 road, via Ama ht, via Ikhwezi Station, turn right at Asi straight, via Protection Services, turn right at Voortrekker Street, proceed ac urn with same route to Madadeni Section	ht at intersection, via Cripple Centre 2, via Amajuba College, via ction robot Road 483, via Matukusa straight enter Albert Wessels Road, School, turn right at Mcebowolwazi at at Mazulu High School, turn left at a Cripple Centre, via Education ajuba College, via Magistrates iphephe Road, enter Albert right, enter Allen Street, proceed cross Terminal Street, enter
12.5	straight, ac Arial) Buhl Eyakho Co Ekhamduz Virginia Su Moyomuhl Utrecht- st Drive or st Allen Stree	cross the Theku River/Buthele lebomshado Shop, turn left at omplex go straight via Ekupha ze Liquor Store L Section, via I upermarket, via Madadeni Ligh le Taxi Rank via Community C traight across Ingagane River rraight, via Railway Station Kar	avel Road, via Sizamokuhle Primary, vi zi Shop 1087, Via Hloniphani Rest on Mkhulukhulu Store, turn right at Kusak kameni Store, turn left at Lokothwayo Madoda Butchery and Café Enterprise nt Textile Industries, via Binda Building centre. At robot turn right enter main ro robot to the next robot via Keyway Mot bochem off-ramp, turn left enter N11 a Town (Allen Street) turn left at Kirkland ank.	the right, enter P 1 Section (MTN kusa/Something XM Section, via Brick Blocks, turn right at the turn right at Madadeni Brewery via Material Supply Store, straight ad from Newcastle to Osizweni tors, return right to Albert Wessels about 1 kilometer drive turn right into
12.6	in Newcas at Allan St turn right i Cavern rol	WCASTLE TAXI RANK AND the proceed straight across Te treet (Main Street) proceed straight nto P483 proceed straight turr	FROM MADADENI SECTION 6 TO VF rminus Street, into Voortrekker Street, aight via Arbor Park Suburbs, turn left I left at Cavern robot to (pick up point) 483 road, via Osizweni to Utrecht, turn	turn left at Kirkland street, turn right enter N11 Road proceed straight, Section 6 return the same road to
12.7	to Kirkland right to Co	Street, turn right enter Allen	RT From Newcastle approved Taxi Rai Street, turn right to N11, turn left to Hel enter Alexandra Road, turn right to Ha e route to Newcastle.	Ipmekkar, turn to Peters Road, turn
12.8	enter Voor	rtrekker Street turn left at Kirkl	TH From Newcastle approved Taxi Ra and Street, turn right enter Allen Street d Taxi Rank return with the same rout	t, turn right to N11 join Crawchaw
12.9	enter Voor Helpmekk	TLE TO PITERMARITZBURG rtrekker Street, turn left to Kirk ar Road, turn right to Peters R Street, turn left to East Street	From Newcastle approved Taxi rank p land Street, turn right enter Allen Stree oad through Industrial, turn right to Co enter Pietermaritzburg approved Taxi	et, turn left to N11, turn left to lenso Road, turn right toN3, turn left
12.10	Voortrekke turn left to left to Alice	TLE TO DURBAN From Newc er Street, turn left into Kirkland Helpmekkar, turn right to Pete e Street, turn left to Albert Roa	astle approved Taxi rank, proceed acr Street, turn right enter Allen Street pro ers Road, turn right to Colenso Road, t id, turn right to Mngeni Road enter app in with the same route to Newcastle.	oceed straight, turn right to N11, urn left to R103, turn left to N3, turn

	transport         Department:         Transport         Province of KwaZulu-Natal	GAZETTE LGKZNG79-2016- MAR REGION: ALL
12.11	ROUTE 20 MADADENI SHOPPING CENTRE TO ALL SE all Sections within Madadeni Township. Pick and drop to a Centre.	
12.12	ROUTE 21 NEWCASTLE TAXI RANK TO NEWCASTLE left at Voortrekker Street turn left into Kirkland Street, turn Drakensburg Drive proceed straight, via Monte Vista, turn Road proceed straight turn right at Drakensburg Drive, tur Lodge, Checkers Shopping Centre, turn right at robot into same route to Newcastle Taxi Rank.	left into Allen Street, proceed straight turn right at left into Aquamarine Drive, turn right into Amethyst n left into Victoria Road proceed straight via Amajuba
12.13	ROUTE 26 FROM MADADENI TO SECTION 6 IN NEWC proceed straight to Cavan Farm robot, turn left road inters right at Utrecht Road intersection enter R34 road proceed enter R33 and R34 to Vryheid proceed straight at cross ro proceed straight via Bhekuzulu Township enter R69 road Coronation, turn right enter R618 road via Ngome Forest straight enter Nongoma Taxi Rank, return same route to	ection enter P483 road, via Osizweni to Utrecht, turn straight via Nhlazadelo School, turn left at Blood River ads before reaching Vryheid on reaching R34 road Louwsburg, proceed straight via Driefontein, via via Benedict Hospital to Nongoma Town proceed
12.14	ROUTE 27 FROM NEWCASTLE TO EMPANGENI From Madadeni Section 6 and Newcastle Taxi Rank. Fror into Voortrekker Street, turn left at Kirkland Street, turn rig Suburb, turn left into N11 road proceed straight turn right right at Utrecht Road intersection enter R34 road proceed proceed straight via Stilwater BP Garage on road to Vryhe proceed on R34 road via Vryheid proceed straight via Mel straight on R34 enter Empangeni Main Road turn right at Empangeni, return same route to Madadeni Section 6 New	ht at Allen Street proceed straight via Arbor Park o P483 road via Blaaubosch Osizweni to Utrecht, turn straight turn left at Bloodriver enter R33 road and R34 bid, turn right at cross roads before entering Vryheid moth, turn left at Enkwalini Ndundulu Area proceed Boxer Shopping Center enter ?A? Taxi Rank
12.15	ROUTE 39 FROM NEWCASTLE TO FRANKFORT From Newcastle Taxi Rank exit with Voortrekker Street ar Street and turn left to road R34 turn right to R103 and turr and turn right Namahadi Street enter into Approved Taxi F	left to R34 enter with back street Frankfort with right
12.16	ROUTE 42 FROM NEWCASTLE TO NORMANDIEN From left with Sutherland Street turn right with Scott Street to Le returning using same route.	
12.17	ROUTE 43 FROM NEWCASTLE TO UTRECHT From Newcastle Taxi Rank with Voortrekker Street turn le and turn left to join N11 road turn right to Utrecht Road an back using the same route.	
12.18	ROUTE 45 FROM NEWCASTLE TO DUNDEEFrom New Street, enter Voortrekker Street turn left to Kirkland Street proceed straight turn left to R621 via NDH enter proceed Landman Street turn left enter Dundee approved Taxi Rat	, turn right enter Allen Street, proceed turn left to N11 straight via Hutternsprut turn left to Dundee enter
12.19	ROUTE 2From Madadeni Library and Community Hall, tu proceed via Amajuba College via Magistrate Office." Of between Section 2 and 3, turn left via KwaSbali Tavern (b Section 1 Clinic via Khuzani Shopping Centre, proceed st Office, via Ikhwezi Section/Police Station, Turn right at Ro at the robot crossing Ingagane River via Matukusa New 1 straight via Railway Station Karbochem. Turn left enter Ro Arbor Park Town houses, proceed on Allen Street enter Voortrekker Street proceed across Terminus Street enter route to Madadeni Township." "	R"From Madadeni Library, turn right to Road intersection etween 2 and 3), turn left Methodist Church, proceed via raight via BP garage, via Amajuba District Municipality bot, turn right to Ingagane Road intersection. Turn right ownship at Keyway Motors (Matukusa) robot proceed ad N11 and right into Allen Street to Newcastle via ewcastle. Turn left at Kirkland Street, turn right at

		<b>transport</b> Department: Transport		GAZETTE LGKZNG79-2016- MAR
2255	Alante Stall	Province of KwaZulu-Natal		REGION: ALL
12.20	Vodacom ( Shoprite C 1 via Secti Station, tur Newcastle Motors pro to Newcass Terminus S Township Railway St straight via	Containers via Bhekukuphiwa R centre, right at Clinic No.7, via K on1, turn left at BP Garage, via rn right at robot, right at Ingagar , turn right at Keyway Motors to beed straight, via Railway Statio etle, proceed on Allen Street, turn Street enter approved Newcastle ALTERNATE: ROUTE 3Starting tation, via Karbochem off-ramp,	n right at eMatsheni Amhlophe via eNyoke testaurant, left at eHashini Stop via St Joh waSbali Tavern, turn left at Methodist Chu Amajuba Municipality Office, via Ikhwezi S te intersection Robot, enter Road 0483 fro Emabhodi, via Protection Service turn en on via Karbochem off-ramp turn left enter n left at Kirkland Street, turn right at Voort e Taxi Rank. Return with same route to M g point same as above but at Keyway Mote turn left enter N11, Turn right at Allen Stre long Terminus Street enter Newcastle ap	In Church, turn right towards Jurch, via Clinic No.1 at Section Section, via Madadeni Police for Utrecht, Osizweni to ter right Allen Street at keyway N11, turn right at Allen Street rekker Street, proceed across adadeni ors proceed straight, via eet to Newcastle, proceed
12.21	at School f Magistrate River, via I towards Be at Methodi Magistrate turn right ir Asiphephe around Te: Section 3 v Center, lef	for Deaf, turn left Clinic No.5, Se Office, via Police Station, Turn Matukusa new Township. At key eer Wholesale, turn left at robot, ist, via Section I, via Amajuba D via Amajuba District, via Ikhwe nto P483 road to Matukusa new Road proceed straight enter Al xtile Industries or return with sar via KwaSbali Tavern, left at Met t at BP Garage via Magistrates	at Madadeni Hospital, turn left at Thokoza ection5, via Ntobeko L. P. School, turn left right to Ingagane intersection, turn right at way Motors (Matukusa) robot turn right at i, proceed. Turn left at Clinic 3 Section 3 vi istrict Office, via Khuzani Shopping Cente zi Section, turn right at Madadeni Police S settlement (pick and drop) proceed straig bert Wessels drive to Newcastle Textile In me route to Madadeni approved taxi Rank hodist, via Section 1, via Amajuba District Office via Amajuba District via Ikhwezi Se urn with same route to approved Checkers	or right Amajuba College, via t the robot crossing Ingagane intersection between 5 and 2 a KwaSibali tavern, Turn left r, left at BP Garage, via station robot, proceed straight ht, turn at Keway Motors into ndustries offload and load all a. Proceed turn left at Clinic 3 Office, via Khuzani Shopping ction, right at Madadeni Police
12.22	at Section Hospital ar Section5 a (Office Circ old KZT de via Matuku Karbochen proceed or	6, turn right across road Moyorr nd Section 6, proceed straight, t and Madadeni Hospital. Turn righ cuit Office) road between Sectio epot, Beer Wholesaler, via Amaj usa new Township. At Keway Mo n, turn left enter road N11 and r n Allen Street enter Newcastle, t	s Tavern (KwaMsimango), turn left at Brew huhle Taxi Rank, Turn right at KwaDlamini urn left Zenzele Shopping Center at Secti ht at road intersection Short Homes. Via C in 5 opening veld, via Amajuba Technolog uba College, via Magistrate Office procee otors (Matukusa) robot proceed straight vi eturn right into Allen Street to Newcastle, turn left at Kirkland Street, turn right at Vo le Taxi Rank. Return with same route to N	i Corner House between on 5, proceed between Cripple Centre via Education by Centre, left enter road from d straight to Ingagane River, a Railway Station, via Arbor Park Town Houses, ortrekker Street, proceed
12.23	Trust Farm Maskraal p proceed st left Shoprit ALTERNA Section 3 ( proceed st Madadeni	VN / EMASONDEZA ROUTE Fin, turn left Jobstown School and proceed straight, enter Section M traight turn left at eMatsheni Am te Checkers enter Checkers app IVE ROUTE From KwaMdlalose Clinic, turn right at road intersec traight via Section 1 Taxi Rank v	rom Kwadanisa stop Jobstown, turn right o Isikhalisezwe S. Primary School, proceed Madadeni, turn right at Iscor Hostel, via Iso hlophe, turn right at corner house KwaMd proved Taxi Rank off-load and return with e corner house proceed straight via Check tion proceed straight via KwaSibali turn le via Ekhuzani, via Embongolweni, via BP G eft proceed straight enter Magistrate and adadeni Checkers.	d across Theku River, via cor Hostel (Ingqayi Hostel) lalose proceed straight turn same route to Masondeza. ters Shopping Center, via ft at Methodist Church carage, via Ikhwezi Section, via

		<b>transport</b> Department: Transport Province of KwaZulu-Natal	GAZETTE LGKZNG79-2016- MAR REGION: ALL
12.24	Street, tur OR ALTERNA Hospital v Road, turr return san Buthelezi 3rd Avenu Newcastle proceed s Hospital S P483 Roa Point Cerr route to N turn left to	A (KILBARCHAN) From Newcastle Taxi Rank, turn n left at Kirkland Street, and turn right at Allen Street ATIVE From Newcastle Taxi Rank, turn right at Ter ia Provincial Hospital Newcastle Prison turn right in n right to Indian Village return same route across N ne route turn left into Ingagane Road, turn left to K Street via Old PowerStation. Proceed straight into the at Ingagane Township Office return with same ro e Taxi Rank proceed across Terminus Street, turn traight turn left at Sutherland Street via Pick N Pay Street proceed straight turn right Allen Street via Ar d to Madadeni, Osizweni and Utrecht, turn right Ka netery, proceed straight enter Vezibuhle Settlemen ewcastle approved Taxi Rank. ALTERNATIVE TO Vezibuhle	minus Street, turn left at Sutherland Street, turn left at nto Allen Street, proceed turn right intoN11 Ladysmith I11, left into Kilbarchen Village, turn left at 4th Avenue ilbarchen Golf Club return same route turn left, at Ingagane Township turn left into Ingagane Club into oute to Madadeni. ALTERNATIVE ROUTE From left at Voortrekker Street, turn right at Kirkland Street, o Shopping center via Technikon SA. Turn left at
12.25	between S via Khuza riverside h Checkers Wholesale turn left vi turn right a at Madade mile stop, straight via Mphazima Osizweni turn left Ky Kwa Bob Centre, tu and Fire S	ADADENI TO OSIZWENI TOWNSHIP From Magis Section 2 and Municipality Offices. Turn right at BP ni Shopping Centre via Methodist Church. Section houses and Section 3 turn right at KwaMaboya. Via Shopping Center via Clinic Section 3, turn left at C a Deport, via Mazibuye Testing Station. Proceed st a Madadeni Hospital road between Section 6 and at road intersection (road between Section 6 and s eni Brewery via Moyomuhle Taxi Rank, turn left at via Blaaubosch area, turn right at Empangeni, turn a Qhubimfundo S. P. School and via Xolani High S a Restaurant and Hlanganani Shopping Centre, pro Business are, via Post Office (Osizweni) and S.A.F waMbhoko (Sand Supply Deport) via Long Homes Shopping Centre, and Maskophasini, turn left at D rn right via KwaMakhanya Shopping Center, turn r	Clinic, and proceed via Madadeni Library, via Beer traight, at Zenzele Shopping Center, turn right and Madadeni Hospital, turn left at Amazulu High School, ection7), via Madoda Shopping Enterprise, turn right the robot enter road to Osizweni and Utrecht via nine in left enter Osizweni Township (South), proceed School. Turn right at KwaMashu stop. Turn left at poceed straight, turn right at road intersection via P.S. Station, turn left proceed straight to Top Tank, Housing, turn right at Matsheketsheni Section, via epot. On the third road from Khuzani Shopping ight at Kwa Vilakazi corner house, via 5 Star Centre e. Proceed Straight via Kakalaspan Area (rural area)
12.26	Gurtherlar Hotel, entr via Babs S Sale, turn At Chemp Haigh Sch	D/BAHLOKAZI From Newcastle approved Taxi Rai nd Street, turn right at Scotts Street, via Pick n Pay er Boundary Street at Lenoxton Township, proceer Scrap yard, via Ncandu Combined School, turn left right to Road D502 to Ekuseni Youth Developmer	A Shopping Centre, proceed straight via Capricorna d via Caltex Garage (Petrol), via Richview Civic Hall, a at Chemsford Road, via Farmers Association Auction at Centre, enter Chempsford Road, proceed straight. High School. Return with the same Road R621 from same route from Gijima School R621, turn right at
12.27	Terminus Arbor Parl Utrecht Ro Road ente	WCASTLE TAXI RANK TO MONDLO From appro	traight at Blood River proceed straight across R33

	transport         Department:         Transport         Province of KwaZulu-Natal	GAZETTE LGKZNG79-2016- MAR REGION: ALL
12.28	ROUTE 24 FROM NEWCASTLE TAXI RANK TO NQUTHU From approves Taxi Rank in Newcastle proceed straight across Terminus Streat At Kirkland Street, turn right at Allen street proceed straight, via Arbor Park Su turn right into P483 Road via Osizweni Road to Utrecht, turn right at Utrecht R Proceed straight at Blood river crossroad proceed across R33 Road enter P54 Rank destination, Return same route to Newcastle.	burb, turn left enter N11 Road then oad intersection enter R34 Road.
12.29	ROUTE 25 FROM NEWCASTLE TO PAULPIETERSBURG From Newcastle Taxi Rank, p Street into Voortrekker Street proceed straight, turn left at Kirkland Street, turn straight via Arbor Park Suburb, turn left enter N11 Road proceed straight, turn Utrecht, turn right at Utrecht Road intersection enter R34 road proceed straigh Road and R34 proceed straight to Vryheid, turn left at Stilwater BP Garage pro Paulpietersburg turn right at Kruger Street proceed straight enter Paulpietersb to Newcastle.	right at Allen Street proceed right into P483 via Osizweni to it, turn left at Blood River enter R33 poceed straight enter R33 road to
12.30	ROUTE 25:FROM NEWCASTLE TO PAULPIETERSBURGFrom Newcastle T Terminus Street into Voortrekker Street proceed straight, turn left at Kirkland S proceed straight via Arbor Park Suburb, turn left enter N11 Road proceed strai Osizweni to Utrecht, turn right at Utrecht Road intersection enter R34 road pro River enter R33 Road and R34 proceed straight to Vryheid, turn left at Stilwate R33 road to Paulpietersburg turn right at Kruger Street proceed straight enter same route to Newcastle.	Street, turn right at Allen Street ight, turn right into P483 via beed straight, turn left at Blood er BP Garage proceed straight enter
12.31	ROUTE 28 FROM NEWCASTLE TO PONGOLA From Newcastle Taxi Rank proceed straight across Terminus Street turn left a Street (Main Street) proceed straight via Arbor Park Suburb turn left enter N11 into R483 via Osizweni to Utrecht turn right at Utrecht road Intersection enter F Bloodriver Road intersection enter R33 and R34 proceed straight via Stilwater before reaching Vryheid proceed on R34 via Bhekzulu Township enter R69 roa intersection enter r66 road via Magudu, turn left enter N2 Road proceed straig same route to Newcastle.	I road, proceed straight turn right R34 road proceed straight turn left at BP Garage turn right at cross road ad via Louwsburg turn left at Road
12.32	ROUTE 1	
	MADADENI TO NEWCASTLE	
	From KwaHofina eCanan Section new settlement housing and the riverside pr Section 3 and Riverside Housing at four way stop proceed straight via Method Taxi Rank, turn right at Section 1 rank proceed straight, turn left at KwaMavus turn left at Lutheran Church proceed straight, turn right Embongolweni Church District Office Ikhwezi Section and via SAPS Station Madadeni at Robot, turn r right at the robot crossing Ingagane River via Railway Station Matukusa New <sup>–</sup> (Matukusa) robot proceed straight via Railway Station Karbochem, turn left en Allen Street to Newcastle, via Arbor Park Town Houses, proceed on Allen Street Kirkland Street, turn right at Voortrekker Street proceed straight across Termin the same route to Madadeni Township.	list Church via Section 1 Clinic and o Corner house proceed straight, n, via BP Garage, via Amajuba right to Ingagane intersection, turn Township at Keyway Motors ter Road N11 and turn right into set enter Newcastle, turn left at
	OR Turn right at Keyway Motors robot into Albert Wessels Road via Emabhodini (I heavy engineering industry. Proceed straight via Engine Garage. Via Four way robot via Kardbro Testing Station, turn right enter Hardwick Street, turn left at I proceed straight, turn right at BP Garage and Brad lows Furnishers, into Allen Kirkland Street, turn right into Voortrekker Street proceed straight across Term approved Taxi Rank. Return with same route to Madadeni Township.	y stop proceed straight, turn right at Kings Hotel into Harding Street Street proceed straight, turn left at

	<b>transport</b> Department:         Transport         Province of KwaZulu-Natal		GAZETTE LGKZNG79-2016- MAR REGION: ALL	
1)	Application Number: APP0046879	2)	Gazette Number: LGKZNG79-2016-MAR	
3)	Applicant: V.J MBIZA ID NO. 6108135785082 Association: MADADENI TAXI OWNERS ASSOCIATION	4)	Applicant Address: P.O BOX 60064 INGQAYIZIVELE	
5)	Existing Licence Holder: EAT BUTHELEZI ID NO. 5111245133087	6)	2957 Existing Licence Holder Address: P O BOX 60064 MADADENI 2951	
7)	Type of application: NORMAL TRANSFER	8)	Operating Licence Number:	
9)	Vehicle Type: MINIBUS	10)	1 x 15 (SEATED) + 0 (STANDING)	
11)	Region: AMAJUBA			
12.1	ROUTE 1 From KwaHofina Canan Section new settlement housing and the riverside proceed straight on road between Section 3 and Riverside Housing at four way stop proceed straight via Methodist Church via Section 1 Clinic and Taxi Rank,turn right at Section 1 Rank proceed straight turn left at KwaMavuso Corner house proceed straight turnleft at Lutheran Church proceed straight run right at Embongolweni Church,via BP Garage via Amajuba District Office Ikhwezi Section and via SAPS Station Madadeni at robot turn right to Ingagane intersection,turn right at the robot crossing Ingagane River via Matukusa New Township at Keyway Motors (Mastukusa) robot proceed straight via Railway Station Karbochem,turn left enter Road N11 and turn right into Allen Street to Newcastle,via Arbor Park Town Houses,proceed on Allen Street enter Newcasle,turn left at Kirkland Street,turn right at Voortrekker Street proceed straight across Terminus Street Taxi Rank return with same route to Madadeni Township.Turn right at Keyway Motors robot into Albert Wesswls Road via Emabhodini (Newcasle Textile Industries and heavy engineering industry),proceed straight Engen Garage via Four way stop proceed straight,turn right at robot via Kardbro Testing Station,turn right enter Hardwick Street,turn left at Kings Hotel into Harding Street proceed straight,turn right at BP Garage and Bradrows Furthers,into Allen Street proceed straight,turn left at Kirklands Street,turn right at BP Garage and Bradrows Furthers,into Allen Street proceed straight,turn left at Kirklands Street,turn with same route to Madadeni Township.			
12.2	2 ROUTE 4From KwaBester (turn off to Iscor), via Hostel, via Egesini, right at road intersection, right at Zenzele T-junction (between 4 and 5), via Wall to Wall shop, via Surgery, via Ezincwadini, via Mazibuye Testing Station, left of right via Amajuba College, via Magistrates Office, via Police Station, turn right at Ingagane Intersection and robot. At Keyway Moors proceed straight via Railway Station, via Karbochem, turn left or enter N11 Road, turn right at Allen Street, via Arbor Park, Police Station/Newcastle High School, turn left at Kirkland Street, turn right at Voortrekker Street proceed across Terminus Street enter approved Newcastle Taxi Rank. Return with same route to Madadeni Township." OR"From bester Stop T-disjunction (Iscor PTY LTD), turn off. Turn left at eMatsheni Amhlophe proceed straight via Old KZT Depot, via World of Praise Church, turn right at T-junction, turn left at Robot Beer Wholesale, Enter road between Section 2 East and Section 5 West, turn right proceed on road, via Section 5, Amajuba College, Magistrates Office and Police Station proceed straight via Railway Station Karbochem, turn left enter Road 11 and turn right into Allen Street to Newcastle. Via Arbor Park Town houses, proceed on Allen Street enter Newcastle, turn right at Kirkland Street, turn right at Voortrekker Street proceed across Terminus Street enter approved Newcastle Taxi Rank. Return with same route to Ingagane T-Junction, turn left at Kirkland Street, turn right at Voortrekker Street proceed on coad, via Section 5, Amajuba College, Magistrates Office and Police Station proceed straight via Railway Station Karbochem, turn left enter Road 11 and turn right into Allen Street to Newcastle. Via Arbor Park Town houses, proceed on Allen Street enter Newcastle, turn left at Kirkland Street, turn right at Voortrekker Street proceed across Terminus Street enter approved Newcastle Taxi Rank. Return with same route to Madadeni Township.			
12.3				

		<b>transport</b> Department: Transport Province of KwaZulu-Nata	1	GAZETTE LGKZNG79-2016- MAR REGION: ALL
12.4	Shop, stra and via Cii Magistrate new settle via Emabh ALTERNA From Eges Primary Sc Zenzele S Circuit Offi Office and Wessels F straight, tu	ight, via Zenzele Shopping C rcuit Office, via Amajuba Tec es Offices and Madadeni Poli ment, at Amatukusa robot, tu nodini Textile and Light Indus TIVE ROUTE sini Section 7 R via Khulakah chool, turn left at L Post Offici upermarket, via Madadeni H ice, via Amajuba Technology I SAPS Station, proceed strai Road, via Amabhodini procee urn left at Kirkland Street, turr	complex, via Madadeni Hospital, tur chnology Centre, turn left enter Sect ce Service, turn left at Ingagane int irn right into Asiphephe Road, proce tries. The Crèche, via Mcebowolwazi Prim- e Box, turn left at House L597, turn ospital, turn right at road intersectio t, turn left, enter Section 2 road, via ght, via Ikhwezi Station, turn right a	tersection robot Road 483, via Matukusa eed straight enter Albert Wessels Road, hary School, turn right at Mcebowolwazi n right at Mazulu High School, turn left at on, via Cripple Centre, via Education Amajuba College, via Magistrates at Asiphephe Road, enter Albert turn right, enter Allen Street, proceed ed across Terminal Street, enter
12.5	straight, ac Arial) Buhl Eyakho Co Ekhamduz Virginia Su Moyomuhl Utrecht- st Drive or st Allen Stree	ARM/SIZANANI SCHOOL G cross the Theku River/Buthel lebomshado Shop, turn left a omplex go straight via Ekuph ze Liquor Store L Section, via upermarket, via Madadeni Lig le Taxi Rank via Community traight across Ingagane Rive traight, via Railway Station Ka	ezi Shop 1087, Via Hloniphani Res t Mkhulukhulu Store, turn right at K akameni Store, turn left at Lokothw Madoda Butchery and Café Enterg ght Textile Industries, via Binda Buil Centre. At robot turn right enter ma r robot to the next robot via Keyway arbochem off-ramp, turn left enter N o Town (Allen Street) turn left at Kir	ary, via Family Pack Store, turn right st on the right, enter P 1 Section (MTN Lusakusa/Something XM Section, via vayo Brick Blocks, turn right at prise, turn right at Madadeni Brewery via lding Material Supply Store, straight in road from Newcastle to Osizweni y Motors, return right to Albert Wessels V11 about 1 kilometer drive turn right into rkland Street, turn right and drive across
12.6	in Newcas at Allan St turn right i Cavern rol	WCASTLE TAXI RANK ANE the proceed straight across T treet (Main Street) proceed si nto P483 proceed straight tu	erminus Street, into Voortrekker St traight via Arbor Park Suburbs, turn rn left at Cavern robot to (pick up po	O VRYHEID From Newcastle Taxi Rank reet, turn left at Kirkland street, turn right left enter N11 Road proceed straight, oint) Section 6 return the same road to turn right at Utrecht road intersection
12.7	to Kirkland right to Co	d Street, turn right enter Allen	Street, turn right to N11, turn left to , enter Alexandra Road, turn right t	ki Rank, turn right at Voortrekker, turn left o Helpmekkar, turn to Peters Road, turn to Harding street enter approved
12.8	enter Voor	rtrekker Street turn left at Kirl		xi Rank proceed across Terminus Street Street, turn right to N11 join Crawchaw route to Newcastle.
12.9	enter Voor Helpmekk	TLE TO PITERMARITZBUR( rtrekker Street, turn left to Kir ar Road, turn right to Peters Street, turn left to East Street	kland Street, turn right enter Allen S Road through Industrial, turn right to	ank proceed across Terminus Street, Street, turn left to N11, turn left to o Colenso Road, turn right toN3, turn left Taxi Rank. Return with the same route
12.10	Voortrekke turn left to left to Alice	TLE TO DURBAN From New er Street, turn left into Kirklan Helpmekkar, turn right to Pe e Street, turn left to Albert Ro	d Street, turn right enter Allen Street ters Road, turn right to Colenso Ro	d across Terminus Street, turn right at et proceed straight, turn right to N11, bad, turn left to R103, turn left to N3, turn r approved Durban Taxi Rank corner of tle.

	<b>transport</b> Department:         Transport         Province of KwaZulu-Natal	GAZETTE LGKZNG79-2016- MAR REGION: ALL
12.11	ROUTE 20 MADADENI SHOPPING CENTRE TO ALL SECTIONS all Sections within Madadeni Township. Pick and drop to and from a Centre.	
12.12	ROUTE 21 NEWCASTLE TAXI RANK TO NEWCASTLE TOWNLA left at Voortrekker Street turn left into Kirkland Street, turn left into A Drakensburg Drive proceed straight, via Monte Vista, turn left into A Road proceed straight turn right at Drakensburg Drive, turn left into Lodge, Checkers Shopping Centre, turn right at robot into Allen Stre same route to Newcastle Taxi Rank.	Allen Street, proceed straight turn right at Aquamarine Drive, turn right into Amethyst Victoria Road proceed straight via Amajuba
12.13	ROUTE 39 FROM NEWCASTLE TO FRANKFORT From Newcastle Taxi Rank exit with Voortrekker Street and turn lef Street and turn left to road R34 turn right to R103 and turn left to R3 and turn right Namahadi Street enter into Approved Taxi Rank in Fi	34 enter with back street Frankfort with right
12.14	ROUTE 42 FROM NEWCASTLE TO NORMANDIEN From Newcas left with Sutherland Street turn right with Scott Street to Lennoxton returning using same route.	
12.15	ROUTE 43 FROM NEWCASTLE TO UTRECHT From Newcastle Taxi Rank with Voortrekker Street turn left to 34 K and turn left to join N11 road turn right to Utrecht Road and turn left back using the same route.	
12.16	ROUTE 2From Madadeni Library and Community Hall, turn left via proceed via Amajuba College via Magistrate Office." OR"From M between Section 2 and 3, turn left via KwaSbali Tavern (between 2 Section 1 Clinic via Khuzani Shopping Centre, proceed straight via Office, via Ikhwezi Section/Police Station, Turn right at Robot, turn at the robot crossing Ingagane River via Matukusa New Township straight via Railway Station Karbochem. Turn left enter Road N11 a Arbor Park Town houses, proceed on Allen Street enter Newcastle Voortrekker Street proceed across Terminus Street enter approved route to Madadeni Township."	Madadeni Library, turn right to Road intersection e and 3), turn left Methodist Church, proceed via BP garage, via Amajuba District Municipality right to Ingagane Road intersection. Turn right at Keyway Motors (Matukusa) robot proceed and right into Allen Street to Newcastle via the Turn left at Kirkland Street, turn right at
12.17	ROUTE 3From Madadeni High School turn right at eMatsheni Amh Vodacom Containers via Bhekukuphiwa Restaurant, left at eHashir Shoprite Centre, right at Clinic No.7, via KwaSbali Tavern, turn left 1 via Section1, turn left at BP Garage, via Amajuba Municipality Off Station, turn right at robot, right at Ingagane intersection Robot, ent Newcastle, turn right at Keyway Motors to Emabhodi, via Protectior Motors proceed straight, via Railway Station via Karbochem off-ran to Newcastle, proceed on Allen Street, turn left at Kirkland Street, tu Terminus Street enter approved Newcastle Taxi Rank. Return with Township.ALTERNATE: ROUTE 3Starting point same as above bu Railway Station, via Karbochem off-ramp, turn left enter N11, Turn straight via Arbor Park Suburbs proceed along Terminus Street enter same route to Madadeni Township.	ni Stop via St John Church, turn right towards at Methodist Church, via Clinic No.1 at Section fice, via Ikhwezi Section, via Madadeni Police ter Road 0483 from Utrecht, Osizweni to n Service turn enter right Allen Street at keyway np turn left enter N11, turn right at Allen Street urn right at Voortrekker Street, proceed across same route to Madadeni ut at Keyway Motors proceed straight, via right at Allen Street to Newcastle, proceed
12.18	ROUTE 5 From Zenzele Shopping Centre, turn right at Madadeni Hospital, tu at School for Deaf, turn left Clinic No.5, Section5, via Ntobeko L. P. Magistrate Office, via Police Station, Turn right to Ingagane interser River, via Matukusa new Township. At keway Motors (Matukusa) ro towards Beer Wholesale, turn left at robot, proceed. Turn left at Clin at Methodist, via Section I, via Amajuba District Office, via Khuzani Magistrate via Amajuba District, via Ikhwezi Section, turn right at M turn right into P483 road to Matukusa new settlement (pick and dro Asiphephe Road proceed straight enter Albert Wessels drive to Ner around Textile Industries or return with same route to Madadeni ap Section 3 via KwaSbali Tavern, left at Methodist, via Section 1, via Center, left at BP Garage via Magistrates Office via Amajuba Distri Station robot, proceed to Newcastle or return with same route to ap	. School, turn left or right Amajuba College, via action, turn right at the robot crossing Ingagane obot turn right at intersection between 5 and 2 nic 3 Section 3 via KwaSibali tavern, Turn left Shopping Center, left at BP Garage, via ladadeni Police Station robot, proceed straight p) proceed straight, turn at Keway Motors into wcastle Textile Industries offload and load all proved taxi Rank. Proceed turn left at Clinic 3 Amajuba District Office, via Khuzani Shopping ct via Ikhwezi Section, right at Madadeni Police

ALSOURCE SUUL

## transport

Department: Transport **Province of KwaZulu-Natal** 



**REGION: ALL** 

12.19 ROUTE 6 From Brewery (Sorghum Beer) Town Miles Tavern (KwaMsimango), turn left at Brewery, via Ithala Industrial site at Section 6, turn right across road Moyomuhle Taxi Rank, Turn right at KwaDlamini Corner House between Hospital and Section 6, proceed straight, turn left Zenzele Shopping Center at Section 5, proceed between Section5 and Madadeni Hospital. Turn right at road intersection Short Homes. Via Cripple Centre via Education (Office Circuit Office) road between Section 5 opening veld, via Amajuba Technology Centre, left enter road from old KZT depot, Beer Wholesaler, via Amajuba College, via Magistrate Office proceed straight to Ingagane River, via Matukusa new Township. At Keway Motors (Matukusa) robot proceed straight via Railway Station, Karbochem, turn left enter road N11 and return right into Allen Street to Newcastle, via Arbor Park Town Houses, proceed on Allen Street enter Newcastle, turn left at Kirkland Street, turn right at Voortrekker Street, proceed across Terminus enter approved Newcastle Taxi Rank. Return with same route to Madadeni Township. 12.20 ROUTE 10 JOBSTOWN / EMASONDEZA ROUTE From Kwadanisa stop Jobstown, turn right on Road D1335, Via Zuka Trust Farm, turn left Jobstown School and Isikhalisezwe S. Primary School, proceed across Theku River, via Maskraal proceed straight, enter Section Madadeni, turn right at Iscor Hostel, via Iscor Hostel (Ingqayi Hostel) proceed straight turn left at eMatsheni Amhlophe, turn right at corner house KwaMdlalose proceed straight turn left Shoprite Checkers enter Checkers approved Taxi Rank off-load and return with same route to Masondeza. ALTERNAIVE ROUTE From KwaMdlalose corner house proceed straight via Checkers Shopping Center, via Section 3 Clinic, turn right at road intersection proceed straight via KwaSibali turn left at Methodist Church proceed straight via Section 1 Taxi Rank via Ekhuzani, via Embongolweni, via BP Garage, via Ikhwezi Section, via Madadeni Police Station at the robot turn left proceed straight enter Magistrate and Welfare Office parking and load / offload. Return the same route to Madadeni Checkers. 12.21 ROUTE 11

### SIBHASHA

SIBHASHA (KILBARCHAN) From Newcastle Taxi Rank, turn left into Terminus Street, Turn right at Voortrekker Street, turn left at Kirkland Street, and turn right at Allen Street."

ALTERNATIVE From Newcastle Taxi Rank, turn right at Terminus Street, turn left at Sutherland Street, turn left at Hospital via Provincial Hospital Newcastle Prison turn right into Allen Street, proceed turn right intoN11 Ladysmith Road, turn right to Indian Village return same route across N11, left into Kilbarchen Village, turn left at 4th Avenue return same route turn left into Ingagane Road, turn left to Kilbarchen Golf Club return same route turn left, at Buthelezi Street via Old PowerStation. Proceed straight into Ingagane Township turn left into Ingagane Club into 3rd Avenue at Ingagane Township Office return with same route to Madadeni. ALTERNATIVE ROUTE From Newcastle Taxi Rank proceed across Terminus Street, turn left at Voortrekker Street, turn right at Kirkland Street, proceed straight turn left at Sutherland Street via Pick N Pay Shopping center via Technikon SA. Turn left at Hospital Street proceed straight turn right Allen Street via Arbor Park Suburb, turn left enter N11 turn right into P483 Road to Madadeni, Osizweni and Utrecht, turn right Karbochem via Karbochem proceed straight via Roy Point Cemetery, proceed straight enter Vezibuhle Settlement (known as Empongpongweni) return with the same route to Newcastle approved Taxi Rank. ALTERNATIVE TO ROUTE 11Turn right to Ballangeigch and return and turn left to Vezibuhle

#### 12.22 ROUTE 12

FROM MADADENI TO OSIZWENI TOWNSHIP From Magistrate Office, Madadeni Township, turn left enter road between Section 2 and Municipality Offices. Turn right at BP Garage proceed straight via Imbongolweni Church, via Khuzani Shopping Centre via Methodist Church. Sections 1 proceed straight at four way stop on road between riverside houses and Section 3 turn right at KwaMaboya. Via eHashini stop. Via St Hohn Church, turn right at Checkers Shopping Center via Clinic Section 3, turn left at Clinic, and proceed via Madadeni Library, via Beer Wholesale Deport, via Mazibuye Testing Station. Proceed straight, at Zenzele Shopping Center, turn right and turn left via Madadeni Hospital road between Section 6 and Madadeni Hospital, turn left at Amazulu High School, turn right at road intersection (road between Section 6 and section7), via Madoda Shopping Enterprise, turn right at Madadeni Brewery via Movomuhle Taxi Rank, turn left at the robot enter road to Osizweni and Utrecht via nine mile stop, via Blaaubosch area, turn right at Empangeni, turn left enter Osizweni Township (South), proceed straight via Qhubimfundo S. P. School and via Xolani High School. Turn right at KwaMashu stop. Turn left at Mphazima Restaurant and Hlanganani Shopping Centre, proceed straight, turn right at road intersection via Osizweni Business are, via Post Office (Osizweni) and S.A.P.S. Station, turn left proceed straight to Top Tank, turn left KwaMbhoko (Sand Supply Deport) via Long Homes Housing, turn right at Matsheketsheni Section, via Kwa Bob Shopping Centre, and Maskophasini, turn left at Depot. On the third road from Khuzani Shopping Centre, turn right via KwaMakhanya Shopping Center, turn right at Kwa Vilakazi corner house, via 5 Star Čentre and Fire Station Osizweni, and turn right at T.V. Liquor Store. Proceed Straight via Kakalaspan Area (rural area) via Millennium Cash Store. Empompini return same route to Madadeni Township.

	<b>transport</b> Department:         Transport         Province of KwaZulu-Natal	GAZETTE LGKZNG79-2016- MAR REGION: ALL
12.23	ROUTE 13 IMPONDO/BAHLOKAZI From Newcastle approved Taxi Rank, turn right a Gurtherland Street, turn right at Scotts Street, via Pick n Pay Shopping Ce Hotel, enter Boundary Street at Lenoxton Township, proceed via Caltex Ce via Babs Scrap yard, via Ncandu Combined School, turn left at Chemsfor Sale, turn right to Road D502 to Ekuseni Youth Development Centre, ente At Chempsford Dam, turn right into Road R621 to Bahlokazi High School. Haigh School via Chemsford Water Works. Return with the same route fro Chelmsford Dam. Return with the same route to Newcastle approved Tax	entre, proceed straight via Capricorna Garage (Petrol), via Richview Civic Hall, d Road, via Farmers Association Auction er Chempsford Road, proceed straight. . Return with the same Road R621 from om Gijima School R621, turn right at
12.24	ROUTE 14 MADADENI TO NEWCASTLE From P1 Section 7(P) proceed straight to H at the corner proceed straight, turn right Engulubeni or Kusakusa enter M Complex proceed straight via Ekhamduze Store, turn left at Lokothwayo EkhamduzeLiquor Store enter L Section proceed, straight turn right, at int (L0 and Section 6, turn left proceed straight, via Amazulu High School, tur straight on road between Madadeni Hospital and Section 6, turn left at Ze between Section 5 Madadeni Hospital, proceed straight turn right enter ro Centre, via Circuit Office, via Amajuba Technology Centre proceed straight Magistrates Office, via Madadeni Police Station proceed straight across ro Newcastle, via Matukusa new settlement, turn right Keyway robot enter A Albert Wessels Drive, via Emabhodini proceed straight via Engine Garage turn right at robot into Faraday Street, via Kadbro Vehicle Testing enter H via Vlam Crescent turn right at Hardwick street proceed straight, turn left I straight, turn left. Allen Street proceed straight, turn left at Kirkland Street, straight Terminus enter approved Newcastle Taxi rank. Return same rout	I-Section 7, via Eyakho Shopping Brick & Tile Supply, turn right at tersection, enter road between Section 7 rn left at Eyethu Motors Spares. Proceed made Scotion 5 and open veld, via Cripple ht turn left, via Amajuba College, via obot, turn right on P483 road, to siphephe road proceed straight enter e, proceed straight across 4 Way stop lardwick Street, turn or proceed straight, Kings Hotel enter Harding Street proceed , turn right at Voortrekker street proceed
12.25	ROUTE 23 FROM NEWCASTLE TAXI RANK TO MONDLO From approved Taxi Rar Terminus Street into Voortrekker Street, turn left at Kirkland Street, turn ri Arbor Park Suburb. Turn left enter N11 Road, Turn right into P483 Road v Utrecht Road intersection enter Road R34 Road. Proceed straight at Bloc Road enter P54 Road to Nquthu, turn left at KwaGrace Shopping Centre Mondlo. Turn left to Mondlo Taxi Rank. Return same route to Newcastle.	ight at Allen Street proceed straight, Via via Osizweni to Utrecht, turn right at od River proceed straight across R33
12.26	ROUTE 24 FROM NEWCASTLE TAXI RANK TO NQUTHU From approves Taxi Rank in Newcastle proceed straight across Terminus at Kirkland Street, turn right at Allen street proceed straight, via Arbor Par turn right into P483 Road via Osizweni Road to Utrecht, turn right at Utreo Proceed straight at Blood river crossroad proceed across R33 Road enter Rank destination, Return same route to Newcastle.	k Suburb, turn left enter N11 Road then children kond intersection enter R34 Road.
12.27	ROUTE 25 FROM NEWCASTLE TO PAULPIETERSBURG From Newcastle Taxi Ra Street into Voortrekker Street proceed straight, turn left at Kirkland Street straight via Arbor Park Suburb, turn left enter N11 Road proceed straight, Utrecht, turn right at Utrecht Road intersection enter R34 road proceed st Road and R34 proceed straight to Vryheid, turn left at Stilwater BP Garag Paulpietersburg turn right at Kruger Street proceed straight enter Paulpiet to Newcastle.	, turn right at Allen Street proceed turn right into P483 via Osizweni to raight, turn left at Blood River enter R33 ge proceed straight enter R33 road to
12.28	ROUTE 28 FROM NEWCASTLE TO PONGOLA From Newcastle Taxi Rank proceed straight across Terminus Street turn Street (Main Street) proceed straight via Arbor Park Suburb turn left enter into R483 via Osizweni to Utrecht turn right at Utrecht road Intersection er Bloodriver Road intersection enter R33 and R34 proceed straight via Stilv before reaching Vryheid proceed on R34 via Bhekzulu Township enter R6 intersection enter r66 road via Magudu, turn left enter N2 Road proceed s same route to Newcastle.	r N11 road, proceed straight turn right nter R34 road proceed straight turn left at vater BP Garage turn right at cross road 69 road via Louwsburg turn left at Road

		<b>transport</b> Department: Transport Province of KwaZulu-Natal	GAZETTE LGKZNG79-2016- MAR REGION: ALL
12.29	From New into Allen turn left in	TLE TAXI RANK TO DANNHAUSER /castle Taxi Rank enter Terminus Street, turn le Street proceed straight via Arbor Park Suburb,	eft at Voortrekker Street turn left Kirkland Street, turn right turn right into N11 Road proceed straight via Ballengich straight turn right enter Dannhauser Town turn left to to Newcastle.
12.30	From Kwa Section 3 Taxi Rank turn left at District Of right at the (Matukusa Allen Stre Kirkland S the same OR Turn right heavy eng robot via P proceed s Kirkland S	and Riverside Housing at four way stop proceed t, turn right at Section 1 rank proceed straight, turn E Lutheran Church proceed straight, turn right E fice Ikhwezi Section and via SAPS Station Made e robot crossing Ingagane River via Railway Station a) robot proceed straight via Railway Station Ka et to Newcastle, via Arbor Park Town Houses, street, turn right at Voortrekker Street proceed s route to Madadeni Township. at Keyway Motors robot into Albert Wessels Re- gineering industry. Proceed straight via Engine Kardbro Testing Station, turn right enter Hardwi traight, turn right at BP Garage and Brad lows I	ing and the riverside proceed straight on road between bed straight via Methodist Church via Section 1 Clinic and turn left at KwaMavuso Corner house proceed straight, imbongolweni Church, via BP Garage, via Amajuba dadeni at Robot, turn right to Ingagane intersection, turn ation Matukusa New Township at Keyway Motors arbochem, turn left enter Road N11 and turn right into proceed on Allen Street enter Newcastle, turn left at straight across Terminus Street Taxi Rank. Return with oad via Emabhodini (Newcastle Textile Industries and Garage. Via Four way stop proceed straight, turn right at ick Street, turn left at Kings Hotel into Harding Street Furnishers, into Allen Street proceed straight, turn left at d straight across Terminus Street enter Newcastle ni Township.

		<b>transport</b> Department: Transport Province of KwaZulu-Natal		GAZETTE LGKZNG79-2016- MAR REGION: ALL
1)	Application	Number: APP0046890	2)	Gazette Number: LGKZNG79-2016-MAR
3)	Applicant: V ID NO. 7906 Association		4)	<b>Applicant Address:</b> LOT 2708 WINGATE AVENUE MARGATE 4275
5)	Existing Lic ID NO. 7005	ence Holder: BN NCANE 115561088	6)	Existing Licence Holder Address: PO BOX 39944 RAMSGATE KZN KWA-ZULU NATAL 4283
7)	Type of app	lication: NORMAL TRANSFER	8)	Operating Licence Number: LKNKZN0153781
9)	Vehicle Type	e: NOT AVAILABLE	10)	1 x 14 (SEATED) + 0 (STANDING)
11)	Region: UG	U-OGWINI		
12.1	Starting p Road Tov up, proce Sompisi proceed p same rou	vards Izingolweni, turn right- gravel road Brear ed along gravel Road – Enkoneni towards Nz Store, turn left D861 to Woza, proceed to Bhar bass Thongasi School, Thongasi Taxi Rank, Ba tine back.	rd turn ner /Nz zimakw mbula <sup>-</sup>	DUTE left into Breamer Road. Proceed along Breamer zimakwe Road, Enkoneni Store- drop off and pick /e, proceed along, pass Entabeni School, proceed Taxi Rank, Thongasi Road towards Port Edward, oad, turn right towards Port Edward Taxi Rank,
12.2	2.PORT E	EDWARD TO WOZA / NZIMAKWE ROUTE		
	Port Edward Taxi Rank turn right into main Road robot, proceed R61 toll towards Margate, proceed R61 Palm Beach, turn left towards Izingolweni. Nzimakwe Roadtarr road, proceed to Munster Road –Munster Shoppir Centre, turn right into Izingolweni gravel Road pass Jericho Store pick up and drop off at Gate store, Thongasi Road D1097, turn right D0861- Woza Road, proceed straight along Woza Roadd, turn left to Port Edward Taxi Rank.			
12.3	<ul> <li>3.PORT EDWARD / XOLO/ GCILIMA ROUTE PORT Edward Taxi Rank towards Xolo route tribal area, Port Edward/ Izingolweni Tarr Road, turn right Penduka towards Gcilima and Margate Taxi Rank, proceed with gravel Road Penduka Manzamhlophe gravel Road, proceed pass Jabulani store D1095 gravel Xolo service gravel road, proceed along towards Gcilima, Kwa Mkhize store – drop off and pick up, turn left to D1092 Nkothaneni, turn around at Nkothaneni/Thuthuka Taxi Rank, turn right – Okhushwini gravel road, Thokothe Road service Delihlazo Taxi Rank, turn around same back.</li> </ul>			
12.4	4. PORT EDWARD TO PORT SHEPSTONE From Port Edward Taxi Rank turn right to the robot, at the robot turn left to R61 and proceed with R61 towards Munster pick up and drop off at munster, proceed to Trafalgar pick up and drop off and proceed towards San Lameer pick up and drop off Marina Beach proceed towards Southbroom Bus stop pick up and drop. Proceed straight with R61, turn left to Alford Road and turn right with Alford to R620, proceed with R620 Marine Drive to Manaba pick up and drop off at Manaba bus stop, proceed with Marine Drive Uvongo pick up and drop off Uvongo bus stop, proceed to St Michaels pick up and drop off at St Michaels, proceed to Shelly Beach stop at Abri Spies pick up and drop off, proceed with Marine Drive towards Mc Donalds Farm stop and drop off Port Shepstone Technikon proceed with R61turn right at Quarry Road intersection turn left in Bazley Road turn left in Cornner Road turn right in Mc Arthur street turn right in Dennis Shepstone turn left in Ryder street across Nelson Mandela into Port Shepstone Taxi Rank same route back to Port Edward. (Change of starting point) as per the decision of the Board			
12.5	From Por Munster p Lameer p straight w	pick up and drop off at Munster, proceed to Tra ick up and drop off Marina Beach proceed tow	afalgar vards S	ot turn left to R61 and proceed with R61 towards pick up and drop off and proceed towards San Southbroom bus stop pick up and drop off, proceed ford to R620, proceed with R620 to Emoyeni Taxi

		<b>transport</b> Department: Transport <b>Province of KwaZulu-Natal</b>		GAZETTE LGKZNG79-2016- MAR REGION: ALL
12.6	6.GCILIMA TO MARGATE Gcilima Taxi Rank, Gcilima R-d Margate, service turn left Nkampini-Mbambi High School pick up drop off Mqadi stopping zone, turn right D203- Bhokodisa, stop at Mhlabulungile School, Thandokuhle Store/Shaka Store drop off and pick up, proceed along D203, turn left R61 towards Margate, turn left at Ramsgate turn off, turn right at Alford Avenue, turn left in Marine drive, turn into Emoyeni Taxi Rank, return same back to Gcilima.			
12.7	7.MVUTSHINI TO MARGATE From Mvutshini Star points Taxi Rank, proceed with gravel road to Mankuntshane pick up at Mbhele bus stop, turn right to D1091 at Banguni store pick up Banguni store, proceed then turn left into gravel road Oatlands towards Gamalakhe, turn right into Fascadale Road to Ramsgate pick up and drop off Ramsgate turn left with R620 to Margate-proceed with Marine Drive turn right to Margate Taxi Rank, same route back to Mvutshini.			
12.8	8.GCILIMA ROUTE TO MARGATE Gcilima Taxi Rank, Gcilima road,Margate service – turn left Nkampini – Mbambi High School pick up and drop off, Mqadi stopping zone turn right D203 – Bhokodisa, stop at Mhlabulungile School, Thandokuhle / Shaka store drop off and pick up, proceed along D203, turn left at R61 towards Margate, turn left at Ramsgate turn off, turn left in Marine Drive, turn right into Emoyeni Taxi Rank, and return opposite route back.			
12.9	From Mar road, Dlar pick up ar	T ROUTE – MARGATE nkuntshane Rank, turn right gravel road nini stop pick up and drop off, Mthomb nd drop off zone, Lamont big stop – dro nala, turn towards Sunduza Taxi Rank.	othi School stopping zone, proceed p off and pick up – Dip Tank, turn of	along to Ludimala Clinic f to service road

		<b>transport</b> Department: Transport <b>Province of KwaZulu-Natal</b>		GAZE LGKZNG79-2 MAR REGION: AL	2016-
1)	Application I	Number: APP0046909	2)	Gazette Number: LGKZNG79-2016	3-MAR
3)	Applicant: LI ID NO. 79040 Association:		4)	Applicant Address: P O BOX 10211 MADADENI KWA-ZULU NATAL 2951	
5)	Existing Lice ID NO. NOT A	ence Holder: NOT APPLICABLE APPLICABLE	6)	Existing Licence Holder Address: NOT APPLICABLE	
7)		ication: NEW OPERATING LICENCE	8)	Operating Licence Number: LKNK	ZN0118592
9)	Vehicle Type		10)	1 x 15 (SEATED) + 0 (STANDING)	
11)	Region: AMA	JUBA			
12.1	MADADEI From Kwa Section 3 Taxi Rank turn left at District Off right at the (Matukusa Allen Stree Kirkland S the same i OR Turn right heavy eng robot via k proceed st Kirkland S approved	NI TO NEWCASTLE Hofina eCanan Section new settlement housir and Riverside Housing at four way stop procee , turn right at Section 1 rank proceed straight, Lutheran Church proceed straight, turn right E fice Ikhwezi Section and via SAPS Station Made e robot crossing Ingagane River via Railway St to proceed straight via Railway Station Ka et to Newcastle, via Arbor Park Town Houses, treet, turn right at Voortrekker Street proceed stroute to Madadeni Township. at Keyway Motors robot into Albert Wessels R ineering industry. Proceed straight via Engine (ardbro Testing Station, turn right enter Hardw traight, turn right at BP Garage and Brad Iows treet, turn right into Voortrekker Street proceed Taxi Rank. Return with same route to Madade	ed stra turn le mbon dadeni arboch proce straigh coad vi Garag ick Str Furnis d straig	ight via Methodist Church via Section ft at KwaMavuso Corner house proce golweni Church, via BP Garage, via A at Robot, turn right to Ingagane inters Matukusa New Township at Keyway N em, turn left enter Road N11 and turn ed on Allen Street enter Newcastle, tu t across Terminus Street Taxi Rank. I a Emabhodini (Newcastle Textile Indu le. Via Four way stop proceed straigh eet, turn left at Kings Hotel into Hardin hers, into Allen Street proceed straigh ght across Terminus Street enter New	1 Clinic and ed straight, Amajuba section, turn Motors n right into urn left at Return with ustries and t, turn right at ng Street nt, turn left at
	From Mad Containers Centre, rig Section1, ' Station, tu Newcastle Motors pro to Newcas Terminus OR ALTERNA Starting po ramp, turn	adeni High School turn right at eMatsheni Aml s via Bhekukuphiwa Restaurant, left at eHashii ht at Clinic No.7, via KwaSbali Tavern, turn lei turn left at BP Garage, via Amajuba Municipali rn right at robot, right at Ingagane intersection , turn right at Keyway Motors to Emabhodi, via sceed straight, via Railway Station via Karboch etle, proceed on Allen Street, turn left at Kirklar Street enter approved Newcastle Taxi Rank. F .TE: ROUTE 3 bint same as above but at Keyway Motors proof left enter N11, Turn right at Allen Street to Ne ninus Street enter Newcastle approved Taxi R	ni Stop ft at M Robot a Prote nem of nd Stre Return ceed s wcast	o via St John Church, turn right toward ethodist Church, via Clinic No.1 at Se ce, via Ikhwezi Section, via Madadeni c, enter Road 0483 from Utrecht, Osiz ection Service turn enter right Allen Str f-ramp turn left enter N11, turn right at vet, turn right at Voortrekker Street, pro with same route to Madadeni Townsh traight, via Railway Station, via Karbo e, proceed straight via Arbor Park Su	ds Shoprite ction 1 via i Police weni to reet at keyway t Allen Street oceed across hip. chem off- burbs proceed

		<b>transport</b> Department: Transport Province of KwaZulu-Natal		GAZETTE LGKZNG79-2016- MAR REGION: ALL
12.3	ROUTE 4			
	(between via Amaju Keyway M Street, via Street pro Township OR	4 and 5), via Wall to Wall shop, v ba College, via Magistrates Offic loors proceed straight via Railwa Arbor Park, Police Station/New ceed across Terminus Street en	stel, via Egesini, right at road intersectiva via Surgery, via Ezincwadini, via Mazib e, via Police Station, turn right at Ingag y Station, via Karbochem, turn left or e castle High School, turn left at Kirkland ter approved Newcastle Taxi Rank. Re LTD), turn off. Turn left at eMatsheni A	buye Testing Station, left of right gane Intersection and robot. At enter N11 Road, turn right at Allen I Street, turn right at Voortrekker sturn with same route to Madadeni
	Old KZT E between S Magistrate Kewway M turn right i turn left at	Depot, via World of Praise Churc Section 2 East and Section 5 We es Office and Police Station proc Aotors (Matukusa) robot proceed nto Allen Street to Newcastle. Vi	n, turn right at T-junction, turn left at Ro st, turn right proceed on road, via Sect eed to Ingagane T-Junction, turn right straight via Railway Station Karboche a Arbor Park Town houses, proceed o prtrekker Street proceed across Termin	bobot Beer Wholesale, Enter road ion 5, Amajuba College, to Ingagane intersection. At m, turn left enter Road 11 and n Allen Street enter Newcastle,
12.4	ROUTE 5			
	at School Magistrate River, via towards B at Method Magistrate turn right i Asiphephe	for Deaf, turn left Clinic No.5, Se e Office, via Police Station, Turn Matukusa new Township. At kev eer Wholesale, turn left at robot, ist, via Section I, via Amajuba Di e via Amajuba District, via Ikhwe nto P483 road to Matukusa new e Road proceed straight enter Al	at Madadeni Hospital, turn left at Thok ction5, via Ntobeko L. P. School, turn l right to Ingagane intersection, turn right vay Motors (Matukusa) robot turn right proceed. Turn left at Clinic 3 Section 3 strict Office, via Khuzani Shopping Cer zi Section, turn right at Madadeni Polici settlement (pick and drop) proceed str bert Wessels drive to Newcastle Textile ne route to Madadeni approved taxi Ra	left or right Amajuba College, via at at the robot crossing Ingagane at intersection between 5 and 2 3 via KwaSibali tavern, Turn left nter, left at BP Garage, via e Station robot, proceed straight raight, turn at Keway Motors into e Industries offload and load all
	Office, via Section, ri	Khuzani Shopping Center, left a	waSbali Tavern, left at Methodist, via t BP Garage via Magistrates Office via obot, proceed to Newcastle or return w	a Amajuba District via Ikhwezi
12.5	ROUTE 6			
	Section 6, and Section Madadenii Office) roa Beer Who new Town enter road Street ent	turn right across road Moyomuh on 6, proceed straight, turn left Z Hospital. Turn right at road inter ad between Section 5 opening ve lesaler, via Amajuba College, via iship. At Keway Motors (Matukus I N11 and return right into Allen S er Newcastle, turn left at Kirkland	Tavern (KwaMsimango), turn left at Br ile Taxi Rank, Turn right at KwaDlamin enzele Shopping Center at Section 5, p section Short Homes. Via Cripple Cent eld, via Amajuba Technology Centre, le a Magistrate Office proceed straight to sa) robot proceed straight via Railway S Street to Newcastle, via Arbor Park Tow d Street, turn right at Voortrekker Street th same route to Madadeni Township.	ii Corner House between Hospital proceed between Section5 and tre via Education (Office Circuit eft enter road from old KZT depot, Ingagane River, via Matukusa Station, Karbochem, turn left wn Houses, proceed on Allen



## transport

Department: Transport **Province of KwaZulu-Natal** 



**REGION: ALL** 

12.6 ROUTE 7

From N Section Taxi Rank KwaNyembe, turn right enter P Section enter road from P1 Stop, via Post Box, turn left at Stafford Clinic or right. Turn right enter M Section. Turn right at road intersection via Dedangifunde High School, turn left Muzikayise Junior Primary, turn right enter L Section straight turn left on road between Section 7 and Section 6 to Madadeni Brewery via Virginia Supermarket, via Madadeni Light Industries, via Binda Hardware Moyomuhle Taxi Rank and Community Centre. At robot turn right enter Main Road P483 from Newcastle to Osizweni, Buffalo flats and Utrecht to Newcastle at Ingagane robot cross-over Ingagane River turn left at Keyway Motors robot into Asiphephe Road enter Albert Wessels Road. Via light and textile Industries eMabhodini to Newcastle via Protection Service turn right Allen Street proceed turn left at Kirkland Street, turn right at Voortrekker Street proceed across Terminus Street, enter approved Newcastle Taxi Rank. Return with same route to Madadaeni Township.

#### 12.7 Route 8

From R-Section Taxi Rank R826 House right, enter road between R-Section and Section 6, turn left Rasta Pazza Shop, straight, via Zenzele Shopping Complex, via Madadeni Hospital, turn right at intersection, via Cripple Centre and via Circuit Office, via Amajuba Technology Centre, turn left enter Section 2, via Amajuba College, via Magistrates Offices and Madadeni Police Service, turn left at Ingagane intersection robot Road 483, via Matukusa new settlement, at Amatukusa robot, turn right into Asiphephe Road, proceed straight enter Albert Wessels Road, via Emabhodini Textile and Light Industies. ALTERNATIVE ROUTE

From Egesini Section 7 R via Khulakahle Creche, via Mcebowolwazi Primary School, turn right at Mcebowolwazi Primary School, turn left at L Post Office Box, turn left at House L597, turn right at Mazulu High School, turn left at Zenzele Supermarket, via Madadeni Hospital, turn right at road intersection, via Cripple Centre, via Education Circuit Office, via Amajuba Technology, turn left, enter Section 2 road, via Amajuba College, via Magistrates Office and SAPS Station, proceed straight, via Ikhwezi Station, turn right at Asiphephe Road, eneter Albert Wessels Road, via Amabhodini proceed straight, via Protection Services, turn right, enetr Allen Street, proceed straight, turn left at Kirkland Street, turn right at Voortrekker Street, proceed across Terminal Street, enter Newcastle Approved Taxi Rank and return with same route to Madadeni Section

#### 12.8 ROUTE 9

LISTER FARM/SIZANANI SCHOOL

Gravel Road, via Sizamokuhle Primary, via Family Pack Store, turn right straight, across the Theku River/Buthelezi Shop 1087, Via Hloniphani Rest on the right, enter P 1 Section (MTN Arial) Buhlebomshado Shop, turn left at Mkhulukhulu Store, turn right at Kusakusa/Something XM Section, via Eyakho Complex go straight via Ekuphakameni Store, turn left at Lokothwayo Brick Blocks, turn right at Ekhamduze Liquor Store L Section, via Madoda Butchery and Café Enterprise, turn right at Madadeni Brewery via Virginia Supermarket, via Madadeni Light Textile Industries, via Binda Building Material Supply Store, straight Moyomuhle Taxi Rank via Community Centre. At robot turn right enter main road from Newcastle to Osizweni Utrecht- straight across Ingagane River robot to the next robot via Keyway Motors, return right to Albert Wessels Drive or straight, via Railway Station Karbochem off-ramp, turn left enter N11 about 1 kilometer drive turn right into Allen Street, via Arbor Park straight into Town (Allen Street) turn left at Kirkland Street, turn right an drive across street enter approved Newcastle Taxi Rank.

	transport         Department:         Transport         Province of KwaZulu-Natal	GAZETTE LGKZNG79-2016- MAR REGION: ALL
12.9	ROUTE 10	
	JOBSTOWN / EMASONDEZA ROUTE	
	From Kwadanisa stop Jobgstown, turn right on Road D1335, Via Zuka Trus Isikhalisezwe S. Primary School, proceed across Theku River, via Maskraal Madadeni, turn right at Iscor Hostel, via Iscor Hostel (Ingqayi Hostel) procee Amhlophe, turn right at corner house KwaMdlalose proceed straight turn left approved Taxi Rank off-load and return with same route to Masondeza.	I proceed straight, enter Section ed straight turn left at eMatsheni
	ALTERNAIVE ROUTE	
	From KwaMdlalose corner house proceed straight via Checkers Shopping C at road intersection proceed straight via KwaSibali turn left at Methodist Chu Taxi Rank via Ekhuzani, via Embongolweni, via BP Garage, via Ikhwezi Sec the robot turn left proceed straight enter Magistrate and Welfare Office park route to Madadeni Checkers.	urch proceed straight via Section 1 ction, via Madadeni Police Station at
12.10	ROUTE 11	
	SIBHASHA (KILBARCHAN)	
	From Newcastle Taxi Rank, turn left into Terminus Street, Turn right at Voor Street, and turn right at Allen Street. OR ALTERNATIVE	rtrekker Street, turn left at Kirkland
	From Newcastle Taxi Rank, turn right at Terminus Street, turn left at Suther Provincial Hospital Newcastle Prison turn right into Allen Street, proceed tur right to Indian Village return same route across N11, left into Kilbarchen Villa same route turn left into Ingagane Road, turn left to Kilbarchen Golf Club ret Street via Old PowerStation. Proceed straight into Ingagane Township; turn Avenue at Ingagane Township Office return with same route to Madadeni. OR	rn right intoN11 Ladysmith Road, turn age, turn left at 4th Avenue return turn same route turn left, at Buthelezi
	ALTERNATIVE ROUTE From Newcastle Taxi Rank proceed across Terminus Street, turn left at Voc Street, proceed straight turn left at Sutherland Street via Pick 'N Pay Shopp at Hospital Street proceed straight turn right Allen Street via Arbor Park Sub P483 Road to Madadeni, Osizweni and Utrecht, turn right Karbochem via Ka Point Cemetery, proceed straight enter Vezibuhle Settlement (known as Em route to Newcastle approved Taxi Rank.	ing center via Technikon SA. Turn left purb, turn left enter N11 turn right into arbochem proceed straight via Roy
	ALTERNATIVE TO ROUTE 11 Turn right to Ballangeigch and return and turn left toVezibuhle	

	transport         Department:         Transport         Province of KwaZulu-Natal	GAZETTE LGKZNG79-2016- MAR REGION: ALL
12.11	ROUTE 12	REGION. ALL
	FROM MADADENI TO OSIZWENI TOWNSHIP	
	From Magistrate Office, Madadeni Township, turn left enter road between S right at BP Garage; proceed straight via Imbongolweni Church, via Khuzan Church. Sections 1 proceed straight at four way stop on road between river KwaMaboya. Via eHashini stop. Via St Hohn Church, turn right at Checkers turn left at Clinic, and proceed via Madadeni Library, via Beer Wholesale D Proceed straight, at Zenzele Shopping Center, turn right and turn left via M 6 and Madadeni Hospital, turn left at Amazulu High School, turn right at road and section7), via Madoda Shopping Enterprise, turn right at Madadeni Br left at the robot enter road to Osizweni and Utrecht via nine mile stop, via E Empangeni, turn left enter Osizweni Township (South), proceed straight via Xolani High School. Turn right at KwaMashu stop. Turn left at Mphazima R Centre, proceed straight, turn right at road intersection via Osizweni Busine S.A.P.S. Station, turn left proceed straight to Top Tank, turn left KwaMbhok Homes Housing, turn right at Matsheketsheni Section, via Kwa Bob Shoppi at Depot. On the third road from Khuzani Shopping Centre, turn right via Kw right at Kwa Vilakazi corner house, via 5 Star Centre and Fire Station Osizw Proceed Straight via Kakalaspan Area (rural area) via Millenium Cash Store Madadeni Township.	i Shopping Centre via Methodist rside houses and Section 3 turn right at s Shopping Center via Clinic Section 3, eport, via Mazibuye Testing Station. adadeni Hospital road between Section ad intersection (road between Section 6 ewery via Moyomuhle Taxi Rank, turn Blaaubosch area, turn right at a Qhubimfundo S. P. School and via estaurant and Hlanganani Shopping ess are, via Post Office (Osizweni) and ko (Sand Supply Deport) via Long ing Centre, and Maskophasini, turn left waMakhanya Shopping Center, turn weni, turn right at T.V. Liquor Store.
12.12	ROUTE 13	
	IMPONDO/BAHLOKAZI From Newcastle approved Taxi Rank, turn right at Terminus street, turn left Scotts Street, via Pick'n Pay Shopping Centre, proceed straight via Caprico Lenoxton Township, proceed via Caltex Garage (Petrol), via Richview Civic Combined School, turn left at Chemsford Road, via Farmers Association A Ekuseni Youth Development Centre, enter Chempsford Road, proceed stra into Road R621 to Bahlokazi High School. Return with the same Road R62 Water Works. Return with the same route from Gijima School R621, turn rig same route to Newcastle approved Taxi Rank.	orna Hotel, enter Boundary Street at c Hall, via Bab's Scrap yard, via Ncandu uction Sale, turn right to Road D502 to aight. At Chempsford Dam, turn right 21 from Haigh School via Chemsford
12.13	ROUTE 14	
	MADADENI TO NEWCASTLE	
	From P1 Section 7(P) proceed straight to Kwamakhulukhulu Supermarket, turn right Engulubeni or Kusakusa enter M-Section 7, via Eyakho Shopping Ekhamduze Store, turn left at Lokothwayo Brick & Tile Supply, turn right at Section proceed, straight turn right, at intersection, enter road between Sec proceed straight, via Amazulu High School, turn left at Eyethu Motors Spar Madadeni Hospital and Section 6, turn left at Zenzele Shopping Centre ent Hospital, proceed straight turn right enter road Section 5 and open veld, via Amajuba Technology Centre proceed straight turn left, via Amajuba College Police Station proceed straight across robot, turn right on P483 road, to Ne turn right Keyway robot enter Asiphephe road proceed straight enter Albert proceed straight via Engine Garage, proceed straight across 4 Way stop tu via Keyba Technology Centre proceed straight across turn or proceed straight of the turn straight of the turn regine Garage.	Complex proceed straight via EkhamduzeLiquor Store enter L ction 7 (L0 and Section 6, turn left es. Proceed straight on road between er road between Section 5 Madadeni a Cripple Centre, via Circuit Office, via e, via Magistrates Office, via Madadeni ewcastle, via Matukusa new settlement, Wessels Drive, via Emabhodini urn right at robot into Faraday Street,

Street, via Kadbro Vehicle Testing enter Hardwick Street, turn or proceed straight, via Vlam Crescent turn right at Hardwick street proceed straight, turn left Kings Hotel enter Harding Street proceed straight, turn left. Allen Street proceed straight, turn left at Kirkland Street, turn right at Voortrekker street proceed straight Terminus enter approved Newcastle Taxi rank. Return same route to P1 Section7.

		<b>transport</b> Department: Transport <b>Province of KwaZulu-Natal</b>		GAZETTE LGKZNG79-2016- MAR REGION: ALL
12.14	ROUTE 1	5		
	FROM NE	WCASTLE TAXI RANK AND FR	OM MADADENI SECTION 6 TO VRYHE	EID
	left at Kirk enter N11 Section 6	land street, turn right at Allan Stre Road proceed straight, turn right	oceed straight across Terminus Street, i eet (Main Street) proceed straight via Art into P483 proceed straight turn left at C bot, turn left at Robot, enter P483 road, road proceed.	oor Park Suburbs, turn left avan robot to (pick up point)
12.15	ROUTE 1	6		
	NEWCAS	TLE TO ESTCOURT		
	Street, tur	n right to N11, turn left to Helpme andra Road, turn right to Harding	right at Voortrekker, turn left to Kirkland kkar, turn to Peters Road, turn right to C street enter approved Estcourt Taxi ran	olense Road, turn left to R103,
12.16	ROUTE 1	7 TLE TO LADYSMITH		
	From New Street, tur	vcastle approved Taxi Rank proce	eed across Terminus Street enter Voortre nt to N11 join Crawchaw Street, turn left tle.	
12.17	ROUTE 1	8		
	NEWCAS	TLE TO PITERMARITZBURG		
	Kirkland S Road thro	Street, turn right enter Allen Street ugh Industrial, turn right to Colen	ed across Terminus Street, enter Voortko , turn left to N11, turn left to Helpmekkar so Road, turn right toN3, turn left to Chui ki Rank. Return with the same route to N	Road, turn right to Peters rch Street, turn left to East
12.18	ROUTE 1	9		
	NEWCAS	TLE TO DURBAN		
	into Kirkla right to Pe to Albert F	nd Street, turn right enter Allen S eters Road, turn right to Colenso F	ed across Terminus Street, turn right at treet proceed straight, turn right to N11, Road, turn left to R103, turn left to N3, tu nter approved Durban Taxi Rank corner astle.	turn left to Helpmekkar, turn rn left to Alice Street, turn left
12.19	ROUTE 2	0		
	MADADEI	NI SHOPPING CENTRE TO ALL	SECTIONS	
	From Mad and turn to	ladeni Shoprite Shopping Centre o Madadeni Shoprite Shopping C	to all Sections within Madadeni Townshi entre.	p. Pick and drop to and from

		<b>transport</b> Department: Transport <b>Province of KwaZulu-Natal</b>		GAZETTE LGKZNG79-2016- MAR REGION: ALL
12.20	From Taxi Street, pro Aquamarir Victoria Ro	TLE TAXI RANK TO NEWCASTLE Rank into Terminus Street turn left ceed straight turn right at Drakensb ne Drive, turn right into Amethyst Ro	at Voortrekker Street turn left into Kirk urg Drive proceed straight, via Monte ad proceed straight turn right at Drake odge, Checkers Shopping Centre, turr	Vista, turn left into ensburg Drive, turn left into
12.21	From appr at Kirkland Turn right Proceed s KwaGrace	WCASTLE TAXI RANK TO MONDL oved Taxi Rank in Newcastle proce I Street, turn right at Allen Street pro into P483 Road via Osizweni to Utre traight at Blood River proceed straig	O ed straight across Terminus Street int ceed straight, Via Arbor Park Suburb echt, turn right at Utrecht Road interse ht across R33 Road enter P54 Road on that Road enter Mondlo. Turn left t	. Turn left enter N11 Road, ection enter Road R34 Road. to Nquthu, turn left at
12.22	From appr Kirkland S turn right i Proceed s	WCASTLE TAXI RANK TO NQUTH oves Taxi Rank in Newcastle proce treet, turn right at Allen street proce nto P483 Road via Osizweni Road t	ed straight across Terminus Street int ed straight, via Arbor Park Suburb, tui o Utrecht, turn right at Utrecht Road ir eed across R33 Road enter P54 Roa	rn left enter N11 Road then ntersection enter R34 Road.
12.23	From New left at Kirkl proceed st road proce Stilwater E	WCASTLE TO PAULPIETERSBUR castle Taxi Rank, proceed straight a land Street, turn right at Allen Street traight, turn right into P483 via Osizv eed straight, turn left at Blood River	across Terminus Street into Voortrekk proceed straight via Arbor Park Subu veni to Utrecht, turn right at Utrecht R enter R33 Road and R34 proceed stra 33 road to Paulpietersburg turn right a	urb, turn left enter N11 Road oad intersection enter R34 aight to Vryheid, turn left at
12.24	From Mad into Voortr Suburb, tu right at Utr proceed st proceed of straight on	WCASTLE TO EMPANGENI adeni Section 6 and Newcastle Tax ekker Street, turn left at Kirkland Sti rn left into N11 road proceed straigh recht Road intersection enter R34 ro traight via Stilwater BP Garage on ro n R34 road via Vryheid proceed stra	Rank. From Newcastle Taxi Rank pr reet, turn right at Allen Street proceed at turn right to P483 road via Blaaubos ad proceed straight turn left at Bloodr bad to Vryheid, turn right at cross road ight via Melmoth, turn left at Enkwalir urn right at Boxer Shopping Center er castle	straight via Arbor Park sch Osizweni to Utrecht, turn river enter R33 road and R34 ds before entering Vryheid hi Ndundulu Area proceed

		transport Department: Transport Province of KwaZulu-Natal	GAZETTE LGKZNG79-2016- MAR REGION: ALL
12.25	ROUTE 28 FROM NE	3 WCASTLE TO PONGOLA	
	Street (Ma into R483 Bloodriver before rea intersectio	castle Taxi Rank proceed straight across Terminus Street turn in Street) proceed straight via Arbor Park Suburb turn left enter via Osizweni to Utrecht turn right at Utrecht road Intersection er Road intersection enter R33 and R34 proceed straight via Stilw ching Vryheid proceed on R34 via Bhekzulu Township enter R6 n enter r66 road via Magudu, turn left enter N2 Road proceed s e to Newcastle.	N11 road, proceed straight turn right nter R34 road proceed straight turn left at vater BP Garage turn right at cross road 99 road via Louwsburg turn left at Road
12.26	ROUTE 29	9 TLE TAXI RANK TO DANNHAUSER	
	into Allen S turn left int	castle Taxi Rank enter Terminus Street, turn left at Voortrkker S Street proceed straight via Arbor Park Suburb, turn right into N1 to R621 road to Skobarin Settlement proceed straight turn right er approved taxi rank, return with same route to Newcastle.	1 Road proceed straight via Ballengich
12.27	ROUTE 39 FROM NE	9 WCASTLE TO FRANKFORT	
	Street and	castle Taxi Rank exit with Volktrekker Street and turn left to 34 turn left to road R34 turn right to R103 and turn left to R34 ente ght Namahadi Street enter into Approved Taxi Rank in Franfort	er with back street Frankfort with right
12.28	ROUTE 42 FROM NE	2 WCASTLE TO NORMANDIEN	
		castle Taxi Rank exit with Terminus Street turn left with Sutherl with Road P39 to Normandien pick and drop returning using sa	
12.29	ROUTE 43 FROM NE	3 WCASTLE TO UTRECHT	
	turn left to	castle Taxi Rank with Vortrekker Street turn left to 34 Kirkland S join N11 road turn right to Utrecht Road and turn left to Utrecht g the same route.	

			transport		GAZETTE	
2			Department: Transport		LGKZNG79-2016- MAR	
	AN STOLEN	E SUIT	Province of KwaZulu-Natal		REGION: ALL	
1)	Ар	plication N	Number: APP0046928	2)	Gazette Number: LGKZNG79-2016-MAR	
3)	ID As	<b>NO.</b> 88071	UPPER HLABISA TAXI OWNERS	4)	Applicant Address: P.O. BOX 143 HLABISA	
5)		isting Lice NO. 53012	ence Holder: BJ GAMA 15494086	6)	3937 Existing Licence Holder Address: P.O. BOX 847 EMPANGENI KWAZULU-NATAL KWA-ZULU NATAL 3880	
7)	Ту	pe of appli	cation: NORMAL TRANSFER	8)	Operating Licence Number: LKNKZN0121330	
9)	Ve	hicle Type	: NOT AVAILABLE	10)	1 x 17 (SEATED) + 0 (STANDING)	
11) Region: UMKHANYAKUDE						
12.1		1.FROM H	ILABISA TAXI RANK TO MTUBATUBA			
			isa Taxi Rank Turn Right to R618 proceed to ubatuba, load return.	Mtuba	tuba and turn right on to John Ross High Way to the	
12.2	2	2.FROM H	ILABISA TO EMPANGENI			
		N2, procee	ed straight, turn right on to D249 to Enseleni d proceed and turn right on to R102, proceed tur	rop the	aight to the cross Road at Nkodibe, turn right on to e passengers then proceed with P517 and turn right urner-road and proceed to B / Rank at Empangeni	
12.3	;	3.1 FROM	HLABISA TO DURBAN			
	From Hlabisa to Durban, turn on to R618, proceed to Nkobide crosses, turn right on to N2 proceed straight and turn left on to M4. Proceed and turn right to Argyle Street. Proceed turn left on to Umgeni Road, proceedand turn righton to Leopold Street and turn right on to Wawick Avenue, proceed and turn right on to Allice Street, proceed straight to join Umgeni Road to a Taxi Rank at Durban Station, load and return.					
	3.2 FROM HLABISA TO DURBAN					
	From Hlabisa to Durban turn right on to R618. Proceed and Nkobide crosses and turn right on to N2. Proceed and turn right to R102, proceed straifgt and turn left at Mthunzini Filling Station, turn right and joinN2 free Way at Mthunzini Plaza, proceed and turn left on to m4, proceed as mentioned on No4 to a Taxi Rank at Durban Station load and return.					
12.4		4. FROM H	HLABISA TO NONGOMA			
	From Hlabisa to Nongoma turn left on to P235? 2 proceed straight to Nongoma Taxi Rank load and return.					

		transport         Department:         Transport         Province of KwaZulu-Natal		GAZETTE LGKZNG79-2016- MAR REGION: ALL
1)	Ар	oplication Number: APP0046929	2)	Gazette Number: LGKZNG79-2016-MAR
3)	Applicant: DR NDLOVU ID NO. 5103045592083 Association: MASIHAMBISANE BARA BUFFALO FLATS T.A		<b>4)</b>	Applicant Address: PO BOX 1170 NEWCASTLE KWA ZULU NATAL
5)		<b>NO.</b> NOT APPLICABLE	6)	2940 Existing Licence Holder Address: NOT APPLICABLE
7)	Ту	pe of application: NEW OPERATING LICENCE	8)	Operating Licence Number: LKNKZN0125927
9)	Ve	ehicle Type: MINIBUS	10)	1 x 15 (SEATED) + 0 (STANDING)
11)		gion: AMAJUBA		
12.1		ROUTE 1 MDAKANE TO From Mdakane Taxi Rank join Road P272, Annadale M Mbabane, Emoyeni, ntendeka, Haalboom, join P296 N via Emmasotsheni enter Allen St, turn left Kirkland Stre approved Newcastle Taxi Rank and return. Restriction points. ROUTE 2 MDAKANE TO NEWCASTLE From Mdakane approved Taxi Rank join P38 Road pic Springbok, Naas Farm, Kwaramlan, Mafahlawane, Ubr and loading at all points, Nine Miles join P483, Cavan I Asiphephe Drive. Enter Industrial area pass N11 join A St, turn left Terminus St enter Taxi Rank and return to Allen Street. Resctrictions – no Restriction to and from	line, Ro ine Mile eet, turn – no res k and dr uhlebom Farm pio lbert Str Sutherla	oi Point Farm, Sharpstone Lake, Kalvlakte, s join P283, Cavan Farm, KwaMathukuza join N11 right Voortrekker St, turn left Terminus St enter striction to and from. Offloading and loading at all op Kilkeel, Mfundweni, Faibreeze join P296 Jokis, zinyathi, Top Rank P296, 42 Complex Offloading ck and drop proceed to KwaMathukuza turn right eet, turn left Kirkland Street, turn right Voortrekker
12.3	ROUTE 3 NEWCASTLE TO DURBAN From Newcastle approved Taxi Rank, proceed across Terminus St, Turn right at Voortrekker Street, Turn left to Kirkland Street, turn right enter Allen Street proceed straight, turn right to N11, turn left to Helpmekkar, turn right to Peters Road, Turn right Colenso Road, turn left to R103, Turn left to n3, Proceed to Mooiriver Tollgate, Marianhill Tollgate, via Pinetown. Turn left to Alice Street Turn left to Albert Road, Umngeni Road and Osborn Road. Return with the same route to Newcastle.			
12.4	<ul> <li>ROUTE 4</li> <li>NEWCASTLE TO EMPANGENI</li> <li>From Newcastle Taxi Rank proceed acroos Terminus Street into Voortrekker Street, turn left at Kirkland Street, turn right at Allen Street proceed straight via Arbor Park surburb, turn left N11 Road proceed straight turn right to P483 Road, via Blaaubosch Osizweni to Utrecht, turn right at Utrecht Road intersection enter R34 Road proceed straight, turn left at Bloodriver enter R33 Road and cross Roads straight via Stilwater BP Garage on Road to Vryheid, turn right across Roads before entering Vryheid proceed on R34 Road via Vryheid. Proceed straight via Ulundi, via Melmoth, turn left at Enkwalini Ndundulu Area. Proceed straight on R34 enter Empangeni Taxi Rank. Return same route to Newcastle.</li> </ul>			

		transport Department: Transport Province of KwaZulu-Natal	GAZETTE LGKZNG79-2016- MAR REGION: ALL
12.5	From New Street turn proceed st	TLE TO PONGOLA /castle Taxi Rank proceed straight across Terminus Street into n right at Allen Street (main Street) proceed straight via Arbor P traight turn right into R483 via Osizweni to Utrech, turn right Utr traight, turn left at Bloodriver Road intersection enter R33 and F	Park surburb, turn left enter N11 Road, recht Road intersection enter R34 Road
	Garage, tu Road, Lou straight en	urn right at cross-road before reaching Vryheid proceed on R34 uwsburg, turn left at Road intersection enter R66 road via Magu nter Pongola Taxi Rank, Return same route to Newcastle.	via Bhekuzulu Township enter R69
12.6	From New Kirkland S	TLE TO LADYSMITH castle approved taxi Rank proceed across Terminus Street ent street, Turn right enter Allen Street Turn right to N11 join Crawc Taxi Rank Return with the same route to Newcastle.	
12.7	From New Kirkland S Road throu	TLE TO PIETERMARITZBURG <i>v</i> castle approved Taxi Rank proceed across Terminus Street, et street, Turn right enter Allen Street, Turn left to N11, Turn left to ugh Industrial, Turn right to peters Road Turn right to Colenso f et enter Pietermaritzburg approved Taxi Rank. Return with the s	Helpmekkar Road, Turn right to Peters Road, Road Turn right to N3, Turn left to
12.8	From New Street, Tur and straig	TLE TO QWAQWA /cstle approved Taxi Rank, proceed across Terminus Street into rn right enter Allen Street proceed straight, Turn right to N11 pa ht, Turn right to N11 pass Ladysmith into N3 drop off Harrismith n passengers via same route.	ass ladysmith into N3 drop off Harrismith
12.9	From New Street, Tur and then r then left in Plein Stree	TLE TO JOHANNESBURG / BARAGWANATH /castle approved Taxi Rank, proceed across Terninus Street int rn left to Allen Street, turn left to Memel Road from Memel Roar ight to Johannesburg. Proceed with N3 left into M2 West and th to Moseley Road, Street, turn right into End Street into Jeppe S et and then turn Rissik Street turn right Beviers Street turn left in to N3 turn left into N12 turn left into old Potchestroom Roa	d join R34 and then proceed up to N3 hen off-ramp left into Harrow Road and Street right into Vonveilegh then left into into Wanderers Street left into Park City
12.10	From New Kirkland S straight; tu enter Van	0 TLE TAXI RANK TO PIET RETIEF vcastle Taxi Rank enter Terminus Street, Turn right at Voortrekk street, turn left into Allen Street proceed straight, turn left near F urn right at De Kock Street into R543, proceed straight via Vuku Rebeek Street at Wakkerstroom enter R543 proceed straight v estend Street enter approved Piet Retief Taxi Rank. Return wi	R T L Office into N11 Road proceed uzakhe Township proceed along R543 via Zuidend Street proceed straight turn

	transport           Department:           Transport           Province of KwaZul	lu-Natal	GAZETTE LGKZNG79-2016- MAR REGION: ALL
12.11	ROUTE 11 NWCASTLE TO ERMELO From Newcastle Taxi Rank left H offloading along N11 until Ermel	Kirkland left Allen into N11 Ermelo Taxi Ra lo Taxi Tank and return.	ank and Return. No loading and
12.12	ROUTE 12 NEWCASTLE TO STANDERTC From Newcastle Taxi Rank left V Standerton Taxi Rank and return	Voortrekker Street turn left Kirkland Street	into Allen Street left N11 into R23 left to
12.13		Voortrekker Street turn left Kirkland Street turn left Nigel to Springs Taxi Rank and ret	
12.14		G erminus Street left Voortrekker Street turn n3 left into R54 left into General Hertzorg	
12.15	ROUTE 15 NEWCATSLE TO BLOEMFONT From Newcastle Taxi Rank in Te R34 turn left into R103 turn right to Welkom and turn to Bloemfon	erminus Street left Voortrekker turn left Kint tinto R714 turn left into R26 corner of Oxfo	rkland Stret into Allen Street left into ord & Gold Street to Bethlehem proceed
12.16	ROUTE 16 OSIZWENI TO KWA-MDAKANE From Osizweni (Top - Rank) P2 Farm,Springbok,Jkis join P38 Ro return.	E 296 Road pass Ubuhlebomzinyathi,Mafahla load Fairbreeze,Mfundweni,Kilkeel to appro	awane,KwaRmlan,Naas oved Mdakane Taxi rank.Direct and

		transport         Department:         Transport         Province of KwaZulu-Natal		GAZETTE LGKZNG79-2016- MAR REGION: ALL
1)	Applicatio	n Number: APP0046931	2)	Gazette Number: LGKZNG79-2016-MAR
3)	Applicant: ID NO. 880	MAKABONGWE MXOLISI GAMA 7145368080 n: UPPER HLABISA TAXI OWNERS	4)	Applicant Address: P.O. BOX 143 HLABISA 3937
5)		<b>cence Holder:</b> BJ GAMA 1215494086	6)	<b>Existing Licence Holder Address:</b> P.O. BOX 143 HLABISA KWA-ZULU NATAL 3937
7)	Type of ap	plication: NORMAL TRANSFER	8)	Operating Licence Number:
9)	Vehicle Ty	pe: MIDIBUS	10)	1 x 21 (SEATED) + 0 (STANDING)
11)	Region: UN	MKHANYAKUDE		
12.1	2.1 1. FROM HLABISA TAXI RANK TO MTUBATUBA From Hlabisa Taxi Rank Turn Right to R618 proceed to Mtubatuba and turn right on to John Ross High Way to th Taxi at Mtubatuba, load return.			tuba and turn right on to John Ross High Way to the
12.2	2 2. FROM HLABISA TO EMPANGENI From Hlabisa to Empangeni turn right on to R168. Proceed straight to the cross Road at Nkodibe, turn right on to N2, proceed straight, turn right on to D249 to Enseleni drop the passengers then proceed with P517 and turn right on to N2, proceed and turn right on to R102, proceed turn to Turner-road and proceed to B / Rank at Empangeni load and return.			
12.3	<ul> <li>3.1 FROM HLABISA TO DURBAN From Hlabisa to Durban, turn on to R618, proceed to Nkobide crosses, turn right onto N2 proceed straight and turn left on to M4. Proceed and turn right to Argyle Street. Proceed turn left on to Umgeni Road, proceed and turn right onto Leopold Street and turn right on to Warwick Avenue, proceed and turn right on to Alice Street, proceed straight to join Umgeni Road to a Taxi Rank at Durban Station, load and return.</li> <li>3.2 FROM HLABISA TO DURBAN From Hlabisa to Durban turn right on to R618. Proceed and Nkobide crosses and turn right on to N2. Proceed and turn right to R102, proceed straight and turn left at Mthunzini Filling Station, turn right and join N2 freeway at Mthunzini Plaza, proceed and turn left on to m4, proceed as mentioned on No4 to a Taxi Rank at Durban Station load and return.</li> </ul>			eed turn left on to Umgeni Road, proceed and turn proceed and turn right on to Alice Street, proceed load and return. Tobide crosses and turn right on to N2. Proceed and illing Station, turn right and join N2 freeway at
12.4		И HLABISA TO NONGOMA abisa to Nongoma turn left on to P235? 2 p	proceed stra	ight to Nongoma Taxi Rank load and return.
12.5	<ul> <li>5 CONDITIONS / RESTRICTIONS <ol> <li>Passengers may be picked up and or set down only at designated Taxi Rank or Taxi Stop, which shall exclude Bus Stop.</li> <li>Entry or ranking on private property is not permitted without permission of the Landlord, a copy of which must be supplied to the Board before issue operating license.</li> <li>Without having entered into an agreement with other operators on a common route, as contemplated by section 88 (2) (b) ofAct 22 of 2000, the picking up or setting down of passengers on such route is not permitted. A copy of such agreement must be supplied to the Board.</li> <li>At ranks, whether on street or off-street, only the taxis that can be accommodated in the demarcated area may occupy the rank, excess vehicles must hold elsewhere at designated holding areas.</li> <li>Rank permits or letters of authority must be produced in respect of all ranks in Municipal areas, in particular major Towns and Cities.6. The allocation of any route or portion of a route is subject to the condition that it has been approved and allocated in good faith and that such route will be invalid should it transpire that the route or portion therefore will, or has caused conflict due to it having been approved based on incorrect or false informatio supplied to the Board or as a result of an error. In such instance the operation license must be returned to the Board for correction.7. The vehicles must be covered by motor vehicle insurance as well as personal liability insurance.</li> </ol> </li> </ul>			

			<b>transport</b> Department: Transport Province of KwaZulu-Natal		GAZETTE LGKZNG79-2016- MAR REGION: ALL
1)	Ар	plication N	lumber: APP0046938	2)	Gazette Number: LGKZNG79-2016-MAR
3)	ID As:	plicant: TO NO. 82121 sociation: SOCIATIO	61024081 RICHMOND TAXI OWNERS	4)	Applicant Address: P O BOX 437 RICHMOND KWA-ZULU NATAL 3780
5)		isting Lice NO. 56020	nce Holder: TJ PHOSWA 25414085	6)	Existing Licence Holder Address: PO BOX 765 RICHMOND KWAZULU NATAL KWA-ZULU NATAL 3780
7)	Ту	pe of appli	cation: NORMAL TRANSFER	8)	Operating Licence Number: LKNKZN0149634
9)	Ve	hicle Type	: NOT AVAILABLE	10)	1 x 13 (SEATED) + 0 (STANDING)
11)	Re	gion: UMG	SUNGUNDLOVU		
12.1		Route 2			
	Masangazane to Richmond INBOUND (FORWARD) From (Origin): Masangazane – P121/D388 (KPX0025) Route: Passing: P121, Shepstone To (Destination): Richmond Rank No.1-off Shepstone Street (KPX0023) OUTBOUND (RETURN) From (Origin): Richmond Rank No.1-off Shepstone Street (KPX0023) Route: Passing: Shepstone, P121 To (Destination): Masangazane – P121/D388 (KPX0025)				
12.2	Route 5         Gengeshe to Richmond         INBOUND - FORWARD         From (Origin) Gengeshe         Route - Passing: D684, P121,MR5,Shepstone Street         To (Destination): Richmond Rank No.1 Shepstone Street (KPX0024)         OUTBOUND - RETURN         From (Origin):Richmond Rank No.1 Shepstone Street (KPX0024)         Route - Passing: Sheptsone Street, MR5, P121,D684         To (Destination): Gengeshe				

		<b>transport</b> Department: Transport Province of KwaZulu-Natal	GAZETTE LGKZNG79-2016- MAR REGION: ALL
12.3	Route 7 Ndaleni to	Richmond	
		D - FORWARD	
		gin): Ndaleni assing: D1229, Shepstone Street nation): Richmond Rank NO. 1-Shepstone Street (KPX0024)	
	OUTBOU	ND - RETURN	
		gin): Richmond Rank No. 1-Shepstone Street (KPX0024) assing: Shepstone Street, D1229 nation): Ndaleni	
12.4	ROUTE 9		
	Simozome	eni to Richmond	
	INBOUNE	D - FORWARD	
	Route - Pa	gin): Simozomeni assing: D1230, D1229, Shepstone Street nation): Richmond Rank No.1-Shepstone Street (KPX0024)	
	оитвои	ND - RETURN	
	Route - Pa	gin) : Richmond Rank No.1-Shepstone Street (KPX0024) assing: Shepstone Street, D1229,d1231, D1230 nation): Simozomeni	

		<b>transport</b> Department: Transport <b>Province of KwaZulu-Natal</b>		GAZETTE LGKZNG79-2016- MAR REGION: ALL
1)	Application N	Number: APP0046939	2)	Gazette Number: LGKZNG79-2016-MAR
3)	Applicant: M ID NO. 49091 Association: ASSOCIATIO	35393088 EDENDALE ESIGODINI TAXI	4)	Applicant Address: P O BOX 11289 DOORPPRET PIETERMARTZBURG KWA-ZULU NATAL 3206
5)	Existing Lice ID NO. 63111	ence Holder: G E P MKHIZE 00357081	6)	Existing Licence Holder Address: 28 LOUISA CIRCLE GRANGE, PMBURG KWAZULU NATAL KWA-ZULU NATAL 3201
7)	Type of appli	ication: NORMAL TRANSFER	8)	Operating Licence Number:
9)	Vehicle Type	: MINIBUS	10)	1 x 13 (SEATED) + 0 (STANDING)
11)	Region: UMO	GUNGUNDLOVU		
12.1	Road right along Piet	into Longmarket Street left into Retief Street	to dest	etown Road 6 to Municipal road 7 into Edendale tination at Reteif Street Terminal from destination Street left into Edendale road to Municipal road 7
12.2	Edendale Asmalls ca	Road. right into Longmarket Street left at Reti ar park site off Pietermaritz Street. from destin street left into Edendale to Municipal Road 7 t	ef Stre ation a	gh Georgetown Road 6 to Municipal Road 7 to eet left at Pietermaritz Street to destination at along Pietermaritz street left into West Street. right h Georgetown Road 6 to origin at Georgetown
12.3	2.3 ENHLAZATSHE ROUTE From Terminus at Enhlazatshe through Georgetown Road 5 to Municipal Road 7 left in Edendale Road right at Longmarket Street left at Retief Street left at Pietermaritz Street to destination point at Asmalls Car park off Pietermaritz Street. From destination along Pietermaritz Street left into West Street right at Loop Street left at Edendale Road to Municipal Road 7 through Georgetown Road 5 to Enhlazatshe Terminus.			
12.4				

			transport		GAZETTE
9			Department: Transport		LGKZNG79-2016- MAR
	- ALE STREET	ALL SAULT	Province of KwaZulu-Natal		REGION: ALL
1)	Ар	plication N	Number: APP0046991	2)	Gazette Number: LGKZNG79-2016-MAR
3)	ID	NO. 45092	MTHALANE 230476083 AZALEA TAXI ASSOCIATION	4)	Applicant Address: 04 MAGIC WARD CINDERELLA PIETERMARITZBURG KWA-ZULU NATAL 3200
5)			ence Holder: NOT APPLICABLE APPLICABLE	6)	Existing Licence Holder Address: NOT APPLICABLE
7)	Ту	pe of appli	ication: NEW OPERATING LICENCE	8)	Operating Licence Number: NOT AVAILABLE
9)	Ve	hicle Type	: MINIBUS	10)	1 x 14 (SEATED) + 0 (STANDING)
11)	Re	gion: UMG	GUNGUNDLOVU		
12.1	l	Restricted			E SCHOOL / 30 / MAQINASE / POST OFFICE / ermaritzburg, Restricted from setting down on
12.2	2				

		<b>transport</b> Department: Transport <b>Province of KwaZulu-Natal</b>		GAZETTE LGKZNG79-2016- MAR REGION: ALL
1)	Application	Number: APP0047000	2)	Gazette Number: LGKZNG79-2016-MAR
3)	ID NO. 53060	HILDAH NOMSA BUTHELEZI 050905088 : NONGOMA TAXI ASSOCIATION	4)	Applicant Address: P.O. BOX 1851 NONGOMA 3950
5)	Existing Lice ID NO. 63071	ence Holder: S MDLETSHE 135373085	6)	Existing Licence Holder Address: P.O. BOX 1851 NONGOMA KWAZULU-NATAL KWA-ZULU NATAL 3950
7)	Type of appl	ication: NORMAL TRANSFER	8)	Operating Licence Number: LKNKZN0110579
9)	Vehicle Type	: NOT AVAILABLE	10)	1 x 15 (SEATED) + 0 (STANDING)
11)	Region: ZUL	ULAND		
12.1	NONGOM FROM NO FROM NO From an a Ulundi and R66 and p up will be Dokodwer into right i left into So right and ( Umngeni forward ro 1.1 ALTEI From app through U Station, pu 1.2 ALTEI From app M13. Drop	A TAXI ASSOCIATION DNGOMA TO DURBAN approved Nongoma Taxi Rank, turn right to N d Melmoth (No drop or pick up will be made). Dass Eshowe. From Eshowe town turn left to made). Proceed along R66 and pass Ginging ni N2 on-ramp turn right and join N2 Toll Roa nto M4 (drop may be made, no pick ups), and oldiers Way (drop off at the Kings Gate), turn (drop can de made at Market, no pick-ups, no Road, and exit left to Osborne Street at the a bute in reverse. RANTIVE ROUTE NO.1 roved Taxi Rank in Nongoma follow route as mvoti Plaza and exit to R102 at the Gateway roceed to Leopold Road and drop off at King' RNATIVEROUTENO.2 roved Taxi Rank in Nongoma, proceed to N2	Procee Total G dlovu (N ad, pass d procee right int o pick-u pprovec per no. Mall to s Gate a Toll Ro	Taxi Rank. Off load, load and return along the 1 above up to Ballito, proceed along N2 Toll Road Umngeni Road, turn left and drop off at the Durban and proceed along as detailed above. ad, exiting left into N3. Proceed along N3, exit to e, into Alice Road (drop will be made at Grey
12.2	FROM NC From Non and cross along R34	over ro R33 along Vryheid. Proceed along F to Utrecht (drop can be made only). proceed	R33 and d along	R618 to Ngome (Drop only), and turn left into R69, Blood Rivier T-juction turn right into R34 proceed R34 and pass Osizweni and Madadeni (no drop olad, load and return along the forward route in
12.3	FROM NO	DNGOMA TO VRYHEID goma Taxi Rank, turn left into R618, proceed l8 and turn left into R69, proceed along to Vry		R618 to Ngome (Drop can be made only), proceed axi Rank. Offload, load and return along forward

		<b>transport</b> Department: Transport Province of KwaZulu-Nata	al	GAZETTE LGKZNG79-2016- MAR REGION: ALL
12.4	ROUTE 4 FROM NO	ONGOMA TO PONGOLA		
	proceed to	o Magudu along R66, at the <sup>-</sup>	nto R66, proceed along R66 and pas I junction turn left along N2 Road, e ad, load and return along forward ro	
12.5	ROUTE 5 FROM NO	DNGOMA TO MKHUZE		
	Siphamba proceed a	anweni, turn left along P234, a long P234 (Bhanganomona e Main Road and turn left to a	pick-ups is made subject to condition	tion and take right along R618 at s made subject to condition 5 below), n 5 below) to N2 and cross over to N2 ad and load return along the forward
12.6	Route 6. FROM NO	ONGOMA TO EMPANGENI		
	Buxeden a proceed to	and Hlabisa (no pick and dro o Richards Bay (drop is made	he Main Road at the junction turn rig p made), proceed to Matubatuba, at e, no pick ups). Proceed along R34 t o 'A' Rank. Off-load, load and return	t the N2 junction, turn right into N2 and to Empangeni and drop off only
	6.1.ALTE	RNATIVE ROUTE		
	R66 and c	drop will be made only. Proce	long R66 and pass Ulundi (No pick o eed along R34 to Ndundulu (drop or ngeni 'A' Rank and return along the	
12.7	ROUTE 8 FROM NO	DNGOMA TO MFOLOZI		
	only), turn ( drop only proceed to Proceed a R66 to Mf	n left to L428 to Ezimpisini Ard y), turn right into D1819 to Ky o Kwa-Gomondo Area, turn lo along R66 to Esigangeni Area emfeni Area, turn left into P7	wa-Minya Area, into R618, turn right eft along D1818 and proceed to Kwa a and turn right into D1821 to Phang	6, proceeding along R66 to Denge Area to Nongoma town 2 into R66 and aMpunza Area and return to R66. gode and return to R66. Proceed along nd return to R66. Proceed along R66 to
12.8	ROUTE 9 FROM NO	DNGOMA TO MAPHOPHOM	A	
	Maphopho right into I turn left in Area, into	oma. Turn left into D1855 to l D1853 to Sheleza and pass M to D1903 to Dabhazi Areaan	Mpumalanga Area and return back ir direturn back in direturn back into D1810. Proceed	naleni Areas turn left into D1810 to D1810. Proceed along D1810 and turn nto D1810. Proceed along D1810 and along D1810 and pass Hlambanyathi Taxi Rank. Offload, load and return

		<b>transport</b> Department: Transport Province of KwaZulu-Natal		GAZETTE LGKZNG79-2016- MAR REGION: ALL
12.9	ROUTE 1 FROM NO	0. DNGOMA TO BUXEDEN		
	turn right i	roved Taxi Rank in Nongoma, into R618, nto R618. At Odushwini Area turn right ir nto R66 into Nongoma Main Road.		
	From appr and return	RNATIVE ROUTE roved Taxi Rank in Nongoma up to R618 back to R618 and proceed to Esinkonko R618 to Buxeden Taxi Rank. Offload, loa	nko Area, turn left into D2032 to N	Ithwadlana Area and return
12.10	ROUTE 1 FROM NO	1. DNGOMA TO USUTHU		
		roved Taxi Rank in Nongoma turn left into nto D1820 to Usuthu approved Taxi Ran		
12.11	N /A			
12.12	N /A			
12.13	N /A			
12.14	N /A			

		<b>transpor</b> Department: Transport <b>Province of Kw</b>				<b>GA</b> LGKZN MAR REGIO
12.15	<ol> <li>Passeng designat Stops.</li> <li>On the i Ladysmi be picke until read</li> <li>On the r until read</li> <li>On the r until read</li> <li>Son the r</li> <li>The allo to the Back</li> <li>Without on a con Act 22 of on such be suppl</li> <li>At ranks that can the rank, holding a</li> <li>Rank perespect of major tow</li> <li>The allo to the con good fait transpire caused of incorrect result of must be</li> <li>The veh</li> </ol>	ONS/RESTRICTIO gers may be picke ed Taxi Rank or T nbound trip to Dur th, Empangeni, M d up enroute from ching the destinati return trip to Nong ching the Magister ranking on private on of the Landlord bard before issue of having entered in mon route, as co f 2000, the picking route is not permit ied to the Board. s, whether on -stre be accommodated	ed up and/or set axi Stop, which rban, Vosloorus andini and Ulur leaving the ma on rank. oma, no passer rial District of Ne e property is no d, a copy of which operating licence to an agreemen ntemplated by s g up or setting d ted. A copy of set ted or off-street, d in the demarc must hold elsev authority must icipal arrears, in e or portion of a been approved oute will be inva portion thereof aving been approved portion thereof aving been approved portion thereof aving been approved on supplied to t nstance the opp pard for correcti red by motor ve	a shall exclude s, Newcastle, ndi, no passeng igisterial of Nor ngers may be songoma. It permitted with ch must be sup section 88 (2) ( lown of passen such agreemer only the taxis rated area may where at design be produced in n particular a route is subject and allocated lid should it will, or has roved based on he Board or as erating licence on.	gers may igoma set down hout oplied erators B) of gers it must occupy lated ct in a	

# GAZETTE

LGKZNG79-2016-MAR REGION: ALL



## transport

Department: Transport **Province of KwaZulu-Natal** 



**REGION: ALL** 

(A)FROM NONGOMA TO JOHANNESBURG 12.16 FROM NONGOMA TAXI RANK TURN LEFT AT JUNCTION ALONG ROAD R618 PROCEED STRAIGHT ALONG THE MAIN ROAD PASS NGOME BEFORE VRYHIED TURN LEFT INTO ROAD R69 AND CROSS OVER R34 AND REACH T JUNCTION TAK LEFT ON ROAD R33 TO DUNDEE. AT BLOOD RIVER TURN RIGHT TO ROAD R34 PROCEED STRAIGHT ALONG THE MAIN ROAD PASS UTRECHT (NO PICK OR DROP) AND PROCEED TO NEWCASTLE T JUNCTION TURN RIGHT ALONG N11 PROCEED STRAIGHT TO VOLKRUST AS OUR REFRESTMENT POINT (NO PASSENGERS TO BE PICKED UP) AND PROCEED TO THE ROBOTS TURN LEFT ALONG ROAD R23 TO HEILDELBERG PROCEED STRAIGHT ALONG THE MAIN ROAD PAST BELFOUR (DROP CAN BE MADE AT BELFOUR NO PICK UPS) AND PROCEED BEFORE REACHING HEILDELBERG CROSS OVER N3 SUBWAY AND TURN RIGHT ENTERING N3 HIGHWAY TO JOHANNESBURG PROCEED STRAIGHT ALONG THE MAIN ROAD PASS BOKSBURG REACHING VOSLOORUS (NO PICK OR DROP IS MADE) AND EXIT LEFT ROAD M2 TO THE CITY, WHEN IN TOWN LEFT FROM M2 AND TAKE RISSIK STREET AND TURN RIGHT AT THE ROBOTS TURN RIGHT ALONG WANDERERS STREET AND TURN LEFT TURN LEFT TO THE TAXI CITY AS OUR DESTINATION, LOAD WILL BE TAKEN AND RETURN ALONG THE SAME ROUTE , NO DROP WILL BE MADE UNTIL REACHING NONGOMA MAGISTERIAL DISTRICT. (A)FROM NONGOMA TO VOSLOORUS 12.17 FROM NONGOMA TAXI RANK TURN LEFT AT JUNCTION ALONG ROAD R618 PROCEED STRAIGHT ALONG THE MAIN ROAD PASS NGOME BEFORE VRYHEID TURN LEFT TO ROAD R69 AND CROSS OVER R34 REACHING T JUNCTION TAKE LEFT ALONG ROAD R33 TO DUNDEE AT BLOOD RIVER TURN RIGHT TO ROAD R34 PROCEED STRAIGHT ALONG THE MAIN ROAD PASS UTRECHT (NO PICK UP OR DROP) AND PROCEED TO NEWCASTLE T JUNCTION TURN RIGHT ALONG N11 PROCEED STRAIGHT TO VOLKRUST AS OUR REFREHMENT POINT (NO PASSENGERS WILL BE PICKED UP) AND PROCEED TO ROBOTS TURN LEFT ALONG ROAD R23 TO HEIDELBURG PROCEED STRAIGHT TO BELFOUR (DROP CAN BE MADE AT BELFOUR, NO PICK UPS) ON PROCEEDING JUST BEFORE HEIDELBURG CROSS

OVER N3 SUBWAY, DROP CAN BE MADE AT HEILDELBURG IF NO PASSENGERS TO BE DROPPED TURN RIGHT AND ENTER N3 HIGHWAY TO JOHANNESBURG. AT BOKSBURG VOLKRUST TURN LEFT ALONG BARRY MARIAN STREET CROSS OVER TO ROBOTS TO THE APPROVED TAXI RANK AND RETURN WITH A LOAD ALONG THE SAME ROUTE (NO PICK UPS TO BE MADE ON THE WAY BACK)

		<b>transport</b> Department: Transport Province of KwaZulu-Natal		GAZETTE LGKZNG80-2016- MAR REGION: ALL
4)	Application	Number: ADD0012606	2)	
1)	••	Number: APP0013606	2) 4)	Gazette Number: LGKZNG80-2016-MAR
3)	ID NO. 7005	M GOVENDER 235252089 I: UMKOMAAS TAXI ASSOCIATION	4)	Applicant Address: 32 PROTEA DRIVE ROSENEATH UMKOMAAS 4170
5)	Existing Lic ID NO. 6209	ence Holder: P NAIDOO 025135089	6)	Existing Licence Holder Address: 44 LOTUS ROAD UMKOMAAS UMKOMAAS KWA-ZULU NATAL 4170
7)	Type of app	lication: NORMAL TRANSFER	8)	Operating Licence Number: LKNKZN0143441
9)	Vehicle Typ	e: NOT AVAILABLE	10)	1 x 12 (SEATED) + 0 (STANDING)
11) 12.1	Region: NIN	IGIZMU 1 AAS TO UMZINTO		
	Reynolds Drop off a Drop off a Turn arou Avenue, Drop off a and load	at Renishaw Station on R102 turn left onto Sco und and rejoin R102 drop off at GJ Crookes Ho turn left onto R612. Drop off at Railway Station at Umzinto taxi Rank turn around and rejoin R6	onto R Park 2 ttburgh spital c - Park 12 the	Ronald Norris Drive. Turn left onto R102 2st Drop off and pick up point on R102 is Crocworld h-Airth Road, drop off at taxi rank on Airth Road.
12.2	UMKOM	AAS TO AMAHLONGWA		
	McLean S off and p at Rosen pick up a Amahlon off and p Stop. Dro Store, tur	Street. Drop off and pick up opposite Fontana f ick up at Ashfield Shopping Centre. Drop off an eath Heights. Turn right at at Roseneath T_juci t Allys Garage on Calendula Avenue. Turn arou gwa, drop off and pick up at Umkomaas Secon ick up at Guwayethu's Stop. Drop off and pick up op off and pick up at Nobantu, drop off and pick	actory, id pick tion,dro und an idary S up at W c up at I	n of Paterson and Barrow Street proceed West on v, drop off and pick up at Naidooville Township, drop k up at Highway Panelbeaters, drop off and pick up rop off and pick up at Gardenia Street. Drop off and nd proceed South on Old Main Road to School. Drop off and pick up at Arena factory, drop Willow Glen Store, drop pff and pick up at Culu's Mtombeni. Drop off and pick up at Rank at Sibiya's seneath and Craigieburn picking and dropping at al
12.3	UMKOM	AAS TO HULL VALLEY		
	McLean Municipa at Midnig onto Sale	Street. Turn right on Calendula Avenue, Drop o I Offices. Drop off and pick up at Allys Garage, ht Café.Turn around and proceed to Santa Ros	off and drop o sa Tow ersectio	Patterson and Barrow Street and drive West on l pick up at Moodley Spar, drop off and pick up at off and pick up at New Haven, drop off and pick up wnship, turn right onto Newtania Road. Turn right tion of Iboza and Nettle Road, return to Umkomaas d journey.

		<b>transport</b> Department: Transport Province of KwaZulu-Natal		GAZETTE LGKZNG80-2016- MAR REGION: ALL
1)	Application N	lumber: APP0046688	2)	Gazette Number: LGKZNG80-2016-MAR
3)	Applicant: T ID NO. 61031 Association: ASSOCIATIO	00741087 CATO-CREST TAXI OWNERS	4)	Applicant Address: 73 COPPERFIELD CLOSE NEWLANDS WEST 4037
5)	Existing Lice ID NO. 62122	nce Holder: B A MNGADI 95853084	6)	Existing Licence Holder Address: 519 ALEXANDER ROAD BIZLEY PIETERMARITZBURG KWA-ZULU NATAL 3201
7)	Type of appli OPERATING	cation: DECEASED TRANSFER AND NEW LICENCE	8)	Operating Licence Number: LKNKZN0131334
9)	Vehicle Type	: NOT AVAILABLE	10)	1 x 15 (SEATED) + 0 (STANDING)
11)	Region: DUR	BAN CENTRAL		
12.1	CATO CR INBOUND From appr Manor,into Dutch Roa into Warwi OUTBOUN From warv Canongate into Bidsto	<ul> <li>Owen Avenue,into Bidstone Road,right into J id,right into Market Road,right into Leopold Sti ck Avenue / Old Dutch Road Taxi Rank and m ND (RETURN)</li> <li>vick Avenue / Old Dutch Road Taxi Rank right e Road,into the Western Freeway (N3) into Be</li> </ul>	Jan Sm reet,rig eturn a t into A erea Ro Road,r	lice Street right into Market Road,right into bad South,left into Jan Smuts Highway (M13) left ight into Molver Road,left into Crompton Road,left

		<b>transport</b> Department: Transport Province of KwaZulu-Natal		GAZETTE LGKZNG80-2016- MAR REGION: ALL
1)	Application N	lumber: APP0046689	2)	Gazette Number: LGKZNG80-2016-MAR
3)	Applicant: T ID NO. 61031 Association: ASSOCIATIO	00741087 CATO-CREST TAXI OWNERS	4)	Applicant Address: 106 SHANNO N DRIVE RESERVOIR 4091
5)	Existing Lice ID NO. 62122	nce Holder: B A MMNGADI 95853084	6)	Existing Licence Holder Address: 519 ALEXANDER ROAD BIZLEY PIETERMARITZBURG KWA-ZULU NATAL 3201
7)	Type of appli OPERATING	cation: DECEASED TRANSFER AND NEW LICENCE	8)	Operating Licence Number: LKNKZN0131335
9)	Vehicle Type	: MINIBUS	10)	1 x 15 (SEATED) + 0 (STANDING)
11)	Region: DUR	BAN CENTRAL		
12.1	CATO CRI INBOUND From appr Manor,into Dutch Roa into Warwi OUTBOUN From warw Canongate into Bidsto	Owen Avenue,into Bidstone Road,right into J d,right into Market Road,right into Leopold Str ck Avenue / Old Dutch Road Taxi Rank and re ND (RETURN) vick Avenue / Old Dutch Road Taxi Rank right Road,into the Western Freeway (N3) into Be	into A rea Ro rea Ro Road,r	lice Street right into Market Road,right into ad South,left into Jan Smuts Highway (M13) left ight into Molver Road,left into Crompton Road,left

		<b>transport</b> Department: Transport Province of KwaZulu-Natal		GAZETTE LGKZNG80-2016- MAR REGION: ALL
1)	Application N	Number: APP0046690	2)	Gazette Number: LGKZNG80-2016-MAR
3)	Applicant: T ID NO. 61031 Association: ASSOCIATIO	00741087 CATO-CREST TAXI OWNERS	4)	Applicant Address: 106 SHANNON DRIVE RESERVORHILLS 4091
5)	Existing Lice ID NO. 62122	nce Holder: B A MNGADI 95853084	6)	Existing Licence Holder Address: 519 ALEXANDER ROAD BIZLEY PIETERMARITZBURG KWA-ZULU NATAL 3201
7)	Type of appli OPERATING	cation: DECEASED TRANSFER AND NEW LICENCE	8)	Operating Licence Number: LKNKZN0131336
9)	Vehicle Type	: NOT AVAILABLE	10)	1 x 15 (SEATED) + 0 (STANDING)
11)	Region: DUR	BAN CENTRAL		
12.1	CATO CRI INBOUND From appr Manor,into Dutch Roa into Warwi OUTBOUN From warw Canongate into Bidsto	Owen Avenue,into Bidstone Road,right into J id,right into Market Road,right into Leopold Str ck Avenue / Old Dutch Road Taxi Rank and re ND (RETURN) vick Avenue / Old Dutch Road Taxi Rank right e Road,into the Western Freeway (N3) into Be	ian Sm reet,rig eturn a into A rea Ro Road,r	lice Street right into Market Road,right into bad South,left into Jan Smuts Highway (M13) left ight into Molver Road,left into Crompton Road,left

		<b>transport</b> Department: Transport Province of KwaZulu-Natal		GAZETTE LGKZNG80-2016- MAR REGION: ALL
1)	Application N	Jumber: APP0046725	2)	Gazette Number: LGKZNG80-2016-MAR
3)	Applicant: C <sup>V</sup> ID NO. 65072	V THWALA 85703086 OSIZWENI UTRECHT B.TAXI	4)	Applicant Address: PO BOX 7785 NEWCASTLE KWA-ZULU NATAL 2940
5)	Existing Lice ID NO. NOT A	nce Holder: NOT APPLICABLE APPLICABLE	6)	Existing Licence Holder Address: NOT APPLICABLE
7)	Type of appli CAPACITY A	cation: INCREASE IN CARRYING ND COV	8)	Operating Licence Number: LKNKZN015144
9)	Vehicle Type	: MIDIBUS	10)	1 x 22 (SEATED) + 0 (STANDING)
11)	Region: AMA	JUBA		
12.1	CHARTER KWAZULU Applies on	R SERVICE: FROM OSIZWENI/NEWCAS J-NATAL ONLY. Iy to permits with an indefinite status.	STLE TAXI	RANK TO POINTS WITHIN THE PROVINCE OF
12.2	From New	castle Taxi Rank, left Kirkland, right Allen 8618 to Nongoma Taxi Rank and return.	Street, left	N11, right MR483, right R34 left R33 onto R69
12.3	From New	castle Taxi Rank, left Kirkland Street, righ pangeni and return.	nt Allen Stre	eet, left N11, right MR483, right R34, to the Taxi
12.4	From New	castle Taxi Rank left Kirkland right Allen s xi Rank and return.	Street left N	11 right MR483 right R34 onto Nkande Road to
12.5	From New	castle Taxi Rank, left Kirkland right Allen ersburg and return	left N11 lef	t MR483 right R34 left R33 right Dumbe Taxi Rank
12.6	From New	castle Taxi Rank, left into Kirkland right A and return.	Ilen Street	left MR483 right R34 left R33 left to R33 Vryheid
12.7	From New	castle Taxi Rank, left Kirkland, right Aller t to Umgeni Road Durban Taxi Rank and	Street, righ return.	nt N11, left N3, left into Alice Street left into Albert
12.8	From New	castle Taxi Rank, left Kirkland, right Aller tzburg Taxi Rank and return.	Street, righ	nt N11, left into N3 right into Church Street to
12.9		castle Taxi Rank, left Kirkland right Allen	Street right	N11 left R621 left R68 to Dundee Taxi Rank and
12.1	From Utre	cht Taxi Rank into R34, into MR483, into i Rank in Newcastle.	N11, into A	llen Street,right into Voortrekker Street to Terminas
12.1		weni Taxi Rank, right into MR483, left R3	4, right to L	Itrecht Taxi Rank and return
12.1	From Men Hardwick		Ilen Street,	, turn right into Albert Wessels Street, right into left into Kirkland Street, right into Voortrekker urn
12.1		weni Top Rank P209 Road to Kwa-Mdak	ane Taxi R	ank and return
12.1		weni Township all units to Madadeni Tow	nship all Se	ections and return

		<b>transport</b> Department: Transport Province of KwaZulu-Natal			GAZETTE LGKZNG80-2016- MAR REGION: ALL
1)	Application N	Number: APP0046727	2)	Gazette Number: LG	KZNG80-2016-MAR
3)	Applicant: T ID NO. 61031 Association:		4)	Applicant Address: 73 COPPERFIELD CF MARBLE 4310	RES
5)	Existing Lice ID NO. 62122	ence Holder: B A MNGADI 95853084	6)	Existing Licence Hol 519 ALEXANDER RC BIZLEY PIETERMARITZBURC KWA-ZULU NATAL 3201	DAD
7)	Type of appli	cation: DECEASED TRANSFER	8)	<b>Operating Licence N</b>	umber: LKNKZN018811
9)	Vehicle Type	: NOT AVAILABLE	10)	1 x 15 (SEATED) + 0	(STANDING)
11)	Region: GRE	ATER NORTH			
12.1	CHARTER FROM INA	R SERVICE ANDA TO POINT WITHIN PROVINCE OF KZ GERS AN ROUTE	N ONL	Y NO PICKING UP OR	SETTING DOWN OF
12.2	FROM EM ALONG M RETURN (M25),ALC ROAD, AL	I THWELENYE TO DURBAN ITSHEBHENI TAXI RANK ON MR25/MR93, A 27, PASSING HLOLOHOLO AND PROCEED TO M27, ALONG M27, LEFT INTO MR93, AL DNG M25, RIGHT INTO THE N2,LEFT INTO I ONG INANDA ROAD, INTO SEA COW LAKE ROAD AND CONTINUE AS PER(1.4)OR (1.5	) alon .ong i Inand E roai	IG ALONG ROAD TO N /IR93, INTO MR936, IN A ROAD(M21) OFF-RA D, RIGHT INTO NORTH	IYONI THWELENYE, AND TO KwaMASHU HIGHWAY MP, LEFT INTO INANDA
12.3	NGOQOK. FROM TH CIRCLE, 1 HIGHWAY RAMP, LE SOLDIER'	EBHENI TO DURBAN VIA NGOQOKAZI: AZI TO DURBAN E STARTING POINT AT EMTSHEBHENI TA: FURNING RIGHT INTO M27, ALONG M27, LI (M25), TURN RIGHT INTO N2, ALONG THE FT INTO M21, INTO SEA COW LAKE ROAD S WAY AND PROCEED TO SOLDIER'S WA' TO WARWICK AVENUE, INTO CENTENARY	EFT IN N2, T RIGH Y TAX	TO MR93/M25, ALONG JRN LEFT INTO THE M IT INTO NORTH COAS RANK), OR (RIGHT IN	6 M25, INTO KwaMASHU 121 (INANDA ROAD)OFF- T ROAD, -(INTO TO LEOPOLD STREET,

		<b>transport</b> Department: Transport Province of KwaZulu-Natal		GAZETTE LGKZNG80-2016- MAR REGION: ALL
12.4	CONGO T FROM TH CIRCLE, PROCEE TURN LE (R12), INT (RIGHT IN	TURNING RIGHT INTO M27, A D TO CONGO AND RETURN A FT INTO MR93, ALONG MR93 TO UMGENI ROAD,-(INTO SO	THEBHENI TAXI RANK ON M25/MR93, AL ALONG M27, TURNING RIGHT INTO UN-M ALONG THE SAME ROUTE TURNING LEI 3, INTO KwaMASHU HIGHWAY (M25), INT LDIER'S WAY AND PROCEED TO SOLDI HT INTO WARWICK AVENUE, INTO CENT	LONG MR93 AROUND THE NAMED ROAD AND FT INTO M27, ALONG M27, O NORTH COAST ROAD ER'S WAY TAXI RANK), OR
	INTO BAY SOLDIER SOLDIER OR	ROAD,-(LEFT INTO ARGYLE I 7 TERRACE, RIGHT INTO STA 'S WAY, RIGHT INTO QUEEN 'S WAY TAXI RANK).	ROAD, RIGHT INTO BRICKHILL ROAD, IN ANGER STREET, LEFT INTO ORDNANCE STREET, RIGHT INTO FIELD STREET AI	ROAD, LEFT INTO ND PROCEED TO
	RIGHT IN RANK. OR SOLDIER INTO WA OR RIGHT IN	TO WARWICK AVENUE, INTO 'S WAY, RIGHT INTO PINE ST RWICK AVENUE, INTO CENT TO LEOPOLD STREET, RIGH	STREET, INTO RUSSEL STREET, LEFT I CENTENARY ROAD AND PROCEED TO REET, INTO RUSSEL STREET, LEFT IN ENARY ROAD AND PROCEED TO CENT T INTO WARWICK AVENUE, RIGHT INTO TO SOLDIER'S WAY TAXI RANK.	D CENTENARY ROAD TAXI TO LEOPOLD SREET, RIGHT ENARY ROAD TAXI RANK.
12.5	FROM TH CIRCLE, I (D138), A (ETHEME NEWLAN RETURN (M25), AL ROAD), A NORTH C	IE STARTING POINT AT EMS PROCEED STRAIGHT PASSIN LONG NEWLANDS EXPRESS ENI)STORE TO EMEPHENI A DS EXPRESS WAY, PROCEE ALONG NEWLANDS EXPRES ONG M25, RIGHT INTO N2, A LONG M21, INTO SEA COW L COAST ROAD OR PROCEED A	MACHOBENI(INANDA)/GWALA'S HOUSE THABHENI TAXI RANK ON M25/MR93, AI NG INANDA POLICE STATION, ALONG N WAY, TURNING LEFT INTO DALMENY F ND RETURN ALONG DALMENNY ROAD, D ALONG NEWLANDS EXPRESS WAY T SS WAY, INTO MR93, ALONG MR93, INTO LONG N2,LEFT INTO M25 OFF-RAMP,-(L AKE ROAD, RIGHT INTO NORTH COAS ALONG THE OFF-RAMP, TURN LEFT INT NI ROAD, AND CONTINUE AS PER (1.4) (	LONG MR93, AROUND THE EWLANDS EXPRESS WAY ROAD, CONTINUE PASSING , TURNING LEFT INTO O GWALA'S HOUSE AND O KWAMASHU HIGHWAY LEFT INTO M21 (INANDA T ROAD, RIGHT INTO O M19(UMGENI ROAD)-INTO
12.6	FROM TH INTO NEV CONTINU ALONG T TURN LE CONTINU	VLANDA EXPRESS WAY (P13 IE ALONG THE ROADP138, T HE ROAD TURNING RIGHT IN FT NEAR THE OLD POST OFI IE PSAAING VUSUKUKHANY/ D UNTIL THE T-JUNCTION W	IENI ON M25/MR93, ALONG MR93 PASSI 38), ALONG P138, TURING RIGHT AFTER URNING RIGHT AFTER PASSING EMAST NTO OLD MACHOBENI ROAD, ALONG OI FICE BUILDING AND CONTINUE PASSIN A PRIMARY SCHOOL. AT THE T-JUNCTIO ITH M27 AND PROCEED TO EMTSHEBH	R PASSING EMASTEBHENI, TEBHISINI, CONTINUE LD MACHOBENI ROAD, IG ZIMELENI STORE, ON WITH M27 AND
12.7	FROM TH CIRCLE, TURNING NAMIBIA, NEWLAN KWAMAS CONTINU	IE STARTING POINT AT EMT PROCEED STRAIGHT PASSIN INTO F16 TREE ROAD, ALOI CONTINUE ALONG AN UN-N DS EXPRESS WAY, ALONG N HU HIGHWAY (M25), ALONG IE ALONG THE OFF-RAMP TO	AMIBIA (INANDA): NAMIBIA TO DURBAN SHEBHENI TAXI RANK ON M25/MR93, AL NG INANDA POLICE STATION, ALONG N NG F16 TREE ROAD, TURNING LEFT INT IAMED ROAD, TURN RIGHT INTO F16 TR IEWLANDS EXPRESS WAY, INTO MR93, M25, TURN RIGHT INTO N2, ALONG N2, O THE INTERSECTION WITH M19 (UMGE IMGENI ROAD AND CONTINUE AS PER (	LONG MR93 AROUND THE EWLANDS EXPRESS WAY, TO AN UN-NAMED ROAD TO REE ROAD, RIGHT INTO ALONG MR93, INTO LEFT INTO M21 OFF-RAMP, ENI ROAD), LEFT INTO M19,

		<b>transport</b> Department: Transport Province of KwaZulu-Nata	1	GAZETTE LGKZNG80-2016- MAR REGION: ALL
12.8	FROM EM NEWLANI LEFT INT NAMIBIA PASSING UNTIL TH	ITSHEBHENI TAXI RANK O DS EXPRESS WAY (P138), D BHEKUZULU DRIVE, ALC AND RETURN TURNING TO THE FIRST LEFT, TURNING E T-JUNCTION WITH BHEK	BHINI/NONHLANHLA'S PLACE N M25/MR93, ALONG THE M25, PASS PASSING INANDA POLICE STATION- DNG BHEKUZULU DRIVE, TURN LEFT D BHEKUZULU DRIVE OR TURNING L G LEFT JUST BEFORE ETHEMBENI B CUZULU DRIVE, TURN LEFT INTO BHE IN EMTSHEBHENI ON M25/MR93.	(INTO EMASTEBHISINI OR TURN TINTO A ROAD LEADING TO EFT INTO ITHENDE DRIVE BUTCHERY, ALONG THIS ROAD
12.9	FROM EN	SIM STORE), PROCEED A HE NARROW ROAD AND R	'IA MSHAYAZAFE N M25/MR93, ALONG M25, TURN RIC LONG THAT ROAD, TURNING RIGHT ETURN TURNING RIGHT INTO M25 A	BEFORE DEPORT, PROCEED
12.10	FROM EN MEMEOR PUTCO D PASSING	IAL/KwaMAWULA, TURN LE EPORT, ALONG THIS ROA KwaSAWOTI, AT THE T-JU	UND/SAWOTI N M25/MR93, ALONG M25, PASSING EFT INTO A ROAD OPPOSITE THE RC D TURNING LEFT JUST AFTER THE S NCTION TURN RIGHT PROCEEDING RIGHT PASSING THE SPORTS GROU	DAD LEADING TO THE OLD SPORTS GROUND, CONTINEU UNTIL THE T-JUNCTION WHICH

		transport			GAZETTE
2		Transport			.GKZNG80-2016- //AR
	And State	Province of KwaZulu-Natal		F	REGION: ALL
1)	Application I	Number: APP0046756	2)	Gazette Number: LGK2	ZNG80-2016-MAR
3)	Applicant: T ID NO. 61031 Association:		4)	Applicant Address: 73 COPPERFIELD CRE NEWLANDS WEST 4037	ES
5)	Existing Lice ID NO. 62122	ence Holder: B A MNGADI 95853084	6)	Existing Licence Hold 519 ALEXANDER ROA BIZLEY PIETERMARITZBURG KWA-ZULU NATAL 3201	
7)	Type of appl	ication: DECEASED TRANSFER	8)	Operating Licence Nu	mber: LKNKZN0145124
9)	Vehicle Type	: NOT AVAILABLE	10)	1 x 15 (SEATED) + 0 (S	TANDING)
11)	Region: GRE	ATER NORTH			
12.1	FROM TH CIRCLE, I (D138), AI (ETHEMB NEWLANI RETURN (M25), AL ROAD), A NORTH C UMGENI 1.1EKUKI FROM EN CIRCLE, I RETURN ALONG M LEFT INT UMGENI ROUTE.	HEBHENI TO DURBAN VIA EMACHOBENI(I E STARTING POINT AT EMSTHABHENI TA PROCEED STRAIGHT PASSING INANDA PO LONG NEWLANDS EXPRESS WAY, TURNIN ENI)STORE TO EMEPHENI AND RETURN A DS EXPRESS WAY, PROCEED ALONG NEW ALONG NEWLANDS EXPRESS WAY, INTO ONG M25, RIGHT INTO N2, ALONG N2,LEF LONG M21, INTO SEA COW LAKE ROAD, R OAST ROAD OR PROCEED ALONG THE O ROAD (R102), ALONG UMGENI ROAD, AND HENI TO DURBAN VIA EKUKHANYENI IANYENI TO DURBAN ITSHEBHENI TAXI RANK(DESPATCHING P PROCEED AND TURNING RIGHT INTO M23, A LONG M27, TURNING LEFT INTO MR93, A L25, RIGHT INTO N2, ALONG THE N2, TURN O INANDA ROAD, INTO SEA COW LAKE RO ROAD AND CONTINUE AS PER(1.4)OR(1.5)	XI RAN DLICE : NG LEF ALONG WLAND MR93, T INTO RIGHT I FF-RAI OCONT OINT)C 7, ALON ALONG NING LI DAD, R	IK ON M25/MR93, ALON STATION, ALONG NEWL T INTO DALMENY ROAD, TUI DALMENNY ROAD, TUI S EXPRESS WAY TO G ALONG MR93, INTO KW M25 OFF-RAMP,-(LEFT NTO NORTH COAST RC MP, TURN LEFT INTO M INUE AS PER (1.4) OR ( DNM25/MR93, ALONG M IG M27 AND PROCEED MR93, INTO KWAMASH EFT AT THE OFF-RAMP IGHT INTO NORTH COA	ANDS EXPRESS WAY D, CONTINUE PASSING RNING LEFT INTO WALA'S HOUSE AND VAMASHU HIGHWAY INTO M21 (INANDA DAD, RIGHT INTO 19(UMGENI ROAD)-INTO 1.5) R93, AROUND THA INTO EKUKHANYENI, U HIGHWAY(M25), TO M21(INANDA ROAD), .ST ROAD, INTO
12.3	FROM EM TURNING INTO MRS LEFT INT SEA COW (1.4)OR(1	WE(SS)INANDA TO DURBAN ITSHEBHENI TAXI RANK ON MR25/MR93, A RIGHT INTO M27, AND PROCEED TO AMA 93, ALONG MR93, INTO KwaMASHU HIGHW O INANDA ROAD(M21)OFF-RAMP, LEFT IN / LAKE ROAD, RIGHT INTO NORTH COAST .5)BELOW.	ATIKWE VAY(M2 T INTO	E(SS), AND RETURN AL( 25), ALONG M25, RIGHT INANDA ROAD, ALONG	ONG M27, TURN LEFT INTO N2, ALONG N2, G INANDA ROAD, INTO
12.4	NGOQOK FROM TH CIRCLE, HIGHWAY RAMP, LE SOLDIER	EBHENI TO DURBAN VIA NGOQOKAZI: AZI TO DURBAN E STARTING POINT AT EMTSHEBHENI TA FURNING RIGHT INTO M27, ALONG M27, LI ((M25), TURN RIGHT INTO N2, ALONG THE FT INTO M21, INTO SEA COW LAKE ROAD S WAY AND PROCEED TO SOLDIER'S WA TO WARWICK AVENUE, INTO CENTENARY	eft in 2 N2, tu ), righ 14 Taxi	TO MR93/M25, ALONG M JRN LEFT INTO THE M2 T INTO NORTH COAST RANK), OR (RIGHT INT	M25, INTO KwaMASHU 11 (INANDA ROAD)OFF- ROAD, -(INTO 0 LEOPOLD STREET,

		transport Department: Transport Province of KwaZulu-Nata	1	GAZETTE LGKZNG80-2016- MAR
	C.		1	REGION: ALL
12.5	CONGO T FROM TH CIRCLE, 1 PROCEEL TURN LEF (R12), INT (RIGHT IN	TURNING RIGHT INTO M27, O TO CONGO AND RETURN FT INTO MR93, ALONG MR9 O UMGENI ROAD,-(INTO SI	STHEBHENI TAXI RANK ON M25/MR93, A ALONG M27, TURNING RIGHT INTO UN- I ALONG THE SAME ROUTE TURNING LE 93, INTO KwaMASHU HIGHWAY (M25), IN OLDIER'S WAY AND PROCEED TO SOLD GHT INTO WARWICK AVENUE, INTO CEN	NAMED ROAD AND FT INTO M27, ALONG M27, TO NORTH COAST ROAD IER'S WAY TAXI RANK), OR
	ALTERNA	TIVELY		
	INTO BAY SOLDIER'	TERRÀCE, RIGHT INTO ST	E ROAD, RIGHT INTO BRICKHILL ROAD, I FANGER STREET, LEFT INTO ORDNANCI N STREET, RIGHT INTO FIELD STREET A	E ROAD, LEFT INTO
	SOLDIER' RIGHT IN RANK. OR	TO WARWICK AVENUE, INT	N STREET, INTO RUSSEL STREET, LEFT TO CENTENARY ROAD AND PROCEED TO	O CENTENARY ROAD TAXI
	INTO WAF OR	RWICK AVENUE, INTO CEN	STREET, INTO RUSSEL STREET, LEFT IN TENARY ROAD AND PROCEED TO CENT	ENARY ROAD TAXI RANK.
			HT INTO WARWICK AVENUE, RIGHT INT D TO SOLDIER'S WAY TAXI RANK.	O ALICE STREET, RIGHT
12.6	INTO NEV CONTINU ALONG TI TURN LEF CONTINU	E TAXI RANK AT EMSTHEB VLANDA EXPRESS WAY (P E ALONG THE ROADP138, HE ROAD TURNING RIGHT T NEAR THE OLD POST O E PSAAING VUSUKUKHAN O UNTIL THE T-JUNCTION V	CHENI ON M25/MR93, ALONG MR93 PASS 138), ALONG P138, TURING RIGHT AFTEI TURNING RIGHT AFTER PASSING EMAS INTO OLD MACHOBENI ROAD, ALONG C FFICE BUILDING AND CONTINUE PASSIN YA PRIMARY SCHOOL. AT THE T-JUNCTIN WITH M27 AND PROCEED TO EMTSHEBH	R PASSING EMASTEBHENI, TEBHISINI, CONTINUE DLD MACHOBENI ROAD, NG ZIMELENI STORE, ION WITH M27 AND
12.7	FROM TH CIRCLE, F TURNING NAMIBIA, NEWLANI KWAMASI CONTINU	E STARTING POINT AT EM PROCEED STRAIGHT PASS INTO F16 TREE ROAD, AL CONTINUE ALONG AN UN- DS EXPRESS WAY, ALONG HU HIGHWAY (M25), ALONG E ALONG THE OFF-RAMP	NAMIBIA (INANDA): NAMIBIA TO DURBAN TSHEBHENI TAXI RANK ON M25/MR93, A SING INANDA POLICE STATION, ALONG N ONG F16 TREE ROAD, TURNING LEFT IN NAMED ROAD, TURN RIGHT INTO F16 TI NEWLANDS EXPRESS WAY, INTO MR93 G M25, TURN RIGHT INTO N2, ALONG N2 FO THE INTERSECTION WITH M19 (UMGE UMGENI ROAD AND CONTINUE AS PER	LONG MR93 AROUND THE NEWLANDS EXPRESS WAY, TO AN UN-NAMED ROAD TO REE ROAD, RIGHT INTO 5, ALONG MR93, INTO 2, LEFT INTO M21 OFF-RAMP, ENI ROAD), LEFT INTO M19,
12.8	FROM EM NEWLANI LEFT INTO NAMIBIA PASSING UNTIL TH	ITSHEBHENI TAXI RANK OI DS EXPRESS WAY (P138), F D BHEKUZULU DRIVE, ALC AND RETURN TURNING TO THE FIRST LEFT, TURNING E T-JUNCTION WITH BHEK	BHINI/NONHLANHLA'S PLACE N M25/MR93, ALONG THE M25, PASSING PASSING INANDA POLICE STATION-(INTO ONG BHEKUZULU DRIVE, TURN LEFT INT BHEKUZULU DRIVE OR TURNING LEFT G LEFT JUST BEFORE ETHEMBENI BUTC UZULU DRIVE, TURN LEFT INTO BHEKUZ IN EMTSHEBHENI ON M25/MR93.	O EMASTEBHISINI OR TURN O A ROAD LEADING TO INTO ITHENDE DRIVE CHERY, ALONG THIS ROAD
12.9	FROM EM ALONG TI INTO THE UMHLANC	HE M25, LEFT INTO THE N2 M41, ALONG THE M41, LE	DCKS N M25/MR93, ALONG MR93, INTO KwaMA 2, ALONG THE N2, LEFT INTO AN OFF-RA FT INTO AN OFF-RAMP TO UMHLANGA I GHTHOUSE ROAD, LEFT INTO TANAGER	MP TO THE M41, RIGHT ROCKS DRIVE, LEFT INTO

		<b>transport</b> Department: Transport <b>Province of KwaZulu-Natal</b>		GAZETTE LGKZNG80-2016- MAR REGION: ALL
12.10	ROUTE 4			
	INTO MR ALONG T CENTEN/ INTO SOI	93, ALONG MR93, INTO KWA HE N2, LEFT INTO THE N3 O ARY ROAD AND PROCEED T	N 1 TO DURBAN : VIA SPHAGHET MASHU HIGHWAY (M25), ALONG N N RAMP, ALONG THE N3, INTO OL D CENTENARY ROAD TAXI RANK) TO SOLDIERS WAY TAXI RANK A	M25 TURN RIGHT INTO THE N2, D DUTCH ROAD – (LEFT INTO ) OR (INTO ALICE STREET, RIGHT
	_			
	WESTE POINT 4.2.FROM AND PI	1 CENTENARY ROAD TAXI R ERN FREEWAY, M3 AND RET ALONG THE SAME ROUTE II 1 SOLDIERS WAY TAXI RANK ROCEED TO THE WESTERN RN TO THE STARTING POINT	URN TO STARTING NREVERSE. INTO PINE STREET FREEWAY(N3)AND	
	DURBAN INTO ME HIGHWA ROAD, I	ANY OF THE ABOVE STARTIN N : VIA NORTH COAST ROAD R93, ALONG THE MR93, INTO AY (M25), ALONG M25, INTO I NTO UMGENI ROAD AND CO ( (1.5) ABOVE.	KWAMASHU NORTH COAST	
12.11	1.10 PUT	CO DEPORT TO DURBAN VIA	MSHAYAZAFE	
	(OLD CAS	SSIM STORE), PROCEED ALC THE NARROW ROAD AND RE	M25/MR93, ALONG M25, TURN RI NG THAT ROAD, TURNING RIGH FURN TURNING RIGHT INTO M25	T BEFORE DEPORT, PROCEED

1		transport		GAZETTE
2		Department:		
4		Transport Province of KwaZulu-Natal		MAR
	Sum Sum			REGION: ALL
1)	Application	Number: APP0046763	2)	Gazette Number: LGKZNG80-2016-MAR
3)	Applicant: T ID NO. 61031 Association:		4)	Applicant Address: 73 COPPERFIELD CRES NEWLANDS WEST 4037
5)	Existing Lice ID NO. 62122	ence Holder: B A MNGADI 295853084	6)	Existing Licence Holder Address: 519 ALEXANDER ROAD BIZLEY PIETERMARITZBURG KWA-ZULU NATAL 3201
7)	Type of appl	ication: DECEASED TRANSFER	8)	Operating Licence Number: LKNKZN016386
9)	Vehicle Type	: NOT AVAILABLE	10)	1 x 15 (SEATED) + 0 (STANDING)
11)	Region: GRE	EATER NORTH		
	CIRCLE, I RETURN ALONG M LEFT INT	PROCEED AND TURNING RIGHT INTO M27 ALONG M27, TURNING LEFT INTO MR93, A	, alón Long IING LI DAD, R	EFT AT THE OFF-RAMP TO M21(INANDA ROAD), IGHT INTO NORTH COAST ROAD, INTO
12.2	FROM EN TURNING INTO MR9 LEFT INT SEA COV	93, ALONG MR93, INTO KwaMASHU HIGHW O INANDA ROAD(M21)OFF-RAMP, LEFT IN	TIKWE AY(M2 F INTO	6 MR93, AROUND THE CIRCLE, PROCEED E(SS), AND RETURN ALONG M27, TURN LEFT 25), ALONG M25, RIGHT INTO N2, ALONG N2, 0 INANDA ROAD, ALONG INANDA ROAD, INTO 0, INTO UMGENI ROAD, AND CONTINUE AS PER
12.3	3 1.3 NYONI THWELENYE TO DURBAN FROM EMTSHEBHENI TAXI RANK ON MR25/MR93, AROUND THE CIRCLE, TURNING RIGHT INTO M27, ALONG M27, PASSING HLOLOHOLO AND PROCEED ALONG ALONG ROAD TO NYONI THWELENYE, AND RETURN TO M27, ALONG M27, LEFT INTO MR93, ALONG MR93, INTO MR936, INTO KwaMASHU HIGHWAY (M25),ALONG M25, RIGHT INTO THE N2,LEFT INTO INANDA ROAD(M21) OFF-RAMP, LEFT INTO INANDA ROAD, ALONG INANDA ROAD, INTO SEA COW LAKE ROAD, RIGHT INTO NORTH COAST ROAD, INTO UMGENI ROAD AND CONTINUE AS PER(1.4)OR (1.5) BELOW.			
12.4				

		<b>transport</b> Department: Transport Province of KwaZulu-Natal		GAZETTE LGKZNG80-2016- MAR REGION: ALL
12.5	CONGO 1 FROM TH CIRCLE, <sup>-</sup> PROCEEI TURN LEI (R12), INT (RIGHT IN	FURNING RIGHT INTO M27, AL D TO CONGO AND RETURN A FT INTO MR93, ALONG MR93, TO UMGENI ROAD,-(INTO SOL	HEBHENI TAXI RANK ON M25/MR93, A ONG M27, TURNING RIGHT INTO UN- LONG THE SAME ROUTE TURNING LE INTO KwaMASHU HIGHWAY (M25), IN <sup>-</sup> DIER'S WAY AND PROCEED TO SOLD T INTO WARWICK AVENUE, INTO CEN	NAMED ROAD AND FT INTO M27, ALONG M27, TO NORTH COAST ROAD IER'S WAY TAXI RANK), OR
	INTO BAY SOLDIER SOLDIER	ROAD,-(LEFT INTO ARGYLE R ′ TERRACE, RIGHT INTO STAI	OAD, RIGHT INTO BRICKHILL ROAD, I NGER STREET, LEFT INTO ORDNANCI STREET, RIGHT INTO FIELD STREET A	E ROAD, LEFT INTO
	RIGHT IN RANK. OR SOLDIER INTO WAI OR RIGHT IN	TO WARWICK AVENUE, INTO 'S WAY, RIGHT INTO PINE STF RWICK AVENUE, INTO CENTE TO LEOPOLD STREET, RIGHT	TREET, INTO RUSSEL STREET, LEFT CENTENARY ROAD AND PROCEED TO REET, INTO RUSSEL STREET, LEFT IN NARY ROAD AND PROCEED TO CENT INTO WARWICK AVENUE, RIGHT INTO TO SOLDIER'S WAY TAXI RANK.	O CENTENARY ROAD TAXI TO LEOPOLD SREET, RIGHT ENARY ROAD TAXI RANK.
12.6	FROM TH CIRCLE, I (D138), AI (ETHEMB NEWLANI RETURN (M25), AL ROAD), A NORTH C	E STARTING POINT AT EMST PROCEED STRAIGHT PASSIN LONG NEWLANDS EXPRESS ENI)STORE TO EMEPHENI AN DS EXPRESS WAY, PROCEED ALONG NEWLANDS EXPRESS ONG M25, RIGHT INTO N2, AL LONG M21, INTO SEA COW L/ OAST ROAD OR PROCEED AN	ACHOBENI (INANDA)/GWALA'S HOUSE HABHENI TAXI RANK ON M25/MR93, A G INANDA POLICE STATION, ALONG N WAY, TURNING LEFT INTO DALMENY ID RETURN ALONG DALMENNY ROAD ALONG NEWLANDS EXPRESS WAY 1 S WAY, INTO MR93, ALONG MR93, INTO ONG N2,LEFT INTO M25 OFF-RAMP,-(I AKE ROAD, RIGHT INTO NORTH COAS LONG THE OFF-RAMP, TURN LEFT INT I ROAD, AND CONTINUE AS PER (1.4)	LONG MR93, AROUND THE NEWLANDS EXPRESS WAY ROAD, CONTINUE PASSING TURNING LEFT INTO TO GWALA'S HOUSE AND O KWAMASHU HIGHWAY LEFT INTO M21 (INANDA T ROAD, RIGHT INTO TO M19(UMGENI ROAD)-INTO
12.7	1.7 NGON FROM TH INTO NEV CONTINU ALONG T TURN LEI CONTINU	IGCWENI IE TAXI RANK AT EMSTHEBHE VLANDA EXPRESS WAY (P138 IE ALONG THE ROADP138, TU HE ROAD TURNING RIGHT IN FT NEAR THE OLD POST OFF IE PSAAING VUSUKUKHANYA D UNTIL THE T-JUNCTION WIT	ENI ON M25/MR93, ALONG MR93 PASS 3), ALONG P138, TURING RIGHT AFTEI IRNING RIGHT AFTER PASSING EMAS TO OLD MACHOBENI ROAD, ALONG C ICE BUILDING AND CONTINUE PASSIN PRIMARY SCHOOL. AT THE T-JUNCTI TH M27 AND PROCEED TO EMTSHEBH	ING THE TRAFFIC CIRCLE R PASSING EMASTEBHENI, TEBHISINI, CONTINUE DLD MACHOBENI ROAD, NG ZIMELENI STORE, ION WITH M27 AND
12.8	FROM TH CIRCLE, I TURNING NAMIBIA, NEWLANI KWAMAS CONTINU	E STARTING POINT AT EMTS PROCEED STRAIGHT PASSIN INTO F16 TREE ROAD, ALON CONTINUE ALONG AN UN-NA DS EXPRESS WAY, ALONG NE HU HIGHWAY (M25), ALONG NE E ALONG THE OFF-RAMP TO	MIBIA (INANDA): NAMIBIA TO DURBAN HEBHENI TAXI RANK ON M25/MR93, A G INANDA POLICE STATION, ALONG N G F16 TREE ROAD, TURNING LEFT IN MED ROAD, TURN RIGHT INTO F16 TI EWLANDS EXPRESS WAY, INTO MR93 M25, TURN RIGHT INTO N2, ALONG N2 THE INTERSECTION WITH M19 (UMGI MGENI ROAD AND CONTINUE AS PER	LONG MR93 AROUND THE NEWLANDS EXPRESS WAY, TO AN UN-NAMED ROAD TO REE ROAD, RIGHT INTO A ALONG MR93, INTO C, LEFT INTO M21 OFF-RAMP, ENI ROAD), LEFT INTO M19,

		transport		CA7ETTE
2		Department:	_	GAZETTE
1	No.	Transport		LGKZNG80-2016- MAR
l'ésenne	ALL SILL	Province of KwaZulu-N	atal	REGION: ALL
12.9	FROM EM NEWLANE LEFT INTO NAMIBIA PASSING UNTIL TH	TSHEBHENI TAXI RANK DS EXPRESS WAY (P138 D BHEKUZULU DRIVE, A AND RETURN TURNING THE FIRST LEFT, TURN E T-JUNCTION WITH BH	B), PASSING INANDA POLICE STA ALONG BHEKUZULU DRIVE, TURN TO BHEKUZULU DRIVE OR TURN ING LEFT JUST BEFORE ETHEME	ENI BUTCHERY, ALONG THIS ROAD O BHEKUZULU DRIVE, RIGHT INTO
12.10	2. EMTSH	EBHENI TO UMHLANGA	ROCKS	
	ALONG THE	HE M25, LEFT INTO THE M41, ALONG THE M41,	LEFT INTO AN OFF-RAMP TO UM	O KwaMASHU HIGHWAY (M25), N OFF-RAMP TO THE M41, RIGHT IHLANGA ROCKS DRIVE, LEFT INTO TANAGER WAY TO AN APPROVED
12.11	ROUTE 2			
	2. EMTSI	HEBHENI TO UMHLANG	A ROCKS	
	Highway ( ramp to th Umhlanga	M25), along the M25, left ie M41, right into the M41 a Rocks Drive, left into Um	on M25/MR93, along MR93, into Kw into the N2, along the N2, left into an , along the M41, left into an off-ramp hlanga Rocks Drive, into Lighthouse approved Taxi Rank in Tanager Way	n off- to
	RETURN I UMHLANC	ROUTE: GA ROCKS TO EMTSHEE	BHENI	
	Lighthouse left into the	e Road, into Umhlanga Ro e N2, along the N2, left int		b the on-ramp to the M41, along the M41, ay (M25), right into KwaMashu Highway,
		Rocks Drive, right into Bla	ackburn Road, right into North Coast eed to Emtshebheni Taxi Rank on M	t Road, into KwaMashu Highway (M25), 25/MR93.
	dropped of	down of passengers on U ff only on forward leg.		n Road on return leg, passengers to be
12.12	1.10 PUTC	CO DEPORT TO DURBAN	N VIA MSHAYAZAFE	
	(OLD CAS ALONG TH (1.5) ABO	SIM STORE), PROCEED HE NARROW ROAD AND VE.	ALONG THAT ROAD, TURNING R RETURN TURNING RIGHT INTO	RN RIGHT INTO KWAMSHAYAZAFE NGHT BEFORE DEPORT, PROCEED M25 AND PROCEED AS IN (1.4) OR
12.13	1.11 PUTC	CO DEPORT/SPORTS GF	ROUND/SAWOTI	
	MEMEOR PUTCO DI PASSING	IAL/KwaMAWULA, TURN EPORT, ALONG THIS RC KwaSAWOTI, AT THE T-	JUNCTION TURN RIGHT PROCEE	

1)	Application	transport Department: Transport Province of KwaZulu-Natal	2)	GAZETTE LGKZNG80-2016- MAR REGION: ALL Gazette Number: LGKZNG80-2016-MAR
3)	Applicant ID NO. 64	: HJ CRAWFORD 06135096082 on: SYDENHAM TAXI OWNERS ASSOCIATIOI	4)	Applicant Address: 23 MEADOW ROAD SYDENHAM DURBAN KWA-ZULU NATAL 4091
5)		.icence Holder: NOT APPLICABLE DT APPLICABLE	6)	Existing Licence Holder Address: NOT APPLICABLE
7)	Type of a	oplication: NEW OPERATING LICENCE	8)	Operating Licence Number:
9)	Vehicle T	/pe: MINIBUS	10)	1 x 22 (SEATED) + 0 (STANDING)
11)	Region: [	URBAN CENTRAL		
12.	DURBAN TO SYDENHAM AND RETURN.From Approved Taxi Rank 53A on Soldiers Way, along Soldiers Way, right into pine street, right into Russel Street, left into Leopold Street, into Market Road, right into Smith Street, right into Warwick Avenue, left into Connongate Road, into western Freeway (N3), westbound, along N3, left into Brickfield Road off-ramp, into Garth Road, along Garth Road passing Jesus Dome Christian Centre, turning right into Waterfall Road, proceed straight into Randles Road, turning right into Stanley Copley Drive, turning left into Alpine Road, proceed along Alpine into Intersite Avenue, then left into Ilala Road, into Supply Road left into Electron Road, into Royal Palm, right into Intersite Avenue, into Alpine Road proceed along Alpine turning right into Stanley Copley Drive, to the end point on Stanley Copley Drive, near King George Hospital's main gate, From the starting point on Stanley Copley Drive, outside King George Hospital, proceed straight into Rippon Road, turn left into Abrey Road, into Sparks Road, turning right into Randles Road, left along Randles Road into Western Freeway (N3), eastbound, along the N3, into Old Dutch Road into Alice Street, right into Soldiers Way and proceed to the end point on Soldiers Way, Rank 53A. NB: PASSENGERS TO BE PICKED UP AND DROPPED OFF AT THE TAXI STOPS PROVIDED AND AUTHORISED BY THE MUNICIPALITY. RESTRICTED FROM PICKING UP PASSENGERS ALONG THE INNER CIRCLE ROUTE.			
12.	along s into Sr along I JOURI JOURI turning Old Du Rank s into Ne NB: PA AUTHO	Soldiers Way, right into pine Street, right into Rus hith Street, right into Warwick Avenue, left into co V3, left into an off-ramp to Brickfield Road, along VEY: Turn left Stanley Copley Drive and proceed VEY: From Rank outside King George V Hospita right into Randles Road, left into an off-ramp to tch Road into Alice Street, turning right into Sold	ssel Stro onnonga brickfie to rank al along the wes liers Wa ad, turn the Ra ED OFF	k outside King George V Hospital, INBOUND Stanley Copley Drive, turn right into Brickfield), stern Freeway (N3), eastbound, along the N3 into ay and proceed to the end point on Soldiers Way, left into Foxglove Place, left into Muscari Road, left nk outside King George V Hospital and return. F AT THE TAXI STOPS PROVIDED AND
12.	From 1 Leopol into the Road, Road, Road, Alpine Electro right in into Br And pr NB: PA AUTHO	d Street, into Market Road, right into Smith Street Western Freeway (N3), westbound, along N3, nto Alpine Road, left into Foxglove Place, turnin eft into Nerina Road, left into Stanley Copley Dri around the circle into Crocus Road, into Dahlia F road, proceed along Alpine Road into Intersite A n Road, into Royal Palm, right into Intersite Aven to Randles Road, left into an off-ramp to the West	Vay, right left into g aroun ive, left Road, tu Avenue, nue, int stern Fr val Stree ED OFF	

			<b>transport</b> Department: Transport Province of KwaZulu-Natal		GAZETTE LGKZNG80-2016- MAR REGION: ALL
1)	Applic	cation N	Number: APP0046873	2)	Gazette Number: LGKZNG80-2016-MAR
3)	ID NO	. 71031	P KUNENE 00457089 MADADENI TAXI OWNERS ASSOCIATIO	<b>4)</b> DN	Applicant Address: P.O BOX 14879 MADADENI 2951
5)			nce Holder: NOT APPLICABLE APPLICABLE	6)	Existing Licence Holder Address: NOT APPLICABLE
7)	Туре	of appli	ication: NEW OPERATING LICENCE	8)	Operating Licence Number: NOT AVAILABLE
9)	Vehic	le Type	: MINIBUS	10)	1 x 15 (SEATED) + 0 (STANDING)
11)	Regio	n: AMA	JUBA		
12.1	1 ROUTE 1 From KwaHofina Canan Section new settlement housing and the riverside proceed straight on road between Section 3 and Riverside Housing at four way stop proceed straight via Methodist Church via Section 1 Clinic and Taxi Rank,turn right at Section 1 Rank proceed straight turn left at KwaMavuso Corner house proceed straight turnleft at Lutheran Church proceed straight rurn right at Embongolweni Church,via BP Garage via Amajuba District Office Ikhwezi Section and via SAPS Station Madadeni at robot turn right to Ingagane intersection,turn right at the robot crossing Ingagane River via Matukusa New Township at Keyway Motors (Mastukusa) robot proceed straight via Railway Station Karbochem,turn left enter Road N11 and turn right into Allen Street to Newcastle,via Arbor Park Town Houses,proceed on Allen Street enter Newcasle,turn left at Kirkland Street,turn right at Voortrekker Street proceed straight across Terminus Street Taxi Rank return with same route to Madadeni Township.Turn right at Keyway Motors robot into Albert Wesswls Road via Emabhodini (Newcasle Textile Industries and heavy engineering industry),proceed straight Engen Garage via Four way stop proceed straight,turn right at robot via Kardbro Testing Station,turn right enter Hardwick Street,turn left at Kings Hotel into Harding Street proceed straight,turn right at BP Garage and Bradrows Furthers,into Allen Street proceed straight,turn left at Kings Hotel into Harding Street proceed straight,turn right at BP Garage and Bradrows Furthers,into Allen Street proceed straight,turn left at Kings Hotel into Harding Street proceed straight at P Garage and Bradrows Furthers,into Allen Street proceed straight, across Terminus Street proceed straight across Terminus Street enter Newcasle approved Taxi Rank return with same route to Madadeni Township.				beceed straight via Methodist Church via Section 1 ight turn left at KwaMavuso Corner house proceed at Embongolweni Church, via BP Garage via Madadeni at robot turn right to Ingagane Matukusa New Township at Keyway Motors chem, turn left enter Road N11 and turn right into d on Allen Street enter Newcasle, turn left at t across Terminus Street Taxi Rank return with rs robot into Albert Wesswls Road via Emabhodini proceed straight Engen Garage via Four way stop , turn right enter Hardwick Street, turn left at Kings age and Bradrows Furthers, into Allen Street rtrkker Street proceed straight across Terminus
12.2	_	UTE 1			
	Frc Se Taz turn Dis rigt (Ma Alle Kirl	MADADENI TO NEWCASTLE From KwaHofina eCanan Section new settlement housing and the riverside proceed straight on road between Section 3 and Riverside Housing at four way stop proceed straight via Methodist Church via Section 1 Clinic and Taxi Rank, turn right at Section 1 rank proceed straight, turn left at KwaMavuso Corner house proceed straight, turn left at Lutheran Church proceed straight, turn right Embongolweni Church, via BP Garage, via Amajuba District Office Ikhwezi Section and via SAPS Station Madadeni at Robot, turn right to Ingagane intersection, turn right at the robot crossing Ingagane River via Railway Station Matukusa New Township at Keyway Motors (Matukusa) robot proceed straight via Railway Station Karbochem, turn left enter Road N11 and turn right into Allen Street to Newcastle, via Arbor Park Town Houses, proceed on Allen Street enter Newcastle, turn left at Kirkland Street, turn right at Voortrekker Street proceed straight across Terminus Street Taxi Rank. Return with the same route to Madadeni Township.			
	Tui hea rob pro Kirl	avy eng oot via K oceed st kland S	ineering industry. Proceed straight via Eng Cardbro Testing Station, turn right enter Hau traight, turn right at BP Garage and Brad lo	ine Garag dwick Str ws Furnis ceed straig	a Emabhodini (Newcastle Textile Industries and ge. Via Four way stop proceed straight, turn right at reet, turn left at Kings Hotel into Harding Street shers, into Allen Street proceed straight, turn left at ght across Terminus Street enter Newcastle vnship.
12.3	left Dra Ro Loo	at Voo akensbu ad proc dge, Ch	rtrekker Street turn left into Kirkland Street, urg Drive proceed straight, via Monte Vista, eed straight turn right at Drakensburg Drive	turn left i turn left i e, turn left	/NLANDS From Taxi Rank into Terminus Street turn into Allen Street, proceed straight turn right at into Aquamarine Drive, turn right into Amethyst t into Victoria Road proceed straight via Amajuba n Street pick and drop to and from. Return with

	<b>transport</b> Department:         Transport         Province of KwaZulu-Natal	GAZETTE LGKZNG80-2016- MAR REGION: ALL
12.4	ROUTE 23 FROM NEWCASTLE TAXI RANK TO MONDLO From approved Taxi Terminus Street into Voortrekker Street, turn left at Kirkland Street, tur Arbor Park Suburb. Turn left enter N11 Road, Turn right into P483 Ro Utrecht Road intersection enter Road R34 Road. Proceed straight at B Road enter P54 Road to Nquthu, turn left at KwaGrace Shopping Cen Mondlo. Turn left to Mondlo Taxi Rank. Return same route to Newcas	rn right at Allen Street proceed straight, Via ad via Osizweni to Utrecht, turn right at Blood River proceed straight across R33 htre proceed straight on that Road enter
12.5	ROUTE 28 FROM NEWCASTLE TO PONGOLA From Newcastle Taxi Rank proceed straight across Terminus Street to Street (Main Street) proceed straight via Arbor Park Suburb turn left e into R483 via Osizweni to Utrecht turn right at Utrecht road Intersectio Bloodriver Road intersection enter R33 and R34 proceed straight via S before reaching Vryheid proceed on R34 via Bhekzulu Township ente intersection enter r66 road via Magudu, turn left enter N2 Road proceed same route to Newcastle.	nter N11 road, proceed straight turn right on enter R34 road proceed straight turn left at Stilwater BP Garage turn right at cross road or R69 road via Louwsburg turn left at Road
12.6	ROUTE 42 FROM NEWCASTLE TO NORMANDIEN From Newcastle left with Sutherland Street turn right with Scott Street to Lennoxton wit returning using same route.	
12.7	ROUTE 45 FROM NEWCASTLE TO DUNDEEFrom Newcastle appro Street, enter Voortrekker Street turn left to Kirkland Street, turn right e proceed straight turn left to R621 via NDH enter proceed straight via H Landman Street turn left enter Dundee approved Taxi Rank return with	nter Allen Street, proceed turn left to N11 Hutternsprut turn left to Dundee enter
12.8	ROUTE 18 NEWCASTLE TO PITERMARITZBURG From Newcastle approved Ta enter Voortrekker Street, turn left to Kirkland Street, turn right enter Al Helpmekkar Road, turn right to Peters Road through Industrial, turn rig to Church Street, turn left to East Street enter Pietermaritzburg approv to Newcastle.	llen Street, turn left to N11, turn left to ght to Colenso Road, turn right toN3, turn left
12.9	ROUTE 19 NEWCASTLE TO DURBAN From Newcastle approved Taxi rank, pro Voortrekker Street, turn left into Kirkland Street, turn right enter Allen S turn left to Helpmekkar, turn right to Peters Road, turn right to Colenso left to Alice Street, turn left to Albert Road, turn right to Mngeni Road e Umngeni Road and Osborn Road. Return with the same route to New	Street proceed straight, turn right to N11, o Road, turn left to R103, turn left to N3, turn enter approved Durban Taxi Rank corner of
12.10	ROUTE 15 FROM NEWCASTLE TAXI RANK AND FROM MADADENI SECTION in Newcastle proceed straight across Terminus Street, into Voortrekke at Allan Street (Main Street) proceed straight via Arbor Park Suburbs, turn right into P483 proceed straight turn left at Cavern robot to (pick u Cavern robot, turn left at Robot, enter P483 road, via Osizweni to Utre enter R34 road proceed.	er Street, turn left at Kirkland street, turn right turn left enter N11 Road proceed straight, up point) Section 6 return the same road to
12.11	ROUTE 13 IMPONDO/BAHLOKAZI From Newcastle approved Taxi Rank, turn rig Gurtherland Street, turn right at Scotts Street, via Pick n Pay Shopping Hotel, enter Boundary Street at Lenoxton Township, proceed via Calte via Babs Scrap yard, via Ncandu Combined School, turn left at Chems Sale, turn right to Road D502 to Ekuseni Youth Development Centre, At Chempsford Dam, turn right into Road R621 to Bahlokazi High Sch Haigh School via Chemsford Water Works. Return with the same rout Chelmsford Dam. Return with the same route to Newcastle approved	g Centre, proceed straight via Capricorna ex Garage (Petrol), via Richview Civic Hall, sford Road, via Farmers Association Auction enter Chempsford Road, proceed straight. nool. Return with the same Road R621 from the from Gijima School R621, turn right at

		transport	
		Transport	LGKZNG80-2016- MAR
1903	URLINE SILEN	Province of KwaZulu-Natal	REGION: ALL
12.12	From app at Kirkland turn right i Proceed s	4 EWCASTLE TAXI RANK TO NQUTHU roves Taxi Rank in Newcastle proceed straight across d Street, turn right at Allen street proceed straight, via A into P483 Road via Osizweni Road to Utrecht, turn righ straight at Blood river crossroad proceed across R33 R tination, Return same route to Newcastle.	Arbor Park Suburb, turn left enter N11 Road then it at Utrecht Road intersection enter R34 Road.
12.13	proceed s right at Ut enter R33 proceed s Coronatio	6 FROM MADADENI TO SECTION 6 IN NEWCASTLE traight to Cavan Farm robot, turn left road intersection recht Road intersection enter R34 road proceed straigh and R34 to Vryheid proceed straight at cross roads be traight via Bhekuzulu Township enter R69 road Louws n, turn right enter R618 road via Ngome Forest, via Be nter Nongoma Taxi Rank, return same route to Madad	enter P483 road, via Osizweni to Utrecht, turn ht via Nhlazadelo School, turn left at Blood River efore reaching Vryheid on reaching R34 road burg, proceed straight via Driefontein, via enedict Hospital to Nongoma Town proceed

		Cransport Department: Transport Province of KwaZulu-Natal		GAZETTE LGKZNG80-2016- MAR REGION: ALL
1)	Application Nu	mber: APP0046891	2)	Gazette Number: LGKZNG80-2016-MAR
3)	Applicant: TT I ID NO. 5409250 Association: M		4)	Applicant Address: P.O BOX 141896 MADADENI 2951
5)	Existing Licent ID NO. NOT AP	<b>ce Holder:</b> NOT APPLICABLE PLICABLE	6)	Existing Licence Holder Address: NOT APPLICABLE
7)	Type of applica	ation: NEW OPERATING LICENCE	8)	Operating Licence Number: NOT AVAILABLE
9)	Vehicle Type:	MINIBUS	10)	1 x 15 (SEATED) + 0 (STANDING)
11)	Region: AMAJU	JBA		
	Route 8 From R-Section Taxi Rank R826 House right, enter road between R-Section and Section 6, turn left Rasta Pazza Shop, straight, via Zenzele Shopping Complex, via Madadeni Hospital, turn right at intersection, via Cripple Cent and via Circuit Office, via Amajuba Technology Centre, turn left enter Section 2, via Amajuba College, via Magistrates Offices and Madadeni Police Service, turn left at Ingagane intersection robot Road 483, via Matukus new settlement, at Amatukusa robot, turn right into Asiphephe Road, proceed straight enter Albert Wessels Road via Emabhodini Textile and Light Industries. ALTERNATIVE ROUTE From Egesini Section 7 R via Khulakahle Crèche, via Mcebowolwazi Primary School, turn right at Mcebowolwaz Primary School, turn left at L Post Office Box, turn left at House L597, turn right at Mazulu High School, turn left at Zenzele Supermarket, via Madadeni Hospital, turn right at road intersection, via Cripple Centre, via Education Circuit Office, via Amajuba Technology, turn left, enter Section 2 road, via Amajuba College, via Magistrates Office and SAPS Station, proceed straight, via Ikhwezi Station, turn right at Asiphephe Road, enter Albert Wessels Road, via Amabhodini proceed straight, via Protection Services, turn right, enter Allen Street, proceed straight, turn left at Kirkland Street, turn right at Voortrekker Street, proceed across Terminal Street, enter Newcastle Approved Taxi Rank and return with same route to Madadeni Section			
12.2	ROUTE 1			
	From KwaHe Section 3 an Taxi Rank, ti turn left at Lu District Offic right at the r (Matukusa) i Allen Street Kirkland Street the same rou OR Turn right at heavy engin robot via Ka proceed stra Kirkland Street	Id Riverside Housing at four way stop proceed urn right at Section 1 rank proceed straight, turn utheran Church proceed straight, turn right E e Ikhwezi Section and via SAPS Station Mac obot crossing Ingagane River via Railway St robot proceed straight via Railway Station Ka to Newcastle, via Arbor Park Town Houses, set, turn right at Voortrekker Street proceed s ute to Madadeni Township. Keyway Motors robot into Albert Wessels Re eering industry. Proceed straight via Engine rdbro Testing Station, turn right enter Hardwi	ed stra turn le mbon daden ation l arboch proce straigh oad vi Garag ick Str Furnis d straig	em, turn left enter Road N11 and turn right into ed on Allen Street enter Newcastle, turn left at a cross Terminus Street Taxi Rank. Return with a Emabhodini (Newcastle Textile Industries and ge. Via Four way stop proceed straight, turn right at reet, turn left at Kings Hotel into Harding Street shers, into Allen Street proceed straight, turn left at ght across Terminus Street enter Newcastle

1		24			
2			transport Department:		GAZETTE
2			Transport		LGKZNG80-2016- MAR
	ALCISUKU	STATE	Province of KwaZulu-Natal		REGION: ALL
1)	Ар	plication N	Number: APP0046894	2)	Gazette Number: LGKZNG80-2016-MAR
3)	ID	plicant: ES NO. 52122 sociation:		4)	Applicant Address: P O BOX 10211 MADADENI KWA-ZULU NATAL 2951
5)			nce Holder: NOT APPLICABLE APPLICABLE	6)	Existing Licence Holder Address: NOT APPLICABLE
7)	Ту	pe of appli	cation: NEW OPERATING LICENCE	8)	Operating Licence Number: LKNKZN0130380
9)	Ve	hicle Type	: MINIBUS	10)	1 x 15 (SEATED) + 0 (STANDING)
11)	Re	gion: AMA	JUBA		
12.1		ROUTE 10	)		
		JOBSTOV	/N / EMASONDEZA ROUTE		
		Isikhalisez Madadeni, Amhlophe	we S. Primary School, proceed across Theku turn right at Iscor Hostel, via Iscor Hostel (Ing	River, ∣qayi ⊢ ∋ed sti	lostel) proceed straight turn left at eMatsheni raight turn left Shoprite Checkers enter Checkers
		ALTERNA	IVE ROUTE		
		at road inte Taxi Rank the robot t	ersection proceed straight via KwaSibali turn le via Ekhuzani, via Embongolweni, via BP Gara	eft at N age, via	rs Shopping Center, via Section 3 Clinic, turn right Methodist Church proceed straight via Section 1 a Ikhwezi Section, via Madadeni Police Station at re Office parking and load / offload. Return the same
12.2		ROUTE 1	1		
		SIBHASH	A (KILBARCHAN)		
			d turn right at Allen Street.	t, Turr	n right at Voortrekker Street, turn left at Kirkland
	From Newcastle Taxi Rank, turn right at Terminus Street, turn left at Sutherland Street, turn left at Hospital via Provincial Hospital Newcastle Prison turn right into Allen Street, proceed turn right intoN11 Ladysmith Road, turn right to Indian Village return same route across N11, left into Kilbarchen Village, turn left at 4th Avenue return same route turn left into Ingagane Road, turn left to Kilbarchen Golf Club return same route turn left, at Buthelezi Street via Old PowerStation. Proceed straight into Ingagane Township; turn left into Ingagane Club into 3rd Avenue at Ingagane Township Office return with same route to Madadeni. OR ALTERNATIVE ROUTE From Newcastle Taxi Rank proceed across Terminus Street, turn left at Voortrekker Street, turn right at Kirkland				
		at Hospital P483 Road Point Cem route to Ne	I Street proceed straight turn right Allen Street d to Madadeni, Osizweni and Utrecht, turn righ etery, proceed straight enter Vezibuhle Settler ewcastle approved Taxi Rank.	via Ar nt Karb	N Pay Shopping center via Technikon SA. Turn left rbor Park Suburb, turn left enter N11 turn right into bochem via Karbochem proceed straight via Roy known as Empongpongweni) return with the same
			TIVE TO ROUTE 11 to Ballangeigch and return and turn left toVezi	buhle	

		<b>transport</b> Department: Transport Province of KwaZulu-Nata	I	GAZETTE LGKZNG80-2016- MAR REGION: ALL
12.3	ROUTE 1	3		
	From New Scotts Str Lenoxton Combinec Ekuseni Y into Road Water Wo	eet, via Pick'n Pay Shopping Township, proceed via Caltex I School, turn left at Chemsfor outh Development Centre, er R621 to Bahlokazi High Scho	urn right at Terminus street, turn left at Centre, proceed straight via Capricorna Garage (Petrol), via Richview Civic Ha d Road, via Farmers Association Aucti ter Chempsford Road, proceed straigh ol. Return with the same Road R621 fi te from Gijima School R621, turn right i Rank.	a Hotel, enter Boundary Street at all, via Bab's Scrap yard, via Ncandu ion Sale, turn right to Road D502 to nt. At Chempsford Dam, turn right rom Haigh School via Chemsford
12.4	ROUTE 1	5		
	FROM NE	WCASTLE TAXI RANK AND	FROM MADADENI SECTION 6 TO V	RYHEID
	left at Kirk enter N11 Section 6	land street, turn right at Allan Road proceed straight, turn r	e proceed straight across Terminus St Street (Main Street) proceed straight v ight into P483 proceed straight turn lef n robot, turn left at Robot, enter P483 i R34 road proceed.	<i>r</i> ia Arbor Park Suburbs, turn left t at Cavan robot to (pick up point)
12.5	ROUTE 1	6		
	NEWCAS	TLE TO ESTCOURT		
	From New Street, tur	/castle approved Taxi Rank, t n right to N11, turn left to Helj andra Road, turn right to Hard	urn right at Voortrekker, turn left to Kirk omekkar, turn to Peters Road, turn righ ling street enter approved Estcourt Ta	nt to Colense Road, turn left to R103,
12.6	ROUTE 1 NEWCAS	7 TLE TO LADYSMITH		
	Street, tur		oceed across Terminus Street enter V right to N11 join Crawchaw Street, tur castle.	
12.7	ROUTE 1	8		
	NEWCAS	TLE TO PITERMARITZBURG	3	
	Kirkland S Road thro	street, turn right enter Allen St ugh Industrial, turn right to Co	oceed across Terminus Street, enter V reet, turn left to N11, turn left to Helpm lenso Road, turn right toN3, turn left to Taxi Rank. Return with the same route	ekkar Road, turn right to Peters Church Street, turn left to East

		<b>transport</b> Department: Transport Province of KwaZulu-Natal	GAZETTE LGKZNG80-2016- MAR REGION: ALL
12.8	ROUTE 1	9	
	NEWCAS	TLE TO DURBAN	
	into Kirkla right to Pe to Albert F	rcastle approved Taxi rank, proceed across Terminus Street, turn right at Vo nd Street, turn right enter Allen Street proceed straight, turn right to N11, tur ters Road, turn right to Colenso Road, turn left to R103, turn left to N3, turn Road, turn right to Mngeni Road enter approved Durban Taxi Rank corner of urn with the same route to Newcastle.	n left to Helpmekkar, turn left to Alice Street, turn left
12.9	ROUTE 20	0	
	MADADE	NI SHOPPING CENTRE TO ALL SECTIONS	
		adeni Shoprite Shopping Centre to all Sections within Madadeni Township. Madadeni Shoprite Shopping Centre.	Pick and drop to and from
12.10	ROUTE 2	1	
	From Taxi Street, pro Aquamarin Victoria Ro	TLE TAXI RANK TO NEWCASTLE TOWNLANDS Rank into Terminus Street turn left at Voortrekker Street turn left into Kirkla occed straight turn right at Drakensburg Drive proceed straight, via Monte V ne Drive, turn right into Amethyst Road proceed straight turn right at Draken oad proceed straight via Amajuba Lodge, Checkers Shopping Centre, turn r rop to and from. Return with same route to Newcastle Taxi Rank.	ista, turn left into sburg Drive, turn left into
12.11	ROUTE 2	3	
	FROM NE	WCASTLE TAXI RANK TO MONDLO	
	at Kirkland Turn right Proceed s KwaGrace	roved Taxi Rank in Newcastle proceed straight across Terminus Street into I Street, turn right at Allen Street proceed straight, Via Arbor Park Suburb. T into P483 Road via Osizweni to Utrecht, turn right at Utrecht Road intersect traight at Blood River proceed straight across R33 Road enter P54 Road to a Shopping Centre proceed straight on that Road enter Mondlo. Turn left to e to Newcastle.	urn left enter N11 Road, tion enter Road R34 Road. Nguthu, turn left at
12.12	ROUTE 24	4	
	FROM NE	WCASTLE TAXI RANK TO NQUTHU	
	Kirkland S turn right i Proceed s	roves Taxi Rank in Newcastle proceed straight across Terminus Street into treet, turn right at Allen street proceed straight, via Arbor Park Suburb, turn nto P483 Road via Osizweni Road to Utrecht, turn right at Utrecht Road inte traight at Blood river crossroad proceed across R33 Road enter P54 Road ination, Return same route to Newcastle.	left enter N11 Road then ersection enter R34 Road.
12.13	ROUTE 2		
	From New left at Kirk proceed si road proce Stilwater E	WCASTLE TO PAULPIETERSBURG reastle Taxi Rank, proceed straight across Terminus Street into Voortrekker land Street, turn right at Allen Street proceed straight via Arbor Park Suburt traight, turn right into P483 via Osizweni to Utrecht, turn right at Utrecht Roa eed straight, turn left at Blood River enter R33 Road and R34 proceed straig 3P Garage proceed straight enter R33 road to Paulpietersburg turn right at I nter Paulpietersburg Taxi Rank. Return same route to Newcastle.	o, turn left enter N11 Road ad intersection enter R34 ght to Vryheid, turn left at

		<b>transport</b> Department: Transport Province of KwaZulu-Natal		GAZETTE LGKZNG80-2016- MAR REGION: ALL
12.14	ROUTE 2	5: WCASTLE TO PAULPIETERSBURG	3	
	left at Kirk proceed s road proce Stilwater E	land Street, turn right at Allen Street traight, turn right into P483 via Osizw eed straight, turn left at Blood River e	cross Terminus Street into Voortrekke proceed straight via Arbor Park Subu eni to Utrecht, turn right at Utrecht Re nter R33 Road and R34 proceed stra 3 road to Paulpietersburg turn right a m same route to Newcastle.	rb, turn left enter N11 Road oad intersection enter R34 aight to Vryheid, turn left at
12.15	ROUTE 20 FROM MA	6 ADADENI TO SECTION 6 IN NEWCA	ASTLE TO NONGOMA	
	Osizweni t School, tu Vryheid or straight via	to Utrecht, turn right at Utrecht Road rn left at Blood River enter R33 and F n reaching R34 road proceed straight a Driefontein, via Coronation, turn rig Town proceed straight enter Nongor	Cavan Farm robot, turn left road inters intersection enter R34 road proceed R34 to Vryheid proceed straight at cro via Bhekuzulu Township enter R69 r ht enter R618 road via Ngome Fores na Taxi Rank, return same route to M	straight via Nhlazadelo oss roads before reaching road Louwsburg, proceed t , via Benedict Hospital to
12.16	ROUTE 2 FROM NE	7: WCASTLE TO EMPANGENI		
	into Voorti Suburb, tu right at Uti proceed s proceed o straight or	ekker Street, turn left at Kirkland Stre rn left into N11 road proceed straigh recht Road intersection enter R34 roa traight via Stilwater BP Garage on ro n R34 road via Vryheid proceed strai	Rank. From Newcastle Taxi Rank pro- cet, turn right at Allen Street proceed t turn right to P483 road via Blaaubos ad proceed straight turn left at Bloodr ad to Vryheid, turn right at cross road ght via Melmoth, turn left at Enkwalin irn right at Boxer Shopping Center er castle	straight via Arbor Park sch Osizweni to Utrecht, turn iver enter R33 road and R34 Is before entering Vryheid i Ndundulu Area proceed
12.17	ROUTE 2 FROM NE	3 WCASTLE TO PONGOLA		
	Street (Ma into R483 Bloodriver before rea intersectio	in Street) proceed straight via Arbor via Osizweni to Utrecht turn right at U Road intersection enter R33 and R3 ching Vryheid proceed on R34 via B	ross Terminus Street turn left at Kirkl Park Suburb turn left enter N11 road Jtrecht road Intersection enter R34 ro 4 proceed straight via Stilwater BP G nekzulu Township enter R69 road via t enter N2 Road proceed straight ent	, proceed straight turn right bad proceed straight turn left at barage turn right at cross road a Louwsburg turn left at Road
12.18	ROUTE 42 FROM NE	2 WCASTLE TO NORMANDIEN		
			Street turn left with Sutherland Street and drop returning using same route.	
12.19	ROUTE 43 FROM NE	3 WCASTLE TO UTRECHT		
	turn left to		eet turn left to 34 Kirkland Street and bad and turn left to Utrecht into Appro	



# transport

Department: Transport **Province of KwaZulu-Natal** 



12.20 ROUTE 45

FROM NEWCASTLE TO DUNDEE

From Newcastle approved Taxi Rank proceed across Terminus Street, enter Voortrekker Street turn left to Kirkland Street, turn right enter Allen Street, proceed turn left to N11 proceed straight turn left to R621 via NDH enter proceed straight via Hutternsprut turn left to Dundee enter Landman Street turn left enter Dundee approved Taxi Rank return with same route to Newcastle.

	Departr Transpo			GAZETTE LGKZNG80-2016- MAR REGION: ALL
1)	Application Number:	APP0046901	2)	Gazette Number: LGKZNG80-2016-MAR
3)	Applicant: TE TSHAB ID NO. 500829073808 Association: MADAD		<b>4)</b> DN	Applicant Address: P.O BOX 4714 MADADENI 2951
5)	Existing Licence Hole ID NO. NOT APPLICA	<b>der:</b> NOT APPLICABLE BLE	6)	Existing Licence Holder Address: NOT APPLICABLE
7)	Type of application: I	NEW OPERATING LICENCE	8)	Operating Licence Number: NOT AVAILABLE
9)	Vehicle Type: MINIBL	IS	10)	1 x 11 (SEATED) + 0 (STANDING)
11)	Region: AMAJUBA			
12.1				DNS From Madadeni Shoprite Shopping Centre to rom and turn to Madadeni Shoprite Shopping
12.2	proceed straight to right at Utrecht Roa enter R33 and R34 proceed straight via Coronation, turn rig straight enter Nong	Cavan Farm robot, turn left road ir d intersection enter R34 road proo to Vryheid proceed straight at cros Bhekuzulu Township enter R69 ro	ntersectio ceed strai ss roads l oad Louw rest, via l	LE TO NONGOMAFrom Madadeni Section 6 n enter P483 road, via Osizweni to Utrecht, turn ght via Nhlazadelo School, turn left at Blood River before reaching Vryheid on reaching R34 road vsburg, proceed straight via Driefontein, via Benedict Hospital to Nongoma Town proceed ideni Section 6 and Newcastle.
12.3	JOBSTOWN / EM Trust Farm, turn lef Maskraal proceed s proceed straight tur left Shoprite Check ALTERNAIVE ROU Section 3 Clinic, tur proceed straight via Madadeni Police St	t Jobstown School and Isikhalisezy straight, enter Section Madadeni, tu n left at eMatsheni Amhlophe, turr ers enter Checkers approved Taxi ITE From KwaMdlalose corner hou n right at road intersection proceed Section 1 Taxi Rank via Ekhuzan	we S. Prir urn right at Rank off- use proce d straight ii, via Eml	Jobstown, turn right on Road D1335, Via Zuka mary School, proceed across Theku River, via at Iscor Hostel, via Iscor Hostel (Ingqayi Hostel) corner house KwaMdlalose proceed straight turn load and return with same route to Masondeza. ed straight via Checkers Shopping Center, via via KwaSibali turn left at Methodist Church bongolweni, via BP Garage, via Ikhwezi Section, via enter Magistrate and Welfare Office parking and
12.4	FROM MADADENI between Section 2 via Khuzani Shoppi riverside houses ar Checkers Shopping Wholesale Deport, turn left via Madade turn right at road im at Madadeni Brewe mile stop, via Blaau straight via Qhubim Mphazima Restaur Osizweni Business turn left KwaMbhok Kwa Bob Shopping Centre, turn right vi and Fire Station Os	and Municipality Offices. Turn righ ng Centre via Methodist Church. S Id Section 3 turn right at KwaMabo g Center via Clinic Section 3, turn levia Mazibuye Testing Station. Proc eni Hospital road between Section 6 ry via Moyomuhle Taxi Rank, turn bosch area, turn right at Empange fundo S. P. School and via Xolani ant and Hlanganani Shopping Cen are, via Post Office (Osizweni) and o (Sand Supply Deport) via Long H Centre, and Maskophasini, turn le a KwaMakhanya Shopping Center	It at BP G Sections 1 bya. Via e eft at Clin ceed strai 6 and Ma 6 and sec left at the eni, turn le High Sch homes Ho eft at Depor r, turn righ or Store. F	te Office, Madadeni Township, turn left enter road arage proceed straight via Imbongolweni Church, proceed straight at four way stop on road between Hashini stop. Via St Hohn Church, turn right at ic, and proceed via Madadeni Library, via Beer ght, at Zenzele Shopping Center, turn right and dadeni Hospital, turn left at Amazulu High School, tion7), via Madoda Shopping Enterprise, turn right e robot enter road to Osizweni and Utrecht via nine eft enter Osizweni Township (South), proceed tool. Turn right at KwaMashu stop. Turn left at eed straight, turn right at road intersection via S. Station, turn left proceed straight to Top Tank, busing, turn right at Matsheketsheni Section, via ot. On the third road from Khuzani Shopping tt at Kwa Vilakazi corner house, via 5 Star Centre Proceed Straight via Kakalaspan Area (rural area) adadeni Township.

	transport         Department:         Transport         Province of KwaZulu-Natal	GAZETTE LGKZNG80-2016- MAR REGION: ALL
12.5	ROUTE 15 FROM NEWCASTLE TAXI RANK AND FROM MADADENI SECTION 6 TO VRYHE in Newcastle proceed straight across Terminus Street, into Voortrekker Street, turn at Allan Street (Main Street) proceed straight via Arbor Park Suburbs, turn left enter turn right into P483 proceed straight turn left at Cavern robot to (pick up point) Secti Cavern robot, turn left at Robot, enter P483 road, via Osizweni to Utrecht, turn right enter R34 road proceed.	left at Kirkland street, turn right N11 Road proceed straight, on 6 return the same road to
12.6	ROUTE 19 NEWCASTLE TO DURBAN From Newcastle approved Taxi rank, proceed across T Voortrekker Street, turn left into Kirkland Street, turn right enter Allen Street proceed turn left to Helpmekkar, turn right to Peters Road, turn right to Colenso Road, turn le left to Alice Street, turn left to Albert Road, turn right to Mngeni Road enter approved Umngeni Road and Osborn Road. Return with the same route to Newcastle.	d straight, turn right to N11, eft to R103, turn left to N3, turn
12.7	ROUTE 16 NEWCASTLE TO ESTCOURT From Newcastle approved Taxi Rank, tu to Kirkland Street, turn right enter Allen Street, turn right to N11, turn left to Helpmek right to Colense Road, turn left to R103, enter Alexandra Road, turn right to Harding Estcourt Taxi rank. Return with the same route to Newcastle.	kar, turn to Peters Road, turn
12.8	ROUTE 17 NEWCASTLE TO LADYSMITH From Newcastle approved Taxi Rank pr enter Voortrekker Street turn left at Kirkland Street, turn right enter Allen Street, turn Street, turn left enter Ladysmith approved Taxi Rank return with the same route to N	right to N11 join Crawchaw
12.9	ROUTE 18 NEWCASTLE TO PITERMARITZBURG From Newcastle approved Taxi rank proce- enter Voortrekker Street, turn left to Kirkland Street, turn right enter Allen Street, turn Helpmekkar Road, turn right to Peters Road through Industrial, turn right to Colenso to Church Street, turn left to East Street enter Pietermaritzburg approved Taxi Rank to Newcastle.	n left to N11, turn left to Road, turn right toN3, turn left
12.10	ROUTE 23 FROM NEWCASTLE TAXI RANK TO MONDLO From approved Taxi Rank in Newc Terminus Street into Voortrekker Street, turn left at Kirkland Street, turn right at Aller Arbor Park Suburb. Turn left enter N11 Road, Turn right into P483 Road via Osizwe Utrecht Road intersection enter Road R34 Road. Proceed straight at Blood River pr Road enter P54 Road to Nguthu, turn left at KwaGrace Shopping Centre proceed st Mondlo. Turn left to Mondlo Taxi Rank. Return same route to Newcastle.	n Street proceed straight, Via ni to Utrecht, turn right at oceed straight across R33
12.11	ROUTE 24 FROM NEWCASTLE TAXI RANK TO NQUTHU From approves Taxi Rank in Newcastle proceed straight across Terminus Street inter at Kirkland Street, turn right at Allen street proceed straight, via Arbor Park Suburb, turn right into P483 Road via Osizweni Road to Utrecht, turn right at Utrecht Road in Proceed straight at Blood river crossroad proceed across R33 Road enter P54 Road Rank destination, Return same route to Newcastle.	turn left enter N11 Road then htersection enter R34 Road.
12.12	ROUTE 25 FROM NEWCASTLE TO PAULPIETERSBURG From Newcastle Taxi Rank, proceed Street into Voortrekker Street proceed straight, turn left at Kirkland Street, turn right straight via Arbor Park Suburb, turn left enter N11 Road proceed straight, turn right Utrecht, turn right at Utrecht Road intersection enter R34 road proceed straight, turn Road and R34 proceed straight to Vryheid, turn left at Stilwater BP Garage proceed Paulpietersburg turn right at Kruger Street proceed straight enter Paulpietersburg Ta to Newcastle.	at Allen Street proceed into P483 via Osizweni to heft at Blood River enter R33 straight enter R33 road to



### transport

Department: Transport **Province of KwaZulu-Natal** 



**REGION: ALL** 

#### 12.13 ROUTE 27

FROM NEWCASTLE TO EMPANGENI

From Madadeni Section 6 and Newcastle Taxi Rank. From Newcastle Taxi Rank proceed across Terminus Street into Voortrekker Street, turn left at Kirkland Street, turn right at Allen Street proceed straight via Arbor Park Suburb, turn left into N11 road proceed straight turn right to P483 road via Blaaubosch Osizweni to Utrecht, turn right at Utrecht Road intersection enter R34 road proceed straight turn left at Bloodriver enter R33 road and R34 proceed straight via Stilwater BP Garage on road to Vryheid, turn right at cross roads before entering Vryheid proceed on R34 road via Vryheid proceed straight via Melmoth, turn left at Enkwalini Ndundulu Area proceed straight on R34 enter Empangeni Main Road turn right at Boxer Shopping Center enter ?A? Taxi Rank Empangeni, return same route to Madadeni Section 6 Newcastle

#### 12.14 ROUTE 28 FROM NEWCASTLE TO PONGOLA From Newcastle Taxi Rank proceed s

From Newcastle Taxi Rank proceed straight across Terminus Street turn left at Kirkland Street turn right at Allen Street (Main Street) proceed straight via Arbor Park Suburb turn left enter N11 road, proceed straight turn right into R483 via Osizweni to Utrecht turn right at Utrecht road Intersection enter R34 road proceed straight turn left at Bloodriver Road intersection enter R33 and R34 proceed straight via Stilwater BP Garage turn right at cross road before reaching Vryheid proceed on R34 via Bhekzulu Township enter R69 road via Louwsburg turn left at Road intersection enter r66 road via Magudu, turn left enter N2 Road proceed straight enter Pongola Taxi Rank return same route to Newcastle.

			<b>transport</b> Department: Transport Province of KwaZulu-Natal			GAZETTE LGKZNG80-2016- MAR REGION: ALL
1)	Ар	plication N	Number: APP0046905	2)	Gazette Number: LG	KZNG80-2016-MAR
3)	Ю	NO. 63082	D NGEMA 200296086 SIZWE TAXI ASSOCIATION	4)	Applicant Address: P.O BOX 1677 NEWCASTLE KWAZULU-NATAL 2940	
5)			ence Holder: NOT APPLICABLE APPLICABLE	6)	Existing Licence Hol NOT APPLICABLE	der Address:
7)	Ту	pe of appli	ication: NEW OPERATING LICENCE	8)	Operating Licence N	umber: NOT AVAILABLE
9)			: NOT AVAILABLE	10)	1 x 0 (SEATED) + 0 (\$	STANDING)
		gion: AMA				
12.1		Street,turn	ASTLE - ERMELOFrom Newcastle Terminus left into Allen Street,into P354T,into N11-4,pa to Ermelo with Kerk Street and turn right into	ass Ch	arlestown,pass Volkrus	
12.2		Street,turn R23 until F to Harrow, Rank.Retu	ASTLE TO JOHANNESBURGFrom Newcastle a left to allen Street,turn left to N11 to R23 unti Pienaar Street in Volkrust turn left into R23,pa into Anderson,turn right to Rissik Street,turn r urn jouney,depart from ark City Rank, Devillier oner Street,turn left into Simmond Street,into	il Piena ss Grey ight to s Stree	ar Street,turn left to Alle ylingstrad,Balfour,turn r Devilliers,turn left into V t,turn left Harrison Stre	en Street,turn leftto N11 to ight into N3,turn into M2,off Vanderers,into park City et,turn right into
12.3		Street,turn R23 until F to Harrow, Rank.Retu Commissio route.New		il Piena ss Grey ght to I s Stree //2 Eas	ar Street,turn left to Alle ylingstrad,Balfour,turn r Devilliers,turn left into W t,turn left Harrison Stre t into N3 and then conti	en Street,turn leftto N11 to ight into N3,turn into M2,off /anderers,into park City et,turn right into nue with same
12.4		Street,turn Volkrust,tu Wakkerstr	CASTLE - PIET RETIEFFrom Newcastle Taxi I left to Kirkland Street,turn left to Allen Street, Irn right at De Kock Street into R543,pass Vul oom,turn left to Kruger Street into R543,pass idend street,turn left into Westend Street,into	turn lef kuzakh Durker	t to N11, pass Charlest e Township into Van Re s Dorp (Mapola) into Ke	orm,into Langsnek Street at beck Street at
12.5		into Allen s into R51 p and return	astle to SpringFrom Sizwe Taxi Rank Newcast street into N11 R23 Volkrus until Pienaar street assing Balfour Nigel up to Spring into second on the same route.NO PICKING UP EN ROU G OFF EN ROUTE ON RETURN JOURNEY.	et, then street f JTE ON	left into R23 again pas then to long distance ta	sing Greylingstad, turn right xi at model transfer centre

		<b>transport</b> Department: Transport Province of KwaZulu-Natal		GAZETTE LGKZNG80-2016- MAR REGION: ALL
1)	Application N	lumber: APP0046955	2)	Gazette Number: LGKZNG80-2016-MAR
3)	Applicant: J & ID NO. 68112 Association: ASS.		4)	Applicant Address: PO BOX 428 HLUHLUWE 3960
5)	Existing Lice ID NO. NOT A	nce Holder: NOT APPLICABLE PPLICABLE	6)	Existing Licence Holder Address: NOT APPLICABLE
7)	Type of appli	cation: NEW OPERATING LICENCE	8)	Operating Licence Number: NOT AVAILABLE
9)	Vehicle Type	: MINIBUS	10)	1 x 15 (SEATED) + 0 (STANDING)
11)	Region: UMK	HANYAKUDE		
12.1	FROM HLI ROAD, PA		ERS C	PASS MKONGE FARM, TURN LEFT ONTO N2 REEK, SHIKISHELA AREA, TURN LEFT ONTO JRN USING THE SAME ROUTE.
12.2	FROM HL PROCEEL ROAD, PR	) TO MTUBA, KWAMSANE, MFOLOZI, MBO	NAMB Y, TUF	IKONGE FARM, TURN LEFT ONTO N2 ROAD I AREA, TURN RIGHT ONTO D249 NSELENI RN RIGHT ONTO N2 ROAD, PASS NSEZI RIVER, AND BACK.
12.3	FROM HL DLANGEZ TO DOKO ROAD MA ROAD, PR	WA, ON R102 ROAD PASS MTHUNZINI TUI DWENI, TURN RIGHT ONTO N2 ROAD, TUF DADENI, PROCEED TO N2 ROAD, TURN R	RN LE RN LEI IGHT ( VILL/	BOVE ON N2 ROAD, PASS EMPANGENI RAIL, FT ONTO R66 ROAD, GINGINDLOVU PROCEED FT TO TUGELA PLAZA AND RIGHT ONTO 258 ONTO R74 ROAD, TURN RIGHT ONTO D233 AGE, PROCEED ONTO M4 ROAD BALLITO,
12.4	FROM HL	/E TO MKUZE JHLUWE TOWN, TURN ONTO R22 ROAD, <sup>-</sup> GA, BAYALA, TURN RIGHT ONTO TO MKHI		
12.5	FROM HLI PONGOLA TURN LEF PROCEEL CLEVELA	A, PIET RETIEF, PROCEED ONTO R29 ROA T ONTO R29 ROAD, TURN RIGHT ONTO N AND PASS GERMISTON, TURN LEFT ON	.D, PA 117 RO 10 N3 IRN RI	TURN RIGHT ONTO N2 ROAD, PASS MKUZE, SS EMELO, BETHAL, KINROSS, LEANDRA, AD, PASS SPRINGS, BRAKPAN TOLL PLAZA, ROAD, TURN LEFT ONTO N17 ROAD PASS GHT ONTO DEVILLIERS STREET, LEFT ONTO RETURN.

	<b>transport</b> Department:         Transport         Province of KwaZulu-Natal		GAZETTE LGKZNG80-2016- MAR REGION: ALL
1)	Application Number: APP0047067	2)	Gazette Number: LGKZNG80-2016-MAR
3)	Applicant: NTSHANGASE TS ID NO. 6607140406089 Association: NOT AVAILABLE	4)	Applicant Address: PO BOX877 MOOI RIVER 3300
5)	Existing Licence Holder: NOT APPLICABLE ID NO. NOT APPLICABLE	6)	Existing Licence Holder Address: NOT APPLICABLE
7)	Type of application: NEW OPERATING LICENCE	8)	Operating Licence Number: NOT AVAILABLE
9)	Vehicle Type: NOT AVAILABLE	10)	1 x 0 (SEATED) + 0 (STANDING)
11)	Region: UMGUNGUNDLOVU		
12.1	from no 93 town view-1st main avenue -7th avenue b street bruntville r103kamber road -d47 to sibonokuhle		

	<b>transport</b> Department:         Transport         Province of KwaZulu-Natal		GAZETTE LGKZNG80-2016- MAR REGION: ALL
1)	Application Number: APP0047070	2)	Gazette Number: LGKZNG80-2016-MAR
3)	Applicant: NTSHANGASE TS ID NO. 6607140406089 Association: NOT AVAILABLE	4)	Applicant Address: PO BOX877 MOOIRIVER 3300
5)	Existing Licence Holder: NOT APPLICABLE ID NO. NOT APPLICABLE	6)	Existing Licence Holder Address: NOT APPLICABLE
7)	Type of application: NEW OPERATING LICENCE	8)	Operating Licence Number: NOT AVAILABLE
9)	Vehicle Type: NOT AVAILABLE	10)	1 x 0 (SEATED) + 0 (STANDING)
11)	Region: UMGUNGUNDLOVU		
12.1	from no 93 town view -1st avenue -7th avenue brunt bruntville r103- kamberg road-d7 to sibonokuhle prin		

		<b>transport</b> Department: Transport <b>Province of KwaZulu-Natal</b>		GAZETTE LGKZNG80-2016- MAR REGION: ALL
1)	Application N	Number: APP0047078	2)	Gazette Number: LGKZNG80-2016-MAR
3)	Applicant: BI ID NO. 57122 Association:		4)	Applicant Address: P.O. BOX 1851 NONGOMA KWAZULU-NATAL
5)	Existing Lice ID NO. NOT A	nce Holder: NOT APPLICABLE APPLICABLE	6)	3950 Existing Licence Holder Address: NOT APPLICABLE
7)	Type of appli	cation: NEW OPERATING LICENCE	8)	Operating Licence Number: LKNKZN0125473
9)	Vehicle Type	: NOT AVAILABLE	10)	1 x 15 (SEATED) + 0 (STANDING)
	Region: ZUL	ULAND		
12.1	NONGOM FROM NC From an a Ulundi and R66 and p up will be Dokodwer	Melmoth (No drop or pick up will be made). F ass Eshowe. From Eshowe town turn left to To made). Proceed along R66 and pass Gingindlo ii N2 on-ramp turn right and join N2 Toll Road	orocee otal Ga ovu (N , pass	a Main Road into R66, proceed along R66 and pass d into R34 and pass Ndundulu and turn right into arage (which is refreshment area. No drop or picks o drop or pick up will be made), and proceed to through Umvoti Plaza and pass Ballito and turn
	left into Sc right and ( Umngeni F forward ro 1.1 ALTEF From appr through U	oldiers Way (drop off at the Kings Gate), turn ri drop can de made at Market, no pick-ups, no Road, and exit left to Osborne Street at the ap ute in reverse. RANTIVE ROUTE NO.1 roved Taxi Rank in Nongoma follow route as p	ght int pick-u provec er no. /all to	Taxi Rank. Off load, load and return along the 1 above up to Ballito, proceed along N2 Toll Road Umngeni Road, turn left and drop off at the Durban
	From appr M13. Drop	RNATIVEROUTENO.2 roved Taxi Rank in Nongoma, proceed to N2 T -off at Engen Garage, cross over to Warwick / oceed to an approved rank at Osborne Street	Avenu	
12.2	FROM NC From None and cross along R34	over ro R33 along Vryheid. Proceed along R3 to Utrecht (drop can be made only). proceed	33 and along	R618 to Ngome (Drop only), and turn left into R69, Blood Rivier T-juction turn right into R34 proceed R34 and pass Osizweni and Madadeni (no drop olad, load and return along the forward route in
12.3	FROM NC	NGOMA TO VRYHEID goma Taxi Rank, turn left into R618, proceed a 8 and turn left into R69, proceed along to Vryh		R618 to Ngome (Drop can be made only), proceed axi Rank. Offload, load and return along forward

		<b>transport</b> Department: Transport Province of KwaZulu-Natal	GAZETTE LGKZNG80-2016- MAR REGION: ALL
12.4	From Non proceed to	DNGOMA TO PONGOLA goma Taxi Rank, turn right into R66, proceed along DMagudu along R66, at the T junction turn left along Taxi Rank in Pongola. Off-load, load and return alor	
12.5	From Non Siphamba proceed a	DNGOMA TO MKHUZE goma Taxi Rank, turn left to Main Road and proceed nweni, turn left along P234, and pass Ekuthokozer long P234 (Bhanganomona pick-ups is made subject Main Road and turn left to approved taxi rank at Mi	ni (pick-ups is made subject to condition 5 below), et to condition 5 below) to N2 and cross over to N2
12.6	From Non Buxeden a proceed to passenger 6.1.ALTEF From Non R66 and d	DNGOMA TO EMPANGENI goma Taxi Rank turn left to the Main Road at the jur and Hlabisa (no pick and drop made), proceed to Ma D Richards Bay (drop is made, no pick ups). Proceed 's at 'B' Rank and proceed to 'A' Rank. Off-load, load RNATIVE ROUTE goma Taxi Rank, turn right along R66 and pass Ulur Irop will be made only. Proceed along R34 to Nduro hi. Offload and load at Empangeni 'A' Rank and retu	Atubatuba, at the N2 junction, turn right into N2 and a along R34 to Empangeni and drop off only d and return along the forward route in reverse. Andi (No pick or drop) and proceed to Melmoth along dulu (drop only), and proceed along R34 to
12.7	From Non Proceed a pass Utree N11 to Vo and Balfou N3 to Joha turn left in	DNGOMA TO JOHANNESBURG goma approved Taxi Rank, turn left at junction, turn long R69 and pass Vryheid and cross over into R33 cht and Newcastle (No pick up or drop will be made) lkrust (refreshment point) (No pick up pick), turn left ur (drop can be made, no picks ups), and proceed in	, at Blood Rivier T junction turn right into R34, and At Newcastle turn right into N11. Proceed along into R23 and proceed to Standerton, Heidenlberg to N3 subway and turn right into N3. Proceed along or drop) and turn left into M2. Proceed along M2 and o Wanderes Street and turn left into an approved
12.8	From appr only), turn ( drop only proceed to Proceed a R66 to Mf	DNGOMA TO MFOLOZI roved Taxi Rank in Nongoma, turn right into R66, pro- left to L428 to Ezimpisini Area (dropping only) and r /), turn right into D1819 to Kwa-Minya Area, into R6 D Kwa-Gomondo Area, turn left along D1818 and pro- long R66 to Esigangeni Area and turn right into D18 emfeni Area, turn left into P703 to Matheni Area and Area and to Mfolozi approved Taxi Rank and return	eturn to R66, proceeding along R66 to Denge Area 18, turn right to Nongoma town 2 into R66 and beceed to KwaMpunza Area and return to R66. 21 to Phangode and return to R66. Proceed along Ukhukho and return to R66. Proceed along R66 to

	transport         Department:         Transport         Province of KwaZulu-Natal	GAZETTE LGKZNG80-2016- MAR REGION: ALL
12.9	ROUTE 9. FROM NONGOMA TO MAPHOPHOMA From approve Taxi Rank in Nongoma , turn left into Main Road, into Esik Maphophoma. Turn left into D1855 to Ekuvukeni Area and return back int right into D1853 to Sheleza and pass Mpumalanga Area and return back int turn left into D1903 to Dabhazi Areaand return back into D1810. Proceed Area , into R618 and pass Hlabisa and proceed to Maphophoma approve along the forward route in reverse.	to D1810. Proceed along D1810 and turn into D1810. Proceed along D1810 and a along D1810 and pass Hlambanyathi
12.10	ROUTE 10. FROM NONGOMA TO BUXEDEN From approved Taxi Rank in Nongoma, into R618, at Esiphambanweni tu turn right into R618. At Odushwini Area turn right into D1856 to Esidinsini turn right into R66 into Nongoma Main Road. 10.1 ALTERNATIVE ROUTE From approved Taxi Rank in Nongoma up to R618 proceed to Dushwini, t and return back to R618 and proceed to Esinkonkonko Area, turn left into back into R618 to Buxeden Taxi Rank. Offload, load and return along the	and pass Njampela Area into D1810, turn left into D1857 to Dongothuli Area, D2032 to Mthwadlana Area and return
12.11	ROUTE 11. FROM NONGOMA TO USUTHU From approved Taxi Rank in Nongoma turn left into R66, at Esigangeni A turn right into D1820 to Usuthu approved Taxi Rank. Offload, load and ret	

		<b>transport</b> Department: Transport Province of KwaZulu-Natal	GA2 LGKZN MAR REGION
12.12	<ol> <li>Passeng designat Stops.</li> <li>On the i Ladysmi be picke until read</li> <li>On the i until read</li> <li>On the i until read</li> <li>Entry or permissi to the Bo</li> <li>Without on a con Act 22 o on such be suppl</li> <li>At ranks that can the rank holding a</li> <li>Rank per respect of major too</li> <li>The allo to the co good fait transpire caused of incorrect result of must be</li> <li>The veh</li> </ol>	Transport Province of KwaZulu-Natal DO ONS/RESTRICTIONS gers may be picked up and/or set down only at ted Taxi Rank or Taxi Stop, which shall exclude Bus inbound trip to Durban, Vosloorus, Newcastle, ith, Empangeni, Mandini and Ulundi, no passengers may ed up enroute from leaving the magisterial of Nongoma ching the destination rank. return trip to Nongoma, no passengers may be set down ching the Magisterial District of Nongoma. r ranking on private property is not permitted without ion of the Landlord, a copy of which must be supplied oard before issue operating licence. t having entered into an agreement with other operators mmon route, as contemplated by section 88 (2) (B) of of 2000, the picking up or setting down of passengers route is not permitted. A copy of such agreement must lied to the Board. s, whether on -street or off-street, only the taxis be accommodated in the demarcated area may occupy a excess vehicles must hold elsewhere at designated	MAR

# GAZETTE

LGKZNG80-2016-MAR REGION: ALL

		transport         Department:         Transport         Province of KwaZulu-Natal		<b>GAZETTE</b> LGKZNG80-2016- MAR REGION: ALL
1)	Application	<b>Number:</b> APP0047098	2)	Gazette Number: LGKZNG80-2016-MAR
3)	ID NO. 780	RZ MKHIZE 1175593080 n: UMNGENI TAXI ASSOCIATION	4)	Applicant Address: 31880 ASHDOWN PLESISSLAER 3216
5)		cence Holder: HM PHUNGULA 2235362080	6)	Existing Licence Holder Address: 1287 WESTRIDGE NEWLANDS WEST, DURBAN KWAZULU-NATAL KWA-ZULU NATAL 4037
7)	Type of ap	plication: NORMAL TRANSFER	8)	Operating Licence Number: LKNKZN0152587
9)	Vehicle Ty	pe: NOT AVAILABLE	10)	1 x 15 (SEATED) + 0 (STANDING)
11)	Region: DL	JRBAN CENTRAL		
12.1	Start-Ma	Journey: arket Road, right into Leopold street, right into nto Umngeni Road, right into intersite Avenu		Avenue, right into Alice Street, left into Albert Kozi place and return.
12.2	From Ko right into	Return Journey: From Kozi place, left into intersite Avenue, left into Umngeni Road, into Soldiers Way, right into Queen Street, right into Russel street, left into Loepold Street, right into Warwick Avenue, right into Alice Street, right into Market Road, and proceed to the taxi Rank on Market Road.		
12.3	Old Nort right into	th Coast Road, left into North Coast Road, in	into Warw	nu Road, into Soldiers Way, right into Queen street, ick Avenue right into Alice street, right into Market
12.4	Start - M	Journey: larket road, right into Leopold street, right int nto Umngeni Road, into North Coast Road, r		Avenue, right into Alice Street, left into Albert Id North Coast Road and return.

		transport Department: Transport		GAZETTE LGKZNG80-2016- MAR	
	State	Province of KwaZulu-Natal		REGION: ALL	
1)	Application	Number: APP0047112	2)	Gazette Number: LGKZNG80-2016-MAR	
3)	Applicant: N ID NO. 75100 Association:		4)	Applicant Address: P.O BOX 50424 OSIZWENI 2952	
5)	Existing Lice ID NO. 72010	ence Holder: GA DLUDLA 056269084	6)	Existing Licence Holder Address: PO BOX 50424 OSIZWENI NEWCASTLE 2952	
7)	Type of appl	ication: NORMAL TRANSFER	8)	Operating Licence Number:	
9)	Vehicle Type	e: MINIBUS	10)	1 x 15 (SEATED) + 0 (STANDING)	
11)	Region: AMA	JUBA			
12.1	2.1 NEWCASTLE SUBURBS (EMAKHISINI) ROUTES CONDITIONS: PASSENGERS ARE LOADED AND OFF-LOADED ANYWHERE AT THEIR REQUEST.STARTING POINT NEWCASTLE TERMINUS From Terminus turn left to Voortrekker Road and turn left to Allen Street, proceed until Drakensberg Road intersection and turn right to Drakensberg Road, proceed and turn left to Tugela Drive and turn right to Von Eck Street, turn left to Aqua-Marine Street and turn right to Amethys Street turn right to Drakensberg Road, on the intersection turn to Victoria Road, proceed till Hardwick Street intersection and turn right to Murchison on the second intersection turn right to Voortrekker Street, proceed till Newcastle Terminus.				
12.2	3.TO Kwa Mdakane TerminusSTARTING POINTFrom Top Rank to move between Osizweni and Lekkerwater Area till you cross the Bridge of Ntendeka River. Continue and move between Mafahlawane and (42) or Inverne Area. Proceed till Skraam area near Ramlan Store and proceed till you cross Mbabane River near Spookmill Fa and proceed till Springboklaagte, proceed till Blackbank primary School, Fairbreeze Primary School and Kilkeel Primary School, proceed till Annievale area till Mdakane Terminus and back to Osizweni.			move between Mafahlawane and (42) or Inverness d till you cross Mbabane River near Spookmill Farm ry School, Fairbreeze Primary School and Kilkeel	
12.3	<ul> <li>2. TO NEWCASTLE.</li> <li>(a) Seventien, Teku, Nine miles till Mathukusa intersection and turn right to Newcastle Industrial, proceed with AsiphepheRoad till Albert Wessel Drive on the third intersection turn right to Diesel Street and turn right to Gutenberg Road and turn left to Stephenson Street, proceed till intersection and turn left to marconi Drive, proceed and turn right to Albert Wessel Drive intersection, then turn right to Faraday Street and turn right to Hardwice Street turn left to either Harding Street or Murchison Street on second intersection turn right to Allen Street and turn right to Voortrekker Road and proceed till N11 (National Road) turn left to N11 then turnright to Ladysmith Road, Allen Street and turn left to Kirkland Street form Mathukusa intersection with (R34) Newcastle Road till intersection turn right to N11 (National Road) and proceed fill the left off-ramp to Albert Wessel Drive and turn left to turn right to N11 (National Road) and proceed till the left off-ramp to Albert Wessel Drive and proceed till intersection turn right to N11 (National Road) and proceed till the left off-ramp to Albert Wessel Drive and proceed to the third intersection and turn right to Ladysmith Road, Allen Street and turn left to either Murchison or Kirkland Street, turn right to Voortrekker Road to Newcastle Terminus and return.</li> </ul>				
12.4	Murchisor into R34 le return ove AGREEM	n street right into Allen Street continue along La eft at Blood River to R34 into Vryheid continue er the same route.TIME TABLE :AS AND WH	adysm along EN RE	k in Newcastle join Voortrekker Street left into ith Road,left into R23 right into Utrecht Road right Kerk Street to the Station Taxi Rank in Vryheid and QUIREDTARIFF : AS PER VRYHEID NO PERSONS WILL BEPICKED UP	



## transport

Department: Transport **Province of KwaZulu-Natal** 



**REGION: ALL** 

- APPROVED ROUTESOSIZWENI TAXI ASSOCIATIONROUTE 1(A) OSIZWENI TAXI ASSOCIATION ROUTES 12.5 TO NEWCASTLESTARTING POINTS1. From Section C Osizweni (Bob?s Shopping Complex).ROUTES"(a) Turn left to Khuzani Shopping Complex on the intersection turn left to Msomi, Proceed and turn right to Makhanya Road, proceed till intersection and turn right to Five Star Shopping Centre, turn left to Xolani High School Road. proceed till intersection and turn right to Empompini Centre then turn left to (R34) Newcastle Road.""(b) Turn right to Long Homes Area, proceed and turn left to Top Rank, proceed until Valley Café intersection and turn right to Police Station Road and on the intersection turn left to Ward Six, Zamazama, proceed till Makhasana intersection and turn right, proceed and turn left to Empompini, turn left to (R34) Newcastle Road.""(c) Proceed to Osizweni High School turn left and turn right to Top Rank, proceed till Valley Café intersection, proceed till Egagasini General Dealer, Phumla Mqashi General Dealer, Makhasana General Dealer, proceed and turn left to Empompini Area and turn left to (R34) Newcastle Road."To Newcastle."a) Proceed from Mathukusa Intersection with (R34) Newcastle Road till N11 (National Road) turn to left to N11 then turn right to Ladysmith Road, Allen Street and turn left to Kirkland Street turn right to Voortrekker Road and to Newcastle Terminus and return.""b) Proceed from Mathukusa intersection with (R34) Newcastle Road till intersection turn right to N11 (National Road) and proceed till the left off-ramp to Albert Wessel Drive and proceed to the third intersection and turn right to Ladysmith Road, Allen Street and turn left to either Murchison or Kirkland Street, turn right to Voortrekker Road to Newcastle Terminus and return along the reverse route to Osizweni."CONDITIONS: NO PICKING UP OR DROPPING OFF ON THE R34 AND N11
- 12.6 ROUTE 2(A) LONG DISTANCE NEWCASTLE TO BENONI AND BACKSTARTING POINTNEWCASTLE TERMINUSFrom Terminus turn left to Voortrekker Street and turn left to Kirkland Street and turn left to Allen Street. Proceed till off-ramp and turn left to N11 (National Road) to Volksrust (No picking up or dropping off in Volkrust). From N11 proceed till Langsnek Street, Volksrust. Proceed till Joubert Street and turn left to Dan Pienaar Street and turn right to R23 to Standerton (No picking up or dropping off in Standerton). Proceed till Botha Street, Standerton. Proceed till Handel Street and proceed till Lombard Street and turn left to R23 to Heidelberg (No picking up or dropping off in Heidelberg), R42 past Nigel, R51 to Springs, proceed and turn left to N17 and turn left to R29 to Springs and turn left to Ermelo Road. Proceed till Second Avenue turn right to Springs Taxi Rank (Drop off on forward journey only). From there turn right to First Street and turn right to Second Street and turn left to Fourth Avenue and proceed till R29. Proceed till R51 to Benoni and turn right to Paul Kruger and turn left to Main Reef Road and turn left to Wilsteard Avenue and turn left to Harpur Eve Street and turn right to Benoni Station Taxi Rank. From Benoni Station Taxi Rank turn to Luton Road and turn right to Liverpool Road and turn left to Lancaster Road, turn right to Birmingham Road turn right to Lincoln Street turn left to Commissioner Street and turn left to Van Dyk Road. Turn right to Barry Marais Road and turn right to R23 to Heidelberg, return via same roads as forward journey via Heidelberg, Standerton, Volksrust

		Department: Transport <b>Province of KwaZulu-Natal</b>		L	GAZETTE GKZNG80-2016- MAR REGION: ALL
1)	Application N	Jumber: APP0047117	2)	Gazette Number: LGKZ	ZNG80-2016-MAR
3)	Applicant: N. ID NO. 63082 Association:		4)	Applicant Address: P O BOX 1677 NEWCASTLE KWAZULU-NATAL 2940	
5)	Existing Lice ID NO. NOT A	nce Holder: NOT APPLICABLE APPLICABLE	6)	Existing Licence Hold NOT APPLICABLE	er Address:
7)	Type of appli	cation: NEW OPERATING LICENCE	8)	Operating Licence Nu	mber: LKNKZN0122743
9)	Vehicle Type	: MINIBUS	10)	1 x 15 (SEATED) + 0 (S	STANDING)
11)	Region: AMA	JUBA			
12.1	From Osiz	FROM OSIZWENI TO MADADENI weni Township all Sections using authorised p cani then turn right at Teku to join BR1.	oublic i	oad transport to join P483	3 at Empompini
12.2	ROUTE 2 OSIZWENI TO MADADENI All section at Osizweni Township to join P483 at Jackalspan passing Empompini Teku,Khuzani then turn right to join BR2 into Madadeni passing Breuery then use any other authorised public transport route via Madadeni Shopping Center,Amajuba Regional Office use all ranking and shopping facilities.				Khuzani then turn right to route via Madadeni
12.3	A. From O turn right in RETURN: RESTRIC B. Freom O Allen Stree RETURN: RESTRIC C. From O Sutherland RETURN: RESTRIC D.From OS Wessels F Newcastle RETURN: RESTRIC E.From Mi Farraday S Newcastle RETURN: RESTRIC	SAME AS FORWARD ROUTE, TION:NO RESTRICTION TO AND FROM. Indozo via Dicks,join P483,turn right into Asipho Street,right into Hardwick Street,left into Murch taxi rank. SAME AS FORWARD ROUTE. TION:NO RESTRICTION TO AND FROM.	urn inten nafour, ekker S neni,E t,left ir tle taxi na,and urchisc ephe F	D Voortrekker Street into I Jakkalspan and join P483 Street into Newcastle Tax sitolo Esitolo,Esimbomvin to Harding Street,right int rank. join P483,turn right into A n Street,turn right into Vo	Newcastle Taxi Rank. 3 turn N11,turn right into i Rank. ni,Xolani towards to Allen Street,left into Asiphepe Road,Albert Portrekker Street int
12.4	From New park surbu Road,inter Vryheid,tu	STLE - EMPANGENI castle Taxi Rank,into Voortrekker Street,turn lu irbs,turn left into N11 Road,turn right to P486 v section enter P41(R34),turn left at Blood river rn right at cross Roads to PP523(R34) vai-Vry 247(R34) into Empangeni Main Road,turn right	∕ia Bla on P4 heid,p	uchbosch to Utrecht,turnr 1(R33) and R34 via Stilwa ass Melmoth,turn left to E	ight to Utrecht ater BP Garage to Inkwalini Ndundulu

		<b>transport</b> Department: Transport Province of KwaZulu-Natal	GAZETTE LGKZNG80-2016- MAR REGION: ALL
12.5	From New Street,turr Utrecht,tu 3(R33),via into P46(F Pongola T		to P486,via Osizweni to River intersection into P34- 23(R33) via Bhekuzulu Township
12.6	Sizwe Tax Continue Kerk Stree	ASTLE TO VRYHEID ki Rank in Newcastle to join Voortrkker Street turn left into Marrchison with N11,turn right P483 Road,turn right to R34 road,turn left at Bllod F et up to Vryheid Station Taxi Rank and return over the same route. TION: PASSENGER TO BE PICKED AND DROPPED OF AT BLOOD	River to R34 Road into Vryheid join
12.7	From New into N11 to	ASTLE TO PAULPIETERSBURG ccastle Taxi Rank join Voortrekker Street turn left into Marchison Stree urn right to join P483 turn right R34 turn left at Blood River to R34 tow to Paulpietersburg Taxi Rank,return over same route.	
12.8	From New N11,turn r Vryheid ar	CASTLE TO ULUNDI vcastle Taxi Rank join Voortrekker street,turn left into Marchison Stree ight to join P483,turn right R34,turn left at Blood River to R34 towards nd turn right to join Memoth Road until into Ulundi turn off proceed unt same route.	Still Water continue towards
12.9	(a) From ( Jackalasp Stop,Kwa' Return as Restrictior (b) From ( stop,Zimb RETURN: RESTRIC (c) From ( via P483 F RETURN: RESTRIC (d)From C Zimbuthu RETURN: RESTRIC	II TO UTRECHT & RETURN Disizweni Section C,D&E via Top Rank towards Empompini join P483 an,Dicks turn off Mndozo School H\Khumalo Stand,Esiteshini,Rautma Cele Stop via either White City Emadaleni to Utrecht taxi Rank. same as forward route 1:No restriction to and from Disizweni Section via Makhanya,Ema Four P483 Road via Enyonini St utb Area via either White City or Emadeleni until Utrecht Taxi Rank. SAME AS FORWARD ROUTE. TION: NO RESTRICTION TO AND FROM. Disizweni C,D &E via Top Rank,Emathangini,Emaromeni Esitolo Esibo Road to Dick turn off Mndozo bus Stop to Madeleni until Utrecht Taxi F SAME AS FORWARD ROUTE. TION:NO RESTRICTION TO AND FROM. Disizweni Section C,D &E via khuzani,Manzana & join main road to P48 Area,Kwacele Stop via White City or Emadeleni until Utrecht Taxi Rar SAME AS ORWARD ROUTE. TION:NORESTRICTION TO AND FROM.	ans Dairy Stop,Zimbuthu Area op,Emasangweni stop Dicks bus mvu Xolani towards Empompini Rank. 33 dicks turn off Mndozo bus Stop
12.10	13. NEWC	CASTLE - DURBAN	
		castle Taxi Rank Voortrekker Street turn to Kirkland Street,turn to Alle Estcourt,Mooiriver,Pietermaritzburg drop passenger at Pinetown.	en Street turn to N11,bypass
12.11	From New Rank and NO PICKI	E TO DUNDEE /castle Taxi Rank into Voortrekker Srteet,turn to Allen Street to N11,by return. NG UP EN ROUTE ON FORWARD JOURNEY,NO PICKING UP OR JOURNEY.	
12.12	From New with passe NO PICKI	ADYSMITH /castle Taxi Rank into Voortrekker Street,turn Allen Street to N11,to La enger via same route. NG UP EN ROUTE ON FORWARD JOURNEY, NO PICKING UP OR JOURNEY.	-



### GAZETTE LGKZNG80-2016-

LGKZNG80-2016-MAR

**REGION: ALL** 

12.13 16. ROUTE TO PIETERMARITZBURG

From Newcastle Taxi into Voortrekker Street turn Kirkland Street,turn Allen Street take N11 bypass ladysmith,Estcourt to N3 bypass Mooiriver,Howick to Pitermaritzburg and return with passengers via same route. NO PICKING UP EN ROUTE ON FORWARD,JOURNEY,NO PICKING UP OR DROPPING OFF EN ROUTE ON RETURN JOURNEY.

			transport Department: Transport Province of KwaZulu-Natal		LG M/	GAZETTE GKZNG80-2016- AR
1)	۸n		lumber: APP0047120	2)	Gazette Number: LGKZ	EGION: ALL
3)	-	plicant: M		2) 4)	Applicant Address:	1000-2010-WAR
-,	ĪD	NO. 56123		-,	P O BOX 974 NAGINA PINETOWN KWA-ZULU NATAL 3604	
5)			nce Holder: NOT APPLICABLE APPLICABLE	6)	Existing Licence Holder NOT APPLICABLE	r Address:
7)	Ту	pe of appli	cation: NEW OPERATING LICENCE	8)	Operating Licence Num	ber: LKNKZN015595
9)		hicle Type		10)	1 x 15 (SEATED) + 0 (ST	ANDING)
	_		BAN WEST			
12.1		Forward: D Road M1 v Crompton New Germ Avenue an right into C	DASSENHOEK TO PINETOWN VIA GERMAI Depart from Dassenhoek Taxi Rank turn left in which becomes Richmond Road then turn left in Street,turn left into Shepstone Road,right into hany Shopping Centre. Return: Depart from Ne id then right into Escombe Road,left into Shep DId Main Road then left into Anderson Street tome Richmond Road M1 then the rest is the s	to Milk into Gl Escon ew Ger stone Taxi R	enuegie Road,turn right int be Road and left into Che many drop off/pick up poin Road and right into Cromp ank in Pinetown, turn left ir	to Lauth and then left into IseA Avenue and left into It turn right into Chelasea ton proceed and turn
12.2	2	ROUTE 2 DASSENHOEK TO DURBAN Forward: Depart from Dassenhoek Taxi rank into Milky Way,proceed straight and turn left into Old Richmond Road M1 which becomes Richmond Road,turn right onto the N3 Free Way ramp towards Durban,proceed along Old dutch Road which becomes Alice Street then right into Market Road and right again into Service Road then proceed to University Avenue Rank No.98 Return: Depart from Rank No.98 University Avenue turn right into lancers road and right into Aliwal Road then into Canon Gate Road and proceed onto the N3 Free Way ramp, proceed along N3 Free Way and turn left into Richmond Road M1 which becomes Old Richmond Road,turn right onto Milky Way then the rest is the same as forward route.				Durban,proceed along nto Service Road then renue turn right into N3 Free Way ramp,
12.3	3	Forward:D Richmond Westmead Return: De	DASSENHOEK TO WESTMEAD VIA MARIAN epart from Dassenhoek Taxi Rank proceed all Road,turn left into Swanfield Road,left into Au I Taxi Stop. epart from Westmead Taxi Stop turn right into S M1, turn right into Milky Way and proceed to D	ong M brey F Swanfi	ulky and turn left into M1 v load then left into Gilits Ro eld Road, right into Richme	vhich becomes ad and left into
12.4	•	STOPS, W 2. ON INB N3, UNTIL 3. ON THE MILKY WA 4. ENTRY PERMISSI 5. WITHOU ROUTE AS DOWN OF BE SUPPL 6. AT RAN	NGERS MAY BE PICKED UP AND/OR SET D /HICH EXCLUDE BUS STOPS. OUND TRIP TO DURBAN,NO PASSENGERS . REACHING UNIVERSITY AVENUE TAXI RA E RETURN TRIP TO DASSENHOEK, NO PAS	S MAY NK. SENG NOT P H MUS T WIT F ACT PERMI ET, OI	BE PICKED UP EN ROUT ERS MAY BE SET DOWN ERMITTED WITHOUT TH ST BE SUPPLIED TO THE TH OTHER OPERATORS 22 OF 2000, THE PICKING 22 OF 2000, THE PICKING TTED. A COPY OF SUCH	TE FROM ENTERING N UNTIL RACHING E WRITTEN BOARD. ON A COMMON G UP OR SETTING AGREEMENT MUST N BE ACCOMODATED

		<b>transport</b> Department: Transport <b>Province of KwaZulu-Natal</b>		GAZETTE LGKZNG80-2016- MAR REGION: ALL		
1)	Application	Number: APP0047133	2)	Gazette Number: LGKZNG80-2016-MAR		
·	Applicant: M ID NO. 6403	1 NGCONGO 205760085 : MOPHELA ESTON TAXI OWNERS	4)	Applicant Address: P.O BOX 221 SWEETHOME FARM KWAZULU-NATAL KWA-ZULU NATAL 3740		
5)		ence Holder: NOT APPLICABLE APPLICABLE	6)	Existing Licence Holder Address: NOT APPLICABLE		
7)		lication: NEW OPERATING LICENCE	8)	Operating Licence Number: LKNKZN0141889		
9)		e: NOT AVAILABLE	10)	1 x 15 (SEATED) + 0 (STANDING)		
11) 12.1	Region: DUI	RBAN WEST				
	(Inbound) From app Jabula St (Outboun From app	<ul> <li>5. FROM ESTON TO MID ILLOVO (Inbound)</li> <li>From approved Taxi Rank in Eston (P21), turn into R603, Mid Illovo, proceed to Taxi Rank at Spar, pass Ismont Jabula Store and Kwa Mathikani Store, direct and return</li> <li>(Outbound)</li> <li>From approved Taxi Rank in Mid Illovo, into R603, proceed towards approved Taxi Rank in Eston (P21), direct and return</li> </ul>				
12.2	From app Treverton		nt to D	103 Old Main Roade to Camperdown cross over to		
		ak square proceed to Camperdown Taxi Rank	,drop c	ff and pick up passengers to Eston Taxi Rank.		
12.3	From app (M50N) p Brickfield right to Co to Theatre	7. FROM MOPHELA TAXI RANK TO DURBAN From approved Taxi Rank at Mophela turn left to MR430 Main Road,turn right to Hammarsdale Main Road (M50N) pass Hammarsdale Industrial area proceed and turn right to N3 straight to Durban,drop passengers at Brickfield,proceed to Tollgate to Tollgate Road. After Tollgate Road at the Bus stop,drop passengers then turn right to Centenary Road drop passengers at Berea Road(station) then turn to Sydney Road,turn left to West Straat to Theatre Lank(stand No 137) Mophela Taxi Rank off and load passengers.				
12.4	FROM M	OPHELA TAXI RANK TO PINETOWN				
	(m50n)an Road,cros Mophela	From approved Taxi Rank at Mophela turn left to MR430 Main Road turn right to Hammarsdale Main Road (m50n)and pass Georgedale right to N3 to Durban,turn left to M13 off ramp to Pinetown turn left to Old Main Road,cross the robot then drop passengers at the Bus stop opposite Midas (Northlane Building)the turn back to Mophela Taxi Rank.				
12.5	From app to Hamme Durban,tu Midas at	9. FROM ESTON TAXI RANK TO PINETOWN From approved Taxi Rank at Eston turn right to D72 then turn left to MR430 pass Mophela,Sankontshe,turn right to Hammersdale Main Road(M50N) pass Georgedale,Hammerdale Industrial area,straight to N3,turn right to Durban,turn left to M13 Old Main Road Pinetown and cross Anderson Road after robot at the Bus stop opposite Midas at (Northlane building) drop passengers then turn back at Eston Taxi Rank.				
12.6	10. FROM ESTON TAXI RANK TO DURBAN TAXI RANK from approved Taxi Rank at Eston turn right to D72 and turn left to MR430 pass Mophela, Sankontshe, Georgedale and Hammersdale(M50N) Industrial area straight to N3 drive to off loading at Brickfield Bus stop, proceed to Toll Gate and then cross Till Gate Road and drop passengers then turn left to Sydney Road turn left to West Street, turn left to Brook Street then right to Theatre Lane (stand No 137) Mophela Eston Rank off load and load passengers then turn back and join West Street turn left to Russel Street then back to Eston Taxi Rank.					

	transport         Department:         Transport         Province of KwaZulu-Natal	GAZETTE LGKZNG80-2016- MAR REGION: ALL
12.7	11. FROM ESTON TAXI RANK TO P.M.B. From approved Taxi Rank at Eston at D72 turn right to R603 turn rig Camperdown,cross over to vander plank square proceed to Camper passengers,back onto R103 towards UMlaas Road and join N3 turn R33 turn right into East Street, Retief and Berg Street (eMatsheni) p From approved Taxi Rank in Berg Street(Rank N02) to approved Taxi	down Taxi Rank pick up and drop off left into Church Street Old GreyTown Road ick up passengers and re-turn.
12.8	1. ESTON TAXI RANK (P21, OFF 489) TO RICHMOND RANK NO.2 (Inbound) From approved Taxi Rank at Eston (P21), into P24, turn left to R624 and Ixopo Main Road, turn left to Shepstone Street to Town, turn rig approved Taxi Rank in Richmond (corner of Chilly Street and Nelson (Outbound) From approved Taxi Rank in Richmond (corner Chilly Street and Nel Street, left into Shepstone Street, right into R56 Richmond and Ixopo Taxi Rank in Eston (P21), direct and return	TO Richmond, turn right to R56 Richmond ht to Chilly Street, right into Nelson Street to n Street), direct and return Ison Street), into Nelson Street, into Chilly
12.9	<ol> <li>2. FROM ESTON TAXI RANK (P21) TO ISIPINGO (Inbound)</li> <li>2.1 From approved Taxi Rank at Eston (P21) into Umbumbulu Road Isipingo, at intersection of Isipingo Main Road, turn left into Isipingo direct and return</li> <li>2.2(Outbound)</li> <li>From approved Taxi Rank in Isipingo (opposite Isipingo Railway Star proceed towards Umbumbulu Road (R603) and proceed to approved</li> </ol>	Taxi Rank, opposite Isipingo Railway Station, tion), turn right into Isipingo intersection and
12.10	3. MOPHELA TO PIETERMARITZBURG 3.1. From Mophela to approved Taxi Rank in Berg Street RANK No. (Inbound) From approved Taxi Rank in Mophela which is situated at the corner Mophela Road, into P430, into P385, which becomes Uitkomst Street passengers only, no off loading passengers), back onto R103 toward Umlaas Road and join N3, turn left into Church Street / Old Greytow left into Pietermaritz Street, turn right into Pine Street, turn right into and Berg Street, direct and return 3.2. From approved Taxi Rank in Berg Street (Rank No.2) to approve (Outbound) From Berg Street Rank (No. 2), right into East Street, which become into and along N3, into P385 and into P430 and proceed to approved Meyiwa Road and Sankontshe and Mophela Road), direct and return	r of Meyiwa Road and Sankotshe and et, cross over to van de Plank Square (pick up ds Umlaas Road, turn right into R603, towards n Road (R33), turn right into East Street, turn Berg Street, to the rank at the corner of Retief ed Taxi Rank in Mophela es Echo Road, into and along Orthmann Road, d Taxi Rank in Mophela (at the corner of
12.11	<ul> <li>4. FROM ESTON RANK (P21) TO MOPHELA (Outbound)</li> <li>From approved Taxi Rank in Eston (P21), turn right into (D72) Moph Mophela Taxi Rank (P430), alternatively, turn right to Meyiwa Road and return</li> <li>(Inbound)</li> <li>From approved Taxi Rank in Mophela (430), into Mophela Road via Rank at Eston (P21)</li> </ul>	to Mcoyi at Mpumalanga Taxi Rank, direct

1						
		transport		GA	ZETTE	
9		Department: Transport			NG80-2016-	
4	ACCOUNTE SUIT	Province of KwaZulu-Natal		MAR	ON: ALL	
1)	••	Number: APP0047138	2)	Gazette Number: LGKZNG8	30-2016-MAR	
3)	Applicant: C ID NO. 56060 Association: ASSOCIATIO	75812080 KWANDENGEZI TAXI OWNERS	4)	Applicant Address: 28 BELETOWER RD NAGINA 3610		
5)	Existing Licence Holder: DN MBAVA ID NO. 6009090961082		6)	Existing Licence Holder Ad P O BOX 18284 MKHONTO ROAD AUCKLAI MARIANHILL KWA-ZULU NATAL 3604		
7)	Type of appli	ication: NORMAL TRANSFER	8)	<b>Operating Licence Number</b>	: LKNKZN0154239	
9)	Vehicle Type	: NOT AVAILABLE	10)	1 x 15 (SEATED) + 0 (STAN	DING)	
11)	Region: DUR	BAN WEST				
	<ul> <li>1.1 From Kwandengezi Taxi Rank in Tom-Tom Road, right into and along Old Richmond Road (MR518 which becomes MR468), turn left into the M1, proceed into and along Richmond Road, into Westmead and back into Richmond Road, into and along Old Main Road, turn right into Anderson Street Taxi Rank in Pinetown, and return to Kwandengezi Taxi Rank generally along the same route in the opposite direction.</li> <li>1.2 Kwandengezi to New Germany and return: From Kwandengezi Taxi Rank in Tom-Tom Road, right into and along Old Richmond Road, turn left into the M1, proceed into and along Richmond Road, turn left into the M1, proceed into and along Richmond Road, turn left into the M1, proceed into and along Richmond Road, into and along Old Main Road, into Crompton Street, into Shepstone Road (M32), into Eston Road and proceed to the Anderson Street Taxi Rank along Crompton Street, Lauth Road, Glenugie Road, Old Main Road into Anderson Street and return to Kwandengezi Taxi Rank generally along the same route in the opposite direction.</li> </ul>					
12.2	2.1 From H along O Highwa Road, ir Warwick and pro ngezi Ta opposite 2.2 From H along O left into on-ramp the Wes Street, i Pine Str and pro ngezi Ta	DENGEZI TO DURBAN AND RETURN. Kwandengezi Taxi Rank in Tom-Tom Road, r Id Main Road, into the M1 which bebomces H y in an Easterly direction and proceed into Gr nto South Coast Road, into M7, into Umbilo R k Avenue, into Alice Street, left into Leopold S ceed to Cannongate Taxi Rank, and return to axi Rank generally along the same rooute in f e direction. Kwandengezi Taxi Rank in Tom-Tom Road, r Id Richmond Road (MR518 which becomes I M1, proceed into and along Richmond Road to to the N3, turn right onto the N3 and proceed stern Freeway (East) into Old Dutch Road, into to Soldiers' Way, right into Queen Street, into reet, into Russel Street, left into Leopold Stre- ceed to Cannongate Taxi Rank, and return to axi Rank generally along the same route in the e direction.	Higginscrimsby coad, inf Street b Kwanc the ight intc MR468) to the d along to Alice to along to Alice to et	on o le- , and , turn		

		<b>transport</b> Department: Transport Province of KwaZulu-Natal		GAZETTE LGKZNG80-2016- MAR REGION: ALL
1)	Application I	Number: APP0047139	2)	Gazette Number: LGKZNG80-2016-MAR
3)	Applicant: W ID NO. 73020 Association:		4)	Applicant Address: P.O. BOX 115 INANDA, DURBAN KWA ZULU NATAL KWA-ZULU NATAL 4031
5)	Existing Lice ID NO. NOT /	ence Holder: NOT APPLICABLE APPLICABLE	6)	Existing Licence Holder Address: NOT APPLICABLE
7)	Type of appl	ication: NEW OPERATING LICENCE	8)	Operating Licence Number: LKNKZN0120356
9)	Vehicle Type	: NOT AVAILABLE	10)	1 x 15 (SEATED) + 0 (STANDING)
11)	Region: DUR	RBAN WEST		
12.1		1010		
	CONDIT	IONS:		
		NGERS MAY BE PICKED UP AND/OR SET D HICH SHALL EXCLUDE BUS STOPS.	OWN	ONLY AT DESIGNATED TAXI RANK OR TAXI
	2. ON THE BE PICKE RANK.	E IN BOUND TRIP TO DURBAN, PINETOWN D UP EN ROUTE FROM ENTERINGTHE N3	and f or m	PIETERMARITZBURG NO PASSENGERS MAY 13, UNTIL REACHING THE DESTINATION TAXI
	3. ON THE OR M13	E RETURN TRIP TO FREDVILLE, NO PASSE	NGEF	S MAY BE SET DOWN UNTIL LEAVING THE N3
		OR RANKING ON PRIVATE PROPERTY IS I ANDLORD, A COPY OF WHICH MUST BE SI		ERMITTED WITHOUT WRITTEN PERMISSION ED TO THE BOARD.
	ROUTE, A DOWN OF		OF AC	TH OTHER OPERATORS ON A COMMON T 22 OF 2000, THE PICKING UP OR SETTING TTED. A COPY OF SUCH AGREEMENT MUST
	АССОМО	IKS, WHETHER ON – STREET OR OFF – ST DATED IN THE DEMARCATED AREA MAY C ERE AT DESIGNATED HOLDING AREAS.	REET CCUI	, ONLY THE TAXIS THAT CAN BE PY THE RANK, EXCESS VEHICLES MUST HOLD
	MUNICIPA	PERMITS OR LETTERS OF AUTHORITY MUS AL AREAS, IN PARTICULAR MAJOR TOWNS ARITZBURG AND DURBAN.		PRODUCED IN RESPECT OF ALL RANKS IN CITIES SUCH AS PINETOWN,
	HAS BEE SHOULD DUE TO I THE BOA	N APPROVED AND ALLOCATED IN GOOD F IT TRANSPIRE THAT THE ROUTE OR PORT T HAVING BEEN APPROVED BASED ON INC	AITH I ION T CORR	OUTE IS SUBJECT TO THE CONDITION THAT IT AND THAT SUCH ROUTE WILL BE INVALID HEREOF WILL, OR HAS CAUSED CONFLICT ECT OR FALSE INFORMATION SUPPLIED TO STANCE THE OPERATING LICENCE MUST BE
		G UP OR SETTING DOWN OF PASSENGER G CENTRE IS SPECIFICALLY FORBIDDEN.	SON	THE N3 AND / OR NEAR THE PAVILLION
	-	'EHICLE MUST BE COVERED BY MOTOR VE INSURANCE	EHICL	E INSURANCE AS WELL AS PERSONAL

	<b>transport</b> Department:         Transport         Province of KwaZulu-Natal	GAZETTE LGKZNG80-2016- MAR REGION: ALL
12.2	APPROVED ROUTES FREDVILLE TAXI ASSOCIATION ROUTE 1 1. FREDVILLE INCHANGA TO CATO RIDGE ABATTOIR From Fredville Taxi Rank turn right into P1-3/R103 turn right into P423/ E Abattoir and rank at the Abattoir, return along the same route to Fredville	
12.3	ROUTE 2 1. FREDVILLE INCHANGA TO PIETERMARITZBURG From Fredville Taxi Rank, turn right into P1-3 / R103 pass Radnor Caltex passengers, right into N3, right into P418, right into P1-3, turn around at along P1, rejoin N3 at Umlaas Road towards Pietermaritzburg. From the Church Street, right into East Street, left into Pietermaritz Street, right into proceed to the Taxi Rank at corner of Berg and Retief Street and return i Street, left into Old Greytown Road, right into on – ramp into and along th the forward route in reverse to Fredville.	Camperdown Magistrate Court proceed N3 turn left into Old Greytown Road/ o Pine Street, right into Berg Street and nto and along Berg Street, right into East
12.4	ROUTE 3 3. FREDVILLE INCHANGA TO HAMMARSDALE From Fredville Taxi Rank, turn right into P1-3, turn left into P245, turn rig towards Hammarsdale, turn left into Kelly Road and rank Outside Bee Ge Fredville in reverse.	
12.5	ROUTE 4 4. FREDVILLE INCHANGA TO HILLCREST 4.1.From Fredville Taxi Rank, turn right into P1-3m, left into P245, left int Road dropping passengers, right into Old Main Road (R103) towards Hill into Hillcrest Taxi Rank and return along the same route to Fredville in re 4.2 From Fredville Taxi Rank, turn left into P1-3 proceed along P1-3/ R10 Botha's Hill dropping passengers left into Inanda Road, right into Hillcres route to Fredville in reverse.	Icrest, left into Inanda Road (M33), Right everse. 03 towards Hillcrest pass Drummond,
12.6	ROUTE 5 5.FREDVILLE INCHANGA TO PINETOWN From Fredville Taxi Rank, turn right into P1-3, turn left into P245, left into Maytime Stores, Kloof dropping passengers pass Fields Hill left into Old Anderson Road Taxi Rank and return along the same route to Fredville in	Main Road, right into Anderson Road into
12.7	ROUTE 6 6. FREDVILLE INCHANGA TO DURBAN From Fredville Taxi Rank, turn right into P1-3, turn left into P 245 left into Durban, pass Marianhill Toll Plaza, left into Berea Road North, dropping right into Market Road right into Service Road behind English Market, joi Road, left into Wills Road and rank at approved ranks for which rank peri 600/609) and return from Wills Road, left into Lancers Road, left into Wa Road, right to join N3 and drive back as per the forward route in reverse	passengers, becoming old Dutch Road, n University Avenue, right into Lancers mits have been issued (500/289,

		5	<b>transport</b> Department: Transport Province of KwaZulu-Natal			GAZETTE LGKZNG80-2016- MAR REGION: ALL
1)	Applicat	on	Number: APP0047142	2)	Gazette Number: LG	KZNG80-2016-MAR
3)	ID NO. 7	1040	IN MBANJWA 085568084 : FOLWENI TAXI ASSOCIATION	4)	Applicant Address: 10831 ILLOVO T/SHI AMANZIMTOTI 4126	P
5)			ence Holder: ELLIOT ZAMA NDLOVU 085534084	6)	Existing Licence Ho B40 FOLWENI T/SHII FOLWENI 4110	
7)	Type of	appl	lication: NORMAL TRANSFER	8)	Operating Licence N	lumber:
9)	Vehicle <sup>®</sup>	Гуре	e: MINIBUS	10)	1 x 15 (SEATED) + 0	(STANDING)
11)	Region:	NIN	GIZMU 1			
12.1	<ul> <li>2.1 FOLWENI TO ISIPINGO</li> <li>From Isipingo Rank on Jadwat Street, right Old Main Road, turn right to M35, proceed towards Malukazi Township, after passing Mbhokodweni Bridge, dropping and picking of passengers going to Folweni, passing Ematsheni Amhlophe, Nsimbini, Police Station, Nkonka Reserve, Dodoza Reserve, Folweni Garage, Folweni Police Station, turn left Ndabezitha Road, into Folweni Taxi Rank and return back on the same route.</li> <li>2.2 FOLWENI TO JACOBS</li> </ul>				ing to Folweni, passing olweni Garage, Folweni he same route.	
	From Folweni Taxi Rank on Ndabezitha Road, proceed along Ndabezitha Road, turn right M35, turn left to Old Main Road, into Jeffels Road, into Wilcox Road, pass Trade Centre, turn right to Prospecton Road, turn left into N2, pass Durban International Airport, left into Inkosi Albert Luthuli Highway, turn off Merewent, right Duranta Road, turn left Lansdowne Road, right Lerwick Road, left Chamberlain Road, left Bluff Road, turn right Blafour Road, proceed straight then turn left into Teakwood Road, into Jacobs Road, turn around at the M4 Interchange back along Balfour Road, right to Jadwat Street, left M4 / Inkosi Albert Luthuli Highway, left N2, right Prospector Road, left Old Main Road, right to Jadwat Street, into Isipingo Taxi Rank.				pecton Road, turn left into Aerewent, right Duranta Road, turn right Blafour und at the M4 Interchange,	
12.3	<ul> <li>FOLWENI TO DURBAN</li> <li>Starting point on D994, passing Department of Agriculture, Njapha Store, Zamakahle Store, Charles Sableo Higl School, Nathanien HP School, turn right R603, left M35, left Old Main Road, into Jeffels Road, into Wilcox Road, pass Trade Centre, right R102/Prospecto Road, left N2, left into M4, left Moore Road, right Warwick Avenue, into University Avenue and proceed to the University Car Park Rank.</li> <li>Return trip: from University Avenue, turn right Lancers Road, left Wills Road, left Syringa Road, left Berea Road, into West Street, right Park Street, into M4 / Inkosi Albert Luthuli Highway, left N2, pass Durban International Airport, turn right Prospecton Road, left Wilcox Road, into Jeffels Road, right M35, passing Malukazi Township, after Mbhokodweni Bridge, pick and drop off passengers. left Ndabezitha Road and rank at Folweni Taxi Rank.</li> </ul>					

			transport Department: Transport Province of KwaZulu-Natal		L	GAZETTE LGKZNG80-2016- MAR REGION: ALL
1)	Ар	plication N	lumber: APP0047156	2)	Gazette Number: LGK	ZNG80-2016-MAR
3)	ID As	NO. 58063	UMZIMKHULU TAXI OWNERS	4)	Applicant Address: PO BOX 594 UMZIMKHULU KWA ZULU NATAL 3297	
5)		isting Lice NO. 51121	nce Holder: MR MAKABA 25157089	6)	Existing Licence Hold P O BOX 135 UMZIMKHULU UMZIMKHULU KWA-ZULU NATAL 3297	er Address:
7)		<b>pe of appli</b> PERATING	cation: DECEASED TRANSFER AND NEW LICENCE	8)	Operating Licence Nu	mber: LKNKZN0141964
9)	Ve	hicle Type	: NOT AVAILABLE	10)	1 x 15 (SEATED) + 0 (S	STANDING)
11)	Re	gion: SISC	NKE			
12.1		Umzimkhu road and ju ramp turn Crompton and turn to PINETOW from Umzi M13 off rai left to M13 Durban Th RETURN I From Thea marian Hill	ULU TO DURBAN lu Taxi Rank turn left join R56 proceed pass lo bin N3 pass Camperdown pass Marian Hill To eft to Richmond Road proceed join M31 Old r Road turn left to M13 proceed and turn right to Durban Theatre Lane Taxi Rank. N ALTERNATIVE ROUTE mkulu Taxi Rank turn right join R56 pass Ixop mp proceed on M13 turn left to M31 Old main join N3 proceed turn right to Berea Road join eatre Lane Taxi Rank.	II Plaza nain R o Berea o,pass Road ( West a o russ)	a proceed and turn left to oad (drop off) and proceed a Road join West Street a Richmond turn right to U (drop off proceed and turn Street and turn left to Bro	M1 Richmond Road off ed and turn right to and turn left to Brook Road mlaas road join N3 take n right to Crompton turn ok road and turn right to Street join N3 pass
12.2	<ul> <li>ROUTE 12 DEPARTURE FROM:UMZIMKULU TO DESTINATION:UMTATA From Umzimkulu Taxi rank turn right join R56 pass Clydesdale Location proceed and pass Ibisi Location proceed and pass Rietvlei Location and Hospital proceed and turn left join N2 pass Mt Ayliff pass M.T. Frere.There are drop offs,pass Qumbu .there are drop offs proceed and pass Tsolo Branch proceed pass North Crest Cross Umtata Bridge proceed and turn right join Eagle Street to Umtata Main Taxi rank and return on the same route.</li> </ul>					

		5	<b>transport</b> Department: Transport <b>Province of KwaZulu-Natal</b>			GAZETTE LGKZNG80-2016- MAR REGION: ALL	
1)	Applicatio	on I	Number: APP0047157		2)	Gazette Number: LGKZNG80-2016-MAR	1
3)	ID NO. 551	121 on:	PMBURG LONG DISTANCE TAXI		4)	Applicant Address: 18 MAGIC ROAD CINDERELLA WARTBUG PIETERMARITZBURG KWA-ZULU NATAL 3201	
5)	Existing L ID NO. 470		ence Holder: BS MALIMELA 05734080		6)	Existing Licence Holder Address: P O BOX 258 WARTBURG KWAZULU NATAL KWA-ZULU NATAL 3233	
7)	Type of ap	opl	ication: DECEASED TRANSFER		8)	Operating Licence Number: LKNKZN0111506	
9)	Vehicle Ty	ype	: NOT AVAILABLE		10)	1 x 15 (SEATED) + 0 (STANDING)	
11)	Region: U	MC	GUNGUNDLOVU				
12.1	ROUTE	E1:					
	PIETER	RM	ARITZBURG - DURBAN (VIA PINE	TOWN)			
	(ASSO	CIA	ATION LIMIT: MAXIMUM 30 VEHIC	LES PER I	DAY)		
	Outbou	Ind	route:				
			rch St Rank No. 3 into Old Market S into Alan Paton St onto N3, into Ol		Henrietta St, right into Jabu Ndlovu St, left into Chief Albert h Rd, to Alice St Rank DBN.		
	Alternat	tive	e Outbound Route:				
	Luthuli rank on	St, 1 O	into Alan Paton St onto N3, onto M	13, into Ol	d Main	St, right into Jabu Ndlovu St, left into Chief Albert n Rd Pinetown, drop off passengers at approved I Main Rd onto N3, into Old Dutch Rd into Alice	
	Inbound	d R	Route:				
	St, right Pieterm	t in nari	to East St, left into Pietermaritz St le	eft into Bos	shoff St	at Bhambatha Rd (Old Greytown Rd), into Church tright into Church St, right into Otto St, left into Vest St, left into Langalibalele St, into Old Market to	
12.2	ROUTE	E 2	:				1
			ARITZBURG - EMPANGENI on restriction: Maximum 6 vehicles	per day)			
	Outbou	ind	route:				
From Church St Rank No. 3 into Old Market St, into Henrietta St, right into J Luthuli St, into Alan Paton St onto N3, onto N2 take off ramp at Main Rd (R3 at Empangeni.							
	Inbound	d R	Route:				
	Bhamba right int	ath to C	a Rd (Old Greytown Rd), into Churc	ch St, right Pietermari	into Ea itz St, I	I (R34) onto N2 onto N3 take off ramp at ast St, left into Pietermaritz St left into Boshoff St left into Pine St, left into Church St, right into West k No 3.	

		<b>transport</b> Department: Transport Province of KwaZulu-Natal		GAZETTE LGKZNG80-2016- MAR REGION: ALL
12.3	ROUTE 4:			
		ARITZBURG - PORT SHEPSTONE on limit: Maximum 8 vehicles per day)		
	Outbound	route:		
	Luthuli St,	rch St Rank No. 3 into Old Market St, ir into Alan Paton St onto N3, onto N2 sc axi rank in Port Shepstone, no pick up	uth bound, take off ramp at Oribi To	oll Plaza onto Main Rd to
	Inbound R	oute:		
	N3, take o left into Bo	oved taxi rank in Port Shepstone no pio ff ramp at Bhambatha Rd (Old Greytow shoff St right into Church St, right into to West St, left into Langalibalele St, int	n Rd), into Church St, right into Eas Dtto St, left into Pietermaritz St, left	st St, left into Pietermaritz St into Pine St, left into Church
12.4	ROUTE 5:			
		ARITZBURG - ISIPINGO on limit: Maximum 10 vehicle per day)		
	Outbound	Route:		
		rch St Rank No. 3 into Old Market St, ir into Alan Paton St onto N3, onto N2 so t Isipingo.		
	Inbound ro	oute:		
	Bhambath St right int	oved taxi rank at Isipingo onto Prospec a Rd (Old Greytown Rd), into Church S o Church St, right into Otto St, left into I ft into Langalibalele St, into Old Marke	t, right into East St, left into Pieterm Pietermaritz St, left into Pine St, left	naritz St into left into Boshoff
12.5	ROUTE 6:			
		ARITZBURG - KOKSTAD on limit: Maximum 15 vehicles per day)		
	Outbound	route:		
		rch St Rank No. 3 into Old Market St, ir into Alan Paton St, left into Alexandra I n Kokstad.		
	Inbound ro	oute:		
	into Camp	oved taxi rank in Kokstad onto N2 north s Drift Rd, right onto Edendale Rd, righ St, left into Church St to Church St Rai	into Church St, right into West St,	
L	I			

		<b>transport</b> Department: Transport Province of KwaZulu-Natal	GAZETTE LGKZNG80-2016- MAR REGION: ALL
12.6	ROUTE 7	:	
		ARITZBURG - UMZIMKHULU on limit: Maximum 8 vehicles per day)	
	Outbound	route:	
		rch St Rank No. 3 into Old Market St, into Henrietta St, right into Jabu Ndlov into Alan Paton St, left into Alexandra Rd, onto Richmond Rd onto R56, to ulu.	
	Inbound ro	pute:	
	Rd, right c	roved taxi rank at Umzimkhulu onto R 56 onto Richmond Rd, into Alexandra onto Edendale Rd, right into Church St, right into West St, left into Langaliba ch St to Church St Rank no 3.	
12.7	ROUTE 8	:	
		ARITZBURG - IXOPO on limit: Maximum 20 vehicles per day)	
	Outbound	route:	
		rch St Rank No. 3 into Old Market St, into Henrietta St, right into Jabu Ndlov into Alan Paton St, left into Alexandra Rd, onto Richmond Rd onto R56, to	
	Inbound ro	pute:	
	onto Eden	roved taxi rank at Ixopo onto R 56 onto Richmond Rd, into Alexandra Rd, le Idale Rd, right into Church St, right into West St, left into Langalibalele St, le to Church St Rank no 3.	
12.8	ROUTE 9	:	
	· · · - · - · · · · ·	ARITZBURG - RICHMOND on limit: Maximum 18 vehicles per day)	
	Outbound	route:	
		rch St Rank No. 3 into Old Market St, into Henrietta St, right into Jabu Ndlov into Alan Paton St, left into Alexandra Rd, onto Richmond Rd onto R56, to I.	
	Inbound ro	bute:	
	right onto	roved taxi rank at Richmond onto R 56 onto Richmond Rd, into Alexandra R Edendale Rd, right into Church St, right into West St, left into Langalibalele to Church St Rank no 3.	d, left into Camps Drift Rd, St, left into Retief St left into

	transport         Department:         Transport         Province of KwaZulu-Natal	GAZETTE LGKZNG80-2016- MAR REGION: ALL
12.9	Route 10:	
	PIETERMARITZBURG - NEWCASTLE (Association limit: 15 vehicles per day)	
	Outbound route:	
	From Church St Rank no 1. onto Church St, right into West St, right into Victoria Town Bush Rd onto N3 north bound onto N11 to approved taxi rank at Newcasi	
	Inbound route:	
	From approved taxi rank at Newcastle onto N11, onto N3 south bound into off r Rd), into Church St, right into Otto St, left into Pietermaritz St, into Pine St to Ch	
12.10	ROUTE 11:	
	PIETERMARITZBURG - LADYSMITH (Association limit: 15 vehicles per day)	
	Outbound route:	
	From Church st Rank no 1. onto Church St, right into West St, right into Victoria Town Bush Rd onto N3 north bound onto N11 to approved taxi rank at Ladysmi	
	Inbound route:	
	From approved taxi rank at Ladysmith onto N11 onto N3 south bound, onto off Rd), into Church St, right into Otto St, left into Pietermaritz St, into Pine St to Ch	
12.11	ROUTE 12:	
	PIETERMARITZBURG - ESTCOURT (Association limit: 11 vehicles per day)	
	Outbound route:	
	From Church st Rank no 1. onto Church St, right into West St, right into Victoria Town Bush Rd onto N3 north bound, off ramp at Estcourt south, onto R103 to a	
	Inbound route:	
	From approved taxi rank at Estcourt onto R 103 onto N3 south bound at Escour Bhambatha Rd (Greytown Rd), into Church St, right into Otto St, left into Pietern Rank no 1.	
12.12	ROUTE 13:	
	PIETERMARITZBURG - BERGVILLE (Association limit: Maximum 6 vehicles per day)	
	Outbound route:	
	From Church st Rank no 1. onto Church St, right into West St, right into Victoria Town Bush Rd onto N3 north bound, onto R74 to approved taxi rank at Bergville Pietermaritzburg empty.	
	Inbound route:	
	From approved taxi rank at Bergville no pick up onto R 74 onto N3 south bound (Greytown Rd), into Church St, right into Otto St, left into Pietermaritz St, into P	

		<b>transport</b> Department: Transport Province of KwaZulu-Natal	GAZETTE LGKZNG80-2016- MAR REGION: ALL		
12.13	ROUTE 1	4			
		ARITZBURG - UNDERBERG VIA BULWER on limit: Maximum 12 vehicles per day)			
	Outbound	route:			
		rch St Terminal No 1 onto Church St, left onto Keat St, into Edendal roved taxi rank in Bulwer continue on R 617 to approved taxi rank in			
	Inbound ro	oute:			
	Bulwer tax	roved taxi rank in Underburg onto R 617 to approved taxi rank at Bul ki rank, proceed along R 617 , left into MR7 into Edendale Rd, right in rmaritz St , left into Pine St to Church St Terminal No 1.			
12.14	Route 15:				
		ARITZBURG - MATATIELE on limit: Maximum 20 vehicles per day)			
	Outbound	nd route:			
	Alexandra	rrch St Rank No. 2 onto Church St, left into Keat St, into Edendale Ro n Rd, into Richmond Rd, into R 56 into N2 back onto oproved taxi rank at Matatiele.	d, left into Camps Drift Rd, right into		
	Inbound ro	oute:			
	R 56 into I right into V	roved taxi rank at Matatiele onto R 56 onto N2 onto Richmond Rd, into Alexandra Rd, left into Camps Drift Rd, right into West St, left into Langilebalele left into Old Market left into Church St itz St, left into Pine St, to Church St Rank no 2.			
12.15	ROUTE 1	6:			
		ARITZBURG - GREYTOWN on limit: 25 vehicles per day)			
	Outbound	pound route:			
	From Dorp	pspruit Taxi Terminal onto Bhambatha Rd onto R 33 to approved tax	i rank in Greytown.		
	Inbound ro	oute:			
		roved taxi rank in Greytown onto R 33 onto Bhambatha Rd into Chur lele St left into East St, right into Church St, into Bhambatha Rd to D			
12.16	Route 17:				
		ARITZBURG - KRANSKOP on limit: Maximum 10 vehicles per day)			
	Outbound	route:			
From Dorpspruit Taxi Te		pspruit Taxi Terminal onto Bhambatha Rd onto R 33 onto R74 to app	proved taxi rank in Kranskop.		
	Inbound ro	oute:			
		roved taxi rank in Kranskop onto R 74 onto R 33 onto Bhambatha Ro angalibalele St left into East St, right into Church St, into Bhambatha			

		transport Department: Transport Province of KwaZulu-Natal	GAZETTE LGKZNG80-2016- MAR REGION: ALL
12.17	ROUTE 18	3:	
		ARITZBURG - NEW HANOVER on limit: Maximum 10 vehicles per day)	
	Outbound	route:	
		ospruit Taxi Terminal onto Bhambatha Rd onto R 33 to approved taxi rank a gers and return to Pietermaritzburg empty.	t New Hanover, no pick up
	Inbound R	oute:	
		oved taxi rank in New Hanover no pick up passengers onto R 33 onto Bhar est St left into Langalibalele St left into East St, right into Church St, into Bh inal.	
12.18	ROUTE 19	):	
		ARITZBURG - MOOI RIVER on limit: Maximum 10 vehicles per day)	
	Outbound	route:	
	From Dorp	sruit Taxi Terminal onto Bhambatha Rd onto N3 northbound to approved ta	axi rank at Mooi River.
	Inbound ro	pute:	
	left into Pie	oved taxi rank at Mooi River onto N3 southbound to Bhambatha Rd into Ch etermaritz St, left into Pine St, left into Church St, right into West St, left into ght into Church St to Dorpspruit Taxi Terminal.	urch St, right into Otto St, Langalibalele St left into
12.19	INTERPRO	OVINCIAL ROUTE	
	ROUTE 20		
	PIETERM	ARITZBURG - MTHATHA	
	Outbound	route:	
		rch St Rank No. 3 into Old Market St, into Henrietta St, right into Jabu Ndlov into Alan Paton St, left into Alexandra Rd, onto Richmond Rd onto R56, N2 t Mthatha.	
	Inbound ro	pute:	
	into Camp	oved taxi rank at Mthatha onto N2 north bound, onto R 56 onto Richmond F s Drift Rd, right onto Edendale Rd, right into Church St, right into West St, le St left into Church St to Church St Rank no 3.	

		<b>transport</b> Department: Transport Province of KwaZulu-Natal	GAZETTE LGKZNG80-2016- MAR REGION: ALL
12.20	INTERPR	OVINCIAL ROUTE: ROUTE 21:	
	PIETERM	ARITZBURG - HARRISMITH	
	Outbound	route:	
	Town Bus	rch st Rank no 1. onto Church St, right into West St, right into Victoria Ro h Rd onto N3 north bound, to approved taxi rank at Harrismith, no pick u itzburg empty.	
	Inbound ro	oute:	
		roved taxi rank at Harrismith no pick up of passengers onto N3 south bo a Rd (Greytown Rd), into Church St, right into Otto St, left into Pieterman.	
12.21	INTERPR	OVINCIAL ROUTE: ROUTE 22:	
	PIETERM	ARITZBURG - JOHANNESBURG	
	Outbound	Route:	
	Town Bus	rch St Rank No 2 onto Church St, right into West St, right into Victoria R h Rd onto N3 north bound into M2 into Rissik St left into Jeppe St, right i anders St to Wanders St Taxi Rank in Johannesburg.	
	Inbound ro	oute:	
		nderers Taxi Rank in Johannesburg onto M2 onto N3 itno Bhambatha Ro o Pietermaritz St, left into Pine St, to Church St Rank no 2.	I into Church St, right into Otto

			transport Department: Transport Province of KwaZulu-Natal	GAZETTE LGKZNG80-2016- MAR REGION: ALL
	12.22	APPLICAE	BLE TO ALL ROUTES - NO DROPPING OFF EN ROUTE UNLESS SCONI	DITIONS/RESTRICTIONS
		1.Passeng Bus Stops	ers may be picked up and/or set down only at designated Taxi Rank or Tax	i Stop, which shall exclude
			ranking on private property is not permitted without permission of the Landl the Board before issue operating license.	ord, a copy of which must be
		88 (2) (B)	having entered into an agreement with other operators on a common route, of Act 22 of 2000, the picking up or setting down of passengers on such rou reement must be supplied to the Board.	
4.At ranks, whether on -street or off-street, only the taxis that can be accommodated occupy the rank, excess vehicles must hold elsewhere at designated holding areas.		n the demarcated area may		
			rmits or letters of authority must be produced in respect of all ranks in muni as and cities.	cipal arrears, in particular
6. The allocation of any route or portion of a route is subject to the condition that it has be allocated in good faith and that such route will be invalid should it transpire that the route has caused conflict due to it having been approved based on incorrect or false informatic or as a result of an error. In such instance the operating license must be returned to the factor.		ute or portion thereof will, or ation supplied to the Board		
		7.The vehi	cle must be covered by motor vehicle insurance as well as personal liability	insurance.
		PECIFIED		

			<b>transport</b> Department: Transport Province of KwaZulu-Natal			GAZETTE LGKZNG80-2016- MAR REGION: ALL
1)	Ар	plication N	Number: APP0047165	2)	Gazette Number: LG	KZNG80-2016-MAR
3)	ĪD	NO. 63080	A VILAKAZI 85430081 OSIZWENI TAXI ASSOCIATION	4)	Applicant Address: P.O. BOX 1026 OSIZWENI NEWCASTLE KWA-ZULU NATAL 3940	
5)			nce Holder: NOT APPLICABLE APPLICABLE	6)	Existing Licence Hol NOT APPLICABLE	lder Address:
7)	Ту	pe of appli	cation: NEW OPERATING LICENCE	8)	Operating Licence N	umber: LKNKZN018828
9)	Ve	hicle Type	: NOT AVAILABLE	10)	1 x 14 (SEATED) + 0	(STANDING)
11)	Re	gion: AMA	JUBA			
12.1	-	OSIZWEN ROUTE 1 (A) OSIZV STARTING 1. From S ROUTES (a) Turn le Makhanya School Ro (b) Turn right tintersectio (c) Proceed proceed til turn left to To Newcas b) Proceed Road) and to Ladysm to Newcas	ection C Osizweni (Bob's Shopping Complex) ft to Khuzani Shopping Complex on the interse Road, proceed till intersection and turn right t ad, proceed till intersection and turn right to En ght to Long Homes Area, proceed and turn left o Police Station Road and on the intersection n and turn right, proceed and turn left to Empo d to Osizweni High School turn left and turn rig I Egagasini General Dealer, Phumla Mqashi G Empompini Area and turn left to (R34) Newca	ection o Five mpom t to To turn le mpini, ght to Senera stle Re wcastle left to l castle Drive urchiso te to C	turn left to Msomi, Proc Star Shopping Centre, pini Centre then turn lef o Rank, proceed until V ft to Ward Six, Zamazar turn left to (R34) Newc Top Rank, proceed till V I Dealer, Makhasana Go bad. e Road till N11 (Nationa Kirkland Street turn righ Road till intersection tur and proceed to the third on or Kirkland Street, tur sizweni.	turn left to Xolani High t to (R34) Newcastle Road. alley Café intersection and ma, proceed till Makhasana astle Road. /alley Café intersection, eneral Dealer, proceed and al Road) turn to left to N11 nt to Voortrekker Road and rn right to N11 (National I intersection and turn right

			<b>transport</b> Department: Transport Province of KwaZulu-Natal		GAZETTE LGKZNG80-2016- MAR REGION: ALL
1)	Ар	plication N	Number: APP0047166	2)	Gazette Number: LGKZNG80-2016-MAR
3)	ID As	NO. 73020	UMBUMBULU TAXI OWNERS	4)	Applicant Address: P O BOX 41008 UMBUMBULU DURBAN KWA-ZULU NATAL 4105
5)		isting Lice NO. 40060	nce Holder: MT MAPHUMULO 90265086	6)	Existing Licence Holder Address: P O BOX 24626 ISIPINGO KWAZULU NATAL KWA-ZULU NATAL 4110
7)		<b>pe of appli</b> PERATING	ication: DECEASED TRANSFER AND NEW LICENCE	8)	Operating Licence Number: LKNKZN0111346
9)	Ve	hicle Type	: MINIBUS	10)	1 x 15 (SEATED) + 0 (STANDING)
11)	Re	gion: NINC	GIZMU 1		
12.1		From appr	ULU TO ESTON oved Taxi Rank at Umbumbulu near Magistra long R603 to Eston approved Taxi Rank and re	ites Co eturn te	ourt proceed to Main Road R603, turn right and o Umbumbulu along on forward route in reverse
12.2	2	From appr R603 and into Old Ma opposite C	proceed along R603, left into Umbumbulu Roa ain Road at Isipingo, left into Alexandra Avenu	ad (M3 ie, righ mas A	urt, proceed to the Main Road R603, turn left into 8) and proceed passing Folweni and Malakazi, left t into Thomas Avenue into approved Taxi Rank venue, right into Church Lane, right into Old Main everse

	<b>transport</b> Department:         Transport         Province of KwaZulu-Natal	GAZETTE LGKZNG80-2016- MAR REGION: ALL
12.3	ROUTE 0 CONDITIONS / RESTRICTIONS	
	<ol> <li>Passengers may be picked up and / or set down only at designated taxi ranks or taxi stops, which shall exclude Bus Stops.</li> </ol>	
	2.On the inbound trip to Isipingo, no passengers may be picked up en route from reaching Malukazi, until reaching the Isipingo Taxi Rank.	
	3.On the return trip to Umbumbulu, no passengers may be set down until passing Malukazi , subject to Condition 5 below.	
	4.Entry or ranking on private property is not permitted without the written permission of the Landlord, a copy of which must be supplied to the Board.	
	5.Without having entered into an agreement with other operators on a common route, as contemplated by Section 88(2)(b) of Act 22 of 2000, the picking up or setting down of passengers on such route is not permitted. A copy of such agreement must be supplied to the Board.	
	6.At ranks, whether on-street or off-street, only the taxis that can be accommodated in the demarcated area may occupy the rank, excess vehicles must hold elsewhere at designated holdings areas	
	7.Rank permits or letters of Authority must be produced in respect of all ranks in Municipal areas, in particular major towns and cities and in particular inter – provincial destinations	
	8. The allocation of any route or portion of a route is subject to the condition that it has been approved and allocated in good faith and that such route will be invalid should it transpire that the route or portion thereof will, or has caused conflict due to having been approved based on incorrect or false information supplied to the Board or as a result of an error. In such instance the operating license must be returned to the Board for correction.	
	9. The vehicle must be covered by Motor Vehicle Insurance as well as Personal Liability Insurance	

			<b>transpo</b> Department: Transport <b>Province of K</b>				GAZETTE LGKZNG80-2016- MAR REGION: ALL
1)	Ann	lication	lumber: APP00	147167	2)	Gazette Number: LG	
1) 3)	App ID N	olicant: SX NO. 78051 sociation:	K MTHETHWA 45231085	BI LOCAL & LONG D. T	4)	Applicant Address: P.O BOX 386 KWAMBONAMBI KWA ZULU NATAL KWA-ZULU NATAL 3915	N2110600-2010-WIAIX
5)			nce Holder: N( APPLICABLE	OT APPLICABLE	6)	Existing Licence Hol NOT APPLICABLE	der Address:
7)	Тур	e of appli	cation: NEW O	PERATING LICENCE	8)	Operating Licence N	umber: NOT AVAILABLE
9)			: NOT AVAILAE	BLE	10)	1 x 0 (SEATED) + 0 (S	STANDING)
· ·		<b>jion:</b> UTH					
12.1	ſ	Manazaret	then, back to Ve	/IBONAMBIFrom Gointh ela, pass Casoline to P23 o KwaMbonambi Taxi R	32 (Maphelai		ass Mhlahlancni to Freeway, to P232, turn left
12.2	12.2 2. KWAMBONAMBI TO DURBAN STATION From KwaMbonambi Taxi Rank (Lot No. 15977) in Regia Street at KwaMbonambi, go down the road (Regi Street), turn right to P232, go down, turn left to N2 freeway, turn left to M4, go down the road, turn right to N down then turn left to R102, down to Durban Station, offload and return without passengers				e road, turn right to M17, go		
12.3	3 3. KWAMBONAMBI TO EMPANGENI (A-Rank) From KwaMbonambi Taxi Rank in Regia Street at KwaMbonambi go down the road (Regia Street), turn left to P232, go up the road to P497, turn right to P511 (to Bhubhubhu & Mthwana then turn back to P497, again pass Zonza, Mbabe & Mabhuyeni, go down and turn to R34, go down Ukula Street, turn right to Biyela Street, turn righ to Main Street, go to A-Rank Empangeni, offload and return with passengers.					back to P497, again pass	
12.4	F	From Kwa P231, go c	Mbonambi Tax	N2 Freeway, go down			(Regia Street), turn right to a Complex Taxi Rank,
12.5	Ę	5. KWAME	BONAMBI TO R	ICHARDSBAY			
	F	P232, go c	down turn left to	N2 Freeway, go down p	bass Mposa,	pass Enseleni, turn left	Regia Street), turn right to to D249, go up the road nd return with passengers
12.6	F	From Sokh Bottle Stor		go down Maphelane Ro 2 Freeway, go up P232 F			alanga Pan, pass Qedusizi wn the Road to
12.7	F L r	From Kwa up the road	d, at the cross J 2499, pass Esiga	egia Street at KwaMbona	Road), go st	raight across to P497, p	eet), turn left into P232, go bass Tandaza Store, turn d and return without
12.8	F F /	From Kwa P232, go c ALTERNA	lown the road, t TIVE:	Rank in Regia Street at urn left into N2 Freeway	, pass Penic	uick, Teza, Safari, Kwal	
	F	P232, go c	lown the road, t		y, pass Penic	cuick, Teza, Safari, Kwa	(Regia Street), turn right into Msani, turn right into R618,

		<b>transport</b> Department: Transport <b>Province of KwaZulu-Natal</b>		GAZETTE LGKZNG80-2016- MAR REGION: ALL
12.9	From Kwa		SERVE a Street, go down the Road (Regia Stre Taner Road, go down to B-Rank, offloa	
12.10	1. Passen Bus Stops 2. Entry or be supplie 3. Without 88 (2) (B) of such ag 4. At ranks occupy the 5. Rank per major town 6. The allo allocated i has cause or as a res	ranking on private property is d to the Board before issue op having entered into an agreen of Act 22 of 2000, athe picking greement must be supplied to tt s, whether on -street or off-stre e rank, excess vehicles must h ermits or letters of authority mu- ns and cities. Discation of any route or portion of n good faith and that such rout d conflict due to it having been sult of an error. In such instanc	nent with other operators on a commor up or setting down of passengers on s	he Landlord, a copy of which must on route, as contemplated by section such route is not permitted. A copy odated in the demarcated area may areas. in municipal arrears, in particular at it has been approved and t the route or portion thereof will, or information supplied to the Board hed to the Board for correction.

			transport		GAZETTE
9			Department: Transport		LGKZNG80-2016- MAR
		ALL SALES	Province of KwaZulu-Natal		REGION: ALL
1)	Ар	plication N	Number: APP0047168	2)	Gazette Number: LGKZNG80-2016-MAR
3)	ID As	NO. 73020	UMBUMBULU TAXI OWNERS	4)	Applicant Address: 21538 EZINYATHINI RESERVE NTINYANE AREA UMBUMBULU KWA-ZULU NATAL 4105
5)		isting Lice NO. 40060	ence Holder: MT MAPHUMULO 90265086	6)	Existing Licence Holder Address: P O BOX 24626 ISIPINGO KWAZULU NATAL KWA-ZULU NATAL 4110
7)		<b>pe of appli</b> PERATING	ication: DECEASED TRANSFER AND NEW LICENCE	8)	Operating Licence Number: LKNKZN0111347
9)	Ve	hicle Type	: MINIBUS	10)	1 x 15 (SEATED) + 0 (STANDING)
11)	Re	gion: NINC	GIZMU 1		
12.1		From appr			ourt proceed to Main Road R603, turn right and to Umbumbulu along on forward route in reverse
12.2	2	From appr R603 and into Old Ma opposite C	proceed along R603, left into Umbumbulu Roa ain Road at Isipingo, left into Alexandra Avenu	ad (M3 ue, righ omas A	burt, proceed to the Main Road R603, turn left into 38) and proceed passing Folweni and Malakazi, left ht into Thomas Avenue into approved Taxi Rank Avenue, right into Church Lane, right into Old Main everse

	transport         Department:         Transport         Province of KwaZulu-Natal	GAZETTE LGKZNG80-2016- MAR REGION: ALL
12.3	ROUTE 0 CONDITIONS / RESTRICTIONS	
	<ol> <li>Passengers may be picked up and / or set down only at designated taxi ranks or taxi stops, which shall exclude Bus Stops.</li> </ol>	
	2.On the inbound trip to Isipingo, no passengers may be picked up en route from reaching Malukazi, until reaching the Isipingo Taxi Rank.	
	3.On the return trip to Umbumbulu, no passengers may be set down until passing Malukazi , subject to Condition 5 below.	
	4.Entry or ranking on private property is not permitted without the written permission of the Landlord, a copy of which must be supplied to the Board.	
	5.Without having entered into an agreement with other operators on a common route, as contemplated by Section 88(2)(b) of Act 22 of 2000, the picking up or setting down of passengers on such route is not permitted. A copy of such agreement must be supplied to the Board.	
	6.At ranks, whether on-street or off-street, only the taxis that can be accommodated in the demarcated area may occupy the rank, excess vehicles must hold elsewhere at designated holdings areas	
	7.Rank permits or letters of Authority must be produced in respect of all ranks in Municipal areas, in particular major towns and cities and in particular inter – provincial destinations	
	8. The allocation of any route or portion of a route is subject to the condition that it has been approved and allocated in good faith and that such route will be invalid should it transpire that the route or portion thereof will, or has caused conflict due to having been approved based on incorrect or false information supplied to the Board or as a result of an error. In such instance the operating license must be returned to the Board for correction.	
	9. The vehicle must be covered by Motor Vehicle Insurance as well as Personal Liability Insurance	

		<b>transport</b> Department: Transport <b>Province of KwaZulu-Natal</b>		GAZETTE LGKZNG80-2016- MAR REGION: ALL
1)	Application	Number: APP0047177	2)	Gazette Number: LGKZNG80-2016-MAR
3)	Applicant: T ID NO. 79072	S MTHEMBU	4)	Applicant Address: P.O BOX 1850 MARGATE 4275
5)	Existing Lice ID NO. 62032	ence Holder: DG GWACELA 250583089	6)	Existing Licence Holder Address: P O BOX 1850 BAMBANANI KWAZULU NATAL KWA-ZULU NATAL 4275
7)	Type of appl	ication: NORMAL TRANSFER	8)	Operating Licence Number: LKNKZN0153728
9)	Vehicle Type	: NOT AVAILABLE	10)	1 x 11 (SEATED) + 0 (STANDING)
11)	Region: UGL	J-OGWINI		
12.1	Starting p Road Tow up, procee Sompisi	vards Izingolweni, turn right- gravel road Brean ed along gravel Road – Enkoneni towards Nz Store, turn left D861 to Woza, proceed to Bhan vass Thongasi School, Thongasi Taxi Rank, Ba	d turn ner /Nz imakw nbula	OUTE left into Breamer Road. Proceed along Breamer zimakwe Road, Enkoneni Store- drop off and pick ve, proceed along, pass Entabeni School, proceed Taxi Rank, Thongasi Road towards Port Edward, Road, turn right towards Port Edward Taxi Rank,
12.2	2.PORT E	DWARD TO WOZA / NZIMAKWE ROUTE		
	Beach, tu Centre, tu	rn left towards Izingolweni. Nzimakwe Road rn right into Izingolweni gravel Road pass Jerio	tarr ro	ed R61 toll towards Margate , proceed R61 Palm ad, proceed to Munster Road –Munster Shopping ore pick up and drop off at Gate store, Thongasi along Woza Roadd, turn left to Port Edward Taxi
12.3	<ul> <li>3.PORT EDWARD / XOLO/ GCILIMA ROUTE</li> <li>PORT Edward Taxi Rank towards Xolo route tribal area, Port Edward/ Izingolweni Tarr Road, turn right Penduka towards Gcilima and Margate Taxi Rank, proceed with gravel Road Penduka Manzamhlophe gravel Road, proceed pass Jabulani store D1095 gravel Xolo service gravel road, proceed along towards Gcilima, Kwa Mkhiz store – drop off and pick up, turn left to D1092 Nkothaneni, turn around at Nkothaneni/Thuthuka Taxi Rank, turn right – Okhushwini gravel road, Thokothe Road service Delihlazo Taxi Rank, turn around same back.</li> </ul>			
12.4	From Port Munster p Lameer p straight w Manaba p Uvongo b Abri Spies Shepston Cornner F Mandela i	ick up and drop off at munster, proceed to Tra ick up and drop off Marina Beach proceed towa ith R61, turn left to Alford Road and turn right v ick up and drop off at Manaba bus stop, proce us stop, proceed to St Michaels pick up and dr s pick up and drop off, proceed with Marine Dri e Technikon proceed with R61turn right at Qua	falgar ards So with Alf ed with op off ve tow arry Ro Dennis k to Po	at St Michaels, proceed to Shelly Beach stop at vards Mc Donalds Farm stop and drop off Port bad intersection turn left in Bazley Road turn left into s Shepstone turn left in Ryder street across Nelson
12.5	From Port Munster p Lameer pi straight w	ick up and drop off at Munster, proceed to Tra ick up and drop off Marina Beach proceed towa	falgar ards S	ot turn left to R61 and proceed with R61 towards pick up and drop off and proceed towards San Southbroom bus stop pick up and drop off, proceed ford to R620, proceed with R620 to Emoyeni Taxi

	<b>transport</b> Department:         Transport         Province of KwaZulu-Natal	GAZETTE LGKZNG80-2016- MAR REGION: ALL
12.6	6.GCILIMA TO MARGATE Gcilima Taxi Rank, Gcilima R-d Margate, service turn left Nkampini-Mbamb stopping zone, turn right D203- Bhokodisa, stop at Mhlabulungile School, T and pick up, proceed along D203, turn left R61 towards Margate, turn left al Avenue, turn left in Marine drive, turn into Emoyeni Taxi Rank, return same	handokuhle Store/Shaka Store drop off t Ramsgate turn off, turn right at Alford
12.7	7.MVUTSHINI TO MARGATE From Mvutshini Star points Taxi Rank, proceed with gravel road to Mankun turn right to D1091 at Banguni store pick up Banguni store, proceed then tu towards Gamalakhe, turn right into Fascadale Road to Ramsgate pick up ar R620 to Margate-proceed with Marine Drive turn right to Margate Taxi Ran	rn left into gravel road Oatlands nd drop off Ramsgate turn left with
12.8	8.GCILIMA ROUTE TO MARGATE Gcilima Taxi Rank, Gcilima road,Margate service – turn left Nkampini – Mba Mqadi stopping zone turn right D203 – Bhokodisa, stop at Mhlabulungile Sc off and pick up, proceed along D203, turn left at R61 towards Margate, turn Marine Drive, turn right into Emoyeni Taxi Rank, and return opposite route b	hool, Thandokuhle / Shaka store drop left at Ramsgate turn off, turn left in
12.9	9.LAMONT ROUTE – MARGATE From Mankuntshane Rank, turn right gravel road D1091, stop Mlonde High road, Dlamini stop pick up and drop off, Mthombothi School stopping zone, pick up and drop off zone, Lamont big stop – drop off and pick up – Dip Tan Ngwemabala, turn towards Sunduza Taxi Rank. Use the same route back to	proceed along to Ludimala Clinic k, turn off to service road

			<b>transport</b> Department: Transport Province of KwaZulu-Natal			GAZETTE LGKZNG80-2016- MAR REGION: ALL
1)	Δn		Jumber: APP0047186	2)	Gazette Number: LG	
3)	Ap ID	plicant: M NO. 65091	A SIYAYA	4)	Applicant Address: P O BOX 2698 EMONDLO KWAZULU- NATAL	
5)			nce Holder: NOT APPLICABLE APPLICABLE	6)	3105 Existing Licence Hole NOT APPLICABLE	der Address:
7)	Ту	pe of appli	cation: NEW OPERATING LICENCE	8)	Operating Licence N	umber: LKNKZN0121605
9)	Ve	hicle Type	: NOT AVAILABLE	10)	1 x 22 (SEATED) + 0 (	(STANDING)
11)	Re	gion: ZUL	JLAND			
12.1		From Mvu turn right u	IVUNYANE TAXI RANK TO VRYHEID hyane Taxi Rank Join P199, proceed to the int intil you reach Emondlo, at the four way stop, f bad, into R34, turn into Church Street, and pro	turn ric	ht at Gobinsimbi Road,	turn left R14 to Vryheid into
12.2		From Mvu proceed al	IVUNYANE TO NEWCASTLE nyane Taxi Rank, join P199, turn left into P258 ong R34, and pass Utrecht, turn left into R37, nto R84 into Allen Street, proceed to Newcastl	into O	sizweni Road, turn left ii	nto N11 turn left shortly and
12.3		From Mvu pass Nkan	VUNYANE TO DUNDEE nyane Taxi Rank, join P199 at the intersection de pass Grace into P54, turn right to Bloodrive rank, off load and pick up and return along the	er, into	R33, turn left Dundee	Mondlo, and proceed and Taxi Rank and proceed to,
12.4	<ul> <li>4.FROM MVUNYANE TO NQUTU</li> <li>From Mvunyane Taxi Rank join P199, at the intersection, turn right into P258 into R9, turn left and proceed to Nqutu Taxi Rank, off load and pick up passengers and return along the same route.</li> </ul>					
12.5		From Mvu pass Blood that becon off load pa	IVUNYANE TO JOHANESSBURG nyane Taxi Rank, join P199 to P258, turn left p driver take R34, pass Utrecht, until you reach I nes P4/5, continue Standerton, turn right using ssengers and proceed along N3 and proceed ng the same route.	N11, tu P4/4	irn right to Volksrust, us to N3 to Heidelberg, turr	ing R23, continue on P4/6, n to Vosloorus Taxi Rank,
12.6		From Mnu and pass \ R20, pass Road, pas	IVUNYANE TO DURBAN vyane Taxi Rank, join P199 at the stop sign, tu /ryheid into R34 and pass Melmoth, turn right Gingindlovu into R23 into Stanger and pass ir s Durban Station into Soldiers Way, proceed to g the same route.	into R to R1	34, pass Melmoth into R 5 into Freeway R28, off	R32 and pass Eshowe into ramp Ballito, into Umgeni

Printed by and obtainable from the Government Printer, Bosman Street, Private Bag X85, Pretoria, 0001. Contact Centre Tel: 012-748 6200. eMail: info.egazette@gpw.gov.za Publications: Tel: (012) 748 6053, 748 6061, 748 6065