

KwaZulu-Natal Province KwaZulu-Natal Provinsie

ISIFUNDAZWE SAKWAZULU-NATALI


# Provincial Gazette • Provinsiale Koerant • Igazethi Yesifundazwe

(Registered at the post office as a newspaper) • (As 'n nuusblad by die poskantoor geregistreer) (Irejistiwee njengephephandaba eposihhovisi)

## PIETERMARITZBURG

Vol. 10

22 SEPTEMBER 2016 22 SEPTEMBER 2016 22 KUMANDULO 2016 No. 1731



This gazette is also available free online at www.gpwonline.co.za

## **IMPORTANT NOTICE:**

THE GOVERNMENT PRINTING WORKS WILL NOT BE HELD RESPONSIBLE FOR ANY ERRORS THAT MIGHT OCCUR DUE TO THE SUBMISSION OF INCOMPLETE / INCORRECT / ILLEGIBLE COPY.

NO FUTURE QUERIES WILL BE HANDLED IN CONNECTION WITH THE ABOVE.

### CONTENTS

		Gazette	Page
		No.	No.
	GENERAL NOTICES • ALGEMENE KENNISGEWINGS		
70	KwaZulu-Natal Gaming and Betting Act (8/2010): Notice of applications received: World Sports Betting KZN (Pty) Ltd	1731	11
70	KwaZulu-Natal Dobbelary en Weddery (8/2010): Kennisgewing van aansoek: World Sports Betting KZN (Pty) Ltd	1731	13
29	Road Carrier Permit: KwaZulu-Natal	1731	17
30	KwaZulu-Natal Ithala Development Finance Corporation Act (5/2013): Department of Economic Development Tourism and Environmental Affairs	1731	75
30	KwaZulu-Natal Wet op Ithala Ontwikkelingsfinansieringskorporasie (5/2013): Departement van Ekonomiese Ontwikkeling, Toerisme en Omgewingsake	1731	76

## IMPORTANT ANNOUNCEMENT

Closing times for the **ORDINARY WEEKLY** *KWAZULU-NATAL PROVINCIAL GAZETTE* 

The closing time is 15:00 sharp on the following days:

26 April 2016, Tuesday for the issue of Thursday 05 May 2016 > 05 May 2016, Thursday for the issue of Thursday 12 May 2016 > 12 May 2016, Thursday for the issue of Thursday 19 May 2016 > 19 May 2016, Thursday for the issue of Thursday 26 May 2016 26 May 2016, Thursday for the issue of Thursday 02 June 2016 02 June 2016, Thursday for the issue of Thursday 09 June 2016 09 June 2016, Thursday for the issue of Thursday 16 June 2016 15 June 2016, Wednesday for the issue of Thursday 23 June 2016 23 June 2016, Thursday for the issue of Thursday 30 June 2016 30 June 2016, Thursday for the issue of Thursday 07 July 2016 07 July 2016, Thursday for the issue of Thursday 14 July 2016 14 July 2016, Thursday for the issue of Thursday 21 July 2016 > 21 July 2016, Thursday for the issue of Thursday 28 July 2016 28 July 2016, Thursday for the issue of Thursday 04 August 2016 03 August 2016, Wednesday for the issue of Thursday 11 August 2016 11 August 2016, Thursday for the issue of Thursday 18 August 2016 18 August 2016, Thursday for the issue of Thursday 25 August 2016 25 August 2016, Thursday for the issue of Thursday 01 September 2016 > 01 September 2016, Thursday for the issue of Thursday 08 September 2016 08 September 2016, Thursday for the issue of Thursday 15 September 2016 15 September 2016, Thursday for the issue of Thursday 22 September 2016 22 September 2016, Thursday for the issue of Thursday 29 September 2016 29 September 2016, Thursday for the issue of Thursday 06 October 2016 06 October 2016, Thursday for the issue of Thursday 13 October 2016 13 October 2016, Thursday for the issue of Thursday 20 October 2016 20 October 2016, Thursday for the issue of Thursday 27 October 2016 27 October 2016, Thursday for the issue of Thursday 03 November 2016 03 November 2016, Thursday for the issue of Thursday 10 November 2016 10 November 2016, Thursday for the issue of Thursday 17 November 2016 17 November 2016, Thursday for the issue of Thursday 24 November 2016 24 November 2016, Thursday for the issue of Thursday 01 December 2016 > 01 December 2016, Thursday for the issue of Thursday 08 December 2016 08 December 2016, Thursday for the issue of Thursday 15 December 2016 > 14 December 2016, Wednesday for the issue of Thursday 22 December 2016 > 21 December 2016, Wednesday for the issue of Thursday 29 December 2016

# LIST OF TARIFF RATES FOR PUBLICATION OF NOTICES COMMENCEMENT: 1 APRIL 2016

## NATIONAL AND PROVINCIAL

Notice sizes for National, Provincial & Tender gazettes 1/4, 2/4, 3/4, 4/4 per page. Notices submitted will be charged at R1000 per full page, pro-rated based on the above categories.

Pricing for National, Provincial - Variable Priced Notices				
Notice Type	Page Space	New Price (R)		
Ordinary National, Provincial	1/4 - Quarter Page	250.00		
Ordinary National, Provincial	2/4 - Half Page	500.00		
Ordinary National, Provincial	3/4 - Three Quarter Page	750.00		
Ordinary National, Provincial	4/4 - Full Page	1000.00		

## **EXTRA-ORDINARY**

All Extra-ordinary National and Provincial gazette notices are non-standard notices and attract a variable price based on the number of pages submitted.

The pricing structure for National and Provincial notices which are submitted as **Extra ordinary submissions** will be charged at **R3000** per page.

The **Government Printing Works** (**GPW**) has established rules for submitting notices in line with its electronic notice processing system, which requires the use of electronic *Adobe* Forms. Please ensure that you adhere to these guidelines when completing and submitting your notice submission.

### **CLOSING TIMES FOR ACCEPTANCE OF NOTICES**

- 1. The *Government Gazette* and *Government Tender Bulletin* are weekly publications that are published on Fridays and the closing time for the acceptance of notices is strictly applied according to the scheduled time for each gazette.
- 2. Please refer to the Submission Notice Deadline schedule in the table below. This schedule is also published online on the Government Printing works website <u>www.gpwonline.co.za</u>

All re-submissions will be subject to the standard cut-off times. All notices received after the closing time will be rejected.

Government Gazette Type	Publication Frequency	Publication Date	Submission Deadline	Cancellations Deadline
National Gazette	Weekly	Friday	Friday 15h00 for next Friday	Tuesday, 12h00 - 3 days prior to publication
Regulation Gazette	Weekly	Friday	Friday 15h00, to be published the following Friday	Tuesday, 12h00 - 3 days prior to publication
Petrol Price Gazette	As required	First Wednesday of the month	One week before publication	3 days prior to publication
Road Carrier Permits	Weekly	Friday	Thursday 15h00, to be published the following Friday	3 days prior to publication
Unclaimed Monies (justice, labour or lawyers)	January / As required 2 per year	Any	15 January / As required	3 days prior to publication
Parliament (acts, white paper, green paper)	As required	Any		3 days prior to publication
Manuals	As required	Any	None	None
State of Budget (National Treasury)	Monthly	Any	7 days prior to publication	3 days prior to publication
Legal Gazettes A, B and C	Weekly	Friday	One week before publication	Tuesday, 12h00 - 3 days prior to publication
Tender Bulletin	Weekly	Friday	Friday 15h00 for next Friday	Tuesday, 12h00 - 3 days prior to publication
Gauteng	Weekly	Wednesday	Two weeks before publication	3 days after submission deadline
Eastern Cape	Weekly	Monday	One week before publication	3 days prior to publication
Northern Cape	Weekly	Monday	One week before publication	3 days prior to publication
North West	Weekly	Tuesday	One week before publication	3 days prior to publication
KwaZulu-Natal	Weekly	Thursday	One week before publication	3 days prior to publication
Limpopo	Weekly	Friday	One week before publication	3 days prior to publication
Mpumalanga	Weekly	Friday	One week before publication	3 days prior to publication
Gauteng Liquor License Gazette	Monthly	Wednesday before the First Friday of the month	Two weeks before publication	3 days after submission deadline
Northern Cape Liquor License Gazette	Monthly	First Friday of the month	Two weeks before publication	3 days after submission deadline
National Liquor License Gazette	Monthly	First Friday of the month	Two weeks before publication	3 days after submission deadline
Mpumalanga Liquor License Gazette	2 per month	Second & Fourth Friday	One week before	3 days prior to publication

#### **NOTICE SUBMISSION PROCESS**

- 3. Download the latest *Adobe* form, for the relevant notice to be placed, from the **Government Printing Works** website <u>www.gpwonline.co.za</u>.
- 4. The Adobe form needs to be completed electronically using Adobe Acrobat / Acrobat Reader. Only electronically completed Adobe forms will be accepted. No printed, handwritten and/or scanned Adobe forms will be accepted.
- 5. The completed electronic *Adobe* form has to be submitted via email to <u>submit.egazette@gpw.gov.za</u>. The form needs to be submitted in its original electronic *Adobe* format to enable the system to extract the completed information from the form for placement in the publication.
- 6. Each notice submission should be sent as a single email. The email should contain **all documentation relating to a particular notice submission**, each as a separate attachment:
  - 6.1. Electronically completed *Adobe* form, specific to the type of notice that is to be placed.
    - 6.1.1. For National *Government Gazette* or *Provincial Gazette* notices, the notices must be accompanied by an electronic Z95 or Z95Prov *Adobe* form
    - 6.1.2. The notice content (body copy) **MUST** be a separate attachment.
  - 6.2. Proof of Payment / Purchase Order: **Government Printing Works** account customer must include a copy of their Purchase Order. **Non-Government Printing Works** account customer needs to submit the proof of payment for the notice
  - 6.3. Where separate notice content is applicable (Z95, Z95 Prov and TForm 3, it should also be attached as a separate attachment. (See specifications below, point 11).
  - 6.4. Any additional notice information if applicable.
- 7. The electronic *Adobe* form will be taken as the primary source for the notice information to be published. Instructions that are on the email body or covering letter that contradicts the notice form content will not be considered. The information submitted on the electronic *Adobe* form will be published as-is.
- 8. To avoid duplicated publication of the same notice and double billing, Please submit your notice ONLY ONCE.
- 9. Notices brought to **GPW** by "walk-in" customers on electronic media can only be submitted in *Adobe* electronic form format. All "walk-in" customers with notices that are not on electronic *Adobe* forms will be routed to the Contact Centre where they will be assisted to complete the forms in the required format.
- 10. Should a customer submit a bulk submission of hard copy notices delivered by a messenger on behalf of any organisation e.g. newspaper publisher, the messenger will be referred back to the sender as the submission does not adhere to the submission rules.

#### COPY (SEPARATE NOTICE CONTENT DOCUMENT)

- 11. Where the copy is part of a separate attachment document for Z95, Z95Prov and TForm03
  - 11.1. Copy of notices must be supplied in a separate document and may not constitute part of any covering letter, purchase order, proof of payment or other attached documents.

The content document should contain only one notice. (You may include the different translations of the same notice in the same document).

11.2. The notice should be set on an A4 page, with margins and fonts set as follows:

Page size = A4 Portrait with page margins: Top = 40mm, LH/RH = 16mm, Bottom = 40mm; Use font size: Arial or Helvetica 10pt with 11pt line spacing;

Page size = A4 Landscape with page margins: Top = 16mm, LH/RH = 40mm, Bottom = 16mm; Use font size: Arial or Helvetica 10pt with 11pt line spacing;

## CANCELLATIONS

- 12. Cancellation of notice submissions are accepted by GPW according to the deadlines stated in the table above in point 2. Non-compliance to these deadlines will result in your request being failed. Please pay special attention to the different deadlines for each gazette. Please note that any notices cancelled after the cancellation deadline will be published and charged at full cost.
- 13. Requests for cancellation must be sent by the original sender of the notice and must accompanied by the relevant notice reference number (N-) in the email body.

#### **A**MENDMENTS TO NOTICES

14. With effect from 01 October 2015, **GPW** will not longer accept amendments to notices. The cancellation process will need to be followed according to the deadline and a new notice submitted thereafter for the next available publication date.

### REJECTIONS

- 15. All notices not meeting the submission rules will be rejected to the customer to be corrected and resubmitted. Assistance will be available through the Contact Centre should help be required when completing the forms. (012-748 6200 or email info.egazette@gpw.gov.za). Reasons for rejections include the following:
  - 15.1. Incorrectly completed forms and notices submitted in the wrong format, will be rejected.
  - 15.2. Any notice submissions not on the correct Adobe electronic form, will be rejected.
  - 15.3. Any notice submissions not accompanied by the proof of payment / purchase order will be rejected and the notice will not be processed.
  - 15.4. Any submissions or re-submissions that miss the submission cut-off times will be rejected to the customer. The Notice needs to be re-submitted with a new publication date.

#### **APPROVAL OF NOTICES**

- 16. Any notices other than legal notices are subject to the approval of the Government Printer, who may refuse acceptance or further publication of any notice.
- 17. No amendments will be accepted in respect to separate notice content that was sent with a Z95 or Z95Prov notice submissions. The copy of notice in layout format (previously known as proof-out) is only provided where requested, for Advertiser to see the notice in final Gazette layout. Should they find that the information submitted was incorrect, they should request for a notice cancellation and resubmit the corrected notice, subject to standard submission deadlines. The cancellation is also subject to the stages in the publishing process, i.e. If cancellation is received when production (printing process) has commenced, then the notice cannot be cancelled.

#### **GOVERNMENT PRINTER INDEMNIFIED AGAINST LIABILITY**

- 18. The Government Printer will assume no liability in respect of-
  - 18.1. any delay in the publication of a notice or publication of such notice on any date other than that stipulated by the advertiser;
  - 18.2. erroneous classification of a notice, or the placement of such notice in any section or under any heading other than the section or heading stipulated by the advertiser;
  - 18.3. any editing, revision, omission, typographical errors or errors resulting from faint or indistinct copy.

#### LIABILITY OF ADVERTISER

19. Advertisers will be held liable for any compensation and costs arising from any action which may be instituted against the Government Printer in consequence of the publication of any notice.

#### **C**USTOMER INQUIRIES

Many of our customers request immediate feedback/confirmation of notice placement in the gazette from our Contact Centre once they have submitted their notice – While **GPW** deems it one of their highest priorities and responsibilities to provide customers with this requested feedback and the best service at all times, we are only able to do so once we have started processing your notice submission.

**GPW** has a 2-working day turnaround time for processing notices received according to the business rules and deadline submissions.

Please keep this in mind when making inquiries about your notice submission at the Contact Centre.

- 20. Requests for information, quotations and inquiries must be sent to the Contact Centre ONLY.
- 21. Requests for Quotations (RFQs) should be received by the Contact Centre at least **2 working days** before the submission deadline for that specific publication.

#### **PAYMENT OF COST**

- 22. The Request for Quotation for placement of the notice should be sent to the Gazette Contact Centre as indicated above, prior to submission of notice for advertising.
- 23. Payment should then be made, or Purchase Order prepared based on the received quotation, prior to the submission of the notice for advertising as these documents i.e. proof of payment or Purchase order will be required as part of the notice submission, as indicated earlier.
- 24. Where there is any doubt about the cost of publication of a notice, and in the case of copy, an enquiry, accompanied by the relevant copy, should be addressed to the Gazette Contact Centre, **Government Printing Works**, Private Bag X85, Pretoria, 0001 email: <u>info.egazette@gpw.gov.za</u> before publication.
- 25. Overpayment resulting from miscalculation on the part of the advertiser of the cost of publication of a notice will not be refunded, unless the advertiser furnishes adequate reasons why such miscalculation occurred. In the event of underpayments, the difference will be recovered from the advertiser, and future notice(s) will not be published until such time as the full cost of such publication has been duly paid in cash or electronic funds transfer into the **Government Printing Works** banking account.
- 26. In the event of a notice being cancelled, a refund will be made only if no cost regarding the placing of the notice has been incurred by the **Government Printing Works**.
- 27. The **Government Printing Works** reserves the right to levy an additional charge in cases where notices, the cost of which has been calculated in accordance with the List of Fixed Tariff Rates, are subsequently found to be excessively lengthy or to contain overmuch or complicated tabulation.

#### **PROOF OF PUBLICATION**

- 28. Copies of any of the *Government Gazette* or *Provincial Gazette* can be downloaded from the **Government Printing Works** website <u>www.gpwonline.co.za</u> free of charge, should a proof of publication be required.
- 29. Printed copies may be ordered from the Publications department at the ruling price. The **Government Printing Works** will assume no liability for any failure to post or for any delay in despatching of such *Government Gazette*(s).

#### **GOVERNMENT PRINTING WORKS CONTACT INFORMATION**

Physical Address: Government Printing Works 149 Bosman Street Pretoria Postal Address: Private Bag X85 Pretoria 0001

For Gazette and Notice submissions: Gazette Submissions: For queries and quotations, contact: Gazette Contact Centre:

Contact person for subscribers: Mrs M. Toka:

#### GPW Banking Details:

Bank: ABSA Bosman Street Account No.: 405 7114 016 Branch Code: 632-005

E-mail: <u>submit.egazette@gpw.gov.za</u> E-mail: <u>info.egazette@gpw.gov.za</u> Tel: 012-748 6200

E-mail: subscriptions@gpw.gov.za Tel: 012-748-6066 / 6060 / 6058 Fax: 012-323-9574

## GENERAL NOTICES • ALGEMENE KENNISGEWINGS

## **NOTICE 70 OF 2016**



## KWAZULU-NATAL GAMING AND BETTING BOARD

## NOTICE OF APPLICATIONS RECEIVED

1. In terms of Section 34 of the KZN Gaming and Betting Act No. 08 of 2010 read with regulation 14 of the Regulations published under the KwaZulu-Natal Gaming and Betting Act, 2010 (Act No. 08 of 2010), notice is hereby given of the application in terms of Section 43 of the said Act to Transfer Bookmaker Licences received from the applicants mentioned below:

APPLICANT / TRANSFEREE	LICENSEE / TRANSFEROR	LICENSEE'S ADDRESS
World Sports Betting KZN (Pty) Ltd	World Sports Betting Cc	<ol> <li>Cnr King Shaka &amp; Cato Street, KwaDukuza, Stanger, Durban</li> <li>474 Dr Prixley Kaseme Street, Durban</li> <li>Shop 15, Space City, Lot 2722, Dawncrest, Verulam, Durban</li> </ol>

2. Applications received for a change in ownership of bookmaker licences: natural persons to a corporate body in terms of Section 97 of the KZN Gaming And Betting Act, No.08 Of 2010:

APPLICANT	LICENSEE	LICENSEE'S ADDRESS
World Sports Betting KZN	<ol> <li>Jonathan Hugh Llewellyn t/a Tongaat Tattersalls</li> </ol>	252/6 Main Road, Chelmsford Hotel, Tongaat, Durban
(Pty) Ltd	2. Janet Moira Grantham t/a Whitehouse Tattersalls	5 Stargate Place, Stonebridge Business Park, Southgate Park, Durban

#### 3. Public inspection of application

The above mentioned applications will, subject to any ruling by the Board to the contrary in accordance with the provisions of section 34 of the KwaZulu-Natal Gaming and Betting Act, 2010 (Act No. 08 of 2010), be open for public inspection at the offices of the Board at the addresses mentioned below for the period from **22 September 2016 to 20 October 2016.** 

The KZN Gaming & Betting Board

Ground Floor (South Tower) and Room G135 Natalia Building 330 Langalibalele Street PIETERMARITZBURG, 3201 3 Nollsworth Crescent Nollsworth Park La Lucia Ridge Umhlanga

### 4. Invitation to lodge representations

Interested persons are hereby invited to lodge any representations in respect of the applicant by no later than **16:00** on **20 October 2016**. Representations should be in writing and must contain at least the following information:

- (a) The name of the applicant to whom the representations relate
- (b) The ground(s) on which representations are made.
- (c) The name, address and telephone number of the person submitting the representations.
- (d) An indication as to whether or not the person making the representations wishes to make oral representations when the Board hears the application.

Any representations that do not contain all of the information referred to in paragraph 3 above, will be deemed not to have been lodged with the Board and will not be considered by the Board.

Representations should be addressed to:

The Chief Executive Officer		
KwaZulu-Natal Gaming and Betting Boa	Ird	
Private Bag X9102	or	3 Nollsworth Crescent
PIETERMARITZBURG		Nollsworth Park
3200		La Lucia Ridge Umhlanga

or faxed to either: (033) 3427853.

(031) 5831820.

**KENNISGEWING 70 VAN 2016** 



## **KENNSIGEWING VAN AANSOEK**

 Ingevolge Artikel 34 van die KZN Dobbelary en Weddery Wet No. 08 van 2010 saamgelees met regulasie 14 van die regulasies afgekondig kragtens die KwaZulu -Natal Dobbelary en Weddery, 2010 (Wet No. 08 van 2010) Regulasies, word hierby kennis gegee van die aansoeke ingevolge Artikel 43 van die genoemde Wet te dra Bookmaker Lisensies wat ontvang is van die:

AANSOEKER/ OORDRAGNEMER	LICENTIEHOUDER / OORDRAGGEWER	ADRES
World Sports Betting KZN (Pty) Ltd	World Sports Betting Cc	<ol> <li>Cnr King Shaka &amp; Cato Street, KwaDukuza, Stanger, Durban</li> <li>474 Dr Prixley Kaseme Street, Durban</li> <li>Shop 15, Space City, Lot 2722, Dawncrest, Verulam, Durban</li> </ol>

4. In terme van Artikel 34, gelees met Regulasie 14 van die KwaZulu-Natal Dobbelary en Weddery, 2010 (Wet No 8 van 2010), word hierby kennis gegee van die aansoek vir 'n verandering in die identiteit van die eienaars van die beroepsweddersbesigheid waarna hieronder verwys word in terme van Artikel 97 van die Wet:

AANSOEKER	BEROEPSWEDDERSBESIGHEID BESIGHEDE	ADRESSE
World Sports Betting KZN (Pty) Ltd	1. Jonathan Hugh Llewellyn t/a Tongaat Tattersalls	252/6 Main Road, Chelmsford Hotel, Tongaat, Durban
	2. Janet Moira Grantham t/a Whitehouse Tattersalls	5 Stargate Place, Stonebridge Business Park, Southgate Park, Durban

#### 5. Openbare inspeksie van aansoek

Die aansoeke lê, behoudens enige teenstrydige reëling deur die raad in ooreenstemming met die bepalings van artikel 34 van die KwaZulu-Natal Dobbelary en Weddery Wet, 2010 (Wet No. 08 van 2010) gelees met Regulasie 14, vir openbare inspeksie ter insae by die kantoor van die Raad by die ondergemelde adres vir die tydperk van 22 September 2016 to 20 Oktober 2016.

KwaZulu-Natal Dobbelary en Weddery Raad Grondvloer (Suid Toring) Kamer G135 Natalia Gebou Langalibalele straat 330 Pietermaritzburg 3200

Of

KwaZulu-Natal Dobbelary en Weddery Raad 3 Nollsworth Crescent Nollsworth Park La Lucia Ridge Umhlanga Durban 4300

#### 3. Uitnodiging om vertoë te rig

Belanghebbende persone word hierby uitgenooi om enige vertoë ten opsigte van die aansoeker te rig teen nie later as **16:00** op **20 Oktober 2016**.

Vertoë moet skriftelik geskied en moet minstens die volgende inligting bevat:

- (a) Die name van die aansoeker waarop die vertoë betrekking het;
- (b) Die grond(e) waarop die vertoë berus;
- (c) Die naam, adres en telefoonnommer van die persoon wat die vertoë rig en
- (d) 'n Aanduiding of die persoon wat die vertoë rig ook mondelikse vertoë wil rig, aldan nie, wanneer die raad die aansoek aanhoor.

Enige vertoë wat nie al die besonderhede bevat wat in paragraaf 3 vermeld word nie, sal geag word nie by die raad ingedien te wees nie en sal nie deur die raad oorweeg word nie.

Vertoë moet gerig word aan:

Die Hoof- Uitvoerende Beampte KwaZulu-Natal Dobbelary en Weddery Raad Private sak 9102 Pietermaritzburg 3200

Of per faks gestuur word na: (033) 342-7853



## ISAZISO NGEZICELO EZAMUKELIWE

 Ngokwesigaba 34 somthetho wezokuGembula waKwaZulu-Natali, (uMthetho No. 08 ka 2010 sifundwa nesigaba 14 soMthethonqubo ngaphansi koMthetho wezokuGembula waKwaZulu-Natali, (uMthetho No. 08 ka 2010), ngalokhu lapha kunikezwa isaziso ngezicelo zokudluliswa kwamalayisensi ngaphansi kwesigaba 43 soMthetho wezokuGembula waKwaZulu-Natali ka 2010 (uMthetho No. 08 ka 2010) mayela namabhizinisi okugembula ezamukelwe kubafakizicelo ababalulwe ngenzansi:

UMUNTU OKUDLULISEWA KUYE ILAYISENSI	UMUNTU ODLULISA ILAYISENSI	IKHELI
World Sports Betting KZN (Pty) Ltd	World Sports Betting Cc	<ol> <li>Cnr King Shaka &amp; Cato Street, KwaDukuza, Stanger, Durban</li> <li>474 Dr Prixley Kaseme Street, Durban</li> <li>Shop 15, Space City, Lot 2722, Dawncrest, Verulam, Durban</li> </ol>

 Izicelo ezamukeliwe zokushintsha izimo zamabhizinisi asuka kubantu nje abajwayelekile aya kwii nkampani ngokomthetho 97 wezokugembula waKwaZulu-Natali ka 2010 (uMthetho No. 08 ka 2010)

UMFAKISICELO	IBHIZINISI ELIJWAYELEKILE	IKHELI LE BHIZINISI ELIJWAYELEKILE
World Sports Betting KZN (Pty) Ltd	1. Jonathan Hugh Llewellyn t/a Tongaat Tattersalls	252/6 Main Road, Chelmsford Hotel, Tongaat, Durban
	2. Janet Moira Grantham t/a Whitehouse Tattersalls	5 Stargate Place, Stonebridge Business Park, Southgate Park, Durban

#### 5. Ukuhlolwa kwesicelo ngumphakathi

Lezi zicelo ezibalulwe ngenhla, kuye ngokuhambisana nanoma yisiphi isinqumo seBhodi esiphikisayo ngokwezinhlinzeko zesigaba 34 soMthetho wezokuGembula waKwaZulu-Natali ka2010 (uMthetho No. 08 ka 2010) ufundwe kanye Nomthethonqubo 14, izicelo zizokwazi ukubonwa ngumphakathi emahhovisi eBhodi kuleli kheli elibhalwe ngezansi esikhathini esisukela kumhla zi **22 ku Mpandula 2016 ukuya ku 20 ku Mfumfu 2016.** 

KwaZulu-Natal Gaming and Betting Board Ground Floor (South Tower) Room G135 Natalia Building 330 Longalibalele Street PIETERMARITZBURG 3200

#### Noma ku

KwaZulu-Natal Gaming and Betting Board 3 Nollsworth Crescent Nollsworth Park La Lucia Ridge Umhlanga Durban 4300

#### 3. Isimemo sokwenza izethulo

Abantu abanentshisekelo bayamenywa ukuba benze izethulo kungakadluli mhla zinga **20 ku Mfumfu 2016** ngaphambi **kwehora lesine ntambama**. Izethulo kufanele zibhalwe futhi zibe nale mininingwane elandelayo:

- (a) Igama lomfakisicelo izethulo eziqondene naye;
- (b) Izizathu izethulo ezenziwa ngaphansi kwazo;
- (c) Igama, ikheli kanye nenombolo yocingo yomuntu oletha izethulo; kanye;
- (d) Nokubalula ukuthi umuntu owenza izethulo ufisa ukwenza izethulo ngomlomo uma iBhodi isilalela isicelo.

Noma iziphi izethulo ezingaluqukethe lonke lolu lwazi olubalulwe endimeni yesi 3 ngenhla zizothathwa ngokuthi azikaze zethulwe kwiBhodi futhi iBhodi angeke izicubungule.

#### Izethulo kufanele zithunyelwe ku:

The Chief Executive Officer KwaZulu-Natal Gaming and Betting Board Private Bag X9102 PIETERMARITZBURG 3200 noma zithunyelwe ngesikhahlamezi kule nombolo: (033) 3427853

		<b>transport</b> Department: Transport Province of KwaZulu-Natal		GAZETTE LGKZNG37-2016-SEP REGION: ALL
1)	Application I	Number: APP0048724	2)	Gazette Number: LGKZNG37-2016-SEP
3)	Applicant: S ID NO. 2015/ Association:		4)	Applicant Address: 15 ELDERBERRY DRIVE DURBAN 4051
5)	Existing Lice ID NO. NOT /	ence Holder: NOT APPLICABLE APPLICABLE	6)	Existing Licence Holder Address: NOT APPLICABLE
7)	Type of appl	ication: NEW OPERATING LICENCE	8)	Operating Licence Number: NOT AVAILABLE
9)	Vehicle Type	: NOT AVAILABLE	10)	1 x 0 (SEATED) + 0 (STANDING)
11)	Region: DUF	RBAN WEST		
12.1	-	ED TOURIST ATTRACTIONS WITHIN THE		TO PRE ARRANGED PICK UP POINTS TO PRE ICE OF KWA ZULU NATAL AND RETURN OR
	•			

		<b>transport</b> Department: Transport Province of KwaZulu-Natal		GAZETTE LGKZNG37-2016-SEP REGION: ALL
1)	Application N	Number: APP0048725	2)	Gazette Number: LGKZNG37-2016-SEP
3)	Applicant: SI ID NO. 20154 Association:		4)	Applicant Address: 15 ELDERBERRY DRIVE DURBAN 4051
5)	Existing Lice ID NO. NOT A	nce Holder: NOT APPLICABLE APPLICABLE	6)	Existing Licence Holder Address: NOT APPLICABLE
7)	Type of appli	cation: NEW OPERATING LICENCE	8)	Operating Licence Number: NOT AVAILABLE
9)	Vehicle Type	: NOT AVAILABLE	10)	1 x 0 (SEATED) + 0 (STANDING)
11)	Region: DUR	BAN WEST		
12.1		ED TOURIST ATTRACTIONS WITHIN TH		TO PRE ARRANGED PICK UP POINTS TO PRE ICE OF KWA ZULU NATAL AND RETURN OR

		<b>transport</b> Department: Transport Province of KwaZulu-Natal		GAZETTE LGKZNG37-2016-SEP REGION: ALL
1)	Application N	lumber: APP0049809	2)	Gazette Number: LGKZNG37-2016-SEP
3)	LTD SITHUL ID NO. 20152	THULI TRANSPORT AND TRADING (PTY) I TRANSPORT AND TRADING (PTY) LTD 8621007 NOT AVAILABLE	4)	Applicant Address: PO BOX 2386 VRYHEID 3100
5)	Existing Lice ID NO. NOT A	nce Holder: NOT APPLICABLE APPLICABLE	6)	Existing Licence Holder Address: NOT APPLICABLE
7)	Type of appli	cation: NEW OPERATING LICENCE	8)	Operating Licence Number: NOT AVAILABLE
9)	Vehicle Type	: NOT AVAILABLE	10)	1 x 0 (SEATED) + 0 (STANDING)
11)	Region: UTH	UKELA		
12.1	THE BUS INTO LEN SCHOOL DAKANEN AND PICK DROP OF THEN PRO PROCEEL SCHOOL RETURN	JANE ROAD WHICH IS P220 ON THE LEFT AND BACK ONTO THE R34 THEN TURNS L II AREA AND THEN TURNS LEFT INTO D19 UP AND THE PROCEED TO SIKHULILE CO F THEN BACK ONTO THE R34 AND TURN L DCEED TO D38 AND TURN RIGHT TO PICK O TO MAHWAQA AREA PICK UP AND THER STOP AND DROP OFF.	AND [ EFT, V 3 TO ( DMBIN EFT A UP TI EAFTI	ITO THE R34 ROAD AND PICK UP THEN TURN DROP OF THEN PICK UP AT LENJANE PRIMARY WHILE DRIVING ON THE R34 ROAD PICK UP AT GLUCKSTAD PRIMARY SCHOOL DROP OFF ED SCHOOL THEN TURN LEFT INTO D219 AND AND PROCEED TO VILLAGE AREA AND PICK UP HEN BACK ONTO R34 AND TURN RIGHT AND ER PROCEED TO KANFOOR COMBINED WHERE THE PICK UP POINTS WILL BECOME

1)	Application	transport         Department:         Transport         Province of KwaZulu-Natal         Number: APP0050521	2)	GAZETTE LGKZNG37-2016-SEP REGION: ALL Gazette Number: LGKZNG37-2016-SEP
3)	Applicant: H ID NO. 36031 Association: ASSOCIATIC	55109083 INNERCITY CIRCLE MINIBUS	4)	Applicant Address: 12 A RIDGE ROAD RIDGE ROAD DURBAN KWA-ZULU NATAL 4001
5)	Existing Lice ID NO. NOT	ence Holder: NOT APPLICABLE APPLICABLE	6)	Existing Licence Holder Address: NOT APPLICABLE
7)		ication: NEW OPERATING LICENCE	8)	Operating Licence Number: NOT AVAILABLE
9)		NOT AVAILABLE	10)	1 x 0 (SEATED) + 0 (STANDING)
		BAN CENTRAL		
	<ul> <li>12.1 CONDITIONS:</li> <li>1. PASSENGERS MAY BE PICKED UP AND/OR SET DOWN ONLY AT DESIGNATED TAXI RANK OR T. STOP, WHICH SHALL EXCLUDE BUS STOPS.</li> <li>2. ON THE INBOUND TRIP DURBAN, NO PASSENGERS MAY BE PICKED UP EN ROUTE FROM ENTE INANDA ROAD (M21), UNTIL REACHING THE SOLDIERS WAY AND CANONGATE ROAD TAXI RANKS</li> <li>3. ON THE RETURN TRIP TO LINDELANI, NO PASSENGERS MAY BE SET DOWN UNTIL REACING LINDELANI.</li> <li>4. ENTRY OR RANKING ON PRIVATE PROPERTY IS NOT PERMITTED WITHOUT WRITTEN PERMISS OF THE LANDLORD, A COPY OF WHICH MUST BE SUPPLIED TO THE BOARD.</li> <li>5. WITHOUT HAVING ENTERED INTO AN AGREEMENT WITH OTHER OPERATORS ON A COMMON ROUTE, AS CONTEMPLATED BY SECTION 88(2)(8) OF ACT 22 OF 2000, THE PICKING UP OR SETTI DOWN OF PASSENGERS ON SUCH ROUTE IS NOT PERMITTED. A COPY OF SUCH AGREEMENT M BE SUPPLIED TO THE BOARD.</li> <li>6.AT RANKS, WHETHER ON - STREET OR OFF - STREET, ONLY THE TAXIS THAT CAN BE ACCOMMODATED IN THE DEMARCATED AREA MAY OCCUPY THE TAXIS THAT CAN BE ACCOMMODATED IN THE DEMARCATED AREA MAY OCCUPY THE RANK, EXCESS VEHICLES MUS HOLD ELSEWHERE AT DESIGNATED HOLDING AREAS.</li> <li>7. NO PICKING UP OR SETTING DOWN OF PASSENGERS EN ROUTE PERMITTED:</li> <li>7.1. ON ROUTE 2 (LINDELANI TO PINETOWN ANDRETURN) BETWEEN INGCEBO DRIVE AND SHEPS ROAD OR ALEXANDRA ROAD, EITHER WAY.</li> <li>7.2. ON ROUTE 3 (LINDELANI TO PHOENIX) BETWEEN NTUZUMA ACCESS ROAD AND PHOENIX TA RANK, EITHER WAY.</li> <li>7.3. NO PICKING UP OF PASSENGERS IN KWAMASHU ON THE FORWARD JOURNEY, AND NO SETT DOWN WITHIN KWAMASHU ON RETURN JOURNEY OF ROUTE 4.</li> <li>7.4. ON ROUTE 5 (LINDELANI TO UMHLANGA TAXI RANK) BETWEEN MALANDELA ROAD AND THE UMHLANGA TAXI RANK).</li> <li>8. RANK PERMITS OR LETTERS OF AUTHORITY MUS BE PRODUCED IN RESPECT OF ALL RANKS II MUNICIPAL AREAS, IN PARTICULAR MAJOR TOWNS AND CITIES AND IN PARTICULAR INTER-PROVINCIAL DESTINATIONS.</li> <li>9. THE ALLOCATION OF ANY ROUTE OR PORTION OF A ROUTE IS SUBJECT TO THE CONDITION THAS BEEN APPROVED AND ALLOCATED IN GOOD FAITH AND THAT SUCH ROUTE</li></ul>			

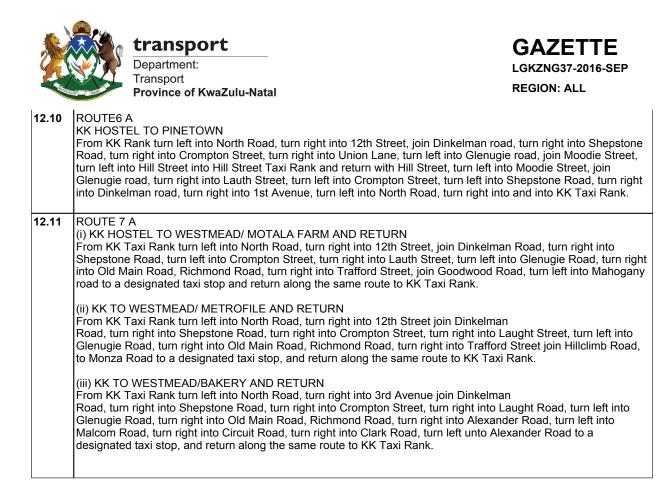
1) 3)	Application Applicant: \	transport Department: Transport Province of KwaZulu-Natal Number: APP0050546 /M HADEBE	2) 4)	GAZETTE LGKZNG37-2016-SEP REGION: ALL Gazette Number: LGKZNG37-2016-SEP Applicant Address:	
	ID NO. 4912 Association OWNERS A	: CLERMONT AND KWADABEKA TAXI	-	D 65 KWADABEKA TOWNSHIP CLERNAVILLE PINETOWN KWA-ZULU NATAL 3602	
5)		ence Holder: NOT APPLICABLE APPLICABLE	6)	Existing Licence Holder Address: NOT APPLICABLE	
7)	Type of app	lication: NEW OPERATING LICENCE	8)	Operating Licence Number: LKNKZN0131105	
9)	Vehicle Typ	e: NOT AVAILABLE	10)	1 x 14 (SEATED) + 0 (STANDING)	
11)	Region: DU	RBAN WEST			
12.1	1 Route 2 A Kwa-Dabeka A to Durban From Kwa-dabeka A Taxi Rank, passing KK Hostel turn left into North Road, turn right into 3rd Avenue join Dinkelman Road, joining Otto Volek Road,join Stapleton Road, join M13, join N3 turn right into Western Freewa turn right into Grey Street turn left into West Street, turn left into Aliwal Street, turn left into Pine Street, turn right into Russel Street, turn left into Leopold Street, to City market, University Avenue turn right into Rank No. 231 Warwick Avenue and return with Warwick Avenue turn left into Cannongate Road along N3 off ramp and using t same route in the opposite direction and proceed to Kwa-Dabeka "A" Taxi Rank.				
12.2					
12.3	B Route 9 A Clermont to Pinetown and return From Clermont Taxi Rank turn right into Clermont Road join Posselt Road join Shepstone Road,turn right into Crompton Street,turn right into Union Lane, turn left into Glenugie Road join Moodie Street,turn right into Hill Street into Hill Street Taxi Rank ans return with Hill Street turn left into Moodie Street join Glenugie Road,turn righ into Lauth Street,turn left into Crompton Street,turn left into shepstone Road join Posselt Road join Clermont Roa turn right into North Road to Clermont Taxi Rank				
12.4					

GAZETTE



## transport

Department: LGKZNG37-2016-SEP Transport **REGION: ALL** Province of KwaZulu-Natal 12.5 Route 0 CONDITIONS GENERAL CONDITIONS APPLICABLE TO ALL ROUTES: 1).PASSENGERS MAY BE PICKED UP AND/OR SET DOWN ONLY AT DESIGNATED TAXI RANKS OR TAXI STOPS, WHICH SHALL EXCLUDE BUS STOPS. 2)ON THE INBOUND TRIP TO DURBAN, NO PASSENGERS MAY BE PICKED UPEN ROUTE FROM ENTERING THE N3, UNTIL REACHING UNIVERSITY AVENUE TAXI RANK NO.231 3)ON THE TRIP TO MOLWENI WYEBANK, NO PASSENGERS MAY BE SET DOWN UNTIL REACHING M13. 4) ENTRY OR RANKING ON PRIVATE PROPERTY IS NOT PERMITTED WITHOUT THE WRITTEN PERMISSION OF THE LANDLORD, A COPY OF WHICH MUST BE SUPPLIED TO THE BOARD. 5)WITHOUT HAVING ENTERED INTO AN AGREEMENT WITH OTHER OPERATORS ON A COMMON ROUTE, AS CONTEMPLATED BY SECTION 88(2) OF ACT 2000, THE PICKING UP OR SETTING OF PASSENGERS ON SUCH AGREEMENT MUST BE SUPPLIED TO THE BOARD. 6)AT RANKS, WHETHER ON-STREET OR OFF-STREET, ONLY THE TAXIS THAT CAN BE ACCOMADATED IN THE DEMARCATED AREA MAY OCCUPY THE RANK. EXCESS VEHICLES MUST HOLD ELSEWHERE. 7)RANK PERMITS OR LETTERS OF AUTHORITY MUST BE PRODUCED IN RESPECT OF ALL RANKS IN MUNICIPAL AREAS, IN PARTICULAR MAJOR TOWNS AND CITIES AND IN PARTICULAR INTER-PROVINCIAL DESTINATIONS 8) THE ALLOCATION OF ANY ROUTE OR PORTION OF ROUTE IS SUBJECT TO THE CONDITION THAT IT HAS BEEN APPROVED AND ALLOCATED IN GOOD FAITH AND THAT SUCH ROUTE WILL BE INVALID SHOULD IT TRANSPIRE THAT THE ROUTE OR PORTION THERE OF WILL, OR HAS CAUSED CONFLICT DUE TO IT HAVING BEEN APPROVED BASED ON INCORRECT OR FALSE INFORMATION SUPPLIED TO THE BOARD OR AS RESULT OF AN ERROR.IN SUCH INSTANCE THE OPERATING LICENCE MUST BE RETURNED TO THE BOARD FOR CORRECTION. 9)THE VEHICLE MUST BE COVERED BY MOTOR VEHICLE INSURANCE AS WELL AS PERSONAL LÍABILITY INSURANCE. 12.6 ROUTE 1A KWA-DABEKA A TO PINETOWN AND RETURN From Kwa- Dabeka A Taxi Rank, passing KK Hostel turn left into North Road, turn left into 3rd Avenue, joining Dinkelman Road, turn right into Shepstone road, turn right into Crompton Street, turn right into Union Lane, Turn left into Glenugie Road joining Moodie Street, turn left into Hill Street, into Hill Street Taxi Rank and return with Hill Street, turn left into Moodie Street join Glenugie Road turn right into Lauth Street, turn left into Crompton Street, turn left into Shepstone Road turn right into Dinkelman road turn left into North Road, and proceed to Kwa-Dabeka "A" Taxi Rank 12.7 ROUTE 3 A KWA-DABEKA D TO PINETOWN From Kwa Dabeka, D Taxi Rank, passing Kwa- Dabeka Clinic turn right into North Road, turn right into 3rd avenue join Dinkelman Road, turn right into Shepstone Road, turn right into Crompton Street, turn right into Union Lane, turn left into Glenugie Road join Moodie Street, turn right into Hill Street, into Hill Taxi Rank and return with Hill Street, turn left into Moodie Street join Glenugie road, turn right into Lauth Street, turn left into Crompton Street, turn left into Shepstone Road, Turn right into Dinkelman road, turn left into 1st avenue, left into North Road and proceed to Kwa Dabeka "D" Taxi Rank. 12.8 ROUTE 4 A KWA-DABEKA D TO DURBAN AND RETURN From Kwa Dabeka D Taxi Rang, passing Kwa-Dabeka clinic turn right into North Road, turn right into 3rd Avenue, join Dinkleman Road, join Otto Volek Road, join Stapleton Road, turn left to M13, join N3, Western Free Way, turn right into Grey Street, turn left into West Street, turn left into Aliwal Street, turn left into Pine Street, turn right into Russel Street, turn left into Leopold Street, turn right into City Market, University Avenue, turn right into Rank No. 231 Warwick Avenue and return with Warwick Avenue, turn left into Cannongate Road along N3 Off Ramp and using the same route in the opposite direction and proceed to Kwa Dabeka "D" Taxi Rank. 12.9 ROUTE 5A KK HOSTEL TO DURBAN AND RETURN From KK Taxi Rank turn left into North Road, turn right into 12th Street join Dinkelman road join Otto Volek road, join Stapleton Road, turn right into M13 join N3, turn right into Western Freeway, turn right into Grey Street, turn left into West Street, turn left into Ailwal Street, turn left into Pine Street, turn right into Russel Street, turn left into Leopold Street, to City Market, University Avenue, turn right into Rank No. 231/ Warwick Avenue and return with Warwick Avenue turning left into Cannongate Road along N3 Off Ramp and using the same route proceeding to KK Hostel Taxi Rank



			<b>transport</b> Department: Transport Province of KwaZulu-Natal		GAZETT LGKZNG37-2016- REGION: ALL	
1)	App	lication N	lumber: APP0050550	2)	Gazette Number: LGKZNG37-2016-SEP	
3)	ID N Asso	<b>O.</b> 58011	F KHWELA 55687086 ST WENDOLINS KLAARWATER TAXI S.	4)	Applicant Address: P O BOX 588 KWANDENGEZI KWAZULU-NATAL	
5)		Existing Licence Holder: NOT APPLICABLE ID NO. NOT APPLICABLE			3607 <b>Existing Licence Holder Address:</b> NOT APPLICABLE	
7)	Туре	e of appli	cation: NEW OPERATING LICENCE	8)	Operating Licence Number: LKNKZN01	12240
9)	Vehi	cle Type	: NOT AVAILABLE	, 10)	1 x 15 (SEATED) + 0 (STANDING)	
11)	Regi	ion: DUR	BAN WEST			
12.1	<ol> <li>Region: DURBAN WEST</li> <li>ROUTE 2 ST WENDOLINS TO DURBAN         <ol> <li>1. From Approved Taxi Rank in St Wendolins,turn right into M1(Richmond Road)turn right into N3 turn left into Old Ducht Road,turn right into Market Road,right into Service Road behind English Market,right into Warwick Avenue Rank No.107 and return.</li> <li>2.2 From St Wendolins Taxi Rank along Klaarwater Road to Klaarwater,turn left into M1 (Richmond Road)turn right into N3 turn left into Old Dutch Road,joining Alice street turn right into Soldiers Way,right into Pine Street, right into N3 turn left into Old Dutch Road,joining Alice street turn right into Soldiers Way,right into Pine Street, right into Russel Street,turn left into Leopold Street,left Market Road,right Service Road to English Market,right into Warwick Avenue Rank No.107 and back to Klaarwater and St Wendolins Taxi Rank.</li> <li>2.3 From St Wendolins Taxi Rank along Klaarwater Road,Dermat Road to Luganda,turn left into Intake road,tu left M1 turn right into N3,turn left into Old Dutch Road,right Market Road,right Service Road behind English Market,turn left into Warwick Place proceed to Taxi Rank No.107 and back to Luganda and St Wendolins Taxi Rank.</li> <li>2.4 From St Wendolins Taxi Rank to Welbedatch West into Dermat Road to Luganda turn right into Thorntree Avenue joining Savanna Drive,turn right into M1,turn left into Hans Dettman Highway (M34)into Limpus Road,I into (M5)Underwood Road,turn right into Stapleton Road,turn right M13,turn left into N3,turn left into Old Dutch Road,turn right Market,right into N3,turn left into Old Dutch Road,right Market, Road, to Luganda turn right into Cold Dutch Road, right M14, turn left into N3, turn left into Thorntree Avenue joining Savanna Drive,turn right into M1,turn left into Hans Dettman Highway (M34)into Limpus Road,I into (M5)Underwood Road,turn right into Stapleton Road,turn right M13,turn left into N3,turn left into Old Dutch Road,right Market Road,righ</li></ol></li></ol>					/ick )turn reet,turn ,right ad,turn h Taxi tree pad,left Dutch
12.2	ROUTE 3 ST WENDOLINS TO DURBAN VIA JACOBS 3.1 From St Wendolins Taxi Rank to Welbedatch West into Dermar Road turn right into Thorntree Avenue joining Savanna Drive,turn right into M1 (Higginson Highway),turn Irft into South Coast Road (R102)turn left into Barrier Lane,turn left into Quality Street,turn left into Balfour Road into Jacobs Road,turn right into M4 proceed to Durban,turn left into Smith Street,turn right into Warwick Avenue Taxi Rank No.107 Warwick Avenue and return to St Wendolins Taxi Rank.					Barrier
12.3	F S M	rom St W avanna E Icwayizer	ST WENDOLINS TO ISIPINGO endolins Taxi Rank to Welbedacth West into D prive,turn right into M1 (Higginson Highway),tur ni Drive,left into Old Main Road (M35),right Ale St Wendolins Taxi Rank.	rn left	into South Coast Road (R102)turn left into	Prince



12.4

## transport

Department: Transport **Province of KwaZulu-Natal** 

Zulu-Natal



APPROVED ROUTES

ST WENDOLINS / KLAARWATER TAXI ASSOCIATION

ROUTE 1

1. TO PINETOWN

1.1 From Approved Taxi Rank in St Wendolins turn right into M1 (Richmond Road) turn left into Abbot Francis Road, turn right into Hospital Road, left into Marianhill Hospital Taxi Rank and back into Hospital Road, turn left into Abbot Francis Road, turn left into M1 (Richmond Road) turn left into Westmead Road, turn right into Circuit Road, turn right into Clark Road, turn right into Alexander Road, turn left into M1 (Richmond Road) becoming Old Main Road, turn right into Anderson Road straight into Anderson Taxi Rank and back to St Wendolins Taxi Rank.

1.2 From St Wendolins Taxi Rank along Klaarwater road to Klaarwater, turn right into Intake Road, turn left into M1 (Richmond Road), turn left into Abbot Francis Road, turn right into Hospital Road, left into Marianhill Hospital Taxi Rank and back into Hospital Road, turn left into Abbot Francis Road, turn left into M1 (Richmond Road) turn left into Westmead Road, turn right into Circuit Road, turn right into Clark Road, turn right into Alexander Road, turn left into M1 (Richmond Road) becoming Old Main Road, turn right into Anderson Road straight into Anderson Taxi Rank and back to Klaarwater Taxi Rank and St Wendolins Taxi Rank

1.3 From St Wendolins Taxi Rank into Klaarwater Road, right into Dermat Road to Luganda, turn left into Intake Road, turn left into M1 (Richmond Road), turn left into Abbot Francis Road, turn right into Hospital Road, left into Marianhill Hospital Taxi Rank and back into Hospital Road, turn left into Abbot Francis Road, turn left into M1 (Richmond Road) turn left into Westmead Road, turn right into Circuit Road, turn right into Clark Road, turn right into Alexander Road, turn left into M1 (Richmond Road) becoming Old Main Road, turn right into Anderson Road straight into Anderson Taxi Rank and back into Lugand Taxi Rank Klaarwater Taxi Rank and St Wendolins Taxi Rank

1.4 From St Wendolins Taxi Rank to Weldedatch West into Dermat Road turn right to Thorntree Avenue joining Savanna Drive, turn left into M1 (Richmond Road) turn left into Abbot Francis Road, turn right into Hospital Road, left into Marianhill Hospital Taxi Rank and back into Hospital Road, turn left into Abbot Francis Road, turn left into M1 (Richmond Road) turn left into Westmead Road, turn right into Circuit Road, turn right into Clark Road, turn right into Alexander Road, turn left into M1 (Richmond Road) becoming Old Main Road, turn right into Anderson Road straight into Anderson Taxi Rank and back into Welbedatch West Taxi Rank and St Wendolins Taxi Rank

			<b>transport</b> Department: Transport Province of KwaZulu-Natal		GAZETTE LGKZNG37-2016-SEP REGION: ALL
1)	Ар	plication N	lumber: APP0050551	2)	Gazette Number: LGKZNG37-2016-SEP
3)	ID As	<b>NO</b> . 58011	ST WENDOLINS KLAARWATER TAXI	4)	Applicant Address: P O BOX 588 KWANDENGEZI KWAZULU-NATAL
5)		Existing Licence Holder: NOT APPLICABLE ID NO. NOT APPLICABLE			3607 <b>Existing Licence Holder Address:</b> NOT APPLICABLE
7)	Туј	pe of appli	cation: NEW OPERATING LICENCE	8)	Operating Licence Number: LKNKZN0128434
9)	Ve	hicle Type	: NOT AVAILABLE	10)	1 x 15 (SEATED) + 0 (STANDING)
		-			
12.1	<ul> <li>Region: DURBAN WEST</li> <li>ROUTE 2 ST WENDOLINS TO DURBAN</li> <li>2.1 From Approved Taxi Rank in St Wendolins,turn right into M1(Richmond Road)turn right into N3 turn left into Old Ducht Road,turn right into Market Road,right into Service Road behind English Market,right into Warwick Avenue Rank No.107 and return.</li> <li>2.2 From St Wendolins Taxi Rank along Klaarwater Road to Klaarwater,turn left into M1 (Richmond Road)turn right into Old Dutch Road,joining Alice street turn right into Soldiers Way,right into Pine Street,tur right into N3 turn left into Old Dutch Road,joining Alice street turn right Service Road to English Market,right into Warwick Avenue Rank No.107 and back to Klaarwater Road, Street, Street, Street, tur right into Russel Street, turn left into Leopold Street, left Market Road,right Service Road to English Market,right into Warwick Avenue Rank No.107 and back to Klaarwater Road, Dermat Road to Luganda, turn left into Intake road,turn left M1 turn right into N3, turn left into Old Dutch Road,right Market Road,right Service Road behind English Market, turn left into N3, turn left into Old Dutch Road,right Market Road,right Service Road behind English Market, turn left into N3, turn left into Old Dutch Road,right Market Road,right Service Road behind English Market, turn left into N3, turn right into M1 (turn right into M1 (turn right into M1, turn left into M1, turn left into M2, turn left into Thorntree Avenue joining Savanna Drive, turn right into M1, turn left into Hans Dettman Highway (M34)into Limpus Road, lei into (M5)Underwood Road, turn right into Stapleton Road, turn right Market, right into Warwick Avenue Taxi Rank No.107 and back to Welbedatch West and St Wendolins Taxi Rank No.107 and back to Welbedatch West and St Wendolins Taxi Rank.</li> </ul>				
12.2	ROUTE 3 ST WENDOLINS TO DURBAN VIA JACOBS 3.1 From St Wendolins Taxi Rank to Welbedatch West into Dermar Road turn right into Thorntree Avenue joining Savanna Drive,turn right into M1 (Higginson Highway),turn Irft into South Coast Road (R102)turn left into Barrier Lane,turn left into Quality Street,turn left into Balfour Road into Jacobs Road,turn right into M4 proceed to Durban,turn left into Smith Street,turn right into Warwick Avenue Taxi Rank No.107 Warwick Avenue and return to St Wendolins Taxi Rank.				
12.3		From St W Savanna D Mcwayizer	Drive,turn right into M1 (Higginson Highway),tu	rn left	at Road turn right into Thorntree Avenue joining into South Coast Road (R102)turn left into Prince er Avenue into Taxi Rank and back to Welbedatch



12.4

## transport

Department: Transport **Province of KwaZulu-Natal**  GAZETTE LGKZNG37-2016-SEP REGION: ALL

APPROVED ROUTES ST WENDOLINS / KLAARWATER TAXI ASSOCIATION

ROUTE 1

1. TO PINETOWN

1.1 From Approved Taxi Rank in St Wendolins turn right into M1 (Richmond Road) turn left into Abbot Francis Road, turn right into Hospital Road, left into Marianhill Hospital Taxi Rank and back into Hospital Road, turn left into Abbot Francis Road, turn left into M1 (Richmond Road) turn left into Westmead Road, turn right into Circuit Road, turn right into Clark Road, turn right into Alexander Road, turn left into M1 (Richmond Road) becoming Old Main Road, turn right into Anderson Road straight into Anderson Taxi Rank and back to St Wendolins Taxi Rank.

1.2 From St Wendolins Taxi Rank along Klaarwater road to Klaarwater, turn right into Intake Road, turn left into M1 (Richmond Road), turn left into Abbot Francis Road, turn right into Hospital Road, left into Marianhill Hospital Taxi Rank and back into Hospital Road, turn left into Abbot Francis Road, turn left into M1 (Richmond Road) turn left into Abbot Francis Road, turn left into M1 (Richmond Road) turn left into Circuit Road, turn right into Clark Road, turn right into Alexander Road, turn left into M1 (Richmond Road) becoming Old Main Road, turn right into Anderson Road straight into Anderson Taxi Rank and back to Klaarwater Taxi Rank and St Wendolins Taxi Rank

1.3 From St Wendolins Taxi Rank into Klaarwater Road, right into Dermat Road to Luganda, turn left into Intake Road, turn left into M1 (Richmond Road), turn left into Abbot Francis Road, turn right into Hospital Road, left into Marianhill Hospital Taxi Rank and back into Hospital Road, turn left into Abbot Francis Road, turn left into M1 (Richmond Road) turn left into Westmead Road, turn right into Circuit Road, turn right into Clark Road, turn right into Alexander Road, turn left into M1 (Richmond Road) becoming Old Main Road, turn right into Anderson Road straight into Anderson Taxi Rank and back into Lugand Taxi Rank Klaarwater Taxi Rank and St Wendolins Taxi Rank

1.4 From St Wendolins Taxi Rank to Weldedatch West into Dermat Road turn right to Thorntree Avenue joining Savanna Drive, turn left into M1 (Richmond Road) turn left into Abbot Francis Road, turn right into Hospital Road, left into Marianhill Hospital Taxi Rank and back into Hospital Road, turn left into Abbot Francis Road, turn left into M1 (Richmond Road) turn left into Westmead Road, turn right into Circuit Road, turn right into Clark Road, turn right into Alexander Road, turn left into M1 (Richmond Road) becoming Old Main Road, turn right into Anderson Road straight into Anderson Taxi Rank and back into Welbedatch West Taxi Rank and St Wendolins Taxi Rank

			<b>transport</b> Department: Transport Province of KwaZulu-Natal		GAZETTE LGKZNG37-2016-SEP REGION: ALL
1)	Ар	plication N	Number: APP0050602	2)	Gazette Number: LGKZNG37-2016-SEP
3)	ıр	NO. 62101	S NYAWO 40788083 SIZWE TAXI ASSOCIATION	4)	Applicant Address: P O BOX 27081 NGAGANE NEWCASTLE KWAZULU-NATAL 2940
5)	5) Existing Licence Holder: NOT APPLICABLE ID NO. NOT APPLICABLE			6)	Existing Licence Holder Address: NOT APPLICABLE
7)	Ту	pe of appli	ication: NEW OPERATING LICENCE	8)	Operating Licence Number: NOT AVAILABLE
9)	Ve	hicle Type	: NOT AVAILABLE	10)	1 x 0 (SEATED) + 0 (STANDING)
11)	Re	gion: AMA	JUBA		
12.1		Street,turn	ASTLE - ERMELOFrom Newcastle Terminus T left into Allen Street,into P354T,into N11-4,pa to Ermelo with Kerk Street and turn right into E	ss Cha	arlestown,pass Volkrust,pass Amersfort entr with
12.2		Street,turn R23 until F to Harrow, Rank.Retu	Pienaar Street in Volkrust turn left into R23,pas	Piena s Grey ght to I s Stree	aar Street,turn left to Allen Street,turn leftto N11 to ylingstrad,Balfour,turn right into N3,turn into M2,off Devilliers,turn left into Wanderers,into park City et,turn left Harrison Street,turn right into
12.3					
12.4	17. Newcastle to SpringFrom Sizwe Taxi Rank Newcastle into Voortrekker street, turn left into Kirkland street left into Allen street into N11 R23 Volkrus until Pienaar street, then left into R23 again passing Greylingstad, turn right into R51 passing Balfour Nigel up to Spring into second street then to long distance taxi at model transfer centre and return on the same route.NO PICKING UP EN ROUTE ON FORWARD JOURNEY,NO PICKING UP OR DROPPING OFF EN ROUTE ON RETURN JOURNEY.				
12.5					

			<b>transport</b> Department: Transport Province of KwaZulu-Nata	I		GAZETTE LGKZNG37-2016-SEP REGION: ALL	
1)	Ар	plication N	lumber: APP0050604		2)	Gazette Number: LGKZNG37-2016-SEP	
3)	ΙD	plicant: A. NO. 62101 sociation:			4)	Applicant Address: P O BOX 2708 NEWCASTLE KWAZULU-NATAL 2940	
5)			nce Holder: NOT APPLICAE APPLICABLE	BLE	6)	Existing Licence Holder Address: NOT APPLICABLE	
7)	Ту	pe of appli	cation: NEW OPERATING L	ICENCE	8)	Operating Licence Number: NOT AVAILABLE	Е
9)	Ve	hicle Type	: NOT AVAILABLE		10)	1 x 0 (SEATED) + 0 (STANDING)	
11)	Re	gion: AMA	JUBA				
12.1			FROM OSIZWENI TO MADA o join P483 at Empompini Te			ownship all Sections using authorised public road ghat at Teku to join BR1.	d
12.2	2 ROUTE 2 OSIZWENI TO MADADENIAll section at Osizweni Township to join P483 at Jackalspan passing Empompini Teku,Khuzani then turn right to join BR2 into Madadeni passing Breuery then use any other authorised public transport route via Madadeni Shopping Center,Amajuba Regional Office use all ranking and shopping facilities.						
12.3	3 ROUTE 3 OSIZWENI TO NEWCASTLE AND RETURNA. From Osizweni Section A,D&F via Top Rank,Ward Five towards Empompini and join Main Road P483 join N11 turn right into Allen Street turn left into Kirklands Street,turn into Voortrekker Street into Newcastle Taxi Rank.RETURN: SAME AS FORWARD ROUTERESTRICTION: NO RESTRICTION TO AND FROM.B. Freom Osizweni Section C,D & F Pass Makhanya Emafour,Jakkalspan and join P483 turn N11,turn right into Allen Street left into Kirkland Street,turn right into Newcastle Taxi Rank.RETURN: SAME AS FORWARD ROUTE.RESTRICTION: NO RESTRICTION TO AND FROM.B. Freom Osizweni Section C,D & F Pass Makhanya Emafour,Jakkalspan and join P483 turn N11,turn right into Allen Street left into Kirkland Street,turn right into Voortrekker Street into Newcastle Taxi Rank.RETURN: SAME AS FORWARD ROUTE.RESTRICTION: NO RESTRICTION TO AND FROM.C. From Osizweni Section C,D & F Emathangini,Emaromeni,Esitolo Esitolo,Esimbomvini,Xolani towards Empompini and join P483, turn right into Hardwick Street,left into Harding Street,right into Allen Street,left into Sutherland,turnright into Voortrekker Street into Newcastle taxi rank.RETURN:SAME AS FORWARD ROUTERESTRICTION TO AND FROM.D.From Osizweni Section C,D &F pass Khuzani,Manzana,and join P483,turn right into Asiphepe Road,Albert Wessels Road,turn right into Hardwick Street,left into Asiphephe Road,Albert Wessels Street,right into Asiphephe Road, Albert Wessels Road,turn right into Hardwick Street,left into Asiphephe Road, into Abert Wessels Street,turn right into Farraday Street,right into Hardwick Street,left into Murchison Street,turn right into Voortrekker Street into Newcastle taxi rank.RETURN:SAME AS FORWARD ROUTE,RESTRICTION:NO RESTRICTION TO AND FROM.E.From Mndozo via Dicks,join P483,turr right into Asiphephe Road,into Albert Wessels Street,turn right into Farraday Street,right into Hardwick Street,left into Murchison Street,turn right into Voortrekker Street into Newcastle taxi rank.RETURN:SAME AS FORWARD ROUTE,RESTRICTION:NO RESTRICTION TO AND FROM.E.Tr					nya F rick urn	
12.4		Street,turn		54T,into N11-4,pas	s Cha	ank,into Voortrekaar,turn left into Kirkland arlestown,pass Volkrust,pass Amersfort entr with o Taxi Rank	ı
12.5							
12.6	6 6. NEWCASTLE - PONGOLAFrom Newcastle Taxi rank, proceed straight across Terminus Street, into Voortekker Street, turn left to Kirkland Street, turn right to Allen Street, via Arbor Park Surburb, turn left to N11 turn right to P486, via Osizweni to Utrecht, turn right to Utrecht Road intersection enter P41(R34), turn left at Blood River intersection into P34-3(R33), via Stillwater BP Garage, turnright at cross Road before Vryheid into P523(R33) via Bhekuzulu Township into P46(R69), via Louwsburg, turn left at Roasd intersection into P52-3 (R66), via magudu, turn left to N2 into Pongola Taxi Rank.						
12.7		Street,turn R23 until F to Harrow, Rank.Retu	left to allen Street,turn left to Pienaar Street in Volkrust turr into Anderson,turn right to Ri rn jouney,depart from ark Cit	N11 to R23 until left into R23,pass ssik Street,turn rig y Rank, Devilliers	Piena s Grey ht to I Stree	rank,join Voortrekker Street,left to Kirkland aar Street,turn left to Allen Street,turn leftto N11 to ylingstrad,Balfour,turn right into N3,turn into M2,c Devilliers,turn left into Wanderers,into park City et,turn left Harrison Street,turn right into st into N3 and then continue with same route.	

12.8

12.9

12.10

12.11



transport
Department:

Transport Province of KwaZulu-Natal



**REGION: ALL** 

8. NEWCASTLE TO VRYHEIDSizwe Taxi Rank in Newcastle to join Voortrkker Street turn left into Marrchison Street right into Allen Street Continue with N11 turn right P483 Road turn right to R34 road turn left at Bllod River to R34 Road into Vryheid join Kerk Street up to Vryheid Station Taxi Rank and return over the same route.RESTRICTIOŃ: PAŚSENGER TO BE PICKÉD AND DROPPED OF AT BLOOD RIVER ONLY. 9. NEWCASTLE TO PAULPIETERSBURGFrom Newcastle Taxi Rank join Voortrekker Street turn left into Marchison Street right into Allen Street, turn left into N11 turn right to join P483 turn right R34 turn left at Blood River to R34 towards Still Water from Still Water turn left into Paulpietersburg Taxi Rank return over same route. ROUTE 11OSIZWENI TO UTRECHT & RETURN(a) From Osizweni Section C,D&E via Top Rank towards Empompini join P483 Road via Kubeka stand Eshlahleni Jackalaspan, Dicks turn off Mndozo School H\Khumalo Stand,Esiteshini,Rautmans Dairy Stop,Zimbuthu Area Stop,KwaCele Stop via either White City Emadaleni to Utrecht taxi Rank Return as same as forward routeRestriction:No restriction to and from(b) From Osizweni Section via Makhanya, Ema Four P483 Road via Enyonini Stop, Emasangweni stop Dicks bus stop, Zimbutb Area via either White City or Emadeleni until Utrecht Taxi Rank.RETURN: SAME AS FORWARD ROUTE.RESTRICTION: NO RESTRICTION TO AND FROM.(c) From Osizweni C,D &E via Top Rank, Emathangini, Emaromeni Esitolo Esibomvu Xolani towards Empompini via P483 Road to Dick turn off Mndozo bus Stop to Madeleni until Utrecht Taxi Rank.RETURN: SAME AS FORWARD ROUTE.RESTRICTION:NO RESTRICTION TO AND FROM.(d)From Osizweni Section C,D &E via khuzani,Manzana & join main road to P483 dicks turn off Mndozo bus Stop Zimbuthu Area, Kwacele Stop via White City or Emadeleni until Utrecht Taxi Rank.RETURN:SAME AS ORWARD ROUTE.RESTRICTION:NORESTRICTION TO AND FROM. 12. NEWCASTLE - PIET RETIEFFrom Newcastle Taxi Rank, into Terminus Street, turn right to Voortrkker Street, turn left to Kirkland Street, turn left to Allen Street, turn left to N11, pass Charlestorm, into Langsnek Street at Volkrust, turn right at De Kock Street into R543, pass Vukuzakhe Township into Van Rebeck Street at

Wakkerstroom,turn left to Kruger Street into R543,pass Valdzakie Township into Val Rebeck Orecet at right to Zuidend street,turn left into Westend Street,into Piet Retief Taxi Rank.

**12.12** 13. NEWCASTLE - DURBANFrom Newcastle Taxi Rank Voortrekker Street turn to Kirkland Street,turn to Allen Street turn to N11,bypass ladysmith,Estcourt,Mooiriver,Pietermaritzburg drop passenger at Pinetown.

14. ROUTE TO DUNDEEFrom Newcastle Taxi Rank into Voortrekker Srteet, turn to Allen Street to N11, bypass Danhauser to Dundee Taxi Rank and return.NO PICKING UP EN ROUTE ON FORWARD JOURNEY, NO PICKING UP OR DROPPING OFF EN ROUTE ON RETURN JOURNEY.
 12.14 15 TO LADYSMITHERE Newcastle Taxi Dank into Voortrekker Street turn Allen Street to N11 to Ladvamith Taxi

12.14 15. TO LADYSMITHFrom Newcastle Taxi Rank into Voortrekker Street,turn Allen Street to N11,to Ladysmith Taxi Rank and return with passenger via same route.NO PICKING UP EN ROUTE ON FORWARD JOURNEY, NO PICKING UP OR DROPING OFF EN ROUTE ON RETURN JOURNEY.

12.15 16. ROUTE TO PIETERMARITZBURGFrom Newcastle Taxi into Voortrekker Street turn Kirkland Street,turn Allen Street take N11 bypass ladysmith,Estcourt to N3 bypass Mooiriver,Howick to Pitermaritzburg and return with passengers via same route.NO PICKING UP EN ROUTE ON FORWARD,JOURNEY,NO PICKING UP OR DROPPING OFF EN ROUTE ON RETURN JOURNEY.

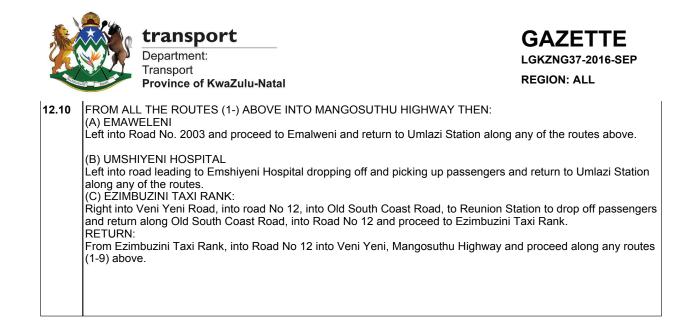
12.16 17. Newcastle to SpringFrom Sizwe Taxi Rank Newcastle into Voortrekker street, turn left into Kirkland street left into Allen street into N11 R23 Volkrus until Pienaar street, then left into R23 again passing Greylingstad, turn right into R51 passing Balfour Nigel up to Spring into second street then to long distance taxi at model transfer centre and return on the same route.NO PICKING UP EN ROUTE ON FORWARD JOURNEY,NO PICKING UP OR DROPPING OFF EN ROUTE ON RETURN JOURNEY.

12.17 1. NEWCASTLE TO JOHANNESBURG From Newcastle Taxi rank,join Voortrekker Street,left to Kirkland Street,turn left to allen Street,turn left to N11 to R23 until Pienaar Street,turn left to Allen Street,turn left to N11 to R23 until Pienaar Street in Volkrust turn left into R23,pass Greylingstrad,Balfour,turn right into N3,turn into M2,off to Harrow,into Anderson,turn right to RissikStreet,turn right to Devilliers,turn left into Wanderers,into park City Rank.Return jouney,depart from ark City Rank, Devilliers Street,turn left Harrison Street,turn right into CommissionerStreet,turn left into Simmond Street,into M2 East into N3 and then continue with same route.Newcastle

		transport         Department:         Transport         Province of KwaZulu-Natal		GAZETTE LGKZNG37-2016-SEP REGION: ALL	
1)	Application	Number: APP0050606	2)	Gazette Number: LGKZNG37-2016-SEP	
3)	Applicant: NID NO. 7809	NB NENE	4)	Applicant Address: A1 RIDGE RD NEWGERMANY 3610	
5)	Existing Lic ID NO. 6111	ence Holder: EM NENE 055640089	6)	Existing Licence Holder Address: P.O. BOX 1537 MONDLO KWAZULU-NATAL KWA-ZULU NATAL 3105	
7)	Type of app OPERATING	lication: DECEASED TRANSFER AND NEW	8)	Operating Licence Number: LKNKZN0124507	
9)	Vehicle Typ	e: NOT AVAILABLE	10)	1 x 15 (SEATED) + 0 (STANDING)	
11)	Region: DU	RBAN WEST			
12.1	<ul> <li>Region: DURBAN WEST</li> <li>APPROVED ROUTES PINETOWN TAXI OWNERS ASSOCIATION (HIIL STREET) ROUTE 1         <ol> <li>PINETOWN -MPUMALANGA T/SHIP</li> <li>PINETOWN -MPUMALANGA TAXI Stop dropping and picking up passengers -On the N3 at the Hammarsdale Interchange turn left into P385 pass Wallers Garage Taxi stop dropping and picking up passengers -On the N3 at the Hammarsdale (Webber) Taxi stop dropping and picking up passengers-to unit 3 (C) Taxi stop dropping and picking up passengers unit 4(D) Taxi stop dropping and picking up passengers-to unit 3 (C) Taxi stop dropping and picking up passengers and return to Pinetown taxi rank along the same route.</li> <li>NB : ROUTE TO BE OPERATED STRICTLY IN ACCORDANCE WITH AGREEMENT WITH MPUMALANGA TAXI ASSOCIATION – LIMITED TO 37 VEHICLES PER DAY</li> <li>PINETOWN TAXI RANK TO HAMMARSDALE INDUSTRIAL AREA</li> <li>From Pinetown Hill Street Taxi Rank, Right Hill Street then joining Anderson Road turn left into Old Main Rd proceed and tu</li></ol></li></ul>				
12.2	From Pin Clairwoo Mcwayiz along Je Return tr M13, tak dropping	d Hospital Taxi stop, dropping passengers-take eni Drive, left into Old South Coast Road, left in ffels Road, right into Old Main Road and rank a ip: Return to M35/Old Main Road, turn right into e left Eden Road, right M5/ Stapleton Road, left passengers at Frame Taxi stop, turn left take S	right i to R10 t the ir R102 M31/0 hepsto	2 dropping passengers, becoming Jeffels Road, left ntersection of Old Main Road and Pardy Road. and left into N2 and take left to N3 take left into	

		<b>transport</b> Department: Transport Province of KwaZulu-Natal	GAZETTE LGKZNG37-2016-SEP REGION: ALL
12.3	From Hill S Avenue (M and proce route to Pi NB : NO F	DWN TO SPRINGFIELD PARK Street Taxi Rank into Hill Street, into Anderson Road, right into Old A19), proceed along M19 to the intersection with N2. Turn left Serv ed to Springfield Industrial Park along Palmfield Road (pick up and inetown in reverse. RANKING IS PERMITTED IN SPRINGFIELD AND PASSENGERS AT DESIGNATED TAXI STOPS.	vice Road, right Inanda Road (M21) d drop off ) and return along the same
12.4	5.1. From join into M only and re Dutch Roa Return to Road (M3 ALTERNA 5.2. From along (M3	DWN TO DURBAN MARKET Hill Street Taxi Rank, into Hill Street, into Anderson Road, left into 13 and proceed to join N3 to Durban.Upon entering Durban proce eturn into N3 and turn left off the N3 at Tollgate to Drop off only. R ad, turn right into Market Road and proceed to Rank 122 to drop of N3 and proced along Berea Road South to Jan Smuts Highway ar 31)and turn left into Anderson Street or Moodie Street to the Rank	eed left to Brick Field Road to drop off Return onto N3 and proceed to Old ff and pick up passengers. nd proceed along M13 into Old Main in Hill Street. Old Main Road (M31) and proceed th and proceeed to Old Dutch Road,
12.5	Starting Po Main Road into Phoer	DWN TO PHOENIX oint: From Pinetown Hill Street Taxi Rank turn right into Hill Street, d picking up passengers, turn left at St. Johns Avenue (M19), turn nix Highway and proceed to Hill Street Taxi Rank in reverse. PICKING UP OR SETTING DOWN OF PASSENGERS EN ROUTE	left into N2, into the M41 off-ramp

			transport Department: Transport Province of KwaZulu-Natal			GAZETTE LGKZNG37-2016-SEP REGION: ALL
1)	Applic	ation N	lumber: APP0050527	2)	Gazette Number: LG	KZNG37-2016-SEP
·	ID NO.	62070	I NHLENGETHWA 10394083 M.N.R (UMLAZI WEST) TAXI ASSOCIATION	4)	Applicant Address: H784 UMLAZI T/SHIP DURBAN 4031	
			nce Holder: JJ ZITHA 85594089	6)	Existing Licence Hol D 1585 UMLAZI TOW UMLAZI KWAZULU-NATAL KWA-ZULU NATAL 4031	
7)	Туре о	of appli	cation: DECEASED TRANSFER	8)	Operating Licence N	umber: LKNKZN0114780
9)	Vehicle	е Туре	: NOT AVAILABLE	10)	1 x 15 (SEATED) + 0 (	(STANDING)
	<b>`</b>		GIZMU 2			
12.1	APPROVED ROUTES M.N.R. UMLAZI WEST TAXI ASSOCIATION Route 1 From the corner of Nqewele Road and Ukhozi Road (Umlazi Station) along Ngqwele Road, left into Road No 804, into Zihlahla Road, Right into Ukhozi Road, left into Mangosuthu Highway and proceed to cnr rd 1202 and Mangosuthu Highway (Ezindongeni).					
12.2	Fro		er Ngqwele Road and Ukhozi Road (Umlazi S and proceed to corner of road 1202 and Mang			
12.3	Mar	ngosuth	he corner of Ngqwele Road and Ukhozi Road( nu Highway, left into Josiah Dlamini Road, into nu Highway and proceed to Ezindongeni.			
12.4	Mar left no.*	ngosuth into Mp 1103, ri	he corner of Ngqwele Road and Ukhozi Road( hu Highway, left into Josiah Dlamini Road, righ bevu Road, left into Scqalaba Avenue, right int ght into Mangosuthu Highway and proceed Ez	t into o Mpe zindon	Mpevu Road, left intoRc vu Road, right into Road geni.	ad no.108075 and return, d no.1002, left into Road
12.5			e corner of Ngqwele Road and Ukhozi Road(L ad no.1204 and proceed to Ezindongeni.	Imlazi	Station), along Ngqwele	e Road, into Road no.1103,
12.6	Mar Ezir	<ul> <li>5. From the corner of Ngqwele Road and Ukhozi Road (Umlazi Station), along Ngqwele Road, left into Mangosuthu Highway, right into Road no.1403, into Road no.1203, right into Road no.1204 and proceed to Ezindongeni</li> </ul>				
12.7	Hig	hway, r	rner of Ngqwele Road and Ukhozi Road (Uml ight into Road no.1204, left into Road no.1203 osuthu Highway and proceed to Ezindongeni.			
12.8	righ left righ	it into M into Mc it into M	e corner of Ngqwele Road and Ukhozi Road (l labhudu Road, left into Mqangala Road, right langala Road, right into Maphitha Road, and r labhuda Road, right into Road No.1103, left in	into M eturn a to Roa	aphutha Road, and retu along Maphutha Road, I ad No.1204 and proceed	rn along Maphitha Road, eft into Mqangala Road, d to Ezindongeni.
12.9	Hig	hway, l	rner of Ngqwele Road and Ukhozi Road (Uml eft into Road No. 403, right into Veni Yeni Roa nu Highway.			



		<b>transport</b> Department: Transport Province of KwaZulu-Natal		GAZETTE LGKZNG37-2016-SEP REGION: ALL			
12.11		TO DURBAN eet North Taxi Rank into the M4, right into	) West Street, Field Street, Pine S	treet			
		ty Avenue Taxi Rank into M4, left into Mo ssell Street, Leopold Road, Market Road,					
	Bay Terrac (iv) Dalton Edwin Swa Dalton Tax	oad into West Street, right into Point Roa æ, Stanger Street, Pine Street to Univers Taxi Rank: M4 (Southern Freeway), left ales VC Drive, into Umbilo Road, Gale St ti Rank. Alternatively South Coast Road, oad/Sydney Road, into Dalton Road Tax	ity Avenue or Pine Street. Edwin Swales off -ramp, right into reet, Moore Road, right into Sydne Wisely Road, Maydon Road, left ir	South Coast Road, into ey Road/ Williams Road to			
	into Leices	od od via Montclair - Mangosuthu Highway, ter Road, left into Kenyon Howden Road Drive, right into Blamey Road, right into S	, right into Montclair Road, right in	to Wood Road, into Roland			
	return alor RESTRIC	ood – Mangosuthu Highway, Old South C g South Coast Road, right into Mangosuf IION : NO PICKING UP OF PASSENGE URY ROAD UNTIL REACHING SOUTH	hu HighwayUmlazi RS WITHIN THE MONTCLAIR AI				
	(vi) Jacobs	:					
	Duranta R Road, left (b). Jacob	osuthu Highway, M4 (Southern Freeway) oad, left into Lansdowne Road, right into nto Bluff Road, left into South Coast Roa s via Werna- Mangosuthu Highway, Sout Road and continue as per route (a) abov	Lerwick Road, left into Chamberla d or return along some route to U h Coast Road, right into Himalaya	in mlazi.			
	left into Ta Road left I	nu Highway, M4 (Southern Freeway), Hin ra Road, into Grays Inn Road, and proce nto Lighthouse Road, left into Bluff Road t into Mangosuthu Highway and proceed	ed right into Tara Road, into Rich (M16), and proceed to South Coa	arson Road, into Wesely st Road left into South Coast			
	CONDITIONS: NO PICKING UP OF PASSENGERS ALONG THE ROUTE OTHER THAN THOSE DESTINED FOR UMLAZI						
	From Ezin Inanda Ro Stops and	gfield Park: dongeni as referred to in route 1 to 9 prod ad (M21) to Springfield Industrial Area , o turn left into Seacow Lake Road and retu Park intersection, turn right into Inanda F	ropping off passengers and pickin rn along SeaCow Lake Road to Ir	g up at designated Taxi anda Road (M21) at			
		NS: NO PASSENGERS MAY BE PICKE COW LAKE ROAD, OTHER THAN THO		R ALONG INANDA ROAD			



## transport

Department: Transport **Province of KwaZulu-Natal** 



**12.12** 11. Pinetown

11.1- via New Germany
Mangosuthu Highway, N2 fREEWAY, n3(Western Freeway), M13, left into Eden Road, off-ramp right into Stapleton Road, left into Old Main Road, right intoEskim Road, left into Shepstone Road, right into Crompton Street, right into Hill Street and proceed to Taxi Rank
11.2- Old Main Road
Mangosuthu Highway, N2 Freeway, N3 Western Freeway, M13 left into Eden Road, off-ramp right into Stapleton Road, left into Old Main Road, left into Crompton Street, right into Old Main Road, left into Crompton Street, right into Old Main Road, left into Crompton Street, right into Hill Street and proceed to Taxi Rank.
11.3- Westmead
Mangosuthu Highway, N2 Freeway, N3 Western Freeway, right into Richmond Road, left into Westmead Road, right into Albert Road, left into Alexander Road, left into Trafford Road, right into Gillits Road, left into Richmond Road, into Old Main Road, right into Crompton Street, right into Hill Street and proceed to the Taxi Rank

	transport         Department:         Transport         Province of KwaZulu-Natal	GAZETTE LGKZNG37-2016-SEP REGION: ALL
10. (A.) Left ir	10B LL THE ROUTES (1 – 9) ABOVE INTO MANGOSUTHU HIGHWAY TH EMAWELENI: nto road no. 2003 and proceed to Emaweleni and return to Umlazi Static proutes above.	
Left ir	UMSHIYENI HOSPITAL: nto a road leading to Emshiyeni Hospital dropping off and picking up pas eturn to Umlazi Station along any of the routes above.	ssengers
Right Statio and p RETU	EZIMBUZINI TAXI RANK: into Veni Yeni Road, into road no. 12, into Old South Coast Road, to Re in to Drop off passengers and return along Old South Coast Road, into roceed to Ezimbuzini Taxi Rank. JRN – From Ezimbuzini Taxi Rank, into Road no. 12 into Veni Yeni, Mar vay and proceed along any of routes (1-9) above.	Road no. 12
	JMLAZI TO DURBAN: Street North Taxi Rank: Into the M4, right into West Street, Field Street, I	Pine Street
	ersity Avenue Taxi Rank: Into M4, left into Moore Road, Warwick Avenue ine, Russel, Leopold Road, Market, Service Road, University Avenue T/	
	Road: West Street, right into Point Road, right into Bay Terrace, right in et to Pine Street or University Avenue Taxi Rank.	nto Shepstone Street, left into
Edwin Sv Dalton T	on Taxi Rank: M4 (Southern Freeway), left Edwin Swales off-ramp, right wales VC Drive, into Umbilo Road, Gale Street, Moore Road, Right into axi Rank. Alternatively South Coast Road, Wisely Road, Maydon Road, ams Road / Sydney Road, into Dalton Road Taxi Rank.	Sydney Road / Williams Road to
Péndlebi Montclai	vood: wood via Montclair – Mangosuthu Highway, left Old South Coast Road, ury Road, right into Leiscester Road, left into Kenyon Howden Road, Rig r Road, right into Wood Road, into Roland Chapman Drive, right into Bla ght into South Coast Road, Mangosuthu Highway Umlazi.	ght into
RESTRI	wood – Mangosuthu Highway, Old South Coast Road, South Coast Roa ong South Coast Road, right into Mangosuthu HighwayUmlazi CTION : NO PICKING UP OF PASSENGERS WITHIN THE MONTCLA BURY ROAD UNTIL REACHING SOUTH COAST ROAD.	-
(vi) Jaco	bs:	
Duranta Road, lei (b). Jaco	ngosuthu Highway, M4 (Southern Freeway), Himalayas Road off-ramp, r Road, left into Lansdowne Road, right into Lerwick Road, left into Cham ft into Bluff Road, left into South Coast Road or return along some route obs via Werna- Mangosuthu Highway, South Coast Road, right into Him as Road and continue as per route (a) above.	iberlain to Umlazi.
left into T Road left	: thu Highway, M4 (Southern Freeway), Himalayas off-ramp into Service Fara Road, into Grays Inn Road, and proceed right into Tara Road, into t Into Lighthouse Road, left into Bluff Road (M16), and proceed to South ght into Mangosuthu Highway and proceed to starting point as per the fo	Richarson Road, into Wesely Coast Road left into South Coast
CONDIT FOR UM	IONS: NO PICKING UP OF PASSENGERS ALONG THE ROUTE OTH ILAZI	ER THAN THOSE DESTINED

		<b>transport</b> Department: Transport Province of KwaZulu-Natal		GAZETTE LGKZNG37-2016-SEP REGION: ALL	
1)	Application I	Number: APP0050664	2)	Gazette Number: LGKZNG37-2016-SEP	
	D NO. 20010	C LOGAN'S TAXIS )7395023 CHATSWORTH MINIBUS ASSOCIATION	4)	Applicant Address: 20 PARVATI ROAD HARINAGAR, SHALLCROSS DURBAN, KWA ZULU NATAL KWA-ZULU NATAL 4093	
		ence Holder: NOT APPLICABLE APPLICABLE	6)	Existing Licence Holder Address: NOT APPLICABLE	
7)	Type of appl	ication: NEW OPERATING LICENCE	8)	Operating Licence Number: LKNKZN0131416	
9)	Vehicle Type	: NOT AVAILABLE	10)	1 x 12 (SEATED) + 0 (STANDING)	
11)	Region: NIN	GIZMU 2			
12.1	APPROVE	ED ROUTES			
	CHATSW	ORTH MINIBUS ASSOCIATION			
	1. FROM PRIVATE RANKING FACILITIES : CHECKERS CENTRE IN JOYHURST STREET TO SHALLCROSS RIDGE CENTRE in Link Road, turn right into Joyhurst Street, turn right into Chatsworth Circle, left into Croftdene Drive, right into Montdene Drive, left into Road 702, left into Road 701, right into Road 751, right into Moorton Drive, left into Arena Park Drive, direct to Moorcross Drive, right into Crossmoor Drive, left into Moorcross Drive, right into Klaarwater Road, right into Link Road, up until Shallcross Ridge Centre and return along the same rout to Checkers Centre in Joyhurst Street.				
12.2	GARAGE Florence N Woohurst		vedanta into Er worth I	a Swami Circle, right into Main Street, direct into ica Avenue, right into Syringa Avenue, left into Main Road, and proceed to Lotus Garage and	
12.3	<ul> <li>3. FROM PRIVATE RANKING FACILITIES : CHECKERS CENTRE IN JOYHURST STREET TO SILVER GLEN SHOPPING MALL, right into Joyhurst Street, right into Chatsworth Circle, left into Croftdene Drive, right into Silverglen Drive, direct into Bull-Bull Drive, left into Havenside Drive, left into Summerfield Road, left into Pelican Drive, left into Silverglen Drive, and proceed into Silverglen Shopping Mall and return along the forward route in reverse to Checkers in Joyhurst Street.</li> </ul>				
12.4	4. FROM	CHECKERS CENTRE IN JOYHURST STREE	T IN C	HATSWORTH, TO DURBAN:	
	Florence M into Road into Arena Road 502 Road 301 left into Ha Coast Roa right into S Edward Si	Nightingale Drive, left into Higginson Highway, 1124 up until the corner with Klaarwater Drive Park Drive, right into Moorton Drive, left into F , left into Road 501, right into Arena Park Drive , right into Woodhurst Drive, into Collier Avenu avenside Drive, right into Impala Drive, right into ad, right into Southern Freeway, left into Moore Soldiers Way, right into Pine Street Rank No. 8	right ir , and r Road 7 e, left ir ue, righ to Higg Road 4 or al	to Main Street, left into Chatsdene Street, right into nto Crossmoor Drive, left into Moorcross Drive, left eturn along Road 1124, left into Moorcross Drive, 51, left into Road 701, right into 702, right into to Chatsworth Circle, right into Main Street, into ti into Chatsworth Main Road, into Pelican Drive, jinson Highway, into Grimbys Road, left into South , right into Warwick Avenue, right into Alice Street, ternatively into Albert Street, then left into Prince to Smith Street, into Southern Freeway and return	

	transport           Department:           Transport           Province of KwaZulu	ı-Natal	GAZETTE LGKZNG37-2016-SEP REGION: ALL
12.5	From Checkers Centre in Joyhurs Florence Nightingale Drive, left in into Road 1124 up until the corner into Arena Park Drive, right into M Road 502, left into Road 501, righ Road 301, right into Woodhurst I left into Havenside Drive, right into Coast Road, right into Southern F right into Soldiers Way, right into	IN JOYHURST STREET IN CHATSWORTH, TO DU st Street, Chatsworth, right into Main Street, left into the Higginson Highway, right into Crossmoor Drive, le with Klaarwater Drive, and return along Road 1124 Moorton Drive, left into Road 751, left into Road 701, nt into Arena Park Drive, left into Chatsworth Circle, Drive, into Collier Avenue, right into Chatsworth Main to Impala Drive, right into Higginson Highway, into G Freeway, left into Moore Road, right into Warwick Av Pine Street Rank No. 84 or alternatively into Albert S I return along Prince Alfred, into Smith Street, into S e.	o Chatsdene Street, right into eft into Moorcross Drive, left 4, left into Moorcross Drive, right into 702, right into right into Main Street, into n Road, into Pelican Drive, irimbys Road, left into South renue, right into Alice Street, Street, then left into Prince
12.6		per day to be identified by the Taxi Association by r d to the Board and the Metro Police on a monthly ba	
12.7	SHOPPING CENTRE IN IMPALA into Westcliff Drive, direct into Pe	KHANS HOSPITAL IN CHATSWORTH CIRCLE TC A DRIVE, right into Chatsworth Circle, right into Flore lican Drive, right into Havenside Drive, right into Imp urn along the forward route in reverse to R. K. Khan	ence Nightingale Drive, right bala Drive, into Mobeni
12.8	CENTRE IN LINK ROAD, left into Road 702, left into Road 701, righ Moorcross Drive, right into Cross	KHANS HOSPITAL IN CHATSWORTH CIRCLE TO b Chatsworth Circle, left into Croftdene Drive, right in th into Road 751, right into Moorton Drive, left into A smoor Drive, left into Moorcross Drive, right into Klaa Ige Centre and return along the forward route in revo	to Montdene Drive, left into rena Park Drive , direct into arwater Road, right into Link
12.9	into Road 702, right into Road 70	NTFORD SHOPPING COMPLEX TO SEVEN TANK 4, right into Nature Reserve Road, proceed to Seve No. 113 at Montford Shopping Complex.	
12.10	ROUTE 00 CHARTER SERVICE FROM CHATSWORTH TAXI RA SETTING DOWN OF PASSENG	NK TO POINT WITHIN THE PROVINCE OF KZN C ERS EN ROUTE.	NLY. NO PICKING UP OR

			<b>transport</b> Department: Transport Province of KwaZulu-Natal		<b>GAZETTE</b> LGKZNG37-2016-SEP REGION: ALL
1)	Ар	plication N	lumber: APP0050680	2)	Gazette Number: LGKZNG37-2016-SEP
3)	ΙD	<b>NO.</b> 64071	I KHANYASE 15460082 CHESTERVILLE WESTVILLE TA	4)	Applicant Address: 48 GARDENS DRIVE CATO MANOR KWAZULU-NATAL KWA-ZULU NATAL 4091
5)			nce Holder: NOT APPLICABLE APPLICABLE	6)	Existing Licence Holder Address: NOT APPLICABLE
7)	Ту	pe of appli	cation: NEW OPERATING LICENCE	8)	Operating Licence Number: LKNKZN017731
9)	Ve	hicle Type	: NOT AVAILABLE	10)	1 x 15 (SEATED) + 0 (STANDING)
11)	Re	gion: DUR	BAN CENTRAL		
	<ul> <li>ROUTE 1 A</li> <li>FROM CHESTERVILLE TOWNSHIP, CHESTERVILLE EXTENSION 1&amp;2 TO DURBAN (TOMATOHALL TAX RANK)</li> <li>INWARD ROUTE: From Chesterville, Chesterville Extension 2, turn into Ingwenya Road, into Denis Shepstone Road, into Chesterville Extension 1, return along Deni Sheptone Road, turn right into Booth Road, left to Bellair Road rig into Umbilo right into Francois Road, turn left into Umbilo Road, turn right into Berea Road (left into Warwick Avenue, right into Alice Street, right into Soldiers' Way, right into Pine Street) OR{ left into West Street, turn I into Aliwal Street, turn left into Pine Street) turn right into Russell Street, turn left into Leopold Street, left into Market Road right into Service Road behind the English Market, to Tomato Hall Taxi Rank and RETURN AS FOLLOWS: From Warwick Avenue (Tomato Hall Taxi Rank) turn left into West Street, turn right into Sydney Road, turn rinto Francois Road, left into Bellair Road right into Booth Road, turn left into Denis Shepstone into Chestervill Extension and return along Denis Shepstone Road, into Ngwenya Road, turn left into a Road leading to Chesterville Extension 2 and proceed to Chesterville Township.</li> <li>NB: NO PASSENGERS TO BE PICKED ALONG WEST STREET</li> </ul>				a Road, into Denis Shepstone Road, into rn right into Booth Road, left to Bellair Road right d, turn right into Berea Road (left into Warwick to Pine Street) OR{ left into West Street, turn left ell Street, turn left into Leopold Street, left into t, to Tomato Hall Taxi Rank and RETURN AS Vest Street, turn right into Sydney Road, turn right , turn left into Denis Shepstone into Chesterville nya Road, turn left into a Road leading to
12.2	2	ROUTE 3		OSLALF	BERT LUTHULI (CATO MANOR) HOSPITAL
		Inward Jou			
	From Chesterville Extension 3 into Chesterville Township, into Chesterville Extension 2 into Ngwenya Road, into Dennis Shepstone Road, into Chesterville Extension 1 return along Dennis Shepstone turn right into Booth Road right into Bellair Road Taxi Rank on Bellair Road opposite Inkosi Albert Luthuli(Cato Manor) Hospital. and RETURN AS FOLLOWS: From the Taxi Rank on Bellair Road opposite Inkosi Albert Luthuli (Cato Manor) Hospital, right into Bellair Road, left into Booth Road, left into Dennis Shepstone Road into Chesterville Extension reuthr along Dennis Shepstone Road into Ngwenya Road, left into Road leading to Chesterville Extension 2 into Chesterville Township then into Chesterville Extension 3 Taxi Rank.				

	<b>transport</b> Department:         Transport         Province of KwaZulu-Natal	GAZETTE LGKZNG37-2016-SEP REGION: ALL
12.3	ROUTE 4 B	
	FROM DURBAN TO WESTVILLE PRISON	
	Inward Journey:	
	From University Avenue Taxi Rank into Warwick Avenue left into Canongate Road i (N3), left into an off-ramp into Spine Road right into Spine Road Extension leading t Rank and RETURN AS FOLLOWS: From Westville Prison into Spine Road left into on ramp into the Western Freeway ( Road, right into Market Road, right into Service Station Road behind the English Ma Service Road into University Avenue Taxi Rank.	to the Westville Prison Taxi N3)Eastbound, into Old Dutch
	CONDITION SPECIFIC TO ROUTE 4 IN TERM OF SECTION 25(1)(C) THE PERMITS OF MEMBERS OF CHASTERVILI ASSOCIATION WHO ARE PERMITTED TO OPERATE THE DURBAN PAVILLION ROUTE AS AT20/11/2003 ARE AMENDED AS FOLLOWS: 2.1 THE ROUTE TO BE USED IS THAT AS GIVEN AS PER THE RECOMMENDATION OF ETHEKWINI MUNICIPALITY AND 2.2 THAT NO PICKING UP OR DROPPING AT THE PAVILLION SHOPPING CENTRE OR ON SPINE ROAD, IS PERMITTED UNTIL SUCH TIME AS THE ASSOCIATION IS AUTHORIZED TO RANK ON THE PAVILLION PROPERTY BY THE OWNER OF THE PAVILION COMPLEX.	
	<ol> <li>2.3 THAT THE ASSOCIATION UTILIZES THE UNIVERSITY AVENUE TAXI RANK.</li> <li>THAT THIS DECISION IS REVIEWABLE BY THE BOARD AT THE STAGE WHEN THE ETHEKWINI MUNICIPALITY HAS MADE RECOMMENDATIONS AN AS REGARDS THE NUMBERS OF VEHICLES NEEDED TO SATIFY THE COMMUTER DEMAND ON THE ROUTE.</li> </ol>	RE
12.4	ROUTE 2 B FROM CHESTERVILLE TO DURBAN INWARD JOURNEY From Cherville Extension 3 to Chesterville Township along Mahlathi Road into Netlle Ropad,turn right into Wiggins Road,left into Bellair Road,into Jan Smuts Highway,tu left into N3 turn left into Berea Road North,proceed to Old Dutch Road,into Alice Str right into a Srvice Road behind English Market) into Tomato Hall Taxi Rank and RE from Tomato Hall Taxi rank into Warwick Avenue,turn left into Canongate Road,proc (N3),Westbound,turn left into Brickfield Road off-ramp,turn left into Brickfield,turn rig Highway,turn left into Bellair Road,turn right into Wiggins Road,intoMahlathi Road a Chesterville Township and to Cheserville Extension 3 Taxi Rank.	Irn left into Brickfield Road,turn reet(right into Market Road or TURN AS FOLLOWS: ceed the Western Freeway ght into Jan Smuts

			transport Department: Transport Province of Kwa				GAZETTE LGKZNG37-2016-SEP REGION: ALL
1)	Ap	plication N	umber: APP0050	704	2)	Gazette Number: LG	KZNG37-2016-SEP
3)	Ap ID As	plicant: MI NO. 71030	B CELE 55723089 UMLAZI A B C AN	ID W TAXI OWNERS	4)	Applicant Address: G1216 UMLAZI TOW PO UMLAZI 4031	NSHIP
5)	Existing Licence Holder: BP SHABANE ID NO. 5211110851084		6)	Existing Licence Ho C 734 UMLAZI T/SHI P O UMLAZI DURBAN KWA-ZULU NATAL 4031	lder Address: P		
7)	Ту	pe of appli	cation: NORMAL	TRANSFER	8)	Operating Licence N	lumber: LKNKZN0120725
9)	Ve	hicle Type	: NOT AVAILABLE	E	10)	1 x 15 (SEATED) + 0	(STANDING)
11)		gion: NING			-	· · ·	
12.1		UMLAZI A Route 1 1. FROM E ROAD, RIG	EMAWELENI TAXI GHT INTO ROAD	DWNERS ASSOCIATIO RANK (ON ROAD 200 336, RIGHT INTO ROA FT INTO MANGOSUTI	)3), ALONG D NO.304,	<b>RIGHT INTO VENIYE</b>	INTO BLESSING MABASO NI, RIGHT INTO
12.2			FO ROAD NO.403				INTO VENIYENI ROAD, LEFT INTO MANGOSUTHU
12.3		Route 3 3. TO DUF	RBAN : (1) FORWA	ARD JOURNEY			
		HIGHWAY RIGHT IN STREET, I INTO PINE 3.2. TO EZ FROM EM MANGOSI MANGOSI PROCEEE	", ALONG MANGC FO HIMALAYAS R RIGHT INTO POIN E STREET, INTO F ZIMBUZINI : AWELWENI TAXI JTHU HIGHWAY, JTHU HIGHWAY,	SUTHU HIGHWAY, IN OAD, LEFT INTO CHIE IT ROAD, RIGHT INTO RUSSELL STREET, AN RANK ALONG ANY O LEFT INTO PRINCE M LEFT INTO SIBUSISO	TO R102, I EF ALBERT D BAY TER ID PROCE F THE ROU ISHIYENI H MDAKANI	LEFT INTO HIMÀLAYA TLUTHULI FREEWAY RACE , RIGHT INTO S ED TO THE RANK IN I JTES (1) OR (2) ABOV IOSPITAL AND RETU E ROAD, INTO PRINCI	
			N JOURNEY: AN TO UMLAZI (A	A,B,C & W)			
		INTO MAR (M30) OFF	RKET ROAD, INTO	CHIEF ALBERT LUTH	IULI FREE AY, RIGH	WAY (M4), INTÓ MAN I INTO SOLOMON MA	<sup>-</sup> INTO LEOPOLD STREET, GOSUTHU HIGHWAY HLANGU ROAD, AND POINT.
		4.2. EZINN	IBUZINI TO UMLA	AZI (A, B, C & W)			
		ROAD, LE	FT INTO MANGO		GHT INTO	SOLOMON MAHLANO	SIBUSISO MADAKANE GU ROAD, LEFT INTO POINT.
		CONDITIC	DNS:				
				PICKED UP AND/OR SI UDE BUS STOPS.	ET DOWN	ONLY AT DESIGNATE	ED TAXI RANK OR TAXI

	transport         Department:         Transport         Province of KwaZulu-Natal	GAZETTE LGKZNG37-2016-SEP REGION: ALL
	2. ON THE INBOUND TRIP TO DURBAN, NO PASSENGERS MAY BE PICKED UP ENTERING (M4) CHIEF ALBERT LUTHULI FREEWAY UNTIL REACHING RUSSEL	
	3. ON THE RETURN TRIP TO UMLAZI, NO PASSENGERS MAY BE SET DOWN UM MANGOSUTHU HIGHWAY.	NTIL REACHING
	4. ENTRY OR RANKING ON PRIVATE PROPERTY IS NOT PERMITTED WITHOUT OF THE LANDLORD, A COPY OF WHICH MUST BE SUPPLIED TO THE BOARD.	WRITTEN PERMISSION
	5. WITHOUT HAVING ENTERED INTO AN AGREEMENT WITH OTHER OPERATOR ROUTE, AS CONTEMPLATED BY SECTION 88(2)(B) OF ACT 22 OF 2000, THE PIO DOWN OF PASSENGERS ON SUCH ROUTE IS NOT PERMITTED. A COPY OF SU BE SUPPLIED TO THE BOARD.	CKING UP OR SETTING
	6. AT RANKS, WHETHER ON – STREET OR OFF – STREET, ONLY THE TAXIS THACCOMODATED IN THE DEMARCATED AREA MAY OCCUPY THE RANK, EXCEST ELSEWHERE AT DESIGNATED HOLDING AREAS.	
	7. RANK PERMITS OR LETTERS OF AUTHORITY MUST BE PRODUCED IN RESP MUNICIPAL AREAS, IN PARTICULAR MAJOR TOWNS AND CITIES AND IN PARTI PROVINCIAL DESTINATIONS.	
	8. THE ALLOCATION OF ANY ROUTE OR PORTION OF A ROUTE IS SUBJECT TO HAS BEEN APPROVED AND ALLOCATED IN GOOD FAITH AND THAT SUCH ROU SHOULD IT TRANSPIRE THAT THE ROUTE OR PORTION THEREOF WILL, OR HA DUE TO IT HAVING BEEN APPROVED BASED ON INCORRECT OR FALSE INFOF THE BOARD OR AS A RESULT OF AN ERROR. IN SUCH INSTANCE THE OPERAT RETURNED TO THE BOARD FOR CORRECTION.	JTE WILL BE INVALID AS CAUSED CONFLICT RMATION SUPPLIED TO
	9. THE VEHICLE MUST BE COVERED BY MOTOR VEHICLE INSURANCE AS WELLIABILITY INSURANCE	LL AS PERSONAL
12.4	Route 4 4. RETURN JOURNEY: 4.1 DURBAN TO UMLAZI (A,B,C & W)	
	FROM THE TAXI RANK ON RUSSELL STREET, ALONG RUSSELL STREET, LEFT INTO MARKET ROAD, INTO CHIEF ALBERT LUTHULI FREEWAY (M4), INTO MAN (M30) OFF – RAMP, INTO MANGOSUTHU HIGHWAY, RIGHT INTO SOLOMON MA PROCEED ALONG ANY OF ROUTES (1) OR (2) IN REVERSE TO THE STARTING	GOSUTHU HIGHWAY
	4.2. EZINMBUZINI TO UMLAZI (A, B, C & W)	
	FROM EZIMBUZINI TAXI RANK, RIGHT INTO PRINCE MCWAYIZENI ROAD, INTO ROAD, LEFT INTO MANGOSUTHU HIGHWAY , RIGHT INTO SOLOMON MAHLANG VENIYENI ROAD AND PROCEED ALONG ROUTES (1) OR (2) TO THE STARTING	GU ROAD, LEFT INTO



Department: Transport **Province of KwaZulu-Natal** 



### 12.5 ROUTES 6

CONDITIONS:

1. PASSENGERS MAY BE PICKED UP AND/OR SET DOWN ONLY AT DESIGNATED TAXI RANK OR TAXI STOP, WHICH SHALL EXCLUDE BUS STOPS.

2. ON THE INBOUND TRIP TO DURBAN, NO PASSENGERS MAY BE PICKED UP EN ROUTE FROM ENTERING (M4) CHIEF ALBERT LUTHULI FREEWAY UNTIL REACHING RUSSELL STREET TAXI RANK

3. ON THE RETURN TRIP TO UMLAZI, NO PASSENGERS MAY BE SET DOWN UNTIL REACHING MANGOSUTHU HIGHWAY.

4. ENTRY OR RANKING ON PRIVATE PROPERTY IS NOT PERMITTED WITHOUT WRITTEN PERMISSION OF THE LANDLORD, A COPY OF WHICH MUST BE SUPPLIED TO THE BOARD.

5. WITHOUT HAVING ENTERED INTO AN AGREEMENT WITH OTHER OPERATORS ON A COMMON ROUTE, AS CONTEMPLATED BY SECTION 88(2)(B) OF ACT 22 OF 2000, THE PICKING UP OR SETTING DOWN OF PASSENGERS ON SUCH ROUTE IS NOT PERMITTED. A COPY OF SUCH AGREEMENT MUST BE SUPPLIED TO THE BOARD.

6. AT RANKS, WHETHER ON – STREET OR OFF – STREET, ONLY THE TAXIS THAT CAN BE ACCOMODATED IN THE DEMARCATED AREA MAY OCCUPY THE RANK, EXCESS VEHICLES MUST HOLD ELSEWHERE AT DESIGNATED HOLDING AREAS.

7. RANK PERMITS OR LETTERS OF AUTHORITY MUST BE PRODUCED IN RESPECT OF ALL RANKS IN MUNICIPAL AREAS, IN PARTICULAR MAJOR TOWNS AND CITIES AND IN PARTICULAR INTER-PROVINCIAL DESTINATIONS.

8. THE ALLOCATION OF ANY ROUTE OR PORTION OF A ROUTE IS SUBJECT TO THE CONDITION THAT IT HAS BEEN APPROVED AND ALLOCATED IN GOOD FAITH AND THAT SUCH ROUTE WILL BE INVALID SHOULD IT TRANSPIRE THAT THE ROUTE OR PORTION THEREOF WILL, OR HAS CAUSED CONFLICT DUE TO IT HAVING BEEN APPROVED BASED ON INCORRECT OR FALSE INFORMATION SUPPLIED TO THE BOARD OR AS A RESULT OF AN ERROR. IN SUCH INSTANCE THE OPERATING LICENCE MUST BE RETURNED TO THE BOARD FOR CORRECTION.

9. THE VEHICLE MUST BE COVERED BY MOTOR VEHICLE INSURANCE AS WELL AS PERSONAL LIABILITY INSURANCE

			<b>transport</b> Department: Transport Province of KwaZulu-Natal			GAZETTE LGKZNG37-2016-SEP REGION: ALL
1)	Ар	plication N	lumber: APP0050710	2)	Gazette Number: LG	KZNG37-2016-SEP
3)	ĪD	plicant: M NO. 73022 sociation:		4)	Applicant Address: PO BOX114 CATO RIDGE 3680	
5)		isting Lice NO. 44030	nce Holder: B ZULU 35570086	6)	Existing Licence Hol PO BOX 114 CATO RIDGE KWAZULU - NATAL KWA-ZULU NATAL 3280	der Address:
7)		<b>pe of appli</b> PERATING	cation: DECEASED TRANSFER AND NEW LICENCE	8)	Operating Licence N	umber: LKNKZN0129050
9)	Ve	hicle Type	: NOT AVAILABLE	10)	1 x 15 (SEATED) + 0	(STANDING)
<u> </u>		<u> </u>	GUNGUNDLOVU			
12.1	<ul> <li>ROUTE 1 CATO RIDGE TO PIETERMARITZBURG From Cato Ridge Taxi Rank turn right into N3 turn left into R603 pick up and drop turn right to Umlaas Road into N3 turn left to Alen Paton Avenue drop off only enter Chief Albert Luthuli turn right into Langa Libalele Street,turn left Retief Street,turn left to Pietermaritz,turn right to Boshoff Street,turn right Hoseenhaffejjee Street turn left Hoosen Haffejee terminal No.1 Taxi Rank.</li> <li>OUTBOUND From Taxi Rank into Haffwjee street,turn right Masukwana Road,turn left to Old Main Road,turn right into N3,turn left R103,and turn left to Cato Ridge Taxi rank.</li> </ul>					Langa Libalele Street,turn affejjee Street turn left
12.2	2 ROUTE 2 NTUKUSWENI TO CATO RIDGE From Ntukusweni Rank (KwaNyoni) to Sihonqane Dive pass St Julius School,turn left Mashayibobu Road to kwaJabula Lion Park Road return to Sihonqane Drive,turn right to Makhanda Road,turn right to Maqatha Road (Siweni)and return left to Mzomunye Road,turn left to Sihonqane Drive,turn left to Makati Road Nconcosi Pick Up and Drop,turn left to Sihonqane Drive,turn left into Vonono Road,tuen right into Sihonqane Road,turn right into Manqini Road,turn right to M52,turn right pick up and drop R103,turn right into Cato Ridge Taxi Direct and return.					
12.3		From Ntuk kwaJabula (Siweni) ai and drop,ti R103,turn Paton Ave Street,turn	VENI TO PIETERMARITZBURG ukusweni Rank(kwaNyoni) to Sihonqane Drive Lion Park Road return to Sihonqane Drive,tur nd return left to Mzomunye Road,turn left to Si urn left to Sihonqane Drive,turn left into Vonor right into N3 turn left into R603 pick up and dr nue drop off only enter Chief Albert Luthuli tur left to Pietermaritz,turn right to Boshoff Street erminal No.1 Taxi Rank direct and return.	rn right honqa v Vono op turr n right	to Makhanda Road,tur ne Drivd,turn left into M n Road,turn right to M5 n right to Umlaas Road i into Langa Libalele Stre	n right to Manqatha Road akati road Nconcosi pick up 2,turn right pick up and drop into N3 turn left to Alen eet,turn left Retief



Department: Transport **Province of KwaZulu-Natal** 



#### 12.4 ROUTE 4 UMSUNDUZI TO PIETERMARITZBURG From uMsunduzi(kwaximba) Taxi Rank right into M54 pass Emkhathini Primary School,turn left to Muthi Road (Mvweni)return to M54 pick and drop,turn left cross the Bridge (uMngeni)Etheku Store,turn back to D1004,turn right into M54 until kwaXimba Taxi Rank.From kwaximba Taxi Rank join M52(Magayisa Road)pick and drop,turn right to Eddie Hagan drive,turn right R103,turn right into N3 turn left into R603 pick up and drop turn right to Umlaad Road into N3 turn left Alen Paton Avenue drop off Only enter Chief Albert Luthuli turn right into Langa Libalele street,turn left Retief Street,turn Ift to Pietermaritz,turn right to Boshoff street,turn right Hoseen Haffejee

Terminal No.1 taxi Rank direct and return. (ii)From uMsunduzi (kwaXimba) Taxi Rank,turn right to M52 enter the pick point No.3(kwaMdluli),turn left Nagle Dam Road (M52)pass No.8,No.7,No.6,No.5,No.4,No.3,No.2,No.1 pick up and drop,turnright to Mbava & Nagle Dam pick up drop and turn back into M52 to enter the Pick point No.3 (kwaMdluli),turn right cross the Bridge strictly no pick up until R103 pick up and drop,turn right into N3 turn left to Alen Paton Avenue drop off only enter Chief Albert Luthuli turn right into Langa Libalelel Street,turn left Retief Street,turn left to Pietermaritz,turn right to Boshoff Street,turn rihgt Hoseen Haffejee street,turn left Hoosen Haffejee Terminal No.1 Taxi Rank direct and return.

(iii)From uMsunduzi (kwaXimba) Taxi Rank,turn right to M54 enter Isithumba pick point No.1 pass Isithumba touism,pass iNtongela School (Isikhelekehle)join R103 pass Inchanga no pick up,enter radhor,R103 pick up and drop turn right into N3 turn left into R603 pick up and drop turn right to Umlaas Road into N3 turn left to Alen Paton Avenue drop off only enter Chief Albert Luthuli turn right into Langa Libalele Street,turn left Retief Street,turn left to Pietermaritz,turn right to Boshoff street,turn right Hosseen Haffejjee Street,turn left Hoosen Haffejee Terminal No.1 Taxi rank direct and return.

#### 12.5 ROUTE 5 MSUNDUZI TO CATO RIDGE

From uMsunduzi (kwaXimba) Taxi Rank right into M54 pass Emkhambathini Primary School,turn left to Muthi Road (Mvweni) return to M54 pick and drop,turn left cross the Bridge(uMngeni) until Etheku Store,turn back to D1004,turn right into M54 until kwaXimba Taxi rank.From kwaXimba Taxi Rank join M52(Magayisa Road) pick and drop,turn right to Eddie Hagan Drive,turn right R103,turn right into Cato Ridge Taxi Rank direct and return.

#### 12.6 ROUTE 6 MSUNDUZI TO CAMPERDOWN

from uMsunduzi (kwaXimba) Taxi Rank right into M54 pass Emkhambathini Primary Shool,turn left to Muthi Road (Mvweni) return to M54 pick and drop,turn left cross the Bridge (uMngeni) until Etheku Store,turn ack to D1004,turn right into M54 until kwaXimba Taxi Rank.From KwaXimba Taxi Rank join M52(Magayisa Road) pick and drop,turn right to Eddie Hagan Drive,turn right R103,turn right into N3 turn left into R603,turn right into R603 into Camperdown Taxi Rankdirect and return.

#### 12.7 ROUTE 7 NTUKUSWENI TO PINETOWN

From ntukusweni Rank (kwaNyoni) to Sihonqane Drive pass St Julius School,turn left Mashayibovu Road to kwaJabula Lion Road return to Sihonqane Drive,turn right to Makhanda Road,turn right to Maqatha Road (Siweni) and return left to Mzomunye Road,turn left to Sihonqane,turn left to Makati Road Nconcosi pick up and drop,turn left to Sihonqane Drive,turn left to Sihonqane Drive,turn left into Vonono Road,turn right to M52,turn left pick up and drop R103,turn left into N3,turn left into M13,turn left into Stanfield Road,turn right into Moodley street,enter Taxi Rank in Pinetown,direct and return.

#### 12.8 ROUTE 8 MSUNDUZI TO DURBAN

From uMsunduzi(kwaXimba) Taxi Rank right into M54 pass Emkhathini Primary School,turn left to Muthi Road (Mvweni) return to M54 pick and drop,turn left cross the Brodge(uMngeni) until eTheku Store,turn back to D1004,turn right into into M54 until kwaXImba Taxi Rank.From kwaXimba Taxi Rank join M52 (Magayisa Road) pick and drop,turn right to Eddie Hagan Drive,turn left R103,turn left into N3,turn left into Marry Road,turn left into West Street,turn left to Brook Street enter the Rank in Theatre Street.

### OUTBOUND

From Theatre Streer,turn left into West Street,turn right into Pine Street enter into N3,turn right into R103,turn right into Eddie Hagan Drive,turn left into Magayisa Road enter Taxi Rank in Msunduzi Taxi Rank(kwaXimba).



Department: Transport Province of KwaZulu-Natal

### GAZETTE LGKZNG37-2016-SEP

**REGION: ALL** 

#### 12.9 ROUTE 9

MSUNDUZI TO HAMMERSDALE

From uMsunduzi (kwaXimba) Taxi Rank right into M54 pass Emkhathini Primary School,turn left to Muthi Road (Mvweni return to M54 pick and drop,turn left cross the Bridge (uMngeni) until eTheku store,turn back to D1004,turn right into M54 until kwaXimba Taxi Rank join M52 (Magayisa Road) pick and drop,turn right to Eddie Hagan Drive,turn Ift R103,enter M50,turn left into N50 via Magaba shopping centre,return N50,turn right M50,turn rightKelly Road enter Taxi Rank in Hammarsdale,direct and return

		transport		GAZETTE	
9		Department: Transport		LGKZNG37-2016-SEP	
4		Province of KwaZulu-Natal		REGION: ALL	
1)	Application	Number: APP0050711	2)	Gazette Number: LGKZNG37-2016-SEP	
3)	Applicant: M ID NO. 73022 Association		4)	Applicant Address: PRIVATE BAG9037 PMBURG 3200	
5)	Existing Lice ID NO. 44030	ence Holder: B ZULU 035570086	6)	Existing Licence Holder Address: PO BOX 114 CATO RIDGE KWAZULU - NATAL KWA-ZULU NATAL 3280	
7)	Type of app	ication: DECEASED TRANSFER	8)	Operating Licence Number: LKNKZN0129051	
9)	Vehicle Type	B: NOT AVAILABLE	10)	1 x 15 (SEATED) + 0 (STANDING)	
11)	Region: UM	GUNGUNDLOVU			
	CATO RIDGE TO PIETERMARITZBURG From Cato Ridge Taxi Rank turn right into N3 turn left into R603 pick up and drop turn right to Umlaas Road into N3 turn left to Alen Paton Avenue drop off only enter Chief Albert Luthuli turn right into Langa Libalele Street,turn left Retief Street,turn left to Pietermaritz,turn right to Boshoff Street,turn right Hoseenhaffejjee Street turn left Hoosen Haffejee terminal No.1 Taxi Rank. OUTBOUND From Taxi Rank into Haffwjee street,turn right Masukwana Road,turn left to Old Main Road,turn right into N3,turn left R103,and turn left to Cato Ridge Taxi rank.				
12.2	2.2 ROUTE 2 NTUKUSWENI TO CATO RIDGE From Ntukusweni Rank (KwaNyoni) to Sihonqane Dive pass St Julius School,turn left Mashayibobu Road to kwaJabula Lion Park Road return to Sihonqane Drive,turn right to Makhanda Road,turn right to Maqatha Road (Siweni)and return left to Mzomunye Road,turn left to Sihonqane Drive,turn left to Makati Road Nconcosi Pick Up and Drop,turn left to Sihonqane Drive,turn left into Vonono Road,tuen right into Sihonqane Road,turn right into Manqini Road,turn right to M52,turn right pick up and drop R103,turn right into Cato Ridge Taxi Direct and return.				
12.3	2.3 ROUTE 3 NTUKUSWENI TO PIETERMARITZBURG From Ntukukusweni Rank(kwaNyoni) to Sihonqane Drive pass St Julius School,turn left Mashayibomvu Road to kwaJabula Lion Park Road return to Sihonqane Drive,turn right to Makhanda Road,turn right to Manqatha Road (Siweni) and return left to Mzomunye Road,turn left to Sihonqane Drivd,turn left into Makati road Nconcosi pick u and drop,turn left to Sihonqane Drive,turn left into Vonon Vonon Road,turn right to M52,turn right pick up and dro R103,turn right into N3 turn left into R603 pick up and drop turn right to Umlaas Road into N3 turn left to Alen Paton Avenue drop off only enter Chief Albert Luthuli turn right into Langa Libalele Street,turn left Retief Street,turn left to Pietermaritz,turn right to Boshoff Street,turn rihgt Hoseen Haffejje Street,turn left Hoosen haffejjee terminal No.1 Taxi Rank direct and return.				

A CONTRAINE	SUM

Department: Tropoport



		Transport <b>Province of KwaZulu-Natal</b>		REGION: ALL
12.4	From uMs (Mvweni)r right into l right to Ec Umlaad R Libalele s Terminal (ii)From u Dam Roa Dam pick		he Bridge (uMngeni)Etheku Store imba Taxi Rank join M52(Magayis nto N3 turn left into R603 pick up op off Only enter Chief Albert Lutt naritz,turn right to Boshoff street,tu to M52 enter the pick point No.3( .3,No.2,No.1 pick up and drop,tur e Pick point No.3 (kwaMdluli),turn	turn back to D1004,turn a Road)pick and drop,turn and drop turn right to huli turn right into Langa urn right Hoseen Haffejee kwaMdluli),turn left Nagle nright to Mbava & Nagle right cross the Bridge
	Chief Albe Boshoff S return. (iii)From u touism,pa drop turn Paton Ave Street,turn	uMsunduzi (kwaXimba) Taxi Rank,turn right uMsunduzi (kwaXimba) Taxi Rank,turn right right into N3 turn left into R603 pick up and enue drop off only enter Chief Albert Luthul n left to Pietermaritz,turn right to Boshoff st Terminal No.1 Taxi rank direct and return.	eet,turn left Retief Street,turn left left Hoosen Haffejee Terminal No t to M54 enter Isithumba pick poin 03 pass Inchanga no pick up,ente drop turn right to Umlaas Road ir i turn right into Langa Libalele Stre	to Pietermaritz,turn right to b.1 Taxi Rank direct and at No.1 pass Isithumba r radhor,R103 pick up and nto N3 turn left to Alen eet,turn left Retief
12.5	From uMs Road (Mv D1004,tur	5 IZI TO CATO RIDGE sunduzi (kwaXimba) Taxi Rank right into M weni) return to M54 pick and drop,turn left rn right into M54 until kwaXimba Taxi rank.I turn right to Eddie Hagan Drive,turn right R	cross the Bridge(uMngeni) until E From kwaXimba Taxi Rank join M	theku Store,turn back to 52(Magayisa Road) pick
12.6	from uMs (Mvweni) D1004,tur and drop,	) IZI TO CAMPERDOWN unduzi (kwaXimba) Taxi Rank right into M5 return to M54 pick and drop,turn left cross rn right into M54 until kwaXimba Taxi Rank turn right to Eddie Hagan Drive,turn right R perdown Taxi Rankdirect and return.	the Bridge (uMngeni) until Etheku .From KwaXimba Taxi Rank join N	Store,turn ack to M52(Magayisa Road) pick
12.7	From ntuk kwaJabula and returr left to Sihe	WENI TO PINETOWN kusweni Rank (kwaNyoni) to Sihongane Dri a Lion Road return to Sihongane Drive,turn n left to Mzomunye Road,turn left to Sihong ongane Drive,turn left into Vonono Road,tur ht into M13,turn left into Stanfield Road,turr	right to Makhanda Road,turn righ qane,turn left to Makati Road Nco rn right to M52,turn left pick up an	nt to Maqatha Road (Siweni) ncosi pick up and drop,turn d drop R103,turn left into
12.8	From uMs (Mvweni) D1004,tur pick and c	J IZI TO DURBAN sunduzi(kwaXimba) Taxi Rank right into M5 return to M54 pick and drop,turn left cross rn right into into M54 until kwaXImba Taxi F drop,turn right to Eddie Hagan Drive,turn le set,turn left to Brook Street enter the Rank i	the Brodge(uMngeni) until eTheku Rank.From kwaXimba Taxi Rank ju ft R103,turn left into N3,turn left in	u Store,turn back to pin M52 (Magayisa Road)
	OUTBOU From The	ND eatre Streer,turn left into West Street,turn riç	ght into Pine Street enter into N3,t	urn right into R103,turn right

From Theatre Streer, turn left into West Street, turn right into Pine Street enter into N3, turn right into R103, turn right into Eddie Hagan Drive, turn left into Magayisa Road enter Taxi Rank in Msunduzi Taxi Rank (kwaXimba).



Department: Transport **Province of KwaZulu-Natal** 



### 12.9 ROUTE 9

MSUNDUZI TO HAMMERSDALE

From uMsunduzi (kwaXimba) Taxi Rank right into M54 pass Emkhathini Primary School,turn left to Muthi Road (Mvweni return to M54 pick and drop,turn left cross the Bridge (uMngeni) until eTheku store,turn back to D1004,turn right into M54 until kwaXimba Taxi Rank join M52 (Magayisa Road) pick and drop,turn right to Eddie Hagan Drive,turn Ift R103,enter M50,turn left into N50 via Magaba shopping centre,return N50,turn right M50,turn rightKelly Road enter Taxi Rank in Hammarsdale,direct and return

		<b>transport</b> Department: Transport Province of KwaZulu-Natal			GAZETTE LGKZNG37-2016-SEP REGION: ALL
1)	Application	Number: APP0050727	2)	Gazette Number: LG	KZNG37-2016-SEP
3)	Applicant: M ID NO. 73022 Association	IC ZULU 285518083 : BUHLEBUYEZA TAXI ASSOCIATION	4)	Applicant Address: P O BOX114 CATO RIDGE	
				3680	
5)	Existing Lice ID NO. 44030	ence Holder: B ZULU 035570086	6)	Existing Licence Hol PO BOX 114 CATO RIDGE KWAZULU - NATAL KWA-ZULU NATAL 3280	der Address:
7)	Type of appl TRANSFER	ication: RENEWAL AND DECEASED	8)		umber: LKNKZN0129052
9)	Vehicle Type	: MINIBUS	10)	1 x 15 (SEATED) + 0	(STANDING)
11)	Region: UM	GUNGUNDLOVU			
12.1	<ul> <li>ROUTE 1 CATO RIDGE TO PIETERMARITZBURG From Cato Ridge Taxi Rank turn right into N3 turn left into R603 pick up and drop turn right to Umlaas Road int N3 turn left to Alen Paton Avenue drop off only enter Chief Albert Luthuli turn right into Langa Libalele Street,tu left Retief Street,turn left to Pietermaritz,turn right to Boshoff Street,turn right Hoseenhaffejjee Street turn left Hoosen Haffejee terminal No.1 Taxi Rank.</li> <li>OUTBOUND From Taxi Rank into Haffwjee street,turn right Masukwana Road,turn left to Old Main Road,turn right into N3,tu left R103,and turn left to Cato Ridge Taxi rank.</li> </ul>				Langa Libalele Street,turn affejjee Street turn left
12.2	ROUTE 2 NTUKUSWENI TO CATO RIDGE From Ntukusweni Rank (KwaNyoni) to Sihonqane Dive pass St Julius School,turn left Mashayibobu Road to kwaJabula Lion Park Road return to Sihonqane Drive,turn right to Makhanda Road,turn right to Maqatha Road (Siweni)and return left to Mzomunye Road,turn left to Sihonqane Drive,turn left to Makati Road Nconcosi Pick Up and Drop,turn left to Sihonqane Drive,turn left into Vonono Road,tuen right into Sihonqane Road,turn right into Manqini Road,turn right to M52,turn right pick up and drop R103,turn right into Cato Ridge Taxi Direct and return.				
12.3	NTUKUS From Ntul kwaJabula (Siweni) a and drop, R103,turn Paton Ave Street,turn	WENI TO PIETERMARITZBURG kukusweni Rank(kwaNyoni) to Sihonqane Drive,tu a Lion Park Road return to Sihonqane Drive,tu nd return left to Mzomunye Road,turn left to S turn left to Sihonqane Drive,turn left into Vonor right into N3 turn left into R603 pick up and di enue drop off only enter Chief Albert Luthuli tur n left to Pietermaritz,turn right to Boshoff Stree erminal No.1 Taxi Rank direct and return.	irn righi ihonqa n Vono rop turr rn right	to Makhanda Road,tur ne Drivd,turn left into M n Road,turn right to M5 n right to Umlaas Road i into Langa Libalele Stre	n right to Manqatha Road akati road Nconcosi pick up 2,turn right pick up and drop into N3 turn left to Alen eet,turn left Retief



Department Transport Province of KwaZulu-Natal



12.4	ROUTE 4
	UMSUNDUZI TO PIETERMARITZBURG
	From uMsunduzi(kwaximba) Taxi Rank right into M54 pass Emkhathini Primary School,turn left to Muthi Road
	(Mvweni)return to M54 pick and drop,turn left cross the Bridge (uMngeni)Etheku Store,turn back to D1004,turn
	right into M54 until kwaXimba Taxi Rank.From kwaximba Taxi Rank join M52(Magayisa Road)pick and drop,turn
	right to Eddie Hagan drive, turn right R103, turn right into N3 turn left into R603 pick up and drop turn right to
	Umlaad Road into N3 turn left Alen Paton Avenue drop off Only enter Chief Albert Luthuli turn right into Langa

ight R103,turn right into N3 turn left into R603 pick up and drop turn right to len Paton Avenue drop off Only enter Chief Albert Luthuli turn right into Langa Libalele street, turn left Retief Street, turn lft to Pietermaritz, turn right to Boshoff street, turn right Hoseen Haffejee Terminal No.1 taxi Rank direct and return. (ii)From uMsunduzi (kwaXimba) Taxi Rank,turn right to M52 enter the pick point No.3(kwaMdluli),turn left Nagle Dam Road (M52)pass No.8,No.7,No.6,No.5,No.4,No.3,No.2,No.1 pick up and drop,turnright to Mbava & Nagle Dam pick up drop and turn back into M52 to enter the Pick point No.3 (kwaMdluli), turn right cross the Bridge strictly no pick up until R103 pick up and drop turn right into N3 turn left to Alen Paton Avenue drop off only enter Chief Albert Luthuli turn right into Langa Libalelel Street turn left Retief Street turn left to Pietermaritz turn right to Boshoff Street, turn rihgt Hoseen Haffejee street, turn left Hoosen Haffejee Terminal No.1 Taxi Rank direct and return.

(iii)From uMsunduzi (kwaXimba) Taxi Rank,turn right to M54 enter Isithumba pick point No.1 pass Isithumba touism, pass iNtongela School (Isikhelekehle)join R103 pass Inchanga no pick up, enter radhor, R103 pick up and drop turn right into N3 turn left into R603 pick up and drop turn right to Umlaas Road into N3 turn left to Alen Paton Avenue drop off only enter Chief Albert Luthuli turn right into Langa Libalele Street, turn left Retief Street, turn left to Pietermaritz, turn right to Boshoff street, turn right Hosseen Haffejjee Street, turn left Hoosen Haffejee Terminal No.1 Taxi rank direct and return.

12.5	IROUTE 5
	IMSUNDUZI TO CATO RIDGE

From uMsunduzi (kwaXimba) Taxi Rank right into M54 pass Emkhambathini Primary School,turn left to Muthi Road (Mvweni) return to M54 pick and drop, turn left cross the Bridge(uMngeni) until Etheku Store, turn back to D1004,turn right into M54 until kwaXimba Taxi rank.From kwaXimba Taxi Rank join M52(Magayisa Road) pick and drop,turn right to Eddie Hagan Drive,turn right R103,turn right into Cato Ridge Taxi Rank direct and return.

#### 12.6 **ROUTE 6** MSUNDUZI TO CAMPERDOWN

from uMsunduzi (kwaXimba) Taxi Rank right into M54 pass Emkhambathini Primary Shool,turn left to Muthi Road (Mvweni) return to M54 pick and drop, turn left cross the Bridge (uMngeni) until Etheku Store, turn ack to D1004,turn right into M54 until kwaXimba Taxi Rank.From KwaXimba Taxi Rank join M52(Magayisa Road) pick and drop, turn right to Eddie Hagan Drive, turn right R103, turn right into N3 turn left into R603, turn right into R603 into Camperdown Taxi Rankdirect and return.

#### 12.7 ROUTE 7 NTUKUSWENI TO PINETOWN

From ntukusweni Rank (kwaNyoni) to Sihonqane Drive pass St Julius School,turn left Mashayibovu Road to kwaJabula Lion Road return to Sihonqane Drive,turn right to Makhanda Road,turn right to Maqatha Road (Siweni) and return left to Mzomunye Road, turn left to Sihongane, turn left to Makati Road Nconcosi pick up and drop, turn left to Sihonqane Drive turn left into Vonono Road, turn right to M52, turn left pick up and drop R103, turn left into N3,turn left into M13,turn left into Stanfield Road,turn right into Moodley street,enter Taxi Rank in Pinetown,direct and return.

#### 12.8 **ROUTE 8** MSUNDUZI TO DURBAN

From uMsunduzi(kwaXimba) Taxi Rank right into M54 pass Emkhathini Primary School,turn left to Muthi Road (Mvweni) return to M54 pick and drop turn left cross the Brodge(uMngeni) until eTheku Store turn back to D1004,turn right into into M54 until kwaXImba Taxi Rank.From kwaXimba Taxi Rank join M52 (Magayisa Road) pick and drop, turn right to Eddie Hagan Drive, turn left R103, turn left into N3, turn left into Marry Road, turn left into West Street, turn left to Brook Street enter the Rank in Theatre Street.

### OUTBOUND

From Theatre Streer, turn left into West Street, turn right into Pine Street enter into N3, turn right into R103, turn right into Eddie Hagan Drive,turn left into Magayisa Road enter Taxi Rank in Msunduzi Taxi Rank(kwaXimba).



Department: Transport **Province of KwaZulu-Natal** 



### 12.9 ROUTE 9

MSUNDUZI TO HAMMERSDALE

From uMsunduzi (kwaXimba) Taxi Rank right into M54 pass Emkhathini Primary School,turn left to Muthi Road (Mvweni return to M54 pick and drop,turn left cross the Bridge (uMngeni) until eTheku store,turn back to D1004,turn right into M54 until kwaXimba Taxi Rank join M52 (Magayisa Road) pick and drop,turn right to Eddie Hagan Drive,turn Ift R103,enter M50,turn left into N50 via Magaba shopping centre,return N50,turn right M50,turn rightKelly Road enter Taxi Rank in Hammarsdale,direct and return

		<b>transport</b> Department: Transport Province of KwaZulu-Natal		GAZETTE LGKZNG37-2016-SEP REGION: ALL
1)		Number: APP0050730	2)	Gazette Number: LGKZNG37-2016-SEP
3)	ID NO. 5503	ST WENDOLINS KLAARWATER TAXI	4)	Applicant Address: J 31910 KRANSKLOOF HOSTEL CLERMONT KWA-ZULU NATAL 3600
5)		ence Holder: NOT APPLICABLE APPLICABLE	6)	Existing Licence Holder Address: NOT APPLICABLE
7)	Type of appl	ication: INCREASE CARRYING CAPACITY	8)	Operating Licence Number: LKNKZN0110448
9)	Vehicle Type	e: MINIBUS	10)	1 x 15 (SEATED) + 0 (STANDING)
11)	Region: DUF	RBAN WEST		
12.1	<ul> <li>2.1 From Old Ducht Avenue R</li> <li>2.2 From right into I into Warw</li> <li>2.3 From left M1 tur Market,tur Rank.</li> <li>2.4 From Avenue jo into (M5)L Road,righ and back</li> </ul>	Road,turn right into Market Road,right into Se ank No.107 and return. St Wendolins Taxi Rank along Klaarwater Roa N3 turn left into Old Dutch Road,joining Alice st Russel Street,turn left into Leopold Street,left N ick Avenue Rank No.107 and back to Klaarwat St Wendolins Taxi Rank along Klaarwater Roa n right into N3,turn left into Old Dutch Road,rig n left into Warwick Place proceed to Taxi Rank St Wendolins Taxi Rank to Welbedatch West in ining Savanna Drive,turn right into M1,turn left Jnderwood Road,turn right into Stapleton Road t Market Road,right Service Road behind Engli to Welbedatch West and St Wendolins Taxi Rank	d to Kl treet tu larket ter and d,Derr ht Mai k No.1 nto De into H l,turn r ish Ma	aarwater,turn left into M1 (Richmond Road)turn Irn right into Soldiers Way,right into Pine Street,turn Road,right Service Road to English Market,right I St Wendolins Taxi Rank. nat Road to Luganda,turn left into Intake road,turn
12.2	3.1 From Savanna Lane,turn Durban,tu St Wendo	Drive,turn right into M1 (Higginson Highway),tu left into Quality Street,turn left into Balfour Roa	irn Irft i ad into	rmar Road turn right into Thorntree Avenue joining nto South Coast Road (R102)turn left into Barrier Jacobs Road,turn right into M4 proceed to le Taxi Rank No.107 Warwick Avenue and return to
12.3	From St V Savanna Mcwayize	Drive,turn right into M1 (Higginson Highway),tu	ırn left	t Road turn right into Thorntree Avenue joining into South Coast Road (R102)turn left into Prince or Avenue into Taxi Rank and back to Welbedatch



12.4

### transport

Department Transport

Province of KwaZulu-Natal



APPROVED ROUTES

ST WENDOLINS / KLAARWATER TAXI ASSOCIATION

ROUTE 1

1. TO PINETOWN

1.1 From Approved Taxi Rank in St Wendolins turn right into M1 (Richmond Road) turn left into Abbot Francis Road, turn right into Hospital Road, left into Marianhill Hospital Taxi Rank and back into Hospital Road, turn left into Abbot Francis Road, turn left into M1 (Richmond Road) turn left into Westmead Road, turn right into Circuit Road, turn right into Clark Road, turn right into Alexander Road, turn left into M1 (Richmond Road) becoming Old Main Road, turn right into Anderson Road straight into Anderson Taxi Rank and back to St Wendolins Taxi Rank.

1.2 From St Wendolins Taxi Rank along Klaarwater road to Klaarwater, turn right into Intake Road, turn left into M1 (Richmond Road), turn left into Abbot Francis Road, turn right into Hospital Road, left into Marianhill Hospital Taxi Rank and back into Hospital Road, turn left into Abbot Francis Road, turn left into M1 (Richmond Road) turn left into Westmead Road, turn right into Circuit Road, turn right into Clark Road, turn right into Alexander Road, turn left into M1 (Richmond Road) becoming Old Main Road, turn right into Anderson Road straight into Anderson Taxi Rank and back to Klaarwater Taxi Rank and St Wendolins Taxi Rank

1.3 From St Wendolins Taxi Rank into Klaarwater Road, right into Dermat Road to Luganda, turn left into Intake Road, turn left into M1 (Richmond Road), turn left into Abbot Francis Road, turn right into Hospital Road, left into Marianhill Hospital Taxi Rank and back into Hospital Road, turn left into Abbot Francis Road, turn left into M1 (Richmond Road) turn left into Westmead Road, turn right into Circuit Road, turn right into Clark Road, turn right into Alexander Road, turn left into M1 (Richmond Road) becoming Old Main Road, turn right into Anderson Road straight into Anderson Taxi Rank and back into Lugand Taxi Rank Klaarwater Taxi Rank and St Wendolins Taxi Rank

1.4 From St Wendolins Taxi Rank to Weldedatch West into Dermat Road turn right to Thorntree Avenue joining Savanna Drive, turn left into M1 (Richmond Road) turn left into Abbot Francis Road, turn right into Hospital Road, left into Marianhill Hospital Taxi Rank and back into Hospital Road, turn left into Abbot Francis Road, turn left into M1 (Richmond Road) turn left into Westmead Road, turn right into Circuit Road, turn right into Clark Road, turn right into Alexander Road, turn left into M1 (Richmond Road) becoming Old Main Road, turn right into Anderson Road straight into Anderson Taxi Rank and back into Welbedatch West Taxi Rank and St Wendolins Taxi Rank

		<b>transport</b> Department: Transport Province of KwaZulu-Natal		GAZETTE LGKZNG37-2016-SEP REGION: ALL
1)	Application I	Number: APP0050694	2)	Gazette Number: LGKZNG37-2016-SEP
3)	ID NO. 65090	DLANGATHI NM 190261086 KRANSKOP TAXI ASSOCIATION	4)	Applicant Address: PO BOX155 KRANSKOP 3268
5)	Existing Lice ID NO. NOT A	ence Holder: NOT APPLICABLE APPLICABLE	6)	Existing Licence Holder Address: NOT APPLICABLE
7)	Type of appl	ication: NEW OPERATING LICENCE	8)	Operating Licence Number: NOT AVAILABLE
9)	Vehicle Type	: MINIBUS	10)	1 x 15 (SEATED) + 0 (STANDING)
11)	Region: UMZ	INYATHI		
12.1		CHARTER SERVICE FROM OSIZWENI		NK TO POINT WITHIN THE PROVINCE OF KZN ERS EN ROUTE.

		transport Department: Transport Province of KwaZulu-Natal			GAZETTE LGKZNG37-2016-SEP REGION: ALL
1)	Application N	lumber: APP0050534	2)	Gazette Number: LG	KZNG37-2016-SEP
3)	Applicant: LV GUMEDE ID NO. 5505245485084 Association: NTUZUMA TAXI ASSOCIATION		4)	Applicant Address: 147 AVOCA HILLS DI DURBAN 4360	RIVE
5)	Existing Lice ID NO. NOT A	nce Holder: NOT APPLICABLE PPLICABLE	6)	Existing Licence Hol NOT APPLICABLE	lder Address:
7)	Type of appli	cation: NEW OPERATING LICENCE	8)	Operating Licence N	umber: LKNKZN016759
) 9)	Vehicle Type:		10)	1 x 13 (SEATED) + 0	
1	Region: GRE		,	· · · · ·	· · · ·
12.1					<ul> <li>Umgeni Road (proceed to into Warwick Avenue into p no forward leg along</li> <li>Ine Inner Circle Routes within eft into Inanda Road (M21)</li> <li>in 1.1 above.</li> <li>2 left into Inanda Road end points as in 1.1 ng the N2 left into the N3 y road Taxi Rank or into</li> <li>ast Road into Umgeni Road ht into Stanger Street left t and proceed to Soldier's and proceed to Centenary setting down on return leg</li> </ul>
	.2 Route 3 Ntuzuma to Verulam From the starting point (Ithendele Drive Taxi Rank)near Kwanozaza Shopping Centre along any of the Inner Circ Routes 1 to 4 within Ntuzuma Township along Ithendele Drive left into Ntuzuma Access Road right into KwaMashu Highway (M25) along the M25 left into R102 pass White house Shopping Centre along R102 right int Wick Street left into Ireland Street and proceed to an approved Taxi Rank on Ireland Street. 3.1 Alternative Route Along the same route above into Ntuzuma Access Road into Industrial Park Road left into Phoenix Highway left into R102 and proceed to Verulam as per the above route. Restriction: No picking up of passengers on Phoenix Highway.				
12.3	3 Route 4 Ntuzuma to Phoenix (Umhlanga) From the starting point (Ithendele Drive Taxi Rank)near Kwanozaza shopping Centre along any of the Inner Circ Routes 1 to 4 within Ntuzuma Township along Ithendele Drive left into Ntuzuma Access Road into Industrial park Road left into Phoenix Highway right into into M41 left into Umhlanga Rocks Drive into Lighthouse Road left into Tanager Way right into Lagoon Drive right into Light House Road left into an on ramp to the M4 right into Argyle Road left into Umgeni Road left into Umgeni Road and proceed to the rank (s) as per any of the routes (1.1 to 1.) ALTERNATIVE ROUTE Along the M25 left into the N2 right into the M41 and proceed as per the above route.				ss Road into Industrial park Lighthouse Road left into to the M4 right into Argyle any of the routes (1.1 to 1.5)
12.4					Access Road right into uzuma. to Albert Street into Umgeni point along Routes in 5.1 Canongate Road or from gate Road) into the Western

		<b>transport</b> Department: Transport Province of KwaZulu-Natal		GAZETTE LGKZNG37-2016-SEP REGION: ALL
12.5	ROUTE 6 INNER	CIRCLE		
	6. RETUR	RN ROUTES		
	6.1 KWA	MASHU TO NTUZUMA		
	From Kwa Drive and Drive.	Mashu Main Taxi Rank on Malandela Road, into proceed to the Inner Circle Routes within Ntuzum	Bhejane Road, left into Ny a and to the rank on Ithen	ala Road, into Ithendele dele Drive near Bhekuzulu
	6.1.1 ALT	ERNATIVE ROUTE		
	Grove, inte Ithendele	Mashu Main Taxi Rank on Malandela Road, into o Ingcebo Drive, right into Ibhucu Drive, right into Drive and proceed to the Inner Circle Routes with Drive near Bhekuzulu Drove.	Umbhalane, right into Ihot	ohe Avenue, left into
	6.2. BEST	ER'S TAXI RANK TO NTUZUMA		
	proce	Bester's Taxi Rank, left into Ntuzuma Access Roa ed to any of the Inner Circle Route(s) 1 to 4 above lele Drive and Bhekuzulu Drive Taxi Rank.		ve and
	6.3. KWAI	MASHU CROSSROADS TO NTUZUMA		
	Highv to any	KwaMashu Crossroads Taxi Rank, left into Malan (ay (M25), left into Ntuzuma Access Road, right ir of the Inner Circel Route(s) 1 to 4 above, until th izulu Drive Taxi Rank.	to Ithendele Drive and pro	oceed
12.6	2.1 From t Routes 1 t KwaMash Umgeni R proceed to 2.2 from t Street. 2.3 From t right into C Chelsea A into Kyala	tuzuma to Pinetown he starting point on Ithendele Drive near Kwanoz o 4 within Ntuzuma Township along Ithendele Dri u Highway (M25) turn right into the N2 along the P oad (M19) into St Johns Avenue right into Old Ma o the end point on Hill Street. he starting point above along the routes indicated ght into Old Main Road right into Moodie Street right he starting point above along the routes indicated Dtto Volek Road left into Shepstone Road left into venue left into Escom Road right into Old Main R mi Road into Circuit Road left into Malcolm Road Road right into Moodie Street right into Hill Street	ve left into Ntuzuma Accer I2 left into Inanda Road (M in Road left into Moodie si above right into the N2 ald ght into Hill Street and pro above right into Umgeni I Regent street right into Cl bad right into Trafford Roa eft into Albert road left into	dd Road right into A21) Off Ramp right into treet right into Hill Street and ong the N2 into the N3 into ceed to the end point on Hill Road (M19) along the M19 helsea Avenue left into id left into Hillclimb Road left o Alexander Road left into

1)	An		transport Department: Transport Province of KwaZulu-Natal	2)	GAZETTE LGKZNG37-2016-SEP REGION: ALL Gazette Number: LGKZNG37-2016-SEP
3)	Ap ID	plicant: A. NO. 62101	S NYAWO	4)	Applicant Address: P.O BOX 2780 NEWCASTLE KWAZULU-NATAL 2940
			nce Holder: NOT APPLICABLE APPLICABLE	6)	Existing Licence Holder Address: NOT APPLICABLE
7)	Ту	pe of appli	cation: NEW OPERATING LICENCE	8)	Operating Licence Number: NOT AVAILABLE
9)	Ve	hicle Type	: MINIBUS	10)	1 x 15 (SEATED) + 0 (STANDING)
11)	Re	gion: AMA	JUBA	-	
12.1			FROM OSIZWENI TO MADADENIFrom Osizv o join P483 at Empompini Teku,Khuzani then t		ownship all Sections using authorised public road ght at Teku to join BR1.
12.2		Empompir		Mada	
12.3					ht into Allen Street turn left into Kirklands ETURN: SAME AS FORWARD . Freom Osizweni Section C,D & F Pass Makhanya In Street left into Kirkland Street,turn right into AS FORWARD ROUTE.RESTRICTION: NO 0 & F Emathangini,Emaromeni,Esitolo , turn right into Hardwick Street,left into Harding oortrekker Street into Newcastle taxi TO AND FROM.D.From Osizweni Section C,D &F Road,Albert Wessels Road,turn right into Hardwick tet int Newcastle taxi rank.RETURN:SAME AS ND FROM.E.From Mndozo via Dicks,join P483,turn into Farraday Street,right into Hardwick Street,left
12.4		Street,turn	STLE - ERMELOFrom Newcastle Terminus T left into Allen Street,into P354T,into N11-4,pa to Ermelo with Kerk Street and turn right into B	ss Cha	arlestown,pass Volkrust,pass Amersfort entr with
12.5		right to alle Utrecht,tur Stilwater E	en Street via Arbor park surburbs,turn left into l nright to Utrecht Road,intersection enter P41( BP Garage to Vryheid,turn right at cross Roads Ndundulu area,into P47(R34) into Empangeni	N11 R R34),tu to PP	o Voortrekker Street,turn left to Kirkland Street,turn load,turn right to P486 via Blauchbosch to urn left at Blood river on P41(R33) and R34 via 2523(R34) vai-Vryheid,pass Melmoth,turn left to Road,turn right at Boxer Shopping Centre 'A' Taxi
12.6		Street,turn P486,via C intersectio Bhekuzulu	left to Kirkland Street,turn right to Allen Street Dsizweni to Utrecht,turn right to Utrecht Road in	,via Ar nterse nright	ction enter P41(R34),turn left at Blood River at cross Road before Vryheid into P523(R33) via
12.7					



Department: Transport **Province of KwaZulu-Natal** 



12.8	8. NEWCASTLE TO VRYHEIDSizwe Taxi Rank in Newcastle to join Voortrkker Street turn left into Marrchison Street,right into Allen Street Continue with N11,turn right P483 Road,turn right to R34 road,turn left at Bllod River to R34 Road into Vryheid join Kerk Street up to Vryheid Station Taxi Rank and return over the same route.RESTRICTION: PASSENGER TO BE PICKED AND DROPPED OF AT BLOOD RIVER ONLY.
12.9	9. NEWCASTLE TO PAULPIETERSBURGFrom Newcastle Taxi Rank join Voortrekker Street turn left into Marchison Street right into Allen Street,turn left into N11 turn right to join P483 turn right R34 turn left at Blood River to R34 towards Still Water,from Still Water turn left into Paulpietersburg Taxi Rank,return over same route.
12.10	ROUTE 110SIZWENI TO UTRECHT & RETURN(a) From Osizweni Section C,D&E via Top Rank towards Empompini join P483 Road via Kubeka stand Eshlahleni Jackalaspan,Dicks turn off Mndozo School H\Khumalo Stand,Esiteshini,Rautmans Dairy Stop,Zimbuthu Area Stop,KwaCele Stop via either White City Emadaleni to Utrecht taxi Rank.Return as same as forward routeRestriction:No restriction to and from(b) From Osizweni Section via Makhanya,Ema Four P483 Road via Enyonini Stop,Emasangweni stop Dicks bus stop,Zimbutb Area via either White City or Emadeleni until Utrecht Taxi Rank.RETURN: SAME AS FORWARD ROUTE.RESTRICTION: NO RESTRICTION TO AND FROM.(c) From Osizweni C,D &E via Top Rank,Emathangini,Emaromeni Esitolo Esibomvu Xolani towards Empompini via P483 Road to Dick turn off Mndozo bus Stop to Madeleni until Utrecht Taxi Rank.RETURN: SAME AS FORWARD ROUTE.RESTRICTION TO AND FROM.(d)From Osizweni Section C,D &E via khuzani,Manzana & join main road to P483 dicks turn off Mndozo bus Stop Zimbuthu Area,Kwacele Stop via White City or Emadeleni until Utrecht Taxi Rank.RETURN:SAME AS ORWARD ROUTE.RESTRICTION:NORESTRICTION TO AND FROM.
12.11	10. NEWCASTLE TO ULUNDIFrom Newcastle Taxi Rank join Voortrekker street,turn left into Marchison Street,right into Allen Street,turn left into N11,turn right to join P483,turn right R34,turn left at Blood River to R34 towards Still Water continue towards Vryheid and turn right to join Memoth Road until into Ulundi turn off proceed until Ulundi Taxi Rank and return along the same route.
12.12	12. NEWCASTLE - PIET RETIEFFrom Newcastle Taxi Rank,into Terminus Street,turn right to Voortrkker Street,turn left to Kirkland Street,turn left to Allen Street,turn left to N11, pass Charlestorm,into Langsnek Street at Volkrust,turn right at De Kock Street into R543,pass Vukuzakhe Township into Van Rebeck Street at Wakkerstroom,turn left to Kruger Street into R543,pass Durkers Dorp (Mapola) into Kerk Street at Piet Retief,turn right to Zuidend street,turn left into Westend Street,into Piet Retief Taxi Rank.
12.13	13. NEWCASTLE - DURBANFrom Newcastle Taxi Rank Voortrekker Street turn to Kirkland Street,turn to Allen Street turn to N11,bypass ladysmith,Estcourt,Mooiriver,Pietermaritzburg drop passenger at Pinetown.
12.14	14. ROUTE TO DUNDEEFrom Newcastle Taxi Rank into Voortrekker Srteet,turn to Allen Street to N11,bypass Danhauser to Dundee Taxi Rank and return.NO PICKING UP EN ROUTE ON FORWARD JOURNEY,NO PICKING UP OR DROPPING OFF EN ROUTE ON RETURN JOURNEY.
12.15	15. TO LADYSMITHFrom Newcastle Taxi Rank into Voortrekker Street,turn Allen Street to N11,to Ladysmith Taxi Rank and return with passenger via same route.NO PICKING UP EN ROUTE ON FORWARD JOURNEY, NO PICKING UP OR DROPING OFF EN ROUTE ON RETURN JOURNEY.
12.16	16. ROUTE TO PIETERMARITZBURGFrom Newcastle Taxi into Voortrekker Street turn Kirkland Street,turn Allen Street take N11 bypass ladysmith,Estcourt to N3 bypass Mooiriver,Howick to Pitermaritzburg and return with passengers via same route.NO PICKING UP EN ROUTE ON FORWARD,JOURNEY,NO PICKING UP OR DROPPING OFF EN ROUTE ON RETURN JOURNEY.
12.17	17. Newcastle to SpringFrom Sizwe Taxi Rank Newcastle into Voortrekker street, turn left into Kirkland street left into Allen street into N11 R23 Volkrus until Pienaar street, then left into R23 again passing Greylingstad, turn right into R51 passing Balfour Nigel up to Spring into second street then to long distance taxi at model transfer centre and return on the same route.NO PICKING UP EN ROUTE ON FORWARD JOURNEY,NO PICKING UP OR DROPPING OFF EN ROUTE ON RETURN JOURNEY.
12.18	1. NEWCASTLE TO JOHANNESBURG From Newcastle Taxi rank,join Voortrekker Street,left to Kirkland Street,turn left to allen Street,turn left to N11 to R23 until Pienaar Street,turn left to Allen Street,turn leftto N11 to R23 until Pienaar Street in Volkrust turn left into R23,pass Greylingstrad,Balfour,turn right into N3,turn into M2,off to Harrow,into Anderson,turn right to RissikStreet,turn right to Devilliers,turn left into Wanderers,into park City Rank.Return jouney,depart from ark City Rank, Devilliers Street,turn left Harrison Street,turn right into CommissionerStreet,turn left into Simmond Street,into M2 East into N3 and then continue with same route.Newcastle

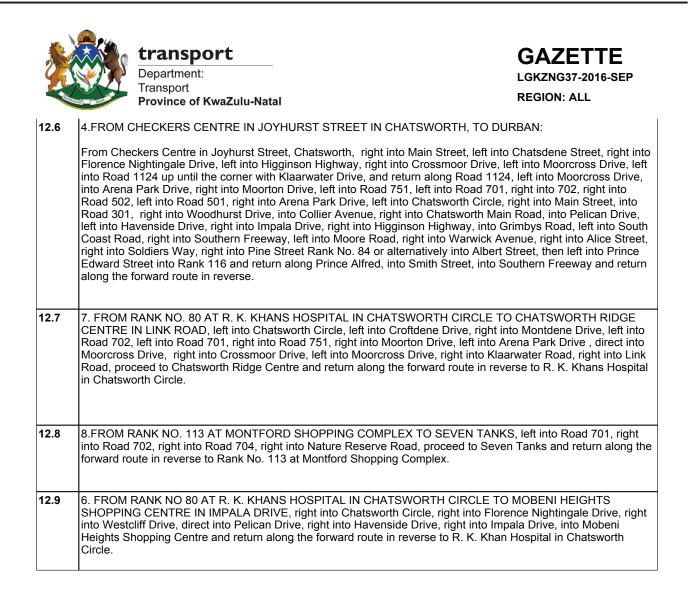
	bepartment Transport Province of			GAZETTE LGKZNG37-2016-SEP REGION: ALL
1)	Application Number: APP	0050623	2)	Gazette Number: LGKZNG37-2016-SEP
3)	Applicant: PD SIBIYA ID NO. 6008280719086 Association: NOT AVAILA	BLE	4)	Applicant Address: P.O BOX 15053 WASBANK 2920
5)	Existing Licence Holder: ID NO. NOT APPLICABLE	NOT APPLICABLE	6)	Existing Licence Holder Address: NOT APPLICABLE
7)	Type of application: NEW	OPERATING LICENCE	8)	Operating Licence Number: NOT AVAILABLE
9)	Vehicle Type: MINIBUS		10)	1 x 24 (SEATED) + 0 (STANDING)
11)	Region: UMZINYATHI			
12.1	FROM LADYSMITH TU PICKING UP CHILDRE NXUMALO TRADITION WILL TURN TO LADYS EKUVUKENI POLICE S TARED ROAD AND TU DUNDEE ROAD AND T	RN LEFT TO SOMESOEK N IN SOMSOEK NEXT TO AL AUTHORITY WHERE A MITH ROAD AND TURN L STATION PICK UP CHILDE RN LEFT TO WASBANK G	GRAVEL R KWASGIDI ALL CHILDR EFT TO EKI EN, FROM T GRAVEL RO ROAD TO N	AND TURN RIGHT TO LADYSMITH ROAD ROAD TO VAALKOP, NAZARET. I WILL START I STORE AND TURN TO NAZARET NEXT TO REN IN NAZARET WILL GATHER AND THEN I CUVUKENI. FROM THERE I WILL STOP NEXT T THERE I WILL TURN RIGHT TO HELPMEKAAR DAD FROM WASBANK ROAD TURN RIGHT TO MAJUBA COLLAGE DROP OFF CHILDREN. N THE PREMISES.

			transpor Department: Transport Province of Kwa					GAZETTE LGKZNG37-2016-SEP REGION: ALL
1)	Applica	tion	Number: APP0050	)640	2)	Ga	azette Number: LG	KZNG37-2016-SEP
3)	ID NO. 4	46042	E MKHIZE 295281088 : MTWALUME TAX	(I ASSOCIATION	4)	P.O	<b>pplicant Address:</b> O BOX122 BBERDENE 20	
5)			ence Holder: NOT APPLICABLE	APPLICABLE	6)		<b>isting Licence Hol</b> DT APPLICABLE	der Address:
7)	Type of	annl	ication: NEW OPP	ERATING LICENCE	8)	Or	perating Licence N	umber: NOT AVAILABLE
9)	•••		: MINIBUS		10)		< 15 (SEATED) + 0 (	
1		•••	J-OGWINI		,			(= ,
12.1	1.2			ANK TO PORT SHE	PSTONE			
	TAX RIGI REY	I RAN HT TU NOLI	IK DROP AND PIC JRN INTO BAISLY	K UP THEN TURN I STREET RIGHT TU LEFT TURN INTO	LEFT INTO F JRN INTO CO	PORT	SHEPSTONE OLD	O HIBBERDENE SPAR MAIN ROAD ALONG G LEFT TURN INTO G RIGHT TURN INTO
	-OR-							
	NEL	SON	MANDELA AVENU	RIGHT TURN INTO / JE ALONG RIGHT T ACTORIES DROP A	URN INTO F	ORT	SHEPSTONE TAX	I RANK OR ALONG
12.2	2 1.3							
	FRO	M M	IWALUME TAXI R	ANK TO UMZINTO				
	FRE LEF	EWA T TUR	Y LEFT TURN INT RN INTO PARK RY	O IFAFA BEACH NO	0.84 DROP A ALONG WES	ND I St O	PICK UP BACK TO F PARK RYNIE TO	0.79,LEFT TURN INTO N2 N2 FREEWAY ALONG UMZINTO, RIGHT TURN
	-OR-							
	FRO	MM	IWALUME TAXI R	ANK				
	LEFT TURN INTO UMZINTO OLD MAIN ROAD ALONG LEFT TURN INTO ESPERANZA MAIN ROAD TO UMZINTO ALONG RIGHT INTO UMZINTO MAIN ROAD ALONG RIGHT TURN INTO UMZINTO TAXI RANI RIGHT TURN INTO PARK RYNIE OLD MAIN ROAD ALONG SCOTTBURGH HOSPITAL RIGHT TURN INT SCOTTBURGH HOSPITAL RIGHT TURN INTO SCOTTBURGH TAXI RANK DROP OFF OR ALONG PENNINGTON DROP OFF RENISHAW STATION BACK TO UMZINTO TAXI RANK.				UMZINTO TAXI RANK OR TAL RIGHT TURN INTO			
	RETURN JOURNEY							
	ALONG MAIN ROAD UMZINTO LEFT TURN INTO PARK RYNIE ROAD RIGHT TURN INTO N2 FREEWAY ALONG LEFT TURN INTO IFAFA BEACH 84 DROP BACK INTO N2 FREEWAY LEFT TURN INTO UMZUM RIGHT TURN ALONG MTWALUME 79 LEFT TURN INTO PORT SHEPSTONE OLD MAIN ROAD ALONG RIGHT TURN INTO MTWALUME TAXI RANK.				T TURN INTO UMZUMBE			
	-OR-	-						
				TAXI RANK ALONG NS MTWALUME TAX		RIG	HT TURN INTO HI	BBERDENE OLD MAIN

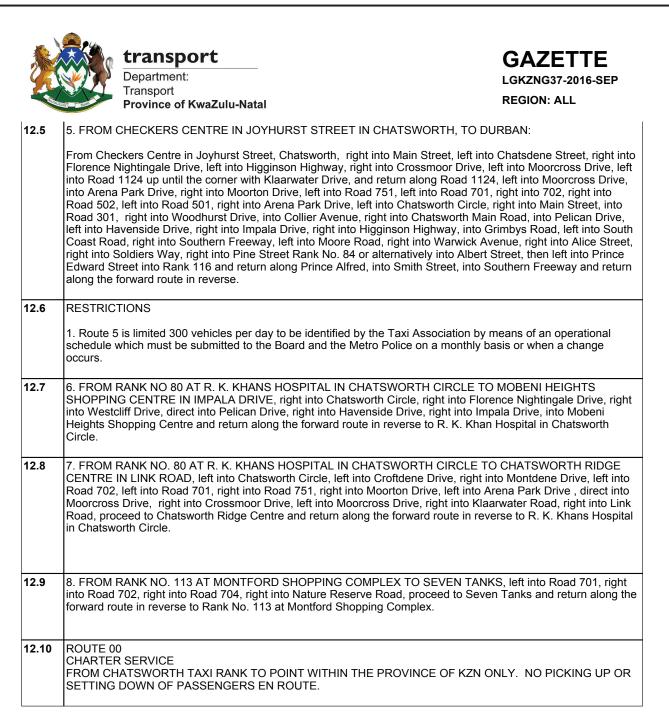
	<b>transport</b> Department:         Transport         Province of KwaZulu-Natal	GAZETTE LGKZNG37-2016-SEP REGION: ALL
12.3	1.4 LOCAL ROUTES ALONG MTWALUME TAXI RANK TO HIBBERDENE LEFT TURN INTO U TURN INTO MTWALUME STATION 79 RIGHT TURN INTO N2 FREEWA HIBBERDENE SPAR TAXI RANK.	
12.4	1.7 FROM MTWALUME TAXI RANK TO UNZUMBE ALONG ISIPOFU ROAD P73 ALONG LEFT TURN INTO PEAKSTONE D D946, ALONG RETURN FROM KWAHLONGWA STORE STORE PICK A CLINIC TAXI RANKD949 LEFT TURN INTO ETSHENI D950 PICK AND I AUTHORITY TO HIBBERDENE. -OR- ALONG KWAHLONGWA TRIBAL AUTHORITY ROAD RIGHT TURN INT ROAD RIGHT TURN INTO BAISLY STREET ALONG LEFT TURN INTO	AND DROP BACK TO MORRISONS DROP ALONG KWAHLONGWA TRIBAL TO PORT SHEPSTONE OLD MAIN
	TURN TO REYNOLD STREET ALONG LEFT TURN TO PORT SHEPSTO RETURN JOURNEY USE THE SAME ROUTES AS ABOVE. ALL LOCAL ROUTES DROP AND	ONE TAXI RANK.
12.5	1. FORWARD JOURNEY :MTWALUME TO DURBAN FROM MTWALUME TAXI RANK, TURTON, ALONG ISIPOFU ROAD UP (ALBERT LUTHULI FREEWAY), LEFT INTO MOORE ROAD OFF-RAMP LEFT INTO ETNA LANE AND PROCEED TO AN APPROVED TAXI RAN ROAD AND WARWICK AVENUE AND RETURN AS PER 1.1.	P, RIGHT INTO WARWICK AVENUE,
	RETURN JOURNEY 1.1. FROM AN APPROVED TAXI RANK AT THE CORNER OF WARWIC LEFT INTO WARWICK AVENUE, RIGHT INTO ALICE STREET, RIGHT MOORE ROAD, INTO M4 (ALBERT LUTHULI FREEWAY) ALONG THE I DESCRIBED IN 1, TO THE MTWALUME TAXI RANK.	INTO MARKET ROAD, LEFT INTO
12.6	2. FROM MTWALUME TAXI RANK TO PORT SHEPSTONE FORWARD JOURNEY FROM MTWALUME TAXI RANK, ALONG ISIPOFU ROAD TO OLD MAIN HIBBERDENE) LEFT INTO HIBBERDENE SPAR TAXI RANK (DROP AN SHEPSTONE OLD MAIN ROAD, TURN RIGHT INTO BAISLY STREET, I INTO REYNOLD STREET, LEFT INTO NELSON MANDELA AVENUE, R RANK. OR ALONG MAIN ROAD, RIGHT INTO ANGLICAN CHURCH ROAD, LEFT I	ND PICK UP)LEFT INTO PORT RIGHT INTO CONNOR STREET, LEFT RIGHT INTO PORT SHEPSTONE TAXI
	RIGHT INTO PORT SHEPSTONE TAXI RANK. OR ALONG MARBURGH ROAD INTO INDUSTRIAL AREA, DROP AND PIC SHEPSTONE TAXI RANK ALONG THE SAME ROUTE. RETURN JOURNEY ALONG NELSON MANDELA AVENUE RIGHT INTO REYNOLD STREET INTO DURBAN OLD MAIN ROAD TO HIBBERDENE AND INTO ISIPOFU MAGESTERIAL DISTRICT COURT AT TURTON INTO MTWALUME TAX	T, LEFT INTO ACKEN STREET LEFT U OLD MAIN ROAD TO UMZUMBE
	OR LEFT INTO ISIPOFU ROAD TO MABHELENI SHAYA MOYA TAXI RANK TO MTWALUME TAXI RANK. OR FROM MTWALUME TAXI RANK ALONG KWAHLONGWA TRIBAL AUTH SHEPSTONE OLD MAIN ROAD, RIGHT INTO BAISLY STREET, LEFT I RIGHT INTO REYNOLD STREET INTO PORT SHEPSTONE TAXI RANK INTO REVERSE.	HORITY ROAD, RIGHT INTO PORT INTO CONNOR STREET ALONG

		<b>transport</b> Department: Transport Province of KwaZulu-Natal	<b>GAZETTE</b> LGKZNG37-2016-SEP REGION: ALL
12.7	FORWAR FROM MT STATION RETURN R104 WES OR FROM MT LEFT INT RIGHT IN OR RIGHT IN INTO SCO RETURN ALONG M LEFT INT TURN ALU ROAD AL OR RETURN	WALUME TAXI RANK ALONG ISIPOFU OLD MAIN ROAD TO , NO 79, LEFT INTO N2 FREEWAY, LEFT INTO IFAFA BEACH, TO N2 FREEWAY, ALONG N2, LEFT INTO PARK RYNIE AND ST, RIGHT INTO UMZINTO AND PROCEED TO UMZINTO TAX WALUME TAXI RANK O AND ALONG UMZINTO OLD MAIN ROAD, LEFT INTO ESPE TO UMZINTO MAIN ROAD AND PROCEED RIGHT INTO UMZI TO PARK RYNIE OLD MAIN ROAD AND PROCEED TO SCOT OTTBURGH TAXI RANK, DROP OFF, AND PROCEED ALONG JOURNEY: IAIN ROAD, R104 FROM UMZINTO, LEFT INTO PARK RYNIE I O IFAFA BEACH, R84 DROP AND RETURN INTO N2 FREEWA ONG MTWALUME WEST SIDE OF MTWALUME R79 LEFT INT ONG ISIPOFU ROAD, RIGHT INTO MTWALUME TAXI RANK. FROM UMZINTO TAXI RANK ALONG MAIN ROAD RIGHT TUF	, NO R84 (DROP AND PICK UP) AND PROCEED TO UMZINTO ALONG (I RANK. ERANZA MAIN ROAD TO UMZINTO, INTO TAXI RANK. TBURGH HOSPITAL, RIGHT TURN THE SAME ROUTE TO UMZINTO. ROAD RIGHT INTO N2 FREEWAY, AY, LEFT INTO UMZUMBE RIGHT TO PORT SHESPTONE OLD MAIN
12.8	CONDITIO RANK OR PROPER WHICH M WITH OTI OF 2000, A COPY O DURBAN, DURBAN UNTIL RE TAXIS TH VEHICLES	TO MTWALUME TAXI RANK. DNS:"1.PASSENGERS MAY BE PICKED UP AND/OR SET DOW TAXI STOP, WHICH SHALL EXCLUDE BUS STOPS.""2.ENTR TY IS NOT PERMITTED WITHOUT WRITTEN PERMISSION OF UST BE SUPPLIED TO THE BOARD.""3.WITHOUT HAVING EI HER OPERATORS ON A COMMON ROUTE, AS CONTEMPLA THE PICKING UP OR SETTING DOWN OF PASSENGERS ON OF SUCH AGREEMENT MUST BE SUPPLIED TO THE BOARD NO PASSENGERS MAY BE PICKED UP EN ROUTE FROM EI TAXI RANK. ""5.ON THE RETURN TRIP TO MTWALUME , NC ACHING ISIPOFU ROAD.""6.AT RANKS WHETHER ON- STRE AT CAN BE ACCOMODATED IN THE DERMACATED AREA M S MUST HOLD ELSEWHERE AT DESIGNATED HOLDING ARE IE LANDLORD OF HIBBERDENE SPAR MUST BE PRODUCED."	AY OR RANKING ON PRIVATE THE LANDLORD, A COPY OF NTERED INTO AN AGREEMENT TED BY SECTION 88(2)(B) OF ACT 22 I SUCH ROUTE IS NOT PERMITTED. ""4.ON THE INBOUND TRIP TO NTERING THE N2, UNTIL REACHING D PASSENGERS MAY BE SET DOWN SET OR OFF -STREET, ONLY THE IAY OCCUPY THE RANK, EXCESS EAS. ""7.WRITTEN PERMISSION

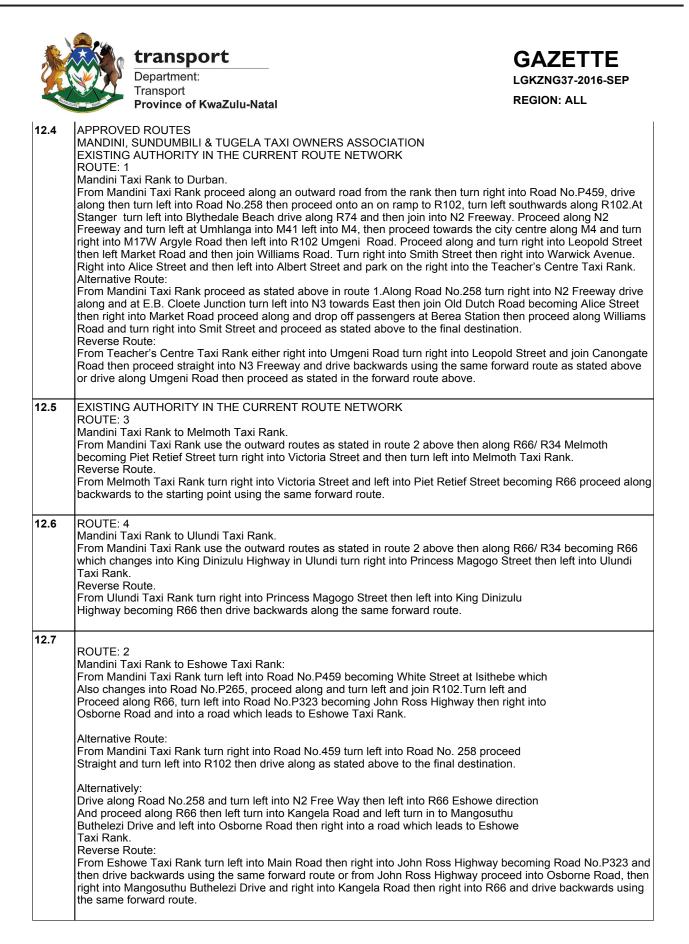
			<b>transport</b> Department: Transport Province of KwaZulu-Natal		GAZETTE LGKZNG37-2016-SEP REGION: ALL
1)	Applicat	tion	Number: APP0050655	2)	Gazette Number: LGKZNG37-2016-SEP
3)	<b>ID NO.</b> 7	6112	D PILLAY 215147080 CHATSWORTH MINIBUS ASSOCIATION	4)	Applicant Address: 7GEMINI CRESCENT WOODHUST 4092
5)	Existing Licence Holder: G MOOROOGASEN ID NO. 7710055206087			6)	Existing Licence Holder Address: 64 DOMINO STREET WESTCLIFF, CHATSWORTH DURBAN, KWA ZULU NATAL 4092
7)		•••	ication: NORMAL TRANSFER	8)	Operating Licence Number:
9)		•••	: MINIBUS	10)	1 x 13 (SEATED) + 0 (STANDING)
	Region:				
12.1	CHE Joyh Road Moor	APPROVED ROUTES CHATSWORTH MINIBUS ASSOCIATION "1.FROM PRIVATE RANKING FACILITIES : CHECKERS CENTRE IN JOYHURST STREET TO SHALLCROSS RIDGE CENTRE in Link Road, turn right int Joyhurst Street, turn right into Chatsworth Circle, left into Croftdene Drive, right into Montdene Drive, left into Road 702, left into Road 701, right into Road 751, right into Moorton Drive, left into Arena Park Drive, direct to Moorcross Drive, right into Crossmoor Drive, left into Moorcross Drive, right into Klaarwater Road, right into Link Road, up until Shallcross Ridge Centre and return along the same route to Checkers Centre in Joyhurst Street."			
12.2	opera	ationa	TIONS "1.Route 5 is limited 300 vehicles per c al schedule which must be submitted to the Bo ccurs."	lay to l ard an	be identified by the Taxi Association by means of an d the Metro Police on a monthly basis or when a
12.3	3 FROM CHECKERS CENTRE IN JOYHURST STREET IN CHATSWORTH, TO DURBAN: From Checkers Centre in Joyhurst Street, Chatsworth, right into Main Street, left into Chatsdene Street, right into Florence Nightingale Drive, left into Higginson Highway, right into Crossmoor Drive, left into Moorcross Drive, left into Road 1124 up until the corner with Klaarwater Drive, and return along Road 1124, left into Moorcross Drive, into Arena Park Drive, right into Moorton Drive, left into Road 751, left into Road 701, right into 702, right into Road 502, left into Road 501, right into Arena Park Drive, into Collier Avenue, right into Chatsworth Circle, right into Main Street, into Road 301, right into Woodhurst Drive, into Collier Avenue, right into Chatsworth Main Road, into Pelican Drive, left into Havenside Drive, right into Impala Drive, right into Higginson Highway, into Grimbys Road, left into South Coast Road, right into Southern Freeway, left into Moore Road, right into Albert Street, then left into Prince Edward Street into Rank 116 and return along Prince Alfred, into Smith Street, into Southern Freeway and return along the forward route in reverse.				
12.4	2. FROM PRIVATE RANKING FACILITIES: CHECKERS CENTRE IN JOYHURST STREET TO LOTUS GARAGE IN CHATSWORTH MAIN ROAD, right Bhaktivedanta Swami Circle, right into Main Street, direct into Florence Nightingale Drive, left into Sunset Avenue, left into Erica Avenue, right into Syringa Avenue, left into Woohurst Drive, right into Collier Avenue, left into Chatsworth Main Road, and proceed to Lotus Garage and return along the forward route in reverse to Checkers Centre in Joyhurst Street.				
12.5	SHO Silver Drive	PPIN rglen , left	G MALL, right into Joyhurst Street, right into C Drive, direct into Bull-Bull Drive, left into Have	hatsw nside	ITRE IN JOYHURST STREET TO SILVER GLEN orth Circle, left into Croftdene Drive, right into Drive, left into Summerfield Road, left into Pelican opping Mall and return along the forward route in



		transport         Department:         Transport         Province of KwaZulu-Natal		GAZETTE LGKZNG37-2016-SEP REGION: ALL		
1)	Applicatio	n Number: APP0050662	2)	Gazette Number: LGKZNG37-2016-SEP		
3)	ID NO. 200	CC LOGAN`S TAXIS 107395023 on: CHATSWORTH MINIBUS ASSOCIATI	<b>4)</b>	Applicant Address: 20 PARVATI ROAD HARINAGAR, SHALLCROSS DURBAN, KWA ZULU NATAL KWA-ZULU NATAL 4093		
5)	Existing Licence Holder: NOT APPLICABLE ID NO. NOT APPLICABLE		6)	Existing Licence Holder Address: NOT APPLICABLE		
7)	Type of ap	plication: NEW OPERATING LICENCE	8)	Operating Licence Number: LKNKZN0131415		
9)	Vehicle Ty	/pe: MINIBUS	10)	1 x 13 (SEATED) + 0 (STANDING)		
11)	Region: N	NGIZMU 2				
12.1	APPRC	VED ROUTES				
	CHATS	WORTH MINIBUS ASSOCIATION				
	1. FROM PRIVATE RANKING FACILITIES : CHECKERS CENTRE IN JOYHURST STREET TO SHALLCR RIDGE CENTRE in Link Road, turn right into Joyhurst Street, turn right into Chatsworth Circle, left into Croft Drive, right into Montdene Drive, left into Road 702, left into Road 701, right into Road 751, right into Moorto Drive, left into Arena Park Drive, direct to Moorcross Drive, right into Crossmoor Drive, left into Moorcross Dr right into Klaarwater Road, right into Link Road, up until Shallcross Ridge Centre and return along the same to Checkers Centre in Joyhurst Street.					
12.2	GARAG Florenc Woohui	2. FROM PRIVATE RANKING FACILITIES: CHECKERS CENTRE IN JOYHURST STREET TO LOTUS GARAGE IN CHATSWORTH MAIN ROAD, right Bhaktivedanta Swami Circle, right into Main Street, direct into Florence Nightingale Drive, left into Sunset Avenue, left into Erica Avenue, right into Syringa Avenue, left into Woohurst Drive, right into Collier Avenue, left into Chatsworth Main Road, and proceed to Lotus Garage and return along the forward route in reverse to Checkers Centre in Joyhurst Street.				
12.3	SHOPP Silvergl Drive, le	3. FROM PRIVATE RANKING FACILITIES : CHECKERS CENTRE IN JOYHURST STREET TO SILVER GLEN SHOPPING MALL, right into Joyhurst Street, right into Chatsworth Circle, left into Croftdene Drive, right into Silverglen Drive, direct into Bull-Bull Drive, left into Havenside Drive, left into Summerfield Road, left into Pelican Drive, left into Silverglen Drive, and proceed into Silverglen Shopping Mall and return along the forward route in reverse to Checkers in Joyhurst Street.				
12.4	4. FRO	M CHECKERS CENTRE IN JOYHURST S	STREET IN C	HATSWORTH, TO DURBAN:		
	4. FROM CHECKERS CENTRE IN JOYHURST STREET IN CHATSWORTH, TO DURBAN: From Checkers Centre in Joyhurst Street, Chatsworth, right into Main Street, left into Chatsdene Street, right into Florence Nightingale Drive, left into Higginson Highway, right into Crossmoor Drive, left into Moorcross Drive, left into Road 1124 up until the corner with Klaarwater Drive, and return along Road 1124, left into Moorcross Drive, into Arena Park Drive, right into Moort Drive, left into Road 751, left into Road 701, right into 702, right into Road 502, left into Road 501, right into Arena Park Drive, into Collier Avenue, right into Chatsworth Circle, right into Pelican Drive, left into Havenside Drive, right into Impala Drive, right into Higginson Highway, into Grimbys Road, left into South Coast Road, right into Southern Freeway, left into Moore Road, right into Warwick Avenue, right into Alice Street, right into Soldiers Way, right into Pine Street Rank No. 84 or alternatively into Albert Street, then left into Prince Edward Street into Rank 116 and return along Prince Alfred, into Smith Street, into Southern Freeway and return along the forward route in reverse.					



		<b>transport</b> Department: Transport Province of KwaZulu-Natal		GAZETTE LGKZNG37-2016-SEP REGION: ALL	
	Source State				
1)	Application	Number: APP0050556	2)	Gazette Number: LGKZNG37-2016-SEP	
3)	ID NO. 7710	Applicant: SM NTOMBELA D NO. 7710085794086 Association: MANDINI-SUNDUMBILI AND TUGELA TAXI D.A		Applicant Address: PO BOX3058 MANDENI 4490	
5)	Existing Lic ID NO. 6104	ence Holder: SIBIYA BT 060544081	6)	Existing Licence Holder Address: P O BOX 4493 SUNDUMBILI 4490	
7)	Type of app	lication: NORMAL TRANSFER	8)	Operating Licence Number:	
9)	Vehicle Type	e: MINIBUS	10)	1 x 15 (SEATED) + 0 (STANDING)	
11)	Region: ILEI	MBE			
	Mandini Taxi Rank to Nongoma Taxi Rank. From Mandini Taxi Rank use the outwards routes as stated in route 2 above then along R66 Becoming King Dinizulu Highway in Ulundi which changes back to R66 after passing Ulundi, Then in Nongoma still along the same route turn left into Nongoma Taxi Rank. Reverse Route. From Nongoma Taxi Rank turn right into R66 then proceed straight to the starting point using the same forward route.				
12.2	2 ROUTE: 7 Mandini Taxi Rank to Empangeni Taxi Rank. From Mandini Taxi Rank either drive along Road No.P459 then join Road No.258 towards R102 northwards or drive along Road No.P459 becoming White Street at Isithebe and proceed along as detailed above in route 2 towards R102, at Empangeni R102 becomes Grantham Highway then turn right towards Fourth Avenue Circle then left and drive along Tanner Road then right into a drive-way which leads to Empangeni Taxi Rank A and finally left into a Long Distance Taxi Rank. Reverse Route. From Empangeni Taxi Rank join Tanner Road then turn left and drive into Fourth Avenue Circle and proceed along R102, use the same forward route to drive back to the starting point.				
12.3	<ul> <li>ROUTE: 9         EXISTING AUTHORITY IN THE CURRENT ROUTE NETWORK         Mandini Taxi Rank to Stanger Taxi Rank.         From Mandini Taxi Rank make use of outward routes as detailed in route 1 above then at an intersection of R10 and Blythedale Beach in Stanger turn right into Link Street and right again joining Balcomb Street then left into Stanger Taxi Rank.         Reverse Route.         From Stanger Taxi Rank drive backwards using the same forward route.     </li> </ul>				



		<b>transport</b> Department: Transport Province of KwaZulu-Natal		GAZETTE LGKZNG37-2016-SEP REGION: ALL
12.8	ROUTE: 6 Mandini Ta From Man and proce No.P237/ Inkosi Mtu Reverse R From Mtub	axi Rank to Mtubatuba Taxi Rank. dini Taxi Rank use the outward routes m ed along N2 Free Way. Drive along N2 a R618 proceed along then turn left into R ubatuba Road then proceed straight to th	entioned in route 2 above then alound after passing KwaMsane Towns verview Road and then right into In e taxi rank.	ship turn right into Road nyathi Road right again into
12.9	ROUTE 10 University From Man along Gree Red Stree Reverse R From agre	Park to Rekens/ Isithebe, Sundumbili to dini Taxi Rank drive along as detailed in en Street then drive along all the main st t.	Isithebe Industrial Area. route 2 above then at Isithebe turn reets such as Yellow Street , Brown	n Street, Orange Street and
12.10		dini Taxi Rank to Empangeni Taxi Rank ner Road to Empangeni Taxi Rank drop		
12.11	Mandini Ta From Man	AUTHORITY IN THE CURRENT ROU axi Rank to Mkuze Taxi Rank. dini Taxi Rank make use of outwards ro long as stated in route 14 above and arr	utes as detailed in routes 8 & 9 abo	ve, then along R102

	<b>transport</b> Department:         Transport         Province of KwaZulu-Natal		<b>GAZETTE</b> LGKZNG37-2016-SEP REGION: ALL		
1)	Application Number: APP0050589	2)	Gazette Number: LGKZNG37-2016-SEP		
3)	Applicant: H SHAIK ID NO. 3603155109083 Association: INNERCITY CIRCLE MINIBUS ASSOCIATION	4)	Applicant Address: 12 A RIDGE ROAD RIDGE ROAD DURBAN KWA-ZULU NATAL 4001		
5)	Existing Licence Holder: NOT APPLICABLE ID NO. NOT APPLICABLE	6)	Existing Licence Holder Address: NOT APPLICABLE		
7)	Type of application: NEW OPERATING LICENCE	8)	Operating Licence Number: NOT AVAILABLE		
9)	Vehicle Type: MINIBUS	10)	1 x 13 (SEATED) + 0 (STANDING)		
11)	Region: DURBAN CENTRAL				
12.1	<ul> <li>11) Region: DORDAN CENTRAL</li> <li>RETURN ROUTE: DURBAN TO MTSHEBHENI AND MANYASENI (1.1 TO 1.14)</li> <li>4.1 From Rank 85 Field Street, into Albert Street, Umgeni Road, into North Coast Road, into KwaMashu Highw 9M25), into MR93, right into M27 pass Emtshebheni Police Station, left into Road P100 and proceed to any of destination points (1.1 to 1.14) above.</li> <li>4.2 From Rank 85 on Field Street, left into Leopold Street, into Canongate Road, into the Western Freeway (N3 right at Spaghetti Junction, into the N2, along the N2, into M27, pass Emtshebheni Police Station, left into P100 and proceed to any destination points (1.1 to 1.14) above. CONDITIONS 1:</li> <li>ON RETURN JOURNEY NO PASSENGERS TO BE SET DOWN ALONG THE ROUTE UNTIL HHOLOHHOLO BUT PASSENGERS CAN BE PICKED UP ALONG THE ROUTE (R102, M25, M27, P100) UNTIL REACHING HHOLOHHOLO)</li> <li>CONDITIONS 2:</li> <li>1. PASSENGERS MAY BE PICKED UP AND/OR SET DOWN ONLY AT DESIGNATED TAXI RANK OR TAXI STOP, WHICH SHALL EXCLUDE BUS STOPS.</li> <li>2. ON THE IN BOUND TRIP DURBAN, NO PASSENGERS MAY BE PICKED UP EN ROUTE FROM ENTERIN HHOLOHHOLO, UNTIL REACHING ETNA LANE OR FIELD STREET TAXI RANK.</li> <li>3. ON THE RETURN TRIP TO NDWEDWE, NO PASSENGERS MAY BE SET DOWN UNTIL REACHING HHOLOHHOLO.</li> <li>4. ENTRY OR RANKING ON PRIVATE PROPERTY IS NOT PERMITTED WITHOUT WRITTEN PERMISSION ON THE LANDLORD, A COPY OF WHICH MUST BE SUPPLIED ON THE BOARD.</li> <li>5. WITHOUT HAVING ENTERED INTO AN AGREEEMENT WITH OTHER OPERATORS ON A COMMON ROUTE, AS CONTEMPLATED BY SECTION 88(2)(B) OF ACT 22 OF 2000, THE PICKING UP OR SETTING DOWN OF PASSENGERS ON SUCH ROUTE IS NOT PERMITTED. A COPY OF SUCH AGREEMENT MUST BE SUPPLIED TO THE BOARD.</li> <li>6. AT RANKS, WHETHER ON-STREET OR OFF-STREET, ONLY THE TAXIS THAT CAN BE ACCOMODATE IN THE DEMARCATED AREA MAY OCCUPY THE RANK, EXCESS VEHICLES MUST HOLD ELSWHERE AT DESIGNATED AREAS.</li> </ul>				

		transport		GAZETTE		
2		Transport Province of KwaZulu-Natal		LGKZNG37-2016-SEP REGION: ALL		
1)	Application I	Number: APP0050596	2)	Gazette Number: LGKZNG37-2016-SEP		
3)	Applicant: B ID NO. 69011 Association:		4)	<b>Applicant Address:</b> D1934 SANGWANA RD KWA MASHU, DURBAN KWA ZULU NATAL 4000		
5)	Existing Lice ID NO. 66051	ence Holder: ZG ZUNGU 55459084	6)	Existing Licence Holder Address: D 1934 SANGWANA ROAD KWAMASHU DURBAN		
				4360		
7)	Type of appl	ication: DECEASED TRANSFER	8)	Operating Licence Number:		
9)	Vehicle Type		10)	1 x 15 (SEATED) + 0 (STANDING)		
<u> </u>		ATER NORTH				
	12.1 ROUTE: 3From Kwamashu Hostel to a new residential area situated near Goat World, to Durban:From KwaMashu Hostel Taxi Rank turn left into Musa Road then right into Malandela Road and right into Hayfields Road, which leads straight into the residential area (Mount Royal) and return along the same route, left into Malandela Road, and join M25 at N2 Freeway bridge turn right into N2 Freeway South Bound. At E.B.CLOETE JUNCTION turn left into N3 Freeway Eastbound, pass Tollgate then turn left into Old Dutch Road, then right into Market Road and right again into Leopold Street. Turn right into Warwick Avenue and then left into the Taxi Ran No.253.Return Route:From Rank No.253 in Warwick Avenue turn left into Warket Road and proceed along N3 Freeway and drive backwards using the same forward route.					
12.2	.2 ROUTE: 2From KwaMashu Hostel Taxi Rank to Redhill Railway Station via Briardene Area:From KwaMashu Hostel turn left into Musa Road and right into Malandela Road then right again into M25. Left into into R102 Phoenix & Verulam turn off, proceed along and turn right into Old North Coast Road and drive straight along the road. Turn left into North Coast Road and then right into Ardrossan Road and take an immediate left into Redhill Railway Station and return along the forward route in reverse					
12.3	3 ROUTE: 6From KwaMashu Hostel Taxi Rank to Sibaya Casino & and Return:From KwaMashu Hostel Taxi Ranl turn left into Musa Road then right into Malandela Road and right into M25 KwaMashu Highway. At N2 Freeway bridge turn left into N2 Freeway Northbound. And proceed along N2 Freeway, turn left into Sibaya Drive and turn right into Sibaya Casino Taxi Rank and return along forward route in reverse.					
12.4	2.4 ROUTE: 4From Kwamashu Hostel to Pinetown via New Germany:From KwaMashu Hostel Taxi Rank turn left into Musa Road then right into Malandela Road and right into Hayfields Road, which leads straight into the residential area And return along the same road (Hayfields Road) backwards then turn left into Malandela Road, and join M25 at N2 Freeway bridge turn right into N2 Freeway South Bound. Turn left at Inanda Road off ramp, proceed straight into Umgeni Road and turn right towards M19 Westville North Direction. Proceed straight and turn left into M32 then right into Blair Atholl Road. Continue along and turn left into Shepstone Road. Turn right into M19 St John?s Avenue and turn right into Old Main Road, left into Moodie Street and then right into Hill Street and finally left into Hill Street Taxi Rank.Return Route:From Pinetown Taxi Rank turn left into Anderson Street and left into M31 Old Main Road then left into M13. Continue along and turn left into M19 pass St John?s Avenue and continue along back to the starting point using the same forward route.					
12.5						
	Drive right into Hunslet Road Left into Hayfield Place (Mount Royal) left to Malandela Road left to Musa Road to Kwamashu Hostel Taxi Rank					

			transport			GAZETTE	
9			Department:			LGKZNG37-2016-SEP	
4		AUTH	Transport Province of KwaZulu-Natal			REGION: ALL	
1)	Applic	cation N	lumber: APP0050523	2)	Gazette Number: LG	KZNG37-2016-SEP	
3)	ID NO Assoc	. 53101	W MHLONGO 05881088 THUTHUKANIMATHULI TAXI N	4)	Applicant Address: P O BOX 2261 STANGER KWA-ZULU NATAL 4450		
5)	Existing Licence Holder: M MJWARA ID NO. 6102015701087		6)	Existing Licence Hol P O BOX 679 UMKOMAAS KWA-ZULU NATAL 4170	der Address:		
7)	Туре	of appli	cation: NORMAL TRANSFER	8)	Operating Licence N	umber:	
9)			: MINIBUS	10)	1 x 15 (SEATED) + 0	(STANDING)	
			GIZMU 1				
12.1	MA	GABHE	ENI TO DURBAN ROUTE				
	From Magabheni Taxi Rank Sidiya Highway turn right pick and drop in the township turn left P197 pick and drop. Turn first right P97 pick and drop, turn left R102 at Emakethe Ebomvu, drop only. Turn left P578 drop, turn right N2 (128), left M4 Inkosi Albert Luthuli Freeway straight to Brook Street. Rank 68. Proceed with R102 drop to Winklespruit, turn left R603, turn right N2 freeway, turn M4 Inkosi Albert Luthuli to Brook Strret Rank68. From P197, right turn P578 drop only, turn left to N2 (128), turn left M4 Inkosi Albert Luthuli Freeway straight to brook Street Rank 68.					l left P578 drop, turn right eed with R102 drop to ok Strret Rank68. From	
	AL	TERNA	TIVE ROUTE				
	From Magabheni Taxi Rank right Sidiya Highway pick and drop, turn right P197 pick and drop, turn left D300 to Ifracom Railway Station, turn left R102 drop turn, left P97 drop, turn right P197 pick and drop, right P578 or R603 drop left N2 freeway, turn right Adams Road AMANZIMTOTI, turn right R102 Kingsway Road, turn around at Amanzimtotil railway Station, proceed with R102 /Kingswayo, Road straight to Prospecton Road becoming R102, turn left Old Main Road, right Inwabi Road, Left Thomas Lane-Isiphingo Rank. Back to N2 northbound, turn left M7, right M5/Sarnia Road becoming Umbilo Road, turn right Gale Street, turn right Berea Road, straight to West Street, left Brook Street Rank 68					d drop, right P578 or R603 y Road, turn around at cton Road becoming R102, N2 northbound, turn left to h Coast Road, turn left M7,	
12.2	MA	GABHE	ENI TO ISIPHINGO				
	The routes are same as to Durban but Isiphingo is the destination. On N2 northbound, turn left Joyner Road becoming Jeffels Road, left Jeffels Road, right Old Main Road, left Inwabi Road, left Thomas Lane to the Rank. or N2 northbound, rurn right Joyner Road, Turn Left Prospection Road becoming R102, turn left Old Main Road, Turn right Inwabi Road, Road, Turn left Thomas Iane to the Rank and return along the same route.						
12.3	MA	GABHE	ENI TO UMKOMAAS				
	From Magabheni Taxi Rank turn left Sidiya Highway, turn right P197, turn left P541, turn left Pp78 Sherpstone Road and Maclean Road, rank at Umkomaas Railway Station and return on the same route.						

### DEPARTMENT OF ECONOMIC DEVELOPMENT, TOURISM AND ENVIRONMENTAL AFFAIRS

NOTICE IN TERMS OF SECTION 42 OF THE KWAZULU-NATAL ITHALA DEVELOPMENT FINANCE CORPORATION ACT, 2013: DETERMINATION OF THE DATE OF THE COMING INTO OPERATION OF THE ITHALA DEVELOPMENT FINANCE CORPORATION ACT, 2013 (ACT NO. 5 OF 2013)

By virtue of the powers vested in me in terms of section 42 of the KwaZulu-Natal Ithala Development Finance Corporation Act, 2013 (Act No. 5 of 2013), I hereby determine that the said Act comes into operation on the date of publication of this notice.

MR'S ZIKALALA, MPL Member of the Executive Council of the Province of KwaZulu-Natal responsible for Economic Development, Tourism and Environmental Affairs

### DEPARTEMENT VAN EKONOMIESE ONTWIKKELING, TOERISME EN OMGEWINGSAKE

KENNISGEWING INGEVOLGE ARTIKEL 42 VAN DIE KWAZULU-NATAL WET OP ITHALA ONTWIKKELINGSFINANSIERINGSKORPORASIE, 2013: BEPALING VAN DIE DATUM VAN INWERKINGTREDING VAN DIE KWAZULU-NATAL WET OP ITHALA ONTWIKKELINGSFINANSIERINGSKORPORASIE, 2013 (WET NO. 5 VAN 2013)

Kragtens die bevoegdhede aan my verleen ingevolge artikel 42 van die KwaZulu-Natal Wet op Ithala Ontwikkelingsfinansieringskorporasie, 2013 (Wet No. 5 van 2013), bepaal ek hiermee dat die vermelde Wet op die datum van publikasie van hierdie kennisgewing in werking tree.

MNR-6-ZIKALALA, LPW Lid van die Uitvoerende Raad van die Provinsie van KwaZulu-Natal verantwoordelik vir Ekonomiese Ontwikkeling, Toerisme en Omgewingsake

### UMNYANGO WEZOKUTHUTHUKISWA KOMNOTHO, EZOKUVAKASHA NEZEMVELO

ISAZISO NGOKWESIGABA 42 SOMTHETHO WE-ITHALA DEVELOPMENT FINANCE CORPORATION WAKWAZULU-NATALI, 2013 (UMTHETHO NO. 5 KA 2013): UKUNQUNYWA KOSUKU LOKUQALA KOKUSEBENZA KOMTHETHO WE-ITHALA DEVELOPMENT FINANCE CORPORATION WAKWAZULU-NATALI, 2013 (UMTHETHO NO. 5 KA 2013)

Ngokwamandla engiwanikwe isigaba 42 soMthetho we-Ithala Development Finance Corporation waKwaZulu-Natali, 2013 (uMthetho No. 5 ka 2013), ngalokhu nginquma ukuthi lo Mthetho uzoqala ukusebenza ngosuku okuzoshicilelwa ngalo lesi saziso.

MNY SZIKALALA

iLungu loMkhandlu oPhethe esiFundazweni saKwaZulu-Natali elibhekele ezokuThuthukiswa koMnotho, ezokuVakasha nezeMvelo

Printed by and obtainable from the Government Printer, Bosman Street, Private Bag X85, Pretoria, 0001. Contact Centre Tel: 012-748 6200. eMail: info.egazette@gpw.gov.za Publications: Tel: (012) 748 6053, 748 6061, 748 6065