

KwaZulu-Natal Province KwaZulu-Natal Provinsie

ISIFUNDAZWE SAKWAZULU-NATALI


Provincial Gazette • Provinsiale Koerant • Igazethi Yesifundazwe

(Registered at the post office as a newspaper) • (As 'n nuusblad by die poskantoor geregistreer) (Irejistiwee njengephephandaba eposihhovisi)

PIETERMARITZBURG

Vol. 10

13 OCTOBER 2016 13 OKTOBER 2016 13 KUMFUMFU 2016 No. 1739



This gazette is also available free online at www.gpwonline.co.za

IMPORTANT NOTICE:

THE GOVERNMENT PRINTING WORKS WILL NOT BE HELD RESPONSIBLE FOR ANY ERRORS THAT MIGHT OCCUR DUE TO THE SUBMISSION OF INCOMPLETE / INCORRECT / ILLEGIBLE COPY.

NO FUTURE QUERIES WILL BE HANDLED IN CONNECTION WITH THE ABOVE.

CONTENTS

		Gazette	Page
		No.	No.
	PROVINCIAL NOTICES • PROVINSIALE KENNISGEWINGS		
171	National Environmental Management Act (107/1998): Application for Environmental Authorisation to undertake		
	the activities	1739	11
33	Road Carrier Permits: KwaZulu-Natal	1739	13

IMPORTANT ANNOUNCEMENT

Closing times for the **ORDINARY WEEKLY** *KWAZULU-NATAL PROVINCIAL GAZETTE*

The closing time is 15:00 sharp on the following days:

26 April 2016, Tuesday for the issue of Thursday 05 May 2016 > 05 May 2016, Thursday for the issue of Thursday 12 May 2016 > 12 May 2016, Thursday for the issue of Thursday 19 May 2016 > 19 May 2016, Thursday for the issue of Thursday 26 May 2016 26 May 2016, Thursday for the issue of Thursday 02 June 2016 02 June 2016, Thursday for the issue of Thursday 09 June 2016 09 June 2016, Thursday for the issue of Thursday 16 June 2016 15 June 2016, Wednesday for the issue of Thursday 23 June 2016 23 June 2016, Thursday for the issue of Thursday 30 June 2016 30 June 2016, Thursday for the issue of Thursday 07 July 2016 07 July 2016, Thursday for the issue of Thursday 14 July 2016 14 July 2016, Thursday for the issue of Thursday 21 July 2016 > 21 July 2016, Thursday for the issue of Thursday 28 July 2016 > 28 July 2016, Thursday for the issue of Thursday 04 August 2016 03 August 2016, Wednesday for the issue of Thursday 11 August 2016 11 August 2016, Thursday for the issue of Thursday 18 August 2016 18 August 2016, Thursday for the issue of Thursday 25 August 2016 25 August 2016, Thursday for the issue of Thursday 01 September 2016 > 01 September 2016, Thursday for the issue of Thursday 08 September 2016 08 September 2016, Thursday for the issue of Thursday 15 September 2016 15 September 2016, Thursday for the issue of Thursday 22 September 2016 22 September 2016, Thursday for the issue of Thursday 29 September 2016 29 September 2016, Thursday for the issue of Thursday 06 October 2016 06 October 2016, Thursday for the issue of Thursday 13 October 2016 13 October 2016, Thursday for the issue of Thursday 20 October 2016 20 October 2016, Thursday for the issue of Thursday 27 October 2016 27 October 2016, Thursday for the issue of Thursday 03 November 2016 03 November 2016, Thursday for the issue of Thursday 10 November 2016 10 November 2016, Thursday for the issue of Thursday 17 November 2016 17 November 2016, Thursday for the issue of Thursday 24 November 2016 24 November 2016, Thursday for the issue of Thursday 01 December 2016 > 01 December 2016, Thursday for the issue of Thursday 08 December 2016 08 December 2016, Thursday for the issue of Thursday 15 December 2016 > 14 December 2016, Wednesday for the issue of Thursday 22 December 2016 > 21 December 2016, Wednesday for the issue of Thursday 29 December 2016

LIST OF TARIFF RATES FOR PUBLICATION OF NOTICES COMMENCEMENT: 1 APRIL 2016

NATIONAL AND PROVINCIAL

Notice sizes for National, Provincial & Tender gazettes 1/4, 2/4, 3/4, 4/4 per page. Notices submitted will be charged at R1000 per full page, pro-rated based on the above categories.

Pricing for National, Provincial - Variable Priced Notices					
Notice Type	Page Space	New Price (R)			
Ordinary National, Provincial	1/4 - Quarter Page	250.00			
Ordinary National, Provincial	2/4 - Half Page	500.00			
Ordinary National, Provincial	3/4 - Three Quarter Page	750.00			
Ordinary National, Provincial	4/4 - Full Page	1000.00			

EXTRA-ORDINARY

All Extra-ordinary National and Provincial gazette notices are non-standard notices and attract a variable price based on the number of pages submitted.

The pricing structure for National and Provincial notices which are submitted as **Extra ordinary submissions** will be charged at **R3000** per page.

The **Government Printing Works** (**GPW**) has established rules for submitting notices in line with its electronic notice processing system, which requires the use of electronic *Adobe* Forms. Please ensure that you adhere to these guidelines when completing and submitting your notice submission.

CLOSING TIMES FOR ACCEPTANCE OF NOTICES

- 1. The *Government Gazette* and *Government Tender Bulletin* are weekly publications that are published on Fridays and the closing time for the acceptance of notices is strictly applied according to the scheduled time for each gazette.
- 2. Please refer to the Submission Notice Deadline schedule in the table below. This schedule is also published online on the Government Printing works website <u>www.gpwonline.co.za</u>

All re-submissions will be subject to the standard cut-off times. All notices received after the closing time will be rejected.

Government Gazette Type	Publication Frequency	Publication Date	Submission Deadline	Cancellations Deadline
National Gazette	Weekly	Friday	Friday 15h00 for next Friday	Tuesday, 12h00 - 3 days prior to publication
Regulation Gazette	Weekly	Friday	Friday 15h00, to be published the following Friday	Tuesday, 12h00 - 3 days prior to publication
Petrol Price Gazette	As required	First Wednesday of the month	One week before publication	3 days prior to publication
Road Carrier Permits	Weekly	Friday	Thursday 15h00, to be published the following Friday	3 days prior to publication
Unclaimed Monies (justice, labour or lawyers)	January / As required 2 per year	Any	15 January / As required	3 days prior to publication
Parliament (acts, white paper, green paper)	As required	Any		3 days prior to publication
Manuals	As required	Any	None	None
State of Budget (National Treasury)	Monthly	Any	7 days prior to publication	3 days prior to publication
Legal Gazettes A, B and C	Weekly	Friday	One week before publication	Tuesday, 12h00 - 3 days prior to publication
Tender Bulletin	Weekly	Friday	Friday 15h00 for next Friday	Tuesday, 12h00 - 3 days prior to publication
Gauteng	Weekly	Wednesday	Two weeks before publication	3 days after submission deadline
Eastern Cape	Weekly	Monday	One week before publication	3 days prior to publication
Northern Cape	Weekly	Monday	One week before publication	3 days prior to publication
North West	Weekly	Tuesday	One week before publication	3 days prior to publication
KwaZulu-Natal	Weekly	Thursday	One week before publication	3 days prior to publication
Limpopo	Weekly	Friday	One week before publication	3 days prior to publication
Mpumalanga	Weekly	Friday	One week before publication	3 days prior to publication
Gauteng Liquor License Gazette	Monthly	Wednesday before the First Friday of the month	Two weeks before publication	3 days after submission deadline
Northern Cape Liquor License Gazette	Monthly	First Friday of the month	Two weeks before publication	3 days after submission deadline
National Liquor License Gazette	Monthly	First Friday of the month	Two weeks before publication	3 days after submission deadline
Mpumalanga Liquor License Gazette	2 per month	Second & Fourth Friday	One week before	3 days prior to publication

NOTICE SUBMISSION PROCESS

- 3. Download the latest *Adobe* form, for the relevant notice to be placed, from the **Government Printing Works** website <u>www.gpwonline.co.za</u>.
- 4. The Adobe form needs to be completed electronically using Adobe Acrobat / Acrobat Reader. Only electronically completed Adobe forms will be accepted. No printed, handwritten and/or scanned Adobe forms will be accepted.
- 5. The completed electronic *Adobe* form has to be submitted via email to <u>submit.egazette@gpw.gov.za</u>. The form needs to be submitted in its original electronic *Adobe* format to enable the system to extract the completed information from the form for placement in the publication.
- 6. Each notice submission should be sent as a single email. The email should contain **all documentation relating to a particular notice submission**, each as a separate attachment:
 - 6.1. Electronically completed *Adobe* form, specific to the type of notice that is to be placed.
 - 6.1.1. For National *Government Gazette* or *Provincial Gazette* notices, the notices must be accompanied by an electronic Z95 or Z95Prov *Adobe* form
 - 6.1.2. The notice content (body copy) **MUST** be a separate attachment.
 - 6.2. Proof of Payment / Purchase Order: **Government Printing Works** account customer must include a copy of their Purchase Order. **Non-Government Printing Works** account customer needs to submit the proof of payment for the notice
 - 6.3. Where separate notice content is applicable (Z95, Z95 Prov and TForm 3, it should also be attached as a separate attachment. (See specifications below, point 11).
 - 6.4. Any additional notice information if applicable.
- 7. The electronic *Adobe* form will be taken as the primary source for the notice information to be published. Instructions that are on the email body or covering letter that contradicts the notice form content will not be considered. The information submitted on the electronic *Adobe* form will be published as-is.
- 8. To avoid duplicated publication of the same notice and double billing, Please submit your notice ONLY ONCE.
- 9. Notices brought to **GPW** by "walk-in" customers on electronic media can only be submitted in *Adobe* electronic form format. All "walk-in" customers with notices that are not on electronic *Adobe* forms will be routed to the Contact Centre where they will be assisted to complete the forms in the required format.
- 10. Should a customer submit a bulk submission of hard copy notices delivered by a messenger on behalf of any organisation e.g. newspaper publisher, the messenger will be referred back to the sender as the submission does not adhere to the submission rules.

COPY (SEPARATE NOTICE CONTENT DOCUMENT)

- 11. Where the copy is part of a separate attachment document for Z95, Z95Prov and TForm03
 - 11.1. Copy of notices must be supplied in a separate document and may not constitute part of any covering letter, purchase order, proof of payment or other attached documents.

The content document should contain only one notice. (You may include the different translations of the same notice in the same document).

11.2. The notice should be set on an A4 page, with margins and fonts set as follows:

Page size = A4 Portrait with page margins: Top = 40mm, LH/RH = 16mm, Bottom = 40mm; Use font size: Arial or Helvetica 10pt with 11pt line spacing;

Page size = A4 Landscape with page margins: Top = 16mm, LH/RH = 40mm, Bottom = 16mm; Use font size: Arial or Helvetica 10pt with 11pt line spacing;

CANCELLATIONS

- 12. Cancellation of notice submissions are accepted by GPW according to the deadlines stated in the table above in point 2. Non-compliance to these deadlines will result in your request being failed. Please pay special attention to the different deadlines for each gazette. Please note that any notices cancelled after the cancellation deadline will be published and charged at full cost.
- 13. Requests for cancellation must be sent by the original sender of the notice and must accompanied by the relevant notice reference number (N-) in the email body.

AMENDMENTS TO NOTICES

14. With effect from 01 October 2015, **GPW** will not longer accept amendments to notices. The cancellation process will need to be followed according to the deadline and a new notice submitted thereafter for the next available publication date.

REJECTIONS

- 15. All notices not meeting the submission rules will be rejected to the customer to be corrected and resubmitted. Assistance will be available through the Contact Centre should help be required when completing the forms. (012-748 6200 or email info.egazette@gpw.gov.za). Reasons for rejections include the following:
 - 15.1. Incorrectly completed forms and notices submitted in the wrong format, will be rejected.
 - 15.2. Any notice submissions not on the correct Adobe electronic form, will be rejected.
 - 15.3. Any notice submissions not accompanied by the proof of payment / purchase order will be rejected and the notice will not be processed.
 - 15.4. Any submissions or re-submissions that miss the submission cut-off times will be rejected to the customer. The Notice needs to be re-submitted with a new publication date.

APPROVAL OF NOTICES

- 16. Any notices other than legal notices are subject to the approval of the Government Printer, who may refuse acceptance or further publication of any notice.
- 17. No amendments will be accepted in respect to separate notice content that was sent with a Z95 or Z95Prov notice submissions. The copy of notice in layout format (previously known as proof-out) is only provided where requested, for Advertiser to see the notice in final Gazette layout. Should they find that the information submitted was incorrect, they should request for a notice cancellation and resubmit the corrected notice, subject to standard submission deadlines. The cancellation is also subject to the stages in the publishing process, i.e. If cancellation is received when production (printing process) has commenced, then the notice cannot be cancelled.

GOVERNMENT PRINTER INDEMNIFIED AGAINST LIABILITY

- 18. The Government Printer will assume no liability in respect of-
 - 18.1. any delay in the publication of a notice or publication of such notice on any date other than that stipulated by the advertiser;
 - 18.2. erroneous classification of a notice, or the placement of such notice in any section or under any heading other than the section or heading stipulated by the advertiser;
 - 18.3. any editing, revision, omission, typographical errors or errors resulting from faint or indistinct copy.

LIABILITY OF ADVERTISER

19. Advertisers will be held liable for any compensation and costs arising from any action which may be instituted against the Government Printer in consequence of the publication of any notice.

CUSTOMER INQUIRIES

Many of our customers request immediate feedback/confirmation of notice placement in the gazette from our Contact Centre once they have submitted their notice – While **GPW** deems it one of their highest priorities and responsibilities to provide customers with this requested feedback and the best service at all times, we are only able to do so once we have started processing your notice submission.

GPW has a 2-working day turnaround time for processing notices received according to the business rules and deadline submissions.

Please keep this in mind when making inquiries about your notice submission at the Contact Centre.

- 20. Requests for information, quotations and inquiries must be sent to the Contact Centre ONLY.
- 21. Requests for Quotations (RFQs) should be received by the Contact Centre at least **2 working days** before the submission deadline for that specific publication.

PAYMENT OF COST

- 22. The Request for Quotation for placement of the notice should be sent to the Gazette Contact Centre as indicated above, prior to submission of notice for advertising.
- 23. Payment should then be made, or Purchase Order prepared based on the received quotation, prior to the submission of the notice for advertising as these documents i.e. proof of payment or Purchase order will be required as part of the notice submission, as indicated earlier.
- 24. Where there is any doubt about the cost of publication of a notice, and in the case of copy, an enquiry, accompanied by the relevant copy, should be addressed to the Gazette Contact Centre, **Government Printing Works**, Private Bag X85, Pretoria, 0001 email: <u>info.egazette@gpw.gov.za</u> before publication.
- 25. Overpayment resulting from miscalculation on the part of the advertiser of the cost of publication of a notice will not be refunded, unless the advertiser furnishes adequate reasons why such miscalculation occurred. In the event of underpayments, the difference will be recovered from the advertiser, and future notice(s) will not be published until such time as the full cost of such publication has been duly paid in cash or electronic funds transfer into the **Government Printing Works** banking account.
- 26. In the event of a notice being cancelled, a refund will be made only if no cost regarding the placing of the notice has been incurred by the **Government Printing Works**.
- 27. The **Government Printing Works** reserves the right to levy an additional charge in cases where notices, the cost of which has been calculated in accordance with the List of Fixed Tariff Rates, are subsequently found to be excessively lengthy or to contain overmuch or complicated tabulation.

PROOF OF PUBLICATION

- 28. Copies of any of the *Government Gazette* or *Provincial Gazette* can be downloaded from the **Government Printing Works** website <u>www.gpwonline.co.za</u> free of charge, should a proof of publication be required.
- 29. Printed copies may be ordered from the Publications department at the ruling price. The **Government Printing Works** will assume no liability for any failure to post or for any delay in despatching of such *Government Gazette*(s).

GOVERNMENT PRINTING WORKS CONTACT INFORMATION

Physical Address: Government Printing Works 149 Bosman Street Pretoria Postal Address: Private Bag X85 Pretoria 0001

For Gazette and Notice submissions: Gazette Submissions: For queries and quotations, contact: Gazette Contact Centre:

Contact person for subscribers: Mrs M. Toka:

GPW Banking Details:

Bank: ABSA Bosman Street Account No.: 405 7114 016 Branch Code: 632-005

E-mail: <u>submit.egazette@gpw.gov.za</u> E-mail: <u>info.egazette@gpw.gov.za</u> Tel: 012-748 6200

E-mail: subscriptions@gpw.gov.za Tel: 012-748-6066 / 6060 / 6058 Fax: 012-323-9574

PROVINCIAL NOTICES • PROVINSIALE KENNISGEWINGS

PROVINCIAL NOTICE 171 OF 2016

Your solution to any environmental challenge.



Monique Uys Managing Director Tel: 0820 7171 70 monique@ace-environmental.co.za Gerhardus Uys Managing Director Tel: 071 470 6772 j.g@ace-environmental.co.za

Environmental Notification

Environmental Authorisation: Public Participation Process for ERECTING A CELLULAR COMMUNICATION TOWER.

Reference X100130 Tx Highsite/Jozini Dam GPS Coordinate S 27.38054 E31.99919

Application for Environmental Authorisation to undertake the following activities

MTN Pty (Ltd), the applicant, has Appointed ACE Environmental Solutions as the competent Environmental Assessment Practitioner to apply for Environmental Authorisations in terms of "Listing Notice 3" MAPS (version 2 ,January 2011)EDTEA and Government Gazette R 985, published in terms of section 24(2) and 24M of the National Environmental Management Act, 1998 (Act 107 of 1998) on in Gazette R985, published on 4 December 2014

Proposed project Development:

The erection of a Tx Highmast communication mast . The mast will be 54m high and the footprint will be 169 sq meters.



PO BOX 782 Bella Bella 0480 - Fax: 086 565 9264 - www.ace-environmental.co.za Company registration number: CK 2005/075/149/23

Your solution to any environmental challenge.



Location:

Monique Uys Managing Director Tel: 0820 7171 70 monique@ace-environmental.co.za Gerhardus Uys Managing Director Tel: 071 470 6772 j.g@ace-environmental.co.za



<u>Geographical co-ordinates:</u> Lat: - 27.38054 (S) Long:31.99919 (E)

Proposed: Tx Highsite Cellular Communication Mast Development

Interested and affected parties (I&APs) are invited to provide written comments. I&APs should refer to TX Highsite Jozini dam , and must provide their comments together with their name, contact details (preferred method of notification, e.g. email address or fax number) and an indication of any direct business, financial, personal or other interest which they have in the application to the contact person indicated below within 45 days from the date of this notice. For a copy of the Basic Assessment please contact the relevant contacts displayed below. Should you have any further queries please call Monique Uys on 0820717170 or fax to 086 565 9264. Alternatively E-mail monique@ace-environmental.co.za /

Please send a copy to G Willis Smith, KZN Department of Economic Development Tourism and Environmental Affairs.

ACE Environmental Solutions



PO BOX 782 Bella Bella 0480 - Fax: 086 565 9264 - www.ace-environmental.co.za Company registration number: CK 2005/075/149/23

		transport Department: Transport Province of KwaZulu-Natal		GAZETTE LGKZNG40-2016-SEP REGION: ALL
1)	Application I	Number: APP0047096	2)	Gazette Number: LGKZNG40-2016-SEP
	Applicant: R ID NO. 78011 Association:		4)	Applicant Address: 31880 ASHODOWN ROAD PLESSISLAER 3216
	Existing Lice ID NO. 76022	ence Holder: HM PHUNGULA 35362080	6)	Existing Licence Holder Address: 1287 WESTRIDGE NEWLANDS WEST, DURBAN KWAZULU-NATAL
				4037
7)	Type of appl	ication: NORMAL TRANSFER	8)	Operating Licence Number: LKNKZN0155221
•		: NOT AVAILABLE BAN CENTRAL	10)	1 X 15 (SEATED) + 0 (STANDING)
12.1	Start-Mark			Avenue, right into Alice Street, left into Albert o Kozi place and return.
12.2	From Kozi right into F	place, left into intersite Avenue, left into l	t into Warw	oad, into Soldiers Way, right into Queen Street, vick Avenue, right into Alice Street, right into Market
12.3	Old North right into F	Coast Road, left into North Coast Road, in	t into Warw	nu Road, into Soldiers Way, right into Queen street vick Avenue right into Alice street, right into Market
12.4	Start - Ma			Avenue, right into Alice Street, left into Albert Id North Coast Road and return.

	transport Department: Transport Province of KwaZulu-Natal		GAZETTE LGKZNG40-2016-SEP REGION: ALL		
1)	Application Number: APP0049914	2)	Gazette Number: LGKZNG40-2016-SEP		
3)	Applicant: PK ZAKWE ID NO. 7602270437086 Association: KWAGCINA TABLE MOUNTAIN TAXI ASSOCIATION	4)	Applicant Address: PO BOX8485 CUMBERWOOD 3235		
5)	Existing Licence Holder: Z ZAKWE ID NO. 6612285242083	6)	Existing Licence Holder Address: PO BOX 8485 CUMBERWOOD KWA-ZULU NATAL 3235		
7)	Type of application: DECEASED TRANSFER	8)	Operating Licence Number:		
9)	Vehicle Type: MINIBUS	10)	1 X 15 (SEATED) + 0 (STANDING)		
11)	Region: UMGUNGUNDLOVU				
	 12.1 CONDITIONS/RESTRICTIONS Passengers may be picked up and/or set down only at designated Taxi Rank or Taxi Stop, which shall exclude Bus Stops. Entry or ranking on private property is not permitted without permission of the Landlord, a copy of which must be supplied to the Board before issue operating license. without having entered into an agreement with other operators on a common route, as contemplated by section 88 (2) (B) of Act 22 of 2000, the picking up or setting down of passengers on such route is not permitted. A copy of such agreement must be supplied to the Board. At ranks, whether on -street or off-street, only the taxis that can be accommodated in the demarcated area may occupy the rank, excess vehicles must hold elsewhere at designated holding areas. Rank permits or letters of authority must be produced in respect of all ranks in municipal arrears, in particular major towns and cities. The allocation of any route or portion of a route is subject to the condition that it has been approved and allocated in good faith and that such route will be invalid should it transpire that the route or portion thereof will, or has caused conflict due to it having been approved based on incorrect or false information supplied to the Board or as a result of an error. In such instance the operating license must be returned to the Board for correction. 				
12.2	KWAGCINA TO PIETERMARITZBURG 1.From approved Taxi Rank at KwaGcina we pick and Mpisemhlophe to return to Maqongqo Store, pick and till L. C. M. factory, Eastwood drop. Turn right on Manning Ave Road go straight pick and of free way, turn right to Echo Road pick and drop join Ex right to Retief Street on the cross Boshop Street to Ma Pietermaritz Street cross Commercial Street, Chapel a drop cross Chapel, Commercial, Boshop Street, Retie NO.5 and return.	drop go drop turr ast Stree arket Squ and turn	straight to Wartburg Cross, turn left Pick and drop n left to Ortman Road (M20) pick and drop, cross et on the circle straight, turn left to Loop Street, turn uare turn right to Otto Street and turn left to right by West Street, return by Berg Street Pick and		

		transport Department: Transport Province of KwaZulu-Natal		GAZETTE LGKZNG40-2016-SEP REGION: ALL
1)	Application	Number: APP0081021	2)	Gazette Number: LGKZNG40-2016-SEP
3)	Applicant: N ID NO. 88070 Association: ASSOCIATIO	46276085 INANDA-CROSSROADS TAXI	4)	Applicant Address: WOODHAVEN PARK MONTCLAIR 4800
5)	Existing Lice ID NO. 72081	ence Holder: TB DLAMINI 25686081	6)	Existing Licence Holder Address: 123 LINNET ROAD WOODHAVEN PARK,MONTCLAIR KWA-ZULU NATAL 4006
7)	Type of appl	ication: NORMAL TRANSFER	8)	Operating Licence Number:
9)	Vehicle Type	: MINIBUS	10)	1 X 15 (SEATED) + 0 (STANDING)
11)	Region: GRE	ATER NORTH		
12.1	 4. FROM EMTSHEBENI TO MOLWENI VIA EMEPHINI & GWALA'S HOUSE FROM EMTSHEBHENI TAXI RANK ON M25, STRAIGHT TO P138, LEFT DALMEY MAIN ROAD UNTIL EMEPHINI DAM AND RETURN BACK ON THE SAME ROUTE. FROM EMTSHEBHENI TAXI RANK M25, STRAIGHT TO P138 TURNING AT THE INTERSECTION P138 AND MOLWENI ROAD AT GWALA'S HOUSE AND RETURN BACK ON THE SAME ROUTE. 			

2		transport Department: Transport Province of KwaZulu-Natal		GAZETTE LGKZNG40-2016-SEP REGION: ALL
1)	Application	Number: APP0081048	2)	Gazette Number: LGKZNG40-2016-SEP
3)	Applicant: M ID NO. 61072 Association:		4)	Applicant Address: P O BOX 67 UMBONGITWIN DURBAN KWA-ZULU NATAL
5)	Existing Lice ID NO. NOT	ence Holder: NOT APPLICABLE APPLICABLE	6)	4120 Existing Licence Holder Address: NOT APPLICABLE
7)	Type of appl	ication: NEW OPERATING LICENCE	8)	Operating Licence Number: LKNKZN016894
9)	Vehicle Type	e: MINIBUS	10)	1 X 15 (SEATED) + 0 (STANDING)
11)	Region: NIN	GIZMU 2		
12.1	Route 1 1. MALUK FROM TH AT THE T POSTUM INTO RAN MALUKA2 POSTUM INTO RAN MALUKA2 POSTUM FROM TH ROAD 24 2403 INTO RIGHT INT 2103 (NE, LEFT AT ALEXAND	AXI STOPS NEAR THE INTERSECTION WIT ROAD, RIGHT INTO M35 LEFT INTO OLD M NK C NEAR REDBRO CENTRE, DROP OFF ZI TAXI RANK ALONG THE SAME ROUTE IN CONTRACTION OF THE SAME ROUTE IN CONTRACTION OF THE SAME ROUTE IN CONTRACT OF THE SAME ROUTE INTO MAN CONTRACT OF THE SAME ROUTE INTO OF THE SAME ROUTE INTO A CONTRACT OF THE SAME ROUTE INTO OF THE SAME ROUTE INTO A CONTRACT OF THE SAME ROUTE INTO OF THE SAME ROUTE INTO A CONTRACT OF THE SAME ROUTE INTO OF THE SAME ROUTE INTO A CONTRACT OF THE SAME ROUTE INTO OF THE SAME ROUTE INTO A CONTRACT OF THE SAME ROUTE INTO OF THE SAME ROUTE INTO A CONTRACT OF THE SAME ROUTE INTO OF THE SAME ROUTE INTO A CONTRACT OF THE SAME ROUTE INTO A C	OSTUN IH RO, IAIN R AND P I REVE OPS, P 03. TU 55, RIG 55, RIG 30, PIC 35, AND 30, PIC 35, AND 30, PIC 30, PIC 31, AND 30, PIC 31, AND 31, AND	OAD, LEFT INTO ALEXANDRA AVENUE, LEFT ICK UP PASSENGERS AND RETURN TO ERSE. DWENI RIVER, ALONG ROADS 2456, LEFT INTO ROCEED ALONG 2456, PASSING ROADS 2464, IRN RIGHT INTO ROAD 2403 AND PROCEED TO GHT INTO 2472 AND PROCEED PASSING ROADS ALONG 2474 TO SOUTH SPINAL ROAD. TURN KING UP NEAR ROAD 2448 AND M35. TURN PROCEED ALONG M35, PICK UP NEAR ROAD DAD 108042, PASSING THE POWER STATION, IGO), LEFT AT SECOND ROBOT INTO A AVENUE TO RANK C IN ISIPINGO (NEAR
12.3	3. PHILAN FROM PH RIGHT IN AND PRO FIELD ST RIGHT IN	TO PROSPECTON ROAD, CONTINUE WITH CEED LEFT INTO M4 (INKOSI ALBERT LUT REET, INTO QUEEN STREET AND PROCES TO ALBERT STREET, LEFT INTO LEOPOLE ND RETURN TO PHILANI VALLEY ALONG	i Pros Thuli), Ed to Stre	LS ROAD, CONTINUE TO WILCOX ROAD, TURN SPECTON ROAD AND TURN RIGHT INTO N2, TURN RIGHT INTO WEST STREET, LEFT INTO RANK 104. FROM QUEEN STREET TAXI RANK, ET, LEFT INTO MARKET ROAD, DIRECT INTO EMAINDER OF THE FORWARD ROUTE IN

			transport Department: Transport Province of KwaZulu-Natal		GAZETTE LGKZNG40-2016-SEP REGION: ALL
1)	Ар	plication I	Number: APP0081050	2)	Gazette Number: LGKZNG40-2016-SEP
3)	ID	NO. 61072	A MKHIZE 195328089 FOLWENI TAXI ASSOCIATION	4)	Applicant Address: P O BOX 67 UMBONGITWINI DURBAN KWA-ZULU NATAL 4120
5)			ence Holder: NOT APPLICABLE APPLICABLE	6)	Existing Licence Holder Address: NOT APPLICABLE
7)	Ту	pe of appli	ication: NEW OPERATING LICENCE	8)	Operating Licence Number: LKNKZN0126234
9)	Ve	hicle Type	: MINIBUS	10)	1 X 15 (SEATED) + 0 (STANDING)
11)	Re	gion: NIN(GIZMU 1		
12.1	 DETAILED ROUTE DESCRIPTION FOLWENI TAXI ASSOCIATION 1. FOLWENI TO ISIPINGO From Isipingo Rank on Jadwat Street, right Old Main Road, turn right to M35, proceed towards Malukazi Township, after passing Mbhokodweni Bridge, dropping and picking of passengers going to Folweni, passing Ematsheni Amhlophe, Nsimbini, Police Station, Nkonka Reserve, Dodoza Reserve, Folweni Garage, Folweni Police Station, turn left Ndabezitha Road, into Folweni Taxi Rank and return back on the same route 				
12.2	2.2 2. FOLWENI TO JACOBS From Folweni Taxi Rank on Ndabezitha Road, proceed along Ndabezitha Road, turn right M35, turn left to Old Main Road, into Jeffels Road, into Wilcox Road, pass Trade Centre, turn right to Prospecton Road, turn left into N2, pass Durban International Airport, left into Inkosi Albert Luthuli Highway, turn off Merewent, right Duranta Road, turn left Lansdowne Road, right Lerwick Road, left Chamberlain Road, left Bluff Road, turn right Blafour Road, proceed straight then turn left into Teakwood Road, into Jacobs Road, turn around at the M4 Interchange, back along Balfour Road, right into Quality Street, left M4 / Inkosi Albert Luthuli Highway, left N2, right Prospecton Road, left Old Main Road, right to Jadwat Street, into Isipingo Taxi Rank				
12.3	 3. FOLWENI TO PROSPECTON From an approved Taxi Rank in Folweni, proceed along Ndabezitha Road, turn right M35, proceed along M35, left into Old Main Road, turn right Jeffels Road, into Joyner Road, pass Toyota Company, turn left to The Avenue East, turn right Prospecton Road, left Old Main Road, right Jadwat Street, to an approved Rank at Isipingo 				

		transport Department: Transport Province of KwaZulu-Natal		GAZETTE LGKZNG40-2016-SEP REGION: ALL
1)	Application	Number: APP0081052	2)	Gazette Number: LGKZNG40-2016-SEP
3)	ID NO. 78050	N KHUMALO 040414083 NONGOMA TAXI ASSOCIATION	4)	Applicant Address: P O BOX 1851 NONGOMA KWA-ZULU NATAL 3950
5)	Existing Lice ID NO. NOT /	ence Holder: NOT APPLICABLE APPLICABLE	6)	Existing Licence Holder Address: NOT APPLICABLE
7)	Type of appl	ication: NEW OPERATING LICENCE	8)	Operating Licence Number: LKNKZN017817
9)	Vehicle Type	: MINIBUS TAXI	10)	1 X 9-16 (SEATED) + 0 (STANDING)
11)	Region: ZUL	ULAND		
12.1				
12.2	FROM NC From Non and cross along R34	over ro R33 along Vryheid. Proceed along R3 to Utrecht (drop can be made only). proceed a	3 and along I	R618 to Ngome (Drop only), and turn left into R69, Blood Rivier T-juction turn right into R34 proceed R34 and pass Osizweni and Madadeni (no drop olad, load and return along the forward route in
12.3	FROM NO	DNGOMA TO VRYHEID goma Taxi Rank, turn left into R618, proceed a 8 and turn left into R69, proceed along to Vryh		R618 to Ngome (Drop can be made only), proceed xi Rank. Offload, load and return along forward

		transport Department: Transport Province of KwaZulu-Natal		GAZETTE LGKZNG40-2016-SEP REGION: ALL
12.4	From Nong	Magudu along R66, at the T	o R66, proceed along R66 and pass Mahla junction turn left along N2 Road, entering	town, and turn right to the
12.5	ROUTE 5. FROM NC	NGOMA TO MKHUZE	d, load and return along forward route in re	
	Siphamba proceed al	nweni, turn left along P234, a long P234 (Bhanganomona p Main Road and turn left to ap	lain Road and proceed to the junction and nd pass Ekuthokozeni (pick-ups is made ick-ups is made subject to condition 5 belo oproved taxi rank at Mkhuze. Offload and lo	subject to condition 5 below), w) to N2 and cross over to N2
12.6	From None Buxeden a proceed to passenger 6.1.ALTEF From None R66 and d	and Hlabisa (no pick and drop b Richards Bay (drop is made, rs at 'B' Rank and proceed to RNATIVE ROUTE goma Taxi Rank, turn right alo rop will be made only. Procee	e Main Road at the junction turn right alon made), proceed to Matubatuba, at the N2 no pick ups). Proceed along R34 to Empa 'A' Rank. Off-load, load and return along th ong R66 and pass Ulundi (No pick or drop) ed along R34 to Ndundulu (drop only), and geni 'A' Rank and return along the forward	junction, turn right into N2 and angeni and drop off only ne forward route in reverse. and proceed to Melmoth along I proceed along R34 to
12.7	From None Proceed a pass Utree N11 to Vol and Balfou N3 to Joha turn left inf	DNGOMA TO JOHANNESBUF goma approved Taxi Rank, tu long R69 and pass Vryheid al cht and Newcastle (No pick up lkrust (refreshment point) (No ur (drop can be made, no pick annesburg, and pass Boksbur to Rissik Street, into Wolmara	RG rn left at junction, turn right into R618, proo nd cross over into R33, at Blood Rivier T ju o or drop will be made). At Newcastle turn i pick up pick), turn left into R23 and procees s ups), and proceed into N3 subway and tu g, Vosloorus (no pick or drop) and turn left ns Street, turn right into Wanderes Street a along the forward route in reverse.	unction turn right into R34, and right into N11. Proceed along ed to Standerton, Heidenlberg urn right into N3. Proceed along into M2. Proceed along M2 and
12.8	N /A			
12.9	N /A			
12.10	N /A			

		transport Department: Transport Province of KwaZulu-Natal		GAZE LGKZNG40 REGION: AI	-2016-SEP
1)		Number: APP0081054	2)	Gazette Number: LGKZNG40-201	6-SEP
3)	Applicant: M ID NO. 61072 Association:		4)	Applicant Address: 88 LOTUS DRIVE ISIPINGO HILLS ISIPINGO KWA-ZULU NATAL 4110	
5)	Existing Lice	ence Holder: NOT APPLICABLE APPLICABLE	6)	Existing Licence Holder Address NOT APPLICABLE	:
7)		ication: NEW OPERATING LICENCE	8)	Operating Licence Number: LKN	
9)	Vehicle Type		10)	1 X 13 (SEATED) + 0 (STANDING))
11) 12.1	Region: NIN	D ROUTE DESCRIPTION			
12.1		TAXI ASSOCIATION			
	1. FOLWE	NI TO ISIPINGO			
	From Isipingo Rank on Jadwat Street, right Old Main Road, turn right to M35, proceed towards Malukazi Township, after passing Mbhokodweni Bridge, dropping and picking of passengers going to Folweni, passing Ematsheni Amhlophe, Nsimbini, Police Station, Nkonka Reserve, Dodoza Reserve, Folweni Garage, Folweni Police Station, turn left Ndabezitha Road, into Folweni Taxi Rank and return back on the same route				i, passing e, Folweni
12.2	 2. FOLWENI TO JACOBS From Folweni Taxi Rank on Ndabezitha Road, proceed along Ndabezitha Road, turn right M35, turn left to Old Main Road, into Jeffels Road, into Wilcox Road, pass Trade Centre, turn right to Prospecton Road, turn left into N2, pass Durban International Airport, left into Inkosi Albert Luthuli Highway, turn off Merewent, right Duranta Road, turn left Lansdowne Road, right Lerwick Road, left Chamberlain Road, left Bluff Road, turn right Blafour Road, proceed straight then turn left into Teakwood Road, into Jacobs Road, turn around at the M4 Interchange, back along Balfour Road, right to Jadwat Street, left M4 / Inkosi Albert Luthuli Highway, left N2, right Prospecton Road, left Old Main Road, right to Jadwat Street, into Isipingo Taxi Rank 				turn left into It Duranta ght Blafour Interchange,
12.3	From an a into Old M	ENI TO PROSPECTON pproved Taxi Rank in Folweni, proceed alor lain Road, turn right Jeffels Road, into Joyne right Prospecton Road, left Old Main Road,	er Road,	pass Toyota Company, turn left to Th	ne Avenue
12.4	From Folv Road, into Hospital, p	ENI TO WINKELSPRUIT veni Taxi Rank, proceed along Ndabezitha F o Joyner Road, turn right into Kingsway, over proceed along R102, pass Amanzimtoti, Wa entre, along R102, becoming Kingsway, into	r Mbhoko rner Bea	odweni Bridge, pass Athlone Park, Ki ch, Doonside, turn around at the Win	ngsway kelspruit
12.5	From Isipi proceed a Golokodo	CODO RESERVE TO ISIPINGO ngo Taxi Rank on Jadwat Street, turn right C long M35, passing Amatshe Amhlophe Res Highway, pass Golokodo School, turn left ir sipingo Rank on the same route	erve, Nko	onka Reserve, Nsimbini Police Station	n, turn left



transport

Department: Transport **Province of KwaZulu-Natal**

GAZETTE

LGKZNG40-2016-SEP

REGION: ALL

12.6 6. FOLWENI TO DURBAN

Starting point on D994, passing Department of Agriculture, Njapha Store, Zamakahle Store, Charles Sableo High School, Nathanien HP School, turn right R603, left M35, left Old Main Road, into Jeffels Road, into Wilcox Road, pass Trade Centre, right R102/Prospecto Road, left N2, left into M4, left Moore Road, right Warwick Avenue, into University Avenue and proceed to the University Car Park Rank.

Return trip: from University Avenue, turn right Lancers Road, left Wills Road, left Syringa Road, left Berea Road, into West Street, right Park Street, into M4 / Inkosi Albert Luthuli Highway, left N2, pass Durban International Airport, turn right Prospecton Road, left Wilcox Road, into Jeffels Road, right M35, passing Malukazi Township, after Mbhokodweni Bridge, pick and drop off passengers, left Ndabezitha Road and rank at Folweni Taxi Rank

			transport Department: Transport Province of KwaZulu-Natal		LGK	ZETTE ZNG40-2016-SEP
	-ALLER -	344				
1)	App	lication N	Number: APP0081066	2)	Gazette Number: LGKZNG	40-2016-SEP
3)			HENEAS OSCAR NZAMA	4)	Applicant Address: SUITE 32	
	Asso		15323085 DURBAN LONG DISTANCE TAXI N		UMNGENI 273 ROAD DURBAN KWA-ZULU NATAL 4001	
5)			nce Holder: NOT APPLICABLE APPLICABLE	6)	Existing Licence Holder A NOT APPLICABLE	ddress:
7)	Туре	e of appli	cation: NEW OPERATING LICENCE	8)	Operating Licence Numbe	r: LKNKZN0113877
9)	Vehi	icle Type	: MINIBUS	10)	1 X 15 (SEATED) + 0 (STAN	NDING)
11)	Regi	ion: DUR	BAN CENTRAL			
12.1	12.1 ROUTE 4. From approved Taxi Ranks in Durban to approved Taxi Ranks in Mahlabathini direct and return Forward Trip					
	F	oin M4 pro	be Street Taxi Rank, into Osborne Street, into beed to N2 at Ballito, into and along N2 to R6 into and along R66 to Ulundi, into Princess Ma	6, into	and along R66 by passing Es	showe, into and along
	R F b ir	y passing nto Umge	o di Taxi Rank into Princess Mgogo Street, into g Eshowe, into and along N2, join M4 at Ballito ni Road, right into Leopold Street, right into Wa o Umgeni Road to Crabbe Street Taxi Rank.	, proce	ed along M4 to Durban, right	into Argyle Road, left
12.2		ROUTE 2. rom appr	oved Taxi Rank in Durban to approved Taxi R	ank in	Kranskop direct and return	
	Forward Trip Route: From Cartwright Flats Taxi Rank into Umgeni Road turn into Argyle Road and join M4 proceed to N2 at Ballito, proceed along N2 into and along R74 by passing Stanger to Kranskop, right into Main Road Kranskop to Kranskop Taxi Rank and return.					
	Return Trip Route: From Kranskop Taxi Rank, into Main Road, into and along R74 by passing Stanger, into and along N2, join M4 at Ballito, proceed along M4 to Durban, right into Argyle Road, left into Umgeni Road, right into Leopold Street, right into Warwick Avenue, right into Alice Street, left into Albert Street to Cartwright Flats Taxi Rank.					

	transport Department: Transport Province of KwaZulu-Natal	GAZETTE LGKZNG40-2016-SEP REGION: ALL
12.3	ROUTE3. From approved Taxi Rank in Durban to approved Taxi Rank in Richardsbay direct and return	
	Forward Trip Route: From Crabbe Street Taxi Rank, into Osborne Street, into First Avenue / Stamfordhi M4 proceed to N2 at Ballito, into and along N2 to R34, into and along R34 (John R Bullion Road, into Kruger Rand Road to Richardsbay Taxi Rank and return.	5, ,
	Return Trip Route: From Richardsbay Taxi Rank, into Kruger Rand road, into and along Bullion road, a Highway), into and along N2, join M4 at Ballito, proceed along M4 to Durban, right Umgeni road, right into Leopold Street, right into Warwick avenue, right into Alice S Umgeni Road into Crabbe Street Taxi Rank.	into Argyle Road, left into
12.4	ROUTE 2B. From approved Taxi Rank in Durban to Wanderers Street, Johannesburg to Park C return	City Taxi Rank No. 2 direct and
	Forward Trip Route: From Crabbe Street / Osborne Street Taxi Rank into First Avenue, Epsome Road, into and along N3 by passing Pietermartizburg, Harrismith to M2 West Johannesbu Road, Anderson Street, Troy Street, Plain Street, Wanderers Street, to Wanderers Johannesburg and return.	urg, into and along Harrow
	Return Trip Route: From Wanderers Street Taxi Rank into Plain Street, Troy Street, Anderson Street, i into and along M2 East, into and along N3 passing Harrismith, and Pietermaritzbur Road, Alice Street, left into Albert Street, Umgeni Road into Crabbe Street / Osborr	g to Durban, into Old Dutch
	Alternatively via Pinetown on return trips to Durban (Drop passengers only): From Johannesburgto N3 into and along M13 to Pinetown into and along Old Ma Street to M13, join N3 at Paradise Valley into and along N3 to Durban, into Old Dur Albert Street, Umgeni Road to Crabbe Street / Osborne Street Taxi Rank. No passengers to be picked up in Pinetown.	

		transport Department: Transport Province of KwaZulu-Natal		GAZETTE LGKZNG40-2016-SEP REGION: ALL
12.5		3. oved Taxi Rank in Durban to app	roved Taxi Rank in Qwaqwa direct and	l return
	Harrismith	wright Flats Taxi Rank into and a	long Umgeni Road, into and along Leop and along R57 to Phuthaditjaba into a	
		ly …into and along N3 to R74, in aba, Mampoi Street to Qwaqwa T	to and along R74, to R712, into and alc axi Rank and return.	ong R712, into and along R57 to
		qwa Taxi Rank into and along Ma	ampoi Street, into and along R57, into a n Road, Alice Street, left into Albert Stre	
	From Qwa Crompton left into All		along M13 to Pinetown into and along C e Valley into and along N3 to Durban in ki Rank.	
12.6	ROUTE 48 From appr		roved Taxi Rank in Welkom direct and	return
	N3 to Harr	wright Flats Taxi Rank into and a ismith, into and along N5 via Betl	long Umgeni Road, right into and along nlehem, Senekal, into and along R70 vi I to Constantia / Mothusi Road to Taxi F	a Ventersberg, into and along
	Virginia, in	kom Taxi Rank into Constantia / M to and along R70 via Ventersberg	Aothusi Road, into and along Power Ro g, into and along N5 via Senekal and B ad, Alice Street, left into Albert Street, in	ethlehem, into Harrismith, into
	From Well M13, join I Taxi Rank	N3 at Paradise Valley into and alo	o Pinetown into and along Old Main Ro ong N3 to Durban into Old Dutch Road,	
		igers to be picked up in Pinetown	L	
	The return	n the route shall be as close as p	save and except where one way streets ossible to that of the forward trip and as	

	transport Department: Transport Province of KwaZulu-Natal		GAZETTE LGKZNG40-2016-SEP REGION: ALL	
1)	Application Number: APP0081067	2)	Gazette Number: LGKZNG40-2016-SEP	
3)	Applicant: PHENEAS OSCAR NZAMA ID NO. 6805315323085 Association: DURBAN LONG DISTANCE TAXI ASSOCIATION	4)	Applicant Address: SUITE 32 UMNGENI 273 ROAD DURBAN KWA-ZULU NATAL 4001	
5)	Existing Licence Holder: NOT APPLICABLE ID NO. NOT APPLICABLE	6)	Existing Licence Holder Address: NOT APPLICABLE	
7)	Type of application: NEW OPERATING LICENCE	8)	Operating Licence Number: LKNKZN0117872	
9)	Vehicle Type: MINIBUS	10)	1 X 15 (SEATED) + 0 (STANDING)	
11)	Region: DURBAN CENTRAL			
12.1	 ROUTE 4. From approved Taxi Ranks in Durban to approved Taxi Ranks in Mahlabathini direct and return Forward Trip Route: From Crabbe Street Taxi Rank, into Osborne Street, into First Avenue / Stamfordhill Road into Argyle Road an join M4 proceed to N2 at Ballito, into and along N2 to R66, into and along R66 by passing Eshowe, into and alor R34, right into and along R66 to Ulundi, into Princess Magogo Street to Ulundi Taxi Rank and return. Return Trip Route: From Ulundi Taxi Rank into Princess Mgogo Street, into and along R66, into and along R34, into and along R6 by passing Eshowe, into and along R6 by passing Eshowe, into and along N2, join M4 at Ballito, proceed along M4 to Durban, right into Argyle Road, into Umgeni Road, right into Leopold Street, right into Warwick Avenue, right into Alice Street, left into Albert Street, into Umgeni Road to Crabbe Street Taxi Rank. 			
	 ROUTE 2. From approved Taxi Rank in Durban to approved Taxi Route: Forward Trip Route: From Cartwright Flats Taxi Rank into Umgeni Road proceed along N2 into and along R74 by passing St. Kranskop Taxi Rank and return. Return Trip Route: From Kranskop Taxi Rank, into Main Road, into and Ballito, proceed along M4 to Durban, right into Argyl into Warwick Avenue, right into Alice Street, left into 	turn into A anger to K I along R74 e Road, le	rgyle Road and join M4 proceed to N2 at Ballito, ranskop, right into Main Road Kranskop to 4 by passing Stanger, into and along N2, join M4 at ft into Umgeni Road, right into Leopold Street, right	

		transport Department: Transport Province of KwaZulu-Natal	GAZETTE LGKZNG40-2016-SEP REGION: ALL
12.3	DURBAN	LONG DISTANCE TAXI ASSOCIATION	
	SCHEDU	LE "A"	
	Provincial	Routes	
	ROUTE 1 1.From ap	proved Taxi Rank in Durban to Approved Taxi Rar	nk in Dundee direct and return
	Leopold S	rip obe Street Taxi Rank, into Osborne Street, into Firs treet join N3 and proceed along N3 to R103 at Col ito and along R68 into Dundee and turn to Victoria	enso, along R103 join N11 proceed to R692 to
	R103, joir	p oria Street Taxi Rank into and along R68, into and N3 at Colenso, into and along N3 to Durban, Old oad to Crabbe Street Taxi Rank.	
12.4		roved Taxi Rank in Durban to approved Taxi Rank sbay direct and return	
	M4 proce	obe Street Taxi Rank, into Osborne Street, into Firs	st Avenue / Stamfordhill Road into Argyle Road join nd along R34 (John Ross Highway), into and along ank and return.
	Highway), Umgeni ro	nardsbay Taxi Rank, into Kruger Rand road, into ar into and along N2, join M4 at Ballito, proceed alor	
12.5	ROUTE 5 From app	roved Taxi Ranks in Durban to approved Taxi Ran	ks in Hluhluwe direct and return
	M4 proce	bbe Street Taxi Rank, into Osborne Street, into Firs	st Avenue / Stamfordhill Road into Argyle Road join hluwe into and along R22, to Main Road Hluluwe, into
	M4 to Dur	uwe Taxi Rank, into Main Road, into and along R2	2, into and along N2, join M4 at Ballito, proceed along right into Leopold Street, right into Warwick Avenue, Id to Crabbe Street Taxi Rank

	transport Department: Transport Province of KwaZulu-Natal	GAZETTE LGKZNG40-2016-SEP REGION: ALL
12.6	ROUTE 6. From approved Taxi Ranks in Durban to approved Taxi Ranks in Newcastle direct	and return
	Route: From Crabbe Street Taxi Rank, into Osborne Street, into First Avenue into Epsome Street, into and along N3 and proceed to R103 at Colenso into and along R103, in turn into Allen Street, into Kirkland Street, Voortrekker Street to Newcastle Taxi Ra	to and along N11 to Newcastle,
	Return Trip Route: From Newcastle Taxi Rank into Voortrekker Street, into Kirkland Street, into Allen and along R103, join N3 at Colenso, into and along N3 to Durban, into Old Dutch F	
12.7	ROUTE 7. From approved Taxi Rank in Durban to approved Taxi Rank in Ladysmtih direct an	nd return
	Forward Trip Route: From Crabbe Street Taxi Rank, into Osborne Street into First Avenue, join Epsome Leopold Street join N3 and proceed along N3, from N3 onto R103 at Colenso join I Queen Street to Ladysmith Taxi Rank and return.	
	Return Trip Route: From Ladysmith Taxi Rank into Queen Street, into N11, into and along R103, join N N3 to Durban, into Old Dutch Road, Alice Street, left into Albert Street, Umgeni Ro	
12.8	ROUTE 9. From approved Taxi Rank in Durban to approved Taxi Ranks in Empangeni direct	and return
	Forward Trip Route: From Crabbe Street Taxi Rank, into Osborne Street, into First Avenue / Stamfordh M4 proceed to N2 at Ballito, into and along N2 to R66, into and along R66 by pass R102 to Empangeni, left into and along John Ross Highway to Empangeni "A" Tax	ing Gingindlovu, into along
	Return Trip	
	Route: From Empangeni "A" Taxi Rank into and along John Ross Highway, right into R102 passing Gingindlovu, into and along N2, join M4 at Ballito, proceed along M4 to Du left into Umgeni Road, right into Leopold Street, right into Warwick Avenue, right in Street, into Umgeni Road to Crabbe Street taxi Rank.	urban, right into Argyle Road,
	Forward Trip Route: From Crabbe Street Taxi Rank, into Osborne Street, into First Avenue / Stamfordh M4 proceed to N2 at Ballito, into and along N2 to R66, into and along R66 by pass R102, into and along Tanner Road (Empangeni Rail), to "B" Rank Empangeni Rail	ing Gingindlovu into and along
	Return Trip Route: From "B" Rank Empangeni Rail into and along Tanner Road, into and along R102, Gingindlovu, into N2, join M4 at Ballito, proceed along M4 to Durban, right into Arg right into Leopold Street, right into Warwick Avenue, right into Alice Street, left into Road to Crabbe Street Taxi rank.	yle Road, into Umgeni Road,

		transport Department: Transport Province of KwaZulu-Natal		GAZETTE LGKZNG40-2016-SEP REGION: ALL
12.9	ROUTE 1 From appr). roved Taxi Rank in Durban to approved T	axi Rank in Mandini direct and retu	ım
	into and a into and a Return Tri Route: From Man into and a Umgeni R	wright Flats Taxi Rank into Umgeni Road long N2 until R245, into and along R245 long main road Mandini to Amatikulu rank	via Darnall to R102, into and along king at the Mandini Taxi Rank and from Amatikulu, into R258, into an ceed along M4 to Durban, right into	R102 to R258 into Mandini, return. nd along R102 via Darnall o Argyle Road, left into
12.10	ROUTE 1	1.		
	From app	roved Taxi Ranks in Durban to approved	Taxi Rank in Melmoth direct and re	eturn
	Route: From Crat proceed to	be Street Taxi Rank, left into Osborne, ir N2 at Ballito, into and along N2 to R66, axi Rank and return.		
	Return Tri Route:	ρ		
	From Melr along M4	noth Taxi Rank into Victoria Street, into a to Durban, right into Argyle Road, left into ght into Alice Street, left into Albert Stree	Umgeni Road, right into Leopold	Street, right in to Warwick
12.11	ROUTE 12 From app	2 roved Taxi Rank in Durban to approved T	axi Rank in Babanango direct and	return
	Forward T Route:			
		wright Flats Taxi Rank into Umgeni Road long the N2 to R66, into and along R66, l		
	Return Tri Route:	p		
	to Durbar	anango Taxi Rank into and along R68, in n, right into Argyle Road, left into Umgeni Nice Street, left into Albert Street, to Carty	Road, right into Leopold Street, rig	at Ballito, proceed along M4 ht into Warwick Avenue,
12.12	ROUTE 1	3. oved Taxi Ranks in Durban to approved [:]	Taxi Ranks in Manguza direct and	return
	into and a	rip wright Flats Taxi Rank into Umgeni Road long N2, into and along R38, into and alo Road Kwangwanase to Kwangwanse Tay	ng R38 by passing Jozini into and	
	along N2,	p ngwanase Taxi Rank into Main Road, int join M4 at Ballito, proceed along M4 to D treet, right into Warwick Avenue, right into	urban, right into Argyle Street, left	into Umgeni Road, right into

		transport Department: Transport Province of KwaZulu-Natal	GAZETTE LGKZNG40-2016-SEP REGION: ALL
12.13	ROUTE 14 From appr	4. roved Taxi Rank in Durban to approved Taxi Rank in Mtubatuba direct and r	eturn
	join M4 pr	' obe Street Taxi Rank, left into Osborne Street into First Avenue / Stamfordhi oceed to N2 at Ballito, into and along N2 to Bhoboza Road (Mtubatuba) into long Riverview Road, into and along John Ross Road, into and along Nyath	and along Bhoboza Road,
	Riverview Durban, ri	p batuba Taxi Rank, into and along Nyathi Road, into and along John Ross Ro Road, into and along Bhoboza Road, into and along N2, join M4 at Ballito, p ght into Argyle Road, left into Umgeni Road, right into Leopold Street, right i Street, left into Albert Street, Umgeni Road to Crabbe Street Taxi Rank.	proceed along M4 to
12.14	ROUTE 1 From appr	5 roved Taxi Rank in Durbanto approved Taxi Rank in Eshowe direct and retu	rn
	join M4 pr	rip obe Street Taxi Rank, left into Osborne Street into First Avenue / Stamfordhi oceed to N2 at Ballito, continue along N2 to R66, into and along R66, to Esh way, into Osborne Road to Eshowe Taxi Rank and return.	
	along N2,	owe Taxi Rank into Osborne Road, into and along John Ross Highway, into join M4 at Ballito, proceed along M4 to Durban, right into Argyle Road, left i treet, right into Warwick Avenue, right into Alice Street, left into Albert Street	nto Umgeni Road, right into
12.15	ROUTE 10 From appr	6 roved Taxi Rank in Durban to approved Taxi Rank in Mkuze direct and retur	n
		wright Flats Taxi Rank into Umgeni Road turn into Argyle Road and join M4 long N2 right into Mkuze Main Road, into Eagle Avenue to Mkuze Taxi Rank	
	Route: From Mku M4 to Dur	' ze Taxi Rank into Eagle Avenue, into Main Road, into and along N2, join M ban, right into Argyle Road, left into Umgeni Road, right into Leopold Street, Alice Street, left into Albert Street to Cartwright Flats Taxi Rank.	
12.16	ROUTE 1 From appr	7. roved Taxi Rank in Durban to approved Taxi Rank in Stanger direct and rea	turn
	R214 via l	rip wright Flats Taxi Rank into Umgeni Road turn into Argyle Road and join M4 Umhlali, join R102 via Shakaskraal turn into Chief Albert Luthuli Street into E tanger Taxi Rank and return.	
	Shakaskra	Dukuza / Stanger Taxi Rank into Balcombe Road, into Chief Albert Luthuli S aal, into R214 via Umhlali , into and along M4 to Durban, into Argyle Road, lo old Street, right into Warwick Avenue, right into Alice Street left into Albert St	eft into Umgeni Road, right

		transport Department: Transport Province of KwaZulu-Nata		GAZETTE LGKZNG40-2016-SEP REGION: ALL
12.17	ROUTE 1 From appr Forward T Route:	roved Taxi Ranks in Durban to	approved Taxi Ranks in Pongola direc	ct and return
	From Cart	to Pongola, turning into Pongo	mgeni Road, into Argyle Road join M4 Ia Taxi Rank and return.	proceed to N2 at Ballito, into and
	Route: From Pon Road, left	gola Taxi Rank, into and along	g N2, join M4 at Ballito, proceed along l eopold Street, right into Warwick Aven Rank.	
12.18	ROUTE 1 From app	•••	approved Taxi Rank in Nongoma	
	and join N	bbe Street Taxi Rank left into 14 proceed to N2 at Ballito, int	Osborne Street, into First Avenue / Sta o and along N2 to R66, into and along bassing Ulundi to Nongoma Taxi Rank	R66 by passing Eshowe, into and
	Eshowe , Umgeni R	goma Taxi Rank, turn into R6 into and along N2, join M4 at l	6 by passing Ulundi, into and along R3 Ballito, proceed along M4 to Durban, riq right into Warwick Avenue, right into A ink.	ght into Argyle Road, left into
12.19	ROUTE 2 From app	•••	approved Taxi Rank in Hlabisa direct a	nd return
		bbe Street Taxi Rank left into o oceed to N2 at Ballito, into an	Osborne Street, into First Avenue / Sta d along N2 to R618 at Mtubatuba, into	0,
	right into A	bisa Taxi Rank into and along Argyle Road, left into Umgeni l	R618, into and along N2, join M4 at Ba Road, right into Leopold Street, right int bad to Crabbe Street Taxi Rank.	

	transport Department: Transport Province of KwaZulu-Natal	GAZETTE LGKZNG40-2016-SEP REGION: ALL
12.20	ROUTE 21. From approved Taxi Rank in Durban to approved Taxi Rank in Vryheid direct and retu	ım
	Forward Trip Route: From Crabbe Street Taxi Rank left into Osborne Street, into First Avenue, Stamfordhil N2 at Ballito into and along N2, to R66 via Gingindlovu into and along R34 via Melmot East on R34 join Stretch Street and turn at Bocret Street to Vryheid Taxi Rank and ret	th and continue to Vryheid
	Return Trip Route: From Vryheid Taxi Rank into Bocret Street, into Stretch Street, into R34 West, into an into and along R66 via Gingindlovu, into and along N2, join M4 at Ballito, proceed alor Argyle Road, left into Umgeni Road, right into Leopold Street, right into Warwick Aven left into Albert Street, Umgeni Road to Crabbe Street Taxi Rank.	ng M4 to Durban, right into
	NB: RETURN JOURNEY	
	The return trip is the forward trip in reverse save and except where one way streets in whereupon the route shall be as close as possible to that of the forward trip and as proceed and the forward trip and trip and the forward trip and the forward trip and trip	
12.21	ROUTE 8 Fom approved Taxi Rank in Durban to approved Taxi Rank in Gingindlovu direct and	return
	Forward Trip Route: From Crabbe Street Taxi Rank, into Osborne Street, into First Avenue/Stamfordhill Ro proceed to N2 at Ballito, proceed along the N2 to R258, into and along R258, into and Street, Gingindlovu, continue along Main Street to Gingindlovu Taxi Rank and return.	
	Return Trip Route: From Gingindlovu Taxi Rank into Main Street, into and along R258, into N2, join M4 a to Durban, right into Argyle Road, left into Umgeni Road, right into Leopold Street, righ right into Alice Street, left into Albert Street, into Umgeni Road to Crabbe Street Taxi F	nt into Warwick Avenue,

		transport Department: Transport Province of KwaZulu-Natal		GAZETTE LGKZNG40-2016-SEP REGION: ALL	
1)	Applicatio	on Number: APP0081078	2)	Gazette Number: LGKZNG40-2016-SEP	
3)	ID NO. 52	t: M MBATHA 03225545081 I on: MAHLABATHINI-ULUNDI TRANS. TION	4)	Applicant Address: P. O. BOX 103 CEZA 3866	
5)	Existing L ID NO. NO	L icence Holder: NOT APPLICABLE DT APPLICABLE	6)	Existing Licence Holder Address: NOT APPLICABLE	
7)	Type of a	pplication: NEW OPERATING LICENCE	8)	Operating Licence Number: LKNKZN0142781	
9)		ype: MINIBUS	10)	1 X 15 (SEATED) + 0 (STANDING)	
11)	Region: Z	ZULULAND			
12.1					
	From L R34 ar Ioad ar	DI TO EMPANGENI Jlundi Plaza Taxi Rank join Princess Magogo R nd turn into Biyela Street to Ok Taxi Rank, offloa nd off-load. Return to Plaza Taxi Rank using the same route.		proceed to Kind Dinizulu Highway (R66) and join d loading , rejoin R34 to Maxwell Old Taxi Rank	
12.2	ULUNI From U R34, tu	DI TO MELMOTH Jlundi Plaza Taxi Rank join Princess Magogo R		proceed to Kind Dinizulu Highway (R66) and join noth Taxi Rank. Return to Ulundi Plaza Taxi Rank	
12.3	 ROUTE 3. ULUNDI TO VRYHEID From Ulundi Plaza Taxi Rank join Princess Magogo Road and proceed to Kind Dinizulu Highway (R66). Turn left into R34 and proceed along the road into Vryheid and join Church Street into Vryheid Plaza Taxi Rank, off-load and load. Proceed to Stretch Crescent Street direct to the Railway Station Taxi Rank. Return to Ulundi Plaza Taxi Rank using the same route. 				
12.4	ULUNE From L	DI TO NONGOMA		proceed to Kind Dinizulu Highway, turn right into undi Plaza Taxi Rank using the same route.	
12.5	From L Dokody turn rig procee into N2	DI TO DURBAN Jlundi Plaza Taxi Rank join Princess Magogo R weni Ram Plaza straight into N3. Proceed alon ght Umngeni Road (R102) and turn right into Os ed with Stamfort Hill Road and turn right into Arg	g N3 unt borne Ta yle Stree	il Durban, turn left into Alice Street and off-load and	
12.6	ULUNE From L passing	DI TO MANDINI		join R66, proceed until joining R102 and turn right to Mandini Plaza Taxi Rank. Return to Ulundi	

	transport Department: Transport Province of KwaZulu-Natal	GAZETTE LGKZNG40-2016-SEP REGION: ALL
12.7	ROUTE 7. ULUNDI TO JOHANNESBURG From Ulundi Plaza Taxi Rank join Princess Magogo Road and join R66 South, proce N11 North to R23 passing Volkrust and join N3 North and turn left into Vosloorus Tax North. Join M1 North into M2 East turning into Rissik Street proceed and turn right ir left into Wanderers Street, Park City Taxi Rank, off-load and load. Return to Ulundi F same route.	ki Rank, offload and rejoin N3 nto DeVilliers Street and turn
12.8	ROUTE 8. ULUNDI TO NKANDLA From Ulundi Plaza Taxi Rank join Princess Magogo Road and join R66 South and jo Nkandla Road and proceed to Nkandla Taxi Rank, off-load and load. Return to Ulun same route.	
12.9	ROUTE 9. ULUNDI TO NQUTHU VAI BABANANGO From Ulundi Plaza Taxi Rank join Princess Magogo Road and join R66 South and jo load at Babanango Taxi Rank. Proceed along R68 to Nquthu Taxi Rank, off-load an Plaza Taxi Rank using the same route.	in R68 to Babanango, off- d laod. Return back to Ulundi

		transport Department: Transport Province of KwaZulu-Natal		GAZETTE LGKZNG40-2016-SEP REGION: ALL	
4)	Application		2)		
1) 3)	Applicant: M ID NO. 93011		2) 4)	Gazette Number: LGKZNG40-2016-SEP Applicant Address: PO BOX43347 INANDA 4310	
5)	Existing Lice ID NO. 63092	ence Holder: JS NENE 235651089	6)	Existing Licence Holder Address: 13 GRANITE GROVE AVOCA HILLS KWAZULU NATAL KWA-ZULU NATAL 4000	
7)	Type of appl OPERATING	ication: DECEASED TRANSFER AND NEW LICENCE	8)	Operating Licence Number: LKNKZN016383	
9)	Vehicle Type	e: MINIBUS TAXI	10)	1 X 9-16 (SEATED) + 0 (STANDING)	
11)	Region: GRE	EATER NORTH			
	FROM EM CIRCLE, I RETURN ALONG M LEFT INT	ALONG M27, TURNING LEFT INTO MR93, A	, alón Long Ing Li Ad, R	NG M27 AND PROCEED INTO EKUKHANYENI, MR93, INTO KwaMASHU HIGHWAY(M25), EFT AT THE OFF-RAMP TO M21(INANDA ROAD), IGHT INTO NORTH COAST ROAD, INTO	
12.2	FROM EM TURNING INTO MR9 LEFT INT SEA COW	93, ALONG MR93, INTO KwaMASHU HIGHW O INANDA ROAD(M21)OFF-RAMP, LEFT INT	TIKWE AY(M2 TINTO	MR93, AROUND THE CIRCLE, PROCEED E(SS), AND RETURN ALONG M27, TURN LEFT 25), ALONG M25, RIGHT INTO N2, ALONG N2, INANDA ROAD, ALONG INANDA ROAD, INTO 9, INTO UMGENI ROAD, AND CONTINUE AS PER	
12.3	.3 1.3 NYONI THWELENYE TO DURBAN FROM EMTSHEBHENI TAXI RANK ON MR25/MR93, AROUND THE CIRCLE, TURNING RIGHT INTO M27, ALONG M27, PASSING HLOLOHOLO AND PROCEED ALONG ALONG ROAD TO NYONI THWELENYE, AND RETURN TO M27, ALONG M27, LEFT INTO MR93, ALONG MR93, INTO MR936, INTO KwaMASHU HIGHWAY (M25),ALONG M25, RIGHT INTO THE N2,LEFT INTO INANDA ROAD(M21) OFF-RAMP, LEFT INTO INANDA ROAD, ALONG INANDA ROAD, INTO SEA COW LAKE ROAD, RIGHT INTO NORTH COAST ROAD, INTO UMGENI ROAD AND CONTINUE AS PER(1.4)OR (1.5) BELOW.				
12.4	NGOQOK FROM TH CIRCLE, HIGHWA RAMP, LE SOLDIER	TURNING RIGHT INTO M27, ALONG M27, LE Y(M25), TURN RIGHT INTO N2, ALONG THE EFT INTO M21, INTO SEA COW LAKE ROAD 'S WAY AND PROCEED TO SOLDIER'S WAY	EFT IN N2, TI , RIGH (TAXI	IK ON MR25/MR93,ALONG MR93 AROUND THE TO MR93/M25, ALONG M25, INTO KwaMASHU JRN LEFT INTO THE M21 (INANDA ROAD)OFF- IT INTO NORTH COAST ROAD, -(INTO RANK), OR (RIGHT INTO LEOPOLD STREET, O AND PROCEED TO CENTENARY ROAD TAXI	

		transport Department: Transport Province of KwaZulu-Natal		GAZETTE LGKZNG40-2016-SEP REGION: ALL
12.5	CONGO T FROM TH CIRCLE, T PROCEEL TURN LEI (R12), INT (RIGHT IN	TURNING RIGHT INTO M27, A D TO CONGO AND RETURN TT INTO MR93, ALONG MR93 O UMGENI ROAD,-(INTO SO	THEBHENI TAXI RANK ON M25/MR93, AL ALONG M27, TURNING RIGHT INTO UN-NA ALONG THE SAME ROUTE TURNING LEF 3, INTO KwaMASHU HIGHWAY (M25), INTO LDIER'S WAY AND PROCEED TO SOLDIE HT INTO WARWICK AVENUE, INTO CENTI	AMED ROAD AND T INTO M27, ALONG M27, D NORTH COAST ROAD R'S WAY TAXI RANK), OR
	INTO BAY SOLDIER SOLDIER	ROAD,-(LEFT INTO ARGYLE ' TERRACE, RIGHT INTO ST/	ROAD, RIGHT INTO BRICKHILL ROAD, IN ANGER STREET, LEFT INTO ORDNANCE STREET, RIGHT INTO FIELD STREET AN	ROAD, LEFT INTO
	RIGHT IN RANK. OR SOLDIER INTO WAI OR RIGHT IN	TO WARWICK AVENUE, INTO 'S WAY, RIGHT INTO PINE S' RWICK AVENUE, INTO CENT TO LEOPOLD STREET, RIGH	STREET, INTO RUSSEL STREET, LEFT IN O CENTENARY ROAD AND PROCEED TO TREET, INTO RUSSEL STREET, LEFT INT ENARY ROAD AND PROCEED TO CENTE IT INTO WARWICK AVENUE, RIGHT INTO TO SOLDIER'S WAY TAXI RANK.	CENTENARY ROAD TAXI O LEOPOLD SREET, RIGHT NARY ROAD TAXI RANK.
12.6	1.6 EMST FROM TH CIRCLE, F (D138), AI (ETHEMB NEWLANI RETURN (M25), AL ROAD), A NORTH C UMGENI F	HEBHENI TO DURBAN VIA E E STARTING POINT AT EMS PROCEED STRAIGHT PASSI ONG NEWLANDS EXPRESS ENI)STORE TO EMEPHENI A DS EXPRESS WAY, PROCEE ALONG NEWLANDS EXPRES ONG M25, RIGHT INTO N2, A LONG M21, INTO SEA COW OAST ROAD OR PROCEED A ROAD (R102), ALONG UMGE	MACHOBENI(INANDA)/GWALA'S HOUSE THABHENI TAXI RANK ON M25/MR93, AL NG INANDA POLICE STATION, ALONG NE WAY, TURNING LEFT INTO DALMENY ROAD, D ALONG NEWLANDS EXPRESS WAY TO SS WAY, INTO MR93, ALONG MR93, INTO LONG N2,LEFT INTO M25 OFF-RAMP,-(LE LAKE ROAD, RIGHT INTO NORTH COAST ALONG THE OFF-RAMP, TURN LEFT INTO NI ROAD, AND CONTINUE AS PER (1.4) O	WLANDS EXPRESS WAY OAD, CONTINUE PASSING TURNING LEFT INTO O GWALA'S HOUSE AND KWAMASHU HIGHWAY EFT INTO M21 (INANDA ROAD, RIGHT INTO O M19(UMGENI ROAD)-INTO
12.7	FROM TH INTO NEV CONTINU ALONG T TURN LEI CONTINU	VLANDA EXPRESS WAY (P1: E ALONG THE ROADP138, T HE ROAD TURNING RIGHT II T NEAR THE OLD POST OF E PSAAING VUSUKUKHANY D UNTIL THE T-JUNCTION W	IENI ON M25/MR93, ALONG MR93 PASSIN 38), ALONG P138, TURING RIGHT AFTER URNING RIGHT AFTER PASSING EMAST NTO OLD MACHOBENI ROAD, ALONG OL FICE BUILDING AND CONTINUE PASSING A PRIMARY SCHOOL. AT THE T-JUNCTIO ITH M27 AND PROCEED TO EMTSHEBHE	PASSING EMASTEBHENI, EBHISINI, CONTINUE D MACHOBENI ROAD, S ZIMELENI STORE, N WITH M27 AND
12.8	FROM TH CIRCLE, F TURNING NAMIBIA, NEWLANI KWAMAS CONTINU	E STARTING POINT AT EMT PROCEED STRAIGHT PASSI INTO F16 TREE ROAD, ALO CONTINUE ALONG AN UN-N DS EXPRESS WAY, ALONG N HU HIGHWAY (M25), ALONG E ALONG THE OFF-RAMP TO	AMIBIA (INANDA): NAMIBIA TO DURBAN SHEBHENI TAXI RANK ON M25/MR93, AL NG INANDA POLICE STATION, ALONG NE NG F16 TREE ROAD, TURNING LEFT INTO IAMED ROAD, TURN RIGHT INTO F16 TRI NEWLANDS EXPRESS WAY, INTO MR93, J M25, TURN RIGHT INTO N2, ALONG N2, I D THE INTERSECTION WITH M19 (UMGEN JMGENI ROAD AND CONTINUE AS PER (WLANDS EXPRESS WAY, O AN UN-NAMED ROAD TO EE ROAD, RIGHT INTO ALONG MR93, INTO LEFT INTO M21 OFF-RAMP, NI ROAD), LEFT INTO M19,

		transport Department: Transport Province of KwaZulu-Nata	I	GAZETTE LGKZNG40-2016-SEP REGION: ALL		
12.9	FROM EM NEWLANI LEFT INT NAMIBIA PASSING UNTIL TH	ITSHEBHENI TAXI RANK OI DS EXPRESS WAY (P138), I O BHEKUZULU DRIVE, ALC AND RETURN TURNING TC THE FIRST LEFT, TURNING E T-JUNCTION WITH BHEK	BHINI/NONHLANHLA'S PLACE N M25/MR93, ALONG THE M25, PASSIN PASSING INANDA POLICE STATION-(IN DNG BHEKUZULU DRIVE, TURN LEFT I D BHEKUZULU DRIVE OR TURNING LEF G LEFT JUST BEFORE ETHEMBENI BU UZULU DRIVE, TURN LEFT INTO BHEK IN EMTSHEBHENI ON M25/MR93.	NTO EMASTEBHISINI OR TURN NTO A ROAD LEADING TO FT INTO ITHENDE DRIVE TCHERY, ALONG THIS ROAD		
12.10	2. EMTSHEBHENI TO UMHLANGA ROCKS FROM EMTSHEBHENI TAXI RANK ON M25/MR93, ALONG MR93, INTO KwaMASHU HIGHWAY (M25), ALONG THE M25, LEFT INTO THE N2, ALONG THE N2, LEFT INTO AN OFF-RAMP TO THE M41, RIGHT INTO THE M41, ALONG THE M41, LEFT INTO AN OFF-RAMP TO UMHLANGA ROCKS DRIVE, LEFT INTO UMHLANGA ROCKS DRIVE, INTO LIGHTHOUSE ROAD, LEFT INTO TANAGER WAY TO AN APPROVED TAXI RANK ON TANAGER WAY.					
12.11	 ROUTE 2 2. EMTSHEBHENI TO UMHLANGA ROCKS 2.1. From Emtshebheni Taxi Rank on M25/MR93, along MR93, into KwaMashu Highway (M25), along the M25, left into the N2, along the N2, left into an off- ramp to the M41, right into the M41, along the M41, left into an off-ramp to Umhlanga Rocks Drive, left into Umhlanga Rocks Drive, into Lighthouse Road, left into Tanager Way to the approved Taxi Rank in Tanager Way. 					
	2.2. From Lighthouse left into the along M25 ALTERNA Umhlanga	GA ROCKS TO EMTSHEBH an approved Taxi Rank in Ta e Road, into Umhlanga Rocks e N2, along the N2, left into th i, into MR93, and proceed to TE 2 : Rocks Drive, right into Black	ENI inager Way, along Tanager Way, right into s Drive, ALTERNATE 1 : right into the on- ne off-ramp to KwaMashu Highway (M25) Emtshebheni Taxi Rank on M25/MR93. burn Road, right into North Coast Road, i to Emtshebheni Taxi Rank on M25/MR93	-ramp to the M41, along the M41, , right into KwaMashu Highway, into KwaMashu Highway (M25),		
12.12	RESTRIC No setting dropped o	TION	langa Rocks Drive and Blackburn Road o			
12.12	FROM EN (OLD CAS	ITSHEBHENI TAXI RANK OI SSIM STORE), PROCEED AI HE NARROW ROAD AND R	N M25/MR93, ALONG M25, TURN RIGH ONG THAT ROAD, TURNING RIGHT B ETURN TURNING RIGHT INTO M25 AN	EFORE DEPORT, PROCEED		
12.13	FROM EN MEMEOR PUTCO D PASSING	IAL/KwaMAWULA, TURN LE EPORT, ALONG THIS ROAI KwaSAWOTI, AT THE T-JU	UND/SAWOTI N M25/MR93, ALONG M25, PASSING SI FT INTO A ROAD OPPOSITE THE ROA D TURNING LEFT JUST AFTER THE SP NCTION TURN RIGHT PROCEEDING U RIGHT PASSING THE SPORTS GROUM	AD LEADING TO THE OLD PORTS GROUND, CONTINEU INTIL THE T-JUNCTION WHICH		

		transport Department: Transport Province of KwaZulu-Natal			GAZETTE LGKZNG40-2016-SEP REGION: ALL
1)	Application	Number: APP0081115	2)	Gazette Number: LG	KZNG40-2016-SEP
3)	Applicant: J. ID NO. 4704 Association: ASSOCIATIO	180253083 : PMBURG LONG DISTANCE TAXI	4)	Applicant Address: P O BOX 8126 CUMBERWOOD PIETERMARITZBURG 3201	G
5)	Existing Lice ID NO. 40010	ence Holder: MP NTULI 035570088	6)	Existing Licence Ho P O BOX 8126 CUMBERWOOD KWA-ZULU NATAL 3201	lder Address:
7)	Type of appl	ication: DECEASED TRANSFER	8)	Operating Licence N	lumber:
9)	Vehicle Type	e: MINIBUS	10)	1 X 15 (SEATED) + 0	(STANDING)
11)	Region: UM	GUNGUNDLOVU			
12.1	Outbound into Chief approved Inbound F ramp at B Boshoff S	ARITZBURG - EMPANGENI (Association rest route: From Church St Rank No. 3 into Old Ma Albert Luthuli St, into Alan Paton St onto N3, o taxi rank at Empangeni. Route: From approved Taxi Rank at Empangen hambatha Rd (Old Greytown Rd), into Church t right into Church St, right into Otto St, left into St, left into Langalibalele St, into Old Market to	arket S onto N2 i direc St, rigl Piete	it, into Henrietta St, righ 2 take off ramp at Main tly onto Main Rd (R34) nt into East St, left into rmaritz St, left into Pine	nt into Jabu Ndlovu St, left Rd (R34) Empangeni to onto N2 onto N3 take off Pietermaritz St left into
12.2					t into Jabu Ndlovu St, left ramp at Oribi Toll Plaza maritzburg empty. o N2 north bound at Oribi St, right into East St, left into maritz St, left into Pine St,
12.3	Church Si St, into Al at Isipingo Inbound r ramp at B Boshoff S	ARITZBURG - ISIPINGO (Association limit: Mat t Rank No. 3 into Old Market St, into Henrietta 3 an Paton St onto N3, onto N2 south bound, tak b. oute: From approved taxi rank at Isipingo onto hambatha Rd (Old Greytown Rd), into Church t right into Church St, right into Otto St, left into St, left into Langalibalele St, into Old Market to	St, righ e off a Prospo St, righ Piete	nt into Jabu Ndlovu St, I imp at R102 Prospector ecton Road onto N2 no nt into East St, left into rmaritz St, left into Pine	left into Chief Albert Luthuli n Rd, to approved taxi rank rth bound, onto N3, take off Pietermaritz St into left into
12.4	Outbound into Chief bound, to Inbound re Alexandra	ARITZBURG - KOKSTAD (Association limit: M route: From Church St Rank No. 3 into Old Ma Albert Luthuli St, into Alan Paton St, left into Al approved taxi rank in Kokstad. oute: From approved taxi rank in Kokstad onto a Rd, left into Camps Drift Rd, right onto Edenda lele St, left into Retief St, left into Church St to	arket S lexand N2 no ale Rd	it, into Henrietta St, righ ra Rd, onto Richmond rth bound, onto R 56 or , right into Church St, ri	nt into Jabu Ndlovu St, left Rd onto R56, N2 south nto Richmond Rd, into
12.5	Church Si St, into Al Inbound r Camps Di	ARITZBURG - UMZIMKHULU (Association lim t Rank No. 3 into Old Market St, into Henrietta 3 an Paton St, left into Alexandra Rd, onto Richn oute: From approved taxi rank at Umzimkhulu o rift Rd, right onto Edendale Rd, right into Churc eft into Church St to Church St Rank no 3.	St, rigł 10nd F 2nto R	nt into Jabu Ndlovu St, I Rd onto R56, to approve 56 onto Richmond Rd,	left into Chief Albert Luthuli ed taxi rank at Umzimkhulu. into Alexandra Rd, left into
12.6	Rank no 1 onto N3 n Inbound r	ARITZBURG - NEWCASTLE (Association limi I. onto Church St, right into West St, right into N orth bound onto N11 to approved taxi rank at N oute: From approved taxi rank at Newcastle on own Rd), into Church St, right into Otto St, left	/ictoria lewcas to N11	a Rd, left into Chattertor stle. I, onto N3 south bound	n Rd, into Town Bush Rd into off ramp at Bhambatha

		transport Department: Transport Province of KwaZulu-Nat	al	GAZETTE LGKZNG40-2016-SEP REGION: ALL
12.7	Outbound Chatterton Inbound ro Rd (Greyto	route: From Church st Rank Rd, into Town Bush Rd ont oute: From approved taxi ran own Rd), into Church St, righ	(Association limit: 15 vehicles per day) no 1. onto Church St, right into West St, o N3 north bound onto N11 to approved t k at Ladysmith onto N11 onto N3 south b nt into Otto St, left into Pietermaritz St, inte	taxi rank at Ladysmith. bound, onto off ramp at Bhambatha
12.8	PIETERM	ARITZBURG - ESTCOURT	(Association limit: 11 vehicles per day)	
		Rd, into Town Bush Rd ont	no 1. onto Church St, right into West St, o N3 north bound, off ramp at Estcourt sc	
	onto off rai		k at Estcourt onto R 103 onto N3 south b own Rd), into Church St, right into Otto S	
12.9	PIETERM	ARITZBURG - BERGVILLE	(Association limit: Maximum 6 vehicles pe	er day)
	Chatterton		no 1. onto Church St, right into West St, o N3 north bound, onto R74 to approved	
		a Rd (Greytown Rd), into Cł	k at Bergville no pick up onto R74 onto N nurch St, right into Otto St, left into Pieterr	
12.10	PIETERM	ARITZBURG - UNDERBER	G VIA BULWER (Association limit: Maxim	num 12 vehicles per day)
			ninal No 1 onto Church St, left onto Keat S nk in Bulwer continue on R617 to approve	
	only pick u	ip at Bulwer taxi rank, proce	k in Underburg onto R 617 to approved ta ed along R 617, left into MR7 into Edenda ft into Pine St to Church St Terminal No ²	ale Rd, right into Church St, left
12.11	Outbound	route: From Church St Rank	(Association limit: Maximum 20 vehicles k No. 2 onto Church St, left into Keat St, in Richmond Rd, into R 56 into N2 back onto	nto Edendale Rd, left into Camps
	Alexandra Langilebal	Rd, left into Camps Drift Rd	k at Matatiele onto R 56 onto N2 ontoR 5 , right into Edendale Rd, right into Church nto Church St, right into Otto St, left into F	n St, right into West St, left into
12.12	PIETERM	ARITZBURG - NEW HANO	/ER (Association limit: Maximum 10 vehic	cles per day)
			Terminal onto Bhambatha Rd onto R33 t d return to Pietermaritzburg empty.	to approved taxi rank at New
	into Churc		nk in New Hanover no pick up passenger o Langalibalele St left into East St, right ir	
12.13	PIETERM	ARITZBURG - MOOI RIVER	(Association limit: Maximum 10 vehicles	per day)
	Outbound Mooi River		Ferminal onto Bhambatha Rd onto N3 nor	rthbound to approved taxi rank at
	into Otto S	it, left into Pietermaritz St, le	k at Mooi River onto N3 southbound to B ft into Pine St, left into Church St, right int t to Dorpspruit Taxi Terminal.	

		transport Department: Transport Province of KwaZulu-Natal	I	GAZETTE LGKZNG40-2016-SEP REGION: ALL
12.14	OUTBOUT FROM CH ST, LEFT RICHMON INBOUND FROM AP INTO ALE ST, RIGH	INTO CHIEF ALBERT LUTHI ID RD ONTO R56, N2 SOUTI ROUTE: PROVED TAXI RANK AT MT XANDRA RD, LEFT INTO CA	O OLD MARKET ST, INTO HENRIETTA ST, JLI ST, INTO ALAN PATON ST, LEFT INTO H BOUND, TO APPROVED TAXI RANK AT HATHA ONTO N2 NORTH BOUND, ONTO AMPS DRIFT RD, RIGHT ONTO EDENDALE D LANGALIBALELE ST, LEFT INTO RETIEF	ALEXANDRA RD, ONTO MTHATHA. R56 ONTO RICHMOND RD, E RD, RIGHT INTO CHURCH
12.15	OUTBOUT FROM CH LEFT INTO RANK AT INBOUND FROM AP ONTO OF	O CHATTERTON RD, INTO T HARRISMITH, NO PICK UP ROUTE: PROVED TAXI RANK AT HA F RAMP AT BHAMBATHA RI	O CHURCH ST, RIGHT INTO WEST ST, RI TOWN BUSH RD ONTO N3 NORTH BOUNE OF PASSENGERS AND RETURN TO PIET RRISMITH NO PICK UP OF PASSENGERS D (GREYTOWN RD), INTO CHURCH ST, R ST TO CHURCH ST RANK NO 1.	D, TO APPROVED TAXI ERMARITZBURG EMPTY.
12.16	outbound i from churc bush rd on wanders s inbound rc	ch st rank no 2 onto church st, nto n3 north bound into m2 int t to wanders st taxi rank in Jo pute:		;, right into bree st, left int
12.17	pietermariti ROUTE1: PER DAY) Ndlovu St, Alternative Ndlovu St, off passen Old Dutch Inbound R Rd), into C Otto St, let	tz st, left into pine st, to church PIETERMARITZBURG - DUF) Outbound route: From Church left into Chief Albert Luthuli S outbound Route: From Chur left into Chief Albert Luthuli S gers at approved rank on Old Rd into Alice Street rank Durf coute: From Alice Street Rank Church St, right into East St, left	RBAN (VIA PINETOWN) (ASSOCIATION LIM ch St Rank No. 3 into Old Market St, into Her St, into Alan Paton St onto N3, into Old Dutch ch St Rank No. 3 into Old Market St, into He St, into Alan Paton St onto N3, onto M13, into Main Rd in Pinetown, NO PICKING UP, folk ban. Durban directly onto N3 take off ramp at Bha eff into Pietermaritz St left into Boshoff St righ Pine St, left into Church St, right into West St	MIT: MAXIMUM 30 VEHICLES nrietta St, right into Jabu n Rd, to Alice St Rank DBN. enrietta St, right into Jabu o Old Main Rd Pinetown, drop ow Old Main Rd onto N3, into ambatha Rd (Old Greytown nt into Church St, right into
12.18	St Rank N Alan Pator Inbound ro Drift Rd, ri	 o. 3 into Old Market St, into H n St, left into Alexandra Rd, or pute: From approved taxi rank 	iation limit: Maximum 20 vehicles per day) O lenrietta St, right into Jabu Ndlovu St, left into nto Richmond Rd onto R56, to approved taxi at Ixopo onto R 56 onto Richmond Rd, into nto Church St, right into West St, left into Lan ano 3.	o Chief Albert Luthuli St, into rank at Ixopo. Alexandra Rd, left into Camps
12.19	Church St St, into Ala Inbound ro Camps Dr	Rank No. 3 into Old Market S an Paton St, left into Alexandr oute: From approved taxi rank	Association limit: Maximum 18 vehicles per d St, into Henrietta St, right into Jabu Ndlovu St a Rd, onto Richmond Rd onto R56, to appro a tRichmond onto R 56 onto Richmond Rd, l, right into Church St, right into West St, left it Rank no 3.	t, left into Chief Albert Luthuli ved taxi rank at Richmond. into Alexandra Rd, left into
12.20	Outbound Inbound ro	route: From Dorpspruit Taxi T oute: From approved taxi rank	REYTOWN (Association limit: 25 vehicles pe Ferminal onto Bhambatha Rd onto R 33 to ap in Greytown onto R33 onto Bhambatha Rd i t St, right into Church St, into Bhambatha Rd	oproved taxi rank in Greytown. into Church St, left into West

		transport Department: Transport Province of KwaZulu-Nata	GAZETTE LGKZNG40-2016-SEP REGION: ALL
12.21	Outbound r Kranskop. Inbound ro	route: From Dorpspruit Taxi ⁻ ute: From approved taxi rank	ANSKOP (Association limit: Maximum 10 vehicles per day) Ferminal onto Bhambatha Rd onto R 33 onto R74 to approved taxi rank in t in Kranskop onto R74 onto R 33 onto Bhambatha Rd into Church St, left ft into East St, right into Church St, into Bhambatha Rd to Dorpspruit Taxi
12.22	1. Passeng Bus Stops. 2. Entry or be supplied 3. Without 88 (2) (B) c of such agr 4. At ranks occupy the 5. Rank pe major town 6. The alloc allocated ir has caused or as a resi	pers may be picked up and/o ranking on private property is d to the Board before issue o having entered into an agree of Act 22 of 2000, the picking reement must be supplied to , whether on - street or off-st rank, excess vehicles must rmits or letters of authority m s and cities. cation of any route or portion n good faith and that such rou d conflict due to it having bee ult of an error. In such instan	ment with other operators on a common route, as contemplated by section up or setting down of passengers on such route is not permitted. A copy

		transport Department: Transport Province of KwaZulu-Natal		GAZETTE LGKZNG40-2016-SEP REGION: ALL
1)	Application I	Number: APP0081117	2)	Gazette Number: LGKZNG40-2016-SEP
3)	Applicant: B ID NO. 66020 Association: ASSOCIATIC	30335084 SONQOBA SIMUNYE TAXI OWNERS	4)	Applicant Address: P.O BOX 145 HARDING 4680
5)	Existing Lice ID NO. 34010	ence Holder: M NDULI 16400084	6)	Existing Licence Holder Address: P O BOX 801 HARDING KWAZULU NATAL 4680
7)	Type of appl	ication: NORMAL TRANSFER	8)	Operating Licence Number:
9)	Vehicle Type	: MINIBUS	10)	1 X 15 (SEATED) + 0 (STANDING)
11)	Region: NIN	GIZMU 2		
12. [,]	shall exclu Higginson passenge Entry or ra must be s route, as o	Ide Bus Stops.2. On the inbound trip to Durb Highway or the N3, until reaching the Cannors may be set down until reaching Old Richm anking on private property is not permitted wi upplied to the Board.5. Without having enter	ban, no p on gate nond Roa ithout the ed into a of 2000,	wwn only at designated taxi ranks or stops, which assengers may be picked up en route from entering Taxi Rank.3. On the return trip to Kwandengezi, no ad (route 2.1.) or Richmond Road (route 2.2).4. e written permission of the landlord, a copy of which n agreement with other operators on a common the picking up or setting down of passengers on a supplied to the Board.

		transport Department: Transport Province of KwaZulu-Natal		GAZETTE LGKZNG40-2016-SEP REGION: ALL
1)	Application	Number: APP0081119	2)	Gazette Number: LGKZNG40-2016-SEP
3)	Applicant: C ID NO. 4704 Association ASSOCIATION	180253083 I: PMBURG LONG DISTANCE TAXI	4)	Applicant Address: P O BOX 8126 CUMBERWOOD PIETERMARITZBURG 3201
5)	Existing Lic ID NO. 4001	ence Holder: MP NTULI 035570088	6)	Existing Licence Holder Address: 25 CORBERT CRESCENT ROAD WESTGATE KWAZULU-NATAL KWA-ZULU NATAL 3201
7)	Type of app	lication: DECEASED TRANSFER	8)	Operating Licence Number: LKNKZN016818
9)		e: NOT AVAILABLE	10)	1 X 15 (SEATED) + 0 (STANDING)
11)	Region: UM	GUNGUNDLOVU		
12.1	ROUTE1	:		
	PIETER	/IARITZBURG - DURBAN (VIA PINETOWN)		
	(ASSOC	ATION LIMIT: MAXIMUM 30 VEHICLES PER	DAY)	
	Outboun	d route:		
		urch St Rank No. 3 into Old Market St, into He t, into Alan Paton St onto N3, into Old Dutch R		St, right into Jabu Ndlovu St, left into Chief Albert ice St Rank DBN.
	Alternativ	ve Outbound Route:		
	Luthuli S rank on (t, into Alan Paton St onto N3, onto M13, into O	ld Main	St, right into Jabu Ndlovu St, left into Chief Albert Rd Pinetown, drop off passengers at approved I Main Rd onto N3, into Old Dutch Rd into Alice
	Inbound	Route:		
	St, right i Pieterma	nto East St, left into Pietermaritz St left into Bo	shoff S	at Bhambatha Rd (Old Greytown Rd), into Church t right into Church St, right into Otto St, left into Vest St, left into Langalibalele St, into Old Market to
12.2	ROUTE	2:		
		ARITZBURG - EMPANGENI tion restriction: Maximum 6 vehicles per day)		
	Outboun	d route:		
		t, into Alan Paton St onto N3, onto N2 take off		St, right into Jabu Ndlovu St, left into Chief Albert t Main Rd (R34) Empangeni to approved taxi rank
	Inbound	Route:		
	Bhambat right into		t into E ritz St,	ast St, left into Pietermaritz St left into Boshoff St left into Pine St, left into Church St, right into West

	transport Department: Transport Province of KwaZulu-Natal	GAZETTE LGKZNG40-2016-SEP REGION: ALL
12.3	ROUTE 4:	
	PIETERMARITZBURG - PORT SHEPSTONE (Association limit: Maximum 8 vehicles per day)	
	Outbound route:	
	From Church St Rank No. 3 into Old Market St, into Henrietta St, right ir Luthuli St, into Alan Paton St onto N3, onto N2 south bound, take off rar approved taxi rank in Port Shepstone, no pick up and return to Pieterma	np at Oribi Toll Plaza onto Main Rd to
	Inbound Route:	
	From approved taxi rank in Port Shepstone no pick up onto Main Rd to I N3, take off ramp at Bhambatha Rd (Old Greytown Rd), into Church St, left into Boshoff St right into Church St, right into Otto St, left into Pieterr St, right into West St, left into Langalibalele St, into Old Market to Churc	right into East St, left into Pietermaritz St naritz St, left into Pine St, left into Church
12.4	ROUTE 5:	
	PIETERMARITZBURG - ISIPINGO (Association limit: Maximum 10 vehicle per day)	
	Outbound Route:	
	From Church St Rank No. 3 into Old Market St, into Henrietta St, right ir Luthuli St, into Alan Paton St onto N3, onto N2 south bound, take off am taxi rank at Isipingo.	
	Inbound route:	
	From approved taxi rank at Isipingo onto Prospecton Road onto N2 nort Bhambatha Rd (Old Greytown Rd), into Church St, right into East St, lef St right into Church St, right into Otto St, left into Pietermaritz St, left into West St, left into Langalibalele St, into Old Market to Church St Rank No	t into Pietermaritz St into left into Boshoff Pine St, left into Church St, right into
12.5	ROUTE 6:	
	PIETERMARITZBURG - KOKSTAD (Association limit: Maximum 15 vehicles per day)	
	Outbound route:	
	From Church St Rank No. 3 into Old Market St, into Henrietta St, right ir Luthuli St, into Alan Paton St, left into Alexandra Rd, onto Richmond Rd taxi rank in Kokstad.	
	Inbound route:	
	From approved taxi rank in Kokstad onto N2 north bound, onto R 56 ont into Camps Drift Rd, right onto Edendale Rd, right into Church St, right i into Retief St, left into Church St to Church St Rank no 3.	

		transport Department: Transport Province of KwaZulu-Natal	GAZETTE LGKZNG40-2016-SEP REGION: ALL
12.6	ROUTE 7:		
		ARITZBURG - UMZIMKHULU on limit: Maximum 8 vehicles per day)	
	Outbound	route:	
		rch St Rank No. 3 into Old Market St, into Henrietta St, right into Jabu Ndlov into Alan Paton St, left into Alexandra Rd, onto Richmond Rd onto R56, to Ilu.	
	Inbound ro	bute:	
	Rd, right o	oved taxi rank at Umzimkhulu onto R 56 onto Richmond Rd, into Alexandra nto Edendale Rd, right into Church St, right into West St, left into Langaliba h St to Church St Rank no 3.	
12.7	ROUTE 8:		
	· · · = · = · · · · ·	ARITZBURG - IXOPO on limit: Maximum 20 vehicles per day)	
	Outbound	route:	
		rch St Rank No. 3 into Old Market St, into Henrietta St, right into Jabu Ndlov into Alan Paton St, left into Alexandra Rd, onto Richmond Rd onto R56, to	
	Inbound ro	bute:	
	onto Eden	oved taxi rank at Ixopo onto R 56 onto Richmond Rd, into Alexandra Rd, le dale Rd, right into Church St, right into West St, left into Langalibalele St, le to Church St Rank no 3.	
12.8	ROUTE 9:		
	· · · = · = · · · · ·	ARITZBURG - RICHMOND on limit: Maximum 18 vehicles per day)	
	Outbound	route:	
		rch St Rank No. 3 into Old Market St, into Henrietta St, right into Jabu Ndlov into Alan Paton St, left into Alexandra Rd, onto Richmond Rd onto R56, to	
	Inbound ro	bute:	
	right onto	roved taxi rank at Richmond onto R 56 onto Richmond Rd, into Alexandra R Edendale Rd, right into Church St, right into West St, left into Langalibalele to Church St Rank no 3.	

		transport Department: Transport Province of KwaZulu-Natal	GAZETTE LGKZNG40-2016-SEP REGION: ALL
12.9	Route 10:	ARITZBURG - NEWCASTLE	
		on limit: 15 vehicles per day)	
	Outbound	route:	
		rch St Rank no 1. onto Church St, right into West St, right into Victoria Rd, h Rd onto N3 north bound onto N11 to approved taxi rank at Newcastle.	left into Chatterton Rd, into
	Inbound re	pute:	
		roved taxi rank at Newcastle onto N11, onto N3 south bound into off ramp a Church St, right into Otto St, left into Pietermaritz St, into Pine St to Church	
12.10	ROUTE 1	1:	
		ARITZBURG - LADYSMITH on limit: 15 vehicles per day)	
	Outbound	route:	
		rch st Rank no 1. onto Church St, right into West St, right into Victoria Rd, h Rd onto N3 north bound onto N11 to approved taxi rank at Ladysmith.	left into Chatterton Rd, into
	Inbound ro	oute:	
		roved taxi rank at Ladysmith onto N11 onto N3 south bound, onto off ramp Church St, right into Otto St, left into Pietermaritz St, into Pine St to Church	
12.11	ROUTE 1	2:	
		ARITZBURG - ESTCOURT on limit: 11 vehicles per day)	
	Outbound	route:	
		rch st Rank no 1. onto Church St, right into West St, right into Victoria Rd, h Rd onto N3 north bound, off ramp at Estcourt south, onto R103 to approv	
	Inbound ro	pute:	
		roved taxi rank at Estcourt onto R 103 onto N3 south bound at Escourt sou a Rd (Greytown Rd), into Church St, right into Otto St, left into Pietermaritz	
12.12	ROUTE 1	3:	
		ARITZBURG - BERGVILLE on limit: Maximum 6 vehicles per day)	
	Outbound	route:	
	Town Bus	rch st Rank no 1. onto Church St, right into West St, right into Victoria Rd, h Rd onto N3 north bound, onto R74 to approved taxi rank at Bergville, no itzburg empty.	
	Inbound ro	oute:	
		roved taxi rank at Bergville no pick up onto R 74 onto N3 south bound onto n Rd), into Church St, right into Otto St, left into Pietermaritz St, into Pine S	

		transport Department: Transport Province of KwaZulu-Natal		GAZETTE LGKZNG40-2016-SEP REGION: ALL
12.13	ROUTE 14	ł		
	· · · · · · · · · · · ·	ARITZBURG - UNDERBERG VIA BULV on limit: Maximum 12 vehicles per day)	VER	
	Outbound	route:		
		rch St Terminal No 1 onto Church St, let oved taxi rank in Bulwer continue on R 6		
	Inbound ro	oute:		
	Bulwer tax	oved taxi rank in Underburg onto R 617 i rank, proceed along R 617 , left into M maritz St , left into Pine St to Church St	R7 into Edendale Rd, right into Ch	
12.14	Route 15:			
		ARITZBURG - MATATIELE on limit: Maximum 20 vehicles per day)		
	Outbound	route:		
	Alexandra	rch St Rank No. 2 onto Church St, left ir Rd, into Richmond Rd, into R 56 into N proved taxi rank at Matatiele.		nto Camps Drift Rd, right into
	Inbound ro	ute:		
	R 56 into F right into V	oved taxi rank at Matatiele onto R 56 or Richmond Rd, into Alexandra Rd, left int Vest St, left into Langilebalele left into O tz St, left into Pine St, to Church St Ran	o Camps Drift Rd, right into Edend Id Market left into Church St, right	
12.15	ROUTE 16	<u>.</u>		
		ARITZBURG - GREYTOWN on limit: 25 vehicles per day)		
	Outbound	route:		
	From Dorp	ospruit Taxi Terminal onto Bhambatha R	d onto R 33 to approved taxi rank	in Greytown.
	Inbound ro	ute:		
		oved taxi rank in Greytown onto R 33 or ele St left into East St, right into Church		
12.16	Route 17:			
		ARITZBURG - KRANSKOP on limit: Maximum 10 vehicles per day)		
	Outbound	route:		
	From Dorp	ospruit Taxi Terminal onto Bhambatha R	d onto R 33 onto R74 to approved	taxi rank in Kranskop.
	Inbound ro	oute:		
		oved taxi rank in Kranskop onto R 74 or ngalibalele St left into East St, right into		

		transport Department: Transport Province of KwaZulu-Natal	GAZETTE LGKZNG40-2016-SEP REGION: ALL
12.17	ROUTE 1	8:	
		ARITZBURG - NEW HANOVER on limit: Maximum 10 vehicles per day)	
	Outbound	route:	
		ospruit Taxi Terminal onto Bhambatha Rd onto R 33 t gers and return to Pietermaritzburg empty.	o approved taxi rank at New Hanover, no pick up
	Inbound F	Route:	
		roved taxi rank in New Hanover no pick up passenger est St left into Langalibalele St left into East St, right i inal.	
12.18	ROUTE 1	9:	
		ARITZBURG - MOOI RIVER on limit: Maximum 10 vehicles per day)	
	Outbound	route:	
	From Dor	osruit Taxi Terminal onto Bhambatha Rd onto N3 nort	hbound to approved taxi rank at Mooi River.
	Inbound re	pute:	
	left into Pi	roved taxi rank at Mooi River onto N3 southbound to I etermaritz St, left into Pine St, left into Church St, righ ght into Church St to Dorpspruit Taxi Terminal.	
12.19	INTERPR	OVINCIAL ROUTE	
	ROUTE 2	0	
	PIETERM	ARITZBURG - MTHATHA	
	Outbound	route:	
	Luthuli St,	rch St Rank No. 3 into Old Market St, into Henrietta S into Alan Paton St, left into Alexandra Rd, onto Richr at Mthatha.	
	Inbound ro	pute:	
	into Camp	roved taxi rank at Mthatha onto N2 north bound, onto os Drift Rd, right onto Edendale Rd, right into Church S St left into Church St to Church St Rank no 3.	

		transport Department: Transport Province of KwaZulu-Natal	GAZETTE LGKZNG40-2016-SEP REGION: ALL
12.20	INTERPR	OVINCIAL ROUTE: ROUTE 21:	
	PIETERM	ARITZBURG - HARRISMITH	
	Outbound	route:	
	Town Bus	rch st Rank no 1. onto Church St, right into West St, right into Victoria Rd, le h Rd onto N3 north bound, to approved taxi rank at Harrismith, no pick up o itzburg empty.	
	Inbound ro	pute:	
		roved taxi rank at Harrismith no pick up of passengers onto N3 south bound a Rd (Greytown Rd), into Church St, right into Otto St, left into Pietermaritz	
12.21	INTERPR	OVINCIAL ROUTE: ROUTE 22:	
	PIETERM	ARITZBURG - JOHANNESBURG	
	Outbound	Route:	
	Town Bus	rch St Rank No 2 onto Church St, right into West St, right into Victoria Rd, le h Rd onto N3 north bound into M2 into Rissik St left into Jeppe St, right into anders St to Wanders St Taxi Rank in Johannesburg.	
	Inbound ro	bute:	
		nderers Taxi Rank in Johannesburg onto M2 onto N3 itno Bhambatha Rd int o Pietermaritz St, left into Pine St, to Church St Rank no 2.	o Church St, right into Otto

		transport Department: Transport Province of KwaZulu-Natal	GAZETTE LGKZNG40-2016-SEP REGION: ALL
12.22	APPLICA	BLE TO ALL ROUTES - NO DROPPING OFF EN ROUTE UNLESS SCON	DITIONS/RESTRICTIONS
	1.Passeng Bus Stops	jers may be picked up and/or set down only at designated Taxi Rank or Tax	xi Stop, which shall exclude
		ranking on private property is not permitted without permission of the Land o the Board before issue operating license.	lord, a copy of which must be
	88 (2) (B)	having entered into an agreement with other operators on a common route of Act 22 of 2000, the picking up or setting down of passengers on such rou reement must be supplied to the Board.	, as contemplated by section ute is not permitted. A copy
		, whether on -street or off-street, only the taxis that can be accommodated e rank, excess vehicles must hold elsewhere at designated holding areas.	in the demarcated area may
		rmits or letters of authority must be produced in respect of all ranks in muni ns and cities.	cipal arrears, in particular
	allocated i has cause	cation of any route or portion of a route is subject to the condition that it has n good faith and that such route will be invalid should it transpire that the ro d conflict due to it having been approved based on incorrect or false inform sult of an error. In such instance the operating license must be returned to t	ute or portion thereof will, or ation supplied to the Board
	7.The veh	icle must be covered by motor vehicle insurance as well as personal liability	/ insurance.

PECIFIED.

			transport Department: Transport Province of KwaZulu-Natal			GAZETTE LGKZNG40-2016-SEP REGION: ALL
1)	Applic	ation	Number: APP0081122	2)	Gazette Number: LG	KZNG40-2016-SEP
3)	ID NO.	4704 ation	A NTULI 180253083 : PMBURG LONG DISTANCE TAXI DN	4)	Applicant Address: P O BOX 8126 CUMBERWOOD PIETERMARITZBURG 3201	3
5)			ence Holder: MP NTULI 035570088	6)	Existing Licence Hol 25 CORBERT CRESC WESTGATE KWAZULU-NATAL KWA-ZULU NATAL 3201	
7)	Туре о	f app	lication: DECEASED TRANSFER	8)	Operating Licence N	umber: LKNKZN016820
9)		•••	e: NOT AVAILABLE	10)	1 X 15 (SEATED) + 0	(STANDING)
-			GUNGUNDLOVU			
12.1	RO	JTE1:				
	PIE	TERM	IARITZBURG - DURBAN (VIA PINETOWN)			
	(ASSOCIATION LIMIT: MAXIMUM 30 VEHICLES PER DAY)					
	Out	bound	l route:			
			urch St Rank No. 3 into Old Market St, into ⊢ , into Alan Paton St onto N3, into Old Dutch			u St, left into Chief Albert
	Alte	rnativ	e Outbound Route:			
	Luth rank	uli St con C	urch St Rank No. 3 into Old Market St, into H , into Alan Paton St onto N3, onto M13, into Ild Main Rd in Pinetown, NO PICKING UP, f ik Durban.	Old Main	Rd Pinetown, drop off p	bassengers at approved
	Inbo	ound F	Route:			
	St, i Piet	ight ir ermai	e Street Rank Durban directly onto N3 take nto East St, left into Pietermaritz St left into E ritz St, left into Pine St, left into Church St, rig t Rank No 3.	Boshoff St	right into Church St, rig	pht into Otto St, left into
12.2	RO	JTE 2				
			IARITZBURG - EMPANGENI ion restriction: Maximum 6 vehicles per day))		
	Out	bound	I route:			
	From Church St Rank No. 3 into Old Market St, into Henrietta St, right into Jabu Ndlovu St, left into Chief Albert Luthuli St, into Alan Paton St onto N3, onto N2 take off ramp at Main Rd (R34) Empangeni to approved taxi rank at Empangeni.					
	Inbo	ound F	Route:			
	Bha righ	mbatl t into	roved Taxi Rank at Empangeni directly onto na Rd (Old Greytown Rd), into Church St, rig Church St, right into Otto St, left into Pieterm o Langalibalele St, into Old Market to Churc	ght into Ea naritz St, I	ast St, left into Pieterma eft into Pine St, left into	ritz St left into Boshoff St

	transport Department: Transport Province of KwaZulu-Natal	GAZETTE LGKZNG40-2016-SEP REGION: ALL
12.3	ROUTE 4:	
	PIETERMARITZBURG - PORT SHEPSTONE (Association limit: Maximum 8 vehicles per day)	
	Outbound route:	
	From Church St Rank No. 3 into Old Market St, into Henrietta St, right into Jabu Ndlo Luthuli St, into Alan Paton St onto N3, onto N2 south bound, take off ramp at Oribi Tc approved taxi rank in Port Shepstone, no pick up and return to Pietermaritzburg empt	Il Plaza onto Main Rd to
	Inbound Route:	
	From approved taxi rank in Port Shepstone no pick up onto Main Rd to N2 north bour N3, take off ramp at Bhambatha Rd (Old Greytown Rd), into Church St, right into Eas left into Boshoff St right into Church St, right into Otto St, left into Pietermaritz St, left St, right into West St, left into Langalibalele St, into Old Market to Church St Rank No	t St, left into Pietermaritz St into Pine St, left into Church
12.4	ROUTE 5:	
	PIETERMARITZBURG - ISIPINGO (Association limit: Maximum 10 vehicle per day)	
	Outbound Route:	
	From Church St Rank No. 3 into Old Market St, into Henrietta St, right into Jabu Ndlo Luthuli St, into Alan Paton St onto N3, onto N2 south bound, take off amp at R102 Pr taxi rank at Isipingo.	
	Inbound route:	
	From approved taxi rank at Isipingo onto Prospecton Road onto N2 north bound, ont Bhambatha Rd (Old Greytown Rd), into Church St, right into East St, left into Pieterm St right into Church St, right into Otto St, left into Pietermaritz St, left into Pine St, left West St, left into Langalibalele St, into Old Market to Church St Rank No 3.	aritz St into left into Boshoff
12.5	ROUTE 6:	
	PIETERMARITZBURG - KOKSTAD (Association limit: Maximum 15 vehicles per day)	
	Outbound route:	
	From Church St Rank No. 3 into Old Market St, into Henrietta St, right into Jabu Ndlo Luthuli St, into Alan Paton St, left into Alexandra Rd, onto Richmond Rd onto R56, Na taxi rank in Kokstad.	
	Inbound route:	
	From approved taxi rank in Kokstad onto N2 north bound, onto R 56 onto Richmond I into Camps Drift Rd, right onto Edendale Rd, right into Church St, right into West St, I into Retief St, left into Church St to Church St Rank no 3.	

		transport Department: Transport Province of KwaZulu-Natal	GAZETTE LGKZNG40-2016-SEP REGION: ALL
12.6	ROUTE 7:		
		ARITZBURG - UMZIMKHULU on limit: Maximum 8 vehicles per day)	
	Outbound	route:	
		rch St Rank No. 3 into Old Market St, into Henrietta St, right into Jabu Ndlov into Alan Paton St, left into Alexandra Rd, onto Richmond Rd onto R56, to Ilu.	
	Inbound ro	bute:	
	Rd, right o	oved taxi rank at Umzimkhulu onto R 56 onto Richmond Rd, into Alexandra nto Edendale Rd, right into Church St, right into West St, left into Langaliba h St to Church St Rank no 3.	
12.7	ROUTE 8:		
		ARITZBURG - IXOPO on limit: Maximum 20 vehicles per day)	
	Outbound	route:	
		rch St Rank No. 3 into Old Market St, into Henrietta St, right into Jabu Ndlo into Alan Paton St, left into Alexandra Rd, onto Richmond Rd onto R56, to	
	Inbound ro	bute:	
	onto Eden	roved taxi rank at Ixopo onto R 56 onto Richmond Rd, into Alexandra Rd, le dale Rd, right into Church St, right into West St, left into Langalibalele St, le to Church St Rank no 3.	
12.8	ROUTE 9:		
		ARITZBURG - RICHMOND on limit: Maximum 18 vehicles per day)	
	Outbound	route:	
		rch St Rank No. 3 into Old Market St, into Henrietta St, right into Jabu Ndlor into Alan Paton St, left into Alexandra Rd, onto Richmond Rd onto R56, to	
	Inbound ro	bute:	
	right onto	roved taxi rank at Richmond onto R 56 onto Richmond Rd, into Alexandra R Edendale Rd, right into Church St, right into West St, left into Langalibalele to Church St Rank no 3.	

		transport Department: Transport Province of KwaZulu-Natal	GAZETTE LGKZNG40-2016-SEP REGION: ALL
12.9	Route 10:		
		ARITZBURG - NEWCASTLE on limit: 15 vehicles per day)	
	Outbound	route:	
		rch St Rank no 1. onto Church St, right into West St, righ h Rd onto N3 north bound onto N11 to approved taxi ran	
	Inbound re	oute:	
		roved taxi rank at Newcastle onto N11, onto N3 south bo Church St, right into Otto St, left into Pietermaritz St, into	
12.10	ROUTE 1	1:	
		ARITZBURG - LADYSMITH on limit: 15 vehicles per day)	
	Outbound	route:	
		rch st Rank no 1. onto Church St, right into West St, righ h Rd onto N3 north bound onto N11 to approved taxi ran	
	Inbound re	oute:	
		roved taxi rank at Ladysmith onto N11 onto N3 south bou Church St, right into Otto St, left into Pietermaritz St, into	
12.11	ROUTE 1	2:	
		ARITZBURG - ESTCOURT on limit: 11 vehicles per day)	
	Outbound	route:	
		rch st Rank no 1. onto Church St, right into West St, righ h Rd onto N3 north bound, off ramp at Estcourt south, or	
	Inbound re	oute:	
		roved taxi rank at Estcourt onto R 103 onto N3 south bouna Rd (Greytown Rd), into Church St, right into Otto St, le	
12.12	ROUTE 1	3:	
		ARITZBURG - BERGVILLE on limit: Maximum 6 vehicles per day)	
	Outbound	route:	
	Town Bus	rch st Rank no 1. onto Church St, right into West St, righ h Rd onto N3 north bound, onto R74 to approved taxi rar itzburg empty.	
	Inbound re	oute:	
		roved taxi rank at Bergville no pick up onto R 74 onto N3 n Rd), into Church St, right into Otto St, left into Pieterman	

		transport Department: Transport Province of KwaZulu-Natal		GAZETTE LGKZNG40-2016-SEP REGION: ALL
12.13	ROUTE 14	4		
	1	ARITZBURG - UNDERBERG VIA BL on limit: Maximum 12 vehicles per da		
	Outbound	route:		
		rch St Terminal No 1 onto Church St, oved taxi rank in Bulwer continue on		
	Inbound ro	oute:		
	Bulwer tax	roved taxi rank in Underburg onto R 6 ki rank, proceed along R 617 , left into maritz St , left into Pine St to Church	MR7 into Edendale Rd, right into C	
12.14	Route 15:			
		ARITZBURG - MATATIELE on limit: Maximum 20 vehicles per da	y)	
	Outbound	route:		
	Alexandra	rch St Rank No. 2 onto Church St, lef Rd, into Richmond Rd, into R 56 into proved taxi rank at Matatiele.		into Camps Drift Rd, right into
	Inbound ro	oute:		
	R 56 into I right into V	roved taxi rank at Matatiele onto R 56 Richmond Rd, into Alexandra Rd, left West St, left into Langilebalele left into itz St, left into Pine St, to Church St R	into Camps Drift Rd, right into Eden Old Market left into Church St, righ	
12.15	ROUTE 1	δ:		
		ARITZBURG - GREYTOWN on limit: 25 vehicles per day)		
	Outbound	route:		
	From Dorp	ospruit Taxi Terminal onto Bhambatha	a Rd onto R 33 to approved taxi rank	k in Greytown.
	Inbound ro	oute:		
		roved taxi rank in Greytown onto R 33 lele St left into East St, right into Chur		
12.16	Route 17:			
		ARITZBURG - KRANSKOP on limit: Maximum 10 vehicles per da	y)	
	Outbound	route:		
	From Dorp	ospruit Taxi Terminal onto Bhambatha	a Rd onto R 33 onto R74 to approve	d taxi rank in Kranskop.
	Inbound ro	oute:		
		roved taxi rank in Kranskop onto R 74 angalibalele St left into East St, right ir		

		transport Department: Transport Province of KwaZulu-Natal	GAZETTE LGKZNG40-2016-SEP REGION: ALL
12.17	ROUTE 1	8:	
		ARITZBURG - NEW HANOVER on limit: Maximum 10 vehicles per day)	
	Outbound	route:	
		pspruit Taxi Terminal onto Bhambatha Rd onto R 33 to approved taxi rank gers and return to Pietermaritzburg empty.	at New Hanover, no pick up
	Inbound R	toute:	
		roved taxi rank in New Hanover no pick up passengers onto R 33 onto Bha lest St left into Langalibalele St left into East St, right into Church St, into B inal.	
12.18	ROUTE 1	9:	
		ARITZBURG - MOOI RIVER on limit: Maximum 10 vehicles per day)	
	Outbound	route:	
	From Dorp	psruit Taxi Terminal onto Bhambatha Rd onto N3 northbound to approved	taxi rank at Mooi River.
	Inbound ro	oute:	
	left into Pi	roved taxi rank at Mooi River onto N3 southbound to Bhambatha Rd into C etermaritz St, left into Pine St, left into Church St, right into West St, left in ght into Church St to Dorpspruit Taxi Terminal.	
12.19	INTERPR	OVINCIAL ROUTE	
	ROUTE 2	0	
	PIETERM	ARITZBURG - MTHATHA	
	Outbound	route:	
	Luthuli St,	rch St Rank No. 3 into Old Market St, into Henrietta St, right into Jabu Ndl into Alan Paton St, left into Alexandra Rd, onto Richmond Rd onto R56, N at Mthatha.	
	Inbound ro	oute:	
	into Camp	roved taxi rank at Mthatha onto N2 north bound, onto R 56 onto Richmond os Drift Rd, right onto Edendale Rd, right into Church St, right into West St, f St left into Church St to Church St Rank no 3.	

		transport Department: Transport Province of KwaZulu-Natal	GAZETTE LGKZNG40-2016-SEP REGION: ALL
12.20	INTERPR	OVINCIAL ROUTE: ROUTE 21:	
	PIETERM	ARITZBURG - HARRISMITH	
	Outbound	route:	
	Town Bus	rch st Rank no 1. onto Church St, right into West St, right into Victoria Rd, le h Rd onto N3 north bound, to approved taxi rank at Harrismith, no pick up o itzburg empty.	
	Inbound ro	pute:	
		roved taxi rank at Harrismith no pick up of passengers onto N3 south bound a Rd (Greytown Rd), into Church St, right into Otto St, left into Pietermaritz	
12.21	INTERPR	OVINCIAL ROUTE: ROUTE 22:	
	PIETERM	ARITZBURG - JOHANNESBURG	
	Outbound	Route:	
	Town Bus	rch St Rank No 2 onto Church St, right into West St, right into Victoria Rd, le h Rd onto N3 north bound into M2 into Rissik St left into Jeppe St, right into anders St to Wanders St Taxi Rank in Johannesburg.	
	Inbound ro	bute:	
		nderers Taxi Rank in Johannesburg onto M2 onto N3 itno Bhambatha Rd int o Pietermaritz St, left into Pine St, to Church St Rank no 2.	o Church St, right into Otto

		transport Department: Transport Province of KwaZulu-Nata	al	GAZETTE LGKZNG40-2016-SEP REGION: ALL
12.22	APPLICA	BLE TO ALL ROUTES - NO I	DROPPING OFF EN ROUTE UNLESS SCOM	NDITIONS/RESTRICTIONS
	1.Passen Bus Stops		r set down only at designated Taxi Rank or Ta	axi Stop, which shall exclude
		ranking on private property is o the Board before issue ope	s not permitted without permission of the Land rating license.	dlord, a copy of which must be
	88 (2) (B)		ement with other operators on a common route g up or setting down of passengers on such ro the Board.	
			eet, only the taxis that can be accommodated hold elsewhere at designated holding areas.	
		ermits or letters of authority m ns and cities.	nust be produced in respect of all ranks in mur	nicipal arrears, in particular
	allocated has cause	in good faith and that such ro ed conflict due to it having bee	of a route is subject to the condition that it ha oute will be invalid should it transpire that the r en approved based on incorrect or false inforr nce the operating license must be returned to	oute or portion thereof will, or mation supplied to the Board
	7.The veh	icle must be covered by moto	or vehicle insurance as well as personal liabili	ty insurance.
	PECIFIED).		

			transport Department: Transport Province of KwaZulu-Natal			GAZETTE LGKZNG40-2016-SEP REGION: ALL	
1)	Ар	plication N	lumber: APP0081123	2)	Gazette Number: LGK	ZNG40-2016-SEP	
3)	ĪD	NO. 80050	V NGUBANE 15763080 DAMBUZA TAXI ASSOCIATION	4)	Applicant Address: 67 SIMS PLACE PIETERMARITZBURG KZN KWA-ZULU NATAL 3201	;	
5)			nce Holder: NOT APPLICABLE APPLICABLE	6)	Existing Licence Hold NOT APPLICABLE	der Address:	
7)	Ту	pe of appli	cation: NEW OPERATING LICENCE	8)	Operating Licence Nu	umber: LKNKZN0123757	
9)	Ve	hicle Type	: MINIBUS	10)	1 X 14 (SEATED) + 0 ((STANDING)	
		- -	SUNGUNDLOVU				
12.1		1.DAMBU2	ZA				
		INBOUND					
			yin): Dambuza – Jobe Butchery (KPE0016) ation): Professor Nyembezi (Symons Centre)	Taxi	Terminal (KPC0093)		
		ROUTE: [Dambuza, Machibini, MR7, Moses Mabhida (E	denda	ile), Langalibalele(Longn	narket), Boshoff.	
		OUTBOUN	ND:				
			jin): Professor Nymbezi (Symons Centre) Tax ation): Dambuza – Jobe Butchery (KPE0016)		erminal (KPC0093)		
		ROUTE: F	Pietermaritzburg, Pine, Moses Mabhida (Edeno	dale),	MR7, Machibisa, Dambu	iza.	
		ALTERNA	TE ROUTINGS:				
		INBOUND	:				
			a, Machibini, MR7, Moses Mabhida (Edendale ˈket), Retief, Church	e), Lan	galibalele		
		B.Dambuz Garfield, C	a, Machibisa, MR7, Moses Mabhida (Edendal hurch	e), Lai	ngalibalele(Longmarket),	Retief, Pietermaritz,	
		C.Dambuz Church, Bo	a, Machibisa, MR7, Moses Mabhida, (Edenda oshoff.	le), La	ingalibalele(Longmarket)), Pietermaritz, Symons,	
		OUTBOUN	ND:				
			aritz, West Street Bus/Taxi Station, West Jabu Dambuza.	Ndlov	vu (Loop),Moses Mabhida	a (Edendale), MR7,	
	B.Pietermaritz, West Street Bus/Taxi Station, West, Burger, Mosese Mabhida (Edendale), MR7, Mac Dambuza.			le), MR7, Machibisa,			
		C.Pietermaritz, West Street Bus/Taxi Station, West, Prir Machibisa, Dambuza.		ce Alfr	red, Campsdrift, Moses N	/labhida (Edendale), MR7,	
		RESTRICT	FIONS				
			ading of passengers along MR7 only permitted n (Inbound Route and Outbound Route). On t				

		transport Department: Transport Province of KwaZulu-Natal	GAZETTE LGKZNG40-2016-SEP REGION: ALL
12.2	2. MACH	IBISA	
		D gin): Dambuza_Joe Butchery (KPE0016) nation) : Professor Nyembezi (Symons Centre) Taxi Terminal (KPC0093	3)
		a, machibisa, Nantshi, Unnmaed Road, HH6,HH5, V771, Machibisa, Hadeb chabisa, Mr7, Moses Mabhida (Edendale), Langalibalele (Longmarket), Bo	
		JND gin): Professor Nyembezi (Symons Centre) Taxi Terminal (KPC0093) nation): Dambuza-Jobe Butchey (KPE0016)	
		tz, Pine, Moses, Mabhida, (Edendale) MR7, Machibisa, Nantshi, Unnameo sa, Hadebe, Left Mount Patridge, Right Pata, Machibisa, Dambuza.	d Road, HH6, HH5, V771,
	ALTERNA	ATE ROUTINGS:	
	INBOUND	D:	
		iza, Machibisa, Nantshi, Unnmaed Road, HH6, HH5, V771, Machibisa. Hac a, Machibisa, MR7, Moses Mabhida (Edendale), (Longmarket), Rietief,Chu	
	Right Pat	iza, machibisa, Nantshi, Unnmaed Road, HH6, HH5, V771, Machibisa, Hac a, Machibisa, MR7, Moses Mabhida (Edendale), Langalibalele (Longamark Church, Boshoff.	
		ıza, machibisa, Natshi, Unnamed Road Patridge, Right Pata, machibisa, M e), Langalibalele (Longmarket), Retief, Pietermaritz, Stmons, Church, Bosh	
	OUTBOU	IND:	
	(Edendal	aritz, West Street Bus /Taxi Station, West, Jabu Ndlovu (Loop), Moses Mat le), MR7, Machibisa, Nansthi, Unnamed Road, HH6, HH5, V771, machibis Right Pata, machibisa, Dambuza.	
		aritz, West Street Bus/Taxi Station, Wet,Burger, Moses Mabhida (Edendale d Road, HH6, HH5, V771, Machibisa, Hadebe, left Mount Patridge, Right Pa	
	Machibisa	aritz, West Street Bus/Taxi Station, Wet, Prince Alfred, Campsdrift, Moses a, Nantshi, Unnamed Road, HH6, HH5, V771, Machibisa, Hadebe, Left Mo a, Dambuza.	
	RESCRIC	CTIONS	
		pading of passengers along Mr7 only permitted between the Caluza Road a ons (Inbound Route and Outbound Route). On this section of the route the l.	

			transport Department: Transport Province of KwaZulu-Natal	GAZETTE LGKZNG40-2016-SEP REGION: ALL
1	2.3	3. NTABE	NI	
): gin): Dambuza-Jobe Butchery KPE001 nation): Professor Nyembezi (Symons Centre) Taxi Terminal (KPC0093)	
			za, Unnamed Road, H1, HH2, Machibisa, MR7, Moses Mabhida (Edendale) Irket), Boshoff.	, Langalibalele
			ND: gin): Professor Nyembezi (Symons Centre) Taxi Terminal (KPC0093) aatio): Dambuza-Jobe Butchery (KPE0016)	
		ROUTE: Pitermartz	r, Pine, Moses Mabhida (Edendale), Mr7, Machibisa, HH2 H1, Unnamed R	oad, Dambuza.
		ALTERNA	ATE ROUTING	
): ouza, Unnamed Road, H1, HH2, Machibisa, MR7, Moses Mabhida (Edenda ket), Retief, Church	le), Langalibalele
			ambuza, Unnamed Road, H1, HH2, machibisa, Mr7, Moses Mabhida (Eden ket), Retief, Pietermaritz, Bourke, Church	dale), Langalibalele
			ambuza, Unnamed Road, H1, HH2, Machibisa, MR7, Moses Mabhida (Eder ket), Retief, Church, Pietermartz, Symons, Church, Boshoff	ndale), Langalibalele
			ND: aritz, west Street Bus/Taxi Station, West, Jabu Ndlovu (Loop), Moses Mabh ı, HH2, H1, Unnamed Road, Dambuza	ida (Edendale), MR7,
			aritz, West Street Bus/Taxi Station, West, Burger, Moses Mabhida (Edenda med Road, Dambuza.	le), MR7, Machibisa, HH2,
			artz, Wet Street Bus/Taxi Station, West, Prince Alfred, Campsdrift, Moses M , HH2, H1, Unnamed Road, Dambuza.	/labhida (Edendale), MR7,
			ading of passengers along MR7 only permitted between the Caluza Road a ons (Inbounding Route and Outbound Route). On this section of the route th	

		transport Department: Transport Province of KwaZulu-Natal	GAZETTE LGKZNG40-2016-SEP REGION: ALL
12.4	4. ESITE	BISINI	
	From (Or To (Desti	gin): Dambuza-Jobe Butchery (KPE0016) nation): Professor Nyembezi (Symons Centre) Taxi Te	erminal (KPC0093)
	INBOUN):	
	ROUTE: Dambuza	, Sitebhisini, MR7, Mabhida (Edendale), Langalibalele	e (Longmarket), Boshoff
	ОИТВОИ	ND:	
		igin); Professor Nyembezi (Symons Centre) Taxi Term nation): Dambuza-Jobe Butchery (KPE0016)	ninal (KPC0093)
	ROUTE: Pieterma	itz, Pine, Moses Mabhida (Edendale), Mr7, Sitebhisin	i, Dambuza.
	ALTERN	ATE ROUTING	
	INBOUNI):	
	A Dambu Church.	za, Sitebhisini, MR7, Moses Mabhida (Edendale), Lan	galibalele (Longamarket), Retief
		za, Sitebhisini, Mr7, Moses Mabhida (Edendale), Lang ritz	galibalele (Longmarket), Retief,
		za, Sitebhisini,MR7, Moses Mabhida (Edendale), Lan Church, Boshoff.	galibalele (Longmarket), Retief Pietermaritz,
	OUTBOU	ND	
		rmartz, West Street Bus?Taxi Station, West, Jabu Ndl i, Dambuza.	ovu (Loop). Moses Mabhida (Edendale), MR7,
	B Piete Dambuza	rmaritz, West Street Bus/Taxi Station, Wet, Burger, Mo	oses Mabhida (Edendale),MR7, Sitebhisini,
		rmaritz, West Street Bus/Taxi Station, West, Prince Al i, Dambuza.	fred, Campsdrift,Moses Mabhida (Edendale), MR7,
		ading of passengers along MR7 only permitted betwe ons (Inbound Route and Outbound Route). On this see	

		transport Department: Transport Province of KwaZulu-Natal		GAZETTE LGKZNG40-2016-SEP REGION: ALL
1)	Application	Number: APP0081127	2)	Gazette Number: LGKZNG40-2016-SEP
3)	Applicant: J. ID NO. 4704 Association ASSOCIATIO	180253083 : PMBURG LONG DISTANCE TAXI	4)	Applicant Address: P O BOX 8126 CUMBERWOOD PIETERMARITZBURG 3201
5)	Existing Lic ID NO. 40010	ence Holder: MP NTULI 035570088	6)	Existing Licence Holder Address: P O BOX 8126 CUMBERWOOD KWA-ZULU NATAL 3201
7)	Type of app	lication: DECEASED TRANSFER	8)	Operating Licence Number:
9)	Vehicle Type	e: MINIBUS	10)	1 X 15 (SEATED) + 0 (STANDING)
11)	Region: UM	GUNGUNDLOVU		
12.1	2.1 PIETERMARITZBURG - EMPANGENI (Association restriction: Maximum 6 vehicles per day) Outbound route: From Church St Rank No. 3 into Old Market St, into Henrietta St, right into Jabu Ndlovu St, left into Chief Albert Luthuli St, into Alan Paton St onto N3, onto N2 take off ramp at Main Rd (R34) Empangeni to approved taxi rank at Empangeni. Inbound Route: From approved Taxi Rank at Empangeni directly onto Main Rd (R34) onto N2 onto N3 take off ramp at Bhambatha Rd (Old Greytown Rd), into Church St, right into East St, left into Pietermaritz St left into Boshoff St right into Church St, right into Otto St, left into Pietermaritz St, left into Pine St left into Church St, right into West St, left into Langalibalele St, into Old Market to Church St Rank No 3.			
12.2	PIETERMARITZBURG - PORT SHEPSTONE (Association limit: Maximum 8 vehicles per day) Outbound route: From Church St Rank No. 3 into Old Market St, into Henrietta St, right into Jabu Ndlovu St, left into Chief Albert Luthuli St, into Alan Paton St onto N3, onto N2 south bound, take off ramp at Oribi Toll Plaza onto Main Rd to approved taxi rank in Port Shepstone, no pick up and return to Pietermaritzburg empty. Inbound Route: From approved taxi rank in Port Shepstone no pick up onto Main Rd to N2 north bound at Oribi Toll Plaza, onto N3, take off ramp at Bhambatha Rd (Old Greytown Rd), into Church St, right into East St, left into Pietermaritz St left into Boshoff St right into Church St, right into Otto St, left into Pietermaritz St, left into Pine St, left into Church St, right into West St, left into Langalibalele St, into Old Market to Church St Rank No 3.			
12.3				
12.4	 PIETERMARITZBURG - KOKSTAD (Association limit: Maximum 15 vehicles per day) Outbound route: From Church St Rank No. 3 into Old Market St, into Henrietta St, right into Jabu Ndlovu St, left into Chief Albert Luthuli St, into Alan Paton St, left into Alexandra Rd, onto Richmond Rd onto R56, N2 south bound, to approved taxi rank in Kokstad. Inbound route: From approved taxi rank in Kokstad onto N2 north bound, onto R 56 onto Richmond Rd, into Alexandra Rd, left into Camps Drift Rd, right onto Edendale Rd, right into Church St, right into West St, left into Langalibalele St, left into Retief St, left into Church St to Church St Rank no 3. 			
12.5	PIETERMARITZBURG - UMZIMKHULU (Association limit: Maximum 8 vehicles per day) Outbound route: From Church St Rank No. 3 into Old Market St, into Henrietta St, right into Jabu Ndlovu St, left into Chief Albert Luthuli St, into Alan Paton St, left into Alexandra Rd, onto Richmond Rd onto R56, to approved taxi rank at Umzimkhulu. Inbound route: From approved taxi rank at Umzimkhulu onto R 56 onto Richmond Rd, into Alexandra Rd, left into Camps Drift Rd, right onto Edendale Rd, right into Church St, right into West St, left into Langalibalele St, left into Retief St left into Church St to Church St Rank no 3.			
12.6	Rank no ² onto N3 n Inbound r	 onto Church St, right into West St, right into orth bound onto N11 to approved taxi rank at N oute: From approved taxi rank at Newcastle on 	/ictoria lewca to N1	ehicles per day) Outbound route: From Church St a Rd, left into Chatterton Rd, into Town Bush Rd stle. 1, onto N3 south bound into off ramp at Bhambatha etermaritz St, into Pine St to Church St Rank no 1.

		transport Department: Transport Province of KwaZulu-Nata	I	GAZETTE LGKZNG40-2016-SEP REGION: ALL	
12.7	Outbound Chatterton Inbound ro Rd (Greyto	route: From Church st Rank Rd, into Town Bush Rd onto oute: From approved taxi ran own Rd), into Church St, righ	(Association limit: 15 vehicles per day) no 1. onto Church St, right into West St, rig o N3 north bound onto N11 to approved tax k at Ladysmith onto N11 onto N3 south bou t into Otto St, left into Pietermaritz St, into I	ki rank at Ladysmith. und, onto off ramp at Bhambatha	
12.8	 PIETERMARITZBURG - ESTCOURT (Association limit: 11 vehicles per day) Outbound route: From Church st Rank no 1. onto Church St, right into West St, right into Victoria Rd, left into Chatterton Rd, into Town Bush Rd onto N3 north bound, off ramp at Estcourt south, onto R103 to approved taxi rank at Estcourt. Inbound route: From approved taxi rank at Estcourt onto R 103 onto N3 south bound at Escourt south on ramp, onto off ramp at Bhambatha Rd (Greytown Rd), into Church St, right into Otto St, left into Pietermaritz St, into Pine St to Church St Rank no 1. 				
12.9	Outbound Chatterton and return Inbound ro	route: From Church st Rank Rd, into Town Bush Rd onto to Pietermaritzburg empty. pute: From approved taxi ranl a Rd (Greytown Rd), into Ch	Association limit: Maximum 6 vehicles per no 1. onto Church St, right into West St, rig N3 north bound, onto R74 to approved ta k at Bergville no pick up onto R74 onto N3 urch St, right into Otto St, left into Pieterma	ght into Victoria Rd, left into xi rank at Bergville, no pick up south bound onto off ramp at	
12.10	Outbound into R 617 Inbound rc only pick u	route: From Church St Term drop off at approved taxi ran oute: From approved taxi ranl p at Bulwer taxi rank, procee	WIA BULWER (Association limit: Maximus inal No 1 onto Church St, left onto Keat St, ik in Bulwer continue on R617 to approved k in Underburg onto R 617 to approved tax ad along R 617, left into MR7 into Edendale ft into Pine St to Church St Terminal No 1.	, into Edendale Rd into MR 7, left taxi rank in Underburg. i rank at Bulwer. No drop off,	
12.11	Outbound Drift Rd, rig Matatiele. Inbound ro Alexandra Langilebal	route: From Church St Rank ght into Alexandra Rd, into R oute: From approved taxi ranl Rd, left into Camps Drift Rd,	Association limit: Maximum 20 vehicles pe No. 2 onto Church St, left into Keat St, into ichmond Rd, into R 56 into N2 back onto F k at Matatiele onto R 56 onto N2 ontoR 56 right into Edendale Rd, right into Church S to Church St, right into Otto St, left into Pie	o Edendale Rd, left into Camps R 56 to approved taxi rank at into Richmond Rd, into St, right into West St, left into	
12.12	Outbound Hanover, r Inbound R into Churc	route: From Dorpspruit Taxi no pick up of passengers and oute: From approved taxi rar	ER (Association limit: Maximum 10 vehicle Terminal onto Bhambatha Rd onto R33 to I return to Pietermaritzburg empty. Ink in New Hanover no pick up passengers Dangalibalele St left into East St, right into	approved taxi rank at New onto R33 onto Bhambatha Rd	
12.13	Outbound Mooi River Inbound ro into Otto S	route: From Dorpsruit Taxi T r. pute: From approved taxi ranl	(Association limit: Maximum 10 vehicles p erminal onto Bhambatha Rd onto N3 north k at Mooi River onto N3 southbound to Bha t into Pine St, left into Church St, right into to Dorpspruit Taxi Terminal.	ambatha Rd into Church St, right	

		transport Department: Transport Province of KwaZulu-Natal		GAZETTE LGKZNG40-2016-SEP REGION: ALL
12.14	OUTBOUN FROM CH ST, LEFT RICHMON INBOUND FROM AP INTO ALE ST, RIGH	INTO CHIEF ALBERT LUTHULI ID RD ONTO R56, N2 SOUTH B ROUTE: PROVED TAXI RANK AT MTHA XANDRA RD, LEFT INTO CAMF	D MARKET ST, INTO HENRIETTA ST, ST, INTO ALAN PATON ST, LEFT INTO OUND, TO APPROVED TAXI RANK AT THA ONTO N2 NORTH BOUND, ONTO 'S DRIFT RD, RIGHT ONTO EDENDAL NGALIBALELE ST, LEFT INTO RETIE	O ALEXANDRA RD, ONTO MTHATHA. O R56 ONTO RICHMOND RD, E RD, RIGHT INTO CHURCH
12.15	OUTBOUT FROM CH LEFT INTO RANK AT INBOUND FROM AP ONTO OF	CHATTERTON RD, INTO TOV HARRISMITH, NO PICK UP OF ROUTE: PROVED TAXI RANK AT HARR	HURCH ST, RIGHT INTO WEST ST, R /N BUSH RD ONTO N3 NORTH BOUN PASSENGERS AND RETURN TO PIET SMITH NO PICK UP OF PASSENGER GREYTOWN RD), INTO CHURCH ST, F FO CHURCH ST RANK NO 1.	ID, TO APPROVED TAXI TERMARITZBURG EMPTY. S ONTO N3 SOUTH BOUND
12.16	outbound from churc bush rd on	ch st rank no 2 onto church st, rig nto n3 north bound into m2 into ris t to wanders st taxi rank in Johar	nt into west st, right into Victoria rd, left i sik st left into jeppe st, right into sauer s nesburg.	
12.17	pietermariti ROUTE1: PER DAY Ndlovu St, Alternative Ndlovu St, off passen Old Dutch Inbound R Rd), into C Otto St, let	tz st, left into pine st, to church st PIETERMARITZBURG - DURBA) Outbound route: From Church S left into Chief Albert Luthuli St, in e Outbound Route: From Church left into Chief Albert Luthuli St, in gers at approved rank on Old Ma Rd into Alice Street rank Durban coute: From Alice Street Rank Du Church St, right into East St, left in	N (VIA PINETOWN) (ASSOCIATION LI t Rank No. 3 into Old Market St, into He nto Alan Paton St onto N3, into Old Dutc St Rank No. 3 into Old Market St, into H nto Alan Paton St onto N3, onto M13, int in Rd in Pinetown, NO PICKING UP, fol	MIT: MAXIMUM 30 VEHICLES enrietta St, right into Jabu th Rd, to Alice St Rank DBN. enrietta St, right into Jabu to Old Main Rd Pinetown, drop llow Old Main Rd onto N3, into nambatha Rd (Old Greytown ght into Church St, right into
12.18	PIETERM, St Rank N Alan Pator Inbound rc Drift Rd, ri	ARITZBURG - IXOPO (Association o. 3 into Old Market St, into Henron St, left into Alexandra Rd, onto poute: From approved taxi rank at	on limit: Maximum 20 vehicles per day) (ietta St, right into Jabu Ndlovu St, left in Richmond Rd onto R56, to approved tax xopo onto R 56 onto Richmond Rd, into Church St, right into West St, left into La 3.	to Chief Albert Luthuli St, into ki rank at Ixopo. Alexandra Rd, left into Camps
12.19	Church St St, into Ala Inbound ro Camps Dr Retief St le	Rank No. 3 into Old Market St, ir an Paton St, left into Alexandra R bute: From approved taxi rank at ift Rd, right onto Edendale Rd, rig eft into Church St to Church St R		St, left into Chief Albert Luthuli oved taxi rank at Richmond. , into Alexandra Rd, left into t into Langalibalele St, left into
12.20	Outbound Inbound ro	route: From Dorpspruit Taxi Terr oute: From approved taxi rank in t	TOWN (Association limit: 25 vehicles p ninal onto Bhambatha Rd onto R 33 to a Greytown onto R33 onto Bhambatha Rd right into Church St, into Bhambatha Re	approved taxi rank in Greytown. I into Church St, left into West

	transport Department: Transport Province of KwaZulu-Natal	GAZETTE LGKZNG40-2016-SEP REGION: ALL
12.21	Route 17: PIETERMARITZBURG - KRANSKOP (Association limit: Maximum 10 v Outbound route: From Dorpspruit Taxi Terminal onto Bhambatha Rd onto R 33 on Kranskop. Inbound route: From approved taxi rank in Kranskop onto R74 onto R 33 onto Bh into West St left into Langalibalele St left into East St, right into Church St, into Br Terminal.	nto R74 to approved taxi rank in ambatha Rd into Church St, left
12.22	 APPLICABLE TO ALL ROUTES - NO DROPPING OFF EN ROUTE UNLESS CC Passengers may be picked up and/or set down only at designated Taxi Rank or Bus Stops. Entry or ranking on private property is not permitted without permission of the L be supplied to the Board before issue operating license. Without having entered into an agreement with other operators on a common r 88 (2) (B) of Act 22 of 2000, the picking up or setting down of passengers on such of such agreement must be supplied to the Board. At ranks, whether on - street or off-street, only the taxis that can be accommod occupy the rank, excess vehicles must hold elsewhere at designated holding area 5. Rank permits or letters of authority must be produced in respect of all ranks in major towns and cities. The allocation of any route or portion of a route is subject to the condition that i allocated in good faith and that such route will be invalid should it transpire that th has caused conflict due to it having been approved based on incorrect or false inf or as a result of an error. In such instance the operating license must be returned 7. The vehicle must be covered by motor vehicle insurance as well as personal lia 	r Taxi Stop, which shall exclude andlord, a copy of which must oute, as contemplated by section n route is not permitted. A copy ated in the demarcated area may as. municipal arrears, in particular t has been approved and re route or portion thereof will, or formation supplied to the Board to the Board for correction.

			transport Department: Transport Province of KwaZulu-Natal		GAZETTE LGKZNG40-2016-SEP REGION: ALL
1) 3)	Ap ID	oplicant: M NO. 80050	Number: APP0081138 V NGUBANE 15763080 DAMBUZA TAXI ASSOCIATION	2) 4)	Gazette Number: LGKZNG40-2016-SEP Applicant Address: 67 SIMS PLACE PIETERMARITZBURG KZN KWA-ZULU NATAL
5)			ence Holder: NOT APPLICABLE APPLICABLE	6)	3201 Existing Licence Holder Address: NOT APPLICABLE
7) 9) 11)	Ve	hicle Type	ication: NEW OPERATING LICENCE : MINIBUS GUNGUNDLOVU	8) 10)	Operating Licence Number: LKNKZN0130266 1 X 15 (SEATED) + 0 (STANDING)
12.1	I	1.DAMBU			
			gin): Dambuza – Jobe Butchery (KPE0016) ation): Professor Nyembezi (Symons Centre)) Taxi	Terminal (KPC0093)
			Dambuza, Machibini, MR7, Moses Mabhida (E		
		OUTBOU		aonac	
		From (Orig	gin): Professor Nymbezi (Symons Centre) Tax ation): Dambuza – Jobe Butchery (KPE0016)		ninal (KPC0093)
		ROUTE: I	Pietermaritzburg, Pine, Moses Mabhida (Eden	dale),	MR7, Machibisa, Dambuza.
		ALTERNA	TE ROUTINGS:		
		INBOUND	:		
			a, Machibini, MR7, Moses Mabhida (Edendale rket), Retief, Church	e), Lan	galibalele
		B.Dambuz Garfield, C	a, Machibisa, MR7, Moses Mabhida (Edendal Church	e), Lai	ngalibalele(Longmarket), Retief, Pietermaritz,
		C.Dambuz Church, B		le), La	angalibalele(Longmarket), Pietermaritz, Symons,
		OUTBOU	ND:		
			aritz, West Street Bus/Taxi Station, West Jabu , Dambuza.	Ndlov	/u (Loop),Moses Mabhida (Edendale), MR7,
		B.Pieterma Dambuza.	aritz, West Street Bus/Taxi Station, West, Burg	ger, Mo	osese Mabhida (Edendale), MR7, Machibisa,
			aritz, West Street Bus/Taxi Station, West, Prin , Dambuza.	ce Alfr	red, Campsdrift, Moses Mabhida (Edendale), MR7,
		RESTRIC	TIONS		
	The off- loading of passengers along MR7 only permitted between the Caluza Road and Machibisa Road intersection (Inbound Route and Outbound Route). On this section of the route the loading of passengers is not permitted.				

		transport Department: Transport Province of KwaZulu-Natal	GAZETTE LGKZNG40-2016-SEP REGION: ALL
12.2	2. MACH	IBISA	
		D gin): Dambuza_Joe Butchery (KPE0016) nation) : Professor Nyembezi (Symons Centre) Taxi Terminal (KPC0093)
		a, machibisa, Nantshi, Unnmaed Road, HH6,HH5, V771, Machibisa, Hadeb chabisa, Mr7, Moses Mabhida (Edendale), Langalibalele (Longmarket), Bos	
		IND gin): Professor Nyembezi (Symons Centre) Taxi Terminal (KPC0093) nation): Dambuza-Jobe Butchey (KPE0016)	
		tz, Pine, Moses, Mabhida, (Edendale) MR7, Machibisa, Nantshi, Unnamed sa, Hadebe, Left Mount Patridge, Right Pata, Machibisa, Dambuza.	l Road, HH6, HH5, V771,
	ALTERNA	ATE ROUTINGS:	
	INBOUND	D:	
		za, Machibisa, Nantshi, Unnmaed Road, HH6, HH5, V771, Machibisa. Had a, Machibisa, MR7, Moses Mabhida (Edendale), (Longmarket), Rietief,Chu	
	Right Pat	za, machibisa, Nantshi, Unnmaed Road, HH6, HH5, V771, Machibisa, Had a, Machibisa, MR7, Moses Mabhida (Edendale), Langalibalele (Longamark Church, Boshoff.	
		iza, machibisa, Natshi, Unnamed Road Patridge, Right Pata, machibisa, Ml e), Langalibalele (Longmarket), Retief, Pietermaritz, Stmons, Church, Bosh	
	OUTBOU	IND:	
	(Edendal	aritz, West Street Bus /Taxi Station, West, Jabu Ndlovu (Loop), Moses Mab le), MR7, Machibisa, Nansthi, Unnamed Road, HH6, HH5, V771, machibisa Right Pata, machibisa, Dambuza.	
		aritz, West Street Bus/Taxi Station, Wet,Burger, Moses Mabhida (Edendale d Road, HH6, HH5, V771, Machibisa, Hadebe, left Mount Patridge, Right Pa	
	Machibisa	aritz, West Street Bus/Taxi Station, Wet, Prince Alfred, Campsdrift, Moses I a, Nantshi, Unnamed Road, HH6, HH5, V771, Machibisa, Hadebe, Left Mo a, Dambuza.	
	RESCRIC	CTIONS	
		pading of passengers along Mr7 only permitted between the Caluza Road a ons (Inbound Route and Outbound Route). On this section of the route the	

		transport Department: Transport Province of KwaZulu-Natal	GAZETTE LGKZNG40-2016-SEP REGION: ALL
12.3	3. NTABE	NI	
	· · · ·): gin): Dambuza-Jobe Butchery KPE001 nation): Professor Nyembezi (Symons Centre) Taxi Terminal (KPC0093)	
		za, Unnamed Road, H1, HH2, Machibisa, MR7, Moses Mabhida (Edendale arket), Boshoff.), Langalibalele
		ND: gin): Professor Nyembezi (Symons Centre) Taxi Terminal (KPC0093) natio): Dambuza-Jobe Butchery (KPE0016)	
	ROUTE: Pitermartz	z, Pine, Moses Mabhida (Edendale), Mr7, Machibisa, HH2 H1, Unnamed F	Road, Dambuza.
	ALTERNA	ATE ROUTING	
): buza, Unnamed Road, H1, HH2, Machibisa, MR7, Moses Mabhida (Edenda ket), Retief, Church	ale), Langalibalele
		ambuza, Unnamed Road, H1, HH2, machibisa, Mr7, Moses Mabhida (Eder ket), Retief, Pietermaritz, Bourke, Church	ndale), Langalibalele
		ambuza, Unnamed Road, H1, HH2, Machibisa, MR7, Moses Mabhida (Ede ket), Retief, Church, Pietermartz, Symons, Church, Boshoff	endale), Langalibalele
		ND: jaritz, west Street Bus/Taxi Station, West, Jabu Ndlovu (Loop), Moses Mab a, HH2, H1, Unnamed Road, Dambuza	hida (Edendale), MR7,
		aritz, West Street Bus/Taxi Station, West, Burger, Moses Mabhida (Edenda med Road, Dambuza.	ale), MR7, Machibisa, HH2,
		artz, Wet Street Bus/Taxi Station, West, Prince Alfred, Campsdrift, Moses a, HH2, H1, Unnamed Road, Dambuza.	Mabhida (Edendale), MR7,
		ading of passengers along MR7 only permitted between the Caluza Road a one (Inbounding Route and Outbound Route). On this section of the route th	

			transport Department: Transport Province of KwaZulu-Natal		GAZETTE LGKZNG40-2016-SEP REGION: ALL
12.	4	4. ESITEE	BISINI		
			gin): Dambuza-Jobe Butchery (KPE0016) nation): Professor Nyembezi (Symons Centre) Taxi Termir	ial (KPC0093)	
		INBOUND):		
		ROUTE: Dambuza,	, Sitebhisini, MR7, Mabhida (Edendale), Langalibalele (Lo	ngmarket), Boshot	ff
		ОИТВОИ	ND:		
			gin); Professor Nyembezi (Symons Centre) Taxi Terminal nation): Dambuza-Jobe Butchery (KPE0016)	(KPC0093)	
		ROUTE: Pietermari	itz, Pine, Moses Mabhida (Edendale), Mr7, Sitebhisini, Da	mbuza.	
		ALTERNA	ATE ROUTING		
		INBOUND):		
		A Dambuz Church.	za, Sitebhisini, MR7, Moses Mabhida (Edendale), Langalit	alele (Longamark	et), Retief
			za, Sitebhisini, Mr7, Moses Mabhida (Edendale), Langaliba	alele (Longmarket), Retief,
		C Dambuz	za, Sitebhisini,MR7, Moses Mabhida (Edendale), Langalib Church, Boshoff.	alele (Longmarket	t), Retief Pietermaritz,
		ОИТВОИ	ND		
			martz, West Street Bus?Taxi Station, West, Jabu Ndlovu (i, Dambuza.	(Loop). Moses Ma	bhida (Edendale), MR7,
		B Pieter Dambuza.	maritz, West Street Bus/Taxi Station, Wet, Burger, Moses	Mabhida (Edenda	ale),MR7, Sitebhisini,
			maritz, West Street Bus/Taxi Station, West, Prince Alfred, i, Dambuza.	Campsdrift,Mose	s Mabhida (Edendale), MR7,
		RESTRIC The off-loa intersectio permitted.	ading of passengers along MR7 only permitted between thons (Inbound Route and Outbound Route). On this section	e Caluza Road ar of the route the lo	nd Machibisa road bading of passengers is not

		transport Department: Transport Province of KwaZulu-Natal		GAZETTE LGKZNG40-2016-SEP REGION: ALL	
1)	Application I	Number: APP0081146	2)	Gazette Number: LGKZNG40-2016-SEP	
3)	ID NO. 71081	S BUTHELEZI 05353084 KLIPRIVER TAXI ASSOCIATION	4)	Applicant Address: 200 KANDAHAR AVENUE ROSE PARK, LADYSMITH KWAZULU-NATAL	
				3370	
5)	Existing Lice ID NO. NOT /	ence Holder: NOT APPLICABLE APPLICABLE	6)	Existing Licence Holder Address: NOT APPLICABLE	
7)	Type of appl CAPACITY A	ication: INCREASE IN CARRYING ND COV	8)	Operating Licence Number: LGKZN0303000235/1	
9)	Vehicle Type	: MIDIBUS	10)	1 X 22 (SEATED) + 0 (STANDING)	
11)	Region: UTH	UKELA			
12.1	12.1 STEADVILLE TO LADYSMITH / LYELL STREET TAXI RANK				
12.2	Inbound From Steadville Taxi Rank at Madiba Street, join Cemetry Road, turn left to Iliing Road, off and load passengers, turn right to Alfred Street, turn left to Crawshaw Road, join Lyell Street, turn left to Lyell Street Taxi Rank. Outbound From Lyell Street Taxi Rank, turn left to Queen Street, turn right to Lyell Street, join Crawshaw Road, turn right to Alfred Street, turn left to Illing Road, off load and load passengers, turn right to Cemetery Road, join Madiba Road at Steadville Taxi Rank. 12.2 CONDITIONS/RESTRICTIONS				
	 Passengers may be picked up and/or set down only at designated Taxi Rank or Taxi Stop, which shall exclude Bus Stops. On the inbound trip to Durban, Newcastle, Dundee, Colenso, Greytown no passengers may be picked up en route from leaving the magisterial of Klipriver until reaching the destination rank. On the return trip to Klipriver, no passengers may be set down until reaching the Magisterial District of Klipriver. Entry or ranking on private property is not permitted without permission of the Landlord, a copy of which must be supplied to the Board before issue operating license. Without having entered into an agreement with other operators on a common route, as contemplated by section 88 (2) (B) of Act 22 of 2000, the picking up or setting down of passengers on such route is not permitted. A copy of such agreement must be supplied to the Board. At ranks, whether on -street or off-street, only the taxis that can be accommodated in the demarcated area may occupy the rank, excess vehicles must hold elsewhere at designated holding areas. Rank permits or letters of authority must be produced in respect of all ranks in municipal arrears, in particular major towns and cities. The allocation of any route or portion of a route is subject to the condition that it has been approved and allocated in good faith and that such route will be invalid should it transpire that the route or portion thereof will, or has caused conflict due to it having been approved based on incorrect or false information supplied to the Board or as a result of an error. In such instance the operating license must be returned to the Board for correction. The vehicle must be covered by motor vehicle insurance as well as personal liability insurance. 				
12.3	 STEADVILLE TO PIETERS INDUSTRIAL AREA Inbound From Steadville Taxi Rank, join Madiba Road, turn left to Tsakane Road, turn right to Pieters Road, and proceed to Pieters Industrial Area Outbound Use the same route as per forward route 				
L					

	transport Department: Transport Province of KwaZulu-Natal		GAZETTE LGKZNG40-2016-SEP REGION: ALL
1)	Application Number: APP0081174	2)	Gazette Number: LGKZNG40-2016-SEP
3)	Applicant: NOMAZULU SAKHEPHI ID NO. 201416256207 Association: NOT AVAILABLE	4)	Applicant Address: PO BOX 15962 MKHUZE
			3965
5)	Existing Licence Holder: NOT APPLICABLE ID NO. NOT APPLICABLE	6)	Existing Licence Holder Address: NOT APPLICABLE
7)	Type of application: NEW OPERATING LICENCE	8)	Operating Licence Number: NOT AVAILABLE
9)	Vehicle Type: BUS	10)	1 X 36+ (SEATED) + 0 (STANDING)
11)	Region: UMKHANYAKUDE		
12.1	from Pongola to different destinations within Pongol	la in kwazul	lu natal

	D T	repartment: ransport rovince of KwaZulu-Natal		GAZETTE LGKZNG40-2016-SEP REGION: ALL
1)	Application Nu	mber: APP0081207	2)	Gazette Number: LGKZNG40-2016-SEP
3)	Applicant: DR I ID NO. 6806105 Association: SI		4)	Applicant Address: PO BOX467 MELMOTH 3835
5)	Existing Licence ID NO. NOT AP	e Holder: NOT APPLICABLE PLICABLE	6)	Existing Licence Holder Address: NOT APPLICABLE
7)	Type of applica	tion: NEW OPERATING LICENCE	8)	Operating Licence Number: LKNKZN0131328
9)	Vehicle Type: N	/INIBUS	10)	1 X 15 (SEATED) + 0 (STANDING)
11)	Region: GREAT	FER NORTH		
12.1	 ROUTE: 2 From KwaMashu Hostel Taxi Rank to Redhill Railway Station via Briardene Area: From KwaMashu Hostel turn left into Musa Road and right into Malandela Road then right again into M25 . Left into into R102 Phoenix & Verulam turn off, proceed along and turn right into Old North Coast Road and drive straight along the road. Turn left into North Coast Road and then right into Ardrossan Road and take an immediat left into Redhill Railway Station and return along the forward route in reverse ROUTE: 4 From KwaMashu Hostel to Pinetown via New Germany: From KwaMashu Hostel Taxi Rank turn left into Musa Road then right into Malandela Road and right into Hayfields Road, which leads straight into the residential area And return along the same road (Hayfields Road) backwards then turn left into Malandela Road, and join M25 at N2 Freeway bridge turn right into N2 Freeway South Bound. Turn left at Inanda Road off ramp, proceed straight into M32 then right into Blair Atholl Road. Continue along and turn left into Shepstone Road. Turn right into M13 St John's Avenue and turn right into Old Main Road, left into Moodie Street and then right into Hill Street and finally left into Hill Street Taxi Rank. 			
12.3	Continue alo the same for ROUTE: 6 From KwaMa From KwaMa KwaMashu H	wn Taxi Rank turn left into Anderson Street a ng and turn left into M19 pass St John's Ave ward route. ashu Hostel Taxi Rank to Sibaya Casino & a ashu Hostel Taxi Rank turn left into Musa Ro lighway. At N2 Freeway bridge turn left into	anue a and Re bad the N2 Fr	en right into Malandela Road and right into M25

X		transport Department: Transport Province of KwaZulu-Natal		GAZETTE LGKZNG40-2016-SEP REGION: ALL
12.4	ROUTE: 3			
	From Kwa Hayfields I into Malan E.B.CLOE then right i	Mashu Hostel Taxi Rank turn I Road, which leads straight into dela Road, and join M25 at N2 TE JUNCTION turn left into N3	ntial area situated near Goat World, to Durba eft into Musa Road then right into Malandela the residential area (Mount Royal) and retu Freeway bridge turn right into N2 Freeway Freeway Eastbound, pass Tollgate then tu in into Leopold Street. Turn right into Warw	a Road and right into urn along the same route, left South Bound. At ırn left into Old Dutch Road,
	Market Ro	k No.253 in Warwick Avenue to	urn left into Warwick Avenue then right into d Street then join Conongate Road and proc route.	Alice Street and right into eed along N3 Freeway and
12.5	APPROVE	ED ROUTES		
		A TAXI ASSOCIATION		
	ADDITION	IAL AUTHORITIES		
	ROUTE: 1			
	From the o the N2 Fre approved	eeway bridge and turn right and route of the asssociation or co o R102 City Centre Route and	Hunslett Road, Eastbound M25 on ramp the Join N2 Freeway and then drive along towa ntinue along North Coast Road. Turn left at join Umgeni Road. Pass Durban Station stil	ards Durban using an Umgeni Bridge and follow the
	(a) proce Street…	ed to Soldiers Way and turn rig	ght and join Queen Street then drive straight	until turning right into Russell
		n right into Leopold Street drive xi Rank No.253 Warwick Aven	e straight up and turn right into Warwick Ave ue.	nue then turn left into the
	Return Ro From Ranl		l left into Warwick Avenue then right into Ali	ce Street, then either:
	(a) Drive same forw		t Street, then right into Umgeni Road and th	en drive backwards using the
	Freeway.		ight into Leopold Street and join Conongate oceed along N2 Freeway then turn left into the starting point.	
12.6	ROUTE: 5			
	From Kwa Hayfields I backwards South Bou	Road, which leads straight into s then turn left into Malandela F ind. At E.B.CLOETE Junction p ine Road off ramp, proceed al Prison.	estville Prison: eft into Musa Road then right into Malandela Mount Royal residential area. And return al Road, and join M25 and at N2 Freeway bridg proceed right and join N3 Freeway Westbou ong Spine Road and join Spine Road Exten	long Hayfields Road ge turn right into N2 Freeway nd towards Westville. Turn
		tville Prison drive backwards u	sing the same forward route as reflected ab	ove in the forward route to



transport

Department: Transport **Province of KwaZulu-Natal**

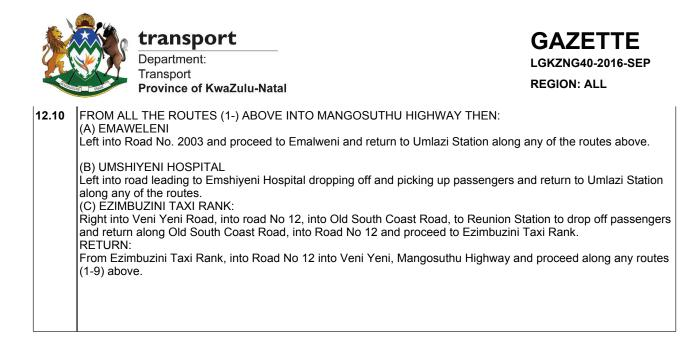


12.7 ROUTE 7

From KwaMashu Hostel Taxi Rank,turn left into Musa Road and then right into Malandela Road and then right and proceed along Hayfields road which leads to the residential area to pick up points in Mount Royal and at Mount Royal set down and pick up up passengers and drive back along Hayfields Road and turn left to Malandela Road and join on ramp onwards M25 and drive along same route at N2 Freeway Bridge take right turn and join N2 South. At EB Cloete Juction,turn left and join N3 Freeway Eastwards,pass Tollgate and turn left into Rank No 253 along Warwick Avenue reserve route drive along the same route as mentioned in route No.1 above.

NB: In route No.4 above there are pick up points and drop offs along the way except on N2 and N3 Freeways only.

			transport Department: Transport Province of KwaZulu-Natal			GAZETTE LGKZNG40-2016-SEP REGION: ALL
	••		Number: APP0081235	2)	Gazette Number: LG	KZNG40-2016-SEP
<i>'</i>	ID NO. 5	5070	A GWAMANDA 75451087 M.N.R (UMLAZI WEST) TAXI ASSOCIATION	4)	Applicant Address: N469 UMLAZI UMLAZI, DURBAN KWAZULU-NATAL	
					4066	
			nce Holder: NOT APPLICABLE APPLICABLE	6)	Existing Licence Hol NOT APPLICABLE	lder Address:
7)	Type of	appli	cation: NEW OPERATING LICENCE	8)	Operating Licence N	umber: LKNKZN0121696
			: MINIBUS TAXI	10)	1 X 9-16 (SEATED) +	
			GIZMU 2	,	(, , , , , , , , , , , , , , , , , , ,	(, , , , , , , , , , , , , , , , , , ,
12.1	 APPROVED ROUTES M.N.R. UMLAZI WEST TAXI ASSOCIATION Route 1 From the corner of Nqewele Road and Ukhozi Road (Umlazi Station) along Ngqwele Road, left into Road No 804, into Zihlahla Road, Right into Ukhozi Road, left into Mangosuthu Highway and proceed to cnr rd 1202 and Mangosuthu Highway (Ezindongeni). 					
12.2		Corr	ner Ngqwele Road and Ukhozi Road (Umlazi S and proceed to corner of road 1202 and Mango			
12.3	Mang	gosutl	he corner of Ngqwele Road and Ukhozi Road(nu Highway, left into Josiah Dlamini Road, into nu Highway and proceed to Ezindongeni.			
12.4	Mang left in	gosutl ito Mp	he corner of Ngqwele Road and Ukhozi Road(nu Highway, left into Josiah Dlamini Road, righ pevu Road, left into Scqalaba Avenue, right into ight into Mangosuthu Highway and proceed Ez	t into l o Mpe	Mpevu Road, left intoRo vu Road, right into Roa	bad no.108075 and return,
12.5			e corner of Ngqwele Road and Ukhozi Road(U ad no.1204 and proceed to Ezindongeni.	Imlazi	Station), along Ngqwel	e Road, into Road no.1103,
12.6	Mang Ezino	gosutl donge		d no.1	203, right into Road no.	1204 and proceed to
12.7	High into N	way, i Nango	orner of Ngqwele Road and Ukhozi Road (Umla right into Road no.1204, left into Road no.1203 osuthu Highway and proceed to Ezindongeni.	, into	road no.1403, left intoP	hila Ndwandwe Road, left
12.8	right left ir	into N ito Mo	e corner of Ngqwele Road and Ukhozi Road (L labhudu Road, left into Mqangala Road, right i qangala Road, right into Maphitha Road, and re labhuda Road, right into Road No.1103, left in	nto M eturn a	aphutha Road, and retu along Maphutha Road, I	ırn along Maphitha Road, left into Mqangala Road,
12.9	High	way, I	orner of Ngqwele Road and Ukhozi Road (Umla eft into Road No. 403, right into Veni Yeni Roa nu Highway.			



	transport Department: Transport Province of KwaZulu-Natal	GAZETTE LGKZNG40-2016-SEP REGION: ALL
	I TO DURBAN	inte Wast Start Field Street Dise Street
(ii)Univers	ity Avenue Taxi Rank into M4, left int	into West Street, Field Street, Pine Street Moore Road, Warwick Avenue, Alice Street, Soldiers Way, Pine bad, Service Road, University Avenue Taxi Rank
Bay Terra (iv) Dalton Edwin Sw Dalton Ta	ce, Stanger Street, Pine Street to Uni n Taxi Rank: M4 (Southern Freeway), ales VC Drive, into Umbilo Road, Gal	left Edwin Swales off -ramp, right into South Coast Road, into e Street, Moore Road, right into Sydney Road/ Williams Road to ad, Wisely Road, Maydon Road, left into Moore Road, into
into Leice	ood via Montclair - Mangosuthu Highv ster Road, left into Kenyon Howden F	/ay, left Old South Coast Road, left into Pendlebury Road, right oad, right into Montclair Road, right into Wood Road, into Roland to South Coast Road, Mangosuthu HighwayUmlazi
return alou RESTRIC	ng South Coast Road, right into Mang	IGERS WITHIN THE MONTCLAIR AREA FROM ENTERING
(vi) Jacob	S:	
Duranta R Road, left (b). Jacob	oad, left into Lansdowne Road, right into Bluff Road, left into South Coast	vay), Himalayas Road off-ramp, right into nto Lerwick Road, left into Chamberlain Road or return along some route to Umlazi. South Coast Road, right into Himalayas Road, Continue along above.
left into Ta Road left	ara Road, into Grays Inn Road, and p Into Lighthouse Road, left into Bluff R	Himalayas off-ramp into Services Road, right into Duranta Road, oceed right into Tara Road, into Richarson Road, into Wesely oad (M16), and proceed to South Coast Road left into South Coast eed to starting point as per the forward route in reverse.
CONDITIO FOR UML		ERS ALONG THE ROUTE OTHER THAN THOSE DESTINED
From Ezin Inanda Ro Stops and	bad (M21) to Springfield Industrial Are I turn left into Seacow Lake Road and	proceed from Mangosuthu Highway into and along N2, right into a , dropping off passengers and picking up at designated Taxi return along SeaCow Lake Road to Inanda Road (M21) at a Road, left onto N2 and return to Umlazi along the same route ir
	ONS: NO PASSENGERS MAY BE PI	CKED UP AT SPRINGFIELD PARK OR ALONG INANDA ROAD

	transport Department: Transport Province of KwaZulu-Natal	GAZETTE LGKZNG40-2016-SEP REGION: ALL
12.12	 Pinetown Pinetown I.1- via New Germany Mangosuthu Highway, N2 fREEWAY, n3(Western Freeway), M13, left into Eden I Stapleton Road, left into Old Main Road, right intoEskim Road, left into Shepston Street, right into Hill Street and proceed to Taxi Rank I.2- Old Main Road Mangosuthu Highway, N2 Freeway, N3 Western Freeway, M13 left into Eden Road, left into Old Main Road, left into Crompton Street, right into Hill Street and 11.3- Westmead Mangosuthu Highway, N2 Freeway, N3 Western Freeway, right into Hill Street and 11.3- Westmead Mangosuthu Highway, N2 Freeway, N3 Western Freeway, right into Richmond Ro right into Albert Road, left into Alexander Road, left into Trafford Road, right into Crompton Street, right into Hill Street and proceed, into Old Main Road, right into Crompton Street, right into Hill Street and proceed Mangosuthu Highway, N2 Freeway, N3 Western Freeway, right into Richmond Ro right into Albert Road, left into Alexander Road, left into Trafford Road, right into Crompton Street, right into Hill Street and proceed Road, into Old Main Road, right into Crompton Street, right into Hill Street and proceed Road, into Old Main Road, right into Crompton Street, right into Hill Street and proceed Road, into Old Main Road, right into Crompton Street, right into Hill Street and proceed Road, into Old Main Road, right into Crompton Street, right into Hill Street and proceed Road, into Old Main Road, right into Crompton Street, right into Hill Street and proceed Road, into Old Main Road, right into Crompton Street, right into Hill Street and proceed Road, into Old Main Road, right into Crompton Street, right into Hill Street and proceed Road, into Old Main Road, right into Crompton Street, right into Hill Street and proceed Road, into Old Main Road, right into Crompton Street, right into Hill Street Alexander Road, R	e Road, right into Crompton ad, off-ramp right into Stapleton proceed to Taxi Rank. oad, left into Westmead Road, Gillits Road, left into Richmond
12.13	ROUTE 10A(iv)Dalton Taxi Rank M4(Southern Freeway), left Edwin Swales off-ramp, right into South Coast Road, into Umbilo Road, Gale Street, Moore Road, right into Sydney Road / Williams Ro Alternatively South Coast Road, Wesley Road, Maydon Road, left into Moore Roa Road, into Dalton Taxi Rank. (V) Clairwood: (a) Clairwood via Montclair - Mangosuthu Highway, left Old South Coast, left into	oad to Dalton Taxi Rank. ad, into Williams Road / Sydney
	Leiscester Road, left intop Kenyon Howden Road, right into Montclair Road, right Chapman Drive,right into Blamey Road, right into South Coast Road, Mangosuth (b) Clairwood Mangosuthu Highway, Old South Coast Road, South Coast Road, right into Sir South Coast Road, right into Mangosuthu HighwayUmlazi.	u HighwayUmlazi
	RESTRICTION : NO PICKING UP OF PASSENGERS WITHIN THE MONTCLAII PENDLEBURY ROAD UNTIL REACHING SOUTH COAST ROAD. (Vii) Bluff	R ARE FROM ENTERING
	Mangosuthu Highway, M4 (Southern Freeway), Himalayas off- ramp into Service left into Tara Road into Grays Inn Road and proceed right into Tara Road,into Ric Road left into Lighthouse Road left into Bluff Road (M16) and proceed to South C Road right into Mangosuthu Highway and proceed to Starting point as per the for	chardson Road into Weseley Coast Road Left into South Coast
	CONDITIONS: NO PICKING UP OF PASSENGERS ALONG THE ROUTE OTHE FOR UMLAZI.	ER THAT THOSE DESTINATED

		transport Department: Transport Province of KwaZulu-Na			GAZETTE LGKZNG40-2016-SEP REGION: ALL
12.14	10. (A.) E Left inte	L THE ROUTES (1 – 9) AE MAWELENI:	BOVE INTO MANGOSUTHU HIG		ng any
	Left inte	MSHIYENI HOSPITAL: o a road leading to Emshiy urn to Umlazi Station along	eni Hospital dropping off and pic g any of the routes above.	king up passeng	ers
	Right ir Station and pro RETUF	to Drop off passengers an oceed to Ezimbuzini Taxi R	Rank, into Road no. 12 into Ven	Road, into Road	no. 12
		MLAZI TO DURBAN: reet North Taxi Rank: Into t	the M4, right into West Street, Fi	eld Street, Pine S	Street
			o M4, left into Moore Road, Warw Market, Service Road, University		e Street, Right into Grey
		Road: West Street, right int at to Pine Street or Univers	o Point Road, right into Bay Terra ity Avenue Taxi Rank.	ace, right into SI	nepstone Street, left into
	Edwin Swa Dalton Tax	ales VC Drive, into Umbilo	Freeway), left Edwin Swales off- Road, Gale Street, Moore Road, n Coast Road, Wisely Road, May to Dalton Road Taxi Rank.	, Right into Sydn	ey Road / Williams Road to
	Péndlebur Montclair I	rood via Montclair – Mango y Road, right into Leisceste Road, right into Wood Roa	suthu Highway, left Old South Ce er Road, left into Kenyon Howde d, into Roland Chapman Drive, ri /langosuthu Highway Umlazi.	n Road, Right int	
	return alor RESTRIC	ng South Coast Road, right TION: NO PICKING UP C	ay, Old South Coast Road, South into Mangosuthu HighwayUm DF PASSENGERS WITHIN THE HING SOUTH COAST ROAD.	lazi	
	(vi) Jacobs	3:			
	Duranta R Road, left (b). Jacob	oad, left into Lansdowne R into Bluff Road, left into Sc	hern Freeway), Himalayas Road load, right into Lerwick Road, left outh Coast Road or return along s Highway, South Coast Road, rig r route (a) above.	t into Chamberlai some route to Ur	n nlazi.
	left into Ta Road left I	ara Road, into Grays Inn Ro Into Lighthouse Road, left i	Freeway), Himalayas off-ramp in bad, and proceed right into Tara nto Bluff Road (M16), and procee y and proceed to starting point as	Road, into Richa	arson Road, into Wesely at Road left into South Coast
	CONDITIC FOR UML		PASSENGERS ALONG THE RO	OUTE OTHER T	HAN THOSE DESTINED

		transport Department: Transport Province of KwaZulu-Natal		GAZETTE LGKZNG40-2016-SEP REGION: ALL	
1)	Application I	Number: APP0081237	2)	Gazette Number: LGKZNG40-2016-SEP	
3)	Applicant: G ID NO. 72050 Association:		4)	Applicant Address: 3 EDGEWOOD PLACE PMBURG 3201	
5)	Existing Lice ID NO. 66102	ence Holder: RN NDLELA 290397082	6)	Existing Licence Holder Address: P.O. BOX 856 EDENDALE PIETERMARITZBURG KWA-ZULU NATAL 3217	
7)	Type of appl	ication: NORMAL TRANSFER	8)	Operating Licence Number:	
9)	Vehicle Type	: MINIBUS	10)	1 X 15 (SEATED) + 0 (STANDING)	
11)	Region: UMC	GUNGUNDLOVU			
12.1	 TAMBOVILLE TERMINUS TO FREEDOM SQUARE TERMINUS NO.2 PMB Inward route: From Tamboville Terminus into GL11-18,G11-19, into GL11-41,G11-35, into GL11-39 into GI1-31 onto Bishopstowe Road into Manning Avenue right into East Street, left into Church Street, to Freedom Square Terminas No.2 Outward Route: From Freeway Square Terminus No.2 into Old Market Street left into Long Market Street, left into Murphy Street, right into Church Street, right into East Street, left into Manning Avenue into Bishopstowe Road, into GL 11- 31,GL11-35,GL11-41,GL11-31,GL11-19, to Tamboville Terminus at GL11-18. 				

		transport Department: Transport Province of KwaZulu-Natal		GAZETTE LGKZNG40-2016-SEP REGION: ALL
1)	Application N	lumber: APP0081239	2)	Gazette Number: LGKZNG40-2016-SEP
3)	Applicant: Pl ID NO. 86032 Association:		4)	Applicant Address: PO BOX465 UMZIMKHULU 3297
5)	Existing Lice ID NO. NOT A	nce Holder: NOT APPLICABLE APPLICABLE	6)	Existing Licence Holder Address: NOT APPLICABLE
7)	Type of appli	cation: NEW OPERATING LICENCE	8)	Operating Licence Number: NOT AVAILABLE
9)	Vehicle Type	: OTHER	10)	1 X 0 (SEATED)
11)	Region: UMZ	INYATHI		
12.1	from uMzir	nkhulu cbd to points within 50km radius	return	

		transport Department: Transport Province of KwaZulu-Natal		GAZETTE LGKZNG40-2016-SEP REGION: ALL	
1)	Application	Number: APP0081252	2)	Gazette Number: LGKZNG40-2016-SEP	
3)	Applicant: M ID NO. 63063 Association OWNERS AS	305827086 : ST WENDOLINS KLAARWATER TAXI	4)	Applicant Address: NO 20 JOHNROSE DRIVE MARIARIDGE PINETOWN KWA-ZULU NATAL 3610	
5)	Existing Lice ID NO. 59012	ence Holder: BT SHEZI 280594080	6)	Existing Licence Holder Address: P O BOX 588 KWANDENGEZI KWAZULU-NATAL KWA-ZULU NATAL 3607	
7)	Type of app	lication: NORMAL TRANSFER	8)	Operating Licence Number: LKNKZN0113330	
9)	Vehicle Type	e: NOT AVAILABLE	10)	1 X 15 (SEATED) + 0 (STANDING)	
11)	Region: DUI	RBAN WEST			
	 ROUTE 2 ST WENDOLINS TO DURBAN From Approved Taxi Rank in St Wendolins, turn right into M1(Richmond Road) turn right into N3 turn left into Old Ducht Road, turn right into Market Road, right into Service Road behind English Market, right into Warwick Avenue Rank No.107 and return. From St Wendolins Taxi Rank along Klaarwater Road to Klaarwater, turn left into M1 (Richmond Road) turn right into N3 turn left into Old Ducht Road, joining Alice street turn right into Soldiers Way, right into Pine Street, turn right into N3 turn left into Old Dutch Road, joining Alice street turn right Service Road to English Market, right into Warwick Avenue Rank No.107 and back to Klaarwater and St Wendolins Taxi Rank. From St Wendolins Taxi Rank along Klaarwater Road, Dermat Road to Luganda, turn left into Intake road, turn left M1 turn right into Warwick Place proceed to Taxi Rank No.107 and back to Luganda and St Wendolins Taxi Rank. From St Wendolins Taxi Rank to Welbedatch West into Dermat Road to Luganda turn right into Thorntree Avenue joining Savanna Drive, turn right into M1, turn left into Hans Dettman Highway (M34) into Limpus Road, left into (M5) Underwood Road, right Service Road behind English Market, right into N3, turn left into Stapleton Road, turn right Market, right into N3, turn left into Old Dutch Road, turn right M13, turn left into N3, turn left into Old Dutch Road, turn right M13, turn left into N3, turn left into Old Dutch Road, right Market, right into Stapleton Road, turn right into N3, turn left into Old Dutch Road, turn right M13, turn left into N3, turn left into Old Dutch Road, right Market, right into N3, turn left into Old Dutch Road, right Market, right into Stapleton Road, turn right into N3, turn left into Old Dutch Road, right Market Road, right Service Road be				
12.2	3.1 From Savanna Lane,turn Durban,tu	Drive,turn right into M1 (Higginson Highway), left into Quality Street,turn left into Balfour Re	t into De turn Irft i oad into	rmar Road turn right into Thorntree Avenue joining into South Coast Road (R102)turn left into Barrier Jacobs Road,turn right into M4 proceed to le Taxi Rank No.107 Warwick Avenue and return to	
12.3	From St V Savanna Mcwayize	Drive, turn right into M1 (Higginson Highway),	turn left,	t Road turn right into Thorntree Avenue joining into South Coast Road (R102)turn left into Prince er Avenue into Taxi Rank and back to Welbedatch	



transport

Department: Transport **Province of KwaZulu-Natal** GAZETTE

REGION: ALL

12.4 APPROVED ROUTES ST WENDOLINS / KLAARWATER TAXI ASSOCIATION

ROUTE 1

1. TO PINETOWN

1.1 From Approved Taxi Rank in St Wendolins turn right into M1 (Richmond Road) turn left into Abbot Francis Road, turn right into Hospital Road, left into Marianhill Hospital Taxi Rank and back into Hospital Road, turn left into Abbot Francis Road, turn left into M1 (Richmond Road) turn left into Westmead Road, turn right into Circuit Road, turn right into Alexander Road, turn left into M1 (Richmond Road) becoming Old Main Road, turn right into Anderson Road straight into Anderson Taxi Rank and back to St Wendolins Taxi Rank.

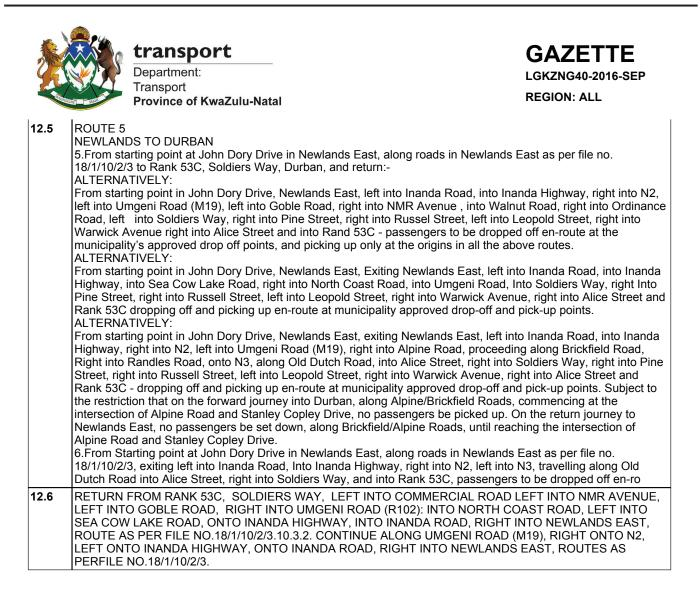
1.2 From St Wendolins Taxi Rank along Klaarwater road to Klaarwater, turn right into Intake Road, turn left into M1 (Richmond Road), turn left into Abbot Francis Road, turn right into Hospital Road, left into Marianhill Hospital Taxi Rank and back into Hospital Road, turn left into Abbot Francis Road, turn left into M1 (Richmond Road) turn left into Westmead Road, turn right into Circuit Road, turn right into Clark Road, turn right into Alexander Road, turn left into M1 (Richmond Road) becoming Old Main Road, turn right into Anderson Road straight into Anderson Taxi Rank and back to Klaarwater Taxi Rank and St Wendolins Taxi Rank

1.3 From St Wendolins Taxi Rank into Klaarwater Road, right into Dermat Road to Luganda, turn left into Intake Road, turn left into M1 (Richmond Road), turn left into Abbot Francis Road, turn right into Hospital Road, left into Marianhill Hospital Taxi Rank and back into Hospital Road, turn left into Abbot Francis Road, turn left into M1 (Richmond Road) turn left into Westmead Road, turn right into Circuit Road, turn right into Clark Road, turn right into Alexander Road, turn left into M1 (Richmond Road) becoming Old Main Road, turn right into Anderson Road straight into Anderson Taxi Rank and back into Lugand Taxi Rank Klaarwater Taxi Rank and St Wendolins Taxi Rank

1.4 From St Wendolins Taxi Rank to Weldedatch West into Dermat Road turn right to Thorntree Avenue joining Savanna Drive, turn left into M1 (Richmond Road) turn left into Abbot Francis Road, turn right into Hospital Road, left into Marianhill Hospital Taxi Rank and back into Hospital Road, turn left into Abbot Francis Road, turn left into M1 (Richmond Road) turn left into Westmead Road, turn right into Circuit Road, turn right into Clark Road, turn right into Alexander Road, turn left into M1 (Richmond Road) becoming Old Main Road, turn right into Anderson Road straight into Anderson Taxi Rank and back into Welbedatch West Taxi Rank and St Wendolins Taxi Rank

			transport Department: Transport Province of KwaZulu-Natal		GAZETTE LGKZNG40-2016-SEP REGION: ALL
1)	Ар	plication N	Number: APP0081268	2)	Gazette Number: LGKZNG40-2016-SEP
3)	ID As	NO. 70052	OSIZWENI UTRECHT B.TAXI	4)	Applicant Address: PO BOX 4209 OSIZWENI NEWCASTLE KWA-ZULU NATAL 2952
5)			ence Holder: NOT APPLICABLE APPLICABLE	6)	Existing Licence Holder Address: NOT APPLICABLE
7)	Ту	pe of appli	ication: NEW OPERATING LICENCE	8)	Operating Licence Number: NOT AVAILABLE
9)	Ve	hicle Type	: MINIBUS	10)	1 X 14 (SEATED) + 0 (STANDING)
11)	Re	gion: AMA	JUBA		
12.1					
12.2	2	Route 15			
		From Osiz	weni Top Rank P209 Road to Kwa-Mdakane T	Faxi Ra	ank and return

		transport Department: Transport		GAZETTE LGKZNG40-2016-SEP	
~		Province of KwaZulu-Natal		REGION: ALL	
1)	Application N	Number: APP0081271	2)	Gazette Number: LGKZNG40-2016-SEP	
3)	Applicant: DI ID NO. 84050 Association: ASSOCIATIO	15299087 NEWLANDS EAST TAXI OWNERS	4)	Applicant Address: 122 MAASBANKER AVENUE NEWLANDS EAST DURBAN 4037	
5)	Existing Lice ID NO. 79081	ence Holder: BE GATER 85199087	6)	Existing Licence Holder Address: 91 SEABASS ROAD NEWLANDS EAST 4037	
7)	Type of appli	ication: NORMAL TRANSFER	8)	Operating Licence Number:	
9)	Vehicle Type		10)	1 X 15 (SEATED) + 0 (STANDING)	
		ATER NORTH			
	.1 ROUTE 4 NEWLANDS TO LA LUCIA MALL 4.1. From starting point in Newlands East, along roads in Newlands East as per file no. "18/1/10/2/3, exiting Newlands East Drive, left into Inanda Road, into Inanda Highway, into Inanda Road, into Sea Cow Lake Road, right into North Coast Road, left into Riverside Road, right onto the M4, left into La Lucia Mall off-ramp, right into Armstrong Avenue, into La Lucia Mall and return ? passengers to be dropped off en-route at the municipality's approved drop off points, and picking up only at the origins in all the above routes. NEWLANDS TO UMHLANGA ROCKS DRIVE 4.2 From starting point in Newlands East, along roads in Newlands East as per file no. "18/1/10/2/3. From John Dory Drive, right into Newlands East Drive, right into Nandi Drive, right onto N2 north, left onto Mount Edgecombe off-ramp, right onto M41,left into Umhlanga Rocks Drive business area and return - passengers to be dropped off en-route at the municipality's approved drop off points, and picking up only at the origins in all the above routes.				
12.2	APPROVED ROUTESNEWLANDS EAST TAXI ASSOCIATION 1.ROUTE 1 NEWLANDS TO WESTMEAD From starting point in Newlands East, along roads in Newlands East as per file no. 18/1/10/23, exiting Newlands East Drive, left into Inanda Road, into Inanda Highway, right into N2, then right into Umgeni Road (M19), proceeding towards St Johns Avenue, right into Old Main Road (Pinetown), into Richmond Road, right into Westmead Industrial Area - and return , passengers to be dropped off en-route at the municipality's approved drop off points, and picking up only at the origins in all the above routes.				
12.3	ROUTE 2 NEWLANDS TO HYPERMARKERT From starting point in Newlands East, along roads in Newlands East as per file no. 18/1/110/2/3, exiting Newlands East Drive, left into Inanda Road, into Inanda Highway, into Inanda Road, into Sea Cow Lake Road, right into North Coast Road, left into Riverside Road, into Prospect Hall Road, right into Uitsig Road, right into Hypermarket and return passengers to be dropped off en-route at the municipality's approved drop off points, and picking up only at the origins in all the above routes.				
12.4	NEWLANI From start East Drive North Coa Union Stre into Escon	, left into Inanda Road, into Inanda Highway, i st Road, into Umgeni Road (R102), left into G	nto Ina oble R proce - pass		



			transport Department: Transport Province of KwaZulu-Nata	I			GAZETTE LGKZNG40-2016-SEP REGION: ALL
1)	Applic	ation N	lumber: APP0081288	:	2)	Gazette Number: LG	KZNG40-2016-SEP
3)	ID NO.	80042	E MNTAMBO 85783084 NOT AVAILABLE		4)	Applicant Address: P O BOX141566 MADADENI KWAZULU-NATAL 2951	
5)	Existir ID NO.	I g Lice NOT A	nce Holder: NOT APPLICAE PPLICABLE	3LE (6)	Existing Licence Hol NOT APPLICABLE	der Address:
7)	Туре с	of appli	cation: NEW OPERATING L	ICENCE	8)	Operating Licence N	umber: NOT AVAILABLE
9)	Vehicl	е Туре	: MINIBUS		10)	1 X 9 (SEATED) + 0 (STANDING)
11)	Regio	n: AMA	JUBA				
12.1	AT D7(168 SEC RIG RO TUI DR SCI AVI TUI SCI OP	:05H3()25-D7 9, JOII CTION GHT TC UTE D UTE D RN RIG HOOL ENUE I RN RIG HOOL, EN SP	ESCRIPTION AT MADADEN FROM HOUSE :1343 JOIN 26 SECTION 4 & BACK TO THE MAIN ROAD TO SEC 1 TURN RIGHT:A280, A9988 NELSON MANDELA ROAD ESCRIPTION 2 HT TO MACRON DRIVE TU IRN LEFT TO PADDOCK ST & TURN LEFT TO VICTORIA DROP OFF CHILDREN AT H HT TO ALLEN STREET, TU TURN LEFT TO AYLIFF STF ACE BEHIND PICK N PAY A OUTE.	THE MAIN ROAD MAIN ROAD SEC TION 3 TURN LEF 3, A1005, A694 AN TURN TO P483 T RN RIGHT TO UM REET AND DROP TURN RIGHT TO UTTERN PARK PI RN LEFT TO PETI REET, TURN LEFT	TION T: C3 ID BA URN URN IFOL O OFF O IMPA RIMA ERSC T TO	I 5 -E 7891 -E8370 BA 3184, C3906-C4693, JC CK TO MAIN ROAD A RIGHT TO ALBERT W OZI DRIVE TURN LEF CHILDREN AT DRAN ALA DRIVE TURN RIG RY SCHOOL TURN LE DN DROP OFF CHILDF MURCHISON STREET	CK TO SECTION 1 ON 2: B DIN THE MAIN ROAD TO MAJUBA ROAD TURN /ESSELS DRIVE. T TO DRANKENSBURG KENSBURG PRIMARY HT TO GEMSBOK EFT TO MEMEL ROAD, REN AT BUSY BEE AND PARK AT THE

			transport Department: Transport		GAZETTE LGKZNG40-2016-SEP
	AN ASSOCIATE	a and	Province of KwaZulu-Natal		REGION: ALL
1)	Ар	plication N	Number: APP0081317	2)	Gazette Number: LGKZNG40-2016-SEP
3)	ĪD	NO. 57080	N MADONDA 30401080 MSAHWENI TAXI OWNERS ASSOCIATION	4)	Applicant Address: P O BOX 192 ADAMS MISSION
					4100
5)		isting Lice NO. 55082	nce Holder: NM MADONDA 75406087	6)	Existing Licence Holder Address: PO BOX 142 ADAMS MISSION KWAZULU-NATAL KWA-ZULU NATAL 4100
7)	Ту	pe of appli	cation: DECEASED TRANSFER	8)	Operating Licence Number: LKNKZN0121512
9)	Ve	hicle Type	: NOT AVAILABLE	10)	1 X 14 (SEATED) + 0 (STANDING)
11)	Re	gion: NINC	GIZMU 1		
12.1	2.1 1. ILLOVU TOWNSHIP: FROM CONDEV, RAINBOW PARK, ILLOVU TOWNSHIP ON ROUTE R603 IN TOWNSHIP SECTION A, B AND C AND PHASE 1- 5 ALL ALONG APPROVED EXISTING UNNAMED ROAD WITHIN ILLOVU TOWNSHIP AND LEFT R603, SHOSI, TO JUNCTION WITH ROAD P242 RIGHT P242 WOODHOUSE TO ITS JUNCTION WITH P197 (OLD NORTH COAST ROAD).				
12.2			ISSION RESERVE ON D1058, TO THOYANA		ERVE BANK, ALONG ROAD D1058 EKUZAMENI DHOUSE, TO ITS JUNCTION WITH ROAD P197
12.3	5	FROM OL	IYISWENI : D DIPPING TANK ADAMS MISSION ON D99 N WITH ROAD P242, LEFT P242 TO ITS JUN		D995 OR R603 ALONG THESE ROUTES TO ITS N WITH P197 –1.
12.4	ł	FROM RA	SCHOOL: NK AT FAKAZI SCHOOL ON D1060 TO ITS . N TO P197-1.	JUNC	FION WITH LEFT R614, RIGHT P242 WITH ITS
12.5	5	MKHAZEN	ZENI RIVER BRIDGE: NI RIVER BRIDGE ADAMS MISSION ALONG HT P242 WOODHOUSE, TO ITS JUNCTION		JNNAMED ROAD TO ITS JUNCTION WITH ROAD ROAD P197-1.
12.6	;	-	SHA: A RANK ADAMS MISSION ALONG UNNAME N WITH P242, LEFT P242 WOODHOUSE, TC	-	

		transport Department: Transport Province of KwaZulu-Natal		GAZETTE LGKZNG40-2016-SEP REGION: ALL
12.7	7. DURBA 7.1. FIRS	N: T ALTERNATE :		
) FURTHER ON P242 BECOMING N NCTION WITH N2, THEN LEFT N2.	137, OLD MAI N ROAD ALSO KNOW	AS MOSS KOLNIK ROAD
	7.2. THE A	LTERNATIVE TO N2:		
	PASS KIN		TO KINGSWAY ROAD, LEFT KINGS R ROAD INTO HUDD ROAD, LEFT D ITO DURBAN.	
	RIGHT BF RANK 119	OAD STREET, RIGHT SMITH STRE IN ALEXANDRA STREET AND RE NTO ON – RAMP M4 ALONG THE S	IT GALE STREET, RIGHT BEREA RO EET, RIGHT RUSSEL STREET, LEFT FURN FROM ALEXANDRA STREETF AME ROADS TO BOTH IT ALTERNA	ALEXANDRA STREET TO RANK ACROSS SMITH
12.8	8. ISIPING	i0 :		
			ROAD BECOMING M35, LEFT PARI G THE SAME ROUTE IN THE OPPO	
12.9	9. PROSP 9.1. FIRST	ECTON ALTERNATIVE:		
	KINGSWA JOYNER I EAST ACI PROSPEC BACK TO	Y ROAD, LEFT KINGSWAY ROAD F ROAD, RIGHT JOYNER ROAD TO T ROSS R102 OR PROSPECTON ROA STON ROAD AND RETURN TO JOY	DR OSS KOLNICK DRIVE ACROSS N BECOMING PROSPECTON ROAD TO TS JUNCTION WITH THE AVENUE E AD , INTO BALTEX ROAD, INTO THE NER ROAD, RIGHT N2 SOUTH ON - E EAST RIGHT INTO PROSPECTON I AND RETURN ALONG THE N2.	O ITS JUNCTION WITH AST, ALONG AVENUE AVENUE EAST RIGHT RAMP. ALTERNATIVE
	9.2. SEC	OND ALTERNATIVE:		
	NORTH T THE AVE BALTEX F	O ITS JUNCTION WITH JOYNER RONNE EAST EITHER THROUGH PRO	MOSS KOLNICK DRIVE, LEFT N2 ON DAD OFF – RAMP PROSPECTON, R SPECTON ROAD AND RETURN TO ER ROAD LEFT TO ON – RAMP N2	IGHT JOYNER ROAD, LEFT JOYNER ROAD OR RIGHT
12.10		WENI TO AMANZIMTOTI		
		M MSAHWENI TO AMANZIMTOTI: FERNATIVE:		
	KINGSWA		RANK OPPOSITE RAILWAY STATIC RIVERSIDE ROAD, RIGHT ISUNDU LONG THE SAME ROUTE.	
	10.2. SEC	OND ALTERNATIVE:		
			AD, LEFT LEWIS DRIVE, LEFT NELS ATION AND RETURN ON THE SAME	
	P242 AND	P197-1 FROM ANY ROUTE IN A TO	RICTED FROM PICKING BEYOUND D THEIR DESTINATION AND ON RE NO PASSENGERS TO BE SET DOW	TURN TRIPS TO THEIR

		transport Department: Transport Province of KwaZulu-Natal		GAZETTE LGKZNG40-2016-SEP REGION: ALL	
1)	Application I	Number: APP0081329	2)	Gazette Number: LGKZNG40-2016-SEP	
3)	Applicant: N ID NO. 81042 Association:		4)	Applicant Address: PO BOX 1851 NONGOMA 3950	
5)	Existing Lice ID NO. 80031	ence Holder: EM SIBIYA 65520087	6)	Existing Licence Holder Address: P.O. BOX 1851 NONGOMA KWAZULU-NATAL	
				3950	
7)	Type of appli	ication: DECEASED TRANSFER	8)	Operating Licence Number:	
9)	Vehicle Type	: MINIBUS	10)	1 X 15 (SEATED) + 0 (STANDING)	
11)	Region: ZUL	ULAND			
12.2	ROUTE 1 NONGOMA TAXI ASSOCIATION FROM NONGOMA TO DURBAN From an approved Nongoma Taxi Rank, turn right to Nongoma Main Road into R66, proceed along R66 and pass Ulundi and Melmoth (No drop or pick up will be made). Proceed into R34 and pass Ndundulu and turn right into R66 and pass Eshowe. From Eshowe town turn left to Total Garage (which is refreshment area. No drop or pick up will be made). Proceed along R66 and pass Gingindlovu (No drop or pick up will be made), and proceed to Dokodweni N2 on-ramp turn right and join N2 Toll Road, pass through Umvoti Plaza and pass Ballito and turn into right into M4 (drop may be made, no pickups), and proceed along M4 to Durban into Ordinance Road, turn left into Soldiers Way (drop off at the Kings Gate), turn right into Leopold Road reaching Warwick Avenue, turn right and (drop can be made at Market, no pick-ups. Proceed to Albert Road and turn right to Umngeni Road, and exit left to Osborne Street at the approved Taxi Rank. Off load, load and return along the forward route in reverse. 1.1 ALTERANTIVE ROUTE NO.1 From approved Taxi Rank in Nongoma follow route as per no.1 above up to Ballito, proceed along N2 Toll Road through Umvoti Plaza and exit to R102 at the Gateway Mall to Umngeni Road, turn left and drop off at the Durban Station, proceed to Leopold Road and drop off at King's Gate and proceed along as detailed above. 1.2 ALTERNATIVE ROUTE NO.2 From approved Taxi Rank in Nongoma, proceed to N2 Toll Road, exiting left into N3. Proceed along N3, exit to M13. Drop-off at Engen Garage, cross over to Warwick Avenue, into Alice Road (drop will be made at Grey Street), proceed to an approved rank at Osborne Street and return along route number 1 above.				
12.2	2 Route 2. FROM NONGOMA TO NEWCASTLE From Nongoma Taxi Rank, turn left into R618, proceed along R618 to Ngome (Drop only), and turn left into R69, and cross over to R33 along Vryheid. Proceed along R33 and Blood Rivier T-junction turn right into R34 proceed along R34 to Utrecht (drop can be made only). proceed along R34 and pass Osizweni and Madadeni (no drop only) and proceed to Newcastle, into Newcastle Taxi Rank. Off load, load and return along the forward route in reverse.				
12.3	FROM NC From Non	NGOMA TO VRYHEID goma Taxi Rank, turn left into R618, proceed a 8 and turn left into R69, proceed along to Vryh		R618 to Ngome (Drop can be made only), proceed axi Rank. Offload, load and return along forward	
12.4	FROM NC From Non proceed to	DNGOMA TO PONGOLA goma Taxi Rank, turn right into R66, proceed a DMagudu along R66, at the T junction turn left Taxi Rank in Pongola. Off-load, load and retur	along		

		transport Department: Transport Province of KwaZulu-Nata	1	GAZETTE LGKZNG40-2016-SEP REGION: ALL
12.5	From Non Siphamba proceed a	DNGOMA TO MKHUZE goma Taxi Rank, turn left to N nweni, turn left along P234, a long P234 (Bhanganomona p Main Road and turn left to ap	Main Road and proceed to the junction and nd pass Ekuthokozeni (pick-ups is made ick-ups is made subject to condition 5 belo oproved taxi rank at Mkhuze. Offload and lo	subject to condition 5 below), w) to N2 and cross over to N2
12.6	From Non Buxeden a proceed to passenger 6.1.ALTEF From Non R66 and d	and Hlabisa (no pick and drop o Richards Bay (drop is made rs at 'B' Rank and proceed to RNATIVE ROUTE goma Taxi Rank, turn right alo drop will be made only. Procee	ne Main Road at the junction turn right alon o made), proceed to Matubatuba, at the N2 , no pickups). Proceed along R34 to Empa 'A' Rank. Off-load, load and return along th ong R66 and pass Ulundi (No pick or drop) ed along R34 to Ndundulu (drop only), and igeni 'A' Rank and return along the forward	junction, turn right into N2 and ngeni and drop off only ne forward route in reverse. and proceed to Melmoth along proceed along R34 to
12.7	From Non Proceed a pass Utrea N11 to Vo and Balfou N3 to Joha turn left in	DNGOMA TO JOHANNESBUI goma approved Taxi Rank, tu long R69 and pass Vryheid a cht and Newcastle (No pick up lkrust (refreshment point) (No ur (drop can be made, no pick annesburg, and pass Boksbur to Rissik Street, into Wolmara	RG Irn left at junction, turn right into R618, proo nd cross over into R33; at Blood Rivier T ju p or drop will be made). At Newcastle turn i pick up pick), turn left into R23 and procee is ups), and proceed into N3 subway and tu rg, Vosloorus (no pick or drop) and turn left ans Street, turn right into Wanderers Street along the forward route in reverse.	unction turn right into R34, and right into N11. Proceed along ed to Standerton, Heidelberg urn right into N3. Proceed along t into M2. Proceed along M2 and
12.8	From app only), turn (drop only proceed to Proceed a R66 to Mfe	DNGOMA TO MFOLOZI proved Taxi Rank in Nongoma left to L428 to Ezimpisini Are y), turn right into D1819 to Kw o Kwa-Gomondo Area, turn le long R66 to Esigangeni Area emfeni Area, turn left into P70	a, turn right into R66, proceed along R66 ar a (dropping only) and return to R66, procee a-Minya Area, into R618, turn right to Nong ft along D1818 and proceed to KwaMpunz and turn right into D1821 to Phangode and 3 to Matheni Area and Ukhukho and returr d Taxi Rank and return along the forward ret	eding along R66 to Denge Area goma town 2 into R66 and a Area and return to R66. d return to R66. Proceed along n to R66. Proceed along R66 to
12.9	From appr Maphophoright into E turn left int Area, into	NGOMA TO MAPHOPHOMA rove Taxi Rank in Nongoma , oma. Turn left into D1855 to E D1853 to Sheleza and pass M to D1903 to Dabhazi Area and	A , turn left into Main Road, into Esikhaleni A kuvukeni Area and return back into D1810 lpumalanga Area and return back into D18 d return back into D1810. Proceed along I proceed to Maphophoma approved Taxi R	 Proceed along D1810 and turn Proceed along D1810 and D1810 and pass Hlambanyathi
12.10	From appr turn right i turn right i 10.1 ALTE From appr and return	DNGOMA TO BUXEDEN roved Taxi Rank in Nongoma, nto R618. At Odushwini Area nto R66 into Nongoma Main F ERNATIVE ROUTE roved Taxi Rank in Nongoma back to R618 and proceed to	, into R618, at Esiphambanweni turn right i turn right into D1856 to Esidinsini and pas Road. up to R618 proceed to Dushwini, turn left i DEsinkonkonko Area, turn left into D2032 t Offload, load and return along the forward	s Njampela Area into D1810, nto D1857 to Dongothuli Area, o Mthwadlana Area and return



GAZETTE LGKZNG40-2016-SEP REGION: ALL

12.11 ROUTE 11.

FROM NONGOMA TO USUTHU

From approved Taxi Rank in Nongoma turn left into R66, at Esigangeni Area turn right to D1821 to Phangode, turn right into D1820 to Usuthu approved Taxi Rank. Offload, load and return along the forward route in reverse.

		transport Department: Transport Province of KwaZulu-Natal		GAZETTE LGKZNG40-2016-SEP REGION: ALL	
1)	Application	Number: APP0081337	2)	Gazette Number: LGKZNG40-2016-SEP	
3)	Applicant: T ID NO. 44010 Association T.A		4)	Applicant Address: P.O BOX 19063 OSIZWENI 2952	
5)	Existing Lic ID NO. 4310	ence Holder: GG MPOFU 015209082	6)	Existing Licence Holder Address: P O BOX 2922 MADADENI NEWCASTLE KWA-ZULU NATAL 2951	
7)	Type of app OPERATING	lication: DECEASED TRANSFER AND NEW	8)	Operating Licence Number: LKNKZN0119261	
9)	Vehicle Type	e: MINIBUS TAXI	10)	1 X 9-16 (SEATED) + 0 (STANDING)	
	Region: AM				
12.1	1 ROUTE 1 NEWCASTLE TO LADYSMITH From Newcastle approved taxi Rank proceed across Terminus Street enter Voortrekker Street, Turn left at Kirkland Street, Turn right enter Allen Street Turn right to N11 join Crawchaw Street, Turn left enter Ladysmith approved Taxi Rank Return with the same route to Newcastle.				
12.2	ROUTE 2 NEWCASTLE TO PIETERMARITZBURG From Newcastle approved Taxi Rank proceed across Terminus Street, enter Voortrekker Street, Turn left to Kirkland Street, Turn right enter Allen Street, Turn left to N11, Turn left to Helpmekkar Road, Turn right to Peters Road through Industrial, Turn right to peters Road Turn right to Colenso Road, Road Turn right to N3, Turn left to East Street enter Pietermaritzburg approved Taxi Rank. Return with the same route to Newcastle.				
12.3	NEWCAS From New Street, Tu and straig	TLE TO QWAQWA vcstle approved Taxi Rank, proceed across Tel irn right enter Allen Street proceed straight, Tur iht, Turn right to N11 pass Ladysmith into N3 di h passengers via same route.	n right	Street into Voortrekker Street, Turn left to Kirkland to N11 pass ladysmith into N3 drop off Harrismith Harrismith and proceed to Qwaqwa Taxi Rank and	
12.4	NEWCAS From New	STLE TO SPRINGS		and Street into Allen Street left N11 into R23 left to ank and return	
12.5	NEWCAT From New turn left i	ROUTE 6 NEWCATSLE TO BLOEMFONTEIN From Newcastle Taxi Rank in Terminus Street left Voortrekker turn left Kirkland Stret into Allen Street left into R34 turn left into R103 turn right into R714 turn left into R26 corner of Oxford & Gold Street to Bethlehem proceed to Welkom and turn to Bloemfontein Taxi Rank and return.			
12.6	MDAKAN From Mda Jokis,Spr Offloading turn right Voortrekk	E TO NEWCASTLE akane approved Taxi Rank join P38 Road pick ingbok, Naas Farm, Kwaramlan, Mafahlawane, g and loading at all points, Nine Miles join P483 Asiphephe Drive. Enter Industrial area pass N1	Ubuhl , Cava 1 join . d returr	ebomzinyathi, Top Rank P296, 42 Complex in Farm pick and drop proceed to KwaMathukuza Albert Street, turn left Kirkland Street, turn right in to Sutherland St, turn left York St or Hospital St	



transport

Department: Transport **Province of KwaZulu-Natal**

GAZETTE LGKZNG40-2016-SEP

REGION: ALL

12.7 ROUTE 8

MDAKANE TO NEWCASTLE

From Mdakane Taxi Rank join Road P272, Annadale Mine, Rooi Point Farm, Sharpstone Lake, Kalvlakte,Mbabane, Emoyeni, ntendeka, Haalboom, join P296 Nine Miles join P283, Cavan Farm, KwaMathukuza join N11 via Emmasotsheni enter Allen St, turn left Kirkland Street, turn right Voortrekker St, turn left Terminus St enter approved Newcastle Taxi Rank and return. Restriction – no restriction to and from. Offloading and loading at all points

		transport Department: Transport Province of KwaZulu-Natal		I	GAZETTE LGKZNG40-2016-SEP REGION: ALL
1)	Applicatio	ו Number: APP0081352	2)	Gazette Number: LGK	ZNG40-2016-SEP
3)	ID NO. 720	AB BIYASE 6260391087 n: PINETOWN TAXI OWNERS ASSOC.(HILL	4)	Applicant Address: P O BOX 21130 PINETOWN KWA-ZULU NATAL 3610	
5)		cence Holder: NOT APPLICABLE F APPLICABLE	6)	Existing Licence Hold NOT APPLICABLE	der Address:
7)	Type of ap	plication: NEW OPERATING LICENCE	8)	Operating Licence Nu	Imber: LKNKZN0130693
9)		pe: MINIBUS	10)	1 X 15 (SEATED) + 0 (
11)	-	JRBAN WEST	,	· · · · · ·	,
12.1	APPRO PINETC ROUTE 1. PINE 1.1. Fro into Old passeng picking Hamma Hamma T/Ship t picking taxi ran NB : RC TAXI AS 1.2 PINI From Pi proceed picking up pass area, dr passeng same rc NB : RC	VED ROUTES WN TAXI OWNERS ASSOCIATION (HIIL STRE 1 TOWN –MPUMALANGA T/SHIP m Pinetown Hill Street Taxi Rank turn right Hill S Main Rd, right into M13 proceed to Kloof Taxi s jers- to Emberton Taxi stop dropping and pickin up passengers Join N3-to Cliffdale Taxi stop dro rsdale Interchange turn left into P385 pass Walle rsdale (Webber) Taxi stop dropping and picking urn left to unit 6(H) Taxi stop dropping and picking up passengers unit 4(D) Taxi stop dropping and c dropping and picking up passengers and return UTE TO BE OPERATED STRICTLY IN ACCOF SSOCIATION – LIMITED TO 37 VEHICLES PEF ETOWN TAXI RANK TO HAMMARSDALE INDI netown Hill Street Taxi Rank, Right Hill Street th and turn right into M13 pass Kloof, drooping an up passengers, to Gillits dropping and picking u jers, to Polo Pony droping and picking up passe engers, and return to N3 and proceed to Hamma engers, to Wallers Garage, dropping and picking up to diles Garage, dropping and picking up jers, turn right to uMlaba Village, dropping and picking up the dropping and picking up passengers and return UTE TO BE OPERATED STRICTLY IN ACCOF SOCIATION – LIMITED TO 37 VEHICLES PEF	Street t stop-dru g up p pping a ers Ga up pas g up p to Pir RDANC DAY USTRI en join d pickin p pass ngers- arsdale g up pa Hamm icking urn alc RDANC	opping -to Gillits Taxi sto assengers -to Polo Pony and picking up passenge rage Taxi stop dropping a sengers-cross the bridge bassengers-to unit 3 (C) g up passengers-unit 1 (A letown taxi rank along the CE WITH AGREEMENT V AL AREA ing Anderson Road turn ng up passengers, to Ma engers, to Emberton dro Joining N3 Cliffdale Taxi a interchange, left into P3 issengers, turn left towar arsdale Shopping centre up passengers, return ba ong the same route in rev	by dropping and picking up y Taxi stop dropping and ers –On the N3 at the and picking up passengers- e towards Mpumalanga Taxi stop dropping and A), back to Mpumalanga e same route. WITH MPUMALANGA left into Old Main Rd aytime, dropping and pping and picking up i stop dropping and picking ds Hammarsdale industrial dropping and picking up ack to Pinetown along the verse.
12.2	From Pi Clairwoo Mcwayiz along J Return t M13, tal dropping	TOWN TO ISIPHINGO netown Hill Street Taxi Rank same as Umlazi NI od Hospital Taxi stop, dropping passengers-take zeni Drive, left into Old South Coast Road, left in effels Road, right into Old Main Road and rank a rip: Return to M35/Old Main Road, turn right into ke left Eden Road, right M5/ Stapleton Road, left g passengers at Frame Taxi stop, turn left take S gers –turn right into Old Main Road, left Anderso	right i to R10 at the ir R102 M31/0 Shepsto	nto M30/South Coast Ro 2 dropping passengers, ntersection of Old Main R and left into N2 and take Dld Main Road, turn right one Road, turn right into	ad, left into Prince becoming Jeffels Road, left Road and Pardy Road. e left to N3 take left into t into Escombe Road, Crompton Street dropping

		transport Department: Transport Province of KwaZulu-Natal		GAZETTE LGKZNG40-2016-SEP REGION: ALL
12.3		WN TO SPRINGFIELD PARK Street Taxi Rank into Hill Street, into Ander	son Road, right into Old Main Ro	ad (M31) left into St. Johns
	Avenue (N and proce route to Pi NB : NO F	119), proceed along M19 to the intersection ed to Springfield Industrial Park along Palm netown in reverse. ANKING IS PERMITTED IN SPRINGFIEL T DESIGNATED TAXI STOPS.	with N2. Turn left Service Road, ifield Road (pick up and drop off	right Inanda Road (M21)) and return along the same
12.4	ROUTE 5 5. PINETO	WN TO DURBAN MARKET		
	join into M only and r Dutch Roa Return to	Hill Street Taxi Rank, into Hill Street, into A 13 and proceed to join N3 to Durban.Upon eturn into N3 and turn left off the N3 at Toll Id, turn right into Market Road and proceed N3 and proced along Berea Road South to 1)and turn left into Anderson Street or Mod	entering Durban proceed left to l gate to Drop off only. Return onto to Rank 122 to drop off and pick Jan Smuts Highway and proceed	Brick Field Road to drop off N3 and proceed to Old up passengers. d along M13 into Old Main
	ALTERNA	TIVE 1 :		
	along (M3	Pinetown taxi rank, into Hill Street, into And 1 to M13 becoming Jan Smuts Highway, le larket Road to Rank 122 and return along	ft into Berea Road North and pro	
40.5				
12.5	ROUTE 3 3. PINETC	WN TO PHOENIX		
	Main Road	bint: From Pinetown Hill Street Taxi Rank t d picking up passengers, turn left at St. Joh nix Highway and proceed to Hill Street Taxi ICKING UP OR SETTING DOWN OF PAS	ns Avenue (M19), turn left into N Rank in reverse.	
12.6	1. From P M13,pick u	N TO WESTWOOD MALL VIA WESTVILL netown Hill Street No 580 right into Anders up and drop off along the route e.g. Westvil nto Westwood Mall Rank and return.	on Road right into Old Main Roa	
12.7	II. From H M13,drop return usir	N TO UNIVERSITY OF KWAZULU NATA Il Street Taxi Rank,right into Anderson,righ and pick up passengers at Westville Centro g the same route. CONDITIONS NO DRC OD MALL (UNIVERSITY ROAD/ESSEX T	t into Old Main Road,proceed to e and proceed straight to Univers PPING OR PICKING UP OF PA	ity Westville Campus and

		transport Department: Transport Province of KwaZulu-Natal		GAZETTE LGKZNG40-2016-SEP REGION: ALL
1)	Application I	Number: APP0081360	2)	Gazette Number: LGKZNG40-2016-SEP
3)	ID NO. 72120	HB SHABALALA 190485081 CHATSWORTH MINIBUS ASSOCIATION	4)	Applicant Address: 29 BRAMCOTH ROAD CATO MANOR DURBAN 4091
5)	Existing Lice ID NO. 53110	ence Holder: VP PILLAY 035090089	6)	Existing Licence Holder Address: 50 CROFTDENE DRIVE CHATSWORTH DURBAN KWA-ZULU NATAL 4092
7)	Type of appl	ication: NORMAL TRANSFER	8)	Operating Licence Number: LKNKZN0120925
9)	Vehicle Type	: NOT AVAILABLE	10)	1 X 22 (SEATED) + 0 (STANDING)
11)	Region: NIN	GIZMU 2		
12.1	into Road		eserve F	LEX TO SEVEN TANKS, left into Road 701, right Road, proceed to Seven Tanks and return along the g Complex.

			transport Department: Transport Province of KwaZulu-Natal		GAZETTE LGKZNG40-2016-SEP REGION: ALL
1)	Applic	ation I	Number: APP0081362	2)	Gazette Number: LGKZNG40-2016-SEP
3)	ID NO.	83102	E MAZIBUKO 25466080 CHATSWORTH MINIBUS ASSOCIATION	4)	Applicant Address: 2609 34TH AVENUE CLERMONT 3610
5)			nce Holder: P PILLAY 65087087	6)	Existing Licence Holder Address: 50 CROFTDENE DRIVE CHATSWORTH DURBAN KWA-ZULU NATAL 4092
7)	Туре о	f appli	cation: NORMAL TRANSFER	8)	Operating Licence Number: LKNKZN018014
9)	Vehicle	э Туре	: NOT AVAILABLE	10)	1 X 14 (SEATED) + 0 (STANDING)
11)	Regior	: NING	GIZMU 2		
12.1	l 5. F	ROM	CHECKERS CENTRE IN JOYHURST STREE	ET IN C	CHATSWORTH, TO DURBAN:
	From Checkers Centre in Joyhurst Street, Chatsworth, right into Main Street, left into Chatsdene Street, right into Florence Nightingale Drive, left into Higginson Highway, right into Crossmoor Drive, left into Moorcross Drive, left into Road 1124 up until the corner with Klaarwater Drive, and return along Road 1124, left into Moorcross Drive, into Arena Park Drive, right into Moorton Drive, left into Road 751, left into Road 701, right into 702, right into Road 502, left into Road 501, right into Arena Park Drive, left into Chatsworth Circle, right into Main Street, into Road 301, right into Woodhurst Drive, into Collier Avenue, right into Chatsworth Main Road, into Pelican Drive, left into Havenside Drive, right into Impala Drive, right into Higginson Highway, into Grimbys Road, left into South Coast Road, right into Southern Freeway, left into Moore Road, right into Warwick Avenue, right into Alice Street, right into Soldiers Way, right into Pine Street Rank No. 84 or alternatively into Albert Street, then left into Prince Edward Street into Rank 116 and return along Prince Alfred, into Smith Street, into Southern Freeway and return along the forward route in reverse.				

		tr:	ansport	:			GAZETTE
2			artment:	•			LGKZNG40-2016-SEP
			nsport	Vulu Notol			REGION: ALL
	SALAN SALAN		vince of Kwaz	SCHWARTCHING II MARYANGTARCHI			
1)			oer: APP00813	364	2)	Gazette Number: LG	KZNG40-2016-SEP
3)	Applicant ID NO. 88 Associati	0815509	3089	INIBUS ASSOCIATION	4) I	Applicant Address: 419 ROAD 701 MONT CHATSWORTH 4092	IFORD
5)	Existing ID NO. 74		Holder: K NAI 8088	DOO	6)	Existing Licence Hol 27 TWINKLE TERRAN ARENA PARK, CHAT DURBAN, KWA ZULU KWA-ZULU NATAL 4092	NCE SWORTH
7)	Type of a	pplicatio	n: NORMAL 1	RANSFER	8)	Operating Licence N	umber:
9)	Vehicle T	ype: MIN	IIBUS		10)	1 X 13 (SEATED) + 0	(STANDING)
,	Region: N	NINGIZM	U 2				
12.1	APPROVED ROUTES CHATSWORTH MINIBUS ASSOCIATION "1.FROM PRIVATE RANKING FACILITIES : CHECKERS CENTRE IN JOYHURST STREET TO SHALLCROSS RIDGE CENTRE in Link Road, turn right into Joyhurst Street, turn right into Chatsworth Circle, left into Croftdene Drive, right into Montdene Drive, left into Road 702, left into Road 701, right into Road 751, right into Moorton Drive, left into Arena Park Drive, direct to Moorcross Drive, right into Crossmoor Drive, left into Moorcross Drive, right into Klaarwater Road, right into Link Road, up until Shallcross Ridge Centre and return along the same route to Checkers Centre in Joyhurst Street."						
12.2	operat		edule which m				Association by means of an monthly basis or when a
12.3	FROM	CHECK	ERS CENTRE	IN JOYHURST STREE	ET IN CHA	TSWORTH, TO DURB	BAN:
	From Checkers Centre in Joyhurst Street, Chatsworth, right into Main Street, left into Chatsdene Street, right into Florence Nightingale Drive, left into Higginson Highway, right into Crossmoor Drive, left into Moorcross Drive, left into Road 1124 up until the corner with Klaarwater Drive, and return along Road 1124, left into Moorcross Drive, into Arena Park Drive, right into Moorton Drive, left into Road 751, left into Road 701, right into 702, right into Road 502, left into Road 501, right into Arena Park Drive, left into Chatsworth Circle, right into Main Street, into Road 301, right into Woodhurst Drive, into Collier Avenue, right into Chatsworth Main Road, into Pelican Drive, left into Havenside Drive, right into Impala Drive, right into Higginson Highway, into Grimbys Road, left into South Coast Road, right into Southern Freeway, left into Moore Road, right into Warwick Avenue, right into Alice Street right into Soldiers Way, right into Pine Street Rank No. 84 or alternatively into Albert Street, then left into Prince Edward Street into Rank 116 and return along Prince Alfred, into Smith Street, into Southern Freeway and return along the forward route in reverse.				ft into Moorcross Drive, left , left into Moorcross Drive, right into 702, right into ight into Main Street, into Road, into Pelican Drive, imbys Road, left into South enue, right into Alice Street, treet, then left into Prince uthern Freeway and return		
12.4	GARA Floren Woohi	GE IN CH ce Nightii urst Drive	HATSWORTH ngale Drive, le , right into Col		aktivedanta left into Eri atsworth N	a Swami Circle, right int ca Avenue, right into S Main Road, and proceed	o Main Street, direct into yringa Avenue, left into
12.5	SHOP Silverg Drive,	PING MA Ilen Drive Ieft into S	LL, right into .	loyhurst Street, right int III-Bull Drive, left into Ha e, and proceed into Silv	to Chatswo avenside [orth Circle, left into Crof Drive, left into Summerf	TREET TO SILVER GLEN ftdene Drive, right into ield Road, left into Pelican along the forward route in

		transport Department: Transport Province of KwaZulu-Natal	GAZETTE LGKZNG40-2016-SEP REGION: ALL
12.6	4.FROM C	CHECKERS CENTRE IN JOYHURST STREET IN CHATSWORTH, TO DUI	RBAN:
	Florence N into Road into Arena Road 502, Road 301, left into Ha Coast Roa right into S Edward St	ckers Centre in Joyhurst Street, Chatsworth, right into Main Street, left into Jightingale Drive, left into Higginson Highway, right into Crossmoor Drive, le 1124 up until the corner with Klaarwater Drive, and return along Road 1124 Park Drive, right into Moorton Drive, left into Road 751, left into Road 701, left into Road 501, right into Arena Park Drive, left into Chatsworth Circle, r right into Woodhurst Drive, into Collier Avenue, right into Chatsworth Main avenside Drive, right into Impala Drive, right into Higginson Highway, into Gr ad, right into Southern Freeway, left into Moore Road, right into Warwick Ave Soldiers Way, right into Pine Street Rank No. 84 or alternatively into Albert S reet into Rank 116 and return along Prince Alfred, into Smith Street, into Sc forward route in reverse.	ft into Moorcross Drive, left , left into Moorcross Drive, right into 702, right into ight into Main Street, into Road, into Pelican Drive, imbys Road, left into South enue, right into Alice Street, treet, then left into Prince
12.7	CENTRE I Road 702, Moorcross Road, proc	RANK NO. 80 AT R. K. KHANS HOSPITAL IN CHATSWORTH CIRCLE TO IN LINK ROAD, left into Chatsworth Circle, left into Croftdene Drive, right into left into Road 701, right into Road 751, right into Moorton Drive, left into Ar Drive, right into Crossmoor Drive, left into Moorcross Drive, right into Klaa ceed to Chatsworth Ridge Centre and return along the forward route in reve orth Circle.	o Montdene Drive, left into ena Park Drive , direct into rwater Road, right into Link
12.8	into Road forward ro	ANK NO. 113 AT MONTFORD SHOPPING COMPLEX TO SEVEN TANKS 702, right into Road 704, right into Nature Reserve Road, proceed to Sever ute in reverse to Rank No. 113 at Montford Shopping Complex.	Tanks and return along the
12.9	SHOPPIN into Westo	RANK NO 80 AT R. K. KHANS HOSPITAL IN CHATSWORTH CIRCLE TO G CENTRE IN IMPALA DRIVE, right into Chatsworth Circle, right into Flore diff Drive, direct into Pelican Drive, right into Havenside Drive, right into Impa mopping Centre and return along the forward route in reverse to R. K. Khan	nce Nightingale Drive, right ala Drive, into Mobeni

			transport Department: Transport Province of KwaZulu-Natal			GAZETTE LGKZNG40-2016-SEP REGION: ALL
1)	Ар	plication N	Number: APP0081378	2)	Gazette Number: LG	KZNG40-2016-SEP
3)	IJр	NO . 51061	S KUNENE 40248089 ZWARTKOP TAXI ASSOCIATION	4)	Applicant Address: PO BOX31 HILTON 3245	
5)		isting Lice NO. 77061	nce Holder: SC KUNENE 95273086	6)	Existing Licence Hol P O BOX 27198 MAYORS WALK PIETERMARITZBURG KWA-ZULU NATAL 3201	
7)	Ty OP	pe of appli ERATING	cation: DECEASED TRANSFER AND NEW	8)	Operating Licence N	umber: LKNKZN0126449
9)			: MINIBUS TAXI	10)	1 X 9-16 (SEATED) +	0 (STANDING)
11)	Re	gion: UMG	GUNGUNDLOVU			
12.1		ZWARTKO ROUTE 1	ED ROUTES OP TAXI ASSOCIATION			
		1.1 FROM	GUBESHE TO RETIEF STREET TERMINAL			
		INBOUND				
			beshe Terminus into and along P399 into ZM1 Mayors walk (M80), into and along Berg Stre			
		1.2 FROM	RETIEF STREET TERMINAL TO GUBESHE			
		OUTBOUN	ND			
		left into Vid	tief Street Terminal into Berg Street, left into E ctoria Road which becomes Winston Road and weetwaters road (M80), into M139, into ZM109	d right	into Mayors Walk which	becomes Swartkop road

		transport Department: Transport Province of KwaZulu-Natal	GAZETTE LGKZNG40-2016-SEP REGION: ALL		
12.2	ROUTE 2				
	2.1 FROM	I HILTON COLLEGE, VIA HILTON SHOPPING CENTRE TO PIETERMARI	ITZBURG CITY TERMINAL		
	INBOUND)			
	N3, into D	ton College into MR139, into Hilton (Quarry Shopping Centre), return to N3 uncan Mckenzie, and into Hyslop road, into Commercial Road and left into lom Square(New Taxi Rank).			
	2.2 FROM	I CITY TERMINAL (FREEDOM SQUARE) TO HILTON COLLEGE.			
	OUTBOUND - From city Terminal (Freedom Square), right into Church Street, left into Boshoff Street, into Chatterton Road, into the N3, into Hilton (Quarry Shopping Centre), return to Hilton and proceed to Hilton College; as per the forward route in reverse; - ALTERNATIVELY;				
		y Terminal (Freedom Square), right into Church Street, and left into N3, in eturn to Hilton and proceed to Hilton College as per the forward route in rev			
12.3	ROUTE 3 3.1 FROM ZAYEKA ROAD TO PIETERMARITZBURGH, RETIEF STREET TERMINAL INBOUND - From Zayeka- Bhekizizwe School (D1132), into and along P399 into ZM109, into MR139, into Sweetwaters Road, into Swartkop Road, into Mayors walk (M80), into and along Berg Street to the rank at the corner of Retief and Berg Street.				
	3.2 FROM	I RETIEF STREET TERMINAL TO ZAYEKA- BHEKIZIZWE SCHOOL			
	OUTBOUND - From Retief Street Terminal into Berg Street, left into East Street, left into Boom Street, right into R etief Street left into Victoria Road which becomes Winston Road and right into Mayors Walk which becomes Swartkop ro and into Sweetwaters road (M80), into M139, into ZM109, into P399 and proceed to Zayeka- Bhekizizwe Sch (D1132).				
12.4	ROUTE 4				
	INBOUND - From Bh	I BHOBHONOMA (D1130)TO PIETERMARITZBURGH, RETIEF STREET) obhonoma, into and along P399 into ZM109, into MR139, into Sweetwaters rs walk (M80), into and along Berg Street to the rank at the corner of Retief	s Road, into Swartkop Road,		
	4.2 FROM RETIEF STREET TERMINAL TO BHOBHONOMA (D1130)				
	OUTBOUI	ND			
	left into Vi	tief Street Terminal into Berg Street, left into East Street, left into Boom Strectoria Road which becomes Winston Road and right into Mayors Walk whice weetwaters road (M80), into M139, into ZM109, into P399 and proceed to E	h becomes Swartkop road		

	transport Department: Transport Province of KwaZulu-Natal	GAZETTE LGKZNG40-2016-SEP REGION: ALL
12.5	ROUTE 5 5.1 FROM EZIBONIVINI TO RETIEF STREET TERMINAL INBOUND - From Ezibonivini, into and along P399 into ZM109, into MR139, into Sweetwaters R into Mayors walk (M80), into and along Berg Street to the rank at the corner of Retier 5.2 FROM RETIEF STREET TERMINAL TO EZIBONIVINI (P142) OUTBOUND - From Retief Street Terminal into Berg Street, left into East Street, left into Boom Str left into Victoria Road which becomes Winston Road and right into Mayors Walk which and into Sweetwaters road (M80), into M139, into ZM109, into P399 and proceed to R	f and Berg Street. eet, right into Retief Street, ch becomes Swartkop road
12.6	ROUTE 6 6.1 FROM MBUTSHANA (A3683) TO HILTON HOTEL INBOUND - From Mbutshana, into p139 and proced to Hilton Hotel direct. 6.2 FROM HILTON HOTEL TO MBUTSHANA (A3683) OUTBOUND - From Hilton Hotel, into P 139 and proceed to Mbutshana direct.	
12.7	 ROUTE 7 7.1 FROM GUBESHE TERMINUS TO SOMME STREET RANK (BELL TO HARVAF INBOUND From Gubeshe Terminus, into MR139, into Hilton, into N3, into Carel Orhtmann Roa Wilson Road, into Zeederburgh Road which becomes Main Road, into Morling Street Street Rank. 7.2 FROM SOMME STREET RANK TO GUBESHE OUTBOUND From Somme Street Rank, into Main Road which becomes Zeederburgh, into Wilso Carel Ohrtmann Road, into P367 into M139 and proceed to Gubeshe Terminus. 	ad, into District Road, into and proceed to Somme
12.8	ROUTE 8 8.1 FROM MBUTSHANA (A3683) TO RETIEF STREET TERMINAL INBOUND - From Mbutshana, into and along P399 into ZM109, into MR139, into Sweetwaters F into Mayors walk (M80), into and along Berg Street to the rank at the corner of Retief 8.2 FROM RETIEF STREET TERMINAL TO MBUTSHANA (A3683) OUTBOUND - From Retief Street Terminal into Berg Street, left into East Street, left into Boom Str left into Victoria Road which becomes Winston Road and right into Mayors Walk whic and into Sweetwaters road (M80), into M139, into ZM109, into P399 and proceed to f	and Berg Street. eet, right into Retief Street, ch becomes Swartkop road

Printed by and obtainable from the Government Printer, Bosman Street, Private Bag X85, Pretoria, 0001. Contact Centre Tel: 012-748 6200. eMail: info.egazette@gpw.gov.za Publications: Tel: (012) 748 6053, 748 6061, 748 6065