

KwaZulu-Natal Province KwaZulu-Natal Provinsie

ISIFUNDAZWE SAKWAZULU-NATALI

Provincial Gazette • Provinsiale Koerant • Igazethi Yesifundazwe


(Registered at the post office as a newspaper) • (As 'n nuusblad by die poskantoor geregistreer) (Irejistiwee njengephephandaba eposihhovisi)

PIETERMARITZBURG

Vol. 11

26 JANUARY 2017 26 JANUARIE 2017 26 KUMASINGANA 2017 No. 1784

PART1 OF 2



IMPORTANT NOTICE:

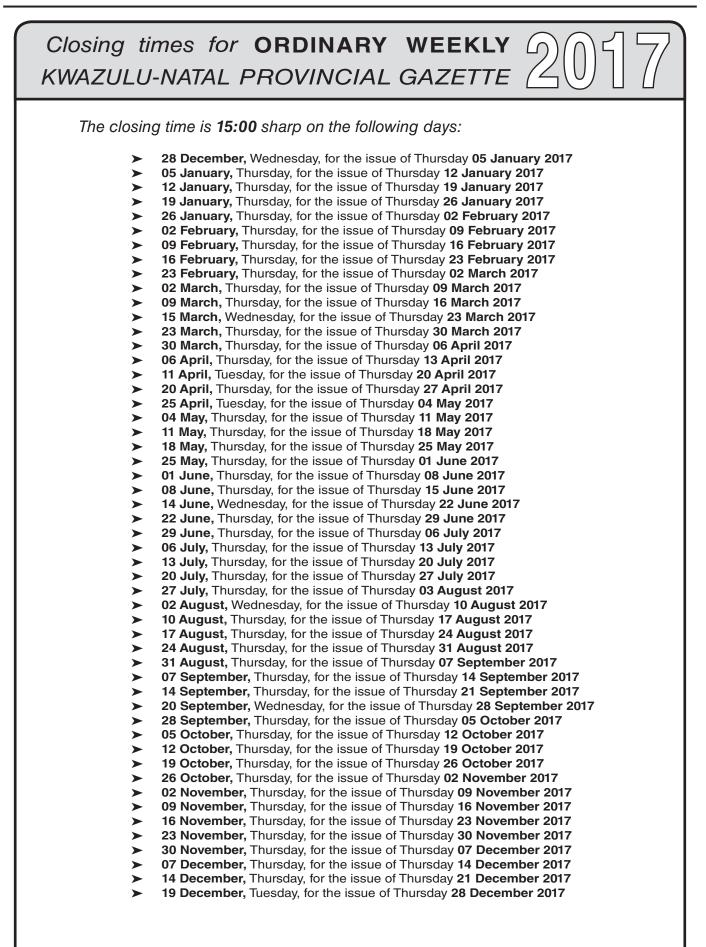
The Government Printing Works will not be held responsible for any errors that might occur due to the submission of incomplete / incorrect / illegible copy.

NO FUTURE QUERIES WILL BE HANDLED IN CONNECTION WITH THE ABOVE.

CONTENTS

No.
10
10 11
). 4 4

No. 1784 3



LIST OF TARIFF RATES FOR PUBLICATION OF NOTICES COMMENCEMENT: 1 APRIL 2016

NATIONAL AND PROVINCIAL

Notice sizes for National, Provincial & Tender gazettes 1/4, 2/4, 3/4, 4/4 per page. Notices submitted will be charged at R1000 per full page, pro-rated based on the above categories.

Pricing for National, Provincial - Variable Priced Notices		
Notice Type	Page Space	New Price (R)
Ordinary National, Provincial	1/4 - Quarter Page	250.00
Ordinary National, Provincial	2/4 - Half Page	500.00
Ordinary National, Provincial	3/4 - Three Quarter Page	750.00
Ordinary National, Provincial	4/4 - Full Page	1000.00

EXTRA-ORDINARY

All Extra-ordinary National and Provincial gazette notices are non-standard notices and attract a variable price based on the number of pages submitted.

The pricing structure for National and Provincial notices which are submitted as **Extra ordinary submissions** will be charged at **R3000** per page.

GOVERNMENT PRINTING WORKS - BUSINESS RULES

The **Government Printing Works** (**GPW**) has established rules for submitting notices in line with its electronic notice processing system, which requires the use of electronic *Adobe* Forms. Please ensure that you adhere to these guidelines when completing and submitting your notice submission.

CLOSING TIMES FOR ACCEPTANCE OF NOTICES

- 1. The *Government Gazette* and *Government Tender Bulletin* are weekly publications that are published on Fridays and the closing time for the acceptance of notices is strictly applied according to the scheduled time for each gazette.
- 2. Please refer to the Submission Notice Deadline schedule in the table below. This schedule is also published online on the Government Printing works website <u>www.gpwonline.co.za</u>

All re-submissions will be subject to the standard cut-off times. All notices received after the closing time will be rejected.

Government Gazette Type	Publication Frequency	Publication Date	Submission Deadline	Cancellations Deadline
National Gazette	Weekly	Friday	Friday 15h00 for next Friday	Tuesday, 12h00 - 3 days prior to publication
Regulation Gazette	Weekly	Friday	Friday 15h00, to be published the following Friday	Tuesday, 12h00 - 3 days prior to publication
Petrol Price Gazette	As required	First Wednesday of the month	One week before publication	3 days prior to publication
Road Carrier Permits	Weekly	Friday	Thursday 15h00, to be published the following Friday	3 days prior to publication
Unclaimed Monies (justice, labour or lawyers)	January / As required 2 per year	Any	15 January / As required	3 days prior to publication
Parliament (acts, white paper, green paper)	As required	Any		3 days prior to publication
Manuals	As required	Any	None	None
State of Budget (National Treasury)	Monthly	Any	7 days prior to publication	3 days prior to publication
Legal Gazettes A, B and C	Weekly	Friday	One week before publication	Tuesday, 12h00 - 3 days prior to publication
Tender Bulletin	Weekly	Friday	Friday 15h00 for next Friday	Tuesday, 12h00 - 3 days prior to publication
Gauteng	Weekly	Wednesday	Two weeks before publication	3 days after submission deadline
Eastern Cape	Weekly	Monday	One week before publication	3 days prior to publication
Northern Cape	Weekly	Monday	One week before publication	3 days prior to publication
North West	Weekly	Tuesday	One week before publication	3 days prior to publication
KwaZulu-Natal	Weekly	Thursday	One week before publication	3 days prior to publication
Limpopo	Weekly	Friday	One week before publication	3 days prior to publication
Mpumalanga	Weekly	Friday	One week before publication	3 days prior to publication
Gauteng Liquor License Gazette	Monthly	Wednesday before the First Friday of the month	Two weeks before publication	3 days after submission deadline
Northern Cape Liquor License Gazette	Monthly	First Friday of the month	Two weeks before publication	3 days after submission deadline
National Liquor License Gazette	Monthly	First Friday of the month	Two weeks before publication	3 days after submission deadline
Mpumalanga Liquor License Gazette	2 per month	Second & Fourth Friday	One week before	3 days prior to publication

GOVERNMENT PRINTING WORKS - BUSINESS RULES

NOTICE SUBMISSION PROCESS

- Download the latest Adobe form, for the relevant notice to be placed, from the Government Printing Works website www.gpwonline.co.za.
- 4. The *Adobe* form needs to be completed electronically using *Adobe Acrobat / Acrobat Reader*. Only electronically completed *Adobe* forms will be accepted. No printed, handwritten and/or scanned *Adobe* forms will be accepted.
- 5. The completed electronic *Adobe* form has to be submitted via email to <u>submit.egazette@gpw.gov.za</u>. The form needs to be submitted in its original electronic *Adobe* format to enable the system to extract the completed information from the form for placement in the publication.
- 6. Each notice submission should be sent as a single email. The email should contain **all documentation relating to a particular notice submission**, each as a separate attachment:
 - 6.1. Electronically completed Adobe form, specific to the type of notice that is to be placed.
 - 6.1.1. For National *Government Gazette* or *Provincial Gazette* notices, the notices must be accompanied by an electronic Z95 or Z95Prov *Adobe* form
 - 6.1.2. The notice content (body copy) **MUST** be a separate attachment.
 - 6.2. Proof of Payment / Purchase Order: **Government Printing Works** account customer must include a copy of their Purchase Order. **Non-Government Printing Works** account customer needs to submit the proof of payment for the notice
 - 6.3. Where separate notice content is applicable (Z95, Z95 Prov and TForm 3, it should also be attached as a separate attachment. (See specifications below, point 11).
 - 6.4. Any additional notice information if applicable.
- 7. The electronic *Adobe* form will be taken as the primary source for the notice information to be published. Instructions that are on the email body or covering letter that contradicts the notice form content will not be considered. The information submitted on the electronic *Adobe* form will be published as-is.
- 8. To avoid duplicated publication of the same notice and double billing, Please submit your notice ONLY ONCE.
- 9. Notices brought to **GPW** by "walk-in" customers on electronic media can only be submitted in *Adobe* electronic form format. All "walk-in" customers with notices that are not on electronic *Adobe* forms will be routed to the Contact Centre where they will be assisted to complete the forms in the required format.
- 10. Should a customer submit a bulk submission of hard copy notices delivered by a messenger on behalf of any organisation e.g. newspaper publisher, the messenger will be referred back to the sender as the submission does not adhere to the submission rules.

COPY (SEPARATE NOTICE CONTENT DOCUMENT)

- 11. Where the copy is part of a separate attachment document for Z95, Z95Prov and TForm03
 - 11.1. Copy of notices must be supplied in a separate document and may not constitute part of any covering letter, purchase order, proof of payment or other attached documents.

The content document should contain only one notice. (You may include the different translations of the same notice in the same document).

11.2. The notice should be set on an A4 page, with margins and fonts set as follows:

Page size = A4 Portrait with page margins: Top = 40mm, LH/RH = 16mm, Bottom = 40mm; Use font size: Arial or Helvetica 10pt with 11pt line spacing;

Page size = A4 Landscape with page margins: Top = 16mm, LH/RH = 40mm, Bottom = 16mm; Use font size: Arial or Helvetica 10pt with 11pt line spacing;

CANCELLATIONS

- 12. Cancellation of notice submissions are accepted by GPW according to the deadlines stated in the table above in point 2. Non-compliance to these deadlines will result in your request being failed. Please pay special attention to the different deadlines for each gazette. Please note that any notices cancelled after the cancellation deadline will be published and charged at full cost.
- 13. Requests for cancellation must be sent by the original sender of the notice and must accompanied by the relevant notice reference number (N-) in the email body.

AMENDMENTS TO NOTICES

14. With effect from 01 October 2015, **GPW** will not longer accept amendments to notices. The cancellation process will need to be followed according to the deadline and a new notice submitted thereafter for the next available publication date.

REJECTIONS

- 15. All notices not meeting the submission rules will be rejected to the customer to be corrected and resubmitted. Assistance will be available through the Contact Centre should help be required when completing the forms. (012-748 6200 or email info.egazette@gpw.gov.za). Reasons for rejections include the following:
 - 15.1. Incorrectly completed forms and notices submitted in the wrong format, will be rejected.
 - 15.2. Any notice submissions not on the correct Adobe electronic form, will be rejected.
 - 15.3. Any notice submissions not accompanied by the proof of payment / purchase order will be rejected and the notice will not be processed.
 - 15.4. Any submissions or re-submissions that miss the submission cut-off times will be rejected to the customer. The Notice needs to be re-submitted with a new publication date.

GOVERNMENT PRINTING WORKS - BUSINESS RULES

APPROVAL OF NOTICES

- 16. Any notices other than legal notices are subject to the approval of the Government Printer, who may refuse acceptance or further publication of any notice.
- 17. No amendments will be accepted in respect to separate notice content that was sent with a Z95 or Z95Prov notice submissions. The copy of notice in layout format (previously known as proof-out) is only provided where requested, for Advertiser to see the notice in final Gazette layout. Should they find that the information submitted was incorrect, they should request for a notice cancellation and resubmit the corrected notice, subject to standard submission deadlines. The cancellation is also subject to the stages in the publishing process, i.e. If cancellation is received when production (printing process) has commenced, then the notice cannot be cancelled.

GOVERNMENT PRINTER INDEMNIFIED AGAINST LIABILITY

- 18. The Government Printer will assume no liability in respect of-
 - 18.1. any delay in the publication of a notice or publication of such notice on any date other than that stipulated by the advertiser;
 - 18.2. erroneous classification of a notice, or the placement of such notice in any section or under any heading other than the section or heading stipulated by the advertiser;
 - 18.3. any editing, revision, omission, typographical errors or errors resulting from faint or indistinct copy.

LIABILITY OF ADVERTISER

19. Advertisers will be held liable for any compensation and costs arising from any action which may be instituted against the Government Printer in consequence of the publication of any notice.

CUSTOMER INQUIRIES

Many of our customers request immediate feedback/confirmation of notice placement in the gazette from our Contact Centre once they have submitted their notice – While **GPW** deems it one of their highest priorities and responsibilities to provide customers with this requested feedback and the best service at all times, we are only able to do so once we have started processing your notice submission.

GPW has a 2-working day turnaround time for processing notices received according to the business rules and deadline submissions.

Please keep this in mind when making inquiries about your notice submission at the Contact Centre.

- 20. Requests for information, quotations and inquiries must be sent to the Contact Centre ONLY.
- 21. Requests for Quotations (RFQs) should be received by the Contact Centre at least **2 working days** before the submission deadline for that specific publication.

GOVERNMENT PRINTING WORKS - BUSINESS RULES

PAYMENT OF COST

- 22. The Request for Quotation for placement of the notice should be sent to the Gazette Contact Centre as indicated above, prior to submission of notice for advertising.
- 23. Payment should then be made, or Purchase Order prepared based on the received quotation, prior to the submission of the notice for advertising as these documents i.e. proof of payment or Purchase order will be required as part of the notice submission, as indicated earlier.
- 24. Where there is any doubt about the cost of publication of a notice, and in the case of copy, an enquiry, accompanied by the relevant copy, should be addressed to the Gazette Contact Centre, **Government Printing Works**, Private Bag X85, Pretoria, 0001 email: <u>info.egazette@gpw.gov.za</u> before publication.
- 25. Overpayment resulting from miscalculation on the part of the advertiser of the cost of publication of a notice will not be refunded, unless the advertiser furnishes adequate reasons why such miscalculation occurred. In the event of underpayments, the difference will be recovered from the advertiser, and future notice(s) will not be published until such time as the full cost of such publication has been duly paid in cash or electronic funds transfer into the **Government Printing Works** banking account.
- 26. In the event of a notice being cancelled, a refund will be made only if no cost regarding the placing of the notice has been incurred by the **Government Printing Works**.
- 27. The **Government Printing Works** reserves the right to levy an additional charge in cases where notices, the cost of which has been calculated in accordance with the List of Fixed Tariff Rates, are subsequently found to be excessively lengthy or to contain overmuch or complicated tabulation.

PROOF OF PUBLICATION

- 28. Copies of any of the *Government Gazette* or *Provincial Gazette* can be downloaded from the **Government Printing Works** website <u>www.gpwonline.co.za</u> free of charge, should a proof of publication be required.
- 29. Printed copies may be ordered from the Publications department at the ruling price. The **Government Printing Works** will assume no liability for any failure to post or for any delay in despatching of such *Government Gazette*(s).

GOVERNMENT PRINTING WORKS CONTACT INFORMATION

Physical Address: Government Printing Works 149 Bosman Street Pretoria Postal Address: Private Bag X85 Pretoria 0001

For Gazette and Notice submissions: Gazette Submissions: For queries and quotations, contact: Gazette Contact Centre:

Contact person for subscribers: Mrs M. Toka:

GPW Banking Details:

Bank: ABSA Bosman Street Account No.: 405 7114 016 Branch Code: 632-005

E-mail: <u>submit.egazette@gpw.gov.za</u> E-mail: <u>info.egazette@gpw.gov.za</u> Tel: 012-748 6200

E-mail: subscriptions@gpw.gov.za Tel: 012-748-6066 / 6060 / 6058 Fax: 012-323-9574

PROVINCIAL NOTICES • PROVINSIALE KENNISGEWINGS

PROVINCIAL NOTICE 8 OF 2017



NOTICE OF APPOINTMENT OF THE KWAZULU-NATAL NATURE CONSERVATION BOARD

The MEC for Economic Development, Tourism and Environmental Affairs in the province of KwaZulu-Natal has, in term of section 4 read with sections 6(1) and 9 of the KwaZulu-Natal Nature Conservation Management Act No 9 of 1997, appointed the following persons as Board of Directors for the KZN Nature Conservation Board for a period of one year with effect from 23 January 2017 up to and including 23 January 2018.

In terms of section 9(1) of the KwaZulu-Natal Nature Conservation Board, the MEC has appointed Mr Zwile Zulu as the Chairperson of the Board.

NO	NAME AND SURNAME	EXPERTISE
01	Mr Zwile Zulu	Knowledge and experience of the business sector
02	Mr Vusi Mvelase	Knowledge and experience of the business sector
03	Adv Nomusa Z Khuzwayo	Knowledge of and experience in Environmental Law
04	Ms Neli Mthembu	Knowledge and experience in Agriculture
05	Dr Francis Nzama	Knowledge and experience in protection and management of Heritage
	Mhlawumbe	Resources
06	Mr Maurice McKenzie	Knowledge and experience in protection and management of heritage
		resources
07	Dr Sunil D Singh	Knowledge and experience in protection and management of
	-	heritage resources
08	Ms Innocentia Molefe	Knowledge and experience in labour matters
09	Adv. Smanga Sethene	Nominated by the MEC to enhance the functionality of the board
10	Sipho Maxwell Mtolo	Nominated by the MEC to enhance the functionality of the board
11	Thulisa Cyprian Ndlela	Nominated by the MEC to enhance the functionality of the board

MR S ZIKALALA, MPL

Member of the Executive Council of the Province of KwaZulu-Natal responsible for Economic Development, Tourism and Environmental Affairs.



transport

Department: Transport **Province of KwaZulu-Nata**l

Gazette

LGKZNGADD - JAN 2017 Region: All

 Application Number: APP0013588 Applicant: MJ SITHOLE ID NO. 5606295573082 Association: NQUTHU DISTRICT PIONEERS TAXI ASSOCIATION Existing Licence Holder: IF APPLICABLE ID NO. NOT APPLICABLE 	2) Gazette Number: LGKZNGADD - JAN 2017 4) Applicant Address: P O BOX 316 NQUTHU 3135 6) Existing Licence Holder Address: NOT APPLICABLE
7) Type of application: ADDITIONAL AUTHORITY 9) Vehicle Type: MINIBUS 11) Region: UTHEKELA	8) Operating Licence Number: LKNKZN0145119/1 10) 1 x 15 (SEATED) + 0 (STANDING)
FIRST TRAFFIC LIGHT INTO AND ALONG R44 INTO P32 INTO N3 AND PROCEED DIRECT TO PIETERMARITZBU	ES R33/R68 VIA GLENCOE R1YSMITH TURN LEFT AT THE 5 BECOMING P544,INTO R103 BYPASSING COLENSO RG. ENTERING PIETERMARITZBURG LEFT INTO THE REET AND PROCEEDS INTO THE APPROVED TAXI RANK
ROUTE 9 FROM NQUTHU TO NONDWENI FROM NQUTHU TAXI RANK TO NONDWENI TAXI RANK FORWARD ROUTE IN REVERSE.(PICKING UP AND SET	
ROUTE 29 FROM NQUTHU TO DUNDEE FROM NQUTHU TAXI RANK, INTO P36/2 INTO R68,LEFT STREET INTO DUNDEE TAXI RANK AND RETURN TO N	INTO R33 INTO VICTORIA STREET, RIGHT INTO SMITH QUTHU ALONG THE FORWARD ROUTE IN REVERSE.
 CONDITIONS/RESTRICTIONS 1.THE PICKING UP AND SETTING DOWN OF PASSENG MUST BE CONDUCTED STRICTLY AND IN ACCORDAN BETWEEN NQUTHU TAXI ASSOCIATION AND DUNDEE DATED 2006.01.03. 2.THE ROUTE MAY ONLY BE ALLOCATED TO THOSE M FOR WHICH SPECIFICALLY APPLICATION HAVE BEEN BY THE BOARD. 	CE WITH AGREEMENT E TAXI ASSOCIATION EMBERS AND VEHICLE
LEFT TO GRAVEL ROAD P432 DOWN TO A T-JUNCTION	DCEED ALONG R68 TO BABANANGO ALONG R68,TURN N FROM VRYHEID TO MELMOTH (R34) RIGHT INTO AND NK AND RETURN WITH SOME PASSENGERS ALONG THE

ROUTE 15 FROM NCEPHENI TO NQUTHU FROM NCEPHENI SUB TAXI RANK INTO AND ALONG P58, TURN INTO R68 AND PROCEED TO NQUTHU TAXI RANK AND RETURN ALONG THE FORWARD ROUTE IN RESERVE. ROUTE 17 FROM MABULULWANE TO NQUTHU FROM MABULULWANE SUB TAXI RANK INTO AND ALONG D1297 INTO R68 AND PROCEED TO NOUTHU TAXI RANK AND RETURN. ROUTE 18. FROM HLAZAKAZI TO NQUTHU FROM HLAZAKAZI SUB TAXI RANK INTO AND ALONG D1362, INTO R68 AND PROCEED TO NQUTHU TAXI RANK AND RETURN. ROUTE 19. FROM MBOKODWENI TO NQUTHU FROM MBOKODWE TO NQUTHU INTO AND ALONG L1992, INTO R68 PROCEED TO NQUTHU TAXI RANK AND RETURN. ROUTE 4 FROM NQUTHU TO EMPANGENI FROM NOUTHU TAXI RANK ALONG THE SAME ROUTE AS IN 3ABOVE.UP TO NKWALINI ALONG R66 AT KWALINI TURN LEFT INTO AND ALONG R34, WHICH BECOMES MAIN ROAD AND PROCEED DIRECT TO EMPANGENI TAXI RANK AND RETURN THE FORWARD ROUTE IN REVERSE. ROUTE 22. FROM GRACE SUB RANK TO MONDLO ALONG P411 AND RETURN. ROUTE 23. FROM GRACE SUB RANK TO DUNDEE. INTO AND ALONG P54. LEFT INTO AND ALONG P34-2. INTO P33 INTO VICTORIA STREET, RIGHT INTO SMITH STREET, INTO THE DUNDEE TAXI RANK AND RETURN. ROUTE 24. FROM GRACE SUB RANK TO VRYHEID, INTO AND ALONG P54, RIGHT INTO AND ALONG P34-2, INTO KERK -CHURCH STREET, TO THE VRYHEID TAXI RANK AND RETURN, ROUTE 25 FROM GRACE SUB RANK TO KINGSLEY, INTO AND ALONG P54 TO BLOODRIVER, LEFT INTO P34-2, INTO P33, LEFT INTO KINGSLEY, INTO AN APPROVED TAXI RANK AND RETURN.

ROUTE 26.

FROM GRACE SUB TAXI RANK TO UTRECHT, INTO AND ALONG P54, INTO R34 (P41), AND PROCEED TO UTRECHT, LEFT INTO UTRECHT TAXI RANK AND RETURN.

ROUTE 20.

FROM GRACE SUB RANK INTO AND ALONG P53 TO NQUTHU TAXI RANK AND RETURN.

ROUTE 11

FROM ST.AUGUSTINE'S TO NQUTHU

FROM AUGUSTINE'S SCHOOL INTO AND ALONG D1361,RIGHT INTO R68 AND PROCEED TO NQUTHU TAXI RANK AND RETURN ALONG THE FORWARD ROUTE IN RESERVE.

ROUTE 9 FROM NQUTHU TO NONDWENI FROM NQUTHU TAXI RANK TO NONDWENI TAXI RANK ALONG MAIN ROAD (P36-2) AND RETURN FORWARD ROUTE IN REVERSE. PICKING UP AND SETTING DOWN PASSENGERS EN ROUTE.	NALONG THE
ROUTE 12 FROM SILUTSHANA TO NQUTHU FROM SILUTSHANA SUB RANK INTO AND ALONG R68 TO NQUTHU TAXI RANK AND RETURN AL FORWARD ROUTE IN RESERVE	ONG THE
ROUTE 13 FROM HLATHI DAM TO NQUTHU FROM HLATHI DAM SUB RANK INTO AND ALONG R68 TO NQUTHU TAXI RANK AND RETURN ALC FORWARD ROUTE IN RESERVE.	DNG THE
ROUTE 14 FROM ISANDLWANA TO NQUTHU FROM ISANDLWANA SUB RANK INTO AND ALONG P58,TURN LEFT INTO R68 AND PROCEED TO RANK AND RETURN ALONG THE FORWARD ROUTE IN REVERSE.	NQUTHU TAXI
ROUTE 7. FROM NQUTHU TO VRYHEID FROM NQUTHU INTO AND ALONG P54,TURN OFF AT MASONDO CROSSING WHICH BECOMES F ALONG MONDLO/GOBINSIMBI WHICH BECOMES R14 AND PROCEED TO JUNCTION OF VRYHEII ROADS WHICH BECOMES R43 AND PROCEED TO UTRECHT STREET IN VRYHEID.AT THE FIRST RIGHT AND SHORT LEFT VRYHEID TAXI RANK AND RETURN ALONG THE FORWARD ROUTE IN RESTRICTIONS: RESTRICTED FROM PICKING UP OR SETTING DOWN AT MONDLO EITHER WAY.	O AND MELMOTH ROBOT, TURN
ROUTE 31. FROM NQUTHU TO LADYSMITH	
FROM NQUTHU TAXI RANK,INTO AND ALONG P36/1 (R68),LEFT INTO R33 TO DUNDEE,PASSING DUNDEE ALONG VICTORIA STREET,INTO KAREL LANDMAN STREET,JOINING R68 AND PROCEE R68,BYPASSING GLENCOE.LEFT INTO ALONG N11-2 TO LADYSMITH.AT THE FIRST ROBOT,TUR ILLING ROAD,AND PROCEEDS TO ILLING ROAD TAXI RANK AND RETURN ALONG THE FORWAR REVERSE. CONDITIONS/RESTRICTIONS	ED ALONG N LEFT INTO EDS ROUTE IN
NO PICKING UP SETTING DOWN OF PASSENGERS ENROUTE BETWEEN NOUTHU AND LADYSM	1ITH.
ROUTE 1: FROM NQUTHU TO JOHANNESBURG FROM NQUTHU TAXI RANK R66 PROCEED TO MNYANDU CROSSING TURN LEFT TO R33/R68 BY ALONG VICTORIA STREET, INTO KAREL LANDMAN, JOINING R68, RIGHT INTO AND LONG N11, E NEWCASTLE AND PROCEEDING THROUGH VOLKRUST ALONG JOUBERT STREET INTO DAN PI (R543) INTO AND ALONG R23 TO STANDERTON, PASSING THROUGH STANDERTON, ALONG BO LOMBARD STREET, KROG STREET INTO R23 BY PASSING GREYLINGSTAD AND BALFOUR TOW HEIDELBERG, TURN RIGHT INTO N3, PROCEED DIRECT INTO VOSLOORUS TAXI RANK AND PRO AND ALONG N17 TO GERMISTON TAXI RANK, OFF LOADING ONLY AND PROCEED DIRECT TO M ALONG N12, PEASE ROAD INTO BARA CITY TAXI RANK AND RETURN INTO NQUTHU ALONG THE ROUTE IN REVERSE.	BY PASS ENAAR STREET THA STREET, VARDS DCEED INTO 12 INTO AND
ROUTE 3 FROM NQUTHU TO DURBAN FROM NQUTHU TAXI RANK INTO AND ALONG R68 TO BABANANGO, RIGHT INTO R34,PASSING T MELMOTH, RIGHT INTO R66 PASSING THROUGH ESHOWE, PROCEED ALONG R66,RIGHT INTO NGINGINDLOVU AND PROCEED TO STANGER ALONG R102,PASSING THROUGH STANGER AND INTO R1020/N2 AND PROCEED DIRECT TO DURBAN INTO R102 INTO UMNGENI ROAD (R102) SE DURBAN STATION AND PROCEED ALONG UMNGENI ROAD INTO SOLDIERS WAY, RIGHT INTO L STREET, LEFT INTO MARKET STREET,RIGHT INTO SMITH STREET,RIGHT INTO WARWICK AVEN UNIVERSITY AVENUE TAXI RANK AND RETURN ALONG WARWICK AVENUE, RIGHT INTO ALICE INTO ALBERT STREET,RIGHT INTO UMNGENI ROAD AND RETURN TO NQUTHU ALONG THE FOF IN REVERSE.	R102 TO TO N2,RIGHT TTING DOWN AT EOPOLD IUE, INTO STREET, LEFT

FROM NQUTHU TO QHUDENI

FROM NQUTHU TAXI RANK INTO AND ALONG R68 AND AND TURN RIGHT INTO P16/3 TO P32 KWABALOYI QHUDENI AND RETURN TO NQUTHU WITH ALONG THE FOWARD ROUTE IN REVERSE.

ROUTE 5.

FROM NQUTU TO NEWCASLE

FROM NQUTHU TAXI RANK INTO AND ALONG INTO AND ALONG P54 TO BLOOD RIVER,INTO R34(P41),INTO R37,LEFT INTO N11 AND PROCEED TO NEWCASTLE,INTO ALLEN STREET AT THE LAST ROBOT TURN LEFT AND RIGHT TO NEWCASTLE TAXI RANK RETURN TO NQUTHU ALONG THE FORWARD ROUTE IN REVERSE.

ROUTE 8.

FROM NQUTHU TO NKANDLA FROM NQUTHU TAXI RANK INTO AND ALONG R68 TO FORT LOUIS,INTO AND ALONG P50-3 STRAIGHT TO

NKANDLA TAXI RANK AND RETURN ALONG THE FORWARD ROUTE IN REVERSE.



transport Department: Transport Province of KwaZulu-Natal

Gazette LGKZNGADD - JAN 2017 Region: All

1) Application Number: APP0013589 3) Applicant: MJ SITHOLE ID NO. 5606295573082 Association: NQUTHU DISTRICT PIONEERS TAXI ASSOCIATION 5) Existing Licence Holder: IF APPLICABLE ID NO. NOT APPLICABLE	2) Gazette Number: LGKZNGADD - JAN 2017 4) Applicant Address: P O BOX 316 NQUTHU 3135 6) Existing Licence Holder Address: NOT APPLICABLE
7) Type of application: ADDITIONAL AUTHORITY 9) Vehicle Type: MINIBUS 11) Region: UTHEKELA	8) Operating Licence Number: LGKZN0203000032/1 10) 1 x 15 (SEATED) + 0 (STANDING)
FIRST TRAFFIC LIGHT INTO AND ALONG R44 INTO P325 INTO N3 AND PROCEED DIRECT TO PIETERMARITZBUR	S R33/R68 VIA GLENCOE R1YSMITH TURN LEFT AT THE BECOMING P544,INTO R103 BYPASSING COLENSO G. ENTERING PIETERMARITZBURG LEFT INTO THE REET AND PROCEEDS INTO THE APPROVED TAXI RANK
ROUTE 9 FROM NQUTHU TO NONDWENI FROM NQUTHU TAXI RANK TO NONDWENI TAXI RANK A FORWARD ROUTE IN REVERSE.(PICKING UP AND SETT	
ROUTE 29 FROM NQUTHU TO DUNDEE FROM NQUTHU TAXI RANK, INTO P36/2 INTO R68,LEFT STREET INTO DUNDEE TAXI RANK AND RETURN TO NO CONDITIONS/RESTRICTIONS 1.THE PICKING UP AND SETTING DOWN OF PASSENGE MUST BE CONDUCTED STRICTLY AND IN ACCORDANC BETWEEN NQUTHU TAXI ASSOCIATION AND DUNDEE DATED 2006.01.03. 2.THE ROUTE MAY ONLY BE ALLOCATED TO THOSE ME FOR WHICH SPECIFICALLY APPLICATION HAVE BEEN BY THE BOARD.	EUTHU ALONG THE FORWARD ROUTE IN REVERSE. RS ON THIS ROUTE CE WITH AGREEMENT TAXI ASSOCIATION EMBERS AND VEHICLE
ROUTE 30 FROM NQUTHU TO ULUNDI FROM NQUTHU TAXI RANK TO ULUNDI TAXI RANK PRO LEFT TO GRAVEL ROAD P432 DOWN TO A T-JUNCTION R34,LEFT INTO AND ALONG R66 INTO ULUNDI TAXI RAN FORWARD ROUTE IN RESERVE.	

ROUTE 15 FROM NCEPHENI TO NQUTHU FROM NCEPHENI SUB TAXI RANK INTO AND ALONG P58,TURN INTO R68 AND PROCEED TO NQUTHU TAXI RANK AND RETURN ALONG THE FORWARD ROUTE IN RESERVE. ROUTE 17 FROM MABULULWANE TO NQUTHU FROM MABULULWANE SUB TAXI RANK INTO AND ALONG D1297 INTO R68 AND PROCEED TO NQUTHU TAXI RANK AND RETURN. ROUTE 18.

FROM HLAZAKAZI TO NQUTHU FROM HLAZAKAZI SUB TAXI RANK INTO AND ALONG D1362, INTO R68 AND PROCEED TO NQUTHU TAXI RANK AND RETURN.

ROUTE 19.

FROM MBOKODWENI TO NQUTHU FROM MBOKODWE TO NQUTHU INTO AND ALONG L1992, INTO R68 PROCEED TO NQUTHU TAXI RANK AND RETURN.

ROUTE 4

FROM NQUTHU TO EMPANGENI

FROM NQUTHU TAXI RANK ALONG THE SAME ROUTE AS IN 3ABOVE, UP TO NKWALINI ALONG R66 AT KWALINI TURN LEFT INTO AND ALONG R34, WHICH BECOMES MAIN ROAD AND PROCEED DIRECT TO EMPANGENI TAXI RANK AND RETURN THE FORWARD ROUTE IN REVERSE.

ROUTE 22.

FROM GRACE SUB RANK TO MONDLO ALONG P411 AND RETURN.

ROUTE 23.

FROM GRACE SUB RANK TO DUNDEE, INTO AND ALONG P54, LEFT INTO AND ALONG P34-2, INTO P33 INTO VICTORIA STREET, RIGHT INTO SMITH STREET, INTO THE DUNDEE TAXI RANK AND RETURN.

ROUTE 24.

FROM GRACE SUB RANK TO VRYHEID, INTO AND ALONG P54, RIGHT INTO AND ALONG P34-2, INTO KERK –CHURCH STREET, TO THE VRYHEID TAXI RANK AND RETURN,

ROUTE 25.

FROM GRACE SUB RANK TO KINGSLEY, INTO AND ALONG P54 TO BLOODRIVER, LEFT INTO P34-2, INTO P33, LEFT INTO KINGSLEY, INTO AN APPROVED TAXI RANK AND RETURN.

ROUTE 26.

FROM GRACE SUB TAXI RANK TO UTRECHT, INTO AND ALONG P54, INTO R34 (P41), AND PROCEED TO UTRECHT, LEFT INTO UTRECHT TAXI RANK AND RETURN.

ROUTE 20.

FROM GRACE SUB RANK INTO AND ALONG P53 TO NQUTHU TAXI RANK AND RETURN.

ROUTE 11

FROM ST.AUGUSTINE'S TO NQUTHU

FROM AUGUSTINE'S SCHOOL INTO AND ALONG D1361,RIGHT INTO R68 AND PROCEED TO NQUTHU TAXI RANK AND RETURN ALONG THE FORWARD ROUTE IN RESERVE.

ROUTE 9 FROM NQUTHU TO NONDWENI FROM NQUTHU TAXI RANK TO NONDWENI TAXI RANK ALONG MAIN ROAD (P36-2) AND RETURI FORWARD ROUTE IN REVERSE. PICKING UP AND SETTING DOWN PASSENGERS EN ROUTE.	N ALONG THE
ROUTE 12 FROM SILUTSHANA TO NQUTHU FROM SILUTSHANA SUB RANK INTO AND ALONG R68 TO NQUTHU TAXI RANK AND RETURN AL FORWARD ROUTE IN RESERVE	LONG THE
ROUTE 13 FROM HLATHI DAM TO NQUTHU FROM HLATHI DAM SUB RANK INTO AND ALONG R68 TO NQUTHU TAXI RANK AND RETURN AL FORWARD ROUTE IN RESERVE.	ONG THE
ROUTE 14 FROM ISANDLWANA TO NQUTHU FROM ISANDLWANA SUB RANK INTO AND ALONG P58,TURN LEFT INTO R68 AND PROCEED TO RANK AND RETURN ALONG THE FORWARD ROUTE IN REVERSE.) NQUTHU TAXI
ROUTE 7. FROM NQUTHU TO VRYHEID FROM NQUTHU INTO AND ALONG P54,TURN OFF AT MASONDO CROSSING WHICH BECOMES I ALONG MONDLO/GOBINSIMBI WHICH BECOMES R14 AND PROCEED TO JUNCTION OF VRYHEI ROADS WHICH BECOMES R43 AND PROCEED TO UTRECHT STREET IN VRYHEID.AT THE FIRST RIGHT AND SHORT LEFT VRYHEID TAXI RANK AND RETURN ALONG THE FORWARD ROUTE IN RESTRICTIONS: RESTRICTED FROM PICKING UP OR SETTING DOWN AT MONDLO EITHER WAY.	ID AND MELMOTH T ROBOT, TURN
ROUTE 31. FROM NQUTHU TO LADYSMITH	
FROM NQUTHU TAXI RANK,INTO AND ALONG P36/1 (R68),LEFT INTO R33 TO DUNDEE,PASSING DUNDEE ALONG VICTORIA STREET,INTO KAREL LANDMAN STREET,JOINING R68 AND PROCED R68,BYPASSING GLENCOE.LEFT INTO ALONG N11-2 TO LADYSMITH.AT THE FIRST ROBOT,TUF ILLING ROAD,AND PROCEEDS TO ILLING ROAD TAXI RANK AND RETURN ALONG THE FORWAF REVERSE. CONDITIONS/RESTRICTIONS	ED ALONG RN LEFT INTO RDS ROUTE IN
NO PICKING UP SETTING DOWN OF PASSENGERS ENROUTE BETWEEN NOUTHU AND LADYSI	MITH.
ROUTE 1: FROM NQUTHU TO JOHANNESBURG FROM NQUTHU TAXI RANK R66 PROCEED TO MNYANDU CROSSING TURN LEFT TO R33/R68 B' ALONG VICTORIA STREET, INTO KAREL LANDMAN, JOINING R68, RIGHT INTO AND LONG N11, NEWCASTLE AND PROCEEDING THROUGH VOLKRUST ALONG JOUBERT STREET INTO DAN PI (R543) INTO AND ALONG R23 TO STANDERTON, PASSING THROUGH STANDERTON, ALONG BO LOMBARD STREET, KROG STREET INTO R23 BY PASSING GREYLINGSTAD AND BALFOUR TOW HEIDELBERG, TURN RIGHT INTO N3, PROCEED DIRECT INTO VOSLOORUS TAXI RANK AND PR AND ALONG N17 TO GERMISTON TAXI RANK, OFF LOADING ONLY AND PROCEED DIRECT TO N ALONG N12, PEASE ROAD INTO BARA CITY TAXI RANK AND RETURN INTO NQUTHU ALONG THI ROUTE IN REVERSE.	BY PASS IENAAR STREET DTHA STREET, VARDS ROCEED INTO M2 INTO AND
ROUTE 3 FROM NQUTHU TO DURBAN FROM NQUTHU TAXI RANK INTO AND ALONG R68 TO BABANANGO, RIGHT INTO R34,PASSING MELMOTH, RIGHT INTO R66 PASSING THROUGH ESHOWE, PROCEED ALONG R66,RIGHT INTO NGINGINDLOVU AND PROCEED TO STANGER ALONG R102,PASSING THROUGH STANGER AND INTO R1020/N2 AND PROCEED DIRECT TO DURBAN INTO R102 INTO UMNGENI ROAD (R102) SE DURBAN STATION AND PROCEED ALONG UMNGENI ROAD INTO SOLDIERS WAY, RIGHT INTO I STREET, LEFT INTO MARKET STREET,RIGHT INTO SMITH STREET,RIGHT INTO WARWICK AVEI UNIVERSITY AVENUE TAXI RANK AND RETURN ALONG WARWICK AVENUE, RIGHT INTO ALICE INTO ALBERT STREET,RIGHT INTO UMNGENI ROAD AND RETURN TO NQUTHU ALONG THE FO IN REVERSE.	R102 TO D TO N2,RIGHT ETTING DOWN AT LEOPOLD NUE, INTO 5 STREET, LEFT

FROM NQUTHU TO QHUDENI

FROM NQUTHU TAXI RANK INTO AND ALONG R68 AND AND TURN RIGHT INTO P16/3 TO P32 KWABALOYI QHUDENI AND RETURN TO NQUTHU WITH ALONG THE FOWARD ROUTE IN REVERSE.

ROUTE 5.

FROM NQUTU TO NEWCASLE

FROM NQUTHU TAXI RANK INTO AND ALONG INTO AND ALONG P54 TO BLOOD RIVER,INTO R34(P41),INTO R37,LEFT INTO N11 AND PROCEED TO NEWCASTLE,INTO ALLEN STREET AT THE LAST ROBOT TURN LEFT AND RIGHT TO NEWCASTLE TAXI RANK RETURN TO NQUTHU ALONG THE FORWARD ROUTE IN REVERSE.

ROUTE 8.

FROM NQUTHU TO NKANDLA FROM NQUTHU TAXI RANK INTO AND ALONG R68 TO FORT LOUIS,INTO AND ALONG P50-3 STRAIGHT TO NKANDLA TAXI RANK AND RETURN ALONG THE FORWARD ROUTE IN REVERSE.



Γ

transportDepartment:
Transport
Province of KwaZulu-Natal

Gazette LGKZNGADD - JAN 2017 Region: All

1) Application Number: APP0013954 3) Applicant: SE BUTHELEZI ID NO. 3006160206086 Association: NQUTHU DISTRICT PIONEERS TAXI ASSOCIATION 5) Existing Licence Holder: IF APPLICABLE ID NO. NOT APPLICABLE	2) Gazette Number: LGKZNGADD - JAN 2017 4) Applicant Address: P O BOX 436 NQUTHU 3135 6) Existing Licence Holder Address: NOT APPLICABLE
7) Type of application: ADDITIONAL AUTHORITY 9) Vehicle Type: MINIBUS 11) Region: UTHEKELA	8) Operating Licence Number: LKNKZN0131552/2 10) 1 x 14 (SEATED) + 0 (STANDING)
FIRST TRAFFIC LIGHT INTO AND ALONG R44 INTO P325 INTO N3 AND PROCEED DIRECT TO PIETERMARITZBUE	ES R33/R68 VIA GLENCOE R1YSMITH TURN LEFT AT THE 5 BECOMING P544,INTO R103 BYPASSING COLENSO RG. ENTERING PIETERMARITZBURG LEFT INTO THE REET AND PROCEEDS INTO THE APPROVED TAXI RANK
ROUTE 9 FROM NQUTHU TO NONDWENI FROM NQUTHU TAXI RANK TO NONDWENI TAXI RANK 7 FORWARD ROUTE IN REVERSE.(PICKING UP AND SET	
ROUTE 29 FROM NQUTHU TO DUNDEE FROM NQUTHU TAXI RANK, INTO P36/2 INTO R68,LEFT STREET INTO DUNDEE TAXI RANK AND RETURN TO NO CONDITIONS/RESTRICTIONS 1.THE PICKING UP AND SETTING DOWN OF PASSENGE MUST BE CONDUCTED STRICTLY AND IN ACCORDAN BETWEEN NQUTHU TAXI ASSOCIATION AND DUNDEE DATED 2006.01.03. 2.THE ROUTE MAY ONLY BE ALLOCATED TO THOSE MI FOR WHICH SPECIFICALLY APPLICATION HAVE BEEN BY THE BOARD.	QUTHU ALONG THE FORWARD ROUTE IN REVERSE. ERS ON THIS ROUTE CE WITH AGREEMENT TAXI ASSOCIATION EMBERS AND VEHICLE
ROUTE 30 FROM NQUTHU TO ULUNDI FROM NQUTHU TAXI RANK TO ULUNDI TAXI RANK PRO LEFT TO GRAVEL ROAD P432 DOWN TO A T-JUNCTION R34,LEFT INTO AND ALONG R66 INTO ULUNDI TAXI RAI FORWARD ROUTE IN RESERVE.	

ROUTE 15 FROM NCEPHENI TO NQUTHU

FROM NCEPHENI SUB TAXI RANK INTO AND ALONG P58, TURN INTO R68 AND PROCEED TO NQUTHU TAXI RANK AND RETURN ALONG THE FORWARD ROUTE IN RESERVE.

ROUTE 17

FROM MABULULWANE TO NQUTHU FROM MABULULWANE SUB TAXI RANK INTO AND ALONG D1297 INTO R68 AND PROCEED TO NQUTHU TAXI RANK AND RETURN.

ROUTE 18.

FROM HLAZAKAZI TO NQUTHU FROM HLAZAKAZI SUB TAXI RANK INTO AND ALONG D1362, INTO R68 AND PROCEED TO NQUTHU TAXI RANK AND RETURN.

ROUTE 19.

FROM MBOKODWENI TO NQUTHU FROM MBOKODWE TO NQUTHU INTO AND ALONG L1992, INTO R68 PROCEED TO NQUTHU TAXI RANK AND RETURN.

ROUTE 4

FROM NQUTHU TO EMPANGENI

FROM NQUTHU TAXI RANK ALONG THE SAME ROUTE AS IN 3ABOVE, UP TO NKWALINI ALONG R66 AT KWALINI TURN LEFT INTO AND ALONG R34, WHICH BECOMES MAIN ROAD AND PROCEED DIRECT TO EMPANGENI TAXI RANK AND RETURN THE FORWARD ROUTE IN REVERSE.

ROUTE 22.

FROM GRACE SUB RANK TO MONDLO ALONG P411 AND RETURN.

ROUTE 23.

FROM GRACE SUB RANK TO DUNDEE, INTO AND ALONG P54, LEFT INTO AND ALONG P34-2, INTO P33 INTO VICTORIA STREET, RIGHT INTO SMITH STREET, INTO THE DUNDEE TAXI RANK AND RETURN.

ROUTE 24.

FROM GRACE SUB RANK TO VRYHEID, INTO AND ALONG P54, RIGHT INTO AND ALONG P34-2, INTO KERK –CHURCH STREET, TO THE VRYHEID TAXI RANK AND RETURN,

ROUTE 25.

FROM GRACE SUB RANK TO KINGSLEY, INTO AND ALONG P54 TO BLOODRIVER, LEFT INTO P34-2, INTO P33, LEFT INTO KINGSLEY, INTO AN APPROVED TAXI RANK AND RETURN.

ROUTE 26.

FROM GRACE SUB TAXI RANK TO UTRECHT, INTO AND ALONG P54, INTO R34 (P41), AND PROCEED TO UTRECHT, LEFT INTO UTRECHT TAXI RANK AND RETURN.

ROUTE 20.

FROM GRACE SUB RANK INTO AND ALONG P53 TO NQUTHU TAXI RANK AND RETURN.

ROUTE 11

FROM ST.AUGUSTINE'S TO NQUTHU

FROM AUGUSTINE'S SCHOOL INTO AND ALONG D1361,RIGHT INTO R68 AND PROCEED TO NQUTHU TAXI RANK AND RETURN ALONG THE FORWARD ROUTE IN RESERVE.

	NDWENI TAXI RANK ALONG MAIN ROAD (P36-2) AND RETURN ALONG THE PICKING UP AND SETTING DOWN PASSENGERS EN ROUTE.
ROUTE 12 FROM SILUTSHANA TO NQUTHU FROM SILUTSHANA SUB RANK IN FORWARD ROUTE IN RESERVE	TO AND ALONG R68 TO NQUTHU TAXI RANK AND RETURN ALONG THE
ROUTE 13 FROM HLATHI DAM TO NQUTHU FROM HLATHI DAM SUB RANK INT FORWARD ROUTE IN RESERVE.	O AND ALONG R68 TO NQUTHU TAXI RANK AND RETURN ALONG THE
ROUTE 14 FROM ISANDLWANA TO NQUTHU FROM ISANDLWANA SUB RANK IN RANK AND RETURN ALONG THE F	ITO AND ALONG P58,TURN LEFT INTO R68 AND PROCEED TO NQUTHU TAXI FORWARD ROUTE IN REVERSE.
ALONG MONDLO/GOBINSIMBI WH ROADS WHICH BECOMES R43 AN RIGHT AND SHORT LEFT VRYHEII RESTRICTIONS:	P54, TURN OFF AT MASONDO CROSSING WHICH BECOMES R9, PROCEED ICH BECOMES R14 AND PROCEED TO JUNCTION OF VRYHEID AND MELMOTH D PROCEED TO UTRECHT STREET IN VRYHEID.AT THE FIRST ROBOT, TURN D TAXI RANK AND RETURN ALONG THE FORWARD ROUTE IN REVERSE. DR SETTING DOWN AT MONDLO EITHER WAY.
ROUTE 31. FROM NQUTHU TO LADYSMITH	
FROM NQUTHU TAXI RANK,INTO A DUNDEE ALONG VICTORIA STREE R68,BYPASSING GLENCOE.LEFT I ILLING ROAD,AND PROCEEDS TO REVERSE. CONDITIONS/RESTRICTIONS	AND ALONG P36/1 (R68),LEFT INTO R33 TO DUNDEE,PASSING THROUGH ET,INTO KAREL LANDMAN STREET,JOINING R68 AND PROCEED ALONG NTO ALONG N11-2 TO LADYSMITH.AT THE FIRST ROBOT,TURN LEFT INTO ILLING ROAD TAXI RANK AND RETURN ALONG THE FORWARDS ROUTE IN DF PASSENGERS ENROUTE BETWEEN NOUTHU AND LADYSMITH.
ROUTE 1: FROM NQUTHU TO JOH FROM NQUTHU TAXI RANK R66 PI ALONG VICTORIA STREET, INTO K NEWCASTLE AND PROCEEDING T (R543) INTO AND ALONG R23 TO S LOMBARD STREET, KROG STREE HEIDELBERG, TURN RIGHT INTO I AND ALONG N17 TO GERMISTON	
ROUTE 3 FROM NQUTHU TO DURBAN FROM NQUTHU TAXI RANK INTO A MELMOTH, RIGHT INTO R66 PASS NGINGINDLOVU AND PROCEED TO INTO R1020/N2 AND PROCEED DIF DURBAN STATION AND PROCEED STREET, LEFT INTO MARKET STR UNIVERSITY AVENUE TAXI RANK A	AND ALONG R68 TO BABANANGO, RIGHT INTO R34,PASSING THROUGH ING THROUGH ESHOWE, PROCEED ALONG R66,RIGHT INTO R102 TO O STANGER ALONG R102,PASSING THROUGH STANGER AND TO N2,RIGHT RECT TO DURBAN INTO R102 INTO UMNGENI ROAD (R102) SETTING DOWN AT O ALONG UMNGENI ROAD INTO SOLDIERS WAY, RIGHT INTO LEOPOLD EET,RIGHT INTO SMITH STREET,RIGHT INTO WARWICK AVENUE, INTO AND RETURN ALONG WARWICK AVENUE, RIGHT INTO ALICE STREET, LEFT O UMNGENI ROAD AND RETURN TO NQUTHU ALONG THE FORWARD ROUTE

FROM NQUTHU TO QHUDENI

FROM NQUTHU TAXI RANK INTO AND ALONG R68 AND AND TURN RIGHT INTO P16/3 TO P32 KWABALOYI QHUDENI AND RETURN TO NQUTHU WITH ALONG THE FOWARD ROUTE IN REVERSE.

ROUTE 5.

FROM NQUTU TO NEWCASLE

FROM NQUTHU TAXI RANK INTO AND ALONG INTO AND ALONG P54 TO BLOOD RIVER,INTO R34(P41),INTO R37,LEFT INTO N11 AND PROCEED TO NEWCASTLE,INTO ALLEN STREET AT THE LAST ROBOT TURN LEFT AND RIGHT TO NEWCASTLE TAXI RANK RETURN TO NQUTHU ALONG THE FORWARD ROUTE IN REVERSE.

ROUTE 8.

FROM NQUTHU TO NKANDLA FROM NQUTHU TAXI RANK INTO AND ALONG R68 TO FORT LOUIS,INTO AND ALONG P50-3 STRAIGHT TO

NKANDLA TAXI RANK INTO AND ALONG R68 TO FORT LOUIS, INTO AND ALONG P50-3 STRAIGH



transport Department: Transport Province of KwaZulu-Natal

Gazette LGKZNGADD - JAN 2017 Region: All

1) Application Number: APP0025341 3) Applicant: SM SIBIYA ID NO. 5210130693088 Association: NQUTHU DISTRICT PIONEERS TAXI ASSOCIATION 5) Existing Licence Holder: IF APPLICABLE ID NO. NOT APPLICABLE	2) Gazette Number: LGKZNGADD - JAN 2017 4) Applicant Address: P O BOX 203 NQUTHU 3135 6) Existing Licence Holder Address: NOT APPLICABLE
7) Type of application: ADDITIONAL AUTHORITY 9) Vehicle Type: MINIBUS 11) Region: UTHEKELA	8) Operating Licence Number: LKNKZN018564/2 10) 1 x 15 (SEATED) + 0 (STANDING)
FIRST TRAFFIC LIGHT INTO AND ALONG R44 INTO P325 INTO N3 AND PROCEED DIRECT TO PIETERMARITZBUF	ES R33/R68 VIA GLENCOE R1YSMITH TURN LEFT AT THE 5 BECOMING P544,INTO R103 BYPASSING COLENSO RG. ENTERING PIETERMARITZBURG LEFT INTO THE REET AND PROCEEDS INTO THE APPROVED TAXI RANK
ROUTE 9 FROM NQUTHU TO NONDWENI FROM NQUTHU TAXI RANK TO NONDWENI TAXI RANK / FORWARD ROUTE IN REVERSE.(PICKING UP AND SET	
ROUTE 29 FROM NQUTHU TO DUNDEE FROM NQUTHU TAXI RANK, INTO P36/2 INTO R68,LEFT STREET INTO DUNDEE TAXI RANK AND RETURN TO NO CONDITIONS/RESTRICTIONS 1.THE PICKING UP AND SETTING DOWN OF PASSENGE	QUTHU ALONG THE FORWARD ROUTE IN REVERSE.
MUST BE CONDUCTED STRICTLY AND IN ACCORDANCE BETWEEN NQUTHU TAXI ASSOCIATION AND DUNDEE DATED 2006.01.03. 2.THE ROUTE MAY ONLY BE ALLOCATED TO THOSE ME FOR WHICH SPECIFICALLY APPLICATION HAVE BEEN BY THE BOARD.	TAXI ASSOCIATION EMBERS AND VEHICLE
ROUTE 30 FROM NQUTHU TO ULUNDI FROM NQUTHU TAXI RANK TO ULUNDI TAXI RANK PRO LEFT TO GRAVEL ROAD P432 DOWN TO A T-JUNCTION R34,LEFT INTO AND ALONG R66 INTO ULUNDI TAXI RAN FORWARD ROUTE IN RESERVE.	

FROM NCEPHENI TO NQUTHU FROM NCEPHENI SUB TAXI RANK INTO AND ALONG P58,TURN INTO R68 AND PROCEED TO NQUTHU TAXI RANK AND RETURN ALONG THE FORWARD ROUTE IN RESERVE.

ROUTE 17

FROM MABULULWANE TO NQUTHU FROM MABULULWANE SUB TAXI RANK INTO AND ALONG D1297 INTO R68 AND PROCEED TO NQUTHU TAXI RANK AND RETURN.

ROUTE 18.

FROM HLAZAKAZI TO NQUTHU FROM HLAZAKAZI SUB TAXI RANK INTO AND ALONG D1362, INTO R68 AND PROCEED TO NQUTHU TAXI RANK AND RETURN.

ROUTE 19.

FROM MBOKODWENI TO NQUTHU FROM MBOKODWE TO NQUTHU INTO AND ALONG L1992, INTO R68 PROCEED TO NQUTHU TAXI RANK AND RETURN.

ROUTE 23.

FROM GRACE SUB RANK TO DUNDEE, INTO AND ALONG P54, LEFT INTO AND ALONG P34-2, INTO P33 INTO VICTORIA STREET, RIGHT INTO SMITH STREET, INTO THE DUNDEE TAXI RANK AND RETURN.

ROUTE 24.

FROM GRACE SUB RANK TO VRYHEID, INTO AND ALONG P54, RIGHT INTO AND ALONG P34-2, INTO KERK –CHURCH STREET, TO THE VRYHEID TAXI RANK AND RETURN,

ROUTE 25.

FROM GRACE SUB RANK TO KINGSLEY, INTO AND ALONG P54 TO BLOODRIVER, LEFT INTO P34-2, INTO P33, LEFT INTO KINGSLEY, INTO AN APPROVED TAXI RANK AND RETURN.

ROUTE 26.

FROM GRACE SUB TAXI RANK TO UTRECHT, INTO AND ALONG P54, INTO R34 (P41), AND PROCEED TO UTRECHT, LEFT INTO UTRECHT TAXI RANK AND RETURN.

ROUTE 20.

FROM GRACE SUB RANK INTO AND ALONG P53 TO NQUTHU TAXI RANK AND RETURN.

ROUTE 11

FROM ST.AUGUSTINE'S TO NQUTHU FROM AUGUSTINE'S SCHOOL INTO AND ALONG D1361,RIGHT INTO R68 AND PROCEED TO NQUTHU TAXI RANK AND RETURN ALONG THE FORWARD ROUTE IN RESERVE.

ROUTE 12

FROM SILUTSHANA TO NQUTHU FROM SILUTSHANA SUB RANK INTO AND ALONG R68 TO NQUTHU TAXI RANK AND RETURN ALONG THE FORWARD ROUTE IN RESERVE

ROUTE 13 FROM HLATHI DAM TO NQUTHU FROM HLATHI DAM SUB RANK INTO AND ALONG R68 TO NQUTHU TAXI RANK AND RETURN ALONG THE FORWARD ROUTE IN RESERVE.
ROUTE 14 FROM ISANDLWANA TO NQUTHU FROM ISANDLWANA SUB RANK INTO AND ALONG P58,TURN LEFT INTO R68 AND PROCEED TO NQUTHU TAXI RANK AND RETURN ALONG THE FORWARD ROUTE IN REVERSE.
ROUTE 31. FROM NQUTHU TO LADYSMITH FROM NQUTHU TO LADYSMITH FROM NQUTHU TAXI RANK,INTO AND ALONG P36/1 (R68),LEFT INTO R33 TO DUNDEE,PASSING THROUGH DUNDEE ALONG VICTORIA STREET,INTO KAREL LANDMAN STREET,JOINING R68 AND PROCEED ALONG R68,BYPASSING GLENCOE.LEFT INTO ALONG N11-2 TO LADYSMITH.AT THE FIRST ROBOT,TURN LEFT INTO ILLING ROAD,AND PROCEEDS TO ILLING ROAD TAXI RANK AND RETURN ALONG THE FORWARDS ROUTE IN REVERSE. CONDITIONS/RESTRICTIONS NO PICKING UP SETTING DOWN OF PASSENGERS ENROUTE BETWEEN NQUTHU AND LADYSMITH.
ROUTE 28 FROM NQUTHU TO QHUDENI FROM NQUTHU TAXI RANK INTO AND ALONG R68 AND AND TURN RIGHT INTO P16/3 TO P32 KWABALOYI QHUDENI AND RETURN TO NQUTHU WITH ALONG THE FOWARD ROUTE IN REVERSE.
ROUTE 8. FROM NQUTHU TO NKANDLA FROM NQUTHU TAXI RANK INTO AND ALONG R68 TO FORT LOUIS,INTO AND ALONG P50-3 STRAIGHT TO NKANDLA TAXI RANK AND RETURN ALONG THE FORWARD ROUTE IN REVERSE.
ROUTE 22. FROM GRACE SUB RANK TO MONDLO ALONG P411 AND RETURN.
ROUTE 10 FROM ZICOLE TO NQUTHU
FROM KWAMBATHA TRADING STORE INTO AND ALONG D1347,RIGHT INTO P54 AND PROCEED TO NQUTHU TAXI RANK AND RETURN ALONG THE FORWARD ROUTE IN REVERSE.



transport

Department: Transport Province of KwaZulu-Natal Gazette LGKZNGADD - JAN 2017

Region: All

1) Application Number: APP0025342 3) Applicant: Z NTOMBELA ID NO. 5807305546080 Association: NQUTHU DISTRICT PIONEERS TAXI ASSOCIATION 5) Existing Licence Holder: IF APPLICABLE ID NO. NOT APPLICABLE	2) Gazette Number: LGKZNGADD - JAN 2017 4) Applicant Address: P O BOX 436 NQUTHU 3135 6) Existing Licence Holder Address: NOT APPLICABLE	
7) Type of application: ADDITIONAL AUTHORITY 9) Vehicle Type: MINIBUS 11) Region: UTHEKELA	8) Operating Licence Number: LKNKZN018490/3 10) 1 x 15 (SEATED) + 0 (STANDING)	
FIRST TRAFFIC LIGHT INTO AND ALONG R44 INTO P325 INTO N3 AND PROCEED DIRECT TO PIETERMARITZBUF	S R33/R68 VIA GLENCOE R1YSMITH TURN LEFT AT THE BECOMING P544,INTO R103 BYPASSING COLENSO G. ENTERING PIETERMARITZBURG LEFT INTO THE REET AND PROCEEDS INTO THE APPROVED TAXI RANK	
ROUTE 9 FROM NQUTHU TO NONDWENI FROM NQUTHU TAXI RANK TO NONDWENI TAXI RANK / FORWARD ROUTE IN REVERSE.(PICKING UP AND SETT	l l l l l l l l l l l l l l l l l l l	
ROUTE 29 FROM NQUTHU TO DUNDEE FROM NQUTHU TAXI RANK, INTO P36/2 INTO R68,LEFT INTO R33 INTO VICTORIA STREET, RIGHT INTO SMITH STREET INTO DUNDEE TAXI RANK AND RETURN TO NQUTHU ALONG THE FORWARD ROUTE IN REVERSE. CONDITIONS/RESTRICTIONS 1.THE PICKING UP AND SETTING DOWN OF PASSENGERS ON THIS ROUTE MUST BE CONDUCTED STRICTLY AND IN ACCORDANCE WITH AGREEMENT BETWEEN NQUTHU TAXI ASSOCIATION AND DUNDEE TAXI ASSOCIATION DATED 2006.01.03. 2.THE ROUTE MAY ONLY BE ALLOCATED TO THOSE MEMBERS AND VEHICLE FOR WHICH SPECIFICALLY APPLICATION HAVE BEEN MADE AND APPROVED BY THE BOARD.		
ROUTE 30 FROM NQUTHU TO ULUNDI FROM NQUTHU TAXI RANK TO ULUNDI TAXI RANK PRO LEFT TO GRAVEL ROAD P432 DOWN TO A T-JUNCTION R34,LEFT INTO AND ALONG R66 INTO ULUNDI TAXI RAM FORWARD ROUTE IN RESERVE.		

ROUTE 15 FROM NCEPHENI TO NQUTHU FROM NCEPHENI SUB TAXI RANK INTO AND ALONG P58, TURN INTO R68 AND PROCEED TO NQUTHU TAXI RANK AND RETURN ALONG THE FORWARD ROUTE IN RESERVE. ROUTE 17 FROM MABULULWANE TO NQUTHU FROM MABULULWANE SUB TAXI RANK INTO AND ALONG D1297 INTO R68 AND PROCEED TO NQUTHU TAXI RANK AND RETURN. ROUTE 18 FROM HLAZAKAZI TO NQUTHU FROM HLAZAKAZI SUB TAXI RANK INTO AND ALONG D1362, INTO R68 AND PROCEED TO NQUTHU TAXI RANK AND RETURN. ROUTE 19. FROM MBOKODWENI TO NQUTHU FROM MBOKODWE TO NQUTHU INTO AND ALONG L1992, INTO R68 PROCEED TO NQUTHU TAXI RANK AND RETURN. ROUTE 4 FROM NQUTHU TO EMPANGENI FROM NOUTHU TAXI RANK ALONG THE SAME ROUTE AS IN 3ABOVE.UP TO NKWALINI ALONG R66 AT KWALINI TURN LEFT INTO AND ALONG R34, WHICH BECOMES MAIN ROAD AND PROCEED DIRECT TO EMPANGENI TAXI RANK AND RETURN THE FORWARD ROUTE IN REVERSE. ROUTE 22. FROM GRACE SUB RANK TO MONDLO ALONG P411 AND RETURN. ROUTE 23. FROM GRACE SUB RANK TO DUNDEE. INTO AND ALONG P54. LEFT INTO AND ALONG P34-2, INTO P33 INTO VICTORIA STREET, RIGHT INTO SMITH STREET, INTO THE DUNDEE TAXI RANK AND RETURN. ROUTE 24. FROM GRACE SUB RANK TO VRYHEID, INTO AND ALONG P54, RIGHT INTO AND ALONG P34-2, INTO KERK -CHURCH STREET, TO THE VRYHEID TAXI RANK AND RETURN, ROUTE 25 FROM GRACE SUB RANK TO KINGSLEY, INTO AND ALONG P54 TO BLOODRIVER, LEFT INTO P34-2, INTO P33, LEFT INTO KINGSLEY, INTO AN APPROVED TAXI RANK AND RETURN. ROUTE 26. FROM GRACE SUB TAXI RANK TO UTRECHT, INTO AND ALONG P54, INTO R34 (P41), AND PROCEED TO UTRECHT, LEFT INTO UTRECHT TAXI RANK AND RETURN. ROUTE 20 FROM GRACE SUB RANK INTO AND ALONG P53 TO NOUTHU TAXI RANK AND RETURN. ROUTE 11 FROM ST.AUGUSTINE'S TO NQUTHU FROM AUGUSTINE'S SCHOOL INTO AND ALONG D1361,RIGHT INTO R68 AND PROCEED TO NQUTHU TAXI RANK AND RETURN ALONG THE FORWARD ROUTE IN RESERVE.

ROUTE 9 FROM NQUTHU TO NONDWENI FROM NQUTHU TAXI RANK TO NONDWENI TAXI RANK ALONG MAIN ROAD (P36-2) AND RETURN ALONG THE FORWARD ROUTE IN REVERSE. PICKING UP AND SETTING DOWN PASSENGERS EN ROUTE.
ROUTE 12 FROM SILUTSHANA TO NQUTHU FROM SILUTSHANA SUB RANK INTO AND ALONG R68 TO NQUTHU TAXI RANK AND RETURN ALONG THE FORWARD ROUTE IN RESERVE
ROUTE 13 FROM HLATHI DAM TO NQUTHU FROM HLATHI DAM SUB RANK INTO AND ALONG R68 TO NQUTHU TAXI RANK AND RETURN ALONG THE FORWARD ROUTE IN RESERVE.
ROUTE 14 FROM ISANDLWANA TO NQUTHU FROM ISANDLWANA SUB RANK INTO AND ALONG P58,TURN LEFT INTO R68 AND PROCEED TO NQUTHU TAXI RANK AND RETURN ALONG THE FORWARD ROUTE IN REVERSE.
ROUTE 7. FROM NQUTHU TO VRYHEID FROM NQUTHU INTO AND ALONG P54, TURN OFF AT MASONDO CROSSING WHICH BECOMES R9, PROCEED ALONG MONDLO/GOBINSIMBI WHICH BECOMES R14 AND PROCEED TO JUNCTION OF VRYHEID AND MELMOTH ROADS WHICH BECOMES R43 AND PROCEED TO UTRECHT STREET IN VRYHEID.AT THE FIRST ROBOT, TURN RIGHT AND SHORT LEFT VRYHEID TAXI RANK AND RETURN ALONG THE FORWARD ROUTE IN REVERSE. RESTRICTIONS: RESTRICTED FROM PICKING UP OR SETTING DOWN AT MONDLO EITHER WAY.
ROUTE 31. FROM NQUTHU TO LADYSMITH
FROM NQUTHU TAXI RANK,INTO AND ALONG P36/1 (R68),LEFT INTO R33 TO DUNDEE,PASSING THROUGH DUNDEE ALONG VICTORIA STREET,INTO KAREL LANDMAN STREET,JOINING R68 AND PROCEED ALONG R68,BYPASSING GLENCOE.LEFT INTO ALONG N11-2 TO LADYSMITH.AT THE FIRST ROBOT,TURN LEFT INTO ILLING ROAD,AND PROCEEDS TO ILLING ROAD TAXI RANK AND RETURN ALONG THE FORWARDS ROUTE IN REVERSE. CONDITIONS/RESTRICTIONS
NO PICKING UP SETTING DOWN OF PASSENGERS ENROUTE BETWEEN NQUTHU AND LADYSMITH.
ROUTE 1: FROM NQUTHU TO JOHANNESBURG FROM NQUTHU TAXI RANK R66 PROCEED TO MNYANDU CROSSING TURN LEFT TO R33/R68 BYPASS DUNDEE ALONG VICTORIA STREET, INTO KAREL LANDMAN, JOINING R68, RIGHT INTO AND LONG N11, BY PASS NEWCASTLE AND PROCEEDING THROUGH VOLKRUST ALONG JOUBERT STREET INTO DAN PIENAAR STREET (R543) INTO AND ALONG R23 TO STANDERTON, PASSING THROUGH STANDERTON, ALONG BOTHA STREET, LOMBARD STREET, KROG STREET INTO R23 BY PASSING GREYLINGSTAD AND BALFOUR TOWARDS HEIDELBERG, TURN RIGHT INTO N3, PROCEED DIRECT INTO VOSLOORUS TAXI RANK AND PROCEED INTO AND ALONG N17 TO GERMISTON TAXI RANK, OFF LOADING ONLY AND PROCEED DIRECT TO M2 INTO AND ALONG N12, PEASE ROAD INTO BARA CITY TAXI RANK AND RETURN INTO NQUTHU ALONG THE FORWARD ROUTE IN REVERSE.
ROUTE 3 FROM NQUTHU TO DURBAN FROM NQUTHU TAXI RANK INTO AND ALONG R68 TO BABANANGO, RIGHT INTO R34,PASSING THROUGH MELMOTH, RIGHT INTO R66 PASSING THROUGH ESHOWE, PROCEED ALONG R66,RIGHT INTO R102 TO NGINGINDLOVU AND PROCEED TO STANGER ALONG R102,PASSING THROUGH STANGER AND TO N2,RIGHT INTO R1020/N2 AND PROCEED DIRECT TO DURBAN INTO R102 INTO UMNGENI ROAD (R102) SETTING DOWN AT DURBAN STATION AND PROCEED ALONG UMNGENI ROAD INTO SOLDIERS WAY, RIGHT INTO LEOPOLD STREET, LEFT INTO MARKET STREET,RIGHT INTO SMITH STREET,RIGHT INTO WARWICK AVENUE, INTO UNIVERSITY AVENUE TAXI RANK AND RETURN ALONG WARWICK AVENUE, RIGHT INTO ALICE STREET, LEFT INTO ALBERT STREET,RIGHT INTO UMNGENI ROAD AND RETURN TO NQUTHU ALONG THE FORWARD ROUTE IN REVERSE.

FROM NQUTHU TO QHUDENI

FROM NQUTHU TAXI RANK INTO AND ALONG R68 AND AND TURN RIGHT INTO P16/3 TO P32 KWABALOYI QHUDENI AND RETURN TO NQUTHU WITH ALONG THE FOWARD ROUTE IN REVERSE.

ROUTE 5.

FROM NQUTU TO NEWCASLE

FROM NQUTHU TAXI RANK INTO AND ALONG INTO AND ALONG P54 TO BLOOD RIVER,INTO R34(P41),INTO R37,LEFT INTO N11 AND PROCEED TO NEWCASTLE,INTO ALLEN STREET AT THE LAST ROBOT TURN LEFT AND RIGHT TO NEWCASTLE TAXI RANK RETURN TO NQUTHU ALONG THE FORWARD ROUTE IN REVERSE.

ROUTE 8.

FROM NQUTHU TO NKANDLA

FROM NQUTHU TAXI RANK INTO AND ALONG R68 TO FORT LOUIS,INTO AND ALONG P50-3 STRAIGHT TO NKANDLA TAXI RANK AND RETURN ALONG THE FORWARD ROUTE IN REVERSE.



transport

Department: Transport Province of KwaZulu-Natal Gazette LGKZNGADD - JAN 2017

Region: All

1) Application Number: APP0025409 3) Applicant: CB NTULI ID NO. 5703135541088 Association: NQUTHU DISTRICT PIONEERS TAXI ASSOCIATION 5) Existing Licence Holder: IF APPLICABLE ID NO. NOT APPLICABLE	2) Gazette Number: LGKZNGADD - JAN 2017 4) Applicant Address: P O BOX 436 NQUTHU 3135 6) Existing Licence Holder Address: NOT APPLICABLE
7) Type of application: ADDITIONAL AUTHORITY 9) Vehicle Type: MINIBUS 11) Region: UTHEKELA	8) Operating Licence Number: LKNKZN0145135/1 10) 1 x 13 (SEATED) + 0 (STANDING)
FIRST TRAFFIC LIGHT INTO AND ALONG R44 INTO P325 INTO N3 AND PROCEED DIRECT TO PIETERMARITZBUF	ES R33/R68 VIA GLENCOE R1YSMITH TURN LEFT AT THE 5 BECOMING P544,INTO R103 BYPASSING COLENSO RG. ENTERING PIETERMARITZBURG LEFT INTO THE REET AND PROCEEDS INTO THE APPROVED TAXI RANK
ROUTE 9 FROM NQUTHU TO NONDWENI FROM NQUTHU TAXI RANK TO NONDWENI TAXI RANK / FORWARD ROUTE IN REVERSE.(PICKING UP AND SET	
ROUTE 29 FROM NQUTHU TO DUNDEE FROM NQUTHU TAXI RANK, INTO P36/2 INTO R68,LEFT INTO R33 INTO VICTORIA STREET, RIGHT INTO SMITH STREET INTO DUNDEE TAXI RANK AND RETURN TO NQUTHU ALONG THE FORWARD ROUTE IN REVERSE. CONDITIONS/RESTRICTIONS 1.THE PICKING UP AND SETTING DOWN OF PASSENGERS ON THIS ROUTE MUST BE CONDUCTED STRICTLY AND IN ACCORDANCE WITH AGREEMENT BETWEEN NQUTHU TAXI ASSOCIATION AND DUNDEE TAXI ASSOCIATION DATED 2006.01.03. 2.THE ROUTE MAY ONLY BE ALLOCATED TO THOSE MEMBERS AND VEHICLE FOR WHICH SPECIFICALLY APPLICATION HAVE BEEN MADE AND APPROVED BY THE BOARD.	
ROUTE 30 FROM NQUTHU TO ULUNDI FROM NQUTHU TAXI RANK TO ULUNDI TAXI RANK PRO LEFT TO GRAVEL ROAD P432 DOWN TO A T-JUNCTION R34,LEFT INTO AND ALONG R66 INTO ULUNDI TAXI RAM FORWARD ROUTE IN RESERVE.	

ROUTE 15 FROM NCEPHENI TO NQUTHU FROM NCEPHENI SUB TAXI RANK INTO AND ALONG P58, TURN INTO R68 AND PROCEED TO NQUTHU TAXI RANK AND RETURN ALONG THE FORWARD ROUTE IN RESERVE. ROUTE 17 FROM MABULULWANE TO NQUTHU FROM MABULULWANE SUB TAXI RANK INTO AND ALONG D1297 INTO R68 AND PROCEED TO NQUTHU TAXI RANK AND RETURN. ROUTE 18 FROM HLAZAKAZI TO NQUTHU FROM HLAZAKAZI SUB TAXI RANK INTO AND ALONG D1362, INTO R68 AND PROCEED TO NQUTHU TAXI RANK AND RETURN. ROUTE 19. FROM MBOKODWENI TO NQUTHU FROM MBOKODWE TO NQUTHU INTO AND ALONG L1992, INTO R68 PROCEED TO NQUTHU TAXI RANK AND RETURN. ROUTE 4 FROM NQUTHU TO EMPANGENI FROM NOUTHU TAXI RANK ALONG THE SAME ROUTE AS IN 3ABOVE.UP TO NKWALINI ALONG R66 AT KWALINI TURN LEFT INTO AND ALONG R34, WHICH BECOMES MAIN ROAD AND PROCEED DIRECT TO EMPANGENI TAXI RANK AND RETURN THE FORWARD ROUTE IN REVERSE. ROUTE 22. FROM GRACE SUB RANK TO MONDLO ALONG P411 AND RETURN. ROUTE 23. FROM GRACE SUB RANK TO DUNDEE. INTO AND ALONG P54. LEFT INTO AND ALONG P34-2, INTO P33 INTO VICTORIA STREET, RIGHT INTO SMITH STREET, INTO THE DUNDEE TAXI RANK AND RETURN. ROUTE 24. FROM GRACE SUB RANK TO VRYHEID, INTO AND ALONG P54, RIGHT INTO AND ALONG P34-2, INTO KERK -CHURCH STREET, TO THE VRYHEID TAXI RANK AND RETURN, ROUTE 25 FROM GRACE SUB RANK TO KINGSLEY, INTO AND ALONG P54 TO BLOODRIVER, LEFT INTO P34-2, INTO P33, LEFT INTO KINGSLEY, INTO AN APPROVED TAXI RANK AND RETURN. ROUTE 26. FROM GRACE SUB TAXI RANK TO UTRECHT, INTO AND ALONG P54, INTO R34 (P41), AND PROCEED TO UTRECHT, LEFT INTO UTRECHT TAXI RANK AND RETURN. ROUTE 20 FROM GRACE SUB RANK INTO AND ALONG P53 TO NOUTHU TAXI RANK AND RETURN. ROUTE 11 FROM ST.AUGUSTINE'S TO NQUTHU FROM AUGUSTINE'S SCHOOL INTO AND ALONG D1361,RIGHT INTO R68 AND PROCEED TO NQUTHU TAXI RANK AND RETURN ALONG THE FORWARD ROUTE IN RESERVE.

ROUTE 9 FROM NQUTHU TO NONDWENI FROM NQUTHU TAXI RANK TO NONDWENI TAXI RANK ALONG MAIN ROAD (P36-2) AND RETURN ALONG THE FORWARD ROUTE IN REVERSE. PICKING UP AND SETTING DOWN PASSENGERS EN ROUTE.
ROUTE 12 FROM SILUTSHANA TO NQUTHU FROM SILUTSHANA SUB RANK INTO AND ALONG R68 TO NQUTHU TAXI RANK AND RETURN ALONG THE FORWARD ROUTE IN RESERVE
ROUTE 13 FROM HLATHI DAM TO NQUTHU FROM HLATHI DAM SUB RANK INTO AND ALONG R68 TO NQUTHU TAXI RANK AND RETURN ALONG THE FORWARD ROUTE IN RESERVE.
ROUTE 14 FROM ISANDLWANA TO NQUTHU FROM ISANDLWANA SUB RANK INTO AND ALONG P58,TURN LEFT INTO R68 AND PROCEED TO NQUTHU TAXI RANK AND RETURN ALONG THE FORWARD ROUTE IN REVERSE.
ROUTE 7. FROM NQUTHU TO VRYHEID FROM NQUTHU INTO AND ALONG P54, TURN OFF AT MASONDO CROSSING WHICH BECOMES R9, PROCEED ALONG MONDLO/GOBINSIMBI WHICH BECOMES R14 AND PROCEED TO JUNCTION OF VRYHEID AND MELMOTH ROADS WHICH BECOMES R43 AND PROCEED TO UTRECHT STREET IN VRYHEID.AT THE FIRST ROBOT, TURN RIGHT AND SHORT LEFT VRYHEID TAXI RANK AND RETURN ALONG THE FORWARD ROUTE IN REVERSE. RESTRICTIONS: RESTRICTED FROM PICKING UP OR SETTING DOWN AT MONDLO EITHER WAY.
ROUTE 31. FROM NOUTHU TO LADYSMITH
FROM NQUTHU TAXI RANK,INTO AND ALONG P36/1 (R68),LEFT INTO R33 TO DUNDEE,PASSING THROUGH DUNDEE ALONG VICTORIA STREET,INTO KAREL LANDMAN STREET,JOINING R68 AND PROCEED ALONG R68,BYPASSING GLENCOE.LEFT INTO ALONG N11-2 TO LADYSMITH.AT THE FIRST ROBOT,TURN LEFT INTO ILLING ROAD,AND PROCEEDS TO ILLING ROAD TAXI RANK AND RETURN ALONG THE FORWARDS ROUTE IN REVERSE. CONDITIONS/RESTRICTIONS
NO PICKING UP SETTING DOWN OF PASSENGERS ENROUTE BETWEEN NQUTHU AND LADYSMITH.
ROUTE 1: FROM NQUTHU TO JOHANNESBURG FROM NQUTHU TAXI RANK R66 PROCEED TO MNYANDU CROSSING TURN LEFT TO R33/R68 BYPASS DUNDEE ALONG VICTORIA STREET, INTO KAREL LANDMAN, JOINING R68, RIGHT INTO AND LONG N11, BY PASS NEWCASTLE AND PROCEEDING THROUGH VOLKRUST ALONG JOUBERT STREET INTO DAN PIENAAR STREET (R543) INTO AND ALONG R23 TO STANDERTON, PASSING THROUGH STANDERTON, ALONG BOTHA STREET, LOMBARD STREET, KROG STREET INTO R23 BY PASSING GREYLINGSTAD AND BALFOUR TOWARDS HEIDELBERG, TURN RIGHT INTO N3, PROCEED DIRECT INTO VOSLOORUS TAXI RANK AND PROCEED INTO AND ALONG N17 TO GERMISTON TAXI RANK, OFF LOADING ONLY AND PROCEED DIRECT TO M2 INTO AND ALONG N12,PEASE ROAD INTO BARA CITY TAXI RANK AND RETURN INTO NQUTHU ALONG THE FORWARD ROUTE IN REVERSE.
ROUTE 3 FROM NQUTHU TO DURBAN FROM NQUTHU TAXI RANK INTO AND ALONG R68 TO BABANANGO, RIGHT INTO R34,PASSING THROUGH MELMOTH, RIGHT INTO R66 PASSING THROUGH ESHOWE, PROCEED ALONG R66,RIGHT INTO R102 TO NGINGINDLOVU AND PROCEED TO STANGER ALONG R102,PASSING THROUGH STANGER AND TO N2,RIGHT INTO R1020/N2 AND PROCEED DIRECT TO DURBAN INTO R102 INTO UMNGENI ROAD (R102) SETTING DOWN AT DURBAN STATION AND PROCEED ALONG UMNGENI ROAD INTO SOLDIERS WAY, RIGHT INTO LEOPOLD STREET, LEFT INTO MARKET STREET,RIGHT INTO SMITH STREET,RIGHT INTO WARWICK AVENUE, INTO UNIVERSITY AVENUE TAXI RANK AND RETURN ALONG WARWICK AVENUE, RIGHT INTO ALICE STREET, LEFT INTO ALBERT STREET,RIGHT INTO UMNGENI ROAD AND RETURN TO NQUTHU ALONG THE FORWARD ROUTE IN REVERSE.

FROM NQUTHU TO QHUDENI

FROM NQUTHU TAXI RANK INTO AND ALONG R68 AND AND TURN RIGHT INTO P16/3 TO P32 KWABALOYI QHUDENI AND RETURN TO NQUTHU WITH ALONG THE FOWARD ROUTE IN REVERSE.

ROUTE 5.

FROM NQUTU TO NEWCASLE

FROM NQUTHU TAXI RANK INTO AND ALONG INTO AND ALONG P54 TO BLOOD RIVER,INTO R34(P41),INTO R37,LEFT INTO N11 AND PROCEED TO NEWCASTLE,INTO ALLEN STREET AT THE LAST ROBOT TURN LEFT AND RIGHT TO NEWCASTLE TAXI RANK RETURN TO NQUTHU ALONG THE FORWARD ROUTE IN REVERSE.

ROUTE 8.

FROM NQUTHU TO NKANDLA

FROM NQUTHU TAXI RANK INTO AND ALONG R68 TO FORT LOUIS,INTO AND ALONG P50-3 STRAIGHT TO NKANDLA TAXI RANK AND RETURN ALONG THE FORWARD ROUTE IN REVERSE.



transport

Department: Transport Province of KwaZulu-Natal Gazette LGKZNGADD - JAN 2017

Region: All

1) Application Number: APP0025411 3) Applicant: ZT KHUMALO ID NO. 5304285575081 Association: NQUTHU DISTRICT PIONEERS TAXI ASSOCIATION 5) Existing Licence Holder: IF APPLICABLE ID NO. NOT APPLICABLE	2) Gazette Number: LGKZNGADD - JAN 2017 4) Applicant Address: P O BOX 436 NQUTHU 3135 6) Existing Licence Holder Address: NOT APPLICABLE
7) Type of application: ADDITIONAL AUTHORITY 9) Vehicle Type: MINIBUS 11) Region: UTHEKELA	8) Operating Licence Number: LGKZN0203000081/1 10) 1 x 15 (SEATED) + 0 (STANDING)
FIRST TRAFFIC LIGHT INTO AND ALONG R44 INTO P325 INTO N3 AND PROCEED DIRECT TO PIETERMARITZBUF	ES R33/R68 VIA GLENCOE R1YSMITH TURN LEFT AT THE 5 BECOMING P544,INTO R103 BYPASSING COLENSO RG. ENTERING PIETERMARITZBURG LEFT INTO THE REET AND PROCEEDS INTO THE APPROVED TAXI RANK
ROUTE 9 FROM NQUTHU TO NONDWENI FROM NQUTHU TAXI RANK TO NONDWENI TAXI RANK / FORWARD ROUTE IN REVERSE.(PICKING UP AND SET	l l l l l l l l l l l l l l l l l l l
ROUTE 29 FROM NQUTHU TO DUNDEE FROM NQUTHU TAXI RANK, INTO P36/2 INTO R68,LEFT INTO R33 INTO VICTORIA STREET, RIGHT INTO SMITH STREET INTO DUNDEE TAXI RANK AND RETURN TO NQUTHU ALONG THE FORWARD ROUTE IN REVERSE. CONDITIONS/RESTRICTIONS 1.THE PICKING UP AND SETTING DOWN OF PASSENGERS ON THIS ROUTE MUST BE CONDUCTED STRICTLY AND IN ACCORDANCE WITH AGREEMENT BETWEEN NQUTHU TAXI ASSOCIATION AND DUNDEE TAXI ASSOCIATION DATED 2006.01.03. 2.THE ROUTE MAY ONLY BE ALLOCATED TO THOSE MEMBERS AND VEHICLE FOR WHICH SPECIFICALLY APPLICATION HAVE BEEN MADE AND APPROVED BY THE BOARD.	
ROUTE 30 FROM NQUTHU TO ULUNDI FROM NQUTHU TAXI RANK TO ULUNDI TAXI RANK PRO LEFT TO GRAVEL ROAD P432 DOWN TO A T-JUNCTION R34,LEFT INTO AND ALONG R66 INTO ULUNDI TAXI RAN FORWARD ROUTE IN RESERVE.	

ROUTE 15 FROM NCEPHENI TO NQUTHU FROM NCEPHENI SUB TAXI RANK INTO AND ALONG P58, TURN INTO R68 AND PROCEED TO NQUTHU TAXI RANK AND RETURN ALONG THE FORWARD ROUTE IN RESERVE. ROUTE 17 FROM MABULULWANE TO NQUTHU FROM MABULULWANE SUB TAXI RANK INTO AND ALONG D1297 INTO R68 AND PROCEED TO NQUTHU TAXI RANK AND RETURN. ROUTE 18 FROM HLAZAKAZI TO NQUTHU FROM HLAZAKAZI SUB TAXI RANK INTO AND ALONG D1362, INTO R68 AND PROCEED TO NQUTHU TAXI RANK AND RETURN. ROUTE 19. FROM MBOKODWENI TO NQUTHU FROM MBOKODWE TO NQUTHU INTO AND ALONG L1992, INTO R68 PROCEED TO NQUTHU TAXI RANK AND RETURN. ROUTE 4 FROM NQUTHU TO EMPANGENI FROM NOUTHU TAXI RANK ALONG THE SAME ROUTE AS IN 3ABOVE.UP TO NKWALINI ALONG R66 AT KWALINI TURN LEFT INTO AND ALONG R34, WHICH BECOMES MAIN ROAD AND PROCEED DIRECT TO EMPANGENI TAXI RANK AND RETURN THE FORWARD ROUTE IN REVERSE. ROUTE 22. FROM GRACE SUB RANK TO MONDLO ALONG P411 AND RETURN. ROUTE 23. FROM GRACE SUB RANK TO DUNDEE. INTO AND ALONG P54. LEFT INTO AND ALONG P34-2, INTO P33 INTO VICTORIA STREET, RIGHT INTO SMITH STREET, INTO THE DUNDEE TAXI RANK AND RETURN. ROUTE 24. FROM GRACE SUB RANK TO VRYHEID, INTO AND ALONG P54, RIGHT INTO AND ALONG P34-2, INTO KERK -CHURCH STREET, TO THE VRYHEID TAXI RANK AND RETURN, ROUTE 25 FROM GRACE SUB RANK TO KINGSLEY, INTO AND ALONG P54 TO BLOODRIVER, LEFT INTO P34-2, INTO P33, LEFT INTO KINGSLEY, INTO AN APPROVED TAXI RANK AND RETURN. ROUTE 26. FROM GRACE SUB TAXI RANK TO UTRECHT, INTO AND ALONG P54, INTO R34 (P41), AND PROCEED TO UTRECHT, LEFT INTO UTRECHT TAXI RANK AND RETURN. ROUTE 20 FROM GRACE SUB RANK INTO AND ALONG P53 TO NOUTHU TAXI RANK AND RETURN. ROUTE 11 FROM ST.AUGUSTINE'S TO NQUTHU FROM AUGUSTINE'S SCHOOL INTO AND ALONG D1361,RIGHT INTO R68 AND PROCEED TO NQUTHU TAXI RANK AND RETURN ALONG THE FORWARD ROUTE IN RESERVE.

ROUTE 9 FROM NQUTHU TO NONDWENI FROM NQUTHU TAXI RANK TO NONDWENI TAXI RANK ALONG MAIN ROAD (P36-2) AND RETURN ALONG THE FORWARD ROUTE IN REVERSE. PICKING UP AND SETTING DOWN PASSENGERS EN ROUTE.
ROUTE 12 FROM SILUTSHANA TO NQUTHU FROM SILUTSHANA SUB RANK INTO AND ALONG R68 TO NQUTHU TAXI RANK AND RETURN ALONG THE FORWARD ROUTE IN RESERVE
ROUTE 13 FROM HLATHI DAM TO NQUTHU FROM HLATHI DAM SUB RANK INTO AND ALONG R68 TO NQUTHU TAXI RANK AND RETURN ALONG THE FORWARD ROUTE IN RESERVE.
ROUTE 14 FROM ISANDLWANA TO NQUTHU FROM ISANDLWANA SUB RANK INTO AND ALONG P58,TURN LEFT INTO R68 AND PROCEED TO NQUTHU TAXI RANK AND RETURN ALONG THE FORWARD ROUTE IN REVERSE.
ROUTE 7. FROM NQUTHU TO VRYHEID FROM NQUTHU INTO AND ALONG P54, TURN OFF AT MASONDO CROSSING WHICH BECOMES R9, PROCEED ALONG MONDLO/GOBINSIMBI WHICH BECOMES R14 AND PROCEED TO JUNCTION OF VRYHEID AND MELMOTH ROADS WHICH BECOMES R43 AND PROCEED TO UTRECHT STREET IN VRYHEID.AT THE FIRST ROBOT, TURN RIGHT AND SHORT LEFT VRYHEID TAXI RANK AND RETURN ALONG THE FORWARD ROUTE IN REVERSE. RESTRICTIONS: RESTRICTED FROM PICKING UP OR SETTING DOWN AT MONDLO EITHER WAY.
ROUTE 31. FROM NQUTHU TO LADYSMITH
FROM NQUTHU TAXI RANK,INTO AND ALONG P36/1 (R68),LEFT INTO R33 TO DUNDEE,PASSING THROUGH DUNDEE ALONG VICTORIA STREET,INTO KAREL LANDMAN STREET,JOINING R68 AND PROCEED ALONG R68,BYPASSING GLENCOE.LEFT INTO ALONG N11-2 TO LADYSMITH.AT THE FIRST ROBOT,TURN LEFT INTO ILLING ROAD,AND PROCEEDS TO ILLING ROAD TAXI RANK AND RETURN ALONG THE FORWARDS ROUTE IN REVERSE. CONDITIONS/RESTRICTIONS
NO PICKING UP SETTING DOWN OF PASSENGERS ENROUTE BETWEEN NQUTHU AND LADYSMITH.
ROUTE 1: FROM NQUTHU TO JOHANNESBURG FROM NQUTHU TAXI RANK R66 PROCEED TO MNYANDU CROSSING TURN LEFT TO R33/R68 BYPASS DUNDEE ALONG VICTORIA STREET, INTO KAREL LANDMAN, JOINING R68, RIGHT INTO AND LONG N11, BY PASS NEWCASTLE AND PROCEEDING THROUGH VOLKRUST ALONG JOUBERT STREET INTO DAN PIENAAR STREET (R543) INTO AND ALONG R23 TO STANDERTON,PASSING THROUGH STANDERTON, ALONG BOTHA STREET, LOMBARD STREET, KROG STREET INTO R23 BY PASSING GREYLINGSTAD AND BALFOUR TOWARDS HEIDELBERG, TURN RIGHT INTO N3, PROCEED DIRECT INTO VOSLOORUS TAXI RANK AND PROCEED INTO AND ALONG N17 TO GERMISTON TAXI RANK, OFF LOADING ONLY AND PROCEED DIRECT TO M2 INTO AND ALONG N12,PEASE ROAD INTO BARA CITY TAXI RANK AND RETURN INTO NQUTHU ALONG THE FORWARD ROUTE IN REVERSE.
ROUTE 3 FROM NQUTHU TO DURBAN FROM NQUTHU TAXI RANK INTO AND ALONG R68 TO BABANANGO, RIGHT INTO R34,PASSING THROUGH MELMOTH, RIGHT INTO R66 PASSING THROUGH ESHOWE, PROCEED ALONG R66,RIGHT INTO R102 TO NGINGINDLOVU AND PROCEED TO STANGER ALONG R102,PASSING THROUGH STANGER AND TO N2,RIGHT INTO R1020/N2 AND PROCEED DIRECT TO DURBAN INTO R102 INTO UMNGENI ROAD (R102) SETTING DOWN AT DURBAN STATION AND PROCEED ALONG UMNGENI ROAD INTO SOLDIERS WAY, RIGHT INTO LEOPOLD STREET, LEFT INTO MARKET STREET,RIGHT INTO SMITH STREET,RIGHT INTO WARWICK AVENUE, INTO UNIVERSITY AVENUE TAXI RANK AND RETURN ALONG WARWICK AVENUE, RIGHT INTO ALICE STREET, LEFT INTO ALBERT STREET,RIGHT INTO UMNGENI ROAD AND RETURN TO NQUTHU ALONG THE FORWARD ROUTE IN REVERSE.

ROUTE 28

FROM NQUTHU TO QHUDENI

FROM NQUTHU TAXI RANK INTO AND ALONG R68 AND AND TURN RIGHT INTO P16/3 TO P32 KWABALOYI QHUDENI AND RETURN TO NQUTHU WITH ALONG THE FOWARD ROUTE IN REVERSE.

ROUTE 5.

FROM NQUTU TO NEWCASLE

FROM NQUTHU TAXI RANK INTO AND ALONG INTO AND ALONG P54 TO BLOOD RIVER,INTO R34(P41),INTO R37,LEFT INTO N11 AND PROCEED TO NEWCASTLE,INTO ALLEN STREET AT THE LAST ROBOT TURN LEFT AND RIGHT TO NEWCASTLE TAXI RANK RETURN TO NQUTHU ALONG THE FORWARD ROUTE IN REVERSE.

ROUTE 8.

FROM NQUTHU TO NKANDLA

FROM NQUTHU TAXI RANK INTO AND ALONG R68 TO FORT LOUIS,INTO AND ALONG P50-3 STRAIGHT TO NKANDLA TAXI RANK AND RETURN ALONG THE FORWARD ROUTE IN REVERSE.



Department: Transport Province of KwaZulu-Natal Gazette LGKZNGADD - JAN 2017

Region: All

1) Application Number: APP0025576 3) Applicant: CB SHABALALA ID NO. 7208210677086 Association: NQUTHU DISTRICT PIONEERS TAXI ASSOCIATION 5) Existing Licence Holder: IF APPLICABLE ID NO. NOT APPLICABLE	2) Gazette Number: LGKZNGADD - JAN 2017 4) Applicant Address: P O BOX 2782 NQUTHU 3135 6) Existing Licence Holder Address: NOT APPLICABLE
7) Type of application: ADDITIONAL AUTHORITY	8) Operating Licence Number: LGKZN0203000037/2
9) Vehicle Type: MINIBUS 11) Region: UTHEKELA	10) 1 x 15 (SEATED) + 0 (STANDING)
ROUTE 32 FROM NOUTHU TO PIETERMARITZBURG FROM NOUTHU TAXI RANK PROCEED AS PER ROUTE 3 PIETERMARITZBURG VIA DUNDEE VIA WHICH BECOME FIRST TRAFFIC LIGHT INTO AND ALONG R44 INTO P325 INTO N3 AND PROCEED DIRECT TO PIETERMARITZBUF	ES R33/R68 VIA GLENCOE R1YSMITH TURN LEFT AT THE 5 BECOMING P544,INTO R103 BYPASSING COLENSO RG. ENTERING PIETERMARITZBURG LEFT INTO THE REET AND PROCEEDS INTO THE APPROVED TAXI RANK
ROUTE 9 FROM NQUTHU TO NONDWENI FROM NQUTHU TAXI RANK TO NONDWENI TAXI RANK / FORWARD ROUTE IN REVERSE.(PICKING UP AND SET	
ROUTE 29 FROM NQUTHU TO DUNDEE FROM NQUTHU TAXI RANK, INTO P36/2 INTO R68,LEFT STREET INTO DUNDEE TAXI RANK AND RETURN TO NO CONDITIONS/RESTRICTIONS 1.THE PICKING UP AND SETTING DOWN OF PASSENGE MUST BE CONDUCTED STRICTLY AND IN ACCORDANG BETWEEN NQUTHU TAXI ASSOCIATION AND DUNDEE DATED 2006.01.03. 2.THE ROUTE MAY ONLY BE ALLOCATED TO THOSE ME FOR WHICH SPECIFICALLY APPLICATION HAVE BEEN BY THE BOARD.	OUTHU ALONG THE FORWARD ROUTE IN REVERSE. ERS ON THIS ROUTE CE WITH AGREEMENT TAXI ASSOCIATION EMBERS AND VEHICLE
ROUTE 30 FROM NQUTHU TO ULUNDI FROM NQUTHU TAXI RANK TO ULUNDI TAXI RANK PRO LEFT TO GRAVEL ROAD P432 DOWN TO A T-JUNCTION R34,LEFT INTO AND ALONG R66 INTO ULUNDI TAXI RAI FORWARD ROUTE IN RESERVE.	

ROUTE 15

FROM NCEPHENI TO NQUTHU FROM NCEPHENI SUB TAXI RANK INTO AND ALONG P58,TURN INTO R68 AND PROCEED TO NQUTHU TAXI RANK AND RETURN ALONG THE FORWARD ROUTE IN RESERVE.

ROUTE 17

FROM MABULULWANE TO NQUTHU FROM MABULULWANE SUB TAXI RANK INTO AND ALONG D1297 INTO R68 AND PROCEED TO NQUTHU TAXI RANK AND RETURN.

ROUTE 18.

FROM HLAZAKAZI TO NQUTHU FROM HLAZAKAZI SUB TAXI RANK INTO AND ALONG D1362, INTO R68 AND PROCEED TO NQUTHU TAXI RANK AND RETURN.

ROUTE 19.

FROM MBOKODWENI TO NQUTHU FROM MBOKODWE TO NQUTHU INTO AND ALONG L1992, INTO R68 PROCEED TO NQUTHU TAXI RANK AND RETURN.

ROUTE 4

FROM NQUTHU TO EMPANGENI

FROM NQUTHU TAXI RANK ALONG THE SAME ROUTE AS IN 3ABOVE,UP TO NKWALINI ALONG R66 AT KWALINI TURN LEFT INTO AND ALONG R34,WHICH BECOMES MAIN ROAD AND PROCEED DIRECT TO EMPANGENI TAXI RANK AND RETURN THE FORWARD ROUTE IN REVERSE.

ROUTE 23.

FROM GRACE SUB RANK TO DUNDEE, INTO AND ALONG P54, LEFT INTO AND ALONG P34-2, INTO P33 INTO VICTORIA STREET, RIGHT INTO SMITH STREET, INTO THE DUNDEE TAXI RANK AND RETURN.

ROUTE 24.

FROM GRACE SUB RANK TO VRYHEID, INTO AND ALONG P54, RIGHT INTO AND ALONG P34-2, INTO KERK –CHURCH STREET, TO THE VRYHEID TAXI RANK AND RETURN,

ROUTE 25.

FROM GRACE SUB RANK TO KINGSLEY, INTO AND ALONG P54 TO BLOODRIVER, LEFT INTO P34-2, INTO P33, LEFT INTO KINGSLEY, INTO AN APPROVED TAXI RANK AND RETURN.

ROUTE 26.

FROM GRACE SUB TAXI RANK TO UTRECHT, INTO AND ALONG P54, INTO R34 (P41), AND PROCEED TO UTRECHT, LEFT INTO UTRECHT TAXI RANK AND RETURN.

ROUTE 20.

FROM GRACE SUB RANK INTO AND ALONG P53 TO NQUTHU TAXI RANK AND RETURN.

ROUTE 11

FROM ST.AUGUSTINE'S TO NQUTHU

FROM AUGUSTINE'S SCHOOL INTO AND ALONG D1361,RIGHT INTO R68 AND PROCEED TO NQUTHU TAXI RANK AND RETURN ALONG THE FORWARD ROUTE IN RESERVE.

ROUTE 9

FROM NQUTHU TO NONDWENI

FROM NQUTHU TAXI RANK TO NONDWENI TAXI RANK ALONG MAIN ROAD (P36-2) AND RETURN ALONG THE FORWARD ROUTE IN REVERSE. PICKING UP AND SETTING DOWN PASSENGERS EN ROUTE.

ROUTE 12 FROM SILUTSHANA TO NQUTHU FROM SILUTSHANA SUB RANK INTO AND ALONG R68 TO NQUTHU TAXI RANK AND RETURN ALONG THE FORWARD ROUTE IN RESERVE
ROUTE 13 FROM HLATHI DAM TO NQUTHU FROM HLATHI DAM SUB RANK INTO AND ALONG R68 TO NQUTHU TAXI RANK AND RETURN ALONG THE FORWARD ROUTE IN RESERVE.
ROUTE 14 FROM ISANDLWANA TO NQUTHU FROM ISANDLWANA SUB RANK INTO AND ALONG P58,TURN LEFT INTO R68 AND PROCEED TO NQUTHU TAXI RANK AND RETURN ALONG THE FORWARD ROUTE IN REVERSE.
ROUTE 31. FROM NQUTHU TO LADYSMITH
FROM NQUTHU TAXI RANK,INTO AND ALONG P36/1 (R68),LEFT INTO R33 TO DUNDEE,PASSING THROUGH DUNDEE ALONG VICTORIA STREET,INTO KAREL LANDMAN STREET,JOINING R68 AND PROCEED ALONG R68,BYPASSING GLENCOE.LEFT INTO ALONG N11-2 TO LADYSMITH.AT THE FIRST ROBOT,TURN LEFT INTO ILLING ROAD,AND PROCEEDS TO ILLING ROAD TAXI RANK AND RETURN ALONG THE FORWARDS ROUTE IN REVERSE.
NEVERSE. CONDITIONS/RESTRICTIONS NO PICKING UP SETTING DOWN OF PASSENGERS ENROUTE BETWEEN NQUTHU AND LADYSMITH.
ROUTE 1: FROM NQUTHU TO JOHANNESBURG FROM NQUTHU TAXI RANK R66 PROCEED TO MNYANDU CROSSING TURN LEFT TO R33/R68 BYPASS DUNDEE ALONG VICTORIA STREET, INTO KAREL LANDMAN, JOINING R68, RIGHT INTO AND LONG N11, BY PASS NEWCASTLE AND PROCEEDING THROUGH VOLKRUST ALONG JOUBERT STREET INTO DAN PIENAAR STREET (R543) INTO AND ALONG R23 TO STANDERTON,PASSING THROUGH STANDERTON, ALONG BOTHA STREET, LOMBARD STREET, KROG STREET INTO R23 BY PASSING GREYLINGSTAD AND BALFOUR TOWARDS HEIDELBERG, TURN RIGHT INTO N3, PROCEED DIRECT INTO VOSLOORUS TAXI RANK AND PROCEED INTO AND ALONG N17 TO GERMISTON TAXI RANK, OFF LOADING ONLY AND PROCEED DIRECT TO M2 INTO AND ALONG N12,PEASE ROAD INTO BARA CITY TAXI RANK AND RETURN INTO NQUTHU ALONG THE FORWARD ROUTE IN REVERSE.
ROUTE 3 FROM NQUTHU TO DURBAN FROM NQUTHU TAXI RANK INTO AND ALONG R68 TO BABANANGO, RIGHT INTO R34, PASSING THROUGH MELMOTH, RIGHT INTO R66 PASSING THROUGH ESHOWE, PROCEED ALONG R66, RIGHT INTO R102 TO NGINGINDLOVU AND PROCEED TO STANGER ALONG R102, PASSING THROUGH STANGER AND TO N2, RIGHT INTO R1020/N2 AND PROCEED DIRECT TO DURBAN INTO R102 INTO UMNGENI ROAD (R102) SETTING DOWN AT DURBAN STATION AND PROCEED ALONG UMNGENI ROAD INTO SOLDIERS WAY, RIGHT INTO LEOPOLD STREET, LEFT INTO MARKET STREET, RIGHT INTO SMITH STREET, RIGHT INTO WARWICK AVENUE, INTO UNIVERSITY AVENUE TAXI RANK AND RETURN ALONG WARWICK AVENUE, RIGHT INTO ALICE STREET, LEFT INTO ALBERT STREET, RIGHT INTO UMNGENI ROAD AND RETURN TO NQUTHU ALONG THE FORWARD ROUTE IN REVERSE.
ROUTE 28 FROM NQUTHU TO QHUDENI FROM NQUTHU TAXI RANK INTO AND ALONG R68 AND AND TURN RIGHT INTO P16/3 TO P32 KWABALOYI QHUDENI AND RETURN TO NQUTHU WITH ALONG THE FOWARD ROUTE IN REVERSE.
ROUTE 8. FROM NQUTHU TO NKANDLA FROM NQUTHU TAXI RANK INTO AND ALONG R68 TO FORT LOUIS,INTO AND ALONG P50-3 STRAIGHT TO NKANDLA TAXI RANK AND RETURN ALONG THE FORWARD ROUTE IN REVERSE.
ROUTE 22. FROM GRACE SUB RANK TO MONDLO ALONG P411 AND RETURN.

ROUTE 10 FROM ZICOLE TO NQUTHU



Department: Transport Province of KwaZulu-Natal Gazette LGKZNGADD - JAN 2017

Region: All

1) Application Number: APP0025577 3) Applicant: SJ LINDA ID NO. 5402175390080 Association: NQUTHU DISTRICT PIONEERS TAXI ASSOCIATION 5) Existing Licence Holder: IF APPLICABLE ID NO. NOT APPLICABLE	2) Gazette Number: LGKZNGADD - JAN 2017 4) Applicant Address: P O BOX 436 NQUTHU 3135 6) Existing Licence Holder Address: NOT APPLICABLE		
7) Type of application: ADDITIONAL AUTHORITY 9) Vehicle Type: MINIBUS 11) Region: UTHEKELA	8) Operating Licence Number: LGKZN0203000080/1 10) 1 x 15 (SEATED) + 0 (STANDING)		
ROUTE 32 FROM NQUTHU TO PIETERMARITZBURG FROM NQUTHU TAXI RANK PROCEED AS PER ROUTE 31 TO LADYSMITH. UPON ENTERING LAD TO PIETERMARITZBURG VIA DUNDEE VIA WHICH BECOMES R33/R68 VIA GLENCOE R1YSMITH TURN LEFT AT T FIRST TRAFFIC LIGHT INTO AND ALONG R44 INTO P325 BECOMING P544,INTO R103 BYPASSING COLENSO INTO N3 AND PROCEED DIRECT TO PIETERMARITZBURG. ENTERING PIETERMARITZBURG LEFT INTO THE CHURCH STREET OFF-RAMP, RIGHT INTO CHURCH STREET AND PROCEEDS INTO THE APPROVED TAXI RA OFF CHURCH STREET AND RETURN ALONG THE FORWARD ROUTE IN REVERSE			
ROUTE 9 FROM NQUTHU TO NONDWENI FROM NQUTHU TAXI RANK TO NONDWENI TAXI RANK A FORWARD ROUTE IN REVERSE.(PICKING UP AND SETT			
ROUTE 29 FROM NQUTHU TO DUNDEE FROM NQUTHU TAXI RANK, INTO P36/2 INTO R68,LEFT STREET INTO DUNDEE TAXI RANK AND RETURN TO NG			
CONDITIONS/RESTRICTIONS 1.THE PICKING UP AND SETTING DOWN OF PASSENGERS ON THIS ROUTE MUST BE CONDUCTED STRICTLY AND IN ACCORDANCE WITH AGREEMENT BETWEEN NQUTHU TAXI ASSOCIATION AND DUNDEE TAXI ASSOCIATION DATED 2006.01.03. 2.THE ROUTE MAY ONLY BE ALLOCATED TO THOSE MEMBERS AND VEHICLE FOR WHICH SPECIFICALLY APPLICATION HAVE BEEN MADE AND APPROVED BY THE BOARD.			
DUTE 30 ROM NQUTHU TO ULUNDI ROM NQUTHU TAXI RANK TO ULUNDI TAXI RANK PROCEED ALONG R68 TO BABANANGO ALONG R68,TURN ROM NQUTHU TAXI RANK TO ULUNDI TAXI RANK PROCEED ALONG R68 TO BABANANGO ALONG R68,TURN EFT TO GRAVEL ROAD P432 DOWN TO A T-JUNCTION FROM VRYHEID TO MELMOTH (R34) RIGHT INTO AND 34,LEFT INTO AND ALONG R66 INTO ULUNDI TAXI RANK AND RETURN WITH SOME PASSENGERS ALONG TI DRWARD ROUTE IN RESERVE.			

FROM NCEPHENI SUB TAXI RANK INTO AND ALONG P58, TURN INTO R68 AND PROCEED TO NQUTHU TAXI

ROUTE 17 FROM MABULULWANE TO NQUTHU FROM MABULULWANE SUB TAXI RANK INTO AND ALONG D1297 INTO R68 AND PROCEED TO NQUTHU TAXI RANK AND RETURN. ROUTE 18. FROM HLAZAKAZI TO NQUTHU FROM HLAZAKAZI SUB TAXI RANK INTO AND ALONG D1362, INTO R68 AND PROCEED TO NQUTHU TAXI RANK AND RETURN. ROUTE 19. FROM MBOKODWENI TO NQUTHU FROM MBOKODWE TO NQUTHU INTO AND ALONG L1992, INTO R68 PROCEED TO NQUTHU TAXI RANK AND RETURN. ROUTE 23. FROM GRACE SUB RANK TO DUNDEE, INTO AND ALONG P54, LEFT INTO AND ALONG P34-2, INTO P33 INTO VICTORIA STREET, RIGHT INTO SMITH STREET, INTO THE DUNDEE TAXI RANK AND RETURN. ROUTE 24. FROM GRACE SUB RANK TO VRYHEID, INTO AND ALONG P54, RIGHT INTO AND ALONG P34-2, INTO KERK -CHURCH STREET, TO THE VRYHEID TAXI RANK AND RETURN, ROUTE 25. FROM GRACE SUB RANK TO KINGSLEY, INTO AND ALONG P54 TO BLOODRIVER, LEFT INTO P34-2, INTO P33, LEFT INTO KINGSLEY, INTO AN APPROVED TAXI RANK AND RETURN. ROUTE 26. FROM GRACE SUB TAXI RANK TO UTRECHT, INTO AND ALONG P54, INTO R34 (P41), AND PROCEED TO UTRECHT, LEFT INTO UTRECHT TAXI RANK AND RETURN. ROUTE 20. FROM GRACE SUB RANK INTO AND ALONG P53 TO NQUTHU TAXI RANK AND RETURN. ROUTE 11 FROM ST.AUGUSTINE'S TO NQUTHU FROM AUGUSTINE'S SCHOOL INTO AND ALONG D1361, RIGHT INTO R68 AND PROCEED TO NQUTHU TAXI RANK AND RETURN ALONG THE FORWARD ROUTE IN RESERVE. ROUTE 12 FROM SILUTSHANA TO NQUTHU FROM SILUTSHANA SUB RANK INTO AND ALONG R68 TO NQUTHU TAXI RANK AND RETURN ALONG THE FORWARD ROUTE IN RESERVE

ROUTE 15

FROM NCEPHENI TO NQUTHU

RANK AND RETURN ALONG THE FORWARD ROUTE IN RESERVE.

ROUTE 13 FROM HLATHI DAM TO NQUTHU FROM HLATHI DAM SUB RANK INTO AND ALONG R68 TO NQUTHU TAXI RANK AND RETURN ALONG THE FORWARD ROUTE IN RESERVE. ROUTE 14 FROM ISANDLWANA TO NQUTHU FROM ISANDLWANA SUB RANK INTO AND ALONG P58,TURN LEFT INTO R68 AND PROCEED TO NQUTHU TAXI RANK AND RETURN ALONG THE FORWARD ROUTE IN REVERSE. ROUTE 31. FROM NQUTHU TO LADYSMITH FROM NQUTHU TAXI RANK,INTO AND ALONG P36/1 (R68),LEFT INTO R33 TO DUNDEE,PASSING THROUGH DUNDEE ALONG VICTORIA STREET, INTO KAREL LANDMAN STREET, JOINING R68 AND PROCEED ALONG R68, BYPASSING GLENCOE. LEFT INTO ALONG N11-2 TO LADYSMITH. AT THE FIRST ROBOT, TURN LEFT INTO ILLING ROAD, AND PROCEEDS TO ILLING ROAD TAXI RANK AND RETURN ALONG THE FORWARDS ROUTE IN REVERSE. CONDITIONS/RESTRICTIONS NO PICKING UP SETTING DOWN OF PASSENGERS ENROUTE BETWEEN NQUTHU AND LADYSMITH. ROUTE 28 FROM NQUTHU TO QHUDENI FROM NQUTHU TAXI RANK INTO AND ALONG R68 AND AND TURN RIGHT INTO P16/3 TO P32 KWABALOYI QHUDENI AND RETURN TO NQUTHU WITH ALONG THE FOWARD ROUTE IN REVERSE. ROUTE 8. FROM NQUTHU TO NKANDLA FROM NOUTHU TAXI RANK INTO AND ALONG R68 TO FORT LOUIS, INTO AND ALONG P50-3 STRAIGHT TO NKANDLA TAXI RANK AND RETURN ALONG THE FORWARD ROUTE IN REVERSE. ROUTE 22. FROM GRACE SUB RANK TO MONDLO ALONG P411 AND RETURN. ROUTE 10 FROM ZICOLE TO NQUTHU FROM KWAMBATHA TRADING STORE INTO AND ALONG D1347, RIGHT INTO P54 AND PROCEED TO NQUTHU TAXI RANK AND RETURN ALONG THE FORWARD ROUTE IN REVERSE.



transportDepartment:
Transport
Province of KwaZulu-Natal

Gazette LGKZNGADD - JAN 2017 Region: All

1) Application Number: APP0025646 3) Applicant: B BUTHELEZI ID NO. 6411285274083 Association: NQUTHU DISTRICT PIONEERS TAXI ASSOCIATION 5) Existing Licence Holder: IF APPLICABLE ID NO. NOT APPLICABLE	2) Gazette Number: LGKZNGADD - JAN 2017 4) Applicant Address: P O BOX 436 NQUTHU 3135 6) Existing Licence Holder Address: NOT APPLICABLE	
7) Type of application: ADDITIONAL AUTHORITY 9) Vehicle Type: MINIBUS 11) Region: UTHEKELA	8) Operating Licence Number: LKNKZN018420/2 10) 1 x 15 (SEATED) + 0 (STANDING)	
FIRST TRAFFIC LIGHT INTO AND ALONG R44 INTO P325 INTO N3 AND PROCEED DIRECT TO PIETERMARITZBUF	ES R33/R68 VIA GLENCOE R1YSMITH TURN LEFT AT THE 5 BECOMING P544,INTO R103 BYPASSING COLENSO RG. ENTERING PIETERMARITZBURG LEFT INTO THE REET AND PROCEEDS INTO THE APPROVED TAXI RANK	
ROUTE 9 FROM NQUTHU TO NONDWENI FROM NQUTHU TAXI RANK TO NONDWENI TAXI RANK / FORWARD ROUTE IN REVERSE.(PICKING UP AND SET		
ROUTE 29 FROM NQUTHU TO DUNDEE FROM NQUTHU TAXI RANK, INTO P36/2 INTO R68,LEFT STREET INTO DUNDEE TAXI RANK AND RETURN TO NO		
CONDITIONS/RESTRICTIONS 1.THE PICKING UP AND SETTING DOWN OF PASSENGERS ON THIS ROUTE MUST BE CONDUCTED STRICTLY AND IN ACCORDANCE WITH AGREEMENT BETWEEN NQUTHU TAXI ASSOCIATION AND DUNDEE TAXI ASSOCIATION DATED 2006.01.03. 2.THE ROUTE MAY ONLY BE ALLOCATED TO THOSE MEMBERS AND VEHICLE FOR WHICH SPECIFICALLY APPLICATION HAVE BEEN MADE AND APPROVED BY THE BOARD.		
ROUTE 30 FROM NQUTHU TO ULUNDI FROM NQUTHU TAXI RANK TO ULUNDI TAXI RANK PRO LEFT TO GRAVEL ROAD P432 DOWN TO A T-JUNCTION R34,LEFT INTO AND ALONG R66 INTO ULUNDI TAXI RAN FORWARD ROUTE IN RESERVE.		

ROUTE 15

FROM NCEPHENI TO NQUTHU FROM NCEPHENI SUB TAXI RANK INTO AND ALONG P58,TURN INTO R68 AND PROCEED TO NQUTHU TAXI RANK AND RETURN ALONG THE FORWARD ROUTE IN RESERVE.

ROUTE 17

FROM MABULULWANE TO NQUTHU FROM MABULULWANE SUB TAXI RANK INTO AND ALONG D1297 INTO R68 AND PROCEED TO NQUTHU TAXI RANK AND RETURN.

ROUTE 18.

FROM HLAZAKAZI TO NQUTHU FROM HLAZAKAZI SUB TAXI RANK INTO AND ALONG D1362, INTO R68 AND PROCEED TO NQUTHU TAXI RANK AND RETURN.

ROUTE 19.

FROM MBOKODWENI TO NQUTHU FROM MBOKODWE TO NQUTHU INTO AND ALONG L1992, INTO R68 PROCEED TO NQUTHU TAXI RANK AND RETURN.

ROUTE 4

FROM NQUTHU TO EMPANGENI

FROM NQUTHU TAXI RANK ALONG THE SAME ROUTE AS IN 3ABOVE, UP TO NKWALINI ALONG R66 AT KWALINI TURN LEFT INTO AND ALONG R34, WHICH BECOMES MAIN ROAD AND PROCEED DIRECT TO EMPANGENI TAXI RANK AND RETURN THE FORWARD ROUTE IN REVERSE.

ROUTE 23.

FROM GRACE SUB RANK TO DUNDEE, INTO AND ALONG P54, LEFT INTO AND ALONG P34-2, INTO P33 INTO VICTORIA STREET, RIGHT INTO SMITH STREET, INTO THE DUNDEE TAXI RANK AND RETURN.

ROUTE 24.

FROM GRACE SUB RANK TO VRYHEID, INTO AND ALONG P54, RIGHT INTO AND ALONG P34-2, INTO KERK –CHURCH STREET, TO THE VRYHEID TAXI RANK AND RETURN,

ROUTE 25.

FROM GRACE SUB RANK TO KINGSLEY, INTO AND ALONG P54 TO BLOODRIVER, LEFT INTO P34-2, INTO P33, LEFT INTO KINGSLEY, INTO AN APPROVED TAXI RANK AND RETURN.

ROUTE 26.

FROM GRACE SUB TAXI RANK TO UTRECHT, INTO AND ALONG P54, INTO R34 (P41), AND PROCEED TO UTRECHT, LEFT INTO UTRECHT TAXI RANK AND RETURN.

ROUTE 20.

FROM GRACE SUB RANK INTO AND ALONG P53 TO NQUTHU TAXI RANK AND RETURN.

ROUTE 11

FROM ST.AUGUSTINE'S TO NQUTHU

FROM AUGUSTINE'S SCHOOL INTO AND ALONG D1361, RIGHT INTO R68 AND PROCEED TO NQUTHU TAXI RANK AND RETURN ALONG THE FORWARD ROUTE IN RESERVE.

ROUTE 9

FROM NQUTHU TO NONDWENI

FROM NQUTHU TAXI RANK TO NONDWENI TAXI RANK ALONG MAIN ROAD (P36-2) AND RETURN ALONG THE FORWARD ROUTE IN REVERSE. PICKING UP AND SETTING DOWN PASSENGERS EN ROUTE.

ROUTE 12 FROM SILUTSHANA TO NQUTHU FROM SILUTSHANA SUB RANK INTO AND ALONG R68 TO NQUTHU TAXI RANK AND RETURN ALONG THE FORWARD ROUTE IN RESERVE
ROUTE 13 FROM HLATHI DAM TO NQUTHU FROM HLATHI DAM SUB RANK INTO AND ALONG R68 TO NQUTHU TAXI RANK AND RETURN ALONG THE FORWARD ROUTE IN RESERVE.
ROUTE 14 FROM ISANDLWANA TO NQUTHU FROM ISANDLWANA SUB RANK INTO AND ALONG P58,TURN LEFT INTO R68 AND PROCEED TO NQUTHU TAXI RANK AND RETURN ALONG THE FORWARD ROUTE IN REVERSE.
ROUTE 31. FROM NQUTHU TO LADYSMITH
FROM NQUTHU TAXI RANK,INTO AND ALONG P36/1 (R68),LEFT INTO R33 TO DUNDEE,PASSING THROUGH DUNDEE ALONG VICTORIA STREET,INTO KAREL LANDMAN STREET,JOINING R68 AND PROCEED ALONG R68,BYPASSING GLENCOE.LEFT INTO ALONG N11-2 TO LADYSMITH.AT THE FIRST ROBOT,TURN LEFT INTO ILLING ROAD,AND PROCEEDS TO ILLING ROAD TAXI RANK AND RETURN ALONG THE FORWARDS ROUTE IN REVERSE. CONDITIONS/RESTRICTIONS
NO PICKING UP SETTING DOWN OF PASSENGERS ENROUTE BETWEEN NQUTHU AND LADYSMITH.
ROUTE 1: FROM NQUTHU TO JOHANNESBURG FROM NQUTHU TAXI RANK R66 PROCEED TO MNYANDU CROSSING TURN LEFT TO R33/R68 BYPASS DUNDEE ALONG VICTORIA STREET, INTO KAREL LANDMAN, JOINING R68, RIGHT INTO AND LONG N11, BY PASS NEWCASTLE AND PROCEEDING THROUGH VOLKRUST ALONG JOUBERT STREET INTO DAN PIENAAR STREET (R543) INTO AND ALONG R23 TO STANDERTON, PASSING THROUGH STANDERTON, ALONG BOTHA STREET, LOMBARD STREET, KROG STREET INTO R23 BY PASSING GREYLINGSTAD AND BALFOUR TOWARDS HEIDELBERG, TURN RIGHT INTO N3, PROCEED DIRECT INTO VOSLOORUS TAXI RANK AND PROCEED INTO AND ALONG N17 TO GERMISTON TAXI RANK, OFF LOADING ONLY AND PROCEED DIRECT TO M2 INTO AND ALONG N12, PEASE ROAD INTO BARA CITY TAXI RANK AND RETURN INTO NQUTHU ALONG THE FORWARD ROUTE IN REVERSE.
ROUTE 3 FROM NQUTHU TO DURBAN FROM NQUTHU TO DURBAN FROM NQUTHU TAXI RANK INTO AND ALONG R68 TO BABANANGO, RIGHT INTO R34,PASSING THROUGH MELMOTH, RIGHT INTO R66 PASSING THROUGH ESHOWE, PROCEED ALONG R66,RIGHT INTO R102 TO NGINGINDLOVU AND PROCEED TO STANGER ALONG R102,PASSING THROUGH STANGER AND TO N2,RIGHT INTO R1020/N2 AND PROCEED DIRECT TO DURBAN INTO R102 INTO UMNGENI ROAD (R102) SETTING DOWN AT DURBAN STATION AND PROCEED ALONG UMNGENI ROAD INTO SOLDIERS WAY, RIGHT INTO LEOPOLD STREET, LEFT INTO MARKET STREET,RIGHT INTO SMITH STREET,RIGHT INTO WARWICK AVENUE, INTO UNIVERSITY AVENUE TAXI RANK AND RETURN ALONG WARWICK AVENUE, RIGHT INTO ALICE STREET, LEFT INTO ALBERT STREET,RIGHT INTO UMNGENI ROAD AND RETURN TO NQUTHU ALONG THE FORWARD ROUTE IN REVERSE.
ROUTE 28 FROM NQUTHU TO QHUDENI FROM NQUTHU TAXI RANK INTO AND ALONG R68 AND AND TURN RIGHT INTO P16/3 TO P32 KWABALOYI QHUDENI AND RETURN TO NQUTHU WITH ALONG THE FOWARD ROUTE IN REVERSE.
ROUTE 8. FROM NQUTHU TO NKANDLA FROM NQUTHU TAXI RANK INTO AND ALONG R68 TO FORT LOUIS,INTO AND ALONG P50-3 STRAIGHT TO NKANDLA TAXI RANK AND RETURN ALONG THE FORWARD ROUTE IN REVERSE.
ROUTE 22. FROM GRACE SUB RANK TO MONDLO ALONG P411 AND RETURN.

ROUTE 10 FROM ZICOLE TO NQUTHU

	transport Department: Transport Province of KwaZulu-Natal		GAZETTE LGKZNG54-2017-JAN REGION: ALL	
1)	Application Number: APP0084116	2)	Gazette Number: LGKZNG54-2017-JAN	
3)	Applicant: S.R. MTSHALI ID NO. 4607280164086 Association: SIZWE TAXI ASSOCIATION	4)	Applicant Address: NO 7388 MADADENI NEWCASTLE KWAZULU-NATAL 2952	
5)	Existing Licence Holder: NOT APPLICABLE ID NO. NOT APPLICABLE	6)	Existing Licence Holder Address: NOT APPLICABLE	
7)	Type of application: NEW OPERATING LICENCE	8)	Operating Licence Number: NOTAVAILABLE	
9)	Vehicle Type: MINIBUS	10)	1 X 13 (SEATED) + 0 (STANDING)	
11)	Region: AMAJUBA			
12.1	14. ROUTE TO DUNDEEFROM NEWCASTLE TAXI F STREET TO N11,BYPASS DANHAUSER TO DUNDE ON FORWARD JOURNEY,NO PICKING UP OR DRO	E TAXI I	RANK AND RETURN.NO PICKING UP EN ROUTE	
12.2	13. NEWCASTLE - DURBANFROM NEWCASTLE TA STREET, TURN TO ALLEN STREET TURN TO N11,B LADYSMITH,ESTCOURT,MOOIRIVER,PIETERMARI	YPASS		
12.3				
12.4	9. NEWCASTLE TO PAULPIETERSBURGFROM NEW TURN LEFT INTO MARCHISON STREET RIGHT INT TO JOIN P483 TURN RIGHT R34 TURN LEFT AT BL STILL WATER TURN LEFT INTO PAULPIETERSBURG	O ALLE	N STREET, TURN LEFT INTO N11 TURN RIGHT VER TO R34 TOWARDS STILL WATER, FROM	
12.5	8. NEWCASTLE TO VRYHEIDSIZWE TAXI RANK IN LEFT INTO MARRCHISON STREET, RIGHT INTO AL ROAD, TURN RIGHT TO R34 ROAD, TURN LEFT AT STREET UP TO VRYHEID STATION TAXI RANK ANI PASSENGER TO BE PICKED AND DROPPED OF AT	LEN STI BLLOD I D RETU	REET CONTINUE WITH N11,TURN RIGHT P483 RIVER TO R34 ROAD INTO VRYHEID JOIN KERK RN OVER THE SAME ROUTE RESTRICTION:	
12.6	AUTHORISED PUBLIC ROAD TRANSPORT TO JOIN RIGHT AT TEKU TO JOIN BR1.	N P483 A	T EMPOMPINI TEKU,KHUZANI THEN TURN	
12.7	ROUTE 2 OSIZWENI TO MADADENIALL SECTION A JACKALSPAN PASSING EMPOMPINI TEKU,KHUZAI PASSING BREUERY THEN USE ANY OTHER AUTH SHOPPING CENTER,AMAJUBA REGIONAL OFFICE	NI THEN ORISED	I TURN RIGHT TO JOIN BR2 INTO MADADENI	



Department: Transport **Province of KwaZulu-Natal**



ROUTE 3 OSIZWENI TO NEWCASTLE AND RETURNA. FROM OSIZWENI SECTION A.D&F VIA TOP 12.8 RANK, WARD FIVE TOWARDS EMPOMPINI AND JOIN MAIN ROAD P483 JOIN N11 TURN RIGHT INTO ALLEN STREET TURN LEFT INTO KIRKLANDS STREET,TURN INTO VOORTREKKER STREET INTO NEWCASTLE TAXI RANK.RETURN: SAME AS FORWARD ROUTERESTRICTION: NO RESTRICTION TO AND FROM.B. FREOM OSIZWENI SECTION C,D & F PASS MAKHANYA EMAFOUR,JAKKALSPAN AND JOIN P483 TURN N11,TURN RIGHT INTO ALLEN STREET LEFT INTO KIRKLAND STREET,TURN RIGHT INTO VOORTREKKER STREET INTO NEWCASTLE TAXI RANK RETURN: SAME AS FORWARD ROUTE.RESTRICTION: NO RESTRICTION TO AND FROM.C. FROM OSIZWENI SECTION C.D & F EMATHANGINI, EMAROMENI, ESITOLO ESITOLO, ESIMBOMVINI, XOLANI TOWARDS EMPOMPINI AND JOIN P483, TURN RIGHT INTO HARDWICK STREET,LEFT INTO HARDING STREET,RIGHT INTO ALLEN STREET, LEFT INTO SUTHERLAND, TURNRIGHT INTO VOORTREKKER STREET INTO NEWCASTLE TAXI RANK.RETURN:SAME AS FORWARD ROUTERESTRICTION TO AND FROM.D.FROM OSIZWENI SECTION C,D &F PASS KHUZANI,MANZANA,AND JOIN P483,TURN RIGHT INTO ASIPHEPE ROAD,ALBERT WESSELS ROAD, TURN RIGHT INTO HARDWICK STREET, LEFT INTO MURCHISON STREET, TURN RIGHT INTO VOORTREKKER STREET INT NEWCASTLE TAXI RANK.RETURN:SAME AS FORWARD ROUTE, RESTRICTION: NO RESTRICTION TO AND FROM.E. FROM MNDOZO VIA DICKS, JOIN P483, TURN RIGHT INTO ASIPHEPHE ROAD, INTO ALBERT WESSELS STREET, TURN RIGHT INTO FARRADAY STREET, RIGHT INTO HARDWICK STREET, LEFT INTO MURCHISON STREET, TURN RIGHT INTO VOORTREKKER STREET INTO NEWCASTLE TAXI RANK.RETURN:SAME AS FORWARD ROUTE.RESTRICTION:NO RESTRICTION TO AND FROM. 12.9 ROUTE 110SIZWENI TO UTRECHT & RETURN(A) FROM OSIZWENI SECTION C,D&E VIA TOP RANK TOWARDS EMPOMPINI JOIN P483 ROAD VIA KUBEKA STAND ESHLAHLENI JACKALASPAN, DICKS TURN OFF MNDOZO SCHOOL H\KHUMALO STAND.ESITESHINI.RAUTMANS DAIRY STOP.ZIMBUTHU AREA STOP, KWACELE STOP VIA EITHER WHITE CITY EMADALENI TO UTRECHT TAXI RANK.RETURN AS SAME AS FORWARD ROUTERESTRICTION:NO RESTRICTION TO AND FROM(B) FROM OSIZWENI SECTION VIA MAKHANYA,EMA FOUR P483 ROAD VIA ENYONINI STOP,EMASANGWÈNÍ STOP DICKS BUS STOP,ZIMBUTB AREA VIA EITHER WHITE CITY OR EMADELENI UNTIL UTRECHT TAXI RANK.RETURN: SAME AS FORWARD ROUTE.RESTRICTION: NO RESTRICTION TO AND FROM.(C) FROM OSIZWENI C,D &E VIA TOP RANK,EMATHANGINI,EMAROMENI ESITOLO ESIBOMVU XOLANI TÒWARDS EMPOMPINI VIA P483 ROAD TO DICK TURN OFF MNDOZO BUS STOP TO MADELENI UNTIL UTRECHT TAXI RANK.RETURN: SAME AS FORWARD ROUTE.RESTRICTION:NO RESTRICTION TO AND FROM.(D)FROM OSIZWENI SECTION C.D &E VIA KHUZANI,MANZANA & JOIN MAIN ROAD TO P483 DICKS TURN OFF MNDOZO BUS STOP ZIMBUTHU AREA, KWACELE STOP VIA WHITE CITY OR EMADELENI UNTIL UTRECHT TAXI RANK.RETURN:SAME AS ORWARD ROUTE.RESTRICTION:NORESTRICTION TO AND FROM. 17. NEWCASTLE TO SPRINGFROM SIZWE TAXI RANK NEWCASTLE INTO VOORTREKKER STREET, TURN 12.10 LEFT INTO KIRKLAND STREET LEFT INTO ALLEN STREET INTO N11 R23 VOLKRUS UNTIL PIENAAR STREET, THEN LEFT INTO R23 AGAIN PASSING GREYLINGSTAD, TURN RIGHT INTO R51 PASSING BALFOUR NIGEL UP TO SPRING INTO SECOND STREET THEN TO LONG DISTANCE TAXI AT MODEL TRANSFER CENTRE AND RETURN ON THE SAME ROUTE.NO PICKING UP EN ROUTE ON FORWARD JOURNEY.NO PICKING UP OR DROPPING OFF EN ROUTE ON RETURN JOURNEY 12.11 1. NEWCASTLE TO JOHANNESBURG FROM NEWCASTLE TAXI RANK, JOIN VOORTREKKER STREET, LEFT TO KIRKLAND STREET,TURN LEFT TO ALLEN STREET,TURN LEFT TO N11 TO R23 UNTIL PIENAAR STREET, TURN LEFT TO ALLEN STREET, TURN LEFTTO N11 TO R23 UNTIL PIENAAR STREET IN VOLKRUST TURN LEFT INTO R23, PASS GREYLINGSTRAD, BALFOUR, TURN RIGHT INTO N3, TURN INTO M2, OFF TO HARROW, INTO ANDERSON, TURN RIGHT TO RISSIKSTREET, TURN RIGHT TO DEVILLIERS, TURN LEFT INTO WANDERERS, INTO PARK CITY RANK RETURN JOUNEY, DEPART FROM ARK CITY RANK, DEVILLIERS STREET,TURN LEFT HARRISON STREET,TURN RIGHT INTO COMMISSIONERSTREET, TURN LEFT INTO SIMMOND STREET, INTO M2 EAST INTO N3 AND THEN CONTINUE WITH SAME ROUTE.NEWCASTLE 12.12 7. NEWCASTLE TO JOHANNESBURGFROM NEWCASTLE TAXI RANK, JOIN VOORTREKKER STREET, LEFT TO KIRKLAND STREET TURN LEFT TO ALLEN STREET TURN LEFT TO N11 TO R23 UNTIL PIENAAR STREET, TURN LEFT TO ALLEN STREET, TURN LEFTTO N11 TO R23 UNTIL PIENAAR STREET IN VOLKRUST TURN LEFT INTO R23,PASS GREYLINGSTRAD,BALFOUR,TURN RIGHT INTO N3,TURN INTO M2, OFF TO HARROW, INTO ANDERSON, TURN RIGHT TO RISSIK STREET, TURN RIGHT TO DEVILLIERS, TURN LEFT INTO WANDERERS, INTO PARK CITY RANK. RETURN JOUNEY, DEPART FROM ARK CITY RANK, DEVILLIERS STREET,TURN LEFT HARRISON STREET,TURN RIGHT INTO COMMISSIONER STREET, TURN LEFT INTO SIMMOND STREET, INTO M2 EAST INTO N3 AND THEN CONTINUE WITH SAME ROUTE. 4. NEWCASTLE - ERMELOFROM NEWCASTLE TERMINUS TAXI RANK, INTO VOORTREKAAR, TURN LEFT 12.13 INTO KIRKLAND STREET.TURN LEFT INTO ALLEN STREET.INTO P354T.INTO N11-4.PASS CHARLESTOWN PASS VOLKRUST PASS AMERSFORT ENTR WITH N11 ROAD TO ERMELO WITH KERK STREET AND TURN RIGHT INTO ERMELO TAXI RANK





Department: Transport **Province of KwaZulu-Natal**



REGION: ALL

12.14 12. NEWCASTLE - PIET RETIEFFROM NEWCASTLE TAXI RANK,INTO TERMINUS STREET,TURN RIGHT TO VOORTRKKER STREET,TURN LEFT TO KIRKLAND STREET,TURN LEFT TO ALLEN STREET,TURN LEFT TO N11, PASS CHARLESTORM,INTO LANGSNEK STREET AT VOLKRUST,TURN RIGHT AT DE KOCK STREET INTO R543,PASS VUKUZAKHE TOWNSHIP INTO VAN REBECK STREET AT WAKKERSTROOM,TURN LEFT TO KRUGER STREET INTO R543,PASS DURKERS DORP (MAPOLA) INTO KERK STREET AT PIET RETIEF,TURN RIGHT TO ZUIDEND STREET,TURN LEFT INTO WESTEND STREET,INTO PIET RETIEF TAXI RANK.

		transport Department: Transport Province of KwaZulu-Natal		LG	GAZETTE SKZNG54-2017-JAN EGION: ALL
1)	Application I	Number: APP0084254	2)	Gazette Number: LGKZN	NG54-2017-JAN
3)	Applicant: S ID NO. 68081 Association: ASSOCIATIC	55918089 THUTHUKANI TAXI OWNERS	4)	Applicant Address: PO BOX 1451 VERULAM, DURBAN KWAZULU-NATAL KWA-ZULU NATAL 4340	
5)	Existing Lice ID NO. NOT /	ence Holder: NOT APPLICABLE APPLICABLE	6)	Existing Licence Holder NOT APPLICABLE	r Address:
7)	Type of appl	ication: NEW OPERATING LICENCE	8)	Operating Licence Num	ber: LKNKZN0145091
9)	Vehicle Type	: MINIBUS	10)	1 X 12 (SEATED) + 0 (ST	TANDING)
11)	Region: GRE	ATER NORTH			
12.1	THUTHUR 1. VERUL FROM PC STREET, P713 LOA TO NTAPE RIGHT TC TO POINT TURN LEI AND OFF THE SAM VERULAN		O P98 TO D ITAPH EACH G ANE PRO0 REAC NDWE	LOADING AND OFF-LOA 1515 LOADING AND OFF- IUKA PRIMARY, TURN RI NDODEMBI PRIMARY SO OFF-LOADING, FROM P CEED TO REACH P713, T H P100 NAD TURN LEFT DWE MAGISTRATE COU	DING TURN RIGHT TO LOADING, PROCEED GHT TO D1651, TURN CHOOL AND RETURN OINT B NTAPHUKA, URN RIGHT LOADING ON P100 LOADING RT AND RETURN ON
12.2	FROM IRI OFF-LOAI LOADING RIGHT TC DRIVE, RI REACH P	AM TO BUFFELSDRAAI: ELAND STREET TAXI RANK TURN RIGHT A DING, TURN LEFT TO OAKLANDS DRIVE LO AND OFF-LOADING, PROCEED TO FIREW REDCLIFFE DRIVE LOADING AND OFF-LC IGHT REDCLIFFE DRIVE LEFT TO P521 LOA 93 AND RETURN ON THE SAME ROUTE LO STREET TAXI RANK IN VERULAM.	oadin ood ading ading	IG, TURN RIGHT TO WES ROAD LOADING AND OFF 3 , TURN LEFT SPORTS \ AND OFF-LOADING, PRO	STBROOK DRIVE, F-LOADING, TURN WAY, RIGTH OAK DCEED STRAIGHT TO
12.3	FROM IRE LOADING HOSPITA REACH P THUBALE	VENI/THUBALETHU TO VERULAM: ELAND STREET TAXI RANK IN VERULAM TU AND OFF-LOADING, PROCEED TO P98 LO L, PROCEED PASS THUMBELA PRIMARY S 100 AND TURN RIGHT P100 LOADING AND THU HIGH SCHOOL, TURN AROUND AT TH DING TO IRELAND STREET TAXI RANK IN V	ADINO CHOO OFF-L	AN OFF-LOADING PASS DL WITH P98 TURN RIGHT OADING, PROCEED WIT ETHU ON THE SAME ROI	S OSINDISWENI T D33 PROCEED TO H P100 TO REACH
12.4	FROM IRE LOADING LEFT TP I GATE AN	AM TO HAZELMERE DAM: ELAND STREET TAXI RANK TURN LEFT AT , TURN RIGHT TO SHALMAR ROAD/P79 PR P530 AND PROCEED TO P239 LOADING AN D RETURN BACK ON THE SAME ROUTE LC FAXI RANK.	OCEE D OFF	D TO P100 LOADING AND -LOADING UNTIL YOU R	O OFF-LOADING TURN EACH THE DAM'S

		transport Department: Transport Province of KwaZulu-Natal		LG	AZETTE KZNG54-2017-JAN GION: ALL
1)	Application	Number: APP0084258	2)	Gazette Number: LGKZN	IG54-2017-JAN
	Applicant: H ID NO. 62073 Association (HARDING)		4)	Applicant Address: P.O. BOX 323 HARDING KWAZULU-NATAL	
		ence Holder: NOT APPLICABLE APPLICABLE	6)	4082 Existing Licence Holder NOT APPLICABLE	Address:
7)	Type of app	lication: NEW OPERATING LICENCE	8)	Operating Licence Numb	ber: LKNKZN0145506
9)	Vehicle Typ	e: MINIBUS	10)	1 X 13 (SEATED) + 0 (ST	ANDING)
11) 12.1	Region: UG				
	ROUTE 1. HARDING TAXI RANK TO DURBAN Approved Taxi Rank in Harding, turn left to Field Street upon reaching the intersection, turn left into Livingstone Street until approaching Livingstone / Hawkins Street intersection, turn right into Hawkins Street leading to N2. Proceed along N2 and turn to the right (East) proceed and turn left into Joyner Road, turn left into Prospecton Road, turn right to Wilcox Road, turn right to Old Main Road (Te Huis), turn right to Mobeni Road join Himalayas Road (Pendlebury Road), to rank 59A (offload & load), (Swinton Road), proceed to N2 until you join Smith Street, Warwick Avenue, Old Dutch Road, Centenary until you join Smith Street, Warwick Avenue, Old Dutch Road, Centenary until you reach Rank B. Offload, load and reurn along the forward route in reverse.				Street leading to N2. left into Prospecton i Road join Himalayas il you join Smith Street, e, Old Dutch Road,
12.2	2 ROUTE 2. HARDING TAXI RANK TO PORT SHEPSTONE Upon leaving Harding Taxi Rank, turn left to Field Street upon reaching the intersection, turn left into Livingstone Street until approaching the Livingstone / Hawkins Street intersection, and turn right into Hawkins Street leading to N2. Proceed along N2, turn to the right (East) and proceed to approved Taxi Rank in Port Shepstone. Offload, load and return along the forward route in reverse.				lawkins Street leading to
12.3	 ROUTE 5. HARDING TAXI RANK TO KOKSTAD From Approved Taxi Rank in Harding turn left into Field Street upon reaching the intersection, turn left into Livingstone Street until you approach the Livingstone / Hawkins Street intersection turn right into Hawkins Street leading to N2. Proceed along N2 and turn to left (West) join R56 and proceed into approved Taxi Rank in Kokstad Taxi Rank. Offload, load and return along the forward route in reverse. 				
12.4	HARDING From App	7. G TO UMZIMKHULU proved Taxi Rank in Harding proceed along Hav ulu. Offload, load and return along the forward			pproved Taxi Rank
12.5	HARDING From app and turn I	8. G TO BIZANA proved Taxi Rank Harding proceed along Hawki eft into R56 to approved Taxi Rank in Bizana in pute forward route in reverse.			

		transport Department: Transport Province of KwaZulu-Natal		GAZETTE LGKZNG54-2017-JAN REGION: ALL
1)	••	Number: APP0084266	2)	Gazette Number: LGKZNG54-2017-JAN
3)	ID NO. 2016/	QADI-NYUSWA TAXI OWNERS	4)	Applicant Address: 38 FOREST HILLS RD WATERFALLS 3610
5)	Existing Lice ID NO. 63030	ence Holder: JD NGCOBO 015826086	6)	Existing Licence Holder Address: 434666 GWALA RD BOTHA'S HILL KWA ZULU NATAL 3660
7)	Type of appl	ication: NORMAL TRANSFER	8)	Operating Licence Number: LGKZN1503000346
9)	Vehicle Type	e: MINIBUS	10)	1 X 15 (SEATED) + 0 (STANDING)
11)	Region: DUF	RBAN WEST		
 11) Region: DURBAN WEST 12.1 ROUTE 1 - NYUSWA TO PINETOWN FROM QADI/NYUSWA RANK ALONG UNNAMED ROADS THROUGH SHELELE, MGOGOZI, MABEDLANA, MLAMBO, MKHIZWANE, EZITHOLENI, MATHEBETHU, MNAMATHA, SHAYAMOYA, SIKHELEKEHLENI, INTO OLD MAIN ROAD PASS VALLEY TRUST, QADI EXTENSION, BOTHA'S HILL, BOTHA'S HILL STATION, PASS KEARSNEY COLLEGE, INTO MKHIZE ROAD, ASSAGAY ROAD, ALONG THE M13 TO HILLCREST TAXI RANK IN INANDA ROAD, RETURN TO THE M13, PASS POLICE STATION,HILDENE, WISTON PARK, GILLETS,MAYTIME CENTRE, KLOOF SHOPPING CENTRE, PROCEED ALONG THE M13 THROUGH FIELD HILL TO THE INTERSECTION WITH OLD MAIN ROAD AND RICHMOND ROAD. ALTERNATE: 1.1 TURN LEFT INTO OLD MAIN ROAD IN PINETOWN AND PROCEED TO ANDERSON STREET TAXI RANK AND RETURN TO THE STARTING POINT ALONG THE SAME ROUTE IN THE OPPOSITE DIRECTION. 1.2 TURN RIGHT INTO RICHMOND ROAD, LEFT INTO TRAFFORD ROAD, HILLCLIMB ROAD, SUZUKA ROAD, KYALAMI ROAD, CIRCUIT ROAD, MALCOLM ROAD, CLARK ROAD, MOSS ROAD, ALEXANDER ROAD, BACK IN TO RICHMOND ROAD, INTO OLD MAIN ROAD, LEFT INTO ANDERSON STREET INTO ANDERSON TAXI RANK AND RETURN TO THE STARTING POINT ALONG THE SAME ROUTE IN THE OPPOSITE DIRECTION. CONDITIONS: 1. PICKING UP AND SETTING DOWN OF PASSENGERS EN ROUTE IN BOTH DIRECTIONS SUBJECT TO AGREEMENTS IN TERMS OF SECTION 88(2)(B) OF ACT 22 OF 2000 WITH AFFECTED TAXI ASSOCIATIONS, IF APPLICABLE. 2. NO PRIVATE PROPERTY MAY BE ENTERED WITHOUT THE WRITTEN APPROVAL OF THE LANDLORE 3. RANK PERMITS FOR EACH VEHICLE TO BE OBTAINED FROM THE AFFECTED MUNICIPALITY. 				MATHA, SHAYAMOYA, SIKHELEKEHLENI, INTO , BOTHA'S HILL, BOTHA'S HILL STATION, PASS AD, ALONG THE M13 TO HILLCREST TAXI ICE STATION, HILDENE, WISTON PARK, PROCEED ALONG THE M13 THROUGH FIELD'S RICHMOND ROAD. PROCEED TO ANDERSON STREET TAXI RANK E ROUTE IN THE OPPOSITE DIRECTION. FFORD ROAD, HILLCLIMB ROAD, SUZUKA CLARK ROAD, MOSS ROAD, ALEXANDER DAD, LEFT INTO ANDERSON STREET INTO POINT ALONG THE SAME ROUTE IN THE N ROUTE IN BOTH DIRECTIONS SUBJECT TO OF 2000 WITH AFFECTED TAXI THE WRITTEN APPROVAL OF THE LANDLORD.

		transport Department: Transport Province of KwaZulu-Natal			GAZETTE LGKZNG54-2017-JAN REGION: ALL
1)	Application N	lumber: APP0084274	2)	Gazette Number: LGK	(ZNG54-2017-JAN
	ID NO. 50032	LAMONTVILLE TAXI OWNERS	4)	Applicant Address: 1741 LUSHOZI ROAD LAMONTVILLE, DURE KWAZULU-NATAL	
				4027	
	Existing Lice ID NO. NOT A	nce Holder: NOT APPLICABLE PPLICABLE	6)	Existing Licence Hold NOT APPLICABLE	der Address:
7)	Type of appli	cation: NEW OPERATING LICENCE	8)	Operating Licence Nu	umber: LKNKZN0115256
9)	Vehicle Type	: MINIBUS TAXI	10)	1 X 9-16 (SEATED) + (0 (STANDING)
11)	Region: NINC	GIZMU 2			
12.1		D ROUTES ILLE TAXI OWNERS ASSOCIATION			
	LAMONTV	ILLE TO DURBAN:			
	 Join Lushezi Road, turn left Hadebe Street ? Mbhele Street. Join Mhlongo Road, turn left Hull Road, right Kaula Road, left to Kulu Street, Gwala Street, Right into Hull Road, into Pendlebury Road, into Himalayas Road, turn left into the on-ramp to Inkosi Albert Luthuli Freeway (M4), left into Moore Road off-ramp, along Moore Road, right into Warwick Avenue and proceed turning right into Tomato Hall Taxi Rank in Warwick Avenue. Same as above, Warwick Avenue, right into Alice Street, right into Soldier's Way and proceed to Soldier's Way Taxi Rank. ALTERNATIVE (1) (M4), right into West Street, right into Point Road, right into Bay Terrace, right into Shepstone Street, left into Pine Street, right into Field Street and proceed to Soldier's Way Taxi Rank. OR Along Pine Street, right into Russell Street, left into Leopold Street, left into Market Road, right into a service road behind English Market and proceed to Tomato Hall Taxi Rank in Warwick Avenue. RESTRICTION: {No picking up of passengers along West Street}. 			into uthuli d	
	 SWINTON ROAD (S.J. SMITH HOSTEL) TO DURBAN From Swinton Road Rank either across to Leicester Road, right Grimsby Road to join South Coast road, or right Pendlebury Road, left to South Coast Road, left M7, right Sarnia Road, right Umbilo Road, right Berea Road, left Warwick Avenue, right Alice Street, right Soldier's Way, turn left to Commercial Road, right into Walnut Road, right into Pine Street, right into Field Street, and proceed to Soldier's Way Taxi Rank or Tomato Hall Taxi Rank using ALTERNATIVE Route (1) above. RETURN JOURNEY 4. DURBAN TO LAMONTVILLE Tomato Hall Taxi Rank (Warwick Avenue) West Street, right into Williams Road, left into Moore Road, into Inkosi Albert Luthulu Freeway (M4), left into Himalayas Road, off-ramp, right into Himalayas Road, into Pendlebury Road, into Hull Road and proceed to Lamontville using route (1) or (4) in reverse. 				
	RETURN JOURNEY 4. DURBAN TO LAMONTVILLE Tomato Hall Taxi Rank (Warwick Avenue) West Street, right into Williams Road, left into Moore Road, into In Albert Luthulu Freeway (M4), left into Himalayas Road, off-ramp, right into Himalayas Road, into Pendlebury				

	transport Department: Transport Province of KwaZulu-Natal	GAZETTE LGKZNG54-2017-JAN REGION: ALL
12.2	Route 3 - LAMONTVILLE TO MEREBANK From Lamontville / Gijima / Mathebula Road, join Lushezi Road, turn left into Ha Street and joing Mhlongo Road, left into Hull Road or right into Kaula Road, left Street, right into Hull Road and into Pendlebury Road, turn left into Leicester Ro and back to Leicester Road, left into Pendlebury Road, left into South Coast Ro Leicester, right into Grimsby Road, right into South Coast Road and proceed to Coast Road	into Kulu Street, left into Gwala oad, left into Crewe Road, drop off ad, left into Grimsby Road, left into
	RETURN JOURNEY - DURBAN TO LAMONTVILLE Tamato Hall Taxi Rank (Warwick Avenue) West Street, right into Williams Road Albert Luthuli Freeway (M4), left into Himalayas Road, off ramp, right into Himal into Hull Road and proceed to Lamontville using the Route 1 or 4 IN REVERSE SOLDIERS WAY TAXI RANK TO LAMONTVILLE Soldiers Way, right into Pine Street, left into Broad Street, right into Smith Stree	ayas Road, into Pendlebury Road,
	(M4) OR: Field Street, left into Leopold Street, left into Market Road, into Williams Road, I Albert Luthuli (M4), left into Himalayas Road, off-ramp right into Himalaya Road and proceed to Lamontville using routes 1 OR 4	
12.3	 SOLDIER'S WAY TAXI RANK TO LAMONTVILLE Soldier's Way, right into Pine Street, left into Broad Street, right into Smith Street Freeway (M4) OR Field Street, left into Leopold Street, left into Market Road, into Williams Road, I Albert Luthuli (M4) left into Himalaya Road off-ramp, right into Himalaya Road, F and proceed to Lamontville using routes (1) or (4). 	eft into Moore Road into Inkosi

		transport Department: Transport Province of KwaZulu-Natal		GAZETTE LGKZNG54-2017-JAN REGION: ALL
·		Number: APP0084277	2)	Gazette Number: LGKZNG54-2017-JAN
	ID NO. 58052	OSIZWENI UTRECHT B.TAXI	4)	Applicant Address: PO BOX 141183 MADADENI KWAZULU-NATAL
		ence Holder: NOT APPLICABLE APPLICABLE	6)	2951 Existing Licence Holder Address: NOT APPLICABLE
7)	Type of appl	ication: NEW OPERATING LICENCE	8)	Operating Licence Number: NOTAVAILABLE
9)	Vehicle Type	: MINIBUS TAXI	10)	1 X 9-16 (SEATED) + 0 (STANDING)
11)	Region: AMA			
12.1	ROUTE 1	3		
	RIGHT IN	SIZWENI TOP RANK P209, ONTO P296 STRE TO ALLEN STREET, INTO KIRKLAND STREE IS STREET TAXI RANK NEWCASTLE AND R	ET, RI	URN LEFT INTO MR483, LEFT INTO N11 ROAD, GHT INTO VOORTREKKER STREET, RIGHT TO N
12.2	ROUTE 19 FROM DICKS FARM IN OSIZWENI ALONG MR483, TURN RIGHT INTO ALBERT WESSELS STREET, TURN RIGHT INTO HARDWICK STREET, TURN LEFT INTO HARDING STREET, RIGHT INTO ALLEN STREET, LEFT INTO KIRKLAND STREET, RIGHT INTO VOORTREKKER STREET, RIGHT INTO TERMINUS STREET TAXI RANK NEWCASTLE AND RETURN			EFT INTO HARDING STREET, RIGHT INTO TO VOORTREKKER STREET, RIGHT INTO
12.3	INTO ALL RIGHT IN	ROUTE 28 FROM NEWCASTLE TAXI RANK, TERMINUS STREET, LEFT INTO KIRKLAND STREET, LEFT INTO ALLEN STREET, RIGHT INTO DRAKENSBERG, LEFT INTO TUGELA STREET (INCANDU PARK), RIGHT INTO HJ VAN ECK STREET, LEFT INTO AQUAMARINE STREET, RIGHT AMETHYST STREET, RIGHT DRAKENSBERG STREET, LEFT INTO VICTORIA ROAD, RIGHT INTO ALLEN STREET TAXI RANK		
12.4	ROUTE 2	3		
	FROM OS	SIZWENI TOWNSHIP ALL UNITS TO MADADI	ΞΝΙ ΤΟ	DWNSHIP ALL SECTIONS AND RETURN
12.5			GHT A	LLEN STREET RIGHT N11 LEFT R621 LEFT R68
12.6	ROUTE 3	2		
	NEWCAS	TLE TO DUNDEE		
	FROM NEWCASTLE TAXI RANK TURN LEFT INTO KIRKLAND THEN RIGHT INTO ALLEN STREET THEN RIGHT INTO N11 THEN LEFT INTO R621 THEN LEFT INTO R68 THEN IN TO DUNDEE TAXI RANK AND RETURN			
12.7	FROM NEWCASTLE TAXI RANK, LEFT KIRKLAND, RIGHT ALLEN STREET, RIGHT N11, LEFT INTO N3 RIGHT INTO CHURCH STREET TO PIETERMARITZBURG TAXI RANK AND RETURN.			
12.8				ALLEN STREET, RIGHT N11, LEFT N3, LEFT O UMGENI ROAD DURBAN TAXI RANK AND
12.9		WCASTLE TAXI RANK, LEFT INTO KIRKLAN 3 LEFT TO R33 VRYHEID TAXI RANK AND RI		GHT ALLEN STREET LEFT MR483 RIGHT R34 N.
12.10	FROM NE			
12.1 [,]	FROM NEWCASTLE TAXI RANK LEFT KIRKLAND RIGHT ALLEN STREET LEFT N11 RIGHT MR483 RIGHT R34 ONTO NKANDE ROAD TO NQUTHU TAXI RANK AND RETURN.			



Department: Transport **Province of KwaZulu-Natal**

GAZETTE LGKZNG54-2017-JAN

REGION: ALL

12.12 ROUTE 37

	FROM NEWCASTLE TAXI RANK TURN LEFT INTO KIRKLAND STREET THEN TURNS RIGHT INTO ALLEN STREET THEN TURNS LEFT INTO N11 THEN TURNS RIGHT INTO MR483 THEN TURNS RIGHT INTO R34 THEN INTO THE TAXI RANK IN EMPANGENI AND RETURN.
-	FROM NEWCASTLE TAXI RANK, LEFT KIRKLAND, RIGHT ALLEN STREET, LEFT N11, RIGHT MR483, RIGHT R34 LEFT R33 ONTO R69 RIGHT INTO R618 TO NONGOMA TAXI RANK AND RETURN.

	A STORES		transport Department: Transport Province of KwaZulu-Natal			GAZETTE LGKZNG54-2017-JAN REGION: ALL
1)	Ар	plication N	lumber: APP0084291	2)	Gazette Number: LG	KZNG54-2017-JAN
3)	ĪD	NO. 55052	MAGWAZA 80663082 ESHOWE & DISTRICT TAXI OWNERS ASS.	4)	Applicant Address: P. O. BOX 1700 ESHOWE 3815	
5)			nce Holder: NOT APPLICABLE APPLICABLE	6)	Existing Licence Hol NOT APPLICABLE	lder Address:
7)	Ту	pe of appli	cation: NEW OPERATING LICENCE	8)	Operating Licence N	umber: LKNKZN0110673
9)	Ve	hicle Type	: MINIBUS	10)	1 X 14 (SEATED) + 0	(STANDING)
11)	Re	gion: UTH	UNGULU			
12.	1	ROUTE 1. ESHOWE	TO DURBAN			
	From Eshowe Taxi Rank (No.47) Main Road turn right to John Roass Highway to R66, turn right pass Gingindlov to Dokodweni Plaza, N2 Freeway straight to Mvoti Plaza proceed				, turn right pass Gingindlovu	
		Here we u	se two ways (drop passengers)			
		First Way:	turn left to Ballito M17 to M4			
		Second W	ay: proceed N2 to Tongaat Plaza pass and tur	n left f	to M80, pass Gateway t	o M4
		Two ways	come together to M4 pass Virginia Airport proc	ceed a	along M4.	
		Turn right	to Argyle Road to Mngeni Road turn left drop p	asser	ngers to Durban Station	
			Ingeni Road, turn right to Leopard Street drop et to Mngeni Road to Durban Long Distance Ta			
		Return use	e same as per forward journey			
12.	2	ROUTE 2. ESHOWE	TO JOHANNESBURG			
	From Eshowe Taxi Rank (no.47) turn left to Osborn Road turn right to Kangela Street, turn left join R66, pass Nkwaleni proceed R66, proceed R66 to Ndundulu Mountain pass Melmoth, turn R34 to Vryheid drop passengers proceed pass Utrecht set down passengers in Newcastle go straight to (T-junction) turn right to N11, Volksrust turn left to R543, Standerton proceed, Turn right to R23 Hidlerburg pass Greylenstand and Balfour turn right to N Freeway, proceed and turn right Rissik Street, turn right Develous, proceed to Sizwe Taxi Rank, return along the same route				o Vryheid drop passengers, n right to N11, Volksrust l and Balfour turn right to N3	
		Set down	and pick –up passengers			
12.	3	ROUTE 3. ESHOWE	TO EMPANGENI			
		Bridge, pro Nkwaleni, right to Byr Biyela Roa	axi Rank (no.47), turn left Osborn Road, turn ri boceed R66, turn rightto P230, turn right to P230 turn right to R34 proceed, drop all the way to E rne Street, turn right O.K. Rank, drop passenge ad to Empangeni Taxi Rank (A.Rank), return us way R34 to R66 to Eshowe) TO N Empar ers pic	Nqoleni to Mhlathuze Br Igeni Town Main Road, ck some passengers, tu	idge join R34 OR R66, pass turn left to Biyela Road, turn rn back to Byrne Street, to

		transport Department: Transport Province of KwaZulu-Nata		GAZETTE LGKZNG54-2017-JAN REGION: ALL
12.4	From Esho	TO GINGINDLOVU owe Taxi Rank (No.47) Main F	Road, turn right to John Ross Highway to turn use the same as per forward journey	
12.5	From Esho Gingindlov Sundumbil	TO MANDINI owe Taxi Rank (No.47) Main F ru, turn right R102, turn right F	Road, turn right to John Roass Highway t 2224, pass Amatikulu Mill, pass Inyoni, pa mbili Taxi Rank, return use the same as	ass Isithebe Industrial Area, enter
12.6	From Esho Nkwaleni p	TO MELMOTH owe Taxi Rank (no.47) to Main proceed R66,drop passengers	n Road to Osborn Road, turn right to Kan s all the way R66,turn right to Victoria Str s per forward journey,drop passengers al	reet,to enter Melmoth Town,turn
12.7	From Esho Nkwaleni p passenger 7.2 ESHOWE From Esho	TO NKANDLA owe Taxi Rank (no.47),turn le proceed R66,pass melmoth T rs),return use same as forward TO NKANDLA (2) owe Taxi Rank (no.47) to Main	ft to Osborn Road,turn right to Kangela S own and turn right to R68,straight to Nkar d journey. n Road to Osborn Road, turn left to Kang ndla Taxi Rank, pick passengers, return	ndla taxi Rank (pick up lela Street, to P50-1 pass
12.8	From Esho Nkwaleni p some pass	TO NONGOMA owe Taxi Rank (no.47), turn le proceed R66, proceed R66 to	oft to Osborne Road, turn right to Kangela Ndundulu Mountain, pass Melmoth, proc eed to Nongoma Taxi Rank, return from	ceed R66, turn right to Ulundi drop
12.9	From Esho turn right F	TO STANGER owe Taxi Rank (no.47) Main F R102, proceed to New Guelde kuza Taxi Rank, pick up passe	Road, turn right to John Ross Highway to rland to Stanger, turn right to R74, turn le engers, return use the same as per forwa	eft to King Shaka Road, turn right

		transport Department: Transport Province of KwaZulu-Nat	al	L	GAZETTE gkzng54-2017-jan egion: all
12.10		TO MBONGOLWANE	nin Road, turn loft to Osborn Re	and turn right to Ka	ngola Straat to DE0 1
	Ntumeni, t		ain Road, turn left to Osborn Ro Mbongolwane Hospital and Mb d drop passengers		
12.11	ROUTE 1 [.] ESHOWE	1. TO ZIQWAQWENI			
	cross Uml		ain Road to Osborn Road, turn ziqwaqweni Area, return using		
12.12	ROUTE 12 ESHOWE	2. TO LINDELA			
	Ntumeni p		ain Road to Osborn Road, turn turn left to P15 Lindela Area, r o Eshowe		
12.13	ROUTE 13 ESHOWE	3 TO MAQHWAKAZI			
	left to R66		d Main Road,turn left to Osbor right to P230 go straight to Ma gers.		
12.14	ROUTE 14 ESHOWE	4 TO ULUNDI			
	Ndundulu	Mountain pass Melmoth. Pro treet to Ulundi Taxi Rank, re	eft to Osborne Road,turn left to oceed with R66, turn right to Pa turn using the same as per for	52/R66 and go straig	ght,turn right to Princess
12.15	ROUTE 1	5 TO NKWALINI			
	left to R66		d Main Road turn left to osborr and drop all the way to Nkwalir journey.		to Kangela Street.Turn
12.16	ROUTE 16 ESHOWE	6 TO VRYHEID			
	Nkwalini p Crescent I	roceed with R66,Pass Melm Road to Vryheid Taxi Rank t	left to Osborn Road. turn right i ioth Town and go straight with o drop and pick passengers. R	R66 becoming R34.	Turn right to Scratch
12.17	ROUTE 17 ESHOWE	7 TO STILO			
	Ntumeni, t Mbongolw	urn left to P218 and proceed	in Road, turn left to Osborn Ro to Mbongolwane Hospital and n,Turn right to D1544 and proo ward journey.	I Mbongolwane Poli	ce Station, Pass

	transport Department: Transport Province of KwaZulu-Natal	GAZETTE LGKZNG54-2017-JAN REGION: ALL
12.18	ROUTE 18 ESHOWE TO NQUTU From Eshowe Taxi Rank (No.47) to Old Main Road,turn left to Osborne Road, T left to R66 cross Umlalazi Bridge and proceed straight to pass Nkwalini, Procee Melmoth Town, Turn right to R68 Nkandla Road,go straight and turn right to pro left to R58 Dundee Road and go straight, Proceed to Nqutu Town(Nqutu Taxi F ,return using the same route as per forward journey	d with Melmoth Road to pass beed with Babanango Road, Turn
12.19	ROUTE 19 ESHOWE TO NTUMENI From Eshowe Taxi Rank(No47) to Main Road,turn left to Osborne Road and tur Eshowe Hospital and go straight pass Mpushini Park,Proceed to P50-1 to Ntum way back to Eshowe,return using the same route as per forward journey.	

			transport Department: Transport Province of KwaZulu-Natal		GAZETTE LGKZNG54-2017-JAN REGION: ALL
1)	Ар	plication N	lumber: APP0084299	2)	Gazette Number: LGKZNG54-2017-JAN
3)	ĪD	plicant: Dl NO. 68053 sociation:		4)	Applicant Address: 162 MVUTHUZA RD IMBALI 3219
5)			nce Holder: NOT APPLICABLE APPLICABLE	6)	Existing Licence Holder Address: NOT APPLICABLE
7)	Ту	pe of appli	cation: NEW OPERATING LICENCE	8)	Operating Licence Number: NOTAVAILABLE
9)	Ve	hicle Type	: MINIBUS TAXI	10)	1 X 9-16 (SEATED) + 0 (STANDING)
11)	Re	gion: UMC	GUNGUNDLOVU		
12.1		1).PASSE STOPS,W 2) ON THE ENTERING 3) ON THE 4) ENTRY PERMISS 5) WITHO ROUTE, A PASSENG 6) AT RAN IN THE DE 7)RANK P MUNICIPA PROVINC 8) THE AL HAS BEEL SHOULD I DUE TO IT THE BOAR RETURNE 9) THE VE	CONDITIONS APPLICABLE TO ALL ROUT NGERS MAY BE PICKED UP AND/OR SET HICH SHALL EXCLUDE BUS STOPS. INBOUND TRIP TO DURBAN, NO PASSEN THE N3, UNTIL REACHING UNIVERSITY TRIP TO MOLWENI WYEBANK, NO PASS OR RANKING ON PRIVATE PROPERTY IS ION OF THE LANDLORD, A COPY OF WHIC UT HAVING ENTERED INTO AN AGREEME S CONTEMPLATED BY SECTION 88(2) OF GERS ON SUCH AGREEMENT MUST BE SU IKS, WHETHER ON-STREET OR OFF-STRE EMARCATED AREA MAY OCCUPY THE RA ERMITS OR LETTERS OF AUTHORITY MU AL AREAS, IN PARTICULAR MAJOR TOWNS IAL DESTINATIONS. LOCATION OF ANY ROUTE OR PORTION N APPROVED AND ALLOCATED IN GOOD IN T TRANSPIRE THAT THE ROUTE OR POR I HAVING BEEN APPROVED BASED ON IN	DOWN NGERS AVENU ENGEF NOT F CH MU3 ENT WI ACT 2 JPPLIE EET, OI NK. EX ST BE S AND OF RO FAITH. TION T ICORR H INST	JE TAXI RANK NO.231 RS MAY BE SET DOWN UNTIL REACHING M13. PERMITTED WITHOUT THE WRITTEN ST BE SUPPLIED TO THE BOARD. TH OTHER OPERATORS ON A COMMON 000, THE PICKING UP OR SETTING OF D TO THE BOARD. NLY THE TAXIS THAT CAN BE ACCOMADATED (CESS VEHICLES MUST HOLD ELSEWHERE. PRODUCED IN RESPECT OF ALL RANKS IN CITIES AND IN PARTICULAR INTER- UTE IS SUBJECT TO THE CONDITION THAT IT AND THAT SUCH ROUTE WILL BE INVALID THERE OF WILL, OR HAS CAUSED CONFLICT ECT OR FALSE INFORMATION SUPPLIED TO ANCE THE OPERATING LICENCE MUST BE

		transport Department: Transport		GAZETTE LGKZNG54-2017-JAN
-		Province of KwaZulu-Natal		REGION: ALL
1)	Application N	Number: APP0084301	2)	Gazette Number: LGKZNG54-2017-JAN
3)	Applicant: S ID NO. 74110 Association:		4)	Applicant Address: 25 DUNBAR ROAD MAYVILLE 4091
5)	Existing Lice ID NO. 58072	ence Holder: SR THABEDE 10809086	6)	Existing Licence Holder Address: 13 GRANITE GROVE AVOCA HILLS KWAZULU-NATAL 4000
7)	Type of appli	ication: NORMAL TRANSFER	8)	Operating Licence Number: LGKZN1403000949
9)	Vehicle Type		10)	1 X 15 (SEATED) + 0 (STANDING)
11) 12.1		ATER NORTH HEBHENI TO DURBAN VIA CONGO INANDA	<u>.</u>	
	CONGO T FROM TH CIRCLE, T PROCEEL TURN LEF (R12), INT (RIGHT IN PROCEEL ALTERNA UMGENI F INTO BAY SOLDIER' SOLDIER' SOLDIER' LEFT INTO TO CENTI	TO DURBAN E STARTING POINT AT EMSTHEBHENI TAX FURNING RIGHT INTO M27, ALONG M27, TU D TO CONGO AND RETURN ALONG THE S/ TO INTO MR93, ALONG MR93, INTO KWAMA O UMGENI ROAD,-(INTO SOLDIER'S WAY / ITO LEOPOLD STREET, RIGHT INTO WARV D TO CENTENARY ROAD TAXI RANK). TIVELY ROAD,-(LEFT INTO ARGYLE ROAD, RIGHT TERRACE, RIGHT INTO STANGER STREE S WAY, RIGHT INTO QUEEN STREET, RIGH S WAY, RIGHT INTO QUEEN STREET, RIGH S WAY, RIGHT INTO QUEEN STREET, RIGH D LEOPOLD STREET, RIGHT INTO WARWIG ENARY ROAD TAXI RANK. SOLDIER'S WAY D LEOPOLD SREET, RIGHT INTO WARWIG	XI RAN JRNIN AME R ASHU AND P VICK A INTO F T, LEF HT INT CK AVE CK AVE DPOLE	OUTE TURNING LEFT INTO M27, ALONG M27, HIGHWAY (M25), INTO NORTH COAST ROAD ROCEED TO SOLDIER'S WAY TAXI RANK), OR AVENUE, INTO CENTENARY ROAD, AND BRICKHILL ROAD, INTO POINT ROAD, RIGHT TI INTO ORDNANCE ROAD, LEFT INTO O FIELD STREET AND PROCEED TO O QUEEN STREET, INTO RUSSEL STREET, ENUE, INTO CENTENARY ROAD AND PROCEED HT INTO PINE STREET, INTO RUSSEL STREET, NUE, INTO CENTENARY ROAD AND PROCEED O STREET, RIGHT INTO WARWICK AVENUE,
12.2	NAMIBIA FROM TH CIRCLE, F TURNING NAMIBIA, NEWLANI KWAMAS CONTINU	PROCEED STRAIGHT PASSING INANDA PC INTO F16 TREE ROAD, ALONG F16 TREE CONTINUE ALONG AN UN-NAMED ROAD, DS EXPRESS WAY, ALONG NEWLANDS EX HU HIGHWAY (M25), ALONG M25, TURN RI	XI RAN DLICE ROAD TURN PRES GHT II ECTIC	NTO N2, ALONG N2, LEFT INTO M21 OFF-RAMP, N WITH M19 (UMGENI ROAD), LEFT INTO M19,
12.3	M25/MR93 PASSING ALONG B BHEKUZL JUST BEF DRIVE, TU	3, ALONG THE M25, PASSING THE TRAFFIC INANDA POLICE STATION-(INTO EMASTEE HEKUZULU DRIVE, TURN LEFT INTO A RO JLU DRIVE OR TURNING LEFT INTO ITHEN	C CIRO BHISIN AD LE DE DF S ROA	N'S PLACE FROM EMTSHEBHENI TAXI RANK ON CLE, INTO NEWLANDS EXPRESS WAY (P138), II OR TURN LEFT INTO BHEKUZULU DRIVE, ADING TO NAMIBIA AND RETURN TURNING TO RIVE PASSING THE FIRST LEFT, TURNING LEFT AD UNTIL THE T-JUNCTION WITH BHEKUZULU OP138 AND PROCEED TO TAXI RANK IN
12.4	INTO KW/ OFF-RAM UMHLAN(AMASHU HIGHWAY (M25), ALONG THE M25 P TO THE M41, RIGHT INTO THE M41, ALO	5, LEF NG TH ROCK	S DRIVE, INTO LIGHTHOUSE ROAD, LEFT INTO

	transport Department: Transport Province of KwaZulu-Natal	GAZETTE LGKZNG54-2017-JAN REGION: ALL
12.5	ROUTE 4 FROM ANY OF THE ABOVE ROUTES IN 1 TO DURBAN: VIA SPHAG INTO MR93, ALONG MR93, INTO KWAMASHU HIGHWAY (M25), ALG ALONG THE N2, LEFT INTO THE N3 ON RAMP, ALONG THE N3, IN CENTENARY ROAD AND PROCEED TO CENTENARY ROAD TAXI F INTO SOLDIERS WAY AND PROCEED TO SOLDIERS WAY TAXI RA RETURN ROUTES: 4.1. FROM CENTENARY ROAD TAXI RANK RETURN TO WESTERN STARTING POINT ALONG THE SAME ROUTE IN REVERSE. 4.2. FROM SOLDIERS WAY TAXI RANK INTO PINE STREET AND PI (N3) AND RETURN TO THE STARTING POINT AS IN 4.1 5. FROM ANY OF THE ABOVE STARTING POINTS TO DURBAN : VI INTO MR93, ALONG THE MR93, INTO KWAMASHU HIGHWAY (M25 ROAD, INTO UMGENI ROAD AND CONTINUE AS PER(1.4) OR (1.5)	ONG M25 TURN RIGHT INTO THE N2, TO OLD DUTCH ROAD ? (LEFT INTO RANK) OR (INTO ALICE STREET, RIGHT ANK AND RETURN AS FOLLOWS: I FREEWAY, M3 AND RETURN TO ROCEED TO THE WESTERN FREEWAY A NORTH COAST ROAD:), ALONG M25, INTO NORTH COAST
12.6	ROUTE 22. EMTSHEBHENI TO UMHLANGA ROCKS FROM EMTSHEBHENI TAXI RANK ON M25/MR93, ALONG MR93, IN ALONG THE M25, LEFT INTO THE N2, ALONG THE N2, LEFT INTO INTO THE M41, ALONG THE M41, LEFT INTO AN OFF-RAMP TO UM UMHLANGA ROCKS DRIVE, INTO LIGHTHOUSE ROAD, LEFT INTO TAXI RANK IN TANAGER WAY. RETURN ROUTE: UMHLANGA ROCKS TO EMTSHEBHENI FROM AN APPROVED TAXI RANK IN TANAGER WAY, ALONG TAN, DRIVE, RIGHT INTO LIGHTHOUSE ROAD, INTO UMHLANGA ROCK ALTERNATE 1 RIGHT INTO THE ON-RAMP TO THE M41, ALONG THE M41, LEFT I INTO THE OFF-RAMP TO KWAMASHU HIGHWAY (M25), RIGHT INT INTO MR93, AND PROCEED TO EMTSHEBHENI TAXI RANK ON M2 ALTERNATE 2 UMHLANGA ROCKS DRIVE, RIGHT INTO BLACKBURN ROAD, RIGH KWAMASHU HIGHWAY (M25), ALONG THE M25, INTO MR93 AND F RANK ON M25/MR93. RESTRICTION NO SETTING DOWN OF PASSENGERS ON UMHLANGA ROCKS DF RETURN LEG, PASSENGERS TO BE DROPPED OFF ONLY ON FOF	AN OFF-RAMP TO THE M41, RIGHT MHLANGA ROCKS DRIVE, LEFT INTO TANAGER WAY TO THE APPROVED AGER WAY, RIGHT INTO LAGOON S DRIVE, NTO THE N2, ALONG THE N2, LEFT O KWAMASHU HIGHWAY, ALONG M25, 5/MR93. HT INTO NORTH COAST ROAD, INTO PROCEED TO EMTSHEBHENI TAXI
12.7	1.10 PUTCO DEPORT TO DURBAN VIA MSHAYAZAFE FROM EMTS ALONG M25, TURN RIGHT INTO KWAMSHAYAZAFE (OLD CASSIM ROAD, TURNING RIGHT BEFORE DEPART, PROCEED ALONG THE TURNING RIGHT INTO M25 AND PROCEED AS IN (1.4) OR (1.5) AB	STORE), PROCEED ALONG THAT E NARROW ROAD AND RETURN
12.8	PUTCO DEPORT/SPORTS GROUND/SAWOTIFROM EMTSHEBHEN M25, PASSING SHEMBE MEMEORIAL/KWAMAWULA, TURN LEFT I LEADING TO THE OLD PUTCO DEPORT, ALONG THIS ROAD TURN GROUND, CONTINEU PASSING KWASAWOTI, AT THE T-JUNCTION THE T-JUNCTION WHICH BECOMES WESTHAM DRIVE, TURN RIG TURN LEFT INTO M25.	NTO A ROAD OPPOSITE THE ROAD NING LEFT JUST AFTER THE SPORTS N TURN RIGHT PROCEEDING UNTIL
12.9	AMATIWE (SS) INANDA TO DURBAN FROM EMTSHEBHENI TAXI RANK ON MR25/MR93, ALONG MR93, A TURNING RIGHT INTO M27, AND PROCEED TO AMATIKWE(SS), AI INTO MR93, ALONG MR93, INTO KWAMASHU HIGHWAY(M25), ALC LEFT INTO INANDA ROAD (M21) OFF-RAMP, LEFT INT INTO INANE SEA COW LAKE ROAD, RIGHT INTO NORTH COAST ROAD, INTO U	ND RETURN ALONG M27, TURN LEFT DNG M25, RIGHT INTO N2, ALONG N2, DA ROAD, ALONG INANDA ROAD, INTO

X		transport Department: Transport Province of KwaZulu-Natal		GAZETTE LGKZNG54-2017-JAN REGION: ALL
	FROM EM ALONG M RETURN HIGHWAY INANDA F INTO UM(27, PASSING HLOLOHOLO TO M27, ALONG M27, LEFT ((M25), ALONG M25, RIGHT ROAD, ALONG INANDA ROA GENI ROAD AND CONTINUE		O NYONI THWELENYE, AND INTO KWAMASHU (M21) OFF-RAMP, LEFT INTO
12.11	FROM TH CIRCLE, F (D138), AI (ETHEMB NEWLANI RETURN (M25), AL ROAD), A NORTH C	E STARTING POINT AT EMS PROCEED STRAIGHT PASS ONG NEWLANDS EXPRESS ENI) STORE TO EMEPHENI DS EXPRESS WAY, PROCES ALONG NEWLANDS EXPRE ONG M25, RIGHT INTO N2, A LONG M21, INTO SEA COW OAST ROAD OR PROCEED	CHOBENI (INANDA)/GWALA'S HOUSE STHABHENI TAXI RANK ON M25/MR93, AI NG INANDA POLICE STATION, ALONG N S WAY, TURNING LEFT INTO DALMENY F AND RETURN ALONG DALMENNY ROAD ED ALONG NEWLANDS EXPRESS WAY T SS WAY, INTO MR93, ALONG MR93, INTO ALONG N2,LEFT INTO M25 OFF-RAMP, (L LAKE ROAD, RIGHT INTO NORTH COAS' ALONG THE OFF-RAMP, TURN LEFT INT UMGENI ROAD, AND CONTINUE AS PER	EWLANDS EXPRESS WAY ROAD, CONTINUE PASSING D, TURNING LEFT INTO TO GWALA'S HOUSE AND D KWAMASHU HIGHWAY LEFT INTO M21 (INANDA T ROAD, RIGHT INTO TO M19 (UMGENI ROAD)
12.12	INTO NEV CONTINU ALONG T TURN LEI CONTINU	E TAXI RANK AT EMSTHEB VLANDA EXPRESS WAY (P1 E ALONG THE ROADP138, HE ROAD TURNING RIGHT T NEAR THE OLD POST OF E PASSING VUSUKUKHANY D UNTIL THE T-JUNCTION W	HENI ON M25/MR93, ALONG MR93 PASS 38), ALONG P138, TURING RIGHT AFTEF FURNING RIGHT AFTER PASSING EMAS NTO OLD MACHOBENI ROAD, ALONG O FICE BUILDING AND CONTINUE PASSIN A PRIMARY SCHOOL. AT THE T-JUNCTIV /ITH M27 AND PROCEED TO EMTSHEBH	R PASSING EMASTEBHENI, TEBHISINI, CONTINUE LD MACHOBENI ROAD, IG ZIMELENI STORE ON WITH M27 AND
12.13	3.1. FROM RIGHT IN ROAD, IN AND TO A OR 3.2. RIGH ALONG T	/I SOLDIERS WAY TAXI RAN TO FIELD STREET, INTO AL TO KWAMASHU HIGHWAY (NY OF THE STARTING POIL T INTO FIELD STREET, LEF HE N3 (WEST BOUND), INT	ANDA (EMTSHEBHENI TAXI RANK) K: BERT STREET, INTO UMGENI ROAD (R1 M25), INTO MR93 AND PROCEED TO EM NTS MENTIONED IN THE FORWARD JOU T INTO LEOPOLD STREET, INTO CANNO O THE N2, ALONG THE N2, LEFT INTO KN N (1.4.) ABOVE IN REVERSE TO THE STA	TSHEBHENI TAXI RANK IRNEY. NGATE ROAD INTO THE N3, WAMASHU HIGHWAY (M25),
12.14	RIGHT IN ROAD, IN EMTSHEE JOURNEY OR 3.4. RIGH CANONG	TO NORTH COAST ROAD, II 3HENI TAXI RANK AND TO A 7 IN REVERSE. IT INTO MARKET ROAD, AL ATE ROAD, INTO THE N3 AL AMASHU HIGHWAY (M25), A	RANK: TO ALICE STREET, LEFT INTO ALBERT S NTO KWAMASHU HIGHWAY (M25) INTO N NY OF THE STARTING POINTS MENTION ONG MARKET ROAD, RIGHT INTO LEOP(ONG THE N3 (WEST BOUND), INTO THE LONG THE M25 AND PROCEED A IN (1.5	M93, PROCEED TO NED ON THE FORWARD DLD STREET, INTO N2 ALONG THE N2, LEFT
12.15	THE MR9		G POINTS TO DURBAN:VIA NORTH COAS AY (M25) ALONG M25,INTO NORTH COA AR(1.5)	

		transport Department: Transport Province of KwaZulu-Nata	al	GAZETTE LGKZNG54-2017-JAN REGION: ALL
12.16	1.1 EKUK FROM EN CIRCLE, RETURN ALONG N LEFT INT	PROCEED AND TURNING F ALONG M27, TURNING LEF //25, RIGHT INTO N2, ALON O INANDA ROAD, INTO SE/	IKHANYENI ESPATCHING POINT)ONM25/MR93, ALOI RIGHT INTO M27, ALONG M27 AND PROC T INTO MR93, ALONG MR93, INTO KWAN G THE N2, TURNING LEFT AT THE OFF-R A COW LAKE ROAD, RIGHT INTO NORTH PER(1.4) OR (1.5)BELOW, PICKING UP AN	EED INTO EKUKHANYENI, MASHU HIGHWAY(M25), AMP TO M21(INANDA ROAD), COAST ROAD, INTO
12.17	NGOQOH FROM TH CIRCLE, HIGHWA' RAMP, LE WAY ANI	TURNING RIGHT INTO M27 Y(M25), TURN RIGHT INTO EFT INTO M21, INTO SEA C O PROCEED TO SOLDIER'S	IGOQOKAZI: ITSHEBHENI TAXI RANK ON MR25/MR93, , ALONG M27, LEFT INTO MR93/M25, ALC N2, ALONG THE N2, TURN LEFT INTO TH OW LAKE ROAD, RIGHT INTO NORTH CC WAY TAXI RANK, OR RIGHT INTO LEOPO ARY ROAD AND PROCEED TO CENTENAI	DNG M25, INTO KWA-MASHU IE M21 (INANDA ROAD)OFF- DAST ROAD, INTO SOLDIER'S OLD STREET, RIGHT INTO

K	24			0 A 7 F T F
		transport		GAZETTE
24		Department: Transport		LGKZNG54-2017-JAN
	ASSESSMENCE SAME	Province of KwaZulu-Natal		REGION: ALL
1)	Application N	Number: APP0084309	2)	Gazette Number: LGKZNG54-2017-JAN
	ID NO. 64102	ZAMOKUHLE TAXI ASSOCIATION	4)	Applicant Address: P O BOX 85 PAULPIETERSBURG KWAZULU NATAL 3180
	Existing Lice ID NO. 30081	nce Holder: WE KHALISWAYO 70251086	6)	Existing Licence Holder Address: P O BOX 85 PAULPIETERSBURG PAULPIETERSBURG KWA-ZULU NATAL 3180
7)	Type of appli	cation: DECEASED TRANSFER	8)	Operating Licence Number: LKNKZN0117126
9)	Vehicle Type	: NOT AVAILABLE	10)	1 X 15 (SEATED) + 0 (STANDING)
11)	Region: UTH	UKELA		
12.1	9. FROM AP	PROVED TAXI RANK AT MANGOSUTHU T	O APP	ROVED TAXI RANK IN PAULPIETTERSBURG
	From Mangosuthu into Piensrans Road P271, turn left to R33, straight INTO Mark Street, turn into Joubert Street turn right into Taxi Rank, drop and pick passengers			
12.2	 I1. FROM APPROVED TAXI RANK IN THOLAKELE TO PAULPIETERSBURG Join Piensrand Road P271, turn left to join R33 straight into Mark Street, turn left into High Street, turn left into Kruger Street, into the Rank, pick and drop passengers 			
12.3	 3 16.FROM PAULPIETTERSBURG TO NEWCASTLE From Paulpiettersburg Taxi Rank at Kruger Street, turn right to Joubert Street, turn right to Kerk Street, turn left to High Street, join R33, straight on with R33, turn right to R34, pass Osizweni, and drop passengers, pass Madadeni and drop passengers, straight with Voortrekker Street, turn left with Kerk Street and turn right with Allen Street, straight to Newcastle Taxi Rank, drop and pick passengers 			
12.4	From Paul into R33, F and drop p Sluiten Str left into Oc into Schee passenger from Kingr N17 from I pass Devo Street and into the R2 to Bolton F from Beno to Boksbui Street to G turn right t	Piet Retief Taxi Rank and drop passengers, tu passengers, N2 from Ermelo, turn right to Bor reet, turn left into Joubert Street, right into En posthuizen Street, right into Bethal at Road N1 epers Street, right into Danwal Street, turn right s, go straight with Voortrekker Streetand usin oss Taxi Rank use the main road and go stra Leandra use Norda Street and go straight to S on, from Springs using the Ermelo Road, go s then go straight to Benoni using the R29, tur 23 using the Heidelberg Road, right at the M5 Road, turn to Liverpool Road, turn left to Lutor ni Taxi Rank, turn right to Burmingham Road rg Taxi Rank and drop passengers, turn right Bermiston Taxi Rank, drop and pick passengers o Jack Street, left into the M2 to Johannesbur	urn to N der Stre 7, from ht and f ig the N ight to Springs traight n left to 6 Lanco h Road , left to co Ron ers, fror rg, go s	Irm left to Joubert Street, turn right to Mark Street, N2 from R33, pass Kerk Street, Piet Retief to Ermelo eet, turn left into Wedge Wood Lane, turn right into eet, pass Ermelo Taxi Rank and drop passengers, Bethal Taxi Rank and drop passengers, go straight take the N17 to Trichard, from Trichard and drop N17 go to Kingross Taxi Rank and drop passengers, Leandra Taxi Rank and drop passengers using the s Taxi Rank and drop passengers with the R29 and to the R29, turn right with R29, into Paul Kruger o Main Reef Road, turn right to Dagerham Road, turn left to Benoni Taxi Rank, drop and pick passengers, the M56, Lincoln Road, left into Commission Street idebult Road M46 to Germiston turn right to Railway m Germiston Taxi Rank, go straight, Rand Road, straight on the M2 to Johannesburg and turn left into eet, turn right into End Street, from End Street go

		transport Department: Transport Province of KwaZulu-Natal		GAZETTE LGKZNG54-2017-JAN REGION: ALL
12.5	1.Passeng Bus Stops 2.Entry or supplied to 3.Without 88 (2) (B) of such ag 4.At ranks occupy the 5.Rank per major town 6.The allo allocated i	ranking on private property is not p o the Board before issue operating having entered into an agreement of Act 22 of 2000, the picking up or greement must be supplied to the B s, whether on -street or off-street, or e rank, excess vehicles must hold e ermits or letters of authority must be ns and cities. cation of any route or portion of a ra in good faith and that such route wi	with other operators on a common rou [.] • setting down of passengers on such r	ndlord, a copy of which must be te, as contemplated by section route is not permitted. A copy d in the demarcated area may unicipal arrears, in particular as been approved and route or portion thereof will, or
12.6	or as a res 7.The veh 6. VRYHE	sult of an error. In such instance the icle must be covered by motor vehi	e operating license must be returned to cle insurance as well as personal liabi	o the Board for correction. lity insurance.
	From Taxi Vryheid.	Rank Paulpietersburg to Vryheid s	traight to Natal Spar turn right into R3	3 right into Taxi rank in

		transport Department: Transport Province of KwaZulu-Natal		GAZETTE LGKZNG54-2017-JAN REGION: ALL		
1)	Application	Number: APP0084316	2)	Gazette Number: LGKZNG54-2017-JAN		
3)	Applicant: J ID NO. 6603 Association		4)	Applicant Address: P.O BOX 634 UMZINTO 4200		
5)	Existing Lic ID NO. 4207	ence Holder: TA NGCOBO 100342085	6)	Existing Licence Holder Address: PO BOX 634 UMZINTO KWAZULU-NATAL KWA-ZULU NATAL 4200		
7)	Type of app OPERATING	lication: DECEASED TRANSFER AND NEW	8)	Operating Licence Number: LKNKZN0129571		
9)	Vehicle Type	e: MINIBUS	10)	1 X 15 (SEATED) + 0 (STANDING)		
11)	Region: UG	J-OGWINI				
	 (FORWARD JOURNEY) Depart from Umzinto Taxi Rank, turn left into Umzinto Old Main Road, turn left into Park Rynie – Umzinto Road, turn left into R6129 (Park Rynie iXopo Road), turn left into R104, then into N2 Freeway North Bound, turn left into Joyner Road, turn right into Jeffels Road, drop off point at the intersection of Prospection Road, turn right into Old South Coast Road, turn left into Prince Mcwayizeni Drice, drop off point Ezimbuzini Taxi Rank, proceed along Prince Mcwayizeni Drive, turn right into Mangosuthu Highway, drop off point at the Umlazi Tehuis Hotel Entrance, proceed along South Coast Road, drop off point at S.J.Smith Hostel Entrance, proceed along the South Coast , drop off point at Merebank Railway Station, proceed along South Coast Road, then turn left into Edwin Swales VC Drive, proceed to Umbilo Road drop off point at King Edward Entrance, proceed along Umbilo Road then turn right into Gale Street, turn left into Warwick Avenue, turn right into the Rank NO 2900-293 and off load passengers (RETURN JOURNEY) Depart from the taxi rank 290-293 Warwick Avenue, Durban, turn left into West Street, turn right into Park Street at the intersection with Smith Street, turn right into R120, drop off point at the GJ Crookes Hospital Entrance, proclong the R102, turn right into R612, drop off and pick up at Umzinto Prison Entrance, turn right into Park Rynie Umzinto road, turn right into Umzinto Old Main Road, turn right into Umzinto Taxi Rank and off load the passengers. 					
12.2	2. UMZINTO TO GHANDINAGER & RETURN: Depart from Umzinto Taxi Rank, turn right into Umzinto Old Main Road (P197/1) turn left into unnamed Road to Riverside Park. Drop of and pick up at the parking area along the unnamed Road at Riverside Park. Turn right back into unnamed Road and turn left into Old Main Road P197/1 drop off and pick up at Temple Road turn off along the same Old Main Road, drop off and pick up at Hazelwood Store proceed along Old Main Road turn right into Flamingo Road leading to Ghandinager Township drop off and pick up at the intersection of Nightingale Road drop off and pick up at intersection of Nightingale and Pelican Road, turn right into Falcon Road drop off and pick up at intersection of Falcon Road drop off and pick up at the intersection of Road, turn left into Nightingale Road, turn right into Flamingo Road , drop off and pick at the intersection of Falcon Road, turn left into Nightingale Road, turn left into P197/1 drop off and pick up at Hazelwood Store, drop off and pick Temple Road proceed along Old Main Road P197/1 drop off and pick up at turn off to Riverside Park proceed along the same road and turn left into Umzinto taxi Rank and drop passengers. (PICK UPS ARE SUBJECT TO CONDITION 3 BELOW)					

	transport Department: Transport Province of KwaZulu-Natal	GAZETTE LGKZNG54-2017-JAN REGION: ALL		
12.3	3. UMZINTO TO BHIZANA AND RETURN :			
	Depart from Umzinto Taxi Rank, turn left at Umzinto Old Main Road, turn left Eright into Freeway Southbound until the end of the Freeway proceed along R61			
	RETURN:			
	Depar from Bhizana Taxi Rank and turn right into R61 Freeway proceed straigh Freeway North Bound at South Broom proceed along the N2 Freeway, turn left again into Esperanza Sezela Road, off load at Burton and off load at Nyuswa, o at Gilbhen , off load at Ndlovin and off load at Mahlubi Store, off load at Bhiniva at Chibini, off load at Esperanza , off load at Eingine Motor Garage, off load at and off load at Checkout Store , pass robot turn right at Umzinto Taxi Rank and	t at the Sezela intersection, turn left off laod at Kwa Shabalala, off load a, off load at Epulangwen, off load FNB Bank , off at Kismet Store		
12.4	4. UMZINTO TO MALANGENI AREA (FORWARD JOURNEY) Depart from the Umzinto Taxi Rank, turn left into the Umzinto Old Main Road, or Standard and First National Banks, turn left into Esperanza Sezela Road, drop Station, proceed along the same road, drop and pick up passengers at Esperan passengers at Drift Store, proceed along the same road, drop and pick up passengers at Ez passengers at Beneva intersection, drop and pick up passengers at Ez passengers at Kwajiji Intersection, drop and pick up passengers at Mahlubi S up passengers at Kwajiji Intersection, drop and pick up passengers at Ndlovini at Glibeni intersection, drop off and pick up passengers at Nabalala point, pro- and pick up at N2 on ramp, proceed into R102 road, drop off at N2 Sezela offr- and pick up passengers at Old Sezela Road Intersection, drop off and pick up a left into D13. Drop off and pick up at KwaShange Loading Zone, proceed along Nkombo intersection then turn right into an unnamed road, proceed along the s KwaMngoma turn right into D13 Road. Proceed along the same Road, pick up School. Proceed along D13 Road until the intersection with Esperanza Sezela Road. Drop off and pick up at KwaThusi, drop off and pick up at Mngqubuzeni i Road. Drop off and pick up at KwaThusi, drop off and pick up at Mngqubuzeni i mad pick up at Plangweni and Esperanza Sezela Road intersection (Plangweni drop off and pick up at Drift Store turn off. Proceed along the same Road, drop Sugar Mill, dropp off and pick up at Somkhandi Hospital. Drop off and pick up at Umzinto Old Main Road, drop off and pick up at Standard Bank and First Natio Kismet Trading Store, drop off and pick up at Curry Bar, drop off ad pick up at O Kismet Trading Store, drop off and pick up at Curry Bar, drop off ad pick up at O Kismet Trading Store, drop off and pick up at Curry Bar, drop off ad pick up at O Kismet Trading Store, drop off and pick up at Curry Bar, drop off ad pick up at O Kismet Trading Store, drop off and pick up at Curry Bar, drop off ad pick up at O Kismet Trading Store, dr	and pick up passengers at Umzinto nza Old Mill, drop and pick up sengers at D13 intersection timangweni, drop off and pick up Store (KwaHlanti), drop off and pick , drop off and pick up passengers ceed along the same road, drop 'amp, proceed along R102, drop off at the D13 Road Intersection, turn g D13 Road, drop off and pick up at same road, drop off and pick up at o and drop off at Mhangamkhulu Road, cross over to the unnamed Circle, proceed along the unnamed drop off and pick up at amed Road until Beneva Esparanza ick up at Ezimangweni. Drop off), drop off and pick up at Esperanza Ld at Umzinto Station, turn right into nal Bank. Drop off and pick up at		
12.5	5. UMZINTO TO KELSO STATION (FORWARD JOURNEY) Depart from Umzinto Taxi Rank, turn left Umzinto Old Main Road, turn left into turn left into D13 Road, proceed, turn left into R102, drop off and pick up at Sel pick up at Umdoni Park entrance, proceed at Tea Garden, drop off and pick up along R102, drop off and pick up at Kelso Clinic Shelter, proceed and turn right and pick up at the Station, proceed along the same Road at Happy Wanderers pick up passengers, turn back along Station Road, turn right into R102, drop of off, proceed along R102, drop off and pick up at Ellingham Estate Holiday Reso Halfway Service Station, proceed right into R612, proceed straight to Park Ryn passengers	lbourne Hotel Golf Club, drop and at Aires Nursery turn off, proceed t into Kelso Station Road, drop off Caravan Park Circle, drop off and ff and pick up at Abrams Farm, turn ort, proceed, drop off and pick up at		
	(RETURN JOURNEY) Depart from Park Rynie Station, turn left into R612, drop off and pick up passer Station, turn left into R102, drop off and pick up passengers at Abrams Farms, pick up passengers at Kelso Station Road, turn off proceed along R102, drop of Clinic Shelter, drop off and pick up passengers at Pennington Tea Gardens, tur Road, drop off and pick up passegers at Nkombo point, proceed along D13 Ro Sezela Esperanza Road, turn right again into Old Main Road Umzinto and turn	proceed along R102, drop off and off and pick up passengers at the rn off , proceed, turn right into D13 ad, at Intersection, turn right into		

		transport Department: Transport Province of KwaZulu-Natal	GAZETTE LGKZNG54-2017-JAN REGION: ALL				
12.6	6. UMZIN	ΤΟ ΤΟ SHAYAMOYA					
	(FORWAF	RD JOURNEY)					
	Depart from the Umzinto Taxi Rank, turn left at the Umzinto Main Road, turn left to Town Board, proceed to Shayamoya along Umzinto Road, off load at the Township and return.						
	Depart fro	(RETURN JOURNEY) Depart from Shayamoya Township, pick up at Passenger, turn left to Town Board, off load passengers, turn right and off load at Kwik Fit, off load at Kismet, off load at Adams Store, proceed to Umzinto and off load at Umzinto Taxi Rank and off load passengers					
12.7		TO TO LUSIKISIKI					
		om Umzinto Taxi Rank and turn left at Umzinto Old Main Road, turn left into N2 Freeway South Bound until the end of the Freeway and proceed					
	Depart fro North Bou Esperanza passenge	J JOURNEY) om Lusikiski Taxi Rank, turn right into R61 Freeway, proceed straight un und at South Broom, proceed along the N2 Freeway, turn left at Sezela i a Sezela Road, off load passengers at Epulangweni, off load passenger ers at Esperanza, off load at Engine Garage, off load Kismet Store and o pass robots, turn right, off load passengers at Umzinto Taxi Rank	inter change, turn left again into rs at Chibini and off load				
12.8		TO TO PORT ST. JOHNS					
	Depart fro	FORWARD JOURNEY) Depart from Umzinto Taxi Rank, turn left Umzinto Old Main Road, turn left into Esperanza Sezela Road, turn right nto N2 Freeway South Bound, until end of Freeway, proceed along R61, direct to Port St. Johns Municipality Taxi Rank					
	Depart fro North Bou into Esper Shabalala load pass at Espera	J JOURNEY) om Port St. Johns Taxi Rank, turn right into R61, proceed straight until th und, at South Broom, proceed along the N2 Freeway, turn left at the Sez ranza Sezela Road, off load at Burton Point and off load passengers at a Point, off load at Gilibheni, off load passengers at Ndlovini, off load pas engers, Beneva off load passengers at Pulangweni, off load passengers inza, off load at Engen Garage, off load at FNB and Standard Bank, off l at Umzinto Taxi Rank, off load passengers	zela Interchange, turn left again Nyuswa turn off, off load at ssengers at Mahlubi Store, off s at Chibini, off load passengers				
12.9	(FORWAF From Umz South Bou R102 Pair drop off M Sea Park	TO TO PORT SHEPSTONE RD JOURNEY) zinto Taxi Rank, turn left into Old Main Road, turn left into Esperanza to undary, turn left into R102, drop off only at Hibberdene along R102, drop rview Mission Umzumbe Road, drop off only at the intersection of R102 felville Road intersection and R102, drop off only at South Port, turn off along R102, turn right into Akien Street, turn left into Nelson Mandela D nto the Rank, offload and pick up	p off only, at the intersection of and Umzumbe Station Road, along R102, drop off only at the				
	From Port turn right i Boundary drop off at	N JOURNEY) t Shepstone Taxi Rank, into Ryder Road, turn left into Shepstone Street into Colley Street, turn left into Bazley Street, left again into R102, turn r r, turn left into Esperanza Sezela Raod, drop of at Burton intersection of t Kwa Nyuswa at Shabalala, drop off at Glibheni drop off at Kwajiji juncti d, turn right into Umzinto Old Main Road, turn right into Umzinto Taxi Ra	right again in N2 Freeway North Esperanza Sezela and R102, ion, turn right into Umzinto Old				

	transport Department: Transport Province of KwaZulu-Natal	GAZETTE LGKZNG54-2017-JAN REGION: ALL
12.10	10. UMZINTO TO SCOTTBURGH & RETURN: Depart from Umzinto Taxi rank , turn left into Umzinto Old Main Road, tu drop off and pick up at Umzinto Secondary School point, turn left into Cou Market proced and turn left into R612 drop off and pick up at Umzinto Pri- drop off at Kwamelhloentombi point, proceed pick up and drop off at kwa off at Ellingham Estates turn off. Proceed along R612, pick up and drop of proceed along the same road pick up and drop off at Karims Lane, pick u drop off and pick up at Café Erica and Total Garage point, drop off and pi pick up at Convent Road turn off, proceed along First Street Park rynie tu drop off and pick at the Pillay Market, proceed along Main Street at the in and pick up at Montana Point, proceed along R102 drop off at Scottburgh Crookes Hospital, proceed on the same road into Scottburgh Taxi Rank. (PICK UP ARE SUBJECT TO CONDITION 3 BELOW)	urt Road drop off and pick up at OK Food ision, Proceed along R612 pick up and Smith turn off, proceed pick up and drop off at Penny Road (Park Hill Garage) up and drop off at Home Affairs turn off, ick up at Railway Station, drop off and urn left into Main Street, Beach Road, ntersection turn right into R102 drop off
12.11	11. UMZINTO TO DUMISA (FORWARD JOURNEY) Depart from Umzinto Taxi Rank, turn right into Umzinto Old Main, turn lef up passengers at the Parking Area, proceed to the Umzinto Old Main Ro- drop off and pick up passengers at Temple Road, drop off and pick up pa along the Old Main Road, turn left into D153 Road, proceed along the D1 Karims, proceed along D153 Road, drop off and pick up at Oqalweni, pro and pick up passengers at Godeni, drop off and pick up passengers at M passengers at Kwa Makhanya, proceed along the same D153, drop off at the same road, drop off and pick up at Kwantobela Store, drop off and pic Esiqiwini, proceed along the same Road, drop and pick up passengers at (FORWARD JOURNEY) Pick up and drop off passengers at kwaDumisa Eringini, proceed along the passengers at Ediphwini Rank, proceed along the same road, pick up and drop off pick up and drop off passengers at kwaNgcobo Store, proceed along the passengers at Ediphwini Rank, proceed along the same road, pick up and proceed pick up and drop off passengers at twaMalungisa, proceed pick and pick passengers at Karims, proceed along the same road (D153), tur up and drop off passengers at Hazelwood Store, proceed along the same at Temple Road, proceed along the Old Main Road, turn right into Riversi up passengers and return into Umzinto Old Main Road, turn left into Umz (PICK UP ARE SUBJECT TO CONDITION 3 BELOW)	ad and turn left, along the Main Road, assengers at Hazelwood Store, proceed 153 Road, then drop off and pick up at beced along the D153 Road then drop off lalungisa, drop off and pick up and pick up at Kwa Ngcobo, proceed on ck up passengers at KwaMvubu t KwaDumisa EringinI D153 Road, pick up and drop at bassengers at kwaNtobela Store proceed, same road, pick up and drop off d drop off passengers at kwaMakhanya, up and drop off at Oqalweni, proceed rn right into Umzinto Old Main Road, pick e road, pick up and drop off passengers side Park parking area, drop off and pick



Department: Transport **Province of KwaZulu-Natal**



12.12 12. UMZINTO TO IFAFA BEACH.

From Umzinto taxi rank turn left into old main road Umzinto. From intersection turn left Esperanza Sezela road turn right to R102. Drop off or pick up Burton intersection drop off pick up drop off on pick up kwa Magwaza Jiji intersection and R102 proceed along R102 drop off or pick up kwa Mahlokohloko compound pick up or drop off at intersection of R102 and P560 road (Bazley road) drop off or pick up at intersectionP560 and Lagoon drive. Turn right into Lagoon drive drop off or pick up at intersection of Waterwood Holiday Cottages Entrance drop off Bazley Beach Caravan Camping Resort.

RETURN

Return along Lagoon Drive drop off and pick up Waterwood Cottages drop off or pick up P560 Lagoon Drive turn left into P560 drop off or pick up at the intersection of P560 and R102 (Kingsdale) turn left into R102 drop off or pick up at the Banana Farm entrance. Return along R102 drop off and pick up at kwa Mahlokohloko compound proceed along R102 drop off or pick up kwa Burton intersection turn left to Esperanza Sezela road drop off and pick up two Multiple was a top off and pick up at Ndlovini drop off pick up kwa Jiji junction drop off and pick up KwaHlanti drop off and pick up at Beneva intersection drop off and pick up Echibini drop off and pick up at Esperanza Drift store turn off drop off and pick up Umzinto Railway Station drop off at Umzinto Motor Garage and pick up turn right to Umzinto Old Main Road at FNB drop off at Quick Fitt or pick up drop off or pick up at Kismet Trading Store pick up or drop off at Adams Drop off, or pick up at Curry Bar drop off or pick up at Checkout proceed along Main Road turn right into the Taxi Rank. (PICK UP ARE SUBJECT TO CONDITION 3 BELOW)

		transport		GAZETTE
2		Department:		LGKZNG54-2017-JAN
-		Transport Province of KwaZulu-Natal		REGION: ALL
1)	Application I	Number: APP0084318	2)	Gazette Number: LGKZNG54-2017-JAN
3)	Applicant: B		4)	Applicant Address:
	ID NO. 61031 Association: ASSOC.	NQUTHU DISTRICT PIONEERS TAXI		P.O BOX 436 NQUTHU 3135
5)	Existing Lice ID NO. 58020	ence Holder: MM DLAME 145817081	6)	Existing Licence Holder Address: P.O.BOX 2374 NQUTHU KWAZULU-NATAL 3135
7)	Type of appl	ication: NORMAL TRANSFER	8)	Operating Licence Number: LGKZN0203000388
9)	Vehicle Type		10)	1 X 15 (SEATED) + 0 (STANDING)
11)				
12.1	DESIGNA TRIP TO I AND JOH, MAGISTE NQUTHU, NQUTHU, WRITTEN BEFORE WITH THE ACT 22 O PERMITT WHETHE! DEMARC, DESIGNA PRODUCI MAJOR T THE VEHI INSURAN CONDITIC INVALID S CONFLIC SUPPLIEI LICENCE	TED TAXI RANKS OR TAXI STOPS, WHICH DURBAN, PIETERMARITZBURG, EMPANGE ANNESBURG NO PASSENGERS MAY BE P RIAL OF NQUTHU UNTIL REACHING THE D NO PASSENGERS MAY BE SET DOWN UN 4. ENTRY OR RANKING ON PRIVATE PRO PERMISSION OF THE LANDLORD, A COPY UPLIFTING THE OPERATING LICENCE5. W E OTHER OPERATORS ON A COMMON RO F 2000, PICKING UP OR SETTING DOWN O ED. A COPY OF SUCH AGREEMENT MUST R ON-STREET OR OFF-STREET, ONLY THE ATED AREA MAY OCCUPY THE RANK, EXO TED HOLDING ARREARS. 7. RANK PERMIT ED WHEN UPLIFTING, IN RESPECT OF AL OWNS AND CITIES AND IN PARTICULAR IN ICLE MUST BE COVERED BY MOTOR VEHI CE.9. THE ALLOCATION OF ANY ROUTE O DN THAT HAS BEEN APPROVED AND ALLO SHOULD IT TRANSPIRE THAT THE ROUTE T DUE TO IT HAVING BEEN APPROVED BA D TO THE BOARD, OR AS A RESULT OF AN MUST BE RETURNED TO THE BOARD FOR	SHAL NI, NE ICKED ESTIN ITIL RI PERT ^V OF W ITHOU UTE, A F PAS BE SU E TAXI E TAXI E SS OR CLE IN R POF CATE OR PO SED C I ERRO	VATION RANK. 3. ON THE RETURN TRIP TO EACHING THE MAGISTERIAL DISTRICT OF Y IS NOT PERMITTED WITHOUT THE 'HICH MUST BE SUPPLIED TO THE BOARD JT HAVING ENTERED INTO AN AGREEMENT AS CONTEMPLATED BY SECTION 88 (2) (B) OF SENGERS ON SUCH ROUTE IS NOT JPPLIED TO THE BOARD. 6. AT RANKS, S THAT CAN BE ACCOMMODATED IN THE /EHICLES MUST HOLD ELSEWHERE AT LETTERS OF AUTHORITY MUST BE KS IN MUNICIPAL ARREARS, IN PARTICULAR PECT OF INTER-PROVINCIAL DESTINATIONS.8. NSURANCE AS WELL AS PERSONAL LIABILITY RTION OF HE ROUTE IS SUBJECT TO THE D IN GOOD FAITH AND SUCH ROUTE WILL BE ORTION THEREOF WILL, OR HAS CAUSED DN INCORRECT OR FALSE INFORMATION DR. IN SUCH INSTANCE THE OPERATING
12.2	FROM GF) and	ALONG P54, INTO R34, RIGHT INTO P251 AND
12.3	FROM GF) AND	ALONG P54, INTO R34, RIGHT INTO P251 AND
12.4	FROM NC FROM NC THROUGI INTO R10 STANGEF UMNGEN INTO SOL STREET,F WARWICI	QUTHU TO DURBAN QUTHU TAXI RANK INTO AND ALONG R68 T H MELMOTH, RIGHT INTO R66 PASSING TH 2 TO NGINGINDLOVU AND PROCEED TO S R AND TO N2,RIGHT INTO R1020/N2 AND P I ROAD (R102) SETTING DOWN AT DURBA DIERS WAY, RIGHT INTO LEOPOLD STRE RIGHT INTO WARWICK AVENUE, INTO UNI	HROU(STANG ROCE N STA ET, LE VERSI IFT IN	GH ESHOWE, PROCEED ALONG R66,RIGHT ER ALONG R102,PASSING THROUGH ED DIRECT TO DURBAN INTO R102 INTO TION AND PROCEED ALONG UMNGENI ROAD FT INTO MARKET STREET,RIGHT INTO SMITH TY AVENUE TAXI RANK AND RETURN ALONG FO ALBERT STREET,RIGHT INTO UMNGENI

	T T	Cransport Department: Transport Province of KwaZulu-Nata		GAZETTE LGKZNG54-2017-JAN REGION: ALL
12.5	FROM NQU R34(P41),IN ROBOT TUF	TO R37, LEFT INTO N11 A	D ALONG INTO AND ALONG P54 TO B ND PROCEED TO NEWCASTLE,INTO / IEWCASTLE TAXI RANK RETURN TO I	ALLEN STREET AT THE LAST
12.6	FROM NQU	R9 PICKING UP AND DRO	RANK ALONG P54,TURN OFF AT MAS(PPING OFF EN ROUTE AND RETURN	
12.7	FROM NQU R9,PROCEE VRYHEID AI VRYHEID AI ALONG THE RESTRICTIO	ED ALONG MONDLO/GOB ND MELMOTH ROADS WH T THE FIRST ROBOT, TUF E FORWARD ROUTE IN RE ONS:	54,TURN OFF AT MASONDO CROSSIN INSIMBI WHICH BECOMES R14 AND P HICH BECOMES R43 AND PROCEED T RN RIGHT AND SHORT LEFT VRYHEID EVERSE. SETTING DOWN AT MONDLO EITHER	PROCEED TO JUNCTION OF O UTRECHT STREET IN O TAXI RANK AND RETURN
12.8	FROM NQU		D ALONG R68 TO FORT LOUIS,INTO A RN ALONG THE FORWARD ROUTE IN	
12.9	FROM NQU DUNDEE AL BY PASS NI PIENAAR S ALONG BO AND BALFC TAXI RANK PROCEED I	ONG VICTORIA STREET, EWCASTLE AND PROCEE TREET (R543) INTO AND A THA STREET, LOMBARD S DUR TOWARDS HEIDELBE AND PROCEED INTO AND DIRECT TO M2 INTO AND	INESBURG CEED TO MNYANDU CROSSING TURI INTO KAREL LANDMAN, JOINING R68 DING THROUGH VOLKRUST ALONG A ALONG R23 TO STANDERTON,PASSIN STREET, KROG STREET INTO R23 BY IRG, TURN RIGHT INTO N3, PROCEED D ALONG N17 TO GERMISTON TAXI R ALONG N12,PEASE ROAD INTO BARA FORWARD ROUTE IN REVERSE.	3, RIGHT INTO AND LONG N11, JOUBERT STREET INTO DAN NG THROUGH STANDERTON, PASSING GREYLINGSTAD D DIRECT INTO VOSLOORUS ANK, OFF LOADING ONLY AND
12.10	FROM NQU	LTERNATIVE ROUTE TU TAXI RANK INTO R34 ⁻ AS IN ROUTE 1 ABOVE.	TO BLOODRIVER, BYPASSING UTREC	CHT,RIGHT INTO N11 AND
12.11	FROM NQU KWALINI TU	JRN LEFT INTO AND ALON	HE SAME ROUTE AS IN 3ABOVE,UP 1 NG R34,WHICH BECOMES MAIN ROAD IN THE FORWARD ROUTE IN REVERS	O AND PROCEED DIRECT TO

	transport Department: Transport Province of KwaZulu-Natal	GAZETTE LGKZNG54-2017-JAN REGION: ALL
12.12	ROUTE 29 FROM NQUTHU TO DUNDEE FROM NQUTHU TAXI RANK, INTO P36/2 INTO R68,LEFT INTO R33 INTO V SMITH STREET INTO DUNDEE TAXI RANK AND RETURN TO NQUTHU ALC REVERSE.	
	CONDITIONS/RESTRICTIONS 1.THE PICKING UP AND SETTING DOWN OF PASSENGERS ON THIS ROU MUST BE CONDUCTED STRICTLY AND IN ACCORDANCE WITH AGREEN BETWEEN NQUTHU TAXI ASSOCIATION AND DUNDEE TAXI ASSOCIATION DATED 2005.01.03.	MENT ON
	2.THE ROUTE MAY ONLY BE ALLOCATED TO THOSE MEMBERS AND VEI FOR WHICH SPECIFICALLY APPLICATION HAVE BEEN MADE AND APPF BY THE BOARD.	-
12.13	ROUTE 9 FROM NQUTHU TO NONDWENI FROM NQUTHU TAXI RANK TO NONDWENI TAXI RANK ALONG MAIN ROA THE FORWARD ROUTE IN REVERSE.(PICKING UP AND SETTING DOWN	
12.14	ROUTE 27 FROM NONDWENI TO VRYHEID	
	FROM NONDWENI INTO ALONG P63-2,LEFT INTO R48(P59-4) AND PROCI ROAD CROSSING WHICH IS R17, TURN LEFT INTO R34 AND PROCEED IN STREET,LEFT INTO CHURCH STREET AND TURN LEFT INTO VRYHEID TA FORWARD ROUTE IN RESERVE.	NTO AND ALONG EAST
12.15	ROUTE 30 FROM NQUTHU TO ULUNDI FROM NQUTHU TAXI RANK TO ULUNDI TAXI RANK PROCEED ALONG R6 R68,TURN LEFT TO GRAVEL ROAD P432 DOWN TO A T-JUNCTION FROM RIGHT INTO AND R34,LEFT INTO AND ALONG R66 INTO ULUNDI TAXI RA PASSENGERS ALONG THE FORWARD ROUTE IN RESERVE.	1 VRYHEID TO MELMOTH (R34)
12.16	ROUTE 31. FROM NQUTHU TO LADYSMITH	
	FROM NQUTHU TAXI RANK,INTO AND ALONG P36/1 (R68),LEFT INTO R33 THROUGH DUNDEE ALONG VICTORIA STREET,INTO KAREL LANDMAN S PROCEED ALONG R68,BYPASSING GLENCOE.LEFT INTO ALONG N11-2 ROBOT,TURN LEFT INTO ILLING ROAD,AND PROCEEDS TO ILLING ROAD ALONG THE FORWARDS ROUTE IN REVERSE. CONDITIONS/RESTRICTIONS NO PICKING UP SETTING DOWN OF PASSENGERS ENROUTE BETWEEN	STREET,JOINING R68 AND TO LADYSMITH.AT THE FIRST D TAXI RANK AND RETURN
12.17	ROUTE 32 FROM NQUTHU TO PIETERMARITZBURG FROM NQUTHU TAXI RANK PROCEED AS PER ROUTE 31 TO LADYSMITH PIETERMARITZBURG VIA DUNDEE VIA WHICH BECOMES R33/R68 VIA GI AT THE FIRST TRAFFIC LIGHT INTO AND ALONG R44 INTO P325 BECOM COLENSO INTO N3 AND PROCEED DIRECT TO PIETERMARITZBURG. EN LEFT INTO THE CHURCH STREET OFF-RAMP, RIGHT INTO CHURCH STR APPROVED TAXI RANK OFF CHURCH STREET AND RETURN ALONG THE REVERSE.	H. UPON ENTERING LAD TO LENCOE R1YSMITH TURN LEFT ING P544,INTO R103 BYPASSING ITERING PIETERMARITZBURG REET AND PROCEEDS INTO THE
12.18	ROUTE 28 FROM NQUTHU TO QHUDENI	
	FROM NQUTHU TAXI RANK INTO AND ALONG R68 AND AND TURN RIGH KWABALOYI QHUDENI AND RETURN TO NQUTHU WITH ALONG THE FOU	

	transport Department: Transport Province of KwaZulu-Natal	GAZETTE LGKZNG54-2017-JAN REGION: ALL
12.19	ROUTE 16 FROM SIBONGILE L1993 SUB RANK TO R68	
	FROM SIBONGILE ALONG L1993 INTO R68 AND PROCEED INTO NQUTHU	I TAXI RANK AND RETURN.
12.20	ROUTE 17 FROM MABULULWANE TO NQUTHU FROM MABULULWANE SUB TAXI RANK INTO AND ALONG D1297 INTO R6	
	TAXI RANK AND RETURN.	
12.21	ROUTE 10 FROM ZICOLE TO NQUTHU	
	FROM KWAMBATHA TRADING STORE INTO AND ALONG D1347, RIGHT IN' NQUTHU TAXI RANK AND RETURN ALONG THE FORWARD ROUTE IN REV	
12.22	ROUTE 11 FROM ST.AUGUSTINE'S TO NQUTHU	
	FROM AUGUSTINE'S SCHOOL INTO AND ALONG D1361, RIGHT INTO R68 / TAXI RANK AND RETURN ALONG THE FORWARD ROUTE IN RESERVE.	AND PROCEED TO NQUTHU
12.23	ROUTE 12 FROM SILUTSHANA TO NQUTHU	
	FROM SILUTSHANA SUB RANK INTO AND ALONG R68 TO NQUTHU TAXI F FORWARD ROUTE IN RESERVE	RANK AND RETURN ALONG THE
12.24	ROUTE 13 FROM HLATHI DAM TO NQUTHU	
	FROM HLATHI DAM SUB RANK INTO AND ALONG R68 TO NQUTHU TAXI F FORWARD ROUTE IN RESERVE.	RANK AND RETURN ALONG THE
12.25	ROUTE 14 FROM ISANDLWANA TO NQUTHU	
	FROM ISANDLWANA SUB RANK INTO AND ALONG P58, TURN LEFT INTO I TAXI RANK AND RETURN ALONG THE FORWARD ROUTE IN REVERSE.	R68 AND PROCEED TO NQUTHU
12.26	ROUTE 15 FROM NCEPHENI TO NQUTHU	
	FROM NCEPHENI SUB TAXI RANK INTO AND ALONG P58,TURN INTO R68 TAXI RANK AND RETURN ALONG THE FORWARD ROUTE IN RESERVE.	AND PROCEED TO NQUTHU
12.27	ROUTE 17 FROM MABULULWANE TO NQUTHU FROM MABULULWANE SUB TAXI RANK INTO AND ALONG D1297 INTO R6 TAXI RANK AND RETURN.	88 AND PROCEED TO NQUTHU
12.28	ROUTE 18. FROM HLAZAKAZI TO NQUTHU FROM HLAZAKAZI SUB TAXI RANK INTO AND ALONG D1362, INTO R68 AN RANK AND RETURN.	ND PROCEED TO NQUTHU TAXI
12.29	ROUTE 19. FROM MBOKODWENI TO NQUTHU FROM MBOKODWE TO NQUTHU INTO AND ALONG L1992, INTO R68 PROG AND RETURN.	CEED TO NQUTHU TAXI RANK

	transport Department: Transport Province of KwaZulu-Natal	GAZETTE LGKZNG54-2017-JAN REGION: ALL			
12.30	ROUTE 20. FROM GRACE SUB RANK INTO AND ALONG P53 TO NQUTHU TAXI RANK AND	RETURN.			
12.31	2.31 ROUTE 22. FROM GRACE SUB RANK TO MONDLO ALONG P411 AND RETURN.				
12.32	2.32 ROUTE 23. FROM GRACE SUB RANK TO DUNDEE, INTO AND ALONG P54, LEFT INTO AND ALONG P34-2, INTO P33 INTO VICTORIA STREET, RIGHT INTO SMITH STREET, INTO THE DUNDEE TAXI RANK AND RETURN.				
12.33	ROUTE 24. FROM GRACE SUB RANK TO VRYHEID, INTO AND ALONG P54, RIGHT INTO AN KERK –CHURCH STREET, TO THE VRYHEID TAXI RANK AND RETURN,	D ALONG P34-2, INTO			
12.34					
12.35	ROUTE 26. FROM GRACE SUB TAXI RANK TO UTRECHT, INTO AND ALONG P54, INTO R34 UTRECHT, LEFT INTO UTRECHT TAXI RANK AND RETURN.	(P41), AND PROCEED TO			

			transpo Department: Transport Province of K						GAZETTE LGKZNG54-2017-JAN REGION: ALL
1)	Ар	plication I	Number: APP00	84321		2)		Gazette Number: LG	KZNG54-2017-JAN
3)	ID As	NO. 64120	OSIZWENI UTF	RECHT B.TAX	KI	4)		Applicant Address: P.O BOX 50007 OSIZWENI NEWCASTLE	
								2952	
5)			nce Holder: NC APPLICABLE)T APPLICAB	ILE	6)		Existing Licence Hol NOT APPLICABLE	der Address:
7)	Ту	pe of appli	ication: NEW O	PERATING L	ICENCE	8)		Operating Licence N	umber: NOTAVAILABLE
9)	Ve	hicle Type	: MINIBUS			10)	1 X 15 (SEATED) + 0	(STANDING)
11)	Re	gion: AMA	JUBA						
12.1		RIGHT IN ROAD, RI	TO OB 2 STREE	T, TURN LEF	T OSIZ 1	STREET, DKIRKLAI	TUI ND S	STREET, TURN RIGH	BIZ 2 STREET, TURN 3, TURN LEFT INTO N11 IT INTO VOORTREKKER
12.2		LEFT INT LEFT INT RIGHT IN KIRKLANI	O OD38 STREE O P296 STREET TO HARDWICK	T, TURN LEF , TURN LEF STREET, LEI HT INTO VOO	t into os t into mf ft into h	SIZ5 STRI 8483, RIG IARDING	EET HT I STR	, TURN RIGHT INTO NTO ALBERT WESS	LEN STREET, LEFT INTO
12.3		STREET, ALLEN ST	TURN RIGHT IN	ITO HARDWI TO KIRKLAN	CK STREI D STREE	ET, TURN F, RIGHT	LEF	, TURN RIGHT INTO FT INTO HARDING S O VOORTREKKER S	TREET, RIGHT INTO
12.4	•	ROUTE 3							
		TURN RIG RIGHT IN ALBERT V STREET,	GHT INTO OA1 S TO OB2 STREE VESSELS STRE	STREET, TUF T, TURN LEF ET, TURN R LEN STREET	RN LEFT C T INTO OS IGHT INTC F, LEFT IN)SIZ3 STF SIZ1 STR) HARDW TO KIRKL	REE ⁻ EET 'ICK _ANI	T, TURN RIGHT INTO , TURN LEFT INTO M STREET, TURN LEF D STREET, RIGHT IN	

			transport Department: Transport Province of KwaZulu-Natal			GAZETTE LGKZNG54-2017-JAN REGION: ALL
1)	Ap	plication I	Number: APP0084323	2)	Gazette Number: LG	KZNG54-2017-JAN
3)	ID As	plicant : T NO . 55061 sociation : SOCIATIO	70312087 OSIZWENI UTRECHT B.TAXI	4)	Applicant Address: P O BOX 50580 OSIZWENI KWA-ZULU NATAL 2952	
5)			nce Holder: NOT APPLICABLE APPLICABLE	6)	Existing Licence Hol NOT APPLICABLE	der Address:
7)	Ту	pe of appli	ication: NEW OPERATING LICENCE	8)	Operating Licence N	umber: NOTAVAILABLE
9)			: MINIBUS TAXI	10)	1 X 9-16 (SEATED) +	0 (STANDING)
<u> </u>		gion: AMA				
12.1		AND RET	4 FROM OSIZWENI TAXI RANK, RIGHT INTC URN	MR4	83, LEFT R34, RIGHT	IO UTRECHT TAXI RANK
12.2			1 WCASTLE TAXI RANK, LEFT KIRKLAND RIC EE TAXI RANK AND RETURN	GHT A	LLEN STREET RIGHT	N11 LEFT R621 LEFT R68
12.3		ROUTE 3	1			
		UTRECHT	TONEWCASTLE			
			RECHT TAXI RANK INTO R34 THEN INTO M GHT INTO VOORTREKKER STREET THEN T			
12.4			WCASTLE TAXI RANK, LEFT KIRKLAND, RIG TO CHURCH STREET TO PIETERMARITZBL			
12.5		ROUTE 32	2			
		NEWCAS	TLE TO DUNDEE			
		-	WCASTLE TAXI RANK TURN LEFT INTO KIF TO N11 THEN LEFT INTO R621 THEN LEFT			-
12.6			WCASTLE TAXI RANK, LEFT KIRKLAND, RIC CE STREET LEFT INTO ALBERT STREET RIC			
12.7		ROUTE 3	3			
		NEWCAS [.]	TLE TO DURBAN			
		THEN TUI	WCASTLE TAXI RANK TURN LEFT INTO KIF RNS RIGHT INTO N11 THEN TURNS LEFT IN RNS LEFT INTO ALBERT STREET THEN TUI D RETURN.	N OTI	3 THEN TURNS LEFT	INTO ALICE STREET
12.8		ROUTE 34	4			
		NEWCAS	TLE TO NQUTHU			
		THEN TU	WCASTLE TAXI RANK TURN LEFT INTO KIF RNS LEFT INTO N11 THEN TURNS RIGHT IN ROAD TO NQUTHU TAXI RANK AND RETUF	N OTI		

	transport GAZETTE Department: LGKZNG54-2017-JAN Transport REGION: ALL
12.9	FROM NEWCASTLE TAXI RANK, LEFT INTO KIRKLAND RIGHT ALLEN STREET LEFT MR483 RIGHT R34 LEFT R33 LEFT TO R33 VRYHEID TAXI RANK AND RETURN.
12.10	FROM NEWCASTLE TAXI RANK, LEFT KIRKLAND RIGHT ALLEN LEFT N11 LEFT MR483 RIGHT R34 LEFT R33 RIGHT DUMBE TAXI RANK IN PAULPIETERSBURG AND RETURN.
12.11	ROUTE 35 NEWCASTLE TO EMPANGENI FROM NEWCASTLE TAXI RANK TURNS LEFT INTO KIRKLAND STREET THEN TURN RIGHT INTO ALLEN STREET THEN TURNS LEFT INTO N11 THEN TURNS RIGHT INTO MR483 THEN TURNS RIGHT INTO R34 THEN TO THE TAXI RANK IN EMANGENI AND RETURN.
12.12	FROM NEWCASTLE TAXI RANK LEFT KIRKLAND RIGHT ALLEN STREET LEFT N11 RIGHT MR483 RIGHT R34 ONTO NKANDE ROAD TO NQUTHU TAXI RANK AND RETURN.
12.13	ROUTE 36 NEWCASTLE TO NONGOMA FROM NEWCASTLE TAXI RANK TURN LEFT INTO KIRKLAND THEN TURNS RIGHT INTO ALLEN STREET THEN TURNS LEFT INTO N11 THEN TURNS RIGHT INTO MR483 THEN TURNS RIGHT INTO R34 THEN TURNS LEFT INTO R33 THEN ONTO R69 THEN TURNS RIGHT INTO R618 TO NONGOMA TAXI RANK AND RETURN.
12.14	ROUTE 37 FROM NEWCASTLE TAXI RANK TURN LEFT INTO KIRKLAND STREET THEN TURNS RIGHT INTO ALLEN STREET THEN TURNS LEFT INTO N11 THEN TURNS RIGHT INTO MR483 THEN TURNS RIGHT INTO R34 THEN INTO THE TAXI RANK IN EMPANGENI AND RETURN.
12.15	ROUTE 37 NEWCASTLE TO PAULPIETERSBURG FROM NEWCASTLE TAXI RANK TURN LEFT INTO KIRKLAND THEN TURNS RIGHT INTO ALLEN THEN TURNS LEFT INTO N11 THEN TURN LEFT INTO MR483 THEN TURN RIGHT INTO R34 THEN TURN LEFT INTO R33 THEN TURN RIGHT INTO DUMBE TAXI RANK IN PAUL PIETERSBURG AND RETURN
12.16	FROM NEWCASTLE TAXI RANK, LEFT KIRKLAND, RIGHT ALLEN STREET, LEFT N11, RIGHT MR483, RIGHT R34 LEFT R33 ONTO R69 RIGHT INTO R618 TO NONGOMA TAXI RANK AND RETURN.
12.17	ROUTE 40 FROM UTRECHT TAXI RANK INTO R34, INTO MR483, INTO N11, INTO ALLEN STREET,RIGHT INTO VOORTREKKER STREET TO TERMINAS STREET TAXI RANK IN NEWCASTLE.

		transport Department: Transport Province of KwaZulu-Natal		GAZETTE LGKZNG54-2017-JAN REGION: ALL
1)	Application I	Number: APP0084360	2)	Gazette Number: LGKZNG54-2017-JAN
3)	Applicant: D ID NO. 73060 Association:		4)	Applicant Address: P O BOX 51581 OSIZWENI KWAZZULU-NATAL 2952
5)	Existing Lice ID NO. NOT A	nce Holder: NOT APPLICABLE APPLICABLE	6)	Existing Licence Holder Address: NOT APPLICABLE
7)	Type of appl	cation: NEW OPERATING LICENCE	8)	Operating Licence Number: NOTAVAILABLE
9)	Vehicle Type	: METERED TAXI	10)	1 X 0-8 (SEATED) + 0 (STANDING)
11)	Region: AMA	JUBA		
12.1	I DEPART I RETURN.	FROM A1650 OSIZWENI TO ARRANGED	PICKUP	POINT WITHIN A 50 KILOMETER RADIUS AND

	D T	ransport epartment: ransport rovince of KwaZulu-Natal		GAZETTE LGKZNG54-2017-JAN REGION: ALL
1)	Application Nu	mber: APP0084361	2)	Gazette Number: LGKZNG54-2017-JAN
3)	Applicant: CS M ID NO. 5507285 Association: No	512082	4)	Applicant Address: P O BOX 78553 OSIZWENI KWAZULU-NATAL 2952
5)	Existing Licence ID NO. NOT API	e Holder: NOT APPLICABLE PLICABLE	6)	Existing Licence Holder Address: NOT APPLICABLE
7)	Type of applica	tion: NEW OPERATING LICENCE	8)	Operating Licence Number: NOTAVAILABLE
9)	Vehicle Type: N	IETERED TAXI	10)	1 X 0-8 (SEATED) + 0 (STANDING)
11)	Region: AMAJU	IBA		
12.1	DEPART FR	OM A1650 TO ARRANGED PICKUP PC	DINT WIT	HIN A 50 KILOMETER RADIUS AND RETURN.

		transport Department: Transport Province of KwaZulu-Natal		GAZETTE LGKZNG54-2017-JAN REGION: ALL
1)	Application N	Jumber: APP0084364	2)	Gazette Number: LGKZNG54-2017-JAN
3)	Applicant: SV ID NO. 75101 Association:		4)	Applicant Address: P O BOX 1068 NEWCASTLE KWAZULU-NATAL 2940
5)	Existing Lice ID NO. NOT A	nce Holder: NOT APPLICABLE APPLICABLE	6)	Existing Licence Holder Address: NOT APPLICABLE
7)	Type of appli	cation: NEW OPERATING LICENCE	8)	Operating Licence Number: NOTAVAILABLE
9)	Vehicle Type	: METERED TAXI	10)	1 X 0-8 (SEATED) + 0 (STANDING)
11)	Region: AMA	JUBA		
12.1	DEPART F	FROM B904 TO ARRANGED PICKUP PO	INT WITH	IN A 50 KILOMETER RADIUS AND RETURN

		transport Department: Transport Province of KwaZulu-Natal		GAZETTE LGKZNG54-2017-JAN REGION: ALL
1)	Application N	Number: APP0084366	2)	Gazette Number: LGKZNG54-2017-JAN
3)	ID NO. 72050	NE HLATSHWAYO 35848082 NOT AVAILABLE	4)	Applicant Address: P O BOX 51994 OSIZWENI KWAZULU-NATAL 2952
5)	Existing Lice ID NO. NOT A	nce Holder: NOT APPLICABLE APPLICABLE	6)	Existing Licence Holder Address: NOT APPLICABLE
7)	Type of appli	cation: NEW OPERATING LICENCE	8)	Operating Licence Number: NOTAVAILABLE
9)	Vehicle Type	: METERED TAXI	10)	1 X 0-8 (SEATED) + 0 (STANDING)
11)	Region: AMA	JUBA		
12.1	I DEPART F	FROM C392 TO ARRANGED PICKUP PO	INT WITH	IIN A 50 KILOMETER RADIUS AND RETURN.

	Dep Trar	ansport artment: isport vince of KwaZulu-Natal		GAZETTE LGKZNG54-2017-JAN REGION: ALL
1)	Application Numb	er: APP0084368	2)	Gazette Number: LGKZNG54-2017-JAN
3)	Applicant: KM LUI ID NO. 690908573. Association: NOT	5088	4)	Applicant Address: P O BOX 1068 OSIZWENI KWAZULU-NATAL 2952
5)	Existing Licence I ID NO. NOT APPLI	Holder: NOT APPLICABLE ICABLE	6)	Existing Licence Holder Address: NOT APPLICABLE
7)	Type of applicatio	n: NEW OPERATING LICENCE	8)	Operating Licence Number: NOTAVAILABLE
9)	Vehicle Type: ME	TERED TAXI	10)	1 X 0-8 (SEATED) + 0 (STANDING)
11)	Region: AMAJUBA	A		
12.1	DEPART FROM	A1463 TO ARRANGED PICKUP	POINT WITH	HIN 50 KILOMETER RADIUS AND RETURN.

	transport Department: Transport Province of KwaZulu-Natal		GAZETTE LGKZNG54-2017-JAN REGION: ALL
1)	Application Number: APP0084370	2)	Gazette Number: LGKZNG54-2017-JAN
3)	Applicant: DA THWALA ID NO. 5411055541084 Association: NOT AVAILABLE	4)	Applicant Address: P O BOX 72223 OSIZWENI KWAZULU-NATAL 2952
5)	Existing Licence Holder: NOT APPLICABLE ID NO. NOT APPLICABLE	6)	Existing Licence Holder Address: NOT APPLICABLE
7)	Type of application: NEW OPERATING LICI	ENCE 8)	Operating Licence Number: NOTAVAILABLE
9)	Vehicle Type: METERED TAXI	10)	1 X 0-8 (SEATED) + 0 (STANDING)
11)	Region: AMAJUBA		
12.1	DEPART FROM A2201 TO ARRANGED F	PICKUP POINT WIT	HIN A 50 KILOMETER RADIUS AND RETURN.

		transport Department: Transport Province of KwaZulu-Natal		GAZE LGKZNG54 REGION: A	4-2017-JAN
1)	Application	Number: APP0084371	2)	Gazette Number: LGKZNG54-20	17-JAN
3)	Applicant: H ID NO. 56087 Association	DILJAN 175160089 : DUNDEE TRANSPORT ASSOCIATION	4)	Applicant Address: PO BOX 1264 DUNDEE KWAZULU-NATAL 3000	
5)		ence Holder: NOT APPLICABLE APPLICABLE	6)	Existing Licence Holder Addres NOT APPLICABLE	s:
7)	Type of appl	ication: NEW OPERATING LICENCE	8)	Operating Licence Number: LKN	JKZN0143328
9)	Vehicle Type	e: MINIBUS	10)	1 X 15 (SEATED) + 0 (STANDING	3)
<u> </u>	Region: UM2	ZINYATHI			
12.1		E TRANSPORT ASSOCIATION			
	Route 1. F KILBARC	FROM DUNDEE TO NEWCASTLE (via HATTI HAN)	NGSP	RUIT, BALLENGEICH, DANNHAUS	SER,
	(R68), pro follow R68 N11, turn Street turi	dee Taxi Rank turn right into Smith Street, pro oceed along Victoria Street (R68), turn right into 3 turn right into R621 proceed along R621 to H right into N11, follow N11 to Newcastle off ram n left into Terminus Street, proceed along Term return along the forward route in reverse.	o Karl I lattings np, left	_andman Street, proceed along Kar pruit, follow R621 to Dannhauser, fo to Newcastle (Allen Street), procee	l Landman, ollow R621 to d along Allen
12.2	From Dun (R68), pro Helpmeka	DUNDEE-POMEROY (VIA HELPMEKAAR) dee Taxi Rank turn right into Smith Street, pro oceed along Victoria Street, left into Wilson Stre aar, follow R33 to Pomeroy, turn into Shepstom Taxi Rank and return along the forward route in	eet (R3 e Stree	 proceed along Wilson Street, fol et, proceed along Shepstone Street, 	llow R33 to
12.3	4. DUNDE From Dun (R68), pro R68 turn r Dannhaus	EE-DANNHAUSER dee Taxi Rank turn right into Smith Street, pro oceed along Victoria Street (R68), turn into Kar right into R621, proceed along R621 to Hatting ser, turn left into Main Street (R204) and proceed bute in reverse.	l Landı spruit,	nan, proceed along Karl Landman S follow R621 to Dannhauser, across	Street, follow the bridge into
12.4	10. DUNE From Dun (R68), pro Street, tur N11 to La Willis Stre turn right	DEE – LADYSMITH Idee Taxi Rank turn right into Smith Street, pro Deceed along Victoria Street (R68), turn right into rn left into R614, proceed along R614, turn left dysmith, proceed along N11 straight to Newca tet, proceed Willis Street, turn right into Illing St into Alfred Street, turn left into Crowshaw Road Deceed along Lyell Road, and turn left into Ladys everse.	o Karl I into R stle R treet T d, proc	_andman Street, proceed along Kar 602, proceed along R602, turn left ir bad, proceed along Newcastle Road axi Rank, offload only. Proceed alor eed along Crowshaw Road, straight	I Landman nto N11, follow I, turn left into ng Illing Street, t into Lyell

		transport Department: Transport Province of KwaZulu-Natal	GAZETTE LGKZNG54-2017-JAN REGION: ALL
12.5	Route 11. DUND	EE – SITHEMBILE TOWNSHIP, GLENCOE	
	(R68), pro Street, turi	dee Taxi Rank turn right into Smith Street, proceed along Smith Street, turn ceed along Victoria Street (R68), turn right into Karl Landman Street, proce n left into R614, proceed along R614 into Glencoe, turn left into Biggar Street to Sithembile, offload, load and return along the forward route in reverse.	ed along Karl Landman
12.6	Route 12		
	12. DUND	EE – NKANDLA	
	(R68), pro Nquthu (R	dee Taxi Rank turn right into Smith Street, proceed along Smith Street, turn ceed along Victoria Street (R68), follow R68/R33, turn right into R68 follow 68), right into P50/3, proceed along P50/3 to Nkandla Taxi Rank, offload, lo ute in reverse.	R68 to Nquthu, turn right at
12.7	Route 13. DUND	EE – NQUTU	
	(R68), pro Nquthu (R	dee Taxi Rank turn right into Smith Street, proceed along Smith Street, turn ceed along Victoria Street (R68), follow R68/R33, turn right into R68 follow 68/P54), across P54 into P36/2, proceed along P36/2 turn left into Nqutu Ta forward route in reverse.	R68 to Nguthu, turn right at
	CONDITIC	DNS / RESTRICTIONS	
		king up and setting down of passengers on this route must be conducted sti t between Dundee Taxi Association and Nquthu Taxi Association dated 200	
		te may only be allocated to those members and vehicle for which specifical approved by the Board.	y application have been



Department: Transport **Province of KwaZulu-Natal**



12.8 Route 16

DUNDEE – ANNIEVILLE

16.1 ALTERANTIVE 1

From Dundee Taxi Rank turn right into Smith Street, proceed along Smith Street, turn right into Victoria Street (R68), proceed along Victoria Street (R68), turn right into Karl Landman Street, proceed along Karl Landman Street, follow R68 turn right into R621 proceed along R621 to Hattingspruit, follow R621 to Dannhauser, follow R621, turn right into P38, proceed along P38 to Annieville, KwaMdakane Taxi Rank, offload, load and return along the forward route in reverse.

CONDITIONS: NO PICK UP ALLOWED AT ANNIVILLE AS PER THE INSTRUCTION OF DUNDEE TAXI ASSOCIATION.

16.2 ALTERNATIVE 2

From Dundee Taxi Rank turn right into Smith Street, proceed along Smith Street, turn right into Victoria Street (R68), proceed along Victoria Street (R68), turn left into Browning Street, proceed along Browning Street, turn right into Union Street, proceed along Union Street, turn left into Argyll Street, proceed along ArgYLL Street to P272 follow P272 to Annieville,KwaMdakane Taxi rank,offload,load and return along forward route in reverse.



Department: Transport **Province of KwaZulu-Natal** GAZETTE LGKZNG54-2017-JAN REGION: ALL

12.9 Route 14

14. DUNDEE - GERMISTON

14.1 ALTERNATIVE 1

From Dundee Taxi Rank turn right into Smith Street, proceed along Smith Street, turn right into Victoria Street (R68), proceed along Victoria Street (R68), turn right into Karl Landman Street, proceed along Karl Landman Street (R68), follow R68, turn right into R621, follow to N11 to Hattingspruit, follow R621 to Dannhauser, follow R621 to N11, turn right into N11, follow N11 to Newcastle, proceed though Newcastle turn left into R34 toward (Memel), proceed along R34 to Memel, follow R34 to Vrede, follow R34 to Cornelia (R103), follow R103, follow R103 to Villiers, proceed along R103 and turn right into N3, follow N3 to Heidelberg, proceed along N3 to Vosloorus, proceed with N3 offramp into Barry Marais Road (R21/Met43), proceed to Boksburg/Vosloorus Taxi Rank proceed along Barry Marais Road (R21/Met 43) on ramp, into N3, proceed with N3, to N17 offramp into Olivier Road (M53), proceed with M53 to Germiston Railway Station Taxi Rank, offload, load and return along the forward route in reverse.

ALTERNATIVE 2

14.2 From Dundee Taxi Rank proceed as per route 14.1 above up to Newcastle. Bypass Newcastle and proceed along N11 to Volksrus into Laingsnek Street, proceed along Laingsnek Street, turn left into Joubert Street, proceed along Joubert Street, turn right into Dan Pienaar Street (R543), proceed along Dan Pienaar Street, turn right into Dan Pienaar Street (R543), proceed along Dan Pienaar Street, turn right into R23, follow R23 to Standerton (Botha Street), proceed along Botha Street, exit Standerton on R23, follow R23 past Greylingstad, follow R23 past Balfour, follow R23 to Heidelberg, at Heidelberg turn right into N3 to Vosloorus, proceed along Barry Marais Road (R21/Met43), proceed to Boksburg/Voksloorus Taxi Rank, proceed along Barry Marais Road (R21/Met43), onramp into N3, proceed with N3 to N17 interchange, proceed with N3 right to Germiston (N17 East), proceed with N17 offramp into Olivier Road (M53), proceed with M53 to Germiston Railway Station Taxi Rank, offload, load and return along the forward route in reverse.

		transport Department: Transport Province of KwaZulu-Natal	I	GAZETTE LGKZNG54-2017-JAN REGION: ALL
12.10	1. Passen Bus Stops 2. On the	inbound trip to Durban, Pieten burg no passengers may be p	or set down only designated Taxi Ranks maritzburg, Empangeni, Germiston, Vry icked up enroute from leaving the magis	/heid, Ladysmith, and
	 4. Entry of which must 5. Without Section 88 copy of su 6. At ranks occupy the 7. Rank per arrears, in 8. The vel 9. The allo callocated in caused co 	ranking on private property is st be supplied to the Board bet having entered into an agree 3 (2) (b) of Act 22 of 2000, pick ch agreement must be supplie s, whether on-street or off-stre e rank, excess vehicles must h ermits or letters of authority me particular major towns and cit nicle must be covered by moto ocation of any route or portion n good faith and such route w inflict due to it having been ap	engers may be set down until reaching s not permitted without the written permi fore uplifting the operating licence ment with the other operators on a com- king up or setting down of passengers of ed to the Board. Thet, only the taxis that can be accommon hold elsewhere at designated holding ar ust be produced when uplifting, in resp- ties and in particular in respect of inter- por vehicle insurance as well as personal of he route is subject to the condition the ill be invalid should it transpire that the in- proved based on incorrect or false infor- operating licence must be returned to the set of the set o	ission of the landlord, a copy of mon route, as contemplated by on such route is not permitted. A dated in the demarcated area may rrears. ect of all ranks in Municipal provincial destinations. liability insurance. nat has been approved and route or portion thereof will, or has mation supplied to the Board, or as
12.11	ALTERNA From Dun Johannes into End S into Nuggy Villiers Str offload, Io ALTERNA From Dun towards J Road (M3 right into C Wanderer	burg, turn right into M2, proceed street, proceed with End Stree et Street, turn left into Commis eet, turn left into Wanderers S ad and return along the forwar TIVE ROUTE 2 dee Taxi Rank proceed as per ohannesburg, follow N3 to Jol 1), proceed with Siemert Road Commissioner Street (R24), tu	s per route 14.1 above up to N3 at Heid ed with M2 offramp into Siemert Road (t offramp into Anderson Street, proceed sisoner Street (R24), turn right into Rissi street, turn left into Noord Street (Johan rd route in reverse. r route 14.2 above up to N3 at Heidelbe hannesburg, turn right into M2, proceed d, into End Street, into Anderson Street, rn right into Rissik Street (M9), turn righ treet (Johannesburg Railway Station Ta	(M31), proceed with Siemert Road, d with Anderson Street, turn right ik Street (M9), turn right into De nesburg Railway Taxi Rank), erg. At Heidelberg turn right into N3 d with M2 offramp into Siemert , turn right into Nugget Street, turn ht into De Villiers Street, turn left

		transport Department: Transport Province of KwaZulu-Natal	L	GAZETTE GKZNG54-2017-JAN REGION: ALL
12.12	Route 5. D	UNDEE –PIETERMARITZBURG		
	5.1 ALTEF	RNATIVE ROUTE 1		
	(R68), pro left into R6 follow R60 turn right in Frere, turn Street, turn	dee Taxi Rank turn right into Smith Street, proceed ceed along Victoria Street (R68), turn right into K 514, proceed along R614, turn left into R602, follo 2 to Elandslaagte, proceed along R602, turn left nto P325, proceed to P544, proceed to Colenso, 1 left into N3, proceed with N3 to Pietermaritzburg n left into Masukwana (East Street), turn right into n left into Piet-Maritz Street, turn left into Pine Str).	arl Landman Street, proceed w R602 to Wasbank, follow I nto N11, follow N11 to Ladys bypassing Colenso, turn left , turn right at Bhambatha (Gr Jabu Ndlovu (Loop Street),	along Karl Landman, turn R602 to Wessesnek, smith, turn left into P32, into R103, proceed to reytown Road) into Church turn right into Boshoff
	OR			
	Street), rig Street, to (Street, righ	reytown Road left into Bhambatha (Greytown Ro ht into Jabu Ndlovu (Loop) Street, right into Bosh Church Street Terminal No1 (Church / Pine) (KPC nt into Berg Street, right into East Street, left into long the remainder of the forward route in reverse	off Street, left into Piet- Marit 0031), and return into Churc Church Street becoming Old	z Street, left into Pine ch Street, left into West
12.13				
	18.1 ALTE From Dune (R68), pro along R68 Nkwaleni,	DUNDEE – EMPANGENI NATIVE 1 dee Taxi Rank turn right into Smith Street, procee ceed along Victoria Street (R68), follow R68/R33 to Babanango, follow R68 up to R34, turn right in turn left towards Empangeni (R34), proceed alon Veightman Street Taxi Rank "A", offload, load and	turn right into R68, follow R6 to R34, follow R34 to Melmo g R34 to Empangeni, straigh	68 to Nquthu, proceed oth, follow R34 to t into Main Road, turn
	From Dune (R68), pro proceed al Taxi Rank proceed al	RANTIVE 2 dee Taxi Rank turn right into Smith Street, proceed ceed along Victoria Street (R68), follow R68/R33 long R34 towards Ulundi (R34), into R66, and pr return to R34, follow R34 to Melmoth, follow R34 long R34 to Empangeni straight into Main Road, eturn along the forward route in reverse.	to Vryheid, turn right into Vry oceed to Ulundi Taxi Rank, o to Nkwaleni, turn left toward	/heid Bypass (R34) ffload only. From Ulundi s Empangeni (R34),



Department: Transport **Province of KwaZulu-Natal**



12.14 6. DUNDEE-DURBAN

6.1 ALTERNATIVE ROUTE 1

From Dundee Taxi Rank follow route 5.1 above up to the N3, proceed with N3 to Cato Ridge, along N3 off ramp into M13, proceed with Old Main Road (M31), turn right into Moodle Street Pinetown, and offload only. Proceed with Moodle Street, turn right into Old Main Road M31, proceed with Old Main Road, turn right into Stappleton Road (M5) proceed with Stappleton Road (M5), turn left into J. S. Marwick Highway (M13), proceed with J. S. Marwick Highway (M13) onramp, into N3, proceed with N3 offramp into Old Dutch Road (M13), proceed with Old Dutch Road (M13), proceed with Old Dutch Road straight into Alice Street, offload only at YMCA. Proceed with Alice Street (M4) turn left into Albert Street, then Umgeni Road, turn left into Crabble Street, turn left into Osborne Street, offload and load and return as per return route no 6.3 below and the remainder of the forward route in reverse.

6.2. ALTERNATIVE ROUTE 2

From Dundee Taxi Rank follow the same route as in 3 above up to Pomeroy, proceed to Tugela Ferry, proceed to Keate's Drift, proceed to Greytown, proceed to New Hanover, and proceed to Pietermaritzburg, entering along New Greytown Road, proceed with New Greytown Road to onramp to N3, proceed with N3, bypass Cato Ridge, proceed along N3- off ramp into M13, left into Old Main Road (M31), proceed with Old Main Road (M31), turn right into Moddle Street Pinetown, offload only. Proceed with Moodle Street, turn right into Old Maid Road (M31), proceed with Old Main Road M31, turn right into Stappleton Road (M5) proceed with Stappleton Road (M5), turn left into J. S. Marwick Highway (M13), proceed with J. S. Marwick Highway (M13), into N3, proceed with N3 offramp into Old Dutch Road (M13), proceed with Old Dutch Road straight into Alice Street, offload only at YMCA. Proceed with Alice Street (M4) turn left into Albert Street, then into Umgeni Road, turn left into Crabble Street, turn left into Osborne Street to Osborne Taxi Rank, offload and load and return as per return route no 6.3 below and the remainder of the forward route in reverse.

CONDITIONS/RESTRICTIONS

No picking up of passengers is allowed on the forward journey, no setting down of passengers is permitted on the return journey between Dundee and Durban.

6.3 RETURN ROUTE

FROM DURBAN TO DUNDEE

From Osbourne Street Taxi Rank into First Avenue join Epson Road, Umgeni Road into Leopold Street, Canongate Road, into the Western Freeway (N3) and proceed along N3 and the remainder of the forward route in reverse to Dundee.

12.15 9. DUNDEE-LOCAL

9.1 ROUTE 1-SIBONGILE TOWNSHIP

From Dundee Taxi Rank turn right into Smith Street, proceed along Smith Street, proceed along Smith Street, turn right into Victoria Street (R68), turn left into Conrhill Street, and proceed along Cornhill Street straight into Sibongile, offload, load and return along the forward route in reverse.

		transport Department: Transport Province of KwaZulu-Natal		GAZETTE LGKZNG54-2017-JAN REGION: ALL
12.16	2. DUNDE	EE TO RORKE'S DRIFT (VIA BON	DOU/DE WAAL)	
	(R68), pro R33, turn	ceed along Victoria Street (R68), to	Street, proceed along Smith Street, turn urn left into Wilson Street (R33), proceed ad along P190 to Rorke's Drift, Shiyane I	d along Wilson Street, follow
	3. DUNDE	EE-POMEROY (VIA HELPMEKAAF	R)	
	(R68), pro Helpmeka	ceed along Victoria Street, left into	Street, proceed along Smith Street, turi Wilson Street (R33), proceed along Wil o Shepstone Street, proceed along She vard route in reverse.	son Street, follow R33 to
12.17	7. DUNDE	E-WASBANK		
	From Dun proceed a	dee Taxi Rank right into Smith Stre long Victoria Street (R68), follow P	eet, proceed along Smith Street, turn rigl 33-2, proceed along P33-2 to Wasbank, offload, load, return along the forward ro	proceed along P33-2, turn
12.18	8. DUNDE	E-VRYHEID		
	(R68), pro turn right i Church St Railway S	nceed with R68/33 becoming R33, p into Vryheid Taxi Rank, offload only creet straight into Stretch Crescent, tation Taxi Rank turn right into Stre	Street, proceed along Smith Street, turn proceed with R33(P34-3) to Vryheid Tow r. From Vryheid Taxi Rank turn left into C turn left into Railway Station Taxi Rank, sch Crescent, proceed into Church Stree eet, into R33 and proceed along the rem	vn straight into Church Street, Church Street, proceed along and offload only. From et, turn right into Vryheid Taxi
12.19	9.2 ROUT	E 2-DUNDEE HOSPITAL		
	right into \	dee Taxi Rank turn right into Smith Victoria Street (R68), turn left into C eturn along forward route in revers	Street, proceed along Smith Street, pro Corporation Street, proceed straight into e.	ceed along Smith Street, turn Dundee Hospital, offload,
12.20	9.3 ROUT	E 3 – STRATHMORE PARK		
			Street, proceed along Smith Street, turn load and return along forward route in r	
12.21	9.4 ROUT	E - PEACEVALE/ FORESTDALE		
	(R68), turr load. Proc Street, pro	n right into Hajee Jamal Street, pro eed with Hajee Jamal Street into F poceed along Commercial Street stra	Street, proceed along Smith Street, turn ceed along Hajee Jamal Street, and turn orestdale, offload, load. From Forestdal aight into Wilson Street, proceed along V Street (R68), and turn left into Taxi Ran	n right into Peacevale, offload, e turn right into Commercial Wilson Street, turn right into
12.22	9.5 ROUT	E – PEACEVALE/FORESTDALE		
	(R68), turr From Mpa	n left into Browning Street, and pro ati Road turn right into Union Street y Centre, offload, load. Proceed al	Street, proceed along Smith Street, turn ceed along Browning Street straight into , proceed along Union Street, turn left in ong Karl Landman Street, turn left into B	Mpati Road, offload, load. to Karl Landman Street to

		transport Department: Transport Province of KwaZulu-Natal		GAZETTE LGKZNG54-2017-JAN REGION: ALL
1)	Application N	lumber: APP0084372	2)	Gazette Number: LGKZNG54-2017-JAN
3)	ID NO. 52052	P MOTLOUNG 15363086 NOT AVAILABLE	4)	Applicant Address: P O BOX 1068 NEWCASTLE KWAZULU NATAL 2940
5)	Existing Lice ID NO. NOT A	nce Holder: NOT APPLICABLE PPLICABLE	6)	Existing Licence Holder Address: NOT APPLICABLE
7)	Type of appli	cation: NEW OPERATING LICENCE	8)	Operating Licence Number: NOTAVAILABLE
9)	Vehicle Type	: METERED TAXI	10)	1 X 0-8 (SEATED) + 0 (STANDING)
11)	Region: AMA	JUBA		
12.1	I DEPART F	ROM A 1650 TO ARRANGED PICKUP P	OINT WIT	HIN A 50 KILOMETER RADIUS AND RETURN.

		transport Department: Transport Province of KwaZulu-Natal		GAZETTE LGKZNG54-2017-JAN REGION: ALL		
1)	Application	Number: APP0084374	2)	Gazette Number: LGKZNG54-2017-JAN		
3)	Applicant: ID NO. 590	W NGUBANE 4020565089 n: DUNDEE TRANSPORT ASSOCIATION	4)	Applicant Address: P.O BOX 1264 DUNDEE 3000		
5)		cence Holder: M.P. NGUBANE 0205769084	6)	Existing Licence Holder Address: 21 RORKE STREET DUNDEE KWAZULU-NATAL KWA-ZULU NATAL 3000		
7)	Type of ap TRANSFEF	plication: RENEWAL AND DECEASED	8)	Operating Licence Number: LKNKZN017991		
9) 11)	Vehicle Ty Region: UN	be: MINIBUS IZINYATHI	10)	1 X 14 (SEATED) + 0 (STANDING)		
, 12.1	_ `					
12.1		EE TRANSPORT ASSOCIATION				
	Route 1 KILBAR	FROM DUNDEE TO NEWCASTLE (via HATT CHAN)	INGSP	RUIT, BALLENGEICH, DANNHAUSER,		
	(R68), p follow R N11, tur Street tu	From Dundee Taxi Rank turn right into Smith Street, proceed along Smith Street, turn right into Victoria Street (R68), proceed along Victoria Street (R68), turn right into Karl Landman Street, proceed along Karl Landman, follow R68 turn right into R621 proceed along R621 to Hattingspruit, follow R621 to Dannhauser, follow R621 to N11, turn right into N11, follow N11 to Newcastle off ramp, left to Newcastle (Allen Street), proceed along Allen Street turn left into Terminus Street, proceed along Terminus Street, turn right into Newcastle Taxi Rank, offload, load and return along the forward route in reverse.				
12.2	Route 3	DUNDEE-POMEROY (VIA HELPMEKAAR)				
	(R68), p Helpmel	roceed along Victoria Street, left into Wilson Str	eet (R3 e Stree	along Smith Street, turn right into Victoria Street 33), proceed along Wilson Street, follow R33 to et, proceed along Shepstone Street, turn left into rse.		
12.3		DEE-DANNHAUSER				
	(R68), p R68 turr Dannha	roceed along Victoria Street (R68), turn into Ka right into R621, proceed along R621 to Hatting	rl Land jspruit,	along Smith Street, turn right into Victoria Street man, proceed along Karl Landman Street, follow follow R621 to Dannhauser, across the bridge into Dannhauser Taxi Rank, off load and return along the		
12.4						
	(R68), p Street, t N11 to L Willis St turn righ Road, p	Route 10 10. DUNDEE – LADYSMITH From Dundee Taxi Rank turn right into Smith Street, proceed along Smith Street, turn right into Victoria Street (R68), proceed along Victoria Street (R68), turn right into Karl Landman Street, proceed along Karl Landman Street, turn left into R614, proceed along R614, turn left into R602, proceed along R602, turn left into N11, follow N11 to Ladysmith, proceed along N11 straight to Newcastle Road, proceed along Newcastle Road, turn left into Willis Street, proceed Willis Street, turn right into Illing Street Taxi Rank, offload only. Proceed along Illing Street, turn right into Alfred Street, turn left into Crowshaw Road, proceed along Crowshaw Road, straight into Lyell Road, proceed along Lyell Road, and turn left into Ladysmith Taxi Rank, offload, load and return along the forward route in reverse.				

	transport Department: Transport Province of KwaZulu-Natal	GAZETTE LGKZNG54-2017-JAN REGION: ALL
12.5	Route 11. DUNDEE – SITHEMBILE TOWNSHIP, GLENCOE	
	From Dundee Taxi Rank turn right into Smith Street, proceed along Smith Street, tur (R68), proceed along Victoria Street (R68), turn right into Karl Landman Street, proc Street, turn left into R614, proceed along R614 into Glencoe, turn left into Biggar Str Main Street to Sithembile, offload, load and return along the forward route in reverse	eed along Karl Landman eet or Uithoek Street, across
12.6	Route 12	
	12. DUNDEE – NKANDLA	
	From Dundee Taxi Rank turn right into Smith Street, proceed along Smith Street, tur (R68), proceed along Victoria Street (R68), follow R68/R33, turn right into R68 follow Nquthu (R68), right into P50/3, proceed along P50/3 to Nkandla Taxi Rank, offload, forward route in reverse.	v R68 to Nquthu, turn right at
12.7	Route 13. DUNDEE – NQUTU	
	From Dundee Taxi Rank turn right into Smith Street, proceed along Smith Street, tur (R68), proceed along Victoria Street (R68), follow R68/R33, turn right into R68 follow Nquthu (R68/P54), across P54 into P36/2, proceed along P36/2 turn left into Nqutu along the forward route in reverse.	v R68 to Nquthu, turn right at
	CONDITIONS / RESTRICTIONS	
	1. The picking up and setting down of passengers on this route must be conducted s agreement between Dundee Taxi Association and Nquthu Taxi Association dated 20	
	2. The route may only be allocated to those members and vehicle for which specifical made and approved by the Board.	ally application have been



Department: Transport **Province of KwaZulu-Natal**



12.8 Route 16

DUNDEE – ANNIEVILLE 16.1 ALTERANTIVE 1

From Dundee Taxi Rank turn right into Smith Street, proceed along Smith Street, turn right into Victoria Street (R68), proceed along Victoria Street (R68), turn right into Karl Landman Street, proceed along Karl Landman Street, follow R68 turn right into R621 proceed along R621 to Hattingspruit, follow R621 to Dannhauser, follow R621, turn right into P38, proceed along P38 to Annieville, KwaMdakane Taxi Rank, offload, load and return along the forward route in reverse.

CONDITIONS: NO PICK UP ALLOWED AT ANNIVILLE AS PER THE INSTRUCTION OF DUNDEE TAXI ASSOCIATION.

16.2 ALTERNATIVE 2

From Dundee Taxi Rank turn right into Smith Street, proceed along Smith Street, turn right into Victoria Street (R68), proceed along Victoria Street (R68), turn left into Browning Street, proceed along Browning Street, turn right into Union Street, proceed along Union Street, turn left into Argyll Street, proceed along ArgYLL Street to P272 follow P272 to Annieville,KwaMdakane Taxi rank,offload,load and return along forward route in reverse.



Department: Transport **Province of KwaZulu-Natal** GAZETTE LGKZNG54-2017-JAN REGION: ALL

12.9 Route 14

14. DUNDEE - GERMISTON

14.1 ALTERNATIVE 1

From Dundee Taxi Rank turn right into Smith Street, proceed along Smith Street, turn right into Victoria Street (R68), proceed along Victoria Street (R68), turn right into Karl Landman Street, proceed along Karl Landman Street (R68), follow R68, turn right into R621, follow to N11 to Hattingspruit, follow R621 to Dannhauser, follow R621 to N11, turn right into N11, follow N11 to Newcastle, proceed though Newcastle turn left into R34 toward (Memel), proceed along R34 to Memel, follow R34 to Vrede, follow R34 to Cornelia (R103), follow R103, follow R103 to Villiers, proceed along R103 and turn right into N3, follow N3 to Heidelberg, proceed and along N3 to Vosloorus, proceed with N3 offramp into Barry Marais Road (R21/Met43), proceed to Boksburg/Vosloorus Taxi Rank proceed along Barry Marais Road (R21/Met 43) on ramp, into N3, proceed with N3, to N17 offramp into Olivier Road (M53), proceed with M53 to Germiston Railway Station Taxi Rank, offload, load and return along the forward route in reverse.

ALTERNATIVE 2

14.2 From Dundee Taxi Rank proceed as per route 14.1 above up to Newcastle. Bypass Newcastle and proceed along N11 to Volksrus into Laingsnek Street, proceed along Laingsnek Street, turn left into Joubert Street, proceed along Joubert Street, turn right into Dan Pienaar Street (R543), proceed along Dan Pienaar Street, turn right into R23, follow R23 to Standerton (Botha Street), proceed along Botha Street, turn left into Lombaard Street, proceed along Lombaard Street, turn left into Krog Street, proceed along Krog Street, exit Standerton on R23, follow R23 past Greylingstad, follow R23 past Balfour, follow R23 to Heidelberg, at Heidelberg turn right into N3 towards Johannesburg, follow N3 to Vosloorus, proceed along Barry Marais Road (R21/Met43), proceed to Boksburg/Voksloorus Taxi Rank, proceed along Barry Marais Road (R21/Met43), onramp into N3, proceed with N3 to N17 interchange, proceed with N3 right to Germiston (N17 East), proceed with N17 offramp into Olivier Road (M53), proceed with M53 to Germiston Railway Station Taxi Rank, offload, load and return along the forward route in reverse.

 12.10 CONDITIONS/RESTRICTIONS Passengers may be picked up and / or set down only designated Taxi Ranks or Taxi Stops, Bus Stops. On the inbound trip to Durban, Pietermaritzburg, Empangeni, Germiston, Vryheid, Ladysmit Johannesburg no passengers may be picked up enroute from leaving the magisterial of Dunde destination rank. On the return trip to Dundee, no passengers may be set down until reaching the Magisterial Entry or ranking on private property is not permitted without the written permission of the lar which must be supplied to the Board before uplifting the operating licence Without having entered into an agreement with the other operators on a common route, as of Section 88 (2) (b) of Act 22 of 2000, picking up or setting down of passengers on such route is 	ZETTE NG54-2017-JAN DN: ALL
 CONDITIONS/RESTRICTIONS 1. Passengers may be picked up and / or set down only designated Taxi Ranks or Taxi Stops, Bus Stops. 2. On the inbound trip to Durban, Pietermaritzburg, Empangeni, Germiston, Vryheid, Ladysmit Johannesburg no passengers may be picked up enroute from leaving the magisterial of Dunde destination rank. 3. On the return trip to Dundee, no passengers may be set down until reaching the Magisterial 4. Entry or ranking on private property is not permitted without the written permission of the lar which must be supplied to the Board before uplifting the operating licence 5. Without having entered into an agreement with the other operators on a common route, as of Section 88 (2) (b) of Act 22 of 2000, picking up or setting down of passengers on such route is 	
 Bus Stops. 2. On the inbound trip to Durban, Pietermaritzburg, Empangeni, Germiston, Vryheid, Ladysmit Johannesburg no passengers may be picked up enroute from leaving the magisterial of Dunde destination rank. 3. On the return trip to Dundee, no passengers may be set down until reaching the Magisterial 4. Entry or ranking on private property is not permitted without the written permission of the lar which must be supplied to the Board before uplifting the operating licence 5. Without having entered into an agreement with the other operators on a common route, as of Section 88 (2) (b) of Act 22 of 2000, picking up or setting down of passengers on such route is 	
Johannesburg no passengers may be picked up enroute from leaving the magisterial of Dunde destination rank. 3. On the return trip to Dundee, no passengers may be set down until reaching the Magisterial 4. Entry or ranking on private property is not permitted without the written permission of the lar which must be supplied to the Board before uplifting the operating licence 5. Without having entered into an agreement with the other operators on a common route, as of Section 88 (2) (b) of Act 22 of 2000, picking up or setting down of passengers on such route is	, which shall exclude
 4. Entry or ranking on private property is not permitted without the written permission of the lar which must be supplied to the Board before uplifting the operating licence 5. Without having entered into an agreement with the other operators on a common route, as a Section 88 (2) (b) of Act 22 of 2000, picking up or setting down of passengers on such route is 	
which must be supplied to the Board before uplifting the operating licence 5. Without having entered into an agreement with the other operators on a common route, as Section 88 (2) (b) of Act 22 of 2000, picking up or setting down of passengers on such route is	I District of Dundee.
Section 88 (2) (b) of Act 22 of 2000, picking up or setting down of passengers on such route is	ndlord, a copy of
copy of such agreement must be supplied to the Board.	
6. At ranks, whether on-street or off-street, only the taxis that can be accommodated in the democcupy the rank, excess vehicles must hold elsewhere at designated holding arrears.	marcated area may
7. Rank permits or letters of authority must be produced when uplifting, in respect of all ranks arrears, in particular major towns and cities and in particular in respect of inter-provincial destine	
8. The vehicle must be covered by motor vehicle insurance as well as personal liability insurar	nce.
9. The allocation of any route or portion of he route is subject to the condition that has been ap allocated in good faith and such route will be invalid should it transpire that the route or portion caused conflict due to it having been approved based on incorrect or false information supplied a result of an error. In such instance the operating licence must be returned to the Board for co	h thereof will, or has d to the Board, or as
12.11 15. DUNDEE – JOHANNESBURG	
ALTERNATIVE ROUTE 1	
From Dundee Taxi Rank turn proceed as per route 14.1 above up to N3 at Heidelberg, follow I Johannesburg, turn right into M2, proceed with M2 offramp into Siemert Road (M31), proceed into End Street, proceed with End Street offramp into Anderson Street, proceed with Anderson into Nugget Street, turn left into Commissioner Street (R24), turn right into Rissik Street (M9), Villiers Street, turn left into Wanderers Street, turn left into Noord Street (Johannesburg Railwa offload, load and return along the forward route in reverse.	d with Siemert Road, n Street, turn right turn right into De
ALTERNATIVE ROUTE 2 From Dundee Taxi Rank proceed as per route 14.2 above up to N3 at Heidelberg. At Heidelber towards Johannesburg, follow N3 to Johannesburg, turn right into M2, proceed with M2 offran Road (M31), proceed with Siemert Road, into End Street, into Anderson Street, turn right into right into Commissioner Street (R24), turn right into Rissik Street (M9), turn right into De Villier Wanderers Street, turn left into Noord Street (Johannesburg Railway Station Taxi Rank), offloa along forward route reverse.	mp into Siemert Nugget Street, turn rs Street, turn left

	transport Department: Transport Province of KwaZulu-Natal	GAZETTE LGKZNG54-2017-JAN REGION: ALL
12.12	Route Charter Service	
	From Dundee Taxi Association to point within province of KZN only. No picking u en routes.	p or setting down of passengers
12.13	Route 5. DUNDEE –PIETERMARITZBURG	
	5.1 ALTERNATIVE ROUTE 1	
	From Dundee Taxi Rank turn right into Smith Street, proceed along Smith Street, (R68), proceed along Victoria Street (R68), turn right into Karl Landman Street, pr left into R614, proceed along R614, turn left into R602, follow R602 to Wasbank, to follow R602 to Elandslaagte, proceed along R602, turn left into N11, follow N11 to turn right into P325, proceed to P544, proceed to Colenso, bypassing Colenso, tu Frere, turn left into N3, proceed with N3 to Pietermaritzburg, turn right at Bhambai Street, turn left into Masukwana (East Street), turn right into Jabu Ndlovu (Loop S Street, turn left into Piet-Maritz Street, turn left into Pine Street to Church Street T (KPC0031).	roceed along Karl Landman, turn follow R602 to Wessesnek, b Ladysmith, turn left into P32, rn left into R103, proceed to tha (Greytown Road) into Church treet), turn right into Boshoff
	OR	
	5.2 New Greytown Road left into Bhambatha (Greytown Road) into Church Street Street), right into Jabu Ndlovu (Loop) Street, right into Boshoff Street, left into Piel Street, to Church Street Terminal No1 (Church / Pine) (KPC0031), and return into Street, right into Berg Street, right into East Street, left into Church Street becomin proceed along the remainder of the forward route in reverse.	t- Maritz Street, left into Pine Church Street, left into West
12.14	ROUTE 17. DUNDEE – LIMEHILL From Dundee Taxi Rank turn right into Smith Street, proceed along Smith Street, (R68), proceed along Victoria Street (R68), follow P33-2, proceed along P33-2 tur P192 turn into P359, follow P359 to Limehille, Uitval Taxi Rank, offload, load alon	rn left into P192, proceed along
12.15		
	Route 18. DUNDEE – EMPANGENI 18.1 ALTENATIVE 1 From Dundee Taxi Rank turn right into Smith Street, proceed along Smith Street, (R68), proceed along Victoria Street (R68), follow R68/R33, turn right into R68, fo along R68 to Babanango, follow R68 up to R34, turn right into R34, follow R34 to Nkwaleni, turn left towards Empangeni (R34), proceed along R34 to Empangeni, s right into Weightman Street Taxi Rank "A", offload, load and return along the forw	llow R68 to Nquthu, proceed Melmoth, follow R34 to straight into Main Road, turn
	18.2 ALTERANTIVE 2 From Dundee Taxi Rank turn right into Smith Street, proceed along Smith Street, (R68), proceed along Victoria Street (R68), follow R68/R33 to Vryheid, turn right in proceed along R34 towards Ulundi (R34), into R66, and proceed to Ulundi Taxi R Taxi Rank return to R34, follow R34 to Melmoth, follow R34 to Nkwaleni, turn left proceed along R34 to Empangeni straight into Main Road, turn right into Weightm load and return along the forward route in reverse.	nto Vryheid Bypass (R34) Rank, offload only. From Ulundi towards Empangeni (R34),



Department: Transport **Province of KwaZulu-Natal**



12.16 6. DUNDEE-DURBAN

6.1 ALTERNATIVE ROUTE 1

From Dundee Taxi Rank follow route 5.1 above up to the N3, proceed with N3 to Cato Ridge, along N3 off ramp into M13, proceed with Old Main Road (M31), turn right into Moodle Street Pinetown, and offload only. Proceed with Moodle Street, turn right into Old Main Road M31, proceed with Old Main Road, turn right into Stappleton Road (M5) proceed with Stappleton Road (M5), turn left into J. S. Marwick Highway (M13), proceed with J. S. Marwick Highway (M13) onramp, into N3, proceed with N3 offramp into Old Dutch Road (M13), proceed with Old Dutch Road (M13), proceed with Old Dutch Road straight into Alice Street, offload only at YMCA. Proceed with Alice Street (M4) turn left into Albert Street, then Umgeni Road, turn left into Crabble Street, turn left into Osborne Street, offload and load and return as per return route no 6.3 below and the remainder of the forward route in reverse.

6.2. ALTERNATIVE ROUTE 2

From Dundee Taxi Rank follow the same route as in 3 above up to Pomeroy, proceed to Tugela Ferry, proceed to Keate's Drift, proceed to Greytown, proceed to New Hanover, and proceed to Pietermaritzburg, entering along New Greytown Road, proceed with New Greytown Road to onramp to N3, proceed with N3, bypass Cato Ridge, proceed along N3- off ramp into M13, left into Old Main Road (M31), proceed with Old Main Road (M31), turn right into Moddle Street Pinetown, offload only. Proceed with Moodle Street, turn right into Old Maid Road (M31), proceed with Old Main Road M31, turn right into Stappleton Road (M5) proceed with Stappleton Road (M5), turn left into J. S. Marwick Highway (M13), proceed with J. S. Marwick Highway (M13), into N3, proceed with N3 offramp into Old Dutch Road (M13), proceed with Old Dutch Road straight into Alice Street, offload only at YMCA. Proceed with Alice Street (M4) turn left into Albert Street, then into Umgeni Road, turn left into Crabble Street, turn left into Osborne Street to Osborne Taxi Rank, offload and load and return as per return route no 6.3 below and the remainder of the forward route in reverse.

CONDITIONS/RESTRICTIONS

No picking up of passengers is allowed on the forward journey, no setting down of passengers is permitted on the return journey between Dundee and Durban.

6.3 RETURN ROUTE

FROM DURBAN TO DUNDEE

From Osbourne Street Taxi Rank into First Avenue join Epson Road, Umgeni Road into Leopold Street, Canongate Road, into the Western Freeway (N3) and proceed along N3 and the remainder of the forward route in reverse to Dundee.

12.17 9. DUNDEE-LOCAL

9.1 ROUTE 1-SIBONGILE TOWNSHIP

From Dundee Taxi Rank turn right into Smith Street, proceed along Smith Street, proceed along Smith Street, turn right into Victoria Street (R68), turn left into Conrhill Street, and proceed along Cornhill Street straight into Sibongile, offload, load and return along the forward route in reverse.

		transport Department: Transport Province of KwaZulu-Natal	GAZETTE LGKZNG54-2017-JAN REGION: ALL			
12.18	2. DUNDE	E TO RORKE'S DRIFT (VIA BON DOU/DE WAAL)				
	From Dundee Taxi Rank turn right into Smith Street, proceed along Smith Street, turn right into Victoria Street (R68), proceed along Victoria Street (R68), turn left into Wilson Street (R33), proceed along Wilson Street, follo R33, turn left into P190 (via Bon Dou) proceed along P190 to Rorke's Drift, Shiyane Mission, off load, load and return along the forward route in reversal.					
	3. DUNDEE-POMEROY (VIA HELPMEKAAR)					
	From Dundee Taxi Rank turn right into Smith Street, proceed along Smith Street, turn right into Victoria Street (R68), proceed along Victoria Street, left into Wilson Street (R33), proceed along Wilson Street, follow R33 to Helpmekaar, follow R33 to Pomeroy, turn into Shepstone Street, proceed along Shepstone Street, turn left interpomeroy Taxi Rank and return along the forward route in reverse.					
12.19	7. DUNDE	E-WASBANK				
	proceed a	dee Taxi Rank right into Smith Street, proceed along s long Victoria Street (R68), follow P33-2, proceed alon ation Street, Wasbank Taxi Rank, offload, load, return	g P33-2 to Wasbank, proceed along P33-2, turn			
12.20	8. DUNDE	E-VRYHEID				
	(R68), pro turn right i Church St Railway S	dee Taxi Rank turn right into Smith Street, proceed al ceed with R68/33 becoming R33, proceed with R33(F nto Vryheid Taxi Rank, offload only. From Vryheid Tax reet straight into Stretch Crescent, turn left into Railwa tation Taxi Rank turn right into Strech Crescent, proce d only and return along Church Street, into R33 and pr	34-3) to Vryheid Town straight into Church Street, ki Rank turn left into Church Street, proceed along by Station Taxi Rank, and offload only. From ed into Church Street, turn right into Vryheid Taxi			
12.21	9.2 ROUT	E 2-DUNDEE HOSPITAL				
	right into V	dee Taxi Rank turn right into Smith Street, proceed al /ictoria Street (R68), turn left into Corporation Street, p eturn along forward route in reverse.				
12.22	9.3 ROUT	E 3 – STRATHMORE PARK				
		dee Taxi Rank turn right into Smith Street, proceed al I turn right into Strathmore, offload, load and return al				
12.23	9.4 ROUT	E - PEACEVALE/ FORESTDALE				
	(R68), turr load. Proc Street, pro	dee Taxi Rank turn right into Smith Street, proceed al n right into Hajee Jamal Street, proceed along Hajee J eed with Hajee Jamal Street into Forestdale, offload, oceed along Commercial Street straight into Wilson St reet (R68), Proceed along Victoria Street (R68), and t	amal Street, and turn right into Peacevale, offload, oad. From Forestdale turn right into Commercial reet, proceed along Wilson Street, turn right into			
12.24	9.5 ROUT	E – PEACEVALE/FORESTDALE				
	(R68), turr From Mpa	dee Taxi Rank turn right into Smith Street, proceed al n left into Browning Street, and proceed along Brownir ti Road turn right into Union Street, proceed along Un y Centre, offload, load. Proceed along Karl Landman ad	ng Street straight into Mpati Road, offload, load. Ion Street, turn left into Karl Landman Street to			

		transport Department: Transport Province of KwaZulu-Natal		GAZETTE LGKZNG54-2017-JAN REGION: ALL			
1)	Application	Number: APP0084375	2)	Gazette Number: LGKZNG54-2017-JAN			
3)	ID NO. 5904	EL HLONGWANE 4155856089 n: SWAYIMANA TAXI ASSOCIATION	4)	Applicant Address: P O BOX 199 WARTBURG KWAZULU NATAL			
5)		cence Holder: NOT APPLICABLE F APPLICABLE	6)	3233 Existing Licence Holder Address: NOT APPLICABLE			
7)	Type of ap	plication: NEW OPERATING LICENCE	8)	Operating Licence Number: LKNKZN016598			
9)	Vehicle Ty	pe: MINIBUS	10)	1 X 15 (SEATED) + 0 (STANDING)			
11)	Region: UN	<i>I</i> GUNGUNDLOVU					
12.1	SWAYIN	IANE TAXI ASSOCIATION					
	APPRO	VED ROUTES					
	Route 1:	-					
	SWAYIN	SWAYIMANE TO PIETERMARITZBURG					
	Outbour	nd route:-					
		From approved taxi rank at Swayimane into P423, left into R614, left into R33 into Greytown Rd, into Church Street, turn right into Retief St, right into Berg St to Church St Rank No.5.					
	Inbound	route:-					
		From Church St Rank No 5 into East St, into Church St, into Greytown Rd, into R33 right into R614 into P423 to approved taxi rank at Swayimane.					
12.2	Route 2:	-					
	SWAYIN	IANE TO DURBAN VIA HAMMERSDALE AND	PINE	TOWN			
	Outbour	nd Route:-					
	Rd to ap to R 103 right into PINETO	From approved taxi rank at Swayimane, left into P423 left into Nagel Dam Rd (MR1-3), right into R 103 into Kelly Rd to approved taxi rank at Hammersdale drop off passengers. NO PICKING UP AT HAMMERSDALE Return to R 103 right onto N3, left at M13 take Pinetown / Westmead off ramp, left into Old Main Rd, right into Moodie St, right into Hill St, left into Link Rd to approved taxi rank at Pinetown. Drop off only NO PICKING UP AT PINETOWN. Into Chapel St, right into Crompton St, left into M13, into N3, left into M4, right into Market Rd, right into University Ave, right into Lancers Rd to approved rank in Durban, Lancers Rd Rank.					
	Inbound	Inbound Route:-					
	into R 10	From Lancers Rd Rank Durban, left into Warwick Ave, left onto N3 northbound, take Cato Ridge off ramp, right into R 103, left into Nagel Dam Rd, right into P423 to approved taxi rank in Swayimane. Drop off on roads D1017, D457, D 1019 and D1013 in Swayimane permitted.					
	Alternati	Alternative inbound route:-					
	From Lancers Rd Rank Durban, left into Warwick Ave into N3 northbound, take off ramp at Greytown Rd Pietermaritzburg into R33 right into R614 right into Windyhill Rd left into D599 to approved taxi rank at Swayimane.						

		transport Department: Transport Province of KwaZulu-Nat	al		GAZETTE LGKZNG54-2017-JAN REGION: ALL		
12.3	Route 3:-						
	WARTBU	RG TO DALTON					
	Outbound	oute:-					
		roved taxi rank in Wartburg i approved taxi rank at Dalton	tburg into Mill Rd, right into R 614, left into D681 into Noodsburg Rd left into Dalton.				
	Inbound ro	oute:-					
	From appr Wartburg.	oved taxi rank at Dalton, int	o Noodsburg Rd into D68	linto R614 into Mill Ro	d to approved taxi rank at		
12.4	Route 4:-						
	WARTBURG TO GREYTOWN						
	Outbound	route:-					
From approved taxi rank in Wartburg into Mill Rd, right into R614, right into Noodsburg Rd, left into Kharight into R33, right onto Sergeant St, to approved taxi rank in Greytown.							
	Inbound route:-						
From approved taxi rank in Greytown, into Sergeant St into R 33 into Khamanzi Rd, into Noodsburg D681, into R614, into Mill Rd to approved taxi rank in Wartburg.					nto Noodsburg Rd, into		
12.5	Route 5:-						
	WARTBU	RG TO NEW HANOVER					
	Outbound						
	From appr	oved taxi rank at Wartburg taxi rank at New Hanover.	nto Mill Rd, left into R 614	, right into Schroeder'	s Rd, left into R 33 left to		
	Inbound ro	oute:-					
	From appi rank at Wa	oved taxi rank at New Hanc artburg.	ver into R 33 into Schroed	ler Rd into R 614, into	Mill Rd to approved taxi		



Department: Transport **Province of KwaZulu-Natal** GAZETTE LGKZNG54-2017-JAN REGION: ALL

12.6 Route 6:-

WARTBURG TO PIETERMARITZBURG

Outbound route:-

From approved taxi rank at Wartburg into Mill Rd, left into R614, left into R33 into Old Greytown Rd, into Church St, left into Market St Rank drop off at Market Rank, left into Long Market St, left into Retief St, right into Berg St to Church St Rank No 5 below East St.

Inbound route:-

From Church St Rank no 5 into East St, into Church St, into Greytown Rd, into R33 right into R614 to approved taxi rank at Wartburg.

		transport Department: Transport Province of KwaZulu-Natal			GAZETTE LGKZNG54-2017-JAN REGION: ALL
1) A	Application N	Number: APP0084381	2)	Gazette Number: LG	KZNG54-2017-JAN
	Applicant: TL D NO. 64032 Association: ASSOCIATIO	55601080 IMBALI UNIT 13 AND 15 TAXI	4)	Applicant Address: PO BOX4 PMBURG 3217	
	Existing Lice D NO. 72031	ence Holder: B MAJODWANE 95290088	6)	Existing Licence Hol P O BOX 377 PIETERMARITZBURG PIETERMARITZBURG KWA-ZULU NATAL 3201	3
7) T	ype of appli	ication: DECEASED TRANSFER	8)	Operating Licence N	umber: LKNKZN0121120
9) V	/ehicle Type	: NOT AVAILABLE	10)	1 X 15 (SEATED) + 0	(STANDING)
11) F	Region: UMO	GUNGUNDLOVU			
12.1	1. PHASE	4			
INBOUND: From (Origin): Phezulu / Nozulu Road Terminus (KPE0006) To (Destination): Slatter Street Taxi Terminal (KPC0023) ROUTE: Phezulu, N30, Unnamed Road, N20, Return N30, Phezulu, Nozulu, Willowfontein, F.J. Sithole Sutherland, Moses Mabhida (Edendale), Langalibalele (Longmarket), Retief, Pietermaritz, Slatter OUTBOUND From (Origin): Slatter Street Taxi Terminal (KPC0023) To (Destination): Phezulu / Nozulu Road Terminus (KPE0006) ROUTE: Pietermaritz, Pine, Moses Mabhida (Edendale), Sutherland, F.J. Sithole, Willowfontein, Nozulu ALTERNATE ROUTINGS OUTBOUND: A.Pietermaritz, West Street Bus / Taxi Station, West, Jabu Ndlovu (Loop), Moses Mabhida (Edendale), Sutherland, F.J. Sithole, Willowfontein, Route 9, Route 6, N30, unnamed, N30, Phezulu B.Pietermaritz, West Street Bus / Taxi Station, West, Burger, Moses Mabhida (Edendale), Sithole, Willowfontein, Route 9, Route 6, N30, unnamed, N30, Phezulu C.Pietermaritz, West Street Bus / Taxi Station, West, Prince Alfred, Campsdrift, Moses Mabhida (Edendale), Sithole, Willowfontein, Route 9, Route 6, N30, unnamed, N30, Phezulu					aritz, Slatter wfontein, Nozulu, Phezulu hida (Edendale), u ale), Sutherland, F.J.

	transport Department: Transport Province of KwaZulu-Natal	GAZETTE LGKZNG54-2017-JAN REGION: ALL
12.2	2. STOCKS PHASE 2,3 & 4	
	INBOUND:	
	From (Origin): Phezulu / Nozulu Road Terminus (KPE0006) To (Destination): Slatter Street Taxi Terminal (KPC0023)	
	ROUTE: Phezulu, N42, Unnamed Road, Unnamed Road, Return Unnamend Road, N Willofontein F.J. Sithole, Sutherland, Moses Mabhida (Edendale), Langalibalele (Long Pietermaritz, Slatter	
	OUTBOUND:	
	From (Origin): Slatter Street Taxi Terminal (KPC0023) To (Destination): Phezulu / Nozulu Road Terminus (KPE0006)	
	ROUTE:Pietermaritz, Pine, Moses Mabhida (Edendale), Sutherland, F.J. Sithole, Will	lowfontein, Nozulu, Phezulu
	ALTERNATE ROUTINGS	
	OUTBOUND:	
	A.Pietermaritz, West Street Bus / Taxi Stration, West, Jabu Ndlovu (Loop), Moses Ma Sutherland, F.J. Sithole, Willowfontein, Nozulu	abhida (Edendale),
	B.Pietermaritz, West Street Bus/Taxi Station, Burger, Moses Mabhida (Edendale), Su Willowfontein, Nozulu	utherland, F. J. Sithole,
	C.Pietermaritz, West Street Bus/Taxi Station, West, Prince Alfred, Campsdrift, Moses Sutherland, F.J. Sithole, Willowfontein, Nozulu	s Mabhida (Edendale),

		Depar Transp			GAZETTE LGKZNG54-2017-JAN REGION: ALL
12.3	3. PHASE	1			
	INBOUND):			
	From (Orig To (Destin		Ekuthuleni Road Terminus (KPE Slatter Street Taxi Terminal (KP		
			eni, Samela, Phezulu, Nozulu, Sa s Mabhida (Edendale), Langaliba		
	OUTBOUN	ND:			
	From (Orig To (Destin		Slatter Street Taxi Terminal (KP Ekuthuleni Road Terminus (KPI		
	ROUTE: Ekuthuleni		Pietermaritz, Pine, Moses Mabhi	da (Edendale), Sutherland, F.	J. Sithole, Willowfontein, Route 9,
	ALTERNA	TE ROL	JTINGS		
	OUTBOUN	ND:			
			est Street Bus / Taxi Station, We ithole, Willowfontein Route 9, Ek		s Mabhida (Edendale),
			est Street Bus / Taxi Station, Wes ein, Route 9, Ekuthuleni	st, Burger, Moses Mabhida (E	dendale), Sutherland, F.J.
			est Street Bus / Taxi Station, We ithole, Willowfontein, Route 9, Ek		Moses Mabhida (Edendale),

	transport Department: Transport Province of KwaZulu-Natal	GAZETTE LGKZNG54-2017-JAN REGION: ALL
12.4	4. UNIT 15	
	INBOUND:	
	From (Origin): Ekuthuleni Road Terminus (KPE0195) To (Destination): Slatter Street Taxi Terminal (KPC0023)	
	ROUTE: Ekuthuleni, Ngcwe, Hlomuka, Ngcwe, Ekuthuleni, Route 9, Q7,Q5,C Yellowood, Cedar, Q7, Route 9, Willofontein, F.J. Sithole, Sutherland, Moses Mabhida (Longmarket), Retief, Pietermaritz, Slatter	
	OUTBOUND:	
	From (Origin): Slatter Street Taxi Terminal (KPC0023) To (Destination): Ekuthuleni Road Terminus (KPE0195)	
	ROUTE: Pietermaritz, Pine, Moses Mabhida (Edendale), Sutherland, F.J. Sithe Ekuthuleni.	ole, Willowfontein, Route9,
	ALTERNATE ROUTINGS	
	OUTBOUND:	
	A. Pietermaritz, West Street Bus / Taxi Station, West, Jabu Ndlovu (Loop), Moses Mal Sutherland, F.J. Sithole, Willowfontein, Route 9, Ekuthuleni	bhida (Edendale),
	 B. Pietermaritz, West Street Bus/Taxi Station, West, Burger, Moses Mabhida (Edenda Willowfontein, Route 9, Ekuthuleni C. Pietermaritz, West Street Bus/Taxi Station, West, Prince Alfred, Campsdrift, Moses Sutherland, F.J. Sithole, Willowfontein, Route9, Ekuthuleni 	

		transport Department: Transport Province of KwaZulu-Natal		GAZETTE LGKZNG54-2017-JAN REGION: ALL
12.5	5. SHAYA	ΜΟΥΑ		
	INBOUND	:		
		igin): Phezulu / Nozulu Road Terminus (KPl ation): Slatter Street Taxi Terminal (KPC002		
	ROUTE: Edendale,	Phezulu, N30, Siwela, N33, N31 Phe Longmarket, Retief, Pietermaritz, Slatter	zulu, Nozulu, Willowfontein, F	J. Sithole, Sutherland,
	OUTBOUND:			
	From (Orig To (Destir	gini): Slatter Street Taxi Terminal (KPC0023 ation): Phezulu / Nozulu Road Terminus (KPI) E0006)	
	ROUTE :	Pietermaritz, Pine, Moses Mabhida (Eo Willowfontein, Nozulu	lendale), Sutherland, F.J. Sith	ole,
	ALTERNA	TE ROUTINGS		
	OUTBOU	ND:		
		naritz, West Street Bus / Taxi Station, West, J d, F.J. Sithole, Willofontein, Nozulu	abu Ndlovu (Loop), Moses Ma	bhida (Edendale),
		aritz, West Street Bus / Taxi Station, West, P d, F.J. Sithole, Willowfontein, Nozulu	rince Alfred, Camsdrift, Moese	es Mabhida (Edendale),
		naritz, West Street Bus / Taxi Station, West, P d, F.J. Sithole, Willofontein, Nozulu	rince Alfred, Campsdrift, Mose	es Mabhida (Edendale),
12.6	FROM IM) R SERVICE BALI 13 AND 13 TAXI RANK TO POINT WIT ING DOWN OF PASSENGERS EN ROUTE.	HIN THE PROVINCE OF KZN	I ONLY. NO PICKING UP

		transport Department: Transport Province of KwaZulu-Natal		GAZETTE LGKZNG54-2017-JAN REGION: ALL
1)	Application I	Number: APP0084384	2)	Gazette Number: LGKZNG54-2017-JAN
3)	Applicant: P ID NO. 60041 Association: STREET)		4)	Applicant Address: PO BOX49 CATO RIDGE 3686
5)	Existing Lice ID NO. 54121	ence Holder: SB DUMA 25940082	6)	Existing Licence Holder Address: P.O BOX 13674 KWANDENGEZI KWAZULU-NATAL KWA-ZULU NATAL 3607
7)	Type of appl TRANSFER	ication: RENEWAL AND DECEASED	8)	Operating Licence Number: LKNKZN0146251
9)	Vehicle Type	: MIDIBUS	10)	1 X 16 (SEATED) + 0 (STANDING)
11)	Region: DUF	RBAN WEST		
12.1	APPROVE PINETOW ROUTE 1 1. PINETO 1.1. From into Old M passenge picking up Hammars T/Ship turn picking up taxi rank c NB : ROU TAXI ASS 1.2 PINET From Pine	DWN –MPUMALANGA T/SHIP Pinetown Hill Street Taxi Rank turn right Hill S lain Rd, right into M13 proceed to Kloof Taxi s rs- to Emberton Taxi stop dropping and picking passengers Join N3-to Cliffdale Taxi stop drop dale Interchange turn left into P385 pass Walle dale (Webber) Taxi stop dropping and picking passengers unit 4(D) Taxi stop dropping and picking passengers unit 4(D) Taxi stop dropping and picking tropping and picking up passengers and return TE TO BE OPERATED STRICTLY IN ACCOR OCIATION – LIMITED TO 37 VEHICLES PER TOWN TAXI RANK TO HAMMARSDALE INDU etown Hill Street Taxi Rank, Right Hill Street the	Street top-dri g up p poping ars Ga up pas ig up p picking to Pir 2 DAY JSTRI en join	rage Taxi stop dropping and picking up passengers- ssengers-cross the bridge towards Mpumalanga bassengers-to unit 3 (C) Taxi stop dropping and g up passengers-unit 1 (A), back to Mpumalanga betown taxi rank along the same route. CE WITH AGREEMENT WITH MPUMALANGA AL AREA ing Anderson Road turn left into Old Main Rd
	proceed and turn right into M13 pass Kloof, drooping and picking up passengers, to Maytime, dropping and picking up passengers, to Gillits dropping and picking up passengers, to Polo Pony droping and picking up passengers- Joining N3 Cliffdale Taxi stop dropping and picking up passengers, and return to N3 and proceed to Hammarsdale interchange, left into P385 dropping and picking up passengers, to Wallers Garage, dropping and picking up passengers, turn left towards Hammarsdale industrial area, dropping and picking up passengers, turn right to uMlaba Village, dropping and picking up passengers, return back to Pinetown along the same route dropping and picking up passengers and return along the same route in reverse. NB : ROUTE TO BE OPERATED STRICTLY IN ACCORDANCE WITH AGREEMENT WITH MPUMALANGA TAXI ASSOCIATION – LIMITED TO 37 VEHICLES PER DAY			
12.2	2. PINETO	OWN TO ISIPHINGO		
	Clairwood Mcwayize along Jefi Return trip M13, take dropping p	Hospital Taxi stop, dropping passengers-take ni Drive, left into Old South Coast Road, left int fels Road, right into Old Main Road and rank a b: Return to M35/Old Main Road, turn right into left Eden Road, right M5/ Stapleton Road, left bassengers at Frame Taxi stop, turn left take S	right i to R10 t the in R102 M31/0 hepsto	2 dropping passengers, becoming Jeffels Road, left ntersection of Old Main Road and Pardy Road. and left into N2 and take left to N3 take left into

	transport Department: Transport Province of KwaZulu-Natal	GAZETTE LGKZNG54-2017-JAN REGION: ALL
From F Avenue and pro route to NB : N OR SE	TOWN TO SPRINGFIELD PARK ill Street Taxi Rank into Hill Street, into Anderson Road (M19), proceed along M19 to the intersection with N2. beceed to Springfield Industrial Park along Palmfield Road Pinetown in reverse. O RANKING IS PERMITTED IN SPRINGFIELD AND P. T AT DESIGNATED TAXI STOPS.	Turn left Service Road, right Inanda Road (M21) d (pick up and drop off) and return along the same
5.1. Fri join intr only ar Dutch Return Road (ALTEF 5.2. Fri along (E 5 ETOWN TO DURBAN MARKET om Hill Street Taxi Rank, into Hill Street, into Anderson o M13 and proceed to join N3 to Durban.Upon entering id return into N3 and turn left off the N3 at Tollgate to Di Road, turn right into Market Road and proceed to Rank to N3 and proced along Berea Road South to Jan Smu M31)and turn left into Anderson Street or Moodie Street NATIVE 1 : om Pinetown taxi rank, into Hill Street, into Anderson Ro M31 to M13 becoming Jan Smuts Highway, left into Bel to Market Road to Rank 122 and return along the same	Durban proceed left to Brick Field Road to drop off rop off only. Return onto N3 and proceed to Old 122 to drop off and pick up passengers. ts Highway and proceed along M13 into Old Main t to the Rank in Hill Street. Dad, right into Old Main Road (M31) and proceed rea Road North and proceed to Old Dutch Road,

			transport Department: Transport Province of KwaZulu-Natal		GAZETTE LGKZNG54-2017-JAN REGION: ALL	
1)	Арр	lication N	lumber: APP0084394	2)	Gazette Number: LGKZNG54-2017-JAN	
3)	ID N Ass	IO. 64032	. MAKHAYE 55601080 IMBALI UNIT 13 AND 15 TAXI N	4)	Applicant Address: PO BOX 4 EDENDALE 3217	
5)			nce Holder: B MAJODWANE 95290088	6)	Existing Licence Holder Address: P O BOX 377 PIETERMARITZBURG PIETERMARITZBURG, KWA ZULU NATAL KWA-ZULU NATAL 3201	
7)	Тур	e of appli	cation: DECEASED TRANSFER	8)	Operating Licence Number: LKNKZN0121118	
9)	Veh	icle Type	: NOT AVAILABLE	10)	1 X 15 (SEATED) + 0 (STANDING)	
11)			GUNGUNDLOVU			
12.	1 1	I. PHASE	4			
	 INBOUND: From (Origin): Phezulu / Nozulu Road Terminus (KPE0006) To (Destination): Slatter Street Taxi Terminal (KPC0023) ROUTE: Phezulu, N30, Unnamed Road, N20, Return N30, Phezulu, Nozulu, Willowfontein, F.J. Sithole, Sutherland, Moses Mabhida (Edendale), Langalibalele (Longmarket), Retief, Pietermaritz, Slatter OUTBOUND From (Origin): Slatter Street Taxi Terminal (KPC0023) To (Destination): Phezulu / Nozulu Road Terminus (KPE0006) ROUTE: Pietermaritz, Pine, Moses Mabhida (Edendale), Sutherland, F.J. Sithole, Willowfontein, Nozulu, Phezulu ALTERNATE ROUTINGS OUTBOUND: A.Pietermaritz, West Street Bus / Taxi Station, West, Jabu Ndlovu (Loop), Moses Mabhida (Edendale), Sutherland, F.J. Sithole, Willowfontein, Route 9, Route 6, N30, unnamed, N30, Phezulu B.Pietermaritz, West Street Bus / Taxi Station, West, Burger, Moses Mabhida (Edendale), Sutherland, F.J. Sithole, Willowfontein, Route 9, Route 6, N30, unnamed, N30, Phezulu B.Pietermaritz, West Street Bus / Taxi Station, West, Prince Alfred, Campsdrift, Moses Mabhida (Edendale), Sutherland, F.J. Sithole, Willowfontein, Route 9, Route 6, N30, unnamed, Phezulu 					



	transport Department: Transport Province of KwaZulu-Natal	GAZETTE LGKZNG54-2017-JAN REGION: ALL
12.3	3. PHASE 1	
	INBOUND:	
	From (Origin): Ekuthuleni Road Terminus (KPE0195) To (Destination): Slatter Street Taxi Terminal (KPC0023)	
	ROUTE: Ekuthuleni, Samela, Phezulu, Nozulu, Samela, Ekuthuleni, Route9, Willowfo Sutherland, Moses Mabhida (Edendale), Langalibalele (Longmarket), Retief, Pieterma	
	OUTBOUND:	
	From (Origin): Slatter Street Taxi Terminal (KPC0023) To (Destination): Ekuthuleni Road Terminus (KPE0195)	
	ROUTE: Pietermaritz, Pine, Moses Mabhida (Edendale), Sutherland, F.J. Sit Ekuthuleni	hole, Willowfontein, Route 9,
	ALTERNATE ROUTINGS	
	OUTBOUND:	
	A.Pietermaritz, West Street Bus / Taxi Station, West, Jabu Ndlovu (Loop), Moses Mal Sutherland, F.J. Sithole, Willowfontein Route 9, Ekuthuleni	ohida (Edendale),
	B.Pietermaritz, West Street Bus / Taxi Station, West, Burger, Moses Mabhida (Edend Sithole, Willowfontein, Route 9, Ekuthuleni	ale), Sutherland, F.J.
	C.Pietermaritz, West Street Bus / Taxi Station, West, Prince Alfred, Campsdrift, Mose Sutherland, F.J. Sithole, Willowfontein, Route 9, Ekuthuleni	s Mabhida (Edendale),

	transport Department: Transport Province of KwaZulu-Natal	GAZETTE LGKZNG54-2017-JAN REGION: ALL
12.4	4. UNIT 15	
	INBOUND:	
	From (Origin): Ekuthuleni Road Terminus (KPE0195) To (Destination): Slatter Street Taxi Terminal (KPC0023)	
	ROUTE: Ekuthuleni, Ngcwe, Hlomuka, Ngcwe, Ekuthuleni, Route 9, Q7,Q5, Yellowood, Cedar, Q7, Route 9, Willofontein, F.J. Sithole, Sutherland, Moses Mabhid (Longmarket), Retief, Pietermaritz, Slatter	
	OUTBOUND:	
	From (Origin): Slatter Street Taxi Terminal (KPC0023) To (Destination): Ekuthuleni Road Terminus (KPE0195)	
	ROUTE: Pietermaritz, Pine, Moses Mabhida (Edendale), Sutherland, F.J. Sith Ekuthuleni.	ole, Willowfontein, Route9,
	ALTERNATE ROUTINGS	
	OUTBOUND:	
	A. Pietermaritz, West Street Bus / Taxi Station, West, Jabu Ndlovu (Loop), Moses Ma Sutherland, F.J. Sithole, Willowfontein, Route 9, Ekuthuleni	bhida (Edendale),
	 B. Pietermaritz, West Street Bus/Taxi Station, West, Burger, Moses Mabhida (Edenda Willowfontein, Route 9, Ekuthuleni C. Pietermaritz, West Street Bus/Taxi Station, West, Prince Alfred, Campsdrift, Moses Sutherland, F.J. Sithole, Willowfontein, Route9, Ekuthuleni 	

		transport Department: Transport Province of KwaZulu-N	Natal		GAZETTE LGKZNG54-2017-JAN REGION: ALL
12.5	5. SHAYAI	МОҮА			
		gin): Phezulu / Nozulu I ation): Slatter Street Tax	Road Terminus (KPE0006) ti Terminal (KPC0023)		
	ROUTE: Edendale,	Phezulu, N30, Si Longmarket, Retief, Piete	iwela, N33, N31 Phezulu, No ermaritz, Slatter	ozulu, Willowfontein, F.	J. Sithole, Sutherland,
	OUTBOUN	ID:			
	From (Orig To (Destina	ini): Slatter Street Taxi ation): Phezulu / Nozulu I	Terminal (KPC0023) Road Terminus (KPE0006)		
	ROUTE :	Pietermaritz, Pine, Willowfontein, No	Moses Mabhida (Edendale) zulu	, Sutherland, F.J. Sith	ble,
	ALTERNA	TE ROUTINGS			
	OUTBOUN	ID:			
	A. Pieterm Sutherland	aritz, West Street Bus / T , F.J. Sithole, Willofontei	⁻ axi Station, West, Jabu Ndlo n, Nozulu	ovu (Loop), Moses Ma	bhida (Edendale),
		aritz, West Street Bus / T , F.J. Sithole, Willowfonte	axi Station, West, Prince Allein, Nozulu	fred, Camsdrift, Moese	es Mabhida (Edendale),
		aritz, West Street Bus / T , F.J. Sithole, Willofontei	「axi Station, West, Prince Al n, Nozulu	fred, Campsdrift, Mose	es Mabhida (Edendale),
12.6	FROM IME	SERVICE	NK TO POINT WITHIN THE GERS EN ROUTE.	E PROVINCE OF KZN	ONLY. NO PICKING UP

			transport Department: Transport Province of KwaZulu-Natal		GAZETTE LGKZNG54-2017-JJ REGION: ALL	_
1)	۸n	nlication I	Number: APP0084395	2)	Gazette Number: LGKZNG54-2017-JAN	
3)	Apj ID I	plicant: Ll NO. 69122		2) 4)	Applicant Address: PO BOX 147 CATO RIDGE KWAZULU - NATAL KWA-ZULU NATAL 3680	
5)			nce Holder: NOT APPLICABLE APPLICABLE	6)	Existing Licence Holder Address: NOT APPLICABLE	
7)	Тур	pe of appl	ication: NEW OPERATING LICENCE	8)	Operating Licence Number: LKNKZN012	29047
9)	Veł	hicle Type	: MINIBUS TAXI	10)	1 X 9-16 (SEATED) + 0 (STANDING)	
11)	Reg	gion: UMC	GUNGUNDLOVU			
12.1		From Cato N3 turn let left Retief Hoosen H OUTBOUI From Taxi	DGE TO PIETERMARITZBURG D Ridge Taxi Rank turn right into N3 turn left in it to Alen Paton Avenue drop off only enter Ch Street,turn left to Pietermaritz,turn right to Bos affejee terminal No.1 Taxi Rank. ND Rank into Haffwjee street,turn right Masukwa and turn left to Cato Ridge Taxi rank.	iief Alb shoff S	pert Luthuli turn right into Langa Libalele Street street,turn right Hoseenhaffejjee Street turn le	et,turn ft
12.2		From Ntuk kwaJabula (Siweni)ar and Drop,	VENI TO CATO RIDGE cusweni Rank (KwaNyoni) to Sihonqane Dive a Lion Park Road return to Sihonqane Drive,tu nd return left to Mzomunye Road,turn left to Si turn left to Sihonqane Drive,turn left into Vono oad,turn right to M52,turn right pick up and dr	irn righ honqai no Roa	nt to Makhanda Road,turn right to Maqatha Ro ne Drive,turn left to Makati Road Nconcosi Pi ad,tuen right into Sihonqane Road,turn right i	oad ick Up into
12.3		From Ntuk kwaJabula (Siweni) a and drop,t R103,turn Paton Ave Street,turn	VENI TO PIETERMARITZBURG ukusweni Rank(kwaNyoni) to Sihonqane Drive,tu a Lion Park Road return to Sihonqane Drive,tu nd return left to Mzomunye Road,turn left to S urn left to Sihonqane Drive,turn left into Vono right into N3 turn left into R603 pick up and du nue drop off only enter Chief Albert Luthuli tur I left to Pietermaritz,turn right to Boshoff Stree erminal No.1 Taxi Rank direct and return.	irn righ ihonga n Vono rop turi rn right	nt to Makhanda Road,turn right to Manqatha F ane Drivd,turn left into Makati road Nconcosi p on Road,turn right to M52,turn right pick up ar n right to Umlaas Road into N3 turn left to Ale t into Langa Libalele Street,turn left Retief	Road pick up nd drop

		transport Department: Transport	GAZETTE LGKZNG54-2017-JAN REGION: ALL
	SUMME SUME	Province of KwaZulu-Natal	REGION. ALL
12.4	From uMs (Mvweni)r right into f right to Ec Umlaad R Libalele st	eturn to M54 pick and drop,turn left 454 until kwaXimba Taxi Rank.Fron die Hagan drive,turn right R103,turn oad into N3 turn left Alen Paton Ave	nto M54 pass Emkhathini Primary School,turn left to Muthi Road cross the Bridge (uMngeni)Etheku Store,turn back to D1004,turn n kwaximba Taxi Rank join M52(Magayisa Road)pick and drop,turn n right into N3 turn left into R603 pick up and drop turn right to enue drop off Only enter Chief Albert Luthuli turn right into Langa Pietermaritz,turn right to Boshoff street,turn right Hoseen Haffejee
	Dam Road Dam pick strictly no Chief Albe	d (M52)pass No.8,No.7,No.6,No.5,N up drop and turn back into M52 to e pick up until R103 pick up and drop ert Luthuli turn right into Langa Libal	n right to M52 enter the pick point No.3(kwaMdluli),turn left Nagle lo.4,No.3,No.2,No.1 pick up and drop,turnright to Mbava & Nagle nter the Pick point No.3 (kwaMdluli),turn right cross the Bridge ,turn right into N3 turn left to Alen Paton Avenue drop off only enter elel Street,turn left Retief Street,turn left to Pietermaritz,turn right to et,turn left Hoosen Haffejee Terminal No.1 Taxi Rank direct and
	touism,pa drop turn Paton Ave Street,turr	ss iNtongela School (Isikhelekehle)j ight into N3 turn left into R603 pick nue drop off only enter Chief Albert	rn right to M54 enter Isithumba pick point No.1 pass Isithumba oin R103 pass Inchanga no pick up,enter radhor,R103 pick up and up and drop turn right to Umlaas Road into N3 turn left to Alen Luthuli turn right into Langa Libalele Street,turn left Retief shoff street,turn right Hosseen Haffejjee Street,turn left Hoosen eturn.
12.5	From uMs Road (Mv D1004,tur	weni) return to M54 pick and drop,tu n right into M54 until kwaXimba Tax	into M54 pass Emkhambathini Primary School,turn left to Muthi Irn left cross the Bridge(uMngeni) until Etheku Store,turn back to i rank.From kwaXimba Taxi Rank join M52(Magayisa Road) pick right R103,turn right into Cato Ridge Taxi Rank direct and return.
12.6	from uMsi (Mvweni) D1004,tur and drop,t	return to M54 pick and drop,turn left n right into M54 until kwaXimba Tax	nto M54 pass Emkhambathini Primary Shool,turn left to Muthi Road cross the Bridge (uMngeni) until Etheku Store,turn ack to i Rank.From KwaXimba Taxi Rank join M52(Magayisa Road) pick right R103,turn right into N3 turn left into R603,turn right into R603
12.7	From ntuk kwaJabula and return left to Siho	a Lion Road return to Sihonqane Dr left to Mzomunye Road,turn left to onqane Drive,turn left into Vonono F ft into M13,turn left into Stanfield Ro	ane Drive pass St Julius School,turn left Mashayibovu Road to ve,turn right to Makhanda Road,turn right to Maqatha Road (Siweni) Sihonqane,turn left to Makati Road Nconcosi pick up and drop,turn toad,turn right to M52,turn left pick up and drop R103,turn left into ad,turn right into Moodley street,enter Taxi Rank in Pinetown,direct
12.8	From uMs (Mvweni) D1004,tur pick and c	return to M54 pick and drop,turn left n right into into M54 until kwaXImba	nto M54 pass Emkhathini Primary School,turn left to Muthi Road cross the Brodge(uMngeni) until eTheku Store,turn back to Taxi Rank.From kwaXimba Taxi Rank join M52 (Magayisa Road) turn left R103,turn left into N3,turn left into Marry Road,turn left into Rank in Theatre Street.
		atre Streer,turn left into West Street	turn right into Pine Street enter into N3,turn right into R103,turn right Road enter Taxi Rank in Msunduzi Taxi Rank(kwaXimba).



transport

Department: Transport **Province of KwaZulu-Natal**

GAZETTE LGKZNG54-2017-JAN

REGION: ALL

12.9 ROUTE 9

MSUNDUZI TO HAMMERSDALE

From uMsunduzi (kwaXimba) Taxi Rank right into M54 pass Emkhathini Primary School,turn left to Muthi Road (Mvweni return to M54 pick and drop,turn left cross the Bridge (uMngeni) until eTheku store,turn back to D1004,turn right into M54 until kwaXimba Taxi Rank join M52 (Magayisa Road) pick and drop,turn right to Eddie Hagan Drive,turn lft R103,enter M50,turn left into N50 via Magaba shopping centre,return N50,turn right M50,turn rightKelly Road enter Taxi Rank in Hammarsdale,direct and return

			transport Department: Transport Province of KwaZulu-Natal				GAZETTE LGKZNG54-2017-JAN REGION: ALL
1)	Ар	plication N	lumber: APP0084404		2)	Gazette Number: LG	KZNG54-2017-JAN
3)	ID	plicant: LN NO. 69122 sociation:	N NTULI 56304080 BUHLEBUYEZA TAXI ASSOCIAT	TION	4)	Applicant Address: PO BOX 147 CATO RIDGE KWAZULU - NATAL KWA-ZULU NATAL 3680	
5)			nce Holder: NOT APPLICABLE APPLICABLE		6)	Existing Licence Hol NOT APPLICABLE	der Address:
7)	Ту	pe of appli	cation: NEW OPERATING LICEN	ICE	8)	Operating Licence N	umber: LKNKZN0129048
9)	Ve	hicle Type	: MINIBUS TAXI		10)	1 X 9-16 (SEATED) +	0 (STANDING)
11)	Re	gion: UMG	GUNGUNDLOVU				
12.1		ROUTE 1 CATO RIDGE TO PIETERMARITZBURG From Cato Ridge Taxi Rank turn right into N3 turn left into R603 pick up and drop turn right to Umlaas Road into N3 turn left to Alen Paton Avenue drop off only enter Chief Albert Luthuli turn right into Langa Libalele Street,turn left Retief Street,turn left to Pietermaritz,turn right to Boshoff Street,turn right Hoseenhaffejjee Street turn left Hoosen Haffejee terminal No.1 Taxi Rank. OUTBOUND From Taxi Rank into Haffwjee street,turn right Masukwana Road,turn left to Old Main Road,turn right into N3,turn left R103,and turn left to Cato Ridge Taxi rank.					Langa Libalele Street,turn affejjee Street turn left
12.2	ROUTE 2 NTUKUSWENI TO CATO RIDGE From Ntukusweni Rank (KwaNyoni) to Sihonqane Dive pass St Julius School,turn left Mashayibobu Road to kwaJabula Lion Park Road return to Sihonqane Drive,turn right to Makhanda Road,turn right to Maqatha Road (Siweni)and return left to Mzomunye Road,turn left to Sihonqane Drive,turn left to Makati Road Nconcosi Pick Up and Drop,turn left to Sihonqane Drive,turn left into Vonono Road,tuen right into Sihonqane Road,turn right into Manqini Road,turn right to M52,turn right pick up and drop R103,turn right into Cato Ridge Taxi Direct and return.						
12.3		From Ntuk kwaJabula (Siweni) ai and drop,ti R103,turn Paton Ave Street,turn	VENI TO PIETERMARITZBURG ukusweni Rank(kwaNyoni) to Siho Lion Park Road return to Sihonqa nd return left to Mzomunye Road,tu urn left to Sihonqane Drive,turn left right into N3 turn left into R603 pic nue drop off only enter Chief Alber left to Pietermaritz,turn right to Bo erminal No.1 Taxi Rank direct and	ne Drive,turn urn left to Sil t into Vonon k up and dro t Luthuli turr shoff Street	n right honqai Vonoi op turn n right	to Makhanda Road,turn ne Drivd,turn left into Ma Road,turn right to M52 right to Umlaas Road i into Langa Libalele Stre	n right to Manqatha Road akati road Nconcosi pick up 2,turn right pick up and drop nto N3 turn left to Alen eet,turn left Retief

	transport Department: Transport Province of KwaZulu-Natal	GAZETTE LGKZNG54-2017-JAN REGION: ALL
12.4	ROUTE 4 UMSUNDUZI TO PIETERMARITZBURG From uMsunduzi(kwaximba) Taxi Rank right into M54 pass Emkhathini Primary Scho (Mvweni)return to M54 pick and drop,turn left cross the Bridge (uMngeni)Etheku Stor right into M54 until kwaXimba Taxi Rank.From kwaximba Taxi Rank join M52(Magayi right to Eddie Hagan drive,turn right R103,turn right into N3 turn left into R603 pick up Umlaad Road into N3 turn left Alen Paton Avenue drop off Only enter Chief Albert Lu Libalele street,turn left Retief Street,turn Ift to Pietermaritz,turn right to Boshoff street, Terminal No.1 taxi Rank direct and return.	e,turn back to D1004,turn isa Road)pick and drop,turn o and drop turn right to thuli turn right into Langa
	(ii)From uMsunduzi (kwaXimba) Taxi Rank,turn right to M52 enter the pick point No.3 Dam Road (M52)pass No.8,No.7,No.6,No.5,No.4,No.3,No.2,No.1 pick up and drop,tu Dam pick up drop and turn back into M52 to enter the Pick point No.3 (kwaMdluli),tur strictly no pick up until R103 pick up and drop,turn right into N3 turn left to Alen Pator Chief Albert Luthuli turn right into Langa Libalelel Street,turn left Retief Street,turn left Boshoff Street,turn rihgt Hoseen Haffejee street,turn left Hoosen Haffejee Terminal N return.	Irnright to Mbava & Nagle n right cross the Bridge N Avenue drop off only enter t to Pietermaritz,turn right to
	(iii)From uMsunduzi (kwaXimba) Taxi Rank,turn right to M54 enter Isithumba pick poi touism,pass iNtongela School (Isikhelekehle)join R103 pass Inchanga no pick up,ent drop turn right into N3 turn left into R603 pick up and drop turn right to Umlaas Road Paton Avenue drop off only enter Chief Albert Luthuli turn right into Langa Libalele St Street,turn left to Pietermaritz,turn right to Boshoff street,turn right Hosseen Haffejjee Haffejee Terminal No.1 Taxi rank direct and return.	er radho ['] r,R103 pick up and into N3 turn left to Alen reet,turn left Retief
12.5	ROUTE 5 MSUNDUZI TO CATO RIDGE From uMsunduzi (kwaXimba) Taxi Rank right into M54 pass Emkhambathini Primary Road (Mvweni) return to M54 pick and drop,turn left cross the Bridge(uMngeni) until I D1004,turn right into M54 until kwaXimba Taxi rank.From kwaXimba Taxi Rank join M and drop,turn right to Eddie Hagan Drive,turn right R103,turn right into Cato Ridge Ta	Etheku Store,turn back to //52(Magayisa Road) pick
12.6	ROUTE 6 MSUNDUZI TO CAMPERDOWN from uMsunduzi (kwaXimba) Taxi Rank right into M54 pass Emkhambathini Primary (Mvweni) return to M54 pick and drop,turn left cross the Bridge (uMngeni) until Ethek D1004,turn right into M54 until kwaXimba Taxi Rank.From KwaXimba Taxi Rank join and drop,turn right to Eddie Hagan Drive,turn right R103,turn right into N3 turn left int into Camperdown Taxi Rankdirect and return.	u Store,turn ack to M52(Magayisa Road) pick

			transport Department: Transport Province of KwaZulu-Natal		GAZETTE LGKZNG54-2017-JAN REGION: ALL	
1)	Ар	plication N	Number: APP0084414	2)	Gazette Number: LGKZNG54-2017-JAN	
3)	ID	plicant: LN NO. 69122 sociation:	N NTULI 56304080 BUHLEBUYEZA TAXI ASSOCIATION	4)	Applicant Address: PO BOX 147 CATO RIDGE KWAZULU - NATAL KWA-ZULU NATAL 3680	
5)			nce Holder: NOT APPLICABLE APPLICABLE	6)	Existing Licence Holder Address: NOT APPLICABLE	
7)	Ту	pe of appli	cation: NEW OPERATING LICENCE	8)	Operating Licence Number: LKNKZN012904	1 6
9)	Ve	hicle Type	: MINIBUS TAXI	10)	1 X 9-16 (SEATED) + 0 (STANDING)	
11)	Re	gion: UMO	SUNGUNDLOVU			
12.1		From Catc N3 turn lef left Retief Hoosen Ha OUTBOUN From Taxi	't to Alen Paton Avenue drop off only enter Ch Street,turn left to Pietermaritz,turn right to Bos affejee terminal No.1 Taxi Rank. ND	ief Alb hoff St	03 pick up and drop turn right to Umlaas Road into bert Luthuli turn right into Langa Libalele Street,tu Street,turn right Hoseenhaffejjee Street turn left nad,turn left to Old Main Road,turn right into N3,tu	ırn
12.2	2 ROUTE 2 NTUKUSWENI TO CATO RIDGE From Ntukusweni Rank (KwaNyoni) to Sihonqane Dive pass St Julius School,turn left Mashayibobu Road to kwaJabula Lion Park Road return to Sihonqane Drive,turn right to Makhanda Road,turn right to Maqatha Road (Siweni)and return left to Mzomunye Road,turn left to Sihonqane Drive,turn left to Makati Road Nconcosi Pick Up and Drop,turn left to Sihonqane Drive,turn left into Vonono Road,tuen right into Sihonqane Road,turn right into Manqini Road,turn right to M52,turn right pick up and drop R103,turn right into Cato Ridge Taxi Direct and return.					Up
12.3		From Ntuk kwaJabula (Siweni) al and drop,t R103,turn Paton Ave Street,turn	I Lion Park Road return to Sihonqane Drive,tu nd return left to Mzomunye Road,turn left to S urn left to Sihonqane Drive,turn left into Vonor	rn righ ihonqa n Vono op turr n right		id k up

	transport Department: Transport Province of KwaZulu-Natal	GAZETTE LGKZNG54-2017-JAN REGION: ALL
12.4	ROUTE 4 UMSUNDUZI TO PIETERMARITZBURG From uMsunduzi(kwaximba) Taxi Rank right into M54 pass Emkhathini Primary Scho (Mvweni)return to M54 pick and drop,turn left cross the Bridge (uMngeni)Etheku Stor right into M54 until kwaXimba Taxi Rank.From kwaximba Taxi Rank join M52(Magay right to Eddie Hagan drive,turn right R103,turn right into N3 turn left into R603 pick u Umlaad Road into N3 turn left Alen Paton Avenue drop off Only enter Chief Albert Lu Libalele street,turn left Retief Street,turn Ift to Pietermaritz,turn right to Boshoff street Terminal No.1 taxi Rank direct and return.	e,turn back to D1004,turn isa Road)pick and drop,turn p and drop turn right to uthuli turn right into Langa
	(ii)From uMsunduzi (kwaXimba) Taxi Rank,turn right to M52 enter the pick point No.3 Dam Road (M52)pass No.8,No.7,No.6,No.5,No.4,No.3,No.2,No.1 pick up and drop,tr Dam pick up drop and turn back into M52 to enter the Pick point No.3 (kwaMdluli),tur strictly no pick up until R103 pick up and drop,turn right into N3 turn left to Alen Pator Chief Albert Luthuli turn right into Langa Libalelel Street,turn left Retief Street,turn left Boshoff Street,turn rihgt Hoseen Haffejee street,turn left Hoosen Haffejee Terminal N return.	urnright to Mbava & Nagle n right cross the Bridge n Avenue drop off only enter t to Pietermaritz,turn right to
	(iii)From uMsunduzi (kwaXimba) Taxi Rank,turn right to M54 enter Isithumba pick po touism,pass iNtongela School (Isikhelekehle)join R103 pass Inchanga no pick up,ent drop turn right into N3 turn left into R603 pick up and drop turn right to Umlaas Road Paton Avenue drop off only enter Chief Albert Luthuli turn right into Langa Libalele S Street,turn left to Pietermaritz,turn right to Boshoff street,turn right Hosseen Haffejjee Haffejee Terminal No.1 Taxi rank direct and return.	ter radhor,R103 pick up and into N3 turn left to Alen treet,turn left Retief
12.5	ROUTE 5 MSUNDUZI TO CATO RIDGE From uMsunduzi (kwaXimba) Taxi Rank right into M54 pass Emkhambathini Primary Road (Mvweni) return to M54 pick and drop,turn left cross the Bridge(uMngeni) until D1004,turn right into M54 until kwaXimba Taxi rank.From kwaXimba Taxi Rank join I and drop,turn right to Eddie Hagan Drive,turn right R103,turn right into Cato Ridge Ta	Etheku Store,turn back to M52(Magayisa Road) pick
12.6	ROUTE 6 MSUNDUZI TO CAMPERDOWN from uMsunduzi (kwaXimba) Taxi Rank right into M54 pass Emkhambathini Primary (Mvweni) return to M54 pick and drop,turn left cross the Bridge (uMngeni) until Ethek D1004,turn right into M54 until kwaXimba Taxi Rank.From KwaXimba Taxi Rank join and drop,turn right to Eddie Hagan Drive,turn right R103,turn right into N3 turn left in into Camperdown Taxi Rankdirect and return.	u Store,turn ack to M52(Magayisa Road) pick
12.7	ROUTE 7 NTUKUSWENI TO PINETOWN From ntukusweni Rank (kwaNyoni) to Sihonqane Drive pass St Julius School,turn let kwaJabula Lion Road return to Sihonqane Drive,turn right to Makhanda Road,turn rig and return left to Mzomunye Road,turn left to Sihonqane,turn left to Makati Road No left to Sihonqane Drive,turn left into Vonono Road,turn right to M52,turn left pick up a N3,turn left into M13,turn left into Stanfield Road,turn right into Moodley street,enter and return.	ght to Maqatha Road (Siweni) oncosi pick up and drop,turn and drop R103,turn left into
12.8	ROUTE 8 MSUNDUZI TO DURBAN From uMsunduzi(kwaXimba) Taxi Rank right into M54 pass Emkhathini Primary Sch (Mvweni) return to M54 pick and drop,turn left cross the Brodge(uMngeni) until eThe D1004,turn right into into M54 until kwaXImba Taxi Rank.From kwaXimba Taxi Rank pick and drop,turn right to Eddie Hagan Drive,turn left R103,turn left into N3,turn left West Street,turn left to Brook Street enter the Rank in Theatre Street.	ku Store,turn back to join M52 (Magayisa Road)
	OUTBOUND From Theatre Streer,turn left into West Street,turn right into Pine Street enter into N3 into Eddie Hagan Drive,turn left into Magayisa Road enter Taxi Rank in Msunduzi Ta	

CONTINUES ON PAGE 130 - PART 2

This gazette is also available free online at www.gpwonline.co.za



KwaZulu-Natal Province KwaZulu-Natal Provinsie

ISIFUNDAZWE SAKWAZULU-NATALI

Provincial Gazette • Provinsiale Koerant • Igazethi Yesifundazwe


(Registered at the post office as a newspaper) • (As 'n nuusblad by die poskantoor geregistreer) (Irejistiwee njengephephandaba eposihhovisi)

PIETERMARITZBURG

Vol. 11

26 JANUARY 2017 26 JANUARIE 2017 26 KUMASINGANA 2017 No. 1784

PART2 OF 2



q



transport

Department: Transport **Province of KwaZulu-Natal**

GAZETTE LGKZNG54-2017-JAN REGION: ALL

12.9 ROUTE 9

MSUNDUZI TO HAMMERSDALE

From uMsunduzi (kwaXimba) Taxi Rank right into M54 pass Emkhathini Primary School,turn left to Muthi Road (Mvweni return to M54 pick and drop,turn left cross the Bridge (uMngeni) until eTheku store,turn back to D1004,turn right into M54 until kwaXimba Taxi Rank join M52 (Magayisa Road) pick and drop,turn right to Eddie Hagan Drive,turn Ift R103,enter M50,turn left into N50 via Magaba shopping centre,return N50,turn right M50,turn rightKelly Road enter Taxi Rank in Hammarsdale,direct and return

transport Department: Transport Province of KwaZulu-Natal		GAZETTE LGKZNG54-2017-JAN REGION: ALL			
Number: APP0084424	2)	Gazette Number: LGKZNG54-2017-JAN			
7120139086 n: NEWLANDS EAST TAXI OWNERS	4)	Applicant Address: 50 TIBURON PLACE NEWDAWN PARK, DURBAN KWAZULU-NATAL			
	6)	4037 Existing Licence Holder Address: NOT APPLICABLE			
blication: NEW OPERATING LICENCE	8)	Operating Licence Number: LKNKZN0110600			
be: MINIBUS	10)	1 X 15 (SEATED) + 0 (STANDING)			
REATER NORTH					
 CONDITIONS/RESTRICTIONS Passengers may be picked up and / or set down only designated Taxi Ranks or Taxi Stops, which shall exclude Bus Stops. Entry or ranking on private property is not permitted without the written permission of the landlord, a copy of which must be supplied to the Board before uplifting the operating licence On the forward journey from Newlands East to the City of Durban, they can only drop-off passengers along Alpine and Brickfield Roads and not pick up passengers. On their return journey they can pickup passengers going to Newlands East along Brickfield and Alpine Roads. No taxis on the forward route are allowed to pick u passengers to Newlands Easts on the way to Durban. They can only pick up passengers on the return journey Newlands East. Without having entered into an agreement with the other operators on a common route, as contemplated by Section 88 (2) (b) of Act 22 of 2000, picking up or setting down of passengers on such route is not permitted. A copy of such agreement must be supplied to the Board. At ranks, whether on-street or off-street, only the taxis that can be accommodated in the demarcated area r occupy the rank, excess vehicles must hold elsewhere at designated holding arrears. Rank permits or letters of authority must be produced when uplifting, in respect of all ranks in Municipal arree in particular major towns and cities and in particular in respect of inter-provincial destinations. The vehicle must be covered by motor vehicle insurance as well as personal liability insurance. The vehicle must be covered by motor vehicle insurance as well as personal liability insurance. The vehicle must be covered by motor welicle insurance as well as personal liability insurance. The vehicle must be covered by motor welicle insurance as well as personal liability insurance. 					
	Department: Transport Province of KwaZulu-Natal Number: APP0084424 F PLAATJIES 7120139086 A: NEWLANDS EAST TAXI OWNERS ON Cence Holder: NOT APPLICABLE APPLICABLE Dilication: NEW OPERATING LICENCE DE: MINIBUS REATER NORTH NONS/RESTRICTIONS ENGRESTRICTIONS ENGRESTRICTIONS ENGRESTRIG on private property is not permitted vo on of the landlord, a copy of which must be sup the forward journey from Newlands East to the C nd Brickfield Roads and not pick up passengers Newlands East along Brickfield and Alpine Roa ers to Newlands Easts on the way to Durban. T Is East. Dut having entered into an agreement with the c 88 (2) (b) of Act 22 of 2000, picking up or settin such agreement must be supplied to the Board. Arks, whether on-street or off-street, only the tax he rank, excess vehicles must hold elsewhere of permits or letters of authority must be produced ular major towns and cities and in particular in r ehicle must be covered by motor vehicle insura	Department: Transport Province of KwaZulu-Natal Number: APP0084424 2) F PLAATJIES 4) 7120139086 4) n: NEWLANDS EAST TAXI OWNERS 6) Cence Holder: NOT APPLICABLE 6) APPLICABLE 6) bilication: NEW OPERATING LICENCE 8) De: MINIBUS 10) REATER NORTH 10) REATER NORTH 10) Numary for the landlord, a copy of which must be supplied to the landlord, a copy of which must be supplied to the landlord, a copy of which must be supplied to the forward journey from Newlands East to the City of E and Brickfield Roads and not pick up passengers. On the Newlands East along Brickfield and Alpine Roads. Not ers to Newlands Easts on the way to Durban. They can be supplied to the Board. New and seast along Brickfield and Alpine Roads. Not ers to Newlands East son the way to Durban. They can be supplied to the Board. Aks, whether on-street or off-street, only the taxis that the rank, excess vehicles must hold elsewhere at desi permits or letters of authority must be produced when ular major towns and cities and in particular in respect the chicle must be covered by motor vehicle insurance as allocation of any route or portion of he route is subject to the conflict due to it having been approved based on incording the top the top the substoce to the top the to			

		transport Department: Transport Province of KwaZulu-Natal		GAZETTE LGKZNG54-2017-JAN REGION: ALL
12.2	NEWLAN 1. ROUTE NEWLAN From star East Drive proceedin Westmea drop off p	DS TO WESTMEAD ting point in Newlands East, along e, left into Inanda Road, into Inanda ng towards St Johns Avenue, right i d Industrial Area – and return , pas oints, and picking up only at the or	roads in Newlands East as per file no. 7 a Highway, right into N2, then right into into Old Main Road (Pinetown), into Ric ssengers to be dropped off en-route at th igins in all the above routes.	Umgeni Road (M19), hmond Road, right into
12.3	From star East Drive North Coa and returr	DS TO HYPERMARKERT ting point in Newlands East, along e, left into Inanda Road, into Inanda ast Road, left into Riverside Road,	roads in Newlands East as per file no. 7 a Highway, into Inanda Road, into Sea (into Prospect Hall Road, right into Uitsig route at the municipality's approved dro	Cow Lake Road, right into Road, right into Hypermarket
12.4	From star East Drive North Coa Union Stro into Escor	DS TO ADDINGTON HOSPITAL ting point in Newlands East, along e, left into Inanda Road, into Inanda ast Road, into Umgeni Road (R102 eet, left into West Street, right into mbe Terrace, to Addington Hospita	roads in Newlands East as per file no.1 a Highway, into Inanda Road, into Sea (?), left into Goble Road, right into NMR A Point Road, proceeding along Point Roa al and return – passengers to be dropper picking up only at the origins in all the a	Cow Lake Road, right into venue, into Walnut Road, into ad, left into Bell Street, right d off en-route at the
12.5	4.1. From 18/1/10/2/ Highway, onto the M passenge origins in NEWLAN 4.2 From 18/ Driv left into U	DS TO LA LUCIA MALL starting point in Newlands East, al /3, exiting Newlands East Drive, lef into Inanda Road, into Sea Cow La M4, left into La Lucia Mall off-ramp, ers to be dropped off en-route at the all the above routes. DS TO UMHLANGA ROCKS DRIV starting point in Newlands East, alk 1/10/2/3. From John Dory Drive, rig ve, right onto N2 north, left onto Mo mhlanga Rocks Drive business are	aake Road, right into North Coast Road, right into Armstrong Avenue, into La Lu e municipality's approved drop off points	, left into Riverside Road, right icia Mall and return – , and picking up only at the no. Nandi 1, ed off en-route at the

		transport Department: Transport Province of KwaZulu-Natal		GAZETTE LGKZNG54-2017-JAN REGION: ALL
12.6	ROUTE 5 NEWLANI	DS TO DURBAN		
	18/1/10/2/3 ALTERNA Highway, I Road, righ Street, left	3 to Rank 53C, Soldiers Way, TIVELY: From starting point i right into N2, left into Umgeni I t into Ordinance Road, left in into Leopold Street, right into ped off en-route at the municip	in Newlands East, along roads in Newl Durban, and return:- n John Dory Drive, Newlands East, left Road (M19), left into Goble Road, right to Soldiers Way, right into Pine Street, Warwick Avenue right into Alice Street vality's approved drop off points, and pic	into Inanda Road, into Inanda into NMR Avenue , into Walnut right into Russel and into Rand 53C – passengers
	Inanda Ro Road, into Street, rigi municipali	ad, into Inanda Highway, into Umgeni Road, Into Soldiers V	n John Dory Drive, Newlands East,Exit Sea Cow Lake Road, right into North C Vay, right Into Pine Street, right into Ru nto Alice Street and Rank 53C dropping	coast ssell Street, left into Leopold
	ALTERNA Inanda Ro along Brick Soldiers W Avenue,rig	TIVELY: From starting point ad, into Inanda Highway, right kfield Road, Right into Randle /ay, right into Pine Street, righ	in John Dory Drive, Newlands East, exi into N2, left into Umgeni Road (M19), s Road, onto N3, along Old Dutch Road into Russell Street, left into Leopold S 53C – dropping off and picking up en-ro	right into Alpine Road, proceeding d, into Alice Street, right into treet, right into Warwick
	Durban, al intersectio passenger East, no p Roads, un	the restriction that on the forw ong Alpine/Brickfield Roads, c n of Alpine Road and Stanley s be picked up. On the return assengers be set down, along til reaching the intersection of opley Drive.	ommencing at the Copley Drive, no journey to Newlands Brickfield/Alpine	
	6.From Sta 18/1/10/2/3 Dutch Roa at the mur 7. From a no.18/1/10 Road,left i Alternative	arting point at John Dory Drive 3, exiting left into Inanda Roac d into Alice Street, right into S icipality's approved drop off p starting point at John Dory Dri //2/3.From John Dory Drive,lef nto Centre Road, right into Rir	in Newlands East, along roads in New , Into Inanda Highway, right into N2, lei oldiers Way, and into Rank 53C, passe pints, and picking up only at the origins ve in Newlands East, along roads in Net i into Marble ray Drive, left into 2nd Yell gside Place, left into Joyce Road proce be dropped off en-route at the municip e above routes.	ft into N3, travelling along Old engers to be dropped off en-route in all the above routes. wlands East as per file owfin Crescent,right into Hippo reding to Inanda Highway,using
	8. From st fileno.18/1 passenger origins in a	arting point at John Dory Drive /10/2/3.From John Dory Drive is to be dropped off en-route a all the above routes.	in Newlands East,along roads in Newl right into Nandi Drive,left onto the N2,υ t the municipality's approved drop off p	using alternatives 5.1,5.2,or 5.3 - oints,and picking up only at the
	Brickfield I onto N2,le 10.2 Retur	Road,proceeding along Alpine ft into Inanda Highway,into Ina	right into Pine Street,onto N3,left into E Road,into Intersite Road,left into Lala F nda,right into Newlands east, route as y,right into Pine Street,onto N3,left onto as per file no. 18/1/10/	Road,into Umgeni Road (M19),right per file no.18/1/10/2/3.
12.7	into Umge 10.3.1. into Newlands 10.3.2. Co	m Rank 53C,Soldiers Way,left ni Road (R102):- o North Coast Road,left into So East,route as per file no.18/1/	19),right onto N2,left onto Inanda Highv	ay,into Inanda Road,right into

		transport Department: Transport Province of KwaZulu-Natal		GAZETTE LGKZNG54-2017-JAN REGION: ALL
1)	Application N	lumber: APP0084428	2)	Gazette Number: LGKZNG54-2017-JAN
3)	Applicant: M. ID NO. 41051 Association:		4)	Applicant Address: 26 SHORES ROAD SCOTTVILLE 3201
5)	Existing Lice ID NO. NOT A	nce Holder: NOT APPLICABLE APPLICABLE	6)	Existing Licence Holder Address: NOT APPLICABLE
7)	Type of appli	cation: NEW OPERATING LICENCE	8)	Operating Licence Number: NOTAVAILABLE
9)	Vehicle Type	: MINIBUS	10)	1 X 15 (SEATED) + 0 (STANDING)
11)	Region: UMO	GUNGUNDLOVU		
12.1	.1 ROUTE DURBAN INBOUND (FORWARD) FROM (ORIGIN): RETIEF STREET RANK NO.3-CHURCH STREET TO PIETERMARITZ (KPC0038) VIA: RETIEF, PRINCE, GEORGE, GARFIEL, CHURCH, RETIEF, PRINCE ALFRED, ECHO, OHRTMANN, N3 TO (DESTINATION): DURBAN OUTBOUND (RETURN) FROM (ORIGIN): DURBAN VIA: N3, CHURCH, RETIEF TO (DESTINATION): RETIRF STREET RANK NO.3-CHURCH TO PIETERMARITZ (KPX0038)			
12.2	FROM CIT	SERVICE Y TAXI ASSOCIATION TO POINTS WITH NG UP OR SETTING DOWN OF PASSENG		

		transport Department: Transport Province of KwaZulu-Natal			L	GAZETTE _GKZNG54-2017-JAN REGION: ALL
1)	Application N	Number: APP0084431	2)	G	azette Number: LGK	ZNG54-2017-JAN
3)	Applicant: M ID NO. 73050 Association: (HARDING)		4) I	P H	pplicant Address: O BOX 633 ARDING 680	
5)	Existing Lice ID NO. NOT A	nce Holder: NOT APPLICABLE APPLICABLE	6)		xisting Licence Hold IOT APPLICABLE	er Address:
7)	Type of appl	cation: NEW OPERATING LICENC	E 8)	0	perating Licence Nu	mber: NOTAVAILABLE
9)	Vehicle Type		10)	1	X 15 (SEATED) + 0 (\$	STANDING)
11) 12.1						
	FROM AP INTERSE HAWKINS ALONG N AND PRO	TAXI RANK TO EGUGWINI PROVED TAXI RANK IN HARDING CTION, TURN LEFT INTO LIVINGST STREET INTERSECTION; TURN F 2 AND TURN TO THE RIGHT, PROC CEED INTO APPROVED TAXI RAN D ROUTE IN REVERSE.	TONE STREE RIGHT INTO H CEED UNTIL	t un Iawł You	ITIL APPROACHING ⁻ (INS STREET LEADIN TURN TO THE LEFT	THE LIVINGSTONE / NG TO N2. PROCEED TO UMZIMKULU ROAD
12.2	HARDING FROM AP INTERSE HAWKINS PROCEEL PROCEEL	TAXI RANK TO KWA-JALI PROVED TAXI RANK IN HARDING CTION, TURN LEFT INTO LIVINGST STREET INTERSECTION; AND TU ALONG N2 AND TURN LEFT (WE AGAIN INTO APPROVED TAXI RA HE FORWARD ROUTE IN REVERS	FONE STREE JRN RIGHT IN ST), PROCEE ANK IN KWA-J	t un Ito i D ui	ITIL APPROACHING ⁻ HAWKINS STREET LE NTIL TURNING TO TH	THE LIVINGSTONE / EADING TO N2. HE LEFT (WEZA ROAD),
12.3	HARDING FROM AP INTERSEC / HAWKIN ALONG N	TAXI RANK TO EKHWEZI PROVED TAXI RANK IN HARDING CTION, YOU TURN LEFT INTO LIVI S STREET INTERSECTION; TURN 2 AND TURN LEFT (WEST) PROCE , LOAD AND RETURN ALONG THE	NGSTONE ST RIGHT INTO EEDS INTO A	rree Haw Ppr	ET UNTIL APPROACH /KINS STREET LEAD OVED TAXI RANK IN	ING THE LIVINGSTONE
12.4	HARDING FROM AP INTERSEC HAWKINS ALONG N	TAXI RANK TO WEZA SAWMILL PROVED TAXI RANK IN HARDING CTION, TURN LEFT INTO LIVINGST STREET INTERSECTION; TURN F 2 AND TURN LEFT (WEZA ROAD) I JRN ALONG THE FORWARD ROU	TONE STREE RIGHT INTO H INTO APPROV	T UN IAWŀ √ED	ITIL YOU APPROACH	I THE LIVINGSTONE / NG TO N2. PROCEED
12.5	HARDING FROM AP INTERSEC HAWKINS ALONG N	D. TAXI RANK TO KWA MBOTHO PROVED TAXI RANK IN HARDING CTION TURN LEFT INTO LIVINGST STREET INTERSECTION, TURN F 2 AND TURN RIGHT (EAST), PROC 9, LOAD AND RETURN ALONG THE	ONE STREET RIGHT INTO H CEED INTO AF	i un Iawi Prr	TIL APPROACHING T (INS STREET LEADII OVED TAXI RANK IN	HE LIVINGSTONE / NG TO N2. PROCEED

		transport Department: Transport Province of KwaZulu-Natal		GAZETTE LGKZNG54-2017-JAN REGION: ALL
12.6	FROM AP INTERSE HAWKINS ALONG N	1. 5 TAXI RANK TO SANTOMBE PROVED TAXI RANK IN HARDING T CTION, TURN LEFT INTO LIVINGST(5 STREET INTERSECTION, TURN RI 2 AND TURN RIGHT (EAST), PROCE D RETURN ALONG THE FORWARD	NE STREET UNTIL APPROACHING GHT INTO HAWKINS STREET LEAL ED INTO APPROVED TAXI RANK I	G LIVINGSTONE / DING TO N2. PROCEED
12.7	FROM AP INTERSE LIVINGST N2. PROC	2. 5 TAXI RANK TO NYUSWA 1PROVED TAXI RANK IN HARDING T CTION, YOU TURN LEFT INTO LIVIN ONE / HAWKINS STREET INTERSEC CEED ALONG N2 AND TURN RIGHT (D, LOAD AND RETURN ALONG THE I	GSTONE STREET UNTIL YOU APP TION; TURN RIGHT INTO HAWKIN EAST), PROCEED INTO APPROVE	ROACH THE IS STREET LEADING TO
12.8	FROM AP INTERSE STREET I TURN LEI ROAD P3	5. 5 TAXI RANK TO KWA-GQIGQA PROVED TAXI RANK IN HARDING T CTION, LEFT INTO LIVINGSTONE ST NTERSECTION, TURN RIGHT INTO FT AND PROCEED ALONG BIZANA F 27 AND PROCEED INTO APPROVED D ROUTE IN REVERSE.	REET UNTIL APPROACHING THE HAWKINS STREET LEADING TO N ROAD UNTIL YOU TURN TO THE LE	LIVINGSTONE / HAWKINS 2. AT HAWKINS STREET EFT TO KWA-GQIGQA
12.9	FROM AP LIVINGST APPROAC BIZANA R	6. 5 TAXI RANK TO KWA-MACHI PROVED TAXI RANK IN HARDING T ONE / FIELD STREET INTERSECTIO CH THE LIVINGSTONE / HAWKINS S OAD UNTIL YOU TURN TO THE LEF ED TAXI RANK. OFFLOAD, LOAD AN	N, YOU TURN LEFT INTO LIVINGS TREET YOU TURN TO THE LEFT A T TO KWAMACHI ROAD P58 AND I	TONE STREET UNTIL YOU ND PROCEED WITH PROCEED INTO

This gazette is also available free online at www.gpwonline.co.za

140 No. 1784

Printed by and obtainable from the Government Printer, Bosman Street, Private Bag X85, Pretoria, 0001. Contact Centre Tel: 012-748 6200. eMail: info.egazette@gpw.gov.za Publications: Tel: (012) 748 6053, 748 6061, 748 6065