

KwaZulu-Natal Province KwaZulu-Natal Provinsie

ISIFUNDAZWE SAKWAZULU-NATALI

# Provincial Gazette • Provinsiale Koerant • Igazethi Yesifundazwe


(Registered at the post office as a newspaper) • (As 'n nuusblad by die poskantoor geregistreer) (Irejistiwee njengephephandaba eposihhovisi)

# PIETERMARITZBURG

Vol. 11

20 JULY 2017 20 JULIE 2017 20 KUNTULIKAZI 2017

No. 1857



q

# **IMPORTANT NOTICE:**

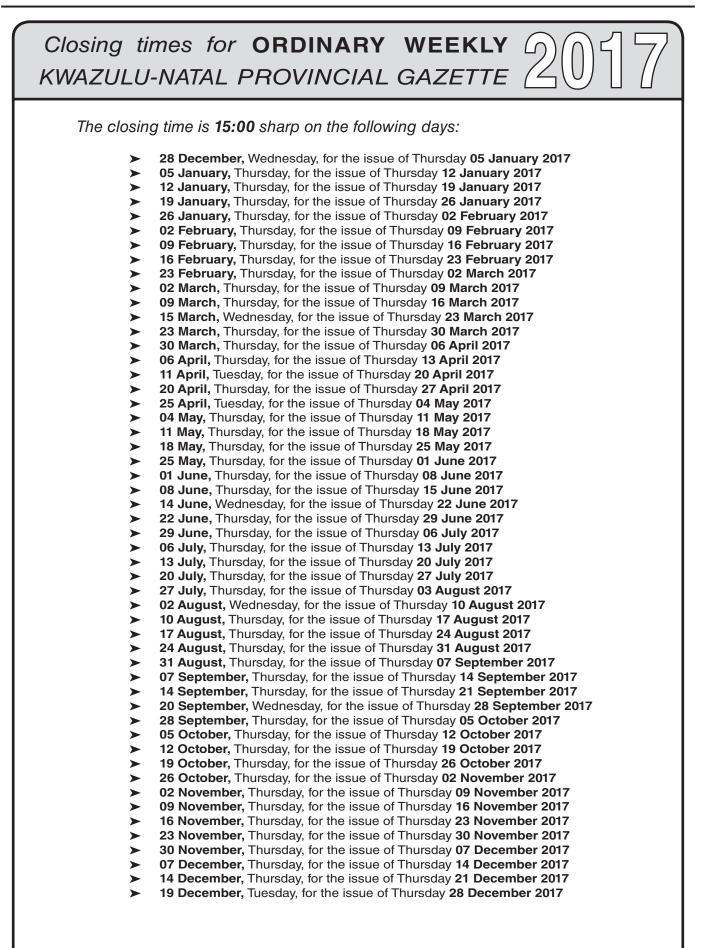
THE GOVERNMENT PRINTING WORKS WILL NOT BE HELD RESPONSIBLE FOR ANY ERRORS THAT MIGHT OCCUR DUE TO THE SUBMISSION OF INCOMPLETE / INCORRECT / ILLEGIBLE COPY.

NO FUTURE QUERIES WILL BE HANDLED IN CONNECTION WITH THE ABOVE.

#### CONTENTS

		Gazette	Page
		No.	No.
	<b>GENERAL NOTICES • ALGEMENE KENNISGEWINGS</b>		
26	KwaZulu-Natal Gaming and Betting Act (8/2010): Notice of an applications received: Thorburn Security Solutions (Pty) Ltd	1857	11
26	KwaZulu-Natal Gaming and Betting Act (8/2010): Kennisgewing van 'n aansoek ontvang: Thorburn Security Solutions (Pty) Ltd	1857	13
39	Road Carrier Permits: KwaZulu-Natal	1857	17
	MUNICIPAL NOTICES • MUNISIPALE KENNISGEWINGS		
96 97	uPhongolo Municipality: MTREF MSCOA Final Budget 2017/18-2019/20 Spatial Planning and Land Use Management Act (16/2013): Appointment of Members to the Abaqulusi	1857	109
98	Municipal Planning Tribunal in terms of section 37(4) Local Government: Municipal Property Rates Act, 2004: Okhahlamba Municipality: Council Resolution	1857	111
99	on tariffs for Property Rates 2017/2018; Property Rates By-Law 2017/2018; and Municipal Tariff By-Law, 2017/2018. Local Government Municipal Property Rates Act, 2004: Assessment of General Rates for the Financial year	1857	112
00	2017/2018 and final dates of payments	1857	121

No. 1857 3



# LIST OF TARIFF RATES FOR PUBLICATION OF NOTICES COMMENCEMENT: 1 APRIL 2016

# NATIONAL AND PROVINCIAL

Notice sizes for National, Provincial & Tender gazettes 1/4, 2/4, 3/4, 4/4 per page. Notices submitted will be charged at R1000 per full page, pro-rated based on the above categories.

Pricing for National, Provincial - Variable Priced Notices			
Notice Type	New Price (R)		
Ordinary National, Provincial	1/4 - Quarter Page	250.00	
Ordinary National, Provincial	2/4 - Half Page	500.00	
Ordinary National, Provincial	3/4 - Three Quarter Page	750.00	
Ordinary National, Provincial	4/4 - Full Page	1000.00	

# **EXTRA-ORDINARY**

All Extra-ordinary National and Provincial gazette notices are non-standard notices and attract a variable price based on the number of pages submitted.

The pricing structure for National and Provincial notices which are submitted as **Extra ordinary submissions** will be charged at **R3000** per page.

The **Government Printing Works** (**GPW**) has established rules for submitting notices in line with its electronic notice processing system, which requires the use of electronic *Adobe* Forms. Please ensure that you adhere to these guidelines when completing and submitting your notice submission.

# **CLOSING TIMES FOR ACCEPTANCE OF NOTICES**

- 1. The *Government Gazette* and *Government Tender Bulletin* are weekly publications that are published on Fridays and the closing time for the acceptance of notices is strictly applied according to the scheduled time for each gazette.
- 2. Please refer to the Submission Notice Deadline schedule in the table below. This schedule is also published online on the Government Printing works website <u>www.gpwonline.co.za</u>

All re-submissions will be subject to the standard cut-off times. **All notices received after the closing time will be rejected**.

Government Gazette Type	Publication Frequency	Publication Date	Submission Deadline	Cancellations Deadline
National Gazette	Weekly	Friday	Friday 15h00 for next Friday	Tuesday, 15h00 - 3 days prior to publication
Regulation Gazette	Weekly	Friday	Friday 15h00, to be published the following Friday	Tuesday, 15h00 - 3 days prior to publication
Petrol Price Gazette	As required	First Wednesday of the month	One week before publication	3 days prior to publication
Road Carrier Permits	Weekly	Friday	Thursday 15h00, to be published the following Friday	3 days prior to publication
Unclaimed Monies (justice, labour or lawyers)	January / As required 2 per year	Any	15 January / As required	3 days prior to publication
Parliament (acts, white paper, green paper)	As required	Any		3 days prior to publication
Manuals	As required	Any	None	None
State of Budget (National Treasury)	Monthly	Any	7 days prior to publication	3 days prior to publication
Legal Gazettes A, B and C	Weekly	Friday	One week before publication	Tuesday, 15h00 - 3 days prior to publication
Tender Bulletin	Weekly	Friday	Friday 15h00 for next Friday	Tuesday, 15h00 - 3 days prior to publication
Gauteng	Weekly	Wednesday	Two weeks before publication	3 days after submission deadline
Eastern Cape	Weekly	Monday	One week before publication	3 days prior to publication
Northern Cape	Weekly	Monday	One week before publication	3 days prior to publication
North West	Weekly	Tuesday	One week before publication	3 days prior to publication
KwaZulu-Natal	Weekly	Thursday	One week before publication	3 days prior to publication
Limpopo	Weekly	Friday	One week before publication	3 days prior to publication
Mpumalanga	Weekly	Friday	One week before publication	3 days prior to publication
Gauteng Liquor License Gazette	Monthly	Wednesday before the First Friday of the month	Two weeks before publication	3 days after submission deadline
Northern Cape Liquor License Gazette	Monthly	First Friday of the month	Two weeks before publication	3 days after submission deadline
National Liquor License Gazette	Monthly	First Friday of the month	Two weeks before publication	3 days after submission deadline
Mpumalanga Liquor License Gazette	2 per month	Second & Fourth Friday	One week before	3 days prior to publication

#### EXTRAORDINARY GAZETTES

3. *Extraordinary Gazettes* can have only one publication date. If multiple publications of an *Extraordinary Gazette* are required, a separate Z95/Z95Prov *Adobe* Forms for each publication date must be submitted.

#### **NOTICE SUBMISSION PROCESS**

- 4. Download the latest *Adobe* form, for the relevant notice to be placed, from the **Government Printing Works** website <u>www.gpwonline.co.za</u>.
- 5. The *Adobe* form needs to be completed electronically using *Adobe Acrobat / Acrobat Reader*. Only electronically completed *Adobe* forms will be accepted. No printed, handwritten and/or scanned *Adobe* forms will be accepted.
- 6. The completed electronic *Adobe* form has to be submitted via email to <u>submit.egazette@gpw.gov.za</u>. The form needs to be submitted in its original electronic *Adobe* format to enable the system to extract the completed information from the form for placement in the publication.
- 7. Every notice submitted **must** be accompanied by an official **GPW** quotation. This must be obtained from the *eGazette* Contact Centre.
- 8. Each notice submission should be sent as a single email. The email **must** contain **all documentation relating to a particular notice submission**.
  - 8.1. Each of the following documents must be attached to the email as a separate attachment:
    - 8.1.1. An electronically completed Adobe form, specific to the type of notice that is to be placed.
      - 8.1.1.1. For National *Government Gazette* or *Provincial Gazette* notices, the notices must be accompanied by an electronic Z95 or Z95Prov *Adobe* form
      - 8.1.1.2. The notice content (body copy) **MUST** be a separate attachment.
    - 8.1.2. A copy of the official **Government Printing Works** quotation you received for your notice . (*Please see Quotation section below for further details*)
    - 8.1.3. A valid and legible Proof of Payment / Purchase Order: **Government Printing Works** account customer must include a copy of their Purchase Order. **Non-Government Printing Works** account customer needs to submit the proof of payment for the notice
    - 8.1.4. Where separate notice content is applicable (Z95, Z95 Prov and TForm 3, it should **also** be attached as a separate attachment. (*Please see the Copy Section below, for the specifications*).
    - 8.1.5. Any additional notice information if applicable.
- 9. The electronic *Adobe* form will be taken as the primary source for the notice information to be published. Instructions that are on the email body or covering letter that contradicts the notice form content will not be considered. The information submitted on the electronic *Adobe* form will be published as-is.
- 10. To avoid duplicated publication of the same notice and double billing, Please submit your notice ONLY ONCE.
- 11. Notices brought to **GPW** by "walk-in" customers on electronic media can only be submitted in *Adobe* electronic form format. All "walk-in" customers with notices that are not on electronic *Adobe* forms will be routed to the Contact Centre where they will be assisted to complete the forms in the required format.
- 12. Should a customer submit a bulk submission of hard copy notices delivered by a messenger on behalf of any organisation e.g. newspaper publisher, the messenger will be referred back to the sender as the submission does not adhere to the submission rules.

#### QUOTATIONS

- 13. Quotations are valid until the next tariff change.
  - 13.1. Take note: GPW's annual tariff increase takes place on 1 April therefore any quotations issued, accepted and submitted for publication up to 31 March will keep the old tariff. For notices to be published from 1 April, a quotation must be obtained from GPW with the new tariffs. Where a tariff increase is implemented during the year, GPW endeavours to provide customers with 30 days' notice of such changes.
- 14. Each quotation has a unique number.
- 15. Form Content notices must be emailed to the eGazette Contact Centre for a quotation.
  - 15.1. The *Adobe* form supplied is uploaded by the Contact Centre Agent and the system automatically calculates the cost of your notice based on the layout/format of the content supplied.
  - 15.2. It is critical that these *Adobe* Forms are completed correctly and adhere to the guidelines as stipulated by **GPW**.

#### 16. APPLICABLE ONLY TO GPW ACCOUNT HOLDERS:

- 16.1. GPW Account Customers must provide a valid GPW account number to obtain a quotation.
- 16.2. Accounts for **GPW** account customers **must** be active with sufficient credit to transact with **GPW** to submit notices.
  - 16.2.1. If you are unsure about or need to resolve the status of your account, please contact the GPW Finance Department prior to submitting your notices. (If the account status is not resolved prior to submission of your notice, the notice will be failed during the process).

#### 17. APPLICABLE ONLY TO CASH CUSTOMERS:

- 17.1. Cash customers doing **bulk payments** must use a **single email address** in order to use the **same proof of payment** for submitting multiple notices.
- 18. The responsibility lies with you, the customer, to ensure that the payment made for your notice(s) to be published is sufficient to cover the cost of the notice(s).
- 19. Each quotation will be associated with one proof of payment / purchase order / cash receipt.
  - 19.1. This means that the quotation number can only be used once to make a payment.

### COPY (SEPARATE NOTICE CONTENT DOCUMENT)

- 20. Where the copy is part of a separate attachment document for Z95, Z95Prov and TForm03
  - 20.1. Copy of notices must be supplied in a separate document and may not constitute part of any covering letter, purchase order, proof of payment or other attached documents.

The content document should contain only one notice. (You may include the different translations of the same notice in the same document).

20.2. The notice should be set on an A4 page, with margins and fonts set as follows:

Page size = A4 Portrait with page margins: Top = 40mm, LH/RH = 16mm, Bottom = 40mm; Use font size: Arial or Helvetica 10pt with 11pt line spacing;

Page size = A4 Landscape with page margins: Top = 16mm, LH/RH = 40mm, Bottom = 16mm; Use font size: Arial or Helvetica 10pt with 11pt line spacing;

# CANCELLATIONS

- 21. Cancellation of notice submissions are accepted by GPW according to the deadlines stated in the table above in point 2. Non-compliance to these deadlines will result in your request being failed. Please pay special attention to the different deadlines for each gazette. Please note that any notices cancelled after the cancellation deadline will be published and charged at full cost.
- 22. Requests for cancellation must be sent by the original sender of the notice and must accompanied by the relevant notice reference number (N-) in the email body.

#### **A**MENDMENTS TO NOTICES

23. With effect from 01 October 2015, **GPW** will not longer accept amendments to notices. The cancellation process will need to be followed according to the deadline and a new notice submitted thereafter for the next available publication date.

# REJECTIONS

- 24. All notices not meeting the submission rules will be rejected to the customer to be corrected and resubmitted. Assistance will be available through the Contact Centre should help be required when completing the forms. (012-748 6200 or email info.egazette@gpw.gov.za). Reasons for rejections include the following:
  - 24.1. Incorrectly completed forms and notices submitted in the wrong format, will be rejected.
  - 24.2. Any notice submissions not on the correct Adobe electronic form, will be rejected.
  - 24.3. Any notice submissions not accompanied by the proof of payment / purchase order will be rejected and the notice will not be processed.
  - 24.4. Any submissions or re-submissions that miss the submission cut-off times will be rejected to the customer. The Notice needs to be re-submitted with a new publication date.

#### **A**PPROVAL OF NOTICES

- 25. Any notices other than legal notices are subject to the approval of the Government Printer, who may refuse acceptance or further publication of any notice.
- 26. No amendments will be accepted in respect to separate notice content that was sent with a Z95 or Z95Prov notice submissions. The copy of notice in layout format (previously known as proof-out) is only provided where requested, for Advertiser to see the notice in final Gazette layout. Should they find that the information submitted was incorrect, they should request for a notice cancellation and resubmit the corrected notice, subject to standard submission deadlines. The cancellation is also subject to the stages in the publishing process, i.e. If cancellation is received when production (printing process) has commenced, then the notice cannot be cancelled.

### **GOVERNMENT PRINTER INDEMNIFIED AGAINST LIABILITY**

- 27. The Government Printer will assume no liability in respect of-
  - 27.1. any delay in the publication of a notice or publication of such notice on any date other than that stipulated by the advertiser;
  - 27.2. erroneous classification of a notice, or the placement of such notice in any section or under any heading other than the section or heading stipulated by the advertiser;
  - 27.3. any editing, revision, omission, typographical errors or errors resulting from faint or indistinct copy.

#### LIABILITY OF ADVERTISER

28. Advertisers will be held liable for any compensation and costs arising from any action which may be instituted against the Government Printer in consequence of the publication of any notice.

## **C**USTOMER INQUIRIES

Many of our customers request immediate feedback/confirmation of notice placement in the gazette from our Contact Centre once they have submitted their notice – While **GPW** deems it one of their highest priorities and responsibilities to provide customers with this requested feedback and the best service at all times, we are only able to do so once we have started processing your notice submission.

**GPW** has a 2-working day turnaround time for processing notices received according to the business rules and deadline submissions.

Please keep this in mind when making inquiries about your notice submission at the Contact Centre.

- 29. Requests for information, quotations and inquiries must be sent to the Contact Centre ONLY.
- 30. Requests for Quotations (RFQs) should be received by the Contact Centre at least **2 working days** before the submission deadline for that specific publication.

#### **PAYMENT OF COST**

- 31. The Request for Quotation for placement of the notice should be sent to the Gazette Contact Centre as indicated above, prior to submission of notice for advertising.
- 32. Payment should then be made, or Purchase Order prepared based on the received quotation, prior to the submission of the notice for advertising as these documents i.e. proof of payment or Purchase order will be required as part of the notice submission, as indicated earlier.
- 33. Every proof of payment must have a valid **GPW** quotation number as a reference on the proof of payment document.
- 34. Where there is any doubt about the cost of publication of a notice, and in the case of copy, an enquiry, accompanied by the relevant copy, should be addressed to the Gazette Contact Centre, **Government Printing Works**, Private Bag X85, Pretoria, 0001 email: <u>info.egazette@gpw.gov.za</u> before publication.
- 35. Overpayment resulting from miscalculation on the part of the advertiser of the cost of publication of a notice will not be refunded, unless the advertiser furnishes adequate reasons why such miscalculation occurred. In the event of underpayments, the difference will be recovered from the advertiser, and future notice(s) will not be published until such time as the full cost of such publication has been duly paid in cash or electronic funds transfer into the **Government Printing Works** banking account.
- 36. In the event of a notice being cancelled, a refund will be made only if no cost regarding the placing of the notice has been incurred by the **Government Printing Works**.
- 37. The **Government Printing Works** reserves the right to levy an additional charge in cases where notices, the cost of which has been calculated in accordance with the List of Fixed Tariff Rates, are subsequently found to be excessively lengthy or to contain overmuch or complicated tabulation.

# **PROOF OF PUBLICATION**

- 38. Copies of any of the *Government Gazette* or *Provincial Gazette* can be downloaded from the **Government Printing Works** website <u>www.gpwonline.co.za</u> free of charge, should a proof of publication be required.
- 39. Printed copies may be ordered from the Publications department at the ruling price. The **Government Printing Works** will assume no liability for any failure to post or for any delay in despatching of such *Government Gazette*(s).

#### **GOVERNMENT PRINTING WORKS CONTACT INFORMATION**

Physical Address:	Postal Address:	GPW Banking Details:
Government Printing Works	Private Bag X85	Bank: ABSA Bosman Street
149 Bosman Street	Pretoria	Account No.: 405 7114 016
Pretoria	0001	Branch Code: 632-005
For Gazette and Notice submiss	ions: Gazette Submissions:	E-mail: submit.egazette@gpw.gov.za
For queries and quotations, con	tact: Gazette Contact Centre:	E-mail: info.egazette@gpw.gov.za
		<b>Tel:</b> 012-748 6200
Contact person for subscribers:	Mrs M. Toka:	E-mail: subscriptions@gpw.gov.za
		Tel: 012-748-6066 / 6060 / 6058
		Fax: 012-323-9574

# GENERAL NOTICES • ALGEMENE KENNISGEWINGS

## NOTICE 26 OF 2017



#### KWAZULU-NATAL GAMING AND BETTING BOARD

#### NOTICE OF AN APPLICATIONS RECEIVED

 In terms of Section 34, read with Regulation 14 of the KwaZulu-Natal Gaming and Betting Act, 2010 (Act No. 8 of 2010), notice is hereby given of an application received for Registration for a Certificate of Suitability in terms of Section 46 (b) of the Act, received from the applicant mentioned below:

APPLICANT	APPLICANT'S ADDRESS
Thorburn Security Solutions (Pty) Ltd	Carpe Diem Building, Quantum Street, Techno Park, Stellenbosch, Western Cape

2. In terms of Section 34, read with Regulation 14 of the KwaZulu-Natal Gaming and Betting Act, 2010 (Act No. 8 of 2010), notice is hereby given of an application received for a Consent to Acquire a Financial Interest in a Holder of a Certificate of Suitability in terms of **Regulation 35 (4)** of the KwaZulu-Natal Gaming and Betting Regulations, received from the applicant mentioned below:

APPLICANT	LICENSEE	LICENSEE'S ADDRESS	RENTE VERKRY
Thorburn Security Solutions (Pty) Ltd	Malandela Security Services (Pty) Ltd	43 Manors Road, Pinetown, KwaZulu- Natal	100%

#### 3. Public inspection of application

The above mentioned application will, subject to any ruling by the Board to the contrary in accordance with the provisions of section 34 of the KwaZulu-Natal Gaming and Betting Act, 2010 (Act No. 08 of 2010) read with regulation 14, be open for public inspection at the offices of the Board at the addresses mentioned below for the period from **20 July 2017 to 18 August 2017**.

KwaZulu-Natal Gaming & Betting Board Ground Floor (South Tower) Room G135 Natalia Building 330 Langalibalele Street PIETERMARITZBURG, 3201

Or

KwaZulu-Natal Gaming & Betting Board 3 Nollsworth Crescent Nollsworth Park La Lucia Ridge Durban 4300

#### 3. Invitation to lodge representations

Interested persons are hereby invited to lodge any representations in respect of the application by **no** later than **16:00** on **18 August 2017.** Representations should be in writing and must contain at least the following information:

- (a) The name of the applicant to whom the representations relate
- (b) The ground(s) on which representations are made.
- (c) The name, address telephone number of the person submitting the representations.
- (d) An indication as to whether or not the person making the representations wishes to make oral representations when the Board hears the application.

Any representations that do not contain all of the information referred to in paragraph 3 above, will be deemed not to have been lodged with the Board and will not be considered by the Board.

Representations should be addressed to: The Chief Executive Officer KwaZulu-Natal Gaming and Betting Board Private Bag X9102 PIETERMARITZBURG 3200

Or faxed to: (033) 3427853.

#### No. 1857 13

#### **KENNISGEWING 26 VAN 2017**



# KWAZULU-NATAL DOBBEL EN WEDDERY RAAD

# **KENNISGEWING VAN 'N AANSOEK ONTVANG**

 Ingevolge Artikel 34, gelees met Regulasie 14 van die KwaZulu-Natal Gaming and Betting Act, 2010 (Wet No. 8 van 2010), word hierby kennis gegee van 'n aansoek ontvang vir Registrasie vir 'n Sertifikaat van Geskiktheid ingevolge Artikel 46 (b) van die Wet, ontvang van die aansoeker hieronder genoem:

AANSOEKER	AANSOEKER SE ADRES
Thorburn Security Solutions (Pty) Ltd	Carpe Diem Building, Quantum Street, Techno Park, Stellenbosch, Western Cape

 Ingevolge Artikel 34, gelees met Regulasie 14 van die KwaZulu-Natal Gaming and Betting Act, 2010 (Wet No. 8 van 2010), word hierby kennis gegee van 'n aansoek ontvang vir 'n toestemming om 'n finansiële belang in 'n Houer van 'n Sertifikaat van Geskiktheid ingevolge Regulasie 35 (4) van die KwaZulu-Natal Gaming and Betting Regulasies, ontvang van die onderstaande aansoeker:

AANSOEKER	KER LICENTIEHOUDER LISE		UBUNGAKO BOKUHLOMULA
Thorburn Security Solutions (Pty) Ltd	Malandela Security Services (Pty) Ltd	43 Manors Road, Pinetown, KwaZulu- Natal	100%

#### 3. Openbare inspeksie van aansoeke

Die aansoek lê, behoudens enige teenstrydige reëling deur die raad in ooreenstemming met die bepalings van artikel 34 van die KwaZulu-Natal Dobbelary en Weddery Wet, 2010 (Wet No. 08 van 2010) gelees met Regulasie 14, vir openbare inspeksie ter insae by die kantoor van die Raad by die ondergemelde adres vir die tydperk van 20 Julie 2017 to 18 Augustus 2017.

KwaZulu-Natal Dobbelary en Weddery Raad Grondvloer (Suid Toring) Kamer G135 Natalia Gebou Langalibalele straat 330 Pietermaritzburg 3200

Of

KwaZulu-Natal Dobbelary en Weddery Raad 3 Nollsworth Crescent Nollsworth Park La Lucia Ridge Durban 4300

#### 4. Uitnodiging om vertoë te rig

Belanghebbende persone word hierby uitgenooi om enige vertoë ten opsigte van die aansoeker te rig teen nie later as **16:00** op **18 Augustus 2017**. Vertoë moet skriftelik geskied en moet minstens die volgende inligting bevat:

- (a) Die name van die aansoeker waarop die vertoë betrekking het;
- (b) Die grond(e) waarop die vertoë berus;
- (c) Die naam, adres en telefoonnommer van die persoon wat die vertoë rig en
- (d) 'n Aanduiding of die persoon wat die vertoë rig ook mondelikse vertoë wil rig, aldan nie, wanneer die raad die aansoek aanhoor.

Enige vertoë wat nie al die besonderhede bevat wat in paragraaf 3 vermeld word nie, sal geag word nie by die raad ingedien te wees nie en sal nie deur die raad oorweeg word nie.

Vertoë moet gerig word aan: Die Hoof- Uitvoerende Beampte KwaZulu-Natal Dobbelary en Weddery Raad Private sak 9102 Pietermaritzburg 3200

Of per faks gestuur word na: (033) 342-7853



### IBHODI YEZOKUGEMBULA YAKWAZULU-NATALI

#### ISAZISO NGEZICELO EZAMUKELIWE

 Ngokomthetho 34 wezokuGembula, ufundwe kanye Nomthethonqubo 14 waKwaZulu-Natali, (uMthetho No. 08 ka 2010), lesi yisaziso ngesicelo esamukeliwe sokubhalisa isitifiketi sokufaneleka ngokomthetho 46 (b) wezokugembula waKwaZulu–Natali ka 2010, ngokwemininingwane ebalulwe ngezansi:

UMFAKISICELO	IKHELI LOMFAKISICELO
Thorburn Security Solutions (Pty) Ltd	Carpe Diem Building, Quantum Street, Techno Park, Stellenbosch, Western Cape

 Ngokomthetho 34 wezokuGembula, ufundwe kanye Nomthethonqubo 14 waKwaZulu-Natali, (uMthetho No. 08 ka 2010), ngalokhu lapha kunikezwa isaziso ngesicelo esamukeliwe selungelo lokuhlomula ngokwezimali ngokomthetho **Regulation 35 (4)** we KwaZulu-Natal Gaming and Betting Regulations, esisuka kumnini wemininingwane ebalulwe ngaphansi:

UMFAKISICELO	UMNINILAYISENSI	IKELI LOMNINILAYISEYINSI	UBUNGAKO BOKUHLOMULA
Thorburn Security Solutions (Pty) Ltd	Malandela Security Services (Pty) Ltd	43 Manors Road, Pinetown, KwaZulu- Natal	100%

#### 1. Ukuhlolwa kwezicelo ngumphakathi

Lesi sicelo esibalulwe ngenhla, kuye ngokuhambisana nanoma yisiphi isinqumo seBhodi esiphikisayo ngokwezinhlinzeko zesigaba 34 soMthetho wezokuGembula waKwaZulu-Natali ka2010 (uMthetho No. 08 ka 2010) ufundwe kanye Nomthethonqubo 14, izicelo zizokwazi ukubonwa ngumphakathi emahhovisi eBhodi kuleli kheli elibhalwe ngezansi esikhathini esisukela kumhla ziyi **20 kuNtulikazi 2017 kuya zingu 18 ku Ncwaba 2017.** 

KwaZulu-Natal Gaming and Betting Board Ground Floor (South Tower) Room G135 Natalia Building 330 Longalibalele Street PIETERMARITZBURG 3200

#### Noma ku

KwaZulu-Natal Gaming and Betting Board 3 Nollsworth Crescent Nollsworth Park La Lucia Ridge Durban 4300

#### 3. Isimemo sokwenza izethulo

Abantu abanentshisekelo bayamenywa ukuba benze izethulo kungakadluli **mhla ziyi 18 ku Ncwaba 2017**ngaphambi **kwehora lesine ntambama**. Izethulo kufanele zibhalwe futhi zibe nalemininingwane elandelayo:

- (a) Igama lomfakisicelo izethulo eziqondene naye;
- (b) Izizathu izethulo ezenziwa ngaphansi kwazo;
- (c) Igama, ikheli kanye nenombolo yocingo yomuntu oletha izethulo; kanye;
- (d) Nokubalula ukuthi umuntu owenza izethulo ufisa ukwenza izethulo ngomlomo uma iBhodi isilalela isicelo.

Noma iziphi izethulo ezingaluqukethe lonke lolu lwazi olubalulwe endimeni 3 ngenhla zizothathwa ngokuthi azikaze zethulwe kwiBhodi futhi iBhodi angeke izicubungule.

#### Izethulo kufanele zithunyelwe ku:

The Chief Executive Officer KwaZulu-Natal Gaming and Betting Board Private Bag X9102 PIETERMARITZBURG 3200

Noma zithunyelwe ngesikhahlamezi kule nombolo: (033) 3427853

	<b>transport</b> Department:         Transport         Province of KwaZulu-Natal		GAZETTE LGKZNG11-2017-JUL REGION: ALL	
1)	Application Number: APP0049080	2)	Gazette Number: LGKZNG11-2017-JUL	
3)	Applicant: DUMA SV ID NO. 7512166207081 Association: UMLAZI A B C AND W TAXI OWNERS ASSOCIATION	4)	Applicant Address: 20 BYRON PLACE DURBAN 3630	
5)	Existing Licence Holder: NOT APPLICABLE ID NO. NOT APPLICABLE	6)	Existing Licence Holder Address: NOT APPLICABLE	
7)	Type of application: NEW OPERATING LICENCE	8)	Operating Licence Number: PMB1259328	
9)	Vehicle Type: MINIBUS TAXI	10)	1 X 9-16 (SEATED) + 0 (STANDING)	
11)	Region: NINGIZMU 2			
12.1	2.1 FROM AN APPROVED RANK ON ROAD P725, INTO AND ALONG D1031, LEFT INTO D1017, LEFT INTO D1011, INTO INWABE ROAD (PICK UP AND DROP ALONG THE WAY),LEFT INTO P725 INTO MANGOSUTHU HIGHWAY, RIGHT INTO PRINCE MCAIZENI DRIVE, RIGHT INTO OLD MAIN ROAD, RIGHT INTO ALEXANDER AVENUE, INTO ALEXANDER AVENUE TAXI RANK, ISIPINGO AND RETURN INTO AND ALONG ALEXANDER AVENUE, INTO THOMAS AVENUE RIGHT INTO CHURCH LANE, LEFT INTO OLD MAIN ROAD AND PROCEED TO ENGONYAMENI ALONG THE REMAINDER OF THE FORWARD ROUTE IN REVERSE.			

		<b>transport</b> Department: Transport <b>Province of KwaZulu-Natal</b>		GAZETTE LGKZNG11-2017-JUL REGION: ALL
1)	Application I	Number: APP0089703	2)	Gazette Number: LGKZNG11-2017-JUL
3)	Applicant: N ID NO. 62091 Association: ASSOCIATIO	95673083 QADI-NYUSWA TAXI OWNERS	4)	Applicant Address: P O BOX 59 BOTHA'SHILL 3660
5)	Existing Lice ID NO. NOT A	nce Holder: NOT APPLICABLE APPLICABLE	6)	Existing Licence Holder Address: NOT APPLICABLE
7)	Type of appl	ication: NEW OPERATING LICENCE	8)	Operating Licence Number: NOTAVAILABLE
9)	Vehicle Type	: MINIBUS TAXI	10)	1 X 9-16 (SEATED) + 0 (STANDING)
11)	Region: DUR	BAN WEST		
12.1	MLAMBO, OLD MAIN KEARSNE RANK IN GILLETS,	MKHIZWANE, EZITHOLENI, MATHEBETHU NOAD PASS VALLEY TRUST, QADI EXTE Y COLLEGE, INTO MKHIZE ROAD, ASSAG NANDA ROAD, RETURN TO THE M13, PAS	J, MNA NSION AY RO S POL NTRE,	PROCEED ALONG THE M13 THROUGH FIELD'S
				OCEED TO ANDERSON STREET TAXI RANK IE ROUTE IN THE OPPOSITE DIRECTION.
	KYALAMI BACK IN	ROAD, CIRCUIT ROAD, MALCOLM ROAD, FO RICHMOND ROAD, INTO OLD MAIN RO K AND RETURN TO THE STARTING POINT	CLARK AD, LE	RD ROAD, HILLCLIMB ROAD, SUZUKA ROAD, K ROAD, MOSS ROAD, ALEXANDER ROAD, FT INTO ANDERSON STREET INTO ANDERSON IG THE SAME ROUTE IN THE OPPOSITE

		<b>transport</b> Department: Transport Province of KwaZulu-Natal		GAZETTE LGKZNG11-2017-JUL REGION: ALL	
1)	Application N	Number: APP0087944	2)	Gazette Number: LGKZNG11-2017-JUL	
3)	Applicant: N. ID NO. 62101 Association:		4)	Applicant Address: P.O. BOX 8996 PIETERMARITZBURG KWAZULU-NATAL KWA-ZULU NATAL 3235	
5)	Existing Lice ID NO. NOT A	nce Holder: NOT APPLICABLE APPLICABLE	6)	Existing Licence Holder Address: NOT APPLICABLE	
7)	Type of appli	cation: NEW OPERATING LICENCE	8)	Operating Licence Number: NOTAVAILABLE	
9)	Vehicle Type		10)	1 X 15 (SEATED) + 0 (STANDING)	
<u> </u>		GUNGUNDLOVU			
12.1	TERMINU DOWNES STREET F OUTBOUI FROM(OF ST,CHUR	RANK NO.3 - PATON TO JÅMES (KPC0026). ND (RETURN) RIGIN):BERG STREET RANK NO.3 - PATON CH,GUMTREE,WILLOW,FITZSIMMONDS,OF	TO EN	ND OFF P566, P477 - N3OR P1 - 5, CB W,GUMTREE, CHURCH,RETIEF,BERG TO BERG MES (KPC0026)VIA BERG	
12.2	ST,CHÙRCH,GUMTREE,WILLOW,FITZSIMMONDS,OHRTMANN,N3,P477,P566 TO INKANYEZI TERMINUS P56 OFF MSUNDUZI (KPX0065).				

		transport Department: Transport Province of Kw					GAZETTE LGKZNG11-2017-JUL REGION: ALL
1)	Application N	lumber: APP008	39019	2	2)	Gazette Number: LG	KZNG11-2017-JUL
3)	Applicant: S ID NO. 50032 Association: O.A	80269084	UMBILI AND TUGEL		•)	Applicant Address: P.O.BOX 3863 MANDENI KWA-ZULU NATAL 4490	
5)	Existing Lice ID NO. NOT A	nce Holder: NO APPLICABLE	T APPLICABLE	6	i)	Existing Licence Hol NOT APPLICABLE	der Address:
7)	Type of appli	cation: NEW OF	PERATING LICENCE	8	5)	Operating Licence N	umber: NOTAVAILABLE
9)	Vehicle Type	: MINIBUS		1	0)	1 X 15 (SEATED) + 0	(STANDING)
11)	Region: ILEN	IBE					
12.1	INTO ROA RAMP TO BEACH DI TURN LEF ALONG M PROCEEE JOIN WILI INTO ALIO	D NO.P459, DR R102, TURN LE RIVE ALONG R7 T AT UMHLANG 4 AND TURN RH ALONG AND T LIAMS ROAD. TU	IVE ALONG THEN TU FT SOUTHWARDS A 4 AND THEN JOIN IN 6A INTO M41 LEFT IN GHT INTO M17W AR URN RIGHT INTO LE JRN RIGHT INTO SM THEN LEFT INTO A	URN LEFT ALONG R1 NTO N2 FF NTO M4, T GYLE RO EOPOLD S 11TH STRE	TINT 102.A REE THEN AD 1 STRE	O ROAD NO.258 THE T STANGER TURN L WAY. PROCEED ALOI PROCEED TOWARD THEN LEFT INTO R102 ET THEN LEFT MARK	ET ROAD AND THEN ARWICK AVENUE. RIGHT
	RIGHT IN TOWARD ROAD PR WILLIAMS	TO N2 FREEWA S EAST THEN JO OCEED ALONG	Y DRIVE ALONG AN DIN OLD DUTCH RO AND DROP OFF PA	D AT E.B. AD BECO SSENGEF	CLC MIN RS A		N LEFT INTO N3 IN RIGHT INTO MARKET IEN PROCEED ALONG
	STREET A	ND JOIN CANO	NGATE ROAD THEN	N PROCEE	ED S S STA	TRAIGHT INTO N3 FR ATED ABOVE OR DRIV	RN RIGHT INTO LEOPOLD EEWAY AND DRIVE /E ALONG UMGENI ROAD

	<b>transport</b> Department:         Transport         Province of KwaZulu-Natal	GAZETTE LGKZNG11-2017-JUL REGION: ALL
12.2	FROM MANDINI TAXI RANK TURN LEFT INTO ROAD NO.P459 BECOMING WHI'	TE STREET AT ISITHEBE
	ALSO CHANGES INTO ROAD NO.P265, PROCEED ALONG AND TURN LEFT AN AND	D JOIN R102.TURN LEFT
	PROCEED ALONG R66, TURN LEFT INTO ROAD NO.P323 BECOMING JOHN RC	OSS HIGHWAY THEN RIGHT
	OSBORNE ROAD AND INTO A ROAD WHICH LEADS TO ESHOWE TAXI RANK.	
	ALTERNATIVE ROUTE: FROM MANDINI TAXI RANK TURN RIGHT INTO ROAD NO.459 TURN LEFT INTO STRAIGHT AND TURN LEFT INTO R102 THEN DRIVE ALONG AS STATED ABOV DESTINATION.	
	ALTERNATIVELY: DRIVE ALONG ROAD NO.258 AND TURN LEFT INTO N2 FREE WAY THEN LEFT	INTO R66 ESHOWE
	DIRECTION AND PROCEED ALONG R66 THEN LEFT TURN INTO KANGELA ROAD AND LEF	
	MANGOSUTHU BUTHELEZI DRIVE AND LEFT INTO OSBORNE ROAD THEN RIGHT INTO A ROA ESHOWE TAXI RANK.	AD WHICH LEADS TO
	REVERSE ROUTE: FROM ESHOWE TAXI RANK TURN LEFT INTO MAIN ROAD THEN RIGHT INTO BECOMING ROAD NO.P323 AND THEN DRIVE BACKWARDS USING THE SAME FROM JOHN ROSS HIGHWAY PROCEED INTO OSBORNE ROAD, THEN RIGHT BUTHELEZI DRIVE AND RIGHT INTO KANGELA ROAD THEN RIGHT INTO R66 A USING THE SAME FORWARD ROUTE.	FORWARD ROUTE OR INTO MANGOSUTHU
12.3	FROM MANDINI TAXI RANK USE THE OUTWARD ROUTES AS STATED IN ROU R66/ R34 MELMOTH BECOMING PIET RETIEF STREET TURN RIGHT INTO VICT TURN LEFT INTO MELMOTH TAXI RANK.	
	FROM MELMOTH TAXI RANK TURN RIGHT INTO VICTORIA STREET AND LEFT STREET BECOMING R66 PROCEED ALONG BACKWARDS TO THE STARTING FORWARD ROUTE.	-
12.4	FROM MANDINI TAXI RANK USE THE OUTWARD ROUTES AS STATED IN ROU R66/ R34 BECOMING R66 WHICH CHANGES INTO KING DINIZULU HIGHWAY IN INTO PRINCESS MAGOGO STREET THEN LEFT INTO ULUNDI TAXI RANK.	
	REVERSE ROUTE. FROM ULUNDI TAXI RANK TURN RIGHT INTO PRINCESS MAGOGO STREET TI DINIZULU	HEN LEFT INTO KING
40.5	HIGHWAY BECOMING R66 THEN DRIVE BACKWARDS ALONG THE SAME FOR	WARD ROUTE.
12.5	MANDINI TAXI RANK TO NONGOMA TAXI RANK.	
	FROM MANDINI TAXI RANK USE THE OUTWARDS ROUTES AS STATED IN RO R66	
	BECOMING KING DINIZULU HIGHWAY IN ULUNDI WHICH CHANGES BACK TO ULUNDI, TUEN IN NONCOMA STULI ALONG THE SAME DOUTE TURNU FET INTO NONC	
	THEN IN NONGOMA STILL ALONG THE SAME ROUTE TURN LEFT INTO NONG	uma taxi rank.
	REVERSE ROUTE.	
	FROM NONGOMA TAXI RANK TURN RIGHT INTO R66 THEN PROCEED STRAID POINT USING THE SAME FORWARD ROUTE.	GHT TO THE STARTING

		<b>transport</b> Department: Transport Province of KwaZulu-Nata	AI REGION: ALL
12.6	ROAD NC PASSING TURN LE MTUBATI	D. 258 TURN LEFT AND PRO KWAMSANE TOWNSHIP T FT INTO RIVERVIEW ROAD JBA ROAD THEN PROCEEI FUBATUBA TAXI RANK DRI	E OUTWARD ROUTES MENTIONED IN ROUTE 2 ABOVE THEN ALONG DCEED ALONG N2 FREE WAY. DRIVE ALONG N2 AND AFTER URN RIGHT INTO ROAD NO.P237/ R618 PROCEED ALONG THEN AND THEN RIGHT INTO INYATHI ROAD RIGHT AGAIN INTO INKOSI D STRAIGHT TO THE TAXI RANK. VE ALONG INKOSI MTUBATUBA ROAD THE TURN LEFT INTO INYATHI DS USING THE SAME FORWARD ROUTE.
12.7	MANDINI FROM MA R102 NOI PROCEEL GRANTH, ALONG T AND FINA REVERSE FROM EN	TAXI RANK TO EMPANGEN ANDINI TAXI RANK EITHER RTHWARDS OR DRIVE ALC D ALONG AS DETAILED AB AM HIGHWAY THEN TURN ANNER ROAD THEN RIGH ALLY LEFT INTO A LONG DI E ROUTE. IPANGENI TAXI RANK JOIN	II TAXI RANK. DRIVE ALONG ROAD NO.P459 THEN JOIN ROAD NO.258 TOWARDS DNG ROAD NO.P459 BECOMING WHITE STREET AT ISITHEBE AND OVE IN ROUTE 2 TOWARDS R102,AT EMPANGENI R102 BECOMES RIGHT TOWARDS FOURTH AVENUE CIRCLE THEN LEFT AND DRIVE FINTO A DRIVE-WAY WHICH LEADS TO EMPANGENI TAXI RANK A
12.8	THE STA	RTING POINT. ANDINI TAXI RANK MAKE U	SE OF OUTWARDS ROUTES AS DETAILED IN ROUTES 8 & 9 ABOVE, IG AS STATED IN ROUTE 14 ABOVE AND ARRIVE AT MKUZE TAXI

			<b>transport</b> Department: Transport Province of KwaZulu-Natal		GAZETTE LGKZNG11-2017-JUL REGION: ALL	
1)	An	nligation N	Number: APP0089433	2)	Gazette Number: LGKZNG11-2017-JUL	
1) 3)		-	MADONDO	2) 4)	Applicant Address:	
3)	ID I	NO. 73012	MADONDO 15347084 MPUMUZA TAXI ASSOCIATION	4)	PO BOX 74839 PIETERMARITZBURG KWAZULU NATAL	
					3200	
5)			nce Holder: NOT APPLICABLE APPLICABLE	6)	Existing Licence Holder Address: NOT APPLICABLE	
7)	Тур	be of appli	cation: NEW OPERATING LICENCE	8)	Operating Licence Number: NOTAVAILABLE	
9)	Vel	hicle Type	: MINIBUS	10)	1 X 15 (SEATED) + 0 (STANDING)	
11)	Re	gion: UMG	GUNGUNDLOVU			
12.1		EDENDAL	E ROAD, RIGHT INTO LONGMARKET STRE	ET, LE	O CALUZA ROAD, LEFT INTO ROAD MR & INTO EFT INTO RETIEF STREET RIGHT INTO IER PIETERMARITZ STREET AND BOSHOFF	
		PIETERM	LGRO TERMINUS INTO PIETERMARITZ STA ARITZ STREETS INTO WEST STREET, RIGH 7 ROAD RIGHT INTO CALUZA ROAD INTO D	HT INT	O LOOP STREET LEFT INTO EDENDALE ROAD	
12.2		MVUBUKA	AZI / PAYIPHINI TO PIETERMARITZBURG			
		INBOUND	ROUTE.			
		FROM MVUBUKAZI / PAYIPHINI TERMINUS INTO DISTRICT ROAD D 1135 INTO MORCOM ROAD INTO LAFFAN ROAD LEFT INTO NEVILLE ROAD RIGHT INTO MAYOR'S WALK, INTO BERG STREET TO TERMINUS AT CNR OF RETIEF AND BERG STREETS.				
		OUTBOUN	ND ROUTE.			
		FROM BERG STREET TERMINUS INTO RETIEF STREET INTO PIETERMARITZ STREET RIGHT INTO PINE STREET RIGHT INTO MAYOR'S WALK, LEFT INTO NEVILLE ROAD, RIGHT INTO LAFFAN ROAD INTO MORCOM ROAD INTO DISTRICT ROAD D 1135 TO TERMINUS AT MVUBUKAZI / PAYIPHINI.				

			transport Department:			GAZETTE
2	ALL REAL		Transport Province of KwaZulu-Natal			LGKZNG11-2017-JUL REGION: ALL
1)	Ap	plication N	Number: APP0089506	2)	Gazette Number: LGk	(ZNG11-2017-JUI
3)	Ap ID	plicant: H NO. 68010	SJ SIMUNYOLA	4)	Applicant Address: 82 MALANDELA RD KWA-NDENGEZI 3707	
5)			nce Holder: NOT APPLICABLE APPLICABLE	6)	Existing Licence Hole NOT APPLICABLE	der Address:
7)	Ту	pe of appli	cation: NEW OPERATING LICENCE	8)	Operating Licence Nu	umber: NOTAVAILABLE
9)	Ve	hicle Type	: OTHER	10)	1 X 0 (SEATED)	
11)		<u> </u>	BAN WEST			
12.1		ROUTE FI	ROM SCHOLARS RESIDENTS TO KWAMAN	ZTNIF	PRIMARY SCHOOL	
		LEFT AT N SPAZA, P TOM-TOM TOM TOM WITH MKA PROCEEE LMBALIYE GATE 32, OLD RICH	RKING 82 MOLONDELA ROAD AT 5:45 -ACF MAROMENI ROAD TO C KHAWULA AND TU ICK ONE COMMUTER. PROCEED WITH KH I ROAD, OPPOSITE VUKUZAKHE SUPERMA I ROAD, TURN LEFT TO UMKABAYI ROAD T ABAYI. TURN RIGHT TO TOM-TOM ROAD, F O WITH TOM TOM ROAD TO MTOTO ROAD EZWE CRDCHE. FROM MTOLO ROAD TO T PICK UP 4 COMMUTERS. PROCEED WITH IMOND ROAD, TURN LEFT AND PROCEED OF OLD RICHMOND ROAD AND UMZWILILI 0.	RN RIG IUPHC ARKET O PIC PICK L AND F OM-TO MAKH WITH	GHT. TO KHUPHUNI R ONI ROAD TO TOM TOM , PICK ONE COMMUT K UP 2 COMMUTERS AT PICK UP ONE COMMUT OM ROAD TURN LEFT ATHINI ROAD, TURN OLD RICHMOND ROAI	OAD NEXT TO SIBISI M ROAD, TURN LEFT AT ER. PROCEED WITH AT NO.26, PROCEED HOUSE NO.412 AND 339. TER NEXT TO TO MAKHOTHANINI AT RIGHT AT PO STREET TO D, TURN RIGHT AT THE
		AFTERNC SCHOOL.	OON FOLLOW THE MORNING ROUTE TO DE	ELIVER	R THE COMMUTERS D	OOR TO DOOR FROM
		TIME TAB	LE STARTS AT 7:30 - 14:30.			
		TIME OF I AT 07:00A	DEPARTURE FROM MY RESIDENCE IN THE M.	MOR	NING IS 05:45 TO COL	LECT THE COMMUTERS
			OON DM MY RESIDENCE PARKING COLLECT TH NIGN ROUTE.	E CON	MUTERS FROM SCH	DOL AT 14:30. FOLLOW
		THE SHU	TTLE IS PARKED AT 16:00.			

			transport			GAZETTE
2			Department:			LGKZNG11-2017-JUL
4	AND SOLING ST		Transport Province of KwaZulu-Natal			REGION: ALL
1)	Appl	ication N	lumber: APP0089523	2)	Gazette Number: LG	KZNG11-2017-JUL
3)	ID NO	<b>O.</b> 74051	FMTHWETHWA 75583081 MTUBATUBA TAXI OWNERS L&L SS.	4)	Applicant Address: P O BOX 1209 MTUBATUBA 3935	
5)			nce Holder: NOT APPLICABLE APPLICABLE	6)	Existing Licence Hol NOT APPLICABLE	der Address:
7)	Туре	e of appli	cation: NEW OPERATING LICENCE	8)	Operating Licence N	umber: NOTAVAILABLE
9)	Vehi	cle Type	: MINIBUS	10)	1 X 15 (SEATED) + 0	(STANDING)
,			HANYAKUDE			
12.1	M	ΙΤUΒΑΤL	IBATO DURBAN.			
	R T C D R R	OAD, TU O ROAD AN ONL URBAN, OAD, TU	APPROVED TAXI RANK IN MTUBATUBA, TU IRN RIGHT ON P237 ROAD, JOIN N2 ROAD, R102, PASS EMPANGENI, STANGER, TONG Y BE DONE) THAN JOIN M41 ROAD, PASS ( TURN RIGHT ON ARGYLE STREET, TURN I IRN RIGHT TO ALICE STREET STRAIGHT TO RAIGHT TO DURBAN STATION AND RETUR NTS.	TURN GAAT, GATEV LEFT ( O UMN	I LEFT, STRAIGHT EM VERULAM (DROPPIN VAY AND JOIN M4, PR ON UMNGENI ROAD, F IGENI, TURN LEFT, PI	PANGENI, TURN RIGHT G OFF PASSENGERS OCEED STRAIGHT TO PROCEED TO LEOPARD ROCEED TO UMNGENI
	R	ESTRIC	FIONS: NO PICKING UP ALONG THE ROUTE	Ξ.		
	A	LTERNA	TIVE ROUTE.			
	R M S R U	IVERVIE ITHUNZI TRAIGH OAD, TU	PROVED TAXI RANK IN MTUBATUBA, TURN W ROAD, TURN RIGHT ON P237 ROAD, JOI NI TOLLGATE, MVOTI PLAZA, TURN LEFT C I TO DURBAN, JOIN ARGYLE STREET, TUR RN RIGHT PROCEED TO WARWICK AVENU ROAD, TURN LEFT, PROCEED ON UMNGE	IN N2, ON M4 N LEF JE, TU	PROCEED STRAIGHT ROAD, PASS BALLITC T UMNGENI ROAD, P IRN RIGHT ALICE STR	ON FREEWAY, PASS O, MHLANGA, LALUCIA, ROCEED LEOPARD REET, STRAIGHT TO
	A	LTERNA	TIVE ROUTE.			
	R T P	FROM APPROVED TAXI RANK IN MTUBATUBA, TURN LEFT ON INYATHI ROAD, TURN LEFT ON RIVERVIEW, TURN RIGHT ON P237 ROAD, JOIN N2, TURN LEFT, PROCEED STRAIGHT PASS MTHUNZINI TOLLGATE, UMVOTI PLAZA, TONGATHI TOLLGATE PROCEED STRAIGHT, TURN LEFT ON ROAD R102, PROCEED STRAIGHT AND JOIN UMNGENI ROAD, TURN LEFT PROCEED AND UMNGENI ROAD, STRAIGHT TO DURBAN STATION AND RETURN.				
			OPPING OF PASSENGERS IS ALLOWED.			
12.2	R R	IVERVIE	PROVED TAXI RANK IN MTUBATUBA, TURN W ROAD, TURN RIGHT ON P237 ROAD, JOI 02, PASS EMPANGENI, PASS GINGINDLOVI TAXI RANK AND RETURN.	N N2,	<b>BEFORE EMPANGEN</b>	I, TURN RIGHT, JOIN
			TION: ONLY DROPPING OF PASSENGERS I	S ALL	OWED.	
12.3	Μ	ITUBATU	IBA TO EMPANGENI.			
	R R	IVERVIE	APPROVED TAXI RANK IN MTUBATUBA, TU W ROAD, TURN RIGHT ON P237 ROAD, JOI 9 JOIN ROAD R102, PROCEED STRAIGHT TO ETURN BACK ON TURNER ROAD, TURN LE	N N2, D EMF	TURN LEFT AND PRO PANGENI, TAKE TURN	DCEED STRAIGHT, TURN ER ROAD, STRAIGHT TO

		<b>transport</b> Department: Transport Province of KwaZulu-Nata	I	GAZETTE LGKZNG11-2017-JUL REGION: ALL
12.4	FROM AP TURN RIC STRAIGH	GHT ON P237 ROAD, JOIN N	UBATUBA, TURN LEFT INYATHI ROAD, LI 2, TURN LEFT, PROCEED STRAIGHT, TU 2) PROCEED ON ROAD P517,CROSS N2, J	RN RIGHT ON D249,
12.5	FROM AP	IK GO STRAIGHT, JOIN JOH	UBATUBA TO APPROVED TAXI RANK IN IN ROSS HIGHWAY, TURN LEFT JOIN RO TO HLABISA AND RETURN.	
12.6	FROM AP MTUBATU ROAD P2	JBA TAXI RANK, JOIN INYA 35/1, PASS HLABISA, NO PI	UBATUBA TO APPROVED TAXI RANK IN THI ROAD, TURN RIGHT ON RIVERVIEW I CKING UP ANDDROPPING OFF OF PASS ED STRAIGHT TO NONGOMA TAXI RANK	ROAD, STRAIGHT TO JOIN ENGERS, PROCEED
12.7	FROM AP MTUBATU RIVERVIE	JBA TAXI RANK, STRAIGHT EW ROAD, TURN RIGHT ANI	UBATUBA TO APPROVED TAXI RANK IN TO JOHN ROSS HIGHWAY, JOIN ROAD F D PROCEED STRAIGHT JOINING N2 ROA UWE TAXI RANK AND RETURN.	P327, TURN LEFT JOINING
12.8	FROM AP	PROVED TAXI RANK IN KW PROCEED STRAIGHT ON I	TO MTUBATUBA TAXI RANK. AMAZIBUKO TO APPROVED TAXI RANK P235/1, AND PASS MPUKUNYONI, MADID TO MTUBATUBA TAXI RANK.	
12.9	FROM AP STRAIGH MANYAM	T TO ROAD P235/1, PASS M	TUBATUBA TAXI RANK. MKHELE TO APPROVED TAXI RANK IN M IGWAZENI SCHOOL, MGEZA, NKWALINI, ZAKHE BOTTLE STORE, MASUKU DIREC	MDOLOMBA, NINELA
12.10	FROM AP STORE, E ESIGQOK STATION ROAD, ST ALTERNA FROM AP	DUTCH REFORM CHURCH, I WENI, NKOMBOSE, MNYAK , CROSS N2 ROAD, JOIN P2 RAIGHT TO MTUBATUBA T TIVE ROUTE PROVED TAXI RANK IN PH	APHASI TO APPROVED TAXI RANK IN MT KWASHANDU STORE, JOIN ROAD P484, KAZI, MDUNGE BUTCHERY, EMNGAMAZII 37, TURN LEFT ON RIVERVIEW ROAD, T	VIA SWELIHLE STORE, NI, FOUR OF US SERVICE URN RIGHT ON INYATHI TUBATUBA. FROM P484
12.11	JOHNROS FROM TA FROM AP	SS HIGHWAY AND GO STRA XI RANK IN RIVERVIEW TO PROVED TAXI RANK IN RIV W ROAD, PASS MTUBATUE	TO JOIN INYATHI ROAD, AND TURN RIG AIGHT TO MTUBATUBA TAXI RANK AND F MTUBATUBA TAXI RANK. YERVIEW TO APPROVED TAXI RANK IN M BA PRIMARY SCHOOL, DIRECT TO MTUB	RETURN. ITUBATUBA, PROCEED ON
12.12	FROM TA	XI RANK IN VULAMEHLO TO PROVED TAXI RANK IN VU	D MTUBATUBA TAXI RANK. LAMEHLO, PASS EMALANDA H.P.SCHOC I ROAD P235, STRAIGHT TO MTUBATUBA	

		transport Department: Transport Province of KwaZ			GAZETTE LGKZNG11-2017-JUL REGION: ALL	L
12.13	FROM AP FROM MT TURN RIG	PROVED TAXI RAN UBATUBA TAXI RA GHT ON ROAD P23	NK IN MTUBATUBA NK, TURN LEFT C 7, TURN LEFT ON	N INYATHI ROAD, TURN N2 ROAD PASS FOUR OF	NK IN KWAMSANE TOWNSHIP LEFT ON RIVERVIEW ROAD, T F US, MKHONZA, EGUGULETHI	'HEN U
12.14	AND DRO FROM AP MTUBATU JOIN N2 F	P PASSENGERS. PROVED TAXI RAN JBA, PASS NKUND	NK IN NKUNDUSI, USI, QAKWINI, MF EFT ON ROAD P23	IOIN ROAD D1992 TO AP EKAYI, EMPANGENI, JOII 37, NQIMULANE, TURN R	RN NO RESTRICTION ON PICK PROVED TAXI RANK IN N ROAD P380, TURN RIGHT TO IGHT ON JOHN ROSS HIGHWA	)
12.15	ST LUCIA FROM AP	PROVED TAXI RAN 37 STRAIGHT TO N	NK IN ST LUCIA TO	APPROVED TAXI RANK	IN MTUBATUBA GO STRAIGHT RMIEDIATE PASSENGERS TO E	
12.16	FROM AP PASS NKO STRAIGH ESIGQOG	ONYANE H.P.SCHO T AND JOIN P235/1	NK IN SIYEMBENI DOL, EMANDLENI ROAD AND TURN TRAIGHT TO MTU	O APPROVED TAXI RAN STORE, GUGULETHU STO RIGHT VIA BHEDANGAY	IK IN MTUBATUBA, ROAD D857 ORE, MLAMULI L.P. SCHOOL, C /E, QUBUKA, MGXANYINI, N JOHN ROSS HIGHWAY, DIRI	GO
12.17	FROM AP MTSHENG KWAMAK P348 VIA ESHESHE KWAZONI	GWANA, PASS KW/ OTI NGENZENI, KV EGEDENI ESIQIWII EVENI, KWAXULU, I DI, EPHAYINDINI, K	NK IN GUNJANENI ADLAMINI, KWAME VAGUMBI, KWAMA NI, GUNJANENI H. KWADINGA, KWAS (WAQUBUKA, JOIN	TO APPROVED TAXI RAN BUYISA, KWAMANQELE, I BHALANE, KWASHOZI, K P.SCHOOL, KWAHLUMIZI HANGASE, KWAMANQEI I ROAD P235/1 PASS EM	NK IN MTUBATUBA, FROM KWANKANYEZI, EGOSPEL, WAMAFELENTWENI, JOIN ROA INQ, EMBENGENI, KWANKOSI, LE, KWAFUKULA, EPARADAYIS GXANYINI, ESIGQOGQOGQOW DIRECT TO MTUBA TAXI RANK	SI, VENI,
12.18	FROM AP KWANDO EMATSHA	DA, MTHIYANE, VU ALINI, KWAZULU, T	NK IN MANANDI TO JMASE, MNTAMBO URN LEFT ON ROJ	) APPROVED TAXI RANK , KWILIZA, JOIN N2 ROAI	N ROAD P237 AND TURN RIGH	
12.19	FROM RC MKHIZE, S TRADING LEFT, STI	SAGM CHURCH, NI STORE, PASS BHO	VAMSHAYA SCHO DLOVU MAJAMISA OBOZA CROSS RO HT ON INYATHI R	OL, MBUYASE, MGENGE , MTHIYANE, ESIPHEKEF DADS, GO STRAIGHT JOI	, GUMEDE, MPINGO, MDLETSH PHEKENI, GEZINHLINIZIYO NING RIVERVIEW ROAD, TURN OSS HIGHWAY, STRAIGHT TO	N
12.20	MCHAKN D495 TUR MGUNDA	WINI SCHOOL, KW. RN RIGHT PASS KW	AJUBISA STORE, 2 VAMAFULEKA CRO IATHI STORE, KWA	OSS ROAD, MNGOMÉZUL ANGQIMLANE MARKET T	( IN MTUBATUBA PASS ANDABANDABA AND JOIN RAC .U, MCHAKWINI MARKET, HEN TURN LEFT AND JOIN RA	

	Image: state of the state	GAZETTE LGKZNG11-2017-JUL REGION: ALL
12.21	FROM TAXI RANK IN NTONDWENI TO MTUBATUBA TAXI RANK. FROM APPROVED TAXI RANK NTONDWENI TO APPROVED TAXI RANK II STORE ON ROAD D495, DUMA SCHOOL, MEYIWA, BUTHELEZI, HLAZANE HIGH SCHOOL, WOZA STORE, EMBONGOLWENI AND KOIN RAOD D1913 STORE, NDIMANDE BRIDGE, SEBENZANATHI TEA ROOM, MANZAMNAND NDIMANDE BRIDGE, SEBENZANATHI TEA ROOM, MANZAMNANDI SCHOO BHEKUMUSA CHURCH, QEDUMONA STORE, EZAGILENI, EMGANWINI EN RIVER STRAIGH TO JOIN N2 ROAD AND TURN RIGHT AT KWASQUMBE IN NKODIBE INTERSECTION TO JOIN ROAD P235/1DIRECT TO MTUBATUBA	, SIKOTHINI STORE, NDIMANDE TURN RIGHT PASS KHULEKANI DI SCHOOL, KHULEKANI STORE, DL, MBONGWENI SCHOOL, MKHUHLWINI, CROSS IHLAZANE NTERSECTION THEN LEFT AT
12.22	FROM MTUBATUBA TAXI RANK TO POINTS WITHIN THE PROVINCE OF K PICKING UP OR SETTING DOWN OF PASSENGERS EN ROUTE. BHEKUZULU TAXI RANK - MTUBATUBA TAXI RANK, 220744220744000534 FROM TAXI RANK IN BHEKUZULU TO MTUBATUBA TAXI RANK FROM APF BHEKUZULU TO APPROVED TAXI RANK IN MTUBATUBA, PASS ENKOSI, TURN LEFT ON ROAD P235 1 VIA KWANINELA MANYAMFU, THANDANANI MTUBATUBA TAXI RANK AND RETURN NKUNDUSI TAXI RANK - MTUBATUBA TAXI RANK 22074422074400053411 , KZNBRC00004511	10, KZNBRC00004510 PROVED TAXI RANK IN THABETHE STORE, ESIBHAYI,
	FROM TAXI RANK IN NKUNDUSI TO MTUBATUBA TAXI RANK FROM APPF NKUNDUSI, JOIN ROAD D1992 TO APPROVED TAXI RANK IN MTUBATUBA MFEKAYI, EMPANGENI, JOIN ROAD P380, TURN RIGHT TO JOIN N2 ROAD P237, NQIMULANE, TURN RIGHT ON JOHN ROSS HIGHWAY, STRAIGHT T RETURN.CK.	A, PASS NKUNDUSI, QAKWINI, D AND TURN LEFT ON ROAD
12.23	FROM TAXI RANK IN BHEKUZULU TO MTUBATUBA TAXI RANK. FROM APPROVED TAXI RANK IN BHEKUZULU TO APPROVED TAXI RANK THABETHE STORE, ESIBHAYI, TURN LEFT ON ROAD P235 - VIA KWANING STORE STAIGHT TO MTUBATUBA.	
12.24	HLUHLUWE DAM. FROM APPROVED TAXI RANK IN HLUHLUWE DAM TO APPROVED TAXI R MVUTSHINI ON ROAD D856 VIA MVUTSHINI DEEP TANK, ETHEMPELINI, K NIJIKIJELA, MPUKANE, GWABALANDA, DUTCH CHURCH, HLAZANE, THUI MADANISHINI THEN JOIN ROAD P495 VIA OPHONDWENI, MGINIDI TEA R MSIZI LP SCHOOL THEN JOIN ROAD P235-1, GO STRAIGHT TO MTUBATU	KWAMTHOLO SCHOOL, LASIBONE HIGH SCHOOL, OOM, LINDOKUHLE STORE
12.25	FROM APPROVED TAXI RANK MONZI ON ROAD P397 TO APPROVED TAX EGALOFINI, ESILENGENI, EMBANGWENI, E ONE AND JOIN ROAD P237AN SAFCOL, 121 BATTALION, NORDAZE DIRECT AND RETURN.	
12.26	26. FROM APPROVED TAXI RANK IN MTUBATUBA TO APPROVED TAXI R FROM MTUBATUBA TAXI RANK STRAIGHT TO JOHN ROSS HIGHWAY JOI STRAIGHT TO N2 ROAD PROCEED STRAIGHT IN N2 ROAD THEN TURN F JOZINI PROCEED STRAIGHT ON N2 ROAD THEN TURN RIGHT ON ROAD SIKHEMELELE, PHELANDABA DIRECT TO MANGUZI TAXI RANK AND RET	IN P237 ROAD AND JOIN P235 - 1 RIGHT ON ROAD P522-1 VIA P522-1 VIA BHAMBANANA,
12.27	27. FROM APPROVED TAXI RANK IN MTUBATUBA TO APPROVED TAXI RANK IN MTUBATUBA TO APPROVED TAXI RANK STRAIGHT TO JOHN ROSS HIGHWAY JOI STRAIGHT TO N2 ROAD AND TURN RIGHT PROCEED STRAIGHT AND JOI PROCEED TO JOIN ROAD P2-8 AND TURN LEFT THEN TURN RIGHT TO JO STRAIGHT VIA LOWER MKHUZE AND PROCEED STRAIGHT TO P466-2 RO MBAZWANE TAXI RANK AND RETURN.	IN P237 ROAD AND JOIN P 235-1 IN P453 VIA HLUHLUWE OIN ROAD P466-1 PROCEED
12.28	NTAMU. FROM APPROVED TAXI RANK IN NTAMU STORE TO APPROVED TAXI RA VIA NKONYANA SCHOOL, MASANGO, KWANTULI, ETHANDENI, EKWAKHE ON ROAD P235-1 THEN JOIN JOHN ROSS HIGHWAY DIRECT TO MTUBAT	ENI SCHOOL AND TURN LEFT

		<b>transport</b> Department: Transport Province of KwaZulu-Nat	al	GAZETTE LGKZNG11-2017-JUL REGION: ALL
12.29	29. MTUB	ATUBA TAXI RANK TO MK	HUZE TAXI RANK.	
	ROSS HIC	HWAY JOIN P237 ROAD		TAXI RANK IN MKHUZE TURN INTO JOHN TO N2 ROAD THEN TURN RIGHT ON THE O RETURN
12.30	ROAD VIA RIVERVIE	MYAKAZA, NKOMBOSE, W ROAD AND TURN RIGH	BHOBOZA, CROSS N2 ROAD	XI RANK IN MTUBATUBA. FROM P484 ) AND JOIN ROAD P237 TURN LEFT ON ND TURN RIGHT AGAIN TO JOIN ) RETURN.
12.31	31. FROM	TAXI RANK IN BHEKAMA	NDLA TO TAXI RANK IN MTUE	BATUBA.
	MDUNGAI MANGENE	NDLOVU, ZAMOKUHLE BA EHLATHINI, KWAMKHONG	R, KWANQIMULANE, TURN F	D TAXI RANK IN MTUBATUBA, PASS RIGHT ON N2, VIA EMASUNDWINI, LEFT TO JOIN ROAD P235/1, HEADING TO N.
12.32	32. FROM	TAXI RANK IN SHIKISHEL	A TO MTUBATUBA TAXI RAN	NK.
	STORE, T		PASS KWAMADABULI, SPHO	AXI RANK IN MTUBATUBA, PASS SQUMBE ONGO, TURN LEFT TO JOIN ROAD P235/1,
12.33	33. FROM	APPROVED TAXI RANK I	N MAZALA TO APPROVED TA	AXI RANK IN MTUBATUBA.
	MARKET,	JOIN N2 ROAD, TURN RIC	GHT, PASS EMASUNDWINI, M	RANK IN MTUBATUBA, PASS MQELANE IONDI STRAIGHT, TURN LEFT AT JBATUBA TAXI RANK AND RETURN.
12.34	34. FROM	APPROVED TAXI RANK I	NOGENGELE TO APPROVED	D TAXI RANK IN MTUBATUBA.
	ENKASEN	II, MDLETSHE, MGEZA, TH	IANDANANI STORE, PHUMLA	AXI RANK IN MTUBATUBA, PASS ANI, SOLOMDONI, MTHETHWA, SIBHAYI MTUBATUBA TAX RANK AND RETURN.

			<b>transport</b> Department: Transport <b>Province of KwaZulu-Natal</b>		GAZETTE LGKZNG11-2017-JUL REGION: ALL
1)	Applicati	on	Number: APP0089565	2)	Gazette Number: LGKZNG11-2017-JUL
3)	ID NO. 48	8081	M NDLOVU 140654080 : UNDERBERG TAXI ASSOCIATION	4)	<b>Applicant Address:</b> P O BOX 109 HIMVILLE KWA-ZULI NATAL 3256
5)			ence Holder: NOT APPLICABLE APPLICABLE	6)	Existing Licence Holder Address: NOT APPLICABLE
7)	Type of a	ppl	ication: NEW OPERATING LICENCE	8)	<b>Operating Licence Number:</b> NOTAVAILABLE
9)	Vehicle 1	уре	e: MINIBUS	10)	1 X 15 (SEATED) + 0 (STANDING)
11)	Region:	SIS	ONKE		
12.1	1. HIN	IEV	ILLE & UNDERBERG -PIETERMARITZBURG.		
	ROUT FROM (SEC0 HALT		/IA P126, MR7, EDENDALE, LONGMARKET, NDERBERG TAXI RANK TURN LEFT ONTO R O TURN OFF) & OFFLOAD IN BULWER, KUMI DENDALE & P.M.BURG.	RITIE 8617 P BA, No	ICK UP, AT FARM UNTIL PEVENSEY TURN OFF CWADI, BOSTON, ELANDSKOP, TAYLORS
	UNDE ROUT LOAD BOST	RBI E: \ IN ON	/IA CHURCH KEATE, EDENDALE, MR7 AND P.M.B TAXI RANK TURN LEFT ON TO KEAT	P126. E,EDE	
12.2	INBO	JNC	SBERG - UNDERBERG. ) FROM: P317 MR7,P126LOAD & OFFLOAD A N ROUTE& TURN RIGHT ON P126(R617) & L		
	RIGH		ND FROM:MR(R617),P317LOAD AT UNERBE N P317 & LOAD ON THE ALL STOPS TO DRA		AXI RANK TURN RIGHT ON (R617) MR7,TURN SBERG GARDENS.
12.3	UNDE	RB	ERG FARMS - UNDERBERG		
	INBO	JND	) FROM: D163,D334,D8,D259,MR7(R617).		
	OUTE FROM		ND NDERBERG TO FARMS		
	LOAD RANK	-	I ALL FARMS AROUND HIMEVILLE & UNDEF	RBERC	G TO UNDERBERG TO UNDERBERG TAXI
	OUTE FROM		ND IDERBERG TO FARMS		
	ROUT	ΈN	TAXI RANK TURN RIGHT MR7(R617)TURN F IR7,D259,D8,D334,D163.	RIGHT	ON HIMMEVILLE ROUTE TO FARMS
12.4	4. UN	DEF	RBERG - BULWER.		
	ROUT BULW	E N ER		NK TU	AXI RANK. RN LEFT ONTO R617 &LOAD ON ALL STOPS TO ENTECOW TURN OFF, FARMS TURN RIGHT
	ROUT	ΈN	ND: FROM BULWER TAXI RANK TO UNDERI IR(617) LOAD AT BULWER TAXI RANK, POLI II TURN.		TAXI RANK. TATION, PHOLELA, DONNYBROOK TURN OFF

		transport Department: Transport Province of KwaZulu-Natal	GAZETTE LGKZNG11-2017-JUL REGION: ALL	
12.5	NDAWAN	A, BUSHMANSNEK-UNDERBERG		
	INBOUND	).		
	NDAWAN	IA, BUSHMANSNEK TO UNDERBERG		
	P616,P32	16,P320,P265,MR7,(P316-1)LOAD FROM NDAWANA 0,P265,&RIGHTON TO MR7(617) BUSHMANSNEK HC RBERG TAXI RANK.	LOCATION (TAXI RANK) ONTO DTEL,BORDER POST (SAPS) & ALL FARMS	
	OUTBOUI FROM UN	MD: IDERBERG TAXI RANK TO NDAWAN,BUSHAMANSN	EK.	
	ROUTE M P316-1,P2	IR7(617-1)P265 P320,P616LOAD AT UNDERBERG TA 265,P320,P616& OFF-LOAD ON ALL FARMS & STOP	XI RANK TURN RIGHT ONTO MR7(R617) ON ROUTE TO BUSHMANSNEK & NDAWANA.	
	ALTERNA	TIVE ROUTINGS.		
	INBOUND	9 P616, P320, P265, P316-1.	265, P316-1.	
		ND: MR7, P125, MR7(P316-1)P265,P320,P616.		
12.6	6. UNDERBERG-IXOPO.			
		NDERBERG TO IXOPO. IR7,P23-2,MAGARET STREET.		
	OUTBOU	ND FROM:IXOPO TO UNDERBERG.		
	DONNYB	XOPO TAXI RANK TURN RIGHT ONTO MARGARET S ROOK PICK UP & LEFT ONTO (R612) P23-2&LEFT OI P & RIGHT TO TAXI RANK IN UNDERBERG.	STREET, LEFT ONTO P23-2 (R612)LEFT INTO NTO MR7 (R617) & PICK UP & OFF-LOAD ON	
	ALTENAT	FIVE ROUTINGS.		
	<b>TURN LEF</b>	0: MR7,P320,D243,P429,P422,P299,P8-3,P23-2,MAGA FT ONTO MR7(R617),PICK UP ON ALL STOPS ON FA LA & OTHER STOPS INTO IXOPO TAXI RANK.		
	OUTBOU	ND.		
	MARGAR	ET STREET,P23-2,P8-3,P299,P422,P429,D243,P320,N	MR7.	
12.7	UNDERBE	ERG – KOKSTAD .		
	INBOUND ALL STOF	9 FROM : MR7(R617) HOPE STREET LOAD AT TAXI F P TO OFF LOAD & LOAD IN SWARTBERG, FRANKLIN	RANK TURN RIGHT ONTO MR7(R617),SPAR I TO KOKSTAD .	
		ND FROM: HOPE STREET,MR7(R617)LOAD& OFFLO GHT ONTO MR7(R617)&ALL STOP ON THE ROUTE T		
12.8	MQATSH	IENI – UNDERBERG.		
		UNDERBERG LOAD AT MQATSHENI LOCATION JO FT MR7 TO TAXI RANK.	IN L933,D1243 TURN RIGHT P346,P27-2,P126	
		ND FROM: MQATSHENI LOAD AT TAXI RANK TURN JRN LEFT TO D1243,L933.	RIGHT MR7, TURN RIGHT TO P126, P27-	

	<b>transport</b> Department:         Transport         Province of KwaZulu-Natal	GAZETTE LGKZNG11-2017-JUL REGION: ALL		
12.9	HIMEVILLE &UNDERBERG - DURBAN.			
	INBOUND: FROM HIMEVILLE & UNDERBERG TO DURBAN.			
	ROUTE: VIA P126, MR7, EDENDALE,NEW PORT, MURRAY, CB DOWNES, MARKET, N3, ALICE STI LOAD AT TAXI AT TAXI RANK TURN LEFT ONTO MR7(R617) & ALL STOP TO BULWER & OFF-LOA STOPS TO DURBAN TURN RIGHT TO EDENDALE TURN RIGHT MARKET &LEFT TO N3 TURN LEF TURN LEFT TO OLD MAIN ROAD TURN RIGHT TO CROMPTON TURN LEFT TO M13 TURN LEFT STREET.			
	OUTBOUND: FROM ALICE STREET TO UNDERBERG.			
	LOAD ALICE STREET TURN RIGHT FIELD STREET TURN RI MARKET TURN LEFT CB DOWENS TURN RIGHT MURRAY, I TO TAXI RANK.			
12.10	10. INBOUND FROM: KILMUN TO UNDERBERG.			
	ROUTE:P429,D1201,D243,P322,MR7. LOAD FROM KILMUN LOCATION (DOZEN, NSIMBINI, MAGC/ SHOBA, THONSINI, QAQENI, NGXOLA, SDANGENIA, ALL FA STORE TURN LEFT TO P320,TURN LEFT MR7,RIGHT TO TA	RMS, MBATINIMPUMULWANE, KILMUN		
	OUTBOUND FROM: UNDERBERG TO KILMUN.			
	ROUTE:MR7,P322,P320,D1201,P429 LOAD FROM TAXI RAN LOAD ALL STOP TO KILMUN TURN LEFT P320 & ALL LOCAT			
	ALTERNATIVE ROUTES.			
	INBOUND:P429,D2160,D200,P320,MR7. OUTBOUND: MR7, P320, D200, D2160, P429.			
12.11	MAHLABATHINI - UNDERBERG.			
	INBOUND: FROM:(ORIGIN) MAHLATHINI TO (DESTINATION) TAXI RANK TURN LEFT MR7 TURN RIGHT D3 OFF-LOAD /LC			
12.12	FROM LOTENI, NHLAMBAMASOKA, LOTENI STORE, TURN F FARMS, HIMEVILLE OFF-LOAD TURN LEFT MR7 LEFT INTO			
	FROM TAXI RANK TURN RIGHT TO MR7 TURN RIGHT TO P	126,P27LEFT TO D1250 & OFF-LOAD ALL		
12.13	LOTENI - IMPENDLE.			
	INBOUND FROM: IMPENDLE ROUTE: D1243, D2150, P346 ,I LOTENI LOCATION, NHLAMBAMASOKA, NKANGALA, STEPN IMPENDLE TAXI RANK.			
	OUTBOUND			
	FROM P130, P127, D363, D1357, P27, P346, D2150, D1243 L RIGHT TO P127, TURN RIGHT TO P346 & PROCEED TO LOT			
12.14	FROM MAQWAQA D505 TURN RIGHT ON P27-1, OKHALWEN LOCATION TURN RIGHT D4 TURN RIGHT ON MR7 & PICK U INTO TAXI RANK			
	FROM TAXI RANK TURN LEFT ONTO MR7 (R617) LOAD/OFF MAKHOLWENI TURN RIGHT P27-1,TURN LEFT D505 TO MAI			
	ALTERNATIVE INBOUND: D2168, P320,P27-1, P126, MR7 OU P126, P27-1, P320, D192, D2168	TBOUND: MR7, D8,P27-1, P320, D2168MR7,		

		<b>transport</b> Department: Transport Province of KwaZulu-Natal		GAZETTE LGKZNG11-2017-JUL REGION: ALL
12.15	FROM MAHAHE, GXA,SANI PASS HOTEL & ALL FARMS ON P318 TURN RIGHT TO P126 TURN LEFT TO MR7, LEFT TO TAXI RANK.			HT TO P126 TURN LEFT TO
	FROM TA		7), TURN RIGHT TO P126, TURN L	EFT P318 TO MAHAHE & OFF-
12.16	(ORIGIN):	HIMEVILLE TO (DESTINATION):	IRN LEFT MR7 LEFT INTO TAXI R. JNDERBERG ROUTE: MR7, P126, LOAD/LOAD ALL STOP TO HIME	, D7 LOAD FROM TAXI RANK

		transport         Department:         Transport         Province of KwaZulu-Natal		GAZETTE LGKZNG11-2017-JUL REGION: ALL	
1)	Applicatio	on Number: APP0089572	2)	Gazette Number: LGKZNG11-2017-JUL	
3)	Applicant: PM NDLOVU ID NO. 4808140654080 Association: UNDERBERG TAXI ASSOCIATION		4)	Applicant Address: P O BOX 109 HIMVILLE KWA-ZULU NATAL 3256	
5)	Existing Licence Holder: NOT APPLICABLE ID NO. NOT APPLICABLE		6)	Existing Licence Holder Address: NOT APPLICABLE	
7)	Type of a	pplication: NEW OPERATING LICENCE	8)	Operating Licence Number: NOTAVAILABLE	
9)	Vehicle T	ype: MINIBUS	10)	1 X 15 (SEATED) + 0 (STANDING)	
11)	Region: S	ISONKE			
12.1	1. HIM	EVILLE & UNDERBERG -PIETERMARITZBUF	RG.		
	ROUTI FROM (SECC HALT,	INBOUND FROM: HIMEVILLE & UNDERBERG TO CHURCH STREET RANK NO.1 CHURCH/PINE (KPC00 ROUTE: VIA P126, MR7, EDENDALE, LONGMARKET, RITIEF, BOOM, PINE. FROM UNDERBERG TAXI RANK TURN LEFT ONTO R617 PICK UP, AT FARM UNTIL PEVENSEY TURN ( (SECOND TURN OFF) & OFFLOAD IN BULWER, KUMBA, NCWADI, BOSTON, ELANDSKOP, TAYLORS HALT, EDENDALE & P.M.BURG.			
	UNDE ROUT LOAD BOST	RBERG. E: VIA CHURCH KEATE, EDENDALE, MR7 AI IN  P.M.B TAXI RANK TURN LEFT ON TO KE	K NO.1-CHURCH/PINE (KPC0031) TO HIMEVILLE & MR7 AND P126. TO KEATE,EDENDALE,MR7 & TURN ONTO P126 & PACK UP IN RN OFF, NKUMBA, BULWER, CENTECOW TURN-OFF FARMS		
12.2	INBOU	DRAKENSBERG - UNDERBERG. INBOUND FROM: P317 MR7,P126LOAD & OFFLOAD AT DRAKENSBERG HOTEL,CASTLE BURN& ALL STOPS ON ROUTE& TURN RIGHT ON P126(R617) & LEFT INTO THE RAXI RANK.			
	RIGHT	OUND FROM:MR(R617),P317LOAD AT UNER ON P317 & LOAD ON THE ALL STOPS TO D		AXI RANK TURN RIGHT ON (R617) MR7,TURN SBERG GARDENS.	
12.3	UNDE	RBERG FARMS - UNDERBERG			
		ND FROM: D163,D334,D8,D259,MR7(R617).			
		UNDERBERG TO FARMS			
	-	LOAD ON ALL FARMS AROUND HIMEVILLE & UNDERBERG TO UNDERBERG TO UNDERBERG TAXI RANK.			
		OUTBOUND FROM UNDERBERG TO FARMS			
	ROUT	LOAD AT TAXI RANK TURN RIGHT MR7(R617)TURN RIGHT ON HIMMEVILLE ROUTE TO FARMS ROUTE MR7,D259,D8,D334,D163.			
12.4	4. UNE	DERBERG - BULWER.			
	ROUT BULW	INBOUND FROM: UNDERBERG TAXI RANK TO BULWER TAXI RANK. ROUTE MR7 (R617) LOAD AT UNDERBERG TAXI RANK TURN LEFT ONTO R617 &LOAD ON ALL STOPS TO BULWER & TURN RIGHT INTO BULWER TAXI RANK OFF CENTECOW TURN OFF, FARMS TURN RIGHT INTO TAXI RANK.			
	ROUTI	DUND: FROM BULWER TAXI RANK TO UNDI E MR(617) LOAD AT BULWER TAXI RANK, P ENI TURN.		TAXI RANK. TATION, PHOLELA, DONNYBROOK TURN OFF	

		<b>transport</b> Department: Transport Province of KwaZulu-Natal	GAZETTE LGKZNG11-2017-JUL REGION: ALL
12.5	NDAWAN	A, BUSHMANSNEK-UNDERBERG	
	INBOUND	).	
	NDAWAN	IA, BUSHMANSNEK TO UNDERBERG	
	FROM P616,P320,P265,MR7,(P316-1)LOAD FROM NDAWANA LOCATION (TAXI RANK) ONTO P616,P320,P265,&RIGHTON TO MR7(617) BUSHMANSNEK HOTEL,BORDER POST (SAPS) & ALL FARMS TO UNDERBERG TAXI RANK.		
	OUTBOUI FROM UN	MD: IDERBERG TAXI RANK TO NDAWAN,BUSHAMANSNEK.	
		IR7(617-1)P265 P320,P616LOAD AT UNDERBERG TAXI RANK TURN RI 265,P320,P616& OFF-LOAD ON ALL FARMS & STOP ON ROUTE TO BU	
	ALTERNA	TIVE ROUTINGS.	
	INBOUND	P616, P320, P265, P316-1.	
	оитвои	ND: MR7, P125, MR7(P316-1)P265,P320,P616.	
12.6	6. UNDERBERG-IXOPO.		
		NDERBERG TO IXOPO. IR7,P23-2,MAGARET STREET.	
	OUTBOUND FROM:IXOPO TO UNDERBERG.		
	ROUTE :IXOPO TAXI RANK TURN RIGHT ONTO MARGARET STREET, LEFT ONTO P23-2 (R612)LEFT INTO DONNYBROOK PICK UP & LEFT ONTO (R612) P23-2&LEFT ONTO MR7 (R617) & PICK UP & OFF-LOAD ON ALL STOP & RIGHT TO TAXI RANK IN UNDERBERG.		
	ALTENATIVE ROUTINGS.		
	INBOUND: MR7,P320,D243,P429,P422,P299,P8-3,P23-2,MAGARET LOAD AT UNDERBERG TAXI RANK TURN LEFT ONTO MR7(R617),PICK UP ON ALL STOPS ON FARMS OFFLOAD IN DONNYBROOK, NKWEZELA & OTHER STOPS INTO IXOPO TAXI RANK.		
	OUTBOUND.		
	MARGARET STREET,P23-2,P8-3,P299,P422,P429,D243,P320,MR7.		
12.7	UNDERBE	ERG – KOKSTAD .	
	INBOUND ALL STOF	FROM : MR7(R617) HOPE STREET LOAD AT TAXI RANK TURN RIGHT P TO OFF LOAD & LOAD IN SWARTBERG, FRANKLIN TO KOKSTAD .	ONTO MR7(R617),SPAR
	OUTBOUI TURN RIG RANK.	ND FROM: HOPE STREET,MR7(R617)LOAD& OFFLOAD IN KOKSTAD, I GHT ONTO MR7(R617)&ALL STOP ON THE ROUTE TO UNDERBERG &	FRANKLIN, SWARTBERG & TURN LEFT INTO TAXI
12.8	MQATSH	ENI – UNDERBERG.	
		UNDERBERG LOAD AT MQATSHENI LOCATION JOIN L933,D1243 TU FT MR7 TO TAXI RANK.	RN RIGHT P346,P27-2,P126
		ND FROM: MQATSHENI LOAD AT TAXI RANK TURN RIGHT MR7,TURN JRN LEFT TO D1243,L933.	RIGHT TO P126,P27-

	<b>transport</b> Department:         Transport         Province of KwaZulu-Natal	GAZETTE LGKZNG11-2017-JUL REGION: ALL		
12.9	HIMEVILLE &UNDERBERG - DURBAN.			
	INBOUND: FROM HIMEVILLE & UNDERBERG TO DURBAN.			
	ROUTE: VIA P126, MR7, EDENDALE,NEW PORT, MURRAY, CB DOWNES, MARKET, N3, ALICE S LOAD AT TAXI AT TAXI RANK TURN LEFT ONTO MR7(R617) & ALL STOP TO BULWER & OFF-LC STOPS TO DURBAN TURN RIGHT TO EDENDALE TURN RIGHT MARKET &LEFT TO N3 TURN LE TURN LEFT TO OLD MAIN ROAD TURN RIGHT TO CROMPTON TURN LEFT TO M13 TURN LEFT STREET.			
	OUTBOUND: FROM ALICE STREET TO UNDERBERG.			
	LOAD ALICE STREET TURN RIGHT FIELD STREET TURN RIGHT BI MARKET TURN LEFT CB DOWENS TURN RIGHT MURRAY, NEWPO TO TAXI RANK.			
12.10	10. INBOUND FROM: KILMUN TO UNDERBERG.			
	ROUTE:P429,D1201,D243,P322,MR7. LOAD FROM KILMUN LOCATION (DOZEN, NSIMBINI, MAGCAKINI, M SHOBA, THONSINI, QAQENI, NGXOLA, SDANGENIA, ALL FARMS, M STORE TURN LEFT TO P320,TURN LEFT MR7,RIGHT TO TAXI RAN	MBATINIMPUMULWANE, KILMUN		
	OUTBOUND FROM: UNDERBERG TO KILMUN.			
	ROUTE:MR7,P322,P320,D1201,P429 LOAD FROM TAXI RANK TURN LOAD ALL STOP TO KILMUN TURN LEFT P320 & ALL LOCATION.	N LEFT MR7TURN RIGHT P3220FF-		
	ALTERNATIVE ROUTES.			
	INBOUND:P429,D2160,D200,P320,MR7. OUTBOUND: MR7, P320, D200, D2160, P429.			
12.11	MAHLABATHINI - UNDERBERG.			
	INBOUND: FROM:(ORIGIN) MAHLATHINI TO (DESTINATION) UNDE TAXI RANK TURN LEFT MR7 TURN RIGHT D3 OFF-LOAD /LOAD AL	RBERG ROUTE D3,MR7 LOAD FROM L STOPS TO.		
12.12	FROM LOTENI, NHLAMBAMASOKA, LOTENI STORE, TURN RIGHT FARMS, HIMEVILLE OFF-LOAD TURN LEFT MR7 LEFT INTO TAXI R			
	FROM TAXI RANK TURN RIGHT TO MR7 TURN RIGHT TO P126,P27 STOPS TO LOTENI	7LEFT TO D1250 & OFF-LOAD ALL		
12.13	LOTENI - IMPENDLE.			
	INBOUND FROM: IMPENDLE ROUTE: D1243, D2150, P346 ,P27, D1 LOTENI LOCATION, NHLAMBAMASOKA, NKANGALA, STEPMORE, IMPENDLE TAXI RANK.			
	OUTBOUND			
	FROM P130, P127, D363, D1357, P27, P346, D2150, D1243 LOAD FI RIGHT TO P127, TURN RIGHT TO P346 & PROCEED TO LOTENI OF			
12.14	FROM MAQWAQA D505 TURN RIGHT ON P27-1, OKHALWENI TURI LOCATION TURN RIGHT D4 TURN RIGHT ON MR7 & PICK UP ON A INTO TAXI RANK			
	FROM TAXI RANK TURN LEFT ONTO MR7 (R617) LOAD/OFF-LOAF MAKHOLWENI TURN RIGHT P27-1,TURN LEFT D505 TO MAHWAQ/			
	ALTERNATIVE INBOUND: D2168, P320,P27-1, P126, MR7 OUTBOUN P126, P27-1, P320, D192, D2168	ND: MR7, D8,P27-1, P320, D2168MR7,		

		Cransport Department: Transport Province of KwaZulu-Natal		GAZETTE LGKZNG11-2017-JUL REGION: ALL
12.15		AHE, GXA,SANI PASS HOTEL & AL TO TAXI RANK.	L FARMS ON P318 TURN RIGHT T	O P126 TURN LEFT TO
	FROM TAX		URN RIGHT TO P126, TURN LEFT	P318 TO MAHAHE & OFF-
12.16	(ORIGIN): H	IMEVILLE TO (DESTINATION): UNI	LEFT MR7 LEFT INTO TAXI RANK DERBERG ROUTE: MR7, P126, D7 AD/LOAD ALL STOP TO HIMEVILLE	LOAD FROM TAXI RANK

		<b>transport</b> Department: Transport Province of KwaZulu-Natal			GAZETTE LGKZNG11-2017-JUL REGION: ALL
1)	Application I	Number: APP0089609	2)	Gazette Number: LG	KZNG11-2017-JUL
	Applicant: F( D NO. 61020 Association: ASSOCIATIO	)21257082 : MAHLABATHINI-ULUNDI TRANS.	4)	Applicant Address: PO BOX 7297 ULUNDI 3838	
	Existing Lice D NO. 66110	ence Holder: JS SHABALALA 065528083	6)	Existing Licence Hol 208 JEPPE AND VON JOHANNESBURG JOHANNESBURG KWA-ZULU NATAL 2001	
7) 1	Type of appli	ication: NORMAL TRANSFER	8)	Operating Licence N	umber: LKNKZN0111883
9) V	/ehicle Type	: NOT AVAILABLE	10)	1 X 13 (SEATED) + 0	(STANDING)
11) F	Region: ZUL	ULAND			
12.1	ROUTE 1.	O EMPANGENI			
	From Ulundi Plaza Taxi Rank join Princess Magogo Road and proceed to Kind Dinizulu Highway (R66) and join R34 and turn into Biyela Street to Ok Taxi Rank, offloading and loading , rejoin R34 to Maxwell Old Taxi Rank load and off-load. Return to Ulundi Plaza Taxi Rank using the same route.				
12.2	From Ulun R34, turn l	O MELMOTH ndi Plaza Taxi Rank join Princess Magogo Road left to Melmoth, turn left into Victoria Street into same route	d and Melm	proceed to Kind Dinizul oth Taxi Rank. Return	u Highway (R66) and join to Ulundi Plaza Taxi Rank
12.3	From Ulun into R34 a and load.	TO VRYHEID ndi Plaza Taxi Rank join Princess Magogo Roa and proceed along the road into Vryheid and joi Proceed to Stretch Crescent Street direct to th s using the same route.	n Chu	rch Street into Vryheid I	Plaza Taxi Rank, off-load
12.4	ROUTE 4. ULUNDI TO NONGOMA From Ulundi Plaza Taxi Rank join Princess Magogo Road and proceed to Kind Dinizulu Highway, turn right into R66 and proceed to Nongoma, off-load and load. Return to Ulundi Plaza Taxi Rank using the same route.				
12.5					

	transport         Department:         Transport         Province of KwaZulu-Natal	GAZETTE LGKZNG11-2017-JUL REGION: ALL
12.6	ROUTE 6. ULUNDI TO MANDINI From Ulundi Plaza Taxi Rank join Princess Magogo Road and join R66, proceed un passing Gingindlovu, turn right into Mandini Road and proceed to Mandini Plaza Tax Plaza Taxi Rank using the same route.	
12.7	ROUTE 8. ULUNDI TO NKANDLA From Ulundi Plaza Taxi Rank join Princess Magogo Road and join R66 South and ju Nkandla Road and proceed to Nkandla Taxi Rank, off-load and load. Return to Ulur same route.	
12.8	ROUTE 9. ULUNDI TO NQUTHU VAI BABANANGO From Ulundi Plaza Taxi Rank join Princess Magogo Road and join R66 South and jo load at Babanango Taxi Rank. Proceed along R68 to Nquthu Taxi Rank, off-load an Plaza Taxi Rank using the same route.	

			<b>transport</b> Department: Transport Province of KwaZulu-Natal		LG RE	<b>AZETTE</b> SKZNG11-2017-JUL SGION: ALL
1)	Ар	plication N	lumber: APP0089610	2)	Gazette Number: LGKZN	NG11-2017-JUL
3)	١D	NO. 61041	K NGUBANE 25305080 DALTON TAXI ASSOCIATION (PMB)	4)	Applicant Address: FAYE LOCATION P O BOX 834 DALTON KWA-ZULU NATAL 3250	
5)			nce Holder: NOT APPLICABLE APPLICABLE	6)	Existing Licence Holder NOT APPLICABLE	Address:
7)	Ту	pe of appli	cation: NEW OPERATING LICENCE	8)	Operating Licence Num	ber: NOTAVAILABLE
9)	Ve	hicle Type	: MINIBUS	10)	1 X 14 (SEATED) + 0 (ST	ANDING)
11)	Re	gion: UMC	SUNGUNDLOVU			
12.1		DALTON -	- PIETERMARITZBURG			
	INBOUND FROM : DALTON – RANK NO. 1 (KPX0051) VIA P503, P36, MR52, P424, MR6, GREYTOWN, CHURCH, OLD MARKET TO LONGMARKET.ADJACENT CAPITAL CENTRE CAR PARK RANK NO. 4, (KPC0083). OUTBOUND.					
			DNGMARKET STREET - ADJACENT RKET, EAST, CHURCH, GREYTOWN ).			
12.2	2	DALTON -	- TONGAAT			
		INBOUND	FROM : DALTON RANK NO.1 (KPX0	051) VIA P581	, P156, MR25 (P2-2) TO 1	ONGAAT.
		OUTBOUN	ND FROM : TONGAAT VIA (P2-2), MR	25, P181 TO I	DALTON RANK NO. 1 (KP	X0051).
12.3	i	INBOUND MARKET,	OVER- PIETERMARITZBURG ROUT FROM : NEW HANOVER RANK ? MF TO LONGMARKET STREET RANK N	R6 (KPX0050) O. 4 ADJACEN	NT CAPITAL CENTRE CAI	R PARK (KPC0083).
		(KPC0083 RANK MR	ND FROM : LONGMARKET STREET I ) VIA: LONGMARKET, EAST, CHURC 6 (KPX0050).	CH, GREYTOV	/N, MR6 TO (DESTINATIO	-
12.4			FROM NEW HANOVER RANK MR6 D: FROM GREYTOWN VIA MR6 TO			)).
12.5		INBOUND	):FROM NEW HANOVER RANK- MR6 ). OUTBOUND: FROM DALTON RAN	6 (KPX0050)VI	A MR6, P156 TO DALTO	N RANK NO.1
12.6	;	NJENGAB	ANTU – DALTON			
		INBOUND	FROM : NJENGABANTU VIA P278, F	P158, P156 TC	) DALTON RANK NO. 1 (K	PX0051).
		OUTBOUN	ND FROM : DALTON RANK NO. 1 (KI	PX0051) VIA F	2156, P158, P278 TO NJEI	NGABANTU (KPX0080).

			<b>transport</b> Department: Transport <b>Province of KwaZulu-Natal</b>		GAZETTE LGKZNG11-2017-JUL REGION: ALL
1)	Ар	plication N	lumber: APP0089622	2)	Gazette Number: LGKZNG11-2017-JUL
'	ID I	NO. 61111	/I MAJOLA 05828080 NKANDLA TAXI OWNERS ASSOCIATION	4)	Applicant Address: P O BOX 777 NKANDLA
			nce Holder: NOT APPLICABLE APPLICABLE	6)	3855 Existing Licence Holder Address: NOT APPLICABLE
7)	Тур	oe of appli	cation: NEW OPERATING LICENCE	8)	Operating Licence Number: NOTAVAILABLE
9)	Vel	hicle Type	: MINIBUS	10)	1 X 15 (SEATED) + 0 (STANDING)
11)	Reg	gion: UTH	UNGULU		
12.1		P50/2 ANI	A TO MELMOTH:FROM APPROVED TAXI RA D PROCEED TO MELMOTH TAXI RANK RET	URN.	
12.2		NKANDLA TO ULUNDI:FROM APPROVED TAXI RANK AT NKANDLA INTO P50/3 R34, INTO R34, INTO R66 (P52/1) AND PROCEEDTO ULUNDI TAXI RANK AND RETURN.			
12.3	8 NAKANDLA TO ESHOWE: FROM APPROVED TAXI RANK AT NAKANDLA INTO P50/3 INTO R66 AND PROCEEDTO ESHOWETAXI RANK AND RETURN.3.2. ALTERNATIVE ROUTE: FROM APROVED TAXI RANK AT NKANDLA INTO P50/3 INTO R34, INTO P50/2, INTO P50/1, TURN LEFT AND PROCEED TO ESHOWE TAXI RANK AND RETURN.				
12.4			DLA TO EMPANGENI: FROM APPROVED TA D TO EMPANGENI TAXI RANK AND RETURN		NK AT NKANDLA, INTO P50/3 R66, AND
12.5			A TO DUNDEE: FROM APPROVED TAXI RA , PROCEED TO DUNDEE TAXI RANK AND R		NKANDLA INTO P50/3, LEFT INTO R68, LEFT
12.6			A TO NQUTHU: FROM APPROVED TAXI RAI TO R68, PROCEED TO NQUTHU TAXI RANK		NKANDLA INTO P50/3, TURN LEFT INTO R34, RETURN.
12.7			A TO VRYHEID: FROM APPROVED TAXI RA JTHU, TURN RIGHT AND PROCEED TO VR		NKANDLA INTO P50/3, TURN LEFT INTO R34, DTAXI RANK AND RETUN.
12.8			TO KWA – DLOMO: FROM APPROVED TAX HT INTO P708 AND PROCEED TO ENDUNG		IK AT NKANDLA, INTO P50/3, TURN LEFT TO DRE/CLINIC AXI RANK AND RETURN.
12.9		NKANDLA TO JOHANNESBURG: FROM APPROVED TAXI RANK AT NKANDLA, INTO P50/3, INTO R34, PASS NQUTHU, UTRECHT, INTO N22, PASS VOLKRUST, STANDERTON, BULTO, TURN RIGHT INTO N3 AND PROCEED TO JOHANNESBURG, INTO TURN LEFT TO M2 MAIN ROAD AND TURN LEFT TO HARROW ROAD AND THEN TURN LEFT ANDERSON ROAD THEN TURN RIGHT INTO TROY STREET. PROCEED STRAIGHT TO PARK CITY TAXI RANK DIRECT AND RETURN ALONG WITH M2 ROAD TURN TO RISSIK STREET THEN STRAIGHT AND TURN RIGHT TO DEVILIES STREET STRAIGHT TO PARK CITY TAXI RANK DIRECT AND RETURN.			
12.10	-		A TO FORT LOUIS: FROM APPROVED TAXI JIS TAXI RANK AND RETURN.	RAN	K AT NKANDLA INTO P50/3, AND PROCEED TO
12.1 <sup>,</sup>			A TO VUMANHLAMVUFROM APPROVED TA TO VUMANHLAMVU TAXI RANK AND RET		ANK AT NKANDLA P50/3, TURN RIGHT AND
12.12			A TO KWA-JELE : FROM APPROVED TAXI F D TO KWA-JELE TAXI RANK TAXI RANK AN		AT NKANDLA INTO P50/3, LEFT INTO P90 AND FURN.
12.1:		R66, INTC ROUTE: A	A TO DURBAN: AS PER ROUTE TO ESHOW N2 AND PROCEED TO APPROVED TAXI R S PER ROUTE ABOVE, PROCEED INTO N2 TO DURBAN TAXI RANK AND RETURN.	ANK I	
12.14			ANDLA TAXI RANK TO POINT WITHIN THE DOWN OF PASSENGERS EN ROUTE.	PROV	INCE OF KZN ONLY. NO PICKING UP OR

2			<b>transport</b> Department: Transport			GAZETTE
4	ANSISTER.	WE SUIT	Province of KwaZulu-Natal			REGION: ALL
1)	Ap	plication N	Number: APP0089624	2)	Gazette Number: LGk	ZNG11-2017-JUL
3)	ID	oplicant: SI NO. 73081 sociation:		4)	Applicant Address: 44 COMRICK ROAD RIDGEPARK PIETERMARITZBURG KWA-ZULU NATAL 3201	i
5)			ence Holder: NOT APPLICABLE APPLICABLE	6)	Existing Licence Hold NOT APPLICABLE	ler Address:
7)	Ту	pe of appli	ication: NEW OPERATING LICENCE	8)	Operating Licence Nu	Imber: NOTAVAILABLE
9)	Ve	hicle Type	: MINIBUS	10)	1 X 13 (SEATED) + 0 (	STANDING)
11)	Re	egion: UMO	GUNGUNDLOVU			
12.1	1	DAMBUZA	۹.			
		CENTRE)	: FROM DAMBUZA – JOBE BUTCHERY (KPE TAXI TERMINAL (KPC0093). DAMBUZA, MACHIBINI, MR7, MOSES MABHI F.			X
		- JOBE BI	ND: FROM PROFESSOR NYMBEZI (SYMONS UTCHERY (KPE0016). PIETERMARITZBURG, PINE, MOSES MABHI		,	
		ALTERNA	TE ROUTINGS.			
	INBOUND: DAMBUZA, MACHIBINI, MR7, MOSES MABHIDA (EDENDALE), LANGALIBALELE (LONGAMARKET), RETIEF, CHURCH. B. DAMBUZA, MACHIBISA, MR7, MOSES MABHIDA (EDENDALE), LANGALIBALELE (LONGMARKET). C. PIETERMARITZ, GARFIELD, CHURCH DAMBUZA, MACHIBISA, MR7, MOSES MABHIDA, (EDENDALE), LANGALIBALELE(LONGMARKET), PIETERMARITZ, SYMONS, CHURCH, BOSHOFF.					
	OUTBOUND: PIETERMARITZ, WEST STREET BUS/TAXI STATION, WEST JABU NDLOVU (LOOP), MOSES MABHIDA (EDENDALE), MR7, MACHIBISA, DAMBUZA. B. PIETERMARITZ, WEST STREET BUS/TAXI STATION, WEST, BURGER, MOSESE MABHIDA (EDENDALE), MR7, MACHIBISA, DAMBUZA. C. PIETERMARITZ, WEST STREET BUS/TAXI STATION, WEST, PRINCE ALFRED, CAMPSDRIFT, MOSES MABHIDA (EDENDALE), MR7, MACHIBISA, DAMBUZA					
		AND MAC	TIONS · LOADING OF PASSENGERS ALONG MR7 C · HIBISA ROAD INTERSECTION (INBOUND R · OUTE THE LOADING OF PASSENGERS IS I	ROUTE	E AND OUTBOUND RO	

			<b>transport</b> Department: Transport Province of KwaZulu-Natal		GAZETTE LGKZNG11-2017-JUL REGION: ALL
12.2	2 2	2. MACHIE	BISA.		
	F	TAXI TERI ROUTE: D MOUNT P	MINAL (KPC0093). AMBUZA, MACHIBISA, NANT	HERY (KPE0016) TO PROFESSOR NYI SHI, UNNMAED ROAD, HH6,HH5, V771 HABISA, MR7, MOSES MABHIDA (EDEI	, MACHIBISA, HADEBE, LEFT
	C	OUTBOUN	ND.		
	E F F	BUTCHEY ROUTE: P	´ (KPE0016). ITERMARITZ, PINE, MOSES, I6, HH5, V771, MACHUBISA, F	NS CENTRE) TAXI TERMINAL (KPC009 MABHIDA, (EDENDALE) MR7, MACHIBI IADEBE, LEFT MOUNT PATRIDGE, RIG	SA, NANTSHI, UNNAMED
	ļ	ALTERNA	TE ROUTINGS		
	I	NBOUND			
	r	MOUNT P		NNMAED ROAD, HH6, HH5, V771, MAC HIBISA, MR7, MOSES MABHIDA (EDEN	
	I I	MOUNT P	ATRIDGE, RIGHT PATA, MAC	NNMAED ROAD, HH6, HH5, V771, MAC HIBISA, MR7, MOSES MABHIDA (EDEN RITZ, SYMONS, CHURCH, BOSHOFF.	
	r		(EDENDALE), LANGALIBALE	NAMED ROAD PATRIDGE, RIGHT PAT LE (LONGMARKET), RETIEF, PIETERM	
	C	OUTBOUN	ND.		
	(	EDENDA		6 /TAXI STATION, WEST, JABU NDLOVI [HI, UNNAMED ROAD, HH6, HH5, V771 HIBISA, DAMBUZA.	
	I I	MR7, MAC		S/TAXI STATION, WET,BURGER, MOSE D ROAD, HH6, HH5, V771, MACHIBISA, DAMBUZA.	
	I I	MABHIDA	(EDENDALE), MR7, MACHIBI	G/TAXI STATION, WET, PRINCE ALFREI SA, NANTSHI, UNNAMED ROAD, HH6, GHT PATA, MACHIBISA, DAMBUZA.	
	ר	MACHIBIS	LOADING OF PASSENGERS	ALONG MR7 ONLY PERMITTED BETWI IBOUND ROUTE AND OUTBOUND ROU NGERS IS NOT PERMITTED.	



		<b>transport</b> Department: Transport Province of KwaZulu-Nata	1	GAZETTE LGKZNG11-2017-JUL REGION: ALL
12.4	ESITEBIS	INI.		
		AMBUZA-JOBE BUTCHERY L (KPC0093).	(KPE0016) TO PROFESSOR NYEMBEZI (S	YMONS CENTRE) TAXI
		ROUTE: DAMBUZA, SITEE RKET), BOSHOFF.	HISINI, MR7, MABHIDA (EDENDALE), LAN	GALIBALELE
	TO (DEST	INATION): DAMBUZA-JOBE	'EMBEZI (SYMONS CENTRE) TAXI TERMII : BUTCHERY (KPE0016). ES MABHIDA (EDENDALE), MR7, SITEBHIS	, , , , , , , , , , , , , , , , , , ,
	ALTERNA	TE ROUTING		
	RETIEF C B. DAMBU RETIEF, F	JZA, SITEBHISINI, MR7, MC HURCH. JZA, SITEBHISINI, MR7, MC PIETERMARITZ	SES MABHIDA (EDENDALE), LANGALIBAL SES MABHIDA (EDENDALE), LANGALIBAL	ELE (LONGMARKET),
		JZA, SITEBHISINI,MR7, MO IETERMARITZ, SYMONS, C	SES MABHIDA (EDENDALE), LANGALIBAL HURCH, BOSHOFF.	ELE (LONGMARKET),
	(EDENDA B. PIETEF MR7, SITE	RMARTZ, WEST STREET BI LE), MR7, SITEBHISINI, DA RMARITZ, WEST STREET B EBHISINI, DAMBUZA.	US/TAXI STATION, WET, BURGER, MOSES	S MABHIDA (EDENDALE),
		RMARITZ, WEST STREET B . (EDENDALE), MR7, SITEB	US/TAXI STATION, WEST, PRINCE ALFRE HISINI, DAMBUZA.	D, CAMPSDRIFT,MOSES
	CALUZA F	ROAD AND MACHIBISA RO	DF PASSENGERS ALONG MR7 ONLY PER AD INTERSECTIONS (INBOUND ROUTE AI LOADING OF PASSENGERS IS NOT PERM	ND OUTBOUND ROUTE). ON

		<b>transport</b> Department: Transport <b>Province of KwaZulu-Natal</b>		GAZETTE LGKZNG11-2017-JUL REGION: ALL	
1) A	pplication	Number: APP0089702	2)	Gazette Number: LGKZNG11-2017-JUL	
3) A ID As	pplicant: M NO. 59112 ssociation: O.A		4)	Applicant Address: P O BOX 7311 LAAGER CENTER PIETERMARTZBURG KWA-ZULU NATAL 3201	
	5) Existing Licence Holder: NOT APPLICABLE ID NO. NOT APPLICABLE			Existing Licence Holder Address: NOT APPLICABLE	
7) Ty	ype of appl	ication: NEW OPERATING LICENCE	8)	Operating Licence Number: NOTAVAILABLE	
9) Ve	ehicle Type	: MINIBUS	10)	1 X 14 (SEATED) + 0 (STANDING)	
11) Region: UMGUNGUNDLOVU					
12.1	MAGWAG	GWA TO PIETERMARITZBURG.			
	INBOUND: FROM MAGWAGWA TERMINUS – P390 (KPV0016). ROUTE: VIA P390, P399, MR7, EDENDALE, LONGMARKET, RETIEF, BERG TO EAST STREET CLINIC RANK – EAST OF BOOM (KPC0084). OUTBOUND: FROM EAST STREET CLINIC RANK- EAST OFF BOOM (KPC0084) ROUTE: VIA EAST, BOOM, PINE, KEATE, EDENDALE, MR7, P390, P399 TO MAGWAGWA TERMINUS – P390				
40.0	(KPV001)	,			
12.2	<ul> <li>1. MAFUNZE – PIETERMARITZBURG</li> <li>INBOUND.</li> <li>FROM: MAFUNZE ROUTE VIA D1123, D1124, MR 7, EDENDALE, LONGMARKET, RETIEF, BERG TO BERG STREET RANK NO. 5 – BELOW EAST (KPC0028).</li> <li>OUTBOUND.</li> <li>FROM BERG STREET RANK NO. 5 - BELOW EAST (KPC0028)"</li> <li>ROUTE VIA BERG, EAST, PIETERMARITZ, PINE, KEATE, EDENDALE, MR 7, D1124, D1123 TO MAFUNZE –</li> </ul>				
12.3	D1123(KF 2. GIBSO	N GATE TO PITERMARITZBURG			
	INBOUND ROUTE: \	) FROM: GIBSON GATE TERMINUS – SEVON /IA UNNAMED ROAD, D1124, MR7, EDENDA STREET RANK NO.5 – BELOW EAST (KPCC)	LE, LO		
	ROUTE V	ND FROM: BERG STREET RANK, NO. 5 BEL IA BERG, EAST, PIETERMARITZ, PINE, KEA DN GATE TERMINUS – SEVONTEIN PRISON	TE, E	DENDALE, MR <sup>´</sup> 7, D1124, UNNAMED ROAD	
12.4	4. MASW	AZINI TO PIETERMARITZBURG.			
	ROUTE V	) FROM: MASWAZINI TERMINUS  – D1139 (K IA D1139, P402, MR7, EDENDALE, LONGMA ' EAST (KPC0028).		84). , RETIEF, BERG TO BERG STREET RANK NO.5	
	OUTBOUND FROM: BERG STREET RANK NO.5 BELOW EAST (KPC0028) "ROUTE VIA BERG, EAST, PIETERMARITZ, PINE, KEATE, EDENDALE, MR7, D1139 TO MASWAZINI TERMINUS – D1139 (KPV0084).				

		<b>transport</b> Department: Transport Province of KwaZulu-Natal	GAZETTE LGKZNG11-2017-JUL REGION: ALL
12.5	9. DEEP	DALE.	
	INBOUN	D FROM: DEEPDALE TO BERG STREET RANK NO9.5 – BELOW EAST	(KPC0028).
	ROUTE: F HAFFEJE	P124, MR7, MOSES MABHIDA (EDENDALE), LANGALIBALELE (LONGN EE (BERG).	ARKET), RETIEF, HOOSEN
	OUTBOU	JND FROM: BERG STREET RANK NO.5 – BELOW EAST (KPC0028) TO	DEEPDALE.
		HOOSEN HAFFEJEE (BERG), MASUKWANA (EAST), PIETERMARITZ, LE), MR7, P124.	PINE, MOSES MABHIDA
	NONE RESTRIC NONE SPECIAL NONE	ATIVE ROUTINGS CTION - CONDITIONS ES AGAINST MAFUNZE, MPUMUZA, INADI, INCWADI TAXI ASSOCIATIO	ON
12.6	ELANDSK	KOP.	
	RANK – B ROUTE: [	D: FROM ELANDSKOP – ZONDI STORE TAXI TERMINUS MR7/ D1123 (1 BELOW EAST (KPC0028). D1122, MR7, MOSES MABHIDA (EDENDALE), LANGALIBALELE (LONG HAFFEJEE (BERG).	
	STORE T. ROUTE: H MABHIDA	ND: FROM EAST STREET RANK NO.5 – BELOW EAST (KPC0028) TO E AXI TERMINUS MR &/D1122(KPV0023). HOOSEN HAFFEJEE (BERG), MASUKWANA (EAST), BOOM, PIETERM/ A (EDENDALE), MR7, D1122. ATIVE ROUTINGS.	
	NONE	TION. CONDITIONS S AGAINST MAFUNZE, MPUMUZA, INADI, INCWADI TAXI ASSOCIATIC	
12.7	10. NCWA		JN.
		D FROM: NCWADI TO BERG STREET RANK NO.5 – BELOW EAST(KF	C0028).
		P121, MR7, MOSES MABHIDA (EDENDALE), LANGALIBALELE (LONGN E (BERG).	ARKET), RETIEF, HOOSEN
	ОИТВОИ	JND FROM: BERG STREET RANK NO.5 – BELOW EAST (KPC0028) TO	NCWADI.
		HOOSEN HAFFEJEE (BERG), MASUKWANA (EAST), PIETERMARITZ, LE), MR7, P121.	PINE, MOSES MABHIDA
		ES AGAINST MAFUNZE, MPUMUZA, INADI, INCWADI TAXI ASSOCIATIO	ИС

		transport Department: Transport Province of KwaZulu-Natal	GAZETTE LGKZNG11-2017-JUL REGION: ALL
12.8	BOOM (K ROUTE: D	D: FROM DINDI TERMINUS – D1126 (KPV0068) TO EAST STREET CLIN PC0084). D1126, MR7, MOSES MABHIDA (EDENDALE), LANGALIBALELE (LONGM HAFFEJEE (BERG), MASUKWANA (EAST).	
	(KPV0068	ND: FROM EAST STREET CLINIC RANK – EAST OFF BOOM (KPC0084) 3) MASUKWANA (EAST), BOON, PINE, MOSES MABHIDA (EDENDALE), M	
	ALTERNA	ATIVE ROUTINGS	
	NONE		
	RESTRIC	TION	
	NONE		
	SPECIAL	CONDITIONS	
	NONE		
	DISPUTE	S AGAINST MAFUNZE, MPUMUZA, INADI, INCWADI TAXI ASSOCIATIO	N
	NONE.		
12.9	11. QAND	JA.	
	BOOM (K ROUTE:	) FROM: QANDA TERMINUS – D1127 (KPV0065) TO EAST STREET CLI (PC0084). D1127, MR7, MOSES MABHIDA (EDENDALE), LANGALIBALELE (LONG HAFFEJEE (BERG), MASUKWANA (EAST).	
	D1127 (Ki	ND FROM: EAST STREET CLINIC RANK – EAST OFF BOOM (KPC0084) PV0065). MASUKWANA (EAST), BOOM, PINE, MOSES MABHIDA (EDENDALE) M	
	NONE RESTRIC NONE SPECIAL NONE	ATIVE ROUTINGS CTION . CONDITIONS ES AGAINST MAFUNZE, MPUMUZA, INADI, INCWADI TAXI ASSOCIATIO	DN
12.10		II TO PIETERMARITZBURG.	
	ROUTE V	D: FROM TAFULENI TERMINUS – D1128 (KPV0062) /IA D1128, MR7, EDENDALE, LONGMARKET, RETIEF, BERG, EAST TO EAST OF BOOM (KPC0084).	EAST STREET CLINIC
	ROUTE V (KPV0062	,	I TERMINUS – D1128
12.11	3. ZONDI	STORE TO PIETERMARITZBURG .	
	ROUTE V	) FROM: MAFAKATHINI – ZONDI STORE – D1122/P 402 (KPV0012). 'IA D1122, MR7, EDENDALE, LONGMARKET, RETIEF, BERG TO BERG EAST (KPC0028).	STREET RANK NO.5 –
	ROUTE V	ND FROM:BERG STREET RANK NO.5 BELOW EAST (KPC0028). IA BERG, EAST, PIETERMARITZ, PINE, KEATE, EDENDALE, MR7, D11 FORE – D1122/P402 (KPV0012).	12 TO MAFAKATHINI –

		transport         Department:         Transport         Province of KwaZulu-Natal		GAZETTE LGKZNG11-2017-JUL REGION: ALL
1)	Application	Number: APP0089709	2)	Gazette Number: LGKZNG11-2017-JUL
3)	ID NO. 7603	RM MATHONSI 135971087 : SWAYIMANA TAXI ASSOCIATION	4)	Applicant Address: P.O.BOX 680 WARTBURG KWAZULU NATAL KWA-ZULU NATAL 3233
5)	Existing Lic ID NO. NOT	ence Holder: NOT APPLICABLE APPLICABLE	6)	Existing Licence Holder Address: NOT APPLICABLE
7)	Type of app	lication: NEW OPERATING LICENCE	8)	Operating Licence Number: NOTAVAILABLE
9)	Vehicle Typ		10)	1 X 14 (SEATED) + 0 (STANDING)
<u> </u>		GUNGUNDLOVU		
12.1	SWAYIM	ANE TO DURBAN VIA HAMMERSDALE AND	PINET	OWN.
	OUTBOUND FROM: APPROVED TAXI RANK AT SWAYIMANE, LEFT INTO P423 LEFT INTO NAGEL DAM RD (MR1-3), RIGHT INTO R 103 INTO KELLY RD TO APPROVED TAXI RANK AT HAMMERSDALE DROP OFF PASSENGERS. NO PICKING UP AT HAMMERSDALE. RETURN TO R 103 RIGHT ONTO N3, LEFT AT M13 TAKE PINETOWN / WESTMEAD OFF RAMP, LEFT INTO OLD MAIN RD, RIGHT INTO MOODIE ST, RIGHT INTO HILL ST, LEFT INTO LINK RD TO APPROVED TAXI RANK AT PINETOWN. DROP OFF ONLY NO PICKING UP AT PINETOWN. INTO CHAPEL ST, RIGHT INTO CROMPTON ST, LEFT INTO M13, INTO N3, LEFT INTO M4, RIGHT INTO MARKET RD, RIGHT INTO UNIVERSITY AVE, RIGHT INTO LANCERS RD TO APPROVED RANK IN DURBAN, LANCERS RD RANK.			
	NORTHE INTO P4		нт ім	D WARWICK AVE, LEFT ONTO N3 TO R 103, LEFT INTO NAGEL DAM RD, RIGHT SOP OFF ON ROADS D1017, D457, D 1019 AND
	ALTERN	ATIVE INBOUND ROUTE:		
	RAMP A	ANCERS RD RANK DURBAN, LEFT INTO WA T GREYTOWN RD PIETERMARITZBURG INT TO D599 TO APPROVED TAXI RANK AT SW	FO R33	RIGHT INTO R614 RIGHT INTO WINDYHILL RD
12.2	WARTBU	JRG TO GREYTOWN.		
	NOODSE	IND FROM: APPROVED TAXI RANK IN WAR BURG RD, LEFT INTO KHAMANZI RD, RIGH <sup></sup> 'ED TAXI RANK IN GREYTOWN.		G INTO MILL RD, RIGHT INTO R614, RIGHT INTO R33, RIGHT ONTO SERGEANT ST, TO
		D NOODSBURG RD, INTO D681, INTO R614,		INTO SERGEANT ST INTO R 33 INTO KHAMANZI MILL RD TO APPROVED TAXI RANK IN
12.3	SWAYIM	ANE TO PIETERMARITZBURG.		
	INTO R3			/AYIMANE INTO P423, LEFT INTO R614, LEFT TURN RIGHT INTO RETIEF ST, RIGHT INTO
	RD, INTO	O R33 RIGHT INTO R614 INTO P423 TO APP		AST ST, INTO CHURCH ST, INTO GREYTOWN D TAXI RANK AT SWAYIMANE.
12.4	WARTBU	JRG TO NEW HANOVER		
				ARTBURG INTO MILL RD, LEFT INTO R 614, APPROVED TAXI RANK AT NEW HANOVER.
		D ROUTE: FROM APPROVED TAXI RANK A 314, INTO MILL RD TO APPROVED TAXI RAI		HANOVER INTO R 33 INTO SCHROEDER RD WARTBURG.



		<b>transport</b> Department: Transport <b>Province of KwaZulu-Natal</b>		GAZETTE LGKZNG11-2017-JUL REGION: ALL
1)	Application N	Number: APP0089724	2)	Gazette Number: LGKZNG11-2017-JUL
3)	ID NO. 70031	KWAGCINA TABLE MOUNTAIN TAXI	4)	Applicant Address: P.O. BOX 27400 DORPSPRUIT PIETERMARITZBURG KWA-ZULU NATAL 3206
5)	Existing Lice ID NO. NOT A	nce Holder: NOT APPLICABLE APPLICABLE	6)	Existing Licence Holder Address: NOT APPLICABLE
7)	Type of appli	cation: NEW OPERATING LICENCE	8)	Operating Licence Number: NOTAVAILABLE
9)	Vehicle Type	: MINIBUS	10)	1 X 15 (SEATED) + 0 (STANDING)
11)	Region: UMC	GUNGUNDLOVU		
12.1	KWAGCIN	IA TO PIETERMARITZBURG.		
	RIGHT VIJ STRAIGH DROP. TURN RIG (M20) PIC STREET ( ON THE C LEFT TO I STREET,	A NONZILA AND MPISEMHLOPHE TO RE T TO WARTBURG CROSS, TURN LEFT F GHT ON MANNING AVE ROAD GO STRA K AND DROP, CROSS FREE WAY, TURN ON THE CIRCLE STRAIGHT, TURN LEFT CROSS BOSHOP STREET TO MARKET S PIETERMARITZ STREET CROSS COMM RETURN BY BERG STREET PICK AND D	ETURN TC PICK AND IGHT PICH N RIGHT T TO LOOF GQUARE T ERCIAL S DROP CRO	ND, DROP, FROM MAQONGQO STORE TURN D MAQONGQO STORE, PICK AND DROP GO DROP TILL L. C. M. FACTORY, EASTWOOD KAND DROP TURN LEFT TO ORTMAN ROAD TO ECHO ROAD PICK AND DROP JOIN EAST STREET, TURN RIGHT TO RETIEF STREET TURN RIGHT TO OTTO STREET AND TURN TREET, CHAPEL AND TURN RIGHT BY WEST OSS CHAPEL, COMMERCIAL, BOSHOP STREET STRAIGHT TO RANK NO.5 AND

			<b>transport</b> Department: Transport Province of KwaZulu-Natal		GAZETTE LGKZNG11-2017-JUL REGION: ALL
1)	Ар	plication N	Number: APP0088706	2)	Gazette Number: LGKZNG11-2017-JUL
3)	ĪD	plicant: E0 NO. 92060 sociation:		4)	<b>Applicant Address:</b> P.O BOX 4762 DANNHAUSER 3080
5)		isting Lice NO. 58020	ence Holder: MZ ZWANE 55588085	6)	<b>Existing Licence Holder Address:</b> 4 AMBERT COURT 199 BEREA ROAD DURBAN KWA-ZULU NATAL 4000
7)	Ту	pe of appli	ication: DECEASED TRANSFER	8)	Operating Licence Number: LKNKZN0117157
9)	Ve	hicle Type	: NOT AVAILABLE	10)	1 X 15 (SEATED) + 0 (STANDING)
11)	Re	gion: AMA	JUBA		
12.1		FROM DA	HAUSER TO DUNDEE: NNHAUSER TAXI RANK PASS STEELDRIF ROAD TO DUNDEE TAXI RANK AND RETU		AD PASS HATTINGSPRUIT ENTER DUNDEE ON
12.2		FROM DA			EED ENTER N11 TURN RIGHT PASS D ENTER ON ALLEN STREET TO TAXI RANK AND
12.3		FROM AN NTSHANG ROAD FR	GASE PROCEED TO NINE MILE AND TURN OM MADADENI PASS MATHUKUZA ENTER	I LEFT R N11 1	BABANE, PASS NTENDEKA TURN LEFT AT ENTER ROAD TO UTRECHT PROCEED PASS TURN LEFT PROCEED TO ARBOR PARK TURN CASTLE APPROVED TAXI RANK AND RETURN.
12.4		FROM DA	NSET HOTEL PASS BLATBACK ENTER LA		ED ON MARIE STREET TO N11 TURN LEFT ITH ON ALEN ROAD TUIRN LEFT TO TAXI RANK
12.5		FROM DA BLATBAC PASS CO PIETERM	K LUFORE ENTER LADYSMITH TURN LEF LENSO PASS ESTCOURT ON ULTRA CITY	T PRO PASS	I11 TURN LEFT PASS SUNSET HOTEL PASS DCEED TO PIETERS ENTER N11 TURN LEFT S MOOIRIVER PASS TOLLGATE PASS EREA ROADTURN LEFT ON ALBERT STREET TO
12.6		FROM NY	ADU TO DUNDEE ANYADU TAXI RANK TO DUNDEE PASS S O TAXI RANK.	HONG	GWE NEW MNE ENTER DUNDEE WILSONS
12.7		FROM MB	ANE TO DANNHAUSER BABANE TAXI RANK TO DANNHAUSER EN FT PASS ANNIEVILLE T-JUNCTION PROCE		TEELDRIFT TURN LEFT PASS HILLTOP FARM O MBABANE.
12.8			IHAUSER TO VRYHEID NNHAUSER, PASS DUNDEE, PASS TAY S	IDE, ST	TRAIGHT TO VRYHEID TAXI RANK AND

		transport Department: Transport Province of KwaZulu-Nat	al	<b>GAZETTE</b> LGKZNG11-2017-JUL REGION: ALL
12.9	FROM KIL	JSER, TURN LEFT TO DAN	PASS HILLTOP, TURN RIGHT TO INHAUSER STRAIGHT TO PASS	D ENTER MAIN RAOD TO S RANK AND RETURN ALONG THE
12.10		RSERVICE	nin the Province of KZN only. No p	picking up or setting down of passengers

1)	Applicatio	transport         Department:         Transport         Province of KwaZulu-Natal         n Number: APP0089212	2)	GAZETTE LGKZNG11-2017-JUL REGION: ALL Gazette Number: LGKZNG11-2017-JUL
3)	Applicant: ID NO. 740	D MBATHA 3240808088 on: MONDLO & DISTRICT TAXI OWNERS	4)	Applicant Address: P.O BOX 822 EMONDLO 3105
5)		icence Holder: ZM MTHEMBU 9095520089	6)	Existing Licence Holder Address: P O BOX 822 EMONDLO KWAZULU-NATAL 3105
7)	Type of ap	plication: DECEASED TRANSFER	8)	<b>Operating Licence Number:</b> LGKZN0803000726
9)		pe: MINIBUS	10)	1 X 15 (SEATED) + 0 (STANDING)
, <i>'</i>	Region: Z			
12.1	JOININ LEFT T		O GRACE,	DBINSIMBBI, PICKING UP PASSENGERS, RIGHT TURN TO P54 TO BLOOD RIVER, TURN 3 / R68 TO DUNDEE TAXI RANK AND BACK
12.2	MONDL	O TO DURBAN.		
	JOININ NKWAL STOP F PASS U DURBA	INI TO ESHOWE, TO GINGINDLOVU, RIG OR REFRESHMENTS, START BACK TO I JMHLANGA ROCKS, RIGHT TO ARGYLE,	ICKSTADT GHT TO DOI N2, PASS S LEFT TO U T TO BERE	TO MELMOTH, JOINING R68 TO NDUNDULU TO CODWENI TO N2, MANDINI TO ULTRA CITY TANGER, LEFT TO BALLITO, RIGHT TO M4, MNGENI ROAD, OFFLOAD PASSENGERS AT A ROAD TO N3, RIGHT OLD MAIN ROAD TO
12.3	START PASSE MPOFII PASSE STREE TO CHI ROUTE STREE HOSPI LANDR	NGERS ON ALL WARDS, TURN LEFT TO NI SECONDARY SCHOOL, PASS VRYHEI NGERS TO MASONS STREET, EAST STF T, DEPUTASIE STREET, WEST STREET, JRCH STREET AND CROSS UTRECHT S E ENTERING VRYHEID, FROM R34, PASS T, UITLANDER, HEREN, AFRIKANER, BO FAL AND PRISON, BACK TO EAST STREE	R34, TURN D STATION REET, HIGH EMNET ST TREET, TUI LAKE SIDE REN, MARP ET, TURN R	, PROCEED TO CHURCH STREET, DELIVERING STREET, PRESIDENT STREET, LANDROS REET, PARK STREET, EDWARD STREET, BACK RN RIGHT TO SHOPRITE TAXI RANK, SECOND , PROCEEDED TO EAST CROSS SOUTH
12.4	MONDI	O TO NEWCASTLE		
	PROCE R37, P/ RIGHT	ED TO P411, RIGHT TO P54, PASS BLOC ASS NINE MILE, LEFT TO N11, TURN TO A TO NEWCASTLE TAXI RANK AND RETUR	DD RIVER S ALLEN STR	OBINSIMBI STREET, PASS POLICE STATION, TORE, CROSS R33 TO R34, TURN LEFT TO EET AT THE LAST ROBOT, TURN LEFT AND ASSENGERS THE SAME ROUTE.
12.5	FROM GOBIN LOAD A PASSE SHOPF	AND LOAD PASSENGERS, BACK TO P54 NGERS, RIGHT TO R34, JOIN CHURCH S	STATION TO TO BLOOD STREET, LE	D P258, RIGHT P54, RIGHT TO D1311, OFF RIVER STORE, OFF LOAD AND LOAD

		<b>transport</b> Department: Transport Province of KwaZulu-Natal		GAZETTE LGKZNG11-2017-JUL REGION: ALL
12.6		TO VRYHEID		
	MCHINSW MONDLO PASS VR	VAQNE CEMETRY, PROCEED TO WARDS, LEFT TO R34, RIGHT TO	D UNNAMED DIRT ROAD, PASS EM 3RD AVENUE TO P463, PICKING U D CRESCENT STREET, PASS MPOF HURCH STREET, RIGHT TO LANDF TAXI RANK THE SAME ROUTES.	IP PASSENGERS ON ALL FINI SECONDARY SCHOOL,
12.7	MONDLO	TO MHLONGO FARM		
	GOBINSIN	MBI STREET, JOIN P258, LEFT D1	SENGERS, TURN RIGHT TO 3RD A 360, LEFT TO D238, CONTINUE TO S, RETURN TO MONDLO THE SAM	MHLONGO FARM TAXI
12.8	6. MOND	LO TO NQUTU.		
	PASS KW	AMANYATHI BOTTLE STORE, PA	EFT TO 3RD AVENUE TO GOBINSII SS NTABABOMVU, TURN LEFT TO ( WITH PASSENGERS THE SAME F	P54, PROCEED TO NQUTU,
12.9	10. MOND	OLO TO BLOODRIVER.		
	GOBINSIN RIVER TA	MBI STREET, PASS POLICE STAT	SENGERS, TURN RIGHT INTO 3RD ION INTO P258, PASS GRACE, RIG P PASSENGERS, RETURN BACK T	HT P54, LEFT INTO BLOOD

		<b>transport</b> Department: Transport <b>Province of KwaZulu-Natal</b>		GAZETTE LGKZNG11-2017-JUL REGION: ALL
1)	Application	Number: APP0089584	2)	Gazette Number: LGKZNG11-2017-JUL
3)	Applicant: N ID NO. 86060 Association		4)	Applicant Address: P O BOX 9684 ST LUCIA 3936
5)	Existing Lic ID NO. 54022	ence Holder: NT MLONDO 280426084	6)	Existing Licence Holder Address: P.O. BOX 9684 ST LUCIA 3936
7)	Type of app	lication: NORMAL TRANSFER	8)	Operating Licence Number: LGKZN0603000343
9)	Vehicle Type	e: MINIBUS	10)	1 X 15 (SEATED) + 0 (STANDING)
11)	Region: UM	KHANYAKUDE		
12.1	KWAGAZ ENYAMA KWALAH	U, KWATHEMBA AND TURN LEFT INTO F	R618, NTO	, ECROSINI, NATAL TIMBER, SAFCOL, 121,
12.2	KWAMSII KWASAN AND PICI	MANGO, KWAHLUMIZINGWÈ, KWADUBE IGWENI, KWANGCULAZA, KWANTULI, AN	, kwaxai 1d kwam Ndonya	K UP AND DROP OFF AT KWANTOMBELA, 3A, EDIBHENI, KWANKOSI, KWAMBOKAZI, KHWEBEZI. TURN LEFT INTO R618. DROP OFF NA, KWANDABA, KWASITHOLE, EPOWER, FORWARD ROUTE IN REVERSE.
12.3	KWAMSII KWASAN KHAYELI CLINIC, F	MANGO, KWAHLUMIZINGWÈ, KWADUBE IGWENI, KWANGCULAZA, KWANTULI, KV SHA, NTOKOZWENI, GAWUZA, B86,22, E	, KWAXAI VAMKHW ZINYAME EMENT A	K UP AND DROP OFF AT KWANTOMBELA, 3A, EDIBHENI, KWANKOSI, KWAMBOKAZI, EBEZI. TURN LEFT INTO R618 THEN INTO NI, EMAGWABABENI, E19, CHECKERS, MONZI ND BACK TO MONZI ROAD, TURN LEFT AT ERSE.

	<b>transport</b> Department:         Transport         Province of KwaZulu-Natal		GAZETTE LGKZNG11-2017-JUL REGION: ALL
1)	Application Number: APP0089632	2)	Gazette Number: LGKZNG11-2017-JUL
3)	Applicant: GZ NDAMSE ID NO. 6307200835083 Association: KOKSTAD TAXI OWNERS ASSOCIATION	4)	Applicant Address: PO BOX1315 KOKSTAD 4700
5)	Existing Licence Holder: E NDAMSE ID NO. 6010106385084	6)	<b>Existing Licence Holder Address:</b> P.O BOX1315 KOKSTAD KWAZULU-NATAL
			4700
7)	Type of application: DECEASED TRANSFER	8)	Operating Licence Number: LGKZN0503000137
9)	Vehicle Type: MINIBUS	10)	1 X 15 (SEATED) + 0 (STANDING)
<u> </u>	Region: SISONKE	0	
12.1	FROM KOKSTAD TAXI RANK DOWER STREET JOIN PRISION TO GOGELA TAXI RANK AND ON RETURN FROM KOKSTAD TAXI RANK DOWER STREET JOIN PAKKIES TAXI RANK AND ON RETURN SAME ROUT	SAME I MAIN	ROUTE TO KOKSTAD., STREET TO HOPE STREET TO R56 TO
	FROM KOKSTAD TAXI RANK DOWER STREET JOIN RETURN ALONG THE SAME ROUTE TO KOKSTAD.		
12.2	KOKSTAD TO CARLTONVILLE.		
	FROM DOWER STREET, MAIN STREET JOIN R394 TO PASSENGERS AND PASS UNDERBERG, BULWER, B OFF PASSENGERS AND PASS MOOI RIVER, ESTCO TO M2 TO RISSIK STREET TO BREE STREET TO WA IN JOHANNESBURG TO KRUGERSDORP TO WEST RANK AND BACK THE SAME ROUTE TO JOHANNES HIGHWAY TO N3 AND N3 AND SAME ROUTE TO KO	OSTO URT,P ANDER ONOR BURG	N,MPHOPHOMENI,JOIN N3 AT HOWICK DROP ASS DEVON,SPRINGS,BRAKPAN,GERMISTON RERS STREET TO PARK STATION TAXI RANK IA,BEKKERSDALE TO CARLTONVILLE TAXI AND JOIN WOLMARANS STREET TO M2
12.3	FROM DOWER STREET, MAIN STREET JOIN GROOI TO SINGISI ROAD, DROP OFF PASSENGERS AND P BACK SAME ROUTE TO KOKSTAD.		
12.4	FROM DOWER STREET, MAIN STREET, REJOIN HO NGWINJINI TAXI RANK AND BACK SAME ROUTE TO		
12.5	3. FROM DOWER STREET (KOKSTAD TAXI RANK) JO HOPE STREET, REJOIN R56 TO N2 DROP AND PASS BIZANA TAXI RANK IN MAIN STREET AND ON RETU	S R61	PAKADE STATION TURN MAGUSHENI R61 TO
12.6	1. FROM DOWER STREET (KOKSTAD TAXI RANK), J HOPE STREET, REJOIN R56 TO N2 DROP AND PAS ROAD IN MOUNT AYLIFF TAXI RANK, JOIN R56 TO N QUMBU, N2 TO TSOLO N2 UMTATA THROUGH MAD UMTATA AND RETURN ALONG THE SAME ROUTE T	S PAK/ //OUN1 ERIA S	ADE STATION N2 TURN OFF TO NTSIZWE T FRERE TAXI RANK AT MAIN ROAD, N2 TO STREET TO YOLK STREET TO MAIN RANK IN
12.7	FROM KOKSTAD TAXI RANK DOWER STREET JOIN HOPE STREET R56 REJOIN R56 TO N2 DROP AND F STREET DROP AT TAXI RANK JOIN R56 TURN OFF AND ON RETURN SAME ROUTE TO KOKSTAD IN RE	PASS F PUTHI	PAKADE STATION TURN OFF TO NTSIZWA I TO TABANKULU TAXI RANK AT MAIN STREET
12.8	KOKSTAD TO PIETERMARITZBURG.		
	FROM DOWER STREET (KOKSTAD TAXI RANK) JOI STREET REJOIN R56 DROP AND PASS UMZIMKULU ALEXANDRA STREET / ROAD TO FRENCH ROAD TO TAXI RANK IN PIETERMARITZBURG AND ON RETUR	I, IXOP DEDEN	PO, RICHMOND, THORNVILLE, JOIN NDALE ROAD/R103/M70 TO STATION ROAD

	<b>transport</b> Department:         Transport         Province of KwaZulu-Natal	GAZETTE LGKZNG11-2017-JUL REGION: ALL
12.9	KOKSTAD TO PIETERMARITZBURG. FROM DOWER STREET (KOKSTAD TAXI RANK) ALONG MAIN STREE FRANKLIN TO SWARTBERG JOIN R617 DROP AND PASS UNDERBER JOIN M70/ EDENDALE ROAD TO STATION ROAD TO TAXI RANK IN PI RETURN SAME ROUTE TO KOKSTAD	RG R617 BULWER AND BOSTON
12.10	9.KOKSTAD TO KOKSTAD. FROM DOWER STREET (KOKSTAD TAXI RANK) ALONG MAIN STREE HOPE STREET, JOIN R56, INTO N2 (DROP OF PASSENGERS), PASS I ROAD, INTO MOUNT AYLIFF TAXI RANK AND RETURN SAME ROUTE	PAKADE STATION INTO NTSIZWA
12.11	FROM DOWER STREET (KOKSTAD TAXI RANK) JOIN MAIN STREET, ( R56 TO UMZIMKULU, IXOPO, RICHMOND JOIN R617 JOIN ALEXANDR PIETERMARITZBURG, JOIN N3 DROP AND PASS HOWICK, MOOI RIVI VILLERS, HIELDELBERG, BOKSBURG, SPRUIT AND ALBERTON STRE BREE STREET TO WANDERERS STREET TO PARK STATION TAXI RA WOLMARANS STREET TO M2 HIGHWAY AND JOIN N3 AND USE THE REVERSE	GROOM STREET, HOPE STREET, & ROAD TO COMMERCIAL ROAD IN ER, HARRISMITH, WARDEN, EET JOIN M2 TO RISSIK STREET TO ANK. ON RETURN JOIN
12.12	FROM DOWER STREET (KOKSTAD TAXI RANK) INTO MAIN STREET S SWARTBERG, DROP AND PASS UNDERBURG, BULWER, BOSTON, M THEN DROP AND PASS MOOIRIVER, ESTCOURT, JOIN N11 TO LADY REJOIN THE N11 THEN DROP AND PASS LADYSMITH, DANHAUSER, TO STANDERTON ALONG R23/ R546/R547/R50 AND ALONG R546 DR SECUNDA TO LEANDRA, JOIN N17 DROP AND PASS DEVON, SPRING TO RISSIK STREET TO BREE STREET TO WANDERERS STREET TO I JOHANNESBURG AND ON RETURN JOIN WOLMARANS STREET TO I SAME ROUTE TO KOKSTAD IN REVERSE.	IPOPHOMENI, JOIN N3 AT HOWICK SMITH THROUGH MAIN STREET NEWCASTLE, VOLKRUST, JOIN R23 OP AND PASS EMBALENHLE SS, BRAKPAN, GERMISTON TO M2 PARK STATION TAXI RANK IN
12.13	FROM DOWER STREET TAXI RANK INTO MURRAY STREET, INTO MA STREET, INTO MATHE STREET, INTO MASINYANE ROAD, INTO MOY, SIWELA LANE, INTO NKOYNA ROAD, INTO GCADINJA ROAD AND RE	ANA ROAD, INTO JULY ROAD, INTO
12.14	FROM (KOKSTAD TAXI RANK) DOWER STREET ALONG MAIN STREE PAKADE STATION, JOIN R61 TO FORT DONALD AND RETURN ALONG FROM KOKSTAD TAXI RANK DOWER STREET, JOIN MAIN STREET, J BACK ON THE SAME ROUTE TO KOKSTAD.	G THE SAME ROUTE TO KOKSTAD.
12.15	FROM KOKSTAD TAXI RANK DOWER STREET JOIN MAIN STREET TO PAKKIES TAXI RANK AND ON RETURN SAME ROUTE TO KOKSTAD.	DHOPE STREET TO R56 TO
12.16	FROM KOKSTAD TAXI RANK DOWER STREET JOIN HOPE STREET TO RETURN ALONG THE SAME ROUTE TO KOKSTAD	O R56 TO NTSIKENI TAXI RANK
12.17	FROM KOKSTAD TAXI RANK TO POINT WITHIN THE PROVINCE OF K SETTING DOWN OF PASSENGERS EN ROUTE.	ZN ONLY. NO PICKING UP OR
12.18	FROM DOWER STREET, MAIN STREET, TO GROOM STREET JOIN HO N2, DROP OFF PASSENGERS AND PASS R61 PAKADE STATION JOIN FLAGSTAFF TAXI RANK AND BACK SAME ROUTE TO KOKSTAD.	- ,
12.19	26. KOKSTAD TO HARDING	
	FROM DOWER STREET, MAIN STREET, TURN TO GROOM STREET, S PASS STAFFORD'S POST, JOIN N2 TO HARDING RANK IN MAIN STRE TO KOKSTAD.	
12.20	FROM DOWER STREET, MAIN STREET, TURN TO GROOM STREET, S PASS STAFFORD'S POST, JOIN N2, DROP OFF PASSENGERS AND P TO MARBURG TO POST SHEPSTONE AND BACK SAME ROUTE TO K	ASS HARDING, PASS IZINGOLWENI OKSTAD.
12.21	2. FROM DOWER STREET (KOKSTAD TAXI RANK) JOIN MAIN STREET HOPE STREET TURN TO R56 DROP AND PASS CEDARVILLE R56 TO MATATIELE AND ON RETURN ALONG THE SAME ROUTE TO KOKSTA	MAIN STREET TAXI RANK IN AD IN REVERSE.
12.22	FROM DOWER STREET (KOKSTAD TAXI RANK) ALONG MAIN STREE HOPE STREET, JOIN R56 DROP AND PASS UMZIMKULU, IXOPO, RIC UMLAAS ROAD TO N3 TO GREY/ BROAD STREET TO SMITH STREET BEREA TAXI RANK IN DURBAN. ON RETURN FROM BEREA TAXI RAN STREET INTO RUSSEL STREET INTO N3 AND USE THE FORWARD R	HMOND AND THORNVILLE JOIN TO M4 TO BROOK STREET INTO JK TO THEATRE LANE, JOIN WEST

		transport Department: Transport Province of KwaZulu-Nata	al	GAZETTE LGKZNG11-2017-JUL REGION: ALL
12.23	SWARTBE DROP AN ALBERTC PARK ST	ERG AND JOIN R617 TO UN D PASS MOOI RIVER, HAR N, JOIN M2 TO RISSIK STF	TAXI RANK) INTO MAIN STREET, JOIN R394 NDERBERG, BULWER, BOSTON, MPOPHON RISMITH, WARDEN, VILLERS, HEILDBERG REET, INTO DE VILLERS STREET TO JOHAI ON RETURN JOIN WOLMARANS STREET TO REVERSE.	MENI, JOIN N3 AT HOWICK , BOKSBURG, SPRUIT, NNESBURG TAXI RANK AT
12.24	N2, DROF	,	EET, TURN TO GROOM STREET, JOIN HOP 3 PAKADE STATION N2 TO MT AYLIFF, JOIN KOKSTAD.	
12.25	AND DRO EZIHLABA FOLLOW ALTERNA MAGWAZ	PPING PASSENGERS AT M ATHINI, MBOKAZI AND EPC THE SAME AS ON ROUTE TIVELY, PICK UP PASSEN A AND TURN RIGHT TO NE	UP PASSENGERS AND PROCEED TO GRAV NGUBANDE, NSIMBINI, TSHENI, SINETHEM DSINI, TURN LEFT INTO NEMBE ROAD AND NO.3, DROP-OFF PASSENGERS AT ISITHE GERS AT NSIMBINI, NGUBANDE, CORNER DULINDE GRAVEL ROAD AND RIGHT ON MA THEBE DIRECT AND RETURN	BA, MAPHATHA STORE, KWA-MANQELE AND BE DIRECT AND RETURN, HOUSE, THEMBENI,
12.26			TAXI RANK)MAIN STREET,GROOM STREET CK SAME ROUTE TO KOKSTAD.	THOPE STREET JOIN R56

			<b>transport</b> Department: Transport Province of KwaZulu-Natal		GAZETTE LGKZNG11-2017-JUL REGION: ALL
1)	Ар	plication N	lumber: APP0089653	2)	Gazette Number: LGKZNG11-2017-JUL
3)	Ъ	NO. 50091	E NGCONGO 15637080 BHEKITHEMBA TAXI ASSOCIATION	4)	<b>Applicant Address:</b> H.1091 UMLAZI TOWNSHIP P.O UMLAZI KWAZULU-NATAL
					4031
5)			nce Holder: NOT APPLICABLE APPLICABLE	6)	Existing Licence Holder Address: NOT APPLICABLE
7)	Ту	pe of appli	cation: NEW OPERATING LICENCE	8)	Operating Licence Number: LKNKZN0127958
9)	Ve	hicle Type	: MINIBUS TAXI	10)	1 X 9-16 (SEATED) + 0 (STANDING)
11)	Re	gion: NINC	GIZMU 2		
12.1		ROUTE 2			
		DINGANE MPONGEI	LE LANE AND PROCEED TO SIMELANE DRI	E, LEF VE. E	RIGHT INTO BHUBESI LANE, RIGHT INTO IT INTO BOYI SIMELANE AVENUE, LEFT INTO NTER SOUTH SPINAL ROAD, LEFT INTO 2104, ROAD (M 35) AND PROCEED AS PER ROUTE NO
12.2	2	ROUTE 3.	2		
		TO PROS	PECTON		
		AND PRO PROSPEC	CEED INTO PROSPECTON ROAD RIGHT IN	TO AN LCOX	T INTO JEFFELS ROAD, INTO JOINER ROAD VENUE EAST, RETURN AND TURN RIGHT INTO ROAD, INTO JEFFELS ROAD AND PROCEED THE FORWARD ROUTE IN REVERSE.

	transport Department: Transport	GAZETTE LGKZNG11-2017-JUL
- Carlos	Province of KwaZulu-Natal	REGION: ALL
12.3	CONDITIONS	
	1. PASSENGERS MAY BE PICKED UP AND/OR SET DOWN ONLY AT DESIGNA STOPS, WHICH WILL EXCLUDE BUS STOPS.	TED TAXI RANKS OR TAXI
	2. ENTRY OR RANKING ON PRIVATE PROPERTY IS NOT PERMITTED WITHOU PERMISSION OF THE LANDLORD, A COPY OF WHICH MUST BE SUPPLIED TO	
	3. WITHOUT HAVING ENTERED INTO AN AGREEMENT WITH OTHER OPERAT ROUTE, AS CONTEMPLATED IN SECTION 88(2)(b) OF ACT 22 OF 2000, THE P DOWN OF PASSENGERS ON SUCH ROUTE IS NOT PERMITTED. A COPY OF S MUST BE SUPPLIED TO THE BOARD.	ICKING UP AND SETTING
	4. AT RANKS, WHETHER ON STREET OR OFF STREET, ONLY THE TAXIS THA IN THE DEMARCATED AREA MAY OCCUPY THE RANK, EXCESS VEHICLES M DESIGNATED HOLDING AREAS.	
	5. RANK PERMITS OR LETTERS OF AUTHORITY MUST BE PRODUCED IN RES MUNICIPAL AREAS, IN PARTICULAR MAJOR TOWNS AND CITIES AND IN PAR PROVINCIAL DESTINATIONS.	
	6. THE ALLOCATION OF ANY ROUTE OR PORTION OF A ROUTE IS SUBJECT HAS BEEN APPROVED AND ALLOCATED IN GOOD FAITH AND THAT SUCH RU SHOULD IT TRANSPIRE THAT THE ROUTE OR PORTION THEREOF WILL, OR DUE TO IT HAVING BEEN APPROVED BASED ON INCORRECT OR FALSE INFO THE BOARD OR AS A RESULT OF AN ERROR. IN SUCH INSTANCE THE OPER RETURNED TO THE BOARD FOR CORRECTION.	OUTE WILL BE INVALID HAS CAUSED CONFLICT ORMATION SUPPLIED TO
	7. THE VEHICLE MUST BE COVERED BY MOTOR VEHICLE INSURANCE AS W LIABILITY INSURANCE	ELL AS PERSONAL
12.4	CONDITIONS - BHEKITHEMBA TAXI ASSOCIATION	
	1.Passengers may be picked up and / or set down only at designated Taxi Ranks of Bus Stops.	r Taxi Stops, which will exclude
	2. Entry or Ranking on private property is not permitted without the written permission which must be supplied to the Board	on of the Landlord, a copy of
	3. Without having entered into an agreement with other operators on a common rou 88(2)(b) of Act 22 of 2000, the picking up and setting down down of passengers on copy of such an agreement must be supplied to the Board	
	<ul> <li>4. At ranks, whether on Street or Off-street, only the taxis that can be accommodate occupy the rank, excess vehicles must hold elsewhere at designated holding areas</li> <li>5. Rank permits or letters of authority must be produced in respect of all ranks in municipality arrears, in particular major town and cities.</li> </ul>	
	6. The allocation of any route or portion of a route is subject to the condition that it has been approved and allocated in good faith and that such route will be invalid should it transpire that the route portion thereof will or has caused	
	transpire that the route portion thereof will, or has caused conflict due to it having been approved based on incorrect or false information supplied to the Board or as result of an error. In such instance the operating license must be	
	<ul><li>returned to the Board for correction.</li><li>7. The vehicle must be covered by motor vehicle insurance as well as personal liability insurance.</li></ul>	

			<b>transport</b> Department: Transport Province of KwaZulu-Natal			GAZETTE LGKZNG11-2017-JUL REGION: ALL
1)	Ар	plication N	Number: APP0089671	2)	Gazette Number: LG	KZNG11-2017-JUL
3)	ID	NO. 64061 sociation:	R NKONYANE 10637082 MANDINI-SUNDUMBILI AND TUGELA TAXI	4)	Applicant Address: P O BOX 4493 SUNDUMBILI KWA-ZULU NATAL 4491	
5)	Ex ID	isting Lice NO. 63082	nce Holder: BN NKONYANE 15677080	6)	Existing Licence Hol P.O. BOX 801 SUNDUMBILI KWA ZULU NATAL KWA-ZULU NATAL 4491	der Address:
7)	Ту	pe of appli	cation: DECEASED TRANSFER	8)	Operating Licence N	umber: LKNKZN0112856
9)	Ve	hicle Type	: NOT AVAILABLE	10)	1 X 15 (SEATED) + 0	(STANDING)
11)	Re	gion: ILEN	1BE			
12.1	I	EXISTING	AUTHORITY IN THE CURRENT ROUTE NET	TWOF	ĸĸ	
		ROUTE: 3				
		From Man	axi Rank to Melmoth Taxi Rank. dini Taxi Rank use the outward routes as state Piet Retief Street turn right into Victoria Street	ed in ro and th	oute 2 above then along nen turn left into Melmot	R66/ R34 Melmoth h Taxi Rank.
	Reverse Route. From Melmoth Taxi Rank turn right into Victoria Street and left into Piet Retief Street becoming R66 proceed alo backwards to the starting point using the same forward route.					ecoming R66 proceed along
12.2	2	ROUTE: 4				
	Mandini Taxi Rank to Ulundi Taxi Rank. From Mandini Taxi Rank use the outward routes as stated in route 2 above then along R66/ R34 becoming R66 which changes into King Dinizulu Highway in Ulundi turn right into Princess Magogo Street then left into Ulundi Taxi Rank					
	Reverse Route. From Ulundi Taxi Rank turn right into Princess Magogo Street then left into King Dinizulu Highway becoming R66 then drive backwards along the same forward route.					

		<b>transport</b> Department: Transport Province of KwaZulu-Natal	GAZETTE LGKZNG11-2017-JUL REGION: ALL				
12.3	ROUTE: 2						
	From Man also chang proceed al	axi Rank to Eshowe Taxi Rank: dini Taxi Rank turn left into Road No.P459 becoming White Str ges into Road No.P265, proceed along and turn left and join R <sup>-</sup> long R66, turn left into Road No.P323 becoming John Ross Hig Road and into a road which leads to Eshowe Taxi Rank.	102.Turn left and				
	Alternative Route: From Mandini Taxi Rank turn right into Road No.459 turn left into Road No. 258 proceed straight and turn left into R102 then drive along as stated above to the final destination.						
	Alternatively: Drive along Road No.258 and turn left into N2 Free Way then left into R66 Eshowe direction and proceed along R66 then left turn into Kangela Road and left turn in to Mangosuthu Buthelezi Drive and left into Osborne Road then right into a road which leads to Eshowe Taxi Rank.						
	then drive right into N	Route: owe Taxi Rank turn left into Main Road then right into John Ros backwards using the same forward route or from John Ross H Aangosuthu Buthelezi Drive and right into Kangela Road then r forward route.	ighway proceed into Osborne Road, then				
12.4	EXISTING	AUTHORITY IN THE CURRENT ROUTE NETWORK					
	ROUTE: 6						
	From Man and proce No.P237/	axi Rank to Mtubatuba Taxi Rank. dini Taxi Rank use the outward routes mentioned in route 2 ab ed along N2 Free Way. Drive along N2 and after passing Kwal R618 proceed along then turn left into Riverview Road and the ubatuba Road then proceed straight to the taxi rank.	Asane Township turn right into Road				
		Route. batuba Taxi Rank drive along Inkosi Mtubatuba Road the turn I Irive backwards using the same forward route.	eft into Inyathi Road				
12.5	ROUTE: 5						
	From Man becoming	axi Rank to Nongoma Taxi Rank. dini Taxi Rank use the outwards routes as stated in route 2 ab King Dinizulu Highway in Ulundi which changes back to R66 a ngoma still along the same route turn left into Nongoma Taxi F	fter passing Ulundi,				
	Reverse R From Nong route.	Route. goma Taxi Rank turn right into R66 then proceed straight to the	e starting point using the same forward				

	bepartment: Transport Province of Kwa		<b>GAZETTE</b> LGKZNG11-2017-JUL REGION: ALL
12.6	ROUTE: 7		
	drive along Road No.P459 b towards R102,at Empangen	her drive along Road No.P459 then join Road becoming White Street at Isithebe and procee ii R102 becomes Grantham Highway then turr nner Road then right into a drive-way which le	d along as detailed above in route 2 n right towards Fourth Avenue Circle
	Reverse Route. From Empangeni Taxi Rank along R102, use the same fo	s join Tanner Road then turn left and drive into orward route to drive back to the starting point	o Fourth Avenue Circle and proceed t.
12.7	ROUTE: 9		
	EXISTING AUTHORITY IN	THE CURRENT ROUTE NETWORK	
		er Taxi Rank. ake use of outward routes as detailed in route anger turn right into Link Street and right aga	
	Reverse Route. From Stanger Taxi Rank dri	ve backwards using the same forward route.	
12.8	ROUTE: 8		
	EXISTING AUTHORITY IN	THE CURRENT ROUTE NETWORK	
		e Taxi Rank. ake use of outwards routes as detailed in route oute 14 above and arrive at Mkuze Taxi Rank	



12.9

transport

Department: Transport **Province of KwaZulu-Natal**  GAZETTE LGKZNG11-2017-JUL

**REGION: ALL** 

APPROVED ROUTES MANDINI, SUNDUMBILI & TUGELA TAXI OWNERS ASSOCIATION EXISTING AUTHORITY IN THE CURRENT ROUTE NETWORK

ROUTE: 1

Mandini Taxi Rank to Durban.

From Mandini Taxi Rank proceed along an outward road from the rank then turn right into Road No.P459, drive along then turn left into Road No.258 then proceed onto an on ramp to R102, turn left southwards along R102.At Stanger turn left into Blythedale Beach drive along R74 and then join into N2 Freeway. Proceed along N2 Freeway and turn left at Umhlanga into M41 left into M4, then proceed towards the city centre along M4 and turn right into M17W Argyle Road then left into R102 Umgeni Road. Proceed along and turn right into Leopold Street then left Market Road and then join Williams Road. Turn right into Smith Street then right into Warwick Avenue. Right into Alice Street and then left into Albert Street and park on the right into the Teacher's Centre Taxi Rank.

## Alternative Route:

From Mandini Taxi Rank proceed as stated above in route 1. Along Road No.258 turn right into N2 Freeway drive along and at E.B. Cloete Junction turn left into N3 towards East then join Old Dutch Road becoming Alice Street then right into Market Road proceed along and drop off passengers at Berea Station then proceed along Williams Road and turn right into Smit Street and proceed as stated above to the final destination.

## Reverse Route:

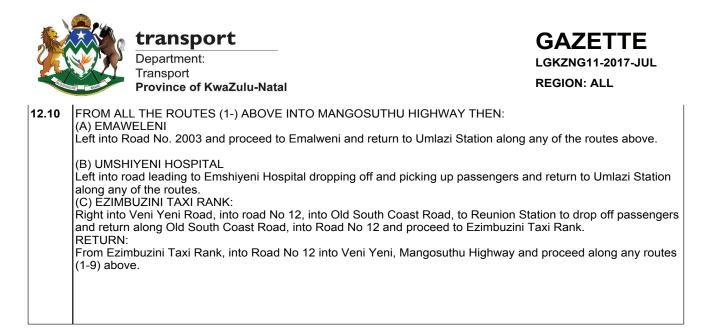
From Teacher's Centre Taxi Rank either right into Umgeni Road turn right into Leopold Street and join Conongate Road then proceed straight into N3 Freeway and drive backwards using the same forward route as stated above or drive along Umgeni Road then proceed as stated in the forward route above.

		<b>transport</b> Department: Transport Province of KwaZulu-Natal		GAZETTE LGKZNG11-2017-JUL REGION: ALL		
1)	Application	Number: APP0089675	2)	Gazette Number: LGKZNG11-2017-JUL		
3)	Applicant: J ID NO. 5501	IM MHLONGO	4)	Applicant Address: P.O. BOX 54107 MTUNZINI 3867		
5)		ence Holder: NOT APPLICABLE APPLICABLE	6)	Existing Licence Holder Address: NOT APPLICABLE		
7)	Type of app	lication: NEW OPERATING LICENCE	8)	Operating Licence Number: LKNKZN0114093		
9)	Vehicle Typ	e: MINIBUS	10)	1 X 13 (SEATED) + 0 (STANDING)		
11)	Region: UT	HUNGULU				
12.1	<ul> <li>APPROVED ROUTES DLANGEZWA PORT DUNFORD TAXI ASSOCIATION</li> <li>1. CHIBINI TO EMPANGENI : FROM CHIBINI TO N2 R102 ROAD VIA CALUZA ROAD P518 ZULULAND UNIVERSITY STRAIGHT TO ESIKHAWINI CROSS R102 TO EMPANGENI, TURN RIGHT TO ZULMET CENTRE AT B. RANK. VIA TANNER ROAD TO MAIN ROAD EMPANGENI TOWN. TURN RIGHT MAXWELL STREET AND TURN LEFT BYRNE STREET TO LOT 63 RANK AND RETURN TO CHIBINI.</li> </ul>					
12.2	FROM G STRAIGH MAIN RC	IT TO EMPANGENI TURN RIGHT ZULMET	CENTR	YAMA P525 ROAD VIA CHIBINI TO N2 R102 RE AT B. RANK AND GO TO EMPANGENI TOWN, LEFT BRYNE STREET TO LOT 63 RANK AND		
12.3	FROM M EMPANG EMPANG	SENI TURN RIGHT TO TANNER ROAD TURI	N RIGH	102 VIA CHIBINI TO N2 R102 STRAIGHT TO IT ZULMET CENTRE AT B. RANK AND GO TO ET AND TURN LEFT BYRENE STREET TO LOT 63		
12.4	FROM PO ROAD, T TOWN. DUNFOF RESTRIC RESTRIC	URN RIGHT ZULMET CENTRE AT B. RANK TURN RIGHT MAXWELL STREET AND TUR RD. CTED FROM PICKING UP ON RETURN LEG CTED FROM SETTING DOWN ON RETURN	. GO TO N LEFT AT M2 LEG AT	2 T N2		
12.5		VULINDLELA TO N2 R102 TO MTHUNZINI   CK TO VULINDLELA LOCATION.	P537 R	ROAD STRAIGHT TO RANK AT MTHUNZINI VIA		

			<b>transport</b> Department: Transport Province of KwaZulu-Natal		GAZETTE LGKZNG11-2017-JUL REGION: ALL	
1) 3)	Application Number: APP0089693 Applicant: NP ZULU ID NO. 6704040278088 Association: NYANDEZULU TAXI ASSOCIATION		2) 4)	Gazette Number: LGKZNG11-2017-JUL Applicant Address: P O BOX 41179 PORSHEPSTONE KWAZULU-NATAL NATAL 4240		
5)			nce Holder: NOT APPLICABLE APPLICABLE	6)	Existing Licence Holder Address: NOT APPLICABLE	
7)	Ту	pe of appli	cation: NEW OPERATING LICENCE	8)	Operating Licence Number: LKNKZN0143716	
9)		hicle Type		10)	1 X 12 (SEATED) + 0 (STANDING)	
<u> </u>		gion: UGU				
12.1		1. GUGUL	ETHU TO PORTSHEPSTONE			
		Gugulethu D916, Okhalweni, Madlala, Railway Tracking, turn right to P55 Norton Farm. Nyandezulu rank, Kwantaka, Bomela Church, Faith Church, kwaTata, Nqoko Bottle Store, Mdlungwana, Sangweni Rank, Betenia, Sport ground, Flusner Farm Settlement Store, turn left Izotsha robots, Zest, Apostoden, Memezi, Norwegian Church, KZT, join N2 Marburg and turn right Mandela Drive gates, Port Natal, Taj Hotel, turn left robots and right into Port Shepstone Rank direct and return (These are picking and droppings).				
		Alternative	e 1:			
	Gugulethu D916 Okhalweni, Madlala, Railway Tracking, turn left on P55 Paddock Road, turn left at Plangweni, Mathange, Madlala, Mansfield Farm, Laynette Road, D178 Mchunu Store, Mbumbazi, turn off Norton Farm, Nyandezulu Taxi Rank, proceed with pick ups and drops on paragraph 01 turn left at robot t o Rider Street to Port Shepstone Taxi Rank direct and return.					
		Alternative	2:			
		Gugulethu D916 Okhalweni Sport Gruonds, Community Hall Esikhaleni, Mzindle, Kwa Mafu, No1. Thingwana Bridge, Madwaleni, Mzindle, Kwa Mafu, No. 1 Thingwana Bridge, Madwaleni, KwaMafu No.2, Railway Tracking turn right P55 using route state on paragraph 02.				
		Alternative	3			
	Gugulethu D916 Okhalweni, Madlala, Nsangwini, Madlala turn right to P55 Nyandezulu, kwaNtaka, Bomela, kwaTata, Assemblies of God, Sangweni, Buyani, cross Izotsha Robots P55, Fosi,turn left Myola, Drive Inn, Mc Donald Farm, Nash Garage, Boboyi River, Oslo Beach 01, Olso Beach 02, Dawn View, Ship Wreek, Hospital, Corner Street, McArthur Street Reynold Street, Dennis Shepstone Street, Quarry Road cross robot at Nelson Mandela Drive into Rider Street into Port Shepstone Taxi Rank direct and return.					
12.2		2. NYANDEZULU TO PORT SHEPSTONE Nyandezulu Taxi Rank, Mbuthweni, Shabeni, Thingwana River, Dafeleni Store Road A442, Maphumulo, Nkomo, Dlangeni Esikhaleni, Ndumeni Farm turn off Dip Tank, Weseli, Bhulunga, Thafeni kwaHlongwa, Bhequ, Bridge, Insingizi School D1055 back to P55 proceed to Port Shepstone using paragraph 01direct and return Nyandezulu P55 proceed to Port Shepstone turn right to kwaMamtolo Store Road A2408, Shibe to Masele, Mbele Mkhize, Matoto turn around proceed and join P55 to Port Shepstone Taxi Rank.				
12.3		3. NYAND	EZULU TO MARGATE			
		Msikaba A stop, turn r Mitchel Bir	River (Boundaries), Ezimangweni, Mavundla S 2410, SangweniTaxi Rank, Bethani Sport Gron right and join R620. Pick & Pay, Union Motors, d Park drop off, Federated Timbers, Manaba, largate Taxi.	und, B St Mil	Buyani, cross robots P55, Fosi, Shelly Beach bus kes drop off R620, Uvongo bus stop, Douglas	



		<b>transport</b> Department: Transport <b>Province of KwaZulu-Natal</b>			GAZETTE LGKZNG11-2017-JUL REGION: ALL
1)	Application	Number: APP0089704	2)	Gazette Number: LG	KZNG11-2017-JUL
	Applicant: J ID NO. 6408 Association		4)	Applicant Address: L 711 UMLAZI T/SHIF P O UMLAZI DURBAN KWA-ZULU NATAL 4031	
		ence Holder: NOT APPLICABLE APPLICABLE	6)	Existing Licence Hol NOT APPLICABLE	der Address:
7)	Type of app	lication: NEW OPERATING LICENCE	8)	Operating Licence N	umber: LKNKZN0128372
9)	Vehicle Typ	e: MINIBUS	10)	1 X 15 (SEATED) + 0	(STANDING)
11)	Region: NIN	GIZMU 2			
	M.N.R. UMLAZI WEST TAXI ASSOCIATION Route 1 From the corner of Nqewele Road and Ukhozi Road (Umlazi Station) along Ngqwele Road, left into Road No 804, into Zihlahla Road, Right into Ukhozi Road, left into Mangosuthu Highway and proceed to cnr rd 1202 and Mangosuthu Highway (Ezindongeni).				
12.2	Route 2 From Corner Ngqwele Road and Ukhozi Road (Umlazi Station), along Ukhozi Road, left into Mangosuthu Highway, and proceed to corner of road 1202 and Mangosuthu Highway (Ezindongeni)				
12.3	3a. From the corner of Ngqwele Road and Ukhozi Road(Umlazi Station), along Ngqwele Road, right into Mangosuthu Highway, left into Josiah Dlamini Road, into Road no.1102, left into Road no.1103, right into Mangosuthu Highway and proceed to Ezindongeni.				
12.4	3b. From the corner of Ngqwele Road and Ukhozi Road(Umlazi Station), along Ukhozi Road, right into Mangosuthu Highway, left into Josiah Dlamini Road, right into Mpevu Road, left intoRoad no.108075 and return, left into Mpevu Road, left into Scqalaba Avenue, right into Mpevu Road, right into Road no.1002, left into Road no.1103, right into Mangosuthu Highway and proceed Ezindongeni.				
12.5	4. From the corner of Ngqwele Road and Ukhozi Road(Umlazi Station), along Ngqwele Road, into Road no.1103, left into Road no.1204 and proceed to Ezindongeni.				
12.6	5. From the corner of Ngqwele Road and Ukhozi Road (Umlazi Station), along Ngqwele Road, left into Mangosuthu Highway, right into Road no.1403, into Road no.1203, right into Road no.1204 and proceed to Ezindongeni				
12.7	6. From corner of Ngqwele Road and Ukhozi Road (Umlazi Station), along Ngqwele Road, left into Mangosuthu Highway, right into Road no.1204, left into Road no.1203, into road no.1403, left intoPhila Ndwandwe Road, left into Mangosuthu Highway and proceed to Ezindongeni.				
12.8	8. From the corner of Ngqwele Road and Ukhozi Road (Umlazi Station), along Ngqwele Road, into Road No.1103, right into Mabhudu Road, left into Mqangala Road, right into Maphutha Road, and return along Maphitha Road, left into Mqangala Road, right into Maphitha Road, and return along Maphutha Road, left into Mqangala Road, right into Road No.1103, left into Road No.1204 and proceed to Ezindongeni.				
12.9	Highway,	orner of Ngqwele Road and Ukhozi Road (Umla left into Road No. 403, right into Veni Yeni Roa thu Highway.			



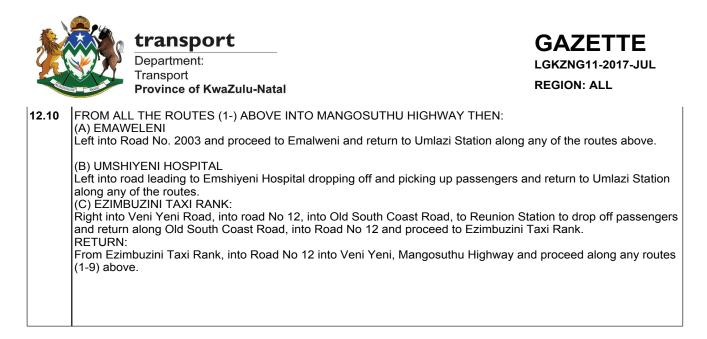
	<b>transport</b> Department: Transport	GAZETTE LGKZNG11-2017-JUL
AND SALES	Province of KwaZulu-Natal	REGION: ALL
	। TO DURBAN reet North Taxi Rank into the M4, right into West Stre	eet, Field Street, Pine Street
	sity Avenue Taxi Rank into M4, left into Moore Road, ussell Street, Leopold Road, Market Road, Service R	
Bay Terra (iv) Daltor Edwin Sw Dalton Ta	Road into West Street, right into Point Road, Waterfro ice, Stanger Street, Pine Street to University Avenue n Taxi Rank: M4 (Southern Freeway), left Edwin Swa vales VC Drive, into Umbilo Road, Gale Street, Mooro ixi Rank. Alternatively South Coast Road, Wisely Roa Road/Sydney Road, into Dalton Road Taxi Rank.	or Pine Street. Iles off -ramp, right into South Coast Road, into e Road, right into Sydney Road/ Williams Road to
into Leice	ood ood via Montclair - Mangosuthu Highway, left Old So ster Road, left into Kenyon Howden Road, right into Drive, right into Blamey Road, right into South Coas	Montclair Road, right into Wood Road, into Rolar
return alo	vood – Mangosuthu Highway, Old South Coast Road ng South Coast Road, right into Mangosuthu Highwa TION : NO PICKING UP OF PASSENGERS WITHI BURY ROAD UNTIL REACHING SOUTH COAST R	ayUmlazi N THE MONTCLAIR AREA FROM ENTERING
(vi) Jacob	s:	
Duranta R Road, left (b). Jacol	gosuthu Highway, M4 (Southern Freeway), Himalaya Road, left into Lansdowne Road, right into Lerwick Ro into Bluff Road, left into South Coast Road or return bs via Werna- Mangosuthu Highway, South Coast R s Road and continue as per route (a) above.	oad, left into Chamberlain along some route to Umlazi.
(vii) Bluff:		
Mangosut left into Ta Road left	thu Highway, M4 (Southern Freeway), Himalayas off ara Road, into Grays Inn Road, and proceed right in Into Lighthouse Road, left into Bluff Road (M16), and nt into Mangosuthu Highway and proceed to starting	to Tara Road, into Richarson Road, into Wesely d proceed to South Coast Road left into South Co
CONDITIO FOR UML	ONS: NO PICKING UP OF PASSENGERS ALONG AZI	THE ROUTE OTHER THAN THOSE DESTINED
From Ezir Inanda Ro Stops and	ngfield Park: ndongeni as referred to in route 1 to 9 proceed from 1 bad (M21) to Springfield Industrial Area , dropping of d turn left into Seacow Lake Road and return along S Park intersection, turn right into Inanda Road, left o	f passengers and picking up at designated Taxi eaCow Lake Road to Inanda Road (M21) at
CONDITIO	ONS: NO PASSENGERS MAY BE PICKED UP AT S	SPRINGFIELD PARK OR ALONG INANDA ROA

		<b>transport</b> Department: Transport <b>Province of KwaZulu-Natal</b>		GAZETTE LGKZNG11-2017-JUL REGION: ALL
12.12	Mangosut Stapleton Street, rig 11.2- Old Mangosut Road, left 11.3- Wes Mangosut right into A	New Germany hu Highway, N2 fREEWAY, n3(Wester Road, left into Old Main Road, right into ht into Hill Street and proceed to Taxi F Main Road hu Highway, N2 Freeway, N3 Western into Old Main Road, left into Crompton	DEskim Road, left into Shepstone Ro cank Freeway, M13 left into Eden Road, o Street, right into Hill Street and proc Freeway, right into Richmond Road, eft into Trafford Road, right into Gillits	oad, right into Crompton off-ramp right into Stapleton ceed to Taxi Rank. left into Westmead Road, s Road, left into Richmond
12.13	M4(South into Umbil Alternative Road, into (V) Clairw (a) Clairw Leiscester	0A(iv)Dalton Taxi Rank ern Freeway), left Edwin Swales off-rar o Road, Gale Street, Moore Road, righ ely South Coast Road, Wesley Road, M o Dalton Taxi Rank. ood: ood via Montclair - Mangosuthu Highwa r Road, left intop Kenyon Howden Road Drive,right into Blamey Road, right into	t into Sydney Road / Williams Road f laydon Road, left into Moore Road, in ny, left Old South Coast, left into Pen I, right into Montclair Road, right into	to Dalton Taxi Rank. nto Williams Road / Sydney dlebury Road, right into Wood Road, into Roland
	South Coa RESTRIC PENDLEE (Vii) Bluff Mangosut left into Ta Road left Road righ	suthu Highway, Old South Coast Road, ast Road, right into Mangosuthu Highwa TION : NO PICKING UP OF PASSENG BURY ROAD UNTIL REACHING SOUT hu Highway, M4 (Southern Freeway), H ara Road into Grays Inn Road and proc into Lighthouse Road left into Bluff Roa t into Mangosuthu Highway and procee DNS: NO PICKING UP OF PASSENGE	ayUmlazi. GERS WITHIN THE MONTCLAIR AF H COAST ROAD. Himalayas off- ramp into Services Ro eed right into Tara Road,into Richard d (M16) and proceed to South Coast d to Starting point as per the forward	RE FROM ENTERING bad right into Duranta Road dson Road into Weseley t Road Left into South Coast d route route in reverse.

		<b>transport</b> Department: Transport Province of KwaZulu-Natal	GAZETTE LGKZNG11-2017-JUL REGION: ALL
12.14	<ol> <li>(A.) E Left into of the r</li> <li>(B.) U Left into and ret</li> <li>(C.) E Right in Station and pro RETUF Highwa</li> <li>(D.) UI (i) Pine Street</li> <li>(ii) Univers Street, Pin</li> <li>(iii) Point F Pine Street</li> <li>(iv) Daltor Edwin Swa Dalton Taxinto William</li> <li>(v) Clairword</li> <li>(a) Clairword</li> <li>(b) Clairword</li> <li>(vi) Jacobs</li> <li>(vi) Jacobs</li> <li>(vi) Jacobs</li> <li>(a). Mang Duranta R Road, left</li> <li>(b) Jacobs</li> </ol>	Transport Province of KwaZulu-Natal DB L THE ROUTES (1 – 9) ABOVE INTO MANGOSUTHU HIGHWAY THE MAWELENI: o road no. 2003 and proceed to Emaweleni and return to Umlazi Station outes above. MSHIYENI HOSPITAL: o a road leading to Emshiyeni Hospital dropping off and picking up pass urn to Umlazi Station along any of the routes above. ZIMBUZINI TAXI RANK: no Veni Yeni Road, into road no. 12, into Old South Coast Road, to Ret to Drop off passengers and return along Old South Coast Road, into F boced to Ezimbuzini Taxi Rank, into Road no. 12 into Veni Yeni, Mang ay and proceed along any of routes (1-9) above. MLAZI TO DURBAN: reet North Taxi Rank: Into the M4, right into West Street, Field Street, P sity Avenue Taxi Rank: Into M4, left into Moore Road, Warwick Avenue, te, Russel, Leopold Road, Market, Service Road, University Avenue T/F Road: West Street, right into Point Road, right into Bay Terrace, right in to to Pine Street or University Avenue Taxi Rank. n Taxi Rank: M4 (Southern Freeway), left Edwin Swales off-ramp, right i ales VC Drive, into Umbilo Road, Gale Street, Moore Road, Right into I ski Rank. Alternatively South Coast Road, Wisely Road, Maydon Road, L ts Road / Sydney Road, into Dalton Road Taxi Rank. pod: ood via Montclair – Mangosuthu Highway, left Old South Coast Road, leg road, right into Leiscester Road, left into Kenyon Howden Road, Right road, right into Leiscester Road, left into Kenyon Howden Road, Right road, right into Leiscester Road, left into Kenyon Howden Road, Right road, right into Leiscester Road, left into Kenyon Howden Road, Right road, right into Leiscester Road, left into Kenyon Howden Road, Right road, right into Leiscester Road, left into Kenyon Howden Road, Right road, right into Leiscester Road, left into Kenyon Howden Road, Right road, right into Leiscester Road, left into Kenyon Howden Road, Right road, right into Leiscester Road, left into Kenyon Howden Road, Right road, right into Leiscester Road, South Coast Road, South Coast Road, rig	REGION: ALL N: a along any sengers union Road no. 12 gosuthu ine Street Alice Street, Right into Grey Alice Street, Right into Grey to Shepstone Street, left into into South Coast Road, into Sydney Road / Williams Road to Left into Moore Road, eft into tinto Sirdar Road, and R AREA FROM ENTERING ght into ierlain o Umlazi.
	left into Ta Road left I Road, righ	hu Highway, M4 (Southern Freeway), Himalayas off-ramp into Services ara Road, into Grays Inn Road, and proceed right into Tara Road, into F nto Lighthouse Road, left into Bluff Road (M16), and proceed to South ( t into Mangosuthu Highway and proceed to starting point as per the for DNS: NO PICKING UP OF PASSENGERS ALONG THE ROUTE OTHE AZI	Richarson Road, into Wesely Coast Road left into South Coast ward route in reverse.

			<b>transport</b> Department: Transport Province of KwaZulu-Natal			GAZETTE LGKZNG11-2017-JUL REGION: ALL
1)	Ар	plication N	lumber: APP0089711	2)	Gazette Number: LG	KZNG11-2017-JUL
3)	ID	plicant: ZN NO. 77100 sociation:		4)	Applicant Address: P O BOX 810 IXOPO KWA-ZULU NATAL 3276	
5)	<ul> <li>5) Existing Licence Holder: NG MSIYA ID NO. 4211040202086</li> </ul>		6)	Existing Licence Hol PO BOX 810 IXOPO KWAZULU NATAL KWA-ZULU NATAL 3276	der Address:	
7)	Ту	pe of appli	cation: NORMAL TRANSFER	8)	Operating Licence N	umber: LKNKZN0115867
9)	Ve	hicle Type	: NOT AVAILABLE	10)	1 X 15 (SEATED) + 0	(STANDING)
11)	Re	gion: SISC	NKE			
12.1		Route 5				
		Ixopo to U	mzimkhulu			
	From Ixopo Taxi Rank turn the left into P312 Road after 2km turn into P408 Road and turn right into P5–1 Road and proceed and tun left into Umzimkulu Taxi Rank. Picking and dropping of passengers along the route. Return route to Ixopo using the same route.					
12.2		Route 12				
		Ixopo to N	okweja			
		From Ixopo Taxi Rank turn left into P312 Road turn into P408 Road about 3km to the P5 Road turn right and proceed about 10km and turn left into P112 Road,proceed about 10km and turn left into D310 and D309 Road to Nokweja. Picking and dropping passengers along the route. Return to Ixopo using the same route.				

			<b>transport</b> Department: Transport Province of KwaZulu-Natal		GAZETTE LGKZNG11-2017-JUL REGION: ALL	
1)	Ар	plication N	lumber: APP0089712	2)	Gazette Number: LGKZNG11-2017-JUL	
3)	ID I	plicant: J.M NO. 640819 sociation:		4)	Applicant Address: L711 UMLAZI TOWNSHIP UMLAZI 4031	
5)			nce Holder: NOT APPLICABLE PPLICABLE	6)	Existing Licence Holder Address: NOT APPLICABLE	
7)	Ту	be of appli	cation: NEW OPERATING LICENCE	8)	Operating Licence Number: LKNKZN0128371	
9)	Vel	hicle Type	: MINIBUS	10)	1 X 15 (SEATED) + 0 (STANDING)	
11)	Re	gion: NING	GIZMU 2			
12.1	2.1 APPROVED ROUTES M.N.R. UMLAZI WEST TAXI ASSOCIATION Route 1 From the corner of Nqewele Road and Ukhozi Road (Umlazi Station) along Ngqwele Road, left into Road No 804, into Zihlahla Road, Right into Ukhozi Road, left into Mangosuthu Highway and proceed to cnr rd 1202 and Mangosuthu Highway (Ezindongeni).					
12.2			er Ngqwele Road and Ukhozi Road (Umlazi S and proceed to corner of road 1202 and Mango			
12.3		Mangosuth	ne corner of Ngqwele Road and Ukhozi Road( nu Highway, left into Josiah Dlamini Road, into nu Highway and proceed to Ezindongeni.			
12.4		Mangosuth left into Mp		t into I Mpe	Mpevu Road, left intoRoad no.108075 and return, vu Road, right into Road no.1002, left into Road	
12.5			e corner of Ngqwele Road and Ukhozi Road(U ad no.1204 and proceed to Ezindongeni.	mlazi	Station), along Ngqwele Road, into Road no.1103,	
12.6						
12.7		6. From corner of Ngqwele Road and Ukhozi Road (Umlazi Station), along Ngqwele Road, left into Mangosuthu Highway, right into Road no.1204, left into Road no.1203, into road no.1403, left intoPhila Ndwandwe Road, left into Mangosuthu Highway and proceed to Ezindongeni.				
12.8		8. From the corner of Ngqwele Road and Ukhozi Road (Umlazi Station), along Ngqwele Road, into Road No.1103, right into Mabhudu Road, left into Mqangala Road, right into Maphutha Road, and return along Maphitha Road, left into Mqangala Road, right into Maphitha Road, and return along Maphutha Road, left into Mqangala Road, right into Road No.1103, left into Mabhuda Road, right into Road No.1103, left into Road No.1204 and proceed to Ezindongeni.				
12.9		9. From corner of Ngqwele Road and Ukhozi Road (Umlazi Station), along Ngqwele Road, left intoMnagosuthu Highway, left into Road No. 403, right into Veni Yeni Road, right into Solomon Mahlangu Road, left into Mangosuthu Highway.				



	<b>transport</b> Department: Transport Province of KwaZulu-Natal	GAZETTE LGKZNG11-2017-JUL REGION: ALL
-	I TO DURBAN reet North Taxi Rank into the M4, right into West	Street, Field Street, Pine Street
	sity Avenue Taxi Rank into M4, left into Moore Ro ussell Street, Leopold Road, Market Road, Servic	ad, Warwick Avenue, Alice Street, Soldiers Way, Pine e Road, University Avenue Taxi Rank
Bay Terra (iv) Daltor Edwin Sw Dalton Ta	ice, Stanger Street, Pine Street to University Ave n Taxi Rank: M4 (Southern Freeway), left Edwin S	Swales off -ramp, right into South Coast Road, into bore Road, right into Sydney Road/ Williams Road to
into Leice	ood via Montclair - Mangosuthu Highway, left Olc	l South Coast Road, left into Pendlebury Road, right nto Montclair Road, right into Wood Road, into Roland oast Road, Mangosuthu HighwayUmlazi
return alor RESTRIC	ng South Coast Road, right into Mangosuthu Higl	THIN THE MONTCLAIR AREA FROM ENTERING
(vi) Jacob	S:	
Duranta Road, left (b) Jacol	gosuthu Highway, M4 (Southern Freeway), Himal Road, left into Lansdowne Road, right into Lerwick into Bluff Road, left into South Coast Road or ref bs via Werna- Mangosuthu Highway, South Coas s Road and continue as per route (a) above.	Road, left into Chamberlain
left into Ta Road left	thu Highway, M4 (Southern Freeway), Himalayas ara Road, into Grays Inn Road, and proceed righ	off-ramp into Services Road, right into Duranta Road, t into Tara Road, into Richarson Road, into Wesely and proceed to South Coast Road left into South Coas ing point as per the forward route in reverse.
CONDITIO FOR UML		NG THE ROUTE OTHER THAN THOSE DESTINED
From Ezir Inanda Ro Stops and	oad (M21) to Springfield Industrial Area , dropping I turn left into Seacow Lake Road and return alon	om Mangosuthu Highway into and along N2, right into g off passengers and picking up at designated Taxi g SeaCow Lake Road to Inanda Road (M21) at ft onto N2 and return to Umlazi along the same route ir
	ONS: NO PASSENGERS MAY BE PICKED UP A	

		<b>transport</b> Department: Transport <b>Province of KwaZulu-Natal</b>		GAZETTE LGKZNG11-2017-JUL REGION: ALL
12.12	Mangosut Stapleton Street, rig 11.2- Old Mangosut Road, left 11.3- Wes Mangosut right into A	New Germany hu Highway, N2 fREEWAY, n3(Wester Road, left into Old Main Road, right int ht into Hill Street and proceed to Taxi F Main Road hu Highway, N2 Freeway, N3 Western into Old Main Road, left into Cromptor	oEskim Road, left into Shepstone Ro Rank 5 Freeway, M13 left into Eden Road, o 5 Street, right into Hill Street and proc Freeway, right into Richmond Road, eft into Trafford Road, right into Gillit	oad, right into Crompton off-ramp right into Stapleton ceed to Taxi Rank. , left into Westmead Road, s Road, left into Richmond
12.13	M4(South into Umbil Alternative Road, into (V) Clairw (a) Clairw Leiscester	0A(iv)Dalton Taxi Rank ern Freeway), left Edwin Swales off-rai o Road, Gale Street, Moore Road, righ ely South Coast Road, Wesley Road, Mo Dalton Taxi Rank. ood: ood via Montclair - Mangosuthu Highwa Road, left intop Kenyon Howden Road Drive,right into Blamey Road, right into	nt into Sydney Road / Williams Road Maydon Road, left into Moore Road, i ay, left Old South Coast, left into Pen d, right into Montclair Road, right into	to Dalton Taxi Rank. nto Williams Road / Sydney ndlebury Road, right into wood Road, into Roland
	South Coa RESTRIC PENDLEE (Vii) Bluff Mangosut left into Ta Road left i Road righ	Suthu Highway, Old South Coast Road ast Road, right into Mangosuthu Highw TION : NO PICKING UP OF PASSENG BURY ROAD UNTIL REACHING SOU hu Highway, M4 (Southern Freeway), I ara Road into Grays Inn Road and proce into Lighthouse Road left into Bluff Roa t into Mangosuthu Highway and procee DNS: NO PICKING UP OF PASSENG	ayUmlazi. GERS WITHIN THE MONTCLAIR AF TH COAST ROAD. Himalayas off- ramp into Services Ro seed right into Tara Road,into Richard ad (M16) and proceed to South Coas ed to Starting point as per the forward	RE FROM ENTERING bad right into Duranta Road dson Road into Weseley t Road Left into South Coast d route route in reverse.

	<b>transport</b> Department: Transport Province of KwaZulu-Natal	GAZETTE LGKZNG11-2017-JUL REGION: ALL
FROM AL 10. (A.) E Left inte	L THE ROUTES (1 – 9) ABOVE INTO MANGOSUTHU HIGHWAY THEN: MAWELENI: o road no. 2003 and proceed to Emaweleni and return to Umlazi Station alo	ng any
Left inte	o a road leading to Emshiyeni Hospital dropping off and picking up passeng	ers
Right ir Station and pro RETUF	nto Veni Yeni Road, into road no. 12, into Old South Coast Road, to Reunion to Drop off passengers and return along Old South Coast Road, into Road oceed to Ezimbuzini Taxi Rank. RN – From Ezimbuzini Taxi Rank, into Road no. 12 into Veni Yeni, Mangosu	l no. 12
		Street
(ii) Univers	sity Avenue Taxi Rank: Into M4, left into Moore Road, Warwick Avenue, Alic	
		hepstone Street, left into
Edwin Swa Dalton Tax	ales VC Drive, into Umbilo Road, Gale Street, Moore Road, Right into Sydn xi Rank. Alternatively South Coast Road, Wisely Road, Maydon Road, Left i	ey Road / Williams Road to
(a) Clairw Pendlebur Montclair I	ood via Montclair – Mangosuthu Highway, left Old South Coast Road, left ir y Road, right into Leiscester Road, left into Kenyon Howden Road, Right int Road, right into Wood Road, into Roland Chapman Drive, right into Blamey	
return alor RESTRIC	ng South Coast Road, right into Mangosuthu HighwayUmlazi TION:NO PICKING UP OF PASSENGERS WITHIN THE MONTCLAIR AF	
(vi) Jacobs	S:	
Duranta R Road, left (b). Jacob	oad, left into Lansdowne Road, right into Lerwick Road, left into Chamberla into Bluff Road, left into South Coast Road or return along some route to Ur os via Werna- Mangosuthu Highway, South Coast Road, right into Himalaya	in nlazi.
left into Ta Road left I	ara Road, into Grays Inn Road, and proceed right into Tara Road, into Richant nto Lighthouse Road, left into Bluff Road (M16), and proceed to South Coast	arson Road, into Wesely st Road left into South Coast
		HAN THOSE DESTINED
	FROM AL 10. (A.) E Left into of the r 10. (B.) U Left into and ret 10. (C.) E Right in Station and pro RETUF Highwa 10 (D.) UI (i) Pine Street (ii) Univers Street, Pir (iii) Point F Pine Street (iv) Daltor Edwin Sw Dalton Ta: into Willian (v) Clairwo (a) Clairwo Pendlebur Montclair I Road, righ (b) Clairwo RESTRIC PENDLEE (vi) Jacobs (a). Mang Duranta R Road, left (b). Jacobs (vii) Bluff: Mangosut left into Ta Road left I Road, righ CONDITIO	<ul> <li>Department: Transport</li> <li>Province of KwaZulu-Natal</li> <li>ROUTE 10B</li> <li>FROM ALL THE ROUTES (1 – 9) ABOVE INTO MANGOSUTHU HIGHWAY THEN:</li> <li>(A) EMAWELENI:</li> <li>Left into road no. 2003 and proceed to Emaweleni and return to Umlazi Station alo of the routes above.</li> <li>(B) UMSHIYENI HOSPITAL:</li> <li>Left into a road leading to Emshiyeni Hospital dropping off and picking up passeng and return to Umlazi Station along any of the routes above.</li> <li>(C) (E) ZIMBUZINI TAXI RANK:</li> <li>Right into Veni Yeni Road, into road no. 12, into Old South Coast Road, to Reuniou Station to Drop off passengers and return along Old South Coast Road, into Road and proceed to Ezimbuzini Taxi Rank.</li> <li>RETURN – From Ezimbuzini Taxi Rank, into Road no. 12 into Veni Yeni, Mangosu Highway and proceed along any of routes (1-9) above.</li> <li>(D) UMLAZI TO DURBAN:</li> <li>(I) Pine Street North Taxi Rank: Into M4, left into Moore Road, Warwick Avenue, Alic Street, Pine, Russel, Leopold Road, Market, Service Road, University Avenue T/R.</li> <li>(III) Point Road: West Street, right into Point Road, right into Bay Terrace, right into S Pine Street to Pine Street or University Avenue Taxi Rank.</li> <li>(V) Dalton Taxi Rank: M4 (Southern Freeway), left Edwin Swales off-ramp, right into Selwin Swales VC Drive, into Umbilo Road, Gale Street, Moore Road, Right into Sdn Datton Taxi Rank. Alternatively South Coast Road, Wisely Road, Maydon Road, Left i intoWilliams Road / sydney Road, into Dalton Road Taxi Rank.</li> <li>(V) Clairwood:</li> <li>(a) Clairwood via Montclair – Mangosuthu Highway, left Old South Coast Road, Right into Bouth Coast Road, right into Mangosuthu HighwayUmlazi.</li> <li>(b) Clairwood – Mangosuthu Highway, Old South Coast Road, South Coast Road, Right int PendLebury Road, right into Leiscester Road, left into Kenyon Howden Road, Right int PendLebury Road, on PORK, Into Mangosuthu HighwayUmlazi.</li></ul>

			<b>transport</b> Department: Transport Province of KwaZulu-Natal			GAZETTE LGKZNG11-2017-JUL REGION: ALL
1)	Ар	plication N	Number: APP0089721	2)	Gazette Number: LG	KZNG11-2017-JUL
3)	ю	NO. 92100	Z DHLALISA 20306086 KLIPRIVER TAXI ASSOCIATION	4)	Applicant Address: P.O BOX 1541 EZAKHELE 3381	
5)		isting Lice NO. 49083	nce Holder: MS DHLALISA 15186080	6)	Existing Licence Hol P.O BOX 1541 EZAKHENI KWAZULU-NATAL 3381	der Address:
7)	Ту	pe of appli	cation: DECEASED TRANSFER	8)	Operating Licence N LGKZN0303000442	umber:
9)	Ve	hicle Type	: MINIBUS	10)	1 X 11 (SEATED) + 0	(STANDING)
11)	Re	gion: UTH	UKELA			
12.1		JONONOS	SKOP TO LADYSMITH / ILLING ROAD TAXI F	RANK.		
		INBOUND				
	FROM APPROVED TAXI RANK IN JONONOSKOP HALL TAXI RANK, PROCEED WITH JONONO ROAD, TURN RIGHT INTO NEWCASTLE N11, ELANDSLAAGTE, TURN LOAD AND OFF LOAD PASSENGERS, ALONG NEWCASTLE ROAD N11, TO MATIWANE STATION, TURN OFF, LOAD AND OFF LOAD PASSENGERS, ALONG NEWCASTLE ROAD N11, ENDAKANE TURN OFF, LOAD AND OFF LOAD PASSENGERS ALONG NEWCASTLE ROAD N11, TURN LEFT INTO THOMPSON ROAD, INTO ILLING ROAD, LOAD AND OFF LOAD, TURN RIGHT INTO ALFRED STREET, TURN LEFT INTO CRAWSHAW ROAD, ALONG CRAWSHAW ROAD INTO LYELL STREET, TURN LEFT INTO LYELL STREET TAXI RANK, AND BACK TO ILLING ROAD TAXI RANK, AS PER FORWARD ROUTE.					
		OUTBOUN	ND.			
		ALONG AI RANK, TU NEWCAS ROAD N1 <sup>2</sup> ELANDSL	ING ROAD TAXI RANK, TURN LEFT INTO IL LFRED STREET, TURN RIGHT INTO NEWCA RN INTO ILLING ROAD, INTO THOMPSON F TLE ROAD, N11 ENDAKANE, TURN OFF, LO 1, MATIWANE STATION, TURN OFF, LOAD A AAGTE TURN OFF, LOAD AND OFF LOAD T SKOP HALL APPROVED TAXI RANK.	ASTLE ROAD, AD AN AND O	ROAD, N11 OR FROM TURN RIGHT INTO N ID OFF LOAD PROCE FF LOAD ALONG NEW	I ILLING ROAD TAXI EWCASTLE, ALONG ED WITH NEWCASTLE VCASTLE ROAD,

		<b>transport</b> Department: Transport <b>Province of KwaZulu-Natal</b>		GAZETTE LGKZNG11-2017-JUL REGION: ALL	
1)	Application N	lumber: APP0089722	2)	Gazette Number: LGKZNG11-2017-JUL	
3)	Applicant: ZO ID NO. 71101 Association:		4)	Applicant Address: P O BOX 2330 EMPANGENI 3880	
5)	Existing Lice ID NO. 65021	nce Holder: AM MCHUNU 05545080	6)	Existing Licence Holder Address: P.O.BOX 2330 EMPANGENI	
				3880	
7)		cation: DECEASED TRANSFER	8)	Operating Licence Number: LGKZN0703000034	
9)	Vehicle Type		10)	1 X 15 (SEATED) + 0 (STANDING)	
, ·	Region: UTH				
12.1	2.1 FROM RICHARDSBAY TAXI RANK, JOIN WEST CENTRAL ARTERIAL, PROCEED TO THE LEFT, JOINING R34, ENTERING VELDENVLEI, PASS VERBAN, OFFLOAD PASSENGERS, PASSING WILDENWEIDE, USING ANTELOPE ALLEY, OFFLOAD PASSENGERS, ENTER BRACKENHAM, VIA FIBROS, OFFLOAD AND LOAD PASSENGERS THEN BACK TO THE RICHARDSBAY TAXI RANK.				
12.2	FROM RIG ROSS PAI EMPANGE TO EMPAI	RKWAY UNTIL TURNING ON THE LEFT OF ENI STATION TAXI RANK, OFFLOAD AND L	THE F	ITRAL ARTERIAL, PROCEEDING TO THE JOHN ROBOT USING TURNER ROAD UNTIL ENTERING PASSENGERS, TAKE UP TURNER ROAD, GOING ANK AT OK BAZAAR AND LOAD, THEN GO BACK	
12.3	FROM RIC PARKWAY ALONG N	Y, JOIN IT ON THE RIGHT SIDE, STRAIGHT	, TURI BAN, T	CEED WITH THE SAME ROAD TO JOHN ROSS N LEFT, AT THE ROBOT ENTER N2, PROCEED FURN LEFT TO UMNGENI ROAD AND PROCEED ND RETURN TO RICHARDSBAY.	
12.4	FROM RIC JOINING J MOUNTAI STRAIGH	SBAY TO NONGOMA VIA ULUNDI CHARDSBAY RANK JOINING WEST CENTR OHN ROSS PARKWAY, PROCEED UNTIL N, TURN RIGHT AT R66, PROCEED STRAI I UNTIL REACHING MASHONA TURN-OFF AND LOAD PASSENGERS, RETURN TO R	Joinin Ght u , Arri	JNTIL REACHING ULUNDI TURN OFF, IVING AT NONGOMA TOWN / VILLAGE,	
12.5					
12.6	UNTIL TUI		RING N	ARTERIAL, TURNING LEFT MR2-31, STRAIGHT I2, PROCEED STRAIGHT TO MKUZE TAXI RANK ROUTE IN REVERSE.	
12.7	ATERIAL, ROAD, PA MEERENS	PROCEED UNTIL TURNING LEFT ON THE SS SMALLROADS, E.G. BAYVIEW, BOULE	JOHN VARD POOL, P	CRAYFISH CREEK, KREWELKRING, MEDWAY	
12.8	ROBOT, P		JRUS /	L, PROCEED LEFT TO R34, TURN RIGHT AT THE ANCHOR STREET, ENTER INSIDE AQUADENE FO RICHARDSBAY RANK	

			transport		GAZETTE
2			Department:		LGKZNG11-2017-JUL
4	ALCONOME OF		Transport Province of KwaZulu-Natal		REGION: ALL
1)	Ар	plication N	Number: APP0089723	2)	Gazette Number: LGKZNG11-2017-JUL
3)	ĪD	plicant: M NO. 74012 sociation:		4)	Applicant Address: P O BOX 81119 EMPANGENI 3880
5)		isting Lice NO. 47042	n <b>ce Holder:</b> NO KHOZA 45559086	6)	Existing Licence Holder Address: P O BOX 81119 EMPANGENI
					3880
7)	Ту	pe of appli	cation: NORMAL TRANSFER	8)	Operating Licence Number: LGKZN0703000632
9)	Ve	hicle Type	: MINIBUS	10)	1 X 14 (SEATED) + 0 (STANDING)
11)		gion: UTH			
12.1			PROVED A-RANK INTO R34, INTO R66 INT D RETURN WITH PASSENGERS.	o os	BORN ROAD TO ESHOWE RANK PICK AND
12.2		-	PROVED A-RANK INTO R34 INTO PIET RET I RANK PICK AND DROP AND RETURN WIT		ITO REKENHOLDM INTO VICTORIA STREET TO SSENGERS
12.3			PROVED A-RANK R34 INTO EAST STREET P AND RETURN WITH PASSENGERS.	INTO	CHURCH STREET INTO VRYHEID PLAZA PICK
12.4			PROVED A-RANK INTO R34 INTO NII KERK TLE TAXI RANK AND RETURN WITH PASSE		
12.5			PROVED A-RANK R34, N2, M27, M4, R102, I WITH PASSENGERS.	M17 T	O DURBAN STATION AND PASS BEREA AND
12.6			PROVED A-RANK R34, BRYN STREET INTC NGINDLOVU AND PROCEED TO MANDENI 1		BAZAAR HANDSON ROAD, TANNER ROAD, N2 RANK AND RETURN WITH PASSENGERS.
12.7	7 FROM APPROVED A-RANK R34, BIYELA STREET, BRYN STREET, OK BAZAAR, HANDSON ROAD, TANNER ROAD, N2, PASS GINGINDLOVU PASS MANDENI PASS TUGELA, MAPHUMULO PASS GREYTOWN ALONG R74 PASS MOOI-RIVER ALONG R622, R103, DIAMOND ROAD, HARDING STREET, ALEXANDER STREET TO ESTCOURT AND RETURN WITH PASSENGERS.				
12.8		ROAD N2 TO MKUZ	E AND RETURN WITH PASSENGERS.	UBA /	ALONG P237 PASS HLUHLUWE AND PROCEED
12.9		TAXI RAN	K, RETURN WITH PASSENGERS.		IGHWAY TO RICHARDSBAY C.B.D. APPROVED
12.1	0		PROVED A-RANK R34, R68 FORTH LIOUS E ENI WITH PASSENGERS.	BABAN	NANGU INTO NQUTHU TAXI RANK TO
12.1	1	FROM AP PASSENG	PROVED A-RANK R34, PIET RETIEF, R226, SERS.	P503,	TO NKANDLA AND RETURN WITH

			<b>transport</b> Department: Transport Province of KwaZulu-Natal			GAZETTE LGKZNG11-2017-JUL REGION: ALL
1)	Applic	ation I	Number: APP0089736	2)	Gazette Number: LG	KZNG11-2017-JUL
3)	ID NO.	74091 iation:	N NTOMBELA  35602080  MAHLABATHINI-ULUNDI TRANS.  N	4)	Applicant Address: P O BOX 7297 ULUNDI 3838	
5)	Existin ID NO.	<b>ig Lice</b> 68072	ence Holder: TM SANGWENI 85489086	6)	Existing Licence Hol P.O. BOX 7297 ULUNDI	der Address:
					3838	
7)	Туре о	of appli	ication: NORMAL TRANSFER	8)	Operating Licence N	umber: LKNKZN0121828
9)	Vehicle	е Туре	: NOT AVAILABLE	10)	1 X 15 (SEATED) + 0	(STANDING)
	Regior	ו: ZUL	ULAND			
12.1	.1 ROUTE 1. ULUNDI TO EMPANGENI From Ulundi Plaza Taxi Rank join Princess Magogo Road and proceed to Kind Dinizulu Highway (R66) and join R34 and turn into Biyela Street to Ok Taxi Rank, offloading and loading , rejoin R34 to Maxwell Old Taxi Rank load and off-load. Return to Ulundi Plaza Taxi Rank using the same route.					
12.2	ROUTE 2. ULUNDI TO MELMOTH From Ulundi Plaza Taxi Rank join Princess Magogo Road and proceed to Kind Dinizulu Highway (R66) and join R34, turn left to Melmoth, turn left into Victoria Street into Melmoth Taxi Rank. Return to Ulundi Plaza Taxi Rank using the same route					
12.3		UTE 3. JNDI T	O VRYHEID			
	into and	From Ulundi Plaza Taxi Rank join Princess Magogo Road and proceed to Kind Dinizulu Highway (R66). Turn left into R34 and proceed along the road into Vryheid and join Church Street into Vryheid Plaza Taxi Rank, off-load and load. Proceed to Stretch Crescent Street direct to the Railway Station Taxi Rank. Return to Ulundi Plaza Taxi Rank using the same route.				Plaza Taxi Rank, off-load
12.4		UTE 4. JNDI T	O NONGOMA			
	From Ulundi Plaza Taxi Rank join Princess Magogo Road and proceed to Kind Dinizulu Highway, turn right into R66 and proceed to Nongoma, off-load and load. Return to Ulundi Plaza Taxi Rank using the same route.				u Highway, turn right into sing the same route.	
12.5		UTE 5. JNDI T	O DURBAN			
	From Ulundi Plaza Taxi Rank join Princess Magogo Road and join R66, proceed left along R66 until joining Dokodweni Ram Plaza straight into N3. Proceed along N3 until Durban, turn left into Alice Street and off-load an turn right Umngeni Road (R102) and turn right into Osborne Taxi Rank (Durban Station) off-load and load, proceed with Stamfort Hill Road and turn right into Argyle Street (M4) North Coast, turn left into Umhlanga Ridge into N2 North or proceed with M4 North and join N2 North at Ballito junction. Return to Ulundi Plaza Taxi Rank using the same route.					

	transport         Department:         Transport         Province of KwaZulu-Natal	GAZETTE LGKZNG11-2017-JUL REGION: ALL			
12.6	ROUTE 6. ULUNDI TO MANDINI				
	From Ulundi Plaza Taxi Rank join Princess Magogo Road and join R66, proceed un passing Gingindlovu, turn right into Mandini Road and proceed to Mandini Plaza Taxi Plaza Taxi Rank using the same route.	ntil joining R102 and turn right xi Rank. Return to Ulundi			
12.7	ROUTE 7. ULUNDI TO JOHANNESBURG				
	From Ulundi Plaza Taxi Rank join Princess Magogo Road and join R66 South, proceed and join R34 North, join N11 North to R23 passing Volkrust and join N3 North and turn left into Vosloorus Taxi Rank, offload and rejoin N3 North. Join M1 North into M2 East turning into Rissik Street proceed and turn right into DeVilliers Street and turn left into Wanderers Street, Park City Taxi Rank, off-load and load. Return to Ulundi Plaza Taxi Rank using the same route.				
12.8	ROUTE 8. ULUNDI TO NKANDLA				
	From Ulundi Plaza Taxi Rank join Princess Magogo Road and join R66 South and Nkandla Road and proceed to Nkandla Taxi Rank, off-load and load. Return to Ulu same route.				
12.9	ROUTE 9. ULUNDI TO NQUTHU VAI BABANANGO				
	From Ulundi Plaza Taxi Rank join Princess Magogo Road and join R66 South and load at Babanango Taxi Rank. Proceed along R68 to Nquthu Taxi Rank, off-load a Plaza Taxi Rank using the same route.				

~		transport		GAZETTE	
2		Department:			
4	ALL	Transport Province of KwaZulu-Natal		REGION: ALL	
1)	Application	Number: APP0088203	2)	Gazette Number: LGKZNG11-2017-JUL	
3)	Applicant: M ID NO. 69061 Association: T.A		4)	Applicant Address: P.O BOX17294 OSIZWENI 2952	
5)	Existing Lice ID NO. 44111	ence Holder: MH MAKHUBO 195433086	6)	<b>Existing Licence Holder Address:</b> PO BOX 51075 OSIZWENI KWA-ZULU NATAL 2951	
7)	Type of appl OPERATING	ication: DECEASED TRANSFER AND NEW LICENCE	8)	<b>Operating Licence Number:</b> LGKZN0103000089	
9)	Vehicle Type		10)	1 X 13 (SEATED) + 0 (STANDING)	
11)					
12.1	.1 FROM MDAKANE TAXI RANK JOIN ROAD P272, ANNADALE MINE, ROOI POINT FARM, SHARPSTONE LAKE, KALVLAKTE, MBABANE, EMOYENI, NTENDEKA, HAALBOOM, JOIN P296 NINE MILES JOIN P283, CAVAN FARM, KWAMATHUKUZA JOIN N11 VIA EMMASOTSHENI ENTER ALLEN ST, TURN LEFT KIRKLAND STREET, TURN RIGHT VOORTREKKER ST, TURN LEFT TERMINUS ST ENTER APPROVED NEWCASTLE TAXI RANK AND RETURN.				
12.2	FROM NEWCASTLE TAXI RANK PROCEED ACROOS TERMINUS STREET INTO VOORTREKKER STREET, TURN LEFT AT KIRKLAND STREET, TURN RIGHT AT ALLEN STREET PROCEED STRAIGHT VIA ARBOR PARK SURBURB, TURN LEFT N11 ROAD PROCEED STRAIGHT TURN RIGHT TO P483 ROAD, VIA BLAAUBOSCH OSIZWENI TO UTRECHT, TURN RIGHT AT UTRECHT ROAD INTERSECTION ENTER R34 ROAD PROCEED STRAIGHT, TURN LEFT AT BLOODRIVER ENTER R33 ROAD AND CROSS ROADS STRAIGHT VIA STILWATER BP GARAGE ON ROAD TO VRYHEID, TURN RIGHT ACROSS ROADS BEFORE ENTERING VRYHEID PROCEED ON R34 ROAD VIA VRYHEID. PROCEED STRAIGHT VIA ULUNDI, VIA MELMOTH, TURN LEFT AT ENKWALINI NDUNDULU AREA. PROCEED STRAIGHT ON R34 ENTER EMPANGENI TAXI RANK. RETURN SAME ROUTE TO NEWCASTLE.				
12.3					
12.4					
12.5					

		<b>transport</b> Department: Transport Province of KwaZulu-Natal	GAZETTE LGKZNG11-2017-JUL REGION: ALL
12.6	FROM NE STREET, STRAIGH RIGHT IN ROAD PR PROCEEL VRYHEID AT ROAD	TLE TO PONGOLA. WCASTLE TAXI RANK PROCEED STRAIGHT ACROSS TERMINUS STF TURN LEFT AT KIRKLAND STREET TURN RIGHT AT ALLEN STREET (I T VIA ARBOR PARK SURBURB, TURN LEFT ENTER N11 ROAD, PROCI TO R483 VIA OSIZWENI TO UTRECH, TURN RIGHT UTRECHT ROAD IN OCEED STRAIGHT, TURN LEFT AT BLOODRIVER ROAD INTERSECTIO O STRAIGHT VIA STILWATER BP GARAGE, TURN RIGHT AT CROSS-R PROCEED ON R34 VIA BHEKUZULU TOWNSHIP ENTER R69 ROAD, L INTERSECTION ENTER R66 ROAD VIA MAGUDU, TURN LEFT ENTER T ENTER PONGOLA TAXI RANK, RETURN SAME ROUTE TO NEWCAS	MAIN STREET) PROCEED EED STRAIGHT TURN NTERSECTION ENTER R34 ON ENTER R33 AND R34 OAD BEFORE REACHING OUWSBURG, TURN LEFT N2 ROAD PROCEED
12.7	FROM NE VOORTRE RIGHT TC	TLE TO LADYSMITH. WCASTLE APPROVED TAXI RANK PROCEED ACROSS TERMINUS ST EKKER STREET, TURN LEFT AT KIRKLAND STREET, TURN RIGHT EN N11 JOIN CRAWCHAW STREET, TURN LEFT ENTERLADYSMITH APF WITH THE SAME ROUTE TO NEWCASTLE.	TER ALLEN STREET TURN
12.8	FROM OS UBUHLEB	II TO KWA-MDAKANE. SIZWENI (TOP - RANK) P296 ROAD PASS SOMZINYATHI,MAFAHLAWANE,KWARMLAN,NAAS FARM,SPRINGBOK, EZE,MFUNDWENI,KILKEEL TO APPROVED MDAKANE TAXI RANK.DIRI	
12.9	FROM MI FAIBREEZ UBUHLEB NINE MILE ASIPHEPI STREET, TO SUTHI	E TO NEWCASTLE. DAKANE APPROVED TAXI RANK JOIN P38 ROAD PICK AND DROP KIL ZE JOIN P296 JOKIS, SPRINGBOK, NAAS FARM, KWARAMLAN, MAFAH BOMZINYATHI, TOP RANK P296, 42 COMPLEX OFFLOADING AND LOA ES JOIN P483, CAVAN FARM PICK AND DROP PROCEED TO KWAMAT HE DRIVE. ENTER INDUSTRIAL AREA PASS N11 JOIN ALBERT STREE TURN RIGHT VOORTREKKER ST, TURN LEFT TERMINUS ST ENTER T ERLAND ST, TURN LEFT YORK ST OR HOSPITAL ST AND TURN RIGH TIONS: NO RESTRICTION TO AND FROM.	ILAWANE, DING AT ALL POINTS, HUKUZA TURN RIGHT T, TURN LEFT KIRKLAND FAXI RANK AND RETURN
12.10	FROM MD FAIBREEZ UBUHLEB NINE MILE ASIPHEPI STREET, TO SUTHI	E TO NEWCASTLE. DAKANE APPROVED TAXI RANK JOIN P38 ROAD PICK AND DROP KILF ZE JOIN P296 JOKIS,SPRINGBOK, NAAS FARM, KWARAMLAN, MAFAH BOMZINYATHI, TOP RANK P296, 42 COMPLEX OFFLOADING AND LOA ES JOIN P483, CAVAN FARM PICK AND DROP PROCEED TO KWA MA HE DRIVE. ENTER INDUSTRIAL AREA PASS N11 JOIN ALBERT STREE TURN RIGHT VOORTREKKER ST, TURN LEFT TERMINUS ST ENTER T ERLAND ST, TURN LEFT YORK ST OR HOSPITAL ST AND TURN RIGH CTIONS ? NO RESTRICTION TO AND FROM.	LAWANE, DING AT ALL POINTS, THUKUZA TURN RIGHT T, TURN LEFT KIRKLAND FAXI RANK AND RETURN

			<b>transport</b> Department: Transport Province of KwaZulu-Natal		GAZETTE LGKZNG11-2017-JUL REGION: ALL
1)	Ар	plication N	Number: APP0089586	2)	Gazette Number: LGKZNG11-2017-JUL
3)	ĪD	plicant: VS NO. 76052 sociation:		4)	Applicant Address: 74 HAVEN VIEW CRESCENT GLENWOOD KWA-ZULU NATAL 3201
5)			nce Holder: NOT APPLICABLE APPLICABLE	6)	Existing Licence Holder Address: NOT APPLICABLE
7)	Ту	pe of appli	cation: NEW OPERATING LICENCE	8)	<b>Operating Licence Number:</b> LGKZN0403000919
9)	Ve	hicle Type	: MINIBUS	10)	1 X 15 (SEATED) + 0 (STANDING)
11)	11) Region: UMGUNGUNDLOVU				
12.1		TAMBOVI	LLE TERMINUS TO FREEDOM SQUARE TER	RMINU	JS NO.2 PMB.
		INWARD	ROUTE.		
		ONTO BIS			O GL11-41,G11-35, INTO GL11-39 INTO GL1-31 GHT INTO EAST STREET, LEFT INTO CHURCH
		OUTWAR	D ROUTE.		
	FROM FREEWAY SQUARE TERMINUS NO.2 INTO OLD MARKET STREET LEFT INTO LONG MARKET STREET, LEFT INTO MURPHY STREET, RIGHT INTO CHURCH STREET, RIGHT INTO EAST STREET, LEFT INTO MANNING AVENUE INTO BISHOPSTOWE ROAD, INTO GL 11-31,GL11-35,GL11-41,GL11-31,GL11-19, TO TAMBOVILLE TERMINUS AT GL11-18				
12.2		GLENWO	OD TERMINUS - LES VAN WYK TO FREEDC	M SQ	UARE NO.2 PMB.
		INWARD F	ROUTE.		
	FROM GLENWOOD TERMINUS ON LES VAN WYK INTO BISHOPSTOWE ROAD INTO MANNING AVENUE RIGHT INTO EAST STREET, LEFT INTO CHURCH STREET, TO FREEDOM SQUARE TERMINUS NO.2.				
		OUTWAR	D ROUTE.		
		STREET,	EEDOM SQUARE TERMINUS NO.2 INTO OL LEFT INTO MURPHY STREET, RIGHT INTO INING AVENUE INTO BISHOPSTOWE ROAL	CHUR	RCH STREET, RIGHT INTO EAST STREET, LEFT

			<b>transport</b> Department: Transport Province of KwaZulu-Natal			GAZETTE LGKZNG11-2017-JUL REGION: ALL
1)	Арр	lication N	lumber: APP0089614	2)	Gazette Number: LGP	KZNG11-2017-JUL
3)	ID N Ass	<b>O.</b> 88123	/ MSWELI 05668089 MTUBATUBA TAXI OWNERS L&L SS.	4)	Applicant Address: P O BOX 3221 MTUBATUBA 3935	
5)			nce Holder: NOT APPLICABLE PPLICABLE	6)	Existing Licence Hole NOT APPLICABLE	der Address:
7)	Тур	e of appli	cation: NEW OPERATING LICENCE	8)	Operating Licence No LGKZN0603000189	umber:
9)	Veh	icle Type	MINIBUS	10)	1 X 15 (SEATED) + 0	(STANDING)
	1) Region: UMKHANYAKUDE					
12.1	2.1 29. MTUBATUBA TAXI RANK TO MKHUZE TAXI RANK.					
	FROM APPROVED TAXI RANK IN MTUBATUBA TO APPROVED TAXI RANK IN MKHUZE TURN INTO JOHN ROSS HIGHWAY JOIN P237 ROAD AND JOIN P235-1 STRAIGHT TO N2 ROAD THEN TURN RIGHT ON THE ROAD P234. PROCEED STRAIGHT TO MKHUZE TAXI RANK AND RETURN					
12.2	F	ROM TA	KI RANK IN BHEKUZULU TO MTUBATUBA T	'AXI R	ANK.	
	Т	НАВЕТН	PROVED TAXI RANK IN BHEKUZULU TO AF E STORE, ESIBHAYI, TURN LEFT ON ROAE "AIGHT TO MTUBATUBA.			
12.3	2	26. FROM	APPROVED TAXI RANK IN MTUBATUBA TO	) APP	ROVED TAXI RANK IN	KWA NGWANASE.
	, J	STRAIGH IOZINI PR	UBATUBA TAXI RANK STRAIGHT TO JOHN T TO N2 ROAD PROCEED STRAIGHT IN N2 OCEED STRAIGHT ON N2 ROAD THEN TUI LELE, PHELANDABA DIRECT TO MANGUZI	ROAI	D THEN TURN RIGHT ( GHT ON ROAD P522-1	ON ROAD P522-1 VIA
12.4	2	7. FROM	APPROVED TAXI RANK IN MTUBATUBA TO	) APP	ROVED TAXI RANK IN	MBAZWANA.
	FROM MTUBATUBA TAXI RANK STRAIGHT TO JOHN ROSS HIGHWAY JOIN P237 ROAD AND JOIN P 235-1 STRAIGHT TO N2 ROAD AND TURN RIGHT PROCEED STRAIGHT AND JOIN P453 VIA HLUHLUWE PROCEED TO JOIN ROAD P2-8 AND TURN LEFT THEN TURN RIGHT TO JOIN ROAD P466-1 PROCEED STRAIGHT VIA LOWER MKHUZE AND PROCEED STRAIGHT TO P466-2 ROAD PROCEED STRAIGHT TO MBAZWANE TAXI RANK AND RETURN.					
12.5	Ν	NTAMU.				
		/IA NKON DN ROAD	PROVED TAXI RANK IN NTAMU STORE TO YANA SCHOOL, MASANGO, KWANTULI, ET P235-1 THEN JOIN JOHN ROSS HIGHWAY		DENI, EKWAKHENI SCH CT TO MTUBATUBA TA	HOOL AND TURN LEFT AXI RANK AND RETURN.
12.6	3	84. FROM	APPROVED TAXI RANK IN OGENGELE TO	APPR	OVED TAXI RANK IN N	ITUBATUBA.
	E	ENKASEN	PROVED TAXI RANK IN OGENGELE TO API I, MDLETSHE, MGEZA, THANDANANI STOF DLAZI, JOIN ROAD P231/1, PROCEED STR/	RE, P⊢	IUMLANI, SOLOMDON	I, MTHETHWA, SIBHAYI

	<b>transport</b> Department:         Transport         Province of KwaZulu-Natal	GAZETTE LGKZNG11-2017-JUL REGION: ALL
12.7	MTUBATUBA TO DURBAN.	
	FROM APPROVED TAXI RANK IN MTUBATUBA, TURN LEFT ON INYATHI ROAD, ROAD, TURN RIGHT ON P237 ROAD, JOIN N2 ROAD, TURN LEFT, STRAIGHT E TO ROAD R102, PASS EMPANGENI, STANGER, TONGAAT, VERULAM (DROPPI CAN ONLY BE DONE) THEN JOIN M41 ROAD, PASS GATEWAY AND JOIN M4, P DURBAN, TURN RIGHT ON ARGYLE STREET, TURN LEFT ON UMNGENI ROAD, ROAD, TURN RIGHT TO ALICE STREET STRAIGHT TO UMNGENI, TURN LEFT, I ROAD, STRAIGHT TO DURBAN STATION AND RETURN NO IMMEDIATE PASSE TWO POINTS.	MPANGENI, TURN RIGHT NG OFF PASSENGERS ROCEED STRAIGHT TO , PROCEED TO LEOPARD PROCEED TO UMNGENI
	RESTRICTION-NO PICKING UP ALONG THE ROUTE.	
	ALTERNATIVE ROUTE.	
	FROM APPROVED TAXI RANK IN MTUBATUBA, TURN LEFT IN INYATHI ROAD, TRIVERVIEW ROAD, TURN RIGHT ON P237 ROAD, JOIN N2, PROCEED STRAIGH MTHUNZINI TOLLGATE, MVOTI PLAZA, TURN LEFT ON M4 ROAD, PASS BALLIT STRAIGHT TO DURBAN, JOIN ARGYLE STREET, TURN LEFT UMNGENI ROAD, ROAD, TURN RIGHT PROCEED TO WARWICK AVENUE, TURN RIGHT ALICE ST UMNGENI ROAD, TURN LEFT, PROCEED ON UMNGENI ROAD, STRAIGHT TO D RETURN.	IT ON FREEWAY, PASS TO, MHLANGA, LA LUCIA, PROCEED LEOPARD TREET, STRAIGHT TO
	ALTERNATIVE ROUTE.	
	FROM APPROVED TAXI RANK IN MTUBATUBA, TURN LEFT ON INYATHI ROAD, RIVERVIEW, TURN RIGHT ON P237 ROAD, JOIN N2, TURN LEFT, PROCEED ST TOLLGATE, UMVOTI PLAZA, TONGAAT TOLLGATE PROCEED STRAIGHT, TURI PROCEED STRAIGHT AND JOIN UMNGENI ROAD, TURN LEFT PROCEED AND STRAIGHT TO DURBAN STATION AND RETURN.	RAIGHT PASS MTHUNZINI N LEFT ON ROAD R102,
12.8	MTUBATUBA TO EMPANGENI.	
	3. FROM APPROVED TAXI RANK IN MTUBATUBA, TURN LEFT ON INYATHI ROA RIVERVIEW ROAD, TURN RIGHT ON P237 ROAD, JOIN N2, TURN LEFT AND PR RIGHT TO JOIN ROAD R102, PROCEED STRAIGHT TO EMPANGENI, TAKE TUR B-RANK RETURN BACK ON TURNER ROAD, TURN LEFT ON R34, TURN RIGHT	OCEED STRAIGHT, TURN NER ROAD, STRAIGHT TO
12.9	FROM APPROVED TAXI RANK IN MTUBATUBA, TURN LEFT ON INYATHI ROAD, RIVERVIEW ROAD, TURN RIGHT ON P237 ROAD, JOIN N2, BEFORE EMPANGE ROAD R102, PASS EMPANGENI, PASS GINGINDLOVU, TURN RIGHT ON ROAD MANDENI TAXI RANK AND RETURN.	NI, TURN RIGHT, JOIN
	RESTRICTION: ONLY DROPPING OF PASSENGERS IS ALLOWED.	

	Depar Trans Provin	nce of KwaZulu-Natal		<b>GAZETTE</b> LGKZNG11-2017-JUL REGION: ALL
12.10	ROAD, TURN RI TO ROAD R102, CAN ONLY BE D DURBAN, TURN ROAD, TURN RI	OVED TAXI RANK IN MTUE GHT ON P237 ROAD, JOIN PASS EMPANGENI, STAN OONE) THAN JOIN M41 RO RIGHT ON ARGYLE STRE GHT TO ALICE STREET S	ATUBA, TURN LEFT ON INYATHI I I N2 ROAD, TURN LEFT, STRAIGH IGER, TONGAAT, VERULAM (DRO AD, PASS GATEWAY AND JOIN M ET, TURN LEFT ON UMNGENI RC TRAIGHT TO UMNGENI, TURN LEI AND RETURN NO IMMEDIATE PAS	IT EMPANGENI, TURN RIGHT PPING OFF PASSENGERS 14, PROCEED STRAIGHT TO DAD, PROCEED TO LEOPARD FT, PROCEED TO UMNGENI
	RESTRICTIONS:	NO PICKING UP ALONG	THE ROUTE.	
	ALTERNATIVE R	ROUTE.		
	RIVERVIEW ROA MTHUNZINI TOL STRAIGHT TO D ROAD, TURN RI	AD, TURN RIGHT ON P237 LGATE, MVOTI PLAZA, TU DURBAN, JOIN ARGYLE ST GHT PROCEED TO WARV	UBA, TURN LEFT IN INYATHI ROA ROAD, JOIN N2, PROCEED STRA JRN LEFT ON M4 ROAD, PASS BA REET, TURN LEFT UMNGENI ROA /ICK AVENUE, TURN RIGHT ALICE ON UMNGENI ROAD, STRAIGHT T	AIGHT ON FREEWAY, PASS LLITO, MHLANGA, LALUCIA, AD, PROCEED LEOPARD E STREET, STRAIGHT TO
	ALTERNATIVE R	ROUTE.		
	RIVERVIEW, TUI TOLLGATE, UM PROCEED STRA	RN RIGHT ON P237 ROAE /OTI PLAZA, TONGATHI T	TUBA, TURN LEFT ON INYATHI RC 9, JOIN N2, TURN LEFT, PROCEED OLLGATE PROCEED STRAIGHT, T 11 ROAD, TURN LEFT PROCEED AI 17 URN.	O STRAIGHT PASS MTHUNZINI TURN LEFT ON ROAD R102,
	ONLY DROPPIN	G OF PASSENGERS IS AL	LOWED.	
12.11	FROM APPROVE	N P237 ROAD, JOIN N2, TU INSELENI, DROP AND PRO	TUBA, TURN LEFT INYATHI ROAD, RN LEFT, PROCEED STRAIGHT, T DCEED ON ROAD P517,CROSS N2	TURN RIGHT ON D249,
12.12	MTUBATUBA TO	-		
	MTUBATUBA TA ROAD P235/1, P	XI RANK, JOIN INYATHI R ASS HLABISA, NO PICKIN	UBA TO APPROVED TAXI RANK I OAD, TURN RIGHT ON RIVERVIEV G UP ANDDROPPING OFF OF PAS TRAIGHT TO NONGOMA TAXI RAI	W ROAD, STRAIGHT TO JOIN SSENGERS, PROCEED
12.13	FROM TAXI RAN	NK IN KWAMSANE TOWN	SHIP TO MTUBATUBA TAXI RANK.	
	FROM MTUBATU	JBA TAXI RANK, TURN LE N ROAD P237, TURN LEFT KWAMKHONZA, TURN T	UBA TO APPROVED TAXI RANK I FT ON INYATHI ROAD, TURN LEF ON N2 ROAD PASS FOUR OF US O THE TAXI RANK AND RETURN N	T ON RIVERVIEW ROAD, THEN , MKHONZA, EGUGULETHU
12.14	FROM TAXI RAN	IK IN VULAMEHLO TO MT	UBATUBA TAXI RANK.	
			EHLO, PASS EMALANDA H.P.SCHO AD P235, STRAIGHT TO MTUBATU	
12.15	,	IK IN RIVERVIEW TO MTU		
			EW TO APPROVED TAXI RANK IN RIMARY SCHOOL, DIRECT TO MTU	

		<b>transport</b> Department: Transport <b>Province of KwaZulu-Natal</b>		<b>GAZETTE</b> LGKZNG11-2017-JUL REGION: ALL
12.16	FROM PH	HAPHASI TAXI RANK TO MTUBAT	JBA TAXI RANK.	
	STORE, D ESIGQOK STATION,	OUTCH REFORM CHURCH, KWAS WENI, NKOMBOSE, MNYAKAZI, N	SI TO APPROVED TAXI RANK IN M HANDU STORE, JOIN ROAD P484, IDUNGE BUTCHERY, EMNGAMAZ IRN LEFT ON RIVERVIEW ROAD, ANK AND RETURN.	VIA SWELIHLE STORE, INI, FOUR OF US SERVICE
	ALTERNA	TIVE ROUTE		
	ROAD VIA	A MYAKAZA, NKOMBOSE, BHOBO W ROAD AND TURN RIGHT TO J	SI TO APPROVED TAXI RANK IN M ZA, CROSS N2 AND JOIN ROAD P DIN INYATHI ROAD, AND TURN RI TO MTUBATUBA TAXI RANK AND	237 TURN LEFT ON GHT AGAIN TO JOIN
12.17	FROM SO	MKHELE TAXI RANK TO MTUBAT	UBA TAXI RANK.	
	STRAIGH MANYAM	T TO ROAD P235/1, PASS MGWA	LE TO APPROVED TAXI RANK IN I ZENI SCHOOL, MGEZA, NKWALINI BOTTLE STORE, MASUKU DIREC	, MDOLOMBA, NINELA
12.18	7. MTUBA	TUBA TO HLUHLUWE.		
	MTUBATU RIVERVIE	JBA TAXI RANK, STRAIGHT TO JC	JBA TO APPROVED TAXI RANK IN DHN ROSS HIGHWAY, JOIN ROAD CEED STRAIGHT JOINING N2 ROA FAXI RANK AND RETURN.	P327, TURN LEFT JOINING
12.19	25. FROM	TAXI RANK IN BHEKAMANDLA T	O TAXI RANK IN MTUBATUBA.	
	MDUNGA MANGEN	NDLOVU, ZAMOKUHLE BAR, KWA	ANDLA TO APPROVED TAXI RANK NQIMULANE, TURN RIGHT ON NA RAIGHT AND TURN LEFT TO JOII I RANK AND RETURN.	2, VIA EMASUNDWINI,
12.20	MTUBATU	JBA TO HLABISA.		
	TAXI RAN		JBA TO APPROVED TAXI RANK IN SS HIGHWAY, TURN LEFT JOIN RO ABISA AND RETURN.	

			<b>transport</b> Department: Transport Province of KwaZulu-Natal			GAZETTE LGKZNG11-2017-JUL REGION: ALL
1)	Ар	plication N	lumber: APP0089625	2)	Gazette Number: LG	KZNG11-2017-JUL
3)	ID I Ass	<b>NO</b> . 56032	SONQOBA SIMUNYE TAXI OWNERS	4)	<b>Applicant Address:</b> P O BOX133 IZINGOLWENI KWAZULU-NATAL	
5)			nce Holder: NOT APPLICABLE APPLICABLE	6)	4680 <b>Existing Licence Hol</b> NOT APPLICABLE	der Address:
7)	Тур	be of appli	cation: NEW OPERATING LICENCE	8)	Operating Licence N LGKZN1203000034	umber:
9)	Veł	nicle Type	: MINIBUS	10)	1 X 15 (SEATED) + 0	(STANDING)
11)	Reg	gion: NINC	GIZMU 2			
12.1		MARKET I	ROAD RANK 59 TO HARDING.			
		BOUND FI SEZELA, I IZINGOLW RETURN. FROM HA ROAD UP INTO JEFI BALTEX A LEFT INTO 100 METR GLEBLAN CONGELA STREET, TURN RIG MARKET I		T, AMA RN INT (ISIPIN THE N ON WIT OROB (INTO COAST TURN I HT IN	ANZIMÍOTI, UMKOMA O N2 PASS MARBURG IGO WEST) AT THE JL EXT ROBOT DRIVE P/ TH STROUD INTO R10 OT M30 AND PROCEED M30 AND PROCEED ROAD, UMBILO R102 NTO GALE STREET A FO ALICE STREET, TU	AS, SCOTTBURGH, S, PADDOCK AND ROCEED ALONG SAME INCTION TURN LEFT AST INTERSECTION WITH 2 ISIPINGO RAIL TURN TURN LEFT FOR ABOUT TO ROBOT NEXT TO , ROSSBURGH, ND PROCEED TO WEST IRN LEFT INTO ALBERT,
12.2		FROM PII UP PASSE STREET A STREET. I PROCEEL BOUND FI SEZELA, I KOKSTAD RETURN PICK UP F INTERNAT THE JUNC PAST INTI R102 ISIP AND TURI PROCEEL AND PRO	N TO MATATIELE. NETOWN TAXI RANK (OPPOSITE GOLDEN ENGERS AND PROCCED ALONG HILL STRE AT THE NEXT ROBOT TURN RIGHT INTO OI DRIVE INTO M13 TOWARDS N3 FREEWAY O ALONG N3 TO DURBANS CITY CENTER T REEWAY. TRAVEL PASS DURBAN AIRPOR HIBBERDENE AND PORT SHEPSTONE AND O (R166) TURN INTO KOKSTAD TAXI RANK. PASSENGERS AND DRIVE INTO R166 ROAL FIONAL AIRPORT. AT ISIPINGO DRIVE LEF CTION TURN LEFT INTO JEFFELS AND TUR ERSECTION WITH BALTEX AND PROCEED INGO RAIL. TURN LEFT INTO OLD MAIN RO N LEFT FOR ABOUT 100 METRES AND DRO N LEFT FOR ABOUT 100 METRES AND DRO O TO ROBOT NEXT TO GLEBLANDS HOSTE CEED TO ISIPINGO M4 SOUTH CO LEFT TO N RIGHT INTO HILL STREET AND DROP PA	EET A LD MA TO DL URN I T, AM/ ) PRO ) PRO D AFTI T TUR N RIG PAST ) AD T( ) PAS ELS (R ) OLD	T THE ROBOT TURN L IN ROAD AND PROCE IRBAN. TRAVEL PASS NTO M4, PROCEED TO ANZIMTOTI, UMKOMA CEED PAST IZINGOLV ER KOKSTAD TURN IN N INTO JOYNER ROAI HT INTO WILCOX. AT ROBOT INTERSECTIO D REUNION. DRIVE TO SSENGERS. TURN BA 102) DRIVE INTO M4 S MAIN ROAD AND TUF	EFT INTO MOODIE ED INTO CROMPTON BRISTON ROAD AND D THE N2 SOUTH COAST AS, SCOTTBURGH, VENI, HARDING, ITO N2 TO DURBAN D (ISIPINGO WEST) AT THE NEXT ROBOT DRIVE DN WITH STROUD INTO D ROBOT M30 UMLAZI CK INTO M30 AND GOUTH COAST FREEWAY RN INTO MOODIE STREET

		transport		GAZETTE
22		Department:		
		Transport		REGION: ALL
1/SUKU	ME SAUR	Province of KwaZulu-Natal		REGION. ALL
12.3	25. PINET	OWN TO PORT SHEPSTONE.		
	UP PASSI STREET A STREET. PROCEEE BOUND F SEZELA, I BANANA I	NETOWN TAXI RANK (OPPOSITE GC ENGERS AND PROCCED ALONG HIL AT THE NEXT ROBOT TURN RIGHT I DRIVE INTO M13 TOWARDS N3 FRE ALONG N3 TO DURBAN?S CITY CE REEWAY. TRAVEL PASS DURBAN A HIBBERDENE TURN INTO R102 A AN BEACH, SUNWICH PORT, ANERLEY, NE (TAXI CITY/RYDER STREET RAN	L STREET AT THE ROBOT TURN NTO OLD MAIN ROAD AND PROC EWAY TO DURBAN. TRAVEL PAS INTER TURN INTO M4, PROCEED IRPORT, AMANZIMTOTI, UMKOM ID PROCEED PASS UMZUMBE, P SOUTH PORT, SEA PARK, UMTE	LEFT INTO MOODIE EED INTO CROMPTON S BRISTON ROAD AND TO THE N2 SOUTH COAST AAS, SCOTTBURGH, UMULA, MELVILLE,
	RETURN.			
	INTERNA WEST) AT ROBOT D STROUD M30 UML/ ROBOT N PROCEEL TURN RIG	RT SHEPSTONE TAXI RANK PROCE FIONAL AIRPORT TURN LEFT INTO I THE JUNCTION TURN LEFT INTO J RIVE PAST INTERSECTION WITH BA NTO R102 ISIPINGO RAIL. TURN LE AZI AND TURN LEFT FOR ABOUT 100 EXT TO GLEBLANDS HOSTELS (R10 D TO ISIPINGO M4 SOUTH CO LEFT SHT INTO HILL STREET AND DROP F	SIPINGO. TURN LEFT INTO JOYN EFFELS AND TURN RIGHT INTO N ALTEX AND PROCEED PAST ROB FT INTO OLD MAIN ROAD TO REU 0 METRES. TURN BACK INTO M3( 02) DRIVE INTO M4 SOUTH COAS TO OLD MAIN ROAD AND TURN II	ER ROAD (ISIPINGO WILCOX. AT THE NEXT OT INTERSECTION WITH JNION. DRIVE TO ROBOT O AND PROCEED TO T FREEWAY AND NTO MOODIE STREET AND
12.4	10. MARK	ET ROAD 59 TO TABANKULU.		
	BOUND F SEZELA, I IZINGOLV	RBANS MARKET ROAD TURN INTO REEWAY. TRAVEL PAST DURBAN A HIBBERDENE AND PORT SHEPSTOI /ENI, HARDING PROCEED ALONG N ) TO TABANKULU. TAXI RANK.	IRPORT, AMANZIMTOTI, UMKOM/ NE TURN INTO N2 PASS MARBUR	AAS, SCOTTBURGH, RG, PADDOCK,
	RETURN.			
	INTO JOY INTO WIL ROBOT IN REUNION PASSENG	PASSENGERS AND TURN INTO N2 A NER ROAD (ISIPINGO WEST) AT TH COX. AT THE NEXT ROBOT DRIVE P ITERSECTION WITH STROUD INTO . DRIVE TO ROBOT M30 UMLAZI AN ERS. TURN BACK INTO M30 AND PI TO M4 SOUTH COAST FREEWAY AN	E JUNCTION TURN LEFT INTO JE AST INTERSECTION WITH BALTE R102 ISIPINGO RAIL. TURN LEFT D TURN LEFT FOR ABOUT 100 MI ROCEED TO ROBOT NEXT TO GL	FFELS AND TURN RIGHT EX AND PROCEED PAST INTO OLD MAIN ROAD TO ETRES AND DROP EBLANDS HOSTELS (R102)
12.5	16. PINET	OWN TO HARDING.		
	UP PASSE STREET A STREET. PROCEEE BOUND F	IETOWN TAXI RANK (OPPOSITE GO ENGERS AND PROCCED ALONG HIL AT THE NEXT ROBOT TURN RIGHT I DRIVE INTO M13 TOWARDS N3 FRE DALONG N3 TO DURBANS CITY CEN REEWAY. TRAVEL PASS DURBAN A HIBBERDENE AND PORT SHEPSTON	L STREET AT THE ROBOT TURN NTO OLD MAIN ROAD AND PROC EWAY TO DURBAN. TRAVEL PAS NTER TURN INTO M4, PROCEED IRPORT, AMANZIMTOTI, UMKOM	LEFT INTO MOODIE EED INTO CROMPTON S BRISTON ROAD AND TO THE N2 SOUTH COAST AAS, SCOTTBURGH,
	RETURN.			
	JOYNER F WILCOX. INTERSEC REUNION PASSENC DRIVE IN N3, TURN MAIN ROA	RDING TAXI RANK TURN INTO N2 D ROAD (ISIPINGO WEST) AT THE JUN AT THE NEXT ROBOT DRIVE PAST I CTION WITH STROUD INTO R102 ISI DRIVE TO ROBOT M30 UMLAZI AN ERS. TURN BACK INTO M30 AND PI TO M4 SOUTH COAST FREEWAY AN LEFT INTO M7 QUEENSBURG INTO AD AND TURN INTO MOODIE STREE ERS AT PINETOWN TAXI RANK.	ICTION TURN LEFT INTO JEFFELS NTERSECTION WITH BALTEX AN PINGO RAIL. TURN LEFT INTO OL D TURN LEFT FOR ABOUT 100 MI ROCEED TO ROBOT NEXT TO GL ID PROCEED TO ISIPINGO M4 SO ST. JOHNS AVENUE NEXT ROBO	S AND TURN RIGHT INTO D PROCEED PAST ROBOT D MAIN ROAD TO ETRES AND DROP EBLANDS HOSTELS (R102) UTH COAST TURN INTO DT TURN LEFT TO OLD

		<b>transport</b> Department: Transport Province of KwaZulu-Natal	GAZETTE LGKZNG11-2017-JUL REGION: ALL
12.6	17. PINET	OWN TO IZINGOLWENI.	
	UP PASSE STREET A STREET. PROCEEE BOUND F SEZELA, I	NETOWN TAXI RANK (OPPOSITE GOLDEN PLATE TAKE AWAY AND MA ENGERS AND PROCCED ALONG HILL STREET AT THE ROBOT TURN I AT THE NEXT ROBOT TURN RIGHT INTO OLD MAIN ROAD AND PROCE DRIVE INTO M13 TOWARDS N3 FREEWAY TO DURBAN. TRAVEL PASS O ALONG N3 TO DURBANS CITY CENTER TURN INTO M4, PROCEED T REEWAY. TRAVEL PASS DURBAN AIRPORT, AMANZIMTOTI, UMKOMA HIBBERDENE AND PORT SHEPSTONE DROP PASSENGERS. TRAVEL VENI TAXI RANK.	LEFT INTO MOODIE EED INTO CROMPTON S BRISTON ROAD AND O THE N2 SOUTH COAST AS, SCOTTBURGH,
	RETURN.		
	TO ISIPIN JEFFELS BALTEX A LEFT INTO 100 METR GLEBLAN SOUTH C ROBOT T	NGOLWENI TAXI RANK PICK UP PASSENGERS AND TURN BACK ALOI GO AND TURN INTO JOYNER ROAD (ISIPINGO WEST) AT THE JUNCT AND TURN RIGHT INTO WILCOX. AT THE NEXT ROBOT DRIVE PAST I IND PROCEED PAST ROBOT INTERSECTION WITH STROUD INTO R10 O OLD MAIN ROAD TO REUNION. DRIVE TO ROBOT M30 UMLAZI AND RES AND DROP PASSENGERS. TURN BACK INTO M30 AND PROCEED DS HOSTELS (R102) DRIVE INTO M4 SOUTH COAST FREEWAY AND F COAST TURN INTO N3, TURN LEFT INTO M7 QUEENSBURG INTO ST. J URN LEFT TO OLD MAIN ROAD AND TURN INTO MOODIE STREET AND AND DROP PASSENGERS AT PINETOWN TAXI RANK.	ION TURN LEFT INTO NTERSECTION WITH 22 ISIPINGO RAIL. TURN TURN LEFT FOR ABOUT TO ROBOT NEXT TO PROCEED TO ISIPINGO M4 OHNS AVENUE NEXT
12.7	25. PINET	OWN TO PORT SHEPSTONE.	
	UP PASSE STREET A STREET. PROCEEE BOUND F SEZELA, I BANANA I	NETOWN TAXI RANK (OPPOSITE GOLDEN PLATE TAKE AWAY AND MA ENGERS AND PROCCED ALONG HILL STREET AT THE ROBOT TURN I AT THE NEXT ROBOT TURN RIGHT INTO OLD MAIN ROAD AND PROCE DRIVE INTO M13 TOWARDS N3 FREEWAY TO DURBAN. TRAVEL PASS D ALONG N3 TO DURBANS CITY CENTER TURN INTO M4, PROCEED T REEWAY. TRAVEL PASS DURBAN AIRPORT, AMANZIMTOTI, UMKOMA HIBBERDENE TURN INTO R102 A AND PROCEED PASS UMZUMBE, PL BEACH, SUNWICH PORT, ANERLEY, SOUTH PORT, SEA PARK, UMTED DNE (TAXI CITY/RYDER STREET RANK).	LEFT INTO MOODIE EED INTO CROMPTON S BRISTON ROAD AND O THE N2 SOUTH COAST AS, SCOTTBURGH, JMULA, MELVILLE,
	RETURN.		
	INTERNA WEST) AT ROBOT D STROUD M30 UMLA ROBOT N PROCEEL	RT SHEPSTONE TAXI RANK PROCEED ALONG THE SAME ROAD TO I TIONAL AIRPORT TURN LEFT INTO ISIPINGO. TURN LEFT INTO JOYNI THE JUNCTION TURN LEFT INTO JEFFELS AND TURN RIGHT INTO W RIVE PAST INTERSECTION WITH BALTEX AND PROCEED PAST ROBO INTO R102 ISIPINGO RAIL. TURN LEFT INTO OLD MAIN ROAD TO REU AZI AND TURN LEFT FOR ABOUT 100 METRES. TURN BACK INTO M30 EXT TO GLEBLANDS HOSTELS (R102) DRIVE INTO M4 SOUTH COAST D TO ISIPINGO M4 SOUTH CO LEFT TO OLD MAIN ROAD AND TURN IN SHT INTO HILL STREET AND DROP PASSENGERS AT PINETOWN TAXI	ER ROAD (ISIPINGO VILCOX. AT THE NEXT DT INTERSECTION WITH NION. DRIVE TO ROBOT AND PROCEED TO FREEWAY AND ITO MOODIE STREET AND

		<b>transport</b> Department: Transport Province of KwaZulu-Natal		GAZETTE LGKZNG11-2017-JUL REGION: ALL
12.8	27. PINET	OWN TO TABANKULU.		
	UP PASS STREET / STREET. PROCEEI BOUND F SEZELA,	ENGERS AND PROCCED ALON AT THE NEXT ROBOT TURN RI DRIVE INTO M13 TOWARDS N D ALONG N3 TO DURBANS CIT REEWAY. TRAVEL PASS DURI HIBBERDENE AND PORT SHEI	TE GOLDEN PLATE TAKE AWAY AND IG HILL STREET AT THE ROBOT TUF GHT INTO OLD MAIN ROAD AND PRO 3 FREEWAY TO DURBAN. TRAVEL PA Y CENTER TURN INTO M4, PROCEEI BAN AIRPORT, AMANZIMTOTI, UMKO PSTONE. TRAVEL PAST IZINGOLWEN LEFT TO TABANKULU TAXI TANK.	RN LEFT INTO MOODIE DCEED INTO CROMPTON ASS BRISTON ROAD AND D TO THE N2 SOUTH COAST MAAS, SCOTTBURGH,
	RETURN.			
	LEFT INT RIGHT IN PAST RO ROAD TC PASSENC	O JOYNER ROAD (ISIPINGO W TO WILCOX. AT THE NEXT RO BOT INTERSECTION WITH STF REUNION. DRIVE TO ROBOT	PASSENGERS TO DURBAN. PROCE EST) AT THE JUNCTION TURN LEFT BOT DRIVE PAST INTERSECTION WI ROUD INTO R102 ISIPINGO RAIL. TUF M30 UMLAZI AND TURN LEFT FOR AI ND PROCEED TO ROBOT NEXT TO ( AY.	INTO JEFFELS AND TURN TH BALTEX AND PROCEED RN LEFT INTO OLD MAIN BOUT 100 METRES DROP
12.9	30. WEMA	A TO HARDING.		
	BOUND F SEZELA,	REEWAY. TRAVEL PAST DURE	INTO M4 SOUTH COAST, PROCEED BAN AIRPORT, AMANZIMTOTI, UMKO PSTONE TURN INTO N2 PASS MARBI	MAAS, SCOTTBURGH,
	RETURN.			
	RIGHT IN PAST RO ROAD TC PASSENC	TO WILCOX. AT THE NEXT RO BOT INTERSECTION WITH STF REUNION. DRIVE TO ROBOT GERS. TURN BACK INTO M30 A	/EST) AT THE JUNCTION TURN LEFT BOT DRIVE PAST INTERSECTION WI ROUD INTO R102 ISIPINGO RAIL. TUF M30 UMLAZI AND TURN LEFT FOR AI ND PROCEED TO ROBOT NEXT TO ( O SWINTON ROAD TAXI RANK (WEM	TH BALTEX AND PROCEED RN LEFT INTO OLD MAIN BOUT 100 METRES DROP GLEBLANDS HOSTELS (R102)
12.10	31. WEMA	A TO IZINGOLWENI.		
	BOUND F SEZELA,	REEWAY. TRAVEL PAST DURE	INTO M4 SOUTH COAST, PROCEED BAN AIRPORT, AMANZIMTOTI, UMKO PSTONE TURN INTO N2 PASS MARBI	MAAS, SCOTTBURGH,
	RETURN.			
	RIGHT IN PAST RO ROAD TC PASSENC	TO WILCOX. AT THE NEXT RO BOT INTERSECTION WITH STF REUNION. DRIVE TO ROBOT GERS. TURN BACK INTO M30 A	/EST) AT THE JUNCTION TURN LEFT BOT DRIVE PAST INTERSECTION WI ROUD INTO R102 ISIPINGO RAIL. TUF M30 UMLAZI AND TURN LEFT FOR A ND PROCEED TO ROBOT NEXT TO ( O SWINTON ROAD TAXI RANK (WEM	TH BALTEX AND PROCEED RN LEFT INTO OLD MAIN BOUT 100 METRES DROP GLEBLANDS HOSTELS (R102)

	transport         Department:         Transport         Province of KwaZulu-Natal	GAZETTE LGKZNG11-2017-JUL REGION: ALL
12.11	32. WEMA TO KOKSTAD.	
	FROM DURBANS MARKET ROAD TURN INTO M4 SOUTH COAST, PROCEED BOUND FREEWAY. TRAVEL PAST DURBAN AIRPORT, AMANZIMTOTI, UMKO SEZELA, HIBBERDENE AND PORT SHEPSTONE TURN INTO N2 PASS MARB IZINGOLWENI, HARDING AND TURN RIGHT INTO KOKSTAD.	MAAS, SCOTTBURGH,
	RETURN.	
	TURN INTO JOYNER ROAD (ISIPINGO WEST) AT THE JUNCTION TURN LEFT RIGHT INTO WILCOX. AT THE NEXT ROBOT DRIVE PAST INTERSECTION WI PAST ROBOT INTERSECTION WITH STROUD INTO R102 ISIPINGO RAIL. TUP ROAD TO REUNION. DRIVE TO ROBOT M30 UMLAZI AND TURN LEFT FOR A PASSENGERS. TURN BACK INTO M30 AND PROCEED TO ROBOT NEXT TO O AND PROCEED ALONG PENDLEBURY TO SWINTON ROAD TAXI RANK (WEN	TH BALTEX AND PROCEED RN LEFT INTO OLD MAIN ABOUT 100 METRES DROP GLEBLANDS HOSTELS (R102)
12.12	WEMA TO MATATIELE.	
	FROM DURBANS MARKET ROAD TURN INTO M4 SOUTH COAST, PROCEED BOUND FREEWAY. TRAVEL PAST DURBAN AIRPORT, AMANZIMTOTI, UMKO SEZELA, HIBBERDENE AND PORT SHEPSTONE TURN INTO N2 PASS MARB IZINGOLWENI, HARDING PROCEED ALONG N2 TO MOUNT AYLIFF. PAST SU THEN TO RANK.TURN INTO JOYNER ROAD (ISIPINGO WEST) AT THE JUNCT JEFFELS AND TURN RIGHT INTO WILCOX. AT THE NEXT ROBOT DRIVE PAS BALTEX AND PROCEED PAST ROBOT INTERSECTION WITH STROUD INTO LEFT INTO OLD MAIN ROAD TO REUNION. DRIVE TO ROBOT M30 UMLAZI AI 100 METRES DROP PASSENGERS. TURN BACK INTO M30 AND PROCEED TO GLEBLANDS HOSTELS (R102) AND PROCEED ALONG PENDLEBURY TO SW (WEMA).	MAAS, SCOTTBURGH, URG, PADDOCK, JGAR BUSH, PAST RHODE TION TURN LEFT INTO ST INTERSECTION WITH R102 ISIPINGO RAIL. TURN ND TURN LEFT FOR ABOUT O ROBOT NEXT TO
12.13	WEMA TO PORT SHEPSTONE.	
	FROM DURBANS MARKET ROAD TURN INTO M4 SOUTH COAST, PROCEED BOUND FREEWAY. TRAVEL PAST DURBAN AIRPORT, AMANZIMTOTI, UMKO SEZELA, HIBBERDENE. TURN INTO R102 A AND PROCEED PAST UMZUMBE BANANA BEACH, SUNWICH PORT, ANERLEY, SOUTH PORT, SEA PARK, UM MARINE DRIVE, OLSO BEACH, SHELLY BEACH, ST. MITCHEALS, UVUNGO. I RAMSGATE, SANLAMEER, TRAFALGAR, PALM BEACH, PROCEED ALONG IZ BRAEMER STORE, MUNSTER, GLENMORE BEACH, LEISURE BAY, PORT ED CARRIBEAN ESTATE, MZAMBA CRAFT VILLAGE AND RETURN TO PORT SHI STREET RANK). PROCEED INTO N2 TOLL ROAD TO DURBAN. TURN INTO JO WEST) AT THE JUNCTION TURN LEFT INTO JEFFELS AND TURN RIGHT INTO ROBOT DRIVE PAST INTERSECTION WITH BALTEX AND PROCEED PAST RO STROUD INTO R102 ISIPINGO RAIL. TURN LEFT INTO OLD MAIN ROAD TO R M30 UMLAZI AND TURN LEFT FOR ABOUT 100 METRES DROP PASSENGER PROCEED TO ROBOT NEXT TO GLEBLANDS HOSTELS (R102) AND PROCEE SWINTON ROAD TAXI RANK (WEMA).	MAAS, SCOTTBURGH, , PUMULA, MELVILLE, TENTWENI. TRAVEL ALONG MANABA (MARINE DRIVE), INGOLWENI ROAD TO WARD, WILD COAST SUN, EPSTONE (TAXI/RYDER DYNER ROAD (ISIPINGO O WILCOX. AT THE NEXT DBOT INTERSECTION WITH REUNION. DRIVE TO ROBOT S. TURN BACK INTO M30 AND
12.14	WEMA TO TABANKULU.	
	FROM DURBANS MARKET ROAD TURN INTO M4 SOUTH COAST, PROCEED BOUND FREEWAY. TRAVEL PAST DURBAN AIRPORT, AMANZIMTOTI, UMKO SEZELA, HIBBERDENE AND PORT SHEPSTONE. TRAVEL PAST IZINGOLWEN AYLIFF AND NEAR SUGAR BUSH TURN LEFT TO TABANKULU TAXI RANK. FROM TABANKULU TAXI RANK PICK UP PASSENGERS TO DURBAN. PROCE JOYNER ROAD (ISIPINGO WEST) AT THE JUNCTION TURN LEFT INTO JEFF WILCOX. AT THE NEXT ROBOT DRIVE PAST INTERSECTION WITH BALTEX A INTERSECTION WITH STROUD INTO R102 ISIPINGO RAIL. TURN LEFT INTO REUNION. DRIVE TO ROBOT M30 UMLAZI AND TURN LEFT FOR ABOUT 100 PASSENGERS. TURN BACK INTO M30 AND PROCEED TO ROBOT NEXT TO AND PROCEED ALONG PENDLEBURY TO SWINTON ROAD TAXI RANK (WEN	MAAS, SCOTTBURGH, NI, HARDING, KOKSTAD, MT. EED TO ISIPINGO.TURN INTO ELS AND TURN RIGHT INTO AND PROCEED PAST ROBOT OLD MAIN ROAD TO METRES DROP GLEBLANDS HOSTELS (R102)

		transport	GAZETTE
25		Department:	LGKZNG11-2017-JUL
		Transport	REGION: ALL
1 DISUK	SAULE SAULE	Province of KwaZulu-Natal	
12.15	4. MARKE	ET ROAD RANK 59 TO IZINGOLWENI.	
	BOUND F SEZELA, LEFT TO N2 AND F AT THE JI DRIVE PA INTO R10 UMLAZI A AND PRO UMBILO F STREET A STREET,	JRBAN'S MARKET ROAD TURN INTO M4 SOUTH COAST, PROCEED TO REEWAY. TRAVEL PAST DURBAN AIRPORT, AMANZIMTOTI, UMKOM HIBBERDENE AND PORT SHEPSTONE TURN INTO N2 PASS MARBUR IZINGOLWENI RANK. FROM IZINGOLWENI TAXI RANK PICK UP PASS PROCEED ALONG SAME ROAD UP TO ISIPINGO. TURN INTO JOYNER UNCTION TURN LEFT INTO JEFFELS AND TURN RIGHT INTO WILCOX AST INTERSECTION WITH BALTEX AND PROCEED PAST ROBOT INTE IZIPINGO RAIL. TURN LEFT INTO OLD MAIN ROAD TO REUNION. D AND TURN LEFT FOR ABOUT 100 METRES AND DROP PASSENGERS. DCEED TO ROBOT NEXT TO GLEBLANDS HOSTELS (R102) DRIVE INTO R102, ROSSBURGH, CONGELA, KING EDWARD HOSPITAL, DALBRIDG AND PROCEED TO WEST STREET, TURN INTO WARWICK AVENUE, TO TURN LEFT INTO ALBERT, TURN RIGHT INTO UMNGENI, TURN INTO DPOLD STREET AND INTO MARKET ROAD.	AAS, SCOTTBURGH, G, PADDOCK AND TURN ENGERS AND TURN INTO ROAD (ISIPINGO WEST) AT THE NEXT ROBOT RSECTION WITH STROUD PRIVE TO ROBOT M30 TURN BACK INTO M30 D SOUTH COAST ROAD, E TURN INTO GALE URN RIGHT INTO ALICE
12.16	5. MARKE	ET ROAD 59 TO KOKSTAD.	
	BOUND F SEZELA,	JRBAN'S MARKET ROAD TURN INTO M4 SOUTH COAST, PROCEED TO REEWAY. TRAVEL PAST DURBAN AIRPORT, AMANZIMTOTI, UMKOM HIBBERDENE AND PORT SHEPSTONE TURN INTO N2 PASS MARBUR WENI, HARDING AND TURN RIGHT INTO KOKSTAD.	AAS, SCOTTBURGH,
	RETURN		
	ROAD UP INTO JEF BALTEX A LEFT INT 100 METF	OKSTAD TAXI RANK PICK UP PASSENGERS AND TURN INTO N2 AND F P TO ISIPINGO. TURN INTO JOYNER ROAD (ISIPINGO WEST) AT THE J FELS AND TURN RIGHT INTO WILCOX. AT THE NEXT ROBOT DRIVE F AND PROCEED PAST ROBOT INTERSECTION WITH STROUD INTO R10 O OLD MAIN ROAD TO REUNION. DRIVE TO ROBOT M30 UMLAZI AND RES AND DROP PASSENGERS.TURN BACK INTO M30 AND PROCEED IDS HOSTELS (R102) DRIVE INTO M4 SOUTH COAST FREEWAY AND F	UNCTION TURN LEFT PAST INTERSECTION WITH 02 ISIPINGO RAIL.TURN 0 TURN LEFT FOR ABOUT TO ROBOT NEXT TO
12.17	FROM DU BOUND F SEZELA, IZINGOLV	ET ROAD 59 MATATIELE JRBAN'S MARKET ROAD TURN INTO M4 SOUTH COAST, PROCEED TO REEWAY. TRAVEL PAST DURBAN AIRPORT, AMANZIMTOTI, UMKOM/ HIBBERDENE AND PORT SHEPSTONE TURN INTO N2 PASS MARBUR VENI, HARDING AND TURN RIGHT INTO KOKSTAD AND PROCEED TO PASSENGERS.	AAS, SCOTTBURGH, G, PADDOCK,
	RETURN		
	(ISIPINGO NEXT RO WITH STF ROBOT M INTO M30	TO N2 AND PROCEED ALONG SAME ROAD UP TO ISIPINGO. TURN IN D WEST) AT THE JUNCTION TURN LEFT INTO JEFFELS AND TURN RIC BOT DRIVE PAST INTERSECTION WITH BALTEX AND PROCEED PAST ROUD INTO R102 ISIPINGO RAIL.TURN LEFT INTO OLD MAIN ROAD TO 130 UMLAZI AND TURN LEFT FOR ABOUT 100 METRES AND DROP PA D AND PROCEED TO ROBOT NEXT TO GLEBLANDS HOSTELS (R102) D REEWAY AND PROCEED TO MARKET ROAD.	GHT INTO WILCOX. AT THE TROBOT INTERSECTION DREUNION. DRIVE TO SSENGERS.TURN BACK

	Image: style="text-align: center;">transport         Department:         Transport         Province of KwaZulu-Natal	GAZETTE LGKZNG11-2017-JUL REGION: ALL
12.18	12. MARKET ROAD RANK 59 TO PORT SHEPSTONE.	
	FROM DURBAN'S MARKET ROAD TURN INTO M4 SOUTH COAST, PROCEED BOUND FREEWAY. TRAVEL PAST DURBAN AIRPORT, AMANZIMTOTI, UMKOI SEZELA, HIBBERDENE. TURN INTO R102 A AND PROCEED PASS UMZUMBE, BANANA BEACH, SUNWICH PORT, ANERLEY, SOUTH PORT, SEA PARK, UMT SHEPSTONE (TAXI CITY/RYDER STREET RANK). RETURN.	MAAS, SCOTTBURGH, PUMULA, MELVILLE,
	FROM PORT SHEPSTONE TAXI RANK PROCEED ALONG SAME ROAD TO DU AIRPORT TURN LEFT AT ISIPINGO. TURN INTO JOYNER ROAD (ISIPINGO WE TURN LEFT INTO JEFFELS AND TURN RIGHT INTO WILCOX. AT THE NEXT RO INTERSECTION WITH BALTEX AND PROCEED PAST ROBOT INTERSECTION ISIPINGO RAIL. TURN LEFT INTO OLD MAIN ROAD TO REUNION. DRIVE TO I TURN LEFT FOR ABOUT 100 METRES. TURN BACK INTO M30 AND PROCEED GLEBLANDS HOSTELS (R102) DRIVE INTO SOUTH COAST ROAD, UMBILO R1 CONGELA, KING EDWARD HOSPITAL, DALBRIDGE TURN INTO GALE STREET STREET, TURN INTO WARWICK AVENUE, TURN RIGHT INTO ALICE STREET, TURN RIGHT INTO UMNGENI, TURN INTO SOLDIERS WAY, TURN INTO LEOP MARKET ROAD.	ST) AT THE JUNCTION DBOT DRIVE PAST WITH STROUD INTO R102 ROBOT M30 UMLAZI AND TO ROBOT NEXT TO 02, ROSSBURGH, AND PROCEED TO WEST TURN LEFT INTO ALBERT,
12.19	PINETOWN TO KOKSTAD	
	FROM PINETOWN TAXI RANK (OPPOSITE GOLDEN PLATE TAKE AWAY AND I UP PASSENGERS AND PROCCED ALONG HILL STREET AT THE ROBOT TURI STREET AT THE NEXT ROBOT TURN RIGHT INTO OLD MAIN ROAD AND PRO STREET. DRIVE INTO M13 TOWARDS N3 FREEWAY TO DURBAN. TRAVEL P. PROCEED ALONG N3 TO DURBAN'S CITY CENTER TURN INTO M4, PROCEED BOUND FREEWAY. TRAVEL PASS OLD DURBAN AIRPORT, AMANZIMTOTI, U SEZELA, HIBBERDENE AND PORT SHEPSTONE DROP PASSENGERS. DRIVI HARDING AND TURN INTO R166 TO KOKSTAD AND DROP PASSENGERS. FR PICK UP PASSENGERS AND TRAVEL ALONG THE SAME ROUTE TO ISIPINGO ROAD (ISIPINGO WEST) AT THE JUNCTION TURN LEFT INTO JEFFELS AND T AT THE NEXT ROBOT DRIVE PAST INTERSECTION WITH BALTEX AND PROC INTERSECTION WITH STROUD INTO R102 ISIPINGO RAIL. TURN LEFT INTO G REUNION. DRIVE TO ROBOT M30 UMLAZI AND TURN LEFT FOR ABOUT 100 I PASSENGERS. TURN BACK INTO M30 AND PROCEED TO ROBOT NEXT TO G DRIVE INTO M4 SOUTH COAST FREEWAY AND PROCEED TO ISIPINGO M4 S N3, TURN LEFT INTO M7 QUEENSBURG INTO ST. JOHNS AVENUE NEXT ROE MAIN ROAD AND TURN INTO MOODIE STREET AND TURN RIGHT INTO HILL S PASSENGERS AT PINETOWN TAXI RANK.	N LEFT INTO MOODIE CEED INTO CROMPTON ASS BRISTON ROAD AND TO THE N2 SOUTH COAST MKOMAAS, SCOTTBURGH, PASS IZINGOLWENI, OM KOKSTAD TAXI RANK AND TURN INTO JOYNER URN RIGHT INTO WILCOX. EED PAST ROBOT DLD MAIN ROAD TO METRES AND DROP LEBLANDS HOSTELS (R102) OUTH COAST TURN INTO OT TURN LEFT TO OLD

			<b>transport</b> Department: Transport Province of KwaZulu-Natal		GAZETTE LGKZNG11-2017-JUL REGION: ALL
1)	Ар	plication N	lumber: APP0089686	2)	Gazette Number: LGKZNG11-2017-JUL
3)	ĪD			4)	Applicant Address: POBOX51 NYONI 3802
5)			nce Holder: NOT APPLICABLE APPLICABLE	6)	Existing Licence Holder Address: NOT APPLICABLE
7)	Ту	pe of appli	cation: NEW OPERATING LICENCE	8)	<b>Operating Licence Number:</b> LGKZN0903000109
9)	Ve	hicle Type	: MINIBUS	10)	1 X 15 (SEATED) + 0 (STANDING)
11)	Re	gion: ILEN	IBE		
12.1		MANDINI	TAXI RANK TO EMPANGENI TAXI RANK.		
		R102 NOF PROCEEL GRANTHA ALONG TA	RTHWARDS OR DRIVE ALONG ROAD NO.P4 ALONG AS DETAILED ABOVE IN ROUTE 2 M HIGHWAY THEN TURN RIGHT TOWARDS	159 BE TOW S FOL VAY V	NO.P459 THEN JOIN ROAD NO.258 TOWARDS ECOMING WHITE STREET AT ISITHEBE AND /ARDS R102,AT EMPANGENI R102 BECOMES JRTH AVENUE CIRCLE THEN LEFT AND DRIVE WHICH LEADS TO EMPANGENI TAXI RANK A
		REVERSE	ROUTE.		
		AVENUE (	PANGENI TAXI RANK JOIN TANNER ROAD CIRCLE AND PROCEED ALONG R102, USE RTING POINT.		N TURN LEFT AND DRIVE INTO FOURTH SAME FORWARD ROUTE TO DRIVE BACK TO
12.2		AT AN IN STREET A	NDINI TAXI RANK MAKE USE OF OUTWARI TERSECTION OF R102 AND BLYTHEDALE E ND RIGHT AGAIN JOINING BALCOMB STRI JSING THE SAME ROUTE	BEACH	
12.3		INTO ROA RAMP TO BEACH DI TURN LEF ALONG M PROCEEE JOIN WILL INTO ALIC	ND NO.P459, DRIVE ALONG THEN TURN LEI R102, TURN LEFT SOUTHWARDS ALONG F RIVE ALONG R74 AND THEN JOIN INTO N2 T AT UMHLANGA INTO M41 LEFT INTO M44 4 AND TURN RIGHT INTO M17W ARGYLE R ALONG AND TURN RIGHT INTO LEOPOLD	FT INT R102./ FREE , THEI OAD OSTRI REET	EET THEN LEFT MARKET ROAD AND THEN THEN RIGHT INTO WARWICK AVENUE. RIGHT
		RIGHT IN TOWARDS ROAD PR WILLIAMS		B. CLO OMIN ERS A	OETE JUNCTION TURN LEFT INTO N3 NG ALICE STREET THEN RIGHT INTO MARKET AT BEREA STATION THEN PROCEED ALONG
		STREET A	ND JOIN CANONGATE ROAD THEN PROCE	EED S	ATED ABOVE OR DRIVE ALONG UMGENI ROAD
12.4		R66/ R34			AS STATED IN ROUTE 2 ABOVE THEN ALONG RN RIGHT INTO VICTORIA STREET AND THEN
		-		-	A STREET AND LEFT INTO PIET RETIEF TO THE STARTING POINT USING THE SAME

	<b>transport</b> Department:         Transport         Province of KwaZulu-Natal	GAZETTE LGKZNG11-2017-JUL REGION: ALL
12.5	FROM MANDINI TAXI RANK USE THE OUTWARD ROUTES AS STATR66/ R34 BECOMING R66 WHICH CHANGES INTO KING DINIZULU INTO PRINCESS MAGOGO STREET THEN LEFT INTO ULUNDI TAX	HIGHWAY IN ULUNDI TURN RIGHT
	FROM ULUNDI TAXI RANK TURN RIGHT INTO PRINCESS MAGOGO DINIZULU HIGHWAY BECOMING R66 THEN DRIVE BACKWARDS ALONG THE	
12.6	FROM MANDINI TAXI RANK TURN LEFT INTO ROAD NO.P459 BEC	
	WHICH ALSO CHANGES INTO ROAD NO.P265, PROCEED ALONG AND TU	RN LEFT AND JOIN R102.TURN LEFT
	AND PROCEED ALONG R66, TURN LEFT INTO ROAD NO.P323 BECOMII INTO	NG JOHN ROSS HIGHWAY THEN RIGHT
	OSBORNE ROAD AND INTO A ROAD WHICH LEADS TO ESHOWE	TAXI RANK.
	ALTERNATIVE ROUTE: FROM MANDINI TAXI RANK TURN RIGHT INTO ROAD NO.459 TURI STRAIGHT AND TURN LEFT INTO R102 THEN DRIVE ALONG AS ST DESTINATION.	
	ALTERNATIVELY: DRIVE ALONG ROAD NO.258 AND TURN LEFT INTO N2 FREE WAY DIRECTION AND PROCEED ALONG R66 THEN LEFT TURN INTO KANGELA RO.	
	MANGOSUTHU BUTHELEZI DRIVE AND LEFT INTO OSBORNE ROAD THEN RIGHT ESHOWE TAXI RANK.	INTO A ROAD WHICH LEADS TO
	REVERSE ROUTE: FROM ESHOWE TAXI RANK TURN LEFT INTO MAIN ROAD THEN R BECOMING ROAD NO.P323 AND THEN DRIVE BACKWARDS USING FROM JOHN ROSS HIGHWAY PROCEED INTO OSBORNE ROAD, T BUTHELEZI DRIVE AND RIGHT INTO KANGELA ROAD THEN RIGHT USING THE SAME FORWARD ROUTE.	G THE SAME FORWARD ROUTE OR THEN RIGHT INTO MANGOSUTHU
12.7	FROM MANDINI TAXI RANK USE THE OUTWARD ROUTES MENTIC ROAD NO. 258 TURN LEFT AND PROCEED ALONG N2 FREE WAY. PASSING KWAMSANE TOWNSHIP TURN RIGHT INTO ROAD NO.P2 TURN LEFT INTO RIVERVIEW ROAD AND THEN RIGHT INTO INYAT MTUBATUBA ROAD THEN PROCEED STRAIGHT TO THE TAXI RAN	DRIVE ALONG N2 AND AFTER 237/ R618 PROCEED ALONG THEN THI ROAD RIGHT AGAIN INTO INKOSI
	FROM MTUBATUBA TAXI RANK DRIVE ALONG INKOSI MTUBATUB ROAD AND THEN DRIVE BACKWARDS USING THE SAME FORWAR	
12.8	FROM MANDINI TAXI RANK TO EMPANGENI TAXI RANK, TURN RIC LEFT INTO R102 (N2), TURN RIGHT USING TANNER ROAD TO EMP PICK UP AT THE RANK, BACK TO MANDINI USING THE SAME ROU	PANGENI TAXI RANK DROP OFF AND
12.9	FROM MANDINI TAXI RANK MAKE USE OF OUTWARDS ROUTES A THEN ALONG R102 PROCEED ALONG AS STATED IN ROUTE 14 A RANK.	

			<b>transport</b> Department: Transport Province of KwaZulu-Natal		GAZETTE LGKZNG11-2017-JUL REGION: ALL
1)	Ар	plication N	Number: APP0089687	2)	Gazette Number: LGKZNG11-2017-JUL
3)	ю	NO. 79083 sociation:	G NGCOBO 00373088 MANDINI-SUNDUMBILI AND TUGELA TAXI	4)	Applicant Address: P O BOX 4832 SUNDUMBILI 4491
5)	Ex ID	isting Lice NO. NOT A	nce Holder: NOT APPLICABLE APPLICABLE	6)	Existing Licence Holder Address: NOT APPLICABLE
7)	Ту	pe of appli	cation: NEW OPERATING LICENCE	8)	<b>Operating Licence Number:</b> LGKZN0903000288
9)	Ve	hicle Type	: MINIBUS	10)	1 X 16 (SEATED) + 0 (STANDING)
11)	Re	gion: ILEM			
12.1		MANDINI <sup>-</sup>	TAXI RANK TO NONGOMA TAXI RANK.		
		R66 BECOMIN ULUNDI, THEN IN N REVERSE FROM NO POINT US	G KING DINIZULU HIGHWAY IN ULUNDI WI NONGOMA STILL ALONG THE SAME ROUT E ROUTE. NGOMA TAXI RANK TURN RIGHT INTO R6 BING THE SAME FORWARD ROUTE.	HICH (	
12.2		FROM MA			NO.P459 THEN JOIN ROAD NO.258 TOWARDS ECOMING WHITE STREET AT ISITHEBE AND
	PROCEED ALONG AS DETAILED ABOVE IN ROUTE 2 TOWARDS R102,AT EMPANGENI R102 BECOMES GRANTHAM HIGHWAY THEN TURN RIGHT TOWARDS FOURTH AVENUE CIRCLE THEN LEFT AND DRIVE ALONG TANNER ROAD THEN RIGHT INTO A DRIVE-WAY WHICH LEADS TO EMPANGENI TAXI RANK A AND FINALLY LEFT INTO A LONG DISTANCE TAXI RANK.				
		REVERSE	ROUTE.		
		AVENUE (	IPANGENI TAXI RANK JOIN TANNER ROAD CIRCLE AND PROCEED ALONG R102, USE RTING POINT.		N TURN LEFT AND DRIVE INTO FOURTH SAME FORWARD ROUTE TO DRIVE BACK TO
12.3		AT AN IN <sup>-</sup> STREET A	NDINI TAXI RANK MAKE USE OF OUTWAR TERSECTION OF R102 AND BLYTHEDALE AND RIGHT AGAIN JOINING BALCOMB STR USING THE SAME ROUTE	BEACI	

	<b>transport</b> Department:         Transport         Province of KwaZulu-Natal	GAZETTE LGKZNG11-2017-JUL REGION: ALL
12.4	FROM MANDINI TAXI RANK PROCEED ALONG AN OUTWARD ROAD FROM THINTO ROAD NO.P459, DRIVE ALONG THEN TURN LEFT INTO ROAD NO.258 TH RAMP TO R102, TURN LEFT SOUTHWARDS ALONG R102.AT STANGER TURN BEACH DRIVE ALONG R74 AND THEN JOIN INTO N2 FREEWAY. PROCEED AL TURN LEFT AT UMHLANGA INTO M41 LEFT INTO M4, THEN PROCEED TOWAI ALONG M4 AND TURN RIGHT INTO M17W ARGYLE ROAD THEN LEFT INTO R PROCEED ALONG AND TURN RIGHT INTO LEOPOLD STREET THEN LEFT MA JOIN WILLIAMS ROAD. TURN RIGHT INTO SMITH STREET THEN RIGHT INTO INTO ALICE STREET AND THEN LEFT INTO ALBERT STREET AND PARK ON T TEACHER'S CENTRE TAXI RANK.	HEN PROCEED ONTO AN ON N LEFT INTO BLYTHEDALE LONG N2 FREEWAY AND RDS THE CITY CENTRE 102 UMGENI ROAD. RKET ROAD AND THEN WARWICK AVENUE. RIGHT
	FROM MANDINI TAXI RANK PROCEED AS STATED ABOVE IN ROUTE 1.ALONG RIGHT INTO N2 FREEWAY DRIVE ALONG AND AT E.B. CLOETE JUNCTION TU TOWARDS EAST THEN JOIN OLD DUTCH ROAD BECOMING ALICE STREET T ROAD PROCEED ALONG AND DROP OFF PASSENGERS AT BEREA STATION WILLIAMS ROAD AND TURN RIGHT INTO SMIT STREET AND PROCEED AS ST FINAL DESTINATION.	IRN LEFT INTO N3 HEN RIGHT INTO MARKET THEN PROCEED ALONG
	FROM TEACHER'S CENTRE TAXI RANK EITHER RIGHT INTO UMGENI ROAD T STREET AND JOIN CANONGATE ROAD THEN PROCEED STRAIGHT INTO N3 BACKWARDS USING THE SAME FORWARD ROUTE AS STATED ABOVE OR D THEN PROCEED AS STATED IN THE FORWARD ROUTE ABOVE.	FREEWAY AND DRIVE
12.5	FROM MANDINI TAXI RANK USE THE OUTWARD ROUTES AS STATED IN ROL R66/ R34 MELMOTH BECOMING PIET RETIEF STREET TURN RIGHT INTO VIC TURN LEFT INTO MELMOTH TAXI RANK.	
	FROM MELMOTH TAXI RANK TURN RIGHT INTO VICTORIA STREET AND LEF STREET BECOMING R66 PROCEED ALONG BACKWARDS TO THE STARTING FORWARD ROUTE.	
12.6	FROM MANDINI TAXI RANK USE THE OUTWARD ROUTES AS STATED IN ROU R66/ R34 BECOMING R66 WHICH CHANGES INTO KING DINIZULU HIGHWAY I INTO PRINCESS MAGOGO STREET THEN LEFT INTO ULUNDI TAXI RANK.	
	REVERSE ROUTE. FROM ULUNDI TAXI RANK TURN RIGHT INTO PRINCESS MAGOGO STREET T DINIZULU HIGHWAY BECOMING R66 THEN DRIVE BACKWARDS ALONG THE SAME FOR	

	<b>transport</b> Department:         Transport         Province of KwaZulu-Natal	GAZETTE LGKZNG11-2017-JUL REGION: ALL
12.7	FROM MANDINI TAXI RANK TURN LEFT INTO ROAD NO.P459 BECOMING WHIT WHICH	E STREET AT ISITHEBE
	ALSO CHANGES INTO ROAD NO.P265, PROCEED ALONG AND TURN LEFT ANI AND	D JOIN R102.TURN LEFT
	PROCEED ALONG R66, TURN LEFT INTO ROAD NO.P323 BECOMING JOHN RC	SS HIGHWAY THEN RIGHT
	OSBORNE ROAD AND INTO A ROAD WHICH LEADS TO ESHOWE TAXI RANK.	
	ALTERNATIVE ROUTE: FROM MANDINI TAXI RANK TURN RIGHT INTO ROAD NO.459 TURN LEFT INTO STRAIGHT AND TURN LEFT INTO R102 THEN DRIVE ALONG AS STATED ABOV DESTINATION.	
	ALTERNATIVELY: DRIVE ALONG ROAD NO.258 AND TURN LEFT INTO N2 FREE WAY THEN LEFT DIRECTION AND PROCEED ALONG R66 THEN LEFT TURN INTO KANGELA ROAD AND LEF MANGOSUTHU	
	BUTHELEZI DRIVE AND LEFT INTO OSBORNE ROAD THEN RIGHT INTO A ROA ESHOWE TAXI RANK.	D WHICH LEADS TO
	REVERSE ROUTE: FROM ESHOWE TAXI RANK TURN LEFT INTO MAIN ROAD THEN RIGHT INTO J BECOMING ROAD NO.P323 AND THEN DRIVE BACKWARDS USING THE SAME FROM JOHN ROSS HIGHWAY PROCEED INTO OSBORNE ROAD, THEN RIGHT BUTHELEZI DRIVE AND RIGHT INTO KANGELA ROAD THEN RIGHT INTO R66 A USING THE SAME FORWARD ROUTE.	FORWARD ROUTE OR INTO MANGOSUTHU
12.8	FROM MANDINI TAXI RANK USE THE OUTWARD ROUTES MENTIONED IN ROU ROAD NO. 258 TURN LEFT AND PROCEED ALONG N2 FREE WAY. DRIVE ALON PASSING KWAMSANE TOWNSHIP TURN RIGHT INTO ROAD NO.P237/ R618 PR TURN LEFT INTO RIVERVIEW ROAD AND THEN RIGHT INTO INYATHI ROAD RIV MTUBATUBA ROAD THEN PROCEED STRAIGHT TO THE TAXI RANK.	IG N2 AND AFTER OCEED ALONG THEN
	FROM MTUBATUBA TAXI RANK DRIVE ALONG INKOSI MTUBATUBA ROAD THE ROAD AND THEN DRIVE BACKWARDS USING THE SAME FORWARD ROUTE.	TURN LEFT INTO INYATHI
12.9	FROM MANDINI TAXI RANK MAKE USE OF OUTWARDS ROUTES AS DETAILED THEN ALONG R102 PROCEED ALONG AS STATED IN ROUTE 14 ABOVE AND A RANK.	,

1)	Application	<b>transport</b> Department: Transport Province of KwaZulu-Natal Number: APP0089729	2)	GAZETTE LGKZNG11-2017-JUL REGION: ALL Gazette Number: LGKZNG11-2017-JUL	
3)	Applicant: M ID NO. 8810 Association ASSOCIATIO	175232085 : UMLAZI NORTH TAXI OWNERS	4)	Applicant Address: 95 MEYIWA AVENUE UMLAZI T/SHIP KWA-ZULU NATAL 4000	
5)	Existing Lic ID NO. 5106	ence Holder: SPP GUMBI 045591088	6)	Existing Licence Holder Address: G 737 UMLAZI T/SHIP KWAZULU NATAL KWA-ZULU NATAL 4031	
7)	Type of app OPERATING	lication: DECEASED TRANSFER AND NEW	8)	Operating Licence Number: LKNKZN0118724	
9)	Vehicle Type		10)	1 X 15 (SEATED) + 0 (STANDING)	
11)	Region: NIN	GIZMU 2	-		
12.1	From app around to PICK 'N E M4, left in right into Street, lef OR "Queen S behind the and return 1.1. From Williams I forward ro 1.2. From Inkosi Alb NB:NO P ON THE 0	King Dingane, left into Sibusiso Mdakane Roa DROP left into Prince Mshiyeni Memorial Hospir to Moore Road right into Warwick Avenue, turr Point Road right into Fisher Street, right into Sh t into Queen Street Taxi Rank and proceed to G treet, right into Russell Street, left into Leopold e English Market, and proceed to the Taxi Rank n as follows: Queen Street Taxi Rank, right into Russell Str Road, left into Moore Road, into Inkosi Albert Lu pute in reverse Warwick Avenue Taxi Rank, left into West Stre warkick Avenue Taxi Rank, left into West Stre	ad R19 tal, bac i right t iepstor Queen Street c" eet, lef uthuli F eet, rig izi alor	Street Rank , left into Market Road, into the Service road ft into Leopold Street, left into Market Road, into Freeway (M4), and proceed to Umlazi along the ht into Williams Road, left into Moore Road, into	
	2 Route 2 From Approved Taxi Rank Umlazi Station North side Sokesimbone Road, left into King Dingane, Borabora turn to King Dingane into Sibusiso Mdakane Road becoming Road R1902, PICK 'N DROP, joining South Coast Road, Edwin Swales VC Drive, M7 right into Sarnia Road pass Rossburgh, right turn Umbilo Road right turn Gale Street turn right into Dalton Road to Approved Taxi Stop in Dalton Road and return from Dalton Road, turn right into Williams Road, into Sydney Road, into Sarnia, Umbilo Road, into Edwin Swales VC Drive (M7), right into South Coast Road, into Mangosuthu Highway (M30), RIGHT INTO rOAD 1902 into Sibusiso Mdakane and proceed as per forward route in reverse to Umlazi Taxi Rank at Umlazi Station North Side				
12.3	From App into Sibus into Isipin	siso Mdakane Road becoming Road R1902, Pl go Old Main Road left to approved Taxi Rank a	CK N'E It Alexa	kesimbone Road, turn left into King Dingane left DROP, turn left into Prince Mcwayizeni and turn left andra Road, left into Church Lane, turn right into mlazi Taxi Rank along the same route in reverse	
12.4	From App turn arour left into P R102 turr	nd back into King Dingane left into Sibusiso Md rince Mcwahyenzi and turn left into Isipingo Olo	akane I Main	cone Road turn left King Dingane, Borabora Road Road becoming Road R1902 PICK 'N DROP, turn Road, turn right into Rana Road, turn right into SET DOWN and return to Umlazi North Taxi Rank	

	<b>transport</b> Department:         Transport         Province of KwaZulu-Natal	GAZETTE LGKZNG11-2017-JUL REGION: ALL
12.5	Route 5 From Approved Taxi Rank Umlazi Station North Side Sokesimbone turn left King I back to King Dingane left Sibusiso Mdakane Road becoming Road R1902 PICK 'N Highway PICK 'N DROP Prince Mshiyeni Memorial Hospital turn left to R102 Umb proceed into and along the Western Freeway (N3) turn left into M13 and turn left in into Alexandra Road, Clark Road right into Moss Road right into Alexandra Road t Swanfield Road, Westmed, and return along the same route to Umlazi North Taxi	N DROP turn left Mangosuthu ilo Road, Berea Road and nto Richmond Road, turn right to Approved Taxi Stop in
12.6	<ul> <li>Route 7 CONDITIONS</li> <li>1. ALL PASSENGERS WILL BE PICKED UP AND DROPPED OFF IN AREAS DE MUNICIPALITY FOR SUCH PURPOSES</li> <li>2. NO PICK UP OF PASSENGERS WILL BE EFFECTED IN AREAS WHICH DO JURISDICTION OF THE ASSOCIATION SAVE PASSENGERS WHO ARE BEING THE STARTING POINT</li> <li>3. ENTRY OR RANKING ON PRIVATE PROPERTY IS NOT PERMITTED WITHO PERMISSION OF THE LANDLORD, A COPY OF WHICH MUST BE SUPPLIED TO</li> <li>4. WITHOUT HAVING ENTERED INTO AN AGREEMENT WITH OTHER OPERA ROUTE AS CONTEMPLATED SECTION 88(2)(B) OF ACT 22 OF 2000, THE PIC OF PASSENGERS ON SUCH ROUTE IS NOT PERMITTED. A COPY OF SUCH SUPPLIED TO THE BOARD.</li> <li>5. AT RANKS, WHETHER ON STREET OR OFF STREET, ONLY THE TAXIS TH ACCOMMODATED IN THE DEMARCATED AREA MAY OCCUPY THE RANK. E HOLD ELSEWHERE.</li> </ul>	NOT FALL UNDER THE G CONVEYED DIRECTLY TO DUT THE WRITTEN TO THE BOARD. TORS ON A COMMON KING UP OR SETTING DOWN AGREEMENT MUST BE
	6. NO PICKING UP OR SETTING DOWN DOWN OF PASSENGERS PERMITTE WESTERN FREEWAY (N3) AND THE M13 EITHER WAY	D ON ROUTE 5 ALONG THE

	-		transpor	t			GAZETTE
2	2		Department: Transport				LGKZNG11-2017-JUL
	SUSSILIUS	STUE	Province of Kw	aZulu-Natal			REGION: ALL
1)	Ар	plication N	Number: APP008	9733	2)	Gazette Number: LG	KZNG11-2017-JUL
3)	ĪD	NO. 47033		XI ASSOCIATION	4)	Applicant Address: PO BOX 10071 DUNDEE KWA ZULU NATAL 3080	
5)			nce Holder: NOT APPLICABLE	F APPLICABLE	6)	Existing Licence Holder Address: NOT APPLICABLE	
7)	Ту	pe of appli	cation: NEW OP	ERATING LICENCE	8)	Operating Licence N	umber: LKNKZN0146275
9)	Ve	hicle Type	: MINIBUS		10)	1 X 15 (SEATED) + 0	(STANDING)
-		gion: AMA					
12.1		FROM DA				D PASS HATTINGSPR	UIT ENTER DUNDEE ON
12.2	<ol> <li>DANNHAUSER TO NEWCASTLE: FROM DANNHAUSER TAXI RANK TO NEWCASTLE PROCEED ENTER N11 TURN RIGHT PASS BALLENGEICH PASS KILBARCHEN TURN LEFT PROCEED ENTER ON ALLEN STREET TO TAXI RANK ANI RETURN.</li> </ol>						
12.3		FROM DA	NSET HOTEL PA	I RANK TO LADYSMI		ED ON MARIE STREET TH ON ALEN ROAD TU	TO N11 TURN LEFT JIRN LEFT TO TAXI RANK
12.4		FROM DA BLATBAC PASS CO PIETERM	K LUFORE ENTE LENSO PASS ES ARITZBURG, PIN	NK TO DURBAN PRO ER LADYSMITH TURN STCOURT ON ULTRA	LEFT PRO	CEED TO PIETERS EN MOOIRIVER PASS TO	SUNSET HOTEL PASS ITER N11 TURN LEFT ILIGATE PASS T ON ALBERT STREET TO
12.5		FROM NY	YADU TO DUNDE ANYADU TAXI R O TAXI RANK.		SS SHONG	WE NEW MNE ENTER	DUNDEE WILSONS
12.6		FROM MB					T PASS HILLTOP FARM
12.7	-	FROM AP				HILLTOP FARM, RIGH	Γ INTO STEELFIELD AND
12.8		10. DANNHAUSER TO VRYHEID FROM DANNHAUSER, PASS DUNDEE, PASS TAY SIDE, STRAIGHT TO VRYHEID TAXI RANK AND RETURN.				TAXI RANK AND	
12.9		FROM NY				P, TURN RIGHT ENTER AME ROUTE.	R MAIN ROAD TO



transport Department: Transport Province of KwaZulu-Natal

## GAZETTE

LGKZNG11-2017-JUL

REGION: ALL

12.10 11. KILKILLIE TO DANNHAUSER FROM KILKILLIE PASS ANNIVILLE, PASS HILLTOP, TURN RIGHT TO ENTER MAIN RAOD TO DANNHAUSER, TURN LEFT TO DANNHAUSER STRAIGHT TO PASS RANK AND RETURN ALONG THE SAME ROUTE.

			<b>transport</b> Department: Transport Province of KwaZulu-Natal			GAZETTE LGKZNG11-2017-JUL REGION: ALL
1)	Ар	plication N	Number: APP0089744	2)	Gazette Number: LG	KZNG11-2017-JUL
3)	ID As	NO. 36112	EDENDALE ESIGODINI TAXI	4)	Applicant Address: PO BOX 413 EDENDALE KZN KWA-ZULU NATAL 3217	
5)	5) Existing Licence Holder: NOT APPLICABLE ID NO. NOT APPLICABLE		6)	Existing Licence Hol NOT APPLICABLE	der Address:	
7)	Ту	pe of appli	ication: NEW OPERATING LICENCE	8)	Operating Licence N LGKZN0403001151	umber:
9)	Ve	hicle Type	: MINIBUS	10)	1 X 15 (SEATED) + 0	(STANDING)
		gion: UMG	GUNGUNDLOVU			
12.1		EDENDAL RETEIF S FROM DE STREET L	IGODINI TERMINUS THROUGH GEORGETO .E ROAD RIGHT INTO LONGMARKET STRE TREET TERMINAL. STINATION ALONG PIETERMARITZ STREE .EFT INTO EDENDALE ROAD TO MUNICIPA NI TERMINUS.	ET LE T LEF	FT INTO RETIEF STRE	EET TO DESTINATION AT
12.2	EDENDALE ROUTE FROM GEORGETOWN LIBRARY TERMINUS THROUGH GEORGETOWN ROAD 6 TO MUNICIPAL ROAD 7 TO EDENDALE ROAD. RIGHT INTO LONGMARKET STREET LEFT AT RETIEF STREE LEFT AT PIETERMARITZ STREET TO DESTINATION AT ASMALLS CAR PARK SITE OFF PIETERMARITZ STREET. FROM DESTINATION ALONG PIETERMARITZ STREET LEFT INTO WEST STREET. RIGHT INTO LOOP STREET LEFT INTO EDENDALE TO MUNICIPAL ROAD 7 THROUGH GEORGETOWN ROAD 6 TO ORIGIN AT GEORGETOWN LIBRARY TERMINUS.				LEFT AT RETIEF STREET E OFF PIETERMARITZ T STREET. RIGHT INTO	
12.3		FROM TERMINUS AT ENHLAZATSHE THROUGH GEORGETOWN ROAD 5 TO MUNICIPAL ROAD 7 LEFT INTO EDENDALE ROAD RIGHT AT LONGMARKET STREET LEFT AT RETIEF STREET LEFT AT PIETERMARITZ STREET TO DESTINATION POINT AT ASMALLS CAR PARK OFF PIETERMARITZ STREET. FROM DESTINATION ALONG PIETERMARITZ STREET LEFT INTO WEST STREET RIGHT AT LOOP STREET LEFT AT EDENDALE ROAD TO MUNICIPAL ROAD 7 THROUGH GEORGETOWN ROAD 5 TO ENHLAZATSHE TERMINUS.				
12.4	'	1. SMERC	TO PIETERMARITZBURG.			
		MUNICIPA LEFT AT F FROM DE STREET L	IERO TERMINUS AT WATERWORKS THROI AL ROAD 7 TO EDENDALE ROAD RIGHT AT PIETERMARITZ STREET TO DESTINATION A STINATION ALONG PIETERMARITZ STREE LEFT INTO EDENDALE ROAD TO MUNICIPA ERMINUS AT WATERWORKS.	LONC AT AS T LEF	MARKET STREET LE MAL'S CAR PARK OFF T INTO WEST STREE	FT AT RETIEF STREET F PIETERMARITZ STREET F RIGHT AT LOOP

# MUNICIPAL NOTICES • MUNISIPALE KENNISGEWINGS

#### **MUNICIPAL NOTICE 96 OF 2017**

ITEM 9.1: uPLMF: 184 <u>MTREF MSCOA FINAL ANNUAL BUDGET 2017/18 - 2019/20 OF</u> uPHONGOLO MUNICIPALITY:

IN A SPECIAL FULL COUNCIL MEETING HELD ON 26 MAY 2017, uPHONGOLO COUNCIL RESOLVED THAT:

uPhongolo Municipality Council, acting in terms of Section 24 of the MFMA, adopts the following on the 2017/18 – 2019/20 final Annual Budget:

- Council adopted the total annual budget 2017/18 comprising: Operating Expenditure R218 296 433 Capital Expenditure R 64 334 969
- 2. Council adopted the following budget related policies, namely:
  - 2.1 Supply Chain Management Policy
  - 2.2 Cash and Investment Policy
  - 2.3 Petty Cash Policy
  - 2.4 Free Basic Services and Indigent Policy
  - 2.5 Tariff Policy
  - 2.6 Travelling and Subsistence Policy
  - 2.7 Asset Management Policy
  - 2.8 Borrowing Management Policy
  - 2.9 Funding and Reserves Policy
  - 2.10 Property Rates Policy
  - 2.11 Virement Policy
  - 2.12 Credit and Debt Collection Policy
  - 2.13 Budget Policy

- 3. Council considered and noted the proposed tariff adjustments to recover service costs as follows:
  - 3.1 The tariffs for Property Rates
  - 3.2 The tariffs for electricity
  - 3.3 The tariffs for solid waste services

(Proposed by the Honourable Deputy Mayor, Clir B Mvelase and seconded by Clir N J Mkhwanazi).

CERTIFIED AS CORRECT ON THIS 26 DAY OF MAY 2017

\*\*\*\*\*\*\*\*\*\*\*\*\*\*\*\*\*\* CLLR V G MASUKU NOURABLE SPEAKER

# MUNICIPAL NOTICE 97 OF 2017

# Appointment of Members to the Abaqulusi Municipal Planning Tribunal in terms of Section 37(4) of the Spatial Planning and Land Use Management Act, 2013 (Act No 16 of 2013)

Notice is hereby given that the Municipality has appointed the following persons as members of the Abaqulusi Municipal Planning Tribunal (MPT) including the Chairperson and Deputy Chairperson in terms of Section 37(4) of the Spatial Planning and Land Use Management Act, 2013 (Act No 16 of 2013):

Private/Non-municipal Employees:

- Town and Regional Planner: Kreason Naidoo
- Town and Regional Planner: Daniel Erhardus Engelbrecht
- Legal Practitioner: Mr Thulani G Nkosi (MPT Deputy Chairperson)
- Legal Practitioner: Mr Sibonelo Ndlovu
- Land Surveyor: Siegfried Ewald Luaterbach

**Municipal Employees:** 

- Director: Development Planning (MPT Chairperson)
- Senior Town Planner in a situation where the Planner is a registered Professional Planner
- Manager: IDP in a situation where the individual is a Planner and is a registered Professional Planner
- Director: Technical Services/Manager: Sewer and Water from the Technical Department in the full-time employ of the Municipality
- Director: Technical Services/Manager: Electricity in the full-time employ of the Municipality
- A person in the employ of the District Municipality dealing with water and sanitation at manager's level or such senior as designated by the District Municipality
- District Environmental Manager or an authorised senior

The above members are to serve on the Abaqulusi Municipal Planning Tribunal in order to assist the Municipality in performing its function and responsibilities related to the determination and making of decisions on land use and land development applications in accordance with relevant sections of the Spatial Planning and Land Use Management Act, 2013 (Act No 16 of 2013). The AbaQulusi Municipal Planning Tribunal will commence its operation within 10 days of the publication of this notice.

D.H ZULU ACTING MUNICIPAL MANAGER DATE

**MUNICIPAL NOTICE 98 OF 2017** 



# COUNCIL RESOLUTION

ON TARIFFS FOR PROPERTY RATES



This gazette is also available free online at **www.gpwonline.co.za** 

MUNICIPAL NOTICE NO: C2017/05/160

OKHAHLAMBA MUNICIPALITY

RESOLUTION LEVYING PROPERTY RATES FOR THE FINANCIAL YEAR 1 JULY 2017 TO 30 JUNE 2018

Notice is hereby given in terms of section 14(1) and (2) of the Local Government: Municipal Property Rates Act, 2004; that the Council resolved by way of council resolution on MAY 2017, to levy rates on property reflected in the schedule below with effect from 1 July 2017.

DESCRIPTION	TARIFF	TARIFF	IMPERMISSABLE	ADDITIONAL
	2016/2017	2017/2018	REBATE	REBATE
RESIDENTIAL, SECTIONAL TITLE RESIDENTIAL,	.00784	.00831	R124.65P/A	20% SECTIONAL TITLE RESIDENTIAL ADDITIONAL R85,000 ON MARKET VALUE

2017/2018

DESCRIPTION	TARIFF 2016/2017	TARIFF 2017/2018	IMPERMISSABLE REBATE	ADDITIONAL REBATE
BUSINESS & COMMERCIAL, RURAL BUSUINESS AND COMMERCIAL	.00784	.00831	0	20% ON APPLICATION LED DEVELOPMENT
INDUSTRIAL	.00784	.00831	0	20% ON APPLICATION LED DEVELOPMENT
PUBLIC SERVICE INFRASTRUCTURE	.00196	.00207	30%	100% EXEMPT
AGRICULTURAL AND AGRICULTURAL SMALL HOLDING	.00196	.00207	0	20% 50% REBATE : DISASTER RELIEF: ON APPLICATION
MUNICIPAL PROPERTIES NON LEASED MUNICIPAL PROPERTIES	.00784	.00831	0	100%
MUNICIPAL PROPERTIES BINDED BY LEASE AGREEMENT	.00784	.00831	0	20%
PRIVATELY DEVELOPED ESTATES	.00784	.00831	0	20%
PROPERTIES FOR RELIGIOUS USE	.00784	.00831	0	100%
VACANT LAND	.00784	.00831	0	
RURAL COMMUAL LAND	.00784	.00831	0	100%

DESCRIPTION	TARIFF 2016/2017	TARIFF 2017/2018	IMPERMISSABLE REBATE	ADDITIONAL REBATE
EDUCATION FACILITIES	.00784	.00831	0	
STATE OWNED PROPERTIES	.00784	.00831	0	
TOURISM AND HOSPITALITY RURAL	.00784	.00831	0	20%
TOURISM AND HOSPITALITY URBAN	.00784	.00831	0	20%
PUBLIC SERVICE PROPERTY		.00831	0	0
VACANT RESIDENTIAL		.00831	0	0
VACANT COMMERCIAL		.01038	0	0

Full details of the Council resolution and rebates, reductions and exclusions specific to each category of owners of properties or owners of a specific category of properties as determined through criteria in the municipality's rates policy are available for inspection on the municipality's offices, website: <a href="http://www.ohahlamba.org.za">www.ohahlamba.org.za</a> and all public libraries.

THE MUNICIPAL MANAGER MR. S.D. SIBANDE OKHAHLAMBA MUNICIPALITY 259 KINGSWAY, BERGVILLE, 3350 P.O. BOX 71, BERGVILLE, 3350 TEL: 036 4488000 FAX: 036 4481986



# PROPERTY RATES BY-LAW 2017/2018

NOTICE NO.

C2017/05/160

DATE: 31 May 2017

Okhahlamba Municipality, hereby, in terms of section 6 of the Local Government: Municipal Property Rates Act, 2004, has by way of Ordinary Council Meeting held on this 31st day of May 2017 adopted the Municipality's Property Rates By-law set out hereunder.

#### PREAMBLE

WHEREAS section 229(1) of the Constitution requires a municipality to impose rates on property and surcharges on fees for the services provided by or on behalf of the municipality.

AND WHERAS section 13 of the Municipal Systems Act read with section 162 of the Constitution require a municipality to promulgate municipal by-laws by publishing them in the gazette of the relevant province.

AND WHERAS section 6 of the Local Government: Municipal Property Rates Act. 2004 requires a municipality to adopt by-laws to give effect to the implementation of its rates policy; the by-laws may differentiate between the different categories of properties and different categories of owners of properties liable for the payment of rates;

NOW THERFORE BE IT ENACTED by the Council of Okhahlamba Local Municipality, as follows:

# 1. **DEFINITIONS**

In this by-law, any word or expression to which a meaning has been assigned in the Local Government: Municipal Property Rates Act, 2004(Act No. 6 of 2004), shall bear the same meaning unless the context indicates otherwise. 'Municipality' means Okhahlamba municipality 'Property Rates Act' means the Local Government: Municipal Property Rates Act, 2004(Act No 6 of 2004);

**'Rates Policy'** means the policy on the levying of rates on rateable properties of Okhahlamba Municipality, contemplated in chapter 2 of the Municipal Property Rates Act

# 2. OBJECTS

The object of this by-law is so to give effect to the implementation of the Rates Policy as contemplated in section 6 of the Municipal Property Rates Act.

# 3. ADOPTION AND IMPLEMENTATIONOF RATES POLICY

3.1. The Municipality shall adopt and implement its Rates Policy consistent with the Municipal Property Rates Act on levying of rates on ratable property within the jurisdiction of the municipality; and

The Municipality shall not be entitled to levy rates other than in terms of its Rates Policy 3.2..

# 4. CONTENTS OF RATES POLICY

# The Rates Policy shall, inter alia:

- 4.1 Apply to all rates levied by the Municipality pursuant to the adoption of its Annual Budget;
- 4.2. Comply with the requirements for;

4.2.1 the adoption and contents of a rates policy specified in section 3 of the Act;

4.2.2 the process f community participation specified in Section 4 of the Act; and

4.2.3 the annual review of a Rates Policy in section 5 of the Act

4.3 Provide for principles, criteria and implementation measures that are consistent with the Municipal Property Rates Act for the levying of rates which the Council may adopt; and

4.4 Provide for enforcement mechanisms that are consistent with the Municipal Property Rates Act and the Local Government Municipal Systems Act, 200( Act No. 32 of 2000).

#### 5. ENFORCEMENT OF THE RATES POLICY

The Municipality's Rates Policy shall be enforced through the Credit Control and Debt Collection Policy and any further enforcement mechanisms stipulate in the Act and the Municipality's Rates Policy.

# 6. SHORT TITLE AND COMMENCEMENT

This By-law is called the Municipal Property Rates By-Law adopted by Council of Okhahlamba Municipality on, and takes effect on 1 July 2017 Council Resolution: C2017/05/160



# MUNICIPAL TARIFF BY-LAW 2017/2018

NOTICE NO. C2017/05/160

DATE: 31 May 2017

Okhahlamba Municipality, hereby, in terms of section 6 of the Local Government: Municipal Property Rates Act, 2004, has by way of Ordinary Council meeting on adopted the Municipality's Tariff By-law set out hereunder.

Council Resolution Number: C2017/05/160

# **Bylaw**

To give effect to the implementation of the Okhahlamba Municipality's Tariff Policy and to provide for matters incidental thereto for.

# Preamble

WHEREAS section 75(1) of the Local Government: Municipal Systems Act, 2000(No.32 of 2000) as amended, requires a municipality to adopt Bylaws to give effect to the implementation of its Tariff Policy;

AND WHEREAS SECTION 75(2) of the Local Government: Municipal Systems Act (No. 32 of 2000) as amended, provides that Bylaws adopted in terms of section 75(1) may differentiate between different categories of properties; and different categories of owners of properties liable for the payment of rates.

BE IT THERFORE ENACTED by the Council of the Okhahlamba Municipality, as follows

#### 1. Definitions

In this Bylaw any word or expression to which a meaning has been assigned in the Local Government: Municipal Systems Act, 2000 (Act 32 of 2000) shall bear the same meaning and unless the context indicates otherwise-

"Act" means the Local Government: Municipal Systems Act, 2000(Act 32 of 2000);

"Council" means the Council of the Okhahlamba Municipality; and

"**tariff**" means a municipal tariff on rates and services envisaged in section 229 of the Constitution of the Republic of South Africa.

#### 2. Adoption and implementation of a Tariff Policy

- The Council shall adopt and implement a Tariff Policy consistent with the Act on the levying of rates and services as provided within the jurisdiction of the municipality; and
- (2) The Council shall not be entitled to levy any fees on other services than in terms of its tariff policy and also where applicable referred to in its Consumer Care and Credit Control Policy

#### 3. Contents of the Tariff Policy

The Council's Tariff Policy shall, inter alia:

- (1) Apply to all tariffs levied by the Council pursuant to the adoptions of its Annual Budget;
- (2) Comply with the requirements for:
  - the adoption and contents of Tariffs Policy specified in section 74 of the Act;
  - the process of community participation as specified in section 75(A) of the Act; and
  - the annual review of a Tariffs Policy specified in the Act.
- (3) Specify any further principles, criteria and implementation measures consistent with the Act for the levying of services which the Council may adopt; and
- (4) Include such further enforcement mechanisms, if any, as the Council may wish to impose.

#### 4. Enforcement of Tariff Policy

The Council's Tariffs Policy shall be enforced through the Credit Control and Debt Collection Bylaw and Policy and any further enforcement mechanisms stipulated in the Act and the Council's Rates Policy.

# 5. Short title and commencement

This Bylaw is the Tariff Bylaw, and takes effect on 1 July 2017

#### **MUNICIPAL NOTICE 99 OF 2017**

#### NEWCASTLE MUNICIPALITY

#### ASSESSMENT OF GENERAL RATES FOR THE FINANCIAL YEAR 2017/2018 AND FINAL DATES OF PAYMENTS

#### NOTICE NO. CS 33/2017

Notice is hereby given in terms of section 14 of the Local Government Municipal Property Rates Act No. 2004, that rates are payable on rateable property within the areas of jurisdiction of the Newcastle Municipality, by a resolution passed by Council with a supporting vote of a majority of its members on 31 May 2016, for the financial year 2017/2018, have been assessed as set out hereunder.

- 1. In terms of the Municipal Property Rates Act, No. 6 of 2004, the general rate for the financial
- 2. year is levied as follows:

	Category & Impermissible	Tariff
(a)	(i) Residential property (Impermissible - R15 000)	1.106 Cents in the Rand
	(ii) Business and commercial	2.931 Cents in the Rand
	(iii) Industrial property	2.931 Cents in the Rand
	(iv) Agricultural property	0.246 Cents in the Rand
	(v) Public service infrastructure	0.246 Cents in the Rand
	(vi) Mining property	2.931 Cents in the Rand
	(vii) Rural communal land	0.246 Cents in the Rand
	(viii) Places of public worship	Exempt
	(xi) Public Benefit Organizations	0.246 Cents in the Rand
	(x) Specialized private non market property	0.246 Cents in the Rand
	(xi) Vacant Land	4.907 Cents in the Rand
(b)	Rebates granted in terms of the Rates Policy:	
	Pensioners	25%
	B&B Accommodation	10%
	Properties effected by disaster	50%
	Commercial Industrial Development with market value of at least R50 million	As per policy
(c)	Indigent accountholders are subsidised	100%
(d)	Public Benefit Organisation who qualify in terms of the policy are exempt from rates	

#### 2. Date of Payment

All rates are payable in twelve equal monthly instalments on or before the fourteenth day following the statement date. Any portion of rates remaining unpaid after due dates aforesaid shall be subject to interest and/or personalities as laid down in the Credit Control, Debt Collection and Customer Care Policy as well as well as in the approved Tariff of Charges. Rates will be charged against any State owned property as an annual amount.

#### 3. Pensioners

On written request annually a reduction of 25% on property rates will be granted to pensioners who own and occupy that property and can prove to the satisfaction of the Strategic Executive Director: Budget and Treasury Office (CFO) that they comply with the following requirements:

- 3.1 Be at least sixty years of age;
- 3.2 Be the sole owner of the property or own the property jointly with his/her spouse;
- 3.3 Make application annually on the prescribed form and within the prescribed time period.

#### 4. Bed and Breakfast Establishments

A Bed and Breakfast Establishment means an establishment, which is primarily a dwelling, and makes excess rooms available to transient guests. On written request annually a reduction of 10% on property rates will be granted to registered Bed & Breakfast Establishments who can prove to the satisfaction of the Strategic Executive Director: Budget and Treasury Office (CFO) that they comply with the following requirements:

- 4.1 The applicant must provide details of the establishment in respect of the total size of developed property, total number of rooms, and facilities available to guests. This will be required to be certified by the member association;
- 4.2 Make application annually on the prescribed form and within the prescribed form and within the prescribed time period;
- 4.3 The applicant must attach a copy of their current Certificate of Membership of the Local Tourism Authority.

# 5. Commercial / Industrial Development

5.1 This benefit is meant for new businesses/commercial developments who will be investing in the Newcastle area and where the property has/will have value of at least R 50 million at the start of business, in the establishment of newly improved sites.

From years 0-4	=	40% rebate
From years 5-6	=	25% rebate
From years 7-8	=	10% rebate
From year 9 onwards	=	0% rebate

- 5.2 An annual application must be made by 30 May preceding the start of each new financial year for which relief is sought;
- 5.3 The applicant must attach to their annual application, a copy of their current Business Licence as well as a set of the company's audited financial statements.

# 6. Indigent

Owners who qualify for indigent support in terms of the Credit Control, Debt Collection and Customer Care Policy will receive a subsidy of 100% on property rates.

#### 7. Public Benefit / Non-Profit Organisations

Public Benefit and Non-Profit Organisation who qualify in terms of the Rates Policy are exempt from rates.

#### 8. Website

This notice is also available on the Newcastle Municipality's website: www.newcastle.gov.za

A detailed copy of the resolution on the levying of rates on property is open for inspection at the Civic Centre, all Municipal Satellite Offices and Libraries for a period of thirty days from date of publication thereof.

B E MSWANE MUNICIPAL MANAGER Newcastle Municipality

Printed by and obtainable from the Government Printer, Bosman Street, Private Bag X85, Pretoria, 0001. Contact Centre Tel: 012-748 6200. eMail: info.egazette@gpw.gov.za Publications: Tel: (012) 748 6053, 748 6061, 748 6065