

KwaZulu-Natal Province KwaZulu-Natal Provinsie

Isifundazwe saKwaZulu-Natali

Provincial Gazette • Provinsiale Koerant • Igazethi Yesifundazwe


(Registered at the post office as a newspaper) • (As 'n nuusblad by die poskantoor geregistreer) (Irejistiwee njengephephandaba eposihhovisi)

PIETERMARITZBURG

Vol. 12

18 JANUARY 2018 18 JANUARIE 2018 18 KUMASINGANA 2018 No. 1916

PART1 OF 2



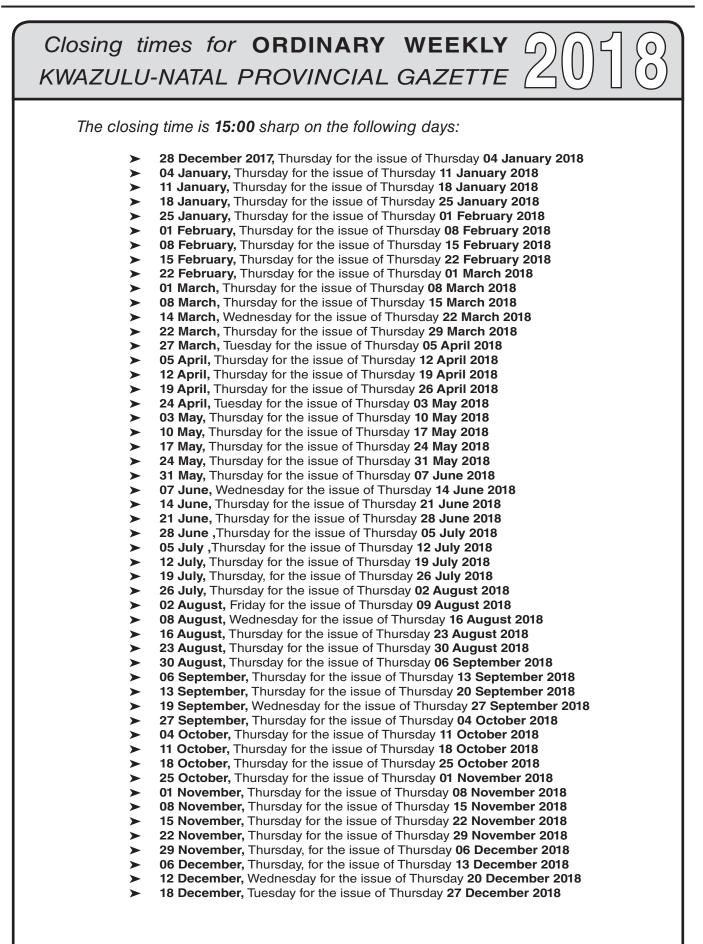
IMPORTANT NOTICE:

THE GOVERNMENT PRINTING WORKS WILL NOT BE HELD RESPONSIBLE FOR ANY ERRORS THAT MIGHT OCCUR DUE TO THE SUBMISSION OF INCOMPLETE / INCORRECT / ILLEGIBLE COPY.

NO FUTURE QUERIES WILL BE HANDLED IN CONNECTION WITH THE ABOVE.

CONTENTS

		Gazette	Page
		No.	No.
	GENERAL NOTICES • ALGEMENE KENNISGEWINGS		
1 1	KwaZulu-Natal Gaming and Betting Act (8/2010), as amended: Notice of various applications received KwaZulu-Natal Dobbelary en Weddery (8/2010), soos gewysig: Kennisgewing van verskeie aansoeke	1916	11
	ontvang	1916	12
3	Road Carrier Permits: KwaZulu-Natal	1916	14
	MUNICIPAL NOTICES • MUNISIPALE KENNISGEWINGS		
1	Spatial Planning and Land Use Management Act (16/2013): Appointment of members to the Okhahlamba Local Municipality Municipal Planning Tribunal in terms of section 35(1) of the Act	1916	186
2	Local Government: Municipal Property Rates Act (6/2004): Resolution on levying property rates in terms of section 14 of the Act: Municipal Resolution No: MAPCO: 131/13/17	1916	187



LIST OF TARIFF RATES FOR PUBLICATION OF NOTICES COMMENCEMENT: 1 APRIL 2016

NATIONAL AND PROVINCIAL

Notice sizes for National, Provincial & Tender gazettes 1/4, 2/4, 3/4, 4/4 per page. Notices submitted will be charged at R1000 per full page, pro-rated based on the above categories.

Pricing for National, Provincial - Variable Priced Notices					
Notice Type	Page Space	New Price (R)			
Ordinary National, Provincial	1/4 - Quarter Page	250.00			
Ordinary National, Provincial	2/4 - Half Page	500.00			
Ordinary National, Provincial	3/4 - Three Quarter Page	750.00			
Ordinary National, Provincial	4/4 - Full Page	1000.00			

EXTRA-ORDINARY

All Extra-ordinary National and Provincial gazette notices are non-standard notices and attract a variable price based on the number of pages submitted.

The pricing structure for National and Provincial notices which are submitted as **Extra ordinary submissions** will be charged at **R3000** per page.

The **Government Printing Works** (**GPW**) has established rules for submitting notices in line with its electronic notice processing system, which requires the use of electronic *Adobe* Forms. Please ensure that you adhere to these guidelines when completing and submitting your notice submission.

CLOSING TIMES FOR ACCEPTANCE OF NOTICES

- 1. The *Government Gazette* and *Government Tender Bulletin* are weekly publications that are published on Fridays and the closing time for the acceptance of notices is strictly applied according to the scheduled time for each gazette.
- 2. Please refer to the Submission Notice Deadline schedule in the table below. This schedule is also published online on the Government Printing works website <u>www.gpwonline.co.za</u>

All re-submissions will be subject to the standard cut-off times. **All notices received after the closing time will be rejected**.

Government Gazette Type	Publication Frequency	Publication Date	Submission Deadline	Cancellations Deadline
National Gazette	Weekly	Friday	Friday 15h00 for next Friday	Tuesday, 15h00 - 3 days prior to publication
Regulation Gazette	Weekly	Friday	Friday 15h00, to be published the following Friday	Tuesday, 15h00 - 3 days prior to publication
Petrol Price Gazette	As required	First Wednesday of the month	One week before publication	3 days prior to publication
Road Carrier Permits	Weekly	Friday	Thursday 15h00, to be published the following Friday	3 days prior to publication
Unclaimed Monies (justice, labour or lawyers)	January / As required 2 per year	Any	15 January / As required	3 days prior to publication
Parliament (acts, white paper, green paper)	As required	Any		3 days prior to publication
Manuals	As required	Any	None	None
State of Budget (National Treasury)	Monthly	Any	7 days prior to publication	3 days prior to publication
Legal Gazettes A, B and C	Weekly	Friday	One week before publication	Tuesday, 15h00 - 3 days prior to publication
Tender Bulletin	Weekly	Friday	Friday 15h00 for next Friday	Tuesday, 15h00 - 3 days prior to publication
Gauteng	Weekly	Wednesday	Two weeks before publication	3 days after submission deadline
Eastern Cape	Weekly	Monday	One week before publication	3 days prior to publication
Northern Cape	Weekly	Monday	One week before publication	3 days prior to publication
North West	Weekly	Tuesday	One week before publication	3 days prior to publication
KwaZulu-Natal	Weekly	Thursday	One week before publication	3 days prior to publication
Limpopo	Weekly	Friday	One week before publication	3 days prior to publication
Mpumalanga	Weekly	Friday	One week before publication	3 days prior to publication
Gauteng Liquor License Gazette	Monthly	Wednesday before the First Friday of the month	Two weeks before publication	3 days after submission deadline
Northern Cape Liquor License Gazette	Monthly	First Friday of the month	Two weeks before publication	3 days after submission deadline
National Liquor License Gazette	Monthly	First Friday of the month	Two weeks before publication	3 days after submission deadline
Mpumalanga Liquor License Gazette	2 per month	Second & Fourth Friday	One week before	3 days prior to publication

EXTRAORDINARY GAZETTES

3. *Extraordinary Gazettes* can have only one publication date. If multiple publications of an *Extraordinary Gazette* are required, a separate Z95/Z95Prov *Adobe* Forms for each publication date must be submitted.

NOTICE SUBMISSION PROCESS

- 4. Download the latest *Adobe* form, for the relevant notice to be placed, from the **Government Printing Works** website <u>www.gpwonline.co.za</u>.
- 5. The *Adobe* form needs to be completed electronically using *Adobe Acrobat / Acrobat Reader*. Only electronically completed *Adobe* forms will be accepted. No printed, handwritten and/or scanned *Adobe* forms will be accepted.
- 6. The completed electronic *Adobe* form has to be submitted via email to <u>submit.egazette@gpw.gov.za</u>. The form needs to be submitted in its original electronic *Adobe* format to enable the system to extract the completed information from the form for placement in the publication.
- 7. Every notice submitted **must** be accompanied by an official **GPW** quotation. This must be obtained from the *eGazette* Contact Centre.
- 8. Each notice submission should be sent as a single email. The email **must** contain **all documentation relating to a particular notice submission**.
 - 8.1. Each of the following documents must be attached to the email as a separate attachment:
 - 8.1.1. An electronically completed Adobe form, specific to the type of notice that is to be placed.
 - 8.1.1.1. For National *Government Gazette* or *Provincial Gazette* notices, the notices must be accompanied by an electronic Z95 or Z95Prov *Adobe* form
 - 8.1.1.2. The notice content (body copy) **MUST** be a separate attachment.
 - 8.1.2. A copy of the official **Government Printing Works** quotation you received for your notice . (*Please see Quotation section below for further details*)
 - 8.1.3. A valid and legible Proof of Payment / Purchase Order: **Government Printing Works** account customer must include a copy of their Purchase Order. **Non-Government Printing Works** account customer needs to submit the proof of payment for the notice
 - 8.1.4. Where separate notice content is applicable (Z95, Z95 Prov and TForm 3, it should **also** be attached as a separate attachment. (*Please see the Copy Section below, for the specifications*).
 - 8.1.5. Any additional notice information if applicable.
- 9. The electronic *Adobe* form will be taken as the primary source for the notice information to be published. Instructions that are on the email body or covering letter that contradicts the notice form content will not be considered. The information submitted on the electronic *Adobe* form will be published as-is.
- 10. To avoid duplicated publication of the same notice and double billing, Please submit your notice ONLY ONCE.
- 11. Notices brought to **GPW** by "walk-in" customers on electronic media can only be submitted in *Adobe* electronic form format. All "walk-in" customers with notices that are not on electronic *Adobe* forms will be routed to the Contact Centre where they will be assisted to complete the forms in the required format.
- 12. Should a customer submit a bulk submission of hard copy notices delivered by a messenger on behalf of any organisation e.g. newspaper publisher, the messenger will be referred back to the sender as the submission does not adhere to the submission rules.

QUOTATIONS

- 13. Quotations are valid until the next tariff change.
 - 13.1. Take note: GPW's annual tariff increase takes place on 1 April therefore any quotations issued, accepted and submitted for publication up to 31 March will keep the old tariff. For notices to be published from 1 April, a quotation must be obtained from GPW with the new tariffs. Where a tariff increase is implemented during the year, GPW endeavours to provide customers with 30 days' notice of such changes.
- 14. Each quotation has a unique number.
- 15. Form Content notices must be emailed to the eGazette Contact Centre for a quotation.
 - 15.1. The *Adobe* form supplied is uploaded by the Contact Centre Agent and the system automatically calculates the cost of your notice based on the layout/format of the content supplied.
 - 15.2. It is critical that these *Adobe* Forms are completed correctly and adhere to the guidelines as stipulated by **GPW**.

16. APPLICABLE ONLY TO GPW ACCOUNT HOLDERS:

- 16.1. GPW Account Customers must provide a valid GPW account number to obtain a quotation.
- 16.2. Accounts for **GPW** account customers **must** be active with sufficient credit to transact with **GPW** to submit notices.
 - 16.2.1. If you are unsure about or need to resolve the status of your account, please contact the **GPW** Finance Department prior to submitting your notices. (If the account status is not resolved prior to submission of your notice, the notice will be failed during the process).

17. APPLICABLE ONLY TO CASH CUSTOMERS:

- 17.1. Cash customers doing **bulk payments** must use a **single email address** in order to use the **same proof of payment** for submitting multiple notices.
- 18. The responsibility lies with you, the customer, to ensure that the payment made for your notice(s) to be published is sufficient to cover the cost of the notice(s).
- 19. Each quotation will be associated with one proof of payment / purchase order / cash receipt.
 - 19.1. This means that the quotation number can only be used once to make a payment.

COPY (SEPARATE NOTICE CONTENT DOCUMENT)

- 20. Where the copy is part of a separate attachment document for Z95, Z95Prov and TForm03
 - 20.1. Copy of notices must be supplied in a separate document and may not constitute part of any covering letter, purchase order, proof of payment or other attached documents.

The content document should contain only one notice. (You may include the different translations of the same notice in the same document).

20.2. The notice should be set on an A4 page, with margins and fonts set as follows:

Page size = A4 Portrait with page margins: Top = 40mm, LH/RH = 16mm, Bottom = 40mm; Use font size: Arial or Helvetica 10pt with 11pt line spacing;

Page size = A4 Landscape with page margins: Top = 16mm, LH/RH = 40mm, Bottom = 16mm; Use font size: Arial or Helvetica 10pt with 11pt line spacing;

CANCELLATIONS

- 21. Cancellation of notice submissions are accepted by GPW according to the deadlines stated in the table above in point 2. Non-compliance to these deadlines will result in your request being failed. Please pay special attention to the different deadlines for each gazette. Please note that any notices cancelled after the cancellation deadline will be published and charged at full cost.
- 22. Requests for cancellation must be sent by the original sender of the notice and must accompanied by the relevant notice reference number (N-) in the email body.

AMENDMENTS TO NOTICES

23. With effect from 01 October 2015, **GPW** will not longer accept amendments to notices. The cancellation process will need to be followed according to the deadline and a new notice submitted thereafter for the next available publication date.

REJECTIONS

- 24. All notices not meeting the submission rules will be rejected to the customer to be corrected and resubmitted. Assistance will be available through the Contact Centre should help be required when completing the forms. (012-748 6200 or email info.egazette@gpw.gov.za). Reasons for rejections include the following:
 - 24.1. Incorrectly completed forms and notices submitted in the wrong format, will be rejected.
 - 24.2. Any notice submissions not on the correct Adobe electronic form, will be rejected.
 - 24.3. Any notice submissions not accompanied by the proof of payment / purchase order will be rejected and the notice will not be processed.
 - 24.4. Any submissions or re-submissions that miss the submission cut-off times will be rejected to the customer. The Notice needs to be re-submitted with a new publication date.

APPROVAL OF NOTICES

- 25. Any notices other than legal notices are subject to the approval of the Government Printer, who may refuse acceptance or further publication of any notice.
- 26. No amendments will be accepted in respect to separate notice content that was sent with a Z95 or Z95Prov notice submissions. The copy of notice in layout format (previously known as proof-out) is only provided where requested, for Advertiser to see the notice in final Gazette layout. Should they find that the information submitted was incorrect, they should request for a notice cancellation and resubmit the corrected notice, subject to standard submission deadlines. The cancellation is also subject to the stages in the publishing process, i.e. If cancellation is received when production (printing process) has commenced, then the notice cannot be cancelled.

GOVERNMENT PRINTER INDEMNIFIED AGAINST LIABILITY

- 27. The Government Printer will assume no liability in respect of-
 - 27.1. any delay in the publication of a notice or publication of such notice on any date other than that stipulated by the advertiser;
 - 27.2. erroneous classification of a notice, or the placement of such notice in any section or under any heading other than the section or heading stipulated by the advertiser;
 - 27.3. any editing, revision, omission, typographical errors or errors resulting from faint or indistinct copy.

LIABILITY OF ADVERTISER

28. Advertisers will be held liable for any compensation and costs arising from any action which may be instituted against the Government Printer in consequence of the publication of any notice.

CUSTOMER INQUIRIES

Many of our customers request immediate feedback/confirmation of notice placement in the gazette from our Contact Centre once they have submitted their notice – While **GPW** deems it one of their highest priorities and responsibilities to provide customers with this requested feedback and the best service at all times, we are only able to do so once we have started processing your notice submission.

GPW has a 2-working day turnaround time for processing notices received according to the business rules and deadline submissions.

Please keep this in mind when making inquiries about your notice submission at the Contact Centre.

- 29. Requests for information, quotations and inquiries must be sent to the Contact Centre ONLY.
- 30. Requests for Quotations (RFQs) should be received by the Contact Centre at least **2 working days** before the submission deadline for that specific publication.

PAYMENT OF COST

- 31. The Request for Quotation for placement of the notice should be sent to the Gazette Contact Centre as indicated above, prior to submission of notice for advertising.
- 32. Payment should then be made, or Purchase Order prepared based on the received quotation, prior to the submission of the notice for advertising as these documents i.e. proof of payment or Purchase order will be required as part of the notice submission, as indicated earlier.
- 33. Every proof of payment must have a valid **GPW** quotation number as a reference on the proof of payment document.
- 34. Where there is any doubt about the cost of publication of a notice, and in the case of copy, an enquiry, accompanied by the relevant copy, should be addressed to the Gazette Contact Centre, **Government Printing Works**, Private Bag X85, Pretoria, 0001 email: <u>info.egazette@gpw.gov.za</u> before publication.
- 35. Overpayment resulting from miscalculation on the part of the advertiser of the cost of publication of a notice will not be refunded, unless the advertiser furnishes adequate reasons why such miscalculation occurred. In the event of underpayments, the difference will be recovered from the advertiser, and future notice(s) will not be published until such time as the full cost of such publication has been duly paid in cash or electronic funds transfer into the **Government Printing Works** banking account.
- 36. In the event of a notice being cancelled, a refund will be made only if no cost regarding the placing of the notice has been incurred by the **Government Printing Works**.
- 37. The **Government Printing Works** reserves the right to levy an additional charge in cases where notices, the cost of which has been calculated in accordance with the List of Fixed Tariff Rates, are subsequently found to be excessively lengthy or to contain overmuch or complicated tabulation.

PROOF OF PUBLICATION

- 38. Copies of any of the *Government Gazette* or *Provincial Gazette* can be downloaded from the **Government Printing Works** website <u>www.gpwonline.co.za</u> free of charge, should a proof of publication be required.
- 39. Printed copies may be ordered from the Publications department at the ruling price. The **Government Printing Works** will assume no liability for any failure to post or for any delay in despatching of such *Government Gazette*(s).

GOVERNMENT PRINTING WORKS CONTACT INFORMATION

Physical Address:	Postal Address:	GPW Banking Details:
Government Printing Works	Private Bag X85	Bank: ABSA Bosman Street
149 Bosman Street	Pretoria	Account No.: 405 7114 016
Pretoria	0001	Branch Code: 632-005
For Gazette and Notice submiss	ions: Gazette Submissions:	E-mail: submit.egazette@gpw.gov.za
For queries and quotations, cont	tact: Gazette Contact Centre:	E-mail: info.egazette@gpw.gov.za
		Tel: 012-748 6200
Contact person for subscribers:	Mrs M. Toka:	E-mail: subscriptions@gpw.gov.za
		Tel: 012-748-6066 / 6060 / 6058
		Fax: 012-323-9574

GENERAL NOTICES • ALGEMENE KENNISGEWINGS

NOTICE 1 OF 2018

KWAZULU-NATAL GAMING AND BETTING BOARD

NOTICE OF APPLICATIONS RECEIVED FOR

1. ACQUISITION OF CONTROLLING INTEREST OR FINANCIAL INTEREST IN TYPE "A" SITE OPERATOR LICENSEE

In terms of Section 34 of the KZN Gaming and Betting Act No. 08 of 2010 as amended, read with Regulation 14 of the Regulations published under the KwaZulu-Natal Gaming and Betting Act, 2010 (Act No. 08 of 2010), notice is hereby given of the application in terms of Section 43 A of the Act aforesaid to Acquire a Controlling Interest or Financial Interest in the Type "A" Site Operator licensee received from the applicant mentioned below:

APPLICANT	PERCENTAGE INTEREST SOUGHT	LICENSEE	ROUTE OPERATOR
Alliyah Trading 218 (Pty) Ltd t/a Kings Pub: 42 Seaforth Road, Highland Hills Durban	100%	Philip Robert t/a Bartel Sport Bar: 531C Bartel Road, Glenwood, Durban	Luck At It KZN (Pty) Ltd t/a Luck @ It

2. RELOCATION OF BUSINESS OPERATIONS OF THE LICENSEE TO OTHER PREMISES

In terms of Section 34 of the KZN Gaming and Betting Act No. 08 of 2010 as amended, read with Regulation 14 of the Regulations published under the KwaZulu-Natal Gaming and Betting Act, 2010 (Act No. 08 of 2010), notice is hereby given of the application in terms of Section 44 of the Act aforesaid to relocate the business operations to other premises received from the Type "A" Site Operator Licensee mentioned below:

LICENSEE / APPLICANT	CURRENT PREMISES	PROPOSED NEW PREMISES	ROUTE OPERATOR
Niresh, Yushendren, Thagaraje	Shop 23 Malvern Centre,	396 Main Road, Escombe,	Vukani Gaming KZN (Pty)
n & Sugendran t/a Punters	Queensburgh	Queensburgh	Ltd t/a V Slots
Arms Restaurant & Pub			

4. Public inspection of application

The above mentioned applications will, subject to any ruling by the Board to the contrary in accordance with the provisions of section 34 of the KwaZulu-Natal Gaming and Betting Act, 2010 (Act No. 08 of 2010), be open for public inspection at the offices of the Board at the address mentioned below for the period from **18 January 2018 to 15 February 2018**.

The KZN Gaming & Betting Board Ground Floor (South Tower) Room G135 Natalia Building 330 Langalibalele Street PIETERMARITZBURG, 3201

5. Invitation to lodge representations

Interested persons are hereby invited to lodge any representations in respect of the application by no later than **16:00** on **15 February 2018**. Representations should be in writing and must contain at least the following information:

- (a) The name of the applicant to whom the representations relate
- (b) The ground(s) on which representations are made.
- (c) The name, address and telephone number of the person submitting the representations.
- (d) An indication as to whether or not the person making the representations wishes to make oral representations when the Board hears the application.

Any representations that do not contain all of the information referred to in paragraph 3 above, will be deemed not to have been lodged with the Board and will not be considered by the Board. Representations should be addressed to:

The Chief Executive Officer KwaZulu-Natal Gaming and Betting Board Private Bag X9102 PIETERMARITZBURG 3200

or faxed to: (033) 3427853.

KENNISGEWING 1 VAN 2018

KWAZULU-NATAL DOBBELARY EN WEDDERY RAAD

1. KENNSIGEWING VAN AANSOEK ONTVANG OM BEHERENDE BELANG OF FINANSIELE BELANGSTELLING IN 'N LISENSIE TE VERKRY

In terme van Artikel 34 van die KZN Dobbelary en Weddery Wet No. 08 van 2010 soos gewysig, saamgelees met regulasie 14 van die regulasies afgekondig kragtens die KwaZulu-Natal Dobbelary en Weddery, 2010 (Wet No. 08 van 2010) Regulasies, word hierby kennis gegee van die aansoek in terme van Artikel 43 van die genoemde Wet te Tipe oordra "A" Perseeloperateurs lisensie ontvang van die ondergenoemde aansoeker:

APPLIKAANT	PERSENTASIE BELANG GEVRAAGDE	LISENSIE	ROUTE OPERATOR
Alliyah Trading 218 (Pty) Ltd t/a Kings Pub: 42 Seaforth Road, Highland Hills Durban	100%	Philip Robert t/a Bartel Sport Bar: 531C Bartel Road, Glenwood, Durban	Luck At It KZN (Edms) Bpk h/a Luck @ It

2. KENNISGEWING VAN DIE AANSOEK ONTVANG IS VIR DIE HERVESTIGING VAN 'N OPERATEUR SITE LISENSIE

Ingevolge artikel 34 van die KZN speletjies en weddery Wet No. 08 van 2010 soos gewysig, gelees met regulasie 14 van die regulasies gepubliseer onder die KwaZulu-Natal speletjies en weddery Wet, 2010 (Wet No. 08 van 2010), word hiermee kennis gegee van die aansoek ingevolge artikel 44 van die Wet voornoem te verhuis die sakebedrywighede na 'n ander perseel ontvang vanaf die tipe "A" werf operateur lisensiehouer hieronder genoem:

LICENTIEHOUDER /	HUIDIGE GEBOU	VOORGESTELDE	ROETE OPERATEUR
APPLIKAANT		GEBOU	
Niresh, Yushendren, Thagaraj	Shop 23 Malvern Centre,	396 Main Road, Escombe,	Vukani Gaming KZN (Edms) Bpk h/a
en & Sugendran t/a Punters	Queensburgh	Queensburgh	V Slots
Arms Restaurant & Pub			

3. Openbare inspeksie van aansoek

Die aansoek lê, behoudens enige teenstrydige reëling deur die raad in ooreenstemming met die bepalings van artikel 34 van die KwaZulu-Natal Dobbelary en Weddery Wet, 2010 (Wet No. 08 van 2010), vir openbare inspeksie ter insae by die kantoor van die Raad by die ondergemelde adres vir die tydperk van **18 Januarie 2018 tot 15 Februarie 2018.**

KwaZulu-Natal Dobbelary en Weddery Raad Grondvloer (Suid Toring) Kamer G135 Natalia Gebou Langalibalele straat 330 Pietermaritzburg 3200

4. Uitnodiging om vertoë te rig

Belanghebbende persone word hierby uitgenooi om enige vertoë ten opsigte van die aansoeker te rig teen nie later as **16:00** op **15** Februarie 2018. Vertoë moet skriftelik geskied en moet minstens die volgende inligting bevat:

- (a) Die name van die aansoeker waarop die vertoë betrekking het;
- (b) Die grond(e) waarop die vertoë berus;
- (c) Die naam, adres en telefoonnommer van die persoon wat die vertoë rig en
- (d) 'n Aanduiding of die persoon wat die vertoë rig ook mondelikse vertoë wil rig, aldan nie, wanneer die raad die aansoek aanhoor.

Enige vertoë wat nie al die besonderhede bevat wat in paragraaf 3 vermeld word nie, sal geag word nie by die raad ingedien te wees nie en sal nie deur die raad oorweeg word nie.

Vertoë moet gerig word aan:

Die Hoof- Uitvoerende Beampte KwaZulu-Natal Dobbelary en Weddery Raad Private sak 9102 Pietermaritzburg 3200

Of per faks gestuur word na: (033) 342-7853

IBHODI YEZOKUGEMBULA YAKWAZULU-NATALI

ISAZISO NGEZICELO EZAMUKELIWE

1. SELUNGELO LOKULAWULA NOMA LOKUHLOMULA NGOKWEZIMALI KUZINDAWO ENGU "A" WOHLOBO LWELAYISENSI YOKUQHUBA IBHIZINISI LOKUGEMBULA

Ngokwesigaba 34 somthetho wezokuGembula waKwaZulu-Natali, (uMthetho No. 08 ka 2010 osuchitshiyelwe, sifundwa nesigaba 14 soMthethonqubo ngaphansi koMthetho wezokuGembula waKwaZulu-Natali, (uMthetho No. 08 ka 2010), ngalokhu lapha kunikezwa isaziso ngesicelo ngaphansi kwesigaba 43 A somthetho obalulwe ngenhla selungelo lokulawula noma lokuhlomula ngokwezimali endaweni engu "A" wohlobo lwelayisensi okuqhuba ibhizinisi lokugembula. Ngenzansi igama lenkampani efake isicelo kanye nekheli layo:

UMFAKISICELO	ISILINGANISO SOMHLOMULO	UMNINI WELAYISENSI	UMNIKAZI WEMISHINI OGUNYAZIWE
Alliyah Trading 218 (Pty) Ltd t/a Kings Pub: 42 Seaforth Road, Highland Hills	100%	Philip Robert t/a Bartel Sport Bar: 531C Bartel Road, Glenwood, Durban	Luck At It KZN (Pty) Ltd t/a Luck @ It
Durban			0

2. NGOKUSHINTSHWA KWENDAWO YOKUSEBENZELA YOHLOBO "A" LWAMALAYISENSI

Ngokwesigaba 34 somthetho wezokuGembula nokuBheja waKwaZulu-Natali, (uMthetho No. 08 ka 2010 osuchitshiyelwe, sifundwa nesigaba 14 soMthethonqubo ngaphansi koMthetho wezokuGembula waKwaZulu-Natali, (uMthetho No. 08 ka 2010), ngalokhu lapha kunikezwa isaziso ngesicelo esitholwe kumqhubi wendawo engu "A" yohlobo lwelayisensi yogugembula ngaphansi kwesigaba 44 ngokushintshwa kwendawo yokusebenzela. Ngenzansi igama lenkampani efake isicelo:

UMNINI WELAYISENSI / UMFAKISICELO	INDAWO YOKUSEBENZELA YAMANJE	INDAWO OKUZOTHUTHELWA KUYONA	UMNIKAZI WEMISHINI OGUNYAZIWE
Niresh,Yushendren,Thagarajen & Sugendran t/a Punters Arms Restaurant & Pub	Shop 23 Malvern Centre, Queensburgh	396 Main Road, Escombe, Queensburgh	Vukani Gaming KZN (Pty) Ltd t/a V Slots

3. Ukuhlolwa kwezicelo ngumphakathi

Lezi zicelo ezibalulwe ngenhla, kuye ngokuhambisana nanoma yisiphi isinqumo seBhodi esiphikisayo ngokwezinhlinzeko zesigaba 34 soMthetho wezokuGembula waKwaZulu-Natali ka2010 (uMthetho No. 08 ka 2010), izicelo zizokwazi ukubonwa ngumphakathi emahhovisi eBhodi kuleli kheli elibhalwe ngezansi esikhathini esisukela kumhla zingu **18 kuMasingana 2018** kuya mhla zingu **15 kuNhlolanja 2018**.

KwaZulu-Natal Gaming and Betting Board Ground Floor (South Tower) Room G135 Natalia Building 330 Longalibalele Street PIETERMARITZBURG 3201

4. Isimemo sokwenza izethulo

Abantu abanentshisekelo bayamenywa ukuba benze izethulo lungakadluli mhla zinga **15 kuNhlolanja 2018** ngaphambi **kwehora lesine ntambama**. Izethulo kufanele zibhalwe futhi zibe nalemininingwane elandelayo:

- (a) Igama lomfakisicelo izethulo eziqondene naye;
- (b) Izizathu izethulo ezenziwa ngaphansi kwazo;
- (c) Igama, ikheli kanye nenombolo yocingo yomuntu oletha izethulo; kanye;
- (d) Nokubalula ukuthi umuntu owenza izethulo ufisa ukwenza izethulo ngomlomo uma iBhodi isilalela isicelo.

Noma iziphi izethulo ezingaluqukethe lonke lolu lwazi olubalulwe endimeni 3 ngenhla zizothathwa ngokuthi azikaze zethulwe kwiBhodi futhi iBhodi angeke izicubungule.

Izethulo kufanele zithunyelwe ku:

The Chief Executive Officer KwaZulu-Natal Gaming and Betting Board Private Bag X9102 PIETERMARITZBURG 3200 noma zithunyelwe ngesikhahlamezi kule nombolo: (033) 3427853

		transport Department: Transport Province of KwaZulu-Natal		GAZETTE LGKZNG70-2018-JAN REGION: ALL
1)	Application N	Number: APP0048595	2)	Gazette Number: LGKZNG70-2018-JAN
3)	Applicant: KI ID NO. 69011 Association:		4)	Applicant Address: P.O BOX 141183 MADADENI KWA-ZULU NATAL 2951
5)	Existing Lice ID NO. NOT A	nce Holder: NOT APPLICABLE APPLICABLE	6)	Existing Licence Holder Address: NOT APPLICABLE
7)	Type of appli	cation: ADD AUTHORISATIONS/ROUTES	8)	Operating Licence Number: LGKZN0103000162
9)	Vehicle Type	: MINIBUS	10)	1 X 13 (SEATED) + 0 (STANDING)
11)	Region: AMA	JUBA		
12.1				

		transport Department: Transport Province of KwaZulu-Natal		GAZETTE LGKZNG70-2018-JAN REGION: ALL
1)	Application I	Number: APP0048596	2)	Gazette Number: LGKZNG70-2018-JAN
3)	Applicant: Pl ID NO. 58081 Association:		4)	Applicant Address: P O BOX 6590 MADADENI KWAZULU- NATAL 2951
5)	Existing Lice ID NO. NOT A	ence Holder: NOT APPLICABLE APPLICABLE	6)	Existing Licence Holder Address: NOT APPLICABLE
7)	Type of appl	ication: ADD AUTHORISATIONS/ROUTES	8)	Operating Licence Number: LGKZN0103000144
9)	Vehicle Type	: MINIBUS	10)	1 X 15 (SEATED) + 0 (STANDING)
11)	Region: AMA	JUBA		
12.1	FROM MA TRADING TO MP1 S STREET, RIGHT TC PASSENC BUTHELE BHAMBA STATION, P483, PAS	TREET, PICK AND DROP, LEFT TO UNNAM PICK UP PASSENGERS, RIGHT TO MAD 9 () UNNAMED STREET PICK UP PASSENGER GERS, LEFT TO MR15 STREET, PICK UP PA ZI ROAD, LEFT TO PRINCE SHINGANGE RO THA ROAD, LEFT TO DR. F MDLALOSE STR PASS AMAJUBA DISTRICT MUNICIPALITY SS KWAMATHUKUZA, PICK AND DROP, LEF	E STRE IED ST NKOS SSEN SSEN DAD, F EET, L OFFIC T TO	EET, RIGHT TO MP 1, PICK AND DROP, RIGHT REET, PICK UP PASSENGERS, RIGHT TO MM1 I MMJ NGUBANE), PICK UP PASSENGERS, GHT TO UNNAMED STREET, PICK UP GERS, RIGHT TO APARINCE MANGOSUTHU

		transport Department: Transport Province of KwaZulu-Natal		GAZETTE LGKZNG70-2018-JAN REGION: ALL
1)	Application I	Number: APP0048597	2)	Gazette Number: LGKZNG70-2018-JAN
3)	Applicant: M ID NO. 60052 Association:		4)	Applicant Address: PO BOX 7940 MADADENI KWAZULU-NATAL
				2951
5)	Existing Lice	ence Holder: NOT APPLICABLE APPLICABLE	6)	Existing Licence Holder Address: NOT APPLICABLE
7)	Type of appl	ication: ADD AUTHORISATIONS/ROUTES	8)	Operating Licence Number: LGKZN0103000036
9)	Vehicle Type	: MINIBUS	10)	1 X 13 (SEATED) + 0 (STANDING)
11)	Region: AMA	JUBA		
12.1	FROM MA TRADING TO MP1 S STREET, RIGHT TC PASSENC BUTHELE BHAMBAT STATION, P483, PAS	TREET, PICK AND DROP, LEFT TO UNNAM PICK UP PASSENGERS, RIGHT TO MAD 9 () UNNAMED STREET PICK UP PASSENGER GERS, LEFT TO MR15 STREET, PICK UP PA ZI ROAD, LEFT TO PRINCE SHINGANGE RO THA ROAD, LEFT TO DR. F MDLALOSE STR PASS AMAJUBA DISTRICT MUNICIPALITY SS KWAMATHUKUZA, PICK AND DROP, LEF	E STRE IED ST NKOS SSEN SSEN DAD, F EET, I OFFIC FT TO	EET, RIGHT TO MP 1, PICK AND DROP, RIGHT REET, PICK UP PASSENGERS, RIGHT TO MM1 MMJ NGUBANE), PICK UP PASSENGERS, GHT TO UNNAMED STREET, PICK UP GERS, RIGHT TO APARINCE MANGOSUTHU

		transport Department: Transport Province of KwaZulu-Natal		GAZETTE LGKZNG70-2018-JAN REGION: ALL
1)	Application N	Number: APP0048994	2)	Gazette Number: LGKZNG70-2018-JAN
3)	Applicant: SI ID NO. 50050 Association:		4)	Applicant Address: P O BOX 405 MADADENI KWA-ZULU NATAL 2940
5)	Existing Lice ID NO. NOT A	nce Holder: NOT APPLICABLE APPLICABLE	6)	Existing Licence Holder Address: NOT APPLICABLE
7)	Type of appli	cation: ADD AUTHORISATIONS/ROUTES	8)	Operating Licence Number: LGKZN0103000029
9)	Vehicle Type	: MINIBUS	10)	1 X 13 (SEATED) + 0 (STANDING)
11)	Region: AMA	JUBA		
12.1	FROM MA TRADING TO MP1 S STREET, RIGHT TC PASSENG BUTHELE BHAMBAT STATION, P483, PAS	TREET, PICK AND DROP, LEFT TO UNNAM PICK UP PASSENGERS, RIGHT TO MAD 9 (DUNNAMED STREET PICK UP PASSENGER GERS, LEFT TO MR15 STREET, PICK UP PA ZI ROAD, LEFT TO PRINCE SHINGANGE RO THA ROAD, LEFT TO DR. F MDLALOSE STR PASS AMAJUBA DISTRICT MUNICIPALITY SS KWAMATHUKUZA, PICK AND DROP, LEF	STRE ED ST NKOS SSEN SSEN DAD, F EET, L OFFIC T TO	EET, RIGHT TO MP 1, PICK AND DROP, RIGHT REET, PICK UP PASSENGERS, RIGHT TO MM1 I MMJ NGUBANE), PICK UP PASSENGERS, GHT TO UNNAMED STREET, PICK UP GERS, RIGHT TO APARINCE MANGOSUTHU

-

		transport Department: Transport Province of KwaZulu-Natal		GAZETTE LGKZNG70-2018-JAN REGION: ALL
1)	Application N	Number: APP0048996	2)	Gazette Number: LGKZNG70-2018-JAN
3)	Applicant: HI ID NO. 61052 Association:		4)	Applicant Address: P O BOX 10211 MADADENI KWA-ZULU NATAL 2951
5)	Existing Lice ID NO. NOT A	nce Holder: NOT APPLICABLE APPLICABLE	6)	Existing Licence Holder Address: NOT APPLICABLE
7)	Type of appl	cation: ADD AUTHORISATIONS/ROUTES	8)	Operating Licence Number: LGKZN0103000111
9)	Vehicle Type	: MINIBUS	10)	1 X 13 (SEATED) + 0 (STANDING)
11)	Region: AMA	JUBA		
12.1	FROM MA TRADING TO MP1 S STREET, RIGHT TC PASSENG BUTHELE BHAMBAT STATION,	TREET, PICK AND DROP, LEFT TO UNNAM PICK UP PASSENGERS, RIGHT TO MAD 9 () UNNAMED STREET PICK UP PASSENGEF GERS, LEFT TO MR15 STREET, PICK UP PA ZI ROAD, LEFT TO PRINCE SHINGANGE RU THA ROAD, LEFT TO DR. F MDLALOSE STR	e stre Ied St (NKOS RS, RIC Ssen Oad, F Reet, I Offic	EET, RIGHT TO MP 1, PICK AND DROP, RIGHT REET, PICK UP PASSENGERS, RIGHT TO MM1 I MMJ NGUBANE), PICK UP PASSENGERS, GHT TO UNNAMED STREET, PICK UP GERS, RIGHT TO APARINCE MANGOSUTHU PICK UP PASSENGERS, RIGHT TO NKOSI LEFT TO AMAJUBA ROAD, PASS BP PETROL CES, RIGHT TO DR. MANDELA ROAD, RIGHT TO

	transport Department: Transport Province of KwaZulu-Natal		GAZETTE LGKZNG70-2018-JAN REGION: ALL
1)	Application Number: APP0049041	2)	Gazette Number: LGKZNG70-2018-JAN
3)	Applicant: SP KUNENE ID NO. 7103100457089 Association: MADADENI TAXI OWNERS ASSOCIATION	4)	Applicant Address: PO BOX 14879 SECTION 4 MADADENI KWA-ZULU NATAL 2951
5)	Existing Licence Holder: NOT APPLICABLE ID NO. NOT APPLICABLE	6)	Existing Licence Holder Address: NOT APPLICABLE
7)	Type of application: ADD AUTHORISATIONS/ROUTES	8)	Operating Licence Number: LGKZN0103000403
9)	Vehicle Type: MINIBUS	10)	1 X 15 (SEATED) + 0 (STANDING)
11)	Region: AMAJUBA		
12.1	I MADADENI TO NEWCASTLE MALL FROM MADADENI TOWNSHIP IN SECTION 7 ALONG TRADING STORE, AND RETURN ALONG BHUNGAN TO MP1 STREET, PICK AND DROP, LEFT TO UNNAN STREET, PICK UP PASSENGERS, RIGHT TO MAD 9 RIGHT TO UNNAMED STREET PICK UP PASSENGE PASSENGERS, LEFT TO MR15 STREET, PICK UP PA BUTHELEZI ROAD, LEFT TO PRINCE SHINGANGE R BHAMBATHA ROAD, LEFT TO DR. F MDLALOSE STF STATION, PASS AMAJUBA DISTRICT MUNICIPALITY P483, PASS KWAMATHUKUZA, PICK AND DROP, LE STREET, LEFT TO NEWCASFLE MALL RAXI RANK A	E STRE MED ST (NKOS RS, RIC ASSEN ROAD, F REET, I (OFFIC EFT TO	EET, RIGHT TO MP 1, PICK AND DROP, RIGHT REET, PICK UP PASSENGERS, RIGHT TO MM1 MMJ NGUBANE), PICK UP PASSENGERS, GHT TO UNNAMED STREET, PICK UP GERS, RIGHT TO APARINCE MANGOSUTHU PICK UP PASSENGERS, RIGHT TO NKOSI LEFT TO AMAJUBA ROAD, PASS BP PETROL CES, RIGHT TO DR. MANDELA ROAD, RIGHT TO N11, RIGHT TO ALLEN STREET, LEFT TO OAK

-

		transport Department: Transport Province of KwaZulu-Natal		GAZETTE LGKZNG70-2018-JAN REGION: ALL
1)	Application N	Number: APP0050199	2)	Gazette Number: LGKZNG70-2018-JAN
3)	Applicant: Z ID NO. 53051 Association:		4)	Applicant Address: P O BOX14855 MADADENI KWAZULU- NATAL 2951
5)	Existing Lice ID NO. NOT A	nce Holder: NOT APPLICABLE APPLICABLE	6)	Existing Licence Holder Address: NOT APPLICABLE
7)	Type of appl	ication: ADD AUTHORISATIONS/ROUTES	8)	Operating Licence Number: LGKZN0103000423
9)	Vehicle Type	: MINIBUS	10)	1 X 15 (SEATED) + 0 (STANDING)
11)	Region: AMA	JUBA		
12.1	FROM MA TRADING TO MP1 S STREET, RIGHT TC PASSENG BUTHELE BHAMBAT STATION,	TREET, PICK AND DROP, LEFT TO UNNAM PICK UP PASSENGERS, RIGHT TO MAD 9 () UNNAMED STREET PICK UP PASSENGEF GERS, LEFT TO MR15 STREET, PICK UP PA ZI ROAD, LEFT TO PRINCE SHINGANGE R (HA ROAD, LEFT TO DR. F MDLALOSE STR	E STRE IED ST (NKOS RS, RIC SSEN OAD, F REET, I OFFIC	EET, RIGHT TO MP 1, PICK AND DROP, RIGHT REET, PICK UP PASSENGERS, RIGHT TO MM1 I MMJ NGUBANE), PICK UP PASSENGERS, GHT TO UNNAMED STREET, PICK UP GERS, RIGHT TO APARINCE MANGOSUTHU PICK UP PASSENGERS, RIGHT TO NKOSI LEFT TO AMAJUBA ROAD, PASS BP PETROL CES, RIGHT TO DR. MANDELA ROAD, RIGHT TO

		transport Department: Transport Province of KwaZulu-Natal		GAZETTE LGKZNG70-2018-JAN REGION: ALL
1)	Application N	lumber: APP0080975	2)	Gazette Number: LGKZNG70-2018-JAN
3)	Applicant: JN ID NO. 55072 Association:		4)	Applicant Address: P.O. BOX 141182 MADADENI NEWCASTLE KWA-ZULU NATAL 2951
5)	Existing Lice ID NO. NOT A	nce Holder: NOT APPLICABLE PPLICABLE	6)	Existing Licence Holder Address: NOT APPLICABLE
7)	Type of appli	cation: ADD AUTHORISATIONS/ROUTES	8)	Operating Licence Number: LGKZN0103000363
9)	Vehicle Type	: MINIBUS	10)	1 X 15 (SEATED) + 0 (STANDING)
11)	Region: AMA	JUBA		
12.1	FROM MA TRADING TO MP1 S STREET, I RIGHT TO PASSENG BUTHELE BHAMBAT STATION, P483, PAS	TREET, PICK AND DROP, LEFT TO UNNAM PICK UP PASSENGERS, RIGHT TO MAD 9 (UNNAMED STREET PICK UP PASSENGER ERS, LEFT TO MR15 STREET, PICK UP PA ZI ROAD, LEFT TO PRINCE SHINGANGE RO THA ROAD, LEFT TO DR. F MDLALOSE STR PASS AMAJUBA DISTRICT MUNICIPALITY SS KWAMATHUKUZA, PICK AND DROP, LEF	E STRE IED ST NKOS SSEN SSEN DAD, F EET, F OFFIC TT TO	EET, RIGHT TO MP 1, PICK AND DROP, RIGHT REET, PICK UP PASSENGERS, RIGHT TO MM1 MMJ NGUBANE), PICK UP PASSENGERS, GHT TO UNNAMED STREET, PICK UP GERS, RIGHT TO APARINCE MANGOSUTHU

		transport Department: Transport Province of KwaZulu-Natal		GAZETTE LGKZNG70-2018-JAN REGION: ALL
1)	Application N	Number: APP0081099	2)	Gazette Number: LGKZNG70-2018-JAN
3)	ID NO. 62031	S MATHEBULA 55966082 MADADENI TAXI OWNERS ASSOCIATION	4)	Applicant Address: PO BOX 10211 NEWCASTLE 2940
5)	Existing Lice ID NO. NOT A	ence Holder: NOT APPLICABLE APPLICABLE	6)	Existing Licence Holder Address: NOT APPLICABLE
7)	Type of appli	ication: ADD AUTHORISATIONS/ROUTES	8)	Operating Licence Number: LGKZN0103000485
9)	Vehicle Type	: MINIBUS	10)	1 X 13 (SEATED) + 0 (STANDING)
11)	Region: AMA	JUBA		
12.1	FROM MA TRADING TO MP1 S STREET, RIGHT TC PASSENG BUTHELE BHAMBAT STATION, P483, PAS	TREET, PICK AND DROP, LEFT TO UNNAM PICK UP PASSENGERS, RIGHT TO MAD 9 () UNNAMED STREET PICK UP PASSENGER GERS, LEFT TO MR15 STREET, PICK UP PA ZI ROAD, LEFT TO PRINCE SHINGANGE RO THA ROAD, LEFT TO DR. F MDLALOSE STR PASS AMAJUBA DISTRICT MUNICIPALITY SS KWAMATHUKUZA, PICK AND DROP, LEF	STRE ED ST NKOS SSEN OAD, F EET, L OFFIC	EET, RIGHT TO MP 1, PICK AND DROP, RIGHT REET, PICK UP PASSENGERS, RIGHT TO MM1 I MMJ NGUBANE), PICK UP PASSENGERS, GHT TO UNNAMED STREET, PICK UP GERS, RIGHT TO APARINCE MANGOSUTHU

	transport Department: Transport Province of KwaZulu-Natal		GAZETTE LGKZNG70-2018-JAN REGION: ALL
1)	Application Number: APP0081100	2)	Gazette Number: LGKZNG70-2018-JAN
3)	Applicant: KS MATHEBULA ID NO. 6203155966082 Association: MADADENI TAXI OWNERS ASSOCIATION	4)	Applicant Address: PO BOX 10211 NEWCASTLE 2940
5)	Existing Licence Holder: NOT APPLICABLE ID NO. NOT APPLICABLE	6)	Existing Licence Holder Address: NOT APPLICABLE
7)	Type of application: ADD AUTHORISATIONS/ROUTES	8)	Operating Licence Number: LGKZN0103000043
9)	Vehicle Type: MINIBUS	10)	1 X 15 (SEATED) + 0 (STANDING)
11)	Region: AMAJUBA		
12.1	MADADENI TO NEWCASTLE MALL FROM MADADENI TOWNSHIP IN SECTION 7 ALONO TRADING STORE, AND RETURN ALONG BHUNGAN TO MP1 STREET, PICK AND DROP, LEFT TO UNNAN STREET, PICK UP PASSENGERS, RIGHT TO MAD 9 RIGHT TO UNNAMED STREET PICK UP PASSENGE PASSENGERS, LEFT TO MR15 STREET, PICK UP PA BUTHELEZI ROAD, LEFT TO PRINCE SHINGANGE F BHAMBATHA ROAD, LEFT TO DR. F MDLALOSE STI STATION, PASS AMAJUBA DISTRICT MUNICIPALITY P483, PASS KWAMATHUKUZA, PICK AND DROP, LE	E STRE MED S ⁻ (NKOS RS, RIG ASSEN ROAD, I REET, I (OFFIG	EET, RIGHT TO MP 1, PICK AND DROP, RIGHT TREET, PICK UP PASSENGERS, RIGHT TO MM1 SI MMJ NGUBANE), PICK UP PASSENGERS, GHT TO UNNAMED STREET, PICK UP GERS, RIGHT TO APARINCE MANGOSUTHU PICK UP PASSENGERS, RIGHT TO NKOSI LEFT TO AMAJUBA ROAD, PASS BP PETROL CES, RIGHT TO DR. MANDELA ROAD, RIGHT TO

		transport Department: Transport Province of KwaZulu-Natal		GAZETTE LGKZNG70-2018-JAN REGION: ALL
1)	Application N	Number: APP0081756	2)	Gazette Number: LGKZNG70-2018-JAN
3)	Applicant: H ID NO. 60102 Association:		4)	Applicant Address: HOUSE NO:3214 SECTION 3 MADADENI KWAZULU NATAL 2951
5)	Existing Lice ID NO. NOT A	nce Holder: NOT APPLICABLE APPLICABLE	6)	Existing Licence Holder Address: NOT APPLICABLE
7)	Type of appli	cation: ADD AUTHORISATIONS/ROUTES	8)	Operating Licence Number: LGKZN0103000476
9)	Vehicle Type	: MINIBUS	10)	1 X 15 (SEATED) + 0 (STANDING)
11)	Region: AMA	JUBA		
12.1	FROM MA TRADING TO MP1 S STREET, RIGHT TC PASSENG BUTHELE BHAMBAT STATION, P483, PAS	TREET, PICK AND DROP, LEFT TO UNNAM PICK UP PASSENGERS, RIGHT TO MAD 9 (DUNNAMED STREET PICK UP PASSENGER BERS, LEFT TO MR15 STREET, PICK UP PA ZI ROAD, LEFT TO PRINCE SHINGANGE RO THA ROAD, LEFT TO DR. F MDLALOSE STR PASS AMAJUBA DISTRICT MUNICIPALITY SS KWAMATHUKUZA, PICK AND DROP, LEF	STRE ED ST NKOS SSEN SSEN DAD, F EET, I OFFIC T TO	EET, RIGHT TO MP 1, PICK AND DROP, RIGHT REET, PICK UP PASSENGERS, RIGHT TO MM1 I MMJ NGUBANE), PICK UP PASSENGERS, GHT TO UNNAMED STREET, PICK UP GERS, RIGHT TO APARINCE MANGOSUTHU

	transport Department: Transport Province of KwaZulu-Natal		GAZETTE LGKZNG70-2018-JAN REGION: ALL
1)	Application Number: APP0081758	2)	Gazette Number: LGKZNG70-2018-JAN
3)	Applicant: SP KUNENE ID NO. 7103100457089 Association: MADADENI TAXI OWNERS ASSOCIATION	4)	Applicant Address: PO BOX 14879 SECTION 4 MADADENI KWA-ZULU NATAL 2951
5)	Existing Licence Holder: NOT APPLICABLE ID NO. NOT APPLICABLE	6)	Existing Licence Holder Address: NOT APPLICABLE
7)	Type of application: ADD AUTHORISATIONS/ROUTES	8)	Operating Licence Number: LGKZN0103000489
9)	Vehicle Type: MINIBUS	10)	1 X 14 (SEATED) + 0 (STANDING)
11)	Region: AMAJUBA		
12.1	MADADENI TO NEWCASTLE MALL FROM MADADENI TOWNSHIP IN SECTION 7 ALONG TRADING STORE, AND RETURN ALONG BHUNGAN TO MP1 STREET, PICK AND DROP, LEFT TO UNNAN STREET, PICK UP PASSENGERS, RIGHT TO MAD 9 RIGHT TO UNNAMED STREET PICK UP PASSENGE PASSENGERS, LEFT TO MR15 STREET, PICK UP PA BUTHELEZI ROAD, LEFT TO PRINCE SHINGANGE R BHAMBATHA ROAD, LEFT TO DR. F MDLALOSE STF STATION, PASS AMAJUBA DISTRICT MUNICIPALITY P483, PASS KWAMATHUKUZA, PICK AND DROP, LE STREET, LEFT TO NEWCASFLE MALL RAXI RANK A	E STRE MED ST (NKOS RS, RIC ASSEN COAD, F REET, I OFFIC FT TO	EET, RIGHT TO MP 1, PICK AND DROP, RIGHT REET, PICK UP PASSENGERS, RIGHT TO MM1 MMJ NGUBANE), PICK UP PASSENGERS, GHT TO UNNAMED STREET, PICK UP GERS, RIGHT TO APARINCE MANGOSUTHU PICK UP PASSENGERS, RIGHT TO NKOSI LEFT TO AMAJUBA ROAD, PASS BP PETROL CES, RIGHT TO DR. MANDELA ROAD, RIGHT TO N11, RIGHT TO ALLEN STREET, LEFT TO OAK

		transport Department: Transport Province of KwaZulu-Natal		GAZETTE LGKZNG70-2018-JAN REGION: ALL
1)	Application N	Number: APP0083826	2)	Gazette Number: LGKZNG70-2018-JAN
3)	Applicant: Al ID NO. 55051 Association:		4)	Applicant Address: PO BOX 6948 MADADENI KWAZULU-NATAL 2951
5)	Existing Lice ID NO. NOT A	ence Holder: NOT APPLICABLE APPLICABLE	6)	Existing Licence Holder Address: NOT APPLICABLE
7)	Type of appli	ication: ADD AUTHORISATIONS/ROUTES	8)	Operating Licence Number: LGKZN0103000460
9)	Vehicle Type	: MINIBUS	10)	1 X 15 (SEATED) + 0 (STANDING)
11)	Region: AMA	JUBA		
12.1	FROM MA TRADING TO MP1 S STREET, RIGHT TC PASSENG BUTHELE BHAMBAT STATION, P483, PAS	TREET, PICK AND DROP, LEFT TO UNNAM PICK UP PASSENGERS, RIGHT TO MAD 9 (DUNNAMED STREET PICK UP PASSENGER GERS, LEFT TO MR15 STREET, PICK UP PA ZI ROAD, LEFT TO PRINCE SHINGANGE RO THA ROAD, LEFT TO DR. F MDLALOSE STR PASS AMAJUBA DISTRICT MUNICIPALITY SS KWAMATHUKUZA, PICK AND DROP, LEF	E STRE IED ST NKOS SSEN SSEN DAD, F EET, I OFFIC TTO	EET, RIGHT TO MP 1, PICK AND DROP, RIGHT REET, PICK UP PASSENGERS, RIGHT TO MM1 I MMJ NGUBANE), PICK UP PASSENGERS, GHT TO UNNAMED STREET, PICK UP GERS, RIGHT TO APARINCE MANGOSUTHU

		transport Department: Transport Province of KwaZulu-Natal		GAZETTE LGKZNG70-2018-JAN REGION: ALL
1)	Application N	lumber: APP0083835	2)	Gazette Number: LGKZNG70-2018-JAN
3)	Applicant: JF ID NO. 57092 Association:		4)	Applicant Address: P O BOX 2277 NEWCASTLE KWAZULU-NATAL 2940
5)	Existing Lice ID NO. NOT A	nce Holder: NOT APPLICABLE APPLICABLE	6)	Existing Licence Holder Address: NOT APPLICABLE
7)	Type of appli	cation: ADD AUTHORISATIONS/ROUTES	8)	Operating Licence Number: LGKZN0103000031
9)	Vehicle Type	: MINIBUS	10)	1 X 15 (SEATED) + 0 (STANDING)
11)	Region: AMA	JUBA		
12.1	FROM MA TRADING TO MP1 S STREET, RIGHT TC PASSENG BUTHELE BHAMBAT STATION, P483, PAS	TREET, PICK AND DROP, LEFT TO UNNAM PICK UP PASSENGERS, RIGHT TO MAD 9 (DUNNAMED STREET PICK UP PASSENGER GERS, LEFT TO MR15 STREET, PICK UP PA ZI ROAD, LEFT TO PRINCE SHINGANGE RO THA ROAD, LEFT TO DR. F MDLALOSE STR PASS AMAJUBA DISTRICT MUNICIPALITY SS KWAMATHUKUZA, PICK AND DROP, LEF	STRE ED ST NKOS SSEN SSEN DAD, F EET, L OFFIC T TO	EET, RIGHT TO MP 1, PICK AND DROP, RIGHT REET, PICK UP PASSENGERS, RIGHT TO MM1 I MMJ NGUBANE), PICK UP PASSENGERS, GHT TO UNNAMED STREET, PICK UP GERS, RIGHT TO APARINCE MANGOSUTHU

-

		transport Department: Transport Province of KwaZulu-Natal		GAZETTE LGKZNG70-2018-JAN REGION: ALL
1)	Application	Number: APP0084079	2)	Gazette Number: LGKZNG70-2018-JAN
3)	ID NO. 44070	P MNGOMEZULU 55453081 MADADENI TAXI OWNERS ASSOCIATION	4)	Applicant Address: P O BOX 14855 MADADENI KWA-ZULU NATAL 2951
5)	Existing Lice ID NO. NOT	ence Holder: NOT APPLICABLE APPLICABLE	6)	Existing Licence Holder Address: NOT APPLICABLE
7)	Type of appl	ication: ADD AUTHORISATIONS/ROUTES	8)	Operating Licence Number: LGKZN0103000122
9)	Vehicle Type	: MINIBUS	10)	1 X 13 (SEATED) + 0 (STANDING)
11)) Region: AMAJUBA			
12.1	Region: AMA	JUBA		

	transport Department: Transport Province of KwaZulu-Natal		GAZETTE LGKZNG70-2018-JAN REGION: ALL
1)	Application Number: APP0084324	2)	Gazette Number: LGKZNG70-2018-JAN
3)	Applicant: NL MAGUDULELA ID NO. 4803175457087 Association: MADADENI TAXI OWNERS ASSOCIATION	4)	Applicant Address: HOUSE NO:8555 SECTION 5 MADADENI KWAZULU- NATAL 2951
5)	Existing Licence Holder: NOT APPLICABLE ID NO. NOT APPLICABLE	6)	Existing Licence Holder Address: NOT APPLICABLE
7)	Type of application: ADD AUTHORISATIONS/ROUTES	8)	Operating Licence Number: LGKZN0103000437
9)	Vehicle Type: MINIBUS	10)	1 X 13 (SEATED) + 0 (STANDING)
11)	Region: AMAJUBA		
12.1	MADADENI TO NEWCASTLE MALL FROM MADADENI TOWNSHIP IN SECTION 7 ALONG BHUNGANE ROAD PROCEED TO MBALENHLE TRADING STORE, AND RETURN ALONG BHUNGANE STREET, RIGHT TO MP 1, PICK AND DROP, RIGHT TO MP1 STREET, PICK AND DROP, LEFT TO UNNAMED STREET, PICK UP PASSENGERS, RIGHT TO MM1 STREET, PICK UP PASSENGERS, RIGHT TO MAD 9 (NKOSI MMJ NGUBANE), PICK UP PASSENGERS, RIGHT TO UNNAMED STREET PICK UP PASSENGERS, RIGHT TO UNNAMED STREET, PICK UP PASSENGERS, LEFT TO MR15 STREET, PICK UP PASSENGERS, RIGHT TO APARINCE MANGOSUTHU BUTHELEZI ROAD, LEFT TO PRINCE SHINGANGE ROAD, PICK UP PASSENGERS, RIGHT TO NKOSI BHAMBATHA ROAD, LEFT TO DR. F MDLALOSE STREET, LEFT TO AMAJUBA ROAD, PASS BP PETROL STATION, PASS AMAJUBA DISTRICT MUNICIPALITY OFFICES, RIGHT TO DR. MANDELA ROAD, RIGHT TO P483, PASS KWAMATHUKUZA, PICK AND DROP, LEFT TO N11, RIGHT TO ALLEN STREET, LEFT TO MADADENI.		

		transport Department: Transport Province of KwaZulu-Natal		GAZETTE LGKZNG70-2018-JAN REGION: ALL
1)	Application N	Number: APP0084442	2)	Gazette Number: LGKZNG70-2018-JAN
3)	Applicant: BI ID NO. 72101 Association:		4)	Applicant Address: HOUSE NO C3939 SECTION 3 MADADENI 2951
5)	Existing Lice ID NO. NOT A	ence Holder: NOT APPLICABLE APPLICABLE	6)	Existing Licence Holder Address: NOT APPLICABLE
7)	Type of appl	ication: ADD AUTHORISATIONS/ROUTES	8)	Operating Licence Number: LGKZN0103000568
9)	Vehicle Type	: MINIBUS	10)	1 X 15 (SEATED) + 0 (STANDING)
11)	Region: AMA	JUBA		
12.1				

	transport Department: Transport Province of KwaZulu-Natal		GAZETTE LGKZNG70-2018-JAN REGION: ALL
1)	Application Number: APP0084456	2)	Gazette Number: LGKZNG70-2018-JAN
3)	Applicant: NL MAGUDULELA ID NO. 4803175457087 Association: MADADENI TAXI OWNERS ASSOCIATION	4)	Applicant Address: HOUSE NO:8555 SECTION 5 MADADENI KWAZULU- NATAL 2951
5)	Existing Licence Holder: NOT APPLICABLE ID NO. NOT APPLICABLE	6)	Existing Licence Holder Address: NOT APPLICABLE
7)	Type of application: ADD AUTHORISATIONS/ROUTES	8)	Operating Licence Number: LGKZN0103000480
9)	Vehicle Type: MINIBUS	10)	1 X 14 (SEATED) + 0 (STANDING)
11)	Region: AMAJUBA		
12.1	MADADENI TO NEWCASTLE MALL FROM MADADENI TOWNSHIP IN SECTION 7 ALONG BHUNGANE ROAD PROCEED TO MBALENHLE TRADING STORE, AND RETURN ALONG BHUNGANE STREET, RIGHT TO MP 1, PICK AND DROP, RIGHT TO MP1 STREET, PICK AND DROP, LEFT TO UNNAMED STREET, PICK UP PASSENGERS, RIGHT TO MM1 STREET, PICK UP PASSENGERS, RIGHT TO MAD 9 (NKOSI MMJ NGUBANE), PICK UP PASSENGERS, RIGHT TO UNNAMED STREET PICK UP PASSENGERS, RIGHT TO UNNAMED STREET, PICK UP PASSENGERS, LEFT TO MR15 STREET, PICK UP PASSENGERS, RIGHT TO APARINCE MANGOSUTHU BUTHELEZI ROAD, LEFT TO PRINCE SHINGANGE ROAD, PICK UP PASSENGERS, RIGHT TO NKOSI BHAMBATHA ROAD, LEFT TO DR. F MDLALOSE STREET, LEFT TO AMAJUBA ROAD, PASS BP PETROL STATION, PASS AMAJUBA DISTRICT MUNICIPALITY OFFICES, RIGHT TO DR. MANDELA ROAD, RIGHT TO P483, PASS KWAMATHUKUZA, PICK AND DROP, LEFT TO N11, RIGHT TO ALLEN STREET, LEFT TO MADADENI.		

		transport Department: Transport Province of KwaZulu-Natal		GAZETTE LGKZNG70-2018-JAN REGION: ALL
1)	Application N	lumber: APP0084544	2)	Gazette Number: LGKZNG70-2018-JAN
3)	ID NO. 62031	S MATHEBULA 55966082 MADADENI TAXI OWNERS ASSOCIATION	4)	Applicant Address: PO BOX 10211 NEWCASTLE 2940
5)	Existing Lice ID NO. NOT A	nce Holder: NOT APPLICABLE APPLICABLE	6)	Existing Licence Holder Address: NOT APPLICABLE
7)	Type of appli	cation: ADD AUTHORISATIONS/ROUTES	8)	Operating Licence Number: LGKZN0103000601
9)	Vehicle Type	: MINIBUS	10)	1 X 15 (SEATED) + 0 (STANDING)
11)	Region: AMA	JUBA		
12.1	FROM MA TRADING TO MP1 S STREET, RIGHT TC PASSENG BUTHELE BHAMBAT STATION, P483, PAS	TREET, PICK AND DROP, LEFT TO UNNAM PICK UP PASSENGERS, RIGHT TO MAD 9 (UNNAMED STREET PICK UP PASSENGER ERS, LEFT TO MR15 STREET, PICK UP PA ZI ROAD, LEFT TO PRINCE SHINGANGE RO THA ROAD, LEFT TO DR. F MDLALOSE STR PASS AMAJUBA DISTRICT MUNICIPALITY SS KWAMATHUKUZA, PICK AND DROP, LEF	STRE ED ST NKOS SSEN OAD, F EET, L OFFIC	EET, RIGHT TO MP 1, PICK AND DROP, RIGHT REET, PICK UP PASSENGERS, RIGHT TO MM1 I MMJ NGUBANE), PICK UP PASSENGERS, GHT TO UNNAMED STREET, PICK UP GERS, RIGHT TO APARINCE MANGOSUTHU

	transport Department: Transport Province of KwaZulu-Natal		GAZETTE LGKZNG70-2018-JAN REGION: ALL
1)	Application Number: APP0084545	2)	Gazette Number: LGKZNG70-2018-JAN
3)	Applicant: KS MATHEBULA ID NO. 6203155966082 Association: MADADENI TAXI OWNERS ASSOCIATION	4)	Applicant Address: PO BOX 10211 NEWCASTLE 2940
5)	Existing Licence Holder: NOT APPLICABLE ID NO. NOT APPLICABLE	6)	Existing Licence Holder Address: NOT APPLICABLE
7)	Type of application: ADD AUTHORISATIONS/ROUTES	8)	Operating Licence Number: LGKZN0103000638
9)	Vehicle Type: MINIBUS	10)	1 X 13 (SEATED) + 0 (STANDING)
11)	Region: AMAJUBA		
12.1	MADADENI TO NEWCASTLE MALL FROM MADADENI TOWNSHIP IN SECTION 7 ALONG BHUNGANE ROAD PROCEED TO MBALENHLE TRADING STORE, AND RETURN ALONG BHUNGANE STREET, RIGHT TO MP 1, PICK AND DROP, RIGHT TO MP1 STREET, PICK AND DROP, LEFT TO UNNAMED STREET, PICK UP PASSENGERS, RIGHT TO MM1 STREET, PICK UP PASSENGERS, RIGHT TO MAD 9 (NKOSI MMJ NGUBANE), PICK UP PASSENGERS, RIGHT TO UNNAMED STREET PICK UP PASSENGERS, RIGHT TO UNNAMED STREET, PICK UP PASSENGERS, LEFT TO MR15 STREET, PICK UP PASSENGERS, RIGHT TO APARINCE MANGOSUTHU BUTHELEZI ROAD, LEFT TO PRINCE SHINGANGE ROAD, PICK UP PASSENGERS, RIGHT TO NKOSI BHAMBATHA ROAD, LEFT TO DR. F MDLALOSE STREET, LEFT TO AMAJUBA ROAD, PASS BP PETROL STATION, PASS AMAJUBA DISTRICT MUNICIPALITY OFFICES, RIGHT TO DR. MANDELA ROAD, RIGHT TO P483, PASS KWAMATHUKUZA, PICK AND DROP, LEFT TO N11, RIGHT TO ALLEN STREET, LEFT TO OAK STREET, LEFT TO NEWCASFLE MALL RAXI RANK AND RETURN ON THE SAME ROUTE TO MADADENI.		

		transport Department: Transport Province of KwaZulu-Natal		GAZETTE LGKZNG70-2018-JAN REGION: ALL
1)	Application N	lumber: APP0085393	2)	Gazette Number: LGKZNG70-2018-JAN
3)	Applicant: M ID NO. 50071 Association: T.A		4)	Applicant Address: P O BOX 3007 NEWCASTLE KWAZULU NATAL
				2940
5)	Existing Lice ID NO. NOT A	nce Holder: NOT APPLICABLE APPLICABLE	6)	Existing Licence Holder Address: NOT APPLICABLE
7)	Type of appli	cation: ADD AUTHORISATIONS/ROUTES	8)	Operating Licence Number: LGKZN0103000513
9)	Vehicle Type	: MINIBUS	10)	1 X 22 (SEATED) + 0 (STANDING)
11)	Region: AMA	JUBA		
12.1	FROM KW PASSENG UP PASSE PICK UP F	ERS, TO NTENDEKA ON P272 PICK UP PA ENGERS, LEFT TO JOIN P296 PICK UP PAS	SSEN SENG D ALL	ASSENGERS, TO MBABANE ON P272 PICK UP GERS, TO KWA NTSHANGASE ON P272 PICK BERS PROCEED TO 9 MILES, LEFT TO P483 EN STREET, PASS BLACK ROCK CASINO, LEFT D RETURN ON THE SAME ROUTE.

		transport Department: Transport Province of KwaZulu-Natal		GAZETTE LGKZNG70-2018-JAN REGION: ALL
1)	Application N	Number: APP0085728	2)	Gazette Number: LGKZNG70-2018-JAN
3)	Applicant: N. ID NO. 49110 Association:		4)	Applicant Address: P O BOX 10211 MADADENI KWAZULU- NATAL 2951
5)	Existing Lice ID NO. NOT A	nce Holder: NOT APPLICABLE APPLICABLE	6)	Existing Licence Holder Address: NOT APPLICABLE
7)	Type of appli	cation: ADD AUTHORISATIONS/ROUTES	8)	Operating Licence Number: LGKZN0103000439
9)	Vehicle Type	: MINIBUS	10)	1 X 13 (SEATED) + 0 (STANDING)
11)	Region: AMA	JUBA		
12.1	FROM MA TRADING TO MP1 S STREET, RIGHT TC PASSENG BUTHELE BHAMBAT STATION, P483, PAS	TREET, PICK AND DROP, LEFT TO UNNAM PICK UP PASSENGERS, RIGHT TO MAD 9 (DUNNAMED STREET PICK UP PASSENGER GERS, LEFT TO MR15 STREET, PICK UP PA ZI ROAD, LEFT TO PRINCE SHINGANGE RO THA ROAD, LEFT TO DR. F MDLALOSE STR PASS AMAJUBA DISTRICT MUNICIPALITY SS KWAMATHUKUZA, PICK AND DROP, LEF	STRE ED ST NKOS SSEN SSEN DAD, F EET, L OFFIC T TO	EET, RIGHT TO MP 1, PICK AND DROP, RIGHT REET, PICK UP PASSENGERS, RIGHT TO MM1 I MMJ NGUBANE), PICK UP PASSENGERS, GHT TO UNNAMED STREET, PICK UP GERS, RIGHT TO APARINCE MANGOSUTHU

		transport Department: Transport Province of KwaZulu-Natal		GAZETTE LGKZNG70-2018-JAN REGION: ALL
1)	Applicati	on Number: APP0085755	2)	Gazette Number: LGKZNG70-2018-JAN
3)	ID NO. 49	:: DH MAKHUBO 02170202082 on: MASIHAMBISANE BARA BUFFALO FLATS	4)	Applicant Address: P.O BOX 17294 EMAHLABATHINI OSIZWENI 2952
5)		Licence Holder: NOT APPLICABLE DT APPLICABLE	6)	Existing Licence Holder Address: NOT APPLICABLE
7)	Type of a	pplication: ADD AUTHORISATIONS/ROUTES	8)	Operating Licence Number: LGKZN0103000026
9)	Vehicle T	ype: MINIBUS	10)	1 X 15 (SEATED) + 0 (STANDING)
11)	Region: /	MAJUBA		
12.1	1 KWAMDAKANE TO NEWCASTLE MALL FROM KWAMDAKANE TAXI RANK ALONG P272 PICK UP PASSENGERS, TO MBABANE ON P272 PICK UP PASSENGERS, TO NTENDEKA ON P272 PICK UP PASSENGERS, TO KWA NTSHANGASE ON P272 PICK UP PASSENGERS, LEFT TO JOIN P296 PICK UP PASSENGERS PROCEED TO 9 MILES, LEFT TO P483 PICK UP PASSENGERS, LEFT TO N11 AND RIGHT TO ALLEN STREET, PASS BLACK ROCK CASINO, LEFT TO OAK STREET INTO NEWCASTLE MALL TAXI RANK AND RETURN ON THE SAME ROUTE.			

		transport Department: Transport Province of KwaZulu-Natal		GAZETTE LGKZNG70-2018-JAN REGION: ALL
1)	Application N	umber: APP0086731	2)	Gazette Number: LGKZNG70-2018-JAN
3)	Applicant: MS ID NO. 580525 Association: N		4)	Applicant Address: PO BOX 14484 MADADENI KWAZULU-NATAL
				2951
5)	Existing Licen ID NO. NOT A	ICE HOIDER: NOT APPLICABLE PPLICABLE	6)	Existing Licence Holder Address: NOT APPLICABLE
7)	Type of applic	ation: ADD AUTHORISATIONS/ROUTES	8)	Operating Licence Number: LGKZN0103000624
9)	Vehicle Type:	MINIBUS	10)	1 X 15 (SEATED) + 0 (STANDING)
11)	Region: AMAJ	UBA		
12.1	FROM MAE TRADING S TO MP1 ST STREET, P RIGHT TO PASSENGE BUTHELEZ BHAMBATH STATION, F P483, PASS	REET, PICK AND DROP, LEFT TO UNNAM ICK UP PASSENGERS, RIGHT TO MAD 9 (UNNAMED STREET PICK UP PASSENGER ERS, LEFT TO MR15 STREET, PICK UP PA I ROAD, LEFT TO PRINCE SHINGANGE RO HA ROAD, LEFT TO DR. F MDLALOSE STR PASS AMAJUBA DISTRICT MUNICIPALITY S KWAMATHUKUZA, PICK AND DROP, LEF	STRE ED ST NKOS S, RIC SSEN DAD, F EET, L OFFIC T TO	EET, RIGHT TO MP 1, PICK AND DROP, RIGHT REET, PICK UP PASSENGERS, RIGHT TO MM1 I MMJ NGUBANE), PICK UP PASSENGERS, GHT TO UNNAMED STREET, PICK UP GERS, RIGHT TO APARINCE MANGOSUTHU

		transport Department: Transport Province of KwaZulu-Natal		GAZETTE LGKZNG70-2018-JAN REGION: ALL
1)	Application I	Number: APP0086732	2)	Gazette Number: LGKZNG70-2018-JAN
3)	Applicant: M ID NO. 51040 Association:		4)	Applicant Address: P O BOX 60390 INQAYIZIVELE NEWCASTLE
				2951
5)	Existing Lice ID NO. NOT A	ence Holder: NOT APPLICABLE APPLICABLE	6)	Existing Licence Holder Address: NOT APPLICABLE
7)	Type of appl	ication: ADD AUTHORISATIONS/ROUTES	8)	Operating Licence Number: LGKZN0103000130
9)	Vehicle Type	: MINIBUS	10)	1 X 15 (SEATED) + 0 (STANDING)
11)	Region: AMA	JUBA		
12.1	FROM MA TRADING TO MP1 S STREET, RIGHT TC PASSENC BUTHELE BHAMBAT STATION, P483, PAS	TREET, PICK AND DROP, LEFT TO UNNAM PICK UP PASSENGERS, RIGHT TO MAD 9 () UNNAMED STREET PICK UP PASSENGER GERS, LEFT TO MR15 STREET, PICK UP PA ZI ROAD, LEFT TO PRINCE SHINGANGE RO FHA ROAD, LEFT TO DR. F MDLALOSE STR , PASS AMAJUBA DISTRICT MUNICIPALITY SS KWAMATHUKUZA, PICK AND DROP, LEF	E STRE IED ST NKOS SSEN SSEN DAD, F EET, I OFFIC FT TO	EET, RIGHT TO MP 1, PICK AND DROP, RIGHT REET, PICK UP PASSENGERS, RIGHT TO MM1 MMJ NGUBANE), PICK UP PASSENGERS, GHT TO UNNAMED STREET, PICK UP GERS, RIGHT TO APARINCE MANGOSUTHU

		transport Department: Transport Province of KwaZulu-Natal		GAZETTE LGKZNG70-2018-JAN REGION: ALL
1)	Application N	Number: APP0086736	2)	Gazette Number: LGKZNG70-2018-JAN
3)	ID NO. 67100	S NDLANGAMANDLA 95365084 MADADENI TAXI OWNERS ASSOCIATION	4)	Applicant Address: P O BOX 60440 INGQAYIZIVELE KWAZULU-NATAL 2957
5)	Existing Lice ID NO. NOT A	ence Holder: NOT APPLICABLE APPLICABLE	6)	Existing Licence Holder Address: NOT APPLICABLE
7)	Type of appli	cation: ADD AUTHORISATIONS/ROUTES	8)	Operating Licence Number: LGKZN0103000523
9)	Vehicle Type	: MINIBUS	10)	1 X 15 (SEATED) + 0 (STANDING)
11)	Region: AMA	JUBA		
12.1	FROM MA TRADING TO MP1 S STREET, RIGHT TC PASSENG BUTHELE BHAMBAT STATION, P483, PAS	TREET, PICK AND DROP, LEFT TO UNNAM PICK UP PASSENGERS, RIGHT TO MAD 9 (DUNNAMED STREET PICK UP PASSENGER GERS, LEFT TO MR15 STREET, PICK UP PA ZI ROAD, LEFT TO PRINCE SHINGANGE RO THA ROAD, LEFT TO DR. F MDLALOSE STR PASS AMAJUBA DISTRICT MUNICIPALITY SS KWAMATHUKUZA, PICK AND DROP, LEF	E STRE IED ST NKOS SSEN SSEN DAD, F EET, L OFFIC FT TO	EET, RIGHT TO MP 1, PICK AND DROP, RIGHT REET, PICK UP PASSENGERS, RIGHT TO MM1 I MMJ NGUBANE), PICK UP PASSENGERS, GHT TO UNNAMED STREET, PICK UP GERS, RIGHT TO APARINCE MANGOSUTHU

-

		transport Department: Transport Province of KwaZulu-Natal		GAZETTE LGKZNG70-2018-JAN REGION: ALL
1)	Application I	Number: APP0086738	2)	Gazette Number: LGKZNG70-2018-JAN
3)	Applicant: JE ID NO. 40021 Association:		4)	Applicant Address: P O BOX 14304 MADADENI KWAZULU-NATAL 2951
5)	Existing Lice ID NO. NOT A	nce Holder: NOT APPLICABLE APPLICABLE	6)	Existing Licence Holder Address: NOT APPLICABLE
7)	Type of appli	cation: ADD AUTHORISATIONS/ROUTES	8)	Operating Licence Number: LGKZN0103000640
9)	Vehicle Type	: MINIBUS	10)	1 X 13 (SEATED) + 0 (STANDING)
11)	Region: AMA	JUBA		
12.1	FROM MA TRADING TO MP1 S STREET, RIGHT TC PASSENG BUTHELE	TREET, PICK AND DROP, LEFT TO UNNAM PICK UP PASSENGERS, RIGHT TO MAD 9 (DUNNAMED STREET PICK UP PASSENGER GERS, LEFT TO MR15 STREET, PICK UP PA ZI ROAD, LEFT TO PRINCE SHINGANGE RO	STRE ED ST NKOS S, RIC SSEN DAD, F	EET, RIGHT TO MP 1, PICK AND DROP, RIGHT REET, PICK UP PASSENGERS, RIGHT TO MM1 I MMJ NGUBANE), PICK UP PASSENGERS, GHT TO UNNAMED STREET, PICK UP GERS, RIGHT TO APARINCE MANGOSUTHU

	transport Department: Transport Province of KwaZulu-Natal		GAZETTE LGKZNG70-2018-JAN REGION: ALL
1)	Application Number: APP0086739	2)	Gazette Number: LGKZNG70-2018-JAN
3)	Applicant: MS KHUMALO ID NO. 5805255601087 Association: MADADENI TAXI OWNERS ASSOCIATION	4)	Applicant Address: PO BOX 14484 MADADENI KWAZULU-NATAL
			2951
5)	Existing Licence Holder: NOT APPLICABLE ID NO. NOT APPLICABLE	6)	Existing Licence Holder Address: NOT APPLICABLE
7)	Type of application: ADD AUTHORISATIONS/ROUTES	8)	Operating Licence Number: LGKZN0103000479
9)	Vehicle Type: MINIBUS	10)	1 X 15 (SEATED) + 0 (STANDING)
11)	Region: AMAJUBA		
12.1	I MADADENI TO NEWCASTLE MALL FROM MADADENI TOWNSHIP IN SECTION 7 ALONG TRADING STORE, AND RETURN ALONG BHUNGANI TO MP1 STREET, PICK AND DROP, LEFT TO UNNAM STREET, PICK UP PASSENGERS, RIGHT TO MAD 9 RIGHT TO UNNAMED STREET PICK UP PASSENGER PASSENGERS, LEFT TO MR15 STREET, PICK UP PA BUTHELEZI ROAD, LEFT TO PRINCE SHINGANGE R BHAMBATHA ROAD, LEFT TO DR. F MDLALOSE STF STATION, PASS AMAJUBA DISTRICT MUNICIPALITY P483, PASS KWAMATHUKUZA, PICK AND DROP, LE STREET, LEFT TO NEWCASFLE MALL RAXI RANK A	E STRE MED ST (NKOS RS, RIC ASSEN COAD, F REET, I ' OFFIC FT TO	EET, RIGHT TO MP 1, PICK AND DROP, RIGHT REET, PICK UP PASSENGERS, RIGHT TO MM1 MMJ NGUBANE), PICK UP PASSENGERS, GHT TO UNNAMED STREET, PICK UP GERS, RIGHT TO APARINCE MANGOSUTHU PICK UP PASSENGERS, RIGHT TO NKOSI LEFT TO AMAJUBA ROAD, PASS BP PETROL CES, RIGHT TO DR. MANDELA ROAD, RIGHT TO N11, RIGHT TO ALLEN STREET, LEFT TO OAK

		transport Department: Transport Province of KwaZulu-Natal		GAZETTE LGKZNG70-2018-JAN REGION: ALL
1)	Application N	Number: APP0086741	2)	Gazette Number: LGKZNG70-2018-JAN
3)	Applicant: To ID NO. 46121 Association:		4)	Applicant Address: P O BOX 10211 MADADENI KWA-ZULU NATAL 2951
5)	Existing Lice ID NO. NOT A	ence Holder: NOT APPLICABLE APPLICABLE	6)	Existing Licence Holder Address: NOT APPLICABLE
7)	Type of appli	ication: ADD AUTHORISATIONS/ROUTES	8)	Operating Licence Number: LGKZN0103000022
9)	Vehicle Type	: MINIBUS	10)	1 X 13 (SEATED) + 0 (STANDING)
11)	Region: AMA	JUBA		
12.1				

		transport Department: Transport Province of KwaZulu-Natal		GAZETTE LGKZNG70-2018-JAN REGION: ALL
1)	Application I	Number: APP0087063	2)	Gazette Number: LGKZNG70-2018-JAN
3)	Applicant: D ID NO. 54061 Association: T.A		4)	Applicant Address: PO BOX 81254 OSIZWENI 2952
5)	Existing Lice	ence Holder: NOT APPLICABLE APPLICABLE	6)	Existing Licence Holder Address: NOT APPLICABLE
7)	Type of appl	ication: ADD AUTHORISATIONS/ROUTES	8)	Operating Licence Number: LGKZN0103000094
9)	Vehicle Type	: MINIBUS	10)	1 X 15 (SEATED) + 0 (STANDING)
11)	Region: AMA	JUBA		
12.1				

			transport Department: Transport Province of KwaZulu-Natal		GAZETTE LGKZNG70-2018-JAN REGION: ALL
1)	Applica	tion	Number: APP0087089	2)	Gazette Number: LGKZNG70-2018-JAN
3)	ID NO.	6203 <i>°</i>	B MADELA 45545087 MASIHAMBISANE BARA BUFFALO FLATS	4)	Applicant Address: PO BOX 3204 OSIZWENI KWAZULU-NATAL 2952
5)			ence Holder: NOT APPLICABLE APPLICABLE	6)	Existing Licence Holder Address: NOT APPLICABLE
7)	Type of	appl	ication: ADD AUTHORISATIONS/ROUTES	8)	Operating Licence Number: LGKZN0103000614
9)	Vehicle	Туре	e: MINIBUS	10)	1 X 15 (SEATED) + 0 (STANDING)
11)	Region	AMA	JUBA		
12.1	I KWAMDAKANE TO NEWCASTLE MALL FROM KWAMDAKANE TAXI RANK ALONG P272 PICK UP PASSENGERS, TO MBABANE ON P272 PICK UP PASSENGERS, TO NTENDEKA ON P272 PICK UP PASSENGERS, TO KWA NTSHANGASE ON P272 PICK UP PASSENGERS, LEFT TO JOIN P296 PICK UP PASSENGERS PROCEED TO 9 MILES, LEFT TO P483 PICK UP PASSENGERS, LEFT TO N11 AND RIGHT TO ALLEN STREET, PASS BLACK ROCK CASINO, LEFT TO OAK STREET INTO NEWCASTLE MALL TAXI RANK AND RETURN ON THE SAME ROUTE.				

		transport Department: Transport Province of KwaZulu-Natal		GAZETTE LGKZNG70-2018-JAN REGION: ALL
1)	Application N	Number: APP0087269	2)	Gazette Number: LGKZNG70-2018-JAN
3)	ID NO. 69122	N MKHWANAZI 40766089 MASIHAMBISANE BARA BUFFALO FLATS	4)	Applicant Address: PO BOX 2301 NEWCASTLE KWAZULU- NATAL 2940
5)	Existing Lice ID NO. NOT A	nce Holder: NOT APPLICABLE APPLICABLE	6)	Existing Licence Holder Address: NOT APPLICABLE
7)	Type of appli	cation: ADD AUTHORISATIONS/ROUTES	8)	Operating Licence Number: LGKZN0103000080
9)	Vehicle Type	: MINIBUS	10)	1 X 15 (SEATED) + 0 (STANDING)
11)	Region: AMA	JUBA		
12.1	KWAMDAKANE TO NEWCASTLE MALL FROM KWAMDAKANE TAXI RANK ALONG P272 PICK UP PASSENGERS, TO MBABANE ON P272 PICK UP PASSENGERS, TO NTENDEKA ON P272 PICK UP PASSENGERS, TO KWA NTSHANGASE ON P272 PICK UP PASSENGERS, LEFT TO JOIN P296 PICK UP PASSENGERS PROCEED TO 9 MILES, LEFT TO P483 PICK UP PASSENGERS, LEFT TO N11 AND RIGHT TO ALLEN STREET, PASS BLACK ROCK CASINO, LEFT TO OAK STREET INTO NEWCASTLE MALL TAXI RANK AND RETURN ON THE SAME ROUTE.			

		transport Department: Transport Province of KwaZulu-Natal		GAZETTE LGKZNG70-2018-JAN REGION: ALL
1)	Application N	Number: APP0087292	2)	Gazette Number: LGKZNG70-2018-JAN
3)	Applicant: TS ID NO. 61032 Association: T.A		4)	Applicant Address: HOUSE NO.751 SECTION 7 MADADENI
				2951
5)	Existing Lice	nce Holder: NOT APPLICABLE APPLICABLE	6)	Existing Licence Holder Address: NOT APPLICABLE
7)	Type of appli	cation: ADD AUTHORISATIONS/ROUTES	8)	Operating Licence Number: LGKZN0103000401
9)	Vehicle Type	: MINIBUS	10)	1 X 15 (SEATED) + 0 (STANDING)
11)	Region: AMA	JUBA		
12.1	FROM KW PASSENG UP PASSE PICK UP F	SERS, TO NTENDEKA ON P272 PICK UP PA ENGERS, LEFT TO JOIN P296 PICK UP PAS	SSEN SENG D ALL	ASSENGERS, TO MBABANE ON P272 PICK UP GERS, TO KWA NTSHANGASE ON P272 PICK SERS PROCEED TO 9 MILES, LEFT TO P483 EN STREET, PASS BLACK ROCK CASINO, LEFT D RETURN ON THE SAME ROUTE.

		transport Department: Transport Province of KwaZulu-Natal		GAZETTE LGKZNG70-2018-JAN REGION: ALL
1)	Application	Number: APP0087357	2)	Gazette Number: LGKZNG70-2018-JAN
3)	Applicant: N ID NO. 72022 Association T.A		4)	Applicant Address: P.O BOX 16682 OSIZWENI
5)		ence Holder: NOT APPLICABLE APPLICABLE	6)	2952 Existing Licence Holder Address: NOT APPLICABLE
7)	Type of appl	ication: ADD AUTHORISATIONS/ROUTES	8)	Operating Licence Number: LGKZN0103000712
9)	Vehicle Type	e: MINIBUS	10)	1 X 15 (SEATED) + 0 (STANDING)
11)	Region: AMA	AJUBA		
12.1	KWAMDAKANE TO NEWCASTLE MALL FROM KWAMDAKANE TAXI RANK ALONG P272 PICK UP PASSENGERS, TO MBABANE ON P272 PICK UP PASSENGERS, TO NTENDEKA ON P272 PICK UP PASSENGERS, TO KWA NTSHANGASE ON P272 PICK UP PASSENGERS, LEFT TO JOIN P296 PICK UP PASSENGERS PROCEED TO 9 MILES, LEFT TO P483 PICK UP PASSENGERS, LEFT TO N11 AND RIGHT TO ALLEN STREET, PASS BLACK ROCK CASINO, LEFT TO OAK STREET INTO NEWCASTLE MALL TAXI RANK AND RETURN ON THE SAME ROUTE.			

		transport Department: Transport Province of KwaZulu-Natal		GAZETTE LGKZNG70-2018-JAN REGION: ALL
1)	Application N	Number: APP0087437	2)	Gazette Number: LGKZNG70-2018-JAN
3)	Applicant: To ID NO. 46121 Association:		4)	Applicant Address: P O BOX 10211 MADADENI KWA-ZULU NATAL 2951
5)	Existing Lice ID NO. NOT A	nce Holder: NOT APPLICABLE APPLICABLE	6)	Existing Licence Holder Address: NOT APPLICABLE
7)	Type of appl	cation: ADD AUTHORISATIONS/ROUTES	8)	Operating Licence Number: LGKZN0103000410
9)	Vehicle Type	: MINIBUS	10)	1 X 15 (SEATED) + 0 (STANDING)
11)	Region: AMA	JUBA		
12.1	FROM MA TRADING TO MP1 S STREET, RIGHT TC PASSENG BUTHELE BHAMBAT STATION, P483, PAS	TREET, PICK AND DROP, LEFT TO UNNAM PICK UP PASSENGERS, RIGHT TO MAD 9 (DUNNAMED STREET PICK UP PASSENGER GERS, LEFT TO MR15 STREET, PICK UP PA ZI ROAD, LEFT TO PRINCE SHINGANGE RO THA ROAD, LEFT TO DR. F MDLALOSE STR PASS AMAJUBA DISTRICT MUNICIPALITY SS KWAMATHUKUZA, PICK AND DROP, LEF	STRE ED ST NKOS SSEN SSEN DAD, F EET, L OFFIC T TO	EET, RIGHT TO MP 1, PICK AND DROP, RIGHT REET, PICK UP PASSENGERS, RIGHT TO MM1 I MMJ NGUBANE), PICK UP PASSENGERS, GHT TO UNNAMED STREET, PICK UP GERS, RIGHT TO APARINCE MANGOSUTHU

		transport Department: Transport Province of KwaZulu-Natal		GAZETTE LGKZNG70-2018-JAN REGION: ALL
1)	Application N	Number: APP0087806	2)	Gazette Number: LGKZNG70-2018-JAN
3)	Applicant: Al ID NO. 73062 Association:		4)	Applicant Address: P O BOX 14053 MADADENI KWAZULU-NATAL 2951
5)	Existing Lice ID NO. NOT A	nce Holder: NOT APPLICABLE APPLICABLE	6)	Existing Licence Holder Address: NOT APPLICABLE
7)	Type of appli	cation: ADD AUTHORISATIONS/ROUTES	8)	Operating Licence Number: LGKZN0103000780
9)	Vehicle Type	: MINIBUS	10)	1 X 15 (SEATED) + 0 (STANDING)
11)	Region: AMA	JUBA		
12.1	, , ,			

		transport Department: Transport Province of KwaZulu-Natal		GAZETTE LGKZNG70-2018-JAN REGION: ALL
1)	Application	Number: APP0088259	2)	Gazette Number: LGKZNG70-2018-JAN
3)	Applicant: A ID NO. 63022 Association: T.A		4)	Applicant Address: P O BOX 52124 KWA-ZULU NATAL 2952
5)	Existing Lice ID NO. NOT	ence Holder: NOT APPLICABLE APPLICABLE	6)	Existing Licence Holder Address: NOT APPLICABLE
7)	Type of appl	ication: ADD AUTHORISATIONS/ROUTES	8)	Operating Licence Number: LGKZN0103000334
9)	Vehicle Type	: MINIBUS	10)	1 X 15 (SEATED) + 0 (STANDING)
11)	Region: AMA	JUBA		
12.1	FROM KV PASSENC UP PASS PICK UP	KWAMDAKANE TO NEWCASTLE MALL FROM KWAMDAKANE TAXI RANK ALONG P272 PICK UP PASSENGERS, TO MBABANE ON P272 PICK UP PASSENGERS, TO NTENDEKA ON P272 PICK UP PASSENGERS, TO KWA NTSHANGASE ON P272 PICK UP PASSENGERS, LEFT TO JOIN P296 PICK UP PASSENGERS PROCEED TO 9 MILES, LEFT TO P483 PICK UP PASSENGERS, LEFT TO N11 AND RIGHT TO ALLEN STREET, PASS BLACK ROCK CASINO, LEFT TO OAK STREET INTO NEWCASTLE MALL TAXI RANK AND RETURN ON THE SAME ROUTE.		

		transport Department: Transport Province of KwaZulu-Natal			GAZETTE LGKZNG70-2018-JAN REGION: ALL
1)	Application N	Number: APP0088263	2)	Gazette Number: LG	KZNG70-2018-JAN
3)	Applicant: SI ID NO. 60053 Association: T.A		4)	Applicant Address: P O OBX 1311 NEWCASTLE KWAZULU NATAL	
				2940	
5)	Existing Lice ID NO. NOT A	nce Holder: NOT APPLICABLE APPLICABLE	6)	Existing Licence Ho NOT APPLICABLE	lder Address:
7)	Type of appli	cation: ADD AUTHORISATIONS/ROUTES	8)	Operating Licence N LGKZN0103000445	lumber:
9)	Vehicle Type	: MINIBUS	10)	1 X 15 (SEATED) + 0	(STANDING)
11)	Region: AMA	JUBA			
12.1	FROM KW PASSENG UP PASSE PICK UP F	KWAMDAKANE TO NEWCASTLE MALL FROM KWAMDAKANE TAXI RANK ALONG P272 PICK UP PASSENGERS, TO MBABANE ON P272 PICK UP PASSENGERS, TO NTENDEKA ON P272 PICK UP PASSENGERS, TO KWA NTSHANGASE ON P272 PICK UP PASSENGERS, LEFT TO JOIN P296 PICK UP PASSENGERS PROCEED TO 9 MILES, LEFT TO P483 PICK UP PASSENGERS, LEFT TO N11 AND RIGHT TO ALLEN STREET, PASS BLACK ROCK CASINO, LEFT TO OAK STREET INTO NEWCASTLE MALL TAXI RANK AND RETURN ON THE SAME ROUTE.			

	bepartment: Transport Province of KwaZu	lu-Natal	GAZETTE LGKZNG70-2018-JAN REGION: ALL	
1)	Application Number: APP008826	5 2)	Gazette Number: LGKZNG70-2018-JAN	
3)	Applicant: SB VILAKAZI ID NO. 6005315283088 Association: MASIHAMBISANE B T.A	4) BARA BUFFALO FLATS	Applicant Address: P O OBX 1311 NEWCASTLE KWAZULU NATAL	
			2940	
5)	Existing Licence Holder: NOT AF ID NO. NOT APPLICABLE	PLICABLE 6)	Existing Licence Holder Address: NOT APPLICABLE	
7)	Type of application: ADD AUTHC	PRISATIONS/ROUTES 8)	Operating Licence Number: LGKZN0103000019	
9)	Vehicle Type: MINIBUS	10)	1 X 15 (SEATED) + 0 (STANDING)	
11)	Region: AMAJUBA			
12.1	KWAMDAKANE TO NEWCASTLE MALL FROM KWAMDAKANE TAXI RANK ALONG P272 PICK UP PASSENGERS, TO MBABANE ON P272 PICK UP PASSENGERS, TO NTENDEKA ON P272 PICK UP PASSENGERS, TO KWA NTSHANGASE ON P272 PICK UP PASSENGERS, LEFT TO JOIN P296 PICK UP PASSENGERS PROCEED TO 9 MILES, LEFT TO P483 PICK UP PASSENGERS, LEFT TO N11 AND RIGHT TO ALLEN STREET, PASS BLACK ROCK CASINO, LEFT TO OAK STREET INTO NEWCASTLE MALL TAXI RANK AND RETURN ON THE SAME ROUTE.			

		transport Department: Transport Province of KwaZulu-Natal		GAZETTE LGKZNG70-2018-JAN REGION: ALL
1)	Application N	Number: APP0088302	2)	Gazette Number: LGKZNG70-2018-JAN
3)	Applicant: M ID NO. 60012 Association: T.A		4)	Applicant Address: P O BOX 2222 NEWCASTLE KWAZULU-NATAL 2940
5)	Existing Lice ID NO. NOT A	nce Holder: NOT APPLICABLE APPLICABLE	6)	Existing Licence Holder Address: NOT APPLICABLE
7)	Type of appli	ication: ADD AUTHORISATIONS/ROUTES	8)	Operating Licence Number: LGKZN0103000786
9)	Vehicle Type	: MINIBUS	10)	1 X 15 (SEATED) + 0 (STANDING)
11)	Region: AMA	JUBA		
12.1	KWAMDAKANE TO NEWCASTLE MALL FROM KWAMDAKANE TAXI RANK ALONG P272 PICK UP PASSENGERS, TO MBABANE ON P272 PICK UP PASSENGERS, TO NTENDEKA ON P272 PICK UP PASSENGERS, TO KWA NTSHANGASE ON P272 PICK UP PASSENGERS, LEFT TO JOIN P296 PICK UP PASSENGERS PROCEED TO 9 MILES, LEFT TO P483 PICK UP PASSENGERS, LEFT TO N11 AND RIGHT TO ALLEN STREET, PASS BLACK ROCK CASINO, LEFT TO OAK STREET INTO NEWCASTLE MALL TAXI RANK AND RETURN ON THE SAME ROUTE.			

		transport Department: Transport Province of KwaZulu-Natal		GAZE LGKZNG70 REGION: A	-2018-JAN
1)	Application	Number: APP0088336	2)	Gazette Number: LGKZNG70-201	8-JAN
3)	Applicant: M ID NO. 60012 Association: T.A		4)	Applicant Address: P O BOX 2222 NEWCASTLE KWAZULU-NATAL 2940	
5)	Existing Lice	ence Holder: NOT APPLICABLE APPLICABLE	6)	Existing Licence Holder Address NOT APPLICABLE	3:
7)	Type of appl	ication: ADD AUTHORISATIONS/ROUTES	8)	Operating Licence Number: LGKZN0103000069	
9)	Vehicle Type	: MINIBUS	10)	1 X 15 (SEATED) + 0 (STANDING)
11)	Region: AMA	JUBA			
12.1	KWAMDAKANE TO NEWCASTLE MALL FROM KWAMDAKANE TAXI RANK ALONG P272 PICK UP PASSENGERS, TO MBABANE ON P272 PICK UP PASSENGERS, TO NTENDEKA ON P272 PICK UP PASSENGERS, TO KWA NTSHANGASE ON P272 PICK UP PASSENGERS, LEFT TO JOIN P296 PICK UP PASSENGERS PROCEED TO 9 MILES, LEFT TO P483 PICK UP PASSENGERS, LEFT TO N11 AND RIGHT TO ALLEN STREET, PASS BLACK ROCK CASINO, LEFT TO OAK STREET INTO NEWCASTLE MALL TAXI RANK AND RETURN ON THE SAME ROUTE.				

			transport Department: Transport Province of KwaZulu-Natal			GAZETTE LGKZNG70-2018-JAN REGION: ALL
1)	Ар	plication N	lumber: APP0088378	2)	Gazette Number: LGK	ZNG70-2018-JAN
3)	ID	NO. 72101	R HADEBE 35607081 MADADENI TAXI OWNERS ASSOCIATION	4)	Applicant Address: HOUSE NO C3939 SECTION 3 MADADENI 2951	
5)			nce Holder: NOT APPLICABLE APPLICABLE	6)	Existing Licence Hold NOT APPLICABLE	der Address:
7)	Ту	pe of appli	cation: ADD AUTHORISATIONS/ROUTES	8)	Operating Licence Nu LGKZN0103000680	ımber:
9)	Ve	hicle Type	: MINIBUS	10)	1 X 15 (SEATED) + 0 ((STANDING)
11)	Re	gion: AMA	JUBA			
12.1		RANK IN I STREET, STRAIGH RIGHT IN RETURN	WCASTLE TAXI RANK AND FROM MADADE NEWCASTLE PROCEED STRAIGHT ACROS TURN LEFT AT KIRKLAND STREET, TURN F T VIA ARBOR PARK SUBURBS, TURN LEFT TO P483 PROCEED STRAIGHT TURN LEFT THE SAME ROAD TO CAVERN ROBOT, TUF I TO UTRECHT, TURN RIGHT AT UTRECHT	S TEF RIGHT ENTE AT CA RN LEI	MINUS STREET, INTO AT ALLAN STREET (M R N11 ROAD PROCEE VERN ROBOT TO (PIC T AT ROBOT, ENTER	VOORTREKKER AIN STREET) PROCEED D STRAIGHT, TURN K UP POINT) SECTION 6 P483 ROAD, VIA
12.2		FROM NE VOORTRE TURN LEF INDUSTRI TURN LEF	TLE TO PITERMARITZBURG. EWCASTLE APPROVED TAXI RANK PROCE EKKER STREET, TURN LEFT TO KIRKLAND ET TO N11, TURN LEFT TO HELPMEKKAR F IAL, TURN RIGHT TO COLENSO ROAD, TUP ET TO EAST STREET ENTER PIETERMARIT UTE TO NEWCASTLE.	STRE ROAD, RN RIC	ET, TURN RIGHT ENTE TURN RIGHT TO PETE GHT TON3, TURN LEFT	ER ALLEN STREET, ERS ROAD THROUGH TO CHURCH STREET,
12.3		FROM NE VOORTRE RIGHT TC	TLE TO LADYSMITH. EWCASTLE APPROVED TAXI RANK PROCE EKKER STREET TURN LEFT AT KIRKLAND S N11 JOIN CRAWCHAW STREET, TURN LE WITH THE SAME ROUTE TO NEWCASTLE.	STRE	ET, TURN RIGHT ENTE	R ALLEN STREET, TURN
12.4		FROM NE VOORTRE PROCEEL ROAD, TU STREET,	TLE TO DURBAN. EWCASTLE APPROVED TAXI RANK, PROCE EKKER STREET, TURN LEFT INTO KIRKLAN O STRAIGHT, TURN RIGHT TO N11, TURN L IRN RIGHT TO COLENSO ROAD, TURN LEF TURN LEFT TO ALBERT ROAD, TURN RIGH K CORNER OF UMNGENI ROAD AND OSBO TLE.	ND STH EFT T T TO IT TO	REET, TURN RIGHT EN O HELPMEKKAR, TURI R103, TURN LEFT TO N MNGENI ROAD ENTER	ITER ALLEN STREET N RIGHT TO PETERS N3, TURN LEFT TO ALICE APPROVED DURBAN
12.5		FROM MA ACROSS RIGHT AT PROCEEL RIGHT AT BLOODRI TO VRYH VIA VRYH PROCEEL	TLE TO EMPANGENI. DADENI SECTION 6 AND NEWCASTLE TAX TERMINUS STREET INTO VOORTREKKER ALLEN STREET PROCEED STRAIGHT VIA STRAIGHT TURN RIGHT TO P483 ROAD V UTRECHT ROAD INTERSECTION ENTER F VER ENTER R33 ROAD AND R34 PROCEED EID, TURN RIGHT AT CROSS ROADS BEFC EID PROCEED STRAIGHT VIA MELMOTH, T STRAIGHT ON R34 ENTER EMPANGENI N ENTER ?A? TAXI RANK EMPANGENI, RETU TLE.	STREI ARBC /IA BL/ R34 R0) STR/) STR/) RE EN FURN /AIN F	ET, TURN LEFT AT KIR R PARK SUBURB, TUF AAUBOSCH OSIZWENI DAD PROCEED STRAIC AIGHT VIA STILWATER NTERING VRYHEID PR LEFT AT ENKWALINI N COAD TURN RIGHT AT	KLAND STREET, TURN RN LEFT INTO N11 ROAD TO UTRECHT, TURN GHT TURN LEFT AT BP GARAGE ON ROAD OCEED ON R34 ROAD IDUNDULU AREA BOXER SHOPPING
12.6		VOORTRE STRAIGH ROAD VIA ROAD. PF	PROVES TAXI RANK IN NEWCASTLE PROC EKKER STREET, TURN LEFT AT KIRKLAND T, VIA ARBOR PARK SUBURB, TURN LEFT OSIZWENI ROAD TO UTRECHT, TURN RIC ROCEED STRAIGHT AT BLOOD RIVER CRO NQUTHU APPROVED TAXI RANK DESTINA	STRE ENTE SHT A SSRO	ET, TURN RIGHT AT A R N11 ROAD THEN TU I UTRECHT ROAD INT AD PROCEED ACROS	LLEN STREET PROCEED RN RIGHT INTO P483 ERSECTION ENTER R34 S R33 ROAD ENTER P54

	transport Department: Transport Province of KwaZulu-Natal	GAZETTE LGKZNG70-2018-JAN REGION: ALL
12.7	MADADENI TO SECTION 6 IN NEWCASTLE TO NONGOMA. FROM MADADENI SECTION 6 PROCEED STRAIGHT TO CAVAN INTERSECTION ENTER P483 ROAD, VIA OSIZWENI TO UTREC INTERSECTION ENTER R34 ROAD PROCEED STRAIGHT VIA N BLOOD RIVER ENTER R33 AND R34 TO VRYHEID PROCEED S REACHING VRYHEID ON REACHING R34 ROAD PROCEED STR ENTER R69 ROAD LOUWSBURG, PROCEED STRAIGHT VIA DF RIGHT ENTER R618 ROAD VIA NGOME FOREST, VIA BENEDIO PROCEED STRAIGHT ENTER NONGOMA TAXI RANK, RETURN AND NEWCASTLE.	HT, TURN RIGHT AT UTRECHT ROAD IHLAZADELO SCHOOL, TURN LEFT AT TRAIGHT AT CROSS ROADS BEFORE RAIGHT VIA BHEKUZULU TOWNSHIP RIEFONTEIN, VIA CORONATION, TURN CT HOSPITAL TO NONGOMA TOWN
12.8	START AT MADADENI TOWNSHIP SECTION 7 N FROM MBALEI STRAIGHT WITH (MAD 12 STR) INKOSI BHUNGANE RD. TURN SIPHESIHLE PRIMARY SCHOOL (T-JUNCTION) TURN RIGHT JO WITH MP1 ST AT T-JUNCTION TURN LEFT. GO STRAIGHT PAS PROCEED STRAIGHT BEFORE 4 WAY STOP TURN RIGHT, GO RIGHT JOINING MM1 STR. PROCEED STRAIGHT AT THE T-JUN RIGHT, JOINING NKOSI J NGUBANE MAD 9 STR, THEN TURN F MCEBOWOLWAZI J.P SCHOLLO AT THE T-JUNCTION TURN LE STRAIGHT AT THE T-JUNCTION TURN RIGHT JOIN PRINCE MA STRAIGHT THEN TURN LEFT JOINING PRINCE SHINGASE RO/ THEN TURN JOINING INKOSIBHAMBATHA ROAD (MAD5 STREI LEFT AT THE Y-JUNCTION JOINING DR F MDLALOSE RD (MAD ROBOTS TURN LEFT JOINING AMAJUBA ROAD (MAD2 STREE' STATION (BP MADADENI TOYOTA GARAGE) PROCEED STRAI JOIN DR NELSON MANDELA ROAD (MAD 1 STREET). PROCEE JOINING P483. PROCEED STRAIGHT PASS KEYWAY MOTORS RAILWAY STATION. PROCEED STRAIGHT AT THE T-JUNCTION THE NATIONAL ROAD (N11). AT THE ROBOT TURN RIGHT JOIN PASS BLACK ROCK CASINO. PROCEED STRAIGHT AT THE TH PROCEED STRAIGHT AND AFTER THE CIRCLE, PROCEED AN NEWCASTLE MALL TAXI RANK, OFFLOAD (DROP) AND JOIN T OPPOSITE ROUTE. EXIT NEWCASTLE MALL TURN RIGHT INTO TURN RIGHT AT THE ROBOT, JOINING ALBERT WESSELS DRI STRAIGHT WITH ALBERT WESSELS DRIVE PASS INDUSTRIAL STRAIGHT CROSSING ALLEN STREET. TURN LEFT JOINING T HOUSE. STRAIGHT JOINING THE CIRCLE THEN TURN LEFT TO (DROP) AND JOIN THE QUEUE OF LOADING AND RETURN OP	RIGHT CONTINUE STRAIGHT, AT DINING MP1 STREET. PROCEED STRAIGHT IS MAKHULUKHULU SUPER MARKET. STRAIGHT AT THE T JUNCTION TURN NCTION MUZIKAYISE J.P SCHOOL TURN RIGHT. PROCEED STRAIGHT PASS FT, JOINING (MR15 STR). PROCEED ANGOSUTHU BUTHELEZI ROAD. PROCEED AD (MAD7 STREET) PROCEED STRAIGHT ET). PROCEED STRAIGHT THEN TURN PASTREET) PROCEED STRAIGHT AT THE T). PROCEED STRAIGHT PASS BP PETROL GHT PASS MADADENI SAPS TURN RIGHT. D STRAIGHT AT THE ROBOT TURN RIGHT. D STRAIGHT AT THE ROBOT TURN RIGHT GARAGE (PETROL GARAGE), PASS N OF N11 OFF RAMP/TURN LEFT JOINING N ALLEN STREET. PROCEED STRAIGHT IIRD ROBOT (OAK STREET) TURN LEFT, D TURN LEFT, PROCEED STRAIGHT OAK STREET PASS THE TRAFFIC CYCLE MOTORS GARAGE (PETROL GARAGE) VE (ASIPHEPHE DRIVE). PROCEED SITE PASS ZAMA RETAILER (PETROL 111, PROCEED WITH ALBERT WESSELES T THE SECOND ROBOT PROCEED HE NEW ROAD, PASS BUILDERS WARE D THE RANK AT THE MALL THEN OFFLOAD

		transport Department: Transport Province of KwaZulu-Natal		GAZETTE LGKZNG70-2018-JAN REGION: ALL
1)	Application N	lumber: APP0088380	2)	Gazette Number: LGKZNG70-2018-JAN
3)	ID NO. 47081	J MNGOMEZULU 45433086 MADADENI TAXI OWNERS ASSOCIATION	4)	Applicant Address: P O BOX 1968 NEWCASTLE KWAZULU- NATAL 2940
5)	Existing Lice ID NO. NOT A	nce Holder: NOT APPLICABLE APPLICABLE	6)	Existing Licence Holder Address: NOT APPLICABLE
7)	Type of appli	cation: ADD AUTHORISATIONS/ROUTES	8)	Operating Licence Number: LGKZN0103000774
9)	Vehicle Type	: MINIBUS	10)	1 X 15 (SEATED) + 0 (STANDING)
11)	Region: AMA	JUBA		
12.1	FROM MA TRADING TO MP1 S STREET, RIGHT TC PASSENG BUTHELE BHAMBAT STATION, P483, PAS	TREET, PICK AND DROP, LEFT TO UNNAM PICK UP PASSENGERS, RIGHT TO MAD 9 (DUNNAMED STREET PICK UP PASSENGER GERS, LEFT TO MR15 STREET, PICK UP PA ZI ROAD, LEFT TO PRINCE SHINGANGE RO THA ROAD, LEFT TO DR. F MDLALOSE STR PASS AMAJUBA DISTRICT MUNICIPALITY SS KWAMATHUKUZA, PICK AND DROP, LEF	STRE ED ST NKOS SSEN SSEN DAD, F EET, L OFFIC T TO	EET, RIGHT TO MP 1, PICK AND DROP, RIGHT REET, PICK UP PASSENGERS, RIGHT TO MM1 I MMJ NGUBANE), PICK UP PASSENGERS, GHT TO UNNAMED STREET, PICK UP GERS, RIGHT TO APARINCE MANGOSUTHU

		transport Department: Transport Province of KwaZulu-Natal		GAZETTE LGKZNG70-2018-JAN REGION: ALL
1)	Application I	Number: APP0088382	2)	Gazette Number: LGKZNG70-2018-JAN
3)	Applicant: SI ID NO. 61022 Association:		4)	Applicant Address: P O BOX 14093 MADADENI NEWCASTLE KWAZULU- NATAL 2951
5)	Existing Lice ID NO. NOT A	nce Holder: NOT APPLICABLE APPLICABLE	6)	Existing Licence Holder Address: NOT APPLICABLE
7)	Type of appli	cation: ADD AUTHORISATIONS/ROUTES	8)	Operating Licence Number: LGKZN0103000785
9)	Vehicle Type	: MINIBUS	10)	1 X 15 (SEATED) + 0 (STANDING)
11)	Region: AMA	JUBA		
12.1				

		transport Department: Transport Province of KwaZulu-Natal		GAZETTE LGKZNG70-2018-JAN REGION: ALL
1)	Application N	lumber: APP0088385	2)	Gazette Number: LGKZNG70-2018-JAN
3)	Applicant: JE ID NO. 40021 Association:		4)	Applicant Address: P O BOX 14304 MADADENI KWAZULU-NATAL 2951
5)	Existing Lice ID NO. NOT A	nce Holder: NOT APPLICABLE APPLICABLE	6)	Existing Licence Holder Address: NOT APPLICABLE
7)	Type of appli	cation: ADD AUTHORISATIONS/ROUTES	8)	Operating Licence Number: LGKZN0103000595
9)	Vehicle Type	: MINIBUS	10)	1 X 13 (SEATED) + 0 (STANDING)
11)	Region: AMA	JUBA		
12.1				

		transport Department: Transport Province of KwaZulu-Natal		GAZETTE LGKZNG70-2018-JAN REGION: ALL
1)	Application	Number: APP0089507	2)	Gazette Number: LGKZNG70-2018-JAN
3)	Applicant: P ID NO. 57042 Association: T.A		4)	Applicant Address: PO BOX 2864 NEWCASTLE 2940
5)	Existing Lice ID NO. NOT	ence Holder: NOT APPLICABLE APPLICABLE	6)	Existing Licence Holder Address: NOT APPLICABLE
7)	Type of appl	ication: ADD AUTHORISATIONS/ROUTES	8)	Operating Licence Number: LGKZN0103000072
9)	Vehicle Type	: MINIBUS	10)	1 X 15 (SEATED) + 0 (STANDING)
11)	Region: AMA	JUBA		
12.1				

	transport Department: Transport Province of KwaZulu-Natal		GAZETTE LGKZNG70-2018-JAN REGION: ALL	
1)	Application Number: APP0089510	2)	Gazette Number: LGKZNG70-2018-JAN	
3)	Applicant: NL MAGUDULELA ID NO. 4803175457087 Association: MADADENI TAXI OWNERS ASSOCIATION	4)	Applicant Address: HOUSE NO:8555 SECTION 5 MADADENI KWAZULU- NATAL 2951	
5)	Existing Licence Holder: NOT APPLICABLE ID NO. NOT APPLICABLE	6)	Existing Licence Holder Address: NOT APPLICABLE	
7)	Type of application: ADD AUTHORISATIONS/ROUTES	8)	Operating Licence Number: LGKZN0103000809	
9)	Vehicle Type: MINIBUS	10)	1 X 13 (SEATED) + 0 (STANDING)	
11)	Region: AMAJUBA			
12.1	1 MADADENI TO NEWCASTLE MALL FROM MADADENI TOWNSHIP IN SECTION 7 ALONG BHUNGANE ROAD PROCEED TO MBALENHLE TRADING STORE, AND RETURN ALONG BHUNGANE STREET, RIGHT TO MP 1, PICK AND DROP, RIGHT TO MP1 STREET, PICK AND DROP, LEFT TO UNNAMED STREET, PICK UP PASSENGERS, RIGHT TO MM1 STREET, PICK UP PASSENGERS, RIGHT TO MAD 9 (NKOSI MMJ NGUBANE), PICK UP PASSENGERS, RIGHT TO UNNAMED STREET PICK UP PASSENGERS, RIGHT TO UNNAMED STREET, PICK UP PASSENGERS, LEFT TO MR15 STREET, PICK UP PASSENGERS, RIGHT TO APARINCE MANGOSUTHU BUTHELEZI ROAD, LEFT TO PRINCE SHINGANGE ROAD, PICK UP PASSENGERS, RIGHT TO NKOSI BHAMBATHA ROAD, LEFT TO DR. F MDLALOSE STREET, LEFT TO AMAJUBA ROAD, PASS BP PETROL STATION, PASS AMAJUBA DISTRICT MUNICIPALITY OFFICES, RIGHT TO DR. MANDELA ROAD, RIGHT TO P483, PASS KWAMATHUKUZA, PICK AND DROP, LEFT TO N11, RIGHT TO ALLEN STREET, LEFT TO OAK STREET, LEFT TO NEWCASFLE MALL RAXI RANK AND RETURN ON THE SAME ROUTE TO MADADENI.			

		transport Department: Transport Province of KwaZulu-Natal		GAZETTE LGKZNG70-2018-JAN REGION: ALL
1)	Application	Number: APP0091134	2)	Gazette Number: LGKZNG70-2018-JAN
3)	ID NO. 20141	ERATIMO TRADING (PTY) LTD 18114307 : NOT AVAILABLE	4)	Applicant Address: P.O BOX 70272 WARD 20 MBOTSHA LOCATION PORT SHEPSTONE 4240
5)		ence Holder: NOT APPLICABLE APPLICABLE	6)	Existing Licence Holder Address: NOT APPLICABLE
7)	Type of appl	ication: NEW OPERATING LICENCE	8)	Operating Licence Number: NOTAVAILABLE
9)	Vehicle Type	: OTHER	10)	1 X 0 (SEATED)
	Region: UGL	J-OGWINI		
12.1	FROM MA AND TO HEADING ROAD OF STRAIGH BACK TO BUS STO MKHOLO PICK UP, TO WETT SECOND. CARRY C MILL ROA CRESCEI ROAD. D ROAD, C/ ANGER F DOWN TH TO 4 WAY SUPERM. MAIN RO. MITCHEL BAZLEY S HEIGHTS UP THE F LEFT TO ON UNTIL AND J HII	THE LAST BUS STOP MSANE BUS STOP PI TO MAIN ROAD CROSSING 1 BUS STOP A POSITE MPUNDE CLINIC MAVESHE BUS S T TO TAXI RANK MTENGWANE BUS STOP MURCHISON GETSI BUS STOP PICK UP, T P PICK UP AND MASHEMBENI BUS STOP F MBE INTERSECTION (ROBOTS), TURN LEF CARRY ON TO JOIN N2 AGAIN AND TAKE S TRSON ROAD LEADING TO MARBURG. TU ARY SCHOOL DROP OFF, DRIVE DOWN DE NUNTIL YOU JOIN THE NEXT ROAD, TURN AD TO JOIN BUCKINGHAM ROAD AND JOIN NT ROAD DROP OFF STUDENTS AT MARBUNT ROAD AND TURN RIGHT TO KENSINGTO RIVE UP THE STEEP TO JOIN DAIRY ROAD ARRY ON UNTIL YOU COME TO T-JUNCTIO PRIMARY SCHOOL DROP OFF. COME BACK TOP AND TAKE LEFT TO JOIN DEEPVAL ARKET. DRIVE DOWN TO THE NEXT STOP AD LEADING TO TOWN (ESCOMBE STREET STREET, CROSS THE INTERSECTION AND PICK UP, DRIVE DOWN AND TURN LEFT T ROAD LEADING BACK TO TOWN, CROSS TH RIBINSON ROAD AND JOIN PELICAN ROAD	O EAC CK UP ND PIC TOP F PICK U URN L PICK U T TO J SUGAF RN LE EEPVA N LEFT THE N JRG P DN RO N AFTE N AND SECTI LE RC , NEAF T). TU ET TC TURN O ELIZ HE INT EET LE . DRC DAD TH	CH OTHER PICK UP. PROCEED TO BUS STOP 3 P. LAST BUS STOP IN MADAKANE NOW CK UP, TURN RIGHT TO N2 HARDING MAIN PICK UP, TURN LEFT TO ORIBI GORGE ROAD JP, BACK ON ORIBI GORGE ROAD COMING LEFT TO N2 HARDING MAIN ROAD NKONKA P, DRIVE ALL THE WAY UP TP SAYITSHENI IOIN PALM DRIVE MERLEWOOD BUS STOP R MILL ROAD AND TAKE AN IMMEDIATE TURN FT TO DEEPVALLE ROAD AT MARBURG LLE ROAD AND TURN TO WILLOWPARK ROAD TO PIONEEER ROAD CROSS THE SUGAR NEXT TURN. TURN RIGHT TO WIMPEY RIMARY SCHOOL, DRIVE DOWN WIMPEY PAD, TURN RIGHT AGAIN TO JOIN VENUS ER DAIRY ROAD, TURN RIGHT TO FRIESLAND D TAKE BRIGHTON ROAD LEADING TO R.A SAME ROAD TO JOIN DAIRY ROAD, DRIVE ON. CROSS TO JOIN PROTEA ROAD. COME DAD AGAIN AND PICK UP AT PICK N WIN R SOLLY'S STORE PICK UP AND JOIN THE RN LEFT TO RYDER STREET, TURN RIGHT TO D CORNOR STREET AND RIGHT TO JOIN RIGHT TO JOIN RIDGE ROAD ATHLONE ZABETH ROAD SYCHELLES PICK UP. DRIVE ERSECTION INTO AIKEN STREET THEN TURN EADING TO ALBERSVILLE ROAD AND CARRY OF AT PORT SHEPSTONE SECONDARY HEN CROSS THE SUGAR MILL ROAD TO JOIN

	transport Department: Transport Province of KwaZulu-Natal		GAZETTE LGKZNG70-2018-JAN REGION: ALL
1)	Application Number: APP0092451	2)	Gazette Number: LGKZNG70-2018-JAN
	Applicant: LE NYATHIKAZI ID NO. 7201035824082 Association: IKHWEZI LOCAL AND LONG DISTANCE	4) TA	Applicant Address: PO BOX 1949 PONGOLA
	Existing Licence Holder: NOT APPLICABLE ID NO. NOT APPLICABLE	6)	3170 Existing Licence Holder Address: NOT APPLICABLE
	Type of application: INCREASE IN CARRYING CAPACITY AND COV	8)	Operating Licence Number: LGKZN0803000313
9)	Vehicle Type: MINIBUS	10)	1 X 19 (SEATED) + 0 (STANDING)
11)	Region: ZULULAND		
12.1	FROM PONGOLA TAXI RANK, TURN LEFT JOIN N/ RETURN.	AUDE ST	REET, TURN RIGHT TO ONVERWACHT AND
12.2	PONGOLA TO PONGOLA SUGAR MILL.		
	3. FROM PONGOLA TAXI RANK, TURN LEFT JOIN N2, PROCEED AND TURN RIGHT TO PONGOLA SUGAR MILL AND RETURN.		
12.3	FROM PONGOLA TAXI RANK, JOIN N2 TO GOLELA CROSSING, TURN LEFT PROCEED TO GOLELA BOARDER POST AND RETURN TO THE CROSSING, TURN LEFT JOIN N2, PROCEED TO INKONKONI CROSSING (JOZINI TURN OFF), TURN LEFT JOINING JOZINI ROAD AND PROCEED TO JOZINI TOWN, PROCEED TO KWASKIIEMELELE CROSS, TURN RIGHT INTO MANGUZI ROAD AND PROCEED INTO KWANGANASE TAXI RANK AND RETURN.		
12.4	 PONGOLA TO NONGOMA. 5. FROM PONGOLA TAXI RANK, TURN LEFT INTO TOWN AND PROCEED TO NONGOMA TOWN AND AND RETURN. 		
12.5	FROM PONGOLA TAXI RANK TURN LEFT INTO N2 AND TURN RIGHT TO R60 AND PROCEED TO VR TURN RIGHT INTO CICIL EMME STREET, TURN LI VRYHEID TAXI RANK AND RETURN.	YHEID, R	69, TURN INTO CHURCH STREET IN VRYHEID,
12.6	FROM PONGOLA TAXI RANK, TURN RIGHT INTO ROAD, TURN LEFT INTO R33 TO PAULPIETTERSE R34, PROCEED AND TURN LEFT TO UTRECHT, JO INTO NEWCASTLE TAXI RANK AND RETURN.	BURG, M	PEVANE, BLOEDRIVER, TURN RIGHT INTO
12.7			
12.8	NCONTSHANE TO PONGOLA.	0 P343 F	
	RIGHT PROCEED TO NAUDE STREET; TURN RIG		
12.9	FROM PONGOLA TAXI RANK, TURN RIGHT INTO N17,PROCEED TO BETHAL, TRICHARDT, KINROS PROCEED TO M1, TURN LEFT INTO RISSIK STRE PROCEED INTO JOHANNESBURG PARK CITY TA	S, LEAN	DRA, DEVON, SPRINGS, BENONÍ, GERMISTON, IN RIGHT INTO DEVILARS STREET AND



GAZETTE LGKZNG70-2018-JAN **REGION: ALL**

		FROM PONGOLA TAXI RANK, TURN RIGHT INTO AND ALONG N2, TO GOGELA, PROCEED TO HLUHLUWE , MTUBATUBA, EMPANGENI ON N2, LEAVING THE N2 AT MOUNT EDGECOMBE, JOIN AND PROCEED ALONG R67, TURN RIGHT AT THE FIRST INTERSECTION TO ARGYLE ROAD, TURN RIGHT AT THE FIRST ROBOTS, PROCEED TO UMGENI ROAD AND TURN RIGHT TO DURBAN TAXI RANK AND RETURN.	
1	2.11	PONGOLA TO PEIT RETIEF.]
		FROM PONGOLA TAXI RANK, TURN RIGHT INTO N2, PROCEED TO PIET RETIEF, TURN LEFT INTO PIET RETIEF TAXI RANK AND RETURN.	

			transport Department: Transport Province of KwaZulu-Natal		GAZETT LGKZNG70-2018 REGION: ALL	
1)	Ар	plication N	Number: APP0093787	2)	Gazette Number: LGKZNG70-2018-JAN	N
3)	ID	plicant: M NO. 71082 sociation:		4)	Applicant Address: PO BOX 78130 EMPANGENI 3880	
5)			ence Holder: NOT APPLICABLE APPLICABLE	6)	Existing Licence Holder Address: NOT APPLICABLE	
7)	Ту	pe of appli	ication: NEW OPERATING LICENCE	8)	Operating Licence Number: NOTAVAI	LABLE
9)	Ve	hicle Type	: MINIBUS	10)	1 X 15 (SEATED) + 0 (STANDING)	
11)	Re	gion: UTH	UNGULU			
12.1			WELEZANE INTO NGWELEZANE INTO THA O D1557 AND RETURN (IF MANGOSUTHU H	-		AY TURN
12.2		FROM NG D1557 AN	WELEZANE INTO NGWELEZANE ROAD TU	RN RI IE HO	IGHT INTO (OLD N2) R102 TURN RIGHT SPITAL.	INTO
12.3			WELEZANE INTO AMANGWE HIGHWAY PF E ROAD AND RETURN.	ROCEE	ED TO D880 AND RETURN OR TURN LE	FT INTO
12.4	12.4 FROM NGWELEZANE INTO NGWELEZANE ROAD TURN LEFT INTO TANNER ROAD AND TURN F INTO RANK B AND RETURN OR PROCEED TO TANNER ROAD AND TURN RIGHT THEN TURN LE MAIN ROAD(ESHOWE ROAD) AND LEFT INTO FRANK BULL AND RIGHT INTO OLD MAIN ROAD, RIGHT OXLAND ROAD TO MAXWELL ROAD AND TURN LEFT INTO LOT 63 OR PROCEED TO COMMERCIAL ROAD AND TURN RIGHT THEN LEFT INTO UNION STREET TO NPA (WAR MEMMI HOSPITAL) AND LEFT INTO UKHULA STREET TURN RIGHT INTO BIYELA STREET AND LEFT INTO MAXWELL STREET AND TURN LEFT INTO SMITH STREET AND RIGHT TO COMMERCIAL ROAD LEFT FROM NGWELEZANE INTO WESTERN BYPASS MR 166 (MELMOTH ROAD) AND PROCEED UKHULA STREET OR TURN RIGHT INTO MAIN ROAD R34 (ESHOWE ROAD) AND TURN LEFT INTO MAXWELL STREET AND RETURN OR FROM NGWELEZANE ROAD TURN LEFT INTO DUNFORD AND TURN LEFT INTO GEMIN ROAD AND LEFT INTO SIGMA CRESCENT PROCEED TO GEMIN F TURN LEFT TO DUNFORD ROAD AND TURN RIGHT INTO PRESIDENT SWART AND LEFT INTO ROAD OR TURN LEFT INTO PRESIDENT SWART TURN RIGHT INTO DUNN ROAD AND LEFT OR		DAD AND TURN RIGHT THEN TURN LEF L AND RIGHT INTO OLD MAIN ROAD, T FT INTO LOT 63 OR PROCEED TO UNION STREET TO NPA (WAR MEMMO) T INTO BIYELA STREET AND LEFT INTO AND RIGHT TO COMMERCIAL ROAD O 166 (MELMOTH ROAD) AND PROCEED (ESHOWE ROAD) AND TURN LEFT INTO (ESHOWE ROAD) AND TURN LEFT INTO IE ROAD TURN LEFT INTO DUNFORD R MA CRESCENT PROCEED TO GEMIN RO PRESIDENT SWART AND LEFT INTO MA	T INTO URN RIAL D R TURN TO O O AD D AD		
12.5			WELEZANE INTO NGWELEZANE ROAD TU ITY PARK AND RETURN.	RN RI	IGHT INTO (OLD N3) R102 TURN RIGHT	INTO
12.6	(JOHN ROSS HIGHWAY) TURN LEFT INT CHACKLINE TURN RIGHT INTO GUIDEN OR RIGHT INTO CBD AND RETURN PRO		ZANE TO RICHARDSBAY GWELEZANE INTO NGWELEZANE ROAD LE DSS HIGHWAY) TURN LEFT INTO GELEIRG/ NE TURN RIGHT INTO GUIDEN GRACHT TU T INTO CBD AND RETURN PROCEED TO JC TO R34 (MTUBA ROAD) TURN RIGHT ALKA	ANG A IRN LE DHN R	AND TURN INTO ALLUMINA ALLE TO EFT INTO BULLION BOULAVARD TURN ROSS HIGHWAY BY KRUGER RAND AND	LEFT
12.7	2.7 NGWELEZANE TO EMPANGENI AND EMPANGENI RAIL. FROM APPROVED TAXI RANK IN NGWELEZANE BY NGWELEZANE ROAD PICK UP AND DROP OF INTO INKANYAMBA DRIVE AT UMHLATHUZE VILLAGE PICK AND DROP LEFT INTO INQUE AVENU AND DROP LEFT INTO INKANYAMBA DRIVE TURN RIGHT INTO MR166 WESTERN BYPASS PICH DROP TURN RIGHT INTO R34 ESHOWE ROAD TURN LEFT INTO MAXWELL STREET DROP OFF RIGHT INTO R34 ESHOWE ROAD TURN LEFT INTO WEIGHTMAN AVENUE PICK AND DROP TUR INTO APOLO AVE PICK AND DROP TO PRESIDENT SWART AND RETURN.		CK AND DROP LEFT INTO INQE AVENUE INTO MR166 WESTERN BYPASS PICK A IT INTO MAXWELL STREET DROP OFF T ITMAN AVENUE PICK AND DROP TURN	E PICK AND TURN		
12.8				RIVE		

	transport Department: Transport Province of KwaZulu-Natal	GAZETTE LGKZNG70-2018-JAN REGION: ALL
12.9	ALTERNATIVE	
	FROM NGWELEZANE ROAD TURN LEFT INTO DUNNFORD ROAD PICK PRESIDENT SWART PICK UP AND DROP TURN RIGHT INTO WEIGHTM OXLAND STRAIGHT TO MAXWELL STREET PICK AND DROP TURN LEF RETURN.	IAN AVENUE TURN RIGHT INTO
12.10	ALTERNATIVE.	
	FROM DUNNFORD ROAD TURN RIGHT INTO PRESIDENT SWART PICH PAUL AVENUE PICK AND DROP TURN LEFT INTO HOSPITAL ROAD PIC UNION STREET PICK AND DROP TURN RIGHT INTO COMMERCIAL RO INTO MAXWELL STREET TURN RIGHT INTO LOT 63 DROP OFF AND RI	CK AND DROP TURN LEFT INTO AD PICK AND DROP TURN LEFT
12.11	NGWELEZANE TO ISIGISI.	
	FROM APPROVED TAXI RANK IN NGWELEZANE LEFT INTO EMANGWE MAKHOSONKE ROAD PICK AND DROP TURN RIGHT INKANYEZI ROAD MADLEBE ROAD PICK AND DROP TO ISIGISI AND RETURN.	

			transport			GAZETTE
2			Department: Transport Province of KwaZulu-Natal			LGKZNG70-2018-JAN REGION: ALL
1)	Арр	lication N	lumber: APP0093792	2)	Gazette Number: LG	KZNG70-2018-JAN
3)	ID N	IO. 73010	MLUNGWANA 15441087 RICHARDS BAY TAXI ASSOCIATION	4)	Applicant Address: PO BOX 70991 RICHARDS BAY 3900	
5)	Exis ID N	sting Lice NO. NOT A	nce Holder: NOT APPLICABLE PPLICABLE	6)	Existing Licence Hol NOT APPLICABLE	der Address:
7)	Тур	e of appli	cation: NEW OPERATING LICENCE	8)	Operating Licence N	umber: NOTAVAILABLE
9)	Veh	icle Type	MINIBUS	10)	1 X 15 (SEATED) + 0	(STANDING)
11)	Reg	jion: UTH	JNGULU			
12.1	RICHARDSBAY TO EMPANGENI FROM RICHARDSBAY TAXI RANK, ENTERING WEST CENTRAL ARTERIAL, PROCEEDING TO THE JOHN ROSS PARKWAY UNTIL TURNING ON THE LEFT OF THE ROBOT USING TURNER ROAD UNTIL ENTERING EMPANGENI STATION TAXI RANK, OFFLOAD AND LOAD PASSENGERS, TAKE UP TURNER ROAD, GOING TO EMPANGENI A RANK USING R34 IF GOING TO THE RANK AT OK BAZAAR AND LOAD, THEN GO BACK TO THE RICHARDSBAY RANK.					
12.2	RICHARDSBAY TO DURBAN FROM RICHARDSBAY RANK JOIN WEST ARTERIAL, PROCEED WITH THE SAME ROAD TO JOHN ROSS PARKWAY, JOIN IT ON THE RIGHT SIDE, STRAIGHT, TURN LEFT, AT THE ROBOT ENTER N2, PROCEED ALONG N2 AND PASS BALLITO, PROCEED TO DURBAN, TURN LEFT TO UMNGENI ROAD AND PROCEED TO DURBAN STATION RANK, OFFLOAD PASSENGERS AND RETURN TO RICHARDSBAY.			T ENTER N2, PROCEED NI ROAD AND PROCEED		
12.3	F	FROM RIC JOINING J MOUNTAI STRAIGH	SBAY TO NONGOMA VIA ULUNDI CHARDSBAY RANK JOINING WEST CENTR OHN ROSS PARKWAY, PROCEED UNTIL N, TURN RIGHT AT R66, PROCEED STRAI I UNTIL REACHING MASHONA TURN-OFF AND LOAD PASSENGERS, RETURN TO R	Joinin Ght u , arri'	G WITH R34, JOIN R66 NTIL REACHING ULUN VING AT NONGOMA TO	AT NDUNDULU IDI TURN OFF,
12.4	F S F	FROM RIC STRAIGH R618 TO M REVERSE	•	I OFF, AND F	CARRY ON WITH N2, 1 RETURN ALONG THE F	FURNING TO R618 TO FORWARD ROUTE IN
12.5	u	UNTIL TUI	CHARDSBAY RANK ENTERING WEST CEN RNING TO THE RIGHT HAND SIDE, ENTER D, LOAD AND RETURN ALONG THE FORW	RING N	2, PROCEED STRAIGH	EFT MR2-31, STRAIGHT IT TO MKUZE TAXI RANK
12.6	/ F F	ATERIAL, ROAD, PA MEERENS ROAD TO	CHARDSBAY RANK, ENTER WEST CENTRA PROCEED UNTIL TURNING LEFT ON THE SS SMALLROADS, E.G. BAYVIEW, BOULE SEE SUBURB, PASS ROAD LIKE PIENKIE F THE HARBOUR, ENTERING MEERENSEE	JOHN VARD OOL, (STOP	ROSS PARKWAY, PRO ENTERING THE BEAC CRAYFISH CREEK, KR & RETURN	DCEED WITH THE SAME H, THEN ENTER EWELKRING, MEDWAY
12.7	F	ROBOT, P	SBAY TAXI RANK TO WEST CENTRAL AR ASS MAMALIA PROCEED RIGHT OF ARCU OFFLOAD AND LOAD PASSENGERS, RET	JRUS A	ANCHOR STREET, EN	FER INSIDE AQUADENE
12.8	F	R34, ENTE ANTELOP	CHARDSBAY TAXI RANK, JOIN WEST CEN ERING VELDENVLEI, PASS VERBAN, OFFL E ALLEY, OFFLOAD PASSENGERS, ENTE ERS THEN BACK TO THE RICHARDSBAY	.OAD F R BRA	PASSENGÉRS, PASSIN CKENHAM, VIA FIBRO	IG WILDENWEIDE, USING

			transport Department: Transport Province of KwaZulu-Natal		GAZETTE LGKZNG70-2018-JAN REGION: ALL
1)	Ар	plication N	Number: APP0093884	2)	Gazette Number: LGKZNG70-2018-JAN
3)	ID As	NO . 62011	MAHLABATHINI-ULUNDI TRANS.	4)	Applicant Address: P.O BOX 814 ULUNDI 3838
5)			nce Holder: NOT APPLICABLE APPLICABLE	6)	Existing Licence Holder Address: NOT APPLICABLE
7)	Ту	pe of appli	ication: NEW OPERATING LICENCE	8)	Operating Licence Number: NOTAVAILABLE
9)	Ve	hicle Type	: MINIBUS	10)	1 X 15 (SEATED) + 0 (STANDING)
11)	Re	gion: ZUL	ULAND		
12.1		ULUNDI T	O EMPANGENI		
		HIGHWAY LOADING	((R66) AND JOIN R34 AND TURN INTO BIYE	ELA S	GO ROAD AND PROCEED TO KIND DINIZULU TREET TO OK TAXI RANK, OFFLOADING AND AD AND OFF-LOAD. RETURN TO ULUNDI PLAZA
12.2		ULUNDI T	O MELMOTH		
	FROM ULUNDI PLAZA TAXI RANK JOIN PRINCESS MAGOGO ROAD AND PROCEED TO KIND DINIZU HIGHWAY (R66) AND JOIN R34, TURN LEFT TO MELMOTH, TURN LEFT INTO VICTORIA STREET INT MELMOTH TAXI RANK. RETURN TO ULUNDI PLAZA TAXI RANK USING THE SAME ROUTE.				, TURN LEFT INTO VICTORIA STREET INTO
12.3		ULUNDI T	O VRYHEID		
		HIGHWAY CHURCH CRESCEN	′ (R66). TURN LEFT INTO R34 AND PROCE STREET INTO VRYHEID PLAZA TAXI RANK	ED AL	GO ROAD AND PROCEED TO KIND DINIZULU ONG THE ROAD INTO VRYHEID AND JOIN -LOAD AND LOAD. PROCEED TO STRETCH TAXI RANK. RETURN TO ULUNDI PLAZA TAXI
12.4		ULUNDI T	O NONGOMA		
		HIGHWAY		ION C	GO ROAD AND PROCEED TO KIND DINIZULU NGOMA, OFF-LOAD AND LOAD. RETURN TO
12.5			RAIGHT INTO N3. PROCEED ALONG N3 UNTIL D, TURN RIGHT UMNGENI ROAD (R102) AND ION) OFF-LOAD AND LOAD, PROCEED WITH STREET (M4) NORTH COAST, TURN LEFT INTO M4 NORTH AND JOIN N2 NORTH AT BALLITO		
12.6		ULUNDI T	O MANDINI		
		JOINING I	UNDI PLAZA TAXI RANK JOIN PRINCESS M R102 AND TURN RIGHT PASSING GINGINDI D TO MANDINI PLAZA TAXI RANK. RETURN	LOVU	
12.7		ULUNDI T	O JOHANNESBURG		
		AND JOIN LEFT INT TURNING INTO WAI	I R34 NORTH, JOIN N11 NORTH TO R23 PAS O VOSLOORUS TAXI RANK, OFFLOAD AND INTO RISSIK STREET PROCEED AND TUR	SSING REJC N RIG	GO ROAD AND JOIN R66 SOUTH, PROCEED G VOLKRUST AND JOIN N3 NORTH AND TURN DIN N3 NORTH. JOIN M1 NORTH INTO M2 EAST GHT INTO DEVILLIERS STREET AND TURN LEFT LOAD AND LOAD. RETURN TO ULUNDI PLAZA

		transport Department: Transport Province of KwaZulu-Natal	GAZETTE LGKZNG70-2018-JAN REGION: ALL
12.8		TO NKANDLA	
	NORTH.		AGOGO ROAD AND JOIN R66 SOUTH AND JOIN R68 DCEED TO NKANDLA TAXI RANK, OFF-LOAD AND G THE SAME ROUTE.
12.9	ULUNDI 1	TO NQUTHU VAI BABANANGO	
	TO BABA	NANGO, OFF-LOAD AT BABANANGO TAXI R	AGOGO ROAD AND JOIN R66 SOUTH AND JOIN R68 ANK. PROCEED ALONG R68 TO NQUTHU TAXI JNDI PLAZA TAXI RANK USING THE SAME ROUTE.

			transport Department: Transport Province of KwaZulu-Natal		GAZETTE LGKZNG70-2018-JAN REGION: ALL
1)	Ар	plication N	Number: APP0093888	2)	Gazette Number: LGKZNG70-2018-JAN
3)	ID As	NO. 63100	MAHLABATHINI-ULUNDI TRANS.	4)	Applicant Address: PO BOX 111 MAHLABATHINI` 3865
5)			nce Holder: NOT APPLICABLE APPLICABLE	6)	Existing Licence Holder Address: NOT APPLICABLE
7)	Ту	pe of appli	cation: NEW OPERATING LICENCE	8)	Operating Licence Number: NOTAVAILABLE
9)	Ve	hicle Type	: MINIBUS	10)	1 X 15 (SEATED) + 0 (STANDING)
11)	Re	gion: ZUL	JLAND		
12.1		ULUNDI T	O EMPANGENI		
	FROM ULUNDI PLAZA TAXI RANK JOIN PRINCESS MAGOGO ROAD AND PROCEED TO KIND DINIZULU HIGHWAY (R66) AND JOIN R34 AND TURN INTO BIYELA STREET TO OK TAXI RANK, OFFLOADING AND LOADING , REJOIN R34 TO MAXWELL OLD TAXI RANK LOAD AND OFF-LOAD. RETURN TO ULUNDI PLA TAXI RANK USING THE SAME ROUTE.				TREET TO OK TAXI RANK, OFFLOADING AND
12.2		ULUNDI T	O MELMOTH		
	FROM ULUNDI PLAZA TAXI RANK JOIN PRINCESS MAGOGO ROAD AND PROCEED TO KIND DINIZULU HIGHWAY (R66) AND JOIN R34, TURN LEFT TO MELMOTH, TURN LEFT INTO VICTORIA STREET INTO MELMOTH TAXI RANK. RETURN TO ULUNDI PLAZA TAXI RANK USING THE SAME ROUTE.				, TURN LEFT INTO VICTORIA STREET INTO
12.3		ULUNDI T	O VRYHEID		
		HIGHWAY CHURCH CRESCEN	′ (R66). TURN LEFT INTO R34 AND PROCE STREET INTO VRYHEID PLAZA TAXI RANK	ED AL	GO ROAD AND PROCEED TO KIND DINIZULU ONG THE ROAD INTO VRYHEID AND JOIN -LOAD AND LOAD. PROCEED TO STRETCH TAXI RANK. RETURN TO ULUNDI PLAZA TAXI
12.4		ULUNDI T	O NONGOMA		
		HIGHWAY		ION C	GO ROAD AND PROCEED TO KIND DINIZULU NGOMA, OFF-LOAD AND LOAD. RETURN TO
12.5				RAIGHT INTO N3. PROCEED ALONG N3 UNTIL D, TURN RIGHT UMNGENI ROAD (R102) AND ON) OFF-LOAD AND LOAD, PROCEED WITH STREET (M4) NORTH COAST, TURN LEFT INTO M4 NORTH AND JOIN N2 NORTH AT BALLITO	
12.6		ULUNDI T	O MANDINI		
	FROM ULUNDI PLAZA TAXI RANK JOIN PRINCESS MAGOGO ROAD AND JOIN R66, PROCEED UNTIL JOINING R102 AND TURN RIGHT PASSING GINGINDLOVU, TURN RIGHT INTO MANDINI ROAD AND PROCEED TO MANDINI PLAZA TAXI RANK. RETURN TO ULUNDI PLAZA TAXI RANK USING THE SAME ROUTE.			, TURN RIGHT INTO MANDINI ROAD AND	
12.7		ULUNDI T	O JOHANNESBURG		
		AND JOIN LEFT INTO TURNING INTO WAN	R34 NORTH, JOIN N11 NORTH TO R23 PA O VOSLOORUS TAXI RANK, OFFLOAD AND INTO RISSIK STREET PROCEED AND TUR	SSING REJC N RIG	GO ROAD AND JOIN R66 SOUTH, PROCEED S VOLKRUST AND JOIN N3 NORTH AND TURN DIN N3 NORTH. JOIN M1 NORTH INTO M2 EAST HT INTO DEVILLIERS STREET AND TURN LEFT LOAD AND LOAD. RETURN TO ULUNDI PLAZA

			transport Department: Transport Province of KwaZulu-Natal	GAZETTE LGKZNG70-2018-JAN REGION: ALL
·	12.8	ULUNDI T	TO NKANDLA	
		NORTH.		AGOGO ROAD AND JOIN R66 SOUTH AND JOIN R68 OCEED TO NKANDLA TAXI RANK, OFF-LOAD AND NG THE SAME ROUTE.
-	12.9	ULUNDI T	O NQUTHU VAI BABANANGO	
		TO BABAI	NANGO, OFF-LOAD AT BABANANGO TAXI F	IAGOGO ROAD AND JOIN R66 SOUTH AND JOIN R68 RANK. PROCEED ALONG R68 TO NQUTHU TAXI LUNDI PLAZA TAXI RANK USING THE SAME ROUTE.

		transport Department: Transport Province of KwaZulu-Natal		GAZETTE LGKZNG70-2018-JAN REGION: ALL
1)	Applicatio	on Number: APP0093894	2)	Gazette Number: LGKZNG70-2018-JAN
3)	ID NO. 64	:: DM NGEMA 12055371083 on: NHLABANE TAXI ASSOCIATION	4)	Applicant Address: P O BOX 2751 RICHARDS BAY 3900
5)		Licence Holder: NOT APPLICABLE DT APPLICABLE	6)	Existing Licence Holder Address: NOT APPLICABLE
7)	Type of a	pplication: NEW OPERATING LICENCE	8)	Operating Licence Number: NOTAVAILABLE
9)	Vehicle T	ype: MINIBUS	10)	1 X 13 (SEATED) + 0 (STANDING)
11)	Region: L	ITHUNGULU		
12.1		SOKHULU TAXI RANK INTO ZM 350, TURN ETURN.	N RIGHT TO	O N2-R102 TO MTUBATUBA TAXI RANK DIRECT
12.2		OM SOKHULU TAXI RANK INTO ZM 350, CC AMBI TAXI RANK, DIRECT AND RETURN.	ONTINUE V	VITH ZM 350 AND CROSS N2 R102 TO KWA-
12.3	D1559 ONLY,		IE WITH P	O P515, CONTINUE WITH P515, JOIN WITH 515, VIA MEERENSEE, DROP PASSENGERS R34 TO CBD TAXI RANK, RICHARDSBAY,
12.4	DROP			5, RIGHT TO RBM ROAD, VIA MEERENSEE, ITH R34 TO EMPANGENI, A-RANK, DIRECT

		transport Department: Transport Province of KwaZulu-Natal			GAZETTE LGKZNG70-2018-JAN REGION: ALL	
1)	Application N	Number: APP0093898	2)	Gazette Number: LG	GKZNG70-2018-JAN	
3)	Applicant: ZE ID NO. 72070 Association: ASSOCIATIO	45422080 MAHLABATHINI-ULUNDI TRANS.	4)	Applicant Address: P.O. BOX 8210 ULUNDI KWAZULU-NATAL		
5)	Existing Lice ID NO. NOT A	n ce Holder: NOT APPLICABLE APPLICABLE	6)	3838 Existing Licence Ho NOT APPLICABLE	older Address:	
7)	Type of appli	cation: NEW OPERATING LICENCE	8)	Operating Licence	Number: NOTAVAILABLE	
9)	Vehicle Type	: MINIBUS	10)	1 X 15 (SEATED) + 0) (STANDING)	
11)	Region: ZUL	ULAND				
12.1	ULUNDI T	O EMPANGENI				
	HIGHWAY LOADING	UNDI PLAZA TAXI RANK JOIN PRING ((R66) AND JOIN R34 AND TURN IN , REJOIN R34 TO MAXWELL OLD T/ K USING THE SAME ROUTE.	TO BIYELA S	FREET TO OK TAXI R	ANK, OFFLOADING AND	
12.2	ULUNDI T	O MELMOTH				
	HIGHWAY	FROM ULUNDI PLAZA TAXI RANK JOIN PRINCESS MAGOGO ROAD AND PROCEED TO KIND DINIZULU HIGHWAY (R66) AND JOIN R34, TURN LEFT TO MELMOTH, TURN LEFT INTO VICTORIA STREET INTO MELMOTH TAXI RANK. RETURN TO ULUNDI PLAZA TAXI RANK USING THE SAME ROUTE.				
12.3	ULUNDI T	O VRYHEID				
	HIGHWAY CHURCH CRESCEN	UNDI PLAZA TAXI RANK JOIN PRING ((R66). TURN LEFT INTO R34 AND STREET INTO VRYHEID PLAZA TAX IT STREET DIRECT TO THE RAILW/ ING THE SAME ROUTE.	PROCEED AL	ONG THE ROAD INTO	O VRYHEID AND JOIN ROCEED TO STRETCH	
12.4	ULUNDI T	O NONGOMA				
	HIGHWAY	UNDI PLAZA TAXI RANK JOIN PRIN 7, TURN RIGHT INTO R66 AND PROO 2 LAZA TAXI RANK USING THE SAME	CEED TO NOM			
12.5	ALONG R DURBAN, TURN RIG STAMFOF UMHLANG	FROM ULUNDI PLAZA TAXI RANK JOIN PRINCESS MAGOGO ROAD AND JOIN R66, PROCEED LEFT ALONG R66 UNTIL JOINING DOKODWENI RAM PLAZA STRAIGHT INTO N3. PROCEED ALONG N3 UNTIL DURBAN, TURN LEFT INTO ALICE STREET AND OFF-LOAD, TURN RIGHT UMNGENI ROAD (R102) AND TURN RIGHT INTO OSBORNE TAXI RANK (DURBAN STATION) OFF-LOAD AND LOAD, PROCEED WITH STAMFORT HILL ROAD AND TURN RIGHT INTO ARGYLE STREET (M4) NORTH COAST, TURN LEFT INTO UMHLANGA RIDGE INTO N2 NORTH OR PROCEED WITH M4 NORTH AND JOIN N2 NORTH AT BALLITO JUNCTION, RETURN TO ULUNDI PLAZA TAXI RANK USING THE SAME ROUTE.				
12.6	ULUNDI T	O MANDINI				
	JOINING I	UNDI PLAZA TAXI RANK JOIN PRING R102 AND TURN RIGHT PASSING G D TO MANDINI PLAZA TAXI RANK. F	INGINDLOVU	, TURN RIGHT INTO N	MANDINI ROAD AND	
12.7	ULUNDI T	O JOHANNESBURG				
	AND JOIN LEFT INTO TURNING INTO WAN	ULUNDI TO JOHANNESBURG FROM ULUNDI PLAZA TAXI RANK JOIN PRINCESS MAGOGO ROAD AND JOIN R66 SOUTH, PROCEED AND JOIN R34 NORTH, JOIN N11 NORTH TO R23 PASSING VOLKRUST AND JOIN N3 NORTH AND TURN LEFT INTO VOSLOORUS TAXI RANK, OFFLOAD AND REJOIN N3 NORTH. JOIN M1 NORTH INTO M2 EAST TURNING INTO RISSIK STREET PROCEED AND TURN RIGHT INTO DEVILLIERS STREET AND TURN LEFT INTO WANDERERS STREET, PARK CITY TAXI RANK, OFF-LOAD AND LOAD. RETURN TO ULUNDI PLAZA TAXI RANK USING THE SAME ROUTE.				

		transport Department: Transport Province of KwaZulu-Natal	GAZETTE LGKZNG70-2018-JAN REGION: ALL
12.8	ULUNDI T	O NKANDLA	
	FROM ULUNDI PLAZA TAXI RANK JOIN PRINCESS MAGOGO ROAD AND JOIN R66 SOUTH AND JOIN R68 NORTH. TURN LEFT INTO NKANDLA ROAD AND PROCEED TO NKANDLA TAXI RANK, OFF-LOAD AND LOAD. RETURN TO ULUNDI PLAZA TAXI RANK USING THE SAME ROUTE.		
12.9	ULUNDI T	O NQUTHU VAI BABANANGO	
	TO BABAI	NANGO, OFF-LOAD AT BABANANGO TAXI R	AGOGO ROAD AND JOIN R66 SOUTH AND JOIN R68 ANK. PROCEED ALONG R68 TO NQUTHU TAXI JNDI PLAZA TAXI RANK USING THE SAME ROUTE.

			transport Department: Transport Province of KwaZulu-Natal			GAZETTE LGKZNG70-2018-JAN REGION: ALL
1)	Ар	plication N	Number: APP0093902	2)	Gazette Number: LG	KZNG70-2018-JAN
3)	ID As	plicant: M NO. 73062 sociation: SOCIATIO	35464082 MAHLABATHINI-ULUNDI TRANS.	4)	Applicant Address: PO BOX 1160 ULUNDI 3838	
5)			nce Holder: NOT APPLICABLE APPLICABLE	6)	Existing Licence Hol NOT APPLICABLE	lder Address:
7)	Ту	pe of appli	cation: NEW OPERATING LICENCE	8)	Operating Licence N	umber: NOTAVAILABLE
9)	Ve	hicle Type	: MINIBUS	10)	1 X 9 (SEATED) + 0 (STANDING)
11)	Re	gion: ZUL	JLAND			
12.1		ULUNDI T	O EMPANGENI			
		HIGHWAY LOADING	UNDI PLAZA TAXI RANK JOIN PRINCESS M ′ (R66) AND JOIN R34 AND TURN INTO BIYE , REJOIN R34 TO MAXWELL OLD TAXI RAN K USING THE SAME ROUTE.	ELA S	TREET TO OK TAXI RA	ANK, OFFLOADING AND
12.2		ULUNDI T	O MELMOTH			
		HIGHWAY	UNDI PLAZA TAXI RANK JOIN PRINCESS M ′ (R66) AND JOIN R34, TURN LEFT TO MELI H TAXI RANK. RETURN TO ULUNDI PLAZA	иотн	, TURN LEFT INTO VIO	CTORIA STREET INTO
12.3		ULUNDI T	O VRYHEID			
		HIGHWAY CHURCH CRESCEN	UNDI PLAZA TAXI RANK JOIN PRINCESS M ' (R66). TURN LEFT INTO R34 AND PROCE STREET INTO VRYHEID PLAZA TAXI RANK IT STREET DIRECT TO THE RAILWAY STAT ING THE SAME ROUTE.	ED AL	ONG THE ROAD INTO	OVRYHEID AND JOIN ROCEED TO STRETCH
12.4		ULUNDI T	O NONGOMA			
		HIGHWAY	UNDI PLAZA TAXI RANK JOIN PRINCESS M ′, TURN RIGHT INTO R66 AND PROCEED T ′LAZA TAXI RANK USING THE SAME ROUTE	O NOM		
12.5		ALONG R DURBAN, TURN RIG STAMFOF UMHLANG	UNDI PLAZA TAXI RANK JOIN PRINCESS M 66 UNTIL JOINING DOKODWENI RAM PLAZ TURN LEFT INTO ALICE STREET AND OFF 6HT INTO OSBORNE TAXI RANK (DURBAN S RT HILL ROAD AND TURN RIGHT INTO ARG GA RIDGE INTO N2 NORTH OR PROCEED V N. RETURN TO ULUNDI PLAZA TAXI RANK (A STR -LOAE STATI YLE S VITH N	XAIGHT INTO N3. PRO D, TURN RIGHT UMNO ON) OFF-LOAD AND L STREET (M4) NORTH (M4 NORTH AND JOIN I	CEED ALONG N3 UNTIL GENI ROAD (R102) AND OAD, PROCEED WITH COAST, TURN LEFT INTO
12.6		ULUNDI T	O MANDINI			
		JOINING F PROCEED ROUTE.	UNDI PLAZA TAXI RANK JOIN PRINCESS M R102 AND TURN RIGHT PASSING GINGINDI D TO MANDINI PLAZA TAXI RANK. RETURN	LOVU	, TURN RIGHT INTO M	IANDINI ROAD AND
12.7		ULUNDI T	O JOHANNESBURG			
		AND JOIN LEFT INTO TURNING INTO WAN	UNDI PLAZA TAXI RANK JOIN PRINCESS M R34 NORTH, JOIN N11 NORTH TO R23 PA O VOSLOORUS TAXI RANK, OFFLOAD AND INTO RISSIK STREET PROCEED AND TUR NDERERS STREET, PARK CITY TAXI RANK, K USING THE SAME ROUTE.	SSING REJC N RIG	G VOLKRUST AND JOI DIN N3 NORTH. JOIN I HT INTO DEVILLIERS	N N3 NORTH AND TURN M1 NORTH INTO M2 EAST STREET AND TURN LEFT

		transport Department: Transport Province of KwaZulu-Natal	GAZETTE LGKZNG70-2018-JAN REGION: ALL	
12.8	ULUNDI 1	TO NKANDLA		
	FROM ULUNDI PLAZA TAXI RANK JOIN PRINCESS MAGOGO ROAD AND JOIN R66 SOUTH AND JOIN R68 NORTH. TURN LEFT INTO NKANDLA ROAD AND PROCEED TO NKANDLA TAXI RANK, OFF-LOAD AND LOAD. RETURN TO ULUNDI PLAZA TAXI RANK USING THE SAME ROUTE.			
12.9	ULUNDI T	O NQUTHU VAI BABANANGO		
	TO BABA	NANGO, OFF-LOAD AT BABANANGO TAXI F	AGOGO ROAD AND JOIN R66 SOUTH AND JOIN R68 RANK. PROCEED ALONG R68 TO NQUTHU TAXI UNDI PLAZA TAXI RANK USING THE SAME ROUTE.	

			transport Department: Transport Province of KwaZulu-Natal			GAZETTE LGKZNG70-2018-JAN REGION: ALL
1)	Applic	cation N	lumber: APP0093903	2)	Gazette Number: LG	KZNG70-2018-JAN
3)	ID NO. Assoc	. 63121	S ZWANE 75588089 MAHLABATHINI-ULUNDI TRANS. N	4)	Applicant Address: P O BOX 430 MAHLABATHINI 3865	
5)			nce Holder: NOT APPLICABLE APPLICABLE	6)	Existing Licence Hol NOT APPLICABLE	lder Address:
7)	Туре с	of appli	cation: NEW OPERATING LICENCE	8)	Operating Licence N	umber: NOTAVAILABLE
9)	Vehicl	le Type	: MINIBUS	10)	1 X 15 (SEATED) + 0	(STANDING)
11)	Regio	n: ZULI	JLAND	-		
12.1	UL	UNDI T	O EMPANGENI	_		
	HIC LO TA	ghway Ading Xi ran	UNDI PLAZA TAXI RANK JOIN PRINCESS M ' (R66) AND JOIN R34 AND TURN INTO BIYE , REJOIN R34 TO MAXWELL OLD TAXI RAN K USING THE SAME ROUTE.	ELA S	TREET TO OK TAXI RA	ANK, OFFLOADING AND
12.2	UL	UNDI T	O MELMOTH			
	HIC	GHWAY	UNDI PLAZA TAXI RANK JOIN PRINCESS M (R66) AND JOIN R34, TURN LEFT TO MELI I TAXI RANK. RETURN TO ULUNDI PLAZA	MOTH	, TURN LEFT INTO VIC	CTORIA STREET INTO
12.3	FR HIC CH CR	ULUNDI TO VRYHEID FROM ULUNDI PLAZA TAXI RANK JOIN PRINCESS MAGOGO ROAD AND PROCEED TO KIND DINIZULU HIGHWAY (R66). TURN LEFT INTO R34 AND PROCEED ALONG THE ROAD INTO VRYHEID AND JOIN CHURCH STREET INTO VRYHEID PLAZA TAXI RANK, OFF-LOAD AND LOAD. PROCEED TO STRETCH CRESCENT STREET DIRECT TO THE RAILWAY STATION TAXI RANK. RETURN TO ULUNDI PLAZA TAXI RANK USING THE SAME ROUTE.				
12.4	UL	UNDI T	O NONGOMA			
	HIC	GHWAY	UNDI PLAZA TAXI RANK JOIN PRINCESS M ', TURN RIGHT INTO R66 AND PROCEED TI LAZA TAXI RANK USING THE SAME ROUTI			
12.5	ALO DU TU ST UM	ong Rí Irban, Rn Rig Amfof Ihlang	UNDI PLAZA TAXI RANK JOIN PRINCESS M 66 UNTIL JOINING DOKODWENI RAM PLAZ TURN LEFT INTO ALICE STREET AND OFF 6HT INTO OSBORNE TAXI RANK (DURBAN 8T HILL ROAD AND TURN RIGHT INTO ARG 6A RIDGE INTO N2 NORTH OR PROCEED V N. RETURN TO ULUNDI PLAZA TAXI RANK V	A STF -LOAI STATI YLE S VITH N	RAIGHT INTO N3. PRO D, TURN RIGHT UMNO ON) OFF-LOAD AND L STREET (M4) NORTH O M4 NORTH AND JOIN I	CEED ALONG N3 UNTIL GENI ROAD (R102) AND OAD, PROCEED WITH COAST, TURN LEFT INTO
12.6	UL	UNDI T	O MANDINI			
40-	JO PR RO	INING F OCEED UTE.	UNDI PLAZA TAXI RANK JOIN PRINCESS M R102 AND TURN RIGHT PASSING GINGIND D TO MANDINI PLAZA TAXI RANK. RETURN	LOVU	, TURN RIGHT INTO M	IANDINI ROAD AND
12.7		UNDI T	O JOHANNESBURG			
	AN LEI TU INT	D JOIN FT INTO RNING FO WAN	UNDI PLAZA TAXI RANK JOIN PRINCESS M R34 NORTH, JOIN N11 NORTH TO R23 PA O VOSLOORUS TAXI RANK, OFFLOAD AND INTO RISSIK STREET PROCEED AND TUR IDERERS STREET, PARK CITY TAXI RANK K USING THE SAME ROUTE.	SSINC REJC N RIG	G VOLKRUST AND JOII DIN N3 NORTH. JOIN N GHT INTO DEVILLIERS	N N3 NORTH AND TURN M1 NORTH INTO M2 EAST STREET AND TURN LEFT

		transport Department: Transport Province of KwaZulu-Natal	GAZETTE LGKZNG70-2018-JAN REGION: ALL	
12.8	ULUNDI 1	TO NKANDLA		
	FROM ULUNDI PLAZA TAXI RANK JOIN PRINCESS MAGOGO ROAD AND JOIN R66 SOUTH AND JOIN R68 NORTH. TURN LEFT INTO NKANDLA ROAD AND PROCEED TO NKANDLA TAXI RANK, OFF-LOAD AND LOAD. RETURN TO ULUNDI PLAZA TAXI RANK USING THE SAME ROUTE.			
12.9	ULUNDI T	O NQUTHU VAI BABANANGO		
	TO BABA	NANGO, OFF-LOAD AT BABANANGO TAXI F	AGOGO ROAD AND JOIN R66 SOUTH AND JOIN R68 RANK. PROCEED ALONG R68 TO NQUTHU TAXI UNDI PLAZA TAXI RANK USING THE SAME ROUTE.	

			transport Department: Transport Province of KwaZulu-Natal		GAZETTE LGKZNG70-2018-JAN REGION: ALL
1)	App	lication N	lumber: APP0093904	2)	Gazette Number: LGKZNG70-2018-JAN
3)	ID N Asso	O. 72070	E MASANGO 45422080 MAHLABATHINI-ULUNDI TRANS. N	4)	Applicant Address: P.O. BOX 8210 ULUNDI KWAZULU-NATAL
5)			nce Holder: NOT APPLICABLE APPLICABLE	6)	3838 Existing Licence Holder Address: NOT APPLICABLE
7)	Туре	e of appli	cation: NEW OPERATING LICENCE	8)	Operating Licence Number: NOTAVAILABLE
9) 11)		cle Type	: MINIBUS JLAND	10)	1 X 15 (SEATED) + 0 (STANDING)
12.1			O EMPANGENI		
	H L T	IIGHWAY OADING AXI RAN	(R66) AND JOIN R34 AND TURN INTO BI , REJOIN R34 TO MAXWELL OLD TAXI RA K USING THE SAME ROUTE.	YELA S	GO ROAD AND PROCEED TO KIND DINIZULU TREET TO OK TAXI RANK, OFFLOADING AND AD AND OFF-LOAD. RETURN TO ULUNDI PLAZA
12.2	U	ILUNDI T	O MELMOTH		
	H	IIGHWAY		LMOTH	GO ROAD AND PROCEED TO KIND DINIZULU I, TURN LEFT INTO VICTORIA STREET INTO RANK USING THE SAME ROUTE.
12.3	U	ILUNDI T	O VRYHEID		
	H C C	IIGHWAY HURCH RESCEN	′ (R66). TURN LEFT INTO R34 AND PROC STREET INTO VRYHEID PLAZA TAXI RAN	EED AL K, OFF	GO ROAD AND PROCEED TO KIND DINIZULU LONG THE ROAD INTO VRYHEID AND JOIN -LOAD AND LOAD. PROCEED TO STRETCH TAXI RANK. RETURN TO ULUNDI PLAZA TAXI
12.4	U	ILUNDI T	O NONGOMA		
	H	IIGHWAY		TO NOI	GO ROAD AND PROCEED TO KIND DINIZULU NGOMA, OFF-LOAD AND LOAD. RETURN TO
12.5	A D T S U	LONG R URBAN, URN RIG TAMFOF	66 UNTIL JOINING DOKODWENI RAM PLA TURN LEFT INTO ALICE STREET AND OF 6HT INTO OSBORNE TAXI RANK (DURBAN 8T HILL ROAD AND TURN RIGHT INTO AR	ZA STF F-LOAI STATI GYLE S WITH N	GO ROAD AND JOIN R66, PROCEED LEFT RAIGHT INTO N3. PROCEED ALONG N3 UNTIL D, TURN RIGHT UMNGENI ROAD (R102) AND ION) OFF-LOAD AND LOAD, PROCEED WITH STREET (M4) NORTH COAST, TURN LEFT INTO M4 NORTH AND JOIN N2 NORTH AT BALLITO G THE SAME ROUTE.
12.6	U	ILUNDI T	O MANDINI		
	J P	OINING F	R102 AND TURN RIGHT PASSING GINGIN	DLOVU	GO ROAD AND JOIN R66, PROCEED UNTIL J, TURN RIGHT INTO MANDINI ROAD AND JLUNDI PLAZA TAXI RANK USING THE SAME
12.7	U	ILUNDI T	O JOHANNESBURG		
	A L T	ND JOIN EFT INTO URNING NTO WAN	R34 NORTH, JOIN N11 NORTH TO R23 P. O VOSLOORUS TAXI RANK, OFFLOAD AN INTO RISSIK STREET PROCEED AND TU	ASSING D REJC RN RIG	GO ROAD AND JOIN R66 SOUTH, PROCEED G VOLKRUST AND JOIN N3 NORTH AND TURN OIN N3 NORTH. JOIN M1 NORTH INTO M2 EAST GHT INTO DEVILLIERS STREET AND TURN LEFT -LOAD AND LOAD. RETURN TO ULUNDI PLAZA

		transport Department: Transport Province of KwaZulu-Natal	GAZETTE LGKZNG70-2018-JAN REGION: ALL	
12.8	ULUNDI T	O NKANDLA		
	FROM ULUNDI PLAZA TAXI RANK JOIN PRINCESS MAGOGO ROAD AND JOIN R66 SOUTH AND JOIN R68 NORTH. TURN LEFT INTO NKANDLA ROAD AND PROCEED TO NKANDLA TAXI RANK, OFF-LOAD AND LOAD. RETURN TO ULUNDI PLAZA TAXI RANK USING THE SAME ROUTE.			
12.9	ULUNDI T	O NQUTHU VAI BABANANGO		
	TO BABA	NANGO, OFF-LOAD AT BABANANGO TAXI RA	GOGO ROAD AND JOIN R66 SOUTH AND JOIN R68 NK. PROCEED ALONG R68 TO NQUTHU TAXI NDI PLAZA TAXI RANK USING THE SAME ROUTE.	

			transport Department: Transport Province of KwaZulu-Natal			GAZETTE LGKZNG70-2018-JAN REGION: ALL
1)	Ар	plication N	Number: APP0093906	2)	Gazette Number: LG	KZNG70-2018-JAN
3)	ID As	NO . 66062	MAHLABATHINI-ULUNDI TRANS.	4)	Applicant Address: PO BOX 1303 KWA-ZULU NATAL 3838	
5)			nce Holder: NOT APPLICABLE APPLICABLE	6)	Existing Licence Ho NOT APPLICABLE	der Address:
7)	Ту	pe of appli	cation: NEW OPERATING LICENCE	8)	Operating Licence N	umber: NOTAVAILABLE
9)			: MINIBUS	10)	1 X 15 (SEATED) + 0	(STANDING)
<u> </u>		gion: ZUL				
12.1		FROM UL HIGHWAY LOADING TAXI RAN	O EMPANGENI UNDI PLAZA TAXI RANK JOIN PRINCESS M ((R66) AND JOIN R34 AND TURN INTO BIYE , REJOIN R34 TO MAXWELL OLD TAXI RAN K USING THE SAME ROUTE.	ELA S	TREET TO OK TAXI RA	ANK, OFFLOADING AND
12.2		ULUNDI T	O MELMOTH			
		HIGHWAY	UNDI PLAZA TAXI RANK JOIN PRINCESS M ′ (R66) AND JOIN R34, TURN LEFT TO MELI H TAXI RANK. RETURN TO ULUNDI PLAZA	ИОТН	, TURN LEFT INTO VIO	CTORIA STREET INTO
12.3		ULUNDI TO VRYHEID FROM ULUNDI PLAZA TAXI RANK JOIN PRINCESS MAGOGO ROAD AND PROCEED TO KIND DINIZULU HIGHWAY (R66). TURN LEFT INTO R34 AND PROCEED ALONG THE ROAD INTO VRYHEID AND JOIN CHURCH STREET INTO VRYHEID PLAZA TAXI RANK, OFF-LOAD AND LOAD. PROCEED TO STRETCH CRESCENT STREET DIRECT TO THE RAILWAY STATION TAXI RANK. RETURN TO ULUNDI PLAZA TAXI RANK USING THE SAME ROUTE.				
12.4		ULUNDI T	O NONGOMA			
		HIGHWAY	UNDI PLAZA TAXI RANK JOIN PRINCESS M ′, TURN RIGHT INTO R66 AND PROCEED T ′LAZA TAXI RANK USING THE SAME ROUTE	10N C		
12.5		ALONG R DURBAN, TURN RIG STAMFOF UMHLANG	UNDI PLAZA TAXI RANK JOIN PRINCESS M 66 UNTIL JOINING DOKODWENI RAM PLAZ TURN LEFT INTO ALICE STREET AND OFF 6HT INTO OSBORNE TAXI RANK (DURBAN S RT HILL ROAD AND TURN RIGHT INTO ARG GA RIDGE INTO N2 NORTH OR PROCEED V N. RETURN TO ULUNDI PLAZA TAXI RANK (A STF -LOAI STATI YLE S VITH N	RAIGHT INTO N3. PRO D, TURN RIGHT UMNO ON) OFF-LOAD AND L STREET (M4) NORTH (M4 NORTH AND JOIN I	CEED ALONG N3 UNTIL GENI ROAD (R102) AND OAD, PROCEED WITH COAST, TURN LEFT INTO
12.6		ULUNDI T	O MANDINI			
40-		JOINING F PROCEED ROUTE.	UNDI PLAZA TAXI RANK JOIN PRINCESS M R102 AND TURN RIGHT PASSING GINGIND D TO MANDINI PLAZA TAXI RANK. RETURN	LOVU	, TURN RIGHT INTO M	ANDINI ROAD AND
12.7		FROM UL AND JOIN LEFT INTO TURNING INTO WAN	O JOHANNESBURG UNDI PLAZA TAXI RANK JOIN PRINCESS M R34 NORTH, JOIN N11 NORTH TO R23 PA O VOSLOORUS TAXI RANK, OFFLOAD AND INTO RISSIK STREET PROCEED AND TUR NDERERS STREET, PARK CITY TAXI RANK, K USING THE SAME ROUTE.	SSING REJC N RIG	G VOLKRUST AND JOI DIN N3 NORTH. JOIN I DHT INTO DEVILLIERS	N N3 NORTH AND TURN M1 NORTH INTO M2 EAST STREET AND TURN LEFT

		transport Department: Transport Province of KwaZulu-Natal	GAZETTE LGKZNG70-2018-JAN REGION: ALL	
12.8	ULUNDI T	O NKANDLA		
	FROM ULUNDI PLAZA TAXI RANK JOIN PRINCESS MAGOGO ROAD AND JOIN R66 SOUTH AND JOIN R68 NORTH. TURN LEFT INTO NKANDLA ROAD AND PROCEED TO NKANDLA TAXI RANK, OFF-LOAD AND LOAD. RETURN TO ULUNDI PLAZA TAXI RANK USING THE SAME ROUTE.			
12.9	ULUNDI T	O NQUTHU VAI BABANANGO		
	TO BABA	NANGO, OFF-LOAD AT BABANANGO TAXI RA	GOGO ROAD AND JOIN R66 SOUTH AND JOIN R68 ANK. PROCEED ALONG R68 TO NQUTHU TAXI INDI PLAZA TAXI RANK USING THE SAME ROUTE.	

	-		transport		C	GAZETTE
2			Department:		-	GKZNG70-2018-JAN
4	SUSSILUT		Transport Province of KwaZulu-Natal		RI	EGION: ALL
					0	
1) 3)	Ap ID As	plicant: No NO. 76120 sociation:	UMLAZI NORTH TAXI OWNERS	2) 4)	Gazette Number: LGKZ Applicant Address: P O BOX 4169 DURBAN	NG70-2018-JAN
5)		SOCIATIO	N nce Holder: NOT APPLICABLE	6)	KWA-ZULU NATAL 4000 Existing Licence Holde	r Addross:
0,			APPLICABLE	0)	NOT APPLICABLE	nulless.
7)	Ту	pe of appli	cation: NEW OPERATING LICENCE	8)	Operating Licence Num	iber: NOTAVAILABLE
9)			: MINIBUS	10)	1 X 15 (SEATED) + 0 (S	TANDING)
11)		gion: NINC				
12.1		KING DING R1902 PIC MEMORIA MOORE R ALONG W SHEPSTC	PROVED TAXI RANK UMLAZI STATION NO GANE BORABORA TURN AROUND TO KIN CK N' DROP LEFT INTO MANGOSUTHU HIG L HOSPITAL, BACK TO MANGOSUTHU HIG COAD RIGHT INTO WARWICK AVENUE, TU VEST STREET RIGHT INTO POINT ROAD R NE STREET, LEFT INTO PINE STREET, RI K AND PROCEED TO QUEEN STREET RAM	g ding Gh wa` Ghwa` Rn Rig Ight II Ght In	GANE, LEFT INTO SIBUSI Y PICK 'N DROP LEFT IN Y, LEFT INTO R102, RIGH GHT TO WEST STREET D NTO FISHER STREET, RI	SO MDAKANE ROAD TO PRINCE MSHIYENI IT INTO M4, LEFT INTO ROP PASSENGERS GHT INTO
		OR				
			EEN STREET, RIGHT INTO RUSSELL STR ROAD, INTO THE SERVICE ROAD BEHIND			
		RETURN				
		INTO MAF	EEN STREET TAXI RANK, RIGHT INTO RU RKET ROAD, INTO WILLIAMS ROAD, LEFT ((M4), AND PROCEED TO UMLAZI ALONG	INTO M	100RE ROAD, INTO INKO	OSI ALBERT LUTHULI
		INTO MOO THE FOR	RWICK AVENUE TAXI RANK, LEFT INTO V DRE ROAD, INTO INKOSI ALBERT LUTHUL WARD ROUTE IN REVERSE NB:NO PICKIN Y AND NO DROPPING OFF ON THE OUTWA	I FREE G UP (WAY (M4), AND PROCEE OF PASSENGERS IN THE	ED TO UMLAZI ALONG
12.2		DINGANE R1902, PI SARNIA R	PROVED TAXI RANK UMLAZI STATION NO , BORABORA TURN TO KING DINGANE IN CK 'N DROP, JOINING SOUTH COAST ROA OAD PASS ROSSBURGH, RIGHT TURN UI TO DALTON ROAD TO APPROVED TAXI ST	TO SIB D, ED MBILO	USISO MDAKANE ROAD WIN SWALES VC DRIVE, ROAD RIGHT TURN GAL	BECOMING ROAD M7 RIGHT INTO
		RETURN	l.			
		road, in [.] Highway	ALTON ROAD, TURN RIGHT INTO WILLIAM TO EDWIN SWALES VC DRIVE (M7), RIGH ⁻ ((M30), RIGHT INTO ROAD 1902 INTO SIBU I REVERSE TO UMLAZI TAXI RANK AT UM	F INTO JSISO	SOUTH COAST ROAD, II MDAKANE AND PROCEE	NTO MANGOSUTHU
12.3		INTO KINO TURN LEF APPROVE ROAD BA	PROVED TAXI RANK UMLAZI STATION NO G DINGANE LEFT INTO SIBUSISO MDAKAN T INTO PRINCE MCWAYIZENI AND TURN D TAXI RANK AT ALEXANDRA ROAD, LEF CK TO ISIPINGO OLD MAIN ROAD AND PR I REVERSE.	NE ROA LEFT I T INTC	AD BECOMING ROAD R19 NTO ISIPINGO OLD MAIN O CHURCH LANE, TURN F	902, PICK AND 'DROP, NROAD LEFT TO RIGHT INTO NWABI



GAZETTE LGKZNG70-2018-JAN

Transport Province of KwaZulu-Natal

REGION: ALL

		transport Department: Transport Province of KwaZulu-Natal		GAZETTE LGKZNG70-2018-JAN REGION: ALL
1)	Application N	lumber: APP0094266	2)	Gazette Number: LGKZNG70-2018-JAN
3)	Applicant: SI ID NO. 92022 Association:		4)	Applicant Address: PO BOX 1027 EMPANGENI 3880
5)	Existing Lice ID NO. NOT A	nce Holder: NOT APPLICABLE APPLICABLE	6)	Existing Licence Holder Address: NOT APPLICABLE
7)	Type of appli	cation: NEW OPERATING LICENCE	8)	Operating Licence Number: NOTAVAILABLE
9)	Vehicle Type	: MINIBUS	10)	1 X 13 (SEATED) + 0 (STANDING)
11)	Region: UTH	UNGULU		
12.1	(R34) THE NKANKAN TO PRESI TURN LEF QALAKOB THERE AF	IN TURN LEFT TO FUKWE STREET AND JO IE ROAD THEN BACK TO PRESIDENT STR DENT STREET THEN TURN LEFT TO JUBA T AGAIN TO JUBA STREET 2 AND THEN T SUSHA PRISON,THEN JOIN R34 WHERE TH	DIN PR EET,TI STRE URN F IEY PI	TREET THEN JOIN EMPANGENI MAIN ROAD ESIDENT STREET STREET,TURN RIGHT TO URN RIGHT AGAIN TO NDLANZI AND GO BACK EET 1 BACK TO PRESIDENT STREET THEN RIGHT TO GWALAGWALA STREET AND CK AND DROP THEN RIGHT TO P568 WHERE DROP OFF SPORT.UNTIL IT GOES RIGHT TO
12.2	DIRECT T SOMOPHO PICK AND WHICH CO EMATHAY	O EDIPHA AND JOIN RIGHT TO D1586,PIC O SCHOOL,EJIKENI ENKANTOLO,KWAMAI DROP AT EZINKEHLINI,ENSIMBINI,EGRO ONTINUES FROM KWAMANYATHI,PICK AN	k and Nyath Undin Id dro Dladi	I AND THEN TAKE RIGHT TO GXIGXI ROAD. I,EPITSINI,KWAMSHINI AND RETURN TO D1586 OP AT .A,KWANKOSI,ETSHENI,GOVENDER,EMOHLON

	transport Department: Transport Province of KwaZulu-Natal		GAZETTE LGKZNG70-2018-JAN REGION: ALL
1)	Application Number: APP0094479	2)	Gazette Number: LGKZNG70-2018-JAN
3)	Applicant: MK DLALISA ID NO. 6903075756089 Association: UMLAZI NORTH TAXI OWNERS ASSOCIATION	4)	Applicant Address: E 646 UMLAZI T/SHIP UMLAZI, DURBAN KWAZULU NATAL
5)	Existing Licence Holder: NOT APPLICABLE ID NO. NOT APPLICABLE	6)	4031 Existing Licence Holder Address: NOT APPLICABLE
7)	Type of application: NEW OPERATING LICENCE	8)	Operating Licence Number: NOTAVAILABLE
9)	Vehicle Type: MINIBUS	10)	1 X 14 (SEATED) + 0 (STANDING)
11)	Region: NINGIZMU 2		
12.1	 FROM APPROVED TAXI RANK UMLAZI STATION N KING DINGANE BORABORA TURN AROUND TO KI R1902 PICK N' DROP LEFT INTO MANGOSUTHU H MEMORIAL HOSPITAL, BACK TO MANGOSUTHU H MOORE ROAD RIGHT INTO WARWICK AVENUE, T ALONG WEST STREET RIGHT INTO POINT ROAD I SHEPSTONE STREET, LEFT INTO PINE STREET, F TAXI RANK AND PROCEED TO QUEEN STREET R/ OR FROM QUEEN STREET, RIGHT INTO RUSSELL STI MARKET ROAD, INTO THE SERVICE ROAD BEHINI RANK. RETURN FROM QUEEN STREET TAXI RANK, RIGHT INTO R INTO MARKET ROAD, INTO WILLIAMS ROAD, LEFT FREEWAY (M4), AND PROCEED TO UMLAZI ALON FROM WARWICK AVENUE TAXI RANK, LEFT INTO INTO MOORE ROAD, INTO INKOSI ALBERT LUTHU THE FORWARD ROUTE IN REVERSE NB:NO PICKI JOURNEY AND NO DROPPING OFF ON THE OUTW 	NG DING IGH WAY IIGHWAY URN RIC RIGHT IN RIGHT IN ANK. REET, LI D THE E USSELL F INTO M G THE F WEST S ILI FREE NG UP (IGANE, LEFT INTO SIBUSISO MDAKANE ROAD AY PICK 'N DROP LEFT INTO PRINCE MSHIYENI AY, LEFT INTO R102, RIGHT INTO M4, LEFT INTO GHT TO WEST STREET DROP PASSENGERS INTO FISHER STREET, RIGHT INTO NTO FIELD STREET, LEFT INTO QUEEN STREET LEFT INTO LEOPOLD STREET, LEFT INTO ENGLISH MARKET, AND PROCEED TO THE TAX L STREET, LEFT INTO LEOPOLD STREET, LEFT MOORE ROAD, INTO INKOSI ALBERT LUTHULI FORWARD ROUTE IN REVERSE. STREET, RIGHT INTO WILLIAMS ROAD, LEFT EWAY (M4), AND PROCEED TO UMLAZI ALONG OF PASSENGERS IN THE CBD ON THE INWARD
12.2	 FROM APPROVED TAXI RANK UMLAZI STATION N DINGANE, BORABORA TURN TO KING DINGANE IF R1902, PICK 'N DROP, JOINING SOUTH COAST RC SARNIA ROAD PASS ROSSBURGH, RIGHT TURN U RIGHT INTO DALTON ROAD TO APPROVED TAXI S RETURN. FROM DALTON ROAD, TURN RIGHT INTO WILLIAI ROAD, INTO EDWIN SWALES VC DRIVE (M7), RIGH HIGHWAY (M30), RIGHT INTO ROAD 1902 INTO SIE ROUTE IN REVERSE TO UMLAZI TAXI RANK AT UM 	NTO SIB DAD, EDV JMBILO STOP IN MS ROA HT INTO BUSISO	BUSISO MDAKANE ROAD BÉCOMING ROAD WIN SWALES VC DRIVE, M7 RIGHT INTO ROAD RIGHT TURN GALE STREET TURN N DALTON ROAD. AD, INTO SYDNEY ROAD, INTO SARNIA, UMBILC SOUTH COAST ROAD, INTO MANGOSUTHU MDAKANE AND PROCEED AS PER FORWARD
12.3	FROM APPROVED TAXI RANK UMLAZI STATION N INTO KING DINGANE LEFT INTO SIBUSISO MDAKA TURN LEFT INTO PRINCE MCWAYIZENI AND TURI APPROVED TAXI RANK AT ALEXANDRA ROAD, LE ROAD BACK TO ISIPINGO OLD MAIN ROAD AND P ROUTE IN REVERSE.	NE ROANE ROAN N LEFT I FT INTC	AD BECOMING ROAD R1902, PICK AND 'DROP, INTO ISIPINGO OLD MAIN ROAD LEFT TO O CHURCH LANE, TURN RIGHT INTO NWABI



GAZETTE LGKZNG70-2018-JAN

REGION: ALL

12.4	FROM APPROVED TAXI RANK UMLAZI STATION NORTH SIDE SOKESIMBONE ROAD TURN LEFT KING DINGANE, BORABORA ROAD TURN AROUND BACK INTO KING DINGANE LEFT INTO SIBUSISO MDAKANE ROAD BECOMING ROAD R1902 PICK 'N DROP, TURN LEFT INTO PRINCE MCWAHYENZI AND TURN LEFT INTO ISIPINGO OLD MAIN ROAD, TURN RIGHT INTO RANA ROAD, TURN RIGHT INTO R102 TURN LEFT INTO PROSPECTION INDUSTRIAL AREA, PICK - UP AND SET DOWN AND RETURN TO UMLAZI NORTH TAXI RANK ALONG THE SAME ROUTE IN REVERSE.
12.5	FROM APPROVED TAXI RANK UMLAZI STATION NORTH SIDE SOKESIMBONE TURN LEFT KING DINGANE BORABORA TURN AROUND BACK TO KING DINGANE LEFT SIBUSISO MDAKANE ROAD BECOMING ROAD R1902 PICK 'N DROP TURN LEFT MANGOSUTHU HIGHWAY PICK 'N DROP PRINCE MSHIYENI MEMORIAL HOSPITAL TURN LEFT TO R102 UMBILO ROAD, BEREA ROAD AND PROCEED INTO AND ALONG THE WESTERN FREEWAY (N3) TURN LEFT INTO M13 AND TURN LEFT INTO RICHMOND ROAD, TURN RIGHT INTO ALEXANDRA ROAD, CLARK ROAD RIGHT INTO MOSS ROAD RIGHT INTO ALEXANDRA ROAD TO APPROVED TAXI STOP IN SWANFIELD ROAD, WESTMED, AND RETURN ALONG THE SAME ROUTE TO UMLAZI NORTH TAXI RANK IN REVERSE.

	transport Department: Transport Province of KwaZulu-Natal		GAZETTE LGKZNG70-2018-JAN REGION: ALL
1)	Application Number: APP0094657	2)	Gazette Number: LGKZNG70-2018-JAN
3)	Applicant: KT KHOZA ID NO. 6112315531084 Association: NHLABANE TAXI ASSOCIATION	4)	Applicant Address: PO BOX 792 RICHARDS BAY
			3900
5)	Existing Licence Holder: NOT APPLICABLE ID NO. NOT APPLICABLE	6)	Existing Licence Holder Address: NOT APPLICABLE
7)	Type of application: NEW OPERATING LICENCE	8)	Operating Licence Number: NOTAVAILABLE
9)	Vehicle Type: MINIBUS	10)	1 X 15 (SEATED) + 0 (STANDING)
11)	Region: UTHUNGULU		
12.1	FROM SOKHULU TAXI RANK INTO ZM 350, TUR AND RETURN.	N RIGHT T	O N2-R102 TO MTUBATUBA TAXI RANK DIRECT
12.2	2. FROM SOKHULU TAXI RANK INTO ZM 350, C MBONAMBI TAXI RANK, DIRECT AND RETURN.	ONTINUE \	WITH ZM 350 AND CROSS N2 R102 TO KWA-
12.3	3. FROM SOKHULU TAXI RANK INTO ZM350, TU D1559, TURN RIGHT INTO RBM ROAD, CONTIN ONLY, ANGLERS ROD, RIGHT TO JOHN ROSS F DIRECT AND RETURN.	UE WITH P	515, VIA MEERENSEE, DROP PASSENGERS
12.4	4. FROM SOKHULU TAXI RANK INTO ZM350, LE DROP PASSENGERS ONLY, ANGLERS ROD, CO AND RETURN.		

		S	transp Department Transport Province of	:	latal					GAZE	0-2018-JAN
1)	Applicatio	on N	lumber: APP	0094700			2)	Gazette N	lumber: LG	KZNG70-20	18-JAN
3)	Applicant ID NO. 62 Associati ASSOCIA	070 on:	95560087 UMLAZI NOF	RTH TAXI O	WNERS		4)	Applicant Q2729 UN P. O. UML DURBAN KWA-ZUL 4066		'NSHIP	
5)			nce Holder: APPLICABLE	NOT APPLI	CABLE		6)	Existing I NOT APP		lder Addres	s:
7)	Type of a	opli	cation: NEW	OPERATIN	IG LICENC	Έ	8)	Operating	g Licence N	lumber: NO	TAVAILABLE
9)	Vehicle T	ype	: MINIBUS				10)	1 X 14 (SI	EATED) + 0	(STANDING	3)
11)	Region: N	IINC	GIZMU 2								
12.1	KING I R1902 MEMO MOOR ALONO SHEPS TAXI F OR FROM MARKI RANK. RETUF FROM INTO N FREEV FROM INTO N THE FO JOURN		EK N' DROP L L HOSPITAL OAD RIGHT EST STREET NE STREET K AND PROC EEN STREET ROAD, INTO EEN STREET ROAD, INTO (M4), AND F RWICK AVE DRE ROAD, I WARD ROUT AND NO DR	BORA TURI EFT INTO I , BACK TO INTO WARY T RIGHT IN , LEFT INTO CEED TO QI T, RIGHT IN THE SERVI T TAXI RAN INTO SERVI PROCEED T NUE TAXI F NUE TAXI F NUE TAXI F NTO INKOS E IN REVER	N AROUNE MANGOSU MANGOSU WICK AVE TO POINT D PINE STF UEEN STR ITO RUSSI ICE ROAD IK, RIGHT IAMS ROAI FO UMLAZ RANK, LEF SI ALBERT RSE NB:NO FF ON THE	D TO KII JTHU HI JTHU H NUE, TU ROAD F REET, R EET RA ELL STF BEHINE INTO RI D, LEFT I ALONG T INTO LUTHU D PICKII E OUTW	NG DIN GH WA IGHWA JRN RI RIGHT I NK. REET, L D THE E USSELI TINTO I G THE I WEST LI FREE NG UP (ARD JO	GANE, LEF Y PICK 'N E Y, LEFT INT GHT TO WE NTO FISHE NTO FIELD EFT INTO L ENGLISH M/ CORVER RO FORWARD I STREET, RI EWAY (M4), OF PASSEN DURNEY.	LEFT INTO ARKET, AN GHT INTO AND PROO	USISO MDA INTO PRING IGHT INTO N T DROP PAS , RIGHT INTO Q STREET, LEF D PROCEEL LEOPOLD S NKOSI ALBE REVERSE. WILLIAMS F CEED TO UN THE CBD ON	AKANE ROAD CE MSHIYENI M4, LEFT INTO SSENGERS O UEEN STREET FT INTO D TO THE TAXI STREET, LEFT FRT LUTHULI ROAD, LEFT MLAZI ALONG N THE INWARD
12.2	DINGA R1902 SARNI RIGHT RETU FROM ROAD HIGHV	NE PIO A R IN IN IN VAY	LTON ROAD	A TURN TO JOINING S ROSSBURG ROAD TO A D, TURN RIG WALES VC IT INTO RO	KING DING OUTH CO H, RIGHT PPROVED PROVED ORIVE (MT AD 1902 IN	GANE IN AST RO TURN L TAXI S WILLIAM 7), RIGH NTO SIE	NTO SIE AD, ED JMBILO STOP IN MS ROA IT INTO BUSISO	SUSISO MD, WIN SWALI ROAD RIG I DALTON F D, INTO SY SOUTH CO MDAKANE	AKANE RO ES VC DRIV HT TURN (COAD. OAST ROAD AND PRO(AD BÉCOMI /E, M7 RIGH GALE STREE AD, INTO SA D, INTO MAN CEED AS PE	ng Road It Into It Turn Rnia, umbilo
12.3	INTO P TURN APPRO ROAD	(INC LEF DVE BA		LEFT INTO S NCE MCWA K AT ALEXA	SIBUSISO YIZENI AN ANDRA RC	MDAKA D TURN DAD, LE	NE RO LEFT FT INT	AD BECOM INTO ISIPIN O CHURCH	ING ROAD IGO OLD M LANE, TUF	R1902, PICH IAIN ROAD L RN RIGHT IN	TO NWABI





Transport
Province of KwaZulu-Natal

REGION: ALL

			transport Department: Transport Province of KwaZulu-Natal		LG	AZETTE KZNG70-2018-JAN GION: ALL
1)	Арр	lication N	lumber: APP0094703	2)	Gazette Number: LGKZN	IG70-2018-JAN
3)	ID N Ass	IO . 64011	W MBAMBO 35377087 UMLAZI NORTH TAXI OWNERS N	4)	Applicant Address: H98 UMLAZI TOWNSHIP PO UMLAZI DURBAN 4031	
5)			nce Holder: NOT APPLICABLE APPLICABLE	6)	Existing Licence Holder NOT APPLICABLE	Address:
7)	Тур	e of appli	cation: NEW OPERATING LICENCE	8)	Operating Licence Num	ber: NOTAVAILABLE
9) 11)		iicle Type gion: NINC	: MINIBUS GIZMU 2	10)	1 X 15 (SEATED) + 0 (ST	ANDING)
12.1		KING DIN R1902 PIC MEMORIA MOORE F ALONG W SHEPSTC	PROVED TAXI RANK UMLAZI STATION NOF GANE BORABORA TURN AROUND TO KING KN' DROP LEFT INTO MANGOSUTHU HIG L HOSPITAL, BACK TO MANGOSUTHU HIG COAD RIGHT INTO WARWICK AVENUE, TUR EST STREET RIGHT INTO POINT ROAD RIG NE STREET, LEFT INTO PINE STREET, RIG K AND PROCEED TO QUEEN STREET RAN	G DING H WAY HWAY N RIG GHT IN GHT IN	ANE, LEFT INTO SIBUSIS / PICK 'N DROP LEFT INT /, LEFT INTO R102, RIGH HT TO WEST STREET DI ITO FISHER STREET, RIC	SO MDAKANE ROAD O PRINCE MSHIYENI T INTO M4, LEFT INTO ROP PASSENGERS GHT INTO
		OR				
	I		EEN STREET, RIGHT INTO RUSSELL STRE ROAD, INTO THE SERVICE ROAD BEHIND 1			
		RETURN				
		INTO MAF	EEN STREET TAXI RANK, RIGHT INTO RUS RKET ROAD, INTO WILLIAMS ROAD, LEFT IN ((M4), AND PROCEED TO UMLAZI ALONG ⁻	NTO M	OORE ROAD, INTO INKO	SI ALBERT LUTHULI
	-	INTO MOO	RWICK AVENUE TAXI RANK, LEFT INTO W DRE ROAD, INTO INKOSI ALBERT LUTHULI WARD ROUTE IN REVERSE NB:NO PICKING AND NO DROPPING OFF ON THE OUTWA	FREE G UP C	WAY (M4), AND PROCEE OF PASSENGERS IN THE	D TO UMLAZI ALONG
12.2		DINGANE R1902, Pl SARNIA R	PROVED TAXI RANK UMLAZI STATION NOF , BORABORA TURN TO KING DINGANE INT CK 'N DROP, JOINING SOUTH COAST ROAL OAD PASS ROSSBURGH, RIGHT TURN UM TO DALTON ROAD TO APPROVED TAXI ST	O SIBI D, EDV IBILO I	JSISO MDAKANE ROAD I VIN SWALES VC DRIVE, I ROAD RIGHT TURN GALE	BÉCOMING ROAD M7 RIGHT INTO
		RETURN	L.			
		road, in [:] Highway	ALTON ROAD, TURN RIGHT INTO WILLIAMS TO EDWIN SWALES VC DRIVE (M7), RIGHT ′ (M30), RIGHT INTO ROAD 1902 INTO SIBU I REVERSE TO UMLAZI TAXI RANK AT UML	INTO SISO I	SOUTH COAST ROAD, IN MDAKANE AND PROCEEI	ITO MANGOSUTHU
12.3	 	INTO KINO TURN LEF APPROVE ROAD BA	PROVED TAXI RANK UMLAZI STATION NOF G DINGANE LEFT INTO SIBUSISO MDAKANI FT INTO PRINCE MCWAYIZENI AND TURN L D TAXI RANK AT ALEXANDRA ROAD, LEFT CK TO ISIPINGO OLD MAIN ROAD AND PRO I REVERSE.	E ROA EFT II INTO	D BECOMING ROAD R19 NTO ISIPINGO OLD MAIN CHURCH LANE, TURN R	02, PICK AND 'DROP, ROAD LEFT TO IGHT INTO NWABI



transport



REGION: ALL

12.4	FROM APPROVED TAXI RANK UMLAZI STATION NORTH SIDE SOKESIMBONE ROAD TURN LEFT KING DINGANE, BORABORA ROAD TURN AROUND BACK INTO KING DINGANE LEFT INTO SIBUSISO MDAKANE ROAD BECOMING ROAD R1902 PICK 'N DROP, TURN LEFT INTO PRINCE MCWAHYENZI AND TURN LEFT INTO ISIPINGO OLD MAIN ROAD, TURN RIGHT INTO RANA ROAD, TURN RIGHT INTO R102 TURN LEFT INTO PROSPECTION INDUSTRIAL AREA, PICK - UP AND SET DOWN AND RETURN TO UMLAZI NORTH TAXI RANK ALONG THE SAME ROUTE IN REVERSE.	
12.5	FROM APPROVED TAXI RANK UMLAZI STATION NORTH SIDE SOKESIMBONE TURN LEFT KING DINGANE BORABORA TURN AROUND BACK TO KING DINGANE LEFT SIBUSISO MDAKANE ROAD BECOMING ROAD R1902 PICK 'N DROP TURN LEFT MANGOSUTHU HIGHWAY PICK 'N DROP PRINCE MSHIYENI MEMORIAL HOSPITAL TURN LEFT TO R102 UMBILO ROAD, BEREA ROAD AND PROCEED INTO AND ALONG THE WESTERN FREEWAY (N3) TURN LEFT INTO M13 AND TURN LEFT INTO RICHMOND ROAD, TURN RIGHT INTO ALEXANDRA ROAD, CLARK ROAD RIGHT INTO MOSS ROAD RIGHT INTO ALEXANDRA ROAD TO APPROVED TAXI STOP IN SWANFIELD ROAD, WESTMED, AND RETURN ALONG THE SAME ROUTE TO UMLAZI NORTH TAXI RANK IN REVERSE.	

		transport Department: Transport Province of KwaZulu-Natal		GAZETTE LGKZNG70-2018-JAN REGION: ALL
1)	Application I	Number: APP0094705	2)	Gazette Number: LGKZNG70-2018-JAN
3)	Applicant: TI ID NO. 72060 Association:		4)	Applicant Address: PO BOX 7135 EMPANGENI RAIL 3910
5)	Existing Lice ID NO. 39101	nce Holder: MP NDABA 05885088	6)	Existing Licence Holder Address: P O BOX 7135 EMPANGENI RAIL 3910
7)	Type of appl	cation: DECEASED TRANSFER	8)	Operating Licence Number: LGKZN0703000831
9)	Vehicle Type	: MINIBUS	10)	1 X 15 (SEATED) + 0 (STANDING)
11)	Region: UTH	UNGULU		
12.1	D1558 A1	NDABAYAKHE.		
	UP AND F AXI RANK ROAD TO	ROCEED STRAIGHT TO THE TRAFFIC C	IRCLE IN	D WITH R102 TO NINIAS OFF-LOAD AND PICK- NTO TANNER ROAD TURN RIGHT TO B -RANK N TO TANNER ROAD INTO THE OLD MAIN LL STREET OFF-LOAD AND PICK -UP AND
12.2	PICK UP / ROAD AN TOWARD	AND RETURN TO R102, PROCEED STRAI D VIA B-RANK AND TURN LEFT AND JOI	GHT TO N TANNE	2 AND PROCEED VIA FILEXTON OFF-LOAD AND TRAFFIC CIRCLE PROCEED TO TANNER ER ROAD, UNTIL REACH OLD MAIN ROAD REET OFF-LOAD AND PICK-UP AND RETURN

			transport Department: Transport Province of KwaZulu-Natal		GAZET LGKZNG70-207 REGION: ALL	
1)	Applicati	on I	Number: APP0094707	2)	Gazette Number: LGKZNG70-2018-J	AN
3)	ID NO. 72	2060	N NDABA 40520088 MASAKHANE TAXI ASSOCIATION	4)	Applicant Address: PO BOX 7135 EMPANGENI RAIL 3910	
5)			nce Holder: MP NDABA 05885088	6)	Existing Licence Holder Address: P O BOX 23 FELIXTON KWAZULU-NATAL KWA-ZULU NATAL 3975	
7)	Type of a	ppl	cation: DECEASED TRANSFER	8)	Operating Licence Number: LKNKZN	N0153075
9)	Vehicle 1	уре	: NOT AVAILABLE	10)	1 X 15 (SEATED) + 0 (STANDING)	
11)	Region:	JTH	UNGULU			
12.1	FROM D1558 AT NDABAYAKHE From D1558 at Ndabayakhe into R102 and proceed with R102 to Ninias off-load and pick-up and proceed straight to the traffic circle into Tanner Road turn right to B -Rank axi Rank off-load and proceed,turn right to join to Tanner Road into the Old Main Road towards Empangeni turn right into Maxwell Street off-load and pick -up and return with the same routes.					
12.2	From to traf	lniw ic ci	WE TAXI RANK e Taxi Rank to R102 and proceed via Telixton rcle proceed to Tanner Road and via B-Rank a ards Empangeni,turn right into Maxwell Street o	and tur	n left and join Tanner Road, until reach (Old Main

	transport Department: Transport Province of KwaZulu-Natal		GAZETTE LGKZNG70-2018-JAN REGION: ALL		
1)	Application Number: APP0094709	2)	Gazette Number: LGKZNG70-2018-JAN		
	Applicant: TM NDABA ID NO. 7206040520088 Association: B-RANK TAXI ASSOCIATION	4)	Applicant Address: PO BOX 7135 EMPANGENI RAIL		
5)	Existing Licence Holder: MP NDABA ID NO. 3910105885088	6)	3910 Existing Licence Holder Address: P O BOX 7135 EMPANGENI RAIL 3910		
7)	Type of application: DECEASED TRANSFER AND NEW OPERATING LICENCE	8)	Operating Licence Number: LGKZN0703000015		
9)	Vehicle Type: MINIBUS	10)	1 X 15 (SEATED) + 0 (STANDING)		
<u> </u>	Region: UTHUNGULU				
12.1	FROM B-RANK TO MHLATHUZE VILLAGE FROM B-R ROAD AND PROCEED TO JOIN NGWELEZANE ROAD MHLATHUZE VILLAGE, AND RETURN WITH THE SAM), TUR	RN RIGHT WITH INKANYAMBA ROAD TO		
12.2	FROM B-RANK TO LOT 63 FROM B-RANK AT EMPANGENI TURN RIGHT TO JOIN TANNER ROAD AND PROCEED LEFT TO JOIN R34 TO CENTRAL PARK,LOFTHEIM AND TURN RIGHT AT THE ROBOT,THEN LEFT TO R34 TO A-RANK AND PROCEED TO LOT 63 AND RETURN ALONG THE SAME ROUTE TO B- RANK.				
12.3	FROM B-RANK TO MTUBATUBA: FROM B-RANK TAX ROAD AND PROCEED AND TURN LEFT TO JOIN R34 THE SOUTH AND TURN RIGHT TO R615 TO MTUBA, PROCEED TO MTUBATUBA TAXI RANK AND RETURI	AT TI TURN	HE ROBOT, TURN RIGHT R102, JOIN N2 FROM NRIGHT TO INKOSI MTUBATUBA ROAD AND		
12.4	FROM B-RANK TO PONGOLA :FROM B-RANK TAXI F ROAD AND PROCEED AND TURN LEFT TO JOIN R34 AND FOLLOW N2 FROM THE SOUTH AND PROCEED ALONG THE N2, RIGHT INTO R29 TO PHONGOLA TA RANK.	AT TI TO G	HE ROBOT, TURN RIGHT TO R102 PROCEED GOGELA, TURN AROUND AND PROCEED		
12.5	FROM B-RANK TO HLABISA FROM B-RANK TAXI RA ROAD AND PROCEED AND TURN LEFT TO JOIN R34 AND TURN LEFT AT NKOBIDE TO JOIN R618 TO HLA ROUTE.	AT TI	HE ROBOT TURN RIGHT AND JOIN N2 NORTH		
12.6	FROM B-RANK TO STANGER: FROM B-RANK IN EMI PROCEED WITH R102 UNTIL REACHING GINGINDLC R102, TURN RIGHT WITH R74 AND TURN LEFT TO K TURN RIGHT TO BALCOMB ROAD, TURN RIGHT AG/ TURN LEFT TO BALCOMB ROAD AND TURN RIGHT	ING S	FURN LEFT INTO R66 AND TURN RIGHT TO SHAKA ROAD, TURN LEFT INTO LINK ROAD, ITO THE STANGER RANK. FROM STANGER		
12.7	FROM B-RANK TO MANDINI: FROM B-RANK TAXI RA TURN INTO R102 AND TURN INTO R66 AND TURN R SITHEBE AND PROCEED TO MANDINI. TURN INTO V TO MANDINI TAXI RANK. FROM MANDINI TAXI RANK LEFT INTO R258 TO R102, TURN LEFT AT R102 AND	IGHT ⁻ VHITE (TURI	TO JOIN R102 AGAIN TURN RIGHT INTO STREET PASS SUNDUMBILI AND PROCEED N RIGHT TO JOIN WHITE STREET AND TURN		
12.8	FROM B-RANK TO GINGINDLOVU :FROM B-RANK TA ROAD AND PROCEED TO R102 TURN LEFT AT R66 A TO GINGINDLOVU TAXI RANK RETURN WITH THE SA	AND T	URN RIGHT TO R102 AGAIN AND TURN RIGHT		
12.9	FROM B-RANK TO MBAZWANA: FROM B-RANK TAXI LEFT TO JOIN R34 AT ROBOT, TURN RIGHT TO R102 HLUHLUWE OFF-RAMP AND JOIN R22 TO MBAZWAN RETURN ALONG THE SAME ROUTE TO B-RANK.	2, JOIN	N N2 FROM SOUTH AND PROCEED TO		
12.1	FROM B-RANK TO MKHUZE: FROM B-RANK TAXI RAAND PROCEED AND TURN LEFT TO JOIN R34 AT THSOUTH AND PROCEED TO MKHUZE TAXI RANK AND	IE ROI	BOT TURN RIGHT TO R102, JOIN N2 FROM THE		



transport

Department: Transport **Province of KwaZulu-Natal** GAZETTE LGKZNG70-2018-JAN

REGION: ALL

12.11 FROM B-RANK TO NONGOMA: FROM B-RANK IN EMPANGENI TURN RIGHT TO TANNER ROAD AND PROCEED AND TURN LEFT TO JOIN R34 AT THE ROBOTS TURN RIGHT JOIN R102 PROCEED AND JOIN N2 NORTH, AT NKADIBE TURN LEFT AND JOIN R618 THROUGH HLABISA STRAIGHT TO NONGOMA, PROCEED ALONG R66 TO ULUNDI AND TURN LEFT TO JOIN R34, PROCEED THROUGH MELMOTH AND TURN LEFT AT NKWALINE CONTINUE WITH R34 AND PROCEED TO B-RANK TAXI RANK. FROM B-RANK TO RICHARDS BAY CBD FROM B-RANK IN EMPANGENI TURN RIGHT AND PROCEED TO 12.12 AND ALONG TANNER ROAD STRAIGHT TO R34, TURN RIGHT INTO R34 AND PROCEED, TURN LEFT TO ALUMINA ALLEE PASS ALTON CAFÉ AND COME BACK JOINING BULLION BOULEVARD STRAIGHT AND TURN LEFT TO GO TOWARDS THE NORTH, AND RETURN ALONG BULLION BOULEVARD TO R34 AND PROCEED WITH THE SAME ROUTES TO B-RANK 12.13 FROM B-RANK TO RICHARDSBAY MEERENSEE FROM B-RANK TAXI RANK IN EMPANGENI TURN RIGHT TO JOIN TANNER ROAD AND TURN RIGHT TO R34 STRAIGHT TO RICHARDS BAY TAXI RANK AND RETURN ALONG R34, PASS ALKANSTRAND BEACH AND ALBORETUM AND PROCEED STRAIGHT TO B-RANK AT EMPANGENI ALONG THE SAME ROUTE. FROM B-RANK IN EMPANGENI ALONG TANNER ROAD, TURN RIGHT INTO R102, AT MTUNZINI GARAGE 12.14 TURN LEFT INTO ROAD 297 AND TURN RIGHT INTO AND PROCEED WITH N2 TO JOIN M4 BALLITO OR MOUNT EDGECOMBE ON RAMP AND PROCEED TO DURBAN TURN RIGHT INTO ARGYLE ROAD AND TURN LEFT TO UMGENI ROAD (R102), TURN RIGHT INTO LEOPOLD STREET AND PROCEED TO WARWICK AVENUE AND OFF-LOAD, PROCEED WITH WARWICK AVENUE, RIGHT INTO ALICE STREET, TURN LEFT INTO OSBORNE ROAD O RANK 35 RETURN FROM OSBORNE ROAD RANK AND TURN RIGHT FIRST AVENUE AND PROCEED WITH RIGHT HAND SIDE INTO STANFORD HILL ROAD. TURN RIGHT TO ARGYLE ROAD AND PROCEED, TURN LEFT AND JOIN M4 THEN LEFT M4 TO JOIN N2 AND RETURN TO B-RANK ALONG THE SAME ROUTES. 12.15 **B-RANK TO MANGUZA.** FROM B-RANK TAXI RANK IN EMPANGENI TURN RIGHT TO JOIN TANNER ROAD AND PROCEED AND TURN LEFT TO JOIN R34 AT THE ROBOT, TURN RIGHT TO JOIN R102 PROCEED STRAIGHT AND JOIN THE N2 FROM THE SOUTH PROCEED ALONG N2 AND TURN RIGHT TO JOIN P522/1 TO BHAMBANANA, TURN RIGHT TO JOIN P522/2 TO PHELANDABA ON THE CHELE TO JOIN R22 FROM MBAZWANA AND PROCEED ALONG R22 TO MANGUZA TAXI RANK WE RETURN WITH R22 VIA MBAZWANA, HLUHLUWE AND JOIN N2 STRAIGHT WITH THE SAME ROUTE. 12.16 **B-RANK TO MANGUZA** FROM B-RANK TAXI RANK IN EMPANGENI TURN RIGHT TO JOIN TANNER ROAD AND PROCEED AND TURN LEFT TO JOIN R34 AT THE ROBOT, TURN RIGHT TO JOIN R102 PROCEED STRAIGHT AND JOIN THE N2 FROM THE SOUTH PROCEED ALONG N2 AND TURN RIGHT TO JOIN P522/1 TO BHAMBANANA, TURN RIGHT TO JOIN P522/2 TO PHELANDABA ON THE CHELE TO JOIN R22 FROM MBAZWANA AND PROCEED ALONG R22 TO MANGUZA TAXI RANK WE RETURN WITH R22 VIA MBAZWANA, HLUHLUWE AND JOIN N2 STRAIGHT WITH THE SAME ROUTE.

			transport Department: Transport Province of KwaZulu-Natal			GAZETTE LGKZNG70-2018-JAN REGION: ALL
1)	Ар	plication N	Number: APP0094711	2)	Gazette Number: LGK	ZNG70-2018-JAN
3)	ID As	NO. 64011	UMLAZI NORTH TAXI OWNERS	4)	Applicant Address: H98 UMLAZI TOWNSH PO UMLAZI DURBAN 4031	ΗP
5)			nce Holder: NOT APPLICABLE APPLICABLE	6)	Existing Licence Hold NOT APPLICABLE	ler Address:
7)	Ту	pe of appli	cation: NEW OPERATING LICENCE	8)	Operating Licence Nu	Imber: NOTAVAILABLE
9) 11)		hicle Type gion: NINO	: MINIBUS GIZMU 2	10)	1 X 15 (SEATED) + 0 (STANDING)
12.1		KING DIN R1902 PIC MEMORIA MOORE F ALONG W SHEPSTC TAXI RAN OR	PROVED TAXI RANK UMLAZI STATION NOF GANE BORABORA TURN AROUND TO KING CK N' DROP LEFT INTO MANGOSUTHU HIG AL HOSPITAL, BACK TO MANGOSUTHU HIG COAD RIGHT INTO WARWICK AVENUE, TUR (EST STREET RIGHT INTO POINT ROAD RIC ONE STREET, LEFT INTO PINE STREET, RIG K AND PROCEED TO QUEEN STREET RAN	G DING H WAY HWAY RN RIG GHT IN GHT IN K.	SANE, LEFT INTO SIBU / PICK 'N DROP LEFT I /, LEFT INTO R102, RIG SHT TO WEST STREET ITO FISHER STREET, I TO FIELD STREET, LE	SISO MDAKANE ROAD NTO PRINCE MSHIYENI SHT INTO M4, LEFT INTO DROP PASSENGERS RIGHT INTO FT INTO QUEEN STREET
			IEEN STREET, RIGHT INTO RUSSELL STRE ROAD, INTO THE SERVICE ROAD BEHIND T			
		INTO MAF	IEEN STREET TAXI RANK, RIGHT INTO RUS RKET ROAD, INTO WILLIAMS ROAD, LEFT IN 7 (M4), AND PROCEED TO UMLAZI ALONG ⁻	NTO N	IOORE ROAD, INTO IN	KOSI ALBERT LUTHULI
		INTO MOO THE FOR	RWICK AVENUE TAXI RANK, LEFT INTO W DRE ROAD, INTO INKOSI ALBERT LUTHULI WARD ROUTE IN REVERSE NB:NO PICKING YAND NO DROPPING OFF ON THE OUTWA	FREE G UP (WAY (M4), AND PROCI OF PASSENGERS IN TH	EED TO UMLAZI ALONG
12.2		DINGANE R1902, Pl SARNIA R	PROVED TAXI RANK UMLAZI STATION NOF , BORABORA TURN TO KING DINGANE INT CK 'N DROP, JOINING SOUTH COAST ROAL OAD PASS ROSSBURGH, RIGHT TURN UM TO DALTON ROAD TO APPROVED TAXI STO	o sibi D, edv Ibilo	USISO MDAKANE ROA VIN SWALES VC DRIVE ROAD RIGHT TURN GA	D BÉCOMING ROAD E, M7 RIGHT INTO
		RETURN	l.			
		road, in Highway	ALTON ROAD, TURN RIGHT INTO WILLIAMS TO EDWIN SWALES VC DRIVE (M7), RIGHT ′ (M30), RIGHT INTO ROAD 1902 INTO SIBU I REVERSE TO UMLAZI TAXI RANK AT UML	INTO SISO I	SOUTH COAST ROAD, MDAKANE AND PROCE	INTO MANGOSUTHU
12.3		INTO KINO TURN LEI APPROVE ROAD BA	PROVED TAXI RANK UMLAZI STATION NOF G DINGANE LEFT INTO SIBUSISO MDAKANI FT INTO PRINCE MCWAYIZENI AND TURN L ED TAXI RANK AT ALEXANDRA ROAD, LEFT CK TO ISIPINGO OLD MAIN ROAD AND PRO I REVERSE.	E ROA EFT II INTO	ND BECOMING ROAD F NTO ISIPINGO OLD MA CHURCH LANE, TURN	1902, PICK AND 'DROP, IN ROAD LEFT TO I RIGHT INTO NWABI



GAZETTE LGKZNG70-2018-JAN

REGION: ALL

12.4	FROM APPROVED TAXI RANK UMLAZI STATION NORTH SIDE SOKESIMBONE ROAD TURN LEFT KING DINGANE, BORABORA ROAD TURN AROUND BACK INTO KING DINGANE LEFT INTO SIBUSISO MDAKANE ROAD BECOMING ROAD R1902 PICK 'N DROP, TURN LEFT INTO PRINCE MCWAHYENZI AND TURN LEFT INTO ISIPINGO OLD MAIN ROAD, TURN RIGHT INTO RANA ROAD, TURN RIGHT INTO R102 TURN LEFT INTO PROSPECTION INDUSTRIAL AREA, PICK - UP AND SET DOWN AND RETURN TO UMLAZI NORTH TAXI RANK ALONG THE SAME ROUTE IN REVERSE.
12.5	FROM APPROVED TAXI RANK UMLAZI STATION NORTH SIDE SOKESIMBONE TURN LEFT KING DINGANE BORABORA TURN AROUND BACK TO KING DINGANE LEFT SIBUSISO MDAKANE ROAD BECOMING ROAD R1902 PICK 'N DROP TURN LEFT MANGOSUTHU HIGHWAY PICK 'N DROP PRINCE MSHIYENI MEMORIAL HOSPITAL TURN LEFT TO R102 UMBILO ROAD, BEREA ROAD AND PROCEED INTO AND ALONG THE WESTERN FREEWAY (N3) TURN LEFT INTO M13 AND TURN LEFT INTO RICHMOND ROAD, TURN RIGHT INTO ALEXANDRA ROAD, CLARK ROAD RIGHT INTO MOSS ROAD RIGHT INTO ALEXANDRA ROAD TO APPROVED TAXI STOP IN SWANFIELD ROAD, WESTMED, AND RETURN ALONG THE SAME ROUTE TO UMLAZI NORTH TAXI RANK IN REVERSE.

			transport Department: Transport Province of KwaZulu-Natal		GAZETTE LGKZNG70-2018-JAN REGION: ALL
1)	Арр	lication N	lumber: APP0094712	2)	Gazette Number: LGKZNG70-2018-JAN
3)	ID N Ass	I O. 64011	W MBAMBO 35377087 UMLAZI NORTH TAXI OWNERS N	4)	Applicant Address: H98 UMLAZI TOWNSHIP PO UMLAZI DURBAN 4031
5)			nce Holder: NOT APPLICABLE PPLICABLE	6)	Existing Licence Holder Address: NOT APPLICABLE
7)	Тур	e of appli	cation: NEW OPERATING LICENCE	8)	Operating Licence Number: NOTAVAILABLE
9) 11)		icle Type ion: NING	: MINIBUS GIZMU 2	10)	1 X 15 (SEATED) + 0 (STANDING)
12.1	F N N A S T	KING DING R1902 PIC MEMORIA MOORE R ALONG W SHEPSTO	GANE BORABORA TURN AROUND TO KING K N' DROP LEFT INTO MANGOSUTHU HIGI L HOSPITAL, BACK TO MANGOSUTHU HIG OAD RIGHT INTO WARWICK AVENUE, TUR EST STREET RIGHT INTO POINT ROAD RIG	g ding h way hway hway sn rig ght in ght in	IDE INTO SOKESIMBONE ROAD LEFT INTO GANE, LEFT INTO SIBUSISO MDAKANE ROAD Y PICK 'N DROP LEFT INTO PRINCE MSHIYENI Y, LEFT INTO R102, RIGHT INTO M4, LEFT INTO GHT TO WEST STREET DROP PASSENGERS NTO FISHER STREET, RIGHT INTO ITO FIELD STREET, LEFT INTO QUEEN STREET
	N F		EEN STREET, RIGHT INTO RUSSELL STRE ROAD, INTO THE SERVICE ROAD BEHIND 1		EFT INTO LEOPOLD STREET, LEFT INTO NGLISH MARKET, AND PROCEED TO THE TAXI
	11	NTO MAF		N OTA	. STREET, LEFT INTO LEOPOLD STREET, LEFT MOORE ROAD, INTO INKOSI ALBERT LUTHULI ORWARD ROUTE IN REVERSE.
	ll T J	NTO MOO	DRE ROAD, INTO INKOSI ALBERT LUTHULI	FREE G UP C	STREET, RIGHT INTO WILLIAMS ROAD, LEFT WAY (M4), AND PROCEED TO UMLAZI ALONG OF PASSENGERS IN THE CBD ON THE INWARD DURNEY.
12.2	L F S	DINGANE R1902, PIO SARNIA R		O SIBI D, EDV BILO	ROAD RIGHT TURN GALE STREET TURN
		RETURN			
	F F F	road, in ⁻ Highway	TO EDWIN SWALES VC DRIVE (M7), RIGHT	INTO SISO I	D, INTO SYDNEY ROAD, INTO SARNIA, UMBILO SOUTH COAST ROAD, INTO MANGOSUTHU MDAKANE AND PROCEED AS PER FORWARD TATION NORTH SIDE.
12.3	II T P F	NTO KINO FURN LEF APPROVE ROAD BAO	G DINGANE LEFT INTO SIBUSISO MDAKANI TINTO PRINCE MCWAYIZENI AND TURN L D TAXI RANK AT ALEXANDRA ROAD, LEFT	E ROA EFT II INTO	TIDE ALONG SOKESIMBONE ROAD, TURN LEFT AD BECOMING ROAD R1902, PICK AND 'DROP, NTO ISIPINGO OLD MAIN ROAD LEFT TO O CHURCH LANE, TURN RIGHT INTO NWABI D TO UMLAZI TAXI RANK ALONG THE SAME





Transport Province of KwaZulu-Natal

REGION: ALL

			transport Department: Transport Province of Kw						GAZETTE LGKZNG70-2018-JAN REGION: ALL
1)	Applic	ation N	Number: APP009	94713		2)	G	azette Number: LG	KZNG70-2018-JAN
3)	ID NO. Assoc	Applicant: TM BUTHELEZI ID NO. 5711275805080 Association: UMLAZI NORTH TAXI OWNERS ASSOCIATION			4)	E P D K	pplicant Address: 418 UMLAZI TOWN O UMLAZI URBAN WA-ZULU NATAL 031	ISHIP	
5)		Existing Licence Holder: NOT APPLICABLE ID NO. NOT APPLICABLE			6)		xisting Licence Ho OT APPLICABLE	lder Address:	
7)	Туре с	of appli	ication: NEW OF	PERATING LIC	CENCE	8)	0	perating Licence N	lumber: NOTAVAILABLE
9)			: MINIBUS			10)	1	X 14 (SEATED) + 0	(STANDING)
· ·			GIZMU 2						
12.1	KIN R19 ME MO ALC SHI TA SHI TA OF FR MA RAI RE FR FR FR FR INT FR INT	IG DIN 1902 PIC 1902 PIC	GANE BORABOI CK N' DROP LEF AL HOSPITAL, B/ ROAD RIGHT INT (EST STREET, RI DNE STREET, LE K AND PROCEE IEEN STREET, F ROAD, INTO THI RKET ROAD, INTO Y (M4), AND PRO ARWICK AVENUE DRE ROAD, INTO	RA TURN ARG T INTO MANG ACK TO MANG O WARWICK IGHT INTO PO TO QUEEN AXI RANK, RI O WILLIAMS DCEED TO UN E TAXI RANK D INKOSI ALE N REVERSE N	OUND TO GOSUTHU GOSUTHU COSUTHU AVENUE DINT ROA E STREET S	A KING DIN J HIGH W J HIGHW/ J HIGHW/ TURN R D RIGHT RANK. STREET, IND THE O RUSSEL FT INTO DNG THE TO WEST HULI FRE CKING UP	IGAI AY P AY, L IGH ⁻ INT(NTC LEF ⁻ ENG FOF STF EW/ OF	NE, LEFT INTO SIB PICK 'N DROP LEFT LEFT INTO R102, R T TO WEST STREE D FISHER STREET D FIELD STREET, L SLISH MARKET, AN REET, LEFT INTO DRE ROAD, INTO II RWARD ROUTE IN I REET, RIGHT INTO AY (M4), AND PROO PASSENGERS IN T	EFT INTO QUEEN STREET STREET, LEFT INTO D PROCEED TO THE TAXI LEOPOLD STREET, LEFT NKOSI ALBERT LUTHULI
12.2	DIN R19 SAI RIG FR FR RO HIG RO	IGANE 202, PI RNIA R BHT IN ETURN COM DA AD, IN GHWAY UTE IN	, BORABORA TU CK 'N DROP, JO COAD PASS ROS TO DALTON ROA I. ALTON ROAD, TI TO EDWIN SWA ((M30), RIGHT II I REVERSE TO U	JRN TO KING INING SOUTH SBURGH, RI AD TO APPRO URN RIGHT II LES VC DRIV NTO ROAD 19 JMLAZI TAXI	DINGANI H COAST GHT TUR OVED TA NTO WILL (E (M7), R 902 INTO RANK AT	E INTO SI ROAD, EI N UMBILO XI STOP II LIAMS RO IGHT INTO SIBUSISO UMLAZI	BUS DWIN D RC D RC N DA AD, C SC D ME STA	ISO MDAKANE RO N SWALES VC DRIV OAD RIGHT TURN G ALTON ROAD. INTO SYDNEY ROA DUTH COAST ROAD DAKANE AND PROC TION NORTH SIDE.	
12.3	INT TUI API RO	o King Rn Lef Prove Ad Ba	G DINGANE LEF FT INTO PRINCE ED TAXI RANK A	T INTO SIBUS MCWAYIZEN T ALEXANDR	SISO MDA NI AND TU RA ROAD,	AKANE RO JRN LEFT LEFT INT	DAD INT O C	BECOMING ROAD O ISIPINGO OLD M HURCH LANE, TUR	IBONE ROAD, TURN LEFT R1902, PICK AND 'DROP, IAIN ROAD LEFT TO RN RIGHT INTO NWABI NK ALONG THE SAME



transport



REGION: ALL

12.4	FROM APPROVED TAXI RANK UMLAZI STATION NORTH SIDE SOKESIMBONE ROAD TURN LEFT KING DINGANE, BORABORA ROAD TURN AROUND BACK INTO KING DINGANE LEFT INTO SIBUSISO MDAKANE ROAD BECOMING ROAD R1902 PICK 'N DROP, TURN LEFT INTO PRINCE MCWAHYENZI AND TURN LEFT INTO ISIPINGO OLD MAIN ROAD, TURN RIGHT INTO RANA ROAD, TURN RIGHT INTO R102 TURN LEFT INTO PROSPECTION INDUSTRIAL AREA, PICK - UP AND SET DOWN AND RETURN TO UMLAZI NORTH TAXI RANK ALONG THE SAME ROUTE IN REVERSE.
12.5	FROM APPROVED TAXI RANK UMLAZI STATION NORTH SIDE SOKESIMBONE TURN LEFT KING DINGANE BORABORA TURN AROUND BACK TO KING DINGANE LEFT SIBUSISO MDAKANE ROAD BECOMING ROAD R1902 PICK 'N DROP TURN LEFT MANGOSUTHU HIGHWAY PICK 'N DROP PRINCE MSHIYENI MEMORIAL HOSPITAL TURN LEFT TO R102 UMBILO ROAD, BEREA ROAD AND PROCEED INTO AND ALONG THE WESTERN FREEWAY (N3) TURN LEFT INTO M13 AND TURN LEFT INTO RICHMOND ROAD, TURN RIGHT INTO ALEXANDRA ROAD, CLARK ROAD RIGHT INTO MOSS ROAD RIGHT INTO ALEXANDRA ROAD TO APPROVED TAXI STOP IN SWANFIELD ROAD, WESTMED, AND RETURN ALONG THE SAME ROUTE TO UMLAZI NORTH TAXI RANK IN REVERSE.

			transport Department: Transport Province of KwaZulu-Natal		LGK	AZETTE KZNG70-2018-JAN GION: ALL
1)	Δn	nlication N	Jumber: APP0094714	2)	Gazette Number: LGKZNO	370-2018- IAN
3)	Ap ID As	plicant: M NO. 69030	K DLALISA 75756089 UMLAZI NORTH TAXI OWNERS	2) 4)	Applicant Address: E 646 UMLAZI T/SHIP UMLAZI, DURBAN KWAZULU NATAL	570-2010-JAN
5)			nce Holder: NOT APPLICABLE APPLICABLE	6)	4031 Existing Licence Holder A NOT APPLICABLE	Address:
7)	Ту	pe of appli	cation: NEW OPERATING LICENCE	8)	Operating Licence Number	er: NOTAVAILABLE
9)	Ve	hicle Type	: MINIBUS	10)	1 X 13 (SEATED) + 0 (STA	NDING)
11)	Re	gion: NINC	GIZMU 2			
12.1		KING DIN R1902 PIC MEMORIA MOORE F ALONG W SHEPSTC TAXI RAN OR FROM QU MARKET I RANK. RETURN FROM QU INTO MAF FREEWAY FROM WA INTO MOO THE FOR JOURNEY	PROVED TAXI RANK UMLAZI STATION NOF GANE BORABORA TURN AROUND TO KING CK N' DROP LEFT INTO MANGOSUTHU HIG L HOSPITAL, BACK TO MANGOSUTHU HIG COAD RIGHT INTO WARWICK AVENUE, TUR COAD RIGHT INTO WARWICK AVENUE, TUR EST STREET RIGHT INTO POINT ROAD RIG INE STREET, LEFT INTO PINE STREET, RIG K AND PROCEED TO QUEEN STREET RAN REEN STREET, RIGHT INTO RUSSELL STRE ROAD, INTO THE SERVICE ROAD BEHIND T CARWICK AVENUE TAXI RANK, RIGHT INTO RUS RKET ROAD, INTO WILLIAMS ROAD, LEFT IN (M4), AND PROCEED TO UMLAZI ALONG ARWICK AVENUE TAXI RANK, LEFT INTO W DRE ROAD, INTO INKOSI ALBERT LUTHULI WARD ROUTE IN REVERSE NB:NO PICKING (AND NO DROPPING OFF ON THE OUTWAN	G DINC H WAY HWAY RN RIC GHT IN K. EET, LI FHE E SSELL NTO M THE F EST S FREE G UP C RD JC	GANE, LEFT INTO SIBUSISC Y PICK 'N DROP LEFT INTO Y, LEFT INTO R102, RIGHT GHT TO WEST STREET DRO NTO FISHER STREET, RIGH ITO FIELD STREET, LEFT II STREET, LEFT INTO LEOF MOORE ROAD, INTO INKOS ORWARD ROUTE IN REVE STREET, RIGHT INTO WILLI WAY (M4), AND PROCEED DF PASSENGERS IN THE C DURNEY.	D MDAKANE ROAD D PRINCE MSHIYENI INTO M4, LEFT INTO OP PASSENGERS HT INTO NTO QUEEN STREET ET, LEFT INTO OCEED TO THE TAXI POLD STREET, LEFT SI ALBERT LUTHULI RSE. IAMS ROAD, LEFT TO UMLAZI ALONG CBD ON THE INWARD
12.2		DINGANE R1902, PH SARNIA R RIGHT IN RETURN FROM DA ROAD, IN HIGHWAY	PROVED TAXI RANK UMLAZI STATION NOF , BORABORA TURN TO KING DINGANE INT CK 'N DROP, JOINING SOUTH COAST ROAD COAD PASS ROSSBURGH, RIGHT TURN UM TO DALTON ROAD TO APPROVED TAXI ST I. ALTON ROAD, TURN RIGHT INTO WILLIAMS TO EDWIN SWALES VC DRIVE (M7), RIGHT Y (M30), RIGHT INTO ROAD 1902 INTO SIBU I REVERSE TO UMLAZI TAXI RANK AT UML	o sib d, edv ibilo op in op in s roa into siso	USISO MDAKANE ROAD BI WIN SWALES VC DRIVE, M ROAD RIGHT TURN GALE DALTON ROAD. D, INTO SYDNEY ROAD, IN SOUTH COAST ROAD, INT MDAKANE AND PROCEED	ECOMING ROAD 7 RIGHT INTO STREET TURN ITO SARNIA, UMBILO O MANGOSUTHU
12.3		FROM AP INTO KINO TURN LEF APPROVE ROAD BA	PROVED TAXI RANK UMLAZI STATION NOF G DINGANE LEFT INTO SIBUSISO MDAKANI T INTO PRINCE MCWAYIZENI AND TURN L ED TAXI RANK AT ALEXANDRA ROAD, LEFT CK TO ISIPINGO OLD MAIN ROAD AND PRO I REVERSE.	RTH S E ROA EFT I	IDE ALONG SOKESIMBON AD BECOMING ROAD R190 NTO ISIPINGO OLD MAIN F O CHURCH LANE, TURN RIC	2, PICK AND 'DROP, ROAD LEFT TO GHT INTO NWABI





Transport Province of KwaZulu-Natal

REGION: ALL

X		24	transport		0 A 3ETTE
			transport Department:		GAZETTE LGKZNG70-2018-JAN
2			Transport		REGION: ALL
	SISTING.	HE SAUHE	Province of KwaZulu-Natal		REGION. ALL
1)	-	-	Number: APP0094715	2) 4)	Gazette Number: LGKZNG70-2018-JAN
3)	ID As	Applicant: MP MZIZI ID NO. 6207095560087 Association: UMLAZI NORTH TAXI OWNERS ASSOCIATION			Applicant Address: Q2729 UMLAZI TOWNSHIP P. O. UMLAZI DURBAN KWA-ZULU NATAL 4066
5)		Existing Licence Holder: NOT APPLICABLE ID NO. NOT APPLICABLE			Existing Licence Holder Address: NOT APPLICABLE
7)	Ту	pe of appli	cation: NEW OPERATING LICENCE	8)	Operating Licence Number: NOTAVAILABLE
9)	Ve	hicle Type	: MINIBUS	10)	1 X 13 (SEATED) + 0 (STANDING)
11)		gion: NINC			
12.1		KING DIN R1902 PIC MEMORIA MOORE F ALONG W SHEPSTC TAXI RAN OR FROM QU MARKET I RANK. RETURN FROM QU INTO MAF FREEWAY FROM WA INTO MOO THE FOR	GANE BORABORA TURN AROUND TO KING CK N' DROP LEFT INTO MANGOSUTHU HIG AL HOSPITAL, BACK TO MANGOSUTHU HIG COAD RIGHT INTO WARWICK AVENUE, TUR (EST STREET RIGHT INTO POINT ROAD RIG ONE STREET, LEFT INTO PINE STREET, RIG K AND PROCEED TO QUEEN STREET RAN REEN STREET, RIGHT INTO RUSSELL STRE ROAD, INTO THE SERVICE ROAD BEHIND TO REEN STREET TAXI RANK, RIGHT INTO RUS RKET ROAD, INTO WILLIAMS ROAD, LEFT IN ((M4), AND PROCEED TO UMLAZI ALONG ARWICK AVENUE TAXI RANK, LEFT INTO W DRE ROAD, INTO INKOSI ALBERT LUTHULI	G DINC H WAY HWAY RN RIC GHT IN GHT IN K. EET, LI THE E SSELL NTO M THE F EST S FREE G UP (EFT INTO LEOPOLD STREET, LEFT INTO QUEEN STREET EFT INTO LEOPOLD STREET, LEFT INTO INGLISH MARKET, AND PROCEED TO THE TAXI STREET, LEFT INTO LEOPOLD STREET, LEFT MOORE ROAD, INTO INKOSI ALBERT LUTHULI FORWARD ROUTE IN REVERSE. STREET, RIGHT INTO WILLIAMS ROAD, LEFT EWAY (M4), AND PROCEED TO UMLAZI ALONG OF PASSENGERS IN THE CBD ON THE INWARD
12.2	2	DINGANE R1902, PIO SARNIA R RIGHT IN RETURN FROM DA ROAD, IN HIGHWAY	, BORABORA TURN TO KING DINGANE INT CK 'N DROP, JOINING SOUTH COAST ROAD COAD PASS ROSSBURGH, RIGHT TURN UM TO DALTON ROAD TO APPROVED TAXI STO I. ALTON ROAD, TURN RIGHT INTO WILLIAMS TO EDWIN SWALES VC DRIVE (M7), RIGHT	o sib D, edv Ibilo Op in S Roa Into Siso	ROAD RIGHT TURN GALE STREET TURN DALTON ROAD. D, INTO SYDNEY ROAD, INTO SARNIA, UMBILO SOUTH COAST ROAD, INTO MANGOSUTHU MDAKANE AND PROCEED AS PER FORWARD
12.3	}	INTO KINO TURN LEF APPROVE ROAD BA	G DINGANE LEFT INTO SIBUSISO MDAKAN FT INTO PRINCE MCWAYIZENI AND TURN L ED TAXI RANK AT ALEXANDRA ROAD, LEFT	E ROA EFT I INTC	SIDE ALONG SOKESIMBONE ROAD, TURN LEFT AD BECOMING ROAD R1902, PICK AND 'DROP, INTO ISIPINGO OLD MAIN ROAD LEFT TO O CHURCH LANE, TURN RIGHT INTO NWABI D TO UMLAZI TAXI RANK ALONG THE SAME





Transport
Province of KwaZulu-Natal

REGION: ALL

			transport Department: Transport Province of KwaZulu-Natal		GAZETTE LGKZNG70-2018-JAN REGION: ALL			
1)	Ар	plication N	Number: APP0094727	2)	Gazette Number: LGKZNG70-2018-JAN			
3)	ID	NO. 77110	A MTHEMBU 015367084 OLD ESHOWE ROAD TAXI ASSOCIATION	4)	Applicant Address: P O BOX 1027 EMPANGENI			
					3880			
5)	Existing Licence Holder: NOT APPLICABLE ID NO. NOT APPLICABLE			6)	Existing Licence Holder Address: NOT APPLICABLE			
7)	Ту	pe of appli	ication: NEW OPERATING LICENCE	8)	Operating Licence Number: NOTAVAILABLE			
9)	Ve	hicle Type	: MINIBUS	10)	1 X 15 (SEATED) + 0 (STANDING)			
11)	Re	gion: UTH	IUNGULU					
12.1		FROM OLD ESHOWE, PICK AND DROPS EMHLALINI, ENKWALINI, KWAQHAMUKA, MSUNDUZI, NCEKWANE, NTSHIDI, QEDUSIZI, DLAMU, MATSHAMNYAMA DROP PASSENGERS TO BOXER RANK RETURN DOING THE SAME.						
12.2	2	OLD ESHOWE (MEVAMHLOPHE) TO EMPANGENI.						
		BINGOMA, ESIPHETHWINI, ENQATHAYI,KWAMSWELI, KHELI,QHUBANDABA, MANKWANYANENI, DIPHINI,SUNDWINI, MEVAMHLOPHE DIRECT AND RETURN DOING PICK AND DROPS TO BOXER RANK EMPANGENI.						
12.3	3	OLD ESHOWE (NQOLENI) TO EMPANGENI.						
		BHOFANISI, DLANGUBO, FASIMBA, KWAMTHEMBU, MNQADAYI, NOMNYAKA, OYEMENI, NGODINI, MAKHEHLE, NTSHELUNTSHELU, MNGAMPONDO TO BOXER RANK, EMPANGENI DIRECT AND RETURN AND DROP DOING THE SAME.						
		ALTERNATIVE ROUTE TO EMPANGENI.						
		TURN LEFT WEIGHTMON, STRAIGHT ALONG BIYELA STREET, TURN RIGHT BRYNE STREET, DROP OFF PASSENGERS, BACK TO THE RANK.						

2		transport Department: Transport Province of KwaZulu-Natal		GAZETTE LGKZNG70-2018-JAN REGION: ALL		
1)	Application	Number: APP0094757	2)	Gazette Number: LGKZNG70-2018-JAN		
3)	ID NO. 93121	X MTHEMBU 55615081 SIPHEMBOKUHLE TAXI ASSOCIATION	4)	Applicant Address: PO BOX 1027 EMPANGENI 3380		
5)	Existing Lice ID NO. NOT	ence Holder: NOT APPLICABLE APPLICABLE	6)	Existing Licence Holder Address: NOT APPLICABLE		
7)	Type of appl	ication: NEW OPERATING LICENCE	8)	Operating Licence Number: NOTAVAILABLE		
9)	Vehicle Type	: MINIBUS	10)	1 X 14 (SEATED) + 0 (STANDING)		
11)	Region: UTH	IUNGULU				
12.1	1 FROM APPROVED TAXI RANK BEHIND SPAR TO BRYNE STREET THEN JOIN EMPANGENI MAIN ROAD (R34) THEN TURN LEFT TO FUKWE STREET AND JOIN PRESIDENT STREET STREET, TURN RIGHT TO NKANKANE ROAD THEN BACK TO PRESIDENT STREET, TURN RIGHT AGAIN TO NDLANZI AND GO BACK TO PRESIDENT STREET THEN TURN LEFT TO JUBA STREET 1 BACK TO PRESIDENT STREET THEN TURN LEFT AGAIN TO JUBA STREET 2 AND THEN TURN RIGHT TO GWALAGWALA STREET AND QALAKOBUSHA PRISON, THEN JOIN R34 WHERE THEY PICK AND DROP THEN RIGHT TO P568 WHERE THERE ARE MANY STOPS PASSING THEY PICK UP AND DROP OFF SPORT. UNTIL IT GOES RIGHT TO ENDODWANE WHERE IT ENDS.					
12.2	DIRECT 1 SOMOPH PICK ANE WHICH C EMATHA	O EDIPHA AND JOIN RIGHT TO D1586,PICH O SCHOOL,EJIKENI ENKANTOLO,KWAMAN D DROP AT EZINKEHLINI,ENSIMBINI,EGROU ONTINUES FROM KWAMANYATHI,PICK AN	(AND IYATH JNDIN D DR(DLADL	I AND THEN TAKE RIGHT TO GXIGXI ROAD. I,EPITSINI,KWAMSHINI AND RETURN TO D1586 OP AT .A,KWANKOSI,ETSHENI,GOVENDER,EMOHLON		

		transport Department: Transport Province of KwaZulu-Natal			GAZETTE LGKZNG70-2018-JAN REGION: ALL
1)	Application N	lumber: APP0094802	2)	Gazette Number: LG	KZNG70-2018-JAN
3)	Applicant: N ID NO. 60123 Association:		4)	Applicant Address: PO BOX 386 KWAMBONAMBI	
				3915	
5)	Existing Lice ID NO. 63020	nce Holder: T MTHETHWA 15936085	6)	Existing Licence Hol P O BOX 386 KWAMBONAMBI	der Address:
				3915	
7)		cation: DECEASED TRANSFER	8)	Operating Licence N LGKZN0703000217	
9)	Vehicle Type		10)	1 X 15 (SEATED) + 0	(STANDING)
11) 12.1	ROAD AN	UNGULU RANK TO MHLATHUZE VILLAGE F D PROCEED TO JOIN NGWELEZA IZE VILLAGE, AND RETURN WITH	ANE ROAD, TUR	N RIGHT WITH INKAN	
12.2	PROCEEL	RANK TO LOT 63 FROM B-RANK A D LEFT TO JOIN R34 TO CENTRAL R34 TO A-RANK AND PROCEED T	PARK,LOFTHE	IM AND TURN RIGHT	AT THE ROBOT, THEN
12.3	ROAD AN THE SOU	RANK TO MTUBATUBA: FROM B-F D PROCEED AND TURN LEFT TO TH AND TURN RIGHT TO R615 TC TO MTUBATUBA TAXI RANK AN	JOIN R34 AT TH MTUBA, TURN	E ROBOT, TURN RIG RIGHT TO INKOSI MT	HT R102, JOIN N2 FROM UBATUBA ROAD AND
12.4	ROAD AN AND FOLI	RANK TO PONGOLA :FROM B-RA D PROCEED AND TURN LEFT TO OW N2 FROM THE SOUTH AND I HE N2, RIGHT INTO R29 TO PHON	JOIN R34 AT TH PROCEED TO G	HE ROBOT, TURN RIG OGELA, TURN AROUN	HT TO R102 PROCEED
12.5	ROAD AN	RANK TO HLABISA FROM B-RANI D PROCEED AND TURN LEFT TO N LEFT AT NKOBIDE TO JOIN R61	JOIN R34 AT TH	HE ROBOT TURN RIGH	HT AND JOIN N2 NORTH
12.6	PROCEEL R102, TUR TURN RIG	RANK TO STANGER: FROM B-RA) WITH R102 UNTIL REACHING G RN RIGHT WITH R74 AND TURN L GHT TO BALCOMB ROAD, TURN R FT TO BALCOMB ROAD AND TUR	INGINDLOVU, TI EFT TO KING SI RIGHT AGAIN IN ⁻	URN LEFT INTO R66 A HAKA ROAD, TURN LE FO THE STANGER RA	ND TURN RIGHT TO FT INTO LINK ROAD, NK. FROM STANGER
12.7	TURN INT SITHEBE TO MAND	RANK TO MANDINI: FROM B-RAN O R102 AND TURN INTO R66 ANI AND PROCEED TO MANDINI. TUF INI TAXI RANK. FROM MANDINI T O R258 TO R102, TURN LEFT AT F	D TURN RIGHT 1 RN INTO WHITE AXI RANK TURN	TO JOIN R102 AGAIN T STREET PASS SUNDI I RIGHT TO JOIN WHI	TURN RIGHT INTO JMBILI AND PROCEED TE STREET AND TURN
12.8	ROAD AN	RANK TO GINGINDLOVU :FROM E D PROCEED TO R102 TURN LEFT NDLOVU TAXI RANK RETURN WI	TAT R66 AND T	JRN RIGHT TO R102 A	
12.9	LEFT TO . HLUHLUV	RANK TO MBAZWANA: FROM B-R. JOIN R34 AT ROBOT, TURN RIGH /E OFF-RAMP AND JOIN R22 TO I ALONG THE SAME ROUTE TO B-F	T TO R102, JOIN MBAZWANA ANI	N2 FROM SOUTH AN	ID PROCEED TO
12.1	AND PRO	RANK TO MKHUZE: FROM B-RAN CEED AND TURN LEFT TO JOIN F ND PROCEED TO MKHUZE TAXI F	R34 AT THE ROE	BOT TURN RIGHT TO I	R102, JOIN N2 FROM THE



Department: Transport **Province of KwaZulu-Natal**



REGION: ALL

12.11	FROM B-RANK TO NONGOMA: FROM B-RANK IN EMPANGENI TURN RIGHT TO TANNER ROAD AND PROCEED AND TURN LEFT TO JOIN R34 AT THE ROBOTS TURN RIGHT JOIN R102 PROCEED AND JOIN N2 NORTH, AT NKADIBE TURN LEFT AND JOIN R618 THROUGH HLABISA STRAIGHT TO NONGOMA, PROCEED ALONG R66 TO ULUNDI AND TURN LEFT TO JOIN R34, PROCEED THROUGH MELMOTH AND TURN LEFT AT NKWALINE CONTINUE WITH R34 AND PROCEED TO B-RANK TAXI RANK.
12.12	FROM B-RANK TO RICHARDS BAY CBD FROM B-RANK IN EMPANGENI TURN RIGHT AND PROCEED TO AND ALONG TANNER ROAD STRAIGHT TO R34, TURN RIGHT INTO R34 AND PROCEED, TURN LEFT TO ALUMINA ALLEE PASS ALTON CAFÉ AND COME BACK JOINING BULLION BOULEVARD STRAIGHT AND TURN LEFT TO GO TOWARDS THE NORTH, AND RETURN ALONG BULLION BOULEVARD TO R34 AND PROCEED WITH THE SAME ROUTES TO B-RANK
12.13	FROM B-RANK TO RICHARDSBAY MEERENSEE FROM B-RANK TAXI RANK IN EMPANGENI TURN RIGHT TO JOIN TANNER ROAD AND TURN RIGHT TO R34 STRAIGHT TO RICHARDS BAY TAXI RANK AND RETURN ALONG R34, PASS ALKANSTRAND BEACH AND ALBORETUM AND PROCEED STRAIGHT TO B- RANK AT EMPANGENI ALONG THE SAME ROUTE.
12.14	FROM B-RANK IN EMPANGENI ALONG TANNER ROAD, TURN RIGHT INTO R102, AT MTUNZINI GARAGE TURN LEFT INTO ROAD 297 AND TURN RIGHT INTO AND PROCEED WITH N2 TO JOIN M4 BALLITO OR MOUNT EDGECOMBE ON RAMP AND PROCEED TO DURBAN TURN RIGHT INTO ARGYLE ROAD AND TURN LEFT TO UMGENI ROAD (R102), TURN RIGHT INTO LEOPOLD STREET AND PROCEED TO WARWICK AVENUE AND OFF-LOAD, PROCEED WITH WARWICK AVENUE, RIGHT INTO ALICE STREET, TURN LEFT INTO OSBORNE ROAD O RANK 35 RETURN FROM OSBORNE ROAD RANK AND TURN RIGHT FIRST AVENUE AND PROCEED WITH RIGHT HAND SIDE INTO STANFORD HILL ROAD, TURN RIGHT TO ARGYLE ROAD AND PROCEED, TURN LEFT AND JOIN M4 THEN LEFT M4 TO JOIN N2 AND RETURN TO B- RANK ALONG THE SAME ROUTES.

			transport Department: Transport Province of KwaZulu-Natal		GAZETTE LGKZNG70-2018-JAN REGION: ALL
	A			0)	0
1) 3)	Ap ID As	plicant: SI NO. 49060	95293084 UMLAZI NORTH TAXI OWNERS	2) 4)	Gazette Number: LGKZNG70-2018-JAN Applicant Address: V 1378 UMLAZI UMLAZI T/SHIP KWAZULU NATAL KWA-ZULU NATAL 4031
5)			nce Holder: NOT APPLICABLE APPLICABLE	6)	Existing Licence Holder Address: NOT APPLICABLE
7)	Ту	pe of appli	ication: NEW OPERATING LICENCE	8)	Operating Licence Number: NOTAVAILABLE
9)	Ve	hicle Type	: MINIBUS	10)	1 X 31 (SEATED) + 0 (STANDING)
11)	Re	gion: NINC	GIZMU 2		
12.1		KING DIN R1902 PIC MEMORIA MOORE F ALONG W SHEPSTC TAXI RAN OR FROM QU MARKET RANK. RETURN FROM QU INTO MAF FREEWA FROM WA INTO MOO THE FOR JOURNEY	GANE BORABORA TURN AROUND TO KING CK N' DROP LEFT INTO MANGOSUTHU HIG AL HOSPITAL, BACK TO MANGOSUTHU HIG ROAD RIGHT INTO WARWICK AVENUE, TUR (EST STREET RIGHT INTO POINT ROAD RIG ONE STREET, LEFT INTO PINE STREET, RIG K AND PROCEED TO QUEEN STREET RAN REEN STREET, RIGHT INTO RUSSELL STRE ROAD, INTO THE SERVICE ROAD BEHIND T (M4), AND PROCEED TO UMLAZI ALONG ARWICK AVENUE TAXI RANK, LEFT INTO W DRE ROAD, INTO INKOSI ALBERT LUTHULI WARD ROUTE IN REVERSE NB:NO PICKING (AND NO DROPPING OFF ON THE OUTWAL	G DINC H WAY HWAY RN RIC GHT IN K. ET, LI FHE E SSELL NTO M THE F EST S FREE G UP C RD JC	NTO FIELD STREET, LEFT INTO QUEEN STREET EFT INTO LEOPOLD STREET, LEFT INTO ENGLISH MARKET, AND PROCEED TO THE TAXI MOORE ROAD, INTO INKOSI ALBERT LUTHULI FORWARD ROUTE IN REVERSE. STREET, RIGHT INTO WILLIAMS ROAD, LEFT EWAY (M4), AND PROCEED TO UMLAZI ALONG OF PASSENGERS IN THE CBD ON THE INWARD DURNEY.
12.2		DINGANE R1902, PI SARNIA R RIGHT IN RETURN FROM DA ROAD, IN HIGHWAY	, BORABORA TURN TO KING DINGANE INT CK 'N DROP, JOINING SOUTH COAST ROAD COAD PASS ROSSBURGH, RIGHT TURN UM TO DALTON ROAD TO APPROVED TAXI STO I. ALTON ROAD, TURN RIGHT INTO WILLIAMS TO EDWIN SWALES VC DRIVE (M7), RIGHT	o sib d, edv ibilo op in s roa into siso	ROAD RIGHT TÜRN GALE STREET TURN I DALTON ROAD. AD, INTO SYDNEY ROAD, INTO SARNIA, UMBILO SOUTH COAST ROAD, INTO MANGOSUTHU MDAKANE AND PROCEED AS PER FORWARD
12.3		FROM AP INTO KINO TURN LEF APPROVE ROAD BA	PROVED TAXI RANK UMLAZI STATION NOF G DINGANE LEFT INTO SIBUSISO MDAKANI FT INTO PRINCE MCWAYIZENI AND TURN L ED TAXI RANK AT ALEXANDRA ROAD, LEFT	RTH S E ROA EFT I	SIDE ALONG SOKESIMBONE ROAD, TURN LEFT AD BECOMING ROAD R1902, PICK AND 'DROP,





Transport Province of KwaZulu-Natal

REGION: ALL

12.4 FROM APPROVED TAXI RANK UMLAZI STATION NORTH SIDE SOKESIMBONE ROAD TURN LEFT KING DINGANE, BORABORA ROAD TURN AROUND BACK INTO KING DINGANE LEFT INTO SIBUSISO MDAKANE ROAD BECOMING ROAD R1902 PICK 'N DROP, TURN LEFT INTO PRINCE MCWAHYENZI AND TURN LEFT INTO ISIPINGO OLD MAIN ROAD, TURN RIGHT INTO RANA ROAD, TURN RIGHT INTO R102 TURN LEFT INTO PROSPECTION INDUSTRIAL AREA, PICK - UP AND SET DOWN AND RETURN TO UMLAZI NORTH TAXI RANK ALONG THE SAME ROUTE IN REVERSE 12.5 FROM APPROVED TAXI RANK UMLAZI STATION NORTH SIDE SOKESIMBONE TURN LEFT KING DINGANE BORABORA TURN AROUND BACK TO KING DINGANE LEFT SIBUSISO MDAKANE ROAD BECOMING ROAD R1902 PICK 'N DROP TURN LEFT MANGOSUTHU HIGHWAY PICK 'N DROP PRINCE MSHIYENI MEMORIAL HOSPITAL TURN LEFT TO R102 UMBILO ROAD, BEREA ROAD AND PROCEED INTO AND ALONG THE WESTERN FREEWAY (N3) TURN LEFT INTO M13 AND TURN LEFT INTO RICHMOND ROAD, TURN RIGHT INTO ALEXANDRA RÒAD, CLARK ROAD RIGHT INTO MOSS ROAD RIGHT INTO ALEXANDRA ROAD TO APPROVED TAXI STOP IN SWANFIELD ROAD, WESTMED, AND RETURN ALONG THE SAME ROUTE TO UMLAZI NORTH TAXI RANK IN REVERSE.

2			transport		GAZETTE
Z	SAUSTRANE SAUS		Transport Province of KwaZulu-Natal		REGION: ALL
1)	Applica	tion I	lumber: APP0094810	2)	Gazette Number: LGKZNG70-2018-JAN
3)		2070 tion:	95560087 UMLAZI NORTH TAXI OWNERS	4)	Applicant Address: Q2729 UMLAZI TOWNSHIP P. O. UMLAZI DURBAN KWA-ZULU NATAL 4066
5)			nce Holder: NOT APPLICABLE APPLICABLE	6)	Existing Licence Holder Address: NOT APPLICABLE
7)	Type of	appl	cation: NEW OPERATING LICENCE	8)	Operating Licence Number: NOTAVAILABLE
9)	Vehicle	Туре	: MINIBUS	10)	1 X 14 (SEATED) + 0 (STANDING)
11)	Region:				
12.1	KING R190 MEM MOC ALOI SHEI TAXI OR FRO RAN RETI FRO INTC FREI FRO INTC THE JOUI) DIN 2 PI(I 10 RIF 10 RIF	GANE BORABORA TURN AROUND TO CK N' DROP LEFT INTO MANGOSUTH L HOSPITAL, BACK TO MANGOSUTH COAD RIGHT INTO WARWICK AVENUE EST STREET RIGHT INTO POINT RO INE STREET, LEFT INTO PINE STREE K AND PROCEED TO QUEEN STREE ROAD, INTO THE SERVICE ROAD BE REEN STREET TAXI RANK, RIGHT INT REEN STREET TAXI RANK RIGHT INT REEN STREET ROAD, INTO WILLIAMS ROAD, R AND NO DROPPING OFF ON THE O	O KING DING IU HIGH WA IU HIGHWA' E, TURN RIG AD RIGHT II T, RIGHT IN T RANK. STREET, L HIND THE E O RUSSELL LEFT INTO M LONG THE F NTO WEST S THULI FREE ICKING UP O UTWARD JO	INTO FIELD STREET, LEFT INTO QUEEN STREET LEFT INTO LEOPOLD STREET, LEFT INTO ENGLISH MARKET, AND PROCEED TO THE TAX .L STREET, LEFT INTO LEOPOLD STREET, LEFT MOORE ROAD, INTO INKOSI ALBERT LUTHULI FORWARD ROUTE IN REVERSE. STREET, RIGHT INTO WILLIAMS ROAD, LEFT EWAY (M4), AND PROCEED TO UMLAZI ALONG OF PASSENGERS IN THE CBD ON THE INWARE OURNEY.
12.2	DING R190 SARI RIGH RE FRC ROA HIGH	GANE 2, PI NIA F 1T IN TURN DURN D, IN 1WAY	, BORABORA TURN TO KING DINGAN CK 'N DROP, JOINING SOUTH COAST OAD PASS ROSSBURGH, RIGHT TU TO DALTON ROAD TO APPROVED TA L ALTON ROAD, TURN RIGHT INTO WIL TO EDWIN SWALES VC DRIVE (M7), F	NE INTO SIB T ROAD, ED' RN UMBILO AXI STOP IN LLIAMS ROA RIGHT INTO D SIBUSISO	AD, INTO SYDNEY ROAD, INTO SARNIA, UMBILO O SOUTH COAST ROAD, INTO MANGOSUTHU O MDAKANE AND PROCEED AS PER FORWARD
12.3	INTC TURI APPI ROA) KIN N LEI ROVE D BA	G DINGANE LEFT INTO SIBUSISO MD T INTO PRINCE MCWAYIZENI AND T D TAXI RANK AT ALEXANDRA ROAD	AKANE ROA URN LEFT I), LEFT INTC	SIDE ALONG SOKESIMBONE ROAD, TURN LEFT DAD BECOMING ROAD R1902, PICK AND 'DROP, INTO ISIPINGO OLD MAIN ROAD LEFT TO O CHURCH LANE, TURN RIGHT INTO NWABI ED TO UMLAZI TAXI RANK ALONG THE SAME






REGION: ALL

Transport Province of KwaZulu-Natal

12.4	FROM APPROVED TAXI RANK UMLAZI STATION NORTH SIDE SOKESIMBONE ROAD TURN LEFT KING DINGANE, BORABORA ROAD TURN AROUND BACK INTO KING DINGANE LEFT INTO SIBUSISO MDAKANE ROAD BECOMING ROAD R1902 PICK 'N DROP, TURN LEFT INTO PRINCE MCWAHYENZI AND TURN LEFT INTO ISIPINGO OLD MAIN ROAD, TURN RIGHT INTO RANA ROAD, TURN RIGHT INTO R102 TURN LEFT INTO PROSPECTION INDUSTRIAL AREA, PICK - UP AND SET DOWN AND RETURN TO UMLAZI NORTH TAXI RANK ALONG THE SAME ROUTE IN REVERSE.
12.5	FROM APPROVED TAXI RANK UMLAZI STATION NORTH SIDE SOKESIMBONE TURN LEFT KING DINGANE BORABORA TURN AROUND BACK TO KING DINGANE LEFT SIBUSISO MDAKANE ROAD BECOMING ROAD R1902 PICK 'N DROP TURN LEFT MANGOSUTHU HIGHWAY PICK 'N DROP PRINCE MSHIYENI MEMORIAL HOSPITAL TURN LEFT TO R102 UMBILO ROAD, BEREA ROAD AND PROCEED INTO AND ALONG THE WESTERN FREEWAY (N3) TURN LEFT INTO M13 AND TURN LEFT INTO RICHMOND ROAD, TURN RIGHT INTO ALEXANDRA ROAD, CLARK ROAD RIGHT INTO MOSS ROAD RIGHT INTO ALEXANDRA ROAD TO APPROVED TAXI STOP IN SWANFIELD ROAD, WESTMED, AND RETURN ALONG THE SAME ROUTE TO UMLAZI NORTH TAXI RANK IN REVERSE.

		transport Department: Transport Province of KwaZulu-Natal		GAZETTE LGKZNG70-2018-JAN REGION: ALL
1)	Application	Number: APP0095299	2)	Gazette Number: LGKZNG70-2018-JAN
3)	Applicant: I ID NO. 6203 Association		4)	Applicant Address: 147A NGQOKAZI AMAOTI KWA-ZULU NATAL 4310
5)		ence Holder: NOT APPLICABLE APPLICABLE	6)	Existing Licence Holder Address: NOT APPLICABLE
7)	Type of app CAPACITY	Ilication: INCREASE IN CARRYING AND COV	8)	Operating Licence Number: LGKZN1403000229
9)	Vehicle Typ	e: MINIBUS	10)	1 X 22 (SEATED) + 0 (STANDING)
11)	Region: GR	EATER NORTH		
12.1	ALONG INTO NO STREET LEOPOL CENTEN	ORTH COAST ROAD (R102), INTO UMGENI R , RIGHT INTO FIELD STREET AND PROCEEL D STREET, RIGHT INTO WARWICK AVENUE IARY ROAD TAXI RANK.	ÈFT IN OAD D TO S	NTO MR93, INTO KWAMASHU HIGHWAY (M25), – (INTO SOLDIER'S WAY, RIGHT INTO QUEEN SOLDIER'S WAY TAXI RANK), OR RIGHT INTO
	ALONG THE N2, CENTEN	LEFT INTO THE ON-RAMP TO THE N3, ALOI	NG TH ′ ROA	(M25), TURN RIGHT INTO THE ON-RAMP TO HE N3, INTO OLD DUTCH ROAD, - (LEFT INTO AD TAXI RANK), OR (INTO ALICE STREET, RIGHT I RANK).
	ALONG N2, ALO ROAD, F (M21), A	NG THE N2 – (TURN LEFT INTO THE OFF-RA RIGHT INTO NORTH COAST ROAD, OR, TURI LONG THE OFF-RAMP, LEFT INTO UMGENI	MP Ť N LEF ROAD	M25), TURN RIGHT INTO THE ON-RAMP TO THE TO INANDA ROAD (M21), INTO SEA COW LAKE TT INTO THE OFF-RAMP TO INANDA ROAD O (M19), ALONG M19) – INTO UMGENI ROAD ARY ROAD TAXI RANK USING ROUTE (1) ABOVE.
	(RIGHT / SCHOOL	HLANGE CASH AND CARRY ON WESTHAM ALONG AND LEFT INTO D403, OR, FOLLOW - ON THE SOUTH SIDE) – LEFT INTO MR93, ROUTES DETAILED ABOVE.	THE R	
	FROM S INTO NO ALONG	ORTH COAST ROAD, INTO KWAMASHU HIGH MR93, TURN RIGHT INTO D403, ALONG D403 ED TO ANY OF THE INNER CIRCLE POINTS (IWAY 3 PAS	SSING LANGALIBALELE SCHOOL, AND
	LEOPOL INTO TH HIGHWA	E ON-RAMP TO THE N2, INTO N2, ALONG TI Y (MR25), INTO MR93, AND CONTINUE AS F	THẾ N HE N2 PER TH	N3 WESTERN FREEWAY, ALONG THE N3, LEFT 2, LEFT INTO THE OFF-RAMP TO KWAMASHU HE RETURN ROUTE 1 ABOVE.
40.0		ENTENARY ROAD TAXI RANK, RIGHT INTO		
12.2	KRAAL), KWAMA INTO M4	SHU HIGHWAY (M25), LEFT INTO THE ON-RA	.ELE S AMP T	RANKS (AMAOTI) ON ROAD D403 (MFEKA'S SCHOOL, TURN LEFT INTO MAIN ROAD 93, INTO TO THE N2, LEFT ALONG THE N2, TURN LEFT E (M41), INTO MOUNT EDGECOMBE, OUTSIDE



GAZETTE LGKZNG70-2018-JAN

REGION: ALL

12.3	FROM AMAOTI (INNER CIRCLE POINTS) ZWELISHA INFORMAL RANK, MFEKA'S KRAAL, ON ROAD D403, ALONG D403 PASSING LANGALIBALELE SCHOOL, LEFT INTO MAIN ROAD 92, ALONG MR93 INTO KWAMASHU HIGHWAY, LEFT INTO THE ON-TAMP TO THE PROVINCIAL ROAD (R102), ALONG R102, RIGHT INTO WICKS STREET, TURN LEFT INTO TODD STREET, RIGHT INTO IRELAND STREET AND PROCEED TO AN APPROVED TAXI RANK ON IRELAND STREET AND RETURN.				
12.4	FROM ANY OF THE INNER CIRCLE POINTS / INFORMAL RANKS ON ROAD D403 (MFEKA'S KRAAL), ALONG D403, TURNING LEFT JOINING WESTHAM DRIVE, LEFT INTO LENHAM DRIVE, RIGHT INTO NORTHERN DRIVE, LEFT INTO PHOENIX HIGHWAY, ALONG PHOENIX HIGHWAY, TURNING RIGHT INTO THE ON-RAMP TO M41, ALONG M41, LEFT INTO THE OFF-RAMP TO UMHLANGA ROCKS DRIVE (M12), LEFT INTO UMHLANGA ROCKS DRIVE, ALONG M12, TURN RIGHT INTO LIGHTHOUSE ROAD, LEFT INTO TANAGER WAY AND PROCEED TO AN APPROVED TAXI RANK ON TANAGER WAY.				
12.5	1. AMAOTI TO CROSS ROADS (KWAMASHU).				
	FROM AMAOTI (INNER CIRCLE POINTS), ALONG D403 PASS LANGALIBALELE SCHOOL, LEFT INTO MAIN ROAD 93, ALONG MR93, INTO KWAMASHU HIGHWAY (M25), TURN LEFT INTO THE OFF-RAMP TO MALANDELA ROAD / MR93 (CROSS ROADS) TAXI RANK AND RETURN ALONG THE SAME ROUTE. RETURN ROUTE 4				
	4.2. KWAMASHU CROSS ROADS TO AMAOTI				
	FROM KWAMASHU CROSS ROADS TAXI RANK (CORNER OF MALANDELA ROAD / MR93), INTO MALANDELA ROAD, LEFT INTO THE ON-RAMP TO KWAMASHU HIGHWAY (M25), INTO MAIN ROAD 93, ALONG MAIN ROAD 93, TURN RIGHT INTO D403, ALONG D403, PASSING LANGALIBALELE SCHOOL AND PROCEED TO ANY OF THE INNER CIRCLE POINTS / INFORMAL RANKS ON ROAD D403 IN AMAOTI.				

			transport			GAZETTE
2			Department:			LGKZNG70-2018-JAN
4	ALSO SUCCE	NE SAUR	Transport Province of KwaZulu-Natal			REGION: ALL
1)	Ар	plication N	Number: APP0095300	2)	Gazette Number: LG	KZNG70-2018-JAN
3)	ID As	NO. 76091	MTUBATUBA TAXI OWNERS L&L	4)	Applicant Address: PO BOX 543 MTUBATUBA 3935	
5)		isting Lice NO. 40043	nce Holder: MM ZAKWE 05388082	6)	Existing Licence Ho P O BOX 1064 MTUBATUBA	lder Address:
					3935	
7)	Ту	pe of appli	ication: NORMAL TRANSFER	8)	Operating Licence N LGKZN0603000552	
9)	Ve	hicle Type	: MINIBUS	10)	1 X 15 (SEATED) + 0	(STANDING)
<u> </u>		-	(HANYAKUDE			
12.1		29. MTUB	ATUBA TAXI RANK TO MKHUZE TAXI RAN	K.		
		ROSS HIG	PROVED TAXI RANK IN MTUBATUBA TO A GHWAY JOIN P237 ROAD AND JOIN P235-1 34. PROCEED STRAIGHT TO MKHUZE TAX	I STRA	IGHT TO N2 ROAD TH	
12.2		EGALOFII	PROVED TAXI RANK MONZI ON ROAD P39 NI, ESILENGENI, EMBANGWENI, E ONE AN 121 BATTALION, NORDAZE DIRECT AND F	ID JOIN	N ROAD P237AND TUF	
12.3		26. FROM	APPROVED TAXI RANK IN MTUBATUBA T	O APP	ROVED TAXI RANK IN	I KWA NGWANASE.
		STRAIGH JOZINI PF	UBATUBA TAXI RANK STRAIGHT TO JOHI IT TO N2 ROAD PROCEED STRAIGHT IN N ROCEED STRAIGHT ON N2 ROAD THEN TU LELE, PHELANDABA DIRECT TO MANGUZ	I2 ROA JRN RI	D THEN TURN RIGHT GHT ON ROAD P522-1	ON ROAD P522-1 VIA
12.4		27. FROM	APPROVED TAXI RANK IN MTUBATUBA T	O APP	ROVED TAXI RANK IN	I MBAZWANA.
		STRAIGH PROCEEL STRAIGH	UBATUBA TAXI RANK STRAIGHT TO JOH T TO N2 ROAD AND TURN RIGHT PROCEE D TO JOIN ROAD P2-8 AND TURN LEFT TH T VIA LOWER MKHUZE AND PROCEED ST NE TAXI RANK AND RETURN.	ED STR	AIGHT AND JOIN P45 RN RIGHT TO JOIN RO	3 VIA HLUHLUWE DAD P466-1 PROCEED
12.5		ST LUCIA				
			PROVED TAXI RANK IN ST LUCIA TO APP 37 STRAIGHT TO MTUBA TAXI RANK AND ED).			
12.6		ΜΤυβάτι	JBA TO EMPANGENI.			
		RIVERVIE RIGHT TC	APPROVED TAXI RANK IN MTUBATUBA, T W ROAD, TURN RIGHT ON P237 ROAD, JO) JOIN ROAD R102, PROCEED STRAIGHT RETURN BACK ON TURNER ROAD, TURN I	DIN N2, TO EMI	TURN LEFT AND PRO PANGENI, TAKE TURN	DCEED STRAIGHT, TURN IER ROAD, STRAIGHT TO
12.7		RIVERVIE ROAD R1	PROVED TAXI RANK IN MTUBATUBA, TUR W ROAD, TURN RIGHT ON P237 ROAD, JO 02, PASS EMPANGENI, PASS GINGINDLOV TAXI RANK AND RETURN.	DIN N2,	BEFORE EMPANGEN	II, TURN RIGHT, JOIN
		RESTRIC	TION: ONLY DROPPING OF PASSENGERS	IS ALL	OWED.	

	transport Department: Transport Province of KwaZulu-Natal	GAZETTE LGKZNG70-2018-JAN REGION: ALL
12.8	MTUBATUBATO DURBAN.	
	1. FROM APPROVED TAXI RANK IN MTUBATUBA, TURN LEFT ON INYATHI RO ROAD, TURN RIGHT ON P237 ROAD, JOIN N2 ROAD, TURN LEFT, STRAIGHT E TO ROAD R102, PASS EMPANGENI, STANGER, TONGAAT, VERULAM (DROPP CAN ONLY BE DONE) THAN JOIN M41 ROAD, PASS GATEWAY AND JOIN M4, I DURBAN, TURN RIGHT ON ARGYLE STREET, TURN LEFT ON UMNGENI ROAD ROAD, TURN RIGHT TO ALICE STREET STRAIGHT TO UMNGENI, TURN LEFT, ROAD, STRAIGHT TO DURBAN STATION AND RETURN NO IMMEDIATE PASSE TWO POINTS.	EMPANGENI, TURN RIGHT PING OFF PASSENGERS PROCEED STRAIGHT TO D, PROCEED TO LEOPARD PROCEED TO UMNGENI
	RESTRICTIONS: NO PICKING UP ALONG THE ROUTE.	
	ALTERNATIVE ROUTE.	
	FROM APPROVED TAXI RANK IN MTUBATUBA, TURN LEFT IN INYATHI ROAD, RIVERVIEW ROAD, TURN RIGHT ON P237 ROAD, JOIN N2, PROCEED STRAIG MTHUNZINI TOLLGATE, MVOTI PLAZA, TURN LEFT ON M4 ROAD, PASS BALLI STRAIGHT TO DURBAN, JOIN ARGYLE STREET, TURN LEFT UMNGENI ROAD, ROAD, TURN RIGHT PROCEED TO WARWICK AVENUE, TURN RIGHT ALICE S UMNGENI ROAD, TURN LEFT, PROCEED ON UMNGENI ROAD, STRAIGHT TO RETURN.	HT ON FREEWAY, PASS ITO, MHLANGA, LALUCIA, , PROCEED LEOPARD TREET, STRAIGHT TO
	ALTERNATIVE ROUTE.	
	FROM APPROVED TAXI RANK IN MTUBATUBA, TURN LEFT ON INYATHI ROAD RIVERVIEW, TURN RIGHT ON P237 ROAD, JOIN N2, TURN LEFT, PROCEED ST TOLLGATE, UMVOTI PLAZA, TONGATHI TOLLGATE PROCEED STRAIGHT, TU PROCEED STRAIGHT AND JOIN UMNGENI ROAD, TURN LEFT PROCEED AND STRAIGHT TO DURBAN STATION AND RETURN.	TRAIGHT PASS MTHUNZINI RN LEFT ON ROAD R102,
	ONLY DROPPING OF PASSENGERS IS ALLOWED.	
12.9	MTUBATUBA TO RICHARDSBAY.	
	FROM APPROVED TAXI RANK IN MTUBATUBA, TURN LEFT INYATHI ROAD, LE TURN RIGHT ON P237 ROAD, JOIN N2, TURN LEFT, PROCEED STRAIGHT, TUF STRAIGHT TO ENSELENI, DROP AND PROCEED ON ROAD P517, CROSS N2, J RICHARDS BAY AND RETURN.	RN RIGHT ON D249,
12.10	MTUBATUBA TO NONGOMA.	
	FROM APPROVED TAXI RANK IN MTUBATUBA TO APPROVED TAXI RANK IN M MTUBATUBA TAXI RANK, JOIN INYATHI ROAD, TURN RIGHT ON RIVERVIEW F ROAD P235/1, PASS HLABISA, NO PICKING UP ANDDROPPING OFF OF PASSI STRAIGHT TO ROAD P235/1, PROCEED STRAIGHT TO NONGOMA TAXI RANK	ROAD, STRAIGHT TO JOIN ENGERS, PROCEED
12.11	FROM TAXI RANK IN NTONDWENI TO MTUBATUBA TAXI RANK.	
	FROM APPROVED TAXI RANK NTONDWENI TO APPROVED TAXI RANK IN MT STORE ON ROAD D495, DUMA SCHOOL, MEYIWA, BUTHELEZI, HLAZANE, SIK HIGH SCHOOL, WOZA STORE, EMBONGOLWENI AND KOIN RAOD D1913 TUR STORE, NDIMANDE BRIDGE, SEBENZANATHI TEA ROOM, MANZAMNANDI SC NDIMANDE BRIDGE, SEBENZANATHI TEA ROOM, MANZAMNANDI SCHOOL, M BHEKUMUSA CHURCH, QEDUMONA STORE, EZAGILENI, EMGANWINI EMKHU RIVER STRAIGH TO JOIN N2 ROAD AND TURN RIGHT AT KWASQUMBE INTER NKODIBE INTERSECTION TO JOIN ROAD P235/1DIRECT TO MTUBATUBA TAX	COTHINI STORE, NDIMANDE RN RIGHT PASS KHULEKANI HOOL, KHULEKANI STORE , MBONGWENI SCHOOL, UHLWINI, CROSS IHLAZANE RSECTION THEN LEFT AT
12.12	FROM TAXI RANK IN KWAMSANE TOWNSHIP TO MTUBATUBA TAXI RANK.	
	FROM APPROVED TAXI RANK IN MTUBATUBA TO APPROVED TAXI RANK IN F FROM MTUBATUBA TAXI RANK, TURN LEFT ON INYATHI ROAD, TURN LEFT O TURN RIGHT ON ROAD P237, TURN LEFT ON N2 ROAD PASS FOUR OF US, M SUPERMARKET KWAMKHONZA, TURN TO THE TAXI RANK AND RETURN NO AND DROP PASSENGERS.	ON RIVERVIEW ROAD, THEN IKHONZA, EGUGULETHU

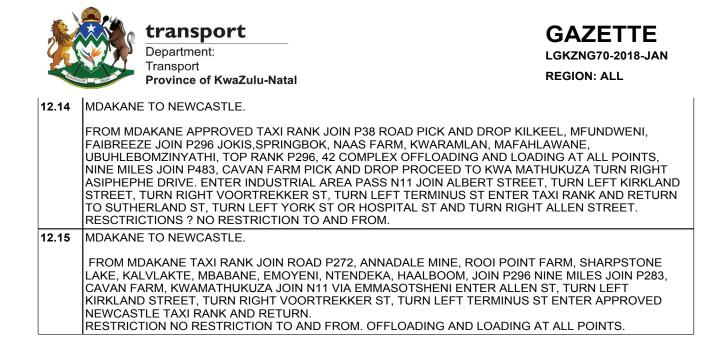
	transport Department: Transport Province of KwaZulu-Natal	GAZETTE LGKZNG70-2018-JAN REGION: ALL
12.13	FROM TAXI RANK IN RIVERVIEW TO MTUBATUBA TAXI RANK.	
	FROM APPROVED TAXI RANK IN RIVERVIEW TO APPROVED TAXI RAN RIVERVIEW ROAD, PASS MTUBATUBA PRIMARY SCHOOL, DIRECT TO RETURN.	
12.14	7. MTUBATUBA TO HLUHLUWE.	
	FROM APPROVED TAXI RANK IN MTUBATUBA TO APPROVED TAXI RA MTUBATUBA TAXI RANK, STRAIGHT TO JOHN ROSS HIGHWAY, JOIN I RIVERVIEW ROAD, TURN RIGHT AND PROCEED STRAIGHT JOINING N JOINING P453, STRAIGHT TO HLUHLUWE TAXI RANK AND RETURN.	ROAD P327, TURN LEFT JOINING
12.15	MTUBATUBA TO HLABISA.	
	FROM APPROVED TAXI RANK IN MTUBATUBA TO APPROVED TAXI RA TAXI RANK GO STRAIGHT, JOIN JOHN ROSS HIGHWAY, TURN LEFT JO ROAD P235-1, PROCEED STRAIGHT TO HLABISA AND RETURN.	

			transport Department: Transport Province of KwaZulu-Natal			GAZETTE LGKZNG70-2018-JAN REGION: ALL
1) A	pplication N	Number: APP0095301	2)	Gazette Number: LGP	KZNG70-2018-JAN
3	ÍD	pplicant: J NO. 39101 ssociation:	MAHLABA 80219088 ZWARTKOP TAXI ASSOCIATION	4)	Applicant Address: P O BOX 2290 CUMBERWOOD PIETERMARITZBURG 3200	3
5		kisting Lice NO. 39101	ence Holder: J MAHLABA 05555087	6)	Existing Licence Hole P O BOX 27198 MAYORS WALK PIETERMARITZBURG KWA-ZULU NATAL 3201	
7) Ty	/pe of appli	cation: DECEASED TRANSFER	8)	Operating Licence N	umber: LKNKZN0116103
9) V	ehicle Type	: NOT AVAILABLE	10)	1 X 15 (SEATED) + 0	(STANDING)
1	1) R	egion: UMC	GUNGUNDLOVU			
1	2.1	-	ED ROUTES DP TAXI ASSOCIATION			
		1.1 FROM	GUBESHE TO RETIEF STREET TERMINAL			
		INBOUND				
	- From Gubeshe Terminus into and along P399 into ZM109, into MR139, into Sweetwaters Road, into Swartke Road, into Mayors walk (M80), into and along Berg Street to the rank at the corner of Retief and Berg Street.					
		1.2 FROM RETIEF STREET TERMINAL TO GUBESHE				
		OUTBOU	ND			
		left into Vi	tief Street Terminal into Berg Street, left into E ctoria Road which becomes Winston Road and weetwaters road (M80), into M139, into ZM109	l right	into Mayors Walk which	becomes Swartkop road
		1				

		transport Department: Transport Province of KwaZulu-Natal	GAZETTE LGKZNG70-2018-JAN REGION: ALL
12.2	ROUTE 2		
	2.1 FROM	HILTON COLLEGE, VIA HILTON SHOPPING CENTRE TO PIETERMARI	TZBURG CITY TERMINAL
	INBOUND		
	N3, into Du	on College into MR139, into Hilton (Quarry Shopping Centre), return to N3 uncan Mckenzie, and into Hyslop road, into Commercial Road and left into I om Square(New Taxi Rank).	
	2.2 FROM	CITY TERMINAL (FREEDOM SQUARE) TO HILTON COLLEGE.	
	into the N3 forward rou - ALTERN	 Terminal (Freedom Square), right into Church Street, left into Boshoff Street, into Hilton (Quarry Shopping Centre), return to Hilton and proceed to Hilton ute in reverse; 	on College; as per the
	Centre), re	turn to Hilton and proceed to Hilton College as per the forward route in reve	erse.
12.3	INBOUND - From Zay	ZAYEKA ROAD TO PIETERMARITZBURGH, RETIEF STREET TERMINA reka- Bhekizizwe School (D1132), into and along P399 into ZM109, into MF Swartkop Road, into Mayors walk (M80), into and along Berg Street to the Street.	R139, into Sweetwaters
	3.2 FROM	RETIEF STREET TERMINAL TO ZAYEKA- BHEKIZIZWE SCHOOL	
	left into Vic	ND tief Street Terminal into Berg Street, left into East Street, left into Boom Stre ctoria Road which becomes Winston Road and right into Mayors Walk which weetwaters road (M80), into M139, into ZM109, into P399 and proceed to Z	h becomes Swartkop road
12.4	ROUTE 0 Charter Se From Zwar	ervice tkop Taxi Rank to points within KZN only.No picking up or setting down of p	passengers en route.

			transport Department: Transport			GAZETTE LGKZNG70-2018-JAN REGION: ALL
	- GISUNU	E SAME	Province of KwaZulu-Natal			
1) 3)	Ap ID	plicant: JE NO. 54111 sociation:	lumber: APP0095317) MAKHOBA 05331080 MASIHAMBISANE BARA BUFFALO FLATS	2) 4)	Gazette Number: LG Applicant Address: P O BOX 51472 OSIZWENI KWAZULU- NATAL	KZNG70-2018-JAN
5)			nce Holder: NOT APPLICABLE \PPLICABLE	6)	2952 Existing Licence Hol NOT APPLICABLE	lder Address:
7)		pe of appli PACITY AI	cation: INCREASE IN CARRYING ND COV	8)	Operating Licence N LGKZN0103000068	lumber:
9)	Ve	hicle Type	: MIDIBUS	10)	1 X 22 (SEATED) + 0	(STANDING)
<u> </u>		gion: AMA				
12.1		LAKE, KAI CAVAN FA KIRKLANI	AKANE TAXI RANK JOIN ROAD P272, ANN/ LVLAKTE, MBABANE, EMOYENI, NTENDEK/ ARM, KWAMATHUKUZA JOIN N11 VIA EMM/ D STREET, TURN RIGHT VOORTREKKER S ILE TAXI RANK AND RETURN.	A, HAA ASOTS	ALBOOM, JOIN P296 N SHENI ENTER ALLEN	NNE MILES JOIN P283, ST, TURN LEFT
12.2		TURN LEF PARK SUF BLAAUBO ROAD PR STRAIGH ENTERING MELMOTH	WCASTLE TAXI RANK PROCEED ACROOS T AT KIRKLAND STREET, TURN RIGHT AT RBURB, TURN LEFT N11 ROAD PROCEED S SCH OSIZWENI TO UTRECHT, TURN RIGH OCEED STRAIGHT, TURN LEFT AT BLOOD T VIA STILWATER BP GARAGE ON ROAD T G VRYHEID PROCEED ON R34 ROAD VIA V 4, TURN LEFT AT ENKWALINI NDUNDULU A ENI TAXI RANK. RETURN SAME ROUTE TO	ALLEI STRAI T AT L RIVER O VRN RYHE NREA.	N STREET PROCEED GHT TURN RIGHT TO JTRECHT ROAD INTE E ENTER R33 ROAD AI (HEID, TURN RIGHT A ID. PROCEED STRAIG PROCEED STRAIGHT	STRAIGHT VIA ARBOR P483 ROAD, VIA RSECTION ENTER R34 ND CROSS ROADS ACROSS ROADS BEFORE GHT VIA ULUNDI, VIA
12.3		VOORTRE TURN LEF INDUSTRI N3, TURN	WCASTLE APPROVED TAXI RANK PROCEE EKKER STREET, TURN LEFT TO KIRKLAND T TO N11, TURN LEFT TO HELPMEKKAR R AL, TURN RIGHT TO PETERS ROAD TURN LEFT TO EAST STREET ENTER PIETERMA E ROUTE TO NEWCASTLE.	STRE OAD, RIGH	ET, TURN RIGHT ENT TURN RIGHT TO PET T TO COLENSO ROAL	TER ALLEN STREET, ERS ROAD THROUGH D, ROAD TURN RIGHT TO
12.4		VOORTRE PROCEEE STRAIGH	WCSTLE APPROVED TAXI RANK, PROCEE EKKER STREET, TURN LEFT TO KIRKLAND O STRAIGHT, TURN RIGHT TO N11 PASS LA T, TURN RIGHT TO N11 PASS LADYSMITH I TAXI RANK AND RETURN WITH PASSENG	STRE DYSM NTO N	ET, TURN RIGHT ENT AITH INTO N3 DROP C N3 DROP OFF HARRIS	ER ALLEN STREET OFF HARRISMITH AND
12.5		FROM NE	ILE TO VREENIGING. WCASTLE TAXI RANK IN TERMINUS STREE STREET INTO ALLEN STREET LEFT INTO GENERAL HERTZORG ROAD LEFT INTO	R34 F	RIGHT INTO R103 LEF	T INTO N3 LEFT INTO R54
12.6		FROM MD FAIBREEZ UBUHLEB NINE MILE ASIPHEPI STREET, TO SUTHE	E TO NEWCASTLE. AKANE APPROVED TAXI RANK JOIN P38 R ZE JOIN P296 JOKIS, SPRINGBOK, NAAS FA OMZINYATHI, TOP RANK P296, 42 COMPLE ES JOIN P483, CAVAN FARM PICK AND DRO HE DRIVE. ENTER INDUSTRIAL AREA PASS TURN RIGHT VOORTREKKER ST, TURN LE ERLAND ST, TURN LEFT YORK ST OR HOS CTIONS ? NO RESTRICTION TO AND FROM	ARM, M EX OF OP PR S N11 A FT TE PITAL	WARAMLAN, MAFAH FLOADING AND LOAE OCEED TO KWAMATI JOIN ALBERT STREE RMINUS ST ENTER T	LAWANE, DING AT ALL POINTS, HUKUZA TURN RIGHT F, TURN LEFT KIRKLAND AXI RANK AND RETURN

		transport Department: Transport Province of KwaZulu-Nata	ı	GAZETTE LGKZNG70-2018-JAN REGION: ALL
12.7	FROM NE VOORTRE	EKKER STREET, TURN LEF	KI RANK, PROCEED ACROSS TERMINUS S T TO KIRKLAND STREET, TURN RIGHT EN TO N11, TURN LEFT TO HELPMEKKAR, TU	ITER ALLEN STREET
	ROAD, TU MOOIRIVE	RN RIGHT COLENSO ROA ER TOLLGATE, MARIANHIL ALBERT ROAD, UMNGENI F	D, TURN LEFT TO R103, TURN LEFT TO N L TOLLGATE, VIA PINETOWN. TURN LEFT ROAD AND OSBORN ROAD. RETURN WITH	3, PROCEED TO TO ALICE STREET TURN
12.8	NEWCSA	ILE TO PONGOLA.		
	STREET, STRAIGH RIGHT IN ROAD PR PROCEEL VRYHEID AT ROAD	TURN LEFT AT KIRKLAND 3 T VIA ARBOR PARK SURBL TO R483 VIA OSIZWENI TO OCEED STRAIGHT, TURN I STRAIGHT VIA STILWATE PROCEED ON R34 VIA BHI INTERSECTION ENTER R6	DEED STRAIGHT ACROSS TERMINUS ST STREET TURN RIGHT AT ALLEN STREET (JRB, TURN LEFT ENTER N11 ROAD, PROC UTRECH, TURN RIGHT UTRECHT ROAD I LEFT AT BLOODRIVER ROAD INTERSECTI ER BP GARAGE, TURN RIGHT AT CROSS-F EKUZULU TOWNSHIP ENTER R69 ROAD, L 16 ROAD VIA MAGUDU, TURN LEFT ENTER ANK, RETURN SAME ROUTE TO NEWCAS	MAIN STREET) PROCEED EED STRAIGHT TURN NTERSECTION ENTER R34 ON ENTER R33 AND R34 ROAD BEFORE REACHING OUWSBURG, TURN LEFT R N2 ROAD PROCEED
12.9	NEWCAS	ILE TO LADYSMITH.		
	VOORTRE RIGHT TO	EKKER STREET, TURN LEF	KI RANK PROCEED ACROSS TERMINUS S T AT KIRKLAND STREET, TURN RIGHT EN REET, TURN LEFT ENTERLADYSMITH AP O NEWCASTLE.	ITER ALLEN STREET TURN
12.10	NEWCAS	TLE TO JOHANNESBURG /	BARAGWANATH.	
	VOORTRE LEFT TO I TO JOHAI HARROW JEPPE ST STREET 1 TAXI RAN	EKKER STREET, TURN LEF MEMEL ROAD FROM MEME NNESBURG. PROCEED WIT ROAD AND THEN LEFT IN REET RIGHT INTO VONVE URN RIGHT BEVIERS STR	XI RANK, PROCEED ACROSS TERNINUS S T TO KIRKLAND STREET, TURN LEFT TO A EL ROAD JOIN R34 AND THEN PROCEED U TH N3 LEFT INTO M2 WEST AND THEN OF TO MOSELEY ROAD, STREET, TURN RIGH ILEGH THEN LEFT INTO PLEIN STREET AN EET TURN LEFT INTO WANDERERS STRE ITO N12 TURN LEFT INTO OLD POTCHEST	ALLEN STREET, TURN JP TO N3 AND THEN RIGHT F-RAMP LEFT INTO IT INTO END STREET INTO ND THEN TURN RISSIK ET LEFT INTO PARK CITY
12.11	NEWCAS	ILE TO SPRINGS.		
	ALLEN ST		T VOORTREKKER STREET TURN LEFT KIF LEFT TO STANDERTON, PROCEED TO BU RN.	
12.12	PROCEEL STREET, AND THEI M2 WEST STREET, INTO PLE WANDER) ACROSS TERNINUS STRI TURN LEFT TO ALLEN STR N PROCEED UP TO N3 AND AND THEN OFF-RAMP LEF TURN RIGHT INTO END ST IN STREET AND THEN TUF ERS STREET LEFT INTO P/	BARAGWANATHFROM NEWCASTLE APPF EET INTO VOORTREKKER STREET, TURN EET, TURN LEFT TO MEMEL ROAD FROM THEN RIGHT TO JOHANNESBURG. PROO T INTO HARROW ROAD AND THEN LEFT REET INTO JEPPE STREET RIGHT INTO V RN RISSIK STREET TURN RIGHT BEVIERS ARK CITY TAXI RANK. FROM N3 TURN LEFT IURN LEFT INTO BARAGWANATH RANK.	LEFT TO KIRKLAND MEMEL ROAD JOIN R34 CEED WITH N3 LEFT INTO INTO MOSELEY ROAD, ONVEILEGH THEN LEFT STREET TURN LEFT INTO
12.13	MDAKANE	TO NEWCASTLE.		
	FAIBREEZ UBUHLEB NINE MILE ASIPHEPI STREET, TO SUTHI	ZE JOIN P296 JOKIS, SPRIN OMZINYATHI, TOP RANK F ES JOIN P483, CAVAN FARI HE DRIVE. ENTER INDUSTF TURN RIGHT VOORTREKK	RANK JOIN P38 ROAD PICK AND DROP KIL IGBOK, NAAS FARM, KWARAMLAN, MAFA 2996, 42 COMPLEX OFFLOADING AND LOA M PICK AND DROP PROCEED TO KWAMA RIAL AREA PASS N11 JOIN ALBERT STREE ER ST, TURN LEFT TERMINUS ST ENTER DRK ST OR HOSPITAL ST AND TURN RIGH TO AND FROM.	HLAWANE, DING AT ALL POINTS, THUKUZA TURN RIGHT ET, TURN LEFT KIRKLAND TAXI RANK AND RETURN



		transport Department: Transport Province of KwaZulu-Natal		GAZETTE LGKZNG70-2018-JAN REGION: ALL
1)	Application I	Number: APP0095342	2)	Gazette Number: LGKZNG70-2018-JAN
3)	ID NO. 79011	NW KHUMALO 25442089 MADADENI TAXI OWNERS ASSOCIATION	4)	Applicant Address: P O BOX 14664 MADADENI KWAZULU-NATAL 2951
5)	Existing Lice ID NO. NOT /	ence Holder: NOT APPLICABLE APPLICABLE	6)	Existing Licence Holder Address: NOT APPLICABLE
7)		ication: NEW OPERATING LICENCE	8)	Operating Licence Number: LGKZN0103000811
9)	Vehicle Type		10)	1 X 15 (SEATED) + 0 (STANDING)
11) 12.1	Region: AMA	AJUBA NAHOFINA CANAN SECTION NEW SETTLEI		
	STRAIGH RANK PR LEFT AT I GARAGE ROBOT T RIVER VI STRAIGH ALLEN ST ENTER N PROCEEI MADADEI EMABHO STRAIGH KARDBRO INTO HAF FURTHEF INTO VOO APPROVE	T VIA METHODIST CHURCH VIA SECTION 1 OCEED STRAIGHT TURN LEFT AT KWAMAY LUTHERAN CHURCH PROCEED STRAIGHT VIA AMAJUBA DISTRICT OFFICE IKHWEZI S URN RIGHT TO INGAGANE INTERSECTION A MATUKUSA NEW TOWNSHIP AT KEYWAY T VIA RAILWAY STATION KARBOCHEM, TUF REET TO NEWCASTLE, VIA ARBOR PARK 1 EWCASTLE, TURN LEFT AT KIRKLAND STREET O STRAIGHT ACROSS TERMINUS STREET NI TOWNSHIP. TURN RIGHT AT KEYWAY MC DINI(NEWCASLE TEXTILE INDUSTRIES AND T ENGEN GARAGE VIA FOUR WAY STOP P D TESTING STATION, TURN RIGHT ENTER F RDING STREET PROCEED STRAIGHT, TURN RS, INTO ALLEN STREET PROCEED STRAIGHT ED TAXI RANK RETURN WITH SAME ROUTE	I CLIN VUSO TURN SECTI ,TURN ' MOT RN LE OWN EET,T DTORS D HEA ROCE I RIGH HT,TU ACRO E TO N	N RIGHT AT THE ROBOT CROSSING INGAGANE ORS (MASTUKUSA) ROBOT PROCEED FT ENTER ROAD N11 AND TURN RIGHT INTO HOUSES,PROCEED ON ALLEN STREET URN RIGHT AT VOORTREKKER STREET RANK RETURN WITH SAME ROUTE TO S ROBOT INTO ALBERT WESSWLS ROAD VIA VY ENGINEERING INDUSTRY),PROCEED ED STRAIGHT,TURN RIGHT AT ROBOT VIA WICK STREET,TURN LEFT AT KINGS HOTEL IT AT BP GARAGE AND BRADROWS JRN LEFT AT KIRKLANDS STREET,TURN RIGHT SS TERMINUS STREET ENTER NEWCASTLE IADADENI TOWNSHIP.
12.2	RIGHT AT EZINCWA MAGISTR AT KEYW ENTER N HIGH SCH ACROSS TO MADA LEFT AT I CHURCH BETWEEI AMAJUBA JUNCTIO PROCEEI RIGHT IN STREET I	ZENZELE T-JUNCTION (BETWEEN 4 AND 3 DINI, VIA MAZIBUYE TESTING STATION, LE ATES OFFICE, VIA POLICE STATION, TURN AY MOORS PROCEED STRAIGHT VIA RAIL 11 ROAD, TURN RIGHT AT ALLEN STREET, HOOL, TURN LEFT AT KIRKLAND STREET, DENI TOWNSHIP OR FROM BESTER STOP EMATSHENI AMHLOPHE PROCEED STRAIG , TURN RIGHT AT T-JUNCTION, TURN LEFT N SECTION 2 EAST AND SECTION 5 WEST, A COLLEGE, MAGISTRATES OFFICE AND PE N, TURN RIGHT TO INGAGANE INTERSECT D STRAIGHT VIA RAILWAY STATION KARBO TO ALLEN STREET TO NEWCASTLE. VIA AI ENTER NEWCASTLE, TURN LEFT AT KIRKL	5), VIA EFT OF I RIGH WAY S VIA A FURN SWCAS T-DIS SHT VI AT RO AT RO DICE ION. A DCHEI RBOR AND S	IT AT INGAGANE INTERSECTION AND ROBOT. STATION, VIA KARBOCHEM, TURN LEFT OR RBOR PARK, POLICE STATION/NEWCASTLE RIGHT AT VOORTREKKER STREET PROCEED STLE TAXI RANK. RETURN WITH SAME ROUTE JUNCTION (ISCOR PTY LTD), TURN OFF. TURN A OLD KZT DEPOT, VIA WORLD OF PRAISE DBOT BEER WHOLESALE, ENTER ROAD I RIGHT PROCEED ON ROAD, VIA SECTION 5, STATION PROCEED TO INGAGANE T- NT KEWWAY MOTORS (MATUKUSA) ROBOT M, TURN LEFT ENTER ROAD 11 AND TURN PARK TOWN HOUSES, PROCEED ON ALLEN



Transport

GAZETTE LGKZNG70-2018-JAN **REGION: ALL**

12.3	FROM N SECTION TAXI RANK KWANYEMBE, TURN RIGHT ENTER P SECTION ENTER ROAD FROM P1 STOP, VIA POST BOX, TURN LEFT AT STAFFORD CLINIC OR RIGHT. TURN RIGHT ENTER M SECTION. TURN RIGHT AT ROAD INTERSECTION VIA DEDANGIFUNDE HIGH SCHOOL, TURN LEFT MUZIKAYISE JUNIOR PRIMARY, TURN RIGHT ENTER L SECTION STRAIGHT TURN LEFT ON ROAD BETWEEN SECTION 7 AND SECTION 6 TO MADADENI BREWERY VIA VIRGINIA SUPERMARKET, VIA MADADENI LIGHT INDUSTRIES, VIA BINDA HARDWARE MOYOMUHLE TAXI RANK AND COMMUNITY CENTRE. AT ROBOT TURN RIGHT ENTER MAIN ROAD P483 FROM NEWCASTLE TO OSIZWENI, BUFFALO FLATS AND UTRECHT TO NEWCASTLE AT INGAGANE ROBOT CROSS-OVER INGAGANE RIVER TURN LEFT AT KEYWAY MOTORS ROBOT INTO ASIPHEPHE ROAD ENTER ALBERT WESSELS ROAD. VIA LIGHT AND TEXTILE INDUSTRIES EMABHODINI TO NEWCASTLE VIA PROTECTION SERVICE TURN RIGHT ALLEN STREET PROCEED TURN LEFT AT KIRKLAND STREET, TURN RIGHT AT VOORTREKKER STREET PROCEED ACROSS TERMINUS STREET, ENTER APPROVED NEWCASTLE TAXI RANK. RETURN WITH SAME ROUTE TO MADADAENI TOWNSHIP.
12.4	FROM R-SECTION TAXI RANK R826 HOUSE RIGHT, ENTER ROAD BETWEEN R-SECTION AND SECTION 6, TURN LEFT RASTA PAZZA SHOP, STRAIGHT, VIA ZENZELE SHOPPING COMPLEX, VIA MADADENI HOSPITAL, TURN RIGHT AT INTERSECTION, VIA CRIPPLE CENTRE AND VIA CIRCUIT OFFICE, VIA AMAJUBA TECHNOLOGY CENTRE, TURN LEFT ENTER SECTION 2, VIA AMAJUBA COLLEGE, VIA MAGISTRATES OFFICES AND MADADENI POLICE SERVICE, TURN LEFT AT INGAGANE INTERSECTION ROBOT ROAD 483, VIA MATUKUSA NEW SETTLEMENT, AT AMATUKUSA ROBOT, TURN RIGHT INTO ASIPHEPHE ROAD, PROCEED STRAIGHT ENTER ALBERT WESSELS ROAD, VIA EMABHODINI TEXTILE AND LIGHT INDUSTRIES. ALTERNATIVE ROUTE FROM EGESINI SECTION 7 R VIA KHULAKAHLE CRÈCHE, VIA MCEBOWOLWAZI PRIMARY SCHOOL, TURN RIGHT AT MCEBOWOLWAZI PRIMARY SCHOOL, TURN LEFT AT L POST OFFICE BOX, TURN LEFT AT HOUSE L597, TURN RIGHT AT MAZULU HIGH SCHOOL, TURN LEFT AT ZENZELE SUPERMARKET, VIA MADADENI HOSPITAL, TURN RIGHT AT ROAD INTERSECTION, VIA CRIPPLE CENTRE, VIA EDUCATION CIRCUIT OFFICE, VIA AMAJUBA TECHNOLOGY, TURN LEFT, ENTER SECTION 2 ROAD, VIA AMAJUBA COLLEGE, VIA MAGISTRATES OFFICE AND SAPS STATION, PROCEED STRAIGHT, VIA IKHWEZI STATION, TURN RIGHT AT ASIPHEPHE ROAD, ENTER ALBERT WESSELS ROAD, VIA AMABHODINI PROCEED STRAIGHT, VIA PROTECTION SERVICES, TURN RIGHT, ENTER ALLEN STREET, PROCEED STRAIGHT, TURN LEFT AT KIRKLAND STREET, TURN RIGHT AT VOORTREKKER STREET, PROCEED STRAIGHT, TURN LEFT AT KIRKLAND STREET, TURN RIGHT AT VOORTREKKER STREET, PROCEED ACROSS TERMINAL STREET, ENTER NEWCASTLE APPROVED TAXI RANK AND RETURN WITH SAME ROUTE TO MADADENI SECTION.
12.5	LISTER FARM/SIZANANI SCHOOL GRAVEL ROAD, VIA SIZAMOKUHLE PRIMARY, VIA FAMILY PACK STORE, TURN RIGHT STRAIGHT, ACROSS THE THEKU RIVER/BUTHELEZI SHOP 1087, VIA HLONIPHANI REST ON THE RIGHT, ENTER P 1 SECTION (MTN ARIAL) BUHLEBOMSHADO SHOP, TURN LEFT AT MKHULUKHULU STORE, TURN RIGHT AT KUSAKUSA/SOMETHING XM SECTION, VIA EYAKHO COMPLEX GO STRAIGHT VIA EKUPHAKAMENI STORE, TURN LEFT AT LOKOTHWAYO BRICK BLOCKS, TURN RIGHT AT EKHAMDUZE LIQUOR STORE L SECTION, VIA MADODA BUTCHERY AND CAFÉ ENTERPRISE, TURN RIGHT AT MADADENI BREWERY VIA VIRGINIA SUPERMARKET, VIA MADADENI LIGHT TEXTILE INDUSTRIES, VIA BINDA BUILDING MATERIAL SUPPLY STORE, STRAIGHT MOYOMUHLE TAXI RANK VIA COMMUNITY CENTRE. AT ROBOT TURN RIGHT ENTER MAIN ROAD FROM NEWCASTLE TO OSIZWENI UTRECHT- STRAIGHT ACROSS INGAGANE RIVER ROBOT TO THE NEXT ROBOT VIA KEYWAY MOTORS, RETURN RIGHT TO ALBERT WESSELS DRIVE OR STRAIGHT, VIA RAILWAY STATION KARBOCHEM OFF- RAMP, TURN LEFT ENTER N11 ABOUT 1 KILOMETER DRIVE TURN RIGHT INTO ALLEN STREET, VIA ARBOR PARK STRAIGHT INTO TOWN (ALLEN STREET) TURN LEFT AT KIRKLAND STREET, TURN RIGHT AND DRIVE ACROSS STREET ENTER APPROVED NEWCASTLE TAXI RANK.
12.6	FROM MADADENI SHOPRITE SHOPPING CENTRE TO ALL SECTIONS WITHIN MADADENI TOWNSHIP. PICK AND DROP TO AND FROM AND TURN TO MADADENI SHOPRITE SHOPPING CENTRE.
12.7	NEWCASTLE TAXI RANK TO NEWCASTLE TOWNLANDS. FROM TAXI RANK INTO TERMINUS STREET TURN LEFT AT VOORTREKKER STREET TURN LEFT INTO KIRKLAND STREET, TURN LEFT INTO ALLEN STREET, PROCEED STRAIGHT TURN RIGHT AT DRAKENSBURG DRIVE PROCEED STRAIGHT, VIA MONTE VISTA, TURN LEFT INTO AQUAMARINE DRIVE, TURN RIGHT INTO AMETHYST ROAD PROCEED STRAIGHT TURN RIGHT AT DRAKENSBURG DRIVE, TURN LEFT INTO VICTORIA ROAD PROCEED STRAIGHT VIA AMAJUBA LODGE, CHECKERS SHOPPING CENTRE, TURN RIGHT AT ROBOT INTO ALLEN STREET PICK AND DROP TO AND FROM. RETURN WITH SAME ROUTE TO NEWCASTLE TAXI RANK.

	transport Department: Transport Province of KwaZulu-Natal	GAZETTE LGKZNG70-2018-JAN REGION: ALL
12.8	FROM NEWCASTLE TO ERMELO. FROM NEWCASTLE TAXI RANK EXIT WITH VOLKTREKKER STREET AND TO STREET AND TURN LEFT TO 31 ALLEN STREET AND TURN LEFT TO JOIN I ENTER TO VOLKRUST WITH LAINGSNEK STREET AREMESFORT ENTER W WITH KIRK STREET AND TURN RIGHT TO JOUBERT STREET AND TURN LE TURN RIGHT TO NAUDE STREET TO APPROVED ERMELO TAXI RANK AND ROUTE,	N11 ROAD TO VOLKRUST /ITH N11 ROAD TO ERMELO EFT TO ENNIS STREET AND
12.9	NEWCASTLE TO PIET RETIEF. FROM NEWCASTLE TAXI RANK EXIT WITH VOLKTREKKER STREET AND TO STREET AND TURN LEFT TO 31 ALLEN STREET AND TURN LEFT VOLKRUS VOLKRUST WITH LAINGSNEK STREET AND TURN RIGHT TO ROAD R543 T AMABOLA ENTER WITH R543 TO PIET RETIEF ENTER WITH KRUGER STRE END STREET AND TURN LEFT WITH BRAND STREET AND TURN LEFT WITH APPROVED TAXI RANK IN PIET RETIEF AND RETURN USING THE SAME RO	ST ROAD N11 ROAD TO O WAKKERSTROOM TO EET AND TURN WITH WEST H MARK STREET ENTER INTO
12.10	NEWCASTLE TO VREDEFROM. NEWCASTLE TAXI RANK EXIT WITH VOLKTREKKER STREET TURN LEFT T TURN LEFT TO 31 ALLEN STREET AND TURN LEFT TO VREDE AND TURN F WITH KERK STREET AND TURN RIGHT WITH CILLERS STREET TO APPROV RETURN USING THE SAME ROUTE.	RIGHT TO R543 TURN LEFT
12.11	NEWCASTLE TO FRANKFORT FROM NEWCASTLE TAXI RANK EXIT WITH VOORTREKKER STREET AND T STREET AND TURN LEFT TO 31 ALLEN STREET AND TURN LEFT TO ROAD AND TURN LEFT TO R34 ENTER WITH BACK STREET FRANKFORT WITH RI NAMAHADI STREET ENTER INTO APPROVED TAXI RANK IN FRANKFORT A SAME ROUTE.	R34 TURN RIGHT TO R103 IGHT AND TURN RIGHT
12.12	NEWCASTLE TO AMERSFOORT. FROM NEWCASTLE TAXI RANK EXIT WITH TERMINUS STREET TURN LEFT AND TURN LEFT TO 31 ALLEN STREET AND JOIN N11 ROAD TO VOLKRUS LAINGSNEK STREET N11 AMERSFOORT ENTER WITH SCHEDING STREET AND RETURN.	T ENTER VOLKRUST WITH
12.13	NEWCASTLE TO NORMANDIEN. FROM NEWCASTLE TAXI RANK EXIT WITH TERMINUS STREET TURN LEFTURN RIGHT WITH SCOTT STREET TO LENNOXTON WITH ROAD P39 TO N RETURNING USING SAME ROUTE.	
12.14	FROM MADADENI LIBRARY AND COMMUNITY HALL, TURN LEFT INTO BEE AT ROBOT, AND PROCEED TO AMAJUBA COLLEGE, MAGISTRATE OFFICE LIBRARY, TURN RIGHT TO ROAD INTERSECTION BETWEEN SECTION 2 AN KWASBALI TAVERN (BETWEEN 2 AND 3), TURN LEFT METHODIST CHURCH CLINIC, KHUZANI SHOPPING CENTRE, PROCEED STRAIGHT TO BP GARAG MUNICIPALITY OFFICE, IKHWEZI SECTION/POLICE STATION, TURN RIGHT INGAGANE ROAD INTERSECTION. TURN RIGHT AT THE ROBOT CROSSING MATUKUSA NEW TOWNSHIP AT KEYWAY MOTORS (MATUKUSA) ROBOT P RAILWAY STATION KARBOCHEM. TURN LEFT ENTER ROAD N11 AND RIGH NEWCASTLE INTO ARBOR PARK TOWN HOUSES, PROCEED ON ALLEN ST TURN LEFT AT KIRKLAND STREET, TURN RIGHT AT VOORTREKKER STRE TERMINUS STREET ENTER APPROVED NEWCASTLE TAXI RANK. RETURN MADADENI TOWNSHIP	. OR FROM MADADENI ND 3, TURN LEFT TO H, PROCEED TO SECTION 1 GE, AMAJUBA DISTRICT TAT ROBOT, TURN RIGHT TO G INGAGANE RIVER TO PROCEED STRAIGHT TO HT INTO ALLEN STREET TO TREET ENTER NEWCASTLE. TET PROCEED ACROSS

CONTINUES ON PAGE 130 - PART 2

This gazette is also available free online at www.gpwonline.co.za



KwaZulu-Natal Province KwaZulu-Natal Provinsie

ISIFUNDAZWE SAKWAZULU-NATALI

Provincial Gazette • Provinsiale Koerant • Igazethi Yesifundazwe


(Registered at the post office as a newspaper) • (As 'n nuusblad by die poskantoor geregistreer) (Irejistiwee njengephephandaba eposihhovisi)

PIETERMARITZBURG

Vol. 12

18 JANUARY 2018 18 JANUARIE 2018 18 KUMASINGANA 2018 No. 1916

PART2 OF 2





Transport Province of KwaZulu-Natal GAZETTE LGKZNG70-2018-JAN REGION: ALL

12.15 FROM MADADENI HIGH SCHOOL, TURN RIGHT AT EMATSHENI AMHLOPHE TO ENYOKENI SECTION 3, TURN LEFT VODACOM CONTAINERS TO BHEKUKUPHIWA RESTAURANT, LEFT AT EHASHINI STOP TO ST JOHN CHURCH, TURN RIGHT TOWARDS SHOPRITE CENTRE, RIGHT AT CLINIC NO.7, TO KWASBALI TAVERN, TURN LEFT AT METHODIST CHURCH, TO CLINIC NO.1 AT SECTION 1 TO SECTION1, TURN LEFT AT BP GARAGE, TO AMAJUBA MUNICIPALITY OFFICE, INTO IKHWEZI SECTION, TO MADADENI POLICE STATION, TURN RIGHT AT ROBOT, RIGHT AT INGAGANE INTERSECTION ROBOT, ENTER ROAD 0483 FROM UTRECHT, OSIZWENI TO NEWCASTLE, TURN RIGHT AT KEYWAY MOTORS TO EMABHODI, PROTECTION SERVICE TURN ENTER RIGHT ALLEN STREET AT KEYWAY MOTORS PROCEED STRAIGHT, INTO RAILWAY STATION, KARBOCHEM OFF-RAMP TURN LEFT ENTER N11, TURN RIGHT AT ALLEN STREET TO NEWCASTLE, PROCEED ON ALLEN STREET, TURN LEFT AT KIRKLAND STREET, TURN RIGHT AT VOORTREKKER STREET, PROCEED ACROSS TERMINUS STREET ENTER APPROVED NEWCASTLE TAXI RANK. RETURN WITH SAME ROUTE TO MADADENI TOWNSHIP ALTERNATE: ROUTE STARTING POINT SAME AS ABOVE BUT AT KEYWAY MOTORS PROCEED STRAIGHT, TO RAILWAY STATION, TO KARBOCHEM OFF-RAMP, TURN LEFT ENTER N11, TURN RIGHT AT ALLEN STREET TO NEWCASTLE, PROCEED STRAIGHT INTO ARBOR PARK SUBURBS PROCEED ALONG TERMINUS STREET ENTER NEWCASTLE APPROVED TAXI RANK. RETURN SAME ROUTE TO MADADENI TOWNSHIP FROM ZENZELE SHOPPING CENTRE, TURN RIGHT AT MADADENI HOSPITAL, TURN LEFT AT THOKOZA SHOPPING CENTRE, TURN RIGHT AT SCHOOL FOR DEAF, TURN LEFT CLINIC NO.5, SECTION5, VIA 12.16 NTOBEKO L. P. SCHOOL, TURN LEFT OR RIGHT AMAJUBA COLLEGE, VIA MAGISTRATE OFFICE, VIA POLICE STATION, TURN RIGHT TO INGAGANE INTERSECTION, TURN RIGHT AT THE ROBOT CROSSING INGAGANE RIVER, VIA MATUKUSA NEW TOWNSHIP. AT KEWAY MOTORS (MATUKUSA) ROBOT TURN RIGHT AT INTERSECTION BETWEEN 5 AND 2 TOWARDS BEER WHOLESALE. TURN LEFT AT ROBOT. PROCEED. TURN LEFT AT CLINIC 3 SECTION 3 VIA KWASIBALI TAVERN, TURN LEFT AT METHODIST, VIA SECTION I, VIA AMAJUBA DISTRICT OFFICE, VIA KHUZANI SHOPPING CENTER, LEFT AT BP GARAGE, VIA MAGISTRATE VIA AMAJUBA DISTRICT, VIA IKHWEZI SECTION, TURN RIGHT AT MADADENI POLICE STATION ROBOT, PROCEED STRAIGHT TURN RIGHT INTO P483 ROAD TO MATUKUSA NEW SETTLEMENT (PICK AND DROP) PROCEED STRAIGHT, TURN AT KEWAY MOTORS INTO ASIPHEPHE ROAD PROCEED STRAIGHT ENTER ALBERT WESSELS DRIVE TO NEWCASTLE TEXTILE INDUSTRIES OFFLOAD AND LOAD ALL AROUND TEXTILE INDUSTRIES OR RETURN WITH SAME ROUTE TO MADADENI APPROVED TAXI RANK. PROCEED TURN LEFT AT CLINIC 3 SECTION 3 VIA KWASBALI TAVERN, LEFT AT METHODIST, VIA SECTION 1, VIA AMAJUBA DISTRICT OFFICE, VIA KHUZANI SHOPPING CENTER, LEFT AT BP GARAGE VIA MAGISTRATES OFFICE VIA AMAJUBA DISTRICT VIA IKHWEZI SECTION, RIGHT AT MADADENI POLICE STATION ROBOT, PROCEED TO NEWCASTLE OR RETURN WITH SAME ROUTE TO APPROVED CHECKERS TAXI RANK. 12.17 FROM BREWERY (SORGHUM BEER) TOWN MILES TAVERN (KWAMSIMANGO), TURN LEFT AT BREWERY, VIA ITHALA INDUSTRIAL SITE AT SECTION 6, TURN RIGHT ACROSS ROAD MOYOMUHLE TAXI RANK, TURN RIGHT AT KWADLAMINI CORNER HOUSE BETWEEN HOSPITAL AND SECTION 6, PROCEED STRAIGHT, TURN LEFT ZENZELE SHOPPING CENTER AT SECTION 5, PROCEED BETWEEN SECTION5 AND MADADENI HOSPITAL. TURN RIGHT AT ROAD INTERSECTION SHORT HOMES. VIA CRIPPLE CENTRE VIA EDUCATION (OFFICE CIRCUIT OFFICE) ROAD BETWEEN SECTION 5 OPENING VELD, VIA AMAJUBA TECHNOLOGY CENTRE, LEFT ENTER ROAD FROM OLD KZT DEPOT, BEER WHOLESALER, VIA AMAJUBA COLLEGE, VIA MAGISTRATE OFFICE PROCEED STRAIGHT TO INGAGANE RIVER, VIA MATUKUSA NEW TOWNSHIP. AT KEWAY MOTORS (MATUKUSA) ROBOT PROCEED STRAIGHT VIA RAILWAY STATION, KARBOCHEM, TURN LEFT ENTER ROAD N11 AND RETURN RIGHT INTO ALLEN STREET TO NEWCASTLE, VIA ARBOR PARK TOWN HOUSES, PROCEED ON ALLEN STREET ENTER NEWCASTLE, TURN LEFT AT KIRKLAND STREET, TURN RIGHT AT VOORTREKKER STREET, PROCEED ACROSS TERMINUS ENTER APPROVED NEWCASTLE TAXI RANK. RETURN WITH SAME ROUTE TO MADADENI TOWNSHIP.

		transport Department: Transport Province of KwaZulu-Natal		GAZETTE LGKZNG70-2018-JAN REGION: ALL
12.18	JOBSTOV	/N / EMASONDEZA ROUTE.		
	LEFT JOB RIVER, VI HOSTEL, AMHLOPH SHOPRITI ROUTE TO STRAIGH INTERSEO STRAIGH IKHWEZI ENTER M	VADANISA STOP JOBSTOWN, TUR STOWN SCHOOL AND ISIKHALISE A MASKRAAL PROCEED STRAIGHT VIA ISCOR HOSTEL (INGQAYI HOS IE, TURN RIGHT AT CORNER HOU CHECKERS ENTER CHECKERS A D MASONDEZA. ALTERNAIVE ROU I VIA CHECKERS SHOPPING CENT CTION PROCEED STRAIGHT VIA KV I VIA SECTION 1 TAXI RANK VIA EH SECTION, VIA MADADENI POLICE S AGISTRATE AND WELFARE OFFICI D MADADENI CHECKERS.	WE S. PRIMARY SCHOOL, PROCE , ENTER SECTION MADADENI, TU TEL) PROCEED STRAIGHT TURN L E KWAMDLALOSE PROCEED STR PPROVED TAXI RANK OFF-LOAD FE FROM KWAMDLALOSE CORNEF ER, VIA SECTION 3 CLINIC, TURN VASIBALI TURN LEFT AT METHODI (HUZANI, VIA EMBONGOLWENI, VIA TATION AT THE ROBOT TURN LEF	ED ACROSS THEKU RN RIGHT AT ISCOR EFT AT EMATSHENI AIGHT TURN LEFT AND RETURN WITH SAME R HOUSE PROCEED RIGHT AT ROAD ST CHURCH PROCEED A BP GARAGE, VIA FT PROCEED STRAIGHT
12.19	SIBHASH	A (KILBARCHAN).		
		WCASTLE TAXI RANK, TURN LEFT TURN LEFT AT KIRKLAND STREET		
	ALTERNA	TIVE.		
	STREET, ALLEN ST RETURN RETURN RETURN STRAIGH	WCASTLE TAXI RANK, TURN RIGH TURN LEFT AT HOSPITAL VIA PRO REET, PROCEED TURN RIGHT INT SAME ROUTE ACROSS N11, LEFT I SAME ROUTE TURN LEFT INTO ING SAME ROUTE TURN LEFT, AT BUTI F INTO INGAGANE TOWNSHIP TUR E TOWNSHIP OFFICE RETURN WIT	VINCIAL HOSPITAL NEWCASTLE P ON11 LADYSMITH ROAD, TURN RI NTO KILBARCHEN VILLAGE, TURN GAGANE ROAD, TURN LEFT TO KIL IELEZI STREET VIA OLD POWERS N LEFT INTO INGAGANE CLUB INT	RISON TURN RIGHT INTO GHT TO INDIAN VILLAGE LEFT AT 4TH AVENUE BARCHEN GOLF CLUB TATION. PROCEED
	ALTERNA	TIVE.		
	VOORTRE SUTHERL HOSPITAI LEFT ENT KARBOCH ENTER VI TO NEWC	ROM NEWCASTLE TAXI RANK PRO EKKER STREET, TURN RIGHT AT K AND STREET VIA PICK N PAY SHO STREET PROCEED STRAIGHT TU ER N11 TURN RIGHT INTO P483 RO IEM VIA KARBOCHEM PROCEED S EZIBUHLE SETTLEMENT (KNOWN A ASTLE APPROVED TAXI RANK. AL JRN AND TURN LEFT TO VEZIBUHI	RKLAND STREET, PROCEED STRA PPING CENTER VIA TECHNIKON S RN RIGHT ALLEN STREET VIA ARE DAD TO MADADENI, OSIZWENI ANI TRAIGHT VIA ROY POINT CEMETE IS EMPONGPONGWENI) RETURN N FERNATIVE TO ROUTE 11TURN RIG	AIGHT TURN LEFT AT A. TURN LEFT AT BOR PARK SUBURB, TURN D UTRECHT, TURN RIGHT RY, PROCEED STRAIGHT WITH THE SAME ROUTE



Department: Transport **Province of KwaZulu-Natal** GAZETTE LGKZNG70-2018-JAN REGION: ALL

12.20 FROM MADADENI TO OSIZWENI TOWNSHIP FROM MAGISTRATE OFFICE, MADADENI TOWNSHIP, TURN LEFT ENTER ROAD BETWEEN SECTION 2 AND MUNICIPALITY OFFICES. TURN RIGHT AT BP GARAGE PROCEED STRAIGHT VIA IMBONGOLWENI CHURCH, VIA KHUZANI SHOPPING CENTRE VIA METHODIST CHURCH. SECTIONS 1 PROCEED STRAIGHT AT FOUR WAY STOP ON ROAD BETWEEN RIVERSIDE HOUSES AND SECTION 3 TURN RIGHT AT KWAMABOYA. VIA EHASHINI STOP. VIA ST HOHN CHURCH, TURN RIGHT AT CHECKERS SHOPPING CENTER VIA CLINIC SECTION 3, TURN LEFT AT CLINIC, AND PROCEED VIA MADADENI LIBRARY, VIA BEER WHOLESALE DEPORT, VIA MAZIBUYE TESTING STATION. PROCEED STRAIGHT, AT ZENZELE SHOPPING CENTER, TURN RIGHT AND TURN LEFT VIA MADADENI HOSPITAL ROAD BETWEEN SECTION 6 AND MADADENI HOSPITAL, TURN LEFT AT AMAZULU HIGH SCHOOL, TURN RIGHT AT ROAD INTERSECTION (ROAD BETWEEN SECTION 6 AND SECTION7), VIA MADODA SHOPPING ENTERPRISE, TURN RIGHT AT MADADENI BREWERY VIA MOYOMUHLE TÁXI RANK, TURN LEFT AT THE ROBOT ENTER ROAD TO OSIZWENI AND UTRECHT VIA NINE MILE STOP, VIA BLAAUBOSCH AREA, TURN RIGHT AT EMPANGENI, TURN LEFT ENTER OSIZWENI TOWNSHIP (SOUTH), PROCEED STRAIGHT VIA QHUBIMFUNDO S. P. SCHOOL AND VIA XOLANI HIGH SCHOOL. TURN RIGHT AT KWAMASHU STOP. TURN LEFT AT MPHAZIMA RESTAURANT AND HLANGANANI SHOPPING CENTRE, PROCEED STRAIGHT, TURN RIGHT AT ROAD INTERSECTION VIA OSIZWENI BUSINESS ARE, VIA POST OFFICE (OSIZWENI) AND S.A.P.S. STATION, TURN LEFT PROCEED STRAIGHT TO TOP TANK, TURN LEFT KWAMBHOKO (SAND SUPPLY DEPORT) VIA LONG HOMES HOUSING, TURN RIGHT AT MATSHEKETSHENI SECTION, VIA KWA BOB SHOPPING CENTRE, AND MASKOPHASINI, TURN LEFT AT DEPOT. ON THE THIRD ROAD FROM KHUZANI SHOPPING CENTRE, TURN RIGHT VIA KWAMAKHANYA SHOPPING CENTER, TURN RIGHT AT KWA VILAKAZI CORNER HOUSE, VIA 5 STAR CENTRE AND FIRE STATION OSIZWENI, AND TURN RIGHT AT T.V. LIQUOR STORE. PROCEED STRAIGHT VIA KAKALASPAN AREA (RURAL AREA) VIA MILLENNIUM CASH STORE. EMPOMPINI RETURN SAME ROUTE TO MADADENI TOWNSHIP IMPONDO/BAHLOKAZI. 12.21 FROM NEWCASTLE APPROVED TAXI RANK, TURN RIGHT AT TERMINUS STREET, TURN LEFT AT GURTHERLAND STREET, TURN RIGHT AT SCOTTS STREET, VIA PICK N PAY SHOPPING CENTRE PROCEED STRAIGHT VIA CAPRICORNA HOTEL, ENTER BOUNDARY STREET AT LENOXTON TOWNSHIP, PROCEED VIA CALTEX GARAGE (PETROL), VIA RICHVIEW CIVIC HALL, VIA BABS SCRAP YARD, VIA NCANDU COMBINED SCHOOL, TÙRN LEFT AT CHEMSFORD ROAD, VIA FARMERS ASSOCIATION AUCTION SALE, TURN RIGHT TO ROAD D502 TO EKUSENI YOUTH DEVELOPMENT CENTRE, ENTER CHEMPSFORD ROAD, PROCEED STRAIGHT. AT CHEMPSFORD DAM, TURN RIGHT INTO ROAD R621 TO BAHLOKAZI HIGH SCHOOL. RETURN WITH THE SAME ROAD R621 FROM HAIGH SCHOOL VIA CHEMSFORD WATER WORKS. RETURN WITH THE SAME ROUTE FROM GIJIMA SCHOOL R621, TURN RIGHT AT CHELMSFORD DAM. RETURN WITH THE SAME ROUTE TO NEWCASTLE APPROVED TAXI RANK. 12.22 MADADENI TO NEWCASTLE. FROM P1 SECTION 7(P) PROCEED STRAIGHT TO KWAMAKHULUKHULU SUPERMARKET, TURN LEFT AT THE CORNER PROCEED STRAIGHT, TURN RIGHT ENGULUBENI OR KUSAKUSA ENTER M-SECTION 7, VIA EYAKHO SHOPPING COMPLEX PROCEED STRAIGHT VIA EKHAMDUZE STORE, TURN LEFT AT LOKOTHWAYO BRICK & TILE SUPPLY, TURN RIGHT AT EKHAMDUZELIQUOR STORE ENTER L SECTION PROCEED, STRAIGHT TURN RIGHT, AT INTERSECTION, ENTER ROAD BETWEEN SECTION 7 (L0 AND SECTION 6, TURN LEFT PROCEED STRAIGHT, VIA AMAZULU HIGH SCHOOL, TURN LEFT AT EYETHU MOTORS SPARES. PROCEED STRAIGHT ON ROAD BETWEEN MADADENI HOSPITAL AND SECTION 6, TURN LEFT AT ZENZELE SHOPPING CENTRE ENTER ROAD BETWEEN SECTION 5 MADADENI HOSPITAL. PROCEED STRAIGHT TURN RIGHT ENTER ROAD SECTION 5 AND OPEN VELD, VIA CRIPPLE CENTRE, VIA CIRCUIT OFFICE, VIA AMAJUBA TECHNOLOGY CENTRE PROCEED STRAIGHT TURN LEFT, VIA AMAJUBA COLLEGE, VIA MAGISTRATES OFFICE, VIA MADADENI POLICE STATION PROCEED STRAIGHT ACROSS ROBOT, TURN RIGHT ON P483 ROAD, TO NEWCASTLE, VIA MATUKUSA NEW SETTLEMENT, TURN RIGHT KEYWAY ROBOT ENTER ASIPHEPHE ROAD PROCEED STRAIGHT ENTER ALBERT WESSELS DRIVE, VIA EMABHODINI PROCEED STRAIGHT VIA ENGINE GARAGE, PROCEED STRAIGHT ACROSS 4 WAY STOP TURN RIGHT AT ROBOT INTO FARADAY STREET, VIA KADBRO VEHICLE TESTING ENTER HARDWICK STREET, TURN OR PROCEED STRAIGHT, VIA VLAM CRESCENT TURN RIGHT AT HARDWICK STREET PROCEED STRAIGHT, TURN LEFT KINGS HOTEL ENTER HARDING STREET PROCEED STRAIGHT, TURN LEFT. ALLEN STREET PROCEED STRAIGHT, TURN LEFT AT KIRKLAND STREET, TURN RIGHT AT VOORTREKKER STREET PROCEED STRAIGHT TERMINUS ENTER APPROVED NEWCASTLE TAXI RANK. RETURN SAME ROUTE TO P1 SECTION7.



Transport

GAZETTE LGKZNG70-2018-JAN

REGION: ALL Province of KwaZulu-Natal 12.23 FROM APPROVED TAXI RANK IN NEWCASTLE PROCEED STRAIGHT ACROSS TERMINUS STREET INTO VOORTREKKER STREET, TURN LEFT AT KIRKLAND STREET, TURN RIGHT AT ALLEN STREET PROCEED STRAIGHT, VIA ARBOR PARK SUBURB. TURN LEFT ENTER N11 ROAD, TURN RIGHT INTO P483 ROAD VIA OSIZWENI TO UTRECHT, TURN RIGHT AT UTRECHT ROAD INTERSECTION ENTER ROAD R34 ROAD. PROCEED STRAIGHT AT BLOOD RIVER PROCEED STRAIGHT ACROSS R33 ROAD ENTER P54 ROAD TO NQUTHU, TURN LEFT AT KWAGRACE SHOPPING CENTRE PROCEED STRAIGHT ON THAT ROAD ENTER MONDLO. TURN LEFT TO MONDLO TAXI RANK. RETURN SAME ROUTE TO NEWCASTLE. 12.24 FROM NEWCASTLE TAXI RANK EXIT WITH VOLTREKKER STREET AND TURN LEFT TO R34 KIRKLAND STREET AND TURN LEFT TO 31 ALLEN STREET ENTER TO VOLKRUST WITH LAINGSNEK TO AMEEFOORT N11 ENTER WITH SCHEPING STREET, TURN LEFT TO SYBRANDS VAN NIE KERK STREET R39 TO MARGEZON ENTER WITH R39 TURN RIGHT TO R17, TURN RIGHT TO R39 TO BETHAL TURN LEFT N17 ERMELO ROAD ENTER TO BETHAL SCHWEPING STREET, TURN LEFT TO CHURCH STREET TURN LEFT AND TURN RIGHT TO CLER STREET TO APPROVED TAXI RANK TO BETHAL AND RETURN USING THE SAME ROUTE FROM NEWCASTLE TAXI RANK EXIT VOLTREKKER STREET TURN LEFT TO 34 KIRK STREET TURN LEFT 12.25 TO31 ALLEN STREET AND TURN LEFT TO ROAD R34 TO MEMEL TURN RIGHT WITH EELIFEES STREET TO APPROVED MEMELSDORP TAXI RANK AND RETURN USING THE SAME ROUTE. 12.26 FROM MADADENI CHECKERS LEFT TO BEER WHOLESALE, TURN RIGHT BETWEEN SECTION 5 AND SECTION 2 TURN RIGHT TO MAJUBA COLLEGE PASS MAGISTRATE OFFICE PROCEED TO TURN RIGHT AT INGAGANE RIVER PROCEED TO MATUKUZA ROBOT PROCEED STRAIGHT TO RAILWAY STATION KARBOCHEM, TURN LEFT ENTER ROAD N11 AND TURN RIGHT INTO ALLEN STREET TO NEWCASTLE LEFT R34 RIGHT R103 RIGHT N3 RIGHT M2 NORTH LEFT TO RAILWAY STREET GERMISTON TAXI RANK AND RETURN 12.27 FROM NEWCASTLE TAXI RANK PROCEED STRAIGHT ACROSS TERMINUS STREET TURN LEFT AT KIRKLAND STREET TURN RIGHT AT ALLEN STREET (MAIN STREET) PROCEED STRAIGHT TO ARBOR PARK SUBURB TURN LEFT ENTER N11 ROAD, PROCEED STRAIGHT TURN RIGHT INTO R483 TO OSIZWENI, UTRECHT TURN RIGHT AT UTRECHT ROAD INTERSECTION ENTER R34 ROAD PROCEED STRAIGHT TURN LEFT AT BLOODRIVER ROAD INTERSECTION ENTER R33 AND R34 PROCEED STRAIGHT TO STILWATER BP GARAGE TURN RIGHT AT CROSS ROAD BEFORE REACHING VRYHEID PROCEED ON R34 TO BHEKZULU TOWNSHIP ENTER R69 ROAD TO LOUWSBURG TURN LEFT AT ROAD INTERSECTION ENTER R66 ROAD TO MAGUDU, TURN LEFT ENTER N2 ROAD PROCEED STRAIGHT ENTER PONGOLA TAXI RANK RETURN SAME ROUTE TO NEWCASTLE. 12.28 FROM NEWCASTLE TAXI RANK ENTER TERMINUS STREET, TURN LEFT AT VOORTREKKER STREET TURN LEFT KIRKLAND STREET, TURN RIGHT INTO ALLEN STREET PROCEED STRAIGHT TO ARBOR PARK SUBURB, TURN RIGHT INTO N11 ROAD PROCEED STRAIGHT TO BALLENGICH TURN LEFT INTO R621 ROAD TO SKOBARIN SETTLEMENT PROCEED STRAIGHT TURN RIGHT ENTER DANNHAUSER TOWN TURN LEFT TO DANNHAUSER APPROVED TAXI RANK, RETURN WITH SAME ROUTE TO NEWCASTLE. FROM NEWCASTLE TAXI RANK EXIT WITH VOLTREKER STREET, TURN LEFT TO R34 KIRKLAND STREET 12.29 AND TURN LEFT TO 31 ALLEN STREET, TURN LEFT TO N11 ROAD VOLKRUST ENTER TO VOLKRUST WITH LAINGNEK STREET, TURN LEFT TO SAREL CILLIERS STREET AND TURN RIGHT INTO APPROVED VOLKRUST TAXI RANK AND RETURN RIGHT WITH LOUWES STREET, TURN RIGHT TO LAINGSNEK STREET RETURNING USING THE SAME ROUTE. 12.30 FROM NEWCASTLE TAXI RANK EXIT WITH VOLKTREKER STREET TURN LEFT TO R34 KIRKLAND STREET AND TURN LEFT 31 ALLEN STREET AND TURN TO JOIN ROAD N11 TO VOLKRUST TO ENTER VOLKRUST WITH LAINGSNEK STREET AND TURN LEFT TO JOUBERT AND TURN RIGHT TO DANPIENAAR STREET ROAD R23ENTER STANDERTON WITH BOTHA STREET TURN RIGHT TO VRY STREET ENTER TO APPROVED STRANDERTON TAXI RANK EXIT WITH ANDRIES PRETORIUS STREET AND RETURN USING THE SAME ROUTE. 12.31 NEWCASTLE TO WITBANK. FROM NEWCASTLE TAXI RANK EXIT WITH VOLTREKKER STREET AND TURN LEFT TO 34 KIRKLAND STREET AND TURN LEFT INTO 31 ALLENSTREET ENTER VOLKRUST WITH LAINGSNEK STREET TO AMESFOORT N11 ENTER WITH SCHEOING STREET TURN LEFT TO SYBRAND VAN NIE KERK STREET R39 TO MARGEZON ENTER WITH R39 TURN RIGHT TO R17 TURN LEFT TO R39 TO BETHAL ENTER WITH R545.



Department: Transport **Province of KwaZulu-Natal**



12.32 FROM KWAHOFINA ECANAN SECTION NEW SETTLEMENT HOUSING AND THE RIVERSIDE PROCEED STRAIGHT ON ROAD BETWEEN SECTION 3 AND RIVERSIDE HOUSING AT FOUR WAY STOP PROCEED STRAIGHT VIA METHODIST CHURCH VIA SECTION 1 CLINIC AND TAXI RANK, TURN RIGHT AT SECTION 1 RANK PROCEED STRAIGHT, TURN LEFT AT KWAMAVUSO CORNER HOUSE PROCEED STRAIGHT, TURN LEFT AT LUTHERAN CHURCH PROCEED STRAIGHT, TURN RIGHT EMBONGOLWENI CHURCH, VIA BP GARAGE, VIA AMAJUBA DISTRICT OFFICE IKHWEZI SECTION AND VIA SAPS STATION MADADENI AT ROBOT, TURN RIGHT TO INGAGANE INTERSECTION, TURN RIGHT AT THE ROBOT CROSSING INGAGANE RIVER VIA RAILWAY STATION MATUKUSA NEW TOWNSHIP AT KEYWAY MOTORS (MATUKUSA) ROBOT PROCEED STRAIGHT VIA RAILWAY STATION KARBOCHEM, TURN LEFT ENTER ROAD N11 AND TURN RIGHT INTO ALLEN STREET TO NEWCASTLE, VIA ARBOR PARK TOWN HOUSES, PROCEED ON ALLEN STREET ENTER NEWCASTLE, TURN LEFT AT KIRKLAND STREET, TURN RIGHT AT VOORTREKKER STREET PROCEED STRAIGHT ACROSS TERMINUS STREET TAXI RANK. RETURN WITH THE SAME ROUTE TO MADADENI TOWNSHIP.

OR

TURN RIGHT AT KEYWAY MOTORS ROBOT INTO ALBERT WESSELS ROAD VIA EMABHODINI NEWCASTLE TEXTILE INDUSTRIES AND HEAVY ENGINEERING INDUSTRY. PROCEED STRAIGHT VIA ENGINE GARAGE. VIA FOUR WAY STOP PROCEED STRAIGHT, TURN RIGHT AT ROBOT VIA KARDBRO TESTING STATION, TURN RIGHT ENTER HARDWICK STREET, TURN LEFT AT KINGS HOTEL INTO HARDING STREET PROCEED STRAIGHT, TURN RIGHT AT BP GARAGE AND BRAD LOWS FURNISHERS, INTO ALLEN STREET PROCEED STRAIGHT, TURN LEFT AT KIRKLAND STREET, TURN RIGHT INTO VOORTREKKER STREET PROCEED STRAIGHT ACROSS TERMINUS STREET ENTER NEWCASTLE APPROVED TAXI RANK. RETURN WITH SAME ROUTE TO MADADENI TOWNSHIP.

			transport Department: Transport Province of KwaZulu-Natal			GAZETTE LGKZNG70-2018-JAN REGION: ALL
1)	Ар	plication N	lumber: APP0095356	2)	Gazette Number: LG	KZNG70-2018-JAN
3)	ID	NO. 61061	OZIGA NOKUSA MLOTSHWA 90266089 SIZWE TAXI ASSOCIATION	4)	Applicant Address: P.O BOX 71 NEWCATLE 2940	
5)		isting Lice NO. 56041	nce Holder: SD MLOTSHWA 45510081	6)	Existing Licence Hol P O BOX 50372 OSIZWENI OSIZWENI KWA-ZULU NATAL 2952	der Address:
7)		pe of appli PERATING	cation: DECEASED TRANSFER AND NEW LICENCE	8)	Operating Licence N	umber: LKNKZN0112797
9)	Ve	hicle Type	: MINIBUS TAXI	10)	1 X 9-16 (SEATED) +	0 (STANDING)
11)	Re	gion: AMA	JUBA			
12.1		From Osiz	FROM OSIZWENI TO MADADENI weni Township all Sections using authorised p ani then turn right at Teku to join BR1.	oublic r	road transport to join P4	83 at Empompini
12.2		All section join BR2 ir	OSIZWENI TO MADADENI at Osizweni Township to join P483 at Jackals to Madadeni passing Breuery then use any of Center,Amajuba Regional Office use all rankin	ther au	thorised public transpor	
12.3	 2.3 ROUTE 3 OSIZWENI TO NEWCASTLE AND RETURN A. From Osizweni Section A,D&F via Top Rank,Ward Five towards Empompini and join Main Road P483 join N turn right into Allen Street turn left into Kirklands Street,turn into Voortrekker Street into Newcastle Taxi Rank. RETURN: SAME AS FORWARD ROUTE RESTRICTION: NO RESTRICTION TO AND FROM. B. Freom Osizweni Section C,D & F Pass Makhanya Emafour,Jakkalspan and join P483 turn N11,turn right int Allen Street left into Kirkland Street,turn right into Voortrekker Street into Newcastle Taxi Rank. RETURN: SAME AS FORWARD ROUTE. RESTRICTION: NO RESTRICTION TO AND FROM. C. From Osizweni Section C,D & F Emathangini,Emaromeni,Esitolo Esitolo,Esimbomvini,Xolani towards Empompini and join P483, turn right into Hardwick Street,left into Harding Street,right into Allen Street,left into Sutherland,turnright into Voortrekker Street into Newcastle taxi rank. RETURN:SAME AS FORWARD ROUTE RESTRICTION TO AND FROM. D. From Osizweni Section C,D & F pass Khuzani,Manzana, and join P483, turn right into Asiphepe Road,Albert Wessels Road,turn right into Hardwick Street,left into Murchison Street,turn right into Voortrekker Street int Newcastle taxi rank. RETURN:SAME AS FORWARD ROUTE, RESTRICTION: NO RESTRICTION TO AND FROM. E. From Mndozo via Dicks, join P483, turn right into Asiphephe Road,into Albert Wessels Street,turn right into Farraday Street,right into Hardwick Street,left into Murchison Street,turn right into Voortrekker Street into Newcastle taxi rank. RETURN:SAME AS FORWARD ROUTE, RESTRICTION: NO RESTRICTION TO AND FROM. E. From Mndozo via Dicks, join P483, turn right into Asiphephe Road,into Albert Wessels Street,turn right into Farraday Street,right into Hardwick Street,left into Murchison Street,turn right into Voortrekker Street into Newcastle taxi rank. RETURN:SAME AS FORWARD ROUTE. RESTRICTION:NO RESTRICTION TO AND FROM			o Newcastle Taxi Rank. 83 turn N11,turn right into axi Rank. rini,Xolani towards into Allen Street,left into Asiphepe Road,Albert /oortrekker Street int		

GAZETTE

REGION: ALL

LGKZNG70-2018-JAN



(b) From Osizweni Section via Makhanya, Ema Four P483 Road via Enyonini Stop, Emasangweni stop Dicks bus stop,Zimbutb Area via either White City or Emadeleni until Utrecht Taxi Rank. RETURN: SAME AS FORWARD ROUTE.

RESTRICTION: NO RESTRICTION TO AND FROM.

(c) From Osizweni C,D &E via Top Rank, Emathangini, Emaromeni Esitolo Esibomvu Xolani towards Empompini via P483 Road to Dick turn off Mndozo bus Stop to Madeleni until Utrecht Taxi Rank. RETURN: SAME AS FORWARD ROUTE. RESTRICTION:NO RESTRICTION TO AND FROM. (d)From Osizweni Section C,D &E via khuzani,Manzana & join main road to P483 dicks turn off Mndozo bus Stop Zimbuthu Area, Kwacele Stop via White City or Emadeleni until Utrecht Taxi Rank. RETURN:SAME AS ORWARD ROUTE.

RESTRICTION:NORESTRICTION TO AND FROM.

	transport Department: Transport Province of KwaZulu-Natal		GAZETTE LGKZNG70-2018-JAN REGION: ALL			
1)	Application Number: APP0095362	2)	Gazette Number: LGKZNG70-2018-JAN			
3)	Applicant: BV THABETHE ID NO. 4805015599085 Association: SIQALOKUHLE TAXI ASSOCIATION	4)	Applicant Address: 10 FEDERIC STREET BLUFF KWAZULU NATAL			
5)	Existing Licence Holder: NOT APPLICABLE ID NO. NOT APPLICABLE	6)	4052 Existing Licence Holder Address: NOT APPLICABLE			
7)	Type of application: NEW OPERATING LICENCE	8)	Operating Licence Number: LGKZN0903000162			
9)	Vehicle Type: MINIBUS	10)	1 X 15 (SEATED) + 0 (STANDING)			
· ·	Region: ILEMBE					
12.1	FROM TONGAAT TO BHAMSHELA ON MARKET LANE TURN LEFT AT ROBOT TO R10 ROAD AND PROCEED TO BHAMSHELA TAXI RAN		ROAD TURN LEFT R614 TAKE NOORDSBURG			
12.2	TONGAAT TO CHIBINI					
	FROM TONGAAT TAXI RANK ON MARKET LANE TURN LEFT INTO R102 MAIN ROAD TURN LEFT INTO NOODSBURG ROAD (R614),PASS BHAMSHELA TAXI RANK TURN RIGHT PASS DEDA SCHOOL AND PROCEED TO THE CHIBINI TAXI RANK AND RETURN ALONG THE SAME ROUTE.					
12.3	FROM TONGAAT TAXI RANK ON MARKET LANE T INTOM41 SOUTH ONTO N2 WEST INTO N3 ONTO RAMP RIGHT INTO OLD MAIN ROAD INTO ANDEF ALONG THE SAME ROUTE.	M13 JS I	MRWICK HIGHWAY TAKE OLD MAIN ROAD OFF-			
12.4	TONGAAT TAXI RANK TO EMPANGENI					
	TONGAAT TAXI RANK ON MARKET LANE TURN L FELIXTON TO R34 TURN LEFT AND PROCEED TO SUPERMARKET AND RETURN ALONG THE SAME	O THE EN	IPANGENI TAXI RANK NEAR BOXER			
12.5	CHIBINI TO TONGAAT					
	FROM CHIBINI TAXI RANK PASS QALAKAHLE HIG NSUZE POLICE STATION PASS KWAMAZIBUKO P TO R102 MAIN ROAD TO TONGAAT TAXI RANK AI	ROCEE	DING WITH R614 TO FAIRBREEZE TURN RIGHT			
12.6	BHAMSHELA TO KWA-MAPHUMULOFROM BHAM STATION LEFT TURN TO QINISANI SCHOOL CRO TOWARDS KWA-MAPHUMULO TAXI.					
12.7	FROM BHAMSHELA TO TONGAAT FROM TAXI RANK TO R614,PASS NSUZE POLICE QINISANI SCHOOL UP TO FAIRBREEZE ROBOT,T MAIN ROAD, TURN RIGHT INTO MARKET LANE TO	URN RIG	HT INTO R102 PROCEED TO TONGAAT WITH			
12.8	FROM TONGAAT TAXI RANK ON MARKET LANE T NOORDSBURG ROAD,R614,PASS NEWTOWN, SE GREY, MSENGENI TO WEWE TAXI RANK, RETUR	BHUDU, F	LYING LOTUS DEPOT, MAZIBUKO, MARY			
12.9	HIGHWAY (M43)RIGHT AT GENAZZANO ROAD, LE	FROM TONGAAT TAXI RANK ON MARKET LANE TURN LEFT AT MAIN ROAD (R102) RIGHT AT WATSON HIGHWAY (M43)RIGHT AT GENAZZANO ROAD, LEFT AT DOLPHIN AVENUE, LEFT AT SOUTH BEACH ROAD TO RANK AT LAMERCY, RETURN ALONG THE SAME ROUTE.				
12.1	FROM TONGAAT TAXI RANK ON MARKET LANE T R614,TURN RIGHT INTO KWAMAZIBUKO, PASS Q BRIDGE PASS UMVOTI AND PROCEED TO KWA-M SAME ROUTE.	INISANI	HIGH SCHOOL PROCEED INTO CROSS THE			



Department: Transport **Province of KwaZulu-Natal**



REGION: ALL

12.11 CONDITIONS

1.PASSENGERS MAY BE PICKED UP AND/ OR SET DOWN ONLY AT DESIGNATED TAXI RANKS OR TAXI STOPS, WHICH SHALL EXCLUDE BUS STOPS. 2. ENTRY OR RANKING ON PRIVATE PROPERTY IS NOT PERMITTED WITHOUT THE WRITTEN

PERMISSION OF THE LANDLORD, A COPY OF WHICH MUST BE SUPPLIED TO THE BOARD. 3. WITHOUT HAVING ENTERED INTO AN AGREEMENT WITH OTHER OPERATORS ON A COMMON ROUTE AS CONTEMPLATED BY SECTION 88(2)(B) OF ACT22 OF 2000 THE PICKING UP OR SETTING DOWN OF PASSENGERS ON SUCH ROUTE IS NOT PERMITTED. A COPY OF SUCH AGREEMENT MUST BE SUPPLIED TO THE BOARD.

4. AT RANKS WHETHER ON-STREET OR OFF-STREET ONLY THE TAXIS THAT CAN BE ACCOMMODATED IN THE DEMARCATED AREA MAY OCCUPY THE RANK. EXCESS VEHICLES MUST HOLD ELSEWHERE.

			transport Department: Transport Province of KwaZul	u-Natal			GAZETTE LGKZNG70-2018-JAN REGION: ALL
1)	Ар	plication I	Number: APP0095366	3	2)	Gazette Number: LG	KZNG70-2018-JAN
3)	Ap ID	• plicant: V NO. 57070	N ZAZA		4)	Applicant Address: P.O BOX 1642 KOKSTAD KWAZULU-NATAL	
5)			e nce Holder: NOT API APPLICABLE	PLICABLE	6)	4700 Existing Licence Ho NOT APPLICABLE	lder Address:
7)	Ту	pe of appl	ication: NEW OPERA	TING LICENCE	8)	Operating Licence N	lumber: LKNKZN0112690
9) 11)		hicle Type gion: SISC	: MINIBUS TAXI DNKE		10)	1 X 9-16 (SEATED) +	0 (STANDING)
12.1	2. FROM DOWER STREET (KOKSTAD TAXI RANK) JOIN MAIN STREET, JOIN BARKER STREET, JOIN HOPE STREET TURN TO R56 DROP AND PASS CEDARVILLE R56 TO MAIN STREET TAXI RANK IN MATATIELE AND ON RETURN ALONG THE SAME ROUTE TO KOKSTAD IN REVERSE.						
12.2	2	STREET F	REJOIN R56 DROP AI RA STREET / ROAD	ND PASS UMZIMŔUL TO FRENCH ROAD T	U, IXOP O EDEN	I STREET, GROOM ST O, RICHMOND, THOR IDALE ROAD/R103/M7 IE ROUTE TO KOKST	NVILLE, JOIN 70 TO STATION ROAD
12.3	5	FRANKLIN M70/ EDE	N TO SWARTBERG JO	OIN R617 DROP ÁND	PASS L	JNDERBERG R617 BL	94 DROP AND PASS R617 JLWER AND BOSTON JOIN IRG AND ON RETURN
12.4	Ļ	HOPE ST UMLAAS	REET REJOIN R56 TO ROAD TO N3 JOIN R MCOYI RANK IN MP	O UMZIMKULU DŔOP 103 TO NTSIMBINI RO	P AND PA DAD TO		
12.5	5	HOPE ST UMLAAS BEREA T	REET, JOIN R56 DRC ROAD TO N3 TO GRE AXI RANK IN DURBAN	DP AND PASS UMZIM EY/ BROAD STREET N. ON RETURN FROM	IKULU, IX TO SMIT M BEREA	XOPO, RICHMOND AN TH STREET TO M4 TO A TAXI RANK TO THE	COOM STREET, AND JOIN ND THORNVILLE JOIN BROOK STREET INTO ATRE LANE, JOIN WEST KOKSTAD IN REVERSE.
12.6	;	FROM DC MAKAE R TOAD, IN	NI LOCATION ROUTE WER STREET TAXI F OAD, INTO STEMERE TO JULY ROAD, ELA LANE, INTO NKO	RANK INTO MURRAY E STREET, INTO MAT	THE STR	REET, INTO MASINYA	NE ROAD, INTO MOYANA



Department: Transport Province of KwaZulu-Natal



REGION: ALL

12.7 17 FROM (KOKSTAD TAXI RANK) DOWER STREET ALONG MAIN STREET, HOPE STREET, JOIN R56 TO PAKADE STATION, JOIN R61 TO FORT DONALD AND RETURN ALONG THE SAME ROUTE TO KOKSTAD. FROM KOKSTAD TAXI RANK DOWER STREET, JOIN MAIN STREET, JOIN R394 TO FRANKLIN R617 AND BACK ON THE SAME ROUTE TO KOKSTAD. 12.8 18 FROM KOKSTAD TAXI RANK DOWER STREET JOIN MAIN STREET JOIN R56 PASS THE MAXIMUM PRISION TO GOGELA TAXI RANK AND ON RETURN SAME ROUTE TO KOKSTAD. 12.9 19 FROM KOKSTAD TAXI RANK DOWER STREET JOIN MAIN STREET TO HOPE STREET TO R56 TO PAKKIES TAXI RANK AND ON RETURN SAME ROUTE TO KOKSTAD. 12.10 20. FROM KOKSTAD TAXI RANK DOWER STREET JOIN HOPE STREET TO R56 TO NTSIKENI TAXI RANK AND RETURN ALONG THE SAME ROUTE TO KOKSTAD 12.11 ROUTE 26 KOKSTAD TO HARDING FROM DOWER STREET, MAIN STREET, TURN TO GROOM STREET, JOIN HOPE STREET, REJOIN R56 PASS STAFFORD'S POST, JOIN N2 TO HARDING RANK IN MAIN STREET AND ON RETURN SAME ROUTE TO KOKSTAD. 12.12 **ROUTE 27** KOKSTAD TO PORT SHEPSTONE FROM DOWER STREET, MAIN STREET, TURN TO GROOM STREET, JOIN HOPE STREET, REJOIN R56, PASS STAFFORD'S POST, JOIN N2, DROP OFF PASSENGERS AND PASS HARDING, PASS IZINGOLWENI TO MARBURG TO POST SHEPSTONE AND BACK SAME ROUTE TO KOKSTAD. 12.13 ROUTE 29 KOKSTAD TO SWARTBERG FROM DOWER STREET, MAIN STREET, JOIN R394, DROP OFF PASSENGERS AND PASS R617, DROP OFF PASSENGERS AND PASS FRANKLIN TO SWARTBERG TAXI RANK AND BACK SAME ROUTE TO KOKSTAD. 12.14 ROUTE 30 KOKSTAD TO TIGER HOEK FROM DOWER STREET, MAIN STREET, JOIN GROOM STREET, REJOIN HOPE STREET TO R56 TURN LEFT TO SINGISI ROAD, DROP OFF PASSENGERS AND PASS NGWINJINI TO TIGERHOEK TAXI RANK AND BACK SAME ROUTE TO KOKSTAD.

			transport Department: Transport Province of KwaZulu-Natal			GAZETTE LGKZNG70-2018-JAN REGION: ALL
1)	Ар	plication N	Jumber: APP0095367	2)	Gazette Number: LG	KZNG70-2018-JAN
·	ID I	NO. 54062	A PHUNGULA 40298087 SWAYIMANA TAXI ASSOCIATION	4)	Applicant Address: P O BOX 425 WARTBURG KWAZULU NATAL 3233	
		isting Lice NO. 48052	nce Holder: TM PHUNGULA 65411080	6)	Existing Licence Hol SWAYIMANA TAXI AS PO BOX 588, WARTE KWA ZULU NATAL KWA-ZULU NATAL 3233	SSOCIATION
7)		pe of appli ANSFER	cation: RENEWAL AND DECEASED	8)	Operating Licence N	umber: LKNKZN018282
				10)	1 X 13 (SEATED) + 0	(STANDING)
11) 12.1			GUNGUNDLOVU NE TAXI ASSOCIATION			
12.1						
		APPROVE	ED ROUTES			
		Route 1:-				
		SWAYIMA	NE TO PIETERMARITZBURG			
		Outbound	route:-			
			oved taxi rank at Swayimane into P423, left in n right into Retief St, right into Berg St to Chur			ytown Rd, into Church
		Inbound ro	oute:-			
			rch St Rank No 5 into East St, into Church St, taxi rank at Swayimane.	into G	reytown Rd, into R33 rig	ht into R614 into P423 to
12.2		Route 2:-				
		SWAYIMA	NE TO DURBAN VIA HAMMERSDALE AND	PINET	OWN	
		Outbound	Route:-			
	From approved taxi rank at Swayimane, left into P423 left into Nagel Dam Rd (MR1-3), right into R 103 into K Rd to approved taxi rank at Hammersdale drop off passengers. NO PICKING UP AT HAMMERSDALE Ret to R 103 right onto N3, left at M13 take Pinetown / Westmead off ramp, left into Old Main Rd, right into Moodi right into Hill St, left into Link Rd to approved taxi rank at Pinetown. Drop off only NO PICKING UP AT PINETOWN. Into Chapel St, right into Crompton St, left into M13, into N3, left into M4, right into Market Rd, ri into University Ave, right into Lancers Rd to approved rank in Durban, Lancers Rd Rank.					IAMMERSDALE Return ain Rd, right into Moodie St, PICKING UP AT right into Market Rd, right
	Inbound Route:-					
	From Lancers Rd Rank Durban, left into Warwick Ave, left onto N3 northbound, take Cato Ridge off ramp, right into R 103, left into Nagel Dam Rd, right into P423 to approved taxi rank in Swayimane. Drop off on roads D101 D457, D 1019 and D1013 in Swayimane permitted.					
		Alternative	inbound route:-			
			ers Rd Rank Durban, left into Warwick Ave inf tzburg into R33 right into R614 right into Windy e.			

		transport Department: Transport Province of KwaZulu-Natal	GAZETTE LGKZNG70-2018-JAN REGION: ALL
12.3	Route 3:-		
	WARTBUI	RG TO DALTON	
	Outbound	route:-	
		oved taxi rank in Wartburg into Mill Rd, right into R 614, left into D681 into approved taxi rank at Dalton.	Noodsburg Rd left into
	Inbound ro	pute:-	
	From appr Wartburg.	oved taxi rank at Dalton, into Noodsburg Rd into D681into R614 into Mill R	d to approved taxi rank at
12.4	Route 4:-		
	WARTBUI	RG TO GREYTOWN	
	Outbound	route:-	
		roved taxi rank in Wartburg into Mill Rd, right into R614, right into Noodsbur R33, right onto Sergeant St, to approved taxi rank in Greytown.	g Rd, left into Khamanzi Rd,
	Inbound ro	pute:-	
	From appr D681, into	roved taxi rank in Greytown, into Sergeant St into R 33 into Khamanzi Rd, i R614, into Mill Rd to approved taxi rank in Wartburg.	nto Noodsburg Rd, into
12.5	Route 5:-		
	WARTBUI	RG TO NEW HANOVER	
	Outbound	route:-	
		roved taxi rank at Wartburg into Mill Rd, left into R 614, right into Schroeder taxi rank at New Hanover.	r's Rd, left into R 33 left to
	Inbound ro	oute:-	
	From appr rank at Wa	roved taxi rank at New Hanover into R 33 into Schroeder Rd into R 614, int artburg.	o Mill Rd to approved taxi



			transport Department: Transport Province of KwaZulu-Natal		GAZETTE LGKZNG70-2018-JAN REGION: ALL
1)	Ap	plication N	Jumber: APP0095368	2)	Gazette Number: LGKZNG70-2018-JAN
3)	Ap ID	plicant: NI NO. 61061	N MLOTSHWA	_, 4)	Applicant Address: P.O BOX 71 NEWCATLE 2940
5)		isting Lice NO. 56041	nce Holder: SD MLOTSHWA 45510081	6)	Existing Licence Holder Address: P O BOX 50372 OSIZWENI OSIZWENI KWA-ZULU NATAL 2952
7)	OF	ERATING		8)	Operating Licence Number: LKNKZN0125975
9)			: MINIBUS TAXI	10)	1 X 9-16 (SEATED) + 0 (STANDING)
		gion: AMA			
12.1		From Osiz	FROM OSIZWENI TO MADADENI weni Township all Sections using authorised p ani then turn right at Teku to join BR1.	ublic r	road transport to join P483 at Empompini
12.2	.2 ROUTE 2 OSIZWENI TO MADADENI All section at Osizweni Township to join P483 at Jackalspan passing Empompini Teku,Khuzani then turn right join BR2 into Madadeni passing Breuery then use any other authorised public transport route via Madadeni Shopping Center,Amajuba Regional Office use all ranking and shopping facilities.			uthorised public transport route via Madadeni	
12.3		A. From O turn right in RETURN: RESTRIC B. Freom O Allen Stree RETURN: RESTRIC C. From O Empompin Sutherland RETURN: RESTRIC D.From Os Wessels R Newcastle RETURN: RESTRIC E.From Mr Farraday S Newcastle RETURN: RESTRIC	hto Allen Street turn left into Kirklands Street,tu SAME AS FORWARD ROUTE FION: NO RESTRICTION TO AND FROM. Dsizweni Section C,D & F Pass Makhanya Em et left into Kirkland Street,turn right into Voortre SAME AS FORWARD ROUTE. FION: NO RESTRICTION TO AND FROM. sizweni Section C,D & F Emathangini,Emaron ii and join P483, turn right into Hardwick Street d,turnright into Voortrekker Street into Newcast SAME AS FORWARD ROUTE FION TO AND FROM. sizweni Section C,D &F pass Khuzani,Manzan toad,turn right into Hardwick Street,left into Mu taxi rank. SAME AS FORWARD ROUTE, FION:NO RESTRICTION TO AND FROM. ndozo via Dicks,join P483,turn right into Asiphe Street,right into Hardwick Street,left into Murch taxi rank. SAME AS FORWARD ROUTE, FION:NO RESTRICTION TO AND FROM. Street,right into Hardwick Street,left into Murch taxi rank. SAME AS FORWARD ROUTE. FION:NO RESTRICTION TO AND FROM.	urn into afour, ekker S neni,Es t,left in tle taxi a,and irchiso	sitolo Esitolo,Esimbomvini,Xolani towards nto Harding Street,right into Allen Street,left into i rank. join P483,turn right into Asiphepe Road,Albert on Street,turn right into Voortrekker Street int Road,into Albert Wessels Street,turn right into
12.4		From New P354T,into			into Kirkland Street,turn left into Allen Street,into sfort entr with N11 Road to Ermelo with Kerk Street

		transport Department: Transport Province of KwaZulu-Nata	ıl	GAZETTE LGKZNG70-2018-JAN REGION: ALL
12.5	From New park surbu Road,inter Vryheid,tu	urbs,turn left into N11 Road,tu rsection enter P41(R34),turn rn right at cross Roads to PP	ekker Street,turn left to Kirkland Street,tu urn right to P486 via Blauchbosch to Utra left at Blood river on P41(R33) and R34 '523(R34) vai-Vryheid,pass Melmoth,turn in Road,turn right at Boxer Shopping Ce	echt,turnright to Utrecht via Stilwater BP Garage to n left to Enkwalini Ndundulu
12.6	From New Street,turn Utrecht,tur 3(R33),via	n right to Allen Street,via Arbo rn right to Utrecht Road inters n Stillwater BP Garage,turnrig R69),via Louwsburg,turn left a	aight across Terminus Street,into Voorte or Park Surburb,turn left to N11 turn right section enter P41(R34),turn left at Blood ht at cross Road before Vryheid into P5 t Roasd intersection into P52-3 (R66),vi	t to P486,via Osizweni to River intersection into P34- 23(R33) via Bhekuzulu Township
12.7	From New R23 until F R23,pass Street,turr	Pienaar Street,turn left to Alle Greylingstrad,Balfour,turn rig right to Devilliers,turn left inf	kker Street,left to Kirkland Street,turn left in Street,turn leftto N11 to R23 until Pien ht into N3,turn into M2,off to Harrow,into io Wanderers,into park City Rank.	naar Street in Volkrust turn left into o Anderson,turn right to Rissik
12.8	Street, turn 8. NEWC Sizwe Tax Continue Kerk Street	n left into Simmond Street,into ASTLE TO VRYHEID it Rank in Newcastle to join V with N11,turn right P483 Roa et up to Vryheid Station Taxi	NK, Devilliers Street,turn left Harrison Street M2 East into N3 and then continue with Toortrkker Street turn left into Marrchison d,turn right to R34 road,turn left at Bllod Rank and return over the same route. PICKED AND DROPPED OF AT BLOO	h same route. n Street,right into Allen Street River to R34 Road into Vryheid join
12.9	From New into N11 tu		ekker Street turn left into Marchison Street R34 turn left at Blood River to R34 tow	
12.10	From New N11,turn r Vryheid ar	ight to join P483,turn right R3	ekker street,turn left into Marchison Stree 34,turn left at Blood River to R34 towards toad until into Ulundi turn off proceed un	s Still Water continue towards
12.11	(a) From (Jackalasp Stop,Kwa(Return as Restriction (b) From (stop,Zimb) RETURN: RESTRIC (c) From (via P483 F RETURN: RESTRIC (d)From (Zimbuthu RETURN:	II TO UTRECHT & RETURN Disizweni Section C,D&E via an,Dicks turn off Mndozo Sch Cele Stop via either White Cir same as forward route 1:No restriction to and from Disizweni Section via Makhan utb Area via either White City SAME AS FORWARD ROU TION: NO RESTRICTION TO Disizweni C,D &E via Top Rar Road to Dick turn off Mndozo SAME AS FORWARD ROU TION:NO RESTRICTION TO Disizweni Section C,D &E via F	D AND FROM. hk,Emathangini,Emaromeni Esitolo Esibo bus Stop to Madeleni until Utrecht Taxi TE. AND FROM. khuzani,Manzana & join main road to P4 City or Emadeleni until Utrecht Taxi Ra	ans Dairy Stop,Zimbuthu Area top,Emasangweni stop Dicks bus omvu Xolani towards Empompini Rank. 183 dicks turn off Mndozo bus Stop

		transport Department: Transport Province of KwaZulu-Natal	GAZETTE LGKZNG70-2018-JAN REGION: ALL
12.12	12. NEW0	CASTLE - PIET RETIEF	
	to Allen S R543,pas R543,pas	vcastle Taxi Rank,into Terminus Street,turn right to Voortrkker St treet,turn left to N11, pass Charlestorm,into Langsnek Street at V s Vukuzakhe Township into Van Rebeck Street at Wakkerstroom s Durkers Dorp (Mapola) into Kerk Street at Piet Retief,turn right o Piet Retief Taxi Rank.	/olkrust,turn right at De Kock Street into n,turn left to Kruger Street into
12.13	13. NEW0	CASTLE - DURBAN	
	From New ladysmith	vcastle Taxi Rank Voortrekker Street turn to Kirkland Street,turn t ,Estcourt,Mooiriver,Pietermaritzburg drop passenger at Pinetown	to Allen Street turn to N11,bypass
12.14	From New Rank and NO PICKI	TE TO DUNDEE vcastle Taxi Rank into Voortrekker Srteet,turn to Allen Street to N return. ING UP EN ROUTE ON FORWARD JOURNEY,NO PICKING UF JOURNEY.	
12.15	From New with passe NO PICKI	ADYSMITH vcastle Taxi Rank into Voortrekker Street,turn Allen Street to N11 enger via same route. ING UP EN ROUTE ON FORWARD JOURNEY, NO PICKING U JOURNEY.	
12.16	From New ladysmith NO PICKI	E TO PIETERMARITZBURG vcastle Taxi into Voortrekker Street turn Kirkland Street,turn Aller ,Estcourt to N3 bypass Mooiriver,Howick to Pitermaritzburg and r ING UP EN ROUTE ON FORWARD,JOURNEY,NO PICKING UF JOURNEY.	return with passengers via same route.
12.17	From Sizv R23 Volk Nigel up to route. NO PICKI	astle to Spring we Taxi Rank Newcastle into Voortrekker street, turn left into Kirk rus until Pienaar street, then left into R23 again passing Greyling o Spring into second street then to long distance taxi at model tra ING UP EN ROUTE ON FORWARD JOURNEY,NO PICKING UF JOURNEY.	gstad, turn right into R51 passing Balfour ansfer centre and return on the same

			transport Department: Transport Province of KwaZulu-Natal			GAZETTE LGKZNG70-2018-JAN REGION: ALL
1)	Ар	plication N	Number: APP0095370	2)	Gazette Number: LG	KZNG70-2018-JAN
3)	ID As	NO. 61121	NEWTOWN ABC TRANS MINIBUS	4)	Applicant Address: PO BOX 58053 INANDA, DURBAN KWA ZULU-NATAL	
					4032	
5)			nce Holder: NOT APPLICABLE APPLICABLE	6)	Existing Licence Hol NOT APPLICABLE	der Address:
7)	Ту	pe of appli	cation: NEW OPERATING LICENCE	8)	Operating Licence N LGKZN1403000305	umber:
9)	Ve	hicle Type	: MINIBUS	10)	1 X 15 (SEATED) + 0	(STANDING)
11)	Re	gion: GRE	ATER NORTH			
12.1		FROM AN	IY OF THE ABOVE ROUTES TO THE FOLLW	VING [DESTINATIONS BEST	ER'S TAXI RANK.
		BHEKUZL	NY OF THE INNER CIRCLE ROUTES ABOVE ILU ROAD, LEFT INTO ITHENDELE DRIVE, L RAMP TO THE M25, RIGHT INTO BESTER'S ISE.	EFT I	NTO NTUZUMA ACCE	SS ROAD, RIGHT INTO
		2.2. KWAN	AASHU CROSS ROADS			
		RAMP, IN PROCEEL	Y OF THE INNER CIRCLE ROUTES ABOVE TO M25, LEFT INTO MALANDELA ROAD OF D TURNING RIGHT INTO KWAMASHU CROS UTE IN REVERSE.	F-RAN	IP, RIGHT INTO MALA	NDELA ROAD, AND
		2.3.KWAN	IASHU STATION			
		FROM AN	Y OF THE INNER CIRCLE ROUTES ABOVE	INTO	ITHENDELE ROAD IN	ГО:
			A ROAD, PROCEED ALONG NYALA ROAD, D TO KWAMASHU TAXI RANK AND RETURN			
			ALA ROAD, LEFT INTO SIBISI ROAD, RIGHT HU TAXI RANK AND RETURN ALONG THE S			PROCEED TO

		transport Department: Transport	GAZETTE LGKZNG70-2018-JAN					
AND DE LA COMPANY	NE SAUNE	Province of KwaZulu-Natal	REGION: ALL					
12.2	DURBAN .	TO NEWTOWN A, B &C						
	5.1.SOLDI	ER'S WAY TAXI RANK						
	CONNAUC RAMP, LE	S WAY TAXI RANK, INTO FIELD STREET, INTO ALBERT STREET, INTO GHT BRIDGE, INTO NORTH COAST ROAD; ONTO THE M25, INTO NTUZ FT INTO NTUZUMA ACCESS ROAD AND PROCEED ALONG ANY OF TI IN REVERSE.	ZUMA ACCESS ROAD OFF-					
	5.2. SOLD	IER'S WAY TAXI RANK						
	CANONG/ HIGHWAY	LDIERS WAY TAXI RANK, INTO FIELD STREET, LEFT INTO LEOPOLD ATE ROAD, INTO THE WESTERN FREEWAY (N3), ONTO THE N2, ALON ((M25), INTO NTUZUMA ACCESS ROAD OFF-RAMP, LEFT INTO NTUZU) ALONG ANY OF THE INNER CIRCLE ROUTES IN REVERSE.	IG THE KWAMASHU					
	5.3. CENT	5.3. CENTENARY ROAD TAXI RANK						
	ALBERT S	NTENARY ROAD TAXI RANK, INTO MARKET ROAD, LEFT INTO ALICE STREET, INTO UMGENI ROAD, INTO NORTH COAST ROAD, INTO THE ROAD OFF-RAMP, LEFT INTO NTUZUMA ACCESS ROAD, AND PROCE RCLE ROUTES IN REVERSE.	M25, INTO NTUZUMA					
	5.4. CENT	ENARY ROAD TAXI RANK						
	CANONG/ KWAMASI	NTENARY TAXI RANK, INTO MARKET ROAD, RIGHT INTO LEOPOLD S ATE ROAD, INTO THE WESTERN FREEWAY (N3), INTO THE N2, ALONG HU HIGHWAY (M25), INTO NTUZUMA ACCESS ROAD OFF-RAMP, LEFT D PROCEED ALONG ANY OF THE INNER ROUTES IN REVERSE.	G THE N2, INTO					
12.3	NEWTOW BHEKUZU SOWETO,	AXI RANK CORNER OF KING BHEKUZULU ROAD AND AN ACCESS RO 'N "A", LEFT INTO KING BHEKUZULU ROAD, TURN RIGHT PROCEEDIN ILU ROAD, TURN LEFT BEFORE THE MARKET, PROCEED ALONG THIS , PROCEED UNTIL INTERSECTION WITH KING BHEKUZULU ROAD, PR OF KING BHEKUZULU ROAD AND THE ROAD TO INANDA NEWTOWN	G ALONG KING S ROAD PARALLEL TO OCEED TO THE RANK					
	BHEKUZU GLEBE. T GROVE, L DRIVE IN	E RANK IN (1) ABOVE, LEFT INTO KING BHEKUZULU ROAD, PROCEED ILU ROAD, RIGHT INTO KING BHEKUZULU ROAD, LEFT INTO UNNAME URN LEFT AND PROCEED ALONG AN UNNAMED ROAD UNTIL INTERS .EFT INTO SOWETO GROVE, TURN RIGHT INTO KING BHEKUZULU DF FO SIYAYA ROAD, LEFT INTO KING BHEKUZULU ROAD, RIGHT INTO K .PHAMA AVENUE, PROCEED TURNING LEFT INTO PHAPHAMA AVENU	ED ROAD TO INANDA SECTION WITH SOWETO RIVE, ALONG SANDLWANA KHUPHUKA GROVE, LEFT					
	TURN RIG BHEKUZU RIGHT IN RIGHT IN	E RANK CORNER OF KING BHEKUZULU ROAD AND THE ACCESS ROA GHT INTO KING BHEKUZULU ROAD, RIGHT INTO AN ACCESS ROAD, L ILU ROAD, LEFT INTO SANDLWANA DRIVE, ALONG SANDLWANA DRIVE TO KING BHEKUZULU ROAD, LEFT INTO SINAMUVA DRIVE, RIGHT INT TO AN UNNAMED ROAD, LEFT INTO ITHENDELE DRIVE, LEFT INTO N TO M25	EFT INTO KING /E, INTO SIYAYA ROAD, FO SOMLANDELA DRIVE,					
	RIGHT IN SENZAKA GROVE, T	AXI RANK CORNER OF KING BHEKUZULU ROAD AND ACCESS ROAD TO KING BHEKUZULU ROAD, INTO ACCESS ROAD, INTO SOWETO GF HLE WALK, RIGHT INTO MASICEBE WAY AND PROCEED TURNING LE THEN RIGHT INTO KING BHEKUZULU ROAD, LEFT INTO SANDLWANA TE (B) ABOVE.	ROVE, RIGHT INTO					



transport

Department: Transport **Province of KwaZulu-Natal** GAZETTE

LGKZNG70-2018-JAN

REGION: ALL

12.43. FROM ANY OF THE INNER CIRCLE ROUTE ABOVE TO DURBAN (AND RETURN AS PER ROUTES IN 5).
3.1. OLD NORTH COAST ROAD"

NORTH COAST ROAD PASS CONNAUGHT BRIDGE INTO UMGENI ROAD, ALONG UMGENI ROAD INTO SOLDIERS WAY, SOLDIERS WAY TAXI RANK INTO FIELD STREET, LEOPOLD STREET, WARWICK AVENUE INTO CENTENARY ROAD TAXI RANK.

3.2. VIA SPAGHETTI JUNCTION.

N2 ON RAMP TO SPAGHETTI JUNCTION ALONG N3, INTO OLD DUTCH ROAD, LEFT INTO CENTENARY ROAD AND PROCEED TO CENTENARY ROAD TAXI RANK.

3.3. VIA POINT.

ALONG UMGENI ROAD, ARGYLE ROAD, BRICKHILL ROAD, POINT ROAD, BAY TERRACE, STANGER STREET, ORDNANCE ROAD, LEFT INTO SOLDIERS WAY, RIGHT INTO QUEENS STREET, RIGHT INTO FIELD STREET, RIGHT INTO SOLDIER'S WAY TAXI RANK.

(RESTRICTED FROM PICKING UP OR SETTING DOWN INTERMEDIATE PASSENGERS FROM ARGYLE ROAD TO ORDNANCE ROAD ON FORWARD AND RETURN JOURNEYS).

			transport Department: Transport Province of KwaZulu-Natal		GAZETTE LGKZNG70-2018-JAN REGION: ALL
				0)	
3)	Ap ID As	plicant: Bł NO. 74122	OSIZWENI UTRECHT B.TAXI	2) 4)	Gazette Number: LGKZNG70-2018-JAN Applicant Address: P.O BOX 50602 OSIZWENI 2952
		isting Lice NO. 73012	nce Holder: JT MDAKANE 10264086	6)	Existing Licence Holder Address: P.O BOX 30150 OSIZWENI
7)	Ту	pe of appli	cation: NORMAL TRANSFER	8)	2952 Operating Licence Number:
9)	Ve	hicle Type	: MINIBUS	10)	LGKZN0103000178 1 X 15 (SEATED) + 0 (STANDING)
·		gion: AMA		- /	
12.1			WCASTLE TAXI RANK, LEFT KIRKLAND, RIG 4 LEFT R33 ONTO R69 RIGHT INTO R618 T		
12.2	FROM NEWCASTLE TAXI RANK TURN LEFT INTO KIRKLAND STREET, TURN RIGHT INTO ALLEN STREET TURN LEFT INTO N11, TURN RIGHT INTO MR483, TURN RIGHT INTO R34, INTO THE TAXI RANK IN EMPANGENI AND RETURN.				
12.3		-	WCASTLE TAXI RANK LEFT KIRKLAND RIG O NKANDE ROAD TO NQUTHU TAXI RANK A		LEN STREET LEFT N11 RIGHT MR483 RIGHT RETURN.
12.4			WCASTLE TAXI RANK, LEFT INTO KIRKLAN LEFT TO R33 VRYHEID TAXI RANK AND RE		GHT ALLEN STREET LEFT MR483 RIGHT R34 N.
12.5					ALLEN STREET, RIGHT N11, LEFT N3, LEFT TO UMGENI ROAD DURBAN TAXI RANK AND
12.6			WCASTLE TAXI RANK, LEFT KIRKLAND, RIG EE TAXI RANK AND RETURN	GHT A	ALLEN STREET, RIGHT N11, LEFT R621 left R68
12.7			WCASTLE TAXI RANK, LEFT KIRKLAND RIG EE TAXI RANK AND RETURN.	SHT A	LLEN STREET RIGHT N11 LEFT R621 LEFT R68
12.8			RECHT TAXI RANK INTO R34, INTO MR483, EKKER STREET TO TERMINAS STREET TA		
12.9		RETURN.	IZWENI TAXI RANK, RIGHT INTO MR483, LE		
12.1	0	FROM OS	IZWENI TOP RANK P209 ROAD TO KWA-ME	DAKA	NE TAXI RANK AND RETURN.
12.1 ⁻	1	FROM OS	IZWENI TOWNSHIP ALL UNITS TO MADADE	ENI TO	OWNSHIP ALL SECTIONS AND RETURN.
12.1	2	PROM MAKHANYA TAXI RANK IN OSIZWENI ALONG OA75 STREET, TURN RIGHT INTO OA23 STREET, TURN RIGHT INTO OA1 STREET, TURN LEFT OSIZ3 STREET, TURN RIGHT INTO OB77 STREET, TURN RIGHT INTO OB2 STREET, TURN LEFT INTO OSIZ1 STREET, TURN LEFT INTO MR483, TURN RIGHT INTO ALBERT WESSELS STREET, TURN RIGHT INTO HARDWICK STREET, TURN LEFT INTO HARDING STREET, RIGHT INTO ALLEN STREET, LEFT INTO KIRKLAND STREET, RIGHT INTO VOORTREKKER STREET TO TERMINUS STREET TAXI RANK NEWCASTLE AND RETURN.			
12.1	3	INGWAVI	JMA TO EKUHLEHLENI		
		NONJINJI RETURN I ROUTE.	KAZI VIA MANISENI SAME ROAD D1840 PAS BACK TO MASHAVANE TURN LEFT TO D184	ST MA	43 PAST BRIDGE TURN LEFT TO D1840 VIA ASHVANE TURN LEFT TO KULEHLENI D1886 MANYISENI RETURN BACK MUSING SAME
12.1	4	NEWCAS	TLE TO DURBAN		
		THEN TUP	WCASTLE TAXI RANK TURN LEFT INTO KIF RNS RIGHT INTO N11 THEN TURNS LEFT IN RNS LEFT INTO ALBERT STREET THEN TUF D RETURN.	ITO N	

	transport Department: Transport Province of KwaZulu-Natal	GAZETTE LGKZNG70-2018-JAN REGION: ALL
12.15	NEWCASTLE TO PAULPIETERSBURG	
	FROM NEWCASTLE TAXI RANK TURN LEFT INTO KIRKLAND THEN TURNS RIG TURNS LEFT INTO N11 THEN TURN LEFT INTO MR483 THEN TURN RIGHT INT INTO R33 THEN TURN RIGHT INTO DUMBE TAXI RANK IN PAUL PIETERSBUR	TO R34 THEN TURN LEFT
12.16	NEWCASTLE TO NQUTHU	
	FROM NEWCASTLE TAXI RANK TURN LEFT INTO KIRKLAND THEN TURNS RIG THEN TURNS LEFT INTO N11 THEN TURNS RIGHT INTO MR483 THEN TURNS NKANDE ROAD TO NQUTHU TAXI RANK AND RETURN.	
12.17	NEWCASTLE TO EMPANGENI	
	FROM NEWCASTLE TAXI RANK TURNS LEFT INTO KIRKLAND STREET THEN STREET THEN TURNS LEFT INTO N11 THEN TURNS RIGHT INTO MR483 THEI THEN TO THE TAXI RANK IN EMANGENI AND RETURN.	
12.18	FROM NEWCASTLE TAXI RANK, LEFT KIRKLAND, RIGHT ALLEN STREET, RIG RIGHT INTO CHURCH STREET TO PIETERMARITZBURG TAXI RANK AND RET	

			transport Department: Transport Province of KwaZulu-Natal			GAZETTE LGKZNG70-2018-JAN REGION: ALL
1)	Ар	plication N	Number: APP0095376	2)	Gazette Number: LG	KZNG70-2018-JAN
3)	ID	NO. 2006/	STANT STAR TRADING 463 CC 154516/23 NOT AVAILABLE	4)	Applicant Address: 23 BOSTON ROAD WENTWORTH DURBAN KWAZULU-NATAL 4052	
5)			nce Holder: NOT APPLICABLE APPLICABLE	6)	Existing Licence Hol NOT APPLICABLE	der Address:
7)	Ту	pe of appli	cation: NEW OPERATING LICENCE	8)	Operating Licence N	umber: NOTAVAILABLE
9)		hicle Type		10)	1 X 50 (SEATED) + 20	0 (STANDING)
11)	Re	gion: UGU				
12.1	 2.1 1.0 - MAQAKALA PRIMARY AND MDLANGATHI HIGH – ST TERESA PRIMARY SCHOOL (16.1KM) HARDING S30.67852 E29.82393 TO S30.74199 E29.90787. FORWARD. STARTING POINT IN KWAMPIKWA AREA AT ST TERESA PRIMARY SCHOOL ON ROAD DG13, 2.7 KM TURN RIGHT AT T - JUNCTION ONTO ROAD P59, 4.2 KM TURN LEFT AT JUNCTION ONTO ROAD P5G AN PASS LUCKY 7 STORES, 7.5 KM PASS MACHI PRIMARY AND SIYAPHAMBILI SECONDARY SCHOOL TUR OFF (ROAD D9L2) ON ROAD D58, 8.2 KM PASS MJIKA PRIMARY SCHOOL TURN OFF (D910) ON ROAD P5G, L0.G KM PASS LNKANYENI YAMACHI PRIMARY SCHOOL TURN OFF AT TSHANGE SHOP ON ROAD P58, 10.8 KM KEEP RIGHT AT Y - JUNCTION ONTO ROAD D908, 14.2KM PASS MDLANGATHI HIGH SCHOOL TERMINAL POINT ON ROAD D90G, 16.1 KM CONTINUE ON ROAD D908 TO MAQAKALA PRIMARY SCHOOL TERMINAL POINT. RETURN. IN REVERSE OF FORWARD JOURNEY. 				ROAD DG13, 2.7 KM ON ONTO ROAD P5G AND CONDARY SCHOOL TURN OFF (D910) ON ROAD HANGE SHOP ON ROAD DLANGATHI HIGH 8 TO MAQAKALA	
	 2.2 1.1 - MAQAKALA PRIMARY AND MDLANGATHI HIGH TO ST TERESA PRIMARY SCHOOL (18.4 KM) HARDING 30.75920 E29.90857 TO S30.67852 E29.82393. FORWARD. STARTING POINT AT HOUSE NUMBER 270525 ON ROAD D908 IN GANGALA AREA, 2.3 KM PASS MAQAKALA PRIMARY SCHOOL TERMINAL POINT ON ROAD D908, 4.2 KM PASS MDLANGATHI HIGH SCHOOL TERMINAL POINT ON ROAD D908, 7.5 KM PASS LNKANYENI YAMACHI PRIMARY SCHOOL TERMINAL POINT ON ROAD D908, 7.5 KM PASS LNKANYENI YAMACHI PRIMARY SCHOOL TERMINAL POINT ON ROAD D908, 7.5 KM PASS LNKANYENI YAMACHI PRIMARY SCHOOL TERMINAL POINT ON ROAD D908, 7.5 KM PASS LNKANYENI YAMACHI PRIMARY SCHOOL TERMINAL POINT ON ROAD D908, 7.5 KM PASS MJIKA PRIMARY TURN OFF D910 ON ROAD P58, LO.9 KM PASS MACHI PRIMARY AND SIYAPHAMBILI SECONDARY SCHOOL TURN OFF D912 ON ROAD P58, 14.2 KM TURN RIGHT AT T - JUNCTION ONTO ROAD P59, 15.7 KM TURN LEFT AT T - JUNCTION ONTO ROAD D913, 18.4 KM CONTINUE ON ROAD D913 TO ST TERESA PRIMARY SCHOOL. RETURN. 					
		IN REVER	SE OF FORWARD JOURNEY.			

		transport Department: Transport	GAZETTE LGKZNG70-2018-JAN REGION: ALL
	State - State	Province of KwaZulu-Natal	
12.3		ANDENI PRIMARY AND MDLANGATHI HIGH. EQABENI (11.7 KM) HARI 5139 E29.9393'L.	DING 530.73837 E30.00083
	FORWAR	D.	
	WIN STO MDLANG ONTO UN ROAD, '10	G POINT AT EQABENI TAKE AWAY ON ROAD P58 IN EQABENI AREA, RE ON ROAD P58, 8.3 KM TURN LEFI AT JUNCTION ONTO ROAD D908 ATHI HIGH SCHOOL TERMINAL POINT ON ROAD D908, 8.9 KM TURN I INAMED ROAD THAT LEADS TO SCHOOL, 9.3 KM KEEP LEFT AT Y - J D.6 KM PASS KHUPKUKANI STORE ON UNNAMED ROAD, 11.7 KM COI ENI PRIMARY SCHOOL TERMINAL POINT.	8, 8.2 KM PASS LEFT AT T - JUNCTION UNCTION ONTO UNNAMED
	RETURN.		
	IN REVER	RSE OF FORWARD JOURNEY.	
12.4		INHLANGA PRIMARY - SPIN AND WIN AND NGQUNGQUMANI VILLAGI 3 E29.9.4430 TO S30.74816 E29.96055.	E (8.1 KM) HARDING
	FORWAR	D.	
	TURN RIC ROAD D9	G POINT AT SPIN AND WIN STORE ON ROAD P58 IN GANGALA AREA GHT AT 4 - WAY STOP ONTO ROAD D906, 3.7 KM PASS EMZINHLANG 05, 5.4 KM CONDUCT A U - TURN AT NGQUNGQUMANI VILLAGE ON F IE ON ROAD D906 TO EMZINHLANGA PRIMARY SCHOOL TERMINAL I	A PRIMARY SCHOOL ON ROAD D906, 8.1 KM
	RETURN.		
		RSE OF FORWARD JOURNEY.	
12.5	1.8 ST TE	RESA PRIMARY SCHOOL (13.8 KM) HARDING S30.70000 E29.79503 T	O S30.67852 E29.82393.
	FORWAR	D.	
	A U TURN TURN AT	G POINT AT HOUSE NUMBER 470220 ON ROAD D913 IN SMALL SETT I AT ST TERESA PRIMARY SCHOOL TERMINAL POINT ON ROAD D913 HOUSE NUMBER 470220 IN SMALL SETTLEMENT ON ROAD D913, 13 RESA PRIMARY SCHOOL TERMINAL POINT.	3, 9.2 KM CONDUCT A U -
	RETURN		
	LN REVE	RSE OF FORWARD JOURNEY	
12.6	SECOND	NTHO STOP TO INKANYENI YAMACHI PRIMARY TO MACHI PRIMARY A ARY SCHOOL AND RETURN TO MJIKA PRIMARY (14.3 KM, HARDTNG) E29.87775 AND S30.72891 E29.87190 TO S30.67870 E29.87775.	-
	FORWAR	D.	
	MACHI LE 7.9 KM OF	G POINT AT MBOTHO STOP, 1.5 KM PASS THANDANI STORE, 3.2 KM EARNERS, 5.6 KM PASS MJIKA TURN OFF, 6.9 KM TURN RIGHT TO M FF LOAD MACHI PRIMARY AND SIYAPHAMBILI SECONDARY LEARNE I LEFT AT T-JUNCTION ON P58, 10.1 KM TURN RIGHT TO MJIKA, 14.3	ACHI PRIMARY SCHOOL, RS, MAKE A U-TURN, 8.9
	RETURN.		
	IN REVER	RSE OF FORWARD JOURNEY.	

		transport Department: Transport Province of KwaZulu-Natal		GAZETTE LGKZNG70-2018-JAN REGION: ALL
12.7	TO 530.7	0857 E29.90435.	Y - VETHE AND MBOTHO (11.0 KM	I) HARDING S30.69077 E29.90872
	FORWAR	D.		
	AND MJIK ONTO RC PRIMARY UNNAMEI MBOTHO	KA AREA), 1.1 KM PASS CRECH DAD P58, 4.4 KM TURN LEFT A TURN OFF), 4.6 KM PASS LNH D ROAD, 6.3 KM PASS THAND STOP ON UNNAMED ROAD , 9	ON UNNAMED ROAD IN LITTLE SE HE ON UNNAMED ROAD, 2.4 KM TU IT - JUNCTION ONTO UNNAMED I KANYENI YAMACHI PRIMARY SCH ANI STORE ON UNNAMED ROAD,7 9.3 KM PASS THANDANI STORE OI MACHI PRIMARY SCHOOL TERMI	URN LEFT AT T - JUNCTION ROAD (LNKANYENI YAMACHI OOL TERMINAL POINT ON 7.8 KM CONDUCT A U - TURN AT N UNNAMED ROAD, 11.0 KM
	RETURN.			
		RSE OF FORWARD JOURNEY.		
12.8	2.0 - KWA	MPHIKWA PRIMARY SCHOOL	(17.3KM) HARDING S30.70000 E29	9.79503 TO S30.68561 E29.78089.
	FORWAR	D.		
	LEFT AT KWAMPH ROAD DG TURN AT ROAD D8	T JUNCTION ONTO ROAD D86 IKWA PRIMARY SCHOOL TER 62, 10.0 KM PASS ALBERT SE BUREA BOTTLE STORE ON R 6 2, 16.6 KM PASS D1100 TUR	470220 IN SMALL SETTLEMENT OI 2, 6.7 KM CROSS RIVER BRIDGE O MINAL POINT ON ROAD D862, 9.6 CONDARY SCHOOL ON ROAD D8 OAD DG62, 15'2 KM PASS ALBERT N OFF ON ROAD DG62, 17 '3 KM C MINAL POINT IN MPHIKWA AREA.	ON ROAD D862, 8.9 KM PASS KM PASS D1100 TURN OFF ON 62, 12.6 KM CONDUCT A U -
	RETURN.			
	IN REVER	RSE OF FORWARD JOURNEY.		
12.9	2.1 - KWA E29.78089		(1S.5 KM) HARDING 530.70000 E2	9.79503 TO S30.68561
	FORWAR	D.		
	LEFT AT KWAMPH ONTO RC ON ROAD	T - JUNCTION ONTO ROAD D8 IKWA PRIMARY SCHOOL TER DAD D1100, 12.2KM CONDUCT D1100, 14.8 KM TURN RIGHT	470220 IN SMALL SETTLEMENT OF 62,6.7 KM CROSS RIVER BRIDGE (MINAL POINT ON ROAD D862,9.6 F TAU - TURN AT HOUSE NUMBER (TAT T - JUNCTION ONTO ROAD D8 Y SCHOOL TERMINAL POINT IN M	ON ROAD D862, 8.9 KM PASS KM TURN LEFT AT T - JUNCTION 440204 IN SMALL SETTLEMENT 862, 15.5 KM CONTINUE ON
	RETURN.			
	LN REVE	RSE OF FORWARD JOURNEY.		
12.10	KWAMPH	IKWA PRIMARY SCHOOL (10.3) HARDING S30.67203 E29.75166	TO S30.68561 E29.78089.
	FORWAR	D.		
	SCHOOL ON ROAD LEFT AT SMALL SE	ON ROAD D862, 3'0 KM PASS DG62 AT KWAMPHIKWA PRIN T - JUNCTION ONTO ROAD D1 ETTLEMENT ON ROAD D1100,	TORE ON ROAD D862, 2.6 KM PAS D1100 TURN OFF ON ROAD D862, /ARY SCHOOL TERMINAL POINT I 100, 7'0 KM CONDUCT A U - TURN 9'6 KM TURN RIGHT AT T - JUNCT HIKWA PRIMARY SCHOOL TERMII	G.7 KM CONDUCT A U - TURN IN MPHIKWA AREA,4.4 KM TURN AT HOUSE NUMBER 440204 IN ION ONTO ROAD D862, 10.3 KM
	RETURN.			
	LN REVE	RSE OF FORWARD JOURNEY.		
·				

		transport Department: Transport Province of KwaZulu-Natal			GAZETTE LGKZNG70-2018-JAN REGION: ALL
1)	Application N	Number: APP0095387	2)	Gazette Number: LG	KZNG70-2018-JAN
3)	Applicant: D ID NO. 69012 Association:		4)	Applicant Address: C992, LULU ROAD HERMAN PLC UMBUMBULU 4105	
5)	Existing Lice ID NO. 64012	ence Holder: MJ KHUMALO 95571081	6)	Existing Licence Ho PO BOX 482 CARLETONVILLE, UI KWAZULU NATAL GAUTENG 2499	
7)	OPERATING				lumber: LKNKZN0130486
9)	Vehicle Type	: MINIBUS	10)	1 X 9 (SEATED) + 0 (STANDING)
11)	Region: UGL				
12.1	2. QOLO	QOLO TO DURBAN :			
	PROCEEL PROCEEL ONLY PRO PROCEEL	DLOQOLO TAXI RANK PICK UP AND PROCE DING TO DURBAN JOYNER ROAD DROP OF D WITH PROSPECTON ROAD JOINING OLD OCEED TO R102 DROP OFF ONLY PROCEE D TO M4 FREEWAY TO DURBAN RANK IN W Y BACK TO N2 DIRECT AND RETURN TO K	FF ONI MAIN ED WIT VARWI	LY PROCEED TO M35 ROAD ISIPINGO JOIN TH HIMALAYA ROAD I ICK AVENUE AND RE	ROAD DROP OFF ONLY NING M35 DROP OFF DROP OFF ONLY
12.2	3. QOLOO	QOLO TO TURTON			
		DLOQOLO PROCEED WITH P75 PICK UP AN D WITH SPOFU ROAD PICK UP AND PROCE LO.			
12.3	4. QOLO	QOLO TO PORT SHEPSTONE :			
	PROCEEL	DLOQOLO PROCEED WITH P75 PICK AND P D WITH SPOFU ROAD PICK UP AND PROCE D BACK TO QOLOQOLO.			
12.4	5. NOMO	YI TO DURBAN:			
	DRIFT 5 F TAXI RAN ONLY PR DROP OF DROP OF	MOYI /SNAGQU PICK UP AND PROCEED W PICK UP A PROCEED WITH ROAD P75 PICK IK DROP OFF ONLY WITH ROAD P22 JOIN F OCEED WITH N2 FREEWAY VIA ISIPINGO E F ONLY PROCEED WITH M35 DROP OFF O F ONLY PROCEED WITH M35 DROP OFF O F ONLY PROCEED.	UP AN P23 RC DROP NLY C	ND PROCEED WITH R DAD VIA SCOTTBURG OFF ONLY PROCEED ROSS PROSPECTON	COAD P197 VIA UMZINTO GH TAXI RANK DROP OFF WITH JOYNER ROADE I ROAD WITH RANA ROAD
12.5	6. EMADU	UNGENI TO DURBAN			
	UP PROC PROCEEI ISIPINGO OFF ONL	IADUNGENI PICK UP PROCEED WITHI UMG EED WITH ROAD P197 VIA UMZINTO TAXI I D WITH P23 ROAD VIA SCOTBURGH DROP THROUGH JOYNER ROAD PROCEED WITH Y PROCEED WITH PROSPECTON ROAD BA VICK AVENUE IN DURBAN RANK DROP OFF	RANK OFF C H M35 ACK T(DROP OFF ONLY PRO DNLY PROCEED WITH DROP OFF ONLY PRO N2 FREEWAY PROC	OCEED WITH P22 I N2 FREEWAY VIA OCEED WITH M35 DROP CEED WITH M4 FREEWAY

	transport Department: Transport Province of KwaZulu-Natal	GAZETTE LGKZNG70-2018-JAN REGION: ALL
12.6	7. UMZINTO TO QOLOQOLO: FROM APPROVED TAXI RANK LAOD AND PROCEED WITH P197 AND PROCEED QOLOQOLO LOCATION.) WITH P75 TO
12.7	11. DURBAN TO NOMOYI FROM APPROVED TAXI RANK LOAD AN PROCEED N2 SOUTH AND PROCEED N SOUTH AND PROCEED WITH P197 TO P75 AND PROCEED WITH LELLOS DRIFT LOCATION.	
12.8	19. EMADUNGENI TO UMGOHA : FROM APPROVED TAXI RANK LOAD AND PROCEED WITH MADUNGENI ROAD I P197 PROCEED TO UMHOHA TAXI RANK.	PROCEED WITH P75 TO

			transport Department: Transport Province of KwaZulu-Natal			GAZETTE LGKZNG70-2018-JAN REGION: ALL
1)	Ар	plication N	Number: APP0095389	2)	Gazette Number: LG	KZNG70-2018-JAN
3)	ID	NO. 2006/	ISTANT STAR TRADING 463 CC 154516/23 NOT AVAILABLE	4)	Applicant Address: 23 BOSTON ROAD WENTWORTH DURBAN KWAZULU-NATAL 4052	
5)			nce Holder: NOT APPLICABLE APPLICABLE	6)	Existing Licence Hole NOT APPLICABLE	der Address:
7)	Ту	pe of appli	ication: NEW OPERATING LICENCE	8)	Operating Licence N	umber: NOTAVAILABLE
9)	Ve	hicle Type	: BUS	10)	1 X 70 (SEATED) + 15	5 (STANDING)
11)	Re	gion: UGL	I-OGWINI			
12.1			AKALA PRIMARY AND MDLANGATHI HIGH 2 E29.82393 TO S30.74199 E29.90787.	– ST 1	ERESA PRIMARY SCH	iool (16.1KM) harding
		FORWAR	D.			
	STARTING POINT IN KWAMPIKWA AREA AT ST TERESA PRIMARY SCHOOL ON ROAD DG13, 2.7 KM TURN RIGHT AT T - JUNCTION ONTO ROAD P59, 4.2 KM TURN LEFT AT JUNCTION ONTO ROAD P5G / PASS LUCKY 7 STORES, 7,5 KM PASS MACHI PRIMARY AND SIYAPHAMBILI SECONDARY SCHOOL TU OFF (ROAD D9L2) ON ROAD D58, 8.2 KM PASS MJIKA PRIMARY SCHOOL TURN OFF (D910) ON ROAD P5G, L0.G KM PASS LNKANYENI YAMACHI PRIMARY SCHOOL TURN OFF AT TSHANGE SHOP ON RO/ P58, 10.8 KM KEEP RIGHT AT Y - JUNCTION ONTO ROAD D908, 14.2KM PASS MDLANGATHI HIGH SCHOOL TERMINAL POINT ON ROAD D90G, 16.1 KM CONTINUE ON ROAD D908 TO MAQAKALA PRIMARY SCHOOL TERMINAL POINT.				ON ONTO ROAD P5G AND CONDARY SCHOOL TURN OFF (D910) ON ROAD HANGE SHOP ON ROAD DLANGATHI HIGH	
		RETURN.				
		IN REVER	SE OF FORWARD JOURNEY.			
12.2	2		AKALA PRIMARY AND MDLANGATHI HIGH 30.75920 E29.90857 TO S30.67852 E29.823		TERESA PRIMARY SO	CHOOL (18.4 KM)
		FORWAR	D.			
		MAQAKAL SCHOOL TERMINA PASS MA KM TURN	G POINT AT HOUSE NUMBER 270525 ON R A PRIMARY SCHOOL TERMINAL POINT ON TERMINAL POINT ON ROAD D908, 7.5 KM F L POINT ON ROAD P58, 9.7 KM PASS MJIKA CHI PRIMARY AND SIYAPHAMBILI SECOND RIGHT AT T - JUNCTION ONTO ROAD P59, 4 KM CONTINUE ON ROAD D913 TO ST TEF	N ROA PASS I A PRIM DARY 3 15.7 I	D D908, 4.2 KM PASS NKANYENI YAMACHI MARY TURN OFF D9LC SCHOOL TURN OFF D KM TURN LEFT AT T -	MDLANGATHI HIGH PRIMARY SCHOOL ON ROAD P58, LO.9 KM 912 ON ROAD P58, 14.2
		RETURN.				
		IN REVER	SE OF FORWARD JOURNEY.			

		transport		GAZETTE
25		Department:		
		Transport		
CARLOSING .	SLUTE	Province of KwaZulu-Nata	I	REGION: ALL
12.3		ANDENI PRIMARY AND MD 5139 E29.9393'L.	LANGATHI HIGH. EQABENI (11.7	KM) HARDING 530.73837 E30.00083
	FORWAR	D.		
	WIN STOP MDLANGA ONTO UN ROAD, '10	RE ON ROAD P58, 8.3 KM T ATHI HIGH SCHOOL TERMI NAMED ROAD THAT LEAD	URN LEFI AT JUNCTION ONTO F NAL POINT ON ROAD D908, 8.9 S TO SCHOOL, 9.3 KM KEEP LEF STORE ON UNNAMED ROAD, 12	KM TURN LEFT AT T - JUNCTION T AT Y - JUNCTION ONTO UNNAMED
	RETURN.			
	IN REVER	SE OF FORWARD JOURNE	Y.	
12.4		NHLANGA PRIMARY - SPIN 3 E29.9.4430 TO S30.74816	I AND WIN AND NGQUNGQUMA E29.96055.	NI VILLAGE (8.1 KM) HARDING
	FORWAR	D.		
	TURN RIG ROAD D9	GHT AT 4 - WAY STOP ONT 05, 5.4 KM CONDUCT A U -		
	RETURN.			
		RSE OF FORWARD JOURN		
12.5	1.8 ST TE	RESA PRIMARY SCHOOL (13.8 KM) HARDING S30.70000 E2	29.79503 TO S30.67852 E29.82393.
	FORWAR	D.		
	A U TURN TURN AT	AT ST TERESA PRIMARY	SCHOOL TERMINAL POINT ON F	IALL SETTLEMENT, 4.6 KM CONDUCT ROAD D913, 9.2 KM CONDUCT A U - D D913, 13.8 KM CONTINUE ON ROAD
	RETURN			
	LN REVE	RSE OF FORWARD JOURN	EY	
12.6	SECOND	ARY SCHOOL AND RETURI	YAMACHI PRIMARY TO MACHI F NTO MJIKA PRIMARY (14.3 KM, 1 E29.87190 TO S30.67870 E29.87	HARDTNG 530.69048 E29.92546 TO
	FORWAR	D.		
	MACHI LE 7.9 KM OF	ARNERS, 5.6 KM PASS MJ F LOAD MACHI PRIMARY LEFT AT T-JUNCTION ON	IKA TURN OFF, 6.9 KM TURN RIG AND SIYAPHAMBILI SECONDAR	RE, 3.2 KM OFF LOAD LNKANYENI GHT TO MACHI PRIMARY SCHOOL, Y LEARNERS, MAKE A U-TURN, 8.9 JIKA, 14.3 KM TO MJIKA PRIMARY
	RETURN.			
	IN REVER	SE OF FORWARD JOURNE	Υ.	

		transport	GAZETTE
- Carbon		Transport Province of KwaZulu-Natal	LGKZNG70-2018-JAN REGION: ALL
12.7		INKANYENI YAMACHI PRIMARY - VETHE AND MBO 0857 E29.90435.	THO (11.0 KM) HARDING S30.69077 E29.90872
	FORWAR	D.	
	AND MJIH ONTO RC PRIMARY UNNAME MBOTHO	G POINT AT VETHES HOUSE ON UNNAMED ROAD (A AREA), 1.1 KM PASS CRECHE ON UNNAMED RO (AD P58, 4.4 KM TURN LEFT AT T - JUNCTION ONT (* TURN OFF), 4.6 KM PASS LNKANYENI YAMACHI P D ROAD, 6.3 KM PASS THANDANI STORE ON UNNA (* STOP ON UNNAMED ROAD, 9.3 KM PASS THANDA JE ON ROAD TO INKANYENI YAMACHI PRIMARY SO	AD, 2.4 KM TURN LEFT AT T - JUNCTION O UNNAMED ROAD (LNKANYENI YAMACHI RIMARY SCHOOL TERMINAL POINT ON AMED ROAD,7.8 KM CONDUCT A U - TURN AT ANI STORE ON UNNAMED ROAD, 11.0 KM
	RETURN.		
		RSE OF FORWARD JOURNEY.	
12.8	2.0 - KWA	MPHIKWA PRIMARY SCHOOL (17.3KM) HARDING S	330.70000 E29.79503 TO S30.68561 E29.78089.
	FORWAR	D.	
	LEFT AT KWAMPH ROAD DO TURN AT ROAD D8	G POINT AT HOUSE NUMBER 470220 IN SMALL SE T JUNCTION ONTO ROAD D862, 6.7 KM CROSS RIV IIKWA PRIMARY SCHOOL TERMINAL POINT ON RO G62, 10.0 KM PASS ALBERT SECONDARY SCHOOL BUREA BOTTLE STORE ON ROAD DG62, 15'2 KM F I6 2, 16.6 KM PASS D1100 TURN OFF ON ROAD DG6 IIKWA PRIMARY SCHOOL TERMINAL POINT IN MPH	ER BRIDGE ON ROAD D862, 8.9 KM PASS AD D862, 9.6 KM PASS D1100 TURN OFF ON ON ROAD D862, 12.6 KM CONDUCT A U - PASS ALBERT SECONDARY SCHOOL ON 62, 17 '3 KM CONTINUE ON ROAD D862 TO
	RETURN.		
		RSE OF FORWARD JOURNEY.	
12.9	2.1 - KWA E29.7808	MPHIKWA PRIMARY SCHOOL (1S.5 KM) HARDING 9.	530.70000 E29.79503 TO S30.68561
	FORWAR	D.	
	LEFT AT KWAMPH ONTO RC ON ROAE	G POINT AT HOUSE NUMBER 470220 IN SMALL SE T - JUNCTION ONTO ROAD D862,6.7 KM CROSS RIV IIKWA PRIMARY SCHOOL TERMINAL POINT ON RO DAD D110O, 12.2KM CONDUCT A U - TURN AT HOU D D110O, 14.8 KM TURN RIGHT AT T - JUNCTION OI 62 TO KWAMPHIKWA PRIMARY SCHOOL TERMINA	VER BRIDGE ON ROAD D862, 8.9 KM PASS AD D862,9.6 KM TURN LEFT AT T - JUNCTION SE NUMBER 440204 IN SMALL SETTLEMENT NTO ROAD D862, 15.5 KM CONTINUE ON
	RETURN.		
		RSE OF FORWARD JOURNEY.	
12.10	KWAMPH	IIKWA PRIMARY SCHOOL (10.3) HARDING S30.6720	3 E29.75166 TO S30.68561 E29.78089.
	FORWAR	D.	
	SCHOOL ON ROAE LEFT AT SMALL SI	G POINT AT BUREA BOTTLE STORE ON ROAD D86 ON ROAD D862, 3'0 KM PASS D1100 TURN OFF ON D DG62 AT KWAMPHIKWA PRIMARY SCHOOL TERM T - JUNCTION ONTO ROAD D1100, 7'0 KM CONDUC ETTLEMENT ON ROAD D1100, 9'6 KM TURN RIGHT JE ON ROAD DG62 TO KWAMPHIKWA PRIMARY SC	I ROAD D862, G.7 KM CONDUCT A U - TURN IINAL POINT IN MPHIKWA AREA,4.4 KM TURN T A U - TURN AT HOUSE NUMBER 440204 IN AT T - JUNCTION ONTO ROAD D862, 10.3 KM
	RETURN.		
	LN REVE	RSE OF FORWARD JOURNEY.	

			transport Department: Transport Province of KwaZulu-Natal			GAZETTE LGKZNG70-2018-JAN REGION: ALL
1)	Ар	plication N	Number: APP0095394	2)	Gazette Number: LG	KZNG70-2018-JAN
3)	ID	NO. 2006/1	STANT STAR TRADING 463 CC 154516/23 NOT AVAILABLE	4)	Applicant Address: 23 BOSTON ROAD WENTWORTH DURBAN KWAZULU-NATAL 4052	
5)			nce Holder: NOT APPLICABLE APPLICABLE	6)	Existing Licence Hol NOT APPLICABLE	der Address:
7)	Ту	pe of appli	cation: NEW OPERATING LICENCE	8)	Operating Licence N	umber: NOTAVAILABLE
9)	Ve	hicle Type	: BUS	10)	1 X 66 (SEATED) + 0	(STANDING)
11)	Re	gion: UGU				
12.1			AKALA PRIMARY AND MDLANGATHI HIGH 2 E29.82393 TO S30.74199 E29.90787. D.	– ST 1	ERESA PRIMARY SCI	HOOL (16.1KM) HARDING
	STARTING POINT IN KWAMPIKWA AREA AT ST TERESA PRIMARY SCHOOL ON ROAD DG13, 2.7 KM TURN RIGHT AT T - JUNCTION ONTO ROAD P59, 4.2 KM TURN LEFT AT JUNCTION ONTO ROAD P5G AN PASS LUCKY 7 STORES, 7,5 KM PASS MACHI PRIMARY AND SIYAPHAMBILI SECONDARY SCHOOL TUR OFF (ROAD D9L2) ON ROAD D58, 8.2 KM PASS MJIKA PRIMARY SCHOOL TURN OFF (D910) ON ROAD P5G, L0.G KM PASS LNKANYENI YAMACHI PRIMARY SCHOOL TURN OFF AT TSHANGE SHOP ON ROAD P58, 10.8 KM KEEP RIGHT AT Y - JUNCTION ONTO ROAD D908, 14.2KM PASS MDLANGATHI HIGH SCHOOL TERMINAL POINT ON ROAD D90G, 16.1 KM CONTINUE ON ROAD D908 TO MAQAKALA PRIMARY SCHOOL TERMINAL POINT.				ON ONTO RÓAD P5G AND CONDARY SCHOOL TURN OFF (D910) ON ROAD HANGE SHOP ON ROAD DLANGATHI HIGH	
		RETURN.				
12.2	IN REVERSE OF FORWARD JOURNEY.					
		IN REVER	SE OF FORWARD JOURNEY.			

		transport Department:	GAZETTE
	ME SAUTE	Transport Province of KwaZulu-Natal	REGION: ALL
12.3		ANDENI PRIMARY AND MDLANGATHI HIGH. EQABENI (11.7 KM) HARI 5139 E29.9393'L.	DING 530.73837 E30.00083
	FORWAR	D.	
	WIN STOP MDLANG ONTO UN ROAD, '10	G POINT AT EQABENI TAKE AWAY ON ROAD P58 IN EQABENI AREA, RE ON ROAD P58, 8.3 KM TURN LEFI AT JUNCTION ONTO ROAD D904 ATHI HIGH SCHOOL TERMINAL POINT ON ROAD D908, 8.9 KM TURN INAMED ROAD THAT LEADS TO SCHOOL, 9.3 KM KEEP LEFT AT Y - J 0.6 KM PASS KHUPKUKANI STORE ON UNNAMED ROAD, 11.7 KM COU ENI PRIMARY SCHOOL TERMINAL POINT.	8, 8.2 KM PASS LEFT AT T - JUNCTION IUNCTION ONTO UNNAMED
	RETURN.		
	IN REVER	RSE OF FORWARD JOURNEY.	
12.4		INHLANGA PRIMARY - SPIN AND WIN AND NGQUNGQUMANI VILLAGI 3 E29.9.4430 TO S30.74816 E29.96055.	E (8.1 KM) HARDING
	FORWAR	D.	
	TURN RIG ROAD D9	G POINT AT SPIN AND WIN STORE ON ROAD P58 IN GANGALA AREA GHT AT 4 - WAY STOP ONTO ROAD D906, 3.7 KM PASS EMZINHLANG 05, 5.4 KM CONDUCT A U - TURN AT NGQUNGQUMANI VILLAGE ON F IE ON ROAD D906 TO EMZINHLANGA PRIMARY SCHOOL TERMINAL	A PRIMARY SCHOOL ON ROAD D906, 8.1 KM
	RETURN.		
	LN REVE	RSE OF FORWARD JOURNEY.	
12.5	1.8 ST TE	RESA PRIMARY SCHOOL (13.8 KM) HARDING S30.70000 E29.79503 T	O S30.67852 E29.82393.
	FORWAR	D.	
	A U TURN TURN AT	G POINT AT HOUSE NUMBER 470220 ON ROAD D913 IN SMALL SETT AT ST TERESA PRIMARY SCHOOL TERMINAL POINT ON ROAD D913 HOUSE NUMBER 470220 IN SMALL SETTLEMENT ON ROAD D913, 13 RESA PRIMARY SCHOOL TERMINAL POINT.	3, 9.2 KM CONDUCT A U -
	RETURN		
	LN REVE	RSE OF FORWARD JOURNEY	
12.6	SECOND	OTHO STOP TO INKANYENI YAMACHI PRIMARY TO MACHI PRIMARY A ARY SCHOOL AND RETURN TO MJIKA PRIMARY (14.3 KM, HARDTNG) E29.87775 AND S30.72891 E29.87190 TO S30.67870 E29.87775.	
	FORWAR	D.	
	MACHI LE 7.9 KM OF	G POINT AT MBOTHO STOP, 1.5 KM PASS THANDANI STORE, 3.2 KM EARNERS, 5.6 KM PASS MJIKA TURN OFF, 6.9 KM TURN RIGHT TO M/ FF LOAD MACHI PRIMARY AND SIYAPHAMBILI SECONDARY LEARNE I LEFT AT T-JUNCTION ON P58, 10.1 KM TURN RIGHT TO MJIKA, 14.3	ACHI PRIMARY SCHOOL, RS, MAKE A U-TURN, 8.9
	RETURN.		
	IN REVER	RSE OF FORWARD JOURNEY.	

		transport Department: Transport Province of KwaZulu-Natal		GAZETTE LGKZNG70-2018-JAN REGION: ALL
12.7	TO 530.7	0857 E29.90435.	Y - VETHE AND MBOTHO (11.0 KM	I) HARDING S30.69077 E29.90872
	FORWAR	D.		
	AND MJIK ONTO RC PRIMARY UNNAMEI MBOTHO	(A AREA), 1.1 KM PASS CRECH DAD P58, 4.4 KM TURN LEFT A TURN OFF), 4.6 KM PASS LNH D ROAD, 6.3 KM PASS THAND STOP ON UNNAMED ROAD , 9	ON UNNAMED ROAD IN LITTLE SE HE ON UNNAMED ROAD, 2.4 KM TU IT - JUNCTION ONTO UNNAMED I KANYENI YAMACHI PRIMARY SCH ANI STORE ON UNNAMED ROAD,7 9.3 KM PASS THANDANI STORE OI MACHI PRIMARY SCHOOL TERMI	URN LEFT AT T - JUNCTION ROAD (LNKANYENI YAMACHI OOL TERMINAL POINT ON 7.8 KM CONDUCT A U - TURN AT N UNNAMED ROAD, 11.0 KM
	RETURN.			
		RSE OF FORWARD JOURNEY.		
12.8	2.0 - KWA	MPHIKWA PRIMARY SCHOOL	(17.3KM) HARDING S30.70000 E29	9.79503 TO S30.68561 E29.78089.
	FORWAR	D.		
	LEFT AT KWAMPH ROAD DG TURN AT ROAD D8	T JUNCTION ONTO ROAD D86 IKWA PRIMARY SCHOOL TER 62, 10.0 KM PASS ALBERT SE BUREA BOTTLE STORE ON R 6 2, 16.6 KM PASS D1100 TUR	470220 IN SMALL SETTLEMENT OI 2, 6.7 KM CROSS RIVER BRIDGE O MINAL POINT ON ROAD D862, 9.6 CONDARY SCHOOL ON ROAD D8 OAD DG62, 15'2 KM PASS ALBERT N OFF ON ROAD DG62, 17 '3 KM C MINAL POINT IN MPHIKWA AREA.	ON ROAD D862, 8.9 KM PASS KM PASS D1100 TURN OFF ON 62, 12.6 KM CONDUCT A U -
	RETURN.			
	IN REVER	RSE OF FORWARD JOURNEY.		
12.9	2.1 - KWA E29.78089		(1S.5 KM) HARDING 530.70000 E2	9.79503 TO S30.68561
	FORWAR	D.		
	LEFT AT KWAMPH ONTO RC ON ROAD	T - JUNCTION ONTO ROAD D8 IKWA PRIMARY SCHOOL TER DAD D1100, 12.2KM CONDUCT D1100, 14.8 KM TURN RIGHT	470220 IN SMALL SETTLEMENT OF 62,6.7 KM CROSS RIVER BRIDGE (MINAL POINT ON ROAD D862,9.6 F TAU - TURN AT HOUSE NUMBER (TAT T - JUNCTION ONTO ROAD D8 Y SCHOOL TERMINAL POINT IN M	ON ROAD D862, 8.9 KM PASS KM TURN LEFT AT T - JUNCTION 440204 IN SMALL SETTLEMENT 862, 15.5 KM CONTINUE ON
	RETURN.			
	LN REVE	RSE OF FORWARD JOURNEY.		
12.10	KWAMPH	IKWA PRIMARY SCHOOL (10.3) HARDING S30.67203 E29.75166	TO S30.68561 E29.78089.
	FORWAR	D.		
	SCHOOL ON ROAD LEFT AT SMALL SE	ON ROAD D862, 3'0 KM PASS DG62 AT KWAMPHIKWA PRIN T - JUNCTION ONTO ROAD D1 ETTLEMENT ON ROAD D1100,	TORE ON ROAD D862, 2.6 KM PAS D1100 TURN OFF ON ROAD D862, /ARY SCHOOL TERMINAL POINT I 100, 7'0 KM CONDUCT A U - TURN 9'6 KM TURN RIGHT AT T - JUNCT HIKWA PRIMARY SCHOOL TERMII	G.7 KM CONDUCT A U - TURN IN MPHIKWA AREA,4.4 KM TURN AT HOUSE NUMBER 440204 IN ION ONTO ROAD D862, 10.3 KM
	RETURN.			
	LN REVE	RSE OF FORWARD JOURNEY.		
·				

			transport Department: Transport Province of KwaZulu-Natal			GAZETTE LGKZNG70-2018-JAN REGION: ALL
1)		•	Number: APP0095395	2)	Gazette Number: LGP	KZNG70-2018-JAN
3)	ĪD	plicant: E NO. 59042 sociation:		4)	Applicant Address: 260 KWA MAKHUTHA AMANZIMTOTI KWAZULU-NATAL	λ
					4126	
5)			nce Holder: NOT APPLICABLE APPLICABLE	6)	Existing Licence Hole NOT APPLICABLE	der Address:
7)	-		cation: NEW OPERATING LICENCE	8)	Operating Licence N u LGKZN1103000033	
9)			: MINIBUS TAXI	10)	1 X 9-16 (SEATED) +	0 (STANDING)
<u> </u>		gion: NINC				
12.1		C AND PH LEFT R60	NDEV, RAINBOW PARK, ILLOVU TOWNSHI IASE 1- 5 ALL ALONG APPROVED EXISTING 3, SHOSI, TO JUNCTION WITH ROAD P242 D NORTH COAST ROAD).	g unn	AMED ROAD WITHIN I	LLOVU TOWNSHIP AND
12.2			NI: ADAMS MISSION RESERVE ON D1058, 7 ENI STORE, TO ITS JUNCTION WITH P242, F 971.			
12.3		ENKANYI	SWENI.			
			D DIPPING TANK ADAMS MISSION ON D994 N WITH ROAD P242, LEFT P242 TO ITS JUN			THESE ROUTES TO ITS
12.4	I	JUNCTION	NK AT FAKAZI SCHOOL ON D1060 TO ITS J N TO P197-1.		,	
12.5			HAZENI RIVER BRIDGE ADAMS MISSION A 42 RIGHT P242 WOODHOUSE, TO ITS JUNC			D TO ITS JUNCTION WITH
12.6			/ELISHA RANK ADAMS MISSION ALONG UN N WITH P242, LEFT P242 WOODHOUSE, TO			
12.7		7. DURBA	Ν.			
		7.1 FIRST	ALTERNATE.			
			D FURTHER ON P242 BECOMING M37, OLD INCTION WITH N2, THEN LEFT N2.	MAIN	I ROAD ALSO KNOW A	AS MOSS KOLNIK ROAD
		7.2. THE A	ALTERNATIVE TO N2:			
		PASS KIN	LNICK DRIVE M37, ACROSS N2 INTO KING GSWAY HOSPITAL, LEFT HEATHER ROAD FIRST AND SECOND ALTERNATIVE INTO D	INTO	HUDD ROAD, LEFT DI	AY ROAD (ALSO R102) CKENS ROAD, RIGHT
		RIGHT BR RANK 119	FT M4, LEFT MOORE ROAD, RIGHT GALE S OAD STREET, RIGHT SMITH STREET, RIGI IN ALEXANDRA STREET AND RETURN FR NTO ON RAMP M4 ALONG THE SAME ROAI IN.	HT RU OM AI	SSEL STREET, LEFT A LEXANDRA STREET R	ALEXANDRA STREET TO ANK ACROSS SMITH
12.8			PINGO, LEFT INTO P197 ALSO KNOW AS O LLVIEW ROAD, ISIPINGO RANK AND RETUP N.			

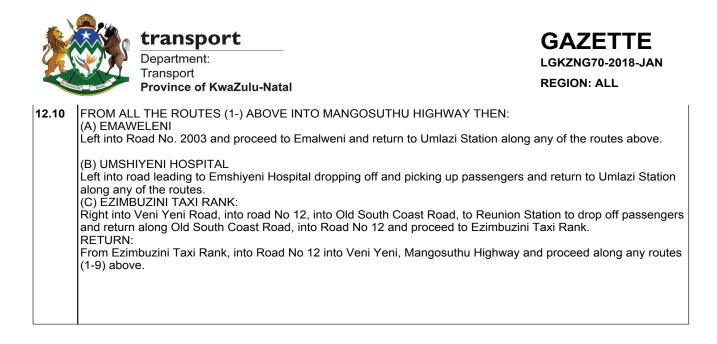
		transport Department: Transport Province of KwaZulu-Natal	GAZETTE LGKZNG70-2018-JAN REGION: ALL
12.9	PROSPEC	CTON	
	9.1. FIRST	LATERNATIVE.	
	KINGSWA JOYNER F EAST ACF	CINGSWAY, P242 BECOMING M37 OR OSS KOLNICK DRIVE ACROSS N AY ROAD, LEFT KINGSWAY ROAD BECOMING PROSPECTON ROAD TO ROAD, RIGHT JOYNER ROAD TO ITS JUNCTION WITH THE AVENUE E ROSS R102 OR PROSPECTON ROAD, INTO BALTEX ROAD, INTO THE CTON ROAD AND RETURN TO JOYNER ROAD, RIGHT N2 SOUTH ON R	D ITS JUNCTION WITH AST, ALONG AVENUE AVENUE EAST RIGHT
	ALTERNA	ATIVE BACK TO BALTEX ROAD,	
		AVENUE EAST RIGHT INTO PROSPECTON ROAD SOUTH BECOMING SOUTH AND RETURN ALONG THE N2.	JOYNER ROAD LEFT ON
	9.2. SECC	DND ALTERNATIVE.	
	TO ITS JU AVENUE I BALTEX F	COMING M37 OLD MAIN ROAD OR MOSS KOLNICK DRIVE, LEFT N2 ON INCTION WITH JOYNER ROAD OFF RAMP PROSPECTON, RIGHT JOYN EAST EITHER THROUGH PROSPECTON ROAD AND RETURN TO JOYN ROAD, LEFT JEFFELS ROAD, JOYNER ROAD LEFT TO ON RAMP N2 SC HE SAME ROUTE.	NER ROAD, LEFT THE NER ROAD OR RIGHT
12.10	10. MSAH	WENI TO AMANZIMTOTI.	
	10.1. FIRS	ST ALTERNATIVE.	
	KINGSWA	O M37 RIGHT INTO KINGSWAY TO RANK OPPOSITE RAILWAY STATIO Y RIGHT NDONGENI DRIVE, LEFT RIVERSIDE ROAD, RIGHT ISUNDU FT TO KINGSWAY AND RETURN ALONG THE SAME ROUTE.	
	10.2. SEC	OND ALTERNATIVE.	
		D BLAZEWAY, RIGHT UMDONI ROAD, LEFT LEWIS DRIVE, LEFT NELSO GHT KINGSWAY AND RANK AT STATION AND RETURN ON THE SAME	
	P242 AND	TION: ALL ROUTE IN B ARE RESTRICTED FROM PICKING BEYOUND T) P197-1 FROM ANY ROUTE IN A TO THEIR DESTINATION AND ON RE UNTIL JUNCTION ARE REACHED NO PASSENGERS TO BE SET DOW!	TURN TRIPS TO THEIR

			transport Department: Transport Province of KwaZulu-Natal		GAZETTE LGKZNG70-2018-JAN REGION: ALL
1)	Ар	plication N	Number: APP0095396	2)	Gazette Number: LGKZNG70-2018-JAN
3)	ĪD	NO. 2006/	ISTANT STAR TRADING 463 CC 154516/23 NOT AVAILABLE	4)	Applicant Address: 23 BOSTON ROAD WENTWORTH DURBAN KWAZULU-NATAL 4052
5)			ence Holder: NOT APPLICABLE APPLICABLE	6)	Existing Licence Holder Address: NOT APPLICABLE
7)	Ту	pe of appli	ication: NEW OPERATING LICENCE	8)	Operating Licence Number: NOTAVAILABLE
9)		hicle Type gion: UGL		10)	1 X 54 (SEATED) + 18 (STANDING)
11)		-			
12.1		SECONDA	THO STOP TO INKANYENI YAMACHI PRIM ARY SCHOOL AND RETURN TO MJIKA PRIM) E29.87775 AND S30.72891 E29.87190 TO S	ЛARY	(14.3 KM, HARDTNG 530.69048 E29.92546 TO
		FORWAR	D.		
		MACHI LE 7.9 KM OF	ARNERS, 5.6 KM PASS MJIKA TURN OFF, 6 FF LOAD MACHI PRIMARY AND SIYAPHAME LEFT AT T-JUNCTION ON P58, 10.1 KM TU	6.9 KN BILI SE	DANI STORE, 3.2 KM OFF LOAD LNKANYENI M TURN RIGHT TO MACHI PRIMARY SCHOOL, ECONDARY LEARNERS, MAKE A U-TURN, 8.9 IGHT TO MJIKA, 14.3 KM TO MJIKA PRIMARY
		RETURN.			
		IN REVER	SE OF FORWARD JOURNEY.		
12.2	2		NKANYENI YAMACHI PRIMARY - VETHE AN 0857 E29.90435.	ND ME	BOTHO (11.0 KM) HARDING S30.69077 E29.90872
		FORWAR	D.		
	STARTING POINT AT VETHES HOUSE ON UNNAMED ROAD IN LITTLE SETTLEMENT (ROAD ACROS AND MJIKA AREA), 1.1 KM PASS CRECHE ON UNNAMED ROAD, 2.4 KM TURN LEFT AT T - JUNCTIO ONTO ROAD P58, 4.4 KM TURN LEFT AT T - JUNCTION ONTO UNNAMED ROAD (LNKANYENI YAMA PRIMARY TURN OFF), 4.6 KM PASS LNKANYENI YAMACHI PRIMARY SCHOOL TERMINAL POINT ON UNNAMED ROAD, 6.3 KM PASS THANDANI STORE ON UNNAMED ROAD, 7.8 KM CONDUCT A U - TU MBOTHO STOP ON UNNAMED ROAD , 9.3 KM PASS THANDANI STORE ON UNNAMED ROAD, 11.0 F CONTINUE ON ROAD TO INKANYENI YAMACHI PRIMARY SCHOOL TERMINAL POINT.				ROAD, 2.4 KM TURN LEFT AT T - JUNCTION NTO UNNAMED ROAD (LNKANYENI YAMACHI II PRIMARY SCHOOL TERMINAL POINT ON INAMED ROAD,7.8 KM CONDUCT A U - TURN AT NDANI STORE ON UNNAMED ROAD, 11.0 KM
		RETURN.			
		IN REVER	SE OF FORWARD JOURNEY.		
12.3	3	2.0 - KWA	MPHIKWA PRIMARY SCHOOL (17.3KM) HAI	RDING	G S30.70000 E29.79503 TO S30.68561 E29.78089.
		FORWAR	D.		
		LEFT AT KWAMPH ROAD DG TURN AT ROAD D8	T JUNCTION ONTO ROAD D862, 6.7 KM CR(IKWA PRIMARY SCHOOL TERMINAL POINT 62, 10.0 KM PASS ALBERT SECONDARY S BUREA BOTTLE STORE ON ROAD DG62, 1	088 F 00 F 000 5'2 KN 000 D	SETTLEMENT ON ROAD DG13,4.0 KM TURN RIVER BRIDGE ON ROAD D862, 8.9 KM PASS ROAD D862, 9.6 KM PASS D1100 TURN OFF ON DL ON ROAD D862, 12.6 KM CONDUCT A U - M PASS ALBERT SECONDARY SCHOOL ON DG62, 17 '3 KM CONTINUE ON ROAD D862 TO IPHIKWA AREA.
		RETURN.			
		IN REVER	SE OF FORWARD JOURNEY.		

		transport		GAZETTE
220		Department:		LGKZNG70-2018-JAN
		Transport Province of KwaZulu-Natal		REGION: ALL
				1
12.4	2.1 - KWA E29.78089		(1S.5 KM) HARDING 530.70000 E29.79	503 TO S30.68561
	FORWAR	D.		
	LEFT AT KWAMPH ONTO RC ON ROAD	T - JUNCTION ONTO ROAD D8 IKWA PRIMARY SCHOOL TER DAD D1100, 12.2KM CONDUCT D1100, 14.8 KM TURN RIGHT	470220 IN SMALL SETTLEMENT ON RC 62,6.7 KM CROSS RIVER BRIDGE ON F MINAL POINT ON ROAD D862,9.6 KM T ⁻ A U - TURN AT HOUSE NUMBER 4402 ⁻ AT T - JUNCTION ONTO ROAD D862, Y SCHOOL TERMINAL POINT IN MPHIK	ROAD D862, 8.9 KM PASS URN LEFT AT T - JUNCTION 204 IN SMALL SETTLEMENT 15.5 KM CONTINUE ON
	RETURN.			
	LN REVER	RSE OF FORWARD JOURNEY.		
12.5	KWAMPH	IKWA PRIMARY SCHOOL (10.3	3) HARDING S30.67203 E29.75166 TO S	30.68561 E29.78089.
	FORWAR	D.		
	SCHOOL ON ROAD LEFT AT SMALL SE	ON ROAD D862, 3'0 KM PASS DG62 AT KWAMPHIKWA PRIN T - JUNCTION ONTO ROAD D1 ETTLEMENT ON ROAD D1100,	TORE ON ROAD D862, 2.6 KM PASS AI D1100 TURN OFF ON ROAD D862, G.7 /ARY SCHOOL TERMINAL POINT IN MI 100, 7'0 KM CONDUCT A U - TURN AT F 9'6 KM TURN RIGHT AT T - JUNCTION HIKWA PRIMARY SCHOOL TERMINAL	KM CONDUCT A U - TURN PHIKWA AREA,4.4 KM TURN HOUSE NUMBER 440204 IN ONTO ROAD D862, 10.3 KM
	RETURN.			
	LN REVER	RSE OF FORWARD JOURNEY.		
12.6		AKALA PRIMARY AND MDLAN 2 E29.82393 TO S30.74199 E29	GATHI HIGH – ST TERESA PRIMARY S .90787.	CHOOL (16.1KM) HARDING
	FORWAR	D.		
	TURN RIG PASS LUC OFF (ROA P5G, L0.G P58, 10.8 SCHOOL	GHT AT T - JUNCTION ONTO R CKY 7 STORES, 7,5 KM PASS M AD D9L2) ON ROAD D58, 8.2 KM G KM PASS LNKANYENI YAMAG KM KEEP RIGHT AT Y - JUNCT	A AT ST TERESA PRIMARY SCHOOL O OAD P59, 4.2 KM TURN LEFT AT JUNC MACHI PRIMARY AND SIYAPHAMBILI S M PASS MJIKA PRIMARY SCHOOL TUR CHI PRIMARY SCHOOL TURN OFF AT T TION ONTO ROAD D908, 14.2KM PASS 90G, 16.1 KM CONTINUE ON ROAD D9	TION ONTO ROAD P5G AND ECONDARY SCHOOL TURN IN OFF (D910) ON ROAD TSHANGE SHOP ON ROAD MDLANGATHI HIGH
	RETURN.			
	IN REVER	RSE OF FORWARD JOURNEY.		
12.7		AKALA PRIMARY AND MDLAN 3 30.75920 E29.90857 TO S30.6	GATHI HIGH TO ST TERESA PRIMARY 7852 E29.82393.	SCHOOL (18.4 KM)
	FORWAR	D.		
	MAQAKAI SCHOOL TERMINA PASS MA KM TURN	LA PRIMARY SCHOOL TERMIN TERMINAL POINT ON ROAD D L POINT ON ROAD P58, 9.7 KM CHI PRIMARY AND SIYAPHAM I RIGHT AT T - JUNCTION ONT	270525 ON ROAD D908 IN GANGALA A IAL POINT ON ROAD D908, 4.2 KM PAS 908, 7.5 KM PASS LNKANYENI YAMAC 1 PASS MJIKA PRIMARY TURN OFF D9 BILI SECONDARY SCHOOL TURN OFF O ROAD P59, 15.7 KM TURN LEFT AT T 13 TO ST TERESA PRIMARY SCHOOL.	S MDLANGATHI HIGH HI PRIMARY SCHOOL LO ON ROAD P58, LO.9 KM D912 ON ROAD P58, 14.2 - JUNCTION ONTO ROAD
	RETURN.			
	IN REVER	RSE OF FORWARD JOURNEY.		

		transport Department: Transport Province of KwaZulu-Natal	GAZETTE LGKZNG70-2018-JAN REGION: ALL
12.8		ANDENI PRIMARY AND MDLANGATHI HIGH. EQABENI (11.7 KM) HARD 5139 E29.9393'L.	NG 530.73837 E30.00083
	FORWARI	D.	
	WIN STOP MDLANGA ONTO UN ROAD, '10	G POINT AT EQABENI TAKE AWAY ON ROAD P58 IN EQABENI AREA, 5 RE ON ROAD P58, 8.3 KM TURN LEFI AT JUNCTION ONTO ROAD D908 ATHI HIGH SCHOOL TERMINAL POINT ON ROAD D908, 8.9 KM TURN L NAMED ROAD THAT LEADS TO SCHOOL, 9.3 KM KEEP LEFT AT Y - JU 0.6 KM PASS KHUPKUKANI STORE ON UNNAMED ROAD, 11.7 KM CON ENI PRIMARY SCHOOL TERMINAL POINT.	8, 8.2 KM PASS EFT AT T - JUNCTION JNCTION ONTO UNNAMED
	RETURN.		
		SE OF FORWARD JOURNEY.	
12.9		NHLANGA PRIMARY - SPIN AND WIN AND NGQUNGQUMANI VILLAGE 3 E29.9.4430 TO S30.74816 E29.96055.	E (8.1 KM) HARDING
	FORWARI	D.	
	TURN RIG ROAD D90	G POINT AT SPIN AND WIN STORE ON ROAD P58 IN GANGALA AREA SHT AT 4 - WAY STOP ONTO ROAD D906, 3.7 KM PASS EMZINHLANGA 05, 5.4 KM CONDUCT A U - TURN AT NGQUNGQUMANI VILLAGE ON R E ON ROAD D906 TO EMZINHLANGA PRIMARY SCHOOL TERMINAL F	A PRIMARY SCHOOL ON COAD D906, 8.1 KM
	RETURN.		
	LN REVER	RSE OF FORWARD JOURNEY.	
12.10	1.8 ST TE	RESA PRIMARY SCHOOL (13.8 KM) HARDING S30.70000 E29.79503 TC	D S30.67852 E29.82393.
	FORWARI	D.	
	A U TURN TURN AT	G POINT AT HOUSE NUMBER 470220 ON ROAD D913 IN SMALL SETTL AT ST TERESA PRIMARY SCHOOL TERMINAL POINT ON ROAD D913 HOUSE NUMBER 470220 IN SMALL SETTLEMENT ON ROAD D913, 13. RESA PRIMARY SCHOOL TERMINAL POINT.	, 9.2 KM CONDUCT A U -
	RETURN.		
	LN REVE	RSE OF FORWARD JOURNEY	

		transport Department: Transport Province of KwaZulu-Natal			GAZETTE LGKZNG70-2018-JAN REGION: ALL
1)	Application	Number: APP0095410	2)	Gazette Number: LGk	ZNG70-2018-JAN
3)	Applicant: N ID NO. 76011 Association:		4)	Applicant Address: K263 UMLAZI UMLAZI TOWNSHIP 4066	
	Existing Lice ID NO. 49050	ence Holder: MG ZUMA 085581086	6)	Existing Licence Hold D 1585 UMLAZI TOWN UMLAZI KWAZULU-NATAL KWA-ZULU NATAL 4031	
	Type of appl OPERATING	ication: DECEASED TRANSFER AND NEW LICENCE	8)	Operating Licence Nu	umber: LKNKZN0118853
9)	Vehicle Type	: MINIBUS TAXI	10)	1 X 9-16 (SEATED) + (0 (STANDING)
11) 12.1	Region: NIN	GIZMU 2 ED ROUTES			
	M.N.R. UMLAZI WEST TAXI ASSOCIATION Route 1 From the corner of Nqewele Road and Ukhozi Road (Umlazi Station) along Ngqwele Road, left into Road No 804, into Zihlahla Road, Right into Ukhozi Road, left into Mangosuthu Highway and proceed to cnr rd 1202 and Mangosuthu Highway (Ezindongeni).				
12.2		ner Ngqwele Road and Ukhozi Road (Umlazi S and proceed to corner of road 1202 and Mango			
12.3	Mangosut	the corner of Ngqwele Road and Ukhozi Road(hu Highway, left into Josiah Dlamini Road, into hu Highway and proceed to Ezindongeni.			
12.4	Mangosut left into M	the corner of Ngqwele Road and Ukhozi Road(hu Highway, left into Josiah Dlamini Road, righ pevu Road, left into Scqalaba Avenue, right into right into Mangosuthu Highway and proceed Ez	t into l o Mpe	Mpevu Road, left intoRo vu Road, right into Road	ad no.108075 and return,
12.5	4. From th left into Ro	ne corner of Ngqwele Road and Ukhozi Road(U oad no.1204 and proceed to Ezindongeni.	Imlazi	Station), along Ngqwele	Road, into Road no.1103,
12.6	Mangosut Ezindonge		d no.1	203, right into Road no.1	1204 and proceed to
12.7	Highway,	orner of Ngqwele Road and Ukhozi Road (Umla right into Road no.1204, left into Road no.1203 osuthu Highway and proceed to Ezindongeni.			
12.8	right into N left into M right into N	ne corner of Ngqwele Road and Ukhozi Road (U Mabhudu Road, left into Mqangala Road, right i qangala Road, right into Maphitha Road, and re Mabhuda Road, right into Road No.1103, left in	nto M eturn a to Roa	aphutha Road, and retur along Maphutha Road, le ad No.1204 and proceed	n along Maphitha Road, eft into Mqangala Road, I to Ezindongeni.
12.9	Highway,	orner of Ngqwele Road and Ukhozi Road (Umla left into Road No. 403, right into Veni Yeni Roa hu Highway.	azi Sta Id, righ	ation), along Ngqwele Ro at into Solomon Mahlang	oad, left intoMnagosuthu ju Road, left into



		transport Department: Transport		GAZETTE LGKZNG70-2018-JAN	
	AND ENTRY	Province of KwaZulu-Natal		REGION: ALL	
12.11	-	I TO DURBAN eet North Taxi Rank into the N	14, right into West Street, Field Street, Pine S	Street	
			, left into Moore Road, Warwick Avenue, Alic arket Road, Service Road, University Avenue		
	Bay Terra (iv) Dalton Edwin Swa Dalton Ta	ce, Stanger Street, Pine Stree 1 Taxi Rank: M4 (Southern Fre ales VC Drive, into Umbilo Ro	o Point Road, Waterfront, return along Point t to University Avenue or Pine Street. way), left Edwin Swales off -ramp, right into ad, Gale Street, Moore Road, right into Sydn oast Road, Wisely Road, Maydon Road, left n Road Taxi Rank.	o South Coast Road, into ley Road/ Williams Road to	
	into Leices	ood via Montclair - Mangosuth ster Road, left into Kenyon Ho	u Highway, left Old South Coast Road, left ir wden Road, right into Montclair Road, right in , right into South Coast Road, Mangosuthu H	nto Wood Road, into Roland	
	return alor RESTRIC	ng South Coast Road, right int	Old South Coast Road, South Coast Road, ri o Mangosuthu Highway…Umlazi PASSENGERS WITHIN THE MONTCLAIR A IG SOUTH COAST ROAD.	-	
	(vi) Jacobs	s:			
	Duranta R Road, left (b). Jacob	load, left into Lansdowne Road into Bluff Road, left into South	n Freeway), Himalayas Road off-ramp, right d, right into Lerwick Road, left into Chamberl o Coast Road or return along some route to L ghway, South Coast Road, right into Himalay ute (a) above.	ain Jmlazi.	
	left into Ta Road left I	ara Road, into Grays Inn Road Into Lighthouse Road, left into	eeway), Himalayas off-ramp into Services Ro , and proceed right into Tara Road, into Ricl Bluff Road (M16), and proceed to South Coa nd proceed to starting point as per the forwa	harson Road, into Wesely ast Road left into South Coast	
	CONDITIC FOR UML		SSENGERS ALONG THE ROUTE OTHER	THAN THOSE DESTINED	
	From Ezin Inanda Ro Stops and	oad (M21) to Springfield Indust I turn left into Seacow Lake Ro	e 1 to 9 proceed from Mangosuthu Highway i rial Area , dropping off passengers and picki pad and return along SeaCow Lake Road to l to Inanda Road, left onto N2 and return to U	ng up at designated Taxi Inanda Road (M21) at	
			Y BE PICKED UP AT SPRINGFIELD PARK (THAN THOSE DESTINED FOR UMLAZI	OR ALONG INANDA ROAD	

		transport Department: Transport Province of KwaZulu-Natal		GAZETTE LGKZNG70-2018-JAN REGION: ALL
12.12	Mangosut Stapleton Street, rig 11.2- Old Mangosut Road, left 11.3- Wes Mangosut right into A	New Germany thu Highway, N2 fREEWAY, n3(W Road, left into Old Main Road, rig ht into Hill Street and proceed to Main Road thu Highway, N2 Freeway, N3 We into Old Main Road, left into Cror stmead thu Highway, N2 Freeway, N3 We Albert Road, left into Alexander Ro	Yestern Freeway), M13, left into Eden Roa ht intoEskim Road, left into Shepstone R Faxi Rank stern Freeway, M13 left into Eden Road, npton Street, right into Hill Street and pro stern Freeway, right into Richmond Road bad, left into Trafford Road, right into Gilli ton Street, right into Hill Street and proce	oad, right into Crompton off-ramp right into Stapleton ceed to Taxi Rank. , left into Westmead Road, ts Road, left into Richmond
12.13	M4(South into Umbil Alternative Road, into	lo Road, Gale Street, Moore Road ely South Coast Road, Wesley Ro o Dalton Taxi Rank.	off-ramp, right into South Coast Road, into I, right into Sydney Road / Williams Road ad, Maydon Road, left into Moore Road,	to Dalton Taxi Rank.
	Leiscester Chapman	ood via Montclair - Mangosuthu ⊢ r Road, left intop Kenyon Howden Drive,right into Blamey Road, rig	ighway, left Old South Coast, left into Pe Road, right into Montclair Road, right into ht into South Coast Road, Mangosuthu H	o Wood Road, into Roland
			Road, South Coast Road, right into Sirdar lighwayUmlazi.	Road, and return along
		TION : NO PICKING UP OF PAS BURY ROAD UNTIL REACHING	SENGERS WITHIN THE MONTCLAIR A SOUTH COAST ROAD.	RE FROM ENTERING
	(Vii) Bluff			
	left into Ta Road left i	ara Road into Grays Inn Road and into Lighthouse Road left into Blu	vay), Himalayas off- ramp into Services R I proceed right into Tara Road,into Richar If Road (M16) and proceed to South Coas roceed to Starting point as per the forwar	dson Road into Weseley at Road Left into South Coast
	CONDITIO FOR UML		ENGERS ALONG THE ROUTE OTHER	THAT THOSE DESTINATED

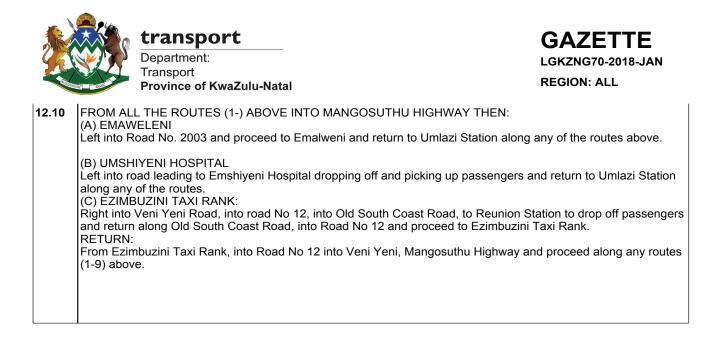
		transport Department: Transport Province of KwaZulu-Natal		GAZETTE LGKZNG70-2018-JAN REGION: ALL
12.14	10. (A.) El Left into	B THE ROUTES (1 – 9) ABOVE INTO MANGO MAWELENI: proad no. 2003 and proceed to Emaweleni and putes above.		ng any
	Left into	MSHIYENI HOSPITAL: a road leading to Emshiyeni Hospital droppin urn to Umlazi Station along any of the routes a		ers
	Right in Station and pro RETUR	ZIMBUZINI TAXI RANK: to Veni Yeni Road, into road no. 12, into Old S to Drop off passengers and return along Old S ceed to Ezimbuzini Taxi Rank. N – From Ezimbuzini Taxi Rank, into Road no y and proceed along any of routes (1-9) above	outh Coast Road, into Road . 12 into Veni Yeni, Mangosu	no. 12
		/ILAZI TO DURBAN: eet North Taxi Rank: Into the M4, right into We	est Street, Field Street, Pine	Street
		ity Avenue Taxi Rank: Into M4, left into Moore e, Russel, Leopold Road, Market, Service Roa		e Street, Right into Grey
		load: West Street, right into Point Road, right in t to Pine Street or University Avenue Taxi Ran		hepstone Street, left into
	Edwin Swa Dalton Tax	Taxi Rank: M4 (Southern Freeway), left Edwin ales VC Drive, into Umbilo Road, Gale Street, I i Rank. Alternatively South Coast Road, Wisel is Road / Sydney Road, into Dalton Road Taxi	Moore Road, Right into Sydn y Road, Maydon Road, Left i	ey Road / Williams Road to
	Pendlebur Montclair F	od: ood via Montclair – Mangosuthu Highway, left y Road, right into Leiscester Road, left into Ker Road, right into Wood Road, into Roland Chapi t into South Coast Road, Mangosuthu Highway	nyon Howden Road, Right in man Drive, right into Blamey	
	return alor RESTRIC	ood – Mangosuthu Highway, Old South Coast g South Coast Road, right into Mangosuthu Hi TON:NO PICKING UP OF PASSENGERS V URY ROAD UNTIL REACHING SOUTH COA	ghway…Umlazi /ITHIN THE MONTCLAIR AI	
	(vi) Jacobs	:		
	Dúranta Ř Road, left (b). Jacob	osuthu Highway, M4 (Southern Freeway), Him oad, left into Lansdowne Road, right into Lerwi nto Bluff Road, left into South Coast Road or r s via Werna- Mangosuthu Highway, South Coa Road and continue as per route (a) above.	ck Road, left into Chamberla eturn along some route to Ur	in nlazi.
	left into Ta Road left I	nu Highway, M4 (Southern Freeway), Himalaya ra Road, into Grays Inn Road, and proceed rig nto Lighthouse Road, left into Bluff Road (M16 t into Mangosuthu Highway and proceed to sta	ht into Tara Road, into Rich), and proceed to South Coa	arson Road, into Wesely st Road left into South Coast
	CONDITIC FOR UML	NS: NO PICKING UP OF PASSENGERS ALC AZI	ONG THE ROUTE OTHER T	HAN THOSE DESTINED

			transport Department: Transport Province of KwaZulu-Natal			GAZETTE LGKZNG70-2018-JAN REGION: ALL
1)	Ар	plication N	Number: APP0095415	2)	Gazette Number: LG	KZNG70-2018-JAN
3)	ID	NO. 2006/1	ISTANT STAR TRADING 463 CC 154516/23 NOT AVAILABLE	4)	Applicant Address: MNQUNDEKWENI LC AMAKHUZE TRIBAL BULWER KWAZULU-NATAL 3244	
5)			nce Holder: NOT APPLICABLE APPLICABLE	6)	Existing Licence Hol NOT APPLICABLE	der Address:
7)	Ту	pe of appli	cation: NEW OPERATING LICENCE	8)	Operating Licence N	umber: NOTAVAILABLE
9)	Ve	hicle Type	: BUS	10)	1 X 63 (SEATED) + 17	7 (STANDING)
11)	Re	gion: UGU	I-OGWINI			
12.1		S30.67852 FORWARI STARTING TURN RIG PASS LUC OFF (ROA P56, L0.G P58, 10.8 SCHOOL PRIMARY RETURN.	AKALA PRIMARY AND MDLANGATHI HIGH 2 E29.82393 TO S30.74199 E29.90787. D. G POINT IN KWAMPIKWA AREA AT ST TERE SHT AT T - JUNCTION ONTO ROAD P59, 4.2 CKY 7 STORES, 7,5 KM PASS MACHI PRIMA D D9L2) ON ROAD D58, 8.2 KM PASS MJIK/ KM PASS LNKANYENI YAMACHI PRIMARY KM KEEP RIGHT AT Y - JUNCTION ONTO R TERMINAL POINT ON ROAD D90G, 16.1 KM SCHOOL TERMINAL POINT.	ESA P KM T RY AI A PRIM SCHO OAD I	RIMARY SCHOOL ON URN LEFT AT JUNCTIO ND SIYAPHAMBILI SEO MARY SCHOOL TURN DOL TURN OFF AT TS D908, 14.2KM PASS MI	ROAD DG13, 2.7 KM ON ONTO ROAD P5G AND CONDARY SCHOOL TURN OFF (D910) ON ROAD HANGE SHOP ON ROAD DLANGATHI HIGH
12.2			AKALA PRIMARY AND MDLANGATHI HIGH	TO ST	TERESA PRIMARY S	CHOOL (18.4 KM)
			30.75920 E29.90857 TO S30.67852 E29.823			- (,
		FORWAR	D.			
		MAQAKAL SCHOOL TERMINA PASS MA KM TURN	G POINT AT HOUSE NUMBER 270525 ON RG A PRIMARY SCHOOL TERMINAL POINT ON TERMINAL POINT ON ROAD D908, 7.5 KM P L POINT ON ROAD P58, 9.7 KM PASS MJIKA CHI PRIMARY AND SIYAPHAMBILI SECOND RIGHT AT T - JUNCTION ONTO ROAD P59, KM CONTINUE ON ROAD D913 TO ST TEF	N ROA PASS I A PRIM DARY S 15.7 I	D D908, 4.2 KM PASS _NKANYENI YAMACHI /ARY TURN OFF D9LC SCHOOL TURN OFF D KM TURN LEFT AT T -	MDLANGATHI HIGH PRIMARY SCHOOL O ON ROAD P58, LO.9 KM 912 ON ROAD P58, 14.2
		RETURN.				
		IN REVER	SE OF FORWARD JOURNEY.			

		transport Department: Transport Province of KwaZulu-Natal		GAZETTE LGKZNG70-2018-JAN REGION: ALL
12.3		ANDENI PRIMARY AND MDLANGATH 5139 E29.9393'L.	I HIGH. EQABENI (11.7 KM) HARD	ING 530.73837 E30.00083
	FORWAR	D.		
	WIN STOP MDLANG ONTO UN ROAD, '10	G POINT AT EQABENI TAKE AWAY O RE ON ROAD P58, 8.3 KM TURN LEFI ATHI HIGH SCHOOL TERMINAL POIN INAMED ROAD THAT LEADS TO SCH D.6 KM PASS KHUPKUKANI STORE O ENI PRIMARY SCHOOL TERMINAL PO	AT JUNCTION ONTO ROAD D908 T ON ROAD D908, 8.9 KM TURN L OOL, 9.3 KM KEEP LEFT AT Y - JU N UNNAMED ROAD, 11.7 KM CON	, 8.2 KM PASS EFT AT T - JUNCTION INCTION ONTO UNNAMED
	RETURN.			
	IN REVER	SE OF FORWARD JOURNEY.		
12.4		INHLANGA PRIMARY - SPIN AND WIN 3 E29.9.4430 TO S30.74816 E29.96055		(8.1 KM) HARDING
	FORWAR	D.		
	TURN RIG ROAD D9	G POINT AT SPIN AND WIN STORE C GHT AT 4 - WAY STOP ONTO ROAD E 05, 5.4 KM CONDUCT A U - TURN AT E ON ROAD D906 TO EMZINHLANG/	9906, 3.7 KM PASS EMZINHLANGA NGQUNGQUMANI VILLAGE ON R	PRIMARY SCHOOL ON OAD D906, 8.1 KM
	RETURN.			
	LN REVE	RSE OF FORWARD JOURNEY.		
12.5	1.8 ST TE	RESA PRIMARY SCHOOL (13.8 KM) H	HARDING S30.70000 E29.79503 TC) S30.67852 E29.82393.
	FORWAR	D.		
	A U TURN TURN AT	G POINT AT HOUSE NUMBER 470220 I AT ST TERESA PRIMARY SCHOOL HOUSE NUMBER 470220 IN SMALL S RESA PRIMARY SCHOOL TERMINAL	TERMINAL POINT ON ROAD D913 SETTLEMENT ON ROAD D913, 13.3	, 9.2 KM CONDUCT A U -
	RETURN			
	LN REVE	RSE OF FORWARD JOURNEY		
12.6	SECOND	THO STOP TO INKANYENI YAMACHI ARY SCHOOL AND RETURN TO MJIK) E29.87775 AND S30.72891 E29.8719	A PRIMARY (14.3 KM, HARDTNG 5	
	FORWAR	D.		
	MACHI LE 7.9 KM OF	G POINT AT MBOTHO STOP, 1.5 KM I EARNERS, 5.6 KM PASS MJIKA TURN FF LOAD MACHI PRIMARY AND SIYA LEFT AT T-JUNCTION ON P58, 10.1	OFF, 6.9 KM TURN RIGHT TO MA PHAMBILI SECONDARY LEARNER	CHI PRIMARY SCHOOL, RS, MAKE A U-TURN, 8.9
	RETURN.			
	IN REVER	SE OF FORWARD JOURNEY.		

		transport	GAZETTE
		Department:	LGKZNG70-2018-JAN
	AND SUM	Transport Province of KwaZulu-Natal	REGION: ALL
12.7		INKANYENI YAMACHI PRIMARY - VETHE AND MBOTHO (11.0 KM 70857 E29.90435.	/) HARDING S30.69077 E29.90872
	FORWAR	D.	
	AND MJIK ONTO RC PRIMARY UNNAMEI MBOTHO	G POINT AT VETHES HOUSE ON UNNAMED ROAD IN LITTLE SE (A AREA), 1.1 KM PASS CRECHE ON UNNAMED ROAD, 2.4 KM T DAD P58, 4.4 KM TURN LEFT AT T - JUNCTION ONTO UNNAMED (* TURN OFF), 4.6 KM PASS LNKANYENI YAMACHI PRIMARY SCH D ROAD, 6.3 KM PASS THANDANI STORE ON UNNAMED ROAD, (* STOP ON UNNAMED ROAD, 9.3 KM PASS THANDANI STORE O JE ON ROAD TO INKANYENI YAMACHI PRIMARY SCHOOL TERM	URN LEFT AT T - JUNCTION ROAD (LNKANYENI YAMACHI IOOL TERMINAL POINT ON 7.8 KM CONDUCT A U - TURN AT IN UNNAMED ROAD, 11.0 KM
	RETURN.		
	IN REVER	RSE OF FORWARD JOURNEY.	
12.8	2.0 - KWA	MPHIKWA PRIMARY SCHOOL (17.3KM) HARDING S30.70000 E2	9.79503 TO S30.68561 E29.78089.
	FORWAR	D.	
	LEFT AT KWAMPH ROAD DG TURN AT ROAD D8	G POINT AT HOUSE NUMBER 470220 IN SMALL SETTLEMENT O T JUNCTION ONTO ROAD D862, 6.7 KM CROSS RIVER BRIDGE O IIKWA PRIMARY SCHOOL TERMINAL POINT ON ROAD D862, 9.6 G62, 10.0 KM PASS ALBERT SECONDARY SCHOOL ON ROAD D8 BUREA BOTTLE STORE ON ROAD DG62, 15'2 KM PASS ALBER I6 2, 16.6 KM PASS D1100 TURN OFF ON ROAD DG62, 17 '3 KM C IIKWA PRIMARY SCHOOL TERMINAL POINT IN MPHIKWA AREA.	ON ROAD D862, 8.9 KM PASS KM PASS D1100 TURN OFF ON 82, 12.6 KM CONDUCT A U - T SECONDARY SCHOOL ON CONTINUE ON ROAD D862 TO
	RETURN.		
		RSE OF FORWARD JOURNEY.	
12.9	2.1 - KWA E29.78089	MPHIKWA PRIMARY SCHOOL (1S.5 KM) HARDING 530.70000 E2 9.	29.79503 TO S30.68561
	FORWAR	۲D.	
	LEFT AT KWAMPH ONTO RC ON ROAD	G POINT AT HOUSE NUMBER 470220 IN SMALL SETTLEMENT C T - JUNCTION ONTO ROAD D862,6.7 KM CROSS RIVER BRIDGE IIKWA PRIMARY SCHOOL TERMINAL POINT ON ROAD D862,9.6 DAD D1100, 12.2KM CONDUCT A U - TURN AT HOUSE NUMBER D D1100, 14.8 KM TURN RIGHT AT T - JUNCTION ONTO ROAD D 162 TO KWAMPHIKWA PRIMARY SCHOOL TERMINAL POINT IN M	ON ROAD D862, 8.9 KM PASS KM TURN LEFT AT T - JUNCTION 440204 IN SMALL SETTLEMENT 862, 15.5 KM CONTINUE ON
	RETURN.		
		RSE OF FORWARD JOURNEY.	
12.10		IIKWA PRIMARY SCHOOL (10.3) HARDING S30.67203 E29.75166	TO S30.68561 E29.78089.
	FORWAR	D.	
	SCHOOL ON ROAD LEFT AT SMALL SE	G POINT AT BUREA BOTTLE STORE ON ROAD D862, 2.6 KM PA3 ON ROAD D862, 3'0 KM PASS D1100 TURN OFF ON ROAD D862 D DG62 AT KWAMPHIKWA PRIMARY SCHOOL TERMINAL POINT T - JUNCTION ONTO ROAD D1100, 7'0 KM CONDUCT A U - TURN ETTLEMENT ON ROAD D1100, 9'6 KM TURN RIGHT AT T - JUNC ⁻ JE ON ROAD DG62 TO KWAMPHIKWA PRIMARY SCHOOL TERMI	, G.7 KM CONDUCT A U - TURN IN MPHIKWA AREA,4.4 KM TURN AT HOUSE NUMBER 440204 IN TION ONTO ROAD D862, 10.3 KM
	RETURN.		
	LN REVE	RSE OF FORWARD JOURNEY.	

		transport Department:		GAZETTE LGKZNG70-2018-JAN
	UNLINE SNUME	Transport Province of KwaZulu-Natal		REGION: ALL
1) A	pplication N	Number: APP0095417	2)	Gazette Number: LGKZNG70-2018-JAN
1	pplicant: NF D NO. 76011 ssociation:		4)	Applicant Address: K263 UMLAZI UMLAZI 4066
	xisting Lice D NO. 49050	nce Holder: MG ZUMA 85581086	6)	Existing Licence Holder Address: D 1585 UMLAZI TOWNSHIP UMLAZI KWAZULU-NATAL KWA-ZULU NATAL 4031
	ype of appli PERATING	cation: DECEASED TRANSFER AND NEW LICENCE	8)	Operating Licence Number: LKNKZN0118852
9) V	ehicle Type	: MINIBUS TAXI	10)	1 X 9-16 (SEATED) + 0 (STANDING)
11) R	egion: NING	GIZMU 2 ED ROUTES	0	
	Route 1 From the c into Zihlah	MLAZI WEST TAXI ASSOCIATION corner of Nqewele Road and Ukhozi Road (Um la Road, Right into Ukhozi Road, left into Mang nu Highway (Ezindongeni).		Station) along Ngqwele Road, left into Road No 804, hu Highway and proceed to cnr rd 1202 and
12.2		er Ngqwele Road and Ukhozi Road (Umlazi S and proceed to corner of road 1202 and Mango		
12.3	Mangosuth	he corner of Ngqwele Road and Ukhozi Road(nu Highway, left into Josiah Dlamini Road, into nu Highway and proceed to Ezindongeni.		
12.4	Mangosuth left into Mp		t into l o Mpe	Mpevu Road, left intoRoad no.108075 and return, evu Road, right into Road no.1002, left into Road
12.5		e corner of Ngqwele Road and Ukhozi Road(U ad no.1204 and proceed to Ezindongeni.	mlazi	i Station), along Ngqwele Road, into Road no.1103,
12.6	Mangosuth Ezindonge		d no.1	203, right into Road no.1204 and proceed to
12.7	Highway, r			ation), along Ngqwele Road, left into Mangosuthu road no.1403, left intoPhila Ndwandwe Road, left
12.8	right into M left into Mo right into M	labhudu Road, left into Mqangala Road, right i qangala Road, right into Maphitha Road, and re labhuda Road, right into Road No.1103, left in	nto Ma eturn a to Roa	
12.9	Highway, I	orner of Ngqwele Road and Ukhozi Road (Umla eft into Road No. 403, right into Veni Yeni Roa nu Highway.		ation), along Ngqwele Road, left intoMnagosuthu ht into Solomon Mahlangu Road, left into



		transport Department: Transport	GAZETT LGKZNG70-2018-	
MASSIMUME	STOR	Province of KwaZulu-Natal	REGION: ALL	
	-	TO DURBAN eet North Taxi Rank into the M4,	right into West Street, Field Street, Pine Street	
			ft into Moore Road, Warwick Avenue, Alice Street, Soldiers Wa et Road, Service Road, University Avenue Taxi Rank	ay, Pine
Ba (iv Ed Da	ay Terrac) Dalton Iwin Swa alton Tax	ce, Stanger Street, Pine Street to Taxi Rank: M4 (Southern Freew ales VC Drive, into Umbilo Road	Point Road, Waterfront, return along Point Road, into Shepston o University Avenue or Pine Street. (ay), left Edwin Swales off -ramp, right into South Coast Road, , Gale Street, Moore Road, right into Sydney Road/ Williams Ro st Road, Wisely Road, Maydon Road, left into Moore Road, into coad Taxi Rank.	into oad to
(a) int	o Leices	ood via Montclair - Mangosuthu H ter Road, left into Kenyon Howd	lighway, left Old South Coast Road, left into Pendlebury Road, en Road, right into Montclair Road, right into Wood Road, into ght into South Coast Road, Mangosuthu HighwayUmlazi	
ret	turn alon ESTRICT	g South Coast Road, right into N	SSENGERS WITHIN THE MONTCLAIR AREA FROM ENTER	
(vi) Jacobs	::		
Du Ro (b)	uranta Ro bad, left i). Jacob	oad, left into Lansdowne Road, r into Bluff Road, left into South C	Freeway), Himalayas Road off-ramp, right into ight into Lerwick Road, left into Chamberlain oast Road or return along some route to Umlazi. vay, South Coast Road, right into Himalayas Road, Continue a (a) above.	long
Ma lef Ro	t into Tai ad left Ir	ra Road, into Grays Inn Road, a nto Lighthouse Road, left into Bl	vay), Himalayas off-ramp into Services Road, right into Durant nd proceed right into Tara Road, into Richarson Road, into We uff Road (M16), and proceed to South Coast Road left into Sou proceed to starting point as per the forward route in reverse.	esely
	ONDITIO DR UMLA		ENGERS ALONG THE ROUTE OTHER THAN THOSE DEST	INED
Ère Ina Ste Ro	om Ézino anda Roa ops and	ad (M21) to Springfield Industria turn left into Seacow Lake Road	to 9 proceed from Mangosuthu Highway into and along N2, rig I Area , dropping off passengers and picking up at designated and return along SeaCow Lake Road to Inanda Road (M21) a nanda Road, left onto N2 and return to Umlazi along the same	Taxi It
			E PICKED UP AT SPRINGFIELD PARK OR ALONG INANDA AN THOSE DESTINED FOR UMLAZI	ROAD

	transport Department: Transport Province of KwaZulu-Natal	GAZETTE LGKZNG70-2018-JAN REGION: ALL
12.12	 11. Pinetown 11.1- via New Germany Mangosuthu Highway, N2 fREEWAY, n3(Western Freeway), M13, left into Eden R Stapleton Road, left into Old Main Road, right intoEskim Road, left into Shepstone Street, right into Hill Street and proceed to Taxi Rank 11.2- Old Main Road Mangosuthu Highway, N2 Freeway, N3 Western Freeway, M13 left into Eden Road Road, left into Old Main Road, left into Crompton Street, right into Hill Street and proceed to Taxi Rank 11.3- Westmead Mangosuthu Highway, N2 Freeway, N3 Western Freeway, right into Richmond Road right into Albert Road, left into Alexander Road, left into Trafford Road, right into Gi Road, into Old Main Road, right into Crompton Street, right into Hill Street and proceed right into Albert Road, left into Alexander Road, left into Trafford Road, right into Gi 	Road, right into Crompton d, off-ramp right into Stapleton roceed to Taxi Rank. ad, left into Westmead Road, llits Road, left into Richmond
12.13	ROUTE 10A(iv)Dalton Taxi Rank M4(Southern Freeway), left Edwin Swales off-ramp, right into South Coast Road, ir into Umbilo Road, Gale Street, Moore Road, right into Sydney Road / Williams Roa Alternatively South Coast Road, Wesley Road, Maydon Road, left into Moore Road Road, into Dalton Taxi Rank.	id to Dalton Taxi Rank.
	 (V) Clairwood: (a) Clairwood via Montclair - Mangosuthu Highway, left Old South Coast, left into P Leiscester Road, left intop Kenyon Howden Road, right into Montclair Road, right in Chapman Drive,right into Blamey Road, right into South Coast Road, Mangosuthu 	nto Wood Road, into Roland
	(b) Clairwood Mangosuthu Highway, Old South Coast Road, South Coast Road, right into Sird South Coast Road, right into Mangosuthu HighwayUmlazi.	ar Road, and return along
	RESTRICTION : NO PICKING UP OF PASSENGERS WITHIN THE MONTCLAIR PENDLEBURY ROAD UNTIL REACHING SOUTH COAST ROAD.	ARE FROM ENTERING
	(Vii) Bluff	
	Mangosuthu Highway, M4 (Southern Freeway), Himalayas off- ramp into Services left into Tara Road into Grays Inn Road and proceed right into Tara Road,into Rich Road left into Lighthouse Road left into Bluff Road (M16) and proceed to South Co Road right into Mangosuthu Highway and proceed to Starting point as per the forw	ardson Road into Weseley ast Road Left into South Coast
	CONDITIONS: NO PICKING UP OF PASSENGERS ALONG THE ROUTE OTHEF FOR UMLAZI.	R THAT THOSE DESTINATED

-

		transport Department: Transport Province of KwaZulu-Natal	GAZETTE LGKZNG70-2018-JAN REGION: ALL
12.14	10. (A.) E Left inte	DB L THE ROUTES (1 – 9) ABOVE INTO MANGOSUTHU HIGHWAY THEN: MAWELENI: o road no. 2003 and proceed to Emaweleni and return to Umlazi Station ald outes above.	ong any
	Left inte	MSHIYENI HOSPITAL: o a road leading to Emshiyeni Hospital dropping off and picking up passeno urn to Umlazi Station along any of the routes above.	gers
	Right in Station and pro RETUR	ZIMBUZINI TAXI RANK: nto Veni Yeni Road, into road no. 12, into Old South Coast Road, to Reunic to Drop off passengers and return along Old South Coast Road, into Road oceed to Ezimbuzini Taxi Rank. RN – From Ezimbuzini Taxi Rank, into Road no. 12 into Veni Yeni, Mangosi ay and proceed along any of routes (1-9) above.	d no. 12
		MLAZI TO DURBAN: reet North Taxi Rank: Into the M4, right into West Street, Field Street, Pine	Street
		sity Avenue Taxi Rank: Into M4, left into Moore Road, Warwick Avenue, Ali e, Russel, Leopold Road, Market, Service Road, University Avenue T/R.	ce Street, Right into Grey
Pine Street to Pine Street or University A (iv) Dalton Taxi Rank: M4 (Southern Fre Edwin Swales VC Drive, into Umbilo Roa Dalton Taxi Rank. Alternatively South Co		Road: West Street, right into Point Road, right into Bay Terrace, right into S et to Pine Street or University Avenue Taxi Rank.	shepstone Street, left into
		n Taxi Rank: M4 (Southern Freeway), left Edwin Swales off-ramp, right into ales VC Drive, into Umbilo Road, Gale Street, Moore Road, Right into Sydr ki Rank. Alternatively South Coast Road, Wisely Road, Maydon Road, Left ns Road / Sydney Road, into Dalton Road Taxi Rank.	ney Road / Williams Road to
	Pendlebur Montclair I	ood: ood via Montclair – Mangosuthu Highway, left Old South Coast Road, left i y Road, right into Leiscester Road, left into Kenyon Howden Road, Right in Road, right into Wood Road, into Roland Chapman Drive, right into Blamey t into South Coast Road, Mangosuthu Highway Umlazi.	to
	return alor RESTRIC	ood – Mangosuthu Highway, Old South Coast Road, South Coast Road, rig ng South Coast Road, right into Mangosuthu HighwayUmlazi TION : NO PICKING UP OF PASSENGERS WITHIN THE MONTCLAIR A SURY ROAD UNTIL REACHING SOUTH COAST ROAD.	-
	(vi) Jacobs	5:	
	Dúranta Ř Road, left (b). Jacob	osuthu Highway, M4 (Southern Freeway), Himalayas Road off-ramp, right oad, left into Lansdowne Road, right into Lerwick Road, left into Chamberla into Bluff Road, left into South Coast Road or return along some route to U os via Werna- Mangosuthu Highway, South Coast Road, right into Himalaya s Road and continue as per route (a) above.	ain mlazi.
	left into Ta Road left I	hu Highway, M4 (Southern Freeway), Himalayas off-ramp into Services Ro ara Road, into Grays Inn Road, and proceed right into Tara Road, into Rich nto Lighthouse Road, left into Bluff Road (M16), and proceed to South Coa t into Mangosuthu Highway and proceed to starting point as per the forwar	arson Road, into Wesely st Road left into South Coast
	CONDITIC FOR UML	DNS: NO PICKING UP OF PASSENGERS ALONG THE ROUTE OTHER 1 AZI	HAN THOSE DESTINED

		transport Department: Transport Province of KwaZulu-Natal			GAZETTE LGKZNG70-2018-JAN REGION: ALL
1)	Applicat	on Number: APP0095419	2)	Gazette Number: LG	KZNG70-2018-JAN
3)	ID NO. 2	t: DISTANT STAR TRADING 463 CC)06/154516/23 ion: NOT AVAILABLE	4)	Applicant Address: 23 BOSTON ROAD WENTWORTH KWAZULU-NATAL 4052	
5)		Licence Holder: NOT APPLICABLE OT APPLICABLE	6)	Existing Licence Ho NOT APPLICABLE	lder Address:
7)	Type of a	application: NEW OPERATING LICENCE	8)	Operating Licence N	umber: NOTAVAILABLE
9)	Vehicle [·]	Type: BUS	10)	1 X 22 (SEATED) + 0	(STANDING)
11)	Region:	UGU-OGWINI			
12.1	SECO	/BOTHO STOP TO INKANYENI YAMACHI PRIM NDARY SCHOOL AND RETURN TO MJIKA PRI 7870 E29.87775 AND S30.72891 E29.87190 TO S	MARY	(14.3 KM, HARDTNG 5	
	FORV	VARD.			
	MACI 7.9 K	TING POINT AT MBOTHO STOP, 1.5 KM PASS ⁻ II LEARNERS, 5.6 KM PASS MJIKA TURN OFF, M OFF LOAD MACHI PRIMARY AND SIYAPHAM JRN LEFT AT T-JUNCTION ON P58, 10.1 KM TU OOL.	6.9 KN BILI SE	I TURN RIGHT TO MAG ECONDARY LEARNER	CHI PRIMARY SCHOOL, S, MAKE A U-TURN, 8.9
	RETU	RN.			
	IN RE	VERSE OF FORWARD JOURNEY.			
12.2		.7 - INKANYENI YAMACHI PRIMARY - VETHE Al 30.70857 E29.90435.	ND ME	OTHO (11.0 KM) HARI	DING S30.69077 E29.90872
	FORV	VARD.			
	STARTING POINT AT VETHES HOUSE ON UNNAMED ROAD IN LITTLE SETTLEMENT (ROAD ACROSS AND MJIKA AREA), 1.1 KM PASS CRECHE ON UNNAMED ROAD, 2.4 KM TURN LEFT AT T - JUNCTION ONTO ROAD P58, 4.4 KM TURN LEFT AT T - JUNCTION ONTO UNNAMED ROAD (LNKANYENI YAMACI PRIMARY TURN OFF), 4.6 KM PASS LNKANYENI YAMACHI PRIMARY SCHOOL TERMINAL POINT ON UNNAMED ROAD, 6.3 KM PASS THANDANI STORE ON UNNAMED ROAD, 7.8 KM CONDUCT A U - TUR MBOTHO STOP ON UNNAMED ROAD, 9.3 KM PASS THANDANI STORE ON UNNAMED ROAD, 11.0 KM CONTINUE ON ROAD TO INKANYENI YAMACHI PRIMARY SCHOOL TERMINAL POINT.		EFT AT T - JUNCTION (LNKANYENI YAMACHI ERMINAL POINT ON CONDUCT A U - TURN AT AMED ROAD, 11.0 KM		
	RETU	RN.			
		VERSE OF FORWARD JOURNEY.			
12.3	2.0 - 1	WAMPHIKWA PRIMARY SCHOOL (17.3KM) HA	RDINC	S S30.70000 E29.79503	3 TO S30.68561 E29.78089.
	FORV	VARD.			
	LEFT KWAI ROAI TURN ROAI	TING POINT AT HOUSE NUMBER 470220 IN SM AT T JUNCTION ONTO ROAD D862, 6.7 KM CR /PHIKWA PRIMARY SCHOOL TERMINAL POINT 0 DG62, 10.0 KM PASS ALBERT SECONDARY S (AT BUREA BOTTLE STORE ON ROAD DG62, 1 0 D86 2, 16.6 KM PASS D1100 TURN OFF ON RO /PHIKWA PRIMARY SCHOOL TERMINAL POINT	oss f f on f choc 15'2 kn dad d	XIVER BRIDGE ON RO. XOAD D862, 9.6 KM PA VL ON ROAD D862, 12. M PASS ALBERT SECC G62, 17 '3 KM CONTIN	AD D862, 8.9 KM PASS SS D1100 TURN OFF ON 6 KM CONDUCT A U - ONDARY SCHOOL ON
	RETU	RN.			
	IN RE	VERSE OF FORWARD JOURNEY.			

		transport		GAZETTE
		Department:		LGKZNG70-2018-JAN
		Transport Province of KwaZulu-Natal		REGION: ALL
	AND SUM			1
12.4	2.1 - KWA E29.78089		(1S.5 KM) HARDING 530.70000 E29.79	503 TO S30.68561
	FORWAR	D.		
	LEFT AT KWAMPH ONTO RC ON ROAD	T - JUNCTION ONTO ROAD D86 IIKWA PRIMARY SCHOOL TERM DAD D1100, 12.2KM CONDUCT D D1100, 14.8 KM TURN RIGHT	70220 IN SMALL SETTLEMENT ON R0 52,6.7 KM CROSS RIVER BRIDGE ON I MINAL POINT ON ROAD D862,9.6 KM T A U - TURN AT HOUSE NUMBER 4402 AT T - JUNCTION ONTO ROAD D862, Y SCHOOL TERMINAL POINT IN MPHI	ROAD D862, 8.9 KM PASS FURN LEFT AT T - JUNCTION 204 IN SMALL SETTLEMENT 15.5 KM CONTINUE ON
	RETURN.			
	LN REVE	RSE OF FORWARD JOURNEY.		
12.5	KWAMPH	IKWA PRIMARY SCHOOL (10.3) HARDING S30.67203 E29.75166 TO S	30.68561 E29.78089.
	FORWAR	D.		
	SCHOOL ON ROAD LEFT AT SMALL SE	ON ROAD D862, 3'0 KM PASS I DG62 AT KWAMPHIKWA PRIM T - JUNCTION ONTO ROAD D1 ETTLEMENT ON ROAD D1100, 3	TORE ON ROAD D862, 2.6 KM PASS A D1100 TURN OFF ON ROAD D862, G.7 IARY SCHOOL TERMINAL POINT IN M 100, 7'0 KM CONDUCT A U - TURN AT 9'6 KM TURN RIGHT AT T - JUNCTION HIKWA PRIMARY SCHOOL TERMINAL	KM CONDUCT A U - TURN PHIKWA AREA,4.4 KM TURN HOUSE NUMBER 440204 IN ONTO ROAD D862, 10.3 KM
	RETURN.			
	LN REVE	RSE OF FORWARD JOURNEY.		
12.6		AKALA PRIMARY AND MDLAN 2 E29.82393 TO S30.74199 E29.	GATHI HIGH – ST TERESA PRIMARY S 90787.	SCHOOL (16.1KM) HARDING
	FORWAR	D.		
	TURN RIC PASS LUC OFF (ROA P5G, L0.C P58, 10.8 SCHOOL	GHT AT T - JUNCTION ONTO R CKY 7 STORES, 7,5 KM PASS M AD D9L2) ON ROAD D58, 8.2 KM G KM PASS LNKANYENI YAMAC KM KEEP RIGHT AT Y - JUNCT	A AT ST TERESA PRIMARY SCHOOL C DAD P59, 4.2 KM TURN LEFT AT JUNC IACHI PRIMARY AND SIYAPHAMBILI S I PASS MJIKA PRIMARY SCHOOL TUR CHI PRIMARY SCHOOL TURN OFF AT ION ONTO ROAD D908, 14.2KM PASS 90G, 16.1 KM CONTINUE ON ROAD D	CTION ONTO ROAD P5G AND SECONDARY SCHOOL TURN RN OFF (D910) ON ROAD TSHANGE SHOP ON ROAD MDLANGATHI HIGH
	RETURN.			
	IN REVER	RSE OF FORWARD JOURNEY.		
12.7		AKALA PRIMARY AND MDLAN 3 30.75920 E29.90857 TO S30.67	GATHI HIGH TO ST TERESA PRIMARY 7852 E29.82393.	ŚCHOOL (18.4 KM)
	FORWAR	D.		
	MAQAKAI SCHOOL TERMINA PASS MA KM TURN	LA PRIMARY SCHOOL TERMIN TERMINAL POINT ON ROAD D L POINT ON ROAD P58, 9.7 KM CHI PRIMARY AND SIYAPHAM I RIGHT AT T - JUNCTION ONT	270525 ON ROAD D908 IN GANGALA A AL POINT ON ROAD D908, 4.2 KM PAS 908, 7.5 KM PASS LNKANYENI YAMAC I PASS MJIKA PRIMARY TURN OFF D9 BILI SECONDARY SCHOOL TURN OFF D ROAD P59, 15.7 KM TURN LEFT AT 13 TO ST TERESA PRIMARY SCHOOL.	SS MDLANGATHI HIGH CHI PRIMARY SCHOOL DLO ON ROAD P58, LO.9 KM D912 ON ROAD P58, 14.2 T - JUNCTION ONTO ROAD
	RETURN.			
	IN REVER	RSE OF FORWARD JOURNEY.		

		transport Department: Transport Province of KwaZulu-Natal	GAZETTE LGKZNG70-2018-JAN REGION: ALL
12.8		ANDENI PRIMARY AND MDLANGATHI HIGH. EQABENI (11.7 KM) HARD 5139 E29.9393'L.	ING 530.73837 E30.00083
	FORWARI	D.	
	WIN STOF MDLANGA ONTO UN ROAD, '10	G POINT AT EQABENI TAKE AWAY ON ROAD P58 IN EQABENI AREA, 5 RE ON ROAD P58, 8.3 KM TURN LEFI AT JUNCTION ONTO ROAD D908 ATHI HIGH SCHOOL TERMINAL POINT ON ROAD D908, 8.9 KM TURN L NAMED ROAD THAT LEADS TO SCHOOL, 9.3 KM KEEP LEFT AT Y - JU 0.6 KM PASS KHUPKUKANI STORE ON UNNAMED ROAD, 11.7 KM CON ENI PRIMARY SCHOOL TERMINAL POINT.	, 8.2 KM PASS EFT AT T - JUNCTION JNCTION ONTO UNNAMED
	RETURN.		
		SE OF FORWARD JOURNEY.	
12.9		NHLANGA PRIMARY - SPIN AND WIN AND NGQUNGQUMANI VILLAGE 3 E29.9.4430 TO S30.74816 E29.96055.	(8.1 KM) HARDING
	FORWARI	D.	
	TURN RIG	G POINT AT SPIN AND WIN STORE ON ROAD P58 IN GANGALA AREA GHT AT 4 - WAY STOP ONTO ROAD D906, 3.7 KM PASS EMZINHLANGA 05, 5.4 KM CONDUCT A U - TURN AT NGQUNGQUMANI VILLAGE ON R E ON ROAD D906 TO EMZINHLANGA PRIMARY SCHOOL TERMINAL F	PRIMARY SCHOOL ON OAD D906, 8.1 KM
	RETURN.		
		RSE OF FORWARD JOURNEY.	
12.10	1.8 ST TE	RESA PRIMARY SCHOOL (13.8 KM) HARDING S30.70000 E29.79503 TC) S30.67852 E29.82393.
	FORWARI	D.	
	A U TURN TURN AT	G POINT AT HOUSE NUMBER 470220 ON ROAD D913 IN SMALL SETTL AT ST TERESA PRIMARY SCHOOL TERMINAL POINT ON ROAD D913 HOUSE NUMBER 470220 IN SMALL SETTLEMENT ON ROAD D913, 13. RESA PRIMARY SCHOOL TERMINAL POINT.	, 9.2 KM CONDUCT A U -
	RETURN.		
	LN REVE	RSE OF FORWARD JOURNEY	

			transport Department: Transport Province of KwaZulu-Natal			GAZETTE LGKZNG70-2018-JAN REGION: ALL
1)	Ар	plication I	Number: APP0095425	2)	Gazette Number: LG	KZNG70-2018-JAN
3)	ID As	NO. 81051	E MDLALOSE 45711080 PINETOWN TAXI OWNERS ASSOC.(HILL	4)	Applicant Address: 1 AMAND PLACE MARIANDALE 3610	
5)		isting Lice NO. 65080	ence Holder: TN SITHOLE 170261082	6)	Existing Licence Hol P O BOX 15590 WESTMEAD PINETOWN KWAZULU NATAL 3608	der Address:
7)	Ту	pe of appl	ication: NORMAL TRANSFER	8)	Operating Licence N LGKZN1503001406	umber:
9)	Ve	hicle Type	: MINIBUS	10)	1 X 15 (SEATED) + 0	(STANDING)
11)		<u> </u>	BAN WEST			
12.1		PINETOW	N TO WESTWOOD MALL VIA WESTVILLE N	IORTH	l.	
		PROCEEL	NETOWN HILL STREET NO 580 RIGHT INTO D TO COWIES HILL JOIN M13, PICK UP AND AND RETURN LEFT INTO UNIVERSITY ROA D RETURN.	DRO	P OFF ALONG THE RO	DUTE E.G. WESTVILLE
12.2		PINETOW	N TO UNIVERSITY OF KWAZULU NATAL VI	A WES	STVILLE NORTH.	
		COWIES I STRAIGH CONDITIC (UNIVERS	LL STREET TAXI RANK, RIGHT INTO ANDE HILL AND JOIN M13, DROP AND PICK UP PA T TO UNIVERSITY WESTVILLE CAMPUS AN DNS NO DROPPING OR PICKING UP OF PAS SITY ROAD/ESSEX TERRACE) ON RETURN	ASSEN ID RET SSEN(IGERS AT WESTVILLE	E CENTRE AND PROCEED ME ROUTE.
12.3		FROM PIN GRIMSBY M30/SOU ROAD, LE ROAD, RI PARDY R INTO N2 A ROAD, LE FRAME TA DROPPIN	VN TO ISIPINGO NETOWN HILL STREET TAXI RANK SAME A: 'ROAD, PASS CLAIRWOOD HOSPITAL TAX TH COAST ROAD, LEFT INTO PRINCE MCW FT INTO R102 DROPPING PASSENGERS, E GHT INTO OLD MAIN ROAD AND RANK AT OAD. RETURN TRIP: RETURN TO M35/OLD AND TAKE LEFT TO N3 TAKE LEFT INTO M1 FT M31/OLD MAIN ROAD, TURN RIGHT INTO AXI STOP, TURN LEFT TAKE SHEPSTONE F G PASSENGERS –TURN RIGHT INTO OLD I LD LANE, RIGHT HILL STREET TAXI RANK.	I STOF /AYIZE BECOM THE IN MAIN I3, TAH O ESC ROAD,	P, DROPPING PASSEN INI DRIVE, LEFT INTO MING JEFFELS ROAD, ITERSECTION OF OLI ROAD, TURN RIGHT I KE LEFT EDEN ROAD, COMBE ROAD, DROPF TURN RIGHT INTO C	NGERS-TAKE RIGHT INTO OLD SOUTH COAST LEFT ALONG JEFFELS D MAIN ROAD AND INTO R102 AND LEFT RIGHT M5/ STAPLETON PING PASSENGERS AT ROMPTON STREET
12.4		PINETOW	N TO DURBAN MARKET.			
		ROAD (M: DURBAN LEFT OFF DUTCH R UP PASSI RETURN ALONG M	TO N3 AND PROCEED ALONG BEREA ROA 113 INTO OLD MAIN ROAD (M31)AND TURN TO THE RANK IN HILL STREET.	PROCE DROI Y. RE ND PR D SOL	ED TO JOIN N3 TO D P OFF ONLY AND RET TURN ONTO N3 AND I OCEED TO RANK 122 JTH TO JAN SMUTS H	URBAN. UPON ENTERING TURN INTO N3 AND TURN PROCEED TO OLD TO DROP OFF AND PICK IGHWAY AND PROCEED
		ROAD (M: ROAD NC	M PINETOWN TAXI RANK, INTO HILL STREE 31) AND PROCEED ALONG (M31 TO M13 BE ORTH AND PROCEED TO OLD DUTCH ROAD ALONG THE SAME ROUTE IN REVERSE.	ECOMI	NG JAN SMUTS HIGH	WAY, LEFT INTO BEREA



transport

Department: Transport **Province of KwaZulu-Natal** GAZETTE LGKZNG70-2018-JAN

REGION: ALL

12.5 PINETOWN – MPUMALANGA T/SHIP.

1.1. FROM PINETOWN HILL STREET TAXI RANK TURN RIGHT HILL STREET THEN JOINING ANDERSON ROAD - TURN LEFT AT THE ROBOT INTO OLD MAIN RD, RIGHT INTO M13 PROCEED TO KLOOF TAXI STOP-DROPPING - TO GILLITS TAXI STOP DROPPING AND PICKING UP PASSENGERS- TO EMBERTON TAXI STOP DROPPING AND PICKING UP PASSENGERS - TO POLO PONY TAXI STOP DROPPING AND PICKING UP PASSENGERS JOIN N3-TO CLIFFDALE TAXI STOP DROPPING AND PICKING UP PASSENGERS -- ON THE N3 AT THE HAMMARSDALE INTERCHANGE TURN LEFT INTO P385 PASS WALLERS GARAGE TAXI STOP DROPPING AND PICKING UP PASSENGERS-HAMMARSDALE (WEBBER) TAXI STOP DROPPING AND PICKING UP PASSENGERS-CROSS THE BRIDGE TOWARDS MPUMALANGA T/SHIP TURN LEFT TO UNIT 6(H) TAXI STOP DROPPING AND PICKING UP PASSENGERS-TO UNIT 3 (C) TAXI STOP DROPPING AND PICKING UP PASSENGERS UNIT 4(D) TAXI STOP DROPPING AND PICKING UP PASSENGERS-UNIT 1 (A), BACK TO MPUMALANGA TAXI RANK DROPPING AND PICKING UP PASSENGERS AND RETURN TO PINETOWN TAXI RANK ALONG THE SAME ROUTE. NB : ROUTE TO BE OPERATED STRICTLY IN ACCORDANCE WITH AGREEMENT WITH MPUMALANGA TAXI ASSOCIATION - LIMITED TO 37 VEHICLES PER DAY. 1.2 PINETOWN TAXI RANK TO HAMMARSDALE INDUSTRIAL AREA. FROM PINETOWN HILL STREET TAXI RANK, RIGHT HILL STREET THEN JOINING ANDERSON ROAD TURN LEFT INTO OLD MAIN RD PROCEED AND TURN RIGHT INTO M13 PASS KLOOF, DROOPING AND PICKING UP PASSENGERS, TO MAYTIME, DROPPING AND PICKING UP PASSENGERS, TO GILLITS DROPPING AND PICKING UP PASSENGERS, TO EMBERTON DROPPING AND PICKING UP PASSENGERS, TO POLO PONY DROPPING AND PICKING UP PASSENGERS- JOINING N3 CLIFFDALE TAXI STOP DROPPING AND PICKING UP PASSENGERS, AND RETURN TO N3 AND PROCEED TO HAMMARSDALE INTERCHANGE, LEFT INTO P385 DROPPING AND PICKING UP PASSENGERS, TO WALLERS GARAGE, DROPPING AND PICKING UP PASSENGERS, TURN LEFT TOWARDS HAMMARSDALE INDUSTRIAL AREA, DROPPING AND PICKING UP PASSENGERS, TURN RIGHT TO HAMMARSDALE SHOPPING CENTRE DROPPING AND PICKING UP PASSENGERS, TURN RIGHT TO UMLABA VILLAGE, DROPPING AND PICKING UP PASSENGERS, RETURN BACK TO PINETOWN ALONG THE SAME ROUTE DROPPING AND PICKING UP PASSENGERS AND RETURN ALONG THE SAME ROUTE IN REVERSE. NB : ROUTE TO BE OPERATED STRICTLY IN ACCORDANCE WITH AGREEMENT WITH MPUMALANGA TAXI ASSOCIATION - LIMITED TO 37 VEHICLES PER DAY. 12.6 FROM PINETOWN HILL STREET TAXI RANK TURN RIGHT INTO HILL STREET, JOINING ANDERSON ROAD, RIGHT INTO OLD MAIN ROAD PICKING UP PASSENGERS, TURN LEFT AT ST. JOHNS AVENUE (M19), TURN LEFT INTO N2, INTO THE M41 OFF-RAMP INTO PHOENIX HIGHWAY AND PROCEED TO HILL STREET TAXI RANK IN REVERSE 12.7 4. PINETOWN TO SPRINGFIELD PARK. FROM HILL STREET TAXI RANK INTO HILL STREET, INTO ANDERSON ROAD, RIGHT INTO OLD MAIN ROAD (M31) LEFT INTO ST. JOHNS AVENUE (M19), PROCEED ALONG M19 TO THE INTERSECTION WITH N2. TURNS LEFT SERVICE ROAD, RIGHT INANDA ROAD (M21) AND PROCEED TO SPRINGFIELD INDUSTRIAL PARK ALONG PALMFIELD ROAD (PICK UP AND DROP OFF) AND RETURN ALONG THE SAME ROUTE TO PINETOWN IN REVERSE. NB: NO RANKING IS PERMITTED IN SPRINGFIELD AND PASSENGERS MAY ONLY BE PICKED UP AND OR SET AT DESIGNATED TAXI STOPS.

MUNICIPAL NOTICES • MUNISIPALE KENNISGEWINGS

MUNICIPAL NOTICE 1 OF 2018



OKHAHLAMBA LOCAL MUNICIPALITY

KWAZULU-NATAL SPATIAL PLANNING AND LAND USE MANAGEMENT ACT, 2013 (SPLUMA) (ACT NO. 16 OF 2013).

APPOINTMENT OF MEMBERS TO THE OKHAHLAMBA LOCAL MUNICIPALITY MUNICIPAL PLANNING TRIBUNAL IN TERMS OF SECTION 35(1) OF THE SPATIAL PLANNING AND LAND USE MANAGEMENT ACT, 2013 (ACT NO. 16 OF 2013).

In terms of Section 35(1) of the Spatial Planning and Land Use Management Act, 2013 (Act No. 16 of 2013) ("the Act), the Okhahlamba Local Municipality has appointed the following persons as members of the Okhahlamba Local Municipality Municipal Planning Tribunal (MPT). In terms of Section 37(1) of "the Act", the term of office of the Members five (5) years from date of appointment.

- Chairperson Miss N Malinga - Uthukela District Municipality Town Planner.
- 2. Deputy chairperson
 - Mr Z Motala Senior Legal Advisor.
- 3. Mr S Nene IDP/PMS Manager.
- 4. Mr M.K Hlatshwayo Engineering Technician.
- 5. Mrs L Motaung LED Officer.
- 6. Miss A Nkosi Building Inspector.

S.D SIBANDE MUNICIPAL MANAGER OKHAHLAMBA LOCAL MUNICIPALITY

MUNICIPAL NOTICE 2 OF 2018



RESOLUTION ON LEVYING PROPERTY RATES IN TERMS OF SECTION 14 OF THE LOCAL GOVERNMENT: MUNICIPAL PROPERTY RATES ACT, 2004. (ACT NO. 6 of 2004). MUNICIPAL RESOLUTION NO: MAPCO: 131/13/17

MAPHUMULO LOCAL MUNICIPALITY

RESOLUTION LEVYING PROPERTY RATES FOR THE FINANCIAL YEAR 1 JULY 2017 TO 30 JUNE 2018.

Notice is hereby given in terms of section 14(1) and (2) of the Local Government: Municipal Property Rates Act, 2004; that the Council resolved by way of council resolution taken on **30 May 2017**, to levy the rates on property reflected in the schedule below with effect from 1 July 2017.

No	category	Cent amount in the Rand rate determined
		for the property category
1	Commercial and business properties	R0.03
2	Sate owned/Government properties	R0.05
3	Public infrastructure properties	R0.03
4	Residential properties	R0.00
5	Public benefit organisation properties	R0.01
6	Mining properties	R0.04
7	Farming and agriculture properties	R0.25
8	Vacant sites	R0.04

Full details of the Council resolution and rebates, reductions and exclusions specific to each category of owners of properties or owners of a specific category of properties as determined through criteria in the municipality's rates policy are available for inspection on the municipality's offices, website (www.maphumulo.gov.za) and public libraries.

MR C. S Mhlongo

DESIGNATION: ACTING MUNICIPAL MANAGER TEL: 032 481 4500

18–25

Printed by and obtainable from the Government Printer, Bosman Street, Private Bag X85, Pretoria, 0001. Contact Centre Tel: 012-748 6200. eMail: info.egazette@gpw.gov.za Publications: Tel: (012) 748 6053, 748 6061, 748 6065