

KwaZulu-Natal Province KwaZulu-Natal Province Isifundazwe saKwaZulu-Natali

Provincial Gazette • Provinsiale Koerant • Igazethi Yesifundazwe

(Registered at the post office as a newspaper) • (As 'n nuusblad by die poskantoor geregistreer) (Irejistiwee njengephephandaba eposihhovisi)

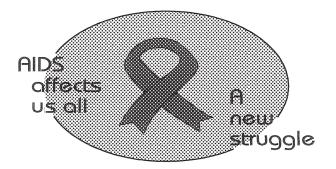
PIETERMARITZBURG

Vol. 13

25 JULY 2019 25 JULIE 2019 25 KUNTULIKAZI 2019 No. 2104

Part 1 of 2

We all have the power to prevent AIDS



Prevention is the cure

AIDS HEWUNE

0800 012 322

DEPARTMENT OF HEALTH

N.B. The Government Printing Works will not be held responsible for the quality of "Hard Copies" or "Electronic Files" submitted for publication purposes





IMPORTANT NOTICE OF OFFICE RELOCATION

GOVERNMENT PRINTING WORKS PUBLICATIONS SECTION

Dear valued customer,

We would like to inform you that with effect from the 1st of November 2019, the Publications Section will be relocating to a new facility at the corner of **Sophie de Bruyn** and **Visagie Street**, **Pretoria**. The main telephone and facsimile numbers as well as the e-mail address for the Publications Section will remain unchanged.

Our New Address: 88 Visagie Street Pretoria 0001

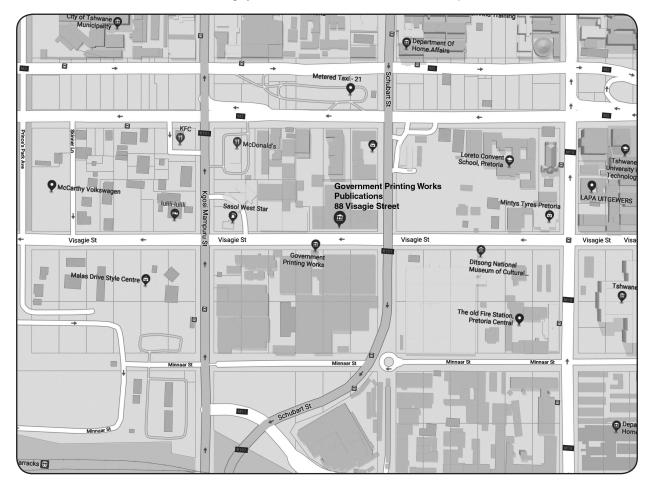
Should you encounter any difficulties in contacting us via our landlines during the relocation period, please contact:

Ms Maureen Toka

Assistant Director: Publications

Cell: 082 859 4910 Tel: 012 748-6066

We look forward to continue serving you at our new address, see map below for our new location.



IMPORTANT NOTICE:

THE GOVERNMENT PRINTING WORKS WILL NOT BE HELD RESPONSIBLE FOR ANY ERRORS THAT MIGHT OCCUR DUE TO THE SUBMISSION OF INCOMPLETE / INCORRECT / ILLEGIBLE COPY.

No future queries will be handled in connection with the above.

CONTENTS

		Gazette No.	Page No.
	GENERAL NOTICES • ALGEMENE KENNISGEWINGS		
36	KwaZulu-Natal Gaming and Betting Act (08/2010 as amended): Removal of Bingo Business to other	0404	40
36	premises		12
37 37	KwaZulu-Natal Gaming and Betting Act, 2010 (Act No.8 of 2010): Notice of applications received		15
	ontvang	2104	17
	PROVINCIAL NOTICES • PROVINSIALE KENNISGEWINGS		
103 29	Municipal Finance Management Act (56/2003): Umvoti Municipality: Assessment of Rates 2019/2020		21 24
	MUNICIPAL NOTICES • MUNISIPALE KENNISGEWINGS		
98	Local Government: Municipal Property Rates Act, 2004: Umfolozi Municipality: Resolution levying property rates for the financial year 1 July 2019 to 30 June 2020	2104	165
99	Spatial Planning and Land Use Management Act, 2013 (Act No. 16 of 2013): Okhahlamba Local Municipality: Office of the Municipal Manager	2104	166
100	Local Government: Municipal Property Rates Act (6/2004): Ulundi Municipality: Resolution Levying Property Rates for the Financial Year 1 July 2019 to 20 June 2020	2104	167

Closing times for **ORDINARY WEEKLY** KWAZULU-NATAL PROVINCIAL GAZETTE

The closing time is **15:00** sharp on the following days:

- 24 December 2018, Thursday for the issue of Thursday 03 January 2019
- 03 January, Thursday for the issue of Thursday 10 January 2019
- 10 January, Thursday for the issue of Thursday 17 January 2019
- 17 January, Thursday for the issue of Thursday 24 January 2019
- 24 January, Thursday for the issue of Thursday 31 January 2019
- 31 January, Thursday for the issue of Thursday 07 February 2019
- 07 February, Thursday for the issue of Thursday 14 February 2019
- 14 February, Thursday for the issue of Thursday 21 February 2019
- 21 February, Thursday for the issue of Thursday 28 February 2019
- 28 February, Thursday for the issue of Thursday 07 March 2019
- 07 March, Thursday for the issue of Thursday 14 March 2019
- 14 March, Thursday for the issue of Thursday 21 March 2019
- 20 March, Wednesday for the issue of Thursday 28 March 2019
- 28 March, Tuesday for the issue of Thursday 04 April 2019
- 04 April, Thursday for the issue of Thursday 11 April 2019
- 11 April, Thursday for the issue of Thursday 18 April 2019
- 16 April, Tuesday for the issue of Thursday 25 April 2019
- 24 April, Wednesday for the issue of Thursday 02 May 2019
- 02 May, Thursday for the issue of Thursday 09 May 2019
- 09 May, Thursday for the issue of Thursday 16 May 2019 16 May, Thursday for the issue of Thursday 23 May 2019
- 23 May, Thursday for the issue of Thursday 30 May 2019
- 30 May, Thursday for the issue of Thursday 06 June 2019
- 06 June, Wednesday for the issue of Thursday 13 June 2019
- 12 June, Wednesday for the issue of Thursday 20 June 2019
- 20 June, Thursday for the issue of Thursday 27 June 2019
- 27 June, Thursday for the issue of Thursday 04 July 2019
- 04 July, Thursday for the issue of Thursday 11 July 2019
- 11 July, Thursday for the issue of Thursday 18 July 2019
- 18 July, Thursday for the issue of Thursday 25 July 2019
- 25 July, Thursday for the issue of Thursday 01 August 2019
- 01 August, Friday for the issue of Thursday 08 August 2019
- 07 August, Wednesday for the issue of Thursday 15 August 2019
- 15 August, Thursday for the issue of Thursday 22 August 2019
- 22 August, Thursday for the issue of Thursday 29 August 2019
- 29 August, Thursday for the issue of Thursday 05 September 2019
- 05 September, Thursday for the issue of Thursday 12 September 2019
- 12 September, Thursday for the issue of Thursday 19 September 2019
- 18 September, Wednesday for the issue of Thursday 26 September 2019
- 26 September, Thursday for the issue of Thursday 03 October 2019 03 October, Thursday for the issue of Thursday 10 October 2019
- 10 October, Thursday for the issue of Thursday 17 October 2019
- 17 October, Thursday for the issue of Thursday 24 October 2019
- 24 October, Thursday for the issue of Thursday 31 October 2019
- 31 October, Thursday for the issue of Thursday 07 November 2019
- 07 November, Thursday for the issue of Thursday 14 November 2019
- 14 November, Thursday for the issue of Thursday 21 November 2019
- 21 November, Thursday for the issue of Thursday 28 November 2019
- 28 November, Thursday for the issue of Thursday 05 December 2019
- 05 December, Thursday for the issue of Thursday 12 December 2019 11 December, Wednesday for the issue of Thursday 19 December 2019
- 18 December, Wednesday for the issue of Thursday 26 December 2019

LIST OF TARIFF RATES

FOR PUBLICATION OF NOTICES

COMMENCEMENT: 1 APRIL 2018

NATIONAL AND PROVINCIAL

Notice sizes for National, Provincial & Tender gazettes 1/4, 2/4, 3/4, 4/4 per page. Notices submitted will be charged at R1008.80 per full page, pro-rated based on the above categories.

Pricing for National, Provincial - Variable Priced Notices			
Notice Type	New Price (R)		
Ordinary National, Provincial	1/4 - Quarter Page	252.20	
Ordinary National, Provincial	2/4 - Half Page	504.40	
Ordinary National, Provincial	3/4 - Three Quarter Page	756.60	
Ordinary National, Provincial	4/4 - Full Page	1008.80	

EXTRA-ORDINARY

All Extra-ordinary National and Provincial gazette notices are non-standard notices and attract a variable price based on the number of pages submitted.

The pricing structure for National and Provincial notices which are submitted as **Extra ordinary submissions** will be charged at R3026.32 per page.

The **Government Printing Works** (**GPW**) has established rules for submitting notices in line with its electronic notice processing system, which requires the use of electronic *Adobe* Forms. Please ensure that you adhere to these guidelines when completing and submitting your notice submission.

CLOSING TIMES FOR ACCEPTANCE OF NOTICES

- 1. The Government Gazette and Government Tender Bulletin are weekly publications that are published on Fridays and the closing time for the acceptance of notices is strictly applied according to the scheduled time for each gazette.
- 2. Please refer to the Submission Notice Deadline schedule in the table below. This schedule is also published online on the Government Printing works website www.gpwonline.co.za

All re-submissions will be subject to the standard cut-off times.

All notices received after the closing time will be rejected.

Government Gazette Type	Publication Frequency	Publication Date	Submission Deadline	Cancellations Deadline
National Gazette	Weekly	Friday	Friday 15h00 for next Friday	Tuesday, 15h00 - 3 working days prior to publication
Regulation Gazette	Weekly	Friday	Friday 15h00 for next Friday	Tuesday, 15h00 - 3 working days prior to publication
Petrol Price Gazette	Monthly	Tuesday before 1st Wednesday of the month	One day before publication	1 working day prior to publication
Road Carrier Permits	Weekly	Friday	Thursday 15h00 for next Friday	3 working days prior to publication
Unclaimed Monies (Justice, Labour or Lawyers)	January / September 2 per year	Last Friday	One week before publication	3 working days prior to publication
Parliament (Acts, White Paper, Green Paper)	As required	Any day of the week	None	3 working days prior to publication
Manuals	Bi- Monthly	2nd and last Thursday of the month	One week before publication	3 working days prior to publication
State of Budget (National Treasury)	Monthly	30th or last Friday of the month	One week before publication	3 working days prior to publication
Extraordinary Gazettes	As required	Any day of the week	Before 10h00 on publication date	Before 10h00 on publication date
Legal Gazettes A, B and C	Weekly	Friday	One week before publication	Tuesday, 15h00 - 3 working days prior to publication
Tender Bulletin	Weekly	Friday	Friday 15h00 for next Friday	Tuesday, 15h00 - 3 working days prior to publication
Gauteng	Weekly	Wednesday	Two weeks before publication	3 days after submission deadline
Eastern Cape	Weekly	Monday	One week before publication	3 working days prior to publication
Northern Cape	Weekly	Monday	One week before publication	3 working days prior to publication
North West	Weekly	Tuesday	One week before publication	3 working days prior to publication
KwaZulu-Natal	Weekly	Thursday	One week before publication	3 working days prior to publication
Limpopo	Weekly	Friday	One week before publication	3 working days prior to publication
Mpumalanga	Weekly	Friday	One week before publication	3 working days prior to publication

Government Gazette Type	Publication Frequency	Publication Date	Submission Deadline	Cancellations Deadline
Gauteng Liquor License Gazette	Monthly	Wednesday before the First Friday of the month	Two weeks before publication	3 working days after submission deadline
Northern Cape Liquor License Gazette	Monthly	First Friday of the month	Two weeks before publication	3 working days after submission deadline
National Liquor License Gazette	Monthly	First Friday of the month	Two weeks before publication	3 working days after submission deadline
Mpumalanga Liquor License Gazette	Bi-Monthly	Second & Fourth Friday	One week before publication	3 working days prior to publication

EXTRAORDINARY GAZETTES

3. *Extraordinary Gazettes* can have only one publication date. If multiple publications of an *Extraordinary Gazette* are required, a separate Z95/Z95Prov *Adobe* Forms for each publication date must be submitted.

Notice Submission Process

- 4. Download the latest *Adobe* form, for the relevant notice to be placed, from the **Government Printing Works** website <u>www.gpwonline.co.za</u>.
- 5. The *Adobe* form needs to be completed electronically using *Adobe Acrobat / Acrobat Reader*. Only electronically completed *Adobe* forms will be accepted. No printed, handwritten and/or scanned *Adobe* forms will be accepted.
- 6. The completed electronic *Adobe* form has to be submitted via email to submit.egazette@gpw.gov.za. The form needs to be submitted in its original electronic *Adobe* format to enable the system to extract the completed information from the form for placement in the publication.
- 7. Every notice submitted **must** be accompanied by an official **GPW** quotation. This must be obtained from the *eGazette* Contact Centre.
- 8. Each notice submission should be sent as a single email. The email **must** contain **all documentation relating to a particular notice submission**.
 - 8.1. Each of the following documents must be attached to the email as a separate attachment:
 - 8.1.1. An electronically completed *Adobe* form, specific to the type of notice that is to be placed.
 - 8.1.1.1. For National *Government Gazette* or *Provincial Gazette* notices, the notices must be accompanied by an electronic Z95 or Z95Prov *Adobe* form
 - 8.1.1.2. The notice content (body copy) **MUST** be a separate attachment.
 - 8.1.2. A copy of the official **Government Printing Works** quotation you received for your notice. (Please see Quotation section below for further details)
 - 8.1.3. A valid and legible Proof of Payment / Purchase Order: **Government Printing Works** account customer must include a copy of their Purchase Order. **Non-Government Printing Works** account customer needs to submit the proof of payment for the notice
 - 8.1.4. Where separate notice content is applicable (Z95, Z95 Prov and TForm 3, it should **also** be attached as a separate attachment. (*Please see the Copy Section below, for the specifications*).
 - 8.1.5. Any additional notice information if applicable.

- 9. The electronic *Adobe* form will be taken as the primary source for the notice information to be published. Instructions that are on the email body or covering letter that contradicts the notice form content will not be considered. The information submitted on the electronic *Adobe* form will be published as-is.
- To avoid duplicated publication of the same notice and double billing, Please submit your notice ONLY ONCE.
- 11. Notices brought to **GPW** by "walk-in" customers on electronic media can only be submitted in *Adobe* electronic form format. All "walk-in" customers with notices that are not on electronic *Adobe* forms will be routed to the Contact Centre where they will be assisted to complete the forms in the required format.
- 12. Should a customer submit a bulk submission of hard copy notices delivered by a messenger on behalf of any organisation e.g. newspaper publisher, the messenger will be referred back to the sender as the submission does not adhere to the submission rules.

QUOTATIONS

- 13. Quotations are valid until the next tariff change.
 - 13.1. Take note: GPW's annual tariff increase takes place on 1 April therefore any quotations issued, accepted and submitted for publication up to 31 March will keep the old tariff. For notices to be published from 1 April, a quotation must be obtained from GPW with the new tariffs. Where a tariff increase is implemented during the year, GPW endeavours to provide customers with 30 days' notice of such changes.
- 14. Each quotation has a unique number.
- 15. Form Content notices must be emailed to the eGazette Contact Centre for a quotation.
 - 15.1. The *Adobe* form supplied is uploaded by the Contact Centre Agent and the system automatically calculates the cost of your notice based on the layout/format of the content supplied.
 - 15.2. It is critical that these *Adobe* Forms are completed correctly and adhere to the guidelines as stipulated by **GPW**.

16. APPLICABLE ONLY TO GPW ACCOUNT HOLDERS:

- 16.1. GPW Account Customers must provide a valid GPW account number to obtain a quotation.
- 16.2. Accounts for GPW account customers must be active with sufficient credit to transact with GPW to submit notices.
 - 16.2.1. If you are unsure about or need to resolve the status of your account, please contact the GPW Finance Department prior to submitting your notices. (If the account status is not resolved prior to submission of your notice, the notice will be failed during the process).

17. APPLICABLE ONLY TO CASH CUSTOMERS:

- 17.1. Cash customers doing **bulk payments** must use a **single email address** in order to use the **same proof of payment** for submitting multiple notices.
- 18. The responsibility lies with you, the customer, to ensure that the payment made for your notice(s) to be published is sufficient to cover the cost of the notice(s).
- 19. Each quotation will be associated with one proof of payment / purchase order / cash receipt.
 - 19.1. This means that the quotation number can only be used once to make a payment.

COPY (SEPARATE NOTICE CONTENT DOCUMENT)

- 20. Where the copy is part of a separate attachment document for Z95, Z95Prov and TForm03
 - 20.1. Copy of notices must be supplied in a separate document and may not constitute part of any covering letter, purchase order, proof of payment or other attached documents.

The content document should contain only one notice. (You may include the different translations of the same notice in the same document).

20.2. The notice should be set on an A4 page, with margins and fonts set as follows:

Page size = A4 Portrait with page margins: Top = 40mm, LH/RH = 16mm, Bottom = 40mm; Use font size: Arial or Helvetica 10pt with 11pt line spacing;

Page size = A4 Landscape with page margins: Top = 16mm, LH/RH = 40mm, Bottom = 16mm; Use font size: Arial or Helvetica 10pt with 11pt line spacing;

CANCELLATIONS

- 21. Cancellation of notice submissions are accepted by GPW according to the deadlines stated in the table above in point 2. Non-compliance to these deadlines will result in your request being failed. Please pay special attention to the different deadlines for each gazette. Please note that any notices cancelled after the cancellation deadline will be published and charged at full cost.
- 22. Requests for cancellation must be sent by the original sender of the notice and must accompanied by the relevant notice reference number (N-) in the email body.

AMENDMENTS TO NOTICES

23. With effect from 01 October 2015, **GPW** will not longer accept amendments to notices. The cancellation process will need to be followed according to the deadline and a new notice submitted thereafter for the next available publication date.

REJECTIONS

- 24. All notices not meeting the submission rules will be rejected to the customer to be corrected and resubmitted. Assistance will be available through the Contact Centre should help be required when completing the forms. (012-748 6200 or email info.egazette@gpw.gov.za). Reasons for rejections include the following:
 - 24.1. Incorrectly completed forms and notices submitted in the wrong format, will be rejected.
 - 24.2. Any notice submissions not on the correct Adobe electronic form, will be rejected.
 - 24.3. Any notice submissions not accompanied by the proof of payment / purchase order will be rejected and the notice will not be processed.
 - 24.4. Any submissions or re-submissions that miss the submission cut-off times will be rejected to the customer. The Notice needs to be re-submitted with a new publication date.

APPROVAL OF NOTICES

- 25. Any notices other than legal notices are subject to the approval of the Government Printer, who may refuse acceptance or further publication of any notice.
- 26. No amendments will be accepted in respect to separate notice content that was sent with a Z95 or Z95Prov notice submissions. The copy of notice in layout format (previously known as proof-out) is only provided where requested, for Advertiser to see the notice in final Gazette layout. Should they find that the information submitted was incorrect, they should request for a notice cancellation and resubmit the corrected notice, subject to standard submission deadlines. The cancellation is also subject to the stages in the publishing process, i.e. If cancellation is received when production (printing process) has commenced, then the notice cannot be cancelled.

GOVERNMENT PRINTER INDEMNIFIED AGAINST LIABILITY

- 27. The Government Printer will assume no liability in respect of—
 - 27.1. any delay in the publication of a notice or publication of such notice on any date other than that stipulated by the advertiser;
 - 27.2. erroneous classification of a notice, or the placement of such notice in any section or under any heading other than the section or heading stipulated by the advertiser;
 - 27.3. any editing, revision, omission, typographical errors or errors resulting from faint or indistinct copy.

LIABILITY OF ADVERTISER

28. Advertisers will be held liable for any compensation and costs arising from any action which may be instituted against the Government Printer in consequence of the publication of any notice.

CUSTOMER INQUIRIES

Many of our customers request immediate feedback/confirmation of notice placement in the gazette from our Contact Centre once they have submitted their notice – While **GPW** deems it one of their highest priorities and responsibilities to provide customers with this requested feedback and the best service at all times, we are only able to do so once we have started processing your notice submission.

GPW has a 2-working day turnaround time for processing notices received according to the business rules and deadline submissions.

Please keep this in mind when making inquiries about your notice submission at the Contact Centre.

- 29. Requests for information, quotations and inquiries must be sent to the Contact Centre ONLY.
- Requests for Quotations (RFQs) should be received by the Contact Centre at least 2 working days before the submission deadline for that specific publication.

PAYMENT OF COST

- 31. The Request for Quotation for placement of the notice should be sent to the Gazette Contact Centre as indicated above, prior to submission of notice for advertising.
- 32. Payment should then be made, or Purchase Order prepared based on the received quotation, prior to the submission of the notice for advertising as these documents i.e. proof of payment or Purchase order will be required as part of the notice submission, as indicated earlier.
- 33. Every proof of payment must have a valid **GPW** quotation number as a reference on the proof of payment document.
- 34. Where there is any doubt about the cost of publication of a notice, and in the case of copy, an enquiry, accompanied by the relevant copy, should be addressed to the Gazette Contact Centre, **Government Printing Works**, Private Bag X85, Pretoria, 0001 email: info.egazette@gpw.gov.za before publication.
- 35. Overpayment resulting from miscalculation on the part of the advertiser of the cost of publication of a notice will not be refunded, unless the advertiser furnishes adequate reasons why such miscalculation occurred. In the event of underpayments, the difference will be recovered from the advertiser, and future notice(s) will not be published until such time as the full cost of such publication has been duly paid in cash or electronic funds transfer into the **Government Printing Works** banking account.
- 36. In the event of a notice being cancelled, a refund will be made only if no cost regarding the placing of the notice has been incurred by the **Government Printing Works**.
- 37. The **Government Printing Works** reserves the right to levy an additional charge in cases where notices, the cost of which has been calculated in accordance with the List of Fixed Tariff Rates, are subsequently found to be excessively lengthy or to contain overmuch or complicated tabulation.

PROOF OF PUBLICATION

- 38. Copies of any of the *Government Gazette* or *Provincial Gazette* can be downloaded from the **Government Printing Works** website www.gpwonline.co.za free of charge, should a proof of publication be required.
- 39. Printed copies may be ordered from the Publications department at the ruling price. The **Government Printing Works** will assume no liability for any failure to post or for any delay in despatching of such *Government Gazette*(s)

GOVERNMENT PRINTING WORKS CONTACT INFORMATION

Physical Address:Postal Address:GPW Banking Details:Government Printing WorksPrivate Bag X85Bank: ABSA Bosman Street149 Bosman StreetPretoriaAccount No.: 405 7114 016Pretoria0001Branch Code: 632-005

For Gazette and Notice submissions: Gazette Submissions: E-mail: submit.egazette@gpw.gov.za
For queries and quotations, contact: Gazette Contact Centre: E-mail: info.egazette@gpw.gov.za

Tel: 012-748 6200

Contact person for subscribers: Mrs M. Toka: E-mail: subscriptions@gpw.gov.za

Tel: 012-748-6066 / 6060 / 6058

Fax: 012-323-9574

GENERAL NOTICES • ALGEMENE KENNISGEWINGS

NOTICE 36 OF 2019



KWAZULU-NATAL GAMING AND BETTING BOARD

NOTICE OF APPLICATION RECEIVED FOR

1. REMOVAL OF BINGO BUSINESS TO OTHER PREMISES

In terms of Section 34 of the KZN Gaming and Betting Act No. 08 of 2010 read with Regulation 14 of the Regulations published under the KwaZulu-Natal Gaming and Betting Act, 2010 (Act No. 08 of 2010 as amended), notice is hereby given of the applications in terms of Section 44 of the Act aforesaid to remove the below mentioned Bingo Business to other premises:

APPLICANT	CURRENT PREMISES	PROPOSED PREMISES	
Silver Crest Bingo (Pty) Ltd	Market Square, President Road, Vryheid	124 King Shaka Street, Stanger	
Silver Crest Bingo (Pty) Ltd	280 Edwin Swales Drive, Bluff, Durban	63 Old Main Road, Hillcrest	

2. Public inspection of application

The above mentioned applications will, subject to any ruling by the Board to the contrary in accordance with the provisions of section 34 of the KwaZulu-Natal Gaming and Betting Act, 2010 (Act No. 08 of 2010 as amended), be open for public inspection at the offices of the Board at the address mentioned below for the period from **25 July 2019 to 22 August 2019**.

The KZN Gaming & Betting Board 1 George MacFarlane Drive, Redlands Estate, Wembley, Pietermaritzburg, 3201

3. Invitation to lodge representations

Interested persons are hereby invited to lodge any representations in respect of the application by no later than **16:00** on **22 August 2019**. Representations should be in writing and must contain at least the following information:

- (a) The name of the applicant to whom the representations relate
- (b) The ground(s) on which representations are made.
- (c) The name, address and telephone number of the person submitting the representations.
- (d) An indication as to whether or not the person making the representations wishes to make oral representations when the Board hears the application.

Any representations that do not contain all of the information referred to in paragraph 3 above, will be deemed not to have been lodged with the Board and will not be considered by the Board.

Representations should be addressed to:

The Chief Executive Officer KwaZulu-Natal Gaming and Betting Board Private Bag X9102 PIETERMARITZBURG 3200

or faxed to: (033) 3427853.

KENNISGEWING 36 VAN 2019



KWAZULU-NATAL DOBBELARY EN WEDDERY RAAD

1. VERWYDERING VAN BINGO BESIGHEID NA ANDER PREMIES

Ingevolge artikel 34 van die KZN wet op Dobbelary en Weddery No. 08 van 2010 soos gewysig gelees met Regulasie 14 van die Regulasies gepubliseer kragtens die KwaZulu-Natal Gaming and Betting Act, 2010 (wet no. 08 van 2010 soos gewysig), word hiermee kennis gegee. Gegee van die aansoek ingevolge Artikel 44 van die wet voornoemde om die ondergenoemde Bingo besigheid na ander persele te verwyder om 'n ander perseel. Die volgende is die naam en adres van die applikant:

APPLIKAANT	HUIDIGE GEBOU	VOORGESTELDE GEBOU
Silver Crest Bingo (Pty) Ltd	Market Square, President Road, Vryheid	124 King Shaka Street, Stanger
Silver Crest Bingo (Pty) Ltd	280 Edwin Swales Drive, Bluff, Durban	63 Old Main Road, Hillcrest

2. Openbare inspeksie van aansoek

Die aansoek lê, behoudens enige teenstrydige reëling deur die raad in ooreenstemming met die bepalings van artikel 34 van die KwaZulu-Natal Dobbelary en Weddery Wet, 2010 (Wet No. 08 van 2010 soos gewysig), vir openbare inspeksie ter insae by die kantoor van die Raad by die ondergemelde adres vir die tydperk van 25 Julie 2019 tot 22 Augustus 2019.

Die KZN Gaming & Betting Board 1 George MacFarlane Rylaan, Redlands Estate, Wembley, Pietermaritzburg, 3201

3. Uitnodiging om vertoë te rig

Belanghebbende persone word hierby uitgenooi om enige vertoë ten opsigte van die aansoeker te rig teen nie later as 16:00 op 22 Augustus 2019. Vertoë moet skriftelik geskied en moet minstens die volgende inligting bevat:

- Die naam van die aansoeker waarop die vertoë betrekking het;
- Die grond(e) waarop die vertoë berus; (b)
- (c) (d) Die naam, adres en telefoonnommer van die persoon wat die vertoë rig en
 - 'n Aanduiding of die persoon wat die vertoë rig ook mondelikse vertoë wil rig, aldan nie, wanneer die raad die aansoek aanhoor.

Enige vertoë wat nie al die besonderhede bevat wat in paragraaf 3 vermeld word nie, sal geag word nie by die raad ingedien te wees nie en sal nie deur die raad oorweeg word nie.

Vertoë moet gerig word aan:

Die Hoof- Uitvoerende Beampte KwaZulu-Natal Dobbelary en Weddery Raad Private sak 9102 Pietermaritzburg

Of per faks gestuur word na: (033) 342-7853



IBHODI YEZOKUGEMBULA YAKWAZULU-NATALI

ISAZISO NGESICELO ESAMUKELIWE

1. NGOKUSHINTSHWA KWENDAWO YOKUSEBENZELA YEBHIZINISI LEMIDLALO YEBHINGO

Ngokwesigaba 34 somthetho wezokuGembula waKwaZulu-Natali, (uMthetho No. 08 ka 2010 sifundwa nesigaba 14 soMthethonqubo ngaphansi koMthetho wezokuGembula waKwaZulu-Natali, (uMthetho No. 08 ka 2010) obukeziwe, ngalokhu lapha kunikezwa isaziso ngezicelo ngaphansi kwesigaba 44 ngokushintshwa kwendawo yokusebenzela. Ngenzansi igama lenkampani efake izicelo:

MFAKISICELO	INDAWO YOKUSEBENZELA YAMANJE	INDAWO OKUZOTHUTHELWA KUYONA
Silver Crest Bingo (Pty) Ltd	Market Square, President Road, Vryheid	124 King Shaka Street, Stanger
Silver Crest Bingo (Pty) Ltd	280 Edwin Swales Drive, Bluff, Durban	63 Old Main Road, Hillcrest

2. Ukuhlolwa kwezicelo ngumphakathi

Lezi zicelo ezibalulwe ngenhla, kuye ngokuhambisana nanoma yisiphi isinqumo seBhodi esiphikisayo ngokwezinhlinzeko zesigaba 34 soMthetho wezokuGembula waKwaZulu-Natali ka2010 (uMthetho No. 08 ka 2010) obukeziwe, izicelo zizokwazi ukubonwa ngumphakathi emahhovisi eBhodi kuleli kheli elibhalwe ngezansi esikhathini esisukela kumhla zingu **25 kuNtulikazi** kuya mhla zingu **22 kuNcwaba 2019.**

Ibhodi lezokuGembula nokuBheja lase KZN 1 George MacFarlane Drive, Redlands Estate, Wembley, Pietermaritzburg, 3201

3. Isimemo sokwenza izethulo

Abantu abanentshisekelo bayamenywa ukuba benze izethulo lungakadluli mhla zinga **22 kuNcwaba 2019** ngaphambi **kwehora lesine ntambama**. Izethulo kufanele zibhalwe futhi zibe nalemininingwane elandelayo:

- (a) Igama lomfakisicelo izethulo eziqondene naye;
- (b) Izizathu izethulo ezenziwa ngaphansi kwazo;
- (c) Igama, ikheli kanye nenombolo yocingo yomuntu oletha izethulo; kanye;
- (d) Nokubalula ukuthi umuntu owenza izethulo ufisa ukwenza izethulo ngomlomo uma iBhodi isilalela isicelo.

Noma iziphi izethulo ezingaluqukethe lonke lolu lwazi olubalulwe endimeni 3 ngenhla zizothathwa ngokuthi azikaze zethulwe kwiBhodi futhi iBhodi angeke izicubungule.

Izethulo kufanele zithunyelwe ku:

The Chief Executive Officer KwaZulu-Natal Gaming and Betting Board Private Bag X9102 PIETERMARITZBURG 3200

noma zithunyelwe ngesikhahlamezi kule nombolo: (033) 3427853

NOTICE 37 OF 2019



NOTICE OF AN APPLICATION RECEIVED

1. APPLICATION RECEIVED FOR APPROVAL OF RELOCATION OF BUSINESS TO OTHER PREMISES IN TERMS OF SECTION 44 (1) OF THE KWAZULU-NATAL GAMING AND BETTING ACT NO. 08 OF 2010, AS AMENDED

In terms of sections 4(1) (b) and 4(3), read with section 4(4) of the Promotion of Administrative Justice Act, 2000 (Act No.3 of 2000) as amended, notice is hereby given of an application received in terms of Sections 44 (1) and 120 (1) of the KwaZulu-Natal Gaming and Betting Act, 2010 (Act No.8 of 2010), as amended, for the relocation of the below mentioned primary betting business, the full particulars of the applicant are set out in the table below:

APPLICANT AND TYPE OF LICENCE	CURRENT LOCATION OF PREMISES	PROPOSED LOCATION OF PREMISES
1. K2014068163 (Pty) Ltd	Stanger Centre King Shaka Street Stanger	124 King Shaka Street Stanger

2. Public inspection of the application

The above mentioned application will, subject to any ruling by the Board to the contrary in accordance with the provisions of section 34 of the KwaZulu-Natal Gaming and Betting Act, 2010 (Act No. 08 of 2010), as amended, read with Regulation 14, be open for public inspection at the offices of the Board at the addresses mentioned below for the period from **25 July 2019 to 05 September 2019.**

KwaZulu-Natal Gaming & Betting Board 1 George McFarlane Drive Redlands Estate Wembley PIETERMARITZBURG, 3201

Or

KwaZulu-Natal Gaming & Betting Board 22 Dorothy Nyembe Road 18th Floor Marine Building Durban 4000

3. Invitation to Lodge Representations

Interested persons are hereby invited to lodge any representations in respect of any of the applications by **no** later than **16:00** on **05 September 2019**. Representations should be in writing and must contain at least the following information:

- (a) The name of the applicant to whom the representations relate
- (b) The ground(s) on which representations are made.
- (c) The name, address telephone number of the person submitting the representations.
- (d) An indication as to whether or not the person making the representations wishes to make oral representations when the Board hears the application.

Any representations that do not contain all of the information referred to in paragraph 3 above, will be deemed not to have been lodged with the Board and will not be considered by the Board.

Representations should be addressed to: The Chief Executive Officer KwaZulu-Natal Gaming and Betting Board Private Bag X9102 PIETERMARITZBURG 3200

Or faxed to: (033) 342 7853.

KENNISGEWING 37 VAN 2019



KENNISGEWING VAN AANSOEKE ONTVANG

4. KENNISGEWING VAN AANSOEKE ONTVANG VIR VERWYDERING EN VERHOUDING VAN PRIMÊRE WEDDERY BESIGHEID AAN ANDER PREMIES IN TERME VAN ARTIKEL 44 (1) VAN DIE KWAZULU-NATAL DOBBELARY EN WEDDERY WET NO. 08 VAN 2010

Ingevolge van artikel 4(1) (b) en 4(3), saamgelees met artikel 4(4) van die Promotion of Administrative Justice Act, 2000 (Act No.3 of 2000) kennisgewing word hiermee gegee van die aansoek ontvang ingevolge artikels 44 (1) en 120 (1) van die KwaZulu-Natal Dobbelary en Weddery Wet, 2010 (Wet No 8 van 2010), vir die hervestiging van die onderstaande primêre weddery besigheid, die volledige besonderhede van die aansoeker word in die tabel hieronder uiteengesit:

AANSOEKER EN DIE SOORT VAN LISENSIE	HUIDIGE ADRES	VOORGESTELDE ADRES
1. K2014068163 (Pty) Ltd	Stanger Centre King Shaka Street Stanger	124 King Shaka Street Stanger

3. Openbare inspeksie van aansoeke

Die aansoek lê, behoudens enige teenstrydige reëling deur die raad in ooreenstemming met die bepalings van artikel 34 van die KwaZulu-Natal Dobbelary en Weddery Wet, 2010 (Wet No. 08 van 2010), gelees met Regulasie 14, vir openbare inspeksie ter insae by die kantoor van die Raad by die ondergemelde adres vir die tydperk van **25 Julie 2019 tot 05 September 2019.**

KwaZulu-Natal Dobbelary en Weddery Raad 1 George McFarlane Drive Redlands Estate Wembley PIETERMARITZBURG, 3201 Of

KwaZulu-Natal Dobbelary en Weddery Raad 22 Dorothy Nyembe Street 18th Floor, Marine Building Durban 4300

4. Uitnodiging om vertoë te rig

Belanghebbende persone word hierby uitgenooi om enige vertoë ten opsigte van die aansoeker te rig teen nie later as 16:00 op 05 September 2019. Vertoë moet skriftelik geskied en moet minstens die volgende inligting bevat:

- (a) Die name van die aansoeker waarop die vertoë betrekking het;
- (b) Die grond(e) waarop die vertoë berus;
- (c) Die naam, adres en telefoonnommer van die persoon wat die vertoë rig en
- (d) 'n Aanduiding of die persoon wat die vertoë rig ook mondelikse vertoë wil rig, aldan nie, wanneer die raad die aansoek aanhoor.

Enige vertoë wat nie al die besonderhede bevat wat in paragraaf 3 vermeld word nie, sal geag word nie by die raad ingedien te wees nie en sal nie deur die raad oorweeg word nie.

Vertoë moet gerig word aan: Die Hoof- Uitvoerende Beampte KwaZulu-Natal Dobbelary en Weddery Raad Private sak 9102 Pietermaritzburg 3200

Of per faks gestuur word na: (033) 342 7853



ISAZISO NGOKWESICELO ESAMUKELIWE

1. ISICELO ESAMUKELIWE SOKUSHINTSHWA KWENDAWO YOKUSEBENZELA

Ngokwesigaba 4(1)(b) no 4(3), sifundwa nesigaba 4(4) ngaphansi koMthetho oKhuthaza Ukwaziswa koMphakathi (uMthetho No. 3 ka 2000), nangokwe sigaba 44(1) kanye nesigaba 120(1) ngaphansi koMthetho wezokuGembula waKwaZulu-Natali, (uMthetho No. 08 ka 2010), kunye nesichibiyelo sawo, ngalokhu lapha kunikezwa isaziso ngesicelo sokushintshwa kwendawo yokugembula. Ngenzansi igama lenkampani efake isicelo kanye nekheli layo:

UMFAKISICELO NOHLOBO LWELAYISENSE	INDAWO YOKUSEBENZELA YAMANJE	INDAWO OKUZOTHUTHELWA KUYONA
1. K2014068163 (Pty) Ltd	Stanger Centre King Shaka Street Stanger	124 King Shaka Street Stanger

2. Ukuhlolwa kwesicelo ngumphakathi

Lesi sicelo esibalulwe ngenhla, kuye ngokuhambisana nanoma yisiphi isinqumo seBhodi esiphikisayo ngokwezinhlinzeko zesigaba 34 soMthetho wezokuGembula waKwaZulu-Natali ka2010 (uMthetho No. 08 ka 2010), kunye nezichibiyelo zawo, ufundwe kanye Nomthethonqubo 14, isicelo sizokwazi ukubonwa ngumphakathi emahhovisi eBhodi kuleli kheli elibhalwe ngezansi esikhathini esisukela kumhlaka **25 Ntulikazi 2019 kuyakumhlaka 05 Mandulo 2019**.

iBhodi YokuGembula NokuBheja YaKwa-Zulu Natal KwaZulu-Natal Gaming & Betting Board Ku 1 George McFarlane Drive Redlands Estate Wembley ePIETERMARITZBURG, 3201

Noma ku

iBhodi YokuGembula NokuBheja YaKwa-Zulu Natal Ku 22 Dorothy Nyembe Street Esitezini 18 Esakhiweni iMarine eThekwini 4000

4. Isimemo sokwenza izethulo

Abantu abanentshisekelo bayamenywa ukuba benze izethulo kungakadluli **05 Mandulo 2019** ngaphambi **kwehora lesine ntambama**. Izethulo kufanele zibhalwe futhi zibe nalemininingwane elandelayo:

- (a) Igama lomfakisicelo izethulo eziqondene naye;
- (b) Izizathu izethulo ezenziwa ngaphansi kwazo;
- (c) Igama, ikheli kanye nenombolo yocingo yomuntu oletha izethulo; kanye;
- (d) Nokubalula ukuthi umuntu owenza izethulo ufisa ukwenza izethulo ngomlomo uma iBhodi isilalela isicelo.

Noma iziphi izethulo ezingaluqukethe lonke lolu lwazi olubalulwe endimeni 3 ngenhla zizothathwa ngokuthi azikaze zethulwe kwiBhodi futhi iBhodi angeke izicubungule.

Izethulo kufanele zithunyelwe ku:

The Chief Executive Officer KwaZulu-Natal Gaming and Betting Board Private Bag X9102 PIETERMARITZBURG 3200

Noma zithunyelwe ngesikhahlamezi kule nombolo: (033) 342 7853

Provincial Notices • Provinsiale Kennisgewings

PROVINCIAL NOTICE 103 OF 2019



UMVOTI MUNICIPALITY

ASSESSMENT OF RATES 2019/2020

Notice is hereby given in accordance with section 24 of the Municipal Finance Management Act, Act 56 of 2003 read together with section 75A of the Municipal Systems Act, act 32 of 2000 and section 14 of the Municipal Property Rates Act, Act 6 of 2004 as amended that council by resolution has assessed and approved the Rates and Tariffs as follows:

UMVOTI MUNICIPALITY: RATE TARIFFS FOR 2019/2020 FINANCIAL YEAR

<u>OWIVOTI MICINIOI</u>	OM CONTINUING ALTER TAKE TO THE ZOTO ZOTO ZOTO ZOTO ZOTO ZOTO ZOTO ZOT				
<u>Number</u>	Category of	Cents in the Rand	Cents in the Rand Value		
	<u>Property</u>	Value 18/19	<u>19/20</u>		
	Residential	1 .75(ONE POINT SEVEN FIVE)	1 .87(ONE POINT EIGHT SEVEN)		
2	Sectional Title	1 .75(ONE POINT	1 .87(ONE POINT EIGHT		
	Residential	SEVEN FIVE)	SEVEN)		
3	Commercial	2.59 (TWO POINT FIVE NINE	2.77 (TWO POINT SEVEN SEVEN)		
4	Industrial	1 .75(ONE POINT SEVEN FIVE)	1 .87(ONE POINT EIGHT SEVEN)		
5	All agricultural	0.44(ZERO POINT FOUR FOUR)	0.47(ZERO POINT FOUR SEVEN)		
6	Communal Property	0.44(ZERO POINT FOUR FOUR)	0.47(ZERO POINT FOUR SEVEN)		
7	Communal Property Associations	0.44(ZERO POINT FOUR FOUR)	0.47(ZERO POINT FOUR SEVEN)		
8	Institutional	1 .75(ONE POINT SEVEN FIVE)	1 .87(ONE POINT EIGHT SEVEN)		
9	National Monuments	1 .75(ONE POINT SEVEN FIVE)	1 .87(ONE POINT EIGHT SEVEN)		
10	Municipal	1 .75(ONE POINT SEVEN FIVE)	1 .87(ONE POINT EIGHT SEVEN)		
11	Public Benefit Organizations	0.44(ZERO POINT FOUR FOUR)	0.47(ZERO POINT FOUR SEVEN)		
12	Public Service Infrastructure	0.44(ZERO POINT FOUR FOUR)	0.47(ZERO POINT FOUR SEVEN)		
13	Special Purpose	1 .75(ONE POINT SEVEN FIVE)	1 .87(ONE POINT EIGHT SEVEN)		
14	Protected Area	1 .75(ONE POINT SEVEN FIVE)	1 .87(ONE POINT EIGHT SEVEN)		
14	State owned	2.59 (TWO POINT FIVE NINE	2.77 (TWO POINT SEVEN SEVEN)		
15	Place of Worship	1 .75(ONE POINT SEVEN FIVE)	1 .87(ONE POINT EIGHT SEVEN)		

16	Properties leased	1 .75(ONE POINT	1 .87(ONE POINT EIGHT
	by the	SEVEN FIVE)	SEVEN)
	Municipality	·	

The following rates rebates shall be granted on the assessed rates

UMVOT	UMVOTI MUNICIPALITY: RATES RELIEF FOR THE FINANCIAL YEAR 2019/2020					
Category of Property	Category of Owner	Impermissible in terms of S17 of the MPRA	Rebate	Reduction in value before rating	Exemption from Rates	Phasing In Discount of rates in terms of section 21
Residential		R15,000 reduction before rating		R60,000		
Sectional Title Residential		R15,000 reduction before rating		R60,000		
Agricultural and small holdings			20%			
Institutional					100%	100% discount of the assessed rates
National					100%	
Monuments						
Municipal					100%	
Protected Area					100%	
Public Benefit Organizations					100%	
Public Service Infrastructure		The first 30% of the value			100%	
Place of Worship		100%				
Owners of Property registered as Indigents		100%				
Owners of property registered as Pensioners (R6000 income limit, unlimited Market value)		60%				

TARRIFF OF CHARGES

All Municipal Tariff of charges has been amended and will lie open for inspection at the office of the Municipal Manager, Budget and Treasury Office, Municipal Web Site and the Library together with the 2019/2020 Capital and Operating budget, during office hours 08:00 to 16:30 from Monday to Friday.

Rates will be levied in 12 equal installments commencing with the July 2019 billing with the final installment being raised in June 2020.

All accounts are due and payable within 12 days from date of account and interest will be raised on all outstanding amounts at a rate of 1.5% per month. Disconnection will follow thereafter and the onus is upon the consumer to ensure that accounts are paid by due date as council does not accept any responsibility of warning notices not being delivered prior to disconnection. Prepaid clients who goes into arrears with their rates and refuse accounts will be blocked from purchasing any prepaid electricity until their accounts are fully settled.

The English text is considered the correct publication in the event of any errors or omissions.

MRS TN NGIBA MUNICIPAL MANAGER P O BOX 71 GREYTOWN, 3250 **NOTICE NO: 4435**



LGKZNG14-2019-JUL

REGION: ALL

Application Number: APP0089293 1)

Applicant: ZV ZWANE ID NO. 6205070436083

3)

Association: WAAIHOEK TAXI ASSOCIATION

Existing Licence Holder: NOT APPLICABLE 5)

ID NO. NOT APPLICABLE

Type of application: ADD AUTHORISATIONS/ROUTES 7)

Vehicle Type: MINIBUS

Region: UTHUKELA 11)

Gazette Number: LGKZNG14-2019-JUL 2)

Applicant Address: 4) P.O BOX 2413 LADYSMITH KWA-ZULU NATAL 3370

Existing Licence Holder Address: 6)

NOT APPLICABLE

Operating Licence Number: LGKZN0303000870 8)

1 X 15 (SEATED) + 0 (STANDING) 10)

KZPRERC2744061 - FROM UITVAL TAXI RANK, ESAMBENENI, P361 KWAHLATHINI 1&2, THOLENI, SLANFORD DOUGLAS, MAHWENI HIGH SCHOOL, EZIHLABATHINI, TURN LEFT TO HELPMEKAAR ROAD , SGWEJE SECONDARY SCHOOL, BACK TO HELPMEKAAR ROAD TURN LEFT TO SOMSHOEK VAALKOP, SPANDIKRONI, BACK TO HELPMEKAAR ROAD TO EKUVUKENI TO WAAIHOEK NOQHAZA, FITTY PARK, BACK TO HELMEKAAR ROAD , JOIN 12.1

IVAALKOP, SPANDIKRONI, BACK 10 HELPMEKAAR ROAD TO EKUVUKENI TO WAAIHOEK NOQHAZA, FITTY PARK, BACK TO HELMEKAAR ROAD, JOIN N11, STRAIGHT TO CRAWSHAW STREET, TO LYLLE STREET TURN LEFT TO PLAZA TAXI RANK (DROP OFF AND PICK UP), BACK LYLLE STREET TO ILLING ROAD TAXI RANK AND RETURN.

ALTERNATIVE: FROM UITVAL TAXI RANK, ESAMBANENI P361, DOUGLAS MAWENI HIGH SCHOOL, EZIHLABATHINI, TURN LEFT TO HELPMEKAAR ROAD, SGWEJE SECONDARY SCHOOL BACK TO HELPMEKAAR ROAD, TURN LEFT TO SOMSHOEK, SPANDITHON, BACK TO HELPMEKAAR ROAD, TO EKUVUKENI, TO WAAIHOEK NOQHAZA, FITTY PARK, BACK TO HELPMEKAAR ROAD, STEDVILLE (DROP OFF AND PICK UP), STRAIGHT TO CRAWSHAW STREET TO LYLLE STREET AND TURN TO PLAZA TAXI RANK (DROP OFF AND PICK) BACK TO LYLLE STREET TO ILLINGS ROAD TAXI RANK AND RETURN.

12.2

KZPRERC2758418 - WAAIHOEK TO LADYSMITH FROM WAAIHOEK NOQHAZA TO HELPMEKAAR ROAD N11, CRAWSHAW, LYLLE STREET TURN TO PLAZA TAXI RANK DROP OFF AND PICK UP PASSENGERS BACK TO LYLLE STREET TO ILLING ROAD TAXI RANK AND RETURN ALONG THE SAME ROUTE.

FROM WAAIHOEK NOQHAZA TO HELPMEKAAR TO SHEPSTONE ROAD, TURN LEFT TO FAIRDOUGH STREET, TURN RIGHT TO HYDE STREET INTO C.F.C.C., BACK TO HYDE STREET AND FAIRDOUGH STREET, LEFT TO EGERTON STREET, RIGHT DIAMANA STREET, CONVENT STREET TURN RIGHT TO MURCHISON STREET, TURN LEFT TO ALEXANDRA STREET AND CROSS MURCHISON TO PORT ROAD, LEFT TO BATTERY STREET, TO HOSPITAL BACK TO ILLING ROAD TAXI RANK AND RETURN ALONG THE SAME ROUTE. (ONLY DROP OFF).

12.3 KZPRERC2758369 - EKUVUKENI TO LADYSMITH

FROM EKUVUKENI TO WAAIHOEK, NOQHAZA, FITTY PARK TO HELPMEKAAR ROAD, STRAIGHT TO CRAWSHAW STREET TOLYLLE STREET, TURN LEFT TO PLAZA RANK DROP OFF AND PICK UP PASSENGERS AND BACK TO LYLLE STREET TO ILLING STREET TAXI RANK AND RETURN ALONG THE SAME ROUTE



LGKZNG14-2019-JUL

REGION: ALL

1)	Application Number: APP0093330	2)	Gazette Number: LGKZNG14-2019-JUL	
3)	Applicant: MC CELE ID NO. 6803095692084 Association: UPPER HLABISA TAXI OWNERS ASSOCIATION	4)	Applicant Address: P.O. BOX 659 HLABISA	
5)	Existing Licence Holder: NOT APPLICABLE ID NO. NOT APPLICABLE	6)	3937 Existing Licence Holder Address: NOT APPLICABLE	
7)	Type of application: NEW OPERATING LICENCE	8)	Operating Licence Number: NOTAVAILABLE	
9)	Vehicle Type: MINIBUS	10)	1 X 15 (SEATED) + 0 (STANDING)	
11)	Region: UMKHANYAKUDE			
12.1	21007X22074410055185 - HLABISA TAXI RANK TO MTUBATUBA			
	FROM HLABISA TAXI RANK TURN RIGHT TO R618 PROCEED TO MTUBATU MTUBATUBA, LOAD RETURN.	JBA AND T	URN RIGHT ON TO JOHN ROSS HIGH WAY TO THE TAXI AT	
12.2	2 21007X2207XJ10055187 - HLABISA TO EMPANGENI			
	FROM HLABISA TO EMPANGENI TURN RIGHT ON TO R168. PROCEED STRAIGHT TO THE CROSS ROAD AT NKODIBE, TURN RIGHT ON TO N2, PROCEED STRAIGHT, TURN RIGHT ON TO D249 TO ENSELENI DROP THE PASSENGERS THEN PROCEED WITH P517 AND TURN RIGHT ON TO N2, PROCEED AND TURN RIGHT ON TO R102, PROCEED TURN TO TURNER-ROAD AND PROCEED TO B / RANK AT EMPANGENI LOAD AND RETURN.			
12.3	21007X21004R10055199 - HLABISA TO DURBAN			
	3.1 FROM HLABISA TO DURBAN, TURN ON TO R618, PROCEED TO NKOBIDE CROSSES, TURN RIGHT ONTO N2 PROCEED STRAIGHT AND TURN LEFT ON TO M4. PROCEED AND TURN RIGHT TO ARGYLE STREET. PROCEED TURN LEFT ON TO UMGENI ROAD, PROCEED AND TURN RIGHT ONTO LEOPOLD STREET AND TURN RIGHT ON TO WARWICK AVENUE, PROCEED AND TURN RIGHT ON TO ALICE STREET, PROCEED STRAIGHT TO JOIN UMGENI ROAD TO A TAXI RANK AT DURBAN STATION, LOAD AND RETURN.			
	3.2 FROM HLABISA TO DURBAN FROM HLABISA TO DURBAN TURN RIGHT ON TO R618. PROCEED AND NU TO R102, PROCEED STRAIGHT AND TURN LEFT AT MTHUNZINI FILLING S PROCEED AND TURN LEFT ON TO M4, PROCEED AS MENTIONED ON NO	TATION, TI	URN RIGHT AND JOIN N2 FREEWAY AT MTHUNZINI PLAZA,	
12.4	21007X2100FK10055200 - HLABISA TO NONGOMA			

FROM HLABISA TO NONGOMA TURN LEFT ON TO P235? 2 PROCEED STRAIGHT TO NONGOMA TAXI RANK LOAD AND RETURN.

12.4



21007X2100FK10055200 - HLABISA TO NONGOMA

GAZETTE

LGKZNG14-2019-JUL

REGION: ALL

1)	Application Number: APP0093332	2)	Gazette Number: LGKZNG14-2019-JUL		
3)	Applicant: MC CELE ID NO. 6803095692084 Association: UPPER HLABISA TAXI OWNERS ASSOCIATION	4)	Applicant Address: P.O. BOX 659 HLABISA		
5)	Existing Licence Holder: NOT APPLICABLE ID NO. NOT APPLICABLE	6)	3937 Existing Licence Holder Address: NOT APPLICABLE		
7)	Type of application: NEW OPERATING LICENCE	8)	Operating Licence Number: NOTAVAILABLE		
9)	Vehicle Type: MINIBUS	10)	1 X 13 (SEATED) + 0 (STANDING)		
11)	Region: UMKHANYAKUDE				
12.1 21007X22074410055185 - HLABISA TAXI RANK TO MTUBATUBA					
	FROM HLABISA TAXI RANK TURN RIGHT TO R618 PROCEED TO MTUBAT MTUBATUBA, LOAD RETURN.	ruba and t	URN RIGHT ON TO JOHN ROSS HIGH WAY TO THE TAXI AT		
12.2	21007X2207XJ10055187 - HLABISA TO EMPANGENI FROM HLABISA TO EMPANGENI TURN RIGHT ON TO R168. PROCEED ST STRAIGHT, TURN RIGHT ON TO D249 TO ENSELENI DROP THE PASSENI TURN RIGHT ON TO R102, PROCEED TURN TO TURNER-ROAD AND PRO	GERS THEN	PROCEED WITH P517 AND TURN RIGHT ON TO N2, PROCEED AND		
12.3	21007X21004R10055199 - HLABISA TO DURBAN				
	3.1 FROM HLABISA TO DURBAN, TURN ON TO R618, PROCEED TO NKOBIDE CROSSES, TURN RIGHT ONTO N2 PROCEED STRAIGHT AND TURN LEF ON TO M4. PROCEED AND TURN RIGHT TO ARGYLE STREET. PROCEED TURN LEFT ON TO UMGENI ROAD, PROCEED AND TURN RIGHT ONTO LEOPOLD STREET AND TURN RIGHT ON TO WARWICK AVENUE, PROCEED AND TURN RIGHT ON TO ALICE STREET, PROCEED STRAIGHT TO JOIN UMGENI ROAD TO A TAXI RANK AT DURBAN STATION, LOAD AND RETURN.				
3.2 FROM HLABISA TO DURBAN FROM HLABISA TO DURBAN TURN RIGHT ON TO R618. PROCEED AND NKOBIDE CROSSES AND TURN RIGHT ON TO N2. PROCEED AND TO R102, PROCEED STRAIGHT AND TURN LEFT AT MTHUNZINI FILLING STATION, TURN RIGHT AND JOIN N2 FREEWAY AT MTHUNZINI F PROCEED AND TURN LEFT ON TO M4, PROCEED AS MENTIONED ON NO4 TO A TAXI RANK AT DURBAN STATION LOAD AND RETURN.					

FROM HLABISA TO NONGOMA TURN LEFT ON TO P235? 2 PROCEED STRAIGHT TO NONGOMA TAXI RANK LOAD AND RETURN.



LGKZNG14-2019-JUL

REGION: ALL

1)	Application Number: APP0101	927

Applicant: JN MPANZA ID NO. 6403025870080 3)

Association: OLD ESHOWE ROAD TAXI ASSOCIATION

Existing Licence Holder: NOT APPLICABLE 5) **ID NO.** NOT APPLICABLE

Type of application: NEW OPERATING LICENCE

Vehicle Type: MINIBUS 9)

7)

Region: UTHUNGULU 11)

Gazette Number: LGKZNG14-2019-JUL 2)

4) Applicant Address: P.O. BOX 7095 **EMPANGENI RAIL** 3910

Existing Licence Holder Address: NOT APPLICABLE 6)

Operating Licence Number: LKNKZN0125749 8)

1 X 15 (SEATED) + 0 (STANDING) 10)

2207XJ2207XJ00051587 - OLD ESHOWE TO EMPANGENIE (EKUPHUMULENI) FROM OLD ESHOWE,PICK AND DROPS EMHLALINI, ENKWALINI, KWAQHAMUKA, MSUNDUZI, NCEKWANE, NTSHIDI, QEDUSIZI, DLAMU, MATSHAMNYAMA DROP PASSENGERS TO BOXER RANK RETURN DOING THE SAME. 12.1

12.2 22071T2207XJ10051588 - OLD ESHOWE (MEVAMHLOPHE) TO EMPANGENI

BINGOMA, ESIPHETHWINI, ENQATHAYI,KWAMSWELI, KHELI,QHUBANDABA, MANKWANYANENI, DIPHINI, SUNDWINI, MEVAMHLOPHE DIRECT AND RETURN DOING PICK AND DROPS TO BOXER RANK EMPANGENI.

12.3 22071T2207XJ10051590 - OLD ESHOWE (NQOLENI) TO EMPANGENI

BHOFANISI, DLANGUBO, FASIMBA, KWAMTHEMBU, MNQADAYI, NOMNYAKA, OYEMENI, NGODINI, MAKHEHLE, NTSHELUNTSHELU, MNGAMPONDO TO BOXER RANK, EMPANGENI DIRECT AND RETURN AND DROP DOING THE SAME.

ALTERNATIVE ROUTE TO EMPANGENI.

TURN LEFT WEIGHTMON, STRAIGHT ALONG BIYELA STREET, TURN RIGHT BRYNE STREET, DROP OFF PASSENGERS, BACK TO THE RANK.



LGKZNG14-2019-JUL

REGION: ALL

1)	Application Number: APP0105188	2)	Gazette Number: LGKZNG14-2019-JUL	
3)	Applicant: S MDLOLO ID NO. 9603015556089	4)	Applicant Address: P O BOX 847	
	Association: A RANK TAXI ASSOCIATION		EMPANGENI	
			3880	
5)	Existing Licence Holder: MB MDLOLO ID NO. 7311305373080	6)	Existing Licence Holder Address: 4TH UNION STREET	
	12 10 1 10 1 10 10 10 10 10 10 10 10 10 10		EMPANGENI	
			3880	
7)	Type of application: DECEASED TRANSFER AND NEW OPERATING	8)	Operating Licence Number: LGKZN0703000185	
9)	LICENCE Vehicle Type: MINIBUS	10)	1 X 15 (SEATED) + 0 (STANDING)	
1		10)	TX 13 (SEATED) + 0 (STANDING)	
11)	Region: UTHUNGULU			
12.1	2207XJ22071T10052057 - A-RANK TO ESHOWE			
	FROM APPROVED A-RANK INTO R34, INTO R66 INTO OSBORN ROAD TO ES	SHOWE F	RANK PICK AND DROP AND RETURN WITH PASSENGERS.	
12.2	2207XJ2206Y410052058 - A-RANK TO MELMOTH			
	FROM APPROVED A-RANK INTO R34 INTO PIET RETIEF INTO REKENHOLDM WITH PASSENGERS	INTO VI	CTORIA STREET TO MELMOTH RANK PICK AND DROP AND RETURN	
12.3	2207XJ2207J510052059 - A-RANK TO VRYHEID			
	FROM APPROVED A-RANK R34 INTO EAST STREET INTO CHURCH STREET INTO VRYHEID PLAZA PICK AND DROP AND RETURN WITH PASSENGERS.			
12.4	2207XJ2202BQ10052061 - A-RANK TO NEWCASTLE			
	FROM APPROVED A-RANK INTO R34 INTO NII KERK HAND INTO VOORTREK PASSENGERS.	KER & PI	ROCEED TO NEWCASTLE TAXI RANK AND RETURN WITH	
12.5	2207XJ11008Z10052062 - A-RANK TO JOHANNESBURG			
	FROM APPROVED A-RANK INTO R34 INTO N11 INTO R23 WANDERERS STREET, PARK CITY TAXI RANK NO.2, JOHANNESBURG DIRECT AND RETURN WITH PASSENGERS.			
12.6	2207XJ2206LS10052063 - A-RANK TO DURBAN			
	FROM APPROVED A-RANK R34, N2, M27, M4, R102, M17 TO DURBAN STATIC	N AND F	ASS BEREA AND RETURN WITH PASSENGERS.	
12.7	2207XJ2206WA10052066 - A-RANK TO MANDINI			
	FROM APPROVED A-RANK R34, BRYN STREET INTO OK BAZAAR HANDSON MANDENI TAXI RANK AND RETURN WITH PASSENGERS.	ROAD, T	ANNER ROAD, N2 PASS GINGINDLOVU AND PROCEED TO	
12.8	2207XJ2202EN10052067 - A-RANK TO ESTCOURT			
	FROM APPROVED A-RANK R34, BIYELA STREET, BRYN STREET, OK BAZAAI			
	MANDENI PASS TUGELA, MAPHUMULO PASS GREYTOWN ALONG R74 PASS ALEXANDER STREET TO ESTCOURT AND RETURN WITH PASSENGERS.	MOOI-F	RIVER ALONG R622, R103, DIAMOND ROAD, HARDING STREET,	
12.9	2207XJ2207XJ00052068 - A-RANK TO MKUZE			
	FROM APPROVE A-RANK R34 BIYELA STREET, BRYN STREET, OK BAZAAR, MTUBATUBA ALONG P237 PASS HLUHLUWE AND PROCEED TO MKUZE AND			
12.10	2207XJ2207W300052056 - A-RANK TO RICHARDS BAY			
	FROM APPROVED A-RANK INTO R34, INTO JOHN ROSS HIGHWAY TO RICHA	RDSBAY	C.B.D. APPROVED TAXI RANK, RETURN WITH PASSENGERS.	
12.11	2207XJ2207EP10052065 - A-RANK TO NKANDLA	/		
	FROM APPROVED A-RANK R34, PIET RETIEF, R226, P503, TO NKANDLA AND RETURN WITH PASSENGERS.			



LGKZNG14-2019-JUL

REGION: ALL

1)	Application Number: APP0105322
----	--------------------------------

3) Applicant: C JELE ID NO. 7806095363084

Association: UPPER HLABISA TAXI OWNERS ASSOCIATION

5) Existing Licence Holder: NOT APPLICABLE ID NO. NOT APPLICABLE

9) Vehicle Type: MIDIBUS

7) Type of application: NEW OPERATING LICENCE

11) Region: UMKHANYAKUDE

2) Gazette Number: LGKZNG14-2019-JUL

4) Applicant Address: P O BOX 470 HLABISA 3937

6) Existing Licence Holder Address: NOT APPLICABLE

8) Operating Licence Number: NOTAVAILABLE

10) 1 X 22 (SEATED) + 0 (STANDING)

12.1 21007X21004R10055199 - HLABISA TO DURBAN

3.1 FROM HLABISA TO DURBAN, TURN ON TO R618, PROCEED TO NKOBIDE CROSSES, TURN RIGHT ONTO N2 PROCEED STRAIGHT AND TURN LEFT ON TO M4. PROCEED AND TURN RIGHT TO ARGYLE STREET. PROCEED TURN LEFT ON TO UMGENI ROAD, PROCEED AND TURN RIGHT ONTO LEOPOLD STREET AND TURN RIGHT ON TO WARWICK AVENUE, PROCEED AND TURN RIGHT ON TO ALICE STREET, PROCEED STRAIGHT TO JOIN UMGENI ROAD TO A TAXI RANK AT DURBAN STATION, LOAD AND RETURN.

3.2 FROM HLABISA TO DURBAN

FROM HLABISA TO DURBAN TURN RIGHT ON TO R618. PROCEED AND NKOBIDE CROSSES AND TURN RIGHT ON TO N2. PROCEED AND TURN RIGHT TO R102, PROCEED STRAIGHT AND TURN LEFT AT MTHUNZINI FILLING STATION, TURN RIGHT AND JOIN N2 FREEWAY AT MTHUNZINI PLAZA, PROCEED AND TURN LEFT ON TO M4, PROCEED AS MENTIONED ON NO4 TO A TAXI RANK AT DURBAN STATION LOAD AND RETURN.

12.2 21007X2100FK10055200 - HLABISA TO NONGOMA

FROM HLABISA TO NONGOMA TURN LEFT ON TO P235? 2 PROCEED STRAIGHT TO NONGOMA TAXI RANK LOAD AND RETURN.

12.3 21007X22074410055185 - HLABISA TAXI RANK TO MTUBATUBA

FROM HLABISA TAXI RANK TURN RIGHT TO R618 PROCEED TO MTUBATUBA AND TURN RIGHT ON TO JOHN ROSS HIGH WAY TO THE TAXI AT MTUBATUBA, LOAD RETURN.

12.4 21007X2207XJ10055187 - HLABISA TO EMPANGENI

FROM HLABISA TO EMPANGENI TURN RIGHT ON TO R168. PROCEED STRAIGHT TO THE CROSS ROAD AT NKODIBE, TURN RIGHT ON TO N2, PROCEED STRAIGHT, TURN RIGHT ON TO D249 TO ENSELENI DROP THE PASSENGERS THEN PROCEED WITH P517 AND TURN RIGHT ON TO N2, PROCEED AND TURN RIGHT ON TO R102, PROCEED TURN TO TURNER-ROAD AND PROCEED TO B / RANK AT EMPANGENI LOAD AND RETURN.



LGKZNG14-2019-JUL

REGION: ALL

1)	Application Number: APP0105404	2)	Gazette Number: LGKZNG14-2019-JUL
3)	Applicant: NM MTHEMBU ID NO. 5705200763083 Association: MBAZWANA TAXI ASSOCIATION	4)	Applicant Address: P.O. BOX 207 MBAZWANA KWA-ZULU NATAL 3974
5)	Existing Licence Holder: NOT APPLICABLE ID NO. NOT APPLICABLE	6)	Existing Licence Holder Address: NOT APPLICABLE
7)	Type of application: ADD AUTHORISATIONS/ROUTES	8)	Operating Licence Number: LGKZN0603000166
9)	Vehicle Type: MINIBUS	10)	1 X 15 (SEATED) + 0 (STANDING)
11)	Region: UMKHANYAKUDE		
12.1	KZPRERC2788210 - MBAZWANA TO RICHARDS BAY FROM MBAZWANA TAXI RANK TURN LEFT INTO P447, TURN LEFT INTO R22 LEFT AND JOIN R614 TURN RIGHT INTO CENTRAL ARTERIAL AND RIGHT IN TURN LEFT INTO RICHARDS BAY TAXI RANK DROP OFF AND RETURN WITH	TO BULL	ION BOULEVARD AND THAN TURN RIGHT INTO KRUGER RAND
12.2	KZPRERC2788259 - MBAZWANA TO MIDDLEBURG FROM MBAZWANA TAXI RANK TURN LEFT INTO P447 STRAIGHT AND CROS INTO R522/58 PASS JOZINI OLD SHOPPING CENTRE, NKONKONI PROCEED TSHELEJUBA HOSPITAL PASS MAHAMBA STRAIGHT UP TO THE END N2 TH MIDDLEBURG TAXI RANK AND RETURN WITH PASSENGERS USING THE SA	AND RIG AN JOIN	CHT INTO N2 NORTH STRAIGHT UP TO PHONGOLA PASS N17 PASS ERMELO TURN RIGHT INTO N11 PASS HEDRIN UP TO



LGKZNG14-2019-JUL

REGION: ALL

1)	Application Number: APP0105415	2)	Gazette Number: LGKZNG14-2019-JUL
3)	Applicant: BC ZIKHALI ID NO. 6201145378087 Association: MBAZWANA TAXI ASSOCIATION	4)	Applicant Address: P O BOX 207 MBAZWANA KWAZULU-NATAL 3974
5)	Existing Licence Holder: NOT APPLICABLE ID NO. NOT APPLICABLE	6)	Existing Licence Holder Address: NOT APPLICABLE
7)	Type of application: ADD AUTHORISATIONS/ROUTES	8)	Operating Licence Number: LGKZN0603000319
9)	Vehicle Type: MINIBUS	10)	1 X 15 (SEATED) + 0 (STANDING)
11)	Region: UMKHANYAKUDE		
12.1	KZPRERC2788210 - MBAZWANA TO RICHARDS BAY FROM MBAZWANA TAXI RANK TURN LEFT INTO P447, TURN LEFT INTO R22 LEFT AND JOIN R614 TURN RIGHT INTO CENTRAL ARTERIAL AND RIGHT IN TURN LEFT INTO RICHARDS BAY TAXI RANK DROP OFF AND RETURN WITH	TO BULL	ION BOULEVARD AND THAN TURN RIGHT INTO KRUGER RAND
12.2	KZPRERC2788259 - MBAZWANA TO MIDDLEBURG FROM MBAZWANA TAXI RANK TURN LEFT INTO P447 STRAIGHT AND CROS INTO R522/58 PASS JOZINI OLD SHOPPING CENTRE, NKONKONI PROCEED TSHELEJUBA HOSPITAL PASS MAHAMBA STRAIGHT UP TO THE END N2 TH MIDDLEBURG TAXI RANK AND RETURN WITH PASSENGERS USING THE SA	AND RIG AN JOIN	CHT INTO N2 NORTH STRAIGHT UP TO PHONGOLA PASS N17 PASS ERMELO TURN RIGHT INTO N11 PASS HEDRIN UP TO



LGKZNG14-2019-JUL

REGION: ALL

Application Number: APP0105585 1)

Applicant: TP GWALA ID NO. 6306155460087 3)

Association: MBAZWANA TAXI ASSOCIATION

Existing Licence Holder: NOT APPLICABLE 5)

ID NO. NOT APPLICABLE

Type of application: ADD AUTHORISATIONS/ROUTES 7)

Vehicle Type: MINIBUS 9) Region: UMKHANYAKUDE

11)

Gazette Number: LGKZNG14-2019-JUL 2)

4) Applicant Address: PO BOX 207 MBAZWANA 3974

Existing Licence Holder Address: NOT APPLICABLE 6)

Operating Licence Number: LGKZN0603000108 8)

1 X 15 (SEATED) + 0 (STANDING) 10)

12.1

KZPRERC2788210 - MBAZWANA TO RICHARDS BAY
FROM MBAZWANA TAXI RANK TURN LEFT INTO P447, TURN LEFT INTO R22 PASS HLUHLUWE TURN LEFT INTO N2 PASS MTUBATUBA, THEN TURN
LEFT AND JOIN R614 TURN RIGHT INTO CENTRAL ARTERIAL AND RIGHT INTO BULLION BOULEVARD AND THAN TURN RIGHT INTO KRUGER RAND
TURN LEFT INTO RICHARDS BAY TAXI RANK DROP OFF AND RETURN WITH PASSENGERS USING THE SAME ROUTES.

12.2

KZPRERC2788259 - MBAZWANA TO MIDDLEBURG
FROM MBAZWANA TAXI RANK TURN LEFT INTO P447 STRAIGHT AND CROSS R22 STRAIGHT JOIN P449 PROCEED PASS JOZINI MALL, THEN TURN LEFT
INTO R522/58 PASS JOZINI OLD SHOPPING CENTRE, NKONKONI PROCEED AND RIGHT INTO N2 NORTH STRAIGHT UP TO PHONGOLA PASS
TSHELEJUBA HOSPITAL PASS MAHAMBA STRAIGHT UP TO THE END N2 THAN JOIN N17 PASS ERMELO TURN RIGHT INTO N11 PASS HEDRIN UP TO
MIDDLEBURG TAXI RANK AND RETURN WITH PASSENGERS USING THE SAME ROUTES.



LGKZNG14-2019-JUL

REGION: ALL

1)	Application Number: APP0105587	2)	Gazette Number: LGKZNG14-2019-JUL
3)	Applicant: DUMISANI MDLULI ID NO. 6608205495082 Association: MBAZWANA TAXI ASSOCIATION	4)	Applicant Address: PO BOX 207 MBAZWANA KWAZULU NATAL
			3974
5)	Existing Licence Holder: NOT APPLICABLE ID NO. NOT APPLICABLE	6)	Existing Licence Holder Address: NOT APPLICABLE
7)	Type of application: ADD AUTHORISATIONS/ROUTES	8)	Operating Licence Number: LGKZN0603000421
9)	Vehicle Type: MINIBUS	10)	1 X 15 (SEATED) + 0 (STANDING)
11)	Region: UMKHANYAKUDE		
12.1	KZPRERC2788210 - MBAZWANA TO RICHARDS BAY FROM MBAZWANA TAXI RANK TURN LEFT INTO P447, TURN LEFT INTO R22 PASS HLUHLUWE TURN LEFT INTO N2 PASS MTUBATUBA, THEN TURN LEFT AND JOIN R614 TURN RIGHT INTO CENTRAL ARTERIAL AND RIGHT INTO BULLION BOULEVARD AND THAN TURN RIGHT INTO KRUGER RAND TURN LEFT INTO RICHARDS BAY TAXI RANK DROP OFF AND RETURN WITH PASSENGERS USING THE SAME ROUTES.		
12.2	KZPRERC2788259 - MBAZWANA TO MIDDLEBURG FROM MBAZWANA TAXI RANK TURN LEFT INTO P447 STRAIGHT AND CR INTO R522/58 PASS JOZINI OLD SHOPPING CENTRE, NKONKONI PROCE TSHELEJUBA HOSPITAL PASS MAHAMBA STRAIGHT UP TO THE END N2 MIDDLEBURG TAXI RANK AND RETURN WITH PASSENGERS USING THE	ED AND RIC THAN JOIN	SHT INTO N2 NORTH STRAIGHT UP TO PHONGOLA PASS N17 PASS ERMELO TURN RIGHT INTO N11 PASS HEDRIN UP TO



LGKZNG14-2019-JUL

REGION: ALL

1)	Application Number: APP0105591	2)	Gazette Number: LGKZNG14-2019-JUL
3)	Applicant: SB MKHIZE	4)	Applicant Address:
	ID NO. 6604125653082		BOX 207
	Association: MBAZWANA TAXI ASSOCIATION		MBAZWANA
			KWAZULU-NATAL
			3974
5)	Existing Licence Holder: NOT APPLICABLE	6)	Existing Licence Holder Address:
'	ID NO. NOT APPLICABLE	٠,	NOT APPLICABLE
7)	Type of application: ADD AUTHORISATIONS/ROUTES	8)	Operating Licence Number: LGKZN0603000235
9)	Vehicle Type: MINIBUS	10)	1 X 15 (SEATED) + 0 (STANDING)
11)	Region: UMKHANYAKUDE		
12.1	KZPRERC2788210 - MBAZWANA TO RICHARDS BAY		
	FROM MBAZWANA TAXI RANK TURN LEFT INTO P447, TURN LEFT INTO R2		
	LEFT AND JOIN R614 TURN RIGHT INTO CENTRAL ARTERIAL AND RIGHT I		
	TURN LEFT INTO RICHARDS BAY TAXI RANK DROP OFF AND RETURN WIT	'H PASSEI	NGERS USING THE SAME ROUTES.
12.2	KZPRERC2788259 - MBAZWANA TO MIDDLEBURG		
	FROM MBAZWANA TAXI RANK TURN LEFT INTO P447 STRAIGHT AND CRO		
	INTO R522/58 PASS JOZINI OLD SHOPPING CENTRE, NKONKONI PROCEEI		
	TSHELEJUBA HOSPITAL PASS MAHAMBA STRAIGHT UP TO THE END N2 T		
1	MIDDLEBURG TAXI RANK AND RETURN WITH PASSENGERS USING THE S	AME ROU	IES.



LGKZNG14-2019-JUL

REGION: ALL

1)	Annlication	Number:	APP0105592

Applicant: MC NGWANE ID NO. 6508205347087 3)

Association: MBAZWANA TAXI ASSOCIATION

Gazette Number: LGKZNG14-2019-JUL 2)

4) **Applicant Address:** HLUHLUWE KWAZULU-NATAL

3960

Existing Licence Holder: NOT APPLICABLE 5)

ID NO. NOT APPLICABLE

Existing Licence Holder Address: 6)

NOT APPLICABLE

Type of application: ADD AUTHORISATIONS/ROUTES 7)

9) Vehicle Type: MINIBUS

Region: UMKHANYAKUDE

11)

8) Operating Licence Number: LGKZN0603000556

10) 1 X 15 (SEATED) + 0 (STANDING)

12.1

KZPRERC2788210 - MBAZWANA TO RICHARDS BAY FROM MBAZWANA TAXI RANK TURN LEFT INTO P447, TURN LEFT INTO R22 PASS HLUHLUWE TURN LEFT INTO N2 PASS MTUBATUBA, THEN TURN LEFT AND JOIN R614 TURN RIGHT INTO CENTRAL ARTERIAL AND RIGHT INTO BULLION BOULEVARD AND THAN TURN RIGHT INTO KRUGER RAND TURN LEFT INTO RICHARDS BAY TAXI RANK DROP OFF AND RETURN WITH PASSENGERS USING THE SAME ROUTES.

12.2

KZPRERC2788259 - MBAZWANA TO MIDDLEBURG
FROM MBAZWANA TAXI RANK TURN LEFT INTO P447 STRAIGHT AND CROSS R22 STRAIGHT JOIN P449 PROCEED PASS JOZINI MALL, THEN TURN LEFT
INTO R522/58 PASS JOZINI OLD SHOPPING CENTRE, NKONKONI PROCEED AND RIGHT INTO N2 NORTH STRAIGHT UP TO PHONGOLA PASS
TSHELEJUBA HOSPITAL PASS MAHAMBA STRAIGHT UP TO THE END N2 THAN JOIN N17 PASS ERMELO TURN RIGHT INTO N11 PASS HEDRIN UP TO MIDDLEBURG TAXI RANK AND RETURN WITH PASSENGERS USING THE SAME ROUTES.



LGKZNG14-2019-JUL

REGION: ALL

Application Number: APP0105602 1)

Applicant: FE MDLETSHE ID NO. 6501235433084 3)

Association: MBAZWANA TAXI ASSOCIATION

Existing Licence Holder: NOT APPLICABLE 5)

ID NO. NOT APPLICABLE

Type of application: ADD AUTHORISATIONS/ROUTES 7)

Vehicle Type: MINIBUS 9)

Region: UMKHANYAKUDE 11)

Gazette Number: LGKZNG14-2019-JUL 2)

4) **Applicant Address:** P.O. BOX 207 MBAZWANA 3974

Existing Licence Holder Address: NOT APPLICABLE 6)

Operating Licence Number: LGKZN0603000128 8)

1 X 15 (SEATED) + 0 (STANDING) 10)

12.1

KZPRERC2788210 - MBAZWANA TO RICHARDS BAY
FROM MBAZWANA TAXI RANK TURN LEFT INTO P447, TURN LEFT INTO R22 PASS HLUHLUWE TURN LEFT INTO N2 PASS MTUBATUBA, THEN TURN
LEFT AND JOIN R614 TURN RIGHT INTO CENTRAL ARTERIAL AND RIGHT INTO BULLION BOULEVARD AND THAN TURN RIGHT INTO KRUGER RAND
TURN LEFT INTO RICHARDS BAY TAXI RANK DROP OFF AND RETURN WITH PASSENGERS USING THE SAME ROUTES.

12.2

KZPRERC2788259 - MBAZWANA TO MIDDLEBURG
FROM MBAZWANA TAXI RANK TURN LEFT INTO P447 STRAIGHT AND CROSS R22 STRAIGHT JOIN P449 PROCEED PASS JOZINI MALL, THEN TURN LEFT
INTO R522/58 PASS JOZINI OLD SHOPPING CENTRE, NKONKONI PROCEED AND RIGHT INTO N2 NORTH STRAIGHT UP TO PHONGOLA PASS
TSHELEJUBA HOSPITAL PASS MAHAMBA STRAIGHT UP TO THE END N2 THAN JOIN N17 PASS ERMELO TURN RIGHT INTO N11 PASS HEDRIN UP TO
MIDDLEBURG TAXI RANK AND RETURN WITH PASSENGERS USING THE SAME ROUTES.



12.2

GAZETTE

LGKZNG14-2019-JUL

REGION: ALL

1)	Application Number: APP0105809	2)	Gazette Number: LGKZNG14-2019-JUL
3)	Applicant: EB SHEZI ID NO. 7306140474085 Association: MBAZWANA TAXI ASSOCIATION	4)	Applicant Address: P O BOX 207 MBAZWANA KWA-ZULU NATAL 3974
5)	Existing Licence Holder: NOT APPLICABLE ID NO. NOT APPLICABLE	6)	Existing Licence Holder Address: NOT APPLICABLE
7)	Type of application: ADD AUTHORISATIONS/ROUTES	8)	Operating Licence Number: LGKZN0603000308
9)	Vehicle Type: MINIBUS	10)	1 X 15 (SEATED) + 0 (STANDING)
11)	Region: UMKHANYAKUDE		
12.	KZPRERC2788210 - MBAZWANA TO RICHARDS BAY FROM MBAZWANA TAXI RANK TURN LEFT INTO P447, TURN LEFT INTO R22 PASS HLUHLUWE TURN LEFT INTO N2 PASS MTUBATUBA, THEN TURN LEFT AND JOIN R614 TURN RIGHT INTO CENTRAL ARTERIAL AND RIGHT INTO BULLION BOULEVARD AND THAN TURN RIGHT INTO KRUGER RAND TURN LEFT INTO RICHARDS BAY TAXI RANK DROP OFF AND RETURN WITH PASSENGERS USING THE SAME ROUTES.		

KZPRERC2788259 - MBAZWANA TO MIDDLEBURG
FROM MBAZWANA TAXI RANK TURN LEFT INTO P447 STRAIGHT AND CROSS R22 STRAIGHT JOIN P449 PROCEED PASS JOZINI MALL, THEN TURN LEFT
INTO R522/58 PASS JOZINI OLD SHOPPING CENTRE, NKONKONI PROCEED AND RIGHT INTO N2 NORTH STRAIGHT UP TO PHONGOLA PASS
TSHELEJUBA HOSPITAL PASS MAHAMBA STRAIGHT UP TO THE END N2 THAN JOIN N17 PASS ERMELO TURN RIGHT INTO N11 PASS HEDRIN UP TO
MIDDLEBURG TAXI RANK AND RETURN WITH PASSENGERS USING THE SAME ROUTES.



LGKZNG14-2019-JUL

1) 3)	Application Number: APP0105829	2)	0#- N
3)	••	2)	Gazette Number: LGKZNG14-2019-JUL
	Applicant: MO MDLETSHE ID NO. 6410095526088	4)	Applicant Address: P.O. BOX 207
	Association: MBAZWANA TAXI ASSOCIATION		MBAZWANA
			KWAZULU-NATAL
			3974
5)	Existing Licence Holder: NOT APPLICABLE	6)	Existing Licence Holder Address:
•	ID NO. NOT APPLICABLE	•	NOT APPLICABLE
7)	Type of application: ADD AUTHORISATIONS/ROUTES	8)	Operating Licence Number: LGKZN0603000443
9)	Vehicle Type: MINIBUS	10)	1 X 13 (SEATED) + 0 (STANDING)
11)	Region: UMKHANYAKUDE		
12.1	KZPRERC2788210 - MBAZWANA TO RICHARDS BAY		
	FROM MBAZWANA TAXI RANK TURN LEFT INTO P447, TURN LEFT INTO R22		
	LEFT AND JOIN R614 TURN RIGHT INTO CENTRAL ARTERIAL AND RIGHT INT		
	TURN LEFT INTO RICHARDS BAY TAXI RANK DROP OFF AND RETURN WITH	PASSEN	NGERS USING THE SAME ROUTES.
12 2	KZPRERC2788259 - MRAZWANA TO MIDDI ERLIRG		
14.4		S R22 S1	RAIGHT JOIN P449 PROCEED PASS JOZINI MALL. THEN TURN LEFT
	INTO R522/58 PASS JOZINI OLD SHOPPING CENTRE, NKONKONI PROCEED		
	TSHELEJUBA HOSPITAL PASS MAHAMBA STRAIGHT UP TO THE END N2 TH		
	MIDDLEBURG TAXI RANK AND RETURN WITH PASSENGERS USING THE SAM	IE ROU	TES.
12.2	KZPRERC2788259 - MBAZWANA TO MIDDLEBURG FROM MBAZWANA TAXI RANK TURN LEFT INTO P447 STRAIGHT AND CROSS	S R22 S1	TRAIGHT JOIN P449 PROCEED PASS JOZINI MALL, THEN TUI



LGKZNG14-2019-JUL

1)	Application Number: APP0105840	2)	Gazette Number: LGKZNG14-2019-JUL
3)	Applicant: SS MLAMBO ID NO. 6303285529089 Association: MBAZWANA TAXI ASSOCIATION	4)	Applicant Address: P.O. BOX 207 MBAZWANA KWAZULU-NATAL
5)	Existing Licence Holder: NOT APPLICABLE ID NO. NOT APPLICABLE	6)	3974 Existing Licence Holder Address: NOT APPLICABLE
7)	Type of application: ADD AUTHORISATIONS/ROUTES	8)	Operating Licence Number: LGKZN0603000022
9)	Vehicle Type: MINIBUS	10)	1 X 15 (SEATED) + 0 (STANDING)
11)	Region: UMKHANYAKUDE		
12.1	KZPRERC2788210 - MBAZWANA TO RICHARDS BAY FROM MBAZWANA TAXI RANK TURN LEFT INTO P447, TURN LEFT INTO R22 LEFT AND JOIN R614 TURN RIGHT INTO CENTRAL ARTERIAL AND RIGHT IN TURN LEFT INTO RICHARDS BAY TAXI RANK DROP OFF AND RETURN WITH	TO BULL	ION BOULEVARD AND THAN TURN RIGHT INTO KRUGER RAND
12.2	KZPRERC2788259 - MBAZWANA TO MIDDLEBURG FROM MBAZWANA TAXI RANK TURN LEFT INTO P447 STRAIGHT AND CROS INTO R522/58 PASS JOZINI OLD SHOPPING CENTRE, NKONKONI PROCEED TSHELEJUBA HOSPITAL PASS MAHAMBA STRAIGHT UP TO THE END N2 TH MIDDLEBURG TAXI RANK AND RETURN WITH PASSENGERS USING THE SA	AND RIG AN JOIN	CHT INTO N2 NORTH STRAIGHT UP TO PHONGOLÁ PASS N17 PASS ERMELO TURN RIGHT INTO N11 PASS HEDRIN UP TO



LGKZNG14-2019-JUL

1)	Application Number: APP0105842	2)	Gazette Number: LGKZNG14-2019-JUL
3)	Applicant: S NGOBESE ID NO. 5303285345081 Association: MBAZWANA TAXI ASSOCIATION	4)	Applicant Address: P.O. BOX 207 MBAZWANA KWAZULU- NATAL 3974
5)	Existing Licence Holder: NOT APPLICABLE ID NO. NOT APPLICABLE	6)	Existing Licence Holder Address: NOT APPLICABLE
7)	Type of application: ADD AUTHORISATIONS/ROUTES	8)	Operating Licence Number: LGKZN0603000129
9)	Vehicle Type: MINIBUS	10)	1 X 15 (SEATED) + 0 (STANDING)
11)	Region: UMKHANYAKUDE		
12.1	KZPRERC2788210 - MBAZWANA TO RICHARDS BAY FROM MBAZWANA TAXI RANK TURN LEFT INTO P447, TURN LEFT INTO R22 LEFT AND JOIN R614 TURN RIGHT INTO CENTRAL ARTERIAL AND RIGHT IN TURN LEFT INTO RICHARDS BAY TAXI RANK DROP OFF AND RETURN WITH	TO BULL	ION BOULEVARD AND THAN TURN RIGHT INTO KRUGER RAND
12.2	KZPRERC2788259 - MBAZWANA TO MIDDLEBURG FROM MBAZWANA TAXI RANK TURN LEFT INTO P447 STRAIGHT AND CROS INTO R522/58 PASS JOZINI OLD SHOPPING CENTRE, NKONKONI PROCEED TSHELEJUBA HOSPITAL PASS MAHAMBA STRAIGHT UP TO THE END N2 TH MIDDLEBURG TAXI RANK AND RETURN WITH PASSENGERS USING THE SA	AND RIG AN JOIN	CHT INTO N2 NORTH STRAIGHT UP TO PHONGOLA PASS N17 PASS ERMELO TURN RIGHT INTO N11 PASS HEDRIN UP TO



LGKZNG14-2019-JUL

REGION: ALL

Application Number: APP0105843

Applicant: J JELE 3) ID NO. 6811215266085

5)

Association: MBAZWANA TAXI ASSOCIATION

Existing Licence Holder: NOT APPLICABLE

ID NO. NOT APPLICABLE

Type of application: ADD AUTHORISATIONS/ROUTES 7)

Vehicle Type: MINIBUS 9)

11)

Region: UMKHANYAKUDE

12.1

KZPRERC2788210 - MBAZWANA TO RICHARDS BAY FROM MBAZWANA TAXI RANK TURN LEFT INTO P447, TURN LEFT INTO R22 PASS HLUHLUWE TURN LEFT INTO N2 PASS MTUBATUBA, THEN TURN LEFT AND JOIN R614 TURN RIGHT INTO CENTRAL ARTERIAL AND RIGHT INTO BULLION BOULEVARD AND THAN TURN RIGHT INTO KRUGER RAND TURN LEFT INTO RICHARDS BAY TAXI RANK DROP OFF AND RETURN WITH PASSENGERS USING THE SAME ROUTES.

12.2 KZPRERC2788259 - MBAZWANA TO MIDDLEBURG

KZPHERCZ/88299 - MBAZWANA TO MIDDLEBURG
FROM MBAZWANA TAXI RANK TURN LEFT INTO P447 STRAIGHT AND CROSS R22 STRAIGHT JOIN P449 PROCEED PASS JOZINI MALL, THEN TURN LEFT
INTO R522/58 PASS JOZINI OLD SHOPPING CENTRE, NKONKONI PROCEED AND RIGHT INTO N2 NORTH STRAIGHT UP TO PHONGOLA PASS
TSHELEJUBA HOSPITAL PASS MAHAMBA STRAIGHT UP TO THE END N2 THAN JOIN N17 PASS ERMELO TURN RIGHT INTO N11 PASS HEDRIN UP TO
MIDDLEBURG TAXI RANK AND RETURN WITH PASSENGERS USING THE SAME ROUTES.

4) Applicant Address: PO BOX207 MBAZWANA KWAZULU-NATAL 3974

Existing Licence Holder Address: 6)

NOT APPLICABLE

Operating Licence Number: LGKZN0603000272 8)

1 X 15 (SEATED) + 0 (STANDING) 10)



LGKZNG14-2019-JUL

1)	Application Number: APP0105844	2)	Gazette Number: LGKZNG14-2019-JUL
וין	•••	2)	
3)	Applicant: TA MLAMBO	4)	Applicant Address:
	ID NO. 7603236020081		PO BOX 207
	Association: MBAZWANA TAXI ASSOCIATION		MBAZWANA
			KWAZULU-NATAL
			3974
5)	Existing Licence Holder: NOT APPLICABLE	6)	Existing Licence Holder Address:
'	ID NO. NOT APPLICABLE	-,	NOT APPLICABLE
7)	Type of application: ADD AUTHORISATIONS/ROUTES	8)	Operating Licence Number: LGKZN0603000003
9)	Vehicle Type: MINIBUS	10)	1 X 15 (SEATED) + 0 (STANDING)
11)	Region: UMKHANYAKUDE		
12.1	KZPRERC2788210 - MBAZWANA TO RICHARDS BAY		
	FROM MBAZWANA TAXI RANK TURN LEFT INTO P447, TURN LEFT INTO		
	LEFT AND JOIN R614 TURN RIGHT INTO CENTRAL ARTERIAL AND RIGHT TURN LEFT INTO RICHARDS BAY TAXI RANK DROP OFF AND RETURN W		
	TORN LEFT INTO RICHARDS BAT TAXI RAIN DROP OFF AND RETORN V	VIIII FASSEI	NGERS USING THE SAME ROUTES.
12.2	KZPRERC2788259 - MBAZWANA TO MIDDLEBURG		
	FROM MBAZWANA TAXI RANK TURN LEFT INTO P447 STRAIGHT AND CF		
	INTO R522/58 PASS JOZINI OLD SHOPPING CENTRE, NKONKONI PROCE		
	TSHELEJUBA HOSPITAL PASS MAHAMBA STRAIGHT UP TO THE END N2		
1	MIDDLEBURG TAXI RANK AND RETURN WITH PASSENGERS USING THE	SAIVIE ROU	165.



LGKZNG14-2019-JUL

1)	Application Number: APP0105852	2)	Gazette Number: LGKZNG14-2019-JUL
3)	Applicant: TA MLAMBO ID NO. 7603236020081 Association: MBAZWANA TAXI ASSOCIATION	4)	Applicant Address: PO BOX 207 MBAZWANA KWAZULU-NATAL
			3974
5)	Existing Licence Holder: NOT APPLICABLE ID NO. NOT APPLICABLE	6)	Existing Licence Holder Address: NOT APPLICABLE
7)	Type of application: ADD AUTHORISATIONS/ROUTES	8)	Operating Licence Number: LGKZN0603000263
9)	Vehicle Type: MINIBUS	10)	1 X 15 (SEATED) + 0 (STANDING)
11)	Region: UMKHANYAKUDE		
12.1	KZPRERC2788210 - MBAZWANA TO RICHARDS BAY FROM MBAZWANA TAXI RANK TURN LEFT INTO P447, TURN LEFT INTO R22 LEFT AND JOIN R614 TURN RIGHT INTO CENTRAL ARTERIAL AND RIGHT IN TURN LEFT INTO RICHARDS BAY TAXI RANK DROP OFF AND RETURN WITH	TO BULL	ION BOULEVARD AND THAN TURN RIGHT INTO KRUGER RAND
12.2	KZPRERC2788259 - MBAZWANA TO MIDDLEBURG FROM MBAZWANA TAXI RANK TURN LEFT INTO P447 STRAIGHT AND CROS INTO R522/58 PASS JOZINI OLD SHOPPING CENTRE, NKONKONI PROCEED TSHELEJUBA HOSPITAL PASS MAHAMBA STRAIGHT UP TO THE END N2 TH MIDDLEBURG TAXI RANK AND RETURN WITH PASSENGERS USING THE SA	and Rig An Join	HT INTO N2 NORTH STRAIGHT UP TO PHONGOLÁ PASS N17 PASS ERMELO TURN RIGHT INTO N11 PASS HEDRIN UP TO



LGKZNG14-2019-JUL

1)	Application Number: APP0105853	2)	Gazette Number: LGKZNG14-2019-JUL	
3)	Applicant: SV NTULI ID NO. 5404225364081 Association: MBAZWANA TAXI ASSOCIATION	4)	Applicant Address: PO BOX 207 MBAZWANA KWAZULU-NATAL 3974	
5)	Existing Licence Holder: NOT APPLICABLE ID NO. NOT APPLICABLE	6)	Existing Licence Holder Address: NOT APPLICABLE	
7)	Type of application: ADD AUTHORISATIONS/ROUTES	8)	Operating Licence Number: LGKZN0603000222	
9)	Vehicle Type: MINIBUS	10)	1 X 15 (SEATED) + 0 (STANDING)	
11)	Region: UMKHANYAKUDE			
12.1	KZPRERC2788210 - MBAZWANA TO RICHARDS BAY FROM MBAZWANA TAXI RANK TURN LEFT INTO P447, TURN LEFT INTO R22 PASS HLUHLUWE TURN LEFT INTO N2 PASS MTUBATUBA, THEN TURN LEFT AND JOIN R614 TURN RIGHT INTO CENTRAL ARTERIAL AND RIGHT INTO BULLION BOULEVARD AND THAN TURN RIGHT INTO KRUGER RAND TURN LEFT INTO RICHARDS BAY TAXI RANK DROP OFF AND RETURN WITH PASSENGERS USING THE SAME ROUTES.			
12.2	KZPRERC2788259 - MBAZWANA TO MIDDLEBURG FROM MBAZWANA TAXI RANK TURN LEFT INTO P447 STRAIGHT AND CROSS R22 STRAIGHT JOIN P449 PROCEED PASS JOZINI MALL, THEN TURN LEFT INTO R522/58 PASS JOZINI OLD SHOPPING CENTRE, NKONKONI PROCEED AND RIGHT INTO N2 NORTH STRAIGHT UP TO PHONGOLA PASS TSHELEJUBA HOSPITAL PASS MAHAMBA STRAIGHT UP TO THE END N2 THAN JOIN N17 PASS ERMELO TURN RIGHT INTO N11 PASS HEDRIN UP TO MIDDLEBURG TAXI RANK AND RETURN WITH PASSENGERS USING THE SAME ROUTES.			



LGKZNG14-2019-JUL

1)	Application Number: APP0105857	2)	Gazette Number: LGKZNG14-2019-JUL	
3)	Applicant: MA MAHLANGU ID NO. 5206066753086 Association: MBAZWANA TAXI ASSOCIATION	4)	Applicant Address: P.O. BOX 207 MBAZWANA KWAZULU-NATAL	
5)	Existing Licence Holder: NOT APPLICABLE ID NO. NOT APPLICABLE	6)	3974 Existing Licence Holder Address: NOT APPLICABLE	
7)	Type of application: ADD AUTHORISATIONS/ROUTES	8)	Operating Licence Number: LGKZN0603000339	
9)	Vehicle Type: MINIBUS	10)	1 X 15 (SEATED) + 0 (STANDING)	
11)	Region: UMKHANYAKUDE			
12.1	KZPRERC2788210 - MBAZWANA TO RICHARDS BAY FROM MBAZWANA TAXI RANK TURN LEFT INTO P447, TURN LEFT INTO R22 PASS HLUHLUWE TURN LEFT INTO N2 PASS MTUBATUBA, THEN TURN LEFT AND JOIN R614 TURN RIGHT INTO CENTRAL ARTERIAL AND RIGHT INTO BULLION BOULEVARD AND THAN TURN RIGHT INTO KRUGER RAND TURN LEFT INTO RICHARDS BAY TAXI RANK DROP OFF AND RETURN WITH PASSENGERS USING THE SAME ROUTES.			
12.2	KZPRERC2788259 - MBAZWANA TO MIDDLEBURG FROM MBAZWANA TAXI RANK TURN LEFT INTO P447 STRAIGHT AND CROSS R22 STRAIGHT JOIN P449 PROCEED PASS JOZINI MALL, THEN TURN LEFT INTO R522/55 PASS JOZINI OLD SHOPPING CENTRE, NKONKONI PROCEED AND RIGHT INTO N2 NORTH STRAIGHT UP TO PHONGOLA PASS TSHELEJUBA HOSPITAL PASS MAHAMBA STRAIGHT UP TO THE END N2 THAN JOIN N17 PASS ERMELO TURN RIGHT INTO N11 PASS HEDRIN UP TO MIDDLEBURG TAXI RANK AND RETURN WITH PASSENGERS USING THE SAME ROUTES.			



LGKZNG14-2019-JUL

1)	Application Number: APP0105859	2)	Gazette Number: LGKZNG14-2019-JUL	
3)	Applicant: SS MLAMBO ID NO. 6303285529089	4)	Applicant Address: P.O. BOX 207	
	Association: MBAZWANA TAXI ASSOCIATION		MBAZWANA	
	ASSOCIATION: MBAZWANA TAXI ASSOCIATION		MBAZWANA KWAZULU-NATAL	
			RWAZOLO-NATAL	
			3974	
5)	Existing Licence Holder: NOT APPLICABLE	6)	Existing Licence Holder Address:	
′	ID NO. NOT APPLICABLE	,	NOT APPLICABLE	
7)	Type of application: ADD AUTHORISATIONS/ROUTES	8)	Operating Licence Number: LGKZN0603000019	
9)	Vehicle Type: MINIBUS	10)	1 X 14 (SEATED) + 0 (STANDING)	
11)	Region: UMKHANYAKUDE			
12.1	KZPRERC2788210 - MBAZWANA TO RICHARDS BAY			
	FROM MBAZWANA TAXI RANK TURN LEFT INTO P447, TURN LEFT INTO R2			
	LEFT AND JOIN R614 TURN RIGHT INTO CENTRAL ARTERIAL AND RIGHT II			
	TURN LEFT INTO RICHARDS BAY TAXI RANK DROP OFF AND RETURN WITH PASSENGERS USING THE SAME ROUTES.			
12.2	KZPRERC2788259 - MBAZWANA TO MIDDLEBURG			
12.2	FROM MBAZWANA TAXI RANK TURN LEFT INTO P447 STRAIGHT AND CRO	SS R22 S	FRAIGHT JOIN P449 PROCEED PASS JOZINI MALL. THEN TURN LEFT	
	INTO R522/58 PASS JOZINI OLD SHOPPING CENTRE, NKONKONI PROCEEI			
	TSHELEJUBA HOSPITAL PASS MAHAMBA STRAIGHT UP TO THE END N2 T			
	MIDDLEBURG TAXI RANK AND RETURN WITH PASSENGERS USING THE SAME ROUTES.			



LGKZNG14-2019-JUL

1)	Application Number: APP0105862	2)	Gazette Number: LGKZNG14-2019-JUL
3)	Applicant: S GUMEDE ID NO. 6301025820081 Association: MBAZWANA TAXI ASSOCIATION	4)	Applicant Address: P.O. BOX 207 MBAZWANA KWAZULU-NATAL
			3974
5)	Existing Licence Holder: NOT APPLICABLE ID NO. NOT APPLICABLE	6)	Existing Licence Holder Address: NOT APPLICABLE
7)	Type of application: ADD AUTHORISATIONS/ROUTES	8)	Operating Licence Number: LGKZN0603000160
9)	Vehicle Type: MINIBUS	10)	1 X 15 (SEATED) + 0 (STANDING)
11)	Region: UMKHANYAKUDE		
12.1	KZPRERC2788210 - MBAZWANA TO RICHARDS BAY FROM MBAZWANA TAXI RANK TURN LEFT INTO P447, TURN LEFT INTO R22 PASS HLUHLUWE TURN LEFT INTO N2 PASS MTUBATUBA, THEN TURN LEFT AND JOIN R614 TURN RIGHT INTO CENTRAL ARTERIAL AND RIGHT INTO BULLION BOULEVARD AND THAN TURN RIGHT INTO KRUGER RAND TURN LEFT INTO RICHARDS BAY TAXI RANK DROP OFF AND RETURN WITH PASSENGERS USING THE SAME ROUTES.		
12.2	KZPRERC2788259 - MBAZWANA TO MIDDLEBURG FROM MBAZWANA TAXI RANK TURN LEFT INTO P447 STRAIGHT AND CROSS R22 STRAIGHT JOIN P449 PROCEED PASS JOZINI MALL, THEN TURN LEFT INTO R522/58 PASS JOZINI OLD SHOPPING CENTRE, NKONKONI PROCEED AND RIGHT INTO N2 NORTH STRAIGHT UP TO PHONGOLA PASS TSHELEJUBA HOSPITAL PASS MAHAMBA STRAIGHT UP TO THE END N2 THAN JOIN N17 PASS ERMELO TURN RIGHT INTO N11 PASS HEDRIN UP TO MIDDLEBURG TAXI RANK AND RETURN WITH PASSENGERS USING THE SAME ROUTES.		



LGKZNG14-2019-JUL

1)	Application Number: APP0105863	2)	Gazette Number: LGKZNG14-2019-JUL
3)	Applicant: I MAGASELA ID NO. 7201315322088 Association: MBAZWANA TAXI ASSOCIATION	4)	Applicant Address: P.O. BOX 207 MBAZWANA KWAZULU-NATAL 3974
5)	Existing Licence Holder: NOT APPLICABLE ID NO. NOT APPLICABLE	6)	Existing Licence Holder Address: NOT APPLICABLE
7)	Type of application: ADD AUTHORISATIONS/ROUTES	8)	Operating Licence Number: LGKZN0603000599
9)	Vehicle Type: MINIBUS	10)	1 X 14 (SEATED) + 0 (STANDING)
11)	Region: UMKHANYAKUDE		
12.1	KZPRERC2788210 - MBAZWANA TO RICHARDS BAY FROM MBAZWANA TAXI RANK TURN LEFT INTO P447, TURN LEFT INTO F LEFT AND JOIN R614 TURN RIGHT INTO CENTRAL ARTERIAL AND RIGHT TURN LEFT INTO RICHARDS BAY TAXI RANK DROP OFF AND RETURN W	INTO BULL	ION BOULEVARD AND THAN TURN RIGHT INTO KRUGER RAND
12.2	KZPRERC2788259 - MBAZWANA TO MIDDLEBURG FROM MBAZWANA TAXI RANK TURN LEFT INTO P447 STRAIGHT AND CR INTO R522/58 PASS JOZINI OLD SHOPPING CENTRE, NKONKONI PROCEI TSHELEJUBA HOSPITAL PASS MAHAMBA STRAIGHT UP TO THE END N2 MIDDLEBURG TAXI RANK AND RETURN WITH PASSENGERS USING THE	ED AND RIG THAN JOIN	SHT INTO N2 NORTH STRAIGHT UP TO PHONGOLA PASS N17 PASS ERMELO TURN RIGHT INTO N11 PASS HEDRIN UP TO



LGKZNG14-2019-JUL

1)	Application Number: APP0105866	2)	Gazette Number: LGKZNG14-2019-JUL
3)	Applicant: DE GUMEDE ID NO. 5012015635089 Association: MBAZWANA TAXI ASSOCIATION	4)	Applicant Address: P.O. BOX 207 MBAZWANA KWAZULU-NATAL
			3974
5)	Existing Licence Holder: NOT APPLICABLE ID NO. NOT APPLICABLE	6)	Existing Licence Holder Address: NOT APPLICABLE
7)	Type of application: ADD AUTHORISATIONS/ROUTES	8)	Operating Licence Number: LGKZN0603000177
9)	Vehicle Type: MINIBUS	10)	1 X 15 (SEATED) + 0 (STANDING)
11)	Region: UMKHANYAKUDE		
12.1	KZPRERC2788210 - MBAZWANA TO RICHARDS BAY FROM MBAZWANA TAXI RANK TURN LEFT INTO P447, TURN LEFT INTO R22 PASS HLUHLUWE TURN LEFT INTO N2 PASS MTUBATUBA, THEN TURN LEFT AND JOIN R614 TURN RIGHT INTO CENTRAL ARTERIAL AND RIGHT INTO BULLION BOULEVARD AND THAN TURN RIGHT INTO KRUGER RAND TURN LEFT INTO RICHARDS BAY TAXI RANK DROP OFF AND RETURN WITH PASSENGERS USING THE SAME ROUTES.		
12.2	KZPRERC2788259 - MBAZWANA TO MIDDLEBURG FROM MBAZWANA TAXI RANK TURN LEFT INTO P447 STRAIGHT AND CROSS R22 STRAIGHT JOIN P449 PROCEED PASS JOZINI MALL, THEN TURN LEFT INTO R522/58 PASS JOZINI OLD SHOPPING CENTRE, NKONKONI PROCEED AND RIGHT INTO N2 NORTH STRAIGHT UP TO PHONGOLA PASS TSHELEJUBA HOSPITAL PASS MAHAMBA STRAIGHT UP TO THE END N2 THAN JOIN N17 PASS ERMELO TURN RIGHT INTO N11 PASS HEDRIN UP TO MIDDLEBURG TAXI RANK AND RETURN WITH PASSENGERS USING THE SAME ROUTES.		



LGKZNG14-2019-JUL

1)	Application Number: APP0105869	2)	Gazette Number: LGKZNG14-2019-JUL	
3)	Applicant: TP FAKUDE ID NO. 6907140510082	4)	Applicant Address: PO BOX 207	
	Association: MBAZWANA TAXI ASSOCIATION		MBAZWANA KWAZULU-NATAL	
			RWAZULU-NATAL	
			3974	
5)	Existing Licence Holder: NOT APPLICABLE ID NO. NOT APPLICABLE	6)	Existing Licence Holder Address: NOT APPLICABLE	
7)	Type of application: ADD AUTHORISATIONS/ROUTES	8)	Operating Licence Number: LGKZN0603000420	
9)	Vehicle Type: MINIBUS	10)	1 X 15 (SEATED) + 0 (STANDING)	
11)	Region: UMKHANYAKUDE			
12.1	KZPRERC2788210 - MBAZWANA TO RICHARDS BAY			
	FROM MBAZWANA TAXI RANK TURN LEFT INTO P447, TURN LEFT INTO R22 LEFT AND JOIN R614 TURN RIGHT INTO CENTRAL ARTERIAL AND RIGHT IN			
	TURN LEFT INTO RICHARDS BAY TAXI RANK DROP OFF AND RETURN WITH PASSENGERS USING THE SAME ROUTES.			
12.2	KZPRERC2788259 - MBAZWANA TO MIDDLEBURG			
	FROM MBAZWANA TAXI RANK TURN LEFT INTO P447 STRAIGHT AND CROS INTO R522/58 PASS JOZINI OLD SHOPPING CENTRE, NKONKONI PROCEED			
	TSHELEJUBA HOSPITAL PASS MAHAMBA STRAIGHT UP TO THE END N2 TH	IAN JOIN	N17 PASS ERMELO TURN RIGHT INTO N11 PASS HEDRIN UP TO	
	MIDDLEBURG TAXI RANK AND RETURN WITH PASSENGERS USING THE SAME ROUTES.			



LGKZNG14-2019-JUL

REGION: ALL

1)	Application	Number:	APP0105954
----	-------------	---------	------------

Applicant: LV MTHEMBU 3) ID NO. 5904240824084

Association: ESIKHAWINI TAXI ASSOCIATION

Existing Licence Holder: NOT APPLICABLE 5)

ID NO. NOT APPLICABLE

Type of application: NEW OPERATING LICENCE 7)

9) Vehicle Type: MINIBUS Region: UTHUNGULU

11)

ESIKHAWINI

3887

Applicant Address:

O BOX 1794

Existing Licence Holder Address: 6) NOT APPLICABLE

8) Operating Licence Number: LKNKZN0125605

Gazette Number: LGKZNG14-2019-JUL

10) 1 X 15 (SEATED) + 0 (STANDING)

12.1 2207YW2207W300050647 - ESIKHAWINI TO RICHARDSBAY

DEPART ESIKHAWINI TAXI RANK, TURN LEFT INTO MTHOMBONI ROAD, RIGHT INTO MDLEBE MPUMA (EAST), INTO MELONI (P106). CARRY STRAIGHT DOWN THE B10 (P106), PAST MADLANKALA, TURN RIGHT INTO R34 (JOHN ROSS PARKWAY), TURN LEFT WEST CENTRAL ARTERIAL CARRY STRAIGHT INTO BULLION BOULEVARD, THEN TURN LEFT INTO TAXI CITY RANK RICHARDSBAY, RETURN ALONG THE SAME ROUTE.

2)

4)

12.2 2207YW2207W300050648 - ESIKHAWINI TO RICHARDS BAY VIA ALTON

2. DEPART ESIKHAWINI RANK, LEFT INTO MTHOMBONI ROAD, RIGHT INTO MDLEBE MPUMA (EAST), INTO MELONI (P106), CARRY ON STRAIGHT DOWN THE B10 (P106), PAST MADLANKALA, TURN RIGHT INTO R34 (JOHN ROSS PARKWAY), TURN RIGHT INTO ALUMINA ALLEE, 100 METRES AWAY FROM THE ROAD, OFF LOADING AT BUS STOP (MARINGINI), RETURN. STRAIGHT ACROSS ALUMINA ALLEE, OFF LOADING AT AMALGAMATED, ENGINE GARAGE, IKHWEZI DEPORT BELL, SHELL GARAGE, ZCBF, DOLLAR DRIVE, TURN RIGHT AND LEFT INTO BULLION BOULEVARD AND TURN LEFT INTO TAXI RANK RICHARDSBAY, AND RETURN ALONG THE SAME

ROUTE

12.3 2207YW2207XJ00050650 - ESIKHAWINI TO EMPANGENI RAIL

DEPART ESIKHAWINI RANK, TURN LEFT INTO MTHOMBONI ROAD, CARRY STRAIGHT INTO D1567, TURN RIGHT INTO N2 (FREEWAY), TURN LEFT INTO R34 (JOHN ROSS PARKWAY), STRAIGHT INTO TANNER ROAD, OFF LOADING AT KENTUCKY, POST OFFICE, EMRICMOTORS AND TURN LEFT INTO B RANK, OFF LOADING THEN TURN INTO MAIN ROAD, TURN LEFT AND RIGHT GRANTHAM HIGHWAY, BACK INTO R34, TURN RIGHT INTO MAXWELL STREET, THEN LEFT INTO LOT 63 TAXI RANK, TURN RIGHT INTO N2 (NGOYA X ROADS) STRAIGHT TO EMPANGNI CIRCLE, LEFT INTO TANNER ROAD, THEN RIGHT INTO B-RANK, TURN RIGHT INTO TANNER ROAD, TURN LEFT INTO R34, RIGHT INTO

MAXWELL STREET, LEFT INTO LOT 63, TAXI RANK EMPANGENI AND RETURN ALONG THE SAME ROUTE.

12.4 2207YW2207XJ00050654 - ESIKHAWINI TO EMPANGENI LOT 63

DEPART ESIKHAWINI RANK, TURN LEFT INTO MTHOMBONI ROAD, STRAIGHT INTO D1567, TURN RIGHT INTO N2, LEFT INTO R34 (JOHN ROSS PARKWAY), STRAIGHT INTO MAIN ROAD, OFF LOADING AT SPEEDY, TURN LEFT INTO PRESIDENT SWART AVENUE, OFF LOADING AT CENTRAL PARK, TOTAL GARAGE, TURN RIGHT INTO MAXWELL STREET, THEN LEFT INTO LOT 63 TAXI RANK EMPANGENI AND RETURN ALONG THE SAME ROUTE.

12.5 2207YW2207W300050655 - ESIKHAWINI (MPEMBENI) TO RICHARDS BAY

> DEPART ESIKHAWINI TAXI RANK, TURN RIGHT INTO MTHOMBONI ROAD, CARRY STRAIGHT ACROSS MDLEBE MPUMA ROBOTS ALONG D887 TO MPEMBENI (LEXON TEA ROOM), TURN BACK ALONG D887, STRAIGHT DOWN THE B10 (P106), PAST MADLANKALA, TURN RIGHT INTO R34 (JOHN ROSS PARKWAY), TURN LEFT INTO WEST CENTRAL ARTERIAL, CARRY STRAIGHT TO BULLION BOULEVARD, THEN LEFT INTO TAXI CITY RANK RICHARDSBAY, ALONG THE SAME ROUTE.

12.6 2207YW2207XJ00050657 - ESIKHAWINI (PORT DUNFORD) TO EMPANGENI

DEPART ESIKHAWINI RANK TO PORT DUNFORD, ALONG D537 TO KWAMOLI TEA ROOM AND TURN BACK ALONG D537, TURN LEFT INTO D1597, STRAIGHT TO MASONGO X ROADS, TURN LEFT INTO MDLEBE MPUMA, RIGHT INTO MELONI (P106), CARRY STRAIGHT DOWNTHE B10 (P106), PAST MADLANKAL, TURN LEFT INTO R34 (JOHN ROSS PARKWAY), TURN LEFT INTO TANNER ROAD, OFFLOADING AT KENTUCKY, POST OFFICE, EMRIC MOTORS, LEFT INTO B-RANK, BACK INTO MAIN ROAD, LEFT AND RIGHT INTO GRANTAM HIGHWAY, TURN RIGHT INTO MAXWELL STREET, THEN LEFT INTO LOT 63 TAXI RANK EMPANGNI, AND RETURN ALONG THE SAME ROUTE.

12.7 2207YW21004R10050659 - ESIKHAWINI TO DURBAN

DEPART ESIKHAWINI RANK, CARRY STRAIGHT INTO D1567, TURN LEFT INTO N2 FREEWAY, CARRY ON STRAIGHT AND TURN RIGHT INTO ARGYLE ROAD, TURN LEFT INTO UMGENI ROAD, TURN RIGHT INTO LEOPOLD STREET, OFF LOADING AT DURBAN STATION, CARRY STRAIGHT TO MARKET STREET, OFF LOADING AT BEREA NEW MARKET DURBAN, RETURN ALONG THE SAME ROUTE.



LGKZNG14-2019-JUL

REGION: ALL

12.8 2207YW2207YW00050661 - 1.PASSENGERS MAY BE PICKED UP AND/OR SET DOWN ONLY AT DESIGNATED

TAXI RANK OR TAXI STOP, WHICH SHALL EXCLUDE BUS STOPS.

2.ENTRY OR RANKING ON PRIVATE PROPERTY IS NOT PERMITTED WITHOUT WRITTEN PERMISSION OF THE LANDLORD, A COPY OF WHICH MUST BE

WRITTEN PERMISSION OF THE LANDLORD, A COPY OF WHICH MOST BE SUPPLIED TO THE BOARD.

3.WITHOUT HAVING ENTERED INTO AN AGREEMENT WITH OTHER OPERATORS ON A COMMON ROUTE, AS CONTEMPLATED BY SECTION 88(2)(B) OF ACT 22 OF 2000, THE PICKING UP OR SETTING DOWN OF PASSENGERS ON SUCH ROUTE IS NOT PERMITTED. A COPY OF SUCH AGREEMENT MUST BE SUPPLIED TO THE BOARD.

SUPPLIED TO THE BOARD.

4.AT RANKS, WHETHER ON – STREET OR OFF – STREET, ONLY THE TAXIS

THAT CAN BE ACCOMODATED IN THE DEMARCATED AREA MAY OCCUPY THE

RANK, EXCESS VEHICLES MUST HOLD ELSEWHERE AT DESIGNATED

HOLDING AREAS.

5.RANK PERMITS OR LETTERS OF AUTHORITY MUST BE PRODUCED IN

RESPECT OF ALL RANKS IN MUNICIPAL AREAS, IN PARTICULAR MAJOR TOWNS AND CITIES AND IN PARTICULAR INTER-PROVINCIAL **DESTINATIONS**

DESTINATIONS.
6.THE ALLOCATION OF ANY ROUTE OR PORTION OF A ROUTE IS SUBJECT TO THE CONDITION THAT IT HAS BEEN APPROVED AND ALLOCATED IN GOOD FAITH AND THAT SUCH ROUTE WILL BE INVALID SHOULD IT TRANSPIRE THAT THE ROUTE OR PORTION THEREOF WILL, OR HAS CAUSED CONFLICT DUE TO IT HAVING BEEN APPROVED BASED ON INCORRECT OR FALSE INFORMATION SUPPLIED TO THE BOARD OR AS A RESULT OF AN ERROR. IN SUCH INSTANCE THE OPERATING LICENCE MUST BE RETURNED TO THE BOARD FOR CORRECTION.
7.THE VEHICLE MUST BE COVERED BY MOTOR VEHICLE INSURANCE AS WELL AS PERSONAL LIABILITY INSURANCE



LGKZNG14-2019-JUL

1)	Application Number: APP0106096	2)	Gazette Number: LGKZNG14-2019-JUL	
3)	Applicant: R MBUYAZI ID NO. 6303025423080 Association: MBAZWANA TAXI ASSOCIATION	4)	Applicant Address: P.O. BOX 207 MBAZWANA KWAZULU - NATAL	
5)	Existing Licence Holder: NOT APPLICABLE ID NO. NOT APPLICABLE	6)	3974 Existing Licence Holder Address: NOT APPLICABLE	
7)	Type of application: ADD AUTHORISATIONS/ROUTES	8)	Operating Licence Number: LGKZN0603000027	
9)	Vehicle Type: MINIBUS	10)	1 X 15 (SEATED) + 0 (STANDING)	
11)	Region: UMKHANYAKUDE			
12.1	KZPRERC2788210 - MBAZWANA TO RICHARDS BAY FROM MBAZWANA TAXI RANK TURN LEFT INTO P447, TURN LEFT INTO R22 PASS HLUHLUWE TURN LEFT INTO N2 PASS MTUBATUBA, THEN TURN LEFT AND JOIN R614 TURN RIGHT INTO CENTRAL ARTERIAL AND RIGHT INTO BULLION BOULEVARD AND THAN TURN RIGHT INTO KRUGER RAND TURN LEFT INTO RICHARDS BAY TAXI RANK DROP OFF AND RETURN WITH PASSENGERS USING THE SAME ROUTES.			
12.2	KZPRERC2788259 - MBAZWANA TO MIDDLEBURG FROM MBAZWANA TAXI RANK TURN LEFT INTO P447 STRAIGHT AND CROSS R22 STRAIGHT JOIN P449 PROCEED PASS JOZINI MALL, THEN TURN LEFT INTO R522/58 PASS JOZINI OLD SHOPPING CENTRE, INKONKONI PROCEED AND RIGHT INTO N2 NORTH STRAIGHT UP TO PHONGOLA PASS TSHELEJUBA HOSPITAL PASS MAHAMBA STRAIGHT UP TO THE END N2 THAN JOIN N17 PASS ERMELO TURN RIGHT INTO N11 PASS HEDRIN UP TO MIDDLEBURG TAXI RANK AND RETURN WITH PASSENGERS USING THE SAME ROUTES.			



LGKZNG14-2019-JUL

REGION: ALL

Gazette Number: LGKZNG14-2019-JUL

1)	Application Number: APP0106157
3)	Applicant: NE NDIMANDE ID NO. 5808255661085
	Association: MBAZWANA TAXI ASSOCIATION

4) **Applicant Address:** P.O. BOX 207 MBAZWANA KWAZULU-NATAL

3974

Existing Licence Holder: NOT APPLICABLE **ID NO.** NOT APPLICABLE

Existing Licence Holder Address: 6)

2)

5)

NOT APPLICABLE

Type of application: ADD AUTHORISATIONS/ROUTES 7)

Operating Licence Number: LGKZN0603000553 8)

Vehicle Type: MINIBUS 9)

12.1

12.2

1 X 15 (SEATED) + 0 (STANDING)

Region: UMKHANYAKUDE 11)

10)

KZPRERC2788210 - MBAZWANA TO RICHARDS BAY
FROM MBAZWANA TAXI RANK TURN LEFT INTO P447, TURN LEFT INTO R22 PASS HLUHLUWE TURN LEFT INTO N2 PASS MTUBATUBA, THEN TURN
LEFT AND JOIN R614 TURN RIGHT INTO CENTRAL ARTERIAL AND RIGHT INTO BULLION BOULEVARD AND THAN TURN RIGHT INTO KRUGER RAND
TURN LEFT INTO RICHARDS BAY TAXI RANK DROP OFF AND RETURN WITH PASSENGERS USING THE SAME ROUTES.

KZPRERC2788259 - MBAZWANA TO MIDDLEBURG
FROM MBAZWANA TAXI RANK TURN LEFT INTO P447 STRAIGHT AND CROSS R22 STRAIGHT JOIN P449 PROCEED PASS JOZINI MALL, THEN TURN LEFT
INTO R522/58 PASS JOZINI OLD SHOPPING CENTRE, NKONKONI PROCEED AND RIGHT INTO N2 NORTH STRAIGHT UP TO PHONGOLA PASS
TSHELEJUBA HOSPITAL PASS MAHAMBA STRAIGHT UP TO THE END N2 THAN JOIN N17 PASS ERMELO TURN RIGHT INTO N11 PASS HEDRIN UP TO
MIDDLEBURG TAXI RANK AND RETURN WITH PASSENGERS USING THE SAME ROUTES.



LGKZNG14-2019-JUL

1)	Application Number: APP0101685	2)	Gazette Number: LGKZNG14-2019-JUL	
3)	Applicant: TA MDLALOSE ID NO. 4205100277087	4)	Applicant Address: P.O BOX 2952	
	Association: ESIKHAWINI TAXI ASSOCIATION		ESIKHAWINI	
			3887	
5)	Existing Licence Holder: NOT APPLICABLE	6)	Existing Licence Holder Address:	
'	ID NO. NOT APPLICABLE	•	NOT APPLICABLE	
7)	Type of application: NEW OPERATING LICENCE	8)	Operating Licence Number: LGKZN0703000625	
9)	Vehicle Type: MINIBUS	10)	1 X 12 (SEATED) + 0 (STANDING)	
11)	Region: UTHUNGULU			
12.1	2207YW2207W300050655 - ESIKHAWINI (MPEMBENI) TO RICHARDS BAY			
	DEPART ESIKHAWINI TAXI RANK, TURN RIGHT INTO MTHOMBONI ROAD, CAI			
	MPEMBENI (LEXON TEA ROOM), TURN BACK ALONG D887, STRAIGHT DOWN PARKWAY), TURN LEFT INTO WEST CENTRAL ARTERIAL, CARRY STRAIGHT			
10.0	RICHARDSBAY, ALONG THE SAME ROUTE.			
12.2	2207YW2207W300050647 - ESIKHAWINI TO RICHARDSBAY			
	DEPART ESIKHAWINI TAXI RANK, TURN LEFT INTO MTHOMBONI ROAD, RIGHDOWN THE B10 (P106), PAST MADLANKALA, TURN RIGHT INTO R34 (JOHN R			
	INTO BULLION BOULEVARD, THEN TURN LEFT INTO TAXI CITY RANK RICHAR			
12.3	2207YW2207XJ00050654 - ESIKHAWINI TO EMPANGENI LOT 63			
	DEPART ESIKHAWINI RANK, TURN LEFT INTO MTHOMBONI ROAD, STRAIGHT INTO D1567, TURN RIGHT INTO N2, LEFT INTO R34 (JOHN ROSS			
	PARKWAY), STRAIGHT INTO MAIN ROAD, OFF LOADING AT SPEEDY, TURN L TOTAL GARAGE, TURN RIGHT INTO MAXWELL STREET, THEN LEFT INTO LO			
12.4	2207YW2207W300050648 - ESIKHAWINI TO RICHARDS BAY VIA ALTON			
	2. DEPART ESIKHAWINI RANK, LEFT INTO MTHOMBONI ROAD, RIGHT INTO M			
	THE B10 (P106), PAST MADLANKALA, TURN RIGHT INTO R34 (JOHN ROSS PATHE ROAD, OFF LOADING AT BUS STOP (MARINGINI),	RKWAY), TURN RIGHT INTO ALUMINA ALLEE, 100 METRES AWAY FROM	
	RETURN. STRAIGHT ACROSS ALUMINA ALLEE, OFF LOADING AT AMALGAMA			
	DOLLAR DRIVE, TURN RIGHT AND LEFT INTO BULLION BOULEVARD AND TU ROUTE.	KN LEF	I INTO TAXI KANK KICHAKUSBAY, AND KETURN ALONG THE SAME	
12.5	2207YW2207XJ00050650 - ESIKHAWINI TO EMPANGENI RAIL			
	DEPART ESIKHAWINI RANK, TURN LEFT INTO MTHOMBONI ROAD, CARRY S			
	R34 (JOHN ROSS PARKWAY), STRAIGHT INTO TANNER ROAD, OFF LOADING RANK, OFF LOADING THEN TURN INTO MAIN ROAD, TURN LEFT AND RIGHT			
	STREET, THEN LEFT INTO LOT 63 TAXI RANK, TURN RIGHT INTO N2 (NGOYA	X ROAD	DS) STRAIGHT	
	TO EMPANGNI CIRCLE, LEFT INTO TANNER ROAD, THEN RIGHT INTO B-RAN MAXWELL STREET, LEFT INTO LOT 63, TAXI RANK EMPANGENI AND RETURN			
12.6	2207YW2207XJ00050657 - ESIKHAWINI (PORT DUNFORD) TO EMPANGENI			
	DEPART ESIKHAWINI RANK TO PORT DUNFORD, ALONG D537 TO KWAMOLI			
	STRAIGHT TO MASONGO X ROADS, TURN LEFT INTO MDLEBE MPUMA, RIGHMADLANKAL, TURN LEFT INTO R34 (JOHN ROSS PARKWAY), TURN LEFT INT			
	MOTORS, LEFT INTO B-RANK, BACK INTO MAIN ROAD, LEFT AND RIGHT INTO	O GRAN		
	INTO LOT 63 TAXI RANK EMPANGNI, AND RETURN ALONG THE SAME ROUTE	=.		



LGKZNG14-2019-JUL

1)	Application Number: APP0106326	2)	Gazette Number: LGKZNG14-2019-JUL	
3)	Applicant: BF MTHEMBU ID NO. 6606255429084 Association: THEMBALABATHETHWA TAXI ASSOCIATION	4)	Applicant Address: P O BOX 8765 EMPANGENI	
5)	Existing Licence Holder: NOT APPLICABLE ID NO. NOT APPLICABLE	6)	3880 Existing Licence Holder Address: NOT APPLICABLE	
7)	Type of application: NEW OPERATING LICENCE	8)	Operating Licence Number: LGKZN0703000729	
9)	Vehicle Type: MINIBUS	10)	1 X 15 (SEATED) + 0 (STANDING)	
11)	Region: UTHUNGULU			
12.1	2207XJ22074410054668 - DONDOTHA TO MTUBATUBA FROM DONDOTHA TAXI RANK, ALONG WITH GRAVEL ROAD TO NKANYEZ PICK UP AND DROP OFF PASSENGERS, SHWASHWENI STORE, PICK AND PASSENGERS, JOIN N2 NORTH, STRAIGHT TO MTUBATUBA AND BACK O	DROP OF	F PASSENGERS, CINCI STORE, PICK UP AND DROP OFF	
12.2	2207XJ2207W300054698 - PHATHANE TO RICHARDS BAY FROM PHATHANE STORE TO RICHARDSBAY, PASS NKANYEZI STORE, PICK UP AND DROP OFF PASSENGERS AT DONDOTHA TAXI RANK, ALONG WITH GRAVEL ROAD, PASS LAMULA VILLAGE, PICK UP AND DROP OFF PASSENGERS, CROSS TO NSELENI TOWNSHIP, PASS NSELENI TAXI RANK, STRAIGHT TO RICHARDSBAY RANK AND BACK ON THE SAME ROUTE WITH LOAD.			
12.3	2207XJ2207W300054694 - DONDOTHA TO RICHARDS BAY FROM DONDOTHA TAXI RANK TO RICHARDS BAY CBD TAXI RANK, PASS BHUBHUBHU SCHOOL, PICK UP AND DROP OFF PASSENGERS, ALONG GRAVEL ROAD, PASS THANDAZA STORE, PICK UP AND DROP OFF PASSENGERS, PROCEED TO KWAMBONAMBI VILLAGE AND ENTER TO N2 AT INTERSECTION OF MTUBATUBA AND SLOVO VILLAGE AND EMPANGENI, PROCEED TO NSELENI AND RICHARDS BAY INTERSECTION, TURN TO RICHARDS BAY TAXI RANK, PICK UP AND DROP OFF PASSENGERS.			
12.4	2207XJ2207XJ00054695 - EFUYENI TO EMPANGENI FROM EFUYENI WARD 13 VILLAGE TO EMPANGENI LOT 63 RANK, PASS M VILLAGE, PICK UP AND DROP OFF PASSENGERS, NTUTHUNGA VILLAGE, THE SAME ROUTE LOAD.			
12.5	2207XJ2207XJ00054696 - PHATHANE TO EMPANGENI FROM PHATHANE STORE TO EMPANGENI LOT 63 RANK, VIA NKANYEZI S AND DROP OFF PASSENGERS, MBABE STORE, PICK UP AND DROP OFF I MTUBATUBA GRAVEL ROAD TO MABHUYENI STORE, STRAIGHT TO EMPA	PASSENGE	RS, ZONZA, PICK UP AND DROP OFF ALONG WIOTH OLD	
12.6	2207XJ2207XJ00054697 - PHATHANE TO EMPANGENI FROM PHATHANE STORE TO EMPANGENI LOT 63 RANK, PASS NKANYEZ AND DROP OFF PASSENGERS, MBABE STORE, PICK UP AND DROP OFF MTUBATUBA GRAVEL ROAD TO MABHUYENI STORE, STRAIGHT TO EMPA	PASSENGE	RS, ZONZA, PICK UP AND DROP OFF ALONG WIOTH OLD	



2207WK2100HB00052389 - NCONTSHANE TO PONGOLA.

12.11

GAZETTE

LGKZNG14-2019-JUL

REGION: ALL

	100	1 TOVITICE OF RWaZulu-Natai				
1)	Application Nun	nber: APP0107034	2)	Gazette Number: LGKZNG14-2019-JUL		
3)		THEMBA SITHOLE	4)	Applicant Address:		
	ID NO. 73071953 Association: IKI	193083 HWEZI LOCAL AND LONG DISTANCE TA		PO BOX 1553 PONGOLA 3170		
5)	Existing Licence ID NO. NOT APP	• Holder: NOT APPLICABLE LICABLE	6)	Existing Licence Holder Address: NOT APPLICABLE		
7)	Type of applicat	ion: NEW OPERATING LICENCE	8)	Operating Licence Number: NOTAVAILABLE		
9)	Vehicle Type: M	INIBUS	10)	1 X 15 (SEATED) + 0 (STANDING)		
11)	Region: ZULULA	ND				
12.1	2100HB11008Z10	0052399 - PONGOLA TO JOHANNESBURG				
	LEANDRA, DEVO		RN LEFT I	MELO, JOIN N17,PROCEED TO BETHAL, TRICHARDT, KINROSS, NTO RISSIK STREET , TURN RIGHT INTO DEVILARS STREET AND		
12.2	2100HB21004R10	0052395 - PONGOLA TO DURBAN				
	THE N2 AT MOU		RIGHT AT	CEED TO HLUHLUWE , MTUBATUBA, EMPANGENI ON N2, LEAVING THE FIRST INTERSECTION TO ARGYLE ROAD, TURN RIGHT AT THE PANK AND RETURN.		
12.3	2100HB2100F510	2100HB2100F510052396 - PONGOLA TO NEWCASTLE				
	PAULPIETTERSE	N TAXI RANK, TURN RIGHT INTO N2, PROCEED AND TURN BURG, MPEVANE, BLOEDRIVER, TURN RIGHT INTO R34, F IGHT INTO NEWCASTLE TAXI RANK AND RETURN.		N COMMONDALE ROAD, TURN LEFT INTO R33 TO AND TURN LEFT TO UTRECHT, JOIN MADADENI ROAD, PROCEED		
12.4	2100HB2100H310052397 - PONGOLA TO PIETERMARITZBURG					
	BLOODRIVER, D N3, PROCEED TO		O FIRST F N OFF TO	TURN LEFT INTO R33, TO PAULPIETTERSBURG, VRYHEID, ROBOTS AND PROCEED, TURN RIGHT INTO R74, TURN LEFT INTO GREYTOWN ROAD, TURN RIGHT TO THE FIRST ROBOTS INTO		
12.5	2100HB2100HB00052390 - PONGOLA TO ONVERWACHT					
	FROM PONGOLA	A TAXI RANK, TURN LEFT JOIN NAUDE STREET, TURN RIG	нт то ол	IVERWACHT AND RETURN.		
12.6	2100HB2100HB00052391 - PONGOLA TO PONGOLA SUGAR MILL					
	FROM PONGOLA	A TAXI RANK, TURN LEFT JOIN N2, PROCEED AND TURN F	RIGHT TO	PONGOLA SUGAR MILL AND RETURN.		
12.7	2100HB2100HB0	2100HB2100HB00052392 - PONGOLA TO KWANGWANASE				
	TURN LEFT JOIN		OFF), TUR	D TO GOLELA BOARDER POST AND RETURN TO THE CROSSING, N LEFT JOINING JOZINI ROAD AND PROCEED TO JOZINI TOWN, ROCEED INTO KWANGANASE TAXI RANK AND RETURN.		
12.8	2100HB2100HB0	0052398 - PONGOLA TO PIET RETIEF.				
	FROM PONGOLA	A TAXI RANK, TURN RIGHT INTO N2, PROCEED TO PIET RI	ETIEF, TUF	RN LEFT INTO PIET RETIEF TAXI RANK AND RETURN.		
12.9	2100HB2100M11	0052394 - PONGOLA TO VRYHEID				
	VRYHEID, R69, T			MAGUDU TOWN AND TURN RIGHT TO R60 AND PROCEED TO EMME STREET, TURN LEFT INTO UTRECHT STREET AND PROCEED		
12.10	2100HB22076I10	052393 - PONGOLA TO NONGOMA				
	PROCEED INTO	ULUNDI CITY COMPLEX TAXI RANK AND RETURN.	ROCEED	TO MAGUDU TOWN AND PROCEED TO NONGOMA TOWN AND		
40 44	220714/1/24001 ID	MODERAND NICONTELIANT TO DONICOLA				

FROM NCOTSHANE TAXI RANK B TURN RIGHT TO P343, PROCEED TO ONVERWACHT ROAD, AND TURN RIGHT PROCEED TO NAUDE STREET; TURN RIGHT INTO PONGOLA TAXI RANK AND RETURN.

12.3



21001721001700056091 - DLANGEZWA TO RICHARDS BAY

GAZETTE

LGKZNG14-2019-JUL

REGION: ALL

1)	Application Number: APP0103873	2)	Gazette Number: LGKZNG14-2019-JUL
3)	Applicant: B ZIBANI ID NO. 7410125485080 Association: KWADLANGEZWA TAXI ASSOCIATION	4)	Applicant Address: P.O BOX 267 KWA-DLANGEZWA 3886
5)	Existing Licence Holder: NOT APPLICABLE ID NO. NOT APPLICABLE	6)	Existing Licence Holder Address: NOT APPLICABLE
7)	Type of application: NEW OPERATING LICENCE	8)	Operating Licence Number: NOTAVAILABLE
9)	Vehicle Type: MINIBUS	10)	1 X 14 (SEATED) + 0 (STANDING)
11)	Region: UTHUNGULU		
12.1	21005B21005B00056089 - DLANGEZWA TO EMPANGENI		
	FROM POST OFFICE KWA-DLANGEZWA MFUNDO STREET (PICK UF CROSS ROAD TO EMPANGENI, TURN RIGHT TO TANNER ROAD, TL ROAD, TURN RIGHT TO PEARCE CRESENT, TURN LEFT TO CORMI	JRN RIGHT TO ZU	LUMET PARK, DRIVE BACK TO TANNER ROAD, TURN LEFT TO MAIN
12.2	21001721001700056090 - DLANGEZWA TO ESIKHAWINI	-	

FROM POST OFFICE KWA-DLANGEZWA (TAXI RANK) MFUNDO STREET, PICK UP AND DROP OFF PASSENGERS, STRAIGHT TO CROSS ROAD R102 TO ESIKHAWINI AND RETURN TO KWA-DLANGEZWA.

FROM POST OFFICE KWA-DLANGEZWA MFUNDO STREET, UNIVERSITY OF ZULULAND, TO CROSS ROAD R102, STRAIGHT TO ESIKHAWINI ROAD, TURN LEFT TO JOIN N2, TURN LEFT AGAIN TO THE RIGHT DIRECTION OF JOHN ROSS HIGHWAY, DRIVE STRAIGHT TO RICHARDSBAY CBD, ALTON ROAD AND RETURN.



LGKZNG14-2019-JUL

1)	Application Number: APP0103329	2)	Gazette Number: LGKZNG14-2019-JUL	
3)	Applicant: SB MKHIZE ID NO. 4402160350082	4)	Applicant Address: P O BOX 5020	
	Association: A RANK TAXI ASSOCIATION		KWAMBONAMBI	
			3915	
5)	Existing Licence Holder: NOT APPLICABLE ID NO. NOT APPLICABLE	6)	Existing Licence Holder Address: NOT APPLICABLE	
	ID NO. NOT ALL EIGABLE		NOT ALL LIGABLE	
7)	Type of application: NEW OPERATING LICENCE	8)	Operating Licence Number: LGKZN0703000555	
9)	Vehicle Type: MINIBUS	10)	1 X 15 (SEATED) + 0 (STANDING)	
11)	Region: UTHUNGULU			
12.1	2207XJ22071T10052057 - A-RANK TO ESHOWE			
	FROM APPROVED A-RANK INTO R34, INTO R66 INTO OSBORN ROAD TO ES	HOWE F	RANK PICK AND DROP AND RETURN WITH PASSENGERS.	
12.2	2207XJ2206Y410052058 - A-RANK TO MELMOTH			
	FROM APPROVED A-RANK INTO R34 INTO PIET RETIEF INTO REKENHOLDM WITH PASSENGERS	INTO VI	CTORIA STREET TO MELMOTH RANK PICK AND DROP AND RETURN	
12.3	2207XJ2207J510052059 - A-RANK TO VRYHEID			
	FROM APPROVED A-RANK R34 INTO EAST STREET INTO CHURCH STREET I	NTO VR	YHEID PLAZA PICK AND DROP AND RETURN WITH PASSENGERS.	
12.4	2207XJ11008Z10052062 - A-RANK TO JOHANNESBURG			
	FROM APPROVED A-RANK INTO R34 INTO N11 INTO R23 WANDERERS STREWITH PASSENGERS.	ET, PAR	K CITY TAXI RANK NO.2, JOHANNESBURG DIRECT AND RETURN	
12.5	2207XJ2206LS10052063 - A-RANK TO DURBAN			
	FROM APPROVED A-RANK R34, N2, M27, M4, R102, M17 TO DURBAN STATION	N AND P	ASS BEREA AND RETURN WITH PASSENGERS.	
12.6	2207XJ2206WA10052066 - A-RANK TO MANDINI			
	FROM APPROVED A-RANK R34, BRYN STREET INTO OK BAZAAR HANDSON MANDENI TAXI RANK AND RETURN WITH PASSENGERS.	ROAD, T	ANNER ROAD, N2 PASS GINGINDLOVU AND PROCEED TO	
12.7	2207XJ2202EN10052067 - A-RANK TO ESTCOURT			
	FROM APPROVED A-RANK R34, BIYELA STREET, BRYN STREET, OK BAZAAR MANDENI PASS TUGELA, MAPHUMULO PASS GREYTOWN ALONG R74 PASS ALEXANDER STREET TO ESTCOURT AND RETURN WITH PASSENGERS.	R, HANDS MOOI-R	SON ROAD, TANNER ROAD, N2, PASS GINGINDLOVU PASS IVER ALONG R622, R103, DIAMOND ROAD, HARDING STREET,	
12.8	2207XJ2207XJ00052068 - A-RANK TO MKUZE			
	FROM APPROVE A-RANK R34 BIYELA STREET, BRYN STREET, OK BAZAAR, MTUBATUBA ALONG P237 PASS HLUHLUWE AND PROCEED TO MKUZE AND			
12.9	2207XJ2207W300052056 - A-RANK TO RICHARDS BAY			
	FROM APPROVED A-RANK INTO R34, INTO JOHN ROSS HIGHWAY TO RICHA	RDSBAY	C.B.D. APPROVED TAXI RANK, RETURN WITH PASSENGERS.	
12.10	2207XJ2207EP10052065 - A-RANK TO NKANDLA			
	FROM APPROVED A-RANK R34, PIET RETIEF, R226, P503, TO NKANDLA AND	RETURI	N WITH PASSENGERS.	
12.11	290909369000HUM93954 - A-RANK TO ULUNDI			
	PICK UP AND DROP OFF, PROCEED TO BIYELA STREET AT THE ROBOT TUR	FROM APPROVED A-RANK IN EMPANGENI TURN RIGHT MAIN ROAD R34 TURN LEFT BIYELA STREET, TURN RIGHT BRYNE STREET TO OK BAZAAR PICK UP AND DROP OFF, PROCEED TO BIYELA STREET AT THE ROBOT TURN RIGHT TO R34 MAIN ROAD PROCEED TO NKWALINI T JUNCTION. TURN RIGHT TO R66 PROCEED WITH R66, TURN RIGHT TO P/. PROCEED TO ULUNDI TAXI RANK AND RETURN WITH THE SAME ROUTE TO A RANK WITH		
12.12	290909369000HUM94273 - A-RANK TO KWANGWANASE			
	FROM APPROVED A-RANK IN EMPANGENI TURN RIGHT MAIN ROAD R34 TUF	RNIFFT	RIYELA STREET TURN RIGHT BRYNE STREET TO OK RAZAAR	
	PICK UP AND DROP OFF, PROCEED TO TURN RIGHT TO MAXWELL STREET ROBOT TURN LEFT TO JOIN N2 PROCEED TURN RIGHT TO P522/1 PROCEED ALONG THE SAME ROUTE TO A RANK WITH PASSENGERS.	AT THE	ROBOT TURN LEFT TO JOIN R34 PROCEED STRAIGHT AT THE	
12.13	290909369000HUM94592 - A-RANK TO MTUBATUBA			
	FROM APPROVED A-RANK IN EMPANGENI TURN RIGHT MAIN ROAD R34 TUF PICK UP AND DROP OFF, PROCEED TO TURN RIGHT TO MAXWELL STREET. ROBOT TURN LEFT TO JOIN R102 PROCEED TO JOIN N2 FROM THE SOUTH RIVERVIEW ROAD TURN RIGHT TO INYATHI ROAD TO MTUBATUBA RANK AN	AT THE AND TUI	ROBOT TURN LEFT TO JOIN R34 PROCEED STRAIGHT AT THE RN RIGHT TO P237 ROAD TO MTUBATUBA THEN TURN LEFT TO	
12.14	290909369000HUM94911 - A-RANK TO TONGAAT			
	FROM APPROVED A-RANK IN EMPANGENI TURN RIGHT MAIN ROAD R34, TU PICK UP AND DROP OFF, PROCEED TO MAXWELL STREET AT THE ROBOT T HIGHWAY), TURN RIGHT TO JOIN N2 PROCEED WITH N2 TURN LEFT OFF HIGHWAY PROCEED TO TONGAAT TAXI RANK AND RETURN ALONG THE SA	URN LE MP BEF	FT TO JOIN R34 MAIN ROAD AT THE ROBOT (JOHN ROSS ORE TONGAAT PLAZA (TOLLGATE), TURN RIGHT TO WATSON	
	•			



LGKZNG14-2019-JUL

1)	Application Number: APP0095476	2)	Gazette Number: LGKZNG14-2019-JUL
3)	Applicant: ZS MATHONSI ID NO. 5308055742086 Association: ESIKHAWINI TAXI ASSOCIATION	4)	Applicant Address: PO BOX 7425 EMPANGENI RAIL KWA-ZULU NATAL 3910
5)	Existing Licence Holder: NOT APPLICABLE ID NO. NOT APPLICABLE	6)	Existing Licence Holder Address: NOT APPLICABLE
7)	Type of application: NEW OPERATING LICENCE	8)	Operating Licence Number: LKNKZN018235
9)	Vehicle Type: MINIBUS	10)	1 X 15 (SEATED) + 0 (STANDING)
11)	Region: UTHUNGULU		
12.1	2207YW2207W300050647 - ESIKHAWINI TO RICHARDSBAY		
	DEPART ESIKHAWINI TAXI RANK, TURN LEFT INTO MTHOMBONI ROAD, RIG DOWN THE B10 (P106), PAST MADLANKALA, TURN RIGHT INTO R34 (JOHN R INTO BULLION BOULEVARD, THEN TURN LEFT INTO TAXI CITY RANK RICHA	OSS PA	RKWAY), TURN LEFT WEST CENTRAL ARTERIAL CARRY STRAIGHT
12.2	2207YW2207W300050648 - ESIKHAWINI TO RICHARDS BAY VIA ALTON		
	2. DEPART ESIKHAWINI RANK, LEFT INTO MTHOMBONI ROAD, RIGHT INTO NTHE B10 (P106), PAST MADLANKALA, TURN RIGHT INTO R34 (JOHN ROSS PATHE ROAD, OFF LOADING AT BUS STOP (MARINGINI), RETURN, STRAIGHT ACROSS ALUMINA ALLEE, OFF LOADING AT AMALGAM, DOLLAR DRIVE, TURN RIGHT AND LEFT INTO BULLION BOULEVARD AND TUROUTE.	ARKWAY ATED, EI), TURN ŘIGHT INTO ALUMINA ÄLLEÉ, 100 METRES AWAY FROM NGINE GARAGE, IKHWEZI DEPORT BELL, SHELL GARAGE, ZCBF,
12.3	2207YW2207XJ00050650 - ESIKHAWINI TO EMPANGENI RAIL		
	DEPART ESIKHAWINI RANK, TURN LEFT INTO MTHOMBONI ROAD, CARRY S R34 (JOHN ROSS PARKWAY), STRAIGHT INTO TANNER ROAD, OFF LOADING RANK, OFF LOADING THEN TURN INTO MAIN ROAD, TURN LEFT AND RIGHT STREET, THEN LEFT INTO LOT 63 TAXI RANK, TURN RIGHT INTO N2 (NGOYA TO EMPANGNI CIRCLE, LEFT INTO TANNER ROAD, THEN RIGHT INTO B-RAN MAXWELL STREET, LEFT INTO LOT 63, TAXI RANK EMPANGENI AND RETUR	GRANTI GRANTI X ROAL IK, TURN	ITUCKY, POST OFFICE, EMRICMOTORS AND TURN LEFT INTO B IAM HIGHWAY, BACK INTO R34, TURN RIGHT INTO MAXWELL DS) STRAIGHT I RIGHT INTO TANNER ROAD, TURN LEFT INTO R34, RIGHT INTO
12.4	2207YW2207XJ00050654 - ESIKHAWINI TO EMPANGENI LOT 63		
	DEPART ESIKHAWINI RANK, TURN LEFT INTO MTHOMBONI ROAD, STRAIGH PARKWAY), STRAIGHT INTO MAIN ROAD, OFF LOADING AT SPEEDY, TURN I TOTAL GARAGE, TURN RIGHT INTO MAXWELL STREET, THEN LEFT INTO LC	LEFT INT	O PRESIDENT SWART AVENUE, OFF LOADING AT CENTRAL PARK,
12.5	2207YW2207W300050655 - ESIKHAWINI (MPEMBENI) TO RICHARDS BAY		
	DEPART ESIKHAWINI TAXI RANK, TURN RIGHT INTO MTHOMBONI ROAD, CA MPEMBENI (LEXON TEA ROOM), TURN BACK ALONG D887, STRAIGHT DOWI PARKWAY), TURN LEFT INTO WEST CENTRAL ARTERIAL, CARRY STRAIGHT RICHARDSBAY, ALONG THE SAME ROUTE.	N THE B	0 (P106), PAST MADLANKALA, TURN RIGHT INTO R34 (JOHN ROSS
12.6	2207YW2207XJ00050657 - ESIKHAWINI (PORT DUNFORD) TO EMPANGENI		
	DEPART ESIKHAWINI RANK TO PORT DUNFORD, ALONG D537 TO KWAMOLI STRAIGHT TO MASONGO X ROADS, TURN LEFT INTO MDLEBE MPUMA, RIGI MADLANKAL, TURN LEFT INTO R34 (JOHN ROSS PARKWAY), TURN LEFT INT MOTORS, LEFT INTO B-RANK, BACK INTO MAIN ROAD, LEFT AND RIGHT INT INTO LOT 63 TAXI RANK EMPANGNI, AND RETURN ALONG THE SAME ROUT	HT INTO TO TANN O GRAN	MELONI (P106), CARRY STRAIGHT DOWNTHE B10 (P106), PAST ER ROAD, OFFLOADING AT KENTUCKY, POST OFFICE, EMRIC
12.7	2207YW21004R10050659 - ESIKHAWINI TO DURBAN		
	DEPART ESIKHAWINI RANK, CARRY STRAIGHT INTO D1567, TURN LEFT INT ROAD, TURN LEFT INTO UMGENI ROAD, TURN RIGHT INTO LEOPOLD STREI STREET, OFF LOADING AT BEREA NEW MARKET DURBAN, RETURN ALONG	ET, OFF	LOADING AT DURBAN STATION, CARRY STRAIGHT TO MARKET



LGKZNG14-2019-JUL

REGION: ALL

2207YW2207YW00050661 - 1.PASSENGERS MAY BE PICKED UP AND/OR SET DOWN ONLY AT DESIGNATED TAXI RANK OR TAXI STOP, WHICH SHALL EXCLUDE BUS STOPS.
2.ENTRY OR RANKING ON PRIVATE PROPERTY IS NOT PERMITTED WITHOUT WRITTEN PERMISSION OF THE LANDLORD, A COPY OF WHICH MUST BE 12.8

WRITTEN PERMISSION OF THE LANDLORD, A COPY OF WHICH MUST BE SUPPLIED TO THE BOARD.

3.WITHOUT HAVING ENTERED INTO AN AGREEMENT WITH OTHER OPERATORS ON A COMMON ROUTE, AS CONTEMPLATED BY SECTION 88(2)(B) OF ACT 22 OF 2000, THE PICKING UP OR SETTING DOWN OF PASSENGERS ON SUCH ROUTE IS NOT PERMITTED. A COPY OF SUCH AGREEMENT MUST BE SUPPLIED TO THE BOARD.

4.AT RANKS, WHETHER ON – STREET OR OFF – STREET, ONLY THE TAXIS THAT CAN BE ACCOMODATED IN THE DEMARCATED AREA MAY OCCUPY THE RANK, EXCESS VEHICLES MUST HOLD ELSEWHERE AT DESIGNATED HOLDING AREAS.

5.RANK PERMITS OR LETTERS OF AUTHORITY MUST BE PRODUCED IN RESPECT OF ALL RANKS IN MINICIPAL AREAS.

RESPECT OF ALL RANKS IN MUNICIPAL AREAS, IN PARTICULAR MAJOR TOWNS AND CITIES AND IN PARTICULAR INTER-PROVINCIAL

TOWNS AND CITIES AND IN PARTICULAR INTER-PROVINCIAL DESTINATIONS.

6. THE ALLOCATION OF ANY ROUTE OR PORTION OF A ROUTE IS SUBJECT TO THE CONDITION THAT IT HAS BEEN APPROVED AND ALLOCATED IN GOOD FAITH AND THAT SUCH ROUTE WILL BE INVALID SHOULD IT TRANSPIRE THAT THE ROUTE OR PORTION THEREOF WILL, OR HAS CAUSED CONFLICT DUE TO IT HAVING BEEN APPROVED BASED ON INCORRECT OR FALSE INFORMATION SUPPLIED TO THE BOARD OR AS A RESULT OF AN ERROR. IN SUCH INSTANCE THE OPERATING LICENCE MUST BE RETURNED TO THE BOARD FOR CORRECTION.

7. THE VEHICLE MUST BE COVERED BY MOTOR VEHICLE INSURANCE AS WELL AS PERSONAL LIABILITY INSURANCE

12.9



2206YH2206YH00051915 - ULUNDI TO NQUTHU VIA BABANANGO

GAZETTE

LGKZNG14-2019-JUL

REGION: ALL

1)	Application Number: APP0106971	2)	Gazette Number: LGKZNG14-2019-JUL
3)	Applicant: MJ BUTHELEZI	4)	Applicant Address:
	ID NO. 5811185659088 Association: MAHLABATHINI-ULUNDI TRANS. ASSOCIATION		P.O. BOX 7297 ULUNDI
			3838
5)	Existing Licence Holder: NOT APPLICABLE ID NO. NOT APPLICABLE	6)	Existing Licence Holder Address: NOT APPLICABLE
7)	Type of application: NEW OPERATING LICENCE	8)	Operating Licence Number: LKNKZN0121833
9)	Vehicle Type: MINIBUS	10)	1 X 15 (SEATED) + 0 (STANDING)
11)	Region: ZULULAND		
12.1	2206YH2207XJ10051905 - ULUNDI TO EMPANGENI		
	FROM ULUNDI PLAZA TAXI RANK JOIN PRINCESS MAGOGO ROAD AND PRIBIYELA STREET TO OK TAXI RANK, OFFLOADING AND LOADING , REJOIN RPLAZA TAXI RANK USING THE SAME ROUTE.		
12.2	2206YH2206Y410051906 - ULUNDI TO MELMOTH		
	FROM ULUNDI PLAZA TAXI RANK JOIN PRINCESS MAGOGO ROAD AND PRI MELMOTH, TURN LEFT INTO VICTORIA STREET INTO MELMOTH TAXI RANK		
12.3	2206YH2207J510051907 - ULUNDI TO VRYHEID		
	FROM ULUNDI PLAZA TAXI RANK JOIN PRINCESS MAGOGO ROAD AND PRI PROCEED ALONG THE ROAD INTO VRYHEID AND JOIN CHURCH STREET IN STRETCH CRESCENT STREET DIRECT TO THE RAILWAY STATION TAXI RA	ITO VRY	HEID PLAZA TAXI RANK, OFF-LOÁD AND LOAD. PROCEED TO
12.4	2206YH22076I10051908 - ULUNDI TO NONGOMA		
	FROM ULUNDI PLAZA TAXI RANK JOIN PRINCESS MAGOGO ROAD AND PRI TO NONGOMA, OFF-LOAD AND LOAD. RETURN TO ULUNDI PLAZA TAXI RA		
12.5	2206YH21004R10051909 - ULUNDI TO DURBAN		
	FROM ULUNDI PLAZA TAXI RANK JOIN PRINCESS MAGOGO ROAD AND JOI STRAIGHT INTO N3. PROCEED ALONG N3 UNTIL DURBAN, TURN LEFT INTO TURN RIGHT INTO OSBORNE TAXI RANK (DURBAN STATION) OFF-LOAD AN ARGYLE STREET (M4) NORTH COAST, TURN LEFT INTO UMHLANGA RIDGE BALLITO JUNCTION. RETURN TO ULUNDI PLAZA TAXI RANK USING THE SA	ALICE S D LOAD, INTO N2	STREET AND OFF-LOAD, TURN RIGHT UMNGENI ROAD (R102) AND PROCEED WITH STAMFORT HILL ROAD AND TURN RIGHT INTO NORTH OR PROCEED WITH M4 NORTH AND JOIN N2 NORTH AT
12.6	2206YH2209QU10051910 - ULUNDI TO MANDINI		
	FROM ULUNDI PLAZA TAXI RANK JOIN PRINCESS MAGOGO ROAD AND JOI GINGINDLOVU, TURN RIGHT INTO MANDINI ROAD AND PROCEED TO MAND SAME ROUTE.		
12.7	2206YH11008Z10051912 - ULUNDI TO JOHANNESBURG		
	FROM ULUNDI PLAZA TAXI RANK JOIN PRINCESS MAGOGO ROAD AND JOI PASSING VOLKRUST AND JOIN N3 NORTH AND TURN LEFT INTO VOSLOOF EAST TURNING INTO RISSIK STREET PROCEED AND TURN RIGHT INTO DE TAXI RANK, OFF-LOAD AND LOAD. RETURN TO ULUNDI PLAZA TAXI RANK	US TAXI	RANK, OFFLOAD AND REJOIN N3 NORTH. JOIN M1 NORTH INTO M2 S STREET AND TURN LEFT INTO WANDERERS STREET, PARK CITY
12.8	2206YH2207EP10051913 - ULUNDI TO NKANDLA		
	FROM ULUNDI PLAZA TAXI RANK JOIN PRINCESS MAGOGO ROAD AND JOI PROCEED TO NKANDLA TAXI RANK, OFF-LOAD AND LOAD. RETURN TO UL		

FROM ULUNDI PLAZA TAXI RANK JOIN PRINCESS MAGOGO ROAD AND JOIN R66 SOUTH AND JOIN R68 TO BABANANGO, OFF-LOAD AT BABANANGO TAXI RANK. PROCEED ALONG R68 TO NQUTHU TAXI RANK, OFF-LOAD AND LOAD. RETURN BACK TO ULUNDI PLAZA TAXI RANK USING THE SAME ROUTE.



LGKZNG14-2019-JUL

REGION: ALL

	Province of Kwazulu-Natal		
1)	Application Number: APP0107157	2)	Gazette Number: LGKZNG14-2019-JUL
3)	Applicant: GK MTHALANE	4)	Applicant Address:
	ID NO. 6410210733080 Association: B-RANK TAXI ASSOCIATION		BOX 1180 EMPANGENI
			3880
5)	Existing Licence Holder: NOT APPLICABLE ID NO. NOT APPLICABLE	6)	Existing Licence Holder Address: NOT APPLICABLE
	IS NOT ALL PROPERTY.		NOT AN EIGHBEE
7)	Type of application: NEW OPERATING LICENCE	8)	Operating Licence Number: LGKZN0703000482
7) 9)	Vehicle Type: MINIBUS	o) 10)	1 X 15 (SEATED) + 0 (STANDING)
11)	Region: UTHUNGULU	10)	TX 10 (CENTED) : 0 (CININDINO)
12.1	2100N921005B00049004 - B-RANK TO MHLATHUZE VILLAGE FROM B-RANK II NGWELEZANE ROAD, TURN RIGHT WITH INKANYAMBA ROAD TO MHLATHU		
12.2	2207XJ2207XJ00049005 - B-RANK TO LOT 63	ZE VILEA	OL, AND RETORN WITH THE GAME ROOTES TO B-TOAIN.
	FROM B-RANK AT EMPANGENI TURN RIGHT TO JOIN TANNER ROAD AND P	ROCEED	LEET TO JOIN R34 TO CENTRAL PARK LOETHEIM AND TURN
	RIGHT AT THE ROBOT, THEN LEFT TO R34 TO A-RANK AND PROCEED TO LC		
12.3	2207XJ22074410049006 - B-RANK TO MTUBATUBA		
	FROM B-RANK TAXI RANK IN EMPANGENI, TURN RIGHT TO TANNER ROAD A R102, JOIN N2 FROM THE SOUTH AND TURN RIGHT TO R615 TO MTUBA, TU		
	TAXI RANK AND RETURN ALONG THE SAME ROUTE TO B-RANK.		
12.4	2207XJ2207WL10049013 - B-RANK TO PONGOLA		
	FROM B-RANK TAXI RANK IN EMPANGENI TURN RIGHT TO TANNER ROAD A TO R102 PROCEED AND FOLLOW N2 FROM THE SOUTH AND PROCEED TO		
	TO PHONGOLA TAXI RANK, RETURN ALONG THE SAME ROUTE TO B-RANK.		, , , , , , , , , , , , , , , , , , , ,
12.5	2207XJ21007X10049014 - B-RANK TO HLABISA		
	FROM B-RANK TAXI RANK IN EMPANGENI TURN RIGHT TO JOIN TANNER RORIGHT AND JOIN N2 NORTH AND TURN LEFT AT NKOBIDE TO JOIN R618 TO		
12.6	2207XJ2206WA10048997 - B-RANK TO MANDINI		
	FROM B-RANK TAXI RANK IN EMPANGENI TO AND ALONG TANNER ROAD T TURN RIGHT INTO SITHEBE AND PROCEED TO MANDINI. TURN INTO WHITE	STREET	PASS SUNDUMBILI AND PROCEED TO MANDINI TAXI RANK. FROM
	MANDINI TAXI RANK TURN RIGHT TO JOIN WHITE STREET AND TURN LEFT ROUTE TO B-RANK.	INTO R2	58 TO R102, TURN LEFT AT R102 AND RETURN ALONG THE SAME
12.7	2207XJ2206WA10049002 - B-RANK TO GINGINDLOVU		
	FROM B-RANK TAXI RANK IN EMPANGENI TO AND ALONG TANNER ROAD A		
12.8	AND TURN RIGHT TO GINGINDLOVU TAXI RANK RETURN WITH THE SAME F 2207XJ22079A10049007 - B-RANK TO MBAZWANA	ROUTE TO	J B-RANK.
12.0		FT TO 10	IN DOLLAT DODOT, TUDNI DIQUIT TO DAGO, JOIN NO FROM COUTLY
	FROM B-RANK TAXI RANK IN EMPANGENI TURN TO TANNER ROAD AND LEI AND PROCEED TO HLUHLUWE OFF-RAMP AND JOIN R22 TO MBAZWANA AN ROUTE TO B-RANK.		
12.9	2207XJ2100DX10049008 - B-RANK TO MKHUZE		
	FROM B-RANK TAXI RANK IN EMPANGENI TURN RIGHT TO TANNER ROAD A TO R102, JOIN N2 FROM THE SOUTH AND PROCEED TO MKHUZE TAXI RAN	AND PRO	CEED AND TURN LEFT TO JOIN R34 AT THE ROBOT TURN RIGHT ETURN ALONG THE SAME ROUTE TO B-RANK.
12.10	2207XJ22076I10049015 - B-RANK TO NONGOMA		
	FROM B-RANK IN EMPANGENI TURN RIGHT TO TANNER ROAD AND PROCE		
	PROCEED AND JOIN N2 NORTH, AT NKADIBE TURN LEFT AND JOIN R618 TH ULUNDI AND TURN LEFT TO JOIN R34, PROCEED THROUGH MELMOTH AND TAXI RANK.		
12.11	2207XJ2100I700049016 - B-RANK TO RICHARDS BAY		
	FROM B-RANK IN EMPANGENI TURN RIGHT AND PROCEED TO AND ALONG		
	TURN LEFT TO ALUMINA ALLEE PASS ALTON CAFÉ AND COME BACK JOINII NORTH, AND RETURN ALONG BULLION BOULEVARD TO R34 AND PROCEED		
12.12	2207XJ2206LS10049151 - B-RANK TO DURBAN		
	FROM B-RANK IN EMPANGENI ALONG TANNER ROAD, TURN RIGHT INTO R		
	INTO AND PROCEED WITH N2 TO JOIN M4 BALLITO OR MOUNT EDGECOMB AND TURN LEFT TO UMGENI ROAD (R102), TURN RIGHT INTO LEOPOLD STI	REET ANI	D PROCEED TO WARWICK AVENUE AND OFF-LOAD, PROCEED
	WITH WARWICK AVENUE, RIGHT INTO ALICE STREET, TURN LEFT INTO OSI RIGHT FIRST AVENUE AND PROCEED WITH RIGHT HAND SIDE INTO STANF LEFT AND JOIN M4 THEN LEFT M4 TO JOIN N2 AND RETURN TO B-RANK ALC	ORD HILL	ROAD, TURN RIGHT TO ARGYLE ROAD AND PROCEED, TURN
12.13	2207XJ2207XJ00146103 - B-RANK TO MANGUZA		

FROM B-RANK TAXI RANK IN EMPANGENI TURN RIGHT TO JOIN TANNER ROAD AND PROCEED AND TURN LEFT TO JOIN R34 AT THE ROBOT, TURN RIGHT TO JOIN R102 PROCEED STRAIGHT AND JOIN THE N2 FROM THE SOUTH PROCEED ALONG N2 AND TURN RIGHT TO JOIN P522/1 TO BHAMBANANA, TURN RIGHT TO JOIN P522/2 TO PHELANDABA ON THE CHELE TO JOIN R22 FROM MBAZWANA AND PROCEED ALONG R22 TO MANGUZA TAXI RANK WE RETURN WITH R22 VIA MBAZWANA, HLUHLUWE AND JOIN N2 STRAIGHT WITH THE SAME ROUTE.



LGKZNG14-2019-JUL

REGION: ALL

12.14

2207XJ2207XJ00146104 - B-RANK TO MANGUZA

FROM B-RANK TAXI RANK IN EMPANGENI TURN RIGHT TO JOIN TANNER ROAD AND PROCEED AND TURN LEFT TO JOIN R34 AT THE ROBOT, TURN RIGHT TO JOIN R102 PROCEED STRAIGHT AND JOIN THE N2 FROM THE SOUTH PROCEED ALONG N2 AND TURN RIGHT TO JOIN P522/1 TO BHAMBANANA, TURN RIGHT TO JOIN P522/2 TO PHELANDABA ON THE CHELE TO JOIN R22 FROM MBAZWANA AND PROCEED ALONG R22 TO MANGUZA TAXI RANK WE RETURN WITH R22 VIA MBAZWANA, HLUHLUWE AND JOIN N2 STRAIGHT WITH THE SAME ROUTE.



LGKZNG14-2019-JUL

	Province of KwaZulu-Natal		REGION: ALL				
1)	Application Number: APP0107386	2)	Gazette Number: LGKZNG14-2019-JUL				
3)	Applicant: TL DLADLA ID NO. 6211075678083 Association: NONGOMA TAXI ASSOCIATION	4)	Applicant Address: P O BOX 1851 NONGOMA				
5)	Existing Licence Holder: NOT APPLICABLE ID NO. NOT APPLICABLE	6)	3950 Existing Licence Holder Address: NOT APPLICABLE				
7)	Type of application: NEW OPERATING LICENCE	8)	Operating Licence Number: LGKZN0803000780				
9)	Vehicle Type: MINIBUS	10)	1 X 15 (SEATED) + 0 (STANDING)				
11)	Region: ZULULAND						
12.1	2207612206YH10050369 - FROM NONGOMA TO ULUNDI AND RETURN						
12.2	22076I2206WA10050370 - FROM NONGOMA TO MANDINI AND RETURN						
12.3	22076I22074410050371 - FROM NONGOMA TO MTUBATUBA AND RETURN	1					
12.4	22076I2207SN10050372 - NONGOMA TO HLABISA						
	FROM NONGOMA TO HLABISA AND RETURN						
12.5	22076I22076I00050374 - CHARTER SERVICE						
	FROM NONGOMA TAXI RANK WITHIN THE PROVINCE OF KZN ONLY. NO	PICKING UF	OR SETTING DOWN OF PASSENGERS EN ROUTE.				
12.6	22076l21004R10050355 - NONGOMA TO DURBAN						
FROM AN APPROVED NONGOMA TAXI RANK, TURN RIGHT TO NONGOMA MAIN ROAD INTO R66, PROCEED ALONG R66 AND PAMELMOTH (NO DROP OR PICK UP WILL BE MADE). PROCEED INTO R34 AND PASS NDUNDULU AND TURN RIGHT INTO R66 AND ESHOWE TOWN TURN LEFT TO TOTAL GARAGE (WHICH IS REFRESHMENT AREA. NO DROP OR PICK UP WILL BE MADE). PROCEED TO DOKODWEN! N2 ON-RAMP TURN RIGHT AND J. PASS GINGINDLOVU (NO DROP OR PICK UP WILL BE MADE), AND PROCEED TO DOKODWEN! N2 ON-RAMP TURN RIGHT AND J. PASS THROUGH UMVOT! PLAZA AND PASS BALLITO AND TURN INTO RIGHT INTO M4 (DROP MAY BE MADE, NO PICKUPS), AND TO DURBAN INTO ORDINANCE ROAD, TURN LEFT INTO SOLDIERS WAY (DROP OFF AT THE KINGS GATE), TURN RIGHT INTO LI REACHING WARWICK AVENUE, TURN RIGHT AND (DROP CAN BE MADE AT MARKET, NO PICK-UPS. PROCEED TO ALBERT ROAD UMNGENI ROAD, AND EXIT LEFT TO OSBORNE STREET AT THE APPROVED TAXI RANK. OFF LOAD, LOAD AND RETURN ALONG IN REVERSE.							
	ALTERANTIVE ROUTE FROM APPROVED TAXI RANK IN NONGOMA FOLLOW ROUTE AS PER NO UMVOTI PLAZA AND EXIT TO R102 AT THE GATEWAY MALL TO UMNGEN LEOPOLD ROAD AND DROP OFF AT KING'S GATE AND PROCEED ALONG	I ROAD, TUF	RN LEFT AND DROP OFF AT THE DURBAN STATION, PROCEED TO				
	ALTERNATIVE ROUTE FROM APPROVED TAXI RANK IN NONGOMA, PROCEED TO N2 TOLL ROA ENGEN GARAGE, CROSS OVER TO WARWICK AVENUE, INTO ALICE ROA RANK AT OSBORNE STREET AND RETURN ALONG ROUTE NUMBER 1 AE	AD (DROP W	LEFT INTO N3. PROCEED ALONG N3, EXIT TO M13. DROP-OFF AT ILL BE MADE AT GREY STREET), PROCEED TO AN APPROVED				
12.7	207612202BQ10050359 - NONGOMA TO NEWCASTLE						
	FROM NONGOMA TAXI RANK, TURN LEFT INTO R618, PROCEED ALONG TO R33 ALONG VRYHEID. PROCEED ALONG R33 AND BLOOD RIVIER T CAN BE MADE ONLY). PROCEED ALONG R34 AND PASS OSIZWENI AND NEWCASTLE TAXI RANK. OFF LOAD, LOAD AND RETURN ALONG THE FC	JUNCTION T MADADENI (URN RIGHT INTO R34 PROCEED ALONG R34 TO UTRECHT (DROP NO DROP ONLY) AND PROCEED TO NEWCASTLE, INTO				
12.8	22076I2207J510050360 - NONGOMA TO VRYHEID						
	FROM NONGOMA TAXI RANK, TURN LEFT INTO R618, PROCEED ALONG TURN LEFT INTO R69, PROCEED ALONG TO VRYHEID TAXI RANK. OFFLO						
12.9	22076l22076l00050361 - NONGOMA TO PONGOLA	371B, E071B7	WE TE TOTAL TESTE TOTAL TOTAL INTEREST.				
	FROM NONGOMA TAXI RANK, TURN RIGHT INTO R66, PROCEED ALONG MAGUDU ALONG R66, AT THE T JUNCTION TURN LEFT ALONG N2 ROAD PONGOLA. OFF-LOAD, LOAD AND RETURN ALONG FORWARD ROUTE IN	, ENTERING					
12.10	22076I2207XJ10050363 - NONGOMA TO EMPANGENI						
	FROM NONGOMA TAXI RANK TURN LEFT TO THE MAIN ROAD AT THE JU (NO PICK AND DROP MADE), PROCEED TO MATUBATUBA, AT THE N2 JU MADE, NO PICK UPS). PROCEED ALONG R34 TO EMPANGENI AND DROF LOAD AND RETURN ALONG THE FORWARD ROUTE IN REVERSE.	NCTION, TU	RN RIGHT INTO N2 AND PROCEED TO RICHARDS BAY (DROP IS				
	ALTERNATIVE ROUTE FROM NONGOMA TAXI RANK, TURN RIGHT ALONG R66 AND PASS ULUN WILL BE MADE ONLY, PROCEED ALONG R34 TO NDUNDULU (DROP ONL EMPANGENI 'A' RANK AND RETURN ALONG THE FORWARD ROUTE IN R	_Y), AND PR					
12.11	22076I22076I00050365 - NONGOMA TO UMFOLOZI						
	FROM APPROVED TAXI RANK IN NONGOMA, TURN RIGHT INTO R66, PRO L428 TO EZIMPISINI AREA (DROPPING ONLY) AND RETURN TO R66, PRO D1819 TO KWA-MINYA AREA, INTO R618, TURN RIGHT TO NONGOMA TO D1818 AND PROCEED TO KWAMPUNZA AREA, AND RETURN TO R66. PRO PHANGODE AND RETURN TO R66. PROCEED ALONG R66 TO MFEMFENI TO R66. PROCEED ALONG R66 TO MFOLOZI AI REVERSE.	OCEEDING A WN 2 INTO F OCEED ALON AREA, TURI	LONG R66 TO DENGE AREA (DROP ONLY), TURN RIGHT INTO 866 AND PROCEED TO KWA-GOMONDO AREA, TURN LEFT ALONG NG R66 TO ESIGANGENI AREA AND TURN RIGHT INTO D1821 TO N LEFT INTO P703 TO MATHENI AREA AND UKHUKHO AND RETURN				



LGKZNG14-2019-JUL

REGION: ALL

12.12 22076122076100050366 - NONGOMA TO MAPHOPHOMA

FROM APPROVE TAXI RANK IN NONGOMA, TURN LEFT INTO MAIN ROAD, INTO ESIKHALENI AREAS TURN LEFT INTO D1810 TO MAPHOPHOMA. TURN LEFT INTO D1855 TO EKUVUKENI AREA AND RETURN BACK INTO D1810. PROCEED ALONG D1810 AND TURN RIGHT INTO D1853 TO SHELEZA AND PASS MPUMALANGA AREA AND RETURN BACK INTO D1810. PROCEED ALONG D1810 AND TURN LEFT INTO D1903 TO DABHAZI AREA AND RETURN BACK INTO D1810. PROCEED ALONG D1810 AND PASS HLAMBANYATHI AREA, INTO R618 AND PASS HLABISA AND PROCEED TO MAPHOPHOMA APPROVED TAXI RANK. OFFLOAD, LOAD AND RETURN ALONG THE FORWARD ROUTE IN REVERSE.

12.13 22076l22076l00050367 - NONGOMA TO BUXEDEN

FROM APPROVED TAXI RANK IN NONGOMA, INTO R618, AT ESIPHAMBANWENI TURN RIGHT INTO D1801 TO ESIKHOKHWANENI, TURN RIGHT INTO R618. AT ODUSHWINI AREA TURN RIGHT INTO D1856 TO ESIDINSINI AND PASS NJAMPELA AREA INTO D1810, TURN RIGHT INTO R66 INTO NONGOMA MAIN ROAD.

ALTERNATIVE ROLLE

FROM APPROVED TAXI RANK IN NONGOMA UP TO R618 PROCEED TO DUSHWINI, TURN LEFT INTO D1857 TO DONGOTHULI AREA, AND RETURN BACK TO R618 AND PROCEED TO ESINKONKONKO AREA, TURN LEFT INTO D2032 TO MTHWADLANA AREA AND RETURN BACK INTO R618 TO BUXEDEN TAXI RANK. OFFLOAD, LOAD AND RETURN ALONG THE FORWARD ROUTE IN REVERSE.

12.14 | 22076|22076|00050368 - NONGOMA TO USUTHU

FROM APPROVED TAXI RANK IN NONGOMA TURN LEFT INTO R66, AT ESIGANGENI AREA TURN RIGHT TO D1821 TO PHANGODE, TURN RIGHT INTO D1820 TO USUTHU APPROVED TAXI RANK. OFFLOAD, LOAD AND RETURN ALONG THE FORWARD ROUTE IN REVERSE.



LGKZNG14-2019-JUL

REGION: ALL

Applicant: BS SUKAZI ID NO. 9010315485086 3)

Association: OLD ESHOWE ROAD TAXI ASSOCIATION

Existing Licence Holder: M BIYELA ID NO. 7005095499085 5)

Gazette Number: LGKZNG14-2019-JUL 2)

4) Applicant Address: P O BOX 60905 O BOX 60905 EMPANGENI 3880

Existing Licence Holder Address: 6)

P O BOX 56414 EMPANGENI

Operating Licence Number: LGKZN0703001103 8)

1 X 13 (SEATED) + 0 (STANDING) 10)

Type of application: NORMAL TRANSFER 7)

Vehicle Type: MINIBUS 9)

Region: UTHUNGULU 11)

2207XJ2207XJ00051587 - OLD ESHOWE TO EMPANGENIE (EKUPHUMULENI) FROM OLD ESHOWE,PICK AND DROPS EMHLALINI, ENKWALINI, KWAQHAMUKA, MSUNDUZI, NCEKWANE, NTSHIDI, QEDUSIZI, DLAMU, MATSHAMNYAMA DROP PASSENGERS TO BOXER RANK RETURN DOING THE SAME. 12.1

12.2 22071T2207XJ10051588 - OLD ESHOWE (MEVAMHLOPHE) TO EMPANGENI

BINGOMA, ESIPHETHWINI, ENQATHAYI,KWAMSWELI, KHELI,OHUBANDABA, MANKWANYANENI, DIPHINI, SUNDWINI, MEVAMHLOPHE DIRECT AND RETURN DOING PICK AND DROPS TO BOXER RANK EMPANGENI.

12.3 22071T2207XJ10051590 - OLD ESHOWE (NQOLENI) TO EMPANGENI

BHOFANISI, DLANGUBO, FASIMBA, KWAMTHEMBU, MNQADAYI, NOMNYAKA, OYEMENI, NGODINI, MAKHEHLE, NTSHELUNTSHELU, MNGAMPONDO TO BOXER RANK, EMPANGENI DIRECT AND RETURN AND DROP DOING THE SAME.

ALTERNATIVE ROUTE TO EMPANGENI.

TURN LEFT WEIGHTMON, STRAIGHT ALONG BIYELA STREET, TURN RIGHT BRYNE STREET, DROP OFF PASSENGERS, BACK TO THE RANK.



LGKZNG14-2019-JUL

REGION: ALL

Application Number: APP0107633 1)

Applicant: SI BUTHELEZI ID NO. 4901110474082 3)

Association: NONGOMA TAXI ASSOCIATION

Existing Licence Holder: STHEMBISO BRIAN MANQELE 5)

ID NO. 7805075433081

Type of application: NORMAL TRANSFER 7)

Vehicle Type: MINIBUS 9)

Region: ZULULAND 11)

Gazette Number: LGKZNG14-2019-JUL 2)

4) **Applicant Address:** P O BOX 1851 NONGOMA 3950

Existing Licence Holder Address: 6)

P.O. BOX 1851 NONGOMA

Operating Licence Number: LGKZN0803001230 8)

1 X 13 (SEATED) + 0 (STANDING) 10)

12.1 2207612207XJ10050363 - NONGOMA TO EMPANGENI

FROM NONGOMA TAXI RANK TURN LEFT TO THE MAIN ROAD AT THE JUNCTION TURN RIGHT ALONG R618, AND PASS ALONG BUXEDEN AND HLABISA (NO PICK AND DROP MADE), PROCEED TO MATUBATUBA, AT THE N2 JUNCTION, TURN RIGHT INTO N2 AND PROCEED TO RICHARDS BAY (DROP IS MADE, NO PICK UPS). PROCEED ALONG R34 TO EMPANGENI AND DROP OFF ONLY PASSENGERS AT 'B' RANK AND PROCEED TO 'A' RANK. OFF-LOAD, LOAD AND RETURN ALONG THE FORWARD ROUTE IN REVERSE.

ALTERNATIVE ROUTE

FROM NONGOMA TAXI RANK, TURN RIGHT ALONG R66 AND PASS ULUNDI (NO PICK OR DROP) AND PROCEED TO MELMOTH ALONG R66 AND DROP WILL BE MADE ONLY. PROCEED ALONG R34 TO NDUNDULU (DROP ONLY), AND PROCEED ALONG R34 TO EMPANGENI. OFFLOAD AND LOAD AT EMPANGENI 'A' RANK AND RETURN ALONG THE FORWARD ROUTE IN REVERSE.

2)

8)



GAZETTE

LGKZNG14-2019-JUL

REGION: ALL

Application Number: APP0109266 1)

Applicant: MJ CEBEKHULU 3) ID NO. 4509295206086 Association: NOT AVAILABLE

Existing Licence Holder: NOT APPLICABLE 5)

9) Vehicle Type: OTHER

12.1

ID NO. NOT APPLICABLE

Type of application: NEW OPERATING LICENCE 7)

Region: DURBAN WEST 11)

4) Applicant Address: O BOX 67129 INANDA 4310

Existing Licence Holder Address: 6) NOT APPLICABLE

Operating Licence Number: NOTAVAILABLE

Gazette Number: LGKZNG14-2019-JUL

10) 1 X 0 (SEATED)

KZPRERC2784780 - SCHOLARS AND THEIR PERSONAL EFFECTS:

NO. D575 AMATIKWE AREA TO SUNFORD PRIMARY SCHOOL

THE VEHICLE START AT HOME HOUSE NO.D575 AMATIKWE AREA 5A WITH 1 LEARNER THEN TURN LEFT JOIN JOHN CHAMANE ROAD THEN PROCEED

TO PICK UP 1 LEARNER AT HOUSE NO.1303 AT MLUNGISI ROAD THEN PROCEED TO PICK UP 2 LEARNER AT HOUSE NO.D576 THEN PROCEED CROSS MAFUKUZELA ROAD

TO PICK UP 1 LEARNER AT HOUSE NO.1303 AT MLUNGISI ROAD THEN PROCEED TO PICK UP 1 LEARNER AT HOUSE NO.L347 THEN PROCEED TO PICK

UP I LEARNER AT HOUSE NO.1513 THEN PROCEED TO PICK UP 2 LEARNERS AT HOUSE NO.08 THEN GO BACK WITH MLUNGISI NDLOVU STREET TO

PICK UP 2 LEARNERS AT UNNAMED ROAD AT CELE COUTAGE THEN GO BACK TO MLUNGISI NDLOVU STREET THEN TURN LEFT TO MAFUKUZEL ROAD

PROCEED TILL PASS NGOQOKAZI HALL THEN TURN LEFT JOIN KHUMBULANI LUTHULI STREET TO PICK UP 1 LEARNER AT HOUSE NO.18584 THEN

PROCEED TO PICK UP 1 LEARNER AT HOUSE NO.HSE38. THEN GO BACK WITH KHUMBULANI LUTHULI STREET THEN TURN LEFT TO JOIN MAFUKUZELA

ROAD THEN PROCEED STRAIGHT PASS LNANDA POLICE STATION THEN PROCEED AND TURN LEFT JOIN CORRIC NDLOVU ROAD PASS ENGEN

GARAGE THEN TURN LEFT AT THE ROBOT THEN JOIN DO LANGALIBALELE ROAD THEN PASS LANGENITYET COLLAGE PROCEED TILL REACH STOP

STREET AND TURN RIGHT THEN TURN LEFT TO JOIN ESSELEN DRIVE TO DROP OFF 9 LEARNERS AT ESSELEN PRIMARY SCHOOL. THEN PROCEED

PASS THE SHELL GARAGE THEN TURN LEFT TO JOIN SESLEN DRIVE TO DROP OFF 9 LEARNERS AT ESSELEN PRIMARY SCHOOL. THEN PROCEED

TO DROP OFF 2 LEARNERS AT SUNFORD PRIMARY SCHOOL. TO DROP OFF 2 LEARNERS AT SUNFORD PRIMARY SCHOOL. THEN GO BACK HOME TO PARK WAIT FOR SCHOOL DEPARTURE. USE THE SAME ROUTE AFTERNOON WHEN PICK UP LEARNERS FROM SCHOOL TO

DROP THEM AT THEIR STATION.

12.7



2207YW21004R10050659 - ESIKHAWINI TO DURBAN

GAZETTE

LGKZNG14-2019-JUL

REGION: ALL

1)	Application Number: APP0109670	2)	Gazette Number: LGKZNG14-2019-JUL			
3)	Applicant: TJ NDLANZI ID NO. 5203135647084 Association: ESIKHAWINI TAXI ASSOCIATION	4)	Applicant Address: PO BOX 10361 EMPANGENI 3880			
5)	Existing Licence Holder: NOT APPLICABLE ID NO. NOT APPLICABLE	6)	Existing Licence Holder Address: NOT APPLICABLE			
7)	Type of application: NEW OPERATING LICENCE	8)	Operating Licence Number: LKNKZN018355			
9)	Vehicle Type: MINIBUS	10)	1 X 15 (SEATED) + 0 (STANDING)			
11)	Region: UTHUNGULU					
12.1	2207YW2207W300050647 - ESIKHAWINI TO RICHARDSBAY					
	DEPART ESIKHAWINI TAXI RANK, TURN LEFT INTO MTHOMBONI ROAD, RIGHT INTO MDLEBE MPUMA (EAST), INTO MELONI (P106). CARRY STRAIGHT DOWN THE B10 (P106), PAST MADLANKALA, TURN RIGHT INTO R34 (JOHN ROSS PARKWAY), TURN LEFT WEST CENTRAL ARTERIAL CARRY STRAIGHT INTO BULLION BOULEVARD, THEN TURN LEFT INTO TAXI CITY RANK RICHARDSBAY, RETURN ALONG THE SAME ROUTE.					
12.2	2207YW2207W300050648 - ESIKHAWINI TO RICHARDS BAY VIA ALTON					
	2. DEPART ESIKHAWINI RANK, LEFT INTO MTHOMBONI ROAD, RIGHT INTO MDLEBE MPUMA (EAST), INTO MELONI (P106), CARRY ON STRAIGHT DOWN THE B10 (P106), PAST MADLANKALA, TURN RIGHT INTO R34 (JOHN ROSS PARKWAY), TURN RIGHT INTO ALUMINA ALLEE, 100 METRES AWAY FROM THE ROAD, OFF LOADING AT BUS STOP (MARINGINI), RETURN. STRAIGHT ACROSS ALUMINA ALLEE, OFF LOADING AT AMALGAMATED, ENGINE GARAGE, IKHWEZI DEPORT BELL, SHELL GARAGE, ZCBF, DOLLAR DRIVE, TURN RIGHT AND LEFT INTO BULLION BOULEVARD AND TURN LEFT INTO TAXI RANK RICHARDSBAY, AND RETURN ALONG THE SAME ROUTE.					
12.3	2207YW2207XJ00050650 - ESIKHAWINI TO EMPANGENI RAIL					
	DEPART ESIKHAWINI RANK, TURN LEFT INTO MTHOMBONI ROAD, CARRY STRAIGHT INTO D1567, TURN RIGHT INTO N2 (FREEWAY), TURN LEFT INTO R34 (JOHN ROSS PARKWAY), STRAIGHT INTO TANNER ROAD, OFF LOADING AT KENTUCKY, POST OFFICE, EMRICMOTORS AND TURN LEFT INTO B RANK, OFF LOADING THEN TURN INTO MAIN ROAD, TURN LEFT AND RIGHT GRANTHAM HIGHWAY, BACK INTO R34, TURN RIGHT INTO MAXWELL STREET, THEN LEFT INTO LOT 63 TAXI RANK, TURN RIGHT INTO N2 (NGOYA X ROADS) STRAIGHT TO EMPANGNI CIRCLE, LEFT INTO TANNER ROAD, THEN RIGHT INTO B-RANK, TURN RIGHT INTO TANNER ROAD, TURN LEFT INTO R34, RIGHT INTO MAXWELL STREET, LEFT INTO LOT 63, TAXI RANK EMPANGENI AND RETURN ALONG THE SAME ROUTE.					
12.4	2207YW2207XJ00050654 - ESIKHAWINI TO EMPANGENI LOT 63					
	DEPART ESIKHAWINI RANK, TURN LEFT INTO MTHOMBONI ROAD, S PARKWAY), STRAIGHT INTO MAIN ROAD, OFF LOADING AT SPEEDY TOTAL GARAGE, TURN RIGHT INTO MAXWELL STREET, THEN LEFT	, TURN LEFT INT	O PRESIDENT SWART AVENUE, OFF LOADING AT CENTRAL PARK,			
12.5	2207YW2207W300050655 - ESIKHAWINI (MPEMBENI) TO RICHARDS BAY					
	DEPART ESIKHAWINI TAXI RANK, TURN RIGHT INTO MTHOMBONI RO MPEMBENI (LEXON TEA ROOM), TURN BACK ALONG D887, STRAIGH PARKWAY), TURN LEFT INTO WEST CENTRAL ARTERIAL, CARRY ST RICHARDSBAY, ALONG THE SAME ROUTE.	IT DOWN THE B1	0 (P106), PAST MADLANKALA, TURN RIGHT INTO R34 (JOHN ROSS			
12.6	2207YW2207XJ00050657 - ESIKHAWINI (PORT DUNFORD) TO EMPANGENI					
	DEPART ESIKHAWINI RANK TO PORT DUNFORD, ALONG D537 TO K STRAIGHT TO MASONGO X ROADS, TURN LEFT INTO MDLEBE MPUN MADLANKAL, TURN LEFT INTO R34 (JOHN ROSS PARKWAY), TURN L MOTORS, LEFT INTO B-RANK, BACK INTO MAIN ROAD, LEFT AND RIG INTO LOT 63 TAXI RANK EMPANGNI, AND RETURN ALONG THE SAMI	MA, RIGHT INTO LEFT INTO TANNI GHT INTO GRAN	MELONI (P106), CARRY STRAIGHT DOWNTHE B10 (P106), PAST ER ROAD, OFFLOADING AT KENTUCKY, POST OFFICE, EMRIC			
⊢—	, , , , , , , , , , , , , , , , , , , ,					

DEPART ESIKHAWINI RANK, CARRY STRAIGHT INTO D1567, TURN LEFT INTO N2 FREEWAY, CARRY ON STRAIGHT AND TURN RIGHT INTO ARGYLE ROAD, TURN LEFT INTO UMGENI ROAD, TURN RIGHT INTO LEOPOLD STREET, OFF LOADING AT DURBAN STATION, CARRY STRAIGHT TO MARKET STREET, OFF LOADING AT BEREA NEW MARKET DURBAN, RETURN ALONG THE SAME ROUTE.



LGKZNG14-2019-JUL

REGION: ALL

2207YW2207YW00050661 - 1.PASSENGERS MAY BE PICKED UP AND/OR SET DOWN ONLY AT DESIGNATED TAXI RANK OR TAXI STOP, WHICH SHALL EXCLUDE BUS STOPS.
2.ENTRY OR RANKING ON PRIVATE PROPERTY IS NOT PERMITTED WITHOUT WRITTEN PERMISSION OF THE LANDLORD, A COPY OF WHICH MUST BE 12.8

WRITTEN PERMISSION OF THE LANDLORD, A COPY OF WHICH MUST BE SUPPLIED TO THE BOARD.

3.WITHOUT HAVING ENTERED INTO AN AGREEMENT WITH OTHER OPERATORS ON A COMMON ROUTE, AS CONTEMPLATED BY SECTION 88(2)(B) OF ACT 22 OF 2000, THE PICKING UP OR SETTING DOWN OF PASSENGERS ON SUCH ROUTE IS NOT PERMITTED. A COPY OF SUCH AGREEMENT MUST BE SUPPLIED TO THE BOARD.

4.AT RANKS, WHETHER ON – STREET OR OFF – STREET, ONLY THE TAXIS THAT CAN BE ACCOMODATED IN THE DEMARCATED AREA MAY OCCUPY THE RANK, EXCESS VEHICLES MUST HOLD ELSEWHERE AT DESIGNATED HOLDING AREAS.

5.RANK PERMITS OR LETTERS OF AUTHORITY MUST BE PRODUCED IN RESPECT OF ALL RANKS IN MINICIPAL AREAS.

RESPECT OF ALL RANKS IN MUNICIPAL AREAS, IN PARTICULAR MAJOR TOWNS AND CITIES AND IN PARTICULAR INTER-PROVINCIAL

TOWNS AND CITIES AND IN PARTICULAR INTER-PROVINCIAL DESTINATIONS.

6. THE ALLOCATION OF ANY ROUTE OR PORTION OF A ROUTE IS SUBJECT TO THE CONDITION THAT IT HAS BEEN APPROVED AND ALLOCATED IN GOOD FAITH AND THAT SUCH ROUTE WILL BE INVALID SHOULD IT TRANSPIRE THAT THE ROUTE OR PORTION THEREOF WILL, OR HAS CAUSED CONFLICT DUE TO IT HAVING BEEN APPROVED BASED ON INCORRECT OR FALSE INFORMATION SUPPLIED TO THE BOARD OR AS A RESULT OF AN ERROR. IN SUCH INSTANCE THE OPERATING LICENCE MUST BE RETURNED TO THE BOARD FOR CORRECTION.

7. THE VEHICLE MUST BE COVERED BY MOTOR VEHICLE INSURANCE AS WELL AS PERSONAL LIABILITY INSURANCE

This gazette is also available free online at www.gpwonline.co.za

12.7



2207YW21004R10050659 - ESIKHAWINI TO DURBAN

GAZETTE

LGKZNG14-2019-JUL

REGION: ALL

1)	Application Number: APP0109671	2)	Gazette Number: LGKZNG14-2019-JUL			
3)	Applicant: TJ NDLANZI ID NO. 5203135647084 Association: ESIKHAWINI TAXI ASSOCIATION	4)	Applicant Address: PO BOX 10361 EMPANGENI 3880			
5)	Existing Licence Holder: NOT APPLICABLE ID NO. NOT APPLICABLE	6)	Existing Licence Holder Address: NOT APPLICABLE			
7)	Type of application: NEW OPERATING LICENCE	8)	Operating Licence Number: LKNKZN018198			
9)	Vehicle Type: MINIBUS	10)	1 X 15 (SEATED) + 0 (STANDING)			
11)	Region: UTHUNGULU					
12.1	2207YW2207W300050647 - ESIKHAWINI TO RICHARDSBAY					
	DEPART ESIKHAWINI TAXI RANK, TURN LEFT INTO MTHOMBONI ROAD, RIGHT INTO MDLEBE MPUMA (EAST), INTO MELONI (P106). CARRY STRAIGHT DOWN THE B10 (P106), PAST MADLANKALA, TURN RIGHT INTO R34 (JOHN ROSS PARKWAY), TURN LEFT WEST CENTRAL ARTERIAL CARRY STRAIGHT INTO BULLION BOULEVARD, THEN TURN LEFT INTO TAXI CITY RANK RICHARDSBAY, RETURN ALONG THE SAME ROUTE.					
12.2	2207YW2207W300050648 - ESIKHAWINI TO RICHARDS BAY VIA ALTON					
	2. DEPART ESIKHAWINI RANK, LEFT INTO MTHOMBONI ROAD, RIGHT INTO MDLEBE MPUMA (EAST), INTO MELONI (P106), CARRY ON STRAIGHT DOWN THE B10 (P106), PAST MADLANKALA, TURN RIGHT INTO R34 (JOHN ROSS PARKWAY), TURN RIGHT INTO ALUMINA ALLEE, 100 METRES AWAY FROM THE ROAD, OFF LOADING AT BUS STOP (MARINGINI), RETURN. STRAIGHT ACROSS ALUMINA ALLEE, OFF LOADING AT AMALGAMATED, ENGINE GARAGE, IKHWEZI DEPORT BELL, SHELL GARAGE, ZCBF, DOLLAR DRIVE, TURN RIGHT AND LEFT INTO BULLION BOULEVARD AND TURN LEFT INTO TAXI RANK RICHARDSBAY, AND RETURN ALONG THE SAME ROUTE.					
12.3	2207YW2207XJ00050650 - ESIKHAWINI TO EMPANGENI RAIL					
	DEPART ESIKHAWINI RANK, TURN LEFT INTO MTHOMBONI ROAD, CARRY STRAIGHT INTO D1567, TURN RIGHT INTO N2 (FREEWAY), TURN LEFT INTO R34 (JOHN ROSS PARKWAY), STRAIGHT INTO TANNER ROAD, OFF LOADING AT KENTUCKY, POST OFFICE, EMRICMOTORS AND TURN LEFT INTO B RANK, OFF LOADING THEN TURN INTO MAIN ROAD, TURN LEFT AND RIGHT GRANTHAM HIGHWAY, BACK INTO R34, TURN RIGHT INTO MAXWELL STREET, THEN LEFT INTO LOT 63 TAXI RANK, TURN RIGHT INTO N2 (NGOYA X ROADS) STRAIGHT TO EMPANGNI CIRCLE, LEFT INTO TANNER ROAD, THEN RIGHT INTO B-RANK, TURN RIGHT INTO TANNER ROAD, TURN LEFT INTO R34, RIGHT INTO MAXWELL STREET, LEFT INTO LOT 63, TAXI RANK EMPANGENI AND RETURN ALONG THE SAME ROUTE.					
12.4	2207YW2207XJ00050654 - ESIKHAWINI TO EMPANGENI LOT 63					
	DEPART ESIKHAWINI RANK, TURN LEFT INTO MTHOMBONI ROAD, STRAIGHT INTO D1567, TURN RIGHT INTO N2, LEFT INTO R34 (JOHN ROSS PARKWAY), STRAIGHT INTO MAIN ROAD, OFF LOADING AT SPEEDY, TURN LEFT INTO PRESIDENT SWART AVENUE, OFF LOADING AT CENTRAL PARK, TOTAL GARAGE, TURN RIGHT INTO MAXWELL STREET, THEN LEFT INTO LOT 63 TAXI RANK EMPANGENI AND RETURN ALONG THE SAME ROUTE.					
12.5	2207YW2207W300050655 - ESIKHAWINI (MPEMBENI) TO RICHARDS BAY					
	DEPART ESIKHAWINI TAXI RANK, TURN RIGHT INTO MTHOMBONI RO MPEMBENI (LEXON TEA ROOM), TURN BACK ALONG D887, STRAIGH PARKWAY), TURN LEFT INTO WEST CENTRAL ARTERIAL, CARRY STI RICHARDSBAY, ALONG THE SAME ROUTE.	T DOWN THE B1	0 (P106), PAST MADLANKALA, TURN RIGHT INTO R34 (JOHN ROSS			
12.6	2207YW2207XJ00050657 - ESIKHAWINI (PORT DUNFORD) TO EMPANGENI					
	DEPART ESIKHAWINI RANK TO PORT DUNFORD, ALONG D537 TO KV STRAIGHT TO MASONGO X ROADS, TURN LEFT INTO MDLEBE MPUN MADLANKAL, TURN LEFT INTO R34 (JOHN ROSS PARKWAY), TURN L MOTORS, LEFT INTO B-RANK, BACK INTO MAIN ROAD, LEFT AND RIC INTO LOT 63 TAXI RANK EMPANGNI, AND RETURN ALONG THE SAME	MA, RIGHT INTO I EFT INTO TANNI GHT INTO GRAN	MELONI (P106), CARRY STRAIGHT DOWNTHE B10 (P106), PAST ER ROAD, OFFLOADING AT KENTUCKY, POST OFFICE, EMRIC			
		-				

DEPART ESIKHAWINI RANK, CARRY STRAIGHT INTO D1567, TURN LEFT INTO N2 FREEWAY, CARRY ON STRAIGHT AND TURN RIGHT INTO ARGYLE ROAD, TURN LEFT INTO UMGENI ROAD, TURN RIGHT INTO LEOPOLD STREET, OFF LOADING AT DURBAN STATION, CARRY STRAIGHT TO MARKET STREET, OFF LOADING AT BEREA NEW MARKET DURBAN, RETURN ALONG THE SAME ROUTE.



LGKZNG14-2019-JUL

REGION: ALL

2207YW2207YW00050661 - 1.PASSENGERS MAY BE PICKED UP AND/OR SET DOWN ONLY AT DESIGNATED TAXI RANK OR TAXI STOP, WHICH SHALL EXCLUDE BUS STOPS.
2.ENTRY OR RANKING ON PRIVATE PROPERTY IS NOT PERMITTED WITHOUT WRITTEN PERMISSION OF THE LANDLORD, A COPY OF WHICH MUST BE 12.8

WRITTEN PERMISSION OF THE LANDLORD, A COPY OF WHICH MUST BE SUPPLIED TO THE BOARD.

3.WITHOUT HAVING ENTERED INTO AN AGREEMENT WITH OTHER OPERATORS ON A COMMON ROUTE, AS CONTEMPLATED BY SECTION 88(2)(B) OF ACT 22 OF 2000, THE PICKING UP OR SETTING DOWN OF PASSENGERS ON SUCH ROUTE IS NOT PERMITTED. A COPY OF SUCH AGREEMENT MUST BE SUPPLIED TO THE BOARD.

4.AT RANKS, WHETHER ON – STREET OR OFF – STREET, ONLY THE TAXIS THAT CAN BE ACCOMODATED IN THE DEMARCATED AREA MAY OCCUPY THE RANK, EXCESS VEHICLES MUST HOLD ELSEWHERE AT DESIGNATED HOLDING AREAS.

5.RANK PERMITS OR LETTERS OF AUTHORITY MUST BE PRODUCED IN RESPECT OF ALL RANKS IN MINICIPAL AREAS.

RESPECT OF ALL RANKS IN MUNICIPAL AREAS, IN PARTICULAR MAJOR TOWNS AND CITIES AND IN PARTICULAR INTER-PROVINCIAL

TOWNS AND CITIES AND IN PARTICULAR INTER-PROVINCIAL DESTINATIONS.

6. THE ALLOCATION OF ANY ROUTE OR PORTION OF A ROUTE IS SUBJECT TO THE CONDITION THAT IT HAS BEEN APPROVED AND ALLOCATED IN GOOD FAITH AND THAT SUCH ROUTE WILL BE INVALID SHOULD IT TRANSPIRE THAT THE ROUTE OR PORTION THEREOF WILL, OR HAS CAUSED CONFLICT DUE TO IT HAVING BEEN APPROVED BASED ON INCORRECT OR FALSE INFORMATION SUPPLIED TO THE BOARD OR AS A RESULT OF AN ERROR. IN SUCH INSTANCE THE OPERATING LICENCE MUST BE RETURNED TO THE BOARD FOR CORRECTION.

7. THE VEHICLE MUST BE COVERED BY MOTOR VEHICLE INSURANCE AS WELL AS PERSONAL LIABILITY INSURANCE

This gazette is also available free online at www.gpwonline.co.za



LGKZNG14-2019-JUL

REGION: ALL

Gazette Number: LGKZNG14-2019-JUL

Existing Licence Holder Address:

1 X 14 (SEATED) + 0 (STANDING)

Applicant Address:

NOT APPLICABLE

P.O BOX 39

BERGVILLE 3350

Application Number: APP0109769 1)

3) Applicant: SL MIYA ID NO. 7209155777089

Association: UNIVERSITY PARK LONG DISTANCE TAXI ASS.

Existing Licence Holder: NOT APPLICABLE 5) **ID NO. NOT APPLICABLE**

7)

9) Vehicle Type: MINIBUS Region: DURBAN CENTRAL

Type of application: NEW OPERATING LICENCE Operating Licence Number: NOTAVAILABLE 8)

12.1

21004R2207EP10053384 - DURBAN TO NKANDLA
FROM UNIVERSITY PARK TAXI RANK NO. 233 IN DURBAN, TURN RIGHT TO WILLS ROAD, TURN LEFT TO WARWICK AVENUE, TURN LEFT TO
CANNONGATE ROAD, RIGHT N3, RIGHT TO N2 STANGER, OFF RAMP TO DOKODWENI ON R66, TURN LEFT TO MELMOTH ON R34, TURN TO R68 AND
PROCEED STRAIGHT TO NKANDLA ON R226, TURN LEFT TO P50/3 TO NKANDLA TAXI RANK

2)

4)

6)

10)

11)

OUTBOUND
RETURN TO DURBAN, PASS MELMOTH, ESHOWE, PROCEED ON R66 TOWARDS DOKODWENI, TURN RIGHT TO R102, PASS MANDENI, STANGER, DROPPING OFF PASSENGERS, BACK TO R66,TURN RIGHT TO N2, TURN LEFT P445, RIGHT TO M4, PASS BALLITO TOWARDS DURBAN NORTH, GO THROUGH M4 TO STANGER STREET INTO PRINCE ALFRED STREET, TURN RIGHT TO ORDINANCE ROAD, PROCEED TO LEOPOLD STREET, LEFT TO MARKET ROAD, RIGHT INTO A SERVICE ROAD BEHIND ENGLISH MARKET, RIGHT AGAIN INTO SERVICE ROAD, INTO UNIVERSITY AVENUE, TURN RIGHT INTO UNIVERSITY PARK TAXI RANK IN DURBAN

12.2 2206LS2202EN10053386 - DURBAN TO ESTCOURT

FROM UNIVERSITY PARK TAXI RANK NO. 233 IN DURBAN, TURN RIGHT TO WILLS ROAD, TURN LEFT TO WARWICK AVENUE, TURN LEFT TO CANNON GATE ROAD, PROCEED TO N3, TOWARDS PIETERMARITZBURG, PASS MOOI RIVER TOLL PLAZA, PROCEED TO ESTCOURT ON N3, TURN LEFT ON ESTCOURT OFF RAMP SOUTH BOUND NO. 168, TURN RIGHT PASS MIDWAY RTI ON R103 TO LORNE STREET, HARDING STREET, TURN LEFT TO ALEXANDER STREET IN ESTCOURT, TURN LEFT TO ESTCOURT TAXI RANK AND RETURN TO DURBAN.

AI TERNATIVE

AL IERNATIVE
AT MOOI-RIVER TURN LEFT TO MOOI-RIVER OFF RAMP THROUGH OFF RAMP TOLLGATE, TURN LEFT AND TURN RIGHT TOWARDS MOOI RIVER R103,
PASS ENGEN GARAGE, OFFLOAD PASSENGERS AT MOOI-RIVER, PROCEED ON OLD MAIN ROAD TO ESTCOURT, PASS WILLOWGRANGE, PASS
AIRODROME, TURN RIGHT ON R103 TO ESTCOURT, LORNE STREET, HARDING STREET, TURN LEFT TO ALEXANDER STREET, TURN LEFT TO
ESTCOURT TAXI RANK AND RETURN TO DURBAN

FROM ESTCOURT TAXI RANK, TURN RIGHT TO ALEXANDER STREET, TURN RIGHT INTO HARDING STREET, TURN LEFT INTO ALBERT STREET, TURN LEFT INTO LORNE STREET, PROCEED ON R103, TURN LEFT AT MIDWAY ON N3, TOWARDS DURBAN, PASS HOWICK, DROPPING CAN BE DONE, LEFT TO M31, OLD MAIN ROAD, PROCEED TO PINETOWN AND OFFLOAD PASSENGERS, PROCEED ON TO DURBAN

12.3

2206LS2202ER10053388 - DURBAN TO BERGVILLE.
FROM UNIVERSITY PARK, LEFT WARWICK AVENUE JOIN N3, PASS ULTRA CITY, TURN LEFT R74 PASS WINTERTON STRAIGHT TO BERGVILLE, WEST

STREET AND BERGVILLE TAXI RANK.

12.4 2206LS2207BP10053389 - DURBAN TO WASBANK. FROM UNIVERSITY PARK TAXI RANK, WARWICK AVENUE, JOIN N3 TURN R103, JOIN PIETER ROAD, HELPMEKAAR, THROUGH UITVAL AND ENTER WASBANK TAXI RANK AND RETURN.

2206LS2207GY10053385 - DURBAN TO NOUTU 12.5

FROM UNIVERSITY PARK TAXI RANK NO. 233 IN DURBAN, TURN RIGHT TO WILLS ROAD, TURN LEFT TO WARWICK AVENUE, TURN LEFT TO CANNONGATE ROAD, RIGHT N3, RIGHT TO N2 STANGER, OFF RAMP TO DOKODWENI ON R66, TURN LEFT TO MELMOTH ON R34, TURN LEFT TO R68 TO BABANANGO, PROCEED TO NQUTU, OFFLOAD AT NQUTU TAXI RANK AND RETURN TO

OUTBOUND

RETURN TO DURBAN, PASS MELMOTH AND ESHOWE, DROPPING OFF PASSENGERS, PROCEED ON R66 TOWARDS DOKODWENI, TURN RIGHT TO R102, PASS MANDENI, STANGER, MAY DROP OFF PASSENGERS, BACK TO R66, TURN RIGHT TO N2, PROCEED AND TURN LEFT P445, RIGHT M4, PASS BALLITO TOWARDS DURBAN NORTH, GO THROUGH M4 TO STANGER STREET INTO PRINCE ALFRED STREET, TURN RIGHT TO ORDINANCE ROAD, PROCEED TO LEOPOLD STREET, TURN LEFT TO MARKET ROAD, RIGHT INTO A SERVICE ROAD, BEHIND ENGLISH MARKET, RIGHT AGAIN INTO A SERVICE ROAD INTO UNIVERSITY AVENUE, TURN RIGHT INTO UNIVERSITY PARK TAXI RANK IN DURBAN



LGKZNG14-2019-JUL

1)	Application Number: APP0109806	2)	Gazette Number: LGKZNG14-2019-JUL
3)	Applicant: KM DLAMINI ID NO. 5512310400089 Association: NHLABANE TAXI ASSOCIATION	4)	Applicant Address: P O BOX 7084 EMPANGENI RAIL 3910
5)	Existing Licence Holder: ID DLAMINI ID NO. 4501165407084	6)	Existing Licence Holder Address: DECEASED 3910
7)	Type of application: DECEASED TRANSFER AND NEW OPERATING LICENCE	8)	Operating Licence Number: LKNKZN0110578
9)	Vehicle Type: MINIBUS	10)	1 X 15 (SEATED) + 0 (STANDING)
11)	Region: UTHUNGULU		
12.1	2209Q922074410052128 - NHLABANE TO MTUBATUBA		
	FROM SOKHULU TAXI RANK INTO ZM 350, TURN RIGHT TO N2 - R102 TO MT	UBATUB	A TAXI RANK DIRECT AND RETURN.
12.2	2209Q92207UV10052129 - NHLABANE TO KWAMBONAMBI FROM SOKHULU TAXI RANK INTO ZM 350, CONTINUE WITH ZM 350 AND CRO	OSS N2 F	R102 TO KWA-MBONAMBI TAXI RANK, DIRECT AND RETURN.
12.3	2209Q92207W300052130 - NHLABANE TO RICHARDS BAY FROM SOKHULU TAXI RANK INTO ZM350, TURN LEFT TO P515, CONTINUE WITH P515, JOIN WITH D1559, TURN RIGHT INTO RBM ROAD, CONTINUE WITH P515, VIA MEERENSEE, DROP PASSENGERS ONLY, ANGLERS ROD, RIGHT TO JOHN ROSS PARKWAY R34 TO CBD TAXI RANK, RICHARDSBAY, DIRECT AND RETURN.		
12.4	2209Q92207XJ00052131 - NHLABANE TO EMPANGENI FROM SOKHULU TAXI RANK INTO ZM350, LEFT TO P515, RIGHT TO RBM ROAD, VIA MEERENSEE, DROP PASSENGERS ONLY, ANGLERS ROD, CONTINUE WITH R34 TO EMPANGENI. A-RANK. DIRECT AND RETURN.		



LGKZNG14-2019-JUL

1)	Application Number: APP0109808	2)	Gazette Number: LGKZNG14-2019-JUL
3)	Applicant: KM DLAMINI ID NO. 5512310400089 Association: NHLABANE TAXI ASSOCIATION	4)	Applicant Address: P O BOX 7084 EMPANGENI RAIL 3910
5)	Existing Licence Holder: ID DLAMINI ID NO. 4501165407084	6)	Existing Licence Holder Address: DECEASED 3910
7)	Type of application: DECEASED TRANSFER AND NEW OPERATING LICENCE	8)	Operating Licence Number: LKNKZN0110585
9)	Vehicle Type: MINIBUS	10)	1 X 15 (SEATED) + 0 (STANDING)
11)	Region: UTHUNGULU		
12.1	2209Q922074410052128 - NHLABANE TO MTUBATUBA		
	FROM SOKHULU TAXI RANK INTO ZM 350, TURN RIGHT TO N2 - R102 TO MT	UBATUB	A TAXI RANK DIRECT AND RETURN.
12.2	2209Q92207UV10052129 - NHLABANE TO KWAMBONAMBI FROM SOKHULU TAXI RANK INTO ZM 350, CONTINUE WITH ZM 350 AND CRO	OSS N2 F	R102 TO KWA-MBONAMBI TAXI RANK, DIRECT AND RETURN.
12.3	2209Q92207W300052130 - NHLABANE TO RICHARDS BAY FROM SOKHULU TAXI RANK INTO ZM350, TURN LEFT TO P515, CONTINUE WITH P515, JOIN WITH D1559, TURN RIGHT INTO RBM ROAD, CONTINUE WITH P515, VIA MEERENSEE, DROP PASSENGERS ONLY, ANGLERS ROD, RIGHT TO JOHN ROSS PARKWAY R34 TO CBD TAXI RANK, RICHARDSBAY, DIRECT AND RETURN.		
12.4	2209Q92207XJ00052131 - NHLABANE TO EMPANGENI FROM SOKHULU TAXI RANK INTO ZM350, LEFT TO P515, RIGHT TO RBM RO CONTINUE WITH R34 TO EMPANGENI, A-RANK, DIRECT AND RETURN.	AD, VIA I	MEERENSEE, DROP PASSENGERS ONLY, ANGLERS ROD,



LGKZNG14-2019-JUL

1)	Application Number: APP0110592	2)	Gazette Number: LGKZNG14-2019-JUL
3)	Applicant: BA ZULU ID NO. 6008085505086 Association: KWAMBONAMBI LOCAL & LONG D. TAXI ASS.	4)	Applicant Address: PO BOX 81937 EMPANGENI
5)	Existing Licence Holder: NOT APPLICABLE ID NO. NOT APPLICABLE	6)	3880 Existing Licence Holder Address: NOT APPLICABLE
7)	Type of application: NEW OPERATING LICENCE	8)	Operating Licence Number: LGKZN0703000890
9)	Vehicle Type: MINIBUS	10)	1 X 13 (SEATED) + 0 (STANDING)
11)	Region: UTHUNGULU		
12.1	2207UV2207XJ10055888 - KWAMBONAMBI TO EMPANGENI		
	FROM KWAMBONAMBI TAXI RANK IN REGIA STREET AT KWAMBONAMBI GO ROAD TO P497, TURN RIGHT TO P511 TO BHUBHUBHU & MTHWANA THEN TU AND TURN TO R34, GO DOWN UKULA STREET, TURN RIGHT TO BIYELA STRE OFFLOAD AND RETURN WITH PASSENGERS.	JRN BAC	CK TO P497, AGAIN PASS ZÓNZA, MBABE & MABHUYENI, GO DOWN
12.2	2207UV2207UV00055889 - KWAMBONAMBI TO KWANGWANASE		
	FROM KWAMBONAMBI TAXI RANK IN REGIA STREET AT KWAMBONAMBI GO TURN LEFT TO N2 FREEWAY, GO DOWN JOZINI 19 ROAD TO R22, DOWN TO PASSENGERS.		
12.3	2207UV2207W310055890 - KWAMBONAMBI TO RICHARDS BAY		
	FROM KWAMBONAMBI TAXI RANK IN REGIA STREET AT KWAMBONAMBI, GO TURN LEFT TO N2 FREEWAY, GO DOWN PASS MPOSA, PASS ENSELENI, TUF ROAD, GO DOWN TO CBD TAXI RANK AT RICHARDS BAY, OFFLOAD AND RET	RN LEFT	TO D249, GO UP THE ROAD TURNING LEFT TO KRUGERRAND
12.4	2207UV2207UV00055891 - SOKHULU TO KWAMBONAMBI		
	FROM SOKHULU TAXI RANK, GO DOWN MAPHELANE ROAD, PASS CASOLINE ACROSS N2 FREEWAY, GO UP P232 ROAD, TURN LEFT TO REGIA STREET, G	SAW M O DOWN	ILL, PASS MALANGA PAN, PASS QEDUSIZI BOTTLE STORE, GO N THE ROAD TO KWAMBONAMBI TAXI RANK.
12.5	2207UV2207UV00055892 - KWAMBONAMBI TO DONDOTHA		
	FROM KWAMBONAMBI IN REGIA STREET AT KWAMBONAMBI, GO DOWN THE CROSS JUNCTION (OLD MTUBATUBA ROAD), GO STRAIGHT ACROSS TO P49 CONTINUE UNTIL YOU REACH DONDITHA TAXI RANK, OFFLOAD AND RETUR	7, PASS	TANDAZA STORE, TURN RIGHT INTO P499, PASS ESIGAGANENI,
12.6	2207UV22074410055893 - KWAMBONAMBI TO MTUBATUBA		
	FROM KWAMBONAMBI TAXI RANK IN REGIA STREET AT KWAMBONAMBI, GO THE ROAD, TURN LEFT INTO N2 FREEWAY, PASS PENICUICK, TEZA, SAFARI,		
	ALTERNATIVE: FROM KWAMBONAMBI TAXI RANK IN REGIA STREET AT KWAMBONAMBI, GO THE ROAD, TURN LEFT ONTO N2 FREEWAY, PASS PENICUICK, TEZA, SAFAR OFFLOAD AND RETURN WITHOUT PASSENGERS.		
12.7	2207UV2209Q910055894 - KWAMBONAMBI TO NHLABANE RESERVE		
	FROM KWAMBONAMBI TAXI RANK IN REGIA STREET, GO DOWN THE ROAD (FREEWAY, TURN RIGHT INTO TANER ROAD, GO DOWN TO B-RANK, OFFLOA		
12.8	2207UV2207UV00055883 - GOINTETHE TO KWA MBONAMBI,		
	FROM GOINTHETHE STORE, TURN LEFT PASS MNDENI, PASS MHLAHLANCN (MAPHELANE ROAD), GO ACROSS N2 FREEWAY, TO P232, TURN LEFT TO RE		
12.9	2207UV2206LS10055887 - KWAMBONAMBI TO DURBAN STATION.		
	FROM KWAMBONAMBI TAXI RANK (LOT NO. 15977) IN REGIA STREET AT KW. P232, GO DOWN, TURN LEFT TO N2 FREEWAY, TURN LEFT TO M4, GO DOWN DOWN TO DURBAN STATION, OFFLOAD AND RETURN WITHOUT PASSENGER	THE RO	MBI, GO DOWN THE ROAD (REGIA STREET), TURN RIGHT TO DAD, TURN RIGHT TO M17, GO DOWN THEN TURN LEFT TO R102,

12.10



GAZETTE

LGKZNG14-2019-JUL

REGION: ALL

1)	Application Number: APP0110597	2)	Gazette Number: LGKZNG14-2019-JUL	
3)	Applicant: S THABETHE ID NO. 5304155257083 Association: NKANDLA TAXI OWNERS ASSOCIATION	4)	Applicant Address: P O BOX 117 NKANDLA 3855	
5)	Existing Licence Holder: NOT APPLICABLE ID NO. NOT APPLICABLE	6)	Existing Licence Holder Address: NOT APPLICABLE	
7)	Type of application: NEW OPERATING LICENCE	8)	Operating Licence Number: LKNKZN0131590	
9)	Vehicle Type: MINIBUS	10)	1 X 15 (SEATED) + 0 (STANDING)	
11)	Region: UTHUNGULU			
12.1	2207EP2206YH10053507 - NKANDLA TO ULUNDI FROM APPROVED TAXI RANK AT NKANDLA INTO P50/3 R34, INTO R34, INTO) R66 (P5	2/1) AND PROCEEDTO ULUNDI TAXI RANK AND RETURN.	
12.2	2207EP22071T10053508 - NKANDLA TO ESHOWE FROM APPROVED TAXI RANK AT NAKANDLA INTO P50/3 INTO R66 AND PROCEEDTO ESHOWETAXI RANK AND RETURN. ALTERNATIVE ROUTE: FROM APROVED TAXI RANK AT NKANDLA INTO P50/3 INTO R34, INTO P50/2, INTO P50/1, TURN LEFT AND PROCEED TO ESHOW TAXI RANK AND RETURN.			
12.3	2207EP2207XJ10053509 - NKANDLA TO EMPANGENI FROM APPROVED TAXI RANK AT NKANDLA, INTO P50/3 R66, AND PROCEED TO EMPANGENI TAXI RANK AND RETURN.			
12.4	2207EP2207BP10053510 - NKANDLA TO DUNDEE FROM APPROVED TAXI RANK AT NKANDLA INTO P50/3, LEFT INTO R68, LEFT INTO R34, PROCEED TO DUNDEE TAXI RANK AND RETURN.			
12.5	2207EP2207J510053512 - NKANDLA TO VRYHEID FROM APPROVED TAXI RANK AT NKANDLA INTO P50/3, TURN LEFT INTO R34, PASS NQUTHU, TURN RIGHT AND PROCEED TO VRYHEID TAXI RANK AND RETURN.			
12.6	2207EP1205GJ10053516 - NKANDLA TO JOHANNESBURG: FROM APPROVED TAXI RANK AT NKANDLA, INTO P50/3, INTO R34, PASS NQUTHU, UTRECHT, INTO N22, PASS VOLKRUST, STANDERTON, BULTO, TURN RIGHT INTO N3 AND PROCEED TO JOHANNESBURG, INTO TURN LEFT TO M2 MAIN ROAD AND TURN LEFT TO HARROW ROAD AND THEN TURN LEFT ANDERSON ROAD THEN TURN RIGHT INTO TROY STREET. PROCEED STRAIGHT TO PARK CITY TAXI RANK DIRECT AND RETURN ALONG WITH M2 ROAD TURN TO RISSIK STREET THEN STRAIGHT AND TURN RIGHT TO DEVILIERS STREET STRAIGHT TO PARK CITY TAXI RANK DIRECT AND RETURN.			
12.7	2207EP2207EP00053519 - NKANDLA TO FORT LOUIS			
	FROM APPROVED TAXI RANK AT NKANDLA INTO P50/3, AND PROCEED TO FORT LOUIS TAXI RANK AND RETURN.			
12.8	2207EP2207EP00053522 - NKANDLA TO VUMANHLAMVU			
	FROM APPROVED TAXI RANK AT NKANDLA P50/3, TURN RIGHT AND PROC	EED TO \	/UMANHLAMVU TAXI RANK AND RETURN.	
12.9	2207EP2206LS10053524 - NKANDLA TO DURBAN: AS PER ROUTE TO ESHOWE ABOVE AND PROCEED INTO P226, INTO R34, INTO R66, INTO N2 AND PROCEED TO APPROVED TAXI RANK IN DURBAN AND RETURN. ALTERNATIVE ROUTE: AS PER ROUTE ABOVE, PROCEED INTO N2, PASS MANDENI, STANGER, TONGAAT AND PROCEED TO DURBAN TAXI RANK AND RETURN.			

2207EP2207EP00053526 - CHARTER: FROM NKANDLA TAXI RANK TO POINT WITHIN THE PROVINCE OF KZN ONLY. NO PICKING UP OR SETTING DOWN OF PASSENGERS EN ROUTE.



LGKZNG14-2019-JUL

REGION: ALL

1) Application Number: APP0110679

3) Applicant: J MNYANGO ID NO. 4107065179086

Association: MTUBATUBA TAXI OWNERS L&L DISTANCE ASS.

5) Existing Licence Holder: NOT APPLICABLE

ID NO. NOT APPLICABLE

2) Gazette Number: LGKZNG14-2019-JUL

4) Applicant Address: P O BOX 3120 MTUBATUBA 3935

6) Existing Licence Holder Address:

NOT APPLICABLE

7) Type of application: NEW OPERATING LICENCE

9) Vehicle Type: MINIBUS11) Region: UMKHANYAKUDE

8) Operating Licence Number: LGKZN0603000240

10) 1 X 15 (SEATED) + 0 (STANDING)

12.1 2207TM22074410146169 - HLUHLUWE TO MTUBATUBA

FROM APPROVED TAXI RANK IN HLUHLUWE DAM TO APPROVED TAXI RANK IN MTUBATUBA VIA MVUTSHINI ON ROAD D856 VIA MVUTSHINI DEEP TANK, ETHEMPELINI, KWAMTHOLO SCHOOL, NIJIKIJELA, MPUKANE, GWABALANDA, DUTCH CHURCH, HLAZANE, THULASIBONE HIGH SCHOOL, MADANISHINI THEN JOIN ROAD P495 VIA OPHONDWENI, MGINIDI TEA ROOM, LINDOKUHLE STORE MSIZI LP SCHOOL THEN JOIN ROAD P235-1, GO STRAIGHT TO MTUBATUBA AND RETURN.

12.2 22074422077Z10146175 - 29. MTUBATUBA TAXI RANK TO MKHUZE TAXI RANK.

FROM APPROVED TAXI RANK IN MTUBATUBA TO APPROVED TAXI RANK IN MKHUZE TURN INTO JOHN ROSS HIGHWAY JOIN P237 ROAD AND JOIN P235-1 STRAIGHT TO N2 ROAD THEN TURN RIGHT ON THE ROAD P234. PROCEED STRAIGHT TO MKHUZE TAXI RANK AND RETURN

12.3 2207442206LS10053395 - MTUBATUBA TO DURBAN.

FROM APPROVED TAXI RANK IN MTUBATUBA, TURN LEFT ON INYATHI ROAD, LEFT ON RIVERVIEW ROAD, TURN RIGHT ON P237 ROAD, JOIN N2 ROAD, TURN LEFT, STRAIGHT EMPANGENI, TURN RIGHT TO ROAD R102, PASS EMPANGENI, STANGER, TONGAAT, VERULAM (DROPPING OFF PASSENGERS CAN ONLY BE DONE) THEN JOIN M41 ROAD, PASS GATEWAY AND JOIN M4, PROCEED STRAIGHT TO DURBAN, TURN RIGHT ON ARGYLE STREET, TURN LEFT ON UMNGENI ROAD, PROCEED TO LEOPARD ROAD, TURN RIGHT TO ALICE STREET STRAIGHT TO UMNGENI, TURN LEFT, PROCEED TO UMNGENI ROAD, STRAIGHT TO DURBAN STATION AND RETURN NO IMMEDIATE PASSENGERS BETWEEN THE TWO POINTS.

RESTRICTION-NO PICKING UP ALONG THE ROUTE

ALTERNATIVE ROUTE.

FROM APPROVED TAXI RANK IN MTUBATUBA, TURN LEFT IN INYATHI ROAD, TURN LEFT ON RIVERVIEW ROAD, TURN RIGHT ON P237 ROAD, JOIN N2, PROCEED STRAIGHT ON FREEWAY, PASS MTHUNZINI TOLLGATE, MVOTI PLAZA, TURN LEFT ON M4 ROAD, PASS BALLITO, MHLANGA, LA LUCIA, STRAIGHT TO DURBAN, JOIN ARGYLE STREET, TURN LEFT UMNGENI ROAD, PROCEED LEOPARD ROAD, TURN RIGHT PROCEED TO WARWICK AVENUE, TURN RIGHT ALICE STREET, STRAIGHT TO UMNGENI ROAD, TURN LEFT, PROCEED ON UMNGENI ROAD, STRAIGHT TO DURBAN STATION

ALTERNATIVE ROUTE.

FROM APPROVED TAXI RANK IN MTUBATUBA, TURN LEFT ON INYATHI ROAD, TURN LEFT ON RIVERVIEW, TURN RIGHT ON P237 ROAD, JOIN N2, TURN LEFT, PROCEED STRAIGHT PASS MTHUNZINI TOLLGATE, UMVOTI PLAZA, TONGAAT TOLLGATE PROCEED STRAIGHT, TURN LEFT ON ROAD R102, PROCEED STRAIGHT AND JOIN UMNGENI ROAD, TURN LEFT PROCEED AND UMNGENI ROAD, STRAIGHT TO DURBAN STATION AND RETURN.

12.4 2207442207XJ10053397 - MTUBATUBA TO EMPANGENI.

3. FROM APPROVED TAXI RANK IN MTUBATUBA, TURN LEFT ON INYATHI ROAD, TURN LEFT ON RIVERVIEW ROAD, TURN RIGHT ON P237 ROAD, JOIN N2, TURN LEFT AND PROCEED STRAIGHT, TURN RIGHT TO JOIN ROAD R102, PROCEED STRAIGHT TO EMPANGENI, TAKE TURNER ROAD, STRAIGHT TO B-RANK RETURN BACK ON TURNER ROAD, TURN LEFT ON R34, TURN RIGHT TO A-RANK AND RETURN.

12.5 2207442209QU10053396 - MTUBATUBA TO MANDENI

FROM APPROVED TAXI RANK IN MTUBATUBA, TURN LEFT ON INYATHI ROAD, TURN LEFT ON RIVERVIEW ROAD, TURN RIGHT ON P237 ROAD, JOIN N2, BEFORE EMPANGENI, TURN RIGHT, JOIN ROAD R102, PASS EMPANGENI, PASS GINGINDLOVU, TURN RIGHT ON ROAD P459, STRAIGHT TO MANDENI TAXI RANK AND RETURN.

RESTRICTION: ONLY DROPPING OF PASSENGERS IS ALLOWED.

12.6 22074420018410053408 - MTUBATUBATO DURBAN.

1. FROM APPROVED TAXI RANK IN MTUBATUBA, TURN LEFT ON INYATHI ROAD, LEFT ON RIVERVIEW ROAD, TURN RIGHT ON P237 ROAD, JOIN N2 ROAD, TURN LEFT, STRAIGHT EMPANGENI, TURN RIGHT TO ROAD R102, PASS EMPANGENI, STANGER, TONGAAT, VERULAM (DROPPING OFF PASSENGERS CAN ONLY BE DONE) THAN JOIN M41 ROAD, PASS GATEWAY AND JOIN M41, PROCEED STRAIGHT TO DURBAN, TURN RIGHT ON ARGYLE STREET, TURN LEFT ON UMNGENI ROAD, PROCEED TO LEOPARD ROAD, TURN RIGHT TO ALICE STREET STRAIGHT TO UMNGENI, TURN LEFT, PROCEED TO UMNGENI ROAD, STRAIGHT TO DURBAN STATION AND RETURN NO IMMEDIATE PASSENGERS BETWEEN THE TWO POINTS.

RESTRICTIONS: NO PICKING UP ALONG THE ROUTE.

ALTERNATIVE ROUTE.

FROM APPROVED TAXI RANK IN MTUBATUBA, TURN LEFT IN INYATHI ROAD, TURN LEFT ON RIVERVIEW ROAD, TURN RIGHT ON P237 ROAD, JOIN N2, PROCEED STRAIGHT ON FREEWAY, PASS MTHUNZINI TOLLGATE, MVOTI PLAZA, TURN LEFT ON M4 ROAD, PASS BALLITO, MHLANGA, LALUCIA, STRAIGHT TO DURBAN, JOIN ARGYLE STREET, TURN LEFT UMNGENI ROAD, PROCEED LEOPARD ROAD, TURN RIGHT PROCEED TO WARWICK AVENUE, TURN RIGHT ALICE STREET, STRAIGHT TO UMNGENI ROAD, TURN LEFT, PROCEED ON UMNGENI ROAD, STRAIGHT TO DURBAN STATION AND RETURN.

AI TERNATIVE ROUTE

FROM APPROVED TAXI RANK IN MTUBATUBA, TURN LEFT ON INYATHI ROAD, TURN LEFT ON RIVERVIEW, TURN RIGHT ON P237 ROAD, JOIN N2, TURN LEFT, PROCEED STRAIGHT PASS MTHUNZINI TOLLGATE, UMVOTI PLAZA, TONGATHI TOLLGATE PROCEED STRAIGHT, TURN LEFT ON ROAD R102, PROCEED STRAIGHT AND JOIN UMNGENI ROAD, TURN LEFT PROCEED AND UMNGENI ROAD, STRAIGHT TO DURBAN STATION AND RETURN.

ONLY DROPPING OF PASSENGERS IS ALLOWED.

12.18

22074422074400053399 - MTUBATUBA TO HLABISA



GAZETTE

LGKZNG14-2019-JUL

REGION: ALL

2207442207W310053398 - MTUBATUBA TO RICHARDS BAY 12.7 FROM APPROVED TAXI RANK IN MTUBATUBA, TURN LEFT INYATHI ROAD, LEFT ON RIVERVIEW ROAD, TURN RIGHT ON P237 ROAD, JOIN N2, TURN LEFT, PROCEED STRAIGHT, TURN RIGHT ON D249, STRAIGHT TO ENSELENI, DROP AND PROCEED ON ROAD P517,CROSS N2, JOIN P231, STRAIGHT TO RICHARDS BAY AND RETURN. 12.8 22074422076I10053400 - MTUBATUBA TO NONGOMA FROM APPROVED TAXI RANK IN MTUBATUBA TO APPROVED TAXI RANK IN NONGOMA, FROM MTUBATUBA TAXI RANK, JOIN INYATHI ROAD, TURN RIGHT ON RIVERVIEW ROAD, STRAIGHT TO JOIN ROAD P235/1, PASS HLABISA, NO PICKING UP ANDDROPPING OFF OF PASSENGERS, PROCEED STRAIGHT TO ROAD P235/1, PROCEED STRAIGHT TO NONGOMA TAXI RANK AND RETURN. 12.9 22074422074400053418 - NTONDWENI TAXI RANK TO MTUBATUBA TAXI RANK FROM APPROVED TAXI RANK NTONDWENI TO APPROVED TAXI RANK IN MTUBTUBA PASS ZAMANI STORE ON ROAD D495, DUMA SCHOOL, MEYIWA, BUTHELEZI, HLAZANE, SIKOTHINI STORE, NDIMANDE HIGH SCHOOL, WOZA STORE, EMBONGOLWENI AND KOIN RAOD D1913 TURN RIGHT PASS KHULEKANI STORE, NDIMANDE BRIDGE, SEBENZANATHI TEA ROOM, MANZAMNANDI SCHOOL, KHULEKANI STORE , NDIMANDE BRIDGE, SEBENZANATHI TEA ROOM, MANZAMNANDI SCHOOL, BHEKUMUSA CHURCH , QEDUMONA STORE, EZAGILENI, EMGANWINI EMKHUHLWINI, CROSS IHLAZANE RIVER STRAIGH TO JOIN N2 ROAD AND TURN RIGHT AT KWASQUMBE INTERSECTION THEN LEFT AT NKODIBE INTERSECTION TO JOIN ROAD P235/1DIRECT TO MTUBATUBA TAXI RANK. 2207TM22074410053419 - HLUHLUWE DAM 12.10 FROM APPROVED TAXI RANK IN HLUHLUWE DAM TO APPROVED TAXI RANK IN MTUBATUBA VIAMVUTSHINI ON ROAD D856 VIA MVUTSHINI DEEP TANK, ETHEMPELINI, KWAMTHOLO SCHOOL,NIJIKIJELA, MPUKANE, GWABALANDA, DUTCH CHURCH, HLAZANE, THULASIBONE HIGH SCHOOL,MADANISHINI THEN JOIN ROAD P495 VIA OPHONDWENI, MGINIDI TEA ROOM, LINDOKUHLE STOREMSIZI LP SCHOOL THEN JOIN ROAD P235 - GO STRAIGHT TO MTUBATUBA AND RETURN. 12.11 22074422074400053407 - KWAMSANE TAXI RANK TO MTUBATUBA TAXI RANK FROM APPROVED TAXI RANK IN MTUBATUBA TO APPROVED TAXI RANK IN KWAMSANE TOWNSHIP FROM MTUBATUBA TAXI RANK, TURN LEFT ON INYATHI ROAD, TURN LEFT ON RIVERVIEW ROAD, THEN TURN RIGHT ON ROAD P237, TURN LEFT ON N2 ROAD PASS FOUR OF US, MKHONZA, EGUGULETHU SUPERMARKET KWAMKHONZA, TURN TO THE TAXI RANK AND RETURN NO RESTRICTION ON PICK UP AND DROP PASSENGERS. 12.12 22074422074400053406 - VULAMEHLO TAXI RANK TO MTUBATUBA TAXI RANK FROM APPROVED TAXI RANK IN VULAMEHLO, PASS EMALANDA H.P.SCHOOL, EMAJUBENI, BHEKANI EZINGQAWENI, KWANSISANDE JOIN ROAD P235, STRAIGHT TO MTUBATUBA TAXI RANK AND RETURN. 12.13 22074422074400053405 - RIVERVIEW TAXI RANK TO MTUBATUBA TAXI RANK. FROM APPROVED TAXI RANK IN RIVERVIEW TO APPROVED TAXI RANK IN MTUBATUBA, PROCEED ON RIVERVIEW ROAD, PASS MTUBATUBA PRIMARY SCHOOL, DIRECT TO MTUBATUBA TAXI RANK AND RETURN. 12.14 22074422074400053404 - PHAPHASI TAXI RANK TO MTUBATUBA TAXI RANK. FROM APPROVED TAXI RANK IN PHAPHASI TO APPROVED TAXI RANK IN MTUBATUBA, PASS BONGANI STORE, DUTCH REFORM CHURCH, KWASHANDU STORE, JOIN ROAD P484, VIA SWELIHLE STORE, ESIGQOKWENI, NKOMBOSE, MNYAKAZI, MDUNGE BUTCHERY, EMNGAMAZINI, FOUR OF US SERVICE STATION, CROSS N2 ROAD, JOIN P237, TURN LEFT ON RIVERVIEW ROAD, TURN RIGHT ON INYATHI ROAD, STRAIGHT TO MTUBATUBA TAXI RANK AND RETURN. ALTERNATIVE ROUTE FROM APPROVED TAXI RANK IN PHAPHASI TO APPROVED TAXI RANK IN MTUBATUBA. FROM P484 ROAD VIA MYAKAZA, NKOMBOSE, BHOBOZA, CROSS N2 AND JOIN ROAD P237 TURN LEFT ON RIVERVIEW ROAD AND TURN RIGHT TO JOIN INYATHI ROAD, AND TURN RIGHT AGAIN TO JOIN JOHNROSS HIGHWAY AND GO STRAIGHT TO MTUBATUBA TAXI RANK AND RETURN. 12.15 22074422074400053403 - SOMKHELE TAXI RANK TO MTUBATUBA TAXI RANK FROM APPROVED TAXI RANK IN SOMKHELE TO APPROVED TAXI RANK IN MTUBATUBA, PROCEED STRAIGHT TO ROAD P235/1, PASS MGWAZENI SCHOOL, MGEZA, NKWALINI, MDOLOMBA, NINELA MANYAMFO, THANDANANI STORE, ZAKHE BOTTLE STORE, MASUKU DIRECT TO MTUBATUBA TAXI 12.16 22074422074400053402 - 8 FROM KWAMAZIRUKO TAXI RANK TO MTUBATUBA TAXI RANK FROM APPROVED TAXI RANK IN KWAMAZIBUKO TO APPROVED TAXI RANK IN MTUBATUBA, PASS ECHIBINI, PROCEED STRAIGHT ON P235/1, AND PASS MPUKUNYONI, MADIDA, EKUPHELENI, NKODIBE N2 INTERSECTION, ESKOM DIRECT TO MTUBATUBA TAXI RANK. 12.17 2207442207TM10053401 - 7. MTUBATUBA TO HLUHLUWE. FROM APPROVED TAXI RANK IN MTUBATUBA TO APPROVED TAXI RANK IN HLUHLUWE, FROM MTUBATUBA TAXI RANK, STRAIGHT TO JOHN ROSS HIGHWAY, JOIN ROAD P327, TURN LEFT JOINING RIVERVIEW ROAD, TURN RIGHT AND PROCEED STRAIGHT JOINING N2 ROAD, PROCEED STRAIGHT JOINING P453, STRAIGHT TO HLUHLUWE TAXI RANK AND RETURN.

FROM APPROVED TAXI RANK IN MTUBATUBA TO APPROVED TAXI RANK IN HLABISA, FROM MTUBA TAXI RANK GO STRAIGHT, JOIN JOHN ROSS HIGHWAY, TURN LEFT JOIN ROAD P237,TURN RIGHT, JOIN ROAD P235-1, PROCEED STRAIGHT TO HLABISA AND RETURN.



LGKZNG14-2019-JUL

REGION: ALL

Application Number: APP0110901 1)

3) Applicant: BN BUTHELEZI ID NO. 5912235587087

Association: NONGOMA TAXI ASSOCIATION

Existing Licence Holder: NOT APPLICABLE 5)

ID NO. NOT APPLICABLE

Type of application: NEW OPERATING LICENCE 7)

Vehicle Type: MINIBUS 9)

11) Region: ZULULAND

Gazette Number: LGKZNG14-2019-JUL 2)

4) Applicant Address: O BOX 1851 NONGOMA

Existing Licence Holder Address: 6) **NOT APPLICABLE**

Operating Licence Number: LGKZN0803000037 8)

1 X 15 (SEATED) + 0 (STANDING) 10)

12.1 22076I21004R10050355 - NONGOMA TO DURBAN

> FROM AN APPROVED NONGOMA TAXI RANK, TURN RIGHT TO NONGOMA MAIN ROAD INTO R66, PROCEED ALONG R66 AND PASS ULUNDI AND MELMOTH (NO DROP OR PICK UP WILL BE MADE). PROCEED INTO R34 AND PASS NDUNDULU AND TURN RIGHT INTO R66 AND PASS ESHOWE. FROM ESHOWE TOWN TURN LEFT TO TOTAL GARAGE (WHICH IS REFRESHMENT AREA. NO DROP OR PICK UP WILL BE MADE). PROCEED ALONG R66 AND PASS GINGINDLOVU (NO DROP OR PICK UP WILL BE MADE), AND PROCEED TO DOKODWENI NO ON-RAMP TURN RIGHT AND JOIN NZ TOLL ROAD, PASS THROUGH UMVOTI PLAZA AND PASS BALLITO AND TURN INTO RIGHT INTO M4 (DROP MAY BE MADE, NO PICKUPS), AND PROCEED ALONG M4 TO DURBAN INTO ORDINANCE ROAD, TURN LEFT INTO SOLDIERS WAY (DROP OFF AT THE KINGS GATE), TURN RIGHT INTO LEOPOLD ROAD REACHING WARWICK AVENUE, TURN RIGHT AND (DROP CAN BE MADE AT MARKET, NO PICK-UPS. PROCEED TO ALBERT ROAD AND TURN RIGHT TO UMNGENI ROAD, AND EXIT LEFT TO OSBORNE STREET AT THE APPROVED TAXI RANK. OFF LOAD, LOAD AND RETURN ALONG THE FORWARD ROUTE IN REVERSE

RECOM APPROVED TAXI RANK IN NONGOMA FOLLOW ROUTE AS PER NO.1 ABOVE UP TO BALLITO, PROCEED ALONG N2 TOLL ROAD THROUGH UMVOTI PLAZA AND EXIT TO R102 AT THE GATEWAY MALL TO UMNGENI ROAD, TURN LEFT AND DROP OFF AT THE DURBAN STATION, PROCEED TO LEOPOLD ROAD AND DROP OFF AT KING'S GATE AND PROCEED ALONG AS DETAILED ABOVE.

ALTERNATIVE ROUTE

RETERNATIVE AUDIE
FROM APPROVED TAXI RANK IN NONGOMA, PROCEED TO N2 TOLL ROAD, EXITING LEFT INTO N3. PROCEED ALONG N3, EXIT TO M13. DROP-OFF AT ENGEN GARAGE, CROSS OVER TO WARWICK AVENUE, INTO ALICE ROAD (DROP WILL BE MADE AT GREY STREET), PROCEED TO AN APPROVED RANK AT OSBORNE STREET AND RETURN ALONG ROUTE NUMBER 1 ABOVE.

12.2 22076I2202BQ10050359 - NONGOMA TO NEWCASTLE

> FROM NONGOMA TAXI RANK, TURN LEFT INTO R618, PROCEED ALONG R618 TO NGOME (DROP ONLY), AND TURN LEFT INTO R69, AND CROSS OVER TO R33 ALONG VRYHEID. PROCEED ALONG R33 AND BLOOD RIVIER T-JUNCTION TURN RIGHT INTO R34 PROCEED ALONG R34 TO UTRECHT (DROP CAN BE MADE ONLY). PROCEED ALONG R34 AND PASS OSIZWENI AND MADADENI (NO DROP ONLY) AND PROCEED TO NEWCASTLE, INTO NEWCASTLE TAXI RANK. OFF LOAD, LOAD AND RETURN ALONG THE FORWARD ROUTE IN REVERSE.

12.3 2207612207J510050360 - NONGOMA TO VRYHEID

FROM NONGOMA TAXI RANK, TURN LEFT INTO R618, PROCEED ALONG R618 TO NGOME (DROP CAN BE MADE ONLY), PROCEED ALONG R618 AND TURN LEFT INTO R69, PROCEED ALONG TO VRYHEID TAXI RANK. OFFLOAD, LOAD AND RETURN ALONG FORWARD ROUTE IN REVERSE.

12.4 22076I22076I00050361 - NONGOMA TO PONGOLA

FROM NONGOMA TAXI RANK, TURN RIGHT INTO R66, PROCEED ALONG R66 AND PASS MAHLANGASI (DROP CAN BE MADE), AND PROCEED TO MAGUDU ALONG R66, AT THE T JUNCTION TURN LEFT ALONG N2 ROAD, ENTERING TOWN, AND TURN RIGHT TO THE APPROVED TAXI RANK IN PONGOLA. OFF-LOAD, LOAD AND RETURN ALONG FORWARD ROUTE IN REVERSE.

12.5 22076122077Z10050362 - NONGOMA TO MKHUZE

> FROM NONGOMA TAXI RANK, TURN LEFT TO MAIN ROAD AND PROCEED TO THE JUNCTION AND TAKE RIGHT ALONG R618 AT SIPHAMBANWENI, TURN LEFT ALONG P234, AND PASS EKUTHOKOZENI (PICK-UPS IS MADE SUBJECT TO CONDITION 5 BELOW), PROCEED ALONG P234 TO N2 AND CROSS OVER TO N2 TO MKHUZE MAIN ROAD AND TURN LEFT TO APPROVED TAXI RANK AT MKHUZE. OFFLOAD AND LOAD RETURN ALONG THE FORWARD ROUTE IN REVERSE

12.6 22076I2207XJ10050363 - NONGOMA TO EMPANGENI

FROM NONGOMA TAXI RANK TURN LEFT TO THE MAIN ROAD AT THE JUNCTION TURN RIGHT ALONG R618, AND PASS ALONG BUXEDEN AND HLABISA (NO PICK AND DROP MADE), PROCEED TO MATUBATUBA, AT THE N2 JUNCTION, TURN RIGHT INTO N2 AND PROCEED TO RICHARDS BAY (DROP IS MADE, NO PICK UPS). PROCEED ALONG R34 TO EMPANGENI AND DROP OFF ONLY PASSENGERS AT 'B' RANK AND PROCEED TO 'A' RANK. OFF-LOAD, LOAD AND RETURN ALONG THE FORWARD ROUTE IN REVERSE.

RELENATIVE AGO TE
FROM NONGOMA TAXI RANK, TURN RIGHT ALONG R66 AND PASS ULUNDI (NO PICK OR DROP) AND PROCEED TO MELMOTH ALONG R66 AND DROP
WILL BE MADE ONLY. PROCEED ALONG R34 TO NDUNDULU (DROP ONLY), AND PROCEED ALONG R34 TO EMPANGENI. OFFLOAD AND LOAD AT
EMPANGENI 'A' RANK AND RETURN ALONG THE FORWARD ROUTE IN REVERSE.

12.7 22076I11008Z10050364 - NONGOMA TO JOHANNESBURG

> FROM NONGOMA APPROVED TAXI RANK, TURN LEFT AT JUNCTION, TURN RIGHT INTO R618, PROCEED ALONG R618 INTO R69. PROCEED ALONG R69 AND PASS VRYHEID AND CROSS OVER INTO R33; AT BLOOD RIVIER T JUNCTION TURN RIGHT INTO R34, AND PASS UTRECHT AND NEWCASTLE (NO PICK UP OR DROP WILL BE MADE). AT NEWCASTLE TURN RIGHT INTO N11. PROCEED ALONG N11 TO VOLKRUST (REFRESHMENT POINT) (NO PICK UP PICK), TURN LEFT INTO R23 AND PROCEED TO STANDERTON, HEIDELBERG AND BALFOUR (DROP CAN BE MADE, NO PICKS UPS), AND PROCEED INTO N3 SUBWAY AND TURN RIGHT INTO N3. PROCEED ALONG N3 TO JOHANNESBURG, AND PASS BOKSBURG, VOSLOORUS (NO PICK OR DROP) AND TURN LEFT INTO M2. PROCEED ALONG M2 AND TURN LEFT INTO RISSIK STREET, INTO WOLMARANS STREET, TURN RIGHT INTO WANDERERS STREET AND TURN LEFT INTO AN APPROVED TAXI RANK. OFFLOAD AND LOAD AND RETURN ALONG THE FORWARD ROUTE IN REVERSE.



LGKZNG14-2019-JUL

REGION: ALL

12.8 22076I22076I00050365 - NONGOMA TO UMFOLOZI

> FROM APPROVED TAXI RANK IN NONGOMA, TURN RIGHT INTO R66, PROCEED ALONG R66 AND PASS HOLINYOKA (DROPPING ONLY), TURN LEFT TO L428 TO EZIMPISINI AREA (DROPPING ONLY) AND RETURN TO R66, PROCEEDING ALONG R66 TO DENGE AREA (DROP ONLY), TURN RIGHT INTO D1819 TO KWA-MINYA AREA, INTO R618, TURN RIGHT TO NONGOMA TOWN 2 INTO R66 AND PROCEED TO KWA-GOMONDO AREA, TURN LEFT ALONG D1818 AND PROCEED TO KWAMPUNZA AREA AND RETURN TO R66, PROCEED ALONG R66 TO ESIGANGENI AREA AND TURN RIGHT INTO D1821 TO PHANGODE AND RETURN TO R66. PROCEED ALONG R66 TO MFEMFENI AREA, TURN LEFT INTO P703 TO MATHENI AREA AND UKHUKHO AND RETURN TO R66. PROCEED ALONG R66 TO KWA-MUSI AREA AND TO MFOLOZI APPROVED TAXI RANK AND RETURN ALONG THE FORWARD ROUTE IN

12.9 22076122076100050366 - NONGOMA TO MAPHOPHOMA

FROM APPROVE TAXI RANK IN NONGOMA, TURN LEFT INTO MAIN ROAD, INTO ESIKHALENI AREAS TURN LEFT INTO D1810 TO MAPHOPHOMA. TURN LEFT INTO D1855 TO EKUVUKENI AREA AND RETURN BACK INTO D1810. PROCEED ALONG D1810 AND TURN RIGHT INTO D1853 TO SHELEZA AND PASS MPUMALANGA AREA AND RETURN BACK INTO D1810. PROCEED ALONG D1810 AND TURN LEFT INTO D1903 TO DABHAZI AREA AND RETURN BACK INTO D1810. PROCEED ALONG D1810 AND PASS HLABISA AND PROCEED TO MAPHOPHOMA APPROVED TAXI RANK. OFFLOAD, LOAD AND RETURN ALONG THE FORWARD ROUTE IN REVERSE.

12.10 22076|22076|00050367 - NONGOMA TO BUXEDEN

FROM APPROVED TAXI RANK IN NONGOMA, INTO R618, AT ESIPHAMBANWENI TURN RIGHT INTO D1801 TO ESIKHOKHWANENI, TURN RIGHT INTO R618. AT ODUSHWINI AREA TURN RIGHT INTO D1856 TO ESIDINSINI AND PASS NJAMPELA AREA INTO D1810, TURN RIGHT INTO R66 INTO NONGOMA MAIN ROAD.

ALTERNATIVE ROUTE
FROM APPROVED TAXI RANK IN NONGOMA UP TO R618 PROCEED TO DUSHWINI, TURN LEFT INTO D1857 TO DONGOTHULI AREA, AND RETURN BACK TO R618 AND PROCEED TO ESINKONKONKO AREA, TURN LEFT INTO D2032 TO MTHWADLANA AREA AND RETURN BACK INTO R618 TO BUXEDEN TAXI RANK. OFFLOAD, LOAD AND RETURN ALONG THE FORWARD ROUTE IN REVERSE.

12.11 22076I22076I00050368 - NONGOMA TO USUTHU

FROM APPROVED TAXI RANK IN NONGOMA TURN LEFT INTO R66, AT ESIGANGENI AREA TURN RIGHT TO D1821 TO PHANGODE, TURN RIGHT INTO D1820 TO USUTHU APPROVED TAXI RANK. OFFLOAD, LOAD AND RETURN ALONG THE FORWARD ROUTE IN REVERSE.



LGKZNG14-2019-JUL

1)	Application Number: APP0111044	2)	Gazette Number: LGKZNG14-2019-JUL	
3)	Applicant: JA MANTENGU ID NO. 6108025412086 Association: INSELENI TAXI ASSOCIATION	4)	Applicant Address: PO BOX 5060 EMPANGENI	
5)	Existing Licence Holder: NOT APPLICABLE ID NO. NOT APPLICABLE	6)	3880 Existing Licence Holder Address: NOT APPLICABLE	
7)	Type of application: NEW OPERATING LICENCE	8)	Operating Licence Number: LGKZN0703001118	
9)	Vehicle Type: MINIBUS	10)	1 X 15 (SEATED) + 0 (STANDING)	
11)	Region: UTHUNGULU			
12.1	2207W32207W300053133 - NSELENI TO RICHARDS BAY. FROM NSELENI TAXI RANK INTO N2, INTO R34 AND PROCEED INTO RICHAINDUSTRIES, INTO HABOUR, AND INTO RICHARDS BAY TAXI RANK AND RE		AND INTO BRACKEHAM ROAD, INTO ALTON ROAD, INTO BUSINESS	
12.2	2207W322074410053135 - NSELENI TO MTUBATUBA NSELENI TAXI RANK TURN LEFT INTO N2, PROCEED ALONG N2 AND TURN RIGHT INTO R102 & PROCEED TO MTUBATUBA TAXI RANK AND RETURN.			
12.3	2207W32100DX10053137 - NSELENI TO MKUZE NSELENI INTO N2, PROCEED ALONG N2, TURN LEFT INTO MKHUZE TAXI RANK AND RETURN.			
12.4	2207W32100DX10053139 - NSELENI TO EMPANGENI NSELENI TAXI RANK TO EMPANGENI TURN RIGHT JOINING N2 SOUTH DRIVING TO EMPANGENI RAIL, TURN RIGHT LEAVING N2 TO R34 ROAD TO EMPANGENI RAIL, TURN LEFT TO MAIN ROAD THEN TURN RIGHT BY USING TANNER ROAD, LEAVE TANNER ROAD STRAIGHT TO THE TAXI RANK AT EMPANGENI RAIL, THEN DRIVE TO EMPANGENI UP TOWN BY USING TANNER ROAD, TURN LEFT JOINING MAXWELL STREET, TURN LEFT TO EMPANGENI TAXI RANK AND RETURN.			
12.5	2207W32100DX10053142 - NSELENI TO MKHOMA FROM NSELENI TAXI RANK INTO BHEJANE ROAD, PROCEED ALONG BHEJARETURN.	ANE, PAS	S MKHOMA (PICK UP PASSENGERS), MKHOMA TAXI RANK AND	
12.6	2207W32100DX10053143 - NSELENI TO MABHUYENI FROM NSELENI TAXI RANK USING BHEJANE ROAD TO MABHUYENI (PICK L ABOVE.	IP PASSE	ENGER), RETURN OR PROCEED TO EMPANGENI AS PER ROUTE 4	
12.7	2207W32100DX10053144 - NSELENI TO KWANGWANASE FROM NESLENI INTO N2, PROCEED ALONG N2 PASS MKHUZE & TURN LEF RETURN.	T INTO P	S22/1 AND PROCEED INTO KWANGWANASE TAXI RANK AND	



LGKZNG14-2019-JUL

REGION: ALL

1)	Application Number: APP0111092	2)	Gazette Number: LGKZNG14-2019-JUL
3)	Applicant: S NKWANYANA ID NO. 8904085577083 Association: OLD ESHOWE ROAD TAXI ASSOCIATION	4)	Applicant Address: P O BOX 1791 EMPANGENI 3880
5)	Existing Licence Holder: ED ZULU ID NO. 6904070617086	6)	Existing Licence Holder Address: P.O. BOX 7095 EMPANGENI RAIL
			3910
7)	Type of application: NORMAL TRANSFER	8)	Operating Licence Number: LGKZN0703000031
9)	Vehicle Type: MINIBUS	10)	1 X 13 (SEATED) + 0 (STANDING)
11)	Region: UTHUNGULU		
12.1	2207XJ2207XJ00051587 - OLD ESHOWE TO EMPANGENIE (EKUPHUML FROM OLD ESHOWE,PICK AND DROPS EMHLALINI, ENKWALINI, KWA MATSHAMNYAMA DROP PASSENGERS TO BOXER RANK RETURN DO	AQHAMUKA, MS	
12.2	22071T2207XJ10051588 - OLD ESHOWE (MEVAMHLOPHE) TO EMPANO	GENI	
	BINGOMA, ESIPHETHWINI, ENQATHAYI,KWAMSWELI, KHELI,OHUBANI RETURN DOING PICK AND DROPS TO BOXER RANK EMPANGENI.	DABA, MANKWA	ANYANENI, DIPHINI, SUNDWINI, MEVAMHLOPHE DIRECT AND
12.3	22071T2207XJ10051590 - OLD ESHOWE (NQOLENI) TO EMPANGENI		
	BHOFANISI, DLANGUBO, FASIMBA, KWAMTHEMBU, MNQADAYI, NOMN BOXER RANK, EMPANGENI DIRECT AND RETURN AND DROP DOING		NI, NGODINI, MAKHEHLE, NTSHELUNTSHELU, MNGAMPONDO TO
	ALTERNATIVE ROUTE TO EMPANGENI.		

TURN LEFT WEIGHTMON, STRAIGHT ALONG BIYELA STREET, TURN RIGHT BRYNE STREET, DROP OFF PASSENGERS, BACK TO THE RANK.



LGKZNG14-2019-JUL

REGION: ALL

1) Application Number: APP0111619

3) Applicant: PB SITHOLE ID NO. 6912090369083

Association: KWA-MASHU TAXI OWNERS ASSOCIATION

5) Existing Licence Holder: BI SITHOLE

ID NO. 6306185338089

2) Gazette Number: LGKZNG14-2019-JUL

4) Applicant Address: J770 SIBHUBHU ROAD KWAMASHU

4360

6) Existing Licence Holder Address:

J 770 SIBHUBHU ROAD KWA-MASHU, DURBAN KWA ZULU-NATAL

4360

7) Type of application: RENEWAL AND DECEASED TRANSFER

9) Vehicle Type: MINIBUS

8) Operating Licence Number: LGKZN1403000176

10) 1 X 15 (SEATED) + 0 (STANDING)

11) Region: GREATER NORTH

12.1 2206UW2206RK00048170 - KWA-MASHU TO PINETOWN

MALANDELA ROAD, INANDA ROAD, INANDA HIGHWAY, RIGHT INTO THE M19, ALONG M19,LEFT INTO SHEPSTONE ROAD, INTO BEVISS ROAD, RIGHT INTO OLD MAIN ROAD (M31),LEFT INTO CROMPTON STREET, RIGHT INTO HILL STREET AND PROCEED TO THE TAXI RANK IN HILL STREET.

12.2 2206UB21004R00048164 - FROM KWAMASHU SECTIONS C,D,& B,K & J AND L & M TO DURBAN

2.1 C. D & B:

UBUBANE ROAD, RIGHT INTO ISIGWEGWE ROAD, INTO ISIPINGO ROAD, LEFT INTO AMANZIMTOTI ROAD, LEFT INTO MALANDELA ROAD, INTO INANDA ROAD, INTO INANDA HIGHWAY, RIGHT INTO N2, INTO WESTERN FREEWAY (N3) ALONG WESTERN FREEWAY (N3), LEFT TO BEREA ROAD NORTH, OLD DUTCH ROAD, ALICE STREET, RIGHT INTO GREY STREET, LEFT INTO COMMERCIAL, LEFT INTO FIELD TO SOLDIER'S WAY TAXI RANK.

AI TERNATIVEI Y

FROM COMMERCIAL ROAD, RIGHT GARDNER STREET, RIGHT INTO PINE STREET INTO WESTERN FREEWAY.

ALTERNATIVELY.

MALANDELA ROAD, M25, N2, INTO WESTERN FREEWAY (N3).

2.2 K & J

NKONJANE ROAD, LEFT INTO SIGWACA ROAD, RIGHT INTO PHOTHWE ROAD, RIGHT INTO MPANGELE ROAD, LEFT INTO MCAKA ROAD, LEFT INTO MKHIWANE ROAD, RIGHT INTO NYALA ROAD, INTO UNDLONDLO ROAD, RIGHT INTO MALANDELA ROAD, INANDA ROAD, INTO INDANDA HIGHWAY, RIGHT INTO N2 INTO WESTERN FREEWAY (N3) EAST BOUND, ALONG TO WESTERN FREEWAY (N3), LEFT TO BEREA ROAD NORTH,INTO OLD DUTCH ROAD, ALICE STREET, RIGHT INTO GREY STREET, LEFT INTO COMMERCIAL, LEFT INTO FIELD, TO SOLDIER'S WAY TAXI RANK.

ALTERNATIVELY

FROM COMMERCIAL ROAD, RIGHT INTO GARDNER STREET, RIGHT INTO PINE STREET TO WESTERN FREEWAY.

ALTERNATIVELY.

MALANDELA ROAD, M25, N2, INTO WESTERN FREEWAY (N3).

2.3. L & M:

BHEJANE ROAD, RIGHT INTO HLOBANE ROAD, LEFT INTO LUTHULI ROAD, RIGHT INTO ZULU ROAD, LEFT INTO NTOMBELA ROAD, RIGHT INTO MALANDELA ROAD, INTO INANDA ROAD, INTO INANDA HIGHWAY, RIGHT INTO N2 WESTERN FREEWAY (N3) EAST BOUND, ALONG TO WESTERN FREEWAY (N3), LEFT TO BEREA ROAD, INTO OLD DUTCH ROAD, ALICE STREET, RIGHT INTO GREY STREET, LEFT INTO COMMERCIAL, LEFT INTO FIELD STREET, TO SOLDIER'S WAY TAXI RANK.

ALTERNATIVELY.

FROM COMMERCIAL ROAD, RIGHT INTO GARDNER STREET, RIGHT INTO PINE STREET TO WESTERN FREEWAY.

ALTERNATIVELY.

MALANDELA ROAD, M25, N2, INTO WESTERN FREEWAY (N3).

ALTERNATIVELY.

NYALA ROAD, LEFT INTO PHITHI, INTO MDONI ROAD, NYALA, INTO MBONDWE ROAD, RIGHT INTO SIBISI ROAD, INTO MKHWANAZI ROAD, LEFT INTO MAKHATHINI ROAD, LEFT INTO MLANGENI ROAD, LEFT INTO NTOMBELA ROAD INTO INANDA ROAD, INTOINANDA HIGHWAY, RIGHT INTO N2 INTO WESTERN FREEWAY (N3) EAST BOUND, ALONG TO WESTERN FREEWAY (N3), LEFT TO BEREA ROAD NORTH, INTO OLD DUTCH ROAD, ALICE STREET, RIGHT INTO GREY STREET, LEFT INTO COMMERCIAL, LEFT INTO FIELD STREET, TO SOLDIER'S WAY TAXI RANK.

ALTERNATIVELY.

FROM COMMERCIAL ROAD, RIGHT INTO GARDNER STREET, RIGHT INTO PINE STREET TO WESTERN FREEWAY.

ALTERNATIVELY.

MALANDELA ROAD, M25, N2 INTO WESTERN FREEWAY (N3)



LGKZNG14-2019-JUL

REGION: ALL

12.3 | 2206UW21004R00048158 - KWA-MASHU TOWNSHIP TO DURBAN

FROM KWA-MASHU TAXI RANK, INTO MALANDELA ROAD, INTO INANDA ROAD, INTO INANDA HIGHWAY, RIGHT INTO N2, INTO WESTERN FREEWAY (N3) ALONG THE WESTERN FREEWAY (N3), LEFT INTO BEREA ROAD NORTH, INTO OLD DUTCH ROAD, ALICE STREET, RIGHT INTO GREY STREET, LEFT INTO COMMERCIAL, LEFT INTO FIELD STREET TO SOLDIER'S WAY TAXI RANK.

FROM COMMERCIAL ROAD, TURN RIGHT INTO GARDNER STREET, RIGHT INTO PINE STREET TO WESTERN FREEWAY

FROM SOLDIER'S WAY TAXI RANK, TO FIELD STREET, LEFT INTO LEOPOLD STREET, TO CANNONGATE ROAD, INTO WESTERN FREEWAY (N3), INTO N2, INANDA ROAD OFF-RAMP, INANDA HIGHWAY, MALANDELA ROAD.

12.4 2206UW2206UW00048169 - KWA-MASHU TO STANGER

FROM APPROVED TAXI RANK IN KWA-MASHU TO APPROVED TAXI RANK IN STANGER TO VERULAM ALONG MALANDELA ROAD, RIGHT INTO M25, LEFT INTO THE N2, ALONG THE N2 LEFT INTO M41, ALONG THE M41 RIGHT INTO WICK STREET, LEFT INTO IRELAND STREET, RIGHT INTO WICK STREET, RIGHT INTO R102, PROCEED ALONG R102, PROCEED ALONG R102 TO STANGER DIRECT AND RETURN.

12.5 2206UW2206M100048173 - KWA-MASHU TO POINT

INWARDS: FROM KWA-MASHU TAXI RANK INTO MALANDELA ROAD, INTO M25 INTO NORTH COAST ROAD, INTO UMGENI ROAD, LEFT INTO ARGYLE ROAD, RIGHT INTO BRICKHILL ROAD, INTO POINT ROAD, DIRECT AND RETURN.

OUTWARDS: FROM POINT ROAD, RIGHT INTO BAY TERRACE ROAD, RIGHT INTO STANGER STREET, INTO ARGYLE ROAD, INTO UMGENI ROAD, INTO M25, LEFT INTO MALANDELA ROAD, INTO KWA-MASHU TAXI RANK.

12.6 | 2206UW2206UD00048176 - KWA-MASHU TOWNSHIP TO KWA-MASHU L & M

FROM KWA-MASHU TO CROSSROADS.

KWA-MASHU TAXI RANK TO CROSSROAD VIA MALANDELA ROAD, LEFT INTO BHEJANE ROAD, RIGHT INTO HLOBANE ROAD, LEFT INTO NDLONDLO ROAD, LEFT INTO LUTHULI ROAD, RIGHT INTO ZULU ROAD, LEFT INTO NTOMBELA ROAD INTO MALANDELA ROAD (CROSSROAD TAXI RANK).

10.2 FROM KWA-MASHU TO M SECTION (NHLUNGWANE).

FROM KWA-MASHU TAXI RANK VIA MALANDELA ROAD LEFT INTO BHEJANE ROAD, LEFT INTO NYALA ROAD LEFT INTO MPUKANE ROAD, RIGHT INTO NYALA ROAD, LEFT INTO BESTER TAXI RANK AND RETURN ALONG THE SAME ROUTE.

10.3 FROM KWA-MASHU TO BESTER

FROM KWA-MASHU TAXI RANK TO BESTER VIA MALANDELA ROAD, INTO BHEJANE ROAD, LEFT INTO SIBISI ROAD, RIGHT INTO NYALA ROAD, RIGHT INTO BUNGEZI ROAD, RIGHT INTO NTUZUMA ACESS ROAD, TO BESTER RANK AND RETURN ALONG THE SAME ROUTE.

10.4 FROM KWA-MASHU TO L SECTION

KWA-MASHU TAXI RANK INTO MALANDELA ROAD, INTO BHEJANE ROAD, LEFT INTO NYALA ROAD, INTO MBONDWE ROAD,RIGHT INTO INGCEBO DRIVE, LEFT INTO IMBONDWE ROAD, LEFT INTO PHITHI ROAD,DIRECT AND RETURN.

10.5 FROM KWA-MASHU TAXI RANK TO N SECTION.

FROM KWA-MASHU TAXI RANK INTO MALANDELA ROAD, INTO BHEJANE ROAD, LEFT INTO NYALA ROAD, INTO UNDIYAZANA DRIVE, LEFT INTO MBONDWE ROAD, LEFT INTO EGUGWINI STREET, LEFT INTO UMATHINTA DRIVE, LEFT INTO IBOHLOLOLO DRIVE, AND RETURN ALONG THE SAME ROUTE.

10.6 KWA-MASHU TAXI RANK TO K & J.

FROM KWA-MASHU TAXI RANK INTO MALANDELA ROAD, RIGHT INTO MKHIWANE ROAD, LEFT INTO MCAKA ROAD, RIGHT INTO MPANGELE ROAD, LEFT INTO PHOTHWE ROAD, LEFT INTO QOPHAMUTHI ROAD, LEFT INTO SAGWACA ROAD, RIGHT INTO NKONJANE ROAD LEFT INTO MALANDELA ROAD, AND RETURN TO THE RANK.

12.7 | 2206UW2206RK00048168 - KWA-MASHU TO PINETOWN

3 A. FROM APPROVED TAXI RANK IN KWA-MASHU TO APPROVED TAXI RANK IN PINETOWN VIA BESTER, CROSSROADS DIRECT AND RETURN.ALONG MALANDELA ROAD, LEFT INTO BHEJANE ROAD, ALONG BHEJANE ROAD, LEFT INTO SIBISI ROAD, RIGHT INTO NYALA ROAD, RIGHT INTO BHUNGEZI ROAD, RIGHT INTO NTUZUMA ACCESS, RIGHT INTO M25 ON- RAMP AND PROCEED TO BESTER'S TAXI RANK.

ALONG MALANDELA ROAD, LEFT INTO BHEJANE ROAD, RIGHT INTO ZULU ROAD, LEFT INTO NTOMBELA ROAD, LEFT INTO MALANDELA ROAD AND PROCEED TO CROSSROADS TAXI RANK.

FROM THE RANK AT KWA-MASHU STATION ALONG ANY OF THE ROUTES ABOVE INTO AND ALONG MALANDELA ROAD, INTO INANDA ROAD, RIGHT INTO THE N2, RIGHT INTO M19, ALONG THE M19, INTO ST.JOHN AVENUE, RIGHT INTO OLD MAIN ROAD (M31), LEFT INTO CROMPTON ROAD, RIGHT INTO HILL STREET AND PROCEED TO THE TAXI RANK.

12.8 2206UW2206U200048172 - KWA-MASHU TO VERULAM

KWA-MASHU STATION, INTO MALANDELA ROAD, INTO HUNSLET ROAD, RIGHT INTO ABERDARE DRIVE, LEFT INTO PHOENIX HIGHWAY, LEFT INTO R102, ALONG R102, RIGHT INTO WICKS STREET, LEFT INTO IRELAND STREET, RIGHT INTO MOSS STREET RIGHT INTO WICKS STREET, LEFT INTO R102, ALONG R102, RIGHT INTO NORTHERN DRIVE, RIGHT INTO PHOENIX HIGHWAY, RIGHT INTO INDUSTRIAL PARK ROAD, INTO NTUZUMA ACCESS ROAD, LEFT INTO BHUNGEZI ROAD, LEFT INTO NYALA, RIGHT INTO BHEJANE ROAD AND PROCEED TO THE RANK ON MALANDELA ROAD AT KWAMASHU STATION.

12.9 2206UW2206UJ00048174 - KWA-MASHU TO KWA-MASHU B D

ROUTE TO C,B & D.

FROM KWA-MASHU B RANK TO KWA-MASHU TAXI RANK (UMSUNDUZI ROAD) INTO AMANZIMTOTI ROAD, UBUBANE ROAD, LEFT INTO ISIHLABELELO ROAD, LEFT INTO SIKHINDI ROAD, LEFT INTO GIYA ROAD, RIGHT INTO PHEPHELO ROAD, RIGHT INTO MQHINO ROAD, RIGHT INTO THABATHA ROAD, RIGHT INTO SIKHINDI ROAD AND BACK TO ISIHLABELELO ROAD, VIA UMBANDO ROAD, INTO SIGWEGWE ROAD, INTO UMSUNDUZI ROAD TO KWA-MASHU TAXI RANK (UMSUNDUZI RANK) AND BACK WITH THE SAME



LGKZNG14-2019-JUL

REGION: ALL

12.10

2206UW2206UW00048175 - CROSSROADS TO KWA-MASHU

FROM CROSSROADS TAXI RANK TO C & D VIA MALANDELA ROAD, INTO UBUBANE ROAD, RIGHT INTO SIGWEGWE ROAD, LEFT INTO INGOME ROAD, RIGHT INTO AMANZIMTOTI ROAD, RIGHT INTO ISIPINGO ROAD AND RETURN BACK ALONG THE SAME ROUTE.

FROM CROSSROADS TAXI RANK TO KWA-MASHU STATION VIA MALANDELA ROAD, RIGHT INTO NTOMBELA ROAD, RIGHT INTO ZULU ROAD, LEFT INTO LUTHULI ROAD, RIGHT INTO NDLONDLO ROAD, RIGHT INTO HLOBANI ROAD, LEFT INTO BHEJANE ROAD INTO KWA-MASHU TAXI RANK (MALANDELA ROAD) AND RETURN ALONG THE SAME ROUTE.



LGKZNG14-2019-JUL

REGION: ALL

Gazette Number: LGKZNG14-2019-JUL

Existing Licence Holder Address:

Application Number: APP0111949 1)

Applicant: SNP NGIDI 3) ID NO. 7009040481081

Association: MALUKAZI TAXI ASSOCIATION

Existing Licence Holder: NOT APPLICABLE 5)

ID NO. NOT APPLICABLE

Type of application: NEW OPERATING LICENCE 7)

Vehicle Type: MINIBUS 9) Region: NINGIZMU 2

11)

Operating Licence Number: NOTAVAILABLE 8)

1 X 13 (SEATED) + 0 (STANDING) 10)

Applicant Address:

NOT APPLICABLE

P O BOX 24311

ISIPINGO 4110

12.1

2206QE21004R00049626 - PHILANI VALLEY TO DURBAN
FROM PHILANI VALLEY TO M35 TURN RIGHT INTO JEFFELS ROAD, CONTINUE TO WILCOX ROAD, TURN RIGHT INTO PROSPECTON ROAD, CONTINUE
WITH PROSPECTON ROAD AND TURN RIGHT INTO NZ, AND PROCEED LEFT INTO M4 (INKOSI ALBERT LUTHULI), TURN RIGHT INTO WEST STREET,
LEFT INTO FIELD STREET, INTO QUEEN STREET AND PROCEED TO RANK 104. FROM QUEEN STREET TAXI RANK, RIGHT INTO ALBERT STREET, LEFT
INTO LEOPOLD STREET, LEFT INTO MARKET ROAD, DIRECT INTO THE M4 AND RETURN TO PHILANI VALLEY ALONG THE REMAINDER OF THE FORWARD ROUTE IN REVERSE.

2)

4)

6)

12.2 2206QE2209WC00049624 - FROM THE TAXI RANK, CORNER OF LOTUS AND POSTUM ROADS, ALONG POSTUM ROAD, PICKING UP AT THE TAXI STOPS NEAR THE INTERSECTION WITH ROADS 6,5,4,3 AND 2 AND PROCEED ALONG POSTUM ROAD, RIGHT INTO M35 LEFT INTO OLD MAIN ROAD, LEFT INTO ALEXANDRA AVENUE, LEFT INTO RANK C NEAR REDBRO CENTRE, DROP OFF AND PICK UP PASSENGERS AND RETURN TO MALUKAZI TAXI RANK ALONG THE SAME ROUTE IN REVERSE

12.3

2209WC2209WC00049625 - ISIPINGO TO ISIPINGO FROM THE TAXI RANK ON ROAD 2456, NEAR EZIMBOKODWENI RIVER, ALONG ROADS 2456, LEFT INTO ROAD 2462, PICKING UP AT DESIGNATED TAXI STOPS, PROCEED ALONG 2456, NEAR EZIMBONOUVENI NIVEY, ALONG ROADS 2496, LEFT INTO ROAD 2402, PICKING UP AT DESIGNATED TAIL STOPS, PROCEED ALONG 2456, PASSING ROADS 2464, 2462, EMAFEYZINI PRIMARY SCHOOL, 2456 AND 2403. TURN RIGHT INTO ROAD 2403 AND PROCEED TO PICK NEAR ROAD 2430, TURN LEFT INTO ROAD 2455, RIGHT INTO 2472 AND PROCEED PASSING ROADS 2403 INTO 2472 INTO 2474 PASSING 2475 AND CONTINUE ALONG 2474 TO SOUTH SPINAL ROAD. TURN RIGHT INTO SOUTH SPINAL ROAD, LEFT INTO MR 80, PICKING UP NEAR ROAD 2448 AND MRS. TURN LEFT INTO MS5 AND PICK UP AT TAXI STOP ON M 35 AND PROCEED ALONG MRS, PICK UP NEAR ROAD 2103 (NEAR SHELL GARAGE) AND PROCEED PASSING ROAD 108042, PASSING THE POWER STATION, LEFT AT THE FIRST ROBOT INTO OLD MAIN ROAD (ISIPINGO), LEFT AT SECOND ROBOT INTO ALEXANDRA AVENUE AND PROCEED ALONG ALEXANDRA AVENUE TO RANK C IN ISIPINGO (NEAR REDBRO CENTRE). AND RETURN ALONG THE SAME ROUTE IN REVERSE.



LGKZNG14-2019-JUL

REGION: ALL

Application Number: APP0111633 1)

Applicant: N DLAMINI 3) ID NO. 8512115843084

Association: CATOR-MANOR TAXI ASSOCIATION

Gazette Number: LGKZNG14-2019-JUL 2)

> Applicant Address 1821 SIYANDA ROAD CATOR MANOR MAYVILLE

4058 **Existing Licence Holder Address:** 6)

NOT APPLICABLE

Existing Licence Holder: NOT APPLICABLE 5)

ID NO. NOT APPLICABLE

Operating Licence Number: LKNKZN0151886 8)

1 X 9-16 (SEATED) + 0 (STANDING) 10)

Type of application: NEW OPERATING LICENCE 7)

Vehicle Type: MINIBUS TAXI 9) 11) Region: DURBAN CENTRAL

21004R21004R00047727 - CATO MANOR TO DURBAN 12.1

ROUTE 2

FROM RANK NO. 70 (DURBAR ROAD) CATO MANOR TO DURBAN (VICTORIA STREET TAXI STOP)

FROM RANK NO.70 ON DURBAR ROAD, ALONG DUNBAR ROAD, RIGHT INTO WIGGINS ROAD, LEFT INTO BELLAIR ROAD, RIGHT INTO JAN SMUTS HIGHWAY, LEFT INTO BRICKFIELD ROAD, LEFT INTO RANDLES ROAD, LEFT INTO AN ONRAMP TO THE WESTERN FREEWAY (N3), EASTBOUND, ALONG THE N3, LEFT INTO AN OFF-RAMP T BEREA ROAD NORTH, RIGHT INTO BOTANIC GARDENS ROAD, LEFT INTO BEREA ROAD SOUTH, INTO BEREA ROAD, INTO WEST STREET LEFT INTO FIELD STREET LEFT INTO QUEENS STREET RIGHT INTO VICTORIA STREET TO THE END OF POINT ON VICTORIA STREET OPPOSITE SOLDIERS 'WAY BUS RANK.

4)

ALTERNATIVE - ROUTE

ALTERNATIVE - ROUTE
FROM RANK NO.70 ON DUNBAR ROAD ALONG DUNBAR ROAD, LEFT INTO BOOTH ROAD INTO FRANCOIS ROAD, LEFT INTO UMBILO ROAD [RIGHT INTO
BEREA ROAD INTO WEST STREET OR INTO GALE STREET, RIGHT INTO MOORE ROAD, LEFT INTO WARWICK AVENUE (ALONG WARWICK AVENUE,
LEFT INTO CANONGATE ROAD AND PROCEED TO CANONGATE SOUTH TAXI RANK) OR (RIGHT INTO WEST STREET)] - LEFT INTO FIELD STREET, LEFT
INTO QUEEN STREET, RIGHT INTO VICTORIA STREET TO THE END POINT ON VICTORIA STREET OPPOSITE SOLDIERS WAY BUS RANK.

RESTRICTED FROM PICKING UP ALONG BEREA ROAD SOUTH AND WEST STREET

12.2 239GUT20018400047779 - PUTNEY PLACE (ENSIMBINI) TO DURBAN TAXI RANK

ENSIMBINI (PUTNEY PLACE) TO DURBAN (VICTORIA STREET TAXI STOP)

FROM THE STARTING POINT AT THE INTERSECTION OF NUBIAN AVENUE AND PUTNEY PLACE/STAFFORD CRESCENT, ALONG NUBIAN AVENUE, LEFT INTO BOROUGH ROAD, LEFT INTO DUNBAR ROAD, RIGHT INTO WIGGINS ROAD, LEFT INTO BELLAIR ROAD, RIGHT INTO JAN SMUTS HIGHWAY LEFT INTO BRICKFIELD ROAD, LEFT INTO RANDLES ROAD, LEFT INTO AN ON-RAMP TO THE WESTERN FREEWAY (N3)EASTBOUND, ALONG THE N3, LEFT INTO AN OFF-RAMP TO BEREA ROAD NORTH, RIGHT INTO BOTANIC GARDENS ROAD, LEFT INTO BEREA ROAD SOUTH, INTO BEREA ROAD INTO WEST STREET, LEFT INTO FIELD STREET, LEFT INTO QUEENS STREET, RIGHT INTO VICTORIA STREET TO THE END POINT OF VICTORIA STREET OPPOSITE SOLDIER'S WAY BUS RANK

ALTERNATIVE

FROM THE STARTING POINT AT THE INTERSECTION OF NUBIAN AVENUE AND PUTNEY PLACE/STAFFORD CRESCENT, ALONG NUBIAN AVENUE, RIGHT INTO BOROUGH ROAD, RIGHT INTO DUNBAR ROAD, LEFT INTO BOOTH ROAD, INTO FRANCOIS ROAD, LEFT INTO UMBILO ROAD (RIGHT INTO BEREA ROAD INTO WEST STREET OR INTO GALE STREET, RIGHT INTO MOORE ROAD, LEFT INTO WARWICK AVENUE (ALONG WARWICK AVENUE, LEFT INTO CANONGATE ROAD AND PROCEED TO CANONGATE SOUTH TAXI RANK) OR RIGHT INTO WEST STREET), LEFT INTO FIELD STREET, LEFT INTO QUEEN STREET, RIGHT INTO VICTORIA STREET TO THE END POINT ON VICTORIA STREET OPPOSITE SOLDIER'S WAY BUS RANK. INWARD JOURNEY - FROM ENSIMBINI (PUTNEY PLACE) TO DURBAN (CANONGATE SOUTH TAXI RANK)FROM THE STARTING POINT AT THE INTERSECTION OF NUBIAN AVENUE, LEFT INTO BOROUGH ROAD, LEFT INTO DUNBAR ROAD, RIGHT INTO WIGGINS ROAD, LEFT INTO DUNBAR ROAD, RIGHT INTO WIGGINS ROAD, LEFT INTO AN ON-RAMP TO THE WESTERN FREEWAY(N3), EASTBOUND, ALONG THE N3, LEFT INTO AN OFF-RAMP TO BEREA ROAD NORTH, INTO OLD DUTCH ROAD, RIGHT INTO MARKET ROAD, RIGHT INTO LEOPOLD STREET, INTO CANONGATE ROAD AND PROCEED TO THE ROAD SOUTH TAXI RANK TO THE END POINT AT CANONGATE ROAD SOUTH TAXI RANK

RESTRICTED FROM PICKING UP ALONG BEREA ROAD SOUTH AND WEST STREET.

RETURN

FROM CANONGATE SOUTH TAXI RANK (DURBAN) TO: ENSIMBINI (PUTNEY PL.) INTO CANONGATE ROAD, INTO THE WESTERN FREEWAY, (N3), WESTBOUND LEFT INTO AN OFF-RAMP TO BRICKFIELD ROAD, LEFT INTO BRICKFIELD ROAD, RIGHT INTO JAN SMUTS HIGHWAY, LEFT INTO BELLAIR ROAD, RIGHT INTO WIGGINS ROAD, LEFT INTO DUNBAR ROAD, RIGHT INTO BOROUGH ROAD, RIGHT INTO NUBIAN AVENUE AND PROCEED TO THE END POINT AT THE INTERSECTION OF NUBIAN AVENUE AND PUTNEY PLACE AND STAFFORD CRESCENT. RETURN JOURNEY - FROM VICTORIA STREET TAXI STOP TO STARTING POINT: ENSIMB.



LGKZNG14-2019-JUL

REGION: ALL

12.3 21004R21004R00047783 - DURBAN METRO TO DURBAN METRO

INWARD JOURNEY FROM RANK NO.70 (DUNBAR ROAD) CATO MANOR TO DURBAN (CANONGATE SOUTH TAXI RANK)

FROM RANK NO.70 ON DUNBAR ROAD, ALONG DUNBAR ROAD, RIGHT INTO WIGGINS ROAD, LEFT INTO BELLAIR ROAD, RIGHT INTO JAN SMUTS HIGHWAY, LEFT INTO BRICKFIELD ROAD, LEFT INTO RANDLES ROAD, LEFT INTO AN ON-RAMP TO THE WESTERN FREEWAY, (N3), EASTBOUND, (N3), ALONG THE N3, LEFT INTO AN OFF-RAMP TO BEREA ROAD NORTH, ALONG BEREA ROAD NORTH, INTO OLD DUTCH ROAD, RIGHT INTO MARKET ROAD, RIGHT INTO LEOPOLD STREET, INTO CANONGATE ROAD AND PROCEED TO THE END POINT AT CANONGATE SOUTH TAXI RANK.

FROM CANONGATE ROAD SOUTH TAXI RANK (DURBAN) TO STARTING POINT: RANK NO:70 (DURBAR ROAD) CATO MANOR.

INTO CANONGATE ROAD, INTO WESTERN FREEWAY (N3), WESTBOUND, LEFT INTO AN OFF-RAMP TO BRICKFIELD ROAD, LEFT INTO BRICKFIELD ROAD, RIGHT INTO JAN SMUTS HIGHWAY, LEFT INTO BELLAIR ROAD, RIGHT INTO WIGGINS ROAD, LEFT INTO DUNBAR ROAD, ALONG DUNBAR ROAD AND PROCEED TO RANK NO:70 ON DUNBAR ROAD.

FROM VICTORIA STREET TAXI STOP TO STARTING POINT: RANK NO:70 (DUNBAR ROAD) CATO MANOR.

FROM PICK UP POINT ON VICTORIA STREET, RIGHT INTO QUEEN STREET, RIGHT INTO RUSSEL STREET, LEFT INTO LEOPOLD STREET, INTO CANONGATE ROAD, INTO THE WESTERN FREEWAY (N3) WESTBOUND, LEFT INTO AN OFF-RAMP TO BRICKFIELD ROAD, LEFT INTO BRICKFIELD ROAD, RIGHT INTO JAN SMUTS HIGHWAY, LEFT INTO BELLAIR ROAD, RIGHT INTO WIGGINS ROAD, LEFT INTO DUNBAR ROAD, ALONG DUNBAR ROAD AND PROCEED TO RANK NO:70 ON DUNBAR ROAD

12.4

21004R21004R00047785 - CATO MANOR (DUNBAR ROAD) TO DURBAN (CANNON GATE SOUTH)
FROM RANK NO.70 DUNBAR ROAD, ALONG DUNBAR ROAD, CROSS OVER BOOTH ROAD, INTO RIDGE VIEW ROAD, LEFT INTO SUNDERLAND ROAD,
LEFT INTO UMKUBAAN DRIVE, RETURN ALONG UMKUBAAN DRIVE, RIGHT INTO RIDGE VIEW ROAD, RIGHT INTO BOOTH ROAD, LEFT INTO BELLAIR
ROAD, AND PROCEED ALONG BELLAIR ROAD TO THE RANK ON BELLAIR ROAD, AND PROCEED ALONG BELLAIR ROAD, RIGHT INTO JAN SMUTS
HIGHWAY, LEFT INTO BRICKFIELD ROAD, LEFT INTO RANDLES ROAD, LEFT INTO AN ON-RAMP TO THE WESTERN FREEWAY (N3), EASTBOUND,
ALONG THE N3, LEFT INTO AN OFF-RAMP TO BEREA ROAD NORTH INTO OLD DUTCH ROAD, RIGHT INTO MARKET STREET, RIGHT INTO LEOPOLD STREET, INTO CANONGATE SOUTH TAXI RANK.

AI TERNATIVE

RIGHT INTO BOTANIC GARDENS ROAD, LEFT INTO BEREA ROAD SOUTH, INTO BEREA ROAD, INTO WEST STREET, LEFT INTO FIELD STREET, LEFT INTO QUEEN STREET, RIGHT INTO VICTORIA STREET TO THE END POINT ON VICTORIA STREET OPPOSITE SOLDIERS WAY BUS RANK AND RETURN AS PER 4.2 OR 4.4

RETURN

RETURN
FROM VICTORIA STREET TAXI STOP TO STARTING POINT: RANK NO: 70 (DUNBAR ROAD) CATO MANORS.
FROM PICK UP POINT ON VICTORIA STREET, RIGHT INTO QUEEN STREET, RIGHT INTO RUSSEL STREET, LEFT INTO LEOPOLD STREET, INTO
CANONGATE ROAD INTO THE WESTERN FREEWAY (N3), WESTBOUND, LEFT INTO AN OFF-RAMP TO BRICKFIELD ROAD, LEFT INTO BRICKFIELD,
RIGHT INTO JAN SMUTS HIGHWAY, LEFT INTO BELLAIR ROAD, RIGHT INTO WIGGINS ROAD, LEFT INTO DUNBAR ROAD, ALONG DUNBAR ROAD AND
PROCEED TO RANK NO: 70 DUNBAR.

INTO GALE STREET, RIGHT INTO MOORE ROAD, LEFT INTO WARWICK AVENUE, [ALONG WARWICK AVENUE, LEFT INTO CANONGATE ROAD AND PROCEED TO CANONGATE SOUTH TAXI RANK] AND RETURN AS PER 4.2

FROM CANONGATE SOUTH TAXI RANK, INTO CANONGATE ROAD, INTO WESTERN FREEWAY N3. WESTBOUND, LEFT INTO CANONGATE ROAD, INTO AN OFF-RAMP TO BRICKFIELD ROAD, RIGHT INTO JAN SMUTS HIGHWAY, LEFT INTO BELLAIR ROAD PROCEED LEFT INTO BOOTH ROAD, LEFT INTO RIDGE VIEW ROAD, LEFT INTO SUNDERLAND ROAD, LEFT INTO UMKUBAAN DRIVE, RETURN ALONG UMKUBAAN DRIVE, RIGHT INTO RIDGE VIEW ROAD, ACROSS BOOTH ROAD INTO DUNBAR ROAD AND PROCEED TO RANK NO: 70 ON DUNBAR ROAD.



LGKZNG14-2019-JUL

1)	Application Number: APP0111952	2)	Gazette Number: LGKZNG14-2019-JUL
3)	Applicant: IN MATIWANE	4)	Applicant Address:
	ID NO. 5211010729083 Association: M.N.R (UMLAZI WEST) TAXI ASSOCIATION		111 ETTRIDE RD BLUFFK
	,		WAZULU-NATAL
			4052
5)	Existing Licence Holder: NOT APPLICABLE	6)	Existing Licence Holder Address:
'	ID NO. NOT APPLICABLE	٠,	NOT APPLICABLE
7)	Type of application: NEW OPERATING LICENCE	8)	Operating Licence Number: LGKZN1203000049
9)	Vehicle Type: MINIBUS	10)	1 X 15 (SEATED) + 0 (STANDING)
11)	Region: NINGIZMU 2	•	
12.1	2202IR2202IR00049126 - FROM THE CORNER OF NGQWELE ROAD AND UKHO NO.1103, LEFT INTO ROAD NO.1204 AND PROCEED TO EZINDONGENI.	DZI ROAI	D (UMLAZI STATION), ALONG NGQWELE ROAD, INTO ROAD
12.2	2202IR2202IR00049128 - FROM CORNER OF NGQWELE ROAD AND UKHOZI R		
	MANGOSUTHU HIGHWAY, RIGHT INTO ROAD NO.1204, LEFT INTO ROAD NO. MANGOSUTHU HIGHWAY AND PROCEED TO EZINDONGENI.	1203, IN	TO ROAD NO.1403, LEFT INTOPHILA NOWANDWE ROAD, LEFT INTO
12.3	2202IR2202IR00049129 - FROM THE CORNER OF NGQWELE ROAD AND UKHO		
	NO.1103, RIGHT INTO MABHUDU ROAD, LEFT INTO MQANGALA ROAD, RIGHT INTO MQANGALA ROAD, RIGHT INTO MAPHITHA ROAD, AND RETURN ALONO		
	ROAD, RIGHT INTO ROAD NO.1103, LEFT INTO ROAD NO.1204 AND PROCEEL		
12.4	2202IR2202IR00049518 - CHARTER SERVICE FROM APPROVED TAXI RANK IN UMLAZI (M.N.R. UMLAZI WEST) TO POINTS \	VITHIN T	THE PROVINCE OF KWAZULU-NATAL ONLY NO PICKING UP OR
	SETTING DOWN OF PASSENGERS EN ROUTE.		THE PROVINCE OF THE EDGE WITH E ONE IT. HO F TOKING OF OR
12.5	2202IR2202IR00049123 - 2. FROM CORNER NGQWELE ROAD AND UKHOZI RO HIGHWAY, AND PROCEED TO CORNER OF ROAD 1202 AND MANGOSUTHU H		
12.6	2202IR2202IR00049124 - FROM THE CORNER OF NGQWELE ROAD AND UKHO		
	MANGOSUTHU HIGHWAY, LEFT INTO JOSIAH DLAMINI ROAD, INTO ROAD NO AND PROCEED TO EZINDONGENI.	-	
12.7	2202IR2202IR00049125 - FROM THE CORNER OF NGQWELE ROAD AND UKHO MANGOSUTHU HIGHWAY. LEFT INTO JOSIAH DLAMINI ROAD. RIGHT INTO MI		
	ROAD, LEFT INTO SCQALABA AVENUE, RIGHT INTO MPEVU ROAD, RIGHT IN		
12.8	HIGHWAY AND PROCEED EZINDONGENI. 2202IR2202IR00049127 - FROM THE CORNER OF NGQWELE ROAD AND UKHO	771 POAI	D (LIMI AZI STATION). ALONG NGOWELE BOAD LEET INTO
12.0	MANGOSUTHU HIGHWAY, RIGHT INTO ROAD NO.1403, INTO ROAD NO.1203,		
12.9	2202IR2202IR00049130 - FROM CORNER OF NGQWELE ROAD AND UKHOZI R MNAGOSUTHU HIGHWAY, LEFT INTO ROAD NO. 403, RIGHT INTO VENI YENI MANGOSUTHU HIGHWAY.		
12.10	2202IR2202IR00049131 - FROM ALL THE ROUTES (1-) ABOVE INTO MANGOSL	ITHU HIC	GHWAY THEN:
	(A) EMAWELENI LEFT INTO ROAD NO. 2003 AND PROCEED TO EMALWENI AND RETURN TO L	JMLAZI S	STATION ALONG ANY OF THE ROUTES ABOVE.
	(B) UMSHIYENI HOSPITAL LEFT INTO ROAD LEADING TO EMSHIYENI HOSPITAL DROPPING OFF AND P OF THE ROUTES.	ICKING L	JP PASSENGERS AND RETURN TO UMLAZI STATION ALONG ANY
	(C) EZIMBUZINI TAXI RANK: RIGHT INTO VENI YENI ROAD, INTO ROAD NO 12, INTO OLD SOUTH COAST F ALONG OLD SOUTH COAST ROAD, INTO ROAD NO 12 AND PROCEED TO EZI		
	RETURN:		
	FROM EZIMBUZINI TAXI RANK, INTO ROAD NO 12 INTO VENI YENI, MANGOSU	JTHU HIG	GHWAY AND PROCEED ALONG ANY ROUTES (1-9) ABOVE.
12.11	2202IR2206RK00049134 - UMLAZI TO PINETOWN.		
	11.1- VIA NEW GERMANY.		
	MANGOSUTHU HIGHWAY, N2 FREEWAY, N3 (WESTERN FREEWAY), M13, LEF INTO OLD MAIN ROAD, RIGHT INTO ESKIM ROAD, LEFT INTO SHEPSTONE RO PROCEED TO TAXI RANK.		
	11.2- OLD MAIN ROAD.		
	MANGOSUTHU HIGHWAY, N2 FREEWAY, N3 WESTERN FREEWAY, M13 LEFT OLD MAIN ROAD, LEFT INTO CROMPTON STREET, RIGHT INTO HILL STREET		
	11.3- WESTMEAD.		
	MANGOSUTHU HIGHWAY, N2 FREEWAY, N3 WESTERN FREEWAY, RIGHT INT ROAD, LEFT INTO ALEXANDER ROAD, LEFT INTO TRAFFORD ROAD, RIGHT II RIGHT INTO CROMPTON STREET, RIGHT INTO HILL STREET AND PROCEED	NTO GIL	LITS ROAD, LEFT INTO RICHMOND ROAD, INTO OLD MAIN ROAD,
12.12	2202IR2202IR00049122 - M.N.R. UMLAZI WEST TAXI ASSOCIATION.		
	DURBAN METRO-DURBAN METRO.		
			ING NICOWELE DOAD LEET INTO POAD NO 904 INTO 71111 ALII A
	FROM THE CORNER OF NQEWELE ROAD AND UKHOZI ROAD (UMLAZI STATI ROAD, RIGHT INTO UKHOZI ROAD, LEFT INTO MANGOSUTHU HIGHWAY AND (EZINDONGENI).		

2)

4)

6)

8)

10)



GAZETTE

LGKZNG14-2019-JUL

REGION: ALL

Operating Licence Number: LGKZN1003000507

Gazette Number: LGKZNG14-2019-JUL

Existing Licence Holder Address:

1 X 15 (SEATED) + 0 (STANDING)

Applicant Address:

P.O BOX 4682

P O BOX 4682 HARDING

HARDING 4680

Application Number: APP0112637 1)

Applicant: NR NDADANE 3) ID NO. 7208060385087

Association: THUTHUKANI TAXI ASSOCIATION (HARDING)

Existing Licence Holder: DW MJAJA 5)

ID NO. 5503315694081

Type of application: DECEASED TRANSFER

9) Vehicle Type: MINIBUS Region: UGU-OGWINI 11)

7)

12.1 22026D22026D00052013 - HARDING TAXI RANK TO WEZA SAWMILL.

> FROM APPROVED TAXI RANK IN HARDING TURN LEFT TO FIELD STREET UPON REACHING THE INTERSECTION, TURN LEFT INTO LIVINGSTONE STREET UNTIL YOU APPROACH THE LIVINGSTONE / HAWKINS STREET INTERSECTION; TURN RIGHT INTO HAWKINS STREET LEADING TO N2. PROCEED ALONG N2 AND TURN LEFT (WEZA ROAD) INTO APPROVED TAXI RANK IN SAWMILL. OFFLOAD, LOAD AND RETURN ALONG THE FORWARD ROUTE IN REVERSE

22026D21004R10052004 - HARDING TAXI RANK TO DURBAN. 12.2

> APPROVED TAXI RANK IN HARDING, TURN LEFT TO FIELD STREET UPON REACHING THE INTERSECTION, TURN LEFT INTO LIVINGSTONE STREET UNTIL APPROACHING LIVINGSTONE / HAWKINS STREET INTERSECTION, TURN RIGHT INTO HAWKINS STREET LEADING TO N2. PROCEED ALONG N2 AND TURN TO THE RIGHT (EAST) PROCEED AND TURN LEFT INTO JOYNER ROAD, TURN LEFT INTO PROSPECTON ROAD, TURN RIGHT TO WILCOX ROAD, TURN RIGHT TO OLD MAIN ROAD (TE HUIS), TURN RIGHT TO MOBENI ROAD JOIN HIMALAYAS ROAD (PENDLEBURY ROAD), TO RANK 59A (OFFLOAD & LOAD), (SWINTON ROAD), PROCEED TO N2 UNTIL YOU JOIN SMITH STREET, WARWICK AVENUE, OLD DUTCH ROAD, CENTENARY UNTIL YOU JOIN SMITH STREET, WARWICK AVENUE, OLD DUTCH ROAD, CENTENARY UNTIL YOU REACH RANK B. OFFLOAD, LOAD AND RETURN ALONG THE FORWARD ROUTE IN REVERSE

12.3 22026D22026D00052007 - HARDING TAXI RANK TO IZINGOLWENI.

FROM APPROVED TAXI RANK IN HARDING, TURN LEFT INTO FIELD STREET UPON REACHING THE INTERSECTION YOU TURN LEFT INTO LIVINGSTONE STREET UNTIL YOU APPROACH THE LIVINGSTONE / HAWKINS STREET INTERSECTION; TURN RIGHT INTO HAWKINS STREET LEADING TO N2. PROCEED ALONG N2AND TURN TO THE RIGHT (EAST) PROCEED UNTIL YOU TURN TO THE RIGHT (END APPROVED TAXI RANK IN IZINGOLWENI. OFFLOAD, LOAD AND RETURN ALONG THE FORWARD ROUTE IN REVERSE.

22026D22068T10052008 - HARDING TAXI RANK TO PIETERMARITZBURG. 12.4

> FROM HARDING TAXI RANK, TURN LEFT TO FIELD STREET, UPON REACHING THE INTERSECTION, TURN LEFT INTO LIVINGSTONE STREET UNTIL APPROACHING THE LIVINGSTONE / HAWKINS STREET INTERSECTION AND TURN RIGHT INTO HAWKINS STREET LEADING TO N2. AT N2, TURN TO THE AFFROACHING THE LIVINGSTONE / FAWMING STREET INTERSECTION AND TON RIGHT INTO HAWAINS STREET LEADING TO VERY AND AT LEFT (WEST) PROCEED UNTIL TURNING RIGHT TO R56. PROCEED ALONG R56 AND PASS UMZIMKULU, IXOPO, RICHMOND, AND AT PIETERMARITZBURG EITHER TURN LEFT INTO COLLEGE ROAD OR TURN LEFT INTO COMMERCIAL ROAD UNTIL JOINING LONGMARKET STREET INTO APPROVED TAXI RANK IN PIETERMARITZBURG. OFFLOAD, LOAD AND RETURN ALONG THE FORWARD ROUTE IN REVERSE.

ONLY DROP OFF AT MZIMKHULU, IXOPO AND RICHMOND.

12.5 22026D22024E10052009 - HARDING TAXI RANK TO KOKSTAD.

FROM APPROVED TAXI RANK IN HARDING TURN LEFT INTO FIELD STREET UPON REACHING THE INTERSECTION, TURN LEFT INTO LIVINGSTONE STREET UNTIL YOU APPROACH THE LIVINGSTONE / HAWKINS STREET INTERSECTION TURN RIGHT INTO HAWKINS STREET LEADING TO N2. PROCEED ALONG N2 AND TURN LEFT (WEST) JOIN 756 AND PROCEED INTO APPROVED TAXI RANK IN KOKSTAD TAXI RANK OFFLOAD, LOAD AND RETURN ALONG THE FORWARD ROUTE IN REVERSE.

12.6 22026D22026D00052010 - HARDING TAXI RANK TO EGUGWINI

> FROM APPROVED TAXI RANK IN HARDING TURN LEFT TO FIELD STREET UPON REACHING THE INTERSECTION, TURN LEFT INTO LIVINGSTONE STREET UNTIL APPROACHING THE LIVINGSTONE / HAWKINS STREET INTERSECTION; TURN RIGHT INTO HAWKINS STREET LEADING TO N2.
> PROCEED ALONG N2 AND TURN TO THE RIGHT, PROCEED UNTIL YOU TURN TO THE LEFT TO UMZIMKULU ROAD AND PROCEED INTO APPROVED TAXI RANK IN GUGWINI. OFFLOAD, LOAD AND RETURN ALONG THE FORWARD ROUTE IN REVERSE.

12.7 22026D22026D00052014 - HARDING TAXI RANK TO KWA MBOTHO

FROM APPROVED TAXI RANK IN HARDING TURN LEFT TO FIELD STREET UPON REACHING THE INTERSECTION TURN LEFT INTO LIVINGSTONE STREET UNTIL APPROACHING THE LIVINGSTONE / HAWKINS STREET INTERSECTION, TURN RIGHT INTO HAWKINS STREET LEADING TO N2. PROCEED ALONG N2 AND TURN RIGHT (EAST), PROCEED INTO APPROVED TAXI RANK IN KWAMBOTHO. OFFLOAD, LOAD AND RETURN ALONG THE FORWARD

22026D22026D00052016 - HARDING TAXI RANK TO NYUSWA. 12.8

FROM APPROVED TAXI RANK IN HARDING TURN LEFT TO FIELD STREET UPON REACHING THE INTERSECTION, YOU TURN LEFT INTO LIVINGSTONE STREET UNTIL YOU APPROACH THE LIVINGSTONE / HAWKINS STREET INTERSECTION; TURN RIGHT INTO HAWKINS STREET LEADING TO N2. PROCEED ALONG N2 AND TURN RIGHT (EAST), PROCEED INTO APPROVED TAXI RANK IN NYUSWA. OFFLOAD, LOAD AND RETURN ALONG THE FORWARD ROUTE IN REVERSE.

12.9 22026D22067A10052006 - HARDING TO PORT SHEPSTONE

> UPON LEAVING HARDING TAXI RANK, TURN LEFT TO FIELD STREET UPON REACHING THE INTERSECTION, TURN LEFT INTO LIVINGSTONE STREET UNTIL APPROACHING THE LIVINGSTONE / HAWKINS STREET INTERSECTION, AND TURN RIGHT INTO HAWKINS STREET LEADING TO N2. PROCEED ALONG N2, TURN TO THE RIGHT (EAST) AND PROCEED TO APPROVED TAXI RANK IN PORT SHEPSTONE. OFFLOAD, LOAD AND RETURN ALONG THE FORWARD ROUTE IN REVERSE.

12.10 22026D22026D00052012 - HARDING TO EKHWEZI

FROM APPROVED TAXI RANK IN HARDING TURN LEFT TO FIELD STREET UPON REACHING THE INTERSECTION, YOU TURN LEFT INTO LIVINGSTONE STREET UNTIL APPROACHING THE LIVINGSTONE / HAWKINS STREET INTERSECTION; TURN RIGHT INTO HAWKINS STREET LEADING TO N2. PROCEED ALONG N2 AND TURN LEFT (WEST) PROCEEDS INTO APPROVED TAXI RANK IN IKHWEZI (WEZA ROAD). OFFLOAD, LOAD AND RETURN ALONG THE FORWARD ROUTE IN REVERSE.



LGKZNG14-2019-JUL

REGION: ALL

12.11 22026D22026D00052015 - HARDING TO SANTOMBE

FROM APPROVED TAXI RANK IN HARDING TURN LEFT TO FIELD STREET UPON REACHING THE INTERSECTION, TURN LEFT INTO LIVINGSTONE STREET UNTIL APPROACHING LIVINGSTONE / HAWKINS STREET INTERSECTION, TURN RIGHT INTO HAWKINS STREET LEADING TO N2. PROCEED ALONG N2 AND TURN RIGHT (EAST), PROCEED INTO APPROVED TAXI RANK IN SANTOMBE. OFFLOAD, LOAD AND RETURN ALONG THE FORWARD ROUTE IN REVERSE.

12.12 | 22026D22026D00052017 - HARDING TO RIETVLEI

FROM APPROVED TAXI RANK IN HARDING TURN LEFT TO FIELD STREET UPON REACHING THE INTERSECTION, TURN LEFT INTO LIVINGSTONE STREET UNTIL APPROACHING THE LIVINGSTONE/HAWKINS STREET INTERSECTION; TURN RIGHT INTO HAWKINS STREET LEADING TO N2. PROCEED ALONG N2 AND TURN RIGHT AND PROCEED INTO APPROVED TAXI RANK IN RIETVLEI. OFFLOAD, LOAD AND RETURN ALONG THE FORWARD ROUTE IN REVERSE.

12.13 22026D22026D00052018 - HARDING TO NGUNJINI

FROM APPROVED TAXI RANK IN HARDING TURN LEFT TO FIELD STREET UPON REACHING THE INTERSECTION, YOU TURN LEFT INTO LIVINGSTONE STREET UNTIL YOU APPROACH THE LIVINGSTONE / HAWKINS STREET INTERSECTION; TURN RIGHT INTO HAWKINS STREET LEADING TO N2. PROCEED ALONG N2 AND TURN LEFT AND PROCEED UNTIL YOU TURN TO THE RIGHT AT SINGISI ROAD AND PROCEED INTO APPROVED TAXI RANK IN NGUNGINI. OFFLOAD, LOAD AND RETURN ALONG THE FORWARD ROUTE IN REVERSE.

12.14 22026D22026D00052019 - HARDING TO KWA-GQIGQA

FROM APPROVED TAXI RANK IN HARDING TURN LEFT TO FIELD STREET UPON REACHING THE INTERSECTION, LEFT INTO LIVINGSTONE STREET UNTIL APPROACHING THE LIVINGSTONE / HAWKINS STREET INTERSECTION, TURN RIGHT INTO HAWKINS STREET LEADING TO N2. AT HAWKINS STREET TURN LEFT AND PROCEED ALONG BIZANA ROAD UNTIL YOU TURN TO THE LEFT TO KWA-GQIGQA ROAD P327 AND PROCEED INTO APPROVED TAXI RANK. OFFLOAD, LOAD AND RETURN ALONG THE FORWARD ROUTE IN REVERSE.

12.15 22026D22026D00052011 - HARDING TO KWA-JALI

FROM APPROVED TAXI RANK IN HARDING TURN LEFT TO FIELD STREET UPON REACHING THE INTERSECTION, TURN LEFT INTO LIVINGSTONE STREET UNTIL APPROACHING THE LIVINGSTONE / HAWKINS STREET INTERSECTION; AND TURN RIGHT INTO HAWKINS STREET LEADING TO N2. PROCEED ALONG N2 AND TURN LEFT (WEST), PROCEED UNTIL TURNING TO THE LEFT (WEZA ROAD), PROCEED AGAIN INTO APPROVED TAXI RANK IN KWA-JALI (D862). OFFLOAD, LOAD AND RETURN ALONG THE FORWARD ROUTE IN REVERSE.



LGKZNG14-2019-JUL

REGION: ALL

Operating Licence Number: LGKZN1403000653

1) Application Number: APP0112682

 Applicant: ID MBATHA ID NO. 9007075577086

Association: KWA-MASHU TAXI OWNERS ASSOCIATION

5) Existing Licence Holder: KI MBATHA

ID NO. 4904105615081

2) Gazette Number: LGKZNG14-2019-JUL

4) Applicant Address:

14 A NORTHCLIFFE AVENUE WESTVILLE

3629

6) Existing Licence Holder Address:

G 2975 MFUNDISI ROAD NTUZUMA

KWA-ZULU NATAL

4310

7) Type of application: RENEWAL AND NORMAL TRANSFER

9) Vehicle Type: MINIBUS

10) 1 X 15 (SEATED) + 0 (STANDING)

11) Region: GREATER NORTH

12.1 2206LN2206RK00047573 - KWA-MASHU CAMP TO PINETOWN

MALANDELA ROAD, INANDA ROAD, INANDA HIGHWAY, RIGHT INTO THE M19, ALONG M19, LEFT INTO SHEPSTONE ROAD, INTO BEVISS ROAD, RIGHT INTO OLD MAIN ROAD (M31), LEFT INTO CROMPTON STREET, RIGHT INTO HILL STREET AND PROCEED TO THE TAXI RANK IN HILL STREET.

8)

12.2 2206UW2206RK00048170 - KWA-MASHU TO PINETOWN

MALANDELA ROAD, INANDA ROAD, INANDA HIGHWAY, RIGHT INTO THE M19, ALONG M19,LEFT INTO SHEPSTONE ROAD, INTO BEVISS ROAD, RIGHT INTO OLD MAIN ROAD (M31),LEFT INTO CROMPTON STREET, RIGHT INTO HILL STREET AND PROCEED TO THE TAXI RANK IN HILL STREET.

12.3 2206UB21004R00048164 - FROM KWAMASHU SECTIONS C,D,& B,K & J AND L & M TO DURBAN

2.1 C, D & B:

UBUBANE ROAD, RIGHT INTO ISIGWEGWE ROAD, INTO ISIPINGO ROAD, LEFT INTO AMANZIMTOTI ROAD, LEFT INTO MALANDELA ROAD, INTO INANDA ROAD, INTO INANDA HIGHWAY, RIGHT INTO N2, INTO WESTERN FREEWAY (N3) ALONG WESTERN FREEWAY (N3), LEFT TO BEREA ROAD NORTH, OLD DUTCH ROAD, ALICE STREET, RIGHT INTO GREY STREET, LEFT INTO COMMERCIAL, LEFT INTO FIELD TO SOLDIER'S WAY TAXI RANK.

ALTERNATIVELY

FROM COMMERCIAL ROAD, RIGHT GARDNER STREET, RIGHT INTO PINE STREET INTO WESTERN FREEWAY.

ALTERNATIVELY.

MALANDELA ROAD, M25, N2, INTO WESTERN FREEWAY (N3).

2.2 K & J

NKONJANE ROAD, LEFT INTO SIGWACA ROAD, RIGHT INTO PHOTHWE ROAD, RIGHT INTO MPANGELE ROAD, LEFT INTO MCAKA ROAD, LEFT INTO MKHIWANE ROAD, RIGHT INTO NYALA ROAD, INTO UNDLONDLO ROAD, RIGHT INTO MALANDELA ROAD, INANDA ROAD, INTO INDANDA HIGHWAY, RIGHT INTO N2 INTO WESTERN FREEWAY (N3), LEFT TO BEREA ROAD NORTH,INTO OLD DUTCH ROAD, ALICE STREET, RIGHT INTO GREY STREET, LEFT INTO COMMERCIAL, LEFT INTO FIELD, TO SOLDIER'S WAY TAXI RANK.

ALTERNATIVELY

FROM COMMERCIAL ROAD, RIGHT INTO GARDNER STREET, RIGHT INTO PINE STREET TO WESTERN FREEWAY.

ALTERNATIVELY.

MALANDELA ROAD, M25, N2, INTO WESTERN FREEWAY (N3).

2.3. L & M:

BHEJANE ROAD, RIGHT INTO HLOBANE ROAD, LEFT INTO LUTHULI ROAD, RIGHT INTO ZULU ROAD, LEFT INTO NTOMBELA ROAD, RIGHT INTO MALANDELA ROAD, INTO INANDA ROAD, INTO INANDA HIGHWAY, RIGHT INTO N2 WESTERN FREEWAY (N3) EAST BOUND, ALONG TO WESTERN FREEWAY (N3), LEFT TO BEREA ROAD, INTO OLD DUTCH ROAD, ALICE STREET, RIGHT INTO GREY STREET, LEFT INTO COMMERCIAL, LEFT INTO FIELD STREET, TO SOLDIER'S WAY TAXI RANK.

ALTERNATIVELY.

FROM COMMERCIAL ROAD, RIGHT INTO GARDNER STREET, RIGHT INTO PINE STREET TO WESTERN FREEWAY.

ALTERNATIVELY.

MALANDELA ROAD, M25, N2, INTO WESTERN FREEWAY (N3).

ALTERNATIVELY.

NYALA ROAD, LEFT INTO PHITHI, INTO MDONI ROAD, NYALA, INTO MBONDWE ROAD, RIGHT INTO SIBISI ROAD, INTO MKHWANAZI ROAD, LEFT INTO MAKHATHINI ROAD, LEFT INTO MLANGENI ROAD, LEFT INTO NZ INTO MAKHATHINI ROAD, LEFT INTO MLANGENI ROAD, LEFT INTO NZ INTO WESTERN FREEWAY (N3), LEFT TO BEREA ROAD NORTH, INTO OLD DUTCH ROAD, ALICE STREET, RIGHT INTO GREY STREET, LEFT INTO COMMERCIAL, LEFT INTO FIELD STREET, TO SOLDIER'S WAY TAXI RANK.

ALTERNATIVELY.

FROM COMMERCIAL ROAD, RIGHT INTO GARDNER STREET, RIGHT INTO PINE STREET TO WESTERN FREEWAY.

ALTERNATIVELY

MALANDELA ROAD, M25, N2 INTO WESTERN FREEWAY (N3).



LGKZNG14-2019-JUL

REGION: ALL

2206UW21004R00048158 - KWA-MASHU TOWNSHIP TO DURBAN 12.4

FROM KWA-MASHU TAXI RANK, INTO MALANDELA ROAD, INTO INANDA ROAD, INTO INANDA HIGHWAY, RIGHT INTO N2, INTO WESTERN FREEWAY (N3) ALONG THE WESTERN FREEWAY (N3), LEFT INTO BEREA ROAD NORTH, INTO OLD DUTCH ROAD, ALICE STREET, RIGHT INTO GREY STREET, LEFT INTO COMMERCIAL, LEFT INTO FIELD STREET TO SOLDIER'S WAY TAXI RANK.

FROM COMMERCIAL ROAD, TURN RIGHT INTO GARDNER STREET, RIGHT INTO PINE STREET TO WESTERN FREEWAY

FROM SOLDIER'S WAY TAXI RANK, TO FIELD STREET, LEFT INTO LEOPOLD STREET, TO CANNONGATE ROAD, INTO WESTERN FREEWAY (N3), INTO N2, INANDA ROAD OFF-RAMP, INANDA HIGHWAY, MALANDELA ROAD.

12.5 2206UW2206UW00048169 - KWA-MASHU TO STANGER

FROM APPROVED TAXI RANK IN KWA-MASHU TO APPROVED TAXI RANK IN STANGER TO VERULAM ALONG MALANDELA ROAD, RIGHT INTO M25, LEFT INTO THE N2, ALONG THE N2 LEFT INTO M41, ALONG THE M41 RIGHT INTO WICK STREET, LEFT INTO IRELAND STREET, RIGHT INTO WICK STREET, RIGHT INTO R102, PROCEED ALONG R102, PROCEED ALONG R102 TO STANGER DIRECT AND

12.6 2206UW2206M100048173 - KWA-MASHU TO POINT

INWARDS: FROM KWA-MASHU TAXI RANK INTO MALANDELA ROAD, INTO M25 INTO NORTH COAST ROAD, INTO UMGENI ROAD, LEFT INTO ARGYLE ROAD, RIGHT INTO BRICKHILL ROAD, INTO POINT ROAD, DIRECT AND RETURN.

OUTWARDS: FROM POINT ROAD, RIGHT INTO BAY TERRACE ROAD, RIGHT INTO STANGER STREET, INTO ARGYLE ROAD, INTO UMGENI ROAD, INTO M25, LEFT INTO MALANDELA ROAD, INTO KWA-MASHU TAXI RANK.

2206UW2206UD00048176 - KWA-MASHU TOWNSHIP TO KWA-MASHU L & M 12.7

FROM KWA-MASHU TO CROSSROADS.

KWA-MASHU TAXI RANK TO CROSSROAD VIA MALANDELA ROAD, LEFT INTO BHEJANE ROAD, RIGHT INTO HLOBANE ROAD, LEFT INTO NDLONDLO ROAD, LEFT INTO LUTHULI ROAD, RIGHT INTO ZULU ROAD, LEFT INTO NTOMBELA ROAD INTO MALANDELA ROAD (CROSSROAD TAXI RANK).

10.2 FROM KWA-MASHU TO M SECTION (NHLUNGWANE).

FROM KWA-MASHU TAXI RANK VIA MALANDELA ROAD LEFT INTO BHEJANE ROAD, LEFT INTO NYALA ROAD LEFT INTO MPUKANE ROAD, RIGHT INTO NYALA ROAD, LEFT INTO BUNGEZI ROAD, RIGHT INTO NTUZUMA ACCESS ROAD, RIGHT INTO M25, INTO BESTER TAXI RANK AND RETURN ALONG THE SAME ROUTE.

10.3 FROM KWA-MASHU TO BESTER

FROM KWA-MASHU TAXI RANK TO BESTER VIA MALANDELA ROAD, INTO BHEJANE ROAD, LEFT INTO SIBISI ROAD, RIGHT INTO NYALA ROAD, RIGHT INTO BUNGEZI ROAD. RIGHT INTO NTUZUMA ACESS ROAD. TO BESTER RANK AND RETURN ALONG THE SAME ROUTE.

10.4 FROM KWA-MASHU TO L SECTION

KWA-MASHU TAXI RANK INTO MALANDELA ROAD, INTO BHEJANE ROAD, LEFT INTO NYALA ROAD, INTO MBONDWE ROAD,RIGHT INTO INGCEBO DRIVE, LEFT INTO IMBONDWE ROAD, LEFT INTO PHITHI ROAD DIRECT AND RETURN.

10.5 FROM KWA-MASHU TAXI RANK TO N SECTION.

FROM KWA-MASHU TAXI RANK INTO MALANDELA ROAD, INTO BHEJANE ROAD, LEFT INTO NYALA ROAD, INTO UNDIYAZANA DRIVE, LEFT INTO MBONDWE ROAD, LEFT INTO EGUGWINI STREET, LEFT INTO UMATHINTA DRIVE, LEFT INTO IBOHLOLOLO DRIVE, AND RETURN ALONG THE SAME ROUTE.

10.6 KWA-MASHU TAXI RANK TO K & J

FROM KWA-MASHU TAXI RANK INTO MALANDELA ROAD, RIGHT INTO MKHIWANE ROAD, LEFT INTO MCAKA ROAD, RIGHT INTO MPANGELE ROAD, LEFT INTO PHOTHWE ROAD, LEFT INTO QOPHAMUTHI ROAD, LEFT INTO SAGWACA ROAD, RIGHT INTO NKONJANE ROAD LEFT INTO MALANDELA ROAD, AND RETURN TO THE RANK.

12.8 2206UW2206RK00048168 - KWA-MASHU TO PINETOWN

> 3 A. FROM APPROVED TAXI RANK IN KWA-MASHU TO APPROVED TAXI RANK IN PINETOWN VIA BESTER, CROSSROADS DIRECT AND RETURN.ALONG MALANDELA ROAD, LEFT INTO BHEJANE ROAD, ALONG BHEJANE ROAD, LEFT INTO SIBISI ROAD, RIGHT INTO NYALA ROAD, RIGHT INTO BHUNGEZI ROAD, RIGHT INTO NTUZUMA ACCESS, RIGHT INTO M25 ON-RAMP AND PROCEED TO BESTER'S TAXI RANK.

ALONG MALANDELA ROAD, LEFT INTO BHEJANE ROAD, RIGHT INTO ZULU ROAD, LEFT INTO NTOMBELA ROAD, LEFT INTO MALANDELA ROAD AND

FROM THE RANK AT KWA-MASHU STATION ALONG ANY OF THE ROUTES ABOVE INTO AND ALONG MALANDELA ROAD, INTO INANDA ROAD, RIGHT INTO THE N2, RIGHT INTO M19, ALONG THE M19, INTO ST.JOHN AVENUE, RIGHT INTO OLD MAIN ROAD (M31), LEFT INTO CROMPTON ROAD, RIGHT INTO HILL STREET AND PROCEED TO THE TAXI RANK.

12.9 2206UW2206U200048172 - KWA-MASHU TO VERULAM

> KWA-MASHU STATION, INTO MALANDELA ROAD, INTO HUNSLET ROAD, RIGHT INTO ABERDARE DRIVE, LEFT INTO PHOENIX HIGHWAY, LEFT INTO R102, ALONG R102, RIGHT INTO WICKS STREET, LEFT INTO IRELAND STREET, RIGHT INTO MOSS STREET RIGHT INTO WICKS STREET, LEFT INTO R102, ALONG R102, RIGHT INTO NORTHERN DRIVE, RIGHT INTO PHOENIX HIGHWAY, RIGHT INTO INDUSTRIAL PARK ROAD, INTO NTUZUMA ACCESS ROAD, LEFT INTO BHUNGEZI ROAD, LEFT INTO NYALA, RIGHT INTO BHEJANE ROAD AND PROCEED TO THE RANK ON MALANDELA ROAD AT KWA-MASHU STATION.

12.10 2206UW2206UJ00048174 - KWA-MASHU TO KWA-MASHU B D

FROM KWA-MASHU B RANK TO KWA-MASHU TAXI RANK (UMSUNDUZI ROAD) INTO AMANZIMTOTI ROAD, UBUBANE ROAD, LEFT INTO ISIHLABELELO ROAD, LEFT INTO SIKHINDI ROAD, LEFT INTO GIYA ROAD, RIGHT INTO PHEPHELO ROAD, RIGHT INTO MQHINO ROAD, RIGHT INTO THABATHA ROAD, RIGHT INTO SIKHINDI ROAD AND BACK TO ISIHLABELELO ROAD, VIA UMBANDO ROAD, INTO SIGWEGWE ROAD, INTO UMSUNDUZI ROAD TO KWA-MASHU TAXI RANK (UMSUNDUZI RANK) AND BACK WITH THE SAME

ROUTE TO C,B & D.



LGKZNG14-2019-JUL

REGION: ALL

12.11 | 2206UW2206UW00048175 - CROSSROADS TO KWA-MASHU

FROM CROSSROADS TAXI RANK TO C & D VIA MALANDELA ROAD, INTO UBUBANE ROAD, RIGHT INTO SIGWEGWE ROAD, LEFT INTO INGOME ROAD, RIGHT INTO AMANZIMTOTI ROAD, RIGHT INTO ISIPINGO ROAD AND RETURN BACK ALONG THE SAME ROUTE.

FROM CROSSROADS TAXI RANK TO KWA-MASHU STATION VIA MALANDELA ROAD, RIGHT INTO NTOMBELA ROAD, RIGHT INTO ZULU ROAD, LEFT INTO LUTHULI ROAD, RIGHT INTO NDLONDLO ROAD, RIGHT INTO HLOBANI ROAD, LEFT INTO BHEJANE ROAD INTO KWA-MASHU TAXI RANK (MALANDELA ROAD) AND RETURN ALONG THE SAME ROUTE.

12.12 | 2206LN21004S00047566 - KWA-MASHU TO DURBAN

FROM KWAMASHU TAXI RANK, INTO MALANDELA ROAD, INTO INANDA ROAD, INTO INANDA HIGHWAY, RIGHT INTO N2, INTO WESTERN FREEWAY (N3) ALONG THE WESTERN FREEWAY (N3) LEFT INTO BEREA ROAD NORTH, INTO OLD DUTCH ROAD, ALICE STREET, RIGHT INTO GREY STREET, LEFT INTO COMMERCIAL LEFT INTO FIELD STREET TO SOLDIER'S WAY TAXI RANK.

FROM COMMERCIAL ROAD RIGHT INTO GARDNER STREET, RIGHT INTO PINE STREET, TO WESTERN FREEWAY

FROM DURBAN BACK TO KWAMASHU FROM SOLDIER'S WAY TAXI RANK, TO FIELD STREET, LEFT INTO LEOPOLD STREET, TO CANNONGATE ROAD, INTO WESTERN FREEWAY (N3), INTO N2, INANDA ROAD OFF-RAMP, INANDA HIGHWAY, MALANDELA ROAD.

12.13 | 2206LN2206RK00047567 - KWA-MASHU CAMP TO PINETOWN

FROM ALONG MALANDELA ROAD, LEFT INTO BHEJANE ROAD, ALONG BHEJANE ROAD, LEFT INTO SIBISI ROAD, RIGHT INTO NYALA ROAD, RIGHT INTO BHUNGEZI ROAD, RIGHT INTO NTUZUMA ACCESS, RIGHT INTO M25 ON-RAMP AND PROCEED TO BESTER'S TAXI RANK. * ALONG MALANDELA ROAD, LEFT INTO BHEJANE ROAD, RIGHT INTO ZULU ROAD, LEFT INTO MALANDELA ROAD, RIGHT INTO ZULU ROAD, LEFT INTO MALANDELA ROAD AND PROCEED TO CROSSROADS TAXI RANK.

FROM THE RANK AT KWAMASHU STATION ALONG ANY OF THE ROUTES ABOVE INTO AND ALONG MALANDELA ROAD, INTO INANDA ROAD, RIGHT INTO N2, RIGHT INTO M19, ALONG THE M19, INTO ST JOHN AVENUE, RIGHT INTO OLD MAIN ROAD (M31), LEFT INTO CROMPTON ROAD, RIGHT INTO HILL STREET AND PROCEED TO THE TAXI RANK.

12.14 2206LN22027Q10047570 - KWA-MASHU CAMP TO STANGER

FROM APPROVED TAXI RANK IN KWAMASHU TO APPROVED TAXI RANK IN STANGER VIA VERULAM
ALONG MALANDELA ROAD, RIGHT INTO M25 ,LEFT INTO THE N2, ALONG THE N2, LEFT INTO M41, ALONG THE M41, RIGHT INTO WICK STREET, LEFT
INTO IRELAND STREET, RIGHT INTO WICK STREET, RIGHT INTO R102, PROCEED ALONG R102, PROCEED ALONG R102 TO STANGER DIRECT AND

12.15 2206LN2206U200047576 - KWA-MASHU CAMP TO VERULAM

FROM KWAMASHU STATION, INTO MALANDELA ROAD, INTO HUNSLET ROAD, RIGTHT INTO ABERDARE DRIVE, LEFT INTO PHOENIX HIGHWAY, LEFT INTO R102, ALONG R102, RIGHT INTO WICKS STREET, LEFT INTO IRELAND STREET, RIGHT INTO MOSS STREET, RIGHT INTO WICKS STREET, LEFT INTO R102, ALONG R102, RIGHT INTO NORTHERN DRIVE, RIGHT INTO PHOENIX HIGHWAY, RIGHT INTO INDUSTRIAL PARK ROAD, INTO NTUZUMA ACCESS ROAD, LEFT INTO BHUNGEZI ROAD, LEFT INTO NYALA, RIGHT INTO BHEJANE ROAD AND PROCEED OT THE RANK ON MALANDELA ROAD AT KWAMASHU STATION.

12.16 2206LN2206M100047580 - KWA-MASHU CAMP TO POINT

FROM KWAMASHU TAXI RANK INTO MALANDELA ROAD, INTO M25 INTO NORTH COAST ROAD, INTO UMGENI ROAD, LEFT INTO ARGYLE ROAD, RIGHT INTO BRICKHILL ROAD, INTO POINT ROAD, DIRECT AND RETURN.
OUTWARDS

FROM POINT ROAD, RIGHT INTO BAYTERRACE ROAD, RIGHT INTO STANGER STREET, INTO ARGYLE ROAD, INTO UMGENI ROAD, INTO MALANDELA ROAD, INTO KWAMASHU TAXI RANK.

12.17 2206LN2206LN00047583 - KWA-MASHU CAMP TO C,B & D ROUTES

FROM KWAMASHU B RANK TO KWAMASHU TAXI RANK (UMSUNDUZI ROAD) INTO AMANZIMTOTI ROAD, UBUBANE ROAD, LEFT INTO ISIHLABELELO ROAD, LEFT INTO SIKHINDI ROAD, LEFT INTO GIYA ROAD, RIGHT INTO PHEPHELO ROAD, RIGHT INTO MQHINO ROAD, RIGHT INTO THABATHA ROAD, RIGHT INTO SIKHINDI ROAD BACK INTO ISIHLABELELO ROAD, VIA UMBANDO ROAD, INTO SIGWEGWE ROAD, INTO UMSUNDUZI ROAD TO KWAMASHU TAXI RANK (UMSUNDUZI RANK) AND BACK WITH THE SAME ROUTE TO C, B & D.

12.18 | 2206LN2206LN00047585 - CROSSROADS TAXI RANK TO KWAMASHU STATION VIA C & D.

1. FROM CROSSROADS TAXI RANK TO C & D VIA MALANDELA ROAD, INTO UBUBANE ROAD, RIGHT INTO SIGWEGWE ROAD, LEFT INTO INGOME ROAD, RIGHT INTO AMANZIMTOTI ROAD, RIGHT INTO ISIPINGO ROAD AND RETURN BACK ALONG THE SAME ROUTE.

2. FROM CROSSROADS TAXI RANK TO KWAMASHU STATION VIA MALANDELA ROAD, RIGHT INTO NTOMBELA ROAD, RIGHT INTO ZULU ROAD, LEFT INTO LUTHULI ROAD, RIGHT INTO NDLONDLO ROAD, RIGHT INTO HLOBANI ROAD, LEFT INTO BHEJANE ROAD INTO KWAMASHU TAXI RANK (MALANDELA ROAD) AND RETURN ALONG THE SAME ROUTE BACK.

12.19 2206LN2206LN00047586 - KWA-MASHU TO KWA-MASHU L AND M SECTION

FROM KWAMASHU TAXI RANK VAIA MALANDELA ROAD, LEFT INTO BHEJANE ROAD, RIGHT INTO NYALA ROAD, LEFT INTO MPUKANE ROAD, RIGHT INTO NYALA ROAD, INTO BUNGEZI RIGHT INTO NTUZUMA ACCESS ROAD, RIGHT INTO M25, INTO BESTER TAXI RANK AND RETURN ALONG THE SAME ROUTE BACK.

FROM KWAMASHU TAXI RANK TO BESTER VIA MALANDELA ROAD, INTO BHEJANE ROAD, LEFT INTO SIBISI ROAD, RIGHT INTO NYALA ROAD, RIGHT INTO BUNGEZI ROAD, RIGHT INTO NTUZUMA ACCESS ROAD, TO BESTER RANK AND RETURN SAME ROUTE BACK.

FROM KWAMASHU TAXI RANK VIA MALANDELA ROAD, INTO BHEJANE ROAD, LEFT INTO MPUNZI ROAD, RIGHT INTO NYALA ROAD, LEFT INTO MBONDWE ROAD, LEFT INTO INGCEBO DRIVE, LEFT INTO IMBONDWE ROAD, LEFT INTO PHITHI ROAD, DIRECT RETURN.

12.20 2206LN2206LN00047587 - KWA-MASHU TO K & J

FROM KWAMASHU TAXI RANK INTO MALANDELA ROAD, RIGHT INTO MKHIWANE ROAD, LEFT INTO MCAKA ROAD, RIGHT INTO MPANGELE ROAD, LEFT INTO PHOTHWE ROAD, LEFT INTO QOPHAMUTHI ROAD, LEFT INTO SAGWACA ROAD, RIGHT INTO NKONJANE ROAD, LEFT INTO MALANDELA ROAD AND RETURN TO THE RANK.



LGKZNG14-2019-JUL

REGION: ALL

12.21

2206LS21004R00048153 - KWA-MASHU SECTIONS TO DURBAN

2. FROM KWAMASHU SECTIONS C, D& B, K & J & L & M TO DURBAN.

2.1. C, D & B.

UBUBANE ROAD, RIGHT INTO ISIGWEGWE ROAD, INTO ISIPINGO ROAD, LEFT TO UMANZIMTOTI ROAD, LEFT INTO MALANDELA ROAD, INTO INANDA ROAD INTO INANDA HIGHWAY, RIGHT INTO N2, INTO WESTERN FREEWAY (N3) ALONG WESTERN FREEWAY (N3), LEFT TO BEREA ROAD, OLD DUTCH ROAD, ALICE STREET, RIGHT INTO GREY STREET, LEFT INTO COMMERCIAL, LEFT INTO FIELD STREET TO SOLDIER'S WAY TAXI RANK.

AI TERNATIVEI Y

FROM COMMERCIAL ROAD, RIGHT GARDNER STREET, RIGHT INTO PINE STREET INTO WESTERN FREEWAY.

ALTERNATIVELY.

MALANDELA ROAD, M25, N2, INTO WESTERN FREEWAY (N3).

2.2 K & J

NKONJANE ROAD, LEFT INTO SAGWACA ROAD, RIGHT INTO PHOTHWE ROAD, RIGHT INTO MPANGELE ROAD, LEFT INTO MCAKA ROAD, LEFT INTO MKHIWANE ROAD, RIGHT INTO NYALA ROAD, INTO UNDLONDLO ROAD,RIGHT INTO MALANDELA ROAD, INANDA ROAD, INTO INANDA HIGHWAY,RIGHT INTO NESTERN FREEWAY (N3) LEFT TO BEREA ROAD NORTH, INTO OLD DUTCH ROAD, ALICE STREET, RIGHTINTO GREY STREET, LEFT INTO COMMERCIAL,LEFT INTO FIELD STREET, TO SOLDIER'S WAY TAXI RANK.

ALTERNATIVELY.

FROM COMMERCIAL ROAD, RIGHT INTO GARNER STREET, AND RIGHT INTO PINE STREET TO WESTERN FREEWAY.

ALTERNATIVELY.

MALANDELA ROAD, M25, N2 INTO WESTERN FREEWAY (N3).

2.3 L & M.

BHEJANE ROAD, RIGHT INTO HLOBANE ROAD, LEFT INTO NDLONDLO ROAD, LEFT INTO LUTHULI ROAD, RIGHT INTO ZULU ROAD, LEFT INTO NTOMBELA ROAD, RIGHT INTO MALANDELA ROAD, INTO INANDA HOAD, INTO INANDA HIGHWAY, RIGHT INTO N2 INTO WESTERN FREEWAY (N3) EAST BOUND, ALONG TO WESTERNFREEWAY (N3), LEFT TO BEREA ROAD NORTH, INTO CID DUTCH ROAD, ALICE STREET, RIGHT INTO GREY STREET, LEFT INTO COMMERCIAL, LEFT INTO FIELD STREET, TO SOLDIER'S WAY TAXI RANK.

ALTERNATIVELY.

FROM COMMERCIAL ROAD, RIGHT INTO GARDNER STREET, RIGHT INTO PINE STREET TO WESTERN FREEWAY.

ALTERNATIVELY.

MALANDELA ROAD, M25, N2, INTO WESTERN FREEWAY (N3).

ALTERNATIVELY.

NYALA ROAD, LEFT INTO PHITHI, INTO MDONI ROAD, NYALA INTO MBONDWE ROAD, RIGHT INTO SIBISI ROAD, INTO MKHWANAZI ROAD, LEFT INTO MLANGENI ROAD, LEFT INTO NTOMBELA ROAD INTO INANDA ROAD, INTO INANDA HIGHWAY, RIGHT INTO N2 INTO WESTERN FREEWAY (N3) EAST BOUND, ALONG TO WESTERN FREEWAY (N3), LEFT TO BEREA ROAD NORTH, INTO OLD DUTCH ROAD, ALICE STREET, RIGHT INTO GREY STREET, LEFT INTO COMMERCIAL, LEFT INTO FIELD STREET, TO SOLDIER'S WAY TAXI RANK.

ALTERNATIVELY.

FROM COMMERCIAL ROAD, RIGHT INTO GARDNER STREET, RIGHT INTO PINE STREET TO WESTERN FREEWAY.



LGKZNG14-2019-JUL

REGION: ALL

Application Number: APP0112699 1)

3) Applicant: JJ MWELASE ID NO. 6110265390089

Association: QADI-NYUSWA TAXI OWNERS ASSOCIATION

Gazette Number: LGKZNG14-2019-JUL 2)

Applicant Address: 4) O. BOX 390 **BOTHAS HILL** KWAZULU-NATAL

Existing Licence Holder Address: NOT APPLICABLE 6)

Existing Licence Holder: NOT APPLICABLE **ID NO.** NOT APPLICABLE

Type of application: NEW OPERATING LICENCE

Vehicle Type: MINIBUS 9)

5)

Operating Licence Number: NOTAVAILABLE 1 X 15 (SEATED) + 0 (STANDING) 10)

11)

Region: DURBAN WEST

12.1 21004R21004R00047933 - NYUSWA TO PINETOWN

FROM QADI/NYUSWA RANK ALONG UNNAMED ROADS THROUGH SHELELE, MGOGOZI, MABEDLANA, MLAMBO, MKHIZWANE, EZITHOLENI, MATHEBETHU, MNAMATHA, SHAYAMOYA, SIKHELEKEHLENI, INTO OLD MAIN ROAD PASS VALLEY TRUST, QADI EXTENSION, BOTHA'S HILL, BOTHA'S HILL STATION, PASS KEARSNEY COLLEGE, INTO MKHIZE ROAD, ASSAGAY ROAD, ALONG THE M13 TO HILLCREST TAXI RANK IN INANDA ROAD, RETURN TO THE M13, PASS POLICE STATION, HILDENE, WISTON PARK, GILLETS, MAYTIME CENTRE, KLOOF SHOPPING CENTRE, PROCEED ALONG THE M13 THROUGH FIELD'S HILL TO THE INTERSECTION WITH OLD MAIN ROAD AND RICHMOND ROAD.

8)

ALTERNATE: TURN LEFT INTO OLD MAIN ROAD IN PINETOWN AND PROCEED TO ANDERSON STREET TAXI RANK AND RETURN TO THE STARTING POINT ALONG THE SAME ROUTE IN THE OPPOSITE DIRECTION.

TURN RIGHT INTO RICHMOND ROAD, LEFT INTO TRAFFORD ROAD, HILLCLIMB ROAD, SUZUKA ROAD, KYALAMI ROAD, CIRCUIT ROAD, MALCOLM ROAD, CLARK ROAD, MOSS ROAD, ALEXANDER ROAD, BACK IN TO RICHMOND ROAD, INTO OLD MAIN ROAD, LEFT INTO ANDERSON STREET INTO ANDERSON TAXI RANK AND RETURN TO THE STARTING POINT ALONG THE SAME ROUTE IN THE OPPOSITE DIRECTION.

12.2 220BGN21004R00193668 - 3. KWANYUSWA TO DURBAN.

> FROM KWANYUSWA TAXI RANK JOIN MANQOBA DRIVE & TURN LEFT INTO OLD MAIN ROAD (BOTHA'S HILL) & RIGHT ON THE ROBOT TO KASSIER ROAD (ASSAGAY) AND LEFT TO N3 (FREEWAY TO DURBAN SET DOWN PASSENGERS AT OFF RAMP TO BRICKFIELD ROAD BUS STOP & BACK TO N3 TURN LEFT TO TOLLGATE AND SET DOWN PASSENGERS ALONG DINIZULU ROAD (BEREA ROAD) AND BACK TO JOHANNES NKOSI STREET (OLD DUTCH ROAD) TURN RIGHT TO MARKET STREET AND SET DOWN PASSENGERS ALONG THE WAY PASS AND TURN RIGHT NEXT TO CHESTERVILLE RANK ACROSS WARWICK AVENUE TO UNIVERSITY LANE UNTIL WE REACH TAXI RANK NO 570 AND RETURN

RETURN TRIP

FROM RANK NO 570 (DURBAN) TURNB TO WARWICK AVENUE (JULIUS NYERERE STREET) AND LEFT INTO N3 FREEWAY - CARRY ON AND TURN RIGHT TO KASSIER ROAD (ASSAGAY) SET DOWN AND PICK UP PASSENGERS AND TURN LEFT OLD MAIN ROAD (BOTHA'S HILL) AND RIGHT TO MANQOBA DRIVE TO KWANYUSWA TAXI RANK.

12.3 220BGN2206NE00193667 - 1. KWANYUSWA TO HILLCREST.

FROM KWANYUSWA TAXI RANK JOIN MANQOBE DRIVE SET DOWN & PICK UP PASSENGERS (CLINIC) TURN LEFT ONTO OLD MAIN ROAD (BOTHA'S HILL) SET DOWN PASSENGERS AND DRIVE ALONG OLD MAQIN ROAD HILLCREST - TURN LEFT INTO INANDA ROAD & RIGHT INTO HILLCREST TAXI RANK RETURN ON THE SAME ROUTE TO KWANYUSWA.

12.4 220BGN220B5900193669 - 4. KWANYUSWA TO CAMPERDOWN.

> FROM KWANYUSWA TAXI RANK JOIN MANQOBA DRIVE AND TURN RIGHT TO OLD MAIN ROAD (BOTHA'S HILL) SET DOWN AND PICK UP PASSENGERS ON THE WAY AND TURN LEFT NEXT TO THOUSANDS HILLHOTEL AND TURN RIGHT INTO MEADWAY ROAD AND TURN RIGHT TO R103 (CATORIDGE) AND TURN RIGHT AND TURN RIGHT INTO DUNBAR SPAR (CATORIDGE) SET DOWN PASSENGERS AND BACK TO R103 AND TURN RIGHT N3 (FREEWAY) RURN LEFT TO CAMPERDOWN TURN OFF AND RIGHT INTO CAMPERDOWN SHOPPING CENTRE (RANK) RETURN SAME ROUTE TO KWANYUSWA TAXI RANK.

RETURN TRIP.

FROM CAMPERDOWN SHOPPING CENTRE (RANK) TURN LEFT INTO N3 FREEWAY AND LEFT INTO R103 CATORIDGE & PICK UP PASSENGERS AT DUNBAR SHOPPING CENTRE AND RETURN TO KWANYUSWA TAXI RANK.

12.5 KZNNRCB601NS115897AA - PINETOWN TO KWANYUSWA

> PINETOWN TO NYUSWA RESERVE VIA ASSEGAY, BOTHAS HILL, GILLITS, HILLCREST, HILLDENE, KLOOF, MAYTIME, WESTERN PARK, VALLEY TRUST, MNATHA, SCHOTCHVILLE, MATHEBETHU, MAMNQOBA

12.6 KZNNRCBC601NS115866 - PINETOWN TO NYUSWA RESERVE VIA MABEDLANE, NGONGOZI, EZITHOLENI, MKHIZWANA, SDANGENI



LGKZNG14-2019-JUL

1)	Application Number: APP0112877	2)	Gazette Number: LGKZNG14-2019-JUL	
3)	Applicant: TE ZWANE ID NO. 4206295456080 Association: NKANDLA TAXI OWNERS ASSOCIATION	4)	Applicant Address: P O BOX 84 NKANDLA	
5)	Existing Licence Holder: NOT APPLICABLE ID NO. NOT APPLICABLE	6)	3855 Existing Licence Holder Address: NOT APPLICABLE	
7)	Type of application: NEW OPERATING LICENCE	8)	Operating Licence Number: LGKZN0703001389	
9)	Vehicle Type: MINIBUS	10)	1 X 15 (SEATED) + 0 (STANDING)	
11)	Region: UTHUNGULU			
12.1	2207EP2207XJ10053509 - NKANDLA TO EMPANGENI FROM APPROVED TAXI RANK AT NKANDLA, INTO P50/3 R66, AND PROCEED	TO EMP	ANGENI TAXI RANK AND RETURN.	
12.2	2207EP2207BP10053510 - NKANDLA TO DUNDEE FROM APPROVED TAXI RANK AT NKANDLA INTO P50/3, LEFT INTO R68, LEF	T INTO F	34, PROCEED TO DUNDEE TAXI RANK AND RETURN.	
12.3	2207EP2207GY10053511 - NKANDLA TO NQUTHU FROM APPROVED TAXI RANK AT NKANDLA INTO P50/3, TURN LEFT INTO R3	4, RIGHT	INTO R68, PROCEED TO NQUTHU TAXI RANK AND RETURN.	
12.4	2207EP2207J510053512 - NKANDLA TO VRYHEID FROM APPROVED TAXI RANK AT NKANDLA INTO P50/3, TURN LEFT INTO R3 AND RETURN.	4, PASS	NQUTHU, TURN RIGHT AND PROCEED TO VRYHEID TAXI RANK	
12.5	2207EP2207EP00053515 - NKANDLA TO KWA – DLOMO			
	FROM APPROVED TAXI RANK AT NKANDLA, INTO P50/3, TURN LEFT TO P70 AND RETURN.	7, RIGHT	INTO P708 AND PROCEED TO ENDUNGA STORE/CLINIC AXI RANK	
12.6	2207EP1205GJ10053516 - NKANDLA TO JOHANNESBURG: FROM APPROVED TAXI RANK AT NKANDLA, INTO P50/3, INTO R34, PASS NQUTHU, UTRECHT, INTO N22, PASS VOLKRUST, STANDERTON, BULTO, TURN RIGHT INTO N3 AND PROCEED TO JOHANNESBURG, INTO TURN LEFT TO M2 MAIN ROAD AND TURN LEFT TO HARROW ROAD AND THEN TURN LEFT ANDERSON ROAD THEN TURN RIGHT INTO TROY STREET. PROCEED STRAIGHT TO PARK CITY TAXI RANK DIRECT AND RETURN ALONG WITH M2 ROAD TURN TO RISSIK STREET THEN STRAIGHT AND TURN RIGHT TO DEVILIERS STREET STRAIGHT TO PARK CITY TAXI RANK DIRECT AND RETURN.			
12.7	2207EP2207EP00053526 - CHARTER: FROM NKANDLA TAXI RANK TO POINT WITHIN THE PROVINCE OF KZN ONLY. NO PICKING UP OR SETTING DOWN OF PASSENGERS EN ROUTE.			
12.8	2207EP2206Y410053506 - NKANDLA TO MELMOTH FROM APPROVED TAXI RANK AT NAKANDLA INTO P50/3, INTO R34, INTO P50/2 AND PROCEED TO MELMOTH TAXI RANK RETURN.			
12.9	2207EP2206YH10053507 - NKANDLA TO ULUNDI FROM APPROVED TAXI RANK AT NKANDLA INTO P50/3 R34, INTO R34, INTO	R66 (P52	2/1) AND PROCEEDTO ULUNDI TAXI RANK AND RETURN.	
12.10	2207EP22071T10053508 - NKANDLA TO ESHOWE FROM APPROVED TAXI RANK AT NAKANDLA INTO P50/3 INTO R66 AND PROCEEDTO ESHOWETAXI RANK AND RETURN. ALTERNATIVE ROUTE: FROM APROVED TAXI RANK AT NKANDLA INTO P50/3 INTO R34, INTO P50/2, INTO P50/1, TURN LEFT AND PROCEED TO ESHOWE TAXI RANK AND RETURN.			
12.11	2207EP2207EP00053519 - NKANDLA TO FORT LOUIS			
	FROM APPROVED TAXI RANK AT NKANDLA INTO P50/3, AND PROCEED TO F	ORT LO	UIS TAXI RANK AND RETURN.	
12.12	2207EP2207EP00053522 - NKANDLA TO VUMANHLAMVU			
	FROM APPROVED TAXI RANK AT NKANDLA P50/3, TURN RIGHT AND PROCE	ED TO V	UMANHLAMVU TAXI RANK AND RETURN.	
12.13	2207EP2207EP00053523 - NKANDLA TO KWA-JELE			
	FROM APPROVED TAXI RANK AT NKANDLA INTO P50/3, LEFT INTO P90 AND	PROCE	ED TO KWA-JELE TAXI RANK TAXI RANK AND RETURN.	
12.14	2207EP2206LS10053524 - NKANDLA TO DURBAN: AS PER ROUTE TO ESHOW PROCEED TO APPROVED TAXI RANK IN DURBAN AND RETURN. ALTERNATIVE ROUTE: AS PER ROUTE ABOVE, PROCEED INTO N2, PASS M/RETURN.			



LGKZNG14-2019-JUL

REGION: ALL

1)	Application Number: APP0112886	2)	Gazette Number: LGKZNG14-2019-JUL
3)	Applicant: MJ SHANGE	4)	Applicant Address:
	ID NO. 5102030414089 Association: MPUMALANGA AND DISTRICT TAXI ASSOCIATION		D22 CELE RD MPUMALANGA T/SHIP
	ASSOCIATION . WILLIAMON AND DISTRICT TAX ASSOCIATION		3699
5)	Existing Licence Holder: MV SHANGE	6)	Existing Licence Holder Address:
	ID NO. 5003215350082		P O BOX 10177 HAMMARSDALE
			3700
7)	Type of application: DECEASED TRANSFER	8)	Operating Licence Number: LGKZN1503001022
9)	Vehicle Type: MINIBUS	10)	1 X 13 (SEATED) + 0 (STANDING)
11)	Region: DURBAN WEST		
12.1	22065P22065Q00052034 - MPUMALANGA TAXI RANK TO CATO RIDGE AND	ABBATOIR	-
	FROM MPUMALANGA TAXI RANK – MEYIWA MAIN ROAD, TURN LEFT 2011 3, TURN LEFT P423 / EDDY HAGAN, DRIVE INTO CATO RIDGE ABBATTOIR		
12.2	22065P22065F10052033 - MPUMALANGA – CAMPERDOWN.		
	INBOUND: FROM MPUMALANGA.	DD CLARL TA	NA DANK AR HASSIT TO CAMPERDONNI STATION (ARC 2004)
	ROUTE: P385, N3, P418, CHURCH STREET, VR PLANK SQUARE TO CAMPE		, ,
	OUTBOUND: FROM CAMPERDOWN TAXI RANK – ADJACENT TO CAMPERD ROUTE: VR PLANK SQUARE, SHEPSTONE, BISHOP, P418, N3, P385 TO MPI		
12.3	22065P22065P00052035 - MPUMALANGA TAXI RANK TO UMLAAS ROAD.		
	INBOUND: FROM MPUMALANGA TAXI RANK, TURN RIGHT TO MEYIWA MAI P385. TURN LEFT R603.	IN ROAD, T	URN LEFT 2011 STREET, TURN RIGHT 74095 STREET, TURN LEFT
	ROUTE: GEORGEDALE, CATO RIDGE, CAMPERDOWN DESTINATION UMLA	AS ROAD.	
	OUTBOUND: FROM UMLAAS ROAD, R603, N3, MPUMALANGA / INCHANGA /	/ CATO RID	GE OFF-RAMP – JOIN R103, TURN RIGHT GEORGEDALE ROAD,
	MEYIWA MAIN ROAD. ROUTE: CAMPERDOWN, CATO RIDGE, GEORGEDALE DESTINATION MPUI	MAI ANGA	TOWNSHIP (ALL SECTIONS INCLUDING EMALANGENI)
12.4	22065P2202EN10052039 - MPUMALANGA TAXI RANK TO ESTCOURT.		(LE SESTIONS INSESSING ENGLISH).
	INBOUND: FROM MPUMALANGA TAXI RANK, TURN RIGHT TO MEYIWA MAIN ROAD, GEORGEDALE ROAD, JOIN R103,N3, OFF RAMP ESTCOURT, HARDING STREET, ALEXANDRA STREET TO ESTCOURT TAXI RANK.		
	OUTBOUND: FROM ESTCOURT TAXI RANK – ALEXANDRA STREET – HARD RIDGE, OFF RANK JOIN R103, TURN RIGHT GEORGEDALE ROAD – MEYIN EMALANGENI).		
12.5	22065P22019O10052040 - MPUMALANGA TAXI RANK TO MATATIELE.		
	INBOUND: FROM MPUMALANGA TAXI RANK, TURN RIGHT TO MEYIWA ROA	AD. TURN L	LEFT TO GEORGEDALE ROAD, JOIN R103, N3 TO
	PIETERMARITZBURG, AND TURN OFF TO R56 UMLAAS ROAD. ROUTE: RICHMOND, IXOPO, UMZIMKHULU, KOSTAD TO OFFLOAD MATATI	-	
	OUTBOUND: FROM MATATIELE TAXI RANK, STATION ROAD, MARKET ROA ROUTE: UMLAAS ROAD, CAMPERDOWN, CATO RIDGE GEORGEDALE TO I		
12.6	22065K2206R400052047 - MPUMALANGA TO WESTMEAD		
	FROM MPUMALANGA TAXI RANK ON MEYIWA MAIN ROAD, TURN LEFT 201	I1 STREET,	TURN RIGHT 74095 STREET, TURN RIGHT P385, TURN RIGHT N3,
	PASS MARIANHILL TOLL PLAZA, LEFT RICHMOND ROAD, LEFT WESTMEAU ROAD, LEFT SWANFIELD ROAD, LEFT INTO TAXI HOLDING ON COMMERCI.		
	MPUMALANGA	AL ROAD A	NO RETURN BACK ON THE SAME ROOTE TO ALL UNITS WITHIN
12.7	22065K2206LS00052048 - MPUMALANGA TAXI RANK TO DURBAN.		
	FROM MPUMALANGA TAXI RANK ON MEYIWA MAIN ROAD, TURN LEFT 201 PASS MARRIANHILL TOLL PLAZA, OR N3, LEFT M13, LEFT OLD MAIN ROAD BEREA ROAD NORTH, RIGHT INTO BEREA ROAD, INTO WEST STREET, LEI STREET AND PINE STREET.	PINETOW	N, RIGHT STAPLETON ROAD, LEFT M13, LEFT N3, TURN LEFT INTO
	ALTERNATIVE ROUTE.		
	FROM BEREA ROAD NORTH, INTO OLD DUTCH ROAD, INTO ALICE STREET TURN SMITH STREET, RIGHT TURN RUSSELL STREET AND PROCEED TO PINE STREET, LEFT TURN INTO N3, FROM THE N3 DRIVE BACKWARDS ON	RANK AS A	BOVE, RETURN TRIP – FROM RANK AT THE INTERSECTION OF
12.8	22065K22065K00052050 - CHARTER SERVICE		

FROM MPUMALANGA TAXI RANK TO POINT WITHIN THE PROVINCE OF KZN ONLY.NO PICKING UP OR SETTING DOWN OF PASSENGERS EN ROUTE.



LGKZNG14-2019-JUL

REGION: ALL

12.9 22065P22068T10052032 - MPUMALANGA - PIETERMARITZBURG (VIA CHURCH STREET).

INBOUND: FROM MPUMALANGA, P385, N3, N3/P338 (UMLAAS ROAD) INTERCHANGE, N3, MARKET ROAD INTERCHANGE, N3, BHAMBATHA (GREYTOWN), CHURCH, MASUKWANA (EAST), BOOM STREET TO BOOM / RETIEF TAXI TERMINAL (KPC0013).

OUTBOUND: FROM BOOM / TAXI TERMINAL (KPC0013), BOOM STREET, MASUKWANA STREET (EAST), ECHO ROAD, ORTHMANN, N3, N3/P338 (UMLAAS ROAD), INTERCHANGE, N3, P385.

ALTERNATIVE - INBOUND

(A) P385, N3, P418, CHURCH STREET, VR PLANK SQUARE (CAMPERDOWN TAXI RANK KPX0021, VR PLANK SQUARE, SHEPSTONE, BISHOP, P418, N3 / P338 (UMLAAS ROAD) INTERCHANGE, N3, MARKET ROAD INTERCHANGE, N3, BHAMBATHA (GREYTOWN), CHURCH STREET, MASUKWANA (EAST), BOOM

(B) P335, N3, P418, CHURCH STREET, VR PLANK SQUARE (CAMPERDOWN TAXI RANK KPX 0021), VR PLANK SQUARE, SHEPSTONE, BISHOP, P418, N3 / P338 (UMLAAS ROAD), INTERCHANGE, N3, MARKET ROAD INTERCHANGE, N3, ARMITAGE, CHATTERTON, BOSHOFF, BOOM STREET, RETIEF STREET, PIETERMARITZ STREET, PINE STREET, BOOM STREET.

ALTERNATIVE - OUTBOUND,

(A) BOOM STREET, MASUKWANA (EAST), ECHO, ORTHMANN, N3, N3 / P338 (UMLAAS ROAD) INTERCHANGE, P418, CHURCH STREET, VR PLANK SQUARE, SHEPSTONE, BISHOP, P418, N3, P385.

RESTRICTIONS

ALONG MARKET ROAD, OFF-RAMP TO MARKET ROAD, ON-RAMP, ONLY OFFLOADING OF PASSENGERS IS PERMITTED. THE LOADING OF PASSENGERS ALONG THIS SECTION OF THE ROUTE IS NOT PERMITTED.

12.10 22065P22065P00052043 - MPUMALANGA TO HAMMERSDALE

FROM (ORIGIN): MPUMALANGA TAXI RANK ON MEYIWA MAIN ROAD, TURN LEFT 2011 STREET, TURN RIGHT 74095 STREET, TURN RIGHT P385, RIGHT TURN KELY ROAD, TURN LEFT ANDERSON ROAD ELANGENI INDUSTRIES AND RETURN BACK ON THE SAME ROUTE TO ALL UNITS WITHIN MPUMALANGA (INCLUDING EMALANGENI)

12.11 22065P2206RK00052046 - MPUMALANGA TAXI RANK TO PINETOWN.

8. FROM MPUMALANGA TAXI RANK ON MEYIWA MAIN ROAD, TURN LEFT 2011 STREET, TURN RIGHT 74095 STREET, TURN RIGHT P385, TURN RIGHT N3, LEFT M13, PASS EVERTON, MAYTIME STORES, KLOOF, LEFT TURN OLD MAIN ROAD, RIGHT ANDERSON ROAD, LEFT TURN STANFIELD LANE, RIGHT INTO HILL STREET BUS RANK AND RETURN BACK ON THE SAME ROUTE TO ALL UNITS WITHIN MPUMALANGA.



LGKZNG14-2019-JUL

1)	Application Number: APP0112914	2)	Gazette Number: LGKZNG14-2019-JUL
3)	Applicant: PB NHLANGULELA ID NO. 6412235725083 Association: NAZARETH TAXI ASSOCIATION	4)	Applicant Address: 22 BLOSE AVENUE NAZERETH
			KWAZULU-NATAL
5)	Existing Licence Holder: NOT APPLICABLE ID NO. NOT APPLICABLE	6)	3610 Existing Licence Holder Address: NOT APPLICABLE
7)	Type of application: NEW OPERATING LICENCE	8)	Operating Licence Number: LKNKZN0124262
9)	Vehicle Type: MINIBUS	10)	1 X 15 (SEATED) + 0 (STANDING)
11)	Region: DURBAN WEST		
12.1	2206R72206LS00047679 - NAZARETH TO DURBAN		
	FROM NAZARETH INTO WILSON DRIVE, RIGHT INTO IFAFA DRIVE, LEFT INTO M13, INTO THE N3, ALONG THE N3, LEFT INTO AN OFF-RAMP TO BEREA ROPINE STREET, AND PROCEED TO THE TAXI RANK ALLOCATED BY THE MUNIRETURN ROUTE: FROM AN APPROVED TAXI RANK, ALONG THE N3, INTO THE M13, LEFT INTO CAVERSHAM, LEFT INTO WINSTON CHURCHILL DRIVE, RIGHT INTO FRARA	AD NORT CIPALIT AN OFF	TH, ALONG SOLDIER'S WAY, RIGHT INTO PINE STREET, ALONG Y. F-RAMP TO M7, LEFT INTO UNDERWOOD ROAD, LEFT INTO
12.2	2206R72206RK00047680 - NAZARETH TO PINETOWN FROM NAZARETH, INTO WILSON DRIVE, LEFT INTO ACACIA ROAD, INTO MA INTO VOORTREKKER STREET, RIGHT INTO MAIAINHILL ROAD, RIGHT INTO AVENUE, INTO PINETOWN RANK IN THE VICINITY OF MOODIE, HILL AND ANI 2.1 PINETOWN TO NAZARETH AND ISLAND VIA ASHLEY RETURN ROUTE 1 FROM PINETOWN TAXI RANK, INTO DALES AVENUE, RIGHT INTO CROMPTO LEFT INTO VOORTREKKER STREET, INTO PROMET SCHOOL AND RETURN A RICHMOND ROAD (M1), LEFT INTO SEVENTH AVENUE, RIGHT INTO ADAMS I RIGHT INTO RUDLOFF ROAD, AND PROCEED TO ISLAND. RETURN ROUTE 2 FROM PINETOWN TAXI RANK, INTO DALES AVENUE, RIGHT INTO CROMPTO INTO AZALEA ROAD, RIGHT INTO JAMES HERBERT ROAD, LEFT INTO MARIA LEFT INTO STREICHER PLACE, LEFT INTO PFANNER ROAD, RIGHT INTO SAL ROAD, RIGHT INTO MARIA LEFT INTO WILSON ROAD AND PROCEED TO NAZARETH. RETURN ROUTE 3 FROM PINETOWN TAXI RANK, INTO DALES AVENUE, RIGHT INTO CROMPTO RIGHT INTO MERRIFIELD ROAD, LEFT INTO JELICO STREET, RIGHT INTO BL PARK, BACK ALONG BRENT ROAD, LEFT INTO JELICO STREET, RIGHT INTO BL LEFT INTO LESTER ROAD. LEFT INTO JELICU EST INTO LESTER ROAD. LEFT INTO JELICU EST INTO LESTER ROAD. LEFT INTO JELICU EST INTO LESTER ROAD. LEFT INTO SAL RANK, RICH BARNE, RIGHT INTO WILSON D	FORRES DERSON N STREI LLONG V ROAD, R N STREI N RIDGI ITER DR N STREI ENHEIM O STREI	STER ROAD, LEFT INTO CROMPTON STREET, LEFT INTO DALES I ROAD. ET, RIGHT INTO FORREST ROAD, LEFT INTO MARIANHILL ROAD, CORTREKKER STREET, LEFT INTO MARIANHILL ROAD, LEFT INTO IGHT INTO MARIAN RIDGE DRIVE, LEFT INTO HOLZNER ROAD, ET, INTO CAVERSHAM, RIGHT INTO MARIAN RIDGE DRIVE, LEFT E DRIVE, LEFT INTO HOLZNER ROAD, RIGHT INTO RUBLOFF ROAD, LIVE, RIGHT INTO JAMES HERBERT DRIVE, RIGHT INTO ACACIA ET, INTO CAVERSHAM, LEFT INTO WINSTON CHURCHILL DRIVE, ROAD, INTO BRENT ROAD, VIA TRAFALGAR CIRCLE, MOSLEY ET, LEFT INTO MERRIFIELD ROAD, RIGHT INTO COLLINS ROAD,
12.3	2206R72206R400047681 - NAZARETH TO WESTMEAD AND RETURN: FROM NAZARETH INTO WILSON DRIVE, LEFT INTO ACACIA ROAD, INTO MAF AVENUE, RIGHT INTO RICHMOND ROAD (M1), LEFT INTO WESTMEAD ROAD, ALEXANDER ROAD, LEFT INTO TAFFORD ROAD, LEFT INTO HILLCLIMB ROAI INTO LEEUKOP ROAD, RIGHT INTO GOODWOOD ROAD, INTO HILLCLIMB RO RICHMOND ROAD, LEFT INTO SEVENTH AVENUE, RIGHT INTO ADAMS ROAE WILSON DRIVE, AND PROCEED TO NAZARETH.	RIGHT I D, RIGHT AD, INTO	INTO CIRCUIT ROAD, RIGHT INTO LARK ROAD, LEFT INTO I INTO MONZA ROAD, RIGHT INTO MONTE CARLO ROAD, RIGHT D TRAFFORD ROAD, LEFT INTO GILLITS ROAD, RIGHT INTO
12.4	2206R72206PA00047682 - NAZARETH TO NEW GERMANY VIA PINESIDE AND FROM NAZARETH INTO WILSON DRIVE, LEFT INTO FRARA DRIVE, LEFT INTO INTO CEROMPTON STREET - RIGHT INTO OLD MAIN ROAD, LEFT INTO ESCON INTO SHEPSTONE ROAD, RIGHT INTO CROMPTON STREET ALTERNATIVE: LEFT INTO SHEPSTONE ROAD, RIGHT INTO REGENT STREET OLD MAIN ROAD, LEFT INTO CROMPTON STREET - INTO CAVERSHAM, LEFT RIGHT INTO WILSON DRIVE, INTO NAZARETH.) LESTE // ROAD, r, RIGHT	R ROAD, RIGHT INTO MARITZ ROAD, RIGHT INTO CAVERSHAM, RIGHT INTO CHALSEA AVENUE, LEFT INTO REGENT STREET, LEFT INTO CHALSEA AVENUE, LEFT INTO ESCOM ROAD, RIGHT INTO
12.5	2206R72206R300047683 - NAZARETH - MARIANHILL (ST. MARY'S HOSPITAL)		
	FROM NAZARETH ALONG MKHIZE ROAD, INTO WILSON DRIVE, LEFT INTO A RIGHT INTO RUDLOFF ROAD, LEFT INTO HOLZNER ROAD, INTO MARIANHILI HOSPITAL. RETURN ROUTE: FROM ST' MARY'S HOSPITAL, ALONG ABBOT ROAD, INTO MARIANHILL ROAI SAUTER DRIVE, RIGHT INTO JAMES HERBERT ROAD, RIGHT INTO ACACIA R NAZARETH.	. ROAD, D, RIGHT	INTO ABBOT FRANCIS ROAD, AND PROCEED TO ST. MARY'S INTO HOLZNER ROAD, RIGHT INTO RUDLOFF ROAD, LEFT INTO



LGKZNG14-2019-JUL

REGION: ALL

Application Number: APP0112915 1)

Applicant: L LOOTZ 3) ID NO. 5908105213085

Association: SYDENHAM TAXI OWNERS ASSOCIATION

Existing Licence Holder: CHARLES BARNABY KING 5)

ID NO. 7401065085089

Gazette Number: LGKZNG14-2019-JUL

4) Applicant Address: 3E OXRAY PLACE **NEWLANDS EAST** 4037

Existing Licence Holder Address: 6) 707 SYDENHAM LODGE 10 RIPPON ROAD

SYDENHAM

Operating Licence Number: LGKZN1303000421 8)

1 X 13 (SEATED) + 0 (STANDING) 10)

Type of application: NORMAL TRANSFER 7) Vehicle Type: MINIBUS

9) 11) Region: DURBAN CENTRAL

21004R2206L600048659 - DURBAN TO SYDENHAM 12.1

DURBAN TO SYDENHAM AND RETURN

DURBAN TO SYDENHAM AND RETURN.
FROM APPROVED TAXI RANK 53A ON SOLDIERS WAY, ALONG SOLDIERS WAY, RIGHT INTO PINE STREET, RIGHT INTO RUSSEL STREET, LEFT INTO LEOPOLD STREET, INTO MARKET REOAD, RIGHT INTO SMITH STREET, RIGHT INTO WARWICK AVENUE, LEFT INTO CANNONGATE ROAD, INTO THE WESTERN FREEWAY (N3), WESTBOUND, ALONG N3, LEFT INTO BRICKFIELD ROAD OFF-RAMP, INTO GARTH ROAD, ALONG GARTH ROAD PASSING JESUS DOME CHRISTIAN CENTRE, TURNING RIGHT INTO WATERFALL ROAD, PROCEED STRAIGHT INTO GARTH ROAD, TURNING RIGHT INTO STANLEY COPLEY DRIVE, TURNING RIGHT INTO WATERFALL ROAD, PROCEED STRAIGHT INTO STANLEY COPLET INTO ALPINE ROAD PROCEED ALONG ALPINE INTO ONTERSITE AVENUE, THEN LEFT INTO ILALA ROAD, INTO SUPPLY ROAD LEFT INTO ELECTRON ROAD, INTO ROYAL PALM, RIGHT INTO INTERSITE AVENUE, INTO ALPINE ROAD PROCEED ALONG ALPINE TURNING RIGHT INTO STANLEY COPELY DRIVE, TO THE RANK ON STANLEY COPELY DRIVE, OUTSIDE KING GEORGE HOSPITAL, PROCEED STRAIGHT INTO RIPPON ROAD, TURN LEFT INTO ABREY ROAD, INTO SPARKS ROAD, TURNING RIGHT INTO RANDLES ROAD, LEFT ALONG RANDLES INTO WESTERN FREEWAY (N3), EASTBOUND, ALONG THE N3 INTO OLD DUTCH ROAD INTO ALICE STREET, RIGHT INTO GREY STREET, TURNING LEFT INTO COMMERCIAL ROAD LEFT INTO FIELD STREET, RIGHT INTO PRINCE EDWARD STREET, RIGHT INTO SOLDIERS WAY AND PROCEED TO RANK 53A ON SOLDIERS WAYNB: PASSENGERS TO BE PICKED UP AND DROPPED OFF AT THE TAXI STOPS PROVIDED AND AUTHORISED BY THE MUNICIPALITY.RESTRICTED FROM PICKING UP PASSENGERS ALONG THE INNER CIRCLE ROUTE.

12.2 21004R2206L600048660 - DURBAN TO SYDENHAM

DURBAN TO SYDENHAM AND RETURN

DURBAN TO SYDENHAM AND RETURN FROM APPROVED TAXI RANK 53A ON SOLDIERS WAY, ALONG SOLDIERS WAY, RIGHT INTO PINE STREET, RIGHT INTO RUSSELL STREET, LEFT INTO LEOPOLD STREET, INTO MARKET ROAD, RIGHT INTO SMITH STREET, RIGHT INTO WARWICK AVENUE, LEFT INTO CANONGATE ROAD, INTO THE WESTERN FREEWAY (N3), WESTBOUND, ALONG N3, LEFT INTO AN OFF-RAMP TO BRICKFIELD ROAD, ALONG BRICKFIELD ROAD, LEFT INTO ALPINE ROAD, LEFT INTO FOXGLOVE PLACE, PLACE, TURNING AROUND GOING UP DAHLIA ROAD, TURNING RIGHT INTO MUSCARI ROAD, LEFT INTO NERINA ROAD, LEFT INTO STANLEY COPELY DRIVE, LEFT INTO LUPIN ROAD AROUND THE TRAFFIC CIRCLE, INTO TULIP ROAD, AROUND THE CIRCLE INTO CROCUS ROAD, INTO DAHLIA ROAD, TURNING RIGHT INTO LARKSPUR ROAD, THEN TURNING LEFT INTO ALPINE ROAD, PROCEED ALONG ALPINE INTO ALPINE INTO INTERSITE AVENUE, THEN LEFT INTO ILALA ROAD, INTO SUPPLY ROAD LEFT INTO ELECTRON ROAD, INTO ROYAL PALM, RIGHT INTO INTERSITE AVENUE, INTO ALPINE ROAD PROCEED ALONG ALPINE TURNING RIGHT INTO BRICKFIELD ROAD, TURNING RIGHT INTO RANDLES ROAD, LEFT INTO AN ON-RAMP TO THE WESTERN FREEWAY (N3), EASTBOUND, ALONG THE N3, TURNING RIGHT INTO BROAD STREET, THEN LEFT INTO WEST STREET, LEFT INTO ALIWAL STREET, LEFT INTO ORDINANCE ROAD, LEFT INTO SOLDIERS WAY AND PROCEED TO RANK 53A ON SOLDIERS WAY. NB:
PASSENGERS TO BE PICKED UP AND DROPPED OFF AT THE TAXI STOPS PROVIDED AND AUTHORISED BY THE MUNICIPALITY. RESTRICTED FROM PASSENGERS TO BE PICKED UP AND DROPPED OFF AT THE TAXI STOPS PROVIDED AND AUTHORISED BY THE MUNICIPALITY. RESTRICTED FROM PICKING UP PASSENGERS ALONG THE INNER CIRCLE ROUTE. THEATRE LANE), DIRECT AND RETURN.

12.3 2206L62206LS00193786 - SYDENHAM TO CBD, QUARRY ROAD ON CRESENT STREET.

FROM APPROVED TAXI RANK 53A, ON STANLEY COPLEY DRIVE OUTSIDE KING GEORGE V HOSPITAL, PICK UP AND DROP OF, PROCEED TO THE INTERSECTION OF ALPINE ROAD AND STANLEY COPLEY DRIVE, PICK UP AND DROP OFF, TURN LEFT ONTO ALPINE ROAD, PICK UP AND DROP OFF, INTO INTERSITE AVENUE, PICK UP AND DROP OFF, TURN LEFT INTO ILALA ROAD, PICK UP AND DROP OFF, INTO SUPPLY ROAD, PICK UP AND DROP OFF, LEFT INTO ROYAL PALM AVENUE, PICK UP AND DROP OFF, RIGHT INTO INTERSITE AVENUE, PICK UP AND DROP OFF, INTO ALPINE ROAD, PICK UP AND DROP OFF, LEFT INTO QUARRY ROAD EAST, PICK UP AND DROP OFF, LEFT INTO ALPINE, PICK UP AND DROP OFF, PROCEED INTO BRICKFIELD ROAD, PICK UP AND DROP OFF, BACK INTO CRESCENT LEFT INTO CRESCENT STREET, PICK UP AND DROP OFF, TURN AROUND AT HILL STREET, PICK UP AND DROP OFF, BACK INTO CRESCENT LEFT INTO BRICKFIELD, PICK UP AND DROP OFF, PROCEED ALONG BRICKFIELD ROAD, PICK UP AND DROP OFF, DROP OF

RETURN TRIP
FROM APPROVED TAXI RANK 53A, RIGHT INTO QUEEN STREET, LEFT INTO FIELD STREET, PICK UP AND DROP OFF, TURNING RIGHT INTO PINE
STREET, PICK UP AND DROP OFF, RIGHT INTO RUSSELL STREET, PICK UP AND DROP OFF, LEFT INTO LEOPOLD STREET PICK UP AND DROP OFF,
INTO MARKET ROAD, PICK UP AND DROP OFF, RIGHT INTO SMITH STREET, PICK UP AND DROP OFF, RIGHT INTO WARWICK AVENUE (APPROVED
HOLDING BAY FOR RANK 53A), PICK UP AND DROP OFF, LEFT INTO CANNON GATE ROAD, (APPROVED STOP 53A), PICK UP AND DROP OFF, INTO
WESTERN FREEWAY, N3 WESTBOUND, LEFT INTO OFF-RAMP TO BRICKFIELD ROAD, ALONG BRICKFIELD ROAD, PICK UP AND DROP OFF, INTO
ALPINE ROAD, PICK UP AND DROP OFF, INTO INTERSITE AVENUE, PICK UP AND DROP OFF, LEFT INTO ILALA ROAD, PICK UP AND DROP OFF, LEFT
INTO SUPPLY ROAD, PICK UP AND DROP OFF, LEFT INTO ELECTRON ROAD, PICK UP AND DROP OFF, RIGHT INTO LAKRSPUR ROAD, PICK UP
AND DROP OFF, LIEFT AROUND THE CIRCLE IN CROCUS ROAD, PICK UP AND DROP OFF, RIGHT INTO LARRSPUR ROAD, PICK UP
AND DROP OFF, LEFT INTO NERINA ROAD, PICK UP AND DROP OFF, RIGHT INTO LARRSPUR ROAD, PICK UP
AND DROP OFF, LEFT INTO NERINA ROAD, PICK UP AND DROP OFF, RIGHT INTO LARRSPUR ROAD, PICK UP
AND DROP OFF, LEFT INTO NERINA ROAD, PICK UP AND DROP OFF, RIGHT INTO STANLEY COPLEY DRIVE, PICK UP AND DROP OFF,
PROCEEDING TO THE APPROVED TAXI RANK 53A ON STANLEY COPLEY DRIVE OUTSIDE KING GEORGE HOSPITAL, PICK U.

12.4 2206L6220BGP00193787 - SYDENHAM TO SOLDIERS WAY

SYDENHAM TO SOLDIERS WAY FROM APPROVED TAXI RANK 53A.

PROCEED RIGHT ALONG STANLEY COPLEY DRIVE ,PICK UP AND DROP OFF , LEFT INTO DAINTREE AVENUE ,PICK UP AND DROP OFF ,RIGHT INTO MCGREGOR ROAD ,PICK UP AND DROP OFF ,RIGHT INTO CLAYTON ROAD ,PICK UP AND DROP OFF ,LEFT ONTO RANDLES ROAD ,PICK UP AND DROP OFF ,LEFT ONTO SPARKS ROAD ,PROCEED ALONG SPARKS ROAD ,PICK UP AND DROP OFF ,TURN RIGHT ONTO RANDLES ROAD ,PICK UP AND DROP OFF ,TURN RIGHT ONTO RANDLES ROAD ,PICK UP AND DROP OFF ,TURN RIGHT ONTO RANDLES ROAD ,PICK UP AND DROP OFF ,TURN RIGHT ONTO RANDLES ROAD ,PICK UP AND DROP OFF ,LEFT INTO WEST STREET ,LEFT INTO ALIWAL STREET ,LEFT INTO ORDINANCE ROAD , LEFT INTO SOLDIERS WAY ,AND PROCEED TO APPROVED TAXI RANK 53A ON SOLDIERS WAY (NO PICKING UP IN WEST STREET , ALIWAL STREET , ORDINANCE ROAD , PICK UP AND DROP OFF ,OUTBOUNDFROM APPROVED TAXI RANK 53A ,TURN RIGHT INTO PINE STREET , PICK UP AND DROP OFF ,ON N3 FREEWAY WESTBOUND , INTO GARTH ROAD , PICK UP AND DROP OFF ,INTO GALWAY ROAD , PICK UP AND DROP OFF ,BACK INTO GARTH ROAD , PICK UP AND DROP OFF ,INTO SPARKS ,PICK UP AND DROP OFF ,INTO ABREY ROAD ,PICK UP AND DROP OFF ,TURN ROAD ,PICK UP AND DROP OFF ,INTO STANLEY COPLEY DRIVE ,PICK UP AND DROP OFF ,INTO HOWELL ROAD ,PICK UP AND DROP OFF ,TURN AROUND AT HOWELL ROAD ,PICK UP AND DROP OFF ,TURN AROUND AT HOWELL ROAD ,PICK UP AND DROP OFF ,TURN AROUND AT HOWELL ROAD ESTATE ,PICK UP AND DROP OFF ,INTO HOWELL ROAD ,PICK UP AND DROP OFF ,TURN AROUND AT HOWELL ROAD ESTATE ,PICK UP AND DROP OFF ,INTO HOWELL ROAD ,PICK UP AND DROP OFF ,TURN AROUND AT HOWELL ROAD PROVED TAXI RANK 53A , OUTSIDE KING GEORGE HOSPITAL ON STANLEY COPLEY DRIVE , PICK UP AND DROP OFF ,TO APPROVED TAXI RANK 53A , OUTSIDE KING GEORGE HOSPITAL ON STANLEY COPLEY DRIVE , PICK UP AND DROP OFF ,TO



LGKZNG14-2019-JUL

REGION: ALL

12.5 2206L621004R00193782 - SYDENHAM TO DURBAN CBD (SOLDIERS WAY)

STARTING AT APPROVED TAXI RANK 53A, STANLEY COPLEY DRIVE PROCEEDING ALONG STANLEY COPLEY DRIVE, PICK UP AND DROP OFF, TURNING LEFT AT RANDLES ROAD, PICK UP AND DROP OF, PROCEED ALONG RANDLES ROAD, TURNING LEFT ONTO N3 FREEWAY TO OLD DUTCH ROAD, INTO ALICE STREET, PICK UP AND DROP OFF, TURNING RIGHT INTO SOLDIERS WAY, PROCEED TO RANK 53A ON SOLDIERS WAY, PICK UP

STARTING AT RANK 53A ON SOLDIERS WAY, RIGHT INTO PINE STREET, PICK UP AND DROP OFF, PROCEED ALONG PINE STREET, JOINING N3 FREEWAY WESTBOUND, TAKING THE LEFT BRICKFIELD OFF-RAM, PICK UP AND DROP OFF, PROCEEDING INTO GARTH ROAD, PICK UP AND DROP OFF, PROCEED ALONG GARTH ROAD, PICK UP AND DROP OFF, PROCEED ALONG GARTH ROAD, PICK UP AND DROP OFF, RIGHT INTO RANDLES ROAD, PICK UP AND DROP OFF, TURNING RIGHT INTO STANLEY COPLEY DRIVE, PICK UP AND DROP OFF, TURN LEFT INTO HOWELL ROAD, PICK UP AND DROP OFF, RIGHT INTO HOWELL ROAD, PICK UP AND DROP OFF, RIGHT INTO STANLEY COPLEY DRIVE, PICK UP AND DROP OFF, TURNING LEFT INTO ALPINE ROAD, PICK UP AND DROP OFF, PROCEED STRAIGHT ALONG STANLEY COPLEY DRIVE, PICK UP AND DROP OFF, TURNING LEFT INTO ALPINE ROAD, PICK UP AND DROP OFF, PROCEED ALONG ALPINE ROAD INTO INTERSITE AVENUE, PICK UP AND DROP OFF, THEN LEFT INTO ILALA ROAD, PICK UP AND DROP OFF, RIGHT INTO SUPPLY ROA, PICK UP AND DROP OFF, INTO SUPPLY ROA, PICK UP AND DROP OFF, RIGHT INTO INTERSITE AVENUE, INTO ALPINE ROAD, PICK UP AND DROP OFF, RIGHT INTO INTERSITE AVENUE, INTO ALPINE ROAD, PICK UP AND DROP OFF, PROCEED ALONG ALPINE ROAD, TURNING RIGHT INTO STANLEY COPLEY DRIVE, PICK UP AND DROP OFF, TURNING LEFT ARANDLES ROAD, PICK UP AND DROP OFF, SIGHTINED ROAD, TURNING RIGHT INTO STANLEY COPLEY DRIVE, PICK UP AND DROP OFF, TURNING LEFT A RANDLES ROAD, PICK UP AND DROP OFF, SIGHTINED STREET, PICK UP AND DROP OFF, RIGHT INTO PRINCE EDWARD STREET, PICK UP AND DROP OFF, RIGHT INTO SPRINCE EDWARD STREET, PICK UP AND DROP OFF, RIGHT INTO SOLDIERS WAY, PROCEED TO RANK 53A ON SOLDIERS WAY, PICK UP AND DROP OFF. STARTING AT RANK 53A ON SOLDIERS WAY, RIGHT INTO PINE STREET, PICK UP AND DROP OFF, PROCEED ALONG PINE STREET, JOINING N3

12.6 2206L62206L400193783 - SYDENHAM TO SHERWOOD.

PROM APPROVED TAXI RANK 53A ON STANLEY COPLEY DRIVE OUTSIDE KING GEORGE V HOSPITAL, PICK UP AND DROP OFF, PROCEED ALONG STANLEY COPLEY DRIVE, PICK UP AND DROP OFF, LEFT INTO NERINA ROAD, PICK UP AND DROP OFF, RIGHT INTO MUSCARI ROAD, PICK UP AND DROP OFF, LEFT INTO DAHLIA, PICK UP AND DROP OFF, LEFT INTO FOXGLOVE PLACE, PICK UP AND DROP OFF, BACK INTO DAHLIA ROAD, PICK UP AND DROP OFF, RIGHT INTO TULIP ROAD, PICK UP AND DROP OFF, AROUND THE TRAFFIC CIRCLE, LEFT INTO LUPIN ROAD, PICK UP AND DROP OFF, RIGHT INTO TULIP ROAD, PICK UP AND DROP OFF, RIGHT ONTO STANLEY COPLEY DRIVE, PICK UP AND DROP OFF, AROUND THE TRAFFIC CIRCLE, LEFT INTO LUPIN ROAD, PICK UP AND DROP OFF, RIGHT ONTO STANLEY COPLEY DRIVE, PICK UP AND DROP OFF, TURNING RIGHT INTO RANDLES ROAD, PICK UP AND DROP OFF, ALONG RANDLES ROAD, INTO WESTERN FREEWAY N3 EASTBOUND, ALONG N3 INTO OLD DUTCH ROAD, INTO ALICE STREET, PICK UP AND DROP OFF, TURNING LEFT INTO COMMERCIAL ROAD, PICK UP AND DROP OFF, LEFT INTO FIELD STREET, PICK UP AND DROP OFF, RIGHT INTO PRINCE EDWARD STREET, PICK UP AND DROP OFF, RIGHT INTO SOLDIERS WAY, AND PROCEED TO RANK 53A ON SOLDIERS WAY, PICK UP AND DROP OFF, RIGHT INTO RUSSELL STREET, PICK UP AND DROP OFF, RIGHT INTO LEOPOLD STREET, PICK UP AND DROP OFF, LEFT INTO LEOPOLD STREET, PICK UP AND DROP OFF, LEFT INTO LEOPOLD STREET, PICK UP AND DROP OFF, LEFT INTO WARWICK AVENUE, PICK UP AND DROP OFF, LEFT INTO CANNON GATE ROAD, PICK UP AND DROP OFF, INTO WASTERD PICK UP AND DROP OFF, RIGHT INTO WARWICK AVENUE, PICK UP AND DROP OFF, LEFT INTO CANNON GATE ROAD, PICK UP AND DROP OFF, INTO WASTERD PICK UP AND DROP OFF, RIGHT INTO SUBSELL STREET, PICK UP AND DROP OFF, RIGHT INTO WARWICK AVENUE, PICK UP AND DROP OFF, LEFT INTO CANNON GATE ROAD, PICK UP AND DROP OFF, INTO WASTERD PICK UP AND DROP OFF, RIGHT INTO WARWICK AVENUE, PICK UP AND DROP OFF, LEFT INTO CANNON GATE ROAD, PICK UP AND DROP OFF, INTO WASTERN FREEWAY N3 WESTBOUND, LEFT ONTO OFF-RAMP ON BRICKFIELD ROAD, PICK UP AND DROP OFF, RIGHT INTO WARWICK AVENUE PICK UP AND DROP OFF, L

12.7 2206L62206L700193784 - SYDENHAM TO SPRINGFIELD BUSINESS PARK

FROM APPROVED TAXI RANK 53A ON STANLEY COPLEY DRIVE, PROCEED ALONG STANLEY COPLEY DRIVE TO ALPINE ROAD INTERSECTION, PICK UP AND DROP OFF, TURN LEFT ONTO ALPINE ROAD, PICK UP AND DROP OFF, PROCEED ALONG ALPINE ROAD, PICK UP AND DROP OFF, TURN LEFT ONTO UMGENI ROAD AT M19 INTERSECTION, LEFT INTO ELECTRON ROAD, PICK UP AND DROP OFF, RIGHT INTO SUPPLY ROAD, PICK UP AND DROP OFF, RIGHT INTO ROAD, PICK UP AND DROP OFF, RIGHT INTO INTERSITE AVENUE, PICK UP AND DROP OFF, RIGHT INTO ROYAL PALM AVENUE, PICK UP AND DROP OFF, LEFT ONTO M19, RIGHT AT ALPINE ROAD, PICK UP AND DROP OFF, PROCEED ALONG ALPINE ROAD, PICK UP AND DROP OFF, INTO BRICKFIELD ROAD, PICK UP AND DROP OFF, RIGHT AT RANDLES ROAD, PICK UP AND DROP OFF, ONTO WESTERN FREEWAY, PROCEED ALONG WESTERN FREEWAY, INTO OLD DUTCH ROAD, INTO ALICE STREET, PICK UP AND DROP OFF, RIGHT AT SOLDIERS WAY, PICK UP AND DROP OFF, ONTO APPROVED TAXI RANK 53A ON SOLDIERS WAY, PICK UP AND DROP OFF.

RETURN / OUTBOUND: FROM APPROVED TAXI RANK 53A ON SOLDIERS WAY, PROCEED ON SOLDIERS WAY, PICK UP AND DROP OFF, RIGHT INTO PINE STREET, PICK UP AND DROP OFF, RUSSELL STREET, ONTO N3 FREEWAY WESTBOUND, LEFT ONTO BRICKFIELD ROAD OFF-RAMP, RIGHT ONTO BRICKFIELD ROAD, PICK UP AND DROP OFF, PROCEED ALONG ALPINE ROAD, PICK UP AND DROP OFF, PROCEED ALONG ALPINE ROAD, PICK UP AND DROP OFF, INTO INTERSITE AVENUE, PROCEED ALONG INTERSITE AVENUE, PICK UP AND DROP OFF, INTO SUPPLY ROAD, PICK UP AND DROP OFF, LEFT INTO ILALA ROAD, PICK UP AND DROP OFF, INTO SUPPLY DRIVE, PICK UP AND DROP OFF, PROCEED TO APPROVED TAXI RANK 53A ON STANLEY COPLEY DRIVE, PICK UP AND DROP OFF, PROCEED TO APPROVED TAXI RANK 53A ON STANLEY COPLEY DRIVE, PICK UP AND DROP OFF, PROCEED TO APPROVED TAXI RANK 53A ON STANLEY COPLEY DRIVE. DRIVE, OUTSIDE KING GEORGE V HOSPITAL , PICK UP AND DROP OFF

2206L6220B6M00193785 - SYDENHAM TO WESTWOOD MALL 12.8

2206.622086M00193785 - SYDENHAM TO WESTWOOD MALL FROM APPROVED TAXI RANK 53A, ON STANLEY COPLEY DRIVE, TURNING LEFT ONTO STANLEY COPLEY DRIVE PICKUP AND DROP OFF, TURN LEFT INTO NERINA ROAD, PICK UP AND DROP OFF, INTO MUSCARI, PICK UP AND DROP OFF, LEFT INTO DAHLIA, PICK UP AND DROP OFF, RIGHT INTO FOXGLOVE, PICK UP AND DROP OFF, LEFT INTO ALPINE, PICK UP AND DROP OFF, LEFT INTO INTERSITE AVENUE, PICK UP AND DROP OFF, LEFT INTO ILALA ROAD, PICK UP AND DROP OFF, INTO SUPPLY ROAD, PICK UP AND DROP OFF, LEFT INTO ELECTRON ROAD, PICK UP AND DROP OFF, INTO ROYAL PALM ROAD, PICK UP AND DROP OFF, LEFT ONTO M19, ONTO ALPINE ROAD, PICK UP AND DROP OFF, RIGHT INTO STANLEY COPLEY DRIVE, PICK UP AND DROP OFF, RIGHT INTO HOWELL ROAD, PICK UP AND DROP OFF, RIGHT INTO HOWELL ROAD, LEFT INTO AVIS ROAD, PICK UP AND DROP OFF, LEFT INTO CLARE ROAD, PICK UP AND DROP OFF, INTO RANDLES ROAD, PICK UP AND DROP OFF, RIGHT INTO STANLEY ROAD, PICK UP AND DROP OFF, LEFT INTO LOCKSLEY DRIVE, PICK UP AND DROP OFF, RIGHT INTO JAN SMUTS AVENUE, LEFT INTO ESSEX TERRACE, RIGHT INTO VARSITY DRIVE, INTO MOTTRAMDALE ROAD, PICK UP AND DROP OFF, AND PROCEED TO WESTWOOD MALL (TAXI HOLDING BAY). LOAD PASSENGERS FOR RETURN TRIP BACK TO SYDENHAM ROUTES.

OCKSUMESTWOOD MALL, INTO MOTTRAMDALE ROAD, PICK UP AND DROP OFF, LEFT INTO OFF RAMP ON JAN SMUTS HIGHWAY, LEFT INTO LOCKSLEY DRIVE, PICK UP AND DROP OFF, LEFT INTO RIPPON ROAD, PICK UP AND DROP OFF, INTO STANLEY COPLEY DRIVE, PICK UP AND DROP OFF, INTO SYDENHAM ROUTES



LGKZNG14-2019-JUL

REGION: ALL

12.9 2206L62206LS00193788 - SYDENHAM TO DURBAN CBD (RANK 53A MARKET).

FROM APPROVED TAXI RANK 53A, OUTSIDE KING GEORGE V HOSPITAL ON STANLEY COPLEY DRIVE, PICK UP AND DROP OFF, RIGHT INTO BRICKFIELD ROAD, PICK UP AND DROP OFF, RIGHT INTO RANDLES ROAD, PICK UP AND DROP OFF, LEFT ONTO N3 WESTBOUND, BEREA ROAD, OLD DUTCH ROAD, RIGHT INTO MARKET ROAD, PICK UP AND DROP OFF, INTO WARWICK AVENUE, PICK UP AND DROP OFF, TO APPROVED HOLDING BAY / RANK ON TAXI RANK 53A, LOAD AND RETURN TO SYDENHAM VIA CANNON GATE ROAD, N3 FREEWAY, EASTBOUND, LEFT ON BRICKFIELD OFF RAMP, RIGHT ONTO BRICKFIELD ROAD, PICK UP AND DROP OFF, PROCEED ALONG BRICKFIELD ROAD, PICK UP AND DROP OFF, TO SPRINGFIELD BUSINESS PARK, PICK UP AND DROP OFF, OR LEFT ONTO STANLEY COPLEY DRIVE TO APPROVED TAXI RANK 53A ON STANLEY COPLEY DRIVE, PICK UP AND DROP OFF.

OUTROUND

FROM APPROVED TAXI RANK 53A, OUTSIDE KING GEORGE V HOSPITAL ON STANLEY COPLEY DRIVE PROCEED ALONG STANLEY COPLEY DRIVE, PICK UP AND DROP OFF, INTO RIPPON ROAD, PICK UP AND DROP OFF, INTO LOCKSLEY AVENUE, PICK UP AND DROP OFF, LEFT INTO JAN SMUTS AVENUE, LEFT INTO BRICKFIELD ROAD, PICK UP AND DROP OFF, LEFT ONTO N3 FREEWAY, EASTBOUND, INTO COMMERCIAL ROAD, PICK UP AND DROP OFF, LEFT INTO FIELD STREET, PICK UP AND DROP OFF, RIGHT INTO QUEEN STREET, PICK UP AND DROP OFF, RIGHT INTO SOLDIERS WAY, TO APPROVED TAXI RANK 53A ON SOLDIERS WAY, PICK UP AND DROP OFF.



LGKZNG14-2019-JUL

1)	Application Number: APP0112918	2)	Gazette Number: LGKZNG14-2019-JUL
3)	Applicant: PB NHLANGULELA ID NO. 6412235725083 Association: NAZARETH TAXI ASSOCIATION	4)	Applicant Address: 22 BLOSE AVENUE NAZERETH KWAZULU-NATAL
5)	Existing Licence Holder: NOT APPLICABLE ID NO. NOT APPLICABLE	6)	3610 Existing Licence Holder Address: NOT APPLICABLE
7)	Type of application: NEW OPERATING LICENCE	8)	Operating Licence Number: LKNKZN0115244
9)	Vehicle Type: MINIBUS	10)	1 X 12 (SEATED) + 0 (STANDING)
11)	Region: DURBAN WEST		
12.1	2206R72206LS00047679 - NAZARETH TO DURBAN		
	FROM NAZARETH INTO WILSON DRIVE, RIGHT INTO IFAFA DRIVE, LEFT M13, INTO THE N3, ALONG THE N3, LEFT INTO AN OFF-RAMP TO BEREA PINE STREET, AND PROCEED TO THE TAXI RANK ALLOCATED BY THE N RETURN ROUTE: FROM AN APPROVED TAXI RANK, ALONG THE N3, INTO THE M13, LEFT I CAVERSHAM, LEFT INTO WINSTON CHURCHILL DRIVE, RIGHT INTO FRA	ROAD NORT MUNICIPALIT INTO AN OFF	TH, ALONG SOLDIER'S WAY, RIGHT INTO PINE STREET, ALONG Y. F-RAMP TO M7, LEFT INTO UNDERWOOD ROAD, LEFT INTO
12.2	2206R72206RK00047680 - NAZARETH TO PINETOWN FROM NAZARETH, INTO WILSON DRIVE, LEFT INTO ACACIA ROAD, INTO VOORTREKKER STREET, RIGHT INTO MARIANHILL ROAD, RIGHT IN AVENUE, INTO PINETOWN RANK IN THE VICINITY OF MOODIE, HILL AND 2.1 PINETOWN TO NAZARETH AND ISLAND VIA ASHLEY RETURN ROUTE 1 FROM PINETOWN TAXI RANK, INTO DALES AVENUE, RIGHT INTO CROM LEFT INTO VOORTREKKER STREET, INTO PROMET SCHOOL AND RETUIN RICHMOND ROAD (M1), LEFT INTO SVENTH AVENUE, RIGHT INTO ADAI RIGHT INTO RUDLOFF ROAD, AND PROCEED TO ISLAND. RETURN ROUTE 2 FROM PINETOWN TAXI RANK, INTO DALES AVENUE, RIGHT INTO CROM INTO AZALEA ROAD, RIGHT INTO JAMES HERBERT ROAD, LEFT INTO MILEFT INTO STREICHER PLACE, LEFT INTO PFANNER ROAD, RIGHT INTO ROAD, INTO WILSON ROAD AND PROCEED TO NAZARETH. RETURN ROUTE 3 FROM PINETOWN TAXI RANK, INTO DALES AVENUE, RIGHT INTO CROM RIGHT INTO MOLES AVENUE, RIGHT INTO CROM RIGHT INTO WALLEFT INTO PROCEED TO NAZARETH. RETURN ROUTE 3 FROM PINETOWN TAXI RANK, INTO DALES AVENUE, RIGHT INTO CROM RIGHT INTO MERRIFIELD ROAD, LEFT INTO BLEICO STREET, RIGHT INTO PARK, BACK ALONG BRENT ROAD, INTO BLENHEIM ROAD, LEFT INTO JELEFT INTO JELEFT INTO WILSON COAD, LEFT INTO FRARK DRIVE, RIGHT INTO WILSON COAD, LEFT INTO FRARA DRIVE, RIGHT INTO WILSON	NTO FORRES ANDERSON PTON STREE RN ALONG V MS ROAD, RI PTON STREE ARIAN RIDGE SAUTER DR PTON STREE O BLENHEIM ELICO STREE	STER ROAD, LEFT INTO CROMPTON STREET, LEFT INTO DALES I ROAD. ET, RIGHT INTO FORREST ROAD, LEFT INTO MARIANHILL ROAD, OORTREKKER STREET, LEFT INTO MARIANHILL ROAD, LEFT INTO IGHT INTO MARIAN RIDGE DRIVE, LEFT INTO HOLZNER ROAD, ET, INTO CAVERSHAM, RIGHT INTO MARIAN RIDGE DRIVE, LEFT E DRIVE, LEFT INTO HOLZNER ROAD, RIGHT INTO RUDLOFF ROAD, IVE, RIGHT INTO JAMES HERBERT DRIVE, RIGHT INTO ACACIA ET, INTO CAVERSHAM, LEFT INTO WINSTON CHURCHILL DRIVE, ROAD, INTO BRENT ROAD, VIA TRAFALGAR CIRCLE, MOSLEY ET, LEFT INTO MERRIFIELD ROAD, RIGHT INTO COLLINS ROAD,
12.3	2206R72206R400047681 - NAZARETH TO WESTMEAD AND RETURN: FROM NAZARETH INTO WILSON DRIVE, LEFT INTO ACACIA ROAD, INTO AVENUE, RIGHT INTO RICHMOND ROAD (M1), LEFT INTO WESTMEAD ROAD, LEFT INTO THE ROAD, LEFT INTO THE ROAD, LEFT INTO THE RICHMOND ROAD, RIGHT INTO GOODWOOD ROAD, INTO HILLCLIME RICHMOND ROAD, LEFT INTO SEVENTH AVENUE, RIGHT INTO ADAMS RICHMOND ROAD, LEFT INTO SEVENTH AVENUE, RIGHT INTO ADAMS RICHMOND ROAD, LEFT INTO SEVENTH AVENUE, RIGHT INTO ADAMS RICHMOND ROAD, LEFT INTO SEVENTH AVENUE, RIGHT INTO ADAMS RICHMOND ROAD, LEFT INTO SEVENTH AVENUE, RIGHT INTO ADAMS RICHMOND ROAD, LEFT INTO SEVENTH AVENUE, RIGHT INTO ADAMS RICHMOND ROAD, LEFT INTO SEVENTH AVENUE, RIGHT INTO ADAMS RICHMOND ROAD, LEFT INTO SEVENTH AVENUE, RIGHT INTO ADAMS RICHMOND ROAD, R	DAD, RIGHT I ROAD, RIGHT B ROAD, INTO DOAD, LEFT II	NTO CIRCUIT ROAD, RIGHT INTO LARK ROAD, LEFT INTO INTO MONZA ROAD, RIGHT INTO MONTE CARLO ROAD, RIGHT O TRAFFORD ROAD, LEFT INTO GILLITS ROAD, RIGHT INTO NTO MARIAN RIDGE DRIVE, INTO ACACIA ROAD, RIGHT INTO
12.4	2206R72206PA00047682 - NAZARETH TO NEW GERMANY VIA PINESIDE A FROM NAZARETH INTO WILSON DRIVE, LEFT INTO FRARA DRIVE, LEFT INTO CROMPTON STREET - RIGHT INTO OLD MAIN ROAD, LEFT INTO ES INTO SHEPSTONE ROAD, RIGHT INTO CROMPTON STREET ALTERNATIVE: LEFT INTO SHEPSTONE ROAD, RIGHT INTO REGENT STF OLD MAIN ROAD, LEFT INTO CROMPTON STREET - INTO CAVERSHAM, LRIGHT INTO WILSON DRIVE, INTO NAZARETH.	INTO LESTEI COM ROAD, REET, RIGHT	R ROAD, RIGHT INTO MARITZ ROAD, RIGHT INTO CAVERSHAM, RIGHT INTO CHALSEA AVENUE, LEFT INTO REGENT STREET, LEFT INTO CHALSEA AVENUE, LEFT INTO ESCOM ROAD, RIGHT INTO



LGKZNG14-2019-JUL

	Flovince of Rwazulu-Natai		
1)	Application Number: APP0112919	2)	Gazette Number: LGKZNG14-2019-JUL
3)	Applicant: PB NHLANGULELA ID NO. 6412235725083 Association: NAZARETH TAXI ASSOCIATION	4)	Applicant Address: 22 BLOSE AVENUE NAZERETH KWAZULU-NATAL
5)	Existing Licence Holder: NOT APPLICABLE ID NO. NOT APPLICABLE	6)	3610 Existing Licence Holder Address: NOT APPLICABLE
7)	Type of application: NEW OPERATING LICENCE	8)	Operating Licence Number: LKNKZN0113846
9)	Vehicle Type: MINIBUS	10)	1 X 15 (SEATED) + 0 (STANDING)
11)	Region: DURBAN WEST		
12.1	2206R72206LS00047679 - NAZARETH TO DURBAN		
	FROM NAZARETH INTO WILSON DRIVE, RIGHT INTO IFAFA DRIVE, LEFT M13, INTO THE N3, ALONG THE N3, LEFT INTO AN OFF-RAMP TO BEREAPINE STREET, AND PROCEED TO THE TAXI RANK ALLOCATED BY THE RETURN ROUTE: FROM AN APPROVED TAXI RANK, ALONG THE N3, INTO THE M13, LEFT CAVERSHAM, LEFT INTO WINSTON CHURCHILL DRIVE, RIGHT INTO FRA	A ROAD NOR' MUNICIPALIT INTO AN OFF	TH, ALONG SOLDIER'S WAY, RIGHT INTO PINE STREET, ALONG Y. F-RAMP TO M7, LEFT INTO UNDERWOOD ROAD, LEFT INTO
12.2	2206R72206RK00047680 - NAZARETH TO PINETOWN FROM NAZARETH, INTO WILSON DRIVE, LEFT INTO ACACIA ROAD, INTO INTO VOORTREKKER STREET, RIGHT INTO MARIANHILL ROAD, RIGHT I AVENUE, INTO PINETOWN RANK IN THE VICINITY OF MOODIE, HILL AND 2.1 PINETOWN TO NAZARETH AND ISLAND VIA ASHLEY RETURN ROUTE 1 FROM PINETOWN TAXI RANK, INTO DALES AVENUE, RIGHT INTO CROM LEFT INTO VOORTREKKER STREET, INTO PROMET SCHOOL AND RETUR RICHMOND ROAD (M1), LEFT INTO SEVENTH AVENUE, RIGHT INTO ADARIGHT INTO RUDLOFF ROAD, AND PROCEED TO ISLAND. RETURN ROUTE 2 FROM PINETOWN TAXI RANK, INTO DALES AVENUE, RIGHT INTO CROM INTO AZALEA ROAD, RIGHT INTO JAMES HERBERT ROAD, LEFT INTO MILEFT INTO STREICHER PLACE, LEFT INTO PFANNER ROAD, RIGHT INTO ROAD, INTO WILSON ROAD AND PROCEED TO NAZARETH. RETURN ROUTE 3 FROM PINETOWN TAXI RANK, INTO DALES AVENUE, RIGHT INTO CROM RIGHT INTO WILSON ROAD AND PROCEED TO NAZARETH. RETURN ROUTE 3 FROM PINETOWN TAXI RANK, INTO DALES AVENUE, RIGHT INTO CROM RIGHT INTO MERRIFIELD ROAD, LEFT INTO JELICO STREET, RIGHT INTO PARK, BACK ALONG BRENT ROAD, INTO BLENHEIM ROAD, LEFT INTO LESTER ROAD, LEFT INTO LESTER ROAD, LEFT INTO SERVE, RIGHT INTO WILSON LEFT INTO SELENHEIM ROAD, LEFT INTO LESTER ROAD, LEFT INTO FRARA DRIVE, RIGHT INTO WILSON LEFT INTO FRARA DRIVE RIGHT INTO WILSON LEFT INTO FRARA DRIVE	INTO FORRES ANDERSON IPTON STREI IRN ALONG V MS ROAD, R IPTON STREI IARIAN RIDGI SAUTER DR IPTON STREI O BLENHEIM ELICO STREI	STER ROAD, LEFT INTO CROMPTON STREET, LEFT INTO DALES I ROAD. ET, RIGHT INTO FORREST ROAD, LEFT INTO MARIANHILL ROAD, CORTREKKER STREET, LEFT INTO MARIANHILL ROAD, LEFT INTO IGHT INTO MARIAN RIDGE DRIVE, LEFT INTO HOLZNER ROAD, ET, INTO CAVERSHAM, RIGHT INTO MARIAN RIDGE DRIVE, LEFT E DRIVE, LEFT INTO HOLZNER ROAD, RIGHT INTO RUDLOFF ROAD, LIVE, RIGHT INTO JAMES HERBERT DRIVE, RIGHT INTO ACACIA ET, INTO CAVERSHAM, LEFT INTO WINSTON CHURCHILL DRIVE, ROAD, INTO BRENT ROAD, VIA TRAFALGAR CIRCLE, MOSLEY ET, LEFT INTO MERRIFIELD ROAD, RIGHT INTO COLLINS ROAD,
12.3	2206R72206R400047681 - NAZARETH TO WESTMEAD AND RETURN: FROM NAZARETH INTO WILSON DRIVE, LEFT INTO ACACIA ROAD, INTO AVENUE, RIGHT INTO RICHMOND ROAD (M1), LEFT INTO WESTMEAD R ALEXANDER ROAD, LEFT INTO TAFFORD ROAD, LEFT INTO HILLCLIMB INTO LEEUKOP ROAD, RIGHT INTO GOODWOOD ROAD, INTO HILLCLIMI RICHMOND ROAD, LEFT INTO SEVENTH AVENUE, RIGHT INTO ADAMS F WILSON DRIVE, AND PROCEED TO NAZARETH.	MARIAN RID OAD, RIGHT ROAD, RIGHT B ROAD, INTO	IGE DRIVE, RIGHT INTO ADAMS ROAD, LEFT INTO SEVENTH INTO CIRCUIT ROAD, RIGHT INTO LARK ROAD, LEFT INTO I INTO MONZA ROAD, RIGHT INTO MONTE CARLO ROAD, RIGHT D TRAFFORD ROAD, LEFT INTO GILLITS ROAD, RIGHT INTO
12.4	2206R72206PA00047682 - NAZARETH TO NEW GERMANY VIA PINESIDE FROM NAZARETH INTO WILSON DRIVE, LEFT INTO FRARA DRIVE, LEFT INTO CROMPTON STREET - RIGHT INTO OLD MAIN ROAD, LEFT INTO ES INTO SHEPSTONE ROAD, RIGHT INTO CROMPTON STREET ALTERNATIVE: LEFT INTO SHEPSTONE ROAD, RIGHT INTO REGENT ST OLD MAIN ROAD, LEFT INTO CROMPTON STREET - INTO CAVERSHAM, RIGHT INTO WILSON DRIVE, INTO NAZARETH.	INTO LESTE SCOM ROAD, REET, RIGHT	R ŘOAD, RIGHT IŃTO MARITZ ROAD, RIGHT INTO CAVERSHAM, RIGHT INTO CHALSEA AVENUE, LEFT INTO REGENT STREET, LEFT INTO CHALSEA AVENUE, LEFT INTO ESCOM ROAD, RIGHT INTO
12.5	2206R72206R300047683 - NAZARETH - MARIANHILL (ST. MARY'S HOSPIT FROM NAZARETH ALONG MKHIZE ROAD, INTO WILSON DRIVE, LEFT IN RIGHT INTO RUDLOFF ROAD, LEFT INTO HOLZNER ROAD, INTO MARIAN HOSPITAL. RETURN ROUTE: FROM ST MARY'S HOSPITAL, ALONG ABBOT ROAD, INTO MARIANHILL I SAUTER DRIVE, RIGHT INTO JAMES HERBERT ROAD, RIGHT INTO ACAGNAZARETH.	, TO ACACIA R NHILL ROAD, ROAD, RIGHT	INTO ABBOT FRANCIS ROAD, AND PROCEED TO ST. MARY'S INTO HOLZNER ROAD, RIGHT INTO RUDLOFF ROAD, LEFT INTO



LGKZNG14-2019-JUL

REGION: ALL

Application Number: APP0112920 1)

Applicant: MR HLOPHE 3) ID NO. 6109245625085

Association: BUHLEBUYEZA TAXI ASSOCIATION

Existing Licence Holder: NOT APPLICABLE 5)

ID NO. NOT APPLICABLE

Type of application: NEW OPERATING LICENCE

9) Vehicle Type: MINIBUS TAXI

7)

Region: UMGUNGUNDLOVU 11)

Gazette Number: LGKZNG14-2019-JUL 2)

4) Applicant Address: SINONQANE DRIVE NTUKUSWENI AREA 3680

Existing Licence Holder Address: 6)

NOT APPLICABLE

8) Operating Licence Number: LGKZN0403000769

10) 1 X 9-16 (SEATED) + 0 (STANDING)

12.1 2100H32100H300053126 - NTUKUSWENI TO CATO RIDGE

FROM NTUKUSWENI RANK (KWANYONI) TO SIHONQANE DIVE PASS ST JULIUS SCHOOL,TURN LEFT MASHAYIBOBU ROAD TO KWAJABULA LION PARK ROAD RETURN TO SIHONQANE DRIVE, TURN RIGHT TO MAKHANDA ROAD,TURN RIGHT TO MAQATHA ROAD(SIWENI) AND RETURN LEFT TO MZOMUNYE ROAD, TURN LEFT TO SIHONQANE DRIVE,TURN LEFT TO MAKATI ROAD NCONCOSI PICK UP AND DROP, TURN LEFT TO SIHONQANE DRIVE, TURN LEFT INTO VONONO ROAD, TUEN RIGHT INTO SIHONQANE ROAD, TURN RIGHT INTO MANQINI ROAD, TURN RIGHT TO M52, TURN RIGHT PICK UP AND DROP R103, TURN RIGHT INTO CATO RIDGE TAXI DIRECT AND RETURN.

12.2 22068T22068T00057758 - UMSUNDUZI TO CAMPERDOWN

FROM UMSUNDUZI (KWAXIMBA) TAXI RANK RIGHT INTO M54 PASS EMKHAMBATHINI PRIMARY SHOOL, TURN LEFT TO MUTHI ROAD (MVWENI) RETURN TO M54 PICK AND DROP, TURN LEFT CROSS THE BRIDGE (UMNGENI) UNTIL ETHEKU STORE, TURN BACK TO D1004, TURN RIGHT INTO M54 UNTIL KWAXIMBA TAXI RANK. FROM KWAXIMBA TAXI RANK JOIN M52 (MAGAYISA ROAD) PICK AND DROP, TURN RIGHT TO EDDIE HAGAN DRIVE, TURN RIGHT R103, TURN RIGHT INTO N3 TURN LEFT INTO R603, TURN RIGHT INTO R603 INTO CAMPERDOWN TAXI RANK DIRECT AND RETURN.

12.3 22065Q22068T10057749 - UMSUNDUZI TO CATO RIDGE

> FROM UMSUNDUZI (KWAXIMBA) TAXI RANK RIGHT INTO M54 PASS EMKHAMBATHINI PRIMARY SCHOOL, TURN LEFT TO MUTHI ROAD (MVWENI) RETURN TO M54 PICK AND DROP, TURN LEFT CROSS THE BRIDGE (UMNGENI) UNTIL ETHEKU STORE, TURN BACK TO D1004, TURN RIGHT INTO M54 UNTIL KWAXIMBA TAXI RANK

FROM KWAXIMBA TAXI RANK JOIN M52 (MAGAYISA ROAD) PICK AND DROP. TURN RIGHT TO EDDIE HAGAN DRIVE. TURN RIGHT R103. TURN RIGHT INTO CATO RIDGE TAXI RANK DIRECT AND RETURN

22068T2206RK10133276 - NTUKUSWENI TO PINETOWN 12.4

FROM NTUKUSWENI RANK (KWANYONI) TO SIHONQANE DRIVE PASS ST JULIUS SCHOOL, TURN LEFT MASHAYIBOVU ROAD TO KWAJABULA LION ROAD RETURN TO SIHONQANE DRIVE, TURN RIGHT TO MAKHANDA ROAD, TURN RIGHT TO MAQATHA ROAD (SIWENI) AND RETURN LEFT TO MZOMUNYE ROAD, TURN LEFT TO SIHONQANE, TURN LEFT TO MAKATI ROAD NCONCOSI PICK UP AND DROP, TURN LEFT TO SIHONQANE DRIVE, TURN LEFT INTO VONONO ROAD, TURN RIGHT TO M52, TURN LEFT PICK UP AND DROP R103, TURN LEFT INTO N3, TURN LEFT INTO M13, TURN LEFT INTO STANFIELD ROAD, TURN RIGHT INTO MOODLEY STREET, ENTER TAXI RANK IN PINETOWN, DIRECT AND RETURN.

12.5 22068T2206LS10133277 - UMSUNDUZI TO DURBAN

> FROM UMSUNDUZI (KWAXIMBA) TAXI RANK RIGHT INTO M54 PASS EMKHATHINI PRIMARY SCHOOL, TURN LEFT TO MUTHI ROAD (MVWENI) RETURN TO M54 PICK AND DROP, TURN LEFT CROSS THE BRIDGE (UMNGENI) UNTIL ETHEKU STORE, TURN BACK TO D1004, TURN RIGHT INTO M54 UNTIL KWAXIMBA TAXI RANK, FROM KWAXIMBA TAXI RANK JOIN M52 (MAGAYISA ROAD) PICK AND DROP, TURN RIGHT TO EDDIE HAGAN DRIVE, TURN LEFT R103, TURN LEFT INTO N3, TURN LEFT INTO MARRY ROAD, TURN LEFT INTO WEST STREET, TURN LEFT TO BROOK STREET ENTER THE RANK IN THEATRE STREET

OUTBOUND
FROM THEATRE STREET, TURN LEFT INTO WEST STREET, TURN RIGHT INTO PINE STREET ENTER INTO N3, TURN RIGHT INTO R103, TURN RIGHT INTO EDDIE HAGAN DRIVE, TURN LEFT INTO MAGAYISA ROAD ENTER TAXI RANK IN MSUNDUZI TAXI RANK (KWAXIMBA).

12.6 22068T22065P10133278 - UMSUNDUZI TO HAMMERSDALE

> FROM UMSUNDUZI (KWAXIMBA) TAXI RANK RIGHT INTO M54 PASS EMKHATHINI PRIMARY SCHOOL, TURN LEFT TO MUTHI ROAD(MVWENI RETURN TO M54 PICK AND DROP, TURN LEFT CROSS THE BRIDGE (UMNGENI) UNTIL ETHEKU STORE, TURN BACK TO D1004, TURN RIGHT INTO M54 UNTIL KWAXIMBA TAXI RANK JOIN M52 (MAGAYISA ROAD) PICK AND DROP, TURN RIGHT TO EDDIE HAGAN DRIVE, TURN LEFT R103, ENTER M50, TURN LEFT INTO N50 VIA MAGABA SHOPPING CENTRE, RETURN N50, TURN RIGHT M50, TURN RIGHTKELLY ROAD ENTER TAXI RANK IN HAMMARSDALE, DIRECT AND RETURN.

2100H32100H300053125 - CATO RIDGE TO PIETERMARITZBURG

FROM CATO RIDGE TAXI RANK TURN RIGHT INTO N3 TURN LEFT INTO R603 PICK UP AND DROP TURN RIGHT TO UMLAAS ROAD INTO N3 TURN LEFT TO ALEN PATON AVENUE DROP OFF ONLY ENTER CHIEF ALBERT LUTHULI TURN RIGHT INTO LANGA LIBALELE STREET, TURN LEFT RETIEF STREET, TURN LEFT TO PIETERMARITZ, TURN RIGHT TO BOSHOFF STREET, TURN RIGHT HOSEEN HAFFEJJEE STREET TURN LEFT HOOSEN HAFFEJEE

OLITROLIND

FROM TAXI RANK INTO HAFFWJEE STREET, TURN RIGHT MASUKWANA ROAD, TURN LEFT TO OLD MAIN ROAD, TURN RIGHT INTO N3, TURN LEFT R103, AND TURN LEFT TO CATO RIDGE TAXI RANK.

12.8 2100H321002M10053127 - NTUKUSWENI TO PIETERMARITZBURG

FROM NTUKUKUSWENI RANK (KWANYONI) TO SIHONQANE DRIVE PASS AT JULIUS SCHOOL, TURN LEFT MASHAYIBOMVU ROAD TO KWAJABULA LION PARK ROAD RETURN TO SIHONQANE DRIVE, TURN RIGHT TO MAKHANDA ROAD, TURN RIGHT TO MANQATHA ROAD (SIWENI) AND RETURN LEFT TO MZOMUNYE ROAD, TURN LEFT TO SIHONQANE DRIVE, TURN LEFT INTO MAKATI ROAD NCONCOSI PICK UP AND DROP, TURN LEFT TO SIHONQANE DRIVE, TURN LEFT INTO VONON ROAD, TURN RIGHT TO M52, TURN RIGHT PICK UP AND DROP R103, TURN RIGHT INTO N3 TURN LEFT INTO R603 PICK UP AND DROP TURN RIGHT TO UMLAAS ROAD INTO N3 TURN LEFT TO ALAN PATON AVENUE DROP OFF ONLY ENTER CHIEF ALBERT LUTHULI TURN RIGHT INTO LANGALIBALELE STREET, TURN LEFT RETIEF STREET, TURN LEFT TO PIETERMARITZ, TURN RIGHT TO BOSHOFF STREET, TURN RIGHT HOSEEN HAFFEJEE STREET, TURN LEFT REMINAL NO.1 TAXI RANK DIRECT AND RETURN.



LGKZNG14-2019-JUL

REGION: ALL

12.9 2100H32100H300053128 - UMSUNDUZI TO PIETERMARITZBURG

FROM UMSUNDUZI (KWAXIMBA) TAXI RANK RIGHT INTO M54 PASS EMKHATHINI PRIMARY SCHOOL, TURN LEFT TO MUTHI ROAD (MVWENI) RETURN TO M54 PICK AND DROP, TURN LEFT CROSS THE BRIDGE (UMNGENI) ETHEKU STORE, TURN BACK TO D1004, TURN RIGHT INTO M54 UNTIL KWAXIMBA TAXI RANK. FROM KWAXIMBA TAXI RANK JOIN M52 (MAGAYISA ROAD) PICK AND DROP, TURN RIGHT TO EDDIE HAGAN DRIVE, TURN RIGHT R103, TURN RIGHT INTO N3 TURN LEFT INTO R603 PICK UP AND DROP TURN RIGHT TO UMLAAD ROAD INTO N3 TURN LEFT ALEN PATON AVENUE DROP OFF ONLY ENTER CHIEF ALBERT LUTHULI TURN RIGHT INTO LANGA LIBALELE STREET, TURN LEFT RETIEF STREET, TURN LFT TO PIETERMARITZ, TURN RIGHT TO BOSHOFF STREET, TURN RIGHT HOSEEN HAFFEJEE TERMINAL NO.1 TAXI RANK DIRECT AND RETURN.

(II) FROM UMSUNDUZI (KWAXIMBA) TAXI RANK, TURN RIGHT TO M52 ENTER THE PICK POINT NO.3 (KWAMDLULI), TURN LEFT NAGLE DAM ROAD (M52) PASS NO.8,NO.7,NO.6,NO.5,NO.4,NO.3,NO.2,NO.1 PICK UP AND DROP, TURNRIGHT TO MBAVA & NAGLE DAM PICK UP DROP AND TURN BACK INTO M52 TO ENTER THE PICK POINT NO.3 (KWAMDLULI), TURN RIGHT CROSS THE BRIDGE STRICTLY NO PICK UP UNTIL R103 PICK UP AND DROP, TURN RIGHT INTO N3 TURN LEFT TO ALEN PATON AVENUE DROP OFF ONLY ENTER CHIEF ALBERT LUTHULI TURN RIGHT INTO LANGA LIBALELEL STREET, TURN LEFT TO PIETERMARITZ, TURN RIGHT TO BOSHOFF STREET, TURN RIHGT HOSEEN HAFFEJEE STREET, TURN LEFT HOOSEN HAFFEJEE TERMINAL NO.1 TAXI RANK DIRECT AND RETURN.

(III) FROM UMSUNDUZI (KWAXIMBA) TAXI RANK, TURN RIGHT TO M54 ENTER ISITHUMBA PICK POINT NO.1 PASS ISITHUMBA TOUISM, PASS INTHONGELA SCHOOL (ISIKHELEKEHLE) JOIN R103 PASS INCHANGA NO PICK UP, ENTER RADHOR, R103 PICK UP AND DROP TURN RIGHT INTO N3 TURN LEFT INTO R603 PICK UP AND DROP TURN RIGHT TO UMLAAS ROAD INTO N3 TURN LEFT TO ALEN PATON AVENUE DROP OFF ONLY ENTER CHIEF ALBERT LUTHULI TURN RIGHT INTO LANGA LIBALELE STREET, TURN LEFT RETIEF STREET, TURN LEFT TO PIETERMARITZ, TURN RIGHT TO BOSHOFF STREET, TURN RIGHT HOSSEEN HAFFEJJEE STREET, TURN LEFT HOOSEN HAFFEJEE TERMINAL NO.1 TAXI RANK DIRECT AND RETURN.



LGKZNG14-2019-JUL

REGION: ALL

Application Number: APP0112931 1)

3) Applicant: BHUDLENI TRADING CC

ID NO. 2009/049691/23

Association: UMLAZI NORTH TAXI OWNERS ASSOCIATION

Existing Licence Holder: NOT APPLICABLE **ID NO.** NOT APPLICABLE 5)

Type of application: NEW OPERATING LICENCE

Vehicle Type: MINIBUS TAXI 9)

11) Region: NINGIZMU 2

Gazette Number: LGKZNG14-2019-JUL 2)

4) Applicant Address: 2 BARBET STREET YELLOWOOD PARK DURBAN KWA-ZULU NATAL

Existing Licence Holder Address: NOT APPLICABLE 6)

Operating Licence Number: LGKZN1203000540 8)

1 X 9-16 (SEATED) + 0 (STANDING) 10)

12.1 2202IR2001A900048880 - UMLAZI - UMLAZI TAXI RANK

FROM APPROVED TAXI RANK UMLAZI STATION NORTH SIDE ALONG SOKESIMBONE ROAD, TURN LEFT INTO KING DINGANE LEFT INTO SIBUSISO MDAKANE ROAD BECOMING ROAD R1902, PICK AND 'DROP, TURN LEFT INTO PRINCE MCWAYIZENI AND TURN LEFT INTO ISIPINGO OLD MAIN ROAD LEFT TO APPROVED TAXI RANK AT ALEXANDRA ROAD, LEFT INTO CHURCH LANE, TURN RIGHT INTO NWABI ROAD BACK TO ISIPINGO OLD MAIN ROAD AND PROCEED TO UMLAZI TAXI RANK ALONG THE SAME ROUTE IN REVERSE

2202IR2002IR00048886 - CONDITIONS 1. ALL PASSENGERS WILL BE PICKED UP AND DROPPED OFF IN AREAS DESIGNATED BY THE MUNICIPALITY FOR SUCH PURPOSES2. NO PICK UP OF PASSENGERS WILL BE EFFECTED IN AREAS WHICH DO NOT FALL UNDER THE JURISDICTION OF THE ASSOCIATION SAVE PASSENGERS WHO ARE BEING CONVEYED DIRECTLY TO THE STARTING POINT3. ENTRY OR RANKING ON PRIVATE PROPERTY IS NOT PERMITTED WITHOUT THE WRITTEN PERMISSION OF THE LANDLORD, A COPY OF WHICH MUST BE SUPPLIED TO THE BOARD.4. WITHOUT HAVING ENTERED INTO AN AGREEMENT WITH OTHER OPERATORS ON A COMMON ROUTE AS CONTEMPLATED SECTION 88(2)(B) OF ACT 22 OF 2000, THE PICKING UP OR SETTING DOWN OF PASSENGERS ON SUCH ROUTE IS NOT PERMITTED. A COPY OF SUCH AGREEMENT MUST BE SUPPLIED TO THE BOARD.5. AT RANKS, WHETHER ON STREET OR OFF STREET, ONLY THE TAXIS THAT CAN BE ACCOMMODATED IN THE DEMARCATED AREA MAY OCCUPY THE RANK. EXCESS VEHICLES MUST HOLD ELSEWHERE.6. NO PICKING UP OR SETTING DOWN DOWN OF PASSENGERS PERMITTED ON ROUTE 5 ALONG THE WESTERN FREEWAY (N3) AND THE M13 EITHER WAY. 12.2

12.3 2202IR239IVY00048878 - UMLAZI TO QUEEN STREET

> FROM APPROVED TAXI RANK UMLAZI STATION NORTH SIDE INTO SOKESIMBONE ROAD LEFT INTO KING DINGANE BORABORA TURN AROUND TO KING DINGANE, LEFT INTO SIBUSISO MDAKANE ROAD R1902 PICK N' DROP LEFT INTO MANGOSUTHU HIGH WAY PICK 'N DROP LEFT INTO PRINCE MSHIYENI MEMORIAL HOSPITAL, BACK TO MANGOSUTHU HIGHWAY, LEFT INTO R102, RIGHT INTO M4, LEFT INTO MOORE ROAD RIGHT INTO WARWICK AVENUE, TURN RIGHT TO WEST STREET DROP PASSENGERS ALONG WEST STREET RIGHT INTO POINT ROAD RIGHT INTO FISHER STREET, RIGHT INTO SHEPSTONE STREET, LEFT INTO PINE STREET, RIGHT INTO FIELD STREET, LEFT INTO QUEEN STREET TAXI RANK AND PROCEED TO QUEEN STREET RANK.

FROM QUEEN STREET, RIGHT INTO RUSSELL STREET, LEFT INTO LEOPOLD STREET, LEFT INTO MARKET ROAD, INTO THE SERVICE ROAD BEHIND THE ENGLISH MARKET, AND PROCEED TO THE TAXI RANK

FROM QUEEN STREET TAXI RANK, RIGHT INTO RUSSELL STREET, LEFT INTO LEOPOLD STREET, LEFT INTO MARKET ROAD, INTO WILLIAMS ROAD, LEFT INTO MOORE ROAD, INTO INKOSI ALBERT LUTHULI FREEWAY (M4), AND PROCEED TO UMLAZI ALONG THE FORWARD ROUTE IN REVERSE.

FROM WARWICK AVENUE TAXI RANK, LEFT INTO WEST STREET, RIGHT INTO WILLIAMS ROAD, LEFT INTO MOORE ROAD, INTO INKOSI ALBERT LUTHULI FREEWAY (M4), AND PROCEED TO UMLAZI ALONG THE FORWARD ROUTE IN REVERSE NB:NO PICKING UP OF PASSENGERS IN THE CBD ON THE INWARD JOURNEY AND NO DROPPING OFF ON THE OUTWARD JOURNEY.

2202IR239QA300048879 - UMLAZI- DALTON ROAD (INANDA 12.4

FROM APPROVED TAXI RANK UMLAZI STATION NORTH SIDE SOKESIMBONE ROAD, LEFT INTO KING DINGANE, BORABORA TURN TO KING DINGANE INTO SIBUSISO MDAKANE ROAD BECOMING ROAD R1902, PICK 'N DROP, JOINING SOUTH COAST ROAD, EDWIN SWALES VC DRIVE, M7 RIGHT INTO SARNIA ROAD PASS ROSSBURGH, RIGHT TURN UMBILO ROAD RIGHT TURN GALE STREET TURN RIGHT INTO DALTON ROAD TO APPROVED TAXI STOP IN DALTON ROAD. RETURN.

FROM DALTON ROAD, TURN RIGHT INTO WILLIAMS ROAD, INTO SYDNEY ROAD, INTO SARNIA, UMBILO ROAD, INTO EDWIN SWALES VC DRIVE (M7), RIGHT INTO SOUTH COAST ROAD, INTO MANGOSUTHU HIGHWAY (M30), RIGHT INTO ROAD 1902 INTO SIBUSISO MDAKANE AND PROCEED AS PER FORWARD ROUTE IN REVERSE TO UMLAZI TAXI RANK AT UMLAZI STATION NORTH SIDE.

2202IR239BKG00048881 - UMLAZI - R102 DURBAN INT. M30 UMLAZI OFF RAMP (MEREWENT)
FROM APPROVED TAXI RANK UMLAZI STATION NORTH SIDE SOKESIMBONE ROAD TURN LEFT KING DINGANE, BORABORA ROAD TURN AROUND
BACK INTO KING DINGANE LEFT INTO SIBUSISO MDAKANE ROAD BECOMING ROAD R1902 PICK 'N DROP, TURN LEFT INTO PRINCE MCWAHYENZI AND
TURN LEFT INTO ISIPINGO OLD MAIN ROAD, TURN RIGHT INTO RANA ROAD, TURN RIGHT INTO R102 TURN LEFT INTO PROSPECTION INDUSTRIAL AREA, PICK - UP AND SET DOWN AND RETURN TO UMLAZI NORTH TAXI RANK ALONG THE SAME ROUTE IN REVERSE

12.6

2202IR2395FB00048882 - UMLAZI - SWANFIELD ROAD (ASHLEY)
FROM APPROVED TAXI RANK UMLAZI STATION NORTH SIDE SOKESIMBONE TURN LEFT KING DINGANE BORABORA TURN AROUND BACK TO KING
DINGANE LEFT SIBUSISO MDAKANE ROAD BECOMING ROAD R1902 PICK 'N DROP TURN LEFT MANGOSUTHU HIGHWAY PICK 'N DROP PRINCE
MSHIYENI MEMORIAL HOSPITAL TURN LEFT TO R102 UMBILO ROAD, BEREA ROAD AND PROCEED INTO AND ALONG THE WESTERN FREEWAY (N3)
TINTO ALEXANDRA ROAD TURN LEFT INTO RICHMOND ROAD, TURN RIGHT INTO ALEXANDRA ROAD, CLARK ROAD RIGHT INTO MOSS ROAD RIGHT
INTO ALEXANDRA ROAD TO APPROVED TAXI STOP IN SWANFIELD ROAD, WESTMED, AND RETURN ALONG THE SAME ROUTE TO UMLAZI NORTH TAXI
RANK IN REVERSE.



LGKZNG14-2019-JUL

REGION: ALL

Application Number: APP0112933 1)

3) Applicant: MD MAKHUBU ID NO. 6506115241085

Association: KLIPRIVER TAXI ASSOCIATION

Existing Licence Holder: NOT APPLICABLE 5)

ID NO. NOT APPLICABLE

Type of application: NEW OPERATING LICENCE

Vehicle Type: MINIBUS 9)

11) Region: UTHUKELA

7)

Gazette Number: LGKZNG14-2019-JUL 2)

4) Applicant Address: LADYSMITH KWA-ZULU NATAL 3370

Existing Licence Holder Address: 6) NOT APPLICABLE

Operating Licence Number: LGKZN0303001183 8)

1 X 15 (SEATED) + 0 (STANDING) 10)

2202DH2100BE00051128 - BLUE BANK TO LADYSMITH /LYELL STREET TAXLRANK 12.1

INBOUND

A. FROM BLUE BANK STORE TAXI RANK, INTO P187 ROAD, OFF LOAD AND LOAD, TURN INTO N11 OFF LOAD AND LOAD INTO LYELL STREET TAXI RANK. OUTBOUND

A. FROM LYELL STREET TAXI RANK TURN LEFT INTO QUEEN STREET, LEFT INTO LYELL STREET, TURN INTO N11 AND TURN INTO P187 ROAD AND INTO BLUE BANK STORE TAXI RANK. INBOUND

INDOME B. FROM BLUE BANK STORE TAXI RANK TURN INTO P187, OFF LOAD AND LOAD TURN RIGHT INTO HARRISMITH ROAD R103 TURN LEFT INTO PORT ROAD TURN INTO KING STREET, TURN LEFT INTO LYELL STREET TAXI RANK. OUTBOUND

B FROM LYELL STREET TAXI RANK TURN LEFT INTO QUEEN STREET AND TURN LEFT INTO KEATE STREET, TURN LEFT INTO PORT ROAD.
ALTERNATIVELY FROM LYELL STREET TAXI RANK, TURN LEFT INT QUEEN STREET, TURN LEFT INTO LYELL STREET, RIGHT INTO KING STREET AND TURN INTO PORT ROAD AND RIGHT ITO HARRISMITH ROAD R103, TURN LEFT INTO P187 ROAD AND TURN INTO BLUE BANK TAXI RANK.

12.2 2202DH2202DH00051141 - CONDITIONS/RESTRICTIONS

PASSENGERS MAY BE PICKED UP AND/OR SET DOWN ONLY AT DESIGNATED TAXI RANK OR TAXI STOP, WHICH SHALL EXCLUDE BUS STOPS.

ON THE INBOUND TRIP TO DURBAN, NEWCASTLE, DUNDEE, COLENSO, GREYTOWN NO PASSENGERS MAY BE PICKED UP ENROUTE FROM LEAVING THE MAGISTERIAL OF KLIPRIVER UNTIL REACHING THE DESTINATION RANK.

ON THE RETURN TRIP TO KKLIPRIVER, NO PASSENGERS MAY BE SET DOWN UNTIL REACHING THE MAGISTERIAL DISTRICT OF KLIPRIVER.

ENTRY OR RANKING ON PRIVATE PROPERTY IS NOT PERMITTED WITHOUT PERMISSION OF THE LANDLORD. A COPY OF WHICH MUST BE SUPPLIED TO THE BOARD BEFORE ISSUE OPERATING LICENCE.

WITHOUT HAVING ENTERED INTO AN AGREEMENT WITH OTHER OPERATORS ON A COMMON ROUTE, AS CONTEMPLATED BY SECTION 88 (2) (B) OF ACT 22 OF 2000, THE PICKING UP OR SETTING DOWN OF PASSENGERS ON SUCH ROUTE IS NOT PERMITTED. A COPY OF SUCH AGREEMENT MUST BE SUPPLIED TO THE BOARD.

AT RANKS, WHETHER ON -STREET OR OFF-STREET, ONLY THE TAXIS THAT CAN BE ACCOMMODATED IN THE DEMARCATED AREA MAY OCCUPY THE RANK, EXCESS VEHICLES MUST HOLD ELSEWHERE AT DESIGNATED HOLDING AREAS.

RANK PERMITS OR LETTERS OF AUTHORITY MUST BE PRODUCED IN RESPECT OF ALL RANKS IN MUNICIPAL ARREARS, IN PARTICULAR MAJOR

THE ALLOCATION OF ANY ROUTE OR PORTION OF A ROUTE IS SUBJECT TO THE CONDITION THAT IT HAS BEEN APPROVED AND ALLOCATED IN GOOD FAITH AND THAT SUCH ROUTE WILL BE INVALID SHOULD IT TRANSPIRE THAT THE ROUTE OR PORTION THEREOF WILL, OR HAS CAUSED CONFLICT DUE TO IT HAVING BEEN APPROVED BASED ON INCORRECT OR FALSE INFORMATION SUPPLIED TO THE BOARD OR AS A RESULT OF AN ERROR. IN SUCH INSTANCE THE OPERATING LICENCE MUST BE RETURNED TO THE BOARD FOR CORRECTION

THE VEHICLE MUST BE COVERED BY MOTOR VEHICLE INSURANCE AS WELL AS PERSONAL LIABILITY INSURANCE



LGKZNG14-2019-JUL

REGION: ALL

Application Number: APP0112945 1)

3) Applicant: MR ZUMA ID NO. 5803185578087

5)

Association: UZIMELENI TAXI ASSOCIATION

Existing Licence Holder: NM NGUBANE

ID NO. 6704010518083

Gazette Number: LGKZNG14-2019-JUL 2)

4) Applicant Address: 2994 MBATHA ROAD MPOPHOMENI TOWNSHIP **MERRIVALE**

3291

Existing Licence Holder Address: 6)

P O BOX 9011 HOWICK

Type of application: NORMAL TRANSFER 7)

Vehicle Type: MINIBUS 9١ Region: UMGUNGUNDLOVU 11)

Operating Licence Number: LGKZN0403002409 8)

1 X 15 (SEATED) + 0 (STANDING) 10)

12.1 22068A22068A00051240 - HOWICK TO KARKI OOF

FROM BELL STREET TAXI RANK TURN LEFT INTO (R103) MAIN STREET TURN RIGHT INTO (P141) KARKLOOF ROAD AND THEN OPERATE AS PER FORWARD ROUTE BACK TO KARKLOOF.

FROM KARKLOOF RESERVE WEST (GUY FARM) OPERATE ALONG (D185) TILL TURN LEFT INTO (P145) AND TURN RIGHT INTO (P141) KARKLOOF ROAD PROCEED TILL TURN LEFT INTO (R103) MAIN STREET AND TURN RIGHT INTO BELL TAXI RANK OPPOSITE HOWICK FALLS GARRAGE.

FROM BELL STREET TAXI RANK TURN LEFT INTO (R103) MAIN STREET AND THEN OPERATE AS PER FORWARD ROUTE BACK TO KARKLOOF RESERVE WEST (GUY FARM).

FROM KARKLOOF RESERVE WEST (GUY FARM) OPERATE ALONG (D815) TURN LEFT INTO (P165) CURRYS POST ROAD TURN LEFT INTO (R103) MAIN STREET AND THEN OPERATE AS PER ROUTE (9) TO BELL STREET TAXI RANK.

22068A2202C710051241 - HOWICK TO GREYTOWN 12.2

> FROM BELL STREET TAXI RANK IN HOWICK OPPOSITE HOWICK FALLS GARAGE, TURN LEFT INTO (R103) MAIN STREET, TURN RIGHT INTO (P141) KARKLOOF ROAD AND THEN PROCEED ALONG THIS ROAD TILL PASS GARTMORE FARM TURN OFF, THIRSTLEDOWN COUNTRY HOUSE MBONA ESTATE AND THEN TURN RIGHT AT THE INTERSECTION OF (P141) KARKLOOF ROAD AND (R622) THEN PROCEED ALONG (R622), TURN RIGHT INTO (R74) LEADING TO GREYTOWN AND THEN PROCEED INTO DÙRBÁN ROAD AND TURN RIGHT INTÓ BELL STREET INTÓ GRÈYTOWN LEADING TO TAXI RAN IN BELL STREET NEXT TO K.F.C.

RETURN FROM BELL STREET TAXI RANK IN GREYTOWN, TURN LEFT INTO DURBAN ROAD PROCEED INTO (R74) AND THEN OPERATE AS PER FORWARD ROUTE BACK TO BELL STREET TAXI RANK IN HOWICK

12.3 22068A22068A00051242 - HOWICK TO DARGLE OLD POLICE STATION:

FROM SOMME STREET TAXI RANK PROCEED STRAIGHT CROSS BELL STREET AND TURN LEFT INTO (R103) MAIN STREET AND THEN OPERATE AS PER FORWARD ROUTE BACK TO DARGLE OLD POLICE STATION (KAMU).

RETURN ROUTE: FROM DARGLE OLD POLICE STATION OPERATE ALONG (P134) DARGLE ROAD AND THEN PASS THE FOLLOWING LOCATIONS ENTRANCE TO (D666), FINCHLY NURSEY, SALGADES FARM, (D17), DARGLE SUPPLY STORE, LIONS RIVER POLO GROUND, HEBRON HAVEN TURN OFF AND THEN TURN RIGHT INTO (R103) PASS LIONS RIVER CATTLE SALE YARD, THOKANS STORE, LIONS RIVER CEMENTERY, MANDELA MANUMENT AND TURN LEFT INTO (R103) MAIN STREET PASS TWEEDIE STORE, PALLET LINK, LEMAC TIMBERS, SUNFIELD, ROMAN CATHOLIC CHURCH, MINI MARKET, TOYOTA HALÌFWAÝ AND THEN TURN RIGHT INTO SOMMÉ STREET AND PROCEED TO SOMME TAXI RANK

12.4 22068A22068A00051243 - HOWICK TO NOTTINGHAM ROAD.

FROM SOMME STREET TAXI RANK IN HOWICK PROCEED STRAIGHT CROSS HARVARD STREET, BELL STREET AND THEN TURN LEFT INTO (R103) MAIN STREET AND OPERATE AS PER FORWARD ROUTE TO NOTTINGHAM.

RETURN ROUTE.

FROM NOTTINGHAM ROAD TAXI RANK TRAVEL ALONG (R103) PASS THE FOLLOWING LOCATIONS, RAWDOWNS HOTEL, ENTRANCE TO VILLAGE SCHOOL, D830, BALGOWAN TRAIN STATION, SWISS AND CHEESE, D18, GRANNY MOUSE HOTEL, LIDGETTON SHOPS, ST IVES STUD ENTRANCE TO DIGGY WIGGLY FARM STALL, LIONS RIVER SALE CATTLE SALE YARD, THOKANS STORE LIONS RIVER CEMETERY, MANDELA MANUMENT AND THEN TURN LEFT INTO (R103) MAIN STREET PASS TWEEDIE STORE, PALLET LINK, LEMAC TIMBERS, SUNFIELD, ROMAN CATHOLIC CHURCH, MINI MARKET, HALFWAY TOYOTA AND TURN RIGHT INTO SOMME STREET LEADING TO SOMMESTREET TAXI RANK IN HOWICK.

22068A22068A00051962 - FROM UZIMELENI TAXI RANK TO POINT WITHIN THE PROVINCE OF KZN ONLY. NO PICKING UP OR SETTING DOWN OF PASSENGERS EN ROUTE. 12.5

12.6 22068A22068G00051239 - HOWICK TO MOUNT WEST.

FROM BELL STREET TAXI RANK, TURN LEFT INTO (R103) MAIN STREET AND THEN OPERATE AS PER FORWARD ROUTE BACK TO MOUNT WEST BP

RETURN ROUTE: FROM MOUNT WEST BP SERVICE STATION PROCEED ALONG (P165) AND THEN PASS THE FOLLOWING LOCATIONS: GREEN FARM, ARLINGTON SAWMILL, AND THEN PROCEED INTO (P165) CURRY POST ROAD PASS BALGOWAN TURN OFF CURRY'S POST STORE, CURRY'S POST LODGE, MULBERRY HILL GUEST HOUSE, FAIR FIELD TURN OFF, OLD HALLIWEL HOTEL, GROUNDCOVER, D369, D287 AND THEN TURN LEFT INTO (R103) MAIN STREET PROCEED TILL TURN RIGHT INTO SOMME STREET AND TURN LEFT INTO BELL STREET LEADING TO BELL STREET TAXI RANK OPPOSITE HOWICK FALLS GARAGE.

NB: NO RESTRICTION FROM PICKING UP AND SETTING DOWN ON FORWARD AND RETURN JOURNEY, BUT PASSENGERS TO BE PICKED UP DROPPED OFF ALONG THE ROUTE ONLY AT TAXI STOPS DESIGNATED BY THE MUNICIPALITY.



LGKZNG14-2019-JUL

REGION: ALL

22068A22068300051236 - HOWICK TO MPOPHOMENI 12.7

FROM APPROVED TAXI RANK IN HOWICK, SOMME STREET TURN RIGHT INTO HARVARD STREET, TURN RIGHT INTO R103 MAIN STREET AND THEN PASS THE FOLLOWING LOCATIONS SARMCOL, MIDLANDS HOSPITAL (ENKAMBINI), GREENFIELD, ESOKENI AND THEN PROCEED INTO ZEEDERBERG ROAD, TURN RIGHT AT TRAFFIC LIGHTS AT MERRIVALE SHELL SERVICE STATION, TURN RIGHT INTO R617 BOSTON ROAD AND THEN PASS SATAN STORES, TUMBLE ROAD, EMAKANINI, N.P.B. AND THEN TURN RIGHT INTO MANDELA HIGHWAY, TURN RIGHT INTO TAMBO ROAD, TURN LEFT INTO CHRIS HANI HIGHWAY THEN TURN LEFT INTO MILLONGO ROAD AT ST. ANNE TRANSITS TAXI RANK, TURN RIGHT INTO MANDELA HIGHWAY THEN PASS MPOPHOMENI TAXI RANK PROCEED ALONG THE SAME ROAD TILL PASS TRANSITS TAXI RANK AT ANGLICAN CHURCH THEN PROCEED TO EBUMNANDINI, MPOPHOMENI CEMENTARY AND WARD 8 (EMASHINGENI).

FROM WARD 8 (EMASHINGENI), MPOPHOMENI CEMENTARY AND EBUMNANDINI OPERATE ALONG MANDELA HIGHWAY TILL PASS MPOPHOMENI TAXI RANK AND EMHLANGENI THEN TURN RIGHT INTO (R617) BOSTON ROAD AND THEN FOLLOW FORWARD ROUTE TILL CROSS UMNGENI BRIDGE AND THEN TURN LEFT INTO MORLING STREET, TURN RIGHT INTO SOMME STREET TAXI RANK THEN PROCEED STRAIGHT CROSS HARVARD STREET, BELL STREET AND THEN TURN LEFT INTO MAIN STREET PASS HALFWAY TOYOTA, MINI MARKET, ROMAN CATHOLIC CHURCH, SUNFIELD AND THEN TURN LEFT INTO GREENDALE SHOPPING CENTRE AND THEN RETURN ALONG MAIN STREET TILL TURN LEFT INTO GUSH AVE AT MINI MARKET, TURN RIGHT INTO MARE STREET, TURN RIGHT INTO KARKLOOF ROAD AND PROCEED LEFT INTO MAIN STREET AND TURN RIGHT INTO MORLING STREET AND TURN INTO SOMME STREET TAXI RANK.

12.8 22068322068T10051237 - MPOPHOMENI TO PIETERMARITZBURG

FROM MPOPHOMENI TAXI RANK PROCEED INTO MANDELA HIGHWAY, TURN RIGHT INTO (R617) BOSTON ROAD AND THEN PROCEED TILL TURN RIGHT TO JOIN (N3) FREEWAY (EAST BOUND) AND THEN OPERATE AS PER ROUTE (2) TO MASUKWANE TAXI RANK IN PIETERMARITZBURG.

FROM MASUKWANE TAXI RANK, TURN LEFT INTO (M70) CHURCH STREET, TURN LEFT TO JOIN (N3) FREEWAY (WEST BOUND) AND THEN PROCEED TILL HOWICK AND UNDERBERG OFF RAMP, AT THE STOP SIGN, TURN LEFT INTO (R617) BOSTON ROAD AND THEN OPERATE AS PER FORWARD ROUTE BACK TO MPOPHOMENI.

NB: RESTRICTED FROM PICKING UP ON FORWARD ROUTE BETWEEN CHATTERTON ROAD AND CHURCH STREET, BUT AT SELGRO CENTRE ALONG BOSHOFF STREET, ONLY PICK UP MPOPHOMENI AND INTENDED PASSENGERS ONLY AND CONVEY THEM TO MASUKWANE TAXI RANK FREE OF CHARGE, BUT PASSENGERS TO BE DROPPED OFF ALONG THE ROUTE, ONLY AT THE TAXI STOPS DESIGNATED BY THE MUNICIPALITY.

12.9 22068A22068T10051238 - HOWICK TO HILTON COLLEGE

> FROM SOMME STREET TAXI RANK IN HOWICK TURN RIGHT INTO HARVARD STREET, TURN RIGHT INTO (R103) MAIN STREET AND THEN OPERATE AS ROUTE (2) TILL CEDARA INTERCHANGE AND TURN INTO (R103) OLD HOWICK ROAD AND TURN LEFT INTO (M80) HILTON AVENUE PASS HILTON CENTRE AND PROCEED TILL HILTON COLLEGE MAIN ENTRANCE.

> FROM HILTON COLLEGE (MAIN ENTRANCE) PROCEED ALONG (M80) HILTON AVENUE TILL TURN RIGHT INTO (R103) OLD HOWICK ROAD AND TURN LEFT TO JOIN (N3) FREEWAY (WEST BOUND) AND THE PROCEED TILL HOWICK AND UNDERBERG OFF RAMP AT THE STOP SIGN TURN RIGHT INTO ZEERDERBERG ROAD AND THEN OPERATE AS PER FORWARD ROUTE TILL CROSS UMNGENI BRIDGE AND TURN LEFT INTO MORLING STREET, TURN RIGHT INTO SOMME STREET TAXI RANK AND THEN OPERATE AS PER RETURN ROUTE OF (1.1) TO THE AFFECTED AREAS

- 12.10 22068A22068A00051961 - CONDITIONS/RESTRICTIONS
 - 1.PASSENGERS MAY BE PICKED UP AND/OR SET DOWN ONLY AT DESIGNATED TAXI RANK OR TAXI STOP, WHICH SHALL EXCLUDE BUS STOPS

 - DESIGNATED TAXT RANK OR TAXT STOP, WHICH SHALL EXCLUDE BUS STOPS.

 2.ON THE INBOUND TRIP TO DURBAN, VOSLOORUS, NEWCASTLE, LADYSMITH, EMPANGENI, MANDINI AND ULUNDI, NO PASSENGERS MAY BE PICKED UP END ROUTE FROM LEAVING THE MAGISTERIAL OF NONGOMA UNTIL REACHING THE DESTINATION RANK.

 3.ON THE RETURN TRIP TO NONGOMA, NO PASSENGERS MAY BE SET DOWN UNTIL REACHING THE MAGISTERIAL DISTRICT OF NONGOMA.

 4.ENTRY OR RANKING ON PRIVATE PROPERTY IS NOT PERMITTED WITHOUT PERMISSION OF THE LANDLORD, A COPY OF WHICH MUST BE SUPPLIED TO THE BOARD BEFORE ISSUE OPERATING LICENCE.

 5.WITHOUT HAVING ENTERED INTO AN AGREEMENT WITH OTHER OPERATORS ON A COMMON ROUTE, AS CONTEMPLATED BY SECTION 88 (2) (8) OF ACT 22 OF 2000, THE PICKING UP OR SETTING DOWN OF PASSENGERS ON SUCH ROUTE IS NOT PERMITTED. A COPY OF SUCH AGREEMENT MUST BE SUPPLIED TO THE BOARD.

 6.AT RANKS, WHETHER ON -STREET OR OFF-STREET, ONLY THE TAXIS THAT CAN BE ACCOMMODATED IN THE DEMARCATED AREA MAY OCCUPY THE RANK, EXCESS VEHICLES MUST HOLD ELSEWHERE AT DESIGNATED HOLDING AREAS.

 7.RANK PERMITS OR LETTERS OF AUTHORITY MUST BE PRODUCED IN

 - HOLDING AREAS.
 7.RANK PERMITS OR LETTERS OF AUTHORITY MUST BE PRODUCED IN RESPECT OF ALL RANKS IN MUNICIPAL ARREARS, IN PARTICULAR MAJOR TOWNS AND CITIES.
 8.THE ALLOCATION OF ANY ROUTE OR PORTION OF A ROUTE IS SUBJECT TO THE CONDITION THAT IT HAS BEEN APPROVED AND ALLOCATED IN GOOD FAITH AND THAT SUCH ROUTE WILL BE INVALID SHOULD IT TRANSPIRE THAT THE ROUTE OR PORTION THEREOF WILL, OR HAS CAUSED CONFLICT DUE TO IT HAVING BEEN APPROVED BASED ON INCORRECT OR FALSE INFORMATION SUPPLIED TO THE BOARD OR AS A RESULT OF AN ERROR. IN SUCH INSTANCE THE OPERATING LICENCE MUST BE RETURNED TO THE BOARD FOR CORRECTION.
 9.THE VEHICLE MUST BE COVERED BY MOTOR VEHICLE INSURANCE AS WELL AS PERSONAL LIABILITY INSURANCE.



LGKZNG14-2019-JUL

REGION: ALL

1)	Application Number: APP0112948	2)	Gazette Number: LGKZNG14-2019-JUL
3)	Applicant: BJ HLUBI ID NO. 4706245583081 Association: ZAMOKUHLE TAXI ASSSOCIATION (PORT SHEPS)	4)	Applicant Address: PO BOX 2069 PORT SHEPSTONE 4240
5)	Existing Licence Holder: ZW GCABA ID NO. 5008145306088	6)	Existing Licence Holder Address: PO BOX 47762 PORT SHEPSTONE KWA-ZULU NATAL
			4278
7)	Type of application: NORMAL TRANSFER	8)	Operating Licence Number: LGKZN1003000333
9)	Vehicle Type: MINIBUS	10)	1 X 15 (SEATED) + 0 (STANDING)
11)	Region: UGU-OGWINI		
12.1	2100HE21004R10054976 - PORT SHEPSTONE TO DURBAN		
	PORT SHEPSTONE ALONG RYDER STREET JOINING R102 TO HIBBERDEN ROAD TO OFF LOAD ISIPHINGO, REUNION, WEMA TO BROOK STREET 61, TO PORT SHEPSTONE TAXI RANK RYDER STREET.		
12.2	22067A22066O10054977 - 2. PORT SHEPSTONE TO UMZINTO		
	PORT SHEPSTONE TAXI RANK ALONG RYDER STREET JOINING R102 TO HIBBERDEN JOINING SEZELA ROAD TO UMZINTO TAXI RANK RETURN TO PORT SHEPSTONE TAXI RANK OFF LOAD FAFA, HIBBERDENE DIRECT TO PORT SHEPSTONE TAXI RANK.		
12.3	2100HE3202US10054979 - PORT SHEPSTONE TO MTATA		
	PORT SHEPSTONE TAXI RANK TO MANDELA DRIVE ALONG N2 IZINGOLWE UMTATA TO MADERIA STREET, AND RETURN TO PORT SHEPSTONE. OFF SHEPSTONE TAXI RANK.		



LGKZNG14-2019-JUL

REGION: ALL

1)	Application Number: APP0112961	2)	Gazette Number: LGKZNG14-2019-JUL
3)	Applicant: DE DLAMINI ID NO. 5205075709089 Association: INKANYEZI TAXI ASSOCIATION	4)	Applicant Address: 53 ALABASTER DRIVE COPSVILLE PIETERMARITZBURG KWA-ZULU NATAL 3201
5)	Existing Licence Holder: NOT APPLICABLE ID NO. NOT APPLICABLE	6)	Existing Licence Holder Address: NOT APPLICABLE
7)	Type of application: NEW OPERATING LICENCE	8)	Operating Licence Number: LGKZN0403000243
9)	Vehicle Type: MINIBUS	10)	1 X 15 (SEATED) + 0 (STANDING)
11)	Region: UMGUNGUNDLOVU		
12.1	22068T22068T00053223 - INKANYEZI TO PIETERMARITZBURG (VIA DURBAN ROAD)		
	ROUTE 1 INBOUND: FROM INKANYEZI TERMINUS - P566 OFF MSUNDUZI (KPX0065) VIA P566 TO END TO P566, RETURN P566, UNNAMED ROAD TO ASIZENZELE SCHOOL, RETURN P566, P477- N3 OR P1-5, CB DOWNES, MARKET, N3-DURBAN, COMMERCIAL, LONGMARKET, RETIEF, BERG. TO : BERG STREET RANK NO.3: PATON TO JAMES (KPX0065) OUTBOUND (RETURN) FROM (ORIGIN): BERG STREET RANK NO.3 - PATON TO JAMES (KPX0065) VIA BERG, EAST, CHURCH, GUMTREE, WILLOW,		
12.2	FITZSIMMONDS, OHRTMANN, N3, P477, P566 TO INKANYEZI TERMINUS- P5		(
12.2	22068T22068T00053224 - INKANYEZI TO PIETERMARITZBURG (VIA CHURCH STREET) ROUTE 2 INBOUN: FROM INKANYEZI TERMINUS P56 OFF MSUNDUZI (KPX0065) VIA P566 TO END OFF P566, P477 - N3 OR P1 - 5, CB DOWNES,MARKET,N3 OHRTMANN, FITSIMMONDS, WILLOW, GUMTREE, CHURCH, RETIEF, BERG TO BERG STREET RANK NO.3 - PATON TO JAMES (KPC0026).		

OUTBOUND (RETURN)
FROM (ORIGIN): BERG STREET RANK NO.3 - PATON TO JAMES (KPC0026)VIA BERG ST, CHURCH, GUMTREE, WILLOW, FITZSIMMONDS, OHRTMANN, N3, P477, P566 TO INKANYEZI TERMINUS P56 OFF MSUNDUZI (KPX0065).

2)



GAZETTE

LGKZNG14-2019-JUL

REGION: ALL

Application Number: APP0112967 1)

3) Applicant: ZM NGCOBO ID NO. 6007280765081

Association: WILLOWFONTEIN TAXI ASSOCIATION

4) **Applicant Address:** 42 NILE ROAD

SCOTTSVILLE **PIETERMARITZBURG** KWA-ZULU NATAL

Existing Licence Holder: NOT APPLICABLE **ID NO**. NOT APPLICABLE 5)

Existing Licence Holder Address: NOT APPLICABLE 6)

Type of application: NEW OPERATING LICENCE 7)

Vehicle Type: MINIBUS 9)

Operating Licence Number: LGKZN0403002620 8)

Gazette Number: LGKZNG14-2019-JUL

1 X 15 (SEATED) + 0 (STANDING) 10)

11) Region: UMGUNGUNDLOVU

12.1 22068T22068T00137067 - WILLOWFONTEIN TO SLATTER STREET - PMB

KWANDLOVU

INBOUND

FROM (ORIGIN): WILLOWFONTEIN TAXI TERMINUS-WILLOWFONTEIN/Z356 (KPE0061)
TO (DESTINATION): SLATTER STREET TAXI TERMINAL (KPC0023)
ROUTE: WILLOWFONTEIN,N48,UNNAMED ROAD,UNNAMED ROADN48, WILLOWFONTEIN, F.J.SITHOLE. SUTHERLAND MOSES MABHIDA (EDENDALE),

LANGALIBALELE, RETIEF, PIETERMARITZ SLATTER.

OUTBOUND: FROM (ORIGIN): SLATTER STREET TAXI TERMINAL (KPC0023) TO (DESTINATION): WILLOWFONTEIN TAXI TERMINUS-WILLOWFONTEIN/Z356 (KPE0061) ROUTE: PIETERITZ, PINE, MOSES MABHIDA (EDENDALE, SUTHERLANS, F.J.SITHOLE, WILLWOFONTEIN.

ALTERNATIVE ROUTING: OUTBOUND A: PIETERMARITZ, WEST STREET BUS/TAXI STATION, WEST, JABU NDLOVU (LOOP)MOSES MABHIDA (EDENDALE), SUTHERLAND, F.J.SITHOLE, WILLOWFONTEIN

B:PIETERMARIZ, WEST STREET BUS/TAXI STATION, WEST BURGER, MOSES MABHIDA (EDENDALE SUTHERLAND, F.J.SITHOLE WILLOWFONTEIN C: PIETERMARITZ, WEST STREET BUS/TAXI STATION, WEST PRINCE ALFRED, CAMPSDRIFT, MOSES MABHIDA (EDENDALE) SUTHERLAND, F.J.SITHOLE, WILLOWFONTEIN

RESTRICTIONS:

ALONG WILLOWFONTEIN ROAD AND F.J. SITHOLE ROAD (FROM N10 TO SUNDERLAND ROAD), ONLY OFF-LOADING OF PASSENGERS IS PERMITTED.

THE LOADING OF PASSENGERS ALONG THIS SECTION OF THE ROUTE IS NOT PERMITTED. SPECIAL CONDITIONS: DISPUTES AGAINST WILLOWFONTEIN TAXI ASSOCIATION:NONE.

12.2 22068T22068T00137068 - WILLOWFONTEIN TO SLATTER STREET - PMB

PHUPHA

INBOUND

INSOUND:
FROM (ORIGIN): WILLOWFONTEIN TAXI TERMINUS - WILLOWFONTEIN/ Z356 (KPE0061)
TO: (DESTINATION): SLATTER STREET TAXI TERMINAL (KPC0023) ROUTE: WILLOWFONTEIN, Z211 RETURN Z211, WILLOWFONTEIN, F.J.SITHOLE, SUTHERLAND, MOSES MABHIDA (EDENDALE), LANGALIBALELE (LONGMAKERT), RETIEF, PIETERMARITZ, SLATTER.
OUTBOUND:

TO (DESTINATION): SLATTER STREET TAXI TERMINAL (KPC0023)
TO (DESTINATION): WILLOWFONTEIN TAXI RANK TERMINUS - WILLOWFONTEIN/Z356 (KPE0061) ROUTE: PIETERMARITZ, PINE, MOSES MABHIDA (EDENDALE), SUTHERLAND, F.J. SITHOLE, WILLOWFONTEIN.
ALTERNATIVE ROUTING:

A: PIETERMARITZ, WEST STREET BUS/TAXI STATION, WEST, JABU NDLOVU (LOOP), MOSES MABHIDA (EDENDALE), SUTHERLAND, F.J.SITHOLE,

WILLOWFONTEIN.
B: PIETERMARITZ, WEST STREET BUS/TAXI STATION, WEST, BURGER, MOSES MABHIDA (EDENDALE), SUTHERLAND, F.J.SITHOLE, WILLOWFONTEIN.
C: PIETERMARITZ, WEST STREET BUS/TAXI STATION, WEST, PRINCE ALFRED, CAMPDRIFTT, MOSES MABHIDA (EDENDALE) SUTHERLAND

F.J.SITHOLE, WILLOWFONTEIN. RESTRICTIONS:

ALONG WILLOWFONTEIN ROAD AND F.J.SITHOLE AND F.J.SITHOLE ROAD (FROM N10 TO SUTHERLAND ROAD), ONLY OFF-LOADING OF PASSENGERS IS PERMITTED. THE LOADING OF PASSENGERS ALONG THIS SECTION OF THE ROUTE IS NOT PERMITTED.

12.3 22068T22068T00137069 - WILLOWFONTEIN TO SLATTER STREET - PMB

TOMU

IOMU
INBOUND:
FROM (ORIGIN): WILLOWFONTEIN TAXI TERMINUS - WILLOWFONTEIN/Z356 (KPE0061)
TO (DESTINATION): SLATTER STREET TAXI TERMINAL (KPC0023) ROUTE: Z356, Z371, Z381, V359, Z356, WILLOWFONTEIN, F.J.SITHOLE, SUTHERLAND, MOSES MABHIDA (EDENDALE), LANGALIBALELE (LONGMARKET), RETIEF, PIETERMARITZ, SLATTER
OUTBOUND:

FROM (ORIGIN): SLATTER STREET TAXI TERMINAL (KPC0023)
TO (DESTINATION): WILLOWFONTEIN TAXI TERMINUS - WILLOWFONTEIN/Z356 (KPE0061) ROUTE: PIETERMARITZ, PINE, MOSESE MABHIDA (EDENDALE), SUNDERLAND, F.J.SITHOLE WILLOWFONTEIN

ALTERNATIVE ROUTING: OUTBOUND

A: PIETERMARITZ, WEST, STREET BUS/ TAXI STATION, WEST, JABU NDLOVU (LOOP) MOSES MABHIDA (EDENDALE), SUTHERLAND, F.J.SITHOLE

A: PIE LERMARITZ, WEST, STREET BUS/ TAXISTATION, WEST, SADOTISES OF LESS, J., MST. M. MEST, SADOTISES OF LESS, J., MST. M. MEST, STREET BUS/ TAXISTATION, WEST BURGER, MOSES MABHIDA (EDENDALE), SUTHERLAND, F.J.SITHOLE, WILLOWFONTEIN C: PIETERMARITZ, WEST STREET BUS/ TAXISTATION, WEST, PRINCE ALFRED, CAMPDRIFT, MOSES MABHIDA (EDENDALE)SUTHERLAND, F.J.SITHOLE, WILLOWFONTEIN

TOTAL CONTROL OF LONG WILLOWFONTEIN BOAD AND F.I.SITHOLE ROAD (FROM N10 TO SUNTHERLAND ROAD) ONLY OFF-LOADING OF PASSENGERS F.J.STHOLE, WILLOWFONTEIN ROAD AND F.J.SITHOLE ROAD (FROM N10 TO SUNTHERLAND ROAD) ONLY OFF-LOADING OF PASSENGERS IS PERMITTED. THE LOADING OF PASSENGERS ALONG THIS SECTION OF THE ROUTE IS NOT PERMITTED.



LGKZNG14-2019-JUL

REGION: ALL

12.4 22068T22068T00137070 - WILLOWFONTEIN TO SLATTER STREET - PMB

WILLOWFONTEIN TAXI TERMINUS / Z356 (KPE0061) TO SLATTER STREET.

FROM WILLOWFONTEIN TAXI TERMINUS N48, Z255,Z248, WILLOWFONTEIN, F.J.SITHOLE, SUNDERLAND, MOSES MABHIDA (EDENDALE), LANGALIBALELE (LONGMARKET, RETIEF, PIETERMARITZ, SLATTER STREET.

FROM SLATTER STREET TAXI TERMINAL (KPC0023)ROUTE: PIETERMARITZ, PINE, MOSES MABHIDA (EDENDALE) SUTHERLAND, F.J.SITHOLE, WILLOWFONTEIN TAXI TERMINUS.

ALTERNATIVE ROUTING.

OUTBOUND.

A. PIETERMARITZ, WEST STREET BUS/TAXI STATION, WEST, JABU NDLOVU, WEST, JABU NDLOVU(LOOP), MOSES MABHIDA (EDENDALE) SUNDERLAND, F.J. SITHOLE, WILLOWFONTEIN, Z248, Z272, Z255, N48, WILLOWFONTEIN B. PIETERMARITZ, WEST STREET BUS / TAXI STATION, WEST BURGER, MOSES MABHIDA (EDENDALE, SUTHERLAND, F.J. SITHOLE, WILLOWFONTEIN, Z248, Z272, Z255, N48, WILLOWFONTEIN.

C. PIETERMARITZ, WEST STREET BUS/TAXI STATION, WEST, PRINCE ALFRED, CAMPSDRIFT, MOSES MABHIDA (EDENDALE)SUTHERLAND, F.J.SITHOLE, WILLOWFONTEIN.

RESTRICTIONS:

ALONG WILLOWFONTEIN ROAD AND F.J. SITHOLE ROAD (FROM10H00 ON SUTHERLAND ROAD) ONLY OFF-LOADING OF PASSENGERS IS PERMITTED. THE LOADING OF PASSENGERS ALONG THIS SECTION OF THE ROUTE IS NOT PERMITTED. SPECIAL CONDITIONS: DISPUTES AGAINST WILLOWFONTEIN TAXI ASSOCIATION.

12.5 22068T22068T00137066 - WILLOWFONTEIN TO SLATTER STREET - PMB

KHUZWAYO

FROM WILLOWFONTEIN TAXI TERMINUS / Z356 (KPE0061) TO SLATTER STREET TAXI TERMINAL(KPC0023).

FROM WILLOWFONTEIN, Z248, Z290 RETURN Z290, Z248, WILLOWFONTEIN F.J. SITHOLE, SUTHERLAND, MOSES MABHIDA (EDENDALE) LANGALIBALELE (LONGMARKET) RETIEF, PIETERMARITZ, SLATTER.

FROM SLATTER STREET TAXI TERMINAL(KPC0023) TO WILLOWFONTEIN TAXI TERMINUS / Z356 (KPE0061).

FROM SLATTER STREET, PIETERMARITZ, PINE, MOSES MABHIDA (EDENDALE) SUTHERLAND, F.J. SITHOLE, WILLOWFONTEIN.

ALTERNATIVE ROUTING.

OUTBOUND

A. PIETERMARITZ, WEST STREET BUS/TAXI STATION, WEST, JABU NDLOVU (LOOP) MOSES MABHIDA (EDENDALE), SUNDERLAND,F.J. SITHOLE,

B. PIETERMARITZ, WEST STREET BUS/TAXI STATION, WEST, BURGER, MOSES MABHIDA (EDENDALE), S UTHERLAND, F.J. SITHOLE, WILLOWFONTEIN C. PIETERMARITZ, WEST STREET BUS/TAXI STATION, WEST, PRINCE ALFRED, CAMPDRIFT, MOSES MABHIDA (EDENDALE) SUTHERLAND. F.J.SITHOLE, WILLOWFONTEIN.

RESTRICTIONS: ALONG WILLOWFONTEIN ROAD AND F.J. SITHOLE ROAD (FROM 10HOO ON SUTHERLAND ROAD), ONLY OFF LOADING OF PASSENGERS IS PERMITTED. THE LOADING OF PASSENGERS ALONG THIS SECTION OF THE ROUTE IS NOT PERMITTED. SPECIAL CONDITIONS: DISPUTES AGAINST WILLOWFONTEIN TAXI ASSOCIATION

22068T22068T00137071 - CONDITIONS/RESTRICTIONS 12.6

1.PASSENGERS MAY BE PICKED UP AND/OR SET DOWN ONLY AT DESIGNATED TAXI RANK OR TAXI STOP, WHICH SHALL EXCLUDE BUS STOPS.
2.ENTRY OR RANKING ON PRIVATE PROPERTY IS NOT PERMITTED WITHOUT PERMISSION OF THE LANDLORD, A COPY OF WHICH MUST BE SUPPLIED TO THE BOARD BEFORE ISSUE OPERATING LICENSE.

3.WITHOUT HAVING ENTERED INTO AN AGREEMENT WITH OTHER OPERATORS ON A COMMON ROUTE, AS CONTEMPLATED BY SECTION 88 (2) (B) OF ACT 22 OF 2000, THE PICKING UP OR SETTING DOWN OF PASSENGERS ON SUCH ROUTE IS NOT PERMITTED. A COPY OF SUCH AGREEMENT MUST

BE SUPPLIED TO THE BOARD.

4.AT RANKS, WHETHER ON -STREET OR OFF-STREET, ONLY THE TAXIS THAT CAN BE ACCOMMODATED IN THE DEMARCATED AREA MAY OCCUPY THE RANK, EXCESS VEHICLES MUST HOLD ELSEWHERE AT DESIGNATED HOLDING AREAS.

5.RANK PÉRMITS OR LETTERS OF AUTHORITY MUST BE PRODUCED IN RESPECT OF ALL RANKS IN MUNICIPAL ARREARS, IN PARTICULAR MAJOR TOWNS AND CITIES.

6 THE ALLOCATION OF ANY ROLITE OR PORTION OF A ROLITE IS SUBJECT TO THE CONDITION THAT IT HAS BEEN APPROVED AND ALLOCATED IN 6. THE ALLOCATION OF ANY ROUTE OR FORTION OF A ROUTE IS SUBJECT TO THE CONDITION THAT IT HAS BEEN AFFROVED AND ALLOCATED IN GOOD FAITH AND THAT SUCH ROUTE WILL BE INVALID SHOULD IT TRANSPIRE THAT THE ROUTE OR PORTION THEREOF WILL, OR HAS CAUSED CONFLICT DUE TO IT HAVING BEEN APPROVED BASED ON INCORRECT OR FALSE INFORMATION SUPPLIED TO THE BOARD OR AS A RESULT OF AN ERROR. IN SUCH INSTANCE THE OPERATING LICENSE MUST BE RETURNED TO THE BOARD FOR CORRECTION.

THE VEHICLE MUST BE COVERED BY MOTOR VEHICLE INSURANCE AS WELL AS PERSONAL LIABILITY INSURANCE



LGKZNG14-2019-JUL

REGION: ALL

Application Number: APP0112980 1)

Applicant: BM PHEWA 3) ID NO. 8309265707080

Association: QADI-NYUSWA TAXI OWNERS ASSOCIATION

Existing Licence Holder:

UYANDA OKUHLE TRADING ENTERPRISE 6) 5)

Gazette Number: LGKZNG14-2019-JUL 2)

4) **Applicant Address:** P O BOX 14471 **BOTHAS HILL** 3660

Existing Licence Holder Address:

P 1524 UMLAZI P O UMLAZI T/SHIP KWA-ZULU NATAL

4031

7) Type of application: NORMAL TRANSFER

9) Vehicle Type: MINIBUS Region: DURBAN WEST

ID NO. 2005/074802/23

8) Operating Licence Number: LGKZN1503001871

10) 1 X 14 (SEATED) + 0 (STANDING)

11)

12.1

21004R21004R00047933 - NYUSWA TO PINETOWN
FROM QADI/NYUSWA RANK ALONG UNNAMED ROADS THROUGH SHELELE, MGOGOZI, MABEDLANA, MLAMBO, MKHIZWANE, EZITHOLENI,
MATHEBETHU, MNAMATHA, SHAYAMOYA, SIKHELEKEHLENI, INTO OLD MAIN ROAD PASS VALLEY TRUST, QADI EXTENSION, BOTHA'S HILL, BOTHA'S
HILL STATION, PASS KEARSNEY COLLEGE, INTO MKHIZE ROAD, ASSAGY ROAD, ALONG THE M13 TO HILLCREST TAXI RANK IN INANDA ROAD,
RETURN TO THE M13, PASS POLICE STATION, HILDENE, WISTON PARK, GILLETS, MAYTIME CENTRE, KLOOF SHOPPING CENTRE, PROCEED ALONG
THE M13 THROUGH FIELD'S HILL TO THE INTERSECTION WITH OLD MAIN ROAD AND RICHMOND ROAD.

TURN LEFT INTO OLD MAIN ROAD IN PINETOWN AND PROCEED TO ANDERSON STREET TAXI RANK AND RETURN TO THE STARTING POINT ALONG THE SAME ROUTE IN THE OPPOSITE DIRECTION.

TURN RIGHT INTO RICHMOND ROAD, LEFT INTO TRAFFORD ROAD, HILLCLIMB ROAD, SUZUKA ROAD, KYALAMI ROAD, CIRCUIT ROAD, MALCOLM ROAD, CLARK ROAD, MOSS ROAD, ALEXANDER ROAD, BACK IN TO RICHMOND ROAD, INTO OLD MAIN ROAD, LEFT INTO ANDERSON STREET INTO ANDERSON TAXI RANK AND RETURN TO THE STARTING POINT ALONG THE SAME ROUTE IN THE OPPOSITE DIRECTION.



LGKZNG14-2019-JUL

REGION: ALL

Application Number: APP0112987 Gazette Number: LGKZNG14-2019-JUL 1) 2) Applicant: SC GUMEDE 3) 4) Applicant Address: ID NO. 8503185637084 J 1162 DINGANE ROAD Association: M.N.R (UMLAZI WEST) TAXI ASSOCIATION P O UMLAZI T/SHIP KWA-ZULU NATAL 4031 Existing Licence Holder: SD GUMEDE **Existing Licence Holder Address:** 5) 6) ID NO. 4807050566086 J 1162 UMLAZI DINGANI ROAD P O UMLAZI T/SHIP KWA-ZULU NATAL 4031 7) Type of application: NORMAL TRANSFER 8) Operating Licence Number: LGKZN1203001423 9) Vehicle Type: MINIBUS 10) 1 X 15 (SEATED) + 0 (STANDING) 11) Region: NINGIZMU 2 2202IR2202IR00049126 - FROM THE CORNER OF NGQWELE ROAD AND UKHOZI ROAD (UMLAZI STATION), ALONG NGQWELE ROAD, INTO ROAD NO.1103, LEFT INTO ROAD NO.1204 AND PROCEED TO EZINDONGENI. 12.1 2202IR2202IR00049128 - FROM CORNER OF NGQWELE ROAD AND UKHOZI ROAD (UMLAZI STATION), ALONG NGQWELE ROAD, LEFT INTO MANGOSUTHU HIGHWAY, RIGHT INTO ROAD NO.1204, LEFT INTO ROAD NO.1203, INTO ROAD NO.1403, LEFT INTOPHILA NDWANDWE ROAD, LEFT INTO 12.2 MANGOSUTHU HIGHWAY AND PROCEED TO EZINDONGENI. 12.3 2202IR2202IR00049123 - 2. FROM CORNER NGQWELE ROAD AND UKHOZI ROAD (UMLAZI STATION), ALONG UKHOZI ROAD, LEFT INTO MANGOSUTHU HIGHWAY, AND PROCEED TO CORNER OF ROAD 1202 AND MANGOSUTHU HIGHWAY (EZINDONGÉNI). 2202IR2202IR00049124 - FROM THE CORNER OF NGQWELE ROAD AND UKHOZI ROAD (UMLAZI STATION), ALONG NGQWELE ROAD, RIGHT INTO MANGOSUTHU HIGHWAY, LEFT INTO JOSIAH DLAMINI ROAD, INTO ROAD NO.1102, LEFT INTO ROAD NO.1103, RIGHT INTO MANGOSUTHU HIGHWAY 12.4 AND PROCEED TO EZINDONGENI. 2202IR2202IR00049125 - FROM THE CORNER OF NGQWELE ROAD AND UKHOZI ROAD (UMLAZI STATION), ALONG UKHOZI ROAD, RIGHT INTO MANGOSUTHU HIGHWAY, LEFT INTO JOSIAH DLAMINI ROAD, RIGHT INTO MPEVU ROAD, LEFT INTOROAD NO.108075 AND RETURN, LEFT INTO MPEVU ROAD, LEFT INTO SCQALABA AVENUE, RIGHT INTO MPEVU ROAD, RIGHT INTO ROAD NO.1002, LEFT INTO ROAD NO.1103, RIGHT INTO MANGOSUTHU 12.5

MANGOSUTHU HIGHWAY, RIGHT INTO ROAD NO.1403, INTO ROAD NO.1203, RIGHT INTO ROAD NO.1204 AND PROCEED TO EZINDONGENI

12.7 2202IR2206RK00049134 - UMLAZI TO PINETOWN.

HIGHWAY AND PROCEED EZINDONGENI.

11.1- VIA NEW GERMANY.

12.6

MANGOSUTHU HIGHWAY, N2 FREEWAY, N3 (WESTERN FREEWAY), M13, LEFT INTO EDEN ROAD, OFF-RAMP RIGHT INTO STAPLETON ROAD, LEFT INTO OLD MAIN ROAD, RIGHT INTO ESKIM ROAD, LEFT INTO SHEPSTONE ROAD, RIGHT INTO CROMPTON STREET, RIGHT INTO HILL STREET AND PROCEED TO TAXI RANK.

2202IR2202IR00049127 - FROM THE CORNER OF NGQWELE ROAD AND UKHOZI ROAD (UMLAZI STATION), ALONG NGQWELE ROAD, LEFT INTO

11.2- OLD MAIN ROAD.

MANGOSUTHU HIGHWAY, N2 FREEWAY, N3 WESTERN FREEWAY, M13 LEFT INTO EDEN ROAD, OFF-RAMP RIGHT INTO STAPLETON ROAD, LEFT INTO OLD MAIN ROAD, LEFT INTO CROMPTON STREET, RIGHT INTO HILL STREET AND PROCEED TO TAXI RANK.

11.3- WESTMEAD

MANGOSUTHU HIGHWAY, N2 FREEWAY, N3 WESTERN FREEWAY, RIGHT INTO RICHMOND ROAD, LEFT INTO WESTMEAD ROAD, RIGHT INTO ALBERT ROAD, LEFT INTO ALEXANDER ROAD, LEFT INTO TRAFFORD ROAD, RIGHT INTO GILLITS ROAD, LEFT INTO RICHMOND ROAD, INTO OLD MAIN ROAD, RIGHT INTO CROMPTON STREET, RIGHT INTO HILL STREET AND PROCEED TO THE TAXI RANK.

12.8 2202JH2202IR00049480 - DALTON TAXI RANK

FROM M4 (SOUTHERN FREEWAY), LEFT EDWIN SWALES OFF-RAMP, RIGHT INTO SOUTH COAST ROAD, INTO EDWIN SWALES VC DRIVE, INTO UMBILO ROAD, GALE STREET, MOORE ROAD, RIGHT INTO SYDNEY ROAD / WILLIAMS ROAD TO DALTON TAXI RANK.

ALTERNATIVELY SOUTH COAST ROAD, WESLEY ROAD, MAYDON ROAD, LEFT INTO MOORE ROAD, INTO WILLIAMS ROAD / SYDNEY ROAD, INTO DALTON TAXI RANK.

(V) CLAIRWOOD

(A) CLARWOOD VIA MONTCLAIR - MANGOSUTHU HIGHWAY, LEFT OLD SOUTH COAST, LEFT INTO PENDLEBURY ROAD, RIGHT INTO LEISCESTER ROAD, LEFT INTOP KENYON HOWDEN ROAD, RIGHT INTO MONTCLAIR ROAD, RIGHT INTO WOOD ROAD, INTO ROLAND CHAPMAN DRIVE, RIGHT INTO BLAMEY ROAD, RIGHT INTO SOUTH COAST ROAD, MANGOSUTHU HIGHWAY UMLAZI

(B) CLAIRWOOD

MANGOSUTHU HIGHWAY, OLD SOUTH COAST ROAD, SOUTH COAST ROAD, RIGHT INTO SIRDAR ROAD, AND RETURN ALONG SOUTH COAST ROAD, RIGHT INTO MANGOSUTHU HIGHWAY UMLAZI.

RESTRICTION : NO PICKING UP OF PASSENGERS WITHIN THE MONTCLAIR ARE FROM ENTERING PENDLEBURY ROAD UNTIL REACHING SOUTH COAST ROAD.

(VII) BLUFF

FROM MANGOSUTHU HIGHWAY, M4 (SOUTHERN FREEWAY), HIMALAYAS OFF- RAMP INTO SERVICES ROAD RIGHT INTO DURANTA ROAD LEFT INTO TARA ROAD INTO GRAYS INN ROAD AND PROCEED RIGHT INTO TARA ROAD, INTO RICHARDSON ROAD INTO WESELEY ROAD LEFT INTO LIGHTHOUSE ROAD LEFT INTO BLUFF ROAD (M16) AND PROCEED TO SOUTH COAST ROAD LEFT INTO SOUTH COAST ROAD RIGHT INTO MANGOSUTHU HIGHWAY AND PROCEED TO STARTING POINT AS PER THE FORWARD ROUTE IN REVERSE.

CONDITIONS: NO PICKING UP OF PASSENGERS ALONG THE ROUTE OTHER THAT THOSE DESTINATED FOR UMLAZI.



LGKZNG14-2019-JUL

REGION: ALL

12.9 2202IR2206LS00049481 - FROM ALL THE ROUTES (1 – 9) ABOVE INTO MANGOSUTHU HIGHWAY THEN.

10. (A.) EMAWELENI: LEFT INTO ROAD NO. 2003 AND PROCEED TO EMAWELENI AND RETURN TO UMLAZI STATION ALONG ANY OF THE ROUTES ABOVE.

10. (B.) UMSHIYENI HOSPITAL: LEFT INTO A ROAD LEADING TO EMSHIYENI HOSPITAL DROPPING OFF AND PICKING UP PASSENGERS AND RETURN TO UMLAZI STATION ALONG ANY OF THE ROUTES ABOVE.

10. (C.) EZIMBUZINI TAXI RANK: RIGHT INTO VENI YENI ROAD, INTO ROAD NO. 12, INTO OLD SOUTH COAST ROAD, TO REUNION STATION TO DROP OFF PASSENGERS AND RETURN ALONG OLD SOUTH COAST ROAD, INTO ROAD NO. 12 AND PROCEED TO EZIMBUZINI TAXI RANK.

FROM EZIMBUZINI TAXI RANK. INTO ROAD NO. 12 INTO VENI YENI. MANGOSUTHU HIGHWAY AND PROCEED. ALONG ANY OF ROUTES (1-9) ABOVE.

10 (D.) UMLAZI TO DURBAN:

(I) PINE STREET NORTH TAXI RANK: INTO THE M4, RIGHT INTO WEST STREET, FIELD STREET, PINE STREET

(II) UNIVERSITY AVENUE TAXI RANK: INTO M4, LEFT INTO MOORE ROAD, WARWICK AVENUE, ALICE STREET, RIGHT INTO GREY STREET, PINE, RUSSEL, LEOPOLD ROAD, MARKET, SERVICE ROAD, UNIVERSITY AVENUE T/R.

(III) POINT ROAD: WEST STREET, RIGHT INTO POINT ROAD, RIGHT INTO BAY TERRACE, RIGHT INTO SHEPSTONE STREET, LEFT INTO PINE STREET TO PINE STREET OR UNIVERSITY AVENUE TAXI RANK

(IV) DALTON TAXI RANK: M4 (SOUTHERN FREEWAY), LEFT EDWIN SWALES OFF-RAMP, RIGHT INTO SOUTH COAST ROAD, INTO EDWIN SWALES VC DRIVE, INTO UMBILO ROAD, GALE STREET, MOORE ROAD, RIGHT INTO SYDNEY ROAD / WILLIAMS ROAD TO DALTON TAXI RANK. ALTERNATIVELY SOUTH COAST ROAD, WISELY ROAD, MAYDON ROAD, LEFT INTO MOORE ROAD, INTOWILLIAMS ROAD / SYDNEY ROAD, INTO DALTON ROAD TAXI RANK.

(V) CLAIRWOOD:

(A) CLAIRWOOD VIA MONTCLAIR – MANGOSUTHU HIGHWAY, LEFT OLD SOUTH COAST ROAD, LEFT INTO PENDLEBURY ROAD, RIGHT INTO LEISCESTER ROAD, LEFT INTO KENYON HOWDEN ROAD, RIGHT INTO MONTCLAIR ROAD, RIGHT INTO WOOD ROAD, INTO ROLAND CHAPMAN DRIVE, RIGHT INTO BLAMEY ROAD, RIGHT INTO SOUTH COAST ROAD, MANGOSUTHU HIGHWAY UMLAZI.

(B) CLAIRWOOD – MANGOSUTHU HIGHWAY, OLD SOUTH COAST ROAD, SOUTH COAST ROAD, RIGHT INTO SIRDAR ROAD, AND RETURN ALONG SOUTH COAST ROAD, RIGHT INTO MANGOSUTHU HIGHWAY UMLAZI.

RESTRICTION: NO PICKING UP OF PASSENGERS WITHIN THE MONTCLAIR AREA FROM ENTERING PENDLEBURY ROAD UNTIL REACHING SOUTH COAST ROAD.

(A). MANGOSUTHU HIGHWAY, M4 (SOUTHERN FREEWAY), HIMALAYAS ROAD OFF-RAMP, RIGHT INTO DURANTA ROAD, LEFT INTO LANSDOWNE ROAD, RIGHT INTO LERWICK ROAD, LEFT INTO CHAMBERLAIN ROAD, LEFT INTO BLUFF ROAD, LEFT INTO SOUTH COAST ROAD OR RETURN ALONG SOME ROUTE TO UMLAZI.
(B).JACOBS VIA WERNA- MANGOSUTHU HIGHWAY, SOUTH COAST ROAD, RIGHT INTO HIMALAYAS ROAD, CONTINUE ALONG HIMALAYAS ROAD AND

CONTINUE AS PER ROUTE (A)ABOVE.

2202IR2202IR00049122 - M.N.R. UMLAZI WEST TAXI ASSOCIATION.

DURBAN METRO-DURBAN METRO.

FROM THE CORNER OF NQEWELE ROAD AND UKHOZI ROAD (UMLAZI STATION) ALONG NGQWELE ROAD, LEFT INTO ROAD NO 804, INTO ZIHLAHLA ROAD, RIGHT INTO UKHOZI ROAD, LEFT INTO MANGOSUTHU HIGHWAY AND PROCEED TO CNR RD 1202 AND MANGOSUTHU HIGHWAY (EZINDONGENI)

12.11 2202IR21004R00049133 - UMLAZI TO DURBAN.

(I)PINE STREET NORTH TAXI RANK INTO THE M4, RIGHT INTO WEST STREET, FIELD STREET, PINE STREET
(II)UNIVERSITY AVENUE TAXI RANK INTO M4, LEFT INTO MOORE ROAD, WARWICK AVENUE, ALICE STREET, SOLDIERS WAY, PINE STREET, RUSSELL
STREET, LEOPOLD ROAD, MARKET ROAD, SERVICE ROAD, UNIVERSITY AVENUE TAXI RANK.
(III)POINT ROAD INTO WEST STREET, RIGHT INTO POINT ROAD, WATERFRONT, RETURN ALONG POINT ROAD, INTO SHEPSTONE STREET, BAY
TERRACE, STANGER STREET, PINE STREET TO UNIVERSITY AVENUE OR PINE STREET.
(IV) DALTON TAXI RANK: M4 (SOUTHERN FREEWAY), LEFT EDWIN SWALES OF-RAMP, RIGHT INTO SOUTH COAST ROAD, INTO EDWIN SWALES VC
DRIVE, INTO UMBILO ROAD, GALE STREET, MOORE ROAD, RIGHT INTO SYDNEY ROAD/ WILLIAMS ROAD TO DALTON TAXI RANK. ALTERNATIVELY
SOUTH COAST ROAD, WISELY ROAD, MAYDON ROAD, LEFT INTO MOORE ROAD, INTO WILLIAMS ROAD/SYDNEY ROAD, INTO DALTON ROAD TAXI

(V)CLAIRWOOD

RANK

(A) CLAIRWOOD VIA MONTCLAIR - MANGOSUTHU HIGHWAY, LEFT OLD SOUTH COAST ROAD, LEFT INTO PENDLEBURY ROAD, RIGHT INTO LEICESTER ROAD, LEFT INTO KENYON HOWDEN ROAD, RIGHT INTO MONTCLAIR ROAD, RIGHT INTO WOOD ROAD, INTO ROLAND CHAPMAN DRIVE, RIGHT INTO BLAMEY ROAD, RIGHT INTO SOUTH COAST ROAD, MANGOSUTHU HIGHWAY...UMLAZI.

(B) CLAIRWOOD - MANGOSUTHU HIGHWAY, OLD SOUTH COAST ROAD, SOUTH COAST ROAD, RIGHT INTO SIRDAR ROAD, AND RETURN ALONG SOUTH COAST ROAD, RIGHT INTO MANGOSUTHU HIGHWAY...UMLAZI.

RESTRICTION: NO PICKING UP OF PASSENGERS WITHIN THE MONTCLAIR AREA FROM ENTERING PENDLEBURY ROAD UNTIL REACHING SOUTH COAST ROAD. (VI) JACOBS:

(VI) JACOBS:

(A). MANGOSUTHU HIGHWAY, M4 (SOUTHERN FREEWAY), HIMALAYAS ROAD OFF-RAMP, RIGHT INTO

DURANTA ROAD, LEFT INTO LANSDOWNE ROAD, RIGHT INTO LERWICK ROAD, LEFT INTO CHAMBERLAIN

ROAD, LEFT INTO BLUFF ROAD, LEFT INTO SOUTH COAST ROAD OR RETURN ALONG SOME ROUTE TO UMLAZI.

(B). JACOBS VIA WERNA- MANGOSUTHU HIGHWAY, SOUTH COAST ROAD, RIGHT INTO HIMALAYAS ROAD, CONTINUE ALONG HIMALAYAS ROAD AND

CONTINUE AS PER ROUTE (A) ABOVE.

CONTINUE AS PER ROUTE (A) ABOVE.

(VII) BLUFF:

MANGOSUTHU HIGHWAY, M4 (SOUTHERN FREEWAY), HIMALAYAS OFF-RAMP INTO SERVICES ROAD, RIGHT INTO DURANTA ROAD, LEFT INTO TARA ROAD, INTO GRAYS INN ROAD, AND PROCEED RIGHT INTO TARA ROAD, INTO RICHARSON ROAD, INTO WESELY ROAD LEFT INTO LIGHTHOUSE ROAD, LEFT INTO BLUFF ROAD (M16), AND PROCEED TO SOUTH COAST ROAD LEFT INTO SOUTH COAST ROAD, RIGHT INTO MANGOSUTHU HIGHWAY AND PROCEED TO STARTING POINT AS PER THE FORWARD ROUTE IN REVERSE.

CONDITIONS: NO PICKING UP OF PASSENGERS ALONG THE ROUTE OTHER THAN THOSE D.



LGKZNG14-2019-JUL

REGION: ALL

1)	Application Number: APP0112988	2)	Gazette Number: LGKZNG14-2019-JUL
3)	Applicant: SM DLAMINI ID NO. 6210245512081 Association: REUNION TAXI ASSOCIATION	4)	Applicant Address: 1 OLD MAIN ROAD ISIPHINGO KWA-ZULU NATAL4110 4110
5)	Existing Licence Holder: MJ MATHUNJWA ID NO. 4106225169086	6)	Existing Licence Holder Address: 138 RADCLIFFE ROAD WOODLANDS,DURBAN KWAZULU-NATAL KWA-ZULU NATAL 4004
7)	Type of application: NORMAL TRANSFER	8)	Operating Licence Number: LGKZN1203001247
9)	Vehicle Type: MINIBUS	10)	1 X 15 (SEATED) + 0 (STANDING)
11)	Region: NINGIZMU 2		
12.1	2209WC2209WC00049800 - REUNION RAILWAY RANK TO ISIPINGO FROM RANK OPPOSITE THE RAILWAY STATION ON M35 (OLD SOUTH COAST ROAD) SOUTH TO ISIPINGO ON M35, RIGHT ALEXANDRA AVENUE, RIGHT INTO THOMAS AVENUE TO THE ISIPINGO RANK AND RETURN, RIGHT INTO CHURCH LANE, LEFT OLD MAIN ROAD, BECOMING OLD SOUTH COAST ROAD TO RANK AT REUNION STATION		
12.2	2209WC2209WC00049801 - REUNION HOSTEL RANK (UMLAZI GLEBE) TO ISIPINGO FROM REUNION HOSTEL TAXI RANK ON M35, ALONG M35 SOUTH TO ALEXANDRA AVENUE TAXI RANK, AND RETURN, RIGHT INTO THOMAS AVENUE, RIGHT INTO CHURCH LANE, LEFT OLD MAIN ROAD BECOMING OLD SOUTH COAST ROAD TO RANK AT REUNION HOSTEL RANK (UMLAZI GLEBE, REUNION).		
12.3	2209WC2202J200049802 - REUNION HOSTEL OR RAILWAY RANK TO MOBEI FROM REUNION RAILWAY RANK, OLD SOUTH COAST ROAD RIGHT R102 (S JUNCTION WITH PENDLEBURY ROAD, RIGHT PENDLEBURY ROAD, RIGHT PENDLEBURY ROAD AND RETURN TO THE STARTING POINT ALONG GRIM	SOUTH CO	OAD AND TURN AROUND AT CLAIRWOOD HOSPITAL GATE LEFT
12.4	2209WC2209WC00049803 - REUNION RAILWAY RANK TO MOBENI FROM STATION TAXI RANK ON OLD COAST ROAD, SOUTH TO ITS JUNCTION WITH R102 LEFT INTO R102/ PROSPECTON ROAD, ACROSS THE FREEWAY ON R102 TO ITS JUNCTION WITH ATO ITS JUNCTION WITH JOYNER ROAD, RIGHT JOYNER ROAD, RIGHT TO ITS JUNCTION WITH R102, RIGHT TO PROSPECTON ROAD, RETURN TO THE RANK ALONG R102, OLD SOUTH COAST ROAD.		
12.5	2209WC2209WC00049804 - REUNION RAILWAY RANK TO PROSPECTON FROM REUNION HOSTEL ON OLD SOUTH COAST ROAD TO ITS JUNCTION ON R102 TO ITS JUNCTION WITH THE AVENUE EAST, LEFT INTO AVENUE ROAD TO ITS JUNCTION WITH R102, RIGHT INTO PROSPECTON ROAD, RE	EAST TO	ITS JUNCTION WITH JOYNER ROAD, CONTINUE ONTO JOYNER



LGKZNG14-2019-JUL

REGION: ALL

Application Number: APP0112989 1)

3) Applicant: OS SIBISI ID NO. 5009125251088

Association: CHESTERVILLE WESTVILLE TA

Gazette Number: LGKZNG14-2019-JUL 2)

4) **Applicant Address** 83 REGENCY COURT

BEREA DURBAN

KWA-ZULU NATAL

Existing Licence Holder: NOT APPLICABLE **ID NO.** NOT APPLICABLE 5)

Existing Licence Holder Address: NOT APPLICABLE 6)

Type of application: NEW OPERATING LICENCE

Vehicle Type: MINIBUS 9)

Operating Licence Number: LGKZN1303000081 8)

1 X 15 (SEATED) + 0 (STANDING) 10)

11) Region: DURBAN CENTRAL

12.1 2206P92206P900047454 - CHESTERVILLE TO DURBAN

> INWARD JOURNEY FROM CHERVILLE EXTENSION 3 TO CHESTERVILLE TOWNSHIP ALONG MAHLATHI ROAD INTO NETLLETON ROAD, INTO WIGGINS ROPAD, TURN RIGHT INTO WIGGINS ROAD, LEFT INTO BELLAIR ROAD, INTO JAN SMUTS HIGHWAY, TURN LEFT INTO BRICKFIELD ROAD, TURN LEFT ROPAD, TURN RIGHT INTO WIGGINS ROAD, LEFT INTO BELLAIR ROAD, INTO AN SMUTS HIGHWAY, TURN LEFT INTO BRICKFIELD ROAD, TORD RIGHT INTO A SRVICE ROAD BEHIND ENGLISH MARKET) INTO TOMATO HALL TAXI RANK AND RETURN AS FOLLOWS: FROM TOMATO HALL TAXI RANK INTO WARWICK AVENUE, TURN LEFT INTO CANONGATE ROAD, PROCEED THE WESTERN FREEWAY (N3), WESTBOUND, TURN LEFT INTO BRICKFIELD ROAD OFF-RAMP, TURN LEFT INTO BRICKFIELD, TURN RIGHT INTO JAN SMUTS HIGHWAY, TURN LEFT INTO BELLAIR ROAD, TURN RIGHT INTO WIGGINS ROAD, INTOMAHLATHI ROAD AND PROCEED ALONG MAHLATHI TO CHESTERVILLE TOWNSHIP AND TO CHESERVILLE EXTENSION 3 TAXI RANK.

12.2 2206LS2206P900161070 - DURBAN TO DURBAN WESTVILLE UNIVERSITY

INWARD JOURNEY

INWARD JOURNEY:
FROM WILLS ROAD TAXI RANK, TURN LEFT INTO WARWICK AVENUE, TURN LEFT INTO CANONGATE ROAD, PROCEED INTO N3 WESTBOUND
HIGHWAY, TURN LEFT INTO JAN SMUTS HIGHWAY OFF RAMP, TURN RIGHT INTO JAN SMUTS HIGHWAY TURN LEFT INTO FORTY FIFTH ROAD VIA
ETHEMBENI RESIDENTIAL AREA, RETURN ALONG FORTY FIFTH ROAD, TURN LEFT INTO JAN SMUTS HIGHWAY, TURN LEFT INTO LEFT INTO
UNIVERSITY ROAD OFF RAMP, TURN RIGHT INTO UNIVERSITY ROAD AND PROCEED TO THE UNIVERSITY OF DURBAN WESTVILLE CAMPUS. FROM
DURBAN WESTVILLE UNIVERSITY CAMPUS TO DURBAN:

OUTWARD JOURNEY:

OUTWARD JOURNEY:
FROM UNIVERSITY OF DURBAN WESTVILLE CAMPUS ALONG UNIVERSITY ROAD, TURN LEFT AND ON RAMP INTO JAN SMUTS HIGHWAY, TURN RIGHT INTO FORTY FIFTH ROAD VIA ETHEMBENI RESIDENTIAL AREA, AND RETURN ALONGFORTY FIFTH ROAD, TURN RIGHT INTO JAN SMUTS HIGHWAY, TURN LEFT INTO N3 HIGHWAY ON RAMP, JOIN N3 EASTBOUND HIGHWAY, OLD DUTCH ROAD, INTO ALICE STREET, TURN RIGHT INTO SOLDIERS WAY INTO GARDINER STREET, TURN LEFT INTO COMMERCIAL ROAD, TURN RIGHT INTO WALNUT ROAD, TURN RIGHT INTO PINE STREET VIA PINE STREET TAXI RANK, PROCEED ALONG PINE STREET TURN RIGHT INTO RUSSELL STREET, TURN LEFT INTO LEOPOLD STREET, TURN RIGHT INTO THE FEEDER ROAD LEADING TO WARWICK AVENUE (TOMATO HALL TAXI RANK).

21004R21004R00047433 - CHESTERVILLE TO DURBAN

FROM CHESTERVILLE TOWNSHIP, CHESTERVILLE EXTENSION 1&2 TO DURBAN (TOMATOHALL TAXI RANK).

INWARD ROUTE:

FROM CHESTERVILLE, CHESTERVILLE EXTENSION 2, TURN INTO INGWENYA ROAD, INTO DENIS SHEPSTONE ROAD, INTO CHESTERVILLE EXTENSION FROM CHESTERVILLE, CHESTERVILLE EXTENSION 2, TORN INTO INGWENYA ROAD, INTO DENIS SHEPSTONE ROAD, INTO CHESTERVILLE EXTENSION 2, TORN INTO BOTH ARE ROAD RIGHT INTO UMBILD RIGHT INTO FRANCOSIS ROAD, TURN ALONG DENI SHEPTONE ROAD, TURN RIGHT INTO BOTH ROAD, LEFT TO BELLAIR ROAD RIGHT INTO UMBILD RIGHT INTO FRANCOSIS ROAD, TURN LEFT INTO UMBILD ROAD, TURN RIGHT INTO BEREA ROAD (LEFT INTO WARWICK AVENUE, RIGHT INTO ALICE STREET, RIGHT INTO SOLDIERS' WAY, RIGHT INTO PINE STREET) TORN LEFT INTO WEST STREET, TURN LEFT INTO ALIWAL STREET, TURN LEFT INTO PINE STREET) TURN RIGHT INTO RUSSELL STREET, TURN LEFT INTO LEOPOLD STREET, LEFT INTO MARKET ROAD RIGHT INTO SERVICE ROAD BEHIND THE ENGLISH MARKET, TO TOMATO HALL TAXI RANK AND RETURN AS FOLLOWS.

FROM WARWICK AVENUE (TOMATO HALL TAXI RANK) TURN LEFT INTO WEST STREET, TURN RIGHT INTO SYDNEY ROAD, TURN RIGHT INTO FRANCOIS ROAD, LEFT INTO BELLAIR ROAD RIGHT INTO BOOTH ROAD, TURN LEFT INTO DENIS SHEPSTONE INTO CHESTERVILLE EXTENSION AND RETURN ALONG DENIS SHEPSTONE ROAD, INTO NGWENYA ROAD, TURN LEFT INTO A ROAD LEADING TO CHESTERVILLE EXTENSION 2 AND PROCEED TO CHESTERVILLE TOWNSHIP.

NB: NO PASSENGERS TO BE PICKED ALONG WEST STREET.



LGKZNG14-2019-JUL

REGION: ALL

21004R21004R00047449 - DURBAN TO WESTVILLE PRISON. 12.4

INWARD JOURNEY: FROM UNIVERSITY AVENUE TAXI RANK INTO WARWICK AVENUE LEFT INTO CANONGATE ROAD INTO THE WESTERN FREEWAY (N3), LEFT INTO AN OFF-RAMP INTO SPINE ROAD RIGHT INTO SPINE ROAD EXTENSION LEADING TO THE WESTVILLE PRISON TAXI RANK.

FROM WESTVILLE PRISON INTO SPINE ROAD LEFT INTO ON RAMP INTO THE WESTERN FREEWAY (N3)EASTBOUND, INTO OLD DUTCH ROAD, RIGHT INTO MARKET ROAD, RIGHT INTO SERVICE STATION ROAD BEHIND THE ENGLISH MARKET, RIGHT INTO AGAIN INTO SERVICE ROAD INTO UNIVERSITY AVENUE TAXI RANK.

CONDITION SPECIFIC TO ROUTE 4

THE DURBAN PAVILLION/WESTVILLE PRIMITS OF MEMBERS OF CHASTERVILLE WESTVILLE TAXI ASSOCIATION WHO ARE PERMITTED TO OPERATE THE DURBAN PAVILLION/WESTVILLE PRISON ROUTE AS AT20/11/2003 ARE AMENDED AS FOLLOWS:

2.1 THE ROUTE TO BE USED IS THAT AS GIVEN AS PER THE

- 2.1 THE ROUTE TO BE USED IS THAT AS GIVEN AS PER THE RECOMMENDATION OF ETHEKWINI MUNICIPALITY AND 2.2 THAT NO PICKING UP OR DROPPING AT THE PAVILLION SHOPPING CENTRE OR ON SPINE ROAD, IS PERMITTED UNTIL SUCH TIME AS THE ASSOCIATION IS AUTHORIZED TO RANK ON THE PAVILLION PROPERTY BY THE OWNER OF THE PAVILION COMPLEX.
- 2.3 THAT THE ASSOCIATION UTILIZES THE UNIVERSITY AVENUE TAXI RANK
- THAT THIS DECISION IS REVIEWABLE BY THE BOARD AT THE STAGE
 WHEN THE ETHEKWINI MUNICIPALITY HAS MADE RECOMMENDATIONS ARE
 AS REGARDS THE NUMBERS OF VEHICLES NEEDED TO SATIFY THE 3. COMMUTER DEMAND ON THE ROUTE.
- 12.5 21004R2206LS00047453 - CHESTERVILLE TO INKOSI ALBERT LUTHULI HOSPITAL
 - 3 B: FROM CHESTERVILLE EXTENSION 1, 2 & 3 TO INKOSI ALBERT LUTHULI(CATO MANOR) HOSPITAL

FROM CHESTERVILLE EXTENSION 3 INTO CHESTERVILLE TOWNSHIP, INTO CHESTERVILLE EXTENSION 2 INTO NGWENYA ROAD. INTO DENNIS SHEPSTONE ROAD, INTO CHESTERVILLE EXTENSION 1, RETURN ALONG DENNIS SHEPSTONE, TURN RIGHT INTO BOOTH ROAD, RIGHT INTO BELLAIR ROAD TAXI RANK ON BELLAIR ROAD OPPOSITE INKOSI ALBERT LUTHULI (CATO MANOR) HOSPITAL.

FROM THE TAXI RANK ON BELLAIR ROAD OPPOSITE INKOSI ALBERT LUTHULI (CATO MANOR) HOSPITAL, RIGHT INTO BELLAIR ROAD, LEFT INTO BOOTH ROAD, LEFT INTO DENNIS SHEPSTONE ROAD INTO CHESTERVILLE EXTENSION RETURN ALONG DENNIS SHEPSTONE ROAD INTO NGWENYA ROAD, LEFT INTO ROAD LEADING TO CHESTERVILLE EXTENSION 2 INTO CHESTERVILLE TOWNSHIP THEN INTO CHESTERVILLE EXTENSION 3 TAXI

12.6 2206LS2206P900047456 - CHESTERVILLE TO DURBAN ROUTE 1B

ROUTE 18
FROM CHERSTERVILLE EXTENSION 2,TURN INTO NGWENYA ROAD, INTO DENIS SHEPSTONE ROAD, INTO CHESTERVILLE EXTENSION1,RETURN ALONG DENNIS SHEPSTONE ROAD, TURN RIGHT INTO BOOTH ROAD, LEFT INTO BELLAIR ROAD RIGHT INTO UMBILO ROAD RIGHT INTO FRANCOIS ROAD, TURN LEFT INTO UMBILO ROAD, TURN RIGHT INTO BEREA ROAD (LEFT INTO WARWICK AVENUE RIGHT INTO ALICE STREET,RIGHT INTO SOLDIER WAY, RIGHT INTO PINE STREET, OR (LEFT INTO WEST STREET, TURN LEFT INTO KIPT INTO PINE STREET, TURN LEFT INTO PINE STREET, TURN RIGHT INTO PINE STREET, TURN LEFT INTO MARKET ROAD, RIGHT INTO SERVICE ROAD BEHIND THE ENGLISH MARKET TO TOMATO HALL TAXI AND RETURN.

FROM WARWICK AVENUE (TOMATO HALL TAXI RANK) TURN LEFT INTO WEST STREET, TURN RIGHT INTO SYDNEY ROAD, TURN RIGHT INTO FRANCOIS ROAD, LEFT INTO BELLAIR ROAD, RIGHT INTO BOOTH ROAD, TURN LEFT INTO DENNIS SHEPSTONE, INTO CHESTERVILLE EXTENSION AND RETURN ALONG DENNIS SHEPSTONE, INTO NGWENYA ROAD, TURN LEFT INTO A ROAD LEADING TO CHESTERVILLE EXTENSION 2 AND PROCEED TO CHESTERVILLE TOWNSHIP

NB: NO PASSENGERS TO BE PICKED ALONG WEST STREET

12.7 2206KN2A6H1X00047435 - FROM CHESTERVILLE EXTENSION 1, 2 & 3 TO INKOSI ALBERT LUTHULI (CATO MANOR) HOSPITAL

INWARD JOURNEY

FROM CHESTERVILLE EXTENSION 3 INTO CHESTERVILLE TOWNSHIP, INTO CHESTERVILLE EXTENSION 2 INTO NGWENYA ROAD, INTO DENNIS SHEPSTONE ROAD, INTO CHESTERVILLE EXTENSION 1 RETURN ALONG DENNIS SHEPSTONE TURN RIGHT INTO BOOTH ROAD, RIGHT INTO BELLAIR ROAD TAXI RANK ON BELLAIR ROAD OPPOSITE INKOSI ALBERT LUTHULI(CATO MANOR) HOSPITAL.

RETURN JOURNEY

FROM THE TAXI RANK ON BELLAIR ROAD OPPOSITE INKOSI ALBERT LUTHULI (CATO MANOR) HOSPITAL, RIGHT INTO BELLAIR ROAD, LEFT INTO BOOTH ROAD, LEFT INTO DENNIS SHEPSTONE ROAD INTO CHESTERVILLE EXTENSION RETURN ALONG DENNIS SHEPSTONE ROAD INTO NGWENYA ROAD, LEFT INTO ROAD LEADING TO CHESTERVILLE EXTENSION 2 INTO CHESTERVILLE TOWNSHIP THEN INTO CHESTERVILLE EXTENSION 3 TAXI

2)

4)

6)



GAZETTE

LGKZNG14-2019-JUL

REGION: ALL

Application Number: APP0112999 1)

Applicant: MP NDLOVU 3) ID NO. 6601095399084

Association: OSIZWENI TAXI ASSOCIATION

Existing Licence Holder: NOT APPLICABLE 5)

ID NO. NOT APPLICABLE

Existing Licence Holder Address: NOT APPLICABLE

Applicant Address:

P.O BOX 10601

OSIZWENI 2952

Type of application: NEW OPERATING LICENCE 7)

9) Vehicle Type: MINIBUS

Region: AMAJUBA 11)

8) Operating Licence Number: LGKZN0103000454

Gazette Number: LGKZNG14-2019-JUL

10) 1 X 14 (SEATED) + 0 (STANDING)

12.1 2100F52100F500047716 - OSIZWENI TO NEWCASTLE

(A) OSIZWENI TAXI ASSOCIATION ROUTES TO NEWCASTLE STARTING POINTS

(A) OSIZWENT TAXI ASSOCIATION ROUTES TO NEWCASTLE STARTING POINTS

1. FROM SECTION C OSIZWENI (BOB'S SHOPPING COMPLEX).

(A) TURN LEFT TO KHUZANI SHOPPING COMPLEX ON THE INTERSECTIONTURN LEFT TO MSOMI, PROCEED AND TURN RIGHT TO MAKHANYA

ROAD, PROCEED TILL INTERSECTION AND TURN RIGHT FIVE STAR SHOPPINGCENTRE, TURN LEFT TO XOLANI HIGH SCHOOL ROAD, PROCEED

TILLINTERSECTION AND TURN RIGHT TO EMPOMPINI CENTRE THEN TURNLEFT TO (R34) NEWCASTLE ROAD.

(B) TURN RIGHT TO LONG HOMES AREA, PROCEED AND TURN LEFT TO TOPRANK, PROCEED UNTIL VALLEY CAFE INTERSECTION AND TURN RIGHTTO

(6) TO NON RIGHT TO CORD ROMES AREA, PROCEED AND TORN LEFT TO TOPRAINS, PROCEED UNIT VALLET CAPE INTERSECTION AND TORN RIGHT POLICE STATION ROAD AND ON THE INTERSECTION TURN LEFT TO TORNARD SIX, ZAMAZAMA, PROCEED TILL MAKHASANA INTERSECTION AND TURN RIGHT, PROCEED AND TURN LEFT TO EMPOMPINI, TURN LEFT TO(R34)NEWCASTLE ROAD.

(C) PROCEED TO OSIZWENI HIGH SCHOOL TURN LEFT AND TURN RIGHT TOTOP RANK, PROCEED TILL VALLEY CAFE INTERSECTION, PROCEEDTILL EGAGASINI GENERAL DEALER, PHUMLA MQASHI GENERAL DEALER, MAKHASANA GENERAL DEALER PROCEED AND TURN LEFT TO EMPOMPINIAREA

AND TURN LEFT TO (R34)NEWCASTLE ROAD.

TO NEWCASTLE

(A) PROCEED FROM MATHUKUSA INTERSECTION WITH (R34) NEWCASTLEROAD TILL N11 (NATIONAL ROAD)TURN TO LEFT TO N11 THEN TURNRIGHT TO LADYSMITH ROAD, ALLEN STREET AND TURN LEFT TOKIRKLAND STREET TURN RIGHT TO VOORTREKKER AND TO TONEWCASTLE TERMINUS AND

RETURN.
(B) PROCEED FROM MATHUKUSA INTERSECTION WITH (R34) NEWCASTLEROAD TILL INTERSECTION TURN RIGHT TO N11 (NATIONAL ROAD)
ANDPROCEED TILL THE LEFT OFF-RAMP TO ALBERT WESSEL DRIVE ANDPROCEED TO THE THIRD INTERSECTION AND TURN RIGHT TOLADYSMITH
ROAD,ALLEN STREET AND TURN LEFT TO EITHERMURCHISON OR KIRKLAND STREET TURN RIGHT TO VOORTREKKER ROADTO NEWCASTLE
TERMINUS AND RETURN ALONG THE RESERVE ROUTE TOOSIZWENI.
CONDITIONS: NO PICKING UP OR DROPPING OFF ON THE N34 AND N11.

12.2 2100F52100F500047717 - NEWCASTLE SUBURBS (EMAKHISINI) TO NEWCASTLE

NEWCASTLE SUBURBS (EMAKHISINI) ROUTES CONDITIONS:PASSENGERS ARE LOADED AND OFF-LOADED ANYWHERE AT THEIR REQUEST.STARTING NEWCASTLE SUBDINES (EWANTISIN) ROOF TERMINUS TURN LEFT TO YOURTREKKER ROAD AND TURN LEFT TO ALLEN STREET, PROCEED UNTIL DRAKENSBERG ROAD, INTERSECTION AND TURN RIGHT TO TORAKENSBERG ROAD, PROCEED AND TURN LEFT TO TUGELA DRIVE AND TURN RIGHT TO VON ECK STREET, TURN LEFT TO AQUA-MARINE STREET AND TURN RIGHT TO AMETHYS STREET TURN RIGHT TO DRAKENSBERG ROAD, ON THE INTERSECTION TURN TO VICTORIA ROAD, PROCEED TILL HARDWICK STREET INTERSECTION AND TURN RIGHT TO MURCHISON ON THE SECOND INTERSECTION TURN RIGHT TO VOORTREKKER STREET, PROCEED TILL NEWCASTLE TERMINUS.

12.3 2100F52100F600047718 - OSIZWENI TO KWAMDAKANE

> FROM TOP RANK TO MOVE BETWEEN OSIZWENI AND LEKKERWATER AREA TILL YOU CROSS THE BRIDGE OF NTENDEKA RIVER. CONTINUE AND MOVE BETWEEN MAFAHLAWANE AND (42) OR INVERNESS AREA. PROCEED TILL SKRAAM AREA NEAR RAMLAN STORE AND PROCEED TILL YOU CROSS MBABANE RIVER NEAR SPOOKMILL FARM AND PROCEED TILL SPRINGBOKLAAGTE, PROCEED TILL BLACKBANK PRIMARY SCHOOL, FAIRBREEZE PRIMARY SCHOOL AND KILKEEL PRIMARY SCHOOL, PROCEED TILL ANNIEVALE AREA TILL MDAKANE TERMINUS AND BACK TO

12.4 2100F52100F500047719 - OSIZWENI TO NEWCASTLE

(A) SEVENTIEN, TEKU, NINE MILES TILL MATHUKUSA INTERSECTION AND TURN RIGHT TO NEWCASTLE INDUSTRIAL, PROCEED WITH ASIPHEPHE ROAD TILL ALBERT WESSEL DRIVE ON THE THIRD INTERSECTION TURN RIGHT TO DIESEL STREET AND TURN RIGHT TO GUTENBERG ROAD AND TURN LEFT TO STEPHENSON STREET, PROCEED TILL INTERSECTION AND TURN LEFT TO MARCONI DRIVE, PROCEED AND TURN RIGHT TO ALBERT WESSEL DRIVE INTERSECTION, THEN TURN RIGHT TO FARADAY STREET AND TURN RIGHT TO INDUSTRIA STREET, PROCEED TILL INTERSECTION NEAR CEMETERY AND TURN LEFT TO VAN DER BIJLROAD AND TURN RIGHT TO HARDWICK STREET TURN LEFT TO EITHER HARDING STREET OR MURCHISON STREET ON SECOND INTERSECTION TURN RIGHT TO ALLEN STREET AND TURN LEFT TO KIRKLAND STREET AND TURN RIGHT TO VOORTREKKER ROAD AND PROCEED TILL NEWCASTLE TERMINUS AND RETURN TO OSIZWENI.

(B) (I)PROCEED FROM MATHUKUSA INTERSECTION WITH (R34) NEWCASTLEROAD TILL N11 (NATIONAL ROAD) TURN LEFT TO N11 THEN TURNRIGHT TO LADYSMITH ROAD, ALLEN STREET AND TURN LEFT TOKIRKLAND STREET TURN RIGHT TO VOORTREKKER ROAD AND TO NEWCASTLE TERMINUS AND RETURN.

AND RETURN.

(II)PROCEED FROM MATHUKUSA INTERSECTION WITH (R34) NEWCASTLE ROAD TILL INTERSECTION TURN RIGHT TO N11 (NATIONAL ROAD) AND PROCEED TILL THE LEFT OFF-RAMP TO ALBERT WESSEL DRIVE AND PROCEED TILL THE LEFT OFF-RAMP TO ALBERT WESSEL DRIVE AND PROCEED TO THE THIRD INTERSECTION AND TURN RIGHT TO LADYSMITH ROAD, ALLEN STREET AND TURN LEFT TO EITHER MURCHISON OR KIRKLAND STREET, TURN RIGHT TO VOORTREKKER ROAD TO NEWCASTLE TERMINUS AND RETURN.

2100F52100F500047724 - NEWCASTLE TO VRYHEID
FROM SIZWE TAXI RANK IN NEWCASTLE JOIN VOORTREKKER STREET LEFT INTO MURCHISON STREET RIGHT INTO ALLEN STREET CONTINUE
ALONG LADYSMITH ROAD,LEFT INTO R23 RIGHT INTO UTRECHT ROAD RIGHT INTO R34 LEFT AT BLOOD RIVER TO R34 INTO VRYHEID CONTINUE
ALONG KERK STREET TO THE STATION TAXI RANK IN VRYHEID AND RETURN OVER THE SAME ROUTE.TIME TABLE: AS AND WHEN REQUIRED
TARIFF: AS PER AGREEMENT RESTRICTION: BETWEEN NEWCASTLE AND VRYHEID NO PERSONS WILL BEPICKED UP AND ALSO BETWEEN VRYHEID 12.5 AND NEWCASTLE



LGKZNG14-2019-JUL

REGION: ALL

12.6 2202BS2100F500050319 - OSIZWENI TO NEWCASTLE

FROM SECTION C OSIZWENI (BOB?S SHOPPING COMPLEX).

ROUTES

(A) TURN LEFT TO KHUZANI SHOPPING COMPLEX ON THE INTERSECTION TURN LEFT TO MSOMI, PROCEED AND TURN RIGHT TO MAKHANYA ROAD, PROCEED TILL INTERSECTION AND TURN RIGHT TO FIVE STAR SHOPPING CENTRE, TURN LEFT TO XOLANI HIGH SCHOOL ROAD, PROCEED TILL INTERSECTION AND TURN RIGHT TO EMPOMPINI CENTRE THEN TURN LEFT TO (R34) NEWCASTLE ROAD.

(B) TURN RIGHT TO LONG HOMES AREA, PROCEED AND TURN LEFT TO TOP RANK, PROCEED UNTIL VALLEY CAFÉ INTERSECTION AND TURN RIGHT TO POLICE STATION ROAD AND ON THE INTERSECTION TURN LEFT TO WARD SIX, ZAMAZAMA, PROCEED TILL MAKHASANA INTERSECTION AND TURN RIGHT, PROCEED AND TURN LEFT TO EMPOMPINI, TURN LEFT TO (R34) NEWCASTLE ROAD.

(C) PROCEED TO OSIZWENI HIGH SCHOOL TURN LEFT AND TURN RIGHT TO TOP RANK, PROCEED TILL VALLEY CAFÉ INTERSECTION, PROCEED TILL EGAGASINI GENERAL DEALER, PHUMLA MQASHI GENERAL DEALER, MAKHASANA GENERAL DEALER, PROCEED AND TURN LEFT TO EMPOMPINI ARREA AND TURN LIPN LEFT TO (R34) NEWCASTLE ROAD.

AREA AND TURN LEFT TO (R34) NEWCASTLE ROAD.

A) PROCEED FROM MATHUKUSA INTERSECTION WITH (R34) NEWCASTLE ROAD TILL N11 (NATIONAL ROAD) TURN TO LEFT TO N11 THEN TURN RIGHT TO LADYSMITH ROAD, ALLEN STREET AND TURN LEFT TO KIRKLAND STREET TURN RIGHT TO VOORTREKKER ROAD AND TO NEWCASTLE TERMINUS AND RETURN

AND RETURN.

B) PROCEED FROM MATHUKUSA INTERSECTION WITH (R34) NEWCASTLE ROAD TILL INTERSECTION TURN RIGHT TO N11 (NATIONAL ROAD) AND PROCEED TILL THE LEFT OFF-RAMP TO ALBERT WESSEL DRIVE AND PROCEED TO THE THIRD INTERSECTION AND TURN RIGHT TO LADYSMITH ROAD, ALLEN STREET AND TURN LEFT TO EITHER MURCHISON OR KIRKLAND STREET, TURN RIGHT TO VOORTREKKER ROAD TO NEWCASTLE TERMINUS AND RETURN ALONG THE REVERSE ROUTE TO OSIZWENI. CONDITIONS: NO PICKING UP OR DROPPING OFF ON THE R34 AND N11

12.7 2202BQ2202BQ00050320 - NEWCASTLE TO BENONI

2202BQ2202BQ00050320 - NEWCASTLE TO BENONI
FROM TERMINUS TURN LEFT TO VOORTREKKER STREET AND TURN LEFT TO KIRKLAND STREET AND TURN LEFT TO ALLEN STREET. PROCEED TILL
OFF-RAMP AND TURN LEFT TO N11 (NATIONAL ROAD) TO VOLKSRUST (NO PICKING UP OR DROPPING OFF IN VOLKRUST). FROM N11 PROCEED TILL
LANGSNEK STREET, VOLKSRUST. PROCEED TILL JOUBERT STREET AND TURN LEFT TO DAN PIENAAR STREET AND TURN RIGHT TO R23 TO
STANDERTON (NO PICKING UP OR DROPPING OFF IN STANDERTON). PROCEED TILL BOTHA STREET, STANDERTON. PROCEED TILL HANDEL STREET
AND PROCEED TILL LOMBARD STREET AND TURN LEFT TO R23 TO HEIDELBERG (NO PICKING UP OR DROPPING OFF IN HEIDELBERG), R42 PAST
NIGEL, R51 TO SPRINGS, PROCEED AND TURN LEFT TO N17 AND TURN LEFT TO R29 TO SPRINGS AND TURN LEFT TO ERMELO ROAD. PROCEED TILL
SECOND AVENUE TURN RIGHT TO SPRINGS TAXI RANK (DROP OFF ON FORWARD JOURNEY ONLY). FROM THERE TURN RIGHT TO FIRST STREET
AND TURN RIGHT TO SECOND STREET AND TURN LEFT TO FOURTH AVENUE AND PROCEED TILL R29. PROCEED TILL R51 TO BENONI AND TURN
RIGHT TO PAUL KRUGER AND TURN LEFT TO MAIN REEF ROAD AND TURN LEFT TO WILSTEARD AVENUE AND TURN LEFT TO HARPUR EVE STREET
AND TURN RIGHT TO BENONI STATION TAXI RANK. FROM BENONI STATION TAXI RANK TURN TO LUTON ROAD AND TURN RIGHT TO LIVERPOOL ROAD
AND TURN LEFT TO LANCASTER ROAD, TURN RIGHT TO BIRMINGHAM ROAD TURN RIGHT TO LIVEOUN STREET TURN LEFT TO COMMISSIONER
STREET AND TURN LEFT TO VAN DYK ROAD. TURN RIGHT TO BARRY MARAIS ROAD AND TURN RIGHT TO R23 TO HEIDELBERG, RETURN VIA SAME
ROADS AS FORWARD JOURNEY VIA HEIDELBERG, STANDERTON, VOLKSRUST.



LGKZNG14-2019-JUL

REGION: ALL

Application Number: APP0113001 1) Applicant: LP NTOZAKHE 3)

ID NO. 7904066025087 Association: THUTHUKANI TAXI ASSOCIATION (HARDING)

Existing Licence Holder: KS NTOZAKHE 5)

ID NO. 4411140433082

Gazette Number: LGKZNG14-2019-JUL 2)

4) Applicant Address: O BOX 244 HARDING 4680

Existing Licence Holder Address: 6)

P O BOX 244 HARDING KWAZULU NATAL 4680

Operating Licence Number: LGKZN1003000652 8)

1 X 14 (SEATED) + 0 (STANDING) 10)

Type of application: DECEASED TRANSFER 7)

Vehicle Type: MINIBUS 9١ Region: UGU-OGWINI

11)

12.1 22026D22026D00052013 - HARDING TAXI RANK TO WEZA SAWMILI

> FROM APPROVED TAXI RANK IN HARDING TURN LEFT TO FIELD STREET UPON REACHING THE INTERSECTION. TURN LEFT INTO LIVINGSTONE STREET UNTIL YOU APPROACH THE LIVINGSTONE / HAWKINS STREET INTERSECTION; TURN RIGHT INTO HAWKINS STREET LEADING TO N2. PROCEED ALONG N2 AND TURN LEFT (WEZA ROAD) INTO APPROVED TAXI RANK IN SAWMILL. OFFLOAD, LOAD AND RETURN ALONG THE FORWARD ROUTE IN REVERSE

12.2 22026D21004R10052004 - HARDING TAXI RANK TO DURBAN.

> APPROVED TAXI RANK IN HARDING, TURN LEFT TO FIELD STREET UPON REACHING THE INTERSECTION, TURN LEFT INTO LIVINGSTONE STREET UNTIL APPROACHING LIVINGSTONE / HAWKINS STREET INTERSECTION, TURN RIGHT INTO HAWKINS STREET LEADING TO N2. PROCEED ALONG N2 AND TURN TO THE RIGHT (EAST) PROCEED AND TURN LEFT INTO JOYNER ROAD, TURN LEFT INTO PROSPECTON ROAD, TURN RIGHT TO WILCOX ROAD, TURN RIGHT TO OLD MAIN ROAD (TE HUIS), TURN RIGHT TO MOBENI ROAD JOIN HIMALAYAS ROAD (PENDLEBURY ROAD), TO RANK 59A (OFFLOAD & LOAD), (SWINTON ROAD), PROCEED TO N2 UNTIL YOU JOIN SMITH STREET, WARWICK AVENUE, OLD DUTCH ROAD, CENTENARY UNTIL YOU JOIN SMITH STREET, WARRICK AVENUE, OLD DUTCH ROAD, THE FORWARD ROLLET IN REVERSE FORWARD ROUTE IN REVERSE.

12.3 22026D22026D00052007 - HARDING TAXI RANK TO IZINGOLWENI.

> FROM APPROVED TAXI RANK IN HARDING, TURN LEFT INTO FIELD STREET UPON REACHING THE INTERSECTION YOU TURN LEFT INTO LIVINGSTONE STREET UNTIL YOU APPROACH THE LIVINGSTONE / HAWKINS STREET INTERSECTION; TURN RIGHT INTO HAWKINS STREET LEADING TO N2. PROCEED ALONG N2AND TURN TO THE RIGHT (EAST) PROCEED UNTIL YOU TURN TO THE RIGHT INTO APPROVED TAXI RANK IN IZINGOLWENI. OFFLOAD, LOAD AND RETURN ALONG THE FORWARD ROUTE IN REVERSE.

22026D22068T10052008 - HARDING TAXI RANK TO PIETERMARITZBURG. 12.4

> FROM HARDING TAXI RANK, TURN LEFT TO FIELD STREET, UPON REACHING THE INTERSECTION, TURN LEFT INTO LIVINGSTONE STREET UNTIL APPROACHING THE LIVINGSTONE / HAWKINS STREET INTERSECTION AND TURN RIGHT INTO HAWKINS STREET LEADING TO N2. AT N2, TURN TO THE LEFT (WEST) PROCEED UNTIL TURNING RIGHT TO R56. PROCEED ALONG R56 AND PASS UMZIMKULU, IXOPO, RICHMOND, AND AT PIETERMARITZBURG EITHER TURN LEFT INTO COLLEGE ROAD OR TURN LEFT INTO COMMERCIAL ROAD UNTIL JOINING LONGMARKET STREET INTO APPROVED TAXI RANK IN PIETERMARITZBURG. OFFLOAD, LOAD AND RETURN ALONG THE FORWARD ROUTE IN REVERSE.

ONLY DROP OFF AT MZIMKHULU, IXOPO AND RICHMOND

12.5 22026D22024E10052009 - HARDING TAXI RANK TO KOKSTAD.

> FROM APPROVED TAXI RANK IN HARDING TURN LEFT INTO FIELD STREET UPON REACHING THE INTERSECTION. TURN LEFT INTO LIVINGSTONE PROCEED ALONG N2 AND TURN LEFT (WEST) JOIN R56 AND PROCEED INTO APPROVED TAXI RANK IN KOKSTAD TAXI RANK OFFLOAD, LOAD AND RETURN ALONG THE FORWARD ROUTE IN REVERSE.

12.6 22026D22026D00052010 - HARDING TAXI RANK TO EGUGWINI

FROM APPROVED TAXI RANK IN HARDING TURN LEFT TO FIELD STREET UPON REACHING THE INTERSECTION, TURN LEFT INTO LIVINGSTONE STREET UNTIL APPROACHING THE LIVINGSTONE / HAWKINS STREET INTERSECTION; TURN RIGHT INTO HAWKINS STREET LEADING TO N2. PROCEED ALONG N2 AND TURN TO THE RIGHT, PROCEED UNTIL YOU TURN TO THE LEFT TO UMZIMKULU ROAD AND PROCEED INTO APPROVED TAXI RANK IN GUGWINI. OFFLOAD, LOAD AND RETURN ALONG THE FORWARD ROUTE IN REVERSE.

12.7 22026D22026D00052014 - HARDING TAXI RANK TO KWA MBOTHO.

> FROM APPROVED TAXI RANK IN HARDING TURN LEFT TO FIELD STREET UPON REACHING THE INTERSECTION TURN LEFT INTO LIVINGSTONE STREET UNTIL APPROACHING THE LIVINGSTONE / HAWKINS STREET INTERSECTION, TURN RIGHT INTO HAWKINS STREET LEADING TO N2. PROCEED ALONG N2 AND TURN RIGHT (EAST), PROCEED INTO APPROVED TAXI RANK IN KWAMBOTHO. OFFLOAD, LOAD AND RETURN ALONG THE FORWARD ROUTE IN REVERSE

12.8 22026D22026D00052016 - HARDING TAXI RANK TO NYUSWA.

> FROM APPROVED TAXI RANK IN HARDING TURN LEFT TO FIELD STREET UPON REACHING THE INTERSECTION, YOU TURN LEFT INTO LIVINGSTONE STREET UNTIL YOU APPROACH THE LIVINGSTONE / HAWKINS STREET INTERSECTION; TURN RIGHT INTO HAWKINS STREET LEADING TO NZ. PROCEED ALONG NAD TURN RIGHT (EAST), PROCEED INTO APPROVED TAXI RANK IN NYUSWA. OFFLOAD, LOAD AND RETURN ALONG THE FORWARD ROUTE IN REVERSE

12.9 22026D22067A10052006 - HARDING TO PORT SHEPSTONE

> UPON LEAVING HARDING TAXI RANK, TURN LEFT TO FIELD STREET UPON REACHING THE INTERSECTION, TURN LEFT INTO LIVINGSTONE STREET UNTIL APPROACHING THE LIVINGSTONE / HAWKINS STREET INTERSECTION, AND TURN RIGHT INTO HAWKINS STREET LEADING TO N2. PROCEED ALONG N2, TURN TO THE RIGHT (EAST) AND PROCEED TO APPROVED TAXI RANK IN PORT SHEPSTONE. OFFLOAD, LOAD AND RETURN ALONG THE FORWARD ROUTE IN REVERSE.

22026D22026D00052012 - HARDING TO EKHWEZI
FROM APPROVED TAXI RANK IN HARDING TURN LEFT TO FIELD STREET UPON REACHING THE INTERSECTION, YOU TURN LEFT INTO LIVINGSTONE
STREET UNTIL APPROACHING THE LIVINGSTONE / HAWKINS STREET INTERSECTION; TURN RIGHT INTO HAWKINS STREET LEADING TO N2. PROCEED
ALONG N2 AND TURN LEFT (WEST) PROCEEDS INTO APPROVED TAXI RANK IN IKHWEZI (WEZA ROAD). OFFLOAD, LOAD AND RETURN ALONG THE FORWARD ROUTE IN REVERSE



LGKZNG14-2019-JUL

REGION: ALL

12.11 22026D22026D00052015 - HARDING TO SANTOMBE

FROM APPROVED TAXI RANK IN HARDING TURN LEFT TO FIELD STREET UPON REACHING THE INTERSECTION, TURN LEFT INTO LIVINGSTONE STREET UNTIL APPROACHING LIVINGSTONE / HAWKINS STREET INTERSECTION, TURN RIGHT INTO HAWKINS STREET LEADING TO N2. PROCEED ALONG N2 AND TURN RIGHT (EAST), PROCEED INTO APPROVED TAXI RANK IN SANTOMBE. OFFLOAD, LOAD AND RETURN ALONG THE FORWARD ROUTE IN REVERSE.

12.12 | 22026D22026D00052017 - HARDING TO RIETVLEI

FROM APPROVED TAXI RANK IN HARDING TURN LEFT TO FIELD STREET UPON REACHING THE INTERSECTION, TURN LEFT INTO LIVINGSTONE STREET UNTIL APPROACHING THE LIVINGSTONE/HAWKINS STREET INTERSECTION; TURN RIGHT INTO HAWKINS STREET LEADING TO N2. PROCEED ALONG N2 AND TURN RIGHT AND PROCEED INTO APPROVED TAXI RANK IN RIETVLEI. OFFLOAD, LOAD AND RETURN ALONG THE FORWARD ROUTE IN REVERSE.

12.13 22026D22026D00052018 - HARDING TO NGUNJINI

FROM APPROVED TAXI RANK IN HARDING TURN LEFT TO FIELD STREET UPON REACHING THE INTERSECTION, YOU TURN LEFT INTO LIVINGSTONE STREET UNTIL YOU APPROACH THE LIVINGSTONE / HAWKINS STREET INTERSECTION; TURN RIGHT INTO HAWKINS STREET LEADING TO N2. PROCEED ALONG N2 AND TURN LEFT AND PROCEED UNTIL YOU TURN TO THE RIGHT AT SINGISI ROAD AND PROCEED INTO APPROVED TAXI RANK IN NGUNGINI. OFFLOAD, LOAD AND RETURN ALONG THE FORWARD ROUTE IN REVERSE.

12.14 22026D22026D00052019 - HARDING TO KWA-GQIGQA

FROM APPROVED TAXI RANK IN HARDING TURN LEFT TO FIELD STREET UPON REACHING THE INTERSECTION, LEFT INTO LIVINGSTONE STREET UNTIL APPROACHING THE LIVINGSTONE / HAWKINS STREET INTERSECTION, TURN RIGHT INTO HAWKINS STREET LEADING TO N2. AT HAWKINS STREET TURN LEFT AND PROCEED ALONG BIZANA ROAD UNTIL YOU TURN TO THE LEFT TO KWA-GQIGQA ROAD P327 AND PROCEED INTO APPROVED TAXI RANK. OFFLOAD, LOAD AND RETURN ALONG THE FORWARD ROUTE IN REVERSE.

12.15 22026D22026D00052020 - HARDING TO KWAMACHI

FROM APPROVED TAXI RANK IN HARDING TURN TO FIELD STREET UPON REACHING THE LIVINGSTONE / FIELD STREET INTERSECTION, YOU TURN LEFT INTO LIVINGSTONE STREET UNTIL YOU APPROACH THE LIVINGSTONE / HAWKINS STREET YOU TURN TO THE LEFT AND PROCEED WITH BIZANA ROAD UNTIL YOU TURN TO THE LEFT TO KWAMACHI ROAD P58 AND PROCEED INTO APPROVED TAXI RANK. OFFLOAD, LOAD AND RETURN ALONG THE FORWARD ROUTE IN REVERSE.

12.16 22026D22026D00052011 - HARDING TO KWA-JALI

FROM APPROVED TAXI RANK IN HARDING TURN LEFT TO FIELD STREET UPON REACHING THE INTERSECTION, TURN LEFT INTO LIVINGSTONE STREET UNTIL APPROACHING THE LIVINGSTONE / HAWKINS STREET INTERSECTION; AND TURN RIGHT INTO HAWKINS STREET LEADING TO N2. PROCEED ALONG N2 AND TURN LEFT (WEST), PROCEED UNTIL TURNING TO THE LEFT (WEZA ROAD), PROCEED AGAIN INTO APPROVED TAXI RANK IN KWA-JALI (D862). OFFLOAD, LOAD AND RETURN ALONG THE FORWARD ROUTE IN REVERSE.

CONTINUES ON PAGE 130 - PART 2



KwaZulu-Natal Province KwaZulu-Natal Province Isifundazwe saKwaZulu-Natali

Provincial Gazette • Provinsiale Koerant • Igazethi Yesifundazwe

(Registered at the post office as a newspaper) • (As 'n nuusblad by die poskantoor geregistreer) (Irejistiwee njengephephandaba eposihhovisi)


PIETERMARITZBURG

Vol. 13

25 JULY 2019 25 JULIE 2019 25 KUNTULIKAZI 2019 No. 2104

Part 2 of 2

We all have the power to prevent AIDS



Prevention is the cure

AIDS HEWUNE

0800 012 322

DEPARTMENT OF HEALTH

N.B. The Government Printing Works will not be held responsible for the quality of "Hard Copies" or "Electronic Files" submitted for publication purposes







LGKZNG14-2019-JUL

REGION: ALL

1)	Application Number: APP0113004	2)	Gazette Number: LGKZNG14-2019-JUL
3)	Applicant: TA MADLALA ID NO. 6601055607088 Association: ZAMOKUHLE TAXI ASSSOCIATION (PORT SHEPS)	4)	Applicant Address: P.O. BOX 128 ANERLEY
5)	Existing Licence Holder: NOT APPLICABLE ID NO. NOT APPLICABLE	6)	4230 Existing Licence Holder Address: NOT APPLICABLE
7)	Type of application: NEW OPERATING LICENCE	8)	Operating Licence Number: LGKZN1003001359
9)	Vehicle Type: MINIBUS	10)	1 X 15 (SEATED) + 0 (STANDING)
11)	Region: UGU-OGWINI		
12.1	2100HE21004R10054976 - PORT SHEPSTONE TO DURBAN		
	PORT SHEPSTONE ALONG RYDER STREET JOINING R102 TO HIBBERDENE LOAD HIBBERDENE, FAFA, UMKOMAAS, AMANZIMTOTI JOINING JOURNEY ROAD TO OFF LOAD ISIPHINGO, REUNION, WEMA TO BROOK STREET 61, AND RETURN TO PORT SHEPSTONE OFFLOAD, UMTHWALUME, HIBBERDENE TO PORT SHEPSTONE TAXI RANK RYDER STREET.		
12.2	22067A22066O10054977 - 2. PORT SHEPSTONE TO UMZINTO		

PORT SHEPSTONE TAXI RANK ALONG RYDER STREET JOINING R102 TO HIBBERDEN JOINING SEZELA ROAD TO UMZINTO TAXI RANK RETURN TO PORT SHEPSTONE TAXI RANK OFF LOAD FAFA, HIBBERDENE DIRECT TO PORT SHEPSTONE TAXI RANK.



LGKZNG14-2019-JUL

REGION: ALL

Application Number: APP0113006 1)

Applicant: VUSI VIVIAN CELE 3) ID NO. 5102265609080

Association: ESTCOURT DISTRICT TAXI ASSOCIATION

Gazette Number: LGKZNG14-2019-JUL 2)

4) Applicant Address: O BOX 456 **ESTCOURT** KWAZULU NATAL

Existing Licence Holder Address: NOT APPLICABLE 6)

Type of application: NEW OPERATING LICENCE 7)

Existing Licence Holder: NOT APPLICABLE **ID NO.** NOT APPLICABLE

Vehicle Type: MINIBUS 9) Region: UTHUKELA

5)

11)

Operating Licence Number: LKNKZN0120790 8)

1 X 13 (SEATED) + 0 (STANDING) 10)

12.1 2202EN2202EN00050198 - HLATHIKHULU TO ESCOURT

> FROM APPROVED TAXI RANK IN HLATHIKHULU INTO C1326, INTO P391, ALONG D1240, PROCEED ALONG P28-9 VIA NHLALAKAHLE NTABAMHLOPHE POLICE STATION, TURN TO P29 LOADING ALONG THE ROUTE UP DUTCH GOODHOME, OFFLOADING ONLY ALONG P29 INTO MARTIN ROAD, HELLET ROAD, RICHMOND ROAD, CONNOR STREET, TURN LET INTO ALEXANDRA STREET INTO TAXI RANK ESCOURT AND RETURN ALONG FORWARD ROUTE IN REVERSE.

FROM APPROVED TAXI RANK IN HLATHIKHULU P170, INTO R103, INTO DRUMMOND ROAD, INTO ALBERT STREET INTO HARDING STREET, INTO ALEXANDRA STREET RANK ESCOURT, DIRECT AND RETURN .

UK FROM APPROVED TAXI RANK IN HLATHIKHULU P171 INTO R103, INTO P29, HARRY MILLER ROAD, SUBWAY ROAD, ALBERT STREET, PHILLIP STREET, ALONG ALEXANDRA STREET INTO TAXI RANK ESCOURT AND RETURN.

FROM APPROVED TAXI RANK IN HLATHIKHULU INTO P28 JOIN P379, PASSING KWADLAMINI, KWANDABA, JOIN P29, PROCEED TO HARRY MILLER ROAD, SUBWAY ROAD, INTO ALBERT STREET, PHILLIP STREET, ALEXANDRA STREET, INTO TAXI RANK ESCOURT. OFFLOADING, LOADING AND RETURN

SETTING DOWN AND PICKING UP PASSENGERS:

- 1. BACON FACTORY ROAD R103 INTO CONNOR STREET INTO ALEXANDRA STREET INTO TAXI RANK.
- 1. BACON FACTORY ROAD RIGS INTO CO
 2. NARROWTEX INTO LOSKOP ROAD;
 3. MASONITE INTO BROOMCLIFFE ROAD;
 4. MASONITE INTO BANK ROAD; AND
 5. MOSAIC INTO BANK ROAD.

- 12.2 2202EN2202DR10050199 - HLATHIKHULU TO MOOI RIVER

FROM HLATHIKHULU TAXI RANK, INTO P169, PROCEED TO P1-7, INTO K. P. X. 0088 MOOI RIVER TAXI RANK AND RETURN ALONG THE FORWARD ROUTE IN REVERSE.

12.3

- 2202EN2202EN00050217 CONDITIONS/RESTRICTIONS

 1. PASSENGERS MAY BE PICKED UP AND / OR SET DOWN ONLY DESIGNATED TAXI RANKS OR TAXI STOPS, WHICH SHALL EXCLUDE BUS STOPS.

 2. ON THE INBOUND TRIP TO DURBAN, PIETERMARITZBURG, EMPANGENI, VEREENIGING, VRYHEID, LADYSMITH, QWAQWA, NEWCASTLE, AND JOHANNESBURG NO PASSENGERS MAY BE PICKED UP ENROUTE FROM LEAVING THE MAGISTERIAL OF ESCOURT UNTIL REACHING THE DESTINATION RANK.
- 3. ON THE RETURN TRIP TO DUNDEE, NO PASSENGERS MAY BE SET DOWN UNTIL REACHING THE MAGISTERIAL DISTRICT OF ESCOURT
- 3. ON THE RETURN TRIP TO DUNDLE, NO PASSENGERS MAY BE SET DOWN UNTIL REACHING THE MAGISTERIAL DISTRICT OF ESCOURT.
 4. ENTRY OR RANKING ON PRIVATE PROPERTY IS NOT PERMITTED WITHOUT THE WRITTEN PERMISSION OF THE LANDLORD, A COPY OF WHICH MUST BE SUPPLIED TO THE BOARD BEFORE UPLIFTING THE OPERATING LICENCE
 5. WITHOUT HAVING ENTERED INTO AN AGREEMENT WITH THE OTHER OPERATORS ON A COMMON ROUTE, AS CONTEMPLATED BY SECTION 88 (2) (B) OF ACT 22 OF 2000, PICKING UP OR SETTING DOWN OF PASSENGERS ON SUCH ROUTE IS NOT PERMITTED. A COPY OF SUCH AGREEMENT MUST BE SUPPLIED TO THE BOARD.

- BE SUPPLIED TO THE BOARD.

 6. AT RANKS, WHETHER ON-STREET OR OFF-STREET, ONLY THE TAXIS THAT CAN BE ACCOMMODATED IN THE DEMARCATED AREA MAY OCCUPY THE RANK, EXCESS VEHICLES MUST HOLD ELSEWHERE AT DESIGNATED HOLDING ARREARS.

 7. RANK PERMITS OR LETTERS OF AUTHORITY MUST BE PRODUCED WHEN UPLIFTING, IN RESPECT OF ALL RANKS IN MUNICIPAL ARREARS, IN PARTICULAR MAJOR TOWNS AND CITIES AND IN PARTICULAR IN RESPECT OF INTER-PROVINCIAL DESTINATIONS.

 8. THE VEHICLE MUST BE COVERED BY MOTOR VEHICLE INSURANCE AS WELL AS PERSONAL LIABILITY INSURANCE.

 9. THE ALLOCATION OF ANY ROUTE OR PORTION OF HE ROUTE IS SUBJECT TO THE CONDITION THAT HAS BEEN APPROVED AND ALLOCATED IN GOOD FAITH AND SUCH ROUTE WILL BE INVALID SHOULD IT TRANSPIRE THAT THE ROUTE OR PORTION THEREOF WILL, OR HAS CAUSED CONFLICT DUE TO IT HAVING BEEN APPROVED BASED ON INCORRECT OR FALSE INFORMATION SUPPLIED TO THE BOARD, OR AS A RESULT OF AN ERROR. IN SUCH INSTANCE THE OPERATING LICENCE MUST BE RETURNED TO THE BOARD FOR CORRECTION.



LGKZNG14-2019-JUL

REGION: ALL

1) Application Number: APP0113010 2) Gazette Number: LGKZNG14-2019-JUL 3) Applicant: GP MBHELE	
ID NO. 5201030663081	
Association: QOLOQOLO TAXI ASSOCIATION Existing Licence Holder: NOT APPLICABLE ID NO. NOT APPLICABLE 7) Type of application: NEW OPERATING LICENCE 8) Operating Licence Number: 1351939 9) Vehicle Type: MINIBUS 10) 1 X 15 (SEATED) + 0 (STANDING) 11) Region: UGU-OGWINI 12.1 22066V2206LS10056319 - UMZINTO TO QOLOQOLO FROM APPROVED TAXI RANK LOAD AND PROCEED WITH P197 AND PROCEED WITH P75 TO QOLOQOLO LOCATION.	
5) Existing Licence Holder: NOT APPLICABLE 6) Existing Licence Holder Address: NOT APPLICABLE 7) Type of application: NEW OPERATING LICENCE 8) Operating Licence Number: 1351939 Vehicle Type: MINIBUS 10) 1 X 15 (SEATED) + 0 (STANDING) 11) Region: UGU-OGWINI 22066V2206LS10056319 - UMZINTO TO QOLOQOLO FROM APPROVED TAXI RANK LOAD AND PROCEED WITH P197 AND PROCEED WITH P75 TO QOLOQOLO LOCATION.	
ID NO. NOT APPLICABLE 7) Type of application: NEW OPERATING LICENCE 8) Operating Licence Number: 1351939 9) Vehicle Type: MINIBUS 10) 1 X 15 (SEATED) + 0 (STANDING) 11) Region: UGU-OGWINI 12.1 22066V2206LS10056319 - UMZINTO TO QOLOQOLO FROM APPROVED TAXI RANK LOAD AND PROCEED WITH P197 AND PROCEED WITH P75 TO QOLOQOLO LOCATION.	
7) Type of application: NEW OPERATING LICENCE 8) Operating Licence Number: 1351939 9) Vehicle Type: MINIBUS 10) 1 X 15 (SEATED) + 0 (STANDING) 11) Region: UGU-OGWINI 12.1 22066V2206LS10056319 - UMZINTO TO QOLOQOLO FROM APPROVED TAXI RANK LOAD AND PROCEED WITH P197 AND PROCEED WITH P75 TO QOLOQOLO LOCATION.	
9) Vehicle Type: MINIBUS 10) 1 X 15 (SEATED) + 0 (STANDING) 11) Region: UGU-OGWINI 12.1 22066V2206LS10056319 - UMZINTO TO QOLOQOLO FROM APPROVED TAXI RANK LOAD AND PROCEED WITH P197 AND PROCEED WITH P75 TO QOLOQOLO LOCATION.	
9) Vehicle Type: MINIBUS 10) 1 X 15 (SEATED) + 0 (STANDING) 11) Region: UGU-OGWINI 12.1 22066V2206LS10056319 - UMZINTO TO QOLOQOLO FROM APPROVED TAXI RANK LOAD AND PROCEED WITH P197 AND PROCEED WITH P75 TO QOLOQOLO LOCATION.	
11) Region: UGU-OGWINI 12.1 22066V2206LS10056319 - UMZINTO TO QOLOQOLO FROM APPROVED TAXI RANK LOAD AND PROCEED WITH P197 AND PROCEED WITH P75 TO QOLOQOLO LOCATION.	
12.1 22066V2206LS10056319 - UMZINTO TO QOLOQOLO FROM APPROVED TAXI RANK LOAD AND PROCEED WITH P197 AND PROCEED WITH P75 TO QOLOQOLO LOCATION.	
FROM APPROVED TAXI RANK LOAD AND PROCEED WITH R102 PROCEED SPOFU ROAD TO LELLAS DRIFT 5 TO QOLOQOLO LOCATIO	ON
12.3 2206LS22066V10056333 - NOMOYI TO UMZINTO	
FROM APPROVED TAXI RANK LOAD AND PROCEED WITH D955 TO LELLOS DRIFT 5 PROCEED WITH D955 TO HELLOS TO UMZINTO TA	AXI RANK.
12.4 2206LS2206LS00056318 - EMADUNGENI TO DURBAN.	
FROM EMADUNGENI PICK UP PROCEED WITHI UMGAI ROAD PICK UP PROCEED WITH ROAD P75 PICK UP PROCEED WITH ROAD P19	97 VIA UMZINTO
TAXI RANK DROP OFF ONLY PROCEED WITH P22 PROCEED WITH P23 ROAD VIA SCOTBURGH DROP OFF ONLY PROCEED WITH N2 F ISIPINGO THROUGH JOYNER ROAD PROCEED WITH M35 DROP OFF ONLY PROCEED WITH M35 DROP OFF ONLY PROCEED WITH PR BACK TO N2 FREEWAY PROCEED WITH M4 FREEWAY TO WARWICK AVENUE IN DURBAN RANK DROP OFF AND LOAD BACK TO EMAI	FREEWAY VIA ROSPECTON ROAD
12.5 2206LS2206LS00056320 - DURBAN TO QOLOQOLO.	
FROM APPROVE TAXI RANK LOAD AND PROCEED WITH M4 PROCEED WITH N2 SOUTH AND PROCEED WITH P197 TO P75 AND QOLO LOCATION.	QOLO GET TO
12.6 2206LS2206LS00056322 - TURTON TO QOLOQOLO.	
FROM APPROVED TAXI RANK LOAD AND PROCEED TO SPOFU ROAD PROCEED WITH LELLOS DRIFT 5 TO QOLOQOLO LOCATION.	
12.7 2206LS2206LS00056324 - DURBAN TO NOMOYI	
FROM APPROVED TAXI RANK LOAD AN PROCEED N2 SOUTH AND PROCEED WITH M4 PROCEED N2 SOUTH AND PROCEED WITH P19 PROCEED WITH LELLOS DRIFT 5 TO D955 TO NOMOY! LOCATION.	97 TO P75 AND
12.8 2206LS2206LS00056325 - DURBAN TO EMADUNGENI	
FROM APPROVED TAXI RANK LOAD AND PROCEED WITH M4 PROCEED WITH N2 SOUTH PROCEED WITH P197 TO P75 PROCEED WIT TO MADUNGENI ROAD TO MADUNGENI AREA.	TH UMGAI ROAD
12.9 2206LS2206LS00056328 - DADENI TO DURBAN	
FROM APPROVED TAXI RANK LOAD AND PROCEED WITH D955 PROCEED LELLOS DRIFT TO P75 PROCEED WITH N2 NORTH PROCEIDURBAN TO WARWICK AVENUE.	ED WITH M4
12.10 2206LS2206LS00056329 - HYMAN TO TURTON	
FROM APPROVED TAXI LOAD PROCEED WITH LELLOS DRIFT 5 PROCEEWD WITH SPOFU ROAD TO TURTON LOCATION.	
12.11 2206LS2206LS00056330 - LELLOS DRIFT TO TURTON	
FROM APPROVED TAXI RANK LOAD PROCEED WITH LELLOS DRIFT 5 TO SPOFU ROAD PROCEED TO TURTON LOCATION.	
12.12 2206LS2206LS00056331 - LELLOS DRIFT TO DURBAN	
FROM APPROVED TAXI RANK AND PROCEED EITH LELLOS DRIFT 5 PROCEED WITH D955 BHOBHWENI LOATION PROCEED TO R102 N2 FREEWAY PROCEED WITH M4 TO WARWICK TAXI RANK.	PROCEED WITH
12.13 2206LS2206LS00056332 - EMADUNGENI TO UMGOHA	
FROM APPROVED TAXI RANK LOAD AND PROCEED WITH MADUNGENI ROAD PROCEED WITH P75 TO P197 PROCEED TO UMHOHA TA	AXI RANK.
12.14 2206LS2206SH10056326 - QOLOQOLO TO SCOTTBURGH	
FROM APPROVED TAXI RANK LOAD PROCEED WITH P75 PICK UP PROCEED WITH P197VIA UMZINTO PROCEED WITH P22 TO P23 TO TAXI RANK.	SCOTTBURGH
12.15 2206SH2206LS10056327 - SCOTTBURGH TO QOLOQOLO	
FROM APPROVED TAXI TRANK LOAD PROCEED WITH P23 TO P22 PROCEED WITH P197 TO P75 TO QOLOQOLO LOACTION.	
12.16 2209WC22066V10055990 - QOLOQOLO TO UMZINTO.	
FROM QOLOQOLO TAXI RANK PICK UP AND PROCEED WITH ROAD P75 JOINING UMZINTO TAXI RANK DIRECT AND RETURN.	
12.17 2209WC22067A10055993 - QOLOQOLO TO PORT SHEPSTONE	
FROM QOLOQOLO PROCEED WITH P75 PICK AND PROCEED WITH LELLOS DRIFT 5 PICK UP AND PROCEED WITH SPOFU ROAD PICK PROCEED WITH R102 DIRECT TO PORT SHEPSTONE RANK AND LOAD BACK TO QOLOQOLO.	C UP AND



LGKZNG14-2019-JUL

REGION: ALL

12.18 2209WC2206LS00055991 - QOLOQOLO TO DURBAN.

FROM QOLOQOLO TAXI RANK PICK UP AND PROCEED WITH P197 ROAD, FROM P19 TO N2 FREEWAY PROCEEDING TO DURBAN JOYNER ROAD DROP OFF ONLY PROCEED TO M35 ROAD DROP OFF ONLY PROCEED WITH PROSPECTON ROAD JOINING OLD MAIN ROAD ISIPINGO JOINING M35 DROP OFF ONLY PROCEED TO R102 DROP OFF ONLY PROCEED WITH HIMALAYA ROAD DROP OFF ONLY PROCEED TO M4 FREEWAY TO DURBAN RANK IN WARWICK AVENUE AND RETURN USING M4 FREEWAY BACK TO N2 DIRECT AND RETURN TO KWA QOLOQOLO.

12.19 2209WC2206LS00055995 - NOMOYI TO DURBAN

FROM NOMOYI /SNAGQU PICK UP AND PROCEED WITH D955 ROAD PICK UP PROCEED WITH LELLOS DRIFT 5 PICK UP A PROCEED WITH ROAD P75 PICK UP AND PROCEED WITH ROAD P197 INTO UMZINTO TAXI RANK, DROP OFF ONLY WITH ROAD P22 JOIN P23 ROAD INTO SCOTTBURGH TAXI RANK DROP OFF ONLY PROCEED WITH NOTHER ROADE DROP OFF ONLY PROCEED WITH M35 DROP OFF ONLY, CROSS PROSPECTON ROAD WITH RANA ROAD DROP OFF ONLY PROCEED WITH M35 DROP OFF ONLY CROSS PROSPECTON ROAD WITH RANA ROAD DROP OFF ONLY PROCEED WITH M35 DROP OFF ONLY CROSS PROSPECTON ROAD WITH RANA ROAD DROP OFF ONLY PROCEED.

12.20 2209WC2209WC00055992 - QOLOQOLO TO TURTON

FROM QOLOQOLO PROCEED WITH P75 PICK UP AND PROCEED WITH LELLOS DRIFT 5 PICK UP PROCEED WITH SPOFU ROAD PICK UP AND PROCEED TO TURTON RANK AND LOAD BACK TO QOLOQOLO.

2)



GAZETTE

LGKZNG14-2019-JUL

REGION: ALL

Gazette Number: LGKZNG14-2019-JUL

Application Number: APP0113011 1)

3) Applicant: Z ZAMA ID NO. 6204095539088 Association: NOT AVAILABLE

Existing Licence Holder: NOT APPLICABLE 5)

ID NO. NOT APPLICABLE

Applicant Address: 4) HIBBERDENE

4220

Existing Licence Holder Address: 6)

NOT APPLICABLE

Type of application: NEW OPERATING LICENCE 7)

9) Vehicle Type: OTHER

Operating Licence Number: NOTAVAILABLE 8) 10) 1 X 0 (SEATED)

Region: UGU-OGWINI 11)

12.1

KZPRERC2788357 - SCHOLARS AND THEIR PERSONAL EFFECTS:
WARD 10, NYANGWINI LOCATION TO BONGUCELE SECONDARY SCHOOL
STARTING POINT, DEPARTING FROM ZAMA RESIDENT AT NYANGWINI LOCATION WARD 10 AND PICK UP THE LEARNER NONTANDO BHENGU AT THE
MAIN GATE. DRIVE TO JOIN ISIPOFU ROAD, TURNING LEFT TOWARDS THE EAST AT 06:05 PICKING UP NOLWAZI DLAMINI ALONG THE ISIPOFU ROAD
NEAR CHIEF LUTHULI HOUSE. MAKING A U-TURN TOWARDS THE WEST, AT ABOUT 06:10 ARRIVE AT NGOBESE BUS STOP NEAR ESIBANINI SCHOOL
PICKING UP THEMBELANI SHOBA, AND LINDO NENE, STILL ALONG ISIPOFU ROAD NEAR ENJENI STORE. AT 06:12 PICKING UP LUYANDA DOYISA,
LONDIWE NTSHANGA SEANDA MAHLENGIDI, DRIVING ALONG-ISIPOFU ROAD NEAR ENJENI STORE. AT 06:12 PICKING UP LUYANDA DOYISA,
LONDIWE NTSHANGA SEANDA MAHLENGIDI, DRIVING ALONG-ISIPOFU ROAD, AT ABOUT 06:15 PICKING UP SANDA GUMEDE, ALWANDE DLAMINI AND
NONJABULO MKHIZE, AT ABOUT 06:17 PICKING UP CEBO MHLANGU AT MAHLANGWINI BUS STOP, AT ABOUT 06:17 PICKING UN DINNINJABULO MAJOLA
AND LUSANDA MAPHANGA PROCEEDING STRAIGHT ALONG ISIPOFU ROAD TOWARDS THE WEST, TURNING AT THE JUNCTION JOINING LELLO'S
DRIFT ROAD TOWARDS MTHWALUME HIGH SCHOOL AT 06:40 DROPPING THE LEARNERS AT MTHWALUME HIGH SCHOOL AND MAKING A U-TURN
DRIVING THE SAME ROUTE THAT WAS USED WHENE CONVEYING MTHWATUME HIGH SCHOOL LEARNERS AT ABOUT 07:05 PICKING UP SISANDA
PHAHTA AND SANDISO NGCOBO AT MAHLANGWINI BUS STOP, PROCEEDING TOWARDS THE EAST ALONG SIPOFU ROAD AT ABOUT 07:08 PICKING UP
THANDIWE SHOBA, SIYABONGA SHAZI, SBONGA SHAZI, PHUMLANI NGCOBO AND SEYUNDO DOYISA AT ENJENI STORE AT ABOUT 07:07:10 PICKING UP
SAMKELO MNCUBE AT KWANGOBESE BUS STOP, ALSO PICKING UP MDUDUZI HLONGWANE, PROCEED TO BONGUCELE SECONDARY SCHOOL
AT ABOUT 07:25 DROPPING THE LEARNERS AT THE SCHOOL'S MAIN GATE. DRIVING BACK TO THE RESIDENT TO COLLECT THE LEARNERS AT THE SCHOOL THE LEARNERS AT BONGUCELE SECONDARY SCHOOL
AT ABOUT 07:25 DROPPING THE LEARNERS AT THE SCHOOL THE LEARNERS AT BONGUCELE SCHOOL LEARNERS ARE DROPPED ALONG BISPOFU ROAD AT 14:55, AT 15:00
PROCEED TO MTHWALUME HIGH SCHOOL



LGKZNG14-2019-JUL

REGION: ALL

Application Number: APP0113017 1)

Applicant: MA SIBIYA 3) ID NO. 7003115489087

Association: OSIZWENI TAXI ASSOCIATION

Existing Licence Holder: JP NGOBESE 5)

ID NO. 6208135606088

Vehicle Type: MINIBUS

Gazette Number: LGKZNG14-2019-JUL 2)

4) Applicant Address: P.O BOX 51334 OSIZWENI 2952

Existing Licence Holder Address: 6)

P O BOX 50130 OSIZWENI KWAZULU- NATAL

Type of application: RENEWAL AND NORMAL TRANSFER Operating Licence Number: LGKZN0103000511 8)

> 1 X 14 (SEATED) + 0 (STANDING) 10)

11) Region: AMAJUBA

7)

9)

12.1 2100F52207J510189161 - NEWCASTLE TO VRYHEID

FROM SIZWE TAXI RANK IN NEWCASTLE JOIN VOORTREKKER STREET LEFT INTO MURCHISON STREET RIGHT INTO ALLEN STREET CONTINUE ALONG LADYSMITH ROAD, LEFT INTO R23 RIGHT INTO UTRECHT ROAD RIGHT INTO R34 LEFT AT BLOOD RIVER TO R34 INTO VRYHEID CONTINUE ALONG KERK STREET TO THE STATION TAXI RANK IN VRYHEID AND RETURN OVER THE SAME ROUTE.
TIME TABLE: AS AND WHEN REQUIRED

: AS PER AGREEMENT

RESTRICTION : BETWEEN NEWCASTLE AND VRYHEID NO PERSONS WILL BE PICKED UP AND ALSO BETWEEN VRYHEID AND NEWCASTLE.

12.2 2202BQ11001710189156 - NEWCASTLE TO BENONI

LONG DISTANCE NEWCASTLE TO BENONI AND BACK STARTING POINT

STARTING POINT NEWCASTLE TERMINUS FROM TERMINUS TURN LEFT TO VOORTREKKER STREET AND TURN LEFT TO KIRKLAND STREET AND TURN LEFT TO ALLEN STREET, PROCEED TILL OFF-RAMP AND TURN LEFT TO N11 (NATIONAL ROAD) TO VOLKSRUST (NO PICKING UP OR DROPPING OFF IN VOLKRUST), FROM N11 PROCEED TILL LANGSNEK STREET, VOLKSRUST, PROCEED TILL JOUBERT STREET AND TURN LEFT TO DAN PIENAAR STREET AND TURN RIGHT TO R23 TO STANDERTON (NO PICKING UP OR DROPPING OFF IN STANDERTON). PROCEED TILL BOTHA STREET, STANDERTON. PROCEED TILL HANDEL STREET AND PROCEED TILL LOMBARD STREET AND TURN LEFT TO R23 TO HEIDELBERG (NO PICKING UP OR DROPPING OFF IN HEIDELBERG), R42 PAST NIGEL, R51 TO SPRINGS, PROCEED AND TURN LEFT TO N17 AND TURN LEFT TO R29 TO SPRINGS AND TURN LEFT TO ERMELO ROAD. PROCEED TILL SECOND AVENUE TURN RIGHT TO SPRINGS TAXI RANK (DROP OFF ON FORWARD JOURNEY ONLY). FROM THERE TURN RIGHT TO FIRST STREET AND TURN RIGHT TO SECOND STREET AND TURN LEFT TO FOURTH AVENUE AND PROCEED TILL R29. PROCEED TILL R51 TO BANONI AND TURN RIGHT TO PAUL KRUGER AND TURN LEFT TO MAIN REEF ROAD AND TURN LEFT TO WILSTEARD AVENUE AND TURN LEFT TO HARPUR EVE STREET AND TURN RIGHT TO BENONI STATION TAXI RANK. FROM BENONI STATION TAXI RANK TURN TO LUTON ROAD AND TURN RIGHT TO LIVON ROAD AND TURN RIGHT TO BARRY MARAIS ROAD AND TURN RIGHT TO R23 TO HEIDELBERG, STANDERTON, VOLKSRUST. HEIDELBERG, RETURN VIA SAME ROADS AS FORWARD JOURNEY VIA HEIDELBERG, STANDERTON, VOLKSRUST.



LGKZNG14-2019-JUL

REGION: ALL

Applicant: \square MAPUMULO MAIL SERVICES PTY LTD ID NO. 1950/038893/07 3)

Association: NOT AVAILABLE

Existing Licence Holder: NOT APPLICABLE **ID NO.** NOT APPLICABLE 5)

Type of application: NEW OPERATING LICENCE 7)

Vehicle Type: BUS 9)

Region: DURBAN CENTRAL 11)

KZNNRCBC601NS117540 - MAPUMULO MAIL SERVICE (PTY) LTD VARIOUS BUS ROUTES_SEE ROUTE DESCRIPTION 12.1

Gazette Number: LGKZNG14-2019-JUL 2)

Applicant Address: P.O. BOX5014 KWADUKUZA 4) 4450

Existing Licence Holder Address: NOT APPLICABLE 6)

Operating Licence Number: LGKZN1501000158 8)

1 X 36+ (SEATED) + 0 (STANDING) 10)



LGKZNG14-2019-JUL

REGION: ALL

1)	Application Number: APP0113030	2)	Gazette Number: LGKZNG14-2019-JUL
3)	Applicant: BT DLAMINI ID NO. 5106200610087 Association: IZINGOLWENI TAXI OWNERS ASSOCIATION	4)	Applicant Address: PO BOX 107 IZINGOLWENI 4260
5)	Existing Licence Holder: MM DLAMINI ID NO. 5102155668089	6)	Existing Licence Holder Address: GERMISTON GERMISTON GERMISTON KWA-ZULU NATAL 1400
7)	Type of application: DECEASED TRANSFER AND NEW OPERATING LICENCE	8)	Operating Licence Number: LKNKZN0124057
9)	Vehicle Type: MINIBUS	10)	1 X 115 (SEATED) + 0 (STANDING)
11)	Region: UGU-OGWINI		
12.1	2209WC2209WC00050609 - IZINGOLWENI TO GCILIMA BAMBULA		
	FROM APPROVED TAXI RANK IN IZINGOLWENI, INTO P284. PROCEED ALON P732 ROAD TO GCILIMA TAXI RANK, OFFLOAD, LOAD AND RETURN ALONG		
12.2	22064C2206LS10050681 - IZINGOLWENI TO CHIBINI		
	FROM APPROVED TAXI RANK IN IZINGOLWENI TURN RIGHT INTO P284,INTO N2,TURN LEFT INTO P58, TO CHIBINI TAXI RANK. OFF LOAD, LOAD AND RETURN ALONG THE FORWARD ROUTE IN REVERSE.		
12.3	21008S21004R10050684 - IZINGOLWENI TO DURBAN		
	FROM APPROVED TAXI RANK IN IZINGOLWENI, TURN LEFT INTO N2-22, AND TURN LEFT INTO M4. PROCEED ALONG M4 TO DURBAN APPROVED TAXI RANK. OFFLOAD, LOAD AND RETURN ALONG THE FORWARD ROUTE IN REVERSE.		
12.4	21008S21008S00050687 - IZINGOLWENI TO EDEN STORE		
	FROM IZINGOLWENI TAXI RANK TAKE P284 TO EDEN STORE APPROVED TAXI RANK. OFFLOAD, LOAD AND RETURN ALONG THE FORWARD ROUTE IN REVERSE.		
12.5	21008S21008S00050709 - IZINGOLWENI RURAL TO HARDING		
	FROM IZINGOLWENI TAXI RANK TURN LEFT TO N2-22.PROCEED ALONG N2-22 INTO HARDING TAXI RANK.OFFLOAD, LOAD AND RETURN ALONG THE FORWARD ROUTE IN REVERSE.		
12.6	21008S21008S00050719 - IZINGOLWENI TO MARGATE		
	FROM IZINGOLWENI TAXI RANK TAKE P284 AND TURN LEFT TO P732 AND STRAIGHT TO MARGATE TAXI RANK AND RETURN ALONG THE SAME ROUTE.		
12.7	21008S21008S00050732 - FROM IZINGOLWENI TAXI RANK TAKE P284, TURN LEFT TO P57 ROAD AND INTO BIZANA TAXI RANK. OFFLOAD, LOAD AND RETURN ALONG THE FORWARD ROUTE IN REVERSE.		
12.8	21008S21008S00050736 - IZINGOLWENI TO ORIBI FLATS		
	FROM IZINGOLWENI TAXI RANK TURN TO N2-22 ORIBI FLATS AND RETURN A	ALONG T	HE SAME ROUTE.
12.9	21008S2100HE10050765 - IZINGOLWENI TO PORT SHEPSTONE TAXI RANK.		
	FROM IZINGOLWENI TAXI RANK TAKE P284, THEN TURN LEFT TO N2-22 STR THE SAME ROUTE.	AIGHT T	HROUGH TO PORT SHEPSTONE TAXI RANK AND RETURN ALONG
12.10	21008S21008S00050769 - IZINGOLWENI TO THONJENI / MAHLABATHINI.		
	FROM IZINGOLWENI TAXI RANK, TURN LEFT TO N2-22, TURN RIGHT TO D86	о то тно	ONJENI / MAHLABATHINI AND RETURN ALONG THE SAME ROUTE.
12.11	21008S21008S00050773 - IZINGOLWENI TO THUNGWA TAXI RANK.		
	FROM IZINGOLWENI TAXI RANK TURN LEFT TO N2-22, TURN RIGHT TO D108 FORWARD ROUTE IN REVERSE.	4 TO TH	UNGWA TAXI RANK. OFFLOAD, LOAD AND RETURN ALONG THE



LGKZNG14-2019-JUL

REGION: ALL

1)	Application Number: APP0113041	2)	Gazette Number: LGKZNG14-2019-JUL
3)	Applicant: K GOVENDER ID NO. 5303295122082 Association: PHOENIX TAXI ASSOCIATION	4)	Applicant Address: 3 CAIRWOOD PLACE WOODVIEW PHOENIX 4068
5)	Existing Licence Holder: NOT APPLICABLE ID NO. NOT APPLICABLE	6)	Existing Licence Holder Address: NOT APPLICABLE
7)	Type of application: NEW OPERATING LICENCE	8)	Operating Licence Number: 1259454
9)	Vehicle Type: MINIBUS	10)	1 X 13 (SEATED) + 0 (STANDING)
11)	Region: GREATER NORTH		
12.1	KZPRERC2759398 - PHOENIX INNER CIRCLE ROUTE UNIT 1 – UNIT 13 FROM PHOENIX TAXI RANK NO.86 INTO PANDORA ROAD, PICK UP PASSENG PHOENIX HIGHWAY, PICK UP PASSENGERS, RIGHT TO LONG BURY, PICK UP PASSENGERS, LEFT TO FERNHAM DRIE, PICK UP PASSENGERS INTO INDUS UP PASSENGERS, RIGHT TO ABERDARE DRIVE PICK UP PASSENGERS RIGH RIGHT TO WHITE HOUSE AND RETURN TO PHOENIX ON THE SAME ROUTE.	P PASSE STRIAL P	NGERS, CROSS PHOENIX HIGHWAY TO LENHAM DRIVE PICK UP PARK DRIVE PICK UP PASSENGERS LEFT TO HUNSLET DRIVE PICK
12.2	KZPRERC2759447 - INNER CIRCLE UNIT 1, 2, 3, 4, 7 AND 8 FROM PHOEMIX TAXI RANK NO.86, LEFT TO LONGCROFT PICK UP PASSENG RIDGECRORT DRIVE PICK UP PASSENGERS, RIGHT TO LONGBURRY DRIVE PASSENGERS, LEFT TO EASTBURY DRIVE PICK UP PASSENGERS, RIGHT TO CENTRE INTO R103 LEFT INTO PHOENIX HIGHWAY, LEFT TO GREENBURY DRISEGATE DRIVE, LEFT TO STONEBRIDGE DRIVE AGAIN, RIGHT TO GREENE STONEBRIDGE DRIVE, LEFT TO ACARA STREET, LEFT TO ACARA STREET, LEFT TO STONEBRIDGE DRIVE, LEFT TO ACARA STREET, LEFT TO ACARA STR	PICK UP WHITE RIVE, LE BURY DR	PASSENGERS, LEFT TO CROFTBURY DRIVE PICK UP HOUSE SHOPPING CENTRE. FROM WHITE HOUSE SHOPPING FETT TO DALEVIEW DRIVE, LEFT TO STONEBRIDGE DRIVE, LEFT TO IVE, LEFT TO TOWER ROAD, LEFT TO CARDINAL ROAD, RIGHT TO
12.3	KZPRERC2759496 - INNER CIRCLE UNIT 1, 2, 3, 4, 5, 6, 7, 8, 9, 10, 11, 12 AND 1 FROM PHOENIX TAXI RANK NO. 86 TO PANDORA ROAD, RIGHT TO LONGCRE PASSENGERS, INTO LENHAM DRIVE PICK UP PASSENGERS, LEFT TO WHET UP PASSENGERS AND RETURN AT THE CLINIC, PICK UP PASSENGERS, LEF INDUTRIAL PARK PICK UP PASSENGERS RIGHT TO PHOENIX HIGHWAY PICK LEFT TO CRANBROOK DRIVE PICK UP PASSENGERS, RIGHT TO ROKFORD PASSENGERS, LEFT TO PHOENIX HIGHWAY PICK UP PASSENGERS, RIGHT	OFT PICK STONE I T TO FER UP PAS DRIVE, I	DRIVE, PICK UP PASSENGERS, LEFT TO BROOKSTONE DRIVE PICK RNHAM DRIVE PICK UP PASSENGERS, LEFT TO PHOENIX SSENGERS LEFT TO CLAYFIELD DRIVE PICK UP PASSENGERS, LEFT TO REDBURY DRIVE, LEFT TO RUSTON PLACE PICK UP
12.4	KZPRERC2759545 - INNER CIRCLE UNTI 13, 14, 15 AND 16 FROM PHOENIX PLAZA TAXI RANK NO.86, RIGHT TO PANDORA STREET PICK UP PASSENGERS, RIGHT TO PHATHEON STREET PICK UP PASSENGERS, RIGHT TO J G CHAMPION DRIVE PICK UP PASSENGERS, RIGHT TO BRAISFORD AVENUE PICK UP PASSENGERS INTO TATFORD AVENUE PICK UP PASSENGERS, LEFT TO RUEFORD AVENUE PICK UP PASSENGERS, LEFT TO RUEFORD AVENUE PICK UP PASSENGERS, RIGHT TO LENHAM DRIVE PICK UP PASSENGERS, LEFT TO NORTHCROFT AVENUE PICK UP PASSENGERS LEFT TO AVELEN CRESCENT PICK UP PASSENGERS RIGHT TO REDLEN ROAD PICK UP PASSENGERS, RIGHT TO ESLEEN CRESCENT PICK UP PASSENGERS RIGHT TO RUFFLEEN ROAD PICK UP PASSENGERS RIGHT TO LENHAM DRIVE PICK UP PASSENGERS, LEFT TO WESTHAM DRIVE, PICK UP PASSENGERS RIGHT TO HEXHAM ROAD, PICK UP PASSENGERS, LEFT TO IVERHAM ROAD, PICK UP PASSENGERS, LEFT TO WESTHAM ROAD, PICK UP PASSENGERS RIGHT TO CHIPPENHAM ROAD, PICK UP PASSENGERS, LEFT TO BROOKSFERN ROAD, PICK UP PASSENGERS RIGHT TO CHIPPENHAM POAD, PICK UP PASSENGERS RIGHT TO WESTHAM ROAD, PICK UP PASSENGERS RIGHT TO BROOKSFERN ROAD, PICK UP PASSENGERS RIGHT TO TOTTENHAM PLACE, PICK UP PASSENGERS LEFT TO HEXHAM, LEFT TO TWICKENHAM PLACE PICK UP PASSENGERS LEFT TO LENHAM PICK UP PASSENGERS RIGHT TO JG CHAMPION DRIVE PICK UP PASSENGERS LEFT TO LENHAM PLACE PICK UP PASSENGERS RIGHT TO LENHAM PLACE PICK UP PASSENGERS LEFT TO LENHAM PLACE PICK UP PASSENGERS RIGHT TO JG CHAMPION DRIVE PICK UP PASSENGERS LEFT TO PHOENIX HIGHWAY RIGHT TO PHATHEON INTO PHOENIX PLAZA TAXI RANK NO.86.		
12.5	KZPRERC2759594 - PALM VIEW ROUTE INNER CIRCLE UNIT 20, 21, 23 AND 25 FROM PHOENIX PLAZA TAXI RANK NO. 86 LEFT TO PERGUSUS ROAD PICK UP PASSENGERS, RIGHT TO PHOENIX HIGHWAY PICK UP PASSENGERS, LEFT TO HANNAFORD DRIVE PICK UP PASSENGERS, RIGHT TO CANEHAVEN DRIVE PICK UP PASSENGERS, RIGHT TO JG CHAMPION DRIVE PICK UP PASSENGERS, LEFT TO PALMVIEW DRIVE PICK UP PASSENGERS, RIGHT TO TRENANCE PARK DRIVE PICK UP PASSENGERS, LEFT TO CENTRAL PARK DRIVE PICK UP PASSENGERS LEFT TO PALMVIEW DRIVE PICK UP PASSENGERS RIGHT TO JG CHAMPION DRIVE PICK UP PASSENGERS, LEFT TO CANEHAVEN DRIVE PICK UP PASSENGERS, LEFT TO HANNAFORD DRIVE PICK UP PASSENGERS RIGHT TO PHOENIX HIGHWAY PICK UP PASSENGERS, LEFT TO LONGCROFT, RIGHT TO PANDORA ROAD TO PHOENIX TAXI RANK NO.86 IN PHOENIX PLAZA.		
12.6	KZPRERC2759643 - TERRANCE MANOR ROUTE UNTI 15, 19, 20, 23 AND 24 FROM PHOENIX PLAZA RANK NO.86 PICK UP PASSENGERS, RIGHT TO PANDORA ROAD PICK UP PASSENGERS RIGHT TO PHARTHENON STREET PICK UP PASSENGERS RIGHT TO CHARTFORD DRIVE PICK UP PASSENGERS, LEFT TO SUNFORD DRIVE PICK UP PASSENGERS, RIGHT TO CHARTFORD DRIVE PICK UP PASSENGERS, LEFT TO SUNFORD DRIVE PICK UP PASSENGERS, RIGHT TO ALLENFORD DRIVE PICK UP PASSENGERS, LEFT TO DIPSIDE ROAD PICK UP PASSENGERS, LEFT TO HANNAFORD DRIVE PICK UP PASSENGERS, INTO BROOKDALE DRIVE PICK UP PASSENGERS, LEFT TO CARDHAM DRIVE PICK UP PASSENGERS, DINCE LEFT TO PALMVIEW DRIVE PICK UP PASSENGERS, LEFT TO TENANCE PARK DRIVE PICK UP PASSENGERS, RIGHT TO CENTRAL PARK DRIVE PICKUP PASSENGERS, RIGHT TO PALMVIEW DRIVE PICKUP PASSENGERS, RIGHT TO CRESTBROOK DRIVE PICK UP PASSENGERS, RIGHT TO CANCHAVEN DRIVE PICK UP PASSENGERS, RIGHT TO PALMVIEW DRIVE PICK UP PASSENGERS, RIGHT TO PANDAFORD DRIVE PICK UP PASSENGERS, RIGHT TO PASSENGERS,		
12.7	KZPRERC2759692 - UNIT 17, 18, 19, 20, 21 AND 22 FROM PHOENIX TAXI RANK NO 86 IN PHOENIX PLAZA, PICK UP PASSENGER HIGHWAY PICK UP PASSENGERS, LEFT TO STANMORE DRIVE PICK UP PASS RUDMORE DRIVE PICK UP PASSENGERS, LEFT TO FORESTHAVEN DRIVE PI PASSENGERS, LEFT TO JG CHAMPION PICK UP PASSENGERS, LEFT TO CAM PICK UP PASSENGERS, LEFT TO CANEHAVEN DRIVE PICK UP PASSENGERS HANNAFORD DRIVE PICK UP PASSENGERS, RIGHT TO PHOENIX HIGHWAY, TO PHOENIX TAXI RANK IN PHOENIX PLAZA.	SENGER CK UP P NEHAVEN S, LEFT T	IS, LEFT TO GROVE END DRIVE PICK UP PASSENGERS, LEFT TO ASSENGERS, RIGHT TO VIEWHAVEN DRIVE PICK UP NOT UNEWHAVEN DRIVE PICK UP PASSENGERS, LEFT TO FOREST HAVEN DRIVE TO FOREST HAVEN DRIVE TO FOREST HAVEN DRIVE PICK UP PASSENGERS, RIGHT TO



LGKZNG14-2019-JUL

REGION: ALL

12.8 KZPRERC2759741 - PHOENIX TO VERULAM

FROM PHOENIX PLAZA TAXI RANK NO.86 TOPHOENIX HIGHWAY PCIK UP PASSENGER, TO RANK NO.103 PICK UP PASSENGERS, RIGHT TO WHITEHOUSE PICK UP POINT, PICK UP PASSENGERS CONTINUE TO MT EDGECOMBE PICK UP POINT PICK UP PASSENGERS CONTINUE ON R103, LEFT TO M27 (JABU NGCOBO DRIVE) INTO IRELAND STREET VERULAM AND RETURN ON THE SAME ROUTE.

PHOENIX TO VERULAM (ALTERNATIVE ROUTE) FROM PHOENIX TAXI RANK NO.86 PICK UP PASSENGERS LEFT TO PEGASUS STREET PICK UP PASSENGERS LEFT TO PHOENIX HIGHWAY PCIK UP PASSENGERS RIGHT TO INDUSTRIAL PARK PICK UP PASSENGERS, RIGHT TO FERNHAM DRIVE PICK UP PASSENGERS, LEFT TO LENHAM DRIVE PICK UP PASSENGERS, LEFT TO JG CHAMPION DRIVE PICK UP PASSENGERS, LEFT TO R102 (GOPALAL HURBANS) RIGHT TO M27, LEFT RO IRELNAD STREET TAXI RANK IN VERULAM.

RETURN ROUTE

FROM IRELAND STREET TAXI RANK IN VERULAM, INTO M27 (JABU NGCOBO) RIGHT TO OLD MAIN ROAD, RIGHT TO PHOENIX PLAZA TAXI RANK IN PHOENIX PLAZA.

12.9

KZPRERC2759790 - PHOENIX TO MT EDGECOMBE FROM PHOENIX TAXI RANK NO.86 IN PHOENIX PLAZA PICK UP PASSENGERS LEFT TO PANDORA STREET PICK UP PASSENGERS LEFT TO PARTHENON PICK UP PASSENGERS RIGHT TO PHOENIX HIGHWAY PICK UP PASSENGERS RIGHT TO R102, LEFT TO SIPHOSETHU ROAD, LEFT TO FLANDERS DRIVE TO FLANDERS MALL IN MT. EDGECOMBE AND RETURN TO PHOENIX PLAZA TAXI RANK NO.86 IN PHOENIX PLAZA ON THE SAME

12.10 KZPRERC2759839 - PHOENIX TO DURBAN

KZPHERCZ/59839 - PHOENIX TO DURBAN
FROM PHOENIX TAXI RANK NO.86 IN PHOENIX PLAZA PICK UP PASSENGERS, LEFT TO PANDORA STREET PICK UP PASSENGERS, LEFT TO
PARTHENON PICK UP PASSENGERS, RIGHT TOPHOENIX HIGHWAY PICK UP PASSENGERS, RIGHT TO R102, LEFT TO SIPHOSETHU ROAD, LEFT TO
FLANDERS DRIVE, INTO M41, RIGHT INTO BRAMFISHER ROAD, LEFT TO SOLDIERS WAY LEFT TO DENNIS HURLEY STREET, LEFT TO INGCUCE
STREET, LEFT TO A B XUMA STREET INTO RANK NO.79 IN DURBAN.
RANK 39 IN DURBAN

FROM BRAMFISHER ROAD LEFT TO GREY STREET LEFT TO PRINCE EDWARD STREET TO RANK NO.39 IN DURBAN AND RETURN TO PHOENIX. RANK 57 IN DURBAN

FROM JULIUS NYERERE AVENUE RIGHT TO MARKET ROAD RIGHT TO JOHANNES NKOSI STREET TO RANK 57 IN DURBAN AND RETURN TO PHOENIX. RANK 250 IN DURBAN

FROM BRAMFISHER ROAD INTO DAVID WEBSTER STREET RIGHT TO JULIUS NYERERE AVENUE, RIGHT TO MARKET ROAD TAXI RANKNO.250 AND



2100HB2100HB00052398 - PONGOLA TO PIET RETIEF.

GAZETTE

LGKZNG14-2019-JUL

REGION: ALL

1)	Application Number: APP0113045	2)	Gazette Number: LGKZNG14-2019-JUL		
3)	Applicant: HN MALINGA ID NO. 6104100737083 Association: IKHWEZI LOCAL AND LONG DISTANCE TA	4)	Applicant Address: P. O. BOX 1709 PONGOLA 3170		
5)	Existing Licence Holder: NOT APPLICABLE ID NO. NOT APPLICABLE	6)	Existing Licence Holder Address: NOT APPLICABLE		
7)	Type of application: NEW OPERATING LICENCE	8)	Operating Licence Number: LGKZN0803000131		
9)	Vehicle Type: MINIBUS	10)	1 X 15 (SEATED) + 0 (STANDING)		
11)	Region: ZULULAND				
12.1	2100HB2100HB00052390 - PONGOLA TO ONVERWACHT				
	FROM PONGOLA TAXI RANK, TURN LEFT JOIN NAUDE STREET, TURN RIG	нт то ол	VERWACHT AND RETURN.		
12.2	2100HB2100HB00052391 - PONGOLA TO PONGOLA SUGAR MILL				
	FROM PONGOLA TAXI RANK, TURN LEFT JOIN N2, PROCEED AND TURN R	IGHT TO I	PONGOLA SUGAR MILL AND RETURN		
12.3	2100HB2100HB00052392 - PONGOLA TO KWANGWANASE				
	FROM PONGOLA TAXI RANK, JOIN N2 TO GOLELA CROSSING, TURN LEFT PROCEED TO GOLELA BOARDER POST AND RETURN TO THE CROSSING, TURN LEFT JOIN N2, PROCEED TO INKONKONI CROSSING (JOZINI TURN OFF), TURN LEFT JOINING JOZINI ROAD AND PROCEED TO JOZINI TOWN, PROCEED TO KWASKIIEMELELE CROSS, TURN RIGHT INTO MANGUZI ROAD AND PROCEED INTO KWANGANASE TAXI RANK AND RETURN.				
12.4	2100HB22076I10052393 - PONGOLA TO NONGOMA				
	FROM PONGOLA TAXI RANK, TURN LEFT INTO N2 AND RIGHT INTO R66, PROCEED TO MAGUDU TOWN AND PROCEED TO NONGOMA TOWN AND PROCEED INTO ULUNDI CITY COMPLEX TAXI RANK AND RETURN.				
12.5	2100HB2100M110052394 - PONGOLA TO VRYHEID				
	FROM PONGOLA TAXI RANK TURN LEFT INTO N2 AND RIGHT TO R66, PRC VRYHEID, R69, TURN INTO CHURCH STREET IN VRYHEID, TURN RIGHT IN TO VRYHEID TAXI RANK AND RETURN.				
12.6	2100HB2100F510052396 - PONGOLA TO NEWCASTLE				
	FROM PONGOLA TAXI RANK, TURN RIGHT INTO N2, PROCEED AND TURN LEFT JOIN COMMONDALE ROAD, TURN LEFT INTO R33 TO PAULPIETTERSBURG, MPEVANE, BLOEDRIVER, TURN RIGHT INTO R34, PROCEED AND TURN LEFT TO UTRECHT, JOIN MADADENI ROAD, PROCEED TO N11, TURN RIGHT INTO NEWCASTLE TAXI RANK AND RETURN.				
12.7	2100HB2100H310052397 - PONGOLA TO PIETERMARITZBURG				
	FROM PONGOLA TAXI RANK, TURN RIGHT INTO N2, PROCEED TO COMMONDALE, TURN LEFT INTO R33, TO PAULPIETTERSBURG, VRYHEID, BLOODRIVER, DUNDEE, JOIN R68 AND PROCEED TO N11, TURN LEFT INTO FIRST ROBOTS AND PROCEED, TURN RIGHT INTO R74, TURN LEFT INTO N3, PROCEED TO ESTCOURT, MOOIRIVER, HOWICK, PROCEED AND TURN OFF TO GREYTOWN ROAD, TURN RIGHT TO THE FIRST ROBOTS INTO PIETERMARITZBURG CITY AND PROCEED TO CHURCH STREET AND RETURN.				
12.8	2207WK2100HB00052389 - NCONTSHANE TO PONGOLA.				
	FROM NCOTSHANE TAXI RANK B TURN RIGHT TO P343, PROCEED TO ON' RIGHT INTO PONGOLA TAXI RANK AND RETURN.	VERWACI	HT ROAD, AND TURN RIGHT PROCEED TO NAUDE STREET; TURN		
12.9	2100HB11008Z10052399 - PONGOLA TO JOHANNESBURG				
	FROM PONGOLA TAXI RANK, TURN RIGHT INTO N2, PROCEED TO PIET RE LEANDRA, DEVON, SPRINGS, BENONI, GERMISTON, PROCEED TO M1, TUI PROCEED INTO JOHANNESBURG PARK CITY TAXI RANK NO-2 AND RETUF	RN LÉFT I			
12.10	2100HB21004R10052395 - PONGOLA TO DURBAN				
	FROM PONGOLA TAXI RANK, TURN RIGHT INTO AND ALONG N2, TO GOGE THE N2 AT MOUNT EDGECOMBE, JOIN AND PROCEED ALONG R67, TURN FIRST ROBOTS, PROCEED TO UMGENI ROAD AND TURN RIGHT TO DURBA	RIGHT AT	THE FIRST INTERSECTION TO ARGYLE ROAD, TURN RIGHT AT THE		

FROM PONGOLA TAXI RANK, TURN RIGHT INTO N2, PROCEED TO PIET RETIEF, TURN LEFT INTO PIET RETIEF TAXI RANK AND RETURN.



LGKZNG14-2019-JUL

REGION: ALL

Gazette Number: LGKZNG14-2019-JUL

156 BATONMORE CRESCENT

Existing Licence Holder Address:

Operating Licence Number: 1262805

1 X 9-16 (SEATED) + 0 (STANDING)

Applicant Address:

NOT APPLICABLE

GROVE END 4068

Application Number: APP0113046 1)

Applicant: D JANKI 3) ID NO. 5709245247086

Association: PHOENIX TAXI ASSOCIATION

Existing Licence Holder: NOT APPLICABLE 5)

ID NO. NOT APPLICABLE

Type of application: NEW OPERATING LICENCE 7)

Vehicle Type: MINIBUS TAXI 9)

12.1

Region: GREATER NORTH 11)

KZPRERC2759398 - PHOENIX INNER CIRCLE ROUTE UNIT 1 – UNIT 13 FROM PHOENIX TAXI RANK NO.86 INTO PANDORA ROAD, PICK UP PASSENGERS, LEFT TO LONGCROFT ROAD, PICK UP PASSENGERS, RIGHT TO PHOENIX HIGHWAY, PICK UP PASSENGERS, RIGHT TO LONG BURY, PICK UP PASSENGERS, CROSS PHOENIX HIGHWAY TO LENHAM DRIVE PICK UP PASSENGERS, LEFT TO FERNHAM DRIE, PICK UP PASSENGERS INTO INDUSTRIAL PARK DRIVE PICK UP PASSENGERS LEFT TO HUNSLET DRIVE PICK UP PASSENGERS, RIGHT TO ABERDARE DRIVE PICK UP PASSENGERS RIGHT TO PHOENIX HIGHWAY, PICK UP PASSENGERS TO HILLHEAD DRIVE RIGHT TO WHITE HOUSE AND RETURN TO PHOENIX ON THE SAME ROUTE

4)

6)

8)

10)

12.2

KZPRERC2759447 - INNER CIRCLE UNIT 1, 2, 3, 4, 7 AND 8
FROM PHOEMIX TAXI RANK NO.86, LEFT TO LONGCROFT PICK UP PASSENGERS, RIGHT TO PHOENIX HIGHWAY PICK UP PASSENGERS, RIGHT TO
RIDGECRORT DRIVE PICK UP PASSENGERS, RIGHT TO LONGBURRY DRIVE PICK UP PASSENGERS, LEFT TO CROFTBURY DRIVE PICK UP
PASSENGERS, LEFT TO EASTBURY DRIVE PICK UP PASSENGERS, RIGHT TO WHITE HOUSE SHOPPING CENTRE. FROM WHITE HOUSE SHOPPING
CENTRE INTO R103 LEFT INTO PHOENIX HIGHWAY, LEFT TO GREENBURY DRIVE, LEFT TO DAIVE, LEFT TO STONEBRIDGE DRIVE, LEFT TO
RISEGATE DRIVE, LEFT TO STONEBRIDGE DRIVE AGAIN, RIGHT TO GREENBURY DRIVE, LEFT TO TOWER ROAD, LEFT TO CARDINAL ROAD, RIGHT TO
STONEBRIDGE DRIVE, LEFT TO ACARA STREET, LEFT TO STONEBRIDGE DRIVE, LEFT TO PHOENIX HIGHWAY, RIGHT TO PANDORA INTO PHOENIX

KZPRERC2759496 - INNER CIRCLE UNIT 1, 2, 3, 4, 5, 6, 7, 8, 9, 10, 11, 12 AND 13
FROM PHOENIX TAXI RANK NO. 86 TO PANDORA ROAD, RIGHT TO LONGCROFT PICK UP PASSENGERS, RIGHT TO LONGBURY DRIVE PICK UP
PASSENGERS, INTO LENHAM DRIVE PICK UP PASSENGERS, LEFT TO WHETSTONE DRIVE, PICK UP PASSENGERS, LEFT TO BROOKSTONE DRIVE PICK 12.3 UP PASSENGERS AND RETURN AT THE CLINIC, PICK UP PASSENGERS, LEFT TO FERNHAM DRIVE PICK UP PASSENGERS, LEFT TO PHOENIX INDUTRIAL PARK PICK UP PASSENGERS RIGHT TO PHOENIX HIGHWAY PICK UP PASSENGERS LEFT TO CLAYFIELD DRIVE PICK UP PASSENGERS, LEFT TO CRANBROOK DRIVE PICK UP PASSENGERS, RIGHT TO ROCKFORD DRIVE, LEFT TO REDBURY DRIVE, LEFT TO RUSTON PLACE PICK UP PASSENGERS, LEFT TO PHOENIX HIGHWAY PICK UP PASSENGERS, RIGHT TO R103 INTO WHITE HOUSE AND RETURN ON THE SAME ROUTE.

KZPRERC2759545 - INNER CIRCLE UNTI 13, 14, 15 AND 16 FROM PHOENIX PLAZA TAXI RANK NO.86, RIGHT TO PANDORA STREET PICK UP PASSENGERS, RIGHT TO PHATHEON STREET PICK UP PASSENGERS, RIGHT TO J G CHAMPION DRIVE PICK UP PASSENGERS, RIGHT TO BRAISFORD AVENUE PICK UP PASSENGERS INTO TATFORD AVENUE PICK UP PASSENGERS, LEFT TO RUEFORD AVENUE PICK UP PASSENGERS, LEFT TO SUNFORD AVENUE PIC UP PASSENGERS, RIGHT TO LENHAM DRIVE PICK 12.4 PASSENGERS, LEFT TO RUEFORD AVENUE PICK UP PASSENGERS, LEFT TO SUNFORD AVENUE PIC UP PASSENGERS, RIGHT TO LENHAM DRIVE PICK UP PASSENGERS, LEFT TO NORTHCROFT AVENUE PICK UP PASSENGERS LEFT TO AVELEN CRESCENT PICK UP PASSENGERS RIGHT TO NORTHCROFT DRIVE PICK UP PASSENGERS, LEFT TO ROAD PICK UP PASSENGERS, RIGHT TO ESLEEN CRESCENT PICK UP PASSENGERS RIGHT TO RUFFLEEN ROAD PICK UP PASSENGERS RIGHT TO LENHAM DRIVE PICK UP PASSENGERS, LEFT TO WESTHAM DRIVE, PICK UP PASSENGERS, RIGHT TO HEXHAM ROAD, PICK UP PASSENGERS, LEFT TO IVERHAM ROAD, PICK UP PASSENGERS, RIGHT TO CHIPPENHAM ROAD PICK UP PASSENGERS RIGHT TO WESTHAM ROAD PICK UP PASSENGERS AND TURN BACK AT KWAMAMBA STORES ON WESTHAM ROAD, PICK UP PASSENGERS LEFT TO HEXHAM ROAD, PICK UP PASSENGERS RIGHT TO TOTTENHAM PLACE, PICK UP PASSENGERS LEFT TO HEXHAM ROAD, PICK UP PASSENGERS RIGHT TO WESTHAM ROAD, PICK UP PASSENGERS RIGHT TO WESTHAM ROAD, PICK UP PASSENGERS RIGHT TO TOTTENHAM PLACE, PICK UP PASSENGERS LEFT TO HEXHAM, LEFT TO TWICKENHAM PLACE PICK UP PASSENGERS LEFT TO HEXHAM ROAD, PICK UP PASSENGERS RIGHT TO JG CHAMPION DRIVE PICK UP PASSENGERS LEFT TO HEXHAM ROAD, PICK UP PASSENGERS RIGHT TO JG CHAMPION DRIVE PICK UP PASSENGERS RIGHT TO JG CHAMPION DRIVE PICK UP PASSENGERS RIGHT TO RUGHNIAN PLACE PICK UP PASSENGERS RIGHT TO RUGHNIAN PLACE PICK UP PASSENGERS LEFT TO LENHAM PLACE RIGHT TO JG CHAMPION DRIVE PICK UP PASSENGERS RIGHT TO RUGHNIAN PLACE PICK UP PASSENGERS R

KZPRERC2759594 - PALM VIEW ROUTE INNER CIRCLE UNIT 20, 21, 23 AND 25
FROM PHOENIX PLAZA TAXI RANK NO.86 LEFT TO PERGUSUS ROAD PICK UP PASSENGERS, RIGHT TO PHOENIX HIGHWAY PICK UP PASSENGERS, LEFT TO HANNAFORD DRIVE PICK UP PASSENGERS, RIGHT TO JG CHAMPION DRIVE PICK UP PASSENGERS, LEFT TO PALMVIEW DRIVE PICK UP PASSENGERS, RIGHT TO TO PALMVIEW DRIVE PICK UP PASSENGERS, LEFT TO CENTRAL PARK DRIVE PICK UP PASSENGERS LEFT TO PALMVIEW DRIVE PICK UP PASSENGERS RIGHT TO JG CHAMPION DRIVE PICK UP PASSENGERS, LEFT TO CANEHAVEN DRIVE PICK UP PASSENGERS, LEFT TO HANNAFORD DRIVE PICK UP PASSENGERS RIGHT TO PHOENIX HIGHWAY PICK UP 12.5 PASSENGERS, LEFT TO LONGCROFT, RIGHT TO PANDORA ROAD TO PHOENIX TAXI RANK NO.86 IN PHOENIX PLAZA

PASSENGERS LEFT TO PHOENIX HIGHWAY RIGHT TO PHATHEON INTO PHOENIX PLAZA TAXI RANK NO.86.

KZPRERC2759643 - TERRANCE MANOR ROUTE UNTI 15, 19, 20, 23 AND 24 FROM PHOENIX PLAZA RANK NO. 86 PICK UP PASSENGERS, RIGHT TO PANDORA ROAD PICK UP PASSENGERS RIGHT TO PHARTHENON STREET PICK UP PASSENGERS RIGHT TO CHARTFORD DRIVE PCICK UP PASSENGERS, RIGHT TO CHARTFORD DRIVE PICK UP PASSENGERS, LEFT TO SUNFORD DRIVE PICK UP PASSENGERS, RIGHT TO ALLENFORD DRIVE PICK UP PASSENGERS, LEFT TO DIPSIDE ROAD PICK UP PASSENGERS, LEFT TO 12.6 DRIVE PICK UP PASSENGERS, RIGHT TO ALLENFORD DRIVE PICK UP PASSENGERS, LEFT TO DIPSIDE ROAD PICK UP PASSENGERS, LEFT TO HANNAFORD DRIVE PICK UP PASSENGERS, LEFT TO CANEHAVEN DRIVE PICK UP PASSENGERS, INTO BROOKDALE DRIVE PICKUP PASSENGERS, LEFT TO CARDHAM DRIVE AND RETURN ON CARDHAM DRIVE TO JOIN CRESTBROOK DRIVE, LEFT TO PALMVIEW DRIVE PICK UP PASSENGERS LEFT TO TO TENANCE PARK DRIVE PICK UP PASSENGERS, RIGHT TO PALMVIEW DRIVE PICK UP PASSENGERS, RIGHT TO PALMVIEW DRIVE PICK UP PASSENGERS, RIGHT TO CRESTBROOK DRIVE PICK UP PASSENGERS, LEFT TO BROOKDALE DRIVE PICK UP PASSENGERS TO CANEHAVEN DRIVE PICK UP PASSENGERS, RIGHT TO PHOENIX HIGHWAY, PICK UP PASSENGERS, LEFT TO ONGCROFT, RIGHT TO PANDORA STREET TO PHOENIX TAXI RANK NO.86 IN PHOENIX PLAZA

12.7 KZPRERC2759692 - UNIT 17, 18, 19, 20, 21 AND 22 RZPHERCZ/19992 - UNIT 17, 18, 19, 20, 21 AND 22
FROM PHOENIX TAXIX RANK NO.86 IN PHOENIX PLAZA, PICK UP PASSENGERS, LEFT TO PARTHENON PICK UP PASSENGERS, RIGHT TO PHOENIX
HIGHWAY PICK UP PASSENGERS, LEFT TO STANMORE DRIVE PICK UP PASSENGERS, LEFT TO GROVE END DRIVE PICK UP PASSENGERS, LEFT TO
RUDMORE DRIVE PICK UP PASSENGERS, LEFT TO FORESTHAVEN DRIVE PICK UP PASSENGERS, RIGHT TO VIEWHAVEN DRIVE PICK UP
PASSENGERS, LEFT TO JG CHAMPION PICK UP PASSENGERS, LEFT TO CANEHAVEN DRIVE PICK UP PASSENGERS, LEFT TO FOREST HAVEN DRIVE
PICK UP PASSENGERS, LEFT TO CANEHAVEN DRIVE PICK UP PASSENGERS, LEFT TO FOREST HAVEN DRIVE PICK UP PASSENGERS, RIGHT TO
HANNAFORD DRIVE PICK UP PASSENGERS, RIGHT TO PHOENIX HIGHWAY, PICK UP PASSENGERS, LEFT TO LONGCROFT, RIGHT TO PANDORA ROAD
TO REJORIEST TAXI BANK IN PLOENTY IN A 74. TO PHOENIX TAXI RANK IN PHOENIX PLAZA



LGKZNG14-2019-JUL

REGION: ALL

12.8 KZPRERC2759741 - PHOENIX TO VERULAM

FROM PHOENIX PLAZA TAXI RANK NO.86 TOPHOENIX HIGHWAY PCIK UP PASSENGER, TO RANK NO.103 PICK UP PASSENGERS, RIGHT TO WHITEHOUSE PICK UP POINT, PICK UP PASSENGERS CONTINUE TO MT EDGECOMBE PICK UP POINT PICK UP PASSENGERS CONTINUE ON R103, LEFT TO M27 (JABU NGCOBO DRIVE) INTO IRELAND STREET VERULAM AND RETURN ON THE SAME ROUTE.

PHOENIX TO VEROLAM (ALTERNATIVE ROUTE)
FROM PHOENIX TAXI RANK NO.86 PICK UP PASSENGERS LEFT TO PEGASUS STREET PICK UP PASSENGERS LEFT TO PHOENIX HIGHWAY PCIK UP
PASSENGERS RIGHT TO INDUSTRIAL PARK PICK UP PASSENGERS, RIGHT TO FERNHAM DRIVE PICK UP PASSENGERS, LEFT TO LENHAM DRIVE PICK
UP PASSENGERS, LEFT TO JG CHAMPION DRIVE PICK UP PASSENGERS, LEFT TO R102 (GOPALAL HURBANS) RIGHT TO M27, LEFT RO IRELNAD STREET TAXI RANK IN VERULAM.

RETURN ROUTE

FROM IRELAND STREET TAXI RANK IN VERULAM, INTO M27 (JABU NGCOBO) RIGHT TO OLD MAIN ROAD, RIGHT TO PHOENIX PLAZA TAXI RANK IN

12.9

KZPRERC2759790 - PHOENIX TO MT EDGECOMBE FROM PHOENIX TAXI RANK NO.86 IN PHOENIX PLAZA PICK UP PASSENGERS LEFT TO PANDORA STREET PICK UP PASSENGERS LEFT TO PARTHENON PICK UP PASSENGERS RIGHT TO PHOENIX HIGHWAY PICK UP PASSENGERS RIGHT TO R102, LEFT TO SIPHOSETHU ROAD, LEFT TO FLANDERS DRIVE TO FLANDERS MALL IN MT. EDGECOMBE AND RETURN TO PHOENIX PLAZA TAXI RANK NO.86 IN PHOENIX PLAZA ON THE SAME ROUTE.

12.10

PAPERIOZ/59839 - PHOENIX TO DURBAN
FROM PHOENIX TAXI RANK NO.86 IN PHOENIX PLAZA PICK UP PASSENGERS, LEFT TO PANDORA STREET PICK UP PASSENGERS, LEFT TO
PARTHENON PICK UP PASSENGERS, RIGHT TOPHOENIX HIGHWAY PICK UP PASSENGERS, RIGHT TO R102, LEFT TO SIPHOSETHU ROAD, LEFT TO
FLANDERS DRIVE, INTO M41, RIGHT INTO BRAMFISHER ROAD, LEFT TO SOLDIERS WAY LEFT TO DENNIS HURLEY STREET, LEFT TO INGCUCE
STREET, LEFT TO A B XUMA STREET INTO RANK NO.79 IN DURBAN.
RANK 39 IN DURBAN

FROM BRAMFISHER ROAD LEFT TO GREY STREET LEFT TO PRINCE EDWARD STREET TO RANK NO.39 IN DURBAN AND RETURN TO PHOENIX. **RANK 57 IN DURBAN**

FROM JULIUS NYERERE AVENUE RIGHT TO MARKET ROAD RIGHT TO JOHANNES NKOSI STREET TO RANK 57 IN DURBAN AND RETURN TO PHOENIX. RANK 250 IN DURBAN

FROM BRAMFISHER ROAD INTO DAVID WEBSTER STREET RIGHT TO JULIUS NYERERE AVENUE, RIGHT TO MARKET ROAD TAXI RANKNO.250 AND



LGKZNG14-2019-JUL

REGION: ALL

	1 TOVINGE OF ITWAZAIG-ITALAI		
1)	Application Number: APP0113047	2)	Gazette Number: LGKZNG14-2019-JUL
3)	Applicant: LP NTOZAKHE ID NO. 7904066025087 Association: THUTHUKANI TAXI ASSOCIATION (HARDING)	4)	Applicant Address: PO BOX 244 HARDING 4680
5)	Existing Licence Holder: WP NTOZAKHE ID NO. 4012255359086	6)	Existing Licence Holder Address: P.O. BOX 262 DURBAN KWAZULU NATAL KWA-ZULU NATAL 4072
7)	Type of application: DECEASED TRANSFER AND NEW OPERATING LICENCE	8)	Operating Licence Number: LKNKZN0112065
9)	Vehicle Type: MINIBUS	10)	1 X 15 (SEATED) + 0 (STANDING)
11)	Region: UGU-OGWINI		
12.1	22026D22026D00052021 - HARDING TO UMZIMKHULU.		
	FROM APPROVED TAXI RANK IN HARDING PROCEED ALONG HAWKINS STREET INTO N2, JOIN R56 TO APPROVED TAXI RANK UMZIMKHULU. OFFLOAD, LOAD AND RETURN ALONG THE FORWARD ROUTE IN REVERSE.		
12.2	2 22026D22026D00052022 - HARDING TO BIZANA.		
	FROM APPROVED TAXI RANK HARDING PROCEED ALONG HAWKINS STREET INTO N2, PROCEED UNTIL YOU JOIN GUNDRIFT/BIZANA, AND TURN LEFT INTO R56 TO APPROVED TAXI RANK IN BIZANA IN THE EASTERN CAPE. OFFLOAD, LOAD AND RETURN ALONG THE FORWARD ROUTE FORWARD ROUTE IN REVERSE.		
12.3 22026D22026D00052024 - FROM APPROVED TAXI RANK IN HARDING PROCEED ALONG HAWKINS STREET INTO N2, PROCEED TOW THEN TURN LEFT INTO N2 TOWARDS UMTATA, TURN LEFT INTO R61 (PHAKADE) PROCEED INTO APPROVED TAXI RANK IN FLAGS OFFLOAD, LOAD AND RETURN ALONG THE FORWARD ROUTE IN REVERSE.			
	ALTERNATIVELY: TURN AT MAGUSHENI (R61) TOWARDS BIZANA, TURN LEF HARDING.	T AND J	OIN HARDING ROAD AT THE NOMLACU TURN OFF PROCEED TO
12.4	22026D22026D00052025 - FROM APPROVED TAXI RANK IN HARDING PROCE AND TURN LEFT TOWARDS UMTATA AND TURN LEFT INTO R61 (PHAKADE) I FLAGSTAFF (DROP OFF), PROCEED ALONG R61 TO LUSIKISIKI TAXI RANK. C ALTERNATIVELY TURN AT MAGUSHENI (R61) TOWARDS BIZANA, TURN LEFT TO HARDING.	PROCEI DFFLOA	DD AND TURN RIGHT AT MAGUSHENI AND PROCEED TO D, LOAD AND RETURN ALONG THE FORWARD ROUTE IN REVERSE.
12.5	22026D11008Z10052026 - HARDING TO JOHANNESBURG		
	21. FROM APPROVED TAXI RANK HARDING PROCEED ALONG HAWKINS STE AND JOIN ALEXANDRA ROAD INTO COMMERCIAL STREET IN PIETERMARITZ VILLIERS, HEIDELBERG, BOKSBURG, SPRUIT, ALBERTON AND JOINING M2 T PARK CITY TAXI RANK AND PROCEED INTO APPROVED TAXI RANK IN JOHA IN REVERSE.	ZBURG, FO RISS	JOIN N3 AND PASS HOWICK, MOOI RIVER, HARRISMITH, WARDEN, IK STREET AND TURN RIGHT INTO DE VILLIERS IN JOHANNESBURG
12.6	22026D7204W610052027 - HARDING TO WELKOM		
	FROM APPROVED TAXI RANK IN HARDING PROCEED ALONG HAWKINS STR AND JOIN ALEXANDRA ROAD INTO COMMERCIAL STREET IN PIETERMARITZ AND PASS BETHLEHEM, SENEKAL, WINBURG, JOIN R73 TO VIRGINIA INTO V ROUTE IN REVERSE.	BURG,	JOIN N3 AND PASS HOWICK, MOOI RIVER, HARRISMITH, JOIN N5



LGKZNG14-2019-JUL

REGION: ALL

1) Application Number: APP0113051

3) Applicant: ZP MKHIZE ID NO. 5003200183084

Association: MPUMUZA TAXI ASSOCIATION

5) Existing Licence Holder: A MKHIZE

ID NO. 4002175269085

2) Gazette Number: LGKZNG14-2019-JUL

4) Applicant Address:

5255 PHAYIPHINI AREA ,MPUMUZA LOCATION PMB

3201

6) Existing Licence Holder Address:

P.O. BOX 74944 PMBURG KWAZULU-NATAL KWA-ZULU NATAL

3201

8) Operating Licence Number: LKNKZN0122399

10) 1 X 13 (SEATED) + 0 (STANDING)

7) Type of application: DECEASED TRANSFER

9) Vehicle Type: NOT AVAILABLE

11) Region: UMGUNGUNDLOVU

12.1 22068C2100H300049328 - MPUMUZA TO PIETERMARITZBURG

FROM LADUMA TERMINUS ON DISTRICT ROAD D1131 INTO CALUZA ROAD, LEFT INTO ROAD MR & INTO EDENDALE ROAD, RIGHT INTO LONGMARKET STREET, LEFT INTO RETIEF STREET RIGHT INTO PIETERMARITZ STREET TO SELGRO TERMINUS AT CORNER PIETERMARITZ STREET AND BOSHOFF

TREET.

FROM SELGRO TERMINUS INTO PIETERMARITZ STREET LEFT TO TERMINUS AT CNR WEST AN PIETERMARITZ STREETS INTO WEST STREET, RIGHT INTO LOOP STREET LEFT INTO EDENDALE ROAD INTO MR7 ROAD RIGHT INTO CALUZA ROAD INTO DISTRICT ROAD D 1131 TO LADUMA TERMINUS.

12.2 2206972100H300049329 - MVUBUKAZI / PAYIPHINI TO PIETERMARITZBURG

NBOUND ROUTE

FROM MVUBUKAZI / PAYIPHINI TERMINUS INTO DISTRICT ROAD D 1135 INTO MORCOM ROAD INTO LAFFAN ROAD LEFT INTO NEVILLE ROAD RIGHT INTO MAYOR'S WALK, INTO BERG STREET TO TERMINUS AT CNR OF RETIEF AND BERG STREETS.

OUTBOUND ROUTE.

FROM BERG STREET TERMINUS INTO RETIEF STREET INTO PIETERMARITZ STREET RIGHT INTO PINE STREET RIGHT INTO MAYOR'S WALK, LEFT INTO NEVILLE ROAD, RIGHT INTO LAFFAN ROAD INTO MORCOM ROAD INTO DISTRICT ROAD D 1135 TO TERMINUS AT MVUBUKAZI / PAYIPHINI.



LGKZNG14-2019-JUL

REGION: ALL

Applicant: XR MSIMANG ID NO. 6604015436085 3) Association: 3 J & CC

Existing Licence Holder: NOT APPLICABLE 5)

ID NO. NOT APPLICABLE

Type of application: NEW OPERATING LICENCE 7)

Vehicle Type: MINIBUS TAXI 9)

Region: UMGUNGUNDLOVU 11)

Gazette Number: LGKZNG14-2019-JUL 2)

4) **Applicant Address:** 81 TANNER RD PMBURG 3201

Existing Licence Holder Address: NOT APPLICABLE 6)

Operating Licence Number: LGKZN0403001278 8)

1 X 9-16 (SEATED) + 0 (STANDING) 10)

12.1 22069J22069J00051963 - IMBALI - MAQELENI

INBOUND: FROM IMBALI UNIT J TERMINUS MAQELENI J1 (KPE0033) VIA J1, J2, ROUTE 13 (KWAPATA), MR7, EDENDALE, LONGMARKET, RETIEF, PIETERMARITZ, SLATTER TO (DESTINATION): SLATTER STREET TAXI TERMINAL (KPC0023).

OUTBOUND: FROM SLATTER STREET TAXI TERMINAL (KPC0023) VIA PIETERMARITZ, WEST STREET BUS/TAXI STATION, WEST, LOOP, EDENDALE, MR7, ROUTE 13 (KWAPATA), J2, J1 TO IMBALI UNIT J TERMINUS MAQELENI J1 (KPE0033).

12.2 22069J22069J00051964 - IMBALI - IMBALI CC ROUTE 2

INBOUND FROM: IMBALI UNIT CC - THWALA VICINITY, IMBALENHLE CLINIC (KPE0190) VIA THWALA, ROUTE 13 (KWAPATA), MR7,EDENDALE,PIETERMARITZBURG,RETIEF, PIETERMARITZBURG SLATTER TO SLATTER STREET TAXI TERMINAL (KPC0023). OUTBOUND FROM: SLATTER STREET TAXI TERMINAL (KPC0023) VIA: PIETERMARITZ, WEST STREET BUS/BUS TAXI STATION, WEST, LOOP, EDENDALE, MR7, ROUTE 13 (KWAPATA) THWALA TO IMBALI UNIT CC- THWALA VINICITY -IMBALENHLE CLINIC (KPE0190)



LGKZNG14-2019-JUL

REGION: ALL

Application Number: APP0113061 1)

3) Applicant: CA PERRETT ID NO. 7610045061081

Association: AUSWENT TAXI ASSOCIATION

Existing Licence Holder: AD SNYMAN 5)

ID NO. 5307145183087

Gazette Number: LGKZNG14-2019-JUL 2)

4) **Applicant Address:** 26 CLAISIA ROAD WENTWORTH **DURBAN** 4052

Existing Licence Holder Address: 6)

22 MARIA CRESCENT WENTWORTH

4052

7) Type of application: NORMAL TRANSFER

9) Vehicle Type: MINIBUS 11) Region: DURBAN CENTRAL 8) Operating Licence Number: LGKZN1303000250

10) 1 X 15 (SEATED) + 0 (STANDING)

2202JE21004R00053150 - WENTWORTH TO DURBAN METRO 12.1

FORWARD JOURNEY - WENTWORTH TO CITY
FROM WENTWORTH STARTING POINT TO RANK 53B IN DURBAN INTO ST. GERAN GROVE, RIGHT INTO TREASURE BEACH ROAD, LEFT INTO IPANEMA
AVENUE, LEFT INTO OCEANDALE ROAD, RIGHT INTO TREASURE BEACH ROAD, RIGHT INTO MARINE DRIVE, LEFT INTO NERISSA ROAD, LEFT INTO
HIGHBURY ROAD, INTO QUALITY STREET, LEFT INTO OGLE ROAD, RIGHT INTO RETREAT STREET, LEFT INTO ALABAMA ROAD, RIGHT INTO TARA
ROAD, RIGHT INTO AMOORA ROAD, RIGHT INTO CYCAS ROAD, RIGHT INTO WHITEHEAD ROAD, LEFT INTO WIEST ROAD, LEFT INTO CROTON ROAD,
RIGHT INTO AMOORA ROAD, INTO OLIVE GROVE, RIGHT INTO IXORA ROAD, RIGHT INTO ARALIA CRESCENT, INTO VICTOR LAWLER ROAD, LEFT INTO
AUSTERVILLE DRIVE, INTO CHAMBERLAIN ROAD, LEFT INTO BLUFF ROAD, LEFT INTO SAGE ROAD, LEFT INTO MILDER STREET, LEFT INTO BLAFOUR
ROAD, INTO JACOBS ROAD, INTO BLAMEY ROAD, RIGHT INTO THE ON-RAMP TO THE SOUTHERN FREEWAY (M4), ALONG THE SOUTHERN FREEWAY,
LEFT INTO THE OFF-RAMP TO MOORE ROAD, ALONG MOORE ROAD, RIGHT INTO WARWICK AVENUE - INTO RANK 53B IN WARWICK AVENUE.

OR
1.1. RIGHT INTO ALICE STREET, RIGHT INTO GREY STREET, LEFT INTO COMMERCIAL ROAD, LEFT INTO FIELD STREET, RIGHT INTO PRINCE EDWARD STREET, RIGHT INTO SOLDIERS WAY AND PROCEED TO RANK 53B IN SOLDIERS-WAY.

12.2 2202JE21004R00053155 - RANK NO.53B IN WARWICK AVENUE TO ADDINGTON HOSPITAL AND RETURN 22023E210044R00053155 - RANK NO.5358 IN WARWICK AVENUE TO ADDINGTON HOSPITAL AND RETURN INTO MARKET LINK ROAD, RIGHT INTO MARKET ROAD, LEFT INTO WEST STREET, RIGHT INTO POINT ROAD, LEFT INTO SOUTH BEACH AVENUE/BELL STREET - LEFT INTO PRINCE STREET, INTO GILLESPIE STREET LEFT INTO ERSKINE TERRACE, ALONG ERSKINE TERRACE, LEFT INTO RUTHERFORD STREET, RIGHT INTO GILLESPIE STREET - LEFT INTO WEST STREET, LEFT INTO FAREWELL STREET, RIGHT INTO SMITH STREET, RIGHT INTO WARWICK AVENUE, INTO RANK 53B IN WARWICK AVENUE.



LGKZNG14-2019-JUL

REGION: ALL

Application Number: APP0113063 1)

Applicant: M SITHOLE 3) ID NO. 8805195796085

Association: BHEKISIZWE TAXI ASSOCIATION

Existing Licence Holder: M SITHOLE 5)

ID NO. 5501035697087

Type of application: DECEASED TRANSFER 7)

9) Vehicle Type: MINIBUS Region: UTHUNGULU 11)

Gazette Number: LGKZNG14-2019-JUL 2)

Applicant Address: 4) O BOX 121 NKANDLA 3855

Existing Licence Holder Address: 6) PO BOX 121

NKANDLA

Operating Licence Number: LGKZN0703001353 8)

10) 1 X 15 (SEATED) + 0 (STANDING)

12.1

2207EP2206Y410121267 - DOLWANE TO MELMOTH
FROM DOLWANE TAXI RANK, TURN LEFT TO JOIN P16/2, PICK UP AND SET DOWN PASSENGERS, GO AHEAD TILL Y-JUNCTION, WRITTEN QUDENI AND
NQUTU, PICK UP AND SET DOWN PASSENGERS, TAKE THE RIGHT HAND TO JOIN P90, GO DOWN AND CROSS NSUZE BRIDGE, PICK UP AND SENDERS, GO AND PASS VILLEKA, GO AHEAD AGAIN TILL STOP SIGN, TURN LEFT TO JOIN R88, GO ON AND CROSS MHLATHUZE BRIDGE,
SET DOWN PASSENGERS, GO PASS KTAZA, STRAIGHT ON TILL STOP SIGN, TURN RIGHT TO JOIN R34, FROM ULUNDI, SET DOWN PASSENGERS, GO STRAIGHT TILL PASS GARAGE, TURN LEFT ON VICTORIA STREET, TURN LEFT AGAIN INTO MELMOTH TAXI RANK

2207EP1205GJ10121271 - NKANDLA TO JOHANNESBURG CBD 12.2

2207EP1205GJ10121271 - NKANDLA TO JOHANNESBURG CBD FROM DOLWANE (NKANDLA) TAXI RANK TAKE P16/2 & P16/3 ROAD, TO R55, TURN LEFT TO R48, THEN LEFT TO R68 IN NQUTHU TO BLOOD RIVER STREET, INTO R34, UTRECHT CONTINUE TO STOP STREET, TURN RIGHT INTO R23 VOLKSRUST ROAD, INTO LAINGNEK STREET, TURN LEFT INTO JOUBERT STREET, RIGHT AGAIN INTO PIENAAR STREET IN VOLKSRUST, CONTINUE ALONG R23, INTO BOTHA STREET, RIGHT ON LOMBARD STREET, LEFT TO R23, PASS ON KROGH STREET, IN STANDERTON, CONTINUE ON R23, PASS GREYLINGSTAD, BALFOUR, TURNING RIGHT INTO N3, CONTINUE LEFT INTO M2 WEST, SET DOWN PASSENGERS, RIGHT INTO M3N REEF ROAD, TURNING LEFT ON THE SAME STREET, JOIN JOHN PAGE ROAD, INTO JEPPE STATION, TURN LEFT INTO COMMISSIONER STREET SET DOWN PASSENGERS, CONTINUE TURN RIGHT INTO VON WIELLIGH, SET DOWN PASSENGERS, CONTINUE TURN RIGHT INTO VINO WIELLIGH, SET DOWN PASSENGERS, CONTINUE TURN RIGHT INTO RISSIK STREET, SET DOWN PASSENGERS, CONTINUE TURN RIGHT INTO RISSIK STREET, SET DOWN PASSENGERS, CONTINUE TURN RIGHT INTO RISSIK STREET, SET DOWN PASSENGERS, CONTINUE INTO PARK CITY IN THE MUNICIPALITY OF INDIVIDUAL OF INTO PARK CITY IN THE MUNICIPALITY OF INDIVIDUAL OF INTO PARK CITY IN THE MUNICIPALITY OF INDIVIDUAL OF INTO PARK CITY IN THE MUNICIPALITY OF INTO PARK CITY OF INTO PARK CITY IN THE MUNICIPALITY OF INTO PARK CITY OF I JOHANNESBURG

FROM PARK CITY ON THE DE VILLIERS, TURN LEFT INTO HARRISON STREET, CONTINUE TURN LEFT INTO MARKET STREET, CONTINUE TURN RIGHT INTO JOHN PAGE INTO MAIN REEF TURN INTO M2, CONTINUE LEFT INTO FREEWAY, CONTINUE SAME ROUTE AS ON THE FORWARD JOURNEY.

2207EP2207EP00121273 - CHARTER SERVICE FROM BHEKISIZWE TAXI RANK TO POINT WITHIN THE PROVINCE OF KZN ONLY 12.3 NO PICKING UP OR SETTING DOWN OF PASSENGERS EN ROUTE

12.4 2207EP2207GY10121268 - DOLWANE TO NOUTU

220/EP 220/GT 10121206 - DOLWANG TO NQUTU
FROM (NKANDLA) DOLWANG TAXI RANK, TURN LEFT TO JOIN P16/2, PICK UP SET DOWN GO ON THE Y-JUNCTION, WRITTEN QUDENI AND NQUTU,
TAKE THE LEFT HAND TO JOIN P16/3, PICK UP AND SET DOWN PASSENGERS, DRIVE ON TO PASS EKOMBE POLICE STATION AND HOSPITAL, PASS
QUDENI TAXI RANK, PASS MACHUWNINI CLINIC, UP TO SLUTSHANA PICK UP AND SET DOWN PASSENGERS, ON THE STOP SIGN TURN LEFT TO JOIN SET DOWN PASSENGERS AND GO STRAIGHT TO NQUTU, AT THE 4 WAY STOP, TURN RIGHT TO SET DOWN PASSENGERS, TURN LEFT TO NQUTU TAXI RANK AND RETURN THE SAME AS ABOVE

12.5 2207EP2206YH10121270 - 8.DOLWANE TO ULUNDI.

> FROM (NKANDLA) DOLWANE TAXI RANK, TURN LEFT TO JOIN P16/2, PICK UP AND SET DOWN PASSENGERS, GO ON TILL Y-JUNCTION WRITTEN QUDENI AND NQUTU, PICK UP AND SET DOWN PASSENGERS, TAKE THE RIGHT HAND TO JOIN P90, PICK UP AND SET DOWN PASSENGERS, GO DOWN TILL NSUZE BRIDGE, GO ON AND PASS VULEKA TILL STOP SIGN, SET DOWN PASSENGERS ONLY, TURN LEFT TO JOIN P50/3, DRIVE 1KM, TURN RIGHT TO JOIN R68, GO ON AND CROSS MHLATHUZE BRIDGE, SET DOWN PASS KATAZA, JUST AFTER KATAZA, TURN LEFT, GO STRAIGHT PASS MTHONJANENI LODGE TILL STOP SIGN, TURN LEFT TO JOIN R66, GO DOWN TURN RIGHT TILL UNDER RAILWAY BRIDGE, TURN RIGHT TO ULUNDI TAXI RANK AND NO RETURN TRIPS

2207EP22068T10121256 - DOLWANE TO PIETERMARITZBURG

ZZUTEPZZUBST 101Z1256 - DULWANE TO PIETEKMAKTIZBURG
FROM (NKANDLA) DOLWANE TAXI RANK, TURN RIGHT ON P16/2, PICK UP AND SET DOWN, TO JOHNSON'S DRIFT UP TO KRANSKOP, PICK UP ON THE
STOP SIGN, TURN RIGHT SET DOWN TO JOIN R74, GO (RESTRICTED FROM PICKING UP AND SETTING DOWN) PASS KRANSKOP, BEFORE
GREYTOWN, TURN LEFT TO JOIN R33, GO AHEAD TO PASS MISAPH, AT THE STOP SIGN TURN LEFT TO JOIN R33 AND GREYTOWN ROAD, BHAMBATHA
ROAD, JUST BEFORE ENTERING THE TOWN (PIETERMARITZBURG), TURN RIGHT TO MASUKWANE TAXI RANK AND NOT RETURN TRIP.

2207EP2206LS10121257 - DOLWANE TO DURBAN 12.7

FROM (NKANDLA) DOLWANE TAXI RANK, TURN RIGHT O JOIN R16/2, DOWN TO JOHNSON'S DRIFT UP TO KRANSKOP, ON THE STOP SIGN TURN RIGHT TO JOIN R74, PASS KRANSKOP, DOWN TO STANGER, PASS STANGER AND KEEP LEFT TO JOIN N2 TO DURBAN, TURN LEFT TO JOIN VICTORY STREET, TURN LEFT TO MARKET TAXI RANK AND RETURN

12.8

2207EP2207KA10121258 - DOLWANE TO KRANSKOP FROM (NKANDLA) DOLWANE TAXI RANK, TURN RIGHT TO JOIN R16/2, PICK UP AND SET DOWN PASSENGERS TO JOHNSONS DRIFT, PICK UP AND SET DOWN PASSENGERS, CROSS THE TUGELA BRIDGE, GO UP AND PASS GCOTHOYI, PICK UP AND SET DOWN PASSENGERS, TILL TO KRANSKOP, AT THE STOP SIGN TURN RIGHT TO KRANSKOP TAXI RANK AND RETURN

2207EP2207EP00121259 - DOLWANE TO NKANDI A 12.9

2207EP2207EP200121259 - DOLWANE TO NKANDLA
FROM (NKANDLA) DOLWANE TAK RANK, TURN LEFT TO JOIN PICK UP AND SET DOWN PASSENGERS P16/2, GO AHEAD TILL Y-JUNCTION, WRITTEN
QUDENI AND NQUTU, TAKE THE RIGHT HAND, JOIN P90, PICK UP AND SET DOWN PASSENGERS, GO ON TILL NSUZE BRIDGE, NO PICK UP AND SET
DOWN, CROSS IT GO ON AND PASS VULEKA ON THE TARRED ROAD TILL STOP SIGN, TURN RIGHT TO JOIN P50/3, GO STRAIGHT TO TOWN PASS
POLICE STATION, TURN RIGHT TO NKANDLA TAXI RANK AND RETURN

12.10

2207EP22071T10121260 - DOLWANE TO ESHOWE
FROM (NKANDLA) DOLWANE TAXI RANK, TURN RIGHT TO JOIN P16/3, SET DOWN, PICK UP PASSENGERS, JUST BEFORE JOHNSONS DRIFT BRIDGE,
TURN LEFT TO JOIN P15, PICK UP AND SET DOWN PASSENGERS, GO AHEAD TILL NSUZE BRIDGE, PICK AND SET DOWN PASSENGERS, CROSS IT UP
TO LINDELA, AT THE STOP SIGN, SET DOWN PASSENGERS ONLY, RIGHT ON P15, GO AHEAD TILL STOP SIGN P50/2, TURN RIGHT, GO STRAIGHT AND
PASS GEORGE HOTEL AT ESHOWE, TAKE LEFT TO ESHOWE TAXI RANK AND RETURN.



LGKZNG14-2019-JUL

REGION: ALL

Application Number: APP0113065 1)

Applicant: TC GUMEDE 3) ID NO. 4005135342082

5)

11)

Association: CLERMONT AND KWADABEKA TAXI OWNERS ASS.

Gazette Number: LGKZNG14-2019-JUL 2)

4) Applicant Address: 3193CLERMONT ROAD CLERNAVILLE KWA-ZULU NATAL

3610

Existing Licence Holder Address: 6)

NOT APPLICABLE

7) Type of application: NEW OPERATING LICENCE

Existing Licence Holder: NOT APPLICABLE

9) Vehicle Type: MINIBUS Region: DURBAN WEST

ID NO. NOT APPLICABLE

8) Operating Licence Number: LKNKZN0111228

10) 1 X 15 (SEATED) + 0 (STANDING)

12.1 2206PC21004R00048109 - KWADABEKA A TO DURBAN

FROM KWADABEKA A TAXI RANK, PASSING KK HOSTEL TURN LEFT INTO NORTH ROAD, TURN RIGHT INTO 3RD AVENUE JOIN DINKELMAN ROAD, JOINING OTTO VOLEK ROAD, JOIN STAPLETON ROAD, JOIN M13, JOIN N3 TURN RIGHT INTO WESTERN FREEWAY, TURN RIGHT INTO GREY STREET TURN LEFT INTO WEST STREET, TURN LEFT INTO WEST STREET, TURN LEFT TURN LEFT INTO WEST STREET, TURN LEFT INTO LEOPOLD STREET, TO CITY MARKET, UNIVERSITY AVENUE TURN RIGHT INTO RANK NO. 231 WARWICK AVENUE AND RETURN WITH WARWICK AVENUE TURN LEFT INTO CANNONGATE ROAD ALONG N3 OFF RAMP AND USING THE SAME ROUTE IN THE OPPOSITE DIRECTION AND PROCEED TO KWA-DABEKA "A" TAXI RANK.

12.2 21004R2206RK00048118 - CLERMONT TO DURBAN

> FROM CLERMONT TAXI RANK TURN RIGHT INTO CLERMONT ROAD, JOIN POSSELT ROAD, TURN LEFT INTO OTTO VOLEK ROAD JOIN STAPLETON ROAD, TURN RIGHT INTO M13 JOIN N3, WESTERN FREE WAY, TURN RIGHT INTO GREY STREET, TURN LEFT INTO WEST STREET, TURN LEFT INTO ALIWAL STREET, TURN LEFT INTO PINE STREET, TURN RIGHT INTO RUSSELL STREET, TURN LEFT INTO LEOPOLD STREET, JOIN MARKET STREET, UNIVERSITY AVENUE TURN RIGHT INTO RANK NO.231 WARWICK AVENUE AND RETURN WITH WARWICK AVENUE, TURN LEFT INTO CANNONGATE ROAD ONTO N3 OFF RAMP AND USE SAME ROUTE TO CLERMONT TAXI RANK

12.3 21004R2206RK00048119 - CLERMONT TO PINETOWN

FROM CLERMONT TAXI RANK TURN RIGHT INTO CLERMONT ROAD JOIN POSSELT ROAD JOIN SHEPSTONE ROAD, TURN RIGHT INTO CROMPTON STREET, TURN RIGHT INTO UNION LANE, TURN LEFT INTO GLENUGIE ROAD JOIN MOODIE STREET, TURN RIGHT INTO HILL STREET INTO HILL STREET TAXI RANK.

RETURN

FROM HILL STREET TURN LEFT INTO MOODIE STREET JOIN GLENUGIE ROAD, TURN RIGHT INTO LAUTH STREET, TURN LEFT INTO CROMPTON STREET, TURN LEFT INTO SHEPSTONE ROAD JOIN POSSELT ROAD JOIN CLERMONT ROAD TURN RIGHT INTO NORTH ROAD TO CLERMONT TAXI

12.4 21004R2206P900048120 - CLERMONT TO WESTMEAD

> FROM CLERMONT TAXI RANK TURN INTO CLERMONT ROAD JOIN POSSELT ROAD JOIN SHEPSTONE ROAD, TURN RIGHT INTO CROMPTON STREET, TURN RIGHT INTO LAUGHT STREET, TURN LEFT INTO GLENUGIE ROAD, TURN LEFT INTO OLD MAIN ROAD, JOIN RICHMOND ROAD, TURN RIGHT INTO TRAFFORD ROAD JOIN GOODWOOD ROAD, TURN LEFT INTO MAHOGANY ROAD A TO A DESIGNATED TAXI STOP AND RETURN ALONG THE SAME ROUTE TO CLERMONT TAXI RANK.

> FROM CLERMONT TAXI RANK TURN RIGHT INTO CLERMONT ROAD JOIN POSSELT ROAD JOIN SHEPSTONE ROAD, TURN RIGHT INTO CROMPTON STREET, TURN RIGHT INTO LAUTH STREET, TURN LEFT INTO GLENUGIE ROAD, TURN RIGHT INTO OLD MAIN ROAD JOIN RICHMOND ROAD, TURN RIGHT INTO TRAFFORD ROAD JOIN HILLCLIMB ROAD TO MONZA TO A DESIGNATED TAXI STOP AND RETURN TO CLERMONT TAXI RANK ALONG THE SAME ROUTE.

FROM CLERMONT TAXI RANK TURN RIGHT INTO CLERMONT ROAD JOIN POSSELT ROAD SHEPSTONE ROAD, TURN RIGHT INTO CROMPTON STREET, TURN RIGHT INTO LAUTH STREET, TURN LEFT INTO GLENUGIE ROAD TURN RIGHT INTO OLD MAIN ROAD JOIN RICHMOND ROAD, TURN RIGHT INTO ALEXANDER ROAD, TURN LEFT TO MALCOLM ROAD, TURN RIGHT INTO CIRCUIT ROAD, TURN RIGHT INTO CLARK ROAD, TURN LEFT INTO ALEXANDER ROAD TO A DESIGNATED TAXI STOP AND RETURN ALONG THE SAME ROUTE TO CLERMONT TAXI RANK.

12.5 2206PC2206RK00050236 - KWADABEKA A TO PINETOWN

> FROM KWADABEKA A TAXI RANK, PASSING KK HOSTEL TURN LEFT INTO NORTH ROAD, TURN LEFT INTO 3RD AVENUE JOINING DINKELMAN ROAD, TURN RIGHT INTO SHEPSTONE ROAD, TURN RIGHT INTO CROMPTON STREET, TURN RIGHT INTO UNION LANE, TURN LEFT INTO GLENUGIE ROAD JOINING MOODIE STREET, TURN LEFT INTO HILL STREET, INTO HILL STREET TAXI RANK AND RETURN WITH HILL STREET, TURN LEFT INTO MOODIE STREET JOIN GLENUGIE ROAD TURN RIGHT INTO LAUTH STREET, TURN LEFT INTO CROMPTON STREET, TURN LEFT INTO SHEPSTONE ROAD TURN RIGHT INTO DINKELMAN ROAD TURN LEFT INTO NORTH ROAD, AND PROCEED TO KWA-DABEKA A TAXI RANK.

12.6 2206PC2206RK00050238 - KWADAREKA D TO PINETOWN

> FROM KWA DABEKA, D TAXI RANK, PASSING KWA- DABEKA CLINIC TURN RIGHT INTO NORTH ROAD, TURN RIGHT INTO 3RD AVENUE JOIN DINKELMAN ROAD, TURN RIGHT INTO SHEPSTONE ROAD, TURN RIGHT INTO MONTH ROAD, TURN RIGHT INTO SHE AVENDE JOIN BINGLIMAN, ROAD, TURN RIGHT INTO SHE AVENDE JOIN BINGLIMAN ROAD, TURN RIGHT INTO HILL STREET, TURN LEFT INTO MOODIE STREET JOIN GLENUGIE ROAD, TURN RIGHT INTO LAUTH STREET, TURN LEFT INTO CROMPTON STREET, TURN LEFT INTO SHEPSTONE ROAD, TURN RIGHT INTO DINKELMAN ROAD, TURN LEFT INTO 1ST AVENUE, LEFT INTO NORTH ROAD AND PROCEED TO KWA DABEKA "D" TAXI RANK.

12.7 2206PC2206LS00050241 - KWADABEKA D TO DURBAN

> FROM KWADABEKA D TAXI RANK, PASSING KWADABEKA CLINIC TURN RIGHT INTO NORTH ROAD, TURN RIGHT INTO 3RD AVENUE, JOIN DINKLEMAN ROAD, JOIN OTTO VOLEK ROAD, JOIN STAPLETON ROAD, TURN LEFT TO M13, JOIN N3, WESTERN FREE WAY, TURN RIGHT INTO GREY STREET, TURN LEFT INTO WEST STREET, TURN LEFT INTO MEST STREET, TURN LEFT INTO HIRE STREET, TURN RIGHT INTO RUSSEL STREET, TURN LEFT INTO LEOPOLD STREET, TURN RIGHT INTO CITY MARKET, UNIVERSITY AVENUE, TURN RIGHT INTO RANK NO. 231 WARWICK AVENUE AND RETURN WITH WARWICK AVENUE, TURN LEFT INTO CANNONGATE ROAD ALONG N3 OFF RAMP AND USING THE SAME ROUTE IN THE OPPOSITE DIRECTION AND PROCEED TO KWADABEKA D TAXI RANK



LGKZNG14-2019-JUL

REGION: ALL

12.8 2206PC2206LS00050243 - KK HOSTEL TO DURBAN

FROM KK TAXI RANK TURN LEFT INTO NORTH ROAD, TURN RIGHT INTO 12TH STREET JOIN DINKELMAN ROAD JOIN OTTO VOLEK ROAD, JOIN STAPLETON ROAD, TURN RIGHT INTO M13 JOIN N3, TURN RIGHT INTO WESTERN FREEWAY, TURN RIGHT INTO GREY STREET, TURN LEFT INTO WEST STREET, TURN LEFT INTO ALLWAL STREET, TURN LEFT INTO PINE STREET, TURN RIGHT INTO RUSSEL STREET, TURN LEFT INTO LEOPOLD STREET, TO CITY MARKET, UNIVERSITY AVENUE, TURN RIGHT INTO RANK NO. 231/ WARWICK AVENUE AND RETURN WITH WARWICK AVENUE TURNING LEFT INTO CANNONGATE ROAD ALONG N3 OFF RAMP AND USING THE SAME ROUTE PROCEEDING TO KK HOSTEL TAXI RANK.

12.9 2206PC2206RK00050246 - KK HOSTEL TO PINETOWN

FROM KK RANK TURN LEFT INTO NORTH ROAD, TURN RIGHT INTO 12TH STREET, JOIN DINKELMAN ROAD, TURN RIGHT INTO SHEPSTONE ROAD, TURN RIGHT INTO CROMPTON STREET, TURN RIGHT INTO UNION LANE, TURN LEFT INTO GLENUGIE ROAD, JOIN MOODIE STREET, TURN LEFT INTO HILL STREET INTO HILL STREET TAXI RANK AND RETURN WITH HILL STREET, TURN LEFT INTO MOODIE STREET, JOIN GLENUGIE ROAD, TURN RIGHT INTO LINTO LAUTH STREET, TURN LEFT INTO CROMPTON STREET, TURN LEFT INTO SHEPSTONE ROAD, TURN RIGHT INTO DINKELMAN ROAD, TURN RIGHT INTO 1ST AVENUE, TURN LEFT INTO NORTH ROAD, TURN RIGHT INTO AND INTO KK TAXI RANK.

12.10 2206PC2206RK00050247 - KK HOSTEL TO WESTMEAD

FROM KK TAXI RANK TURN LEFT INTO NORTH ROAD, TURN RIGHT INTO 12TH STREET, JOIN DINKELMAN ROAD, TURN RIGHT INTO SHEPSTONE ROAD, TURN LEFT INTO CROMPTON STREET, TURN RIGHT INTO LAUTH STREET, TURN LEFT INTO GLENUGIE ROAD, TURN RIGHT INTO OLD MAIN ROAD, RICHMOND ROAD, TURN RIGHT INTO TRAFFORD STREET, JOIN GOODWOOD ROAD, TURN LEFT INTO MAHOGANY ROAD TO A DESIGNATED TAXI STOP AND RETURN ALONG THE SAME ROUTE TO KK TAXI RANK.

FROM KK TAXI RANK TURN LEFT INTO NORTH ROAD, TURN RIGHT INTO 12TH STREET JOIN DINKELMAN ROAD, TURN RIGHT INTO SHEPSTONE ROAD, TURN RIGHT INTO CROMPTON STREET, TURN RIGHT INTO LAUGHT STREET, TURN LEFT INTO GLENUGIE ROAD, TURN RIGHT INTO OLD MAIN ROAD, RICHMOND ROAD, TURN RIGHT INTO TRAFFORD STREET JOIN HILLCLIMB ROAD, TO MONZA ROAD TO A DESIGNATED TAXI STOP, AND RETURN ALONG THE SAME ROUTE TO KK TAXI RANK.

FROM KK TAXI RANK TURN LEFT INTO NORTH ROAD, TURN RIGHT INTO 3RD AVENUE JOIN DINKELMAN
ROAD, TURN RIGHT INTO SHEPSTONE ROAD, TURN RIGHT INTO CROMPTON STREET, TURN RIGHT INTO LAUGHT ROAD, TURN LEFT INTO GLENUGIE
ROAD, TURN RIGHT INTO OLD MAIN ROAD, RICHMOND ROAD, TURN RIGHT INTO ALEXANDER ROAD, TURN LEFT INTO MALCOM ROAD, TURN RIGHT
INTO CIRCUIT ROAD, TURN RIGHT INTO CLARK ROAD, TURN LEFT UNTO ALEXANDER ROAD TO A DESIGNATED TAXI STOP, AND RETURN ALONG THE
SAME ROLITE TO KK TAXI RANK



LGKZNG14-2019-JUL

REGION: ALL

Application Number: APP0113068 1)

Applicant: TC GUMEDE 3) ID NO. 4005135342082

Association: CLERMONT AND KWADABEKA TAXI OWNERS ASS.

Gazette Number: LGKZNG14-2019-JUL 2)

4) Applicant Address 598 INKANYEZI ROAD CLERNAVILLE KWAZULU NATAL

Existing Licence Holder Address: NOT APPLICABLE 6)

Type of application: NEW OPERATING LICENCE

Existing Licence Holder: NOT APPLICABLE **ID NO.** NOT APPLICABLE

Vehicle Type: MINIBUS 9) Region: DURBAN WEST

5)

11)

Operating Licence Number: LKNKZN0112638 8)

1 X 15 (SEATED) + 0 (STANDING) 10)

12.1 2206PC21004R00048109 - KWADABEKA A TO DURBAN

> FROM KWADABEKA A TAXI RANK, PASSING KK HOSTEL TURN LEFT INTO NORTH ROAD, TURN RIGHT INTO 3RD AVENUE JOIN DINKELMAN ROAD, JOINING OTTO VOLEK ROAD, JOIN STAPLETON ROAD, JOIN M13, JOIN N3 TURN RIGHT INTO WESTERN FREEWAY, TURN RIGHT INTO GREY STREET TURN LEFT INTO WEST STREET, TURN LEFT INTO ALIWAL STREET, TURN LEFT INTO PINE STREET, TURN RIGHT INTO RESSEL STREET, TURN LEFT INTO LEOPOLD STREET, TO CITY MARKET, UNIVERSITY AVENUE TURN RIGHT INTO RANK NO. 231 WARWICK AVENUE AND RETURN WITH WARWICK AVENUE TURN LEFT INTO LEOPOLD STREET, TO CITY MARKET, UNIVERSITY AVENUE TURN RIGHT INTO RANK NO. 231 WARWICK AVENUE AND RETURN WITH WARWICK AVENUE TURN LEFT INTO CANNONGATE ROAD ALONG N3 OFF RAMP AND USING THE SAME ROUTE IN THE OPPOSITE DIRECTION AND PROCEED TO KWA-DABEKA "A" TAXI RANK.

21004R2206RK00048118 - CLERMONT TO DURBAN 12.2

> FROM CLERMONT TAXI RANK TURN RIGHT INTO CLERMONT ROAD, JOIN POSSELT ROAD, TURN LEFT INTO OTTO VOLEK ROAD JOIN STAPLETON ROAD, TURN RIGHT INTO M13 JOIN N3, WESTERN FREE WAY, TURN RIGHT INTO GREY STREET, TURN LEFT INTO WEST STREET, TURN LEFT INTO ALIWAL STREET, TURN LEFT INTO PINE STREET, TURN RIGHT INTO RUSSELL STREET, TURN LEFT INTO LEOPOLD STREET, JOIN MARKET STREET, UNIVERSITY AVENUE TURN RIGHT INTO RANK NO.231 WARWICK AVENUE AND RETURN WITH WARWICK AVENUE, TURN LEFT INTO CANNONGATE ROAD ONTO N3 OFF RAMP AND USE SAME ROUTE TO CLERMONT TAXI RANK.

12.3 21004R2206RK00048119 - CLERMONT TO PINETOWN

> FROM CLERMONT TAXI RANK TURN RIGHT INTO CLERMONT ROAD JOIN POSSELT ROAD JOIN SHEPSTONE ROAD, TURN RIGHT INTO CROMPTON STREET, TURN RIGHT INTO UNION LANE, TURN LEFT INTO GLENUGIE ROAD JOIN MOODIE STREET, TURN RIGHT INTO HILL STREET INTO HILL STREET TAXI RANK.

RETURN

FROM HILL STREET TURN LEFT INTO MOODIE STREET JOIN GLENUGIE ROAD, TURN RIGHT INTO LAUTH STREET, TURN LEFT INTO CROMPTON STREET, TURN LEFT INTO SHEPSTONE ROAD JOIN POSSELT ROAD JOIN CLERMONT ROAD TURN RIGHT INTO NORTH ROAD TO CLERMONT TAXI

12.4 21004R2206P900048120 - CLERMONT TO WESTMEAD

> FROM CLERMONT TAXI RANK TURN INTO CLERMONT ROAD JOIN POSSELT ROAD JOIN SHEPSTONE ROAD, TURN RIGHT INTO CROMPTON STREET, TURN RIGHT INTO LAUGHT STREET, TURN LEFT INTO GLENUGIE ROAD, TURN LEFT INTO OLD MAIN ROAD, JOIN RICHMOND ROAD, TURN RIGHT INTO TRAFFORD ROAD JOIN GOODWOOD ROAD, TURN LEFT INTO MAHOGANY ROAD A TO A DESIGNATED TAXI STOP AND RETURN ALONG THE SAME ROUTE TO CLERMONT TAXI RANK.

> FROM CLERMONT TAXI RANK TURN RIGHT INTO CLERMONT ROAD JOIN POSSELT ROAD JOIN SHEPSTONE ROAD. TURN RIGHT INTO CROMPTON STREET, TURN RIGHT INTO LAUTH STREET, TURN LEFT INTO GLENUGIE ROAD, TURN RIGHT INTO OLD MAIN ROAD JOIN RICHMOND ROAD, TURN RIGHT INTO TRAFFORD ROAD JOIN HILLCLIMB ROAD TO MONZA TO A DESIGNATED TAXI STOP AND RETURN TO CLERMONT TAXI RANK ALONG THE SAME ROUTE.

FROM CLERMONT TAXI RANK TURN RIGHT INTO CLERMONT ROAD JOIN POSSELT ROAD SHEPSTONE ROAD, TURN RIGHT INTO CROMPTON STREET, TURN RIGHT INTO LAUTH STREET, TURN LEFT INTO GLENUGIE ROAD TURN RIGHT INTO OLD MAIN ROAD JOIN RICHMOND ROAD, TURN RIGHT INTO ALEXANDER ROAD, TURN LEFT TO MALCOLM ROAD, TURN RIGHT INTO CIRCUIT ROAD, TURN RIGHT INTO CLARK ROAD, TURN LEFT INTO ALEXANDER ROAD TO A DESIGNATED TAXI STOP AND RETURN ALONG THE SAME ROUTE TO CLERMONT TAXI RANK.

12.5

21004R2206P900048121 - CONDITIONS
GENERAL CONDITIONS APPLICABLE TO ALL ROUTES:
1).PASSENGERS MAY BE PICKED UP AND/OR SET DOWN ONLY AT DESIGNATED TAXI RANKS OR TAXI STOPS, WHICH SHALL EXCLUDE BUS STOPS.
2) ON THE INBOUND TRIP TO DURBAN, NO PASSENGERS MAY BE PICKED UPEN ROUTE FROM ENTERING THE N3, UNTIL REACHING UNIVERSITY **AVENUE TAXI RANK NO.231**

AVENUE TAXI RANK NO.231

3) ON THE TRIP TO MOLWENI WYEBANK, NO PASSENGERS MAY BE SET DOWN UNTIL REACHING M13.

4) ENTRY OR RANKING ON PRIVATE PROPERTY IS NOT PERMITTED WITHOUT THE WRITTEN PERMISSION OF THE LANDLORD, A COPY OF WHICH MUST BE SUPPLIED TO THE BOARD.

5) WITHOUT HAVING ENTERED INTO AN AGREEMENT WITH OTHER OPERATORS ON A COMMON ROUTE, AS CONTEMPLATED BY SECTION 88(2) OF ACT 2000, THE PICKING UP OR SETTING OF PASSENGERS ON SUCH AGREEMENT MUST BE SUPPLIED TO THE BOARD.

6) AT RANKS, WHETHER ON-STREET OR OFF-STREET, ONLY THE TAXIS THAT CAN BE ACCOMADATED IN THE DEMARCATED AREA MAY OCCUPY THE RANK. EXCESS VEHICLES MUST HOLD ELSEWHERE.

7) RANK PERMITS OR LETTERS OF AUTHORITY MUST BE PRODUCED IN RESPECT OF ALL RANKS IN MUNICIPAL AREAS, IN PARTICULAR MAJOR TOWNS AND CITIES AND IN PARTICULAR INTER-PROVINCIAL DESTINATIONS.

8) THE ALLOCATION OF ANY ROUTE OR PORTION OF ROUTE IS SUBJECT TO THE CONDITION THAT IT HAS BEEN APPROVED AND ALLOCATED IN GOOD FAITH AND THAT SUCH ROUTE WILL BE INVALID SHOULD IT TRANSPIRE THAT THE ROUTE OR PORTION THERE OF WILL, OR HAS CAUSED CONFLICT DUE TO IT HAVING BEEN APPROVED BASED ON INCORRECT OR FALSE INFORMATION SUPPLIED TO THE BOARD OR AS RESULT OF AN ERROR.IN SUCH INSTANCE THE OPERATING LICENCE MUST BE RETURNED TO THE BOARD FOR CORRECTION.

9) THE VEHICLE MUST BE COVERED BY MOTOR VEHICLE INSURANCE AS WELL AS PERSONAL LIABILITY INSURANCE.

2206PC2206RK00050236 - KWADABEKA A TO PINETOWN 12.6

> FROM KWADABEKA A TAXI RANK, PASSING KK HOSTEL TURN LEFT INTO NORTH ROAD, TURN LEFT INTO 3RD AVENUE JOINING DINKELMAN ROAD, TURN RIGHT INTO SHEPSTONE ROAD, TURN RIGHT INTO CROMPTON STREET, TURN RIGHT INTO UNION LANE, TURN LEFT INTO GLENUGIE ROAD JOINING MOODIE STREET, TURN LEFT INTO HILL STREET, INTO HILL STREET TAXI RANK AND RETURN WITH HILL STREET, TURN LEFT INTO MOODIE STREET JOIN GLENUGIE ROAD TURN RIGHT INTO LAUTH STREET, TURN LEFT INTO CROMPTON STREET, TURN LEFT INTO SHEPSTONE ROAD TURN RIGHT INTO DINKELMAN ROAD TURN LEFT INTO NORTH ROAD, AND PROCEED TO KWA-DABEKA A TAXI RANK.



LGKZNG14-2019-JUL

REGION: ALL

12.7 | 2206PC2206RK00050238 - KWADABEKA D TO PINETOWN

FROM KWA DABEKA, D TAXI RANK, PASSING KWA- DABEKA CLINIC TURN RIGHT INTO NORTH ROAD, TURN RIGHT INTO 3RD AVENUE JOIN DINKELMAN ROAD, TURN RIGHT INTO SHEPSTONE ROAD, TURN RIGHT INTO CROMPTON STREET, TURN RIGHT INTO UNION LANE, TURN LEFT INTO GLENUGIE ROAD JOIN MOODIE STREET, TURN RIGHT INTO HILL STREET, INTO HILL TAXI RANK AND RETURN WITH HILL STREET, TURN LEFT INTO MOODIE STREET JOIN GLENUGIE ROAD, TURN RIGHT INTO LAUTH STREET, TURN LEFT INTO CROMPTON STREET, TURN LEFT INTO SHEPSTONE ROAD, TURN RIGHT INTO DINKELMAN ROAD, TURN LEFT INTO 1ST AVENUE, LEFT INTO NORTH ROAD AND PROCEED TO KWA DABEKA "D" TAXI RANK.

12.8 2206PC2206LS00050241 - KWADABEKA D TO DURBAN

FROM KWADABEKA D TAXI RANK, PASSING KWADABEKA CLINIC TURN RIGHT INTO NORTH ROAD, TURN RIGHT INTO 3RD AVENUE, JOIN DINKLEMAN ROAD, JOIN OTTO VOLEK ROAD, JOIN STAPLETON ROAD, TURN LEFT TO M13, JOIN N3, WESTERN FREE WAY, TURN RIGHT INTO GREY STREET, TURN LEFT INTO WEST STREET, TURN LEFT INTO HEFT INTO HEFT INTO WEST STREET, TURN LEFT INTO LEOPOLD STREET, TURN RIGHT INTO CANNONGATE ROAD ALONG N3 OFF RAMP AND USING THE SAME ROUTE IN THE OPPOSITE DIRECTION AND PROCEED TO KWADABEKA D TAXI RANK.

12.9 2206PC2206LS00050243 - KK HOSTEL TO DURBAN

FROM KK TAXI RANK TURN LEFT INTO NORTH ROAD, TURN RIGHT INTO 12TH STREET JOIN DINKELMAN ROAD JOIN OTTO VOLEK ROAD, JOIN STAPLETON ROAD, TURN RIGHT INTO M13 JOIN N3, TURN RIGHT INTO WESTERN FREEWAY, TURN RIGHT INTO GREY STREET, TURN LEFT INTO WEST STREET, TURN LEFT INTO AILWAL STREET, TURN LEFT INTO PINE STREET, TURN RIGHT INTO RUSSEL STREET, TURN LEFT INTO LEOPOLD STREET, TO CITY MARKET, UNIVERSITY AVENUE, TURN RIGHT INTO RANK NO. 231/ WARWICK AVENUE AND RETURN WITH WARWICK AVENUE TURNING LEFT INTO CANNONGATE ROAD ALONG N3 OFF RAMP AND USING THE SAME ROUTE PROCEEDING TO KK HOSTEL TAXI RANK.

12.10 2206PC2206RK00050246 - KK HOSTEL TO PINETOWN

FROM KK RANK TURN LEFT INTO NORTH ROAD, TURN RIGHT INTO 12TH STREET, JOIN DINKELMAN ROAD, TURN RIGHT INTO SHEPSTONE ROAD, TURN RIGHT INTO CROMPTON STREET, TURN RIGHT INTO UNION LANE, TURN LEFT INTO GLENUGIE ROAD, JOIN MOODIE STREET, TURN LEFT INTO HILL STREET INTO HILL STREET TAXI RANK AND RETURN WITH HILL STREET, TURN LEFT INTO MOODIE STREET, JOIN GLENUGIE ROAD, TURN RIGHT INTO LINTO LAUTH STREET, TURN LEFT INTO CROMPTON STREET, TURN LEFT INTO SHEPSTONE ROAD, TURN RIGHT INTO DINKELMAN ROAD, TURN RIGHT INTO 1ST AVENUE, TURN LEFT INTO NORTH ROAD, TURN RIGHT INTO AND INTO KK TAXI RANK.

12.11 2206PC2206RK00050247 - KK HOSTEL TO WESTMEAD

FROM KK TAXI RANK TURN LEFT INTO NORTH ROAD, TURN RIGHT INTO 12TH STREET, JOIN DINKELMAN ROAD, TURN RIGHT INTO SHEPSTONE ROAD, TURN LEFT INTO CROMPTON STREET, TURN RIGHT INTO LAUTH STREET, TURN LEFT INTO GLENUGIE ROAD, TURN RIGHT INTO OLD MAIN ROAD, RICHMOND ROAD, TURN RIGHT INTO TRAFFORD STREET, JOIN GOODWOOD ROAD, TURN LEFT INTO MAHOGANY ROAD TO A DESIGNATED TAXI STOP AND RETURN ALONG THE SAME ROUTE TO KK TAXI RANK.

FROM KK TAXI RANK TURN LEFT INTO NORTH ROAD, TURN RIGHT INTO 12TH STREET JOIN DINKELMAN ROAD, TURN RIGHT INTO SHEPSTONE ROAD, TURN RIGHT INTO CROMPTON STREET, TURN RIGHT INTO LAUGHT STREET, TURN LEFT INTO GLENUGIE ROAD, TURN RIGHT INTO OLD MAIN ROAD, RICHMOND ROAD, TURN RIGHT INTO TRAFFORD STREET JOIN HILLCLIMB ROAD, TO MONZA ROAD TO A DESIGNATED TAXI STOP, AND RETURN ALONG THE SAME ROUTE TO KK TAXI RANK.

FROM KK TAXI RANK TURN LEFT INTO NORTH ROAD, TURN RIGHT INTO 3RD AVENUE JOIN DINKELMAN ROAD, TURN LEFT INTO NORTH ROAD, TURN RIGHT INTO SHEPSTONE ROAD, TURN RIGHT INTO LAUGHT ROAD, TURN LEFT INTO GLENUGIE ROAD, TURN RIGHT INTO OLD MAIN ROAD, RICHMOND ROAD, TURN RIGHT INTO ALEXANDER ROAD, TURN LEFT INTO MALCOM ROAD, TURN RIGHT INTO CLERK ROAD, TURN LEFT UNTO ALEXANDER ROAD TO A DESIGNATED TAXI STOP, AND RETURN ALONG THE SAME ROUTE TO KK TAXI RANK.

12.19



GAZETTE

LGKZNG14-2019-JUL

	Transport Province	of KwaZulu-Natal		REGION: ALL	
1)	Application Number: APP011	3074	2)	Gazette Number: LGKZNG14-2019-JUL	
3)	Applicant: MW PHENYANE ID NO. 5102025284083 Association: NQUTHU DISTR	ICT PIONEERS TAXI ASSOC.	4)	Applicant Address: PO BOX 436 NQUTHU	
5)	Existing Licence Holder: NOT ID NO. NOT APPLICABLE	APPLICABLE	6)	3135 Existing Licence Holder Address: NOT APPLICABLE	
7)	Type of application: NEW OP	ERATING LICENCE	8)	Operating Licence Number: LGKZN0203000048	
9)	Vehicle Type: MINIBUS		10)	1 X 15 (SEATED) + 0 (STANDING)	
11)	Region: UMZINYATHI				
12.1	2207GY2207GY00050420 - FROP PASSENGERS EN ROUTE.	2207GY2207GY00050420 - FROM NQUTHU TAXI RANK TO POINT WITHIN THE PROVINCE OF KZN ONLY. NO PICKING UP OR SETTING DOWN OF PASSENGERS EN ROUTE.			
12.2	2207GY2207GY00050412 - GRA FROM GRACE SUB RANK, INTO		INTO P251 AND PF	ROCEED TO NZIMANDE MINE AND RETURN.	
12.3	2207GY2207GY00050413 - GRA FROM GRACE SUB RANK, INTO		INTO P251 AND PI	ROCEED TO NZIMANDE MINE AND RETURN.	
12.4	2207GY2206KU10047656 - NQUTU TO DURBAN FROM NQUTHU TAXI RANK INTO AND ALONG R68 TO BABANANGO, RIGHT INTO R34,PASSING THROUGH MELMOTH, RIGHT INTO R66 PASSING THROUGH ESHOWE, PROCEED ALONG R66,RIGHT INTO R102 TO NGINGINDLOVU AND PROCEED TO STANGER ALONG R102,PASSING THROUGH STANGER AND TO N2,RIGHT INTO R1020/N2 AND PROCEED DIRECT TO DURBAN INTO R102 INTO UMNGENI ROAD (R102) SETTING DOWN AT DURBAN STATION AND PROCEED ALONG UMNGENI ROAD INTO SOLDIERS WAY, RIGHT INTO LEOPOLD STREET, LEFT INTO MARKET STREET,RIGHT INTO SMITH STREET,RIGHT INTO WARWICK AVENUE, INTO UNIVERSITY AVENUE TAXI RANK AND RETURN ALONG WARWICK AVENUE, RIGHT INTO ALICE STREET, LEFT INTO ALBERT STREET.RIGHT INTO UMNGENI ROAD AND RETURN TO NQUTHU ALONG THE FORWARD ROUTE IN REVERSE.				
12.5	2207GY2202BQ10047668 - NQUTU TO NEWCASTLE FROM NQUTHU TAXI RANK INTO AND ALONG INTO AND ALONG P54 TO BLOOD RIVER, INTO R34(P41), INTO R37, LEFT INTO N11 AND PROCEED TO NEWCASTLE, INTO ALLEN STREET AT THE LAST ROBOT TURN LEFT AND RIGHT TO NEWCASTLE TAXI RANK RETURN TO NQUTHU ALONG THE FORWARD ROUTE IN REVERSE.				
12.6	2207GY2207J510047669 - NQUTHU TO EMONDLO FROM NQUTHU TO EMONDLO TAXI RANK ALONG P54,TURN OFF AT MASONDO CROSSING WHICH BECOMES R9 PICKING UP AND DROPPING OFF EN ROUTE AND RETURN ALONG THE FORWARD ROUTE IN REVERSE.				
12.7	2207GY2207J510047671 - NQUTHU TO VRYHEID FROM NQUTHU INTO AND ALONG P54,TURN OFF AT MASONDO CROSSING WHICH BECOMES R9,PROCEED ALONG MONDLO/GOBINSIMBI WHICH				
	VRYHEID.AT THE FIRST ROBO	BECOMES R14 AND PROCEED TO JUNCTION OF VRYHEID AND MELMOTH ROADS WHICH BECOMES R43 AND PROCEED TO UTRECHT STREET IN VRYHEID.AT THE FIRST ROBOT, TURN RIGHT AND SHORT LEFT VRYHEID TAXI RANK AND RETURN ALONG THE FORWARD ROUTE IN REVERSE.			
12.8	2207GY2207EP10047677 - NQUTHU TO NKANDLA FROM NQUTHU TAXI RANK INTO AND ALONG R68 TO FORT LOUIS,INTO AND ALONG P50-3 STRAIGHT TO NKANDLA TAXI RANK AND RETURN ALONG THE FORWARD ROUTE IN REVERSE.				
12.9	2207GY1205GJ10047654 - NQUTU TO JOHANNESBURG FROM NQUTHU TAXI RANK R66 PROCEED TO MNYANDU CROSSING TURN LEFT TO R33/R68 BYPASS DUNDEE ALONG VICTORIA STREET, INTO KAREL LANDMAN, JOINING R68, RIGHT INTO AND LONG N11, BY PASS NEWCASTLE AND PROCEEDING THROUGH VOLKRUST ALONG JOUBERT STREET INTO DAN PIENAAR STREET (R543) INTO AND ALONG R23 TO STANDERTON, PASSING THROUGH STANDERTON, ALONG BOTHA STREET, LOMBARD STREET KROG STREET INTO R23 BY PASSING GREYLINGSTAD AND BALFOUR TOWARDS HEIDELBERG, TURN RIGHT INTO N3, PROCEED DIRECT INTO VOSLOORUS TAXI RANK AND PROCEED INTO AND ALONG N17 TO GERMISTON TAXI RANK, OFF LOADING ONLY AND PROCEED DIRECT TO M2 INTO AND ALONG N12, PEASE ROAD INTO BARA CITY TAXI RANK AND RETURN INTO NQUTHU ALONG THE FORWARD ROUTE IN REVERSE.				
12.10		2207GY1205GJ10047655 - NQUTU TO JOHANNESBURG CBD FROM NQUTU TAXI RANK INTO R34 TO BLOODRIVER, BYPASSING UTRECHT,RIGHT INTO N11 AND PROCEED AS IN ROUTE (JOHANNESBURG)			
12.11	FROM NQUTHU TAXI RANK ALC	2207GY2207GY00047657 - NQUTU TO EMPANGENI FROM NQUTHU TAXI RANK ALONG THE SAME ROUTE AS IN 3ABOVE,UP TO NKWALINI ALONG R66 AT KWALINI TURN LEFT INTO AND ALONG R34,WHICH BECOMES MAIN ROAD AND PROCEED DIRECT TO EMPANGENI TAXI RANK AND RETURN THE FORWARD ROUTE IN REVERSE.			
12.12	2207GY2207J510047659 - NQUTU TO NONDWENI FROM NQUTHU TAXI RANK TO NONDWENI TAXI RANK ALONG MAIN ROAD (P36-2 AND RETURN ALONG THE FORWARD ROUTE IN REVERSE.(PICKING UP AND SETTING DOWN PASSENGERS EN ROUTE.				
12.13	FROM NONDWENI INTO ALONG R34 AND PROCEED INTO AND	2207J52207J500047660 - NONDWENI TO VRYHEID FROM NONDWENI INTO ALONG P63-2,LEFT INTO R48(P59-4) AND PROCEED TO MONDLO - VRYHEID ROAD CROSSING WHICH IS R17, TURN LEFT INTO R34 AND PROCEED INTO AND ALONG EAST STREET,LEFT INTO CHURCH STREET AND TURN LEFT INTO VRYHEID TAXI RANK AND RETURN ALONG FORWARD ROUTE IN RESERVE.			
12.14	2207GY2207GY00047664 - NQUTU TO QHUDENI FROM NQUTHU TAXI RANK INTO AND ALONG R68 AND AND TURN RIGHT INTO P16/3 TO P32 KWABALOYI QHUDENI AND RETURN TO NQUTHU WITH ALONG THE FOWARD ROUTE IN REVERSE.				
12.15	2207GY2207GY00047665 - SIBC FROM SIBONGILE ALONG L199	NGILE TO NQUTU 3 INTO R68 AND PROCEED INTO NQ	UTHU TAXI RANK	AND RETURN.	
12.16	2207GY2207GY00047666 - MABULULWANE TO NQUTU FROM MABULULWANE SUB TAXI RANK INTO AND ALONG D1297 INTO R68 AND PROCEED TO NQUTHU TAXI RANK AND RETURN.				
12.17	FROM KWAMBATHA TRADING	2207GY2207GY00047672 - ZICOLE TO NQUTU FROM KWAMBATHA TRADING STORE INTO AND ALONG D1347,RIGHT INTO P54 AND PROCEED TO NQUTHU TAXI RANK AND RETURN ALONG THE FORWARD ROUTE IN REVERSE.			
12.18	2207GY2207GY00047673 - ST. AUGUSTINE TO NQUTU FROM AUGUSTINE'S SCHOOL INTO AND ALONG D1361,RIGHT INTO R68 AND PROCEED TO NQUTHU TAXI RANK AND RETURN ALONG THE FORWARD ROUTE IN RESERVE.				
12 10	2207CV2207CV00047674 CILLI	TOURNIA TO MOUTH			

2207GY2207GY00047674 - SILUTSHANA TO NQUTU FROM SILUTSHANA SUB RANK INTO AND ALONG R68 TO NQUTHU TAXI RANK AND RETURN ALONG THE FORWARD ROUTE IN RESERVE



LGKZNG14-2019-JUL REGION: ALL

12.20	2207GY2207GY00047675 - HLATHI DAM TO NQUTU FROM HLATHI DAM SUB RANK INTO AND ALONG R68 TO NQUTHU TAXI RANK AND RETURN ALONG THE FORWARD ROUTE IN RESERVE.			
12.21	2207GY2207GY00047676 - ISANDLWANA TO NQUTHU FROM ISANDLWANA SUB RANK INTO AND ALONG P58,TURN LEFT INTO R68 AND PROCEED TO NQUTHU TAXI RANK AND RETURN ALONG THE FORWARD ROUTE IN REVERSE.			
12.22	2207GY2207GY00047678 - NCEPHENI TO NQUTU FROM NCEPHENI SUB TAXI RANK INTO AND ALONG P58,TURN INTO R68 AND PROCEED TO NQUTHU TAXI RANK AND RETURN ALONG THE FORWARD ROUTE IN RESERVE.			
12.23	2207GY2207GY00050375 - MABULULWANE TO NQUTU FROM MABULULWANE SUB TAXI RANK INTO AND ALONG D1297 INTO R68 AND PROCEED TO NQUTHU TAXI RANK AND RETURN.			
12.24	2207GY2207GY00050409 - HLAZAKAZI TO NQUTHO FROM HLAZAKAZI SUB TAXI RANK INTO AND ALONG D1362, INTO R68 AND PROCEED TO NQUTHU TAXI RANK AND RETURN.			
12.25	2207GY2207GY00050410 - MBOKODWENI TO NQUTU FROM MBOKODWE TO NQUTHU INTO AND ALONG L1992, INTO R68 PROCEED TO NQUTHU TAXI RANK AND RETURN.			
12.26	2207GY2207GY00050411 - GRACE SUB TO NQUTU FROM GRACE SUB RANK INTO AND ALONG P53 TO NQUTHU TAXI RANK AND RETURN.			
12.27	2207GY2207GY00050414 - GRACE SUB TO MONDLO FROM GRACE SUB RANK TO MONDLO ALONG P411 AND RETURN.			
12.28	2207GY2207GY00050415 - GRACE SUB TO DUNDEE FROM GRACE SUB RANK TO DUNDEE, INTO AND ALONG P54, LEFT INTO AND ALONG P34-2, INTO P33 INTO VICTORIA STREET, RIGHT INTO SMITH STREET, INTO THE DUNDEE TAXI RANK AND RETURN.			
12.29	2207GY2207GY00050416 - GRACE SUB TO VRYHEID FROM GRACE SUB RANK TO VRYHEID, INTO AND ALONG P54, RIGHT INTO AND ALONG P34-2, INTO KERK -CHURCH STREET, TO THE VRYHEID TAXI RANK AND RETURN,			
12.30	2207GY2207GY00050417 - GRACE SUB TO KINGSLEY FROM GRACE SUB RANK TO KINGSLEY, INTO AND ALONG P54 TO BLOODRIVER, LEFT INTO P34-2, INTO P33, LEFT INTO KINGSLEY, INTO AN APPROVED TAXI RANK AND RETURN.			
12.31	2207GY2207GY00050418 - GRACE SUB TO UTRECHT FROM GRACE SUB TAXI RANK, INTO AND ALONG P54, INTO R34 (P41), AND PROCEED TO UTRECHT, LEFT INTO UTRECHT TAXI RANK AND RETURN.			



LGKZNG14-2019-JUL

REGION: ALL

Gazette Number: LGKZNG14-2019-JUL

Application Number: APP0113077 1) 3) Applicant: TM ZUMA ID NO. 6408295249089 Association: MAFUNZE MPUMUZA INADI INCWADI T.O.A

4) **Applicant Address:** P. O BOX 214 **ELANDSKOP**

KWAZULU-NATAL

2)

Existing Licence Holder: NOT APPLICABLE **ID NO**. NOT APPLICABLE 5)

Existing Licence Holder Address: NOT APPLICABLE 6)

Type of application: NEW OPERATING LICENCE 7)

Vehicle Type: MINIBUS TAXI 9)

Region: UMGUNGUNDLOVU

Operating Licence Number: LGKZN0403000287 8)

1 X 9-16 (SEATED) + 0 (STANDING) 10)

12.1 22068T22068T00053554 - CHARTER SERVICE

> FROM MAFUNZE, MPUMUZA, INADI, INCWADI TAXI RANK TO POINTS WITHIN THE PROVINCE OF KZN ONLY. NO PICKING UP OR SETTING DOWN OF PASSENGERS ON ROUTE.

12.2 22068T22068T00053561 - DINDI TO PIETERMARITZBURG

INBOUND: FROM DINDI TERMINUS – D1126 (KPV0068) TO EAST STREET CLINIC RANK – EAST OFF BOOM (KPC0084). ROUTE: D1126, MR7, MOSES MABHIDA (EDENDALE), LANGALIBALELE (LONGMARKET), RETIEF, HOOSEN HAFFEJEE (BERG), MASUKWANA (EAST).

OUTBOUND: FROM EAST STREET CLINIC RANK – EAST OFF BOOM (KPC0084) TO DINDI TERMINUS – (KPV0068) ROUTE: MASUKWANA (EAST), BOON, PINE, MOSES MABHIDA (EDENDALE), MR7, D1126.

ALTERNATIVE ROUTINGS

NONE

11)

RESTRICTION

NONE

SPECIAL CONDITIONS

NONE

DISPUTES AGAINST MAFUNZE, MPUMUZA, INADI, INCWADI TAXI ASSOCIATION

12.3 22068T22068T00053563 - ELANDSKOP TO PIETERMARITZBURG

INBOUND: FROM ELANDSKOP – ZONDI STORE TAXI TERMINUS MR7/ D1123 (KPV0023) TO BERG STREET RANK – BELOW EAST (KPC0028). ROUTE: D1122, MR7, MOSES MABHIDA (EDENDALE), LANGALIBALELE (LONGMARKET), RETIEF, HOOSEN HAFFEJEE (BERG).

OUTBOUND: FROM EAST STREET RANK NO.5 – BELOW EAST (KPC0028) TO ELANDSKOP – ZONDI STORE TAXI TERMINUS MR &/D1122(KPV0023). ROUTE: HOOSEN HAFFEJEE (BERG), MASUKWANA (EAST), BOOM, PIETERMARITZ, PINE, MOSES MABHIDA (EDENDALE), MR7, D1122. ALTERNATIVE ROUTINGS. NONE

RESTRICTION.

SPECIAL CONDITIONS

DISPUTES AGAINST MAFUNZE, MPUMUZA, INADI, INCWADI TAXI ASSOCIATION.

12.4 22068T22068T00053559 - MAGWAGWA TO PIETERMARITZBURG

INBOUND: FROM MAGWAGWA TERMINUS – P390 (KPV0016). ROUTE: VIA P390, P399, MR7, EDENDALE, LONGMARKET, RETIEF, BERG TO EAST STREET CLINIC RANK – EAST OF BOOM (KPC0084).

OUTBOUND: FROM EAST STREET CLINIC RANK- EAST OFF BOOM (KPC0084)
ROUTE: VIA EAST, BOOM, PINE, KEATE, EDENDALE, MR7, P390, P399 TO MAGWAGWA TERMINUS – P390 (KPV0016).

12 5 22068T22068T00053560 - TAFULENI TO PIETERMARITZBURG

INBOUND: FROM TAFULENI TERMINUS - D1128 (KPV0062)

ROUTE VIA D1128, MR7, EDENDALE, LONGMARKET, RETIEF, BERG, EAST TO EAST STREET CLINIC RANK – EAST OF BOOM (KPC0084).

OUTBOUND:FROM EAST STREET CLINIC RANK- EAST OFF BOOM (KPC0084) ROUTE VIA EAST, BOOM, PINE, KEATE, EDENDALE, MR7, D1128 TO TAFULENI TERMINUS – D1128 (KPV0062)

12.6 22068T22068T00053555 - 1. MAFUNZE TO PIETERMARITZBURG

INBOUND.

FROM: MAFUNZE ROUTE VIA D1123, D1124, MR 7, EDENDALE, LONGMARKET, RETIEF, BERG TO BERG STREET RANK NO. 5 - BELOW EAST (KPC0028).

FROM BERG STREET RANK NO. 5 - BELOW EAST (KPC0028)"
ROUTE VIA BERG, EAST, PIETERMARITZ, PINE, KEATE, EDENDALE, MR 7, D1124, D1123 TO MAFUNZE – D1123(KPV0036).



LGKZNG14-2019-JUL

REGION: ALL

12.7 22068T22068T00053556 - 2. GIBSON GATE TO PITERMARITZBURG

INBOUND FROM: GIBSON GATE TERMINUS – SEVONTEIN PRISON (KPV0032). ROUTE: VIA UNNAMED ROAD, D1124, MR7, EDENDALE, LONGMARKET, RETIEF, BERG TO BERG STREET RANK NO.5 – BELOW EAST (KPC0028).

OUTBOUND FROM: BERG STREET RANK, NO. 5 BELOW EAST (KPC0028). ROUTE VIA BERG, EAST, PIETERMARITZ, PINE, KEATE, EDENDALE, MR 7, D1124, UNNAMED ROAD TO GIBSON GATE TERMINUS – SEVONTEIN PRISON (KPV0032).

12.8 22068T22068T00053557 - 3. ZONDI STORE TO PIETERMARITZBURG

INBOUND FROM: MAFAKATHINI – ZONDI STORE – D1122/P 402 (KPV0012). ROUTE VIA D1122, MR7, EDENDALE, LONGMARKET, RETIEF, BERG TO BERG STREET RANK NO.5 – BELOW EAST (KPC0028).

OUTBOUND FROM:BERG STREET RANK NO.5 BELOW EAST (KPC0028). ROUTE VIA BERG, EAST, PIETERMARITZ, PINE, KEATE, EDENDALE, MR7, D112 TO MAFAKATHINI – ZONDI STORE – D1122/P402 (KPV0012).

12.9 22068T22068T00053558 - 4. MASWAZINI TO PIETERMARITZBURG

INBOUND FROM: MASWAZINI TERMINUS – D1139 (KPV0084). ROUTE VIA D1139, P402, MR7, EDENDALE, LONGMARKET, RETIEF, BERG TO BERG STREET RANK NO.5 – BELOW EAST (KPC0028).

OUTBOUND FROM: BERG STREET RANK NO.5 BELOW EAST (KPC0028)
"ROUTE VIA BERG, EAST, PIETERMARITZ, PINE, KEATE, EDENDALE, MR7, D1139 TO MASWAZINI TERMINUS – D1139 (KPV0084)



LGKZNG14-2019-JUL

REGION: ALL

Application Number: APP0113081 Gazette Number: LGKZNG14-2019-JUL 1) 2) Applicant: GG HADEBE 3) 4) Applicant Address: ID NO. 8208210439080 894 IKHWEZI RD Association: MOLWENI WYEBANK TAXI ASSOCIATION MOLWENI LINKHILLS 3652 Existing Licence Holder: Z.C HADEBE **Existing Licence Holder Address:** 5) 6) ID NO. 8105265745082 **BOX 138** LINKHILLS KWAZULU NATAL KWA-ZULU NATAL 3652 Type of application: DECEASED TRANSFER AND NEW OPERATING Operating Licence Number: LKNKZN0125388 7) 8) LICENCE Vehicle Type: MINIBUS TAXI 1 X 9-16 (SEATED) + 0 (STANDING) 9) 10) Region: DURBAN WEST 11) 12.1 2206RK2206RK00047568 - 1. MOLWENI TO PINETOWN FROM MOLWENI TAXI RANK TURN RIGHT TO INANDA ROAD AND PROCEED PASS WATERFALL TO HILLCREST THEN TURN LEFT TO OLD MAIN ROAD AND LEFT TO M13 PROCEED AND TURN LEFT INTO OLD MAIN ROAD AND TURN RIGHT TO ANDERSON RD. INTO ANDERSON RD. TAXI RANK AND RETURN TO MOLWENI. 12.2 2206RK2206RK00047569 - 2. MOLWENI TO NEW GERMANY. FROM MOLWENI TAXI RANK TURN RIGHT TO INANDA ROAD PROCEED TURN LEFT OLD MAIN RD. AND TURN LEFT TO M13 AND TURN LEFT TO OLD MAIN ROAD IN PINETOWN AND TURN LEFT TO GLENUGIE RD. AND THEN TURN RIGHT TO LAUTH ROAD AND TURN LEFT TO CROMPTON STREET AND THEN LEFT TO SHEPSTONE RD. TO NEW GERMANY AND TURN AROUND AND RETURN BY THE SAME ROUTE. 2206RK2206R400047571 - 3, MOLWENI TO WESTMEAD. 12.3 FROM MOLWENI TAXI RANK TURN RIGHT TO INANDA RD. TURN LEFT OLD MAIN ROAD AND TURN LEFT TO M13 TURN RIGHT TO RICHMOND ROAD LEFT TO TRAFFORD ROAD LEFT TO ALEXANDER ROAD, LEFT ALEXANDER ROAD AND RETURN BY THE SAME ROUTE. 12.4 2206O52206OY00047572 - MOLWENI TO HILLCREST FROM MOLWENI TAXI RANK TURN RIGHT TO INANDA ROAD AND TURN LEFT OLD MAIN ROAD (R103) PROCEED TO A TAXI STOP NEAR BUS TOYOTA AND THEN TURN BACK AT ASHLEY DRIVE TO HILLCREST TAXI RANK AND RETURN TO MOLWENI BY THE SAME ROUTE. 12.5 2206O52206PE00047575 - MOLWENI TO WATERFALL FROM MOLWENI TAXI RANK, TURN RIGHT TO INANDA ROAD AND TURN LEFT TO LINK RD AND THEN TURN RIGHT TO ROCK ROAD AND THEN TURN RIGHT INTO INANDA ROAD AND DRIVE INTO WATERFALL TAXI RANK AND THEN BACK TO MOLWENI TAXI RANK ALONG THE SAME ROUTE. 2206NE2206RK00047577 - HILLCREST TO PINETOWN 12.6 FROM HILLCREST TAXI RANK LEFT INANDA ROAD, LEFT OLD MAIN ROAD, TURN LEFT TO M13 AND TURN LEFT TO OLD MAIN ROAD AND THEN TURN RIGHT TO ANDERSON ROAD AND INTO ANDERSON ROAD TAXI RANK AND RETURN TO HILLCREST TAXI RANK. 12.7 2206O52206OY00047578 - MOLWENI TO KLOOF FROM MOLWENI TAXI RANK TURN RIGHT TO INANDA ROAD AND TURN LEFT TO LINK ROAD AND TURN RIGHT INTO BRIDLE ROAD AND PROCEED PAST KRANSKLOOF NATURE RESERVE PROCEED ON KLOOF FALLS ROAD INTO CHURCH ROAD TURN RIGHT INTO OLD MAIN ROAD INTO VILLAGE SHOPPING CENTRE AND RETURN. 12.8 2206O52206LS00047579 - MOLWENI TO DURBAN AND RETURN FROM MOLWENI TAXI RANK TURN RIGHT TO INANDA ROAD, LEFT OLD MAIN ROAD THEN TURN LEFT INTO M13 AND LEFT INTO N3 AT PARADISE VALLEY AND PROCEED INTO DURBAN, TURN LEFT INTO BEREA ROAD NORTH, INTO OLD DUTCH ROAD, TURN RIGHT INTO MARKET ROAD, RIGHT INTO UNIVERSITY AVENUE, RIGHT TO LANCERS ROAD, RIGHT INTO WILLS ROAD PROCEED INTO THE ALLOCATED TAXI RANK. FROM WILLS ROAD TAXI RANK, RIGHT INTO WARWICK AVENUE / MARKET ROAD, LEFT INTO WEST STREET, LEFT INTO RUSSEL STREET AND PROCEED DIRECTLY TO THE WESTERN FREEWAY (N3) AND RETURN TO MOLWENI TAXI RANK ALONG THE SAME ROUTE IN THE OPPOSITE 12.9 2206OZ2206PA00047581 - WYEBANK TO NEW GERMANY - PINETOWN AND RETURN FROM WYEBANK TAXI RANK TURN LEFT TO HILLTOP ROAD, AND TURN LEFT INTO CRESCENT THEN TURN RIGHT INTO HILLTOP ROAD, TURN RIGHT FROM WYEBANK TAXI RANK TURN LEFT TO HILLTOP ROAD, AND TURN LEFT INTO CRESCENT THEN TURN RIGHT INTO HILLTOP ROAD, TURN RIGHT INTO WYEBANK ROAD, AND TURN LEFT INTO GLAMIS ROAD, THEN CROSS INTO SANDER ROAD AND TURN LEFT INTO CONVENTRY AVENUE AND LEFT INTO SANDER ROAD, AND TURN LEFT INTO ESCOM ROAD, LEFT VALLEY VIEW ROAD, RIGHT INTO LENNER ROAD, LEFT INTO FALCON ROAD, RIGHT INTO OHLEK ROAD, THEN PROCEED ON STAPLETON ROAD, RIGHT INTO OLD MAIN ROAD, RIGHT INTO SECOM ROAD, LEFT INTO SECOM ROAD, RIGHT INTO OLD MAIN ROAD, RIGHT INTO SECOM ROAD, LEFT INTO SECOM ROAD, RIGHT INTO DEVON ROAD RIGHT INTO OPPENHEIMER STREET, RIGHT INTO BEVONS ON STREET, RIGHT INTO OPPENHEIMER STREET, LEFT INTO DEVON ROAD RIGHT INTO OPPENHEIMER STREET, RIGHT INTO BEVISS ROAD, LEFT INTO CHERRY ROAD, LEFT INTO HENWOOD ROAD AND TURN AROUND ON HENWOOD ROAD TO REJON CHERRY ROAD, LEFT INTO CHERRY ROAD, LEFT INTO CROMPTON STREET, RIGHT INTO HALIFAX ROAD TO REJON CROMPTON STREET ALONG CROMPTON STREET, RIGHT INTO SCOTT ROAD, LEFT INTO MANORS ROAD, LEFT INTO GLENUGIE ROAD, THEN PROCEED ON MOODIE STREET, RIGHT INTO HILL STREET THEN JOIN ANDERSON ROAD AND RANK AT ANDERSON ROAD TAXI RANK AND RETURN TO WYBANK ALONG THE SAME ROUTE.



LGKZNG14-2019-JUL

REGION: ALL

12.10 | 2206OZ2206RK00047582 - WYEBANK TO PINETOWN AND RETURN

8.1 FROM WYEBANK TAXI RANK TURN LEFT TO CIRCLE DRIVE, PROCEED AND TURN RIGHT TO ORCHID AVENUE AND TURN LEFT INTO DAISY LANE AND TURN RIGHT INTO ALMOND AVENUE AND RIGHT INTO ALOE AVENUE AND LEFT INTO CHERRY ROAD, AND TURN RIGHT INTO CIRCLE DRIVE AND RIGHT INTO WYEBANK ROAD AND TURN RIGHT INTO THUTHUKA DRIVE AND LEFT INTO WYEBANK ROAD, RIGHT INTO UMUNGA ROAD, LEFT UMUNGA ROAD RIGHT WYBANK ROAD THEN TURN LEFT INTO GLAMIS ROAD AND TURN RIGHT INTO GORDON PIRRIE CRESCENT AND RIGHT INTO GLAMIS ROAD THEN TURN RIGHT INTO BOSSE STREET AND RIGHT INTO BOHMER ROAD CROSS INTO HIGH STREET, TURN RIGHT INTO CAMPBELL ROAD WHICH BECOMES GLENUGIE ROAD AND TURN RIGHT INTO KINGS ROAD AND LEFT INTO ANDERSON ROAD TAXI RANK AND RETURN BY THE SAME ROUTE TO WYBANK TAXI RANK.

8.2 FROM WYBANK TAXI RANK TURN LEFT INTO UMUNGA ROAD, THEN TURN RIGHT INTO UMDONI CRESCENT AND TURN LEFT INTO UMUNGA ROAD AND LEFT INTO WYBANK ROAD AND RIGHT INTO THUTHUKA DRIVE AND LEFT INTO WYBANK ROAD, THEN LEFT INTO GLAMIS ROAD, TURN RIGHT INTO BOSSE STREET, RIGHT INTO BOHMER ROAD THEN CROSS INTO HIGH SREET AND RIGHT INTO MANORS ROAD AND RIGHT INTO DOONE ROAD, LEFT INTO BEARE DRIVE, CROSS TO JOIN FAIRVIEW CRESCENT AND RIGHT INTO FRILEIGH ROAD LEFT INTO TYRONE SPY, RIGHT INTO PADFIELD ROAD AND LEFT INTO MANORS ROAD, TURN RIGHT INTO GLENUGIE ROAD AND TURN RIGHT INTO KINGS ROAD AND LEFT INTO ANDERSON ROAD INTO ANDERSON ROAD TAXI RANK AND RETURN BY THE SAME ROUTE TO WYBANK TAXI RANK.

8.3 FROM WYBANK TAXI RANK TURN RIGHT INTO DAHLIA DRIVE, RIGHT INTO ZAMOKUHLE ROAD AND TURN RIGHT INTO ROCK AND TURN RIGHT INTO WYBANK ROAD, RIGHT INTO MARIEVALE DRIVE AND TURN RIGHT INTO KRANTZVIEW ROAD AND TURN LEFT INTO EDWIN SWALES ROAD AND PROCEED INTO KLOOFLANDS ROAD AND LEFT INTO BUCKINGHAM ROAD AND LEFT INTO EMOLWENI ROAD AND RIGHT INTO DAN PIENAAR ROAD, LEFT INTO DOUGLAS ROAD AND TURN LEFT INTO KLOOF FALLS ROAD AND RIGHT INTO IMPANGELE ROAD, TURN LEFT INTO ABELIA ROAD AND RIGHT INTO CHURCH ROAD, PROCEED TO WILLINGDON AVENUE TURN RIGHT INTO PIONEER ROAD, PROCEED INTO OLD MAIN ROAD, AND TURN LEFT INTO VILLAGE ROAD LEFT INTO M13 AND TURN LEFT INTO OLD MAIN ROAD AND RIGHT INTO ANDERSON ROAD INTO ANDERSON TAXI RANK AND RETURN BY THE SAME ROUTE TO WYBANK TAXI RANK.

12.11 22060Z2206R400049196 - 9 WYEBANK AND WESTMEAD AND RETURN

FROM WYEBANK TAXI RANK TURN RIGHT INTO FANNIN ROAD, PROCEED TO UMGABABA ROAD AND TURN BACK BY THE SAME ROAD AND TURN RIGHT INTO WYEBANK ROAD, PROCEED TO PIONEER ROAD, TURN LEFT INTO M13 AND RIGHT INTO RICHMOND ROAD, TURN RIGHT TO TRAFFORD ROAD, HILLCLIMB ROAD INTO GOODWOOD ROAD, PROCEED TO P.M.C. GROUP AND RETURN BY THE SAME ROUTE AND TURN RIGHT INTO HILLCLIMB ROAD, TURN LEFT INTO SUKUZA ROAD, TURN RIGHT INTO KYLAMI ROAD, TURN LEFT INTO CIRCUIT ROAD AND TURN LEFT INTO MALCOLM ROAD, TURN RIGHT INTO ALBERT ROAD, TURN LEFT INTO WESTMEAD ROAD AND TURN LEFT INTO ROAD, CROSS INTO OLD MAIN ROAD AND TURN RIGHT INTO ANDERSON ROAD INTO ANDERSON ROAD TAXI RANK AND RETURN TO WYEBANK ALONG THE SAME ROUTE.

12.12 | 22060Z21004R00049197 - WYEBANK TO DURBAN AND RETURN

FROM MOLWENI TAXI RANK PROCEED BY WYBANK ROAD, TURN LEFT INTO GLAMIS ROAD, CROSS TO SANDER ROAD, TURN LEFT INTO CONVENTRY AVENUE, TURN RIGHT INTO SHEPSTONE ROAD, TURN LEFT INTO OLD MAIN ROAD, TURN RIGHT INTO STAPLETON ROAD, LEFT INTO M13 JOIN N3 TOWARDS DURBAN, LEFT INTO BEREA ROAD NORTH, PROCEED TO JOIN OLD DUTCH ROAD, RIGHT INTO MARKET ROAD, RIGHT INTO UNIVERSITY AVENUE, RIGHT INTO LANCERS LANE, RIGHT INTO WILLS ROAD AND RANK AT WILLS ROAD TAXI RANK.
RETURN ALONG WARWICK AVENUE/MARKET ROAD, LEFT INTO WEST STREET, LEFT INTO RUSSEL STREET AND PROCEED DIRECTLY INTO WESTERN FREEWAY (N3)AND RETURN TO MOLWENI TAXI RANKALONG THE SAME ROUTE IN THE OPPOSITE DIRECTION.



LGKZNG14-2019-JUL

REGION: ALL

Application Number: APP0113090 1)

3) Applicant: JS MANZI ID NO. 5904045787080

Association: BHOOLAS TAXI ASSOCIATION

Existing Licence Holder: NOT APPLICABLE 5) **ID NO. NOT APPLICABLE**

7) Type of application: NEW OPERATING LICENCE

Vehicle Type: MINIBUS TAXI 9١

Region: GREATER NORTH 11)

Gazette Number: LGKZNG14-2019-JUL 2)

Applicant Address: 4) D11 NGOME ROAD KWA MASHU, DURBAN KWA ZULU NATAL 4360

Existing Licence Holder Address: 6) NOT APPLICABLE

Operating Licence Number: LGKZN1403000060 8)

1 X 9-16 (SEATED) + 0 (STANDING) 10)

12.1 2206LS2206SA00055922 - BHOOLAS TAXLRANK TO PHOENIX PLAZA

> FROM BHOOLAS TAXI RANK TURN LEFT INTO INDUSTRIAL ROAD THEN LEFT AGAIN INTO PHOENIX HIGHWAY PROCEED ALONG AND TURN RIGHT INTO RYDALVALE DRIVE THEN LEFT INTO PARTHENON STREET PICK AND DROP. TURN RIGHT INTO PANDORA STREET THEN TURN LEFT AND DRIVE INTO PHOENIX TAXI RANK OR ALTERNATIVELY, PROCEED ALONG RYDAVALE DRIVE AND TURN LEFT INTO LONGCROFT DRIVE AND LEFT INTO PHOENIX HIGHWAY, LEFT INTO PARTHENON STREET AND LEFT INTO PANDORA STREET DROP OF PASSENCERS THEN TURN LEFT INTO THE PHOENIX TAXI RANK PICK UP PASSENGERS AND RETURN BACK TO BHOOLAS TAXI RANK DOING THE SAMETHING.

REVERSE ROUTE

FROM PHOENIX TAXI RANK DRIVE BACKWARDS USING THE SAME FORWARD ROUTE.

. ALTERNATIVE ROUTE: VIA GOOLAM'S SUPERMARKET AND OHLANGA CASH & CARRY. DRIVE ALONG INDUSTRIAL PARK ROAD, TURN LEFT INTO FERNHAM DRIVE AND LEFT AGAIN INTO GILHAM AVENUE AND DRIVE ALONG AS STATED IN ROUTE 3 ABOVE AND DRIVE BACK ALONG WESTHAM DRIVE THEN LEFT INTO LENHAM DRIVE AND RIGHT INTO NORTHEN DRIVE. THEN LEFT INTO PHOENIX HIGHWAY RIGHT INTO PARTHERNON STREET THEN LEFT INTO PHOENIX PLAZA.

12.2 2206LS2206TW00055924 - 3. BHOOLAS TAXI RANK TO WHITE HOUSE, PHOENIX.

FROM BHOOLAS TAXI RANK TURN LEFT INTO PHOENIX INDUSTRIAL ROAD AND THEN RIGHT INTO ABERDARE DRIVE TURN LEFT ALONG ABERDARE DRIVE AND FINALLY TURN RIGHT INTO PHOENIX HIGHWAY. RIGHT INTO STONEBRIDGE DRIVE AND THEN LEFT INTO R102

ALTERNATIVELY.

DRIVE ALONG PHOENIX HIGHWAY FROM ABERDARE DRIVE AND PROCEED STRAIGHT THEN FINALLY TURN LEFT INTO R102.TURN LEFT INTO MARSHALL DRIVE, RIGHT INTO BURNSIDE ROAD. AND THEN RIGHT INTO FIELD ROAD, RIGHT INTO SIPHOSETHU DRIVE AND THEN LEFT INTO SUGAR MILL WAY. PROCEED TO JOIN GOLF COURSE DRIVE RIGHT INTO FLANDERS DRIVE, TURN AROUND AT MONTGOMERY DRIVE THEN TURN LEFT INTO GOLF COURSE DRIVE THEN LEFT INTO CORNUBIA DRIVE AND RIGHT INTO HILLHEAD ROAD THEN TURN LEFT INTO R102 DRIVE ALONG AND PARK AT

ALTERNATIVE ROUTE:

FROM BHOOLAS TAXI RANK TURN RIGHT INTO INDUSTRIAL PARK ROAD AND LEFT INTO M25 PROCEED STRAIGHT AND TURN LEFT INTO R102 THEN DRIVE ALONG TO WHITEHOUSE.
REVERSE ROUTE:

FROM WHITEHOUSE PROCEED ALONG R102 THEN TURN RIGHT M25 AND DRIVE STRAIGHT BACK TO THE STARTING POINT USING THE SAME FORWARD ROUTE OR ALTERNATIVELY, USE THE FORWARD ROUTE AS STATED ABOVE IN 4.

3. BHOOLAS TAXI RANK TO WHITE HOUSE, PHOENIX. FROM BHOOLAS TAXI RANK TURN LEFT INTO PHOENIX INDUSTRIAL ROAD AND THEN RIGHT INTO ABERDARE DRIVE TURN LEFT ALONG ABERDARE DRIVE AND FINALLY TURN RIGHT INTO PHOENIX HIGHWAY, RIGHT INTO STONEBRIDGE DRIVE AND THEN LEFT INTO R102 AND PROCEED TO WHITE HOUSE SHOPPING CENTRE

ALTERNATIVE ROUTE:

FROM BHOOLAS TAXI RANK TURN RIGHT INTO INDUSTRIAL PARK ROAD AND LEFT INTO M25 PROCEED STRAIGHT AND TURN LEFT INTO R102 THEN DRIVE ALONG TO WHITEHOUSE. REVERSE ROUTE:

REVERSE ROUTE.
FROM WHITEHOUSE PROCEED ALONG R102 THEN TURN RIGHT M25 AND DRIVE STRAIGHT BACK TO THE STARTING POINT USING THE SAME FORWARD ROUTE OR ALTERNATIVELY, USE THE SAME FORWARD ROUTE AS STATED IN 2 ABOVE.

12.3 2206LS2206U200055925 - 4.BHOOLAS STORE TO VERULAM VIA PHOENIX RESIDENTIAL AREA.

FROM BHOOLAS TAXI RANK TURN LEFT INTO INDUSTRIAL PARK ROAD PROCEED ALONG THEN TURN LEFT INTO PHOENIX HIGHWAY AND PROCEED STRAIGHT AND TURN LEFT INTO NORTHEN DRIVE, PROCEED UNTIL R102 AND TURN LEFT INTO IT , TURN RIGHT INTO WICK STREET AND LEFT INTO AND LEFT INTO IRELAND STREET AND LEFT INTO VERULAM TAXI RANK

ALTERNATIVELY FROM BHOOLAS RANK , TURN LEFT INTO INDUSTRIAL PARK ROAD AND LEFT INTO FERNHAM DRIVE AND LEFT AGAIN INTO LEBNHAM DRIVE , THEN TURN LEFT INTO NORTHEN DRIVE AND LEFT AGAIN INTO R102 TOWARDS VERULAM , INTO WICKS STREET AND LEFT INTO IRELAND AND LEFT INTO VERULAM TAXI RANK.



LGKZNG14-2019-JUL

REGION: ALL

1)	Application Number: APP0113093	2)	Gazette Number: LGKZNG14-2019-JUL		
3)	Applicant: MM ZWANE	4)	Applicant Address:		
	ID NO. 6810295330084 Association: IKHWEZI LOCAL AND LONG DISTANCE TA		PO BOX 1796 PONGOLA		
	ASSOCIATION: INFIVEZI LOCAL AND LONG DISTANCE TA		3170		
5)	Existing Licence Holder: MBONGENI HAMILTON ZULU	6)	Existing Licence Holder Address:		
'	ID NO. 7411275479089	•	P O BOX 520		
			PONGOLA		
			3170		
7)	Type of application: NORMAL TRANSFER	8)	Operating Licence Number: LGKZN0803001286		
9)	Vehicle Type: MINIBUS	10)	1 X 15 (SEATED) + 0 (STANDING)		
11)	Region: ZULULAND				
12.1	2100HB2100HB00052390 - PONGOLA TO ONVERWACHT				
	FROM PONGOLA TAXI RANK, TURN LEFT JOIN NAUDE STREET, TURN RIGHT	TO ON	/ERWACHT AND RETURN		
12.2	2100HB2100HB00052391 - PONGOLA TO PONGOLA SUGAR MILL	10 011	ENWAGIII AND ILLIGINI.		
12.3	FROM PONGOLA TAXI RANK, TURN LEFT JOIN N2, PROCEED AND TURN RIGHT TO PONGOLA SUGAR MILL AND RETURN.				
12.3	2100HB2100HB00052392 - PONGOLA TO KWANGWANASE				
	FROM PONGOLA TAXI RANK, JOIN N2 TO GOLELA CROSSING, TURN LEFT PROCEED TO GOLELA BOARDER POST AND RETURN TO THE CROSSING,				
	TURN LEFT JOIN N2, PROCEED TO INKONKONI CROSSING (JOZINI TURN OFF), TURN LEFT JOINING JOZINI ROAD AND PROCEED TO JOZINI TOWN, PROCEED TO KWASKIIEMELELE CROSS, TURN RIGHT INTO MANGUZI ROAD AND PROCEED INTO KWANGANASE TAXI RANK AND RETURN.				
12.4	2100HB22076I10052393 - PONGOLA TO NONGOMA				
	FROM PONGOLA TAXI RANK, TURN LEFT INTO N2 AND RIGHT INTO R66, PROCEED TO MAGUDU TOWN AND PROCEED TO NONGOMA TOWN AND				
	PROCEED INTO ULUNDI CITY COMPLEX TAXI RANK AND RETURN.				
12.5	2100HB2100M110052394 - PONGOLA TO VRYHEID				
	FROM PONGOLA TAXI RANK TURN LEFT INTO N2 AND RIGHT TO R66, PROCEED TO MAGUDU TOWN AND TURN RIGHT TO R60 AND PROCEED TO				
	VRYHEID, R69, TURN INTO CHURCH STREET IN VRYHEID, TURN RIGHT INTO CICIL EMME STREET, TURN LEFT INTO UTRECHT STREET AND PROCEED TO VRYHEID TAXI RANK AND RETURN.				
12.6	2100HB2100F510052396 - PONGOLA TO NEWCASTLE				
	FROM PONGOLA TAXI RANK, TURN RIGHT INTO N2, PROCEED AND TURN LEFT JOIN COMMONDALE ROAD, TURN LEFT INTO R33 TO PAULPIETTERSBURG, MPEVANE, BLOEDRIVER, TURN RIGHT INTO R34, PROCEED AND TURN LEFT TO UTRECHT, JOIN MADADENI ROAD, PROCEED				
	TO N11, TURN RIGHT INTO NEWCASTLE TAXI RANK AND RETURN.				
12.7	2100HB2100H310052397 - PONGOLA TO PIETERMARITZBURG				
	FROM PONGOLA TAXI RANK, TURN RIGHT INTO N2, PROCEED TO COMMONDALE, TURN LEFT INTO R33, TO PAULPIETTERSBURG, VRYHEID,				
	BLOODRIVER, DUNDEE, JOIN R68 AND PROCEED TO N11, TURN LEFT INTO FIRST ROBOTS AND PROCEED, TURN RIGHT INTO R74, TURN LEFT INTO N3, PROCEED TO ESTCOURT, MOOIRIVER, HOWICK, PROCEED AND TURN OFF TO GREYTOWN ROAD, TURN RIGHT TO THE FIRST ROBOTS INTO				
	PIETERMARITZBURG CITY AND PROCEED TO CHURCH STREET AND RETURN.				
12.8	2207WK2100HB00052389 - NCONTSHANE TO PONGOLA.				
	FROM NCOTSHANE TAXI RANK B TURN RIGHT TO P343, PROCEED TO ONVERWACHT ROAD, AND TURN RIGHT PROCEED TO NAUDE STREET; TURN				
	RIGHT INTO PONGOLA TAXI RANK AND RETURN.				
12.9	2100HB2100HB00052398 - PONGOLA TO PIET RETIEF.				
	FROM PONGOLA TAXI RANK, TURN RIGHT INTO N2, PROCEED TO PIET RETIEF, TURN LEFT INTO PIET RETIEF TAXI RANK AND RETURN.				



LGKZNG14-2019-JUL

REGION: ALL

1) Application Number: APP0113101

3) Applicant: BP MBONA ID NO. 8003205309087

Association: ESTCOURT DISTRICT TAXI ASSOCIATION

5) Existing Licence Holder: NOT APPLICABLE

ID NO. NOT APPLICABLE

7) Type of application: NEW OPERATING LICENCE

9) Vehicle Type: MINIBUS

11) Region: UTHUKELA

2) Gazette Number: LGKZNG14-2019-JUL

4) Applicant Address: PO BOX 64044 ESTCOURT KWA-ZULU NATAL 3310

6) Existing Licence Holder Address:

NOT APPLICABLE

8) Operating Licence Number: LGKZN0303000135

10) 1 X 16 (SEATED) + 0 (STANDING)

12.1 | 2202EN2202EN00050204 - MHUBHENI TO ESTCOURT

2202EN2202EN00050204 - MHUBHENI TO ESTCOURT FROM MHUBHENI TO ESTCOURT FROM MHUBHENI TAXI RANK INTO D1381 LOADING AND OFFLOADING ALONG THE WAY. PASS GREYSTONE, HILTON FARM, WEMBEZI OFFLOADING AND TURN RIGHT INTO P29 NTABAMHLOPHE ROAD, OFFLOADING, INTO MARTIN ROAD, HELLET ROAD, RICHMOND ROAD, CONNOR STREET, AND TURN LEFT INTO ALEXANDRA STREET INTO TAXI RANK AND RETURN ALONG THE FORWARD ROUTE IN REVERSE. FROM MHUBHENI ALONG P17, DALTON, LOADING AND OFFLOADING ALONG THE WAY, PASS GREYSTONE, BLUE HAZE, INTO P29 NTABAMHLOPHE ROAD, INTO MARTIN ROAD, HELLET ROAD, CONNOR STREET, AND TURN LEFT INTO ALEXANDRA STREET, INTO TAXI RANK, OFFLOADING, LOADING AND RETURN.

FROM P29 INTO HARRY MILLER ROAD, RIGHT INTO SUBWAY ROAD, RIGHT INTO ALBERT STREET, LEFT INTO PHILLIP STREET, INTO ALEXANDRA STREET, INTO THE TAXI RANK AND RETURN.

FROM P29. INTO HARY MILLER ROAD, INTO SUBWAY ROAD, INTO ALBERT STREET INTO PHILLIPS STREET INTO ALEXANDRA STREET INTO TAXI RANK



LGKZNG14-2019-JUL

REGION: ALL

1)	Application Number: APP0113107		Gazette Number: LGKZNG14-2019-JUL		
'	Applicant: MS KHANYILE ID NO. 6108225567085 Association: NQUTHU DISTRICT PIONEERS TAXI ASSOC.	4)	Applicant Address: P O BOX 436 NQUTHU KWAZULU-NATAL		
	Existing Licence Holder: NOT APPLICABLE ID NO. NOT APPLICABLE	6)	3135 Existing Licence Holder Address: NOT APPLICABLE		
7)	Type of application: NEW OPERATING LICENCE	8)	Operating Licence Number: LGKZN0203000036		
9)	Vehicle Type: MINIBUS	10)	1 X 15 (SEATED) + 0 (STANDING)		
11)	Region: UMZINYATHI				
12.1	2207GY2207GY00050412 - GRACE SUB TO NZIMANDE FROM GRACE SUB RANK, INTO AND ALONG P54, INTO R34, RIGHT INTO P25	1 AND PI	ROCEED TO NZIMANDE MINE AND RETURN.		
12.2	2207GY2207GY00050413 - GRACE SUB TO NZIMANDE FROM GRACE SUB RANK, INTO AND ALONG P54, INTO R34, RIGHT INTO P25	1 AND PI	ROCEED TO NZIMANDE MINE AND RETURN.		
12.3	2207GY2206KU10047656 - NQUTU TO DURBAN FROM NQUTHU TAXI RANK INTO AND ALONG R68 TO BABANANGO, RIGHT INTO R34, PASSING THROUGH MELMOTH, RIGHT INTO R66 PASSING THROUGH ESHOWE, PROCEED ALONG R66, RIGHT INTO R102 TO NGINGINDLOVU AND PROCEED TO STANGER ALONG R102, PASSING THROUGH STANGER AND TO N2, RIGHT INTO R1020/N2 AND PROCEED DIRECT TO DURBAN INTO R102 INTO UMNGENI ROAD (R102) SETTING DOWN AT DURBAN STATION AND PROCEED ALONG UMNGENI ROAD INTO SOLDIERS WAY, RIGHT INTO LEOPOLD STREET, LEFT INTO MARKET STREET, RIGHT INTO SMITH STREET, RIGHT INTO WARWICK AVENUE, INTO UNIVERSITY AVENUE TAXI RANK AND RETURN ALONG WARWICK AVENUE, RIGHT INTO ALICE STREET, LEFT INTO ALBERT STREET, RIGHT INTO UMNGENI ROAD AND RETURN TO NQUTHU ALONG THE FORWARD ROUTE IN REVERSE.				
12.4	2207GY2202BQ10047668 - NQUTU TO NEWCASTLE FROM NQUTHU TAXI RANK INTO AND ALONG INTO AND ALONG P54 TO BLOOD RIVER, INTO R34(P41), INTO R37, LEFT INTO N11 AND PROCEED TO NEWCASTLE, INTO ALLEN STREET AT THE LAST ROBOT TURN LEFT AND RIGHT TO NEWCASTLE TAXI RANK RETURN TO NQUTHU ALONG THE FORWARD ROUTE IN REVERSE.				
12.5	2207GY2207J510047669 - NQUTHU TO EMONDLO FROM NQUTHU TO EMONDLO TAXI RANK ALONG P54, TURN OFF AT MASONDO CROSSING WHICH BECOMES R9 PICKING UP AND DROPPING OFF EN ROUTE AND RETURN ALONG THE FORWARD ROUTE IN REVERSE.				
12.6	2207GY2207J510047671 - NQUTHU TO VRYHEID				
	FROM NQUTHU INTO AND ALONG P54, TURN OFF AT MASONDO CROSSING WHICH BECOMES R9, PROCEED ALONG MONDLO/GOBINSIMBI WHICH BECOMES R14 AND PROCEED TO JUNCTION OF VRYHEID AND MELMOTH ROADS WHICH BECOMES R43 AND PROCEED TO UTRECHT STREET IN VRYHEID.AT THE FIRST ROBOT, TURN RIGHT AND SHORT LEFT VRYHEID TAXI RANK AND RETURN ALONG THE FORWARD ROUTE IN REVERSE.				
12.7	2207GY2207EP10047677 - NQUTHU TO NKANDLA				
	FROM NQUTHU TAXI RANK INTO AND ALONG R68 TO FORT LOUIS,INTO AND ALONG P50-3 STRAIGHT TO NKANDLA TAXI RANK AND RETURN ALONG THE FORWARD ROUTE IN REVERSE.				
12.8	2207GY1205GJ10047654 - NQUTU TO JOHANNESBURG FROM NQUTHU TAXI RANK R66 PROCEED TO MNYANDU CROSSING TURN LEFT TO R33/R68 BYPASS DUNDEE ALONG VICTORIA STREET, INTO KAREL LANDMAN, JOINING R68, RIGHT INTO AND LONG N11, BY PASS NEWCASTLE AND PROCEEDING THROUGH VOLKRUST ALONG JOUBERT STREET INTO DAN PIENAAR STREET (R543) INTO AND ALONG R23 TO STANDERTON, PASSING THROUGH STANDERTON, ALONG BOTHA STREET, LOMBARD STREET, KROG STREET INTO R23 BY PASSING GREYLINGSTAD AND BALFOUR TOWARDS HEIDELBERG, TURN RIGHT INTO N3, PROCEED DIRECT INTO VOSLOORUS TAXI RANK AND PROCEED INTO AND ALONG N17 TO GERMISTON TAXI RANK, OFF LOADING ONLY AND PROCEED DIRECT TO M2 INTO AND ALONG N12, PEASE ROAD INTO BARA CITY TAXI RANK AND RETURN INTO NQUTHU ALONG THE FORWARD ROUTE IN REVERSE.				
12.9	2207GY1205GJ10047655 - NQUTU TO JOHANNESBURG CBD FROM NQUTU TAXI RANK INTO R34 TO BLOODRIVER, BYPASSING UTRECHT, RIGHT INTO N11 AND PROCEED AS IN ROUTE (JOHANNESBURG)				
12.10	2207GY2207GY00047657 - NQUTU TO EMPANGENI FROM NQUTHU TAXI RANK ALONG THE SAME ROUTE AS IN 3ABOVE, UP TO NKWALINI ALONG R66 AT KWALINI TURN LEFT INTO AND ALONG R34,WHICH BECOMES MAIN ROAD AND PROCEED DIRECT TO EMPANGENI TAXI RANK AND RETURN THE FORWARD ROUTE IN REVERSE.				
12.11	2207GY2207J510047659 - NQUTU TO NONDWENI FROM NQUTHU TAXI RANK TO NONDWENI TAXI RANK ALONG MAIN ROAD (P36-2 AND RETURN ALONG THE FORWARD ROUTE IN REVERSE.(PICKING UP AND SETTING DOWN PASSENGERS EN ROUTE.				
12.12	2207J52207J500047660 - NONDWENI TO VRYHEID FROM NONDWENI INTO ALONG P63-2,LEFT INTO R48(P59-4) AND PROCEED TO MONDLO - VRYHEID ROAD CROSSING WHICH IS R17, TURN LEFT INTO R34 AND PROCEED INTO AND ALONG EAST STREET,LEFT INTO CHURCH STREET AND TURN LEFT INTO VRYHEID TAXI RANK AND RETURN ALONG FORWARD ROUTE IN RESERVE.				
12.13	2207GY2206YH10047661 - NQUTHU TO ULUNDI				
	FROM NOUTHU TAXI RANK TO ULUNDI TAXI RANK PROCEED ALONG R68 TO T-JUNCTION FROM VRYHEID TO MELMOTH (R34) RIGHT INTO AND R34, LEFT PASSENGERS ALONG THE FORWARD ROUTE IN RESERVE.				
12.14	2207GY22068T10047663 - NQUTHU TO PIETERMARITZBURG				
	FROM NQUTHU TAXI RANK PROCEED AS PER ROUTE 31 TO LADYSMITH. UP BECOMES R33/R68 VIA GLENCOE R1YSMITH TURN LEFT AT THE FIRST TRAE BYPASSING COLENSO INTO N3 AND PROCEED DIRECT TO PIETERMARITZBU OFF-RAMP, RIGHT INTO CHURCH STREET AND PROCEEDS INTO THE APPROFORWARD ROUTE IN REVERSE.	FIC LIG JRG. EN	HT INTO AND ALONG R44 INTO P325 BECOMING P544,INTO R103 ITERING PIETERMARITZBURG LEFT INTO THE CHURCH STREET		
12.15	2207GY2207GY00047664 - NQUTU TO QHUDENI FROM NQUTHU TAXI RANK INTO AND ALONG R68 AND AND TURN RIGHT INTO P16/3 TO P32 KWABALOYI QHUDENI AND RETURN TO NQUTHU WITH ALONG THE FOWARD ROUTE IN REVERSE.				
12.16	2207GY2207GY00047665 - SIBONGILE TO NQUTU FROM SIBONGILE ALONG L1993 INTO R68 AND PROCEED INTO NQUTHU TAX	(I RANK	AND RETURN.		



LGKZNG14-2019-JUL REGION: ALL

12.17	2207GY2207GY00047666 - MABULULWANE TO NQUTU FROM MABULULWANE SUB TAXI RANK INTO AND ALONG D1297 INTO R68 AND PROCEED TO NQUTHU TAXI RANK AND RETURN.			
12.18	2207GY2207GY00047672 - ZICOLE TO NQUTU FROM KWAMBATHA TRADING STORE INTO AND ALONG D1347,RIGHT INTO P54 AND PROCEED TO NQUTHU TAXI RANK AND RETURN ALONG THE FORWARD ROUTE IN REVERSE.			
12.19	2207GY2207GY00047673 - ST. AUGUSTINE TO NQUTU FROM AUGUSTINE'S SCHOOL INTO AND ALONG D1361,RIGHT INTO R68 AND PROCEED TO NQUTHU TAXI RANK AND RETURN ALONG THE FORWARD ROUTE IN RESERVE.			
12.20	2207GY2207GY00047674 - SILUTSHANA TO NQUTU FROM SILUTSHANA SUB RANK INTO AND ALONG R68 TO NQUTHU TAXI RANK AND RETURN ALONG THE FORWARD ROUTE IN RESERVE			
12.21	2207GY2207GY00047675 - HLATHI DAM TO NQUTU FROM HLATHI DAM SUB RANK INTO AND ALONG R68 TO NQUTHU TAXI RANK AND RETURN ALONG THE FORWARD ROUTE IN RESERVE.			
12.22	2207GY2207GY00047676 - ISANDLWANA TO NQUTHU FROM ISANDLWANA SUB RANK INTO AND ALONG P58,TURN LEFT INTO R68 AND PROCEED TO NQUTHU TAXI RANK AND RETURN ALONG THE FORWARD ROUTE IN REVERSE.			
12.23	2207GY2207GY00047678 - NCEPHENI TO NQUTU FROM NCEPHENI SUB TAXI RANK INTO AND ALONG P58,TURN INTO R68 AND PROCEED TO NQUTHU TAXI RANK AND RETURN ALONG THE FORWARD ROUTE IN RESERVE.			
12.24	2207GY2207GY00050375 - MABULULWANE TO NQUTU FROM MABULULWANE SUB TAXI RANK INTO AND ALONG D1297 INTO R68 AND PROCEED TO NQUTHU TAXI RANK AND RETURN.			
12.25	2207GY2207GY00050409 - HLAZAKAZI TO NQUTHO FROM HLAZAKAZI SUB TAXI RANK INTO AND ALONG D1362, INTO R68 AND PROCEED TO NQUTHU TAXI RANK AND RETURN.			
12.26	2207GY2207GY00050410 - MBOKODWENI TO NQUTU FROM MBOKODWE TO NQUTHU INTO AND ALONG L1992, INTO R68 PROCEED TO NQUTHU TAXI RANK AND RETURN.			
12.27	2207GY2207GY00050411 - GRACE SUB TO NQUTU FROM GRACE SUB RANK INTO AND ALONG P53 TO NQUTHU TAXI RANK AND RETURN.			
12.28	2207GY2207GY00050414 - GRACE SUB TO MONDLO FROM GRACE SUB RANK TO MONDLO ALONG P411 AND RETURN.			
12.29	2207GY2207GY00050415 - GRACE SUB TO DUNDEE FROM GRACE SUB RANK TO DUNDEE, INTO AND ALONG P54, LEFT INTO AND ALONG P34-2, INTO P33 INTO VICTORIA STREET, RIGHT INTO SMITH STREET, INTO THE DUNDEE TAXI RANK AND RETURN.			
12.30	2207GY2207GY00050416 - GRACE SUB TO VRYHEID FROM GRACE SUB RANK TO VRYHEID, INTO AND ALONG P54, RIGHT INTO AND ALONG P34-2, INTO KERK -CHURCH STREET, TO THE VRYHEID TAXI RANK AND RETURN,			
12.31	2207GY2207GY00050417 - GRACE SUB TO KINGSLEY FROM GRACE SUB RANK TO KINGSLEY, INTO AND ALONG P54 TO BLOODRIVER, LEFT INTO P34-2, INTO P33, LEFT INTO KINGSLEY, INTO AN APPROVED TAXI RANK AND RETURN.			
12.32	2207GY2207GY00050418 - GRACE SUB TO UTRECHT FROM GRACE SUB TAXI RANK, INTO AND ALONG P54, INTO R34 (P41), AND PROCEED TO UTRECHT, LEFT INTO UTRECHT TAXI RANK AND RETURN.			



LGKZNG14-2019-JUL

REGION: ALL

	A II II A A A A A A A A A A A A A A A A	2)	0		
1)	Application Number: APP0113112		Gazette Number: LGKZNG14-2019-JUL		
	Applicant: MS KHANYILE	4)	Applicant Address: P O BOX 436		
	ID NO. 6108225567085 Association: NQUTHU DISTRICT PIONEERS TAXI ASSOC.		NQUTHU		
			KWAZULU-NATAL		
			3135		
5)	Existing Licence Holder: NOT APPLICABLE	6)	Existing Licence Holder Address:		
	ID NO. NOT APPLICABLE	,	NOT APPLICABLE		
7)	Type of application: NEW OPERATING LICENCE	8)	Operating Licence Number: LGKZN0203000044		
1	Vehicle Type: MINIBUS	10)	1 X 15 (SEATED) + 0 (STANDING)		
11)	Region: UMZINYATHI	,			
12.1	2207GY2207GY00050412 - GRACE SUB TO NZIMANDE FROM GRACE SUB RANK, INTO AND ALONG P54, INTO R34, RIGHT INTO P25	1 AND PI	ROCEED TO NZIMANDE MINE AND RETURN		
12.2	2207GY2207GY00050413 - GRACE SUB TO NZIMANDE	1741011	NOOLES TO NEIMAN WAS INNE THE POINT.		
	FROM GRACE SUB RANK, INTO AND ALONG P54, INTO R34, RIGHT INTO P25	1 AND PI	ROCEED TO NZIMANDE MINE AND RETURN.		
12.3	2207GY2206KU10047656 - NQUTU TO DURBAN FROM NQUTHU TAXI RANK INTO AND ALONG R68 TO BABANANGO, RIGHT IN	NTO R34	PASSING THROUGH MELMOTH, RIGHT INTO R66 PASSING		
	THROUGH ESHOWE, PROCEED ALONG R66,RIGHT INTO R102 TO NGINGIND STANGER AND TO N2,RIGHT INTO R1020/N2 AND PROCEED DIRECT TO DUR				
	STATION AND PROCEED ALONG UMNGENI ROAD INTO SOLDIERS WAY, RIG	HT INTO	LEOPOLD STREET, LEFT INTO MARKET STREET, RIGHT INTO		
	SMITH STREET, RIGHT INTO WARWICK AVENUE, INTO UNIVERSITY AVENUE STREET, LEFT INTO ALBERT STREET, RIGHT INTO UMNGENI ROAD AND RET	TAXI RA URN TO	NK AND RETURN ALONG WARWICK AVENUE, RIGHT INTO ALICE NQUTHU ALONG THE FORWARD ROUTE IN REVERSE.		
12.4	2207GY2202BQ10047668 - NQUTU TO NEWCASTLE				
	FROM NQUTHU TAXI RANK INTO AND ALONG INTO AND ALONG P54 TO BLOWNEWCASTLE, INTO ALLEN STREET AT THE LAST ROBOT TURN LEFT AND RIC				
	FORWARD ROUTE IN REVERSE.		12.10.10.12 I WATER TOTAL TO RECORD THE		
12.5		FROM NOUTHU TO EMONDLO TAXI RANK ALONG P54, TURN OFF AT MASONDO CROSSING WHICH BECOMES R9 PICKING UP AND DROPPING OFF EN			
12.6	ROUTE AND RETURN ALONG THE FORWARD ROUTE IN REVERSE. 2207GY2207J510047671 - NQUTHU TO VRYHEID				
	FROM NQUTHU INTO AND ALONG P54, TURN OFF AT MASONDO CROSSING WHICH BECOMES R9, PROCEED ALONG MONDLO/GOBINSIMBI WHICH BECOMES R14 AND PROCEED TO JUNCTION OF VRYHEID AND MELMOTH ROADS WHICH BECOMES R43 AND PROCEED TO UTRECHT STREET IN VRYHEID.AT THE FIRST ROBOT, TURN RIGHT AND SHORT LEFT VRYHEID TAXI RANK AND RETURN ALONG THE FORWARD ROUTE IN REVERSE.				
12.7	2207GY2207EP10047677 - NQUTHU TO NKANDLA				
	FROM NQUTHU TAXI RANK INTO AND ALONG R68 TO FORT LOUIS,INTO AND ALONG P50-3 STRAIGHT TO NKANDLA TAXI RANK AND RETURN ALONG THE FORWARD ROUTE IN REVERSE.				
12.8	2207GY1205GJ10047654 - NQUTU TO JOHANNESBURG FROM NQUTHU TAXI RANK R66 PROCEED TO MNYANDU CROSSING TURN L		D22/D60 DVDACC DUNDEE ALONO VICTORIA CTREET INTO KAREL		
	LANDMAN, JOINING R68, RIGHT INTO AND LONG N11, BY PASS NEWCASTLE	AND PR	OCEEDING THROUGH VOLKRUST ALONG JOUBERT STREET INTO		
	DAN PIENAAR STREET (R543) INTO AND ALONG R23 TO STANDERTON,PASS KROG STREET INTO R23 BY PASSING GREYLINGSTAD AND BALFOUR TOWA				
	VOSLOORUS TAXI RANK AND PROCEED INTO AND ALONG N17 TO GERMIST	ON TAX	RANK, OFF LOADING ONLY AND PROCEED DIRECT TO M2 INTO		
12.9	AND ALONG N12, PEASE ROAD INTO BARA CITY TAXI RANK AND RETURN IN 2207GY1205GJ10047655 - NQUTU TO JOHANNESBURG CBD	TO NQU	THU ALONG THE FORWARD ROUTE IN REVERSE.		
	FROM NQUTU TAXI RANK INTO R34 TO BLOODRIVER, BYPASSING UTRECHT	RIGHT I	NTO N11 AND PROCEED AS IN ROUTE (JOHANNESBURG)		
12.10	2207GY2207GY00047657 - NQUTU TO EMPANGENI FROM NQUTHU TAXI RANK ALONG THE SAME ROUTE AS IN 3ABOVE,UP TO				
40	R34,WHICH BECOMES MAIN ROAD AND PROCEED DIRECT TO EMPANGENI T	AXI RAN	IK AND RETURN THE FORWARD ROUTE IN REVERSE.		
12.11	2207GY2207J510047659 - NQUTU TO NONDWENI FROM NQUTHU TAXI RANK TO NONDWENI TAXI RANK ALONG MAIN ROAD (P36-2 AND RETURN ALONG THE FORWARD ROUTE IN REVERSE.(PICKING UP AND SETTING DOWN PASSENGERS EN ROUTE.				
12.12	2207J52207J500047660 - NONDWENI TO VRYHEID	TO 1:0:	DI O MOMISIO DO LO COCCUMO COMO COMO COMO COMO COMO COMO		
	FROM NONDWENI INTO ALONG P63-2,LEFT INTO R48(P59-4) AND PROCEED R34 AND PROCEED INTO AND ALONG EAST STREET,LEFT INTO CHURCH ST				
	FORWARD ROUTE IN RESERVE.				
12.13	2207GY2206YH10047661 - NQUTHU TO ULUNDI				
	FROM NQUTHU TAXI RANK TO ULUNDI TAXI RANK PROCEED ALONG R68 TO BABANANGO ALONG R68, TURN LEFT TO GRAVEL ROAD P432 DOWN TO A T-JUNCTION FROM VRYHEID TO MELMOTH (R34) RIGHT INTO AND R34, LEFT INTO AND ALONG R66 INTO ULUNDI TAXI RANK AND RETURN WITH SOME PASSENGERS ALONG THE FORWARD ROUTE IN RESERVE.				
12.14	2207GY22068T10047663 - NQUTHU TO PIETERMARITZBURG				
	FROM NQUTHU TAXI RANK PROCEED AS PER ROUTE 31 TO LADYSMITH. UPON ENTERING LAD TO PIETERMARITZBURG VIA DUNDEE VIA WHICH				
	BECOMES R33/R68 VIA GLENCOE R1YSMITH TURN LEFT AT THE FIRST TRAFFIC LIGHT INTO AND ALONG R44 INTO P325 BECOMING P544,INTO R103				
	BYPASSING COLENSO INTO N3 AND PROCEED DIRECT TO PIETERMARITZBURG. ENTERING PIETERMARITZBURG LEFT INTO THE CHURCH STREET OFF-RAMP, RIGHT INTO CHURCH STREET AND PROCEEDS INTO THE APPROVED TAXI RANK OFF CHURCH STREET AND RETURN ALONG THE				
	FORWARD ROUTE IN REVERSE.				
12.15	2207GY2207GY00047664 - NQUTU TO QHUDENI FROM NQUTHU TAXI RANK INTO AND ALONG R68 AND AND TURN RIGHT INTO P16/3 TO P32 KWABALOYI QHUDENI AND RETURN TO NQUTHU WITH				
46.45	ALONG THE FOWARD ROUTE IN REVERSE.				
12.16	2207GY2207GY00047665 - SIBONGILE TO NQUTU FROM SIBONGILE ALONG L1993 INTO R68 AND PROCEED INTO NQUTHU TAXI RANK AND RETURN.				
	•				



LGKZNG14-2019-JUL REGION: ALL

12.17	2207GY2207GY00047666 - MABULULWANE TO NQUTU FROM MABULULWANE SUB TAXI RANK INTO AND ALONG D1297 INTO R68 AND PROCEED TO NQUTHU TAXI RANK AND RETURN.				
12.18	2207GY2207GY00047672 - ZICOLE TO NQUTU FROM KWAMBATHA TRADING STORE INTO AND ALONG D1347,RIGHT INTO P54 AND PROCEED TO NQUTHU TAXI RANK AND RETURN ALONG THE FORWARD ROUTE IN REVERSE.				
12.19	2207GY2207GY20047673 - ST. AUGUSTINE TO NQUTU FROM AUGUSTINE'S SCHOOL INTO AND ALONG D1361,RIGHT INTO R68 AND PROCEED TO NQUTHU TAXI RANK AND RETURN ALONG THE FORWARD ROUTE IN RESERVE.				
12.20	2207GY2207GY00047674 - SILUTSHANA TO NQUTU FROM SILUTSHANA SUB RANK INTO AND ALONG R68 TO NQUTHU TAXI RANK AND RETURN ALONG THE FORWARD ROUTE IN RESERVE				
12.21	2207GY2207GY00047675 - HLATHI DAM TO NQUTU FROM HLATHI DAM SUB RANK INTO AND ALONG R68 TO NQUTHU TAXI RANK AND RETURN ALONG THE FORWARD ROUTE IN RESERVE.				
12.22	2207GY2207GY00047676 - ISANDLWANA TO NQUTHU FROM ISANDLWANA SUB RANK INTO AND ALONG P58,TURN LEFT INTO R68 AND PROCEED TO NQUTHU TAXI RANK AND RETURN ALONG THE FORWARD ROUTE IN REVERSE.				
12.23	2207GY2207GY00047678 - NCEPHENI TO NQUTU FROM NCEPHENI SUB TAXI RANK INTO AND ALONG P58,TURN INTO R68 AND PROCEED TO NQUTHU TAXI RANK AND RETURN ALONG THE FORWARD ROUTE IN RESERVE.				
12.24	2207GY2207GY00050375 - MABULULWANE TO NQUTU FROM MABULULWANE SUB TAXI RANK INTO AND ALONG D1297 INTO R68 AND PROCEED TO NQUTHU TAXI RANK AND RETURN.				
12.25	2207GY2207GY00050409 - HLAZAKAZI TO NQUTHO FROM HLAZAKAZI SUB TAXI RANK INTO AND ALONG D1362, INTO R68 AND PROCEED TO NQUTHU TAXI RANK AND RETURN.				
12.26	2207GY2207GY00050410 - MBOKODWENI TO NQUTU FROM MBOKODWE TO NQUTHU INTO AND ALONG L1992, INTO R68 PROCEED TO NQUTHU TAXI RANK AND RETURN.				
12.27	2207GY2207GY00050411 - GRACE SUB TO NQUTU FROM GRACE SUB RANK INTO AND ALONG P53 TO NQUTHU TAXI RANK AND RETURN.				
12.28	2207GY2207GY00050414 - GRACE SUB TO MONDLO FROM GRACE SUB RANK TO MONDLO ALONG P411 AND RETURN.				
12.29	2207GY2207GY00050415 - GRACE SUB TO DUNDEE FROM GRACE SUB RANK TO DUNDEE, INTO AND ALONG P54, LEFT INTO AND ALONG P34-2, INTO P33 INTO VICTORIA STREET, RIGHT INTO SMITH STREET, INTO THE DUNDEE TAXI RANK AND RETURN.				
12.30	2207GY2207GY00050416 - GRACE SUB TO VRYHEID FROM GRACE SUB RANK TO VRYHEID, INTO AND ALONG P54, RIGHT INTO AND ALONG P34-2, INTO KERK -CHURCH STREET, TO THE VRYHEID TAXI RANK AND RETURN,				
12.31	2207GY2207GY00050417 - GRACE SUB TO KINGSLEY FROM GRACE SUB RANK TO KINGSLEY, INTO AND ALONG P54 TO BLOODRIVER, LEFT INTO P34-2, INTO P33, LEFT INTO KINGSLEY, INTO AN APPROVED TAXI RANK AND RETURN.				
12.32	2207GY2207GY00050418 - GRACE SUB TO UTRECHT FROM GRACE SUB TAXI RANK, INTO AND ALONG P54, INTO R34 (P41), AND PROCEED TO UTRECHT, LEFT INTO UTRECHT TAXI RANK AND RETURN.				

MUNICIPAL NOTICES • MUNISIPALE KENNISGEWINGS

MUNICIPAL NOTICE 98 OF 2019



Notice Date: <u>2019/06/07</u>

MUNICIPAL NOTICE <u>UMFOLOZI MUNICIPALITY</u>

RESOLUTION LEVYING PROPERTY RATES FOR THE FINANCIAL YEAR 1 JULY 2019 TO 30 JUNE 2020

Notice is hereby given in terms of section 14(1) and (2) of the Local Government:

Municipal Property Rates Act, 2004; that the Council resolved by way of council resolution number

MBM01548, to levy the rates on property reflected in the schedule below with effect from 1 July 2019.

	Cent amount in the Rand determined
CATEGORIES F PROPERTY RATES	for the relevant property category
Agricultural	0.00300
Business/Hotel	0.04790
Industrial	0.04790
Residential	0.01200
Public Service Purposes	0.05390
Public Service Infrastructure	0.00300
Church/PBO	Exempt
Municipal Properties	Exempt

Full details of the Council resolution and rebates, reductions and exclusions specific to each category of owners of properties or owners of a specific category of properties as determined through criteria in the municipality's rates policy are available for inspection on the municipality's offices and all public libraries.

NAME: MR KE GAMEDE

DESIGNATION: MUNICIPAL MANAGER

P O BOX 96 KWAMBONAMBI

3915

035 580 1421

MUNICIPAL NOTICE 99 OF 2019



LOCAL MUNICIPALITY OFFICE OF THE MUNICIPAL MANAGER

P. O. BOX 71, BERGVILLE, 3350

IN TERMS OF SECTION 35(1) OF READ WITH SECTION 37(4) OF THE SPATIAL PLANNING AND LAND USE MANAGEMENT ACT, 2013 AND SECTION 8(1)(a) OF THE OKHAHLAMBA SPATIAL PLANNING AND LAND USE MANAGEMENT BY-LAW: ESTABLISHMENT OF THE OKHAHLAMBA MUNICIPALITY PLANNING TRIBUNAL AND APPOINTMENT OF MEMBERS TO SERVE ON THE OKHAHLAMBA MUNICIPAL PLANNING TRIBUNAL IN TERMS OF THE SPATIAL PLANNING AND LAND USE MANAGEMENT ACT NO. 16 OF 2013 SECTION 35 (1) AND THE OKHAHLAMBA MUNICIPAL SPATIAL PLANNING AND LAND USE MANAGEMENT BY-LAW SECTION 8 (1) (a) In terms of Section 35(1) read with Section 37(4) of the Spatial Planning and Land Use Management Act, 2013 (Act No. 16 of 2013) and Section 8(1)(a) of the Okhahlamba Spatial Planning and Land Use Management Bylaw, the Okhahlamba Municipal Council has established a Municipal Planning Tribunal and has appointed the following persons as Tribunal members for a period of five years:

Internal Members:

Mr. Mongezi Mlotshwa (Chairperson)

Mr. Zaid Motala (Deputy Chairperson)

Mr. Sifiso Nene

Mr. Mlungisi Hlatshwayo

Mrs. Londiwe Motaung

Miss Andile Nkosi

Mr. Thembinkosi Langa

External Members:

Mr Walter Van Rensburg Mr Prabin Govender Mr Wynand Viljoen (Deputy Chairperson)

MR. S.N MALINGA MUNICIPAL MANAGER OKHAHLAMBA LOCAL MUNICIPALITY

MUNICIPAL NOTICE 100 OF 2019

UMASIPALA WASOLUNDI

Private Bag X17 Ulundi 3838



ULUNDI MUNICIPALITY

Tel: 035 - 8745100 Fax: 035 - 8745174/0866022580 E-mail: nmthabela@ulundi.gov.za

RESOLUTION ON LEVYING PROPERTY RATES IN TERMS OF SECTION 14 OF THE LOCAL GOVERNMENT: MUNICIPAL PROPERTY RATES ACT, 2004. (ACT NO. 6 of 2004).

MUNICIPAL NOTICE NO: 16 of 2018/201927 JUNE 2019

RESOLUTION LEVYING PROPERTY RATES FOR THE FINANCIAL YEAR 1 JULY 2019 TO 30 JUNE 2020

Notice is hereby given in terms of Section 14 of the Local Government: Municipal Property Rates Act, No. 6 of 2004 and Local Government: Municipal Amendment Act, No. 29 of 2014, that the Council resolved by way of council resolution number A2/4, on the 29th of May 2019 to levy the rates on properties as reflected in the schedule below with effect from 1 July 2019.

	Tariff: Cent amount		
Category of property	in the Rand	Impermissible	Rebate
Residential property	0.01668	R15 000	R45 000
Business and	0.03337		
commercial property		-	-
State owned properties	0.03337		
		-	-
Agricultural property	0.00418	-	-
Specialized non-market	0.01668		
property		-	-
Vacant land	0.03337	-	_

Full details of the Council resolution and rebates, reductions and exclusions specific to each category of owners of properties or owners of a specific category of properties as determined through criteria in the municipality's rates policy are available for inspection on the municipality's offices, website (www.ulundi.gov.za) and all public libraries.

NAME: N G ZULU

DESIGNATION: MUNICIPAL MANAGER

PRIVATE BAG X 17

ULUNDI 3838

TEL: 035 874 5100

Printed by and obtainable from the Government Printer, Bosman Street, Private Bag X85, Pretoria, 0001. Contact Centre Tel: 012-748 6200. eMail: info.egazette@gpw.gov.za Publications: Tel: (012) 748 6053, 748 6061, 748 6065