

KwaZulu-Natal Province KwaZulu-Natal Provinsie

ISIFUNDAZWE SAKWAZULU-NATALI

Provincial Gazette • Provinsiale Koerant • Igazethi Yesifundazwe


(Registered at the post office as a newspaper) • (As 'n nuusblad by die poskantoor geregistreer) (Irejistiwee njengephephandaba eposihhovisi)

PIETERMARITZBURG

Vol. 13

1 AUGUST 2019 1 AUGUSTUS 2019 1 KUNCWABA 2019 No. 2105

PART1 OF 2



IMPORTANT NOTICE OF OFFICE RELOCATION

GOVERNMENT PRINTING WORKS PUBLICATIONS SECTION

Dear valued customer,

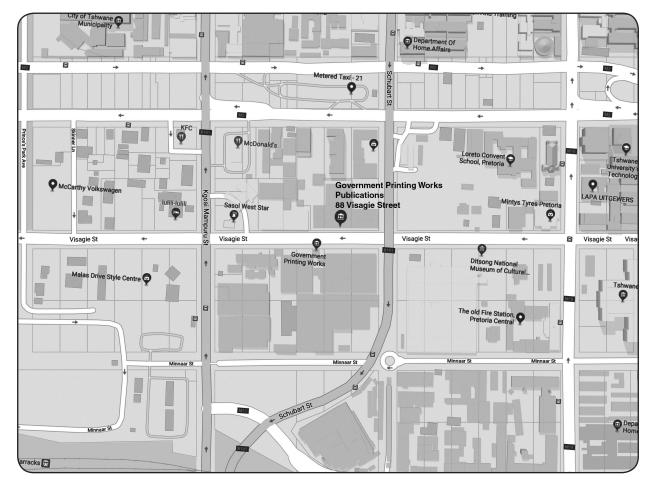
We would like to inform you that with effect from the 1st of November 2019, the Publications Section will be relocating to a new facility at the corner of **Sophie de Bruyn** and **Visagie Street**, **Pretoria**. The main telephone and facsimile numbers as well as the e-mail address for the Publications Section will remain unchanged.

Our New Address: 88 Visagie Street Pretoria 0001

Should you encounter any difficulties in contacting us via our landlines during the relocation period, please contact:

Ms Maureen Toka Assistant Director: Publications Cell: 082 859 4910 Tel: 012 748-6066

We look forward to continue serving you at our new address, see map below for our new location.



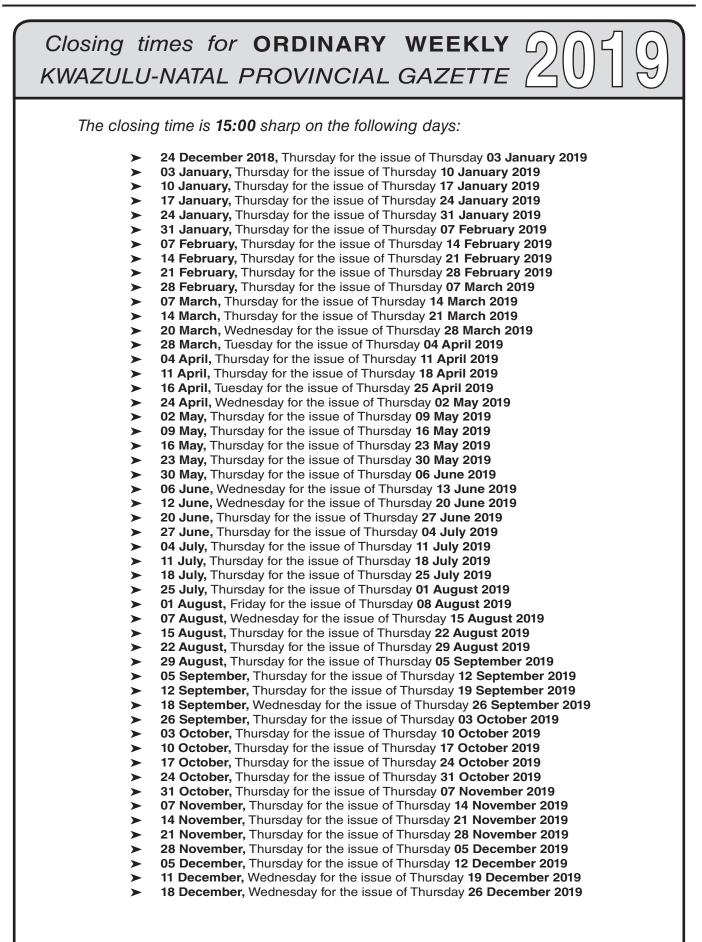
IMPORTANT NOTICE:

THE GOVERNMENT PRINTING WORKS WILL NOT BE HELD RESPONSIBLE FOR ANY ERRORS THAT MIGHT OCCUR DUE TO THE SUBMISSION OF INCOMPLETE / INCORRECT / ILLEGIBLE COPY.

NO FUTURE QUERIES WILL BE HANDLED IN CONNECTION WITH THE ABOVE.

CONTENTS

		Gazette No.	Page No.
	GENERAL NOTICES • ALGEMENE KENNISGEWINGS		
38	Public Finance Management Act (1/1999): Appointment of One Independent Audit Committee Member (One member)	2105	12
	PROVINCIAL NOTICES • PROVINSIALE KENNISGEWINGS		
104	Municipal Finance Management Act (56/2003): Dr Nkosazana Dlamini Zuma Municipality: Final IDP, SDF, Budget and Tariffs of Charges for 2019/2020	2105	13
105	Municipal Property Rates Act (6/2004): Dr Nkosazana Dlamini Zuma Municipality: Public notice calling for inspection of the supplementary valuation roll and lodging of objections	2105	22
106	National Road Traffic Act (93/1996): Appointment of a New Registering Authority	2105	24
106	Nasionale Padverkeerswet (93/1996): Aanstelling van Nuwe Registrasie-Owerheid	2105	25
107	National Road Traffic Act (93/1996): Appointment of a New Registering Authority	2105	26
107	Nasionale Padverkeerswet (93/1996): Aanstelling van Nuwe Registrasie-Owerheid	2105	27
108	Spatial Planning and Land Use Management Act (16/2013): Zululand District Joint Municipal Planning		
	Tribunal is in a position to commence its duties	2105	28
109	National Environmental Management Act (107/1998): Adoption of the Environmental Management		
	Framework for the uMgungundlovu District Municipality	2105	29
109	Nasionale Wet op Omgewingsbestuur (107/1998): Aanvaarding van die Omgewingsbestuursraamwerk vir		
	die uMgungundlovu Munisipaliteit	2105	30
110	Local Government: Municipal Property Rates Act (6/2004): Okhahlamba Local Municipality: Resolution		
	levying property rates for the financial year 1 July 2019 to 30 June 2020	2105	32
30	Road Carrier Permits: KwaZulu-Natal	2105	35
	MUNICIPAL NOTICES • MUNISIPALE KENNISGEWINGS		
101	City of Umhlathuze: Erratum: Calling for inspection of the Ninth Supplementary Valuation Roll and Lodging of Objections against the Valuation of a Property	2105	211
102	Local Government: Municipal Property Rates Act (6/2004): Mthonjaneni Municipality: Resolution levying		
	property rates for the financial year 1 July 2019 to 30 June 2020	2105	212
103	Local Government: Municipal Property Rates Act (6/2004): Msinga Municipality: Resolution levying property		
	rates in terms of section 14 of the Act	2105	214



LIST OF TARIFF RATES FOR PUBLICATION OF NOTICES

COMMENCEMENT: 1 APRIL 2018

NATIONAL AND PROVINCIAL

Notice sizes for National, Provincial & Tender gazettes 1/4, 2/4, 3/4, 4/4 per page. Notices submitted will be charged at R1008.80 per full page, pro-rated based on the above categories.

Pricing for National, Provincial - Variable Priced Notices					
Notice Type	New Price (R)				
Ordinary National, Provincial	1/4 - Quarter Page	252.20			
Ordinary National, Provincial	2/4 - Half Page	504.40			
Ordinary National, Provincial	3/4 - Three Quarter Page	756.60			
Ordinary National, Provincial	4/4 - Full Page	1008.80			

EXTRA-ORDINARY

All Extra-ordinary National and Provincial gazette notices are non-standard notices and attract a variable price based on the number of pages submitted.

The pricing structure for National and Provincial notices which are submitted as **Extra ordinary submissions** will be charged at R3026.32 per page.

The **Government Printing Works** (**GPW**) has established rules for submitting notices in line with its electronic notice processing system, which requires the use of electronic *Adobe* Forms. Please ensure that you adhere to these guidelines when completing and submitting your notice submission.

CLOSING TIMES FOR ACCEPTANCE OF NOTICES

- 1. The *Government Gazette* and *Government Tender Bulletin* are weekly publications that are published on Fridays and the closing time for the acceptance of notices is strictly applied according to the scheduled time for each gazette.
- 2. Please refer to the Submission Notice Deadline schedule in the table below. This schedule is also published online on the Government Printing works website <u>www.gpwonline.co.za</u>

All re-submissions will be subject to the standard cut-off times. **All notices received after the closing time will be rejected**.

Government Gazette Type	Publication Frequency	Publication Date	Submission Deadline	Cancellations Deadline
National Gazette	Weekly	Friday	Friday 15h00 for next Friday	Tuesday, 15h00 - 3 working days prior to publication
Regulation Gazette	Weekly	Friday	Friday 15h00 for next Friday	Tuesday, 15h00 - 3 working days prior to publication
Petrol Price Gazette	Monthly	Tuesday before 1st Wednesday of the month	One day before publication	1 working day prior to publication
Road Carrier Permits	Weekly	Friday	Thursday 15h00 for next Friday	3 working days prior to publication
Unclaimed Monies (Justice, Labour or Lawyers)	January / September 2 per year	Last Friday	One week before publication	3 working days prior to publication
Parliament (Acts, White Paper, Green Paper)	As required	Any day of the week	None	3 working days prior to publication
Manuals	Bi- Monthly	2nd and last Thursday of the month	One week before publication	3 working days prior to publication
State of Budget (National Treasury)	Monthly	30th or last Friday of the month	One week before publication	3 working days prior to publication
Extraordinary Gazettes	As required	Any day of the week	Before 10h00 on publication date	Before 10h00 on publication date
Legal Gazettes A, B and C	Weekly	Friday	One week before publication	Tuesday, 15h00 - 3 working days prior to publication
Tender Bulletin	Weekly	Friday	Friday 15h00 for next Friday	Tuesday, 15h00 - 3 working days prior to publication
Gauteng	Weekly	Wednesday	Two weeks before publication	3 days after submission deadline
Eastern Cape	Weekly	Monday	One week before publication	3 working days prior to publication
Northern Cape	Weekly	Monday	One week before publication	3 working days prior to publication
North West	Weekly	Tuesday	One week before publication	3 working days prior to publication
KwaZulu-Natal	Weekly	Thursday	One week before publication	3 working days prior to publication
Limpopo	Weekly	Friday	One week before publication	3 working days prior to publication
Mpumalanga	Weekly	Friday	One week before publication	3 working days prior to publication

Government Gazette Type	Publication Frequency	Publication Date	Submission Deadline	Cancellations Deadline
Gauteng Liquor License Gazette	Monthly	Wednesday before the First Friday of the month	Two weeks before publication	3 working days after submission deadline
Northern Cape Liquor License Gazette	Monthly	First Friday of the month	Two weeks before publication	3 working days after submission deadline
National Liquor License Gazette	Monthly	First Friday of the month	Two weeks before publication	3 working days after submission deadline
Mpumalanga Liquor License Gazette	Bi-Monthly	Second & Fourth Friday	One week before publication	3 working days prior to publication

EXTRAORDINARY GAZETTES

3. *Extraordinary Gazettes* can have only one publication date. If multiple publications of an *Extraordinary Gazette* are required, a separate Z95/Z95Prov *Adobe* Forms for each publication date must be submitted.

NOTICE SUBMISSION PROCESS

- 4. Download the latest *Adobe* form, for the relevant notice to be placed, from the **Government Printing Works** website <u>www.gpwonline.co.za</u>.
- 5. The *Adobe* form needs to be completed electronically using *Adobe Acrobat / Acrobat Reader*. Only electronically completed *Adobe* forms will be accepted. No printed, handwritten and/or scanned *Adobe* forms will be accepted.
- 6. The completed electronic *Adobe* form has to be submitted via email to <u>submit.egazette@gpw.gov.za</u>. The form needs to be submitted in its original electronic *Adobe* format to enable the system to extract the completed information from the form for placement in the publication.
- 7. Every notice submitted **must** be accompanied by an official **GPW** quotation. This must be obtained from the *eGazette* Contact Centre.
- 8. Each notice submission should be sent as a single email. The email **must** contain **all documentation relating to a particular notice submission**.
 - 8.1. Each of the following documents must be attached to the email as a separate attachment:
 - 8.1.1. An electronically completed *Adobe* form, specific to the type of notice that is to be placed.
 - 8.1.1.1. For National *Government Gazette* or *Provincial Gazette* notices, the notices must be accompanied by an electronic Z95 or Z95Prov *Adobe* form
 - 8.1.1.2. The notice content (body copy) **MUST** be a separate attachment.
 - 8.1.2. A copy of the official **Government Printing Works** quotation you received for your notice. (*Please see Quotation section below for further details*)
 - 8.1.3. A valid and legible Proof of Payment / Purchase Order: **Government Printing Works** account customer must include a copy of their Purchase Order. **Non-Government Printing Works** account customer needs to submit the proof of payment for the notice
 - 8.1.4. Where separate notice content is applicable (Z95, Z95 Prov and TForm 3, it should **also** be attached as a separate attachment. (*Please see the Copy Section below, for the specifications*).
 - 8.1.5. Any additional notice information if applicable.

- 9. The electronic *Adobe* form will be taken as the primary source for the notice information to be published. Instructions that are on the email body or covering letter that contradicts the notice form content will not be considered. The information submitted on the electronic *Adobe* form will be published as-is.
- 10. To avoid duplicated publication of the same notice and double billing, Please submit your notice ONLY ONCE.
- 11. Notices brought to **GPW** by "walk-in" customers on electronic media can only be submitted in *Adobe* electronic form format. All "walk-in" customers with notices that are not on electronic *Adobe* forms will be routed to the Contact Centre where they will be assisted to complete the forms in the required format.
- 12. Should a customer submit a bulk submission of hard copy notices delivered by a messenger on behalf of any organisation e.g. newspaper publisher, the messenger will be referred back to the sender as the submission does not adhere to the submission rules.

QUOTATIONS

- 13. Quotations are valid until the next tariff change.
 - 13.1. Take note: GPW's annual tariff increase takes place on 1 April therefore any quotations issued, accepted and submitted for publication up to 31 March will keep the old tariff. For notices to be published from 1 April, a quotation must be obtained from GPW with the new tariffs. Where a tariff increase is implemented during the year, GPW endeavours to provide customers with 30 days' notice of such changes.
- 14. Each quotation has a unique number.
- 15. Form Content notices must be emailed to the eGazette Contact Centre for a quotation.
 - 15.1. The *Adobe* form supplied is uploaded by the Contact Centre Agent and the system automatically calculates the cost of your notice based on the layout/format of the content supplied.
 - 15.2. It is critical that these *Adobe* Forms are completed correctly and adhere to the guidelines as stipulated by **GPW**.

16. APPLICABLE ONLY TO GPW ACCOUNT HOLDERS:

- 16.1. GPW Account Customers must provide a valid GPW account number to obtain a quotation.
- 16.2. Accounts for **GPW** account customers **must** be active with sufficient credit to transact with **GPW** to submit notices.
 - 16.2.1. If you are unsure about or need to resolve the status of your account, please contact the GPW Finance Department prior to submitting your notices. (If the account status is not resolved prior to submission of your notice, the notice will be failed during the process).

17. APPLICABLE ONLY TO CASH CUSTOMERS:

- 17.1. Cash customers doing **bulk payments** must use a **single email address** in order to use the **same proof of payment** for submitting multiple notices.
- 18. The responsibility lies with you, the customer, to ensure that the payment made for your notice(s) to be published is sufficient to cover the cost of the notice(s).
- 19. Each quotation will be associated with one proof of payment / purchase order / cash receipt.

19.1. This means that the quotation number can only be used once to make a payment.

COPY (SEPARATE NOTICE CONTENT DOCUMENT)

- 20. Where the copy is part of a separate attachment document for Z95, Z95Prov and TForm03
 - 20.1. Copy of notices must be supplied in a separate document and may not constitute part of any covering letter, purchase order, proof of payment or other attached documents.

The content document should contain only one notice. (You may include the different translations of the same notice in the same document).

20.2. The notice should be set on an A4 page, with margins and fonts set as follows:

Page size = A4 Portrait with page margins: Top = 40mm, LH/RH = 16mm, Bottom = 40mm; Use font size: Arial or Helvetica 10pt with 11pt line spacing;

Page size = A4 Landscape with page margins: Top = 16mm, LH/RH = 40mm, Bottom = 16mm; Use font size: Arial or Helvetica 10pt with 11pt line spacing;

CANCELLATIONS

- 21. Cancellation of notice submissions are accepted by GPW according to the deadlines stated in the table above in point 2. Non-compliance to these deadlines will result in your request being failed. Please pay special attention to the different deadlines for each gazette. Please note that any notices cancelled after the cancellation deadline will be published and charged at full cost.
- 22. Requests for cancellation must be sent by the original sender of the notice and must accompanied by the relevant notice reference number (N-) in the email body.

AMENDMENTS TO NOTICES

23. With effect from 01 October 2015, **GPW** will not longer accept amendments to notices. The cancellation process will need to be followed according to the deadline and a new notice submitted thereafter for the next available publication date.

REJECTIONS

- 24. All notices not meeting the submission rules will be rejected to the customer to be corrected and resubmitted. Assistance will be available through the Contact Centre should help be required when completing the forms. (012-748 6200 or email info.egazette@gpw.gov.za). Reasons for rejections include the following:
 - 24.1. Incorrectly completed forms and notices submitted in the wrong format, will be rejected.
 - 24.2. Any notice submissions not on the correct Adobe electronic form, will be rejected.
 - 24.3. Any notice submissions not accompanied by the proof of payment / purchase order will be rejected and the notice will not be processed.
 - 24.4. Any submissions or re-submissions that miss the submission cut-off times will be rejected to the customer. The Notice needs to be re-submitted with a new publication date.

APPROVAL OF NOTICES

- 25. Any notices other than legal notices are subject to the approval of the Government Printer, who may refuse acceptance or further publication of any notice.
- 26. No amendments will be accepted in respect to separate notice content that was sent with a Z95 or Z95Prov notice submissions. The copy of notice in layout format (previously known as proof-out) is only provided where requested, for Advertiser to see the notice in final Gazette layout. Should they find that the information submitted was incorrect, they should request for a notice cancellation and resubmit the corrected notice, subject to standard submission deadlines. The cancellation is also subject to the stages in the publishing process, i.e. If cancellation is received when production (printing process) has commenced, then the notice cannot be cancelled.

GOVERNMENT PRINTER INDEMNIFIED AGAINST LIABILITY

- 27. The Government Printer will assume no liability in respect of-
 - 27.1. any delay in the publication of a notice or publication of such notice on any date other than that stipulated by the advertiser;
 - 27.2. erroneous classification of a notice, or the placement of such notice in any section or under any heading other than the section or heading stipulated by the advertiser;
 - 27.3. any editing, revision, omission, typographical errors or errors resulting from faint or indistinct copy.

LIABILITY OF ADVERTISER

28. Advertisers will be held liable for any compensation and costs arising from any action which may be instituted against the Government Printer in consequence of the publication of any notice.

CUSTOMER INQUIRIES

Many of our customers request immediate feedback/confirmation of notice placement in the gazette from our Contact Centre once they have submitted their notice – While **GPW** deems it one of their highest priorities and responsibilities to provide customers with this requested feedback and the best service at all times, we are only able to do so once we have started processing your notice submission.

GPW has a 2-working day turnaround time for processing notices received according to the business rules and deadline submissions.

Please keep this in mind when making inquiries about your notice submission at the Contact Centre.

- 29. Requests for information, quotations and inquiries must be sent to the Contact Centre ONLY.
- Requests for Quotations (RFQs) should be received by the Contact Centre at least 2 working days before the submission deadline for that specific publication.

PAYMENT OF COST

- 31. The Request for Quotation for placement of the notice should be sent to the Gazette Contact Centre as indicated above, prior to submission of notice for advertising.
- 32. Payment should then be made, or Purchase Order prepared based on the received quotation, prior to the submission of the notice for advertising as these documents i.e. proof of payment or Purchase order will be required as part of the notice submission, as indicated earlier.
- 33. Every proof of payment must have a valid **GPW** quotation number as a reference on the proof of payment document.
- 34. Where there is any doubt about the cost of publication of a notice, and in the case of copy, an enquiry, accompanied by the relevant copy, should be addressed to the Gazette Contact Centre, **Government Printing Works**, Private Bag X85, Pretoria, 0001 email: <u>info.egazette@gpw.gov.za</u> before publication.
- 35. Overpayment resulting from miscalculation on the part of the advertiser of the cost of publication of a notice will not be refunded, unless the advertiser furnishes adequate reasons why such miscalculation occurred. In the event of underpayments, the difference will be recovered from the advertiser, and future notice(s) will not be published until such time as the full cost of such publication has been duly paid in cash or electronic funds transfer into the **Government Printing Works** banking account.
- 36. In the event of a notice being cancelled, a refund will be made only if no cost regarding the placing of the notice has been incurred by the **Government Printing Works**.
- 37. The **Government Printing Works** reserves the right to levy an additional charge in cases where notices, the cost of which has been calculated in accordance with the List of Fixed Tariff Rates, are subsequently found to be excessively lengthy or to contain overmuch or complicated tabulation.

PROOF OF PUBLICATION

- 38. Copies of any of the *Government Gazette* or *Provincial Gazette* can be downloaded from the **Government Printing Works** website <u>www.gpwonline.co.za</u> free of charge, should a proof of publication be required.
- 39. Printed copies may be ordered from the Publications department at the ruling price. The **Government Printing Works** will assume no liability for any failure to post or for any delay in despatching of such *Government Gazette*(s)

GOVERNMENT PRINTING WORKS CONTACT INFORMATION

Physical Address:	Postal Address:	GPW Banking Details:	
Government Printing Works	Private Bag X85	Bank: ABSA Bosman Street	
149 Bosman Street	Pretoria	Account No.: 405 7114 016	
Pretoria	0001	Branch Code: 632-005	
For Gazette and Notice submiss	ions: Gazette Submissions:	E-mail: submit.egazette@gpw.gov.za	
For queries and quotations, con	tact: Gazette Contact Centre:	E-mail: info.egazette@gpw.gov.za	
		Tel: 012-748 6200	
Contact person for subscribers:	Mrs M. Toka:	E-mail: subscriptions@gpw.gov.za	
		Tel: 012-748-6066 / 6060 / 6058	
		Fax: 012-323-9574	

General Notices • Algemene Kennisgewings

NOTICE 38 OF 2019



APPOINTMENT OF ONE INDEPENDENT AUDIT COMMITTEE MEMBER

(ONE MEMBER)

The KwaZulu-Natal Gaming & Betting Board (The Board) hereby invites applications from suitably qualified and interested professionals to fill one position as a members of its Audit Committee in line with the provisions of Section 51(1) and 77 of the Public Finance Management Act, 1 of 1999, read with regulation 27.1 of the Treasury Regulations.

ESSENTIAL REQUIREMENTS: A relevant degree or equivalent qualification in Accounting, Risk Management or Auditing. Proven expertise and experience in the fields of financial management; risk management; performance management and internal auditing is a pre requisite. Excellent communication skills (verbal and written). Applicants must not be in the employment of any government institution or organ of state. Knowledge of the Public Finance Management Act and its Treasury Regulations, GRAP standards and legislation governing the Gambling sector will serve as an added advantage.

DUTIES: The Audit Committee will carry out its responsibilities as legislated by the Public Finance Management Act and Treasury Regulations, and operate according to its approved charter. The roles and responsibilities of the Audit Committee are clearly defined in the approved charter of the Committee. The Audit Committee will fulfil its oversight responsibilities to ensure that the Board maintains effective, efficient and transparent systems of financial and risk management and internal control. The Committee will review the effectiveness of the Internal Audit Activity and provide direction; the work of external auditors and the Board's financial statements. The Audit Committee will also ensure compliance with legislation and assist the Accounting Authority in the effective execution of its responsibilities by reporting and making recommendations to the Accounting Authority on a regular basis.

TERM OF OFFICE AND REMUNERATION: The term of office of the appointed candidate will be 3 years, after which it will be reviewed by the Accounting Authority. The person appointed to the Audit Committee will be remunerated at rates determined by KZN Provincial Treasury.

Applications must be accompanied by an updated comprehensive curriculum vitae as well as copies of qualifications and identity documents. Applications can be emailed to ramdasv@kzngbb.org.za. The Board will conduct background checks on preferred candidates prior to their appointment.

CLOSING DATE AND TIME: 16H00 ON 15 AUGUST 2019. No late applications will be accepted.

Enquiries: Mr. V. Ramdas 033-345 2714 during office hours.

PROVINCIAL NOTICES • PROVINSIALE KENNISGEWINGS

PROVINCIAL NOTICE 104 OF 2019



DR NKOSAZANA DLAMINI ZUMA MUNICIPALITY

PUBLIC NOTICE

FINAL IDP, SDF, BUDGET AND TARIFFS OF CHARGES FOR 2019/2020

Notice is hereby given that the Council of Dr Nkosazana Dlamini Zuma has sat on the 30th May 2019 to consider, note and approve the following documents as tabled by the Mayor:

- The Final IDP for 2019/20 financial year in terms of Section 28 (2) of the Municipal Systems Act 32 of 2000, and Section 16 (2) of Municipal Finance Management Act (56 of 2003),
- The Final SDF for 2019/20 financial year in terms of in terms of Section 28 (2) of the Municipal Systems Act 32 of 2000, and Section 16 (2) of Municipal Finance Management Act (56 of 2003),
- The Final Budget for 2019/20 financial year in terms of Chapter 4 the Municipal Systems Act, No. 32 of 2000, read with Section 22 of the Municipal Finance Management Act, No. 56 of 2003 and in terms of Section 16(1) of the MFMA
- Final budget and tariffs of charges for 2019/2020

The 2019/2020 Final IDP, SDF & Budget is now available for viewing in the Municipal Buildings and on the Municipal website and the municipality will assist those who require assistance in the determination of rates payables.

DESCRIPTION	2019/2020 FINAL BUDGET	2020/2021 BUDGET ESTMATES	2020/2021 BUDGET ESTIMATES
REVENUE			
PROPERTY RATES	-39 361 096	-41 486 595	-43 726 871
SERVICE CHARGES	-3 799 676	-4 004 858	-4 221 121
LICENCES AND PERMITS	-998 133	-1 052 032	-1 108 842
FINES	-597 476	-629 740	-663 746
GOVERNMENT GRANTS AND SUBSIDES	-170 556 000	-177 740 000	-194 856 000
INTEREST ON INVESTMENTS	-7 741 359	-8 159 392	-8 599 999
OTHER REVENUE	-3 151 311	-3 321 481	-3 500 841
Total Revenue	-226 205 050	-236 394 099	-256 677 420

OPERATING EXPENDITURE			
EMPLOYEE RELATED COSTS	63 964 945	67 345 774	70 940 286
COUNCILLORS REMUNERATION	12 627 427	13 309 309	14 028 011
GENERAL EXPENDITURE	46 142 481	49 035 753	53 904 181
PROGRAMMES	14 285 587	15 057 009	15 870 087
REPAIRS AND MAINTENANCE	9 403 584	9 911 378	10 446 592
PROVISIONS	41 614 976	43 646 060	46 002 948
Total Operating Expenditure	188 039 000	198 376 858	211 267 546

CAPITAL EXPENDITURE			
Municipal Infrastructure Grant	27 149 000	28 486 000	30 409 000
Other Expenditure	41 495 000	35 266 238	37 171 354
Total Capital Expenditure	68 644 000	63 752 238	67 580 354
Integrated National Electrification			
Programme	8 000 000	9 204 000	15 000 000
TOTAL BUDGET (OPEX + CAPEX)	264 683 000	271 333 192	293 847 900

DR NDZ FINAL TARIFFS OF CHARGES FOR 2019/2020

RESOLUTION LEVYING PROPERTY RATES FOR THE FINANCIAL YEAR 1 JULY 2019 TO 30 JUNE 2020

Notice is hereby given in terms of section 14(1) and (2) of the Local Government Municipal Property Rates Act, 2004 that the Council resolves by way of Council Resolution number 2019/05/00138, to levy the rates on property reflected in the schedule below with effect from 01 July 2019

Full details of the Council Resolution and rebates, reductions and exclusions specific to each category of owners of properties or owners of a specific category of properties as determined through criteria in the municipality's rates policy are available for inspection in the municipality's offices, website (www.ndz.gov.za) and all public libraries

	Dr Nkosazana	Dr Nkosazana	Dr Nkosazana
	Dlamini Zuma	Dlamini Zuma	Dlamini Zuma
	Municipality	Municipality	Municipality
	Tariffs Include	Tariffs	Proposed
	CPI(p/a)	2018/2019	Tariffs
CATEGORY	2017/2018		2019/2020
CAT01: RESIDENTIAL PROPERTIES	1,45c/R	1,53c/R	1,61c/R
CAT02: BUSINESS & COMMERCIAL PROPERTIES	2,23c/R	2,35c/R	2,47c/R
CAT03: AGRICULTURAL PROPERTIES	0,36c/R	0,38c/R	0,40c/R
CAT04: STATE OWNED PROPERTIES	1,45c/R	1,53c/R	1,61c/R
CAT05: PSI	0,36c/R	0,38c/R	0,40c/R

CAT06: PBO	0,36c/R	0,38c/R	0,40c/R
CAT08: TOURISM & HOSPITALITY	0,72c/R	0,76c/R	2,47c/R
CAT10: RESIDENTIAL SMALL HOLDING	1,45c/R	1,53c/R	1,61c/R
CAT12: VACANT LAND	1,45c/R	1,53c/R	1,61c/R
CAT14: INDUSTRIAL PROPERTIES	2,23c/R	2,35c/R	2,47c/R
CAT15: MUNICIPAL PROPERTIES	0c/R	0c/R	0c/R
REFUSE REMOVAL	AMOUNT	AMOUNT	AMOUNT
DESCRIPTION			
Government Housing	719,43	758,98	798,47
Residential Properties	3 596,24	3 794,03	3991,32
Residential Properties: Creighton, Bulwer and	1 184,00	1 247,00	1312,00
Donnybrook			
Tourism & Hospitality Urban properties	3 596,24	3 794,03	3991,32
Agriculture & Residential smallholding properties	3 596,24	3 794,03	3991,32
Bulk Refuse		89 542,68	94 198.90
Goods /Service			
Business and other properties are billed for the			
sum of the business within each			
Centre/Mall/Property.			
Business & Other properties			
Commercial	4 716,00	4 966,00	5224,23
Large	18 398,00	19 373,00	20380,40
"Significant volume of waste and difficult to handle"			
Medium	9 103,00	9 585,00	10083,42
Small	4 456,00	4 692,00	4935,98
Garden Refuse (per load)	236,00	249,00	262,70
Illegal Dumping			D 2000
All illegal dumping will be charge R3000 as a fine			R 3000
(NEW)			
Use of Dr Nkosazana Dlamini Zuma Municipality			
by private customers			
If scale is used Dr Nkosazana Dlamini Zuma			
Municipality will use recycling scaling tariffs per			

kilogram			
Private dumping (per load sorted)			300,00
Private dumping (per load unsorted)			500,00
ROAD ENDOWMENTS			
1. 90-200 sqm	1 774,00	1 868,00	1965,00
2. 201 – 400 sqm	3 547,00	3 735,00	3929,00
3. 401 – 800 sqm	6 207,00	6 536,00	6875,00
>801 sqm	8 867,00	9 337,00	9822,00
CEMETERY			
1 Indigent burial fee	53,00	56,00	59,00
2 burial fees	692,00	729,00	767,00
3 ashes burial fee	53,00	56,00	59,00
4 cemetery fees	399,00	420,00	425,00
HALL HIRE ALL FORMER KSM			
1 Funerals (R17 per hour)	124,00	130,00	137,00
2 Beauty Contests (R30 per hour)	213,00	224,00	236,00
3 Weddings (R69 per hour)	497,00	523,00	550,00
4 Deposit	443,00	466,00	490,00
Creighton Hall			
Deposit R500,00			
Weddings (R146 per hour)	1 057,00	1 113,00	1171,00
Commercial Use (R117 per hour)	844,00	889,00	935,00
Goods /Service			
Governmental Use (R117 per hour)	844,00	889,00	935,00
Concerts (R146 per hour)	1 057,00	1 113,00	1171,00
Rehearsal (R30 per hour)	213,00	224,00	236,00
Functions (R146 per hour)	1 057,00	1 113,00	1171,00
Religious Services Whole Day (R97 per hour)	701,00	738,00	776,00
Religious Services Sunday Mornings (R20 per hour)	146,00	154,00	162,00

Bulwer Hall			I
Deposit R1 000,00			
Commercial Use (R387 per hour)	2 797,00	2 945,00	3098,00
Commercial Use/Associations (R293 per hour)	2 116,00	2 228,00	2344,00
Governmental Use (R294 per hour)	2 116,00	2 228,00	2344,00
Concerts (R389 per hour)	2 797,00	2 945,00	3092,00
Rehearsal (R49 per hour)	350,00	369,00	388,00
Functions (R389 per hour)	2 116,00	2 228,00	2344,00
Religious Services Whole Day (R202 per hour)	1 452,00	1 529,00	1609,00
Religious Services Sunday Mornings (R97 per	701,00	738,00	776,00
hour)			
Bulwer Library Facility Room			
Deposit R500,00			
Commercial Use (R20 per hour)	146,00	154,00	162,00
Government Departments (R20 per hour)	146,00	154,00	162,00
Other Community Halls			
Deposit R100.00			
Weddings (R82 per hour)	593,00	624,00	656,00
Commercial Use (R82 per hour)	593,00	624,00	656,00
Goods /Service			
Governmental Use (R39 per hour)	296,00	312,00	330,00
Concerts (R33 per hour)	237,00	250,00	263,00
Rehearsal (R8 per hour)	59,00	62,00	65,00
Functions (R83 per hour)	593,00	624,00	656,00
Religious Services Whole Day (R16 per hour)	119,00	125,00	131,00
Religious Services Sunday Mornings (R13 per	95,00	100,00	105,00
hour)			
PERMITS			
1 Vendor permits	76,00	80,00	84,00
2 Taxi permits	80,00	84,00	88,00
LIBRARIES			
1 Photocopy – A3 per copy	9,00	9,50	10,00
2 Photocopies – A4 per copy	5,00	5,20	5,50
Faxing	8,00	8,40	8,80
PLOT CLEARING			
1 Firebreaks / Plot clearing	1 103,00	1 161,00	1221,00
SPECIAL REMOVAL			

18 No. 2105

	493,00	519,00	545,00
VALUATION			
1 Valuation roll/ supplementary per electronic	302,00	318,00	335,00
сору			
2 Valuation roll / supplementary roll per	317,00	333,00	350,00
electronic copy			
3 Valuation appeal / reasoning fee	152,00	160,00	168,00
CLEARING CERTIFICATE			
1 Certificate cost	101,00	106,00	112,00
MISCELLANEOUS CHARGES			
1. Refuse Bags (20's)	33,00	35,00	37,00
2. Refuse Bags (50's)	67,00	70,00	74,00
3. Photocopies – A3 per copy	18,00	19,00	20,00
4. Photocopies – A4 per copy	5,00	5,20	5,50
5. Photocopies – AO per copy	121,00	127,00	134,00
Tender Document	377,00	397,00	418,00
Quotes document	138,00	145,00	153,00
BUILDING CONTROL CHARGES			
Erecting a building prior to local authority's	113,00	119,00	125,00
approval (charge per day as per NBR)			
Failing to comply with notice prohibiting erection	113,00	119,00	125,00
of a building (charge per day as per NBR)			
Occupying a building prior to issue of certificate	1 688,00	1 777,00	1869,00
by local authority			
Hinder or obstructs any building officer etc	2 526,00	2 660,00	2798,00
Failing to maintain any mechanical equipment or	843,00	888,00	934,00
service installation in connection with a building			
condition			
Failing to comply with notice to comply with	2 526,00	2 660,00	2798,00
regulation			
Perform trade of plumbing without being trained	898,00	946,00	995,00
plumber etc.			
Carry out of plumbing work by a person other	843,00	888,00	934,00
than a trained plumber, or exempted person			
Trained plumber cases or permits non-trained	843,00	888,00	934,00
plumber to practice the trade of plumbing etc.			
No notice given of intention to erect or demolish a	843,00	888,00	934,00
building			

Goods /Service (THIS FALLS UNDER			
BUILDING CONTROL CHARGES)	0.42.00	000.00	024.00
No notice given that tranches/drains are ready for	843,00	888,00	934,00
inspections	1 (99 00	1 777 00	19/0.00
Construction of foundation before approval of	1 688,00	1 777,00	1869,00
trenches and excavations	0.42.00	000.00	024.00
Owner backfills or enclose drainage installation	843,00	888,00	934,00
before inspection, testing and approval	2.526.00	2 ((0.00	2700.00
Using of building for purpose other than the	2 526,00	2 660,00	2798,00
purpose on the approved plan or for a purpose			
which causes a change in the class of occupancy	0.42.00		
Deviates from approved plan	843,00	888,00	934,00
Fails to cease work after notification of Council to	2 526,00	2 660,00	2798,00
do so			
Fails to comply with Notice to erect building in	843,00	888,00	934,00
accordance with regulation			
Failing to provide protection of the edge of a	1 263,00	1 330,00	1400,00
balcony, bridge, flat roof or similar place			
Access to swimming pool not controlled	1 263,00	1 330.00	1400,00
Demolishing a building without permission from	126,00	133,00	140,00
Local Council			
Leaving a building in cause of demolition in a	2 526,00	2 660,00	2798,00
state dangerous to the public or any adjoining			
property			
Fail to erect a fence, hoarding or barricade	1 683,00	1 772,00	1864,00
Fail to confine any work of erection or demolition	843,00	888,00	934,00
within the boundaries of site			
Fails to observe conditions imposed by Local	843,00	888,00	934,00
Authority			
Construct any pit latrine without the permission	843,00	888,00	934,00
of the local Authority			
·			
Goods /Service (THIS FALLS UNDER			
X X			
BUILDING CONTROL CHARGES)	942.00	000 00	024.00
Fail to observe conditions imposed to Local	843,00	888,00	934,00
Authority	0.42.00	000.00	024.00
Fail to limit dust arising from work etc.	843,00	888,00	934,00
-			

Failing to comply with a notice to cut into or lay	843,00	888,00	934,00
open work or to carry out tests	, ,		
Failing to comply with a notice to remove rubble,	843,00	888,00	938,00
rubbish and/or debris from a building site			
Failing to comply with a notice to remove surplus	843,00	888,00	934,00
material and matter from the site or land or	, ,		,
public street or arising from building or			
demolition work			
Erecting or demolishing a building without		888,00	934,00
providing sanitary facilities for employees			
Fail to provide drainage installation	843,00	888,00	934,00
Fail to lay, alter or extend any drain etc.	2 526,00	2 660,00	2798,00
Permit sewerage to enter any street	2 526,00	2 660,00	2798,00
Permit sewerage to enter any river etc.	2 526,00	2 660,00	
Cause or permit storm water to enter any	843,00	888,00	934,00
drainage installation on any site			
Discharge or cause discharge of any water from a	843,00	888,00	934,00
swimming pool etc. or any public street etc.			
Goods /Service (THIS FALLS UNDER			
BUILDING CONTROL CHARGES)			
Fail to seal opening to pipe or drain etc.	843,00	888,00	934,00
(REMOVE THIS)			
Fail to seal opening permanently disconnected	843,00	888,00	934,00
drain			
Fail to notify the municipality of disconnecting of	843,00	888,00	934,00
any drainage installation(REMOVE THIS)			
INDUSTRIAL/COMMERCIAL (THIS FALLS			
UNDER BUILDING CONTROL CHARGES)			
Interfere with any sewer or connecting sewer	1 684,00	1 773,00	1865,00
Fail to seal opening to piper or drain etc.	843,00	888,00	934,00
Fail to notify municipality of disconnecting of any	843,00	888,00	934,00
drainage installation			
Interfere with any sewer or connecting sewer	1 531,00	1 612,00	1695,00
Break into or interfere with any drainage	1 531,00	1 612,00	1695,00
installation etc.			
Put into use any drainage installation before	1 684,00	1 773,00	1865,00
inspection etc.			

Construct any pit latrine without the permission	843,00	888,00	934,00
of the municipality			
Fail to provide sufficient fire extinguishers etc.	1 684,00	1 773,00	1865,00
Cause or permit any escape route to be rendered	1 684,00	1 773,00	1865,00
less effective etc.			
TOWN PLANNING			
Copies of Document A4 (per page)	5,00	5,50	5,80
Copies of Document A3 (per page)	9,00	9,50	10,00
Copies of Document A2 (per page)	18,00	19,00	20,00

Due dates for rates and refuse

- That the final date for payment of annual rates be fixed at 27 September 2019 with a 3.2% discount for full payment upfront.
- That rates and refuse are payable over a period of twelve equal instalments with the first instalments payable on or before the last day of August 2019. Thereafter each monthly instalment must be paid on or before the last working day of each month. Interest/penalties will accrue at 18% per annum if an instalment is not paid by the last working day of the month, and a flat 10% collection charge will be charged on any monthly instalments that fall two months into arrears, in terms of the Council's Credit Control and Debt Collection Policy
- All other tariffs of charges for services rendered by the municipality will be increased by 5,2% unless other increase below 5,2% has been indicated in this document or budget document.

MR NC Vezi

Municipal Manager

Dr Nkosazana Dlamini Zuma Municipality

PROVINCIAL NOTICE 105 OF 2019



DR NKOSAZANA DLAMINI ZUMA MUNICIPALITY

Municipal Notice

PUBLIC NOTICE CALLING FOR INSPECTION OF THE SUPPLEMENTARY VALUATION ROLL AND LODGING OF OBJECTIONS

In terms of the Municipal Property Rates Act, 2004 (Act No. 6 of 2004), hereinafter referred to as the "Act", it is advised that the 2ND Supplementary Valuation roll for the financial years 01 July 2017 to 30 June 2022 is open for public inspection at

- Main Municipal offices in Creighton and Himeville
- Library at Bulwer
- Library at Creighton
 Library at Underberg

during office hours from 05TH April 2019 to 14TH June 2019.

An invitation is hereby made in terms of section 49(1)(a)(ii) and 78(2) of the Act that any owner of property or other person who so desires should lodge an objection with the Municipal Manager in respect of any matter reflected in, or omitted from, the **supplementary** valuation roll <u>within the above-mentioned</u> <u>period</u>.

Attention is specifically drawn to the fact that in terms of section 50(2) of the Act an objection must be in relation to a specific individual property and not against the valuation roll as such. The form for the lodging of an objection is obtainable from the Municipal Offices.

Within the above-mentioned period, the completed forms must be returned to the following address: Municipal Manager, "Supplementary Valuation Roll", Dr Nkosazana Dlamini Zuma Municipality, P.O. Box 62, Creighton, 3263 or PO Box 43, Himeville, 3256. Completed forms can also be handed in at Main Road, Creighton or 32 Arbuckle Street, Himeville.

For enquiries please phone Ms T Piper (033) 702-3000 or by email: <u>mpra@ndz.gov.za</u>

Municipal Manager Municipal Offices



DR NKOSAZANA DLAMINI ZUMA MUNICIPALITY

ISAZISO ESIMEMA UMPHAKATHI UKUBA UZOHLOLA UHLU LWEZILINGANISOMANANI (GENERAL VALUATION ROLL) NOKUFAKA ISICELO SOKUPHIKISA

Kwasizwa umphakathi, ngokwesigaba 49(1)(a)(i)sifundwa ndawonye nesigaba 78(2) soMthetho woHulumeni Basemakhaya: uMthetho Wentela yoBuninimhlaba kaMasipala ka2004, (Umthetho ongunombolo 6 ka-2004), obuye ubizwe ngokuthi uMthetho, ukuthi uhlu lwezilinganisomanani lonyaka wezimali 01 July 2017 kuya ku 30 June 2022 selivulelekile ukuthi umphakathi uluhlole emahhovisi kamasipala Dr Nkosazana Dlamini Zuma kusukela zingu **05TH April 2019** kuya ku **14TH June 2019** 01 June 2018. Ngaphezu kwalokho luyatholakala nakulezizindawo ezilandelayo:

- Main Municipal offices in Creighton and Himeville
- Library at Bulwer
- Library at Creighton
- Library at Underberg

Isimemo senziwe, ngokwesigaba 49(1)(a)(ii) soMthetho, noma ngubani ongumnikazi wendlu noma omunye nje-ke umuntu onesifiso sokuba afake isicelo sokuphikisa emenenjeni kamasipala kanoma yikuphi okusohlwini lwezilinganisomanani elinenezelayo noma okusalile, phakathi kwesikhathi esibekwe ngenhla.

Umphakathi uyaxwayiswa ukuthi ngokwesigaba 50(2) soMthetho ukuphikisa kumele kuqondane ngqo naleyondlu ofisa ukuphikisa ngayo kodwa kungabi ngohlu lwezilinganisomanani olunenezelayo. Ifomu lokufaka isiphikiso liyatholakala kaMasipala Dr Nkosazana Dlamini Zuma Municipality (Creighton Office and Underberg Office), eBulwer Library, Creighton Library nase Underberg Library.

Amafomu asegcwalisiwe kumele abuyiselwe kuleli kheli elilandelayo P O Box 62, Creighton, 3263, nase P O Box 43, Himeville, **kodwa kungaba ngcono uma ungawaletha mathupha, sicela lokhu ukuze sibenesiqiniseko sokuthi uwalethile kamasipala.**

Uma ninemibuzo ningaxhumana noSiphosiphelele Manyathi kulezinombolo (039) 833 1038 or <u>revenueofficer@ndz.gov.za</u> noma Tanya Piper (033 702 3000 or <u>pipert@ndz.gov.za</u>

Municipal Manager Municipal Offices

PROVINCIAL NOTICE 106 OF 2019

DEPARTMENT OF TRANSPORT

NATIONAL ROAD TRAFFIC ACT, 1996 (ACT NO. 93 OF 1996): APPOINTMENT OF A NEW REGISTERING AUTHORITY

The MEC for Transport: KwaZulu-Natal, has, in terms of Section 3 (1) of the National Road Traffic Act, 1996 (Act No. 93 of 1996), declared Kloof Post Office as a registering authority, with effect from 1 August 2019.

Kloof Post Office 33 Kloof Village Mall Shop 216/217 Kloof 3640

PROVINSIALE KENNISGEWING 106 VAN 2019

DEPARTEMENT VAN VERVOER

NASIONALE PADVERKEERSWET, 1996 (WET NO. 93 VAN 1996): AANSTELLING VAN NUWE REGISTRASIE-OWERHEID

Die LUR van Vervoer: KwaZulu-Natal, het ingevolge artikel 3 (1) van die Nasionale Padverkeerswet, 1996 (Wet No. 93 van 1996), die Kloof Poskantoor as registrasie-owerheid verklaar, met ingang van 1 Augustus 2019.

Kloof Post Office 33 Kloof Village Mall Shop 216/217 Kloof 3640

UMNYANGO WEZOKUTHUTHA

UMTHETHO WOKUHAMBA KWEZIMOTO EMGWAQENI, 1996 (UMTHETHO NO 93 KA 1996): UKUQOKWAKWESIKHUNGO SOKUBHALISA IZIMOTO ESISHA.

ILungu loMkhandlu oPhethe elibhekele ezokuThutha esiFundazweni sakwaKwaZulu-Natali, ngokwesigaba 3 (1) soMthetho KaZwelonke wokuHamba KweziMoto eMgwaqeni, 1996 (uMthetho No. 93 ka 1996), umemezela i Kloof Posi Hhovisi njengesiKhungo Sokubhalisa iziMoto, kusukela mhla zi 01 Ncwaba 2019.

Kloof Post Office 33 Kloof Village Mall Shop 216/217 Kloof 3640

PROVINCIAL NOTICE 107 OF 2019 DEPARTMENT OF TRANSPORT

NATIONAL ROAD TRAFFIC ACT, 1996 (ACT NO. 93 OF 1996): APPOINTMENT OF A NEW REGISTERING AUTHORITY

The MEC for Transport: KwaZulu-Natal, has, in terms of Section 3 (1) of the National Road Traffic Act, 1996 (Act No. 93 of 1996), declared Kings Roads Post Office as a registering authority, with effect from 01 August 2019.

Kings Roads Post Office Shop 251 Pinecrest Centre Kings Roads Pinetown 3610

PROVINSIALE KENNISGEWING 107 VAN 2019 DEPARTEMENT VAN VERVOER

NASIONALE PADVERKEERSWET, 1996 (WET NO. 93 VAN 1996): AANSTELLING VAN NUWE REGISTRASIE-OWERHEID

Die LUR van Vervoer: KwaZulu-Natal, het ingevolge artikel 3 (1) van die Nasionale Padverkeerswet, 1996 (Wet No. 93 van 1996), die Kings Straats Poskantoor as registrasie-owerheid verklaar, met ingang van 01 Augustus 2019.

Kings Roads Poskantoor Shop 251 Pinecrest Centre Kings Roads Pinetown 3610

UMNYANGO WEZOKUTHUTHA

UMTHETHO WOKUHAMBA KWEZIMOTO EMGWAQENI, 1996 (UMTHETHO NO 93 KA 1996): UKUQOKWAKWESIKHUNGO SOKUBHALISA IZIMOTO ESISHA.

ILungu loMkhandlu oPhethe elibhekele ezokuThutha esiFundazweni sakwaKwaZulu-Natali, ngokwesigaba 3 (1) soMthetho KaZwelonke wokuHamba KweziMoto eMgwaqeni, 1996 (uMthetho No. 93 ka 1996), umemezela i Kings Roads Posi Hhovisi njengesiKhungo Sokubhalisa iziMoto, kusukela mhla zi 01 Ncwaba 2019

Kings Roads Posi Hhovisi Shop 251 Pinecrest Centre Kings Roads Pinetown 3610

PROVINCIAL NOTICE 108 OF 2019

Notice is hereby given in terms of Section 36 (1) (a) and (b), and Sections 37(4) and (5) of the Spatial Planning and Land Use Management Act 16 of 2013 that the Zululand District Joint Municipal Planning Tribunal is in a position to commence its duties and that the following persons are its members:

External Member	Proffession	Role
Mark Faku	Town and Regional Planner	Member
Etieene Cronje	Town and Regional Planner	Member
Mthembeni Mkhize	Architecture & Town Planner	Member
Coenraad Strachan	Town and Regional Planner	Member
Erhard Engelbrecht	Town and Regional Planner	Member
Bruce Barsdorf	Land Surveying	Member
Frank Naude	Land Surveying	Member
Thulani Nkosi	Legal	Member
Sthokozile Ngubane	Environment	Member
Fiedel Gopaul	Legal	Member
Siphelelisiwe Sithole	Town and Regional Planner	Member
Eugene Bosch	Civil Engineer	Member
Internal Member	Proffession	Role
Bongumusa Mpulo	Town and Regional Planner	Deputy Chairperson
Nomathemba Zulu	Town and Regional Planner	Deputy Chairperson
Christopher Buthelezi	Town and Regional Planner	Deputy Chairperson
Sibusiso Mtshali	Town and Regional Planner	JMPT Registrar
Thabazani Dubazana	Town and Regional Planner	Deputy Chairperson
Shared Services Chief Planner (vacant)	Town and Regional Planner	Chairperson
Shared Services Senior Planner (vacant)	Town and Regional Planner	Deputy Chairperson

The Zululand District Joint Municipal Planning Tribunal will execute its functions according to Part C of the SPLUMA Act 16 of 2003.

The Appeals Authority in terms of Section 51 of the SPLUMA Act 16 of 2013 shall be each of the participating local municipalities.

Municipal Notice 58 of 2018, published in the Kwa-Zulu Natal Provincial Gazette No. 1964 dated 14 June 2018, is hereby withdrawn.

CLLR. T.D. BUTHELEZI HONOURABLE MAYOR ZULULAND DISTRICT MUNICIPALITY

No. 2105 29

PROVINCIAL NOTICE 109 OF 2019

DEPARTMENT OF ECONOMIC DEVELOPMENT, TOURISM AND ENVIRONMENTAL AFFAIRS

NOTICE IN TERMS OF SECTION 24(2) AND (3) OF THE NATIONAL ENVIRONMENTAL MANAGEMENT ACT 1998, (ACT NO. 107 OF 1998), READ WITH REGULATION 5(4) OF THE ENVIRONMENTAL MANAGEMENT FRAMEWORK REGULATIONS, 2010 (GOVERNMENT NOTICE R. 547): ADOPTION OF THE ENVIRONMENTAL MANAGEMENT FRAMEWORK FOR THE UMGUNGUNDLOVU DISTRICT MUNICIPALITY

I, Nomusa Dube-Ncube, Member of the KwaZulu-Natal Executive Council responsible for Economic Development, Tourism and Environmental Affairs, by virtue of the powers vested in me in terms of section 24(2) and (3) of the National Environmental Management Act, 1998 (Act No. 107 of 1998), read with regulation 5(4) of the Environmental Management Framework Regulations, 2010 (Government Notice No. R. 547), hereby give notice –

(1) of the Environmental Management Framework for the uMgungundlovu District Municipality, which has been adopted in terms of subregulations 3(1) and 5(1) of the Environmental Management Framework Regulations, 2010 (Government Notice No. R. 547); and

(2) that the Environmental Management Framework for the uMgungundlovu District Municipality, contemplated in subparagraph (1), can be accessed for viewing as follows:

(a) on the website: <u>www.umdmemf.org.za</u>

OR

(b) at the Department of Economic Development, Tourism and Environmental Affairs, 270 Jabu Ndlovu Street, Pietermaritzburg, 3201;

Private Bag X9152, Pietermaritzburg, 3200; telephone: (033) 264 2515; fax: (033) 264 2680; web site: <u>www.kznedtea.gov.za</u>;

by contacting Mr Ian Felton; telephone (033) 345 1820; email: ian.felton@kznedtea.gov.za

OR

(c) at the Environmental Management Unit of the uMgungundlovu District Municipality, 242 Langalibalele Street
P O Box 3235, Pietermaritzburg, 3201; telephone: (033) 897 6700
web site: www.umdm.gov.za;

by contacting Ms Nokulunga Nxumalo telephone (033) 897 6723 email:Nokulunga.nxumalo@umdm.gov.za

interest.	Given under my hand at UTTERMART RBURG on this .02 day of TUCY nineteen.	two thousand and
-----------	--	------------------

MRS. NOMUSA DUBE-NCUBE, MPL

Member of the Executive Council of the Province of KwaZulu-Natal responsible for Economic Development, Tourism and Environmental Affairs

PROVINSIALE KENNISGEWING 109 VAN 2019

DEPARTEMENT VAN EKONOMIESE ONTWIKKELING, TOERISME EN OMGEWINGSAKE

KENNISGEWING INGEVOLGE ARTIKEL 24(2) EN (3) VAN DIE NASIONALE WET OP OMGEWINGSBESTUUR, 1998 (WET NO. 107 VAN 1998), GELEES MET REGULASIE 5(4) VAN DIE OMGEWINGSBESTUURSRAAMWERK REGULASIES. 2010 (GOEWERMENTSKENNISGEWING NO. R. 547): AANVAARDING DIE VAN OMGEWINGSBESTUURSRAAMWERK VIR DIE UMGUNGUNDLOVU MUNISIPALITEIT

Ek, Nomusa Dube-Ncube, Lid van die KwaZulu-Natal Uitvoerende Raad verantwoordelik vir Ekonomiese Ontwikkeling, Toerisme en Omgewingsake, uit hoofde van die bevoegdhede in my gesetel ingevolge artikel 24(2) en (3) van die Nasionale Wet op Omgewingsbestuur, 1998 (Wet No. 107 van 1998), gelees met regulasie 5(4) van die Omgewingsbestuursraamwerk Regulasies, 2010 (Goewermentskennisgewing No. R. 547), gee hiermee kennis -

(1) van die Omgewingsbestuursraamwerk vir die uMgungundlovu Munisipaliteit wat aangeneem is ingevolge subregulasies 3(1) en 5(1) van die Omgewingsbestuursraamwerk Regulasies, 2010 (Goewermentskennisgewing No. R. 547); en

(2) dat die Omgewingsbestuursraamwerk vir die uMgungundlovu Munisipaliteit, soos bedoel in subparagraaf (1), toeganklik kan wees vir besigtiging soos volg:

(a) by die webwerf: www.umdmemf.org.za OF

(b) by die Departement van Ekonomiese Ontwikkeling, Toerisme en Omgewingsake,

Jabu Ndlovustraat 270, Pietermaritzburg, 3201; Privaatsak X9152, Pietermaritzburg, 3200; telefoon: (033) 264 2515; faks: (033) 264 2680; webwerf: www.kznedtea.gov.za;

kontak Mnr Ian Felton; telefoon: (033) 347 1820; epos:ian.felton@kznedtea.gov.za

OF

(c) by die Omgewingsbestuur eenheid van die uMgungundlovu Munisipaliteit, 242 Langalibalele Street

P O Box 3235, Pietermaritzburg, 3201; telephone: (033) 897 6700 web site: www.umdm.gov.za

kontak: Ms Nokulunga Nxumalo telefoon: (033) 897-6723 epos: Nokulunga,nxumalo@umdm.gov.za

Gegee onder my Hand te Tweeduisend-en-negentien

RMARITZBURY op hierdie 02 dag van JULY

MEV NOMUSA DUBE-NCUBE, LPW

Lid van die Uitvoerende Raad van die Provinsie van KwaZulu-Natal verantwoordelik vir Ekonomiese Ontwikkeling, Toerisme en Omgewingsake

No. 2105 31

UMNYANGO WEZOKUTHUTHUKISWA KOMNOTHO, EZOKUVAKASHA NEZEMVELO

ISAZISO NGOKWESIGABA 24(2) NO (3) SOMTHETHO WOKUPHATHWA KWEZEMVELO KAZWELONKE, 1998 (UMTHETHO NO. 107 KA 1998), SIFUNDWA NOMTHETHONQUBO 5(4) WEMITHETHONQUBO EWUMHLAHLANDLELA YOKUPHATHWA KWEZEMVELO, 2010 (ISAZISO SIKAHULUMENI NO. R. 547): UKUQALISWA KOMHLAHLANDLELA WOKUPHATHWA **KWEZEMVELO** KUMASPALA WESIFUNDA SASEMGUNGUNDLOVU

Mina, Nomusa Dube-Ncube, iLungu loMkhandlu oPhethe esiFundazweni saKwaZulu-Natali elibhekele ezokuThuthukiswa koMnotho, ezokuVakasha nezeMvelo, ngokwamandla engiwanikezwe isigaba 24(2) no (3) soMthetho wokuPhathwa kwezeMvelo kaZwelonke, 1998 (uMthetho No. 107 ka 1998), sifundwa nomthethonqubo 5(4) weMithethonqubo ewuMhlahlandlela yokuPhathwa kwezeMvelo, 2010 (iSaziso sikaHulumeni No. R. 547), ngalokhu ngikhipha iSaziso –

 ngoMhlahlandlela wokuPhathwa kwezeMvelo kumaspala wesifunda saseMgungundlovu, oqaliswe ngokwesigatshana semithethonqubo 3(1) no 5(1) seMithethonqubo ewuMhlahlandlela yokuPhathwa kwezeMvelo, 2010 (iSaziso sikaHulumeni No. R. 547); kanye

(2) nokuthi uMhlahlandlela wokuPhathwa kwezeMvelo kumaspala wasifunda saseMgungundlovu, okuhlongozwe kwindinyana (1), uyatholakala ukuze uhlolwe kanje:

(a) kwisizindalwazi: www.umdmemf.org.za NOMA

(b) eMnyangweni wezokuThuthukiswa koMnotho, ezokuVakasha nezeMvelo,

270 Jabu Ndlovu Street, Pietermaritzburg, 3201; ngeposi eMgungundlovu, Private Bag X9152, 3200; ngocingo: (033) 264 2515; ngefeksi: (033) 264 2680; kwisizindalwazi: www.kznedtea.gov.za;

ngokuxhumana noMnu. lan Felton ucingo: (033) 3471820; i-imeyli: ian.felton@kznedtea.gov.za

NOMA

 (c) eMnyangweni wezokuphathwa kwezeMvelo, kuMasipala wase uMgungundlovu, kunombolo

242 Langalibalele Street; Pietermaritzburg, 3201; ngeposi eMgungundlovu, P O Box 3235, 3201; ngocingo: (033) 897 6700 kwisizindalwazi: www.umdm.gov.za

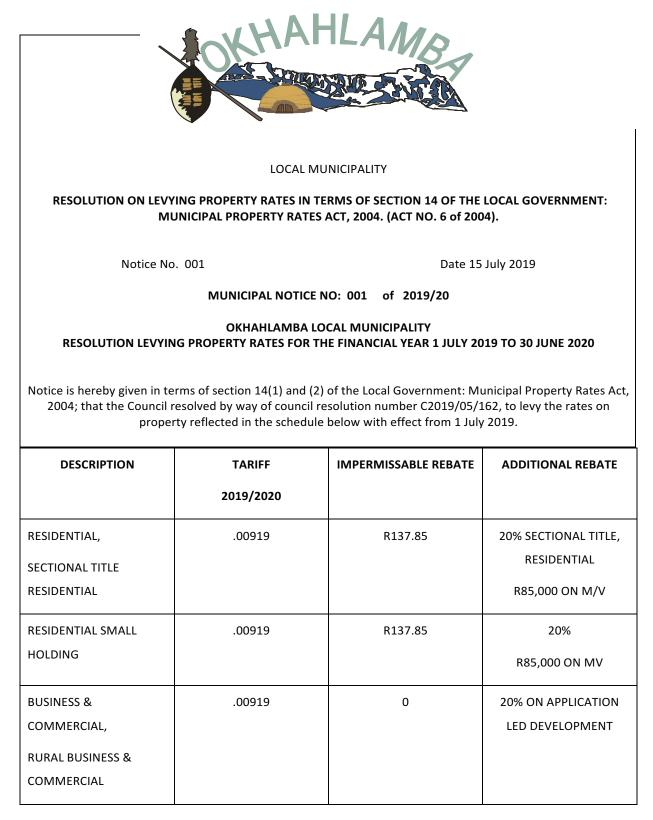
ngokuxhumana no Nksz Nokulunga Nxumalo ucingo: (033) 897 6723 i-imeyli:-Nokulunga.nxumalo@umdm.gov.za

Sikhishwe ngaphansi kweSandla sami METERMARITZBURM ngalolu suku OZ ku JUCY oNyakeni weziNkulungwane eziMbili neShumi nesishiyagalolunye.

NKZ. NOMUSA DUBE-NCUBE, MPL

iLungu loMkhandlu oPhethe esiFundazweni saKwaZulu-Natali elibhekele ezokuThuthukiswa koMnotho, ezokuVakasha nezeMvelo

PROVINCIAL NOTICE 110 OF 2019



INDUSTRIAL	.00919	0	20% ON APPLICATION LED DEVELOPMENT
PUBLIC SERVICE INFRASTRUCTURE	.00216	30%	70%
AGRICULTURAL AND AGRICULTURAL SMALL HOLDING	.00230	0	20% 30% DISASTER RELIEF ON APPLICATION
MUNICIPAL PROPERTIES NON LEASED MUNICIPAL PROPERTIES	.00919	0	100%
MUNICIPAL PROPERTIES BINDED BY LEASE AGREEMENT	.00919	0	100%
PRIVATELY DEVELOPED ESTATES	.00919	0	20%
PROPERTIES FOR RELIGIOUS USE	.00919	0	100%
COMMUNAL LAND, COMMUNAL PROPERTY ASS	.00919	0	100%
RURAL COMMUNAL PROPERTY	.00919	0	100%
EDUCATION FACILITIES	.00919	0	
STATE OWNED PROPERTIES	.00919	0	
TOURISM AND HOSPITALITY RURAL	.00919	0	20% ADDITIONAL 5% ON EMPLIYONG LOCAL

			RESIDENTS
TOURISM AND	.00919	0	20%
HOSPITALITY URBAN			ADDITIONAL 5% ON
			EMPLIYONG LOCAL
			RESIDENTS
PUBLIC SERVICE	.00919	0	
PURPOSES			
VACANT LAND	.01149	0	NO REBATE
(RESIDENTIAL)			
VACANT LAND	0.01149	0	NO REBATE
(COMMERCIAL)			
PUBLIC BENEFIT	0.01149		100%
ORGANISATION			

Full details of the Council resolution and rebates, reductions and exclusions specific to each category of owners of properties or owners of a specific category of properties as determined through criteria in the municipality's tariff policy are available for inspection on the municipality's offices, website (www.okhahlamba.gov.za) and all public libraries.

NAME: NS MALINGA DESIGNATION:MUNICIPAL MANAGER 259 KINGSWAY ROAD BERGVILLE 3350 TEL: 036 448 8000/02

		transport Department: Transport Province of KwaZulu-Natal		GAZETTE LGKZNG15-2019-JUL REGION: ALL	
1)	Application Nun	nber: APP0086291	2)	Gazette Number: LGKZNG15-2019-JUL	
3)	Applicant: BE G ID NO. 79092556 Association: ES		4)	Applicant Address: P.O BOX 168 ESTCOURT KWAZULU-NATAL 3310	
5)	Existing Licence ID NO. NOT APP	e Holder: NOT APPLICABLE PLICABLE	6)	Existing Licence Holder Address: NOT APPLICABLE	
7)	Type of applicat	tion: ADD AUTHORISATIONS/ROUTES	8)	Operating Licence Number: LGKZN0303000392	
9)	Vehicle Type: M	INIBUS	10)	1 X 15 (SEATED) + 0 (STANDING)	
11)	Region: UTHUK	ELA			
12.1	 2202EN2202EN00050181 - CORNFIELDS TO ESCOURT FROM APPROVED TAXI RANK IN CORNFIELDS ALONG D489 LEFT INTO R74, LEFT INTO R103, INTO LORNE STREET, INTO HARDING STREET, INTO ALEXANDRA STREET TO APPROVED TAXI RANK IN ALEXANDRA STREET AND RETURN ALONG THE FORWARD ROUTE IN REVERSE (SUBJECT TO RESTRICTION NUMBER 5, PICKING UP AND SETTING DOWN ENROUTE). ALTERNATIVE ROUTE. FROM APPROVED TAXI RANK IN FRERE, TURN RIGHT INTO R103, INTO LORNE STREET, INTO HARDING STREET, TURN INTO ALEXANDRA STREET AND RETURN ALVANDRA STREET TO APPROVED TAXI RANK IN FRERE, TURN RIGHT INTO R103, INTO LORNE STREET, INTO HARDING STREET, TURN INTO ALEXANDRA STREET INTO APPROVED TAXI RANK IN FRERE, TURN RIGHT INTO R103, INTO LORNE STREET, INTO HARDING STREET, TURN INTO ALEXANDRA STREET INTO APPROVED TAXI RANK IN ALEXANDRA STREET AND RETURN ALONG FORWARD ROUTE IN REVERSE. SETTING DOWN AND PICKING UP PASSENGERS. BACON FACTORY ROAD R103 INTO CONNOR STREET INTO ALEXANDRA STREET INTO TAXI RANK. NARROWTEX INTO LOSKOP ROAD. MASONITE INTO BROMCULIFFE ROAD. MASONITE INTO BANK ROAD. MOSAIC INTO BANK ROAD. 				
12.2	2202EN2202EN00050183 - ESTCOURT TO MABHALONINI FROM APPROVED TAXI RANK IN MABHALONINI, INTO AND ALONG R103, INTO DRUMMOND ROAD, LEFT INTO ALBERT STREET, RIGHT INTO PHILLIP STREET, INTO ALEXANDRA STREET, INTO ALEXANDRA STREET TAXI RANK AND RETURN ALONG THE FORWARD ROUTE IN REVERSE.				

		transport Department: Transport Province of KwaZulu-Natal		GAZETTE LGKZNG15-2019-JUL REGION: ALL	
1)	Application Nur	mber: APP0093718	2)	Gazette Number: LGKZNG15-2019-JUL	
3)	Applicant: R P S ID NO. 7609065 Association: M		4)	Applicant Address: P O BOX 879 MTUBATUBA	
5)	Existing Licenc ID NO. NOT APP	e Holder: NOT APPLICABLE PLICABLE	6)	3935 Existing Licence Holder Address: NOT APPLICABLE	
7)	Type of applica	tion: NEW OPERATING LICENCE	8)	Operating Licence Number: NOTAVAILABLE	
9)	Vehicle Type: M		10)	1 X 15 (SEATED) + 0 (STANDING)	
11)	Region: UMKHA	ANYAKUDE			
12.1	22074420018410	0053408 - MTUBATUBATO DURBAN.			
	ROAD, TURN LE PASSENGERS C STREET, TURN	EFT, STRAIGHT EMPANGENI, TURN RIGHT TO F CAN ONLY BE DONE) THAN JOIN M41 ROAD, PA LEFT ON UMNGENI ROAD, PROCEED TO LEOP	ROAD RI02, PASS EMP, SS GATEWAY AND JO PARD ROAD, TURN RIG	T ON RIVERVIEW ROAD, TURN RIGHT ON 1237 ROAD, JOIN N2 ANGENI, STANGER, TONGAAT, VERULAM (DROPPING OFF IN M4, PROCEED STRAIGHT TO DURBAN, TURN RIGHT ON ARGYLE HIT TO ALICE STREET STRAIGHT TO UMNGENI, TURN LEFT, YMEDIATE PASSENGERS BETWEEN THE TWO POINTS.	
	RESTRICTIONS	NO PICKING UP ALONG THE ROUTE.			
	ALTERNATIVE F	ROUTE.			
	FROM APPROVED TAXI RANK IN MTUBATUBA, TURN LEFT IN INYATHI ROAD, TURN LEFT ON RIVERVIEW ROAD, TURN RIGHT ON \$237 ROAD, JOIN N2, PROCEED STRAIGHT ON FREEWAY, PASS MTHUNZINI TOLLGATE, MVOTI PLAZA, TURN LEFT ON \$4 ROAD, PASS BALLITO, MHLANGA, LALUCIA, STRAIGHT TO DURBAN, JOIN ARGYLE STREET, TURN LEFT UMNGENI ROAD, PROCEED LEOPARD ROAD, TURN RIGHT PROCEED TO WARWICK AVENUE, TURN RIGHT ALICE STREET, STRAIGHT TO UMNGENI ROAD, TURN LEFT, PROCEED ON UMNGENI ROAD, STRAIGHT TO DURBAN STATION AN RETURN.				
	ALTERNATIVE F	ROUTE.			
	LEFT, PROCEED	D STRAIGHT PASS MTHUNZINI TOLLGATE, UMV	OTI PLAZA, TONGATH	LEFT ON RIVERVIEW, TURN RIGHT ON P237 ROAD, JOIN N2, TURN HI TOLLGATE PROCEED STRAIGHT, TURN LEFT ON ROAD R102, ENI ROAD, STRAIGHT TO DURBAN STATION AND RETURN.	
		IG OF PASSENGERS IS ALLOWED.			
12.2	FROM APPROVED TAXI RANK IN MTUBATUBA, TURN LEFT ON INYATHI ROAD, TURN LEFT ON RIVERVIEW ROAD, TURN RIGHT ON 237 ROAD, JOIN N2, BEFORE EMPANGENI, TURN RIGHT, JOIN ROAD R102, PASS EMPANGENI, PASS GINGINDLOVU, TURN RIGHT ON ROAD R459, STRAIGHT TO MANDENI TAXI RANK AND RETURN.				
	RESTRICTION: 0	ONLY DROPPING OF PASSENGERS IS ALLOWE	ED.		
12.3	2207442207XJ10	0053397 - MTUBATUBA TO EMPANGENI.			
	N2, TURN LEFT		DIN ROAD RI02, PROCE	RN LEFT ON RIVERVIEW ROAD, TURN RIGHT ON 2237 ROAD, JOIN EED STRAIGHT TO EMPANGENI, TAKE TURNER ROAD, STRAIGHT TO RANK AND RETURN.	
12.4	2207442207W310053398 - MTUBATUBA TO RICHARDS BAY				
	FROM APPROVED TAXI RANK IN MTUBATUBA, TURN LEFT INYATHI ROAD, LEFT ON RIVERVIEW ROAD, TURN RIGHT ON 237 ROAD, JOIN N2, TURN LEFT, PROCEED STRAIGHT, TURN RIGHT ON D249, STRAIGHT TO ENSELENI, DROP AND PROCEED ON ROAD P517, CROSS N2, JOIN P231, STRAIGHT TO RICHARDS BAY AND RETURN.				
12.5	22074422074400053399 - MTUBATUBA TO HLABISA				
	FROM APPROVED TAXI RANK IN MTUBATUBA TO APPROVED TAXI RANK IN HLABISA, FROM MTUBA TAXI RANK GO STRAIGHT, JOIN JOHN ROSS HIGHWAY, TURN LEFT JOIN ROAD #237,TURN RIGHT, JOIN ROAD #235-1, PROCEED STRAIGHT TO HLABISA AND RETURN.				
12.6	22074422076110053400 - MTUBATUBA TO NONGOMA.				
	FROM APPROVED TAXI RANK IN MTUBATUBA TO APPROVED TAXI RANK IN NONGOMA, FROM MTUBATUBA TAXI RANK, JOIN INYATHI ROAD, TURN RIGHT ON RIVERVIEW ROAD, STRAIGHT TO JOIN ROAD P235/1, PASS HLABISA, NO PICKING UP ANDDROPPING OFF OF PASSENGERS, PROCEED STRAIGHT TO ROAD P235/1, PROCEED STRAIGHT TO NONGOMA TAXI RANK AND RETURN.				
12.7		0053401 - 7. MTUBATUBA TO HLUHLUWE.			
	FROM APPROVED TAXI RANK IN MTUBATUBA TO APPROVED TAXI RANK IN HLUHLUWE, FROM MTUBATUBA TAXI RANK, STRAIGHT TO JOHN ROSS HIGHWAY, JOIN ROAD 7327, TURN LEFT JOINING RIVERVIEW ROAD, TURN RIGHT AND PROCEED STRAIGHT JOINING NZ ROAD, PROCEED STRAIGHT JOINING P453, STRAIGHT TO HLUHLUWE TAXI RANK AND RETURN.				
12.8	22074422074400	0053402 - 8. FROM KWAMAZIBUKO TAXI RANK 1	ΓΟ ΜΤUBATUBA ΤΑΧΙ Γ	RANK.	
	MPUKUNYONI, I	MADIDA, EKUPHELENI, NKODIBE N2 INTERSEC	TION, ESKOM DIRECT	BATUBA, PASS ECHIBINI, PROCEED STRAIGHT ON 2 35/1, AND PASS TO MTUBATUBA TAXI RANK.	
12.9	22074422074400	0053403 - SOMKHELE TAXI RANK TO MTUBATU	BA TAXI RANK.		
	FROM APPROVED TAXI RANK IN SOMKHELE TO APPROVED TAXI RANK IN MTUBATUBA, PROCEED STRAIGHT TO ROAD 1235/1, PASS MGWAZENI SCHOOL, MGEZA, NKWALINI, MDOLOMBA, NINELA MANYAMFO, THANDANANI STORE, ZAKHE BOTTLE STORE, MASUKU DIRECT TO MTUBATUBA TAXI RANK AND RETURN.				

		transport	
2		transport Department:	GAZETTE
24		Transport	LGKZNG15-2019-JUL
	AUSTRALIE SAME	Province of KwaZulu-Nata	I REGION: ALL
12.10	2207442207440	0053404 - PHAPHASI TAXI RANK TO MT	UBATUBA TAXI RANK.
	KWASHANDU S	TORE, JOIN ROAD P484, VIA SWELIHLE TATION, CROSS N2 ROAD, JOIN P237, T	OVED TAXI RANK IN MTUBATUBA, PASS BONGANI STORE, DUTCH REFORM CHURCH, E STORE, ESIGQOKWENI, NKOMBOSE, MNYAKAZI, MDUNGE BUTCHERY, EMNGAMAZINI, FOUR OF URN LEFT ON RIVERVIEW ROAD, TURN RIGHT ON INYATHI ROAD, STRAIGHT TO MTUBATUBA TAX
	ALTERNATIVE F	ROUTE	
	N2 AND JOIN R		OVED TAXI RANK IN MTUBATUBA. FROM R 84 ROAD VIA MYAKAZA, NKOMBOSE, BHOBOZA, CROSS ROAD AND TURN RIGHT TO JOIN INYATHI ROAD, AND TURN RIGHT AGAIN TO JOIN JOHNROSS ANK AND RETURN.
12.11		0053405 - RIVERVIEW TAXI RANK TO M	
		ED TAXI RANK IN RIVERVIEW TO APPR CT TO MTUBATUBA TAXI RANK AND RE	OVED TAXI RANK IN MTUBATUBA, PROCEED ON RIVERVIEW ROAD, PASS MTUBATUBA PRIMARY TURN.
12.12	22074422074400	0053406 - VULAMEHLO TAXI RANK TO N	ITUBATUBA TAXI RANK.
		ED TAXI RANK IN VULAMEHLO, PASS E //TUBATUBA TAXI RANK AND RETURN.	MALANDA H.P.SCHOOL, EMAJUBENI, BHEKANI EZINGQAWENI, KWANSISANDE JOIN ROAD P235,
12.13	2207442207440	0053407 - KWAMSANE TAXI RANK TO N	ITUBATUBA TAXI RANK
	INYATHI ROAD, EGUGULETHU	TURN LEFT ON RIVERVIEW ROAD, THI SUPERMARKET KWAMKHONZA, TURN	ROVED TAXI RANK IN KWAMSANE TOWNSHIP FROM MTUBATUBA TAXI RANK, TURN LEFT ON EN TURN RIGHT ON ROAD F237, TURN LEFT ON N2 ROAD PASS FOUR OF US, MKHONZA, TO THE TAXI RANK AND RETURN NO RESTRICTION ON PICK UP AND DROP PASSENGERS.
12.14		0147455 - NKUNDUSI TAXI RANK TO MT	
	EMPANGENI, JO STRAIGHT TO M	DIN ROAD P380, TURN RIGHT TO JOIN N MTUBATUBA TAXI RANK AND RETURN.	AD D1992 TO APPROVED TAXI RANK IN MTUBATUBA, PASS NKUNDUSI, QAKWINI, MFEKAYI, 12 ROAD AND TURN LEFT ON ROAD P237, NQIMULANE, TURN RIGHT ON JOHN ROSS HIGHWAY,
12.15		147457 - ST LUCIA TO MTUBATUBA TA	
		ED TAXI RANK IN ST LUCIA TO APPRO' NO INTERMIEDIATE PASSENGERS TO I	VED TAXI RANK IN MTUBATUBA GO STRAIGHT ON ROAD 2 37 STRAIGHT TO MTUBA TAXI RANK 3E CONVEYED).
12.16		0053413 - MACHIBINI TO MTUBATUBA T	
	STORE, GUGUL	ETHU STORE, MLAMULI L.P. SCHOOL,	OVED TAXI RANK IN MTUBATUBA, ROAD 1857 PASS NKONYANE H.P.SCHOOL, EMANDLENI GO STRAIGHT AND JOIN 1235/1 ROAD AND TURN RIGHT VIA BHEDANGAYE, QUBUKA, MGXANYINI, , TURN RIGHT ON JOHN ROSS HIGHWAY, DIRECT TO MTUBATUBA TAXI RANK AND RETURN
12.17		0053414 - GUNJANENI TAXI RANK TO M	
	KWAMANQELE, VIA EGEDENI E KWAMANQELE,	KWANKANYEZI, EGOSPEL, KWAMAKO SIQIWINI, GUNJANENI H.P.SCHOOL, KV KWAFUKULA, EPARADAYISI, KWAZON	ROVED TAXI RANK IN MTUBATUBA, FROM MTSHENGWANA, PASS KWADLAMINI, KWAMBUYISA, TI NGENZENI, KWAGUMBI, KWAMABHALANE, KWASHOZI, KWAMAFELENTWENI, JOIN ROAD P348 VAHLUMIZINQ, EMBENGENI, KWANKOSI, ESHESHEVENI, KWAXULU, KWADINGA, KWASHANGASE, DI, EPHAYINDINI, KWAQUBUKA, JOIN ROAD I235/1 PASS EMGXANYINI, ESIGQOGQOGQOWENI, DSS HIGHWAY DIRECT TO MTUBA TAXI RANK AND RETURN
12.18	2207442207440	0053415 - MANANDINI TAXI RANK TO M	TUBATUBA TAXI RANK
	KWILIZA, JOIN N		VED TAXI RANK IN MTUBATUBA, ROAD 0759 VIA KWANDODA, MTHIYANE, VUMASE, MNTAMBO, ALINI, KWAZULU, TURN LEFT ON ROAD 1235/1, TURN LEFT ON ROAD 1237 AND TURN RIGHT ON A TAXI RANK AND RETURN
12.19	2207442207440	0053416 - KWAMSHAYA TAXI RANK TO	MTUBATUBA TAXI RANK
	MTHIYANE, ESI LEFT, STRAIGH	PHEKEPHEKENI, GEZINHLINIZIYO TRA T, TURN RIGHT ON INYATHI ROAD, RIG	YASE, MGENGE, GUMEDE, MPINGO, MDLETSHE, MKHIZE, SAGM CHURCH, NDLOVU MAJAMISA, DING STORE, PASS BHOBOZA CROSS ROADS, GO STRAIGHT JOINING RIVERVIEW ROAD, TURN SHT ON JOHN ROSS HIGHWAY, STRAIGHT TO MTUBATUBA TAXI RANK AND RETURN.
12.20		0053417 - MGASELA TAXI RANK TO MTU	
	ETHAYINI, KWA	NDABANDABA AND JOIN RAOD D495 TU	IVED TAXI RANK IN MTUBATUBA PASS MCHAKNWINI SCHOOL, KWAJUBISA STORE, ZENZELE, JRN RIGHT PASS KWAMAFULEKA CROSS ROAD, MNGOMEZULU, MCHAKWINI MARKET, ANE MARKET THEN TURN LEFT AND JOIN RAOD 1235/1 DIRECT TO MTUBATUBA TAXI RANK AND
12.21	2207442207440	0053418 - NTONDWENI TAXI RANK TO N	/ITUBATUBA TAXI RANK.
	BUTHELEZI, HL. KHULEKANI STO SEBENZANATH EMKHUHLWINI, INTERSECTION	AZANE, SIKOTHINI STORE, NDIMANDE ORE, NDIMANDE BRIDGE, SEBENZANA I TEA ROOM, MANZAMNANDI SCHOOL, CROSS IHLAZANE RIVER STRAIGH TO TO JOIN ROAD P235/1DIRECT TO MTU	
12.22		0146082 - BHEKUZULU TO MTUBATUBA	
	ROAD P235 - VI.	A KWANINELA MANYAMFU, THANDANA	
12.23		0146169 - HLUHLUWE TO MTUBATUBA	
	ETHEMPELINI, I	KWAMTHOLO SCHOOL, NIJIKIJELA, MP AD P495 VIA OPHONDWENI, MGINIDI TE	APPROVED TAXI RANK IN MTUBATUBA VIA MVUTSHINI ON ROAD BĞƏ VIA MVUTSHINI DEEP TANK, UKANE, GWABALANDA, DUTCH CHURCH, HLAZANE, THULASIBONE HIGH SCHOOL, MADANISHINI A ROOM, LINDOKUHLE STORE MSIZI LP SCHOOL THEN JOIN ROAD P235-1, GO STRAIGHT TO
12.24	22074422074400	0146170 - MONZI TO MTUBATUBA	
			O APPROVED TAXI RANK IN MTUBATUBA VIA EGALOFINI, ESILENGENI, EMBANGWENI, E ONE AND DL, 121 BATTALION, NORDAZE DIRECT AND RETURN.



transport

Department: Transport Province of KwaZulu-Natal

GAZETTE

LGKZNG15-2019-JUL

REGION: ALL

12.25 22074422074400146171 - MTUBATUBA TO KWANGWANASE FROM MTUBATUBA TAXI RANK STRAIGHT TO JOHN ROSS HIGHWAY JOIN 1237 ROAD AND JOIN 1235 - 1 STRAIGHT TO N2 ROAD PROCEED STRAIGHT IN N2 ROAD THEN TURN RIGHT ON ROAD 1522-1 VIA JOZINI PROCEED STRAIGHT ON N2 ROAD THEN TURN RIGHT ON ROAD 1522-1 VIA BHAMBANANA, SIKHEMELELE, PHELANDABA DIRECT TO MANGUZI TAXI RANK AND RETURN.

12.26 22074422074400146173 - MTUBATUBA TO MBAZWANA.
 FROM MTUBATUBA TAXI RANK STRAIGHT TO JOHN ROSS HIGHWAY JOIN 1237 ROAD AND JOIN P 235-1 STRAIGHT TO N2 ROAD AND TURN RIGHT PROCEED STRAIGHT AND JOIN P453 VIA HLUHLUWE PROCEED TO JOIN ROAD P2-8 AND TURN LEFT THEN TURN RIGHT TO JOIN ROAD P466-1 PROCEED STRAIGHT VIA LOWER MKHUZE AND PROCEED STRAIGHT TO P466-2 ROAD PROCEED STRAIGHT TO MBAZWANE TAXI RANK AND RETURN.
 12.27 22074422074400146174 - NTAMU TO MTUBATUBA

FROM APPROVED TAXI RANK IN NTAMU STORE TO APPROVED TAXI RANK IN MTUBATUBA TAXI RANK VIA NKONYANA SCHOOL, MASANGO, KWANTULI, ETHANDENI, EKWAKHENI SCHOOL AND TURN LEFT ON ROAD P235-1 THEN JOIN JOHN ROSS HIGHWAY DIRECT TO MTUBATUBA TAXI RANK AND RETURN.
 22074422077Z10146175 - 29. MTUBATUBA TAXI RANK TO MKHUZE TAXI RANK.
 FROM APPROVED TAXI RANK IN MTUBATUBA TO APPROVED TAXI RANK IN MKHUZE TURN INTO JOHN ROSS HIGHWAY JOIN P237 ROAD AND JOIN P235-1 STRAIGHT TO N2 ROAD THEN TURN RIGHT ON THE ROAD P234. PROCEED STRAIGHT TO MKHUZE TAXI RANK AND RETURN
 12.29
 22074422074400146177 - PHAPHASI TO MTUBATUBA
 FROM APPROVED TAXI RANK IN PHAPHASI TO APPROVED TAXI RANK IN MTUBATUBA. FROM R84 ROAD VIA MYAKAZA, NKOMBOSE, BHOBOZA, CROSS N2 ROAD AND JOIN ROAD P237 TURN LEFT ON RIVERVIEW ROAD AND TURN RIGHT TO JOIN INYATHI ROAD AND TURN RIGHT AGAIN TO JOIN JOHN ROSS HIGHWAY AND GO STRAIGHT TO MTUBATUBA AND RETURN.

12.30 22074422074400146178 - 31. FROM TAXI RANK IN BHEKAMANDLA TO TAXI RANK IN MTUBATUBA.

FROM APPROVED TAXI RANK IN BHEKAMANDLA TO APPROVED TAXI RANK IN MTUBATUBA, PASS MDUNGANDLOVU, ZAMOKUHLE BAR, KWANQIMULANE, TURN RIGHT ON N2, VIA EMASUNDWINI, MANGENEHLATHINI, KWAMKHONO, GO STRAIGHT AND TURN LEFT TO JOIN ROAD F235/1, HEADING TO MTUBATUBA DIRECT TO MTUBATUBA TAXI RANK AND RETURN.
 12.31 22074422074400146179 - 32. FROM TAXI RANK IN SHIKISHELA TO MTUBATUBA TAXI RANK.

 FROM APPROVED TAXI RANK IN SHIKISHELA TO APPROVED TAXI RANK IN MTUBATUBA, PASS SQUMBE STORE, TURN RIGHT ON & ROAD, PASS KWAMADABULI, SPHONGO, TURN LEFT TO JOIN ROAD P235/1, DIRECT TO MTUBATUBA TAXI RANK AND RETURN.

 12.32
 22074422074400146180 - 33. FROM APPROVED TAXI RANK IN MAZALA TO APPROVED TAXI RANK IN MTUBATUBA.

 FROM APPROVED TAXI RANK IN MAZALA TO APPROVED TAXI RANK IN MTUBATUBA, PASS MQELANE MARKET, JOIN & ROAD, TURN RIGHT, PASS EMASUNDWINI, MONDI STRAIGHT, TURN LEFT AT NKODIBE INTERSECTION, JOIN ROAD 1235/1 HEADING TO MTUBATUBA TAXI RANK AND RETURN.

 12.33
 22074422074400146182 - 34. FROM APPROVED TAXI RANK IN OGENGELE TO APPROVED TAXI RANK IN MTUBATUBA.

FROM APPROVED TAXI RANK IN OGENGELE TO APPROVED TAXI RANK IN MTUBATUBA, PASS ENKASENI, MDLETSHE, MGEZA, THANDANANI STORE, PHUMLANI, SOLOMDONI, MTHETHWA, SIBHAYI STORE, NDLAZI, JOIN ROAD P231/1, PROCEED STRAIGHT TO MTUBATUBA TAX RANK AND RETURN.

		transport Department: Transport Province of KwaZulu-Natal		GAZETTE LGKZNG15-2019-JUL REGION: ALL
1)	Application Nur	nber: APP0096123	2)	Gazette Number: LGKZNG15-2019-JUL
3)	Applicant: Z SH ID NO. 63021355 Association: DU		4)	Applicant Address: PO BOX 9684 ST LUCIA
				3936
5)	Existing Licence ID NO. NOT APF	e Holder: NOT APPLICABLE PLICABLE	6)	Existing Licence Holder Address: NOT APPLICABLE
7)	Type of applicat	tion: NEW OPERATING LICENCE	8)	Operating Licence Number: LGKZN0603000220
9)	Vehicle Type: M	INIBUS	10)	1 X 14 (SEATED) + 0 (STANDING)
11)	Region: UMKHA	NYAKUDE		
12.1	22074H22074400051951 - DUKUDUKU TO MTUBATUBA FROM KWANKUZI PICK UP AND DROP OFF AT KWANKUNZI, KWAMTHEMBU, KHIPHINKUNZI SCHOOL KWAGAZU, KWATHEMBA AND TURN LEFT INTO R618, NTOKOZWENI, GAWUZA, B86, E22, ENYAMAZANENI, MGQWABAGQWABENI, E19, CHECKERS, ECROSINI, NATAL TIMBER, SAFCOL, 121, KWALAHLUMLENZE, NORDALE THEN INTO MTUBATUBA TAXI RANK AND RETURN ALONG THE FORWARD ROUTE IN REVERSE			
12.2	DEPART FROM KWAXABA, EDIE OFF AND PICK-U	BHENI, KWANKOSI, KWAMBOKAZI, KWASANGWENI,	KWANGCULAZA,	WANTOMBELA, KWAMSIMANGO, KWAHLUMIZINGWE, KWADUBE, KWANTULI, AND KWAMKHWEBEZI. TURN LEFT INTO 1618. DROP SITHOLE, EPOWER, THAWULENI TO ST. LUCIA TAXI RANK AND

		transport Department: Transport Province of KwaZulu-Natal		GAZETTE LGKZNG15-2019-JUL REGION: ALL
1)	Application Num	nber: APP0097553	2)	Gazette Number: LGKZNG15-2019-JUL
3)	Applicant: NE M ID NO. 75020954 Association: NG		4)	Applicant Address: P.O. BOX 424 EMPANGENI 3880
5)	Existing Licence ID NO. NOT APP	Bit Holder: NOT APPLICABLE	6)	Existing Licence Holder Address: NOT APPLICABLE
7)	Type of applicat	ion: NEW OPERATING LICENCE	8)	Operating Licence Number: LGKZN0703000530
9)	Vehicle Type: MI	NIBUS	10)	1 X 15 (SEATED) + 0 (STANDING)
11)	Region: UTHUN	GULU		
12.1	FROM NGWELEZ GELEIRGANG AN OR RIGHT INTO	ND TURN INTO ALLUMINA ALLE TO CHACKLINE TU	RN RIGHT INTO GL	O MAIN ROAD R34 (JOHN ROSS HIGHWAY) TURN LEFT INTO JIDEN GRACHT TURN LEFT INTO BULLION BOULAVARD TURN LEFT RAND AND TURN RIGHT INTO R34 (MTUBA ROAD) TURN RIGHT
12.2	FROM NGWELEZ TANNER ROAD A TURN RIGHT OX INTO UNION STF MAXWELL STRE BYPASS MR 166 MAXWELL STRE INTO SIGMA CRE	AND TURN RIGHT THEN TURN LEFT INTO MAIN RO LAND ROAD TO MAXWELL ROAD AND TURN LEFT EET TO NPA (WAR MEMORIAL HOSPITAL) AND LE ET AND TURN LEFT INTO SMITH STREET AND RIG (MELMOTH ROAD) AND PROCEED TO UKHULA ST ET AND RETURN OR FROM NGWELEZANE ROAD T	TANNER ROAD AN AD(ESHOWE ROAL INTO LOT63 OR PF FT INTO UKHULA S HT TO COMMERCI. REET OR TURN RI 'URN LEFT INTO D O DUNFORD ROAD	D TURN RIGHT INTO RANK B AND RETURN OR PROCEED TO D) AND LEFT INTO FRANK BULL AND RIGHT INTO OLD MAIN ROAD, ROCEED TO COMMERCIAL ROAD AND TURN RIGHT THEN LEFT STREET TURN RIGHT INTO BIYELA STREET AND LEFT INTO AL ROAD OR TURN LEFT FROM NGWELEZANE INTO WESTERN GHT INTO MAIN ROAD R34 (ESHOWE ROAD) AND TURN LEFT INTO UNFORD ROAD AND TURN LEFT INTO GEMIN ROAD AND LEFT O AND TURN RIGHT INTO PRESIDENT SWART AND LEFT INTO MAIN LEFT OR RIGHT TO FRANK BULL.
12.3		052135 - NGWELEZANE TO KWADLANGWEZWA ZANE INTO NGWELEZANE ROAD TURN RIGHT INTO) (OLD N3) R102 TU	JRN RIGHT INTO UNIVERSITY PARK AND RETURN.

	transport Department: Transport Province of KwaZulu-Natal		GAZETTE LGKZNG15-2019-JUL REGION: ALL	
1)	Application Number: APP0104955	2)	Gazette Number: LGKZNG15-2019-JUL	
3)	Applicant: HO MAZIBUKO ID NO. 6211175558086 Association: NOT AVAILABLE	4)	Applicant Address: BOX 1459 MTUBTUBA 3935	
5)	Existing Licence Holder: NOT APPLICABLE ID NO. NOT APPLICABLE	6)	Existing Licence Holder Address: NOT APPLICABLE	
7)	Type of application: NEW OPERATING LICENCE	8)	Operating Licence Number: NOTAVAILABLE	
9)	Vehicle Type: OTHER	10)	1 X 0 (SEATED)	
11)	Region: UMKHANYAKUDE			
12.1	1 KZPRERC2788406 - SCHOLARS AND THEIR PERSONAL EFFECTS: WARD 14, KWAMSHAYA AREA TO OPHAPHASI PRIMARY SCHOOL FROM KWAMSHAYA AREA WARD14 AT KWAMAZIBUKO HOME NEAR POLE NUMBER3283 TO ZULU HOME NEAR POLE NUMBER MTBR 3282PICK UP 6 LEARNERS STILL AT KWAMSHAYA AREA WARD14 USING UNNAMMED ROAD TO GENGE HOME NEAR POLE NUMBER MTBR 3539 AND PICK UP 4 LEARNERS TO MNGOMEZULU HOUSE NEAR POLE NUMBER T3567L12 PICK UP 5 LEARNERS THEN JOIN ROAD L1996 STRAIGHT ON TO OPHAPHASI PRIMARY SCHOOL AND DROP ALL LEARNERS AND RETURN THE SAME ROUTE.			

		transport Department: Transport Province of KwaZulu-Natal		GAZETTE LGKZNG15-2019-JUL REGION: ALL
1)	Application Nun	nber: APP0102783	2)	Gazette Number: LGKZNG15-2019-JUL
3)	Applicant: MM N ID NO. 64092953 Association: MA		4)	Applicant Address: P.O. BOX 8661 EMPANGENI RAIL
5)	Existing Licence ID NO. NOT APF	e Holder: NOT APPLICABLE PLICABLE	6)	3910 Existing Licence Holder Address: NOT APPLICABLE
7)	Type of applicat	ion: NEW OPERATING LICENCE	8)	Operating Licence Number: NOTAVAILABLE
9)	Vehicle Type: M	INIBUS	10)	1 X 14 (SEATED) + 0 (STANDING)
11)	Region: UTHUN	GULU		
12.1	2207XJ2207XJ00053503 - MATSHANA RANK to Matshana START AT MATSHANA BOTTLE STORE, ID 519, D880, R34, MAIN ROAD, MAIN RANK DROP OF MAIN ROAD, JWAYELANI -DROP, MAXWELL STREET, POWER SPAR - DROP, MAXWELL STREET, SHOPRITE - DROP, MAXWELL STREET, STANDARD BANK - DROP, KHULA STREET, UNION STREET, SPAR - DROP, COMMERCIAL STREET, TURNBULL, MAIN ROAD, LOFTHEIM RANK - PICK AND DROP, BACK TO MATSHANA RANK - B 80 - PICK UP AND DROP OFF, D1591 - PICK AND DROP.			
	(RESTRICTED FROM PICKING UP ON FORWARD LEG AT NGWELEZANE , RESTRICTED FROM SETTING DOWN ON RETURN LEG AT NGWELZANE.)			D FROM SETTING DOWN ON RETURN LEG AT NGWELZANE.)
	MATSHANA RANK - D1591, D880, EMANGWENI HIGHWAY, NGWELEZANA RANK - DROP, NGWELEZANA ROAD, 134, MHLATUZE VIILAGE - DROP, NGWELZANE ROAD, VW - DROP, TANNER, FIRST STREET, TANNER ROAD, NGWELEZANE ROAD, METRO - PICK, NPA - PICK, 1654 MHLATUZE VILLAGE - PICK, NGWELEZANE RANK - PICK, EMANGWENI HIGHWAY, 12880, AND D1591 MATSHANA.			
		ROM PICKING UP ON FORWARD LEGT AT NGWELAZANE ROM SETTING DOWN ON RETURN LEG AT NGWELZANE).	<u>.</u>	

		transport Department: Transport Province of KwaZulu-Natal		GAZETTE LGKZNG15-2019-JUL REGION: ALL
1)	Application Nun	nber: APP0105396	2)	Gazette Number: LGKZNG15-2019-JUL
3)	Applicant: JR N ID NO. 66040157 Association: ME		4)	Applicant Address: P O BOX 207 MBAZWANA
				3974
5)	Existing Licence ID NO. NOT APP	e Holder: NOT APPLICABLE PLICABLE	6)	Existing Licence Holder Address: NOT APPLICABLE
7)	Type of applicat	ion: ADD AUTHORISATIONS/ROUTES	8)	Operating Licence Number: LGKZN0603000099
9)	Vehicle Type: M	INIBUS	10)	1 X 15 (SEATED) + 0 (STANDING)
11)	Region: UMKHA	NYAKUDE		
12.1	KZPRERC2788210 - MBAZWANA TO RICHARDS BAY FROM MBAZWANA TAXI RANK TURN LEFT INTO F447, TURN LEFT INTO R22 PASS HLUHLUWE TURN LEFT INTO N2 PASS MTUBATUBA, THEN TURN LEFT AND JOIN R614 TURN RIGHT INTO CENTRAL ARTERIAL AND RIGHT INTO BULLION BOULEVARD AND THAN TURN RIGHT INTO KRUGER RAND TURN LEFT INTO RICHARDS BAY TAXI RANK DROP OFF AND RETURN WITH PASSENGERS USING THE SAME ROUTES.			
12.2	KZPRERC2788259 - MBAZWANA TO MIDDLEBURG FROM MBAZWANA TAXI RANK TURN LEFT INTO P447 STRAIGHT AND CROSS R22 STRAIGHT JOIN P449 PROCEED PASS JOZINI MALL, THEN TURN LEFT INTO R522/58 PASS JOZINI OLD SHOPPING CENTRE, NKONKONI PROCEED AND RIGHT INTO N2 NORTH STRAIGHT UP TO PHONGOLA PASS TSHELEJUBA HOSPITAL PASS MAHAMBA STRAIGHT UP TO THE END N2 THAN JOIN N17 PASS ERMELO TURN RIGHT INTO N11 PASS HEDRIN UP TO MIDDLEBURG TAXI RANK AND RETURN WITH PASSENGERS USING THE SAME ROUTES.			

		transport Department: Transport Province of KwaZulu-Natal		GAZETTE LGKZNG15-2019-JUL REGION: ALL	
1)	Application Nun	nber: APP0105407	2)	Gazette Number: LGKZNG15-2019-JUL	
3)	Applicant: MA M ID NO. 57043053 Association: ME		4)	Applicant Address: PO BOX 207 MBAZWANA KWAZULU-NATAL	
				3974	
5)	Existing Licence ID NO. NOT APP	Beneficial Holder: NOT APPLICABLE	6)	Existing Licence Holder Address: NOT APPLICABLE	
7)	Type of applicat	ion: ADD AUTHORISATIONS/ROUTES	8)	Operating Licence Number: LGKZN0603000013	
9)	Vehicle Type: M	NIBUS	10)	1 X 15 (SEATED) + 0 (STANDING)	
11)	Region: UMKHA	NYAKUDE			
12.1	KZPRERC2788210 - MBAZWANA TO RICHARDS BAY FROM MBAZWANA TAXI RANK TURN LEFT INTO R447, TURN LEFT INTO R22 PASS HLUHLUWE TURN LEFT INTO N2 PASS MTUBATUBA, THEN TURN LEFT AND JOIN R614 TURN RIGHT INTO CENTRAL ARTERIAL AND RIGHT INTO BULLION BOULEVARD AND THAN TURN RIGHT INTO KRUGER RAND TURN LEFT INTO RICHARDS BAY TAXI RANK DROP OFF AND RETURN WITH PASSENGERS USING THE SAME ROUTES.				
12.2					

		transport Department: Transport Province of KwaZulu-Natal		GAZETTE LGKZNG15-2019-JUL REGION: ALL
1)	Application Nun	nber: APP0105408	2)	Gazette Number: LGKZNG15-2019-JUL
3)	Applicant: VT M ID NO. 63072358 Association: ME		4)	Applicant Address: P.O. BOX 207 MBAZWANA
				3974
5)	Existing Licence ID NO. NOT APP	e Holder: NOT APPLICABLE LICABLE	6)	Existing Licence Holder Address: NOT APPLICABLE
7)	Type of applicat	ion: ADD AUTHORISATIONS/ROUTES	8)	Operating Licence Number: LGKZN0603000002
9)	Vehicle Type: M	NIBUS	10)	1 X 15 (SEATED) + 0 (STANDING)
11)	Region: UMKHA	NYAKUDE		
12.1	KZPRERC2788210 - MBAZWANA TO RICHARDS BAY FROM MBAZWANA TAXI RANK TURN LEFT INTO R47, TURN LEFT INTO R22 PASS HLUHLUWE TURN LEFT INTO N2 PASS MTUBATUBA, THEN TURN LEFT AND JOIN R614 TURN RIGHT INTO CENTRAL ARTERIAL AND RIGHT INTO BULLION BOULEVARD AND THAN TURN RIGHT INTO KRUGER RAND TURN LEFT INTO RICHARDS BAY TAXI RANK DROP OFF AND RETURN WITH PASSENGERS USING THE SAME ROUTES.			
12.2	KZPRERC2788259 - MBAZWANA TO MIDDLEBURG FROM MBAZWANA TAXI RANK TURN LEFT INTO P447 STRAIGHT AND CROSS R22 STRAIGHT JOIN P449 PROCEED PASS JOZINI MALL, THEN TURN LEFT INTO R522/58 PASS JOZINI OLD SHOPPING CENTRE, NKONKONI PROCEED AND RIGHT INTO N2 NORTH STRAIGHT UP TO PHONGOLA PASS TSHELEJUBA HOSPITAL PASS MAHAMBA STRAIGHT UP TO THE END N2 THAN JOIN N17 PASS ERMELO TURN RIGHT INTO N11 PASS HEDRIN UP TO MIDDLEBURG TAXI RANK AND RETURN WITH PASSENGERS USING THE SAME ROUTES.			

		transport Department: Transport Province of KwaZulu-Natal		GAZETTE LGKZNG15-2019-JUL REGION: ALL	
1)	Application Nun	nber: APP0105411	2)	Gazette Number: LGKZNG15-2019-JUL	
3)	Applicant: ZP TI ID NO. 49013054 Association: ME		4)	Applicant Address: P.O. BOX 207 MBAZWANA KWAZULU-NATAL	
				3974	
5)	Existing Licence ID NO. NOT APP	Holder: NOT APPLICABLE	6)	Existing Licence Holder Address: NOT APPLICABLE	
7)	Type of applicat	ion: ADD AUTHORISATIONS/ROUTES	8)	Operating Licence Number: LGKZN0603000266	
9)	Vehicle Type: M	NIBUS	10)	1 X 15 (SEATED) + 0 (STANDING)	
11)	Region: UMKHA	NYAKUDE			
12.1	KZPRERC2788210 - MBAZWANA TO RICHARDS BAY FROM MBAZWANA TAXI RANK TURN LEFT INTO R447, TURN LEFT INTO R22 PASS HLUHLUWE TURN LEFT INTO N2 PASS MTUBATUBA, THEN TURN LEFT AND JOIN R614 TURN RIGHT INTO CENTRAL ARTERIAL AND RIGHT INTO BULLION BOULEVARD AND THAN TURN RIGHT INTO KRUGER RAND TURN LEFT INTO RICHARDS BAY TAXI RANK DROP OFF AND RETURN WITH PASSENGERS USING THE SAME ROUTES.				
12.2					

		transport Department: Transport Province of KwaZulu-Natal		GAZETTE LGKZNG15-2019-JUL REGION: ALL
1)	Application Nur	nber: APP0105596	2)	Gazette Number: LGKZNG15-2019-JUL
3)	Applicant: MO N ID NO. 64100955 Association: ME		4)	Applicant Address: P.O. BOX207 MBAZWANA KWAZULU-NATAL
				3974
5)	Existing Licence ID NO. NOT APP	e Holder: NOT APPLICABLE PLICABLE	6)	Existing Licence Holder Address: NOT APPLICABLE
7)	Type of applicat	tion: ADD AUTHORISATIONS/ROUTES	8)	Operating Licence Number: LGKZN0603000322
9)	Vehicle Type: M	INIBUS	10)	1 X 15 (SEATED) + 0 (STANDING)
11)	Region: UMKHA	NYAKUDE		
12.1	KZPRERC2788210 - MBAZWANA TO RICHARDS BAY FROM MBAZWANA TAXI RANK TURN LEFT INTO R47, TURN LEFT INTO R22 PASS HLUHLUWE TURN LEFT INTO N2 PASS MTUBATUBA, THEN TURN LEFT AND JOIN R614 TURN RIGHT INTO CENTRAL ARTERIAL AND RIGHT INTO BULLION BOULEVARD AND THAN TURN RIGHT INTO KRUGER RAND TURN LEF' INTO RICHARDS BAY TAXI RANK DROP OFF AND RETURN WITH PASSENGERS USING THE SAME ROUTES.			
12.2	KZPRERC2788/259 - MBAZWANA TO MIDDLEBURG FROM MBAZWANA TAXI RANK TURN LEFT INTO P447 STRAIGHT AND CROSS R22 STRAIGHT JOIN P449 PROCEED PASS JOZINI MALL, THEN TURN LEFT INTO R522/58 PASS JOZINI OLD SHOPPING CENTRE, NKONKONI PROCEED AND RIGHT INTO N2 NORTH STRAIGHT UP TO PHONGOLA PASS TSHELEJUBA HOSPITAL PASS MAHAMBA STRAIGHT UP TO THE END X THAN JOIN N17 PASS ERMELO TURN RIGHT INTO N1 PASS HEDRIN UP TO MIDDLEBURG TAXI RANK AND RETURN WITH PASSENGERS USING THE SAME ROUTES.			

		transport Department: Transport Province of KwaZulu-Natal		GAZETTE LGKZNG15-2019-JUL REGION: ALL
1)	Application Nur	nber: APP0105814	2)	Gazette Number: LGKZNG15-2019-JUL
3)	Applicant: TP G ID NO. 63061554 Association: ME		4)	Applicant Address: PO BOX 207 MBAZWANA 3974
5)	Existing Licence ID NO. NOT APP	e Holder: NOT APPLICABLE PLICABLE	6)	Existing Licence Holder Address: NOT APPLICABLE
7)	Type of applicat	ion: ADD AUTHORISATIONS/ROUTES	8)	Operating Licence Number: LGKZN0603000397
9)	Vehicle Type: M	INIBUS	10)	1 X 15 (SEATED) + 0 (STANDING)
11)	Region: UMKHA	NYAKUDE		
12.1	KZPRERC2788210 - MBAZWANA TO RICHARDS BAY FROM MBAZWANA TAXI RANK TURN LEFT INTO P447, TURN LEFT INTO R22 PASS HLUHLUWE TURN LEFT INTO N2 PASS MTUBATUBA, THEN TURN LEFT AND JOIN R614 TURN RIGHT INTO CENTRAL ARTERIAL AND RIGHT INTO BULLION BOULEVARD AND THAN TURN RIGHT INTO KRUGER RAND TURN LEF' INTO RICHARDS BAY TAXI RANK DROP OFF AND RETURN WITH PASSENGERS USING THE SAME ROUTES.			
12.2	FROM MBAZWA INTO R522/58 PA TSHELEJUBA HO	ASS JOZINI OLD SHOPPING CENTRE, NKONKONI PRO	CEED AND RIG	RAIGHT JOIN P449 PROCEED PASS JOZINI MALL, THEN TURN LEFT HT INTO N2 NORTH STRAIGHT UP TO PHONGOLA PASS 117 PASS ERMELO TURN RIGHT INTO N11 PASS HEDRIN UP TO TES.

	transport Department: Transport Province of KwaZulu-Natal		GAZETTE LGKZNG15-2019-JUL REGION: ALL
1)	Application Number: APP0105838	2)	Gazette Number: LGKZNG15-2019-JUL
3)	Applicant: TP GWALA ID NO. 6306155460087 Association: MBAZWANA TAXI ASSOCIATION	4)	Applicant Address: PO BOX 207 MBAZWANA 3974
5)	Existing Licence Holder: NOT APPLICABLE ID NO. NOT APPLICABLE	6)	Existing Licence Holder Address: NOT APPLICABLE
7)	Type of application: ADD AUTHORISATIONS/ROUTES	8)	Operating Licence Number: LGKZN0603000095
9)	Vehicle Type: MINIBUS	10)	1 X 15 (SEATED) + 0 (STANDING)
11)	Region: UMKHANYAKUDE		
12.1	KZPRERC2788210 - MBAZWANA TO RICHARDS BAY FROM MBAZWANA TAXI RANK TURN LEFT INTO R47, TURN LEFT INTO R22 PASS HLUHLUWE TURN LEFT INTO N2 PASS MTUBATUBA, THEN TURN LEFT AND JOIN R614 TURN RIGHT INTO CENTRAL ARTERIAL AND RIGHT INTO BULLION BOULEVARD AND THAN TURN RIGHT INTO KRUGER RAND TURN LEFT INTO RICHARDS BAY TAXI RANK DROP OFF AND RETURN WITH PASSENGERS USING THE SAME ROUTES.		
12.2	KZPRERC2788259 - MBAZWANA TO MIDDLEBURG FROM MBAZWANA TAXI RANK TURN LEFT INTO R447 STRAIGHT AND CF INTO R522/58 PASS JOZINI OLD SHOPPING CENTRE, NKONKONI PROCE TSHELEJUBA HOSPITAL PASS MAHAMBA STRAIGHT UP TO THE END M MIDDLEBURG TAXI RANK AND RETURN WITH PASSENGERS USING THE	EED AND RIG	HT INTO Nº NORTH STRAIGHT UP TO PHONGOLA PASS

		transport Department: Transport Province of KwaZulu-Natal		GAZETTE LGKZNG15-2019-JUL REGION: ALL
1)	Application Nur	nber: APP0105850	2)	Gazette Number: LGKZNG15-2019-JUL
3)	Applicant: MC N ID NO. 65082053 Association: ME		4)	Applicant Address: P.O. BOX 519 HLUHLUWE KWAZULU-NATAL
5)	Existing Licence ID NO. NOT APF	e Holder: NOT APPLICABLE PLICABLE	6)	3960 Existing Licence Holder Address: NOT APPLICABLE
7)	Type of applicat	tion: ADD AUTHORISATIONS/ROUTES	8)	Operating Licence Number: LGKZN0603000592
9)	Vehicle Type: M	INIBUS	10)	1 X 15 (SEATED) + 0 (STANDING)
11)	Region: UMKHA	NYAKUDE		
12.1	FROM MBAZWA AND JOIN R614		NTO BULLION BO	UHLUWE TURN LEFT INTO № PASS MTUBATUBA, THEN TURN LEFT DULEVARD AND THAN TURN RIGHT INTO KRUGER RAND TURN LEF G THE SAME ROUTES.
12.2	FROM MBAZWA INTO R522/58 PA TSHELEJUBA HO	ASS JOZINI OLD SHOPPING CENTRE, NKONKONI PRO	DCEED AND RIG	RAIGHT JOIN P449 PROCEED PASS JOZINI MALL, THEN TURN LEFT HT INTO N2 NORTH STRAIGHT UP TO PHONGOLA PASS 117 PASS ERMELO TURN RIGHT INTO N11 PASS HEDRIN UP TO TES.

		transport Department: Transport Province of KwaZulu-Natal		GAZETTE LGKZNG15-2019-JUL REGION: ALL
1)	Application Nun	nber: APP0105856	2)	Gazette Number: LGKZNG15-2019-JUL
3)	Applicant: VT M ID NO. 63072358 Association: ME		4)	Applicant Address: P.O. BOX 207 MBAZWANA
5)	Existing Licence ID NO. NOT APP	Holder: NOT APPLICABLE LICABLE	6)	3974 Existing Licence Holder Address: NOT APPLICABLE
7)	Type of applicat	ion: ADD AUTHORISATIONS/ROUTES	8)	Operating Licence Number: LGKZN0603000199
9)	Vehicle Type: M	NIBUS	10)	1 X 15 (SEATED) + 0 (STANDING)
11)	Region: UMKHA	NYAKUDE		
12.1	FROM MBAZWAI		TO BULLION BO	JHLUWE TURN LEFT INTO N2 PASS MTUBATUBA, THEN TURN LEFT JULEVARD AND THAN TURN RIGHT INTO KRUGER RAND TURN LEF G THE SAME ROUTES.
12.2	FROM MBAZWAI INTO R522/58 PA TSHELEJUBA HO	SS JOZINI OLD SHOPPING CENTRE, NKONKONI PROC	EED AND RIGH THAN JOIN N	RAIGHT JOIN P449 PROCEED PASS JOZINI MALL, THEN TURN LEFT HT INTO N2 NORTH STRAIGHT UP TO PHONGOLA PASS 17 PASS ERMELO TURN RIGHT INTO N11 PASS HEDRIN UP TO ES.

		transport Department: Transport Province of KwaZulu-Natal		GAZETTE LGKZNG15-2019-JUL REGION: ALL
1)	Application Nur	nber: APP0105865	2)	Gazette Number: LGKZNG15-2019-JUL
3)	Applicant: ZP TI ID NO. 49013054 Association: ME		4)	Applicant Address: P.O. BOX 207 MBAZWANA KWAZULU-NATAL
5)	Existing Licence ID NO. NOT APF	e Holder: NOT APPLICABLE PLICABLE	6)	3974 Existing Licence Holder Address: NOT APPLICABLE
7)	Type of applicat	ion: ADD AUTHORISATIONS/ROUTES	8)	Operating Licence Number: LGKZN0603000253
9)	Vehicle Type: M	INIBUS	10)	1 X 15 (SEATED) + 0 (STANDING)
11)	Region: UMKHA	NYAKUDE		
12.1	FROM MBAZWA AND JOIN R614		TO BULLION B	UHLUWE TURN LEFT INTO N2 PASS MTUBATUBA, THEN TURN LEFT DULEVARD AND THAN TURN RIGHT INTO KRUGER RAND TURN LEF G THE SAME ROUTES.
12.2	FROM MBAZWA INTO R522/58 PA TSHELEJUBA HO	ASS JOZINI OLD SHOPPING CENTRE, NKONKONI PRO	CEED AND RIG	RAIGHT JOIN P449 PROCEED PASS JOZINI MALL, THEN TURN LEFT HT INTO N2 NORTH STRAIGHT UP TO PHONGOLA PASS 1/17 PASS ERMELO TURN RIGHT INTO N11 PASS HEDRIN UP TO FES.

		transport Department: Transport Province of KwaZulu-Natal		GAZETTE LGKZNG15-2019-JUL REGION: ALL
1)	Application Num	iber: APP0106020	2)	Gazette Number: LGKZNG15-2019-JUL
3)	Applicant: TRAN ID NO. 1999/0219 Association: NO		4)	Applicant Address: PO BOX 7286 EMPANGENI RAIL 3910
5)	Existing Licence ID NO. NOT APP	Holder: NOT APPLICABLE LICABLE	6)	Existing Licence Holder Address: NOT APPLICABLE
7)	Type of applicat	ion: NEW OPERATING LICENCE	8)	Operating Licence Number: 1319453
9)	Vehicle Type: BL	JS	10)	1 X 30 (SEATED) + 0 (STANDING)
11)	Region: UTHUN	GULU		
12.1	ROUTE 1: FROM BAY AND RETUR ROUTE 2: BETWI ROUTE 2: FROM (B) ORGANISEC AS PER ANNEXL SCHOLAR AND T KWAMBONAMBI WITHIN MEEREN SITUATED WITHI CHARTER SERV FROM PRE-ARR, MPUMALANGA A SUBJECT TO TH PERSONS UNDE OR MORE OF TH (I) A WEDDING (II) A FUNERAL (III) A SPORT ME	IN. EEN PRE ARRANGED PICK UP POINTS WITHIN MEERE PRE ARRANGED PICK UP POINTS WITHIN ESIKHAWIN PARTIES PRO FORMA IRE "A" "EACHERS AND THEIR PERSONAL EFFECTS: ROUTE 1: DIRECT TO HIGH SCHOOLS SITUATED WITHIN RICHAI SE AND ARBORETUM IN RICHARDS BAY ROUTE 3: FR IN RICHARDS BAY AND RETURN. ORGANISEC PARTIES IN RETURN. E CONDITIONS THAT: THE CONVEYANCE OF SUCH A 0 RTAKE THE FORWARD JOURNEY AND THE RETURN J IE FOLLOWING:	A AND KWAME INSE AND ARB II DIRECT TO S E FROM PRE A RDS BAY AND OM PRE ARRA S (PRO FORM/ WAZULU NATA GROUP OF PE	BONAMBI DIRECT TO HIGH SCHOOLS SITUATED WITHIN RICHARDS BORETUM IN RICHARDS BAY ROUTE SCHOOLS SITUATED WITHIN RICHARDS BAY AND RETURN. RRANGED PICK UP POINTS WITHIN MTUBATUBA AND RETURN. ROUTE2: BETWEEN PRE ARRANGED PICK UP POINTS INGED PICK UP POINTS WITHIN ESIKHAWINI DIRECT TO SCHOOLS

		transport Department: Transport Province of KwaZulu-Natal		GAZETTE LGKZNG15-2019-JUL REGION: ALL
1)	Application Nur	nber: APP0106528	2)	Gazette Number: LGKZNG15-2019-JUL
3)	Applicant: NA H ID NO. 70021203 Association: AM		4)	Applicant Address: P.O BOX 362 LOSKOP 3330
5)	Existing Licence ID NO. NOT APF	e Holder: NOT APPLICABLE LICABLE	6)	Existing Licence Holder Address: NOT APPLICABLE
7)	Type of applicat	ion: ADD AUTHORISATIONS/ROUTES	8)	Operating Licence Number: LGKZN0303000413
9)	Vehicle Type: M	INIBUS	10)	1 X 15 (SEATED) + 0 (STANDING)
11)	Region: UTHUK	ELA		
12.1	FROM APPROVE MJUREYELI PRI			GHT TO CHURIC, SAVEMORE, BONKHULE HIGH SCHOOL, ADING AND OFF LOADING AT NESS HOTEL, CHAMPAGNE SPORT,
12.2	FROM DLANGAL LOADING, BATA JOIN BROOMCL	SHOE CO. KWAMDAKANE, LOSKOP POLICE STATION, FF ROAD, TONGAAT, MASONITE TURN RIGHT JOIN AL	LINDOKUHLE EXANDRA STI	CHOOL BHENGU STORE. SAVE MOR STORE, CLINIC JOIN PIO DRYCOTT STORE OFF- LOADING TENISIN MOONILIEGH TURN LEFT REET TURN RIGHT COME TO ESTCOURT. LOSKOP ROAD PIO TO AMANGWE TAXI RANK AND RETURN.
12.3	FROM AMANGW	0053914 - LOSKOP TO WINTERTON E TRIBAL COURT (TAXI RANK), TAKE LEFT JOIN PIO, LO FFLOADING, LOADING AT WINTERTON AND RETURN /		DFF LOADING, TURN RIGHT TO R600, STRAIGHT TO WINTERTON, AME ROUTE.

		transport Department: Transport Province of KwaZulu-Natal		GAZETTE LGKZNG15-2019-JUL REGION: ALL
1)	Application Nun	nber: APP0110205	2)	Gazette Number: LGKZNG15-2019-JUL
3)	Applicant: F SIM ID NO. 55072257 Association: ES		4)	Applicant Address: P O BOX 101373 RICHARDS BAY 3901
5)	Existing Licence ID NO. NOT APF	e Holder: NOT APPLICABLE PLICABLE	6)	Existing Licence Holder Address: NOT APPLICABLE
7)	Type of applicat	tion: NEW OPERATING LICENCE	8)	Operating Licence Number: LKNKZN018187
9)	Vehicle Type: M	INIBUS	10)	1 X 15 (SEATED) + 0 (STANDING)
11)	Region: UTHUN	GULU		
12.1	2207YW2207W30	00050647 - ESIKHAWINI TO RICHARDSBAY		
	DOWN THE B10		(JOHN ROSS PA	MDLEBE MPUMA (EAST), INTO MELONI (P106). CARRY STRAIGHT RKWAY), TURN LEFT WEST CENTRAL ARTERIAL CARRY STRAIGHT ′, RETURN ALONG THE SAME ROUTE.
12.2	2207YW2207W30	00050648 - ESIKHAWINI TO RICHARDS BAY VIA ALT	ON	
	THE B10 (P106), ROAD, OFF LOA RETURN, STRAI	PAST MADLANKALA, TURN RIGHT INTO R34 (JOHN DING AT BUS STOP (MARINGINI), GHT ACROSS ALUMINA ALLEE, OFF LOADING AT A	ROSS PARKWAY	MPUMA (EAST), INTO MELONI (P106), CARRY ON STRAIGHT DOWN), TURN RIGHT INTO ALUMINA ALLEE,100 METRES AWAY FROM THE NGINE GARAGE, IKHWEZI DEPORT BELL, SHELL GARAGE, ZCBF, T INTO TAXI RANK RICHARDSBAY, AND RETURN ALONG THE SAME
12.3	2207YW2207XJ0	0050650 - ESIKHAWINI TO EMPANGENI RAIL		
	R34 (JOHN ROS RANK, OFF LOA STREET, THEN I TO EMPANGNI C	S PARKWAY), STRAIGHT INTO TANNER ROAD, OFF DING THEN TURN INTO MAIN ROAD, TURN LEFT AN LEFT INTO LOT63 TAXI RANK, TURN RIGHT INTO №	LOADING AT KEN ND RIGHT GRANT 2 (NGOYA X ROAD TO B-RANK, TURN	N RIGHT INTO TANNER ROAD, TURN LEFT INTO 184, RIGHT INTO
12.4	2207YW2207XJ0	0050654 - ESIKHAWINI TO EMPANGENI LOT 63		
	PARKWAY), STR	AIGHT INTO MAIN ROAD, OFF LOADING AT SPEED	Y, TURN LEFT INT	01567, TURN RIGHT INTO N2, LEFT INTO R34 (JOHN ROSS O PRESIDENT SWART AVENUE, OFF LOADING AT CENTRAL PARK, I RANK EMPANGENI AND RETURN ALONG THE SAME ROUTE.
12.5	2207YW2207W30	00050655 - ESIKHAWINI (MPEMBENI) TO RICHARDS	BAY	
	MPEMBENI (LEX	ON TEA ROOM), TURN BACK ALONG D887, STRAIG RN LEFT INTO WEST CENTRAL ARTERIAL, CARRY S	HT DOWN THE BI	RAIGHT ACROSS MDLEBE MPUMA ROBOTS ALONG 1287 TO 0 (P106), PAST MADLANKALA, TURN RIGHT INTO R34 (JOHN ROSS LION BOULEVARD, THEN LEFT INTO TAXI CITY RANK RICHARDSBAY
12.6	2207YW2207XJ0	0050657 - ESIKHAWINI (PORT DUNFORD) TO EMPA	NGENI	
	STRAIGHT TO M MADLANKAL, TU MOTORS, LEFT	IASONGO X ROADS, TURN LEFT INTO MDLEBE MPL JRN LEFT INTO R34 (JOHN ROSS PARKWAY), TURN	JMA, RIGHT INTO LEFT INTO TANN RIGHT INTO GRAN	OM AND TURN BACK ALONG 0537, TURN LEFT INTO D1597, MELONI (P106), CARRY STRAIGHT DOWNTHE B10 (P106), PAST ER ROAD, OFFLOADING AT KENTUCKY, POST OFFICE, EMRIC TAM HIGHWAY, TURN RIGHT INTO MAXWELL STREET, THEN LEFT
12.7	2207YW21004R1	0050659 - ESIKHAWINI TO DURBAN		
	ROAD, TURN LE STREET, OFF LO	FT INTO UMGENI ROAD, TURN RIGHT INTO LEOPO DADING AT BEREA NEW MARKET DURBAN, RETURI	LD STREET, OFF	EEWAY, CARRY ON STRAIGHT AND TURN RIGHT INTO ARGYLE LOADING AT DURBAN STATION, CARRY STRAIGHT TO MARKET ME ROUTE.
12.8	2207YW2207YW	00050660 - CHARTER SERVICE		
	FROM ESIKHAW	INI TAXI RANK TO POINT WITHIN THE PROVINCE O	F KZN ONLY.NO I	PICKING UP OR SETTING DOWN OF PASSENGERS EN ROUTE.



GAZETTE

LGKZNG15-2019-JUL

REGION: ALL

12.9 2207YW2207YW00050661 - 1. PASSENGERS MAY BE PICKED UP AND/OR SET DOWN ONLY AT DESIGNATED TAXI RANK OR TAXI STOP, WHICH SHALL EXCLUDE BUS STOPS.
2.ENTRY OR RANKING ON PRIVATE PROPERTY IS NOT PERMITTED WITHOUT WRITTEN PERMISSION OF THE LANDLORD, A COPY OF WHICH MUST BE SUPPLIED TO THE BOARD.
3.WITHOUT HAVING ENTERED INTO AN AGREEMENT WITH OTHER OPERATORS ON A COMMON ROUTE, AS CONTEMPLATED BY SECTION88(2)(B) OF ACT 22 OF 2000, THE PICKING UP OR SETTING DOWN OF PASSENGERS ON SUCH ROUTE IS NOT PERMITTED. A COPY OF SUCH AGREEMENT MUST BE SUPPLIED TO THE BOARD.
4.AT RANKS, WHETHER ON – STREET OR OFF – STREET, ONLY THE TAXIS THAT CAN BE ACCOMODATED IN THE DEMARCATED AREA MAY OCCUPY THE RANK, EXCESS VEHICLES MUST HOLD ELSEWHERE AT DESIGNATED HOLDING AREAS.
5.RANK PERMITS OR LETTERS OF AUTHORITY MUST BE PRODUCED IN RESPECT OF ALL RANKS IN MUNICIPAL AREAS, IN PARTICULAR MAJOR TOWNS AND CITIES AND IN PARTICULAR INTER-PROVINCIAL DESTINATIONS.
6.THE ALLOCATION OF ANY ROUTE OR PORTION OF A ROUTE IS SUBJECT TO THE CONDITION THAT IT HAS BEEN APPROVED AND ALLOCATED IN GOOD FAITH AND THAT SUCH ROUTE WILL BE INVALID SHOULD IT TRANSPIRE THAT THE ROUTE OR PORTION OF A ROUTE IS SUBJECT TO THE CONFILT ON THAT SUCH ROUTE WILL BE INVALID SHOULD IT TRANSPIRE THAT THE ROUTE OR PORTION APPROVED AND ALLOCATED IN ICORRECT OR FLASE INFORMATION SUPPLIED TO THE BOARD OR AS A RESULT OF AN ERROR. IN SUCH INSTANCE THE OPPRATED NO INCORRECT OR FLASE INFORMATION SUPPLIED TO THE BOARD OR AS A RESULT OF THE ROOT TO THE BOARD FOR CORRECTION.
7. THE VEHICLE MUST BE COVERED BY MOTOR VEHICLE INSURANCE AS WELL AS PERSONAL LIABILITY INSURANCE

		transport		GAZETTE
Q		Department:		LGKZNG15-2019-JUL
- 4		Transport		REGION: ALL
	SNUE SNUE	Province of KwaZulu-Natal		NEGION: ALL
1)	Application Num	nber: APP0110206	2)	Gazette Number: LGKZNG15-2019-JUL
3)	Applicant: F SIN ID NO. 55072257 Association: ES		4)	Applicant Address: P O BOX 101373 MEERENSEE 3901
5)	Existing Licence ID NO. NOT APF	e Holder: NOT APPLICABLE PLICABLE	6)	Existing Licence Holder Address: NOT APPLICABLE
7)	Type of applicat	tion: NEW OPERATING LICENCE	8)	Operating Licence Number: LKNKZN018188
9)	Vehicle Type: M	INIBUS	10)	1 X 15 (SEATED) + 0 (STANDING)
11)	Region: UTHUN	GULU		
12.1	2207YW2207W3	00050647 - ESIKHAWINI TO RICHARDSBAY		
	DOWN THE B10		OHN ROSS PAR	MDLEBE MPUMA (EAST), INTO MELONI (P106). CARRY STRAIGHT RKWAY), TURN LEFT WEST CENTRAL ARTERIAL CARRY STRAIGHT , RETURN ALONG THE SAME ROUTE.
12.2	2207YW2207W3	00050648 - ESIKHAWINI TO RICHARDS BAY VIA ALTON		
	THE B10 (P106), ROAD, OFF LOA RETURN, STRAI	PAST MADLANKALA, TURN RIGHT INTO R34 (JOHN RO DING AT BUS STOP (MARINGINI), GHT ACROSS ALUMINA ALLEE. OFF LOADING AT AMAI	SS PARKWAY	MPUMA (EAST), INTO MELONI (P106), CARRY ON STRAIGHT DOWN), TURN RIGHT INTO ALUMINA ALLEE,100 METRES AWAY FROM THE NGINE GARAGE, IKHWEZI DEPORT BELL, SHELL GARAGE, ZCBF, I INTO TAXI RANK RICHARDSBAY, AND RETURN ALONG THE SAME
12.3	2207YW2207XJ0	0050650 - ESIKHAWINI TO EMPANGENI RAIL		
	R34 (JOHN ROS RANK, OFF LOA STREET, THEN I TO EMPANGNI (S PARKWAY), STRAIGHT INTO TANNER ROAD, OFF LO DING THEN TURN INTO MAIN ROAD, TURN LEFT AND F LEFT INTO LOT63 TAXI RANK, TURN RIGHT INTO № (Ni	ADING AT KEN RIGHT GRANTI GOYA X ROAD B-RANK, TURN	RIGHT INTO TANNER ROAD, TURN LEFT INTO 134, RIGHT INTO
12.4	2207YW2207XJ0	0050654 - ESIKHAWINI TO EMPANGENI LOT 63		
	PARKWAY), STR	AIGHT INTO MAIN ROAD, OFF LOADING AT SPEEDY, T	URN LEFT INT	01567, TURN RIGHT INTO N2, LEFT INTO R34 (JOHN ROSS O PRESIDENT SWART AVENUE, OFF LOADING AT CENTRAL PARK, I RANK EMPANGENI AND RETURN ALONG THE SAME ROUTE.
12.5	2207YW2207W3	00050655 - ESIKHAWINI (MPEMBENI) TO RICHARDS BA	Y	
	MPEMBENI (LEX	ON TEA ROOM), TURN BACK ALONG D887, STRAIGHT RN LEFT INTO WEST CENTRAL ARTERIAL, CARRY STRA	DOWN THE B1	RAIGHT ACROSS MDLEBE MPUMA ROBOTS ALONG 1887 TO 0 (P106), PAST MADLANKALA, TURN RIGHT INTO R34 (JOHN ROSS LION BOULEVARD, THEN LEFT INTO TAXI CITY RANK RICHARDSBAY
12.6	2207YW2207XJ0	0050657 - ESIKHAWINI (PORT DUNFORD) TO EMPANG	ENI	
	STRAIGHT TO M MADLANKAL, TU MOTORS, LEFT	IASONGO X ROADS, TURN LEFT INTO MDLEBE MPUMA JRN LEFT INTO R34 (JOHN ROSS PARKWAY), TURN LEI	A, RIGHT INTO FT INTO TANN IT INTO GRAN	OM AND TURN BACK ALONG 0537, TURN LEFT INTO D1597, MELONI (P106), CARRY STRAIGHT DOWNTHE B10 (P106), PAST ER ROAD, OFFLOADING AT KENTUCKY, POST OFFICE, EMRIC TAM HIGHWAY, TURN RIGHT INTO MAXWELL STREET, THEN LEFT
12.7	2207YW21004R1	0050659 - ESIKHAWINI TO DURBAN		
	ROAD, TURN LE STREET, OFF LO	FT INTO UMGENI ROAD, TURN RIGHT INTO LEOPOLD S DADING AT BEREA NEW MARKET DURBAN, RETURN A	STREET, OFF	EWAY, CARRY ON STRAIGHT AND TURN RIGHT INTO ARGYLE LOADING AT DURBAN STATION, CARRY STRAIGHT TO MARKET ME ROUTE.
12.8	2207YW2207YW	00050660 - CHARTER SERVICE		
	FROM ESIKHAW	INI TAXI RANK TO POINT WITHIN THE PROVINCE OF K	ZN ONLY.NO F	PICKING UP OR SETTING DOWN OF PASSENGERS EN ROUTE.



GAZETTE

LGKZNG15-2019-JUL

REGION: ALL

12.9 2207YW2207YW00050661 - 1.PASSENGERS MAY BE PICKED UP AND/OR SET DOWN ONLY AT DESIGNATED TAXI RANK OR TAXI STOP, WHICH SHALL EXCLUDE BUS STOPS.
2.ENTRY OR RANKING ON PRIVATE PROPERTY IS NOT PERMITTED WITHOUT WRITTEN PERMISSION OF THE LANDLORD, A COPY OF WHICH MUST BE SUPPLIED TO THE BOARD.
3.WITHOUT HAVING ENTERED INTO AN AGREEMENT WITH OTHER OPERATORS ON A COMMON ROUTE. AS CONTEMPLATED BY SECTION88(2)(B) OF ACT 22 OF 2000, THE PICKING UP OR SETTING DOWN OF PASSENGERS ON SUCH ROUTE IS NOT PERMITTED. A COPY OF SUCH AGREEMENT MUST BE SUPPLIED TO THE BOARD.
4.AT RANKS, WHETHER ON – STREET OR OFF – STREET, ONLY THE TAXIS THAT CAN BE ACCOMODATED IN THE DEMARCATED AREA MAY OCCUPY THE RANK, EXCESS VEHICLES MUST HOLD ELSEWHERE AT DESIGNATED HOLDING AREAS.
5.RANK PERMITS OR LETTERS OF AUTHORITY MUST BE PRODUCED IN RESPECT OF ALL RANKS IM UNICIPAL AREAS, IN PARTICULAR MAJOR TOWNS AND CITIES AND IN PARTICULAR INTER-PROVINCIAL DESTINATIONS.
6.THE ALLOCATION OF ANY ROUTE OR PORTION OF A ROUTE IS SUBJECT TO THE CONDITION THAT IT HAS BEEN APPROVED AND ALLOCATED IN GOOD FAITH AND THAT SUCH ROUTE WILL BE INVALID SHOULD IT TRANSPIRE THAT THE ROUTE OR PORTION OF A ROUTE IS SUBJECT TO THE CONDITION THAT IT HAS BEEN APPROVED AND ALLOCATED IN GOOD FAITH AND THAT SUCH ROUTE WILL BE INVALID SHOULD IT TRANSPIRE THAT THE ROUTE OR PORTION THEREOF WILL, OR HAS CAUSED CONFLICT DUE TO IT HAVING BEEN APPROVED BASED ON INCORRECT OR FALSE INFORMATION SUPPLIED TO THE BOARD OR AS A RESULT OF AND ERROR. IN SUCH INSTANCE THE OPERATING LICENCE MUST BE RETURNED TO THE BOARD FOR CORRECTION.
7.THE VEHICLE MUST BE COVERED BY MOTOR VEHICLE INSURANCE AS WELL AS PERSONAL LIABILITY INSURANCE

		transport Department: Transport Province of KwaZulu-Natal		GAZETTE LGKZNG15-2019-JUL REGION: ALL
1)	Application Nun	nber: APP0110584	2)	Gazette Number: LGKZNG15-2019-JUL
3)	ID NO. 73041904	PHUMZILE XABA 141088 D ESHOWE ROAD TAXI ASSOCIATION	4)	Applicant Address: P.O. BOX 1525 EMPANGENI 3880
5)	Existing Licence ID NO. NOT APP	e Holder: NOT APPLICABLE LICABLE	6)	Existing Licence Holder Address: NOT APPLICABLE
7)	Type of applicat	ion: NEW OPERATING LICENCE	8)	Operating Licence Number: LGKZN0703000060
9)	Vehicle Type: M	NIBUS	10)	1 X 15 (SEATED) + 0 (STANDING)
11)	Region: UTHUN	GULU		
12.1	FROM OLD ESH	051587 - OLD ESHOWE TO EMPANGENIE (EKUPHUMU OWE,PICK AND DROPS EMHLALINI, ENKWALINI, KWA A DROP PASSENGERS TO BOXER RANK RETURN DO	QHAMUKA, MS	
12.2	BINGOMA, ESIPI	051588 - OLD ESHOWE (MEVAMHLOPHE) TO EMPANG HETHWINI, ENQATHAYI,KWAMSWELI, KHELI,QHUBANE PICK AND DROPS TO BOXER RANK EMPANGENI.		ANYANENI, DIPHINI, SUNDWINI, MEVAMHLOPHE DIRECT AND
12.3	BHOFANISI, DLA BOXER RANK, E ALTERNATIVE R	MPANGÈNI DIRECT AND RETURN ÀND DROP D'OING T OUTE TO EMPANGENI.	THE SAME.	NI, NGODINI, MAKHEHLE, NTSHELUNTSHELU, MNGAMPONDO TO TREET, DROP OFF PASSENGERS, BACK TO THE RANK.

2	transport Department: Transport Province of KwaZulu-Natal		GAZETTE LGKZNG15-2019-JUL REGION: ALL
1)	Application Number: APP0110687	2)	Gazette Number: LGKZNG15-2019-JUL
3)	Applicant: MARINPINE TRANSPORT (PTY) LTD ID NO. 1970/014849/07 Association: NOT AVAILABLE	4)	Applicant Address: PO BOX 386 PINETOWN 3600
5)	Existing Licence Holder: NOT APPLICABLE ID NO. NOT APPLICABLE	6)	Existing Licence Holder Address: NOT APPLICABLE
7)	Type of application: NEW OPERATING LICENCE	8)	Operating Licence Number: NOTAVAILABLE
9) 11)	Vehicle Type: BUS Region: DURBAN WEST	10)	1 X 61 (SEATED) + 8 (STANDING)



transport

Transport Province of KwaZulu-Natal



REGION: ALL

KZPRERC2782673 - VARIOUS BUS ROUTES - MARINPINE TRANSPORT - UNIVERSITY ROUTES MARINPINE TRANSPORT (PTY) LTD TRADING AS OLYMPIC BUS LINES ACUTT; 251 ANTON LEMBEDE STREET – (BUSES TO TERMINATE IN ANTON LEMBEDE ONLY) ALONG ANTON LEMBEDE INTO KHUZIMPI SHEZI ROAD (WILLIAMS ROAD) INTO SYDNEY ROAD, RIGHT INTO RICK TURNER AVENUE, TURN RIGHT INTO PRINCESS ALICE AVENUE TO JUBILEE HALL BUS STOP HOWARD CAMPUS RETURN FROM HOWARD CAMPUS JUBILEE HALL VIA PRINCESS ALICE AVENUE INTO RICK TURNER, LEFT INTO UMBILO ROAD, RIGHT INTO BEREA ROAD INTO WEST STREET RIGHT INTO MAHATMA GANDHI ROAD RIGHT INTO ANTON LEMBEDE TO TERMINATE A'251 ANTON LEMBEDE. ANCHOR / PARKLEIGH; 82 DIAKONIA STREET – TURN ONTO JOSEPH MDULI STREET, LEFT INTO ANTON LEMBEDE, STRAIGHT INTO KHUZIMPI SHEZI ROAD (WILLIAMS ROAD)INTO SYDNEY ROAD, RIGHT INTO RICK TURNER AVENUE, TURN RIGHT INTO PRINCESS ALICE AVENUE TO JUBILEE HALL BUS STOP LIVINARD CAMPUS STOP. HOWARD CAMPUS. INTO WARWICK AVENUE CAMPUS JUBILEE HALL BUS STOP VIA PRINCESS ALICE LEFT INTO RICK TURNER, LEFT INTO UMBILO, INTO BEREA ROAD INTO WARWICK AVENUE RIGHT INTO ALICE STREET RIGHT INTO YUSUF DADOO RIGHT INTO ANTON LEMBEDE INTO DIAKONA STREET TO TERMINATE AT 82 DIAKONA STREET. COLONIAL; 330 DOCTOR PIXLEY KASEME (WEST) STREET – ALONG PIXLEY KASEME, RIGHT INTO MAHATMA GANDHI ROAD, RIGHT INTO ANTON LEMBEDE, STRAIGHT INTO KHUZIMPI SHEZI ROAD, RIGHT INTO RICK TURNER AVENUE, TURN RIGHT INTO PRINCESS ALICE AVENUE TO JUBILEE HALL BUS STOP HOWARD CAMPUS BUS STOP, HOWARD CAMPUS JUBILEE HALL BUS STOP VIA PRINCESS ALICE AVENUE, LEFT INTO RICK TURNER, LEFT INTO UMBILO, RIGHT INTO BEREA INTO DOCTOR PIXLEY KASEME (WEST) STREET TO TERMINATE AT330 DOCTOR PIXLEY KASEME STREET. ESCOMBE / BEREA; 34 UMBILO ROAD – FROM TERMINUS 34 UMBILO ROAD, LEFT INTO BEREA STREET, LEFT INTO BULWER ROAD, RIGHT INTO RICK TURNER TURN RIGHT INTO PRINCESS ALICE AVENUE TO JUBILEE HALL BUS STOP, HOWARD CAMPUS. RETURN FROM HOWARD CAMPUS JUBILEE HALL BUS STOP VIA PRINCESS ALICE AVENUE, LEFT INTO RICK TURNER, LEFT INTO UMBILO, TO TERMINATE A T34 UMBILO ROAD. RETURN FROM HOWARD CAMPUS JUBILEE HALL BUS STOP VIA PRINCESS ALICE AVENUE, LEFT INTO RICK TURNER, LEFT INTO UMBILO, TO TERMINATE AT34 UMBILO ROAD. CAMDEN; CORNER OF HUNT AND CHE GUEVARA STREET, BUS STOP – ALONG CHE GUEVARA ROAD, RIGHT INTO MAGWAZA MPHALALA, RIGHT INTO RICK TURNER ROAD, RIGHT INTO PRINCESS ALICE AVENUE TO JUBILEE HALL BUS STOP, HOWARD CAMPUS. RETURN FROM HOWARD CAMPUS JUBILEE HALL BUS STOP VIA PRINCESS ALICE AVENUE, LEFT INTO RICK TURNER, LEFT INTO UMBILO, LEFT INTO CHE GUEVARA STREET TO BUS STOP AT THE CORNER OF HUNT AND CHE GUEVARA STREET. SEABOARD; 57 ANTON LEMBEDE STREET – ALONG ANTON LEMBEDE STREET , STRAIGHT INTO KHUZIMPI SHEZI ROAD, RIGHT INTO RICK TURNER AVENUE, TURN RIGHT INTO PRINCESS ALICE AVENUE TO JUBILEE HALL BUS STOP, HOWARD CAMPUS. RETURN FROM HOWARD CAMPUS ALONG PRINCESS ALICE AVENUE, LEFT INTO RICK TURNER, LEFT INTO RICK TURNER AVENUE, TURN RIGHT INTO PRINCESS ALICE AVENUE TO JUBILEE HALL BUS STOP, HOWARD CAMPUS. RETURN FROM HOWARD CAMPUS ALONG PRINCESS ALICE AVENUE, LEFT INTO RICK TURNER, LEFT INTO BUS ORAD, RIGHT INTO BEREA ROAD, INTO WEST STREET RIGHT INTO MAHATMA GANDHI ROAD RIGHT TO57 ANTON LEMBEDE STREET. SAN SABLE: 84 HOSPITAL ROAD – DOWN HOSPITAL ROAD, RIGHT INTO QASHANA KHUZWAYO, LEFT INTO ANTON LEMBEDE STREET, STRAIGHT INTO KHUJZIMPI SHEZI ROAD, RIGHT AVENUE TURN RIGHT INTO RICK TURNER AVENUE TO JUBILE HAUL BUS STOP HOWARD KHUZIMPI SHEZI ROAD, RIGHT INTO RICK TURNER AVENUE, TURN RIGHT INTO PRINCESS ALICE AVENUE TO JUBILEE HALL BUS STOP, HOWARD RETURN FROM HOWARD CAMPUS JUBILEE HALL BUS STOP ALONG PRINCESS ALIVE AVENUE LEFT INTI RICK TURNER, LEFT INTO UMBILO, RIGHT INTO BEREA ROAD INTO WEST STREET RIGHT INTO MAHATMA GANDHI LEFT T084 HOSPITAL ROAD. LANDMARK; 393 DOCTOR PIXLEY KASEME STREET – ALONG DOCTOR PIXLEY KASEME STREET, RIGHT INTO MAHATMA GANDHI STREET, INTO ANTON LEMBEDE STREET, STRAIGHT INTO KHUZIMPI SHEZI ROAD, RIGHT INTO RICK TURNER AVENUE, TURN RIGHT INTO PRINCESS ALICE AVENUE TO JUBILEE HALL BUS STOP, HOWARD CAMPUS . RETURN FROM HOWARD CAMPUS JUBILEE HALL BUS STOP ALONG PRINCESS ALICE AVENUE, LEFT INTO RICK TURNER, LEFT INTO UMBILO, RIGHT RETURN FROM HOWARD CAMPOS JUBILEE HALL BUS STOP ALONG PRIVESS ALICE AVENUE, LEFT INTO RICH TORNER, LEFT INTO UMBILD, RIGHT INTO BEREA ROAD INTO DOCTOR PIXLEY KASEME STREET TO RESIDENCE AT393 DOCTOR PIXLEY KASEME STREET. RESERVOIR HEIGHTS; BUS STOP AT MOUNT BATTEN DRIVE LAYBY OPPOSITE POLICE STATION AND WINCHESTER ROAD- DOWN MT. BATTEN DRIVE, TURN RIGHT ON TO THE N2, LEFT ONTO THE N3, LEFT AT SHERWOOD OFF RAMP, FOLLOW KING CETSHWAYO HIGHWAY, TURN RIGHT INTO CATO MANOR GARDENS, LEFT INTO RICK TURNER ROAD, TURN RIGHT INTO PRINCESS ALICE AVENUE TO JUBILEE HALL BUS STOP, HOWARD. RETURN VIA SAME ROUTE. ASPARA/VICTORIA HEIGHTS; AT204 YUSUF DADOO STREET, BUS STOP- DOWN YUSUF DADOO STREET, TURN RIGHT INTO ANTON LEMBEDE, STRAIGHT INTO KHUZIMPI SHEZI ROAD, RIGHT INTO RICK TURNER AVENUE, TURN RIGHT INTO PRINCESS ALICE AVENUE TO JUBILEE HALL BUS STOP, HOWARD CAMPUS. RETURN FROM HOWARD CAMPUS JUBILEE BUS STOP ALONG PRINCESS ALICE AVENUE, LEFT INTO RICK TURNER, LEFT INTO UMBILO, RIGHT INTO BEREA ROAD LEFT INTO WARWICK AVENUE, RIGHT INTO ALICE STREET, RIGHT T0204 YUSUF DADOO STREET BUS STOP. DISNEY HEIGHTS; 201 SPARKS ROAD – FROM SPARKS ROAD LEFT TO RANDLES ROAD, KEEP RIGHT AT WATERFALL ROAD, TURN LEFT INTO KING CETSHWAYO HIGHWAY, FOLLOW ROAD TO THE RIGHT, TURN LEFT AT RICK TURNER ROAD, TURN RIGHT INTO PRINCESS ALICE AVENUE TO JUBILEE HALL BUS STOP, HOWARD CAMPUS. RETURN VIA SAME ROUTE. ESSENWOOD: - 234 ESSENWOOD ROAD – ALONG ESSENWOOD ROAD, TURN LEFT INTO VAUSE ROAD, RIGHT INTO OVERPORT DRIVE, TURN RIGHT INTO PROBLEM MKHIZE BECOMES BULWER, TURN RIGHT INTO RICK TURNER ROAD, TURN RIGHT INTO PRINCESS ALICE AVENUE, TO JUBILEE HALL BUS STOP, HOWARD CAMPUS. RETURN FROM HOWARD CAMPUS ALONG PRINCESS ALICE AVENUE, TURN LEFT INTO RICK TURNER, LEFT INTO UMBILO, LEFT INTO BEREA ROAD REI TO 234 ESSENWOOD ROAD (RESIDENCE). DERBY STREET: 13 DERBY STREET – LEFT INTO DR. YUSUF DADOO STREET INTO ANTON LEMBEDE STREET, STRAIGHT INTO KHUZIMPI SHEZI ROAD, RIGHT INTO RICK TURNER AVENUE, TURN RIGHT INTO PRINCESS ALICE AVENUE TO JUBILEE HALL BUS STOP, HOWARD CAMPUS. RETURN FROM HOWARD CAMPUS ALONG PRINCESS ALICE AVENUE, TURN LEFT INTO RICK TURNER, LEFT INTO UMBILO ROAD, RIGHT INTO BEREA INTO WARWICK, TURN RIGHT INTO ALICE STREET, LEFT INTO ALBERT STREET, RIGHT 103 DERBY STREET. NEW COMPLEX; 44 BOWEN AVENUE – FROM BUS STOP ON BOWAN AVENUE, TURN RIGHT INTO GROSVENOR ROAD, TURN RIGHT INTO RICK TURNER. ROAD, TURN LEFT INTO PRINCESS ALICE AVENUE TO JUBILEE HALL BUS STOP, HOWARD CAMPUS. RETURN VIA SAME ROUTE. WAKESLEIGH; 157 WAKESLEIGH ROAD – PICK-UP AT LAYBY NEXT TO THE RESIDENCE - ALONG WAKESLEIGH ROAD INTO VUSI MZIMELA ROAD, TURN RIGHT INTO RICK TURNER, TAKE FOURTH LEFT INTO PRINCESS ALIVE AVENUE, TO JUBILEE HALL BUS STOP, HOWARD CAMPUS RETURN VIA SAME ROUTE. REI DRN VIA SAME ROUTE. INTERCAMPUS (WESTVILLE TO HOWARD) - FROM WESTVILLE CAMPUS FOLLOW UNIVERSITY ROAD, TURN RIGHT ONTO KING CETSHWAYO HIGHWAY, TURN RIGHT INTO VUSI MZIMELA ROAD, TURN LEFT INTO MARY THIPE STREET, TURN RIGHT INTO SPORT ROAD, TURN LEFT INTO DALE ROAD, TURN RIGHT INTO QUEEN ELIZABETH AVENUE, TURN RIGHT INTO GATE NO2 INTO HOWARD CAMPUS. RETURN VIA SAME ROUTE. NB. FOOT NOTE TO ALL ROUTES SPECIFIED IN THIS ANNEXURE. HOWARD COLLEGE ALONG FLOOFLOOFLOOF SAS SPECIFIED IN THIS ANNEXURE, SHALL OPERATE ALONG THE PRESCRIBED ROUTES, TO AND FROM HOWARD COLLEGE ALONG RICK TURNER ROAD ONLY. BETWEEN 07H00 AND 18H00 ALL RESIDENCE ROUTES AS SPECIFIED IN THIS ANNEXURE, SHALL TERMINATE AND DEPART FROM THE JUBILEE HALL BUS STOP ONLY BUS STOP ONLY. CHARTER SERVICE IN TERMS OF SECTION 1 (VI) OF ACT 22, OF 2000: FROM PLACE OF BUSINESS AT 254 RICHMOND ROAD, MARIANHILL, PINETOWN FROM WHERE THE VEHICLE WILL BE DISPATCHED TO A PRE-ARRANGED PICK-UP POINT WITHIN THE PROVINCE OF KWAZULU-NATAL AND FROM SUCH A POINT TO POINTS WITHIN THE REPUBLIC OF SOUTH AFRICA AND RETURN TO THE PRE-ARRANGED PICK-UP POINTS. AFRICA AND RETURN TO THE PRE-ARRANGED PICK-UP POINTS. RENDER A "CHARTER SERVICE" AS CONTEMPLATED BY CHAPTER 1 OF ACT NO. 5, OF 2009: NATIONAL LAND TRANSPORT ACT.2009: MEANS A PUBLIC TRANSPORT SERVICE OPERATED BY ROAD INVOLVING THE HIRE OF A VEHICLE AND A DRIVER FOR A JOURNEY AT A CHARGE ARRANGED BEFOREHAND WITH THE OPERATOR, WHERE-(A) NEITHER THE OPERATOR NOR THE DRIVER CHARGES THE PASSENGERS INDIVIDUAL FARES; (B) THE PERSON HIRING THE SERVICE HAS THE RIGHT TO DECIDE THE ROUTE, DATE AND TIME OF TRAVEL ; AND (C) THE PASSENGERS ARE CONVEYED TO A COMMON DESTINATION. AND INCLUDES VEHICLES HIRED WITH DRIVERS CONTEMPLATED IN SECTION 67, OF ACT NO. 5, OF 2009: NATIONAL LAND TRANSPORT ACT,2009. This gazette is also available free online at **www.gpwonline.co.za**

	transport Department: Transport Province of KwaZulu-Natal		GAZETTE LGKZNG15-2019-JUL REGION: ALL
1)	Application Number: APP0110691	2)	Gazette Number: LGKZNG15-2019-JUL
3)	Applicant: MARINPINE TRANSPORT (PTY) LTD ID NO. 1970/014849/07 Association: NOT AVAILABLE	4)	Applicant Address: PO BOX 386 PINETOWN 3600
5)	Existing Licence Holder: NOT APPLICABLE ID NO. NOT APPLICABLE	6)	Existing Licence Holder Address: NOT APPLICABLE
7)	Type of application: NEW OPERATING LICENCE	8)	Operating Licence Number: NOTAVAILABLE
9) 11)	Vehicle Type: BUS Region: DURBAN WEST	10)	1 X 65 (SEATED) + 8 (STANDING)



transport Department:

Transport



REGION: ALL

Province of KwaZulu-Natal KZPRERC2782673 - VARIOUS BUS ROUTES - MARINPINE TRANSPORT - UNIVERSITY ROUTES MARINPINE TRANSPORT (PTY) LTD TRADING AS OLYMPIC BUS LINES ACUTT; 251 ANTON LEMBEDE STREET – (BUSES TO TERMINATE IN ANTON LEMBEDE ONLY) ALONG ANTON LEMBEDE INTO KHUZIMPI SHEZI ROAD (WILLIAMS ROAD) INTO SYDNEY ROAD, RIGHT INTO RICK TURNER AVENUE, TURN RIGHT INTO PRINCESS ALICE AVENUE TO JUBILEE HALL BUS STOP HOWARD CAMPUS RETURN FROM HOWARD CAMPUS JUBILEE HALL VIA PRINCESS ALICE AVENUE INTO RICK TURNER, LEFT INTO UMBILO ROAD, RIGHT INTO BEREA ROAD INTO WEST STREET RIGHT INTO MAHATMA GANDHI ROAD RIGHT INTO ANTON LEMBEDE TO TERMINATE A'251 ANTON LEMBEDE. ANCHOR / PARKLEIGH; 82 DIAKONIA STREET – TURN ONTO JOSEPH MDULI STREET, LEFT INTO ANTON LEMBEDE, STRAIGHT INTO KHUZIMPI SHEZI ROAD (WILLIAMS ROAD)INTO SYDNEY ROAD, RIGHT INTO RICK TURNER AVENUE, TURN RIGHT INTO PRINCESS ALICE AVENUE TO JUBILEE HALL BUS STOP LIVINARD CAMPUS STOP. HOWARD CAMPUS. INTO WARWICK AVENUE CAMPUS JUBILEE HALL BUS STOP VIA PRINCESS ALICE LEFT INTO RICK TURNER, LEFT INTO UMBILO, INTO BEREA ROAD INTO WARWICK AVENUE RIGHT INTO ALICE STREET RIGHT INTO YUSUF DADOO RIGHT INTO ANTON LEMBEDE INTO DIAKONA STREET TO TERMINATE AT 82 DIAKONA STREET. COLONIAL; 330 DOCTOR PIXLEY KASEME (WEST) STREET – ALONG PIXLEY KASEME, RIGHT INTO MAHATMA GANDHI ROAD, RIGHT INTO ANTON LEMBEDE, STRAIGHT INTO KHUZIMPI SHEZI ROAD, RIGHT INTO RICK TURNER AVENUE, TURN RIGHT INTO PRINCESS ALICE AVENUE TO JUBILEE HALL BUS STOP HOWARD CAMPUS BUS STOP, HOWARD CAMPUS JUBILEE HALL BUS STOP VIA PRINCESS ALICE AVENUE, LEFT INTO RICK TURNER, LEFT INTO UMBILO, RIGHT INTO BEREA INTO DOCTOR PIXLEY KASEME (WEST) STREET TO TERMINATE AT330 DOCTOR PIXLEY KASEME STREET. ESCOMBE / BEREA; 34 UMBILO ROAD – FROM TERMINUS 34 UMBILO ROAD, LEFT INTO BEREA STREET, LEFT INTO BULWER ROAD, RIGHT INTO RICK TURNER TURN RIGHT INTO PRINCESS ALICE AVENUE TO JUBILEE HALL BUS STOP, HOWARD CAMPUS. RETURN FROM HOWARD CAMPUS JUBILEE HALL BUS STOP VIA PRINCESS ALICE AVENUE, LEFT INTO RICK TURNER, LEFT INTO UMBILO, TO TERMINATE A T34 UMBILO ROAD. RETURN FROM HOWARD CAMPUS JUBILEE HALL BUS STOP VIA PRINCESS ALICE AVENUE, LEFT INTO RICK TURNER, LEFT INTO UMBILO, TO TERMINATE AT34 UMBILO ROAD. CAMDEN; CORNER OF HUNT AND CHE GUEVARA STREET, BUS STOP – ALONG CHE GUEVARA ROAD, RIGHT INTO MAGWAZA MPHALALA, RIGHT INTO RICK TURNER ROAD, RIGHT INTO PRINCESS ALICE AVENUE TO JUBILEE HALL BUS STOP, HOWARD CAMPUS. RETURN FROM HOWARD CAMPUS JUBILEE HALL BUS STOP VIA PRINCESS ALICE AVENUE, LEFT INTO RICK TURNER, LEFT INTO UMBILO, LEFT INTO CHE GUEVARA STREET TO BUS STOP AT THE CORNER OF HUNT AND CHE GUEVARA STREET. SEABOARD; 57 ANTON LEMBEDE STREET – ALONG ANTON LEMBEDE STREET , STRAIGHT INTO KHUZIMPI SHEZI ROAD, RIGHT INTO RICK TURNER AVENUE, TURN RIGHT INTO PRINCESS ALICE AVENUE TO JUBILEE HALL BUS STOP, HOWARD CAMPUS. RETURN FROM HOWARD CAMPUS ALONG PRINCESS ALICE AVENUE, LEFT INTO RICK TURNER, LEFT INTO RICK TURNER AVENUE, TURN RIGHT INTO PRINCESS ALICE AVENUE TO JUBILEE HALL BUS STOP, HOWARD CAMPUS. RETURN FROM HOWARD CAMPUS ALONG PRINCESS ALICE AVENUE, LEFT INTO RICK TURNER, LEFT INTO BUS ORAD, RIGHT INTO BEREA ROAD, INTO WEST STREET RIGHT INTO MAHATMA GANDHI ROAD RIGHT TO57 ANTON LEMBEDE STREET. SAN SABLE: 84 HOSPITAL ROAD – DOWN HOSPITAL ROAD, RIGHT INTO QASHANA KHUZWAYO, LEFT INTO ANTON LEMBEDE STREET, STRAIGHT INTO KHUJZIMPI SHEZI ROAD, RIGHT AVENUE TURN RIGHT INTO RICK TURNER AVENUE TO JUBILE HAUL BUS STOP HOWARD KHUZIMPI SHEZI ROAD, RIGHT INTO RICK TURNER AVENUE, TURN RIGHT INTO PRINCESS ALICE AVENUE TO JUBILEE HALL BUS STOP, HOWARD RETURN FROM HOWARD CAMPUS JUBILEE HALL BUS STOP ALONG PRINCESS ALIVE AVENUE LEFT INTI RICK TURNER, LEFT INTO UMBILO, RIGHT INTO BEREA ROAD INTO WEST STREET RIGHT INTO MAHATMA GANDHI LEFT T084 HOSPITAL ROAD. LANDMARK; 393 DOCTOR PIXLEY KASEME STREET – ALONG DOCTOR PIXLEY KASEME STREET, RIGHT INTO MAHATMA GANDHI STREET, INTO ANTON LEMBEDE STREET, STRAIGHT INTO KHUZIMPI SHEZI ROAD, RIGHT INTO RICK TURNER AVENUE, TURN RIGHT INTO PRINCESS ALICE AVENUE TO JUBILEE HALL BUS STOP, HOWARD CAMPUS . RETURN FROM HOWARD CAMPUS JUBILEE HALL BUS STOP ALONG PRINCESS ALICE AVENUE, LEFT INTO RICK TURNER, LEFT INTO UMBILO, RIGHT RETURN FROM HOWARD CAMPOS JUBILEE HALL BUS STOP ALONG PRIVESS ALICE AVENUE, LEFT INTO RICH TORNER, LEFT INTO UMBILD, RIGHT INTO BEREA ROAD INTO DOCTOR PIXLEY KASEME STREET TO RESIDENCE AT393 DOCTOR PIXLEY KASEME STREET. RESERVOIR HEIGHTS; BUS STOP AT MOUNT BATTEN DRIVE LAYBY OPPOSITE POLICE STATION AND WINCHESTER ROAD- DOWN MT. BATTEN DRIVE, TURN RIGHT ON TO THE N2, LEFT ONTO THE N3, LEFT AT SHERWOOD OFF RAMP, FOLLOW KING CETSHWAYO HIGHWAY, TURN RIGHT INTO CATO MANOR GARDENS, LEFT INTO RICK TURNER ROAD, TURN RIGHT INTO PRINCESS ALICE AVENUE TO JUBILEE HALL BUS STOP, HOWARD. RETURN VIA SAME ROUTE. ASPARA/VICTORIA HEIGHTS; AT204 YUSUF DADOO STREET, BUS STOP- DOWN YUSUF DADOO STREET, TURN RIGHT INTO ANTON LEMBEDE, STRAIGHT INTO KHUZIMPI SHEZI ROAD, RIGHT INTO RICK TURNER AVENUE, TURN RIGHT INTO PRINCESS ALICE AVENUE TO JUBILEE HALL BUS STOP, HOWARD CAMPUS. RETURN FROM HOWARD CAMPUS JUBILEE BUS STOP ALONG PRINCESS ALICE AVENUE, LEFT INTO RICK TURNER, LEFT INTO UMBILO, RIGHT INTO BEREA ROAD LEFT INTO WARWICK AVENUE, RIGHT INTO ALICE STREET, RIGHT T0204 YUSUF DADOO STREET BUS STOP. DISNEY HEIGHTS; 201 SPARKS ROAD – FROM SPARKS ROAD LEFT TO RANDLES ROAD, KEEP RIGHT AT WATERFALL ROAD, TURN LEFT INTO KING CETSHWAYO HIGHWAY, FOLLOW ROAD TO THE RIGHT, TURN LEFT AT RICK TURNER ROAD, TURN RIGHT INTO PRINCESS ALICE AVENUE TO JUBILEE HALL BUS STOP, HOWARD CAMPUS. RETURN VIA SAME ROUTE. ESSENWOOD: - 234 ESSENWOOD ROAD – ALONG ESSENWOOD ROAD, TURN LEFT INTO VAUSE ROAD, RIGHT INTO OVERPORT DRIVE, TURN RIGHT INTO PROBLEM MKHIZE BECOMES BULWER, TURN RIGHT INTO RICK TURNER ROAD, TURN RIGHT INTO PRINCESS ALICE AVENUE, TO JUBILEE HALL BUS STOP, HOWARD CAMPUS. RETURN FROM HOWARD CAMPUS ALONG PRINCESS ALICE AVENUE, TURN LEFT INTO RICK TURNER, LEFT INTO UMBILO, LEFT INTO BEREA ROAD REI TO 234 ESSENWOOD ROAD (RESIDENCE). DERBY STREET: 13 DERBY STREET – LEFT INTO DR. YUSUF DADOO STREET INTO ANTON LEMBEDE STREET, STRAIGHT INTO KHUZIMPI SHEZI ROAD, RIGHT INTO RICK TURNER AVENUE, TURN RIGHT INTO PRINCESS ALICE AVENUE TO JUBILEE HALL BUS STOP, HOWARD CAMPUS. RETURN FROM HOWARD CAMPUS ALONG PRINCESS ALICE AVENUE, TURN LEFT INTO RICK TURNER, LEFT INTO UMBILO ROAD, RIGHT INTO BEREA INTO WARWICK, TURN RIGHT INTO ALICE STREET, LEFT INTO ALBERT STREET, RIGHT 103 DERBY STREET. NEW COMPLEX; 44 BOWEN AVENUE – FROM BUS STOP ON BOWAN AVENUE, TURN RIGHT INTO GROSVENOR ROAD, TURN RIGHT INTO RICK TURNER. ROAD, TURN LEFT INTO PRINCESS ALICE AVENUE TO JUBILEE HALL BUS STOP, HOWARD CAMPUS. RETURN VIA SAME ROUTE. WAKESLEIGH; 157 WAKESLEIGH ROAD – PICK-UP AT LAYBY NEXT TO THE RESIDENCE - ALONG WAKESLEIGH ROAD INTO VUSI MZIMELA ROAD, TURN RIGHT INTO RICK TURNER, TAKE FOURTH LEFT INTO PRINCESS ALIVE AVENUE, TO JUBILEE HALL BUS STOP, HOWARD CAMPUS RETURN VIA SAME ROUTE. INTERCAMPUS (WESTVILLE TO HOWARD) - FROM WESTVILLE CAMPUS FOLLOW UNIVERSITY ROAD, TURN RIGHT ONTO KING CETSHWAYO HIGHWAY, TURN RIGHT INTO VUSI MZIMELA ROAD, TURN LEFT INTO MARY THIPE STREET, TURN RIGHT INTO SPORT ROAD, TURN LEFT INTO DALE ROAD, TURN RIGHT INTO QUEEN ELIZABETH AVENUE, TURN RIGHT INTO GATE NO2 INTO HOWARD CAMPUS. RETURN VIA SAME ROUTE. NB. FOOT NOTE TO ALL ROUTES SPECIFIED IN THIS ANNEXURE. HOWARD COLLEGE ALONG RICK TURNER ROAD ONLY. BETWEEN 07H00 AND 18H00 ALL RESIDENCE ROUTES AS SPECIFIED IN THIS ANNEXURE, SHALL TERMINATE AND DEPART FROM THE JUBILEE HALL BUS STOP ONLY BUS STOP ONLY. CHARTER SERVICE IN TERMS OF SECTION 1 (VI) OF ACT 22, OF 2000: FROM PLACE OF BUSINESS AT 254 RICHMOND ROAD, MARIANHILL, PINETOWN FROM WHERE THE VEHICLE WILL BE DISPATCHED TO A PRE-ARRANGED PICK-UP POINT WITHIN THE PROVINCE OF KWAZULU-NATAL AND FROM SUCH A POINT TO POINTS WITHIN THE REPUBLIC OF SOUTH AFRICA AND RETURN TO THE PRE-ARRANGED PICK-UP POINTS. AFRICA AND RETURN TO THE PRE-ARRANGED PICK-UP POINTS. RENDER A "CHARTER SERVICE" AS CONTEMPLATED BY CHAPTER 1 OF ACT NO. 5, OF 2009: NATIONAL LAND TRANSPORT ACT.2009: MEANS A PUBLIC TRANSPORT SERVICE OPERATED BY ROAD INVOLVING THE HIRE OF A VEHICLE AND A DRIVER FOR A JOURNEY AT A CHARGE ARRANGED BEFOREHAND WITH THE OPERATOR, WHERE-(A) NEITHER THE OPERATOR NOR THE DRIVER CHARGES THE PASSENGERS INDIVIDUAL FARES; (B) THE PERSON HIRING THE SERVICE HAS THE RIGHT TO DECIDE THE ROUTE, DATE AND TIME OF TRAVEL ; AND (C) THE PASSENGERS ARE CONVEYED TO A COMMON DESTINATION. AND INCLUDES VEHICLES HIRED WITH DRIVERS CONTEMPLATED IN SECTION 67, OF ACT NO. 5, OF 2009: NATIONAL LAND TRANSPORT ACT,2009. This gazette is also available free online at **www.gpwonline.co.za**

	transport Department: Transport Province of KwaZulu-Nata	GAZETTE LGKZNG15-2019-JUL REGION: ALL	
1)	Application Number: APP0110705	2) Gazette Number: LGKZNG15-2019-JUL	
3)	Applicant: MARINPINE TRANSPORT (PTY) LTD ID NO. 1970/014849/07 Association: NOT AVAILABLE	4) Applicant Address: PO BOX 386 PINETOWN 3600	
5)	Existing Licence Holder: NOT APPLICABLE ID NO. NOT APPLICABLE	6) Existing Licence Holder Address: NOT APPLICABLE	
7)	Type of application: NEW OPERATING LICENCE	8) Operating Licence Number: NOTAVAILABLE	
9) 11)	Vehicle Type: BUS Region: DURBAN WEST	10) 1 X 65 (SEATED) + 8 (STANDING)	



transport

Transport Province of KwaZulu-Natal

KZPRERC2782673 - VARIOUS BUS ROUTES - MARINPINE TRANSPORT - UNIVERSITY ROUTES



REGION: ALL

MARINPINE TRANSPORT (PTY) LTD TRADING AS OLYMPIC BUS LINES ACUTT; 251 ANTON LEMBEDE STREET – (BUSES TO TERMINATE IN ANTON LEMBEDE ONLY) ALONG ANTON LEMBEDE INTO KHUZIMPI SHEZI ROAD (WILLIAMS ROAD) INTO SYDNEY ROAD, RIGHT INTO RICK TURNER AVENUE, TURN RIGHT INTO PRINCESS ALICE AVENUE TO JUBILEE HALL BUS STOP HOWARD CAMPUS RETURN FROM HOWARD CAMPUS JUBILEE HALL VIA PRINCESS ALICE AVENUE INTO RICK TURNER, LEFT INTO UMBILO ROAD, RIGHT INTO BEREA ROAD INTO WEST STREET RIGHT INTO MAHATMA GANDHI ROAD RIGHT INTO ANTON LEMBEDE TO TERMINATE A'251 ANTON LEMBEDE. ANCHOR / PARKLEIGH; 82 DIAKONIA STREET – TURN ONTO JOSEPH MDULI STREET, LEFT INTO ANTON LEMBEDE, STRAIGHT INTO KHUZIMPI SHEZI ROAD (WILLIAMS ROAD)INTO SYDNEY ROAD, RIGHT INTO RICK TURNER AVENUE, TURN RIGHT INTO PRINCESS ALICE AVENUE TO JUBILEE HALL BUS STOP LIVINARD CAMPUS STOP. HOWARD CAMPUS. INTO WARWICK AVENUE CAMPUS JUBILEE HALL BUS STOP VIA PRINCESS ALICE LEFT INTO RICK TURNER, LEFT INTO UMBILO, INTO BEREA ROAD INTO WARWICK AVENUE RIGHT INTO ALICE STREET RIGHT INTO YUSUF DADOO RIGHT INTO ANTON LEMBEDE INTO DIAKONA STREET TO TERMINATE AT 82 DIAKONA STREET. COLONIAL; 330 DOCTOR PIXLEY KASEME (WEST) STREET – ALONG PIXLEY KASEME, RIGHT INTO MAHATMA GANDHI ROAD, RIGHT INTO ANTON LEMBEDE, STRAIGHT INTO KHUZIMPI SHEZI ROAD, RIGHT INTO RICK TURNER AVENUE, TURN RIGHT INTO PRINCESS ALICE AVENUE TO JUBILEE HALL BUS STOP HOWARD CAMPUS BUS STOP, HOWARD CAMPUS JUBILEE HALL BUS STOP VIA PRINCESS ALICE AVENUE, LEFT INTO RICK TURNER, LEFT INTO UMBILO, RIGHT INTO BEREA INTO DOCTOR PIXLEY KASEME (WEST) STREET TO TERMINATE AT330 DOCTOR PIXLEY KASEME STREET. ESCOMBE / BEREA; 34 UMBILO ROAD – FROM TERMINUS 34 UMBILO ROAD, LEFT INTO BEREA STREET, LEFT INTO BULWER ROAD, RIGHT INTO RICK TURNER TURN RIGHT INTO PRINCESS ALICE AVENUE TO JUBILEE HALL BUS STOP, HOWARD CAMPUS. RETURN FROM HOWARD CAMPUS JUBILEE HALL BUS STOP VIA PRINCESS ALICE AVENUE, LEFT INTO RICK TURNER, LEFT INTO UMBILO, TO TERMINATE A T34 UMBILO ROAD. RETURN FROM HOWARD CAMPUS JUBILEE HALL BUS STOP VIA PRINCESS ALICE AVENUE, LEFT INTO RICK TURNER, LEFT INTO UMBILO, TO TERMINATE AT34 UMBILO ROAD. CAMDEN; CORNER OF HUNT AND CHE GUEVARA STREET, BUS STOP – ALONG CHE GUEVARA ROAD, RIGHT INTO MAGWAZA MPHALALA, RIGHT INTO RICK TURNER ROAD, RIGHT INTO PRINCESS ALICE AVENUE TO JUBILEE HALL BUS STOP, HOWARD CAMPUS. RETURN FROM HOWARD CAMPUS JUBILEE HALL BUS STOP VIA PRINCESS ALICE AVENUE, LEFT INTO RICK TURNER, LEFT INTO UMBILO, LEFT INTO CHE GUEVARA STREET TO BUS STOP AT THE CORNER OF HUNT AND CHE GUEVARA STREET. SEABOARD; 57 ANTON LEMBEDE STREET – ALONG ANTON LEMBEDE STREET , STRAIGHT INTO KHUZIMPI SHEZI ROAD, RIGHT INTO RICK TURNER AVENUE, TURN RIGHT INTO PRINCESS ALICE AVENUE TO JUBILEE HALL BUS STOP, HOWARD CAMPUS. RETURN FROM HOWARD CAMPUS ALONG PRINCESS ALICE AVENUE, LEFT INTO RICK TURNER, LEFT INTO RICK TURNER AVENUE, TURN RIGHT INTO PRINCESS ALICE AVENUE TO JUBILEE HALL BUS STOP, HOWARD CAMPUS. RETURN FROM HOWARD CAMPUS ALONG PRINCESS ALICE AVENUE, LEFT INTO RICK TURNER, LEFT INTO BUS ORAD, RIGHT INTO BEREA ROAD, INTO WEST STREET RIGHT INTO MAHATMA GANDHI ROAD RIGHT TO57 ANTON LEMBEDE STREET. SAN SABLE: 84 HOSPITAL ROAD – DOWN HOSPITAL ROAD, RIGHT INTO QASHANA KHUZWAYO, LEFT INTO ANTON LEMBEDE STREET, STRAIGHT INTO KHUJZIMPI SHEZI ROAD, RIGHT AVENUE TURN RIGHT INTO RICK TURNER AVENUE TO JUBILE HAUL BUS STOP HOWARD KHUZIMPI SHEZI ROAD, RIGHT INTO RICK TURNER AVENUE, TURN RIGHT INTO PRINCESS ALIĆE AVENUE TO JUBILEE HALL BUS STOP, HOWARD RETURN FROM HOWARD CAMPUS JUBILEE HALL BUS STOP ALONG PRINCESS ALIVE AVENUE LEFT INTI RICK TURNER, LEFT INTO UMBILO, RIGHT INTO BEREA ROAD INTO WEST STREET RIGHT INTO MAHATMA GANDHI LEFT T084 HOSPITAL ROAD. LANDMARK; 393 DOCTOR PIXLEY KASEME STREET – ALONG DOCTOR PIXLEY KASEME STREET, RIGHT INTO MAHATMA GANDHI STREET, INTO ANTON LEMBEDE STREET, STRAIGHT INTO KHUZIMPI SHEZI ROAD, RIGHT INTO RICK TURNER AVENUE, TURN RIGHT INTO PRINCESS ALICE AVENUE TO JUBILEE HALL BUS STOP, HOWARD CAMPUS . RETURN FROM HOWARD CAMPUS JUBILEE HALL BUS STOP ALONG PRINCESS ALICE AVENUE, LEFT INTO RICK TURNER, LEFT INTO UMBILO, RIGHT RETURN FROM HOWARD CAMPOS JUBILEE HALL BUS STOP ALONG PRIVESS ALICE AVENUE, LEFT INTO RICH TORNER, LEFT INTO UMBILD, RIGHT INTO BEREA ROAD INTO DOCTOR PIXLEY KASEME STREET TO RESIDENCE AT393 DOCTOR PIXLEY KASEME STREET. RESERVOIR HEIGHTS; BUS STOP AT MOUNT BATTEN DRIVE LAYBY OPPOSITE POLICE STATION AND WINCHESTER ROAD- DOWN MT. BATTEN DRIVE, TURN RIGHT ON TO THE N2, LEFT ONTO THE N3, LEFT AT SHERWOOD OFF RAMP, FOLLOW KING CETSHWAYO HIGHWAY, TURN RIGHT INTO CATO MANOR GARDENS, LEFT INTO RICK TURNER ROAD, TURN RIGHT INTO PRINCESS ALICE AVENUE TO JUBILEE HALL BUS STOP, HOWARD. RETURN VIA SAME ROUTE. ASPARA/VICTORIA HEIGHTS; AT204 YUSUF DADOO STREET, BUS STOP- DOWN YUSUF DADOO STREET, TURN RIGHT INTO ANTON LEMBEDE, STRAIGHT INTO KHUZIMPI SHEZI ROAD, RIGHT INTO RICK TURNER AVENUE, TURN RIGHT INTO PRINCESS ALICE AVENUE TO JUBILEE HALL BUS STOP, HOWARD CAMPUS. RETURN FROM HOWARD CAMPUS JUBILEE BUS STOP ALONG PRINCESS ALICE AVENUE, LEFT INTO RICK TURNER, LEFT INTO UMBILO, RIGHT INTO BEREA ROAD LEFT INTO WARWICK AVENUE, RIGHT INTO ALICE STREET, RIGHT T0204 YUSUF DADOO STREET BUS STOP. DISNEY HEIGHTS; 201 SPARKS ROAD – FROM SPARKS ROAD LEFT TO RANDLES ROAD, KEEP RIGHT AT WATERFALL ROAD, TURN LEFT INTO KING CETSHWAYO HIGHWAY, FOLLOW ROAD TO THE RIGHT, TURN LEFT AT RICK TURNER ROAD, TURN RIGHT INTO PRINCESS ALICE AVENUE TO JUBILEE HALL BUS STOP, HOWARD CAMPUS. RETURN VIA SAME ROUTE. ESSENWOOD: - 234 ESSENWOOD ROAD – ALONG ESSENWOOD ROAD, TURN LEFT INTO VAUSE ROAD, RIGHT INTO OVERPORT DRIVE, TURN RIGHT INTO PROBLEM MKHIZE BECOMES BULWER, TURN RIGHT INTO RICK TURNER ROAD, TURN RIGHT INTO PRINCESS ALICE AVENUE, TO JUBILEE HALL BUS STOP, HOWARD CAMPUS. RETURN FROM HOWARD CAMPUS ALONG PRINCESS ALICE AVENUE, TURN LEFT INTO RICK TURNER, LEFT INTO UMBILO, LEFT INTO BEREA ROAD REI TO 234 ESSENWOOD ROAD (RESIDENCE). DERBY STREET: 13 DERBY STREET – LEFT INTO DR. YUSUF DADOO STREET INTO ANTON LEMBEDE STREET, STRAIGHT INTO KHUZIMPI SHEZI ROAD, RIGHT INTO RICK TURNER AVENUE, TURN RIGHT INTO PRINCESS ALICE AVENUE TO JUBILEE HALL BUS STOP, HOWARD CAMPUS. RETURN FROM HOWARD CAMPUS ALONG PRINCESS ALICE AVENUE, TURN LEFT INTO RICK TURNER, LEFT INTO UMBILO ROAD, RIGHT INTO BEREA INTO WARWICK, TURN RIGHT INTO ALICE STREET, LEFT INTO ALBERT STREET, RIGHT 103 DERBY STREET. NEW COMPLEX; 44 BOWEN AVENUE – FROM BUS STOP ON BOWAN AVENUE, TURN RIGHT INTO GROSVENOR ROAD, TURN RIGHT INTO RICK TURNER. ROAD, TURN LEFT INTO PRINCESS ALICE AVENUE TO JUBILEE HALL BUS STOP, HOWARD CAMPUS. RETURN VIA SAME ROUTE. WAKESLEIGH; 157 WAKESLEIGH ROAD – PICK-UP AT LAYBY NEXT TO THE RESIDENCE - ALONG WAKESLEIGH ROAD INTO VUSI MZIMELA ROAD, TURN RIGHT INTO RICK TURNER, TAKE FOURTH LEFT INTO PRINCESS ALIVE AVENUE, TO JUBILEE HALL BUS STOP, HOWARD CAMPUS RETURN VIA SAME ROUTE. REI DRN VIA SAME ROUTE. INTERCAMPUS (WESTVILLE TO HOWARD) - FROM WESTVILLE CAMPUS FOLLOW UNIVERSITY ROAD, TURN RIGHT ONTO KING CETSHWAYO HIGHWAY, TURN RIGHT INTO VUSI MZIMELA ROAD, TURN LEFT INTO MARY THIPE STREET, TURN RIGHT INTO SPORT ROAD, TURN LEFT INTO DALE ROAD, TURN RIGHT INTO QUEEN ELIZABETH AVENUE, TURN RIGHT INTO GATE NO2 INTO HOWARD CAMPUS. RETURN VIA SAME ROUTE. NB. FOOT NOTE TO ALL ROUTES SPECIFIED IN THIS ANNEXURE. HOWARD COLLEGE ALONG RICK TURNER ROAD ONLY. BETWEEN 07H00 AND 18H00 ALL RESIDENCE ROUTES AS SPECIFIED IN THIS ANNEXURE, SHALL TERMINATE AND DEPART FROM THE JUBILEE HALL BUS STOP ONLY BUS STOP ONLY. CHARTER SERVICE IN TERMS OF SECTION 1 (VI) OF ACT 22, OF 2000: FROM PLACE OF BUSINESS AT 254 RICHMOND ROAD, MARIANHILL, PINETOWN FROM WHERE THE VEHICLE WILL BE DISPATCHED TO A PRE-ARRANGED PICK-UP POINT WITHIN THE PROVINCE OF KWAZULU-NATAL AND FROM SUCH A POINT TO POINTS WITHIN THE REPUBLIC OF SOUTH AFRICA AND RETURN TO THE PRE-ARRANGED PICK-UP POINTS. AFRICA AND RETURN TO THE PRE-ARRANGED PICK-UP POINTS. RENDER A "CHARTER SERVICE" AS CONTEMPLATED BY CHAPTER 1 OF ACT NO. 5, OF 2009: NATIONAL LAND TRANSPORT ACT.2009: MEANS A PUBLIC TRANSPORT SERVICE OPERATED BY ROAD INVOLVING THE HIRE OF A VEHICLE AND A DRIVER FOR A JOURNEY AT A CHARGE ARRANGED BEFOREHAND WITH THE OPERATOR, WHERE-(A) NEITHER THE OPERATOR NOR THE DRIVER CHARGES THE PASSENGERS INDIVIDUAL FARES; (B) THE PERSON HIRING THE SERVICE HAS THE RIGHT TO DECIDE THE ROUTE, DATE AND TIME OF TRAVEL ; AND (C) THE PASSENGERS ARE CONVEYED TO A COMMON DESTINATION. AND INCLUDES VEHICLES HIRED WITH DRIVERS CONTEMPLATED IN SECTION 67, OF ACT NO. 5, OF 2009: NATIONAL LAND TRANSPORT ACT,2009. This gazette is also available free online at **www.gpwonline.co.za**

	transport Department: Transport Province of KwaZulu-Natal	_	ETTE 15-2019-JUL ALL
1)	Application Number: APP0110716	2) Gazette Number: LGKZNG15	5-2019-JUL
3)	Applicant: MARINPINE TRANSPORT (PTY) LTD ID NO. 1970/014849/07 Association: NOT AVAILABLE	4) Applicant Address: PO BOX 386 PINETOWN 3600	
5)	Existing Licence Holder: NOT APPLICABLE ID NO. NOT APPLICABLE	6) Existing Licence Holder Add NOT APPLICABLE	Iress:
7)	Type of application: NEW OPERATING LICENCE	8) Operating Licence Number:	NOTAVAILABLE
9) 11)	Vehicle Type: BUS Region: DURBAN WEST	10) 1 X 65 (SEATED) + 8 (STANE	DING)



transport

Transport Province of KwaZulu-Natal



REGION: ALL

KZPRERC2782673 - VARIOUS BUS ROUTES - MARINPINE TRANSPORT - UNIVERSITY ROUTES MARINPINE TRANSPORT (PTY) LTD TRADING AS OLYMPIC BUS LINES ACUTT; 251 ANTON LEMBEDE STREET – (BUSES TO TERMINATE IN ANTON LEMBEDE ONLY) ALONG ANTON LEMBEDE INTO KHUZIMPI SHEZI ROAD (WILLIAMS ROAD) INTO SYDNEY ROAD, RIGHT INTO RICK TURNER AVENUE, TURN RIGHT INTO PRINCESS ALICE AVENUE TO JUBILEE HALL BUS STOP HOWARD CAMPUS RETURN FROM HOWARD CAMPUS JUBILEE HALL VIA PRINCESS ALICE AVENUE INTO RICK TURNER, LEFT INTO UMBILO ROAD, RIGHT INTO BEREA ROAD INTO WEST STREET RIGHT INTO MAHATMA GANDHI ROAD RIGHT INTO ANTON LEMBEDE TO TERMINATE A'251 ANTON LEMBEDE. ANCHOR / PARKLEIGH; 82 DIAKONIA STREET – TURN ONTO JOSEPH MDULI STREET, LEFT INTO ANTON LEMBEDE, STRAIGHT INTO KHUZIMPI SHEZI ROAD (WILLIAMS ROAD)INTO SYDNEY ROAD, RIGHT INTO RICK TURNER AVENUE, TURN RIGHT INTO PRINCESS ALICE AVENUE TO JUBILEE HALL BUS STOP LIVINARD CAMPUS STOP. HOWARD CAMPUS. INTO WARWICK AVENUE CAMPUS JUBILEE HALL BUS STOP VIA PRINCESS ALICE LEFT INTO RICK TURNER, LEFT INTO UMBILO, INTO BEREA ROAD INTO WARWICK AVENUE RIGHT INTO ALICE STREET RIGHT INTO YUSUF DADOO RIGHT INTO ANTON LEMBEDE INTO DIAKONA STREET TO TERMINATE AT 82 DIAKONA STREET. COLONIAL; 330 DOCTOR PIXLEY KASEME (WEST) STREET – ALONG PIXLEY KASEME, RIGHT INTO MAHATMA GANDHI ROAD, RIGHT INTO ANTON LEMBEDE, STRAIGHT INTO KHUZIMPI SHEZI ROAD, RIGHT INTO RICK TURNER AVENUE, TURN RIGHT INTO PRINCESS ALICE AVENUE TO JUBILEE HALL BUS STOP HOWARD CAMPUS BUS STOP, HOWARD CAMPUS JUBILEE HALL BUS STOP VIA PRINCESS ALICE AVENUE, LEFT INTO RICK TURNER, LEFT INTO UMBILO, RIGHT INTO BEREA INTO DOCTOR PIXLEY KASEME (WEST) STREET TO TERMINATE AT330 DOCTOR PIXLEY KASEME STREET. ESCOMBE / BEREA; 34 UMBILO ROAD – FROM TERMINUS 34 UMBILO ROAD, LEFT INTO BEREA STREET, LEFT INTO BULWER ROAD, RIGHT INTO RICK TURNER TURN RIGHT INTO PRINCESS ALICE AVENUE TO JUBILEE HALL BUS STOP, HOWARD CAMPUS. RETURN FROM HOWARD CAMPUS JUBILEE HALL BUS STOP VIA PRINCESS ALICE AVENUE, LEFT INTO RICK TURNER, LEFT INTO UMBILO, TO TERMINATE A T34 UMBILO ROAD. RETURN FROM HOWARD CAMPUS JUBILEE HALL BUS STOP VIA PRINCESS ALICE AVENUE, LEFT INTO RICK TURNER, LEFT INTO UMBILO, TO TERMINATE AT34 UMBILO ROAD. CAMDEN; CORNER OF HUNT AND CHE GUEVARA STREET, BUS STOP – ALONG CHE GUEVARA ROAD, RIGHT INTO MAGWAZA MPHALALA, RIGHT INTO RICK TURNER ROAD, RIGHT INTO PRINCESS ALICE AVENUE TO JUBILEE HALL BUS STOP, HOWARD CAMPUS. RETURN FROM HOWARD CAMPUS JUBILEE HALL BUS STOP VIA PRINCESS ALICE AVENUE, LEFT INTO RICK TURNER, LEFT INTO UMBILO, LEFT INTO CHE GUEVARA STREET TO BUS STOP AT THE CORNER OF HUNT AND CHE GUEVARA STREET. SEABOARD; 57 ANTON LEMBEDE STREET – ALONG ANTON LEMBEDE STREET , STRAIGHT INTO KHUZIMPI SHEZI ROAD, RIGHT INTO RICK TURNER AVENUE, TURN RIGHT INTO PRINCESS ALICE AVENUE TO JUBILEE HALL BUS STOP, HOWARD CAMPUS. RETURN FROM HOWARD CAMPUS ALONG PRINCESS ALICE AVENUE, LEFT INTO RICK TURNER, LEFT INTO RICK TURNER AVENUE, TURN RIGHT INTO PRINCESS ALICE AVENUE TO JUBILEE HALL BUS STOP, HOWARD CAMPUS. RETURN FROM HOWARD CAMPUS ALONG PRINCESS ALICE AVENUE, LEFT INTO RICK TURNER, LEFT INTO BUS ORAD, RIGHT INTO BEREA ROAD, INTO WEST STREET RIGHT INTO MAHATMA GANDHI ROAD RIGHT TO57 ANTON LEMBEDE STREET. SAN SABLE: 84 HOSPITAL ROAD – DOWN HOSPITAL ROAD, RIGHT INTO QASHANA KHUZWAYO, LEFT INTO ANTON LEMBEDE STREET, STRAIGHT INTO KHUJZIMPI SHEZI ROAD, RIGHT AVENUE TURN RIGHT INTO RICK TURNER AVENUE TO JUBILE HAUL BUS STOP HOWARD KHUZIMPI SHEZI ROAD, RIGHT INTO RICK TURNER AVENUE, TURN RIGHT INTO PRINCESS ALICE AVENUE TO JUBILEE HALL BUS STOP, HOWARD RETURN FROM HOWARD CAMPUS JUBILEE HALL BUS STOP ALONG PRINCESS ALIVE AVENUE LEFT INTI RICK TURNER, LEFT INTO UMBILO, RIGHT INTO BEREA ROAD INTO WEST STREET RIGHT INTO MAHATMA GANDHI LEFT T084 HOSPITAL ROAD. LANDMARK; 393 DOCTOR PIXLEY KASEME STREET – ALONG DOCTOR PIXLEY KASEME STREET, RIGHT INTO MAHATMA GANDHI STREET, INTO ANTON LEMBEDE STREET, STRAIGHT INTO KHUZIMPI SHEZI ROAD, RIGHT INTO RICK TURNER AVENUE, TURN RIGHT INTO PRINCESS ALICE AVENUE TO JUBILEE HALL BUS STOP, HOWARD CAMPUS . RETURN FROM HOWARD CAMPUS JUBILEE HALL BUS STOP ALONG PRINCESS ALICE AVENUE, LEFT INTO RICK TURNER, LEFT INTO UMBILO, RIGHT RETURN FROM HOWARD CAMPOS JUBILEE HALL BUS STOP ALONG PRIVESS ALICE AVENUE, LEFT INTO RICH TORNER, LEFT INTO UMBILD, RIGHT INTO BEREA ROAD INTO DOCTOR PIXLEY KASEME STREET TO RESIDENCE AT393 DOCTOR PIXLEY KASEME STREET. RESERVOIR HEIGHTS; BUS STOP AT MOUNT BATTEN DRIVE LAYBY OPPOSITE POLICE STATION AND WINCHESTER ROAD- DOWN MT. BATTEN DRIVE, TURN RIGHT ON TO THE N2, LEFT ONTO THE N3, LEFT AT SHERWOOD OFF RAMP, FOLLOW KING CETSHWAYO HIGHWAY, TURN RIGHT INTO CATO MANOR GARDENS, LEFT INTO RICK TURNER ROAD, TURN RIGHT INTO PRINCESS ALICE AVENUE TO JUBILEE HALL BUS STOP, HOWARD. RETURN VIA SAME ROUTE. ASPARA/VICTORIA HEIGHTS; AT204 YUSUF DADOO STREET, BUS STOP- DOWN YUSUF DADOO STREET, TURN RIGHT INTO ANTON LEMBEDE, STRAIGHT INTO KHUZIMPI SHEZI ROAD, RIGHT INTO RICK TURNER AVENUE, TURN RIGHT INTO PRINCESS ALICE AVENUE TO JUBILEE HALL BUS STOP, HOWARD CAMPUS. RETURN FROM HOWARD CAMPUS JUBILEE BUS STOP ALONG PRINCESS ALICE AVENUE, LEFT INTO RICK TURNER, LEFT INTO UMBILO, RIGHT INTO BEREA ROAD LEFT INTO WARWICK AVENUE, RIGHT INTO ALICE STREET, RIGHT T0204 YUSUF DADOO STREET BUS STOP. DISNEY HEIGHTS; 201 SPARKS ROAD – FROM SPARKS ROAD LEFT TO RANDLES ROAD, KEEP RIGHT AT WATERFALL ROAD, TURN LEFT INTO KING CETSHWAYO HIGHWAY, FOLLOW ROAD TO THE RIGHT, TURN LEFT AT RICK TURNER ROAD, TURN RIGHT INTO PRINCESS ALICE AVENUE TO JUBILEE HALL BUS STOP, HOWARD CAMPUS. RETURN VIA SAME ROUTE. ESSENWOOD: - 234 ESSENWOOD ROAD – ALONG ESSENWOOD ROAD, TURN LEFT INTO VAUSE ROAD, RIGHT INTO OVERPORT DRIVE, TURN RIGHT INTO PROBLEM MKHIZE BECOMES BULWER, TURN RIGHT INTO RICK TURNER ROAD, TURN RIGHT INTO PRINCESS ALICE AVENUE, TO JUBILEE HALL BUS STOP, HOWARD CAMPUS. RETURN FROM HOWARD CAMPUS ALONG PRINCESS ALICE AVENUE, TURN LEFT INTO RICK TURNER, LEFT INTO UMBILO, LEFT INTO BEREA ROAD REI TO 234 ESSENWOOD ROAD (RESIDENCE). DERBY STREET: 13 DERBY STREET – LEFT INTO DR. YUSUF DADOO STREET INTO ANTON LEMBEDE STREET, STRAIGHT INTO KHUZIMPI SHEZI ROAD, RIGHT INTO RICK TURNER AVENUE, TURN RIGHT INTO PRINCESS ALICE AVENUE TO JUBILEE HALL BUS STOP, HOWARD CAMPUS. RETURN FROM HOWARD CAMPUS ALONG PRINCESS ALICE AVENUE, TURN LEFT INTO RICK TURNER, LEFT INTO UMBILO ROAD, RIGHT INTO BEREA INTO WARWICK, TURN RIGHT INTO ALICE STREET, LEFT INTO ALBERT STREET, RIGHT 103 DERBY STREET. NEW COMPLEX; 44 BOWEN AVENUE – FROM BUS STOP ON BOWAN AVENUE, TURN RIGHT INTO GROSVENOR ROAD, TURN RIGHT INTO RICK TURNER. ROAD, TURN LEFT INTO PRINCESS ALICE AVENUE TO JUBILEE HALL BUS STOP, HOWARD CAMPUS. RETURN VIA SAME ROUTE. WAKESLEIGH; 157 WAKESLEIGH ROAD – PICK-UP AT LAYBY NEXT TO THE RESIDENCE - ALONG WAKESLEIGH ROAD INTO VUSI MZIMELA ROAD, TURN RIGHT INTO RICK TURNER, TAKE FOURTH LEFT INTO PRINCESS ALIVE AVENUE, TO JUBILEE HALL BUS STOP, HOWARD CAMPUS RETURN VIA SAME ROUTE. INTERCAMPUS (WESTVILLE TO HOWARD) - FROM WESTVILLE CAMPUS FOLLOW UNIVERSITY ROAD, TURN RIGHT ONTO KING CETSHWAYO HIGHWAY, TURN RIGHT INTO VUSI MZIMELA ROAD, TURN LEFT INTO MARY THIPE STREET, TURN RIGHT INTO SPORT ROAD, TURN LEFT INTO DALE ROAD, TURN RIGHT INTO QUEEN ELIZABETH AVENUE, TURN RIGHT INTO GATE NO2 INTO HOWARD CAMPUS. RETURN VIA SAME ROUTE. NB. FOOT NOTE TO ALL ROUTES SPECIFIED IN THIS ANNEXURE. HOWARD COLLEGE ALONG RICK TURNER ROAD ONLY. BETWEEN 07H00 AND 18H00 ALL RESIDENCE ROUTES AS SPECIFIED IN THIS ANNEXURE, SHALL TERMINATE AND DEPART FROM THE JUBILEE HALL BUS STOP ONLY BUS STOP ONLY. CHARTER SERVICE IN TERMS OF SECTION 1 (VI) OF ACT 22, OF 2000: FROM PLACE OF BUSINESS AT 254 RICHMOND ROAD, MARIANHILL, PINETOWN FROM WHERE THE VEHICLE WILL BE DISPATCHED TO A PRE-ARRANGED PICK-UP POINT WITHIN THE PROVINCE OF KWAZULU-NATAL AND FROM SUCH A POINT TO POINTS WITHIN THE REPUBLIC OF SOUTH AFRICA AND RETURN TO THE PRE-ARRANGED PICK-UP POINTS. AFRICA AND RETURN TO THE PRE-ARRANGED PICK-UP POINTS. RENDER A "CHARTER SERVICE" AS CONTEMPLATED BY CHAPTER 1 OF ACT NO. 5, OF 2009: NATIONAL LAND TRANSPORT ACT.2009: MEANS A PUBLIC TRANSPORT SERVICE OPERATED BY ROAD INVOLVING THE HIRE OF A VEHICLE AND A DRIVER FOR A JOURNEY AT A CHARGE ARRANGED BEFOREHAND WITH THE OPERATOR, WHERE-(A) NEITHER THE OPERATOR NOR THE DRIVER CHARGES THE PASSENGERS INDIVIDUAL FARES; (B) THE PERSON HIRING THE SERVICE HAS THE RIGHT TO DECIDE THE ROUTE, DATE AND TIME OF TRAVEL ; AND (C) THE PASSENGERS ARE CONVEYED TO A COMMON DESTINATION. AND INCLUDES VEHICLES HIRED WITH DRIVERS CONTEMPLATED IN SECTION 67, OF ACT NO. 5, OF 2009: NATIONAL LAND TRANSPORT ACT,2009. This gazette is also available free online at **www.gpwonline.co.za**

		transport Department: Transport Province of KwaZulu-Natal		GAZETTE LGKZNG15-2019-JUL REGION: ALL
1)	Application Num	nber: APP0110718	2)	Gazette Number: LGKZNG15-2019-JUL
3)	Applicant: MARI ID NO. 1970/014 Association: NC		4)	Applicant Address: PO BOX 386 PINETOWN 3600
5)	Existing Licence Holder: NOT APPLICABLE ID NO. NOT APPLICABLE		6)	Existing Licence Holder Address: NOT APPLICABLE
7)	Type of application: NEW OPERATING LICENCE		8)	Operating Licence Number: NOTAVAILABLE
9) 11)	Vehicle Type: BU Region: DURBA		10)	1 X 64 (SEATED) + 25 (STANDING)



transport

Transport Province of KwaZulu-Natal

KZPRERC2782673 - VARIOUS BUS ROUTES - MARINPINE TRANSPORT - UNIVERSITY ROUTES



REGION: ALL

MARINPINE TRANSPORT (PTY) LTD TRADING AS OLYMPIC BUS LINES ACUTT; 251 ANTON LEMBEDE STREET – (BUSES TO TERMINATE IN ANTON LEMBEDE ONLY) ALONG ANTON LEMBEDE INTO KHUZIMPI SHEZI ROAD (WILLIAMS ROAD) INTO SYDNEY ROAD, RIGHT INTO RICK TURNER AVENUE, TURN RIGHT INTO PRINCESS ALICE AVENUE TO JUBILEE HALL BUS STOP HOWARD CAMPUS RETURN FROM HOWARD CAMPUS JUBILEE HALL VIA PRINCESS ALICE AVENUE INTO RICK TURNER, LEFT INTO UMBILO ROAD, RIGHT INTO BEREA ROAD INTO WEST STREET RIGHT INTO MAHATMA GANDHI ROAD RIGHT INTO ANTON LEMBEDE TO TERMINATE A'251 ANTON LEMBEDE. ANCHOR / PARKLEIGH; 82 DIAKONIA STREET – TURN ONTO JOSEPH MDULI STREET, LEFT INTO ANTON LEMBEDE, STRAIGHT INTO KHUZIMPI SHEZI ROAD (WILLIAMS ROAD)INTO SYDNEY ROAD, RIGHT INTO RICK TURNER AVENUE, TURN RIGHT INTO PRINCESS ALICE AVENUE TO JUBILEE HALL BUS STOP LIVINARD CAMPUS STOP. HOWARD CAMPUS. INTO WARWICK AVENUE CAMPUS JUBILEE HALL BUS STOP VIA PRINCESS ALICE LEFT INTO RICK TURNER, LEFT INTO UMBILO, INTO BEREA ROAD INTO WARWICK AVENUE RIGHT INTO ALICE STREET RIGHT INTO YUSUF DADOO RIGHT INTO ANTON LEMBEDE INTO DIAKONA STREET TO TERMINATE AT 82 DIAKONA STREET. COLONIAL; 330 DOCTOR PIXLEY KASEME (WEST) STREET – ALONG PIXLEY KASEME, RIGHT INTO MAHATMA GANDHI ROAD, RIGHT INTO ANTON LEMBEDE, STRAIGHT INTO KHUZIMPI SHEZI ROAD, RIGHT INTO RICK TURNER AVENUE, TURN RIGHT INTO PRINCESS ALICE AVENUE TO JUBILEE HALL BUS STOP HOWARD CAMPUS BUS STOP, HOWARD CAMPUS JUBILEE HALL BUS STOP VIA PRINCESS ALICE AVENUE, LEFT INTO RICK TURNER, LEFT INTO UMBILO, RIGHT INTO BEREA INTO DOCTOR PIXLEY KASEME (WEST) STREET TO TERMINATE AT330 DOCTOR PIXLEY KASEME STREET. ESCOMBE / BEREA; 34 UMBILO ROAD – FROM TERMINUS 34 UMBILO ROAD, LEFT INTO BEREA STREET, LEFT INTO BULWER ROAD, RIGHT INTO RICK TURNER TURN RIGHT INTO PRINCESS ALICE AVENUE TO JUBILEE HALL BUS STOP, HOWARD CAMPUS. RETURN FROM HOWARD CAMPUS JUBILEE HALL BUS STOP VIA PRINCESS ALICE AVENUE, LEFT INTO RICK TURNER, LEFT INTO UMBILO, TO TERMINATE A T34 UMBILO ROAD. RETURN FROM HOWARD CAMPUS JUBILEE HALL BUS STOP VIA PRINCESS ALICE AVENUE, LEFT INTO RICK TURNER, LEFT INTO UMBILO, TO TERMINATE AT34 UMBILO ROAD. CAMDEN; CORNER OF HUNT AND CHE GUEVARA STREET, BUS STOP – ALONG CHE GUEVARA ROAD, RIGHT INTO MAGWAZA MPHALALA, RIGHT INTO RICK TURNER ROAD, RIGHT INTO PRINCESS ALICE AVENUE TO JUBILEE HALL BUS STOP, HOWARD CAMPUS. RETURN FROM HOWARD CAMPUS JUBILEE HALL BUS STOP VIA PRINCESS ALICE AVENUE, LEFT INTO RICK TURNER, LEFT INTO UMBILO, LEFT INTO CHE GUEVARA STREET TO BUS STOP AT THE CORNER OF HUNT AND CHE GUEVARA STREET. SEABOARD; 57 ANTON LEMBEDE STREET – ALONG ANTON LEMBEDE STREET , STRAIGHT INTO KHUZIMPI SHEZI ROAD, RIGHT INTO RICK TURNER AVENUE, TURN RIGHT INTO PRINCESS ALICE AVENUE TO JUBILEE HALL BUS STOP, HOWARD CAMPUS. RETURN FROM HOWARD CAMPUS ALONG PRINCESS ALICE AVENUE, LEFT INTO RICK TURNER, LEFT INTO RICK TURNER AVENUE, TURN RIGHT INTO PRINCESS ALICE AVENUE TO JUBILEE HALL BUS STOP, HOWARD CAMPUS. RETURN FROM HOWARD CAMPUS ALONG PRINCESS ALICE AVENUE, LEFT INTO RICK TURNER, LEFT INTO BUS ORAD, RIGHT INTO BEREA ROAD, INTO WEST STREET RIGHT INTO MAHATMA GANDHI ROAD RIGHT TO57 ANTON LEMBEDE STREET. SAN SABLE: 84 HOSPITAL ROAD – DOWN HOSPITAL ROAD, RIGHT INTO QASHANA KHUZWAYO, LEFT INTO ANTON LEMBEDE STREET, STRAIGHT INTO KHUJZIMPI SHEZI ROAD, RIGHT AVENUE TURN RIGHT INTO RICK TURNER AVENUE TO JUBILE HAUL BUS STOP HOWARD KHUZIMPI SHEZI ROAD, RIGHT INTO RICK TURNER AVENUE, TURN RIGHT INTO PRINCESS ALIĆE AVENUE TO JUBILEE HALL BUS STOP, HOWARD RETURN FROM HOWARD CAMPUS JUBILEE HALL BUS STOP ALONG PRINCESS ALIVE AVENUE LEFT INTI RICK TURNER, LEFT INTO UMBILO, RIGHT INTO BEREA ROAD INTO WEST STREET RIGHT INTO MAHATMA GANDHI LEFT T084 HOSPITAL ROAD. LANDMARK; 393 DOCTOR PIXLEY KASEME STREET – ALONG DOCTOR PIXLEY KASEME STREET, RIGHT INTO MAHATMA GANDHI STREET, INTO ANTON LEMBEDE STREET, STRAIGHT INTO KHUZIMPI SHEZI ROAD, RIGHT INTO RICK TURNER AVENUE, TURN RIGHT INTO PRINCESS ALICE AVENUE TO JUBILEE HALL BUS STOP, HOWARD CAMPUS . RETURN FROM HOWARD CAMPUS JUBILEE HALL BUS STOP ALONG PRINCESS ALICE AVENUE, LEFT INTO RICK TURNER, LEFT INTO UMBILO, RIGHT RETURN FROM HOWARD CAMPOS JUBILEE HALL BUS STOP ALONG PRIVESS ALICE AVENUE, LEFT INTO RICH TORNER, LEFT INTO UMBILD, RIGHT INTO BEREA ROAD INTO DOCTOR PIXLEY KASEME STREET TO RESIDENCE AT393 DOCTOR PIXLEY KASEME STREET. RESERVOIR HEIGHTS; BUS STOP AT MOUNT BATTEN DRIVE LAYBY OPPOSITE POLICE STATION AND WINCHESTER ROAD- DOWN MT. BATTEN DRIVE, TURN RIGHT ON TO THE N2, LEFT ONTO THE N3, LEFT AT SHERWOOD OFF RAMP, FOLLOW KING CETSHWAYO HIGHWAY, TURN RIGHT INTO CATO MANOR GARDENS, LEFT INTO RICK TURNER ROAD, TURN RIGHT INTO PRINCESS ALICE AVENUE TO JUBILEE HALL BUS STOP, HOWARD. RETURN VIA SAME ROUTE. ASPARA/VICTORIA HEIGHTS; AT204 YUSUF DADOO STREET, BUS STOP- DOWN YUSUF DADOO STREET, TURN RIGHT INTO ANTON LEMBEDE, STRAIGHT INTO KHUZIMPI SHEZI ROAD, RIGHT INTO RICK TURNER AVENUE, TURN RIGHT INTO PRINCESS ALICE AVENUE TO JUBILEE HALL BUS STOP, HOWARD CAMPUS. RETURN FROM HOWARD CAMPUS JUBILEE BUS STOP ALONG PRINCESS ALICE AVENUE, LEFT INTO RICK TURNER, LEFT INTO UMBILO, RIGHT INTO BEREA ROAD LEFT INTO WARWICK AVENUE, RIGHT INTO ALICE STREET, RIGHT T0204 YUSUF DADOO STREET BUS STOP. DISNEY HEIGHTS; 201 SPARKS ROAD – FROM SPARKS ROAD LEFT TO RANDLES ROAD, KEEP RIGHT AT WATERFALL ROAD, TURN LEFT INTO KING CETSHWAYO HIGHWAY, FOLLOW ROAD TO THE RIGHT, TURN LEFT AT RICK TURNER ROAD, TURN RIGHT INTO PRINCESS ALICE AVENUE TO JUBILEE HALL BUS STOP, HOWARD CAMPUS. RETURN VIA SAME ROUTE. ESSENWOOD: - 234 ESSENWOOD ROAD – ALONG ESSENWOOD ROAD, TURN LEFT INTO VAUSE ROAD, RIGHT INTO OVERPORT DRIVE, TURN RIGHT INTO PROBLEM MKHIZE BECOMES BULWER, TURN RIGHT INTO RICK TURNER ROAD, TURN RIGHT INTO PRINCESS ALICE AVENUE, TO JUBILEE HALL BUS STOP, HOWARD CAMPUS. RETURN FROM HOWARD CAMPUS ALONG PRINCESS ALICE AVENUE, TURN LEFT INTO RICK TURNER, LEFT INTO UMBILO, LEFT INTO BEREA ROAD REI TO 234 ESSENWOOD ROAD (RESIDENCE). DERBY STREET: 13 DERBY STREET – LEFT INTO DR. YUSUF DADOO STREET INTO ANTON LEMBEDE STREET, STRAIGHT INTO KHUZIMPI SHEZI ROAD, RIGHT INTO RICK TURNER AVENUE, TURN RIGHT INTO PRINCESS ALICE AVENUE TO JUBILEE HALL BUS STOP, HOWARD CAMPUS. RETURN FROM HOWARD CAMPUS ALONG PRINCESS ALICE AVENUE, TURN LEFT INTO RICK TURNER, LEFT INTO UMBILO ROAD, RIGHT INTO BEREA INTO WARWICK, TURN RIGHT INTO ALICE STREET, LEFT INTO ALBERT STREET, RIGHT 103 DERBY STREET. NEW COMPLEX; 44 BOWEN AVENUE – FROM BUS STOP ON BOWAN AVENUE, TURN RIGHT INTO GROSVENOR ROAD, TURN RIGHT INTO RICK TURNER. ROAD, TURN LEFT INTO PRINCESS ALICE AVENUE TO JUBILEE HALL BUS STOP, HOWARD CAMPUS. RETURN VIA SAME ROUTE. WAKESLEIGH; 157 WAKESLEIGH ROAD – PICK-UP AT LAYBY NEXT TO THE RESIDENCE - ALONG WAKESLEIGH ROAD INTO VUSI MZIMELA ROAD, TURN RIGHT INTO RICK TURNER, TAKE FOURTH LEFT INTO PRINCESS ALIVE AVENUE, TO JUBILEE HALL BUS STOP, HOWARD CAMPUS RETURN VIA SAME ROUTE. INTERCAMPUS (WESTVILLE TO HOWARD) - FROM WESTVILLE CAMPUS FOLLOW UNIVERSITY ROAD, TURN RIGHT ONTO KING CETSHWAYO HIGHWAY, TURN RIGHT INTO VUSI MZIMELA ROAD, TURN LEFT INTO MARY THIPE STREET, TURN RIGHT INTO SPORT ROAD, TURN LEFT INTO DALE ROAD, TURN RIGHT INTO QUEEN ELIZABETH AVENUE, TURN RIGHT INTO GATE NO2 INTO HOWARD CAMPUS. RETURN VIA SAME ROUTE. NB. FOOT NOTE TO ALL ROUTES SPECIFIED IN THIS ANNEXURE. HOWARD COLLEGE ALONG RICK TURNER ROAD ONLY. BETWEEN 07H00 AND 18H00 ALL RESIDENCE ROUTES AS SPECIFIED IN THIS ANNEXURE, SHALL TERMINATE AND DEPART FROM THE JUBILEE HALL BUS STOP ONLY BUS STOP ONLY. CHARTER SERVICE IN TERMS OF SECTION 1 (VI) OF ACT 22, OF 2000: FROM PLACE OF BUSINESS AT 254 RICHMOND ROAD, MARIANHILL, PINETOWN FROM WHERE THE VEHICLE WILL BE DISPATCHED TO A PRE-ARRANGED PICK-UP POINT WITHIN THE PROVINCE OF KWAZULU-NATAL AND FROM SUCH A POINT TO POINTS WITHIN THE REPUBLIC OF SOUTH AFRICA AND RETURN TO THE PRE-ARRANGED PICK-UP POINTS. AFRICA AND RETURN TO THE PRE-ARRANGED PICK-UP POINTS. RENDER A "CHARTER SERVICE" AS CONTEMPLATED BY CHAPTER 1 OF ACT NO. 5, OF 2009: NATIONAL LAND TRANSPORT ACT.2009: MEANS A PUBLIC TRANSPORT SERVICE OPERATED BY ROAD INVOLVING THE HIRE OF A VEHICLE AND A DRIVER FOR A JOURNEY AT A CHARGE ARRANGED BEFOREHAND WITH THE OPERATOR, WHERE-(A) NEITHER THE OPERATOR NOR THE DRIVER CHARGES THE PASSENGERS INDIVIDUAL FARES; (B) THE PERSON HIRING THE SERVICE HAS THE RIGHT TO DECIDE THE ROUTE, DATE AND TIME OF TRAVEL; AND (C) THE PASSENGERS ARE CONVEYED TO A COMMON DESTINATION. AND INCLUDES VEHICLES HIRED WITH DRIVERS CONTEMPLATED IN SECTION 67, OF ACT NO. 5, OF 2009: NATIONAL LAND TRANSPORT ACT,2009. This gazette is also available free online at **www.gpwonline.co.za**

	transport Department: Transport Province of KwaZulu-P	Natal	GAZETTE LGKZNG15-2019-JUL REGION: ALL
1)	Application Number: APP0110725	2)	Gazette Number: LGKZNG15-2019-JUL
3)	Applicant: MARINPINE TRANSPORT (PTY) LT ID NO. 1970/014849/07 Association: NOT AVAILABLE	D 4)	Applicant Address: PO BOX 386 PINETOWN 3600
5)	Existing Licence Holder: NOT APPLICABLE ID NO. NOT APPLICABLE	6)	Existing Licence Holder Address: NOT APPLICABLE
7)	Type of application: NEW OPERATING LICEN	ICE 8)	Operating Licence Number: NOTAVAILABLE
9)	Vehicle Type: BUS	10)	1 X 22 (SEATED) + 0 (STANDING)
11)	Region: DURBAN WEST		



transport Department:

Transport Province of KwaZulu-Natal



REGION: ALL

12.1 KZPRERC2782673 - VARIOUS BUS ROUTES - MARINPINE TRANSPORT - UNIVERSITY ROUTES MARINPINE TRANSPORT (PTY) LTD TRADING AS OLYMPIC BUS LINES ACUTT; 251 ANTON LEMBEDE STREET – (BUSES TO TERMINATE IN ANTON LEMBEDE ONLY) ALONG ANTON LEMBEDE INTO KHUZIMPI SHEZI ROAD (WILLIAMS ROAD) INTO SYDNEY ROAD, RIGHT INTO RICK TURNER AVENUE, TURN RIGHT INTO PRINCESS ALICE AVENUE TO JUBILEE HALL BUS STOP HOWARD CAMPUS RETURN FROM HOWARD CAMPUS JUBILEE HALL VIA PRINCESS ALICE AVENUE INTO RICK TURNER, LEFT INTO UMBILO ROAD, RIGHT INTO BEREA ROAD INTO WEST STREET RIGHT INTO MAHATMA GANDHI ROAD RIGHT INTO ANTON LEMBEDE TO TERMINATE A'251 ANTON LEMBEDE. ANCHOR / PARKLEIGH; 82 DIAKONIA STREET – TURN ONTO JOSEPH MDULI STREET, LEFT INTO ANTON LEMBEDE, STRAIGHT INTO KHUZIMPI SHEZI ROAD (WILLIAMS ROAD)INTO SYDNEY ROAD, RIGHT INTO RICK TURNER AVENUE, TURN RIGHT INTO PRINCESS ALICE AVENUE TO JUBILEE HALL BUS STOP LIVINARD CAMPUS STOP. HOWARD CAMPUS. INTO WARWICK AVENUE CAMPUS JUBILEE HALL BUS STOP VIA PRINCESS ALICE LEFT INTO RICK TURNER, LEFT INTO UMBILO, INTO BEREA ROAD INTO WARWICK AVENUE RIGHT INTO ALICE STREET RIGHT INTO YUSUF DADOO RIGHT INTO ANTON LEMBEDE INTO DIAKONA STREET TO TERMINATE AT 82 DIAKONA STREET. COLONIAL; 330 DOCTOR PIXLEY KASEME (WEST) STREET – ALONG PIXLEY KASEME, RIGHT INTO MAHATMA GANDHI ROAD, RIGHT INTO ANTON LEMBEDE, STRAIGHT INTO KHUZIMPI SHEZI ROAD, RIGHT INTO RICK TURNER AVENUE, TURN RIGHT INTO PRINCESS ALICE AVENUE TO JUBILEE HALL BUS STOP HOWARD CAMPUS BUS STOP, HOWARD CAMPUS JUBILEE HALL BUS STOP VIA PRINCESS ALICE AVENUE, LEFT INTO RICK TURNER, LEFT INTO UMBILO, RIGHT INTO BEREA INTO DOCTOR PIXLEY KASEME (WEST) STREET TO TERMINATE AT330 DOCTOR PIXLEY KASEME STREET. ESCOMBE / BEREA; 34 UMBILO ROAD – FROM TERMINUS 34 UMBILO ROAD, LEFT INTO BEREA STREET, LEFT INTO BULWER ROAD, RIGHT INTO RICK TURNER TURN RIGHT INTO PRINCESS ALICE AVENUE TO JUBILEE HALL BUS STOP, HOWARD CAMPUS. RETURN FROM HOWARD CAMPUS JUBILEE HALL BUS STOP VIA PRINCESS ALICE AVENUE, LEFT INTO RICK TURNER, LEFT INTO UMBILO, TO TERMINATE A T34 UMBILO ROAD. RETURN FROM HOWARD CAMPUS JUBILEE HALL BUS STOP VIA PRINCESS ALICE AVENUE, LEFT INTO RICK TURNER, LEFT INTO UMBILO, TO TERMINATE AT34 UMBILO ROAD. CAMDEN; CORNER OF HUNT AND CHE GUEVARA STREET, BUS STOP – ALONG CHE GUEVARA ROAD, RIGHT INTO MAGWAZA MPHALALA, RIGHT INTO RICK TURNER ROAD, RIGHT INTO PRINCESS ALICE AVENUE TO JUBILEE HALL BUS STOP, HOWARD CAMPUS. RETURN FROM HOWARD CAMPUS JUBILEE HALL BUS STOP VIA PRINCESS ALICE AVENUE, LEFT INTO RICK TURNER, LEFT INTO UMBILO, LEFT INTO CHE GUEVARA STREET TO BUS STOP AT THE CORNER OF HUNT AND CHE GUEVARA STREET. SEABOARD; 57 ANTON LEMBEDE STREET – ALONG ANTON LEMBEDE STREET , STRAIGHT INTO KHUZIMPI SHEZI ROAD, RIGHT INTO RICK TURNER AVENUE, TURN RIGHT INTO PRINCESS ALICE AVENUE TO JUBILEE HALL BUS STOP, HOWARD CAMPUS. RETURN FROM HOWARD CAMPUS ALONG PRINCESS ALICE AVENUE, LEFT INTO RICK TURNER, LEFT INTO RICK TURNER AVENUE, TURN RIGHT INTO PRINCESS ALICE AVENUE TO JUBILEE HALL BUS STOP, HOWARD CAMPUS. RETURN FROM HOWARD CAMPUS ALONG PRINCESS ALICE AVENUE, LEFT INTO RICK TURNER, LEFT INTO BUS ORAD, RIGHT INTO BEREA ROAD, INTO WEST STREET RIGHT INTO MAHATMA GANDHI ROAD RIGHT TO57 ANTON LEMBEDE STREET. SAN SABLE: 84 HOSPITAL ROAD – DOWN HOSPITAL ROAD, RIGHT INTO QASHANA KHUZWAYO, LEFT INTO ANTON LEMBEDE STREET, STRAIGHT INTO KHUJZIMPI SHEZI ROAD, RIGHT AVENUE TURN RIGHT INTO RICK TURNER AVENUE TO JUBILE HAUL BUS STOP HOWARD KHUZIMPI SHEZI ROAD, RIGHT INTO RICK TURNER AVENUE, TURN RIGHT INTO PRINCESS ALICE AVENUE TO JUBILEE HALL BUS STOP, HOWARD RETURN FROM HOWARD CAMPUS JUBILEE HALL BUS STOP ALONG PRINCESS ALIVE AVENUE LEFT INTI RICK TURNER, LEFT INTO UMBILO, RIGHT INTO BEREA ROAD INTO WEST STREET RIGHT INTO MAHATMA GANDHI LEFT T084 HOSPITAL ROAD. LANDMARK; 393 DOCTOR PIXLEY KASEME STREET – ALONG DOCTOR PIXLEY KASEME STREET, RIGHT INTO MAHATMA GANDHI STREET, INTO ANTON LEMBEDE STREET, STRAIGHT INTO KHUZIMPI SHEZI ROAD, RIGHT INTO RICK TURNER AVENUE, TURN RIGHT INTO PRINCESS ALICE AVENUE TO JUBILEE HALL BUS STOP, HOWARD CAMPUS . RETURN FROM HOWARD CAMPUS JUBILEE HALL BUS STOP ALONG PRINCESS ALICE AVENUE, LEFT INTO RICK TURNER, LEFT INTO UMBILO, RIGHT RETURN FROM HOWARD CAMPOS JUBILEE HALL BUS STOP ALONG PRIVESS ALICE AVENUE, LEFT INTO RICH TORNER, LEFT INTO UMBILD, RIGHT INTO BEREA ROAD INTO DOCTOR PIXLEY KASEME STREET TO RESIDENCE AT393 DOCTOR PIXLEY KASEME STREET. RESERVOIR HEIGHTS; BUS STOP AT MOUNT BATTEN DRIVE LAYBY OPPOSITE POLICE STATION AND WINCHESTER ROAD- DOWN MT. BATTEN DRIVE, TURN RIGHT ON TO THE N2, LEFT ONTO THE N3, LEFT AT SHERWOOD OFF RAMP, FOLLOW KING CETSHWAYO HIGHWAY, TURN RIGHT INTO CATO MANOR GARDENS, LEFT INTO RICK TURNER ROAD, TURN RIGHT INTO PRINCESS ALICE AVENUE TO JUBILEE HALL BUS STOP, HOWARD. RETURN VIA SAME ROUTE. ASPARA/VICTORIA HEIGHTS; AT204 YUSUF DADOO STREET, BUS STOP- DOWN YUSUF DADOO STREET, TURN RIGHT INTO ANTON LEMBEDE, STRAIGHT INTO KHUZIMPI SHEZI ROAD, RIGHT INTO RICK TURNER AVENUE, TURN RIGHT INTO PRINCESS ALICE AVENUE TO JUBILEE HALL BUS STOP, HOWARD CAMPUS. RETURN FROM HOWARD CAMPUS JUBILEE BUS STOP ALONG PRINCESS ALICE AVENUE, LEFT INTO RICK TURNER, LEFT INTO UMBILO, RIGHT INTO BEREA ROAD LEFT INTO WARWICK AVENUE, RIGHT INTO ALICE STREET, RIGHT T0204 YUSUF DADOO STREET BUS STOP. DISNEY HEIGHTS; 201 SPARKS ROAD – FROM SPARKS ROAD LEFT TO RANDLES ROAD, KEEP RIGHT AT WATERFALL ROAD, TURN LEFT INTO KING CETSHWAYO HIGHWAY, FOLLOW ROAD TO THE RIGHT, TURN LEFT AT RICK TURNER ROAD, TURN RIGHT INTO PRINCESS ALICE AVENUE TO JUBILEE HALL BUS STOP, HOWARD CAMPUS. RETURN VIA SAME ROUTE. ESSENWOOD: - 234 ESSENWOOD ROAD – ALONG ESSENWOOD ROAD, TURN LEFT INTO VAUSE ROAD, RIGHT INTO OVERPORT DRIVE, TURN RIGHT INTO PROBLEM MKHIZE BECOMES BULWER, TURN RIGHT INTO RICK TURNER ROAD, TURN RIGHT INTO PRINCESS ALICE AVENUE, TO JUBILEE HALL BUS STOP, HOWARD CAMPUS. RETURN FROM HOWARD CAMPUS ALONG PRINCESS ALICE AVENUE, TURN LEFT INTO RICK TURNER, LEFT INTO UMBILO, LEFT INTO BEREA ROAD REI TO 234 ESSENWOOD ROAD (RESIDENCE). DERBY STREET: 13 DERBY STREET – LEFT INTO DR. YUSUF DADOO STREET INTO ANTON LEMBEDE STREET, STRAIGHT INTO KHUZIMPI SHEZI ROAD, RIGHT INTO RICK TURNER AVENUE, TURN RIGHT INTO PRINCESS ALICE AVENUE TO JUBILEE HALL BUS STOP, HOWARD CAMPUS. RETURN FROM HOWARD CAMPUS ALONG PRINCESS ALICE AVENUE, TURN LEFT INTO RICK TURNER, LEFT INTO UMBILO ROAD, RIGHT INTO BEREA INTO WARWICK, TURN RIGHT INTO ALICE STREET, LEFT INTO ALBERT STREET, RIGHT 103 DERBY STREET. NEW COMPLEX; 44 BOWEN AVENUE – FROM BUS STOP ON BOWAN AVENUE, TURN RIGHT INTO GROSVENOR ROAD, TURN RIGHT INTO RICK TURNER. ROAD, TURN LEFT INTO PRINCESS ALICE AVENUE TO JUBILEE HALL BUS STOP, HOWARD CAMPUS. RETURN VIA SAME ROUTE. WAKESLEIGH; 157 WAKESLEIGH ROAD – PICK-UP AT LAYBY NEXT TO THE RESIDENCE - ALONG WAKESLEIGH ROAD INTO VUSI MZIMELA ROAD, TURN RIGHT INTO RICK TURNER, TAKE FOURTH LEFT INTO PRINCESS ALIVE AVENUE, TO JUBILEE HALL BUS STOP, HOWARD CAMPUS RETURN VIA SAME ROUTE. REI DRN VIA SAME ROUTE. INTERCAMPUS (WESTVILLE TO HOWARD) - FROM WESTVILLE CAMPUS FOLLOW UNIVERSITY ROAD, TURN RIGHT ONTO KING CETSHWAYO HIGHWAY, TURN RIGHT INTO VUSI MZIMELA ROAD, TURN LEFT INTO MARY THIPE STREET, TURN RIGHT INTO SPORT ROAD, TURN LEFT INTO DALE ROAD, TURN RIGHT INTO QUEEN ELIZABETH AVENUE, TURN RIGHT INTO GATE NO2 INTO HOWARD CAMPUS. RETURN VIA SAME ROUTE. NB. FOOT NOTE TO ALL ROUTES SPECIFIED IN THIS ANNEXURE.

HOWARD COLLEGE ALONG RICK TURNER ROAD ONLY.

BETWEEN 07H00 AND 18H00 ALL RESIDENCE ROUTES AS SPECIFIED IN THIS ANNEXURE, SHALL TERMINATE AND DEPART FROM THE JUBILEE HALL BUS STOP ONLY

BUS STOP ONLY. CHARTER SERVICE IN TERMS OF SECTION 1 (VI) OF ACT 22, OF 2000: FROM PLACE OF BUSINESS AT 254 RICHMOND ROAD, MARIANHILL, PINETOWN FROM WHERE THE VEHICLE WILL BE DISPATCHED TO A PRE-ARRANGED PICK-UP POINT WITHIN THE PROVINCE OF KWAZULU-NATAL AND FROM SUCH A POINT TO POINTS WITHIN THE REPUBLIC OF SOUTH AFRICA AND RETURN TO THE PRE-ARRANGED PICK-UP POINTS.

AFRICA AND RETURN TO THE PRE-ARRANGED PICK-UP POINTS. RENDER A "CHARTER SERVICE" AS CONTEMPLATED BY CHAPTER 1 OF ACT NO. 5, OF 2009: NATIONAL LAND TRANSPORT ACT.2009: MEANS A PUBLIC TRANSPORT SERVICE OPERATED BY ROAD INVOLVING THE HIRE OF A VEHICLE AND A DRIVER FOR A JOURNEY AT A CHARGE ARRANGED BEFOREHAND WITH THE OPERATOR, WHERE-(A) NEITHER THE OPERATOR NOR THE DRIVER CHARGES THE PASSENGERS INDIVIDUAL FARES; (B) THE PERSON HIRING THE SERVICE HAS THE RIGHT TO DECIDE THE ROUTE, DATE AND TIME OF TRAVEL; AND (C) THE PASSENGERS ARE CONVEYED TO A COMMON DESTINATION. AND INCLUDES VEHICLES HIRED WITH DRIVERS CONTEMPLATED IN SECTION 67, OF ACT NO. 5, OF 2009: NATIONAL LAND TRANSPORT ACT,2009.

	transport Department: Transport Province of KwaZulu-Natal		GAZETTE LGKZNG15-2019-JUL REGION: ALL
1)	Application Number: APP0110728	2)	Gazette Number: LGKZNG15-2019-JUL
3)	Applicant: MARINPINE TRANSPORT (PTY) LTD ID NO. 1970/014849/07 Association: NOT AVAILABLE	4)	Applicant Address: PO BOX 386 PINETOWN 3600
5)	Existing Licence Holder: NOT APPLICABLE ID NO. NOT APPLICABLE	6)	Existing Licence Holder Address: NOT APPLICABLE
7)	Type of application: NEW OPERATING LICENCE	8)	Operating Licence Number: NOTAVAILABLE
9)	Vehicle Type: BUS	10)	1 X 65 (SEATED) + 8 (STANDING)
11)	Region: DURBAN WEST		



transport

Transport Province of KwaZulu-Natal



REGION: ALL

KZPRERC2782673 - VARIOUS BUS ROUTES - MARINPINE TRANSPORT - UNIVERSITY ROUTES MARINPINE TRANSPORT (PTY) LTD TRADING AS OLYMPIC BUS LINES ACUTT; 251 ANTON LEMBEDE STREET – (BUSES TO TERMINATE IN ANTON LEMBEDE ONLY) ALONG ANTON LEMBEDE INTO KHUZIMPI SHEZI ROAD (WILLIAMS ROAD) INTO SYDNEY ROAD, RIGHT INTO RICK TURNER AVENUE, TURN RIGHT INTO PRINCESS ALICE AVENUE TO JUBILEE HALL BUS STOP HOWARD CAMPUS RETURN FROM HOWARD CAMPUS JUBILEE HALL VIA PRINCESS ALICE AVENUE INTO RICK TURNER, LEFT INTO UMBILO ROAD, RIGHT INTO BEREA ROAD INTO WEST STREET RIGHT INTO MAHATMA GANDHI ROAD RIGHT INTO ANTON LEMBEDE TO TERMINATE A'251 ANTON LEMBEDE. ANCHOR / PARKLEIGH; 82 DIAKONIA STREET – TURN ONTO JOSEPH MDULI STREET, LEFT INTO ANTON LEMBEDE, STRAIGHT INTO KHUZIMPI SHEZI ROAD (WILLIAMS ROAD)INTO SYDNEY ROAD, RIGHT INTO RICK TURNER AVENUE, TURN RIGHT INTO PRINCESS ALICE AVENUE TO JUBILEE HALL BUS STOP LIVINARD CAMPUS STOP. HOWARD CAMPUS. INTO WARWICK AVENUE CAMPUS JUBILEE HALL BUS STOP VIA PRINCESS ALICE LEFT INTO RICK TURNER, LEFT INTO UMBILO, INTO BEREA ROAD INTO WARWICK AVENUE RIGHT INTO ALICE STREET RIGHT INTO YUSUF DADOO RIGHT INTO ANTON LEMBEDE INTO DIAKONA STREET TO TERMINATE AT 82 DIAKONA STREET. COLONIAL; 330 DOCTOR PIXLEY KASEME (WEST) STREET – ALONG PIXLEY KASEME, RIGHT INTO MAHATMA GANDHI ROAD, RIGHT INTO ANTON LEMBEDE, STRAIGHT INTO KHUZIMPI SHEZI ROAD, RIGHT INTO RICK TURNER AVENUE, TURN RIGHT INTO PRINCESS ALICE AVENUE TO JUBILEE HALL BUS STOP HOWARD CAMPUS BUS STOP, HOWARD CAMPUS JUBILEE HALL BUS STOP VIA PRINCESS ALICE AVENUE, LEFT INTO RICK TURNER, LEFT INTO UMBILO, RIGHT INTO BEREA INTO DOCTOR PIXLEY KASEME (WEST) STREET TO TERMINATE AT330 DOCTOR PIXLEY KASEME STREET. ESCOMBE / BEREA; 34 UMBILO ROAD – FROM TERMINUS 34 UMBILO ROAD, LEFT INTO BEREA STREET, LEFT INTO BULWER ROAD, RIGHT INTO RICK TURNER TURN RIGHT INTO PRINCESS ALICE AVENUE TO JUBILEE HALL BUS STOP, HOWARD CAMPUS. RETURN FROM HOWARD CAMPUS JUBILEE HALL BUS STOP VIA PRINCESS ALICE AVENUE, LEFT INTO RICK TURNER, LEFT INTO UMBILO, TO TERMINATE A T34 UMBILO ROAD. RETURN FROM HOWARD CAMPUS JUBILEE HALL BUS STOP VIA PRINCESS ALICE AVENUE, LEFT INTO RICK TURNER, LEFT INTO UMBILO, TO TERMINATE AT34 UMBILO ROAD. CAMDEN; CORNER OF HUNT AND CHE GUEVARA STREET, BUS STOP – ALONG CHE GUEVARA ROAD, RIGHT INTO MAGWAZA MPHALALA, RIGHT INTO RICK TURNER ROAD, RIGHT INTO PRINCESS ALICE AVENUE TO JUBILEE HALL BUS STOP, HOWARD CAMPUS. RETURN FROM HOWARD CAMPUS JUBILEE HALL BUS STOP VIA PRINCESS ALICE AVENUE, LEFT INTO RICK TURNER, LEFT INTO UMBILO, LEFT INTO CHE GUEVARA STREET TO BUS STOP AT THE CORNER OF HUNT AND CHE GUEVARA STREET. SEABOARD; 57 ANTON LEMBEDE STREET – ALONG ANTON LEMBEDE STREET , STRAIGHT INTO KHUZIMPI SHEZI ROAD, RIGHT INTO RICK TURNER AVENUE, TURN RIGHT INTO PRINCESS ALICE AVENUE TO JUBILEE HALL BUS STOP, HOWARD CAMPUS. RETURN FROM HOWARD CAMPUS ALONG PRINCESS ALICE AVENUE, LEFT INTO RICK TURNER, LEFT INTO RICK TURNER AVENUE, TURN RIGHT INTO PRINCESS ALICE AVENUE TO JUBILEE HALL BUS STOP, HOWARD CAMPUS. RETURN FROM HOWARD CAMPUS ALONG PRINCESS ALICE AVENUE, LEFT INTO RICK TURNER, LEFT INTO BUS ORAD, RIGHT INTO BEREA ROAD, INTO WEST STREET RIGHT INTO MAHATMA GANDHI ROAD RIGHT TO57 ANTON LEMBEDE STREET. SAN SABLE: 84 HOSPITAL ROAD – DOWN HOSPITAL ROAD, RIGHT INTO QASHANA KHUZWAYO, LEFT INTO ANTON LEMBEDE STREET, STRAIGHT INTO KHUJZIMPI SHEZI ROAD, RIGHT AVENUE TURN RIGHT INTO RICK TURNER AVENUE TO JUBILE HAUL BUS STOP HOWARD KHUZIMPI SHEZI ROAD, RIGHT INTO RICK TURNER AVENUE, TURN RIGHT INTO PRINCESS ALICE AVENUE TO JUBILEE HALL BUS STOP, HOWARD RETURN FROM HOWARD CAMPUS JUBILEE HALL BUS STOP ALONG PRINCESS ALIVE AVENUE LEFT INTI RICK TURNER, LEFT INTO UMBILO, RIGHT INTO BEREA ROAD INTO WEST STREET RIGHT INTO MAHATMA GANDHI LEFT T084 HOSPITAL ROAD. LANDMARK; 393 DOCTOR PIXLEY KASEME STREET – ALONG DOCTOR PIXLEY KASEME STREET, RIGHT INTO MAHATMA GANDHI STREET, INTO ANTON LEMBEDE STREET, STRAIGHT INTO KHUZIMPI SHEZI ROAD, RIGHT INTO RICK TURNER AVENUE, TURN RIGHT INTO PRINCESS ALICE AVENUE TO JUBILEE HALL BUS STOP, HOWARD CAMPUS . RETURN FROM HOWARD CAMPUS JUBILEE HALL BUS STOP ALONG PRINCESS ALICE AVENUE, LEFT INTO RICK TURNER, LEFT INTO UMBILO, RIGHT RETURN FROM HOWARD CAMPOS JUBILEE HALL BUS STOP ALONG PRIVESS ALICE AVENUE, LEFT INTO RICH TORNER, LEFT INTO UMBILD, RIGHT INTO BEREA ROAD INTO DOCTOR PIXLEY KASEME STREET TO RESIDENCE AT393 DOCTOR PIXLEY KASEME STREET. RESERVOIR HEIGHTS; BUS STOP AT MOUNT BATTEN DRIVE LAYBY OPPOSITE POLICE STATION AND WINCHESTER ROAD- DOWN MT. BATTEN DRIVE, TURN RIGHT ON TO THE N2, LEFT ONTO THE N3, LEFT AT SHERWOOD OFF RAMP, FOLLOW KING CETSHWAYO HIGHWAY, TURN RIGHT INTO CATO MANOR GARDENS, LEFT INTO RICK TURNER ROAD, TURN RIGHT INTO PRINCESS ALICE AVENUE TO JUBILEE HALL BUS STOP, HOWARD. RETURN VIA SAME ROUTE. ASPARA/VICTORIA HEIGHTS; AT204 YUSUF DADOO STREET, BUS STOP- DOWN YUSUF DADOO STREET, TURN RIGHT INTO ANTON LEMBEDE, STRAIGHT INTO KHUZIMPI SHEZI ROAD, RIGHT INTO RICK TURNER AVENUE, TURN RIGHT INTO PRINCESS ALICE AVENUE TO JUBILEE HALL BUS STOP, HOWARD CAMPUS. RETURN FROM HOWARD CAMPUS JUBILEE BUS STOP ALONG PRINCESS ALICE AVENUE, LEFT INTO RICK TURNER, LEFT INTO UMBILO, RIGHT INTO BEREA ROAD LEFT INTO WARWICK AVENUE, RIGHT INTO ALICE STREET, RIGHT T0204 YUSUF DADOO STREET BUS STOP. DISNEY HEIGHTS; 201 SPARKS ROAD – FROM SPARKS ROAD LEFT TO RANDLES ROAD, KEEP RIGHT AT WATERFALL ROAD, TURN LEFT INTO KING CETSHWAYO HIGHWAY, FOLLOW ROAD TO THE RIGHT, TURN LEFT AT RICK TURNER ROAD, TURN RIGHT INTO PRINCESS ALICE AVENUE TO JUBILEE HALL BUS STOP, HOWARD CAMPUS. RETURN VIA SAME ROUTE. ESSENWOOD: - 234 ESSENWOOD ROAD – ALONG ESSENWOOD ROAD, TURN LEFT INTO VAUSE ROAD, RIGHT INTO OVERPORT DRIVE, TURN RIGHT INTO PROBLEM MKHIZE BECOMES BULWER, TURN RIGHT INTO RICK TURNER ROAD, TURN RIGHT INTO PRINCESS ALICE AVENUE, TO JUBILEE HALL BUS STOP, HOWARD CAMPUS. RETURN FROM HOWARD CAMPUS ALONG PRINCESS ALICE AVENUE, TURN LEFT INTO RICK TURNER, LEFT INTO UMBILO, LEFT INTO BEREA ROAD REI TO 234 ESSENWOOD ROAD (RESIDENCE). DERBY STREET: 13 DERBY STREET – LEFT INTO DR. YUSUF DADOO STREET INTO ANTON LEMBEDE STREET, STRAIGHT INTO KHUZIMPI SHEZI ROAD, RIGHT INTO RICK TURNER AVENUE, TURN RIGHT INTO PRINCESS ALICE AVENUE TO JUBILEE HALL BUS STOP, HOWARD CAMPUS. RETURN FROM HOWARD CAMPUS ALONG PRINCESS ALICE AVENUE, TURN LEFT INTO RICK TURNER, LEFT INTO UMBILO ROAD, RIGHT INTO BEREA INTO WARWICK, TURN RIGHT INTO ALICE STREET, LEFT INTO ALBERT STREET, RIGHT 103 DERBY STREET. NEW COMPLEX; 44 BOWEN AVENUE – FROM BUS STOP ON BOWAN AVENUE, TURN RIGHT INTO GROSVENOR ROAD, TURN RIGHT INTO RICK TURNER. ROAD, TURN LEFT INTO PRINCESS ALICE AVENUE TO JUBILEE HALL BUS STOP, HOWARD CAMPUS. RETURN VIA SAME ROUTE. WAKESLEIGH; 157 WAKESLEIGH ROAD – PICK-UP AT LAYBY NEXT TO THE RESIDENCE - ALONG WAKESLEIGH ROAD INTO VUSI MZIMELA ROAD, TURN RIGHT INTO RICK TURNER, TAKE FOURTH LEFT INTO PRINCESS ALIVE AVENUE, TO JUBILEE HALL BUS STOP, HOWARD CAMPUS RETURN VIA SAME ROUTE. REI DRN VIA SAME ROUTE. INTERCAMPUS (WESTVILLE TO HOWARD) - FROM WESTVILLE CAMPUS FOLLOW UNIVERSITY ROAD, TURN RIGHT ONTO KING CETSHWAYO HIGHWAY, TURN RIGHT INTO VUSI MZIMELA ROAD, TURN LEFT INTO MARY THIPE STREET, TURN RIGHT INTO SPORT ROAD, TURN LEFT INTO DALE ROAD, TURN RIGHT INTO QUEEN ELIZABETH AVENUE, TURN RIGHT INTO GATE NO2 INTO HOWARD CAMPUS. RETURN VIA SAME ROUTE. NB. FOOT NOTE TO ALL ROUTES SPECIFIED IN THIS ANNEXURE. HOWARD COLLEGE ALONG FLOOFLOOFLOOF SAS SPECIFIED IN THIS ANNEXURE, SHALL OPERATE ALONG THE PRESCRIBED ROUTES, TO AND FROM HOWARD COLLEGE ALONG RICK TURNER ROAD ONLY. BETWEEN 07H00 AND 18H00 ALL RESIDENCE ROUTES AS SPECIFIED IN THIS ANNEXURE, SHALL TERMINATE AND DEPART FROM THE JUBILEE HALL BUS STOP ONLY BUS STOP ONLY. CHARTER SERVICE IN TERMS OF SECTION 1 (VI) OF ACT 22, OF 2000: FROM PLACE OF BUSINESS AT 254 RICHMOND ROAD, MARIANHILL, PINETOWN FROM WHERE THE VEHICLE WILL BE DISPATCHED TO A PRE-ARRANGED PICK-UP POINT WITHIN THE PROVINCE OF KWAZULU-NATAL AND FROM SUCH A POINT TO POINTS WITHIN THE REPUBLIC OF SOUTH AFRICA AND RETURN TO THE PRE-ARRANGED PICK-UP POINTS. AFRICA AND RETURN TO THE PRE-ARRANGED PICK-UP POINTS. RENDER A "CHARTER SERVICE" AS CONTEMPLATED BY CHAPTER 1 OF ACT NO. 5, OF 2009: NATIONAL LAND TRANSPORT ACT.2009: MEANS A PUBLIC TRANSPORT SERVICE OPERATED BY ROAD INVOLVING THE HIRE OF A VEHICLE AND A DRIVER FOR A JOURNEY AT A CHARGE ARRANGED BEFOREHAND WITH THE OPERATOR, WHERE-(A) NEITHER THE OPERATOR NOR THE DRIVER CHARGES THE PASSENGERS INDIVIDUAL FARES; (B) THE PERSON HIRING THE SERVICE HAS THE RIGHT TO DECIDE THE ROUTE, DATE AND TIME OF TRAVEL ; AND (C) THE PASSENGERS ARE CONVEYED TO A COMMON DESTINATION. AND INCLUDES VEHICLES HIRED WITH DRIVERS CONTEMPLATED IN SECTION 67, OF ACT NO. 5, OF 2009: NATIONAL LAND TRANSPORT ACT,2009. This gazette is also available free online at **www.gpwonline.co.za**

	transport Department: Transport Province of KwaZulu-Natal		GAZETTE LGKZNG15-2019-JUL REGION: ALL
1)	Application Number: APP0110790	2) Gazette I	Number: LGKZNG15-2019-JUL
3)	Applicant: MARINPINE TRANSPORT (PTY) LTD ID NO. 1970/014849/07 Association: NOT AVAILABLE	4) Applican PO BOX PINETOV 3600	
5)	Existing Licence Holder: NOT APPLICABLE ID NO. NOT APPLICABLE		Licence Holder Address: PLICABLE
7)	Type of application: NEW OPERATING LICENCE	8) Operatin	g Licence Number: NOTAVAILABLE
9)	Vehicle Type: BUS	10) 1 X 65 (S	EATED) + 8 (STANDING)
11)	Region: DURBAN WEST		



transport

Transport Province of KwaZulu-Natal

KZPRERC2782673 - VARIOUS BUS ROUTES - MARINPINE TRANSPORT - UNIVERSITY ROUTES



REGION: ALL

MARINPINE TRANSPORT (PTY) LTD TRADING AS OLYMPIC BUS LINES ACUTT; 251 ANTON LEMBEDE STREET – (BUSES TO TERMINATE IN ANTON LEMBEDE ONLY) ALONG ANTON LEMBEDE INTO KHUZIMPI SHEZI ROAD (WILLIAMS ROAD) INTO SYDNEY ROAD, RIGHT INTO RICK TURNER AVENUE, TURN RIGHT INTO PRINCESS ALICE AVENUE TO JUBILEE HALL BUS STOP HOWARD CAMPUS RETURN FROM HOWARD CAMPUS JUBILEE HALL VIA PRINCESS ALICE AVENUE INTO RICK TURNER, LEFT INTO UMBILO ROAD, RIGHT INTO BEREA ROAD INTO WEST STREET RIGHT INTO MAHATMA GANDHI ROAD RIGHT INTO ANTON LEMBEDE TO TERMINATE A'251 ANTON LEMBEDE. ANCHOR / PARKLEIGH; 82 DIAKONIA STREET – TURN ONTO JOSEPH MDULI STREET, LEFT INTO ANTON LEMBEDE, STRAIGHT INTO KHUZIMPI SHEZI ROAD (WILLIAMS ROAD)INTO SYDNEY ROAD, RIGHT INTO RICK TURNER AVENUE, TURN RIGHT INTO PRINCESS ALICE AVENUE TO JUBILEE HALL BUS STOP LIVINARD CAMPUS STOP. HOWARD CAMPUS. INTO WARWICK AVENUE CAMPUS JUBILEE HALL BUS STOP VIA PRINCESS ALICE LEFT INTO RICK TURNER, LEFT INTO UMBILO, INTO BEREA ROAD INTO WARWICK AVENUE RIGHT INTO ALICE STREET RIGHT INTO YUSUF DADOO RIGHT INTO ANTON LEMBEDE INTO DIAKONA STREET TO TERMINATE AT 82 DIAKONA STREET. COLONIAL; 330 DOCTOR PIXLEY KASEME (WEST) STREET – ALONG PIXLEY KASEME, RIGHT INTO MAHATMA GANDHI ROAD, RIGHT INTO ANTON LEMBEDE, STRAIGHT INTO KHUZIMPI SHEZI ROAD, RIGHT INTO RICK TURNER AVENUE, TURN RIGHT INTO PRINCESS ALICE AVENUE TO JUBILEE HALL BUS STOP HOWARD CAMPUS BUS STOP, HOWARD CAMPUS JUBILEE HALL BUS STOP VIA PRINCESS ALICE AVENUE, LEFT INTO RICK TURNER, LEFT INTO UMBILO, RIGHT INTO BEREA INTO DOCTOR PIXLEY KASEME (WEST) STREET TO TERMINATE AT330 DOCTOR PIXLEY KASEME STREET. ESCOMBE / BEREA; 34 UMBILO ROAD – FROM TERMINUS 34 UMBILO ROAD, LEFT INTO BEREA STREET, LEFT INTO BULWER ROAD, RIGHT INTO RICK TURNER TURN RIGHT INTO PRINCESS ALICE AVENUE TO JUBILEE HALL BUS STOP, HOWARD CAMPUS. RETURN FROM HOWARD CAMPUS JUBILEE HALL BUS STOP VIA PRINCESS ALICE AVENUE, LEFT INTO RICK TURNER, LEFT INTO UMBILO, TO TERMINATE A T34 UMBILO ROAD. RETURN FROM HOWARD CAMPUS JUBILEE HALL BUS STOP VIA PRINCESS ALICE AVENUE, LEFT INTO RICK TURNER, LEFT INTO UMBILO, TO TERMINATE AT34 UMBILO ROAD. CAMDEN; CORNER OF HUNT AND CHE GUEVARA STREET, BUS STOP – ALONG CHE GUEVARA ROAD, RIGHT INTO MAGWAZA MPHALALA, RIGHT INTO RICK TURNER ROAD, RIGHT INTO PRINCESS ALICE AVENUE TO JUBILEE HALL BUS STOP, HOWARD CAMPUS. RETURN FROM HOWARD CAMPUS JUBILEE HALL BUS STOP VIA PRINCESS ALICE AVENUE, LEFT INTO RICK TURNER, LEFT INTO UMBILO, LEFT INTO CHE GUEVARA STREET TO BUS STOP AT THE CORNER OF HUNT AND CHE GUEVARA STREET. SEABOARD; 57 ANTON LEMBEDE STREET – ALONG ANTON LEMBEDE STREET , STRAIGHT INTO KHUZIMPI SHEZI ROAD, RIGHT INTO RICK TURNER AVENUE, TURN RIGHT INTO PRINCESS ALICE AVENUE TO JUBILEE HALL BUS STOP, HOWARD CAMPUS. RETURN FROM HOWARD CAMPUS ALONG PRINCESS ALICE AVENUE, LEFT INTO RICK TURNER, LEFT INTO RICK TURNER AVENUE, TURN RIGHT INTO PRINCESS ALICE AVENUE TO JUBILEE HALL BUS STOP, HOWARD CAMPUS. RETURN FROM HOWARD CAMPUS ALONG PRINCESS ALICE AVENUE, LEFT INTO RICK TURNER, LEFT INTO BUS ORAD, RIGHT INTO BEREA ROAD, INTO WEST STREET RIGHT INTO MAHATMA GANDHI ROAD RIGHT TO57 ANTON LEMBEDE STREET. SAN SABLE: 84 HOSPITAL ROAD – DOWN HOSPITAL ROAD, RIGHT INTO QASHANA KHUZWAYO, LEFT INTO ANTON LEMBEDE STREET, STRAIGHT INTO KHUJZIMPI SHEZI ROAD, RIGHT AVENUE TURN RIGHT INTO RICK TURNER AVENUE TO JUBILE HAUL BUS STOP HOWARD KHUZIMPI SHEZI ROAD, RIGHT INTO RICK TURNER AVENUE, TURN RIGHT INTO PRINCESS ALIĆE AVENUE TO JUBILEE HALL BUS STOP, HOWARD RETURN FROM HOWARD CAMPUS JUBILEE HALL BUS STOP ALONG PRINCESS ALIVE AVENUE LEFT INTI RICK TURNER, LEFT INTO UMBILO, RIGHT INTO BEREA ROAD INTO WEST STREET RIGHT INTO MAHATMA GANDHI LEFT T084 HOSPITAL ROAD. LANDMARK; 393 DOCTOR PIXLEY KASEME STREET – ALONG DOCTOR PIXLEY KASEME STREET, RIGHT INTO MAHATMA GANDHI STREET, INTO ANTON LEMBEDE STREET, STRAIGHT INTO KHUZIMPI SHEZI ROAD, RIGHT INTO RICK TURNER AVENUE, TURN RIGHT INTO PRINCESS ALICE AVENUE TO JUBILEE HALL BUS STOP, HOWARD CAMPUS . RETURN FROM HOWARD CAMPUS JUBILEE HALL BUS STOP ALONG PRINCESS ALICE AVENUE, LEFT INTO RICK TURNER, LEFT INTO UMBILO, RIGHT RETURN FROM HOWARD CAMPOS JUBILEE HALL BUS STOP ALONG PRIVESS ALICE AVENUE, LEFT INTO RICH TORNER, LEFT INTO UMBILD, RIGHT INTO BEREA ROAD INTO DOCTOR PIXLEY KASEME STREET TO RESIDENCE AT393 DOCTOR PIXLEY KASEME STREET. RESERVOIR HEIGHTS; BUS STOP AT MOUNT BATTEN DRIVE LAYBY OPPOSITE POLICE STATION AND WINCHESTER ROAD- DOWN MT. BATTEN DRIVE, TURN RIGHT ON TO THE N2, LEFT ONTO THE N3, LEFT AT SHERWOOD OFF RAMP, FOLLOW KING CETSHWAYO HIGHWAY, TURN RIGHT INTO CATO MANOR GARDENS, LEFT INTO RICK TURNER ROAD, TURN RIGHT INTO PRINCESS ALICE AVENUE TO JUBILEE HALL BUS STOP, HOWARD. RETURN VIA SAME ROUTE. ASPARA/VICTORIA HEIGHTS; AT204 YUSUF DADOO STREET, BUS STOP- DOWN YUSUF DADOO STREET, TURN RIGHT INTO ANTON LEMBEDE, STRAIGHT INTO KHUZIMPI SHEZI ROAD, RIGHT INTO RICK TURNER AVENUE, TURN RIGHT INTO PRINCESS ALICE AVENUE TO JUBILEE HALL BUS STOP, HOWARD CAMPUS. RETURN FROM HOWARD CAMPUS JUBILEE BUS STOP ALONG PRINCESS ALICE AVENUE, LEFT INTO RICK TURNER, LEFT INTO UMBILO, RIGHT INTO BEREA ROAD LEFT INTO WARWICK AVENUE, RIGHT INTO ALICE STREET, RIGHT T0204 YUSUF DADOO STREET BUS STOP. DISNEY HEIGHTS; 201 SPARKS ROAD – FROM SPARKS ROAD LEFT TO RANDLES ROAD, KEEP RIGHT AT WATERFALL ROAD, TURN LEFT INTO KING CETSHWAYO HIGHWAY, FOLLOW ROAD TO THE RIGHT, TURN LEFT AT RICK TURNER ROAD, TURN RIGHT INTO PRINCESS ALICE AVENUE TO JUBILEE HALL BUS STOP, HOWARD CAMPUS. RETURN VIA SAME ROUTE. ESSENWOOD: - 234 ESSENWOOD ROAD – ALONG ESSENWOOD ROAD, TURN LEFT INTO VAUSE ROAD, RIGHT INTO OVERPORT DRIVE, TURN RIGHT INTO PROBLEM MKHIZE BECOMES BULWER, TURN RIGHT INTO RICK TURNER ROAD, TURN RIGHT INTO PRINCESS ALICE AVENUE, TO JUBILEE HALL BUS STOP, HOWARD CAMPUS. RETURN FROM HOWARD CAMPUS ALONG PRINCESS ALICE AVENUE, TURN LEFT INTO RICK TURNER, LEFT INTO UMBILO, LEFT INTO BEREA ROAD REI TO 234 ESSENWOOD ROAD (RESIDENCE). DERBY STREET: 13 DERBY STREET – LEFT INTO DR. YUSUF DADOO STREET INTO ANTON LEMBEDE STREET, STRAIGHT INTO KHUZIMPI SHEZI ROAD, RIGHT INTO RICK TURNER AVENUE, TURN RIGHT INTO PRINCESS ALICE AVENUE TO JUBILEE HALL BUS STOP, HOWARD CAMPUS. RETURN FROM HOWARD CAMPUS ALONG PRINCESS ALICE AVENUE, TURN LEFT INTO RICK TURNER, LEFT INTO UMBILO ROAD, RIGHT INTO BEREA INTO WARWICK, TURN RIGHT INTO ALICE STREET, LEFT INTO ALBERT STREET, RIGHT 103 DERBY STREET. NEW COMPLEX; 44 BOWEN AVENUE – FROM BUS STOP ON BOWAN AVENUE, TURN RIGHT INTO GROSVENOR ROAD, TURN RIGHT INTO RICK TURNER. ROAD, TURN LEFT INTO PRINCESS ALICE AVENUE TO JUBILEE HALL BUS STOP, HOWARD CAMPUS. RETURN VIA SAME ROUTE. WAKESLEIGH; 157 WAKESLEIGH ROAD – PICK-UP AT LAYBY NEXT TO THE RESIDENCE - ALONG WAKESLEIGH ROAD INTO VUSI MZIMELA ROAD, TURN RIGHT INTO RICK TURNER, TAKE FOURTH LEFT INTO PRINCESS ALIVE AVENUE, TO JUBILEE HALL BUS STOP, HOWARD CAMPUS RETURN VIA SAME ROUTE. REI DRN VIA SAME ROUTE. INTERCAMPUS (WESTVILLE TO HOWARD) - FROM WESTVILLE CAMPUS FOLLOW UNIVERSITY ROAD, TURN RIGHT ONTO KING CETSHWAYO HIGHWAY, TURN RIGHT INTO VUSI MZIMELA ROAD, TURN LEFT INTO MARY THIPE STREET, TURN RIGHT INTO SPORT ROAD, TURN LEFT INTO DALE ROAD, TURN RIGHT INTO QUEEN ELIZABETH AVENUE, TURN RIGHT INTO GATE NO2 INTO HOWARD CAMPUS. RETURN VIA SAME ROUTE. NB. FOOT NOTE TO ALL ROUTES SPECIFIED IN THIS ANNEXURE. HOWARD COLLEGE ALONG FLOOFLOOFLOOF SAS SPECIFIED IN THIS ANNEXURE, SHALL OPERATE ALONG THE PRESCRIBED ROUTES, TO AND FROM HOWARD COLLEGE ALONG RICK TURNER ROAD ONLY. BETWEEN 07H00 AND 18H00 ALL RESIDENCE ROUTES AS SPECIFIED IN THIS ANNEXURE, SHALL TERMINATE AND DEPART FROM THE JUBILEE HALL BUS STOP ONLY BUS STOP ONLY. CHARTER SERVICE IN TERMS OF SECTION 1 (VI) OF ACT 22, OF 2000: FROM PLACE OF BUSINESS AT 254 RICHMOND ROAD, MARIANHILL, PINETOWN FROM WHERE THE VEHICLE WILL BE DISPATCHED TO A PRE-ARRANGED PICK-UP POINT WITHIN THE PROVINCE OF KWAZULU-NATAL AND FROM SUCH A POINT TO POINTS WITHIN THE REPUBLIC OF SOUTH AFRICA AND RETURN TO THE PRE-ARRANGED PICK-UP POINTS. AFRICA AND RETURN TO THE PRE-ARRANGED PICK-UP POINTS. RENDER A "CHARTER SERVICE" AS CONTEMPLATED BY CHAPTER 1 OF ACT NO. 5, OF 2009: NATIONAL LAND TRANSPORT ACT.2009: MEANS A PUBLIC TRANSPORT SERVICE OPERATED BY ROAD INVOLVING THE HIRE OF A VEHICLE AND A DRIVER FOR A JOURNEY AT A CHARGE ARRANGED BEFOREHAND WITH THE OPERATOR, WHERE-(A) NEITHER THE OPERATOR NOR THE DRIVER CHARGES THE PASSENGERS INDIVIDUAL FARES; (B) THE PERSON HIRING THE SERVICE HAS THE RIGHT TO DECIDE THE ROUTE, DATE AND TIME OF TRAVEL ; AND (C) THE PASSENGERS ARE CONVEYED TO A COMMON DESTINATION. AND INCLUDES VEHICLES HIRED WITH DRIVERS CONTEMPLATED IN SECTION 67, OF ACT NO. 5, OF 2009: NATIONAL LAND TRANSPORT ACT,2009. This gazette is also available free online at **www.gpwonline.co.za**

	transport Department: Transport Province of KwaZulu-Natal		GAZETTE LGKZNG15-2019-JUL REGION: ALL
1)	Application Number: APP0110794	2)	Gazette Number: LGKZNG15-2019-JUL
3)	Applicant: MARINPINE TRANSPORT (PTY) LTD ID NO. 1970/014849/07 Association: NOT AVAILABLE	4)	Applicant Address: PO BOX 386 PINETOWN 3600
5)	Existing Licence Holder: NOT APPLICABLE ID NO. NOT APPLICABLE	6)	Existing Licence Holder Address: NOT APPLICABLE
7)	Type of application: NEW OPERATING LICENCE	8)	Operating Licence Number: NOTAVAILABLE
9)	Vehicle Type: BUS	10)	1 X 65 (SEATED) + 25 (STANDING)
11)	Region: DURBAN WEST		



transport

Transport Province of KwaZulu-Natal



REGION: ALL

KZPRERC2782673 - VARIOUS BUS ROUTES - MARINPINE TRANSPORT - UNIVERSITY ROUTES MARINPINE TRANSPORT (PTY) LTD TRADING AS OLYMPIC BUS LINES ACUTT; 251 ANTON LEMBEDE STREET – (BUSES TO TERMINATE IN ANTON LEMBEDE ONLY) ALONG ANTON LEMBEDE INTO KHUZIMPI SHEZI ROAD (WILLIAMS ROAD) INTO SYDNEY ROAD, RIGHT INTO RICK TURNER AVENUE, TURN RIGHT INTO PRINCESS ALICE AVENUE TO JUBILEE HALL BUS STOP HOWARD CAMPUS RETURN FROM HOWARD CAMPUS JUBILEE HALL VIA PRINCESS ALICE AVENUE INTO RICK TURNER, LEFT INTO UMBILO ROAD, RIGHT INTO BEREA ROAD INTO WEST STREET RIGHT INTO MAHATMA GANDHI ROAD RIGHT INTO ANTON LEMBEDE TO TERMINATE A'251 ANTON LEMBEDE. ANCHOR / PARKLEIGH; 82 DIAKONIA STREET – TURN ONTO JOSEPH MDULI STREET, LEFT INTO ANTON LEMBEDE, STRAIGHT INTO KHUZIMPI SHEZI ROAD (WILLIAMS ROAD)INTO SYDNEY ROAD, RIGHT INTO RICK TURNER AVENUE, TURN RIGHT INTO PRINCESS ALICE AVENUE TO JUBILEE HALL BUS STOP LIVINARD CAMPUS STOP. HOWARD CAMPUS. INTO WARWICK AVENUE CAMPUS JUBILEE HALL BUS STOP VIA PRINCESS ALICE LEFT INTO RICK TURNER, LEFT INTO UMBILO, INTO BEREA ROAD INTO WARWICK AVENUE RIGHT INTO ALICE STREET RIGHT INTO YUSUF DADOO RIGHT INTO ANTON LEMBEDE INTO DIAKONA STREET TO TERMINATE AT 82 DIAKONA STREET. COLONIAL; 330 DOCTOR PIXLEY KASEME (WEST) STREET – ALONG PIXLEY KASEME, RIGHT INTO MAHATMA GANDHI ROAD, RIGHT INTO ANTON LEMBEDE, STRAIGHT INTO KHUZIMPI SHEZI ROAD, RIGHT INTO RICK TURNER AVENUE, TURN RIGHT INTO PRINCESS ALICE AVENUE TO JUBILEE HALL BUS STOP HOWARD CAMPUS BUS STOP, HOWARD CAMPUS JUBILEE HALL BUS STOP VIA PRINCESS ALICE AVENUE, LEFT INTO RICK TURNER, LEFT INTO UMBILO, RIGHT INTO BEREA INTO DOCTOR PIXLEY KASEME (WEST) STREET TO TERMINATE AT330 DOCTOR PIXLEY KASEME STREET. ESCOMBE / BEREA; 34 UMBILO ROAD – FROM TERMINUS 34 UMBILO ROAD, LEFT INTO BEREA STREET, LEFT INTO BULWER ROAD, RIGHT INTO RICK TURNER TURN RIGHT INTO PRINCESS ALICE AVENUE TO JUBILEE HALL BUS STOP, HOWARD CAMPUS. RETURN FROM HOWARD CAMPUS JUBILEE HALL BUS STOP VIA PRINCESS ALICE AVENUE, LEFT INTO RICK TURNER, LEFT INTO UMBILO, TO TERMINATE A T34 UMBILO ROAD. RETURN FROM HOWARD CAMPUS JUBILEE HALL BUS STOP VIA PRINCESS ALICE AVENUE, LEFT INTO RICK TURNER, LEFT INTO UMBILO, TO TERMINATE AT34 UMBILO ROAD. CAMDEN; CORNER OF HUNT AND CHE GUEVARA STREET, BUS STOP – ALONG CHE GUEVARA ROAD, RIGHT INTO MAGWAZA MPHALALA, RIGHT INTO RICK TURNER ROAD, RIGHT INTO PRINCESS ALICE AVENUE TO JUBILEE HALL BUS STOP, HOWARD CAMPUS. RETURN FROM HOWARD CAMPUS JUBILEE HALL BUS STOP VIA PRINCESS ALICE AVENUE, LEFT INTO RICK TURNER, LEFT INTO UMBILO, LEFT INTO CHE GUEVARA STREET TO BUS STOP AT THE CORNER OF HUNT AND CHE GUEVARA STREET. SEABOARD; 57 ANTON LEMBEDE STREET – ALONG ANTON LEMBEDE STREET , STRAIGHT INTO KHUZIMPI SHEZI ROAD, RIGHT INTO RICK TURNER AVENUE, TURN RIGHT INTO PRINCESS ALICE AVENUE TO JUBILEE HALL BUS STOP, HOWARD CAMPUS. RETURN FROM HOWARD CAMPUS ALONG PRINCESS ALICE AVENUE, LEFT INTO RICK TURNER, LEFT INTO RICK TURNER AVENUE, TURN RIGHT INTO PRINCESS ALICE AVENUE TO JUBILEE HALL BUS STOP, HOWARD CAMPUS. RETURN FROM HOWARD CAMPUS ALONG PRINCESS ALICE AVENUE, LEFT INTO RICK TURNER, LEFT INTO BUS ORAD, RIGHT INTO BEREA ROAD, INTO WEST STREET RIGHT INTO MAHATMA GANDHI ROAD RIGHT TO57 ANTON LEMBEDE STREET. SAN SABLE: 84 HOSPITAL ROAD – DOWN HOSPITAL ROAD, RIGHT INTO QASHANA KHUZWAYO, LEFT INTO ANTON LEMBEDE STREET, STRAIGHT INTO KHUZIMPI SHEZI ROAD, RIGHT AVENUE TURN RIGHT INTO RICK TURNER AVENUE TO JUBILE HAUL BUS STOP HOWARD KHUZIMPI SHEZI ROAD, RIGHT INTO RICK TURNER AVENUE, TURN RIGHT INTO PRINCESS ALICE AVENUE TO JUBILEE HALL BUS STOP, HOWARD RETURN FROM HOWARD CAMPUS JUBILEE HALL BUS STOP ALONG PRINCESS ALIVE AVENUE LEFT INTI RICK TURNER, LEFT INTO UMBILO, RIGHT INTO BEREA ROAD INTO WEST STREET RIGHT INTO MAHATMA GANDHI LEFT T084 HOSPITAL ROAD. LANDMARK; 393 DOCTOR PIXLEY KASEME STREET – ALONG DOCTOR PIXLEY KASEME STREET, RIGHT INTO MAHATMA GANDHI STREET, INTO ANTON LEMBEDE STREET, STRAIGHT INTO KHUZIMPI SHEZI ROAD, RIGHT INTO RICK TURNER AVENUE, TURN RIGHT INTO PRINCESS ALICE AVENUE TO JUBILEE HALL BUS STOP, HOWARD CAMPUS . RETURN FROM HOWARD CAMPUS JUBILEE HALL BUS STOP ALONG PRINCESS ALICE AVENUE, LEFT INTO RICK TURNER, LEFT INTO UMBILO, RIGHT RETURN FROM HOWARD CAMPOS JUBILEE HALL BUS STOP ALONG PRIVESS ALICE AVENUE, LEFT INTO RICH TORNER, LEFT INTO UMBILD, RIGHT INTO BEREA ROAD INTO DOCTOR PIXLEY KASEME STREET TO RESIDENCE AT393 DOCTOR PIXLEY KASEME STREET. RESERVOIR HEIGHTS; BUS STOP AT MOUNT BATTEN DRIVE LAYBY OPPOSITE POLICE STATION AND WINCHESTER ROAD- DOWN MT. BATTEN DRIVE, TURN RIGHT ON TO THE N2, LEFT ONTO THE N3, LEFT AT SHERWOOD OFF RAMP, FOLLOW KING CETSHWAYO HIGHWAY, TURN RIGHT INTO CATO MANOR GARDENS, LEFT INTO RICK TURNER ROAD, TURN RIGHT INTO PRINCESS ALICE AVENUE TO JUBILEE HALL BUS STOP, HOWARD. RETURN VIA SAME ROUTE. ASPARA/VICTORIA HEIGHTS; AT204 YUSUF DADOO STREET, BUS STOP- DOWN YUSUF DADOO STREET, TURN RIGHT INTO ANTON LEMBEDE, STRAIGHT INTO KHUZIMPI SHEZI ROAD, RIGHT INTO RICK TURNER AVENUE, TURN RIGHT INTO PRINCESS ALICE AVENUE TO JUBILEE HALL BUS STOP, HOWARD CAMPUS. RETURN FROM HOWARD CAMPUS JUBILEE BUS STOP ALONG PRINCESS ALICE AVENUE, LEFT INTO RICK TURNER, LEFT INTO UMBILO, RIGHT INTO BEREA ROAD LEFT INTO WARWICK AVENUE, RIGHT INTO ALICE STREET, RIGHT T0204 YUSUF DADOO STREET BUS STOP. DISNEY HEIGHTS; 201 SPARKS ROAD – FROM SPARKS ROAD LEFT TO RANDLES ROAD, KEEP RIGHT AT WATERFALL ROAD, TURN LEFT INTO KING CETSHWAYO HIGHWAY, FOLLOW ROAD TO THE RIGHT, TURN LEFT AT RICK TURNER ROAD, TURN RIGHT INTO PRINCESS ALICE AVENUE TO JUBILEE HALL BUS STOP, HOWARD CAMPUS. RETURN VIA SAME ROUTE. ESSENWOOD: - 234 ESSENWOOD ROAD – ALONG ESSENWOOD ROAD, TURN LEFT INTO VAUSE ROAD, RIGHT INTO OVERPORT DRIVE, TURN RIGHT INTO PROBLEM MKHIZE BECOMES BULWER, TURN RIGHT INTO RICK TURNER ROAD, TURN RIGHT INTO PRINCESS ALICE AVENUE, TO JUBILEE HALL BUS STOP, HOWARD CAMPUS. RETURN FROM HOWARD CAMPUS ALONG PRINCESS ALICE AVENUE, TURN LEFT INTO RICK TURNER, LEFT INTO UMBILO, LEFT INTO BEREA ROAD REI TO 234 ESSENWOOD ROAD (RESIDENCE). DERBY STREET: 13 DERBY STREET – LEFT INTO DR. YUSUF DADOO STREET INTO ANTON LEMBEDE STREET, STRAIGHT INTO KHUZIMPI SHEZI ROAD, RIGHT INTO RICK TURNER AVENUE, TURN RIGHT INTO PRINCESS ALICE AVENUE TO JUBILEE HALL BUS STOP, HOWARD CAMPUS. RETURN FROM HOWARD CAMPUS ALONG PRINCESS ALICE AVENUE, TURN LEFT INTO RICK TURNER, LEFT INTO UMBILO ROAD, RIGHT INTO BEREA INTO WARWICK, TURN RIGHT INTO ALICE STREET, LEFT INTO ALBERT STREET, RIGHT 103 DERBY STREET. NEW COMPLEX; 44 BOWEN AVENUE – FROM BUS STOP ON BOWAN AVENUE, TURN RIGHT INTO GROSVENOR ROAD, TURN RIGHT INTO RICK TURNER. ROAD, TURN LEFT INTO PRINCESS ALICE AVENUE TO JUBILEE HALL BUS STOP, HOWARD CAMPUS. RETURN VIA SAME ROUTE. WAKESLEIGH; 157 WAKESLEIGH ROAD – PICK-UP AT LAYBY NEXT TO THE RESIDENCE - ALONG WAKESLEIGH ROAD INTO VUSI MZIMELA ROAD, TURN RIGHT INTO RICK TURNER, TAKE FOURTH LEFT INTO PRINCESS ALIVE AVENUE, TO JUBILEE HALL BUS STOP, HOWARD CAMPUS RETURN VIA SAME ROUTE. REI DRN VIA SAME ROUTE. INTERCAMPUS (WESTVILLE TO HOWARD) - FROM WESTVILLE CAMPUS FOLLOW UNIVERSITY ROAD, TURN RIGHT ONTO KING CETSHWAYO HIGHWAY, TURN RIGHT INTO VUSI MZIMELA ROAD, TURN LEFT INTO MARY THIPE STREET, TURN RIGHT INTO SPORT ROAD, TURN LEFT INTO DALE ROAD, TURN RIGHT INTO QUEEN ELIZABETH AVENUE, TURN RIGHT INTO GATE NO2 INTO HOWARD CAMPUS. RETURN VIA SAME ROUTE. NB. FOOT NOTE TO ALL ROUTES SPECIFIED IN THIS ANNEXURE. HOWARD COLLEGE ALONG FLOOFLOOFLOOF SAS SPECIFIED IN THIS ANNEXURE, SHALL OPERATE ALONG THE PRESCRIBED ROUTES, TO AND FROM HOWARD COLLEGE ALONG RICK TURNER ROAD ONLY. BETWEEN 07H00 AND 18H00 ALL RESIDENCE ROUTES AS SPECIFIED IN THIS ANNEXURE, SHALL TERMINATE AND DEPART FROM THE JUBILEE HALL BUS STOP ONLY BUS STOP ONLY. CHARTER SERVICE IN TERMS OF SECTION 1 (VI) OF ACT 22, OF 2000: FROM PLACE OF BUSINESS AT 254 RICHMOND ROAD, MARIANHILL, PINETOWN FROM WHERE THE VEHICLE WILL BE DISPATCHED TO A PRE-ARRANGED PICK-UP POINT WITHIN THE PROVINCE OF KWAZULU-NATAL AND FROM SUCH A POINT TO POINTS WITHIN THE REPUBLIC OF SOUTH AFRICA AND RETURN TO THE PRE-ARRANGED PICK-UP POINTS. AFRICA AND RETURN TO THE PRE-ARRANGED PICK-UP POINTS. RENDER A "CHARTER SERVICE" AS CONTEMPLATED BY CHAPTER 1 OF ACT NO. 5, OF 2009: NATIONAL LAND TRANSPORT ACT.2009: MEANS A PUBLIC TRANSPORT SERVICE OPERATED BY ROAD INVOLVING THE HIRE OF A VEHICLE AND A DRIVER FOR A JOURNEY AT A CHARGE ARRANGED BEFOREHAND WITH THE OPERATOR, WHERE-(A) NEITHER THE OPERATOR NOR THE DRIVER CHARGES THE PASSENGERS INDIVIDUAL FARES; (B) THE PERSON HIRING THE SERVICE HAS THE RIGHT TO DECIDE THE ROUTE, DATE AND TIME OF TRAVEL ; AND (C) THE PASSENGERS ARE CONVEYED TO A COMMON DESTINATION. AND INCLUDES VEHICLES HIRED WITH DRIVERS CONTEMPLATED IN SECTION 67, OF ACT NO. 5, OF 2009: NATIONAL LAND TRANSPORT ACT,2009. This gazette is also available free online at **www.gpwonline.co.za**

	transport Department: Transport Province of KwaZulu-Natal		GAZETTE LGKZNG15-2019-JUL REGION: ALL
1)	Application Number: APP0110799	2)	Gazette Number: LGKZNG15-2019-JUL
3)	Applicant: MARINPINE TRANSPORT (PTY) LTD ID NO. 1970/014849/07 Association: NOT AVAILABLE	4)	Applicant Address: PO BOX 386 PINETOWN 3600
5)	Existing Licence Holder: NOT APPLICABLE ID NO. NOT APPLICABLE	6)	Existing Licence Holder Address: NOT APPLICABLE
7)	Type of application: NEW OPERATING LICENCE	8)	Operating Licence Number: NOTAVAILABLE
9)	Vehicle Type: BUS	10)	1 X 35 (SEATED) + 8 (STANDING)
11)	Region: DURBAN WEST		



transport

Transport Province of KwaZulu-Natal

KZPRERC2782673 - VARIOUS BUS ROUTES - MARINPINE TRANSPORT - UNIVERSITY ROUTES



REGION: ALL

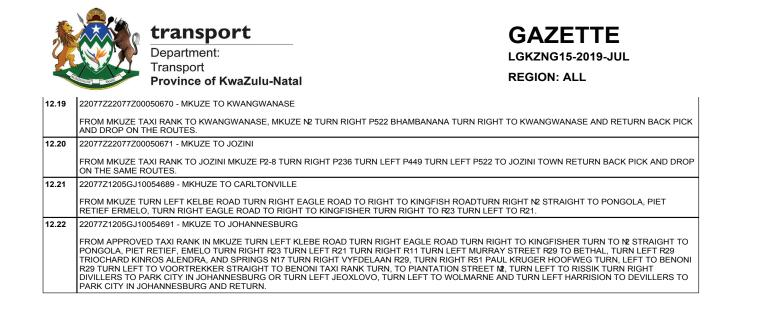
MARINPINE TRANSPORT (PTY) LTD TRADING AS OLYMPIC BUS LINES ACUTT; 251 ANTON LEMBEDE STREET – (BUSES TO TERMINATE IN ANTON LEMBEDE ONLY) ALONG ANTON LEMBEDE INTO KHUZIMPI SHEZI ROAD (WILLIAMS ROAD) INTO SYDNEY ROAD, RIGHT INTO RICK TURNER AVENUE, TURN RIGHT INTO PRINCESS ALICE AVENUE TO JUBILEE HALL BUS STOP HOWARD CAMPUS RETURN FROM HOWARD CAMPUS JUBILEE HALL VIA PRINCESS ALICE AVENUE INTO RICK TURNER, LEFT INTO UMBILO ROAD, RIGHT INTO BEREA ROAD INTO WEST STREET RIGHT INTO MAHATMA GANDHI ROAD RIGHT INTO ANTON LEMBEDE TO TERMINATE A'251 ANTON LEMBEDE. ANCHOR / PARKLEIGH; 82 DIAKONIA STREET – TURN ONTO JOSEPH MDULI STREET, LEFT INTO ANTON LEMBEDE, STRAIGHT INTO KHUZIMPI SHEZI ROAD (WILLIAMS ROAD)INTO SYDNEY ROAD, RIGHT INTO RICK TURNER AVENUE, TURN RIGHT INTO PRINCESS ALICE AVENUE TO JUBILEE HALL BUS STOP LIVINARD CAMPUS STOP. HOWARD CAMPUS. INTO WARWICK AVENUE CAMPUS JUBILEE HALL BUS STOP VIA PRINCESS ALICE LEFT INTO RICK TURNER, LEFT INTO UMBILO, INTO BEREA ROAD INTO WARWICK AVENUE RIGHT INTO ALICE STREET RIGHT INTO YUSUF DADOO RIGHT INTO ANTON LEMBEDE INTO DIAKONA STREET TO TERMINATE AT 82 DIAKONA STREET. COLONIAL; 330 DOCTOR PIXLEY KASEME (WEST) STREET – ALONG PIXLEY KASEME, RIGHT INTO MAHATMA GANDHI ROAD, RIGHT INTO ANTON LEMBEDE, STRAIGHT INTO KHUZIMPI SHEZI ROAD, RIGHT INTO RICK TURNER AVENUE, TURN RIGHT INTO PRINCESS ALICE AVENUE TO JUBILEE HALL BUS STOP HOWARD CAMPUS BUS STOP, HOWARD CAMPUS JUBILEE HALL BUS STOP VIA PRINCESS ALICE AVENUE, LEFT INTO RICK TURNER, LEFT INTO UMBILO, RIGHT INTO BEREA INTO DOCTOR PIXLEY KASEME (WEST) STREET TO TERMINATE AT330 DOCTOR PIXLEY KASEME STREET. ESCOMBE / BEREA; 34 UMBILO ROAD – FROM TERMINUS 34 UMBILO ROAD, LEFT INTO BEREA STREET, LEFT INTO BULWER ROAD, RIGHT INTO RICK TURNER TURN RIGHT INTO PRINCESS ALICE AVENUE TO JUBILEE HALL BUS STOP, HOWARD CAMPUS. RETURN FROM HOWARD CAMPUS JUBILEE HALL BUS STOP VIA PRINCESS ALICE AVENUE, LEFT INTO RICK TURNER, LEFT INTO UMBILO, TO TERMINATE A T34 UMBILO ROAD. RETURN FROM HOWARD CAMPUS JUBILEE HALL BUS STOP VIA PRINCESS ALICE AVENUE, LEFT INTO RICK TURNER, LEFT INTO UMBILO, TO TERMINATE AT34 UMBILO ROAD. CAMDEN; CORNER OF HUNT AND CHE GUEVARA STREET, BUS STOP – ALONG CHE GUEVARA ROAD, RIGHT INTO MAGWAZA MPHALALA, RIGHT INTO RICK TURNER ROAD, RIGHT INTO PRINCESS ALICE AVENUE TO JUBILEE HALL BUS STOP, HOWARD CAMPUS. RETURN FROM HOWARD CAMPUS JUBILEE HALL BUS STOP VIA PRINCESS ALICE AVENUE, LEFT INTO RICK TURNER, LEFT INTO UMBILO, LEFT INTO CHE GUEVARA STREET TO BUS STOP AT THE CORNER OF HUNT AND CHE GUEVARA STREET. SEABOARD; 57 ANTON LEMBEDE STREET – ALONG ANTON LEMBEDE STREET , STRAIGHT INTO KHUZIMPI SHEZI ROAD, RIGHT INTO RICK TURNER AVENUE, TURN RIGHT INTO PRINCESS ALICE AVENUE TO JUBILEE HALL BUS STOP, HOWARD CAMPUS. RETURN FROM HOWARD CAMPUS ALONG PRINCESS ALICE AVENUE, LEFT INTO RICK TURNER, LEFT INTO RICK TURNER AVENUE, TURN RIGHT INTO PRINCESS ALICE AVENUE TO JUBILEE HALL BUS STOP, HOWARD CAMPUS. RETURN FROM HOWARD CAMPUS ALONG PRINCESS ALICE AVENUE, LEFT INTO RICK TURNER, LEFT INTO BUS ORAD, RIGHT INTO BEREA ROAD, INTO WEST STREET RIGHT INTO MAHATMA GANDHI ROAD RIGHT TO57 ANTON LEMBEDE STREET. SAN SABLE: 84 HOSPITAL ROAD – DOWN HOSPITAL ROAD, RIGHT INTO QASHANA KHUZWAYO, LEFT INTO ANTON LEMBEDE STREET, STRAIGHT INTO KHUZIMPI SHEZI ROAD, RIGHT AVENUE TURN RIGHT INTO RICK TURNER AVENUE TO JUBILE HAUL BUS STOP HOWARD KHUZIMPI SHEZI ROAD, RIGHT INTO RICK TURNER AVENUE, TURN RIGHT INTO PRINCESS ALICE AVENUE TO JUBILEE HALL BUS STOP, HOWARD RETURN FROM HOWARD CAMPUS JUBILEE HALL BUS STOP ALONG PRINCESS ALIVE AVENUE LEFT INTI RICK TURNER, LEFT INTO UMBILO, RIGHT INTO BEREA ROAD INTO WEST STREET RIGHT INTO MAHATMA GANDHI LEFT T084 HOSPITAL ROAD. LANDMARK; 393 DOCTOR PIXLEY KASEME STREET – ALONG DOCTOR PIXLEY KASEME STREET, RIGHT INTO MAHATMA GANDHI STREET, INTO ANTON LEMBEDE STREET, STRAIGHT INTO KHUZIMPI SHEZI ROAD, RIGHT INTO RICK TURNER AVENUE, TURN RIGHT INTO PRINCESS ALICE AVENUE TO JUBILEE HALL BUS STOP, HOWARD CAMPUS . RETURN FROM HOWARD CAMPUS JUBILEE HALL BUS STOP ALONG PRINCESS ALICE AVENUE, LEFT INTO RICK TURNER, LEFT INTO UMBILO, RIGHT RETURN FROM HOWARD CAMPOS JUBILEE HALL BUS STOP ALONG PRIVESS ALICE AVENUE, LEFT INTO RICH TORNER, LEFT INTO UMBILD, RIGHT INTO BEREA ROAD INTO DOCTOR PIXLEY KASEME STREET TO RESIDENCE AT393 DOCTOR PIXLEY KASEME STREET. RESERVOIR HEIGHTS; BUS STOP AT MOUNT BATTEN DRIVE LAYBY OPPOSITE POLICE STATION AND WINCHESTER ROAD- DOWN MT. BATTEN DRIVE, TURN RIGHT ON TO THE N2, LEFT ONTO THE N3, LEFT AT SHERWOOD OFF RAMP, FOLLOW KING CETSHWAYO HIGHWAY, TURN RIGHT INTO CATO MANOR GARDENS, LEFT INTO RICK TURNER ROAD, TURN RIGHT INTO PRINCESS ALICE AVENUE TO JUBILEE HALL BUS STOP, HOWARD. RETURN VIA SAME ROUTE. ASPARA/VICTORIA HEIGHTS; AT204 YUSUF DADOO STREET, BUS STOP- DOWN YUSUF DADOO STREET, TURN RIGHT INTO ANTON LEMBEDE, STRAIGHT INTO KHUZIMPI SHEZI ROAD, RIGHT INTO RICK TURNER AVENUE, TURN RIGHT INTO PRINCESS ALICE AVENUE TO JUBILEE HALL BUS STOP, HOWARD CAMPUS. RETURN FROM HOWARD CAMPUS JUBILEE BUS STOP ALONG PRINCESS ALICE AVENUE, LEFT INTO RICK TURNER, LEFT INTO UMBILO, RIGHT INTO BEREA ROAD LEFT INTO WARWICK AVENUE, RIGHT INTO ALICE STREET, RIGHT T0204 YUSUF DADOO STREET BUS STOP. DISNEY HEIGHTS; 201 SPARKS ROAD – FROM SPARKS ROAD LEFT TO RANDLES ROAD, KEEP RIGHT AT WATERFALL ROAD, TURN LEFT INTO KING CETSHWAYO HIGHWAY, FOLLOW ROAD TO THE RIGHT, TURN LEFT AT RICK TURNER ROAD, TURN RIGHT INTO PRINCESS ALICE AVENUE TO JUBILEE HALL BUS STOP, HOWARD CAMPUS. RETURN VIA SAME ROUTE. ESSENWOOD: - 234 ESSENWOOD ROAD – ALONG ESSENWOOD ROAD, TURN LEFT INTO VAUSE ROAD, RIGHT INTO OVERPORT DRIVE, TURN RIGHT INTO PROBLEM MKHIZE BECOMES BULWER, TURN RIGHT INTO RICK TURNER ROAD, TURN RIGHT INTO PRINCESS ALICE AVENUE, TO JUBILEE HALL BUS STOP, HOWARD CAMPUS. RETURN FROM HOWARD CAMPUS ALONG PRINCESS ALICE AVENUE, TURN LEFT INTO RICK TURNER, LEFT INTO UMBILO, LEFT INTO BEREA ROAD REI TO 234 ESSENWOOD ROAD (RESIDENCE). DERBY STREET: 13 DERBY STREET – LEFT INTO DR. YUSUF DADOO STREET INTO ANTON LEMBEDE STREET, STRAIGHT INTO KHUZIMPI SHEZI ROAD, RIGHT INTO RICK TURNER AVENUE, TURN RIGHT INTO PRINCESS ALICE AVENUE TO JUBILEE HALL BUS STOP, HOWARD CAMPUS. RETURN FROM HOWARD CAMPUS ALONG PRINCESS ALICE AVENUE, TURN LEFT INTO RICK TURNER, LEFT INTO UMBILO ROAD, RIGHT INTO BEREA INTO WARWICK, TURN RIGHT INTO ALICE STREET, LEFT INTO ALBERT STREET, RIGHT 103 DERBY STREET. NEW COMPLEX; 44 BOWEN AVENUE – FROM BUS STOP ON BOWAN AVENUE, TURN RIGHT INTO GROSVENOR ROAD, TURN RIGHT INTO RICK TURNER. ROAD, TURN LEFT INTO PRINCESS ALICE AVENUE TO JUBILEE HALL BUS STOP, HOWARD CAMPUS. RETURN VIA SAME ROUTE. WAKESLEIGH; 157 WAKESLEIGH ROAD – PICK-UP AT LAYBY NEXT TO THE RESIDENCE - ALONG WAKESLEIGH ROAD INTO VUSI MZIMELA ROAD, TURN RIGHT INTO RICK TURNER, TAKE FOURTH LEFT INTO PRINCESS ALIVE AVENUE, TO JUBILEE HALL BUS STOP, HOWARD CAMPUS RETURN VIA SAME ROUTE. REI DRN VIA SAME ROUTE. INTERCAMPUS (WESTVILLE TO HOWARD) - FROM WESTVILLE CAMPUS FOLLOW UNIVERSITY ROAD, TURN RIGHT ONTO KING CETSHWAYO HIGHWAY, TURN RIGHT INTO VUSI MZIMELA ROAD, TURN LEFT INTO MARY THIPE STREET, TURN RIGHT INTO SPORT ROAD, TURN LEFT INTO DALE ROAD, TURN RIGHT INTO QUEEN ELIZABETH AVENUE, TURN RIGHT INTO GATE NO2 INTO HOWARD CAMPUS. RETURN VIA SAME ROUTE. NB. FOOT NOTE TO ALL ROUTES SPECIFIED IN THIS ANNEXURE. HOWARD COLLEGE ALONG FLOOFLOOFLOOF SAS SPECIFIED IN THIS ANNEXURE, SHALL OPERATE ALONG THE PRESCRIBED ROUTES, TO AND FROM HOWARD COLLEGE ALONG RICK TURNER ROAD ONLY. BETWEEN 07H00 AND 18H00 ALL RESIDENCE ROUTES AS SPECIFIED IN THIS ANNEXURE, SHALL TERMINATE AND DEPART FROM THE JUBILEE HALL BUS STOP ONLY BUS STOP ONLY. CHARTER SERVICE IN TERMS OF SECTION 1 (VI) OF ACT 22, OF 2000: FROM PLACE OF BUSINESS AT 254 RICHMOND ROAD, MARIANHILL, PINETOWN FROM WHERE THE VEHICLE WILL BE DISPATCHED TO A PRE-ARRANGED PICK-UP POINT WITHIN THE PROVINCE OF KWAZULU-NATAL AND FROM SUCH A POINT TO POINTS WITHIN THE REPUBLIC OF SOUTH AFRICA AND RETURN TO THE PRE-ARRANGED PICK-UP POINTS. AFRICA AND RETURN TO THE PRE-ARRANGED PICK-UP POINTS. RENDER A "CHARTER SERVICE" AS CONTEMPLATED BY CHAPTER 1 OF ACT NO. 5, OF 2009: NATIONAL LAND TRANSPORT ACT.2009: MEANS A PUBLIC TRANSPORT SERVICE OPERATED BY ROAD INVOLVING THE HIRE OF A VEHICLE AND A DRIVER FOR A JOURNEY AT A CHARGE ARRANGED BEFOREHAND WITH THE OPERATOR, WHERE-(A) NEITHER THE OPERATOR NOR THE DRIVER CHARGES THE PASSENGERS INDIVIDUAL FARES; (B) THE PERSON HIRING THE SERVICE HAS THE RIGHT TO DECIDE THE ROUTE, DATE AND TIME OF TRAVEL; AND (C) THE PASSENGERS ARE CONVEYED TO A COMMON DESTINATION. AND INCLUDES VEHICLES HIRED WITH DRIVERS CONTEMPLATED IN SECTION 67, OF ACT NO. 5, OF 2009: NATIONAL LAND TRANSPORT ACT,2009. This gazette is also available free online at **www.gpwonline.co.za**

		transport Department: Transport Province of KwaZulu-Natal		GAZETTE LGKZNG15-2019-JUL REGION: ALL
1)	Application Nur	nber: APP0111160	2)	Gazette Number: LGKZNG15-2019-JUL
3)	Applicant: TA H ID NO. 56011254 Association: ES		4)	Applicant Address: PO BOX 51583 ESTCOURT KWAZULU-NATAL 3310
5)	Existing Licence ID NO. NOT APP	e Holder: NOT APPLICABLE PLICABLE	6)	Existing Licence Holder Address: NOT APPLICABLE
7)	Type of applicat	ion: ADD AUTHORISATIONS/ROUTES	8)	Operating Licence Number: LGKZN0303000262
9)	Vehicle Type: M	INIBUS	10)	1 X 15 (SEATED) + 0 (STANDING)
11)	Region: UTHUK	ELA		
12.1	FROM APPROVE Q. DEPO, FIVE F OFFLOADING TU STREET INTO T/ ALTERNATIVE R FROM P29 NTAE ALEXANDRA ST SETTING DOWN 1. BACON FACTI 2. NARROWTEX	COM, NKWEZELA, TURN LEFT TO LOCKSLOY, NEWL JRN RIGHT INTO P29 NTABAMHLOPHE ROAD INTO M AXI RANK, OFFLOADING AND LOADING AND RETURN OUTE MAMHLOPHE ROAD, INTO HARRY MILLER ROAD, SUB REET INTO TAXI RANK. OFFLOADING, LOADING AND AND PICKING UP PASSENGERS: DRY ROAD R103 INTO CONNOR STREET INTO ALEXA INTO LOSKOP ROAD. TO BROOMCLIFFE ROAD. TO BANK ROAD.	ANDS, LOADING ARTIN ROAD, H I ALONG THE FC WAY ROAD, ALL RETURN THE F	BERT STREET, PHILLIP STREET, AND TURN RIGHT INTO ORWARD ROUTE IN REVERSE.

	transport Department: Transport Province of KwaZulu-Natal		GAZETTE LGKZNG15-2019-JUL REGION: ALL
1)	Application Number: APP0111388	2)	Gazette Number: LGKZNG15-2019-JUL
3)	Applicant: NP DLAMINI ID NO. 7201115730084 Association: ESTCOURT DISTRICT TAXI ASSOCIATION	4)	Applicant Address: P O BOX 228 COLENSO LADYSMITH KWA-ZULU NATAL 3360
5)	Existing Licence Holder: NOT APPLICABLE ID NO. NOT APPLICABLE	6)	Existing Licence Holder Address: NOT APPLICABLE
7)	Type of application: ADD AUTHORISATIONS/ROUTES	8)	Operating Licence Number: LGKZN0303001308
9)	Vehicle Type: MINIBUS	10)	1 X 15 (SEATED) + 0 (STANDING)
11)	Region: UTHUKELA		
12.1	2202EN2202DH10050186 - ESTCOURT TO LADYSMITH FROM APPROVED TAXI RANK IN ESCOURT (ALEXANDRA), LEFT INTO COLENSO ALONG R103, PASS ROOSBOM, STRAIGHT TO LADYSMITH OFFLOADING AND PROCEED INTO ILLING ROADTAXI RANK OFFLOAD	INTO QUEEN S	STREET, INTO LYELL STREET, INTO ALFRED STREET INTO TAXI RAN

		transport		GAZETTE
0		Department:		LGKZNG15-2019-JUL
-		Transport		REGION: ALL
	SAUKE SAUKE	Province of KwaZulu-Natal		REGION. ALL
1)	Application Nun	nber: APP0112302	2)	Gazette Number: LGKZNG15-2019-JUL
3)	Applicant: CE G ID NO. 92061163	344080	4)	Applicant Address: PO BOX 630
	Association: HL	UHLUWE L.AND L.DIST. TAXI OWNERS ASS.		HLUHLUWE 3960
5)	Existing Licence ID NO. 71011257	e Holder: PP GWALA 705086	6)	Existing Licence Holder Address: 10724 NZIMA STREET TSAKANE BRAKPAN GAUTENG 1550
7)	Type of applicat	tion: DECEASED TRANSFER AND NEW OPERATING	8)	Operating Licence Number: LKNKZN0153117
9)	Vehicle Type: M	INIBUS TAXI	10)	1 X 9-16 (SEATED) + 0 (STANDING)
11)	Region: UMKHA			
12.1		0146449 - HLUHLUWE TO MTUBATUBA.		
		VE TOWN, TURN RIGHT INTO R22 ROAD, PASS MKONGE FAF EK, SHIKISHELA AREA, TURN LEFT ONTO R618 ROAD TO M1		N LEFT ONTO N2 ROAD, PASS BUSHLANDS AREA, MFEKAYI, BA TOWN TAXI RANK AND RETURN USING THE SAME ROUTE.
12.2	2207TM2207XJ10	0146450 - HLUHLUWE TO EMPANGEN.		
	MBONAMBI ARE			ONTO № ROAD PROCEED TO MTUBA, KWAMSANE, MFOLOZI, ROAD, RICHARDSBAY, TURN RIGHT ONTO № ROAD, PASS NSEZI
12.3	2207TM2206LS1	0146451 - HLUHLUWE TO DURBAN		
	TURN LEFT ONT ONTO 258 ROAD PASS ESHAKA V	O R66 ROAD, GINGINDLOVU PROCEED TO DOKODWENI, TU MADADENI, PROCEED TO N2 ROAD, TURN RIGHT ONTO R7	IRN RIGH 4 ROAD,	EMPANGENI RAIL, DLANGEZWA, ON R102 ROAD PASS MTHUNZINI TT ONTO N2 ROAD, TURN LEFT TO TUGELA PLAZA AND RIGHT , TURN RIGHT ONTO D233 ROAD, PROCEED ONTO R102 ROAD, DAD, PASS M43 ROAD TONGAAT, TURN LEFT ONTO M41 ROAD,
12.4	2207TM22077Z1	0146452 - HLUHLUWE TO MKUZE		
		VE TOWN, TURN ONTO R22 ROAD, TURN LEFT ONTO N2 ROA KI RANK AND BACK	AD, PASS	S NGWENI, MHLOSINGA, BAYALA, TURN RIGHT ONTO ROAD
12.5	2207TM1205GJ1	0146453 - HLUHLUWE TO GAUTENG		
	ROAD, PASS EM PLAZA, PROCEE	IELO, BETHAL, KINROSS, LEANDRA, TURN LEFT ONTO R29 F	ROAD, TU N LEFT (AD, PASS MKUZE, PONGOLA, PIET RETIEF, PROCEED ONTO R29 JRN RIGHT ONTO N17 ROAD, PASS SPRINGS, BRAKPAN TOLL DNTO N17 ROAD PASS CLEVELAND, TURN LEFT ONTO RISSIK T, ENTERING PARK CITY RANK AND RETURN
12.6	2207TM2207TM0	0146454 - NHLWATHI TO HLUHLUWE TAXI RANK.		
	AND PASS ZIFUI		22 ROAD	HONGA TURN ONTO 1475 PASS ZIBAYENI TRIBAL, NGODINI AREA D PASS SIMOLO AREA TREE LODGE UMZINENE RIVER AND CROSS FURN.
12.7	2207TM22077Z10	0146461 - HLUHLUWE TO MBAZWANA		
				AY TURN RIGHT & PROCEED ONTO P22 ROAD. PASS FALSE BAY, O P22 ROAD TO MBAZWANE TAXI RANK AND RETURN TO THE
12.8	2207TM2207TM0	0146462 - MNQOBOKAZI TO HLUHLUWE TAXI RANK		
		KAZI INTO R22 ROAD PASS KWAGIBA SCHOOL, EMADOLWE IS FARM, FALSE BAY TO HLUHLUWE TOWN AND RETURN TO		NDUKU AREA, MAKHASA TRIBAL, PROCEED AND PASS ISIBHIAYI ME ROUTE.
12.9	2207TM2207TM0	0146463 - NOMPONDO TO HLUHLUWE TAXI RANK.		
		DO STORE ONTO D856 PASS NCEMANE TURN ONTO R22 RC D CROSS UM ZINENE RIVER PASS TREE LODGE AND CROS		CEED AND PASS MAZINYWENI, KWABHEJANE, MGANWINI, AD MKONGE FARM TO HLUHLUWE AND RETURN TO THE SAME

		transport Department: Transport Province of KwaZulu-Natal		GAZETTE LGKZNG15-2019-JUL REGION: ALL
1)	Application Nun	nber: APP0112574	2)	Gazette Number: LGKZNG15-2019-JUL
3)	Applicant: AF M ID NO. 54121353 Association: MA		4)	Applicant Address: P.O. BOX 320 JOZINI KWAZULU-NATAL 3969
5)	Existing Licence ID NO. NOT APP	Holder: NOT APPLICABLE	6)	Existing Licence Holder Address: NOT APPLICABLE
7)	Type of applicat	ion: NEW OPERATING LICENCE	8)	Operating Licence Number: LKNKZN0120845
9)	Vehicle Type: M	NIBUS	10)	1 X 14 (SEATED) + 0 (STANDING)
11)	Region: UMKHA	NYAKUDE		
12.1	2100DX2100DX0	0050601 - MKUZE TO MBAZWANE		
	FROM MKUZE TA		44 TURN RIG	HT TO P444 TO MBAZWANE AND RETURN BACK PICK AND DROP OF
12.2			TURN RIGHT	P444 TO MSELENI D 1885 AND RETURN BACK PICK AND DROP ON
12.3		050622 - MKUZE TO KWAJOBE AXI RANK INTO P2-8 TURN RIGHT P236 TURN RIGHT P4	44 TURN RIG	HT D820 TO KWAJOBE AND RETURN BACK AND DROP.
12.4		050646 - MKUZE TO GUNJINI	-	-
	FROM MKUZE T	AXI RANK TO GUJINI MKUZE P2-8 TURN RIGHT P236 TU	RN RIGHT A1	138 GUJINI AND RETURN PICK AND DROP ON THE SAME ROUTES
12.5		050649 - MKUZE TO MHLEKAZI		
			7 TO MHLEKA	ZI AND RETURN BACK TO THE SAME ROUTES PICK AND DROP
12.6	FROM MKUZE TA		464 TURN RIC	GHT P2-8 TURN LEFT A1160 TURN RIGHT A1153 TO VELUKUKHANYA
12.7		CK AND DROP ON THE SAME ROUTES. 050652 - MKUZE TO TSHANENI		
		USUUSSZ - MIKUZE TO TSHANENI AXI RANK TO TSHANENI P2-8 TURN LEFT A 1158 TSHAN	IENI RETURN	BACK PICK AND DROP ON THE SAME ROUTES.
12.8		050653 - MKUZE TO MAVELA		
	FROM MKUZE TA SAME ROUTES.	AXI RANK TO MAVELA STORE P2-8 TURN RIGHT P 236	TURN LEFT D	1823 TO MAVEL AAND RETURN BACK PICK AND DROP ON THE
12.9	22077Z22077Z00	050656 - MKUZE TO PONGOLA		
		AXI RANK TO PONGOLA MKUZE N2 TO PONGOLA TOWI		
12.10		050658 - FROM MKUZE TAXI RANK TO KWASIKHEMELE WASIKHEMELELE AND TURN PICK AND DROP TO MKU		'URN RIGHT P522 TURN RIGHT P449 LEFT D9 TURN D1834 AND GO < SAME ROUTES.
12.11	22077Z22077Z00	050662 - MKUZE TO EKUHLEHLENI		
	EKUHLEHLENI C	LINIC AND PICK AND DROP ON THE SAME ROUTES.	522 BHAMBAN	IANA TURN LEFT P443 TO D 1841 TURN LEFT TO D1911
12.12	22077Z22077Z00	050663 - MKUZE TO MANYISENI		
10	SAME ROUTES F	PICK AND DROP	NANA TURN L	EFT P443 TO D1841 TO MANYISENI CLINIC AND RETURN TO THE
12.13		0050664 - MKUZE TO INGWAVUMA		
		AME ROUTES .MKUZE TO INGWAVUMA MKUZE Nº RIG		A TURN LEFT P443 TO INGWAVUMA AND RETURN BACK PICK AND RN LEFT D850 P443 TO INGWAVUMA AND RETURN PICK AND DROP
12.14	22077Z22079O00	0050665 - MKUZE TO INGWAVUMA		
	FROM MKUZE TA DROP ON THE S		2 TURN LEFT	D 850 TURN LEFT D1837 TO INGWAVUMA AND RETURN PICK AND
12.15	22077Z22077Z00	050666 - MKUZE TO NDUMO		
		AXI RANK TO NDUMO TOWN MKUZE N2 RIGHT P522 BH OUTES PICK AND DROP.	AMBANANA 1	URN RIGHT P443 TURN LRFT P435 TO NDUMO AND RETURN BACK
12.16	22077Z22077Z00	050667 - MKUZE TO HLUHLUWE		
	FROM MKUZE TA ROUTES.	AXI RANK TO HLUHLUWE MKUZE N2 TURN LEFT TO HL) RETURN PICK AND DROP TO MKUZE TAXI RANK AND SAME
12.17			ON2 TURN R	102 TO MTUBATUBA AND RETURN PICK AND DROP TO MKUZE TAXI
12.18	22077Z22077Z00	050669 - MKUZE TO EMPANGENI		
		AXI RANK TO EMPANGENI MKUZE TAXI RANK EAGLE T TO MKUZE TAXI RANK AND SAME ROUTES.	0 N2 R34 EMF	ANGENI STATION AND EMPANGENI TO NKWALINI B93 RETURN



	transport Department: Transport Province of KwaZulu-Natal		GAZETTE LGKZNG15-2019-JUL REGION: ALL
1)	Application Number: APP0112625	2)	Gazette Number: LGKZNG15-2019-JUL
3)	Applicant: MARINPINE TRANSPORT (PTY) LTD ID NO. 1970/014849/07 Association: NOT AVAILABLE	4)	Applicant Address: PO BOX 386 PINETOWN 3600
5)	Existing Licence Holder: NOT APPLICABLE ID NO. NOT APPLICABLE	6)	Existing Licence Holder Address: NOT APPLICABLE
7)	Type of application: NEW OPERATING LICENCE	8)	Operating Licence Number: NOTAVAILABLE
9)	Vehicle Type: BUS	10)	1 X 66 (SEATED) + 15 (STANDING)
11)	Region: DURBAN CENTRAL		



transport Department:

Transport Province of KwaZulu-Natal

MARINPINE TRANSPORT (PTY) LTD TRADING AS OLYMPIC BUS LINES

KZPRERC2782673 - VARIOUS BUS ROUTES - MARINPINE TRANSPORT - UNIVERSITY ROUTES



REGION: ALL

ACUTT; 251 ANTON LEMBEDE STREET – (BUSES TO TERMINATE IN ANTON LEMBEDE ONLY) ALONG ANTON LEMBEDE INTO KHUZIMPI SHEZI ROAD (WILLIAMS ROAD) INTO SYDNEY ROAD, RIGHT INTO RICK TURNER AVENUE, TURN RIGHT INTO PRINCESS ALICE AVENUE TO JUBILEE HALL BUS STOP HOWARD CAMPUS HOWARD CAMPUS. RETURN FROM HOWARD CAMPUS JUBILEE HALL VIA PRINCESS ALICE AVENUE INTO RICK TURNER, LEFT INTO UMBILO ROAD, RIGHT INTO BEREA ROAD INTO WEST STREET RIGHT INTO MAHATMA GANDHI ROAD RIGHT INTO ANTON LEMBEDE TO TERMINATE A⁷251 ANTON LEMBEDE. ANCHOR / PARKLEIGH; 82 DIAKONIA STREET – TURN ONTO JOSEPH MDULI STREET, LEFT INTO ANTON LEMBEDE, STRAIGHT INTO KHUZIMPI SHEZI ROAD (WILLIAMS ROAD)INTO SYDNEY ROAD, RIGHT INTO RICK TURNER AVENUE, TURN RIGHT INTO PRINCESS ALICE AVENUE TO JUBILEE HALL BUS STOP, HOWARD CAMPUS. NOT THE ADDA ON TH AT 82 DIAKONA STREET AT 82 DIAKONA STREET. COLONIAL, 330 DOCTOR PIXLEY KASEME (WEST) STREET – ALONG PIXLEY KASEME, RIGHT INTO MAHATMA GANDHI ROAD, RIGHT INTO ANTON LEMBEDE, STRAIGHT INTO KHUZIMPI SHEZI ROAD, RIGHT INTO RICK TURNER AVENUE, TURN RIGHT INTO PRINCESS ALICE AVENUE TO JUBILEE HALL BUS STOP, HOWARD CAMPUS. RETURN FROM HOWARD CAMPUS JUBILEE HALL BUS STOP VIA PRINCESS ALICE AVENUE, LEFT INTO RICK TURNER, LEFT INTO UMBILO, RIGHT INTO BEREA INTO DOCTOR PIXLEY KASEME (WEST) STREET TO TERMINATE AT330 DOCTOR PIXLEY KASEME STREET. ESCOMBE / BEREA; 34 UMBILO ROAD – FROM TERMINUS 34 UMBILO ROAD, LEFT INTO BEREA STREET, LEFT INTO BULWER ROAD, RIGHT INTO RICK TURNER TURN RIGHT INTO PRINCESS ALICE AVENUE TO JUBILEE HALL BUS STOP, HOWARD CAMPUS. RETURN FROM HOWARD CAMPUS JUBILEE HALL BUS STOP VIA PRINCESS ALICE AVENUE, LEFT INTO BULWER ROAD, RIGHT INTO RICK TURNER TURN RIGHT INTO PRINCESS ALICE AVENUE TO JUBILEE HALL BUS STOP, HOWARD CAMPUS. RETURN FROM HOWARD CAMPUS JUBILEE HALL BUS STOP VIA PRINCESS ALICE AVENUE, LEFT INTO RICK TURNER, LEFT INTO UMBILO, TO TERMINATE AT341 UMBILO POAD RETURN FROM HOWARD CAMPUS JUBILEE HALL BUS STOP VIA PRINCESS ALICE AVENUE, LEFT INTO RICK TURNER, LEFT INTO UMBILO, TO TERMINATE AT34 UMBILO ROAD. CAMDEN; CORNER OF HUNT AND CHE GUEVARA STREET, BUS STOP – ALONG CHE GUEVARA ROAD, RIGHT INTO MAGWAZA MPHALALA, RIGHT INTO RICK TURNER ROAD, RIGHT INTO PRINCESS ALICE AVENUE TO JUBILEE HALL BUS STOP, HOWARD CAMPUS. RETURN FROM HOWARD CAMPUS JUBILEE HALL BUS STOP VIA PRINCESS ALICE AVENUE, LEFT INTO RICK TURNER, LEFT INTO UMBILO, LEFT INTO CHE GUEVARA STREET TO BUS STOP AT THE CORNER OF HUNT AND CHE GUEVARA STREET. SEABOARD; 57 ANTON LEMBEDE STREET – ALONG ANTON LEMBEDE STREET, STRAIGHT INTO KHUZIMPI SHEZI ROAD, RIGHT INTO RICK TURNER AVENUE, TURN RIGHT INTO PRINCESS ALICE AVENUE TO JUBILEE HALL BUS STOP, HOWARD CAMPUS. RETURN ROM HOWARD CAMPUS ALIOR AVENUE TO JUBILEE HALL BUS STOP, HOWARD CAMPUS. RETURN RIGHT INTO PRINCESS ALICE AVENUE TO JUBILEE HALL BUS STOP, HOWARD CAMPUS. INTO WEST STREET RIGHT INTO MAHATMA GANDHI ROAD RIGHT TO57 ANTON LEMBEDE STREET. SAN SABLE: 84 HOSPITAL ROAD – DOWN HOSPITAL ROAD, RIGHT TO57 ANTON LEMBEDE STREET. SAN SABLE: 84 HOSPITAL ROAD – DOWN HOSPITAL ROAD, RIGHT TINTO QASHANA KHUZWAYO, LEFT INTO ANTON LEMBEDE STREET, STRAIGHT INTO KHUIZIMPI SHEZI ROAD. RIGHT INTO RUNC TURNER AVENUE TURN RIGHT INTO GADD. RIGHT INTO BORD AND HINTO BARDA DOWN HOSPITAL ROAD. RIGHT INTO MADA CAMPUS ALLOND PRINCESS ALICE AVENUE, LEFT INTO ANTON LEMBEDE STREET, STRAIGHT INTO MAHATMA GANDHI ROAD RIGHT INTO GASHANA KHUZWAYO, LEFT INTO ANTON LEMBEDE STREET, STRAIGHT INTO HUNIZIMPI SHEZI ROAD. RIGHT INTO RUNC TURNER AVENUE TURN RIGHT INTO PRINCESS ALICE TURNER AVENUE HURZIMPI SHEZI ROAD. RIGHT INTO ROAD RIGHT TINTO RIGHT INTO PRINCESS ALICE AVENUE TO JUBILEE HALL BUS STOP. HOWARD KHUZIMPI SHEZI ROAD, RIGHT INTO RICK TURNER AVENUE, TURN RIGHT INTO PRINCESS ALICE AVENUE TO JUBILEE HALL BUS STOP, HOWARD RETURN FROM HOWARD CAMPUS JUBILEE HALL BUS STOP ALONG PRINCESS ALIVE AVENUE LEFT INTI RICK TURNER, LEFT INTO UMBILO, RIGHT INTO BEREA ROAD INTO WEST STREET RIGHT INTO MAHATMA GANDHI LEFT TO& HOSTIL ROAD. LANDMARK; 393 DOCTOR PIXLEY KASEME STREET – ALONG DOCTOR PIXLEY KASEME STREET, RIGHT INTO MAHATMA GANDHI STREET, INTO ANTON LEMBEDE STREET, STRAIGHT INTO KHUZIMPI SHEZI ROAD, RIGHT INTO RICK TURNER AVENUE, TURN RIGHT INTO PRINCESS ALICE AVENUE TO DIBILEE HALL BUS STOP, HOWARD CAMPUS . RETURN FROM HOWARD CAMPUS JUBILEE HALL BUS STOP ALONG PRINCESS ALICE AVENUE, LEFT INTO RICK TURNER, LEFT INTO UMBILO, RIGHT INTO BEREA ROAD INTO DOCTOR PIXLEY KASEME STREET TO RESIDENCE AT393 DOCTOR PIXLEY KASEME STREET. RESERVOIR HEIGHTS; BUS STOP AT MOUNT BATTEN DRIVE LAYBY OPPOSITE POLICE STATION AND WINCHESTER ROAD-DOWN MT. BATTEN DRIVE, TURN RIGHT ON TO THE N2, LEFT ONTO THE N3, LEFT AT SHERWOOD OFF RAMP, FOLLOW KING CETSHWAYO HIGHWAY, TURN RIGHT INTO CATO MANOR GARDENS, LEFT INTO RICK TURNER ROAD, TURN RIGHT INTO PRINCESS ALICE AVENUE TO JUBILEE HALL BUS STOP, HOWARD. RETURN VIA SAME ROUTE. ASPARAVICTORIA HEIGHTS; AT204 YUSUF DADOO STREET, BUS STOP- DOWN YUSUF DADOO STREET, TURN RIGHT INTO ANTON LEMBEDE, STRAIGHT INTO KHUZIMPI SHEZI ROAD, RIGHT INTO RICK TURNER AVENUE, TURN RIGHT INTO PRINCESS ALICE AVENUE TO JUBILEE HALL BUS STOP, HOWARD CAMPUS. TOP, HOWARD CAMPUS JUBILEE BUS STOP ALONG PRINCESS ALICE AVENUE, LEFT INTO RICK TURNER, LEFT INTO UMBILO, RIGHT INTO BEREA ROAD LEFT INTO WARWICK AVENUE, RIGHT INTO ALICE STREET, RIGHT T0204 YUSUF DADOO STREET BUS STOP. DISNEY HEIGHTS; 201 SPARKS ROAD – FROM SPARKS ROAD LEFT TO RANDLES ROAD, KEEP RIGHT AT WATERFALL ROAD, TURN LEFT INTO KING CETSHWAYO HIGHWAY, FOLLOW ROAD TO THE RIGHT, TURN LEFT AT RICK TURNER ROAD, TURN RIGHT INTO PRINCESS ALICE AVENUE TO JUBILEE HALL BUS STOP, HOWARD CAMPUS. RETURN VIA SAME ROUTE. ESSENWOOD: - 234 ESSENWOOD ROAD – ALONG ESSENWOOD ROAD, TURN LEFT INTO VAUSE ROAD, RIGHT INTO OVERPORT DRIVE, TURN RIGHT INTO PROBLEM MKHIZE BECOMES BULWER, TURN RIGHT INTO RICK TURNER ROAD, TURN RIGHT INTO PRINCESS ALICE AVENUE, TO JUBILEE HALL BUS STOP, HOWARD CAMPUS. RETURN FROM HOWARD CAMPUS ALONG PRINCESS ALICE AVENUE, TURN LEFT INTO RICK TURNER, LEFT INTO UMBILO, LEFT INTO BEREA ROAD REI DRIV FROM HOWARD CAMPOS ALONG PRINCESS ALICE AVENUE, TORN LEFT INTO RICK TURNER, LEFT INTO UMBILO, LEFT INTO BEREA ROAD RIGHT TO 234 ESSENWOOD ROAD (RESIDENCE). DERBY STREET: 13 DERBY STREET – LEFT INTO DR. YUSUF DADOO STREET INTO ANTON LEMBEDE STREET, STRAIGHT INTO KHUZIMPI SHEZI ROAD, RIGHT INTO RICK TURNER AVENUE, TURN RIGHT INTO PRINCESS ALICE AVENUE TO JUBILEE HALL BUS STOP, HOWARD CAMPUS. RETURN FROM HOWARD CAMPUS ALONG PRINCESS ALICE AVENUE, TURN LEFT INTO RICK TURNER, LEFT INTO UMBILO ROAD, RIGHT INTO BEREA INTO WARWICK, TURN RIGHT INTO ALICE STREET, LEFT INTO ALBERT STREET, RIGHT 103 DERBY STREET. NEW COMPLEX: 44 BOWEN AVENUE – FROM BUS STOP ON BOWAN AVENUE, TURN RIGHT INTO GROSVENOR ROAD, TURN RIGHT INTO RICK TURNER. ROAD, TURN LEFT INTO PRICESS ALICE AVENUE TO JUBILEE HALL BUS STOP, HOWARD CAMPUS. RETURN VIA SAME ROUTE. WAKESLEIGH; 157 WAKESLEIGH ROAD – PICK-UP AT LAYBY NEXT TO THE RESIDENCE - ALONG WAKESLEIGH ROAD INTO VUSI MZIMELA ROAD, TURN RIGHT INTO RICK TURNER, TAKE FOURTH LEFT INTO PRINCESS ALIVE AVENUE, TO JUBILEE HALL BUS STOP, HOWARD CAMPUS RETURN VIA SAME ROUTE.

INTERCAMPUS (WESTVILLE TO HOWARD) - FROM WESTVILLE CAMPUS FOLLOW UNIVERSITY ROAD, TURN RIGHT ONTO KING CETSHWAYO HIGHWAY, TURN RIGHT INTO VUSI MZIMELA ROAD, TURN LEFT INTO MARY THIPE STREET, TURN RIGHT INTO SPORT ROAD, TURN LEFT INTO DALE ROAD, TURN RIGHT INTO QUEEN ELIZABETH AVENUE, TURN RIGHT INTO GATE NO2 INTO HOWARD CAMPUS.

RETURN VIA SAME ROUTE.

NB. FOOT NOTE TO ALL ROUTES SPECIFIED IN THIS ANNEXURE:

BETWEEN 18H00 AND 07H00 ALL ROUTES AS SPECIFIED IN THIS ANNEXURE, SHALL OPERATE ALONG THE PRESCRIBED ROUTES, TO AND FROM HOWARD COLLEGE ALONG RICK TURNER ROAD ONLY.

BETWEEN 07H00 AND 18H00 ALL RESIDENCE ROUTES AS SPECIFIED IN THIS ANNEXURE, SHALL TERMINATE AND DEPART FROM THE JUBILEE HALL BUS STOP ONLY

BUS STOP ONLY. CHARTER SERVICE IN TERMS OF SECTION 1 (VI) OF ACT 22, OF 2000: FROM PLACE OF BUSINESS AT 254 RICHMOND ROAD, MARIANHILL, PINETOWN FROM WHERE THE VEHICLE WILL BE DISPATCHED TO A PRE-ARRANGED PICK-UP POINT WITHIN THE PROVINCE OF KWAZULU-NATAL AND FROM SUCH A POINT TO POINTS WITHIN THE REPUBLIC OF SOUTH AFRICA AND RETURN TO THE PRE-ARRANGED PICK-UP POINTS. RENDER A "CHARTER SERVICE" AS CONTEMPLATED BY CHAPTER 1 OF ACT NO. 5, OF 2009: NATIONAL LAND TRANSPORT ACT,2009: MEANS A PUBLIC TRANSPORT SERVICE OPERATED BY ROAD INVOLVING THE HIRE OF A VEHICLE AND A DRIVER FOR A JOURNEY AT A CHARGE ARRANGED BEFOREHAND WITH THE OPERATOR, WHERE-IAN NETWER THE OPERATOR, WHERE-

	transport Department: Transport Province of KwaZu	ılu-Natal		GAZETTE LGKZNG15-2019-JUL REGION: ALL
1)	Application Number: APP0112632	2)	G	azette Number: LGKZNG15-2019-JUL
3)	Applicant: MARINPINE TRANSPORT (PT ID NO. 1970/014849/07 Association: NOT AVAILABLE	Y) LTD 4)	PC Pl	pplicant Address: O BOX 386 INETOWN 500
5)	Existing Licence Holder: NOT APPLICAB ID NO. NOT APPLICABLE	BLE 6)		xisting Licence Holder Address: OT APPLICABLE
7)	Type of application: NEW OPERATING LI	ICENCE 8)	O	perating Licence Number: NOTAVAILABLE
9)	Vehicle Type: BUS	10	1	X 64 (SEATED) + 8 (STANDING)
11)	Region: DURBAN CENTRAL			



transport Department:

Transport Province of KwaZulu-Natal

KZPRERC2782673 - VARIOUS BUS ROUTES - MARINPINE TRANSPORT - UNIVERSITY ROUTES



REGION: ALL

MARINPINE TRANSPORT (PTY) LTD TRADING AS OLYMPIC BUS LINES ACUTT; 251 ANTON LEMBEDE STREET – (BUSES TO TERMINATE IN ANTON LEMBEDE ONLY) ALONG ANTON LEMBEDE INTO KHUZIMPI SHEZI ROAD (WILLIAMS ROAD) INTO SYDNEY ROAD, RIGHT INTO RICK TURNER AVENUE, TURN RIGHT INTO PRINCESS ALICE AVENUE TO JUBILEE HALL BUS STOP HOWARD CAMPUS HOWARD CAMPUS. RETURN FROM HOWARD CAMPUS JUBILEE HALL VIA PRINCESS ALICE AVENUE INTO RICK TURNER, LEFT INTO UMBILO ROAD, RIGHT INTO BEREA ROAD INTO WEST STREET RIGHT INTO MAHATMA GANDHI ROAD RIGHT INTO ANTON LEMBEDE TO TERMINATE A⁷251 ANTON LEMBEDE. ANCHOR / PARKLEIGH; 82 DIAKONIA STREET – TURN ONTO JOSEPH MDULI STREET, LEFT INTO ANTON LEMBEDE, STRAIGHT INTO KHUZIMPI SHEZI ROAD (WILLIAMS ROAD)INTO SYDNEY ROAD, RIGHT INTO RICK TURNER AVENUE, TURN RIGHT INTO PRINCESS ALICE AVENUE TO JUBILEE HALL BUS STOP, HOWARD CAMPUS. NOT THE ADDA ON TH AT 82 DIAKONA STREET AT 82 DIAKONA STREET. COLONIAL, 330 DOCTOR PIXLEY KASEME (WEST) STREET – ALONG PIXLEY KASEME, RIGHT INTO MAHATMA GANDHI ROAD, RIGHT INTO ANTON LEMBEDE, STRAIGHT INTO KHUZIMPI SHEZI ROAD, RIGHT INTO RICK TURNER AVENUE, TURN RIGHT INTO PRINCESS ALICE AVENUE TO JUBILEE HALL BUS STOP, HOWARD CAMPUS. RETURN FROM HOWARD CAMPUS JUBILEE HALL BUS STOP VIA PRINCESS ALICE AVENUE, LEFT INTO RICK TURNER, LEFT INTO UMBILO, RIGHT INTO BEREA INTO DOCTOR PIXLEY KASEME (WEST) STREET TO TERMINATE AT330 DOCTOR PIXLEY KASEME STREET. ESCOMBE / BEREA; 34 UMBILO ROAD – FROM TERMINUS 34 UMBILO ROAD, LEFT INTO BEREA STREET, LEFT INTO BULWER ROAD, RIGHT INTO RICK TURNER TURN RIGHT INTO PRINCESS ALICE AVENUE TO JUBILEE HALL BUS STOP, HOWARD CAMPUS. RETURN FROM HOWARD CAMPUS JUBILEE HALL BUS STOP VIA PRINCESS ALICE AVENUE, LEFT INTO BULWER ROAD, RIGHT INTO RICK TURNER TURN RIGHT INTO PRINCESS ALICE AVENUE TO JUBILEE HALL BUS STOP, HOWARD CAMPUS. RETURN FROM HOWARD CAMPUS JUBILEE HALL BUS STOP VIA PRINCESS ALICE AVENUE, LEFT INTO RICK TURNER, LEFT INTO UMBILO, TO TERMINATE AT341 UMBILO POAD RETURN FROM HOWARD CAMPUS JUBILEE HALL BUS STOP VIA PRINCESS ALICE AVENUE, LEFT INTO RICK TURNER, LEFT INTO UMBILO, TO TERMINATE AT34 UMBILO ROAD. CAMDEN; CORNER OF HUNT AND CHE GUEVARA STREET, BUS STOP – ALONG CHE GUEVARA ROAD, RIGHT INTO MAGWAZA MPHALALA, RIGHT INTO RICK TURNER ROAD, RIGHT INTO PRINCESS ALICE AVENUE TO JUBILEE HALL BUS STOP, HOWARD CAMPUS. RETURN FROM HOWARD CAMPUS JUBILEE HALL BUS STOP VIA PRINCESS ALICE AVENUE, LEFT INTO RICK TURNER, LEFT INTO UMBILO, LEFT INTO CHE GUEVARA STREET TO BUS STOP AT THE CORNER OF HUNT AND CHE GUEVARA STREET. SEABOARD; 57 ANTON LEMBEDE STREET – ALONG ANTON LEMBEDE STREET, STRAIGHT INTO KHUZIMPI SHEZI ROAD, RIGHT INTO RICK TURNER AVENUE, TURN RIGHT INTO PRINCESS ALICE AVENUE TO JUBILEE HALL BUS STOP, HOWARD CAMPUS. RETURN ROM HOWARD CAMPUS ALIOR AVENUE TO JUBILEE HALL BUS STOP, HOWARD CAMPUS. RETURN RIGHT INTO PRINCESS ALICE AVENUE TO JUBILEE HALL BUS STOP, HOWARD CAMPUS. INTO WEST STREET RIGHT INTO MAHATMA GANDHI ROAD RIGHT TO57 ANTON LEMBEDE STREET. SAN SABLE: 84 HOSPITAL ROAD – DOWN HOSPITAL ROAD, RIGHT TO57 ANTON LEMBEDE STREET. SAN SABLE: 84 HOSPITAL ROAD – DOWN HOSPITAL ROAD, RIGHT TINTO QASHANA KHUZWAYO, LEFT INTO ANTON LEMBEDE STREET, STRAIGHT INTO KHUIZIMPI SHEZI ROAD. RIGHT INTO RUNC TURNER AVENUE TURN RIGHT INTO GADD. RIGHT INTO BORD AND HINTO BARDA DOWN HOSPITAL ROAD. RIGHT INTO MADA CAMPUS ALLOND PRINCESS ALICE AVENUE, LEFT INTO ANTON LEMBEDE STREET, STRAIGHT INTO MAHATMA GANDHI ROAD RIGHT INTO GASHANA KHUZWAYO, LEFT INTO ANTON LEMBEDE STREET, STRAIGHT INTO HUNIZIMPI SHEZI ROAD. RIGHT INTO RUNC TURNER AVENUE TURN RIGHT INTO PRINCESS ALICE TURNER AVENUE HURZIMPI SHEZI ROAD. RIGHT INTO ROAD RIGHT TINTO RIGHT INTO PRINCESS ALICE AVENUE TO JUBILEE HALL BUS STOP. HOWARD KHUZIMPI SHEZI ROAD, RIGHT INTO RICK TURNER AVENUE, TURN RIGHT INTO PRINCESS ALICE AVENUE TO JUBILEE HALL BUS STOP, HOWARD RETURN FROM HOWARD CAMPUS JUBILEE HALL BUS STOP ALONG PRINCESS ALIVE AVENUE LEFT INTI RICK TURNER, LEFT INTO UMBILO, RIGHT INTO BEREA ROAD INTO WEST STREET RIGHT INTO MAHATMA GANDHI LEFT TO& HOSTIL ROAD. LANDMARK; 393 DOCTOR PIXLEY KASEME STREET – ALONG DOCTOR PIXLEY KASEME STREET, RIGHT INTO MAHATMA GANDHI STREET, INTO ANTON LEMBEDE STREET, STRAIGHT INTO KHUZIMPI SHEZI ROAD, RIGHT INTO RICK TURNER AVENUE, TURN RIGHT INTO PRINCESS ALICE AVENUE TO DIBILEE HALL BUS STOP, HOWARD CAMPUS . RETURN FROM HOWARD CAMPUS JUBILEE HALL BUS STOP ALONG PRINCESS ALICE AVENUE, LEFT INTO RICK TURNER, LEFT INTO UMBILO, RIGHT INTO BEREA ROAD INTO DOCTOR PIXLEY KASEME STREET TO RESIDENCE AT393 DOCTOR PIXLEY KASEME STREET. RESERVOIR HEIGHTS; BUS STOP AT MOUNT BATTEN DRIVE LAYBY OPPOSITE POLICE STATION AND WINCHESTER ROAD-DOWN MT. BATTEN DRIVE, TURN RIGHT ON TO THE N2, LEFT ONTO THE N3, LEFT AT SHERWOOD OFF RAMP, FOLLOW KING CETSHWAYO HIGHWAY, TURN RIGHT INTO CATO MANOR GARDENS, LEFT INTO RICK TURNER ROAD, TURN RIGHT INTO PRINCESS ALICE AVENUE TO JUBILEE HALL BUS STOP, HOWARD. RETURN VIA SAME ROUTE. ASPARAVICTORIA HEIGHTS; AT204 YUSUF DADOO STREET, BUS STOP- DOWN YUSUF DADOO STREET, TURN RIGHT INTO ANTON LEMBEDE, STRAIGHT INTO KHUZIMPI SHEZI ROAD, RIGHT INTO RICK TURNER AVENUE, TURN RIGHT INTO PRINCESS ALICE AVENUE TO JUBILEE HALL BUS STOP, HOWARD CAMPUS. TOP, HOWARD CAMPUS JUBILEE BUS STOP ALONG PRINCESS ALICE AVENUE, LEFT INTO RICK TURNER, LEFT INTO UMBILO, RIGHT INTO BEREA ROAD LEFT INTO WARWICK AVENUE, RIGHT INTO ALICE STREET, RIGHT T0204 YUSUF DADOO STREET BUS STOP. DISNEY HEIGHTS; 201 SPARKS ROAD – FROM SPARKS ROAD LEFT TO RANDLES ROAD, KEEP RIGHT AT WATERFALL ROAD, TURN LEFT INTO KING CETSHWAYO HIGHWAY, FOLLOW ROAD TO THE RIGHT, TURN LEFT AT RICK TURNER ROAD, TURN RIGHT INTO PRINCESS ALICE AVENUE TO JUBILEE HALL BUS STOP, HOWARD CAMPUS. RETURN VIA SAME ROUTE. ESSENWOOD: - 234 ESSENWOOD ROAD – ALONG ESSENWOOD ROAD, TURN LEFT INTO VAUSE ROAD, RIGHT INTO OVERPORT DRIVE, TURN RIGHT INTO PROBLEM MKHIZE BECOMES BULWER, TURN RIGHT INTO RICK TURNER ROAD, TURN RIGHT INTO PRINCESS ALICE AVENUE, TO JUBILEE HALL BUS STOP, HOWARD CAMPUS. RETURN FROM HOWARD CAMPUS ALONG PRINCESS ALICE AVENUE, TURN LEFT INTO RICK TURNER, LEFT INTO UMBILO, LEFT INTO BEREA ROAD REI DRIV FROM HOWARD CAMPOS ALONG PRINCESS ALICE AVENUE, TORN LEFT INTO RICK TURNER, LEFT INTO UMBILO, LEFT INTO BEREA ROAD RIGHT TO 234 ESSENWOOD ROAD (RESIDENCE). DERBY STREET: 13 DERBY STREET – LEFT INTO DR. YUSUF DADOO STREET INTO ANTON LEMBEDE STREET, STRAIGHT INTO KHUZIMPI SHEZI ROAD, RIGHT INTO RICK TURNER AVENUE, TURN RIGHT INTO PRINCESS ALICE AVENUE TO JUBILEE HALL BUS STOP, HOWARD CAMPUS. RETURN FROM HOWARD CAMPUS ALONG PRINCESS ALICE AVENUE, TURN LEFT INTO RICK TURNER, LEFT INTO UMBILO ROAD, RIGHT INTO BEREA INTO WARWICK, TURN RIGHT INTO ALICE STREET, LEFT INTO ALBERT STREET, RIGHT 103 DERBY STREET. NEW COMPLEX: 44 BOWEN AVENUE – FROM BUS STOP ON BOWAN AVENUE, TURN RIGHT INTO GROSVENOR ROAD, TURN RIGHT INTO RICK TURNER. ROAD, TURN LEFT INTO PRICESS ALICE AVENUE TO JUBILEE HALL BUS STOP, HOWARD CAMPUS. RETURN VIA SAME ROUTE. WAKESLEIGH; 157 WAKESLEIGH ROAD – PICK-UP AT LAYBY NEXT TO THE RESIDENCE - ALONG WAKESLEIGH ROAD INTO VUSI MZIMELA ROAD, TURN

RIGHT INTO RICK TURNER, TAKE FOURTH LEFT INTO PRINCESS ALIVE AVENUE, TO JUBILEE HALL BUS STOP, HOWARD CAMPUS RETURN VIA SAME ROUTE.

INTERCAMPUS (WESTVILLE TO HOWARD) - FROM WESTVILLE CAMPUS FOLLOW UNIVERSITY ROAD, TURN RIGHT ONTO KING CETSHWAYO HIGHWAY, TURN RIGHT INTO VUSI MZIMELA ROAD, TURN LEFT INTO MARY THIPE STREET, TURN RIGHT INTO SPORT ROAD, TURN LEFT INTO DALE ROAD, TURN RIGHT INTO QUEEN ELIZABETH AVENUE, TURN RIGHT INTO GATE NO2 INTO HOWARD CAMPUS. RETURN VIA SAME ROUTE.

NB. FOOT NOTE TO ALL ROUTES SPECIFIED IN THIS ANNEXURE:

BETWEEN 18H00 AND 07H00 ALL ROUTES AS SPECIFIED IN THIS ANNEXURE, SHALL OPERATE ALONG THE PRESCRIBED ROUTES, TO AND FROM HOWARD COLLEGE ALONG RICK TURNER ROAD ONLY.

BETWEEN 07H00 AND 18H00 ALL RESIDENCE ROUTES AS SPECIFIED IN THIS ANNEXURE, SHALL TERMINATE AND DEPART FROM THE JUBILEE HALL BUS STOP ONLY

BUS STOP ONLY. CHARTER SERVICE IN TERMS OF SECTION 1 (VI) OF ACT 22, OF 2000: FROM PLACE OF BUSINESS AT 254 RICHMOND ROAD, MARIANHILL, PINETOWN FROM WHERE THE VEHICLE WILL BE DISPATCHED TO A PRE-ARRANGED PICK-UP POINT WITHIN THE PROVINCE OF KWAZULU-NATAL AND FROM SUCH A POINT TO POINTS WITHIN THE REPUBLIC OF SOUTH AFRICA AND RETURN TO THE PRE-ARRANGED PICK-UP POINTS. RENDER A "CHARTER SERVICE" AS CONTEMPLATED BY CHAPTER 1 OF ACT NO. 5, OF 2009: NATIONAL LAND TRANSPORT ACT,2009: MEANS A PUBLIC TRANSPORT SERVICE OPERATED BY ROAD INVOLVING THE HIRE OF A VEHICLE AND A DRIVER FOR A JOURNEY AT A CHARGE ARRANGED BEFOREHAND WITH THE OPERATOR, WHERE-IAN NETWER THE OPERATOR, WHERE-

		transport Department: Transport Province of KwaZulu-Natal		GAZETTE LGKZNG15-2019-JUL REGION: ALL
1)	Application Nun	nber: APP0112645	2)	Gazette Number: LGKZNG15-2019-JUL
3)	Applicant: MARI ID NO. 1970/014 Association: NC		4)	Applicant Address: PO BOX 386 PINETOWN 3600
5)	Existing Licence ID NO. NOT APP	e Holder: NOT APPLICABLE LICABLE	6)	Existing Licence Holder Address: NOT APPLICABLE
7)	Type of applicat	ion: NEW OPERATING LICENCE	8)	Operating Licence Number: NOTAVAILABLE
9) 11)	Vehicle Type: BU Region: DURBA		10)	1 X 65 (SEATED) + 8 (STANDING)



transport
Department:

Transport Province of KwaZulu-Natal

KZPRERC2782673 - VARIOUS BUS ROUTES - MARINPINE TRANSPORT - UNIVERSITY ROUTES



REGION: ALL

MARINPINE TRANSPORT (PTY) LTD TRADING AS OLYMPIC BUS LINES ACUTT; 251 ANTON LEMBEDE STREET – (BUSES TO TERMINATE IN ANTON LEMBEDE ONLY) ALONG ANTON LEMBEDE INTO KHUZIMPI SHEZI ROAD (WILLIAMS ROAD) INTO SYDNEY ROAD, RIGHT INTO RICK TURNER AVENUE, TURN RIGHT INTO PRINCESS ALICE AVENUE TO JUBILEE HALL BUS STOP HOWARD CAMPUS HOWARD CAMPUS. RETURN FROM HOWARD CAMPUS JUBILEE HALL VIA PRINCESS ALICE AVENUE INTO RICK TURNER, LEFT INTO UMBILO ROAD, RIGHT INTO BEREA ROAD INTO WEST STREET RIGHT INTO MAHATMA GANDHI ROAD RIGHT INTO ANTON LEMBEDE TO TERMINATE A⁷251 ANTON LEMBEDE. ANCHOR / PARKLEIGH; 82 DIAKONIA STREET – TURN ONTO JOSEPH MDULI STREET, LEFT INTO ANTON LEMBEDE, STRAIGHT INTO KHUZIMPI SHEZI ROAD (WILLIAMS ROAD)INTO SYDNEY ROAD, RIGHT INTO RICK TURNER AVENUE, TURN RIGHT INTO PRINCESS ALICE AVENUE TO JUBILEE HALL BUS STOP, HOWARD CAMPUS. NOT THE ADDA ON TH AT 82 DIAKONA STREET AT 82 DIAKONA STREET. COLONIAL, 330 DOCTOR PIXLEY KASEME (WEST) STREET – ALONG PIXLEY KASEME, RIGHT INTO MAHATMA GANDHI ROAD, RIGHT INTO ANTON LEMBEDE, STRAIGHT INTO KHUZIMPI SHEZI ROAD, RIGHT INTO RICK TURNER AVENUE, TURN RIGHT INTO PRINCESS ALICE AVENUE TO JUBILEE HALL BUS STOP, HOWARD CAMPUS. RETURN FROM HOWARD CAMPUS JUBILEE HALL BUS STOP VIA PRINCESS ALICE AVENUE, LEFT INTO RICK TURNER, LEFT INTO UMBILO, RIGHT INTO BEREA INTO DOCTOR PIXLEY KASEME (WEST) STREET TO TERMINATE AT330 DOCTOR PIXLEY KASEME STREET. ESCOMBE / BEREA; 34 UMBILO ROAD – FROM TERMINUS 34 UMBILO ROAD, LEFT INTO BEREA STREET, LEFT INTO BULWER ROAD, RIGHT INTO RICK TURNER TURN RIGHT INTO PRINCESS ALICE AVENUE TO JUBILEE HALL BUS STOP, HOWARD CAMPUS. RETURN FROM HOWARD CAMPUS JUBILEE HALL BUS STOP VIA PRINCESS ALICE AVENUE, LEFT INTO BULWER ROAD, RIGHT INTO RICK TURNER TURN RIGHT INTO PRINCESS ALICE AVENUE TO JUBILEE HALL BUS STOP, HOWARD CAMPUS. RETURN FROM HOWARD CAMPUS JUBILEE HALL BUS STOP VIA PRINCESS ALICE AVENUE, LEFT INTO RICK TURNER, LEFT INTO UMBILO, TO TERMINATE AT341 UMBILO POAD RETURN FROM HOWARD CAMPUS JUBILEE HALL BUS STOP VIA PRINCESS ALICE AVENUE, LEFT INTO RICK TURNER, LEFT INTO UMBILO, TO TERMINATE AT34 UMBILO ROAD. CAMDEN; CORNER OF HUNT AND CHE GUEVARA STREET, BUS STOP – ALONG CHE GUEVARA ROAD, RIGHT INTO MAGWAZA MPHALALA, RIGHT INTO RICK TURNER ROAD, RIGHT INTO PRINCESS ALICE AVENUE TO JUBILEE HALL BUS STOP, HOWARD CAMPUS. RETURN FROM HOWARD CAMPUS JUBILEE HALL BUS STOP VIA PRINCESS ALICE AVENUE, LEFT INTO RICK TURNER, LEFT INTO UMBILO, LEFT INTO CHE GUEVARA STREET TO BUS STOP AT THE CORNER OF HUNT AND CHE GUEVARA STREET. SEABOARD; 57 ANTON LEMBEDE STREET – ALONG ANTON LEMBEDE STREET, STRAIGHT INTO KHUZIMPI SHEZI ROAD, RIGHT INTO RICK TURNER AVENUE, TURN RIGHT INTO PRINCESS ALICE AVENUE TO JUBILEE HALL BUS STOP, HOWARD CAMPUS. RETURN ROM HOWARD CAMPUS ALIOR AVENUE TO JUBILEE HALL BUS STOP, HOWARD CAMPUS. RETURN RIGHT INTO PRINCESS ALICE AVENUE TO JUBILEE HALL BUS STOP, HOWARD CAMPUS. INTO WEST STREET RIGHT INTO MAHATMA GANDHI ROAD RIGHT TO57 ANTON LEMBEDE STREET. SAN SABLE: 84 HOSPITAL ROAD – DOWN HOSPITAL ROAD, RIGHT TO57 ANTON LEMBEDE STREET. SAN SABLE: 84 HOSPITAL ROAD – DOWN HOSPITAL ROAD, RIGHT TINTO QASHANA KHUZWAYO, LEFT INTO ANTON LEMBEDE STREET, STRAIGHT INTO KHUIZIMPI SHEZI ROAD. RIGHT INTO RUNC TURNER AVENUE TURN RIGHT INTO GADD. RIGHT INTO BORD AND HINTO BARDA DOWN HOSPITAL ROAD. RIGHT INTO MADA CAMPUS ALLOND PRINCESS ALICE AVENUE, LEFT INTO ANTON LEMBEDE STREET, STRAIGHT INTO MAHATMA GANDHI ROAD RIGHT INTO GASHANA KHUZWAYO, LEFT INTO ANTON LEMBEDE STREET, STRAIGHT INTO HUNIZIMPI SHEZI ROAD. RIGHT INTO RUNC TURNER AVENUE TURN RIGHT INTO PRINCESS ALICE TURNER AVENUE HURZIMPI SHEZI ROAD. RIGHT INTO ROAD RIGHT TINTO RIGHT INTO PRINCESS ALICE AVENUE TO JUBILEE HALL BUS STOP. HOWARD KHUZIMPI SHEZI ROAD, RIGHT INTO RICK TURNER AVENUE, TURN RIGHT INTO PRINCESS ALICE AVENUE TO JUBILEE HALL BUS STOP, HOWARD RETURN FROM HOWARD CAMPUS JUBILEE HALL BUS STOP ALONG PRINCESS ALIVE AVENUE LEFT INTI RICK TURNER, LEFT INTO UMBILO, RIGHT INTO BEREA ROAD INTO WEST STREET RIGHT INTO MAHATMA GANDHI LEFT TO& HOSTIL ROAD. LANDMARK; 393 DOCTOR PIXLEY KASEME STREET – ALONG DOCTOR PIXLEY KASEME STREET, RIGHT INTO MAHATMA GANDHI STREET, INTO ANTON LEMBEDE STREET, STRAIGHT INTO KHUZIMPI SHEZI ROAD, RIGHT INTO RICK TURNER AVENUE, TURN RIGHT INTO PRINCESS ALICE AVENUE TO DIBILEE HALL BUS STOP, HOWARD CAMPUS . RETURN FROM HOWARD CAMPUS JUBILEE HALL BUS STOP ALONG PRINCESS ALICE AVENUE, LEFT INTO RICK TURNER, LEFT INTO UMBILO, RIGHT INTO BEREA ROAD INTO DOCTOR PIXLEY KASEME STREET TO RESIDENCE AT393 DOCTOR PIXLEY KASEME STREET. RESERVOIR HEIGHTS; BUS STOP AT MOUNT BATTEN DRIVE LAYBY OPPOSITE POLICE STATION AND WINCHESTER ROAD-DOWN MT. BATTEN DRIVE, TURN RIGHT ON TO THE N2, LEFT ONTO THE N3, LEFT AT SHERWOOD OFF RAMP, FOLLOW KING CETSHWAYO HIGHWAY, TURN RIGHT INTO CATO MANOR GARDENS, LEFT INTO RICK TURNER ROAD, TURN RIGHT INTO PRINCESS ALICE AVENUE TO JUBILEE HALL BUS STOP, HOWARD. RETURN VIA SAME ROUTE. ASPARAVICTORIA HEIGHTS; AT204 YUSUF DADOO STREET, BUS STOP- DOWN YUSUF DADOO STREET, TURN RIGHT INTO ANTON LEMBEDE, STRAIGHT INTO KHUZIMPI SHEZI ROAD, RIGHT INTO RICK TURNER AVENUE, TURN RIGHT INTO PRINCESS ALICE AVENUE TO JUBILEE HALL BUS STOP, HOWARD CAMPUS. TOP, HOWARD CAMPUS JUBILEE BUS STOP ALONG PRINCESS ALICE AVENUE, LEFT INTO RICK TURNER, LEFT INTO UMBILO, RIGHT INTO BEREA ROAD LEFT INTO WARWICK AVENUE, RIGHT INTO ALICE STREET, RIGHT T0204 YUSUF DADOO STREET BUS STOP. DISNEY HEIGHTS; 201 SPARKS ROAD – FROM SPARKS ROAD LEFT TO RANDLES ROAD, KEEP RIGHT AT WATERFALL ROAD, TURN LEFT INTO KING CETSHWAYO HIGHWAY, FOLLOW ROAD TO THE RIGHT, TURN LEFT AT RICK TURNER ROAD, TURN RIGHT INTO PRINCESS ALICE AVENUE TO JUBILEE HALL BUS STOP, HOWARD CAMPUS. RETURN VIA SAME ROUTE. ESSENWOOD: - 234 ESSENWOOD ROAD – ALONG ESSENWOOD ROAD, TURN LEFT INTO VAUSE ROAD, RIGHT INTO OVERPORT DRIVE, TURN RIGHT INTO PROBLEM MKHIZE BECOMES BULWER, TURN RIGHT INTO RICK TURNER ROAD, TURN RIGHT INTO PRINCESS ALICE AVENUE, TO JUBILEE HALL BUS STOP, HOWARD CAMPUS. RETURN FROM HOWARD CAMPUS ALONG PRINCESS ALICE AVENUE, TURN LEFT INTO RICK TURNER, LEFT INTO UMBILO, LEFT INTO BEREA ROAD REI DRIV FROM HOWARD CAMPOS ALONG PRINCESS ALICE AVENUE, TORN LEFT INTO RICK TURNER, LEFT INTO UMBILO, LEFT INTO BEREA ROAD RIGHT TO 234 ESSENWOOD ROAD (RESIDENCE). DERBY STREET: 13 DERBY STREET – LEFT INTO DR. YUSUF DADOO STREET INTO ANTON LEMBEDE STREET, STRAIGHT INTO KHUZIMPI SHEZI ROAD, RIGHT INTO RICK TURNER AVENUE, TURN RIGHT INTO PRINCESS ALICE AVENUE TO JUBILEE HALL BUS STOP, HOWARD CAMPUS. RETURN FROM HOWARD CAMPUS ALONG PRINCESS ALICE AVENUE, TURN LEFT INTO RICK TURNER, LEFT INTO UMBILO ROAD, RIGHT INTO BEREA INTO WARWICK, TURN RIGHT INTO ALICE STREET, LEFT INTO ALBERT STREET, RIGHT T03 DERBY STREET. NEW COMPLEX: 44 BOWEN AVENUE – FROM BUS STOP ON BOWAN AVENUE, TURN RIGHT INTO GROSVENOR ROAD, TURN RIGHT INTO RICK TURNER. ROAD, TURN LEFT INTO PRICESS ALICE AVENUE TO JUBILEE HALL BUS STOP, HOWARD CAMPUS. RETURN VIA SAME ROUTE. WAKESLEIGH; 157 WAKESLEIGH ROAD – PICK-UP AT LAYBY NEXT TO THE RESIDENCE - ALONG WAKESLEIGH ROAD INTO VUSI MZIMELA ROAD, TURN RIGHT INTO RICK TURNER, TAKE FOURTH LEFT INTO PRINCESS ALIVE AVENUE, TO JUBILEE HALL BUS STOP, HOWARD CAMPUS RETURN VIA SAME ROUTE. INTERCAMPUS (WESTVILLE TO HOWARD) - FROM WESTVILLE CAMPUS FOLLOW UNIVERSITY ROAD, TURN RIGHT ONTO KING CETSHWAYO HIGHWAY, TURN RIGHT INTO VUSI MZIMELA ROAD, TURN LEFT INTO MARY THIPE STREET, TURN RIGHT INTO SPORT ROAD, TURN LEFT INTO DALE ROAD, TURN RIGHT INTO QUEEN ELIZABETH AVENUE, TURN RIGHT INTO GATE NO2 INTO HOWARD CAMPUS. RETURN VIA SAME ROUTE. NB. FOOT NOTE TO ALL ROUTES SPECIFIED IN THIS ANNEXURE: BETWEEN 18H00 AND 07H00 ALL ROUTES AS SPECIFIED IN THIS ANNEXURE, SHALL OPERATE ALONG THE PRESCRIBED ROUTES, TO AND FROM HOWARD COLLEGE ALONG RICK TURNER ROAD ONLY. BETWEEN 07H00 AND 18H00 ALL RESIDENCE ROUTES AS SPECIFIED IN THIS ANNEXURE, SHALL TERMINATE AND DEPART FROM THE JUBILEE HALL BUS STOP ONLY BUS STOP ONLY. CHARTER SERVICE IN TERMS OF SECTION 1 (VI) OF ACT 22, OF 2000: FROM PLACE OF BUSINESS AT 254 RICHMOND ROAD, MARIANHILL, PINETOWN FROM WHERE THE VEHICLE WILL BE DISPATCHED TO A PRE-ARRANGED PICK-UP POINT WITHIN THE PROVINCE OF KWAZULU-NATAL AND FROM SUCH A POINT TO POINTS WITHIN THE REPUBLIC OF SOUTH AFRICA AND RETURN TO THE PRE-ARRANGED PICK-UP POINTS. RENDER A "CHARTER SERVICE" AS CONTEMPLATED BY CHAPTER 1 OF ACT NO. 5, OF 2009: NATIONAL LAND TRANSPORT ACT,2009: MEANS A PUBLIC TRANSPORT SERVICE OPERATED BY ROAD INVOLVING THE HIRE OF A VEHICLE AND A DRIVER FOR A JOURNEY AT A CHARGE ARRANGED BEFOREHAND WITH THE OPERATOR, WHERE-IA NETWER THE OPERATOR, WHERE-(A) NEITHER THE OPERATOR, WHERE-(A) NEITHER THE OPERATOR NOR THE DRIVER CHARGES THE PASSENGERS INDIVIDUAL FARES; (B) THE PERSON HIRING THE SERVICE HAS THE RIGHT TO DECIDE THE ROUTE, DATE AND TIME OF TRAVEL ; AND (C) THE PASSENGERS ARE CONVEYED TO A COMMON DESTINATION. AND INCLUDES VEHICLES HIRED WITH DRIVERS CONTEMPLATED IN SECTION 67, OF ACT NO. 5, OF 2009: NATIONAL LAND TRANSPORT ACT,2009.

		transport Department: Transport Province of KwaZulu-Natal		GAZETTE LGKZNG15-2019-JUL REGION: ALL
1)	Application Nun	nber: APP0112649	2)	Gazette Number: LGKZNG15-2019-JUL
3)	Applicant: MAR ID NO. 1970/014 Association: NC		4)	Applicant Address: PO BOX 386 PINETOWN 3600
5)	Existing Licence ID NO. NOT APP	e Holder: NOT APPLICABLE PLICABLE	6)	Existing Licence Holder Address: NOT APPLICABLE
7)	Type of applicat	tion: NEW OPERATING LICENCE	8)	Operating Licence Number: NOTAVAILABLE
9)	Vehicle Type: Bl	S	10)	1 X 65 (SEATED) + 8 (STANDING)
11)	Region: DURBA	N CENTRAL		



transport Department:

Transport Province of KwaZulu-Natal

MARINPINE TRANSPORT (PTY) LTD TRADING AS OLYMPIC BUS LINES

KZPRERC2782673 - VARIOUS BUS ROUTES - MARINPINE TRANSPORT - UNIVERSITY ROUTES



REGION: ALL

ACUTT; 251 ANTON LEMBEDE STREET – (BUSES TO TERMINATE IN ANTON LEMBEDE ONLY) ALONG ANTON LEMBEDE INTO KHUZIMPI SHEZI ROAD (WILLIAMS ROAD) INTO SYDNEY ROAD, RIGHT INTO RICK TURNER AVENUE, TURN RIGHT INTO PRINCESS ALICE AVENUE TO JUBILEE HALL BUS STOP HOWARD CAMPUS HOWARD CAMPUS. RETURN FROM HOWARD CAMPUS JUBILEE HALL VIA PRINCESS ALICE AVENUE INTO RICK TURNER, LEFT INTO UMBILO ROAD, RIGHT INTO BEREA ROAD INTO WEST STREET RIGHT INTO MAHATMA GANDHI ROAD RIGHT INTO ANTON LEMBEDE TO TERMINATE A⁷251 ANTON LEMBEDE. ANCHOR / PARKLEIGH; 82 DIAKONIA STREET – TURN ONTO JOSEPH MDULI STREET, LEFT INTO ANTON LEMBEDE, STRAIGHT INTO KHUZIMPI SHEZI ROAD (WILLIAMS ROAD)INTO SYDNEY ROAD, RIGHT INTO RICK TURNER AVENUE, TURN RIGHT INTO PRINCESS ALICE AVENUE TO JUBILEE HALL BUS STOP, HOWARD CAMPUS. NOT THE ADDA AND A REPORT OF A AT 82 DIAKONA STREET AT 82 DIAKONA STREET. COLONIAL, 330 DOCTOR PIXLEY KASEME (WEST) STREET – ALONG PIXLEY KASEME, RIGHT INTO MAHATMA GANDHI ROAD, RIGHT INTO ANTON LEMBEDE, STRAIGHT INTO KHUZIMPI SHEZI ROAD, RIGHT INTO RICK TURNER AVENUE, TURN RIGHT INTO PRINCESS ALICE AVENUE TO JUBILEE HALL BUS STOP, HOWARD CAMPUS. RETURN FROM HOWARD CAMPUS JUBILEE HALL BUS STOP VIA PRINCESS ALICE AVENUE, LEFT INTO RICK TURNER, LEFT INTO UMBILO, RIGHT INTO BEREA INTO DOCTOR PIXLEY KASEME (WEST) STREET TO TERMINATE AT330 DOCTOR PIXLEY KASEME STREET. ESCOMBE / BEREA; 34 UMBILO ROAD – FROM TERMINUS 34 UMBILO ROAD, LEFT INTO BEREA STREET, LEFT INTO BULWER ROAD, RIGHT INTO RICK TURNER TURN RIGHT INTO PRINCESS ALICE AVENUE TO JUBILEE HALL BUS STOP, HOWARD CAMPUS. RETURN FROM HOWARD CAMPUS JUBILEE HALL BUS STOP VIA PRINCESS ALICE AVENUE, LEFT INTO BULWER ROAD, RIGHT INTO RICK TURNER TURN RIGHT INTO PRINCESS ALICE AVENUE TO JUBILEE HALL BUS STOP, HOWARD CAMPUS. RETURN FROM HOWARD CAMPUS JUBILEE HALL BUS STOP VIA PRINCESS ALICE AVENUE, LEFT INTO RICK TURNER, LEFT INTO UMBILO, TO TERMINATE AT341 UMBILO POAD RETURN FROM HOWARD CAMPUS JUBILEE HALL BUS STOP VIA PRINCESS ALICE AVENUE, LEFT INTO RICK TURNER, LEFT INTO UMBILO, TO TERMINATE AT34 UMBILO ROAD. CAMDEN; CORNER OF HUNT AND CHE GUEVARA STREET, BUS STOP – ALONG CHE GUEVARA ROAD, RIGHT INTO MAGWAZA MPHALALA, RIGHT INTO RICK TURNER ROAD, RIGHT INTO PRINCESS ALICE AVENUE TO JUBILEE HALL BUS STOP, HOWARD CAMPUS. RETURN FROM HOWARD CAMPUS JUBILEE HALL BUS STOP VIA PRINCESS ALICE AVENUE, LEFT INTO RICK TURNER, LEFT INTO UMBILO, LEFT INTO CHE GUEVARA STREET TO BUS STOP AT THE CORNER OF HUNT AND CHE GUEVARA STREET. SEABOARD; 57 ANTON LEMBEDE STREET – ALONG ANTON LEMBEDE STREET, STRAIGHT INTO KHUZIMPI SHEZI ROAD, RIGHT INTO RICK TURNER AVENUE, TURN RIGHT INTO PRINCESS ALICE AVENUE TO JUBILEE HALL BUS STOP, HOWARD CAMPUS. RETURN ROM HOWARD CAMPUS ALIOR AVENUE TO JUBILEE HALL BUS STOP, HOWARD CAMPUS. RETURN RIGHT INTO PRINCESS ALICE AVENUE TO JUBILEE HALL BUS STOP, HOWARD CAMPUS. INTO WEST STREET RIGHT INTO MAHATMA GANDHI ROAD RIGHT TO57 ANTON LEMBEDE STREET. SAN SABLE: 84 HOSPITAL ROAD – DOWN HOSPITAL ROAD, RIGHT TO57 ANTON LEMBEDE STREET. SAN SABLE: 84 HOSPITAL ROAD – DOWN HOSPITAL ROAD, RIGHT TINTO QASHANA KHUZWAYO, LEFT INTO ANTON LEMBEDE STREET, STRAIGHT INTO KHUIZIMPI SHEZI ROAD. RIGHT INTO RUNC TURNER AVENUE TURN RIGHT INTO GADD. RIGHT INTO BORD AND HINTO BARDA DOWN HOSPITAL ROAD. RIGHT INTO PRINCESS ALICE AVENUE TO ROAD, RIGHT TO57 ANTON LEMBEDE STREET. KHUZIMPI SHEZI ROAD, RIGHT INTO RICK TURNER AVENUE, TURN RIGHT INTO PRINCESS ALICE AVENUE TO JUBILEE HALL BUS STOP, HOWARD RETURN FROM HOWARD CAMPUS JUBILEE HALL BUS STOP ALONG PRINCESS ALIVE AVENUE LEFT INTI RICK TURNER, LEFT INTO UMBILO, RIGHT INTO BEREA ROAD INTO WEST STREET RIGHT INTO MAHATMA GANDHI LEFT TO& HOSTIL ROAD. LANDMARK; 393 DOCTOR PIXLEY KASEME STREET – ALONG DOCTOR PIXLEY KASEME STREET, RIGHT INTO MAHATMA GANDHI STREET, INTO ANTON LEMBEDE STREET, STRAIGHT INTO KHUZIMPI SHEZI ROAD, RIGHT INTO RICK TURNER AVENUE, TURN RIGHT INTO PRINCESS ALICE AVENUE TO DIBILEE HALL BUS STOP, HOWARD CAMPUS . RETURN FROM HOWARD CAMPUS JUBILEE HALL BUS STOP ALONG PRINCESS ALICE AVENUE, LEFT INTO RICK TURNER, LEFT INTO UMBILO, RIGHT INTO BEREA ROAD INTO DOCTOR PIXLEY KASEME STREET TO RESIDENCE AT393 DOCTOR PIXLEY KASEME STREET. RESERVOIR HEIGHTS; BUS STOP AT MOUNT BATTEN DRIVE LAYBY OPPOSITE POLICE STATION AND WINCHESTER ROAD-DOWN MT. BATTEN DRIVE, TURN RIGHT ON TO THE N2, LEFT ONTO THE N3, LEFT AT SHERWOOD OFF RAMP, FOLLOW KING CETSHWAYO HIGHWAY, TURN RIGHT INTO CATO MANOR GARDENS, LEFT INTO RICK TURNER ROAD, TURN RIGHT INTO PRINCESS ALICE AVENUE TO JUBILEE HALL BUS STOP, HOWARD. RETURN VIA SAME ROUTE. ASPARAVICTORIA HEIGHTS; AT204 YUSUF DADOO STREET, BUS STOP- DOWN YUSUF DADOO STREET, TURN RIGHT INTO ANTON LEMBEDE, STRAIGHT INTO KHUZIMPI SHEZI ROAD, RIGHT INTO RICK TURNER AVENUE, TURN RIGHT INTO PRINCESS ALICE AVENUE TO JUBILEE HALL BUS STOP, HOWARD CAMPUS.

TOP, HOWARD CAMPUS JUBILEE BUS STOP ALONG PRINCESS ALICE AVENUE, LEFT INTO RICK TURNER, LEFT INTO UMBILO, RIGHT INTO BEREA ROAD LEFT INTO WARWICK AVENUE, RIGHT INTO ALICE STREET, RIGHT T0204 YUSUF DADOO STREET BUS STOP. DISNEY HEIGHTS; 201 SPARKS ROAD – FROM SPARKS ROAD LEFT TO RANDLES ROAD, KEEP RIGHT AT WATERFALL ROAD, TURN LEFT INTO KING CETSHWAYO HIGHWAY, FOLLOW ROAD TO THE RIGHT, TURN LEFT AT RICK TURNER ROAD, TURN RIGHT INTO PRINCESS ALICE AVENUE TO JUBILEE HALL BUS STOP, HOWARD CAMPUS.

RETURN VIA SAME ROUTE. ESSENWOOD: - 234 ESSENWOOD ROAD – ALONG ESSENWOOD ROAD, TURN LEFT INTO VAUSE ROAD, RIGHT INTO OVERPORT DRIVE, TURN RIGHT INTO PROBLEM MKHIZE BECOMES BULWER, TURN RIGHT INTO RICK TURNER ROAD, TURN RIGHT INTO PRINCESS ALICE AVENUE, TO JUBILEE HALL

BUS STOP, HOWARD CAMPUS. RETURN FROM HOWARD CAMPUS ALONG PRINCESS ALICE AVENUE, TURN LEFT INTO RICK TURNER, LEFT INTO UMBILO, LEFT INTO BEREA ROAD

REI DRIV FROM HOWARD CAMPOS ALONG PRINCESS ALICE AVENUE, TORN LEFT INTO RICK TURNER, LEFT INTO UMBILO, LEFT INTO BEREA ROAD RIGHT TO 234 ESSENWOOD ROAD (RESIDENCE). DERBY STREET: 13 DERBY STREET – LEFT INTO DR. YUSUF DADOO STREET INTO ANTON LEMBEDE STREET, STRAIGHT INTO KHUZIMPI SHEZI ROAD, RIGHT INTO RICK TURNER AVENUE, TURN RIGHT INTO PRINCESS ALICE AVENUE TO JUBILEE HALL BUS STOP, HOWARD CAMPUS. RETURN FROM HOWARD CAMPUS ALONG PRINCESS ALICE AVENUE, TURN LEFT INTO RICK TURNER, LEFT INTO UMBILO ROAD, RIGHT INTO BEREA INTO WARWICK, TURN RIGHT INTO ALICE STREET, LEFT INTO ALBERT STREET, RIGHT T03 DERBY STREET. NEW COMPLEX: 44 BOWEN AVENUE – FROM BUS STOP ON BOWAN AVENUE, TURN RIGHT INTO GROSVENOR ROAD, TURN RIGHT INTO RICK TURNER.

ROAD, TURN LEFT INTO PRICESS ALICE AVENUE TO JUBILEE HALL BUS STOP, HOWARD CAMPUS. RETURN VIA SAME ROUTE. WAKESLEIGH; 157 WAKESLEIGH ROAD – PICK-UP AT LAYBY NEXT TO THE RESIDENCE - ALONG WAKESLEIGH ROAD INTO VUSI MZIMELA ROAD, TURN

RIGHT INTO RICK TURNER, TAKE FOURTH LEFT INTO PRINCESS ALIVE AVENUE, TO JUBILEE HALL BUS STOP, HOWARD CAMPUS RETURN VIA SAME ROUTE.

INTERCAMPUS (WESTVILLE TO HOWARD) - FROM WESTVILLE CAMPUS FOLLOW UNIVERSITY ROAD, TURN RIGHT ONTO KING CETSHWAYO HIGHWAY, TURN RIGHT INTO VUSI MZIMELA ROAD, TURN LEFT INTO MARY THIPE STREET, TURN RIGHT INTO SPORT ROAD, TURN LEFT INTO DALE ROAD, TURN RIGHT INTO QUEEN ELIZABETH AVENUE, TURN RIGHT INTO GATE NO2 INTO HOWARD CAMPUS. RETURN VIA SAME ROUTE.

NB. FOOT NOTE TO ALL ROUTES SPECIFIED IN THIS ANNEXURE:

BETWEEN 18H00 AND 07H00 ALL ROUTES AS SPECIFIED IN THIS ANNEXURE, SHALL OPERATE ALONG THE PRESCRIBED ROUTES, TO AND FROM HOWARD COLLEGE ALONG RICK TURNER ROAD ONLY.

BETWEEN 07H00 AND 18H00 ALL RESIDENCE ROUTES AS SPECIFIED IN THIS ANNEXURE, SHALL TERMINATE AND DEPART FROM THE JUBILEE HALL BUS STOP ONLY

BUS STOP ONLY. CHARTER SERVICE IN TERMS OF SECTION 1 (VI) OF ACT 22, OF 2000: FROM PLACE OF BUSINESS AT 254 RICHMOND ROAD, MARIANHILL, PINETOWN FROM WHERE THE VEHICLE WILL BE DISPATCHED TO A PRE-ARRANGED PICK-UP POINT WITHIN THE PROVINCE OF KWAZULU-NATAL AND FROM SUCH A POINT TO POINTS WITHIN THE REPUBLIC OF SOUTH AFRICA AND RETURN TO THE PRE-ARRANGED PICK-UP POINTS. RENDER A "CHARTER SERVICE" AS CONTEMPLATED BY CHAPTER 1 OF ACT NO. 5, OF 2009: NATIONAL LAND TRANSPORT ACT,2009: MEANS A PUBLIC TRANSPORT SERVICE OPERATED BY ROAD INVOLVING THE HIRE OF A VEHICLE AND A DRIVER FOR A JOURNEY AT A CHARGE ARRANGED BEFOREHAND WITH THE OPERATOR, WHERE-IAN NETWER THE OPERATOR, WHERE-

	transport Department: Transport Province of KwaZulu-Natal		GAZETTE LGKZNG15-2019-JUL REGION: ALL
1)	Application Number: APP0112653	2)	Gazette Number: LGKZNG15-2019-JUL
3)	Applicant: MARINPINE TRANSPORT (PTY) LTD ID NO. 1970/014849/07 Association: NOT AVAILABLE	4)	Applicant Address: PO BOX 386 PINETOWN 3600
5)	Existing Licence Holder: NOT APPLICABLE ID NO. NOT APPLICABLE	6)	Existing Licence Holder Address: NOT APPLICABLE
7)	Type of application: NEW OPERATING LICENCE	8)	Operating Licence Number: NOTAVAILABLE
9)	Vehicle Type: BUS	10)	1 X 65 (SEATED) + 8 (STANDING)
11)	Region: DURBAN CENTRAL		



transport Department: Transport

Province of KwaZulu-Natal

MARINPINE TRANSPORT (PTY) LTD TRADING AS OLYMPIC BUS LINES

KZPRERC2782673 - VARIOUS BUS ROUTES - MARINPINE TRANSPORT - UNIVERSITY ROUTES



REGION: ALL

ACUTT; 251 ANTON LEMBEDE STREET – (BUSES TO TERMINATE IN ANTON LEMBEDE ONLY) ALONG ANTON LEMBEDE INTO KHUZIMPI SHEZI ROAD (WILLIAMS ROAD) INTO SYDNEY ROAD, RIGHT INTO RICK TURNER AVENUE, TURN RIGHT INTO PRINCESS ALICE AVENUE TO JUBILEE HALL BUS STOP HOWARD CAMPUS HOWARD CAMPUS. RETURN FROM HOWARD CAMPUS JUBILEE HALL VIA PRINCESS ALICE AVENUE INTO RICK TURNER, LEFT INTO UMBILO ROAD, RIGHT INTO BEREA ROAD INTO WEST STREET RIGHT INTO MAHATMA GANDHI ROAD RIGHT INTO ANTON LEMBEDE TO TERMINATE A⁷251 ANTON LEMBEDE. ANCHOR / PARKLEIGH; 82 DIAKONIA STREET – TURN ONTO JOSEPH MDULI STREET, LEFT INTO ANTON LEMBEDE, STRAIGHT INTO KHUZIMPI SHEZI ROAD (WILLIAMS ROAD)INTO SYDNEY ROAD, RIGHT INTO RICK TURNER AVENUE, TURN RIGHT INTO PRINCESS ALICE AVENUE TO JUBILEE HALL BUS STOP, HOWARD CAMPUS. NOT THE ADDA AND A REPORT OF A AT 82 DIAKONA STREET AT 82 DIAKONA STREET. COLONIAL, 330 DOCTOR PIXLEY KASEME (WEST) STREET – ALONG PIXLEY KASEME, RIGHT INTO MAHATMA GANDHI ROAD, RIGHT INTO ANTON LEMBEDE, STRAIGHT INTO KHUZIMPI SHEZI ROAD, RIGHT INTO RICK TURNER AVENUE, TURN RIGHT INTO PRINCESS ALICE AVENUE TO JUBILEE HALL BUS STOP, HOWARD CAMPUS. RETURN FROM HOWARD CAMPUS JUBILEE HALL BUS STOP VIA PRINCESS ALICE AVENUE, LEFT INTO RICK TURNER, LEFT INTO UMBILO, RIGHT INTO BEREA INTO DOCTOR PIXLEY KASEME (WEST) STREET TO TERMINATE AT330 DOCTOR PIXLEY KASEME STREET. ESCOMBE / BEREA; 34 UMBILO ROAD – FROM TERMINUS 34 UMBILO ROAD, LEFT INTO BEREA STREET, LEFT INTO BULWER ROAD, RIGHT INTO RICK TURNER TURN RIGHT INTO PRINCESS ALICE AVENUE TO JUBILEE HALL BUS STOP, HOWARD CAMPUS. RETURN FROM HOWARD CAMPUS JUBILEE HALL BUS STOP VIA PRINCESS ALICE AVENUE, LEFT INTO BULWER ROAD, RIGHT INTO RICK TURNER TURN RIGHT INTO PRINCESS ALICE AVENUE TO JUBILEE HALL BUS STOP, HOWARD CAMPUS. RETURN FROM HOWARD CAMPUS JUBILEE HALL BUS STOP VIA PRINCESS ALICE AVENUE, LEFT INTO RICK TURNER, LEFT INTO UMBILO, TO TERMINATE AT341 UMBILO POAD RETURN FROM HOWARD CAMPUS JUBILEE HALL BUS STOP VIA PRINCESS ALICE AVENUE, LEFT INTO RICK TURNER, LEFT INTO UMBILO, TO TERMINATE AT34 UMBILO ROAD. CAMDEN; CORNER OF HUNT AND CHE GUEVARA STREET, BUS STOP – ALONG CHE GUEVARA ROAD, RIGHT INTO MAGWAZA MPHALALA, RIGHT INTO RICK TURNER ROAD, RIGHT INTO PRINCESS ALICE AVENUE TO JUBILEE HALL BUS STOP, HOWARD CAMPUS. RETURN FROM HOWARD CAMPUS JUBILEE HALL BUS STOP VIA PRINCESS ALICE AVENUE, LEFT INTO RICK TURNER, LEFT INTO UMBILO, LEFT INTO CHE GUEVARA STREET TO BUS STOP AT THE CORNER OF HUNT AND CHE GUEVARA STREET. SEABOARD; 57 ANTON LEMBEDE STREET – ALONG ANTON LEMBEDE STREET, STRAIGHT INTO KHUZIMPI SHEZI ROAD, RIGHT INTO RICK TURNER AVENUE, TURN RIGHT INTO PRINCESS ALICE AVENUE TO JUBILEE HALL BUS STOP, HOWARD CAMPUS. RETURN ROM HOWARD CAMPUS ALIOR AVENUE TO JUBILEE HALL BUS STOP, HOWARD CAMPUS. RETURN RIGHT INTO PRINCESS ALICE AVENUE TO JUBILEE HALL BUS STOP, HOWARD CAMPUS. INTO WEST STREET RIGHT INTO MAHATMA GANDHI ROAD RIGHT TO57 ANTON LEMBEDE STREET. SAN SABLE: 84 HOSPITAL ROAD – DOWN HOSPITAL ROAD, RIGHT TO57 ANTON LEMBEDE STREET. SAN SABLE: 84 HOSPITAL ROAD – DOWN HOSPITAL ROAD, RIGHT TINTO QASHANA KHUZWAYO, LEFT INTO ANTON LEMBEDE STREET, STRAIGHT INTO KHUIZIMPI SHEZI ROAD. RIGHT INTO RUNC TURNER AVENUE TURN RIGHT INTO GADD. RIGHT INTO BORD AND HINTO BARDA AND RUCH AVENUE TO JUBILE AVENUE TO ROAD. RIGHT INTO PRINCESS ALICE AVENUE TO STANTON LEMBEDE STREET. KHUZIMPI SHEZI ROAD, RIGHT INTO RICK TURNER AVENUE, TURN RIGHT INTO PRINCESS ALICE AVENUE TO JUBILEE HALL BUS STOP, HOWARD RETURN FROM HOWARD CAMPUS JUBILEE HALL BUS STOP ALONG PRINCESS ALIVE AVENUE LEFT INTI RICK TURNER, LEFT INTO UMBILO, RIGHT INTO BEREA ROAD INTO WEST STREET RIGHT INTO MAHATMA GANDHI LEFT T084 HOSPITAL ROAD. LANDMARK; 393 DOCTOR PIXLEY KASEME STREET – ALONG DOCTOR PIXLEY KASEME STREET, RIGHT INTO MAHATMA GANDHI STREET, INTO ANTON LEMBEDE STREET, STRAIGHT INTO KHUZIMPI SHEZI ROAD, RIGHT INTO RICK TURNER AVENUE, TURN RIGHT INTO PRINCESS ALICE AVENUE TO DIBILEE HALL BUS STOP, HOWARD CAMPUS . RETURN FROM HOWARD CAMPUS JUBILEE HALL BUS STOP ALONG PRINCESS ALICE AVENUE, LEFT INTO RICK TURNER, LEFT INTO UMBILO, RIGHT INTO BEREA ROAD INTO DOCTOR PIXLEY KASEME STREET TO RESIDENCE AT393 DOCTOR PIXLEY KASEME STREET. RESERVOIR HEIGHTS; BUS STOP AT MOUNT BATTEN DRIVE LAYBY OPPOSITE POLICE STATION AND WINCHESTER ROAD-DOWN MT. BATTEN DRIVE, TURN RIGHT ON TO THE N2, LEFT ONTO THE N3, LEFT AT SHERWOOD OFF RAMP, FOLLOW KING CETSHWAYO HIGHWAY, TURN RIGHT INTO CATO MANOR GARDENS, LEFT INTO RICK TURNER ROAD, TURN RIGHT INTO PRINCESS ALICE AVENUE TO JUBILEE HALL BUS STOP, HOWARD. RETURN VIA SAME ROUTE. ASPARAVICTORIA HEIGHTS; AT204 YUSUF DADOO STREET, BUS STOP- DOWN YUSUF DADOO STREET, TURN RIGHT INTO ANTON LEMBEDE, STRAIGHT INTO KHUZIMPI SHEZI ROAD, RIGHT INTO RICK TURNER AVENUE, TURN RIGHT INTO PRINCESS ALICE AVENUE TO JUBILEE HALL BUS STOP, HOWARD CAMPUS. TOP, HOWARD CAMPUS JUBILEE BUS STOP ALONG PRINCESS ALICE AVENUE, LEFT INTO RICK TURNER, LEFT INTO UMBILO, RIGHT INTO BEREA ROAD LEFT INTO WARWICK AVENUE, RIGHT INTO ALICE STREET, RIGHT T0204 YUSUF DADOO STREET BUS STOP. DISNEY HEIGHTS; 201 SPARKS ROAD – FROM SPARKS ROAD LEFT TO RANDLES ROAD, KEEP RIGHT AT WATERFALL ROAD, TURN LEFT INTO KING CETSHWAYO HIGHWAY, FOLLOW ROAD TO THE RIGHT, TURN LEFT AT RICK TURNER ROAD, TURN RIGHT INTO PRINCESS ALICE AVENUE TO JUBILEE HALL BUS STOP, HOWARD CAMPUS. RETURN VIA SAME ROUTE. ESSENWOOD: - 234 ESSENWOOD ROAD – ALONG ESSENWOOD ROAD, TURN LEFT INTO VAUSE ROAD, RIGHT INTO OVERPORT DRIVE, TURN RIGHT INTO PROBLEM MKHIZE BECOMES BULWER, TURN RIGHT INTO RICK TURNER ROAD, TURN RIGHT INTO PRINCESS ALICE AVENUE, TO JUBILEE HALL BUS STOP, HOWARD CAMPUS. RETURN FROM HOWARD CAMPUS ALONG PRINCESS ALICE AVENUE, TURN LEFT INTO RICK TURNER, LEFT INTO UMBILO, LEFT INTO BEREA ROAD

REI DRIV FROM HOWARD CAMPOS ALONG PRINCESS ALICE AVENUE, TORN LEFT INTO RICK TURNER, LEFT INTO UMBILO, LEFT INTO BEREA ROAD RIGHT TO 234 ESSENWOOD ROAD (RESIDENCE). DERBY STREET: 13 DERBY STREET – LEFT INTO DR. YUSUF DADOO STREET INTO ANTON LEMBEDE STREET, STRAIGHT INTO KHUZIMPI SHEZI ROAD, RIGHT INTO RICK TURNER AVENUE, TURN RIGHT INTO PRINCESS ALICE AVENUE TO JUBILEE HALL BUS STOP, HOWARD CAMPUS. RETURN FROM HOWARD CAMPUS ALONG PRINCESS ALICE AVENUE, TURN LEFT INTO RICK TURNER, LEFT INTO UMBILO ROAD, RIGHT INTO BEREA INTO WARWICK, TURN RIGHT INTO ALICE STREET, LEFT INTO ALBERT STREET, RIGHT T03 DERBY STREET. NEW COMPLEX: 44 BOWEN AVENUE – FROM BUS STOP ON BOWAN AVENUE, TURN RIGHT INTO GROSVENOR ROAD, TURN RIGHT INTO RICK TURNER.

ROAD, TURN LEFT INTO PRICESS ALICE AVENUE TO JUBILEE HALL BUS STOP, HOWARD CAMPUS. RETURN VIA SAME ROUTE. WAKESLEIGH; 157 WAKESLEIGH ROAD – PICK-UP AT LAYBY NEXT TO THE RESIDENCE - ALONG WAKESLEIGH ROAD INTO VUSI MZIMELA ROAD, TURN

RIGHT INTO RICK TURNER, TAKE FOURTH LEFT INTO PRINCESS ALIVE AVENUE, TO JUBILEE HALL BUS STOP, HOWARD CAMPUS RETURN VIA SAME ROUTE.

INTERCAMPUS (WESTVILLE TO HOWARD) - FROM WESTVILLE CAMPUS FOLLOW UNIVERSITY ROAD, TURN RIGHT ONTO KING CETSHWAYO HIGHWAY, TURN RIGHT INTO VUSI MZIMELA ROAD, TURN LEFT INTO MARY THIPE STREET, TURN RIGHT INTO SPORT ROAD, TURN LEFT INTO DALE ROAD, TURN RIGHT INTO QUEEN ELIZABETH AVENUE, TURN RIGHT INTO GATE NO2 INTO HOWARD CAMPUS. RETURN VIA SAME ROUTE.

NB. FOOT NOTE TO ALL ROUTES SPECIFIED IN THIS ANNEXURE:

BETWEEN 18H00 AND 07H00 ALL ROUTES AS SPECIFIED IN THIS ANNEXURE, SHALL OPERATE ALONG THE PRESCRIBED ROUTES, TO AND FROM HOWARD COLLEGE ALONG RICK TURNER ROAD ONLY.

BETWEEN 07H00 AND 18H00 ALL RESIDENCE ROUTES AS SPECIFIED IN THIS ANNEXURE, SHALL TERMINATE AND DEPART FROM THE JUBILEE HALL BUS STOP ONLY

BUS STOP ONLY. CHARTER SERVICE IN TERMS OF SECTION 1 (VI) OF ACT 22, OF 2000: FROM PLACE OF BUSINESS AT 254 RICHMOND ROAD, MARIANHILL, PINETOWN FROM WHERE THE VEHICLE WILL BE DISPATCHED TO A PRE-ARRANGED PICK-UP POINT WITHIN THE PROVINCE OF KWAZULU-NATAL AND FROM SUCH A POINT TO POINTS WITHIN THE REPUBLIC OF SOUTH AFRICA AND RETURN TO THE PRE-ARRANGED PICK-UP POINTS. RENDER A "CHARTER SERVICE" AS CONTEMPLATED BY CHAPTER 1 OF ACT NO. 5, OF 2009: NATIONAL LAND TRANSPORT ACT,2009: MEANS A PUBLIC TRANSPORT SERVICE OPERATED BY ROAD INVOLVING THE HIRE OF A VEHICLE AND A DRIVER FOR A JOURNEY AT A CHARGE ARRANGED BEFOREHAND WITH THE OPERATOR, WHERE-IAN NETWER THE OPERATOR, WHERE-

	Depart Transp			GAZETTE LGKZNG15-2019-JUL REGION: ALL
1)	Application Number: APP	0112654	2)	Gazette Number: LGKZNG15-2019-JUL
3)	Applicant: MARINPINE TR ID NO. 1970/014849/07 Association: NOT AVAILA	. ,	4)	Applicant Address: PO BOX 386 PINETOWN 3600
5)	Existing Licence Holder: 1 ID NO. NOT APPLICABLE	NOT APPLICABLE	6)	Existing Licence Holder Address: NOT APPLICABLE
7)	Type of application: NEW	OPERATING LICENCE	8)	Operating Licence Number: NOTAVAILABLE
9) 11)	Vehicle Type: BUS Region: DURBAN CENTR/	AL	10)	1 X 65 (SEATED) + 8 (STANDING)



transport Department:

Transport



REGION: ALL

Province of KwaZulu-Natal

12.1 KZPRERC2782673 - VARIOUS BUS ROUTES - MARINPINE TRANSPORT - UNIVERSITY ROUTES

MARINPINE TRANSPORT (PTY) LTD TRADING AS OLYMPIC BUS LINES

ACUTT; 251 ANTON LEMBEDE STREET – (BUSES TO TERMINATE IN ANTON LEMBEDE ONLY) ALONG ANTON LEMBEDE INTO KHUZIMPI SHEZI ROAD (WILLIAMS ROAD) INTO SYDNEY ROAD, RIGHT INTO RICK TURNER AVENUE, TURN RIGHT INTO PRINCESS ALICE AVENUE TO JUBILEE HALL BUS STOP HOWARD CAMPUS

HOWARD CAMPUS. RETURN FROM HOWARD CAMPUS JUBILEE HALL VIA PRINCESS ALICE AVENUE INTO RICK TURNER, LEFT INTO UMBILO ROAD, RIGHT INTO BEREA ROAD INTO WEST STREET RIGHT INTO MAHATMA GANDHI ROAD RIGHT INTO ANTON LEMBEDE TO TERMINATE A⁷251 ANTON LEMBEDE. ANCHOR / PARKLEIGH; 82 DIAKONIA STREET – TURN ONTO JOSEPH MDULI STREET, LEFT INTO ANTON LEMBEDE, STRAIGHT INTO KHUZIMPI SHEZI ROAD (WILLIAMS ROAD)INTO SYDNEY ROAD, RIGHT INTO RICK TURNER AVENUE, TURN RIGHT INTO PRINCESS ALICE AVENUE TO JUBILEE HALL BUS STOP, HOWARD CAMPUS.

NOT THE ADDA ON TH AT 82 DIAKONA STREET

AT 82 DIAKONA STREET. COLONIAL, 330 DOCTOR PIXLEY KASEME (WEST) STREET – ALONG PIXLEY KASEME, RIGHT INTO MAHATMA GANDHI ROAD, RIGHT INTO ANTON LEMBEDE, STRAIGHT INTO KHUZIMPI SHEZI ROAD, RIGHT INTO RICK TURNER AVENUE, TURN RIGHT INTO PRINCESS ALICE AVENUE TO JUBILEE HALL BUS STOP, HOWARD CAMPUS. RETURN FROM HOWARD CAMPUS JUBILEE HALL BUS STOP VIA PRINCESS ALICE AVENUE, LEFT INTO RICK TURNER, LEFT INTO UMBILO, RIGHT INTO BEREA INTO DOCTOR PIXLEY KASEME (WEST) STREET TO TERMINATE AT330 DOCTOR PIXLEY KASEME STREET. ESCOMBE / BEREA; 34 UMBILO ROAD – FROM TERMINUS 34 UMBILO ROAD, LEFT INTO BEREA STREET, LEFT INTO BULWER ROAD, RIGHT INTO RICK TURNER TURN RIGHT INTO PRINCESS ALICE AVENUE TO JUBILEE HALL BUS STOP, HOWARD CAMPUS. RETURN FROM HOWARD CAMPUS JUBILEE HALL BUS STOP VIA PRINCESS ALICE AVENUE, LEFT INTO BULWER ROAD, RIGHT INTO RICK TURNER TURN RIGHT INTO PRINCESS ALICE AVENUE TO JUBILEE HALL BUS STOP, HOWARD CAMPUS. RETURN FROM HOWARD CAMPUS JUBILEE HALL BUS STOP VIA PRINCESS ALICE AVENUE, LEFT INTO RICK TURNER, LEFT INTO UMBILO, TO TERMINATE AT341 UMBILO POAD

RETURN FROM HOWARD CAMPUS JUBILEE HALL BUS STOP VIA PRINCESS ALICE AVENUE, LEFT INTO RICK TURNER, LEFT INTO UMBILO, TO TERMINATE AT34 UMBILO ROAD. CAMDEN; CORNER OF HUNT AND CHE GUEVARA STREET, BUS STOP – ALONG CHE GUEVARA ROAD, RIGHT INTO MAGWAZA MPHALALA, RIGHT INTO RICK TURNER ROAD, RIGHT INTO PRINCESS ALICE AVENUE TO JUBILEE HALL BUS STOP, HOWARD CAMPUS. RETURN FROM HOWARD CAMPUS JUBILEE HALL BUS STOP VIA PRINCESS ALICE AVENUE, LEFT INTO RICK TURNER, LEFT INTO UMBILO, LEFT INTO CHE GUEVARA STREET TO BUS STOP AT THE CORNER OF HUNT AND CHE GUEVARA STREET. SEABOARD; 57 ANTON LEMBEDE STREET – ALONG ANTON LEMBEDE STREET , STRAIGHT INTO KHUZIMPI SHEZI ROAD, RIGHT INTO RICK TURNER AVENUE, TURN RIGHT INTO PRINCESS ALICE AVENUE TO JUBILEE HALL BUS STOP, HOWARD CAMPUS. RETURN ROM HOWARD CAMPUS ALIOR AVENUE TO JUBILEE HALL BUS STOP, HOWARD CAMPUS. RETURN RIGHT INTO PRINCESS ALICE AVENUE TO JUBILEE HALL BUS STOP, HOWARD CAMPUS. INTO WEST STREET RIGHT INTO MAHATMA GANDHI ROAD RIGHT TO57 ANTON LEMBEDE STREET. SAN SABLE: 84 HOSPITAL ROAD – DOWN HOSPITAL ROAD, RIGHT TO57 ANTON LEMBEDE STREET. SAN SABLE: 84 HOSPITAL ROAD – DOWN HOSPITAL ROAD, RIGHT TINTO QASHANA KHUZWAYO, LEFT INTO ANTON LEMBEDE STREET, STRAIGHT INTO KHUIZIMPI SHEZI ROAD. RIGHT INTO RUNC TURNER AVENUE TURN RIGHT INTO GAD RIGHT INTO GADAD. RIGHT INTO PRINCESS ALICE AVENUE, TURN RIGHT INTO ANTON LEMBEDE STREET.

KHUZIMPI SHEZI ROAD, RIGHT INTO RICK TURNER AVENUE, TURN RIGHT INTO PRINCESS ALICE AVENUE TO JUBILEE HALL BUS STOP, HOWARD

RETURN FROM HOWARD CAMPUS JUBILEE HALL BUS STOP ALONG PRINCESS ALIVE AVENUE LEFT INTI RICK TURNER, LEFT INTO UMBILO, RIGHT INTO BEREA ROAD INTO WEST STREET RIGHT INTO MAHATMA GANDHI LEFT TO& HOSTIL ROAD. LANDMARK; 393 DOCTOR PIXLEY KASEME STREET – ALONG DOCTOR PIXLEY KASEME STREET, RIGHT INTO MAHATMA GANDHI STREET, INTO ANTON LEMBEDE STREET, STRAIGHT INTO KHUZIMPI SHEZI ROAD, RIGHT INTO RICK TURNER AVENUE, TURN RIGHT INTO PRINCESS ALICE AVENUE TO

DIBILEE HALL BUS STOP, HOWARD CAMPUS . RETURN FROM HOWARD CAMPUS JUBILEE HALL BUS STOP ALONG PRINCESS ALICE AVENUE, LEFT INTO RICK TURNER, LEFT INTO UMBILO, RIGHT

INTO BEREA ROAD INTO DOCTOR PIXLEY KASEME STREET TO RESIDENCE AT393 DOCTOR PIXLEY KASEME STREET. RESERVOIR HEIGHTS; BUS STOP AT MOUNT BATTEN DRIVE LAYBY OPPOSITE POLICE STATION AND WINCHESTER ROAD-DOWN MT. BATTEN DRIVE, TURN RIGHT ON TO THE N2, LEFT ONTO THE N3, LEFT AT SHERWOOD OFF RAMP, FOLLOW KING CETSHWAYO HIGHWAY, TURN RIGHT INTO CATO MANOR GARDENS, LEFT INTO RICK TURNER ROAD, TURN RIGHT INTO PRINCESS ALICE AVENUE TO JUBILEE HALL BUS STOP, HOWARD. RETURN VIA SAME ROUTE.

ASPARAVICTORIA HEIGHTS; AT204 YUSUF DADOO STREET, BUS STOP- DOWN YUSUF DADOO STREET, TURN RIGHT INTO ANTON LEMBEDE, STRAIGHT INTO KHUZIMPI SHEZI ROAD, RIGHT INTO RICK TURNER AVENUE, TURN RIGHT INTO PRINCESS ALICE AVENUE TO JUBILEE HALL BUS STOP, HOWARD CAMPUS.

TOP, HOWARD CAMPUS JUBILEE BUS STOP ALONG PRINCESS ALICE AVENUE, LEFT INTO RICK TURNER, LEFT INTO UMBILO, RIGHT INTO BEREA ROAD LEFT INTO WARWICK AVENUE, RIGHT INTO ALICE STREET, RIGHT T0204 YUSUF DADOO STREET BUS STOP. DISNEY HEIGHTS; 201 SPARKS ROAD – FROM SPARKS ROAD LEFT TO RANDLES ROAD, KEEP RIGHT AT WATERFALL ROAD, TURN LEFT INTO KING CETSHWAYO HIGHWAY, FOLLOW ROAD TO THE RIGHT, TURN LEFT AT RICK TURNER ROAD, TURN RIGHT INTO PRINCESS ALICE AVENUE TO JUBILEE HALL BUS STOP, HOWARD CAMPUS.

RETURN VIA SAME ROUTE. ESSENWOOD: - 234 ESSENWOOD ROAD – ALONG ESSENWOOD ROAD, TURN LEFT INTO VAUSE ROAD, RIGHT INTO OVERPORT DRIVE, TURN RIGHT INTO PROBLEM MKHIZE BECOMES BULWER, TURN RIGHT INTO RICK TURNER ROAD, TURN RIGHT INTO PRINCESS ALICE AVENUE, TO JUBILEE HALL

BUS STOP, HOWARD CAMPUS. RETURN FROM HOWARD CAMPUS ALONG PRINCESS ALICE AVENUE, TURN LEFT INTO RICK TURNER, LEFT INTO UMBILO, LEFT INTO BEREA ROAD

REI DRIV FROM HOWARD CAMPOS ALONG PRINCESS ALICE AVENUE, TORN LEFT INTO RICK TURNER, LEFT INTO UMBILO, LEFT INTO BEREA ROAD RIGHT TO 234 ESSENWOOD ROAD (RESIDENCE). DERBY STREET: 13 DERBY STREET – LEFT INTO DR. YUSUF DADOO STREET INTO ANTON LEMBEDE STREET, STRAIGHT INTO KHUZIMPI SHEZI ROAD, RIGHT INTO RICK TURNER AVENUE, TURN RIGHT INTO PRINCESS ALICE AVENUE TO JUBILEE HALL BUS STOP, HOWARD CAMPUS. RETURN FROM HOWARD CAMPUS ALONG PRINCESS ALICE AVENUE, TURN LEFT INTO RICK TURNER, LEFT INTO UMBILO ROAD, RIGHT INTO BEREA INTO WARWICK, TURN RIGHT INTO ALICE STREET, LEFT INTO ALBERT STREET, RIGHT T03 DERBY STREET. NEW COMPLEX: 44 BOWEN AVENUE – FROM BUS STOP ON BOWAN AVENUE, TURN RIGHT INTO GROSVENOR ROAD, TURN RIGHT INTO RICK TURNER.

ROAD, TURN LEFT INTO PRICESS ALICE AVENUE TO JUBILEE HALL BUS STOP, HOWARD CAMPUS. RETURN VIA SAME ROUTE. WAKESLEIGH; 157 WAKESLEIGH ROAD – PICK-UP AT LAYBY NEXT TO THE RESIDENCE - ALONG WAKESLEIGH ROAD INTO VUSI MZIMELA ROAD, TURN

RIGHT INTO RICK TURNER, TAKE FOURTH LEFT INTO PRINCESS ALIVE AVENUE, TO JUBILEE HALL BUS STOP, HOWARD CAMPUS RETURN VIA SAME ROUTE.

INTERCAMPUS (WESTVILLE TO HOWARD) - FROM WESTVILLE CAMPUS FOLLOW UNIVERSITY ROAD, TURN RIGHT ONTO KING CETSHWAYO HIGHWAY, TURN RIGHT INTO VUSI MZIMELA ROAD, TURN LEFT INTO MARY THIPE STREET, TURN RIGHT INTO SPORT ROAD, TURN LEFT INTO DALE ROAD, TURN RIGHT INTO QUEEN ELIZABETH AVENUE, TURN RIGHT INTO GATE NO2 INTO HOWARD CAMPUS. RETURN VIA SAME ROUTE.

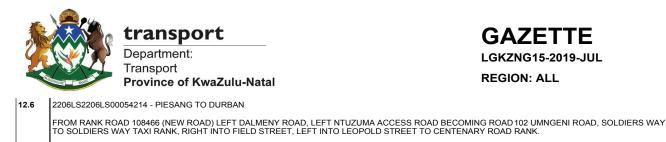
NB. FOOT NOTE TO ALL ROUTES SPECIFIED IN THIS ANNEXURE:

BETWEEN 18H00 AND 07H00 ALL ROUTES AS SPECIFIED IN THIS ANNEXURE, SHALL OPERATE ALONG THE PRESCRIBED ROUTES, TO AND FROM HOWARD COLLEGE ALONG RICK TURNER ROAD ONLY.

BETWEEN 07H00 AND 18H00 ALL RESIDENCE ROUTES AS SPECIFIED IN THIS ANNEXURE, SHALL TERMINATE AND DEPART FROM THE JUBILEE HALL BUS STOP ONLY

BUS STOP ONLY. CHARTER SERVICE IN TERMS OF SECTION 1 (VI) OF ACT 22, OF 2000: FROM PLACE OF BUSINESS AT 254 RICHMOND ROAD, MARIANHILL, PINETOWN FROM WHERE THE VEHICLE WILL BE DISPATCHED TO A PRE-ARRANGED PICK-UP POINT WITHIN THE PROVINCE OF KWAZULU-NATAL AND FROM SUCH A POINT TO POINTS WITHIN THE REPUBLIC OF SOUTH AFRICA AND RETURN TO THE PRE-ARRANGED PICK-UP POINTS. RENDER A "CHARTER SERVICE" AS CONTEMPLATED BY CHAPTER 1 OF ACT NO. 5, OF 2009: NATIONAL LAND TRANSPORT ACT,2009: MEANS A PUBLIC TRANSPORT SERVICE OPERATED BY ROAD INVOLVING THE HIRE OF A VEHICLE AND A DRIVER FOR A JOURNEY AT A CHARGE ARRANGED BEFOREHAND WITH THE OPERATOR, WHERE-IA NETWER THE OPERATOR, WHERE-

×.	× 19			
3		transport		GAZETTE
- 9		Department:		LGKZNG15-2019-JUL
4	ALLER STORE	Transport Province of KwaZulu-Natal		REGION: ALL
1)	Application Nun	nber: APP0112885	2)	Gazette Number: LGKZNG15-2019-JUL
3)	Applicant: N KH		4)	Applicant Address:
	ID NO. 81080609 Association: PIE	ESANG RIVER TRANSPORT SERVICES		10 PALMBROOK BROOKDALE
				PHOENIX 4068
5)		e Holder: ZMI KHUZWAYO	6)	Existing Licence Holder Address:
	ID NO. 69011753	335085		PO BOX25299 GATEWAY
				KWAZULU NATAL KWA-ZULU NATAL
				4321
7)	Vehicle Type: N		8)	Operating Licence Number: LKNKZN0123209 1 X 15 (SEATED) + 0 (STANDING)
9) 11)	Region: GREAT		10)	TX 15 (SEATED) + 0 (STANDING)
12.1		0054209 - UMDLOTI TO DURBAN		
	FROM APPROVE	ED RANK ON M27 (PREVIOUSLY ROAD 96) AT CALTEX GAR	AGE, M27	TO AN
	ON-RAMP M4 SC	DUTH, LEFT M4 SOUTH UMHLANGA ROCKS DRIVE, LIGHTH	OUSE RO	AD, LEFT TANNAGER WAY, LAGOON DRIVE, LIGHTHOUSE ROAD STREET, RIGHT WARWICK AVENUE, RIGHT ALICE STREET, RIGHT
	GREY STREET, I	PRINCE EDWARD STREET TAXI RANK AND RETURN, LEFT VERSE DIRECTION.	FIELD ST	REET, RIGHT OLD FORT ROAD, LEFT M, HENCE ALONG THE SAME
12.2	2206LS2206LS00	0054210 - WATERLOO TO DURBAN		
	TO ROAD M27, N		Γ, RIGHT I	DAD, STIFANOT ROAD20214, PYTHON ROAD, WOODPECKER ROAD NTO ORDINANCE ROAD, INTO LEOPOLD STREET, RIGHT INTO ALICE NK.
		MON ROAD 2028, CROCODILE ROAD, PLUM STREET 20108		LOVISA ROAD, ROAD 20214, STIFANOT ROAD, ROAD 20114, LILLY TO M4 OFF – RAMP SOUTH ALONG M4 TO $$ -
	UMHLANGA ROO M4 SOUTH.	CKS OFF-RAMP LEFT UMHLANGA ROCKS DRIVE, BECOMIN	IG LIGHTH	IOUSE ROAD, TANNAGER WAY, LAGOON DRIVE, LIGHTHOUSE ROAE
	SECOND ALTER	NATIVE.		
	AVENUE, RIGHT		G M4 INTO	JE, AND TURN AROUND AT THE TAXI RANK ON ARMSTRONG STANGER STREET, RIGHT ORDINANCE ROAD, INTO LEOPOLD ET, LEFT INTO PRINCE ALFRED STREET TAXI RANK.
	RETURN ROUTE	<u>.</u>		
	ALONG THE ALT	ERNATIVES SET OUT ABOVE IN REVERSE.	OLD FORT	ROAD, LEFT INTO STANGER STREET INTO M AND PROCEED
12.3		0054211 - WATERLOO TO VERULAM		
	ROAD TO M27 A (B). FROM APPR	LONG M27 TO THE TAXI RANK IN IRELAND STREET AND R	ETURN AL	250, ROAD 2026, LOVISA ROAD, 2028, CROCODILE ROAD, PLUM
	FIRST ALTERNA	TIVE		
		THE ROUTES AS SET OUT IN PARAGRAPHS (A) AND (B) ALC RELAND STREET TAXI RANK AND RETURN ALONG THE SA		TO LOTUS ROAD, TEMPLE VALLEY, GARLAND STREET, MOSS E.
	SECOND ALTER	NATIVE		
		ANK PROCEED TO SOUTH RIDGE, WATERLOO MPA WAYE	RIDGE, M2	7 TO WATERLOO.
12.4		0054212 - WATERLOO TO PHOENIX PLAZA		
	RÓAD TO M27 T			ER ROAD, STIFANAT ROAD20214, PYTHON ROAD, WOODPECKER Y, PROCEED ALONG PHOENIX HIGHWAY TO PHOENIX PLAZA TAXI
	20113, LEMON R	OVED TAXI RANK IN MDENI ROAD, CROCODILE ROAD, TO OAD 2028, CROCODILE ROAD, PLUM STREET ON M27 TO I IG PHOENIX P1929 TAXI RANK AND RETURN ALONG THE S	M4 ON RA	6, LOVISA ROAD 20214, STIFANAT ROAD, ROAD 20114, LILLY ROAD MP SOUTH TO R79, OTTAWA R102 TO PHOENIX HIGHWAY, TE.
12.5	2206LS2206LS00	0054213 - PIESANG TO KWAMASHU STATION		
		ROAD 108466 (NEW ROAD) LEFT INTO ITHENDELE DRIVE DAD TO RANK AND RETURN ALONG THE SAME ROUTE.	INTO NYA	LA ROAD, LEFT INTO SIBISI ROAD, RIGHT BHEJANE ROAD, RIGHT



FROM RANK ROAD 108466 (NEW ROAD), LEFT DALMENY ROAD, LEFT NTUZUMA ACCESS ROAD RIGHT BECOMING R102, M25, RIGHT ALONG N2 TO N2 OFF RAMP WITH INANDA ROAD, LEFT M21 INANDA ROAD THROUGH SPRINGFIELD PARK, RIGHT NORTH COAST ROAD, BECOMING UMNGENI ROAD, RIGHT LEOPOLD STREET WARWICK AVENUE TO CENTENARY ROAD TAXI RANK. (NO PICKING UP OF PASSENGERS ALONG UMNGENI ROAD).

FROM RANK ROAD 108466 (NEW ROAD), LEFT DALMENY ROAD LEFT NTUZUMA ACCESS ROAD BECOMING ROAD 102 M25, RIGHT N2 ALONG N2 TO ITS OFF RAMPWITH M21 AND UMNGENI LEFT M19, INTO UMNGENI M19 CONNAUGHT BRIDGE, UMNGENI ROAD SOLDIERS WAY TAXI RANK, RIGHT INTO FIELD STREET, LEFT INTO LEOPOLD STREET, WARWICK AVENUE TO CENTENARY ROAD TAXI RANK.(NO PICKING UP OF PASSENGERS ALONG UMNGENI ROAD).

Province of KwaZulu-Natal REGOV: ALL 11 Application Number: APP0112954 2) Gazette Number: LGKZN1552019-JUL 31 Application Number: APP0112954 2) Gazette Number: LGKZN1552019-JUL 31 Application Number: APP0112954 2) Gazette Number: LGKZN1552019-JUL 31 Application: KWAMAKHUTHA UTD TAXI OWNERS ASSOCIATION 92 Application: Address: 892 KWAMAKHUTHA TALL 51 Existing Leones Holder: NOT APPLICABLE 6) Operating Leones Holder: Address: NOT APPLICABLE 6) 70 Type of application: NEW OPERATING LICENCE 9) Operating Licence Number: LKNK2N0142637 9) Vehicle Type: KINIBUS 10) 11 X 15 (SEATED) + 0 (STANDING) 121 Exigon: NINGZMU 1 124 2200000000000000000000000000000000000			transport Department: Transport		GAZETTE LGKZNG15-2019-JUL	
 Applicant: BC NGOBESE D AG NGOBESES D AG NGOBESSER D AG NGOBES		ANSWER SAUL			REGION: ALL	
ID NO. 630603308087 S82 KWAMAKHUTHA UTD TAXI OWNERS ASSOCIATION S82 KWAMAKHUTHA TSHIP P 0 AMAZUTOTI DURBAN MARKENDER 51 Existing Lieence Holder: NOT APPLICABLE 6) Existing Lieence Holder: Address: NOT APPLICABLE 6) 7) Type of application: NEW OPERATING LICENCE 8) Operating Lieence Holder: Address: NOT APPLICABLE 6) 7) Type of application: NEW OPERATING LICENCE 8) Operating Lieence Number: LKNKZN0142837 9) Vehicle Type: MINIEUS 10) 1 X 15 (SEATED) + 0 (STANDING) 121 Ezoedoczzewycobescos FROM KWAMAHUTHA TO ISIPINGO 122 Ezoedoczzewycobescos FROM KWAMAHUTHA TO ISIPINGO 123 Ezoedoczzewycobescos PROM KWAMAHUTHA TO ISIPINGO 124 Ezoedoczzewycobescos PROM KWAMAHUTHA STOR ROAD, LEPT THITO PAROP ROAD, AND PROCEED TO SECTON 19.20.21.222 APASING GOSPEL, CHURCH TURN RIGHT KING, AND RETURN ROAD, STRANDT TO SECTON 19.20.21.222 APASING GOSPEL, CHURCH TURN RIGHT KING, AND RETURN ROAD, STRANDT TO SECTON 19.20.21.222 APASING GOSPEL, CHURCH TURN RIGHT KING, AND RETURN ROAD, STRANDT TO SECTON 19.20.21.222 APASING GOSPEL, CHURCH TURN ROAD, STRANDT NEW KING, AND RETURN ROAD, STRANDT TO SECTON 19.20.21.222 APASING GOSPEL, CHURCH TURN ROAD, STRANDT TO SECTON 19.20.21.222 APASING GOSPEL, CHURCH TURN ROAD, STRANDT TO SECTON 19.20.21.222 APASING GOSPEL, CHURCH TURN ROAD, STRANDT TO SECTON 19.20.21.222 APASING GOSPEL, CHURCH TURN ROAD,	1)	Application Num	nber: APP0112954	2)	Gazette Number: LGKZNG15-2019-JUL	
ID NO. NOT APPLICABLE NOT APPLICABLE 7) Type of application: NEW OPERATING LICENCE 8) Operating Licence Number: LKNKZN0142637 9) Vehicle Type: MINBUS 10) 1 X 15 (SEATED) + 0 (STANDING) 11) Region: NINGIZMU 1 11 12 226802299WC0005800 - KWAMARHUTHA TO ISIPINGO KWAMARHUTHA COMPREHENSIVE HICH SCHOOL PASSING SWERS WAMARHUTHA WASTE WATER TURN RICHT TO SECTION 10.11 TURN LEFT TO KWAMARHUTHA COMPREHENSIVE HICH SCHOOL PASSING SUPERMARKET TO WAMARHUTHA TO SERVICE DO SECTION 20.21 z.22 ASISSING GRANG COMPREHENSIVE HIGH SCHOOL PASSING KWAMARHUTHA COMPREHENSIVE HICH SCHOOL PASSING SUPERMARKET TO WAMARHUTHA TO SERVICE DO SECTION 20.21 z.22 ASISSING GRANG CHURCH TURN RICHT ROLD, ISING SOMPLAVARE ROAD TO TOXICE, EZIMEORODWENI PASSING KUSAKUSA PRIMARY SCHOOL ZUZUMCHUELE HICH SCHOOL PASSING RWAMARHUTHA TO SERVICE DO SECTION 20.21 z.22 ASISSING GRANG RETURN ROLD, ISING SOMPLAVARE ROAD TO TOXICE, EZIMEORODWENI PASSING KUSAKUSA PRIMARY SCHOOL ZUZUMCHUELE HICH SCHOOL PASSING RWAMARHUTHA TO ISING OM TWAMARHUTHA CEMITERY, KWAMARHUTHA TO ISING OM RWAMARHUTHA CEMITERY, KWAMARHUTHA TO ISING OM FROM KWAMARHUTHA TO RANG RANG TO TOWN TO AMAR ROAD STRAICH TO WOODHOUSE SUPERMARKET THEN TURN RIGHT MS. PASSING RWAMARHUTHA CEMITERY, KWAMARHUTHA TO ISING OM FROM KWAMARHUTHA TO RANG RANG TO TUNN LEFT TO LAVENDER GATE DRIVE TO MUSTRUL PARK AUMOE FACTORY AND RETURN ALONG TO SAME ROOTE IN REVERSE 12.2 2208002208900000508303 - KWAMARHUTHA TO ISING GM RWAMARHUTHA SCHOLT DRIVE TO MUSTRUL PARK AUMOE FACTORY AND RETURN ALONG TO SAME ROOTE IN REVERSE 12.4 220800220890000508303 - KWAMARHUTHA TO ISING KURANARHUTHA SAME ROOTE IN REVERSE 12.4 22080022089000	3)	ID NO. 63060303 Association: KV	366087 VAMAKHUTHA UTD TAXI OWNERS ASSOCIATION	ŗ	892 KWAMAKHUTHA T/SHIP P O AMANZIMTOTI DURBAN KWA-ZULU NATAL 4126	
 9) Vehicle Type: MINIEUS 10) 1 X 15 (SEATED) + 0 (STANDING) 11. Region: MINICUSU 1 12. 2000 (20090) (20005300-KWAMAXHUTHA TO ISIPINGO 12. FROM KWAMAKHUTHA TAXI RAKK MTHAMBO ROAD PASSING KWAMAKHUTHA WASTE WATER TURN RIGHT TO SECTION, 10, 11 TURN LEFT TO KWAMAKHUTHA SCORTS GROUND PROCEED TO SECTION 19, 20, 12, 22 PASSING GOSPEL CHIRCH TURN RIGHT TO SECTION, 10, 11 TURN LEFT TO KWAMAKHUTHA SCORTS GROUND PROCEED TO SECTION 19, 20, 12, 22 PASSING GOSPEL CHIRCH TURN RIGHT USING SOMPLYAME ROAD TO THE RAKE TO WAMAKHUTHA COMPREHENSIVE HIGH SCHOOL PASSING KWAMAKHUTHA SCORTS GROUND PROCEED TO SECTION 19, 20, 12, 22 PASSING GOSPEL CHIRCH TURN RIGHT TO SECTION, 00, 16 PINGO, AND RET ALONG THE SAME ROUTE IN REVERSE. 12. 2200020900000300301 - MAKHUTHA TO ISIPINGO 12. 22000209000000300301 - MAKHUTHA TO ISIPINGO PARDY ROAD AND PROCEED TO THE TAXI RANK IN PARDY ROAD, ISIPINGO, AND RET RAKUTHA COMPREHENV, KUMBEONW, TONDE, E-KHELINEDEN HOBSTALL, ORELT PRIMARY SCHOOL LIND S PARS STRAIGHT MES, PASSING KWAMAKHUTHA COMPREHENV, KUMBEONW, TONDE, E-KHELINEDEN HOBSTALL, ORELT PRIMARY SCHOOL IN JUND S PARS STRAIGHT TO ISIPINGO PARDY ROAD TAXI RANK ORGONG SIGURA AND RETURN. 12. 2000R0200000300303 - KANAHUTHA TO ISIPINGO WASHABALALA USING OLD MAIN ROAD (AB), TURN RGH TO AMANZIMTOTI ROAD TURN LEFT TO LAVENDER GATE DRIVE TO INDUSTRIAL PARK AUNDE FACTORY AND RETURN ALONG TO SME TO MOSONG SIGURA AND TURN LEFT TO LAVENDER GATE DRIVE TO INDUSTRIAL PARK AUNDE FACTORY AND RETURN ALONG TO SME VENDER SE. 12. 2000R022009000030323 - CHARTER SERVICE 12. 2000R022009000030323 - CHARTER SERVICE 12. 2000R02200900030323 - CHARTER SERVICE 12. 2000R022009000030323 - CHARTER SERVICE 12. 2000R022009000030323 - CHARTER SERVICE 12. 2000R02200000030332 - CHARTER SERVICE 12. 2000R022009000030332 - CHARTER SERVICE 12. 2000R02200000030332 - CHARTER SERVICE 13. 2000R02200000030332 - CHARTER SERVICE 14. 2000R022	5)			6)		
 11) Region: NINGIZMU 1 12.1 12.2006/02/2009/000605030 - KWAMAKHUTHA TO ISIPINGO 12.1 12.2006/02/2009/000605030 - KWAMAKHUTHA TO ISIPINGO 12.1 12.1 12.1 12.1 12.1 12.2006/02/2009/000605030 - KWAMAKHUTHA TO ISIPINGO 12.2006/02/2009/000605031 - MARKHUTHA TO ISIPINGO 12.3006/02/2009/000605031 - MARKHUTHA TO ISIPINGO 12.4006 - MARKHUTHA CEMETERY, KWAMBOWA, TOXIDE, EXHLENGEN HOSPITAL, ONENT PRIMARY SCHOOL IN LOTUS PARK STRAIGHT TO ISIPINGO 12.3006/02/2009/000605033 - KWAMAKHUTHA TO ISIPINGO 12.41007 - MARKHUTHA TOXIDE, EXHLENGEN HOSPITAL, ONENT PRIMARY SCHOOL IN LOTUS PARK STRAIGHT TO ISIPINGO 12.42106/02/2009/0000303 - KWAMAKHUTHA TO ISIPINGO 12.421006/02/2009/0000303 - KWAMAKHUTHA TO ISIPINGO 12.421006/02/2009/0000303 - KWAMAKHUTHA TO ISIPINGO 12.421006/02/2009/0000303 - KWAMAKHUTHA TOXIDE, EXHLENGEN HOSPITAL, ONENT PRIMARY SCHOOL IN LOTUS PARK STRAIGHT TO ISIPINGO 12.421006/02/2009/0000303 - KWAMAKHUTHA TOXIDE, EXHLENGEN TO INDUSTRIAL PARK AUNDE FACTORY AND RETURN ALONG TI SAME ROUTE IN REVERSE. 12.421006/02/2009/000303 - KWAMAKHUTHA TOXIDE, EXHLENGEN TO TAKANAKHUTA TOXIDE, EXHLENGEN TO TAKANAKHUTA TOXIDE, EXHLENGEN TOXIDE, EXHLENGEN	7)	Type of applicat	tion: NEW OPERATING LICENCE	8)	Operating Licence Number: LKNKZN0142637	
 12.1 12.2 <li< td=""><th>9)</th><td>Vehicle Type: M</td><td>INIBUS</td><td>10)</td><td>1 X 15 (SEATED) + 0 (STANDING)</td></li<>	9)	Vehicle Type: M	INIBUS	10)	1 X 15 (SEATED) + 0 (STANDING)	
 FROM KWAMAKHUTHA TAXI RANK MTHAMBO ROAD PASSING KWAMAKHUTHA WASTE WATER TURN RICHT TO SECTION 10.11 TURN LEFT TO KWAMAKHUTHA SPORTS GROUND PROCEED TO SECTION 10.21.22.3 PASSING GOSPEL CHICH TURN RIGHT USING SOMPURANE ROAD TO TO TOXING EXMINES HIGH SCHOL PASSIN KWAMAKHUTHA SPORTS GROUND PROCEED TO SECTION 10.21.22.3 PASSING GOSPEL CHICH TURN RIGHT USING SOMPURANE ROAD TO TO TOXING SOMPURANE ROAD TO TOXING SOMPURANE ROAD TO TOXING SOMPURANE ROAD TOXING SOMPURANE ROAD TOXING SOMPURANE ROAD TOXING THE SAME ROUTE IN REVERSE. 12.2 2000 CO209W CO080301 - MAKHUTHA TO ISIPINGO 12.3 2000 CO209W CO080301 - MAKHUTHA TO ISIPINGO 12.4 2000 CO209W CO080303 - KWAMAKHUTHA TO ISIPINGO 12.3 2000 CO209W CO080530 - KWAMAKHUTHA TO ISIPINGO 12.4 2100 REDUCTERY, KWAMBO ROAD TO KWASHABALALA USING OLD MAIN ROAD (MS), TURN TO AMANZIMTOTI ROAD TURN LEFT MAY PROCEED TO MOSS KOLNICK ROAD TURN. LEFT TO LAVENDER GATE DRIVE TO INDUSTRIAL PARK ANDE FACTORY AND RETURN ALONG TI SAME ROUTE IN REVERSE. 12.4 2100 REDUCTION TA TAXI RANK, MTHAMBO ROAD TO KWASHABALALA USING OLD MAIN ROAD (MS), TURN TO AMANZIMTOTI ROAD TURN LEFT TO LAVENDER GATE DRIVE TO INDUSTRIAL PARK ANDE FACTORY AND RETURN ALONG TI SAME ROUTE IN REVERSE. 12.4 2100 REDUCTION TO PASSENGES ON ROUTE. 12.5 200W CO208 SOLTAGE ROAD TURN LEFT NOT DURADA VIA ABOURTOWN. 12.6 200W CO208 SOLTAGE ROAD CORE ON ROUTE. 13.6 2209W CO208 SOLTAGE ROAD KWAMAKHUTHA TO DURADA VIA ABOURTOWN. 14.7 ROAD KWAMAKHUTHA TAXI RANK KORDA AND PROCEED ON THE LEFT. TURN RIGHT INTO AND RESTING SOMPLAY. 15.6 200W CO209W CO208 SOLTAGE ROAD KON ROUTE. 16.7 LON KWAMAKHUTHA TAXI RAWK ROAD	11)	Region: NINGIZ	MU 1			
 FROM WADE ROAD EZIMANOWENI TURN RIGHT TO ADAMS ROAD STRAIGHT TO WOODHOUSE SUPERMARKET THEN TURN RIGHT MES, PASSING PARDY ROAD TAXI RANK DIRECT AND RETURN. 20000022090C0000303. KWAMAKHUTHA TO ISIPINGO FROM KWAMAKHUTHA TAXI RANK, MTHAMBO ROAD TO KWASHABALAL A USING OLD MAIN ROAD (MS), TURN TO AMANZIMTOTI ROAD TURN LEFT M37 PROCEED TO MOSS KOLINGK ROAD TURN LEFT TO LAVENDER GATE DRIVE TO INDUSTRIAL PARK AUNDE FACTORY AND RETURN ALONG TI SAME ROUTE IN REVERSE. 21.4 2100421004200352. SCHARTER SERVICE FROM KWAMAKHUTHA TAXI RANK TO POINTS WITHIN THE PROVINCE OF KWAZULU-NATAL ONLY. NO PICCING UP OR SETTING DOWN OF PASSENGERS ON ROUTE. 12.5 2209WC2206LS00148155 - FROM KWAMAKHUTHA TO DURBAN VIA ABOURTOWN. FROM A REGISTERED TAXI RANK IN KWAMAKHUTHA TURN RIGHT INTO MAN, PASS COASTAL COLLEGE ON THE LEFT. PASS KWAMAKHUTHA CLINICON THE RIGHT. PASS KWASHABALALA ON THE RIGHT PASS KWAMAKHUTHA SERVICE STATION ON THE LEFT. TURN RIGHT INTO ANSON ROADTURN LEFT TO JOIN KINGSWARDALA. FOR COEED TO THE ASS KWAMAKHUTHA CLINICON THE RIGHT. PASS KWASHABALALA ON LEFT INTO JACOBS OFF RAMP (DROP ONLY) BACK TO FREWAYOVER. THE BRIDGE PASS MOSSKOLINI, RAMP, TURN LEFT TO JOIN KINGSWAY ROAD, (PROCEED TO THE SAS KWAMAKHUTHA CLINICON THE RIGHT. PASS KWASHABALALA ON LEFT INTO JACOBS OFF RAMP (DROP ONLY) BACK TO FREWAY, TURN LEFT INTO ONDER BOAD, RIGHT INTO WARWICK AVENUE, RIGHT INTO ALICE STREET, RIGHT INTO ADUR DRAD, TURN RIGHT INTO DICKENS ROAD, T UEFT TINTO MEREWAYNORTH BOUND, PROCEED DAND TURN LIEFT INTO ADUR SAN PROTEVINUE SAK KAWAMAKHUTHA TO ISIPINGO VIA ARBOURTOWN. FROM AN APPROYED TAXI RANK IN KWAMAKHUTHA TO ISIPINGO VIA ARBOURTOWN. FROM AN APPROYED TAXI RANK IN KWAMAKHUTHA TO ISIPINGO VIA ARBOURTOWN. FROM AN APPROYED TAXI RANK IN KWAMAKHUTHA TO ISIPINGO VIA ARBOURTOWN. FROM AN APPROYED TAXI RANK IN KWAMAKHUTHA TURN RIGHT INTO ADURES KWAMAKHUTHA SERVICE STREET, RIGHT INTO DICKENG ROAD, DAND PROCEED THA		FROM KWAMAK KWAMAKHUTHA KWAMAKHUTHA TIOXIDE, EZIMB PRIMARY SCHO ALONG THE SAM	HUTHA TAXI RANK MTHAMBO ROAD PASSING KWAMAKHU COMPREHENSIVE HIGH SCHOOL PASSING SIFISO SUPER SPORTS GROUND PROCEED TO SECTION 19,20,21,22,23 F OKODWENI PASSING KUSAKUSA PRIMARY SCHOOL, ZUZU OL LEFT INTO OLD MAIN ROAD, LEFT INTO PARDY ROAD A ME ROUTE IN REVERSE.	RMARKET PASSING IMQHUEL	TO KWAMAKHUTHA COMPREHENSIVE HIGH SCHOOL PASSING GOSPEL CHURCH TURN RIGHT USING SOMPUKANE ROAD TO E HIGH SCHOOL, PASSING EKUHLENGI HOSPITAL, ORIENT	
 FROM KWAMAKHUTHA TAXI RANK, MTHAMBO ROAD TO KWASHABALALA USING OLD MAIN ROAD (MS), TURN TO AMANZIMTOTI ROAD TURN LEFT TO LAVENDER GATE DRIVE TO INDUSTRIAL PARK AUNDE FACTORY AND RETURN ALONG TI SAME ROUTE IN REVERSE. 12.4 2100470678325 - CHARTER SERVICE FROM KWAMAKHUTHA TAXI RANK TO POINTS WITHIN THE PROVINCE OF KWAZULU-NATAL ONLY. NO PICKING UP OR SETTING DOWN OF PASSENGERS ON ROUTE. 12.5 2209WC2206LS00148155 - FROM KWAMAKHUTHA TO DURBAN VIA ABOURTOWN. FROM A REGISTERED TAXI RANK IN KWAMAKHUTHA TO DURBAN VIA ABOURTOWN. FROM A REGISTERED TAXI RANK IN KWAMAKHUTHA TO DURBAN VIA ABOURTOWN. FROM A REGISTERED TAXI RANK IN KWAMAKHUTHA TO DURBAN VIA ABOURTOWN. RAMP, TURN LEFT TO JOIN MST PASS SOUTIGATE INDUSTRIAL AREA, PROCEED TO CROSS THE FREEWAY VOLET THE BIRDE PASS MOKESKOLINI RAMP. TURN LEFT INTO JOIN MST PASS SOUTIGATE INDUSTRIAL AREA, PROCEED TO CROSS THE FREEWAY VOLET THE BIRDE PASS MOKESKOLINI RAMP. TURN LEFT TO JOIN MST RASS SOUTIGATE INDUSTRIAL AREA, PROCEED TO CROSS THE FREEWAY VOLET THE BIRDE PASS MOKESKOLINI RAMP. TURN LEFT INTO JOIN MST PASS SOUTIGATE INDUSTRIAL AREA, PROCEED TO AROS KINASIMAT HOSTICUL OVER THE BIRDE PASS MOKESKOLINI RAMP. TURN LEFT INTO JOIN MST PASS SOUTIGATE INDUSTRIAL AREA, PROCEED TO AROS KINASIMAY HOSTICUL DE RADE MORTINITO DICKEN ROAD AND PROCEED STRAIGHT INTO MAR PROVER TAUL DET XITOTI DICKEN ROAD AND PROCEED STRAIGHT INTO MAR PROVER THAT DA SERVICE STRAIGHT INTO DICKEN ROAD AND PROCEED TO THE TAXI RANK IN NO108 AND RETURN USING THE SAME APPROVED ROUTING MORE CROSS SUBJOURTING AND RETURN SING SUZUMUKAL RANG TINTO MARTINITO DICKEN ROAD DI THE RIGHT, TURN LEFT INTO ALEXANDRA STREET, AND PROCEED TO THE TAXI RANK IN NO108 AND RETURN USING THE SAME APPROVED ROUTING MORE CROSS MORE AND PROVED TAXI RANK IN RAMAKHUTHA TO SIPINGO VIA ARBOURTOWN. FROM AN APPROVED TAXI RANK IN KWAMAKHUTHA TO INFINIT MORE TINTO MARGY MARKHUTHA SERVICE STATION ON THE RIGHT, TURN RIGHT INTO ARSS	12.2	FROM WADE RO KWAMAKHUTHA	DAD EZIMANGWENI TURN RIGHT TO ADAMS ROAD STRAIGI A CEMETERY, KWAMBONWA, TIOXIDE, EKHLENGENI HOSPI			
FROM KWAMAKHUTHA TAXI RANK TO POINTS WITHIN THE PROVINCE OF KWAZULU-NATAL ONLY. NO PICKING UP OR SETTING DOWN OF PASSENGERS ON ROUTE. 12.5 2209WC2206LS00148155 - FROM KWAMAKHUTHA TO DURBAN VIA ABOURTOWN. FROM A REGISTERED TAXI RANK IN KWAMAKHUTHA TURN RIGHT INTO MAN, PASS COASTAL COLLEGE ON THE LEFT, PASS KWAMAKHUTHA CLINICON THE RIGHT, PASS KWASHABALALA ON THE RIGHT, PASS KWAMAKHUTHA SERVICE STATION ON THE LEFT, TURN RIGHT INTO MASON ROADTURN LEFT TO JOIN KINSSWAY ROAD, (PROCEED TO PASS KINGSWAY HOSPITAL) TURN LEFT IN TO OPPENHEIMER ROAD AND PROCEED STRAIGHT INTO THE TAXI RANK IN ABOURTOWN. FROM MADU TURN LEFT INTO ADSOTS THE REEWAY OVER THE BRIDGE PASS MOSSKOLNI RAMP, TURN LEFT TO JOIN KINSSWAY ROAD, (PROCEED TO PASS KINGSWAY HOSPITAL) TURN LEFT IN TO OPPENHEIMER ROAD AND PROCEED STRAIGHT INTO MARVICK AVENUE, RIGHT INTO ALCE STREET, RIGHT INTO SMITH STREET, RIGHT INTO SUBJECT TO SUBJECT TO SUBJECT TO ALEXANDRA STREET, AND PROCEED TO THE TAXI RANK IN NO108 AND RETURN USING THE SAME APPROVED ROUT WOORE ROAD, RIGHT INTO WARWICK AVENUE, RIGHT INTO ALIC STREET, RIGHT INTO SMITH STREET, RIGHT INTO SUBVEC2209WCC2108158 - FROM KWAMAKHUTHA TO ISIPINGO VIA ARBOURTOWN. 12.6 2209WCC2209WCC0148158 - FROM KWAMAKHUTHA TURN RIGHT INTO MAN PASS COASTAL COLLEGE ON THE LEFT PASS KWAMAKHUTHA CLIN THE RIGHT, PASS KWASHABALALA, TURN LEFT INTO SOMPUKANE ROAD, PASS SYADUMA DEPOT ON THE RIGHT, TURN RIGHT TO THE FULL GOSPEL CHURCH (KWAMAKHUTHA CURN RIGHT INTO MAN PASS COASTAL COLLEGE ON THE LIFT, TASS KWAMAKHUTHA CLIN THE RIGHT INTO OPPENHEIMER, PASS EZIMBOKOOWENI RAILWAY STATUN, PROCEED TO THE LAR, TURN RIGHT INTO RAROW RADA, PASS EZIMBOKOOWENI RAILWAY STATUN, TURN RIGHT TINTO ARBOUR ROAD, AND PROCEED TO TAXI RANK I ARROUT NON, FROM ARBOURT TOWAR RAW ROROS ARBOUR RADAD TO JOIN OPPENHEIMER ROAD, PASS WOODHOUSE LOKEN NOA ROAD, PASS MEEL G	12.3	FROM KWAMAKHUTHA TAXI RANK, MTHAMBO ROAD TO KWASHABALALA USING OLD MAIN ROAD (M85), TURN TO AMANZIMTOTI ROAD TURN LEFT M37 PROCEED TO MOSS KOLNICK ROAD TURN LEFT TO LAVENDER GATE DRIVE TO INDUSTRIAL PARK AUNDE FACTORY AND RETURN ALONG THI				
 FROM A REGISTERED TAXI RANK IN KWAMAKHUTHA TURN RIGHT INTO M4N, PASS COASTAL COLLEGE ON THE LEFT, TURN RIGHT INTO MASON ROADTURN LEFT TO JOIN MAY PASS SUTHAGTE INDUSTRIAL AREA, PROCEED TO CROSS THE REEWAY OVER THE BRIDGE PASS MOSSKOLINI RAAMP, TURN LEFT TO JOIN KINGSWAY ROAD, (PROCEED TO PASS KINGSWAY HOSPITAL) TURN LEFT IN TO OPPENHEIMER ROAD AND PROCEED STRAIGHT INTO HET TAXI RANK IN ABOURTOWN, FROM ABOURTOWN MALL TURN LEFT INTO ADOUR ROAD, TURN RIGHT INTO DICKENS ROAD, TLEFT INTO MA THE TAXI RANK IN ABOURTOWN, FROM ABOURTOWN MALL TURN LEFT INTO ADOUR ROAD, TURN RIGHT INTO DICKENS ROAD, TLEFT INTO MA THE REWAYNORTH BOUND, PROCEED AND TURN LEFT INTO JACCBS OFF RAMP (DROP ONL') BACK TO FREEWAY, TURN LEFT INTO ALICE STREET, RIGHT INTO AGNOT REEVAY, TURN LEFT INTO SUBJESL STREET, LEFT INTO ALEXANDRA STREET, AND PROCEED TO THE TAXI RANK IN NO108 AND RETURN USING THE SAME APPROVED ROUT 12.6 2209WC2209WC00148158 - FROM KWAMAKHUTHA TURN RIGHT INTO MAN IN NO108 AND RETURN USING THE RIGHT, TURN RIGHT INTO THE FILL GOSPEL CHURCH (KWAMAKHUTHA TURN RIGHT INTO MARK IN NO108 AND RETURN USING THE RIGHT, TURN RIGHT INTO THE FILL GOSPEL CHURCH (KWAMAKHUTHA CEMETERY ON THE RIGHT, PROCEED STRAIGHT TILL PASSING ZUZUMCHELE HIGH SCHOOL DLEFT JOIN M37, TURN RIGHT INTO APPARKS BRIDGE INTO KYNOCHROAD, PASS KWAMAKHUTHA SERVICE STATION ON THE RIGHT, TURN RIGHT INTO THE FULL GOSPEL CHURCH (KWAMAKHUTHA CEMETERY ON THE RIGHT, TURN RIGHT TINTO AROUR ROAD, ANS SUKADIMA DEPOT ON THE RIGHT, TURN RIGHT TINTO DICKEN ROAD, TURN RIGHT INTO OPPENHEIMER, PASS EZIMBOKODWENI RAILWAY STATION, JURN RIGHT TINTO AROUR COAD, PASS CHICKEN LICKEN ON THE RIGHT, PASS SHELD MA DEPOT ON THE RIGHT, TURN RIGHT TO DAX RAMC ROAD, PASS SUH ADMA DEPOT ON THE RIGHT, TURN RIGHT TO DAX RAMC ROAD, PASS DEPT OF HOME AFFAIRS ON THE LEFT, PASS TRADE CENTRE ON THE LEFT, TURN RIGHT TINTO DOPONTAL RURN RIGHT TO TAXI RANK KORS ON THE LEFT, PASS TRADE CENTRE ON THE LEFT. TURN INTO SIPINGO DUD MAIN ROAD, TURN RIGHT TO PARKS BRIDGE TOWN TAXI RANK COSS OV	12.4	FROM KWAMAKHUTHA TAXI RANK TO POINTS WITHIN THE PROVINCE OF KWAZULU-NATAL ONLY.				
 CLINICON THE RIGHT, PASS KWASHABALALA ON THE RIGHT, PASS KWAMAKHUTHA SERVICE STATION ON THE LEFT. TURN RIGHT INTO MASON ROADTURN LEFT TO JOIN KINGSWAY ROAD, (PROCEED TO PASS KINGSWAY HOSPITAL) TURN LEFT INTO OPPENHEIMER ROAD AND PROCEED STRAIGHT INTO THE TAXI RANK IN ABOURTOWN, FROM ABOURTOWN MALL TURN LEFT INTO ABOUR ROAD. TURN RIGHT INTO LICKENS ROAD AND PROCEED STRAIGHT INTO THE TAXI RANK IN ABOURTOWN, FROM ABOURTOWN MALL TURN LEFT INTO ABOUR ROAD. TURN RIGHT INTO ICKENS ROAD TO ROBE ROAD, RIGHT INTO MARVICK AVENUE, RIGHT INTO ALICE STREET, RIGHT INTO GREY STREET, RIGHT INTO SMITH STREET, RIGHT INTO MARVICK AVENUE, RIGHT INTO ALICE STREET, RIGHT INTO GREY STREET, RIGHT INTO SMITH STREET, RIGHT INTO RUSSEL STREET, LEFT INTO ALEXANDRA STREET, AND PROCEED TO THE TAXI RANK IN NO108 AND RETURN USING THE SAME APPROVED ROUT 12.6 2209WC2209WC00148158 - FROM KWAMAKHUTHA TO ISIPINGO VIA ARBOURTOWN. FROM AN APPROVED TAXI RANK IN KWAMAKHUTHA TO ISIPINGO VIA ARBOURTOWN. FROM AN APPROVED TAXI RANK IN KWAMAKHUTHA TO SOMPUKANE ROAD. PASS KWAMAKHUTHA SERVICE STATION ON THE RIGHT, TURN RIGHT TO THE FULL GOSPEL CHURCH (KWAMAKHUTHA SOMPUKANE ROAD. PASS KWAMAKHUTHA SERVICE STATION ON THE RIGHT, TURN RIGHT INTO MASON THE RIGHT, TURN RIGHT INTO OPENHEIMER, PASS EZIMBOKODWENI RAILWAY STATION, TURN RIGHT INTO ARBOUR ROAD, AND PROCEED TO TAXI RANK IN AND TO NTHA RIGHT INTO OPENHEIMER, PASS EZIMBOKODWENI RAILWAY STATION, TURN RIGHT INTO ARBOUR ROAD, AND PROCEED TO TAXI RANK I ARBOUR TOWN. FROM ARBOURT TOWN TAXI RANK CROSS ARBOUR ROAD TO JOIN OPPENHEIMER ROAD. PASS CHICKEN LOCKEN ROAD, TURN RIGHT INTO ON ARBOURT ROAD, TURN RIGHT TO PASS CHICKEN LICKEN ON THE LEFT, FORS SURADANT AUXINA ROAD, TURN RIGHT TO ARBOUR TOWN. FROM ARBOURT TOWN TAXI RANK CROSS ARBOUR ROAD TO JOIN OPPENHEIMER ROAD. PASS CHICKEN LICKEN ON THE RIGHT PASS SHELL GRANTS), ON THE LEFT, ROSS TRADE CENTRE ON THE EXEMPT. TURN LEFT INTO KING WAY ROAD, PROCEED TO TAXI RANK I ARBOURTOWN. FROM ARBOURTOWN TO KWAMAKHUTHA.<th>12.5</th><td>2209WC2206LS0</td><td>00148155 - FROM KWAMAKHUTHA TO DURBAN VIA ABOURT</td><td>FOWN.</td><td></td>	12.5	2209WC2206LS0	00148155 - FROM KWAMAKHUTHA TO DURBAN VIA ABOURT	FOWN.		
 FROM AN APPROVED TAXI RANK IN KWAMAKHUTHA TURN RIGHT INTO M4N PASS COASTAL COLLEGE ON THE LEFT PASS KWAMAKHUTHA CLINI THE RIGHT, PASS KWASHABALALA, TURN LEFT INTO SOMPUKANE ROAD, PASS KWAMAKHUTHA SERVICE STATION ON THE RIGHT, TURN RIGHT TO THE FULL GOSPEL CHURCH (KWAMAKHUTHA CEMETERY ON THE RIGHT), PROCEED STRAIGHT TILL PASSING ZUZUMQHELE HIGH SCHOOL O LEFT JOIN M37, TURN RIGHT INTO PARKS BRIDGE INTO KYNOCHROAD, PASS SIYADUMA DEPOT ON THE RIGHT, TURN LEFT INTO DICKEN ROAD, TURN RIGHT INTO OPPENHEIMER, PASS EZIMBOKODWENI RAILWAY STATION, TURN RIGHT INTO ARBOUR ROAD, AND PROCEED TO TAXI RANK I ARBOUR TOWN. FROM ARBOUR TOWN TAXI RANK CROSS ARBOUR ROAD TO JOIN OPPENHEIMER ROAD, PASS CHICKEN LICKEN ON THE RIGHT PASS SHELL GARAGE (GRANTS), ON THE LEFT, CROSS OVER THE FREEWAY, TURN LEFT INTO KINGS WAY ROAD, PROCEED TO TAXI RANK NO610. AND RETURN USING THE SAME ROUTE. NO PICKING UP OF PASSENGERS BETWEEN PROSPECTON ROAD AND PARDY ROAD ON THE ROUTE TO ISIPINGO.APPROVED. 2209WC20148159 - ARBOURTOWN TO KWAMAKHUTHA. FROM APPROVED TAXI IN ARBOURTOWN TO RWAMAKHUTHA. FROM APPROVED TAXI IN ARBOURTOWN TURN RIGHT INTO M37, PASSING AUNDE FACTORY PROCEED STRAIGHT, PASS WOODHOUSE USING M37 PROCEED STRAIGHT AND TURN NO P14, THEN RIGHT INTO M37, PASSING AUNDE FACTORY PROCEED STRAIGHT, PASS WOODHOUSE USING M37 RANK DIRECT AND RETURN USING THE SAME APPROVED ROUTE. 2209WC2206ME00148160 - KWAMAKHUTHA TO ATHLONE PARK VIA ARBOURTOWN. FROM A REGISTERED TAXI RANK IN KWAMAKHUTHA TURN LEFT INTO M4S, TURN LEFT INTO M37E, PROCEED STRAIGHT PASS WOODHOUSE GARAGE, PASS THE SOUTH GATE INDUSTRIAL AREA ON THE RIGHT HAND SIDE, TURN LEFT INTO M37E, PROCEED STRAIGHT PASS WOODHOUSE GARAGE, PASS THE SOUTH GATE INDUSTRIAL AREA ON THE LEFT. TURN LEFT INTO M37E, PROCEED STRAIGHT PASS WOODHOUSE GARAGE, PASS THE SOUTH GATE INDUSTRIAL AND ATHLEFT INTO M4S, TURN LEFT INTO MARNER ROAD, TO ATHLONE PARK CENTRE IN RANK 66 FROM ATHLONE PARK CENTRE RANK66, TURN LEFT INTO LINXOUT ROAD, TURN RIG		CLINICON THE RIGHT, PASS KWASHABALALA ON THE RIGHT, PASS KWAMAKHUTHA SERVICE STATION ON THE LEFT, TURN RIGHT INTO MASON ROADTURN LEFT TO JOIN M37 PASS SOUTHGATE INDUSTRIAL AREA, PROCEED TO CROSS THE FREEWAY OVER THE BRIDGE PASS MOSSKOLNIK RAMP, TURN LEFT TO JOIN KINGSWAY ROAD, (PROCEED TO PASS KINGSWAY HOSPITAL) TURN LEFT IN TO OPPENHEIMER ROAD AND PROCEED STRAIGHT INTO THE TAXI RANK IN ABOURTOWN. FROM ABOURTOWN MALL TURN LEFT INTO ABOUR ROAD, TURN RIGHT INTO DICKENS ROAD, TU LEFT INTO M4 FREEWAYNORTH BOUND, PROCEED AND TURN LEFT INTO JACOBS OFF RAMP (DROP ONLY) BACK TO FREEWAY, TURN LEFT INTO MOORE ROAD, RIGHT INTO WARWICK AVENUE, RIGHT INTO ALICE STREET, RIGHT INTO GREY STREET, RIGHT INTO SMITH STREET, RIGHT INTO				
 THE RIGHT, PASS KWASHABALALA, TURN LEFT INTO SOMPUKANE ROAD, PASS KWAMAKHUTHA SERVICE STATION ON THE RIGHT, TURN RIGHT TO THE FULL GOSPEL CHURCH (KWAMAKHUTHA CEMETERY ON THE RIGHT), PROCEED STRAIGHT TILL PASSING ZUZUMQHELE HIGH SCHOOL O LEFT JOIN M37, TURN RIGHT INTO PARKS BRIDGE INTO KYNOCHROAD, PASS SIYADUMA DEPOT ON THE RIGHT, TURN LEFT INTO DICKEN ROAD, TURN RIGHT INTO OPPENHEIMER, PASS EZIMBOKODWENI RAILWAY STATION, TURN RIGHT INTO ARBOUR ROAD, AND PROCEED TO TAXI RANK I ARBOUR TOWN. FROM ARBOUR TOWN TAXI RANK CROSS ARBOUR ROAD TO JOIN OPPENHEIMER ROAD, PASS CHICKEN LICKEN ON THE RIGHT, PASS SHELL GARAGE (GRANTS), ON THE LEFT, CROSS OVER THE FREEWAY, TURN LEFT INTO KINGS WAY ROAD, PROCEED TO PROSPECTOON ROAD, PASS DEPT OF HOME AFFAIRS ON THE LEFT, PASS TRADE CENTRE ON THE LEFT, TURN INTO ISIPINGO OLD MAIN ROAD, TURN RIGHT TO PARDY ROAD INTO KWAMAKHUTHA TAXI RANK NO610. AND RETURN USING THE SAME ROUTE. NO PICKING UP OF PASSENGERS BETWEEN PROSPECTON ROAD AND PARDY ROAD ON THE ROUTE TO ISIPINGO.APPROVED. 2209WC2209WC0148159 - ARBOURTOWN TO KWAMAKHUTHA. FROM APPROVED TAXI IN ARBOURTOWN TURN RIGHT INTO M37, PASSING AUNDE FACTORY PROCEED STRAIGHT, PASS WOODHOUSE USING M2 PROCEED STRAIGHT AND TURN USING THE SAME ROUTE. 2209WC2206ME00148169 - ARBOURTOWN TO KWAMAKHUTHA. FROM APPROVED TAXI IN ARBOURTOWN TURN RIGHT INTO M37, FWAMAKHUTHA, TURN LEFT TO MAIN ROAD AND PROCEED TO KWA MAKHUTHA TARNK DIRECT AND RETURN USING THE SAME APPROVED ROUTE. 12.8 2209WC2206ME00148160 - KWAMAKHUTHA TO ATHLONE PARK VIA ARBOURTOWN. FROM A REGISTERED TAXI RANK IN KWAMAKHUTHA TURN LEFT INTO M4S, TURN LEFT INTO M37E, PROCEED STRAIGHT PASS WOODHOUSE GARAGE, PASS THE SOUTH GATE INDUSTRIAL AREA ON THE RIGHT HAND SIDE, TURN LEFT INTO M37E, PROCEED STRAIGHT PASS WOODHOUSE GARAGE, PASS THE SOUTH GATE INDUSTRIAL AREA ON THE RIGHT HAND SIDE, TURN LEFT INTO MARRER ROAD, TO ATHLONE PARK CENTRE IN RANK 66, FROM ATHLONE PARK CENTRE RANK 66, TURN LEF	12.6	2209WC2209WC	200148158 - FROM KWAMAKHUTHA TO ISIPINGO VIA ARBOL	JRTOWN.		
 FROM APPROVED TAXI IN ARBOURTOWN TURN RIGHT INTO M37, PASSING AUNDE FACTORY PROCEED STRAIGHT, PASS WOODHOUSE USING M37, PROCEED STRAIGHT AND TURN TO P14, THEN RIGHT INTO M37 KWAMAKHUTHA, TURN LEFT TO MAIN ROAD AND PROCEED TO KWA MAKHUTHA RANK DIRECT AND RETURN USING THE SAME APPROVED ROUTE. 2209WC2206ME00148160 - KWAMAKHUTHA TO ATHLONE PARK VIA ARBOURTOWN. FROM A REGISTERED TAXI RANK IN KWAMAKHUTHA TURN LEFT INTO M4S, TURN LEFT INTO M37E, PROCEED STRAIGHT PASS WOODHOUSE GARAGE, PASS THE SOUTH GATE INDUSTRIAL AREA ON THE RIGHT HAND SIDE, TURN LEFT TO CROSS OVER THE FREEWAY AND TURN LEFT INT KINGSWAY ROAD, PASSKINGSWAY HOSPITAL ON THE LEFT. TURN LEFT INTO KING ROAD TURN LEFT INTO WARNER ROAD, TO ATHLONE PARK CENTRE IN RANK 66, FROM ATHLONE PARK CENTRE RANK66, TURN LEFT INTO KING ROAD TURN RIGHT INTO DICKING ROAD, TO ATHLONE PARK CENTRE IN RANK 66, FROM ATHLONE PARK CENTRE RANK66, TURN LEFT INTO KINA RBOUTOWN, TURN RIGHT INTO DICKING ROAD AND PROCEED TO TAXI RANK IN ARBOUTOWN, TURN TO KWAMAKHUTHA USING THE SAME ROUTEAPPROVEDCONDITIONS: THE APPLICANTS ARE ALLOWED TO RANK/PARK VEHICLES ACCORDING TO THE NUMBER OF BAYS ALLOCATED IN RANK/PARK VEHICLES ACCORDING TO THE NUMBER OF BAYS ALLOCATED IN TO NAKIPARK VEHICLES ACCORDING TO THE NUMBER OF BAYS ALLOCATED IN TAKUPARK VEHICLES ACCORDING TO THE NUMBER OF BAYS ALLOCATED IN TO NAKIPARK VEHICLES ACCORDING TO THE NUMBER OF BAYS ALLOCATED IN TO ATHLONE PARK CENTRE ANNE/PARK VEHICLES ACCORDING TO THE NUMBER OF BAYS ALLOCATED IN TO NAKIPARK VEHICLES ACCORDING TO THE NUMBER OF BAYS ALLOCATED IN TO NAKIPARK VEHICLES ACCORDING TO THE NUMBER OF BAYS ALLOCATED IN THE APPROVEDCONDITIONS: THE APPLICANTS ARE ALLOWED TO RANKIPARK VEHICLES ACCORDING TO THE NUMBER OF BAYS ALLOCATED IN THE APPROVEDCONDITIONS: THE APPLICANTS ARE ALLOWED TO RANKIPARK VEHICLES ACCORDING TO THE NUMBER OF BAYS ALLOCATED IN THE APPROVEDCONDITIONS: THE APPLICANTS ARE ALLOWED TO RANKIPARK VEHICLES ACCORDING TO THE NUMBER OF BAYS AND THE APPLICANTS ARE ALLOWED TO RANKIPARK V		THE RIGHT, PAS TO THE FULL G LEFT JOIN M37, TURN RIGHT IN' ARBOUR TOWN PASS SHELL GA ROAD, PASS DE PARDY ROAD IN PROSPECTON F	SS KWASHABALALA, TURN LEFT INTO SOMPUKANE ROAD, DSPEL CHURCH (KWAMAKHUTHA CEMETERY ON THE RIG TURN RIGHT INTO PARKS BRIDGE INTO KYNOCHROAD, PA TO OPPENHEIMER, PASS EZIMBOKODWENI RAILWAY STAT . FROM ARBOUR TOWN TAXI RANK CROSS ARBOUR ROAD RAGE (GRANTS), ON THE LEFT, CROSS OVER THE FREEW PT OF HOME AFFAIRS ON THE LEFT, PASS TRADE CENTRI ITO KWAMAKHUTHA TAXI RANK NO610. AND RETURN USIN ROAD AND PARDY ROAD ON THE ROUTE TO ISIPINGO.APPI	PASS KW HT), PROG ASS SIYAI FION, TUR D TO JOIN /AY, TUR E ON THE IG THE S/	AMAKHUTHA SERVICE STATION ON THE RIGHT, TURN RIGHT NEXT DEED STRAIGHT TILL PASSING ZUZUMQHELE HIGH SCHOOL ON TH DUMA DEPOT ON THE RIGHT, TURN LEFT INTO DICKEN ROAD, IN RIGHT INTO ARBOUR ROAD, AND PROCEED TO TAXI RANK IN I OPPENHEIMER ROAD, PASS CHICKEN LICKEN ON THE RIGHT, N LEFT INTO KINGS WAY ROAD, PROCEED TO PROSPECTOON LEFT, TURN INTO ISIPINGO OLD MAIN ROAD, TURN RIGHT TO	
PROCEED STRAIGHT AND TURN TO P14, THEN RIGHT INTO M37 KWAMAKHUTHA, TURN LEFT TO MAIN ROAD AND PROCEED TO KWA MAKHUTHA RANK DIRECT AND RETURN USING THE SAME APPROVED ROUTE. 12.8 2209WC2206ME00148160 - KWAMAKHUTHA TO ATHLONE PARK VIA ARBOURTOWN. FROM A REGISTERED TAXI RANK IN KWAMAKHUTHA TURN LEFT INTO M4S, TURN LEFT INTO M37E, PROCEED STRAIGHT PASS WOODHOUSE GARAGE, PASS THE SOUTH GATE INDUSTRIAL AREA ON THE RIGHT HAND SIDE, TURN LEFT TO CROSS OVER THE FREEWAY AND TURN LEFT INT KINGSWAY ROAD, PASSKINGSWAY HOSPITAL ON THE LEFT. TURN LEFT INTO KING ROAD TURN LEFT INTO WARNER ROAD, TO ATHLONE PARK CENTRE IN RANK 66, FROM ATHLONE PARK CENTRE RANK66, TURN LEFT INTO KING ROAD, TURN RIGHT INTO DICKING ROAD, CROSS OVER FREEWAY, TURN RIGHT INTO ABOUR ROAD AND PROCEED TO TAXI RANK IN ARBOUTOWN, TURN TO KWAMAKHUTHA USING THE SAME ROUTEAPPROVEDCONDITIONS:THE APPLICANTS ARE ALLOWED TO RANK/PARK VEHICLES ACCORDING TO THE NUMBER OF BAYS ALLOCATED I	12.7	2209WC2209WC	00148159 - ARBOURTOWN TO KWAMAKHUTHA.			
FROM A REGISTERED TAXI RANK IN KWAMAKHUTHA TURN LEFT INTO M4S, TURN LEFT INTO M37E, PROCEED STRAIGHT PASS WOODHOUSE GARAGE, PASS THE SOUTH GATE INDUSTRIAL AREA ON THE RIGHT HAND SIDE, TURN LEFT TO CROSS OVER THE FREEWAY AND TURN LEFT INT KINGSWAY ROAD, PASSKINGSWAY HOSPITAL ON THE LEFT. TURN LEFT INTO KING ROAD TURN LEFT INTO WARNER ROAD, TO ATHLONE PARK CENTRE IN RANK 66.FROM ATHLONE PARK CENTRE RANK66, TURN LEFT INTO LINXOUT ROAD, TURN RIGHT INTO DICKING ROAD, CROSS OVER FREEWAY, TURN RIGHT INTO ABOUR ROAD AND PROCEED TO TAXI RANK IN ARBOUTOWN, TURN TO KWAMAKHUTHA USING THE SAME ROUTEAPPROVEDCONDITIONS:THE APPLICANTS ARE ALLOWED TO RANK/PARK VEHICLES ACCORDING TO THE NUMBER OF BAYS ALLOCATED I		PROCEED STRA	AIGHT AND TURN TO P14, THEN RIGHT INTO M37 KWAMAKH			
GARAGE, PASS THE SOUTH GATE INDUSTRIAL AREA ON THE RIGHT HAND SIDE, TURN LEFT TO CROSS OVER THE FREEWAY AND TURN LEFT INT KINGSWAY ROAD, PASSKINGSWAY HOSPITAL ON THE LEFT. TURN LEFT INTO KING ROAD TURN LEFT INTO WARNER ROAD, TO ATHLONE PARK CENTRE IN RANK 66.FROM ATHLONE PARK CENTRE RANK66, TURN LEFT INTO LINXOUT ROAD, TURN RIGHT INTO DICKING ROAD, CROSS OVER FREEWAY, TURN RIGHT INTO ABOUR ROAD AND PROCEED TO TAXI RANK IN ARBOUTOWN, TURN TO KWAMAKHUTHA USING THE SAME ROUTEAPPROVEDCONDITIONS:THE APPLICANTS ARE ALLOWED TO RANK/PARK VEHICLES ACCORDING TO THE NUMBER OF BAYS ALLOCATED I	12.8	2209WC2206ME	00148160 - KWAMAKHUTHA TO ATHLONE PARK VIA ARBOU	URTOWN.		
ANDORTOWNWALL.		GARAGE, PASS KINGSWAY ROA CENTRE IN RAN FREEWAY, TURI	THE SOUTH GATE INDUSTRIAL AREA ON THE RIGHT HAND D, PASSKINGSWAY HOSPITAL ON THE LEFT. TURN LEFT IN K 66.FROM ATHLONE PARK CENTRE RANK66, TURN LEFT N RIGHT INTO ABOUR ROAD AND PROCEED TO TAXI RANK EDCONDITIONS:THE APPLICANTS ARE ALLOWED TO RANK) SIDE, TU NTO KING INTO LINX (IN ARBO	JRN LEFT TO CROSS OVER THE FREEWAY AND TURN LEFT INTO ROAD TURN LEFT INTO WARNER ROAD, TO ATHLONE PARK KOUT ROAD, TURN RIGHT INTO DICKING ROAD, CROSS OVER THE UTOWN, TURN TO KWAMAKHUTHA USING THE SAME	

		transport Department: Transport Province of KwaZulu-Natal		GAZETTE LGKZNG15-2019-JUL REGION: ALL	
1)	Application Num	nber: APP0112966	2)	Gazette Number: LGKZNG15-2019-JUL	
3)	Applicant: TR/ ID NO. 1999/0215 Association: NO		4)	Applicant Address: PO BOX 7286 EMPANGENI RAIL 3910	
5)	Existing Licence ID NO. NOT APP	Holder: NOT APPLICABLE LICABLE	6)	Existing Licence Holder Address: NOT APPLICABLE	
7)	Type of applicat	ion: NEW OPERATING LICENCE	8)	Operating Licence Number: 1319990	
9)	Vehicle Type: BL	JS	10)	1 X 36+ (SEATED) + 0 (STANDING)	
11)	Region: UTHUN	GULU			
12.1	(A) SCHOLAR AN ROUTE 1: FROM BAY AND RETUR ROUTE 2: BETW 3: FROM PRE AR	N. EEN PRE ARRANGED PICK UP POINTS WITHIN MEER RANGED PICK UP POINTS WITHIN ESIKHAWINI DIRE PARTIES PRO FORMA	ENSE AND ARB		
	SCHOLAR AND TEACHERS AND THEIR PERSONAL EFFECTS: ROUTE 1: FROM PRE ARRANGED PICK UP POINTS WITHIN MTUBATUBA AND KWAMBONAMBI DIRECT TO HIGH SCHOOLS SITUATED WITHIN RICHARDS BAY AND RETURN. ROUTE2: BETWEEN PRE ARRANGED PICK UP POI WITHIN MEERENSE AND ARBORETUM IN RICHARDS BAY ROUTE3: FROM PRE ARRANGED PICK UP POINTS WITHIN ESIKHAWINI DIRECT TO SCH SITUATED WITHIN RICHARDS BAY AND RETURN. ORGANISEC PARTIES (PRO FORMA) AS PER ANNEXURE "A"				
	CHARTER SERVICE IN TERMS OF SECTION 1 (VI) OF ACT 22 OF 2000. FROM PRE-ARRANGED PICK UP POINTS WITHIN THE PROVINCE OF KWAZULU NATAL TO POINTS WITHIN THE PROVINCES KWAZULU NATAL AND MPUMALANGA AND RETURN. SUBJECT TO THE CONDITIONS THAT: THE CONVEYANCE OF SUCH A GROUP OF PERSONS MAY ONLY BE UNDERTAKEN IF THE SAME GROUP OF PERSONS UNDERTAKE THE FORWARD JOURNEY AND THE RETURN JOURNEY AS A PARTY FOR THE EXCLUSIVE MUTUAL PURPOSE TO ATTEND C OR MORE OF THE FOLLOWING: (I) A WEDDING (II) A FUNERAL (III) A FULIEGIOUS GATHERING (IV) A SPORT MEETING, EITHER AS COMPETITORS A SPECTATORS (V) A PICNIC OR ANY OTHER SIMILAR FORM OF ORGANIZED AMUSEMENTS OR RECREATION.				

		transport Department: Transport Province of KwaZulu-Natal		GAZETTE LGKZNG15-2019-JUL REGION: ALL		
1)	Application Nun	nber: APP0112990	2)	Gazette Number: LGKZNG15-2019-JUL		
3)	Applicant: ET N ID NO. 66032553 Association: QA		4)	Applicant Address: P O BOX 500 BOTHA'S HILL PINETOWN KWA-ZULU NATAL 3660		
5)	Existing Licence ID NO. NOT APF	e Holder: NOT APPLICABLE LICABLE	6)	Existing Licence Holder Address: NOT APPLICABLE		
7)	Type of applicat	ion: NEW OPERATING LICENCE	8)	Operating Licence Number: LKNKZN0120277		
9)	Vehicle Type: M	INIBUS TAXI	10)	1 X 9-16 (SEATED) + 0 (STANDING)		
11)	Region: DURBA	NWEST				
12.1	21004R21004R00047933 - NYUSWA TO PINETOWN FROM QADI/NYUSWA RANK ALONG UNNAMED ROADS THROUGH SHELELE, MGOGOZI, MABEDLANA, MLAMBO, MKHIZWANE, EZITHOLENI, MATHEBETHU, MNAMATHA, SHAYAMOYA, SIKHELEKEHLENI, INTO OLD MAIN ROAD PASS VALLEY TRUST, QADI EXTENSION, BOTHA'S HILL, BOTHA'S HILL STATION, PASS KEARSNEY COLLEGE, INTO MKHIZE ROAD, ASSAGAY ROAD, ALONG THE M3 TO HILLCREST TAXI RANK IN INANDA ROAD, RETURN TO THE M13, PASS POLICE STATION,HILDENE, WISTON PARK, GILLETS,MAYTIME CENTRE, KLOOF SHOPPING CENTRE, PROCEED ALONG THE M3 THROUGH FIELD'S HILL TO THE INTERSECTION WITH OLD MAIN ROAD AND RICHMOND ROAD.					
	ALTERNATE: TURN LEFT INTO OLD MAIN ROAD IN PINETOWN AND PROCEED TO ANDERSON STREET TAXI RANK AND RETURN TO THE STARTING POINT ALONG SAME ROUTE IN THE OPPOSITE DIRECTION.					
	ROAD, CLARK R		CHMOND ROA	D, SUZUKA ROAD, KYALAMI ROAD, CIRCUIT ROAD, MALCOLM AD, INTO OLD MAIN ROAD, LEFT INTO ANDERSON STREET INTO ROUTE IN THE OPPOSITE DIRECTION.		

	transport Department: Transport Province of KwaZulu-Natal		GAZETTE LGKZNG15-2019-JUL REGION: ALL
1)	Application Number: APP0112662	2)	Gazette Number: LGKZNG15-2019-JUL
3)	Applicant: MARINPINE TRANSPORT (PTY) LTD ID NO. 1970/014849/07 Association: NOT AVAILABLE	4)	Applicant Address: PO BOX 386 PINETOWN 3600
5)	Existing Licence Holder: NOT APPLICABLE ID NO. NOT APPLICABLE	6)	Existing Licence Holder Address: NOT APPLICABLE
7)	Type of application: NEW OPERATING LICENCE	8)	Operating Licence Number: NOTAVAILABLE
9)	Vehicle Type: BUS	10)	1 X 65 (SEATED) + 8 (STANDING)
11)	Region: DURBAN CENTRAL		



transport

Transport Province of KwaZulu-Natal

KZPRERC2782673 - VARIOUS BUS ROUTES - MARINPINE TRANSPORT - UNIVERSITY ROUTES



REGION: ALL

MARINPINE TRANSPORT (PTY) LTD TRADING AS OLYMPIC BUS LINES ACUTT; 251 ANTON LEMBEDE STREET – (BUSES TO TERMINATE IN ANTON LEMBEDE ONLY) ALONG ANTON LEMBEDE INTO KHUZIMPI SHEZI ROAD (WILLIAMS ROAD) INTO SYDNEY ROAD, RIGHT INTO RICK TURNER AVENUE, TURN RIGHT INTO PRINCESS ALICE AVENUE TO JUBILEE HALL BUS STOP HOWARD CAMPUS RETURN FROM HOWARD CAMPUS JUBILEE HALL VIA PRINCESS ALICE AVENUE INTO RICK TURNER, LEFT INTO UMBILO ROAD, RIGHT INTO BEREA ROAD INTO WEST STREET RIGHT INTO MAHATMA GANDHI ROAD RIGHT INTO ANTON LEMBEDE TO TERMINATE A'251 ANTON LEMBEDE. ANCHOR / PARKLEIGH; 82 DIAKONIA STREET – TURN ONTO JOSEPH MDULI STREET, LEFT INTO ANTON LEMBEDE, STRAIGHT INTO KHUZIMPI SHEZI ROAD (WILLIAMS ROAD)INTO SYDNEY ROAD, RIGHT INTO RICK TURNER AVENUE, TURN RIGHT INTO PRINCESS ALICE AVENUE TO JUBILEE HALL BUS STOP LIVINARD CAMPUS STOP. HOWARD CAMPUS. INTO WARWICK AVENUE CAMPUS JUBILEE HALL BUS STOP VIA PRINCESS ALICE LEFT INTO RICK TURNER, LEFT INTO UMBILO, INTO BEREA ROAD INTO WARWICK AVENUE RIGHT INTO ALICE STREET RIGHT INTO YUSUF DADOO RIGHT INTO ANTON LEMBEDE INTO DIAKONA STREET TO TERMINATE AT 82 DIAKONA STREET. COLONIAL; 330 DOCTOR PIXLEY KASEME (WEST) STREET – ALONG PIXLEY KASEME, RIGHT INTO MAHATMA GANDHI ROAD, RIGHT INTO ANTON LEMBEDE, STRAIGHT INTO KHUZIMPI SHEZI ROAD, RIGHT INTO RICK TURNER AVENUE, TURN RIGHT INTO PRINCESS ALICE AVENUE TO JUBILEE HALL BUS STOP HOWARD CAMPUS BUS STOP, HOWARD CAMPUS JUBILEE HALL BUS STOP VIA PRINCESS ALICE AVENUE, LEFT INTO RICK TURNER, LEFT INTO UMBILO, RIGHT INTO BEREA INTO DOCTOR PIXLEY KASEME (WEST) STREET TO TERMINATE AT330 DOCTOR PIXLEY KASEME STREET. ESCOMBE / BEREA; 34 UMBILO ROAD – FROM TERMINUS 34 UMBILO ROAD, LEFT INTO BEREA STREET, LEFT INTO BULWER ROAD, RIGHT INTO RICK TURNER TURN RIGHT INTO PRINCESS ALICE AVENUE TO JUBILEE HALL BUS STOP, HOWARD CAMPUS. RETURN FROM HOWARD CAMPUS JUBILEE HALL BUS STOP VIA PRINCESS ALICE AVENUE, LEFT INTO RICK TURNER, LEFT INTO UMBILO, TO TERMINATE A T34 UMBILO ROAD. RETURN FROM HOWARD CAMPUS JUBILEE HALL BUS STOP VIA PRINCESS ALICE AVENUE, LEFT INTO RICK TURNER, LEFT INTO UMBILO, TO TERMINATE AT34 UMBILO ROAD. CAMDEN; CORNER OF HUNT AND CHE GUEVARA STREET, BUS STOP – ALONG CHE GUEVARA ROAD, RIGHT INTO MAGWAZA MPHALALA, RIGHT INTO RICK TURNER ROAD, RIGHT INTO PRINCESS ALICE AVENUE TO JUBILEE HALL BUS STOP, HOWARD CAMPUS. RETURN FROM HOWARD CAMPUS JUBILEE HALL BUS STOP VIA PRINCESS ALICE AVENUE, LEFT INTO RICK TURNER, LEFT INTO UMBILO, LEFT INTO CHE GUEVARA STREET TO BUS STOP AT THE CORNER OF HUNT AND CHE GUEVARA STREET. SEABOARD; 57 ANTON LEMBEDE STREET – ALONG ANTON LEMBEDE STREET , STRAIGHT INTO KHUZIMPI SHEZI ROAD, RIGHT INTO RICK TURNER AVENUE, TURN RIGHT INTO PRINCESS ALICE AVENUE TO JUBILEE HALL BUS STOP, HOWARD CAMPUS. RETURN FROM HOWARD CAMPUS ALONG PRINCESS ALICE AVENUE, LEFT INTO RICK TURNER, LEFT INTO RICK TURNER AVENUE, TURN RIGHT INTO PRINCESS ALICE AVENUE TO JUBILEE HALL BUS STOP, HOWARD CAMPUS. RETURN FROM HOWARD CAMPUS ALONG PRINCESS ALICE AVENUE, LEFT INTO RICK TURNER, LEFT INTO BUS ORAD, RIGHT INTO BEREA ROAD, INTO WEST STREET RIGHT INTO MAHATMA GANDHI ROAD RIGHT TO57 ANTON LEMBEDE STREET. SAN SABLE: 84 HOSPITAL ROAD – DOWN HOSPITAL ROAD, RIGHT INTO QASHANA KHUZWAYO, LEFT INTO ANTON LEMBEDE STREET, STRAIGHT INTO KHUJZIMPI SHEZI ROAD, RIGHT AVENUE TURN RIGHT INTO RICK TURNER AVENUE TO JUBILE HAUL BUS STOP HOWARD KHUZIMPI SHEZI ROAD, RIGHT INTO RICK TURNER AVENUE, TURN RIGHT INTO PRINCESS ALIĆE AVENUE TO JUBILEE HALL BUS STOP, HOWARD RETURN FROM HOWARD CAMPUS JUBILEE HALL BUS STOP ALONG PRINCESS ALIVE AVENUE LEFT INTI RICK TURNER, LEFT INTO UMBILO, RIGHT INTO BEREA ROAD INTO WEST STREET RIGHT INTO MAHATMA GANDHI LEFT T084 HOSPITAL ROAD. LANDMARK; 393 DOCTOR PIXLEY KASEME STREET – ALONG DOCTOR PIXLEY KASEME STREET, RIGHT INTO MAHATMA GANDHI STREET, INTO ANTON LEMBEDE STREET, STRAIGHT INTO KHUZIMPI SHEZI ROAD, RIGHT INTO RICK TURNER AVENUE, TURN RIGHT INTO PRINCESS ALICE AVENUE TO JUBILEE HALL BUS STOP, HOWARD CAMPUS . RETURN FROM HOWARD CAMPUS JUBILEE HALL BUS STOP ALONG PRINCESS ALICE AVENUE, LEFT INTO RICK TURNER, LEFT INTO UMBILO, RIGHT RETURN FROM HOWARD CAMPOS JUBILEE HALL BUS STOP ALONG PRIVESS ALICE AVENUE, LEFT INTO RICH TORNER, LEFT INTO UMBILD, RIGHT INTO BEREA ROAD INTO DOCTOR PIXLEY KASEME STREET TO RESIDENCE AT393 DOCTOR PIXLEY KASEME STREET. RESERVOIR HEIGHTS; BUS STOP AT MOUNT BATTEN DRIVE LAYBY OPPOSITE POLICE STATION AND WINCHESTER ROAD- DOWN MT. BATTEN DRIVE, TURN RIGHT ON TO THE N2, LEFT ONTO THE N3, LEFT AT SHERWOOD OFF RAMP, FOLLOW KING CETSHWAYO HIGHWAY, TURN RIGHT INTO CATO MANOR GARDENS, LEFT INTO RICK TURNER ROAD, TURN RIGHT INTO PRINCESS ALICE AVENUE TO JUBILEE HALL BUS STOP, HOWARD. RETURN VIA SAME ROUTE. ASPARA/VICTORIA HEIGHTS; AT204 YUSUF DADOO STREET, BUS STOP- DOWN YUSUF DADOO STREET, TURN RIGHT INTO ANTON LEMBEDE, STRAIGHT INTO KHUZIMPI SHEZI ROAD, RIGHT INTO RICK TURNER AVENUE, TURN RIGHT INTO PRINCESS ALICE AVENUE TO JUBILEE HALL BUS STOP, HOWARD CAMPUS. RETURN FROM HOWARD CAMPUS JUBILEE BUS STOP ALONG PRINCESS ALICE AVENUE, LEFT INTO RICK TURNER, LEFT INTO UMBILO, RIGHT INTO BEREA ROAD LEFT INTO WARWICK AVENUE, RIGHT INTO ALICE STREET, RIGHT T0204 YUSUF DADOO STREET BUS STOP. DISNEY HEIGHTS; 201 SPARKS ROAD – FROM SPARKS ROAD LEFT TO RANDLES ROAD, KEEP RIGHT AT WATERFALL ROAD, TURN LEFT INTO KING CETSHWAYO HIGHWAY, FOLLOW ROAD TO THE RIGHT, TURN LEFT AT RICK TURNER ROAD, TURN RIGHT INTO PRINCESS ALICE AVENUE TO JUBILEE HALL BUS STOP, HOWARD CAMPUS. RETURN VIA SAME ROUTE. ESSENWOOD: - 234 ESSENWOOD ROAD – ALONG ESSENWOOD ROAD, TURN LEFT INTO VAUSE ROAD, RIGHT INTO OVERPORT DRIVE, TURN RIGHT INTO PROBLEM MKHIZE BECOMES BULWER, TURN RIGHT INTO RICK TURNER ROAD, TURN RIGHT INTO PRINCESS ALICE AVENUE, TO JUBILEE HALL BUS STOP, HOWARD CAMPUS. RETURN FROM HOWARD CAMPUS ALONG PRINCESS ALICE AVENUE, TURN LEFT INTO RICK TURNER, LEFT INTO UMBILO, LEFT INTO BEREA ROAD REI TO 234 ESSENWOOD ROAD (RESIDENCE). DERBY STREET: 13 DERBY STREET – LEFT INTO DR. YUSUF DADOO STREET INTO ANTON LEMBEDE STREET, STRAIGHT INTO KHUZIMPI SHEZI ROAD, RIGHT INTO RICK TURNER AVENUE, TURN RIGHT INTO PRINCESS ALICE AVENUE TO JUBILEE HALL BUS STOP, HOWARD CAMPUS. RETURN FROM HOWARD CAMPUS ALONG PRINCESS ALICE AVENUE, TURN LEFT INTO RICK TURNER, LEFT INTO UMBILO ROAD, RIGHT INTO BEREA INTO WARWICK, TURN RIGHT INTO ALICE STREET, LEFT INTO ALBERT STREET, RIGHT 103 DERBY STREET. NEW COMPLEX; 44 BOWEN AVENUE – FROM BUS STOP ON BOWAN AVENUE, TURN RIGHT INTO GROSVENOR ROAD, TURN RIGHT INTO RICK TURNER. ROAD, TURN LEFT INTO PRINCESS ALICE AVENUE TO JUBILEE HALL BUS STOP, HOWARD CAMPUS. RETURN VIA SAME ROUTE. WAKESLEIGH; 157 WAKESLEIGH ROAD – PICK-UP AT LAYBY NEXT TO THE RESIDENCE - ALONG WAKESLEIGH ROAD INTO VUSI MZIMELA ROAD, TURN RIGHT INTO RICK TURNER, TAKE FOURTH LEFT INTO PRINCESS ALIVE AVENUE, TO JUBILEE HALL BUS STOP, HOWARD CAMPUS RETURN VIA SAME ROUTE. REI DRN VIA SAME ROUTE. INTERCAMPUS (WESTVILLE TO HOWARD) - FROM WESTVILLE CAMPUS FOLLOW UNIVERSITY ROAD, TURN RIGHT ONTO KING CETSHWAYO HIGHWAY, TURN RIGHT INTO VUSI MZIMELA ROAD, TURN LEFT INTO MARY THIPE STREET, TURN RIGHT INTO SPORT ROAD, TURN LEFT INTO DALE ROAD, TURN RIGHT INTO QUEEN ELIZABETH AVENUE, TURN RIGHT INTO GATE NO2 INTO HOWARD CAMPUS. RETURN VIA SAME ROUTE. NB. FOOT NOTE TO ALL ROUTES SPECIFIED IN THIS ANNEXURE. HOWARD COLLEGE ALONG FLOOFLOOFLOOF SAS SPECIFIED IN THIS ANNEXURE, SHALL OPERATE ALONG THE PRESCRIBED ROUTES, TO AND FROM HOWARD COLLEGE ALONG RICK TURNER ROAD ONLY. BETWEEN 07H00 AND 18H00 ALL RESIDENCE ROUTES AS SPECIFIED IN THIS ANNEXURE, SHALL TERMINATE AND DEPART FROM THE JUBILEE HALL BUS STOP ONLY BUS STOP ONLY. CHARTER SERVICE IN TERMS OF SECTION 1 (VI) OF ACT 22, OF 2000: FROM PLACE OF BUSINESS AT 254 RICHMOND ROAD, MARIANHILL, PINETOWN FROM WHERE THE VEHICLE WILL BE DISPATCHED TO A PRE-ARRANGED PICK-UP POINT WITHIN THE PROVINCE OF KWAZULU-NATAL AND FROM SUCH A POINT TO POINTS WITHIN THE REPUBLIC OF SOUTH AFRICA AND RETURN TO THE PRE-ARRANGED PICK-UP POINTS. AFRICA AND RETURN TO THE PRE-ARRANGED PICK-UP POINTS. RENDER A "CHARTER SERVICE" AS CONTEMPLATED BY CHAPTER 1 OF ACT NO. 5, OF 2009: NATIONAL LAND TRANSPORT ACT.2009: MEANS A PUBLIC TRANSPORT SERVICE OPERATED BY ROAD INVOLVING THE HIRE OF A VEHICLE AND A DRIVER FOR A JOURNEY AT A CHARGE ARRANGED BEFOREHAND WITH THE OPERATOR, WHERE-(A) NEITHER THE OPERATOR NOR THE DRIVER CHARGES THE PASSENGERS INDIVIDUAL FARES; (B) THE PERSON HIRING THE SERVICE HAS THE RIGHT TO DECIDE THE ROUTE, DATE AND TIME OF TRAVEL; AND (C) THE PASSENGERS ARE CONVEYED TO A COMMON DESTINATION. AND INCLUDES VEHICLES HIRED WITH DRIVERS CONTEMPLATED IN SECTION 67, OF ACT NO. 5, OF 2009: NATIONAL LAND TRANSPORT ACT,2009. This gazette is also available free online at **www.gpwonline.co.za**

		transport Department: Transport Province of KwaZulu-Natal		GAZETTE LGKZNG15-2019-JUL REGION: ALL
1)	Application Nur	nber: APP0112667	2)	Gazette Number: LGKZNG15-2019-JUL
3)	Applicant: MAR ID NO. 1970/014 Association: NO		4)	Applicant Address: PO BOX 386 PINETOWN 3600
5)	Existing Licence ID NO. NOT APF	e Holder: NOT APPLICABLE PLICABLE	6)	Existing Licence Holder Address: NOT APPLICABLE
7)	Type of applicat	tion: NEW OPERATING LICENCE	8)	Operating Licence Number: NOTAVAILABLE
9) 11)	Vehicle Type: BI Region: DURBA		10)	1 X 65 (SEATED) + 8 (STANDING)



transport

Transport Province of KwaZulu-Natal

KZPRERC2782673 - VARIOUS BUS ROUTES - MARINPINE TRANSPORT - UNIVERSITY ROUTES



REGION: ALL

MARINPINE TRANSPORT (PTY) LTD TRADING AS OLYMPIC BUS LINES ACUTT; 251 ANTON LEMBEDE STREET – (BUSES TO TERMINATE IN ANTON LEMBEDE ONLY) ALONG ANTON LEMBEDE INTO KHUZIMPI SHEZI ROAD (WILLIAMS ROAD) INTO SYDNEY ROAD, RIGHT INTO RICK TURNER AVENUE, TURN RIGHT INTO PRINCESS ALICE AVENUE TO JUBILEE HALL BUS STOP HOWARD CAMPUS RETURN FROM HOWARD CAMPUS JUBILEE HALL VIA PRINCESS ALICE AVENUE INTO RICK TURNER, LEFT INTO UMBILO ROAD, RIGHT INTO BEREA ROAD INTO WEST STREET RIGHT INTO MAHATMA GANDHI ROAD RIGHT INTO ANTON LEMBEDE TO TERMINATE A'251 ANTON LEMBEDE. ANCHOR / PARKLEIGH; 82 DIAKONIA STREET – TURN ONTO JOSEPH MDULI STREET, LEFT INTO ANTON LEMBEDE, STRAIGHT INTO KHUZIMPI SHEZI ROAD (WILLIAMS ROAD)INTO SYDNEY ROAD, RIGHT INTO RICK TURNER AVENUE, TURN RIGHT INTO PRINCESS ALICE AVENUE TO JUBILEE HALL BUS STOP LIVINARD CAMPUS STOP. HOWARD CAMPUS. INTO WARWICK AVENUE CAMPUS JUBILEE HALL BUS STOP VIA PRINCESS ALICE LEFT INTO RICK TURNER, LEFT INTO UMBILO, INTO BEREA ROAD INTO WARWICK AVENUE RIGHT INTO ALICE STREET RIGHT INTO YUSUF DADOO RIGHT INTO ANTON LEMBEDE INTO DIAKONA STREET TO TERMINATE AT 82 DIAKONA STREET. COLONIAL; 330 DOCTOR PIXLEY KASEME (WEST) STREET – ALONG PIXLEY KASEME, RIGHT INTO MAHATMA GANDHI ROAD, RIGHT INTO ANTON LEMBEDE, STRAIGHT INTO KHUZIMPI SHEZI ROAD, RIGHT INTO RICK TURNER AVENUE, TURN RIGHT INTO PRINCESS ALICE AVENUE TO JUBILEE HALL BUS STOP HOWARD CAMPUS BUS STOP, HOWARD CAMPUS JUBILEE HALL BUS STOP VIA PRINCESS ALICE AVENUE, LEFT INTO RICK TURNER, LEFT INTO UMBILO, RIGHT INTO BEREA INTO DOCTOR PIXLEY KASEME (WEST) STREET TO TERMINATE AT330 DOCTOR PIXLEY KASEME STREET. ESCOMBE / BEREA; 34 UMBILO ROAD – FROM TERMINUS 34 UMBILO ROAD, LEFT INTO BEREA STREET, LEFT INTO BULWER ROAD, RIGHT INTO RICK TURNER TURN RIGHT INTO PRINCESS ALICE AVENUE TO JUBILEE HALL BUS STOP, HOWARD CAMPUS. RETURN FROM HOWARD CAMPUS JUBILEE HALL BUS STOP VIA PRINCESS ALICE AVENUE, LEFT INTO RICK TURNER, LEFT INTO UMBILO, TO TERMINATE A T34 UMBILO ROAD. RETURN FROM HOWARD CAMPUS JUBILEE HALL BUS STOP VIA PRINCESS ALICE AVENUE, LEFT INTO RICK TURNER, LEFT INTO UMBILO, TO TERMINATE AT34 UMBILO ROAD. CAMDEN; CORNER OF HUNT AND CHE GUEVARA STREET, BUS STOP – ALONG CHE GUEVARA ROAD, RIGHT INTO MAGWAZA MPHALALA, RIGHT INTO RICK TURNER ROAD, RIGHT INTO PRINCESS ALICE AVENUE TO JUBILEE HALL BUS STOP, HOWARD CAMPUS. RETURN FROM HOWARD CAMPUS JUBILEE HALL BUS STOP VIA PRINCESS ALICE AVENUE, LEFT INTO RICK TURNER, LEFT INTO UMBILO, LEFT INTO CHE GUEVARA STREET TO BUS STOP AT THE CORNER OF HUNT AND CHE GUEVARA STREET. SEABOARD; 57 ANTON LEMBEDE STREET – ALONG ANTON LEMBEDE STREET , STRAIGHT INTO KHUZIMPI SHEZI ROAD, RIGHT INTO RICK TURNER AVENUE, TURN RIGHT INTO PRINCESS ALICE AVENUE TO JUBILEE HALL BUS STOP, HOWARD CAMPUS. RETURN FROM HOWARD CAMPUS ALONG PRINCESS ALICE AVENUE, LEFT INTO RICK TURNER, LEFT INTO RICK TURNER AVENUE, TURN RIGHT INTO PRINCESS ALICE AVENUE TO JUBILEE HALL BUS STOP, HOWARD CAMPUS. RETURN FROM HOWARD CAMPUS ALONG PRINCESS ALICE AVENUE, LEFT INTO RICK TURNER, LEFT INTO BUS ORAD, RIGHT INTO BEREA ROAD, INTO WEST STREET RIGHT INTO MAHATMA GANDHI ROAD RIGHT TO57 ANTON LEMBEDE STREET. SAN SABLE: 84 HOSPITAL ROAD – DOWN HOSPITAL ROAD, RIGHT INTO QASHANA KHUZWAYO, LEFT INTO ANTON LEMBEDE STREET, STRAIGHT INTO KHUJZIMPI SHEZI ROAD, RIGHT AVENUE TURN RIGHT INTO RICK TURNER AVENUE TO JUBILE HAUL BUS STOP HOWARD KHUZIMPI SHEZI ROAD, RIGHT INTO RICK TURNER AVENUE, TURN RIGHT INTO PRINCESS ALIĆE AVENUE TO JUBILEE HALL BUS STOP, HOWARD RETURN FROM HOWARD CAMPUS JUBILEE HALL BUS STOP ALONG PRINCESS ALIVE AVENUE LEFT INTI RICK TURNER, LEFT INTO UMBILO, RIGHT INTO BEREA ROAD INTO WEST STREET RIGHT INTO MAHATMA GANDHI LEFT T084 HOSPITAL ROAD. LANDMARK; 393 DOCTOR PIXLEY KASEME STREET – ALONG DOCTOR PIXLEY KASEME STREET, RIGHT INTO MAHATMA GANDHI STREET, INTO ANTON LEMBEDE STREET, STRAIGHT INTO KHUZIMPI SHEZI ROAD, RIGHT INTO RICK TURNER AVENUE, TURN RIGHT INTO PRINCESS ALICE AVENUE TO JUBILEE HALL BUS STOP, HOWARD CAMPUS . RETURN FROM HOWARD CAMPUS JUBILEE HALL BUS STOP ALONG PRINCESS ALICE AVENUE, LEFT INTO RICK TURNER, LEFT INTO UMBILO, RIGHT RETURN FROM HOWARD CAMPOS JUBILEE HALL BUS STOP ALONG PRIVESS ALICE AVENUE, LEFT INTO RICH TORNER, LEFT INTO UMBILD, RIGHT INTO BEREA ROAD INTO DOCTOR PIXLEY KASEME STREET TO RESIDENCE AT393 DOCTOR PIXLEY KASEME STREET. RESERVOIR HEIGHTS; BUS STOP AT MOUNT BATTEN DRIVE LAYBY OPPOSITE POLICE STATION AND WINCHESTER ROAD- DOWN MT. BATTEN DRIVE, TURN RIGHT ON TO THE N2, LEFT ONTO THE N3, LEFT AT SHERWOOD OFF RAMP, FOLLOW KING CETSHWAYO HIGHWAY, TURN RIGHT INTO CATO MANOR GARDENS, LEFT INTO RICK TURNER ROAD, TURN RIGHT INTO PRINCESS ALICE AVENUE TO JUBILEE HALL BUS STOP, HOWARD. RETURN VIA SAME ROUTE. ASPARA/VICTORIA HEIGHTS; AT204 YUSUF DADOO STREET, BUS STOP- DOWN YUSUF DADOO STREET, TURN RIGHT INTO ANTON LEMBEDE, STRAIGHT INTO KHUZIMPI SHEZI ROAD, RIGHT INTO RICK TURNER AVENUE, TURN RIGHT INTO PRINCESS ALICE AVENUE TO JUBILEE HALL BUS STOP, HOWARD CAMPUS. RETURN FROM HOWARD CAMPUS JUBILEE BUS STOP ALONG PRINCESS ALICE AVENUE, LEFT INTO RICK TURNER, LEFT INTO UMBILO, RIGHT INTO BEREA ROAD LEFT INTO WARWICK AVENUE, RIGHT INTO ALICE STREET, RIGHT T0204 YUSUF DADOO STREET BUS STOP. DISNEY HEIGHTS; 201 SPARKS ROAD – FROM SPARKS ROAD LEFT TO RANDLES ROAD, KEEP RIGHT AT WATERFALL ROAD, TURN LEFT INTO KING CETSHWAYO HIGHWAY, FOLLOW ROAD TO THE RIGHT, TURN LEFT AT RICK TURNER ROAD, TURN RIGHT INTO PRINCESS ALICE AVENUE TO JUBILEE HALL BUS STOP, HOWARD CAMPUS. RETURN VIA SAME ROUTE. ESSENWOOD: - 234 ESSENWOOD ROAD – ALONG ESSENWOOD ROAD, TURN LEFT INTO VAUSE ROAD, RIGHT INTO OVERPORT DRIVE, TURN RIGHT INTO PROBLEM MKHIZE BECOMES BULWER, TURN RIGHT INTO RICK TURNER ROAD, TURN RIGHT INTO PRINCESS ALICE AVENUE, TO JUBILEE HALL BUS STOP, HOWARD CAMPUS. RETURN FROM HOWARD CAMPUS ALONG PRINCESS ALICE AVENUE, TURN LEFT INTO RICK TURNER, LEFT INTO UMBILO, LEFT INTO BEREA ROAD REI TO 234 ESSENWOOD ROAD (RESIDENCE). DERBY STREET: 13 DERBY STREET – LEFT INTO DR. YUSUF DADOO STREET INTO ANTON LEMBEDE STREET, STRAIGHT INTO KHUZIMPI SHEZI ROAD, RIGHT INTO RICK TURNER AVENUE, TURN RIGHT INTO PRINCESS ALICE AVENUE TO JUBILEE HALL BUS STOP, HOWARD CAMPUS. RETURN FROM HOWARD CAMPUS ALONG PRINCESS ALICE AVENUE, TURN LEFT INTO RICK TURNER, LEFT INTO UMBILO ROAD, RIGHT INTO BEREA INTO WARWICK, TURN RIGHT INTO ALICE STREET, LEFT INTO ALBERT STREET, RIGHT 103 DERBY STREET. NEW COMPLEX; 44 BOWEN AVENUE – FROM BUS STOP ON BOWAN AVENUE, TURN RIGHT INTO GROSVENOR ROAD, TURN RIGHT INTO RICK TURNER. ROAD, TURN LEFT INTO PRINCESS ALICE AVENUE TO JUBILEE HALL BUS STOP, HOWARD CAMPUS. RETURN VIA SAME ROUTE. WAKESLEIGH; 157 WAKESLEIGH ROAD – PICK-UP AT LAYBY NEXT TO THE RESIDENCE - ALONG WAKESLEIGH ROAD INTO VUSI MZIMELA ROAD, TURN RIGHT INTO RICK TURNER, TAKE FOURTH LEFT INTO PRINCESS ALIVE AVENUE, TO JUBILEE HALL BUS STOP, HOWARD CAMPUS RETURN VIA SAME ROUTE. REI DRN VIA SAME ROUTE. INTERCAMPUS (WESTVILLE TO HOWARD) - FROM WESTVILLE CAMPUS FOLLOW UNIVERSITY ROAD, TURN RIGHT ONTO KING CETSHWAYO HIGHWAY, TURN RIGHT INTO VUSI MZIMELA ROAD, TURN LEFT INTO MARY THIPE STREET, TURN RIGHT INTO SPORT ROAD, TURN LEFT INTO DALE ROAD, TURN RIGHT INTO QUEEN ELIZABETH AVENUE, TURN RIGHT INTO GATE NO2 INTO HOWARD CAMPUS. RETURN VIA SAME ROUTE. NB. FOOT NOTE TO ALL ROUTES SPECIFIED IN THIS ANNEXURE. HOWARD COLLEGE ALONG FLOOFLOOFLOOF SAS SPECIFIED IN THIS ANNEXURE, SHALL OPERATE ALONG THE PRESCRIBED ROUTES, TO AND FROM HOWARD COLLEGE ALONG RICK TURNER ROAD ONLY. BETWEEN 07H00 AND 18H00 ALL RESIDENCE ROUTES AS SPECIFIED IN THIS ANNEXURE, SHALL TERMINATE AND DEPART FROM THE JUBILEE HALL BUS STOP ONLY BUS STOP ONLY. CHARTER SERVICE IN TERMS OF SECTION 1 (VI) OF ACT 22, OF 2000: FROM PLACE OF BUSINESS AT 254 RICHMOND ROAD, MARIANHILL, PINETOWN FROM WHERE THE VEHICLE WILL BE DISPATCHED TO A PRE-ARRANGED PICK-UP POINT WITHIN THE PROVINCE OF KWAZULU-NATAL AND FROM SUCH A POINT TO POINTS WITHIN THE REPUBLIC OF SOUTH AFRICA AND RETURN TO THE PRE-ARRANGED PICK-UP POINTS. AFRICA AND RETURN TO THE PRE-ARRANGED PICK-UP POINTS. RENDER A "CHARTER SERVICE" AS CONTEMPLATED BY CHAPTER 1 OF ACT NO. 5, OF 2009: NATIONAL LAND TRANSPORT ACT.2009: MEANS A PUBLIC TRANSPORT SERVICE OPERATED BY ROAD INVOLVING THE HIRE OF A VEHICLE AND A DRIVER FOR A JOURNEY AT A CHARGE ARRANGED BEFOREHAND WITH THE OPERATOR, WHERE-(A) NEITHER THE OPERATOR NOR THE DRIVER CHARGES THE PASSENGERS INDIVIDUAL FARES; (B) THE PERSON HIRING THE SERVICE HAS THE RIGHT TO DECIDE THE ROUTE, DATE AND TIME OF TRAVEL; AND (C) THE PASSENGERS ARE CONVEYED TO A COMMON DESTINATION. AND INCLUDES VEHICLES HIRED WITH DRIVERS CONTEMPLATED IN SECTION 67, OF ACT NO. 5, OF 2009: NATIONAL LAND TRANSPORT ACT,2009. This gazette is also available free online at **www.gpwonline.co.za**

		transport Department: Transport Province of KwaZulu-Natal		GAZETTE LGKZNG15-2019-JUL REGION: ALL
1)	Application Nun	nber: APP0113000	2)	Gazette Number: LGKZNG15-2019-JUL
3)	Applicant: SL GI ID NO. 54090154 Association: UM		4)	Applicant Address: P O BOX 23796 ISIPINGO KWA-ZULU NATAL 4126
5)	Existing Licence ID NO. NOT APP	e Holder: NOT APPLICABLE PLICABLE	6)	Existing Licence Holder Address: NOT APPLICABLE
7)	Type of applicat	ion: NEW OPERATING LICENCE	8)	Operating Licence Number: LGKZN1103000058
9)	Vehicle Type: M	INIBUS	10)	1 X 15 (SEATED) + 0 (STANDING)
11)	Region: NINGIZI	MU 1		
	PROCEED NOR1 TURN LEFT P726 DROP, TURN RIC PICK AND DROP DROP, BECOMIN ON ALEXANDRA ROAD, TURN RIC OFF LOADING, T	THBOUND PICK AND DROP, EITHER TURN LEFT ON 197 OR 8 PICK AND DROP, TURN AROUND AT AFRICA CHURCH PIC 3HT R102, TURN AROUND AT UMGABABA STATION PICK AI 1, TURN LEFT 1978 PICK AND DROP, TURN RIGHT N2, TURN 1G PROSPECTON ROAD, TURN LEFT OLD MAIN ROAD, TUR AVENUE, TURN LEFT OLD MAIN ROAD, TURN AROUND AT 3HT R102, TURN LEFT TO N2, TURN LEFT M4/ ALBERT LUT	R TURN LE CK AND DI ND DROP I LEFT AD, RN RIGHT I THE ISIP HULI HIGH RIGHT IN	OP, TURN AROUND ON #331 PICK AND DROP, TURN LEFT R102, FT ON D1062 PICK AND DROP, TURN RIGHT P197 PICK AND DROP, ROP, TURN LEFT #97 PICK AND DROP, TURN RIGHT F578 PICK AND AMS ROAD, TURN RIGHT R102/ KINGSWAY ROAD AND PICK AND AMS ROAD, TURN RIGHT R102/ KINGSWAY ROAD AND PICK AND ALEXANDRA AVENUE, TURN AROUND AT THE ISIPINGO TAXI RANK VINGO TAXI RANK ON ALEXANDRA AVENUE, TURN LEFT OLD MAIN HWAY, TURN LEFT MOORE ROAD, TURN RIGHT WARWICK AVENUE TO SMITH STREET, TURN RIGHT INTO RUSSELL STREET, TURN LEFT WARD TRIP.
12.2				
	KINGSBURGH C AND DROP, PAS ALEXANDRA AVI	ENTRE PICK AND DROP, PROCEED ON R102 NORTHBOUN S AMAZIMTOTI STATION PICK AND DROP, BECOMING PRO ENUE AND ISIPINGO C RANK AND RETURN ON THE SAME	D, PASS V	TURN RIGHT ARAUCARIA ROAD PICK AND DROP, TURN AROUND AT VARNER BEACH PICK AND DROP, PASS DOONSIDE STATION PICK N ROAD PICK AND DROP, TURN LEFT OLD MAIN ROAD, TURN RIGHT
12.3	FROM ISIPINGO PROSPECTON F ROAD BECOMIN LEFT INTO UMG, SOUTHBOUND,T ON D1062 OR TL STATION PICK A MOODIE STREE	IOAD, ON PROSPECTON EITHER TURN RIGHT N2, LEFT AL G KINGSWAY ROAD/ R102, PICK AND DROP AT AMAZIMTO ABABA RAILWAY STATION, PICK AND DROP, RETURN BAC URN RIGHT P578 PICK AND DROP. TURN LEFT P197 PICK JRN RIGHT P97 PICK AND DROP ALONG BOTH ROADS ANE IND DROP, TURN RIGHT # 33303, TURN RIGHT A#3307, TURN	DAMS ROADTI RAILWA K TO 1702, AND DROI D TURN RI N LEFT A8	RIGHT CHURCH LANE, TURN LEFT OLD MAIN ROAD, TURN RIGHT TO AD, RIGHT KINGSWAY ROAD, OR PROCEED ALONG PROSPECTON AY STATION, PROCEED ALONG R02 AND DROP AT WINKELSPRUIT, PROCEED ALONG R102, PROCEED ALONG R102 P, TURN RIGHT P728, PICK AND DROP ON P197 EITHER TURN LEFT IGHT R102, PROCEED ALONG R102 PASS IIFRACOMBE RAILWAY 327, TURN AROUND ON A83272, TURN RIGHT R102, TURN LEFT IRN RIGHT BISSET STREET, TURN PATTERSON STREET AND RANK

×.		transport			CAZETTE
2		Department:			GAZETTE
		Transport			REGION: ALL
	Shinkune Shink	Province of KwaZulu-Natal			
1)		nber: APP0113036	2)		r: LGKZNG15-2019-JUL
3)	Applicant: S SIN ID NO. 54091050 Association: PH		4)	Applicant Addre 90 WHETSONE PHOENIX 4068	
5)	Existing Licence ID NO. NOT APP	e Holder: NOT APPLICABLE PLICABLE	6)	Existing Licence NOT APPLICABL	e Holder Address: _E
7)	Type of applicat	ion: NEW OPERATING LICENCE	8)	Operating Licen	ce Number: 1263184
9)	Vehicle Type: M	INIBUS TAXI	10)	1 X 9-16 (SEATE	D) + 0 (STANDING)
11)	Region: GREAT	ER NORTH			
12.1	FROM PHOENIX PHOENIX HIGHV PASSENGERS, I UP PASSENGEF	98 - PHOENIX INNER CIRCLE ROUTE UNIT 1 – TAXI RANK NO.86 INTO PANDORA ROAD, PIC VAY, PICK UP PASSENGERS, RIGHT TO LONG LEFT TO FERNHAM DRIE, PICK UP PASSENGE S, RIGHT TO ABERDARE DRIVE PICK UP PASS E HOUSE AND RETURN TO PHOENIX ON THE	K UP PASSENGERS, L BURY, PICK UP PASS RS INTO INDUSTRIAL SENGERS RIGHT TO F	ENGERS, CROSS PH PARK DRIVE PICK UF	OENIX HIGHWAY TO LENHAM DRIVE PICK UP P PASSENGERS LEFT TO HUNSLET DRIVE PICK
12.2 KZPRERC2759447 - INNER CIRCLE UNIT 1, 2, 3, 4, 7 AND 8 FROM PHOEMIX TAXI RANK NO.86, LEFT TO LONGCROFT PICK UP PASSENGERS, RIGHT TO PHOENIX HIGHWAY PICK UP PASSENGER RIDGECRORT DRIVE PICK UP PASSENGERS, RIGHT TO LONGBURRY DRIVE PICK UP PASSENGERS, LEFT TO CROFTBURY DRIVE PIC PASSENGERS, LEFT TO EASTBURY DRIVE PICK UP PASSENGERS, RIGHT TO WHITE HOUSE SHOPPING CENTRE. FROM WHITE HOUS CENTRE INTO R103 LEFT INTO PHOENIX HIGHWAY, LEFT TO GREENBURY DRIVE, LEFT TO DALEVIEW DRIVE, LEFT TO STONEBRIDGE RISEGATE DRIVE, LEFT TO STONEBRIDGE DRIVE AGAIN, RIGHT TO GREENBURY DRIVE, LEFT TO TOWER ROAD, LEFT TO CARDINAL I STONEBRIDGE DRIVE, LEFT TO ACARA STREET, LEFT TO STONEBRIDGE DRIVE, LEFT TO PHOENIX HIGHWAY, RIGHT TO PANDORA IN PLAZA TAXI RANK NO.86.			FT TO CROFTBURY DRIVE PICK UP CENTRE. FROM WHITE HOUSE SHOPPING RIVE, LEFT TO STONEBRIDGE DRIVE, LEFT TO R ROAD, LEFT TO CARDINAL ROAD, RIGHT TO		
12.3	FROM PHOENIX PASSENGERS, I UP PASSENGER INDUTRIAL PAR LEFT TO CRANE	96 - INNER CIRCLE UNIT 1, 2, 3, 4, 5, 6, 7, 8, 9, TAXI RANK NO. 86 TO PANDORA ROAD, RIGH NTO LENHAM DRIVE PICK UP PASSENGERS, IS AND RETURN AT THE CLINIC, PICK UP PASS K PICK UP PASSENGERS RIGHT TO PHOENIX ROOK DRIVE PICK UP PASSENGERS, RIGHT LEFT TO PHOENIX HIGHWAY PICK UP PASSEN	T TO LONGCROFT PIO LEFT TO WHETSTONE SENGERS, LEFT TO F HIGHWAY PICK UP PA TO ROCKFORD DRIVE	E DRIVE, PICK UP PAS ERNHAM DRIVE PICK ASSENGERS LEFT TO E, LEFT TO REDBURY	SSENGERS, LEFT TO BROOKSTONE DRIVE PICK UP PASSENGERS, LEFT TO PHOENIX O CLAYFIELD DRIVE PICK UP PASSENGERS, DRIVE, LEFT TO RUSTON PLACE PICK UP
12.4	KZPRERC2759545 - INNER CIRCLE UNTI 13, 14, 15 AND 16 FROM PHOENIX PLAZA TAXI RANK NO86, RIGHT TO PANDORA STREET PICK UP PASSENGERS, RIGHT TO PHATHEON STREET PICK UP PASSEN RIGHT TO J G CHAMPION DRIVE PICK UP PASSENGERS, RIGHT TO BRAISFORD AVENUE PICK UP PASSENGERS, RIGHT TO LENHAM DRIVE PASSENGERS, LEFT TO RUEFORD AVENUE PICK UP PASSENGERS, LEFT TO SUNFORD AVENUE PIC UP PASSENGERS, RIGHT TO LENHAM DRIVU PASSENGERS, LEFT TO NORTHCROFT AVENUE PICK UP PASSENGERS, LEFT TO SUNFORD AVENUE PICK UP PASSENGERS, RIGHT TO LENHAM DRIVU PASSENGERS, LEFT TO NORTHCROFT AVENUE PICK UP PASSENGERS LEFT TO AVELEN CRESCENT PICK UP PASSENGERS, RIGHT TO LENHAM DRIVU PASSENGERS, LEFT TO NORTHCROFT AVENUE PICK UP PASSENGERS LEFT TO AVELEN CRESCENT PICK UP PASSENGERS RIGHT TO NEDI ROAD PICK UP PASSENGERS, RIGHT TO ESLEEN CRESCENT PICK UP PASSENGERS LEFT TO NORTHCROFT DRIVUE PICK UP PASSENGERS, LEFT ESLEEN CRESCENT PICK UP PASSENGERS RIGHT TO NUFFLEEN ROAD PICK UP PASSENGERS, LEFT TO IVERHAM ROAD, PICK UP PASSENGERS RIGHT TO CHIPPENHAM ROAD PICK UP PASSENGERS RIGHT TO LENHAM ROAD, PICK UP PASSENGERS RIGHT TO CHIPPENHAM ROAD PICK UP PASSENGERS LEFT TO HEXHAM ROAD, PICK UP PASSENGERS RIGHT TO TOTTENHAM ROAD PICK UP PASSENGERS LEFT TO HEXHAM ROAD, PICK UP PASSENGERS LEFT TO BESTEN RO PICK UP PASSENGERS RIGH TO TOTTENHAM PLACE, PICK UP PASSENGERS LEFT TO HEXHAM ROAD, PICK UP PASSENGERS RIGHT TO DENCKSFERN RO PICK UP PASSENGERS RIGH TO TOTTENHAM PLACE, PICK UP PASSENGERS LEFT TO HEXHAM ROAD, PICK UP PASSENGERS RIGHT TO JG CHAMPION DRIVE P PASSENGERS LEFT TO VESTHAM ROAD PICK UP PASSENGERS LEFT TO HEXHAM PLACE RICK UP PASSENGERS RIGHT TO JG CHAMPION DRIVE P PASSENGERS RIGH TO TOTTENHAM PLACE, PICK UP PASSENGERS LEFT TO HEXHAM ROAD, PICK UP PASSENGERS RIGHT TO JG CHAMPION DRIVE P PASSENGERS LEFT TO HEXHAN ROAD PICK UP PASSENGERS LEFT TO HEXHAM ROAD, DICK UP PASSENGERS RIGHT TO JG CHAMPION DRIVE P PASSENGERS LEFT TO HOLENIX HIGHWAY RIGHT TO PHATHEON INTO PHOR VAX AXXI RANK NO86.				ENGERS INTO TATFORD AVENUE PICK UP PASSENGERS, RIGHT TO LENHAM DRIVE PICK T PICK UP PASSENGERS RIGHT TO NEDLEN ROFT DRIVE PICK UP PASSENGERS, LEFT TO TO LENHAM DRIVE PICK UP PASSENGERS, EFT TO IVERHAM ROAD, PICK UP JP PASSENGERS AND TURN BACK AT ASSENGERS LEFT TO BROOKSFERN ROAD, O TWICKENHAM PLACE PICK UP PASSENGERS GERS RIGHT TO JG CHAMPION DRIVE PICK UP
12.5	FROM PHOENIX LEFT TO HANNA PASSENGERS, I DRIVE PICK UP CANEHAVEN DF		ROAD PICK UP PASS TO CANEHAVEN DRIV ERS, RIGHT TO TREN K UP PASSENGERS F FORD DRIVE PICK UP	E PICK UP PASSENGE IANCE PARK DRIVE P RIGHT TO JG CHAMPIC PASSENGERS RIGHT	ERS, RIGHT TO JG CHAMPION DRIVE PICK UP ICK UP PASSENGERS, LEFT TO CENTRAL PARK DN DRIVE PICK UP PASSENGERS, LEFT TO TO PHOENIX HIGHWAY PICK UP
12.6	FROM PHOENIX UP PASSENGEF DRIVE PICK UP HANNAFORD DF LEFT TO CARDH TO TENANCE P/ PASSENGERS, I PICK UP PASSE	R RIGHT TO CHARTFORD DRIVE PCICK UP P PASSENGERS, RIGHT TO ALLENFORD DRIVE RIVE PICK UP PASSENGERS, LEFT TO CANEH	RIGHT TO PANDORA F SSENGERS, RIGHT T PICK UP PASSENGER AVEN DRIVE PICK UP E TO JOIN CRESTBRO CENTRAL PARK DRIV SENGERS, LEFT TO B IP PASSENGERS, RIG	O CHARTFORD DRIV S, LEFT TO DIPSIDE I PASSENGERS, INTO OK DRIVE, LEFT TO F E PICKUP PASSENGE ROOKDALE DRIVE PIG IHT TO PHOENIX HIGI	BROOKDALE DRIVE PICKUP PASSENGERS, ALMVIEW DRIVE PICK UP PASSENGERS LEFT ES, RIGHT TOPALMVIEW DRIVE PICKUP CK UP PASSENGERS TO CANEHAVEN DRIVE
12.7	FROM PHOENIX HIGHWAY PICK RUDMORE DRIV LEFT TO JG CH/ PASSENGERS, I	AMPION PICK UP PASSENGERS, LEFT TO CAN LEFT TO CANEHAVEN DRIVE PICK UP PASSEN PASSENGERS, RIGHT TO PHOENIX HIGHWAY	E PICK UP PASSENGE AVEN DRIVE PICK UP EHAVEN DRIVE PICK IGERS, LEFT TO FOR	RS, LEFT TO GROVE PASSENGERS, RIGH UP PASSENGERS, LE EST HAVEN DRIVE PIO	END DRIVE PICK UP PASSENGERS, LEFT TO T TO VIEWHAVEN DRIVE PICK UP PASSENGERS

		transport Department: Transport Province of KwaZulu-Nata	1	GAZETTE LGKZNG15-2019-JUL REGION: ALL
12.8	FROM PHOENIX WHITEHOUSE P LEFT TO M27 (JA PHOENIX TO VE FROM PHOENIX PASSENGERS R UP PASSENGERS STREET TAXI RA RETURN ROUTE	ICK UP POINT, PICK UP PASSENGERS IBU NGCOBO DRIVE) INTO IRELAND S RULAM (ALTERNATIVE ROUTE) TAXI RANK NO.86 PICK UP PASSENGI IGHT TO INDUSTRIAL PARK PICK UP F S, LEFT TO JG CHAMPION DRIVE PICH NK IN VERULAM. STREET TAXI RANK IN VERULAM, INT	HIGHWAY PCIK UP PASSENGER, TO RANK NO103 CONTINUE TO MT EDGECOMBE PICK UP POINT P TREET VERULAM AND RETURN ON THE SAME RO ERS LEFT TO PEGASUS STREET PICK UP PASSENG ASSENGERS, RIGHT TO FERNHAM DRIVE PICK UF & UP PASSENGERS, LEFT TO RI02 (GOPALAL HURE O M27 (JABU NGCOBO) RIGHT TO OLD MAIN ROAD	ICK UP PASSENGERS CONTINUE ON R103, UTE. GERS LEFT TO PHOENIX HIGHWAY PCIK UP PASSENGERS, LEFT TO LENHAM DRIVE PICK BANS) RIGHT TO M27, LEFT RO IRELNAD
12.9	FROM PHOENIX PARTHENON PIO	CK UP PASSENGERS RIGHT TO PHOE	PICK UP PASSENGERS LEFT TO PANDORA STREE NIX HIGHWAY PICK UP PASSENGERS RIGHT TO R OMBE AND RETURN TO PHOENIX PLAZA TAXI RAN	02, LEFT TO SIPHOSETHU ROAD, LEFT TO
12.10	FROM PHOENIX PARTHENON PIO FLANDERS DRIV LEFT TO A B XUU RANK 39 IN DUR FROM BRAMFIS RANK 57 IN DUR	CK UP PASSENGERS, RIGHT TOPHOE (F., INTO M41, RIGHT INTO BRAMFISHE MA STREET INTO RANK NO79 IN DURI (BAN) HER ROAD LEFT TO GREY STREET LE (BAN) YERERE AVENUE RIGHT TO MARKET	PICK UP PASSENGERS, LEFT TO PANDORA STREI NIX HIGHWAY PICK UP PASSENGERS, RIGHT TO R ER ROAD, LEFT TO SOLDIERS WAY LEFT TO DENNI 3AN. EFT TO PRINCE EDWARD STREET TO RANK NO39 I ROAD RIGHT TO JOHANNES NKOSI STREET TO RA	02, LEFT TO SIPHOSETHU ROAD, LEFT TO S HURLEY STREET, LEFT TO INGCUCE STREET N DURBAN AND RETURN TO PHOENIX.

FROM BRAMFISHER ROAD INTO DAVID WEBSTER STREET RIGHT TO JULIUS NYERERE AVENUE, RIGHT TO MARKET ROAD TAXI RANKN@50 AND RETURN TO PHOENIX.

	transport Department: Transport Province of KwaZulu-Natal		GAZETTE LGKZNG15-2019-JUL REGION: ALL
1)	Application Number: APP0113038	2)	Gazette Number: LGKZNG15-2019-JUL
3)	Applicant: TP MKHIZE ID NO. 6312125904089 Association: KWANDENGEZI TAXI OWNERS ASSOCIATION	4)	Applicant Address: 43 MAVIYO ROAD KWANDENGEZI 3607
5)	Existing Licence Holder: DT DLAMINI ID NO. 5508130678086	6)	Existing Licence Holder Address: P O BOX 13294 KWANDENGEZI PINETOWN 3610
7)	Type of application: NORMAL TRANSFER	8)	Operating Licence Number: LGKZN1503001200
9)	Vehicle Type: MINIBUS	10)	1 X 13 (SEATED) + 0 (STANDING)
11)	Region: DURBAN WEST		
12.1	2206RK2206RK00048105 - KWANDENGEZI TO PINETOWN FROM KWANDENGEZI TAXI RANK IN TOM-TOM ROAD, RIGHT INTO A INTO THE M1, PROCEED INTO AND ALONG RICHMOND ROAD, INTO ' TURN RIGHT INTO ANDERSON STREET TAXI RANK IN PINETOWN, AI KWANDENGEZI TO NEW GERMANY AND RETURN: FROM KWANDEN ROAD, TURN LEFT INTO THE M1, PROCEED INTO AND ALONG RICH SHEPSTONE ROAD (M32), INTO ESTON ROAD AND PROCEED TO AN GLENUGIE ROAD, OLD MAIN ROAD INTO ANDERSON STREET AND R	WESTMEAD AND ND RETURN TO H GEZI TAXI RANK MOND ROAD, INT IDERSON STREE	DEACK INTO RICHMOND ROAD, INTO AND ALONG OLD MAIN ROAD, (WANDENGEZI TAXI RANK AND RETURN USING THE SAME ROUTE. IN TOM-TOM ROAD, RIGHT INTO AND ALONG OLD RICHMOND 'O AND ALONG OLD MAIN ROAD, INTO CROMPTON STREET, INTO T TAXI RANK ALONG CROMPTON STREET, LAUTH ROAD,
12.2	2206RK21004R00048106 - KWANDENGEZI TO DURBAN METRO FROM KWANDENGEZI TAXI RANK IN TOM-TOM ROAD, RIGHT INTO A HIGHWAY IN AN EASTERLY DIRECTION AND PROCEED INTO GRIMS WARWICK AVENUE, INTO ALICE STREET, LEFT INTO LEOPOLD STRE NGEZI TAXI RANK GENERALLY ALONG THE SAME ROOUTE IN THE C 2.2 FROM KWANDENGEZI TAXI RANK IN TOM-TOM ROAD, RIGHT INT LEFT INTO MI, PROCEED INTO AND ALONG RICHMOND ROAD TO TH WESTERN FREEWAY (EAST) INTO OLD DUTCH ROAD, INTO ALICE S' INTO RUSSEL STREET, LEFT INTO LEOPOLD STREET AND PROCEED GENERALLY ALONG THE SAME ROUTE IN THE OPPOSITE DIRECTION	BY ROAD, INTO S EET AND PROCE OPPOSITE DIREC O AND ALONG (HE ON-RAMP TO TREET, INTO SO D TO CANNONGA	SOUTH COAST ROAD, INTO M, INTO UMBILO ROAD, INTO ED TO CANNONGATE TAXI RANK, AND RETURN TO KWANDE- TION. DLD RICHMOND ROAD (MIR 18 WHICH BECOMES MR468), TURN THE N8, TURN RIGHT ONTO THE N3 AND PROCEED ALONG THE LDIERS' WAY, RIGHT INTO QUEEN STREET, INTO PINE STREET,

		transport Department: Transport Province of KwaZulu-Natal		GAZETTE LGKZNG15-2019-JUL REGION: ALL
1)	Application Nur	nber: APP0113039	2)	Gazette Number: LGKZNG15-2019-JUL
3)	Applicant: R DF ID NO. 66121150 Association: PF		4)	Applicant Address: 6 CLAYMANOR CLOSE TERENCE MANOR PHOENIX 4068
5)	Existing Licenc ID NO. NOT APP	e Holder: NOT APPLICABLE PLICABLE	6)	Existing Licence Holder Address: NOT APPLICABLE
7)	Type of applicat	tion: NEW OPERATING LICENCE	8)	Operating Licence Number: 1270522
9)	Vehicle Type: M		10)	1 X 15 (SEATED) + 0 (STANDING)
11)	Region: GREAT		10,	
12.1	FROM PHOENIX PHOENIX HIGH PASSENGERS, I UP PASSENGEF	VAY, PICK UP PASSENGERS, RIGHT TO LONG BURY, LEFT TO FERNHAM DRIE, PICK UP PASSENGERS INTO	SSENGERS, LE PICK UP PASSE DINDUSTRIAL F RS RIGHT TO PH	EFT TO LONGCROFT ROAD, PICK UP PASSENGERS, RIGHT TO INGERS, CROSS PHOENIX HIGHWAY TO LENHAM DRIVE PICK UP PARK DRIVE PICK UP PASSENGERS LEFT TO HUNSLET DRIVE PICK HOENIX HIGHWAY, PICK UP PASSENGERS TO HILLHEAD DRIVE
12.2	KZPRERC2759447 - INNER CIRCLE UNIT 1, 2, 3, 4, 7 AND 8 FROM PHOEMIX TAXI RANK NO.86, LEFT TO LONGCROFT PICK UP PASSENGERS, RIGHT TO PHOENIX HIGHWAY PICK UP PASSENGERS, RIGHT TO RIDGECRORT DRIVE PICK UP PASSENGERS, RIGHT TO LONGBURRY DRIVE PICK UP PASSENGERS, LEFT TO CROFTBURY DRIVE PICK UP PASSENGERS, LEFT TO EASTBURY DRIVE PICK UP PASSENGERS, RIGHT TO WHITE HOUSE SHOPPING CENTRE. FROM WHITE HOUSE SHOPPING CENTRE INTO R103 LEFT INTO PHOENIX HIGHWAY, LEFT TO GREENBURY DRIVE, LEFT TO DALEVIEW DRIVE, LEFT TO STONEBRIDGE DRIVE, LEFT TO RISEGATE DRIVE, LEFT TO STONEBRIDGE DRIVE AGAIN, RIGHT TO GREENBURY DRIVE, LEFT TO TOWER ROAD, LEFT TO CARDINAL ROAD, RIGHT TO STONEBRIDGE DRIVE, LEFT TO ACARA STREET, LEFT TO STONEBRIDGE DRIVE, LEFT TO PHOENIX HIGHWAY, RIGHT TO PHOENIX PLAZA TAXI RANK NO.86.			
12.3	KZPRERC2759496 - INNER CIRCLE UNIT 1, 2, 3, 4, 5, 6, 7, 8, 9, 10, 11, 12 AND 13 FROM PHOENIX TAXI RANK NO. 86 TO PANDORA ROAD, RIGHT TO LONGCROFT PICK UP PASSENGERS, RIGHT TO LONGBURY DRIVE PICK UP PASSENGERS, INTO LENHAM DRIVE PICK UP PASSENGERS, LEFT TO WHETSTONE DRIVE, PICK UP PASSENGERS, LEFT TO BROOKSTONE DRIVE PICI UP PASSENGERS AND RETURN AT THE CLINIC, PICK UP PASSENGERS, LEFT TO FERNHAM DRIVE PICK UP PASSENGERS, LEFT TO PHOENIX INDUTRIAL PARK PICK UP PASSENGERS RIGHT TO PHOENIX HIGHWAY PICK UP PASSENGERS LEFT TO CLAYFIELD DRIVE PICK UP PASSENGERS, LEFT TO CRANBROOK DRIVE PICK UP PASSENGERS, RIGHT TO ROCKFORD DRIVE, LEFT TO REDBURY DRIVE, LEFT TO RUSTON PLACE PICK UP PASSENGERS, LEFT TO PHOENIX HIGHWAY PICK UP PASSENGERS, LEFT TO REDBURY DRIVE, LEFT TO RUSTON PLACE PICK UP PASSENGERS, LEFT TO PHOENIX HIGHWAY PICK UP PASSENGERS, RIGHT TO ROCKFORD DRIVE, LEFT TO REDBURY DRIVE, LEFT TO RUSTON PLACE PICK UP PASSENGERS, LEFT TO PHOENIX HIGHWAY PICK UP PASSENGERS, RIGHT TO ROZHTOR DRIVE, LEFT TO REDBURY DRIVE, LEFT TO RUSTON PLACE PICK UP PASSENGERS, LEFT TO PHOENIX HIGHWAY PICK UP PASSENGERS, RIGHT TO ROZHTOR DRIVE, LEFT TO REDBURY DRIVE, LEFT TO RUSTON PLACE PICK UP PASSENGERS, LEFT TO PHOENIX HIGHWAY PICK UP PASSENGERS, RIGHT TO ROZHTOR DRIVE, LEFT TO RUSTON N THE SAME ROUTE.			
12.4	KZPRERC2759545 - INNER CIRCLE UNTI 13, 14, 15 AND 16 FROM PHOENIX PLAZA TAXI RANK NO86, RIGHT TO PANDORA STREET PICK UP PASSENGERS, RIGHT TO PHATHEON STREET PICK UP PASSENGERS, RIGHT TO J G CHAMPION DRIVE PICK UP PASSENGERS, RIGHT TO BRAISFORD AVENUE PICK UP PASSENGERS INTO TATFORD AVENUE PICK UP PASSENGERS, LEFT TO RUEFORD AVENUE PICK UP PASSENGERS, LEFT TO SUNFORD AVENUE PICK UP PASSENGERS, RIGHT TO LENHAM DRIVE PIC UP PASSENGERS, LEFT TO NORTHCROFT AVENUE PICK UP PASSENGERS, LEFT TO AVELEN CRESCENT PICK UP PASSENGERS, RIGHT TO NEDLEN, ROAD PICK UP PASSENGERS, RIGHT TO ESLEEN CRESCENT PICK UP PASSENGERS LEFT TO NORTHCROFT DRIVE PICK UP PASSENGERS, LEFT TO SUBJECK UP PASSENGERS, RIGHT TO RUFFLEEN ROAD PICK UP PASSENGERS RIGHT TO LENHAM DRIVE PICK UP PASSENGERS, LEFT TO ESLEEN CRESCENT PICK UP PASSENGERS RIGHT TO RUFFLEEN ROAD PICK UP PASSENGERS RIGHT TO LENHAM DRIVE, PICK UP PASSENGERS, LEFT TO SUBJECK UP PASSENGERS, RIGHT TO RUFFLEEN ROAD PICK UP PASSENGERS, LEFT TO IVERHAM ROAD, PICK UP PASSENGERS RIGHT TO CHIPPENHAM ROAD PICK UP PASSENGERS RIGHT TO WESTHAM ROAD, PICK UP PASSENGERS RIGHT TO HEXHAM ROAD, PICK UP PASSENGERS LEFT TO TO TO TURE BACK AT KWAMAMBA STORES ON WESTHAM ROAD, PICK UP PASSENGERS RIGHT TO WESTHAM ROAD, PICK UP PASSENGERS RIGHT TO ROKSFERN ROAD, PICK UP PASSENGERS RIGH TO TOTTENHAM PLACE, PICK UP PASSENGERS LEFT TO HEXHAM, LEFT TO TWICKENHAM PLACE PICK UP PASSENGERS, LEFT TO HEXAM, LEFT TO WESTHAM ROAD, PICK UP PASSENGERS LEFT TO LENHAM ROAD, PICK UP PASSENGERS RIGHT TO JG CHAMPION DRIVE PICK UL PASSENGERS RIGHT TO TOTTENHAM PLACE, PICK UP PASSENGERS LEFT TO LENHAM, ROAD, PICK UP PASSENGERS RIGHT TO JG CHAMPION DRIVE PICK UL PASSENGERS RIGHT TO TOTTENHAM PLACE, PICK UP PASSENGERS LEFT TO LENHAM ROAD, ROBEN LEFT TO THEXAM, LEFT TO VESTHAM ROAD PICK UP PASSENGERS, LEFT TO LENHAM PICK UP PASSENGERS RIGHT TO JG CHAMPION DRIVE PICK UL PASSENGERS RIG			INUE PICK UP PASSENGERS INTO TATFORD AVENUE PICK UP DRD AVENUE PIC UP PASSENGERS, RIGHT TO LENHAM DRIVE PICK AVELEN CRESCENT PICK UP PASSENGERS RIGHT TO NEDLEN 5 LEFT TO NORTHCROFT DRIVE PICK UP PASSENGERS, LEFT TO SSENGERS RIGHT TO LENHAM DRIVE PICK UP PASSENGERS, JP PASSENGERS, LEFT TO IVERHAM ROAD, PICK UP STHAM ROAD PICK UP PASSENGERS AND TURN BACK AT M ROAD, PICK UP PASSENGERS LEFT TO BROOKSFERN ROAD, IO HEXHAM, LEFT TO TWICKENHAM PLACE PICK UP PASSENGERS M PICK UP PASSENGERS RIGHT TO JG CHAMPION DRIVE PICK UP
12.5	KZPRERC2759594 - PALM VIEW ROUTE INNER CIRCLE UNIT 20, 21, 23 AND 25 FROM PHOENIX PLAZA TAXI RANK NO86 LEFT TO PERGUSUS ROAD PICK UP PASSENGERS, RIGHT TO PHOENIX HIGHWAY PICK UP PASSENGERS, LEFT TO HANNAFORD DRIVE PICK UP PASSENGERS, RIGHT TO CANEHAVEN DRIVE PICK UP PASSENGERS, RIGHT TO JG CHAMPION DRIVE PICK UP PASSENGERS, LEFT TO PALMVIEW DRIVE PICK UP PASSENGERS, RIGHT TO TRANACE PARK DRIVE PICK UP PASSENGERS, LEFT TO CANTRAL PARK DRIVE PICK UP PASSENGERS LEFT TO PALMVIEW DRIVE PICK UP PASSENGERS RIGHT TO JG CHAMPION DRIVE PICK UP PASSENGERS, LEFT TO CANEHAVEN DRIVE PICK UP PASSENGERS, LEFT TO HANNAFORD DRIVE PICK UP PASSENGERS RIGHT TO THO PHOENIX HIGHWAY PICK UP PASSENGERS, LEFT TO DALMVIEW DRIVE PICK UP PASSENGERS RIGHT TO JHOENIX HIGHWAY PICK UP PASSENGERS, LEFT TO DALMANAFORD DRIVE PICK UP PASSENGERS RIGHT TO PHOENIX HIGHWAY PICK UP PASSENGERS, LEFT TO DADADAR ROAD TO PHOENIX TAXI RANK NØ6 IN PHOENIX PLAZA.			
12.6	KZPRERC2759643 - TERRANCE MANOR ROUTE UNTI 15, 19, 20, 23 AND 24 FROM PHOENIX PLAZA RANK NO.86 PICK UP PASSENGERS, RIGHT TO PANDORA ROAD PICK UP PASSENGERS RIGHT TO PHARTHENON STREET PICK UP PASSENGERS RIGHT TO CHARTFORD DRIVE PICK UP PASSENGERS, RIGHT TO CHARTFORD DRIVE PICK UP PASSENGERS, LEFT TO SUNFORD DRIVE PICK UP PASSENGERS, RIGHT TO ALLENFORD DRIVE PICK UP PASSENGERS, LEFT TO DIPSIDE ROAD PICK UP PASSENGERS, LEFT TO HANNAFORD DRIVE PICK UP PASSENGERS, LEFT TO CANEHAVEN DRIVE PICK UP PASSENGERS, INTO BROOKDALE DRIVE PICK UP PASSENGERS, LEFT TO CARDHAM DRIVE AND RETURN ON CARDHAM DRIVE TO JOIN CRESTBROOK DRIVE, LEFT TO PALMVIEW DRIVE PICK UP PASSENGERS, LEFT TO TENANCE PARK DRIVE PICK UP PASSENGERS, RIGHT TO CENTRAL PARK DRIVE PICKUP PASSENGERS, RIGHT TOPALMVIEW DRIVE PICK UP PASSENGERS, RIGHT TO CRESTBROOK DRIVE PICK UP PASSENGERS, LEFT TO BROOKDALE DRIVE PICK UP PASSENGERS TO CANEHAVEN DRIVE PICK UP PASSENGERS, RIGHT TO CRESTBROOK DRIVE PICK UP PASSENGERS, RIGHT TOPALMVIEW DRIVE PICKUP PASSENGERS, RIGHT TO CRESTBROOK DRIVE PICK UP PASSENGERS, RIGHT TO PHOENIX HIGHWAY, PICK UP PASSENGERS, LEFT TO LONGCROFT, RIGHT TO PANDORA STREET TO PHOENIX TAXI RANK Nœ6 IN PHOENIX PLAZA.			
12.7	FROM PHOENIX HIGHWAY PICK RUDMORE DRIV LEFT TO JG CH/ PASSENGERS, I	UP PASSENGERS, LEFT TO STANMORE DRIVE PICK U RE PICK UP PASSENGERS, LEFT TO FORESTHAVEN D AMPION PICK UP PASSENGERS, LEFT TO CANEHAVEI LEFT TO CANEHAVEN DRIVE PICK UP PASSENGERS, PASSENGERS, RIGHT TO PHOENIX HIGHWAY, PICK U	JP PASSENGER RIVE PICK UP F N DRIVE PICK U LEFT TO FORE	TO PARTHENON PICK UP PASSENGERS, RIGHT TO PHOENIX IS, LEFT TO GROVE END DRIVE PICK UP PASSENGERS, LEFT TO PASSENGERS, RIGHT TO VIEWHAVEN DRIVE PICK UP PASSENGERS IP PASSENGERS, LEFT TO FOREST HAVEN DRIVE PICK UP ST HAVEN DRIVE PICK UP PASSENGERS, RIGHT TO HANNAFORD S, LEFT TO LONGCROFT, RIGHT TO PANDORA ROAD TO PHOENIX

		transport Department: Transport Province of KwaZulu-Nata	ıl	GAZETTE LGKZNG15-2019-JUL REGION: ALL
12.8	FROM PHOENIX WHITEHOUSE P LEFT TO M27 (J/ PHOENIX TO VE FROM PHOENIX PASSENGERS F UP PASSENGERS STREET TAXI R/ RETURN ROUTE	ICK UP POINT, PICK UP PASSENGERS ABU NGCOBO DRIVE) INTO IRELAND S RULAM (ALTERNATIVE ROUTE) TAXI RANK NO.86 PICK UP PASSENG RIGHT TO INDUSTRIAL PARK PICK UP SS, LEFT TO JG CHAMPION DRIVE PIC ANK IN VERULAM.	HIGHWAY PCIK UP PASSENGER, TO RANK NO10 © CONTINUE TO MT EDGECOMBE PICK UP POINT TREET VERULAM AND RETURN ON THE SAME R ERS LEFT TO PEGASUS STREET PICK UP PASSEN PASSENGERS, RIGHT TO FERNHAM DRIVE PICK U & UP PASSENGERS, LEFT TO R102 (GOPALAL HUP O M27 (JABU NGCOBO) RIGHT TO OLD MAIN ROA	PICK UP PASSENGERS CONTINUE ON R103, DUTE. NGERS LEFT TO PHOENIX HIGHWAY PCIK UP JP PASSENGERS, LEFT TO LENHAM DRIVE PICK RBANS) RIGHT TO 127, LEFT RO IRELNAD
12.9	FROM PHOENIX PARTHENON PIO	CK UP PASSENGERS RIGHT TO PHOE	PICK UP PASSENGERS LEFT TO PANDORA STRE NIX HIGHWAY PICK UP PASSENGERS RIGHT TO F OMBE AND RETURN TO PHOENIX PLAZA TAXI RA	R02, LEFT TO SIPHOSETHU ROAD, LEFT TO
12.10	FROM PHOENIX PARTHENON PIC FLANDERS DRIV LEFT TO A B XUU RANK 39 IN DUR FROM BRAMFIS RANK 57 IN DUR FROM JULIUS N RANK 250 IN DU	CK UP PASSENGERS, RIGHT TOPHOE (E, INTO M41, RIGHT INTO BRAMFISH) MA STREET INTO RANK NO79 IN DUR (BAN) HER ROAD LEFT TO GREY STREET LI (BAN) YERERE AVENUE RIGHT TO MARKET RBAN) HER ROAD INTO DAVID WEBSTER ST		R02, LEFT TO SIPHOSETHU ROAD, LEFT TO NIS HURLEY STREET, LEFT TO INGCUCE STREET IN DURBAN AND RETURN TO PHOENIX. RANK57 IN DURBAN AND RETURN TO PHOENIX.

	transport Department: Transport Province of KwaZulu-Natal		GAZETTE LGKZNG15-2019-JUL REGION: ALL
1)	Application Number: APP0113044	2)	Gazette Number: LGKZNG15-2019-JUL
3)	Applicant: NV SHABALALA ID NO. 6011185810083 Association: MAPHEPHETHE TAXI ASSOCIATION	4)	Applicant Address: 8 ARBEFELDY STREET WESTVILLE 4018
5)	Existing Licence Holder: NOT APPLICABLE ID NO. NOT APPLICABLE	6)	Existing Licence Holder Address: NOT APPLICABLE
7)	Type of application: NEW OPERATING LICENCE	8)	Operating Licence Number: LGKZN1403000151
9)	Vehicle Type: MINIBUS TAXI	10)	1 X 9-16 (SEATED) + 0 (STANDING)
11)	Region: GREATER NORTH		
12.1	2206PM2206LS00055480 - VUTHA TO DURBAN.		
	FROM APPROVED TAXI RANK IN KWAVUTHA STORE ALONG VUTHA F MR93/M25(KWAMASHU HIGHWAY)INTO NORTH COAST ROAD INTO U RIGHT INTO ALICE STREET RIGHT INTO SOLDIERS WAY ROAD AND F	MGENI ROAD R	IGHT INTO LEOPOLD STREET RIGHT INTO WARWICK AVENUE
	ALTERNATIVELY: FROM KWAMASHU HIGHWAY (N25) TURN RIGHT INT RIGHT INTO SOLDIERS WAY ROAD AND PROCEED INTO SOLDIERS W		

	transport Department: Transport Province of KwaZu			GAZETTE LGKZNG15-2019-JUL REGION: ALL
1)	Application Number: APP0112672	2)	Gazette Number: LGKZNG15-2019-JUL
3)	Applicant: MARINPINE TRANSPORT (PT ID NO. 1970/014849/07 Association: NOT AVAILABLE	Y) LTD 4)	Applicant Address: PO BOX 386 PINETOWN 3600
5)	Existing Licence Holder: NOT APPLICAB ID NO. NOT APPLICABLE	3LE 6)	Existing Licence Holder Address: NOT APPLICABLE
7)	Type of application: NEW OPERATING L	ICENCE 8)	Operating Licence Number: NOTAVAILABLE
9)	Vehicle Type: BUS	1	0)	1 X 65 (SEATED) + 8 (STANDING)
11)	Region: DURBAN CENTRAL			



12.1

transport Department:

Transport Province of KwaZulu-Natal

MARINPINE TRANSPORT (PTY) LTD TRADING AS OLYMPIC BUS LINES

KZPRERC2782673 - VARIOUS BUS ROUTES - MARINPINE TRANSPORT - UNIVERSITY ROUTES



REGION: ALL

ACUTT; 251 ANTON LEMBEDE STREET – (BUSES TO TERMINATE IN ANTON LEMBEDE ONLY) ALONG ANTON LEMBEDE INTO KHUZIMPI SHEZI ROAD (WILLIAMS ROAD) INTO SYDNEY ROAD, RIGHT INTO RICK TURNER AVENUE, TURN RIGHT INTO PRINCESS ALICE AVENUE TO JUBILEE HALL BUS STOP HOWARD CAMPUS HOWARD CAMPUS. RETURN FROM HOWARD CAMPUS JUBILEE HALL VIA PRINCESS ALICE AVENUE INTO RICK TURNER, LEFT INTO UMBILO ROAD, RIGHT INTO BEREA ROAD INTO WEST STREET RIGHT INTO MAHATMA GANDHI ROAD RIGHT INTO ANTON LEMBEDE TO TERMINATE A⁷251 ANTON LEMBEDE. ANCHOR / PARKLEIGH; 82 DIAKONIA STREET – TURN ONTO JOSEPH MDULI STREET, LEFT INTO ANTON LEMBEDE, STRAIGHT INTO KHUZIMPI SHEZI ROAD (WILLIAMS ROAD)INTO SYDNEY ROAD, RIGHT INTO RICK TURNER AVENUE, TURN RIGHT INTO PRINCESS ALICE AVENUE TO JUBILEE HALL BUS STOP, HOWARD CAMPUS. NOT THE ADDA ON TH AT 82 DIAKONA STREET AT 82 DIAKONA STREET. COLONIAL, 330 DOCTOR PIXLEY KASEME (WEST) STREET – ALONG PIXLEY KASEME, RIGHT INTO MAHATMA GANDHI ROAD, RIGHT INTO ANTON LEMBEDE, STRAIGHT INTO KHUZIMPI SHEZI ROAD, RIGHT INTO RICK TURNER AVENUE, TURN RIGHT INTO PRINCESS ALICE AVENUE TO JUBILEE HALL BUS STOP, HOWARD CAMPUS. RETURN FROM HOWARD CAMPUS JUBILEE HALL BUS STOP VIA PRINCESS ALICE AVENUE, LEFT INTO RICK TURNER, LEFT INTO UMBILO, RIGHT INTO BEREA INTO DOCTOR PIXLEY KASEME (WEST) STREET TO TERMINATE AT330 DOCTOR PIXLEY KASEME STREET. ESCOMBE / BEREA; 34 UMBILO ROAD – FROM TERMINUS 34 UMBILO ROAD, LEFT INTO BEREA STREET, LEFT INTO BULWER ROAD, RIGHT INTO RICK TURNER TURN RIGHT INTO PRINCESS ALICE AVENUE TO JUBILEE HALL BUS STOP, HOWARD CAMPUS. RETURN FROM HOWARD CAMPUS JUBILEE HALL BUS STOP VIA PRINCESS ALICE AVENUE, LEFT INTO BULWER ROAD, RIGHT INTO RICK TURNER TURN RIGHT INTO PRINCESS ALICE AVENUE TO JUBILEE HALL BUS STOP, HOWARD CAMPUS. RETURN FROM HOWARD CAMPUS JUBILEE HALL BUS STOP VIA PRINCESS ALICE AVENUE, LEFT INTO RICK TURNER, LEFT INTO UMBILO, TO TERMINATE AT341 UMBILO POAD RETURN FROM HOWARD CAMPUS JUBILEE HALL BUS STOP VIA PRINCESS ALICE AVENUE, LEFT INTO RICK TURNER, LEFT INTO UMBILO, TO TERMINATE AT34 UMBILO ROAD. CAMDEN; CORNER OF HUNT AND CHE GUEVARA STREET, BUS STOP – ALONG CHE GUEVARA ROAD, RIGHT INTO MAGWAZA MPHALALA, RIGHT INTO RICK TURNER ROAD, RIGHT INTO PRINCESS ALICE AVENUE TO JUBILEE HALL BUS STOP, HOWARD CAMPUS. RETURN FROM HOWARD CAMPUS JUBILEE HALL BUS STOP VIA PRINCESS ALICE AVENUE, LEFT INTO RICK TURNER, LEFT INTO UMBILO, LEFT INTO CHE GUEVARA STREET TO BUS STOP AT THE CORNER OF HUNT AND CHE GUEVARA STREET. SEABOARD; 57 ANTON LEMBEDE STREET – ALONG ANTON LEMBEDE STREET, STRAIGHT INTO KHUZIMPI SHEZI ROAD, RIGHT INTO RICK TURNER AVENUE, TURN RIGHT INTO PRINCESS ALICE AVENUE TO JUBILEE HALL BUS STOP, HOWARD CAMPUS. RETURN ROM HOWARD CAMPUS ALIOR AVENUE TO JUBILEE HALL BUS STOP, HOWARD CAMPUS. RETURN RIGHT INTO PRINCESS ALICE AVENUE TO JUBILEE HALL BUS STOP, HOWARD CAMPUS. INTO WEST STREET RIGHT INTO MAHATMA GANDHI ROAD RIGHT TO57 ANTON LEMBEDE STREET. SAN SABLE: 84 HOSPITAL ROAD – DOWN HOSPITAL ROAD, RIGHT TO57 ANTON LEMBEDE STREET. SAN SABLE: 84 HOSPITAL ROAD – DOWN HOSPITAL ROAD, RIGHT TINTO QASHANA KHUZWAYO, LEFT INTO ANTON LEMBEDE STREET, STRAIGHT INTO KHUIZIMPI SHEZI ROAD. RIGHT INTO RUNC TURNER AVENUE TURN RIGHT INTO GADD. RIGHT INTO BORD AND HINTO BARDA DOWN HOSPITAL ROAD. RIGHT INTO MADA CAMPUS ALLOND PRINCESS ALICE AVENUE, LEFT INTO ANTON LEMBEDE STREET, STRAIGHT INTO MAHATMA GANDHI ROAD RIGHT INTO GASHANA KHUZWAYO, LEFT INTO ANTON LEMBEDE STREET, STRAIGHT INTO HUNIZIMPI SHEZI ROAD. RIGHT INTO RUNC TURNER AVENUE TURN RIGHT INTO PRINCESS ALICE TURNER AVENUE HURZIMPI SHEZI ROAD. RIGHT INTO ROAD RIGHT TITO RIGHT INTO PRINCESS ALICE AVENUE TO JUBILEE HALL BUS STOP. HOWARD KHUZIMPI SHEZI ROAD, RIGHT INTO RICK TURNER AVENUE, TURN RIGHT INTO PRINCESS ALICE AVENUE TO JUBILEE HALL BUS STOP, HOWARD RETURN FROM HOWARD CAMPUS JUBILEE HALL BUS STOP ALONG PRINCESS ALIVE AVENUE LEFT INTI RICK TURNER, LEFT INTO UMBILO, RIGHT INTO BEREA ROAD INTO WEST STREET RIGHT INTO MAHATMA GANDHI LEFT TO& HOSTIL ROAD. LANDMARK; 393 DOCTOR PIXLEY KASEME STREET – ALONG DOCTOR PIXLEY KASEME STREET, RIGHT INTO MAHATMA GANDHI STREET, INTO ANTON LEMBEDE STREET, STRAIGHT INTO KHUZIMPI SHEZI ROAD, RIGHT INTO RICK TURNER AVENUE, TURN RIGHT INTO PRINCESS ALICE AVENUE TO JUBILEE HALL BUS STOP, HOWARD CAMPUS . RETURN FROM HOWARD CAMPUS JUBILEE HALL BUS STOP ALONG PRINCESS ALICE AVENUE, LEFT INTO RICK TURNER, LEFT INTO UMBILO, RIGHT

INTO BEREA ROAD INTO DOCTOR PIXLEY KASEME STREET TO RESIDENCE AT393 DOCTOR PIXLEY KASEME STREET. RESERVOIR HEIGHTS; BUS STOP AT MOUNT BATTEN DRIVE LAYBY OPPOSITE POLICE STATION AND WINCHESTER ROAD-DOWN MT. BATTEN DRIVE, TURN RIGHT ON TO THE N2, LEFT ONTO THE N3, LEFT AT SHERWOOD OFF RAMP, FOLLOW KING CETSHWAYO HIGHWAY, TURN RIGHT INTO CATO MANOR GARDENS, LEFT INTO RICK TURNER ROAD, TURN RIGHT INTO PRINCESS ALICE AVENUE TO JUBILEE HALL BUS STOP, HOWARD. RETURN VIA SAME ROUTE.

ASPARAVICTORIA HEIGHTS; AT204 YUSUF DADOO STREET, BUS STOP- DOWN YUSUF DADOO STREET, TURN RIGHT INTO ANTON LEMBEDE, STRAIGHT INTO KHUZIMPI SHEZI ROAD, RIGHT INTO RICK TURNER AVENUE, TURN RIGHT INTO PRINCESS ALICE AVENUE TO JUBILEE HALL BUS STOP, HOWARD CAMPUS.

TOP, HOWARD CAMPUS JUBILEE BUS STOP ALONG PRINCESS ALICE AVENUE, LEFT INTO RICK TURNER, LEFT INTO UMBILO, RIGHT INTO BEREA ROAD LEFT INTO WARWICK AVENUE, RIGHT INTO ALICE STREET, RIGHT T0204 YUSUF DADOO STREET BUS STOP. DISNEY HEIGHTS; 201 SPARKS ROAD – FROM SPARKS ROAD LEFT TO RANDLES ROAD, KEEP RIGHT AT WATERFALL ROAD, TURN LEFT INTO KING CETSHWAYO HIGHWAY, FOLLOW ROAD TO THE RIGHT, TURN LEFT AT RICK TURNER ROAD, TURN RIGHT INTO PRINCESS ALICE AVENUE TO JUBILEE HALL BUS STOP, HOWARD CAMPUS.

RETURN VIA SAME ROUTE. ESSENWOOD: - 234 ESSENWOOD ROAD – ALONG ESSENWOOD ROAD, TURN LEFT INTO VAUSE ROAD, RIGHT INTO OVERPORT DRIVE, TURN RIGHT INTO PROBLEM MKHIZE BECOMES BULWER, TURN RIGHT INTO RICK TURNER ROAD, TURN RIGHT INTO PRINCESS ALICE AVENUE, TO JUBILEE HALL

BUS STOP, HOWARD CAMPUS. RETURN FROM HOWARD CAMPUS ALONG PRINCESS ALICE AVENUE, TURN LEFT INTO RICK TURNER, LEFT INTO UMBILO, LEFT INTO BEREA ROAD

REI DRIV FROM HOWARD CAMPOS ALONG PRINCESS ALICE AVENUE, TORN LEFT INTO RICK TURNER, LEFT INTO UMBILO, LEFT INTO BEREA ROAD RIGHT TO 234 ESSENWOOD ROAD (RESIDENCE). DERBY STREET: 13 DERBY STREET – LEFT INTO DR. YUSUF DADOO STREET INTO ANTON LEMBEDE STREET, STRAIGHT INTO KHUZIMPI SHEZI ROAD, RIGHT INTO RICK TURNER AVENUE, TURN RIGHT INTO PRINCESS ALICE AVENUE TO JUBILEE HALL BUS STOP, HOWARD CAMPUS. RETURN FROM HOWARD CAMPUS ALONG PRINCESS ALICE AVENUE, TURN LEFT INTO RICK TURNER, LEFT INTO UMBILO ROAD, RIGHT INTO BEREA INTO WARWICK, TURN RIGHT INTO ALICE STREET, LEFT INTO ALBERT STREET, RIGHT 103 DERBY STREET. NEW COMPLEX: 44 BOWEN AVENUE – FROM BUS STOP ON BOWAN AVENUE, TURN RIGHT INTO GROSVENOR ROAD, TURN RIGHT INTO RICK TURNER.

ROAD, TURN LEFT INTO PRICESS ALICE AVENUE TO JUBILEE HALL BUS STOP, HOWARD CAMPUS. RETURN VIA SAME ROUTE. WAKESLEIGH; 157 WAKESLEIGH ROAD – PICK-UP AT LAYBY NEXT TO THE RESIDENCE - ALONG WAKESLEIGH ROAD INTO VUSI MZIMELA ROAD, TURN

RIGHT INTO RICK TURNER, TAKE FOURTH LEFT INTO PRINCESS ALIVE AVENUE, TO JUBILEE HALL BUS STOP, HOWARD CAMPUS RETURN VIA SAME ROUTE.

INTERCAMPUS (WESTVILLE TO HOWARD) - FROM WESTVILLE CAMPUS FOLLOW UNIVERSITY ROAD, TURN RIGHT ONTO KING CETSHWAYO HIGHWAY, TURN RIGHT INTO VUSI MZIMELA ROAD, TURN LEFT INTO MARY THIPE STREET, TURN RIGHT INTO SPORT ROAD, TURN LEFT INTO DALE ROAD, TURN RIGHT INTO QUEEN ELIZABETH AVENUE, TURN RIGHT INTO GATE NO2 INTO HOWARD CAMPUS. RETURN VIA SAME ROUTE.

NB. FOOT NOTE TO ALL ROUTES SPECIFIED IN THIS ANNEXURE:

BETWEEN 18H00 AND 07H00 ALL ROUTES AS SPECIFIED IN THIS ANNEXURE, SHALL OPERATE ALONG THE PRESCRIBED ROUTES, TO AND FROM HOWARD COLLEGE ALONG RICK TURNER ROAD ONLY.

BETWEEN 07H00 AND 18H00 ALL RESIDENCE ROUTES AS SPECIFIED IN THIS ANNEXURE, SHALL TERMINATE AND DEPART FROM THE JUBILEE HALL BUS STOP ONLY

BUS STOP ONLY. CHARTER SERVICE IN TERMS OF SECTION 1 (VI) OF ACT 22, OF 2000: FROM PLACE OF BUSINESS AT 254 RICHMOND ROAD, MARIANHILL, PINETOWN FROM WHERE THE VEHICLE WILL BE DISPATCHED TO A PRE-ARRANGED PICK-UP POINT WITHIN THE PROVINCE OF KWAZULU-NATAL AND FROM SUCH A POINT TO POINTS WITHIN THE REPUBLIC OF SOUTH AFRICA AND RETURN TO THE PRE-ARRANGED PICK-UP POINTS. RENDER A "CHARTER SERVICE" AS CONTEMPLATED BY CHAPTER 1 OF ACT NO. 5, OF 2009: NATIONAL LAND TRANSPORT ACT,2009: MEANS A PUBLIC TRANSPORT SERVICE OPERATED BY ROAD INVOLVING THE HIRE OF A VEHICLE AND A DRIVER FOR A JOURNEY AT A CHARGE ARRANGED BEFOREHAND WITH THE OPERATOR, WHERE-IAN NETWER THE OPERATOR, WHERE-

(A) NEITHER THE OPERATOR, WHERE-(A) NEITHER THE OPERATOR NOR THE DRIVER CHARGES THE PASSENGERS INDIVIDUAL FARES; (B) THE PERSON HIRING THE SERVICE HAS THE RIGHT TO DECIDE THE ROUTE, DATE AND TIME OF TRAVEL ; AND (C) THE PASSENGERS ARE CONVEYED TO A COMMON DESTINATION. AND INCLUDES VEHICLES HIRED WITH DRIVERS CONTEMPLATED IN SECTION 67, OF ACT NO. 5, OF 2009: NATIONAL LAND TRANSPORT ACT,2009.

		transport Department: Transport Province of KwaZulu-Natal		GAZETTE LGKZNG15-2019-JUL REGION: ALL
1)	Application Nun	nber: APP0113050	2)	Gazette Number: LGKZNG15-2019-JUL
3)	Applicant: ZP M ID NO. 50032001 Association: MF		4)	Applicant Address: 5255 PHAYIPHINI AREA ,MPUMUZA LOCATION PMB 3201
5)	Existing Licence ID NO. 40021752	e Holder: A MKHIZE 269085	6)	Existing Licence Holder Address: P.O. BOX 74944 PMBURG KWAZULU-NATAL KWA-ZULU NATAL 3201
7)	Type of applicat	tion: DECEASED TRANSFER	8)	Operating Licence Number: LKNKZN0122439
9)	Vehicle Type: No	OT AVAILABLE	10)	1 X 15 (SEATED) + 0 (STANDING)
11)	Region: UMGUN	NGUNDLOVU		
12.1	FROM LADUMA STREET, LEFT IN STREET. FROM SELGRO	NTO RETIEF STREET RIGHT INTO PIETERMARITZ STRI	EET TO SELGR	D ROAD MR & INTO EDENDALE ROAD, RIGHT INTO LONGMARKET O TERMINUS AT CORNER PIETERMARITZ STREET AND BOSHOFF R WEST AN PIETERMARITZ STREETS INTO WEST STREET, RIGHT ZA ROAD INTO DISTRICT ROAD D 1131 TO LADUMA TERMINUS.
12.2	2206972100H300	0049329 - MVUBUKAZI / PAYIPHINI TO PIETERMARITZB	URG	
	INBOUND ROUT	E.		
		AZI / PAYIPHINI TERMINUS INTO DISTRICT ROAD D113 NALK, INTO BERG STREET TO TERMINUS AT CNR OF		M ROAD INTO LAFFAN ROAD LEFT INTO NEVILLE ROAD RIGHT ERG STREETS.
	OUTBOUND ROU	UTE.		
		REET TERMINUS INTO RETIEF STREET INTO PIETERM RIGHT INTO LAFFAN ROAD INTO MORCOM ROAD INTO		RIGHT INTO PINE STREET RIGHT INTO MAYORS WALK, LEFT INTO AD D 1135 TO TERMINUS AT MVUBUKAZI / PAYIPHINI.

	transport Department: Transport Province of KwaZulu-Natal		GAZETTE LGKZNG15-2019-JUL REGION: ALL
1)	Application Number: APP0112685	2)	Gazette Number: LGKZNG15-2019-JUL
3)	Applicant: MARINPINE TRANSPORT (PTY) LTD ID NO. 1970/014849/07 Association: NOT AVAILABLE	-,	Applicant Address: PO BOX 386 PINETOWN 3600
5)	Existing Licence Holder: NOT APPLICABLE ID NO. NOT APPLICABLE		Existing Licence Holder Address: NOT APPLICABLE
7)	Type of application: NEW OPERATING LICENCE	8)	Operating Licence Number: NOTAVAILABLE
9) 11)	Vehicle Type: BUS Region: DURBAN CENTRAL	10)	1 X 66 (SEATED) + 15 (STANDING)



12.1

transport Department:

Transport



REGION: ALL Province of KwaZulu-Natal KZPRERC2782673 - VARIOUS BUS ROUTES - MARINPINE TRANSPORT - UNIVERSITY ROUTES MARINPINE TRANSPORT (PTY) LTD TRADING AS OLYMPIC BUS LINES ACUTT; 251 ANTON LEMBEDE STREET – (BUSES TO TERMINATE IN ANTON LEMBEDE ONLY) ALONG ANTON LEMBEDE INTO KHUZIMPI SHEZI ROAD (WILLIAMS ROAD) INTO SYDNEY ROAD, RIGHT INTO RICK TURNER AVENUE, TURN RIGHT INTO PRINCESS ALICE AVENUE TO JUBILEE HALL BUS STOP HOWARD CAMPUS RETURN FROM HOWARD CAMPUS JUBILEE HALL VIA PRINCESS ALICE AVENUE INTO RICK TURNER, LEFT INTO UMBILO ROAD, RIGHT INTO BEREA ROAD INTO WEST STREET RIGHT INTO MAHATMA GANDHI ROAD RIGHT INTO ANTON LEMBEDE TO TERMINATE A'251 ANTON LEMBEDE. ANCHOR / PARKLEIGH; 82 DIAKONIA STREET – TURN ONTO JOSEPH MDULI STREET, LEFT INTO ANTON LEMBEDE, STRAIGHT INTO KHUZIMPI SHEZI ROAD (WILLIAMS ROAD)INTO SYDNEY ROAD, RIGHT INTO RICK TURNER AVENUE, TURN RIGHT INTO PRINCESS ALICE AVENUE TO JUBILEE HALL BUS STOP LIVINARD CAMPUS STOP. HOWARD CAMPUS. INTO WARWICK AVENUE CAMPUS JUBILEE HALL BUS STOP VIA PRINCESS ALICE LEFT INTO RICK TURNER, LEFT INTO UMBILO, INTO BEREA ROAD INTO WARWICK AVENUE RIGHT INTO ALICE STREET RIGHT INTO YUSUF DADOO RIGHT INTO ANTON LEMBEDE INTO DIAKONA STREET TO TERMINATE AT 82 DIAKONA STREET. COLONIAL; 330 DOCTOR PIXLEY KASEME (WEST) STREET – ALONG PIXLEY KASEME, RIGHT INTO MAHATMA GANDHI ROAD, RIGHT INTO ANTON LEMBEDE, STRAIGHT INTO KHUZIMPI SHEZI ROAD, RIGHT INTO RICK TURNER AVENUE, TURN RIGHT INTO PRINCESS ALICE AVENUE TO JUBILEE HALL BUS STOP HOWARD CAMPUS BUS STOP, HOWARD CAMPUS JUBILEE HALL BUS STOP VIA PRINCESS ALICE AVENUE, LEFT INTO RICK TURNER, LEFT INTO UMBILO, RIGHT INTO BEREA INTO DOCTOR PIXLEY KASEME (WEST) STREET TO TERMINATE AT330 DOCTOR PIXLEY KASEME STREET. ESCOMBE / BEREA; 34 UMBILO ROAD – FROM TERMINUS 34 UMBILO ROAD, LEFT INTO BEREA STREET, LEFT INTO BULWER ROAD, RIGHT INTO RICK TURNER TURN RIGHT INTO PRINCESS ALICE AVENUE TO JUBILEE HALL BUS STOP, HOWARD CAMPUS. RETURN FROM HOWARD CAMPUS JUBILEE HALL BUS STOP VIA PRINCESS ALICE AVENUE, LEFT INTO RICK TURNER, LEFT INTO UMBILO, TO TERMINATE A T34 UMBILO ROAD. RETURN FROM HOWARD CAMPUS JUBILEE HALL BUS STOP VIA PRINCESS ALICE AVENUE, LEFT INTO RICK TURNER, LEFT INTO UMBILO, TO TERMINATE AT34 UMBILO ROAD. CAMDEN; CORNER OF HUNT AND CHE GUEVARA STREET, BUS STOP – ALONG CHE GUEVARA ROAD, RIGHT INTO MAGWAZA MPHALALA, RIGHT INTO RICK TURNER ROAD, RIGHT INTO PRINCESS ALICE AVENUE TO JUBILEE HALL BUS STOP, HOWARD CAMPUS. RETURN FROM HOWARD CAMPUS JUBILEE HALL BUS STOP VIA PRINCESS ALICE AVENUE, LEFT INTO RICK TURNER, LEFT INTO UMBILO, LEFT INTO CHE GUEVARA STREET TO BUS STOP AT THE CORNER OF HUNT AND CHE GUEVARA STREET. SEABOARD; 57 ANTON LEMBEDE STREET – ALONG ANTON LEMBEDE STREET , STRAIGHT INTO KHUZIMPI SHEZI ROAD, RIGHT INTO RICK TURNER AVENUE, TURN RIGHT INTO PRINCESS ALICE AVENUE TO JUBILEE HALL BUS STOP, HOWARD CAMPUS. RETURN FROM HOWARD CAMPUS ALONG PRINCESS ALICE AVENUE, LEFT INTO RICK TURNER, LEFT INTO RICK TURNER AVENUE, TURN RIGHT INTO PRINCESS ALICE AVENUE TO JUBILEE HALL BUS STOP, HOWARD CAMPUS. RETURN FROM HOWARD CAMPUS ALONG PRINCESS ALICE AVENUE, LEFT INTO RICK TURNER, LEFT INTO BUS ORAD, RIGHT INTO BEREA ROAD, INTO WEST STREET RIGHT INTO MAHATMA GANDHI ROAD RIGHT TO57 ANTON LEMBEDE STREET. SAN SABLE: 84 HOSPITAL ROAD – DOWN HOSPITAL ROAD, RIGHT INTO QASHANA KHUZWAYO, LEFT INTO ANTON LEMBEDE STREET, STRAIGHT INTO KHUJZIMPI SHEZI ROAD, RIGHT AVENUE TURN RIGHT INTO RICK TURNER AVENUE TO JUBILE HAUL BUS STOP HOWARD KHUZIMPI SHEZI ROAD, RIGHT INTO RICK TURNER AVENUE, TURN RIGHT INTO PRINCESS ALIĆE AVENUE TO JUBILEE HALL BUS STOP, HOWARD RETURN FROM HOWARD CAMPUS JUBILEE HALL BUS STOP ALONG PRINCESS ALIVE AVENUE LEFT INTI RICK TURNER, LEFT INTO UMBILO, RIGHT INTO BEREA ROAD INTO WEST STREET RIGHT INTO MAHATMA GANDHI LEFT T084 HOSPITAL ROAD. LANDMARK; 393 DOCTOR PIXLEY KASEME STREET – ALONG DOCTOR PIXLEY KASEME STREET, RIGHT INTO MAHATMA GANDHI STREET, INTO ANTON LEMBEDE STREET, STRAIGHT INTO KHUZIMPI SHEZI ROAD, RIGHT INTO RICK TURNER AVENUE, TURN RIGHT INTO PRINCESS ALICE AVENUE TO JUBILEE HALL BUS STOP, HOWARD CAMPUS . RETURN FROM HOWARD CAMPUS JUBILEE HALL BUS STOP ALONG PRINCESS ALICE AVENUE, LEFT INTO RICK TURNER, LEFT INTO UMBILO, RIGHT RETURN FROM HOWARD CAMPOS JUBILEE HALL BUS STOP ALONG PRIVESS ALICE AVENUE, LEFT INTO RICH TORNER, LEFT INTO UMBILD, RIGHT INTO BEREA ROAD INTO DOCTOR PIXLEY KASEME STREET TO RESIDENCE AT393 DOCTOR PIXLEY KASEME STREET. RESERVOIR HEIGHTS; BUS STOP AT MOUNT BATTEN DRIVE LAYBY OPPOSITE POLICE STATION AND WINCHESTER ROAD- DOWN MT. BATTEN DRIVE, TURN RIGHT ON TO THE N2, LEFT ONTO THE N3, LEFT AT SHERWOOD OFF RAMP, FOLLOW KING CETSHWAYO HIGHWAY, TURN RIGHT INTO CATO MANOR GARDENS, LEFT INTO RICK TURNER ROAD, TURN RIGHT INTO PRINCESS ALICE AVENUE TO JUBILEE HALL BUS STOP, HOWARD. RETURN VIA SAME ROUTE. ASPARA/VICTORIA HEIGHTS; AT204 YUSUF DADOO STREET, BUS STOP- DOWN YUSUF DADOO STREET, TURN RIGHT INTO ANTON LEMBEDE, STRAIGHT INTO KHUZIMPI SHEZI ROAD, RIGHT INTO RICK TURNER AVENUE, TURN RIGHT INTO PRINCESS ALICE AVENUE TO JUBILEE HALL BUS STOP, HOWARD CAMPUS. RETURN FROM HOWARD CAMPUS JUBILEE BUS STOP ALONG PRINCESS ALICE AVENUE, LEFT INTO RICK TURNER, LEFT INTO UMBILO, RIGHT INTO BEREA ROAD LEFT INTO WARWICK AVENUE, RIGHT INTO ALICE STREET, RIGHT T0204 YUSUF DADOO STREET BUS STOP. DISNEY HEIGHTS; 201 SPARKS ROAD – FROM SPARKS ROAD LEFT TO RANDLES ROAD, KEEP RIGHT AT WATERFALL ROAD, TURN LEFT INTO KING CETSHWAYO HIGHWAY, FOLLOW ROAD TO THE RIGHT, TURN LEFT AT RICK TURNER ROAD, TURN RIGHT INTO PRINCESS ALICE AVENUE TO JUBILEE HALL BUS STOP, HOWARD CAMPUS. RETURN VIA SAME ROUTE. ESSENWOOD: - 234 ESSENWOOD ROAD – ALONG ESSENWOOD ROAD, TURN LEFT INTO VAUSE ROAD, RIGHT INTO OVERPORT DRIVE, TURN RIGHT INTO PROBLEM MKHIZE BECOMES BULWER, TURN RIGHT INTO RICK TURNER ROAD, TURN RIGHT INTO PRINCESS ALICE AVENUE, TO JUBILEE HALL BUS STOP, HOWARD CAMPUS. RETURN FROM HOWARD CAMPUS ALONG PRINCESS ALICE AVENUE, TURN LEFT INTO RICK TURNER, LEFT INTO UMBILO, LEFT INTO BEREA ROAD REI TO 234 ESSENWOOD ROAD (RESIDENCE). DERBY STREET: 13 DERBY STREET – LEFT INTO DR. YUSUF DADOO STREET INTO ANTON LEMBEDE STREET, STRAIGHT INTO KHUZIMPI SHEZI ROAD, RIGHT INTO RICK TURNER AVENUE, TURN RIGHT INTO PRINCESS ALICE AVENUE TO JUBILEE HALL BUS STOP, HOWARD CAMPUS. RETURN FROM HOWARD CAMPUS ALONG PRINCESS ALICE AVENUE, TURN LEFT INTO RICK TURNER, LEFT INTO UMBILO ROAD, RIGHT INTO BEREA INTO WARWICK, TURN RIGHT INTO ALICE STREET, LEFT INTO ALBERT STREET, RIGHT 103 DERBY STREET. NEW COMPLEX; 44 BOWEN AVENUE – FROM BUS STOP ON BOWAN AVENUE, TURN RIGHT INTO GROSVENOR ROAD, TURN RIGHT INTO RICK TURNER. ROAD, TURN LEFT INTO PRINCESS ALICE AVENUE TO JUBILEE HALL BUS STOP, HOWARD CAMPUS. RETURN VIA SAME ROUTE. WAKESLEIGH; 157 WAKESLEIGH ROAD – PICK-UP AT LAYBY NEXT TO THE RESIDENCE - ALONG WAKESLEIGH ROAD INTO VUSI MZIMELA ROAD, TURN RIGHT INTO RICK TURNER, TAKE FOURTH LEFT INTO PRINCESS ALIVE AVENUE, TO JUBILEE HALL BUS STOP, HOWARD CAMPUS RETURN VIA SAME ROUTE. REI DRN VIA SAME ROUTE. INTERCAMPUS (WESTVILLE TO HOWARD) - FROM WESTVILLE CAMPUS FOLLOW UNIVERSITY ROAD, TURN RIGHT ONTO KING CETSHWAYO HIGHWAY, TURN RIGHT INTO VUSI MZIMELA ROAD, TURN LEFT INTO MARY THIPE STREET, TURN RIGHT INTO SPORT ROAD, TURN LEFT INTO DALE ROAD, TURN RIGHT INTO QUEEN ELIZABETH AVENUE, TURN RIGHT INTO GATE NO2 INTO HOWARD CAMPUS. RETURN VIA SAME ROUTE. NB. FOOT NOTE TO ALL ROUTES SPECIFIED IN THIS ANNEXURE. HOWARD COLLEGE ALONG FLOOFLOOFLOOF SAS SPECIFIED IN THIS ANNEXURE, SHALL OPERATE ALONG THE PRESCRIBED ROUTES, TO AND FROM HOWARD COLLEGE ALONG RICK TURNER ROAD ONLY. BETWEEN 07H00 AND 18H00 ALL RESIDENCE ROUTES AS SPECIFIED IN THIS ANNEXURE, SHALL TERMINATE AND DEPART FROM THE JUBILEE HALL BUS STOP ONLY BUS STOP ONLY. CHARTER SERVICE IN TERMS OF SECTION 1 (VI) OF ACT 22, OF 2000: FROM PLACE OF BUSINESS AT 254 RICHMOND ROAD, MARIANHILL, PINETOWN FROM WHERE THE VEHICLE WILL BE DISPATCHED TO A PRE-ARRANGED PICK-UP POINT WITHIN THE PROVINCE OF KWAZULU-NATAL AND FROM SUCH A POINT TO POINTS WITHIN THE REPUBLIC OF SOUTH AFRICA AND RETURN TO THE PRE-ARRANGED PICK-UP POINTS. AFRICA AND RETURN TO THE PRE-ARRANGED PICK-UP POINTS. RENDER A "CHARTER SERVICE" AS CONTEMPLATED BY CHAPTER 1 OF ACT NO. 5, OF 2009: NATIONAL LAND TRANSPORT ACT.2009: MEANS A PUBLIC TRANSPORT SERVICE OPERATED BY ROAD INVOLVING THE HIRE OF A VEHICLE AND A DRIVER FOR A JOURNEY AT A CHARGE ARRANGED BEFOREHAND WITH THE OPERATOR, WHERE-(A) NEITHER THE OPERATOR NOR THE DRIVER CHARGES THE PASSENGERS INDIVIDUAL FARES; (B) THE PERSON HIRING THE SERVICE HAS THE RIGHT TO DECIDE THE ROUTE, DATE AND TIME OF TRAVEL; AND (C) THE PASSENGERS ARE CONVEYED TO A COMMON DESTINATION. AND INCLUDES VEHICLES HIRED WITH DRIVERS CONTEMPLATED IN SECTION 67, OF ACT NO. 5, OF 2009: NATIONAL LAND TRANSPORT ACT,2009. This gazette is also available free online at **www.gpwonline.co.za**

		transport Department: Transport Province of KwaZulu-Natal		GAZETTE LGKZNG15-2019-JUL REGION: ALL	
1)	Application Nur	nber: APP0113082	2)	Gazette Number: LGKZNG15-2019-JUL	
3)	ID NO. 2016/311	YOLEYO (PTY) LTD 380/07 GWELEZANE TAXI ASSOCIATION	4)	Applicant Address: P O BOX 650 EMPANGENI 3880	
5)	Existing Licenc ID NO. 3708300	e Holder: CAT MATE 187080	6)	Existing Licence Holder Address: P O BOX 650 EMPANGENI	
				3880	
7)		tion: NORMAL TRANSFER	8)	Operating Licence Number: LGKZN0703000779	
9)	Vehicle Type: M		10)	1 X 15 (SEATED) + 0 (STANDING)	
11)	Region: UTHUN				
12.1	FROM NGWELE GELEIRGANG A OR RIGHT INTO	2207XF2207W300052136 - NGWELEZANE TO RICHARDSBAY FROM NGWELEZANE INTO NGWELEZANE ROAD LEFT INTO TANNER AND RIGHT INTO MAIN ROAD R34 (JOHN ROSS HIGHWAY) TURN LEFT INTO GELEIRGANG AND TURN INTO ALLUMINA ALLE TO CHACKLINE TURN RIGHT INTO GUIDEN GRACHT TURN LEFT INTO BULLION BOULAVARD TURN LEFT OR RIGHT INTO CBD AND RETURN PROCEED TO JOHN ROSS HIGHWAY BY KRUGER RAND AND TURN RIGHT INTO R34 (MTUBA ROAD) TURN RIGHT ALKAN STRAND (BEACHES) AND RETURN.			
12.2			(OLD N2) R102 TU	JRN RIGHT INTO D1557 AND RETURN OR PROCEED TO	
12.3	FROM NGWELE	2207XF2207XF00057778 - NGWELEZANE TO NQUTSHINI FROM NGWELEZANE INTO NGWELEZANE INTO THANDUYISE DRIVE OR MANGOSUTHU HIGHWAY TURN LEFT INTO DI557 AND RETURN (IF MANGOSUTHU HIGHWAY TURN RIGHT).			
12.4		0057779 - NGWELEZANE TO MATSHANA ZANE INTO AMANGWE HIGHWAY PROCEED TO D880) AND RETURN OI	R TURN LEFT INTO MADLEBE ROAD AND RETURN.	
12.5	FROM APPROVI VILLAGE PICK A AND DROP TUR	2207XF2207XJ00181460 - NGWELEZANE TO EMPANGENI AND EMPANGENI RAIL. FROM APPROVED TAXI RANK IN NGWELEZANE BY NGWELEZANE ROAD PICK UP AND DROP OF LEFT INTO INKANYAMBA DRIVE AT UMHLATHUZE VILLAGE PICK AND DROP LEFT INTO INQE AVENUE PICK AND DROP LEFT INTO INKANYAMBA DRIVE TURN RIGHT INTO RAGE WESTERN BYPASS PICK AND DROP TURN RIGHT INTO R34 ESHOWE ROAD TURN LEFT INTO MAXWELL STREET DROP OFF TURN RIGHT INTO R34 ESHOWE ROAD TURN LEFT INTO WEIGHTMAN AVENUE PICK AND DROP TURN LEFT INTO APOLO AVE PICK AND DROP TO PRESIDENT SWART AND RETURN.			
12.6		0181463 - ALTERNATIVE.			
	TURN RIGHT IN			NTO INQE AVENUE AT UMHLATHUZE VILLAGE PICK AND DROP ANE ROAD PICK AND DROP TURN LEFT INTO TANNER ROAD TURN	
12.7	2207XF2207XJ0 ALTERNATIVE	2207XF2207XJ00181464 - NGWELEZANE TO EMPANGENI AND EMPANGENI RAIL ALTERNATIVE			
				RN LEFT INTO PRESIDENT SWART PICK UP AND DROP TURN ELL STREET PICK AND DROP TURN LEFT INTO LOT63 DROP OFF	
12.8	2207XF2207XJ0 ALTERNATIVE.	0181465 - NGWELEZANE TO EMPANGENI AND EMPA	NGENI RAIL		
	HOSPITAL ROA		PICK AND DROP	RN LEFT INTO PAUL AVENUE PICK AND DROP TURN LEFT INTO TURN RIGHT INTO COMMERCIAL ROAD PICK AND DROP TURN LEF	
12.9	2207XF220BBU0	00181466 - NGWELEZANE TO ISIGISI.			
		ED TAXI RANK IN NGWELEZANE LEFT INTO EMANGV D PICK AND DROP TURN LEFT INTO MADLEBE ROAI		URN LEFT MAKHOSONKE ROAD PICK AND DROP TURN RIGHT P TO ISIGISI AND RETURN.	
12.10	FROM NGWELE TANNER ROAD TURN RIGHT OJ INTO UNION ST MAXWELL STRE BYPASS MR 166 MAXWELL STRE INTO SIGMA CR ROAD OR TURN	2207XF2207XJ00052134 - NGWELEZANE TO EMPANGENI AND EMPANGENI RAIL FROM NGWELEZANE INTO NGWELEZANE TO EMPANGENI AND EMPANGENI RAIL FROM NGWELEZANE INTO NGWELEZANE ROAD TURN LEFT INTO TANNER ROAD AND TURN RIGHT INTO RANK B AND RETURN OR PROCEED TO TANNER ROAD AND TURN RIGHT THEN TURN LEFT INTO MAIN ROAD(ESHOWE ROAD) AND LEFT INTO FRANK BULL AND RIGHT INTO OLD MAIN ROAD, TURN RIGHT OXLAND ROAD TO MAXWELL ROAD AND TURN LEFT INTO LOT63 OR PROCEED TO COMMERCIAL ROAD AND TURN RIGHT THEN LEFT INTO UNION STREET TO NPA (WAR MEMORIAL HOSPITAL) AND LEFT INTO UKHULA STREET TURN RIGHT INTO BIYELA STREET AND LEFT INTO MAXWELL STREET AND TURN LEFT INTO SMITH STREET AND RIGHT TO COMMERCIAL ROAD OR TURN LEFT FROM NGWELEZANE INTO WARD ROAD DAWELEZANE ROAD TURN LEFT INTO MAIN ROAD AND TURN LEFT INTO BIYELA STREET AND LEFT INTO MAXWELL STREET AND TURN LEFT INTO SMITH STREET AND RIGHT TO COMMERCIAL ROAD OR TURN LEFT FROM NGWELEZANE INTO WAS TREET AND TURN LEFT INTO SMITH STREET AND RIGHT TO COMMERCIAL ROAD OR TURN LEFT FROM NGWELEZANE INTO WAS TREET AND TURN LEFT INTO SMITH STREET TO TURN LEFT INTO MAIN ROAD R34 (ESHOWE ROAD) AND TURN LEFT INTO SIGMA CRESCENT PROCEED TO UKHULA STREET ON TURN LEFT INTO GEMIN ROAD AND LEFT INTO SIGMA CRESCENT PROCEED TO GEMIN ROAD TURN LEFT TO DUNFORD ROAD AND TURN LEFT INTO GEMIN ROAD AND LEFT INTO SIGMA CRESCENT PROCEED TO GEMIN ROAD TURN LEFT INTO DUNFORD ROAD AND TURN LEFT INTO GEMIN ROAD AND LEFT INTO SIGMA CRESCENT PROCEED TO GEMIN ROAD TURN LEFT INTO DUNFORD ROAD AND TURN LEFT INTO GEMIN ROAD AND LEFT INTO SIGMA CRESCENT PROCEED TO RESIDENT SWART TURN RIGHT INTO DUNFORD ROAD AND TURN RIGHT INTO PRESIDENT SWART AND LEFT INTO MAIN ROAD OR TURN LEFT INTO PRESIDENT SWART TURN RIGHT INTO DUNFORD ROAD AND TURN RIGHT INTO PRESIDENT SWART AND LEFT INTO MAIN			
12.11		0052135 - NGWELEZANE TO KWADLANGWEZWA ZANE INTO NGWELEZANE ROAD TURN RIGHT INTO		IRN RIGHT INTO UNIVERSITY PARK AND RETURN	

		transport Department: Transport Province of KwaZulu-Natal		GAZETTE LGKZNG15-2019-JUL REGION: ALL
1)	Application Nun	nber: APP0113089	2)	Gazette Number: LGKZNG15-2019-JUL
- /	Applicant: MV M ID NO. 68010559 Association: NE		4)	Applicant Address: P O BOX 58036 KWA-ZIMELE DURBAN KWA-ZULU NATAL 4032
	Existing Licence ID NO. NOT APF	e Holder: NOT APPLICABLE PLICABLE	6)	Existing Licence Holder Address: NOT APPLICABLE
7)	Type of applicat	tion: NEW OPERATING LICENCE	8)	Operating Licence Number: 1268939
	Vehicle Type: M	INIBUS TAXI	10)	1 X 9-16 (SEATED) + 0 (STANDING)
11)	Region: GREAT	ERNORTH		
12.1	21004R2206OA0	0049229 - DURBAN METRO TO INANDA		
	5.1.SOLDIER'S V	VAY TAXI RANK		
		IE M25, INTO NTUZUMA ACCESS ROAD OFF-RAMP, LEFT I		ENI ROAD, ACROSS CONNAUGHT BRIDGE, INTO NORTH COAST UMA ACCESS ROAD AND PROCEED ALONG ANY OF THE INNER
	5.2. SOLDIER'S	WAY TAXI RANK		
	ONTO THE N2, A			ET, INTO CANONGATE ROAD, INTO THE WESTERN FREEWAY (8), OAD OFF-RAMP, LEFT INTO NTUZUMA ACCESS ROAD AND
	5.3. CENTENARY ROAD TAXI RANK			
	COAST ROAD, I			ET, LEFT INTO ALBERT STREET, INTO UMGENI ROAD, INTO NORTH) NTUZUMA ACCESS ROAD, AND PROCEED ALONG ANY OF THE
	5.4. CENTENAR	Y ROAD TAXI RANK		
	INTO THE N2, AL			T, INTO CANONGATE ROAD, INTO THE WESTERN FREEWAY (N3), CESS ROAD OFF-RAMP, LEFT INTO NTUZUMA ACCESS ROAD AND
12.2	2202HT2206OB0	0049224 - INANDA NU TO INANDA-GLEBE		
12.3	APPROVED ROUTES 1, 2, 3, 4,5 NEWTOWN ABC TRANS MINIBUS OWNERS ASSOCIATION ROUTE 1 1. INNER CIRCLE ROUTES WITHIN NEWTOWN A, E C, SOWETO & INANDA GLEBE A.FROM A TAXI RANK CORNER OF KING BHEKUZULU ROAD AND AN ACCESS ROAD TO NEWTOWN "A", LEFT INTO KIN BHEKUZULU ROAD, TURN RIGHT PROCEEDING ALONG KING BHEKUZULU ROAD, TURN LEFT BEFORE THE MARKET, PROCEED ALONG THIS ROAD PARALLEL TO SOWETO, PROCEED UNTIL INTERSECTION WITH KING BHEKUZULU ROAD, PROCEED TO THE RANK CORNER OF KING BHEKUZULU ROAD AND THE ROAD TO INANDA NEWTOWN"A". "B .FROM THE RANK IN (1) ABOVE, LEFT INTO KING BHEKUZULU ROAD, PROCEED TURN LEFT " INT KING BHEKUZULU ROAD, RIGHT INTO KING BHEKUZULU ROAD, LEFT INTO WINAMED ROAD TO INANDA GLEBE. TURN LEFT AND PROCEED TURN LEFT " INT KING BHEKUZULU ROAD, RIGHT INTO KING BHEKUZULU ROAD, LEFT INTO SOWETO GROVE, TURN RIGHT INTO KING BHEKUZULU DRIVE, ALONG SANDLWANA DRIVE INTO SIYAYA ROAD, LEFT INTO KING BHEKUZULU ROAD, RIGHT INTO KHUPHUKA GROVE, LEFT INTO PHAPHAMA AVENUE, PROCEED TURNING LEFT INTO PHAPHAMA AVENUE, TURN RIGHT INTO M25" C. FROM THE RANK CORNER OF KING BHEKUZULU ROAD AND THE ACCESS ROAD TO "NEWTOWN "A", TURN RIGHT INTO KING BHEKUZULU ROAD, RIGHT INTO KING BHEKUZULU ROAD AND THE ACCESS ROAD TO "NEWTOWN "A", TURN RIGHT INTO KING BHEKUZULU ROAD, RIGHT INTO KING BHEKUZULU ROAD AND THE ACCESS ROAD TO "NEWTOWN "A", TURN RIGHT INTO KING BHEKUZULU ROAD, RIGHT INTO KING BHEKUZULU ROAD, LEFT INTO SINAMUVA DRIVE RIGHT INTO SOMLANDELA DRIVE, RIGHT INTO AN UNNAMED ROAD, RIGHT INTO KING BHEKUZULU ROAD, LEFT INTO SINAMUVA DRIVE RIGHT INTO SOMLANDELA DRIVE, RIGHT INTO AN UNNAMED ROAD, ACCESS ROAD TO "NEWTOWN"A", RIGHT INTO KING BHEKUZULU ROAD, INTO ACCESS ROAD, INTO SOWETO GROVE, KING BHEKUZULU ROAD AND ACCESS ROAD TO "NEWTOWN"A", RIGHT INTO KING BHEKUZULU ROAD, INTO ACCESS ROAD, INTO SOWETO GROVE, RIGHT INTO SENZAKAHLE WALK, RIGHT INTO MASICEB DRIVA, RIGHT INTO KING BHEKUZULU ROAD, SOWETO GROVE, THEN RIGHT INTO KING BHEKUZULU ROAD, LEFT INTO SINAMUVA DRIVE SOWETO GROVE, THEN RIGHT INTO KING BHEKUZULU ROAD, LEFT I			ROAD AND AN ACCESS ROAD TO NEWTOWN "A", LEFT INTO KING JRN LEFT BEFORE THE MARKET, PROCEED ALONG THIS ROAD ROAD, PROCEED TO THE RANK CORNER OF KING BHEKUZULU , LEFT INTO KING BHEKUZULU ROAD, PROCEED TURN LEFT " INTO ED ROAD TO INANDA GLEBE. TURN LEFT AND PROCEED ALONG AN O GROVE, TURN RIGHT INTO KING BHEKUZULU DRIVE, ALONG T INTO KHUPHUKA GROVE, LEFT INTO PHAPHAMA AVENUE, "ROM THE RANK CORNER OF KING BHEKUZULU ROAD AND THE HT INTO AN ACCESS ROAD, LEFT INTO KING BHEKUZULU ROAD, GHT INTO KING BHEKUZULU ROAD, LEFT INTO SINAMUVA DRIVE, ENDELE DRIVE, LEFT INTO NTUZUMA ACCESS ROAD, RIGHT INTO ROAD TO "NEWTOWNA", RIGHT INTO KING BHEKUZULU ROAD, TI TINTO MASICEBE WAY AND PROCEED TURNING LEFT INTO
	FROM A TAXI RA RAILWAY ROAD	AND PROCEED TO BRIDGE CITY INTERMODAL FACILITY.	EFT INTO	THENDELE DRIVE LEFT INTO NTUZUMA ACCESS RIGHT TO
12.4				
	3.1. OLD NORTH	F THE INNER CIRCLE ROUTE ABOVE TO DURBAN (AND RE I COAST ROAD"	TURN AS	PER ROUTES IN5).
		ROAD PASS CONNAUGHT BRIDGE INTO UMGENI ROAD, A LEOPOLD STREET, WARWICK AVENUE INTO CENTENARY		GENI ROAD INTO SOLDIERS WAY, SOLDIERS WAY TAXI RANK INTO XI RANK.
	3.2. VIA SPAGHE	ETTI JUNCTION.		
	N2 ON RAMP TO RANK.	SPAGHETTI JUNCTION ALONG N3, INTO OLD DUTCH ROA	ND, LEFT II	NTO CENTENARY ROAD AND PROCEED TO CENTENARY ROAD TAXI
	3.3. VIA POINT.			
	WAY, RIGHT INT	O QUEENS STREET, RIGHT INTO FIELD STREET, RIGHT IN	NTO SOLD	
		ROM PICKING UP OR SETTING DOWN INTERMEDIATE PAS ANCE ROAD ON FORWARD AND RETURN JOURNEYS).	SENGER	S FROM ARGYLE

		transport Department: Transport Province of KwaZulu-Nata	al	GAZETTE LGKZNG15-2019-JUL REGION: ALL
12.5	2206OA21004R0	0049228 - INANDA NEWTOWN TO DUP	RBAN METRO	
	M19, INTO SHEP	STONE ROAD, OLD MAIN ROAD, ESC	INTO AND ALONG THE 125, RIGHT INTO THE 12, II COM ROAD, SHEPSTONE ROAD, RIGHT INTO CROM L STREET TAXI RANK AND RETURN ALONG THE SA	IPTON STREET, RIGHT INTO OLD MAIN ROAD,
	OR			
	ROAD, ALEXAND	DER ROAD TO WESTMED AND RETUR	FORD ROAD, HILLCLIMB ROAD, KHAYALAMI ROAD RN ALONG ALEXANDER ROAD, LEFT INTO RICHMO AXI RANK AND RETURN ALONG THE SAME ROUTE	ND ROAD, INTO OLD MAIN ROAD, RIGHT INTO
12.6	2206UG2206S90	0049225 - BESTER TO KWA-MASHU		
	FROM ANY OF T	HE ABOVE ROUTES TO THE FOLLWIN	NG DESTINATIONS BESTERS TAXI RANK.	
		ZUMA ACCESS ROAD, RIGHT INTO TH	INTO KING BHEKUZULU ROAD, ALONG KING BHEK HE ON-RAMP TO THE 125, RIGHT INTO BESTER'S T	
	2.2. KWAMASHU	I CROSS ROADS		
	FROM ANY OF THE INNER CIRCLE ROUTES ABOVE INTO M25, RIGHT PROCEEDING ALONG M25 ON-RAMP, INTO M25, LEFT INTO MALANDELA ROAD OFF-RAMP, RIGHT INTO MALANDELA ROAD, AND PROCEED TURNING RIGHT INTO KWAMASHU CROSSROADS TAXI RANK AND RETURN ALONG THE SAME ROUTE IN REVERSE.			
	2.3.KWAMASHU	STATION		
	FROM ANY OF T	THE INNER CIRCLE ROUTES ABOVE IN	NTO ITHENDELE ROAD INTO:	
		AD, PROCEED ALONG NYALA ROAD, F WAMASHU TAXI RANK AND RETURN /	RIGHT INTO BHEJANE ROAD AND ALONG THE SAME ROUTE IN REVERSE.	
	2.3.2. NYALA RO ROUTE IN REVE		NTO BHEJANE ROAD AND PROCEED TO KWAMASH	HU TAXI RANK AND RETURN ALONG THE SAME
12.7	NU2202HT2206C	DB00049224 - INANDA TO INANDA		
	NEWTOWN "A", I PROCEED ALON	ANK CORNER OF KING BHEKUZULU R LEFT INTO KING BHEKUZULU ROAD, 1	TURN RIGHT PROCEEDING ALONG KING BHEKUZU 0, PROCEED UNTIL INTERSECTION WITH KING BH	
	BHEKUZULU RO WITH SOWETO (LEFT INTO KING	DAD, LÉFT INTO UNNAMED ROAD TO I GROVE, LEFT INTO SOWETO GROVE,	KUZULU ROAD, PROCEED TURN LEFT " INTO KING NANDA GLEBE. TURN LEFT AND PROCEED ALONG , TURN RIGHT INTO KING BHEKUZULU DRIVE, ALO JPHUKA GROVE, LEFT INTO PHAPHAMA AVENUE,	G AN UNNAMED ROAD UNTIL INTERSECTION NG SANDLWANA DRIVE INTO SIYAYA ROAD,
	INTO AN ACCES	S ROAD, LEFT INTO KING BHEKUZUL	AD AND THE ACCESS ROAD TO "NEWTOWN"A", TU U ROAD, LEFT INTO SANDLWANA DRIVE, ALONG S A DRIVE, RIGHT INTO SOMLANDELA DRIVE, RIGHT)AD, RIGHT INTO M25	SANDLWANA DRIVE, INTO SIYAYA ROAD, RIGHT
	ROAD, INTO SO	WETO GROVE, RIGHT INTO SENZAKA	ROAD AND ACCESS ROAD TO "NEWTOWN"A", RIGH HILE WALK, RIGHT INTO MASICEBE WAY AND PRO TO SANDLWANA DRIVE AND PROCEED AS PER RO	CEED TURNING LEFT INTO SOWETO GROVE,

		transport Department: Transport Province of KwaZulu-Natal		GAZETTE LGKZNG15-2019-JUL REGION: ALL
1)	Application Nun	nber: APP0113105	2)	Gazette Number: LGKZNG15-2019-JUL
3)	Applicant: BA M ID NO. 63061555 Association: NC	572089	4)	Applicant Address: P.O BOX 85 PAULPIETERSBURG 3180
5)	Existing Licence ID NO. NOT APF	e Holder: NOT APPLICABLE LICABLE	6)	Existing Licence Holder Address: NOT APPLICABLE
7)	Type of applicat	ion: NEW OPERATING LICENCE	8)	Operating Licence Number: NOTAVAILABLE
9)	Vehicle Type: O	THER	10)	1 X 0 (SEATED)
11)	Region: UTHUK	ELA		
12.1	MANGOSUTHU FROM HOME MA ONE CHILD AND NEAR THE TAR- EMAPHAYIPHI A TURN LEFT TO E	TURN RIGHT AND PROCEED TO THE MAIN ROAD NO.L1 ROAD I PICK THREE CHILDREN THEN BACK STRAIGHT V ND NKOSO HOUSE I PICK TWO CHILDREN AT THR BUS	305 AT MAHL NITH ROAD N TERMINAL AI	URN RIGHT, PASS BAMBANANI CRECHE AT HUNENE HOME I PICK OKHOZI SHOP PASS OPHUZANE ROAD THERE IS XYLU HOME IO.P271 STRAIGHT TO KHANYISELUZULU HIGH SCHOOL. PASS ID DRIVE STRAIGHT TO KHANYISELUZULU HIGH SCHOOL AND IRK OUTSIDE THE SCHOOL PREMISES AND WAIT FOR SCHOOL

-

		transport Department: Transport Province of KwaZulu-Natal		GAZETTE LGKZNG15-2019-JUL REGION: ALL
1)	Application Nun	nber: APP0113118	2)	Gazette Number: LGKZNG15-2019-JUL
3)	Applicant: C MK ID NO. 52012604 Association: QA		4)	Applicant Address: P O BOX 318 BOTHAS HILL PINETOWN KWA-ZULU NATAL 3660
5)	Existing Licence ID NO. NOT APF	e Holder: NOT APPLICABLE LICABLE	6)	Existing Licence Holder Address: NOT APPLICABLE
7)	Type of applicat	ion: NEW OPERATING LICENCE	8)	Operating Licence Number: LGKZN1503001296
9)	Vehicle Type: M	INIBUS	10)	1 X 15 (SEATED) + 0 (STANDING)
11)	Region: DURBA	NWEST		
12.1	21004R21004R00047933 - NYUSWA TO PINETOWN FROM QADI/NYUSWA RANK ALONG UNNAMED ROADS THROUGH SHELELE, MGOGOZI, MABEDLANA, MLAMBO, MKHIZWANE, EZITHOLENI, MATHEBETHU, MNAMATHA, SHAYAMOYA, SIKHELEKEHLENI, INTO OLD MAIN ROAD PASS VALLEY TRUST, QADI EXTENSION, BOTHA'S HILL, BOTHA'S HILL STATION, PASS KEARSNEY COLLEGE, INTO MKHIZE ROAD, ASSAGAY ROAD, ALONG THE M3 TO HILLCREST TAXI RANK IN INANDA ROAD, RETURN TO THE M13, PASS POLICE STATION,HILDENE, WISTON PARK, GILLETS,MAYTIME CENTRE, KLOOF SHOPPING CENTRE, PROCEED ALONG THE M3 THROUGH FIELD'S HILL TO THE INTERSECTION WITH OLD MAIN ROAD AND RICHMOND ROAD.			
		O OLD MAIN ROAD IN PINETOWN AND PROCEED TO A THE OPPOSITE DIRECTION.	NDERSON STR	EET TAXI RANK AND RETURN TO THE STARTING POINT ALONG THE
	ROAD, CLARK R		ICHMOND ROA	D, SUZUKA ROAD, KYALAMI ROAD, CIRCUIT ROAD, MALCOLM D, INTO OLD MAIN ROAD, LEFT INTO ANDERSON STREET INTO OUTE IN THE OPPOSITE DIRECTION.

		transport Department: Transport Province of KwaZulu-Natal		GAZETTE LGKZNG15-2019-JUL REGION: ALL
1)	Application Nun	nber: APP0113120	2)	Gazette Number: LGKZNG15-2019-JUL
3)	Applicant: SA D ID NO. 86112856 Association: NC	56084	4)	Applicant Address: P O BOX 33284 BULWER 3244
5)	Existing Licence ID NO. NOT APF	e Holder: NOT APPLICABLE PLICABLE	6)	Existing Licence Holder Address: NOT APPLICABLE
7)	Type of applicat	ion: NEW OPERATING LICENCE	8)	Operating Licence Number: NOTAVAILABLE
9)	Vehicle Type: M	ETERED TAXI	10)	1 X 0-8 (SEATED) + 0 (STANDING)
11)	Region: UMGUN	IGUNDLOVU		
12.1		04 - METER TAXI AND THEIR PERSONAL EFFECTS CENTRE T5 JACKSON STREET BULWER TO POIN		METER (50KM) RADIUS THERFROM AND RETURN.

		transport		GAZETTE
2		Department:		LGKZNG15-2019-JUL
-		Transport		REGION: ALL
	SAME	Province of KwaZulu-Natal		ALCION. ALL
1)		nber: APP0113121	2)	Gazette Number: LGKZNG15-2019-JUL
3)	Applicant: PZ N ID NO. 5807230	520085	4)	Applicant Address: PO BOX 1499
	Association: BA	AMBANANI TAXI ASSOCIATION(KZN)		MARGATE
5)	Existing Licenc ID NO. NOT APP	e Holder: NOT APPLICABLE PLICABLE	6)	4275 Existing Licence Holder Address: NOT APPLICABLE
7)	Type of applica	tion: NEW OPERATING LICENCE	8)	Operating Licence Number: LKNKZN0153740
9)	Vehicle Type: M	INIBUS	10)	1 X 15 (SEATED) + 0 (STANDING)
11)	Region: UGU-O	GWINI		
12.1	220BGG2206FG	00194258 - PORT EDWARD / BRAEMAR/IZINGOLWE	NI/ MARGATE ROU	ITE
	IZINGOLWENI, 1 ROAD – ENKON PROCEED TO B	URN RIGHT- GRAVEL ROAD BREAMER /NZIMAKWI ENI TOWARDS NZIMAKWE, PROCEED ALONG, PA	E ROAD, ENKONEN SS ENTABENI SCH S PORT EDWARD, I	D BREAMER ROAD. PROCEED ALONG BREAMER ROAD TOWARDS II STORE- DROP OFF AND PICK UP, PROCEED ALONG GRAVEL OOL, PROCEED SOMPISI STORE, TURN LEFT D861 TO WOZA, PROCEED PASS THONGASI SCHOOL, THONGASI TAXI RANK, BACK.
12.2	2206FG220BGG	00194259 - PORT EDWARD TO WOZA / NZIMAKWE	ROUTE.	
	TURN LEFT TOW	VARDS IZINGOLWENI. NZIMAKWE ROADTARR R	OAD, PROCEED TO P AND DROP OFF A	R61 TOLL TOWARDS MARGATE, PROCEED R61 PALM BEACH,) MUNSTER ROAD ?MUNSTER SHOPPING CENTRE, TURN RIGHT T GATE STORE, THONGASI ROAD 00097, TURN RIGHT D0861- VARD TAXI RANK.
12.3	2206FG220BGG	00194260 - PORT EDWARD - XOLO/ GCILIMA ROUT	E	
	FROM PORT EDWARD / XOLO/ GCILIMA ROUTEPORT EDWARD TAXI RANK TOWARDS XOLO ROUTE TRIBAL AREA, PORT EDWARD/ IZINGOLWENI TARR ROAD, TURN RIGHT PENDUKA TOWARDS GCILIMA AND MARGATE TAXI RANK, PROCEED WITH GRAVEL ROAD PENDUKA MANZAMHLOPHE GRAVEL ROAD, PROCEED PASS JABULANI STORE D1095 GRAVEL XOLO SERVICE GRAVEL ROAD, PROCEED ALONG TOWARDS GCILIMA, KWA MKHIZE STORE ? DROP OFF AND PICK UP, TURN LEFT TO D1092 NKOTHANENI, TURN AROUND AT NKOTHANENI/THUTHUKA TAXI RANK, TURN RIGHT OKHUSHWINI GRAVEL ROAD, THOKOTHE ROAD SERVICE DELIHLAZO TAXI RANK, TURN AROUND SAME BACK.			
	2206FG22067A00194261 - PORT EDWARD TO PORT SHEPSTONE FROM PORT EDWARD TAXI RANK TURN RIGHT TO THE ROBOT, AT THE ROBOT TURN LEFT TO B 1 AND PROCEED WITH R61 TOWARDS MUNSTER PICK UP AND DROP OFF AT MUNSTER, PROCEED TO TRAFALGAR PICK UP AND DROP OFF AND PROCEED TOWARDS SAN LAMEER PICK UP AND DROP OFF MARINA BEACH PROCEED TOWARDS SOUTHBROOM BUS STOP PICK UP AND DROP. PROCEED STRAIGHT WITH R 61, TURN LEFT TO ALFORD ROAD AND TURN RIGHT WITH ALFORD TO R620, PROCEED WITH R620 MARINE DRIVE TO MANDAB PICK UP AND DROP OFF AT MANDAB ABUS STOP, PROCEED WITH MARINE DRIVE. UVONGO PICK UP AND DROP OFF, UVONGO BUS STOP, PROCEED TO ST MICHAELS PICK UP AND DROP OFF AT ST MICHAELS, PROCEED TO SHELLY BEACH STOP AT ABRI SPIES PICK UP AND DROP OFF, PROCEED WITH MARINE DRIVE TOWARDS MC DONALDS FARN STOP AND DROP OFF PORT SHEPSTONE TECHNIKON PROCEED WITH R61TURN RIGHT AT QUARRY ROAD INTERSECTION TURN LEFT IN BALLEY ROAD TURN LEFT INTO CORNNER ROAD TURN RIGHT IN MC ARTHUR STREET TURN RIGHT IN DENNIS SHEPSTONE TURN LEFT IN RYDER STREET ACROSS NELSON MANDELA INTO PORT SHEPSTONE TAXI RANK SAME ROUTE BACK TO PORT EDWARD.(CHANGE OF STARTING POINT) AS PER THE DECISION OF THE BOARD.			
12.5	220BGG2206EZ	00194262 - PORT EDWARD TO MARGATE.		
	UP AND DROP (MARINA BEACH	OFF AT MUNSTER, PROCEED TO TRAFALGAR PICK	UP AND DROP OF PICK UP AND DROP	IN LEFT TO B1 AND PROCEED WITH R61 TOWARDS MUNSTER PICK F AND PROCEED TOWARDS SAN LAMEER PICK UP AND DROP OFF 9 OFF, PROCEED STRAIGHT WITH R61 , TURN LEFT TO ALFORD TAXI RANK, SAME ROUTE BACK TO THE RANK.
12.6	2206EO2206EZ0	00194263 - GCILIMA TO MARGATE GCILIMA TAXI RA	NK.	
	BHOKODISA, ST R61 TOWARDS	OP AT MHLABULUNGILE SCHOOL, THANDOKUHLE	STORE/SHAKA ST	DL PICK UP DROP OFF MQADI STOPPING ZONE, TURN RIGHT 1203- TORE DROP OFF AND PICK UP, PROCEED ALONG 1203, TURN LEFT LFORD AVENUE, TURN LEFT IN MARINE DRIVE, TURN INTO EMOYEI
12.7	2206EV2206EZ0	0194264 - MVUTSHINI TO MARGATE.		
	D1091 AT BANG RIGHT INTO FAS	UNI STORE PICK UP BANGUNI STORE, PROCEED	THEN TURN LEFT I P OFF RAMSGATE	NKUNTSHANE PICK UP AT MBHELE BUS STOP, TURN RIGHT TO NTO GRAVEL ROAD OATLANDS TOWARDS GAMALAKHE, TURN TURN LEFT WITH 1820 TO MARGATE-PROCEED WITH MARINE
12.8	2206EO2206EZ0	00194265 - 8.GCILIMA ROUTE TO MARGATE.		
	STOPPING ZON PROCEED ALON	E TURN RIGHT D203 BHOKODISA, STOP AT MHLAB	ULUNGILE SCHOO TURN LEFT AT RA	INI MBAMBI HIGH SCHOOL PICK UP AND DROP OFF, MQADI IL, THANDOKUHLE / SHAKA STORE DROP OFF AND PICK UP, MSGATE TURN OFF, TURN LEFT IN MARINE DRIVE, TURN RIGHT
12.9	220BGY2206EZ0	00194266LAMONT ROUTE- MARGATE .		
	STOP PICK UP A	AND DROP OFF, MTHOMBOTHI SCHOOL STOPPING	S ZONE, PROCEED	IGH SCHOOL, PROCEED ALONG D1091 GRAVEL ROAD, DLAMINI ALONG TO LUDIMALA CLINIC PICK UP AND DROP OFF ZONE, OAD NGWEMABALA, TURN TOWARDS SUNDUZA TAXI RANK. USE

X	1				
		transport		GAZ	ETTE
5		Department: Transport		LGKZNG	15-2019-JUL
~	ALL ALLE SALE	Province of KwaZulu-Natal		REGION:	ALL
1)	Application Nun	nber: APP0113122	2)	Gazette Number: LGKZNG15-	2019-JUL
3)	Applicant: PZ M ID NO. 58072305 Association: BA		4)	Applicant Address: HOUSE NO. 1136 GAMALAKHE 4249	
5)	Existing Licence ID NO. NOT APP	Holder: NOT APPLICABLE	6)	Existing Licence Holder Add NOT APPLICABLE	ress:
7)	••••••	ion: NEW OPERATING LICENCE	8)	Operating Licence Number: L	
9)	Vehicle Type: Mi Region: UGU-OC		10)	1 X 15 (SEATED) + 0 (STANDI	NG)
11) 12.1		00194259 - PORT EDWARD TO WOZA / NZIMAKWE R			
12.1		WARD TAXI RANK TURN RIGHT INTO MAIN ROAD R			
	TURN LEFT TOW INTO IZINGOLWI WOZA ROAD, PF	/ARDS IZINGOLWENI. NZIMAKWE ROADTARR RC ENI GRAVEL ROAD PASS JERICHO STORE PICK UP ROCEED STRAIGHT ALONG WOZA ROADD, TURN LI	DAD, PROCEED TO AND DROP OFF A EFT TO PORT EDV	MUNSTER ROAD ?MUNSTER SH T GATE STORE, THONGASI ROAD	OPPING CENTRE, TURN RIGHT
12.2		00194260 - PORT EDWARD - XOLO/ GCILIMA ROUTE			
	ROAD, TURN RIC ROAD, PROCEE DROP OFF AND	WARD / XOLO/ GCILIMA ROUTEPORT EDWARD TAX 3HT PENDUKA TOWARDS GCILIMA AND MARGATE D PASS JABULANI STORE D1095 GRAVEL XOLO SE PICK UP, TURN LEFT TO D1092 NKOTHANENI, TURN THOKOTHE ROAD SERVICE DELIHLAZO TAXI RANK	TAXI RANK, PROC RVICE GRAVEL RO AROUND AT NKO	EED WITH GRAVEL ROAD PENI DAD, PROCEED ALONG TOWARDS DTHANENI/THUTHUKA TAXI RANK,	DUKA MANZAMHLOPHE GRAVEL GCILIMA, KWA MKHIZE STORE ?
12.3	2206FG22067A0	0194261 - PORT EDWARD TO PORT SHEPSTONE			
	FROM PORT EDWARD TAXI RANK TURN RIGHT TO THE ROBOT, AT THE ROBOT TURN LEFT TO ® 1 AND PROCEED WITH R61 TOWARDS MUNSTER PICK UP AND DROP OFF AT MUNSTER, PROCEED TO TRAFALGAR PICK UP AND DROP OFF AND PROCEED TOWARDS SAN LAMEER PICK UP AND DROP OFF MARINA BEACH PROCEED TOWARDS SOUTHBROOM BUS STOP PICK UP AND DROP. PROCEED STRAIGHT WITH R 61, TURN LEFT TO ALFORD ROAD AND TURN RIGHT WITH ALFORD TO R620, PROCEED WITH R620 MARINE DRIVE TO MANABA PICK UP AND DROP OFF AT MANABA BUS STOP, PROCEED WITH MARINE DRIVE UVONGO PICK UP AND DROP OFF UVONGO BUS STOP, PROCEED TO ST MICHAELS PICK UP AND DROP OFF AT ST MICHAELS, PROCEED TO SHELLY BEACH STOP AT ABRI SPIES PICK UP AND DROP OFF, PROCEED WITH MARINE DRIVE TOWARDS MC DONALDS FAR STOP AND DROP OFF PORT SHEPSTONE TECHNIKON PROCEED WITH R61TURN RIGHT AT QUARRY ROAD INTERSECTION TURN LEFT IN BAZLEY ROA TURN LEFT INTO CORNNER ROAD TURN RIGHT IN MC ARTHUR STREET TURN RIGHT IN DENNIS SHEPSTONE TURN LEFT IN RYDER STREET ACROSS NELSON MANDELA INTO PORT SHEPSTONE TAXI RANK SAME ROUTE BACK TO PORT EDWARD.(CHANGE OF STARTING POINT) AS PER THE DECISION OF THE BOARD.				LAMEER PICK UP AND DROP OFF URN LEFT TO ALFORD ROAD IT MANABA BUS STOP, PICK UP AND DROP OFF AT ST VE TOWARDS MC DONALDS FARM ION TURN LEFT IN BAZLEY ROAE IFT IN RYDER STREET ACROSS
12.4		0194264 - MVUTSHINI TO MARGATE.			
	D1091 AT BANG RIGHT INTO FAS	NI STAR POINTS TAXI RANK, PROCEED WITH GRA JNI STORE PICK UP BANGUNI STORE, PROCEED T CADALE ROAD TO RAMSGATE PICK UP AND DROP GHT TO MARGATE TAXI RANK, SAME ROUTE BACK	HEN TURN LEFT II OFF RAMSGATE	TO GRAVEL ROAD OATLANDS TO	WARDS GAMALAKHE, TURN
12.5	2206EO2206EZ0	0194265 - 8.GCILIMA ROUTE TO MARGATE.			
	STOPPING ZONE PROCEED ALON	TAXI RANK, GCILIMA ROAD, MARGATE SERVICE TI E TURN RIGHT D203 BHOKODISA, STOP AT MHLABI (G D203, TURN LEFT AT R61 TOWARDS MARGATE, T FAXI RANK, AND RETURN OPPOSITE ROUTE BACK.	JLUNGILE SCHOO IURN LEFT AT RAI	L, THANDOKUHLE / SHAKA STORE	DROP OFF AND PICK UP,
12.6	220BGY2206EZ0	0194266LAMONT ROUTE- MARGATE .			
	STOP PICK UP A LAMONT BIG ST	ISHANE RANK, TURN RIGHT GRAVEL ROAD 11091, ND DROP OFF, MTHOMBOTHI SCHOOL STOPPING OP ? DROP OFF AND PICK UP ? DIP TANK, TURN O IE BACK TO MARGATE TAXI RANK AND RETURN.	ZONE, PROCEED	ALONG TO LUDIMALA CLINIC P	ICK UP AND DROP OFF ZONE,
12.7	220BGG2206EZ0	0194262 - PORT EDWARD TO MARGATE.			
	UP AND DROP C MARINA BEACH	WARD TAXI RANK TURN RIGHT TO THE ROBOT, AT IFF AT MUNSTER, PROCEED TO TRAFALGAR PICK PROCEED TOWARDS SOUTHBROOM BUS STOP P N RIGHT WITH ALFORD TO R620, PROCEED WITH R	UP AND DROP OF ICK UP AND DROF	F AND PROCEED TOWARDS SAN I OFF, PROCEED STRAIGHT WITH	AMEER PICK UP AND DROP OFF R61, TURN LEFT TO ALFORD
12.8	2206EO2206EZ0	0194263 - GCILIMA TO MARGATE GCILIMA TAXI RAM	NK.		
	BHOKODISA, ST R61 TOWARDS M	R-D MARGATE, SERVICE TURN LEFT NKAMPINI-MB OP AT MHLABULUNGILE SCHOOL, THANDOKUHLE MARGATE, TURN LEFT AT RAMSGATE TURN OFF, URN SAME BACK TO GCILIMA.	STORE/SHAKA ST	ORE DROP OFF AND PICK UP, PR	OCEED ALONG 203, TURN LEFT
12.9	220BGG2206FG0	00194258 - PORT EDWARD / BRAEMAR/IZINGOLWEN	NI/ MARGATE ROU	TE	
	IZINGOLWENI, T ROAD – ENKONE PROCEED TO BE	T – BREAMER ROAD, IZINGOLWENI, PORT EDWAR URN RIGHT- GRAVEL ROAD BREAMER /NZIMAKWE ENI TOWARDS NZIMAKWE, PROCEED ALONG, PAS 4AMBULA TAXI RANK, THONGASI ROAD TOWARDS FURN RIGHT TOWARDS PORT EDWARD TAXI RANK	ROAD, ENKONEN S ENTABENI SCH PORT EDWARD, F	I STORE- DROP OFF AND PICK UP DOL, PROCEED SOMPISI STORE, PROCEED PASS THONGASI SCHOO	, PROCEED ALONG GRAVEL TURN LEFT D861 TO WOZA,

		transport Department: Transport Province of KwaZulu-Natal		GAZETTE LGKZNG15-2019-JUL REGION: ALL
1)	Application Num	nber: APP0113124	2)	Gazette Number: LGKZNG15-2019-JUL
3)	Applicant: NV C ID NO. 66090656 Association: HIC		4)	Applicant Address: BB 1237 UMLAZI TOWNSHIP P.O. UMLAZI DURBAN KWA-ZULU NATAL 4031
5)	Existing Licence ID NO. NOT APP	Holder: NOT APPLICABLE LICABLE	6)	Existing Licence Holder Address: NOT APPLICABLE
7)	Type of applicat	ion: NEW OPERATING LICENCE	8)	Operating Licence Number: LGKZN0503000002
9)	Vehicle Type: MI	NIBUS	10)	1 X 14 (SEATED) + 0 (STANDING)
11)	Region: SISONK	Æ		
12.1	2100HE21004R10048948 - HIGHFLATS TO DURBAN FROM HIGHFLATS TAXI RANK, TURN LEFT INTO R612 AND PROCEED TO PARK RYNIE, LEFT INTO N2 AND PROCEED TO DURBAN, ENTERING DURBAN ALONG THE (M4) SOUTHERN FREEWAY, TURN LEFT INTO MOORE ROAD AND PROCEED TO RANK100A IN SYDNEY ROAD AND RETURN TO HIGHFLATS TAXI RANK AS FOLLOWS: FROM SYDNEY ROAD TAXI RANK, RIGHT INTO CANBERRA ROAD OR MC DONALD ROAD, RIGHT INTO GALE STREET AND PROCEED AS PER ROUTE1 IN THE OPPOSITE DIRECTION TO HIGHFLATS TAXI RANK. INBOUND ROUTE SAME AS ROUTE 1 UP TO M4 THEN: LEFT INTO SMITH STREET OR LEFT INTO MOORE ROAD, RIGHT INTO WARWICK AVENUE, LEFT INTO ETNA LANE AND PROCEED TO E TNA ROAD TAXI RANK, AND RETURN SUBSTANTIALLY ALONG THE SAME ROUTES TO HIGHFLATS.			
12.2	FROM HIGH FLA RICHMOND AND ROAD, LEFT INT STREET, RIGHT	RETURN TO R56 AND PROCEED TO PIETERMARIT O COMMERCIAL ROAD, RIGHT INTO LONGMARKET	ZBURG, ENTERIN STREET, LEFT IN	AND PROCEED TO PORT SHEPSTONE ROAD TAXI RANK IN G PIETERMARITZBURG ALONG RICHMOND ROAD, ALEXANDRA TO OLD MARKET TAXI RANK AND RETURN ALONG LONGMARKET DMMERCIAL ROAD AND RETURN TO HIGHFLATS ALONG THE SAME
12.3	FROM HIGHFLAT	0048950 - HIGHFLATS TO IXOPO IS TAXI RANK INTO ALONG R612 TO IXOPO, LEFT IN I RANK ALONG THE SAME ROUTE.	NTO MAIN STREET	TO THE IXOPO TAXI RANK IN MAIN STREET AND RETURN TO
12.4		0048953 - HIGHFLATS TO ST FAITHS. IS TAXI RANK TO ST FAITHS TAXI RANK ALONG 188	AND RETURN.	

		transport		GAZETTE	
234		Department:		_	
		Transport		LGKZNG15-2019-JUL	
	STATE STATE	Province of KwaZulu-Natal		REGION: ALL	
1)	Application Nun	nber: APP0113125	2)	Gazette Number: LGKZNG15-2019-JUL	
3)	Applicant: PZ M ID NO. 58072305 Association: BA		4)	Applicant Address: HOUSE 1136 GAMALAKHE 4295	
5)	Existing Licence ID NO. NOT APF	Holder: NOT APPLICABLE	6)	Existing Licence Holder Address: NOT APPLICABLE	
7)	Type of applicat	ion: NEW OPERATING LICENCE	8)	Operating Licence Number: LKNKZN0153868	
9)	Vehicle Type: M		10)	1 X 14 (SEATED) + 0 (STANDING)	
11)	Region: UGU-O	GWINI			
12.1	220BGG2206FG0	00194258 - PORT EDWARD / BRAEMAR/IZINGOLW	VENI/ MARGATE ROU	DUTE	
	IZINGOLWENI, T ROAD – ENKONI PROCEED TO BI BALULA ROAD,	URN RIGHT- GRAVEL ROAD BREAMER /NZIMAKY ENI TOWARDS NZIMAKWE, PROCEED ALONG, P AMBULA TAXI RANK, THONGASI ROAD TOWARI FURN RIGHT TOWARDS PORT EDWARD TAXI RA	WE ROAD, ENKONEN ASS ENTABENI SCH DS PORT EDWARD, NK, SAME ROUTINE	TO BREAMER ROAD. PROCEED ALONG BREAMER ROAD NI STORE- DROP OFF AND PICK UP, PROCEED ALONG HOOL, PROCEED SOMPISI STORE, TURN LEFT DB61 TO , PROCEED PASS THONGASI SCHOOL, THONGASI TAXI E BACK.	GRAVEL WOZA,
12.2	2206FG220BGG0	00194259 - PORT EDWARD TO WOZA / NZIMAKWI	E ROUTE.		
	TURN LEFT TOW	ARDS IZINGOLWENI. NZIMAKWE ROADTARR	ROAD, PROCEED TO UP AND DROP OFF	D 161 TOLL TOWARDS MARGATE, PROCEED 161 PALM E TO MUNSTER ROAD ?MUNSTER SHOPPING CENTRE, T AT GATE STORE, THONGASI ROAD 10097, TURN RIGHT DWARD TAXI RANK.	URN RIGHT
12.3	2206FG220BGG0	00194260 - PORT EDWARD - XOLO/ GCILIMA ROU	ITE		
	ROAD, TURN RIG ROAD, PROCEE DROP OFF AND	GHT PENDUKA TOWARDS GCILIMA AND MARGA ⁻ D PASS JABULANI STORE D1095 GRAVEL XOLO S	TE TAXI RANK, PRO SERVICE GRAVEL R JRN AROUND AT NK	DS XOLO ROUTE TRIBAL AREA, PORT EDWARD/ IZINGOI DCEED WITH GRAVEL ROAD PENDUKA MANZAMHLOP ROAD, PROCEED ALONG TOWARDS GCILIMA, KWA MKH KOTHANENI/THUTHUKA TAXI RANK, TURN RIGHT OKHUS D SAME BACK.	PHE GRAVEL
12.4	2206FG22067A0	0194261 - PORT EDWARD TO PORT SHEPSTONE			
	FROM PORT EDWARD TAXI RANK TURN RIGHT TO THE ROBOT, AT THE ROBOT TURN LEFT TO B1 AND PROCEED WITH R61 TOWARDS MUNSTER PICK UP AND DROP OFF AT MUNSTER, PROCEED TO TRAFALGAR PICK UP AND DROP OFF AND PROCEED TOWARDS SAN LAMEER PICK UP AND DROP OFF MARINA BEACH PROCEED TOWARDS SOUTHBROOM BUS STOP PICK UP AND DROP. PROCEED STRAIGHT WITH R61, TURN LEFT TO ALFORD ROAD AND TURN RIGHT WITH ALFORD TO R620, PROCEED WITH R620 MARINE DRIVE TO MANDAB PICK UP AND DROP OFF AT MANABA BUS STOP, PROCEED WITH MARINE DRIVE UVONGO PICK UP AND DROP OFF UVONGO BUS STOP, PROCEED TO ST MICHAELS PICK UP AND DROP OFF AT ST MICHAELS, PROCEED TO SHELLY BEACH STOP AT ABRI SPIES PICK UP AND DROP OFF, PROCEED WITH MARINE DRIVE TOWARDS MC DONALDS FAR STOP AND DROP OFF PORT SHEPSTONE TECHNIKON PROCEED WITH R61TURN RIGHT AT QUARRY ROAD INTERSECTION TURN LEFT IN BAZLEY ROAD TURN LEFT INTO CORNNER ROAD TURN RIGHT IN MC ARTHUR STREET TURN RIGHT IN DENNIS SHEPSTONE TURN LEFT IN RYDER STREET ACROSS NELSON MANDELA INTO PORT SHEPSTONE TAXI RANK SAME ROUTE BACK TO PORT EDWARD.(CHANGE OF STARTING POINT) AS PER THE DECISION OF THE BOARD.				
12.5	220BGG2206EZ0	0194262 - PORT EDWARD TO MARGATE.			
	UP AND DROP C MARINA BEACH	OFF AT MUNSTER, PROCEED TO TRAFALGAR PIC PROCEED TOWARDS SOUTHBROOM BUS STOP	CK UP AND DROP OI P PICK UP AND DRO	URN LEFT TO B 1 AND PROCEED WITH R61 TOWARDS MU DFF AND PROCEED TOWARDS SAN LAMEER PICK UP AN DP OFF, PROCEED STRAIGHT WITH R61, TURN LEFT TO <i>J</i> II TAXI RANK, SAME ROUTE BACK TO THE RANK.	ID DROP OFF
12.6	2206EO2206EZ0	0194263 - GCILIMA TO MARGATE GCILIMA TAXI F	RANK.		
	BHOKODISA, ST R61 TOWARDS I	OP AT MHLABULUNGILE SCHOOL, THANDOKUHI	LE STORE/SHAKA S	COL PICK UP DROP OFF MQADI STOPPING ZONE, TURN STORE DROP OFF AND PICK UP, PROCEED ALONG 2003, ALFORD AVENUE, TURN LEFT IN MARINE DRIVE, TURN	TURN LEFT
12.7	2206EV2206EZ0	0194264 - MVUTSHINI TO MARGATE.			
	FROM MVUTSHINI STAR POINTS TAXI RANK, PROCEED WITH GRAVEL ROAD TO MANKUNTSHANE PICK UP AT MBHELE BUS STOP, TURN RIGHT TO D1091 AT BANGUNI STORE PICK UP BANGUNI STORE, PROCEED THEN TURN LEFT INTO GRAVEL ROAD OATLANDS TOWARDS GAMALAKHE, TURN RIGHT INTO FASCADALE ROAD TO RAMSGATE PICK UP AND DROP OFF RAMSGATE TURN LEFT WITH R020 TO MARGATE-PROCEED WITH MARINE DRIVE TURN RIGHT TO MARGATE TAXI RANK, SAME ROUTE BACK TO MVUTSHINI.				
12.8	2206EO2206EZ0	0194265 - 8.GCILIMA ROUTE TO MARGATE.			
	STOPPING ZONI PROCEED ALON INTO EMOYENI	E TURN RIGHT D203 BHOKÓDISA, STOP AT MHLA IG D203, TURN LEFT AT R61 TOWARDS MARGATI TAXI RANK, AND RETURN OPPOSITE ROUTE BAC	ABULUNGILE SCHOO E, TURN LEFT AT RA	PINI MBAMBI HIGH SCHOOL PICK UP AND DROP OFF, M IOL, THANDOKUHLE / SHAKA STORE DROP OFF AND PIC AMSGATE TURN OFF, TURN LEFT IN MARINE DRIVE, TU	CK UP,
12.9	220BGY2206EZ0	0194266LAMONT ROUTE- MARGATE .			
	STOP PICK UP A LAMONT BIG ST	ND DROP OFF, MTHOMBOTHI SCHOOL STOPPIN	NG ZONE, PROCEED	HIGH SCHOOL, PROCEED ALONG D1091 GRAVEL ROAD D ALONG TO LUDIMALA CLINIC PICK UP AND DROP (ROAD NGWEMABALA, TURN TOWARDS SUNDUZA TAXI	OFF ZONE,

CONTINUES ON PAGE 130 - PART 2

This gazette is also available free online at www.gpwonline.co.za



KwaZulu-Natal Province KwaZulu-Natal Provinsie

ISIFUNDAZWE SAKWAZULU-NATALI

Provincial Gazette • Provinsiale Koerant • Igazethi Yesifundazwe


(Registered at the post office as a newspaper) • (As 'n nuusblad by die poskantoor geregistreer) (Irejistiwee njengephephandaba eposihhovisi)

PIETERMARITZBURG

Vol. 13

1 AUGUST 2019 1 AUGUSTUS 2019 1 KUNCWABA 2019 No. 2105

PART2 OF 2



		transport Department: Transport Province of KwaZulu-Natal		GAZETTE LGKZNG15-2019-JUL REGION: ALL
1)	Application Nun	nber: APP0113128	2)	Gazette Number: LGKZNG15-2019-JUL
3)	Applicant: NV C ID NO. 66090656 Association: HIG		4)	Applicant Address: BB 1237 UMLAZI TOWNSHIP P.O. UMLAZI DURBAN KWA-ZULU NATAL 4031
5)	Existing Licence ID NO. NOT APP	e Holder: NOT APPLICABLE PLICABLE	6)	Existing Licence Holder Address: NOT APPLICABLE
7)	Type of applicat	ion: NEW OPERATING LICENCE	8)	Operating Licence Number: LGKZN0503000019
9)	Vehicle Type: M	INIBUS	10)	1 X 15 (SEATED) + 0 (STANDING)
11)	Region: SISONK	Æ	,	
, 12.1		0048952 - HIGHFLATS TO HLOKOZI TS TAXI RANK INTO R612, TURN INTO AND ALONG P73		
12.2	2100HE21004R10 FROM HIGHFLAT ALONG THE (M4 TAXI RANK AS F FROM SYDNEY I	0048948 - HIGHFLATS TO DURBAN TS TAXI RANK, TURN LEFT INTO R612 AND PROCEED) SOUTHERN FREEWAY, TURN LEFT INTO MOORE RC OLLOWS:	TO PARK RYNI DAD AND PROC	E, LEFT INTO Nº AND PROCEED TO DURBAN, ENTERING DURBAN EED TO RANK100A IN SYDNEY ROAD AND RETURN TO HIGHFLATS OAD, RIGHT INTO GALE STREET AND PROCEED AS PER ROUTE1 IN
	INBOUND ROUT	E		RE ROAD, RIGHT INTO WARWICK AVENUE, LEFT INTO ETNA LANE THE SAME ROUTES TO HIGHFLATS.
12.3				
12.4	FROM HIGHFLAT	0048950 - HIGHFLATS TO IXOPO TS TAXI RANK INTO ALONG F612 TO IXOPO, LEFT INT I RANK ALONG THE SAME ROUTE.	O MAIN STREE	T TO THE IXOPO TAXI RANK IN MAIN STREET AND RETURN TO
12.5	2100HE22066O1	0048951 - HIGHFLATS TO UMZINTO		
	FROM HIGHFLAT	TS TAXI RANK, TURNS LEFT INTO R612 AND PROCEEI	D TO UMZINTO	TAXI RANK AND RETURN ALONG THE SAME ROUTE.
12.6		0048953 - HIGHFLATS TO ST FAITHS. TS TAXI RANK TO ST FAITHS TAXI RANK ALONG 168 A	ND RETURN.	

	24			0 A 7 F 7 F
M		transport		GAZETTE
1		Department: Transport		LGKZNG15-2019-JUL
	Anstrume State	Province of KwaZulu-Natal		REGION: ALL
1)	Application Nun	nber: APP0113135	2)	Gazette Number: LGKZNG15-2019-JUL
⁻ /	Applicant: PP KI ID NO. 66102803 Association: UN		4)	Applicant Address: G284 UMLAZI TOWNSHIP P O UMLAZI 4066
	Existing Licence ID NO. NOT APP	e Holder: NOT APPLICABLE PLICABLE	6)	Existing Licence Holder Address: NOT APPLICABLE
7) .	Type of applicat	ion: NEW OPERATING LICENCE	8)	Operating Licence Number: LGKZN1203000835
9)	Vehicle Type: M	INIBUS	10)	1 X 15 (SEATED) + 0 (STANDING)
11)	Region: NINGIZI	MU 2		
12.1	FROM APPROVE MDAKANE ROAD LEFT TO APPRO) BECOMING ROAD R1902, PICK AND 'DROP, TURN LEFT INT() PRINC LANE, T	ROAD, TURN LEFT INTO KING DINGANE LEFT INTO SIBUSISO E MCWAYIZENI AND TURN LEFT INTO ISIPINGO OLD MAIN ROAD URN RIGHT INTO NWABI ROAD BACK TO ISIPINGO OLD MAIN
12.2	2202IR2202IR00048886 - CONDITIONS 1. ALL PASSENGERS WILL BE PICKED UP AND DROPPED OFF IN AREAS DESIGNATED BY THE MUNICIPALIT SUCH PURPOSES2. NO PICK UP OF PASSENGERS WILL BE EFFECTED IN AREAS WHICH DO NOT FALL UNDER THE JURISDICTION OF THE ASSOCIATION SAVE PASSENGERS WHO ARE BEING CONVEYED DIRECTLY TO THE STARTING POINT3. ENTRY OR RANKING ON PRIVATE PROPE IS NOT PERMITTED WITHOUT THE WRITTEN PERMISSION OF THE LANDLORD, A COPY OF WHICH MUST BE SUPPLIED TO THE BOARD.4. WITHOU HAVING ENTERED INTO AN AGREEMENT WITH OTHER OPERATORS ON A COMMON ROUTE AS CONTEMPLATED SECTION 88(2)(B) OF ACT 22 OF THE PICKING UP OR SETTING DOWN OF PASSENGERS ON SUCH ROUTE IS NOT PERMITTED. A COPY OF SUCH AGREEMENT MUST BE SUPPLIE THE BOARD.5. AT RANKS, WHETHER ON STREET OR OFF STREET, ONLY THE TAXIS THAT CAN BE ACCOMMODATED IN THE DEMARCATED ARE/ OCCUPY THE RANK. EXCESS VEHICLES MUST HOLD ELSEWHERE.6. NO PICKING UP OR SETTING DOWN OF PASSENGERS PERMITTED C ROUTE 5 ALONG THE WESTERN FREEWAY (N3) AND THE M13 EITHER WAY.			IICH DO NOT FALL UNDER THE JURISDICTION OF THE STARTING POINT3. ENTRY OR RANKING ON PRIVATE PROPERTY PY OF WHICH MUST BE SUPPLIED TO THE BOARD.4. WITHOUT ROUTE AS CONTEMPLATED SECTION 88(2)(B) OF ACT 22 OF 2000, RMITTED. A COPY OF SUCH AGREEMENT MUST BE SUPPLIED TO THAT CAN BE ACCOMMODATED IN THE DEMARCATED AREA MAY
12.3	2202IR239IVY000	048878 - UMLAZI TO QUEEN STREET		
	DINGANE, LEFT MSHIYENI MEMO AVENUE, TURN	INTO SIBUSISO MDAKANE ROAD R1902 PICK N' DROP LEFT DRIAL HOSPITAL, BACK TO MANGOSUTHU HIGHWAY, LEFT IN RIGHT TO WEST STREET DROP PASSENGERS ALONG WEST	INTO M/ ITO RIO2 STREE	DAD LEFT INTO KING DINGANE BORABORA TURN AROUND TO KING ANGOSUTHU HIGH WAY PICK 'N DROP LEFT INTO PRINCE 2, RIGHT INTO M4, LEFT INTO MOORE ROAD RIGHT INTO WARWICK T RIGHT INTO POINT ROAD RIGHT INTO FISHER STREET, RIGHT FT INTO QUEEN STREET TAXI RANK AND PROCEED TO QUEEN
	OR			
		TREET, RIGHT INTO RUSSELL STREET, LEFT INTO LEOPOLD ET, AND PROCEED TO THE TAXI RANK.	STREE	T, LEFT INTO MARKET ROAD, INTO THE SERVICE ROAD BEHIND THI
	RETURN			
				DLD STREET, LEFT INTO MARKET ROAD, INTO WILLIAMS ROAD, EED TO UMLAZI ALONG THE FORWARD ROUTE IN REVERSE.
	FREEWAY (M4),			MS ROAD, LEFT INTO MOORE ROAD, INTO INKOSI ALBERT LUTHUL SE NB:NO PICKING UP OF PASSENGERS IN THE CBD ON THE
12.4	FROM APPROVE INTO SIBUSISO I SARNIA ROAD P IN DALTON ROA RETURN. FROM DALTON F RIGHT INTO SOU	MDAKANE ROAD BECOMING ROAD R1902, PICK 'N DROP, JOI ASS ROSSBURGH, RIGHT TURN UMBILO ROAD RIGHT TURN D. ROAD, TURN RIGHT INTO WILLIAMS ROAD, INTO SYDNEY RO	NING S GALE S AD, INT HT INTC	LEFT INTO KING DINGANE, BORABORA TURN TO KING DINGANE DUTH COAST ROAD, EDWIN SWALES VC DRIVE, M RIGHT INTO TREET TURN RIGHT INTO DALTON ROAD TO APPROVED TAXI STOF O SARNIA, UMBILO ROAD, INTO EDWIN SWALES VC DRIVE (M), ROAD 1902 INTO SIBUSISO MDAKANE AND PROCEED AS PER SIDE
12.5	2202IR239BKG00 FROM APPROVE INTO KING DING LEFT INTO ISIPII	0048881 - UMLAZI - R102 DURBAN INT. M30 UMLAZI OFF RAMF ED TAXI RANK UMLAZI STATION NORTH SIDE SOKESIMBONE ANE LEFT INTO SIBUSISO MDAKANE ROAD BECOMING ROAI	P (MERE ROAD 1 D R1902 RIGHT	WENT) URN LEFT KING DINGANE, BORABORA ROAD TURN AROUND BACK PICK 'N DROP, TURN LEFT INTO PRINCE MCWAHYENZI AND TURN INTO RIO2 TURN LEFT INTO PROSPECTION INDUSTRIAL AREA,
12.6	FROM APPROVE DINGANE LEFT S MSHIYENI MEMO TURN LEFT INTO	SIBUSISO MDAKANE ROAD BECOMING ROAD R1902 PICK 'N [DRIAL HOSPITAL TURN LEFT TO R102 UMBILO ROAD, BEREA D M13 AND TURN LEFT INTO RICHMOND ROAD, TURN RIGHT XA ROAD TO APPROVED TAXI STOP IN SWANFIELD ROAD, WI	DROP TI ROAD A INTO AL	EFT KING DINGANE BORABORA TURN AROUND BACK TO KING JRN LEFT MANGOSUTHU HIGHWAY PICK 'N DROP PRINCE ND PROCEED INTO AND ALONG THE WESTERN FREEWAY (NS) .EXANDRA ROAD, CLARK ROAD RIGHT INTO MOSS ROAD RIGHT), AND RETURN ALONG THE SAME ROUTE TO UMLAZI NORTH TAXI

		transport Department: Transport Province of KwaZulu-Natal		GAZETTE LGKZNG15-2019-JUL REGION: ALL
1)	Application Nun	nber: APP0113136	2)	Gazette Number: LGKZNG15-2019-JUL
3)	Applicant: SN S ID NO. 82060155 Association: HIG		4)	Applicant Address: 165 LANGTON ROAD MONCLAIR DURBAN KWA-ZULU NATAL 4004
5)	Existing Licence ID NO. NOT APF	e Holder: NOT APPLICABLE LICABLE	6)	Existing Licence Holder Address: NOT APPLICABLE
7)	Type of applicat	ion: NEW OPERATING LICENCE	8)	Operating Licence Number: LGKZN0503000039
9)	Vehicle Type: M	NIBUS	10)	1 X 15 (SEATED) + 0 (STANDING)
11)	Region: SISONK	Æ		
12.1		0048952 - HIGHFLATS TO HLOKOZI IS TAXI RANK INTO R612, TURN INTO AND ALONG P73		AXI RANK AND RETURN ALONG THE SAME ROLITE
12.2	2100HE21004R1 FROM HIGHFLA ALONG THE (M4 TAXI RANK AS F	0048948 - HIGHFLATS TO DURBAN IS TAXI RANK, TURN LEFT INTO R612 AND PROCEED T) SOUTHERN FREEWAY, TURN LEFT INTO MOORE RO, OLLOWS:	O PARK RYNI AD AND PROC	E, LEFT INTO N2 AND PROCEED TO DURBAN, ENTERING DURBAN EED TO RANK100A IN SYDNEY ROAD AND RETURN TO HIGHFLATS DAD, RIGHT INTO GALE STREET AND PROCEED AS PER ROUTE1 IN
	THE OPPOSITE INBOUND ROUT SAME AS ROUTI	DIRECTION TO HIGHFLATS TAXI RANK. E		E ROAD, RIGHT INTO WARWICK AVENUE, LEFT INTO ETNA LANE
12.3	FROM HIGH FLA RICHMOND AND ROAD, LEFT INT STREET, RIGHT	RETURN TO R56 AND PROCEED TO PIETERMARITZBU O COMMERCIAL ROAD, RIGHT INTO LONGMARKET ST	JRG, ENTERIN REET, LEFT IN	AND PROCEED TO PORT SHEPSTONE ROAD TAXI RANK IN G PIETERMARITZBURG ALONG RICHMOND ROAD, ALEXANDRA ITO OLD MARKET TAXI RANK AND RETURN ALONG LONGMARKET OMMERCIAL ROAD AND RETURN TO HIGHFLATS ALONG THE SAME
12.4	FROM HIGHFLA	0048950 - HIGHFLATS TO IXOPO IS TAXI RANK INTO ALONG F612 TO IXOPO, LEFT INTC I RANK ALONG THE SAME ROUTE.	MAIN STREE	T TO THE IXOPO TAXI RANK IN MAIN STREET AND RETURN TO
12.5	2100HE22066O1	0048951 - HIGHFLATS TO UMZINTO		
	FROM HIGHFLA	TS TAXI RANK, TURNS LEFT INTO R612 AND PROCEED	TO UMZINTO	TAXI RANK AND RETURN ALONG THE SAME ROUTE.
12.6		0048953 - HIGHFLATS TO ST FAITHS. FS TAXI RANK TO ST FAITHS TAXI RANK ALONG 168 AN	ID RETURN.	

		transport		GAZETTE
Q		Department:		LGKZNG15-2019-JUL
4	and a second	Transport Province of KwaZulu-Natal		REGION: ALL
1)	Application Nun	nber: APP0113145	2)	Gazette Number: LGKZNG15-2019-JUL
3)	Applicant: PP KI ID NO. 66102803 Association: UN		4)	Applicant Address: G284 UMLAZI TOWNSHIP P O UMLAZI 4066
5)	Existing Licence ID NO. NOT APP	Holder: NOT APPLICABLE	6)	Existing Licence Holder Address: NOT APPLICABLE
7)	Type of applicat	ion: NEW OPERATING LICENCE	8)	Operating Licence Number: LKNKZN019007
9)	Vehicle Type: M	NIBUS	10)	1 X 15 (SEATED) + 0 (STANDING)
11)	Region: NINGIZI	MU 2		
12.1	2202IR239IVY000	048878 - UMLAZI TO QUEEN STREET		
	DINGANE, LEFT MSHIYENI MEMO AVENUE, TURN	INTO SIBUSISO MDAKANE ROAD R1902 PICK N' DROP LE DRIAL HOSPITAL, BACK TO MANGOSUTHU HIGHWAY, LEI RIGHT TO WEST STREET DROP PASSENGERS ALONG W	EFT INTO M FT INTO R10 /EST STREE	ROAD LEFT INTO KING DINGANE BORABORA TURN AROUND TO KINC MANGOSUTHU HIGH WAY PICK 'N DROP LEFT INTO PRINCE 02, RIGHT INTO M4, LEFT INTO MOORE ROAD RIGHT INTO WARWICK ET RIGHT INTO POINT ROAD RIGHT INTO FISHER STREET, RIGHT LEFT INTO QUEEN STREET TAXI RANK AND PROCEED TO QUEEN
	OR			
		TREET, RIGHT INTO RUSSELL STREET, LEFT INTO LEOP ET, AND PROCEED TO THE TAXI RANK.	OLD STREE	ET, LEFT INTO MARKET ROAD, INTO THE SERVICE ROAD BEHIND THI
	RETURN			
				POLD STREET, LEFT INTO MARKET ROAD, INTO WILLIAMS ROAD, CEED TO UMLAZI ALONG THE FORWARD ROUTE IN REVERSE.
	FREEWAY (M4), J	(AVENUE TAXI RANK, LEFT INTO WEST STREET, RIGHT AND PROCEED TO UMLAZI ALONG THE FORWARD ROUT EY AND NO DROPPING OFF ON THE OUTWARD JOURNE	E IN REVER	IAMS ROAD, LEFT INTO MOORE ROAD, INTO INKOSI ALBERT LUTHUL RSE NB:NO PICKING UP OF PASSENGERS IN THE CBD ON THE
12.2	FROM APPROVE INTO SIBUSISO I SARNIA ROAD P IN DALTON ROA RETURN. FROM DALTON F RIGHT INTO SOU	MDAKANE ROAD BECOMING ROAD R1902, PICK 'N DROP ASS ROSSBURGH, RIGHT TURN UMBILO ROAD RIGHT TU D. ROAD, TURN RIGHT INTO WILLIAMS ROAD, INTO SYDNEY	, Joining S JRN Gale S (Road, INT RIGHT INT(D, LEFT INTO KING DINGANE, BORABORA TURN TO KING DINGANE SOUTH COAST ROAD, EDWIN SWALES VC DRIVE, M7 RIGHT INTO STREET TURN RIGHT INTO DALTON ROAD TO APPROVED TAXI STOF TO SARNIA, UMBILO ROAD, INTO EDWIN SWALES VC DRIVE (M7), O ROAD 1902 INTO SIBUSISO MDAKANE AND PROCEED AS PER 1 SIDE
12.3	2202IR2001A900	048880 - UMLAZI - UMLAZI TAXI RANK		
	MDAKANE ROAD	BECOMING ROAD R1902, PICK AND 'DROP, TURN LEFT	INTO PRINO RCH LANE,	E ROAD, TURN LEFT INTO KING DINGANE LEFT INTO SIBUSISO ICE MCWAYIZENI AND TURN LEFT INTO ISIPINGO OLD MAIN ROAD TURN RIGHT INTO NWABI ROAD BACK TO ISIPINGO OLD MAIN SE.
12.4	FROM APPROVE INTO KING DING LEFT INTO ISIPI	ANE LEFT INTO SIBUSISO MDAKANE ROAD BECOMING F	ONE ROAD ROAD R1902 JRN RIGHT	I TURN LEFT KING DINGANE, BORABORA ROAD TURN AROUND BACK 12 PICK 'N DROP, TURN LEFT INTO PRINCE MCWAHYENZI AND TURN I INTO R102 TURN LEFT INTO PROSPECTION INDUSTRIAL AREA,
12.5	2202IR2395FB00048882 - UMLAZI - SWANFIELD ROAD (ASHLEY) FROM APPROVED TAXI RANK UMLAZI STATION NORTH SIDE SOKESIMBONE TURN LEFT KING DINGANE BORABORA TURN AROUND BACK TO KING DINGANE LEFT SIBUSISO MDAKANE ROAD BECOMING ROAD R1902 PICK 'N DROP TURN LEFT MANGOSUTHU HIGHWAY PICK 'N DROP PRINCE MSHIYENI MEMORIAL HOSPITAL TURN LEFT TO R102 UMBILO ROAD, BEREA ROAD AND PROCEED INTO AND ALONG THE WESTERN FREEWAY (NS) TURN LEFT INTO M13 AND TURN LEFT INTO RICHMOND ROAD, TURN RIGHT INTO ALEXANDRA ROAD, CLARK ROAD RIGHT INTO MOSS ROAD RIGHT INTO ALEXANDRA ROAD TO APPROVED TAXI STOP IN SWANFIELD ROAD, WESTMED, AND RETURN ALONG THE SAME ROUTE TO UMLAZI NORTH TAXI RANK IN REVERSE.			
12.6		048885 - CHARTER SERVICE ORTH TAXI RANK TO POINTS WITHIN THE PROVINCE OF	KWAZULU	J NATAL AND RETURN. (NB ONLY FOR INDEFINITE PERMITS / OL)
12.7	2202IR2202IR000 SUCH PURPOSE ASSOCIATION S IS NOT PERMITT HAVING ENTERE THE PICKING UF THE BOARD.5. A OCCUPY THE R/	048886 - CONDITIONS 1. ALL PASSENGERS WILL BE PICK (S2. NO PICK UP OF PASSENGERS WILL BE EFFECTED IN AVE PASSENGERS WHO ARE BEING CONVEYED DIRECT ED WITHOUT THE WRITTEN PERMISSION OF THE LANDI ED INTO AN AGREEMENT WITH OTHER OPERATORS ON O OR SETTING DOWN OF PASSENGERS ON SUCH ROUTE T RANKS, WHETHER ON STREET OR OFF STREET, ONLY	ED UP AND N AREAS WI LY TO THE LORD, A CC A COMMON IS NOT PE (THE TAXIS PICKING U	D DROPPED OFF IN AREAS DESIGNATED BY THE MUNICIPALITY FOR

		transport Department: Transport		GAZETTE LGKZNG15-2019-JUL REGION: ALL
	ASSEMULTINE SASHE	Province of KwaZulu-Natal		
1)	••	nber: APP0113159	2)	Gazette Number: LGKZNG15-2019-JUL
3)	Applicant: HT D ID NO. 52111957 Association: DA		4)	Applicant Address: P.O.BOX 11354 MARIANHILL KZN KWA-ZULU NATAL 3610
5)	Existing Licence ID NO. NOT APP	e Holder: NOT APPLICABLE PLICABLE	6)	Existing Licence Holder Address: NOT APPLICABLE
7)	Type of applicat	tion: NEW OPERATING LICENCE	8)	Operating Licence Number: LKNKZN0124724
9)	Vehicle Type: M		10)	1 X 15 (SEATED) + 0 (STANDING)
11)	Region: DURBA			
12.1	2206NB2206RK00047938 - DASSENHOEK TO PINETOWN VIA GERMANY. FROM DASSENHOEK TAXI RANK TURN LEFT INTO MILKY WAY, PROCEED AND TURN LEFT INTO OLD RICHMOND ROAD M WHICH BECOMES RICHMOND ROAD THEN TURN LEFT INTO GLENUEGIE ROAD, TURN RIGHT INTO LAUTH AND THEN LEFT INTO CROMPTON STREET, TURN LEFT INTO SHEPSTONE ROAD, RIGHT INTO ESCOMBE ROAD AND LEFT INTO CHELSEA AVENUE AND LEFT INTO NEW GERMANY SHOPPING CENTRE. RETURN: FROM NEW GERMANY DROP OFF/PICK UP POINT TURN RIGHT INTO CHELASEA AVENUE AND THEN RIGHT INTO ESCOMBE ROAD, LEFT INTO SHEPSTONE ROAD AND RIGHT INTO CROMPTON PROCEED AND TURN RIGHT INTO OLD MAIN ROAD THEN LEFT INTO ANDERSON STREET TAXI RANK IN PINETOWN, TURN LEFT INTO OLD MAIN ROAD WHICH BECOME RICHMOND ROAD M THEN THE REST IS THE SAME AS FORWARD ROUTE.			
12.2	2206NB21004R00047939 - DASSENHOEK TO DURBAN FROM DASSENHOEK TAXI RANK INTO MILKY WAY, PROCEED STRAIGHT AND TURN LEFT INTO OLD RICHMOND ROAD M WHICH BECOMES RICHMOND ROAD, TURN RIGHT ONTO THE N3 FREE WAY RAMP TOWARDS DURBAN, PROCEED ALONG OLD DUTCH ROAD WHICH BECOMES ALICE STREET THEN RIGHT INTO MARKET ROAD AND RIGHT AGAIN INTO SERVICE ROAD THEN PROCEED TO UNIVERSITY AVENUE RANK NO98 FROM RANK NO.98 UNIVERSITY AVENUE TURN RIGHT INTO LANCERS ROAD AND RIGHT INTO ALIWAL ROAD THEN INTO CANON GATE ROAD AND PROCEED ONTO THE N3 FREE WAY RAMP, PROCEED ALONG N8 FREE WAY AND TURN LEFT INTO RICHMOND ROAD M WHICH BECOMES OLD			
12.3		AD, TURN RIGHT ONTO MILKY WAY THEN THE REST IS THE 5 0047940 - DASSENHOEK TO WESTMEAD VIA MARIANRIDGE,		
		NHOEK TAXI RANK PROCEED ALONG MULKY AND TURN LEF AD, LEFT INTO AUBREY ROAD THEN LEFT INTO GILITS ROA		
	WAY AND PROC	EED TO DASSENHOEK.	IT INTO I	RICHMOND ROAD, WHICH BECOMES MI, TURN RIGHT INTO MILKY
12.4	1. PASSENGERS 2. ON INBOUND RANK. 3. ON THE RETU	IRN TRIP TO DASSENHOEK, NO PASSENGERS MAY BE SET	ID ROUT DOWN L	E FROM ENTERING NB, UNTIL REACHING UNIVERSITY AVENUE TAXI
	MUST BE SUPPL 5. WITHOUT HAV ACT 22 OF 2000, SUPPLIED TO TI	LIED TO THE BOARD. VING ENTERED INTO AN AGREEMENT WITH OTHER OPERAT THE PICKING UP OR SETTING DOWN OF PASSENGERS ON HE BOARD.	FORS ON SUCH F	I A COMMON ROUTE AS CONTEMPLATED BY SECTION 88(2)(B) OF OUTE IS NOT PERMITTED. A COPY OF SUCH AGREEMENT MUST BE BE ACCOMMODATED IN THE DEMARCATED AREA MAY OCCUPY THE
		VEHICLES MUST HOLD ELSEWHERE.		

		transport Department: Transport Province of KwaZulu-Natal		GAZETTE LGKZNG15-2019-JUL REGION: ALL
1)	Application Nur	nber: APP0113161	2)	Gazette Number: LGKZNG15-2019-JUL
3)	Applicant: CL P ID NO. 6007075 Association: TS		4)	Applicant Address: 22 JOHN ROSE DRIVE MARIANNRIDGE 3605
5)	Existing Licenc ID NO. NOT APP	e Holder: NOT APPLICABLE PLICABLE	6)	Existing Licence Holder Address: NOT APPLICABLE
7)	Type of application	tion: NEW OPERATING LICENCE	8)	Operating Licence Number: LKNKZN0112172
9)	Vehicle Type: M	INIBUS TAXI	10)	1 X 9-16 (SEATED) + 0 (STANDING)
11)	Region: DURBA	N WEST		
12.2	AND THEN TUR DRIVE ALONG T TURN RIGHT IN' AND PROCEED RETURN ROUTE INTO OLD MAIN 2206R12206R40 FROM TSHELIM LEFT AGAIN INT RIGHT INTO SW ROUTE IN REVE 2206R121004R0 USING THE SAM N3 FREEWAY TT ROAD AND TUR RETURN FROM PROCEED ALON FORWARD ROU	N LEFT INTO ALEXANDER ROAD AND LEFT INTO ALBER 'HE RESIDENTIAL AREA AT EMMAUS TO A DESIGNATED TO WESTMEAD ROAD, THEN LEFT INTO RICHMOND RO. TO ANDERSON TAXI RANK IN PINETOWN E BACK TO THE STARTING POINT AT TSHELIMNYAMA: F ROAD (M31) BECOMING RICHMOND ROAD, DRIVE BACK 0049303 - TSHELIMNYAMA TO WESTMEAD NYAMA TAXI RANK DRIVE ALONG AS STATED IN ROUTE O AUBREY ROAD. LEFT INTO GILLITS ROAD AND THEN 'ANFIELD ROAD AND RIGHT AGAIN INTO RICHMOND RO :RSE. 0049304 - TSHELIMNYAMA TO DURBAN, RANK NO.107: IE ROUTE TURN LEFT INTO ABBOT FRANCIS ROAD THEN ONARDS DURBAN, DRIVE ALONG & AND TURN LEFT IN N LEFT INTO LANCERS ROAD THEN RIGHT INTO WILLS RANK 107 ALONG WARWICK AVENUE AND TURN LEFT I	T ROAD, RIG PICK-UP PO AD BECOMIN ROM ANDER (WARDS TO / A ABOVE, ALI LEFT INTO W AD (M1). DRIV N LEFT AGAI TO BEREA R ROAD AND L NTO CANNOI	ICIS ROAD, THEN LEFT INTO RICHMOND ROAD (M). DRIVE ALONG HT TURN INTO WESTMEAD ROAD AND LEFT INTO EMMAUS ROAD, INT/ DROP-OFF POINT AND PROCEED ALONG EMMAUS ROAD, G OLD MAIN ROAD (M31). TURN RIGHT INTO ANDERSON STREET SON TAXI RANK TURN LEFT INTO ANDERSON STREET AND LEFT ALL DROP-OFF POINTS USING THE FORWARD ROUTE IN REVERSE. DNG RICHMOND ROAD M1 TURN LEFT INTO SWANFIELD ROAD, TESTMEAD TAXI STOP AND RETURN ALONG GILLITS ROAD, TURN TE BACKWARDS TO THE STARTING POINT USING THE FORWARD N INTO RICHMOND ROAD (M1), RIGHT TURN INTO AN ON RAMP TO DAD NORTH, RIGHT INTO BOTANIC GARDENS, LEFT INTO BEREA EFT INTO WARWICK AVENUE AND PARK IN RANK NOLO7. NGATE ROAD, RIGHT JOINING AN ON RAMP INTO 18 FREEWAY. ND DRIVE BACK TO THE STARTING POINT USING THE SAME
12.4	1.NB. ALL PASS 2.NO PICK UP O PASSENGERS' 3).PASSENGERS' 4).ENTRY OR R/ MUST BE SUPPI 5).WITHOUT HA' ACT 22 OF 2000, SUPPLIED TO T 6).AT RANKS, W RANK. EXCESS 7.RANK PERMIT PRODUCED IN PARTICU 8.THE ALLOCAT GOOD FAITH AN CONFLICT DUE ERROR. IN SUC	ENGERS WILL BE PICKED UP AND DROPPED OF IN ARE F PASSENGERS WILL BE EFFECTED IN AREAS WHICH I VHO ARE BEING CONVEYED DIRECTLY TO THE STARTI S MAY BE PICK UP AND SET DOWN ONLY AT DESIGANT ANKING ON PRIVATE PROPERTY IS NOT PERMITTED WI LIED TO THE BOARD. VING ENTERED INTO AN AGREEMENT WITH OTHER OP THE PICKING UP OR SETTING OF PASSENGERS ON SU HE BOARD. HETHER ON-STREET OR OFF-STREET, ONLY THE TAXIS VEHICLES MUST HOLD ELSEWHERE. S OR LETTERS OF AUTHORITY MUST BE IN RESPECT OF ALL RANKS IN MUNICIPAL AREAS, CULAR MAJOR TOWNS AND CITIES AND IN ILAR INTER-PROVINCIAL DESTINATIONS. ION OF ANY ROUTE OR PORTION OF A ROUTE IS SUBJI ID THAT SUCH ROUTE WILL BE INVALID SHOULD IT TRA	DO NOT FALL NG POINT. ED TAXI RAN THOUT THE V ERATORS ON ICH ROUTE IS S THAT CAN I ECT TO THE (INSPIRE THA I OR FALSE I F OR FALSE I RNED TO THI	

1				<u> </u>
3		transport		GAZETTE
54		Department:		LGKZNG15-2019-JUL
	SUBSTITUTE SUM	Transport Province of KwaZulu-Natal		REGION: ALL
1)	Application Nur	nber: APP0113163	2)	Gazette Number: LGKZNG15-2019-JUL
	Applicant: CL P		4)	Applicant Address:
	ID NO. 60070752 Association: Pll	217082 NETOWN TAXI OWNERS ASSOC.(HILL STREET)		22 JOHN ROSE DRIVE MARIANNRIDGE 3605
	Existing Licence ID NO. NOT APP	e Holder: NOT APPLICABLE PLICABLE	6)	Existing Licence Holder Address: NOT APPLICABLE
7)	Type of applicat	tion: NEW OPERATING LICENCE	8)	Operating Licence Number: LKNKZN0127548
9)	Vehicle Type: M	INIBUS TAXI	10)	1 X 9-16 (SEATED) + 0 (STANDING)
11)	Region: DURBA	N WEST		
12.1	2206RK22065P0	0049688 - PINETOWN TO HAMMERSDALE		
	MAIN RD, RIGHT EMBERTON TAX CLIFFDALE TAX WALLERS GARA PASSENGERS-C TO UNIT 3 (C) TA	INTO M13 PROCEED TO KLOOF TAXI STOP-DROPPING KI STOP DROPPING AND PICKING UP PASSENGERS-TO F I STOP DROPPING AND PICKING UP PASSENGERS-ON T GE TAXI STOP DROPPING AND PICKING UP PASSENGEF ROSS THE BRIDGE TOWARDS MPUMALANGA T/SHIP TU XXI STOP DROPPING AND PICKING UP PASSENGERS UNI	-TO GILLITS POLO PONY HE N3 AT T RS-HAMMAF RN LEFT TO T4(D) TAXI	INING ANDERSON ROAD - TURN LEFT AT THE ROBOT INTO OLD & TAXI STOP DROPPING AND PICKING UP PASSENGERS- TO TAXI STOP DROPPING AND PICKING UP PASSENGERS JOIN N8-TO HE HAMMARSDALE INTERCHANGE TURN LEFT INTO P385 PASS SDALE (WEBBER) TAXI STOP DROPPING AND PICKING UP O UNITG(H) TAXI STOP DROPPING AND PICKING UP PASSENGERS- STOP DROPPING AND PICKING UP PASSENGERS-UNIT1 (A), BACK JRN TO PINETOWN TAXI RANK ALONG THE SAME ROUTE.
	DAY.		MENT WITH	I MPUMALANGA TAXI ASSOCIATION- LIMITED TO 37 VEHICLES PER
	1.2 PINETOWN 1	TAXI RANK TO HAMMARSDALE INDUSTRIAL AREA.		
	DROPPING AND PASSENGERS- INTERCHANGE, LEFT TOWARDS DROPPING AND PINETOWN ALO	PICKING UP PASSENGERS, TO EMBERTON DROPPING A JOINING N3 CLIFFDALE TAXI STOP DROPPING AND PICKI LEFT INTO P385 DROPPING AND PICKING UP PASSENGE HAMMARSDALE INDUSTRIAL AREA, DROPPING AND PIC PICKING UP PASSENGERS, TURN RIGHT TO UMLABA VII NG THE SAME ROUTE DROPPING AND PICKING UP PASS	ND PICKIN NG UP PAS RS, TO WA KING UP P LAGE, DRC ENGERS A	TIME, DROPPING AND PICKING UP PASSENGERS, TO GILLITS G UP PASSENGERS, TO POLO PONY DROPPING AND PICKING UP SENGERS, AND RETURN TO Nº AND PROCEED TO HAMMARSDALE LLERS GARAGE, DROPPING AND PICKING UP PASSENGERS, TURN ASSENGERS, TURN RIGHT TO HAMMARSDALE SHOPPING CENTRE JPPING AND PICKING UP PASSENGERS, RETURN BACK TO ND RETURN ALONG THE SAME ROUTE IN REVERSE.
12.2	2206RK2209WC	00049689 - PINETOWN TO ISIPINGO		
	FROM PINETOWN HILL STREET TAXI RANK SAME AS UMLAZI NMR UP TO N2, LEFT EXIT 154 LEFT INTO GRIMSBY ROAD, PASS CLAIRWOOD HOSPITAL TAXI STOP, DROPPING PASSENGERS-TAKE RIGHT INTO M30/SOUTH COAST ROAD, LEFT INTO PRINCE MCWAYIZENI DRIVE, LEFT INTO OLD SOUTH COAST ROAD, LEFT INTO R102 DROPPING PASSENGERS, BECOMING JEFFELS ROAD, LEFT ALONG JEFFELS ROAD, RIGHT INTO OLD MAIN ROAD AND RANK AT THE INTERSECTION OF OLD MAIN ROAD AND PARDY ROAD. RETURN TRIP: RETURN TO M3/OLD MAIN ROAD, TURN RIGHT INTO R102 AND LEFT INTO N2 AND TAKE LEFT TO NS TAKE LEFT INTO M3, TAKE LEFT EDEN ROAD, RIGHT M5/ STAPLETON ROAD, LEFT M3/IOLD MAIN ROAD, TURN RIGHT INTO ESCOMBE ROAD, DROPPING PASSENGERS AT FRAME TAXI STOP, TURN LEFT TAKE SHEPSTONE ROAD, TURN RIGHT INTO CROMPTON STREET DROPPING PASSENGERS –TURN RIGHT INTO OLD MAIN ROAD, LEFT ANDERSON ROAD, LEFT STANFIELD LANE, RIGHT HILL STREET TAXI RANK.			
12.3	2206RK2206L70	0049690 - 4. PINETOWN TO SPRINGFIELD PARK.		
	PROCEED ALON	IG M19 TO THE INTERSECTION WITH N2. TURNS LEFT SE	RVICE ROA	NTO OLD MAIN ROAD (M21) LEFT INTO ST. JOHNS AVENUE (M19), D, RIGHT INANDA ROAD (M21) AND PROCEED TO SPRINGFIELD N ALONG THE SAME ROUTE TO PINETOWN IN REVERSE.
12.4		G IS PERMITTED IN SPRINGFIELD AND PASSENGERS MA 0049691 - PINETOWN TO DURBAN.	Y ONLY BE	PICKED UP AND OR SET AT DESIGNATED TAXI STOPS.
	PROCEED TO JO TURN LEFT OFF AND PROCEED RETURN TO N3	DIN N3 TO DURBAN. UPON ENTERING DURBAN PROCEEL THE N3 AT TOLLGATE TO DROP OFF ONLY. RETURN ON TO RANK 122 TO DROP OFF AND PICK UP PASSENGERS.	LEFT TO E TO IS AND F JTS HIGHW	FT INTO OLD MAIN ROAD (M31) AN PROCEED TO JOIN INTO M13 AND SRICK FIELD ROAD TO DROP OFF ONLY AND RETURN INTO N8 AND PROCEED TO OLD DUTCH ROAD, TURN RIGHT INTO MARKET ROAD (AY AND PROCEED ALONG M3 INTO OLD MAIN ROAD (M31)AND TREET.
	ALTERNATIVE 1			
	BECOMING JAN AND RETURN A	SMUTS HIGHWAY, LEFT INTO BEREA ROAD NORTH AND LONG THE SAME ROUTE IN REVERSE.	ROAD, RIG⊦ PROCEED	IT INTO OLD MAIN ROAD (M81) AND PROCEED ALONG (M31 TO M13 TO OLD DUTCH ROAD, RIGHT INTO MARKET ROAD TO RANK 122
12.5	FROM PINETOW PASSENGERS,			S ANDERSON ROAD, RIGHT INTO OLD MAIN ROAD PICKING UP THE M41 OFF-RAMP INTO PHOENIX HIGHWAY AND PROCEED TO
12.6		0144121 - PINETOWN TO WESTWOOD MALL VIA WESTVIL	LE NORTH	
		ALONG THE ROUTE E.G. WESTVILLE CENTRE AND RETU		OLD MAIN ROAD, PROCEED TO COWIES HILL JOIN M13, PICK UP ITO UNIVERSITY ROAD / ESSEX TERRANCE INTO WESTWOOD



12.7

transport Department: Transport GAZETTE LGKZNG15-2019-JUL

REGION: ALL

Province of KwaZulu-Natal

2206RK2206RK00144122 - PINETOWN TO UNIVERSITY OF KWAZULU NATAL VIA WESTVILLE.

FROM HILL STREET TAXI RANK, RIGHT INTO ANDERSON, RIGHT INTO OLD MAIN ROAD, PROCEED TO COWIES HILL AND JOIN M3, DROP AND PICK UP PASSENGERS AT WESTVILLE CENTRE AND PROCEED STRAIGHT TO UNIVERSITY WESTVILLE CAMPUS AND RETURN USING THE SAME ROUTE. CONDITIONS NO DROPPING OR PICKING UP OF PASSENGERS OUTSIDE WESTWOOD MALL (UNIVERSITY ROAD/ESSEX TERRACE) ON RETURN TRIP.

		transport Department: Transport Province of KwaZulu-Natal			GAZETTE LGKZNG15-2019-JUL REGION: ALL
1) 3)			2) 4)	Gazette Numi Applicant Ad PO BOX 31 MKUZE KWAZULU-NA	
5)	Existing Licence ID NO. NOT APP	Holder: NOT APPLICABLE LICABLE	6)	3965 Existing Lice NOT APPLICA	nce Holder Address: ABLE
7) 9) 11)	Vehicle Type: BL Region: UMKHA	NYAKUDE	8) 10)		ence Number: LGKZN0601000166 ED) + 25 (STANDING)
12.1	ROUTE 1A3 DEPART INGWAY TERMINUS - CON MKUZE TERMINU ROUTE 1A1 DEPART INGWAY TERMINUS - CON MKUZE TERMINU ROUTE 1A1 DEPART INGWAY TERMINUS - CON MKUZE TERMINU ROUTE 1A1 DEPART MAVEL/ RIGHT INTO P23. RETURN IN REVI ROUTE 1B1 DEPART EMACH INTO D851 TO D5 INTO P449 TO P2- FALCON STREET RETURN IN REVI ROUTE 1B2 DEPART INGWAY TO JOZINI TERM ON P236 TO P2-5 RETURN IN REVI ROUTE 1C1 DEPART INGWAY TO JOZINI TERM ON P236 TO P2-5 RETURN IN REVI ROUTE 1C2 DEPART INGWAY TERMINUS RETURN IN REVI ROUTE 1C2 DEPART INGWAY TERMINUS RETURN IN REVI ROUTE 1C2 DEPART INGWAY TERMINUS RETURN IN REVI ROUTE 1D DEPART REVIR ROUTE 2D DEPART ENGON RIGHT INTO D18 TERMINUS - RETURN IN REVI ROUTE 3 DEPART ESIGAY D1884 TO 18426 TO RIGHT ONTO P2: ONTO FALCON S RETURN IN REVI ROUTE 5 DEPART ESUGAY ROUTE 6A DEPART MANGU ROUTE 7A DEPART MANGU ROUTE 7A DEPART MANGU ROUTE 7A DEPART MANGU	ITINUE ON P522-1 TO N2 – LEFT INTO N2 T JS. ERSE ORDER. /JUMA TERMINUS ON P443 TO D851 – RIGH ITINUE ON P522-1 TO N2 – LEFT INTO N2 T JS. ERSE ORDER. A TERMINUS ALONG D1823 TO P236 – LEFT 4 TO FALCON STREET – RIGHT INTO FALC ERSE ORDER. OBENI TERMINUS ON D1886 TO P443 – TUI 350 – TURN RIGHT INTO D850 TO P522-1 – 36 – TURN RIGHT INTO P236 TO UBOMBO 1 – RIGHT INTO FALCON STREET TO MKUZ ERSE ORDER. /JUMA TERMINUS ON P443 TO D851 – TURN INUS – RETURN ON P522-1 TO P449 – TUR 1000 – TURN RIGHT INTO P236 TO UBOMBO 1 – RIGHT INTO P2-9 TO P234 – RIGHT INTO F ERSE ORDER. /JUMA TERMINUS ON D1839 TO D1837 – LEF 1000 – TURN RIGHT INTO D1839 TO D1837 – LEF ERSE ORDER /JUMA TERMINUS ON D1839 TO D1837 – LEF ERSE ORDER /JUMA TERMINUS ON D1838 TO D1837 – LEF ERSE ORDER /JUMA TERMINUS ON D1838 TO D1837 – TURN RMINUS. ERSE ORDER /JAMENI TERMINUS ON D1838 TO D1837 – TURN RMINUS. ERSE ORDER /JAMENI TERMINUS ON D1838 TO D1837 – TURN RIGHT INTO P443 – TURN RIGHT INTO P433 ERSE ORDER ANYENI HEADING SOUTH ON D1851 TO P43 20 TO UBOMBO TERMINUS. – CONTINUE OI TREET TO MKUZE TERMINUS. ERSE ORDER ZE TERMINAL TO R22 – TURN RIGHT ONTO 0 P2-9 TO P234 – RIGHT INTO P234 TO FAL ERSE ORDER ZA (INTERSECTION OF F522/2 AND D1834) (CF TONTO UNKNOWN ROAD TO D1835 – TI TURN LEFT ONTO P336 TO UBOMBO TERM 1 – RIGHT INTO FALCON STREET TO MKUZE ERSE ORDER ZE TERMINAL TO R22 – TURN RIGHT ONTO 1 – RIGHT INTO FALCON STREET TO MKUZE ERSE ORDER ZE TERMINAL TO R22 – TURN RIGHT ONTO 2 P2-9 TO P234 – RIGHT INTO P234 TO FAL ERSE ORDER ZE TERMINAL TO R22 – TURN RIGHT ONTO 2 P2-9 TO P234	TO P234 – LEFT INTO P23 T INTO D851 TO D850 – F TO P234 – LEFT INTO P23 ONTO P236 TO UBOMB ON STREET TO MKUZE T RN LEFT INTO P443 TO II TURN RIGHT INTO P443 TO II TURN RIGHT INTO P522- TERMINUS – CONTINUE 22 TERMINUS – CONTINUE 234 TO FALCON STREE FT INTO D1837 TO D850 - N RIGHT ONTO D1840 TO NGWAVUMA TERMINUS- TO IMGWAVUMA TERMINUS- TO TO T	A (MKUZE T-OFF) – RIGHT INTO D850 TG 4 (MKUZE T-OFF) – D TERMINUS – RET FERMINUS. NGWAVUMA TERMI 1 TO JOZINI TERMI ON P236 TO P2-9 – 350 – TURN RIGHT 1236 – TURN RIGHT 1236 – TURN RIGHT 1 T – RIGHT INTO D850 D1839 – TURN RIGH NTO D1911 TO D850 D1839 – TURN RIGH NTO D1911 TO D18- CONTINUE ON P4- NUS. TURN LEFT INTO D 10 P433 – TURN RIG 435 TO P522/2 – TU 10 N P522-1 TO P444 NTO P3-9 TO P234 INUE ON P522/2 TO ONTO UNKNOWN I 1 LEFT ONTO P236 TO FALCON STREE N RIGHT ONTO D21 TO P449 – TURN LEFT N RIGHT ONTO D21 TO P449 – TURN TO N TURN RIGHT ONTO ONTINUE LEFT WIT - TURN RIGHT ONTO	LEFT AT SLIP WAY, PAST MKUZE BUS DEPOT TO 'URN ON P236 TO P2-9 – LEFT INTO P2-9 TO P234 – INUS – CONTINUE ON P443 TO D851 – TURN RIGHT NUS – RETURN ON P522-1 TO P449 – TURN RIGHT INTO P2-9 TO P234 – RIGHT INTO P234 TO INTO D850 TO P522-1 – TURN RIGHT INTO P522-1 'INTO P236 TO UBOMBO TERMINUS – CONTINUE LCON STREET TO MKUZE TERMINUS. O D850 – RIGHT INTO D850 TO P522-1 – RIGHT TO P522-1 – RIGHT INTO P522-1 TO JOZINI HT INTO D1839 WHICH LEADS INTO P443 TO 42 – TURN LEFT INTO D1842 TO D1840 – TURN 43 WHICH LEADS INTO P443 TO 143 WHICH LEADS INTO P443 TO INTO P433 TO INGWAVUMA TERMINUS. IRN RIGHT ONTO P522/2 TO D1836 – TURN LEFT 19 – TURN RIGHT INTO P522/2 TO D1836 – TURN LEFT 19 – TURN RIGHT INTO P449 TO P236 – TURN – RIGHT ONTO P234 TO FALCON STREET – RIGHT O D1834 – TURN LEFT ONTO D1834 TO D21 – TURN ROAD TO D1835 – TURN RIGHT ONTO D1835 TO TO UBOMBO TERMINUS – CONTINUE ON P236 TO ET TO MKUZE TERMINUS. TO D9 – TURN LEFT ONTO D9 TO UNKNOWN EFT ONTO P449 TO P444 – TURN RIGHT ONTO 'INTO P2-9 TO P234 – RIGHT INTO P234 TO 'INTO P2-9 TO P234 – RIGHT INTO P236 TO 'INTO P2-9 TO P234 – RIGHT INTO P236 TO 'INTO P2-9 TO P234 – TURN LEFT ONTO D1885 TO 'O P444 TO P236 – TURN LEFT ONTO D1885 TO
	NSELENI HOSPIT	AL – RETURN ON D1185 TO R22 – TURN LI	EFT ONTO R22 TO P444 -	- TURN RIGHT ONT	

	transport Department: Transport Province of KwaZulu-Natal	L	GAZETTE .GKZNG15-2019-JUL REGION: ALL
R22 TO D852 – T INTERSECTION CONTINUE ON F TERMINUS. RETURN IN REV ROUTE 8 DEPART MANAE 9 – LEFT ONTO RETURN IN REV ROUTE 9A DEPART KWA-M TO UBOMBO TE	ERSE ORDER HANA TERMINAL ON R22 TO D1885 – TURN LEF 'URN LEFT ONTO D852 TO R22 – TURN LEFT ON OF R22 & P447 – TURN RIGHT ONTO P447 TO P4 '236 TO P2-9 – LEFT ONTO P2-9 TO P234 – RIGH' 'ERSE ORDER BA ON D1182 TO P444 – TURN RIGHT ONTO P444 P2-9 TO P234 – TURN RIGHT ONTO P244 TO FAL 'ERSE ORDER AZIBUKO TERMINUS ON D820 TO D1833 – TURN RMINUS – CONTINUE ON P236 TO P2-9 – LEFT O T TO MKUZE TERMINUS.	TO R22 TO MBAZWANA TERMINUS – DEPAR 44 – TURN LEFT ONTO P444 TO P236 - TURI ONTO P234 TO FALCON STREET – TURN R TO P236 - TURN LEFT ONTO P236 TO UBOM CON STREET – RIGHT ONTO FALCON STREI RIGHT ONTO D1833 TO P444 - TURN LEFT C	T MBAZWANA TERMINUS TO THE N LEFT ONTO P236 TO UBOMBO TERMINUS – RIGHT ONTO FALCON STREET TO MKUZE IBO TERMINUS – CONTINUE ON P236 TO P2- ET TO MKUZE TERMINUS.
P236 - TURN LEI – TURN RIGHT C RETURN IN REV ROUTE 10 DEPART BIVA TI LEFT INTO D9 TO	ERMINUS ON UNNAMED ROAD - RIGHT INTO DI8 O P449 – RIGHT INTO P449 TO P522-1 – LEFT INT REET – LEFT ONTO JAN MIELIE STREET – LEFT	IUE P236 TO P2-9 – LEFT ONTO P2-9 TO P23 34 TO KWAMKHULU (BIVA2) - RETURN ON E O P522-1 TO JOZINI TERMINUS – CONTINUE	34 – RIGHT ONTO P234 TO FALCON STREET D1834 TO D21 – RIGHT INTO D21 TO D9 –

	Departm Transpo			GAZETTE LGKZNG15-2019-JUL REGION: ALL
)	Application Number: APP0	113174	2)	Gazette Number: LGKZNG15-2019-JUL
)	Applicant: RIPPLE EFFE0 ID NO. 2007/013965/23 Association: NOT AVAILAB		4)	Applicant Address: PO BOX 31 MKUZE KWAZULU-NATAL
)	Existing Licence Holder: No ID NO. NOT APPLICABLE	OT APPLICABLE	6)	3965 Existing Licence Holder Address: NOT APPLICABLE
)	Type of application: NEW C	PERATING LICENCE	8)	Operating Licence Number: LGKZN0601000164
)	Vehicle Type: BUS		10)	1 X 66 (SEATED) + 25 (STANDING)
1)	Region: UMKHANYAKUDE			
	MKUZE TERMINUS. RETURN IN REVERSE ORDEI ROUTE 1A1 DEPART INGWAVUMA TERM TERMINUS - CONTINUE ON F MKUZE TERMINUS. RETURN IN REVERSE ORDEI ROUTE 1A4 DEPART MAVELA TERMINUS	R. INUS ON P443 TO D851 – RIGHT INTO D851 2522-1 TO N2 – LEFT INTO N2 TO P234 – LEF R. ALONG D1823 TO P236 – LEFT ONTO P236 N STREET – RIGHT INTO FALCON STREET	TO D850 – RIG FT INTO P234 TO UBOMBO	(MKUZE T-OFF) – LEFT AT SLIP WAY, PAST MKUZE BUS DEPOT TO GHT INTO D850 TO P522-1 – RIGHT INTO P522-1 TO JOZINI (MKUZE T-OFF) – LEFT AT SLIP WAY, PAST MKUZE BUS DEPOT TO TERMINUS – RETURN ON P236 TO P2-9 – LEFT INTO P2-9 TO P234 – RMINUS.
	DEPART EMACHOBENI TERM INTO D851 TO D850 – TURN F FALCON STREET – RIGHT IN RETURN IN REVERSE ORDEI ROUTE 1B2 DEPART INGWAVUMA TERM TO JOZINI TERMINUS – RETL ON P236 TO P2-9 – LEFT INTO RETURN IN REVERSE ORDEI ROUTE 1C1	RIGHT INTO D850 TO P522-1 – TURN RIGHT RIGHT INTO P236 TO UBOMBO TERMINUS – TO FALCON STREET TO MKUZE TERMINUS R. INUS ON P443 TO D851 – TURN RIGHT INTO JRN ON P522-1 TO P449 – TURN RIGHT INTO D P2-9 TO P234 – RIGHT INTO P234 TO FALC R. INUS ON D1839 TO D1837 – LEFT INTO D183	INTO P522-1 CONTINUE C 	WAVUMA TERMINUS- CONTINUE ON P443 TO D851 - TURN RIGHT TO JOZINI TERMINUS - RETURN ON P522-1 TO P449 - TURN RIGHT IN P236 TO P2-9 - LEFT INTO P2-9 TO P234 - RIGHT INTO P234 TO 0 - TURN RIGHT INTO D850 TO P522-1 - TURN RIGHT INTO P522-1 36 - TURN RIGHT INTO D850 TO VBOMBO TERMINUS - CONTINUE - RIGHT INTO FALCON STREET TO MKUZE TERMINUS. A GWALIWENI) TO D850 - RIGHT INTO D850 TO P522-1 - RIGHT
	TERMINUS RETURN IN REVERSE ORDEI ROUTE 1D	INUS ON DI839 TO D1837 – LEFT INTO D183 R		RIGHT INTO D850 TO P522-1 – RIGHT INTO P522-1 TO JOZINI 1839 – TURN RIGHT INTO D1839 WHICH LEADS INTO P443 TO
	INGWAYUMA TERMINUS. RETURN IN REVERSE ORDEI ROUTE 2 DEPART ENGONYAMENI TEF RIGHT INTO D1840 TO P443 - TERMINUS – RETURN ON D1 RETURN IN REVERSE ORDEI	R RMINUS ON UNNAMED ROAD TO D1911 – TU - TURN RIGHT INTO P443 TO INGWAVUMA 839 WHICH LEADS INTO P433 TO IMGWAV	JRN LEFT ONT TERMINUS- C	TO D1911 TO D1842 – TURN LEFT INTO D1842 TO D1840 – TURN CONTINUE ON P443 WHICH LEADS INTO D1839 TO LINDIZWE
	D1884 TO D1842 – TURN LEF RETURN IN REVERSE ORDEI ROUTE 5 DEPART EKUKHANYENI HEA	T ONTO D1842 TO D1840 – TURN RIGHT ON R DING SOUTH ON D1851 TO P435 – TURN LE	NTO D1840 TO	JRN LEFT INTO D1884 TO EKUHLEHLENI (KWAMBOY)- RETURN ON P433 – TURN RIGHT ONTO P433 TO INGWAVUMA TERMINUS. 35 TO P522/2 – TURN RIGHT ONTO P522/2 TO D1836 – TURN LEFT JN P522-1 TO P449 – TURN RIGHT INTO P449 TO P236 – TURN
	RIGHT ONTO P236 TO UBOM ONTO FALCON STREET TO N RETURN IN REVERSE ORDEI ROUTE 6A DEPART MANGUZE TERMINA RIGHT ONTO D21 TO D9 – TU P449 – TURN LEFT ONTO P44	BO TERMINUS – CONTINUE ON P236 TO P2 IKUZE TERMINUS. R AL TO R22 – TURN RIGHT ONTO R22 TO P52 IRN LEFT ONTO D9 TO UNKNOWN ROAD – 19 TO P444 – TURN RIGHT ONTO P444 TO 34 – RIGHT INTO P234 TO FALCON STREET	2-9 – LEFT ON 2/2 – CONTIN TURN LEFT O 2236 – TURN L	TO P2-9 TO P234 – RIGHT ONTO P234 TO FALCON STREET – RIGHT UE ON P522/2 TO D1834 – TURN LEFT ONTO D1834 TO D21 – TURN NTO UNKNOWN ROAD TO D1835 – TURN RIGHT ONTO D1835 TO EFT ONTO P236 TO UBOMBO TERMINUS – CONTINUE ON P236 TO
	ROAD – TURN LEFT ONTO UJ P444 TO P236 – TURN LEFT C FALCON STREET – RIGHT IN RETURN IN REVERSE ORDEI ROUTE 7A DEPART MANGUZE TERMINA NSELENI HOSPITAL – RETUR	NKNOWN ROAD TO D1835 – TURN RIGHT O DNTO P236 TO UBOMBO TERMINUS – CONT TO FALCON STREET TO MKUZE TERMINUS R AL TO R22 – TURN RIGHT ONTO R22 TO P52 IN ON D1185 TO R22 – TURN LEFT ONTO R2	0NTO D1835 T TINUE ON P23 3. 22 / 2 AND CO1 22 TO P444 – 1	RIGHT ONTO D21 TO D9 – TURN LEFT ONTO D9 TO UNKNOWN O P449 – TURN LEFT ONTO P449 TO P444 – TURN RIGHT ONTO 6 TO P2-9 – LEFT INTO P2-9 TO P234 – RIGHT INTO P234 TO NTINUE LEFT WITH R22 TO D1885 – TURN LEFT ONTO D1885 TO FURN RIGHT ONTO P444 TO P236 – TURN LEFT ONTO P236 TO HT ONTO P234 TO FALCON STREET – RIGHT ONTO FALCON

	Department: Transport Province of KwaZulu-Natal	GAZETTE LGKZNG15-2019-JUL REGION: ALL
RETURN I ROUTE 70 DEPART I R22 TO D INTERSE(CONTINU TERMINU RETURN I BOUTE 8 DEPART I 9 – LEFT 0 RETURN I ROUTE 9	NGUTSHANA TERMINAL ON R22 TO D1885 – TURN LEFT ONTO 852 – TURN LEFT ONTO D852 TO R22 – TURN LEFT ONTO R22 CTION OF R22 & P447 – TURN RIGHT ONTO P447 TO P444 – TL E ON P236 TO P2-9 – LEFT ONTO P2-9 TO P234 – RIGHT ONTO S. IN REVERSE ORDER MANABA ON D1182 TO P444 – TURN RIGHT ONTO P444 TO P23 ONTO P2-9 TO P234 – TURN RIGHT ONTO P234 TO FALCON ST IN REVERSE ORDER A	0 D1885 TO NSELENI HOSPITAL – RETURN ON D1185 TO R22 – TURN LEFT ONTO TO MBAZWANA TERMINUS – DEPART MBAZWANA TERMINUS TO THE JRN LEFT ONTO P444 TO P236 - TURN LEFT ONTO P236 TO UBOMBO TERMINUS – 0 P234 TO FALCON STREET – TURN RIGHT ONTO FALCON STREET TO MKUZE 66 - TURN LEFT ONTO P236 TO UBOMBO TERMINUS – CONTINUE ON P236 TO P2- FREET – RIGHT ONTO FALCON STREET TO MKUZE TERMINUS. ONTO D1833 TO P444 - TURN LEFT ONTO P444 TO P236 - TURN LEFT ONTO P236
FALCON S RETURN I POUTE 90 DEPART F P236 - TU - TURN R RETURN I RETURN I DEPART E LEFT INTO	STREET TO MKUZE TERMINUS. IN REVERSE ORDER B HLABISA TERMINUS ON A1121 TO A1138 – TURN RIGHT ONTO IRN LEFT ONTO P236 TO UBOMBO TERMINUS – CONTINUE P2 IGHT ONTO FALCON STREET TO MKUZE TERMINUS. IN REVERSE ORDER 0 BIVA TERMINUS ON UNNAMED ROAD - RIGHT INTO D1834 TO I	2-9 TO P234 – RIGHT ONTO P234 TO FALCON STREET – TURN RIGHT ONTO A1138 TO D820 – TURN RIGHT ONTO D820 TO P444 - TURN LEFT ONTO P444 TO 36 TO P2-9 – LEFT ONTO P2-9 TO P234 – RIGHT ONTO P234 TO FALCON STREET KWAMKHULU (BIVA2) - RETURN ON D1834 TO D21 – RIGHT INTO D21 TO D9 – I-1 TO JOZINI TERMINUS – CONTINUE ON P522-1 TO N2 – LEFT INTO N2 – RIGHT ONGOLA TERMINUS

1) Application Number: APP0113176 2) Gazette Number: IdRX015:2019-JUL 3) Application Number: APP0113176 2) Gazette Number: IdRX015:2019-JUL 3) Application: NOT AVAILABLE 4) Application: NOT AVAILABLE 6) Existing Licence Holder: NOT APPLICABLE 6) Existing Licence Holder: NOT APPLICABLE 7) Type of application: NEW OPERATING LICENCE 9) Operating Licence Number: IdRX00001000177 9) Vehicle Type: BUS 10) 1 X 64 (SEATED) + 25 (STANDING) 11 Region: UNMHARYAKUDE 10) 1 X 64 (SEATED) + 25 (STANDING) 12.1 RCPRETCS3224 - VANIOUS ROUTES 10) 1 X 64 (SEATED) + 25 (STANDING) 12.1 RCPRETCS3224 - VANIOUS ROUTES 100 1 X 64 (SEATED) + 25 (STANDING) 12.1 RCPRETCS3224 - VANIOUS ROUTES ROUTE 143 13.1 RCPRETCS3224 - VANIOUS ROUTES ROUTE 143 14.1 RCPRETCS3224 - VANIOUS ROUTES ROUTE 143 15.1 RCPRETCS3224 - VANIOUS ROUTES ROUTE 143 16.1 RCPRETCS3224 - VANIOUS ROUTES ROUTE 143 17.1 RCPRETCH 200 PS2 + 10 PS2 + 10 PS2 + 10 PS2 + 10 JO2NI RCPRETCH 1100 PS2 + 10 PS2 + 10 JO2NI 18.1 RCPRETCH 200 PS2 + 10 JO2NI RCPRETCH 1100 PS2 + 10 JO2NI <tr< th=""><th></th><th></th><th>transport Department: Transport Province of KwaZulu-Natal</th><th></th><th>GAZETTE LGKZNG15-2019-JUL REGION: ALL</th></tr<>			transport Department: Transport Province of KwaZulu-Natal		GAZETTE LGKZNG15-2019-JUL REGION: ALL
 Existing Licence Holder: NOT APPLICABLE B. NOT APPLICABLE NOT APPLICABLE NOT APPLICABLE B. Operating Licence Holder Address: NOT APPLICABLE Type of application: NEW OPERATING LICENCE B. Operating Licence Number: LGKZN0601000177 Vehicle Type: BUS B. Operating Licence Number: LGKZN0601000177 Type of application: NEW OPERATING LICENCE B. Operating Licence Number: LGKZN0601000177 Type of application: NEW OPERATING SUBSECTION DESS REPERT: NEGOMINA ERINNUS ON DISS TO DISS 7 - LEFT INTO DISS 10 DISS - RIGHT INTO DBS0 TO P522.1 - RIGHT INTO P522.1 TO JOZINI DEPART INGOMINA ERINNUS ON DISS 10 DISS 7 - LEFT INTO DISS 10 DISS - RIGHT INTO DBS0 TO P522.1 - RIGHT INTO P522.1 TO JOZINI MEURIN IN REVERSE ORDER. ROUTE 140 ROUTE 141 ROUTE 140 ROUTE 161 ROUTE 161 ROUTE 161 ROUTE		Applicant: RIF ID NO. 2007/013	PLE EFFECT 40 CC 965/23	2) 4)	PO BOX 31 MKUZE
 9) Vehicle Type: BUS 10) 1 X 64 (SEATED) + 25 (STANDING) 11) Region: UMKHANYAKUDE 12.1 12.1	5)			6)	Existing Licence Holder Address:
ROUTE 143 DEPART INGWAUMA TERMINUS ON DR39 TO D1837 – LEFT INTO D1837 TO D850 – RIGHT INTO D850 TO P522-1 – RIGHT INTO P522-1 TO JOZINI TERMINUS – CONTINUE ON P522-1 TO N2 – LEFT INTO N2 TO P234 – LEFT INTO P234 (MKUZE T-OFF) – LEFT AT SLIP WAY, PAST MKUZE BUS DEPOT MKUZE TERMINUS. RETURN NI REVERSE ORDER. DEPART INGWAUMA TERMINUS ON PA3 TO D851 – RIGHT INTO D850 – RIGHT INTO D850 TO P522-1 – RIGHT INTO P522-1 TO JOZINI TERMINUS – CONTINUE ON P522-1 TO N2 – LEFT INTO N2 TO P234 – LEFT INTO P234 (MKUZE T-OFF) – LEFT AT SLIP WAY, PAST MKUZE BUS DEPOT MKUZE TERMINUS. RETURN IN REVERSE ORDER. ROUTE 144 DEPART MAVED REVERSE ORDER. ROUTE 144 DEPART MAVED REVERSE ORDER. ROUTE 181 DEPART MAVED REVERSE ORDER. REVEN IN REVENSE ORDER. REVEN IN REVERSE ORDER. REVEN IN REVERSE ORDER. REVEN IN REVENSE ORDER. REVEN IN REVERSE ORDER. ROUTE 1CI DEPART INGWAVUMA TERMINUS ON D1839 TO D1837 – LEFT INTO D1837 TO D1830 – TURN RIGHT INTO D850 TO P522-1 – TURN RIGHT INTO P522-1 TO V440 – TURN RIGHT INTO P522-1 TO R440 – TURN RIGHT INTO D850 TO P522-1 – RIGHT INTO D850 TO P522-1 – RIGHT INTO D1842 TO D1842 – TURN RIGHT INTO D1843 TO D1839 TO LIBASI TO LIBASI TO LIBASI TO D1837 – LEFT INTO D1837 TO D1830 – TURN RIGHT INTO D1830 TO LIBASI TO D1831 – TURN RIGHT INTO D1840 TO P522-1 – RIGHT) 1)	Vehicle Type: BL Region: UMKHA	IS NYAKUDE	,	
DEPART MANGUZE TERMINAL TO R22 - TURN RIGHT ONTO R22 TO P522/2 - CONTINUE ON P52/2/ TO D1834 - TURN LEFT ONTO D1838 TO D21 - TU RIGHT ONTO D21 TO D9 - TURN LEFT ONTO D9 TO UNKNOWN ROAD - TURN LEFT ONTO UNKNOWN ROAD TO D1835 - TURN RIGHT ONTO D1835 TO P449 - TURN LEFT ONTO P249 TO P444 - TURN RIGHT ONTO P444 TO P236 - TURN LEFT ONTO P236 TO UBOMBO TERMINUS - CONTINUE ON P236 P2-9 - LEFT INTO P2-9 TO P234 - RIGHT INTO P234 TO FALCON STREET - RIGHT INTO FALCON STREET TO MKUZE TERMINUS. RETURN IN REVERSE ORDER ROUTE 6B DEPART MBUYISA (INTERSECTION OF P522/2 AND D1834) ON D1834 TO D21 - TURN RIGHT ONTO D21 TO D9 - TURN LEFT ONTO D9 TO UNKNOWN ROAD - TURN LEFT ONTO UNKNOWN ROAD TO D1835 - TURN RIGHT ONTO D1835 TO P449 - TURN LEFT ONTO P444 - TURN RIGHT ONTO P444 TO P236 - TURN LEFT ONTO P236 TO UBOMBO TERMINUS - CONTINUE ON P236 TO P2-9 - LEFT INTO P2-9 TO P234 - RIGHT INTO P234 TO FALCON STREET - RIGHT INTO FALCON STREET TO MKUZE TERMINUS. RETURN IN REVERSE ORDER ROUTE 7A DEPART MANGUZE TERMINAL TO R22 - TURN RIGHT ONTO R22 TO P522 / 2 AND CONTINUE LEFT WITH R22 TO D1885 - TURN LEFT ONTO D1885 TO NSELENI HOSPITAL - RETURN NO D1135 TO R22 - TURN RIGHT ONTO R22 TO P522 / 2 AND CONTINUE LEFT WITH R22 TO D1885 - TURN LEFT ONTO D1885 TO NSELENI HOSPITAL - RETURN ON D1135 TO R22 - TURN RIGHT ONTO R22 TO P244 - TURN RIGHT ONTO P444 TO P236 - TURN LEFT ONTO D1885 TO NSELENI HOSPITAL - RETURN ON D1135 TO R22 - TURN RIGHT ONTO P234 TO F44CON STREET - RIGHT INTO P234 TO P44CON TO P236 TO P234 - RIGHT ONTO D1885 TO NSELENI HOSPITAL - RETURN ON D1185 TO R22 - TURN P22 TO P522 / 2 AND CONTINUE LEFT WITH R22 TO D1885 - TURN LEFT ONTO D1885 TO NSELENI HOSPITAL - RETURN ON D185 TO R22 - TURN P234 OF P444 - TURN RIGHT ONTO P444 TO P236 - TURN LEFT ONTO P445 TO UBOMBO TERMINUS - CONTINUE ON P236 TO P2-9 TO P234 - RIGHT ONTO P444 TO P236 - TURN LEFT ONTO P44CON STREET - RIGHT ONTO P44CON STREET - RIGHT ONTO P44CON STREET - RIGHT ONTO P44CON TO P236 TO P234 - RIGHT ONTO P44CON STREET - RIGHT ONTO P44CON STREET - RIGHT ONTO P44CON STREET	2.1	ROUTE 1A3 DEPART INGWAY TERMINUS - COD MKUZE TERMINU ROUTE 1A1 DEPART INGWAY TERMINUS - CON MKUZE TERMINU ROUTE 1A1 DEPART INGWAY TERMINUS - CON MKUZE TERMINU ROUTE 1A1 DEPART MAVEL/ RIGHT INTO P23. RETURN IN REVI ROUTE 1B1 DEPART EMACH INTO D449 TO P2 FALCON STREET RETURN IN REVI ROUTE 1B2 DEPART INGWAY TO JOZINI TERM ON P236 TO P2-5 RETURN IN REVI ROUTE 1C1 DEPART INGWAY TO JOZINI TERM ON P236 TO P2-5 RETURN IN REVI ROUTE 1C2 DEPART INGWAY TO JOZINI TERM ON P236 TO P2-5 RETURN IN REVI ROUTE 1C2 DEPART INGWAY TERMINUS RETURN IN REVI ROUTE 1C2 DEPART INGWAY TERMINUS RETURN IN REVI ROUTE 1C2 DEPART INGWAY TERMINUS RETURN IN REVI ROUTE 1D DEPART ENGON RIGHT INTO D18 TERMINUS - RET RETURN IN REVI ROUTE 3 DEPART ESIGAY DEPART ESIGAY DEPART ESIGAY DEPART ESIGAY DEPART ESIGAY DEPART ESIGAY DEPART ESIGAY DEPART ESIGAY DEPART ESIGAY RETURN IN REVI ROUTE 5 DEPART ESIGAY DEPART ESIGAY DEPART ESIGAY DEPART MANGU RIGHT ONTO D2 P449 - TURN LEP ROUTE 6A DEPART MANGU RIGHT ONTO D2 P449 - TURN LEP RETURN IN REVI ROUTE 6A DEPART MANGU ROUTE 6A DEPART MANGU RETURN IN REVI ROUTE 6A DEPART MANGU RIGHT ONTO D2 P449 - TURN LEP ROUTE 6A DEPART MANGU ROUTE 7A DEPART MANGU ROUTE 7A DEPART MANGU ROUTE 7A DEPART MANGU ROUTE 7A DEPART MANGU	AVMA TERMINUS ON DI839 TO D1837 – LEFT INTO ATTINUE ON P522-1 TO N2 – LEFT INTO N2 TO P234 JS. ERSE ORDER. AVMA TERMINUS ON P443 TO D851 – RIGHT INTO ATTINUE ON P522-1 TO N2 – LEFT INTO N2 TO P234 JS. ERSE ORDER. A TERMINUS ALONG DI823 TO P236 – LEFT ONTO 4 TO FALCON STREET – RIGHT INTO FALCON STREES ERSE ORDER. OBENI TERMINUS ON D1886 TO P443 – TURN LEF JS0 – TURN RIGHT INTO D236 TO UBOMBO TERMIN T- RIGHT INTO FALCON STREET TO MKUZE TERMINUS - TURN RIGHT INTO P236 TO UBOMBO TERMIN T- RIGHT INTO FALCON STREET TO MKUZE TERMINUS – RETURN ON P522-1 TO P449 – TURN RIGHT INUS – RETURN ON P522-1 TO P449 – TURN RIGHT INUS – RETURN ON P522-1 TO P449 – TURN RIGHT INUS – RETURN ON D1839 TO D1837 – LEFT INTO D21NI TERMINUS ON D1839 TO D1837 – LEFT INTO D21NI TERMINUS ON D1838 TO D1837 – LEFT INTO ERSE ORDER //UMA TERMINUS ON D1838 TO D1837 – LEFT INTO D21NI TERMINUS ON D1838 TO D1837 – LEFT INTO ERSE ORDER //UMA TERMINUS ON D1838 TO D1837 – TURN RIGHT RMINUS. ERSE ORDER //UMA TERMINUS ON D1838 TO D1837 – TURN RIGHT RMINUS. ERSE ORDER //UMA TERMINUS ON D1838 TO D1837 – TURN RIGHT RMINUS. ERSE ORDER //UMA TERMINUS ON D1838 TO D1837 – TURN RIGHT RMINUS. ERSE ORDER //UMA TERMINUS ON D1838 TO D1837 – TURN RIGHT RMINUS. ERSE ORDER //UMA TERMINUS ON D1838 TO D1837 – TURN RIGHT RMINUS. ERSE ORDER // AMENI TERMINUS ON UNNAMED ROAD TO D1911 40 TO P443 – TURN RIGHT INTO P443 TO INGWAV // URN ON D1912 TO D1842 – TURN RIGHT ONTO D – TURN LEFT ONTO D1842 – TURN RIGHT ONTO D = TURN LEFT ONTO D1842 – TURN RIGHT ONTO D 522/1 – TURN LEFT ONTO P522/1 TO JOZINI TER 26 TO UBOMBO TERMINUS. – CONTINUE ON P236 TREET TO MKUZE TERMINUS. ERSE ORDER // A (INTERSECTION OF F522/2 AND D1851 TO P435 – TURN RIGHT ONTO UNKNOWN ROAD TO D1834 ON D18 ERSE ORDER // A (INTERSECTION OF F522/2 AND D1834 ON D18 ERSE ORDER // A (INTERSECTION OF F522/2 AND D1834 ON D18 ERSE ORDER // A (INTERSECTION OF P326 TO UBOMBO TERMINUS. – FRSE ORDER // A L RETURN ON D1185 TO R22 – TURN RIGHT ONTO R22 T 'A C INTERSECTION OF P326 TO UBOMBO TERMINUS. – - RIGHT INTO P440 TO P236	4 – LEFT INTO P234 D851 TO D850 – RIG 4 – LEFT INTO P234 P236 TO UBOMBO REET TO MKUZE TE T INTO P443 TO ING RIGHT INTO P522-1 NUS – CONTINUE C MINUS. I INTO D851 TO D851 T INTO D449 TO P2 D D1837 TO D850 – F T INTO D1837 TO D D D1837 TO D850 – F T INTO D1837 TO D 11 – TURN LEFT ONT /UMA TERMINUS – C GWAVUMA TERMINUS – C GWAVUMA TERMINUS – C GWAVUMA TERMINUS – C IT INTO D1884 – TU HT ONTO D1884 – TU HT ONTO D1884 – TU HT ONTO D1884 – TU RN LEFT ONTO P43 RMINUS – RETURN C TO P522/2 – CONTIN DAD – TURN LEFT ON 4 TO P236 – TURN L TREET – RIGHT INTO 134 TO D21 – TURN I GHT ONTO D1835 TO CONTINUE ON P23 MINUS.	(MKUZE T-OFF) – LEFT AT SLIP WAY, PAST MKUZE BUS DEPOT TO SHT INTO D850 TO P522-1 – RIGHT INTO P522-1 TO JOZINI (MKUZE T-OFF) – LEFT AT SLIP WAY, PAST MKUZE BUS DEPOT TO TERMINUS – RETURN ON P236 TO P2-9 – LEFT INTO P2-9 TO P234 – RMINUS. SWAVUMA TERMINUS – CONTINUE ON P443 TO D851 – TURN RIGHT TO JOZINI TERMINUS – RETURN ON P522-1 TO P449 – TURN RIGHT INTO P2-9 – LEFT INTO P2-9 TO P234 – RIGHT INTO P234 TO 0 – TURN RIGHT INTO D850 TO P522-1 – TURN RIGHT INTO P522-1 36 – TURN RIGHT INTO D850 TO P522-1 – TURN RIGHT INTO P522-1 36 – TURN RIGHT INTO P236 TO UBOMBO TERMINUS – CONTINUE – RIGHT INTO FALCON STREET TO MKUZE TERMINUS. A GWALIWENI) TO D850 – RIGHT INTO D850 TO P522-1 – RIGHT RIGHT INTO D850 TO P522-1 – RIGHT INTO P522-1 TO JOZINI 1839 – TURN RIGHT INTO D1839 WHICH LEADS INTO P443 TO TO D1911 TO D1842 – TURN LEFT INTO D1842 TO D1840 – TURN CONTINUE ON P443 WHICH LEADS INTO D1839 TO LINDIZWE US. JRN LEFT INTO D1884 TO EKUHLEHLENI (KWAMBOY)- RETURN ON 19433 – TURN RIGHT ONTO P522/2 TO D1836 – TURN LEFT ND P522/2 – TURN RIGHT ONTO P522/2 TO D1836 – TURN LEFT NTO D1934 – TURN RIGHT INTO P443 TO D1839 TO LINDIZWE US. RIGHT ONTO P433 – TURN RIGHT ONTO P522/2 TO D1836 – TURN LEFT NTO P2-9 TO P234 – RIGHT ONTO P229 TO P234 – RIGHT INTO D1834 – TURN RIGHT INTO P443 TO D1835 TO LINDIZWE UE ON P522/2 – TURN RIGHT ONTO P234 TO FALCON STREET – RIGHT UE ON P522/2 TO D1834 – TURN LEFT ONTO D1834 TO D21 – TURN TO P2-9 TO P234 – RIGHT ONTO P234 TO FALCON STREET – RIGHT WE ON P522/2 TO D1834 – TURN LEFT ONTO D1835 TO EFT ONTO P236 TO UBOMBO TERMINUS – CONTINUE ON P236 TO D FALCON STREET TO MKUZE TERMINUS. RIGHT ONTO D21 TO D9 – TURN LEFT ONTO D9 TO UNKNOWN 0 P449 – TURN LEFT ONTO P449 TO P234 – RIGHT INTO P234 TO VINUE LEFT WITH R22 TO D1885 – TURN LEFT ONTO D1885 TO URN RIGHT ONTO P444 TO P236 – TURN LEFT ONTO D1885 TO URN RIGHT ONTO P444 TO P236 – TURN LEFT ONTO D1885 TO URN RIGHT ONTO P444 TO P236 – TURN LEFT ONTO D1885 TO

	transport Department: Transport Province of KwaZulu-Natal	GAZETTE LGKZNG15-2019-JUL REGION: ALL
R22 TO D852 – 1 INTERSECTION CONTINUE ON F TERMINUS. RETURN IN REV ROUTE 8 DEPART MANAG 9 – LEFT ONTO RETURN IN REV ROUTE 9A DEPART KWA-M TO UBOMBO TE	ERSE ORDER SHANA TERMINAL ON F22 TO D1885 – TUF TURN LEFT ONTO D852 TO R22 – TURN LE OF R22 & P447 – TURN RIGHT ONTO P44 2236 TO P2-9 – LEFT ONTO P2-9 TO P234 ZERSE ORDER BA ON D1182 TO P444 – TURN RIGHT ONTO P2-9 TO P234 – TURN RIGHT ONTO P234 ZERSE ORDER MAZIBUKO TERMINUS ON D820 TO D1833 RMINUS – CONTINUE ON P236 TO P2-9 – T TO MKUZE TERMINUS.	N LEFT ONTO D1885 TO NSELENI HOSPITAL – RETURN ON D1185 TO R22 – TURN LEFT ONTO FT ONTO R22 TO MBAZWANA TERMINUS – DEPART MBAZWANA TERMINUS TO THE 7 TO P444 – TURN LEFT ONTO P444 TO P236 - TURN LEFT ONTO P236 TO UBOMBO TERMINUS – RIGHT ONTO P234 TO FALCON STREET – TURN RIGHT ONTO FALCON STREET TO MKUZE O P444 TO P236 - TURN LEFT ONTO P236 TO UBOMBO TERMINUS – CONTINUE ON P236 TO P2- TO FALCON STREET – RIGHT ONTO FALCON STREET TO MKUZE TERMINUS. TURN RIGHT ONTO D1833 TO P444 - TURN LEFT ONTO P444 TO P236 - TURN LEFT ONTO P236 LEFT ONTO P2-9 TO P234 – RIGHT ONTO P234 TO FALCON STREET – TURN RIGHT ONTO
P236 - TURN LE – TURN RIGHT (RETURN IN REV ROUTE 10 DEPART BIVA T LEFT INTO D9 T	FT ONTO P236 TO UBOMBO TERMINUS – ONTO FALCON STREET TO MKUZE TERMI 'ERSE ORDER ERMINUS ON UNNAMED ROAD - RIGHT IN O P449 – RIGHT INTO P449 TO P522-1 – LE REET – LEFT ONTO JAN MIELIE STREET -	TO DI834 TO KWAMKHULU (BIVA2) - RETURN ON D1834 TO D21 – RIGHT INTO D21 TO D9 – FT INTO P522-1 TO JOZINI TERMINUS – CONTINUE ON P522-1 TO N2 – LEFT INTO N2 – RIGHT

	transport Department: Transport Province of KwaZulu-Natal		GAZETTE LGKZNG15-2019-JUL REGION: ALL
	Application Number: APP0113177	2)	Gazette Number: LGKZNG15-2019-JUL
	Applicant: Applicant: ID NO. 2007/013965/23 Association: NOT AVAILABLE	4)	Applicant Address: PO BOX 31 MKUZE KWAZULU-NATAL
	Existing Licence Holder: NOT APPLICABLE ID NO. NOT APPLICABLE	6)	3965 Existing Licence Holder Address: NOT APPLICABLE
	Type of application: NEW OPERATING LICENCE Vehicle Type: BUS	8) 10)	Operating Licence Number: LGKZN0601000179 1 X 65 (SEATED) + 24 (STANDING)
)	Region: UMKHANYAKUDE	,	
	MKUZE TERMINUS. RETURN IN REVERSE ORDER. ROUTE 1A1 DEPART INGWAVUMA TERMINUS ON R43 TO D851 – RIGHT INTO D851 TERMINUS - CONTINUE ON P522-1 TO N2 – LEFT INTO N2 TO P234 – LEF MKUZE TERMINUS. RETURN IN REVERSE ORDER. ROUTE 1A4 DEPART MAVELA TERMINUS ALONG D1823 TO P236 – LEFT ONTO P236 RIGHT INTO P234 TO FALCON STREET – RIGHT INTO FALCON STREET – RETURN IN REVERSE ORDER. ROUTE 1B1 DEPART EMACHOBENI TERMINUS ON D1886 TO P443 – TURN LEFT INTI INTO P841 TO D850 – TURN RIGHT INTO D850 TO P522-1 – TURN RIGHT INTO P449 TO P236 – TURN RIGHT INTO P236 TO UBOMBO TERMINUS –	TO UBOMBO TO UBOMBO TO MKUZE TE O P443 TO IN UNTO P522-1	(MKUZE T-OFF) – LEFT AT SLIP WAY, PAST MKUZE BUS DEPOT TO TERMINUS – RETURN ON P236 TO P2-9 – LEFT INTO P2-9 TO P234 – ERMINUS. GWAVUMA TERMINUS – CONTINUE ON P443 TO D851 – TURN RIGHT TO JOZINI TERMINUS – RETURN ON P522-1 TO P449 – TURN RIGHT
	FALCON STREET – RIGHT INTO FALCON STREET TO MKUZE TERMINUS RETURN IN REVERSE ORDER. ROUTE 1B2 DEPART INGWAVUMA TERMINUS ON R43 TO D851 – TURN RIGHT INTO TO JOZINI TERMINUS – RETURN ON P522-1 TO P449 – TURN RIGHT INTO ON P236 TO P2-9 – LEFT INTO P2-9 TO P234 – RIGHT INTO P234 TO FALO RETURN IN REVERSE ORDER. ROUTE 1C1 DEPART INGWAVUMA TERMINUS ON D1839 TO D1837 – LEFT INTO D183 INTO P522-1 TO JOZINI TERMINUS RETURN IN REVERSE ORDER ROUTE 1C2	3. 0 D851 TO D85 0 P449 TO P2 CON STREET 37 (V	50 – TURN RIGHT INTO D850 TO P522-1 – TURN RIGHT INTO P522-1 236 – TURN RIGHT INTO P236 TO UBOMBO TERMINUS – CONTINUE – RIGHT INTO FALCON STREET TO MKUZE TERMINUS. IA GWALIWENI) TO D850 – RIGHT INTO D850 TO P522-1 – RIGHT
	DEPART INGWAVUMA TERMINUS ON DI839 TO D1837 – LEFT INTO D183 TERMINUS RETURN IN REVERSE ORDER ROUTE 1D DEPART KWA-JOHN TERMINUS ON D1838 TO D1837 – TURN RIGHT INTO INGWAVUMA TERMINUS. RETURN IN REVERSE ORDER		
	ROUTE 2 DEPART ENGONYAMENI TERMINUS ON UNNAMED ROAD TO DI911 – TL RIGHT INTO D1840 TO P443 – TURN RIGHT INTO P443 TO INGWAVUMA TERMINUS – RETURN ON D1839 WHICH LEADS INTO P433 TO INGWAV RETURN IN REVERSE ORDER ROUTE 3	TERMINUS- (UMA TERMIN	CONTINUE ON P443 WHICH LEADS INTO D1839 TO LINDIZWE US.
	DEPART ESIGAYWENI ON D1912 TO D1842 – TURN RIGHT ONTO D1842 D1884 TO D1842 – TURN LEFT ONTO D1842 TO D1840 – TURN RIGHT ON RETURN IN REVERSE ORDER ROUTE 5 DEPART EKUKHANYENI HEADING SOUTH ON D1851 TO P435 – TURN LE ONTO D1836 TO P522/1 – TURN LEFT ONTO P522/1 TO JOZINI TERMINU	NTO D1840 TO) P433 – TURN RIGHT ONTO P433 TO INGŴAVUMA TERMINUS. 35 TO P522/2 – TURN RIGHT ONTO P522/2 TO D1836 – TURN LEFT
	RIGHT ONTO P236 TO UBOMBO TERMINUS – CONTINUE ON P236 TO P2 ONTO FALCON STREET TO MKUZE TERMINUS. RETURN IN REVERSE ORDER ROUTE 6A DEPART MANGUZE TERMINAL TO R22 – TURN RIGHT ONTO R22 TO P52	2-9 – LEFT ON	ITO P2-9 TO P234 – RIGHT ONTO P234 TO FALCON STREET – RIGHT
	RIGHT ONTO D21 TO D9 – TURN LEFT ONTO D9 TO UNKNOWN ROAD – P449 – TURN LEFT ONTO P449 TO P444 – TURN RIGHT ONTO P444 TO F P2-9 – LEFT INTO P2-9 TO P234 – RIGHT INTO P234 TO FALCON STREET RETURN IN REVERSE ORDER	TURN LEFT O 236 – TURN I	NTO UNKNOWN ROAD TO D1835 – TURN RIGHT ONTO D1835 TO LEFT ONTO P236 TO UBOMBO TERMINUS – CONTINUE ON P236 TO
	ROUTE 6B DEPART MBUYISA (INTERSECTION OF P522/2 AND D1834) ON D1834 TO ROAD – TURN LEFT ONTO UNKNOWN ROAD TO D1835 – TURN RIGHT C P444 TO P236 – TURN LEFT ONTO P236 TO UBOMBO TERMINUS – CON FALCON STREET – RIGHT INTO FALCON STREET TO MKUZE TERMINUS RETURN IN REVERSE ORDER ROUTE 7A	ONTO D1835 T TINUE ON P23	O P449 – TURN LEFT ONTO P449 TO P444 – TURN RIGHT ONTO
	DEPART MANGUZE TERMINAL TO R22 – TURN RIGHT ONTO R22 TO P52 NSELENI HOSPITAL – RETURN ON D1185 TO R22 – TURN LEFT ONTO R2 UBOMBO TERMINUS – CONTINUE ON P236 TO P2-9 – LEFT ONTO P2-9 1	22 TO P444 –	TURN RIGHT ONTO P444 TO P236 – TURN LEFT ONTO P236 TO

	transport Department: Transport Province of KwaZulu-Natal		GAZETTE LGKZNG15-2019-JUL REGION: ALL
R22 TO D852 – T INTERSECTION CONTINUE ON F TERMINUS. RETURN IN REV ROUTE 8 DEPART MANAE 9 – LEFT ONTO RETURN IN REV ROUTE 9A DEPART KWA-M TO UBOMBO TE	ERSE ORDER HANA TERMINAL ON R22 TO D1885 – TURN LEFT URN LEFT ONTO D852 TO R22 – TURN LEFT ONT OF R22 & P447 – TURN RIGHT ONTO P447 TO P44 2236 TO P2-9 – LEFT ONTO P2-9 TO P234 – RIGHT (ERSE ORDER BA ON D1182 TO P444 – TURN RIGHT ONTO P444 T P2-9 TO P234 – TURN RIGHT ONTO P234 TO FALC (ERSE ORDER (AZIBUKO TERMINUS ON D820 TO D1833 – TURN F RMINUS – CONTINUE ON P236 TO P2-9 – LEFT OF T TO MKUZE TERMINUS.	O R22 TO MBAZWANA TERMINUS – DEPA 4 – TURN LEFT ONTO P444 TO P236 - TUI ONTO P234 TO FALCON STREET – TURN O P236 - TURN LEFT ONTO P236 TO UBO ON STREET – RIGHT ONTO FALCON STR RIGHT ONTO D1833 TO P444 - TURN LEFT	RT MBAZWANA TERMINUS TO THE RN LEFT ONTO P236 TO UBOMBO TERMINUS – RIGHT ONTO FALCON STREET TO MKUZE MBO TERMINUS – CONTINUE ON P236 TO P2- EET TO MKUZE TERMINUS.
P236 - TURN LEI – TURN RIGHT C RETURN IN REV ROUTE 10 DEPART BIVA TI LEFT INTO D9 TO	ERMINUS ON UNNAMED ROAD - RIGHT INTO DI83 O P449 - RIGHT INTO P449 TO P522-1 - LEFT INTO REET - LEFT ONTO JAN MIELIE STREET - LEFT I	UE P236 TO P2-9 – LEFT ONTO P2-9 TO P 4 TO KWAMKHULU (BIVA2) - RETURN ON 9 P522-1 TO JOZINI TERMINUS – CONTINU	234 – RIGHT ONTO P234 TO FALCON STREET I D1834 TO D21 – RIGHT INTO D21 TO D9 –

	transport Department: Transport Province of KwaZulu-Natal		GAZETTE LGKZNG15-2019-JUL REGION: ALL
,		2) 4)	Gazette Number: LGKZNG15-2019-JUL Applicant Address: PO BOX 31 MKUZE KWAZULU-NATAL
5) Existing Licence ID NO. NOT APP	Holder: NOT APPLICABLE LICABLE	6)	3965 Existing Licence Holder Address: NOT APPLICABLE
 Vehicle Type: BU Region: UMKHA 	NYAKUDE	8) 10)	Operating Licence Number: LGKZN0601000165 1 X 65 (SEATED) + 25 (STANDING)
ROUTE 1A3 DEPART INGWA TERMINUS - COI MKUZE TERMINI RETURN IN REV ROUTE 1A1 DEPART INGWA TERMINUS - COI MKUZE TERMINI RETURN IN REV ROUTE 1A4 DEPART MAVEL RIGHT INTO P23 RETURN IN REV ROUTE 1B1 DEPART EMACH INTO P449 TO P2 FALCON STREE RETURN IN REV ROUTE 1B2 DEPART INGWA TO JOZINI TERM ON P236 TO P2-5 RETURN IN REV ROUTE 1C1 DEPART INGWA TO JOZINI TERM ON P236 TO P2-5 RETURN IN REV ROUTE 1C2 DEPART INGWA TO JOZINI TERM ON P236 TO P2-5 RETURN IN REV ROUTE 1C1 DEPART INGWA TO JOZINI TERM NON P236 TO P2-5 RETURN IN REV ROUTE 1C2 DEPART INGWA TERMINUS RETURN IN REV ROUTE 1D DEPART INGWA TERMINUS RETURN IN REV ROUTE 2 DEPART ENGON RIGHT INTO D18 TERMINUS – RET RETURN IN REV ROUTE 3 DEPART ESIGAY D1884 TO D1842 RETURN IN REV ROUTE 5 DEPART ESIGAY D1844 TO P1840 RETURN IN REV ROUTE 6A DEPART MANGL RIGHT ONTO P2 ONTO FALCON S RETURN IN REV ROUTE 6B DEPART MANGL ROUTE 6B DEPART MANGL ROUTE 7A DEPART MANGL	ITINUE ON P522-1 TO N2 – LEFT INTO N2 TO P234 – LEF JS. ERSE ORDER. //UMA TERMINUS ON R43 TO D851 – RIGHT INTO D851 T ITINUE ON P522-1 TO N2 – LEFT INTO N2 TO P234 – LEF JS. ERSE ORDER. A TERMINUS ALONG D1823 TO P236 – LEFT ONTO P236 T 4 TO FALCON STREET – RIGHT INTO FALCON STREET T ERSE ORDER. OBENI TERMINUS ON D1886 TO P433 – TURN LEFT INTO 360 – TURN RIGHT INTO D850 TO P522-1 – TURN RIGHT INTO 360 – TURN RIGHT INTO P236 TO UBOMBO TERMINUS F1 – RIGHT INTO FALCON STREET TO MKUZE TERMINUS ERSE ORDER. //UMA TERMINUS ON R43 TO D851 – TURN RIGHT INTO INUS – RETURN ON P522-1 TO P449 – TURN RIGHT INTO INUS – RETURN ON P522-1 TO P449 – TURN RIGHT INTO INUS – RETURN ON D1839 TO D1837 – LEFT INTO D1833 JOZINI TERMINUS ERSE ORDER. //UMA TERMINUS ON D1839 TO D1837 – LEFT INTO D1833 JOZINI TERMINUS ERSE ORDER //UMA TERMINUS ON D1839 TO D1837 – LEFT INTO D1833 JOZINI TERMINUS ERSE ORDER //UMA TERMINUS ON D1839 TO D1837 – TURN RIGHT INTO RMINUS. ERSE ORDER //UMA TERMINUS ON D1838 TO D1837 – TURN RIGHT INTO RMINUS. ERSE ORDER //UMA TERMINUS ON D1838 TO D1837 – TURN RIGHT INTO RMINUS. ERSE ORDER //MENI TERMINUS ON UNNAMED ROAD TO D1911 – TU 40 TO P443 TO INGWAVUMA T TURN ON D1839 WHICH LEADS INTO P433 TO INGWAVU ERSE ORDER //MENI TERMINUS ON UNNAMED ROAD TO D1941 – TU 40 TO P443 TURN RIGHT INTO P443 TO INGWAVUS ERSE ORDER //MENI TERMINUS ON UNNAMED ROAD TO D1941 – TU 20 TO P449 TO D1842 – TURN RIGHT ONTO D1842 T – TURN LEFT ONTO D1842 TO D1840 – TURN RIGHT ON 27 TO UBOMBO TERMINUS – CONTINUE ON P236 TO P2 27 TO D00 HERMINUS – CONTINUE ON P236 TO P2 27 TO P234 – RIGHT INTO P522/1 TO JOZINI TERMINUS 26 TO UBOMBO TERMINUS – CONTINUE ON P236 TO P2 27 TO P234 – RIGHT INTO P324 TO FALCON STREET ERSE ORDER 24 (INTERSECTION OF F522/2 AND D1834) ON D1834 TO 27 TONTO UNKNOWN ROAD TO D1835 – TURN RIGHT ON 27 TONTO UNKNOWN ROAD TO D1835 – TURN RIGHT ON 27 TONTO UNKNOWN ROAD TO D1834) ON D1834 TO 27 TONTO UNKNOWN ROAD TO D1835 – TURN RIGHT ONTO 28 CORDER 24 TERMINAL TO R22 – TURN RIGHT ONTO R22 TO P527 36 (INTERSECTION OF F522/2 AND D1834	T INTO P234 TO D850 – RIC T INTO P234 TO UBOMBO O MKUZE TE D P443 TO INC INTO P522-1 CONTINUE C D P443 TO INC INTO P522-1 CONTINUE C D P449 TO P2 CON STREET 7 (VI 7 TO D850 – F D D1837 TO D RN LEFT ON TO D1884 – TI TO D1885 – TI TO D1885 – TI TO D1885 – TI TO D1885 – TI	SWAVUMA TERMINUS – CONTINUE ON P443 TO D851 – TURN RIGHT TO JOZINI TERMINUS – RETURN ON P522-1 TO P449 – TURN RIGHT N P236 TO P2-9 – LEFT INTO P2-9 TO P234 – RIGHT INTO P234 TO 0 – TURN RIGHT INTO D850 TO P522-1 – TURN RIGHT INTO P522-1 36 – TURN RIGHT INTO P236 TO UBOMBO TERMINUS – CONTINUE – RIGHT INTO FALCON STREET TO MKUZE TERMINUS. A GWALIWENI) TO D850 – RIGHT INTO D850 TO P522-1 – RIGHT RIGHT INTO D850 TO P522-1 – RIGHT INTO P522-1 TO JOZINI 1839 – TURN RIGHT INTO D1839 WHICH LEADS INTO P443 TO TO D1911 TO D1842 – TURN LEFT INTO D1842 TO D1840 – TURN CONTINUE ON P443 WHICH LEADS INTO P443 TO TO D1911 TO D1842 – TURN LEFT INTO D1842 TO D1840 – TURN CONTINUE ON P443 WHICH LEADS INTO D1839 TO LINDIZWE US. JRN LEFT INTO D1884 TO EKUHLEHLENI (KWAMBOY)- RETURN ON P433 – TURN RIGHT ONTO P433 TO INGWAVUMA TERMINUS. 15 TO P522/2 – TURN RIGHT ONTO P522/2 TO D1836 – TURN LEFT DN P522-1 TO P449 – TURN RIGHT INTO P449 TO P236 – TURN TO P2-9 TO P234 – RIGHT ONTO P234 TO FALCON STREET – RIGHT UE ON P522/2 TO D1834 – TURN LEFT ONTO D1834 TO D21 – TURN NTO UNKNOWN ROAD TO D1835 – TURN RIGHT ONTO P1855 TO EFT ONTO P236 TO UBOMBO TERMINUS – CONTINUE ON P236 TO INFO UNKNOWN ROAD TO D1835 – TURN RIGHT ONTO D1835 TO D1835 TO P236 TO VE336 – TURN RIGHT ONTO P234 TO FALCON STREET – RIGHT

	transport Department: Transport Province of KwaZulu-Natal	GAZETTE LGKZNG15-2019-JUL REGION: ALL
R22 TO D852 – T INTERSECTION CONTINUE ON F TERMINUS. RETURN IN REV ROUTE 8 DEPART MANAE 9 – LEFT ONTO RETURN IN REV ROUTE 9A DEPART KWA-M TO UBOMBO TE	YERSE ORDER HANA TERMINAL ON R22 TO D1885 – TURN LEFT 'URN LEFT ONTO D852 TO R22 – TURN LEFT ONT OF R22 & P447 – TURN RIGHT ONTO P447 TO P4 '236 TO P2-9 – LEFT ONTO P2-9 TO P234 – RIGHT 'ERSE ORDER BA ON D1182 TO P444 – TURN RIGHT ONTO P444 'P2-9 TO P234 – TURN RIGHT ONTO P234 TO FALC 'ERSE ORDER AZIBUKO TERMINUS ON D820 TO D1833 – TURN RMINUS – CONTINUE ON P236 TO P2-9 – LEFT O T TO MKUZE TERMINUS.	ONTO D1885 TO NSELENI HOSPITAL – RETURN ON D1185 TO R22 – TURN LEFT ONTO O R22 TO MBAZWANA TERMINUS – DEPART MBAZWANA TERMINUS TO THE 4 – TURN LEFT ONTO P444 TO P236 - TURN LEFT ONTO P236 TO UBOMBO TERMINUS – ONTO P234 TO FALCON STREET – TURN RIGHT ONTO FALCON STREET TO MKUZE TO P236 – TURN LEFT ONTO P236 TO UBOMBO TERMINUS – CONTINUE ON P236 TO P2- ON STREET – RIGHT ONTO FALCON STREET TO MKUZE TERMINUS. RIGHT ONTO D1833 TO P444 - TURN LEFT ONTO P444 TO P236 - TURN LEFT ONTO P236 TO P2-9 TO P234 – RIGHT ONTO P234 TO FALCON STREET – TURN RIGHT ONTO
P236 - TURN LEI – TURN RIGHT (RETURN IN REV ROUTE 10 DEPART BIVA TI LEFT INTO D9 TO	FT ONTO P236 TO UBOMBO TERMINUS – CONTIN NNTO FALCON STREET TO MKUZE TERMINUS. 'ERSE ORDER ERMINUS ON UNNAMED ROAD - RIGHT INTO DI8: O P449 – RIGHT INTO P449 TO P522-1 – LEFT INTO REET – LEFT ONTO JAN MIELIE STREET – LEFT I	ONTO A1138 TO D820 – TURN RIGHT ONTO D820 TO P444 - TURN LEFT ONTO P444 TO UE P236 TO P2-9 – LEFT ONTO P2-9 TO P234 – RIGHT ONTO P234 TO FALCON STREET 14 TO KWAMKHULU (BIVA2) - RETURN ON D1834 TO D21 – RIGHT INTO D21 TO D9 – 0 P522-1 TO JOZINI TERMINUS – CONTINUE ON P522-1 TO N2 – LEFT INTO N2 – RIGHT NTO PONGOLA TERMINUS

	transport Department: Transport Province of KwaZulu-Natal		GAZETTE LGKZNG15-2019-JUL REGION: ALL
.,		2) 4)	Gazette Number: LGKZNG15-2019-JUL Applicant Address: PO BOX 31 MKUZE KWAZULU-NATAL
5) Existing Licence ID NO. NOT APP	Holder: NOT APPLICABLE LICABLE	6)	3965 Existing Licence Holder Address: NOT APPLICABLE
 7) Type of applicat 9) Vehicle Type: BL 11) Region: UMKHA 		8) 10)	Operating Licence Number: LGKZN0601000161 1 X 64 (SEATED) + 25 (STANDING)
ROUTE 1A3 DEPART INGWA TERMINUS - COI MKUZE TERMINI RETURN IN REV ROUTE 1A1 DEPART INGWA TERMINUS - COI MKUZE TERMINI RETURN IN REV ROUTE 1A1 DEPART INGWA TO TE 1A4 DEPART MAVEL RIGHT INTO P23 RETURN IN REV ROUTE 1B1 DEPART EMACH INTO P449 TO P. FALCON STREE RETURN IN REV ROUTE 1B2 DEPART INGWA TO JOZINI TERM ON P236 TO P2-6 RETURN IN REV ROUTE 1C1 DEPART INGWA TO JOZINI TERM ON P236 TO P2-5 RETURN IN REV ROUTE 1C2 DEPART INGWA TO DET 1C2 DEPART INGWA TERMINUS RETURN IN REV ROUTE 1D DEPART INGWA TERMINUS RETURN IN REV ROUTE 2 DEPART ENGON RIGHT INTO D18 TERMINUS - RE RETURN IN REV ROUTE 3 DEPART ESIGAY D1884 TO D1842 RETURN IN REV ROUTE 5 DEPART ESIGAY D1884 TO D1842 RETURN IN REV ROUTE 5 DEPART ESIGAY D1884 TO D1842 RETURN IN REV ROUTE 6 DEPART MANGL RIGHT ONTO P2 ONTO FALCON S RETURN IN REV ROUTE 68 DEPART MANGL ROUTE 68 DEPART MANGL ROUTE 7A DEPART MANGL	ITINUE ON P522-1 TO N2 – LEFT INTO N2 TO P234 – LEF JS. ERSE ORDER. //UMA TERMINUS ON P443 TO D851 – RIGHT INTO D851 T TTINUE ON P522-1 TO N2 – LEFT INTO N2 TO P234 – LEF JS. ERSE ORDER. A TERMINUS ALONG D1823 TO P236 – LEFT ONTO P236 T 4 TO FALCON STREET – RIGHT INTO FALCON STREET T ERSE ORDER. OBENI TERMINUS ON D1886 TO P443 – TURN LEFT INTO J50 – TURN RIGHT INTO P236 TO UBOMBO TERMINUS – 1 – RIGHT INTO P236 TO UBOMBO TERMINUS – 1 – RIGHT INTO FALCON STREET TO MKUZE TERMINUS. ERSE ORDER. //UMA TERMINUS ON P443 TO D851 – TURN RIGHT INTO J100 – TURN RIGHT INTO P234 TO B851 – TURN RIGHT INTO J101 – TURN RIGHT INTO P234 – RIGHT INTO P234 TO FALC ERSE ORDER. //UMA TERMINUS ON D1839 TO D1837 – LEFT INTO D1837 J02INI TERMINUS ERSE ORDER //UMA TERMINUS ON D1839 TO D1837 – LEFT INTO D1837 J02INI TERMINUS ERSE ORDER //UMA TERMINUS ON D1839 TO D1837 – LEFT INTO D1837 J02INI TERMINUS ERSE ORDER //UMA TERMINUS ON D1839 TO D1837 – TURN RIGHT INTO RMINUS. ERSE ORDER //UMA TERMINUS ON D1839 TO D1837 – TURN RIGHT INTO RMINUS. ERSE ORDER //UMA TERMINUS ON D1839 TO D1837 – TURN RIGHT INTO RMINUS. ERSE ORDER //MENI TERMINUS ON UNNAMED ROAD TO D1911 – TUI 40 TO P443 – TURN RIGHT INTO P443 TO INGWAVUA ERSE ORDER //MENI TERMINUS ON UNNAMED ROAD TO D1911 – TUI 40 TO P443 – TURN RIGHT INTO P443 TO INGWAVUE ERSE ORDER //MENI TERMINUS ON UNNAMED ROAD TO D1911 – TUI 40 TO P443 – TURN RIGHT INTO P443 TO INGWAVUE ERSE ORDER //MENI TERMINUS ON UNNAMED ROAD TO D1942 T – TURN LEFT ONTO D1842 TO D1842 – TURN RIGHT ONTO D1842 T – TURN LEFT ONTO D1842 TO D1840 – TURN RIGHT ON ERSE ORDER // MYENI HEADING SOUTH ON D1851 TO P435 – TURN LEFT ONTO P449 TO P444 – TURN RIGHT ONTO P236 TO P2- 25 TO P234 – RIGHT INTO P234 TO FALCON STREET TO ERSE ORDER // A (INTERSECTION OF F522/2 AND D1834) ON D1834 TO 1 / FROHTO UNKNOWN ROAD TO D1835 – TURN RIGHT ONTO FURN LEFT ONTO P236 TO UBOMBO TERMINUS. ERSE ORDER // A (INTERSECTION OF F522/2 AND D1834) ON D1834 TO 1 / FIGHT INTO FALCON STREET TO MKUZE TERMINUS. ERSE ORDER	T INTO P234 T INTO P234 T INTO P234 TO D850 – RIC T INTO P234 TO UBOMBO O MKUZE TE P443 TO INC INTO P522-1 CONTINUE C D851 TO D85 P449 TO P2 CON STREET T (VI T TO D850 – F P449 TO P2 CON STREET T (VI T TO D850 – F P D1837 TO D RN LEFT ON TO D1884 – TI TO D1884 – TI TO D1840 TO FT ONTO P43 S – RETURN (9 – LEFT ON 2/2 – CONTIN URN LEFT ON 2/2 – CONTIN URN LEFT ON 2/2 – CONTIN D21 – TURN I INUE ON P23 - 2/ 2 AND COI 2 / 2 AND COI 2 / 2 AND COI	GWAVUMA TERMINUS – CONTINUE ON P443 TO D851 – TURN RIGHT TO JOZINI TERMINUS – RETURN ON P522-1 TO P449 – TURN RIGHT IN P236 TO P2-9 – LEFT INTO P2-9 TO P234 – RIGHT INTO P234 TO 0 – TURN RIGHT INTO D850 TO P522-1 – TURN RIGHT INTO P522-1 36 – TURN RIGHT INTO P236 TO UBOMBO TERMINUS – CONTINUE – RIGHT INTO FALCON STREET TO MKUZE TERMINUS. A GWALIWENI) TO D850 – RIGHT INTO D850 TO P522-1 – RIGHT RIGHT INTO D850 TO P522-1 – RIGHT INTO P522-1 TO JOZINI 1839 – TURN RIGHT INTO D1839 WHICH LEADS INTO P443 TO TO D1911 TO D1842 – TURN LEFT INTO D1842 TO D1840 – TURN 20NTINUE ON P443 WHICH LEADS INTO P1840 – TURN 20NTINUE ON P443 WHICH LEADS INTO D1839 TO LINDIZWE US. JRN LEFT INTO D1884 TO EKUHLEHLENI (KWAMBOY)- RETURN ON 19433 – TURN RIGHT ONTO P433 TO INGWAVUMA TERMINUS. 35 TO P522/2 – TURN RIGHT ONTO P522/2 TO D1836 – TURN LEFT DN P522-1 TO P449 – TURN RIGHT INTO P449 TO P236 – TURN TO P2-9 TO P234 – RIGHT ONTO P234 TO FALCON STREET – RIGHT WE ON P522/2 TO D1834 – TURN LEFT ONTO D1834 TO D21 – TURN NTO UNKNOWN ROAD TO D1835 – TURN RIGHT ONTO D1835 TO EFT ONTO P236 TO UBOMBO TERMINUS – CONTINUE ON P236 TO NTO UNKNOWN ROAD TO D1835 – TURN RIGHT ONTO D1835 TO 201936 – TURN RIGHT ONTO P234 TO P410 ONTO D1835 TO 201936 – TURN RIGHT ONTO P234 TO P410 ONTO D1835 TO 201937 – TURN RIGHT ONTO P234 TO P410 ONTO D1835 TO 201934 – RIGHT ONTO P234 TO RIGHT ONTO D1835 TO 201936 – TURN RIGHT ONTO P234 TO P236 – TURN D10 UNKNOWN ROAD TO D1835 – TURN RIGHT ONTO D1834 TO D21 – TURN

	transport Department: Transport Province of KwaZulu-Natal		GAZETTE LGKZNG15-2019-JUL REGION: ALL
R22 TO D852 – T INTERSECTION CONTINUE ON F TERMINUS. RETURN IN REV ROUTE 8 DEPART MANAE 9 – LEFT ONTO RETURN IN REV ROUTE 9A DEPART KWA-M TO UBOMBO TE	ERSE ORDER HANA TERMINAL ON R22 TO D1885 – TURN LEFT O TURN LEFT ONTO D852 TO R22 – TURN LEFT ONTO OF R22 & P447 – TURN RIGHT ONTO P444 TO 236 TO P2-9 – LEFT ONTO P2-9 TO P234 – RIGHT O TERSE ORDER BA ON D1182 TO P444 – TURN RIGHT ONTO P444 TO P2-9 TO P234 – TURN RIGHT ONTO P234 TO FALCO TERSE ORDER AZIBUKO TERMINUS ON D820 TO D1833 – TURN RI RMINUS – CONTINUE ON P236 TO P2-9 – LEFT ONT T TO MKUZE TERMINUS.	R22 TO MBAZWANA TERMINUS – DEP – TURN LEFT ONTO P444 TO P236 - TI INTO P234 TO FALCON STREET – TURI P236 - TURN LEFT ONTO P236 TO UB IN STREET – RIGHT ONTO FALCON ST GHT ONTO D1833 TO P444 - TURN LEF	ART MBAZWANA TERMINUS TO THE URN LEFT ONTO P236 TO UBOMBO TERMINUS – N RIGHT ONTO FALCON STREET TO MKUZE OMBO TERMINUS – CONTINUE ON P236 TO P2- REET TO MKUZE TERMINUS.
P236 - TURN LEI – TURN RIGHT C RETURN IN REV ROUTE 10 DEPART BIVA TI LEFT INTO D9 TO	ERMINUS ON UNNAMED ROAD - RIGHT INTO DI834 O P449 – RIGHT INTO P449 TO P522-1 – LEFT INTO REET – LEFT ONTO JAN MIELIE STREET – LEFT IN	E P236 TO P2-9 – LEFT ONTO P2-9 TO TO KWAMKHULU (BIVA2) - RETURN O P522-1 TO JOZINI TERMINUS – CONTIN	P234 – RIGHT ONTO P234 TO FALCON STREET

De Tra	ransport epartment: ansport rovince of KwaZulu-Natal		GAZETTE LGKZNG15-2019-JUL REGION: ALL
 Application Number Applicant: □ RIPPLE ID NO. 2007/013965/ Association: NOT A 	E EFFECT 40 CC 23	2) 4)	Gazette Number: LGKZNG15-2019-JUL Applicant Address: PO BOX 31 MKUZE KWAZULU-NATAL
5) Existing Licence Ho ID NO. NOT APPLIC	Ider: NOT APPLICABLE ABLE	6)	3965 Existing Licence Holder Address: NOT APPLICABLE
 Type of application: Vehicle Type: BUS Region: UMKHANYA 	NEW OPERATING LICENCE	8) 10)	Operating Licence Number: LGKZN0601000163 1 X 65 (SEATED) + 25 (STANDING)
TERMINUS - CONTIN MKUZE TERMINUS. RETURN IN REVERSI ROUTE 1A1 DEPART INGWAVUM TERMINUS - CONTIN MKUZE TERMINUS. RETURN IN REVERSI ROUTE 1A4 DEPART MAVELA TE RIGHT INTO P234 TO RETURN IN REVERSI ROUTE 1B1 DEPART EMACHOBE INTO D851 TO D850 - INTO P449 TO P236 - FALCON STREET - R RETURN IN REVERSI ROUTE 1B2 DEPART INGWAVUM TO JOZINI TERMINUS ON P236 TO P2-9 - LI RETURN IN REVERSI ROUTE 1C1 DEPART INGWAVUM INTO P522-1 TO JOZI RETURN IN REVERSI ROUTE 1C2 DEPART INGWAVUM TERMINUS RETURN IN REVERSI ROUTE 1D DEPART INGWAVUM TERMINUS RETURN IN REVERSI ROUTE 1D DEPART KWA-JOHN INGWAVUMA TERMINUS RETURN IN REVERSI ROUTE 2 DEPART ENGONYAW RIGHT INTO D1840 TI TERMINUS - RETURI RETURN IN REVERSI ROUTE 3 DEPART ESIGAYWEN D1884 TO D1842 - TL RETURN IN REVERSI ROUTE 5 DEPART ESIGAYWEN D1884 TO D1842 - TL RETURN IN REVERSI ROUTE 5 DEPART ESIGAYWEN D1836 TO P522 RIGHT ONTO D21 TO P449 - TURN LEFT O P449 - TURN LEFT O P449 - TURN LEFT O P444 TO P236 - TURN FALCON STREET - R RETURN IN REVERSI ROUTE 68 DEPART MANGUZE 1 ROUTE 68 DEPART MANGUZE 1 RETURN IN REVERSI ROUTE 68 DEPART MANGUZE 1 RETURN IN REVERSI ROUTE 64 DEPART MANGUZE 1 RETURN IN REVERSI ROUTE 64 DEPART MANGUZE 1 RETURN IN REVERSI ROUTE 64 DEPART MANGUZE 1 RETURN IN REVERSI ROUTE 68 DEPART MANGUZE 1 RETURN IN REVERSI ROUTE 7A DEPART MANGUZE 1 RETURN IN REVERSI ROUTE 7A	A TERMINUS ON DI839 TO D1837 – LEFT INTO D1837 TO I UE ON P522-1 TO N2 – LEFT INTO N2 TO P234 – LEFT INT E ORDER. A TERMINUS ON P443 TO D851 – RIGHT INTO D851 TO D8 UE ON P522-1 TO N2 – LEFT INTO N2 TO P234 – LEFT INT E ORDER. RMINUS ALONG DI823 TO P236 – LEFT ONTO P236 TO UE FALCON STREET – RIGHT INTO FALCON STREET TO MK E ORDER. SIN TERMINUS ON D1886 TO P443 – TURN LEFT INTO P443 – TURN RIGHT INTO D850 TO P522-1 – TURN RIGHT INTO FURN RIGHT INTO D850 TO P522-1 – TURN RIGHT INTO FURN RIGHT INTO P36 TO UBOMBO TERMINUS – CONT IGHT INTO FALCON STREET TO MKUZE TERMINUS. E ORDER. A TERMINUS ON P443 TO D851 – TURN RIGHT INTO P443 EFT INTO P2-9 TO P234 – RIGHT INTO P234 TO FALCON S E ORDER. A TERMINUS ON D1839 TO D1837 – LEFT INTO D1837 NI TERMINUS E ORDER A TERMINUS ON D1839 TO D1837 – LEFT INTO D1837 TO I E ORDER A TERMINUS ON D1838 TO D1837 – LEFT INTO D1837 TO I E ORDER E ORDER HENI TERMINUS ON D1838 TO D1837 – TURN RIGHT INTO D1837 NUS E ORDER I ENDIER I ERMINUS ON D1838 TO D1837 – LEFT INTO D1837 TO I E ORDER I ENDIER I ERMINUS ON D1838 TO D1837 – TURN RIGHT INTO D1837 NUS E ORDER I ENDIER I ERMINUS ON D1838 TO D1837 – TURN RIGHT INTO D1837 NO D1839 WHICH LEADS INTO P433 TO INGWAVUMA TERMI N ON D1839 WHICH LEADS INTO P433 TO INGWAVUMA TERMI N ON D1839 WHICH LEADS INTO P433 TO INGWAVUMA TERMI N ON D1839 WHICH LEADS INTO P433 TO INGWAVUMA TERMI N ON D1842 TO D1842 – TURN RIGHT ONTO D1842 TO D1 JRN LEFT ONTO D1842 TO D1840 – TURN RIGHT ONTO D 2 ORDER ENI HEADING SOUTH ON D1851 TO P435 – TURN LEFT ON 2/1 – TURN LEFT ONTO P522/1 TO JOZINI TERMINUS – RE O UBOMBO TERMINUS – CONTINUE ON P236 TO P29 – LI 2ET TO MKUZE TERMINUS. E ORDER ENI HEADING SOUTH ON D1851 TO P435 – TURN RIGHT ONTO D 2 O DEGRE ENI HEADING SOUTH ON D1851 TO P435 – TURN RIGHT ONTO D 2 O DOMEN TERMINAL TO R22 – TURN RIGHT ONTO R22 TO P522/2 – O 2 O NOTO UNKNOWN ROAD TO D1854 TO RAUCON STREET – RIG E ORDER NTERSECTION OF F522/2 AND D1834) ON D1834 TO D21 – ONTO UNKNOWN ROAD TO D1854 – TURN RIGHT ONTO R22 TO 2 2 O RDER NTERSECTION OF F522/2 AND D1834) O	0 P234 50 - RIC 0 P234 50 - RIC 0 P234 50 - RIC 0 P234 50 - RIC 10 P25 50 - RIC 10 P25 50 - RIC 10 P25 10	SWAVUMA TERMINUS – CONTINUE ON P443 TO D851 – TURN RIGHT TO JOZINI TERMINUS – RETURN ON P522-1 TO P449 – TURN RIGHT N P236 TO P2-9 – LEFT INTO P2-9 TO P234 – RIGHT INTO P234 TO D – TURN RIGHT INTO D850 TO P522-1 – TURN RIGHT INTO P522-1 36 – TURN RIGHT INTO P236 TO UBOMBO TERMINUS – CONTINUE - RIGHT INTO FALCON STREET TO MKUZE TERMINUS. A GWALIWENI) TO D850 – RIGHT INTO D850 TO P522-1 – RIGHT RIGHT INTO D850 TO P522-1 – RIGHT INTO P522-1 TO JOZINI 839 – TURN RIGHT INTO D1839 WHICH LEADS INTO P443 TO TO D1911 TO D1842 – TURN LEFT INTO D1842 TO D1840 – TURN ONTINUE ON P443 WHICH LEADS INTO P1840 – TURN ONTINUE ON P443 WHICH LEADS INTO D1839 TO LINDIZWE JS. IRN LEFT INTO D1884 TO EKUHLEHLENI (KWAMBOY)- RETURN ON P433 – TURN RIGHT ONTO P433 TO INGWAVUMA TERMINUS. 5 TO P522/2 – TURN RIGHT ONTO P522/2 TO D1836 – TURN LEFT IN P522-1 TO P449 – TURN RIGHT INTO P449 TO P236 – TURN TO P2-9 TO P234 – RIGHT ONTO P234 TO FALCON STREET – RIGHT JE ON P522/2 TO D1834 – TURN LEFT ONTO D1834 TO D21 – TURN NTO UNKNOWN ROAD TO D1835 – TURN RIGHT ONTO D1835 TO EFT ONTO P236 TO UBOMBO TERMINUS – CONTINUE ON P236 TO

	transport Department: Transport Province of KwaZulu-Natal		GAZETTE LGKZNG15-2019-JUL REGION: ALL
R22 TO D852 – T INTERSECTION CONTINUE ON F TERMINUS. RETURN IN REV ROUTE 8 DEPART MANAE 9 – LEFT ONTO I RETURN IN REV ROUTE 9A	ERSE ORDER HANA TERMINAL ON R22 TO D1885 – TURN LEFT 'URN LEFT ONTO D852 TO R22 – TURN LEFT ONT OF R22 & P447 – TURN RIGHT ONTO P447 TO P4 '236 TO P2-9 – LEFT ONTO P2-9 TO P234 – RIGHT 'ERSE ORDER HA ON D1182 TO P444 – TURN RIGHT ONTO P444 T P2-9 TO P234 – TURN RIGHT ONTO P234 TO FALC	O R22 TO MBAZWANA TERMINUS – DEP 14 – TURN LEFT ONTO P444 TO P236 - TI ONTO P234 TO FALCON STREET – TUR 70 P236 - TURN LEFT ONTO P236 TO UB 10N STREET – RIGHT ONTO FALCON ST	ART MBAZWANA TERMINUS TO THE URN LEFT ONTO P236 TO UBOMBO TERMINUS – N RIGHT ONTO FALCON STREET TO MKUZE OMBO TERMINUS – CONTINUE ON P236 TO P2- REET TO MKUZE TERMINUS.
TO UBOMBO TE FALCON STREE RETURN IN REV ROUTE 9B DEPART HLABIS P236 - TURN LEI - TURN RIGHT C RETURN IN REV ROUTE 10 DEPART BIVA TI LEFT INTO D9 TI	RMINUS – CONTINUE ON P236 TO P2-9 – LEFT OF T TO MKUZE TERMINUS. ERSE ORDER A TERMINUS ON A1121 TO A1138 – TURN RIGHT (T ONTO P236 TO UBOMBO TERMINUS – CONTIN DNTO FALCON STREET TO MKUZE TERMINUS. ERSE ORDER ERMINUS ON UNNAMED ROAD - RIGHT INTO D183 D P449 – RIGHT INTO P449 TO P522-1 – LEFT INTO REET – LEFT ONTO JAN MIELIE STREET – LEFT INTO	NTO P2-9 TO P234 – RIGHT ONTO P234 T ONTO A1138 TO D820 – TURN RIGHT ON UE P236 TO P2-9 – LEFT ONTO P2-9 TO 14 TO KWAMKHULU (BIVA2) - RETURN O D P522-1 TO JOZINI TERMINUS – CONTIN	TO FALCON STREET – TURN RIGHT ONTO TO D820 TO P444 - TURN LEFT ONTO P444 TO P234 – RIGHT ONTO P234 TO FALCON STREET IN D1834 TO D21 – RIGHT INTO D21 TO D9 –

	transport Department: Transport Province of KwaZulu-Natal		GAZETTE LGKZNG15-2019-JUL REGION: ALL	
I)	Application Number: APP0113182	2)	Gazette Number: LGKZNG15-2019-JUL	
3)	Applicant: □ RIPPLE EFFECT 40 CC ID NO. 2007/013965/23 Association: NOT AVAILABLE	4)	Applicant Address: PO BOX 31 MKUZE KWAZULU-NATAL	
5)	Existing Licence Holder: NOT APPLICABLE ID NO. NOT APPLICABLE	6)	3965 Existing Licence Holder Address: NOT APPLICABLE	
7)	Type of application: NEW OPERATING LICENCE	8)	Operating Licence Number: LGKZN0601000160	
,))	Vehicle Type: BUS	10)	1 X 65 (SEATED) + 25 (STANDING)	
1)	Region: UMKHANYAKUDE			
	DEPART INGWAVUMA TERMINUS ON DI 839 TO D1837 – LEFT INTO D TERMINUS - CONTINUE ON P522-1 TO N2 – LEFT INTO N2 TO P234 – MKUZE TERMINUS. RETURN IN REVERSE ORDER. ROUTE 1A1 DEPART INGWAVUMA TERMINUS ON P443 TO D851 – RIGHT INTO D8 TERMINUS - CONTINUE ON P522-1 TO N2 – LEFT INTO N2 TO P234 – MKUZE TERMINUS. RETURN IN REVERSE ORDER. ROUTE 1A4 DEPART MAVELA TERMINUS ALONG DI 823 TO P236 – LEFT ONTO P2 RIGHT INTO P234 TO FALCON STREET – RIGHT INTO FALCON STREE RETURN IN REVERSE ORDER. ROUTE 1B1 DEPART EMACHOBENI TERMINUS ON D1886 TO P443 – TURN LEFT II	LEFT INTO P234 551 TO D850 – RII LEFT INTO P234 236 TO UBOMBO ET TO MKUZE TE	(MKUZE T-OFF) – LEFT AT SLIP WAY, PAST MKUZE BUS DEPOT TO GHT INTO D850 TO P522-1 – RIGHT INTO P522-1 TO JOZINI (MKUZE T-OFF) – LEFT AT SLIP WAY, PAST MKUZE BUS DEPOT TO TERMINUS – RETURN ON P236 TO P2-9 – LEFT INTO P2-9 TO P234 – ERMINUS.	
	INTO D851 TO D850 – TURN RIGHT INTO D850 TO P522-1 – TURN RIG INTO P449 TO P236 – TURN RIGHT INTO P236 TO UBOMBO TERMINU FALCON STREET – RIGHT INTO FALCON STREET TO MKUZE TERMIN RETURN IN REVERSE ORDER. ROUTE 1B2 DEPART INGWAVUMA TERMINUS ON P443 TO D851 – TURN RIGHT IN TO JOZINI TERMINUS – RETURN ON P522-1 TO P449 – TURN RIGHT I ON P236 TO P2-9 – LEFT INTO P2-9 TO P234 – RIGHT INTO P234 TO F RETURN IN REVERSE ORDER. ROUTE 1C1 DEPART INGWAVUMA TERMINUS ON D1839 TO D1837 – LEFT INTO D INTO P522-1 TO JOZINI TERMINUS RETURN IN REVERSE ORDER	IS – CONTINUE C NUS. ITO D851 TO D85 INTO P449 TO P2 FALCON STREET	DN P236 TO P2-9 – LEFT INTO P2-9 TO P234 – RIGHT INTO P234 TO 50 – TURN RIGHT INTO D850 TO P522-1 – TURN RIGHT INTO P522-1 136 – TURN RIGHT INTO P236 TO UBOMBO TERMINUS – CONTINUE	
	ROUTE 1C2 DEPART INGWAVUMA TERMINUS ON DI839 TO D1837 – LEFT INTO D1837 TO D850 – RIGHT INTO D850 TO P522-1 – RIGHT INTO P522-1 TO JOZINI TERMINUS RETURN IN REVERSE ORDER ROUTE 1D DEPART KWA-JOHN TERMINUS ON D1838 TO D1837 – TURN RIGHT INTO D1837 TO D1839 – TURN RIGHT INTO D1839 WHICH LEADS INTO P443 TO			
	INGWAVUMA TERMINUS. RETURN IN REVERSE ORDER ROUTE 2 DEPART ENGONYAMENI TERMINUS ON UNNAMED ROAD TO DI911– RIGHT INTO D1840 TO P443 – TURN RIGHT INTO P443 TO INGWAVUM TERMINUS – RETURN ON D1839 WHICH LEADS INTO P433 TO IMGW RETURN IN REVERSE ORDER ROUTE 3	A TERMINUS- 0	CONTINUE ON P443 WHICH LEADS INTO D1839 TO LINDIZWE	
	DEPART ESIGAYWENI ON DI912 TO D1842 – TURN RIGHT ONTO D18 D1884 TO D1842 – TURN LEFT ONTO D1842 TO D1840 – TURN RIGHT RETURN IN REVERSE ORDER ROUTE 5 DEPART EKUKHANYENI HEADING SOUTH ON D1851 TO P435 – TURN ONTO D1836 TO P522/1 – TURN LEFT ONTO P522/1 TO JOZINI TERMII RIGHT ONTO P236 TO UBOMBO TERMINUS – CONTINUE ON P236 TO	ONTO D1840 TO) P433 – TURN RIGHT ONTO P433 TO INGWAVUMA TÉRMINUS. 35 TO P522/2 – TURN RIGHT ONTO P522/2 TO D1836 – TURN LEFT ON P522-1 TO P449 – TURN RIGHT INTO P449 TO P236 – TURN	
	ONTO FALCON STREET TO MKUZE TERMINUS. RETURN IN REVERSE ORDER ROUTE 6A DEPART MANGUZE TERMINAL TO R22 – TURN RIGHT ONTO R22 TO I RIGHT ONTO D21 TO D9 – TURN LEFT ONTO D9 TO UNKNOWN ROAE P449 – TURN LEFT ONTO P449 TO P444 – TURN RIGHT ONTO P444 T P2-9 – LEFT INTO P2-9 TO P234 – RIGHT INTO P234 TO FALCON STRE RETURN IN REVERSE ORDER	D – TURN LEFT C O P236 – TURN I	NTO UNKNOWN ROAD TO D1835 – TURN RIGHT ONTO D1835 TO LEFT ONTO P236 TO UBOMBO TERMINUS – CONTINUE ON P236 TO	
	ROUTE 6B DEPART MBUYISA (INTERSECTION OF P522/2 AND D1834) ON D1834 ROAD – TURN LEFT ONTO UNKNOWN ROAD TO D1835 – TURN RIGH P444 TO P236 – TURN LEFT ONTO P236 TO UBOMBO TERMINUS – C FALCON STREET – RIGHT INTO FALCON STREET TO MKUZE TERMIN RETURN IN REVERSE ORDER ROUTE 7A DEPART MANGUZE TERMINAL TO R22 – TURN RIGHT ONTO R22 TO F NSELENI HOSPITAL – RETURN ON D1185 TO R22 – TURN LEFT ONTO UBOMBO TERMINUS – CONTINUE ON P236 TO P2-9 – LEFT ONTO P2-	IT ONTO D1835 T ONTINUE ON P23 NUS. P522 / 2 AND CO O R22 TO P444 -	O P449 – TURN LEFT ONTO P449 TO P444 – TURN RIGHT ONTO 36 TO P2-9 – LEFT INTO P2-9 TO P234 – RIGHT INTO P234 TO NTINUE LEFT WITH R22 TO D1885 – TURN LEFT ONTO D1885 TO TURN RIGHT ONTO P444 TO P236 – TURN LEFT ONTO P236 TO	

	transport Department: Transport Province of KwaZulu-Natal	GAZETTE LGKZNG15-2019-JUL REGION: ALL
R22 TO D852 – 1 INTERSECTION CONTINUE ON F TERMINUS. RETURN IN REV ROUTE 8 DEPART MANAG 9 – LEFT ONTO RETURN IN REV ROUTE 9A DEPART KWA-M TO UBOMBO TE	ERSE ORDER SHANA TERMINAL ON F22 TO D1885 – TUF TURN LEFT ONTO D852 TO R22 – TURN LE OF R22 & P447 – TURN RIGHT ONTO P44 2236 TO P2-9 – LEFT ONTO P2-9 TO P234 ZERSE ORDER BA ON D1182 TO P444 – TURN RIGHT ONTO P2-9 TO P234 – TURN RIGHT ONTO P234 ZERSE ORDER MAZIBUKO TERMINUS ON D820 TO D1833 RMINUS – CONTINUE ON P236 TO P2-9 – T TO MKUZE TERMINUS.	N LEFT ONTO D1885 TO NSELENI HOSPITAL – RETURN ON D1185 TO R22 – TURN LEFT ONTO FT ONTO R22 TO MBAZWANA TERMINUS – DEPART MBAZWANA TERMINUS TO THE 7 TO P444 – TURN LEFT ONTO P444 TO P236 - TURN LEFT ONTO P236 TO UBOMBO TERMINUS – RIGHT ONTO P234 TO FALCON STREET – TURN RIGHT ONTO FALCON STREET TO MKUZE O P444 TO P236 - TURN LEFT ONTO P236 TO UBOMBO TERMINUS – CONTINUE ON P236 TO P2- TO FALCON STREET – RIGHT ONTO FALCON STREET TO MKUZE TERMINUS. TURN RIGHT ONTO D1833 TO P444 - TURN LEFT ONTO P444 TO P236 - TURN LEFT ONTO P236 LEFT ONTO P2-9 TO P234 – RIGHT ONTO P234 TO FALCON STREET – TURN RIGHT ONTO
P236 - TURN LE – TURN RIGHT (RETURN IN REV ROUTE 10 DEPART BIVA T LEFT INTO D9 T	FT ONTO P236 TO UBOMBO TERMINUS – ONTO FALCON STREET TO MKUZE TERMI 'ERSE ORDER ERMINUS ON UNNAMED ROAD - RIGHT IN O P449 – RIGHT INTO P449 TO P522-1 – LE REET – LEFT ONTO JAN MIELIE STREET -	TO DI834 TO KWAMKHULU (BIVA2) - RETURN ON D1834 TO D21 – RIGHT INTO D21 TO D9 – FT INTO P522-1 TO JOZINI TERMINUS – CONTINUE ON P522-1 TO N2 – LEFT INTO N2 – RIGHT

	transport Department: Transport Province of KwaZulu-Natal		GAZETTE LGKZNG15-2019-JUL REGION: ALL
,		2) 4)	Gazette Number: LGKZNG15-2019-JUL Applicant Address: PO BOX 31 MKUZE KWAZULU-NATAL
5) Existing Licenc ID NO. NOT APP	e Holder: NOT APPLICABLE PLICABLE	6)	3965 Existing Licence Holder Address: NOT APPLICABLE
 Type of application Vehicle Type: Bill Region: UMKHA 		8) 10)	Operating Licence Number: LGKZN0601000184 1 X 65 (SEATED) + 25 (STANDING)
ROUTE 1A3 DEPART INGWA TERMINUS - CO MKUZE TERMIN RETURN IN REV ROUTE 1A1 DEPART INGWA TERMINUS - CO MKUZE TERMIN RETURN IN REV ROUTE 1A4 DEPART MAVEL RIGHT INTO P23 RETURN IN REV ROUTE 1B1 DEPART EMACH INTO P449 TO P FALCON STREE RETURN IN REV ROUTE 1B2 DEPART INGWA TO JOZINI TERM ON P236 TO P2- RETURN IN REV ROUTE 1C1 DEPART INGWA TO JOZINI TERM ON P236 TO P2- RETURN IN REV ROUTE 1C2 DEPART INGWA TERMINUS RETURN IN REV ROUTE 1D DEPART INGWA TERMINUS RETURN IN REV ROUTE 1D DEPART KWA-J1 INGWAVUMA TE RETURN IN REV ROUTE 1D DEPART ESIGA DEPART ESIGA DEPART ESIGA D1884 TO D1843 RETURN IN REV ROUTE 5 DEPART ESIGA D1884 TO D1844 RETURN IN REV ROUTE 5 DEPART ESIGA D1884 TO D1844 RETURN IN REV ROUTE 5 DEPART ESIGA D1884 TO D1844 RETURN IN REV ROUTE 6A DEPART MANGI RIGHT ONTO P2 ONTO FALCON RETURN IN REV ROUTE 6A DEPART MANGI RIGHT ONTO P2 ONTO FALCON STREE RETURN IN REV ROUTE 6B DEPART MANGI RIGHT ONTO P2 ONTO FALCON STREE RETURN IN REV ROUTE 6B DEPART MANGI RIGHT ONTO P2 ONTO FALCON STREE RETURN IN REV ROUTE 6B DEPART MANGI RIGHT ONTO P2 ONTO FALCON STREE RETURN IN REV ROUTE 6A DEPART MANGI RIGHT ONTO P2 ONTO FALCON STREE RETURN IN REV ROUTE 6A DEPART MANGI RIGHT ONTO P2 ONTO FALCON STREE RETURN IN REV ROUTE 7A DEPART MANGI NSELENI HOSPI	NTINUE ON P522-1 TO N2 – LEFT INTO N2 TO P234 – LEF US. TERSE ORDER. VUMA TERMINUS ON P443 TO D851 – RIGHT INTO D851 – NTINUE ON P522-1 TO N2 – LEFT INTO N2 TO P234 – LEF US. TERSE ORDER. A TERMINUS ALONG D1823 TO P236 – LEFT ONTO P236 4 TO FALCON STREET – RIGHT INTO FALCON STREET 1 TERSE ORDER. 40BENI TERMINUS ON D1886 TO P443 – TURN LEFT INTO 800 – TURN RIGHT INTO P236 TO UB0MB0 TERMINUS 726 – TURN RIGHT INTO P236 TO UB0MB0 TERMINUS 726 – TURN RIGHT INTO P236 TO UB0MB0 TERMINUS 728 – TURN RIGHT INTO P234 TO D851 – TURN RIGHT INTO 17 – RIGHT INTO FALCON STREET TO MKUZE TERMINUS 728 – TURN RIGHT INTO P234 TO D851 – TURN RIGHT INTO 180 – TURN RIGHT INTO P234 TO D851 – TURN RIGHT INTO 180 – TURN ON P522-1 TO P449 – TURN RIGHT INTO 180 – LEFT INTO P2.9 TO P234 – RIGHT INTO P234 TO FALC 728 FE ORDER. VUMA TERMINUS ON D1839 TO D1837 – LEFT INTO D183 JOZINI TERMINUS 727 VUMA TERMINUS ON D1839 TO D1837 – LEFT INTO D183 727 JOZINI TERMINUS ON D1838 TO D1837 – LEFT INTO D183 728 FE ORDER 0401 TERMINUS ON D1838 TO D1837 – TURN RIGHT INTO 1810 TO P443 – TURN RIGHT INTO P443 TO INGWAVI 74 TERMINUS ON UNNAMED ROAD TO D1911 – TU 74 JO TO 444 – TURN RIGHT INTO P443 TO INGWAVI 75 TURN ON D1839 WHICH LEADS INTO P433 TO INGWAVI 76 RESE ORDER 174 MENI IEADING SOUTH ON D1851 TO P435 – TURN RIGHT ON 76 TO UB049 TERMINUS – CONTINUE ON P236 TO P2 77 TURN LEFT ONTO D1842 TO D1840 – TURN RIGHT ON 76 RESE ORDER 174 TURN LEFT ONTO D1842 TO D1840 – TURN RIGHT ON 77 ERSE ORDER 175 ONTO D1842 TO D1842 – TURN RIGHT ONTO D1842 TO 76 RESE ORDER 174 TO RUEFT ONTO D1842 TO D1840 – TURN RIGHT ON 77 ERSE ORDER 175 ONTO P449 TO P444 – TURN RIGHT ONTO P435 – TURN LEFT 76 RESE ORDER 174 TO RUEFT ONTO D9 TO UNKNOWN ROAD – TO 77 RIGHT INTO FALCON STREET TO MKUZE TERMINUS 76 RESE ORDER 175 ONTO UNKNOWN ROAD TO D1855 – TURN RIGHT O 76 ROTO UNKNOWN ROAD TO D1855 – TURN RIGHT O 77 RIGHT INTO FALCON STREET TO MKUZE TERMINUS 77 RIGHT INTO FALCON STREET TO MKUZE TERMINUS 77 RIGHT INTO FALCON STREET TO MKUZE TE	TI INTO P234 TO D850 – RIC TI INTO P234 TO UBOMBO TO MKUZE TE D P443 TO INC INTO P522-1 CONTINUE O D P443 TO INC INTO P522-1 CONTINUE O D P449 TO P522-1 TO D850 – F D P449 TO P52 CON STREET TO D1837 TO D D D1837 TO D D D1837 TO D URN LEFT ONT TERMINUS – C UMA TERMINUS – C UMA TE	SWAVUMA TERMINUS – CONTINUE ON P443 TO D851 – TURN RIGHT TO JOZINI TERMINUS – RETURN ON P522-1 TO P449 – TURN RIGHT IN P236 TO P2-9 – LEFT INTO P2-9 TO P234 – RIGHT INTO P234 TO 0 – TURN RIGHT INTO D850 TO P522-1 – TURN RIGHT INTO P522-1 36 – TURN RIGHT INTO P236 TO UBOMBO TERMINUS – CONTINUE – RIGHT INTO FALCON STREET TO MKUZE TERMINUS. A GWALIWENI) TO D850 – RIGHT INTO D850 TO P522-1 – RIGHT RIGHT INTO D850 TO P522-1 – RIGHT INTO P522-1 TO JOZINI 1839 – TURN RIGHT INTO D1839 WHICH LEADS INTO P443 TO TO D1911 TO D1842 – TURN LEFT INTO D1842 TO D1840 – TURN CONTINUE ON P443 WHICH LEADS INTO P1840 – TURN CONTINUE ON P443 WHICH LEADS INTO D1839 TO LINDIZWE US. JRN LEFT INTO D1884 TO EKUHLEHLENI (KWAMBOY)- RETURN ON 19433 – TURN RIGHT ONTO P433 TO INGWAVUMA TERMINUS. 35 TO P522/2 – TURN RIGHT ONTO P522/2 TO D1836 – TURN LEFT DN P522-1 TO P449 – TURN RIGHT INTO P449 TO P236 – TURN TO P2-9 TO P234 – RIGHT ONTO P234 TO FALCON STREET – RIGHT UE ON P522/2 TO D1834 – TURN LEFT ONTO D1834 TO D21 – TURN NTO UNKNOWN ROAD TO D1835 – TURN RIGHT ONTO P1835 TO EFT ONTO P236 TO UBOMBO TERMINUS – CONTINUE ON P236 TO NTO UNKNOWN ROAD TO D1835 – TURN RIGHT ONTO D1835 TO D1835 TO P236 TO D1834 – TURN RIGHT ONTO D1834 TO D21 – TURN NTO UNKNOWN ROAD TO D1835 – TURN RIGHT ONTO D1835 TO D1835 TO P236 TO UBOMBO TERMINUS – CONTINUE ON P236 TO

	transport Department: Transport Province of KwaZulu-Natal	GAZETTE LGKZNG15-2019-JUL REGION: ALL
R22 TO D852 – 1 INTERSECTION CONTINUE ON F TERMINUS. RETURN IN REV ROUTE 8 DEPART MANAG 9 – LEFT ONTO RETURN IN REV ROUTE 9A DEPART KWA-M TO UBOMBO TE	ERSE ORDER SHANA TERMINAL ON F22 TO D1885 – TUF TURN LEFT ONTO D852 TO R22 – TURN LE OF R22 & P447 – TURN RIGHT ONTO P44 2236 TO P2-9 – LEFT ONTO P2-9 TO P234 ZERSE ORDER BA ON D1182 TO P444 – TURN RIGHT ONTO P2-9 TO P234 – TURN RIGHT ONTO P234 ZERSE ORDER MAZIBUKO TERMINUS ON D820 TO D1833 RMINUS – CONTINUE ON P236 TO P2-9 – T TO MKUZE TERMINUS.	N LEFT ONTO D1885 TO NSELENI HOSPITAL – RETURN ON D1185 TO R22 – TURN LEFT ONTO FT ONTO R22 TO MBAZWANA TERMINUS – DEPART MBAZWANA TERMINUS TO THE 7 TO P444 – TURN LEFT ONTO P444 TO P236 - TURN LEFT ONTO P236 TO UBOMBO TERMINUS – RIGHT ONTO P234 TO FALCON STREET – TURN RIGHT ONTO FALCON STREET TO MKUZE O P444 TO P236 - TURN LEFT ONTO P236 TO UBOMBO TERMINUS – CONTINUE ON P236 TO P2- TO FALCON STREET – RIGHT ONTO FALCON STREET TO MKUZE TERMINUS. TURN RIGHT ONTO D1833 TO P444 - TURN LEFT ONTO P444 TO P236 - TURN LEFT ONTO P236 LEFT ONTO P2-9 TO P234 – RIGHT ONTO P234 TO FALCON STREET – TURN RIGHT ONTO
P236 - TURN LE – TURN RIGHT (RETURN IN REV ROUTE 10 DEPART BIVA T LEFT INTO D9 T	FT ONTO P236 TO UBOMBO TERMINUS – ONTO FALCON STREET TO MKUZE TERMI 'ERSE ORDER ERMINUS ON UNNAMED ROAD - RIGHT IN O P449 – RIGHT INTO P449 TO P522-1 – LE REET – LEFT ONTO JAN MIELIE STREET -	TO DI834 TO KWAMKHULU (BIVA2) - RETURN ON D1834 TO D21 – RIGHT INTO D21 TO D9 – FT INTO P522-1 TO JOZINI TERMINUS – CONTINUE ON P522-1 TO N2 – LEFT INTO N2 – RIGHT

	transport Department: Transport Province of KwaZulu-Natal		GAZETTE LGKZNG15-2019-JUL REGION: ALL
, ,		2) 4)	Gazette Number: LGKZNG15-2019-JUL Applicant Address: PO BOX 31 MKUZE KWAZULU-NATAL
5) Existing Licence ID NO. NOT APP	Holder: NOT APPLICABLE LICABLE	6)	3965 Existing Licence Holder Address: NOT APPLICABLE
9) Vehicle Type: BU 11) Region: UMKHA	NYAKUDE	8) 10)	Operating Licence Number: LGKZN0601000162 1 X 64 (SEATED) + 25 (STANDING)
ROUTE 1A3 DEPART INGWA' TERMINUS - CO MKUZE TERMINU ROUTE 1A1 DEPART INGWA' TERMINUS - CO MKUZE TERMINU ROUTE 1A1 DEPART INGWA' TERMINUS - CO MKUZE TERMINU RETURN IN REV/ ROUTE 1A4 DEPART MAVEL RIGHT INTO P23 RETURN IN REV/ ROUTE 1B1 DEPART EMACH INTO P449 TO P2 FALCON STREE RETURN IN REV/ ROUTE 1B2 DEPART INGWA' TO JOZINI TERM ON P236 TO P2-6 RETURN IN REV/ ROUTE 1C1 DEPART INGWA' TO JOZINI TERM ON P236 TO P2-6 RETURN IN REV/ ROUTE 1C2 DEPART INGWA' TO DET 1C2 DEPART INGWA' TERMINUS RETURN IN REV/ ROUTE 1D DEPART INGWA' TERMINUS RETURN IN REV/ ROUTE 1D DEPART ENGON RIGHT INTO D18 TERMINUS - RE' RETURN IN REV/ ROUTE 3 DEPART ESIGAY D1844 TO D1842 RETURN IN REV/ ROUTE 5 DEPART ESIGAY D1844 TO 1842 RETURN IN REV/ ROUTE 6 DEPART EXIGAY D1844 TO 1842 RETURN IN REV/ ROUTE 6 DEPART MANGLU ROUTE 6B DEPART MANGLU ROUTE 7A DEPART MANGLU ROUTE 7A DEPART MANGLU ROUTE 7A DEPART MANGLU	ITINUE ON P522-1 TO N2 – LEFT INTO N2 TO P234 – LEF JS. ERSE ORDER. //UMA TERMINUS ON R43 TO D851 – RIGHT INTO D851 T ITINUE ON P522-1 TO N2 – LEFT INTO N2 TO P234 – LEF JS. ERSE ORDER. A TERMINUS ALONG D1823 TO P236 – LEFT ONTO P236 T 4 TO FALCON STREET – RIGHT INTO FALCON STREET T ERSE ORDER. OBENI TERMINUS ON D1886 TO P433 – TURN LEFT INTO 360 – TURN RIGHT INTO D850 TO P522-1 – TURN RIGHT INTO 360 – TURN RIGHT INTO P236 TO UBOMBO TERMINUS F1 – RIGHT INTO FALCON STREET TO MKUZE TERMINUS ERSE ORDER. //UMA TERMINUS ON R43 TO D851 – TURN RIGHT INTO INUS – RETURN ON P522-1 TO P449 – TURN RIGHT INTO INUS – RETURN ON P522-1 TO P449 – TURN RIGHT INTO INUS – RETURN ON D1839 TO D1837 – LEFT INTO D1833 JOZINI TERMINUS ERSE ORDER. //UMA TERMINUS ON D1839 TO D1837 – LEFT INTO D1833 JOZINI TERMINUS ERSE ORDER //UMA TERMINUS ON D1839 TO D1837 – LEFT INTO D1833 JOZINI TERMINUS ERSE ORDER //UMA TERMINUS ON D1839 TO D1837 – TURN RIGHT INTO RMINUS. ERSE ORDER //UMA TERMINUS ON D1838 TO D1837 – TURN RIGHT INTO RMINUS. ERSE ORDER //UMA TERMINUS ON D1838 TO D1837 – TURN RIGHT INTO RMINUS. ERSE ORDER //MENI TERMINUS ON UNNAMED ROAD TO D1911 – TU 40 TO P443 TO INGWAVUMA T TURN ON D1839 WHICH LEADS INTO P433 TO INGWAVU ERSE ORDER //MENI TERMINUS ON UNNAMED ROAD TO D1941 – TU 40 TO P443 TURN RIGHT INTO P443 TO INGWAVUS ERSE ORDER //MENI TERMINUS ON UNNAMED ROAD TO D1941 – TU 20 TO P449 TO D1842 – TURN RIGHT ONTO D1842 T – TURN LEFT ONTO D1842 TO D1840 – TURN RIGHT ON 27 TO UBOMBO TERMINUS – CONTINUE ON P236 TO P2 27 TO D00 HERMINUS – CONTINUE ON P236 TO P2 27 TO P234 – RIGHT INTO P522/1 TO JOZINI TERMINUS 26 TO UBOMBO TERMINUS – CONTINUE ON P236 TO P2 27 TO P234 – RIGHT INTO P324 TO FALCON STREET ERSE ORDER 24 (INTERSECTION OF F522/2 AND D1834) ON D1834 TO 27 TONTO UNKNOWN ROAD TO D1835 – TURN RIGHT ON 27 TONTO UNKNOWN ROAD TO D1835 – TURN RIGHT ON 27 TONTO UNKNOWN ROAD TO D1834) ON D1834 TO 27 TONTO UNKNOWN ROAD TO D1835 – TURN RIGHT ONTO 28 CORDER 24 TERMINAL TO R22 – TURN RIGHT ONTO R22 TO P527 36 (INTERSECTION OF F522/2 AND D1834	T INTO P234 T INTO P234 T INTO P234 TO D850 – RIC T INTO P234 TO UBOMBO O MKUZE TE P443 TO INC INTO P522-1 CONTINUE C D851 TO D85 P449 TO P2 CON STREET T (VI T TO D850 – F P449 TO P2 CON STREET T (VI T TO D850 – F P D1837 TO D RN LEFT ON TO D1884 – TI TO D1884 – TI TO D1840 TO FT ONTO P43 S – RETURN (P – LEFT ON 2/2 – CONTIN URN LEFT ON 2/2 – CONTIN URN LEFT ON 2/2 – CONTIN D21 – TURN I INUE ON P23 - 2/ 2 AND COI 2 / 2 AND COI 2 / 2 AND COI	SWAVUMA TERMINUS – CONTINUE ON P443 TO D851 – TURN RIGHT TO JOZINI TERMINUS – RETURN ON P522-1 TO P449 – TURN RIGHT IN P236 TO P2-9 – LEFT INTO P2-9 TO P234 – RIGHT INTO P234 TO 0 – TURN RIGHT INTO D850 TO P522-1 – TURN RIGHT INTO P522-1 36 – TURN RIGHT INTO P236 TO UBOMBO TERMINUS – CONTINUE – RIGHT INTO FALCON STREET TO MKUZE TERMINUS. A GWALIWENI) TO D850 – RIGHT INTO D850 TO P522-1 – RIGHT RIGHT INTO D850 TO P522-1 – RIGHT INTO P522-1 TO JOZINI 1839 – TURN RIGHT INTO D1839 WHICH LEADS INTO P443 TO TO D1911 TO D1842 – TURN LEFT INTO D1842 TO D1840 – TURN CONTINUE ON P443 WHICH LEADS INTO P1840 – TURN CONTINUE ON P443 WHICH LEADS INTO D1839 TO LINDIZWE US. JRN LEFT INTO D1884 TO EKUHLEHLENI (KWAMBOY)- RETURN ON 19433 – TURN RIGHT ONTO P433 TO INGWAVUMA TERMINUS. 35 TO P522/2 – TURN RIGHT ONTO P522/2 TO D1836 – TURN LEFT DN P522-1 TO P449 – TURN RIGHT INTO P449 TO P236 – TURN TO P2-9 TO P234 – RIGHT ONTO P234 TO FALCON STREET – RIGHT UE ON P522/2 TO D1834 – TURN LEFT ONTO D1834 TO D21 – TURN NTO UNKNOWN ROAD TO D1835 – TURN RIGHT ONTO P1835 TO EFT ONTO P236 TO UBOMBO TERMINUS – CONTINUE ON P236 TO NTO UNKNOWN ROAD TO D1835 – TURN RIGHT ONTO D1835 TO D1835 TO P236 TO D1834 – TURN RIGHT ONTO D1834 TO D21 – TURN NTO UNKNOWN ROAD TO D1835 – TURN RIGHT ONTO D1835 TO D1835 TO P236 TO UBOMBO TERMINUS – CONTINUE ON P236 TO

	transport Department: Transport Province of KwaZulu-Natal	GAZETTE LGKZNG15-2019-JUL REGION: ALL
R22 TO D852 – T INTERSECTION CONTINUE ON F TERMINUS. RETURN IN REV ROUTE 8 DEPART MANAE 9 – LEFT ONTO RETURN IN REV ROUTE 9A DEPART KWA-M TO UBOMBO TE	YERSE ORDER HANA TERMINAL ON R22 TO D1885 – TURN LEFT 'URN LEFT ONTO D852 TO R22 – TURN LEFT ONT OF R22 & P447 – TURN RIGHT ONTO P447 TO P4 '236 TO P2-9 – LEFT ONTO P2-9 TO P234 – RIGHT 'ERSE ORDER BA ON D1182 TO P444 – TURN RIGHT ONTO P444 'P2-9 TO P234 – TURN RIGHT ONTO P234 TO FALC 'ERSE ORDER AZIBUKO TERMINUS ON D820 TO D1833 – TURN RMINUS – CONTINUE ON P236 TO P2-9 – LEFT O T TO MKUZE TERMINUS.	ONTO D1885 TO NSELENI HOSPITAL – RETURN ON D1185 TO R22 – TURN LEFT ONTO O R22 TO MBAZWANA TERMINUS – DEPART MBAZWANA TERMINUS TO THE 4 – TURN LEFT ONTO P444 TO P236 - TURN LEFT ONTO P236 TO UBOMBO TERMINUS – ONTO P234 TO FALCON STREET – TURN RIGHT ONTO FALCON STREET TO MKUZE TO P236 – TURN LEFT ONTO P236 TO UBOMBO TERMINUS – CONTINUE ON P236 TO P2- ON STREET – RIGHT ONTO FALCON STREET TO MKUZE TERMINUS. RIGHT ONTO D1833 TO P444 - TURN LEFT ONTO P444 TO P236 - TURN LEFT ONTO P236 TO P2-9 TO P234 – RIGHT ONTO P234 TO FALCON STREET – TURN RIGHT ONTO
P236 - TURN LEI – TURN RIGHT (RETURN IN REV ROUTE 10 DEPART BIVA TI LEFT INTO D9 TO	FT ONTO P236 TO UBOMBO TERMINUS – CONTIN NNTO FALCON STREET TO MKUZE TERMINUS. 'ERSE ORDER ERMINUS ON UNNAMED ROAD - RIGHT INTO DI8: O P449 – RIGHT INTO P449 TO P522-1 – LEFT INTO REET – LEFT ONTO JAN MIELIE STREET – LEFT I	ONTO A1138 TO D820 – TURN RIGHT ONTO D820 TO P444 - TURN LEFT ONTO P444 TO UE P236 TO P2-9 – LEFT ONTO P2-9 TO P234 – RIGHT ONTO P234 TO FALCON STREET 14 TO KWAMKHULU (BIVA2) - RETURN ON D1834 TO D21 – RIGHT INTO D21 TO D9 – 0 P522-1 TO JOZINI TERMINUS – CONTINUE ON P522-1 TO N2 – LEFT INTO N2 – RIGHT NTO PONGOLA TERMINUS

Province of KwaZulu-Natal	EGION: ALL
1) Application Number: APP0113187 2) Gazette Number: LG 3) Applicant: □ RIPPLE EFFECT 40 CC 4) Applicant Address: PO BOX 31 ID NO. 2007/013965/23 PO BOX 31 MKUZE Association: NOT AVAILABLE KWAZULU-NATAL	
 5) Existing Licence Holder: NOT APPLICABLE (Di NO. NOT APPLICABLE) 6) Existing Licence Holder: NOT APPLICABLE 10 NO. NOT APPLICABLE 10 NO. NOT APPLICABLE 	older Address:
7)Type of application: NEW OPERATING LICENCE8)Operating Licence N9)Vehicle Type: BUS10)1 X 61 (SEATED) + 211)Region: UMKHANYAKUDE10)1 X 61 (SEATED) + 2	Number: LGKZN0601000180 28 (STANDING)
 12.1 KZPRERC273224 - VARIOUS ROUTES ROUTE 1A3 DEPART INGWAVUMA TERMINUS ON DI839 TO D1837 - LEFT INTO D1837 TO D850 - RIGHT INTO D850 TO P52 TERMIVEC COMINUM CON P522-11 TO X2 - LEFT INTO N2 TO P234 - LEFT INTO P234 (MKUZE T-OFF) - LEFT / RETURN IN REVERSE ORDER. ROUTE 1A1 DEPART INGWAVUMA TERMINUS ON R43 TO D851 - RIGHT INTO D851 TO D850 - RIGHT INTO D850 TO P52- TERMINUS - CONTINUE ON P522-1 TO X2 - LEFT INTO R2 TO P234 - LEFT INTO P234 (MKUZE T-OFF) - LEFT / MKUZE TERMINUS - CORTINUE ON P236 TO X2 - LEFT ONTO P236 TO UBOMBO TERMINUS - RETURN O RETURN IN REVERSE ORDER. ROUTE 182 DEPART INGWAVUMA TERMINUS ON D433 TO D451 - TURN RIGHT INTO P444 TO 226 - TURN RIGHT INTO TO 10.021M TERMINUS - ETURN ON P522-1 TO P249 - LEFT INTO D451 TO D450 - TURN RIGHT INTO A TO AD210 TO P240 - RIGHT INTO P341 OT D440 TO P236 - TURN RIGHT INTO AD40 TO P326 - TURN RIGHT INTO P440 TO P326 - TURN RIGHT INTO AD40 TO P326 TO P326 - TURN RIGHT INTO AD40 TO P326 - TURN RIGHT INTO D420 TO 226 - TURN RIGHT INTO AD40 TO P326 - TURN RIGHT INTO D420 TO P326 TO P326 - TURN RIGHT INTO D420 TO P326 TO P326 - TURN RI	AT SLIP WAY, PAST MKUZE BUS DEPOT TO -1 – RIGHT INTO P522-1 TO JOZINI AT SLIP WAY, PAST MKUZE BUS DEPOT TO ON P236 TO P2-9 – LEFT INTO P2-9 TO P234 – CONTINUE ON P443 TO D851 – TURN RIGHT RETURN ON P522-1 TO P449 – TURN RIGHT INTO P2-9 TO P234 – RIGHT INTO P522-1 P236 TO UBOMBO TERMINUS – CONTINUE STREET TO MKUZE TERMINUS. 0 – RIGHT INTO D850 TO P522-1 – RIGHT 22-1 – RIGHT INTO P522-1 TO JOZINI 0 D1839 WHICH LEADS INTO P443 TO JRN LEFT INTO D1842 TO D1840 – TURN ICH LEADS INTO D1839 TO LINDIZWE TO EKUHLEHLENI (KWAMBOY)- RETURN ON VTO P433 TO INGWAVUMA TERMINUS. GHT ONTO P522/2 TO D1836 – TURN ICH IRN RIGHT INTO P449 TO P236 – TURN 1T ONTO P234 TO FALCON STREET – RIGHT 4 – TURN LEFT ONTO D1834 TO D21 – TURN TO D1835 – TURN RIGHT ONTO D1835 TO MKUZE TERMINUS. 0 – TURN LEFT ONTO D9 TO UNKNOWN NTO P434 TO P444 – TURN RIGHT ONTO P2-9 TO P234 – RIGHT INTO P234 TO TO D1885 – TURN LEFT ONTO D1885 TO 4 TO P236 – TURN LEFT ONTO D1885 TO 10 D1885 – TURN LEFT ONTO D1885 TO

	transport Department: Transport Province of KwaZulu-Natal		GAZETTE LGKZNG15-2019-JUL REGION: ALL
R22 TO D852 – T INTERSECTION CONTINUE ON F TERMINUS. RETURN IN REV ROUTE 8 DEPART MANAE 9 – LEFT ONTO RETURN IN REV ROUTE 9A DEPART KWA-M TO UBOMBO TE	TERSE ORDER SHANA TERMINAL ON R22 TO D1885 – TURN LEFT (TURN LEFT ONTO D852 TO R22 – TURN LEFT ONTO OF R22 & P447 – TURN RIGHT ONTO P447 TO P44 2236 TO P2-9 – LEFT ONTO P2-9 TO P234 – RIGHT (P2-9 TO P2-9 – LEFT ONTO P2-9 TO P234 – RIGHT (P2-9 TO P234 – TURN RIGHT ONTO P234 TO FALC (P2-9 TO P234 – TURN RIGHT ONTO P234 TO P236 TO P2-9 – LEFT ON T TO MKUZE TERMINUS.) R22 TO MBAZWANA TERMINUS – DEP 4 – TURN LEFT ONTO P444 TO P236 - TI DNTO P234 TO FALCON STREET – TURI D P236 - TURN LEFT ONTO P236 TO UB DN STREET – RIGHT ONTO FALCON ST IGHT ONTO D1833 TO P444 - TURN LEF	ART MBAZWANA TERMINUS TO THE URN LEFT ONTO P236 TO UBOMBO TERMINUS – N RIGHT ONTO FALCON STREET TO MKUZE OMBO TERMINUS – CONTINUE ON P236 TO P2- REET TO MKUZE TERMINUS.
P236 - TURN LEI – TURN RIGHT (RETURN IN REV ROUTE 10 DEPART BIVA TI LEFT INTO D9 TI	ERMINUS ON UNNAMED ROAD - RIGHT INTO D183 O P449 – RIGHT INTO P449 TO P522-1 – LEFT INTO REET – LEFT ONTO JAN MIELIE STREET – LEFT IN	IE P236 TO P2-9 – LEFT ONTO P2-9 TO I TO KWAMKHULU (BIVA2) - RETURN O P522-1 TO JOZINI TERMINUS – CONTIN	P234 – RIGHT ONTO P234 TO FALCON STREET

	transport Department: Transport Province of KwaZulu-Natal		GAZETTE LGKZNG15-2019-JUL REGION: ALL
,		2) 4)	Gazette Number: LGKZNG15-2019-JUL Applicant Address: PO BOX 31 MKUZE KWAZULU-NATAL
5) Existing Licenc ID NO. NOT API	e Holder: NOT APPLICABLE PLICABLE	6)	3965 Existing Licence Holder Address: NOT APPLICABLE
 Type of applica Vehicle Type: B Region: UMKH/ 		8) 10)	Operating Licence Number: LGKZN0601000168 1 X 64 (SEATED) + 25 (STANDING)
ROUTE 1A3 DEPART INGWA TERMINUS - CC MKUZE TERMIN RETURN IN REN ROUTE 1A1 DEPART INGWA TERMINUS - CC MKUZE TERMIN RETURN IN REN ROUTE 1A1 DEPART MAVEL RGHT INTO P22 RETURN IN REN ROUTE 1B1 DEPART EMACI INTO P449 TO P FALCON STREE RETURN IN REN ROUTE 1B2 DEPART INGWA TO JOZINI TERM ON P336 TO P2 RETURN IN REN ROUTE 1C1 DEPART INGWA TO JOZINI TERM ON P336 TO P2 RETURN IN REN ROUTE 1C2 DEPART INGWA TERMINUS RETURN IN REN ROUTE 1D DEPART INGWA TERMINUS RETURN IN REN ROUTE 1D DEPART ESIGA DEPART MANGI RIGHT ONTO P2 ONTO FALCON STREE RETURN IN REN ROUTE 6B DEPART MANGI RIGHT ONTO P2 ONTO FALCON STREE RETURN IN REN ROUTE 6B DEPART MANGI ROUTE 7A DEPART MANGI	INTINUE ON P522-1 TO N2 – LEFT INTO N2 TO P234 – L US. VERSE ORDER. VUMA TERMINUS ON P443 TO D851 – RIGHT INTO D85 INTINUE ON P522-1 TO N2 – LEFT INTO N2 TO P234 – L US. VERSE ORDER. A TERMINUS ALONG D1823 TO P236 – LEFT ONTO P23 34 TO FALCON STREET – RIGHT INTO FALCON STREET VERSE ORDER. HOBENI TERMINUS ON D1886 TO P443 – TURN LEFT IN 1850 – TURN RIGHT INTO P236 TO UBOMBO TERMINUS 17 – RIGHT INTO FALCON STREET TO MKUZE TERMINUS VERSE ORDER. VUMA TERMINUS ON P443 TO D851 – TURN RIGHT INT 18105 – RTURN RIGHT INTO P234 TO P449 – TURN RIGHT INT 19 – LEFT INTO P2-9 TO P234 – RIGHT INTO P234 TO FA VERSE ORDER. VUMA TERMINUS ON D1839 TO D1837 – LEFT INTO D13 VERSE ORDER VUMA TERMINUS ON D1839 TO D1837 – LEFT INTO D13 VERSE ORDER VUMA TERMINUS ON D1838 TO D1837 – LEFT INTO D13 VERSE ORDER VUMA TERMINUS ON D1838 TO D1837 – TURN RIGHT INT 24 FERSE ORDER VUMA TERMINUS ON D1838 TO D1837 – TURN RIGHT INT 25 ORDER VUMA TERMINUS ON D1838 TO D1837 – TURN RIGHT INT 26 ORDER VUMA TERMINUS ON D1838 TO D1837 – TURN RIGHT INT 27 ERSE ORDER VUMA TERMINUS ON D1838 TO D1837 – TURN RIGHT INT 28 ORDER VYMENI TERMINUS ON D1842 – TURN RIGHT ONTO D1842 2 – TURN LEFT ONTO D1842 – TURN RIGHT ONTO D1844 2 – TURN LEFT ONTO D1842 TO D1840 – TURN RIGHT ONTO 28 ORDER 40 YUENI ON D1912 TO D1842 – TURN RIGHT ONTO D1844 2 – TURN LEFT ONTO D1842 TO D1840 – TURN RIGHT ONTO 28 TO UBOMBO TERMINUS. – CONTINUE ON P236 TO I 30 TO UBOMBO TERMINUS. – CONTINUE ON P236 TO I 31 TO D9 – TURN LEFT ONTO P5221 TO JOZINI TERMINUS. VERSE ORDER UZE TERMINAL TO R22 – TURN RIGHT ONTO R22 TO P2 21 TO D9 – TURN LEFT ONTO D9 TO UNKNOWN ROAD 21 TO P449 TO P444 – TURN RIGHT ONTO R22 TO P2 21 TO D9 – TURN LEFT ONTO P324 TO FALCON STREET 50 (INTERSECTION OF F52212 AND D1834) ON D1834 T 16 (INTERSECTION OF F52212 AND D1834) ON D1834 T 16 (INTERSECTION OF F52212 AND D1835 – TURN RIGHT 17 AL – RETURN ON D1185 TO R22 – TURN LEFT ONTO P234 TO FALCON STREET 17 AL – RETURN NO D1185 TO R22 – TURN LEFT ONTO P234 TO FALCON STREET 17	EFT INTO P234 1 TO D850 – RIC EFT INTO P234 1 TO UBOMBO 1 TO MKUZE TE 1 TO P443 TO INC 1 TINTO P522-1 3 - CONTINUE O 1 JS. 1 O D851 TO D85 1 TO P449 TO P22 1 CON STREET 837 (VI 837 TO D850 – F TO D1837 TO D 1 URN LEFT ONT A TERMINUS – C 1 URN LEFT ONT 2 TO D1884 – TL DNTO D1884 – TL DNTO D1884 – TL 2 TO D1884 – TL 2 TO D1884 – TL 2 TO D1884 – TL 1 US – RETURN C P2-9 – LEFT ON 522/2 – CONTIN – TURN LEFT ONT 0 P236 – TURN L ET – RIGHT INTO 1 O D21 – TURN I 1 O D10 J835 TI NTINUE ON P23 JS. 522 / 2 AND COP R22 TO P444 – 1	GWAVUMA TERMINUS – CONTINUE ON P443 TO D851 – TURN RIGHT TO JOZINI TERMINUS – RETURN ON P522-1 TO P449 – TURN RIGHT IN P236 TO P2-9 – LEFT INTO P2-9 TO P234 – RIGHT INTO P234 TO 0 – TURN RIGHT INTO D850 TO P522-1 – TURN RIGHT INTO P522-1 36 – TURN RIGHT INTO P236 TO UBOMBO TERMINUS – CONTINUE – RIGHT INTO FALCON STREET TO MKUZE TERMINUS. A GWALIWENI) TO D850 – RIGHT INTO D850 TO P522-1 – RIGHT RIGHT INTO D850 TO P522-1 – RIGHT INTO P522-1 TO JOZINI 1839 – TURN RIGHT INTO D1839 WHICH LEADS INTO P443 TO TO D1911 TO D1842 – TURN LEFT INTO D1842 TO D1840 – TURN 20NTINUE ON P443 WHICH LEADS INTO P1840 – TURN 20NTINUE ON P443 WHICH LEADS INTO D1839 TO LINDIZWE US. JRN LEFT INTO D1884 TO EKUHLEHLENI (KWAMBOY)- RETURN ON 19433 – TURN RIGHT ONTO P433 TO INGWAVUMA TERMINUS. 35 TO P522/2 – TURN RIGHT ONTO P522/2 TO D1836 – TURN LEFT DN P522-1 TO P449 – TURN RIGHT INTO P449 TO P236 – TURN TO P2-9 TO P234 – RIGHT ONTO P234 TO FALCON STREET – RIGHT WE ON P522/2 TO D1834 – TURN LEFT ONTO D1834 TO D21 – TURN NTO UNKNOWN ROAD TO D1835 – TURN RIGHT ONTO D1835 TO EFT ONTO P236 TO UBOMBO TERMINUS – CONTINUE ON P236 TO NTO UNKNOWN ROAD TO D1835 – TURN RIGHT ONTO D1835 TO 201936 – TURN RIGHT ONTO P234 TO P410 ONTO D1835 TO 201936 – TURN RIGHT ONTO P234 TO P410 ONTO D1835 TO 201937 – TURN RIGHT ONTO P234 TO P410 ONTO D1835 TO 201934 – RIGHT ONTO P234 TO RIGHT ONTO D1835 TO 201936 – TURN RIGHT ONTO P234 TO P236 – TURN D10 UNKNOWN ROAD TO D1835 – TURN RIGHT ONTO D1834 TO D21 – TURN

	transport Department: Transport Province of KwaZulu-Natal		GAZETTE LGKZNG15-2019-JUL REGION: ALL
R22 TO D852 – 1 INTERSECTION CONTINUE ON F TERMINUS. RETURN IN REV ROUTE 8	VERSE ORDER SHANA TERMINAL ON F22 TO D1885 – TURN LEFT C TURN LEFT ONTO D852 TO R22 – TURN LEFT ONTO OF R22 & P447 – TURN RIGHT ONTO P447 TO P444 P236 TO P2-9 – LEFT ONTO P2-9 TO P234 – RIGHT C	PR22 TO MBAZWANA TERMINUS – DEP. – TURN LEFT ONTO P444 TO P236 - TU INTO P234 TO FALCON STREET – TURN	ART MBAZWANA TERMINUS TO THE JRN LEFT ONTO P236 TO UBOMBO TERMINUS – N RIGHT ONTO FALCON STREET TO MKUZE
9 – LEFT ONTO RETURN IN REV ROUTE 9A DEPART KWA-M TO UBOMBO TE FALCON STREE RETURN IN REV	P2-9 TO P234 – TURN RIGHT ONTO P234 TO FALCO VERSE ORDER IAZIBUKO TERMINUS ON D820 TO D1833 – TURN RI ERMINUS – CONTINUE ON P236 TO P2-9 – LEFT ONT ET TO MKUZE TERMINUS.	ON STREET – RIGHT ONTO FALCON ST	REET TO MKUZE TERMINUS. T ONTO P444 TO P236 - TURN LEFT ONTO P236
P236 - TURN LE – TURN RIGHT (RETURN IN REV ROUTE 10 DEPART BIVA T LEFT INTO D9 T	ERMINUS ON UNNAMED ROAD - RIGHT INTO DI834 O P449 – RIGHT INTO P449 TO P522-1 – LEFT INTO REET – LEFT ONTO JAN MIELIE STREET – LEFT IN	E P236 TO P2-9 – LEFT ONTO P2-9 TO F TO KWAMKHULU (BIVA2) - RETURN OI P522-1 TO JOZINI TERMINUS – CONTIN	P234 – RIGHT ONTO P234 TO FALCON STREET N D1834 TO D21 – RIGHT INTO D21 TO D9 –

		transport Department: Transport Province of KwaZulu-Na	atal		GAZETTE LGKZNG15-2019-JUL REGION: ALL
1) 3)	••		2) 4)		Gazette Number: LGKZNG15-2019-JUL Applicant Address: PO BOX 31 MKUZE KWAZULU-NATAL
5)	Existing Licence ID NO. NOT APP	Holder: NOT APPLICABLE	6))	3965 Existing Licence Holder Address: NOT APPLICABLE
7) 9) 11)	Type of applicat Vehicle Type: BU Region: UMKHA		E 8j 1(Operating Licence Number: LGKZN0601000171 1 X 66 (SEATED) + 14 (STANDING)
12.1	ROUTE 1A3 DEPART INGWA TERMINUS - COI MKUZE TERMINI RETURN IN REV ROUTE 1A1 DEPART INGWA TERMINUS - COI MKUZE TERMINI RETURN IN REV ROUTE 1A4 DEPART MAVEL RIGHT INTO P23 RETURN IN REV ROUTE 1B1 DEPART EMACH INTO D851 TO D INTO P449 TO P2 FALCON STREE RETURN IN REV ROUTE 1B2 DEPART INGWA TO JOZINI TERM ON P236 TO P2-5 RETURN IN REV ROUTE 1C1 DEPART INGWA TO JOZINI TERM ON P236 TO P2-5 RETURN IN REV ROUTE 1C1 DEPART INGWA TO JOZINI TERM ON P236 TO P2-5 RETURN IN REV ROUTE 1C1 DEPART INGWA TERMINUS RETURN IN REV ROUTE 1C2 DEPART INGWA TERMINUS RETURN IN REV ROUTE 2 DEPART ENGON RIGHT INTO D18 TERMINUS - RE RETURN IN REV ROUTE 5 DEPART ESIGAY D1884 TO D1836 TO RETURN IN REV ROUTE 5 DEPART ENGON RIGHT ONTO P2 ONTO FALCON S RETURN IN REV ROUTE 6A DEPART MANGL RETURN IN REV ROUTE 6 DEPART MANGL RETURN IN REV ROUTE 10 DEPART MANGL RETURN IN REV ROUTE 7 DEPART MANGL	ITINUE ON P522-1 TO N2 – LEFT IN JS. ERSE ORDER. /UMA TERMINUS ON R443 TO D851 TINUE ON P522-1 TO N2 – LEFT IN JS. ERSE ORDER. A TERMINUS ALONG D1823 TO P234 4 TO FALCON STREET – RIGHT INT ERSE ORDER. OBENI TERMINUS ON D1886 TO P4 350 – TURN RIGHT INTO D850 TO P 360 – TURN RIGHT INTO D850 TO P 361 – TURN RIGHT INTO P236 TO U 17 – RIGHT INTO FALCON STREET T ERSE ORDER. /UMA TERMINUS ON P443 TO D851 INUS – RETURN ON P522-1 TO P44 0 – LEFT INTO P2-9 TO P234 – RIGH 2021NI TERMINUS ON D1839 TO D18 2021NI TERMINUS ON D1838 TO D183 ERSE ORDER /UMA TERMINUS ON D1838 TO D183 ERSE ORDER 2040 TO P443 – TURN RIGHT INTO P4 10 TO P443 – TURN RIGHT INTO P4 10 TO P443 – TURN RIGHT INTO P4 21 TURN LEFT ONTO D1842 – TURN – TURN LEFT ONTO D1842 TO D18 21 ESE ORDER WENI ON D1912 TO D1842 – TURN – TURN LEFT ONTO D1842 TO D18 22 ERMINAL TO R22 – TURN RIGH 10 OD 9 – TURN LEFT ONTO P522/1 30 TO UBOMBO TERMINUS. ERSE ORDER 22 TERMINAL TO R22 – TURN RIGH 24 TO P2-9 TO P234 – RIGHT INTO P344 25 TO SUBOBO TERMINUS. 25 ERSE ORDER 26 TONTO P449 TO P444 – TURN RIGH 27 ONTO P449 TO P444 – TURN RIGH 28 CORDER 28 (INTERSECTION OF P522/2 AND 29 TO P234 – RIGHT INTO P324 29 TERMINAL TO R22 – TURN RIGH 20 TURN LEFT ONTO P326 TO UBOMB 29 TURN LEFT ONTO P236 TO UBOMB 20 TURN LEFT ONTO P236 TO UBOMB 29 TURN LEFT ONTO P236 TO UBOMB	ATO N2 TO P234 – LEFT INTO F ATO P236 TO UBON TO FALCON STREET TO MKUZ ATO TO AND ATO AND ATO AND AND ATO AND ATO AND ATO AND AND ATO AND AND ATO	- RIC - RI	GWAVUMA TERMINUS - CONTINUE ON P443 TO D851 - TURN RIGHT TO JOZINI TERMINUS - RETURN ON P522-1 TO P449 - TURN RIGHT DN P236 TO P2-9 - LEFT INTO P2-9 TO P234 - RIGHT INTO P234 TO 50 - TURN RIGHT INTO D850 TO P522-1 - TURN RIGHT INTO P522-1 136 - TURN RIGHT INTO P236 TO UBOMBO TERMINUS - CONTINUE - RIGHT INTO FALCON STREET TO MKUZE TERMINUS. IA GWALIWENI) TO D850 - RIGHT INTO D850 TO P522-1 - RIGHT RIGHT INTO D850 TO P522-1 - RIGHT INTO P522-1 TO JOZINI 11839 - TURN RIGHT INTO D1839 WHICH LEADS INTO P443 TO TO D1911 TO D1842 - TURN LEFT INTO D1842 TO D1840 - TURN CONTINUE ON P443 WHICH LEADS INTO D1840 - TURN CONTINUE ON P443 WHICH LEADS INTO D1839 TO LINDIZWE IUS. URN LEFT INTO D1884 TO EKUHLEHLENI (KWAMBOY)- RETURN ON D P433 - TURN RIGHT ONTO P433 TO INGWAVUMA TERMINUS. 35 TO P522/2 - TURN RIGHT ONTO P522/2 TO D1836 - TURN LEFT ON P522/1 TO P449 - TURN RIGHT INTO P449 TO P236 - TURN ITO P2-9 TO P234 - RIGHT ONTO P234 TO FALCON STREET - RIGHT NUE ON P522/2 TO D1834 - TURN LEFT ONTO D1835 TO LEFT ONTO D234 - RIGHT ONTO P234 TO FALCON STREET - RIGHT NUE ON P522/2 TO D1834 - TURN LEFT ONTO D1835 TO LEFT ONTO P236 TO UBOMBO TERMINUS - CONTINUE ON P236 TO P30TO UNKNOWN ROAD TO D1835 - TURN RIGHT ONTO D1835 TO LEFT ONTO P236 TO UBOMBO TERMINUS - CONTINUE ON P236 TO O FALCON STREET TO MKUZE TERMINUS.
					TURN RIGHT ONTO P444 TO P236 – TURN LEFT ONTO P236 TO SHT ONTO P234 TO FALCON STREET – RIGHT ONTO FALCON

	transport Department: Transport Province of KwaZulu-Natal	L	GAZETTE GKZNG15-2019-JUL REGION: ALL
R22 TO D852 – T INTERSECTION CONTINUE ON F TERMINUS. RETURN IN REV ROUTE 8 DEPART MANAE 9 – LEFT ONTO RETURN IN REV ROUTE 9A DEPART KWA-M TO UBOMBO TE	ERSE ORDER HANA TERMINAL ON R22 TO D1885 – TURN LEF 'URN LEFT ONTO D852 TO R22 – TURN LEFT ON OF R22 & P447 – TURN RIGHT ONTO P447 TO P4 '236 TO P2-9 – LEFT ONTO P2-9 TO P234 – RIGH' 'ERSE ORDER BA ON D1182 TO P444 – TURN RIGHT ONTO P444 P2-9 TO P234 – TURN RIGHT ONTO P244 TO FAL 'ERSE ORDER AZIBUKO TERMINUS ON D820 TO D1833 – TURN RMINUS – CONTINUE ON P236 TO P2-9 – LEFT O T TO MKUZE TERMINUS.	TO R22 TO MBAZWANA TERMINUS – DEPAR 44 – TURN LEFT ONTO P444 TO P236 - TURI ONTO P234 TO FALCON STREET – TURN R TO P236 - TURN LEFT ONTO P236 TO UBOM CON STREET – RIGHT ONTO FALCON STREI RIGHT ONTO D1833 TO P444 - TURN LEFT C	T MBAZWANA TERMINUS TO THE N LEFT ONTO P236 TO UBOMBO TERMINUS – IIGHT ONTO FALCON STREET TO MKUZE IBO TERMINUS – CONTINUE ON P236 TO P2- ET TO MKUZE TERMINUS.
P236 - TURN LEI – TURN RIGHT C RETURN IN REV ROUTE 10 DEPART BIVA TI LEFT INTO D9 TO	ERMINUS ON UNNAMED ROAD - RIGHT INTO DI8 O P449 – RIGHT INTO P449 TO P522-1 – LEFT INT REET – LEFT ONTO JAN MIELIE STREET – LEFT	IUE P236 TO P2-9 – LEFT ONTO P2-9 TO P23 34 TO KWAMKHULU (BIVA2) - RETURN ON E O P522-1 TO JOZINI TERMINUS – CONTINUE	34 – RIGHT ONTO P234 TO FALCON STREET 01834 TO D21 – RIGHT INTO D21 TO D9 –

	transport Department: Transport Province of KwaZulu-Natal		GAZETTE LGKZNG15-2019-JUL REGION: ALL
,		2) 4)	Gazette Number: LGKZNG15-2019-JUL Applicant Address: PO BOX 31 MKUZE KWAZULU-NATAL
5) Existing Licenc ID NO. NOT APP	e Holder: NOT APPLICABLE PLICABLE	6)	3965 Existing Licence Holder Address: NOT APPLICABLE
7) Type of applica 9) Vehicle Type: B 11) Region: UMKHA		8) 10)	Operating Licence Number: LGKZN0601000190 1 X 66 (SEATED) + 21 (STANDING)
ROUTE 1A3 DEPART INGWA TERMINUS - CO MKUZE TERMIN RETURN IN REV ROUTE 1A1 DEPART INGWA TERMINUS - CO MKUZE TERMIN RETURN IN REV ROUTE 1A4 DEPART MAVEL RIGHT INTO P23 RETURN IN REV ROUTE 1B1 DEPART EMACH INTO P449 TO P FALCON STREE RETURN IN REV ROUTE 1B2 DEPART INGWA TO JOZINI TERM ON P386 TO P2- RETURN IN REV ROUTE 1C1 DEPART INGWA ITO JOZINI TERM ON P386 TO P2- RETURN IN REV ROUTE 1C2 DEPART INGWA TERMINUS RETURN IN REV ROUTE 1D DEPART INGWA TERMINUS RETURN IN REV ROUTE 1D DEPART KWA-J1 INGWAVUMA TE RETURN IN REV ROUTE 1D DEPART ESIGA DEPART MANGI RIGHT ONTO P2 ONTO FALCON RETURN IN REV ROUTE 5 DEPART ESIGA DEPART MANGI RIGHT ONTO P2 ONTO FALCON RETURN IN REV ROUTE 6A DEPART MANGI RIGHT ONTO P2 ONTO FALCON STREE RETURN IN REV ROUTE 6B DEPART MANGI ROUTE 6B DEPART MANGI NSELENI HOSPI	NTINUE ON P522-1 TO N2 – LEFT INTO N2 TO P234 – LE US. VERSE ORDER. VUMA TERMINUS ON P443 TO D851 – RIGHT INTO D857 NTINUE ON P522-1 TO N2 – LEFT INTO N2 TO P234 – LE US. VERSE ORDER. A TERMINUS ALONG D1823 TO P236 – LEFT ONTO P238 4 TO FALCON STREET – RIGHT INTO FALCON STREET VERSE ORDER. HOBENI TERMINUS ON D1886 TO P443 – TURN LEFT INT 850 – TURN RIGHT INTO D850 TO P522-1 – TURN RIGH 236 – TURN RIGHT INTO P236 TO UBOMBO TERMINUS 1. – RIGHT INTO FALCON STREET TO MKUZE TERMINU VERSE ORDER. VUMA TERMINUS ON P443 TO D851 – TURN RIGHT INTI 10105 – RETURN ON P522-1 TO P449 – TURN RIGHT INTI 10105 – RETURN ON P522-1 TO P449 – TURN RIGHT INTI 10105 – RETURN ON P522-1 TO P449 – TURN RIGHT INTI 10105 – RETURN ON P522-1 TO P449 – TURN RIGHT INTI 10105 – RETURN ON D1839 TO D1837 – LEFT INTO D18 VERSE ORDER VUMA TERMINUS ON D1839 TO D1837 – LEFT INTO D18 VERSE ORDER VUMA TERMINUS ON D1838 TO D1837 – LEFT INTO D18 VERSE ORDER VUMA TERMINUS ON D1838 TO D1837 – TURN RIGHT INTI 340 TO P443 – TURN RIGHT INTO P443 TO INGWAVUMA 1500 TO P443 – TURN RIGHT INTO P443 TO INGWAVUMA 1500 TO P443 – TURN RIGHT INTO P433 TO INGWAVUMA 1500 TO P443 – TURN RIGHT INTO P433 TO INGWAVUMA 1500 TO P443 – TURN RIGHT INTO P433 TO INGWAVUMA 1500 TO P443 – TURN RIGHT INTO P433 TO INGWAVUMA 1500 TO P443 – TURN RIGHT INTO P433 TO INGWAVUMA 1500 TO P443 – TURN RIGHT INTO P433 TO INGWAVUMA 1500 TO P443 – TURN RIGHT INTO P433 TO INGWAVUMA 1500 TO P443 – TURN RIGHT INTO P433 TO INGWAVUMA 1500 TO P443 – TURN RIGHT INTO P433 TO INGWAVUMA 1500 TO P443 – TURN RIGHT INTO P433 TO INGWAVUMA 1500 TO P443 – TURN RIGHT INTO P433 TO INGWAVUMA 1500 TO P444 – TURN RIGHT ONTO P326 TO F 1510 TO TO P444 – TURN RIGHT ONTO P326 TO F 1510 TOTO P444 – TURN RIGHT ONTO R22 TO P5 1510 TO D9 – TURN LEFT ONTO D9 TO UNKNOWN ROAD – 1510 TO P444 – TURN RIGHT ONTO R22 TO P5 1510 TO D9 – TURN LEFT ONTO P324 TO FALCON STREET 1500 TO P444 – RIGHT INTO P334 TO FALCON STREET 1500 TO P444 – RIGHT INTO P334 TO FALCON STREET 1500 TO P444 – RIGHT	EFT INTO P234 1 TO D850 – RIC EFT INTO P234 6 TO UBOMBO 7 TO MKUZE TE TO P443 TO INC T INTO P522-1 7 O P443 TO INC T INTO P522-1 9 CONTINUE O 10 D443 TO D85 TO P449 TO P22 LCON STREET 337 (VI 337 TO D850 – F TO D1837 TO D 10 D1837 TO D 10 D1837 TO D 10 D1837 TO D 10 D1884 – TU 10 NTO D1885 –	SWAVUMA TERMINUS – CONTINUE ON P443 TO D851 – TURN RIGHT TO JOZINI TERMINUS – RETURN ON P522-1 TO P449 – TURN RIGHT IN P236 TO P2-9 – LEFT INTO P2-9 TO P234 – RIGHT INTO P234 TO 0 – TURN RIGHT INTO D850 TO P522-1 – TURN RIGHT INTO P522-1 36 – TURN RIGHT INTO P236 TO UBOMBO TERMINUS – CONTINUE – RIGHT INTO FALCON STREET TO MKUZE TERMINUS. A GWALIWENI) TO D850 – RIGHT INTO D850 TO P522-1 – RIGHT RIGHT INTO D850 TO P522-1 – RIGHT INTO P522-1 TO JOZINI 1839 – TURN RIGHT INTO D1839 WHICH LEADS INTO P443 TO TO D1911 TO D1842 – TURN LEFT INTO D1842 TO D1840 – TURN CONTINUE ON P443 WHICH LEADS INTO P1840 – TURN CONTINUE ON P443 WHICH LEADS INTO D1839 TO LINDIZWE US. JRN LEFT INTO D1884 TO EKUHLEHLENI (KWAMBOY)- RETURN ON 19433 – TURN RIGHT ONTO P433 TO INGWAVUMA TERMINUS. 35 TO P522/2 – TURN RIGHT ONTO P522/2 TO D1836 – TURN LEFT DN P522-1 TO P449 – TURN RIGHT INTO P449 TO P236 – TURN TO P2-9 TO P234 – RIGHT ONTO P234 TO FALCON STREET – RIGHT UE ON P522/2 TO D1834 – TURN LEFT ONTO D1834 TO D21 – TURN NTO UNKNOWN ROAD TO D1835 – TURN RIGHT ONTO P1835 TO EFT ONTO P236 TO UBOMBO TERMINUS – CONTINUE ON P236 TO NTO UNKNOWN ROAD TO D1835 – TURN RIGHT ONTO D1835 TO D1835 TO P236 TO D1834 – TURN RIGHT ONTO D1834 TO D21 – TURN NTO UNKNOWN ROAD TO D1835 – TURN RIGHT ONTO D1835 TO D1835 TO P236 TO UBOMBO TERMINUS – CONTINUE ON P236 TO

	transport Department: Transport Province of KwaZulu-Natal		GAZETTE LGKZNG15-2019-JUL REGION: ALL
R22 TO D852 – 1 INTERSECTION CONTINUE ON F TERMINUS. RETURN IN REV ROUTE 8 DEPART MANAG 9 – LEFT ONTO RETURN IN REV ROUTE 9A DEPART KWA-M TO UBOMBO TE	ERSE ORDER SHANA TERMINAL ON R22 TO D1885 – TURN LEFT O TURN LEFT ONTO D852 TO R22 – TURN LEFT ONTO OF R22 & P447 – TURN RIGHT ONTO P447 TO P444 2236 TO P2-9 – LEFT ONTO P2-9 TO P234 – RIGHT O (ERSE ORDER BA ON D1182 TO P444 – TURN RIGHT ONTO P444 TO P2-9 TO P234 – TURN RIGHT ONTO P234 TO FALCO (ERSE ORDER IAZIBUKO TERMINUS ON D820 TO D1833 – TURN R RMINUS – CONTINUE ON P236 TO P2-9 – LEFT ON T TO MKUZE TERMINUS.	R22 TO MBAZWANA TERMINUS – DEP – TURN LEFT ONTO P444 TO P236 - TI ONTO P234 TO FALCON STREET – TURI P236 - TURN LEFT ONTO P236 TO UB ON STREET – RIGHT ONTO FALCON ST GHT ONTO D1833 TO P444 - TURN LEF	ART MBAZWANA TERMINUS TO THE URN LEFT ONTO P236 TO UBOMBO TERMINUS – N RIGHT ONTO FALCON STREET TO MKUZE OMBO TERMINUS – CONTINUE ON P236 TO P2- REET TO MKUZE TERMINUS.
P236 - TURN LE – TURN RIGHT (RETURN IN REV ROUTE 10 DEPART BIVA T LEFT INTO D9 T	ERMINUS ON UNNAMED ROAD - RIGHT INTO DI834 O P449 – RIGHT INTO P449 TO P522-1 – LEFT INTO REET – LEFT ONTO JAN MIELIE STREET – LEFT IN	E P236 TO P2-9 – LEFT ONTO P2-9 TO TO KWAMKHULU (BIVA2) - RETURN O P522-1 TO JOZINI TERMINUS – CONTIN	P234 – RIGHT ONTO P234 TO FALCON STREET N D1834 TO D21 – RIGHT INTO D21 TO D9 –

	transport Department: Transport Province of KwaZulu-Natal		GAZETTE LGKZNG15-2019-JUL REGION: ALL
,		2) 4)	Gazette Number: LGKZNG15-2019-JUL Applicant Address: PO BOX 31 MKUZE KWAZULU-NATAL
5) Existing Licenc ID NO. NOT APP	e Holder: NOT APPLICABLE PLICABLE	6)	3965 Existing Licence Holder Address: NOT APPLICABLE
7) Type of applica 9) Vehicle Type: B 11) Region: UMKH/		8) 10)	Operating Licence Number: LGKZN0601000189 1 X 66 (SEATED) + 21 (STANDING)
ROUTE 1A3 DEPART INGWA TERMINUS - CO MKUZE TERMIN RETURN IN REV ROUTE 1A1 DEPART INGWA TERMINUS - CO MKUZE TERMIN RETURN IN REV ROUTE 1A4 DEPART MAVEL RIGHT INTO P23 RETURN IN REV ROUTE 1B1 DEPART EMACH INTO P449 TO P FALCON STREE RETURN IN REV ROUTE 1B2 DEPART INGWA TO JOZINI TERM ON P386 TO P2- RETURN IN REV ROUTE 1C1 DEPART INGWA ITO JOZINI TERM ON P386 TO P2- RETURN IN REV ROUTE 1C2 DEPART INGWA TERMINUS RETURN IN REV ROUTE 1D DEPART INGWA TERMINUS RETURN IN REV ROUTE 1D DEPART KWA-J1 INGWAVUMA TE RETURN IN REV ROUTE 1D DEPART ESIGA DEPART MANGI RIGHT ONTO P2 ONTO FALCON RETURN IN REV ROUTE 5 DEPART ESIGA DEPART MANGI RIGHT ONTO P2 ONTO FALCON RETURN IN REV ROUTE 6A DEPART MANGI RIGHT ONTO P2 ONTO FALCON STREE RETURN IN REV ROUTE 6B DEPART MANGI ROUTE 6B DEPART MANGI NSELENI HOSPI	NTINUE ON P522-1 TO N2 – LEFT INTO N2 TO P234 – LE US. VERSE ORDER. VUMA TERMINUS ON P443 TO D851 – RIGHT INTO D857 NTINUE ON P522-1 TO N2 – LEFT INTO N2 TO P234 – LE US. VERSE ORDER. A TERMINUS ALONG D1823 TO P236 – LEFT ONTO P238 4 TO FALCON STREET – RIGHT INTO FALCON STREET VERSE ORDER. HOBENI TERMINUS ON D1886 TO P443 – TURN LEFT INT 850 – TURN RIGHT INTO D850 TO P522-1 – TURN RIGH 236 – TURN RIGHT INTO P236 TO UBOMBO TERMINUS 1. – RIGHT INTO FALCON STREET TO MKUZE TERMINU VERSE ORDER. VUMA TERMINUS ON P443 TO D851 – TURN RIGHT INTI 10105 – RETURN ON P522-1 TO P449 – TURN RIGHT INTI 10105 – RETURN ON P522-1 TO P449 – TURN RIGHT INTI 10105 – RETURN ON P522-1 TO P449 – TURN RIGHT INTI 10105 – RETURN ON P522-1 TO P449 – TURN RIGHT INTI 10105 – RETURN ON D1839 TO D1837 – LEFT INTO D18 VERSE ORDER VUMA TERMINUS ON D1839 TO D1837 – LEFT INTO D18 VERSE ORDER VUMA TERMINUS ON D1838 TO D1837 – LEFT INTO D18 VERSE ORDER VUMA TERMINUS ON D1838 TO D1837 – TURN RIGHT INTI 340 TO P443 – TURN RIGHT INTO P443 TO INGWAVUMA 1500 TO P443 – TURN RIGHT INTO P443 TO INGWAVUMA 1500 TO P443 – TURN RIGHT INTO P433 TO INGWAVUMA 1500 TO P443 – TURN RIGHT INTO P433 TO INGWAVUMA 1500 TO P443 – TURN RIGHT INTO P433 TO INGWAVUMA 1500 TO P443 – TURN RIGHT INTO P433 TO INGWAVUMA 1500 TO P443 – TURN RIGHT INTO P433 TO INGWAVUMA 1500 TO P443 – TURN RIGHT INTO P433 TO INGWAVUMA 1500 TO P443 – TURN RIGHT INTO P433 TO INGWAVUMA 1500 TO P443 – TURN RIGHT INTO P433 TO INGWAVUMA 1500 TO P443 – TURN RIGHT INTO P433 TO INGWAVUMA 1500 TO P443 – TURN RIGHT INTO P433 TO INGWAVUMA 1500 TO P443 – TURN RIGHT INTO P433 TO INGWAVUMA 1500 TO P444 – TURN RIGHT ONTO P326 TO F 1510 TO TO P444 – TURN RIGHT ONTO P326 TO F 1510 TOTO P444 – TURN RIGHT ONTO R22 TO P5 1510 TO D9 – TURN LEFT ONTO D9 TO UNKNOWN ROAD – 1510 TO P444 – TURN RIGHT ONTO R22 TO P5 1510 TO D9 – TURN LEFT ONTO P324 TO FALCON STREET 1500 TO P444 – RIGHT INTO P334 TO FALCON STREET 1500 TO P444 – RIGHT INTO P334 TO FALCON STREET 1500 TO P444 – RIGHT	EFT INTO P234 1 TO D850 – RIC EFT INTO P234 6 TO UBOMBO 7 TO MKUZE TE TO P443 TO INC T INTO P522-1 7 O P443 TO INC T INTO P522-1 9 CONTINUE O 10 D443 TO D85 TO P449 TO P22 LCON STREET 337 (VI 337 TO D850 – F TO D1837 TO D 10 D1837 TO D 10 D1837 TO D 10 D1837 TO D 10 D1884 – TU 10 NTO D1885 –	SWAVUMA TERMINUS – CONTINUE ON P443 TO D851 – TURN RIGHT TO JOZINI TERMINUS – RETURN ON P522-1 TO P449 – TURN RIGHT IN P236 TO P2-9 – LEFT INTO P2-9 TO P234 – RIGHT INTO P234 TO 0 – TURN RIGHT INTO D850 TO P522-1 – TURN RIGHT INTO P522-1 36 – TURN RIGHT INTO P236 TO UBOMBO TERMINUS – CONTINUE – RIGHT INTO FALCON STREET TO MKUZE TERMINUS. A GWALIWENI) TO D850 – RIGHT INTO D850 TO P522-1 – RIGHT RIGHT INTO D850 TO P522-1 – RIGHT INTO P522-1 TO JOZINI 1839 – TURN RIGHT INTO D1839 WHICH LEADS INTO P443 TO TO D1911 TO D1842 – TURN LEFT INTO D1842 TO D1840 – TURN CONTINUE ON P443 WHICH LEADS INTO P1840 – TURN CONTINUE ON P443 WHICH LEADS INTO D1839 TO LINDIZWE US. JRN LEFT INTO D1884 TO EKUHLEHLENI (KWAMBOY)- RETURN ON 19433 – TURN RIGHT ONTO P433 TO INGWAVUMA TERMINUS. 35 TO P522/2 – TURN RIGHT ONTO P522/2 TO D1836 – TURN LEFT DN P522-1 TO P449 – TURN RIGHT INTO P449 TO P236 – TURN TO P2-9 TO P234 – RIGHT ONTO P234 TO FALCON STREET – RIGHT UE ON P522/2 TO D1834 – TURN LEFT ONTO D1834 TO D21 – TURN NTO UNKNOWN ROAD TO D1835 – TURN RIGHT ONTO P1835 TO EFT ONTO P236 TO UBOMBO TERMINUS – CONTINUE ON P236 TO NTO UNKNOWN ROAD TO D1835 – TURN RIGHT ONTO D1835 TO D1835 TO P236 TO D1834 – TURN RIGHT ONTO D1834 TO D21 – TURN NTO UNKNOWN ROAD TO D1835 – TURN RIGHT ONTO D1835 TO D1835 TO P236 TO UBOMBO TERMINUS – CONTINUE ON P236 TO

	transport Department: Transport Province of KwaZulu-Natal	GAZETTE LGKZNG15-2019-JUL REGION: ALL
R22 TO D852 – T INTERSECTION CONTINUE ON F TERMINUS. RETURN IN REV ROUTE 8 DEPART MANAE 9 – LEFT ONTO RETURN IN REV ROUTE 9A DEPART KWA-M TO UBOMBO TE	YERSE ORDER SHANA TERMINAL ON R22 TO D1885 – TURN LE TURN LEFT ONTO D852 TO R22 – TURN LEFT O OF R22 & P447 – TURN RIGHT ONTO P447 TO 2236 TO P2-9 – LEFT ONTO P2-9 TO P234 – RIG YERSE ORDER BA ON D1182 TO P444 – TURN RIGHT ONTO P44 P2-9 TO P234 – TURN RIGHT ONTO P234 TO F7 YERSE ORDER IAZIBUKO TERMINUS ON D820 TO D1833 – TUF RMINUS – CONTINUE ON P236 TO P2-9 – LEFT T TO MKUZE TERMINUS.	FT ONTO D1885 TO NSELENI HOSPITAL – RETURN ON D1185 TO R22 – TURN LEFT ONTO NTO R22 TO MBAZWANA TERMINUS – DEPART MBAZWANA TERMINUS TO THE P444 – TURN LEFT ONTO P444 TO P236 - TURN LEFT ONTO P236 TO UBOMBO TERMINUS – HT ONTO P234 TO FALCON STREET – TURN RIGHT ONTO FALCON STREET TO MKUZE 14 TO P236 - TURN LEFT ONTO P236 TO UBOMBO TERMINUS – CONTINUE ON P236 TO P2- LCON STREET – RIGHT ONTO FALCON STREET TO MKUZE TERMINUS. IN RIGHT ONTO D1833 TO P444 - TURN LEFT ONTO P444 TO P236 - TURN LEFT ONTO P236 ONTO P2-9 TO P234 – RIGHT ONTO P234 TO FALCON STREET – TURN RIGHT ONTO
P236 - TURN LEI – TURN RIGHT (RETURN IN REV ROUTE 10 DEPART BIVA TI LEFT INTO D9 TI	FT ONTO P236 TO UBOMBO TERMINUS – CON ONTO FALCON STREET TO MKUZE TERMINUS 'ERSE ORDER ERMINUS ON UNNAMED ROAD - RIGHT INTO I O P449 – RIGHT INTO P449 TO P522-1 – LEFT I REET – LEFT ONTO JAN MIELIE STREET – LEF	1834 TO KWAMKHULU (BIVA2) - RETURN ON D1834 TO D21 – RIGHT INTO D21 TO D9 – VTO P522-1 TO JOZINI TERMINUS – CONTINUE ON P522-1 TO N2 – LEFT INTO N2 – RIGHT

	transport Department: Transport Province of KwaZulu-Natal	GAZETTE LGKZNG15-2019-JUL REGION: ALL
1)	Application Number: APP0113197	2) Gazette Number: LGKZNG15-2019-JUL
3)	Applicant: SM MUDALY ID NO. 5005105088086 Association: NORTHERN SUBURBS TAXI ASSOCIATION	4) Applicant Address: 11 MEERUT PLACE NORTHDALE PMB 3201
5)	Existing Licence Holder: NOT APPLICABLE ID NO. NOT APPLICABLE	6) Existing Licence Holder Address: NOT APPLICABLE
7)	Type of application: NEW OPERATING LICENCE	8) Operating Licence Number: LKNKZN0112887
9)	Vehicle Type: MINIBUS TAXI	10) 1 X 9-16 (SEATED) + 0 (STANDING)
11)	Region: UMGUNGUNDLOVU	
12.1	22068T22068T00053106 - NORTHDALE N0.4 – OLYMPIA WAY T	FREEDOM SQUARE TERMINAL
	INBOUND FROM: REGINA/RESERVOIR- NORTHDALE PRIMAR	SCHOOL (KPR0017) TO FREEDOM SQUARE TERMINAL NO2-OFF CHURCH (KPC00
	FROM REGINA, OLYMPIA, DECCAN, BALHAMBRA, NAIDOO, CH	TA MOTALA (OLD GREYTOWN), BHAMBATHA (GREYTOWN), CHURCH.
	OUTBOUND FROM: FREEDOM SQUARE TERMINAL NO2 -OFF (KPR00017)	HURCH (KPC0001) TO REGINA/RESERVOIR - NORTHDALE PRIMARY SCHOOL
	FROM OLD MARKET, LANGALIBALELE (LONGMARKET), MURP BALHAMBRA, DECCAN, OLYMPIA, REGINA, RESERVOIR, RETU	Y, CHURCH, BHAMBATHA (GREYTOWN), CHOTA MOTALA (OLD GREYTOWN), NAID(N REGINA.
	ALTERNATIVE ROUTING	
	OUTBOUND A CHURCH, NEW GREYTOWN, OLD GREYTOWN.	
		EYTOWN ROAD FROM MANCHESTER ROAD TO OLD GREYTOWN ROAD, AND IN ONG THIS SECTION OF THE ROUTE, THE LOADING OF PASSENGERS IS NOT

1		transport		GAZETTE
2		Department:		
4		Transport Province of KwaZulu-Natal		REGION: ALL
	Anniastian Num			Gazette Number: LGKZNG15-2019-JUL
1) 3)	Application Nun Applicant: J RAI	nber: APP0113202 MPERSAAD	2) 4)	Applicant Address:
0,	ID NO. 45120950		-)	57 SWALLOWHAVEN ROAD FORESTHAVEN PHOENIX 4068
5)	Existing Licence ID NO. NOT APP	Holder: NOT APPLICABLE	6)	Existing Licence Holder Address: NOT APPLICABLE
7)	Type of applicat	ion: NEW OPERATING LICENCE	8)	Operating Licence Number: 1263172
9)	Vehicle Type: M		10)	1 X 15 (SEATED) + 0 (STANDING)
11)	Region: GREAT			
12.1	FROM PHOENIX PHOENIX HIGHV PASSENGERS, L UP PASSENGER	VAY, PICK UP PASSENGERS, RIGHT TO LONG BURY, PICK U LEFT TO FERNHAM DRIE, PICK UP PASSENGERS INTO INDUS	P PASSE STRIAL F	EFT TO LONGCROFT ROAD, PICK UP PASSENGERS, RIGHT TO ENGERS, CROSS PHOENIX HIGHWAY TO LENHAM DRIVE PICK UP PARK DRIVE PICK UP PASSENGERS LEFT TO HUNSLET DRIVE PICK HOENIX HIGHWAY, PICK UP PASSENGERS TO HILLHEAD DRIVE
12.2	FROM PHOEMIX RIDGECRORT DI PASSENGERS, L CENTRE INTO R RISEGATE DRIVI STONEBRIDGE I PLAZA TAXI RAN	RIVE PICK UP PASSENGERS, RIGHT TO LONGBURRY DRIVE LEFT TO EASTBURY DRIVE PICK UP PASSENGERS, RIGHT TO 103 LEFT INTO PHOENIX HIGHWAY, LEFT TO GREENBURY D E, LEFT TO STONEBRIDGE DRIVE AGAIN, RIGHT TO GREEND DRIVE, LEFT TO ACARA STREET, LEFT TO STONEBRIDGE DF IK NO86.	PICK UF D WHITE RIVE, LE BURY DF RIVE, LEI	GHT TO PHOENIX HIGHWAY PICK UP PASSENGERS, RIGHT TO P PASSENGERS, LEFT TO CROFTBURY DRIVE PICK UP HOUSE SHOPPING CENTRE. FROM WHITE HOUSE SHOPPING EFT TO DALEVIEW DRIVE, LEFT TO STONEBRIDGE DRIVE, LEFT TO RIVE, LEFT TO TOWER ROAD, LEFT TO CARDINAL ROAD, RIGHT TO FT TO PHOENIX HIGHWAY, RIGHT TO PANDORA INTO PHOENIX
12.3	FROM PHOENIX PASSENGERS, II UP PASSENGER INDUTRIAL PARI LEFT TO CRANB	IS AND RETURN AT THE CLINIC, PICK UP PASSENGERS, LEF K PICK UP PASSENGERS RIGHT TO PHOENIX HIGHWAY PICI	DFT PICI STONE T TO FE UP PAS DRIVE,	DRIVE, PICK UP PASSENGERS, LEFT TO BROOKSTONE DRIVE PICK RNHAM DRIVE PICK UP PASSENGERS, LEFT TO PHOENIX SSENGERS LEFT TO CLAYFIELD DRIVE PICK UP PASSENGERS, LEFT TO REDBURY DRIVE, LEFT TO RUSTON PLACE PICK UP
12.4	FROM PHOENIX RIGHT TO J G CI PASSENGERS, L UP PASSENGERS, L UP PASSENGERS ROAD PICK UP F ESLEEN CRESC LEFT TO WESTH PASSENGERS R KWAMAMBA STO PICK UP PASSEI LEFT TO HEXAM	HAMPION DRIVE PICK UP PASSENGERS, RIGHT TO BRAISFC LEFT TO RUEFORD AVENUE PICK UP PASSENGERS, LEFT TO (S), LEFT TO NORTHCROFT AVENUE PICK UP PASSENGERS) PASSENGERS, RIGHT TO ESLEEN CRESCENT PICK UP PASS ENT PICK UP PASSENGERS RIGHT TO RUFFLEEN ROAD PIC IAM DRIVE, PICK UP PASSENGERS RIGHT TO HEXHAM ROAD IGHT TO CHIPPENHAM ROAD PICK UP PASSENGERS RIGHT DRES ON WESTHAM ROAD, PICK UP PASSENGERS LEFT TO NGERS RIGH TO TOTTENHAM PLACE, PICK UP PASSENGERS	RD AVE SUNFC EFT TO ENGERS K UP PA D, PICK I TO WES HEXHAI S LEFT 1 D LENHA	STHAM ROAD PICK UP PASSENGERS AND TÜRN BACK AT M ROAD, PICK UP PASSENGERS LEFT TO BROOKSFERN ROAD, TO HEXHAM, LEFT TO TWICKENHAM PLACE PICK UP PASSENGERS M PICK UP PASSENGERS RIGHT TO JG CHAMPION DRIVE PICK UP
12.5	FROM PHOENIX LEFT TO HANNA PASSENGERS, L DRIVE PICK UP I CANEHAVEN DR	FORD DRIVE PICK UP PASSENGERS, RIGHT TO CANEHAVEI .EFT TO PALMVIEW DRIVE PICK UP PASSENGERS, RIGHT TO	P PASSE N DRIVE) TRENA SERS RIG CK UP P	
12.6	FROM PHOENIX UP PASSENGER DRIVE PICK UP I HANNAFORD DF LEFT TO CARDH TO TENANCE PA PASSENGERS, F PICK UP PASSEI	IS RIGHT TO CHARTFORD DRIVE PCICK UP PASSENGERS, R PASSENGERS, RIGHT TO ALLENFORD DRIVE PICK UP PASS RIVE PICK UP PASSENGERS, LEFT TO CANEHAVEN DRIVE PI IAM DRIVE AND RETURN ON CARDHAM DRIVE TO JOIN CRE ARK DRIVE PICK UP PASSENGERS, RIGHT TO CENTRAL PAR	IGHT TC ENGERS CK UP P STBROC K DRIVE F TO BR RS, RIGH	ASSENGERS, INTO BROOKDALE DRIVE PICKUP PASSENGERS, XK DRIVE, LEFT TO PALMVIEW DRIVE PICK UP PASSENGERS LEFT E PICKUP PASSENGERS, RIGHT TOPALMVIEW DRIVE PICKUP OOKDALE DRIVE PICK UP PASSENGERS TO CANEHAVEN DRIVE IT TO PHOENIX HIGHWAY, PICK UP PASSENGERS, LEFT TO
12.7	FROM PHOENIX HIGHWAY PICK RUDMORE DRIV LEFT TO JG CHA PASSENGERS, L	UP PASSENGERS, LEFT TO STANMORE DRIVE PICK UP PAS E PICK UP PASSENGERS, LEFT TO FORESTHAVEN DRIVE P IMPION PICK UP PASSENGERS, LEFT TO CANEHAVEN DRIVE LEFT TO CANEHAVEN DRIVE PICK UP PASSENGERS, LEFT T PASSENGERS, RIGHT TO PHOENIX HIGHWAY, PICK UP PASS	SÉNGEF CK UP F E PICK U O FORE	TO PARTHENON PICK UP PASSENGERS, RIGHT TO PHOENIX 85, LEFT TO GROVE END DRIVE PICK UP PASSENGERS, LEFT TO PASSENGERS, RIGHT TO VIEWHAVEN DRIVE PICK UP PASSENGERS JP PASSENGERS, LEFT TO FOREST HAVEN DRIVE PICK UP ST HAVEN DRIVE PICK UP PASSENGERS, RIGHT TO HANNAFORD S, LEFT TO LONGCROFT, RIGHT TO PANDORA ROAD TO PHOENIX

		transport Department: Transport Province of KwaZulu-Nata	I	GAZETTE LGKZNG15-2019-JUL REGION: ALL
12.8	FROM PHOENIX WHITEHOUSE P LEFT TO M27 (JA PHOENIX TO VE FROM PHOENIX PASSENGERS R UP PASSENGER STREET TAXI RA RETURN ROUTE	ICK UP POINT, PICK UP PASSENGERS ABU NGCOBO DRIVE) INTO IRELAND ST RULAM (ALTERNATIVE ROUTE) TAXI RANK NO.86 PICK UP PASSENGE RIGHT TO INDUSTRIAL PARK PICK UP P IS, LEFT TO JG CHAMPION DRIVE PICK ANK IN VERULAM. E STREET TAXI RANK IN VERULAM, INTO	HIGHWAY PCIK UP PASSENGER, TO RANK NO103 CONTINUE TO MT EDGECOMBE PICK UP POINT P IREET VERULAM AND RETURN ON THE SAME ROI RS LEFT TO PEGASUS STREET PICK UP PASSENG ASSENGERS, RIGHT TO FERNHAM DRIVE PICK UF UP PASSENGERS, LEFT TO RI02 (GOPALAL HURE D M27 (JABU NGCOBO) RIGHT TO OLD MAIN ROAD	ICK UP PASSENGERS CONTINUE ON R103, UTE. GERS LEFT TO PHOENIX HIGHWAY PCIK UP PASSENGERS, LEFT TO LENHAM DRIVE PICK BANS) RIGHT TO M27, LEFT RO IRELNAD
12.9	FROM PHOENIX PARTHENON PIO	CK UP PASSENGERS RIGHT TO PHOEN	PICK UP PASSENGERS LEFT TO PANDORA STREE NIX HIGHWAY PICK UP PASSENGERS RIGHT TO R OMBE AND RETURN TO PHOENIX PLAZA TAXI RAN	02, LEFT TO SIPHOSETHU ROAD, LEFT TO
12.10	FROM PHOENIX PARTHENON PIO FLANDERS DRIV LEFT TO A B XUI RANK 39 IN DUR FROM BRAMFIS RANK 57 IN DUR	CK UP PASSENGERS, RIGHT TOPHOEN /E, INTO M41, RIGHT INTO BRAMFISHE MA STREET INTO RANK NO79 IN DURB BAN HER ROAD LEFT TO GREY STREET LEI BAN YERERE AVENUE RIGHT TO MARKET F	PICK UP PASSENGERS, LEFT TO PANDORA STREI NIX HIGHWAY PICK UP PASSENGERS, RIGHT TO R R ROAD, LEFT TO SOLDIERS WAY LEFT TO DENNI JAN. FT TO PRINCE EDWARD STREET TO RANK NO39 I ROAD RIGHT TO JOHANNES NKOSI STREET TO RA	02, LEFT TO SIPHOSETHU ROAD, LEFT TO S HURLEY STREET, LEFT TO INGCUCE STREET N DURBAN AND RETURN TO PHOENIX.

FROM BRAMFISHER ROAD INTO DAVID WEBSTER STREET RIGHT TO JULIUS NYERERE AVENUE, RIGHT TO MARKET ROAD TAXI RANKN@50 AND RETURN TO PHOENIX.

No. 2105 171

5		transport		GAZETTE
Z		Transport Province of KwaZulu-Natal		REGION: ALL
1)	Application Num	iber: APP0113207	2)	Gazette Number: LGKZNG15-2019-JUL
3)	Applicant: NB SI ID NO. 65012151 Association: PH		4)	Applicant Address: 73HEXHAM ROAD WESTHAM PHENIX KWA-ZULU NATAL 4068
5)	Existing Licence ID NO. NOT APP	Holder: NOT APPLICABLE LICABLE	6)	Existing Licence Holder Address: NOT APPLICABLE
7)	Type of applicat	ion: NEW OPERATING LICENCE	8)	Operating Licence Number: 1273352
9)	Vehicle Type: MI	NIBUS	10)	1 X 15 (SEATED) + 0 (STANDING)
11)	Region: GREAT	ER NORTH		
12.1	FROM PHOENIX PHOENIX HIGHW PASSENGERS, L UP PASSENGER	IAY, PICK UP PASSENGERS, RIGHT TO LONG BURY, PICK EFT TO FERNHAM DRIE, PICK UP PASSENGERS INTO IND	UP PASSE USTRIAL F GHT TO PH	EFT TO LONGCROFT ROAD, PICK UP PASSENGERS, RIGHT TO ENGERS, CROSS PHOENIX HIGHWAY TO LENHAM DRIVE PICK UP PARK DRIVE PICK UP PASSENGERS LEFT TO HUNSLET DRIVE PICK HOENIX HIGHWAY, PICK UP PASSENGERS TO HILLHEAD DRIVE
12.2	FROM PHOEMIX RIDGECRORT DI PASSENGERS, L CENTRE INTO R RISEGATE DRIVI	RIVE PICK UP PASSENGERS, RIGHT TO LONGBURRY DRIV EFT TO EASTBURY DRIVE PICK UP PASSENGERS, RIGHT 103 LEFT INTO PHOENIX HIGHWAY, LEFT TO GREENBURY E, LEFT TO STONEBRIDGE DRIVE AGAIN, RIGHT TO GREEI JRIVE, LEFT TO ACARA STREET, LEFT TO STONEBRIDGE I	E PICK UP TO WHITE DRIVE, LE NBURY DF	GHT TO PHOENIX HIGHWAY PICK UP PASSENGERS, RIGHT TO PASSENGERS, LEFT TO CROFTBURY DRIVE PICK UP HOUSE SHOPPING CENTRE. FROM WHITE HOUSE SHOPPING FT TO DALEVIEW DRIVE, LEFT TO STONEBRIDGE DRIVE, LEFT TO RIVE, LEFT TO TOWER ROAD, LEFT TO CARDINAL ROAD, RIGHT TO FT TO PHOENIX HIGHWAY, RIGHT TO PANDORA INTO PHOENIX
12.3	FROM PHOENIX PASSENGERS, II UP PASSENGER INDUTRIAL PARI LEFT TO CRANB	NTO LENHAM DRIVE PICK UP PASSENGERS, LEFT TO WHE S AND RETURN AT THE CLINIC, PICK UP PASSENGERS, LE K PICK UP PASSENGERS RIGHT TO PHOENIX HIGHWAY PI	ROFT PICI ETSTONE EFT TO FE CK UP PAS RD DRIVE,	SSENGERS LEFT TO CLAYFIELD DRIVE PICK UP PASSENGERS, LEFT TO REDBURY DRIVE, LEFT TO RUSTON PLACE PICK UP
12.4	FROM PHOENIX RIGHT TO J G CI PASSENGERS, L UP PASSENGERS, L UP PASSENGERS ROAD PICK UP F ESLEEN CRESCI LEFT TO WESTH PASSENGERS R KWAMAMBA STC PICK UP PASSEI LEFT TO HEXAM	HAMPION DRIVE PICK UP PASSENGERS, RIGHT TO BRAISS EFT TO RUEFORD AVENUE PICK UP PASSENGERS, LEFT S, LEFT TO NORTHCROFT AVENUE PICK UP PASSENGERS PASSENGERS, RIGHT TO ESLEEN CRESCENT PICK UP PAS ENT PICK UP PASSENGERS RIGHT TO RUFFLEEN ROAD P AM DRIVE, PICK UP PASSENGERS RIGHT TO HEXHAM RO IGHT TO CHIPPENHAM ROAD PICK UP PASSENGERS RIG NRES ON WESTHAM ROAD, PICK UP PASSENGERS RIG VGERS RIGH TO TOTTENHAM PLACE, PICK UP PASSENGE	FORD AVE TO SUNFO S LEFT TO SSENGERS ICK UP PA AD, PICK I 1T TO WES O HEXHAI RS LEFT 1 TO LENHA	STHAM ROAD PICK UP PASSENGERS AND TURN BACK AT M ROAD, PICK UP PASSENGERS LEFT TO BROOKSFERN ROAD, TO HEXHAM, LEFT TO TWICKENHAM PLACE PICK UP PASSENGERS M PICK UP PASSENGERS RIGHT TO JG CHAMPION DRIVE PICK UP
12.5	FROM PHOENIX LEFT TO HANNA PASSENGERS, L DRIVE PICK UP F CANEHAVEN DR	FORD DRIVE PICK UP PASSENGERS, RIGHT TO CANEHAV EFT TO PALMVIEW DRIVE PICK UP PASSENGERS, RIGHT	UP PASSE EN DRIVE TO TRENA NGERS RIG PICK UP P	
12.6	FROM PHOENIX UP PASSENGER DRIVE PICK UP I HANNAFORD DR LEFT TO CARDH TO TENANCE PA PASSENGERS, F PICK UP PASSEI	S RIGHT TO CHARTFORD DRIVE PCICK UP PASSENGERS, PASSENGERS, RIGHT TO ALLENFORD DRIVE PICK UP PAS IVE PICK UP PASSENGERS, LEFT TO CANEHAVEN DRIVE AM DRIVE AND RETURN ON CARDHAM DRIVE TO JOIN CR RK DRIVE PICK UP PASSENGERS, RIGHT TO CENTRAL PA IGHT TO CRESTBROOK DRIVE PICK UP PASSENGERS, LE	RIGHT TC SENGERS PICK UP P ESTBROC RK DRIVE FT TO BR ERS, RIGH	DAD PICK UP PASSENGERS RIGHT TO PHARTHENON STREET PICK O CHARTFORD DRIVE PICK UP PASSENGERS, LEFT TO SUNFORD S, LEFT TO DIPSIDE ROAD PICK UP PASSENGERS, LEFT TO ASSENGERS, INTO BROOKDALE DRIVE PICKUP PASSENGERS , K DRIVE, LEFT TO PALMVIEW DRIVE PICK UP PASSENGERS LEFT PICKUP PASSENGERS, RIGHT TOPALMVIEW DRIVE PICKUP OOKDALE DRIVE PICK UP PASSENGERS TO CANEHAVEN DRIVE IT TO PHOENIX HIGHWAY, PICK UP PASSENGERS, LEFT TO IX PLAZA.
12.7	FROM PHOENIX HIGHWAY PICK (RUDMORE DRIV LEFT TO JG CHA PASSENGERS, L	JP PASSENGERS, LEFT TO STANMORE DRIVE PICK UP PA E PICK UP PASSENGERS, LEFT TO FORESTHAVEN DRIVE MPION PICK UP PASSENGERS, LEFT TO CANEHAVEN DRI EFT TO CANEHAVEN DRIVE PICK UP PASSENGERS, LEFT PASSENGERS, RIGHT TO PHOENIX HIGHWAY, PICK UP PA	SSENGER PICK UP F VE PICK U TO FORE	TO PARTHENON PICK UP PASSENGERS, RIGHT TO PHOENIX IS, LEFT TO GROVE END DRIVE PICK UP PASSENGERS, LEFT TO ASSENGERS, RIGHT TO VIEWHAVEN DRIVE PICK UP PASSENGERS IP PASSENGERS, LEFT TO FOREST HAVEN DRIVE PICK UP ST HAVEN DRIVE PICK UP PASSENGERS, RIGHT TO HANNAFORD S, LEFT TO LONGCROFT, RIGHT TO PANDORA ROAD TO PHOENIX

		transport Department: Transport Province of KwaZulu-Nata	1	GAZETTE LGKZNG15-2019-JUL REGION: ALL
12.8	FROM PHOENIX WHITEHOUSE P LEFT TO M27 (JA PHOENIX TO VE FROM PHOENIX PASSENGERS R UP PASSENGERS STREET TAXI RA RETURN ROUTE	ICK UP POINT, PICK UP PASSENGERS ABU NGCOBO DRIVE) INTO IRELAND S RULAM (ALTERNATIVE ROUTE) TAXI RANK NO.86 PICK UP PASSENGI RUGHT TO INDUSTRIAL PARK PICK UP F IS, LEFT TO JG CHAMPION DRIVE PICH ANK IN VERULAM. E STREET TAXI RANK IN VERULAM, INT	HIGHWAY PCIK UP PASSENGER, TO RANK NO103 CONTINUE TO MT EDGECOMBE PICK UP POINT P TREET VERULAM AND RETURN ON THE SAME RO PASSENGERS, RIGHT TO FERNHAM DRIVE PICK UF ASSENGERS, RIGHT TO FERNHAM DRIVE PICK UF (UP PASSENGERS, LEFT TO R102 (GOPALAL HURE O M27 (JABU NGCOBO) RIGHT TO OLD MAIN ROAD	ICK UP PASSENGERS CONTINUE ON R103, UTE. GERS LEFT TO PHOENIX HIGHWAY PCIK UP PASSENGERS, LEFT TO LENHAM DRIVE PICK BANS) RIGHT TO M27, LEFT RO IRELNAD
12.9	FROM PHOENIX PARTHENON PIO	CK UP PASSENGERS RIGHT TO PHOE	PICK UP PASSENGERS LEFT TO PANDORA STREE NIX HIGHWAY PICK UP PASSENGERS RIGHT TO R OMBE AND RETURN TO PHOENIX PLAZA TAXI RAN	02, LEFT TO SIPHOSETHU ROAD, LEFT TO
12.10	FROM PHOENIX PARTHENON PIO FLANDERS DRIV LEFT TO A B XUU RANK 39 IN DUR FROM BRAMFIS RANK 57 IN DUR	CK UP PASSENGERS, RIGHT TOPHOE (Æ, INTO M41, RIGHT INTO BRAMFISHE MA STREET INTO RANK NO79 IN DURI (BAN HER ROAD LEFT TO GREY STREET LE (BAN YERERE AVENUE RIGHT TO MARKET	PICK UP PASSENGERS, LEFT TO PANDORA STREI NIX HIGHWAY PICK UP PASSENGERS, RIGHT TO R ER ROAD, LEFT TO SOLDIERS WAY LEFT TO DENNI 3AN. EFT TO PRINCE EDWARD STREET TO RANK NO39 I ROAD RIGHT TO JOHANNES NKOSI STREET TO RA	02, LEFT TO SIPHOSETHU ROAD, LEFT TO S HURLEY STREET, LEFT TO INGCUCE STREET N DURBAN AND RETURN TO PHOENIX.

FROM BRAMFISHER ROAD INTO DAVID WEBSTER STREET RIGHT TO JULIUS NYERERE AVENUE, RIGHT TO MARKET ROAD TAXI RANKN@50 AND RETURN TO PHOENIX.

		transport		GAZETTE
2		Department: Transport		LGKZNG15-2019-JUL
	ALLER SLOP	Province of KwaZulu-Natal		REGION: ALL
1)	••	iber: APP0113215	2)	Gazette Number: LGKZNG15-2019-JUL
3)	Applicant: UV N. ID NO. 70030251 Association: PH		4)	Applicant Address: 12 BATNMORE CRESCENT STANMORE KWA-ZULU NATAL 4068
5)	Existing Licence ID NO. NOT APP	• Holder: NOT APPLICABLE LICABLE	6)	Existing Licence Holder Address: NOT APPLICABLE
7)	Type of applicat	ion: NEW OPERATING LICENCE	8)	Operating Licence Number: 1267165
9)	Vehicle Type: MI	NIBUS	10)	1 X 15 (SEATED) + 0 (STANDING)
11)	Region: GREAT	ER NORTH		
12.1	FROM PHOENIX PHOENIX HIGHW PASSENGERS, L UP PASSENGER RIGHT TO WHITE	IAY, PICK UP PASSENGERS, RIGHT TO LONG BURY, PICK UF EFT TO FERNHAM DRIE, PICK UP PASSENGERS INTO INDUS S, RIGHT TO ABERDARE DRIVE PICK UP PASSENGERS RIGH E HOUSE AND RETURN TO PHOENIX ON THE SAME ROUTE.	P PASSE STRIAL F	FT TO LONGCROFT ROAD, PICK UP PASSENGERS, RIGHT TO NGERS, CROSS PHOENIX HIGHWAY TO LENHAM DRIVE PICK UP YARK DRIVE PICK UP PASSENGERS LEFT TO HUNSLET DRIVE PICK HOENIX HIGHWAY, PICK UP PASSENGERS TO HILLHEAD DRIVE
12.2	FROM PHOEMIX RIDGECRORT DI PASSENGERS, L CENTRE INTO R RISEGATE DRIVI STONEBRIDGE I PLAZA TAXI RAN	RIVE PICK UP PASSENGERS, RIGHT TO LONGBURRY DRIVE EFT TO EASTBURY DRIVE PICK UP PASSENGERS, RIGHT TO 103 LEFT INTO PHOENIX HIGHWAY, LEFT TO GREENBURY D E, LEFT TO STONEBRIDGE DRIVE AGAIN, RIGHT TO GREENE RIVE, LEFT TO ACARA STREET, LEFT TO STONEBRIDGE DR K NO86.	PICK UF O WHITE RIVE, LE BURY DF RIVE, LEF	GHT TO PHOENIX HIGHWAY PICK UP PASSENGERS, RIGHT TO PASSENGERS, LEFT TO CROFTBURY DRIVE PICK UP HOUSE SHOPPING CENTRE. FROM WHITE HOUSE SHOPPING FT TO DALEVIEW DRIVE, LEFT TO STONEBRIDGE DRIVE, LEFT TO IVE, LEFT TO TOWER ROAD, LEFT TO CARDINAL ROAD, RIGHT TO FT TO PHOENIX HIGHWAY, RIGHT TO PANDORA INTO PHOENIX
12.3	FROM PHOENIX PASSENGERS, II UP PASSENGER INDUTRIAL PARH LEFT TO CRANB	S AND RETURN AT THE CLINIC, PICK UP PASSENGERS, LEF K PICK UP PASSENGERS RIGHT TO PHOENIX HIGHWAY PICK	DFT PICH STONE T TO FE UP PAS DRIVE,	DRIVE, PICK UP PASSENGERS, LEFT TO BROOKSTONE DRIVE PICK RNHAM DRIVE PICK UP PASSENGERS, LEFT TO PHOENIX SSENGERS LEFT TO CLAYFIELD DRIVE PICK UP PASSENGERS, LEFT TO REDBURY DRIVE, LEFT TO RUSTON PLACE PICK UP
12.4	FROM PHOENIX RIGHT TO J G CI PASSENGERS, L UP PASSENGERS, L UP PASSENGERS, L ESLEEN CRESCI LEFT TO WESTH PASSENGERS R KWAMAMBA STC PICK UP PASSEI LEFT TO HEXAM	HAMPION DRIVE PICK UP PASSENGERS, RIGHT TO BRAISFO LEFT TO RUEFORD AVENUE PICK UP PASSENGERS, LEFT TO S, LEFT TO NORTHCROFT AVENUE PICK UP PASSENGERS I PASSENGERS, RIGHT TO ESLEEN CRESCENT PICK UP PASS ENT PICK UP PASSENGERS RIGHT TO RUFFLEEN ROAD PIC AM DRIVE, PICK UP PASSENGERS RIGHT TO HEXHAM ROAD IGHT TO CHIPPENHAM ROAD PICK UP PASSENGERS RIGHT DRES ON WESTHAM ROAD, PICK UP PASSENGERS LEFT TO VGERS RIGH TO TOTTENHAM PLACE, PICK UP PASSENGERS	RD AVE SUNFC EFT TO ENGERS K UP PA), PICK I TO WES HEXHAI S LEFT 1) LENHA	STHAM ROAD PICK UP PASSENGERS AND TURN BACK AT # ROAD, PICK UP PASSENGERS LEFT TO BROOKSFERN ROAD, "O HEXHAM, LEFT TO TWICKENHAM PLACE PICK UP PASSENGERS M PICK UP PASSENGERS RIGHT TO JG CHAMPION DRIVE PICK UP
12.5	FROM PHOENIX LEFT TO HANNA PASSENGERS, L DRIVE PICK UP F CANEHAVEN DR	FORD DRIVE PICK UP PASSENGERS, RIGHT TO CANEHAVEN EFT TO PALMVIEW DRIVE PICK UP PASSENGERS, RIGHT TO	P PASSE N DRIVE) TRENA GERS RIO CK UP P	
12.6	FROM PHOENIX UP PASSENGER DRIVE PICK UP F HANNAFORD DR LEFT TO CARDH TO TENANCE PA PASSENGERS, F PICK UP PASSET	S RIGHT TO CHARTFORD DRIVE PCICK UP PASSENGERS, R PASSENGERS, RIGHT TO ALLENFORD DRIVE PICK UP PASSE IVE PICK UP PASSENGERS, LEFT TO CANEHAVEN DRIVE PI AM DRIVE AND RETURN ON CARDHAM DRIVE TO JOIN CRES RK DRIVE PICK UP PASSENGERS, RIGHT TO CENTRAL PAR	IGHT TC ENGERS CK UP P STBROO K DRIVE F TO BRO S, RIGH	ASSENGERS, INTO BROOKDALE DRIVE PICKUP PASSENGERS, K DRIVE, LEFT TO PALMVIEW DRIVE PICK UP PASSENGERS LEFT PICKUP PASSENGERS, RIGHT TOPALMVIEW DRIVE PICKUP OOKDALE DRIVE PICK UP PASSENGERS TO CANEHAVEN DRIVE IT TO PHOENIX HIGHWAY, PICK UP PASSENGERS, LEFT TO
12.7	FROM PHOENIX HIGHWAY PICK (RUDMORE DRIV LEFT TO JG CHA PASSENGERS, L	JP PASSENGERS, LEFT TO STANMORE DRIVE PICK UP PASS E PICK UP PASSENGERS, LEFT TO FORESTHAVEN DRIVE PI MPION PICK UP PASSENGERS, LEFT TO CANEHAVEN DRIVE LEFT TO CANEHAVEN DRIVE PICK UP PASSENGERS, LEFT TO PASSENGERS, RIGHT TO PHOENIX HIGHWAY, PICK UP PASS	SENGER CK UP P E PICK U D FORES	TO PARTHENON PICK UP PASSENGERS, RIGHT TO PHOENIX S, LEFT TO GROVE END DRIVE PICK UP PASSENGERS, LEFT TO ASSENGERS, RIGHT TO VIEWHAVEN DRIVE PICK UP PASSENGERS P PASSENGERS, LEFT TO FOREST HAVEN DRIVE PICK UP ST HAVEN DRIVE PICK UP PASSENGERS, RIGHT TO HANNAFORD S, LEFT TO LONGCROFT, RIGHT TO PANDORA ROAD TO PHOENIX

		transport Department: Transport Province of KwaZulu-Nata	1	GAZETTE LGKZNG15-2019-JUL REGION: ALL
12.8	FROM PHOENIX WHITEHOUSE P LEFT TO M27 (JA PHOENIX TO VE FROM PHOENIX PASSENGERS R UP PASSENGERS STREET TAXI RA RETURN ROUTE	ICK UP POINT, PICK UP PASSENGERS IBU NGCOBO DRIVE) INTO IRELAND S RULAM (ALTERNATIVE ROUTE) TAXI RANK NO.86 PICK UP PASSENGI IGHT TO INDUSTRIAL PARK PICK UP F S, LEFT TO JG CHAMPION DRIVE PICH NK IN VERULAM. STREET TAXI RANK IN VERULAM, INT	HIGHWAY PCIK UP PASSENGER, TO RANK NO103 CONTINUE TO MT EDGECOMBE PICK UP POINT P TREET VERULAM AND RETURN ON THE SAME ROI ERS LEFT TO PEGASUS STREET PICK UP PASSENG ASSENGERS, RIGHT TO FERNHAM DRIVE PICK UF & UP PASSENGERS, LEFT TO RI02 (GOPALAL HURE O M27 (JABU NGCOBO) RIGHT TO OLD MAIN ROAD	ICK UP PASSENGERS CONTINUE ON R103, JTE. BERS LEFT TO PHOENIX HIGHWAY PCIK UP PASSENGERS, LEFT TO LENHAM DRIVE PICK JANS) RIGHT TO M27, LEFT RO IRELNAD
12.9	FROM PHOENIX PARTHENON PIO	CK UP PASSENGERS RIGHT TO PHOE	PICK UP PASSENGERS LEFT TO PANDORA STREE NIX HIGHWAY PICK UP PASSENGERS RIGHT TO RO OMBE AND RETURN TO PHOENIX PLAZA TAXI RAN	2, LEFT TO SIPHOSETHU ROAD, LEFT TO
12.10	FROM PHOENIX PARTHENON PIO FLANDERS DRIV LEFT TO A B XUU RANK 39 IN DUR FROM BRAMFIS RANK 57 IN DUR	CK UP PASSENGERS, RIGHT TOPHOE (F., INTO M41, RIGHT INTO BRAMFISHE MA STREET INTO RANK NO79 IN DURI (BAN) HER ROAD LEFT TO GREY STREET LE (BAN) YERERE AVENUE RIGHT TO MARKET	PICK UP PASSENGERS, LEFT TO PANDORA STREE NIX HIGHWAY PICK UP PASSENGERS, RIGHT TO R ER ROAD, LEFT TO SOLDIERS WAY LEFT TO DENNI 3AN. EFT TO PRINCE EDWARD STREET TO RANK NO39 II ROAD RIGHT TO JOHANNES NKOSI STREET TO RA	02, LEFT TO SIPHOSETHU ROAD, LEFT TO S HURLEY STREET, LEFT TO INGCUCE STREET N DURBAN AND RETURN TO PHOENIX.

FROM BRAMFISHER ROAD INTO DAVID WEBSTER STREET RIGHT TO JULIUS NYERERE AVENUE, RIGHT TO MARKET ROAD TAXI RANKN@50 AND RETURN TO PHOENIX.

		transport Department: Transport Province of KwaZulu-Natal		GAZETTE LGKZNG15-2019-JUL REGION: ALL
1)	Application Nur	nber: APP0113218	2)	Gazette Number: LGKZNG15-2019-JUL
3)	Applicant: MG S ID NO. 89022456 Association: IN		4)	Applicant Address: P.O BOX 1595 DUNDEE 3000
5)	Existing Licence ID NO. 83030955	e Holder: FP SITHOLE 541082	6)	Existing Licence Holder Address: P O BOX 1595 DUNDEE KWAZULU-NATAL
-	Type of applicat	tion: NORMAL TRANSFER	0)	3000 Operating Licence Number: LGKZN0103000041
7)			8)	
9)	Vehicle Type: M		10)	1 X 14 (SEATED) + 0 (STANDING)
11)	Region: AMAJU	ВА		
12.1	2202BQ2207BP10054548 - DANNHAUSER TO DUNDEE FROM DANNHAUSER TAXI RANK PASS STEELDRIFT ROAD PASS HATTINGSPRUIT ENTER DUNDEE ON KARELS ROAD TO DUNDEE TAXI RANK AND RETURN.			
12.2	FROM DANNHAU	0054551 - DANNHAUSER TO NEWCASTLE JSER TAXI PROCEED ENTER N11, TURN RIGHT PAS I RANK AND RETURN.	S BALLENGEICH	PASS KILBARCHEN TURN LEFT, PROCEED ENTER ON ALLEN
12.3		0054576 - ANNIVILLE TO DANNHAUSER ED TAX RANK AT ANNIVILLE RIGHT INTO HILLTOP F	ARM, RIGHT INTO) STEELFIELD AND PROCEED TO DANNHAUSER TAXI RANK AND

		transport		
2		transport Department:		GAZETTE
24		Transport		LGKZNG15-2019-JUL
	SALE SALE	Province of KwaZulu-Natal		REGION: ALL
1)	Application Nur	nber: APP0113236	2)	Gazette Number: LGKZNG15-2019-JUL
3)	Applicant: JM S ID NO. 59110806		4)	Applicant Address: PO BOX 1894
		MALAKHE TAXI OWNERS ASSOCIATION		MARGATE 4275
5)	Existing Licence ID NO. 59102557	e Holder: PT SILANGWE 735081	6)	Existing Licence Holder Address: PO BOX 1894 MARGATE 4275
7)	Type of applicat	tion: DECEASED TRANSFER AND NEW OPERATING CONVERSION	8)	Operating Licence Number: 1367029
9)	Vehicle Type: M		10)	1 X 15 (SEATED) + 0 (STANDING)
11)	Region: UGU-O	GWINI 0055114 - GAMALAKHE TO PORT SHEPSTONE VIA SHELLY B		
12.1				
	PROCEED TO R SHEPSTONE ST LEFT ONTO MB/ ROAD,TURN RIC	620, TURN RIGHT ONTO R012, TURN LEFT ONTO BAZLEY ST REET AND BACK, TURN LEFT ONTO RYDER STREET, TURN NNGO VALLEY AND BACK, TURN LEFT ONTO ALBERVILLE R0 HT ONTO N2 AND BACK TO R102, TURN LEFT ONTO MAIN H	REET, TU LEFT ON DAD, TUF IARDING	JSING KNOX GORE ROAD, TURN LEFT ONTO MARINE DRIVE, JSIN RIGHT ONTO REYNOLD STREET, TURN LEFT ONTO DENNIS TO BAZLEY STREET, TURN LEFT ONTO REYNOLD STREET, TURN RN LEFT ONTO UMZIMKHULU SUGAR MILL ROAD /OLD DURBAN THROUGH ESCOMBE STREET, TURN RIGHT ONTO REYNOLD DNTO R620 BACK TO GAMALAKHE USING THE ROUTE MENTIONED
	STOPPING POIL	NTS.		
	PASSENGERS II DRIVE IN NASH SHEPSTONE PR SCHOOL, PORT SHEPSTONE PR PRIMARY, MERL APPROVED.	N THE FOLLOWING AREA:- ST MICHAELS, SURF BAY, MYOLA SERVICE STATION, ESAVIDI TECHNICAL COLLEGE, ZEBRA-I OVINCIAL HOSPITAL, PORT SHEPSTONE POST OFFICE SHC SHEPSTONE JUNIOR PRIMARY, PORT SHEPSTONE SENIOF IMARY, PORT SHEPSTONE SECONDARY SCHOOL, JAI HIND EWOOD SECONDARY, MARBURG SECONDARY, MERLEWO	A, BEAXH MBANGO DPRITE C R PRIMAR U PRIMA OD PRIM	HECKERS, O.K. FURNITURE STORE, PORT SHEPSTONE HIGH Y, SUID-NATAL HOERSKOOL, SUID-NATAL PRIMERE SKOOL, PORT RY, R.A. ENGAR PRIMARY, MARBURG PRIMARY, MERLEWOOD ARY AND MERLEWOOD PRE-PRIMARY SCHOOL. DECISION:
12.2	2206EX22067A0	0056412 - GAMALAKHE TO PORT SHEPSTONE ROUTE DESC	RIPTION	
	ROAD TO ESCO RIGHT ONTO NZ ROAD, PROCEE LOCK ROAD, TU BUSHVALE ROA LEFT ONTO BUS FOLLOWING AR ZEBRA / MBANG SHEPSTONE HC BEACH TERMIN GARAGE, ENGIN CHECKERS, CH HOSPITAL, MAR KWAMALANDEL	MBE STREET, TURN RIGHT ONTO AIKEN STREET, TURN LEI /R102, TURN LEFT ONTO R620, TURN LEFT ONTO MARINE D D ONTO WARTSKI DRIVE, PROCEED TO ROOSEVELDT ROA RN ONTO LOUIS BOTH AVENUE, TURN LEFT ONTO LINKS R D OR FROM BOBBY LOCK ROAD TURN RIGHT TO LINKS RO SHVALE ROAD TO GAMALAKHE OR BACK TO PORT SHEPST EAS:- GAMALAKHE TOWNSHIP, INKULU, QINABOUT, ESIGEL O VALLEY, OGWINI REGIONAL OFFICE, NASH SERVICE STA SPITAL, PICK 'N PAY, PORT SHEPSTONE POST OFFICE, O. US, MYOLA, SURF BAY, ST MICHAEL'S SHELLY BEACH, ESK IE GARAGE, SPAR SUPERMARKET, MANABA, ENKONGWEN ECKERS, MARGATE POLICE STATION, PICK 'N PAY, VILLAGE GATE PRE-PRIMARY, MARGATE PRIMARY, MARGATE AIRPO A, MARGATE EXTENSION 3&7.	FT ONTO DRIVE, TU D, TURN OAD, PRI AD, TURN ONE. STO DLENI, KV TION, PC C. FURNIT OM, IVUN I, MARGA E OF HAP	N LEFT TO TEDDER ROAD, PROCEED TO ALEXANDER ROAD, TURN OPPING POINTS: PICK UP AND DROP OF PASSENGERS FROM THE VAXABA, EMQOLOMBENI, MARBURG, PORT SHEPSTONE TOWN,
12.3				
12.4	HARDING ROAD MBANGO VALLE SHEPSTONE ST ONTO R102, TUI STOPPING POIN IMKULU, QINAB FOLLOWING AR MARBURG SEC PORT SHEPSTC HOERSKOOL. P FURNITURE, SH	/ N2 AND BACK, TURN LEFT ONTO UMZIMKHULU SUGAR MI Y ROAD AND BACK, TURN RIGHT ONTO ALBERSVILLE ROAI REET, PROCEED TO MARINE DRIVE AND BACK, TURN RIGH RN LEFT ONTO R102, TURN LEFT ONTO AIKEN STREET AND ITS: GAMALAKHE - MARGATE TAXI OWNERS ASSOCIATION: DUT, ESIGEDLENI, EMQOLOMBENIAND THEMBALIHLE FULL EA: IZOTSHA, EMNQAMULEZWENI, SKOGHEIM, MARBURG I DNDARY, MELERWOOD SECONDARY, MERLEYWOOD PRIM/ NE PRIMARY, JAI HINDU PRIMARY, PORT SHEPSTONE SEC	LL ROAD, D, PROCE T ONTO I TURN LE S TAXIS T OF PASS BATES AI ARY, MEF ONDARY IE HIGH S	IRANSPORT PASSENGERS FROM GAMALAKHE TOWNSHIP, ENGERS PICKING AND DROPPING OF PASSENGERS IN THE ND PORT SHEPSTONE TOWN, PICK AND DROP OFF LEARNERS AT RLEWOOD PRE-PRIMARY, MARBURG PRIMARY, R.A ENGAR PRIMAR , PORT SHEPSTONE JUNIOR AND SENIOR PRIMARY, SUID-NATAL SCHOOL, PICK 'N PAY, PORT SHEPSTONE POST OFFICE, O.K.
		ALAKHE TAXI OWNERS ASSOCIATION TAXIS FROM THEIR		
	MARGATE USIN ALEXANDER RC ROAD, PROCEE LEFT ONTO BAZ STREET, AND B. STREET, TURN ROAD, TURN RI THE SAME ROU PASSENGERS F CHECKERS, MA MARGATE AIRP EZINYOWINI, KC SERVICE STATI N'PAY, PORT SF SENIOR PRIMAF JAIHINDU, MARE	G MARINE DRIVE, TURN RIGHT ONTO ERAMUS ROAD, PRO AD, TURN RIGHT ONTO TEDDER STREET, PROCEED TO LO D TO ROOSEVELDT STREET, WARSTKI DRIVE, TURN LEFT C LEY STREET, TURN RIGHT ONTO CONNER STREET, TURN I ACK TO RYDER STREET, TURN RIGHT ONTO ESCOMBE STF LEFT ONTO MBANUO VALLEY ROAD AND BACK, TURN LEFT GHT ONTO N2 AND BACK. TURN LEFT ONTO MAIN HARDING TE AS MENTIONED ABOVE. STOPPING POINTS: OUR TAXIS ROM THE FOLLOWING AREAS: CHECKERS, PRIDE AND PRI RIGATE SPORTS SCHOOL, MARGATE PRE - PRIMARY, VILLA ORT, EZIMSIMBINI, /LUSTRE PLATINU, KWAMALANDELA, KW MITI, ST MICHAEL'S, SURF BAY, ESKOM, SHELLY BEACH, M DN, PORT SHEPSTONE/ESYIDI TECHNICAL COLLEGE, DUWI IEPSTONE HIGH SCHOOL, PORT SHEPSTONE PROVINCIAL I Y, SUID NATAL HOER SKOOL, PORT SHEPSTONE SENIOR F	CEED TO UIS BOTH DNTO R62 LEFT ON REET, TUI ONTO AI ROAD, F ROAD, F FROM OU DE, MAR(GE OF H, AGXAGX YOLA, BE NI REGIC HOSPITA PRIMARY RE/PRIMA	WARSTKI DRIVE, ROOSEVELDT STREET, TURN RIGHT ONTO 4A AVENUE, LINKS ROAD, BOBBY LOCK AND BACK TO PETER 10, PROCEED TO MARINE DRIVE, TURN RIGHT ONTO R102, TURN TO REYNOLD STREET, TURN LEFT ONTO DENNIS SHEPSTONE RN LEFT ONTO ROBINSON STREET, TURN LEFT ONTO REYNOLD BERSVILLE ROAD, TURN LEFT ONTO UNZIMKHULU/OLD DURBAN ROCEED TO ESCOMBE STREET, RETURN TO MARGATE USING JR PICK UP POINTS IN MARGATE PICK UP AND DROP OFF GATE TOWN, MARGATE POLICE STATION, PICK 'N PAY, SHOPRITE APPINESS, MARGATE PRIVATE HOSPITAL, EXTENSION%7,



FROM GAMALAKHE TOWNSHIP OUR TAXIS PROCEED ONTO LAMALIA STRAIGHT TO ST MICHAEL'S, TURN LEFT ONTO MARINE DRIVE, PAST SURF BAY, ESKOM, SHELLY BEACH AND BACK STILL USING MARINE DRIVE, TURN LEFT INTO MARGATE TOWN, TURN RIGHT ONTO ERASMUS ROAD, PROCEED TO WARSTKI DRIVE ONTO ROOSEVELDT STREET PICKING UP AND DROPPING OF PASSENGERS, PROCEED ONTO TEDDER STREET, ACROSS BOBBY LOCK AND BACK, USING THE SAME ROUTE AS MENTIONED - ABOVE BACK TO GAMALAKHE TOWNSHIP.STOPPING POINTS: MARGATE - GAMALKHE ASSOCIATION'S TAXIS PICK UP AND DROP OFF PASSENGERS FROM GAMALAKHE TOWNSHIP, INKULU, THEMBALIHLE, EMQOLOMBENI, ENSAMUWINI, QIMAABOUT, ESIGEDLENI, KWAXABA, ST MICHAELS, SHELLY BEACH, IVUNGU EZINYONINI, MANABA, ENKONGWENI, MARGATEIN TOWN, VILLAGE OF HAPPINESS, MARGATE PRIVATE HOSPITAL, MARGATE SPORT SCHOOL, MARGATE PRE-PRIMARY, MARGATE PRIMARY, SOUTH COAST ACADEMY, AND EZINSIMBINI, LUSTRE PLATING OR VIA ZOTSHA USING BUSHYVALE ROAD ZOTSHA, TURN RIGHT ONTO R9, IE SHELLY BEACH, JOIN MARINE DRIVE TO MARGATE.

		transport Department: Transport Province of KwaZulu-Natal		GAZETTE LGKZNG15-2019-JUL REGION: ALL
1)	Application Nun	nber: APP0113240	2)	Gazette Number: LGKZNG15-2019-JUL
3)	Applicant: KHA ID NO. 84011157 Association: NO	722086	4)	Applicant Address: P.O BOX 977 PAULPIETERSBURG 3180
5)	Existing Licence ID NO. NOT APF	e Holder: NOT APPLICABLE PLICABLE	6)	Existing Licence Holder Address: NOT APPLICABLE
7)	Type of applicat	tion: NEW OPERATING LICENCE	8)	Operating Licence Number: NOTAVAILABLE
9)	Vehicle Type: O	THER	10)	1 X 0 (SEATED)
11)	Region: UTHUK	ELA		
12.1	D1347 BILANYOI THE STARTING 1101 AND TAKES TAKE 2 KIDS AN 1111AND TAKE2 HOUSE NUMBEF GOES STRAIGH TURNS LEFT TO WHEN YOU PAS KIDS AND TURN TOWARDS THE INTO COMMONE	S2 KIDS THE DRIVE STRAIGHT AND TAKE 1 KID AT SE D THEN TURN RIGHT TO HOUSE NUMBER 984 TO TA KIDS THEN TAKE RIGHT TOWARDS MANGOSUTHU ' R 894 AND THEN MAKE A U TURN BACK ONTO THE M T AND THEN TURNS RIGHT INTO R33 TOWARDS EDU EDUMBE LOCATION AND GETS TO HOUSE NUMBER S THROUGH EMBIZO THEN TURN LEFT TO HOUSE N RIGHT AND TAKE1 KID AT HOUSE NUMBER 1153 THE LUTHELA CHURCH A THEN TURN RIGHT AND TURN L	ECTION D HOUSI KE 1 KID AND TH VILLAGE AND TA AIN ROAD THEN MBE LOCATION 591 TO TAKE 2 F UMBER991 TO T EN DRIVE STRAI LEFT TOWARDS KWASHUKU SE	KING UP AT KWAHLATSHWAYO KIDS AT SECTION C HOUSE NUMBE E NUMBER 953 AND THEN TURN LEFT TO HOUSE NUMBER 993 AND IE TURN LEFT TOWARDS THE PETROL STATION AT HOUSE NUMBER VALE RIGHT AGAIN INTO MANGOSUTHU VILLAGE AND TAKE? KIDS AT I TAKE RIGHT INTO F271.TOWARDS EDUMBE TOWN WHERE IT THEN TAKES LEFT TOWARDS THE CHC HOSPITAL THERE AFTER KIDS TO AND THERE AFTER GOES TO HOUSE NUMBER 843 X KIDS TAKE 1 THEN TURN RIGHT INTO HOUSE NUMBER 1010 TO TAKE 2 GHT AT HOUSE NUMBER 1162 TAKE 2 KIDS AND TAKE RIGHT AGAIN F33 AND TURN LEFT INTO R33 GO STRAIGHT AND TAKE RIGHT CONDARY SCHOOL WHERE I PARK AND WAIT FOR THE SCHOOL GATE AND FOLLOW THE SAME ROUTE BACK.

No. 2105 179

*		transport		
2		transport Department:		GAZETTE
		Transport		LGKZNG15-2019-JUL
	ASSESSMENTE SALVE	Province of KwaZulu-Natal		REGION: ALL
1)	Application Nur	nber: APP0113242	2)	Gazette Number: LGKZNG15-2019-JUL
3)	Applicant: TC M ID NO. 6807225 Association: M		4)	Applicant Address: PO BOX 149 HIBBERDENE KWA ZULU NATAL
5)	Existing Licenc ID NO. NOT APP	e Holder: NOT APPLICABLE PLICABLE	6)	4220 Existing Licence Holder Address: NOT APPLICABLE
7)	Type of applica	tion: NEW OPERATING LICENCE	8)	Operating Licence Number: NOTAVAILABLE
9)	Vehicle Type: M	INIBUS	10)	1 X 15 (SEATED) + 0 (STANDING)
11)	Region: UGU-O	GWINI		
12.1	22064C21004R1	0049099 - MTWALUME TO DURBAN METRO		
	MOORE ROAD (T INTO ETNA LANE	NG THE N2, INTO M4 (ALBERT LUTHULI FREEWAY), LEFT INTO AND PROCEED TO AN APPROVED TAXI RANK AT THE CORNER OF
	STREET, RIGHT			ONGATE ROAD, LEFT INTO WARWICK AVENUE, RIGHT INTO ALICE LUTHULI FREEWAY) ALONG THE M4, INTO THE M2 AND PROCEED AS
12.2	22064C2100HE0	0049100 - MTWALUME TO PORT SHEPSTONE		
	RANK (DROP AN		MAIN ROAD, TURN I	SHEPSTONE AND HIBBERDENE) LEFT INTO HIBBERDENE SPAR TAXI RIGHT INTO BAISLY STREET, RIGHT INTO CONNOR STREET, LEFT IT SHEPSTONE TAXI RANK.
	ALONG MAIN RO	DAD, RIGHT INTO ANGLICAN CHURCH ROAD, LEF	FT INTO NELSON M	IANDELA AVENUE, RIGHT INTO PORT SHEPSTONE TAXI RANK.
	OR ALONG MARBUI	RGH ROAD INTO INDUSTRIAL AREA, DROP AND I	PICK AND RETURN	INTO PORT SHEPSTONE TAXI RANK ALONG THE SAME ROUTE.
	AND INTO ISIPO			KEN STREET LEFT INTO DURBAN OLD MAIN ROAD TO HIBBERDENE T AT TURTON INTO MTWALUME TAXI RANK.
		OFU ROAD TO MABHELENI SHAYA MOYA TAXI RA	ANK, DROP AND PIC	CK UP, AND RETURN TO MTWALUME TAXI RANK.
		, LEFT INTO CONNOR STREET ALONG RIGHT IN		RIGHT INTO PORT SHEPSTONE OLD MAIN ROAD, RIGHT INTO SET INTO PORT SHEPSTONE TAXI RANK AND RETURN ALONG SAME
12.3	22064C22063U0	0047688 - 1.7 FROM MTWALUME TAXI RANK TO L	JMZUMBE	
		ID DROP BACK TO MORRISONS CLINIC TAXI RAN		FT TURN MSWILILI 19946, ALONG RETURN FROM KWAHLONGWA I INTO ETSHENI 1950 PICK AND DROP ALONG KWAHLONGWA TRIBAL
	ALONG KWAHLO	O CONNOR STREET ALONG RIGHT TURN TO RE		TONE OLD MAIN ROAD RIGHT TURN INTO BAISLY STREET ALONG ONG LEFT TURN TO PORT SHEPSTONE TAXI RANK.
	RETURN JOURN	IEY ROUTES AS ABOVE. ALL LOCAL ROUTES DROP	AND PICK UPS.	
12.4	22064C22063V0	0047687 - MTWALUME TO HIBBERDENE		
		JME TAXI RANK TO HIBBERDENE LEFT TURN INT /AY ALONG LEFT TURN INTO HIBBERDENE SPAR		IAIN ROAD, RIGHT TURN INTO MTWALUME STATION79 RIGHT TURN
12.5	22064C22066V1	0049101 - MTWALUME TO UMZINTO		
	INTO IFAFA BEA		TO N2 FREEWAY, AL	HT INTO MTWALUME STATION, NO79, LEFT INTO N2 FREEWAY, LEFT LONG N2, LEFT INTO PARK RYNIE AND PROCEED TO UMZINTO $\zeta_{\rm c}$
	FROM MTWALU	ME TAXI RANK LEFT INTO AND ALONG UMZINTO ROAD AND PROCEED RIGHT INTO UMZINTO TAX		LEFT INTO ESPERANZA MAIN ROAD TO UMZINTO, RIGHT INTO
	RIGHT INTO PAI PROCEED ALON	NG THE SAME ROUTE TO UMZINTO.	COTTBURGH HOSPI	ITAL, RIGHT TURN INTO SCOTTBURGH TAXI RANK, DROP OFF, AND
	INTO N2 FREEW	DAD, R104 FROM UMZINTO, LEFT INTO PARK RYI	MTWALUME WEST S	NTO N2 FREEWAY, LEFT INTO IFAFA BEACH, R84 DROP AND RETURN SIDE OF MTWALUME R9 LEFT INTO PORT SHESPTONE OLD MAIN
	FROM UMZINTC	TAXI RANK ALONG MAIN ROAD RIGHT TURN IN	TO HIBBERDENE OL	LD MAIN RIGHT INTO MTWALUME TAXI RANK.

		transport Department: Transport Province of KwaZulu-Nata	al	GAZETTE LGKZNG15-2019-JUL REGION: ALL
12.6	2206LS22066V10	047685 - MTWALUME TO UMZINTO		
	IFAFA BEACH NO) RIGHT TURN INTO MTWALUME STATION NO79,LEF FREEWAY ALONG LEFT TURN INTO PARK RYNIE U TURN INTO UMZINTO TAXI RANK.	
	-OR-			
	RIGHT INTO UMZ SCOTTBURGH H	ZINTO MAIN ROAD ALONG RIGHT TUP	NTO OLD MAIN ROAD ALONG LEFT TURN INTO ESF RN INTO UMZINTO TAXI RANK OR RIGHT TURN INTO URGH HOSPITAL RIGHT TURN INTO SCOTTBURGH TO UMZINTO TAXI RANK.	PARK RYNIE OLD MAIN ROAD ALONG
	BACK INTO N2 F	AD UMZINTO LEFT TURN INTO PARK	RYNIE ROAD RIGHT TURN INTO N2 FREEWAY ALOI RIGHT TURN ALONG MTWALUME79 LEFT TURN IN	
	-OR-			
	RETURN FROM U RANK.	JMZINTO TAXI RANK ALONG MAIN RO	DAD RIGHT TURN INTO HIBBERDENE OLD MAIN RO.	AD ALONG RIGHT TURNS MTWALUME TAXI
12.7	2206LS22067A10	047684 - MTWALUME TO PORT SHEP	STONE	
	DROP AND PICK	UP THEN TURN LEFT INTO PORT SH	ROAD PORT SHEPSTONE AND HIBBERDENE TURN EPSTONE OLD MAIN ROAD ALONG RIGHT TURN IN ALONG LEFT TURN INTO NELSON MANDELA AVENI	TO BAISLY STREET RIGHT TURN INTO CONNOR
	-OR-			
			IN CHURCH ROAD ALONG LEFT TURN INTO NELSO H ROAD INTO FACTORIES DROP AND PICK BACK IN	

		transport		GAZETTE
- Sh		Department: Transport		LGKZNG15-2019-JUL
4	AUSTRALIE SAUR	Province of KwaZulu-Natal		REGION: ALL
1)	Application Nun	nber: APP0113244	2)	Gazette Number: LGKZNG15-2019-JUL
	Applicant: TC M		4)	Applicant Address:
	ID NO. 68072257 Association: MT	WALUME TAXI ASSOCIATION		PO BOX 26010 HIBBERDENE KWA ZULU NATAL
	Existing Licence ID NO. NOT APF	e Holder: NOT APPLICABLE PLICABLE	6)	4220 Existing Licence Holder Address: NOT APPLICABLE
7)	Type of applicat	tion: NEW OPERATING LICENCE	8)	Operating Licence Number: NOTAVAILABLE
	Vehicle Type: M		10)	1 X 13 (SEATED) + 0 (STANDING)
11) 12.1	Region: UGU-O	GWINI 0049099 - MTWALUME TO DURBAN METRO		
12.1				
	MOORE ROAD C			G THE N2, INTO M4 (ALBERT LUTHULI FREEWAY), LEFT INTO ND PROCEED TO AN APPROVED TAXI RANK AT THE CORNER OF
	STREET, RIGHT			NGATE ROAD, LEFT INTO WARWICK AVENUE, RIGHT INTO ALICE UTHULI FREEWAY) ALONG THE M4, INTO THE M2 AND PROCEED AS
12.2		0049100 - MTWALUME TO PORT SHEPSTONE		
	RANK (DROP AN INTO REYNOLD		D, TURN R	HEPSTONE AND HIBBERDENE) LEFT INTO HIBBERDENE SPAR TAXI IGHT INTO BAISLY STREET, RIGHT INTO CONNOR STREET, LEFT SHEPSTONE TAXI RANK.
	OR ALONG MAIN RC OR	DAD, RIGHT INTO ANGLICAN CHURCH ROAD, LEFT INTO N	ELSON MA	NDELA AVENUE, RIGHT INTO PORT SHEPSTONE TAXI RANK.
		RGH ROAD INTO INDUSTRIAL AREA, DROP AND PICK AND	RETURN II	NTO PORT SHEPSTONE TAXI RANK ALONG THE SAME ROUTE.
	AND INTO ISIPO			EN STREET LEFT INTO DURBAN OLD MAIN ROAD TO HIBBERDENE AT TURTON INTO MTWALUME TAXI RANK.
		OFU ROAD TO MABHELENI SHAYA MOYA TAXI RANK, DROF	AND PIC	K UP, AND RETURN TO MTWALUME TAXI RANK.
		, LEFT INTO CONNOR STREET ALONG RIGHT INTO REYNC		GHT INTO PORT SHEPSTONE OLD MAIN ROAD, RIGHT INTO T INTO PORT SHEPSTONE TAXI RANK AND RETURN ALONG SAME
12.3	22064C22063U00	0047688 - 1.7 FROM MTWALUME TAXI RANK TO UMZUMBE		
	STORE PICK AN AUTHORITY TO	D DROP BACK TO MORRISONS CLINIC TAXI RANK D949 LE		TURN MSWILILI 1946, ALONG RETURN FROM KWAHLONGWA NTO ETSHENI 1950 PICK AND DROP ALONG KWAHLONGWA TRIBAL
	-OR- ALONG KWAHLO LEFT TURN INTO	ONGWA TRIBAL AUTHORITY ROAD RIGHT TURN INTO POR D CONNOR STREET ALONG RIGHT TURN TO REYNOLD ST	T SHEPST REET ALO	ONE OLD MAIN ROAD RIGHT TURN INTO BAISLY STREET ALONG NG LEFT TURN TO PORT SHEPSTONE TAXI RANK.
	RETURN JOURN	IEY ROUTES AS ABOVE. ALL LOCAL ROUTES DROP AND PICK	UPS.	
12.4	22064C22063V00	0047687 - MTWALUME TO HIBBERDENE		
		JME TAXI RANK TO HIBBERDENE LEFT TURN INTO UMZIN' AY ALONG LEFT TURN INTO HIBBERDENE SPAR TAXI RAN		AIN ROAD, RIGHT TURN INTO MTWALUME STATION79 RIGHT TURN
12.5	22064C22066V10	0049101 - MTWALUME TO UMZINTO		
	INTO IFAFA BEA		EWAY, AL	T INTO MTWALUME STATION, N079, LEFT INTO N2 FREEWAY, LEFT ONG №, LEFT INTO PARK RYNIE AND PROCEED TO UMZINTO
	FROM MTWALUI	ME TAXI RANK LEFT INTO AND ALONG UMZINTO OLD MAIN ROAD AND PROCEED RIGHT INTO UMZINTO TAXI RANK.	I ROAD, LE	EFT INTO ESPERANZA MAIN ROAD TO UMZINTO, RIGHT INTO
	RIGHT INTO PAR PROCEED ALON	IG THE SAME ROUTE TO UMZINTO.	GH HOSPIT	TAL, RIGHT TURN INTO SCOTTBURGH TAXI RANK, DROP OFF, AND
	INTO N2 FREEW	DAD, R104 FROM UMZINTO, LEFT INTO PARK RYNIE ROAD		ONZ FREEWAY, LEFT INTO IFAFA BEACH, 1824 DROP AND RETURN IDE OF MTWALUME 179 LEFT INTO PORT SHESPTONE OLD MAIN
		TAXI RANK ALONG MAIN ROAD RIGHT TURN INTO HIBBER	RDENE OL	D MAIN RIGHT INTO MTWALUME TAXI RANK.

		transport Department: Transport Province of KwaZulu-Nata	al	GAZETTE LGKZNG15-2019-JUL REGION: ALL
12.6	2206LS22066V10	047685 - MTWALUME TO UMZINTO		
	IFAFA BEACH NO) RIGHT TURN INTO MTWALUME STATION NO79,LEF FREEWAY ALONG LEFT TURN INTO PARK RYNIE U TURN INTO UMZINTO TAXI RANK.	
	-OR-			
	RIGHT INTO UMZ SCOTTBURGH H	ZINTO MAIN ROAD ALONG RIGHT TUP	NTO OLD MAIN ROAD ALONG LEFT TURN INTO ESF RN INTO UMZINTO TAXI RANK OR RIGHT TURN INTO URGH HOSPITAL RIGHT TURN INTO SCOTTBURGH TO UMZINTO TAXI RANK.	PARK RYNIE OLD MAIN ROAD ALONG
	BACK INTO N2 F	AD UMZINTO LEFT TURN INTO PARK	RYNIE ROAD RIGHT TURN INTO N2 FREEWAY ALOI RIGHT TURN ALONG MTWALUME79 LEFT TURN IN	
	-OR-			
	RETURN FROM U RANK.	JMZINTO TAXI RANK ALONG MAIN RO	DAD RIGHT TURN INTO HIBBERDENE OLD MAIN RO.	AD ALONG RIGHT TURNS MTWALUME TAXI
12.7	2206LS22067A10	047684 - MTWALUME TO PORT SHEP	STONE	
	DROP AND PICK	UP THEN TURN LEFT INTO PORT SH	ROAD PORT SHEPSTONE AND HIBBERDENE TURN EPSTONE OLD MAIN ROAD ALONG RIGHT TURN IN ALONG LEFT TURN INTO NELSON MANDELA AVENI	TO BAISLY STREET RIGHT TURN INTO CONNOR
	-OR-			
			IN CHURCH ROAD ALONG LEFT TURN INTO NELSO H ROAD INTO FACTORIES DROP AND PICK BACK IN	

		transport Department: Transport Province of KwaZulu-Natal		GAZETTE LGKZNG15-2019-JUL REGION: ALL
1)	Application Num	ber: APP0113247	2)	Gazette Number: LGKZNG15-2019-JUL
3)	Applicant: KHAY ID NO. 84011157 Association: NO	22086	4)	Applicant Address: P.O BOX 977 PAULPIETERSBURG 3180
5)	Existing Licence ID NO. NOT APPI	Holder: NOT APPLICABLE LICABLE	6)	Existing Licence Holder Address: NOT APPLICABLE
7)	Type of applicati	on: NEW OPERATING LICENCE	8)	Operating Licence Number: NOTAVAILABLE
9)	Vehicle Type: OT	HER	10)	1 X 0 (SEATED)
11)	Region: UTHUKE	LA		
12.1	D1347 BILANYON THE STARTING P AND TAKE 2 KIDS AND TAKE 2 KIDS AND 1124 AND TAKE 2 AT HOUSE NUMB GOES STRAIGHT TURNS LEFT TO WHEN YOU PASS KIDS AND TURN I TOWARDS THE L LEFT TOWARDS I KWASHUKU SEC	IS THE DRIVE STRAIGHT AND TAKE 1 KID AT SECTION THEN TURN RIGHT TO HOUSE NUMBER 999 TO TAK KIDS THEN TAKE RIGHT TOWARDS MANGOSUTHU V ER 815 AND THEN MAKE A U TURN BACK ONTO THE AND THEN TURNS RIGHT INTO R33 TOWARDS EDUM EDUMBE LOCATION AND GETS TO HOUSE NUMBER4 THROUGH EMBIZO THEN TURN LEFT TO HOUSE NU RIGHT AND TAKE1 KID AT HOUSE NUMBER501 THEN UTHELA CHURCH AND TAKE2 KIDS AT HOUSE NUMB R33 AND TURN LEFT INTO R33 GO STRAIGHT AND TA	N D HOUSE NUI E 1 KID AND TH IILLAGE AND T/ MAIN ROAD TH IBE LOCATION INBER510 TO T I DRIVE STRAIG IER 723 THEN T IKE RIGHT INTO THE SCHOOL T	UP KIDS AT KWAHLATSHWAYO SECTION C HOUSE NUMBERI200 MBER913 AND THEN TURN LEFT TO HOUSE NUMBER985 AND E TURN LEFT TOWARDS THE PETROL STATION AT HOUSE NUMBEF AKE RIGHT AGAIN INTO MANGOSUTHU VILLAGE AND TAKE KIDS IEN TAKE RIGHT INTO 12/1 TOWARDS EDUMBE TOWN WHERE IT THEN TAKE RIGHT INTO 12/1 TOWARDS EDUMBE TOWN WHERE IT THEN TAKES LEFT TOWARDS THE CHC HOSPITAL THEREAFTER KIDS TO AND THERE AFTER GOES TO HOUSE NUMBER495 3 KIDS 'AKE 1 THEN TURN RIGHT INTO HOUSE NUMBER50 TO TAKE 2 SHT AT HOUSE NUMBER610 TAKE 2 KIDS AND TAKE RIGHT AGAIN URN RIGHT AND TAKE1 KID AT HOUSE NUMBER765 AND TURN O COMMONDALE ROAD AND GO STRAIGHT AND TAKE LEFT INTO O BE DISMISSED AND TAKE THE KIDS FROM THE SCHOOL

		transport Department: Transport Province of KwaZulu-Natal		GAZETTE LGKZNG15-2019-JUL REGION: ALL
1)	Application Nur	nber: APP0113252	2)	Gazette Number: LGKZNG15-2019-JUL
3)	Applicant: KHA ID NO. 8401115 Association: NO		4)	Applicant Address: P.O BOX 977 PAULPIETERSBURG 3180
5)	Existing Licenc ID NO. NOT APF	e Holder: NOT APPLICABLE PLICABLE	6)	Existing Licence Holder Address: NOT APPLICABLE
7)	Type of applica	tion: NEW OPERATING LICENCE	8)	Operating Licence Number: NOTAVAILABLE
9)	Vehicle Type: O	THER	10)	1 X 0 (SEATED)
11)	Region: UTHUK	ELA		
12.1	KZPRERC2788896 - TSCHOLARS AND THEIR PERSONAL EFFECTS: HOUSE NUMBER 59 KRUGER, EDUMBE TOWN TO KWASHUKU SECONDARY SCHOOL THE STARTING POINT ADDRESS IS EDUMBE TOWN HOUSE NUMBER59 KRUGER THE TRANSPORT STARTS PICKING UP KIDS IN EDUMBE TOWN, HOUSE NUMBER 16 SMITH STREET AND TAKES3 KIDS AND TURNS TO THE LEFT AT MARK STREET TO TAKE2 KID AT HOUSE NUMBER 18 AND TAKES RIGHT TO 57 KRUGER TO TAKE4 KIDS AND TAKE LEFT INTO R33 AND THEN TAKES LEFT TOWARDS THE CHC HOSPITAL THEREAFTER TURNS LEFT TO EDUMBE LOCATION AND GETS TO HOUSE NUMBER455 TO TAKE 2 KIDS TO AND THERE AFTER GOES TO HOUSE NUMBER516 PICKS 3 KIDS WHEN YOU PASS THROUGH EMBIZO THEIN TURN LEFT TO HOUSE NUMBER450 TO TAKE 2 KIDS TO AND THERE AFTER GOES TO HOUSE NUMBER510 TO TAKE 2 KIDS AND TURN RIGHT AND TAKE1 KID AT HOUSE NUMBER4501 THEN DRIVE STRAIGHT AT HOUSE NUMBER270 TAKE 2 KIDS AND TAKE RIGHT AGAIN TOWARDS THE LUTHELA CHURCH AND TAKE2 KIDS AT HOUSE NUMBER501 THEN DRIVE STRAIGHT AT HOUSE NUMBER270 TAKE 2 KIDS AND TAKE RIGHT AGAIN TOWARDS THE LUTHELA CHURCH AND TAKE2 KIDS AT HOUSE NUMBER501 THEN DRIVE STRAIGHT AND TAKE 1 KID AT HOUSE NUMBER760 AND TURN LEFT TOWARDS R33 AND TURN LEFT INTO R33 GO STRAIGHT AND TAKE RIGHT INTO COMMONDALE ROAD AND GO STRAIGHT AND TAKE LEFT INTO KWASHUKU SECONDARY SCHOOL WHERE 1 PARK AND WAIT FOR THE SCHOOL TO BE DISMISSED AND TAKE THE KIDS FROM THE SCHOOL PARKING OUTSIDE THE GATE AND FOLLOW THE SAME ROUTE BACK.			

	transport Department: Transport Province of KwaZulu-Natal		GAZETTE LGKZNG15-2019-JUL REGION: ALL
1)	Application Number: APP0113262	2)	Gazette Number: LGKZNG15-2019-JUL
3)	Applicant: CCZ MALIMELA ID NO. 5809270829087 Association: NOT AVAILABLE	4)	Applicant Address: PO BOX 57 WARTBURG 3233
5)	Existing Licence Holder: NOT APPLICABLE ID NO. NOT APPLICABLE	6)	Existing Licence Holder Address: NOT APPLICABLE
7)	Type of application: NEW OPERATING LICENCE	8)	Operating Licence Number: 1286658
9)	Vehicle Type: BUS	10)	1 X 64 (SEATED) + 25 (STANDING)
11)	Region: UMGUNGUNDLOVU		
12.1	KZPRERC2789043 - NOMNGANGA LOCATION, INANDA TO EAST STREE FROM NOMNGANGA LOCATION AT INANDA, NEW HANOVER DISTNDA D2205 TURNING LEFT AT KHANYILE STORE, PASS MATHINSI BOUNDA PROCEEDING TO WARTBURG JOINING R614 PROCEEDING TOWARDS EAST STREET BUS RANK AND RETURN BACK ALONG THE SAME ROU	ALONG LDI017 RY STOP BRU' PIETERMARIT	Y KHANYILE STORE ALONG D22085 TO INKULULEKO AND ALONG YNSHILL, TURNING LEFT AT BRUYNSHILL AND JOINING L#23,

		transport Department: Transport Province of KwaZulu-Natal		GAZETTE LGKZNG15-2019-JUL REGION: ALL
1)	Application Nun	nber: APP0113272	2)	Gazette Number: LGKZNG15-2019-JUL
3)	Applicant: NG H ID NO. 64102856 Association: ZA		4)	Applicant Address: PO BOX 11036 UMZINTO 4200
5)	Existing Licence ID NO. NOT APF	e Holder: NOT APPLICABLE PLICABLE	6)	Existing Licence Holder Address: NOT APPLICABLE
7)	Type of applicat	tion: NEW OPERATING LICENCE	8)	Operating Licence Number: NOTAVAILABLE
9)	Vehicle Type: M		10)	1 X 15 (SEATED) + 0 (STANDING)
11)	Region: UGU-O	GWINI		
12.2	20018A22067A00053170 - KENTERTON TO HIGHFLATS FROM APPROVED TAXI RANK IN KENTERTON, RIGHT INTO AND ALONG R 612, TO HIGHFLATS TAXI RANK AND RETURN ALONG THE FORWARD ROUTE IN REVERSE 20018A22067A00053173 - KENTERTON TO IFAFA GATE FROM APPROVED TAXI RANK AT KENTERTON ALONG D180, PASS THROUGH MBIYANE, KWAMVUMBU AND KWA MHLONGO, TURN INTO D36, PASS THROUGH ENDLINI EBOVU AND ETIYENI (PICK UP AND SETTING DOWN IS SUBJECT TO CONDITION 5), PROCEED ALONG D336, TURN LEFT INTO R612, PROCEED TO IFAFA GATEAPPROVED TAXI RANK, OFF LOAD, LOAD, LOAD, AND RETURN ALONG THE FORWARD ROUTE IN REVERSE			
12.3			P729, PASSING TH	ROUGH BHOBHOBAO, MPONDO AND SIJAHILI, INTO AND ALONG
				ENTERTON TAXI RANK ALONG THE FORWARD ROUTE IN REVERSE
	REVERSE			TAXI RANK AND RETURN ALONG THE FORWARD, ROUTE IN
	FROM APPROVE REVERSE	ED TAXI RANK AT KENTERTON ALONG D307, INTO F	R612 TO UMZINTO	TAXI RANK AND RETURN ALONG THE, FORWARD ROUTE IN
12.4	2. FROM APPRO AND RETURN TO ALONG R102, LE MOORE ROAD, F INTO ALICE STR	D R612, LEFT INTO THE R102 AND PROCEED TO TH EFT INTO D188, RIGHT INTO N2 AND PROCEED DIRI RIGHT INTO WARWICK AVENUE AND PROCEED TO EET, RIGHT INTO MARKET STREET, PROCEED DIR	HE GJ CROOKS HO ECT TO DURBAN, RANK292/4 OFF N RECT INTO THE M	P TO THE R612 TO UMZINTO TAXI RANK (DROPPING OFF ONLY))SPITAL AT SCOTTSBURGH (DROPPING OFF ONLY), PROCEED ALONG THE NZ, WHICH BECOMES THE N4 FREEWAY, LEFT INTO VARWICK AVENUE AND RETURN ALONG WARWICK AVENUE, RIGHT , RETURN ALONG THE FORWARD ROUTE IN REVERSE.
12.5		0053965 - FROM ZAKHELE TAXI RANK TO POINT WI OR SETTING DOWN OF PASSENGERS EN ROUTE.	THIN THE PROVIN	ICE OF KZN ONLY.

		transport Department: Transport Province of KwaZulu-Natal		GAZETTE LGKZNG15-2019-JUL REGION: ALL
1)	Application Num	nber: APP0113278	2)	Gazette Number: LGKZNG15-2019-JUL
3)	Applicant: T HA ID NO. 76092858	DEBE	2) 4)	Applicant Address: P624 MABOPHA AVE UMLAZI 4031
5)	Existing Licence ID NO. 54041557	e Holder: DE HADEBE 752081	6)	Existing Licence Holder Address: P O BOX 36642 NTOKOZWENI KWA-ZULU NATAL 4089
7)	Type of applicat	tion: NORMAL TRANSFER	8)	Operating Licence Number: LGKZN1203001339
9)	Vehicle Type: M	INIBUS	10)	1 X 15 (SEATED) + 0 (STANDING)
11)	Region: NINGIZ	MU 2		
12.1	FROM Z RANK J RIGHT INTO 107 INTO MR60, RIG JOIN MAYIBUYE	159, RIGHT INTO SOUTH SPINAL RÓAD, TURN INTO (MR60), HT INTO ROAD 2103 U SECTION, TURN LEFT INTO ROAD 21 DRIVE AND PROCEED AS PER ROUTE 5.	, UMBUME	AD 2474 AND RETURN ALONG ROAD 2456, RIGHT INTO ROAD 2403, 3ULU ROAD TO Y SECTION PHILANI AREA AND RETURN, TURN LEFT T INTO MAYIBUYE DRIVE, TURN LEFT INTO GUM TREE CRESCENT,
12.2	2206QB21004R00049768 - UMLAZI SECTION Z TO DURBAN METRO FROM Z RANK JOIN MKHIWANE STREET, LEFT INTO MAYIBUYE DRIVE, TURN RIGHT INTO ROAD1603, TURN RIGHT INTO UMDLEBE ROAD, RIGHT INTO BANANA ROAD, LEFT JOIN UMDLEBE ROAD, RIGHT INTO ROAD 1603 INTO ROAD 1703, 1702, UNIT 17, TURN RIGHT, JOIN MANGOSUTHU HIGHWAY AND PROCEED AS PER ROUTE 5.			
12.3	FROM Z RANK, S	FO NGWENYA GROVE, TURN RIGHT INTO BOYI SIMELANE /	TURN RIG AVENUE,	HT INTO DINIZULU GROVE, TURN RIGHT INTO BHUBESI PLACE AA, LEFT INTO MUGABE ROAD, LEFT INTO SOUTH SPINAL ROAD AND
12.4	FROM Z RANK, S SECTION, SOUT LEFT INTO JEQE	'H SPINAL ROAD, TURN INTO BHAMBATHA STREET, TURN I E LN, TURN RIGHT INTO MAFUKUZELA STREET, TURN LEFT	NTO SHA INTO MS	AA AND RETURN RIGHT INTO SOUTH SPINAL ROAD TO CC KA CIRCLE (BB). TURN RIGHT INTO BHAMBATHA STREET, TURN QHOBOZA CRESCENT, TURN LEFT INTO MNYANDU ROAD, TURN LEFT INTO SOUTH SPINAL ROAD AND PROCEED AND PROCEED AS
12.5	2206QB21004R0	0049769 - UMLAZI SECTION Z TO DURBAN METRO		
	ROAD, TURN RIG TURN LEFT INTO JOIN M4 FREEW	GHT INTO ROAD 2403, INTO MAYIBUYE STREET, TURN LEF D ROAD 421 AND JOIN MANGOSUTHU HIGHWAY, V ROBOT,	T INTO PH PASS EZ RN LEFT II	NZANGAKHONA CLOSE AND RETURN RIGHT INTO SOUTH SPINAL IAMBILI ROAD, P SECTION, TURN RIGHT INTO MAYIBUYE DRIVE, IMBUZINI, PASS MSHIYENI HOSPITAL, PASS REUNION, JOIN 100, NTO FIELD STREET, TURN LEFT INTO PINE STREET, ALONG N REVERSE.
	ROAD, RIGHT IN INTO SARNIA RO	TOMANGOSUTHU HIGHWAY TO SOUTH COAST ROAD PAS	S WEMA,	HT INTO ROAD1603, INTOEPHRAIM MDALA INTO MAPHUMULO MOBENI, CLAIRWOOD, LEFT INTO EDWIN SWALES VCDRIVE RIGHT RWICK AVENUE, RIGHT INTO ALICE STREET, RIGHT INTO MARKET
				ING LEFT INTO EZIMBUZINI TAXI RANK OR PROCEED JOINING OLD OSI ALBERTLUTHULI FREEWAY AND PROCEED TO RANK101/50.
	5.4. FROM MANGOSUTHU HIGHWAY TURN LEFT INTO OFF RAMP "TO MSHIYENI HOSPITAL AND TURNING LEFT INTO AN ONRAMP TO MANGOSUTHU HIGHWAY INTO SOUTH COAST ROAD AND PROCEED TO THE M4 (INKOSI ALBERT LUTHULI FREEWAY). LEFT INTO MOORE ROAD OFF RAMP INTO WARWICK AVENUE, RIGHT INTO ALICE STREET, RIGHT INTO MARKET ROAD AND PROCEED TO RANK101/50 ON MARKET ROAD.			
	ALTERNATIVE			
	ROAD, INTO LEC		CE STREE	RACE, RIGHT INTO STANGER STREET, LEFT INTO ORDNANCE T, RIGHT INTO MARKET ROAD AND PROCEED TO RANK 101/50 ON SE.
				INTO ALICE STREET, RIGHT INTO GREYSTREET, RIGHT INTO ANK101 AND RETURN SUBSTANTIALLY ALONG THE SAME ROUTE IN

K		transport		0 A 3ETTE		
2		transport Department:		GAZETTE		
		Transport		LGKZNG15-2019-JUL		
	AND SALE SALE	Province of KwaZulu-Natal		REGION: ALL		
1)	Application Nur	nber: APP0113279	2)	Gazette Number: LGKZNG15-2019-JUL		
3)	Applicant: MN T ID NO. 28071552 Association: MA		4)	Applicant Address: P.O. BOX 3840 MANDENI		
5)	Existing Licence ID NO. NOT APP	e Holder: NOT APPLICABLE PLICABLE	6)	4490 Existing Licence Holder Address: NOT APPLICABLE		
7)	Type of applicat	tion: NEW OPERATING LICENCE	8)	Operating Licence Number: LGKZN0903000035		
9)	Vehicle Type: M	INIBUS	10)	1 X 15 (SEATED) + 0 (STANDING)		
11)	Region: ILEMBE					
12.1	2206WA2206W9	00047517 - MANDINI TAXI RANK TO NONGOMA				
	FROM MANDINI TAXI RANK USE THE OUTWARDS ROUTES AS STATED IN ROUTE2 ABOVE THEN ALONG R66 BECOMING KING DINIZULU HIGHWAY IN ULUNDI WHICH CHANGES BACK TO R66 AFTER PASSING ULUNDI, THEN IN NONGOMA STILL ALONG THE SAME ROUTE TURN LEFT INTO NONGOMA TAXI RANK.					
	REVERSE ROUT	ΓE.				
	FROM NONGON	IA TAXI RANK TURN RIGHT INTO R66 THEN PROCEED STRA	IGHT TO	THE STARTING POINT USING THE SAME FORWARD ROUTE.		
12.2	2206WA2202H11	10047518 - MANDINI TO EMPANGENI				
	FROM MANDINI TAXI RANK EITHER DRIVE ALONG ROAD NO.P459 THEN JOIN ROAD NO.258 TOWARDS R102 NORTHWARDS OR DRIVE ALONG ROAD NO.P459 BECOMING WHITE STREET AT ISITHEBE AND PROCEED ALONG AS DETAILED ABOVE IN ROUTEZ TOWARDS R102,AT EMPANGENI R102 BECOMING WHITH STREET AT ISITHEBE AND PROCEED ALONG AS DETAILED ABOVE IN ROUTEZ TOWARDS R102,AT EMPANGENI R102 BICOMES GRANTHAM HIGHWAY THEN TURN RIGHT TOWARDS FOURTH AVENUE CIRCLE THEN LEFT AND DRIVE ALONG TANNER ROAD THEN RIGHT INTO A DRIVE-WAY WHICH LEADS TO EMPANGENI TAXI RANK A AND FINALLY LEFT INTO A LONG DISTANCE TAXI RANK.					
	REVERSE ROUT	ſE.				
		ENI TAXI RANK JOIN TANNER ROAD THEN TURN LEFT AND D ROUTE TO DRIVE BACK TO THE STARTING POINT.	DRIVE IN	TO FOURTH AVENUE CIRCLE AND PROCEED ALONG 1802, USE THE		
12.3	2206WA1205GJ1	10047523 - MANDINI TO STANGER				
	FROM MANDINI BEACH IN STAN USING THE SAM	IGER TURN RIGHT INTO LINK STREET AND RIGHT AGAIN JO	D IN ROU OINING B	TE1 ABOVE THEN AT AN INTERSECTION OF R102 AND BLYTHEDALE ALCOMB STREET THEN LEFT INTO STANGER TAXI RANK. RETURN		
12.4	2206WA2206LS10047529 - MANDINI TAXI RANK TO DURBAN TAXI RANK FROM MANDINI TAXI RANK PROCEED ALONG AN OUTWARD ROAD FROM THE RANK THEN TURN RIGHT INTO ROAD NO.R59, DRIVE ALONG THEN TURN LEFT INTO ROAD NO.258 THEN PROCEED ONTO AN ON RAMP TO RIO2, TURN LEFT SOUTHWARDS ALONG RI02.AT STANGER TURN LEFT INTO BLYTHEDALE BEACH DRIVE ALONG R74 AND THEN JOIN INTO N2 FREEWAY. PROCEED ALONG N2 FREEWAY AND TURN LEFT AT UMHLANGA INTO M1 LEFT INTO M4, THEN PROCEED TOWARDS THE CITY CENTRE ALONG M4 AND TURN RIGHT INTO M17W ARGYLE ROAD THEN LEFT INTO R102 UMGENI ROAD. PROCEED ALONG AND TURN RIGHT INTO LEOPOLD STREET THEN LEFT MARKET ROAD AND THEN JOIN WILLIAMS ROAD. TURN RIGHT INTO SMITH STREET THEN RIGHT INTO WARWICK AVENUE. RIGHT INTO ALICE STREET AND THEN LEFT INTO ALBERT STREET AND PARK ON THE RIGHT INTO THE TEACHER'S CENTRE TAXI. RANK.					
	CLOETE JUNCT PROCEED ALON	TAXI RANK PROCEED AS STATED ABOVE IN ROUTE1.ALON ION TURN LEFT INTO N3 TOWARDS EAST THEN JOIN OLD D	DUTCH RO	NO.258 TURN RIGHT INTO N2 FREEWAY DRIVE ALONG AND AT E.B. DAD BECOMING ALICE STREET THEN RIGHT INTO MARKET ROAD ED ALONG WILLIAMS ROAD AND TURN RIGHT INTO SMIT STREET		
	PROCEED STRA	R'S CENTRE TAXI RANK EITHER RIGHT INTO UMGENI ROAD		GHT INTO LEOPOLD STREET AND JOIN CANONGATE ROAD THEN E FORWARD ROUTE AS STATED ABOVE OR DRIVE ALONG UMGENI		
12.5	FROM MANDINI	10047487 - MANDINI TAXI RANK TO MELMOTH TAXI RANK TAXI RANK USE THE OUTWARD ROUTES AS STATED IN RC RIGHT INTO VICTORIA STREET AND THEN TURN LEFT INTO		OVE THEN ALONG R66/ R34 MELMOTH BECOMING PIET RETIEF 'H TAXI RANK.		
		H TAXI RANK TURN RIGHT INTO VICTORIA STREET AND LEI O THE STARTING POINT USING THE SAME FORWARD ROUT		PIET RETIEF STREET BECOMING R66 PROCEED ALONG		
12.6	FROM MANDINI	0047489 - MANDINI TAXI RANK TO ULUNDI TAXI RANK TAXI RANK USE THE OUTWARD ROUTES AS STATED IN RC HIGHWAY IN ULUNDI TURN RIGHT INTO PRINCESS MAGOG		OVE THEN ALONG R66/ R34 BECOMING R66 WHICH CHANGES INTO T THEN LEFT INTO ULUNDI TAXI RANK.		
	FROM ULUNDI T	REVERSE ROUTE. FROM ULUNDI TAXI RANK TURN RIGHT INTO PRINCESS MAGOGO STREET THEN LEFT INTO KING DINIZULU HIGHWAY BECOMING F66 THEN DRIVE BACKWARDS ALONG THE SAME FORWARD ROUTE.				

		transport Department: Transport Province of KwaZulu-Natal	GAZETTE LGKZNG15-2019-JUL REGION: ALL
12.7	2206WA22071T1	0047514 - MANDINI TO ESHOWE	
	ALSO CHANGES PROCEED ALON	TAXI RANK TURN LEFT INTO ROAD NO.P459 BECOMING WHITE STREET AT ISITHEBE WI 5 INTO ROAD NO.P265, PROCEED ALONG AND TURN LEFT AND JOIN R102.TURN LEFT AN IG R66, TURN LEFT INTO ROAD NO.P323 BECOMING JOHN ROSS HIGHWAY THEN RIGHT D AND INTO A ROAD WHICH LEADS TO ESHOWE TAXI RANK.	D
		OUTE: TAXI RANK TURN RIGHT INTO ROAD NO.459 TURN LEFT INTO ROAD NO. 258 PROCEED TURN LEFT INTO R102 THEN DRIVE ALONG AS STATED ABOVE TO THE FINAL DESTINAT	ION.
	AND PROCEED	/: COAD NO 258 AND TURN LEFT INTO N2 FREE WAY THEN LEFT INTO R66 ESHOWE DIRECT ALONG R66 THEN LEFT TURN INTO KANGELA ROAD AND LEFT TURN IN TO MANGOSUTI VE AND LEFT INTO OSBORNE ROAD THEN RIGHT INTO A ROAD WHICH LEADS TO ESHO	IU
	BACKWARDS US	'E: TAXI RANK TURN LEFT INTO MAIN ROAD THEN RIGHT INTO JOHN ROSS HIGHWAY BEC SING THE SAME FORWARD ROUTE OR FROM JOHN ROSS HIGHWAY PROCEED INTO OS BUTHELEZI DRIVE AND RIGHT INTO KANGELA ROAD THEN RIGHT INTO R66 AND DRIVE B	BORNE ROAD, THEN RIGHT INTO
12.8	FROM MANDINI ALONG N2 FREE	20047516 - MANDINI TAXI RANK TO MTUBATUBA TAXI RANK TAXI RANK USE THE OUTWARD ROUTES MENTIONED IN ROUTE 2 ABOVE THEN ALONG E WAY. DRIVE ALONG RE AND AFTER PASSING KWAMSANE TOWNSHIP TURN RIGHT INTO D RIVERVIEW ROAD AND THEN RIGHT INTO INYATHI ROAD RIGHT AGAIN INTO INKOSI N NK.	D ROAD NO.P237/ R618 PROCEED ALONG THEN
	RETURN ROUTE FROM MTUBATU THE SAME FOR	JBA TAXI RANK DRIVE ALONG INKOSI MTUBATUBA ROAD THE TURN LEFT INTO INYATHI	ROAD AND THEN DRIVE BACKWARDS USING
12.9	FROM MANDINI)0047515 - UNIVERSITY PARK TO REKENS/ISITHEBE, SUNDUMBILI TO ISITHEBE INDUSTF TAXI RANK DRIVE ALONG AS DETAILED IN ROUTE2 ABOVE THEN AT ISITHEBE TURN LE RIVE ALONG ALL THE MAIN STREETS SUCH AS YELLOW STREET , BROWN STREET, OF	FT INTO BLUE STREET THEN GO ALONG GREEN
	RETURN ROUTE FROM AGREED SAME FORWARI	UPON PICK-UP POINTS IN ISITHEBE INDUSTRIAL AREA DRIVE ALONG ALL MAIN STREET	S BACK TO THE STARTING POINT USING THE
12.10	FROM MANDINI	0047520 - MANDINI TAXI RANK TO EMPANGENI TAXI RANK TAXI RANK TO EMPANGENI TAXI RANK, TURN RIGHT FROM MANDINI ROBOT, TURN LEF NGENI TAXI RANK DROP OFF AND PICK UP AT THE RANK, BACK TO MANDINI USING THE	
12.11	FROM MANDINI	0047527 - MANDINI TAXI RANK TO MKUZE TAXI RANK TAXI RANK MAKE USE OF OUTWARDS ROUTES AS DETAILED IN ROUTES8 & 9 ABOVE, 1 OVE AND ARRIVE AT MKUZE TAXI RANK.	HEN ALONG R102 PROCEED ALONG AS STATED

		transport Department: Transport Province of KwaZulu-Natal		GAZETTE LGKZNG15-2019-JUL REGION: ALL
1)	Application Nun	nber: APP0113295	2)	Gazette Number: LGKZNG15-2019-JUL
3)	ID NO. 2017/136	KITHEMBA TRANSPORT SERVICES (PTY) LTD 988/07 IEKITHEMBA TAXI ASSOCIATION	4)	Applicant Address: Z755 UMLAZI PO UMLAZI UMLAZI 4031
5)	Existing Licence ID NO. NOT APF	e Holder: NOT APPLICABLE PLICABLE	6)	Existing Licence Holder Address: NOT APPLICABLE
7)	Type of applicat	tion: NEW OPERATING LICENCE	8)	Operating Licence Number: NOTAVAILABLE
9)	Vehicle Type: M	INIBUS	10)	1 X 14 (SEATED) + 0 (STANDING)
11)	Region: NINGIZ	MU 2		
12.1	1 2206PX2209WC00049169 - SECTION CC TO ISIPINGO / PROSPECTON FROM CC SECTION TAXI RANK INTO SOUTH SPINAL ROAD, LEFT INTO2104, LEFT INTO 2103 AND PROCEED TO M.R. 60 AND TURN LEFT INTO AND ALONG UMBUMBULU ROAD (M 35) AND PROCEED TO ISIPINGO OR PROSPECTON AS PER ROUTES 6.1 OR 6.2 AND RETURN ALONG THE SAME ROUTE IN REVERSE.			
12.2	FROM M35, LEF	RETURN AND TURN RIGHT INTO PROSPECTON ROAD AN		ROAD AND PROCEED INTO PROSPECTON ROAD, RIGHT INTO D, INTO OLD MAIN ROAD AND PROCEED TO UMLAZI AS PER THE

2		transport Department: Transport Province of KwaZulu-Natal		GAZETTE LGKZNG15-2019-JUL REGION: ALL
1)	Application Nur	nber: APP0113299	2)	Gazette Number: LGKZNG15-2019-JUL
3)	Applicant: BM N ID NO. 51032156 Association: ILL		4)	Applicant Address: P O BOX 23536 ISIPINGO KWA-ZULU NATAL 4110
5)	Existing Licence ID NO. NOT APP	e Holder: NOT APPLICABLE PLICABLE	6)	Existing Licence Holder Address: NOT APPLICABLE
7)	Type of applicat	tion: NEW OPERATING LICENCE	8)	Operating Licence Number: LGKZN1103000126
9)	Vehicle Type: M	INIBUS	10)	1 X 15 (SEATED) + 0 (STANDING)
11)	Region: NINGIZ	MU 1		
12.1	FROM APPROVE	00053551 - ILLOVU TOWNSHIP TO UMBUMBULU ED TAXI RANK IN ILLOVU TOWNSHIP PASS KWASHC H SCHOOL, AND TURN RIGHT INTO P725 ROAD LEA	DZI STORE, PASS	ADAM DIPPING TANK, PASS UMPUSHENI TRADING STORE PASS JMBULU RANK AND RETURN.
12.2	2209WC2206LS00053549 - ILLOVO TOWNSHIP TO PROSPECTION FROM APPROVED TAXI RANK SITUATED AT RAINBOW PARK ILLOVU TOWNSHIP, ALONG 803 TURN LEFT INTO ROAD 10570 AND CROSS ILLOVU 7 (GRAVEL ROAD) AND TURN LEFT INTO ROAD 10160 AND TURN RIGHT INTO R603 PASS KWA SHOZI STORE TURN RIGHT INTO M37, PASS SHALENI ROAD (D995) PASS WOODHOUSE STORE INTO MOSS KOLNIK ROAD, CROSS V2 BRIDGE AND TURN LEFT INTO KINGSWAY ROAD, PASS KINGSWAY HOSPITAL AND CROSS UMBONGITWINI RIVER AND FIND PROSPECTION ROAD PASS HOME AFFAIRS OFFICES ON THE LEFT HAND SIDE CROSS THE ROBOTS AT THE CROSS SECTION OF JOINER ROAD AND PROSPECTION ROAD, TURN RIGHT INTO EAST THE AVE, PASS CALTEX GARAGE ON THE LEFT HAND SIDE AND TURN RIGHT INTO JOINER ROAD SURROUNDING TOYOTA MANUFACTURING COUNTRY AND TURN LEFT INTO PROSPECTION ROAD AND TURN RIGHT INTO AN APPROVED TAXI RANK NEAR HOME AFFAIRS OFFICES AND RETURN			
12.3	2209WC2206LS00053543 - ILLOVU TOWNSHIP TO DURBAN. FROM APPROVED TAXI RANK SITUATED AT RAINBOW PARK ILLOVU TOWNSHIP SITUATED ALONG B 03 PASS ILLOVU PROJECT MUNICIPALITY OFFICES, TURN LEFT INTO ROAD 1045, AND TURN LEFT INTO R603. TURN RIGHT INTO D995(SHELENI ROAD), PASS OLD AGRICULTURAL OFFICES, TURN LEFT INTO M37 AND FIND MOSS KOLNIK ROAD ALONG THE SAME ROAD. TURN LEFT INTO N2 FREEWAY TURN LEFT INTO M4 (NORTH BOUND), TURN LEFT INTO MOORE ROAD TURN RIGHT INTO WARWICK AVENUE RIGHT INTO WEST STREET RIGHT INTO BROAD STREET AND RIGHT INTO SMITH STREET TURN RIGHT INTO RUSSEL STREET, TURN LEFT INTO ALEXANDRA STREET WHERE ADAMS TAXI RANK IS SITUATED AND RETURN.			
12.4	(NO PICKING UP OF PASSENGERS ON WEST STREET). 2209WC2209WC00053545 - ILLOVO TOWNSHIP - ISIPINGO FROM ILLOVU TAXI RANK SITUATED AT RAINBOW PARK IN ILLOVU TOWNSHIP ALONG R 03, TURN LEFT INTO ROAD 10570 AND CROSS ILLOVU 7 (GRAVEL ROAD) AND TURN LEFT INTO 10163 AND TURN RIGHT INTO R603 AND TURN RIGHT INTO 10080 AND TURN LEFT INTO 10070 AND TURN RIGHT INTO M37, PASS SHELENI ROAD (D995) AND PASS WOODHOUSE STORE. TURN LEFT INTO MASON ROAD, TURN RIGHT INTO OLD SOUTH COAST ROAD, PASS KWA MBONGWA STORES, CROSS UMBONGITWINI BRIDGE AND CROSS ROBOTS AND THE INTERSECTION OF M5 AND OLD SOUTH COAST ROAD, CROSS THE ROBOTS AT PLAT DRIVE AND OLD SOUTH COAST ROAD AND TURN LEFT AT THE ROBOTS AT PARDY ROAD AND TURN RIGHT INTO HILLVIEW ROAD AND TURN LEFT INTO HILLVIEW PLACE WHERE AN APPROVED TAXI IS SITUATED AND RETURN.			
12.5	FROM APPROVE ROAD AND TUR BHEKULWANDL	N RIGHT INTO 10080 AND CONTINUE INTO ROAD 83	803 AND UNNAME CROSS N2 FREEV	TOWNSHIP, TURN LEFT INTO ROAD 10570 AND CROSS ILLOVO 7 ED GRAVEL ROAD AND TURN RIGHT INTO SEADONE ROAD PASS VAY BRIDGE AND LEFT INTO KINGSWAY ROAD AND TURN RIGHT TURN.
12.6	FROM APPROVE 7 (GRAVEL ROA ILLOVU TOWNS TESTING GROU	D) AND TURN LEFT INTO ROAD 10163 AND TURN RIG HIP MUNICIPALITY OFFICES ON THE RIGHT HAND S	GHT INTO R603 AI	LONG 1803 TURN LEFT INTO THE ROAD 10570 AND CROSS ILLOVU ND TURN RIGHT INTO 10080 AND TURN LEFT INTO R603, PASS N GARAGE ON THE RIGHT HAND SIDE , PASS WINKLESPRUIT JAD ON THE ROBOTS, AND TURN RIGHT INTO AN APPROVED TAXI

		transport Department: Transport Province of KwaZulu-Natal		GAZETTE LGKZNG15-2019-JUL REGION: ALL
1)	Application Nur	nber: APP0113309	2)	Gazette Number: LGKZNG15-2019-JUL
3)	Applicant: H MI ID NO. 72121259 Association: PI		4)	Applicant Address: 34 SAUTER DRIVE MARIANHILL PARK KWA-ZULU NATAL 3610
5)	Existing Licenc ID NO. NOT APP	e Holder: NOT APPLICABLE PLICABLE	6)	Existing Licence Holder Address: NOT APPLICABLE
7)	Type of applica	tion: NEW OPERATING LICENCE	8)	Operating Licence Number: LKNKZN0149034
9)	Vehicle Type: M	INIBUS TAXI	10)	1 X 9-16 (SEATED) + 0 (STANDING)
11)	Region: DURBA	N WEST		
12.1	2206RK22065P0	0049688 - PINETOWN TO HAMMERSDALE		
	MAIN RD, RIGHT EMBERTON TAX CLIFFDALE TAX WALLERS GARA PASSENGERS-(TO UNIT 3 (C) TA TO MPUMALAN(F INTO M13 PROCEED TO KLOOF TAXI STOP-DROPPING- (I STOP DROPPING AND PICKING UP PASSENGERS-TO F I STOP DROPPING AND PICKING UP PASSENGERS-ON T GE TAXI STOP DROPPING AND PICKING UP PASSENGEF CROSS THE BRIDGE TOWARDS MPUMALANGA T/SHIP TU AXI STOP DROPPING AND PICKING UP PASSENGERS UNI GA TAXI RANK DROPPING AND PICKING UP PASSENGERS	-TO GILLITS POLO PON HE N3 AT T RS-HAMMAF RN LEFT TO T4(D) TAXI S AND RET	INING ANDERSON ROAD - TURN LEFT AT THE ROBOT INTO OLD 5 TAXI STOP DROPPING AND PICKING UP PASSENGERS JOIN N8-TO 7 TAXI STOP DROPPING AND PICKING UP PASSENGERS JOIN N8-TO HE HAMMARSDALE INTERCHANGE TURN LEFT INTO P385 PASS 83DALE (WEBBER) TAXI STOP DROPPING AND PICKING UP 0 UNITIG(H) TAXI STOP DROPPING AND PICKING UP PASSENGERS- STOP DROPPING AND PICKING UP PASSENGERS-UNIT1 (A), BACK JRN TO PINETOWN TAXI RANK ALONG THE SAME ROUTE.
	NB : ROUTE TO DAY.	BE OPERATED STRICTLY IN ACCORDANCE WITH AGREE	MENT WITH	H MPUMALANGA TAXI ASSOCIATION LIMITED TO 37 VEHICLES PER
	1.2 PINETOWN	TAXI RANK TO HAMMARSDALE INDUSTRIAL AREA.		
	RIGHT INTO M13 DROPPING AND PASSENGERS- INTERCHANGE, LEFT TOWARDS DROPPING AND PINETOWN ALO	3 PASS KLOOF, DROOPING AND PICKING UP PASSENGEF PICKING UP PASSENGERS, TO EMBERTON DROPPING A JOINING N3 CLIFFDALE TAXI STOP DROPPING AND PICKI LEFT INTO P385 DROPPING AND PICKING UP PASSENGE B HAMMARSDALE INDUSTRIAL AREA, DROPPING AND PIC IPICKING UP PASSENGERS, TURN RIGHT TO UMLABA VII NG THE SAME ROUTE DROPPING AND PICKING UP PASS	RS, TO MAY AND PICKIN NG UP PAS RS, TO WA KING UP P LLAGE, DR ENGERS A	DERSON ROAD TURN LEFT INTO OLD MAIN RD PROCEED AND TURN TIME, DROPPING AND PICKING UP PASSENGERS, TO GILLITS G UP PASSENGERS, TO POLO PONY DROPPING AND PICKING UP SENGERS, AND RETURN TO № AND PROCEED TO HAMMARSDALE LLERS GARAGE, DROPPING AND PICKING UP PASSENGERS, TURN ASSENGERS, TURN RIGHT TO HAMMARSDALE SHOPPING CENTRE DPING AND PICKING UP PASSENGERS, RETURN BACK TO ND RETURN ALONG THE SAME ROUTE IN REVERSE.
12.2	2206RK2209WC	00049689 - PINETOWN TO ISIPINGO		
	TAXI STOP, DRO COAST ROAD, L RANK AT THE IN LEFT INTO N2 A RIGHT INTO ESO	DPPING PASSENGERS-TAKE RIGHT INTO M0/SOUTH COA LEFT INTO R102 DROPPING PASSENGERS, BECOMING JE ITERSECTION OF OLD MAIN ROAD AND PARDY ROAD. RE ND TAKE LEFT TO NB TAKE LEFT INTO M13, TAKE LEFT EI COMBE ROAD, DROPPING PASSENGERS AT FRAME TAXI	ST ROAD, FFELS ROA TURN TRII DEN ROAD, STOP, TUF	XIT 154 LEFT INTO GRIMSBY ROAD, PASS CLAIRWOOD HOSPITAL LEFT INTO PRINCE MCWAYIZENI DRIVE, LEFT INTO OLD SOUTH LD, LEFT ALONG JEFFELS ROAD, RIGHT INTO OLD MAIN ROAD AND 2: RETURN TO M\$5/OLD MAIN ROAD, TURN RIGHT INTO R102 AND RIGHT M5/ STAPLETON ROAD, LEFT M31/OLD MAIN ROAD, TURN N LEFT TAKE SHEPSTONE ROAD, TURN RIGHT INTO CROMPTON RISON ROAD, LEFT STANFIELD LANE, RIGHT HILL STREET TAXI
12.3	2206RK2206L70	0049690 - 4. PINETOWN TO SPRINGFIELD PARK.		
	PROCEED ALON INDUSTRIAL PA	NG M19 TO THE INTERSECTION WITH N2. TURNS LEFT SE RK ALONG PALMFIELD ROAD (PICK UP AND DROP OFF) A	RVICE ROA	INTO OLD MAIN ROAD (M31) LEFT INTO ST. JOHNS AVENUE (M19), ID, RIGHT INANDA ROAD (M21) AND PROCEED TO SPRINGFIELD IN ALONG THE SAME ROUTE TO PINETOWN IN REVERSE.
12.4		G IS PERMITTED IN SPRINGFIELD AND PASSENGERS MA 0049691 - PINETOWN TO DURBAN.	Y ONLY BE	PICKED UP AND OR SET AT DESIGNATED TAXI STOPS.
12.4	5.1. FROM HILL PROCEED TO JO TURN LEFT OFF AND PROCEED RETURN TO N3	STREET TAXI RANK, INTO HILL STREET, INTO ANDERSON DIN N3 TO DURBAN. UPON ENTERING DURBAN PROCEEL THE N3 AT TOLLGATE TO DROP OFF ONLY. RETURN ON TO RANK 122 TO DROP OFF AND PICK UP PASSENGERS.	D LEFT TO E TO IS AND UTS HIGHW	FT INTO OLD MAIN ROAD (M31) AN PROCEED TO JOIN INTO M13 AND RICK FIELD ROAD TO DROP OFF ONLY AND RETURN INTO N3 AND PROCEED TO OLD DUTCH ROAD, TURN RIGHT INTO MARKET ROAD (AY AND PROCEED ALONG M3 INTO OLD MAIN ROAD (M31)AND TREET.
	ALTERNATIVE 1			
	BECOMING JAN			IT INTO OLD MAIN ROAD (M31) AND PROCEED ALONG (M31 TO M13 TO OLD DUTCH ROAD, RIGHT INTO MARKET ROAD TO RANK 122
12.5	2206RK2206SA0	0049693 - PINETOWN TO PHOENIX		
	PASSENGERS,			G ANDERSON ROAD, RIGHT INTO OLD MAIN ROAD PICKING UP THE M41 OFF-RAMP INTO PHOENIX HIGHWAY AND PROCEED TO
12.6	2206RK2206RK0	00144121 - PINETOWN TO WESTWOOD MALL VIA WESTVIL	LE NORTH	
		ALONG THE ROUTE E.G. WESTVILLE CENTRE AND RETU		OLD MAIN ROAD, PROCEED TO COWIES HILL JOIN M13, PICK UP ITO UNIVERSITY ROAD / ESSEX TERRANCE INTO WESTWOOD



12.7

transport Department: Transport GAZETTE LGKZNG15-2019-JUL

REGION: ALL

Province of KwaZulu-Natal

2206RK2206RK00144122 - PINETOWN TO UNIVERSITY OF KWAZULU NATAL VIA WESTVILLE.

FROM HILL STREET TAXI RANK, RIGHT INTO ANDERSON, RIGHT INTO OLD MAIN ROAD, PROCEED TO COWIES HILL AND JOIN M3, DROP AND PICK UP PASSENGERS AT WESTVILLE CENTRE AND PROCEED STRAIGHT TO UNIVERSITY WESTVILLE CAMPUS AND RETURN USING THE SAME ROUTE. CONDITIONS NO DROPPING OR PICKING UP OF PASSENGERS OUTSIDE WESTWOOD MALL (UNIVERSITY ROAD/ESSEX TERRACE) ON RETURN TRIP.

		transport		GAZETTE
9		Department: Transport		LGKZNG15-2019-JUL
-	ALISTINGE STILL	Province of KwaZulu-Natal		REGION: ALL
1)	Application Nur	nber: APP0113312	2)	Gazette Number: LGKZNG15-2019-JUL
3)	Applicant: KR M ID NO. 61122253 Association: YE	INGOMA 360087 LLOW-WOOD PARK TAXI ASSOCIATION	4)	Applicant Address: 29 CHANDLER CRESCENT WOODLANDS DURBAN 4004
5)	Existing Licence ID NO. NOT APF	e Holder: NOT APPLICABLE PLICABLE	6)	Existing Licence Holder Address: NOT APPLICABLE
7)	Type of applicat	tion: NEW OPERATING LICENCE	8)	Operating Licence Number: LKNKZN0130270
9)	Vehicle Type: M		10)	1 X 15 (SEATED) + 0 (STANDING)
11)	Region: DURBA			
	 12.1 2202J52206LS00053702 - YELLOWWOOD PARK TO DURBAN 1. FORWARD JOURNEY: YELLOWWOOD PARK, TO DURBAN 1.1. FROM PELICAN PLACE YELLOWWOOD PARK, TURN LEFT INTO CURLEW CRESCENT, RIGHT INTO KINGFISHER ROAD, RIGHT INTO KENYON HOWDEN ROAD, RIGHT INTO TERNWAY AVENUE, INTO LINNET ROAD, RIGHT INTO KENYON HOWDEN ROAD, LEFT INTO BALE AVENUE, RIGHT INTO VERITY AVENUE, INTO LANGTON ROAD, RIGHT INTO UNIGATE ROAD, INTO WOOD ROAD, INTO WOND CHAPMAN DRIVE, RIGHT INTO BLAMEY ROAD, LEFT INTO SOUTH COAST ROAD, LICE STREET AND PROCEED TO THE TAXI RANK ON ALICE STREET AND RENOTES AND ROAD, LEFT INTO SOUTH COAST ROAD, LICE STREET AND PROCEED TO THE TAXI RANK ON ALICE STREET AND RENOTES. 1.2. ALONG THE SAME ROUTE AS ABOVE, INTO ALICE STREET AND RETURN AS PER ROUTES. 1.3. ALONG THE SAME ROUTE AS ABOVE, INTO KENYON HOWDEN ROAD, RIGHT INTO BLAMEY ROAD, LEFT INTO COMMERCIAL ROAD, RIGHT INTO ALICE STREET AND RETURN AS PER ROUTES. 1.3. ALONG THE SAME ROUTE AS ABOVE, INTO MENYON HOWDEN ROAD, RIGHT INTO BLAMEY ROAD, LEFT INTO SOUTH COAST ROAD, INTO MANUCA AVENUE, RIGHT INTO SALISTINTO SOLDIERS WAY, LEFT INTO COMMERCIAL ROAD, RIGHT INTO ALICE STREET AND RETURN AS PER ROUTES. 1.3. ALONG THE SAME ROUTE AS ABOVE, INTO KENYON HOWDEN ROAD, RIGHT INTO BLAMEY ROAD, LEFT INTO SOUTH COAST ROAD, INTO MALICE STREET AND RETURN AS PER ROUTES. 1.3. ALONG THE SAME ROUTE AS IN (1.3)ABOVE, INTO BEREA ROAD, RIGHT INTO BLAMEY ROAD, LEFT INTO ALICE STREET AND PROCEED TO THE TAXI RANK ON ALICE STREET. INTO STOP, ALONG PINE STREET, RIGHT INTO ALICE STREET AND ROCED AS IN (1.3)ABOVE, INTO BEREA ROAD, RIGHT INTO WARWICK AVENUE, RIGHT INTO ALICE STREET, RIGHT INTO ALICE STREET AND PROCEED TO THE TAXI RANK ON ALICE STREET. 1.3. ALONG THE SAME ROUTE AS IN (1.3)ABOVE, INTO BEREA ROAD, RIGHT INTO BLAREY ROAD, INTO ALICE STREET. AND PROCEED TO THE TAXI RANK ON ALICE STREET. 1.3. ALONG ANY OF THE ROUTES 1.1 TO 1.3 ABOVE, INTO BERA ROAD, INTO WARWI			KENYÓN HOWDEN ROAD, LEFT INTO BÀLE AVENUE, RIGHT INTO ROAD, INTO ROLAND CHAPMAN DRIVE, RIGHT INTO BLAMEY ARINA ROAD, INTO UMBILO ROAD, RIGHT INTO BEREA ROAD, LEFT KANK ON ALICE STREET AND RETURN AS PER ROUTB. RS WAY, LEFT INTO COMMERCIAL ROAD, RIGHT INTO WALNUT STREET, RIGHT INTO RUSSELL STREET, RIGHT INTO WALNUT STREET, RIGHT INTO RUSSELL STREET, RIGHT INTO ALICE STREET 3. TO RADCLIFF, RIGHT INTO GLANNVILLE ROAD, RIGHT INTO ALMEY ROAD, LEFT INTO SOUTH COAST ROAD, INTO A ROAD, LEFT INTO WARWICK AVENUE, RIGHT INTO ALICE R ROUTS. VARWICK AVENUE, RIGHT INTO ALICE STREET, INTO SOLDIERS E STREET, INTO TAXI STOP, ALONG PINE STREET, RIGHT INTO ALICE STREET. REET, LEFT INTO ALIWAL STREET, LEFT INTO PINE STREET, INTO INTO ALICE STREET AND PROCEED TO THE TAXI RANK IN ALICE COSI ALBERT LUTHULI FREEWAY (M), RIGHT INTO WEST STREET, P, ALONG PINE STREET, RIGHT INTO ALICE STREET AND PROCEED TO INKOSI ALBERT LUTHUIL FREEWAY (M), NITO MOORE ROAD E STREET AND PROCEED TO ALICE STREET AND PROCEED TO INKOSI ALBERT LUTHUIL FREEWAY (M), INTO MOORE ROAD E STREET AND PROCEED TO ALICE STREET TAXI RANK. POLD STREET, LEFT INTO MARKET STREET, INTO WILLAMS ROAD/ NTO SOUTH COAST ROAD, RIGHT INTO BALMEY ROAD AND ERSE. WERCIAL ROAD, RIGHT INTO WALNUT ROAD, RIGHT INTO PINE R STREET, RIGHT INTO SMITH STREET, INTO WILLIAMS/SYDNEY TH COAST ROAD, RIGHT INTO BLAMEY ROAD AND PROCEED TO TH COAST ROAD, RIGHT INTO BLAMEY ROAD AND PROCEED TO
12.2	2 2202J52202JH00053703 - YELLOWWOOD PARK TO CLAIRWOOD YELLOWWOOD PARK TO CLAIRWOOD (TRENT ROAD) TAXI RANK FROM PELICAN PLACE, TURN LEFT INTO CURLEW CRESCENT, RIGHT INTO KINGFISHER ROAD, RIGHT INTO KENYON HOWDEN ROAD, RIGHT INTO RADCLIFF ROAD, RIGHT INTO GLANVILLE ROAD, LEFT INTO ALAMEIN AVENUE, RIGHT INTO NORWICH CRESCENT, RIGHT INTO ATHERSTONE PLAC LEFT INTO MONTCLAIR ROAD, RIGHT INTO BLAMEY ROAD, LEFT INTO SOUTH COAST ROAD, LEFT INTO TRENT ROAD AND PROCEED TO THE TAXI RANK ON TRENT ROAD AND RETURN RETURN JOURNEY : CLAIRWOOD (TRENT ROAD) TO YELLOWWOOD PARK.			
		OAD TAXI RANK, RIGHT INTO SOUTH COAST ROAD, RIGHT IN THE FORWARD ROUTES IN REVERSE.	NTO BLA	MEY ROAD, AND PROCEED TO YELLOWWOOD PARK TAXI RANK

		transport Department: Transport Province of KwaZulu-Natal		GAZETTE LGKZNG15-2019-JUL REGION: ALL
1)	Application Nun	nber: APP0113314	2)	Gazette Number: LGKZNG15-2019-JUL
3)	Applicant: DLAE ID NO. 55091357 Association: WE		4)	Applicant Address: PO BOX 121 WEENEN KWAZULU-NATAL 3325
5)	Existing Licence ID NO. NOT APF	B Holder: NOT APPLICABLE CLICABLE	6)	Existing Licence Holder Address: NOT APPLICABLE
7)	Type of applicat	ion: NEW OPERATING LICENCE	8)	Operating Licence Number: LKNKZN0112774
9)	Vehicle Type: M	NIBUS	10)	1 X 14 (SEATED) + 0 (STANDING)
11)	Region: UTHUK	ELA		
12.1	WEENEN TAXI R LEFT ON R74, P ALONG FORWA		DURBAN STREE	F STREET, TURN RIGHT INTO ANDRIES PRETORIUS STREET, TURN T, TO GREYTOWN TAXI RANK: OFFLOAD, LOAD AND RETURN
	PROCEED FROM	WEENEN TAXI RANK AS TO ESTCOURT, TAKE R03	TO HOSPITAL H	ILL, TURN LEFT TO NO PROCEED ON N3 TO DURBAN, TAKE ALICE OFFLOAD, LOAD AND RETURN ALONG THE FORWARD ROUTE IN
12.3	TURN LEFT INTO STREET, TURN I TURN LEFT ON I LEFT ON THE NO	RIGHT INTO ANDRIES PRETORIUS STREET, TURN RI 3103, PROCEED ALONG THE R103 INTO HARDING ST 9, PROCEED ALONG THE N3 TO PIETERMARITZBURG 1EET, TURN LEFT INTO RETIEF STREET, TURN RIGH	TURN RIGHT IN GHT ON R4, PR REET, INTO LOF G, TURN RIGHT II	TO RETIEF STREET, TURN RIGHT INTO ANDRIES PRETORIUS OCEED ALONG R74 TO ESTCOURT BRANCH, TURN LEFT ON P13, RNE STREET AND THEN PROCEED UP TO HOSPITAL HILL, TURN NTO CHURCH STREET, TURN RIGHT TO EAST STREET, TURN LEFT ARITZBURG TAXI RANK, OFF LOAD, LOAD AND RETURN ALONG THE

		transport Department: Transport Province of KwaZulu-Natal		GAZETTE LGKZNG15-2019-JUL REGION: ALL
1)	Application Nur	nber: APP0113320	2)	Gazette Number: LGKZNG15-2019-JUL
3)	Applicant: MK Z ID NO. 63040353 Association: CL		4)	Applicant Address: 1118 ZAZI ROAD CLERMONT KWA-ZULU NATAL 3602
5)	Existing Licence ID NO. NOT APP	e Holder: NOT APPLICABLE PLICABLE	6)	Existing Licence Holder Address: NOT APPLICABLE
7)	Type of applicat	tion: NEW OPERATING LICENCE	8)	Operating Licence Number: LGKZN1503000723
9)	Vehicle Type: M	INIBUS TAXI	10)	1 X 9-16 (SEATED) + 0 (STANDING)
11)	Region: DURBA	N WEST		
12.1	21004R2206RK0	0048118 - CLERMONT TO DURBAN		
	ROAD, TURN RI ALIWAL STREET UNIVERSITY AV ROAD ONTO N3	GHT INTO M13 JOIN N3, WESTERN FREE WAY, TURN RIGHT F, TURN LEFT INTO PINE STREET, TURN RIGHT INTO RUSS ENUE TURN RIGHT INTO RANK NO231 WARWICK AVENUE OFF RAMP AND USE SAME ROUTE TO CLERMONT TAXI R.	T INTO GF ELL STRE AND RET	ROAD, TURN LEFT INTO OTTO VOLEK ROAD JOIN STAPLETON REY STREET, TURN LEFT INTO WEST STREET, TURN LEFT INTO ET, TURN LEFT INTO LEOPOLD STREET, JOIN MARKET STREET, URN WITH WARWICK AVENUE, TURN LEFT INTO CANNONGATE
12.2	GENERAL CONI 1).PASSENGERS 2) ON THE INBO AVENUE TAXI R 3) ON THE TRIP 4) ENTRY OR RAY MUST BE SUPPI 5) WITHOUT HAY 2000, THE PICKL 6) AT RANKS, W RANK. EXCESS 7)RANK PERMIT AND CITIES AND 8) THE ALLOCAY GOOD FAITH AN CONFLICT DUE ERROR.IN SUCH 9) THE VEHICLE 2206PC2206LSO	UND TRIP TO DURBAN, NO PASSENGERS MAY BE PICKED ANK NO231 TO MOLWENI WYEBANK, NO PASSENGERS MAY BE SET D ANKING ON PRIVATE PROPERTY IS NOT PERMITTED WITH LIED TO THE BOARD. VING ENTERED INTO AN AGREEMENT WITH OTHER OPER. NG UP OR SETTING OF PASSENGERS ON SUCH AGREEMI HETHER ON-STREET OR OFF-STREET, ONLY THE TAXIS T VEHICLES MUST HOLD ELSEWHERE. S OR LETTERS OF AUTHORITY MUST BE PRODUCED IN RI O IN PARTICULAR INTER-PROVINCIAL DESTINATIONS. TION OF ANY ROUTE OR PORTION OF ROUTE IS SUBJECT ID THAT SUCH ROUTE WILL BE INVALID SHOULD IT TRANS TO IT HAVING BEEN APPROVED BASED ON INCORRECT O 1 INSTANCE THE OPERATING LICENCE MUST BE RETURNE MUST BE COVERED BY MOTOR VEHICLE INSURANCE AS 0050241 - KWADABEKA D TO DURBAN	UPEN RC OWN UN OUT THE ATORS OF ENT MUST HAT CAN ESPECT C TO THE C PIRE THA R FALSE ED TO THI WELL AS	WRITTEN PERMISSION OF THE LANDLORD, A COPY OF WHICH N A COMMON ROUTE, AS CONTEMPLATED BY SECTION88(2) OF ACT BE SUPPLIED TO THE BOARD. BE ACCOMADATED IN THE DEMARCATED AREA MAY OCCUPY THE OF ALL RANKS IN MUNICIPAL AREAS, IN PARTICULAR MAJOR TOWNS CONDITION THAT IT HAS BEEN APPROVED AND ALLOCATED IN IT THE ROUTE OR PORTION THERE OF WILL, OR HAS CAUSED INFORMATION SUPPLIED TO THE BOARD OR AS RESULT OF AN E BOARD FOR CORRECTION. PERSONAL LIABILITY INSURANCE.
	ROAD, JOIN OT LEFT INTO WES LEOPOLD STRE WARWICK AVEN	TO VOLEK ROAD, JOIN STAPLETON ROAD, TURN LEFT TO T STREET, TURN LEFT INTO ALIWAL STREET, TURN LEFT ET, TURN RIGHT INTO CITY MARKET, UNIVERSITY AVENUE	M13, JOIN INTO PINE E, TURN R	NORTH ROAD, TURN RIGHT INTORD AVENUE, JOIN DINKLEMAN N3, WESTERN FREE WAY, TURN RIGHT INTO GREY STREET, TURN E STREET, TURN RIGHT INTO RUSSEL STREET, TURN LEFT INTO IGHT INTO RANK NO231 WARWICK AVENUE AND RETURN WITH ID USING THE SAME ROUTE IN THE OPPOSITE DIRECTION AND
12.4	2206PC2206LS0	0050243 - KK HOSTEL TO DURBAN		
	STAPLETON RO STREET, TURN TO CITY MARKE	AD, TURN RIGHT INTO M13 JOIN N3, TURN RIGHT INTO WE LEFT INTO AILWAL STREET, TURN LEFT INTO PINE STREE	STERN FI T, TURN F WARWICI	ET JOIN DINKELMAN ROAD JOIN OTTO VOLEK ROAD, JOIN REEWAY, TURN RIGHT INTO GREY STREET, TURN LEFT INTO WEST NGHT INTO RUSSEL STREET, TURN LEFT INTO LEOPOLD STREET, & AVENUE AND RETURN WITH WARWICK AVENUE TURNING LEFT DCEEDING TO KK HOSTEL TAXI RANK.
12.5	2206PC2206RK0	00050246 - KK HOSTEL TO PINETOWN		
	TURN RIGHT IN HILL STREET IN INTO LAUTH ST	TO CROMPTON STREET, TURN RIGHT INTO UNION LANE, 1 TO HILL STREET TAXI RANK AND RETURN WITH HILL STRE	TURN LEF EET, TURN NTO SHEI	DIN DINKELMAN ROAD, TURN RIGHT INTO SHEPSTONE ROAD, T INTO GLENUGIE ROAD, JOIN MOODIE STREET, TURN LEFT INTO I LEFT INTO MOODIE STREET, JOIN GLENUGIE ROAD, TURN RIGHT 3STONE ROAD, TURN RIGHT INTO DINKELMAN ROAD, TURN RIGHT TAXI RANK.
12.6	2206PC21004R0	0048109 - KWADABEKA A TO DURBAN		
	JOINING OTTO TURN LEFT INTO INTO LEOPOLD AVENUE TURN I KWA-DABEKA "/	VOLEK ROAD, JOIN STAPLETON ROAD, JOIN M13, JOIN N3 D WEST STREET, TURN LEFT INTO ALIWAL STREET, TURN STREET, TO CITY MARKET, UNIVERSITY AVENUE TURN RI LEFT INTO CANNONGATE ROAD ALONG N8 OFF RAMP AND A" TAXI RANK.	TURN RIG LEFT INT GHT INTC	DAD, TURN RIGHT INTŒRD AVENUE JOIN DINKELMAN ROAD, HT INTO WESTERN FREEWAY, TURN RIGHT INTO GREY STREET O PINE STREET, TURN RIGHT INTO RUSSEL STREET, TURN LEFT RANK NO231 WARWICK AVENUE AND RETURN WITH WARWICK HE SAME ROUTE IN THE OPPOSITE DIRECTION AND PROCEED TO
12.7	21004R2206RK0	0048119 - CLERMONT TO PINETOWN		
				ROAD JOIN SHEPSTONE ROAD, TURN RIGHT INTO CROMPTON IOODIE STREET, TURN RIGHT INTO HILL STREET INTO HILL STREET
	RETURN			
				N RIGHT INTO LAUTH STREET, TURN LEFT INTO CROMPTON IT ROAD TURN RIGHT INTO NORTH ROAD TO CLERMONT TAXI

		transport	GAZETTE
Sh		Department:	LGKZNG15-2019-JUL
		Transport	REGION: ALL
	ANNUME STATE	Province of KwaZulu-Natal	
12.8	21004R2206P900	048120 - CLERMONT TO WESTMEAD	
	TURN RIGHT INT TRAFFORD ROA	O LAUGHT STREET, TURN LEFT INTO GLENUGIE RO	SSELT ROAD JOIN SHEPSTONE ROAD, TURN RIGHT INTO CROMPTON STREET, AD, TURN LEFT INTO OLD MAIN ROAD, JOIN RICHMOND ROAD, TURN RIGHT INTO ANY ROAD A TO A DESIGNATED TAXI STOP AND RETURN ALONG THE SAME
	STREET, TURN F	RIGHT INTO LAUTH STREET, TURN LEFT INTO GLENU	DIN POSSELT ROAD JOIN SHEPSTONE ROAD, TURN RIGHT INTO CROMPTON GIE ROAD, TURN RIGHT INTO OLD MAIN ROAD JOIN RICHMOND ROAD, TURN A DESIGNATED TAXI STOP AND RETURN TO CLERMONT TAXI RANK ALONG THE
	TURN RIGHT INT ALEXANDER RO	O LAUTH STREET, TURN LEFT INTO GLENUGIE ROA	DIN POSSELT ROAD SHEPSTONE ROAD, TURN RIGHT INTO CROMPTON STREET, D TURN RIGHT INTO OLD MAIN ROAD JOIN RICHMOND ROAD, TURN RIGHT INTO TO CIRCUIT ROAD, TURN RIGHT INTO CLARK ROAD, TURN LEFT INTO ALEXANDER E ROUTE TO CLERMONT TAXI RANK.
12.9	2206PC2206RK0	0050236 - KWADABEKA A TO PINETOWN	
	TURN RIGHT INT JOINING MOODIE STREET JOIN GL	O SHEPSTONE ROAD, TURN RIGHT INTO CROMPTO E STREET, TURN LEFT INTO HILL STREET, INTO HILL	NTO NORTH ROAD, TURN LEFT INTORD AVENUE JOINING DINKELMAN ROAD, N STREET, TURN RIGHT INTO UNION LANE, TURN LEFT INTO GLENUGIE ROAD STREET TAXI RANK AND RETURN WITH HILL STREET, TURN LEFT INTO MOODIE JRN LEFT INTO CROMPTON STREET, TURN LEFT INTO SHEPSTONE ROAD TURN PROCEED TO KWA-DABEKA A TAXI RANK.
12.10	2206PC2206RK0	0050238 - KWADABEKA D TO PINETOWN	
	ROAD, TURN RIC ROAD JOIN MOC STREET JOIN GL	GHT INTO SHEPSTONE ROAD, TURN RIGHT INTO CRO DIE STREET, TURN RIGHT INTO HILL STREET, INTO ENUGIE ROAD, TURN RIGHT INTO LAUTH STREET, T	JRN RIGHT INTO NORTH ROAD, TURN RIGHT INTORD AVENUE JOIN DINKELMAN IMPTON STREET, TURN RIGHT INTO UNION LANE, TURN LEFT INTO GLENUGIE IILL TAXI RANK AND RETURN WITH HILL STREET, TURN LEFT INTO MOODIE URN LEFT INTO CROMPTON STREET, TURN LEFT INTO SHEPSTONE ROAD, TURN INTO NORTH ROAD AND PROCEED TO KWA DABEKA'D'' TAXI RANK.
12.11	2206PC2206RK0	0050247 - KK HOSTEL TO WESTMEAD	
	TURN LEFT INTO RICHMOND ROA	CROMPTON STREET, TURN RIGHT INTO LAUTH STR	TO 12TH STREET, JOIN DINKELMAN ROAD, TURN RIGHT INTO SHEPSTONE ROAD, REET, TURN LEFT INTO GLENUGIE ROAD, TURN RIGHT INTO OLD MAIN ROAD, DWOOD ROAD, TURN LEFT INTO MAHOGANY ROAD TO A DESIGNATED TAXI STOP
	ROAD, TURN RIG ROAD, TURN RIG		MPTON STREET, TURN RIGHT INTO LAUGHT STREET, TURN LEFT INTO GLENUGIE RIGHT INTO TRAFFORD STREET JOIN HILLCLIMB ROAD, TO MONZA ROAD TO A
	ROAD, TURN RIG ROAD, TURN RIG	SHT INTO OLD MAIN ROAD, RÍCHMOND ROAD, TURN DAD, TURN RIGHT INTO CLARK ROAD, TURN LEFT UI	TO3RD AVENUE JOIN DINKELMAN MPTON STREET, TURN RIGHT INTO LAUGHT ROAD, TURN LEFT INTO GLENUGIE RIGHT INTO ALEXANDER ROAD, TURN LEFT INTO MALCOM ROAD, TURN RIGHT ITO ALEXANDER ROAD TO A DESIGNATED TAXI STOP, AND RETURN ALONG THE

		transport		GAZETTE		
2		Department:		LGKZNG15-2019-JUL		
4	AND AND A SUM	Transport Province of KwaZulu-Natal		REGION: ALL		
1)	Application Nun	nber: APP0113333	2)	Gazette Number: LGKZNG15-2019-JUL		
3)	Applicant: SG N		4)	Applicant Address:		
	ID NO. 58120302 Association: MA	ASIHAMBISANE BARA BUFFALO FLATS T.A		P.O BOX 433 DANNHAUSER KWAZULU-NATAL 3080		
5)	Existing Licence ID NO. NOT APF	e Holder: NOT APPLICABLE PLICABLE	6)	Existing Licence Holder Address: NOT APPLICABLE		
7)	Type of applicat	tion: NEW OPERATING LICENCE	8)	Operating Licence Number: LGKZN0103000457		
9)	Vehicle Type: M	INIBUS	10)	1 X 14 (SEATED) + 0 (STANDING)		
11)	Region: AMAJU	BA				
12.1	2202BQ2202BQ00055680 - MDAKANE TO NEWCASTLE FROM MDAKANE TAXI RANK JOIN ROAD P272, ANNADALE MINE, ROOI POINT FARM, SHARPSTONE LAKE, KALVLAKTE, MBABANE, EMOYENI, NTENDEKA, HAALBOOM, JOIN P296 NINE MILES JOIN P283, CAVAN FARM, KWAMATHUKUZA JOIN N1 VIA EMMASOTSHENI ENTER ALLEN ST, TURN LEFT KIRKLAND STREET, TURN RIGHT VOORTREKKER ST, TURN LEFT TERMINUS ST ENTER APPROVED NEWCASTLE TAXI RANK AND RETURN.					
12.2	2202BQ2100HB10055687 - NEWCASTLE TO EMPANGENI FROM NEWCASTLE TAXI RANK PROCEED ACROOS TERMINUS STREET INTO VOORTREKKER STREET, TURN LEFT AT KIRKLAND STREET, TURN RIGHT AT ALLEN STREET PROCEED STRAIGHT VIA ARBOR PARK SURBURB, TURN LEFT M1 ROAD PROCEED STRAIGHT TURN RIGHT TO P483 ROAD, VIA BLAAUBOSCH OSIZWENI TO UTRECHT, TURN RIGHT AT UTRECHT ROAD INTERSECTION ENTER R4 ROAD PROCEED STRAIGHT, TURN LEFT AT BLOODRIVER ENTER R33 ROAD AND CROSS ROADS STRAIGHT VIA STILWATER BP GARAGE ON ROAD TO VRYHEID, TURN RIGHT ACROSS ROADS BEFORE ENTERING VRYHEID PROCEED ON R34 ROAD VIA VRYHEID. PROCEED STRAIGHT VIA ULUNDI, VIA MELMOTH, TURN LEFT AT ENKWALINI NDUNDULU AREA. PROCEED STRAIGHT ON R34 ENTER EMPANGENI TAXI RANK. RETURN SAME ROUTE TO NEWCASTLE.					
12.3	2202BQ7203CE10055706 - NEWCASTLE TO QWAQWA FROM NEWCSTLE APPROVED TAXI RANK, PROCEED ACROSS TERMINUS STREET INTO VOORTREKKER STREET, TURN LEFT TO KIRKLAND STREET, TURN RIGHT ENTER ALLEN STREET PROCEED STRAIGHT, TURN RIGHT TO N1 PASS LADYSMITH INTO N3 DROP OFF HARRISMITH AND STRAIGHT, TURN RIGHT TO N1 PASS LADYSMITH INTO N3 DROP OFF HARRISMITH AND PROCEED TO QWAQWA TAXI RANK AND RETURN WITH PASSENGERS VIA SAME ROUTE.					
12.4	2202BQ1205S210055712 - NEWCASTLE TO VREENIGING. FROM NEWCASTLE TAXI RANK IN TERMINUS STREET LEFT VOORTREKKER STREET TURN LEFT KIRKLAND STREET INTO ALLEN STREET LEFT INTO R34 RIGHT INTO R103 LEFT INTO N3 LEFT INTO R54 LEFT INTO GENERAL HERTZORG ROAD LEFT INTO UNION LEFT TO VEREENING TAXI RANK AN RETURN.					
12.5	2202BQ2202BQ0	0055682 - MDAKANE TO NEWCASTLE.				
	FARM, KWARAM JOIN P483, CAV/ ALBERT STREE	ILAN, MAFAHLAWANE, UBUHLEBOMZINYATHI, TOP RA AN FARM PICK AND DROP PROCEED TO KWAMATHUI T, TURN LEFT KIRKLAND STREET, TURN RIGHT VOOF	ANK 1296, 42 CO KUZA TURN RIG RTREKKER ST, 1	IFUNDWENI, FAIBREEZE JOIN P296 JOKIS, SPRINGBOK, NAAS MPLEX OFFLOADING AND LOADING AT ALL POINTS, NINE MILES IHT ASIPHEPHE DRIVE. ENTER INDUSTRIAL AREA PASS NI JOIN URN LEFT TERMINUS ST ENTER TAXI RANK AND RETURN TO TREET. RESCTRICTIONS ? NO RESTRICTION TO AND FROM.		
12.6	2202BQ2206LS10055685 - NEWCASTLE TO DURBAN.					
	STREET, TURN	RIGHT ENTER ALLEN STREET PROCEED STRAIGHT, ⁻ DLENSO ROAD, TURN LEFT TO R103, TURN LEFT TO N	TURN RIGHT TO 13, PROCEED TO	N RIGHT AT VOORTREKKER STREET, TURN LEFT TO KIRKLAND N 1, TURN LEFT TO HELPMEKKAR, TURN RIGHT TO PETERS ROAD, D MOOIRIVER TOLLGATE, MARIANHILL TOLLGATE, VIA PINETOWN. DSBORN ROAD. RETURN WITH THE SAME ROUTE TO NEWCASTLE.		
12.7	2202BQ2207WL1	0055701 - NEWCSATLE TO PONGOLA.				
	TURN RIGHT AT TURN RIGHT IN AT BLOODRIVER REACHING VRY	ALLEN STREET (MAIN STREET) PROCEED STRAIGHT TO R483 VIA OSIZWENI TO UTRECH, TURN RIGHT UTF R ROAD INTERSECTION ENTER R33 AND R34 PROCEE HEID PROCEED ON R34 VIA BHEKUZULU TOWNSHIP	I VIA ARBOR PA RECHT ROAD IN ED STRAIGHT VI ENTER R69 ROA	ITO VOORTREKKER STREET, TURN LEFT AT KIRKLAND STREET RK SURBURB, TURN LEFT ENTER N1 ROAD, PROCEED STRAIGHT ITERSECTION ENTER R34 ROAD PROCEED STRAIGHT, TURN LEFT A STILWATER BP GARAGE, TURN RIGHT AT CROSS-ROAD BEFORE D, LOUWSBURG, TURN LEFT AT ROAD INTERSECTION ENTER R66 GOLA TAXI RANK, RETURN SAME ROUTE TO NEWCASTLE.		
12.8	2202BQ2202DH1	0055702 - NEWCASTLE TO LADYSMITH.				
	TURN RIGHT EN			ENTER VOORTREKKER STREET, TURN LEFT AT KIRKLAND STREET, TURN LEFT ENTERLADYSMITH APPROVED TAXI RANK RETURN		
12.9	2202BQ1205GJ1	0055707 - NEWCASTLE TO JOHANNESBURG				
	NEWCASTLE TO	D JOHANNESBURG / BARAGWANATH.				
	TURN LEFT TO A JOHANNESBURG STREET, TURN I STREET TURN F	FROM NEWCASTLE APPROVED TAXI RANK, PROCEED ACROSS TERNINUS STREET INTO VOORTREKKER STREET, TURN LEFT TO KIRKLAND STREET, TURN LEFT TO ALLEN STREET, TURN LEFT TO MEMEL ROAD FROM MEMEL ROAD JOIN R4 AND THEN PROCEED UP TO N3 AND THEN RIGHT TO JOHANNESBURG. PROCEED WITH N3 LEFT INTO M2 WEST AND THEN OFF-RAMP LEFT INTO HARROW ROAD AND THEN LEFT INTO MOSELEY ROAD, STREET, TURN RIGHT INTO END STREET INTO JEPPE STREET RIGHT INTO VONVEILEGH THEN LEFT INTO PLEIN STREET AND THEN TURN RISSIK STREET TURN RIGHT BEVIERS STREET TURN LEFT INTO WANDERERS STREET LEFT INTO PARK CITY TAXI RANK. FROM N3 TURN LEFT INTO N12 TURN LEFT INTO OLD POTCHESTROOM ROAD TURN LEFT INTO BARAGWANATH RANK.				
12.10	2202BQ1203D51	0055711 - NEWCASTLE TO SPRINGS.				
		TLE TAXI RANK LEFT VOORTREKKER STREET TURN PROCEED TO BULFOUR TURN LEFT NIGEL TO SPRING		STREET INTO ALLEN STREET LEFT NI1 INTO R23 LEFT TO ND RETURN.		

	E T	Pepartment: Transport Transport		GAZETTE LGKZNG15-2019-JUL REGION: ALL
1)	Application Number	er: APP0113341	2)	Gazette Number: LGKZNG15-2019-JUL
3)	Applicant: PM GOV ID NO. 6506025134 Association: NOT	081	4)	Applicant Address: 28 SILVER ROAD NEWHOLMES PIETERMAIRTZBURG KWA-ZULU NATAL 3200
5)	Existing Licence H ID NO. NOT APPLIC	older: NOT APPLICABLE CABLE	6)	Existing Licence Holder Address: NOT APPLICABLE
7)	Type of application	: NEW OPERATING LICENCE	8)	Operating Licence Number: NOTAVAILABLE
9)	Vehicle Type: OTH	ER	10)	1 X 0 (SEATED)
11)	Region: UMGUNG	JNDLOVU		
12.1	FROM 28 SILVER R	CHARTER SERVICE AND THEIR PERSONAL EFFEC OAD, NEWHOLMES, PIETERMARIZBURG TO PRE-AR 'S TO POINTS WITHIN THE REPUBLIC OF SOUTH AF	RRANGED PICI	K UP POINTS WITHIN THE PROVINCE OF KWAZULU NATAL AND TURN.

ð		transport Department:		GAZETTE
4	ALL	Transport Province of KwaZulu-Natal		REGION: ALL
1)	Application Nur	nber: APP0113350	2)	Gazette Number: LGKZNG15-2019-JUL
3)	Applicant: SK M ID NO. 5205245 Association: AU		4)	Applicant Address: 570 TARA ROAD BLUFF KWAZULU-NATAL
5)	Existing Licence ID NO. NOT APP	e Holder: NOT APPLICABLE PLICABLE	6)	4052 Existing Licence Holder Address: NOT APPLICABLE
7)	Type of applicat	tion: NEW OPERATING LICENCE	8)	Operating Licence Number: NOTAVAILABLE
9)	Vehicle Type: M	INIBUS	10)	1 X 13 (SEATED) + 0 (STANDING)
11)	Region: DURBA	N CENTRAL		
12.1	2202JE21004R00	0053150 - WENTWORTH TO DURBAN METRO		
	FORWARD JOURNEY - WENTWORTH TO CITY FROM WENTWORTH STARTING POINT TO RANK 53B IN DURBAN INTO ST. GERAN GROVE, RIGHT INTO TREASURE BEACH ROAD, LEFT INTO IPANEM. AVENUE, LEFT INTO CCEANDALE ROAD, RIGHT INTO TREASURE BEACH ROAD, RIGHT INTO MARINE DRIVE, LEFT INTO NERISSA ROAD, LEFT INTO HIGHBURY ROAD, INTO QUALITY STREET, LEFT INTO OGLE ROAD, RIGHT INTO RETREAT STREET, LEFT INTO ALABAMA ROAD, RIGHT INTO TARA ROAD, RIGHT INTO AMOORA ROAD, RIGHT INTO CYCAS ROAD, RIGHT INTO WHITEHEAD ROAD, LEFT INTO WIEST ROAD, LEFT INTO CROTON ROAD, RIGHT INTO AMOORA ROAD, NIOT OLIVE GROVE, RIGHT INTO IXORA ROAD, RIGHT INTO ARALIA CRESCENT, INTO VICTOR LAWLER ROAD, LEFT INTO AUSTERVILLE DRIVE, INTO CHAMBERLAIN ROAD, LEFT INTO BLUFF ROAD, LEFT INTO SAGE ROAD, LEFT INTO MILNER STREET, LEFT LEFT INTO BALFOUI ROAD, INTO JACOBS ROAD, INTO BLAMEY ROAD, RIGHT INTO THE ON-RAMP TO THE SOUTHERN FREEWAY (M), ALONG THE SOUTHERN FREEWAY LEFT INTO THE OFF-RAMP TO MOORE ROAD, ALONG MOORE ROAD, RIGHT INTO WARWICK AVENUE - INTO RANK53B IN WARWICK AVENUE. OR			
		INTO SOLDIERS WAY AND PROCEED TO RANK53B IN SOL		AL ROAD, LEFT INTO FIELD STREET, RIGHT INTO PRINCE EDWARD Y.
12.2		0053153 - CITY TO WENTWORTH IEY FROM EACH RANK - CITY TO WENTWORTH UTE NO.1.		
	FROM RANK NO.53B IN SOLDIERS WAY TO WENTWORTH ALONG SOLDIERS WAY, INTO GARDINER STREET, RIGHT INTO VICTORIA EMBANKMENT, IN THE ON-RAMP TO THE SOUTHERN FREEWAY (M4), ALONG THE SOUTHERN FREEWAY, LEFT INTO JACOBS OFF-RAMP, LEFT INTO QUALITY STREET, RIGHT INTO AUSTERVILLE DRIVE, LEFT INTO VICTOR LAWLER ROAD, INTO ARALIA CRESCENT, LEFT INTO IXORA ROAD, LEFT INTO OLIVE GROVE, INTO AMOORA ROAD, LEFT INTO CROTON ROAD, RIGHT INTO WIEST ROAD, RIGHT INTO WHITEHEAD ROAD, LEFT INTO CYCAS ROAD, LEFT INTO AMOORA ROAD, LEFT INTO TARA ROAD, LEFT INTO ALABAMA ROAD, RIGHT INTO RETREAT STREET, LEFT INTO OGLE ROAD, RIGHT INTO QUALITY STREET, INTO HIGHBURY ROAD, RIGHT INTO NERRISA ROAD, RIGHT INTO MARINE DRIVE, LEFT INTO TREASURE BEACH ROAD, LEFT INTO OCEANDALE ROAD, RIGHT INTO IPANEMA AVENUE, RIGHT INTO TREASURE BEACH ROAD, LEFT INTO THE END POINT AT HAWAII PLACE.			AY, LEFT INTO JACOBS OFF-RAMP, LEFT INTO QUALITY STREET, CRESCENT, LEFT INTO IXORA ROAD, LEFT INTO OLIVE GROVE, INTO WHITEHEAD ROAD, LEFT INTO CYCAS ROAD, LEFT INTO ETREAT STREET, LEFT INTO OGLE ROAD, RIGHT INTO QUALITY DRIVE, LEFT INTO TREASURE BEACH ROAD, LEFT INTO
	RETURN ROUTE	E NO.2.		
	MOORE ROAD, I RAMP, ALONG J INTO QUALITY S INTO OLIVE GRO ROAD, LEFT INT INTO QUALITY S INTO OCEANDA HAWAII PLACE.	INTO THE ON-RAMP TO THE SOUTHERN FREEWAY (MI), A IACOBS ROAD, INTO BALFOUR ROAD, LEFT INTO PHILLIP STREET, RIGHT INTO AUSTERVILLE DRIVE, LEFT INTO VIC DVE, INTO AMOORA ROAD, LEFT INTO CROTON ROAD, RI O AMOORA ROAD, LEFT INTO TARA ROAD, LEFT INTO AL STREET, INTO HIGHBURY ROAD, RIGHT INTO NERRISA RO LE ROAD, RIGHT INTO IPANEMA AVENUE, RIGHT INTO TR	LONG THE FRAME ST TOR LAWL GHT INTO ' ABAMA RC DAD, RIGHT EASURE B	DAD, RIGHT INTO MARKET ROAD, INTO WILLIAMS ROAD, LEFT INTO SOUTHERN FREEWAY, LEFT INTO CLAIRWOOD/JACOBS OFF- REET, INTO HIME STREET, LEFT INTO LAWLEY STREET, RIGHT ER ROAD, INTO ARALIA CRESCENT, LEFT INTO IXORA ROAD, LEFT WIEST ROAD, RIGHT INTO WHITEHEAD ROAD, LEFT INTO CYCAS AD, RIGHT INTO RETREAT STREET, LEFT INTO OGLE ROAD, RIGHT INTO MARINE DRIVE, LEFT INTO TREASURE BEACH ROAD, LEFT EACH ROAD, LEFT INTO ST. GERAN GROVE, TO THE END POINT AT
12.3	FROM RANK NO WEST STREET, INTO ERSKINE	RIGHT INTO POINT ROAD, LEFT INTO SOUTH BEACH AVE	ID RETURN NUE/BELL RFORD ST	I INTO MARKET LINK ROAD, RIGHT INTO MARKET ROAD, LEFT INTO STREET - LEFT INTO PRINCE STREET, INTO GILLESPIE STREET LEF REET, RIGHT INTO GILLESPIE STREET - LEFT INTO WEST STREET,

		transport Department: Transport Province of KwaZulu-Natal		GAZETTE LGKZNG15-2019-JUL REGION: ALL
1)	Application Nur	nber: APP0113351	2)	Gazette Number: LGKZNG15-2019-JUL
3)	Applicant: BE J ID NO. 6410045 Association: SI		4)	Applicant Address: P.O BOX 1677 NEWCASTLE
5)	Existing Licenc ID NO. NOT APF	e Holder: NOT APPLICABLE PLICABLE	6)	2940 Existing Licence Holder Address: NOT APPLICABLE
7)	Type of applica	tion: NEW OPERATING LICENCE	8)	Operating Licence Number: LKNKZN0112793
9)	Vehicle Type: M	INIBUS	10)	1 X 15 (SEATED) + 0 (STANDING)
11)	Region: AMAJU			
12.1		00047491 - OSIZWENI TO NEWCASTLE - MADADENI		
		II TO MADADENI FROM OSIZWENI TOWNSHIP ALL SECTIO KU,KHUZANI THEN TURN RIGHT AT TEKU TO JOIN BRI.	NS USING	AUTHORISED PUBLIC ROAD TRANSPORT TO JOIN P483 AT
12.2	2202BQ2202BQ	00047492 - OSIZWENI TO NEWCASTLE - MADADENI		
	MADADENI PAS REGIONAL OFF	SING BREUERY THEN USE ANY OTHER AUTHORISED PUE ICE USE ALL RANKING AND SHOPPING FACILITIES.		POMPINI TEKU,KHUZANI THEN TURN RIGHT TO JOIN BIZ INTO SPORT ROUTE VIA MADADENI SHOPPING CENTER,AMAJUBA
12.3	 2202BQ2202BQ00047493 - OSIZWENI TO NEWCASTLE OSIZWENI TO NEWCASTLE AND RETURN FROM OSIZWENI SECTION A, D& VIA TOP RANK, WARD FIVE TOWARDS EMPOMPINI AND JOIN MAIN ROAD F483 JOIN N11 TURN RIGHT INTO ALLEN STREET TURN LEFT INTO KIRKLANDS STREET, TURN INTO VOORTREKKER STREET INTO NEWCASTLE TAXI RANK. RETURN: SAME AS FORWARD ROUTE RESTRICTION: NO RESTRICTION TO AND FROM B. FROM OSIZWENI SECTION C, D & F PASS MAKHANYA EMAFOUR, JAKKALSPAN AND JOIN F483 TURN N11, TURN RIGHT INTO ALLEN STREET LEFT INTO KIRKLAND STREET, TURN RIGHT INTO VOORTREKKER STREET INTO NEWCASTLE TAXI RANK. RETURN: SAME AS FORWARD ROUTE RESTRICTION: NO RESTRICTION TO AND FROM. C. FROM OSIZWENI SECTION C, D & F EMATHANGINI, EMAROMENI, ESITOLO, ESIMBOMVINI, XOLANI TOWARDS EMPOMPINI AND JOIN F483, TURN RIGHT INTO HARDWICK STREET, LEFT INTO HARDING STREET, RIGHT INTO ALLEN STREET, LEFT INTO SUTHERLAND, TURN RIGHT INTO VOORTREKKER STREET INTO NEWCASTLE TAXI RANK. RETURN: SAME AS FORWARD ROUTE RESTRICTION TO AND FROM D.FROM OSIZWENI SECTION C, D & F PASS KHUZANI, MANZANA , AND JOIN F483, TURN RIGHT INTO ASIPHEPE ROAD, ALBERT WESSELS ROAD, TURN RIGHT INTO HARDWICK STREET, LEFT INTO MURCHISON STREET, TURN RIGHT INTO VOORTREKKER STREET INTO NEWCASTLE TAXI RANK. RETURN: SAME AS FORWARD ROUTE RESTRICTION TO AND FROM D.FROM OSIZWENI SECTION C, D AND FROM D.FROM OSIZWENI SECTION COAND FROM B.FROM NDOZO VIA DICKS, JOIN P483, TURN RIGHT INTO ALBERT WESSELS STREET, TURN RIGHT INTO FARRADAY STREET, RIGHT INTO HARDWICK STREET, LEFT INTO MURCHISON STREET, TURN RIGHT INTO VOORTREKKER STREET INTO NEWCASTLE TAXI RANK. RETURN: SAME AS FORWARD ROUTE RESTRICTION. NO RESTRICTION TO AND FROM E.FROM MNDOZO VIA DICKS, JOIN P483, TURN RIGHT INTO ASIPHEPHE ROAD, INTO ALBERT WESSELS STREET, TURN RIGHT INTO FARRADAY STREET, R			INTO NEWCASTLE TAXI RANK. ND JOIN 1483 TURN N11, TURN RIGHT INTO ALLEN STREET LEFT STLE TAXI RANK. SOMVINI, XOLANI TOWARDS EMPOMPINI AND JOIN 1483, TURN STREET, LEFT INTO SUTHERLAND, TURN RIGHT INTO N RIGHT INTO ASIPHEPE ROAD, ALBERT WESSELS ROAD, TURN O VOORTREKKER STREET INTO NEWCASTLE TAXI RANK.
	FROM NEWCAS P354T,INTO N11			KIRKLAND STREET, TURN LEFT INTO ALLEN STREET, INTO R WITH N1 ROAD TO ERMELO WITH KERK STREET AND TURN
12.5	FROM NEWCAS SURBURBS, TU ENTER P41(R34 PP523(R34) VAI-	RN LEFT INTO N11 ROAD, TURN RIGHT TO P486 VIA BLAUC), TURN LEFT AT BLOOD RIVER ON P41(R33) AND R34 VIA	CHBOSCH	LAND STREET, TURN RIGHT TO ALLEN STREET VIA ARBOR PARK TO UTRECHT, TURN RIGHT TO UTRECHT ROAD, INTERSECTION R BP GARAGE TO VRYHEID, TURN RIGHT AT CROSS ROADS TO AREA,INTO P47(R34) INTO EMPANGENI MAIN ROAD,TURN RIGHT AT
12.6	2202BQ2202BQ00047496 - NEWCASTLE TO PONGOLA FROM NEWCASTLE TAXI RANK, PROCEED STRAIGHT ACROSS TERMINUS STREET, INTO VOORTEKKER STREET, TURN LEFT TO KIRKLAND STREET, TURN RIGHT TO ALLEN STREET, VIA ARBOR PARK SURBURB, TURN LEFT TO N1 TURN RIGHT TO P486, VIA OSIZWENI TO UTRECHT, TURN RIGHT TO UTRECHT ROAD INTERSECTION ENTER P41(R34), TURN LEFT AT BLOOD RIVER INTERSECTION INTO P34-3(R33), VIA STILLWATER BP GARAGE, TURN RIGHT AT CROSS ROAD BEFORE VRYHEID INTO P523(R33) VIA BHEKUZDLU TOWNSHIP INTO P46(R69), VIA LOUWSBURG, TURN LEFT AT ROASD INTERSECTION INTO P52-3 (R66), VIA MAGUDU, TURN LEFT TO N2 INTO PONGOLA TAXI RANK.			
12.7	2202BQ2202BQ00047497 - NEWCASTLE TO JOHANNESBURG FROM NEWCASTLE TAXI RANK, JOIN VOORTREKKER STREET, LEFT TO KIRKLAND STREET, TURN LEFT TO ALLEN STREET, TURN LEFT TO N11 TO R23 UNTIL PIENAAR STREET, TURN LEFT TO ALLEN STREET, TURN LEFT TO N1 TO R23 UNTIL PIENAAR STREET IN VOLKRUST TURN LEFT INTO R23, PASS GREYLINGSTRAD, BALFOUR, TURN RIGHT INTO N3, TURN INTO M2, OFF TO HARROW, INTO ANDERSON, TURN RIGHT TO RISSIK STREET, TURN RIGHT TO DEVILLIERS, TURN LEFT INTO WANDERERS, INTO PARK CITY RANK. RETURN JOUNEY DEPART FROM ARK CITY RANK, DEVILLIERS STREET, TURN LEFT HARRISON STREET, TURN RIGHT INTO COMMISSIONER STREET, TURN LEFT INTO			
12.8		ET, INTO M2 EAST INTO N3 AND THEN CONTINUE WITH S/ 00047498 - NEWCASTLE TO VRYHEID		L.
	SIZWE TAXI RAI WITH N11,TURN	NK IN NEWCASTLE TO JOIN VOORTRKKER STREET TURN I RIGHT P483 ROAD,TURN RIGHT TO R34 ROAD,TURN LEF	T AT BLLO	MARRCHISON STREET, RIGHT INTO ALLEN STREET CONTINUE D RIVER TO R34 ROAD INTO VRYHEID JOIN KERK STREET UP TO V: PASSENGER TO BE PICKED AND DROPPED OF AT BLOOD RIVER
12.9	FROM NEWCAS			CHISON STREET RIGHT INTO ALLEN STREET, TURN LEFT INTO N1 DWARDS STILL WATER, FROM STILL WATER TURN LEFT INTO


		transport	GAZETTE
- Sh		Transport	LGKZNG15-2019-JUL
\sim	AND AND A SAURE	Province of KwaZulu-Natal	REGION: ALL
12.10	FROM NEWCAS N11,TURN RIGH	T TO JOIN P483, TURN RIGHT R34, TURN LEFT	T, TURN LEFT INTO MARCHISON STREET, RIGHT INTO ALLEN STREET, TURN LEFT INTO AT BLOOD RIVER TO R34 TOWARDS STILL WATER CONTINUE TOWARDS VRYHEID AND JRN OFF PROCEED UNTIL ULUNDI TAXI RANK AND RETURN ALONG THE SAME ROUTE.
12.11	(A) FROM OSIZV TURN OFF MND EMADALENI TO RETURN AS SAI RESTRICTION: N (B) FROM OSIZV EITHER WHITE (RETURN: SAME RESTRICTION: N (C) FROM OSIZV TURN OFF MND RETURN: SAME (D)FROM OSIZV AREA, KWACELE RETURN: SAME	OZO SCHOOL KHUMALO STAND, ESITESHIN UTRECHT TAXI RANK. WE AS FORWARD ROUTE. YO RESTRICTION TO AND FROM. VENI SECTION VIA MAKHANYA, EMA FOUR P4 CITY OR EMADELENI UNTIL UTRECHT TAXI R AS FORWARD ROUTE. YO RESTRICTION TO AND FROM. VENI C, D & E VIA TOP RANK, EMATHANGINI, E OZO BUS STOP TO MADELENI UNTIL UTREC AS FORWARD ROUTE.	DS EMPOMPINI JOIN F483 ROAD VIA KUBEKA STAND ESHLAHLENI JACKALASPAN, DICKS , RAUTMANS DAIRY STOP, ZIMBUTHU AREA STOP, KWACELE STOP VIA EITHER WHITE CIT 33 ROAD VIA ENYONINI STOP, EMASANGWENI STOP DICKS BUS STOP, ZIMBUTB AREA VIA ANK. MAROMENI ESITOLO ESIBOMVU XOLANI TOWARDS EMPOMPINI VIA F483 ROAD TO DICK HT TAXI RANK.
12.12	FROM NEWCAS ALLEN STREET, VUKUZAKHE TO	TURN LEFT TO N11, PASS CHARLESTORM, II WNSHIP INTO VAN REBECK STREET AT WA	JRN RIGHT TO VOORTRKKER STREET, TURN LEFT TO KIRKLAND STREET,TURN LEFT TO TO LANGSNEK STREET AT VOLKRUST, TURN RIGHT AT DE KOCK STREET INTO B 43, PASS KERSTROOM, TURN LEFT TO KRUGER STREET INTO B 43, PASS DURKERS DORP TO ZUIDEND STREET, TURN LEFT INTO WESTEND STREET, INTO PIET RETIEF TAXI RANK.
12.13	FROM NEWCAS	0047504 - NEWCASTLE TO DURBAN TLE TAXI RANK VOORTREKKER STREET TUF OIRIVER, PIETERMARITZBURG DROP PASSE	IN TO KIRKLAND STREET, TURN TO ALLEN STREET TURN TO N1, BYPASS LADYSMITH, NGER AT PINETOWN.
12.14	FROM TAXI RAN		ALLEN STREET TO N1, BYPASS DANHAUSER TO DUNDEE TAXI RANK AND RETURN. NO G UP OR DROPPING OFF EN ROUTE ON RETURN JOURNEY.
12.15	FROM TAXI RAN		N STREET TO N1,TO LADYSMITH TAXI RANK AND RETURN WITH PASSENGER VIA SAME , NO PICKING UP OR DROPING OFF EN ROUTE ON RETURN JOURNEY.
12.16	FROM NEWCAS N3 BYPASS MO		N KIRKLAND STREET, TURN ALLEN STREET TAKE N1 BYPASS LADYSMITH, ESTCOURT TO D RETURN WITH PASSENGERS VIA SAME ROUTE.NO PICKING UP EN ROUTE ON
12.17	FROM SIZWE TA VOLKRUS UNTIL SPRINGS INTO S EN ROUTE ON F	PIENAAR STREET, THEN LEFT INTO R23 AG	STREET, TURN LEFT INTO KIRKLAND STREET LEFT INTO ALLEN STREET INTO N11 R23 AIN PASSING GREYLINGSTAD, TURN RIGHT INTO R1 PASSING BALFOUR NIGEL UP TO TAXI AT MODEL TRANSFER CENTRE AND RETURN ON THE SAME ROUTE.NO PICKING UP JOURNEY.

		transport Department: Transport Province of KwaZulu-Natal		GAZETTE LGKZNG15-2019-JUL REGION: ALL
1)	Application Num	nber: APP0113354	2)	Gazette Number: LGKZNG15-2019-JUL
3)	Applicant: Z MAI ID NO. 72031152 Association: TR		4)	Applicant Address: 14 ALMOND LANE TRENANCE PARK VERULAM 4340
	Existing Licence ID NO. 51021701	e Holder: V LAL BEHARIE 32087	6)	Existing Licence Holder Address: S4 MAPLE DRIVE TRENANCE PARK VERULAM 4340
7)	Type of applicat	ion: NORMAL TRANSFER	8)	Operating Licence Number: LGKZN1403002078
	Vehicle Type: MI		10)	1 X 9 (SEATED) + 0 (STANDING)
11)	Region: GREATE	ER NORTH		
	FROM RANK NO 126 MOSS STREET TURN RIGHT INTO WICK STREET PROCEED STRAIGHT INTO INANDA ROAD, PICK AND DROP TURN LEFT INTO COTTONWOOD DRIVE PICK AND DROP AT CIRCLE TURN LEFT ONTO MADRONA DRIVE, PICK AND DROP TURN LEFT INTO SOFTWOOD DRIVE, PICK AND DROP TURN RIGHT INTO TEAKWOOD DRIVE, PICK AND DROP TURN RIGHT INTO TANGERINE STREET, PICK AND DROP TURN LEFT INTO MADRONA DRIVE, PICK AND DROP LEFT INTO COTTONWOOD DRIVE, PICK AND DROP TURN RIGHT INTO CEDAR STREET, PICK UP AND DROP, TURN RIGHT INTO TASMAN STREET, PICK AND DROP, TURN LEFT INTO COTTONWOOD DRIVE PICK AND DROP, TURN RIGHT INTO INANDA ROAD PICK AND DROP, TURN RIGHT INTO TERANACE DRIVE, PICK AND DROP ACROSS INANDA ROAD(PICK AND DROP) INTO OCEANWAVE ROAD (PICK AND DROP) TURN LEFT INTO OCEAN OYSTER ROAD (PICK AND DROP) TURN AROUND THE OCEAN OYSTER ROAD (PICK AND DROP) TURN LEFT INTO OCEANWAVE (PICK AND DROP) TURN LEFT INTO SUNLARK DRIVE (PICK AND DROP) TURN RIGHT INTO MAKLAND DRIVE (PICK AND DROP) LEFT INTO INANDA ROAD (PICK AND DROP) TURN LERT INTO SUNLARK DRIVE (PICK AND DROP) TURN RIGHT INTO OXLANDS DRIVE (PICK AND DROP) TURN LEFT INTO INANDA ROAD (PICK AND DROP) TURN AROUND THE OCEAN OYSTER ROAD (PICK AND DROP) TURN LEFT INTO ILEFT INTO INANDA ROAD (PICK AND DROP) TURN AROUND THE OXEAN DROP) TURN RIGHT INTO MAKLANDS DRIVE (PICK AND DROP) TURN LEFT INTO INANDA ROAD (PICK AND DROP) TURN AROB DRIVE (PICK AND DROP) TURN RIGHT INTO MAKLAND ZAVE (PICK AND DROP) TURN LEFT INTO ILEFT INTO INANDA ROAD (PICK AND DROP) INANDA ROAD BECOMING WICK STREET TURN LEFT INTO MOSS STREET TAXI RANK.			
12.2	2206U22206U300142103 - VERULAM TO MOUNTVIEW TOWNSHIPS VIA GLENHAVEN SCHOOL, MOUNTVIEW SECONDARY & VERULAM INDUSTRIAL SITES AND RETURN. FROM TAXI RANK NO.126 MOSS STREET TURN RIGHT INTO WICK STREET PROCEED STRAIGHT INTO INANDA ROAD (PICK AND DROP) LEFT INTO AMORA DRIVE (PICK AND DROP) TURN LEFT INTO BRIDGEFORD DRIVE (PICK AND DRIVE) TURN AROUND ON BRIDGEFORD DRIVE (PICK AND DROP) TURN AROUND BRIDGEFORD DRIVE (PICK AND DROP) CIRCLE INTO JACARANDA AVENUE (PICK AND DROP) TURN LEFT INTO MOUNTVIEW DRIVE (PICK AND DROP) TURN LEFT INTO JACARANDA AVENUE, ACROSS INTO INANDA ROAD (PICK AND DROP) TURN LEFT INTO MOUNTVIEW DRIVE (PICK AND DROP) TURN RIGHT INTO CANNA PLACE (PICK AND DROP) TURN RIGHT DINTO LARKSPUR DRIVE (PICK AND DROP) TURN RIGHT INTO GLENHAVEN DRIVE (PICK AND DROP) TURN RIGHT DINTO LARKSPUR DRIVE (PICK AND DROP) TURN RIGHT INTO GLENHAVEN DRIVE (PICK AND DROP) TURN RIGHT INTO LARKSPUR DRIVE (PICK AND DROP) TURN RIGHT INTO GLENHAVEN DRIVE (PICK AND DROP) TURN RIGHT INTO DIANTHUS (PICK AND DROP) TURN LEFT INTO GLENAR AVENUE (PICK AND DROP) TURN RIGHT INTO FILVE (PICK AND DROP) TURN RIGHT INTO DIANTHUS ROAD (PICK AND DROP) TURN RIGHT INTO ROSEMARY DRIVE (PICK AND DROP) TURN RIGHT INTO FAIRVIEW DRIVE (PICK AND DROP) TURN RIGHT INTO DIANTHUS ROAD (PICK AND DROP) TURN RIGHT INTO ROSEMARY DRIVE (PICK AND DROP) TURN RIGHT INTO FAIRVIEW DRIVE (PICK AND DROP) TURN RIGHT INTO TO DISTREET (PICK AND DROP) TURN LEFT INTO RUSSOM STREET TO INDUSTRIAL SITES (PICK AND DROP) TURN RIGHT INTO APOLLO STREET (PICK AND DROP) TURN LEFT INTO MUSSION SOAD TURN LEFT INTO MUSSION ROAD (PICK AND DROP) TURN RIGHT INTO CALOMBUS ROAD (PICK AND DROP) TURN LEFT INTO EAGLE ROAD (PICK AND DROP) TURN LEFT INTO MUSSION ROAD (PICK AND DROP) TURN RIGHT INTO COLOMBUS ROAD (PICK AND DROP) TURN LEFT INTO AROUND ON COLOMBUS ROAD TURN RIGHT INTO RUSSOM STREET (PICK AND DROP) TURN LEFT INTO MOSS STREET RANK NO. 126.			
12.3	2206U22206U000142104 - VERULAM TO REDCLIFFE FROM MOSS STREET TAXI RANK NO.126 TURN LEFT INTO IRELAND STREET (PICK AND DROP) TURN RIGHT INTO TODD STREET (PICK AND DROP), TURN LEFT INTO OAKLANDS DRIVE (PICK AND DROP), TURN LEFT INTO WESTBROOK DRIVE (PICK AND DROP) BECOMING FIRWOOD ROAD (PICK AND DROP), TURN LEFT SPORTWAY (PICK AND DROP), TURN RIGHT INTO OAKDRIVE (PICK AND DROP), TURN LEFT INTO ORCHID DRIVE (PICK AND DROP), TURN LEFT INTO VALLEYVIEW (PICK AND DROP), TURN LEFT INTO REDCLIFF DRIVE (PICK AND DROP), TURN RIGHT INTO BUFFELSDRAAI ROAD (PICK AND DROP), TURN RIGHT INTO OAKFORD PRIORY STREET (PICK AND DROP) BECOMING TODD STREET (PICK AND DROP), TURN LEFT INTO IRELAND STREET (PICK AND DROP), TURN RIGHT INTO MOSS STREET TAXI RANK NO.126.			
12.4	FROM MOSS STE TURN RIGHT INT (PICK AND DROF	O HIMALAYA DRIVE (PICK AND DROP) CROSS THE FOUR W	AD INTO	ND DROP), TURN RIGHT INTO TODD STREET (PICK AND DROP), INZA DRIVE (PICK AND DROP), TURN AROUND ON INCA DRIVE O INFORMAL SETTLEMENTS ON HIMALAYA DRIVE (PICK AND STREET TO RANK NO126.

*		transport		GAZETTE
2		Department:		•••
2		Transport		LGKZNG15-2019-JUL
	SUR SUR	Province of KwaZulu-Natal		REGION: ALL
1)	Application Nur	nber: APP0113357	2)	Gazette Number: LGKZNG15-2019-JUL
3)	Applicant: SV N		4)	Applicant Address:
	ID NO. 62041058 Association: KL	802088 IPRIVER TAXI ASSOCIATION		PO BOX 48 ELANDSLAAGTE
				2900
5)	Existing Licenc	e Holder: M MNYONI	6)	Existing Licence Holder Address:
0,	ID NO. 2805140		0,	P O BOX 48
				ELANGSLAAGTE LADYSMITH
				KWA-ZULU NATAL 3370
7)	Type of applicat	tion: DECEASED TRANSFER	8)	Operating Licence Number: LKNKZN0111022
9)	Vehicle Type: N		-, 10)	1 X 13 (SEATED) + 0 (STANDING)
11)	Region: UTHUK	ELA	,	
12.1	2202DG2100BF0	00051104 - DRIEFONTEIN TO LADYSMITH		
	FROM APPROVED TAXI RANK IN MATHONDWANE TAXI RANK TO STATION POINT IN NGOGO THROUGH DRIEFONTEIN ROAD B 37, FROM NGOGO ALONG DRIEFONTEIN ROAD, D837, TURN OFF RANJIESVLAKTE, LOAD AND OFF LOAD, ALONG DRIEFONTEIN ROAD D 837 GUDLINTABN TURN OFF LOA AND OFFLOAD ALONG DRIEFONTEIN ROAD, TURN LEFT INTO WATERSHED AND BALDASKRAAL, LOAD AND OFF LOAD AND BACK TO DRIEFONTEIN ROAD D837, ALONG DRIEFONTEIN ROAD B37, INTO DOORNHOEK, TURN OFF LOAD AND OFF LOAD AND OFF LOAD AND D837 MTTENI, TURN OFF, LOAD AND OFF LOAD, ALONG DRIEFONTEIN ROAD, D837 NITSHALINSTHALI, TURN OFF, LOAD AND OFF LOAD, ALONG DRIEFONTEIN ROAD, D837 MTTENI, TURN OFF, LOAD AND OFF LOAD, ALONG DRIEFONTEIN ROAD, D37 NITSHALINSTHALI, TURN OFF, LOAD AND OFF LOAD, ALONG DRIEFONTEIN ROAD, B37 TURN INTO NEWCASTLE ROAD N11, TURN LEFT INTO THOMPSON ROAD, ALONG THOMPSON ROAD INTO ILLING ROAD, OFF LOAD AND TURN RIGHT INTO ALFRED STREET, TURN LEFT INTO CRAWSHAW ROAD INTO LYELL STREET AND TURN LEFT INTO LYELL STREET TAXI RANK. ALTERNATIVELY FROM ALFRED STREET TURN LEFT INTO MURCHISON STREET, TURN LEFT INTO KING STREET, TURN LEFT INTO LYELL STREET, TURN RIGHT INTO LYELL STREET TAXI RANK, AND BACK TO ILLING ROAD			
	NEWCASTLE RC NEWCASTLE RC OFFLOAD INTO DRIEFONTEIN R DRIEFONTEIN R	DAD, ALTERNATIVELY FROM ILLING ROAD TAXI RA DAD N11, TURN LEFT INTO DRIEFONTEIN D837 ROA MTATCNI TURN OFF LOAD AND OFFLOAD, ALONG OAD TURN RIGHT INTO WATERSHED AND BALDA'	NK TURN RIGHT IN AD ALONG DRIEFO DRIEFONTEIN RO SKRAAL LOAD AND OFFLOAD, DRIEFOI	FRED STREET ALONG ALFRED STREET TURN RIGHT INTO ITO ILLING ROAD INTO THOMPSON ROAD, TURN RIGHT INTO NTEIN ROAD INTO NTSHALINTSHALI TURN OFF AND LOAD AND NAD 1837 TO DOORNHOEK TURN OFF LOAD AND OFFLOAD, ALONG 0 OFFLOAD BACK TO DRIEFONTEIN ROAD, TURN RIGHT INTO RNTEIN ROAD, RANJIESVLAKTE TURN OFF LOAD AND OFFLOAD
12.2		00051140 - FROM KLIPRIVER TAXI RANK TO POINTS ENGERS EN ROUTE.	3 WITHIN THE PRO	VINCE OF KWAZULU-NATAL ONLY. NO PICKING UP OR SETTING
12.3	2202DH2202DH0	00051141 - CONDITIONS/RESTRICTIONS		
	PASSENGERS N	AY BE PICKED UP AND/OR SET DOWN ONLY AT D	ESIGNATED TAXI F	RANK OR TAXI STOP, WHICH SHALL EXCLUDE BUS STOPS.
		ND TRIP TO DURBAN, NEWCASTLE, DUNDEE, COLE IAL OF KLIPRIVER UNTIL REACHING THE DESTINA		NO PASSENGERS MAY BE PICKED UP ENROUTE FROM LEAVING
	ON THE RETUR	N TRIP TO KKLIPRIVER, NO PASSENGERS MAY BE	SET DOWN UNTIL	REACHING THE MAGISTERIAL DISTRICT OF KLIPRIVER.
		KING ON PRIVATE PROPERTY IS NOT PERMITTED BEFORE ISSUE OPERATING LICENCE.	WITHOUT PERMIS	SION OF THE LANDLORD, A COPY OF WHICH MUST BE SUPPLIED
		, THE PICKING UP OR SETTING DOWN OF PASSEN		COMMON ROUTE, AS CONTEMPLATED BY SECTION88 (2) (B) OF OUTE IS NOT PERMITTED. A COPY OF SUCH AGREEMENT MUST BE
		THER ON -STREET OR OFF-STREET, ONLY THE TA VEHICLES MUST HOLD ELSEWHERE AT DESIGNAT		ACCOMMODATED IN THE DEMARCATED AREA MAY OCCUPY THE AS.
	RANK PERMITS TOWNS AND CIT		D IN RESPECT OF	ALL RANKS IN MUNICIPAL ARREARS, IN PARTICULAR MAJOR
	GOOD FAITH AN CONFLICT DUE	ID THAT SUCH ROUTE WILL BE INVALID SHOULD I	T TRANSPIRE THAT RECT OR FALSE IN	ONDITION THAT IT HAS BEEN APPROVED AND ALLOCATED IN T THE ROUTE OR PORTION THEREOF WILL, OR HAS CAUSED NFORMATION SUPPLIED TO THE BOARD OR AS A RESULT OF AN E BOARD FOR CORRECTION.
	THE VEHICLE M	UST BE COVERED BY MOTOR VEHICLE INSURANC	E AS WELL AS PER	RSONAL LIABILITY INSURANCE.

		transport Department: Transport Province of KwaZulu-Natal		GAZETTE LGKZNG15-2019-JUL REGION: ALL
1)	Application Nun	nber: APP0113363	2)	Gazette Number: LGKZNG15-2019-JUL
3)	Applicant: SM Z ID NO. 73010253 Association: ED		4)	Applicant Address: 716 UNIT 13 N32 RD IMBALI 3201
5)	Existing Licence ID NO. 60072056	Holder: YF PHIRI 63080	6)	Existing Licence Holder Address: PO BOX601 EDENDALE 3217
7)	Type of applicat	ion: NORMAL TRANSFER	8)	Operating Licence Number: LGKZN0403002276
9)	Vehicle Type: M	NIBUS	10)	1 X 15 (SEATED) + 0 (STANDING)
11)	Region: UMGUN	IGUNDLOVU		
12.1	EDENDALE ROU FROM GEORGE STREET LEFT A DESTINATION A	TOWN LIBRARY TERMINUS THROUGH GEORGETOWN TRETIEF STREET LEFT AT PIETERMARITZ STREET TO	D DESTINATIO	UNICIPAL ROAD 7 TO EDENDALE ROAD. RIGHT INTO LONGMARKET N AT ASMALLS CAR PARK SITE OFF PIETERMARITZ STREET. FROM 'O LOOP STREET LEFT INTO EDENDALE TO MUNICIPAL ROAD' JS.
12.2	2206952100H300049117 - EDENDALE TO PIETERMARITZBURG ENHLAZATSHE ROUTE FROM TERMINUS AT ENHLAZATSHE THROUGH GEORGETOWN ROAD5 TO MUNICIPAL ROAD7 LEFT INTO EDENDALE ROAD RIGHT AT LONGMARKET STREET LEFT AT RETIEF STREET LEFT AT PIETERMARITZ STREET TO DESTINATION POINT AT ASMALLS CAR PARK OFF PIETERMARITZ STREET. FROM DESTINATION ALONG PIETERMARITZ STREET LEFT INTO WEST STREET RIGHT AT LOOP STREET LEFT AT EDENDALE ROAD TO MUNICIPAL ROAD			
12.3		RGETOWN ROAD 5 TO ENHLAZATSHE TERMINUS. 1049113 - SMERO TO PIETERMARITZBURG		
	AT LONGMARKE STREET FROM D	T STREET LEFT AT RETIEF STREET LEFT AT PIETERI	MARITZ STREE	6 TURN RIGHT TO MUNICIPAL ROAD 7 TO EDENDALE ROAD RIGHT T TO DESTINATION AT ASMAL'S CAR PARK OFF PIETERMARITZ EET RIGHT AT LOOP STREET LEFT INTO EDENDALE ROAD TO RWORKS.

		transport Department:		GAZETTE LGKZNG15-2019-JUL		
4	ANNUME BUT	Transport Province of KwaZulu-Natal		REGION: ALL		
1)	Application Nur	nber: APP0113367	2)	Gazette Number: LGKZNG15-2019-JUL		
3)	Applicant: TC M ID NO. 6807225 Association: M		4)	Applicant Address: PO BOX 26010 HIBBERDENE KWA ZULU NATAL		
5)	Existing Licenc ID NO. NOT APP	e Holder: NOT APPLICABLE PLICABLE	6)	4220 Existing Licence Holder Address: NOT APPLICABLE		
7)	Type of applica	tion: NEW OPERATING LICENCE	8)	Operating Licence Number: LKNKZN0127483		
9)	Vehicle Type: M	INIBUS	10)	1 X 12 (SEATED) + 0 (STANDING)		
11)	Region: UGU-O	GWINI				
12.1	2206LS22067A1	0047684 - MTWALUME TO PORT SHEPSTONE				
	DROP AND PICK	VUP THEN TURN LEFT INTO PORT SHEPSTONE OLD M	AIN ROAD ALC	HIBBERDENE TURN LEFT INTO HIBBERDENE SPAR TAXI RANK NG RIGHT TURN INTO BAISLY STREET RIGHT TURN INTO CONNOR ON MANDELA AVENUE ALONG RIGHT TURN INTO PORT SHEPSTONI		
	-OR-					
				TURN INTO NELSON MANDELA AVENUE ALONG RIGHT TURN INTO P AND PICK BACK INTO PORT SHEPSTONETAXI RANK.		
12.2	2206LS22066V1	0047685 - MTWALUME TO UMZINTO				
	FROM MTWALUME ALONG OLD MAIN ROAD UMZINTO RIGHT TURN INTO MTWALUME STATION NO79,LEFT TURN INTO N2 FREEWAY LEFT TURN INTO IFAFA BEACH NO84 DROP AND PICK UP BACK TO N2 FREEWAY ALONG LEFT TURN INTO PARK RYNIE UMZINTO104 ALONG WEST OF PARK RYNIE TO UMZINTO, RIGHT TURN INTO UMZINTO ALONG LEFT TURN INTO UMZINTO TAXI RANK.					
	-OR-	-OR-				
	FROM MTWALUME TAXI RANK LEFT TURN INTO UMZINTO OLD MAIN ROAD ALONG LEFT TURN INTO ESPERANZA MAIN ROAD TO UMZINTO ALONG RIGHT INTO UMZINTO MAIN ROAD ALONG RIGHT TURN INTO UMZINTO TAXI RANK OR RIGHT TURN INTO PARK RYNIE OLD MAIN ROAD ALONG SCOTTBURGH HOSPITAL RIGHT TURN INTO SCOTTBURGH HOSPITAL RIGHT TURN INTO SCOTTBURGH TAXI RANK DROP OFF OR ALONG PENNINGTON DROP OFF RENISHAW STATION BACK TO UMZINTO TAXI RANK.					
	RETURN JOURNEY ALONG MAIN ROAD UMZINTO LEFT TURN INTO PARK RYNIE ROAD RIGHT TURN INTO N2 FREEWAY ALONG LEFT TURN INTO IFAFA BEACH84 DROP BACK INTO N2 FREEWAY LEFT TURN INTO UMZUMBE RIGHT TURN ALONG MTWALUME79 LEFT TURN INTO PORT SHEPSTONE OLD MAIN ROAD ALONG RIGHT TURN INTO MTWALUME TAXI RANK.					
	-OR-					
	RETURN FROM RANK.	UMZINTO TAXI RANK ALONG MAIN ROAD RIGHT TURN	N INTO HIBBER	DENE OLD MAIN ROAD ALONG RIGHT TURNS MTWALUME TAXI		
12.3	22064C22063V0	0047687 - MTWALUME TO HIBBERDENE				
		UME TAXI RANK TO HIBBERDENE LEFT TURN INTO UM /AY ALONG LEFT TURN INTO HIBBERDENE SPAR TAXI		NN ROAD, RIGHT TURN INTO MTWALUME STATION79 RIGHT TURN		
12.4	22064C22063U0	0047688 - 1.7 FROM MTWALUME TAXI RANK TO UMZU	MBE			
	ALONG ISIPOFU ROAD P73 ALONG LEFT TURN INTO PEAKSTONE D895, ALONG LEFT TURN MSWILILI D946, ALONG RETURN FROM KWAHLONGWA STORE PICK AND DROP BACK TO MORRISONS CLINIC TAXI RANK D949 LEFT TURN INTO ETSHENI D950 PICK AND DROP ALONG KWAHLONGWA TRIBA AUTHORITY TO HIBBERDENE. -OR-					
	LEFT TURN INT	O CONNOR STREET ALONG RIGHT TURN TO REYNOLI		ONE OLD MAIN ROAD RIGHT TURN INTO BAISLY STREET ALONG NG LEFT TURN TO PORT SHEPSTONE TAXI RANK.		
	RETURN JOURN USE THE SAME	NEY ROUTES AS ABOVE. ALL LOCAL ROUTES DROP AND F	PICK UPS.			
12.5	22064C21004R1	0049099 - MTWALUME TO DURBAN METRO				
	MOORE ROAD (ME TAXI RANK, TURTON, ALONG ISIPOFU ROAD UP TO DFF-RAMP, RIGHT INTO WARWICK AVENUE, LEFT INTO DAD AND WARWICK AVENUE AND RETURN AS PERI.1	D ETNA LANE A	G THE N2, INTO M4 (ALBERT LUTHULI FREEWAY), LEFT INTO ND PROCEED TO AN APPROVED TAXI RANK AT THE CORNER OF		
	FROM AN APPROVED TAXI RANK AT THE CORNER OF WARWICK AVENUE AND CAONGATE ROAD, LEFT INTO WARWICK AVENUE, RIGHT INTO ALICE STREET, RIGHT INTO MARKET ROAD, LEFT INTO MOORE ROAD, INTO M4 (ALBERT LUTHULI FREEWAY) ALONG THE M4, INTO THE M2 AND PROCEED AS DESCRIBED IN 1, TO THE MTWALUME TAXI RANK.					



		transport		GAZETTE	
2		Department: Transport		LGKZNG15-2019-JUL	
	ALL	Province of KwaZulu-Natal		REGION: ALL	
1)	Application Nur	nber: APP0113368	2)	Gazette Number: LGKZNG15-2019-JUL	
3)	Applicant: PE N ID NO. 4909050 Association: KV		4)	Applicant Address: PO BOX 494 KWANGWANASE KWAZULU-NATAL 3973	
5)	Existing Licenc ID NO. 4301045	e Holder : MA MTHEMBU 341086	6)	Existing Licence Holder Address: P.O. BOX 494 KWANGWANASE	
7)	Type of applica	tion: RENEWAL AND DECEASED TRANSFER	8)	3973 Operating Licence Number: LGKZN0603000086	
9)	Vehicle Type: M		10)	1 X 15 (SEATED) + 0 (STANDING)	
11)	Region: UMKHA		10,		
, 12.1	22079A21004R1	0052191 - KWANGWANASE TO DURBAN			
	FROM KWANGWANASE WE TAKE R2/5 WEST ROAD, STRAIGHT TO PHELINDABA CYCLE, TURN LEFT TO R2, PASS NGUTSHANE, PASS MSELENI, MBAZWANA, PASS LOWER MKUZE, MDUKU, PASS HLUHLUWE, STRAIGHT TO WEST ROAD, TURN LEFT TO R2, SOUTH PASS MFEKAYI, MTUBATUBA, PASS MBONAMBI, TO MANDENI AND ONLY DROP PASSENGERS, PASS STANGER TAXI RANK, EMPANGENI, MAHARINI, GINGINDLOVU, STANGER ROAD TO DURBAN, MHLANGA TO THE ROBOD NEAR CASINO, WE TAKE ARGUI STREET, WE PASS TRAIN BRIDGE, TURN LEFT R02, MNGENI ROAD, PASS DURBAN STATION TO THE YMCA TAXI AND RETURN USING THE SAME ROUTE.				
12.2	22079A2207XJ10052192 - KWANGWANASE TO EMPANGENI				
	FROM KWANGWANASE WE TAKE R22/5 WEST ROAD, STRAIGHT TO EPHELINDABA CYCLE AND CONTINUE TO R522/5, PASS SKHEMELE AND CROSS PONGOLA RIVER, PASS MALWALWA BOOM GATE PASS BHAMBANANA AND TURN LEFT TO R22/1 TO JOZINI PASS NKOKONI, TURN LEFT TO N2 SOUTH, STRAIGHT N2, PASS MKUZE, PASS BABAYALAA HOTEL, PASS HLUHLUWE, PASS MTUBA, VIA MBONAMBI, PASS NSELENI STRAIGHT M2-JUNCTION, TURN RIGHT TO R102, WE GO STRAIGHT TO THE SECOND ROBOT, TURN LEFT, TAKE RIGHT TO TANNER ROAD, TURN LEFT TO B-RANK AND RETURN TO SAME ROUTE.				
12.3	22079A22079A00052196 - KWANGWANASE TO EPHONDWENI				
	FROM KWANGWANASE TAXI RANK WE TAKE F22/5 WEST ROAD, PASS PHELINDABA CYCLE, PROCEED STRAIGHT TO F322/5, PASS SCABAZINI, SHANGWANA, MTIKINI, SKHEMELELE, TURN TO D1894, PASS NDABA CLINIC, OPHONDWENI MARKET, DIRECT AND RETURN USING THE SAME ROUTE				
12.4	22079A22079A0	0052197 - KWANGWANASE TO MBAZWANA			
	VIA GENERAL C	OR EGAGASINI, NGUTSHANA PASS MLAMULA, MSELENI HOS	NDABA C SPITAL, M	YCLE, RETURN LEFT TO R22/0, PASS NSALAMANGA HIGH SCHOOL BAZWANA TAXI RANK, DIRECT AND RETURN ON THE SAME ROUTE	
12.5	22079A22079A0	0052198 - KWANGWANASE TO MANZENGWENYA			
	FROM KWANGWANASE TAXI RANK WE TAKE R22/5 WEST ROAD, PASS ZANGOMENI, KWA-NONDWAYIZA, PASS PHELINDABA CYCLE, TURN LEFT TO R22/0, PASS KOFI PRIMARY, VILANCE NSALAMANGA HIGH SCHOOL, PASS EGAGASINI, NGUTSHANA, LEFT TO D849 STRAIGHT TO D1849, PASS MAKATSINI, MAPHOYISENI, EMTHUZINI, PASS HLAHLAMBA STRAIGHT TO CHITHIMUZI AND MANZENGWENYA PRIMARY SCHOOL AND DIRECT AND RETURN USING THE SAME ROUTE				
12.6	22079A22079A0	0052199 - KWANGWANASE TO EMFIHLWENI			
		NGWANASE TAXI RANK WE TAKE R2/5 WEST ROAD, TURN RIGHT INTO D1881, PASS SHAYIANA HIGH SCHOOL, PASS ZAMALEKA TO IOME STRAIGHT ROAD TO MFIHLWENI ROYAL AND RETURN TO THE SAME ROUTE			
12.7	22079A22079A0	0052200 - KWANGWANASE TO KWAPHUZAMINI			
	FROM KWANGWANASE TAXI RANK WE TAKE R2/5 EASTERN / NORTH LALA LODGE, PASS STAR OF THE SEA HIGH SCHOOL NEAR BORDER RIGHT TO SOKA LEZANGOMA, TURN LEFT ROAD NO NUMBER TO KWAPHUZA BORDER, PASS NAZARETH CHURCH TEMPLE AND MTHWETHWA OLD SHOP, STRAIGHT KWAPHUZA MINI BORDER POST DIRECT AND RETURN ON THE SAME ROUTE				
12.8	22079A1205GJ1	0052209 - KWANGWANASE TO JOHANNESBURG			
	FROM KWANGWANASE WE TAKE R22/5 WEST ROAD PASS PHELINDABA CYCLE, PROCEED STRAIGHT TO R522/5 PASS SKHEMELELE TO MAKWAKWA BOOM GATE STRAIGHT TO BHAMBANANA TO JOZINI DAM, PROCEED STRAIGHT TO NKONKONI AND RIGHT TO N2, NORTH PASS PHONGOLA PASS TSHEJUBA HOSPITAL, PASS ERMELO WE PROCEED TO R17 BETHAL PASS TRICHARD VIA KING ROSE LESLEY, PASS SPRINGS, PASS BENONI VIA GERMISTON WE TAKE COMMERCIAL STREET STRAIGHT, TURN TO WALMARUS STREET, TURN TO WANDERES STREET TO THE PARK CITY TAXI RANK NO.1 AND RETURN USING THE SAME ROUTE.				

No.	transport		GAZETTE		
2	Transport Province of KwaZulu-Natal		REGION: ALL		
1)	Application Number: APP0113369	2)	Gazette Number: LGKZNG15-2019-JUL		
3)	Applicant: PE MTHEMBU ID NO. 4909050616083 Association: KWANGWANASE TAXI ASSOCIATION	4)	Applicant Address: PO BOX 494 KWANGWANASE KWAZULU-NATAL 3973		
5)	Existing Licence Holder: MA MTHEMBU ID NO. 4301045341086	6)	Existing Licence Holder Address: P.O. BOX 494 KWANGWANASE		
7)	Type of application: DECEASED TRANSFER	8)	3973 Operating Licence Number: LGKZN0603000651		
9) 11)	Vehicle Type: MINIBUS Region: UMKHANYAKUDE	10)	1 X 14 (SEATED) + 0 (STANDING)		
12.1	22079A2207XJ10052192 - KWANGWANASE TO EMPANGENI FROM KWANGWANASE WE TAKE R22/5 WEST ROAD, STRAIGHT TO EPHELINDABA CYCLE AND CONTINUE TO R522/5, PASS SKHEMELE AND CROSS PONGOLA RIVER, PASS MALWALWA BOOM GATE PASS BHAMBANANA AND TURN LEFT TO R22/1 TO JOZINI PASS NKOKONI, TURN LEFT TO N2 SOUTH, STRAIGHT N2, PASS MKUZE, PASS BABAYALAA HOTEL, PASS HLUHLUWE, PASS MTUBA, VIA MBONAMBI, PASS NSELENI STRAIGHT M Y-JUNCTION, TURN RIGHT TO R102, WE GO STRAIGHT TO THE SECOND ROBOT, TURN LEFT, TAKE RIGHT TO TANNER ROAD, TURN LEFT TO B-RANK AND RETURN TO SAME ROUTE.				
12.2	22079A22077Z10052193 - KWANGWANASE TO MKUZE FROM KWANGWANASE TAXI RANK WE TAKE R22/5 WEST ROAD, STRAIGHT TO PHELINDABA CYCLE, TAKE R522/5 WEST, PASS SCABAZINI, PASS SKHEMELELE, PASS MAKWAKWA, PASS BHAMBANANA, TURN INTO R22/51 PASS JOZINI, NKONKONI, TURN LEFT INTO N2 SOUTH, DRIVE 12KM, TURN LEFT INTO MKUZE TAXI RANK AND RETURN ON THE SAME ROUTE.				
12.3	22079A22079A00052194 - KWANGWANASE TO INGWAVUMA FROM KWANGWANASE TAXI RANK WE TAKE F22/5 WEST ROAD, PASS PHELINDABA CYCLE, WE TAKE F522/5 STRAIGHT TO SCABAZINI, PASS SKHEMELELE PASS MAKWAKWA, BHAMBANANA AND PROCEED STRAIGHT INGWAVUMA ROPAD, PASS NTABEYENGWE TO INGWAVUMA TAXI RANK AND RETURN TO THE SAME ROUTE.				
12.4	22079A22079A00052195 - KWANGWANASE TO SKHEMELELE FROM KWANGWANASE TAXI RANK WE TAKE R2/5 WEST ROAD, PASS ZANGOMENI, PASS NONDWAYIZA, PASS PHELINDABA CYCLE, PROCEED				
12.5	STRAIGHT TO R522/5, PASS SCABAZINI, PASS MTIKINI AND SKHEMELELE AND RETURN TO THE SAME ROUTE 22079A22079A00052196 - KWANGWANASE TO EPHONDWENI FROM KWANGWANASE TAXI RANK WE TAKE R22/5 WEST ROAD, PASS PHELINDABA CYCLE, PROCEED STRAIGHT TO R522/5, PASS SCABAZINI, SHANGWANA, MTIKINI, SKHEMELELE, TURN TO D1894, PASS NDABA CLINIC, OPHONDWENI MARKET, DIRECT AND RETURN USING THE SAME ROUTE				
12.6	22079A22079A00052197 - KWANGWANASE TO MBAZWANA FROM KWANGWANASE TAXI RANK WE TAKE P22/5 WEST ROAD, VIA PHELINDABA CYCLE, RETURN LEFT TO P22/0, PASS NSALAMANGA HIGH SCHOOL				
12.7	VIA GENERAL OR EGAGASINI, NGUTSHANA PASS MLAMULA, MSELENI HOSPITAL, MBAZWANA TAXI RANK, DIRECT AND RETURN ON THE SAME ROUTE 22079A22079A00052198 - KWANGWANASE TO MANZENGWENYA FROM KWANGWANASE TAXI RANK WE TAKE R2/5 WEST ROAD, PASS ZANGOMENI, KWA-NONDWAYIZA, PASS PHELINDABA CYCLE, TURN LEFT TO R22/0, PASS KOFI PRIMARY, VILANCE NSALAMANGA HIGH SCHOOL, PASS EGAGASINI, NGUTSHANA, LEFT TO DI849 STRAIGHT TO D1849, PASS MAKATSINI, MAPHOYISENI, EMTHUZINI, PASS HLAHLAMBA STRAIGHT TO CHITHIMUZI AND MANZENGWENYA PRIMARY SCHOOL AND DIRECT AND RETURN USING THE SAME ROUTE				
12.8		OAD, TURN RIGHT INTO	D1881, PASS SHAYIANA HIGH SCHOOL, PASS ZAMALEKA TO		
12.9	MASINGA HOME STRAIGHT ROAD TO MFIHLWENI ROYAL AND RETURN TO THE SAME ROUTE 22079A22079A00052200 - KWANGWANASE TO KWAPHUZAMINI FROM KWANGWANASE TAXI RANK WE TAKE R2/5 EASTERN / NORTH LALA LODGE, PASS STAR OF THE SEA HIGH SCHOOL NEAR BORDER RIGHT TO SOKA LEZANGOMA, TURN LEFT ROAD NO NUMBER TO KWAPHUZA BORDER, PASS NAZARETH CHURCH TEMPLE AND MTHWETHWA OLD SHOP, STRAIGHT KWAPHUZA MINI BORDER POST DIRECT AND RETURN ON THE SAME ROUTE				

		transport Department: Transport Province of KwaZulu-Natal		GAZETTE LGKZNG15-2019-JUL REGION: ALL
1)	Application Nun	nber: APP0113410	2)	Gazette Number: LGKZNG15-2019-JUL
3)	Applicant: SE MDLALOSE ID NO. 8105145711080 Association: UMLAZI A B C AND W TAXI OWNERS ASSOCIATION		4)	Applicant Address: 1 AMOND PLACE 20 MARANNDALE PINETOWN 3610
5)	Existing Licence Holder: NOT APPLICABLE ID NO. NOT APPLICABLE		6)	Existing Licence Holder Address: NOT APPLICABLE
7)	Type of application: NEW OPERATING LICENCE			Operating Licence Number: LGKZN1203000439
9)	Vehicle Type: M	NIBUS	10)	1 X 15 (SEATED) + 0 (STANDING)
11)	Region: NINGIZ	MU 2		
12.1	220BG5220BG60	0192232 - EMAWELENI – EZIMBUZINI		
	FROM EMAWELENI TAXI RANK ON ROAD 203 ALONG ROAD 203, LEFT INTO VEN YENI ROAD, RIGHT INTO ROAD 403 AND RETURN, RIGHT INTO SOLOMON MAHALANGU, LEFT INTO MANGOSUTHU HIGHWAY ALONG MANGOSUTHU HIGHWAY, LEFT INTO PRINCE MSHIYENI HOSPITAL AND RETURN TURNING RIGHT INTO MANGOUSUTHU HIGHWAY, LEFT INTO SIBUSISO MDAKANE ROAD INTO PRINCE MCWAYIZENI ROAD, PROCEED TO EZIMBUZINI AND RETURN TO EMAWELENI TAXI RANK ALONG THE SAME ROUTE IN REVERSE.			
12.2	220BG52206LS00192231 - EMAWELENI – DURBAN FROM EMAWELENI TAXI RANK ON ROAD 203 ALONG ROAD 203, RIGHT INTO BLESSING MABASO ROAD, RIGHT INTO ROAD 336, RIGHT INTO ROAD 304, INTO VEN YENI, RIGHT INTO SOLOM MAHLANGU, LEFT INTO MANGOSUTHU HIGHWAY ALONG MANGOSUTHU HIGH WAY INTO R02, LEFT INTO HIMALAYA ROAD OFF RAMP, RIGHT INTO HIMALAYA ROAD, LEFT INTO CHIEF ALBERT LUTHULI HIGHWAY (M), RIGHT INTO WEST STREET, RIGHT POINT ROAD, RIGHT INTO BAY TERRISE, RIGHT INTO SHEPSTONE ROAD, LEFT INTO PINE STREET, INTO USSELL STREET AND PROCEED TO RUSSELL STREET, RETURN AS FELLOW FROM TAXI RANK RUSSELL ALONG RUSSELL STREET, LEFT INTO LEPORD STREET INTO MARKET ROAD, INTO CHIEF ALBERT LUTHULI FREEWAY (M) OFF RAMP INTO MANGOSUTHU HIGH WAY, RIGHT INTO SOLOMON MAHLANGU ROAD, INTO VEN YENI INTO ROAD304, ROAD 336, INTO BLESSING MABASO ROAD INTO ROAD 203 EMAWELENI TAXI RANK.			

MUNICIPAL NOTICES • MUNISIPALE KENNISGEWINGS

MUNICIPAL NOTICE 101 OF 2019

CITY OF UMHLATHUZE

ERRATUM

CALLING FOR INSPECTION OF THE NINTH SUPPLEMENTARY VALUATION ROLL AND LODGING OF OBJECTIONS AGAINST THE VALUATION OF A PROPERTY

Public please disregard incorrect objection date as advertised on 3 May 2019 in the Zululand Observer.

The objection period is now open from 18 July 2019 to 30 August 2019. The completed forms must be returned and reach Manager's office on or before the closing date of 30 August 2019. Completed objection forms can be posted to Private Bag X1004, Richards Bay, 3900 or hand delivered to Room C128 or C145 (First Floor), uMhlathuze Municipality, 5 Mark Strasse, Central Business District, Richards Bay or e-mail: <u>SitholeAT@umhlathuze.gov.za</u>, <u>stalanda@umhlathuze.gov.za</u>, faxed / 035-907 5444 /5 /6 /7.

Civic Offices Private Bag X1004 RICHARDS BAY 3900

DR N J SIBEKO MUNICIPAL MANAGER

MN80/2019 DMS 1352949

MUNICIPAL NOTICE 102 OF 2019



MTHONJANENI MUNICIPALITY.

RESOLUTION LEYVING PROPERTY RATES FOR THE FINANCIAL YEAR 1 JULY 2019 TO 30 JUNE 2020

Notice is hereby given in terms of section 14(1) and (2) of the Local Government :

Municipal Property Rates Act, 2004; that the council resolved by way of council resolution number MLMSC 19/429, to levy the rates on the property reflected in the Schedule below with effect from 1 July 2019.

	2018/2019	2019/2020
Category of property	Cent amount in the Rand	
	Determined for the	
	relevant	
	property category	
Agriculture	0.34	0.36
Commercial	1.72	1.82
Industrial	1.72	1.82
Land Reform	EXEMPT	EXEMPT
Municipal Property	EXEMPT	EXEMPT
Place of worship	EXEMPT	EXEMPT
Place of benefit	EXEMPT	EXEMPT
organisation		
Public service	0.34	0.36
infrastructure		
Public service purpose	1.38	1.45
State owned	1.38	1.45
Residential	1.38	1.45
Rural tourism and	1.38	1.45
Hospitality		
State trust land	1.72	1.81
Urban tourism and	1.38	1.45
Hospitality		
Vacant land	1.72	1.81
Unauthorised use		1.81

Rebates	2018/19	2019/20	
Residential properties	20%	15%	
State owned	0%	0%	
All other properties other than residential ,agriculture, and public service infrastructure	18%	15%	
Agriculture	60%	40%	
Public service infrastructure	30%	30%	

A Residential property has a reduction of R50 000 on market value

TARIFFS INCREASE BASED ON 5% CPI INFLATION RATE FORECAST FOR 2019/20

NAME: PP SIBIYA

DESIGNATION: MUNICIPAL MANAGER

21 REINHOLD STREET

MELMOTH

3835

TELEPHONE: 035 450 2082

FAX: 035 450 2056

MUNICIPAL NOTICE 103 OF 2019



MSINGA MUNICIPALITY

RESOLUTION LEVYING PROPERTY RATES IN TERMS OF SECTION 14 OF THE LOCAL GOVERNMENT: MUNICIPAL PROPERTY RATES ACT, 2004. (ACT NO.6 of 2004).

MSINGA LOCAL MUNICIPALITY

RESOLUTION LEVYING PROPERTY RATES FOR THE FINANCIAL YEAR 1JULY 2019 TO 30 JUNE 2020

Notice is hereby given in terms of section 14(1) and (2) of the Local Government: Municipal Property Rates Act, 2004; that at its meeting of 19/06/2019, the Council resolved by way of council resolution number **44/2019 FC**, to levy the rates on property reflected in the schedule below with effect from 1 July 2019.

Category of property	Cent amount in the Rand rate determined for the relevant property category
Residential property	0.01
Business and commercial property	0.02
Industrial property	0.02
Agricultural property	0.002

1 | Page

Public service infrastructure property	0.002
Public benefit organisation property	0.02
State Trust Land	0.02
State owned Property	0.02
Vacant land	0.02

1 PART TEN: RELIEF MEASURES FOR OWNER CATEGORIES AND PROPERTY USE CATEGORIES.

The municipality has identified the following use categories of properties and the requisite criteria for the purposes of granting exemptions, rebates or reductions to the owners of these categories of property in terms of section 15 of the Act:

The municipality has identified the following categories of owners of properties and the requisite criteria for the purposes of granting exemptions, rebates or reductions in terms of section 15 of the Act:

10.1 Indigent Owners				
10.1.1 Criteria	In order to qualify as an indigent owner, the owner must:			
	(a)	Be the sole owner of the property or own the property jointly with his/her spouse;		
	(b)	Live permanently on the property;		
(c) Not own any other property w		Not own any other property within Msinga municipality;		
	(d)	Have an income threshold of R3200.00 as defined in the Indigent Policy and be listed in the Indigent Register;		
	(e)	Make application annually on the prescribed form and within the prescribed period and submit a valid RSA bar coded ID		
10.1.2 Relief Granted	Exempted from paying property Rates			

10.2 Pensioner Owners			
10.2.1 – Criteria	In order to qualify as a pensioner owner, the owner must:		
	(a)	Be at least 60 years of age;	
	(b)	For a residential category of property be the sole owner of the property or own the property jointly with his/her spouse;	
	(c)	Not be granted more than one pensioner rebate at a time;	
	(d)	Live permanently on the property;	
	(e)	Make application annually on the prescribed form and within the prescribed period and submit a valid RSA bar coded ID.	

10.2.2 – Relief Granted	Percentage Rebate or reduction on the market value of the property: 50 %	A rebate or reduction may be applied at the Council's discretion, dependent on budgetary affordability
		factors.

10.3 Disabled Owners			
10.3.1 – Criteria	In order to qualify as a disabled person, the owner must:		
	(a)	Be the sole owner of the pr jointly with his/her spouse;	roperty or own the property
	(b) Live permanently on the property;		operty;
	(c) May not own any other property within the Msinga municipality;		
	(d)	Have an income threshold Customer Care Policy;	I as defined in the Council's
	(e) Make application annually on the prescribed form within the prescribed period and submit a valid R bar coded ID.		
10.3.2 – Relief Granted	on the market value of the be applied at the Council		• • •

10.4 Child-Headed Households			
10.4.1 Criteria	Criteria A household may be recognized as a child-headed house if it is deemed to fit the definition as contained at the begin of this policy, and the owner must -		
	 (a) Live permanently on the property; (b) May not own any other property within the Msinga municipality; (c) Make application annually on the prescribed form and within the prescribed period and submit a valid RSA bar coded ID. 		
10.4.2 Relief Granted	Exempted from paying rates.	A rebate or reduction may be applied at the Council's discretion, dependent on budgetary affordability factors.	

10.5 Properties Owned by	/ Public	Benefit Organizations ((PBO)
10.5.1 Criteria	In order to qualify owners shall be registered as a Public Benefit Activities as listed in Part 1 of the 9 th Schedule to the Income Tax Act and must -		
	(a)	Make application in writir	ng annually to the municipality
	(b)	registration as a Public I the Income Tax Act co	nership of the property and Benefit Organization in terms of onducting one or more of the o benefit activities listed in Part 1 anitarian; or
	(c)		ing the criteria shall pay the PBO f as published annually.
10.5.2 Relief Granted	PBO's will granted 25% rebate		Determined by Council at its discretion, dependent on budgetary affordability factors.

<u>Note</u>: It is noted that this position is motivated by the need for non-profit organizations who **are not** registered in terms of the 9th schedule, Income Tax Act, to register with SARS in order to be eligible for rates relief.

10.6 Owners of properties economic conditions	s affect	ed by a disaster or other serious adverse social or	
10.6.1 Criteria	The owner of any category of property may make application for the consideration of a reduction in the municipal valuation of his/her property as contemplated in section 15 of the Act, where it is contended that the market value of the property is being affected by -		
	(a)	A disaster within the meaning of the Disaster Management Act (57 of 2002); or	
	(b)	Any other serious adverse social or economic conditions as may be defined and determined by the Council.	
	(c)	To retain the relief the owner must apply annually for a review in April, preceding the year of rates implementation. The municipal valuer may at his/her discretion amend the market value if the property is reinstated and deemed habitable.	
10.6.2 Relief Granted	The relief provided will be in the form of a reduction in the municipal valuation of the property in relation to a certificate issued for this purpose by the Municipal Valuer, effective from the date of the disaster.		
	The resultant reduction in the quantum of the rates payable will be for the current financial year only and calculated on pro-rata basis from the date of the disaster or advers conditions to the end of the financial year.		

10.7 Owners of nature res	10.7 Owners of nature reserves / conservation areas		
10.7.1 – Criteria	Nature Reserves and Conservation areas which are proclaimed in terms of the National Environmental Management: Protected Areas Act, 2003, shall be exempted from rates, subject to an application and evidence being submitted by the owner and on approval by the municipality.		
	Conservation areas shall receive exemption application and production of the relevant evide	Existing and Newly Proclaimed Nature Reserves / Conservation areas shall receive exemption upon application and production of the relevant evidence of Proclamation by the owner.	
	(b)	Nature Reserves/ conservation areas not Proclaimed as aforesaid, shall be rated as vacant land or agricultural property based on the definitions and may only be	

			ce the owners have presented on to a nature reserve or
	(c)	••	h evidence and information in on claiming Nature reserve or
	(d)		lity may also be classified as a vation area for the purpose of the owner –
		 The municipality co environmentally sensitive; 	onsiders that the area is
		environmental servitude h	conservation purposes or an as been registered in favour of environmentally sensitive area,
		prepares and implements	e assistance of the Municipality, an approved management plan nproving the local environment.
	 (e) In cases where a Nature reserve or Conservation area developed and is used for more than one purpose the municipal valuer will apply the multiple purpose us approach in terms of sections 9 (1) (c), 8 (2) (i) and apportion the different use values in terms section 9 (2) of the Act. 		or more than one purpose the oly the multiple purpose use ctions 9 (1) (c), 8 (2) (i) and
10.7.2 – Relief Granted	Rates exemption over whole or portion of the property		Relief may be applied for and granted at the Council's discretion.

10.8 Developers who own property within the municipality		
10.8.1 – Criteria	nod the Dev	rder to stimulate Development in certain key development es of the municipality, which are identified and defined by municipality's approved Economic Spatial Plan, relopers shall be afforded a rebate, as approved by Council s annual budget, subject to the following criteria -
	(a)	The development must fall within a development node approved by Council;
	(b)	The developer must register the development for the rebate at least (four months) prior to the submission of building plans to the Planning and Development Department;
	(c)	The application must include development and sale plan which will indicate-
		 the phases of development and the time period in which the developer expects the development to be completed and transferred out to prospective purchasers in the development; The number of units expected to be sold for manufacturing purposes; A job creation plan.
	(d)	The developer must submit a report at the end of the Municipal financial year indicating the number of units within the development that have been transferred and any amendments to the sales plan;
	(e)	 The rebate— a) shall be limited to three years from the date the development plan is approved, for investments with a certain specified property market value, set by Council; b) shall be apportioned in accordance with the completion and transfer of units within the development and shall be credited to the developer's rates account at the end of a Financial year and; c) excludes bulk services development.
	(f)	Major national projects undertaken by the State or organ of State may be granted a rebate as determined by the Council.
10.8.2 Rebate Granted	Pero	centage Rebate: 25% A rebate may be applied at the Council's discretion,

			dependent on budgetary affordability factors.
10.9 Bed and Breakfast, g other holiday accommodat		-	ges, student residences and
10.9.1 – Criteria	On Application, Bed and Breakfast, Guesthouse establishments, Holiday Accommodation, Student Accommodation and Back-packers lodges may receive a rebate as determined by Council at its annual budget. All other accommodation establishments operating as a business will not qualify for a rebate.		
	 (a) For the types listed an annual application must be may by 30 April preceding the start of the new financial yes for which relief is sought. (c) A Bed & Breakfast / Guesthouse / Back-packer lod must be registered with Tourism KwaZulu – Natal and local Community Tourism Organisation (CTO). In t absence of a CTO, then the establishment must registered with a recognised Tourism Industry body; 		
	 (d) A Bed & Breakfast / Guesthouse / Back-packing must offer accommodation facilities and dining only to registered guests. Establishments that is offer conferencing, spa's, hair salons etc. will n (e) For the types listed the applicant must provide the establishment in respect of total size of a property, total number of rooms, and facilities a (f) To qualify the use and improvements must approved by the municipality. 		n facilities and dining facilities Establishments that in addition,
			ect of total size of developed
10.9.2 – Rebate Granted	Percentage Rebate: 25%		On application, the property use, may receive a rebate as determined by Council at its annual budget.

10.10 Agricultural Property use		
10.10.1 Criteria	 (a) To qualify for relief the owner of an agricultural property must make application to the municipal manager annually by April preceding the year of rates implementation; 	
	(b) To qualify the property must be used for bone fide agriculture as determined by the municipal valuer;	

	(c) When considering criteria to be applied in respect of any relief for properties used for agricultural purposes a municipality must consider -		
	i.	The extent of servic in respect of such p	es provided by the municipality properties;
	ii.	The contribution economy;	of agriculture to the local
	 iii. The extent to which agriculture assists in methe service delivery and development obligation of the municipality; and iv. The contribution of agriculture to the social economic welfare of farm workers; 		and development obligations
			-
	criteria	•	on/s within the municipal submission motivating for the / April the preceding year of
10.10.2 Relief granted	prescribed	nted in terms of the d gazetted ratios to applicants	Relief applied at the Council's discretion, dependent on budgetary affordability factors

10.11 Residential Proper Valuation Threshol	rties with a Market Value Below a Prescribed Municipal d
10.11.1 Criteria	It is recorded that in terms of section 17(1)(h) of the Act that the levying of rates on the first R15,000 of the market value of a residential property is impermissible.
	The owner of a property assigned to a category determined by this policy for residential purposes with a municipal valuation below a threshold to be determined annually through the budgetary process shall be exempted from the liability for the payment of rates. In other words, a further discretionary reduction may be applied to the residential category of properties in addition to the first R15,000 of the market value which is a prescribed as an impermissible rate.
10.11.2 Relief Granted	The owner of a property meeting the above criteria is exempted from the payment of rates. A maximum relief of R40000.00 is declared in 2019/2020 financial year.

The above relief shall be subject to the following conditions -

- (i) All applications for relief must be in writing in the prescribed form and must reach the Municipality before **30 April** preceding the year of rates implementation;
- (ii) The Municipal Manager or his/her nominee must process and approve compliant applications;
- (iii) The Municipality retains the right to refuse a rebate, reduction or exemption if the details supplied on the application form are incomplete, incorrect or false;
- (iv) Where applicable for relief the use of any land or buildings, or any part thereof, shall not be for the private pecuniary benefit of any individual, whether as a shareholder in a company or otherwise;
- (v) Where applicable for relief, if during the currency of any financial year, any such land or building is used for any purpose other than the purpose for which it was so exempted, the Municipality shall impose rates thereon or on such portion so used, at a rate proportionate to the period of such use; and
- (vi) Once the Application is granted, the Applicant is required to submit annually, an affidavit confirming the use or ownership of the property as the case may be.

2 PART ELEVEN: COMMUNITY PARTICIPATION

- **11.1** It is recorded that the municipality may only adopt its rates policy or any amendment thereof or any review of its policy after following a process of community participation in accordance with Chapter 4 of the Municipal Systems Act, as well as sections 4 and 5 of the Act. These provisions include:
 - **11.1.1** Building capacity of the local community to enable it to participate in the affairs of the municipality; and
 - **11.1.2** To foster community participation for which the municipality will allocate funds in its budget for such processes.
- **11.2** Participation by the local community in municipal affairs will take place through the political structures of the municipality; the mechanisms, processes and procedures for participation in municipal governance and any other appropriate mechanisms processes and procedures established by the municipality.
- **11.3** The municipality will provide for:
 - **11.3.1** The receipt, processing and consideration of petitions, objections and comments lodged by the members of the local community;
 - **11.3.2** Public meetings and hearings by the Council and other political structures (e.g. ward committees) and political office bearers of the municipality;
 - **11.3.3** Consultative sessions with locally recognized community organizations and where appropriate traditional authorities.

11 | Page

- **11.4** Communication with the public relating to the rates policy will be in terms of section 4(2) of the Act by notice in:
 - **11.4.1** Local newspapers circulating in its area and determined by the council as a newspaper of record; and/or
 - **11.4.2** Official notice boards and other public places accessible to the public including the library and the municipal offices; and
 - **11.4.3** Inviting the local community to submit comments and representations within the time specified in the notice;
 - **11.4.4** Publication of the relevant documentation of the municipal website.

3 PART TWELVE: RECOVERY OF RATES

- **12.1** The following shall be liable for the payment of rates levied by the municipality:
 - **12.1.1** Owner of a property;
 - **12.1.2** Joint owners of a property, who shall be liable jointly and severally;
 - **12.1.3** The owner of a sectional title unit; and
 - **12.1.4** In relation to agricultural properties:
 - **12.1.4.1** any one joint owner of the agricultural property for all the rates levied on the agricultural property; or
 - **12.1.4.2** Each individual joint owner for that portion of rates levied on the joint owner's undivided share in the agricultural property, whichever option the municipality may choose in relation to agricultural properties.
- **12.2** In terms of section 26 of the Act the municipality will recover rates:

12.2.1 on an installment basis; or annually, as may be agreed between the parties.

- **12.3** The municipality will furnish each person liable for the payment of rates with a written account in terms of section 27 of the Act.
- **12.4** The municipality may recover rates in arrears from tenants and occupiers in accordance with the provisions of section 28 of the Act.
- **12.5** The municipality may recover rates due, either whole or in part, from the agent of the owner if this is more convenient for the municipality and in terms of section 29 of the Act.

- **12.6** Rates must be paid on or before a date determined by the municipality. The municipality may impose interest on overdue amounts.
- **12.7** The procedures regarding the determination of rates or any portion that are outstanding and the processes to be followed to recover such amounts are contained within the municipality's Credit Control Policy and Debt Collection Policy.

4 PART THIRTEEN: CONSOLIDATION AND APPORTIONMENT OF PAYMENTS

13. Separate accounts of persons liable for payment to the municipality for either rates or services may be consolidated in one account and any appropriation of payments will be done in accordance with the municipality's credit control policy.

5 PART FOURTEEN: DEFERMENT OF RATES

The municipality may on application defer the payment of rates in terms of section 26(3) of the Act but only in special circumstances which may be prescribed by the Council.

6 PART FIFTEEN: IMPERMISSIBLE RATES IN TERMS OF SECTION 17 OF THE ACT

- **15.1** It is recorded that the municipality may not, in terms of section 17 of the Act levy a rate on:
 - **15.1.1** the first 30% of the market value of Public Service Infrastructure;
 - **15.1.2** the first R15,000 of the market value of a property assigned in the valuation roll or supplementary valuation roll of a municipality to a category determined by the municipality
 - (i) for residential properties; or
 - (ii) for properties used for multiple purposes, provided one or more components of the property are used for residential purposes; or
 - **15.1.3** A property registered in the name of and used primarily as a place of public worship by a religious community, including an official residence registered in the name of that community which is occupied by an office-bearer of that community who officiates at services at that place of worship.
 - **15.1.4** The Minister, acting with the concurrence of the Minister of Finance, may from time to time by notice in the *Gazette*, increase the monetary threshold referred to in subsection 15.1.2 to reflect inflation.

- **15.1.5** The Minister may, by notice in the *Gazette*, lower the percentage referred to in subsection 15.1.1 but only after consultation with
 - Relevant Cabinet members responsible for the various aspects of public service infrastructure;
 - (ii) Organized local government; and
 - (iii) Relevant public service infrastructure entities.
- **15.1.6** The exclusion from rates of a property referred to in subsection 15.1.3 lapses if the property
 - (i) Is disposed of by the religious community owning it; or
 - (ii) Is no longer used primarily as a place of public worship by a religious community or, in the case of an official residence contemplated in that subsection, is no longer used as such an official residence.
 - **15.1.6.1** If the exclusion from rates of a property used as such an official residence lapses, the religious community owning the property becomes liable to the municipality concerned for any rates that, had it not been for subsection 15.1.3 would have been payable on the property during the period of one year preceding the date on which the exclusion lapsed.
 - **15.1.6.2** The amount for which the religious community becomes liable in terms of paragraph 15.1.6.1 must be regarded as rates in arrears, and the applicable interest on that amount is payable to the municipality.

7 PART SIXTEEN: CONSTITUTIONALLY IMPERMISSIBLE RATES

- **16.1** The Act provides that in terms of section 229(2)(a) of the Constitution a municipality may not exercise its power to levy rates on property in a way that would materially an unreasonably prejudice -
 - **16.1.1** national economic policies;
 - 16.1.2 economic activities across its boundaries; or
 - **16.1.3** the national mobility of goods, services, capital or labour.

8 PART SEVENTEEN: NEWLY RATED PROPERTY

- **17.1** Any property which has not previously been rated must be phased in over a period of three financial years subject to the condition that:
 - **17.1.1** property registered in the name of a land reform beneficiary must be phased in after the exclusion period referred to in section 17(1)(g) of the Act;
 - **17.1.2** The phasing in period shall be as set out in the following table:

Applicable rates for newly ratable properties to be phased in over three years

Year	Percentage Rates Payable
First	25%
Second	50%
Third	75%

NAME: SL SOKHELA DESIGNATION: MUNICIPAL MANAGER

MSINGA MUNICIPALITY

UMKHANDLU WASEMSINGA

PRIVATE BAG X530

TUGELA FERRY 3010

TEL: 033-4930762

FAX: 033-4930767

Email: senzo.sokhela@umsinga.gov.za

This gazette is also available free online at www.gpwonline.co.za

Printed by and obtainable from the Government Printer, Bosman Street, Private Bag X85, Pretoria, 0001. Contact Centre Tel: 012-748 6200. eMail: info.egazette@gpw.gov.za Publications: Tel: (012) 748 6053, 748 6061, 748 6065