

KwaZulu-Natal Province KwaZulu-Natal Province Isifundazwe saKwaZulu-Natali

Provincial Gazette • Provinsiale Koerant • Igazethi Yesifundazwe

(Registered at the post office as a newspaper) • (As 'n nuusblad by die poskantoor geregistreer) (Irejistiwee njengephephandaba eposihhovisi)

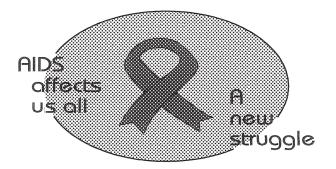
PIETERMARITZBURG

Vol. 13

19 DECEMBER 2019 19 DESEMBER 2019 19 KUZIBANDLELA 2019 No. 2149

Part 1 of 3

We all have the power to prevent AIDS



Prevention is the cure

AIDS HEWUNE

0800 012 322

DEPARTMENT OF HEALTH

N.B. The Government Printing Works will not be held responsible for the quality of "Hard Copies" or "Electronic Files" submitted for publication purposes





IMPORTANT NOTICE OF OFFICE RELOCATION



Private Bag X85, PRETORIA, 0001 149 Bosman Street, PRETORIA Tel: 012 748 6197, Website: www.gpwonline.co.za

URGENT NOTICE TO OUR VALUED CUSTOMERS: PUBLICATIONS OFFICE'S RELOCATION HAS BEEN TEMPORARILY SUSPENDED.

Please be advised that the GPW Publications office will no longer move to 88 Visagie Street as indicated in the previous notices.

The move has been suspended due to the fact that the new building in 88 Visagie Street is not ready for occupation yet.

We will later on issue another notice informing you of the new date of relocation.

We are doing everything possible to ensure that our service to you is not disrupted.

As things stand, we will continue providing you with our normal service from the current location at 196 Paul Kruger Street, Masada building.

Customers who seek further information and or have any questions or concerns are free to contact us through telephone 012 748 6066 or email Ms Maureen Toka at Maureen. Toka@gpw.gov.za or cell phone at 082 859 4910.

Please note that you will still be able to download gazettes free of charge from our website www.gpwonline.co.za.

We apologies for any inconvenience this might have caused.

Issued by GPW Communications

IMPORTANT NOTICE:

THE GOVERNMENT PRINTING WORKS WILL NOT BE HELD RESPONSIBLE FOR ANY ERRORS THAT MIGHT OCCUR DUE TO THE SUBMISSION OF INCOMPLETE / INCORRECT / ILLEGIBLE COPY.

No future queries will be handled in connection with the above.

CONTENTS

		Gazette No.	Page No.
		IVO.	IVO.
	GENERAL NOTICES • ALGEMENE KENNISGEWINGS		
58	KwaZulu-Natal Gaming and Betting Act, 2010 (Act No. 08 of 2010): Notice of amendments to the KZN Gaming Rules of 2013	2149	14
58	KwaZulu-Natal Dobbel en Weddenskap Wet, 2010 (Wet No. 08 van 2010): Kennisgewing van voorgestelde wysigings aan die KZN-Dobbel Spelreëls van 2013	2149	17
	PROVINCIAL NOTICES • PROVINSIALE KENNISGEWINGS		
178 178 179	National Road Traffic Act (93/1996): Moratorium on seven-character personalised licence numbers	2149 2149	22 22
49	upon which bets may be stuck in KwaZulu-Natal	2149 2149	23 25
	MUNICIPAL NOTICES • MUNISIPALE KENNISGEWINGS		
146	Housing Act (63/1997): Ethekwini Municipality: Statutory Notice No. 2815: Notice of Expropriation	2149	251



HIGH ALERT: SCAM WARNING!!!

TO ALL SUPPLIERS AND SERVICE PROVIDERS OF THE GOVERNMENT PRINTING WORKS

It has come to the attention of the GOVERNMENT PRINTING WORKS that there are certain unscrupulous companies and individuals who are defrauding unsuspecting businesses disguised as representatives of the Government Printing Works (GPW).

The scam involves the fraudsters using the letterhead of *GPW* to send out fake tender bids to companies and requests to supply equipment and goods.

Although the contact person's name on the letter may be of an existing official, the contact details on the letter are not the same as the *Government Printing Works*'. When searching on the Internet for the address of the company that has sent the fake tender document, the address does not exist.

The banking details are in a private name and not company name. Government will never ask you to deposit any funds for any business transaction. *GPW* has alerted the relevant law enforcement authorities to investigate this scam to protect legitimate businesses as well as the name of the organisation.

Example of e-mails these fraudsters are using:

PROCUREMENT@GPW-GOV.ORG

Should you suspect that you are a victim of a scam, you must urgently contact the police and inform the *GPW*.

GPW has an official email with the domain as @gpw.gov.za

Government e-mails DO NOT have org in their e-mail addresses. All of these fraudsters also use the same or very similar telephone numbers. Although such number with an area code 012 looks like a landline, it is not fixed to any property.

GPW will never send you an e-mail asking you to supply equipment and goods without a purchase/order number. GPW does not procure goods for another level of Government. The organisation will not be liable for actions that result in companies or individuals being resultant victims of such a scam.

Government Printing Works gives businesses the opportunity to supply goods and services through RFQ / Tendering process. In order to be eligible to bid to provide goods and services, suppliers must be registered on the National Treasury's Central Supplier Database (CSD). To be registered, they must meet all current legislative requirements (e.g. have a valid tax clearance certificate and be in good standing with the South African Revenue Services - SARS).

The tender process is managed through the Supply Chain Management (SCM) system of the department. SCM is highly regulated to minimise the risk of fraud, and to meet objectives which include value for money, open and effective competition, equitability, accountability, fair dealing, transparency and an ethical approach. Relevant legislation, regulations, policies, guidelines and instructions can be found on the tender's website.

Fake Tenders

National Treasury's CSD has launched the Government Order Scam campaign to combat fraudulent requests for quotes (RFQs). Such fraudulent requests have resulted in innocent companies losing money. We work hard at preventing and fighting fraud, but criminal activity is always a risk.

How tender scams work

There are many types of tender scams. Here are some of the more frequent scenarios:

Fraudsters use what appears to be government department stationery with fictitious logos and contact details to send a fake RFQ to a company to invite it to urgently supply goods. Shortly after the company has submitted its quote, it receives notification that it has won the tender. The company delivers the goods to someone who poses as an official or at a fake site. The Department has no idea of this transaction made in its name. The company is then never paid and suffers a loss.

OR

Fraudsters use what appears to be government department stationery with fictitious logos and contact details to send a fake RFQ to Company A to invite it to urgently supply goods. Typically, the tender specification is so unique that only Company B (a fictitious company created by the fraudster) can supply the goods in question.

Shortly after Company A has submitted its quote it receives notification that it has won the tender. Company A orders the goods and pays a deposit to the fictitious Company B. Once Company B receives the money, it disappears. Company A's money is stolen in the process.

Protect yourself from being scammed

- If you are registered on the supplier databases and you receive a request to tender or quote that seems to be from a government department, contact the department to confirm that the request is legitimate. Do not use the contact details on the tender document as these might be fraudulent.
- Compare tender details with those that appear in the Tender Bulletin, available online at www.gpwonline.co.za
- Make sure you familiarise yourself with how government procures goods and services. Visit the tender website for more information on how to tender.
- If you are uncomfortable about the request received, consider visiting the government department and/or the place of delivery and/or the service provider from whom you will be sourcing the goods.
- In the unlikely event that you are asked for a deposit to make a bid, contact the SCM unit of the department in question to ask whether this is in fact correct.

Any incidents of corruption, fraud, theft and misuse of government property in the *Government Printing Works* can be reported to:

Supply Chain Management: Ms. Anna Marie Du Toit, Tel. (012) 748 6292.

Email: Annamarie.DuToit@gpw.gov.za

Marketing and Stakeholder Relations: Ms Bonakele Mbhele, at Tel. (012) 748 6193.

Email: Bonakele.Mbhele@gpw.gov.za

Security Services: Mr Daniel Legoabe, at tel. (012) 748 6176.

Email: <u>Daniel.Legoabe@gpw.gov.za</u>

Closing times for ORDINARY WEEKLY 2020 KWAZULU-NATAL PROVINCIAL GAZETTE

The closing time is **15:00** sharp on the following days:

- > 23 December 2019, Monday for the issue of Thursday 02 January 2020
- ➤ 02 January, Thursday for the issue of Thursday 09 January 2020
- ➤ 09 January, Thursday for the issue of Thursday 16 January 2020
- ➤ 16 January, Thursday for the issue of Thursday 23 January 2020
- 23 January, Thursday for the issue of Thursday 30 January 2020
- ➤ 30 January, Thursday for the issue of Thursday 06 February 2020
- 06 February, Thursday for the issue of Thursday 13 February 2020
 13 February, Thursday for the issue of Thursday 20 February 2020
- 20 February, Thursday for the issue of Thursday 27 February 2020
- > 20 February, Thursday for the issue of Thursday 27 February 2020
- ➤ 27 February, Thursday for the issue of Thursday 05 March 2020
- > 05 March, Thursday for the issue of Thursday 12 March 2020
- ➤ 12 March, Thursday for the issue of Thursday 19 March 2020
- ➤ 19 March, Thursday for the issue of Thursday 26 March 2020
- ➤ 26 March, Thursday for the issue of Thursday 02 April 2020
- ➤ 02 April, Thursday for the issue of Thursday 09 April 2020
- ➤ 07 April, Thursday for the issue of Thursday 16 April 2020
- ➤ 16 April, Thursday for the issue of Thursday 23 April 2020
- 22 April, Wednesday for the issue of Thursday 30 April 2020
- > 29 April, Wednesday for the issue of Thursday 07 May 2020
- > 07 May, Thursday for the issue of Thursday 14 May 2020
- > 14 May, Thursday for the issue of Thursday 21 May 2020
- > 21 May, Thursday for the issue of Thursday 28 May 2020
- ➤ 28 May, Thursday for the issue of Thursday 04 June 2020
- 04 June, Thursday for the issue of Thursday 11 June 2020
 10 June, Wednesday for the issue of Thursday 18 June 2020
- ➤ 18 June, Thursday for the issue of Thursday 25 June 2020
- ➤ 25 June,Thursday for the issue of Thursday 02 July 2020
- > 02 July, Thursday for the issue of Thursday 09 July 2020
- > 09 July, Thursday for the issue of Thursday 16 July 2020
- ➤ 16 July, Thursday for the issue of Thursday 23 July 2020
- > 23 July, Thursday for the issue of Thursday 30 July 2020
- > 30 July, Thursday for the issue of Thursday 06 August 2020
- ➤ 05 August, Wednesday for the issue of Thursday 13 August 2020
- ➤ 13 August, Thursday for the issue of Thursday 20 August 2020
- > 20 August, Thursday for the issue of Thursday 27 August 2020
- 27 August, Thursday for the issue of Thursday 03 September 2020
- 03 September, Thursday for the issue of Thursday 10 September 2020
- ➤ 10 September, Thursday for the issue of Thursday 17 September 2020
- > 17 September, Thursday for the issue of Thursday 24 September 2020
- ➤ 23 September, Wednesday for the issue of Thursday 01 October 2020
- 01 October, Thursday for the issue of Thursday 08 October 2020
- ➤ 08 October, Thursday for the issue of Thursday 15 October 2020
- ➤ 15 October, Thursday for the issue of Thursday 22 October 2020
- ➤ 22 October, Thursday for the issue of Thursday 29 October 2020
- 29 October, Thursday for the issue of Thursday 05 November 2020
 November, Thursday for the issue of Thursday 12 November 2020
- of November, Thursday for the issue of Thursday 12 November 2020
- ➤ 12 November, Thursday for the issue of Thursday 19 November 2020
- ➤ 19 November, Thursday for the issue of Thursday 26 November 2020
- 26 November, Thursday for the issue of Thursday 03 December 2020
 03 December, Thursday for the issue of Thursday 10 December 2020
- ➤ 09 December, Wednesday for the issue of Thursday 17 December 2020
- ➤ 17 December, Wednesday for the issue of Thursday 24 December 2020
- > 23 December, Wednesday for the issue of Thursday 31 December 2020

LIST OF TARIFF RATES

FOR PUBLICATION OF NOTICES

COMMENCEMENT: 1 APRIL 2018

NATIONAL AND PROVINCIAL

Notice sizes for National, Provincial & Tender gazettes 1/4, 2/4, 3/4, 4/4 per page. Notices submitted will be charged at R1008.80 per full page, pro-rated based on the above categories.

Pricing for National, Provincial - Variable Priced Notices						
Notice Type	Page Space	New Price (R)				
Ordinary National, Provincial	1/4 - Quarter Page	252.20				
Ordinary National, Provincial	2/4 - Half Page	504.40				
Ordinary National, Provincial	3/4 - Three Quarter Page	756.60				
Ordinary National, Provincial	4/4 - Full Page	1008.80				

EXTRA-ORDINARY

All Extra-ordinary National and Provincial gazette notices are non-standard notices and attract a variable price based on the number of pages submitted.

The pricing structure for National and Provincial notices which are submitted as **Extra ordinary submissions** will be charged at R3026.32 per page.

The **Government Printing Works** (**GPW**) has established rules for submitting notices in line with its electronic notice processing system, which requires the use of electronic *Adobe* Forms. Please ensure that you adhere to these guidelines when completing and submitting your notice submission.

CLOSING TIMES FOR ACCEPTANCE OF NOTICES

- 1. The Government Gazette and Government Tender Bulletin are weekly publications that are published on Fridays and the closing time for the acceptance of notices is strictly applied according to the scheduled time for each gazette.
- 2. Please refer to the Submission Notice Deadline schedule in the table below. This schedule is also published online on the Government Printing works website www.gpwonline.co.za

All re-submissions will be subject to the standard cut-off times. All notices received after the closing time will be rejected.

Government Gazette Type	Publication	Publication Date	Submission Deadline	Cancellations Deadline
	Frequency			
National Gazette	Weekly	Friday	Friday 15h00 for next Friday	Tuesday, 15h00 - 3 working days prior to publication
Regulation Gazette	Weekly	Friday	Friday 15h00 for next Friday	Tuesday, 15h00 - 3 working days prior to publication
Petrol Price Gazette	Monthly	Tuesday before 1st Wednesday of the month	One day before publication	1 working day prior to publication
Road Carrier Permits	Weekly	Friday	Thursday 15h00 for next Friday	3 working days prior to publication
Unclaimed Monies (Justice, Labour or Lawyers)	January / September 2 per year	Last Friday	One week before publication	3 working days prior to publication
Parliament (Acts, White Paper, Green Paper)	As required	Any day of the week	None	3 working days prior to publication
Manuals	Bi- Monthly	2nd and last Thursday of the month	One week before publication	3 working days prior to publication
State of Budget (National Treasury)	Monthly	30th or last Friday of the month	One week before publication	3 working days prior to publication
Extraordinary Gazettes	As required	Any day of the week	Before 10h00 on publication date	Before 10h00 on publication date
Legal Gazettes A, B and C	Weekly	Friday	One week before publication	Tuesday, 15h00 - 3 working days prior to publication
Tender Bulletin	Weekly	Friday	Friday 15h00 for next Friday	Tuesday, 15h00 - 3 working days prior to publication
Gauteng	Weekly	Wednesday	Two weeks before publication	3 days after submission deadline
Eastern Cape	Weekly	Monday	One week before publication	3 working days prior to publication
Northern Cape	Weekly	Monday	One week before publication	3 working days prior to publication
North West	Weekly	Tuesday	One week before publication	3 working days prior to publication
KwaZulu-Natal	Weekly	Thursday	One week before publication	3 working days prior to publication
Limpopo	Weekly	Friday	One week before publication	3 working days prior to publication
Mpumalanga	Weekly	Friday	One week before publication	3 working days prior to publication

Government Gazette Type	Publication Frequency	Publication Date	Submission Deadline	Cancellations Deadline
Gauteng Liquor License Gazette	Monthly	Wednesday before the First Friday of the month	Two weeks before publication	3 working days after submission deadline
Northern Cape Liquor License Gazette	Monthly	First Friday of the month	Two weeks before publication	3 working days after submission deadline
National Liquor License Gazette	Monthly	First Friday of the month	Two weeks before publication	3 working days after submission deadline
Mpumalanga Liquor License Gazette	Bi-Monthly	Second & Fourth Friday	One week before publication	3 working days prior to publication

EXTRAORDINARY GAZETTES

3. Extraordinary Gazettes can have only one publication date. If multiple publications of an Extraordinary Gazette are required, a separate Z95/Z95Prov Adobe Forms for each publication date must be submitted.

Notice Submission Process

- 4. Download the latest *Adobe* form, for the relevant notice to be placed, from the **Government Printing Works** website <u>www.gpwonline.co.za</u>.
- 5. The *Adobe* form needs to be completed electronically using *Adobe Acrobat / Acrobat Reader*. Only electronically completed *Adobe* forms will be accepted. No printed, handwritten and/or scanned *Adobe* forms will be accepted.
- 6. The completed electronic *Adobe* form has to be submitted via email to submit.egazette@gpw.gov.za. The form needs to be submitted in its original electronic *Adobe* format to enable the system to extract the completed information from the form for placement in the publication.
- 7. Every notice submitted **must** be accompanied by an official **GPW** quotation. This must be obtained from the *eGazette* Contact Centre.
- 8. Each notice submission should be sent as a single email. The email **must** contain **all documentation relating to a particular notice submission**.
 - 8.1. Each of the following documents must be attached to the email as a separate attachment:
 - 8.1.1. An electronically completed *Adobe* form, specific to the type of notice that is to be placed.
 - 8.1.1.1. For National *Government Gazette* or *Provincial Gazette* notices, the notices must be accompanied by an electronic Z95 or Z95Prov *Adobe* form
 - 8.1.1.2. The notice content (body copy) **MUST** be a separate attachment.
 - 8.1.2. A copy of the official **Government Printing Works** quotation you received for your notice. (*Please see Quotation section below for further details*)
 - 8.1.3. A valid and legible Proof of Payment / Purchase Order: **Government Printing Works** account customer must include a copy of their Purchase Order. **Non-Government Printing Works** account customer needs to submit the proof of payment for the notice
 - 8.1.4. Where separate notice content is applicable (Z95, Z95 Prov and TForm 3, it should **also** be attached as a separate attachment. (*Please see the Copy Section below, for the specifications*).
 - 8.1.5. Any additional notice information if applicable.

- 9. The electronic *Adobe* form will be taken as the primary source for the notice information to be published. Instructions that are on the email body or covering letter that contradicts the notice form content will not be considered. The information submitted on the electronic *Adobe* form will be published as-is.
- To avoid duplicated publication of the same notice and double billing, Please submit your notice ONLY ONCE.
- 11. Notices brought to **GPW** by "walk-in" customers on electronic media can only be submitted in *Adobe* electronic form format. All "walk-in" customers with notices that are not on electronic *Adobe* forms will be routed to the Contact Centre where they will be assisted to complete the forms in the required format.
- 12. Should a customer submit a bulk submission of hard copy notices delivered by a messenger on behalf of any organisation e.g. newspaper publisher, the messenger will be referred back to the sender as the submission does not adhere to the submission rules.

QUOTATIONS

- 13. Quotations are valid until the next tariff change.
 - 13.1. Take note: GPW's annual tariff increase takes place on 1 April therefore any quotations issued, accepted and submitted for publication up to 31 March will keep the old tariff. For notices to be published from 1 April, a quotation must be obtained from GPW with the new tariffs. Where a tariff increase is implemented during the year, GPW endeavours to provide customers with 30 days' notice of such changes.
- 14. Each quotation has a unique number.
- 15. Form Content notices must be emailed to the *eGazette* Contact Centre for a quotation.
 - 15.1. The *Adobe* form supplied is uploaded by the Contact Centre Agent and the system automatically calculates the cost of your notice based on the layout/format of the content supplied.
 - 15.2. It is critical that these *Adobe* Forms are completed correctly and adhere to the guidelines as stipulated by **GPW**.

16. APPLICABLE ONLY TO GPW ACCOUNT HOLDERS:

- 16.1. GPW Account Customers must provide a valid GPW account number to obtain a quotation.
- 16.2. Accounts for GPW account customers must be active with sufficient credit to transact with GPW to submit notices.
 - 16.2.1. If you are unsure about or need to resolve the status of your account, please contact the GPW Finance Department prior to submitting your notices. (If the account status is not resolved prior to submission of your notice, the notice will be failed during the process).

17. APPLICABLE ONLY TO CASH CUSTOMERS:

- 17.1. Cash customers doing **bulk payments** must use a **single email address** in order to use the **same proof of payment** for submitting multiple notices.
- 18. The responsibility lies with you, the customer, to ensure that the payment made for your notice(s) to be published is sufficient to cover the cost of the notice(s).
- 19. Each quotation will be associated with one proof of payment / purchase order / cash receipt.
 - 19.1. This means that the quotation number can only be used once to make a payment.

COPY (SEPARATE NOTICE CONTENT DOCUMENT)

- 20. Where the copy is part of a separate attachment document for Z95, Z95Prov and TForm03
 - 20.1. Copy of notices must be supplied in a separate document and may not constitute part of any covering letter, purchase order, proof of payment or other attached documents.

The content document should contain only one notice. (You may include the different translations of the same notice in the same document).

20.2. The notice should be set on an A4 page, with margins and fonts set as follows:

Page size = A4 Portrait with page margins: Top = 40mm, LH/RH = 16mm, Bottom = 40mm; Use font size: Arial or Helvetica 10pt with 11pt line spacing;

Page size = A4 Landscape with page margins: Top = 16mm, LH/RH = 40mm, Bottom = 16mm; Use font size: Arial or Helvetica 10pt with 11pt line spacing;

CANCELLATIONS

- 21. Cancellation of notice submissions are accepted by GPW according to the deadlines stated in the table above in point 2. Non-compliance to these deadlines will result in your request being failed. Please pay special attention to the different deadlines for each gazette. Please note that any notices cancelled after the cancellation deadline will be published and charged at full cost.
- 22. Requests for cancellation must be sent by the original sender of the notice and must accompanied by the relevant notice reference number (N-) in the email body.

AMENDMENTS TO NOTICES

23. With effect from 01 October 2015, **GPW** will not longer accept amendments to notices. The cancellation process will need to be followed according to the deadline and a new notice submitted thereafter for the next available publication date.

REJECTIONS

- 24. All notices not meeting the submission rules will be rejected to the customer to be corrected and resubmitted. Assistance will be available through the Contact Centre should help be required when completing the forms. (012-748 6200 or email info.egazette@gpw.gov.za). Reasons for rejections include the following:
 - 24.1. Incorrectly completed forms and notices submitted in the wrong format, will be rejected.
 - 24.2. Any notice submissions not on the correct Adobe electronic form, will be rejected.
 - 24.3. Any notice submissions not accompanied by the proof of payment / purchase order will be rejected and the notice will not be processed.
 - 24.4. Any submissions or re-submissions that miss the submission cut-off times will be rejected to the customer. The Notice needs to be re-submitted with a new publication date.

APPROVAL OF NOTICES

- 25. Any notices other than legal notices are subject to the approval of the Government Printer, who may refuse acceptance or further publication of any notice.
- 26. No amendments will be accepted in respect to separate notice content that was sent with a Z95 or Z95Prov notice submissions. The copy of notice in layout format (previously known as proof-out) is only provided where requested, for Advertiser to see the notice in final Gazette layout. Should they find that the information submitted was incorrect, they should request for a notice cancellation and resubmit the corrected notice, subject to standard submission deadlines. The cancellation is also subject to the stages in the publishing process, i.e. If cancellation is received when production (printing process) has commenced, then the notice cannot be cancelled.

GOVERNMENT PRINTER INDEMNIFIED AGAINST LIABILITY

- 27. The Government Printer will assume no liability in respect of—
 - 27.1. any delay in the publication of a notice or publication of such notice on any date other than that stipulated by the advertiser;
 - 27.2. erroneous classification of a notice, or the placement of such notice in any section or under any heading other than the section or heading stipulated by the advertiser;
 - 27.3. any editing, revision, omission, typographical errors or errors resulting from faint or indistinct copy.

LIABILITY OF ADVERTISER

28. Advertisers will be held liable for any compensation and costs arising from any action which may be instituted against the Government Printer in consequence of the publication of any notice.

CUSTOMER INQUIRIES

Many of our customers request immediate feedback/confirmation of notice placement in the gazette from our Contact Centre once they have submitted their notice – While **GPW** deems it one of their highest priorities and responsibilities to provide customers with this requested feedback and the best service at all times, we are only able to do so once we have started processing your notice submission.

GPW has a 2-working day turnaround time for processing notices received according to the business rules and deadline submissions.

Please keep this in mind when making inquiries about your notice submission at the Contact Centre.

- 29. Requests for information, quotations and inquiries must be sent to the Contact Centre ONLY.
- Requests for Quotations (RFQs) should be received by the Contact Centre at least 2 working days before the submission deadline for that specific publication.

PAYMENT OF COST

- 31. The Request for Quotation for placement of the notice should be sent to the Gazette Contact Centre as indicated above, prior to submission of notice for advertising.
- 32. Payment should then be made, or Purchase Order prepared based on the received quotation, prior to the submission of the notice for advertising as these documents i.e. proof of payment or Purchase order will be required as part of the notice submission, as indicated earlier.
- 33. Every proof of payment must have a valid **GPW** quotation number as a reference on the proof of payment document.
- 34. Where there is any doubt about the cost of publication of a notice, and in the case of copy, an enquiry, accompanied by the relevant copy, should be addressed to the Gazette Contact Centre, **Government Printing Works**, Private Bag X85, Pretoria, 0001 email: info.egazette@gpw.gov.za before publication.
- 35. Overpayment resulting from miscalculation on the part of the advertiser of the cost of publication of a notice will not be refunded, unless the advertiser furnishes adequate reasons why such miscalculation occurred. In the event of underpayments, the difference will be recovered from the advertiser, and future notice(s) will not be published until such time as the full cost of such publication has been duly paid in cash or electronic funds transfer into the **Government Printing Works** banking account.
- 36. In the event of a notice being cancelled, a refund will be made only if no cost regarding the placing of the notice has been incurred by the **Government Printing Works**.
- 37. The **Government Printing Works** reserves the right to levy an additional charge in cases where notices, the cost of which has been calculated in accordance with the List of Fixed Tariff Rates, are subsequently found to be excessively lengthy or to contain overmuch or complicated tabulation.

Proof of publication

- 38. Copies of any of the *Government Gazette* or *Provincial Gazette* can be downloaded from the **Government Printing Works** website www.gpwonline.co.za free of charge, should a proof of publication be required.
- 39. Printed copies may be ordered from the Publications department at the ruling price. The **Government Printing Works** will assume no liability for any failure to post or for any delay in despatching of such *Government Gazette*(s)

GOVERNMENT PRINTING WORKS CONTACT INFORMATION

Physical Address:Postal Address:GPW Banking Details:Government Printing WorksPrivate Bag X85Bank: ABSA Bosman Street149 Bosman StreetPretoriaAccount No.: 405 7114 016Pretoria0001Branch Code: 632-005

For Gazette and Notice submissions: Gazette Submissions: E-mail: submit.egazette@gpw.gov.za
For queries and quotations, contact: Gazette Contact Centre: E-mail: info.egazette@gpw.gov.za

Tel: 012-748 6200

Contact person for subscribers: Mrs M. Toka: E-mail: subscriptions@gpw.gov.za

Tel: 012-748-6066 / 6060 / 6058

Fax: 012-323-9574

GENERAL NOTICES • ALGEMENE KENNISGEWINGS

NOTICE 58 OF 2019



NOTICE OF AMENDMENTS TO THE KZN GAMING RULES OF 2013.

 Notice is hereby given that the KwaZulu-Natal Gaming and Betting Board, acting in terms of section 7(1)(m) of the KwaZulu-Natal Gaming and Betting Act, 2010 (Act No. 08 of 2010), is proposing an amendment KwaZulu-Natal Gaming Rules of 2013. Copies of the proposed amendments to the Gaming Rules are now available on our website www.kzngbb.org.za or at our offices as described below:

Pietermaritzburg Office	Durban Office
KZNGBB House 1 George MacFarlane Drive Redlands Estate Wembley, Pietermaritzburg 3201	The Marine Building 22 Dorothy Nyembe Street Durban Central 4000

General Explanatory Notes:

Г	1 Words in hold type	in square bracket	s indicate omission	from existing enactments
	i vvoius ili bolu tvbe	illi Suuale blackei	is illuicate ullissiuli	HOIH EXISTING CHACTINEITS

Words underlined in a solid line indicates insertion into existing enactments.

PART 4

BINGO

CHAPTER 19

DEFINITIONS AND APPLICATION OF RULES

"Game" means the game of bingo as defined in terms of the KZNGBB ACT;

"Electronic Linked/ Simultaneous Games" means one or more bingo games which are linked to the central ball draw whereby the prize is determined by the local server

CHAPTER 20

BINGO OPERATIONS

20.3 Organisational Structure / Jobs' compendium

(3) A Bingo Operator may not outsource any of the functions assigned to its employees through its ICS or the Act, without the prior written approval of the Board

- (4) No person may simultaneously perform incompatible gambling-related functions allocated to more than one position, without the prior written approval of the Board.
- (5) This rule does not preclude the holder of a Bingo operator licence from utilising additional categories of employees, or the Board from ordering such operators to utilise additional categories of employees, where it deems this necessary for the proper conduct and effective supervision and control of any gambling-related activity.
- (6) Registered employees must be appointed on each Bingo Hall.

CHAPTER 22

BINGO DEVICES

22.1 Random Number Selecting Devices

22.1.2 Any random number-selecting device must be designed, manufactured and used in such a way that the randomness of the numbers selected will be ensured at all times.

23.3 Electronic bingo devices and bingo server requirements

- 4) All electronic bingo devices or bingo servers that are exposed for play shall be directly linked to the MCS.
- (5) All Electronic Bingo devices and/or bingo servers must be located within the premises authorized to conduct or host bingo games in terms of the KwaZulu-Natal Gaming and Betting Act
- (6) The information recorded in terms of Rules 20.6.2 must be stored in electronic format for a minimum of five (5) years after completion of each game in terms of Rule 20.6.3.
- (7) The licensee to develop backup and recovery procedures (ICSs) for the Bingo Server at the bingo hall/site. The Internal Control Standards and Procedures (ICSs) should be submitted to the Board for approval in terms if Rule 20.6.

23.5 Monitoring and Control System (MCS) for bingo

- 23.5.1 No person or licensee shall import, distribute, install, convert or modify any MCS unless the MCS has been separately certified by the NRCS, approved by the Board for use and approved for installation.
- 23.5.2 Costs for incurred by the Board for re-certifications shall be borne by the licensee

23.6 Monitoring and control system (MCS) access by the Board

(4) The licensee to develop backup and recovery procedures (ICSs) for the MCS. The Internal Control Standards and Procedures (ICSs) should be submitted to the Board for approval.

23.10 Monitoring and Control System (MCS): Journal entries

(2) All journal entries shall be submitted to Board and be authorised prior to implementation.

CHAPTER 24

LPM'S AT BINGO SITES

(1) The provisions of Rules 14; 15; 16; 17 and 18 shall apply with necessary changes required by context to Bingo Operators who operate LPMs which were granted in terms section 58(g) of the KwaZulu-Natal Gambling Act, 1996 (Act No. 10 of 1996).

KENNISGEWING 58 VAN 2019



KENNISGEWING VAN VOORGESTELDE WYSIGINGS AAN DIE KZN-DOBBEL SPELREËLS VAN 2013

Kennis word hiermee geskied dat die KwaZulu-Natal Dobbel en Weddenskap Raad, wat handel in terme van artikel 7 (1) (m) van die KwaZulu-Natal Dobbel en Weddenskap Wet, 2010 (Wet No. 08 van 2010), die voorgestelde wysiging van die KwaZulu-Natal-spelreëls van 2013. Afskrifte van die voorgestelde gewysigde spelreëls is nou beskikbaar op ons webwerf www.kzngbb.org.za of by ons kantore soos hieronder beskryf:

Pietermaritzburg Office	Durban Office
KZNGBB House 1 George MacFarlane Drive Redlands Estate Wembley, Pietermaritzburg 3201	The Marine Building 22 Dorothy Nyembe Street Durban Central 4000

General Explanatory Notes:

г	1 Marcala ta la alabaca	:	laa. al . a.k.a. ! al ! a.a.			•-
	I Words in hold tvi	se in saliare	brackets indica	ite omission ti	rom existing enactmen	tς

____ Words underlined in a solid line indicates insertion into existing enactments.

PART 4

BINGO

CHAPTER 19

DEFINITIONS AND APPLICATION OF RULES

"Game" means the game of bingo as defined in terms of the KZNGBB ACT;

"Electronic Linked/ Simultaneous Games" means one or more bingo games which are linked to the central ball draw whereby the prize is determined by the local server

CHAPTER 20

BINGO OPERATIONS

20.3 Organisational Structure / Jobs' compendium

- (3) A Bingo Operator may not outsource any of the functions assigned to its employees through its ICS or the Act, without the prior written approval of the Board
- No person may simultaneously perform incompatible gambling-related functions allocated to more than one position, without the prior written approval of the Board.
- (5) This rule does not preclude the holder of a Bingo operator licence from utilising additional categories of employees, or the Board from ordering such operators to utilise additional categories of employees, where it deems this necessary for the proper conduct and effective supervision and control of any gambling-related activity.
- (6) Registered employees must be appointed on each Bingo Hall.

CHAPTER 22

BINGO DEVICES

22.3 <u>Random Number Selecting Devices</u>

22.1.2 Any random number-selecting device must be designed, manufactured and used in such a way that the randomness of the numbers selected will be ensured at all times.

23.3 Electronic bingo devices and bingo server requirements

- 4) All electronic bingo devices or bingo servers that are exposed for play shall be directly linked to the MCS.
- (5) All Electronic Bingo devices and/or bingo servers must be located within the premises authorized to conduct or host bingo games in terms of the KwaZulu-Natal Gaming and Betting Act
- (6) The information recorded in terms of Rules 20.6.2 must be stored in electronic format for a minimum of five (5) years after completion of each game in terms of Rule 20.6.3.
- (7) The licensee to develop backup and recovery procedures (ICSs) for the Bingo Server at the bingo hall/site. The Internal Control Standards and Procedures (ICSs) should be submitted to the Board for approval in terms if Rule 20.6.

23.5 Monitoring and Control System (MCS) for bingo

23.5.1 No person or licensee shall import, distribute, install, convert or modify any MCS unless the MCS has been separately certified by the NRCS, approved by the Board for use and approved for installation.

23.5.2 Costs for incurred by the Board for re-certifications shall be borne by the licensee

23.6 Monitoring and control system (MCS) access by the Board

(4) The licensee to develop backup and recovery procedures (ICSs) for the MCS. The Internal Control Standards and Procedures (ICSs) should be submitted to the Board for approval.

23.10 Monitoring and Control System (MCS): Journal entries

(2) All journal entries shall be submitted to Board and be authorised prior to implementation.

CHAPTER 24

LPM'S AT BINGO SITES

(1) The provisions of Rules 14; 15; 16; 17 and 18 shall apply with necessary changes required by context to Bingo Operators who operate LPMs which were granted in terms section 58(g) of the KwaZulu-Natal Gambling Act, 1996 (Act No. 10 of 1996).



ISAZISO SOKUSHINTSHA KWEMITHETHO YOKUGEMBULA KZN GAMING RULES OF 2013

Isaziso sikhishwa umnyango waKwaZulu- Natal Gaming & Betting Board ngokwesigaba 7 (1) (m) somthetho waKwaZulu-Natal Gaming & Betting Act, 2010(Act No.08 of 2010), kuhlongozwa ukushintsha imithetho yokugembula engaphansi Kwe KwaZulu- Natal Gamig Rules of 2013. Imifanekiso yemithetho itholakala kwinkundla yokuxhumana www.kzngbb.org.za noma emahovisi abhalwe Phansi:

Pietermaritzburg Office	Durban Office
KZNGBB House 1 George MacFarlane Drive Redlands Estate Wembley, Pietermaritzburg 3201	The Marine Building 22 Dorothy Nyembe Street Durban Central 4000

General Explanatory Notes:

I	Γ	1 Words in bold	type in square	brackets indicate	omission from	existing enactments.
	L	1	., pc oqua. c	Diddicts illuitate	• • • • • • • • • • • • • • • • • • • •	chisting chactiments

____ Words underlined in a solid line indicates insertion into existing enactments.

PART 4

BINGO

CHAPTER 19

DEFINITIONS AND APPLICATION OF RULES

"Game" means the game of bingo as defined in terms of the KZNGBB ACT;

"Electronic Linked/ Simultaneous Games" means one or more bingo games which are linked to the central ball draw whereby the prize is determined by the local server

CHAPTER 20

BINGO OPERATIONS

20.3 Organisational Structure / Jobs' compendium

(3) A Bingo Operator may not outsource any of the functions assigned to its employees through its ICS or the Act, without the prior written approval of the Board

- No person may simultaneously perform incompatible gambling-related functions allocated to more than one position, without the prior written approval of the Board.
- (5) This rule does not preclude the holder of a Bingo operator licence from utilising additional categories of employees, or the Board from ordering such operators to utilise additional categories of employees, where it deems this necessary for the proper conduct and effective supervision and control of any gambling-related activity.
- (6) Registered employees must be appointed on each Bingo Hall.

CHAPTER 22

BINGO DEVICES

22.2 Random Number Selecting Devices

22.1.2 Any random number-selecting device must be designed, manufactured and used in such a way that the randomness of the numbers selected will be ensured at all times.

23.3 Electronic bingo devices and bingo server requirements

- 4) All electronic bingo devices or bingo servers that are exposed for play shall be directly linked to the MCS.
- (5) All Electronic Bingo devices and/or bingo servers must be located within the premises authorized to conduct or host bingo games in terms of the KwaZulu-Natal Gaming and Betting Act
- (6) The information recorded in terms of Rules 20.6.2 must be stored in electronic format for a minimum of five (5) years after completion of each game in terms of Rule 20.6.3.
- (7) The licensee to develop backup and recovery procedures (ICSs) for the Bingo Server at the bingo hall/site. The Internal Control Standards and Procedures (ICSs) should be submitted to the Board for approval in terms if Rule 20.6.

23.5 Monitoring and Control System (MCS) for bingo

- 23.5.1 No person or licensee shall import, distribute, install, convert or modify any MCS unless the MCS has been separately certified by the NRCS, approved by the Board for use and approved for installation.
- 23.5.2 Costs for incurred by the Board for re-certifications shall be borne by the licensee

23.6 Monitoring and control system (MCS) access by the Board

(4) The licensee to develop backup and recovery procedures (ICSs) for the MCS. The Internal Control Standards and Procedures (ICSs) should be submitted to the Board for approval.

23.10 Monitoring and Control System (MCS): Journal entries

(2) All journal entries shall be submitted to Board and be authorised prior to implementation.

CHAPTER 24

LPM'S AT BINGO SITES

(1) The provisions of Rules 14; 15; 16; 17 and 18 shall apply with necessary changes required by context to Bingo Operators who operate LPMs which were granted in terms section 58(g) of the KwaZulu-Natal Gambling Act, 1996 (Act No. 10 of 1996).

Provincial Notices • Provinsiale Kennisgewings

PROVINCIAL NOTICE 178 OF 2019

DEPARTMENT OF TRANSPORT MORATORIUM ON SEVEN-CHARACTER PERSONALISED LICENCE NUMBERS

The Member of the Executive Council responsible for Transport in the Province of KwaZulu- Natal has, in terms of Regulation 28 of the National Road Traffic Act, 1996 (Act No. 93 of 1996), approved the moratorium on seven-character personalised licence numbers. The Province of KwaZulu-Natal will issue a maximum of six-character personalised licence number with effect from 19 December 2019.

PROVINSIALE KENNISGEWING 178 VAN 2019

DEPARTEMENT VAN VERVOER MORATORUIM OP SEWE KARAKTER PERSOONLIKE LICENSIENOMMERS

The Lid van die Uitvoerende Raad verantwoordelik vir Vervoer in die Provinsie van KwaZulu- Natal het, ingevolge Regulasie 28 van die Nationale Padverkeers Wet, 1996 (Wet No. 93 of 1996), die moratorium op sewe-karakter persoonlike lisensienommers goedgekeur. Die Provinsie van KwaZulu-Natal sal 'n maksimum van ses-karakter persoonlike lisensienommers uitreik met inwerkingtreding vanaf 19 Desember 2019.

UMNYANGO WEZOKUTHUTHA UKUMISWA KOKUKHISHWA KWEZINHLAMVU EZIYISIKHOMBISA EZIKHETHEKILE ZAMALAYISENSI EZIMOTO

ILungu loMkhandlu oPhethe elibhekele ezokuThutha esiFundazweni saKwaZulu-Natali, ngokoMthethonqubo 28 woMthetho kaZwelonke wokuHamba kweziMoto eMgaqweni, 1996 (uMthetho No. 93 ka 1996), ligunyaze ukumiswa kokukhishwa kwezinhlamvu eziyisikhombisa ezikhethekile zamalayisensi ezimoto. IsiFundazwe saKwaZulu-Natali siyokhipha izinhlamvu ezikhethekile ezingeqile kweziyisithupha kusukela mhla ziyi-19 kuZibandlela 2019.

PROVINCIAL NOTICE 179 OF 2019

DEPARTMENT OF ECONOMIC DEVELOPMENT, TOURISM AND ENVIRONMENTAL AFFAIRS: KWAZULU-NATAL

DETERMINATION, IN TERMS OF REGULATION 171 OF THE KWAZULU-NATAL GAMING AND BETTING REGULATIONS, 2012, THAT THE RESULTS OF VARIOUS LOTTERIES OPERATED IN VARIOUS FOREIGN STATES ARE AN "OTHER EVENT OR CONTINGENCY" UPON WHICH BETS MAY BE STRUCK IN KWAZULU-NATAL

In terms of Regulation 171 of the KwaZulu-Natal Gaming and Betting Regulations, 2012, I hereby determine

-

- (i) Zamlottery 7 of 42
- (ii) Zamlottery keno 20 of 80
- (iii) Zamlottery 1 of 13 plus
- (iv) Zamlottery1 of 13 bonus
- (v) Zamlottery 5 of 69 plus
- (vi) Zamlottery 5 of 49 plus
- (vii) Zamlottery 5 of 30 plus
- (viii) Zamlottery 5 of 24 plus
- (ix) Zamlottery 5 of 24 bonus
- (x) Zamlottery 5 of 16 plus
- (xi) Zamlottery 6 of 12 plus
- (xii) Zamlottery 6 of 19 plus
- (xiii) Zamlottery 6 of 42 plus
- (xiv) Zamlottery 6 of 90 daily
- (xv) Zamlottery 6 of 90 daily plus

to be other events or contingencies upon which bets may be struck in KwaZulu-Natal.

Given under my Hand at Pietermaritzburg, this 2nd day of December, Two thousand and Nineteen.

MS NOMUSA DUBE-NCUBE, MPL

Member of the Executive Council of the Province of KwaZulu-Natal responsible for gaming and betting

UMNYANGO WEZOKUTHUTHUKISWA KOMNOTHO, EZOKUVAKASHA KANYE NEZEMVELO WAKWAZULU-NATALI

ISINQUMO NGOKOMTHETHONQUBO 171 WEMITHETHONQUBO YEMIDLALO YEMALI NOKUBHEJA YAKWAZULU-NATALI, 2012 SOKUTHI IMIPHUMELA EYEHLUKENE YELOTHO EDLALWA EMAZWENI ANGAPHANDLE EHLUKAHLUKENE "INGEMINYE IMICIMBI ENGABHEJELWA" KWAZULU-NATALI

NgokoMthethonqubo 171 weMithethonqubo yemiDlalo yeMali nokuBheja yaKwaZulu-Natali, 2012, ngalokhu nginquma ukuthi –

- (i) i-Zamlottery 7 of 42
- (ii) i-Zamlottery keno 20 of 80
- (iii) i-Zamlottery 1 of 13 plus
- (iv) i-Zamlottery1 of 13 bonus
- (v) i-Zamlottery 5 of 69 plus
- (vi) i-Zamlottery 5 of 49 plus
- (vii) i-Zamlottery 5 of 30 plus
- (viii) i-Zamlottery 5 of 24 plus
- (ix) i-Zamlottery 5 of 24 bonus
- (x) i-Zamlottery 5 of 16 plus
- (xi) i-Zamlottery 6 of 12 plus
- (xii) i-Zamlottery 6 of 19 plus
- (xiii) i-Zamlottery 6 of 42 plus
- (xiv) i-Zamlottery 6 of 90 daily
- (m) / Earmonery o er oo damy
- (xv) i-Zamlottery 6 of 90 daily plus

izoba "ngeminye imicimbi engabhejelwa" KwaZulu-Natali.

Sikhishwe ngaphansi kweSandla sami eMgungundlovu ngalolu suku mhla zi-2 kuZibandlela, ngoNyaka weziNkulungwane eziMbili neShumi nesiShiyagalolunye.

NKK. NOMUSA DUBE-NCUBE, ILUNGU LESISHAYAMTHETHO SESIFUNDAZWE

ILungu loMkhandlu oPhethe esiFundazweni saKwaZulu-Natali elibhekele ezemiDlalo yeMali nokuBheja



LGKZNG34-2019-NOV

REGION: ALL

1)	Application Number: APP0042648	2)	Gazette Number: LGKZNG34-2019-NOV		
3)	Applicant: ENM MSIMANGA ID NO. 6612215601085 Association: ESTCOURT DISTRICT TAXI ASSOCIATION	4)	Applicant Address: P.O BOX 31 COLENSO KWAZULU NATAL 3360		
5)	Existing Licence Holder: NOT APPLICABLE ID NO. NOT APPLICABLE	6)	Existing Licence Holder Address: NOT APPLICABLE		
7)	Type of application: ADD AUTHORISATIONS/ROUTES	8)	Operating Licence Number: LGKZN0303001283		
9)	Vehicle Type: MINIBUS	10)	1 X 15 (SEATED) + 0 (STANDING)		
11)	Region: UTHUKELA				
12.1	KZPRERC2798843 - COLENSO TO WEENEN FROM AN APPROVED TAXI RANK IN COLENSO ALONG SIR GEORGE STREET, TURN LEFT INTO R74, PROCEED WITH R74 AND TURN LEFT INTO ANDRIES PRETORIUS STREET, TURN LEFT INTO RETIEF STREET, LEFT INTO BELL STREET, LEFT INTO VALLEY STREET AND RIGHT INTO WEENEN TAXI RANK. DROP OFF PASSENGERS. LOAD PASSENGRS AND RETURN TO COLENSO USING THE SAME ROUTE IN REVERSE.				
12.2	KZPRERC2798892 - COLENSO TO EKUTHULENI FROM AN APPROVED TAXI RANK IN COLENSO ALONG SIR GEORGE STREET, TURN LEFT INTO R74, PROCEED AND TURN LEFT INTO EKUTHULENI TAXI RANK DROPPING AND PICKING PASSENGERS AND RETURN TO COLENSO USING THE SAME ROUTE IN REVERSE.				
12.3	KZPRERC2804429 - COLENSO TO LADYSMITH AND RETURN (ALTERNATIVE ROUTE) FROM APPROVED TAXI RANK IN COLENSO INTO SIR GEORGE STREET, TURN LEFT PASS THE BRIDGE, TURN RIGHT INTO R103, PROCEED ALONG R103, PASS ROOSBOOM (DROP OFF PASSENGERS ONLY), TURN LEFT INTO SHORT STREET, TURN RIGHT INTO LYELL STREET TAXI RANK AND RETURN ALONG THE SAME ROUTE.				
12.4	KZPRERC2804331 - COLENSO TO NKANYEZINI AND RETURN FROM APPROVED TAXI RANK IN COLENSO SIR GEORGE STREET, TURN LEFT INTO DAVIDSON STREET AND TURN RIGHT INTO POWER STREET PROCEEDING INTO NKANYEZINI AND RETURN ALONG THE SAME ROUTE.				
12.5	KZPRERC2804380 - COLENSO TO GANASHOEK AND RETURN FROM APPROVED TAXI RANK IN COLENSO SIR GEORGE STREET, TURN PROCEEDING PASS NKANYEZINI, TURN LEFT INTO D448 INTO GANASHO				



LGKZNG34-2019-NOV REGION: ALL

	Province of Rwazulu-Natar		
1)	Application Number: APP0117686	2)	Gazette Number: LGKZNG34-2019-NOV
3)	Applicant: MV MPANZA ID NO. 7405245387083 Association: KWANGWANASE TAXI ASSOCIATION	4)	Applicant Address: PO BOX 775 KWA-NGWANASE KWA ZULU NATAL
5)	Existing Licence Holder: NOT APPLICABLE ID NO. NOT APPLICABLE	6)	3973 Existing Licence Holder Address: NOT APPLICABLE
7)	Type of application: NEW OPERATING LICENCE	8)	Operating Licence Number: NOTAVAILABLE
9)	Vehicle Type: MINIBUS	10)	1 X 14 (SEATED) + 0 (STANDING)
11)	Region: UMKHANYAKUDE		
12.1	22079A1205GJ10052209 - KWANGWANASE TO JOHANNESBURG		
	FROM KWANGWANASE WE TAKE R22/5 WEST ROAD PASS PHELINDABA BOOM GATE STRAIGHT TO BHAMBANANA TO JOZINI DAM, PROCEED ST TSHEJUBA HOSPITAL, PASS ERMELO WE PROCEED TO R17 BETHAL PA GERMISTON WE TAKE COMMERCIAL STREET STRAIGHT, TURN TO WAL NO.1 AND RETURN USING THE SAME ROUTE.	TRAIGHT TO SS TRICHAR	NKONKONI AND RIGHT TO N2, NORTH PASS PHONGOLA PASS ID VIA KING ROSE LESLEY, PASS SPRINGS, PASS BENONI VIA
12.2	22079A21004R10052191 - KWANGWANASE TO DURBAN		
	FROM KWANGWANASE WE TAKE R22/5 WEST ROAD, STRAIGHT TO PHE MBAZWANA, PASS LOWER MKUZE, MDUKU, PASS HLUHLUWE, STRAIGH PASS MBONAMBI, TO MANDENI AND ONLY DROP PASSENGERS, PASS S TO DURBAN, MHLANGA TO THE ROBOD NEAR CASINO, WE TAKE ARGU DURBAN STATION TO THE YMCA TAXI AND RETURN USING THE SAME F	HT TO WEST STANGER TA I STREET, W	ROAD, TURN LEFT TO №, SOUTH PASS MFEKAYI, MTUBATUBA, XI RANK. EMPANGENI. MAHARINI. GINGINDLOVU. STANGER ROAD
12.3	22079A22077Z10052193 - KWANGWANASE TO MKUZE		
	FROM KWANGWANASE TAXI RANK WE TAKE R22/5 WEST ROAD, STRAIG SKHEMELELE, PASS MAKWAKWA, PASS BHAMBANANA, TURN INTO R22 LEFT INTO MKUZE TAXI RANK AND RETURN ON THE SAME ROUTE.		
12.4	22079A22079A00052194 - KWANGWANASE TO INGWAVUMA		
	FROM KWANGWANASE TAXI RANK WE TAKE R22/5 WEST ROAD, PASS I SKHEMELELE PASS MAKWAKWA, BHAMBANANA AND PROCEED STRAIG AND RETURN TO THE SAME ROUTE.	PHELINDABA GHT INGWAV	CYCLE, WE TAKE R522/5 STRAIGHT TO SCABAZINI, PASS UMA ROPAD, PASS NTABEYENGWE TO INGWAVUMA TAXI RANK
12.5	22079A22079A00052195 - KWANGWANASE TO SKHEMELELE FROM KWANGWANASE TAXI RANK WE TAKE R22/5 WEST ROAD, PASS 2 STRAIGHT TO R522/5, PASS SCABAZINI, PASS MTIKINI AND SKHEMELEL		
12.6	22079A22079A00052196 - KWANGWANASE TO EPHONDWENI		
	FROM KWANGWANASE TAXI RANK WE TAKE R22/5 WEST ROAD, PASS F SHANGWANA, MTIKINI, SKHEMELELE, TURN TO D1894, PASS NDABA CL		
12.7	22079A22079A00052197 - KWANGWANASE TO MBAZWANA		
	FROM KWANGWANASE TAXI RANK WE TAKE R22/5 WEST ROAD, VIA PH VIA GENERAL OR EGAGASINI, NGUTSHANA PASS MLAMULA, MSELENI H		
12.8	22079A22079A00052198 - KWANGWANASE TO MANZENGWENYA		
	FROM KWANGWANASE TAXI RANK WE TAKE R22/5 WEST ROAD, PASS 2 R22/0, PASS KOFI PRIMARY, VILANCE NSALAMANGA HIGH SCHOOL, PA MAKATSINI, MAPHOYISENI, EMTHUZINI, PASS HLAHLAMBA STRAIGHT TI RETURN USING THE SAME ROUTE	SS EGAGASÍ	NI, NGUTSHANA, LEFT TO D1849 STRAIGHT TO D1849, PASS
12.9	22079A22079A00052199 - KWANGWANASE TO EMFIHLWENI		
	FROM KWANGWANASE TAXI RANK WE TAKE R22/5 WEST ROAD, TURN I MASINGA HOME STRAIGHT ROAD TO MFIHLWENI ROYAL AND RETURN		
12.10	22079A22079A00052200 - KWANGWANASE TO KWAPHUZAMINI		
	FROM KWANGWANASE TAXI RANK WE TAKE R22/5 EASTERN / NORTH L SOKA LEZANGOMA, TURN LEFT ROAD NO NUMBER TO KWAPHUZA BOF STRAIGHT KWAPHUZA MINI BORDER POST DIRECT AND RETURN ON TH	RDER, PASS I	NAZARETH CHURCH TEMPLE AND MTHWETHWA OLD SHOP,
12.11	22079A2207XJ10052192 - KWANGWANASE TO EMPANGENI		
	FROM KWANGWANASE WE TAKE R22/5 WEST ROAD, STRAIGHT TO EPPONGOLA RIVER, PASS MALWALWA BOOM GATE PASS BHAMBANANA / SOUTH, STRAIGHT N2, PASS MKUZE, PASS BABAYALAA HOTEL, PASS HJUNCTION, TURN RIGHT TO R102, WE GO STRAIGHT TO THE SECOND FAND RETURN TO SAME ROUTE.	AND TURN LE ILUHLUWE, F	EFT TO R522/1 TO JOZINI PASS NKOKONI, TURN LEFT TO N2 PASS MTUBA, VIA MBONAMBI, PASS NSELENI STRAIGHT N2 Y-



LGKZNG34-2019-NOV

REGION: ALL

1) Application Number: APP0117820

3)

Applicant: HA DLAMINI ID NO. 5009290634084 Association: AMANGWE-BHEKUZULU TAXI ASSOCIATION

Existing Licence Holder: NOT APPLICABLE ID NO. NOT APPLICABLE 5)

Type of application: ADD AUTHORISATIONS/ROUTES 7)

Vehicle Type: MINIBUS 9)

Region: UTHUKELA 11)

12.1

2001A12202EF00053914 - LOSKOP TO WINTERTON

FROM AMANGWE TRIBAL COURT (TAXI RANK), TAKE LEFT JOIN P10, LOADING AND OFF LOADING, TURN RIGHT TO R600, STRAIGHT TO WINTERTON, LOADING AND OFFLOADING, LOADING AT WINTERTON AND RETURN ALONG THE SAME ROUTE.

2) Gazette Number: LGKZNG34-2019-NOV

Applicant Address: 4) P O BOX 430 LOSKOP KWA-ZULU NATAL 3330

Existing Licence Holder Address: NOT APPLICABLE 6)

Operating Licence Number: LGKZN0303000551 8)

1 X 15 (SEATED) + 0 (STANDING) 10)

12.6



GAZETTE

LGKZNG34-2019-NOV REGION: ALL

1)	Application Number: APP0118134	2)	Gazette Number: LGKZNG34-2019-NOV
3)	Applicant: QS NGCOBO ID NO. 7201025567089 Association: HIGHFLATS TAXI ASSOCIATION	4)	Applicant Address: M 528 UMLAZI T/SHIP UMLAZI KWA-ZULU NATAL 4066
5)	Existing Licence Holder: NOT APPLICABLE ID NO. NOT APPLICABLE	6)	Existing Licence Holder Address: NOT APPLICABLE
7)	Type of application: NEW OPERATING LICENCE	8)	Operating Licence Number: NOTAVAILABLE
9)	Vehicle Type: MINIBUS	10)	1 X 15 (SEATED) + 0 (STANDING)
11)	Region: SISONKE		
12.1	2100HE21004R10048948 - HIGHFLATS TO DURBAN FROM HIGHFLATS TAXI RANK, TURN LEFT INTO R612 AND PROCEED TO P ALONG THE (M4) SOUTHERN FREEWAY, TURN LEFT INTO MOORE ROAD A TAXI RANK AS FOLLOWS: FROM SYDNEY ROAD TAXI RANK, RIGHT INTO CANBERRA ROAD OR MC D IN THE OPPOSITE DIRECTION TO HIGHFLATS TAXI RANK. INBOUND ROUTE SAME AS ROUTE 1 UP TO M4 THEN: LEFT INTO SMITH STREET OR LEFT IN AND PROCEED TO ETNA ROAD TAXI RANK, AND RETURN SUBSTANTIALLY	ONALD F	CEED TO RANK 100A IN SYDNEY ROAD AND RETURN TO HIGHFLATS ROAD, RIGHT INTO GALE STREET AND PROCEED AS PER ROUTE 1 RE ROAD, RIGHT INTO WARWICK AVENUE, LEFT INTO ETNA LANE
12.2	2100HE2100H310048949 - HIGHFLATS TO PIETERMARITZBURG FROM HIGH FLATS TAXI RANK, RIGHT INTO AND ALONG R612, TURN RIGH RICHMOND AND RETURN TO R56 AND PROCEED TO PIETERMARITZBURG ROAD, LEFT INTO COMMERCIAL ROAD, RIGHT INTO LONGMARKET STREE STREET, RIGHT INTO BOSCHOFF STREET, RIGHT INTO LOOP STREET, LEI ROUTE IN THE OPPOSITE DIRECTION.	, ENTERII T, LEFT I	NG PIETERMARITZBURG ALONG RICHMOND ROAD, ALEXANDRA NTO OLD MARKET TAXI RANK AND RETURN ALONG LONGMARKET
12.3	2100HE22066O10048951 - HIGHFLATS TO UMZINTO		
	FROM HIGHFLATS TAXI RANK, TURNS LEFT INTO R612 AND PROCEED TO	UMZINTO	TAXI RANK AND RETURN ALONG THE SAME ROUTE.
12.4	2100HE22066O10048952 - HIGHFLATS TO HLOKOZI FROM HIGHFLATS TAXI RANK INTO R612, TURN INTO AND ALONG P73 TO	HLOKOZI	I TAXI RANK AND RETURN ALONG THE SAME ROUTE.
12.5	2100HE22066V10048953 - HIGHFLATS TO ST FAITHS.		
	FROM HIGHFLATS TAXI RANK TO ST FAITHS TAXI RANK ALONG P68 AND F	RETURN.	

2100HE22069U10048950 - HIGHFLATS TO IXOPO FROM HIGHFLATS TAXI RANK INTO ALONG R612 TO IXOPO, LEFT INTO MAIN STREET TO THE IXOPO TAXI RANK IN MAIN STREET AND RETURN TO HIGHFLATS TAXI RANK ALONG THE SAME ROUTE.



2100DX2100DX00140237 - MKUZE TO NQUTSHINI

GAZETTE

LGKZNG34-2019-NOV

		Transport Province of KwaZulu-Natal		REGION: ALL		
1)	Application Numb	per: APP0118173	2)	Gazette Number: LGKZNG34-2019-NOV		
3)	Applicant: LB NDI ID NO. 760723061 Association: MAS		4)	Applicant Address: PO BOX 448 INGWAVUMA KWAZULU-NATAL		
5)	Existing Licence ID NO. NOT APPL	Holder: NOT APPLICABLE ICABLE	6)	3968 Existing Licence Holder Address: NOT APPLICABLE		
7)	Type of application	on: NEW OPERATING LICENCE	8)	Operating Licence Number: NOTAVAILABLE		
9)	Vehicle Type: MIN		10)	1 X 15 (SEATED) + 0 (STANDING)		
11)	Region: UMKHAN					
12.1	FROM MKUZE TAX	29551 - MKUZE TO ULUNDI KI RANK TO ULUNDI TURN LEFT TO KLEBE ROAD, TURN RI 166 TO ULUNDI, PICK AND DROP AND RETURN TO THE SAI	GHT TO ME ROUT	EAGLE AVE, TURN RIGHT TO KINGFISHER CROSS N2 TO R618 TE.		
12.2	2100DX11008Z101	29553 - MKUZE TO HLABISA				
		RIGHT TO P450 TURN LEFT TO P470 TURN LEFT TO P235/		IGHT TO EAGLE AVE TURN RIGHT TO KINGFISHER ROAD TURN RIGHT TO HLABISA TAXI RANK PICK AND DROP AND RETURN TO		
12.3	2100DX11008Z101	40246 - NDUMO TO JOHANNESBURG				
	NKONKONI, TURN BETHAL,TRICHAR LEFT TO R21 TO E TURN LEFT RISSII	BOKSBURG TURN RIGHT TO R29, OR N17 TO GERMANY TA	3, TURN UGER H XI RANK	P443, TURN BHAMBANANA, TURN RIGHT P522 TO JOZINI RIGHT TO R23, TURN LEFT TO MURRAY STREET, R29 TO OOFWEG, TURN LEFT TO VOORTREKKER TO BENONI RANK, TURN I, TURN TO LEFT PLANTATION STREET M2 TO JOHANNESBURG, R TURN TO JOE SLOVO TURN LEFT TO WOLMARANE TURN LEFT		
12.4		40236 - MKUZE TO GERMISTON				
	RETIEF, ERMELO		ETHAL, T	I RIGHT KINGFISHER, TURN RIGHT STRAIGHT TO PONGOLA, PIET FRICHARD, KINROSS, LEANDRA R51 PAUL KRUGER, HOUFWEG ERMISTON TAXI RANK AND RETURN ON THE SAME.		
12.5	FROM MKUZE TAX	29555 - MKUZE TO MASHAVANE KI RANK TO MASHAVANE TURN LEFT TO KLEBE ROAD TUF 1522 TURN LEFT TO P522 TURN LEFT TO P443 TURN RIGHT		T TO EAGLE AVE TURN RIGHT TO KINGFISHER TURN RIGHT TO N2 PICK AND DROP AND RETURN TO THE SAME ROUTE.		
12.6	2100DX21004R101	2100DX21004R10140243 - MKUZE TO DURBAN				
		KI RANK TURN RIGHT EAGLE ROAD, TURN LEFT N2, TURN ONGAAT, VERULAM, MOUNT EDGECOMBE, AVOCA TO DU		O EMPANGENI, MTHUNZINI, GINGINDLOVU, STANGER, UMHLALI, ND RETURN		
12.7	2100DX2100DX000	2100DX2100DX00050601 - MKUZE TO MBAZWANE				
	FROM MKUZE TAX ON THE SAME RO		JRN RIGI	HT TO P444 TO MBAZWANE AND RETURN BACK PICK AND DROP		
12.8	2100DX2100DX00140224 - MKUZE TO BIVA					
		KI RANK TO BIVA TURN LEFT KLEBE ROAD TURN RIGHT EA P449 TURN LEFT D9 TURN RIGHT D21 STRAIGHT TO BIVA		E TURN RIGHT KINGFISHER TURN RIGHT N2 TURN RIGHT P522 DROP AND RETURN ON THE SAME ROUTE.		
12.9	FROM MKUZE TAX	140225 - MKUZE TO GOLELA KI RANK TO GOLELA TURN LEFT KLEBE ROAD, TURN RIGH GOLELA PICK AND DROP OFF AND RETURN ON THE SAME		GLE TURN AVE, TURN RIGHT TO KINGFISHER, TURN RIGHT N2,		
12.10	2100DX2100DX00	2100DX2100DX00140227 - MKUZE TO MABUYAKHULU				
		KI RANK, TURN LEFT KLEBE ROAD, TURN RIGHT EAGLE AV BUYAKHULU AND RETURN ON THE SAME ROUTE.	'E TURN	, RIGHT KINGFISHER TURN RIGHT, N2 TURN RIGHT P522, TURN		
12.11		140229 - FROM MKUZE TAXI RANK, TURN LEFT KLEBE ROA HT TO P444 TURN LEFT TO R22 TURN RIGHT TO D1850 TO		RIGHT EAGLE AVE, TURN LEFT KINGFISHER TO P2-8, TURN RIGHT PICK AND DROP AND RETURN ON THE SAME ROUTE.		
12.12	FROM MKUZE TAX	140230 - MKUZE TO EBUHLENI KI RANK TO EBUHLENI TURN LEFT KLEBE ROAD TURN RIG T TOD240 TURN RIGHT D1812 PICK AND DROP AND RETUR		LEAVE TURN RIGHT KINGFISHER CROSS N2 TO R618 TURN LEFT IE SAME ROUTE.		
12.13	FROM MKUZE TAX	140232 - MKUZE TO MANABA KI RANK, TURN LEFT KLEBE ROAD, TURN RIGHT EAGLE AV EFT D1882, PICK AND DROP AND RETURN ON THE SAME R		I LEFT KINGFISHER, TURN LEFT P2-8 TURN TO P236, TURN RIGHT		
12.14	2100DX2100DX00	2100DX2100DX00140233 - MKUZE TO EMKHONJENI				
		KI RANK TO EMKHONJENI, TURN LEFT KLEBE ROAD, TURN N RIGHT P449, 7KM PICK AND DROP AND RETURN ON THE		EAGLE AVE, TURN RIGHT KINGFISHER, TURN RIGHT N2, TURN IOUTE.		
12.15	2100DX2100DX00	2100DX2100DX00140234 - MKUZE TO EKUKHANYENI				
		KI RANK, TURN LEFT KLEBE ROAD, TURN RIGHT EAGLE AV AMBANANA, TURN RIGHT P443D1842, PICK AND DROP ANI		I RIGHT KINGFISHER, TURN RIGHT N2 TURN RIGHT P522, TURN IN ON THE SAME ROUTE.		

MKUZE TAXI RANK TO NOUTSHINI TURN LEFT KLEBE, TURN RIGHT EAGLE AVE, TURN RIGHT KINGFISHER, TURN LEFT N2 TURN, R22 TURN RIGHT D675, PICK AND DROP AND RETURN ON THE SAME ROUTE



LGKZNG34-2019-NOV REGION: ALL

12.17	2100DX2100DX00140242 - MKUZE TO EKUHLEHLENI FROM MKUZE TAXI RANK TO EKUHLEHLENI MKUZE N2, TURN RIGHT P522, BHAMBANANA TURN P443 TO D1841 TURN LEFT TO D1911, EKUHLEHLENI CLINIC AND PICK AND DROP OFF ON THE SAME ROUTES.		
12.18	2100DX2100JU10140226 - MKUZE TO STANGER FROM MKUZE TAXI RANK TO STANGER TURN LEFT KLEBE ROAD TURN RIGHT EAGLE AVE TURN RIGHT KINGFISHER TURN LEFT N2 TURN RIGHT R102 A EMPANGENI, MTUNZINI, GINGINDLOVU, MANDENI TO MANDENI TO STANGER TAXI RANK AND RETURN ON THE SAME ROUTE.		
12.19	2100DX2100M110140238 - MKUZE TO VRYHEID FROM MKUZE TAXI RANK, TURN LEFT KLEBE ROAD, TURN EAGLE AVE, TURN RIGHT N2, TURN LEFT R69, TURN LEFT R66,TURN RIGHT TO TAXI RANK AND RETURN ON THE SAME ROUTE.		
12.20	2100DX2206YH10129557 - MKUZE TO MANGQUNGUBEZANA		
	FROM MKUZE TAXI RANK TO MANGQUNGUBEZANA TURN LEFT KLEBE ROAD EAGLE AVE TURN LEFT TO KINGFISHER ROAD TURN LEFT TO P/8 TURN LEFT TO D 1887 PICK AND DROP AND RETURN TO THE SAME ROUTE.		
12.21	2100DX5100KO10140231 - MKUZE TO THABAZIMBI FROM MKUZE TAXI RANK, TAXI RANK, TURN LEFT KLEBE ROAD, TURN RIGHT EAGLE AVE, TURN RIGHT KINGFISHER, TURN RIGHT N2. JOIN N17 TURN RIGHT BETHAL R545 TURN LEFT N4 TURN RIGHT N1 TURN LEFT N4 TURNRIGHT R511 TURN R510 TURN RIGHT ELAND STREET, TURN LEFT TO VANDEEJJL, TURN RIGHT TO THABAZIMBI TAXI RANK AND RETURN ON THE SAME ROUTE FROM MKUZE TAXI TO PRETORIA TAXI RANK, TURN LEFT KLEBE ROAD, TURN RIGHT EAGLE AVE, TURN RIGHT KINGFISHER, TURN RIGHT N2 JOIN N17 R545, TURN LEFT N4 JOIN M2 TURN RIGHT VENDEN STREET, TURN RIGHT TURN RIGHT TURN RIGHT IN PRETORIA TAXI RANK AND RETURN ON THE SAME ROUTE.		
12.22	2100DX61009S10129556 - MKUZE TO NDONSA FROM MKUZE TAXI RANK TO NDONSA TURN LEFT TO KLEBE ROAD TURN RIGHT TO EAGLE AVE TURN RIGHT TO KINGFISHER ROAD TURN RIGHT TO N2 TURN RIGHT TO P522 TURN RIGHT TO P449 PICK AND DROP AND RETURN TO THE SAE ROUTE.		
12.23	2100DX61009S10140245 - MKUZE RURAL TO KLERKSDORP FROM APPRPOVED TAXI RANK IN MKUZE, TURN LEFT KLEBE ROAD, TURN RIGHT EAGLE ROAD, TO RIGHT TO KINGFISHER, TURN RIGHT N2, STRAIGHT TO PONGOLO, PIET-RETIEF, ERMELO TURN RIGHT TO R23, TURN LEFT TO R21, TURN RIGHT TO R11, TURN LEFT TO MURRAY STREET, R29 TO BETHAL, TURN LEFT TO R29, TRIOCHARD, KINROSE ALENDRA TURN LEFT TO R50, TURN RIGHT TO N17, TURN LEFT TO N3, TURN LEFT TO N12, TURN LEFT TO ANDERSON.		
12.24	2100DX7100MF10129538 - MKUZE TO NONGOMA FROM MKUZE TAXI RANK TO NONGOMA TURN LEFT TO KLEBE ROAD TURN RIGHT TO EAGLE AVE TURN RIGHT TO KINGFISHER ROAD CROSS N2 R618 TURN RIGHT TO R66 TO NONGOMA PICK AND DROP AND RETURN TO THE SAME ROUTE.		
12.25	2100DX7100MF10140247 - MKUZE RURAL TO WELKOM FROM APPROVED TAXI RANK IN MKUZE TO WELKOM, TURN LEFT KLEBE ROAD, TURN EAGLE ROAD, TURN RIGHT TO R11, TURN LEFT TO MURRAY STREET R29, BETHAL TRICHARD KINROSS, ALENDRA, DEVON, SPRING N17 TURN LEFT TO N3, TURN LEFT TO N12 CARLTONVILLE, POTCHEFSTROOM TO WELKOM RANK AND RETURN.		
12.26	22077Z1205GJ10054689 - MKHUZE TO CARLTONVILLE		
	FROM MKUZE TURN LEFT KELBE ROAD TURN RIGHT EAGLE ROAD TO RIGHT TO KINGFISH ROADTURN RIGHT N2 STRAIGHT TO PONGOLA, PIET RETIEF ERMELO, TURN RIGHT EAGLE ROAD TO RIGHT TO KINGFISHER TURN RIGHT TO R23 TURN LEFT TO R21.		
12.27	22077Z1205GJ10054691 - MKUZE TO JOHANNESBURG		
	FROM APPROVED TAXI RANK IN MKUZE TURN LEFT KLEBE ROAD TURN RIGHT EAGLE ROAD TURN RIGHT TO KINGFISHER TURN TO N2 STRAIGHT TO PONGOLA, PIET RETIEF, EMELO TURN RIGHT R23 TURN LEFT R21 TURN RIGHT R11 TURN LEFT MURRAY STREET R29 TO BETHAL, TURN LEFT R29 TRIOCHARD KINROS ALENDRA, AND SPRINGS N17 TURN RIGHT VYFOELAAN R5, TURN RIGHT R51 PAUL KRUGER HOOFWEG TURN, LEFT TO BENONI R29 TURN LEFT TO VOORTREKKER STRAIGHT TO BENONI TAXI RANK TURN, TO PIANTATION STREET M2, TURN LEFT TO RISSIK TURN RIGHT DIVILLERS TO PARK CITY IN JOHANNESBURG OR TURN LEFT JEOXLOVO, TURN LEFT TO WOLMARNE AND TURN LEFT HARRISION TO DEVILLERS TO PARK CITY IN JOHANNESBURG AND RETURN.		
12.28	22077Z22077Z00050620 - MKUZE TO MSELENI FROM MKUZE TAXI RANK TO MSELENI MKUZE P2-8 TURN RIGHT P236,TURN RIGHT P444 TO MSELENI D 1885 AND RETURN BACK PICK AND DROP ON THE SAME ROUTES.		
12.29	22077Z22077Z00050622 - MKUZE TO KWAJOBE		
	FROM MKUZE TAXI RANK INTO P2-8 TURN RIGHT P236 TURN RIGHT P444 TURN RIGHT D820 TO KWAJOBE AND RETURN BACK AND DROP.		
12.30	22077Z22077Z00050646 - MKUZE TO GUNJINI		
10.5:	FROM MKUZE TAXI RANK TO GUJINI MKUZE P2-8 TURN RIGHT P236 TURN RIGHT A1138 GUJINI AND RETURN PICK AND DROP ON THE SAME ROUTES		
12.31	22077Z22077Z00050649 - MKUZE TO MHLEKAZI		
12.32	FROM MKUZE TAXI RANK TO MHLEKAZI MKUZE P-2-8 TURN LEFT D1887 TO MHLEKAZI AND RETURN BACK TO THE SAME ROUTES PICK AND DROP 22077Z22077Z00050651 - MKUZE TO VELAKUKHANYA		
12.32	FROM MKUZE TAXI RANK TO VELAKUKHANYA MKUZEN2 TURN LEFT D 464 TURN RIGHT P2-8 TURN LEFT A1160 TURN RIGHT A1153 TO VELUKUKHANYA AND RETURN PICK AND DROP ON THE SAME ROUTES.		
12.33	22077Z22077Z00050652 - MKUZE TO TSHANENI		
	FROM MKUZE TAXI RANK TO TSHANENI P2-8 TURN LEFT A 1158 TSHANENI RETURN BACK PICK AND DROP ON THE SAME ROUTES.		
12.34	22077Z22077Z00050653 - MKUZE TO MAVELA		
	FROM MKUZE TAXI RANK TO MAVELA STORE P2-8 TURN RIGHT P 236 TURN LEFT D1823 TO MAVEL AAND RETURN BACK PICK AND DROP ON THE SAME ROUTES.		
12.35	22077Z22077Z00050656 - MKUZE TO PONGOLA		
	FROM MKUZE TAXI RANK TO PONGOLA MKUZE N2 TO PONGOLA TOWN AND RETURN BACK PICK ON THE SAME ROUTES.		
12.36	22077Z22077Z00050658 - FROM MKUZE TAXI RANK TO KWASIKHEMELE MKUZE N2 TURN RIGHT P522 TURN RIGHT P449 LEFT D9 TURN D1834 AND GO STRAIGHT TO KWASIKHEMELELE AND TURN PICK AND DROP TO MKUZE TAXI RANK SAME ROUTES.		
12.37	22077Z22077Z00050662 - MKUZE TO EKUHLEHLENI		
	FROM MKUZE TAXI RANK TO EKUHLEHLENI MKUZE N2 TURN RIGHT P522 BHAMBANANA TURN LEFT P443 TO D 1841 TURN LEFT TO D1911 EKUHLEHLENI CLINIC AND PICK AND DROP ON THE SAME ROUTES.		



12.38	22077Z22077Z00050663 - MKUZE TO MANYISENI
	FROM MKUZE TO MANYISENI CLINIC MKUZE N2 TURN RIGHT BHAMBANANA TURN LEFT P443 TO D1841 TO MANYISENI CLINIC AND RETURN TO THE SAME ROUTES PICK AND DROP
12.39	22077Z22077Z00050666 - MKUZE TO NDUMO
	FROM MKUZE TAXI RANK TO NDUMO TOWN MKUZE N2 RIGHT P522 BHAMBANANA TURN RIGHT P443 TURN LRFT P435 TO NDUMO AND RETURN BACK TO THE SAME ROUTES PICK AND DROP.
12.40	22077Z22077Z00050667 - MKUZE TO HLUHLUWE
	FROM MKUZE TAXI RANK TO HLUHLUWE MKUZE N2 TURN LEFT TO HLUHLUWE AND RETURN PICK AND DROP TO MKUZE TAXI RANK AND SAME ROUTES.
12.41	22077Z22077Z00050668 - MKUZE TO MTUBATUBA FROM MKUZE TAXI RANK EAGLE TO N2 TURN R102 TO MTUBATUBA AND RETURN PICK AND DROP TO MKUZE TAXI RANK AND SAME ROUTES.
12.42	22077Z22077Z00050669 - MKUZE TO EMPANGENI
	FROM MKUZE TAXI RANK TO EMPANGENI MKUZE TAXI RANK EAGLE TO N2 R34 EMPANGENI STATION AND EMPANGENI TO NKWALINI P393 RETURN PICK AND DROP TO MKUZE TAXI RANK AND SAME ROUTES.
12.43	22077Z22077Z00050670 - MKUZE TO KWANGWANASE
	FROM MKUZE TAXI RANK TO KWANGWANASE, MKUZE N2 TURN RIGHT P522 BHAMBANANA TURN RIGHT TO KWANGWANASE AND RETURN BACK PICK AND DROP ON THE ROUTES.
12.44	22077Z22077Z00050671 - MKUZE TO JOZINI
	FROM MKUZE TAXI RANK TO JOZINI MKUZE P2-8 TURN RIGHT P236 TURN LEFT P449 TURN LEFT P522 TO JOZINI TOWN RETURN BACK PICK AND DROP ON THE SAME ROUTES.
12.45	22077Z22079O00050664 - MKUZE TO INGWAVUMA
	FROM MKUZE TAXI RANK TO INGWAVUMA MKUZE N2 TURN RIGHT P522 BHAMANANA TURN LEFT P443 TO INGWAVUMA AND RETURN BACK PICK AND DROP ON THE SAME ROUTES .MKUZE TO INGWAVUMA MKUZE N2 RIGHT P5232 TURN LEFT D850 P443 TO INGWAVUMA AND RETURN PICK AND DROP ON THE SAME ROUTES.
12.46	22077Z22079O00050665 - MKUZE TO INGWAVUMA
	FROM MKUZE TAXI RANK TO INGWAVUMA MKUZE N2 TURN RIGHT P522 TURN LEFT D 850 TURN LEFT D1837 TO INGWAVUMA AND RETURN PICK AND DROP ON THE SAME ROUTES.
12.47	KZPRERC2762240 - JOZINI TO MBAZWANA
	FROM JOZINI TAXI RANK TO MBAZWANA TURN RIGHT INTO P444, TURN RIGHT INTO P444 TO MBAZWANA AND RETURN, PICK AND DROP USING THE SAME ROUTE.
12.48	KZPRERC2762289 - JOZINI TO MSELENI
	FROM JOZINI TAXI RANK TO MSELENI TURN RIGHT INTO P444 TO MSELENI D1885 PICK AND DROP AND RETURN, PICK AND DROP USING THE SAME ROUTE.
12.49	KZPRERC2762338 - JOZINI TO KWAJOBE
	FROM JOZINI TAXI RANK TO KWAJOBE TURN RIGHT INTO P444 TURN RIGHT INTO D820 TO KWAJOBE PICK AND DROP AND RETURN BACK AND DROP OFF USING THE SAME ROUTE.
12.50	KZPRERC2762387 - JOZINI TO GUJINI
	FROM JOZINI TAXI RANK TO GUJINI TURN RIGHT INTO A1138 GUJINI PICK AND DROP AND RETURN USING THE SAME ROUTE.
12.51	KZPRERC2762436 - JOZINI TO MHLEKAZI
	FROM JOZINI TAXI RANK TO MHLEKAZI MKUZE P-2-8 TURN LEFT INTO D1887 TO MHLEKAZI AND RETURN ON THE SAME ROUTE PICK AND DROP.
12.52	KZPRERC2762485 - JOZINI TO VELAKUKHANYA
	FROM JOZINI TAXI RANK TO VELAKUKHANYA MKUZE N2 TURN LEFT INTO D464 TURN LEFT INTO D464 TURN RIGHT INTO P2-8 TURN LEFT INTO A1160 TURN RIGHT INTO A1153 TO VELAKUKHANYA AND RETURN PICK AND DROP ON THE SAME ROUTE.
12.53	KZPRERC2762534 - JOZINI TO TSHANENI
	FROM JOZINI TAXI RANK TO TSHANENI P2-8 TURN RIGHT INTO P236 TURN LEFT INTO D1823 TO MAVELA PICK AND DROP AND RETURN USING THE SAME ROUTE.
12.54	KZPRERC2762583 - JOZINI TO MAVELA
	FROM JOZINI TAXI RANK TO MAVELA STORE P2-8 TURN RIGHT INTO P236 TURN LEFT INTO K1823 TO MAVELA PICK AND DROP AND RETURN PICK AND DROP ON THE SAME ROUTE.
12.55	KZPRERC2762632 - JOZINI TO PONGOLA
	FROM JOZINI TAXI RANK TO PONGOLA TURN LEFT FROM TAXI RANK STRAIGHT AND TURN RIGHT INTO N2 TO PONGOLA TOWN PICK AND DROP AND RETURN USING THE SAME ROUTE.
12.56	KZPRERC2762681 - JOZINI TO KWASIKHEMELELE
	FROM JOZINI TAXI RANK TO KWASIKHEMELELE JOZINI N2 TURN RIGHT P522 TURN RIGHT INTO P449 LEFT D9 TURN D1834 AND GO STRAIGHT TO KWASIKHEMELELE PICK AND DROP AND RETURN USING THE SAME ROUTE.
12.57	KZPRERC2762730 - JOZINI TO EKUHLEHLENI
	FROM JOZINI TAXI RANK TO EKUHLEHLENI JOZINI N2 TURN RIGHT P522 BHAMBANANA TURN LEFT P443 TO D1841 TURN LEFT TO D1911 EKUHLEHLENI CLINIC PICK AND DROP AND RETURN USING THE SAME ROUTE.



	L			
12.58	KZPRERC2762779 - JOZINI TO MANYISENI			
	FROM JOZINI TAXI RANK TO MANYISENI CLINIC JOZINI N2 TURN RIGHT AT BHAMBANANA TURN LEFT INTO P443 TO D1841 TO MANYISENI CLINIC PICK AND DROP AND RETURN USING THE SAME ROUTE.			
12.59	KZPRERC2762828 - JOZINI TO INGWAVUMA			
	FROM JOZINI TAXI RANK TO INGWAVUMA JOZINI N2 TURN RIGHT INTO P522 BHAMBANANA TURN LEFT INTO P443 TO INGWAVUMA PICK AND DROP AND RETURN USING THE SAME ROUTE.			
	JOZINI TO INGWAVUMA (ALTERNATIVE)			
	FROM JOZINI TAXI RANK TURN RIGHT INTO P522 TURN RIGHT INTO P522 TURN LEFT INTO D850 TURN LEFT INTO D1837 TO INGWAVUMA PICK AND DROP AND RETURN USING THE SAME ROUTE.			
12.60	KZPRERC2762877 - JOZINI TO NDUMO			
	FROM JOZINI TAXI RANK TURN RIGHT INTO P522 BHAMBANANA TURN RIGHT INTO P443 TURN LEFT INTO P435 UP TO NDUMO PICK AND DROP AND RETURN WITH PASSENGERS ON THE SAME ROUTE.			
12.61	KZPRERC2762926 - JOZINI TO HLUHLUWE			
	FROM JOZINI TAXI RANK TURN LEFT SRAIGHT WITH JOZINI ROAD AND ON N2 TURN LEFT STRAIGHT TO HLUHLUWE TAXI RANK AND RETURN WITH PASSENGERS USING THE SAME ROUTE.			
12.62	KZPRERC2762975 - JOZINI TO MTUBATUBA			
	FROM JOZINI TO MTUBATUBA TAXI RANK USING EAGLE TURN LEFT ON N2 TURN LEFT INTO R102 TO MTUBATUBA AND RETURN WITH PASSENGER USING THE SAME ROUTE.			
12.63	KZPRERC2763024 - JOZINI TO EMPANGENI			
	FROM JOZINI TAXI RANK TURN LEFT INTO P522 TURN LEFT INTO N2 STRAIGHT PASS HLUHLUWE, MTUBATUBA STRAIGHT THEN TURN RIGHT INTO P475 STRAIGHT AND TURN LEFT INTO MAIN ROAD THEN TURN RIGHT INTO TANNER ROAD UP TO B-RANK TAXI RANK AND RETURN WITH PASSENGERS USING THE SAME ROUTE.			
12.64	KZPRERC2763073 - JOZINI TO MKHUZE			
	FROM JOZINI TAXI RANK LEFT INTO N2 TAKE LEFT INTO KINGFISH LEFT INTO KLEBE UP TO MKHUZE TAXI RANK AND RETURN WITH PASSENGERS USING THE SAME ROUTE.			
12.65	KZPRERC2763122 - JOZINI TO KWANGWANASE			
	FROM JOZINI TAXI RANK TURN RIGHT INTO P522 IN T-JUCTION TURN RIGHT INTO P443 STRAIGHT TO KWANGWANASE TAXI RANK AND RETURN WITH PASSENGERS USING THE SAME ROUTE.			
12.66	KZPRERC2763171 - JOZINI TO CALTONVILLE			
	FROM JOZINI TAXI RANK TURN LEFT INTO P522, TURN RIGHT INTO N2 STRAIGHT PASS PONGOLA STRAIGHT PASS PIET RITIEF PASS ERMELO JOIN N17 TURN RIGHT INTO N3 STRAIGHT, TURN LEFT INTO R29 STRAIGHT PASS KLERSDORP THEN TURN RIGHT INTO R23 UP TO CARLTONVILLE AND RETURN WITH PASSENGERS USING THE SAME ROUTE.			
12.67	KZPRERC2763220 - JOZINI TO JOHANNESBURG			
	FROM JOZINI TAXI RANK TURN LEFT INTO P522 TURN RIGHT INTO N2 STRAIGHT INTO PONGOLA, PIET RETIEF TURN RIGHT TO R23, TURN LEFT TO MURRAY STREET R29 TO BETHAL, TRICHARD, KINROSE DEVON SPRINGS, TURN RIGHT R51, PAUL KRUGER HOOFWEG, TURN LEFT TO VOORTREKKER TO BENONI RANK, TURN LEFT TO R21 TO BOKSBURG TURN RIGHT TO R29, OR ERMELO JOIN N17 STRAIGHT THEN TURN RIGHT INTO N3 STRAIGHT, TURN RIGHT INTO M2, TURN LEFT INTO RISSIK AND THEN TURN RIGHT DEVILLIERS TO PARK CITY AND RETURN OR TURN TO JOE SLOVO TURN LEFT TO WOLMARANE TURN LEFT HARRISSON TURN LEFT DEVILLIERS TO PARK CITY AND RETURN WITH PASSENGERS.			
	JOZINI TO JOHANNESBURG (ALTERNATIVE)			
	FROM JOZINI TAXI RANK TURN LEFT INTO P522 TURN RIGHT INTO N2 STRAIGHT INTO PONGOLA, PIET RETIEF TURN RIGHT TO R23, TURN LEFT R21 THEN TURN RIGHT R11, TURN LEFT TO MURRAY STREET R29 TO BETHAL, TRICHARD, KINROSE ALENDRA AND SPRINGS N17 TURN RIGHT VYFDELAAN R29, TURN RIGHT RS1PAUL KRUGER HOOFWEG TURN LEFT TO BENONI R29 TURN LEFT TO VOORTREKKER STRAIGHT TO BENONI TAXI RANK TURN TO PIANTATION STREET M2, TURN LEFT TO RISSIK TURN RIGHT DEVILLIES TO PARK CITY IN JOHANNESBURG OR TURN LEFT JOE SLOVO, TURN LEFT TO WOLMARNE AND TURN LEFT HARRISSION TO DE VILLIES TO PARK CITY IN JOHANNESBURG AND RETURN WITH PASSENGERS USING THE SAME ROUTES.			
12.68	KZPRERC2763269 - JOZINI TO ULUNDI			
	FROM JOZINI TAXI RANK TURN LEFT INTO P522 TURN LEFT INTO N2 THEN TURN RIGHT INTO R618, TURN RIGHT INTO R66 STRAIGHT AND TURN RIGHT AGAIN IN PRINCESS MAGOGO UP TO ULUNDI TAXI RANK DROP OFF AND RETURN WITH PASSENGERS USING THE SAME ROUTE.			
12.69	KZPRERC2763318 - JOZINI TO NONGOMA			
	FROM JOZINI TAXI RANK TURN LEFT INTO P522, TURN LEFT ON N2 THEN TURN RIGHT INTO R618, TURN RIGHT INTO R66 UP TO NONGOMA TAXI RANK DROP OFF AND RETURN WITH PASSENGERS USING THE SAME ROUTE.			
12.70	KZPRERC2763367 - JOZINI TO HLABISA			
	FROM JOZINI TAXI RANK TURN LEFT INTO P522, TURN LEFT INTO N2 THEN TURN RIGHT INTO P450 UP TO HLABISA TAXI RANK DROP OFF AND RETURN WITH PASSENGERS USING THE SAME ROUTE.			
12.71	KZPRERC2763416 - JOZINI TO GOLELA			
	FROM JOZINI TAXI RANK TURN LEFT INTO P522, TURN RIGHT INTO N2 AND TURN RIGHT INTO NO NAME ROAD GRAVELL ROAD UP TO GOLELA AND RETURN USING THE SAME ROUTE.			
12.72	KZPRERC2763465 - JOZINI TO STANGER			
	L			
	FROM JOZINI TAXI RANK TURN LEFT INTO P522, TURN RIGHT INTO N2 STRAIGHT THEN TURN LEFT INTO NO NAME ROAD AND TURN LEFT INTO STANGER UP TO STANGER TAXI RANK AND RETURN WITH PASSENGERS USING THE SAME ROUTE.			
12.73				



12.74	KZPRERC2763563 - JOZINI TO EBUHLENI
	FROM JOZINI TAXI RANK TURN LEFT INTO P522 TURN LEFT INTO N2 THEN TURN LEFT INTO R618, TURN LEFT INTO D180, TURN RIGHT INTO D240, TURN RIGHT D1812 PICK AND DROP UP TO EBUHLENI AND RETURN USING THE SAME ROUTE.
12.75	KZPRERC2763612 - JOZINI TO MASHAVANE
	FROM JOZINI TAXI RANK TURN RIGHT INTO P522 GO STRAIGHT UP TO T-JUNCTION THEN TURN LEFT INTO P443, TURN RIGHT INTO P1842 UP TO MASHAVANA PICK AND DROP AND RETURN WITH PASSENGERS USING THE SAME ROUTE.
12.76	KZPRERC2763661 - JOZINI TO MANGQUNGUBEZANA
	FROM JOZINI TAXI RANK TURN LEFT INTO P522, TURN LEFT INTO N2 THEN TURN LEFT INTO KING FISH, TURN RIGHT INTO P2/8 AND THEN TURN LEFT INTO D1887 UP TO MANGQUNGUBEZANA PICK AND DROP AND RETURN USING THE SAME ROUTE WITH PASSENGERS.
12.77	KZPRERC2763710 - JOZINI TO BIVA KLEBE
	FROM JOZINI TAXI RANK TURN RIGHT INTO P522, TURN RIGHT INTO P449 THEN TURN LEFT INTO D9, TURN RIGHT INTO D21 AND GO STRAIGHT UP TO BIZA PICK AND DROP AND RETURN USING THE SAME ROUTE.
12.78	KZPRERC2763759 - JOZINI TO MANABA
	FROM JOZINI TAXI RANK TURN RIGHT INTO P522 TURN RIGHT INTO P449 THEN TURN LEFT INTO D9, TURN RIGHT INTO D1850 TURN RIGHT INTO D1882 UP TO MANABA PICK AND DROP AND RETURN USING THE SAME ROUTE AND RETURN WITH PASSENGERS.
12.79	KZPRERC2763808 - JOZINI TO MKHONJENI
	FROM JOZINI TAXI RANK TURN RIGHT INTO P522, TURN RIGHT INTO P449 THEN TURN LEFT INTO D9 STRAIGHT UP TO MKHONJANENI PICK AND DROP AND RETURN BACK WITH PASSENGERS.
12.80	KZPRERC2763857 - JOZINI TO GERMISTON
	FROM JOZINI TAXI RANK TURN LEFT INTO P522 TURN RIGHT INTO N2 PASS PONGOLA, PIET RETIEF, ERMELO JOIN N17 TURN RIGHT INTO R29 PASS BETHAL TRICHARD, KINROSS, LEANDRA JOIN R51 PAUL KRUGER HOUFWEG, TURN LEFT INTO R21 VOORTREKKER PASS BENONI TURN LEFT INTO R21 UP TO GERMISTONE TAXI RANK AND RETURN USING THE SAME ROUTE WITH PASSENGERS.
12.81	KZPRERC2763906 - JOZINI TO NQUTSHINI
	FROM JOZINI TAXI RANK TURN LEFT INTO P522, TURN RIGHT INTO N2 TURN LEFT INTO ZULUNYANA THEN LEFT INTO R22, TURN RIGHT INTO D675 UP TO NQUTSHINI PICK AND DROP AND RETURN USING THE SAME ROUTE.
12.82	KZPRERC2763955 - JOZINI TO VRYHEID
	FROM JOZINI TAXI RANK TURN LEFT INTO P522, TURN RIGHT INTO N2, TURN LEFT INTO R69, TURN LEFT INTO R66 THEN TURN RIGHT AT TOTAL GARAGE UP TO VRYHEID TAXI RANK DROP OFF AND RETURN BACK WITH PASSENGERS USING THE SAME ROUTE.
12.83	KZPRERC2764004 - JOZINI TO DURBAN
	FROM JOZINI TAXI RANK TURN LEFT INTO P522, TURN LEFT INTO N2 PASS MKHUZE, HLUHLUWE, MTUBATUBA, RICHARDS BAY TURN RIGHT TO EMPANGENI, MTHUNZINI, GINGINDLOVU, STANGER, UMHLALI, SHAKASKRAAL, TONGAAT, VERULAM, MOUNT EDGECOMBE, AVOCA TO DURBAN AND RETURN WITH PASSENGERS USING THE SAME ROUTE.
12.84	KZPRERC2764053 - JOZINI TO KLERKDORP
	FROM JOZINI TAXI RANK TURN LEFT INTO P522, TURN RIGHT INTO N2 STRAIGHT TO PONGOLA, PIET RETIEF, ERMELO TURN RIGHT TO R23, TURN LEFT TO R21, TURN RIGHT TO R11, TURN LEFT TO MURRAY STREET, R29 TO BETHAL TURN LEFT TO R29 TRIOCHARD, KINROSE ALEXANDRA TURN LEFT TO R50, TURN RIGHT TO N17, TURN LEFT N3 TURN LEFT TO N12, TURN LEFT TO UNDERSON DROP OFF AND RETURN WITH PASSENGERS USING THE SAME ROUTE.
12.85	KZPRERC2764102 - JOZINI TO WELKOM
	FROM JOZINI TAXI RANK TURN LEFT INTO P522 TURN RIGHT INTO N2 STRAIGHT INTO PONGOLA, PIET RETIEF TURN RIGHT TO R23, TURN LEFT R21 THEN TURN RIGHT R11, TURN LEFT TO MURRAY STREET R29 TO BETHAL, TRICHARD, KINROSS, ALENDRA, DEVON, SPRING N17 TURN LEFT TO N3 THEN TURN LEFT TO N12 CALTONVILLE, POTCHEFSTROOM TO WELKOM TAXI RANK DROP OFF AND RETURN WITH PASSENGERS USING THE SAME ROUTE.
12.86	KZPRERC2764151 - JOZINI TO NDONSA
	FROM JOZINI TAXI RANK TURN RIGHT INTO P522 TURN RIGHT TO P449 PICK AND DROP AND RETURN USING THE SAME ROUTE PICK AND DROP.
12.87	KZPRERC2764200 - JOZINI TO MABUYAKHULU
	FROM JOZINI TAXI RANK TURN RIGHT INTO P522 TURN LEFT TO P443 TO MABUYAKHULU PICK AND DROP AND RETURN ON THE SAME ROUTE.
12.88	KZPRERC2764249 - JOZINI TO EKUKHANYENI
	FROM JOZINI TAXI RANK TURN RIGHT INTO P522, TURN LEFT INTO P443 STRAIGHT UP TO BHAMBANANA TURN RIGHT TO D1842 PICK AND DROP AND RETURN ON THE SAME ROUTE.
12.89	KZPRERC2764298 - JOZINI TO EMANYISENI
	FROM JOZINI TAXI RANK TURN RIGHT INTO P522 TURN LEFT INTO P443 TO D1841 MANYISENI CLINIC AND RETURN WITH THE SAME ROUTE PICK AND DROP.
12.90	KZPRERC2764347 - JOZINI TO BHAMBANANI
	FROM JOZINI TAXI RANK TURN RIGHT INTO P522 STRAIGHT TURN LEFT INTO P443 BHAMBANANI THEN RIGHT INTO D2375 UP TO BHAMBANANI PICK AND DROP AND RETURN WITH PASSENGERS USING THE SAME ROUTE.
12.91	KZPRERC2764396 - JOZINI TO JOZINI MALL
	FROM JOZINI TAXI RANK TURN RIGHT INTO P522 THEN TURN RIGHT ON THE T-JUNCTION STRAIGHT UP TO JOZINI MALL TAXI RANK PICK AND DROP AND RETURN USING THE SAME ROUTE.
12.92	KZPRERC2764445 - JOZINI TO MBOZA
	FROM JOZINI TAXI RANK TURN RIGHT INTO P522 TURN RIGHT INTO JOZINI MALL ROAD PASS MALL, TURN LEFT INTO P1834 STRAIGHT PASS MJINDI FARM GO STRAIGHT UP TO MBOZA PICK AND DROP AND RETURN USING THE SAME ROUTE.



12.93

KZPRERC2764494 - JOZINI TO MSIYANE

FROM JOZINI TAXI RANK TURN RIGHT INTO P522 STRAIGHT THEN TURN LEFT INTO D850 UP TO MSIYANE PICK AND DROP AND RETURN WITH PASSENGERS USING THE SAME ROUTE.



GAZETTE LGKZNG34-2019-NOV

REGION: ALL

	Province of KwaZulu-Natal		REGION: ALL			
1)	Application Number: APP0118417	2)	Gazette Number: LGKZNG34-2019-NOV			
3)	Applicant: NH SIBIYA	4)	Applicant Address:			
,	ID NO. 5812240826084 Association: MASIBAMBISANE TAXI OWNERS ASSOCIATION		P.O. BOX 60 JOZINI			
	ASSOCIATION TAX OWNER ASSOCIATION		KWAZULU-NATAL			
			3969			
5)	Existing Licence Holder: NOT APPLICABLE	6)	Existing Licence Holder Address:			
,	ID NO. NOT APPLICABLE	,	NOT APPLICABLE			
7)	Type of application: NEW OPERATING LICENCE	8)	Operating Licence Number: NOTAVAILABLE			
9)	Vehicle Type: MINIBUS	10)	1 X 15 (SEATED) + 0 (STANDING)			
11)	Region: UMKHANYAKUDE	10,	(82.1125) (81.11131114)			
12.1	KZPRERC2762240 - JOZINI TO MBAZWANA					
	FROM JOZINI TAXI RANK TO MBAZWANA TURN RIGHT INTO P444, TURN I SAME ROUTE.	RIGHT INTO) P444 TO MBAZWANA AND RETURN, PICK AND DROP USING THE			
12.2	KZPRERC2762289 - JOZINI TO MSELENI					
	FROM JOZINI TAXI RANK TO MSELENI TURN RIGHT INTO P444 TO MSELE ROUTE.	NI D1885 P	PICK AND DROP AND RETURN, PICK AND DROP USING THE SAME			
12.3	KZPRERC2762338 - JOZINI TO KWAJOBE					
	FROM JOZINI TAXI RANK TO KWAJOBE TURN RIGHT INTO P444 TURN RIG OFF USING THE SAME ROUTE.	GHT INTO D	820 TO KWAJOBE PICK AND DROP AND RETURN BACK AND DROP			
12.4	KZPRERC2762387 - JOZINI TO GUJINI					
	FROM JOZINI TAXI RANK TO GUJINI TURN RIGHT INTO A1138 GUJINI PICA	K AND DRO	P AND RETURN USING THE SAME ROUTE.			
12.5	KZPRERC2762436 - JOZINI TO MHLEKAZI					
	FROM JOZINI TAXI RANK TO MHLEKAZI MKUZE P-2-8 TURN LEFT INTO D1	1887 TO MH	ILEKAZI AND RETURN ON THE SAME ROUTE PICK AND DROP.			
12.6	KZPRERC2762485 - JOZINI TO VELAKUKHANYA					
	FROM JOZINI TAXI RANK TO VELAKUKHANYA MKUZE N2 TURN LEFT INTO D464 TURN LEFT INTO D464 TURN RIGHT INTO P2-8 TURN LEFT INTO A1160 TURN RIGHT INTO A1153 TO VELAKUKHANYA AND RETURN PICK AND DROP ON THE SAME ROUTE.					
12.7	KZPRERC2762534 - JOZINI TO TSHANENI					
	FROM JOZINI TAXI RANK TO TSHANENI P2-8 TURN RIGHT INTO P236 TURSAME ROUTE.	RN LEFT IN	TO D1823 TO MAVELA PICK AND DROP AND RETURN USING THE			
12.8	KZPRERC2762583 - JOZINI TO MAVELA	KZPRERC2762583 - JOZINI TO MAVELA				
	FROM JOZINI TAXI RANK TO MAVELA STORE P2-8 TURN RIGHT INTO P23 DROP ON THE SAME ROUTE.	6 TURN LE	FT INTO K1823 TO MAVELA PICK AND DROP AND RETURN PICK AN			
12.9	KZPRERC2762632 - JOZINI TO PONGOLA					
	FROM JOZINI TAXI RANK TO PONGOLA TURN LEFT FROM TAXI RANK STRETURN USING THE SAME ROUTE.	RAIGHT AN	D TURN RIGHT INTO N2 TO PONGOLA TOWN PICK AND DROP AND			
12.10	KZPRERC2762681 - JOZINI TO KWASIKHEMELELE					
	FROM JOZINI TAXI RANK TO KWASIKHEMELELE JOZINI N2 TURN RIGHT F KWASIKHEMELELE PICK AND DROP AND RETURN USING THE SAME ROL		RIGHT INTO P449 LEFT D9 TURN D1834 AND GO STRAIGHT TO			
12.11	KZPRERC2762730 - JOZINI TO EKUHLEHLENI					
	FROM JOZINI TAXI RANK TO EKUHLEHLENI JOZINI N2 TURN RIGHT P522 BHAMBANANA TURN LEFT P443 TO D1841 TURN LEFT TO D1911 EKUHLEHLENI CLINIC PICK AND DROP AND RETURN USING THE SAME ROUTE.					
12.12	KZPRERC2762779 - JOZINI TO MANYISENI					
	FROM JOZINI TAXI RANK TO MANYISENI CLINIC JOZINI N2 TURN RIGHT A AND DROP AND RETURN USING THE SAME ROUTE.	Т ВНАМВА	NANA TURN LEFT INTO P443 TO D1841 TO MANYISENI CLINIC PICK			
12.13	KZPRERC2762828 - JOZINI TO INGWAVUMA					
	FROM JOZINI TAXI RANK TO INGWAVUMA JOZINI N2 TURN RIGHT INTO P522 BHAMBANANA TURN LEFT INTO P443 TO INGWAVUMA PICK AND DROP AND RETURN USING THE SAME ROUTE.					
	JOZINI TO INGWAVUMA (ALTERNATIVE)					
	FROM JOZINI TAXI RANK TURN RIGHT INTO P522 TURN RIGHT INTO P522 DROP AND RETURN USING THE SAME ROUTE.	2 TURN LEF	T INTO D850 TURN LEFT INTO D1837 TO INGWAVUMA PICK AND			
12.14	KZPRERC2762877 - JOZINI TO NDUMO					
	FROM JOZINI TAXI RANK TURN RIGHT INTO P522 BHAMBANANA TURN RI RETURN WITH PASSENGERS ON THE SAME ROUTE.	IGHT INTO	P443 TURN LEFT INTO P435 UP TO NDUMO PICK AND DROP AND			
12.15	KZPRERC2762926 - JOZINI TO HLUHLUWE					
	FROM JOZINI TAXI RANK TURN LEFT SRAIGHT WITH JOZINI ROAD AND C PASSENGERS USING THE SAME ROUTE.	N N2 TURN	I LEFT STRAIGHT TO HLUHLUWE TAXI RANK AND RETURN WITH			



GAZETTE LGKZNG34-2019-NOV

REGION: ALL

12.16	KZPRERC2762975 - JOZINI TO MTUBATUBA	
	FROM JOZINI TO MTUBATUBA TAXI RANK USING EAGLE TURN LEFT ON N2 TURN LEFT INTO R102 TO MTUBATUBA AND RETURN WITH PASSENGER USING THE SAME ROUTE.	
12.17	KZPRERC2763024 - JOZINI TO EMPANGENI	
	FROM JOZINI TAXI RANK TURN LEFT INTO P522 TURN LEFT INTO N2 STRAIGHT PASS HLUHLUWE, MTUBATUBA STRAIGHT THEN TURN RIGHT INTO P475 STRAIGHT AND TURN LEFT INTO MAIN ROAD THEN TURN RIGHT INTO TANNER ROAD UP TO B-RANK TAXI RANK AND RETURN WITH PASSENGERS USING THE SAME ROUTE.	
12.18	KZPRERC2763073 - JOZINI TO MKHUZE	
	FROM JOZINI TAXI RANK LEFT INTO N2 TAKE LEFT INTO KINGFISH LEFT INTO KLEBE UP TO MKHUZE TAXI RANK AND RETURN WITH PASSENGERS USING THE SAME ROUTE.	
12.19	KZPRERC2763122 - JOZINI TO KWANGWANASE	
	FROM JOZINI TAXI RANK TURN RIGHT INTO P522 IN T-JUCTION TURN RIGHT INTO P443 STRAIGHT TO KWANGWANASE TAXI RANK AND RETURN WITH PASSENGERS USING THE SAME ROUTE.	
12.20	KZPRERC2763171 - JOZINI TO CALTONVILLE	
	FROM JOZINI TAXI RANK TURN LEFT INTO P522, TURN RIGHT INTO N2 STRAIGHT PASS PONGOLA STRAIGHT PASS PIET RITIEF PASS ERMELO JOIN N17 TURN RIGHT INTO N3 STRAIGHT, TURN LEFT INTO R29 STRAIGHT PASS KLERSDORP THEN TURN RIGHT INTO R23 UP TO CARLTONVILLE AND RETURN WITH PASSENGERS USING THE SAME ROUTE.	
12.21	KZPRERC2763220 - JOZINI TO JOHANNESBURG	
	FROM JOZINI TAXI RANK TURN LEFT INTO P522 TURN RIGHT INTO N2 STRAIGHT INTO PONGOLA, PIET RETIEF TURN RIGHT TO R23, TURN LEFT TO MURRAY STREET R29 TO BETHAL, TRICHARD, KINROSE DEVON SPRINGS, TURN RIGHT R51, PAUL KRUGER HOOFWEG, TURN LEFT TO VOORTREKKER TO BENONI RANK, TURN LEFT TO R21 TO BOKSBURG TURN RIGHT TO R29, OR ERMELO JOIN N17 STRAIGHT THEN TURN RIGHT INTO N3 STRAIGHT, TURN RIGHT INTO M2, TURN LEFT INTO RISSIK AND THEN TURN RIGHT DEVILLIERS TO PARK CITY AND RETURN OR TURN TO JOE SLOVO TURN LEFT TO WOLMARANE TURN LEFT HARRISSON TURN LEFT DEVILLIERS TO PARK CITY AND RETURN WITH PASSENGERS.	
	JOZINI TO JOHANNESBURG (ALTERNATIVE)	
	FROM JOZINI TAXI RANK TURN LEFT INTO P522 TURN RIGHT INTO N2 STRAIGHT INTO PONGOLA, PIET RETIEF TURN RIGHT TO R23, TURN LEFT R21 THEN TURN RIGHT R11, TURN LEFT TO MURRAY STREET R29 TO BETHAL, TRICHARD, KINROSE ALENDRA AND SPRINGS N17 TURN RIGHT VYFOELANA R29, TURN RIGHT R51PAUL KRUGER HOOFWEG TURN LEFT TO BENONI R29 TURN LEFT TO VOORTREKKER STRAIGHT TO BENONI TAXI RANK TURN TO PIANTATION STREET M2, TURN LEFT TO RISSIK TURN RIGHT DEVILLIES TO PARK CITY IN JOHANNESBURG OR TURN LEFT JOE SLOVO, TURN LEFT TO WOLMARNE AND TURN LEFT HARRISSION TO DE VILLIES TO PARK CITY IN JOHANNESBURG AND RETURN WITH PASSENGERS USING THE SAME ROUTES.	
12.22	KZPRERC2763269 - JOZINI TO ULUNDI	
	FROM JOZINI TAXI RANK TURN LEFT INTO P522 TURN LEFT INTO N2 THEN TURN RIGHT INTO R618, TURN RIGHT INTO R66 STRAIGHT AND TURN RIGHT AGAIN IN PRINCESS MAGOGO UP TO ULUNDI TAXI RANK DROP OFF AND RETURN WITH PASSENGERS USING THE SAME ROUTE.	
12.23	KZPRERC2763318 - JOZINI TO NONGOMA	
	FROM JOZINI TAXI RANK TURN LEFT INTO P522, TURN LEFT ON N2 THEN TURN RIGHT INTO R618, TURN RIGHT INTO R66 UP TO NONGOMA TAXI RANK DROP OFF AND RETURN WITH PASSENGERS USING THE SAME ROUTE.	
12.24	KZPRERC2763367 - JOZINI TO HLABISA	
	FROM JOZINI TAXI RANK TURN LEFT INTO P522, TURN LEFT INTO N2 THEN TURN RIGHT INTO P450 UP TO HLABISA TAXI RANK DROP OFF AND RETURN WITH PASSENGERS USING THE SAME ROUTE.	
12.25	KZPRERC2763416 - JOZINI TO GOLELA	
	FROM JOZINI TAXI RANK TURN LEFT INTO P522, TURN RIGHT INTO N2 AND TURN RIGHT INTO NO NAME ROAD GRAVELL ROAD UP TO GOLELA AND RETURN USING THE SAME ROUTE.	
12.26	KZPRERC2763465 - JOZINI TO STANGER	
	FROM JOZINI TAXI RANK TURN LEFT INTO P522, TURN RIGHT INTO N2 STRAIGHT THEN TURN LEFT INTO NO NAME ROAD AND TURN LEFT INTO STANGER UP TO STANGER TAXI RANK AND RETURN WITH PASSENGERS USING THE SAME ROUTE.	
12.27	KZPRERC2763514 - JOZINI TO MABIBI	
	FROM JOZINI TAXI RANK TURN RIGHT INTO P532, TURN RIGHT INTO P449 AND TURN LEFT INTO D9, TURN RIGHT INTO 1850 UP TO MABIBI AND RETURN USING THE SAME ROUTE.	
12.28	KZPRERC2763563 - JOZINI TO EBUHLENI	
	FROM JOZINI TAXI RANK TURN LEFT INTO P522 TURN LEFT INTO N2 THEN TURN LEFT INTO R618, TURN LEFT INTO D180, TURN RIGHT INTO D240, TURN RIGHT D1812 PICK AND DROP UP TO EBUHLENI AND RETURN USING THE SAME ROUTE.	
12.29	KZPRERC2763612 - JOZINI TO MASHAVANE	
	FROM JOZINI TAXI RANK TURN RIGHT INTO P522 GO STRAIGHT UP TO T-JUNCTION THEN TURN LEFT INTO P443, TURN RIGHT INTO P1842 UP TO MASHAVANA PICK AND DROP AND RETURN WITH PASSENGERS USING THE SAME ROUTE.	
12.30	KZPRERC2763661 - JOZINI TO MANGQUNGUBEZANA	
	FROM JOZINI TAXI RANK TURN LEFT INTO P522, TURN LEFT INTO N2 THEN TURN LEFT INTO KING FISH, TURN RIGHT INTO P2/8 AND THEN TURN LEFT INTO D1887 UP TO MANGQUNGUBEZANA PICK AND DROP AND RETURN USING THE SAME ROUTE WITH PASSENGERS.	
12.31	KZPRERC2763710 - JOZINI TO BIVA KLEBE	
	FROM JOZINI TAXI RANK TURN RIGHT INTO P522, TURN RIGHT INTO P449 THEN TURN LEFT INTO D9, TURN RIGHT INTO D21 AND GO STRAIGHT UP TO BIZA PICK AND DROP AND RETURN USING THE SAME ROUTE.	
12.32	VZDDEDCOZCOZCO LOZINI TO MANADA	
	KZPRERC2763759 - JOZINI TO MANABA	



12.33	KZPRERC2763808 - JOZINI TO MKHONJENI
	FROM JOZINI TAXI RANK TURN RIGHT INTO P522, TURN RIGHT INTO P449 THEN TURN LEFT INTO D9 STRAIGHT UP TO MKHONJANENI PICK AND DROP AND RETURN BACK WITH PASSENGERS.
12.34	KZPRERC2763857 - JOZINI TO GERMISTON
	FROM JOZINI TAXI RANK TURN LEFT INTO P522 TURN RIGHT INTO N2 PASS PONGOLA, PIET RETIEF, ERMELO JOIN N17 TURN RIGHT INTO R29 PASS BETHAL TRICHARD, KINROSS, LEANDRA JOIN R51 PAUL KRUGER HOUFWEG, TURN LEFT INTO R21 VOORTREKKER PASS BENONI TURN LEFT INTO R21 UP TO GERMISTONE TAXI RANK AND RETURN USING THE SAME ROUTE WITH PASSENGERS.
12.35	KZPRERC2763906 - JOZINI TO NQUTSHINI
	FROM JOZINI TAXI RANK TURN LEFT INTO P522, TURN RIGHT INTO N2 TURN LEFT INTO ZULUNYANA THEN LEFT INTO R22, TURN RIGHT INTO D675 UP TO NQUTSHINI PICK AND DROP AND RETURN USING THE SAME ROUTE.
12.36	KZPRERC2763955 - JOZINI TO VRYHEID
	FROM JOZINI TAXI RANK TURN LEFT INTO P522, TURN RIGHT INTO N2, TURN LEFT INTO R69, TURN LEFT INTO R66 THEN TURN RIGHT AT TOTAL GARAGE UP TO VRYHEID TAXI RANK DROP OFF AND RETURN BACK WITH PASSENGERS USING THE SAME ROUTE.
12.37	KZPRERC2764004 - JOZINI TO DURBAN
	FROM JOZINI TAXI RANK TURN LEFT INTO P522, TURN LEFT INTO N2 PASS MKHUZE, HLUHLUWE, MTUBATUBA, RICHARDS BAY TURN RIGHT TO EMPANGENI, MTHUNZINI, GINGINDLOVU, STANGER, UMHLALI, SHAKASKRAAL, TONGAAT, VERULAM, MOUNT EDGECOMBE, AVOCA TO DURBAN AND RETURN WITH PASSENGERS USING THE SAME ROUTE.
12.38	KZPRERC2764053 - JOZINI TO KLERKDORP
	FROM JOZINI TAXI RANK TURN LEFT INTO P522, TURN RIGHT INTO N2 STRAIGHT TO PONGOLA, PIET RETIEF, ERMELO TURN RIGHT TO R23, TURN LEFT TO R21, TURN RIGHT TO R11, TURN LEFT TO MURRAY STREET, R29 TO BETHAL TURN LEFT TO R29 TRIOCHARD, KINROSE ALEXANDRA TURN LEFT TO R50, TURN RIGHT TO N17, TURN LEFT N3 TURN LEFT TO N12, TURN LEFT TO UNDERSON DROP OFF AND RETURN WITH PASSENGERS USING THE SAME ROUTE.
12.39	KZPRERC2764102 - JOZINI TO WELKOM
	FROM JOZINI TAXI RANK TURN LEFT INTO P522 TURN RIGHT INTO N2 STRAIGHT INTO PONGOLA, PIET RETIEF TURN RIGHT TO R23, TURN LEFT R21 THEN TURN RIGHT R11, TURN LEFT TO MURRAY STREET R29 TO BETHAL, TRICHARD, KINROSS, ALENDRA, DEVON, SPRING N17 TURN LEFT TO N3 THEN TURN LEFT TO N12 CALTONVILLE, POTCHEFSTROOM TO WELKOM TAXI RANK DROP OFF AND RETURN WITH PASSENGERS USING THE SAME ROUTE.
12.40	KZPRERC2764151 - JOZINI TO NDONSA
	FROM JOZINI TAXI RANK TURN RIGHT INTO P522 TURN RIGHT TO P449 PICK AND DROP AND RETURN USING THE SAME ROUTE PICK AND DROP.
12.41	KZPRERC2764200 - JOZINI TO MABUYAKHULU
	FROM JOZINI TAXI RANK TURN RIGHT INTO P522 TURN LEFT TO P443 TO MABUYAKHULU PICK AND DROP AND RETURN ON THE SAME ROUTE.
12.42	KZPRERC2764249 - JOZINI TO EKUKHANYENI
	FROM JOZINI TAXI RANK TURN RIGHT INTO P522, TURN LEFT INTO P443 STRAIGHT UP TO BHAMBANANA TURN RIGHT TO D1842 PICK AND DROP AND RETURN ON THE SAME ROUTE.
12.43	KZPRERC2764298 - JOZINI TO EMANYISENI
	FROM JOZINI TAXI RANK TURN RIGHT INTO P522 TURN LEFT INTO P443 TO D1841 MANYISENI CLINIC AND RETURN WITH THE SAME ROUTE PICK AND DROP.
12.44	KZPRERC2764347 - JOZINI TO BHAMBANANI
	FROM JOZINI TAXI RANK TURN RIGHT INTO P522 STRAIGHT TURN LEFT INTO P443 BHAMBANANI THEN RIGHT INTO D2375 UP TO BHAMBANANI PICK AND DROP AND RETURN WITH PASSENGERS USING THE SAME ROUTE.
12.45	KZPRERC2764396 - JOZINI TO JOZINI MALL
	FROM JOZINI TAXI RANK TURN RIGHT INTO P522 THEN TURN RIGHT ON THE T-JUNCTION STRAIGHT UP TO JOZINI MALL TAXI RANK PICK AND DROP AND RETURN USING THE SAME ROUTE.
12.46	KZPRERC2764445 - JOZINI TO MBOZA
	FROM JOZINI TAXI RANK TURN RIGHT INTO P522 TURN RIGHT INTO JOZINI MALL ROAD PASS MALL, TURN LEFT INTO P1834 STRAIGHT PASS MJINDI FARM GO STRAIGHT UP TO MBOZA PICK AND DROP AND RETURN USING THE SAME ROUTE.
12.47	KZPRERC2764494 - JOZINI TO MSIYANE
	FROM JOZINI TAXI RANK TURN RIGHT INTO P522 STRAIGHT THEN TURN LEFT INTO D850 UP TO MSIYANE PICK AND DROP AND RETURN WITH PASSENGERS USING THE SAME ROUTE.
	•



LGKZNG34-2019-NOV REGION: ALL

	Province of KwaZulu-Natal		REGION: ALL	
1)	Application Number: APP0118439	2)	Gazette Number: LGKZNG34-2019-NOV	
3)	Applicant: PF FAKUDE ID NO. 6112065270081 Association: MASIBAMBISANE TAXI OWNERS ASSOCIATION	4)	Applicant Address: P.O. BOX 173 MKUZE KWAZULU-NATAL	
5)	Existing Licence Holder: NOT APPLICABLE ID NO. NOT APPLICABLE	6)	3969 Existing Licence Holder Address: NOT APPLICABLE	
7)	Type of application: NEW OPERATING LICENCE	8)	Operating Licence Number: NOTAVAILABLE	
9)	Vehicle Type: MINIBUS	10)	1 X 14 (SEATED) + 0 (STANDING)	
11)	Region: UMKHANYAKUDE			
12.1	2100DX11008Z10129551 - MKUZE TO ULUNDI FROM MKUZE TAXI RANK TO ULUNDI TURN LEFT TO KLEBE RO TURN RIGHT TO R66 TO ULUNDI, PICK AND DROP AND RETURN			
12.2	2100DX11008Z10129553 - MKUZE TO HLABISA			
			RIGHT TO EAGLE AVE TURN RIGHT TO KINGFISHER ROAD TURN I RIGHT TO HLABISA TAXI RANK PICK AND DROP AND RETURN TO	
12.3	2100DX11008Z10140246 - NDUMO TO JOHANNESBURG			
	LEFT TO R21 TO BOKSBURG TURN RIGHT TO R29, OR N17 TO 0	RIGHT TO R23, TURI R51, PAUL KRUGER I GERMANY TAXI RAN CITY AND RETURN,		
12.4	2100DX1205D010140236 - MKUZE TO GERMISTON			
		ET R29 TO BETHAL,	N RIGHT KINGFISHER, TURN RIGHT STRAIGHT TO PONGOLA, PIET TRICHARD, KINROSS, LEANDRA R51 PAUL KRUGER, HOUFWEG GERMISTON TAXI RANK AND RETURN ON THE SAME.	
12.5	2100DX21004R10129555 - MKUZE TO MASHAVANE FROM MKUZE TAXI RANK TO MASHAVANE TURN LEFT TO KLEE TURN RIGHT TO P522 TURN LEFT TO P522 TURN LEFT TO P443	BE ROAD TURN RIGH TURN RIGHT D 1842	IT TO EAGLE AVE TURN RIGHT TO KINGFISHER TURN RIGHT TO N2 PICK AND DROP AND RETURN TO THE SAME ROUTE.	
12.6	2100DX21004R10140243 - MKUZE TO DURBAN			
	FROM MKUZE TAXI RANK TURN RIGHT EAGLE ROAD, TURN LEI SHAKASKRAAL, TONGAAT, VERULAM, MOUNT EDGECOMBE, AV	FT N2, TURN RIGHT VOCA TO DURBAN A	TO EMPANGENI, MTHUNZINI, GINGINDLOVU, STANGER, UMHLALI, ND RETURN	
12.7	2100DX2100DX00050601 - MKUZE TO MBAZWANE			
	FROM MKUZE TAXI RANK INTO P2-8 TURN RIGHT P236 TURN RION THE SAME ROUTES.	IGHT P444 TURN RIG	SHT TO P444 TO MBAZWANE AND RETURN BACK PICK AND DROP	
12.8	2100DX2100DX00140224 - MKUZE TO BIVA			
	FROM MKUZE TAXI RANK TO BIVA TURN LEFT KLEBE ROAD TU TURN P522 TURN P449 TURN LEFT D9 TURN RIGHT D21 STRAIC		/E TURN RIGHT KINGFISHER TURN RIGHT N2 TURN RIGHT P522 DROP AND RETURN ON THE SAME ROUTE.	
12.9	2100DX2100DX00140225 - MKUZE TO GOLELA FROM MKUZE TAXI RANK TO GOLELA TURN LEFT KLEBE ROAD TURN RIGHT TO GOLELA PICK AND DROP OFF AND RETURN O), TURN RIGHT TO EA N THE SAME ROUTE	AGLE TURN AVE, TURN RIGHT TO KINGFISHER, TURN RIGHT N2,	
12.10	2100DX2100DX00140227 - MKUZE TO MABUYAKHULU			
	FROM MKUZE TAXI RANK, TURN LEFT KLEBE ROAD, TURN RIGI LEFT P443 TO MABUYAKHULU AND RETURN ON THE SAME ROI		N, RIGHT KINGFISHER TURN RIGHT, N2 TURN RIGHT P522, TURN	
12.11	2100DX2100DX00140229 - FROM MKUZE TAXI RANK, TURN LEFT TO P23 TURN RIGHT TO P444 TURN LEFT TO R22 TURN RIGHT		N RIGHT EAGLE AVE, TURN LEFT KINGFISHER TO P2-8, TURN RIGHT I PICK AND DROP AND RETURN ON THE SAME ROUTE.	
12.12		AD TURN RIGHT EAG AND RETURN ON T	BLEAVE TURN RIGHT KINGFISHER CROSS N2 TO R618 TURN LEFT HE SAME ROUTE.	
12.13			N LEFT KINGFISHER, TURN LEFT P2-8 TURN TO P236, TURN RIGHT	
12.14				
	FROM MKUZE TAXI RANK TO EMKHONJENI, TURN LEFT KLEBE RIGHT P522, TURN RIGHT P449, 7KM PICK AND DROP AND RET			
12.15		HT EAGLE AVE, TUR	N RIGHT KINGFISHER, TURN RIGHT N2 TURN RIGHT P522, TURN	
12.16	2100DX2100DX00140237 - MKUZE TO NQUTSHINI	AD DUOL WIND HELD	THE ON THE ONIVE ROUTE.	

MKUZE TAXI RANK TO NOUTSHINI TURN LEFT KLEBE, TURN RIGHT EAGLE AVE, TURN RIGHT KINGFISHER, TURN LEFT N2 TURN, R22 TURN RIGHT D675, PICK AND DROP AND RETURN ON THE SAME ROUTE



GAZETTE LGKZNG34-2019-NOV

REGION: ALL

,	Trovince of twazara natar
12.17	2100DX2100DX00140242 - MKUZE TO EKUHLEHLENI FROM MKUZE TAXI RANK TO EKUHLEHLENI MKUZE N2, TURN RIGHT P522, BHAMBANANA TURN P443 TO D1841 TURN LEFT TO D1911, EKUHLEHLENI CLINIC AND PICK AND DROP OFF ON THE SAME ROUTES.
12.18	2100DX2100JU10140226 - MKUZE TO STANGER FROM MKUZE TAXI RANK TO STANGER TURN LEFT KLEBE ROAD TURN RIGHT EAGLE AVE TURN RIGHT KINGFISHER TURN LEFT N2 TURN RIGHT R102 A EMPANGENI, MTUNZINI, GINGINDLOVU, MANDENI TO MANDENI TO STANGER TAXI RANK AND RETURN ON THE SAME ROUTE.
12.19	2100DX2100M110140238 - MKUZE TO VRYHEID FROM MKUZE TAXI RANK, TURN LEFT KLEBE ROAD, TURN EAGLE AVE, TURN RIGHT N2, TURN LEFT R69, TURN LEFT R66,TURN RIGHT TO TAXI RANK AND RETURN ON THE SAME ROUTE.
12.20	2100DX2206YH10129557 - MKUZE TO MANGQUNGUBEZANA
	FROM MKUZE TAXI RANK TO MANGQUNGUBEZANA TURN LEFT KLEBE ROAD EAGLE AVE TURN LEFT TO KINGFISHER ROAD TURN LEFT TO P/8 TURN LEFT TO D 1887 PICK AND DROP AND RETURN TO THE SAME ROUTE.
12.21	2100DXs100Ko10140231 - MKUZE TO THABAZIMBI FROM MKUZE TAXI RANK TAXI RANK, TURN LEFT KLEBE ROAD, TURN RIGHT EAGLE AVE, TURN RIGHT KINGFISHER, TURN RIGHT N2. JOIN N17 TURN RIGHT BETHAL RS45 TURN LEFT N4 TURN RIGHT N1 TURN LEFT N4 TURNRIGHT RS11 TURN RS10 TURN RIGHT ELAND STREET, TURN LEFT TO VANDEEJJL, TURN RIGHT TO THABAZIMBI TAXI RANK AND RETURN ON THE SAME ROUTE FROM MKUZE TAXI TO PRETORIA TAXI RANK, TURN LEFT KLEBE ROAD, TURN RIGHT EAGLE AVE, TURN RIGHT KINGFISHER, TURN RIGHT N2 JOIN N17 RS45, TURN LEFT N4 JOIN M2 TURN RIGHT VENDEN STREET, TURN RIGHT TURN RIGHT IN PRETORIA TAXI RANK AND RETURN ON THE SAME ROUTE.
12.22	2100DX61009S10129556 - MKUZE TO NDONSA FROM MKUZE TAXI RANK TO NDONSA TURN LEFT TO KLEBE ROAD TURN RIGHT TO EAGLE AVE TURN RIGHT TO KINGFISHER ROAD TURN RIGHT TO N2 TURN RIGHT TO P522 TURN RIGHT TO P449 PICK AND DROP AND RETURN TO THE SAE ROUTE.
12.23	2100DX61009S10140245 - MKUZE RURAL TO KLERKSDORP FROM APPRPOVED TAXI RANK IN MKUZE, TURN LEFT KLEBE ROAD, TURN RIGHT EAGLE ROAD, TO RIGHT TO KINGFISHER, TURN RIGHT N2, STRAIGHT TO PONGOLO, PIET-RETIEF, ERMELO TURN RIGHT TO R23, TURN LEFT TO R21, TURN RIGHT TO R11, TURN LEFT TO MURRAY STREET, R29 TO BETHAL, TURN LEFT TO R29, TRIOCHARD, KINROSE ALENDRA TURN LEFT TO R50, TURN RIGHT TO N17, TURN LEFT TO N3, TURN LEFT TO N12, TURN LEFT TO ANDERSON.
12.24	2100DX7100MF10129538 - MKUZE TO NONGOMA FROM MKUZE TAXI RANK TO NONGOMA TURN LEFT TO KLEBE ROAD TURN RIGHT TO EAGLE AVE TURN RIGHT TO KINGFISHER ROAD CROSS N2 R618 TURN RIGHT TO R66 TO NONGOMA PICK AND DROP AND RETURN TO THE SAME ROUTE.
12.25	2100DX7100MF10140247 - MKUZE RURAL TO WELKOM FROM APPROVED TAXI RANK IN MKUZE TO WELKOM, TURN LEFT KLEBE ROAD, TURN EAGLE ROAD, TURN RIGHT TO R11, TURN LEFT TO MURRAY STREET R29, BETHAL TRICHARD KINROSS, ALENDRA, DEVON, SPRING N17 TURN LEFT TO N3, TURN LEFT TO N12 CARLTONVILLE, POTCHEFSTROOM TO WELKOM RANK AND RETURN.
12.26	22077Z1205GJ10054689 - MKHUZE TO CARLTONVILLE
	FROM MKUZE TURN LEFT KELBE ROAD TURN RIGHT EAGLE ROAD TO RIGHT TO KINGFISH ROADTURN RIGHT N2 STRAIGHT TO PONGOLA, PIET RETIEF ERMELO, TURN RIGHT EAGLE ROAD TO RIGHT TO KINGFISHER TURN RIGHT TO R23 TURN LEFT TO R21.
12.27	22077Z1205GJ10054691 - MKUZE TO JOHANNESBURG
	FROM APPROVED TAXI RANK IN MKUZE TURN LEFT KLEBE ROAD TURN RIGHT EAGLE ROAD TURN RIGHT TO KINGFISHER TURN TO N2 STRAIGHT TO PONGOLA, PIET RETIEF, EMELO TURN RIGHT R23 TURN LEFT R21 TURN RIGHT R11 TURN LEFT MURRAY STREET R29 TO BETHAL, TURN LEFT R29 TRIOCHARD KINROS ALENDRA, AND SPRINGS N17 TURN RIGHT VYFDELAAN R29, TURN RIGHT R51 PAUL KRUGER HOOFWEG TURN, LEFT TO BENONI R29 TURN LEFT TO VOORTREKKER STRAIGHT TO BENONI TAXI RANK TURN, TO PIANTATION STREET M2, TURN LEFT TO RISSIK TURN RIGHT DIVILLERS TO PARK CITY IN JOHANNESBURG OR TURN LEFT JEOXLOVO, TURN LEFT TO WOLMARNE AND TURN LEFT HARRISION TO DEVILLERS TO PARK CITY IN JOHANNESBURG AND RETURN.
12.28	22077Z22077Z00050620 - MKUZE TO MSELENI FROM MKUZE TAXI RANK TO MSELENI MKUZE P2-8 TURN RIGHT P236,TURN RIGHT P444 TO MSELENI D 1885 AND RETURN BACK PICK AND DROP ON THE SAME ROUTES.
12.29	22077Z22077Z00050622 - MKUZE TO KWAJOBE
10.00	FROM MKUZE TAXI RANK INTO P2-8 TURN RIGHT P236 TURN RIGHT P444 TURN RIGHT D820 TO KWAJOBE AND RETURN BACK AND DROP. 22077Z22077Z00050646 - MKUZE TO GUNJINI
12.30	
12.31	FROM MKUZE TAXI RANK TO GUJINI MKUZE P2-8 TURN RIGHT P236 TURN RIGHT A1138 GUJINI AND RETURN PICK AND DROP ON THE SAME ROUTES 22077Z22077Z00050649 - MKUZE TO MHLEKAZI
12.31	
12.32	FROM MKUZE TAXI RANK TO MHLEKAZI MKUZE P-2-8 TURN LEFT D1887 TO MHLEKAZI AND RETURN BACK TO THE SAME ROUTES PICK AND DROP 220777222077Z00050651 - MKUZE TO VELAKUKHANYA
12.32	FROM MKUZE TAXI RANK TO VELAKUKHANYA MKUZEN2 TURN LEFT D 464 TURN RIGHT P2-8 TURN LEFT A1160 TURN RIGHT A1153 TO VELUKUKHANYA AND RETURN PICK AND DROP ON THE SAME ROUTES.
12.33	22077Z22077Z00050652 - MKUZE TO TSHANENI
	FROM MKUZE TAXI RANK TO TSHANENI P2-8 TURN LEFT A 1158 TSHANENI RETURN BACK PICK AND DROP ON THE SAME ROUTES.
12.34	22077Z22077Z00050653 - MKUZE TO MAVELA
	FROM MKUZE TAXI RANK TO MAVELA STORE P2-8 TURN RIGHT P 236 TURN LEFT D1823 TO MAVEL AAND RETURN BACK PICK AND DROP ON THE SAME ROUTES.
12.35	22077Z22077Z00050656 - MKUZE TO PONGOLA
	FROM MKUZE TAXI RANK TO PONGOLA MKUZE N2 TO PONGOLA TOWN AND RETURN BACK PICK ON THE SAME ROUTES.
12.36	22077Z22077Z00050658 - FROM MKUZE TAXI RANK TO KWASIKHEMELE MKUZE N2 TURN RIGHT P522 TURN RIGHT P449 LEFT D9 TURN D1834 AND GO STRAIGHT TO KWASIKHEMELELE AND TURN PICK AND DROP TO MKUZE TAXI RANK SAME ROUTES.
12.37	22077Z22077Z00050662 - MKUZE TO EKUHLEHLENI
	FROM MKUZE TAXI RANK TO EKUHLEHLENI MKUZE N2 TURN RIGHT P522 BHAMBANANA TURN LEFT P443 TO D 1841 TURN LEFT TO D1911 EKUHLEHLENI CLINIC AND PICK AND DROP ON THE SAME ROUTES.



12.38	22077Z22077Z00050663 - MKUZE TO MANYISENI
	FROM MKUZE TO MANYISENI CLINIC MKUZE N2 TURN RIGHT BHAMBANANA TURN LEFT P443 TO D1841 TO MANYISENI CLINIC AND RETURN TO THE SAME ROUTES PICK AND DROP
12.39	22077Z22077Z00050666 - MKUZE TO NDUMO
	FROM MKUZE TAXI RANK TO NDUMO TOWN MKUZE N2 RIGHT P522 BHAMBANANA TURN RIGHT P443 TURN LRFT P435 TO NDUMO AND RETURN BACK TO THE SAME ROUTES PICK AND DROP.
12.40	22077Z22077Z00050667 - MKUZE TO HLUHLUWE
	FROM MKUZE TAXI RANK TO HLUHLUWE MKUZE N2 TURN LEFT TO HLUHLUWE AND RETURN PICK AND DROP TO MKUZE TAXI RANK AND SAME ROUTES.
12.41	22077Z22077Z00050668 - MKUZE TO MTUBATUBA FROM MKUZE TAXI RANK EAGLE TO N2 TURN R102 TO MTUBATUBA AND RETURN PICK AND DROP TO MKUZE TAXI RANK AND SAME ROUTES.
12.42	22077Z22077Z00050669 - MKUZE TO EMPANGENI
	FROM MKUZE TAXI RANK TO EMPANGENI MKUZE TAXI RANK EAGLE TO N2 R34 EMPANGENI STATION AND EMPANGENI TO NKWALINI P393 RETURN PICK AND DROP TO MKUZE TAXI RANK AND SAME ROUTES.
12.43	22077Z22077Z00050670 - MKUZE TO KWANGWANASE
	FROM MKUZE TAXI RANK TO KWANGWANASE, MKUZE N2 TURN RIGHT P522 BHAMBANANA TURN RIGHT TO KWANGWANASE AND RETURN BACK PICK AND DROP ON THE ROUTES.
12.44	22077Z22077Z00050671 - MKUZE TO JOZINI
	FROM MKUZE TAXI RANK TO JOZINI MKUZE P2-8 TURN RIGHT P236 TURN LEFT P449 TURN LEFT P522 TO JOZINI TOWN RETURN BACK PICK AND DROP ON THE SAME ROUTES.
12.45	22077Z22079O00050664 - MKUZE TO INGWAVUMA
	FROM MKUZE TAXI RANK TO INGWAVUMA MKUZE N2 TURN RIGHT P522 BHAMANANA TURN LEFT P443 TO INGWAVUMA AND RETURN BACK PICK AND DROP ON THE SAME ROUTES .MKUZE TO INGWAVUMA MKUZE N2 RIGHT P5232 TURN LEFT D850 P443 TO INGWAVUMA AND RETURN PICK AND DROP ON THE SAME ROUTES.
12.46	22077Z22079O00050665 - MKUZE TO INGWAVUMA
	FROM MKUZE TAXI RANK TO INGWAVUMA MKUZE N2 TURN RIGHT P522 TURN LEFT D 850 TURN LEFT D1837 TO INGWAVUMA AND RETURN PICK AND DROP ON THE SAME ROUTES.
12.47	KZPRERC2762240 - JOZINI TO MBAZWANA
	FROM JOZINI TAXI RANK TO MBAZWANA TURN RIGHT INTO P444, TURN RIGHT INTO P444 TO MBAZWANA AND RETURN, PICK AND DROP USING THE SAME ROUTE.
12.48	KZPRERC2762289 - JOZINI TO MSELENI
	FROM JOZINI TAXI RANK TO MSELENI TURN RIGHT INTO P444 TO MSELENI D1885 PICK AND DROP AND RETURN, PICK AND DROP USING THE SAME ROUTE.
12.49	KZPRERC2762338 - JOZINI TO KWAJOBE
	FROM JOZINI TAXI RANK TO KWAJOBE TURN RIGHT INTO P444 TURN RIGHT INTO D820 TO KWAJOBE PICK AND DROP AND RETURN BACK AND DROP OFF USING THE SAME ROUTE.
12.50	KZPRERC2762387 - JOZINI TO GUJINI
	FROM JOZINI TAXI RANK TO GUJINI TURN RIGHT INTO A1138 GUJINI PICK AND DROP AND RETURN USING THE SAME ROUTE.
12.51	KZPRERC2762436 - JOZINI TO MHLEKAZI
	FROM JOZINI TAXI RANK TO MHLEKAZI MKUZE P-2-8 TURN LEFT INTO D1887 TO MHLEKAZI AND RETURN ON THE SAME ROUTE PICK AND DROP.
12.52	KZPRERC2762485 - JOZINI TO VELAKUKHANYA
	FROM JOZINI TAXI RANK TO VELAKUKHANYA MKUZE N2 TURN LEFT INTO D464 TURN LEFT INTO D464 TURN RIGHT INTO P2-8 TURN LEFT INTO A1160 TURN RIGHT INTO A1153 TO VELAKUKHANYA AND RETURN PICK AND DROP ON THE SAME ROUTE.
12.53	KZPRERC2762534 - JOZINI TO TSHANENI
	FROM JOZINI TAXI RANK TO TSHANENI P2-8 TURN RIGHT INTO P236 TURN LEFT INTO D1823 TO MAVELA PICK AND DROP AND RETURN USING THE SAME ROUTE.
12.54	KZPRERC2762583 - JOZINI TO MAVELA
	FROM JOZINI TAXI RANK TO MAVELA STORE P2-8 TURN RIGHT INTO P236 TURN LEFT INTO K1823 TO MAVELA PICK AND DROP AND RETURN PICK AND DROP ON THE SAME ROUTE.
12.55	KZPRERC2762632 - JOZINI TO PONGOLA
	FROM JOZINI TAXI RANK TO PONGOLA TURN LEFT FROM TAXI RANK STRAIGHT AND TURN RIGHT INTO N2 TO PONGOLA TOWN PICK AND DROP AND RETURN USING THE SAME ROUTE.
12.56	KZPRERC2762681 - JOZINI TO KWASIKHEMELELE
	FROM JOZINI TAXI RANK TO KWASIKHEMELELE JOZINI N2 TURN RIGHT P522 TURN RIGHT INTO P449 LEFT D9 TURN D1834 AND GO STRAIGHT TO KWASIKHEMELELE PICK AND DROP AND RETURN USING THE SAME ROUTE.
12.57	KZPRERC2762730 - JOZINI TO EKUHLEHLENI
	FROM JOZINI TAXI RANK TO EKUHLEHLENI JOZINI N2 TURN RIGHT P522 BHAMBANANA TURN LEFT P443 TO D1841 TURN LEFT TO D1911 EKUHLEHLENI CLINIC PICK AND DROP AND RETURN USING THE SAME ROUTE.



12.58	KZPRERC2762779 - JOZINI TO MANYISENI	
	FROM JOZINI TAXI RANK TO MANYISENI CLINIC JOZINI N2 TURN RIGHT AT BHAMBANANA TURN LEFT INTO P443 TO D1841 TO MANYISENI CLINIC PICK AND DROP AND RETURN USING THE SAME ROUTE.	
12.59	KZPRERC2762828 - JOZINI TO INGWAVUMA	
	FROM JOZINI TAXI RANK TO INGWAVUMA JOZINI N2 TURN RIGHT INTO P522 BHAMBANANA TURN LEFT INTO P443 TO INGWAVUMA PICK AND DROP AND RETURN USING THE SAME ROUTE.	
	JOZINI TO INGWAVUMA (ALTERNATIVE)	
	FROM JOZINI TAXI RANK TURN RIGHT INTO P522 TURN RIGHT INTO P522 TURN LEFT INTO D850 TURN LEFT INTO D1837 TO INGWAVUMA PICK AND DROP AND RETURN USING THE SAME ROUTE.	
12.60	KZPRERC2762877 - JOZINI TO NDUMO	
	FROM JOZINI TAXI RANK TURN RIGHT INTO P522 BHAMBANANA TURN RIGHT INTO P443 TURN LEFT INTO P435 UP TO NDUMO PICK AND DROP AND RETURN WITH PASSENGERS ON THE SAME ROUTE.	
12.61	KZPRERC2762926 - JOZINI TO HLUHLUWE	
	FROM JOZINI TAXI RANK TURN LEFT SRAIGHT WITH JOZINI ROAD AND ON N2 TURN LEFT STRAIGHT TO HLUHLUWE TAXI RANK AND RETURN WITH PASSENGERS USING THE SAME ROUTE.	
12.62	KZPRERC2762975 - JOZINI TO MTUBATUBA	
	FROM JOZINI TO MTUBATUBA TAXI RANK USING EAGLE TURN LEFT ON N2 TURN LEFT INTO R102 TO MTUBATUBA AND RETURN WITH PASSENGER USING THE SAME ROUTE.	
12.63	KZPRERC2763024 - JOZINI TO EMPANGENI	
	FROM JOZINI TAXI RANK TURN LEFT INTO P522 TURN LEFT INTO N2 STRAIGHT PASS HLUHLUWE, MTUBATUBA STRAIGHT THEN TURN RIGHT INTO P475 STRAIGHT AND TURN LEFT INTO MAIN ROAD THEN TURN RIGHT INTO TANNER ROAD UP TO B-RANK TAXI RANK AND RETURN WITH PASSENGERS USING THE SAME ROUTE.	
12.64	KZPRERC2763073 - JOZINI TO MKHUZE	
	FROM JOZINI TAXI RANK LEFT INTO N2 TAKE LEFT INTO KINGFISH LEFT INTO KLEBE UP TO MKHUZE TAXI RANK AND RETURN WITH PASSENGERS USING THE SAME ROUTE.	
12.65	KZPRERC2763122 - JOZINI TO KWANGWANASE	
	FROM JOZINI TAXI RANK TURN RIGHT INTO P522 IN T-JUCTION TURN RIGHT INTO P443 STRAIGHT TO KWANGWANASE TAXI RANK AND RETURN WITH PASSENGERS USING THE SAME ROUTE.	
12.66	KZPRERC2763171 - JOZINI TO CALTONVILLE	
	FROM JOZINI TAXI RANK TURN LEFT INTO P522, TURN RIGHT INTO N2 STRAIGHT PASS PONGOLA STRAIGHT PASS PIET RITIEF PASS ERMELO JOIN N17 TURN RIGHT INTO N3 STRAIGHT, TURN LEFT INTO R29 STRAIGHT PASS KLERSDORP THEN TURN RIGHT INTO R23 UP TO CARLTONVILLE AND RETURN WITH PASSENGERS USING THE SAME ROUTE.	
12.67	KZPRERC2763220 - JOZINI TO JOHANNESBURG	
	FROM JOZINI TAXI RANK TURN LEFT INTO P522 TURN RIGHT INTO N2 STRAIGHT INTO PONGOLA, PIET RETIEF TURN RIGHT TO R23, TURN LEFT TO MURRAY STREET R29 TO BETHAL, TRICHARD, KINROSE DEVON SPRINGS, TURN RIGHT R51, PAUL KRUGER HOOFWEG, TURN LEFT TO VOORTREKKER TO BENONI RANK, TURN LEFT TO R21 TO BOKSBURG TURN RIGHT TO R29, OR ERMELO JOIN N17 STRAIGHT THEN TURN RIGHT INTO N3 STRAIGHT, TURN RIGHT INTO N2, TURN LEFT INTO RISSIK AND THEN TURN RIGHT END PARK CITY AND RETURN OR TURN TO JOE SLOVO TURN LEFT TO WOLMARANE TURN LEFT HARRISSON TURN LEFT DEVILLIERS TO PARK CITY AND RETURN WITH PASSENGERS.	
	JOZINI TO JOHANNESBURG (ALTERNATIVE)	
	FROM JOZINI TAXI RANK TURN LEFT INTO P522 TURN RIGHT INTO N2 STRAIGHT INTO PONGOLA, PIET RETIEF TURN RIGHT TO R23, TURN LEFT R21 THEN TURN RIGHT R11, TURN LEFT TO MURRAY STREET R29 TO BETHAL, TRICHARD, KINROSE ALENDRA AND SPRINGS N17 TURN RIGHT VYFDELAAN R29, TURN RIGHT R51PAUL KRUGER HOOFWEG TURN LEFT TO BENONI R29 TURN LEFT TO VOORTREKKER STRAIGHT TO BENONI TAXI RANK TURN TO PIANTATION STREET M2, TURN LEFT TO RISSIK TURN RIGHT DEVILLIES TO PARK CITY IN JOHANNESBURG OR TURN LEFT JOE SLOVO, TURN LEFT TO WOLMARNE AND TURN LEFT HARRISSION TO DE VILLIES TO PARK CITY IN JOHANNESBURG AND RETURN WITH PASSENGERS USING THE SAME ROUTES.	
12.68	KZPRERC2763269 - JOZINI TO ULUNDI	
	FROM JOZINI TAXI RANK TURN LEFT INTO P522 TURN LEFT INTO N2 THEN TURN RIGHT INTO R618, TURN RIGHT INTO R66 STRAIGHT AND TURN RIGHT AGAIN IN PRINCESS MAGOGO UP TO ULUNDI TAXI RANK DROP OFF AND RETURN WITH PASSENGERS USING THE SAME ROUTE.	
12.69	KZPRERC2763318 - JOZINI TO NONGOMA	
	FROM JOZINI TAXI RANK TURN LEFT INTO P522, TURN LEFT ON N2 THEN TURN RIGHT INTO R618, TURN RIGHT INTO R66 UP TO NONGOMA TAXI RANK DROP OFF AND RETURN WITH PASSENGERS USING THE SAME ROUTE.	
12.70	KZPRERC2763367 - JOZINI TO HLABISA	
	FROM JOZINI TAXI RANK TURN LEFT INTO P522, TURN LEFT INTO N2 THEN TURN RIGHT INTO P450 UP TO HLABISA TAXI RANK DROP OFF AND RETURN WITH PASSENGERS USING THE SAME ROUTE.	
12.71	KZPRERC2763416 - JOZINI TO GOLELA	
	FROM JOZINI TAXI RANK TURN LEFT INTO P522, TURN RIGHT INTO N2 AND TURN RIGHT INTO NO NAME ROAD GRAVELL ROAD UP TO GOLELA AND RETURN USING THE SAME ROUTE.	
12.72	KZPRERC2763465 - JOZINI TO STANGER	
	FROM JOZINI TAXI RANK TURN LEFT INTO P522, TURN RIGHT INTO N2 STRAIGHT THEN TURN LEFT INTO NO NAME ROAD AND TURN LEFT INTO STANGER UP TO STANGER TAXI RANK AND RETURN WITH PASSENGERS USING THE SAME ROUTE.	
12.73	KZPRERC2763514 - JOZINI TO MABIBI	
	FROM JOZINI TAXI RANK TURN RIGHT INTO P532, TURN RIGHT INTO P449 AND TURN LEFT INTO D9, TURN RIGHT INTO 1850 UP TO MABIBI AND RETURN USING THE SAME ROUTE.	



GAZETTE LGKZNG34-2019-NOV

REGION: ALL

12.74 KZPRERC2763563 - JOZINI TO EBUHLENI FROM JOZINI TAXI RANK TURN LEFT INTO P522 TURN LEFT INTO N2 THEN TURN LEFT INTO R618, TURN LEFT INTO D180, TURN RIGHT INTO D240, TURN RIGHT D1812 PICK AND DROP UP TO EBUHLENI AND RETURN USING THE SAME ROUTE. KZPRERC2763612 - JOZINI TO MASHAVANE 12.75 FROM JOZINI TAXI RANK TURN RIGHT INTO P522 GO STRAIGHT UP TO T-JUNCTION THEN TURN LEFT INTO P443, TURN RIGHT INTO P1842 UP TO MASHAVANA PICK AND DROP AND RETURN WITH PASSENGERS USING THE SAME ROUTE. KZPRERC2763661 - JOZINI TO MANGQUNGUBEZANA 12.76 FROM JOZINI TAXI RANK TURN LEFT INTO P522, TURN LEFT INTO N2 THEN TURN LEFT INTO KING FISH, TURN RIGHT INTO P2/8 AND THEN TURN LEFT INTO D1887 UP TO MANGQUNGUBEZANA PICK AND DROP AND RETURN USING THE SAME ROUTE WITH PASSENGERS. 12.77 KZPRERC2763710 - JOZINI TO BIVA KLEBE FROM JOZINI TAXI RANK TURN RIGHT INTO P522, TURN RIGHT INTO P449 THEN TURN LEFT INTO D9, TURN RIGHT INTO D21 AND GO STRAIGHT UP TO BIZA PICK AND DROP AND RETURN USING THE SAME ROUTE. KZPRERC2763759 - JOZINI TO MANABA 12.78 FROM JOZINI TAXI RANK TURN RIGHT INTO P522 TURN RIGHT INTO P449 THEN TURN LEFT INTO D9, TURN RIGHT INTO D1850 TURN RIGHT INTO D1882 UP TO MANABA PICK AND DROP AND RETURN USING THE SAME ROUTE AND RETURN WITH PASSENGERS. 12.79 KZPRERC2763808 - JOZINI TO MKHONJENI FROM JOZINI TAXI RANK TURN RIGHT INTO P522, TURN RIGHT INTO P449 THEN TURN LEFT INTO D9 STRAIGHT UP TO MKHONJANENI PICK AND DROP AND RETURN BACK WITH PASSENGERS. 12.80 KZPRERC2763857 - JOZINI TO GERMISTON FROM JOZINI TAXI RANK TURN LEFT INTO P522 TURN RIGHT INTO N2 PASS PONGOLA, PIET RETIEF, ERMELO JOIN N17 TURN RIGHT INTO R29 PASS BETHAL TRICHARD, KINROSS, LEANDRA JOIN R51 PAUL KRUGER HOUFWEG, TURN LEFT INTO R21 VOORTREKKER PASS BENONI TURN LEFT INTO R21 UP TO GERMISTONE TAXI RANK AND RETURN USING THE SAME ROUTE WITH PASSENGERS. 12.81 KZPRERC2763906 - JOZINI TO NQUTSHINI FROM JOZINI TAXI RANK TURN LEFT INTO P522, TURN RIGHT INTO N2 TURN LEFT INTO ZULUNYANA THEN LEFT INTO R22, TURN RIGHT INTO D675 UP TO NQUTSHINI PICK AND DROP AND RETURN USING THE SAME ROUTE. KZPRERC2763955 - JOZINI TO VRYHEID FROM JOZINI TAXI RANK TURN LEFT INTO P522, TURN RIGHT INTO N2, TURN LEFT INTO R69, TURN LEFT INTO R66 THEN TURN RIGHT AT TOTAL GARAGE UP TO VRYHEID TAXI RANK DROP OFF AND RETURN BACK WITH PASSENGERS USING THE SAME ROUTE. 12.83 KZPRERC2764004 - JOZINI TO DURBAN FROM JOZINI TAXI RANK TURN LEFT INTO P522, TURN LEFT INTO N2 PASS MKHUZE, HLUHLUWE, MTUBATUBA, RICHARDS BAY TURN RIGHT TO EMPANGENI, MTHUNZINI, GINGINDLOVU, STANGER, UMHLALI, SHAKASKRAAL, TONGAAT, VERULAM, MOUNT EDGECOMBE, AVOCA TO DURBAN AND RETURN WITH PASSENGERS USING THE SAME ROUTE. 12.84 KZPRERC2764053 - JOZINI TO KLERKDORP FROM JOZINI TAXI RANK TURN LEFT INTO P522, TURN RIGHT INTO N2 STRAIGHT TO PONGOLA, PIET RETIEF, ERMELO TURN RIGHT TO R23, TURN LEFT TO R21, TURN RIGHT TO R11, TURN LEFT TO MURRAY STREET, R29 TO BETHAL TURN LEFT TO R29 TRIOCHARD, KINROSE ALEXANDRA TURN LEFT TO R50, TURN RIGHT TO N17, TURN LEFT N3 TURN LEFT TO N12, TURN LEFT TO UNDERSON DROP OFF AND RETURN WITH PASSENGERS USING 12.85 KZPRERC2764102 - JOZINI TO WELKOM FROM JOZINI TAXI RANK TURN LEFT INTO P522 TURN RIGHT INTO N2 STRAIGHT INTO PONGOLA, PIET RETIEF TURN RIGHT TO R23, TURN LEFT R21 THEN TURN RIGHT R11, TURN LEFT TO MURRAY STREET R29 TO BETHAL, TRICHARD, KINROSS, ALENDRA, DEVON, SPRING N17 TURN LEFT TO N3 THEN TURN LEFT TO N12 CALTONVILLE, POTCHEFSTROOM TO WELKOM TAXI RANK DROP OFF AND RETURN WITH PASSENGERS USING THE SAME 12.86 KZPRERC2764151 - JOZINI TO NDONSA FROM JOZINI TAXI RANK TURN RIGHT INTO P522 TURN RIGHT TO P449 PICK AND DROP AND RETURN USING THE SAME ROUTE PICK AND DROP. 12.87 KZPRERC2764200 - JOZINI TO MABUYAKHULU FROM JOZINI TAXI RANK TURN RIGHT INTO P522 TURN LEFT TO P443 TO MABUYAKHULU PICK AND DROP AND RETURN ON THE SAME ROUTE. 12.88 KZPRERC2764249 - JOZINI TO EKUKHANYENI FROM JOZINI TAXI RANK TURN RIGHT INTO P522, TURN LEFT INTO P443 STRAIGHT UP TO BHAMBANANA TURN RIGHT TO D1842 PICK AND DROP AND RETURN ON THE SAME ROUTE KZPRERC2764298 - JOZINI TO EMANYISENI 12.89 FROM JOZINI TAXI RANK TURN RIGHT INTO P522 TURN LEFT INTO P443 TO D1841 MANYISENI CLINIC AND RETURN WITH THE SAME ROUTE PICK AND 12.90 KZPRERC2764347 - JOZINI TO BHAMBANANI FROM JOZINI TAXI RANK TURN RIGHT INTO P522 STRAIGHT TURN LEFT INTO P443 BHAMBANANI THEN RIGHT INTO D2375 UP TO BHAMBANANI PICK AND DROP AND RETURN WITH PASSENGERS USING THE SAME ROUTE. 12.91 KZPRERC2764396 - JOZINI TO JOZINI MALL FROM JOZINI TAXI RANK TURN RIGHT INTO P522 THEN TURN RIGHT ON THE T-JUNCTION STRAIGHT UP TO JOZINI MALL TAXI RANK PICK AND DROP AND RETURN USING THE SAME ROUTE. 12.92 KZPRERC2764445 - JOZINI TO MBOZA FROM JOZINI TAXI RANK TURN RIGHT INTO P522 TURN RIGHT INTO JOZINI MALL ROAD PASS MALL, TURN LEFT INTO P1834 STRAIGHT PASS MJINDI

FARM GO STRAIGHT UP TO MBOZA PICK AND DROP AND RETURN USING THE SAME ROUTE



12.93

KZPRERC2764494 - JOZINI TO MSIYANE

FROM JOZINI TAXI RANK TURN RIGHT INTO P522 STRAIGHT THEN TURN LEFT INTO D850 UP TO MSIYANE PICK AND DROP AND RETURN WITH PASSENGERS USING THE SAME ROUTE.



LGKZNG34-2019-NOV REGION: ALL

1)	Application Number: APP0118440	2)	Gazette Number: LGKZNG34-2019-NOV		
3)	Applicant: ML NDLAZI ID NO. 5912020486081 Association: MASIBAMBISANE TAXI OWNERS ASSOCIATION	4)	Applicant Address: PO BOX 603 UBOMBO KWAZULU-NATAL		
5)	Existing Licence Holder: NOT APPLICABLE ID NO. NOT APPLICABLE	6)	3970 Existing Licence Holder Address: NOT APPLICABLE		
7)	Type of application: NEW OPERATING LICENCE	8)	Operating Licence Number: NOTAVAILABLE		
9)	Vehicle Type: MINIBUS	10)	1 X 14 (SEATED) + 0 (STANDING)		
11)	Region: UMKHANYAKUDE				
12.1	KZPRERC2762240 - JOZINI TO MBAZWANA				
	FROM JOZINI TAXI RANK TO MBAZWANA TURN RIGHT INTO P444, TURN RI SAME ROUTE.	GHT INTO	D P444 TO MBAZWANA AND RETURN, PICK AND DROP USING THE		
12.2	KZPRERC2762289 - JOZINI TO MSELENI				
	FROM JOZINI TAXI RANK TO MSELENI TURN RIGHT INTO P444 TO MSELEN ROUTE.	I D1885 F	ICK AND DROP AND RETURN, PICK AND DROP USING THE SAME		
12.3	KZPRERC2762338 - JOZINI TO KWAJOBE				
	FROM JOZINI TAXI RANK TO KWAJOBE TURN RIGHT INTO P444 TURN RIGHOFF USING THE SAME ROUTE.	IT INTO E	820 TO KWAJOBE PICK AND DROP AND RETURN BACK AND DROP		
12.4	KZPRERC2762387 - JOZINI TO GUJINI				
	FROM JOZINI TAXI RANK TO GUJINI TURN RIGHT INTO A1138 GUJINI PICK A	AND DRO	P AND RETURN USING THE SAME ROUTE.		
12.5	KZPRERC2762436 - JOZINI TO MHLEKAZI				
	FROM JOZINI TAXI RANK TO MHLEKAZI MKUZE P-2-8 TURN LEFT INTO D18	87 TO MF	ILEKAZI AND RETURN ON THE SAME ROUTE PICK AND DROP.		
12.6	KZPRERC2762485 - JOZINI TO VELAKUKHANYA				
	FROM JOZINI TAXI RANK TO VELAKUKHANYA MKUZE N2 TURN LEFT INTO TURN RIGHT INTO A1153 TO VELAKUKHANYA AND RETURN PICK AND DRC				
12.7	KZPRERC2762534 - JOZINI TO TSHANENI				
	FROM JOZINI TAXI RANK TO TSHANENI P2-8 TURN RIGHT INTO P236 TURN SAME ROUTE.	LEFT IN	TO D1823 TO MAVELA PICK AND DROP AND RETURN USING THE		
12.8	KZPRERC2762583 - JOZINI TO MAVELA				
	FROM JOZINI TAXI RANK TO MAVELA STORE P2-8 TURN RIGHT INTO P236 DROP ON THE SAME ROUTE.	TURN LE	FT INTO K1823 TO MAVELA PICK AND DROP AND RETURN PICK AND		
12.9	KZPRERC2762632 - JOZINI TO PONGOLA				
	FROM JOZINI TAXI RANK TO PONGOLA TURN LEFT FROM TAXI RANK STRARETURN USING THE SAME ROUTE.	AIGHT AN	D TURN RIGHT INTO N2 TO PONGOLA TOWN PICK AND DROP AND		
12.10	KZPRERC2762681 - JOZINI TO KWASIKHEMELELE				
	FROM JOZINI TAXI RANK TO KWASIKHEMELELE JOZINI N2 TURN RIGHT P5 KWASIKHEMELELE PICK AND DROP AND RETURN USING THE SAME ROUT		RIGHT INTO P449 LEFT D9 TURN D1834 AND GO STRAIGHT TO		
12.11	KZPRERC2762730 - JOZINI TO EKUHLEHLENI				
	FROM JOZINI TAXI RANK TO EKUHLEHLENI JOZINI N2 TURN RIGHT P522 BI CLINIC PICK AND DROP AND RETURN USING THE SAME ROUTE.	HAMBAN	ANA TURN LEFT P443 TO D1841 TURN LEFT TO D1911 EKUHLEHLENI		
12.12	KZPRERC2762779 - JOZINI TO MANYISENI				
	FROM JOZINI TAXI RANK TO MANYISENI CLINIC JOZINI N2 TURN RIGHT AT AND DROP AND RETURN USING THE SAME ROUTE.	BHAMBA	NANA TURN LEFT INTO P443 TO D1841 TO MANYISENI CLINIC PICK		
12.13	KZPRERC2762828 - JOZINI TO INGWAVUMA				
	FROM JOZINI TAXI RANK TO INGWAVUMA JOZINI N2 TURN RIGHT INTO P522 BHAMBANANA TURN LEFT INTO P443 TO INGWAVUMA PICK AND DROP AND RETURN USING THE SAME ROUTE.				
	JOZINI TO INGWAVUMA (ALTERNATIVE)				
	FROM JOZINI TAXI RANK TURN RIGHT INTO P522 TURN RIGHT INTO P522 T DROP AND RETURN USING THE SAME ROUTE.	TURN LEF	T INTO D850 TURN LEFT INTO D1837 TO INGWAVUMA PICK AND		
12.14	KZPRERC2762877 - JOZINI TO NDUMO				
	FROM JOZINI TAXI RANK TURN RIGHT INTO P522 BHAMBANANA TURN RIG RETURN WITH PASSENGERS ON THE SAME ROUTE.	HT INTO	P443 TURN LEFT INTO P435 UP TO NDUMO PICK AND DROP AND		
12.15	KZPRERC2762926 - JOZINI TO HLUHLUWE				
	FROM JOZINI TAXI RANK TURN LEFT SRAIGHT WITH JOZINI ROAD AND ON PASSENGERS USING THE SAME ROUTE.	N2 TURN	LEFT STRAIGHT TO HLUHLUWE TAXI RANK AND RETURN WITH		
	<u> </u>				



12.16	KZPRERC2762975 - JOZINI TO MTUBATUBA
	FROM JOZINI TO MTUBATUBA TAXI RANK USING EAGLE TURN LEFT ON N2 TURN LEFT INTO R102 TO MTUBATUBA AND RETURN WITH PASSENGER USING THE SAME ROUTE.
12.17	KZPRERC2763024 - JOZINI TO EMPANGENI
	FROM JOZINI TAXI RANK TURN LEFT INTO P522 TURN LEFT INTO N2 STRAIGHT PASS HLUHLUWE, MTUBATUBA STRAIGHT THEN TURN RIGHT INTO P475 STRAIGHT AND TURN LEFT INTO MAIN ROAD THEN TURN RIGHT INTO TANNER ROAD UP TO B-RANK TAXI RANK AND RETURN WITH PASSENGERS USING THE SAME ROUTE.
12.18	KZPRERC2763073 - JOZINI TO MKHUZE
	FROM JOZINI TAXI RANK LEFT INTO N2 TAKE LEFT INTO KINGFISH LEFT INTO KLEBE UP TO MKHUZE TAXI RANK AND RETURN WITH PASSENGERS USING THE SAME ROUTE.
12.19	KZPRERC2763122 - JOZINI TO KWANGWANASE
	FROM JOZINI TAXI RANK TURN RIGHT INTO P522 IN T-JUCTION TURN RIGHT INTO P443 STRAIGHT TO KWANGWANASE TAXI RANK AND RETURN WITH PASSENGERS USING THE SAME ROUTE.
12.20	KZPRERC2763171 - JOZINI TO CALTONVILLE
	FROM JOZINI TAXI RANK TURN LEFT INTO P522, TURN RIGHT INTO N2 STRAIGHT PASS PONGOLA STRAIGHT PASS PIET RITIEF PASS ERMELO JOIN N17 TURN RIGHT INTO N3 STRAIGHT, TURN LEFT INTO R29 STRAIGHT PASS KLERSDORP THEN TURN RIGHT INTO R23 UP TO CARLTONVILLE AND RETURN WITH PASSENGERS USING THE SAME ROUTE.
12.21	KZPRERC2763220 - JOZINI TO JOHANNESBURG
	FROM JOZINI TAXI RANK TURN LEFT INTO P522 TURN RIGHT INTO N2 STRAIGHT INTO PONGOLA, PIET RETIEF TURN RIGHT TO R23, TURN LEFT TO MURRAY STREET R29 TO BETHAL, TRICHARD, KINROSE DEVON SPRINGS, TURN RIGHT R51, PAUL KRUGER HOOFWEG, TURN LEFT TO VOORTREKKER TO BENONI RANK, TURN LEFT TO R21 TO BOKSBURG TURN RIGHT TO R29, OR ERMELO JOIN N17 STRAIGHT THEN TURN RIGHT INTO N3 STRAIGHT, TURN RIGHT INTO M2, TURN LEFT INTO RISSIK AND THEN TURN RIGHT DEVILLIERS TO PARK CITY AND RETURN OR TURN TO JOE SLOVO TURN LEFT TO WOLMARANE TURN LEFT HARRISSON TURN LEFT DEVILLIERS TO PARK CITY AND RETURN WITH PASSENGERS.
	JOZINI TO JOHANNESBURG (ALTERNATIVE)
	FROM JOZINI TAXI RANK TURN LEFT INTO P522 TURN RIGHT INTO N2 STRAIGHT INTO PONGOLA, PIET RETIEF TURN RIGHT TO R23, TURN LEFT R21 THEN TURN RIGHT R11, TURN LEFT TO MURRAY STREET R29 TO BETHAL, TRICHARD, KINROSE ALENDRA AND SPRINGS N17 TURN RIGHT VYFDELAN R29, TURN RIGHT R51 PAUL KRUGER HOOFWEG TURN LEFT TO BRONII R29 TURN LEFT TO VOORTREKKER STRAIGHT TO BENONI TAXI RANK TURN TO PIANTATION STREET M2, TURN LEFT TO RISSIK TURN RIGHT DEVILLIES TO PARK CITY IN JOHANNESBURG OR TURN LEFT JOE SLOVO, TURN LEFT TO WOLMARNE AND TURN LEFT HARRISSION TO DE VILLIES TO PARK CITY IN JOHANNESBURG AND RETURN WITH PASSENGERS USING THE SAME ROUTES.
12.22	KZPRERC2763269 - JOZINI TO ULUNDI
	FROM JOZINI TAXI RANK TURN LEFT INTO P522 TURN LEFT INTO N2 THEN TURN RIGHT INTO R618, TURN RIGHT INTO R66 STRAIGHT AND TURN RIGHT AGAIN IN PRINCESS MAGOGO UP TO ULUNDI TAXI RANK DROP OFF AND RETURN WITH PASSENGERS USING THE SAME ROUTE.
12.23	KZPRERC2763318 - JOZINI TO NONGOMA
	FROM JOZINI TAXI RANK TURN LEFT INTO P522, TURN LEFT ON N2 THEN TURN RIGHT INTO R618, TURN RIGHT INTO R66 UP TO NONGOMA TAXI RANK DROP OFF AND RETURN WITH PASSENGERS USING THE SAME ROUTE.
12.24	KZPRERC2763367 - JOZINI TO HLABISA
	FROM JOZINI TAXI RANK TURN LEFT INTO P522, TURN LEFT INTO N2 THEN TURN RIGHT INTO P450 UP TO HLABISA TAXI RANK DROP OFF AND RETURN WITH PASSENGERS USING THE SAME ROUTE.
12.25	KZPRERC2763416 - JOZINI TO GOLELA
	FROM JOZINI TAXI RANK TURN LEFT INTO P522, TURN RIGHT INTO N2 AND TURN RIGHT INTO NO NAME ROAD GRAVELL ROAD UP TO GOLELA AND RETURN USING THE SAME ROUTE.
12.26	KZPRERC2763465 - JOZINI TO STANGER
	FROM JOZINI TAXI RANK TURN LEFT INTO P522, TURN RIGHT INTO N2 STRAIGHT THEN TURN LEFT INTO NO NAME ROAD AND TURN LEFT INTO
12.27	STANGER UP TO STANGER TAXI RANK AND RETURN WITH PASSENGERS USING THE SAME ROUTE. KZPRERC2763514 - JOZINI TO MABIBI
12.27	FROM JOZINI TAXI RANK TURN RIGHT INTO P532, TURN RIGHT INTO P449 AND TURN LEFT INTO D9, TURN RIGHT INTO 1850 UP TO MABIBI AND
12.28	RETURN USING THE SAME ROUTE. KZPRERC2763563 - JOZINI TO EBUHLENI
12.20	FROM JOZINI TAXI RANK TURN LEFT INTO P522 TURN LEFT INTO N2 THEN TURN LEFT INTO R618, TURN LEFT INTO D180, TURN RIGHT INTO D240, TURN RIGHT D1812 PICK AND DROP UP TO EBUHLENI AND RETURN USING THE SAME ROUTE.
12.29	KZPRERC2763612 - JOZINI TO MASHAVANE
	FROM JOZINI TAXI RANK TURN RIGHT INTO P522 GO STRAIGHT UP TO T-JUNCTION THEN TURN LEFT INTO P443, TURN RIGHT INTO P1842 UP TO MASHAVANA PICK AND DROP AND RETURN WITH PASSENGERS USING THE SAME ROUTE.
12.30	KZPRERC2763661 - JOZINI TO MANGQUNGUBEZANA
	FROM JOZINI TAXI RANK TURN LEFT INTO P522, TURN LEFT INTO N2 THEN TURN LEFT INTO KING FISH, TURN RIGHT INTO P2/8 AND THEN TURN LEFT INTO D1887 UP TO MANGQUNGUBEZANA PICK AND DROP AND RETURN USING THE SAME ROUTE WITH PASSENGERS.
12.31	KZPRERC2763710 - JOZINI TO BIVA KLEBE
	FROM JOZINI TAXI RANK TURN RIGHT INTO P522, TURN RIGHT INTO P449 THEN TURN LEFT INTO D9, TURN RIGHT INTO D21 AND GO STRAIGHT UP TO BIZA PICK AND DROP AND RETURN USING THE SAME ROUTE.
12.32	KZPRERC2763759 - JOZINI TO MANABA
	FROM JOZINI TAXI RANK TURN RIGHT INTO P522 TURN RIGHT INTO P449 THEN TURN LEFT INTO D9, TURN RIGHT INTO D1850 TURN RIGHT INTO D1882 UP TO MANABA PICK AND DROP AND RETURN USING THE SAME ROUTE AND RETURN WITH PASSENGERS.



12.33	KZPRERC2763808 - JOZINI TO MKHONJENI
	FROM JOZINI TAXI RANK TURN RIGHT INTO P522, TURN RIGHT INTO P449 THEN TURN LEFT INTO D9 STRAIGHT UP TO MKHONJANENI PICK AND DROP AND RETURN BACK WITH PASSENGERS.
12.34	KZPRERC2763857 - JOZINI TO GERMISTON
	FROM JOZINI TAXI RANK TURN LEFT INTO P522 TURN RIGHT INTO N2 PASS PONGOLA, PIET RETIEF, ERMELO JOIN N17 TURN RIGHT INTO R29 PASS BETHAL TRICHARD, KINROSS, LEANDRA JOIN R51 PAUL KRUGER HOUFWEG, TURN LEFT INTO R21 VOORTREKKER PASS BENONI TURN LEFT INTO R21 UP TO GERMISTONE TAXI RANK AND RETURN USING THE SAME ROUTE WITH PASSENGERS.
12.35	KZPRERC2763906 - JOZINI TO NQUTSHINI
	FROM JOZINI TAXI RANK TURN LEFT INTO P522, TURN RIGHT INTO N2 TURN LEFT INTO ZULUNYANA THEN LEFT INTO R22, TURN RIGHT INTO D675 UP TO NOUTSHINI PICK AND DROP AND RETURN USING THE SAME ROUTE.
12.36	KZPRERC2763955 - JOZINI TO VRYHEID
	FROM JOZINI TAXI RANK TURN LEFT INTO P522, TURN RIGHT INTO N2, TURN LEFT INTO R69, TURN LEFT INTO R66 THEN TURN RIGHT AT TOTAL GARAGE UP TO VRYHEID TAXI RANK DROP OFF AND RETURN BACK WITH PASSENGERS USING THE SAME ROUTE.
12.37	KZPRERC2764004 - JOZINI TO DURBAN
	FROM JOZINI TAXI RANK TURN LEFT INTO P522, TURN LEFT INTO N2 PASS MKHUZE, HLUHLUWE, MTUBATUBA, RICHARDS BAY TURN RIGHT TO EMPANGENI, MTHUNZINI, GINGINDLOVU, STANGER, UMHLALI, SHAKASKRAAL, TONGAAT, VERULAM, MOUNT EDGECOMBE, AVOCA TO DURBAN AND RETURN WITH PASSENGERS USING THE SAME ROUTE.
12.38	KZPRERC2764053 - JOZINI TO KLERKDORP
	FROM JOZINI TAXI RANK TURN LEFT INTO P522, TURN RIGHT INTO N2 STRAIGHT TO PONGOLA, PIET RETIEF, ERMELO TURN RIGHT TO R23, TURN LEFT TO R21, TURN RIGHT TO R11, TURN LEFT TO MURRAY STREET, R29 TO BETHAL TURN LEFT TO R29 TRIOCHARD, KINROSE ALEXANDRA TURN LEFT TO R50, TURN RIGHT TO N17, TURN LEFT N3 TURN LEFT TO N12, TURN LEFT TO UNDERSON DROP OFF AND RETURN WITH PASSENGERS USING THE SAME ROUTE.
12.39	KZPRERC2764102 - JOZINI TO WELKOM
	FROM JOZINI TAXI RANK TURN LEFT INTO P522 TURN RIGHT INTO N2 STRAIGHT INTO PONGOLA, PIET RETIEF TURN RIGHT TO R23, TURN LEFT R21 THEN TURN RIGHT R11, TURN LEFT TO MURRAY STREET R29 TO BETHAL, TRICHARD, KINROSS, ALENDRA, DEVON, SPRING N17 TURN LEFT TO N3 THEN TURN LEFT TO N12 CALTONVILLE, POTCHEFSTROOM TO WELKOM TAXI RANK DROP OFF AND RETURN WITH PASSENGERS USING THE SAME ROUTE.
12.40	KZPRERC2764151 - JOZINI TO NDONSA
	FROM JOZINI TAXI RANK TURN RIGHT INTO P522 TURN RIGHT TO P449 PICK AND DROP AND RETURN USING THE SAME ROUTE PICK AND DROP.
12.41	KZPRERC2764200 - JOZINI TO MABUYAKHULU
	FROM JOZINI TAXI RANK TURN RIGHT INTO P522 TURN LEFT TO P443 TO MABUYAKHULU PICK AND DROP AND RETURN ON THE SAME ROUTE.
12.42	KZPRERC2764249 - JOZINI TO EKUKHANYENI
	FROM JOZINI TAXI RANK TURN RIGHT INTO P522, TURN LEFT INTO P443 STRAIGHT UP TO BHAMBANANA TURN RIGHT TO D1842 PICK AND DROP AND RETURN ON THE SAME ROUTE.
12.43	KZPRERC2764298 - JOZINI TO EMANYISENI
	FROM JOZINI TAXI RANK TURN RIGHT INTO P522 TURN LEFT INTO P443 TO D1841 MANYISENI CLINIC AND RETURN WITH THE SAME ROUTE PICK AND DROP.
12.44	KZPRERC2764347 - JOZINI TO BHAMBANANI
	FROM JOZINI TAXI RANK TURN RIGHT INTO P522 STRAIGHT TURN LEFT INTO P443 BHAMBANANI THEN RIGHT INTO D2375 UP TO BHAMBANANI PICK AND DROP AND RETURN WITH PASSENGERS USING THE SAME ROUTE.
12.45	KZPRERC2764396 - JOZINI TO JOZINI MALL
	FROM JOZINI TAXI RANK TURN RIGHT INTO P522 THEN TURN RIGHT ON THE T-JUNCTION STRAIGHT UP TO JOZINI MALL TAXI RANK PICK AND DROP AND RETURN USING THE SAME ROUTE.
12.46	KZPRERC2764445 - JOZINI TO MBOZA
	FROM JOZINI TAXI RANK TURN RIGHT INTO P522 TURN RIGHT INTO JOZINI MALL ROAD PASS MALL, TURN LEFT INTO P1834 STRAIGHT PASS MJINDI FARM GO STRAIGHT UP TO MBOZA PICK AND DROP AND RETURN USING THE SAME ROUTE.
12.47	KZPRERC2764494 - JOZINI TO MSIYANE
	FROM JOZINI TAXI RANK TURN RIGHT INTO P522 STRAIGHT THEN TURN LEFT INTO D850 UP TO MSIYANE PICK AND DROP AND RETURN WITH PASSENGERS USING THE SAME ROUTE.



GAZETTE LGKZNG34-2019-NOV

REGION: ALL

	Province of KwaZulu-Natal		REGION: ALL		
1)	Application Number: APP0118444	2)	Gazette Number: LGKZNG34-2019-NOV		
3)	Applicant: Q MYENI ID NO. 5304265464082 Association: MASIBAMBISANE TAXI OWNERS ASSOCIATION	4)	Applicant Address: P.O. BOX 54 MKUZE KWAZULU-NATAL 3965		
5)	Existing Licence Holder: NOT APPLICABLE ID NO. NOT APPLICABLE	6)	Existing Licence Holder Address: NOT APPLICABLE		
7)	Type of application: NEW OPERATING LICENCE	8)	Operating Licence Number: NOTAVAILABLE		
9)	Vehicle Type: MINIBUS	10)	1 X 15 (SEATED) + 0 (STANDING)		
11)	Region: UMKHANYAKUDE				
12.1	KZPRERC2762240 - JOZINI TO MBAZWANA				
	FROM JOZINI TAXI RANK TO MBAZWANA TURN RIGHT INTO P444, TURSAME ROUTE.	RN RIGHT INTO	D P444 TO MBAZWANA AND RETURN, PICK AND DROP USING THE		
12.2	KZPRERC2762289 - JOZINI TO MSELENI				
	FROM JOZINI TAXI RANK TO MSELENI TURN RIGHT INTO P444 TO MSEROUTE.	ELENI D1885 P	ICK AND DROP AND RETURN, PICK AND DROP USING THE SAME		
12.3	KZPRERC2762338 - JOZINI TO KWAJOBE				
	FROM JOZINI TAXI RANK TO KWAJOBE TURN RIGHT INTO P444 TURN OFF USING THE SAME ROUTE.	RIGHT INTO D	820 TO KWAJOBE PICK AND DROP AND RETURN BACK AND DROP		
12.4	KZPRERC2762387 - JOZINI TO GUJINI				
	FROM JOZINI TAXI RANK TO GUJINI TURN RIGHT INTO A1138 GUJINI F	PICK AND DRO	P AND RETURN USING THE SAME ROUTE.		
12.5	KZPRERC2762436 - JOZINI TO MHLEKAZI				
	FROM JOZINI TAXI RANK TO MHLEKAZI MKUZE P-2-8 TURN LEFT INTO	D1887 TO MH	LEKAZI AND RETURN ON THE SAME ROUTE PICK AND DROP.		
12.6	KZPRERC2762485 - JOZINI TO VELAKUKHANYA				
	FROM JOZINI TAXI RANK TO VELAKUKHANYA MKUZE N2 TURN LEFT I TURN RIGHT INTO A1153 TO VELAKUKHANYA AND RETURN PICK AND				
12.7	KZPRERC2762534 - JOZINI TO TSHANENI				
	FROM JOZINI TAXI RANK TO TSHANENI P2-8 TURN RIGHT INTO P236 1 SAME ROUTE.	TURN LEFT IN	TO D1823 TO MAVELA PICK AND DROP AND RETURN USING THE		
12.8	KZPRERC2762583 - JOZINI TO MAVELA				
	FROM JOZINI TAXI RANK TO MAVELA STORE P2-8 TURN RIGHT INTO 1 DROP ON THE SAME ROUTE.	P236 TURN LE	FT INTO K1823 TO MAVELA PICK AND DROP AND RETURN PICK AND		
12.9	KZPRERC2762632 - JOZINI TO PONGOLA				
	FROM JOZINI TAXI RANK TO PONGOLA TURN LEFT FROM TAXI RANK RETURN USING THE SAME ROUTE.	STRAIGHT AN	D TURN RIGHT INTO N2 TO PONGOLA TOWN PICK AND DROP AND		
12.10	KZPRERC2762681 - JOZINI TO KWASIKHEMELELE				
	FROM JOZINI TAXI RANK TO KWASIKHEMELELE JOZINI N2 TURN RIGH KWASIKHEMELELE PICK AND DROP AND RETURN USING THE SAME F		RIGHT INTO P449 LEFT D9 TURN D1834 AND GO STRAIGHT TO		
12.11	KZPRERC2762730 - JOZINI TO EKUHLEHLENI				
	FROM JOZINI TAXI RANK TO EKUHLEHLENI JOZINI N2 TURN RIGHT P5 CLINIC PICK AND DROP AND RETURN USING THE SAME ROUTE.	522 BHAMBANA	ANA TURN LEFT P443 TO D1841 TURN LEFT TO D1911 EKUHLEHLENI		
12.12	KZPRERC2762779 - JOZINI TO MANYISENI				
	FROM JOZINI TAXI RANK TO MANYISENI CLINIC JOZINI N2 TURN RIGH AND DROP AND RETURN USING THE SAME ROUTE.	IT AT BHAMBA	NANA TURN LEFT INTO P443 TO D1841 TO MANYISENI CLINIC PICK		
12.13	KZPRERC2762828 - JOZINI TO INGWAVUMA				
	FROM JOZINI TAXI RANK TO INGWAVUMA JOZINI N2 TURN RIGHT INTO P522 BHAMBANANA TURN LEFT INTO P443 TO INGWAVUMA PICK AND DROP AND RETURN USING THE SAME ROUTE.				
	JOZINI TO INGWAVUMA (ALTERNATIVE)				
	FROM JOZINI TAXI RANK TURN RIGHT INTO P522 TURN RIGHT INTO P DROP AND RETURN USING THE SAME ROUTE.	522 TURN LEF	T INTO D850 TURN LEFT INTO D1837 TO INGWAVUMA PICK AND		
12.14	KZPRERC2762877 - JOZINI TO NDUMO				
	FROM JOZINI TAXI RANK TURN RIGHT INTO P522 BHAMBANANA TURN RETURN WITH PASSENGERS ON THE SAME ROUTE.	N RIGHT INTO	P443 TURN LEFT INTO P435 UP TO NDUMO PICK AND DROP AND		
12.15	KZPRERC2762926 - JOZINI TO HLUHLUWE				

FROM JOZINI TAXI RANK TURN LEFT SRAIGHT WITH JOZINI ROAD AND ON N2 TURN LEFT STRAIGHT TO HLUHLUWE TAXI RANK AND RETURN WITH PASSENGERS USING THE SAME ROUTE.



12.16	KZPRERC2762975 - JOZINI TO MTUBATUBA
12.10	FROM JOZINI TO MTUBATUBA TAXI RANK USING EAGLE TURN LEFT ON N2 TURN LEFT INTO R102 TO MTUBATUBA AND RETURN WITH PASSENGER
	USING THE SAME ROUTE.
12.17	KZPRERC2763024 - JOZINI TO EMPANGENI
	FROM JOZINI TAXI RANK TURN LEFT INTO P522 TURN LEFT INTO N2 STRAIGHT PASS HLUHLUWE, MTUBATUBA STRAIGHT THEN TURN RIGHT INTO P475 STRAIGHT AND TURN LEFT INTO MAIN ROAD THEN TURN RIGHT INTO TANNER ROAD UP TO B-RANK TAXI RANK AND RETURN WITH PASSENGERS USING THE SAME ROUTE.
12.18	KZPRERC2763073 - JOZINI TO MKHUZE
	FROM JOZINI TAXI RANK LEFT INTO N2 TAKE LEFT INTO KINGFISH LEFT INTO KLEBE UP TO MKHUZE TAXI RANK AND RETURN WITH PASSENGERS USING THE SAME ROUTE.
12.19	KZPRERC2763122 - JOZINI TO KWANGWANASE
	FROM JOZINI TAXI RANK TURN RIGHT INTO P522 IN T-JUCTION TURN RIGHT INTO P443 STRAIGHT TO KWANGWANASE TAXI RANK AND RETURN WITH PASSENGERS USING THE SAME ROUTE.
12.20	KZPRERC2763171 - JOZINI TO CALTONVILLE
	FROM JOZINI TAXI RANK TURN LEFT INTO P522, TURN RIGHT INTO N2 STRAIGHT PASS PONGOLA STRAIGHT PASS PIET RITIEF PASS ERMELO JOIN N17 TURN RIGHT INTO N3 STRAIGHT, TURN LEFT INTO R29 STRAIGHT PASS KLERSDORP THEN TURN RIGHT INTO R23 UP TO CARLTONVILLE AND RETURN WITH PASSENGERS USING THE SAME ROUTE.
12.21	KZPRERC2763220 - JOZINI TO JOHANNESBURG
	FROM JOZINI TAXI RANK TURN LEFT INTO P522 TURN RIGHT INTO N2 STRAIGHT INTO PONGOLA, PIET RETIEF TURN RIGHT TO R23, TURN LEFT TO MURRAY STREET R29 TO BETHAL, TRICHARD, KINROSE DEVON SPRINGS, TURN RIGHT R51, PAUL KRUGER HOOFWEG, TURN LEFT TO VOORTREKKER TO BENONI RANK, TURN LEFT TO R21 TO BOKSBURG TURN RIGHT TO R29, OR ERMELO JOIN N17 STRAIGHT THEN TURN RIGHT INTO N3 STRAIGHT, TURN RIGHT INTO M2, TURN LEFT INTO RISSIK AND THEN TURN RIGHT DEVILLIERS TO PARK CITY AND RETURN OR TURN TO JOE SLOVO TURN LEFT TO WOLMARANE TURN LEFT HARRISSON TURN LEFT DEVILLIERS TO PARK CITY AND RETURN WITH PASSENGERS.
	JOZINI TO JOHANNESBURG (ALTERNATIVE)
	FROM JOZINI TAXI RANK TURN LEFT INTO P522 TURN RIGHT INTO N2 STRAIGHT INTO PONGOLA, PIET RETIEF TURN RIGHT TO R23, TURN LEFT R21 THEN TURN RIGHT R11, TURN LEFT TO MURRAY STREET R29 TO BETHAL, TRICHARD, KINROSE ALENDRA AND SPRINGS N17 TURN RIGHT VYFDELAAN R29, TURN RIGHT R51 PAUL KRUGER HOOFWEG TURN LEFT TO BENONI R29 TURN LEFT TO VOORTREKKER STRAIGHT TO BENONI TAXI RANK TURN TO PIANTATION STREET M2, TURN LEFT TO RISSIK TURN RIGHT DEVILLIES TO PARK CITY IN JOHANNESBURG OR TURN LEFT JOE SLOVO, TURN LEFT TO WOLMARNE AND TURN LEFT HARRISSION TO DE VILLIES TO PARK CITY IN JOHANNESBURG AND RETURN WITH PASSENGERS USING THE SAME ROUTES.
12.22	KZPRERC2763269 - JOZINI TO ULUNDI
	FROM JOZINI TAXI RANK TURN LEFT INTO P522 TURN LEFT INTO N2 THEN TURN RIGHT INTO R618, TURN RIGHT INTO R66 STRAIGHT AND TURN RIGHT AGAIN IN PRINCESS MAGOGO UP TO ULUNDI TAXI RANK DROP OFF AND RETURN WITH PASSENGERS USING THE SAME ROUTE.
12.23	KZPRERC2763318 - JOZINI TO NONGOMA
	FROM JOZINI TAXI RANK TURN LEFT INTO P522, TURN LEFT ON N2 THEN TURN RIGHT INTO R618, TURN RIGHT INTO R66 UP TO NONGOMA TAXI RANK DROP OFF AND RETURN WITH PASSENGERS USING THE SAME ROUTE.
12.24	KZPRERC2763367 - JOZINI TO HLABISA
	FROM JOZINI TAXI RANK TURN LEFT INTO P522, TURN LEFT INTO N2 THEN TURN RIGHT INTO P450 UP TO HLABISA TAXI RANK DROP OFF AND RETURN WITH PASSENGERS USING THE SAME ROUTE.
12.25	KZPRERC2763416 - JOZINI TO GOLELA
	FROM JOZINI TAXI RANK TURN LEFT INTO P522, TURN RIGHT INTO N2 AND TURN RIGHT INTO NO NAME ROAD GRAVELL ROAD UP TO GOLELA AND RETURN USING THE SAME ROUTE.
12.26	KZPRERC2763465 - JOZINI TO STANGER
	FROM JOZINI TAXI RANK TURN LEFT INTO P522, TURN RIGHT INTO N2 STRAIGHT THEN TURN LEFT INTO NO NAME ROAD AND TURN LEFT INTO
12.27	STANGER UP TO STANGER TAXI RANK AND RETURN WITH PASSENGERS USING THE SAME ROUTE. KZPRERC2763514 - JOZINI TO MABIBI
12.27	FROM JOZINI TAXI RANK TURN RIGHT INTO P532, TURN RIGHT INTO P449 AND TURN LEFT INTO D9, TURN RIGHT INTO 1850 UP TO MABIBI AND
10.00	RETURN USING THE SAME ROUTE.
12.28	KZPRERC2763563 - JOZINI TO EBUHLENI
	FROM JOZINI TAXI RANK TURN LEFT INTO P522 TURN LEFT INTO N2 THEN TURN LEFT INTO R618, TURN LEFT INTO D180, TURN RIGHT INTO D240, TURN RIGHT D1812 PICK AND DROP UP TO EBUHLENI AND RETURN USING THE SAME ROUTE.
12.29	KZPRERC2763612 - JOZINI TO MASHAVANE
	FROM JOZINI TAXI RANK TURN RIGHT INTO P522 GO STRAIGHT UP TO T-JUNCTION THEN TURN LEFT INTO P443, TURN RIGHT INTO P1842 UP TO MASHAVANA PICK AND DROP AND RETURN WITH PASSENGERS USING THE SAME ROUTE.
12.30	KZPRERC2763661 - JOZINI TO MANGQUNGUBEZANA
	FROM JOZINI TAXI RANK TURN LEFT INTO P522, TURN LEFT INTO N2 THEN TURN LEFT INTO KING FISH, TURN RIGHT INTO P2/8 AND THEN TURN LEFT INTO D1887 UP TO MANGQUNGUBEZANA PICK AND DROP AND RETURN USING THE SAME ROUTE WITH PASSENGERS.
12.31	KZPRERC2763710 - JOZINI TO BIVA KLEBE
	FROM JOZINI TAXI RANK TURN RIGHT INTO P522, TURN RIGHT INTO P449 THEN TURN LEFT INTO D9, TURN RIGHT INTO D21 AND GO STRAIGHT UP TO BIZA PICK AND DROP AND RETURN USING THE SAME ROUTE.
12.32	KZPRERC2763759 - JOZINI TO MANABA
	FROM JOZINI TAXI RANK TURN RIGHT INTO P522 TURN RIGHT INTO P449 THEN TURN LEFT INTO D9, TURN RIGHT INTO D1850 TURN RIGHT INTO D1882 UP TO MANABA PICK AND DROP AND RETURN USING THE SAME ROUTE AND RETURN WITH PASSENGERS.



12.33	KZPRERC2763808 - JOZINI TO MKHONJENI
12.55	
	FROM JOZINI TAXI RANK TURN RIGHT INTO P522, TURN RIGHT INTO P449 THEN TURN LEFT INTO D9 STRAIGHT UP TO MKHONJANENI PICK AND DROP AND RETURN BACK WITH PASSENGERS.
12.34	KZPRERC2763857 - JOZINI TO GERMISTON
	FROM JOZINI TAXI RANK TURN LEFT INTO P522 TURN RIGHT INTO N2 PASS PONGOLA, PIET RETIEF, ERMELO JOIN N17 TURN RIGHT INTO R29 PASS BETHAL TRICHARD, KINROSS, LEANDRA JOIN R51 PAUL KRUGER HOUFWEG, TURN LEFT INTO R21 VOORTREKKER PASS BENONI TURN LEFT INTO R21 UP TO GERMISTONE TAXI RANK AND RETURN USING THE SAME ROUTE WITH PASSENGERS.
12.35	KZPRERC2763906 - JOZINI TO NQUTSHINI
	FROM JOZINI TAXI RANK TURN LEFT INTO P522, TURN RIGHT INTO N2 TURN LEFT INTO ZULUNYANA THEN LEFT INTO R22, TURN RIGHT INTO D675 UP TO NQUTSHINI PICK AND DROP AND RETURN USING THE SAME ROUTE.
12.36	KZPRERC2763955 - JOZINI TO VRYHEID
	FROM JOZINI TAXI RANK TURN LEFT INTO P522, TURN RIGHT INTO N2, TURN LEFT INTO R69, TURN LEFT INTO R66 THEN TURN RIGHT AT TOTAL GARAGE UP TO VRYHEID TAXI RANK DROP OFF AND RETURN BACK WITH PASSENGERS USING THE SAME ROUTE.
12.37	KZPRERC2764004 - JOZINI TO DURBAN
	FROM JOZINI TAXI RANK TURN LEFT INTO P522, TURN LEFT INTO N2 PASS MKHUZE, HLUHLUWE, MTUBATUBA, RICHARDS BAY TURN RIGHT TO EMPANGENI, MTHUNZINI, GINGINDLOVU, STANGER, UMHLALI, SHAKASKRAAL, TONGAAT, VERULAM, MOUNT EDGECOMBE, AVOCA TO DURBAN AND RETURN WITH PASSENGERS USING THE SAME ROUTE.
12.38	KZPRERC2764053 - JOZINI TO KLERKDORP
	FROM JOZINI TAXI RANK TURN LEFT INTO P522, TURN RIGHT INTO N2 STRAIGHT TO PONGOLA, PIET RETIEF, ERMELO TURN RIGHT TO R23, TURN LEFT TO R21, TURN RIGHT TO R11, TURN LEFT TO MURRAY STREET, R29 TO BETHAL TURN LEFT TO R29 TRIOCHARD, KINROSE ALEXANDRA TURN LEFT TO R50, TURN RIGHT TO N17, TURN LEFT N3 TURN LEFT TO N12, TURN LEFT TO UNDERSON DROP OFF AND RETURN WITH PASSENGERS USING THE SAME ROUTE.
12.39	KZPRERC2764102 - JOZINI TO WELKOM
	FROM JOZINI TAXI RANK TURN LEFT INTO P522 TURN RIGHT INTO N2 STRAIGHT INTO PONGOLA, PIET RETIEF TURN RIGHT TO R23, TURN LEFT R21 THEN TURN RIGHT R11, TURN LEFT TO MURRAY STREET R29 TO BETHAL, TRICHARD, KINROSS, ALENDRA, DEVON, SPRING N17 TURN LEFT TO N3 THEN TURN LEFT TO N12 CALTONVILLE, POTCHEFSTROOM TO WELKOM TAXI RANK DROP OFF AND RETURN WITH PASSENGERS USING THE SAME ROUTE.
12.40	KZPRERC2764151 - JOZINI TO NDONSA
	FROM JOZINI TAXI RANK TURN RIGHT INTO P522 TURN RIGHT TO P449 PICK AND DROP AND RETURN USING THE SAME ROUTE PICK AND DROP.
12.41	KZPRERC2764200 - JOZINI TO MABUYAKHULU
	FROM JOZINI TAXI RANK TURN RIGHT INTO P522 TURN LEFT TO P443 TO MABUYAKHULU PICK AND DROP AND RETURN ON THE SAME ROUTE.
12.42	KZPRERC2764249 - JOZINI TO EKUKHANYENI
	FROM JOZINI TAXI RANK TURN RIGHT INTO P522, TURN LEFT INTO P443 STRAIGHT UP TO BHAMBANANA TURN RIGHT TO D1842 PICK AND DROP AND RETURN ON THE SAME ROUTE.
12.43	KZPRERC2764298 - JOZINI TO EMANYISENI
	FROM JOZINI TAXI RANK TURN RIGHT INTO P522 TURN LEFT INTO P443 TO D1841 MANYISENI CLINIC AND RETURN WITH THE SAME ROUTE PICK AND DROP.
12.44	KZPRERC2764347 - JOZINI TO BHAMBANANI
	FROM JOZINI TAXI RANK TURN RIGHT INTO P522 STRAIGHT TURN LEFT INTO P443 BHAMBANANI THEN RIGHT INTO D2375 UP TO BHAMBANANI PICK AND DROP AND RETURN WITH PASSENGERS USING THE SAME ROUTE.
12.45	KZPRERC2764396 - JOZINI TO JOZINI MALL
	FROM JOZINI TAXI RANK TURN RIGHT INTO P522 THEN TURN RIGHT ON THE T-JUNCTION STRAIGHT UP TO JOZINI MALL TAXI RANK PICK AND DROP AND RETURN USING THE SAME ROUTE.
12.46	KZPRERC2764445 - JOZINI TO MBOZA
	FROM JOZINI TAXI RANK TURN RIGHT INTO P522 TURN RIGHT INTO JOZINI MALL ROAD PASS MALL, TURN LEFT INTO P1834 STRAIGHT PASS MJINDI FARM GO STRAIGHT UP TO MBOZA PICK AND DROP AND RETURN USING THE SAME ROUTE.
12.47	KZPRERC2764494 - JOZINI TO MSIYANE
	FROM JOZINI TAXI RANK TURN RIGHT INTO P522 STRAIGHT THEN TURN LEFT INTO D850 UP TO MSIYANE PICK AND DROP AND RETURN WITH PASSENGERS USING THE SAME ROUTE.



LGKZNG34-2019-NOV REGION: ALL

1)	Application Number: APP0118446	2)	Gazette Number: LGKZNG34-2019-NOV		
3)	Applicant: NH SIBIYA	4)	Applicant Address:		
	ID NO. 5812240826084 Association: MASIBAMBISANE TAXI OWNERS ASSOCIATION		P.O. BOX 60 JOZINI		
	ASSOCIATION TAX OWNERS ASSOCIATION		KWAZULU-NATAL		
			3969		
5)	Existing Licence Holder: NOT APPLICABLE	6)	Existing Licence Holder Address:		
,	ID NO. NOT APPLICABLE	٥,	NOT APPLICABLE		
7)	Type of application: NEW OPERATING LICENCE	8)	Operating Licence Number: NOTAVAILABLE		
9)	Vehicle Type: MINIBUS	10)	1 X 15 (SEATED) + 0 (STANDING)		
11)	Region: UMKHANYAKUDE				
12.1	KZPRERC2762240 - JOZINI TO MBAZWANA				
	FROM JOZINI TAXI RANK TO MBAZWANA TURN RIGHT INTO P444, TURN R SAME ROUTE.	IGHT INTO	D P444 TO MBAZWANA AND RETURN, PICK AND DROP USING THE		
12.2	KZPRERC2762289 - JOZINI TO MSELENI				
	FROM JOZINI TAXI RANK TO MSELENI TURN RIGHT INTO P444 TO MSELEN ROUTE.	NI D1885 P	ICK AND DROP AND RETURN, PICK AND DROP USING THE SAME		
12.3	KZPRERC2762338 - JOZINI TO KWAJOBE				
	FROM JOZINI TAXI RANK TO KWAJOBE TURN RIGHT INTO P444 TURN RIG OFF USING THE SAME ROUTE.	HT INTO E	820 TO KWAJOBE PICK AND DROP AND RETURN BACK AND DROP		
12.4	KZPRERC2762387 - JOZINI TO GUJINI				
	FROM JOZINI TAXI RANK TO GUJINI TURN RIGHT INTO A1138 GUJINI PICK	AND DRO	P AND RETURN USING THE SAME ROUTE.		
12.5	KZPRERC2762436 - JOZINI TO MHLEKAZI				
	FROM JOZINI TAXI RANK TO MHLEKAZI MKUZE P-2-8 TURN LEFT INTO D18	387 TO MH	LEKAZI AND RETURN ON THE SAME ROUTE PICK AND DROP.		
12.6	KZPRERC2762485 - JOZINI TO VELAKUKHANYA				
	FROM JOZINI TAXI RANK TO VELAKUKHANYA MKUZE N2 TURN LEFT INTO TURN RIGHT INTO A1153 TO VELAKUKHANYA AND RETURN PICK AND DR				
12.7	KZPRERC2762534 - JOZINI TO TSHANENI				
	FROM JOZINI TAXI RANK TO TSHANENI P2-8 TURN RIGHT INTO P236 TURI SAME ROUTE.	N LEFT IN	TO D1823 TO MAVELA PICK AND DROP AND RETURN USING THE		
12.8	KZPRERC2762583 - JOZINI TO MAVELA				
	FROM JOZINI TAXI RANK TO MAVELA STORE P2-8 TURN RIGHT INTO P236 DROP ON THE SAME ROUTE.	TURN LE	FT INTO K1823 TO MAVELA PICK AND DROP AND RETURN PICK AND		
12.9	KZPRERC2762632 - JOZINI TO PONGOLA				
	FROM JOZINI TAXI RANK TO PONGOLA TURN LEFT FROM TAXI RANK STR RETURN USING THE SAME ROUTE.	AIGHT AN	D TURN RIGHT INTO N2 TO PONGOLA TOWN PICK AND DROP AND		
12.10	KZPRERC2762681 - JOZINI TO KWASIKHEMELELE				
	FROM JOZINI TAXI RANK TO KWASIKHEMELELE JOZINI N2 TURN RIGHT P. KWASIKHEMELELE PICK AND DROP AND RETURN USING THE SAME ROU		RIGHT INTO P449 LEFT D9 TURN D1834 AND GO STRAIGHT TO		
12.11	KZPRERC2762730 - JOZINI TO EKUHLEHLENI				
	FROM JOZINI TAXI RANK TO EKUHLEHLENI JOZINI N2 TURN RIGHT P522 E CLINIC PICK AND DROP AND RETURN USING THE SAME ROUTE.	BHAMBANA	ANA TURN LEFT P443 TO D1841 TURN LEFT TO D1911 EKUHLEHLENI		
12.12	KZPRERC2762779 - JOZINI TO MANYISENI				
	FROM JOZINI TAXI RANK TO MANYISENI CLINIC JOZINI N2 TURN RIGHT AT AND DROP AND RETURN USING THE SAME ROUTE.	Г ВНАМВА	NANA TURN LEFT INTO P443 TO D1841 TO MANYISENI CLINIC PICK		
12.13					
	FROM JOZINI TAXI RANK TO INGWAVUMA JOZINI N2 TURN RIGHT INTO P522 BHAMBANANA TURN LEFT INTO P443 TO INGWAVUMA PICK AND DROP AND RETURN USING THE SAME ROUTE.				
	JOZINI TO INGWAVUMA (ALTERNATIVE)				
	FROM JOZINI TAXI RANK TURN RIGHT INTO P522 TURN RIGHT INTO P522 DROP AND RETURN USING THE SAME ROUTE.	TURN LEF	T INTO D850 TURN LEFT INTO D1837 TO INGWAVUMA PICK AND		
12.14	KZPRERC2762877 - JOZINI TO NDUMO				
	FROM JOZINI TAXI RANK TURN RIGHT INTO P522 BHAMBANANA TURN RIG RETURN WITH PASSENGERS ON THE SAME ROUTE.	GHT INTO	P443 TURN LEFT INTO P435 UP TO NDUMO PICK AND DROP AND		
12.15	KZPRERC2762926 - JOZINI TO HLUHLUWE				
	FROM JOZINI TAXI RANK TURN LEFT SRAIGHT WITH JOZINI ROAD AND OF PASSENGERS USING THE SAME ROUTE.	N N2 TURN	LEFT STRAIGHT TO HLUHLUWE TAXI RANK AND RETURN WITH		
	-				



PASSENGERS USING THE SAME ROUTE. 12.20 KZPRERC2763171 - JOZINI TO CALTONVILLE FROM JOZINI TAXI RANK TURN LEFT INTO P522, TURN RIGHT INTO N2 STRAIGHT PASS PONGOLA STRAIGHT PASS PIET RITIEF PASS ERMELO JOIN N17 TURN RIGHT INTO N3 STRAIGHT, TURN LEFT INTO R29 STRAIGHT PASS KLERSDORP THEN TURN RIGHT INTO R23 UP TO CARLTONVILLE AND RETURN WITH PASSENGERS USING THE SAME ROUTE. 12.21 KZPRERC2763220 - JOZINI TO JOHANNESBURG FROM JOZINI TAXI RANK TURN LEFT INTO P522 TURN RIGHT INTO N2 STRAIGHT INTO PONGOLA, PIET RETIEF TURN RIGHT TO R23, TURN LEFT TO WORTHERKER TO BENON! RANK, TURN LEFT TO PORTH RIGHT TO R29, OR ERMELO JOIN N17 STRAIGHT THEN THEN RIGHT INTO N3 STRAIGHT, TURN RIGHT INTO M2, TURN LEFT INTO RISSIK AND THEN TURN RIGHT DEVILLIERS TO PARK CITY AND RETURN OR TURN TO JOE SLOVO TURN LEFT TO WOLMARANE TURN LEFT HARRISSON TURN LEFT DEVILLIERS TO PARK CITY AND RETURN WITH PASSENGERS. JOZINI TO JOHANNESBURG (ALTERNATIVE) FROM JOZINI TAXI RANK TURN LEFT INTO P522 TURN RIGHT INTO N2 STRAIGHT INTO PONGOLA, PIET RETIEF TURN RIGHT TO R23, TURN LEFT R21 THEN TURN RIGHT T11, TURN LEFT TO MURRAY STREET R29 TO BETHAL, TRICHARD, KINROSE ALENDRA AND SPRINGS N17 TURN RIGHT VYFDELAAN R29, TURN RIGHT R11, TURN LEFT TO MURRAY STREET R29 TO BETHAL, TRICHARD, KINROSE ALENDRA AND SPRINGS N17 TURN RIGHT N17 RANK TURN TO PIANTATION STREET M2, TURN LEFT TO BENONI R29 TURN LEFT TO VOORTREKKER STRAIGHT TO BENONI TAXI RANK TURN TO PIANTATION STREET M2, TURN LEFT TO BENONI R29 TURN LEFT TO TO VOORTREKKER STRAIGHT TO BENONI TAXI RANK TURN LEFT M2, TURN LEFT TO RIGHT TO RIGHT DEVILLIES TO PARK CITY IN JOHANNESBURG OR TURN LEFT JOE SLOVO, TURN LEFT TO WOLMARNE AND TURN LEFT THAR RIGHT SAME ROUTES. 12.22 KZPRERC2763269 - JOZINI TO ULUNDI FROM JOZINI TAXI RANK TURN LEFT INTO P522 TURN LEFT INTO N2 THEN TURN RIGHT INTO R618, TURN RIGHT INTO R66 STRAIGHT AND TURN RIGHT AGAIN IN PRINCESS MAGOGO UP TO ULUNDI TAXI RANK DROP OFF AND RETURN WITH PASSENGERS USING THE SAME ROUTE.	12.16	KZPRERC2762975 - JOZINI TO MTUBATUBA		
FROM JOZINI TAXI RAIN TURN LEFT INTO P922 TURN LEFT INTO N2 STRAIGHT PASS HLUHLUWE, MTUBATUBA STRAIGHT THEN TURN RIGHT INTO P275 STRAIGHT RAIN TURN LEFT INTO DAMN ROAD THEN TURN RIGHT INTO TANNER ROAD UP TO B-RAINK TAXI RAINK AND RETURN WITH PASSENGERS USING THE ADMINISTRATION OF THE TOWN TO MANUE. 12.18 KOPRERCZ98307 - JOZINI TO KWANGWANASE FROM JOZINI TAXI RAINK TURN RIGHT INTO N2 TAXE LEFT INTO KINGPISH LEFT INTO KLEBE UP TO MIGHUZE TAXI RAINK AND RETURN WITH PASSENGERS USING THE SAME ROUTE. 12.29 KOPRERCZ983127 - JOZINI TO KWANGWANASE FROM JOZINI TAXI RAINK TURN RIGHT INTO PS22 IN T-JUCTION TURN RIGHT INTO P443 STRAIGHT TO KWANGWANASE TAXI RAINK AND RETURN WITH PASSENGERS USING THE SAME ROUTE. 12.20 KOPRERCZ98317 - JOZINI TO CALTONYILLE FROM JOZINI TAXI RAINK TURN LEFT INTO P522. TURN RIGHT INTO N2 STRAIGHT PASS PONGOLA STRAIGHT PASS PET RITLEF PASS ERMELO JOIN RETURN WITH PASSENGERS USING THE SAME ROUTE. 12.21 KOPRERCZ98329 - JOZINI TO JOHANNESBURG FROM JOZINI TAXI RAINK TURN LEFT INTO P922 TURN RIGHT INTO N2 STRAIGHT PASS PONGOLA STRAIGHT BY SPET RITLEF PASS ERMELO JOIN RETURN WITH PASSENGERS USING THE SAME ROUTE. 12.22 KOPRERCZ98329 - JOZINI TO JOHANNESBURG FROM JOZINI TAXI RAINK TURN LEFT INTO P922 TURN RIGHT INTO N2 STRAIGHT RIS, PAUL KRUDER HOOPWEG, TURN LEFT TO MARRAY STREET RS TO SETHAL, TRICHARD, KNROSE BEVON SPRINGS TURN RIGHT RS, PAUL KRUDER HOOPWEG, TURN LEFT TO MARRAY STREET RS TO SETHAL, TRICHARD, KNROSE BEVON SPRINGS TURN RIGHT RS, PAUL KRUDER HOOPWEG, TURN LEFT TO MARRAY STREET RS TO SETHAL, TRICHARD KNROSE ALEXDRA AND SPRINGS TURN LEFT TO MARRAY STREET RS TO SETHAL TRICHARD KNROSE ALEXDRA AND SPRINGS BYT TURN RIGHT TO THE RIGHT TO JOZIN TAXI RAINK TURN LEFT TO MARRAY STREET RS TO SETHAL, TRICHARD KNROSE ALEXDRA AND SPRINGS BYT TURN RIGHT THEN TURN RIGHT THEN RIGHT TO JOZIN TAXI RAINK TURN LEFT TO MARRAY STREET RS TO RESPERT TO SERVE TURN RIGHT TO AND RETURN WITH PASSENGER USING THE SAME ROUTE. 12.24 KOPPERCZ98389 - JOZINI TO LUNDIO TAXI RAINK DROPO PF AND RETURN RIGHT INTO RGS TRAIGHT				
PA75 STRAIGHT AND TURN LEFT INTO MAIN ROAD THEN TURN RIGHT INTO TANNER ROAD UP TO B-RANK TAXI RANK AND RETURN WITH PASSENGERS USING THE SAME ROUTE. 12.18 KZPRERCZYSSIZ - JOZINI TO KINCHUZE FROM JOZINI TOX KINCHUZE TAXI RANK AND RETURN WITH PASSENGERS USING THE SAME ROUTE. 12.19 KZPRERCZYSIZ - JOZINI TOX KWANGWANASE FROM JOZINI TOX KWANGWANASE FAXI RANK TURN RIGHT INTO PS2 IN TJUUTION TURN RIGHT INTO P443 STRAIGHT TOX KWANGWANASE FROM JOZINI TAXI RANK TURN RIGHT INTO P522 IN TJUUTION TURN RIGHT INTO P443 STRAIGHT TOX KWANGWANASE TAXI RANK AND RETURN WITH PASSENGERS USING THE SAME ROUTE. 12.20 KZPRERCZYSSIZ - JOZINI TOX KWANGWANASE FROM JOZINI TAXI RANK TURN LEFT INTO P522 TURN RIGHT INTO N2 STRAIGHT PASS PONGOLA STRAIGHT PASS PIET RITIEF PASS ERMELO JOIN IN TO TURN RIGHT INTO RESTRAIGHT. THE THOT RESPONDED STRAIGHT PASS PIET RITIEF PASS ERMELO JOIN IN TO TURN RIGHT INTO RISTARDITY TURN RIGHT TO RESPONDED STRAIGHT PASS PIET RITIEF PASS ERMELO JOIN IN TO TURN RIGHT TO TAXI STRAIGHT. THE THOT RESPONDED STRAIGHT PASS PIET RITIEF PASS ERMELO JOIN IN TO TURN RIGHT TO THE ADARD THE SAME ROUTE. 12.21 KZPRERCZYSSZO - JOZINI TO JOHANNESBURG FROM JOZINI TAXI RANK TURN LEFT INTO P522 TURN RIGHT INTO N2 STRAIGHT INTO PONGOLA, PIET RETIEF TURN RIGHT TO R83, TURN LEFT TO WORTH THE TO THE	12.17			
FROM JOZINI TAXI RANK LEFT INTO N2 TAKE LEFT INTO KINGFISH LEFT INTO KLEBE UP TO MKHUZE TAXI RANK AND RETURN WITH PASSENGERS USING THE SAME ROUTE. 12.19 KZPPERCZ951212 JOZINI TO KWANGWANASE FROM JOZINI TAXI RANK TURN RIGHT INTO PS22 IN T-JUCTION TURN RIGHT INTO P443 STRAIGHT TO KWANGWANASE TAXI RANK AND RETURN WITH PASSENGERS USING THE SAME ROUTE. 12.20 KZPRERC2763171 - JOZINI TO CALTONVILLE FROM JOZINI TAXI RANK TURN LEFT INTO PS22 INT RIGHT INTO N2 STRAIGHT PASS PONGOLA STRAIGHT PASS PITE RITIEF PASS ERMELO JOIN N17 TURN RIGHT INTO N2 STRAIGHT, THEN TURN RIGHT INTO RS2 INTO CARLTONVILLE AND N17 TURN RIGHT INTO N2 STRAIGHT PASS RUERSDORP THEN TURN RIGHT INTO R23 UP TO CARLTONVILLE AND RETURN WITH PASSENGERS USING THE SAME ROUTE. 12.21 KZPRERCZ76320 - JOZINI TO JOHANNESBURG FROM JOZINI TAXI RANK TURN LEFT INTO PS22 TURN RIGHT INTO N2 STRAIGHT INTO PONGOLA, PIET RETIEF TURN RIGHT TO R23. TURN LEFT TO VORTHERKER TO BENONI RANK. TURN LEFT TO TO SEE TO SENSEURIS TURN RIGHT TO N2 OR ERMELO JOIN N17 STRAIGHT THEN TURN RIGHT INTO N2 STRAIGHT INTO PASSENGERS. JOZINI TO JOHANNESBURG HAT INTO N2, TURN LEFT TO RESSELVED TURN RIGHT TO N2. OR ERMELO JOIN N17 STRAIGHT HINT UNN TURN LEFT TO WOORTHEKKER TO BENONI RANK. TURN LEFT TO TO SEE TURN RIGHT TO N2 STRAIGHT INTO PASS CHIEF TO WOORTHEKKER TO BENONI RANK. TURN LEFT TO TO SEE TURN RIGHT TO PASSENGERS. JOZINI TO JOHANNESBURG (ALTERNATURE) FROM JOZINI TAXI RANK TURN LEFT INTO PS22 TURN RIGHT INTO N2 STRAIGHT INTO PONGOLA, PIET RETIEF TURN RIGHT TO R23. TURN LEFT TO TO SEE TURN RIGHT TO PASSENGERS. JOZINI TO JOHANNESBURG (ALTERNATURE) FROM JOZINI TAXI RANK TURN LEFT INTO PS22 TURN RIGHT INTO N2 STRAIGHT INTO PONGOLA, PIET RETIEF TURN RIGHT TO THE TURN RIGHT TO SEPALL KRIUGER HOOFWEG TURN LEFT TO DENONI RAY IN THE PASSENGERS. 12.22 KZPRERCZ76369 JOZINI TO ULUNDI TAXI RANK TURN LEFT TO RETURN RIGHT TINTO RESSENGERS SITE ADARD TO RETURN WITH PASSENGER SUSING THE SAME ROUTE. 12.23 KZPRERCZ76369 JOZINI TO ULUNDI TAXI RANK TURN LEFT INTO PS22 TURN LEFT INTO N2 THEN TUR		P475 STRAIGHT AND TURN LEFT INTO MAIN ROAD THEN TURN RIGHT INTO TANNER ROAD UP TO B-RANK TAXI RANK AND RETURN WITH		
USING THE SAME ROUTE. 12.19 XZPREACZ9512 - JOZINI TO KWANGWANASE FROM JOZINI TAXI RANK TURN RIGHT INTO P922 IN T-JUCTION TURN RIGHT INTO P443 STRAIGHT TO KWANGWANASE TAXI RANK AND RETURN WITH-PASSENGERS USING THE SAME ROUTE. FROM JOZINI TAXI RANK TURN LEFT INTO P922 IN T-JUCTION TURN RIGHT INTO P443 STRAIGHT PASS PONGOLA STRAIGHT PASS PIET RITIEF PASS EMELO JOIN INTO TURN RIGHT INTO RASS FRAIGHT, TURN LEFT INTO R92 STRAIGHT PASS PONGOLA STRAIGHT PASS PIET RITIEF PASS EMELO JOIN INTO TURN RIGHT INTO R93 STRAIGHT, TURN LEFT INTO R93 STRAIGHT PASS KLERSDORP THEN TURN RIGHT INTO R93 UP TO CARL'ONVILLE AND RETURN WITH PASSENGERS USING THE SAME ROUTE. 12.21 XZPREACZ9529 - JOZINI TO JOHANNESSURGE FROM JOZINI TAXI RANK TURN LEFT INTO P522 TURN RIGHT INTO R9 STRAIGHT INTO PONGOLA, PIET BETIEF TURN RIGHT TO R23. TURN LEFT TO WORTHSKKERT TO BENONI RANK. TURN LEFT TO R93 TO BENOSEMBROS. TURN RIGHT TO R93, OR BRIMELO JOIN R17 STRAIGHT TO BENONI RANK. TURN LEFT TO R91 TO BENOSEMBROS. TURN RIGHT TO R93, OR BRIMELO JOIN R17 STRAIGHT THEN TURN RIGHT INTO A STRAIGHT. TURN RIGHT INTO ME, TURN RIGHT INTO ME, TURN RIGHT TO BENOSI RANK. TURN LEFT TO R91 TO BENOSEMBROS. TURN RIGHT TO R93, OR BRIMELO JOIN R17 STRAIGHT THEN TURN RIGHT INTO ME STRAIGHT THEN RIGHT TO BENOSI RANK. TURN LEFT TO R91 TO BENOSEMBROS. TURN RIGHT TO R93, OR BRIMELO JOIN R17 STRAIGHT THEN TURN RIGHT INTO ME STRAIGHT THEN RIGHT TO R93, OR BRIMELO JOIN R17 STRAIGHT THEN TURN RIGHT TO R94 TO STRAIGHT THEN THEN RIGHT TO SHAIL RIGHT TO STRAIGHT THEN THEN RIGHT TO SHAIL RIGHT TO STRAIGHT THEN THEN RIGHT TO THE TO THE TO THE TORSE THE TOP THE TOP TO THE TORSE TO PARK CITY AND RETURN WITH PASSENGERS. JOZIN TO JOHANNESSURG (ALTERNATE) FROM JOZIN TAXI RANK TURN LEFT INTO R922 TURN LEFT INTO R93 STRAIGHT INTO PONGOLA, PIET RETIEF TURN RIGHT TO TO STRAIGHT THE TO SHAIL RIGHT TO PONGOLA, PIET RETIEF TURN RIGHT THAN TO THE TOP TO THE TURN RIGHT THAN TO PONGOLA, PIET RETIEF TURN RIGHT THAN THE TOP TO THE TURN RIGHT THAN TO PONGOLA, PIET RETIEF TURN RIGHT THAN THE TO	12.18	KZPRERC2763073 - JOZINI TO MKHUZE		
FROM JOZINI TAXI RANK TURN RIGHT INTO P522 IN T-JUCTION TURN RIGHT INTO P443 STRAIGHT TO KWANGWANASE TAXI RANK AND RETURN WITH PASSENGERS USING THE SAME ROUTE. 12.20 KZPRECZ78371 - JOZINI TO CALTOWILLE FROM JOZINI TAXI RANK TURN LEFT INTO P522 TURN RIGHT INTO N2 STRAIGHT PASS PONGOLA STRAIGHT PASS PIET RITIEF PASS ERMELD JOIN NYT TURN RIGHT INTO N3 STRAIGHT, TURN LEFT INTO P23 STRAIGHT PASS KLERSDORP THEN TURN RIGHT INTO R23 UP TO CARLTONVILLE AND RETURN WITH PASSENGERS USING THE SAME ROUTE. KZPRECZ783220 - JOZINI TO JOHANNESBURG FROM JOZINI TAXI RANK TURN LEFT INTO P522 TURN RIGHT INTO N2 STRAIGHT INTO PONGOLA, PIET RETIEF TURN RIGHT TO R23. TURN LEFT TO NOTHERKER TO BERNON PIAN. TURN LEFT TO R21 DE SCREWALD JOIN NOTHERKER TO BERNON PIAN. TURN LEFT TO R21 DE SCREWALD JOIN CONTREKER TO BERNON PIAN. TURN LEFT TO R21 DE SCREWALD JOIN CONTREKER TO BERNON PIAN. TURN LEFT TO R21 DE SCREWALD JOIN TO JOHANNESBURG (ALTERNATIVE) JOZINI TO JOHANNESBURG (ALTERNATIVE) JOZINI TO JOHANNESBURG (ALTERNATIVE) FROM JOZINI TAXI RANK TURN LEFT INTO P522 TURN RIGHT INTO N2 STRAIGHT INTO PONGOLA, PIET RETIEF TURN RIGHT TO R23, TURN LEFT R21 THEN TURN RIGHT TO TO JOHANNESBURG (ALTERNATIVE) JOZINI TO JOHANNESBURG (ALTERNATIVE) FROM JOZINI TAXI RANK TURN LEFT INTO P522 TURN RIGHT INTO N2 STRAIGHT INTO PONGOLA, PIET RETIEF TURN RIGHT TO R23, TURN LEFT R21 THEN TURN RIGHT TO PONGOLA, PIET RETIEF TURN RIGHT TO R23, TURN LEFT R21 THEN TURN RIGHT TO JOHANNESBURG AND TURN LEFT TO WORLD AND THE PT TO WOR		USING THE SAME ROUTE.		
PASSENGERS USING THE SAME ROUTE. 12.20 (ZPRERGZ93171-30(IN) TO CALTOWILLE FROM JOZNII TAXI RANK TURN LEFT INTO PS22. TURN RIGHT INTO N2 STRAIGHT PASS PORGOLA STRAIGHT PASS PIET RITTEP PASS ERMELO JOIN N17 TURN RIGHT INTO N3 STRAIGHT, TURN LEFT INTO R29 STRAIGHT PASS KLERSDORP THEN TURN RIGHT INTO R29 UP TO CARLTONVILLE AND RETURN WITH PASSENGERS USING THE SAME ROUTE. 12.21 (XPRERGZ78520-JOZNII TO JOHANNESBURG FROM JOZNII TAXI RANK TURN LEFT INTO PS22 TURN RIGHT INTO N2 STRAIGHT INTO PONGOLA, PIET RETIEF TURN RIGHT TO R23. TURN LEFT TO WOORTREKKER TO BENDON RANK, TURN PS22 TURN RIGHT INTO N2 STRAIGHT INTO PONGOLA, PIET RETIEF TURN RIGHT TO R23. TURN LEFT TO NOONTREKKER TO BENOM RANK, TURN LEFT TO R21 DO BOSSBURG TURN RIGHT TO R29. OR FEMELO JOIN N17 STRAIGHT THEN TURN RIGHT INTO N3 STRAIGHT, TURN RIGHT INTO N8 STRAIGHT, TURN RIGHT TO R29. DO BOSSBURG TURN RIGHT TO SET PARK CITY AND RETURN OR TURN TO JOE SLOVO TURN LEFT TO WOOLMARANE TURN LEFT TO R21 DO BOSSBURG TURN RIGHT TO PARK CITY AND RETURN OR TURN TO JOE SLOVO TURN LEFT TO WOOLMARANE TURN LEFT TO WEN SENS AND THEN TURN RIGHT DEVILLERS TO PARK CITY AND RETURN OR TURN TO JOE SLOVO TURN LEFT TO WOOLMARANE TURN LEFT TO WEN SENS AND THEN TURN RIGHT DEVILLERS TO PARK CITY AND RETURN OR TURN TO JOE SLOVO, TURN LEFT TO WOOLMARANE TURN LEFT TO WEN SENS AND THEN TURN RIGHT DEVILLERS TO PARK CITY AND RETURN WITH PASSENGER TO RETURN TO BENDOM TAX TO PARK CITY IN JOHANNESBURG AND SPRINGS IN TAY TURN RIGHT TO R29. TURN LEFT TO WEN SENS AND THE SAME ROUTE. 12.22 KZPRERCZ783416-JOZNIT TO WILLDID TO SEAD TURN LEFT TO TO DE VILLIES TO PARK CITY IN JOHANNESBURG OR TURN LEFT TO SEAD TURN RIGHT DEVILLES TO PARK CITY IN JOHANNESBURG OR TURN LEFT TO WEN SENS AND THE SAME ROUTE. 12.23 KZPRERCZ783316-JOZNIT TO WILLDID TAXI RANK DROP OFF AND RETURN WITH PASSENGERS USING THE SAME ROUTE. 12.24 KZPRERCZ783316-JOZNIT TO WOOLMARN AND THE TIMP LEFT INTO N2 THEN TURN RIGHT INTO NAME ROAD GRAVELL ROAD UP TO NONGOMA TAXI RANK DROP OFF AND RETURN WITH PASSENGERS USING THE SAME ROUTE. 1	12.19	KZPRERC2763122 - JOZINI TO KWANGWANASE		
FROM JOZINI TAXI RANK TURN LEFT INTO P522, TURN RIGHT INTO N2 STRAIGHT PASS PONGOLA STRAIGHT PASS PIET RITIEF PASS ERMELO JOIN N17 TURN RIGHT INTO N3 STRAIGHT, TURN LEFT INTO R29 STRAIGHT PASS KLERSDORP THEN TURN RIGHT INTO R29 UP TO CARLTONVILLE AND RETURN WITH PASSENGERS USING THE SAME ROUTE. 12.21 KZPRERCZ783220 - JOZINI TO JOHANNESBURG FROM JOZINI TAXI RANK TURN LEFT INTO PS22 TURN RIGHT INTO N2 STRAIGHT INTO PONGOLA, PIET RETIEF TURN RIGHT TO R23. TURN LEFT TO WORTREKERE TO BETWALL. TRICHARD, KINROSE DEVON SPRINGS, TURN RIGHT R51, PALL KRUGER HOOFWEG, TURN LEFT TO VOORTREKKER TO BERON IRANK, TURN LEFT TO R10 SOKSBURG TURN RIGHT TO R29. OR ERMELO JOIN N17 STRAIGHT INTO N2 STRAIGHT, TURN RIGHT BY TO MAIN THEN TURN RIGHT INTO N3 STRAIGHT, TURN RIGHT INTO M2. TURN LEFT TO R11 TO R05 SOKSBURG TURN RIGHT DEVILLERS TO PARK CITY AND RETURN DET TOR AND SLOVO TURN LEFT TO WOLMARANE TURN LEFT THAT TURN LEFT TOR THE TURN RIGHT THAT THE NT RIGHT TO M2. TURN LEFT THAT THE NT RIGHT RIGHT TOR PS22 TURN RIGHT INTO PS25 TURN RIGHT STO PARK CITY AND RETURN WITH PASSENGERS. JOZINI TO JOHANNESBURG (ALTERNATIVE) FROM JOZINI TAXI RANK TURN LEFT TIND PS22 TURN RIGHT INTO N2 STRAIGHT INTO PONGOLA, PIET RETIEF TURN RIGHT TO R23. TURN LEFT R21 THEN TURN RIGHT THE TURN RIGHT THE SIPAUL KRUGER HOOFWEG TURN LEFT TO BENONI R29 TURN LEFT TO VOORTREKKER STRAIGHT TO BENONI TAXI RANK TURN TO PIANTATION STREET R87. TURN LEFT HOR RIGHT TO PS25 TURN LEFT TO BENONI R29 TURN LEFT TO WOOLMARINE AND TURN LEFT HARRISSION TO DE VILLIES TO PARK CITY IN JOHANNESBURG AND RETURN WITH PASSENGER USING THE SAME ROUTE. 12.22 KZPRERCZ763269 - JOZINI TO ULUNDI FROM JOZINI TAXI RANK TURN LEFT INTO PS22 TURN LEFT INTO N2 THEN TURN RIGHT INTO R618, TURN RIGHT INTO R66 UP TO NONGOMA TAXI RANK DROP OFF AND RETURN WITH PASSENGERS USING THE SAME ROUTE. 12.23 KZPRERCZ763369 - JOZINI TO NONGOMA FROM JOZINI TAXI RANK TURN LEFT INTO PS22, TURN RIGHT INTO N2 THEN TURN RIGHT INTO NAME ROAD BY TO NAME ROUTE. 12.24 KZPRERCZ763369 - JOZINI TO NAME RANK TURN DEFT INTO				
N17 TURN RIGHT INTO NS STRAIGHT, TURN LEFT INTO R2S STRAIGHT PASS KLERSDORP THEN TURN RIGHT INTO R23 UP TO CARLTONVILLE AND RETURN WITH PASSENGERS USING THE SAME ROUTE. 12.21 12.21 12.21 12.22 12.22 12.22 12.22 12.23 12.24 12.24 12.24 12.24 12.26 12.26 12.26 12.26 12.26 12.26 12.26 12.26 12.27 12.26 12.26 12.26 12.26 12.26 12.26 12.26 12.26 12.27 12.26	12.20	KZPRERC2763171 - JOZINI TO CALTONVILLE		
FROM JOZINI TAXI RANK TURN LEFT INTO PS22 TURN RIGHT INTO PS2 STRAIGHT INTO PONGOLA, PIET RETIEF TURN RIGHT TO R23, TURN LEFT TO MURRAY STREET R29 TO BETHAL, TRICHARD, KINROSS DEVON SPRINGS, TURN RIGHT R51, PAUK REUGER HOOPMEG, TURN LEFT TO TO YOORTREKKER TO BERNONI RANK, TURN LEFT TO R51 TO BOKSSURG TURN RIGHT TO R29, OR ERMELD JOIN NIT STRAIGHT THEN TURN RIGHT INTO NS STRAIGHT, TURN RIGHT INTO M2, TURN LEFT HARRISSON TURN LEFT DEVILLERS TO PARK CITY AND RETURN OR TURN TO JOE SLOVO TURN LEFT TO WOOLMARANE TURN LEFT HARRISSON TURN LEFT DEVILLERS TO PARK CITY AND RETURN WITH PASSENGERS. JOZINI TO JOHANNESBURG (ALTERNATIVE) FROM JOZINI TAXI RANK TURN LEFT INTO PS22 TURN RIGHT INTO N2 STRAIGHT INTO PONGOLA, PIET RETIEF TURN RIGHT TO R23, TURN LEFT R21 THEN TURN RIGHT TITI, TURN LEFT TO MURRAY STREET R29 TO BETHAL, TRICHARD, KINROSS ALENDRA AND SPRINGS N17 TURN RIGHT TO WENT AND RETURN RIGHT TO RESONANT RIGHT TO RESONANT RIGHT TO RESONANT RIGHT TO RESONANT RIGHT ON RIGHT TO WOOLMARNE SURGO OR TURN LEFT TO SISSIN TURN RIGHT DEVILLES TO PARK CITY IN JOHANNESBURG OR TURN LEFT JOE SLOVO, TURN LEFT TO WOOLMARNE RUR DEVELOPED. EXPRENCES AND SOLVE SERVICE AND RESONANT RIGHT SERVICES TO PARK CITY IN JOHANNESBURG OR TURN LEFT JOE SLOVO, TURN LEFT TO WOOLMARNE AND TURN LEFT HARRISSION TO DE VILLIES TO PARK CITY IN JOHANNESBURG AND RETURN WITH PASSENGER USING THE SAME ROUTE. 12.23 KZPRERCZ783269 JOZINI TO ULUNDI FROM JOZINI TAXI RANK TURN LEFT INTO PS22 TURN LEFT INTO N2 THEN TURN RIGHT INTO R618, TURN RIGHT INTO R66 BY TO NONGOMA TAXI RANK DROP OFF AND RETURN WITH PASSENGERS USING THE SAME ROUTE. 12.24 KZPRERCZ783318 - JOZINI TO NONGOMA FROM JOZINI TAXI RANK TURN LEFT INTO PS22, TURN LEFT INTO N2 THEN TURN RIGHT INTO PS50 UP TO HLABISA TAXI RANK DROP OFF AND RETURN WITH PASSENGERS USING THE SAME ROUTE. 12.25 KZPRERCZ783367 - JOZINI TO GOLELA FROM JOZINI TAXI RANK TURN LEFT INTO PS22, TURN RIGHT INTO N2 AND TURN RIGHT INTO NO NAME ROAD AND TURN LEFT INTO PS40 AND RETURN WITH PASSENGERS USING THE SAME ROUTE. 12.26 KZ		N17 TURN RIGHT INTO N3 STRAIGHT, TURN LEFT INTO R29 STRAIGHT PASS KLERSDORP THEN TURN RIGHT INTO R23 UP TO CARLTONVILLE AND		
MURRAY STREET R29 TO BENONI RAIK, TURN LEFT TO PET 10 BOXSBURG TURN RIGHT RS1, PAUL KRUGER HOOFWEG, TURN LEFT TO TO PET 10 BOXSBURG TURN RIGHT TO R29, OR BRIGHT STANGIGHT THEN TURN RIGHT INTO NS STRAIGHT, TURN RIGHT INTO MS. TURN LEFT INTO RISSIK AND THEN TURN RIGHT DEVILLIERS TO PARK CITY AND RETURN OR TURN TO JOE SLOVO TURN LEFT TO WOLMARANE TURN LEFT HARRISSON TURN LEFT DEVILLIERS TO PARK CITY AND RETURN WITH PASSENGERS. JOZINI TO JOHANNESBURG (ALTERNATIVE) FROM JOZINI TAXI RAIK TURN LEFT INTO PS22 TURN RIGHT INTO N2 STRAIGHT INTO PONGOLA, PIET RETIEF TURN RIGHT TO R3. TURN LEFT R21 THEN TURN RIGHT R11, TURN LEFT INTO MURRAY STREET R29 TO BETHAL. TRICHARD, KINROSE ALENDRA AND SPRINGS N17 TURN RIGHT TYPOPLAN R29, TURN RIGHT STRAUL KRUGER HOOFWEG TURN LEFT TO BENONI R29 TURN LEFT TO WOLMARNE AND TURN RIGHT STRAUL RTURE R121 TO MUSTAY STREET R29 TO BENONI R29 TURN LEFT TO WOLMARNE AND TURN LEFT AND STRAIGHT TO BENONI R29 TURN LEFT TO WOLMARNE AND TURN LEFT HOR SIGN TURN RIGHT STRAIGHT TO BENONI R29 TURN LEFT TO WOLMARNE AND TURN LEFT HOR SIGN THE SAME ROUTE. 12.22 KZPERECZ68369 - JOZINI TO ULUNDI FROM JOZINI TAXI RANK TURN LEFT INTO PS22 TURN LEFT INTO N2 THEN TURN RIGHT INTO R618, TURN RIGHT INTO R66 STRAIGHT AND TURN RIGHT RAIK AGAIN IN PRINCESS MAGGGO UP TO ULUNDI TAXI RANK DROP OFF AND RETURN WITH PASSENGERS USING THE SAME ROUTE. 12.24 KZPERECZ68361 - JOZINI TO NONGOMA FROM JOZINI TAXI RANK TURN LEFT INTO PS22, TURN LEFT INTO N2 THEN TURN RIGHT INTO R618, TURN RIGHT INTO R66 UP TO NONGOMA TAXI RANK DROP OFF AND RETURN WITH PASSENGERS USING THE SAME ROUTE. 12.25 KZPERECZ68367 - JOZINI TO HLABISA FROM JOZINI TAXI RANK TURN LEFT INTO PS22, TURN RIGHT INTO N2 THEN TURN RIGHT INTO NAME ROAD GRAVELL ROAD UP TO GOLELA AND RETURN WITH PASSENGERS USING THE SAME ROUTE. 12.26 KZPERECZ68363 - JOZINI TO STANGER FROM JOZINI TAXI RANK TURN LEFT INTO PS22, TURN RIGHT INTO N2 STRAIGHT THEN TURN LEFT INTO NO NAME ROAD AND TURN LEFT INTO STANGER PO' TO	12.21	KZPRERC2763220 - JOZINI TO JOHANNESBURG		
FROM JOZINI TAXI RANK TURN LEFT INTO P522 TURN RIGHT INTO N2 STRAIGHT INTO PONGOLA, PIET RETIEF TURN RIGHT TO R23, TURN LEFT R21 THEN TURN RIGHT R11, TURN LEFT TO MURRAY STREET R29 TO BETHAL, TRICHARD, KINROSE ALENDRA AND SPRINGS N17 TURN RIGHT VYFDELAAN R29, TURN RIGHT R51 PAUL KRUGER HOOFWEG TURN LEFT TO BENONI R29 TURN LEFT TO VOLDARNIGHT TO BENONI TAXI RANK TURN TO PIANTATION STREET M2, TURN LEFT TO RISSIK TURN RIGHT DEVILLIES TO PARK CITY IN JOHANNESBURG OR TURN LEFT JOE SLOVO, TURN LEFT TO WOLDARNE AND TURN LEFT HARRISSION TO DE VILLIES TO PARK CITY IN JOHANNESBURG AND RETURN WITH PASSENGER USING THE SAME ROUTES. 12.22 KZPRERC2763269 - JOZINI TO ULUNDI FROM JOZINI TAXI RANK TURN LEFT INTO P522 TURN LEFT INTO N2 THEN TURN RIGHT INTO R618. TURN RIGHT INTO R66 STRAIGHT AND TURN RIGH AGAIN IN PRINCESS MAGGOGO UP TO ULUNDI TAXI RANK DROP OFF AND RETURN WITH PASSENGERS USING THE SAME ROUTE. 12.23 KZPRERC2763318 - JOZINI TO NONGOMA FROM JOZINI TAXI RANK TURN LEFT INTO P522, TURN LEFT ON N2 THEN TURN RIGHT INTO R618, TURN RIGHT INTO R66 UP TO NONGOMA TAXI RANI ROPO OFF AND RETURN WITH PASSENGERS USING THE SAME ROUTE. 12.24 KZPRERC2763367 - JOZINI TO HLABISA FROM JOZINI TAXI RANK TURN LEFT INTO P522, TURN LEFT INTO N2 THEN TURN RIGHT INTO P450 UP TO HLABISA TAXI RANK DROP OFF AND RETURN WITH PASSENGERS USING THE SAME ROUTE. 12.25 KZPRERC2763416 - JOZINI TO GOLELA FROM JOZINI TAXI RANK TURN LEFT INTO P522, TURN RIGHT INTO N2 AND TURN RIGHT INTO NO NAME ROAD GRAVELL ROAD UP TO GOLELA AND RETURN USING THE SAME ROUTE. 12.26 KZPRERC2763465 - JOZINI TO STANGER FROM JOZINI TAXI RANK TURN LEFT INTO P522, TURN RIGHT INTO N2 STRAIGHT THEN TURN LEFT INTO NO NAME ROAD AND TURN LEFT INTO STANGER UP TO STANGER TAXI RANK AND RETURN WITH PASSENGERS USING THE SAME ROUTE. 12.27 KZPRERC2763465 - JOZINI TO STANGER FROM JOZINI TAXI RANK TURN LEFT INTO P522, TURN RIGHT INTO N2 STRAIGHT THEN TURN LEFT INTO N3 RIGHT INTO 1850 UP TO MABIBI AND RETURN USING THE SAME ROUTE. 12.28 KZPRERC2763663 - JOZINI TO EBUHLEN AND RETURN WITH PAS		MURRAY STREET R29 TO BETHAL, TRICHARD, KINROSE DEVON SPRINGS, TURN RIGHT R51, PAÜL KRUGER HOOFWEG, TURN LEFT TO VOORTREKKER TO BENONI RANK, TURN LEFT TO R21 TO BOKSBURG TURN RIGHT TO R29, OR ERMELO JOIN N17 STRAIGHT THEN TURN RIGHT INTO N3 STRAIGHT, TURN RIGHT INTO M2, TURN LEFT INTO RISSIK AND THEN TURN RIGHT DEVILLIERS TO PARK CITY AND RETURN OR TURN TO JOE		
THEN TURN RIGHT R11, TURN LEFT TO MURRAY STREET R29 TO BETHAL, TRICHARD, KINROSE A LENDRA AND SPRINGS N17 TURN RIGHT VYFOELAN R29, TURN RIGHT RSIPAUL KRUGER HOOPWEGT TURN LEFT TO BENONI R29 TURN LEFT TO YOODRITEKKER STRAIGHT TO BENONI TAXI RANK TURN TO PLANTATION STREET M2, TURN LEFT TO RISSIK TURN RIGHT DEVILLIES TO PARK CITY IN JOHANNESBURG OR TURN LEFT JOE SLOVO, TURN LEFT TO WOLMARNE AND TURN LEFT TO RISSIK TURN RIGHT DEVILLIES TO PARK CITY IN JOHANNESBURG AND RETURN WITH PASSENGER USING THE SAME ROUTE. 12.22 KZPRERC2763269 - JOZINI TO ULUNDI FROM JOZINI TAXI RANK TURN LEFT INTO P522 TURN LEFT INTO N2 THEN TURN RIGHT INTO R618, TURN RIGHT INTO R66 STRAIGHT AND TURN RIGHARD AGAIN IN PRINCESS MAGOGO UP TO ULUNDI TAXI RANK DROP OFF AND RETURN WITH PASSENGERS USING THE SAME ROUTE. 12.23 KZPRERC2763318 - JOZINI TO NONGOMA FROM JOZINI TAXI RANK TURN LEFT INTO P522, TURN LEFT ON N2 THEN TURN RIGHT INTO R618, TURN RIGHT INTO R66 UP TO NONGOMA TAXI RAND POP OFF AND RETURN WITH PASSENGERS USING THE SAME ROUTE. 12.24 KZPRERC2763367 - JOZINI TO HLABISA FROM JOZINI TAXI RANK TURN LEFT INTO P522, TURN LEFT INTO N2 THEN TURN RIGHT INTO P450 UP TO HLABISA TAXI RANK DROP OFF AND RETURN WITH PASSENGERS USING THE SAME ROUTE. 12.25 KZPRERC2763416 - JOZINI TO GOLELA FROM JOZINI TAXI RANK TURN LEFT INTO P522, TURN RIGHT INTO N2 AND TURN RIGHT INTO NO NAME ROAD GRAVELL ROAD UP TO GOLELA AND RETURN USING THE SAME ROUTE. 12.26 KZPRERC2763416 - JOZINI TO STANGER FROM JOZINI TAXI RANK TURN LEFT INTO P522, TURN RIGHT INTO N2 STRAIGHT THEN TURN LEFT INTO NO NAME ROAD AND TURN LEFT INTO STANGER FROM JOZINI TAXI RANK TURN LEFT INTO P522, TURN RIGHT INTO N2 STRAIGHT THEN TURN LEFT INTO NO NAME ROAD AND TURN LEFT INTO STANGER UP TO STANGER TAXI RANK AND RETURN WITH PASSENGERS USING THE SAME ROUTE. 12.26 KZPRERC2763514 - JOZINI TO MABIBI FROM JOZINI TAXI RANK TURN LEFT INTO P522 TURN LEFT INTO N2 THEN TURN LEFT INTO D9, TURN RIGHT INTO 1850 UP TO MABIBI AND RETURN USING THE SAME ROUTE. 12.28 KZPRERC2763514 - JOZINI TO MABIBI FROM JOZ		JOZINI TO JOHANNESBURG (ALTERNATIVE)		
FROM JOZINI TAXI RANK TURN LEFT INTO P522 TURN LEFT INTO N2 THEN TURN RIGHT INTO R618, TURN RIGHT INTO R66 STRAIGHT AND TURN RIGH AGAIN IN PRINCESS MAGOGO UP TO ULUNDI TAXI RANK DROP OFF AND RETURN WITH PASSENGERS USING THE SAME ROUTE. 12.23 KZPRERC2763318 - JOZINI TO NONGOMA FROM JOZINI TAXI RANK TURN LEFT INTO P522, TURN LEFT ON N2 THEN TURN RIGHT INTO R618, TURN RIGHT INTO R66 UP TO NONGOMA TAXI RAND DROP OFF AND RETURN WITH PASSENGERS USING THE SAME ROUTE. 12.24 KZPRERC2763367 - JOZINI TO HLABISA FROM JOZINI TAXI RANK TURN LEFT INTO P522, TURN LEFT INTO N2 THEN TURN RIGHT INTO P450 UP TO HLABISA TAXI RANK DROP OFF AND RETURN WITH PASSENGERS USING THE SAME ROUTE. 12.25 KZPRERC2763416 - JOZINI TO GOLELA FROM JOZINI TAXI RANK TURN LEFT INTO P522, TURN RIGHT INTO N2 AND TURN RIGHT INTO N0 NAME ROAD GRAVELL ROAD UP TO GOLELA AND RETURN USING THE SAME ROUTE. 12.26 KZPRERC2763465 - JOZINI TO STANGER FROM JOZINI TAXI RANK TURN LEFT INTO P522, TURN RIGHT INTO N2 STRAIGHT THEN TURN LEFT INTO N0 NAME ROAD AND TURN LEFT INTO STANGER UP TO STANGER TAXI RANK AND RETURN WITH PASSENGERS USING THE SAME ROUTE. 12.27 KZPRERC2763514 - JOZINI TO MABIBI FROM JOZINI TAXI RANK TURN RIGHT INTO P532, TURN RIGHT INTO P449 AND TURN LEFT INTO D9, TURN RIGHT INTO 1850 UP TO MABIBI AND RETURN USING THE SAME ROUTE. 12.28 KZPRERC2763563 - JOZINI TO EBUHLENI FROM JOZINI TAXI RANK TURN RIGHT INTO P522 TURN LEFT INTO N2 THEN TURN LEFT INTO R618, TURN LEFT INTO D180, TURN RIGHT INTO D240, TURN RIGHT D1812 PICK AND DROP UP TO EBUHLENI AND RETURN USING THE SAME ROUTE. 12.29 KZPRERC2763612 - JOZINI TO MASHAVANE FROM JOZINI TAXI RANK TURN RIGHT INTO P522 GO STRAIGHT UP TO T-JUNCTION THEN TURN LEFT INTO P443, TURN RIGHT INTO P1842 UP TO MASHAVANA PICK AND DROP AND RETURN WITH PASSENGERS USING THE SAME ROUTE.		THEN TURN RIGHT R11, TURN LEFT TO MURRAY STREET R29 TO BETHAL, TRICHARD, KINROSE ALENDRA AND SPRINGS N17 TURN RIGHT VYFDELAAN R29, TURN RIGHT R51PAUL KRUGER HOOFWEG TURN LEFT TO BENONI R29 TURN LEFT TO VOORTREKKER STRAIGHT TO BENONI TAXI RANK TURN TO PIANTATION STREET M2, TURN LEFT TO RISSIK TURN RIGHT DEVILLIES TO PARK CITY IN JOHANNESBURG OR TURN LEFT JOE SLOVO, TURN LEFT TO WOLMARNE AND TURN LEFT HARRISSION TO DE VILLIES TO PARK CITY IN JOHANNESBURG AND RETURN WITH PASSENGERS		
AGAIN IN PRINCESS MAGOGO UP TO ULUNDI TAXI RANK DROP OFF AND RETURN WITH PASSENGERS USING THE SAME ROUTE. 12.23 KZPRERC2763318 - JOZINI TO NONGOMA FROM JOZINI TAXI RANK TURN LEFT INTO P522, TURN LEFT ON N2 THEN TURN RIGHT INTO R618, TURN RIGHT INTO R66 UP TO NONGOMA TAXI RANK DROP OFF AND RETURN WITH PASSENGERS USING THE SAME ROUTE. 12.24 KZPRERC2763367 - JOZINI TO HLABISA FROM JOZINI TAXI RANK TURN LEFT INTO P522, TURN LEFT INTO N2 THEN TURN RIGHT INTO P450 UP TO HLABISA TAXI RANK DROP OFF AND RETURN WITH PASSENGERS USING THE SAME ROUTE. 12.25 KZPRERC2763416 - JOZINI TO GOLELA FROM JOZINI TAXI RANK TURN LEFT INTO P522, TURN RIGHT INTO N2 AND TURN RIGHT INTO NO NAME ROAD GRAVELL ROAD UP TO GOLELA AND RETURN USING THE SAME ROUTE. 12.26 KZPRERC2763465 - JOZINI TO STANGER FROM JOZINI TAXI RANK TURN LEFT INTO P522, TURN RIGHT INTO N2 STRAIGHT THEN TURN LEFT INTO NO NAME ROAD AND TURN LEFT INTO STANGER UP TO STANGER TAXI RANK AND RETURN WITH PASSENGERS USING THE SAME ROUTE. 12.27 KZPRERC2763514 - JOZINI TO MABIBI FROM JOZINI TAXI RANK TURN RIGHT INTO P532, TURN RIGHT INTO P449 AND TURN LEFT INTO D9, TURN RIGHT INTO 1850 UP TO MABIBI AND RETURN USING THE SAME ROUTE. 12.28 KZPRERC2763563 - JOZINI TO EBUHLENI FROM JOZINI TAXI RANK TURN LEFT INTO P522 TURN LEFT INTO N2 THEN TURN LEFT INTO R618, TURN LEFT INTO D180, TURN RIGHT INTO D240, TURN RIGHT D1812 PICK AND DROP UP TO EBUHLENI AND RETURN USING THE SAME ROUTE. 12.29 KZPRERC2763612 - JOZINI TO MASHAVANE FROM JOZINI TAXI RANK TURN RIGHT INTO P522 GO STRAIGHT UP TO T-JUNCTION THEN TURN LEFT INTO P443, TURN RIGHT INTO P1842 UP TO MASHAVANA PICK AND DROP AND RETURN WITH PASSENGERS USING THE SAME ROUTE.	12.22	KZPRERC2763269 - JOZINI TO ULUNDI		
FROM JOZINI TAXI RANK TURN LEFT INTO P522, TURN LEFT ON N2 THEN TURN RIGHT INTO R618, TURN RIGHT INTO R66 UP TO NONGOMA TAXI RANI DROP OFF AND RETURN WITH PASSENGERS USING THE SAME ROUTE. 12.24 KZPRERC2763367 - JOZINI TO HLABISA FROM JOZINI TAXI RANK TURN LEFT INTO P522, TURN LEFT INTO N2 THEN TURN RIGHT INTO P450 UP TO HLABISA TAXI RANK DROP OFF AND RETURN WITH PASSENGERS USING THE SAME ROUTE. 12.25 KZPRERC2763416 - JOZINI TO GOLELA FROM JOZINI TAXI RANK TURN LEFT INTO P522, TURN RIGHT INTO N2 AND TURN RIGHT INTO N0 NAME ROAD GRAVELL ROAD UP TO GOLELA AND RETURN USING THE SAME ROUTE. 12.26 KZPRERC2763465 - JOZINI TO STANGER FROM JOZINI TAXI RANK TURN LEFT INTO P522, TURN RIGHT INTO N2 STRAIGHT THEN TURN LEFT INTO N0 NAME ROAD AND TURN LEFT INTO STANGER UP TO STANGER TAXI RANK AND RETURN WITH PASSENGERS USING THE SAME ROUTE. 12.27 KZPRERC2763514 - JOZINI TO MABIBI FROM JOZINI TAXI RANK TURN RIGHT INTO P532, TURN RIGHT INTO P449 AND TURN LEFT INTO D9, TURN RIGHT INTO 1850 UP TO MABIBI AND RETURN USING THE SAME ROUTE. 12.28 KZPRERC2763563 - JOZINI TO EBUHLENI FROM JOZINI TAXI RANK TURN LEFT INTO P522 TURN LEFT INTO N2 THEN TURN LEFT INTO R618, TURN LEFT INTO D180, TURN RIGHT INTO D240, TURN RIGHT D1812 PICK AND DROP UP TO EBUHLENI AND RETURN USING THE SAME ROUTE. 12.29 KZPRERC2763612 - JOZINI TO MASHAVANE FROM JOZINI TAXI RANK TURN RIGHT INTO P522 GO STRAIGHT UP TO T-JUNCTION THEN TURN LEFT INTO P443, TURN RIGHT INTO P1842 UP TO MASHAVANA PICK AND DROP AND RETURN WITH PASSENGERS USING THE SAME ROUTE.		FROM JOZINI TAXI RANK TURN LEFT INTO P522 TURN LEFT INTO N2 THEN TURN RIGHT INTO R618, TURN RIGHT INTO R66 STRAIGHT AND TURN RIGHT AGAIN IN PRINCESS MAGOGO UP TO ULUNDI TAXI RANK DROP OFF AND RETURN WITH PASSENGERS USING THE SAME ROUTE.		
DROP OFF AND RETURN WITH PASSENGERS USING THE SAME ROUTE. 12.24 KZPRERC2763367 - JOZINI TO HLABISA FROM JOZINI TAXI RANK TURN LEFT INTO P522, TURN LEFT INTO N2 THEN TURN RIGHT INTO P450 UP TO HLABISA TAXI RANK DROP OFF AND RETURN WITH PASSENGERS USING THE SAME ROUTE. 12.25 KZPRERC2763416 - JOZINI TO GOLELA FROM JOZINI TAXI RANK TURN LEFT INTO P522, TURN RIGHT INTO N2 AND TURN RIGHT INTO NO NAME ROAD GRAVELL ROAD UP TO GOLELA AND RETURN USING THE SAME ROUTE. 12.26 KZPRERC2763465 - JOZINI TO STANGER FROM JOZINI TAXI RANK TURN LEFT INTO P522, TURN RIGHT INTO N2 STRAIGHT THEN TURN LEFT INTO NO NAME ROAD AND TURN LEFT INTO STANGER UP TO STANGER TAXI RANK AND RETURN WITH PASSENGERS USING THE SAME ROUTE. 12.27 KZPRERC2763514 - JOZINI TO MABIBI FROM JOZINI TAXI RANK TURN RIGHT INTO P532, TURN RIGHT INTO P449 AND TURN LEFT INTO D9, TURN RIGHT INTO 1850 UP TO MABIBI AND RETURN USING THE SAME ROUTE. 12.28 KZPRERC2763563 - JOZINI TO EBUHLENI FROM JOZINI TAXI RANK TURN LEFT INTO P522 TURN LEFT INTO N2 THEN TURN LEFT INTO R618, TURN LEFT INTO D180, TURN RIGHT INTO D240, TURN RIGHT D1812 PICK AND DROP UP TO EBUHLENI AND RETURN USING THE SAME ROUTE. 12.29 KZPRERC2763612 - JOZINI TO MASHAVANE FROM JOZINI TAXI RANK TURN RIGHT INTO P522 GO STRAIGHT UP TO T-JUNCTION THEN TURN LEFT INTO P443, TURN RIGHT INTO P1842 UP TO MASHAVANA PICK AND DROP AND RETURN WITH PASSENGERS USING THE SAME ROUTE.	12.23	KZPRERC2763318 - JOZINI TO NONGOMA		
FROM JOZINI TAXI RANK TURN LEFT INTO P522, TURN LEFT INTO N2 THEN TURN RIGHT INTO P450 UP TO HLABISA TAXI RANK DROP OFF AND RETURN WITH PASSENGERS USING THE SAME ROUTE. 12.25 KZPRERC2763416 - JOZINI TO GOLELA FROM JOZINI TAXI RANK TURN LEFT INTO P522, TURN RIGHT INTO N2 AND TURN RIGHT INTO NO NAME ROAD GRAVELL ROAD UP TO GOLELA AND RETURN USING THE SAME ROUTE. 12.26 KZPRERC2763465 - JOZINI TO STANGER FROM JOZINI TAXI RANK TURN LEFT INTO P522, TURN RIGHT INTO N2 STRAIGHT THEN TURN LEFT INTO NO NAME ROAD AND TURN LEFT INTO STANGER UP TO STANGER TAXI RANK AND RETURN WITH PASSENGERS USING THE SAME ROUTE. 12.27 KZPRERC2763514 - JOZINI TO MABIBI FROM JOZINI TAXI RANK TURN RIGHT INTO P532, TURN RIGHT INTO P449 AND TURN LEFT INTO D9, TURN RIGHT INTO 1850 UP TO MABIBI AND RETURN USING THE SAME ROUTE. 12.28 KZPRERC2763563 - JOZINI TO EBUHLENI FROM JOZINI TAXI RANK TURN LEFT INTO P522 TURN LEFT INTO N2 THEN TURN LEFT INTO R618, TURN LEFT INTO D180, TURN RIGHT INTO D240, TURN RIGHT D1812 PICK AND DROP UP TO EBUHLENI AND RETURN USING THE SAME ROUTE. 12.29 KZPRERC2763612 - JOZINI TO MASHAVANE FROM JOZINI TAXI RANK TURN RIGHT INTO P522 GO STRAIGHT UP TO T-JUNCTION THEN TURN LEFT INTO P443, TURN RIGHT INTO P1842 UP TO MASHAVANA PICK AND DROP AND RETURN WITH PASSENGERS USING THE SAME ROUTE.		FROM JOZINI TAXI RANK TURN LEFT INTO P522, TURN LEFT ON N2 THEN TURN RIGHT INTO R618, TURN RIGHT INTO R66 UP TO NONGOMA TAXI RANK DROP OFF AND RETURN WITH PASSENGERS USING THE SAME ROUTE.		
RETURN WITH PASSENGERS USING THE SAME ROUTE. 12.25 KZPRERC2763416 - JOZINI TO GOLELA FROM JOZINI TAXI RANK TURN LEFT INTO P522, TURN RIGHT INTO N2 AND TURN RIGHT INTO NO NAME ROAD GRAVELL ROAD UP TO GOLELA AND RETURN USING THE SAME ROUTE. 12.26 KZPRERC2763465 - JOZINI TO STANGER FROM JOZINI TAXI RANK TURN LEFT INTO P522, TURN RIGHT INTO N2 STRAIGHT THEN TURN LEFT INTO NO NAME ROAD AND TURN LEFT INTO STANGER UP TO STANGER TAXI RANK AND RETURN WITH PASSENGERS USING THE SAME ROUTE. 12.27 KZPRERC2763514 - JOZINI TO MABIBI FROM JOZINI TAXI RANK TURN RIGHT INTO P532, TURN RIGHT INTO P449 AND TURN LEFT INTO D9, TURN RIGHT INTO 1850 UP TO MABIBI AND RETURN USING THE SAME ROUTE. 12.28 KZPRERC2763563 - JOZINI TO EBUHLENI FROM JOZINI TAXI RANK TURN LEFT INTO P522 TURN LEFT INTO N2 THEN TURN LEFT INTO R618, TURN LEFT INTO D180, TURN RIGHT INTO D240, TURN RIGHT D1812 PICK AND DROP UP TO EBUHLENI AND RETURN USING THE SAME ROUTE. 12.29 KZPRERC2763612 - JOZINI TO MASHAVANE FROM JOZINI TAXI RANK TURN RIGHT INTO P522 GO STRAIGHT UP TO T-JUNCTION THEN TURN LEFT INTO P443, TURN RIGHT INTO P1842 UP TO MASHAVANA PICK AND DROP AND RETURN WITH PASSENGERS USING THE SAME ROUTE.	12.24	KZPRERC2763367 - JOZINI TO HLABISA		
FROM JOZINI TAXI RANK TURN LEFT INTO P522, TURN RIGHT INTO N2 AND TURN RIGHT INTO NO NAME ROAD GRAVELL ROAD UP TO GOLELA AND RETURN USING THE SAME ROUTE. 12.26 KZPRERC2763465 - JOZINI TO STANGER FROM JOZINI TAXI RANK TURN LEFT INTO P522, TURN RIGHT INTO N2 STRAIGHT THEN TURN LEFT INTO NO NAME ROAD AND TURN LEFT INTO STANGER UP TO STANGER TAXI RANK AND RETURN WITH PASSENGERS USING THE SAME ROUTE. 12.27 KZPRERC2763514 - JOZINI TO MABIBI FROM JOZINI TAXI RANK TURN RIGHT INTO P532, TURN RIGHT INTO P449 AND TURN LEFT INTO D9, TURN RIGHT INTO 1850 UP TO MABIBI AND RETURN USING THE SAME ROUTE. 12.28 KZPRERC2763563 - JOZINI TO EBUHLENI FROM JOZINI TAXI RANK TURN LEFT INTO P522 TURN LEFT INTO N2 THEN TURN LEFT INTO R618, TURN LEFT INTO D180, TURN RIGHT INTO D240, TURN RIGHT D1812 PICK AND DROP UP TO EBUHLENI AND RETURN USING THE SAME ROUTE. 12.29 KZPRERC2763612 - JOZINI TO MASHAVANE FROM JOZINI TAXI RANK TURN RIGHT INTO P522 GO STRAIGHT UP TO T-JUNCTION THEN TURN LEFT INTO P443, TURN RIGHT INTO P1842 UP TO MASHAVANA PICK AND DROP AND RETURN WITH PASSENGERS USING THE SAME ROUTE.				
RETURN USING THE SAME ROUTE. 12.26 KZPRERC2763465 - JOZINI TO STANGER FROM JOZINI TAXI RANK TURN LEFT INTO P522, TURN RIGHT INTO N2 STRAIGHT THEN TURN LEFT INTO NO NAME ROAD AND TURN LEFT INTO STANGER UP TO STANGER TAXI RANK AND RETURN WITH PASSENGERS USING THE SAME ROUTE. 12.27 KZPRERC2763514 - JOZINI TO MABIBI FROM JOZINI TAXI RANK TURN RIGHT INTO P532, TURN RIGHT INTO P449 AND TURN LEFT INTO D9, TURN RIGHT INTO 1850 UP TO MABIBI AND RETURN USING THE SAME ROUTE. 12.28 KZPRERC2763563 - JOZINI TO EBUHLENI FROM JOZINI TAXI RANK TURN LEFT INTO P522 TURN LEFT INTO N2 THEN TURN LEFT INTO R618, TURN LEFT INTO D180, TURN RIGHT INTO D240, TURN RIGHT D1812 PICK AND DROP UP TO EBUHLENI AND RETURN USING THE SAME ROUTE. 12.29 KZPRERC2763612 - JOZINI TO MASHAVANE FROM JOZINI TAXI RANK TURN RIGHT INTO P522 GO STRAIGHT UP TO T-JUNCTION THEN TURN LEFT INTO P443, TURN RIGHT INTO P1842 UP TO MASHAVANA PICK AND DROP AND RETURN WITH PASSENGERS USING THE SAME ROUTE.	12.25	KZPRERC2763416 - JOZINI TO GOLELA		
FROM JOZINI TAXI RANK TURN LEFT INTO P522, TURN RIGHT INTO N2 STRAIGHT THEN TURN LEFT INTO NO NAME ROAD AND TURN LEFT INTO STANGER UP TO STANGER TAXI RANK AND RETURN WITH PASSENGERS USING THE SAME ROUTE. 12.27 KZPRERC2763514 - JOZINI TO MABIBI FROM JOZINI TAXI RANK TURN RIGHT INTO P532, TURN RIGHT INTO P449 AND TURN LEFT INTO D9, TURN RIGHT INTO 1850 UP TO MABIBI AND RETURN USING THE SAME ROUTE. 12.28 KZPRERC2763563 - JOZINI TO EBUHLENI FROM JOZINI TAXI RANK TURN LEFT INTO P522 TURN LEFT INTO N2 THEN TURN LEFT INTO R618, TURN LEFT INTO D180, TURN RIGHT INTO D240, TURN RIGHT D1812 PICK AND DROP UP TO EBUHLENI AND RETURN USING THE SAME ROUTE. 12.29 KZPRERC2763612 - JOZINI TO MASHAVANE FROM JOZINI TAXI RANK TURN RIGHT INTO P522 GO STRAIGHT UP TO T-JUNCTION THEN TURN LEFT INTO P443, TURN RIGHT INTO P1842 UP TO MASHAVANA PICK AND DROP AND RETURN WITH PASSENGERS USING THE SAME ROUTE.				
STANGER UP TO STANGER TAXI RANK AND RETURN WITH PASSENGERS USING THE SAME ROUTE. 12.27 KZPRERC2763514 - JOZINI TO MABIBI FROM JOZINI TAXI RANK TURN RIGHT INTO P532, TURN RIGHT INTO P449 AND TURN LEFT INTO D9, TURN RIGHT INTO 1850 UP TO MABIBI AND RETURN USING THE SAME ROUTE. 12.28 KZPRERC2763563 - JOZINI TO EBUHLENI FROM JOZINI TAXI RANK TURN LEFT INTO P522 TURN LEFT INTO N2 THEN TURN LEFT INTO R618, TURN LEFT INTO D180, TURN RIGHT INTO D240, TURN RIGHT D1812 PICK AND DROP UP TO EBUHLENI AND RETURN USING THE SAME ROUTE. 12.29 KZPRERC2763612 - JOZINI TO MASHAVANE FROM JOZINI TAXI RANK TURN RIGHT INTO P522 GO STRAIGHT UP TO T-JUNCTION THEN TURN LEFT INTO P443, TURN RIGHT INTO P1842 UP TO MASHAVANA PICK AND DROP AND RETURN WITH PASSENGERS USING THE SAME ROUTE.	12.26	KZPRERC2763465 - JOZINI TO STANGER		
FROM JOZINI TAXI RANK TURN RIGHT INTO P532, TURN RIGHT INTO P449 AND TURN LEFT INTO D9, TURN RIGHT INTO 1850 UP TO MABIBI AND RETURN USING THE SAME ROUTE. 12.28 KZPRERC2763563 - JOZINI TO EBUHLENI FROM JOZINI TAXI RANK TURN LEFT INTO P522 TURN LEFT INTO N2 THEN TURN LEFT INTO R618, TURN LEFT INTO D180, TURN RIGHT INTO D240, TURN RIGHT D1812 PICK AND DROP UP TO EBUHLENI AND RETURN USING THE SAME ROUTE. 12.29 KZPRERC2763612 - JOZINI TO MASHAVANE FROM JOZINI TAXI RANK TURN RIGHT INTO P522 GO STRAIGHT UP TO T-JUNCTION THEN TURN LEFT INTO P443, TURN RIGHT INTO P1842 UP TO MASHAVANA PICK AND DROP AND RETURN WITH PASSENGERS USING THE SAME ROUTE.				
RETURN USING THE SAME ROUTE. 12.28 KZPRERC2763563 - JOZINI TO EBUHLENI FROM JOZINI TAXI RANK TURN LEFT INTO P522 TURN LEFT INTO N2 THEN TURN LEFT INTO R618, TURN LEFT INTO D180, TURN RIGHT INTO D240, TURN RIGHT D1812 PICK AND DROP UP TO EBUHLENI AND RETURN USING THE SAME ROUTE. 12.29 KZPRERC2763612 - JOZINI TO MASHAVANE FROM JOZINI TAXI RANK TURN RIGHT INTO P522 GO STRAIGHT UP TO T-JUNCTION THEN TURN LEFT INTO P443, TURN RIGHT INTO P1842 UP TO MASHAVANA PICK AND DROP AND RETURN WITH PASSENGERS USING THE SAME ROUTE.	12.27	KZPRERC2763514 - JOZINI TO MABIBI		
12.28 KZPRERC2763563 - JOZINI TO EBUHLENI FROM JOZINI TAXI RANK TURN LEFT INTO P522 TURN LEFT INTO N2 THEN TURN LEFT INTO R618, TURN LEFT INTO D180, TURN RIGHT INTO D240, TURN RIGHT D1812 PICK AND DROP UP TO EBUHLENI AND RETURN USING THE SAME ROUTE. 12.29 KZPRERC2763612 - JOZINI TO MASHAVANE FROM JOZINI TAXI RANK TURN RIGHT INTO P522 GO STRAIGHT UP TO T-JUNCTION THEN TURN LEFT INTO P443, TURN RIGHT INTO P1842 UP TO MASHAVANA PICK AND DROP AND RETURN WITH PASSENGERS USING THE SAME ROUTE.				
TURN RIGHT D1812 PICK AND DROP UP TO EBUHLENI AND RETURN USING THE SAME ROUTE. 12.29 KZPRERC2763612 - JOZINI TO MASHAVANE FROM JOZINI TAXI RANK TURN RIGHT INTO P522 GO STRAIGHT UP TO T-JUNCTION THEN TURN LEFT INTO P443, TURN RIGHT INTO P1842 UP TO MASHAVANA PICK AND DROP AND RETURN WITH PASSENGERS USING THE SAME ROUTE.	12.28			
FROM JOZINI TAXI RANK TURN RIGHT INTO P522 GO STRAIGHT UP TO T-JUNCTION THEN TURN LEFT INTO P443, TURN RIGHT INTO P1842 UP TO MASHAVANA PICK AND DROP AND RETURN WITH PASSENGERS USING THE SAME ROUTE.				
MASHAVANA PICK AND DROP AND RETURN WITH PASSENGERS USING THE SAME ROUTE.	12.29	KZPRERC2763612 - JOZINI TO MASHAVANE		
12.30 KZPRERC2763661 - JOZINI TO MANGQUNGUBEZANA				
	12.30	KZPRERC2763661 - JOZINI TO MANGQUNGUBEZANA		
FROM JOZINI TAXI RANK TURN LEFT INTO P522, TURN LEFT INTO N2 THEN TURN LEFT INTO KING FISH, TURN RIGHT INTO P2/8 AND THEN TURN LEFT INTO D1887 UP TO MANGQUNGUBEZANA PICK AND DROP AND RETURN USING THE SAME ROUTE WITH PASSENGERS.		FROM JOZINI TAXI RANK TURN LEFT INTO P522, TURN LEFT INTO N2 THEN TURN LEFT INTO KING FISH, TURN RIGHT INTO P2/8 AND THEN TURN LEFT INTO D1887 UP TO MANGQUNGUBEZANA PICK AND DROP AND RETURN USING THE SAME ROUTE WITH PASSENGERS.		
12.31 KZPRERC2763710 - JOZINI TO BIVA KLEBE	12.31	KZPRERC2763710 - JOZINI TO BIVA KLEBE		
FROM JOZINI TAXI RANK TURN RIGHT INTO P522, TURN RIGHT INTO P449 THEN TURN LEFT INTO D9, TURN RIGHT INTO D21 AND GO STRAIGHT UP TO BIZA PICK AND DROP AND RETURN USING THE SAME ROUTE.		FROM JOZINI TAXI RANK TURN RIGHT INTO P522, TURN RIGHT INTO P449 THEN TURN LEFT INTO D9, TURN RIGHT INTO D21 AND GO STRAIGHT UP TO BIZA PICK AND DROP AND RETURN USING THE SAME ROUTE.		
12.32 KZPRERC2763759 - JOZINI TO MANABA	12.32	KZPRERC2763759 - JOZINI TO MANABA		
		FROM JOZINI TAXI RANK TURN RIGHT INTO P522 TURN RIGHT INTO P449 THEN TURN LEFT INTO D9, TURN RIGHT INTO D1850 TURN RIGHT INTO D1882 UP TO MANABA PICK AND DROP AND RETURN USING THE SAME ROUTE AND RETURN WITH PASSENGERS.		



12.33	KZPRERC2763808 - JOZINI TO MKHONJENI	
	FROM JOZINI TAXI RANK TURN RIGHT INTO P522, TURN RIGHT INTO P449 THEN TURN LEFT INTO D9 STRAIGHT UP TO MKHONJANENI PICK AND DROP AND RETURN BACK WITH PASSENGERS.	
12.34	KZPRERC2763857 - JOZINI TO GERMISTON	
	FROM JOZINI TAXI RANK TURN LEFT INTO P522 TURN RIGHT INTO N2 PASS PONGOLA, PIET RETIEF, ERMELO JOIN N17 TURN RIGHT INTO R29 PASS BETHAL TRICHARD, KINROSS, LEANDRA JOIN R51 PAUL KRUGER HOUFWEG, TURN LEFT INTO R21 VOORTREKKER PASS BENONI TURN LEFT INTO R21 UP TO GERMISTONE TAXI RANK AND RETURN USING THE SAME ROUTE WITH PASSENGERS.	
12.35	KZPRERC2763906 - JOZINI TO NQUTSHINI	
	FROM JOZINI TAXI RANK TURN LEFT INTO P522, TURN RIGHT INTO N2 TURN LEFT INTO ZULUNYANA THEN LEFT INTO R22, TURN RIGHT INTO D675 UP TO NQUTSHINI PICK AND DROP AND RETURN USING THE SAME ROUTE.	
12.36	KZPRERC2763955 - JOZINI TO VRYHEID	
	FROM JOZINI TAXI RANK TURN LEFT INTO P522, TURN RIGHT INTO N2, TURN LEFT INTO R69, TURN LEFT INTO R66 THEN TURN RIGHT AT TOTAL GARAGE UP TO VRYHEID TAXI RANK DROP OFF AND RETURN BACK WITH PASSENGERS USING THE SAME ROUTE.	
12.37	KZPRERC2764004 - JOZINI TO DURBAN	
	FROM JOZINI TAXI RANK TURN LEFT INTO P522, TURN LEFT INTO N2 PASS MKHUZE, HLUHLUWE, MTUBATUBA, RICHARDS BAY TURN RIGHT TO EMPANGENI, MTHUNZINI, GINGINDLOVU, STANGER, UMHLALI, SHAKASKRAAL, TONGAAT, VERULAM, MOUNT EDGECOMBE, AVOCA TO DURBAN AND RETURN WITH PASSENGERS USING THE SAME ROUTE.	
12.38	KZPRERC2764053 - JOZINI TO KLERKDORP	
	FROM JOZINI TAXI RANK TURN LEFT INTO P522, TURN RIGHT INTO N2 STRAIGHT TO PONGOLA, PIET RETIEF, ERMELO TURN RIGHT TO R23, TURN LEFT TO R21, TURN RIGHT TO R11, TURN LEFT TO MURRAY STREET, R29 TO BETHAL TURN LEFT TO R29 TRIOCHARD, KINROSE ALEXANDRA TURN LEFT TO R50, TURN RIGHT TO N17, TURN LEFT N3 TURN LEFT TO N12, TURN LEFT TO UNDERSON DROP OFF AND RETURN WITH PASSENGERS USING THE SAME ROUTE.	
12.39	KZPRERC2764102 - JOZINI TO WELKOM	
	FROM JOZINI TAXI RANK TURN LEFT INTO P522 TURN RIGHT INTO N2 STRAIGHT INTO PONGOLA, PIET RETIEF TURN RIGHT TO R23, TURN LEFT R21 THEN TURN RIGHT R11, TURN LEFT TO MURRAY STREET R29 TO BETHAL, TRICHARD, KINROSS, ALENDRA, DEVON, SPRING N17 TURN LEFT TO N3 THEN TURN LEFT TO N12 CALTONVILLE, POTCHEFSTROOM TO WELKOM TAXI RANK DROP OFF AND RETURN WITH PASSENGERS USING THE SAME ROUTE.	
12.40	KZPRERC2764151 - JOZINI TO NDONSA	
	FROM JOZINI TAXI RANK TURN RIGHT INTO P522 TURN RIGHT TO P449 PICK AND DROP AND RETURN USING THE SAME ROUTE PICK AND DROP.	
12.41	KZPRERC2764200 - JOZINI TO MABUYAKHULU	
	FROM JOZINI TAXI RANK TURN RIGHT INTO P522 TURN LEFT TO P443 TO MABUYAKHULU PICK AND DROP AND RETURN ON THE SAME ROUTE.	
12.42		
	FROM JOZINI TAXI RANK TURN RIGHT INTO P522, TURN LEFT INTO P443 STRAIGHT UP TO BHAMBANANA TURN RIGHT TO D1842 PICK AND DROP AND RETURN ON THE SAME ROUTE.	
12.43	KZPRERC2764298 - JOZINI TO EMANYISENI	
	FROM JOZINI TAXI RANK TURN RIGHT INTO P522 TURN LEFT INTO P443 TO D1841 MANYISENI CLINIC AND RETURN WITH THE SAME ROUTE PICK AND DROP.	
12.44	KZPRERC2764347 - JOZINI TO BHAMBANANI	
	FROM JOZINI TAXI RANK TURN RIGHT INTO P522 STRAIGHT TURN LEFT INTO P443 BHAMBANANI THEN RIGHT INTO D2375 UP TO BHAMBANANI PICK AND DROP AND RETURN WITH PASSENGERS USING THE SAME ROUTE.	
12.45	KZPRERC2764396 - JOZINI TO JOZINI MALL	
	FROM JOZINI TAXI RANK TURN RIGHT INTO P522 THEN TURN RIGHT ON THE T-JUNCTION STRAIGHT UP TO JOZINI MALL TAXI RANK PICK AND DROP AND RETURN USING THE SAME ROUTE.	
12.46	KZPRERC2764445 - JOZINI TO MBOZA	
	FROM JOZINI TAXI RANK TURN RIGHT INTO P522 TURN RIGHT INTO JOZINI MALL ROAD PASS MALL, TURN LEFT INTO P1834 STRAIGHT PASS MJINDI FARM GO STRAIGHT UP TO MBOZA PICK AND DROP AND RETURN USING THE SAME ROUTE.	
12.47	KZPRERC2764494 - JOZINI TO MSIYANE	
	FROM JOZINI TAXI RANK TURN RIGHT INTO P522 STRAIGHT THEN TURN LEFT INTO D850 UP TO MSIYANE PICK AND DROP AND RETURN WITH PASSENGERS USING THE SAME ROUTE.	



LGKZNG34-2019-NOV REGION: ALL

1)	Application Number: APP0118447	2)	Gazette Number: LGKZNG34-2019-NOV
·	• •	•	
3)	Applicant: BP GUMEDE ID NO. 4012125683087	4)	Applicant Address: PO BOX 258
	Association: MASIBAMBISANE TAXI OWNERS ASSOCIATION		JOZINI
			KWAZULU-NATAL 3969
5)	Existing Licence Holder: NOT APPLICABLE	6)	Existing Licence Holder Address:
٥,	ID NO. NOT APPLICABLE	٥,	NOT APPLICABLE
7)	Type of application: NEW OPERATING LICENCE	8)	Operating Licence Number: NOTAVAILABLE
9)	Vehicle Type: MINIBUS	10)	1 X 15 (SEATED) + 0 (STANDING)
11)	Region: UMKHANYAKUDE	,	
12.1	KZPRERC2762240 - JOZINI TO MBAZWANA		
	FROM JOZINI TAXI RANK TO MBAZWANA TURN RIGHT INTO P444, TURN I	RIGHT INTO	P444 TO MRAZWANA AND RETURN, PICK AND DROP USING THE
	SAME ROUTE.	iliaili livio	TI THE TO MIDAZWANA AND TIETOTIN, FIOR AND BRIOT COING THE
12.2	KZPRERC2762289 - JOZINI TO MSELENI		
	FROM JOZINI TAXI RANK TO MSELENI TURN RIGHT INTO P444 TO MSELE ROUTE.	ENI D1885 P	ICK AND DROP AND RETURN, PICK AND DROP USING THE SAME
12.3	KZPRERC2762338 - JOZINI TO KWAJOBE		
	FROM JOZINI TAXI RANK TO KWAJOBE TURN RIGHT INTO P444 TURN RIG OFF USING THE SAME ROUTE.	GHT INTO D	820 TO KWAJOBE PICK AND DROP AND RETURN BACK AND DROP
12.4	KZPRERC2762387 - JOZINI TO GUJINI		
	FROM JOZINI TAXI RANK TO GUJINI TURN RIGHT INTO A1138 GUJINI PIC	K AND DRO	P AND RETURN USING THE SAME ROUTE.
12.5	KZPRERC2762436 - JOZINI TO MHLEKAZI		
	FROM JOZINI TAXI RANK TO MHLEKAZI MKUZE P-2-8 TURN LEFT INTO D1	1887 TO MH	LEKAZI AND RETURN ON THE SAME ROUTE PICK AND DROP.
12.6	KZPRERC2762485 - JOZINI TO VELAKUKHANYA		
	FROM JOZINI TAXI RANK TO VELAKUKHANYA MKUZE N2 TURN LEFT INTO		
12.7	TURN RIGHT INTO A1153 TO VELAKUKHANYA AND RETURN PICK AND DE KZPRERC2762534 - JOZINI TO TSHANENI	ROP ON THE	E SAME ROUTE.
12.7			
	FROM JOZINI TAXI RANK TO TSHANENI P2-8 TURN RIGHT INTO P236 TUR SAME ROUTE.	RN LEFT INT	O D1823 TO MAVELA PICK AND DROP AND RETURN USING THE
12.8	KZPRERC2762583 - JOZINI TO MAVELA		
	FROM JOZINI TAXI RANK TO MAVELA STORE P2-8 TURN RIGHT INTO P23 DROP ON THE SAME ROUTE.	6 TURN LEF	T INTO K1823 TO MAVELA PICK AND DROP AND RETURN PICK AND
12.9	KZPRERC2762632 - JOZINI TO PONGOLA		
	FROM JOZINI TAXI RANK TO PONGOLA TURN LEFT FROM TAXI RANK STI RETURN USING THE SAME ROUTE.	RAIGHT ANI	TURN RIGHT INTO N2 TO PONGOLA TOWN PICK AND DROP AND
12.10	KZPRERC2762681 - JOZINI TO KWASIKHEMELELE		
	FROM JOZINI TAXI RANK TO KWASIKHEMELELE JOZINI N2 TURN RIGHT F KWASIKHEMELELE PICK AND DROP AND RETURN USING THE SAME ROL		RIGHT INTO P449 LEFT D9 TURN D1834 AND GO STRAIGHT TO
12.11	KZPRERC2762730 - JOZINI TO EKUHLEHLENI		
	FROM JOZINI TAXI RANK TO EKUHLEHLENI JOZINI N2 TURN RIGHT P522 CLINIC PICK AND DROP AND RETURN USING THE SAME ROUTE.	BHAMBANA	NA TURN LEFT P443 TO D1841 TURN LEFT TO D1911 EKUHLEHLENI
12.12	KZPRERC2762779 - JOZINI TO MANYISENI		
	FROM JOZINI TAXI RANK TO MANYISENI CLINIC JOZINI N2 TURN RIGHT A AND DROP AND RETURN USING THE SAME ROUTE.	AT BHAMBAI	NANA TURN LEFT INTO P443 TO D1841 TO MANYISENI CLINIC PICK
12.13	KZPRERC2762828 - JOZINI TO INGWAVUMA		
	FROM JOZINI TAXI RANK TO INGWAVUMA JOZINI N2 TURN RIGHT INTO P AND RETURN USING THE SAME ROUTE.	522 BHAMB	ANANA TURN LEFT INTO P443 TO INGWAVUMA PICK AND DROP
	JOZINI TO INGWAVUMA (ALTERNATIVE)		
	FROM JOZINI TAXI RANK TURN RIGHT INTO P522 TURN RIGHT INTO P522 DROP AND RETURN USING THE SAME ROUTE.	2 TURN LEF	T INTO D850 TURN LEFT INTO D1837 TO INGWAVUMA PICK AND
12.14	KZPRERC2762877 - JOZINI TO NDUMO		
	FROM JOZINI TAXI RANK TURN RIGHT INTO P522 BHAMBANANA TURN RI RETURN WITH PASSENGERS ON THE SAME ROUTE.	IGHT INTO F	P443 TURN LEFT INTO P435 UP TO NDUMO PICK AND DROP AND
12.15	KZPRERC2762926 - JOZINI TO HLUHLUWE		
	FROM JOZINI TAXI RANK TURN LEFT SRAIGHT WITH JOZINI ROAD AND O	N N2 TURN	LEFT STRAIGHT TO HLUHLUWE TAXI RANK AND RETURN WITH
	PASSENGERS USING THE SAME ROUTE.		



GAZETTE LGKZNG34-2019-NOV

REGION: ALL

12.16	KZPRERC2762975 - JOZINI TO MTUBATUBA			
12.10	FROM JOZINI TO MTUBATUBA TAXI RANK USING EAGLE TURN LEFT ON N2 TURN LEFT INTO R102 TO MTUBATUBA AND RETURN WITH PASSENGER			
	USING THE SAME ROUTE.			
12.17	KZPRERC2763024 - JOZINI TO EMPANGENI			
	FROM JOZINI TAXI RANK TURN LEFT INTO P522 TURN LEFT INTO N2 STRAIGHT PASS HLUHLUWE, MTUBATUBA STRAIGHT THEN TURN RIGHT INTO P475 STRAIGHT AND TURN LEFT INTO MAIN ROAD THEN TURN RIGHT INTO TANNER ROAD UP TO B-RANK TAXI RANK AND RETURN WITH PASSENGERS USING THE SAME ROUTE.			
12.18	KZPRERC2763073 - JOZINI TO MKHUZE			
	FROM JOZINI TAXI RANK LEFT INTO N2 TAKE LEFT INTO KINGFISH LEFT INTO KLEBE UP TO MKHUZE TAXI RANK AND RETURN WITH PASSENGERS USING THE SAME ROUTE.			
12.19	KZPRERC2763122 - JOZINI TO KWANGWANASE			
	FROM JOZINI TAXI RANK TURN RIGHT INTO P522 IN T-JUCTION TURN RIGHT INTO P443 STRAIGHT TO KWANGWANASE TAXI RANK AND RETURN WITH PASSENGERS USING THE SAME ROUTE.			
12.20	KZPRERC2763171 - JOZINI TO CALTONVILLE			
	FROM JOZINI TAXI RANK TURN LEFT INTO P522, TURN RIGHT INTO N2 STRAIGHT PASS PONGOLA STRAIGHT PASS PIET RITIEF PASS ERMELO JOIN N17 TURN RIGHT INTO N3 STRAIGHT, TURN LEFT INTO R29 STRAIGHT PASS KLERSDORP THEN TURN RIGHT INTO R23 UP TO CARLTONVILLE AND RETURN WITH PASSENGERS USING THE SAME ROUTE.			
12.21	KZPRERC2763220 - JOZINI TO JOHANNESBURG			
	FROM JOZINI TAXI RANK TURN LEFT INTO P522 TURN RIGHT INTO N2 STRAIGHT INTO PONGOLA, PIET RETIEF TURN RIGHT TO R23, TURN LEFT TO MURRAY STREET R29 TO BETHAL, TRICHARD, KINROSE DEVON SPRINGS, TURN RIGHT R51, PAUL KRUGER HOOFWEG, TURN LEFT TO VOORTREKKER TO BENONI RANK, TURN LEFT TO R21 TO BOKSBURG TURN RIGHT TO R29, OR ERMELO JOIN N17 STRAIGHT THEN TURN RIGHT INTO N3 STRAIGHT, TURN RIGHT INTO M2, TURN LEFT INTO RISSIK AND THEN TURN RIGHT DEVILLIERS TO PARK CITY AND RETURN OR TURN TO JOE SLOVO TURN LEFT TO WOLMARANE TURN LEFT HARRISSON TURN LEFT DEVILLIERS TO PARK CITY AND RETURN WITH PASSENGERS.			
	JOZINI TO JOHANNESBURG (ALTERNATIVE)			
	FROM JOZINI TAXI RANK TURN LEFT INTO P522 TURN RIGHT INTO N2 STRAIGHT INTO PONGOLA, PIET RETIEF TURN RIGHT TO R23, TURN LEFT R21 THEN TURN RIGHT R11, TURN LEFT TO MURRAY STREET R29 TO BETHAL, TRICHARD, KINROSE ALENDRA AND SPRINGS N17 TURN RIGHT VYFDELAAN R29, TURN RIGHT R51 PAUL KRUGER HOOFWEG TURN LEFT TO BENONI R29 TURN LEFT TO VOORTREKKER STRAIGHT TO BENONI TAXI RANK TURN TO PIANTATION STREET M2, TURN LEFT TO RISSIK TURN RIGHT DEVILLIES TO PARK CITY IN JOHANNESBURG OR TURN LEFT JOE SLOVO, TURN LEFT TO WOLMARNE AND TURN LEFT HARRISSION TO DE VILLIES TO PARK CITY IN JOHANNESBURG AND RETURN WITH PASSENGERS USING THE SAME ROUTES.			
12.22	KZPRERC2763269 - JOZINI TO ULUNDI			
	FROM JOZINI TAXI RANK TURN LEFT INTO P522 TURN LEFT INTO N2 THEN TURN RIGHT INTO R618, TURN RIGHT INTO R66 STRAIGHT AND TURN RIGHT AGAIN IN PRINCESS MAGOGO UP TO ULUNDI TAXI RANK DROP OFF AND RETURN WITH PASSENGERS USING THE SAME ROUTE.			
12.23	KZPRERC2763318 - JOZINI TO NONGOMA			
	FROM JOZINI TAXI RANK TURN LEFT INTO P522, TURN LEFT ON N2 THEN TURN RIGHT INTO R618, TURN RIGHT INTO R66 UP TO NONGOMA TAXI RANK DROP OFF AND RETURN WITH PASSENGERS USING THE SAME ROUTE.			
12.24	KZPRERC2763367 - JOZINI TO HLABISA			
	FROM JOZINI TAXI RANK TURN LEFT INTO P522, TURN LEFT INTO N2 THEN TURN RIGHT INTO P450 UP TO HLABISA TAXI RANK DROP OFF AND RETURN WITH PASSENGERS USING THE SAME ROUTE.			
12.25	KZPRERC2763416 - JOZINI TO GOLELA			
	FROM JOZINI TAXI RANK TURN LEFT INTO P522, TURN RIGHT INTO N2 AND TURN RIGHT INTO NO NAME ROAD GRAVELL ROAD UP TO GOLELA AND RETURN USING THE SAME ROUTE.			
12.26	KZPRERC2763465 - JOZINI TO STANGER			
	FROM JOZINI TAXI RANK TURN LEFT INTO P522, TURN RIGHT INTO N2 STRAIGHT THEN TURN LEFT INTO NO NAME ROAD AND TURN LEFT INTO			
12.27	STANGER UP TO STANGER TAXI RANK AND RETURN WITH PASSENGERS USING THE SAME ROUTE. KZPRERC2763514 - JOZINI TO MABIBI			
	FROM JOZINI TAXI RANK TURN RIGHT INTO P532, TURN RIGHT INTO P449 AND TURN LEFT INTO D9, TURN RIGHT INTO 1850 UP TO MABIBI AND			
10.00	RETURN USING THE SAME ROUTE.			
12.28	KZPRERC2763563 - JOZINI TO EBUHLENI			
	FROM JOZINI TAXI RANK TURN LEFT INTO P522 TURN LEFT INTO N2 THEN TURN LEFT INTO R618, TURN LEFT INTO D180, TURN RIGHT INTO D240, TURN RIGHT D1812 PICK AND DROP UP TO EBUHLENI AND RETURN USING THE SAME ROUTE.			
12.29	KZPRERC2763612 - JOZINI TO MASHAVANE			
	FROM JOZINI TAXI RANK TURN RIGHT INTO P522 GO STRAIGHT UP TO T-JUNCTION THEN TURN LEFT INTO P443, TURN RIGHT INTO P1842 UP TO MASHAVANA PICK AND DROP AND RETURN WITH PASSENGERS USING THE SAME ROUTE.			
12.30	KZPRERC2763661 - JOZINI TO MANGQUNGUBEZANA			
	FROM JOZINI TAXI RANK TURN LEFT INTO P522, TURN LEFT INTO N2 THEN TURN LEFT INTO KING FISH, TURN RIGHT INTO P2/8 AND THEN TURN LEFT INTO D1887 UP TO MANGQUNGUBEZANA PICK AND DROP AND RETURN USING THE SAME ROUTE WITH PASSENGERS.			
12.31	KZPRERC2763710 - JOZINI TO BIVA KLEBE			
	FROM JOZINI TAXI RANK TURN RIGHT INTO P522, TURN RIGHT INTO P449 THEN TURN LEFT INTO D9, TURN RIGHT INTO D21 AND GO STRAIGHT UP TO BIZA PICK AND DROP AND RETURN USING THE SAME ROUTE.			
12.32	KZPRERC2763759 - JOZINI TO MANABA			
	FROM JOZINI TAXI RANK TURN RIGHT INTO P522 TURN RIGHT INTO P449 THEN TURN LEFT INTO D9, TURN RIGHT INTO D1850 TURN RIGHT INTO D1882 UP TO MANABA PICK AND DROP AND RETURN USING THE SAME ROUTE AND RETURN WITH PASSENGERS.			



12.33	KZPRERC2763808 - JOZINI TO MKHONJENI		
	FROM JOZINI TAXI RANK TURN RIGHT INTO P522, TURN RIGHT INTO P449 THEN TURN LEFT INTO D9 STRAIGHT UP TO MKHONJANENI PICK AND DROP AND RETURN BACK WITH PASSENGERS.		
12.34	KZPRERC2763857 - JOZINI TO GERMISTON		
	FROM JOZINI TAXI RANK TURN LEFT INTO P522 TURN RIGHT INTO N2 PASS PONGOLA, PIET RETIEF, ERMELO JOIN N17 TURN RIGHT INTO R29 PASS BETHAL TRICHARD, KINROSS, LEANDRA JOIN R51 PAUL KRUGER HOUFWEG, TURN LEFT INTO R21 VOORTREKKER PASS BENONI TURN LEFT INTO R21 UP TO GERMISTONE TAXI RANK AND RETURN USING THE SAME ROUTE WITH PASSENGERS.		
12.35	KZPRERC2763906 - JOZINI TO NQUTSHINI		
	FROM JOZINI TAXI RANK TURN LEFT INTO P522, TURN RIGHT INTO N2 TURN LEFT INTO ZULUNYANA THEN LEFT INTO R22, TURN RIGHT INTO D675 UP TO NQUTSHINI PICK AND DROP AND RETURN USING THE SAME ROUTE.		
12.36	KZPRERC2763955 - JOZINI TO VRYHEID		
	FROM JOZINI TAXI RANK TURN LEFT INTO P522, TURN RIGHT INTO N2, TURN LEFT INTO R69, TURN LEFT INTO R66 THEN TURN RIGHT AT TOTAL GARAGE UP TO VRYHEID TAXI RANK DROP OFF AND RETURN BACK WITH PASSENGERS USING THE SAME ROUTE.		
12.37	KZPRERC2764004 - JOZINI TO DURBAN		
	FROM JOZINI TAXI RANK TURN LEFT INTO P522, TURN LEFT INTO N2 PASS MKHUZE, HLUHLUWE, MTUBATUBA, RICHARDS BAY TURN RIGHT TO EMPANGENI, MTHUNZINI, GINGINDLOVU, STANGER, UMHLALI, SHAKASKRAAL, TONGAAT, VERULAM, MOUNT EDGECOMBE, AVOCA TO DURBAN AND RETURN WITH PASSENGERS USING THE SAME ROUTE.		
12.38	KZPRERC2764053 - JOZINI TO KLERKDORP		
	FROM JOZINI TAXI RANK TURN LEFT INTO P522, TURN RIGHT INTO N2 STRAIGHT TO PONGOLA, PIET RETIEF, ERMELO TURN RIGHT TO R23, TURN LEFT TO R21, TURN RIGHT TO R11, TURN LEFT TO MURRAY STREET, R29 TO BETHAL TURN LEFT TO R29 TRIOCHARD, KINROSE ALEXANDRA TURN LEFT TO R50, TURN RIGHT TO N17, TURN LEFT N3 TURN LEFT TO N12, TURN LEFT TO UNDERSON DROP OFF AND RETURN WITH PASSENGERS USING THE SAME ROUTE.		
12.39	KZPRERC2764102 - JOZINI TO WELKOM		
	FROM JOZINI TAXI RANK TURN LEFT INTO P522 TURN RIGHT INTO N2 STRAIGHT INTO PONGOLA, PIET RETIEF TURN RIGHT TO R23, TURN LEFT R21 THEN TURN RIGHT R11, TURN LEFT TO MURRAY STREET R29 TO BETHAL, TRICHARD, KINROSS, ALENDRA, DEVON, SPRING N17 TURN LEFT TO N3 THEN TURN LEFT TO N12 CALTONVILLE, POTCHEFSTROOM TO WELKOM TAXI RANK DROP OFF AND RETURN WITH PASSENGERS USING THE SAME ROUTE.		
12.40	KZPRERC2764151 - JOZINI TO NDONSA		
	FROM JOZINI TAXI RANK TURN RIGHT INTO P522 TURN RIGHT TO P449 PICK AND DROP AND RETURN USING THE SAME ROUTE PICK AND DROP.		
12.41	KZPRERC2764200 - JOZINI TO MABUYAKHULU		
	FROM JOZINI TAXI RANK TURN RIGHT INTO P522 TURN LEFT TO P443 TO MABUYAKHULU PICK AND DROP AND RETURN ON THE SAME ROUTE.		
12.42	KZPRERC2764249 - JOZINI TO EKUKHANYENI		
	FROM JOZINI TAXI RANK TURN RIGHT INTO P522, TURN LEFT INTO P443 STRAIGHT UP TO BHAMBANANA TURN RIGHT TO D1842 PICK AND DROP AND RETURN ON THE SAME ROUTE.		
12.43	KZPRERC2764298 - JOZINI TO EMANYISENI		
	FROM JOZINI TAXI RANK TURN RIGHT INTO P522 TURN LEFT INTO P443 TO D1841 MANYISENI CLINIC AND RETURN WITH THE SAME ROUTE PICK AND DROP.		
12.44	KZPRERC2764347 - JOZINI TO BHAMBANANI		
	FROM JOZINI TAXI RANK TURN RIGHT INTO P522 STRAIGHT TURN LEFT INTO P443 BHAMBANANI THEN RIGHT INTO D2375 UP TO BHAMBANANI PICK AND DROP AND RETURN WITH PASSENGERS USING THE SAME ROUTE.		
12.45	KZPRERC2764396 - JOZINI TO JOZINI MALL		
	FROM JOZINI TAXI RANK TURN RIGHT INTO P522 THEN TURN RIGHT ON THE T-JUNCTION STRAIGHT UP TO JOZINI MALL TAXI RANK PICK AND DROP AND RETURN USING THE SAME ROUTE.		
12.46	KZPRERC2764445 - JOZINI TO MBOZA		
	FROM JOZINI TAXI RANK TURN RIGHT INTO P522 TURN RIGHT INTO JOZINI MALL ROAD PASS MALL, TURN LEFT INTO P1834 STRAIGHT PASS MJINDI FARM GO STRAIGHT UP TO MBOZA PICK AND DROP AND RETURN USING THE SAME ROUTE.		
12.47	KZPRERC2764494 - JOZINI TO MSIYANE		
	FROM JOZINI TAXI RANK TURN RIGHT INTO P522 STRAIGHT THEN TURN LEFT INTO D850 UP TO MSIYANE PICK AND DROP AND RETURN WITH PASSENGERS USING THE SAME ROUTE.		



LGKZNG34-2019-NOV REGION: ALL

1)	Application Number: APP0118449	2)	Gazette Number: LGKZNG34-2019-NOV			
3)	Applicant: TV FAKUDE ID NO. 7604065433080 Association: MASIBAMBISANE TAXI OWNERS ASSOCIATION	4)	Applicant Address: P.O BOX 54 MKUZE KWAZULU-NATAL			
5)	Existing Licence Holder: NOT APPLICABLE ID NO. NOT APPLICABLE	6)	3965 Existing Licence Holder Address: NOT APPLICABLE			
7)	Type of application: NEW OPERATING LICENCE	8)	Operating Licence Number: NOTAVAILABLE			
9) 11)	Vehicle Type: MINIBUS Region: UMKHANYAKUDE	10)	1 X 13 (SEATED) + 0 (STANDING)			
12.1	KZPRERC2762240 - JOZINI TO MBAZWANA					
	FROM JOZINI TAXI RANK TO MBAZWANA TURN RIGHT INTO P444, TURN RIG SAME ROUTE.	HT INTO	P444 TO MBAZWANA AND RETURN, PICK AND DROP USING THE			
12.2	KZPRERC2762289 - JOZINI TO MSELENI					
	FROM JOZINI TAXI RANK TO MSELENI TURN RIGHT INTO P444 TO MSELENI ROUTE.	D1885 P	ICK AND DROP AND RETURN, PICK AND DROP USING THE SAME			
12.3	KZPRERC2762338 - JOZINI TO KWAJOBE					
	FROM JOZINI TAXI RANK TO KWAJOBE TURN RIGHT INTO P444 TURN RIGHT OFF USING THE SAME ROUTE.	Γ INTO D	820 TO KWAJOBE PICK AND DROP AND RETURN BACK AND DROP			
12.4	KZPRERC2762387 - JOZINI TO GUJINI					
	FROM JOZINI TAXI RANK TO GUJINI TURN RIGHT INTO A1138 GUJINI PICK A	ND DRO	P AND RETURN USING THE SAME ROUTE.			
12.5	KZPRERC2762436 - JOZINI TO MHLEKAZI					
12.6	FROM JOZINI TAXI RANK TO MHLEKAZI MKUZE P-2-8 TURN LEFT INTO D188 KZPRERC2762485 - JOZINI TO VELAKUKHANYA	7 TO MH	LEKAZI AND RETURN ON THE SAME ROUTE PICK AND DROP.			
12.0	FROM JOZINI TAXI RANK TO VELAKUKHANYA MKUZE N2 TURN LEFT INTO L TURN RIGHT INTO A1153 TO VELAKUKHANYA AND RETURN PICK AND DRO					
12.7	KZPRERC2762534 - JOZINI TO TSHANENI	014 1111	LOWE HOUTE.			
	FROM JOZINI TAXI RANK TO TSHANENI P2-8 TURN RIGHT INTO P236 TURN SAME ROUTE.	LEFT INT	O D1823 TO MAVELA PICK AND DROP AND RETURN USING THE			
12.8	KZPRERC2762583 - JOZINI TO MAVELA					
	FROM JOZINI TAXI RANK TO MAVELA STORE P2-8 TURN RIGHT INTO P236 1 DROP ON THE SAME ROUTE.	URN LEI	FT INTO K1823 TO MAVELA PICK AND DROP AND RETURN PICK AND			
12.9	KZPRERC2762632 - JOZINI TO PONGOLA					
	FROM JOZINI TAXI RANK TO PONGOLA TURN LEFT FROM TAXI RANK STRA RETURN USING THE SAME ROUTE.	GHT ANI	D TURN RIGHT INTO N2 TO PONGOLA TOWN PICK AND DROP AND			
12.10	KZPRERC2762681 - JOZINI TO KWASIKHEMELELE					
	FROM JOZINI TAXI RANK TO KWASIKHEMELELE JOZINI N2 TURN RIGHT P52 KWASIKHEMELELE PICK AND DROP AND RETURN USING THE SAME ROUTI		RIGHT INTO P449 LEFT D9 TURN D1834 AND GO STRAIGHT TO			
12.11	KZPRERC2762730 - JOZINI TO EKUHLEHLENI					
	FROM JOZINI TAXI RANK TO EKUHLEHLENI JOZINI NZ TURN RIGHT P522 BH CLINIC PICK AND DROP AND RETURN USING THE SAME ROUTE.	AMBANA	NA TURN LEFT P443 TO D1841 TURN LEFT TO D1911 EKUHLEHLENI			
12.12	KZPRERC2762779 - JOZINI TO MANYISENI					
	FROM JOZINI TAXI RANK TO MANYISENI CLINIC JOZINI N2 TURN RIGHT AT I AND DROP AND RETURN USING THE SAME ROUTE.	BHAMBA	NANA TURN LEFT INTO P443 TO D1841 TO MANYISENI CLINIC PICK			
12.13	KZPRERC2762828 - JOZINI TO INGWAVUMA					
	FROM JOZINI TAXI RANK TO INGWAVUMA JOZINI N2 TURN RIGHT INTO P522 BHAMBANANA TURN LEFT INTO P443 TO INGWAVUMA PICK AND DROP AND RETURN USING THE SAME ROUTE.					
	JOZINI TO INGWAVUMA (ALTERNATIVE)					
	FROM JOZINI TAXI RANK TURN RIGHT INTO P522 TURN RIGHT INTO P522 TI DROP AND RETURN USING THE SAME ROUTE.	JRN LEF	T INTO D850 TURN LEFT INTO D1837 TO INGWAVUMA PICK AND			
12.14	KZPRERC2762877 - JOZINI TO NDUMO					
	FROM JOZINI TAXI RANK TURN RIGHT INTO P522 BHAMBANANA TURN RIGHRETURN WITH PASSENGERS ON THE SAME ROUTE.	IT INTO I	P443 TURN LEFT INTO P435 UP TO NDUMO PICK AND DROP AND			
12.15	KZPRERC2762926 - JOZINI TO HLUHLUWE					
	FROM JOZINI TAXI RANK TURN LEFT SRAIGHT WITH JOZINI ROAD AND ON PASSENGERS USING THE SAME ROUTE.	N2 TURN	LEFT STRAIGHT TO HLUHLUWE TAXI RANK AND RETURN WITH			



FROM JOZINI TO MTUBATUBA TAXI RANK USING EAGLE TURN LEFT ON N2 TURN LEFT INTO R102 TO MTUBATUBA AND R USING THE SAME ROUTE.	RETURN WITH PASSENGER
12.17 KZPRERC2763024 - JOZINI TO EMPANGENI	
FROM JOZINI TAXI RANK TURN LEFT INTO P522 TURN LEFT INTO N2 STRAIGHT PASS HLUHLUWE, MTUBATUBA STRAIGHT P475 STRAIGHT AND TURN LEFT INTO MAIN ROAD THEN TURN RIGHT INTO TANNER ROAD UP TO B-RANK TAXI RANK AN PASSENGERS USING THE SAME ROUTE.	
12.18 KZPRERC2763073 - JOZINI TO MKHUZE	
FROM JOZINI TAXI RANK LEFT INTO N2 TAKE LEFT INTO KINGFISH LEFT INTO KLEBE UP TO MKHUZE TAXI RANK AND REUSING THE SAME ROUTE.	TURN WITH PASSENGERS
12.19 KZPRERC2763122 - JOZINI TO KWANGWANASE	
FROM JOZINI TAXI RANK TURN RIGHT INTO P522 IN T-JUCTION TURN RIGHT INTO P443 STRAIGHT TO KWANGWANASE T/PASSENGERS USING THE SAME ROUTE.	AXI RANK AND RETURN WITH
12.20 KZPRERC2763171 - JOZINI TO CALTONVILLE	
FROM JOZINI TAXI RANK TURN LEFT INTO P522, TURN RIGHT INTO N2 STRAIGHT PASS PONGOLA STRAIGHT PASS PIET IN N17 TURN RIGHT INTO N3 STRAIGHT, TURN LEFT INTO R29 STRAIGHT PASS KLERSDORP THEN TURN RIGHT INTO R23 UIRETURN WITH PASSENGERS USING THE SAME ROUTE.	
12.21 KZPRERC2763220 - JOZINI TO JOHANNESBURG	
FROM JOZINI TAXI RANK TURN LEFT INTO P522 TURN RIGHT INTO N2 STRAIGHT INTO PONGOLA, PIET RETIEF TURN RIGI MURRAY STREET R29 TO BETHAL, TRICHARD, KINROSE DEVON SPRINGS, TURN RIGHT R51, PAUL KRUGER HOOFWEG, VOORTREKKER TO BENONI RANK, TURN LEFT TO R21 TO BOKSBURG TURN RIGHT TO R29, OR ERMELO JOIN N17 STRAIN N3 STRAIGHT, TURN RIGHT INTO M2, TURN LEFT INTO RISSIK AND THEN TURN RIGHT DEVILLIERS TO PARK CITY AND RESLOVO TURN LEFT TO WOLMARANE TURN LEFT HARRISSON TURN LEFT DEVILLIERS TO PARK CITY AND RETURN WITH	TURN LEFT TO GHT THEN TURN RIGHT INTO ETURN OR TURN TO JOE
JOZINI TO JOHANNESBURG (ALTERNATIVE)	
FROM JOZINI TAXI RANK TURN LEFT INTO P522 TURN RIGHT INTO N2 STRAIGHT INTO PONGOLA, PIET RETIEF TURN RIGI THEN TURN RIGHT R11, TURN LEFT TO MURRAY STREET R29 TO BETHAL, TRICHARD, KINROSE ALENDRA AND SPRINGS VYFDELAAN R29, TURN RIGHT R51PAUL KRUGER HOOFWEG TURN LEFT TO BENONI R29 TURN LEFT TO VOORTREKKER RANK TURN TO PIANTATION STREET M2, TURN LEFT TO RISSIK TURN RIGHT DEVILLIES TO PARK CITY IN JOHANNESBUF SLOVO, TURN LEFT TO WOLMARNE AND TURN LEFT HARRISSION TO DE VILLIES TO PARK CITY IN JOHANNESBURG AND USING THE SAME ROUTES.	N17 TURN RIGHT STRAIGHT TO BENONI TAXI RG OR TURN LEFT JOE
12.22 KZPRERC2763269 - JOZINI TO ULUNDI	
FROM JOZINI TAXI RANK TURN LEFT INTO P522 TURN LEFT INTO N2 THEN TURN RIGHT INTO R618, TURN RIGHT INTO R6 AGAIN IN PRINCESS MAGOGO UP TO ULUNDI TAXI RANK DROP OFF AND RETURN WITH PASSENGERS USING THE SAME	
12.23 KZPRERC2763318 - JOZINI TO NONGOMA	
FROM JOZINI TAXI RANK TURN LEFT INTO P522, TURN LEFT ON N2 THEN TURN RIGHT INTO R618, TURN RIGHT INTO R66 DROP OFF AND RETURN WITH PASSENGERS USING THE SAME ROUTE.	UP TO NONGOMA TAXI RANK
12.24 KZPRERC2763367 - JOZINI TO HLABISA	
FROM JOZINI TAXI RANK TURN LEFT INTO P522, TURN LEFT INTO N2 THEN TURN RIGHT INTO P450 UP TO HLABISA TAXI RETURN WITH PASSENGERS USING THE SAME ROUTE.	RANK DROP OFF AND
12.25 KZPRERC2763416 - JOZINI TO GOLELA	
FROM JOZINI TAXI RANK TURN LEFT INTO P522, TURN RIGHT INTO N2 AND TURN RIGHT INTO NO NAME ROAD GRAVELL RETURN USING THE SAME ROUTE.	ROAD UP TO GOLELA AND
12.26 KZPRERC2763465 - JOZINI TO STANGER	
FROM JOZINI TAXI RANK TURN LEFT INTO P522, TURN RIGHT INTO N2 STRAIGHT THEN TURN LEFT INTO NO NAME ROAD STANGER UP TO STANGER TAXI RANK AND RETURN WITH PASSENGERS USING THE SAME ROUTE.) AND TURN LEFT INTO
12.27 KZPRERC2763514 - JOZINI TO MABIBI	
FROM JOZINI TAXI RANK TURN RIGHT INTO P532, TURN RIGHT INTO P449 AND TURN LEFT INTO D9, TURN RIGHT INTO 18	350 UP TO MABIBI AND
RETURN USING THE SAME ROUTE. 12.28 KZPRERC2763563 - JOZINI TO EBUHLENI	
FROM JOZINI TAXI RANK TURN LEFT INTO P522 TURN LEFT INTO N2 THEN TURN LEFT INTO R618, TURN LEFT INTO D180, TURN RIGHT D1812 PICK AND DROP UP TO EBUHLENI AND RETURN USING THE SAME ROUTE.	, TURN RIGHT INTO D240,
12.29 KZPRERC2763612 - JOZINI TO MASHAVANE	
FROM JOZINI TAXI RANK TURN RIGHT INTO P522 GO STRAIGHT UP TO T-JUNCTION THEN TURN LEFT INTO P443, TURN R MASHAVANA PICK AND DROP AND RETURN WITH PASSENGERS USING THE SAME ROUTE.	RIGHT INTO P1842 UP TO
12.30 KZPRERC2763661 - JOZINI TO MANGQUNGUBEZANA	
FROM JOZINI TAXI RANK TURN LEFT INTO P522, TURN LEFT INTO N2 THEN TURN LEFT INTO KING FISH, TURN RIGHT INTO INTO D1887 UP TO MANGQUNGUBEZANA PICK AND DROP AND RETURN USING THE SAME ROUTE WITH PASSENGERS.	O P2/8 AND THEN TURN LEFT
12.31 KZPRERC2763710 - JOZINI TO BIVA KLEBE	
FROM JOZINI TAXI RANK TURN RIGHT INTO P522, TURN RIGHT INTO P449 THEN TURN LEFT INTO D9, TURN RIGHT INTO D8 BIZA PICK AND DROP AND RETURN USING THE SAME ROUTE.	D21 AND GO STRAIGHT UP TO
12.32 KZPRERC2763759 - JOZINI TO MANABA	
FROM JOZINI TAXI RANK TURN RIGHT INTO P522 TURN RIGHT INTO P449 THEN TURN LEFT INTO D9, TURN RIGHT INTO D UP TO MANABA PICK AND DROP AND RETURN USING THE SAME ROUTE AND RETURN WITH PASSENGERS.	01850 TURN RIGHT INTO D1882



12.33	KZPRERC2763808 - JOZINI TO MKHONJENI	
	FROM JOZINI TAXI RANK TURN RIGHT INTO P522, TURN RIGHT INTO P449 THEN TURN LEFT INTO D9 STRAIGHT UP TO MKHONJANENI PICK AND DROP AND RETURN BACK WITH PASSENGERS.	
12.34	KZPRERC2763857 - JOZINI TO GERMISTON	
	FROM JOZINI TAXI RANK TURN LEFT INTO P522 TURN RIGHT INTO N2 PASS PONGOLA, PIET RETIEF, ERMELO JOIN N17 TURN RIGHT INTO R29 PASS BETHAL TRICHARD, KINROSS, LEANDRA JOIN R51 PAUL KRUGER HOUFWEG, TURN LEFT INTO R21 VOORTREKKER PASS BENONI TURN LEFT INTO R21 UP TO GERMISTONE TAXI RANK AND RETURN USING THE SAME ROUTE WITH PASSENGERS.	
12.35	KZPRERC2763906 - JOZINI TO NQUTSHINI	
	FROM JOZINI TAXI RANK TURN LEFT INTO P522, TURN RIGHT INTO N2 TURN LEFT INTO ZULUNYANA THEN LEFT INTO R22, TURN RIGHT INTO D675 UP TO NQUTSHINI PICK AND DROP AND RETURN USING THE SAME ROUTE.	
12.36	KZPRERC2763955 - JOZINI TO VRYHEID	
	FROM JOZINI TAXI RANK TURN LEFT INTO P522, TURN RIGHT INTO N2, TURN LEFT INTO R69, TURN LEFT INTO R66 THEN TURN RIGHT AT TOTAL GARAGE UP TO VRYHEID TAXI RANK DROP OFF AND RETURN BACK WITH PASSENGERS USING THE SAME ROUTE.	
12.37	KZPRERC2764004 - JOZINI TO DURBAN	
	FROM JOZINI TAXI RANK TURN LEFT INTO P522, TURN LEFT INTO N2 PASS MKHUZE, HLUHLUWE, MTUBATUBA, RICHARDS BAY TURN RIGHT TO EMPANGENI, MTHUNZINI, GINGINDLOVU, STANGER, UMHLALI, SHAKASKRAAL, TONGAAT, VERULAM, MOUNT EDGECOMBE, AVOCA TO DURBAN AND RETURN WITH PASSENGERS USING THE SAME ROUTE.	
12.38	KZPRERC2764053 - JOZINI TO KLERKDORP	
	FROM JOZINI TAXI RANK TURN LEFT INTO P522, TURN RIGHT INTO N2 STRAIGHT TO PONGOLA, PIET RETIEF, ERMELO TURN RIGHT TO R23, TURN LEFT TO R21, TURN RIGHT TO R11, TURN LEFT TO MURRAY STREET, R29 TO BETHAL TURN LEFT TO R29 TRIOCHARD, KINROSE ALEXANDRA TURN LEFT TO R50, TURN RIGHT TO N17, TURN LEFT N3 TURN LEFT TO N12, TURN LEFT TO UNDERSON DROP OFF AND RETURN WITH PASSENGERS USING THE SAME ROUTE.	
12.39	KZPRERC2764102 - JOZINI TO WELKOM	
	FROM JOZINI TAXI RANK TURN LEFT INTO P522 TURN RIGHT INTO N2 STRAIGHT INTO PONGOLA, PIET RETIEF TURN RIGHT TO R23, TURN LEFT R21 THEN TURN RIGHT R11, TURN LEFT TO MURRAY STREET R29 TO BETHAL, TRICHARD, KINROSS, ALENDRA, DEVON, SPRING N17 TURN LEFT TO N3 THEN TURN LEFT TO N12 CALTONVILLE, POTCHEFSTROOM TO WELKOM TAXI RANK DROP OFF AND RETURN WITH PASSENGERS USING THE SAME ROUTE.	
12.40	KZPRERC2764151 - JOZINI TO NDONSA	
	FROM JOZINI TAXI RANK TURN RIGHT INTO P522 TURN RIGHT TO P449 PICK AND DROP AND RETURN USING THE SAME ROUTE PICK AND DROP.	
12.41	KZPRERC2764200 - JOZINI TO MABUYAKHULU	
	FROM JOZINI TAXI RANK TURN RIGHT INTO P522 TURN LEFT TO P443 TO MABUYAKHULU PICK AND DROP AND RETURN ON THE SAME ROUTE.	
12.42		
	FROM JOZINI TAXI RANK TURN RIGHT INTO P522, TURN LEFT INTO P443 STRAIGHT UP TO BHAMBANANA TURN RIGHT TO D1842 PICK AND DROP AND RETURN ON THE SAME ROUTE.	
12.43	KZPRERC2764298 - JOZINI TO EMANYISENI	
	FROM JOZINI TAXI RANK TURN RIGHT INTO P522 TURN LEFT INTO P443 TO D1841 MANYISENI CLINIC AND RETURN WITH THE SAME ROUTE PICK AND DROP.	
12.44	KZPRERC2764347 - JOZINI TO BHAMBANANI	
	FROM JOZINI TAXI RANK TURN RIGHT INTO P522 STRAIGHT TURN LEFT INTO P443 BHAMBANANI THEN RIGHT INTO D2375 UP TO BHAMBANANI PICK AND DROP AND RETURN WITH PASSENGERS USING THE SAME ROUTE.	
12.45	KZPRERC2764396 - JOZINI TO JOZINI MALL	
	FROM JOZINI TAXI RANK TURN RIGHT INTO P522 THEN TURN RIGHT ON THE T-JUNCTION STRAIGHT UP TO JOZINI MALL TAXI RANK PICK AND DROP AND RETURN USING THE SAME ROUTE.	
12.46	KZPRERC2764445 - JOZINI TO MBOZA	
	FROM JOZINI TAXI RANK TURN RIGHT INTO P522 TURN RIGHT INTO JOZINI MALL ROAD PASS MALL, TURN LEFT INTO P1834 STRAIGHT PASS MJINDI FARM GO STRAIGHT UP TO MBOZA PICK AND DROP AND RETURN USING THE SAME ROUTE.	
12.47	KZPRERC2764494 - JOZINI TO MSIYANE	
	FROM JOZINI TAXI RANK TURN RIGHT INTO P522 STRAIGHT THEN TURN LEFT INTO D850 UP TO MSIYANE PICK AND DROP AND RETURN WITH PASSENGERS USING THE SAME ROUTE.	
12.47	FROM JOZINI TAXI RANK TURN RIGHT INTO P522 STRAIGHT THEN TURN LEFT INTO D850 UP TO MSIYANE PICK AND DROP AND RETURN	



GAZETTE LGKZNG34-2019-NOV

REGION: ALL

9-NOV			
:			
AVAILABLE			
CK AND DROP USING THE			
DROP USING THE SAME			
RETURN BACK AND DROP			
ſE.			
UTE PICK AND DROP.			
2-8 TURN LEFT INTO A1160			
ND DETUDNING THE			
ND RETURN USING THE			
ROP AND RETURN PICK AND			
OWN PICK AND DROP AND			
AND GO STRAIGHT TO			
EFT TO D1911 EKUHLEHLEN			
TO MANYISENI CLINIC PICK			
/AVUMA PICK AND DROP			
INGWAVUMA PICK AND			
DROP AND RETURN USING THE SAME ROUTE. KZPRERC2762877 - JOZINI TO NDUMO			
MO PICK AND DROP AND			
ANK AND RETURN WITH			
ANK AND			



GAZETTE LGKZNG34-2019-NOV

REGION: ALL

12.16	KZPRERC2762975 - JOZINI TO MTUBATUBA			
12.10	FROM JOZINI TO MTUBATUBA TAXI RANK USING EAGLE TURN LEFT ON N2 TURN LEFT INTO R102 TO MTUBATUBA AND RETURN WITH PASSENGER			
	USING THE SAME ROUTE.			
12.17	KZPRERC2763024 - JOZINI TO EMPANGENI			
	FROM JOZINI TAXI RANK TURN LEFT INTO P522 TURN LEFT INTO N2 STRAIGHT PASS HLUHLUWE, MTUBATUBA STRAIGHT THEN TURN RIGHT INTO P475 STRAIGHT AND TURN LEFT INTO MAIN ROAD THEN TURN RIGHT INTO TANNER ROAD UP TO B-RANK TAXI RANK AND RETURN WITH PASSENGERS USING THE SAME ROUTE.			
12.18	KZPRERC2763073 - JOZINI TO MKHUZE			
	FROM JOZINI TAXI RANK LEFT INTO N2 TAKE LEFT INTO KINGFISH LEFT INTO KLEBE UP TO MKHUZE TAXI RANK AND RETURN WITH PASSENGERS USING THE SAME ROUTE.			
12.19	KZPRERC2763122 - JOZINI TO KWANGWANASE			
	FROM JOZINI TAXI RANK TURN RIGHT INTO P522 IN T-JUCTION TURN RIGHT INTO P443 STRAIGHT TO KWANGWANASE TAXI RANK AND RETURN WITH PASSENGERS USING THE SAME ROUTE.			
12.20	KZPRERC2763171 - JOZINI TO CALTONVILLE			
	FROM JOZINI TAXI RANK TURN LEFT INTO P522, TURN RIGHT INTO N2 STRAIGHT PASS PONGOLA STRAIGHT PASS PIET RITIEF PASS ERMELO JOIN N17 TURN RIGHT INTO N3 STRAIGHT, TURN LEFT INTO R29 STRAIGHT PASS KLERSDORP THEN TURN RIGHT INTO R23 UP TO CARLTONVILLE AND RETURN WITH PASSENGERS USING THE SAME ROUTE.			
12.21	KZPRERC2763220 - JOZINI TO JOHANNESBURG			
	FROM JOZINI TAXI RANK TURN LEFT INTO P522 TURN RIGHT INTO N2 STRAIGHT INTO PONGOLA, PIET RETIEF TURN RIGHT TO R23, TURN LEFT TO MURRAY STREET R29 TO BETHAL, TRICHARD, KINROSE DEVON SPRINGS, TURN RIGHT R51, PAUL KRUGER HOOFWEG, TURN LEFT TO VOORTREKKER TO BENONI RANK, TURN LEFT TO R21 TO BOKSBURG TURN RIGHT TO R29, OR ERMELO JOIN N17 STRAIGHT THEN TURN RIGHT INTO N3 STRAIGHT, TURN RIGHT INTO M2, TURN LEFT INTO RISSIK AND THEN TURN RIGHT DEVILLIERS TO PARK CITY AND RETURN OR TURN TO JOE SLOVO TURN LEFT TO WOLMARANE TURN LEFT HARRISSON TURN LEFT DEVILLIERS TO PARK CITY AND RETURN WITH PASSENGERS.			
	JOZINI TO JOHANNESBURG (ALTERNATIVE)			
	FROM JOZINI TAXI RANK TURN LEFT INTO P522 TURN RIGHT INTO N2 STRAIGHT INTO PONGOLA, PIET RETIEF TURN RIGHT TO R23, TURN LEFT R21 THEN TURN RIGHT R11, TURN LEFT TO MURRAY STREET R29 TO BETHAL, TRICHARD, KINROSE ALENDRA AND SPRINGS N17 TURN RIGHT VYFDELAAN R29, TURN RIGHT R51PAUL KRUGER HOOFWEG TURN LEFT TO BENONI R29 TURN LEFT TO VOORTREKKER STRAIGHT TO BENONI TAXI RANK TURN TO PIANTATION STREET M2, TURN LEFT TO RISSIK TURN RIGHT DEVILLIES TO PARK CITY IN JOHANNESBURG OR TURN LEFT JOE SLOVO, TURN LEFT TO WOLMARNE AND TURN LEFT HARRISSION TO DE VILLIES TO PARK CITY IN JOHANNESBURG AND RETURN WITH PASSENGERS USING THE SAME ROUTES.			
12.22	KZPRERC2763269 - JOZINI TO ULUNDI			
	FROM JOZINI TAXI RANK TURN LEFT INTO P522 TURN LEFT INTO N2 THEN TURN RIGHT INTO R618, TURN RIGHT INTO R66 STRAIGHT AND TURN RIGHT AGAIN IN PRINCESS MAGOGO UP TO ULUNDI TAXI RANK DROP OFF AND RETURN WITH PASSENGERS USING THE SAME ROUTE.			
12.23	KZPRERC2763318 - JOZINI TO NONGOMA			
	FROM JOZINI TAXI RANK TURN LEFT INTO P522, TURN LEFT ON N2 THEN TURN RIGHT INTO R618, TURN RIGHT INTO R66 UP TO NONGOMA TAXI RANK DROP OFF AND RETURN WITH PASSENGERS USING THE SAME ROUTE.			
12.24	KZPRERC2763367 - JOZINI TO HLABISA			
	FROM JOZINI TAXI RANK TURN LEFT INTO P522, TURN LEFT INTO N2 THEN TURN RIGHT INTO P450 UP TO HLABISA TAXI RANK DROP OFF AND RETURN WITH PASSENGERS USING THE SAME ROUTE.			
12.25	KZPRERC2763416 - JOZINI TO GOLELA			
	FROM JOZINI TAXI RANK TURN LEFT INTO P522, TURN RIGHT INTO N2 AND TURN RIGHT INTO NO NAME ROAD GRAVELL ROAD UP TO GOLELA AND RETURN USING THE SAME ROUTE.			
12.26	KZPRERC2763465 - JOZINI TO STANGER			
	FROM JOZINI TAXI RANK TURN LEFT INTO P522, TURN RIGHT INTO N2 STRAIGHT THEN TURN LEFT INTO NO NAME ROAD AND TURN LEFT INTO			
12.27	STANGER UP TO STANGER TAXI RANK AND RETURN WITH PASSENGERS USING THE SAME ROUTE. KZPRERC2763514 - JOZINI TO MABIBI			
	FROM JOZINI TAXI RANK TURN RIGHT INTO P532, TURN RIGHT INTO P449 AND TURN LEFT INTO D9, TURN RIGHT INTO 1850 UP TO MABIBI AND			
10.00	RETURN USING THE SAME ROUTE.			
12.28	KZPRERC2763563 - JOZINI TO EBUHLENI			
	FROM JOZINI TAXI RANK TURN LEFT INTO P522 TURN LEFT INTO N2 THEN TURN LEFT INTO R618, TURN LEFT INTO D180, TURN RIGHT INTO D240, TURN RIGHT D1812 PICK AND DROP UP TO EBUHLENI AND RETURN USING THE SAME ROUTE.			
12.29	KZPRERC2763612 - JOZINI TO MASHAVANE			
	FROM JOZINI TAXI RANK TURN RIGHT INTO P522 GO STRAIGHT UP TO T-JUNCTION THEN TURN LEFT INTO P443, TURN RIGHT INTO P1842 UP TO MASHAVANA PICK AND DROP AND RETURN WITH PASSENGERS USING THE SAME ROUTE.			
12.30	KZPRERC2763661 - JOZINI TO MANGQUNGUBEZANA			
	FROM JOZINI TAXI RANK TURN LEFT INTO P522, TURN LEFT INTO N2 THEN TURN LEFT INTO KING FISH, TURN RIGHT INTO P2/8 AND THEN TURN LEFT INTO D1887 UP TO MANGQUNGUBEZANA PICK AND DROP AND RETURN USING THE SAME ROUTE WITH PASSENGERS.			
12.31	KZPRERC2763710 - JOZINI TO BIVA KLEBE			
	FROM JOZINI TAXI RANK TURN RIGHT INTO P522, TURN RIGHT INTO P449 THEN TURN LEFT INTO D9, TURN RIGHT INTO D21 AND GO STRAIGHT UP TO BIZA PICK AND DROP AND RETURN USING THE SAME ROUTE.			
12.32	KZPRERC2763759 - JOZINI TO MANABA			
	FROM JOZINI TAXI RANK TURN RIGHT INTO P522 TURN RIGHT INTO P449 THEN TURN LEFT INTO D9, TURN RIGHT INTO D1850 TURN RIGHT INTO D1882 UP TO MANABA PICK AND DROP AND RETURN USING THE SAME ROUTE AND RETURN WITH PASSENGERS.			



12.33	KZPRERC2763808 - JOZINI TO MKHONJENI		
12.55	FROM JOZINI TAXI RANK TURN RIGHT INTO P522, TURN RIGHT INTO P449 THEN TURN LEFT INTO D9 STRAIGHT UP TO MKHONJANENI PICK AND DRO		
	AND RETURN BACK WITH PASSENGERS.		
12.34	KZPRERC2763857 - JOZINI TO GERMISTON		
	FROM JOZINI TAXI RANK TURN LEFT INTO P522 TURN RIGHT INTO N2 PASS PONGOLA, PIET RETIEF, ERMELO JOIN N17 TURN RIGHT INTO R29 PASS BETHAL TRICHARD, KINROSS, LEANDRA JOIN R51 PAUL KRUGER HOUFWEG, TURN LEFT INTO R21 VOORTREKKER PASS BENONI TURN LEFT INTO R21 UP TO GERMISTONE TAXI RANK AND RETURN USING THE SAME ROUTE WITH PASSENGERS.		
12.35	KZPRERC2763906 - JOZINI TO NQUTSHINI		
	FROM JOZINI TAXI RANK TURN LEFT INTO P522, TURN RIGHT INTO N2 TURN LEFT INTO ZULUNYANA THEN LEFT INTO R22, TURN RIGHT INTO D675 UP TO NQUTSHINI PICK AND DROP AND RETURN USING THE SAME ROUTE.		
12.36	KZPRERC2763955 - JOZINI TO VRYHEID		
	FROM JOZINI TAXI RANK TURN LEFT INTO P522, TURN RIGHT INTO N2, TURN LEFT INTO R69, TURN LEFT INTO R66 THEN TURN RIGHT AT TOTAL GARAGE UP TO VRYHEID TAXI RANK DROP OFF AND RETURN BACK WITH PASSENGERS USING THE SAME ROUTE.		
12.37	KZPRERC2764004 - JOZINI TO DURBAN		
	FROM JOZINI TAXI RANK TURN LEFT INTO P522, TURN LEFT INTO N2 PASS MKHUZE, HLUHLUWE, MTUBATUBA, RICHARDS BAY TURN RIGHT TO EMPANGENI, MTHUNZINI, GINGINDLOVU, STANGER, UMHLALI, SHAKASKRAAL, TONGAAT, VERULAM, MOUNT EDGECOMBE, AVOCA TO DURBAN AND RETURN WITH PASSENGERS USING THE SAME ROUTE.		
12.38	KZPRERC2764053 - JOZINI TO KLERKDORP		
	FROM JOZINI TAXI RANK TURN LEFT INTO P522, TURN RIGHT INTO N2 STRAIGHT TO PONGOLA, PIET RETIEF, ERMELO TURN RIGHT TO R23, TURN LEFT TO R21, TURN RIGHT TO R11, TURN LEFT TO MURRAY STREET, R29 TO BETHAL TURN LEFT TO R29 TRIOCHARD, KINROSE ALEXANDRA TURN LEFT TO R50, TURN RIGHT TO N17, TURN LEFT N3 TURN LEFT TO N12, TURN LEFT TO UNDERSON DROP OFF AND RETURN WITH PASSENGERS USING THE SAME ROUTE.		
12.39	KZPRERC2764102 - JOZINI TO WELKOM		
	FROM JOZINI TAXI RANK TURN LEFT INTO P522 TURN RIGHT INTO N2 STRAIGHT INTO PONGOLA, PIET RETIEF TURN RIGHT TO R23, TURN LEFT R21 THEN TURN RIGHT R11, TURN LEFT TO MURRAY STREET R29 TO BETHAL, TRICHARD, KINROSS, ALENDRA, DEVON, SPRING N17 TURN LEFT TO N3 THEN TURN LEFT TO N12 CALTONVILLE, POTCHEFSTROOM TO WELKOM TAXI RANK DROP OFF AND RETURN WITH PASSENGERS USING THE SAME ROUTE.		
12.40	KZPRERC2764151 - JOZINI TO NDONSA		
	FROM JOZINI TAXI RANK TURN RIGHT INTO P522 TURN RIGHT TO P449 PICK AND DROP AND RETURN USING THE SAME ROUTE PICK AND DROP.		
12.41	KZPRERC2764200 - JOZINI TO MABUYAKHULU		
	FROM JOZINI TAXI RANK TURN RIGHT INTO P522 TURN LEFT TO P443 TO MABUYAKHULU PICK AND DROP AND RETURN ON THE SAME ROUTE.		
12.42	KZPRERC2764249 - JOZINI TO EKUKHANYENI		
	FROM JOZINI TAXI RANK TURN RIGHT INTO P522, TURN LEFT INTO P443 STRAIGHT UP TO BHAMBANANA TURN RIGHT TO D1842 PICK AND DROP AND RETURN ON THE SAME ROUTE.		
12.43	KZPRERC2764298 - JOZINI TO EMANYISENI		
	FROM JOZINI TAXI RANK TURN RIGHT INTO P522 TURN LEFT INTO P443 TO D1841 MANYISENI CLINIC AND RETURN WITH THE SAME ROUTE PICK AND DROP.		
12.44	KZPRERC2764347 - JOZINI TO BHAMBANANI		
	FROM JOZINI TAXI RANK TURN RIGHT INTO P522 STRAIGHT TURN LEFT INTO P443 BHAMBANANI THEN RIGHT INTO D2375 UP TO BHAMBANANI PICK AND DROP AND RETURN WITH PASSENGERS USING THE SAME ROUTE.		
12.45	KZPRERC2764396 - JOZINI TO JOZINI MALL		
	FROM JOZINI TAXI RANK TURN RIGHT INTO P522 THEN TURN RIGHT ON THE T-JUNCTION STRAIGHT UP TO JOZINI MALL TAXI RANK PICK AND DROP AND RETURN USING THE SAME ROUTE.		
12.46	KZPRERC2764445 - JOZINI TO MBOZA		
	FROM JOZINI TAXI RANK TURN RIGHT INTO P522 TURN RIGHT INTO JOZINI MALL ROAD PASS MALL, TURN LEFT INTO P1834 STRAIGHT PASS MJINDI FARM GO STRAIGHT UP TO MBOZA PICK AND DROP AND RETURN USING THE SAME ROUTE.		
12.47	KZPRERC2764494 - JOZINI TO MSIYANE		
	FROM JOZINI TAXI RANK TURN RIGHT INTO P522 STRAIGHT THEN TURN LEFT INTO D850 UP TO MSIYANE PICK AND DROP AND RETURN WITH PASSENGERS USING THE SAME ROUTE.		



LGKZNG34-2019-NOV

REGION: ALL

Gazette Number: LGKZNG34-2019-NOV

Applicant Address:

UMLAZI KWAZULU NATAL

4031

AA900 UMLAZI TOWNSHIP

Existing Licence Holder Address: NOT APPLICABLE

1 X 15 (SEATED) + 0 (STANDING)

Operating Licence Number: NOTAVAILABLE

1) Application Number: APP0118452

Applicant: TN KHUZWAYO 3) ID NO. 8401015515085

Association: KWAMNYANDU TAXI OWNERS ASSOCIATION

Existing Licence Holder: NOT APPLICABLE 5) **ID NO. NOT APPLICABLE**

7)

Vehicle Type: MINIBUS 9)

Region: NINGIZMU 2 11)

Type of application: NEW OPERATING LICENCE

2206QB21004R00049765 - UMLAZI SECTION Z TO DURBAN METRO 12.1 FROM Z RANK, JOIN SPINAL ROAD, TURN RIGHT INTO BOYI SIMELANE ROAD, TURN RIGHT INTO DINIZULU GROVE, TURN RIGHT INTO BHUBESI PLACE AA TURN RIGHT INTO NGWENYA GROVE, TURN RIGHT INTO BOYI SIMELANE AVENUE, LEFT INTO MUGABE ROAD, LEFT INTO SOUTH SPINAL ROAD AND PROCEED AS PER ROUTE 5.

12.2 2206QB21004R00049766 - UMLAZI SECTION Z TO DURBAN METRO

> FROM Z RANK, JOIN SOUTH SPINAL ROAD, TURN RIGHT INTO CHICAGO CRESCENT AA AND RETURN RIGHT INTO SOUTH SPINAL ROAD TO CC SECTION, SOUTH SPINAL ROAD, TURN INTO BHAMBATHA STREET, TURN INTO SHAKA CIRCLE (BB). TURN RIGHT INTO BHAMBATHA STREET, TURN LEFT INTO JEQE LN, TURN RIGHT INTO MAFUKUZELA STREET, TURN LEFT INTO MSQHOBOZA CRESCENT, TURN LEFT INTO MYANDU ROAD, TURN RIGHT INTO NANDI ROAD, LEFT INTO MAFUKUZELA STREET, RIGHT INTO JEQE LN, LEFT INTO SOUTH SPINAL ROAD AND PROCEED AND PROCEED AS PER ROUTE 5.

2)

4)

6)

8)

10)

12.3 2206QB21004R00049767 - UMLAZI SECTION Z TO DURBAN METRO

FROM Z RANK JOIN ROAD 2403 TO PHASE 4.5.6.7.8, LEFT INTO ROAD 2456 INTO ROAD 2474 AND RETURN ALONG ROAD 2456, RIGHT INTO ROAD 2403, RIGHT INTO 107159, RIGHT INTO SOUTH SPINAL ROAD, TURN INTO (MR60), UMBUMBULU ROAD TO Y SECTION PHILANI AREA AND RETURN, TURN LEFT INTO MR60, RIGHT INTO ROAD 2103 U SECTION, TURN LEFT INTO ROAD 2108, RIGHT INTO MAYIBUYE DRIVE, TURN LEFT INTO GUM TREE CRESCENT, JOIN MAYIBUYE DRIVE AND PROCEED AS PER ROUTE 5.

2206QB21004R00049768 - UMLAZI SECTION Z TO DURBAN METRO 12.4

FROM Z RANK JOIN MKHIWANE STREET, LEFT INTO MAYIBUYE DRIVE, TURN RIGHT INTO ROAD 1603, TURN RIGHT INTO UMDLEBE ROAD, RIGHT INTO BANANA ROAD, LEFT JOIN UMDLEBE ROAD, RIGHT INTO ROAD 1603 INTO ROAD 1703, 1702, UNIT 17, TURN RIGHT, JOIN MANGOSUTHU HIGHWAY AND PROCEED AS PER ROUTE 5.

12.5 2206QB21004R00049769 - UMLAZI SECTION Z TO DURBAN METRO

> 5.1. FROM Z BANK, JOIN SOUTH SPINAL ROAD, LEFT INTO BOAD 2631 INTO KING SENZANGAKHONA CLOSE AND BETURN BIGHT INTO SOUTH SPINAL ROAD, TURN RIGHT INTO ROAD 2403, INTO MAYIBUYE STREET, TURN LEFT INTO PHAMBILI ROAD, P SECTION, TURN RIGHT INTO MAYIBUYE DRIVE, TURN LEFT INTO ROAD 421 AND JOIN MANGOSUTHU HIGHWAY, V ROBOT, PASS EZIMBUZINI, PASS MSHIYENI HOSPITAL, PASS REUNION, JOIN \$10, DIN \$10, DIN \$10, DURBAN INTO WEST STREET TO POINT ROAD, TURN LEFT INTO FIELD STREET, TURN LEFT INTO PINE STREET, ALONG KINGSGATE TO MARKET, TO RANK 101/50 AND RETURN ALONG THE SAME ROUTE IN REVERSE.

> 5.2. FROM Z RANK JOIN MKHIWANE STREET, LEFT INTOMAYIBUYE DRIVE, TURN RIGHT INTO ROAD 1603, INTOEPHRAIM MDALA INTO MAPHUMULO ROAD, RIGHT INTOMANGOSUTHU HIGHWAY TO SOUTH COAST ROAD PASS WEMA, MOBENI, CLAIRWOOD, LEFT INTO EDWIN SWALES VCDRIVE RIGHT INTO SARNIA ROAD, INTO UMBILO ROAD, RIGHTINTO BEREA ROAD, LEFT INTO WARWICK AVENUE, RIGHT INTO ALICE STREET, RIGHT INTO MARKET ROAD AND PROCEED TO MARKET RANK 101/50, AND RETURN.

> 5.3. FROM MANGOSUTHU HIGHWAY, RIGHT INTO ROAD NO.12 AND PROCEED TURNING LEFT INTO EZIMBUZINI TAXI RANK OR PROCEED JOINING OLD SOUTH COAST ROAD, RIGHT INTO SOUTH COAST ROAD, PROCEED TO JOIN M4 INKOSI ALBERTLUTHULI FREEWAY AND PROCEED TO RANK 101/50.

5.4. FROM MANGOSUTHU HIGHWAY TURN LEFT INTO OFF RAMP "TO MSHIYENI HOSPITAL AND TURNING LEFT INTO AN ONRAMP TO MANGOSUTHU HIGHWAY INTO SOUTH COAST ROAD AND PROCEED TO THE M4 (INKOSI ALBERT LUTHULI FREEWAY). LEFT INTO MOORE ROAD OFF RAMP INTO WARWICK AVENUE, RIGHT INTO ALICE STREET, RIGHT INTO MARKET ROAD AND PROCEED TO RANK 101/50 ON MARKET ROAD.

ALTERNATIVE

5.5. FROM M4 RIGHT INTO WEST STREET INTO POINT ROAD, RIGHT "INTO BAY TERRACE, RIGHT INTO STANGER STREET, LEFT INTO ORDNANCE ROAD, INTO LEOPARD STREET, INTO WARWICK AVENUE, RIGHT INTO ALICE STREET, RIGHT INTO MARKET ROAD AND PROCEED TO RANK 101/50 ON MARKET ROAD AND RETURN SUBSTANTIALLY ALONG THE SAME ROUTE IN REVERSE.

5.6. FROM M4 LEFT INTO MOORE ROAD OFF RAMP INTO WARWICK "AVENUE, RIGHT INTO ALICE STREET, RIGHT INTO GREYSTREET, RIGHT INTO QUEEN STREET AND PROCEED TO RANK ON QUEEN OUTSIDE THE CATHEDRAL, RANK 101 AND RETURN SUBSTANTIALLY ALONG THE SAME ROUTE IN REVERSE.



LGKZNG34-2019-NOV

REGION: ALL

Gazette Number: LGKZNG34-2019-NOV

Applicant Address:

NOT APPLICABLE

UMLAZI KWAZULU NATAL

4031

AA900 UMLAZI TOWNSHIP

Existing Licence Holder Address:

1 X 0 (SEATED) + 0 (STANDING)

Operating Licence Number: NOTAVAILABLE

1) Application Number: APP0118453

Applicant: TN KHUZWAYO 3) **ID NO.** 8401015515085

Association: KWAMNYANDU TAXI OWNERS ASSOCIATION

Existing Licence Holder: NOT APPLICABLE 5)

ID NO. NOT APPLICABLE

- Type of application: NEW OPERATING LICENCE 7)
- Vehicle Type: MINIBUS 9)
- Region: NINGIZMU 2 11)

12.1

- - 2206QB21004R00049765 UMLAZI SECTION Z TO DURBAN METRO FROM Z RANK, JOIN SPINAL ROAD, TURN RIGHT INTO BOYI SIMELANE ROAD, TURN RIGHT INTO DINIZULU GROVE, TURN RIGHT INTO BHUBESI PLACE AA TURN RIGHT INTO NGWENYA GROVE, TURN RIGHT INTO BOYI SIMELANE AVENUE, LEFT INTO MUGABE ROAD, LEFT INTO SOUTH SPINAL ROAD AND PROCEED AS PER ROUTE 5.

2)

4)

6)

8)

10)

12.2 2206QB21004R00049766 - UMLAZI SECTION Z TO DURBAN METRO

> FROM Z RANK, JOIN SOUTH SPINAL ROAD, TURN RIGHT INTO CHICAGO CRESCENT AA AND RETURN RIGHT INTO SOUTH SPINAL ROAD TO CC SECTION, SOUTH SPINAL ROAD, TURN INTO BHAMBATHA STREET, TURN INTO SHAKA CIRCLE (BB). TURN RIGHT INTO BHAMBATHA STREET, TURN LEFT INTO JEQE LN, TURN RIGHT INTO MAFUKUZELA STREET, TURN LEFT INTO MSQHOBOZA CRESCENT, TURN LEFT INTO MNYANDU ROAD, TURN RIGHT INTO NANDI ROAD, LEFT INTO MAFUKUZELA STREET, RIGHT INTO JEQE LN, LEFT INTO SOUTH SPINAL ROAD AND PROCEED AND PROCEED AS PER ROUTE 5.

12.3 2206QB21004R00049767 - UMLAZI SECTION Z TO DURBAN METRO

FROM Z RANK JOIN ROAD 2403 TO PHASE 4.5.6.7.8, LEFT INTO ROAD 2456 INTO ROAD 2474 AND RETURN ALONG ROAD 2456, RIGHT INTO ROAD 2403, RIGHT INTO 107159, RIGHT INTO SOUTH SPINAL ROAD, TURN INTO (MR60), UMBUMBULU ROAD TO Y SECTION PHILANI AREA AND RETURN, TURN LEFT INTO MR60, RIGHT INTO ROAD 2103 U SECTION, TURN LEFT INTO ROAD 2108, RIGHT INTO MAYIBUYE DRIVE, TURN LEFT INTO GUM TREE CRESCENT, JOIN MAYIBUYE DRIVE AND PROCEED AS PER ROUTE 5.

2206QB21004R00049768 - UMLAZI SECTION Z TO DURBAN METRO 12.4

FROM Z RANK JOIN MKHIWANE STREET, LEFT INTO MAYIBUYE DRIVE, TURN RIGHT INTO ROAD 1603, TURN RIGHT INTO UMDLEBE ROAD, RIGHT INTO BANANA ROAD, LEFT JOIN UMDLEBE ROAD, RIGHT INTO ROAD 1603 INTO ROAD 1703, 1702, UNIT 17, TURN RIGHT, JOIN MANGOSUTHU HIGHWAY AND PROCEED AS PER ROUTE 5.

12.5 2206QB21004R00049769 - UMLAZI SECTION Z TO DURBAN METRO

> 5.1, FROM Z BANK, JOIN SOUTH SPINAL BOAD, LEFT INTO ROAD 2631 INTO KING SENZANGAKHONA CLOSE AND RETURN RIGHT INTO SOUTH SPINAL ROAD, TURN RIGHT INTO ROAD 2403, INTO MAYIBUYE STREET, TURN LEFT INTO PHAMBILI ROAD, P SECTION, TURN RIGHT INTO MAYIBUYE DRIVE, TURN LEFT INTO ROAD 421 AND JOIN MANGOSUTHU HIGHWAY, V ROBOT, PASS EZIMBUZINI, PASS MSHIYENI HOSPITAL, PASS REUNION, JOIN MASO, JOIN MAS REEWAY TO DURBAN INTO WEST STREET TO POINT ROAD, TURN LEFT INTO FIELD STREET, TURN LEFT INTO PINE STREET, ALONG KINGSGATE TO MARKET, TO RANK 101/50 AND RETURN ALONG THE SAME ROUTE IN REVERSE.

> 5.2. FROM Z RANK JOIN MKHIWANE STREET, LEFT INTOMAYIBUYE DRIVE, TURN RIGHT INTO ROAD 1603, INTOEPHRAIM MDALA INTO MAPHUMULO ROAD, RIGHT INTOMANGOSUTHU HIGHWAY TO SOUTH COAST ROAD PASS WEMA, MOBENI, CLAIRWOOD, LEFT INTO EDWIN SWALES VCDRIVE RIGHT INTO SARNIA ROAD, INTO UMBILO ROAD, RIGHTINTO BEREA ROAD, LEFT INTO WARWICK AVENUE, RIGHT INTO ALICE STREET, RIGHT INTO MARKET ROAD AND PROCEED TO MARKET RANK 101/50, AND RETURN.

> 5.3. FROM MANGOSUTHU HIGHWAY, RIGHT INTO ROAD NO.12 AND PROCEED TURNING LEFT INTO EZIMBUZINI TAXI RANK OR PROCEED JOINING OLD SOUTH COAST ROAD, RIGHT INTO SOUTH COAST ROAD, PROCEED TO JOIN M4 INKOSI ALBERTLUTHULI FREEWAY AND PROCEED TO RANK 101/50.

HIGHWAY INTO SOUTH COAST ROAD AND PROCEED TO THE M4 (INKOSI ALBERT LUTHULI FREEWAY). LEFT INTO MOORE ROAD OFF RAMP INTO WARWICK AVENUE, RIGHT INTO ALICE STREET, RIGHT INTO MARKET ROAD AND PROCEED TO RANK 101/50 ON MARKET ROAD.

ALTERNATIVE

5.5. FROM M4 RIGHT INTO WEST STREET INTO POINT ROAD, RIGHT "INTO BAY TERRACE, RIGHT INTO STANGER STREET, LEFT INTO ORDNANCE ROAD, INTO LEOPARD STREET, INTO WARWICK AVENUE, RIGHT INTO ALICE STREET, RIGHT INTO MARKET ROAD AND PROCEED TO RANK 101/50 ON MARKET ROAD AND RETURN SUBSTANTIALLY ALONG THE SAME ROUTE IN REVERSE.

5.6. FROM M4 LEFT INTO MOORE ROAD OFF RAMP INTO WARWICK "AVENUE, RIGHT INTO ALICE STREET, RIGHT INTO GREYSTREET, RIGHT INTO QUEEN STREET AND PROCEED TO RANK ON QUEEN OUTSIDE THE CATHEDRAL, RANK 101 AND RETURN SUBSTANTIALLY ALONG THE SAME ROUTE IN REVERSE.



LGKZNG34-2019-NOV REGION: ALL

1)	Application Number: APP0118454	2)	Gazette Number: LGKZNG34-2019-NOV	
'	Applicant: BB XULU ID NO. 6508210474082 Association: MASIBAMBISANE TAXI OWNERS ASSOCIATION	4)	Applicant Address: PO BOX 77023 JOZINI 3969	
	Existing Licence Holder: NOT APPLICABLE ID NO. NOT APPLICABLE	6)	Existing Licence Holder Address: NOT APPLICABLE	
7)	Type of application: NEW OPERATING LICENCE	8)	Operating Licence Number: NOTAVAILABLE	
9)	Vehicle Type: MINIBUS	10)	1 X 14 (SEATED) + 0 (STANDING)	
11)	Region: UMKHANYAKUDE			
12.1	KZPRERC2762240 - JOZINI TO MBAZWANA			
	FROM JOZINI TAXI RANK TO MBAZWANA TURN RIGHT INTO P444, TURN SAME ROUTE.	RIGHT INTO	P444 TO MBAZWANA AND RETURN, PICK AND DROP USING THE	
12.2	KZPRERC2762289 - JOZINI TO MSELENI			
	FROM JOZINI TAXI RANK TO MSELENI TURN RIGHT INTO P444 TO MSELE ROUTE.	ENI D1885 P	CK AND DROP AND RETURN, PICK AND DROP USING THE SAME	
12.3	KZPRERC2762338 - JOZINI TO KWAJOBE			
	FROM JOZINI TAXI RANK TO KWAJOBE TURN RIGHT INTO P444 TURN RIG OFF USING THE SAME ROUTE.	GHT INTO D	820 TO KWAJOBE PICK AND DROP AND RETURN BACK AND DROP	
12.4	KZPRERC2762387 - JOZINI TO GUJINI			
12.5	FROM JOZINI TAXI RANK TO GUJINI TURN RIGHT INTO A1138 GUJINI PICI KZPRERC2762436 - JOZINI TO MHLEKAZI	K AND DRO	P AND RETURN USING THE SAME ROUTE.	
12.5	FROM JOZINI TAXI RANK TO MHLEKAZI MKUZE P-2-8 TURN LEFT INTO D	1007 TO MU	LEKAZI AND DETLIDN ON THE SAME DOLLTE DICK AND DDOD	
12.6	KZPRERC2762485 - JOZINI TO VELAKUKHANYA	1007 10 1011	ELRAZI AND RETORN ON THE SAME ROUTE FICK AND DROF.	
	FROM JOZINI TAXI RANK TO VELAKUKHANYA MKUZE N2 TURN LEFT INTO D464 TURN LEFT INTO D464 TURN RIGHT INTO P2-8 TURN LEFT INTO A116 TURN RIGHT INTO A1153 TO VELAKUKHANYA AND RETURN PICK AND DROP ON THE SAME ROUTE.			
12.7	KZPRERC2762534 - JOZINI TO TSHANENI			
	FROM JOZINI TAXI RANK TO TSHANENI P2-8 TURN RIGHT INTO P236 TUR SAME ROUTE.	RN LEFT INT	O D1823 TO MAVELA PICK AND DROP AND RETURN USING THE	
12.8	KZPRERC2762583 - JOZINI TO MAVELA			
	FROM JOZINI TAXI RANK TO MAVELA STORE P2-8 TURN RIGHT INTO P236 TURN LEFT INTO K1823 TO MAVELA PICK AND DROP AND RETURN PICK ANI DROP ON THE SAME ROUTE.			
12.9 KZPRERC2762632 - JOZINI TO PONGOLA				
	FROM JOZINI TAXI RANK TO PONGOLA TURN LEFT FROM TAXI RANK STRAIGHT AND TURN RIGHT INTO N2 TO PONGOLA TOWN PICK AND DROP AND RETURN USING THE SAME ROUTE.			
12.10	KZPRERC2762681 - JOZINI TO KWASIKHEMELELE			
	FROM JOZINI TAXI RANK TO KWASIKHEMELELE JOZINI N2 TURN RIGHT F KWASIKHEMELELE PICK AND DROP AND RETURN USING THE SAME ROL	P522 TURN JTE.	RIGHT INTO P449 LEFT D9 TURN D1834 AND GO STRAIGHT TO	
RWASIKHEMELELE PICK AND DHOP AND RETURN USING THE SAME HOUTE. 12.11 KZPRERC2762730 - JOZINI TO EKUHLEHLENI				
	FROM JOZINI TAXI RANK TO EKUHLEHLENI JOZINI N2 TURN RIGHT P522 CLINIC PICK AND DROP AND RETURN USING THE SAME ROUTE.	BHAMBANA	NA TURN LEFT P443 TO D1841 TURN LEFT TO D1911 EKUHLEHLENI	
12.12	KZPRERC2762779 - JOZINI TO MANYISENI			
	FROM JOZINI TAXI RANK TO MANYISENI CLINIC JOZINI N2 TURN RIGHT AT BHAMBANANA TURN LEFT INTO P443 TO D1841 TO MANYISENI CLINIC F			
12.13	AND DROP AND RETURN USING THE SAME ROUTE. KZPRERC2762828 - JOZINI TO INGWAVUMA			
	FROM JOZINI TAXI RANK TO INGWAVUMA JOZINI N2 TURN RIGHT INTO P AND RETURN USING THE SAME ROUTE.	522 BHAME	ANANA TURN LEFT INTO P443 TO INGWAVUMA PICK AND DROP	
	JOZINI TO INGWAVUMA (ALTERNATIVE)			
	FROM JOZINI TAXI RANK TURN RIGHT INTO P522 TURN RIGHT INTO P522 DROP AND RETURN USING THE SAME ROUTE.	2 TURN LEF	T INTO D850 TURN LEFT INTO D1837 TO INGWAVUMA PICK AND	
12.14				
	FROM JOZINI TAXI RANK TURN RIGHT INTO P522 BHAMBANANA TURN RIGHT INTO P443 TURN LEFT INTO P435 UP TO NDUMO PICK AND DROP AND RETURN WITH PASSENGERS ON THE SAME ROUTE.			
12.15 KZPRERC2762926 - JOZINI TO HLUHLUWE				
	FROM JOZINI TAXI RANK TURN LEFT SRAIGHT WITH JOZINI ROAD AND C PASSENGERS USING THE SAME ROUTE.	N N2 TURN	LEFT STRAIGHT TO HLUHLUWE TAXI RANK AND RETURN WITH	
12.16	KZPRERC2762975 - JOZINI TO MTUBATUBA			
1	FROM JOZINI TO MTUBATUBA TAXI RANK USING EAGLE TURN LEFT ON I	N2 TURN LE	FT INTO R102 TO MTUBATUBA AND RETURN WITH PASSENGER	



FROM JOZNIT TAXI FLANK TURN LEET INTO PEZZ TURN LEFT INTO NZ STRAIGHT PASS HUJLLIUME, MTUBATURA STRAIGHT THEN TURN RIGHT INTO PASSENGERS USING THE SAME ROUTE. 12.18 KZPREGZESSOTS - JOZNIT TO KMANUZE FROM JOZNIT TAXI RAWK LEFT INTO NZ TAKE LEFT INTO KINGFISH LEFT INTO KLEBE UP TO MKHUZE TAXI RAWK AND RETURN WITH PASSENGERS USING THE SAME ROUTE. 12.19 KZPREGZZESSTS - JOZNIT TO KWANGWAMASE FROM JOZNIT TAXI RAWK LEFT INTO NZ TAKE LEFT INTO KINGFISH LEFT INTO KLEBE UP TO MKHUZE TAXI RAWK AND RETURN WITH PASSENGER SING THE SAME ROUTE. 12.20 KZPREGZZESSTS - JOZNIT TO KWANGWAMASE FROM JOZNIT TAXI RAWK TURN RIGHT INTO PEZZ IN T-JUCTION TURN RIGHT INTO P443 STRAIGHT TO KWANGWAMASE TAXI RAMK AND RETURN PASSENGERS USING THE SAME ROUTE. 12.20 KZPREGZZESST - JOZNIT TO CALCTOVILLE AN RETURN WITH PASSENGERS USING THE SAME ROUTE. 12.21 KZPREGZZESSZO - JOZNIT TO CALCTOVILLE AN RETURN WITH PASSENGERS USING THE SAME ROUTE. 12.22 KZPREGZZESSZO - JOZNIT TO CALCTOVILLE AN RETURN WITH PASSENGERS USING THE SAME ROUTE. 12.23 KZPREGZZESSZO - JOZNIT TO JOHANNESBURG FROM JOZNIT TAXI RAWK TURN LEFT INTO PSSZ TURN RIGHT INTO NZ STRAIGHT TURN DIGHT RITO RZS DIET RITTER PASS EDRIELD JI MORRAN STREET REX TO BE THAL TEXTED KING TO RES STRAIGHT TURN RIGHT TO PASS HUR REVURN RIGHT TO RZS TURN RIGHT TO NZ STRAIGHT TURN RIGHT TO RZS TURN RIGHT TO NZ STRAIGHT TURN RIGHT TO RZS TURN RIGHT TO NZ STRAIGHT TURN RIGHT TO RZS TURN RIGHT TO RZS TURN RIGHT TO NZ STRAIGHT TURN RIGHT TO RIGHT TO RZS TURN RIGHT TO NZ STRAIGHT TURN RIGHT TO RZS TURN RIGHT TO NZ STRAIGHT TURN RIGHT TO RZS TURN RIGHT TO NZ STRAIGHT TURN RIGHT TO RZS TURN RIGHT TO NZ STRAIGHT TURN RIGHT TO RZS TURN RIGHT TO NZ STRAIGHT TURN RIGHT TO RAS RIGHT AND RIGHT TO NZ STRAIGHT TURN RIGHT RIGHT TO RZS TURN RIGHT TO NZ STRAIGHT TURN RIGHT TO RAS RIGHT AND RIGHT TO NZ STRAIGHT TURN RIGHT TO NZ AND RETURN WITH PASSENGERS. 10.20 TURN RIGHT RIGHT RIGHT RIGHT TO RESZ TURN RIGHT INTO NZ STRAIGHT INTO PASSE ALENDRA AND SPRINGS N 17 TURN RIGHT TO NZ AND RIGHT TO PARK CITY AND RETURN WITH PASSE	
FROM JOZINI TAXI RANK LEFT INTO N2 TAKE LEFT INTO KIINGFISH LEFT INTO KLEBE UP TO MKHUZE TAXI RANK AND RETURN WITH PASSENGEI 12.19 KZPREGZ78312 - JOZINI TO KWANGWANASE FROM JOZINI TAXI RANK TURN RIGHT INTO PS22 IN TJUCTION TURN RIGHT INTO P433 STRAIGHT TO KWANGWANASE TAXI RANK AND RETURN PASSENGERS USING THE SAME ROUTE. 12.20 KZPREGZ783171 - JOZINI TO CALTONVILLE FROM JOZINI TAXI RANK TURN LEFT INTO P522 TURN RIGHT INTO N2 STRAIGHT PASS PONGOLA STRAIGHT PASS PIET RITIEF PASS EMBELOJ, INT TURN RIGHT INTO N3 STRAIGHT, TURN LEFT INTO P82 STRAIGHT PASS KLERSDORP THEN TURN RIGHT INTO R23 UP TO CARLTONVILLE AN RETURN WITH PASSENGERS USING THE SAME ROUTE. 12.21 KZPREGZ78320 - JOZINI TO JOHANNESBURG FROM JOZINI TAXI RANK TURN LEFT INTO P522 TURN RIGHT INTO N2 STRAIGHT PASS PONGOLA PIET RETURN RIGHT TO R23 UP TO CARLTONVILLE AN RETURN WITH PASSENGERS USING THE SAME ROUTE. 12.22 KZPREGZ78320 - JOZINI TO JOHANNESBURG FROM JOZINI TAXI RANK TURN LEFT INTO P522 TURN RIGHT INTO N2 STRAIGHT TO PONGOLA, PIET RETURN RIGHT TO R23. TURN LEFT TO WOORTREKKER TO BENOND RANK, TURN LEFT TO R21 TO BOXSBURG TURN RIGHT TO R20, OR ERMELO JOIN N17 STRAIGHT THEN TURN RIGHT TO R20. TURN LEFT TO WOORTREKKER TO BENOND RANKS, SISK AND THEN TURN RIGHT TO R20, OR ERMELO JOIN N17 STRAIGHT THEN TURN RIGHT TO R20. OR ERMELO JOIN N17 STRAIGHT THEN TURN RIGHT TO R20. TURN RIGHT TO R20. TURN RIGHT TO R20. TURN RIGHT TO R20. TO RANK CITY AND RETURN N17 TURN RIGHT TO R20. TO RANK CITY AND RETURN N17 TURN RIGHT TO R20. TURN RIGHT TO R20. TO RANK CITY AND RETURN N17 TURN RIGHT TO R20. TURN RIGHT TO R20	
USING THE SAME ROUTE. 12.19 XZPRECZ783122 - JOZINI TO KWANGWANASE FROM JOZINI TAXI RANK TURN RIGHT INTO P522 IN T-JUCTION TURN RIGHT INTO P443 STRAIGHT TO KWANGWANASE TAXI RANK AND RETURN PASSENGERS USING THE SAME ROUTE. XZPRECZ783114 - JOZINI TO CALTOWILLE FROM JOZINI TAXI RANK TURN LEFT INTO P522. TURN RIGHT INTO N2 STRAIGHT PASS PONGOLA STRAIGHT PASS PIET RITTER PASS ERMELO JI NT TURN RIGHT INTO N3 STRAIGHT, TURN LEFT INTO R29 STRAIGHT PASS KLERSDORP THEN TURN RIGHT INTO R29 UP TO CARLTONVILLE AN RETURN WITH PASSENGERS USING THE SAME ROUTE. XZPRECZ78220 - JOZINI TO JOHANNESBURG FROM JOZINI TAXI RANK TURN LEFT INTO P522 TURN RIGHT INTO N2 STRAIGHT PASS PONGOLA STRAIGHT PINTO R29 UP TO CARLTONVILLE AN RETURN WITH PASSENGERS USING THE SAME ROUTE. XZPRECZ78220 - JOZINI TO JOHANNESBURG FROM JOZINI TAXI RANK TURN LEFT INTO P522 TURN RIGHT INTO N2 STRAIGHT INTO PONGOLA, PIET RETIEF TURN RIGHT TO R22, TURN LEFT TO VOORTREKKER TO BERON RANK, TURN LEFT TO RETURN RIGHT INTO N2 STRAIGHT, TURN RIGHT B51, PAUL KRUGER HOOFWEG, TURN LEFT TO VOORTREKKER TO BERK CITY AND RETURN OR TURN RIGHT INTO N2 STRAIGHT, TURN RIGHT INTO N2, TURN LEFT TO RICH SOKSUBARD THEN TURN RIGHT B51, PAUL KRUGER HOOFWEG, TURN LEFT TO SED SCHOOL STRAIGHT STO PARK CITY AND RETURN OR TURN TO JOU SLOVO TURN LEFT TO WOLMARANE TURN LEFT THAT DESIGN AND THEN TURN RIGHT BY STRAIGHT THE AND RIGHT TO PASSEN RIGHT STO PARK CITY AND RETURN RIGHT TO R23, TURN LEFT THEN TURN RIGHT TO PASSEN RIGHT STO PARK CITY AND RETURN RIGHT TO R23, TURN LEFT THEN TURN RIGHT TO PASSEN RIGHT STRAIGHT TO R23, TURN LEFT THEN TURN RIGHT TO THE STRAIGHT TO R25 TURN LEFT THEN TURN RIGHT TO R25 TURN LEFT TO PASSEN RIGHT STRAIGHT TO R25 TURN LEFT THEN TURN RIGHT TO R30 TURN RIGHT STO PARK CITY AND RETURN RIGHT TO R23, TURN LEFT THEN TURN RIGHT TO R30 TURN RIGHT STAND R	
FROM JOZINI TAXI RANK TURN RIGHT INTO PS22 IN T-JUCTION TURN RIGHT INTO P443 STRAIGHT TO KWANGWANASE TAXI RANK AND RETURN PASSENGERS USING THE SAME ROUTE. 7. PREFECTION TO CALTOWNILLE 7. ROUTE RECORDS TO THE SAME ROUTE. 8. ROUTE ROUND STRAIGHT TURN LEFT INTO PS22. TURN RIGHT INTO N2 STRAIGHT PASS PONGOLA STRAIGHT PASS PIET RITIEF PASS ERMELO JUNIO TURN RIGHT INTO N3 STRAIGHT PASS RITIER PASS ERMELO JUNIO TURN RIGHT INTO N3 STRAIGHT PASS RITIER PASS ERMELO JUNIO TURN RIGHT INTO ROUTE RITIER PASS ERMELO JUNIO TURN RIGHT PASSENGERS USING THE SAME ROUTE. 7. ROUTE RECORD THE SAME ROUTE RECORDS THE SAME ROUTE. 8. ROUTE RECORDS THE SAME ROUTE RECORDS THE SAME ROUTE. 8. ROUTE RECORDS THE SAME ROUTE RECORDS THE SAME ROUTE. 8. ROUTE RECORDS THE SAME ROUTE RECORDS THE SAME ROUTE. 8. ROUTE RECORDS THE SAME ROUTE RECORDS THE SAME ROUTE. 8. ROUTE RECORDS THE SAME ROUTE RECORDS THE SAME ROUTE. 9. ROUTE RECORDS THE SAME ROUTE RECORDS THE SAME ROUTE. 9. STRAIGHT, TURN RIGHT INTO M2. TURN LEFT TO RESON THE SAME ROUTE. 9. JOZINI TO JOHANNESBURG (ALTERNATIVE) FROM JOZINI TAXI RANK TURN LEFT INTO PS22 TURN RIGHT INTO PONSOLA, PIET RETIEF TURN RIGHT TO RESON THE SAME ROUTE. 9. JOZINI TO JOHANNESBURG (ALTERNATIVE) FROM JOZINI TAXI RANK TURN LEFT INTO PS22 TURN RIGHT INTO PONSOLA, PIET RETIEF TURN RIGHT TO RESON THE SAME ROUTE. 9. JOZINI TO JOHANNESBURG (ALTERNATIVE) FROM JOZINI TAXI RANK TURN LEFT TO PS22 TURN RIGHT INTO PONSOLA, PIET RETIEF TURN RIGHT TO RESON THE SAME ROUTE. 9. JOZINI TO JOHANNESBURG (ALTERNATIVE) FROM JOZINI TAXI RANK TURN LEFT TO PS22 TURN RIGHT INTO PS25 TURN LEFT TO BENAID RESON RE	SENGERS
PASSENGERS USING THE SAME ROUTE 12.20 KZPRERCZ83171 - JOZINI TO CALTONVILLE FROM JOZINI TAXI RANK TURN LEFT INTO PS22, TURN RIGHT INTO N2 STRAIGHT PASS PONGOLA STRAIGHT PASS PIET RITIEF PASS ERMELO JK N17 TURN RIGHT INTO N3 STRAIGHT, TURN LEFT INTO PS22, TURN RIGHT PASS KLERSDORP THEN TURN RIGHT INTO R23 UP TO CARLTONVILLE AN RETURN WITH PASSENGERS USING THE SAME ROUTE. 12.21 KZPRERCZ783220 - JOZINI TO JOHANNESBURG FROM JOZINI TAXI RANK TURN LEFT INTO PS22 TURN RIGHT INTO N2 STRAIGHT INTO PONGOLA, PIET RETIEF TURN RIGHT TO R23, TURN LEFT MURRAY STREET R29 TO BETHAL, TRICHARD, KINNOSE DEVON SPRINGS, TURN RIGHT RS1, PAUL KRUGER HOOFWEG, TURN LEFT TO VOORTREKKER TO BENONI RANK, TURN LEFT TO R21 TO BOXSSUNG TURN RIGHT TO R22, OR ERMELO JOIN N17 STRAIGHT THEN TURN RIGHT NS STRAIGHT, TURN RIGHT TO WOLLARANE. TURN LEFT TO R21 TO BOXSSUNG TURN RIGHT TO R22, OR ERMELO JOIN N17 STRAIGHT THEN TURN RIGHT NS STRAIGHT, TURN RIGHT TO WOLLARANE. TURN LEFT HARRISSON TURN LEFT TO PS21 TURN RIGHT TO PS2 TO PARK CITY AND RETURN WITH PASSENGERS. JOZINI TO JOHANNESBURG (ALTERNATIVE) FROM JOZINI TAXI RANK TURN LEFT INTO PS22 TURN RIGHT INTO N2 STRAIGHT INTO PONGOLA, PIET RETIEF TURN RIGHT TO R23, TURN LEFT THEN TURN RIGHT STRAIGHT, TO RESEND TO PS22 TURN RIGHT TO PS21 TURN LEFT TO BOX TURN LEFT TO BOX TO STRAIGHT TO R23, TURN LEFT THEN TURN RIGHT STRAIGHT TO RESEND THE STRAIGHT TO R24 TURN RIGHT VEPCLAM R29, TURN RIGHT STRAIGHT TO SEX TURN LEFT TO BETHAL, TRICHARD, KINNOSE ALENDRA AND SPRINGS N17 TURN RIGHT VEPCLAM R29, TURN RIGHT TO WOLLARANE AND TURN LEFT HARRISSION TO DE VILLES TO PARK CITY IN JOHANNESBURG AND RETURN WITH PASSEN SLOVO, TURN LEFT TO WOLLARANE AND TURN LEFT HARRISSION TO DE VILLES TO PARK CITY IN JOHANNESBURG AND RETURN WITH PASSEN USING THE SAME ROUTE. 12.22 KZPRERCZ78338 - JOZINI TO WILLDI TAXI RANK DROP OFF AND RETURN WITH PASSENGERS USING THE SAME ROUTE. 12.24 KZPRERCZ783318 - JOZINI TO NONGOMA FROM JOZINI TAXI RANK TURN LEFT INTO PS22, TURN LEFT INTO N2 THEN TURN RIGHT INTO NAME ROAD GRAVELL ROAD UP TO	
FROM JOZINI TAXI RANK TURN LEFT INTO PS22, TURN RIGHT INTO N2 STRAIGHT PASS PONGOLA STRAIGHT PASS PIET RITIEF PASS ERMELO JA NT TURN RIGHT INTO R25 STRAIGHT, TURN LEFT INTO R25 STRAIGHT PASS KLERSDORP THEN TURN RIGHT INTO R25 UP TO CARLTONVILLE AN RETURN WITH PASSENGERS USING THE SAME ROUTE. 12.21 KZPRERC2783220 - JOZINI TO JOHANNESBURG FROM JOZINI TAXI RANK TURN LEFT INTO PS22 TURN RIGHT INTO N2 STRAIGHT INTO PONGOLA, PIET RETIEF TURN RIGHT TO R23, TURN LEFT MURRAY STREET R29 TO BETHAL, TRICHARD, KIRNOSE DEVON SPRINGS, TURN RIGHT TO R29, OR EMBELO JOIN MY STRAIGHT THEN TURN RIGHT ON VOORTHEAKER TO BENOW RANK, TURN LEFT TO R21 TO SOKSBURG TURN RIGHT TO R29, OR EMBELO JOIN MY STRAIGHT THEN TURN RIGHT ON SOLVOY TURN LEFT TO WOLMARANE TURN LEFT HARRISSON TURN LEFT TO RETITE DEVILLIERS TO PARK CITY AND RETURN WITH PASSENGERS. JOZINI TO JOHANNESBURG (ALTERNATIVE) FROM JOZINI TAXI RANK TURN LEFT INTO PS22 TURN RIGHT INTO N2 STRAIGHT INTO PONGOLA, PIET RETIFE TURN RIGHT TO PS23, TURN LEFT THEN TURN RIGHT TO THEN TURN RIGHT TO MURRAY STREET R28 TO BETHAL, TRICHARD, KINROSE A LENDRA AND SPRINGS N7 TURN RIGHT PASSENGERS. THEN TURN RIGHT R11, TURN LEFT TO MURRAY STREET R28 TO BETHAL, TRICHARD, KINROSE A LENDRA AND SPRINGS N7 TURN RIGHT PASSENGERS. SLOVO, TURN LEFT TO WOLMARNE AND TURN LEFT TO RISKS TURN RIGHT EVELLES TO PARK CITY IN JOHANNESBURG ON TURN LIEFT TO SLOVO, TURN LEFT TO WOLMARNE AND TURN LEFT TO RISKS TURN RIGHT EVELLES TO PARK CITY IN JOHANNESBURG ON TURN LIEFT JOSE SLOVO, TURN LEFT TO WOLMARNE AND TURN LEFT TO RISKS TURN RIGHT EVEN RIGHT INTO R66 STRAIGHT AND TURN RIGHT EVEN WITH PASSENGERS USING THE SAME ROUTE. 12.22 KZPRERC2763269 - JOZINI TO ULUNDI TAXI RANK DROP OFF AND RETURN WITH PASSENGERS USING THE SAME ROUTE. 12.24 KZPRERC2763361 - JOZINI TO NONGOMA FROM JOZINI TAXI RANK TURN LEFT INTO PS22 TURN LEFT INTO N2 THEN TURN RIGHT INTO R618, TURN RIGHT INTO R66 UP TO NONGOMA TAXI DROP OFF FAND RETURN WITH PASSENGERS USING THE SAME ROUTE. 12.25 KZPRERC2763363 - JOZINI TO LIABISA FROM JOZINI TAXI RANK	ETURN WITH
N17 TURN RIGHT INTO N3 STRAIGHT, TURN LEFT INTO R29 STRAIGHT PASS KLERSDORP THEN TURN RIGHT INTO R29 UP TO CARLTONVILLE AN RETURN WITH PASSENGERS USING THE SAME ROUTE. 12.21 KZPRERC2763220 - JOZINI TO JOHANNESBURG FROM JOZINI TAXI RANK TURN LEFT INTO PS22 TURN RIGHT INTO N2 STRAIGHT INTO PONGOLA, PIET RETIEF TURN RIGHT TO R23, TURN LEFT WURRAY STREET R29 TO BETHAL, TRICHARD, KINROSE DEVON SPRINGS, TURN RIGHT R51, PAUL KRUGER HOOFWEG, TURN LEFT TO VOORTREKKER TO BENONI RANK, TURN LEFT TO R21 TO BOXSBURG TURN RIGHT TO R29, OR ERMELD, JOIN INT STRAIGHT THEN TURN RIGHT N3 STRAIGHT, TURN RIGHT TO R31, TURN LEFT TO R91 TO BOXSBURG TURN RIGHT TO R29, OR ERMELD, JOIN INT STRAIGHT THEN TURN RIGHT N3 STRAIGHT, TURN RIGHT RIGHT TO R81 KIND RIGHT TO R81 KIND AND THEN TURN RIGHT TO R92, OR ERMELD, JOIN BETURN OR TURN TO JOIN SLOVO TURN LEFT TO WOLMARANE TURN LEFT HARRISSON TURN LEFT DEVILLIERS TO PARK CITY AND RETURN WITH PASSENGERS. JOZINI TO JOHANNESBURG (ALTERNATIVE) FROM JOZINI TAXI RANK TURN LEFT IOM MERAY STREET R29 TO BETHAL, TRICHARD, KINDOS ALENDRA AND SPRINGS N17 TURN RIGHT TO TYPO PAGE AND RESTORMED AND SPRINGS N17 TURN RIGHT TYPO PAGE AND RESTORMED AND SPRINGS N17 TURN RIGHT TYPO PAGE AND RESTORMED AND SPRINGS N17 TURN RIGHT TYPO PAGE AND RESTORMED AND SPRINGS N17 TURN RIGHT TYPO PAGE AND RESTORMED AND SPRINGS N17 TURN RIGHT TYPO PAGE AND RESTORMED AND SPRINGS N17 TURN RIGHT TYPO PAGE AND RESTORMED AND SPRINGS N17 TURN RIGHT TYPO PAGE AND RESTORMED AND SPRINGS N17 TURN RIGHT TYPO PAGE AND RESTORMED AND SPRINGS N17 TURN RIGHT TYPO PAGE AND RESTORMED AND SPRINGS N17 TURN RIGHT TYPO PAGE AND RESTORMED AND SPRINGS N17 TURN RIGHT TYPO PAGE AND RESTORMED AND	
FROM JOZINI TAXI RANK TURN LEFT INTO P522 TURN RIGHT INTO N2 STRAIGHT INTO PONGOLA, PIET RETIEF TURN RIGHT TO R23, TURN LEFT MURRAY STREET R29 TO BETHAL, TRICHARD, KINROSE DEVON SPRINGS, TURN RIGHT R51, PAUL KRUGER HOOFWEG, TURN LEFT TO YOORTREKKER TO BENONI RANK, TURN LEFT TO 72 IT D BOKSBURG TURN RIGHT TO R29, OR ERMELO JOIN N17 STRAIGHT THEN TURN RIGHT N3 STRAIGHT, TURN RIGHT INTO M2, TURN LEFT INTO RISSIK AND THEN TURN RIGHT DEVILLIERS TO PARK CITY AND RETURN OR TURN TO JOIN SLOVO TURN LEFT TO WOLMARANE TURN LEFT HATO RISSIK AND THEN TURN RIGHT DEVILLIERS TO PARK CITY AND RETURN OR TURN TO JOIN SLOVO TURN LEFT TO WOLMARANE TURN LEFT HATO RISSIS AND THEN TURN RIGHT DOWN LEFT BETTER TURN RIGHT TO REAR CITY AND RETURN WITH PASSENGERS. JOZINI TO JOHANNESBURG (ALTERNATIVE) FROM JOZINI TAXI RANK TURN LEFT INTO PS22 TURN RIGHT INTO N2 STRAIGHT INTO PONGOLA. PIET RETIEF TURN RIGHT TO R23, TURN LEFT THEN TURN RIGHT TO REAR CITY WITH THE RETURN RIGHT TO REAR CITY WITH THE RETURN RIGHT TO REAR CITY WITH RIGHT TO REAR CITY WITH RIGHT TO REAR CITY WITH RIGHT RIGHT REAR STRAIGHT TO READ RIGHT TO REAR CITY WITH JURN RIGHT TO READ RIGHT RIN	
MURRAY STREET R29 TO BETHAL, TRICHARD, KINROSE DEVON SPRINGS, TURN RIGHT TO 81, PAUL KRUGER HOOFWEG, TURN LEFT TO VOORTREKKER TO BENONI RANK, TURN LEFT TO R21 TO BOKSBURG TURN RIGHT TO R29, OR ERMELD JOIN IN 7 STRAIGHT THEN TURN RIGHT NS STRAIGHT, TURN RIGHT INTO M2. TURN LEFT INTO RISSIK AND THEN TURN RIGHT DEVILLIERS TO PARK CITY AND RETURN OR TURN TO JOIN SLOVO TURN LEFT TO WOLMARANE TURN LEFT INTO RISSIK AND THEN TURN RIGHT DEVILLIERS TO PARK CITY AND RETURN OR TURN TO JOIN JOIN TO JOHANNESBURG (ALTERNATIVE) FROM JOZINI TAXI RANK TURN LEFT INTO P522 TURN RIGHT INTO N2 STRAIGHT INTO PONGOLA, PIET RETIEF TURN RIGHT TO R23, TURN LEFT THEN TURN RIGHT F11, TURN LEFT TO MURRAY STREET R29 TO BETHAL, TRICHARD, KINROSE ALENDRA AND SPRINGS N17 TURN RIGHT VYFDELANN R29, TURN RIGHT SIPPAUL KRUGER HOOFWEG TURN LEFT TO BENONI R29 TURN LEFT TO WOLMARN RIGHT TO WOLD SHOW THE PHORD THE PEND RIGHT SHALL THE PASSEN USING THE SAME ROUTES. 12.22 KZPRERC2763269 - JOZINI TO ULUNDI FROM JOZINI TAXI RANK TURN LEFT INTO P522 TURN LEFT INTO N2 THEN TURN RIGHT INTO R618, TURN RIGHT INTO R66 STRAIGHT AND TURN AGAIN IN PRINCESS MAGGOGO UP TO ULUNDI TAXI RANK DROP OFF AND RETURN WITH PASSENGERS USING THE SAME ROUTE. 12.23 KZPRERC2763318 - JOZINI TO NONGOMA FROM JOZINI TAXI RANK TURN LEFT INTO P522, TURN LEFT ON N2 THEN TURN RIGHT INTO R618, TURN RIGHT INTO R66 UP TO NONGOMA TAXI DROP OFF AND RETURN WITH PASSENGERS USING THE SAME ROUTE. 12.24 KZPRERC2763367 - JOZINI TO HLABISA FROM JOZINI TAXI RANK TURN LEFT INTO P522, TURN LEFT INTO N2 THEN TURN RIGHT INTO N5 NAME ROAD GRAVELL ROAD UP TO GOLELA RETURN WITH PASSENGERS USING THE SAME ROUTE. 12.25 KZPRERC2763361 - JOZINI TO STANGER FROM JOZINI TAXI RANK TURN LEFT INTO P522, TURN RIGHT INTO N2 THEN TURN RIGHT INTO NO NAME ROAD GRAVELL ROAD UP TO GOLELA RETURN USING THE SAME ROUTE. 12.26 KZPRERC2763361 - JOZINI TO STANGER FROM JOZINI TAXI RANK TURN LEFT INTO P522, TURN RIGHT INTO N2 STRAIGHT THEN TURN LEFT INTO NA RIGHT INTO 1850 UP TO MABIBI AND RETURN USING THE SAME ROUTE. 12.27	
FROM JOZINI TAXI RANK TURN LEFT INTO PS22 TURN RIGHT INTO N2 STRAIGHT INTO PONGOLA, PIET RETIEF TURN RIGHT TO R23, TURN LEFT THEN TURN RIGHT R11, TURN LEFT TO MURRAY STREET R29 TO BETHAL, TRICHARD, KINROSS ALENDRA AND SPRINGS N17 TURN RIGHT VYFDELAN R29, TURN RIGHT TO BENONI RANK TURN TO PIANTATION STREET R29, TURN LEFT TO BETHAL, TRICHARD, KINROSS ALENDRA AND SPRINGS N17 TURN RIGHT TO BENONI RANK TURN TO PIANTATION STREET R29, TURN LEFT TO BETHAL, TRICHARD, KINROSS ALENDRA AND SPRINGS N17 TURN RIGHT TO BENONI RANK TURN TO PIANTATION STREET R29, TURN LEFT TO BENONI R29 TURN LEFT TO VOORTREKKER STRAIGHT TO BENONI RANK TURN TO PIANTATION STREET R29, TURN LEFT TO BENONI RANK TURN LEFT TO WIGHT TO POSSESSED STORE TO PARK CITY IN JOHANNESBURG OR TURN LEFT JOE SLOVEY, THE SAME ROUTES. 12.22 KZPRERC2763269 - JOZINI TO LUUNDI 12.23 KZPRERC2763269 - JOZINI TO ULUNDI TAXI RANK DROP OFF AND RETURN WITH PASSENGERS USING THE SAME ROUTE. 12.24 KZPRERC2763318 - JOZINI TO NONGOMA FROM JOZINI TAXI RANK TURN LEFT INTO PS22, TURN LEFT INTO N2 THEN TURN RIGHT INTO R618, TURN RIGHT INTO R66 UP TO NONGOMA TAXI DROP OFF AND RETURN WITH PASSENGERS USING THE SAME ROUTE. 12.24 KZPRERC2763367 - JOZINI TO HLABISA FROM JOZINI TAXI RANK TURN LEFT INTO PS22, TURN LEFT INTO N2 THEN TURN RIGHT INTO P450 UP TO HLABISA TAXI RANK DROP OFF AND RETURN WITH PASSENGERS USING THE SAME ROUTE. 12.25 KZPRERC2763416 - JOZINI TO GOLELA FROM JOZINI TAXI RANK TURN LEFT INTO PS22, TURN RIGHT INTO N2 AND TURN RIGHT INTO NO NAME ROAD GRAVELL ROAD UP TO GOLELA A RETURN USING THE SAME ROUTE. 12.26 KZPRERC2763465 - JOZINI TO STANGER FROM JOZINI TAXI RANK TURN LEFT INTO PS22, TURN RIGHT INTO N2 STRAIGHT THEN TURN LEFT INTO NO NAME ROAD AND TURN LEFT INTO STANGER TAXI RANK AND RETURN WITH PASSENGERS USING THE SAME ROUTE. 12.27 KZPRERC2763563 - JOZINI TO MABIBI FROM JOZINI TAXI RANK TURN LEFT INTO PS22, TURN RIGHT INTO P449 AND TURN LEFT INTO D9, TURN RIGHT INTO 1850 UP TO MABIBI AND RETURN USING THE SAME ROUTE. 12.28 KZPRERC2763563 - JOZINI TO MABIBI HI	RIGHT INTO
THEN TURN RIGHT R11, TURN LEFT TO MURRAY STREET R29 TO BETHAL, TRICHARD, KINROSE ALENDRA AND SPRINGS N17 TURN RIGHT VYFDELAAN R29, TURN RIGHT R51PAUL KRUGER HOOPWEG TURN LEFT TO BENON IZEP TO VOORTREKKER STRAIGHT TO BENON IN RANK TURN TO PIANTATION STREET M2, TURN LEFT TO RISSIK TURN RIGHT DEVILLIES TO PARK CITY IN JOHANNESBURG OR TURN LEFT JOE SLOVO, TURN LEFT TO WOOMMARNE AND TURN LEFT TO RISSIK TURN RIGHT DEVILLIES TO PARK CITY IN JOHANNESBURG OR TURN LEFT JOE SLOVO, TURN LEFT TO WOOMMARNE AND TURN LEFT HARRISSION TO DE VILLIES TO PARK CITY IN JOHANNESBURG AND RETURN WITH PASSEN USING THE SAME ROUTES. 12.22 KZPRERC2763269 - JOZINI TO ULUNDI FROM JOZINI TAXI RANK TURN LEFT INTO P522 TURN LEFT INTO N2 THEN TURN RIGHT INTO R618, TURN RIGHT INTO R66 STRAIGHT AND TURN AGAIN IN PRINCESS MAGOGO UP TO ULUNDI TAXI RANK DROP OFF AND RETURN WITH PASSENGERS USING THE SAME ROUTE. 12.23 KZPRERC2763318 - JOZINI TO NONGOMA FROM JOZINI TAXI RANK TURN LEFT INTO P522, TURN LEFT ON N2 THEN TURN RIGHT INTO R618, TURN RIGHT INTO R66 UP TO NONGOMA TAXI DROP OFF AND RETURN WITH PASSENGERS USING THE SAME ROUTE. 12.24 KZPRERC2763367 - JOZINI TO HLABISA FROM JOZINI TAXI RANK TURN LEFT INTO P522, TURN LEFT INTO N2 THEN TURN RIGHT INTO P450 UP TO HLABISA TAXI RANK DROP OFF AND RETURN WITH PASSENGERS USING THE SAME ROUTE. 12.25 KZPRERC2763416 - JOZINI TO GOLELA FROM JOZINI TAXI RANK TURN LEFT INTO P522, TURN RIGHT INTO N2 AND TURN RIGHT INTO NO NAME ROAD GRAVELL ROAD UP TO GOLELA A RETURN USING THE SAME ROUTE. 12.26 KZPRERC276346 - JOZINI TO STANGER FROM JOZINI TAXI RANK TURN LEFT INTO P522, TURN RIGHT INTO N2 STRAIGHT THEN TURN LEFT INTO NO NAME ROAD AND TURN LEFT INTO STANGER UP TO STANGER TAXI RANK AND RETURN WITH PASSENGERS USING THE SAME ROUTE. 12.27 KZPRERC276351 - JOZINI TO MABIBI FROM JOZINI TAXI RANK TURN RIGHT INTO P532, TURN RIGHT INTO P449 AND TURN LEFT INTO D9, TURN RIGHT INTO 1850 UP TO MABIBI AND RETURN USING THE SAME ROUTE. 12.28 KZPRERC2763563 - JOZINI TO EBUHLENI FROM JOZINI TAXI RANK TURN LEFT INTO P522 TURN LEF	
FROM JOZINI TAXI RANK TURN LEFT INTO P522 TURN LEFT INTO N2 THEN TURN RIGHT INTO R618, TURN RIGHT INTO R66 STRAIGHT AND TURN AGAIN IN PRINCESS MAGOGO UP TO ULUNDI TAXI RANK DROP OFF AND RETURN WITH PASSENGERS USING THE SAME ROUTE. 12.23 KZPRERC2763318 - JOZINI TO NONGOMA FROM JOZINI TAXI RANK TURN LEFT INTO P522, TURN LEFT ON N2 THEN TURN RIGHT INTO R618, TURN RIGHT INTO R66 UP TO NONGOMA TAXI DROP OFF AND RETURN WITH PASSENGERS USING THE SAME ROUTE. 12.24 KZPRERC2763367 - JOZINI TO HLABISA FROM JOZINI TAXI RANK TURN LEFT INTO P522, TURN LEFT INTO N2 THEN TURN RIGHT INTO P450 UP TO HLABISA TAXI RANK DROP OFF AND RETURN WITH PASSENGERS USING THE SAME ROUTE. 12.25 KZPRERC2763416 - JOZINI TO GOLELA FROM JOZINI TAXI RANK TURN LEFT INTO P522, TURN RIGHT INTO N2 AND TURN RIGHT INTO NO NAME ROAD GRAVELL ROAD UP TO GOLELA A RETURN USING THE SAME ROUTE. 12.26 KZPRERC2763465 - JOZINI TO STANGER FROM JOZINI TAXI RANK TURN LEFT INTO P522, TURN RIGHT INTO N2 STRAIGHT THEN TURN LEFT INTO NO NAME ROAD AND TURN LEFT INTO STANGER UP TO STANGER TAXI RANK AND RETURN WITH PASSENGERS USING THE SAME ROUTE. 12.27 KZPRERC2763514 - JOZINI TO MABIBI FROM JOZINI TAXI RANK TURN RIGHT INTO P532, TURN RIGHT INTO P449 AND TURN LEFT INTO D9, TURN RIGHT INTO 1850 UP TO MABIBI AND RETURN USING THE SAME ROUTE. 12.28 KZPRERC2763563 - JOZINI TO EBUHLENI FROM JOZINI TAXI RANK TURN LEFT INTO P522 TURN LEFT INTO N2 THEN TURN LEFT INTO R618, TURN LEFT INTO D180, TURN RIGHT INTO D244 TURN RIGHT INTO L850 UP TO EBUHLENI AND RETURN USING THE SAME ROUTE.	IT ENONI TAXI FT JOE
AGAIN IN PRINCESS MAGOGO UP TO ULUNDI TAXI RANK DROP OFF AND RETURN WITH PASSENGERS USING THE SAME ROUTE. 12.23 KZPRERC2763318 - JOZINI TO NONGOMA FROM JOZINI TAXI RANK TURN LEFT INTO P522, TURN LEFT ON N2 THEN TURN RIGHT INTO R618, TURN RIGHT INTO R66 UP TO NONGOMA TAXI DROP OFF AND RETURN WITH PASSENGERS USING THE SAME ROUTE. 12.24 KZPRERC2763367 - JOZINI TO HABISA FROM JOZINI TAXI RANK TURN LEFT INTO P522, TURN LEFT INTO N2 THEN TURN RIGHT INTO P450 UP TO HLABISA TAXI RANK DROP OFF AND RETURN WITH PASSENGERS USING THE SAME ROUTE. 12.25 KZPRERC2763416 - JOZINI TO GOLELA FROM JOZINI TAXI RANK TURN LEFT INTO P522, TURN RIGHT INTO N2 AND TURN RIGHT INTO NO NAME ROAD GRAVELL ROAD UP TO GOLELA A RETURN USING THE SAME ROUTE. 12.26 KZPRERC2763465 - JOZINI TO STANGER FROM JOZINI TAXI RANK TURN LEFT INTO P522, TURN RIGHT INTO N2 STRAIGHT THEN TURN LEFT INTO NO NAME ROAD AND TURN LEFT INTO STANGER UP TO STANGER TAXI RANK AND RETURN WITH PASSENGERS USING THE SAME ROUTE. 12.27 KZPRERC2763514 - JOZINI TO MABIBI FROM JOZINI TAXI RANK TURN RIGHT INTO P532, TURN RIGHT INTO P449 AND TURN LEFT INTO D9, TURN RIGHT INTO 1850 UP TO MABIBI AND RETURN USING THE SAME ROUTE. 12.28 KZPRERC2763563 - JOZINI TO EBUHLENI FROM JOZINI TAXI RANK TURN LEFT INTO P522 TURN LEFT INTO N2 THEN TURN LEFT INTO R618, TURN LEFT INTO D180, TURN RIGHT INTO D241 TURN RIGHT D1812 PICK AND DROP UP TO EBUHLENI AND RETURN USING THE SAME ROUTE.	
FROM JOZINI TAXI RANK TURN LEFT INTO P522, TURN LEFT ON N2 THEN TURN RIGHT INTO R618, TURN RIGHT INTO R66 UP TO NONGOMA TAXI DROP OFF AND RETURN WITH PASSENGERS USING THE SAME ROUTE. 12.24 KZPRERC2763367 - JOZINI TO HLABISA FROM JOZINI TAXI RANK TURN LEFT INTO P522, TURN LEFT INTO N2 THEN TURN RIGHT INTO P450 UP TO HLABISA TAXI RANK DROP OFF AND RETURN WITH PASSENGERS USING THE SAME ROUTE. 12.25 KZPRERC2763416 - JOZINI TO GOLELA FROM JOZINI TAXI RANK TURN LEFT INTO P522, TURN RIGHT INTO N2 AND TURN RIGHT INTO NO NAME ROAD GRAVELL ROAD UP TO GOLELA A RETURN USING THE SAME ROUTE. 12.26 KZPRERC2763465 - JOZINI TO STANGER FROM JOZINI TAXI RANK TURN LEFT INTO P522, TURN RIGHT INTO N2 STRAIGHT THEN TURN LEFT INTO NO NAME ROAD AND TURN LEFT INTO STANGER UP TO STANGER TAXI RANK AND RETURN WITH PASSENGERS USING THE SAME ROUTE. 12.27 KZPRERC2763514 - JOZINI TO MABIBI FROM JOZINI TAXI RANK TURN RIGHT INTO P532, TURN RIGHT INTO P449 AND TURN LEFT INTO D9, TURN RIGHT INTO 1850 UP TO MABIBI AND RETURN USING THE SAME ROUTE. 12.28 KZPRERC2763563 - JOZINI TO EBUHLENI FROM JOZINI TAXI RANK TURN LEFT INTO P522 TURN LEFT INTO N2 THEN TURN LEFT INTO R618, TURN LEFT INTO D180, TURN RIGHT INTO D244 TURN RIGHT D1812 PICK AND DROP UP TO EBUHLENI AND RETURN USING THE SAME ROUTE.) TURN RIGHT
DROP OFF AND RETURN WITH PASSENGERS USING THE SAME ROUTE. 12.24 KZPRERC2763367 - JOZINI TO HLABISA FROM JOZINI TAXI RANK TURN LEFT INTO P522, TURN LEFT INTO N2 THEN TURN RIGHT INTO P450 UP TO HLABISA TAXI RANK DROP OFF AND RETURN WITH PASSENGERS USING THE SAME ROUTE. 12.25 KZPRERC2763416 - JOZINI TO GOLELA FROM JOZINI TAXI RANK TURN LEFT INTO P522, TURN RIGHT INTO N2 AND TURN RIGHT INTO NO NAME ROAD GRAVELL ROAD UP TO GOLELA A RETURN USING THE SAME ROUTE. 12.26 KZPRERC2763465 - JOZINI TO STANGER FROM JOZINI TAXI RANK TURN LEFT INTO P522, TURN RIGHT INTO N2 STRAIGHT THEN TURN LEFT INTO NO NAME ROAD AND TURN LEFT INTO STANGER UP TO STANGER TAXI RANK AND RETURN WITH PASSENGERS USING THE SAME ROUTE. 12.27 KZPRERC2763514 - JOZINI TO MABIBI FROM JOZINI TAXI RANK TURN RIGHT INTO P532, TURN RIGHT INTO P449 AND TURN LEFT INTO D9, TURN RIGHT INTO 1850 UP TO MABIBI AND RETURN USING THE SAME ROUTE. 12.28 KZPRERC2763563 - JOZINI TO EBUHLENI FROM JOZINI TAXI RANK TURN LEFT INTO P522 TURN LEFT INTO N2 THEN TURN LEFT INTO R618, TURN LEFT INTO D180, TURN RIGHT INTO D244 TURN RIGHT D1812 PICK AND DROP UP TO EBUHLENI AND RETURN USING THE SAME ROUTE.	
FROM JOZINI TAXI RANK TURN LEFT INTO P522, TURN LEFT INTO N2 THEN TURN RIGHT INTO P450 UP TO HLABISA TAXI RANK DROP OFF AND RETURN WITH PASSENGERS USING THE SAME ROUTE. 12.25 KZPRERC2763416 - JOZINI TO GOLELA FROM JOZINI TAXI RANK TURN LEFT INTO P522, TURN RIGHT INTO N2 AND TURN RIGHT INTO NO NAME ROAD GRAVELL ROAD UP TO GOLELA A RETURN USING THE SAME ROUTE. 12.26 KZPRERC2763465 - JOZINI TO STANGER FROM JOZINI TAXI RANK TURN LEFT INTO P522, TURN RIGHT INTO N2 STRAIGHT THEN TURN LEFT INTO NO NAME ROAD AND TURN LEFT INTO STANGER UP TO STANGER TAXI RANK AND RETURN WITH PASSENGERS USING THE SAME ROUTE. 12.27 KZPRERC2763514 - JOZINI TO MABIBI FROM JOZINI TAXI RANK TURN RIGHT INTO P532, TURN RIGHT INTO P449 AND TURN LEFT INTO D9, TURN RIGHT INTO 1850 UP TO MABIBI AND RETURN USING THE SAME ROUTE. 12.28 KZPRERC2763563 - JOZINI TO EBUHLENI FROM JOZINI TAXI RANK TURN LEFT INTO P522 TURN LEFT INTO N2 THEN TURN LEFT INTO R618, TURN LEFT INTO D180, TURN RIGHT INTO D244 TURN RIGHT D1812 PICK AND DROP UP TO EBUHLENI AND RETURN USING THE SAME ROUTE.	1A TAXI RANK
RETURN WITH PASSENGERS USING THE SAME ROUTE. 12.25 KZPRERC2763416 - JOZINI TO GOLELA FROM JOZINI TAXI RANK TURN LEFT INTO P522, TURN RIGHT INTO N2 AND TURN RIGHT INTO NO NAME ROAD GRAVELL ROAD UP TO GOLELA A RETURN USING THE SAME ROUTE. 12.26 KZPRERC2763465 - JOZINI TO STANGER FROM JOZINI TAXI RANK TURN LEFT INTO P522, TURN RIGHT INTO N2 STRAIGHT THEN TURN LEFT INTO NO NAME ROAD AND TURN LEFT INTO STANGER UP TO STANGER TAXI RANK AND RETURN WITH PASSENGERS USING THE SAME ROUTE. 12.27 KZPRERC2763514 - JOZINI TO MABIBI FROM JOZINI TAXI RANK TURN RIGHT INTO P532, TURN RIGHT INTO P449 AND TURN LEFT INTO D9, TURN RIGHT INTO 1850 UP TO MABIBI AND RETURN USING THE SAME ROUTE. 12.28 KZPRERC2763563 - JOZINI TO EBUHLENI FROM JOZINI TAXI RANK TURN LEFT INTO P522 TURN LEFT INTO N2 THEN TURN LEFT INTO R618, TURN LEFT INTO D180, TURN RIGHT INTO D240 TURN RIGHT D1812 PICK AND DROP UP TO EBUHLENI AND RETURN USING THE SAME ROUTE.	
FROM JOZINI TAXI RANK TURN LEFT INTO P522, TURN RIGHT INTO N2 AND TURN RIGHT INTO NO NAME ROAD GRAVELL ROAD UP TO GOLELA A RETURN USING THE SAME ROUTE. 12.26 KZPRERC2763465 - JOZINI TO STANGER FROM JOZINI TAXI RANK TURN LEFT INTO P522, TURN RIGHT INTO N2 STRAIGHT THEN TURN LEFT INTO NO NAME ROAD AND TURN LEFT INTO STANGER UP TO STANGER TAXI RANK AND RETURN WITH PASSENGERS USING THE SAME ROUTE. 12.27 KZPRERC2763514 - JOZINI TO MABIBI FROM JOZINI TAXI RANK TURN RIGHT INTO P532, TURN RIGHT INTO P449 AND TURN LEFT INTO D9, TURN RIGHT INTO 1850 UP TO MABIBI AND RETURN USING THE SAME ROUTE. 12.28 KZPRERC2763563 - JOZINI TO EBUHLENI FROM JOZINI TAXI RANK TURN LEFT INTO P522 TURN LEFT INTO N2 THEN TURN LEFT INTO R618, TURN LEFT INTO D180, TURN RIGHT INTO D244 TURN RIGHT D1812 PICK AND DROP UP TO EBUHLENI AND RETURN USING THE SAME ROUTE.	: AND
RETURN USING THE SAME ROUTE. 12.26 KZPRERC2763465 - JOZINI TO STANGER FROM JOZINI TAXI RANK TURN LEFT INTO P522, TURN RIGHT INTO N2 STRAIGHT THEN TURN LEFT INTO NO NAME ROAD AND TURN LEFT INTO STANGER UP TO STANGER TAXI RANK AND RETURN WITH PASSENGERS USING THE SAME ROUTE. 12.27 KZPRERC2763514 - JOZINI TO MABIBI FROM JOZINI TAXI RANK TURN RIGHT INTO P532, TURN RIGHT INTO P449 AND TURN LEFT INTO D9, TURN RIGHT INTO 1850 UP TO MABIBI AND RETURN USING THE SAME ROUTE. 12.28 KZPRERC2763563 - JOZINI TO EBUHLENI FROM JOZINI TAXI RANK TURN LEFT INTO P522 TURN LEFT INTO N2 THEN TURN LEFT INTO R618, TURN LEFT INTO D180, TURN RIGHT INTO D240 TURN RIGHT D1812 PICK AND DROP UP TO EBUHLENI AND RETURN USING THE SAME ROUTE.	
FROM JOZINI TAXI RANK TURN LEFT INTO P522, TURN RIGHT INTO N2 STRAIGHT THEN TURN LEFT INTO NO NAME ROAD AND TURN LEFT INTO STANGER UP TO STANGER TAXI RANK AND RETURN WITH PASSENGERS USING THE SAME ROUTE. 12.27 KZPRERC2763514 - JOZINI TO MABIBI FROM JOZINI TAXI RANK TURN RIGHT INTO P532, TURN RIGHT INTO P449 AND TURN LEFT INTO D9, TURN RIGHT INTO 1850 UP TO MABIBI AND RETURN USING THE SAME ROUTE. 12.28 KZPRERC2763563 - JOZINI TO EBUHLENI FROM JOZINI TAXI RANK TURN LEFT INTO P522 TURN LEFT INTO N2 THEN TURN LEFT INTO R618, TURN LEFT INTO D180, TURN RIGHT INTO D244 TURN RIGHT D1812 PICK AND DROP UP TO EBUHLENI AND RETURN USING THE SAME ROUTE.	LELA AND
STANGER UP TO STANGER TAXI RANK AND RETURN WITH PASSENGERS USING THE SAME ROUTE. 12.27 KZPRERC2763514 - JOZINI TO MABIBI FROM JOZINI TAXI RANK TURN RIGHT INTO P532, TURN RIGHT INTO P449 AND TURN LEFT INTO D9, TURN RIGHT INTO 1850 UP TO MABIBI AND RETURN USING THE SAME ROUTE. 12.28 KZPRERC2763563 - JOZINI TO EBUHLENI FROM JOZINI TAXI RANK TURN LEFT INTO P522 TURN LEFT INTO N2 THEN TURN LEFT INTO R618, TURN LEFT INTO D180, TURN RIGHT INTO D240 TURN RIGHT D1812 PICK AND DROP UP TO EBUHLENI AND RETURN USING THE SAME ROUTE.	
FROM JOZINI TAXI RANK TURN RIGHT INTO P532, TURN RIGHT INTO P449 AND TURN LEFT INTO D9, TURN RIGHT INTO 1850 UP TO MABIBI AND RETURN USING THE SAME ROUTE. 12.28 KZPRERC2763563 - JOZINI TO EBUHLENI FROM JOZINI TAXI RANK TURN LEFT INTO P522 TURN LEFT INTO N2 THEN TURN LEFT INTO R618, TURN LEFT INTO D180, TURN RIGHT INTO D240 TURN RIGHT D1812 PICK AND DROP UP TO EBUHLENI AND RETURN USING THE SAME ROUTE.	Γ INTO
RETURN USING THE SAME ROUTE. 12.28 KZPRERC2763563 - JOZINI TO EBUHLENI FROM JOZINI TAXI RANK TURN LEFT INTO P522 TURN LEFT INTO N2 THEN TURN LEFT INTO R618, TURN LEFT INTO D180, TURN RIGHT INTO D244 TURN RIGHT D1812 PICK AND DROP UP TO EBUHLENI AND RETURN USING THE SAME ROUTE.	
FROM JOZINI TAXI RANK TURN LEFT INTO P522 TURN LEFT INTO N2 THEN TURN LEFT INTO R618, TURN LEFT INTO D180, TURN RIGHT INTO D241 TURN RIGHT D1812 PICK AND DROP UP TO EBUHLENI AND RETURN USING THE SAME ROUTE.	I AND
TURN RIGHT D1812 PICK AND DROP UP TO EBUHLENI AND RETURN USING THE SAME ROUTE.	
	TO D240,
12.29 KZPRERC2763612 - JOZINI TO MASHAVANE	
FROM JOZINI TAXI RANK TURN RIGHT INTO P522 GO STRAIGHT UP TO T-JUNCTION THEN TURN LEFT INTO P443, TURN RIGHT INTO P1842 UP TO MASHAVANA PICK AND DROP AND RETURN WITH PASSENGERS USING THE SAME ROUTE.	2 UP TO
12.30 KZPRERC2763661 - JOZINI TO MANGQUNGUBEZANA	
FROM JOZINI TAXI RANK TURN LEFT INTO P522, TURN LEFT INTO N2 THEN TURN LEFT INTO KING FISH, TURN RIGHT INTO P2/8 AND THEN TURN INTO D1887 UP TO MANGQUNGUBEZANA PICK AND DROP AND RETURN USING THE SAME ROUTE WITH PASSENGERS.	N TURN LEFT
12.31 KZPRERC2763710 - JOZINI TO BIVA KLEBE	
FROM JOZINI TAXI RANK TURN RIGHT INTO P522, TURN RIGHT INTO P449 THEN TURN LEFT INTO D9, TURN RIGHT INTO D21 AND GO STRAIGHT BIZA PICK AND DROP AND RETURN USING THE SAME ROUTE.	AIGHT UP TO
12.32 KZPRERC2763759 - JOZINI TO MANABA	
FROM JOZINI TAXI RANK TURN RIGHT INTO P522 TURN RIGHT INTO P449 THEN TURN LEFT INTO D9, TURN RIGHT INTO D1850 TURN RIGHT INTO UP TO MANABA PICK AND DROP AND RETURN USING THE SAME ROUTE AND RETURN WITH PASSENGERS.	IT INTO D1882
12.33 KZPRERC2763808 - JOZINI TO MKHONJENI	
FROM JOZINI TAXI RANK TURN RIGHT INTO P522, TURN RIGHT INTO P449 THEN TURN LEFT INTO D9 STRAIGHT UP TO MKHONJANENI PICK AND AND RETURN BACK WITH PASSENGERS.	



12.34	KZPRERC2763857 - JOZINI TO GERMISTON
	FROM JOZINI TAXI RANK TURN LEFT INTO P522 TURN RIGHT INTO N2 PASS PONGOLA, PIET RETIEF, ERMELO JOIN N17 TURN RIGHT INTO R29 PASS BETHAL TRICHARD, KINROSS, LEANDRA JOIN R51 PAUL KRUGER HOUFWEG, TURN LEFT INTO R21 VOORTREKKER PASS BENONI TURN LEFT INTO R21 UP TO GERMISTONE TAXI RANK AND RETURN USING THE SAME ROUTE WITH PASSENGERS.
12.35	KZPRERC2763906 - JOZINI TO NQUTSHINI
	FROM JOZINI TAXI RANK TURN LEFT INTO P522, TURN RIGHT INTO N2 TURN LEFT INTO ZULUNYANA THEN LEFT INTO R22, TURN RIGHT INTO D675 UP TO NQUTSHINI PICK AND DROP AND RETURN USING THE SAME ROUTE.
12.36	KZPRERC2763955 - JOZINI TO VRYHEID
	FROM JOZINI TAXI RANK TURN LEFT INTO P522, TURN RIGHT INTO N2, TURN LEFT INTO R69, TURN LEFT INTO R66 THEN TURN RIGHT AT TOTAL GARAGE UP TO VRYHEID TAXI RANK DROP OFF AND RETURN BACK WITH PASSENGERS USING THE SAME ROUTE.
12.37	KZPRERC2764004 - JOZINI TO DURBAN
	FROM JOZINI TAXI RANK TURN LEFT INTO P522, TURN LEFT INTO N2 PASS MKHUZE, HLUHLUWE, MTUBATUBA, RICHARDS BAY TURN RIGHT TO EMPANGENI, MTHUNZINI, GINGINDLOVU, STANGER, UMHLALI, SHAKASKRAAL, TONGAAT, VERULAM, MOUNT EDGECOMBE, AVOCA TO DURBAN AND RETURN WITH PASSENGERS USING THE SAME ROUTE.
12.38	KZPRERC2764053 - JOZINI TO KLERKDORP
	FROM JOZINI TAXI RANK TURN LEFT INTO P522, TURN RIGHT INTO N2 STRAIGHT TO PONGOLA, PIET RETIEF, ERMELO TURN RIGHT TO R23, TURN LEFT TO R21, TURN RIGHT TO R11, TURN LEFT TO MURRAY STREET, R29 TO BETHAL TURN LEFT TO R29 TRIOCHARD, KINROSE ALEXANDRA TURN LEFT TO R50, TURN RIGHT TO N17, TURN LEFT N3 TURN LEFT TO N12, TURN LEFT TO UNDERSON DROP OFF AND RETURN WITH PASSENGERS USING THE SAME ROUTE.
12.39	KZPRERC2764102 - JOZINI TO WELKOM
	FROM JOZINI TAXI RANK TURN LEFT INTO P522 TURN RIGHT INTO N2 STRAIGHT INTO PONGOLA, PIET RETIEF TURN RIGHT TO R23, TURN LEFT R21 THEN TURN RIGHT R11, TURN LEFT TO MURRAY STREET R29 TO BETHAL, TRICHARD, KINROSS, ALENDRA, DEVON, SPRING N17 TURN LEFT TO N3 THEN TURN LEFT TO N12 CALTONVILLE, POTCHEFSTROOM TO WELKOM TAXI RANK DROP OFF AND RETURN WITH PASSENGERS USING THE SAME ROUTE.
12.40	KZPRERC2764151 - JOZINI TO NDONSA
	FROM JOZINI TAXI RANK TURN RIGHT INTO P522 TURN RIGHT TO P449 PICK AND DROP AND RETURN USING THE SAME ROUTE PICK AND DROP.
12.41	KZPRERC2764200 - JOZINI TO MABUYAKHULU
	FROM JOZINI TAXI RANK TURN RIGHT INTO P522 TURN LEFT TO P443 TO MABUYAKHULU PICK AND DROP AND RETURN ON THE SAME ROUTE.
12.42	KZPRERC2764249 - JOZINI TO EKUKHANYENI
	FROM JOZINI TAXI RANK TURN RIGHT INTO P522, TURN LEFT INTO P443 STRAIGHT UP TO BHAMBANANA TURN RIGHT TO D1842 PICK AND DROP AND RETURN ON THE SAME ROUTE.
12.43	KZPRERC2764298 - JOZINI TO EMANYISENI
	FROM JOZINI TAXI RANK TURN RIGHT INTO P522 TURN LEFT INTO P443 TO D1841 MANYISENI CLINIC AND RETURN WITH THE SAME ROUTE PICK AND DROP.
12.44	KZPRERC2764347 - JOZINI TO BHAMBANANI
	FROM JOZINI TAXI RANK TURN RIGHT INTO P522 STRAIGHT TURN LEFT INTO P443 BHAMBANANI THEN RIGHT INTO D2375 UP TO BHAMBANANI PICK AND DROP AND RETURN WITH PASSENGERS USING THE SAME ROUTE.
12.45	KZPRERC2764396 - JOZINI TO JOZINI MALL
	FROM JOZINI TAXI RANK TURN RIGHT INTO P522 THEN TURN RIGHT ON THE T-JUNCTION STRAIGHT UP TO JOZINI MALL TAXI RANK PICK AND DROP AND RETURN USING THE SAME ROUTE.
12.46	KZPRERC2764445 - JOZINI TO MBOZA
	FROM JOZINI TAXI RANK TURN RIGHT INTO P522 TURN RIGHT INTO JOZINI MALL ROAD PASS MALL, TURN LEFT INTO P1834 STRAIGHT PASS MJINDI FARM GO STRAIGHT UP TO MBOZA PICK AND DROP AND RETURN USING THE SAME ROUTE.
12.47	KZPRERC2764494 - JOZINI TO MSIYANE
	FROM JOZINI TAXI RANK TURN RIGHT INTO P522 STRAIGHT THEN TURN LEFT INTO D850 UP TO MSIYANE PICK AND DROP AND RETURN WITH PASSENGERS USING THE SAME ROUTE.



LGKZNG34-2019-NOV REGION: ALL

1)	Application Number: APP0118456	2)	Gazette Number: LGKZNG34-2019-NOV		
1 '	**	2)			
3)	Applicant: S THABEDE ID NO. 5707175371082	4)	Applicant Address: P O BOX 9		
	Association: MASIBAMBISANE TAXI OWNERS ASSOCIATION		MKUZE		
			KWAZULU-NATAL 3965		
5)	Existing Licence Holder: NOT APPLICABLE	6)	Existing Licence Holder Address:		
	ID NO. NOT APPLICABLE		NOT APPLICABLE		
7)	Type of application: NEW OPERATING LICENCE	8)	Operating Licence Number: NOTAVAILABLE		
9)	Vehicle Type: MINIBUS	10)	1 X 12 (SEATED) + 0 (STANDING)		
11)	Region: UMKHANYAKUDE				
12.1	KZPRERC2762240 - JOZINI TO MBAZWANA				
	FROM JOZINI TAXI RANK TO MBAZWANA TURN RIGHT INTO P444, TURN RIGHT INTO P444 TO MBAZWANA AND RETURN, PICK AND DROP USING TH SAME ROUTE.				
12.2	KZPRERC2762289 - JOZINI TO MSELENI				
	FROM JOZINI TAXI RANK TO MSELENI TURN RIGHT INTO P444 TO MSELE ROUTE.	ENI D1885 P	CK AND DROP AND RETURN, PICK AND DROP USING THE SAME		
12.3	KZPRERC2762338 - JOZINI TO KWAJOBE				
	FROM JOZINI TAXI RANK TO KWAJOBE TURN RIGHT INTO P444 TURN RIGOFF USING THE SAME ROUTE.	GHT INTO D	820 TO KWAJOBE PICK AND DROP AND RETURN BACK AND DROP		
12.4	KZPRERC2762387 - JOZINI TO GUJINI				
	FROM JOZINI TAXI RANK TO GUJINI TURN RIGHT INTO A1138 GUJINI PIC	K AND DRO	P AND RETURN USING THE SAME ROUTE.		
12.5	KZPRERC2762436 - JOZINI TO MHLEKAZI				
	FROM JOZINI TAXI RANK TO MHLEKAZI MKUZE P-2-8 TURN LEFT INTO D	1887 TO MH	LEKAZI AND RETURN ON THE SAME ROUTE PICK AND DROP.		
12.6	KZPRERC2762485 - JOZINI TO VELAKUKHANYA				
	FROM JOZINI TAXI RANK TO VELAKUKHANYA MKUZE N2 TURN LEFT INTO D464 TURN LEFT INTO D464 TURN RIGHT INTO P2-8 TURN LEFT INTO A TURN RIGHT INTO A1153 TO VELAKUKHANYA AND RETURN PICK AND DROP ON THE SAME ROUTE.				
12.7	KZPRERC2762534 - JOZINI TO TSHANENI				
	FROM JOZINI TAXI RANK TO TSHANENI P2-8 TURN RIGHT INTO P236 TUR SAME ROUTE.	RN LEFT INT	O D1823 TO MAVELA PICK AND DROP AND RETURN USING THE		
12.8	KZPRERC2762583 - JOZINI TO MAVELA				
	FROM JOZINI TAXI RANK TO MAVELA STORE P2-8 TURN RIGHT INTO P20 DROP ON THE SAME ROUTE.	36 TURN LEF	T INTO K1823 TO MAVELA PICK AND DROP AND RETURN PICK AND		
12.9	KZPRERC2762632 - JOZINI TO PONGOLA				
	FROM JOZINI TAXI RANK TO PONGOLA TURN LEFT FROM TAXI RANK ST RETURN USING THE SAME ROUTE.	RAIGHT ANI	D TURN RIGHT INTO N2 TO PONGOLA TOWN PICK AND DROP AND		
12.10	KZPRERC2762681 - JOZINI TO KWASIKHEMELELE				
	FROM JOZINI TAXI RANK TO KWASIKHEMELELE JOZINI N2 TURN RIGHT KWASIKHEMELELE PICK AND DROP AND RETURN USING THE SAME RO		RIGHT INTO P449 LEFT D9 TURN D1834 AND GO STRAIGHT TO		
12.11					
	FROM JOZINI TAXI RANK TO EKUHLEHLENI JOZINI N2 TURN RIGHT P522 CLINIC PICK AND DROP AND RETURN USING THE SAME ROUTE.	BHAMBANA	NA TURN LEFT P443 TO D1841 TURN LEFT TO D1911 EKUHLEHLEN		
12.12	KZPRERC2762779 - JOZINI TO MANYISENI				
	FROM JOZINI TAXI RANK TO MANYISENI CLINIC JOZINI N2 TURN RIGHT AND DROP AND RETURN USING THE SAME ROUTE.	AT BHAMBAI	NANA TURN LEFT INTO P443 TO D1841 TO MANYISENI CLINIC PICK		
12.13	KZPRERC2762828 - JOZINI TO INGWAVUMA				
	FROM JOZINI TAXI RANK TO INGWAVUMA JOZINI N2 TURN RIGHT INTO P522 BHAMBANANA TURN LEFT INTO P443 TO INGWAVUMA PICK AND DROP AND RETURN USING THE SAME ROUTE.				
JOZINI TO INGWAVUMA (ALTERNATIVE)					
	FROM JOZINI TAXI RANK TURN RIGHT INTO P522 TURN RIGHT INTO P52: DROP AND RETURN USING THE SAME ROUTE.	2 TURN LEF	T INTO D850 TURN LEFT INTO D1837 TO INGWAVUMA PICK AND		
12.14	KZPRERC2762877 - JOZINI TO NDUMO				
	FROM JOZINI TAXI RANK TURN RIGHT INTO P522 BHAMBANANA TURN R RETURN WITH PASSENGERS ON THE SAME ROUTE.	IGHT INTO F	2443 TURN LEFT INTO P435 UP TO NDUMO PICK AND DROP AND		
12.15	KZPRERC2762926 - JOZINI TO HLUHLUWE				
	FROM JOZINI TAXI RANK TURN LEFT SRAIGHT WITH JOZINI ROAD AND C PASSENGERS USING THE SAME ROUTE.	ON N2 TURN	LEFT STRAIGHT TO HLUHLUWE TAXI RANK AND RETURN WITH		



12.16	KZPRERC2762975 - JOZINI TO MTUBATUBA
	FROM JOZINI TO MTUBATUBA TAXI RANK USING EAGLE TURN LEFT ON N2 TURN LEFT INTO R102 TO MTUBATUBA AND RETURN WITH PASSENGER USING THE SAME ROUTE.
12.17	KZPRERC2763024 - JOZINI TO EMPANGENI
	FROM JOZINI TAXI RANK TURN LEFT INTO P522 TURN LEFT INTO N2 STRAIGHT PASS HLUHLUWE, MTUBATUBA STRAIGHT THEN TURN RIGHT INTO P475 STRAIGHT AND TURN LEFT INTO MAIN ROAD THEN TURN RIGHT INTO TANNER ROAD UP TO B-RANK TAXI RANK AND RETURN WITH PASSENGERS USING THE SAME ROUTE.
12.18	KZPRERC2763073 - JOZINI TO MKHUZE
	FROM JOZINI TAXI RANK LEFT INTO N2 TAKE LEFT INTO KINGFISH LEFT INTO KLEBE UP TO MKHUZE TAXI RANK AND RETURN WITH PASSENGERS USING THE SAME ROUTE.
12.19	KZPRERC2763122 - JOZINI TO KWANGWANASE
	FROM JOZINI TAXI RANK TURN RIGHT INTO P522 IN T-JUCTION TURN RIGHT INTO P443 STRAIGHT TO KWANGWANASE TAXI RANK AND RETURN WITH PASSENGERS USING THE SAME ROUTE.
12.20	KZPRERC2763171 - JOZINI TO CALTONVILLE
	FROM JOZINI TAXI RANK TURN LEFT INTO P522, TURN RIGHT INTO N2 STRAIGHT PASS PONGOLA STRAIGHT PASS PIET RITIEF PASS ERMELO JOIN N17 TURN RIGHT INTO N3 STRAIGHT, TURN LEFT INTO R29 STRAIGHT PASS KLERSDORP THEN TURN RIGHT INTO R23 UP TO CARLTONVILLE AND RETURN WITH PASSENGERS USING THE SAME ROUTE.
12.21	KZPRERC2763220 - JOZINI TO JOHANNESBURG
	FROM JOZINI TAXI RANK TURN LEFT INTO P522 TURN RIGHT INTO N2 STRAIGHT INTO PONGOLA, PIET RETIEF TURN RIGHT TO R23, TURN LEFT TO MURRAY STREET R29 TO BETHAL, TRICHARD, KINROSE DEVON SPRINGS, TURN RIGHT R51, PAUL KRUGER HOOFWEG, TURN LEFT TO VOORTREKKER TO BENONI RANK, TURN LEFT TO R21 TO BOKSBURG TURN RIGHT TO R29, OR ERMELO JOIN N17 STRAIGHT THEN TURN RIGHT INTO N3 STRAIGHT, TURN RIGHT DEVILLERS TO PARK CITY AND RETURN OR TURN TO JOE SLOVO TURN LEFT TO WOLMARANE TURN LEFT HARRISSON TURN LEFT DEVILLIERS TO PARK CITY AND RETURN WITH PASSENGERS.
	JOZINI TO JOHANNESBURG (ALTERNATIVE)
	FROM JOZINI TAXI RANK TURN LEFT INTO P522 TURN RIGHT INTO N2 STRAIGHT INTO PONGOLA, PIET RETIEF TURN RIGHT TO R23, TURN LEFT R21 THEN TURN RIGHT R11, TURN LEFT TO MURRAY STREET R29 TO BETHAL, TRICHARD, KINROSE ALENDRA AND SPRINGS N17 TURN RIGHT VYFOELANA R29, TURN RIGHT R51PAUL KRUGER HOOFWEG TURN LEFT TO BENONI R29 TURN LEFT TO VOORTREKKER STRAIGHT TO BENONI TAXI RANK TURN TO PIANTATION STREET M2, TURN LEFT TO RISSIK TURN RIGHT DEVILLIES TO PARK CITY IN JOHANNESBURG OR TURN LEFT JOE SLOVO, TURN LEFT TO WOLMARNE AND TURN LEFT HARRISSION TO DE VILLIES TO PARK CITY IN JOHANNESBURG AND RETURN WITH PASSENGERS USING THE SAME ROUTES.
12.22	KZPRERC2763269 - JOZINI TO ULUNDI
	FROM JOZINI TAXI RANK TURN LEFT INTO P522 TURN LEFT INTO N2 THEN TURN RIGHT INTO R618, TURN RIGHT INTO R66 STRAIGHT AND TURN RIGHT AGAIN IN PRINCESS MAGOGO UP TO ULUNDI TAXI RANK DROP OFF AND RETURN WITH PASSENGERS USING THE SAME ROUTE.
12.23	KZPRERC2763318 - JOZINI TO NONGOMA
	FROM JOZINI TAXI RANK TURN LEFT INTO P522, TURN LEFT ON N2 THEN TURN RIGHT INTO R618, TURN RIGHT INTO R66 UP TO NONGOMA TAXI RANK DROP OFF AND RETURN WITH PASSENGERS USING THE SAME ROUTE.
12.24	KZPRERC2763367 - JOZINI TO HLABISA
	FROM JOZINI TAXI RANK TURN LEFT INTO P522, TURN LEFT INTO N2 THEN TURN RIGHT INTO P450 UP TO HLABISA TAXI RANK DROP OFF AND RETURN WITH PASSENGERS USING THE SAME ROUTE.
12.25	KZPRERC2763416 - JOZINI TO GOLELA
	FROM JOZINI TAXI RANK TURN LEFT INTO P522, TURN RIGHT INTO N2 AND TURN RIGHT INTO NO NAME ROAD GRAVELL ROAD UP TO GOLELA AND RETURN USING THE SAME ROUTE.
12.26	KZPRERC2763465 - JOZINI TO STANGER
	FROM JOZINI TAXI RANK TURN LEFT INTO P522, TURN RIGHT INTO N2 STRAIGHT THEN TURN LEFT INTO NO NAME ROAD AND TURN LEFT INTO STANGER UP TO STANGER TAXI RANK AND RETURN WITH PASSENGERS USING THE SAME ROUTE.
12.27	KZPRERC2763514 - JOZINI TO MABIBI
	FROM JOZINI TAXI RANK TURN RIGHT INTO P532, TURN RIGHT INTO P449 AND TURN LEFT INTO D9, TURN RIGHT INTO 1850 UP TO MABIBI AND RETURN USING THE SAME ROUTE.
12.28	KZPRERC2763563 - JOZINI TO EBUHLENI
	FROM JOZINI TAXI RANK TURN LEFT INTO P522 TURN LEFT INTO N2 THEN TURN LEFT INTO R618, TURN LEFT INTO D180, TURN RIGHT INTO D240, TURN RIGHT D1812 PICK AND DROP UP TO EBUHLENI AND RETURN USING THE SAME ROUTE.
12.29	KZPRERC2763612 - JOZINI TO MASHAVANE
	FROM JOZINI TAXI RANK TURN RIGHT INTO P522 GO STRAIGHT UP TO T-JUNCTION THEN TURN LEFT INTO P443, TURN RIGHT INTO P1842 UP TO MASHAVANA PICK AND DROP AND RETURN WITH PASSENGERS USING THE SAME ROUTE.
12.30	KZPRERC2763661 - JOZINI TO MANGQUNGUBEZANA
	FROM JOZINI TAXI RANK TURN LEFT INTO P522, TURN LEFT INTO N2 THEN TURN LEFT INTO KING FISH, TURN RIGHT INTO P2/8 AND THEN TURN LEFT INTO D1887 UP TO MANGQUNGUBEZANA PICK AND DROP AND RETURN USING THE SAME ROUTE WITH PASSENGERS.
12.31	KZPRERC2763710 - JOZINI TO BIVA KLEBE
	FROM JOZINI TAXI RANK TURN RIGHT INTO P522, TURN RIGHT INTO P449 THEN TURN LEFT INTO D9, TURN RIGHT INTO D21 AND GO STRAIGHT UP TO BIZA PICK AND DROP AND RETURN USING THE SAME ROUTE.
12.32	KZPRERC2763759 - JOZINI TO MANABA
	FROM JOZINI TAXI RANK TURN RIGHT INTO P522 TURN RIGHT INTO P449 THEN TURN LEFT INTO D9, TURN RIGHT INTO D1850 TURN RIGHT INTO D1882 UP TO MANABA PICK AND DROP AND RETURN USING THE SAME ROUTE AND RETURN WITH PASSENGERS.



12.33	3 KZPRERC2763808 - JOZINI TO MKHONJENI			
	FROM JOZINI TAXI RANK TURN RIGHT INTO P522, TURN RIGHT INTO P449 THEN TURN LEFT INTO D9 STRAIGHT UP TO MKHONJANENI PICK AND DR AND RETURN BACK WITH PASSENGERS.			
12.34	KZPRERC2763857 - JOZINI TO GERMISTON			
	FROM JOZINI TAXI RANK TURN LEFT INTO P522 TURN RIGHT INTO N2 PASS PONGOLA, PIET RETIEF, ERMELO JOIN N17 TURN RIGHT INTO R29 PASS BETHAL TRICHARD, KINROSS, LEANDRA JOIN R51 PAUL KRUGER HOUFWEG, TURN LEFT INTO R21 VOORTREKKER PASS BENONI TURN LEFT INTO R21 UP TO GERMISTONE TAXI RANK AND RETURN USING THE SAME ROUTE WITH PASSENGERS.			
12.35	KZPRERC2763906 - JOZINI TO NQUTSHINI			
	FROM JOZINI TAXI RANK TURN LEFT INTO P522, TURN RIGHT INTO N2 TURN LEFT INTO ZULUNYANA THEN LEFT INTO R22, TURN RIGHT INTO D675 UP TO NQUTSHINI PICK AND DROP AND RETURN USING THE SAME ROUTE.			
12.36	KZPRERC2763955 - JOZINI TO VRYHEID			
	FROM JOZINI TAXI RANK TURN LEFT INTO P522, TURN RIGHT INTO N2, TURN LEFT INTO R69, TURN LEFT INTO R66 THEN TURN RIGHT AT TOTAL GARAGE UP TO VRYHEID TAXI RANK DROP OFF AND RETURN BACK WITH PASSENGERS USING THE SAME ROUTE.			
12.37	KZPRERC2764004 - JOZINI TO DURBAN			
	FROM JOZINI TAXI RANK TURN LEFT INTO P522, TURN LEFT INTO N2 PASS MKHUZE, HLUHLUWE, MTUBATUBA, RICHARDS BAY TURN RIGHT TO EMPANGENI, MTHUNZINI, GINGINDLOVU, STANGER, UMHLALI, SHAKASKRAAL, TONGAAT, VERULAM, MOUNT EDGECOMBE, AVOCA TO DURBAN AND RETURN WITH PASSENGERS USING THE SAME ROUTE.			
12.38	KZPRERC2764053 - JOZINI TO KLERKDORP			
	FROM JOZINI TAXI RANK TURN LEFT INTO P522, TURN RIGHT INTO N2 STRAIGHT TO PONGOLA, PIET RETIEF, ERMELO TURN RIGHT TO R23, TURN LEFT TO R21, TURN RIGHT TO R11, TURN LEFT TO MURRAY STREET, R29 TO BETHAL TURN LEFT TO R29 TRIOCHARD, KINROSE ALEXANDRA TURN LEFT TO R50, TURN RIGHT TO N17, TURN LEFT N3 TURN LEFT TO N12, TURN LEFT TO UNDERSON DROP OFF AND RETURN WITH PASSENGERS USING THE SAME ROUTE.			
12.39	KZPRERC2764102 - JOZINI TO WELKOM			
	FROM JOZINI TAXI RANK TURN LEFT INTO P522 TURN RIGHT INTO N2 STRAIGHT INTO PONGOLA, PIET RETIEF TURN RIGHT TO R23, TURN LEFT R21 THEN TURN RIGHT R11, TURN LEFT TO MURRAY STREET R29 TO BETHAL, TRICHARD, KINROSS, ALENDRA, DEVON, SPRING N17 TURN LEFT TO N3 THEN TURN LEFT TO N12 CALTONVILLE, POTCHEFSTROOM TO WELKOM TAXI RANK DROP OFF AND RETURN WITH PASSENGERS USING THE SAME ROUTE.			
12.40	KZPRERC2764151 - JOZINI TO NDONSA			
	FROM JOZINI TAXI RANK TURN RIGHT INTO P522 TURN RIGHT TO P449 PICK AND DROP AND RETURN USING THE SAME ROUTE PICK AND DROP.			
12.41	KZPRERC2764200 - JOZINI TO MABUYAKHULU			
	FROM JOZINI TAXI RANK TURN RIGHT INTO P522 TURN LEFT TO P443 TO MABUYAKHULU PICK AND DROP AND RETURN ON THE SAME ROUTE.			
12.42	KZPRERC2764249 - JOZINI TO EKUKHANYENI			
	FROM JOZINI TAXI RANK TURN RIGHT INTO P522, TURN LEFT INTO P443 STRAIGHT UP TO BHAMBANANA TURN RIGHT TO D1842 PICK AND DROP AND RETURN ON THE SAME ROUTE.			
12.43	KZPRERC2764298 - JOZINI TO EMANYISENI			
	FROM JOZINI TAXI RANK TURN RIGHT INTO P522 TURN LEFT INTO P443 TO D1841 MANYISENI CLINIC AND RETURN WITH THE SAME ROUTE PICK AND DROP.			
12.44	KZPRERC2764347 - JOZINI TO BHAMBANANI			
	FROM JOZINI TAXI RANK TURN RIGHT INTO P522 STRAIGHT TURN LEFT INTO P443 BHAMBANANI THEN RIGHT INTO D2375 UP TO BHAMBANANI PICK AND DROP AND RETURN WITH PASSENGERS USING THE SAME ROUTE.			
12.45	KZPRERC2764396 - JOZINI TO JOZINI MALL			
	FROM JOZINI TAXI RANK TURN RIGHT INTO P522 THEN TURN RIGHT ON THE T-JUNCTION STRAIGHT UP TO JOZINI MALL TAXI RANK PICK AND DROP AND RETURN USING THE SAME ROUTE.			
12.46	KZPRERC2764445 - JOZINI TO MBOZA			
	FROM JOZINI TAXI RANK TURN RIGHT INTO P522 TURN RIGHT INTO JOZINI MALL ROAD PASS MALL, TURN LEFT INTO P1834 STRAIGHT PASS MJINDI FARM GO STRAIGHT UP TO MBOZA PICK AND DROP AND RETURN USING THE SAME ROUTE.			
12.47	KZPRERC2764494 - JOZINI TO MSIYANE			
	FROM JOZINI TAXI RANK TURN RIGHT INTO P522 STRAIGHT THEN TURN LEFT INTO D850 UP TO MSIYANE PICK AND DROP AND RETURN WITH PASSENGERS USING THE SAME ROUTE.			
	•			



LGKZNG34-2019-NOV

REGION: ALL

1) Application Number: APP0118478

 Applicant: P CHETTY ID NO. 7803065230088

Association: CHATSWORTH MINIBUS ASSOCIATION

Type of application: RENEWAL AND DECEASED TRANSFER

5) Existing Licence Holder: G MOGANADEN

ID NO. 6606215262088

2) Gazette Number: LGKZNG34-2019-NOV

4) Applicant Address: 26 TELSTAR PLACE BAIVIEW CHATSWORTH 4092

6) Existing Licence Holder Address: 574 DEMAT ROAD SAVANNA PAGE CHATSWORTH KWAZIJI II-NATAI

4092

8) Operating Licence Number: LGKZN1203000296

10) 1 X 12 (SEATED) + 0 (STANDING)

9) Vehicle Type: MINIBUS11) Region: NINGIZMU 2

7)

12.1 22064X21004R00050283 - CHATSWORTH TO DURBAN METRO FROM PRIVATE RANKING FACILITIES : CHECKERS CENTRE IN JOYHURST STREET TO SHALLCROSS RIDGE CENTRE IN LINK ROAD, TURN RIGHT INTO JOYHURST STREET, TURN RIGHT INTO CHATSWORTH CIRCLE, LEFT INTO CROFTDENE DRIVE, RIGHT INTO MONTDENE DRIVE, LEFT INTO ROAD 702, LEFT INTO ROAD 701, RIGHT INTO ROAD 751, RIGHT INTO MOORTON DRIVE, LEFT INTO ARENA PARK DRIVE, DIRECT TO MOORCROSS DRIVE, RIGHT INTO CROSSMOOR DRIVE, LEFT INTO MOORCROSS DRIVE, RIGHT INTO KLAARWATER ROAD, RIGHT INTO LINK ROAD, UP UNTIL SHALLCROSS RIDGE CENTRE AND RETURN ALONG THE SAME ROUTE TO CHECKERS CENTRE IN JOYHURST STREET.

12.2 22064X21004R00050287 - CHECKERS CENTRE IN JOYHURST STREET IN CHATSWORTH, TO DURBAN:

FROM CHECKERS CENTRE IN JOYHURST STREET, CHATSWORTH, RIGHT INTO MAIN STREET, LEFT INTO CHATSDENE STREET, RIGHT INTO FLORENCE NIGHTINGALE DRIVE, LEFT INTO HIGGINSON HIGHWAY, RIGHT INTO CROSSMOOR DRIVE, LEFT INTO MOORCROSS DRIVE, LEFT INTO ROAD 1124 UP UNTIL THE CORNER WITH KLAARWATER DRIVE, AND RETURN ALONG ROAD 1124, LEFT INTO MOORCROSS DRIVE, INTO ARENA PARK DRIVE, RIGHT INTO MOORTON DRIVE, LEFT INTO ROAD 501, LEFT INTO ROAD 501, RIGHT INTO MOORTON DRIVE, LEFT INTO ROAD 501, RIGHT INTO ARENA PARK DRIVE, LEFT INTO CHATSWORTH CIRCLE, RIGHT INTO MAIN STREET, INTO ROAD 301, RIGHT INTO WOODHURST DRIVE, INTO COLLIER AVENUE, RIGHT INTO CHATSWORTH MAIN ROAD, INTO PELICAN DRIVE, LEFT INTO HAVENSIDE DRIVE, RIGHT INTO IMPALA DRIVE, RIGHT INTO HIGGINSON HIGHWAY, INTO GRIMBYS ROAD, LEFT INTO SOUTH COAST ROAD, RIGHT INTO SOUTHERN FREEWAY, LEFT INTO MOORE ROAD, RIGHT INTO WARWICK AVENUE, RIGHT INTO ALBERT STREET, THEN LEFT INTO PRINCE EDWARD STREET INTO RANK 116 AND RETURN ALONG PRINCE ALFRED, INTO SMITH STREET, INTO SOUTHERN FREEWAY AND RETURN ALONG THE FORWARD ROUTE IN REVERSE.

12.3 22064X22064X00050284 - CHATSWORTH TOWN CENTRE TO CHATSWORTH

RIGHT BHAKTIVEDANTA SWAMI CIRCLE, RIGHT INTO MAIN STREET, DIRECT INTO FLORENCE NIGHTINGALE DRIVE, LEFT INTO SUNSET AVENUE, LEFT INTO ERICA AVENUE, RIGHT INTO SYRINGA AVENUE, LEFT INTO WOOHURST DRIVE, RIGHT INTO COLLIER AVENUE, LEFT INTO CHATSWORTH MAIN ROAD, AND PROCEED TO LOTUS GARAGE AND RETURN ALONG THE FORWARD ROUTE IN REVERSE TO CHECKERS CENTRE IN JOYHURST STREET.

12.4 22064X22064X00050285 - CHATSWORTH TO CHATSWORTH

RIGHT INTO JOYHURST STREET, RIGHT INTO CHATSWORTH CIRCLE, LEFT INTO CROFTDENE DRIVE, RIGHT INTO SILVERGLEN DRIVE, DIRECT INTO BULL-BULL DRIVE, LEFT INTO HAVENSIDE DRIVE, LEFT INTO SUMMERFIELD ROAD, LEFT INTO PELICAN DRIVE, LEFT INTO SILVERGLEN DRIVE, AND PROCEED INTO SILVERGLEN SHOPPING MALL AND RETURN ALONG THE FORWARD ROUTE IN REVERSE TO CHECKERS IN JOYHURST STREET.

12.5 22064X21004R00050286 - FROM CHECKERS CENTRE IN JOYHURST STREET IN CHATSWORTH, TO DURBAN:

FROM CHECKERS CENTRE IN JOYHURST STREET, CHATSWORTH, RIGHT INTO MAIN STREET, LEFT INTO CHATSDENE STREET, RIGHT INTO FLORENCE NIGHTINGALE DRIVE, LEFT INTO HIGGINSON HIGHWAY, RIGHT INTO CROSSMOOR DRIVE, LEFT INTO MOORCROSS DRIVE, LEFT INTO ROAD 1124 UP UNTIL THE CORNER WITH KLAARWATER DRIVE, AND RETURN ALONG ROAD 1124, LEFT INTO MOORCROSS DRIVE, INTO ARENA PARK DRIVE, LEFT INTO ROAD 751, RIGHT INTO 702, RIGHT INTO ROAD 502, LEFT INTO ROAD 501, RIGHT INTO ARENA PARK DRIVE, LEFT INTO CHATSWORTH CIRCLE, RIGHT INTO MAIN STREET, INTO ROAD 301, RIGHT INTO WOODHURST DRIVE, INTO COLLIER AVENUE, RIGHT INTO CHATSWORTH MAIN ROAD, INTO PELICAN DRIVE, LEFT INTO HAVENSIDE DRIVE, RIGHT INTO INTO AND RIVE, RIGHT INTO GRIMBYS ROAD, LEFT INTO SOUTH COAST ROAD, RIGHT INTO SOUTHERN FREEWAY, LEFT INTO MOORE ROAD, RIGHT INTO WARWICK AVENUE, RIGHT INTO ALDEST STREET, RIGHT INTO SOUTHERN WAY, RIGHT INTO PINC STREET RANK NO. 84 OR ALTERNATIVELY INTO ALBERT STREET, THEN LEFT INTO PRINCE EDWARD STREET INTO RANK 116 AND RETURN ALONG PRINCE ALFRED, INTO SMITH STREET, INTO SOUTHERN FREEWAY AND RETURN ALONG THE FORWARD ROUTE IN REVERSE.

12.6

22064X22064X00050290 - CHATSWORTH CIRCLE TO CHATSWORTH RIDGE CENTRE
FROM RANK NO. 80 AT R. K. KHANS HOSPITAL IN CHATSWORTH CIRCLE TO CHATSWORTH RIDGE CENTRE IN LINK ROAD, LEFT INTO CHATSWORTH
CIRCLE, LEFT INTO CROFTDENE DRIVE, RIGHT INTO MONTDENE DRIVE, LEFT INTO ROAD 701, RIGHT INTO ROAD 751, RIGHT
INTO MOORTON DRIVE, LEFT INTO ARENA PARK DRIVE, DIRECT INTO MOORCROSS DRIVE, RIGHT INTO CROSSMOOR DRIVE, LEFT INTO
MOORCROSS DRIVE, RIGHT INTO KLAARWATER ROAD, RIGHT INTO LINK ROAD, PROCEED TO CHATSWORTH RIDGE CENTRE AND RETURN ALONG
THE FORWARD ROUTE IN REVERSE TO R. K. KHANS HOSPITAL IN CHATSWORTH CIRCLE.

12.7 22064S22064S00050291 - MONTFORD TO MONTFORD

FROM RANK NO. 113 AT MONTFORD SHOPPING COMPLEX TO SEVEN TANKS, LEFT INTO ROAD 701, RIGHT INTO ROAD 702, RIGHT INTO ROAD 704, RIGHT INTO NATURE RESERVE ROAD, PROCEED TO SEVEN TANKS AND RETURN ALONG THE FORWARD ROUTE IN REVERSE TO RANK NO. 113 AT MONTFORD SHOPPING COMPLEX.

12.8 22064/2202J000050289 - 6.CHATSWORTH TO MOBENI HEIGHTS
FROM RANK NO 80 AT R. K. KHANS HOSPITAL IN CHATSWORTH CIRCLE TO MOBENI HEIGHTS SHOPPING CENTRE IN IMPALA DRIVE, RIGHT INTO
CHATSWORTH CIRCLE, RIGHT INTO FLORENCE NIGHTINGALE DRIVE, RIGHT INTO WESTCLIFF DRIVE, DIRECT INTO PELICAN DRIVE, RIGHT INTO
HAVENSIDE DRIVE, RIGHT INTO IMPALA DRIVE, INTO MOBENI HEIGHTS SHOPPING CENTRE AND RETURN ALONG THE FORWARD ROUTE IN REVERSE
TO R. K. KHAN HOSPITAL IN CHATSWORTH CIRCLE.



LGKZNG34-2019-NOV REGION: ALL

1)	Application Number: APP0118515	2)	Gazette Number: LGKZNG34-2019-NOV		
3)	Applicant: TJ NKOSI	4)	Applicant Address:		
	ID NO. 8111075209087 Association: OSIZWENI UTRECHT B.TAXI ASSOCIATION		P.O BOX 50284 OSIZWENI 2953		
5)	Existing Licence Holder: NOT APPLICABLE	6)	Existing Licence Holder Address:		
	ID NO. NOT APPLICABLE		NOT APPLICABLE		
7)	Type of application: NEW OPERATING LICENCE	8)	Operating Licence Number: LGKZN0103000358		
9)	Vehicle Type: MINIBUS	10)	1 X 15 (SEATED) + 0 (STANDING)		
11)	Region: AMAJUBA				
12.1	2100F52100F500047405 - NEWCASTLE (TERMINUS STREET) TO NEWCAST	TLE (ALLEN	STREET TAXI RANK)		
	FROM NEWCASTLE TAXI RANK, TERMINUS STREET, LEFT INTO KIRKLAND STREET, LEFT INTO ALLEN STREET, RIGHT INTO DRAKENSBERG, LEFT INTO TUGELA STREET (INCANDU PARK), RIGHT INTO HUVAN ECK STREET, LEFT INTO AQUAMARINE STREET, RIGHT AMETHYST STREET, RIGHT DRAKENSBERG STREET, LEFT INTO VICTORIA ROAD, RIGHT INTO ALLEN STREET TAXI RANK				
12.2	2100F521005B10047394 - NEWCASTLE TO NONGOMA				
	FROM NEWCASTLE TAXI RANK, LEFT KIRKLAND, RIGHT ALLEN STREET, I NONGOMA TAXI RANK AND RETURN.	LEFT N11,	RIGHT MR483, RIGHT R34 LEFT R33 ONTO R69 RIGHT INTO R618 TO		
12.3	2100F52100NE10047395 - NEWCASTLE TO EMPANGENI				
	FROM NEWCASTLE TAXI RANK TURN LEFT INTO KIRKLAND STREET, TURN RIGHT INTO ALLEN STREET, TURN LEFT INTO N11, TURN RIGHT INTO MR483, TURN RIGHT INTO R34, INTO THE TAXI RANK IN EMPANGENI AND RETURN.				
12.4	2100F52100GN10047396 - NEWCASTLE TO NQUTHU				
	FROM NEWCASTLE TAXI RANK LEFT KIRKLAND RIGHT ALLEN STREET LE RANK AND RETURN.	EFT N11 RIG	GHT MR483 RIGHT R34 ONTO NKANDE ROAD TO NQUTHU TAXI		
12.5	2100F52100M110047397 - NEWCASTLE TO DUMBE				
	FROM NEWCASTLE TAXI RANK, LEFT KIRKLAND RIGHT ALLEN LEFT N11 LEFT MR483 RIGHT R34 LEFT R33 RIGHT DUMBE TAXI RANK IN PAULPIETERSBURG AND RETURN.				
12.6	2100F521004R10047398 - NEWCASTLE TO VRYHEID				
	FROM NEWCASTLE TAXI RANK, LEFT INTO KIRKLAND RIGHT ALLEN STRERETURN.	EET LEFT N	MR483 RIGHT R34 LEFT R33 LEFT TO R33 VRYHEID TAXI RANK AND		
12.7	2100F52100H310047399 - NEWCASTLE TO DURBAN				
	FROM NEWCASTLE TAXI RANK, LEFT KIRKLAND, RIGHT ALLEN STREET, I RIGHT TO UMGENI ROAD DURBAN TAXI RANK AND RETURN.	RIGHT N11	, LEFT N3, LEFT INTO ALICE STREET LEFT INTO ALBERT STREET		
12.8	2202BQ2207BP10189241 - NEWCASTLE TO DUNDEE				
	FROM NEWCASTLE TAXI RANK, LEFT KIRKLAND, RIGHT ALLEN STREET, I	RIGHT N11	, LEFT R621 LEFT R68 TO DUNDEE TAXI RANK AND RETURN		
12.9	2100F521003Q10047402 - UTRECHT TO NEWCASTLE				
	FROM UTRECHT TAXI RANK INTO R34, INTO MR483, INTO N11, INTO ALLEN STREET, RIGHT INTO VOORTREKKER STREET TO TERMINAS STREET TAXI RANK IN NEWCASTLE.				
12.10	2202BS2100F600047408 - OSIZWENI TAXI RANK TO UTRECHT TAXI RANK				
FROM OSIZWENI TAXI RANK, RIGHT INTO MR483, LEFT R34, RIGHT TO UTRECHT TAXI RANK AND RETURN.					
12.11	2202BS2100F600047418 - OSIZWENI TOP RANK P209 TO KWA-MDAKANE TAXI RANK				
	FROM OSIZWENI TOP RANK P209 ROAD TO KWA-MDAKANE TAXI RANK AND RETURN.				
12.12	2202BS2100F500047416 - OSIZWENI TAXI RANK OB1 TO NEWCASTLE (TERMINUS STREET TAXI RANK)				
	FROM OSIZWENI TAXI RANK OB1 STREET, TURN LEFT INTO MR483, RIGH HARDING STREET, RIGHT INTO ALLEN STREET, LEFT INTO KIRKLAND ST TAXI RANK NEWCASTLE AND RETURN.				
12.13	2100F521004P10047400 - NEWCASTLE TO PIETERMARITZBURG				

FROM NEWCASTLE TAXI RANK, LEFT KIRKLAND, RIGHT ALLEN STREET, RIGHT N11, LEFT INTO N3 RIGHT INTO CHURCH STREET TO PIETERMARITZBURG TAXI RANK AND RETURN.



LGKZNG34-2019-NOV

REGION: ALL

1) Application Number: APP0118532

Applicant: K SUBRAMONEY 3) ID NO. 7108175126089

Association: CHATSWORTH MINIBUS ASSOCIATION

Existing Licence Holder: NOT APPLICABLE 5) **ID NO.** NOT APPLICABLE

Type of application: NEW OPERATING LICENCE 7)

Vehicle Type: MINIBUS 9)

Region: NINGIZMU 2 11)

Gazette Number: LGKZNG34-2019-NOV 2)

Applicant Address: 4) 3 ROAD NO 747 ROAD CHTSWORTH RISECLIFF KWA-7UI U NATAI 4092

Existing Licence Holder Address: NOT APPLICABLE 6)

Operating Licence Number: NOTAVAILABLE 8)

1 X 11 (SEATED) + 0 (STANDING) 10)

21004R21004R00050288 - RESTRICTIONS
ROUTE 5 (FROM CHECKERS CENTRE IN JOYHURST STREET IN CHATSWORTH, TO DURBAN) IS LIMITED TO 300 VEHICLES PER DAY TO BE IDENTIFIED
BY THE TAXI ASSOCIATION BY MEANS OF AN OPERATIONAL SCHEDULE WHICH MUST BE SUBMITTED TO THE BOARD AND THE METRO POLICE ON A 12.1 MONTHLY BASIS OR WHEN A CHANGE OCCURS.

12.2 22064S22064S00050291 - MONTFORD TO MONTFORD

> FROM RANK NO. 113 AT MONTFORD SHOPPING COMPLEX TO SEVEN TANKS, LEFT INTO ROAD 701, RIGHT INTO ROAD 702, RIGHT INTO ROAD 704, RIGHT INTO NATURE RESERVE ROAD, PROCEED TO SEVEN TANKS AND RETURN ALONG THE FORWARD ROUTE IN REVERSE TO RANK NO. 113 AT MONTFORD SHOPPING COMPLEX

12.3

22064X21004R00050283 - CHATSWORTH TO DURBAN METRO
FROM PRIVATE RANKING FACILITIES: CHECKERS CENTRE IN JOYHURST STREET TO SHALLCROSS RIDGE CENTRE IN LINK ROAD, TURN RIGHT INTO
JOYHURST STREET, TURN RIGHT INTO CHATSWORTH CIRCLE, LEFT INTO CROFTDENE DRIVE, RIGHT INTO MONTDENE DRIVE, LEFT INTO ROAD 702,
ILEFT INTO ROAD 701, RIGHT INTO ROAD 751, RIGHT INTO MOORTON DRIVE, LEFT INTO ARENA PARK DRIVE, DIRECT TO MOORCROSS DRIVE, RIGHT
INTO CROSSMOOR DRIVE, LEFT INTO MOORCROSS DRIVE, RIGHT INTO KLAARWATER ROAD, RIGHT INTO LINK ROAD, UP UNTIL SHALLCROSS RIDGE
CENTRE AND RETURN ALONG THE SAME ROUTE TO CHECKERS CENTRE IN JOYHURST STREET.

22064X21004R00050286 - FROM CHECKERS CENTRE IN JOYHURST STREET IN CHATSWORTH, TO DURBAN: 12.4

FROM CHECKERS CENTRE IN JOYHURST STREET, CHATSWORTH, RIGHT INTO MAIN STREET, LEFT INTO CHATSDENE STREET, RIGHT INTO FLORENCE NIGHTINGALE DRIVE, LEFT INTO HIGGINSON HIGHWAY, RIGHT INTO CROSSMOOR DRIVE, LEFT INTO MOORCROSS DRIVE, LEFT INTO ROAD 1124 UP UNTIL THE CORNER WITH KLAARWATER DRIVE, AND RETURN ALONG ROAD 1124, LEFT INTO MOORCROSS DRIVE, INTO ARENA PARK DRIVE, RIGHT INTO MOORTON DRIVE, LEFT INTO ROAD 501, LEFT INTO ROAD 501, RIGHT INTO MOORTON DRIVE, LEFT INTO ROAD 501, RIGHT INTO MOORTON DRIVE, LEFT INTO CHATSWORTH CIRCLE, RIGHT INTO MAIN STREET, INTO ROAD 301, RIGHT INTO WOODHURST DRIVE, INTO COLLIER AVENUE, RIGHT INTO CHATSWORTH MAIN ROAD, INTO PELICAN DRIVE, LEFT INTO HAVENSIDE DRIVE, RIGHT INTO IMPALA DRIVE, RIGHT INTO HIGGINSON HIGHWAY, INTO GRIMBYS ROAD, LEFT INTO SOUTH COAST ROAD, RIGHT INTO SOUTHERN FREEWAY, LEFT INTO MOORE ROAD, RIGHT INTO WARWICK AVENUE, RIGHT INTO ALICE STREET, RIGHT INTO SOLDIERS WAY, RIGHT INTO PINE STREET RANK NO. 84 OR ALTERNATIVELY INTO ALBERT STREET, THEN LEFT INTO PRINCE EDWARD STREET INTO RANK 116 AND RETURN ALONG PRINCE ALFRED, INTO SMITH STREET, INTO SOUTHERN FREEWAY AND RETURN ALONG PRINCE ALFRED, INTO SMITH STREET, INTO SOUTHERN FREEWAY AND RETURN ALONG THE FORWARD ROUTE IN REVERSE.

12.5 22064X21004R00050287 - CHECKERS CENTRE IN JOYHURST STREET IN CHATSWORTH, TO DURBAN:

FROM CHECKERS CENTRE IN JOYHURST STREET, CHATSWORTH, RIGHT INTO MAIN STREET, LEFT INTO CHATSDENE STREET, RIGHT INTO FLORENCE NIGHTINGALE DRIVE, LEFT INTO HIGGINSON HIGHWAY, RIGHT INTO CROSSMOOR DRIVE, LEFT INTO MOORCROSS DRIVE, LEFT INTO ROAD 1124 UP UNTIL THE CORNER WITH KLAARWATER DRIVE, AND RETURN ALONG ROAD 1124, LEFT INTO MOORCROSS DRIVE, INTO ARENA PARK DRIVE, RIGHT INTO MOORTON DRIVE, LEFT INTO ROAD 751, LEFT INTO ROAD 701, RIGHT INTO 702, RIGHT INTO ROAD 502, LEFT INTO ROAD 501, RIGHT INTO ARENA PARK DRIVE, LEFT INTO CHATSWORTH CIRCLE, RIGHT INTO MAIN STREET, INTO ROAD 301, RIGHT INTO WOODHURST DRIVE, INTO COLLIER AVENUE, RIGHT INTO CHATSWORTH MAIN ROAD, INTO PELICAN DRIVE, LEFT INTO HAVENSIDE DRIVE, RIGHT INTO IMPALA DRIVE, RIGHT INTO HIGGINSON HIGHWAY, INTO GRIMBYS ROAD, LEFT INTO SOUTH COAST ROAD, RIGHT INTO SOUTHERN FREEWAY, LEFT INTO MOORE ROAD, RIGHT INTO WARWICK AVENUE, RIGHT INTO ALICE STREET, RIGHT INTO SOLDIERS WAY, RIGHT INTO PINE STREET RANK NO. 84 OR ALTERNATIVELY INTO ALBERT STREET, THEN LEFT INTO PRINCE EDWARD STREET INTO RANK 116 AND RETURN ALONG PRINCE ALFRED, INTO SMITH STREET INTO RANK 116 AND RETURN ALONG PRINCE ALFRED, INTO SMITH STREET INTO RANK 116 AND RETURN ALONG PRINCE ALFRED, INTO SMITH STREET, INTO SOUTHERN FREEWAY AND RETURN ALONG THE FORWARD ROUTE IN REVERSE

2206AX2202J000050289 - 6.CHATSWORTH TO MOBENI HEIGHTS
FROM RANK NO 80 AT R. K. KHANS HOSPITAL IN CHATSWORTH CIRCLE TO MOBENI HEIGHTS SHOPPING CENTRE IN IMPALA DRIVE, RIGHT INTO
CHATSWORTH CIRCLE, RIGHT INTO FLORENCE NIGHTINGALE DRIVE, RIGHT INTO WESTCLIFF DRIVE, DIRECT INTO PELICAN DRIVE, RIGHT INTO
HAVENSIDE DRIVE, RIGHT INTO IMPALA DRIVE, INTO MOBENI HEIGHTS SHOPPING CENTRE AND RETURN ALONG THE FORWARD ROUTE IN REVERSE
TO R. K. KHAN HOSPITAL IN CHATSWORTH CIRCLE. 12.6

12.7 22064X22064X00050284 - CHATSWORTH TOWN CENTRE TO CHATSWORTH

RIGHT BHAKTIVEDANTA SWAMI CIRCLE, RIGHT INTO MAIN STREET, DIRECT INTO FLORENCE NIGHTINGALE DRIVE, LEFT INTO SUNSET AVENUE, LEFT INTO ERICA AVENUE, RIGHT INTO SYRINGA AVENUE, LEFT INTO WOOHURST DRIVE, RIGHT INTO COLLIER AVENUE, LEFT INTO CHATSWORTH MAIN ROAD, AND PROCEED TO LOTUS GARAGE AND RETURN ALONG THE FORWARD ROUTE IN REVERSE TO CHECKERS CENTRE IN JOYHURST STREET.

12.8

RIGHT INTO JOYHURST STREET, RIGHT INTO CHATSWORTH CIRCLE, LEFT INTO CROETDENE DRIVE, RIGHT INTO SILVERGLEN DRIVE, DIRECT INTO BULL-BULL DRIVE, LEFT INTO HAVENSIDE DRIVE, LEFT INTO SUMMERFIELD ROAD, LEFT INTO PELICAN DRIVE, LEFT INTO SILVERGLEN DRIVE, AND PROCEED INTO SILVERGLEN SHOPPING MALL AND RETURN ALONG THE FORWARD ROUTE IN REVERSE TO CHECKERS IN JOYHURST STREET.

22064X22064X00050290 - CHATSWORTH CIRCLE TO CHATSWORTH RIDGE CENTRE 12.9 22064X22064X00050290 - CHATSWORTH CIRCLE TO CHATSWORTH HIDGE CENTRE
FROM RANK NO. 80 AT R. K. KHANS HOSPITAL IN CHATSWORTH CIRCLE TO CHATSWORTH RIDGE CENTRE IN LINK ROAD, LEFT INTO CHATSWORTH
CIRCLE, LEFT INTO CROFTDENE DRIVE, RIGHT INTO MONTDENE DRIVE, LEFT INTO ROAD 702, LEFT INTO ROAD 701, RIGHT INTO ROAD 751, RIGHT
INTO MOORTON DRIVE, LEFT INTO ARENA PARK DRIVE, DIRECT INTO MOORCROSS DRIVE, RIGHT INTO CROSSMOOR DRIVE, LEFT INTO
MOORCROSS DRIVE, RIGHT INTO KLAARWATER ROAD, RIGHT INTO LINK ROAD, PROCEED TO CHATSWORTH RIDGE CENTRE AND RETURN ALONG
THE FORWARD ROUTE IN REVERSE TO R. K. KHANS HOSPITAL IN CHATSWORTH CIRCLE.

22064X22064X00051643 - CHARTER SERVICE 12.10

FROM CHATSWORTH TAXI RANK TO POINT WITHIN THE PROVINCE OF KZN ONLY. NO PICKING UP OR SETTING DOWN OF PASSENGERS EN ROUTE



REGION: ALL

12.11 KZPRERC2789974 - CHATSWORTH TO SAVANNAH PARK

FROM PRIVATE CHECKERS RANK IN CHATSWORTH TURN LEFT MAIN ROAD INTO RIGHT BHAKTIVEDANTA SWAMI CIRCLE, LEFT R K KHAN CIRCLE, TURN RIGHT SHALLCROSS ROAD PICK AND DROP, TURN RIGHT RIDGE SHOPPING COMPLEX DROPS AND PICK UP PASSENGERS AND TURN BACK RIGHT INTO SHALLCROSS ROAD, LEFT INTO KLAARWATER ROAD, LEFT HAND SITTMAN HIGHWAY, RIGHT HIGGINSON HIGHWAY, LEFT MEADOCS ROAD, RIGHT SAVANAH DRIVE, INTO THORN TREE, RIGHT PROCEED INTO RIGHT GROSSLAND, LEFT DEMAT ROAD PROCEED STRAIGHT THEN TURN LEFT MAJOLA ROAD INTO RIGHT DEMAT ROAD AND INTAKE ROAD AND RETURN BACK WITH PASSENGERS TO PRIVATE CHECKERS RANK IN CHATSWORTH.

12.12 KZPRERC2790023 - CHATSWORTH TO JACOBS

FROM PRIVATE CHECKERS RANK IN CHATSWORTH TURN LEFT MAIN ROAD, INTO RIGHT BHAKTIVEDANTA SWAMI TO FLORENCE NIGHTINGALE HIGHWAY, LEFT R K KHAN, RIGHT SHALLCROSS JOINS RIGHT HIGGINSON HIGHWAY EAST (M1) (WITH PASSENGERS ON), INTO GRIMSBY, LEFT TO SOUTH COAST ROAD, TURN RIGHT BLUFF ROAD (M16), RIGHT CHAMBERLAIN ROAD, LEFT QUALITY STREET, RIGHT LAWLEY STREET DROPS THEN LEFT HIME STREET, THEN RIGHT BROOKLYN ROAD SATTING DOWN PASSENGERS RIGHT SHETLAND ROAD, LEFT CHAMBERLAIN ROAD CIRCLE TO RIGHT THEN, LEFT PHILLIP FRAME, RIGHT BALFOUR ROAD SATTING DOWN PASSENGERS LEFT TO BLUFF ROAD IN RETURN TO CHATSWORTH.

12.13 KZPRERC2790072 - CHATSWORTH TO GALLERIA
FROM PRIVATE CHECKERS RANK IN CHATSWORTH TURN LEFT MAIN ROAD, INTO RIGHT BHAKTIVEDANTA SWAMI TO FLORENCE NIGHTINGALE
HIGHWAY, LEFT R K KHAN, RIGHT SHALLCROSS JOINS RIGHT HIGGINSON HIGHWAY EAST (M1) (WITH PASSENGERS ON) FROM CHATSWORTH, TURN
RIGHT N2 SOUTH COAST PROCEED THEN TURN LEFT MOSS KOLNIK DRIVE INTO RIGHT ARBOUR ROAD TAXI RANK DROPPING OFF / PICKING UP AND
RETURN THE SAME ROUTE IN REVERSE TO CHATSWORTH WITH PASSENGERS.

12.14 KZPRERC2790121 - CHATSWORTH TO BURLINGTON

FROM PRIVATE CHECKERS RANK IN CHATSWORTH TURN LEFT MAIN ROAD INTO RIGHT BHAKTIVEDANTA SWAMI CIRCLE, LEFT R K KHAN CIRCLE TURN RIGHT SHALLCROSS ROAD WITH PASSENGERS RIGHT TO BURLINGTON ROAD, SATTING DOWN AND PICK PASSENGERS INTO PIET RETIEF, RIGHT MARTIN ROAD INTO DOWNIE CRESCENT CIRCLE INTO MARTIN ROAD THEN LEFT BURLINGTON ROAD IN REVERSE TO CHATSWORTH.

12.15 KZPRERC2790170 - CHATSWORTH TO NORTHDENE

FROM PRIVATE CHECKERS RANK IN CHATSWORTH TURN LEFT MAIN ROAD INTO RIGHT BHAKTIVEDANTA SWAMI CIRCLE, LEFT R K KHAN CIRCLE, TURN RIGHT SHALLCROSS ROAD, LEFT HIGGINSON HIGHWAY (M1), WITH PASSENGERS, TURN RIGHT HANS DETTMAN HIGHWAY (M34), TURN RIGHT WILTSHIRE, LEFT BROOCKDALE ROAD PICK AND DROP INTO RIZT ROAD, RIGHT TAGORE ROAD INTO KASHMIR AVE, RIGHT MARCELLINE DRIVE INTO RIGHT BROOCKDALE ROAD, LEFT TO WILTSHIRE, LEFT TO HANS DETTMAN HIGHWAY IN REVERSE WITH PASSENGERS TO CHATSWORTH.



LGKZNG34-2019-NOV

REGION: ALL

1) Application Number: APP0118575

Applicant: S CHETTY 3) ID NO. 6204285056083

Association: CHATSWORTH MINIBUS ASSOCIATION

Existing Licence Holder: NOT APPLICABLE 5) **ID NO.** NOT APPLICABLE

Type of application: NEW OPERATING LICENCE 7)

Vehicle Type: MINIBUS 9)

Region: NINGIZMU 2 11)

Gazette Number: LGKZNG34-2019-NOV 2)

Applicant Address: 4) 41 TAMMANY AVENUE CROFTDENE CHATSWORTH KWA-ZULU NATAL

Existing Licence Holder Address: NOT APPLICABLE 6)

Operating Licence Number: NOTAVAILABLE 8)

1 X 14 (SEATED) + 0 (STANDING) 10)

21004R21004R00050288 - RESTRICTIONS
ROUTE 5 (FROM CHECKERS CENTRE IN JOYHURST STREET IN CHATSWORTH, TO DURBAN) IS LIMITED TO 300 VEHICLES PER DAY TO BE IDENTIFIED
BY THE TAXI ASSOCIATION BY MEANS OF AN OPERATIONAL SCHEDULE WHICH MUST BE SUBMITTED TO THE BOARD AND THE METRO POLICE ON A 12.1 MONTHLY BASIS OR WHEN A CHANGE OCCURS.

12.2 22064S22064S00050291 - MONTFORD TO MONTFORD

> FROM RANK NO. 113 AT MONTFORD SHOPPING COMPLEX TO SEVEN TANKS, LEFT INTO ROAD 701, RIGHT INTO ROAD 702, RIGHT INTO ROAD 704, RIGHT INTO NATURE RESERVE ROAD, PROCEED TO SEVEN TANKS AND RETURN ALONG THE FORWARD ROUTE IN REVERSE TO RANK NO. 113 AT MONTFORD SHOPPING COMPLEX

12.3

22064X21004R00050283 - CHATSWORTH TO DURBAN METRO
FROM PRIVATE RANKING FACILITIES: CHECKERS CENTRE IN JOYHURST STREET TO SHALLCROSS RIDGE CENTRE IN LINK ROAD, TURN RIGHT INTO
JOYHURST STREET, TURN RIGHT INTO CHATSWORTH CIRCLE, LEFT INTO CROFTDENE DRIVE, RIGHT INTO MONTDENE DRIVE, LEFT INTO ROAD 702,
ILEFT INTO ROAD 701, RIGHT INTO ROAD 751, RIGHT INTO MOORTON DRIVE, LEFT INTO ARENA PARK DRIVE, DIRECT TO MOORCROSS DRIVE, RIGHT
INTO CROSSMOOR DRIVE, LEFT INTO MOORCROSS DRIVE, RIGHT INTO KLAARWATER ROAD, RIGHT INTO LINK ROAD, UP UNTIL SHALLCROSS RIDGE
CENTRE AND RETURN ALONG THE SAME ROUTE TO CHECKERS CENTRE IN JOYHURST STREET.

22064X21004R00050286 - FROM CHECKERS CENTRE IN JOYHURST STREET IN CHATSWORTH, TO DURBAN: 12.4

FROM CHECKERS CENTRE IN JOYHURST STREET, CHATSWORTH, RIGHT INTO MAIN STREET, LEFT INTO CHATSDENE STREET, RIGHT INTO FLORENCE NIGHTINGALE DRIVE, LEFT INTO HIGGINSON HIGHWAY, RIGHT INTO CROSSMOOR DRIVE, LEFT INTO MOORCROSS DRIVE, LEFT INTO ROAD 1124 UP UNTIL THE CORNER WITH KLAARWATER DRIVE, AND RETURN ALONG ROAD 1124, LEFT INTO MOORCROSS DRIVE, INTO ARENA PARK DRIVE, RIGHT INTO MOORTON DRIVE, LEFT INTO ROAD 751, LEFT INTO ROAD 751, LEFT INTO MOORTON DRIVE, RIGHT INTO ROAD 502, LEFT INTO ROAD 501, RIGHT INTO ARENA PARK DRIVE, LEFT INTO CHATSWORTH CIRCLE, RIGHT INTO MAIN STREET, INTO ROAD 301, RIGHT INTO WOODHURST DRIVE, INTO COLLIER AVENUE, RIGHT INTO CHATSWORTH MAIN ROAD, INTO PELICAN DRIVE, LEFT INTO HAVENSIDE DRIVE, RIGHT INTO IMPALA DRIVE, RIGHT INTO HIGGINSON HIGHWAY, INTO GRIMBYS ROAD, LEFT INTO SOUTH COAST ROAD, RIGHT INTO SOUTHERN FREEWAY, LEFT INTO MOORE ROAD, RIGHT INTO VARBWICK AVENUE, RIGHT INTO ALICE STREET, RIGHT INTO SOLDIERS WAY, RIGHT INTO PINE STREET RANK NO. 84 OR ALTERNATIVELY INTO ALBERT STREET, THEN LEFT INTO PRINCE EDWARD STREET INTO RANK 116 AND RETURN ALONG PRINCE ALFRED, INTO SMITH STREET, INTO SOUTHERN FREEWAY AND RETURN ALONG PRINCE ALFRED, INTO SMITH STREET, INTO SOUTHERN FREEWAY AND RETURN ALONG THE FORWARD ROUTE IN REVERSE.

12.5 22064X21004R00050287 - CHECKERS CENTRE IN JOYHURST STREET IN CHATSWORTH, TO DURBAN:

FROM CHECKERS CENTRE IN JOYHURST STREET, CHATSWORTH, RIGHT INTO MAIN STREET, LEFT INTO CHATSDENE STREET, RIGHT INTO FLORENCE NIGHTINGALE DRIVE, LEFT INTO HIGGINSON HIGHWAY, RIGHT INTO CROSSMOOR DRIVE, LEFT INTO MOORCROSS DRIVE, LEFT INTO ROAD 1124 UP UNTIL THE CORNER WITH KLAARWATER DRIVE, AND RETURN ALONG ROAD 1124, LEFT INTO MOORCROSS DRIVE, INTO ARENA PARK DRIVE, RIGHT INTO MOORTON DRIVE, LEFT INTO ROAD 751, LEFT INTO ROAD 701, RIGHT INTO 702, RIGHT INTO ROAD 502, LEFT INTO ROAD 501, RIGHT INTO ARENA PARK DRIVE, LEFT INTO CHATSWORTH CIRCLE, RIGHT INTO MAIN STREET, INTO ROAD 301, RIGHT INTO WOODHURST DRIVE, INTO COLLIER AVENUE, RIGHT INTO CHATSWORTH MAIN ROAD, INTO PELICAN DRIVE, LEFT INTO HAVENSIDE DRIVE, RIGHT INTO IMPALA DRIVE, RIGHT INTO HIGGINSON HIGHWAY, INTO GRIMBYS ROAD, LEFT INTO SOUTH COAST ROAD, RIGHT INTO SOUTHERN FREEWAY, LEFT INTO MOORE ROAD, RIGHT INTO WARWICK AVENUE, RIGHT INTO ALICE STREET, RIGHT INTO SOLDIERS WAY, RIGHT INTO PINE STREET RANK NO. 84 OR ALTERNATIVELY INTO ALBERT STREET, THEN LEFT INTO PRINCE EDWARD STREET INTO RANK 116 AND RETURN ALONG PRINCE ALFRED, INTO SMITH STREET INTO RANK 116 AND RETURN ALONG PRINCE ALFRED, INTO SMITH STREET INTO RANK 116 AND RETURN ALONG PRINCE ALFRED, INTO SMITH STREET, INTO SOUTHERN FREEWAY AND RETURN ALONG THE FORWARD ROUTE IN REVERSE

2206AX2202J000050289 - 6.CHATSWORTH TO MOBENI HEIGHTS
FROM RANK NO 80 AT R. K. KHANS HOSPITAL IN CHATSWORTH CIRCLE TO MOBENI HEIGHTS SHOPPING CENTRE IN IMPALA DRIVE, RIGHT INTO
CHATSWORTH CIRCLE, RIGHT INTO FLORENCE NIGHTINGALE DRIVE, RIGHT INTO WESTCLIFF DRIVE, DIRECT INTO PELICAN DRIVE, RIGHT INTO
HAVENSIDE DRIVE, RIGHT INTO IMPALA DRIVE, INTO MOBENI HEIGHTS SHOPPING CENTRE AND RETURN ALONG THE FORWARD ROUTE IN REVERSE
TO R. K. KHAN HOSPITAL IN CHATSWORTH CIRCLE. 12.6

12.7 22064X22064X00050284 - CHATSWORTH TOWN CENTRE TO CHATSWORTH

RIGHT BHAKTIVEDANTA SWAMI CIRCLE, RIGHT INTO MAIN STREET, DIRECT INTO FLORENCE NIGHTINGALE DRIVE, LEFT INTO SUNSET AVENUE, LEFT INTO ERICA AVENUE, RIGHT INTO SYRINGA AVENUE, LEFT INTO WOOHURST DRIVE, RIGHT INTO COLLIER AVENUE, LEFT INTO CHATSWORTH MAIN ROAD, AND PROCEED TO LOTUS GARAGE AND RETURN ALONG THE FORWARD ROUTE IN REVERSE TO CHECKERS CENTRE IN JOYHURST STREET.

12.8

RIGHT INTO JOYHURST STREET. RIGHT INTO CHATSWORTH CIRCLE, LEFT INTO CROFTDENE DRIVE, RIGHT INTO SILVERGLEN DRIVE, DIRECT INTO BULL-BULL DRIVE, LEFT INTO HAVENSIDE DRIVE, LEFT INTO SUMMERFIELD ROAD, LEFT INTO PELICAN DRIVE, LEFT INTO SILVERGLEN DRIVE, AND PROCEED INTO SILVERGLEN SHOPPING MALL AND RETURN ALONG THE FORWARD ROUTE IN REVERSE TO CHECKERS IN JOYHURST STREET.

22064X22064X00050290 - CHATSWORTH CIRCLE TO CHATSWORTH RIDGE CENTRE 12.9 22064X22064X00050290 - CHATSWORTH CIRCLE TO CHATSWORTH HIDGE CENTRE
FROM RANK NO. 80 AT R. K. KHANS HOSPITAL IN CHATSWORTH CIRCLE TO CHATSWORTH RIDGE CENTRE IN LINK ROAD, LEFT INTO CHATSWORTH
CIRCLE, LEFT INTO CROFTDENE DRIVE, RIGHT INTO MONTDENE DRIVE, LEFT INTO ROAD 702, LEFT INTO ROAD 701, RIGHT INTO ROAD 751, RIGHT
INTO MOORTON DRIVE, LEFT INTO ARENA PARK DRIVE, DIRECT INTO MOORCROSS DRIVE, RIGHT INTO CROSSMOOR DRIVE, LEFT INTO
MOORCROSS DRIVE, RIGHT INTO KLAARWATER ROAD, RIGHT INTO LINK ROAD, PROCEED TO CHATSWORTH RIDGE CENTRE AND RETURN ALONG
THE FORWARD ROUTE IN REVERSE TO R. K. KHANS HOSPITAL IN CHATSWORTH CIRCLE.

22064X22064X00051643 - CHARTER SERVICE 12.10

FROM CHATSWORTH TAXI RANK TO POINT WITHIN THE PROVINCE OF KZN ONLY. NO PICKING UP OR SETTING DOWN OF PASSENGERS EN ROUTE



REGION: ALL

12.11 KZPRERC2789974 - CHATSWORTH TO SAVANNAH PARK

FROM PRIVATE CHECKERS RANK IN CHATSWORTH TURN LEFT MAIN ROAD INTO RIGHT BHAKTIVEDANTA SWAMI CIRCLE, LEFT R K KHAN CIRCLE, TURN RIGHT SHALLCROSS ROAD PICK AND DROP, TURN RIGHT RIDGE SHOPPING COMPLEX DROPS AND PICK UP PASSENGERS AND TURN BACK RIGHT INTO SHALLCROSS ROAD, LEFT INTO KLAARWATER ROAD, LEFT HAND SICH HIGHWAY, RIGHT HIGGINSON HIGHWAY, LEFT MEADOCS ROAD, RIGHT SAVANAH DRIVE, INTO THORN TREE, RIGHT PROCEED INTO RIGHT GROSSLAND, LEFT DEMAT ROAD PROCEED STRAIGHT THEN TURN LEFT MAJOLA ROAD INTO RIGHT DEMAT ROAD AND INTAKE ROAD AND RETURN BACK WITH PASSENGERS TO PRIVATE CHECKERS RANK IN CHATSWORTH

12.12 KZPRERC2790023 - CHATSWORTH TO JACOBS

FROM PRIVATE CHECKERS RANK IN CHATSWORTH TURN LEFT MAIN ROAD, INTO RIGHT BHAKTIVEDANTA SWAMI TO FLORENCE NIGHTINGALE HIGHWAY, LEFT R K KHAN, RIGHT SHALLCROSS JOINS RIGHT HIGGINSON HIGHWAY EAST (M1) (WITH PASSENGERS ON), INTO GRIMSBY, LEFT TO SOUTH COAST ROAD, TURN RIGHT BLUFF ROAD (M16), RIGHT CHAMBERLAIN ROAD, LEFT QUALITY STREET, RIGHT LAWLEY STREET DROPS THEN LEFT HIME STREET, THEN RIGHT BROOKLYN ROAD SATTING DOWN PASSENGERS RIGHT SHETLAND ROAD, LEFT CHAMBERLAIN ROAD CIRCLE TO RIGHT THEN, LEFT PHILLIP FRAME, RIGHT BALFOUR ROAD SATTING DOWN PASSENGERS LEFT TO BLUFF ROAD IN RETURN TO CHATSWORTH.

12.13 KZPRERC2790072 - CHATSWORTH TO GALLERIA
FROM PRIVATE CHECKERS RANK IN CHATSWORTH TURN LEFT MAIN ROAD, INTO RIGHT BHAKTIVEDANTA SWAMI TO FLORENCE NIGHTINGALE
HIGHWAY, LEFT R K KHAN, RIGHT SHALLCROSS JOINS RIGHT HIGGINSON HIGHWAY EAST (M1) (WITH PASSENGERS ON) FROM CHATSWORTH, TURN
RIGHT N2 SOUTH COAST PROCEED THEN TURN LEFT MOSS KOLNIK DRIVE INTO RIGHT ARBOUR ROAD TAXI RANK DROPPING OFF / PICKING UP AND
RETURN THE SAME ROUTE IN REVERSE TO CHATSWORTH WITH PASSENGERS.

12.14 KZPRERC2790121 - CHATSWORTH TO BURLINGTON

FROM PRIVATE CHECKERS RANK IN CHATSWORTH TURN LEFT MAIN ROAD INTO RIGHT BHAKTIVEDANTA SWAMI CIRCLE, LEFT R K KHAN CIRCLE TURN RIGHT SHALLCROSS ROAD WITH PASSENGERS RIGHT TO BURLINGTON ROAD, SATTING DOWN AND PICK PASSENGERS INTO PIET RETIEF, RIGHT MARTIN ROAD INTO DOWNIE CRESCENT CIRCLE INTO MARTIN ROAD THEN LEFT BURLINGTON ROAD IN REVERSE TO CHATSWORTH.

12.15 KZPRERC2790170 - CHATSWORTH TO NORTHDENE

FROM PRIVATE CHECKERS RANK IN CHATSWORTH TURN LEFT MAIN ROAD INTO RIGHT BHAKTIVEDANTA SWAMI CIRCLE, LEFT R K KHAN CIRCLE, TURN RIGHT SHALLCROSS ROAD, LEFT HIGGINSON HIGHWAY (M1), WITH PASSENGERS, TURN RIGHT HANS DETTMAN HIGHWAY (M34), TURN RIGHT WILTSHIRE, LEFT BROOCKDALE ROAD PICK AND DROP INTO RIZT ROAD, RIGHT TAGORE ROAD INTO KASHMIR AVE, RIGHT MARCELLINE DRIVE INTO RIGHT BROOCKDALE ROAD, LEFT TO WILTSHIRE, LEFT TO HANS DETTMAN HIGHWAY IN REVERSE WITH PASSENGERS TO CHATSWORTH.



LGKZNG34-2019-NOV REGION: ALL

1)	Application Number: APP0118613	2)	Gazette Number: LGKZNG34-2019-NOV		
3)	Applicant: BUTHELEZI DC ID NO. 5907220699087 Association: VRYHEID TAXI ASSOCIATION	4)	Applicant Address: PO BOX 1979 EMONDLO		
			KWAZULU-NATAL 3105		
5)	Existing Licence Holder: NOT APPLICABLE ID NO. NOT APPLICABLE	6)	Existing Licence Holder Address: NOT APPLICABLE		
7)	Type of application: NEW OPERATING LICENCE	8)	Operating Licence Number: LGKZN0803000485		
9)	Vehicle Type: MINIBUS	10)	1 X 15 (SEATED) + 0 (STANDING)		
11)	Region: ZULULAND				
12.1	2100M12100M100047987 - VRYHEID PLAZA TO SKOLBERG				
	FROM VRYHEID PLAZA TAXI RANK INTO CHURCH STREET, TURN RIGH LEFT INTO SKOLBERG TAXI RANK AND RETURN.	IT INTO EMME	ET STREET, JOIN R33, CONTINUE WITH THE SAME ROAD AND TURN		
12.2	2207J62207J500047989 - BHEKUZULU TO VRYHEID				
	FROM BHEKUZULU TAXI RANK TO VRYHEID PLAZAFROM BHEKUZULU THE SAME ROAD AND JOIN CHURCH STREET, CONTINUE WITH SAME FAND TURN LEFT INTO SOUTH STREET, CONTINUE WITH THE SAME RC BHEKUZULU TAXI RANK.	ROAD AND TU	RN LEFT INTO WEST STREET, CONTINUE WITH THE SAME ROAD		
12.3	2100M12207J500047986 - VRYHEID PLAZA TO DANNY DALTON				
	FROM VRYHEID PLAZA TAXI RANK INTO CHURCH STREET, CONTINUE DALTON AND RETURN ALONG THE SAME ROUTE.	WITH THE SA	ME ROAD, JOIN R34, CONTINUE WITH THE SAME ROAD, TO DANNY		
12.4	2207J52202DH10121011 - VRYHEID TO LADYSMITH				
	FROM VRYHEID PLAZA TAXI RANK INTO CHURCH STREET AND JOIN R PASS GLENCOE, CONTINUE WITH THE SAME ROAD AND JOIN N11 AND AND RETURN USING THE SAME ROUTE				
12.5	2100M121005B10047696 - VRYHEID PLAZA TAXI RANK TO EMPANGENI				
	FROM VRYHEID PLAZA TAXI RANK IN VRYHEID INTO STRETCH CRESC ROAD, PASS MELMOTH TURN LEFT TO NKWALINI, CONTINUE THE SAN RETURN JOURNEY: SAME AS FORWARD JOURNEY.				
12.6	2207J52207GY10121010 - VRYHEID TO NQUTHU.				
	FROM VRYHEID TAXI RANK INTO CHURCH STREET AND JOIN R34,CON P54,CONTINUE WITH THE SAME ROAD AND TURN LEFT INTO NQUTHU		THE SAME ROAD AND TURN LEFT AT BLOOD RIVER INTO		
	RETURN JOURNEY: SAME AS FORWARD JOURNEY.				
	FROM VRYHEID PLAZA TAXI RANK INTO CHURCH STREET THEN TURN TURN RIGHT INTO P463 CONTINUE WITH THE SAME ROAD INTO EMON THE SAME ROAD AND TURN LEFT INTO NQUTHU TAXI RANK.				
	RETURN JOURNEY SAME AS FORWARD JOURNEY.				
12.7	2207J52207EP10121012 - VRYHEID TO NKANDLA.				
	FROM VRYHEID PLAZA TAXI RANK INTO CHURCH STREET, AND JOIN R BLOODRIVER, CONTINUE WITH THE SAME ROAD PASS NOUTHU CONT WITH THE SAME ROAD UNTIL NKANDLA TAXI RANK.				
	RETURN JOURNEY: SAME AS FORWARD JOURNEY.				
12.8	KZN601NS10160 - VRYHEID TO ERMELO				
	FROM VRYHEID TAXI RANK INTO STRECH CRESCENT ROAD, TURN LE PROCEED WITH R33 AND TURN LEFT INTO N2, CONTINUE WITH N2 INT TURN LEFT TO BORDER STREET AND STRAIGHT TO THE END OF THA' INTO ERMELO TAXI RANK AND RETURN.	O PIET RETIÉ	F, CONTINUE WITH N2 INTO ERMELO, VOORTREKKER (N2) AND		



LGKZNG34-2019-NOV

REGION: ALL

1) Application Number: APP0118620

Applicant: A SINGH 3) ID NO. 7608235223081

Association: PHOENIX TAXI ASSOCIATION

Existing Licence Holder: NOT APPLICABLE **ID NO.** NOT APPLICABLE 5)

Type of application: NEW OPERATING LICENCE 7)

Vehicle Type: MINIBUS TAXI 9)

Region: GREATER NORTH 11)

Gazette Number: LGKZNG34-2019-NOV 2)

Applicant Address: 4) 33 COTSWOLD DRIVE DAWNCLIFFE WESTVILLE 3630

Existing Licence Holder Address: 6)

NOT APPLICABLE

Operating Licence Number: 1263202 8)

1 X 9-16 (SEATED) + 0 (STANDING) 10)

12.1 KZPRERC2759398 - PHOENIX INNER CIRCLE ROUTE UNIT 1 - UNIT 13

NZPHENOZ/395989 - PHOLENIX INNEH CIHCLE HOU I E UNII 13 - UNII 13 PASSENGERS, LEFT TO LONGCROFT ROAD, PICK UP PASSENGERS, RIGHT TO PHOENIX TAXI RANK NO.86 INTO PANDORA ROAD, PICK UP PASSENGERS, LEFT TO LONGCROFT ROAD, PICK UP PASSENGERS, RIGHT TO LONG BURY, PICK UP PASSENGERS, CROSS PHOENIX HIGHWAY TO LENHAM DRIVE PICK UP PASSENGERS, LEFT TO FERNHAM DRIF, PICK UP PASSENGERS INTO INDUSTRIAL PARK DRIVE PICK UP PASSENGERS LEFT TO HUNSLET DRIVE PICK UP PASSENGERS, LEFT TO HUNSLET DRIVE PICK UP PASSENGERS, RIGHT TO ABENDARE DRIVE PICK UP PASSENGERS TO HILLHEAD DRIVE RIGHT TO WHITE HOUSE AND RETURN TO PHOENIX ON THE SAME ROUTE.

KZPRERC2759447 - INNER CIRCLE UNIT 1, 2, 3, 4, 7 AND 8
FROM PHOEMIX TAXI RANK NO.86, LEFT TO LONGCROFT PICK UP PASSENGERS, RIGHT TO PHOENIX HIGHWAY PICK UP PASSENGERS, RIGHT TO RIDGECRORT DRIVE PICK UP PASSENGERS, RIGHT TO LONGBURRY DRIVE PICK UP PASSENGERS, LEFT TO CROFTBURY DRIVE, PROVIDE SHOPPING CENTRE. FROM WHITE HOUSE SHOPPING CENTRE INTO RIOS LEFT INTO PHOENIX HIGHWAY, LEFT TO GREENBURY DRIVE, LEFT TO DALEVIEW DRIVE, LEFT TO STONEBRIDGE DRIVE, LEFT TO RISEGATE DRIVE, LEFT TO TOWER ROAD, LEFT TO CARDINAL ROAD, RIGHT TO GREENBURY DRIVE, LEFT TO TOWER ROAD, LEFT TO CARDINAL ROAD, RIGHT TO CARDINAL ROAD. STONEBRIDGE DRIVE, LEFT TO ACARA STREET, LEFT TÓ STONEBRIDGE DRIVE, LEFT TO PHOENIX HIGHWAY, RÍGHT TO PANDORA INTO PHOENIX

KZPRERC2759496 - INNER CIRCLE UNIT 1, 2, 3, 4, 5, 6, 7, 8, 9, 10, 11, 12 AND 13
FROM PHOENIX TAXI RANK NO. 86 TO PANDORA ROAD, RIGHT TO LONGCROFT PICK UP PASSENGERS, RIGHT TO LONGBURY DRIVE PICK UP
PASSENGERS, INTO LENHAM DRIVE PICK UP PASSENGERS, LEFT TO WHETSTONE DRIVE, PICK UP PASSENGERS, LEFT TO BROOKSTONE DRIVE PICK
UP PASSENGERS AND RETURN AT THE CLINIC, PICK UP PASSENGERS, LEFT TO FERNHAM DRIVE PICK UP PASSENGERS, LEFT TO PHOENIX
INDUTRIAL PARK PICK UP PASSENGERS RIGHT TO PHOENIX HIGHWAY PICK UP PASSENGERS LEFT TO CLAYFIELD DRIVE PICK UP PASSENGERS, 12.3 LEFT TO CRANBROOK DRIVE PICK UP PASSENGERS, RIGHT TO ROCKFORD DRIVE, LEFT TO REDBURY DRIVE, LEFT TO RUSTON PLACE PICK UP PASSENGERS, RIGHT TO R103 INTO WHITE HOUSE AND RETURN ON THE SAME ROUTE.

12.4

PASSENGERS, LEFT TO PHOENIX HIGHWAY PICK UP PASSENGERS, RIGHT TO R103 INTO WHITE HOUSE AND RETURN ON THE SAME ROUTE.

KZPRERC2759545 - INNER CIRCLE UNTI 13, 14, 15 AND 16
FROM PHOENIX PLAZA TAXI RANK NO.86, RIGHT TO PANDORA STREET PICK UP PASSENGERS, RIGHT TO DEALSFORD AVENUE PICK UP PASSENGERS INTO TATFORD AVENUE PICK UP PASSENGERS, RIGHT TO J G CHAMPION DRIVE PICK UP PASSENGERS, RIGHT TO BRAISFORD AVENUE PICK UP PASSENGERS INTO TATFORD AVENUE PICK UP PASSENGERS, RIGHT TO RUENHAM DRIVE PICK UP PASSENGERS, LEFT TO NORTHCROFT AVENUE PICK UP PASSENGERS, RIGHT TO NEDLEN ROAD PICK UP PASSENGERS, RIGHT TO SUFFICE OF PASSENGERS LEFT TO NORTHCROFT DRIVE PICK UP PASSENGERS, LEFT TO RESCENT PICK UP PASSENGERS, RIGHT TO REDLEN ROAD PICK UP PASSENGERS, RIGHT TO RESCENT PICK UP PASSENGERS, RIGHT TO LENHAM DRIVE PICK UP PASSENGERS, LEFT TO WESTHAM DRIVE, PICK UP PASSENGERS, RIGHT TO HEXHAM ROAD, PICK UP PASSENGERS, LEFT TO WESTHAM DRIVE, PICK UP PASSENGERS RIGHT TO HEXHAM ROAD, PICK UP PASSENGERS RIGHT TO CHIPPENHAM ROAD, PICK UP PASSENGERS, LEFT TO NERHAM ROAD, PICK UP PASSENGERS, LEFT TO BROOKSFERN ROAD, PICK UP PASSENGERS RIGHT TO TOTTENHAM PLACE, PICK UP PASSENGERS LEFT TO HEXHAM, LEFT TO TWICKENHAM PLACE PICK UP PASSENGERS LEFT TO PASSENGERS RIGHT TO JG CHAMPION DRIVE PICK UP PASSENGERS LEFT TO HEXHAM, LEFT TO TWICKENHAM PLACE PICK UP PASSENGERS LEFT TO HEXHAM, LEFT TO TWICKENHAM PLACE PICK UP PASSENGERS LEFT TO PHOENIX HIGHWAY RIGHT TO PSENGERS, LEFT TO LENHAM PICK UP PASSENGERS RIGHT TO JG CHAMPION DRIVE PICK UP PASSENGERS LEFT TO PHOENIX HIGHWAY RIGHT TO PSENGERS, LEFT TO LENHAM PICK UP PASSENGERS RIGHT TO JG CHAMPION DRIVE PICK UP PASSENGERS LEFT TO PHOENIX HIGHWAY RIGHT TO PSENGERS, LEFT TO LENHAM PICK UP PASSENGERS RIGHT TO JG CHAMPION DRIVE PICK UP PASSENGERS LEFT TO DEANDERS LEFT TO MEDIX PLAZE TAXI RANK NO.86. PASSENGERS LEFT TO PHOENIX HIGHWAY RIGHT TO PHATHEON INTO PHOENIX PLAZA TAXI RANK NO.86.

KZPRERC2759594 - PALM VIEW ROUTE INNER CIRCLE UNIT 20, 21, 23 AND 25
FROM PHOENIX PLAZA TAXI RANK NO.86 LEFT TO PERGUSUS ROAD PICK UP PASSENGERS, RIGHT TO PHOENIX HIGHWAY PICK UP PASSENGERS,
LEFT TO HANNAFORD DRIVE PICK UP PASSENGERS, RIGHT TO CANEHAVEN DRIVE PICK UP PASSENGERS, RIGHT TO JG CHAMPION DRIVE PICK UP
PASSENGERS, LEFT TO PALMVIEW DRIVE PICK UP PASSENGERS, RIGHT TO TRENANCE PARK DRIVE PICK UP PASSENGERS, LEFT TO CENTRAL PARK
DRIVE PICK UP PASSENGERS LEFT TO PALMVIEW DRIVE PICK UP PASSENGERS RIGHT TO JG CHAMPION DRIVE PICK UP PASSENGERS, LEFT TO
CANEHAVEN DRIVE PICK UP PASSENGERS, LEFT TO HANNAFORD DRIVE PICK UP PASSENGERS RIGHT TO PHOENIX HIGHWAY PICK UP 12.5 PASSENGERS, LEFT TO LONGCROFT, RIGHT TO PANDORA ROAD TO PHOENIX TAXI RANK NO.86 IN PHOENIX PLAZA.

KZPRERC2759643 - TERRANCE MANOR ROUTE UNTI 15, 19, 20, 23 AND 24
FROM PHOENIX PLAZA RANK NO.86 PICK UP PASSENGERS, RIGHT TO PANDORA ROAD PICK UP PASSENGERS RIGHT TO PHARTHENON STREET PICK
UP PASSENGERS RIGHT TO CHARTFORD DRIVE PCICK UP PASSENGERS, RIGHT TO CHARTFORD DRIVE PICK UP PASSENGERS, LEFT TO SUNFORD
DRIVE PICK UP PASSENGERS, RIGHT TO ALLENFORD DRIVE PICK UP PASSENGERS, LEFT TO DRIVE PICK UP PASSENGERS, LEFT TO SUNFORD
DRIVE PICK UP PASSENGERS, RIGHT TO ALLENFORD DRIVE PICK UP PASSENGERS, INTO BROOKDALE DRIVE PICKUP PASSENGERS,
LEFT TO CARDHAM DRIVE AND RETURN ON CARDHAM DRIVE TO JOIN CRESTBROOK DRIVE, LEFT TO PALMVIEW DRIVE PICK UP PASSENGERS,
TO TENANCE PARK DRIVE PICK UP PASSENGERS, RIGHT TO CENTRAL PARK DRIVE PICKUP PASSENGERS, RIGHT TOPALMVIEW DRIVE PICK UP
PASSENGERS, RIGHT TO CRESTBROOK DRIVE PICK UP PASSENGERS, LEFT TO BROOKDALE DRIVE PICK UP PASSENGERS TO DRIVE PICK UP
PASSENGERS, RIGHT TO CRESTBROOK DRIVE PICK UP PASSENGERS, RIGHT TOPALMVIEW DRIVE PICK UP
PASSENGERS, RIGHT TO HANNAFORD DRIVE PICK UP PASSENGERS, RIGHT TO PHOENIX HIGHWAY, PICK UP PASSENGERS, LEFT TO
LONGCROFT, RIGHT TO PANDORA STREET TO PHOENIX TAXI RANK NO.86 IN PHOENIX PLAZA.

KZPRERC2759692 - UNIT 17, 18, 19, 20, 21 AND 22
FROM PHOENIX TAXI RANK NO.86 IN PHOENIX PLAZA, PICK UP PASSENGERS, LEFT TO PARTHENON PICK UP PASSENGERS, RIGHT TO PHOENIX
HIGHWAY PICK UP PASSENGERS, LEFT TO STANMORE DRIVE PICK UP PASSENGERS, LEFT TO GROVE END DRIVE PICK UP PASSENGERS, LEFT TO
RIUDMORE DRIVE PICK UP PASSENGERS, LEFT TO FORESTHAVEN DRIVE PICK UP PASSENGERS, RIGHT TO VIEWHAVEN DRIVE PICK UP
PASSENGERS, LEFT TO JG CHAMPION PICK UP PASSENGERS, LEFT TO CANEHAVEN DRIVE PICK UP PASSENGERS, LEFT TO FOREST HAVEN DRIVE
PICK UP PASSENGERS, LEFT TO CANEHAVEN DRIVE PICK UP PASSENGERS, LEFT TO FOREST HAVEN DRIVE
PICK UP PASSENGERS, LEFT TO CANEHAVEN DRIVE PICK UP PASSENGERS, LEFT TO FOREST HAVEN DRIVE
PICK UP PASSENGERS, LEFT TO CANEHAVEN DRIVE PICK UP PASSENGERS, LEFT TO FOREST HAVEN DRIVE PICK UP PASSENGERS, RIGHT TO
HANNAFORD DRIVE PICK UP PASSENGERS, RIGHT TO PHOENIX HIGHWAY, PICK UP PASSENGERS, LEFT TO LONGCROFT, RIGHT TO PANDORA ROAD
TO BLICATIVE TAXI DANIE IN BLICANIY DI AZAIC 12.7 TO PHOENIX TAXI RANK IN PHOENIX PLAZA



REGION: ALL

12.8

KZPRERC2759741 - PHOENIX TO VERULAM FROM PHOENIX HIGHWAY PCIK UP PASSENGER, TO RANK NO.103 PICK UP PASSENGERS, RIGHT TO WHITEHOUSE PICK UP POINT, PICK UP PASSENGERS CONTINUE TO MT EDGECOMBE PICK UP POINT PICK UP PASSENGERS CONTINUE ON R103, LEFT TO M27 (JABU NGCOBO DRIVE) INTO IRELAND STREET VERULAM AND RETURN ON THE SAME ROUTE.

PHOENIX TO VERULAM (ALTERNATIVE ROUTE)

FROM PHOENIX TAXI RANK NO.86 PICK UP PASSENGERS LEFT TO PEGASUS STREET PICK UP PASSENGERS LEFT TO PHOENIX HIGHWAY PCIK UP PASSENGERS RIGHT TO INDUSTRIAL PARK PICK UP PASSENGERS, RIGHT TO IED PASSENGERS, LEFT TO LENHAM DRIVE PICK UP PASSENGERS, LEFT TO JENHAM DRIVE PICK UP PASSENGERS, LEFT TO RIO2 (GOPALAL HURBANS) RIGHT TO M27, LEFT RO IRELNAD STREET TAXI RANK IN VERULAM.

FROM IRELAND STREET TAXI RANK IN VERULAM, INTO M27 (JABU NGCOBO) RIGHT TO OLD MAIN ROAD, RIGHT TO PHOENIX PLAZA TAXI RANK IN PHOENIX PLAZA.

12.9

KZPRERC2759790 - PHOENIX TO MT EDGECOMBE FROM PHOENIX TAXI RANK NO.86 IN PHOENIX PLAZA PICK UP PASSENGERS LEFT TO PANDORA STREET PICK UP PASSENGERS LEFT TO PARTHENON PICK UP PASSENGERS RIGHT TO PHOENIX HIGHWAY PICK UP PASSENGERS RIGHT TO R102, LEFT TO SIPHOSETHU ROAD, LEFT TO FLANDERS DRIVE TO FLANDERS MALL IN MT. EDGECOMBE AND RETURN TO PHOENIX PLAZA TAXI RANK NO.86 IN PHOENIX PLAZA ON THE SAME

12.10

EZPRERC2759839 - PHOENIX TO DURBAN
FROM PHOENIX TAXI RANK NO.86 IN PHOENIX PLAZA PICK UP PASSENGERS, LEFT TO PANDORA STREET PICK UP PASSENGERS, LEFT TO
PARTHENON PICK UP PASSENGERS, RIGHT TOPHOENIX HIGHWAY PICK UP PASSENGERS, RIGHT TO RIO2, LEFT TO SIPHOSETHU ROAD, LEFT TO
FLANDERS DRIVE, INTO M41, RIGHT INTO BRAMFISHER ROAD, LEFT TO SOLDIERS WAY LEFT TO DENNIS HURLEY STREET, LEFT TO INGCUCE
STREET, LEFT TO A B XUMA STREET INTO RANK NO.79 IN DURBAN.
RANK 39 IN DURBAN
FROM BRAMFISHER ROAD LEFT TO GREY STREET LEFT TO PRINCE EDWARD STREET TO RANK NO.39 IN DURBAN AND RETURN TO PHOENIX.
RANK 57 IN DURBAN
FROM JULIUS NYERERE AVENUE RIGHT TO MARKET ROAD RIGHT TO JOHANNES NKOSI STREET TO RANK57 IN DURBAN AND RETURN TO PHOENIX.

RANK 250 IN DURBAN
FROM BRAMFISHER ROAD INTO DAVID WEBSTER STREET RIGHT TO JULIUS NYERERE AVENUE, RIGHT TO MARKET ROAD TAXI RANKNO.250 AND

RETURN TO PHOENIX



LGKZNG34-2019-NOV

REGION: ALL

1) Application Number: APP0118622

Applicant: A SINGH 3) ID NO. 7608235223081

Association: PHOENIX TAXI ASSOCIATION

Existing Licence Holder: NOT APPLICABLE 5)

ID NO. NOT APPLICABLE

Type of application: NEW OPERATING LICENCE 7)

Vehicle Type: MINIBUS TAXI 9)

Region: GREATER NORTH 11)

Gazette Number: LGKZNG34-2019-NOV 2)

Applicant Address: 4) 33 COTSWOLD DRIVE WESTVILLE 3629

Existing Licence Holder Address: 6)

NOT APPLICABLE

Operating Licence Number: 1265918 8)

1 X 9-16 (SEATED) + 0 (STANDING) 10)

12.1

KZPRERC2759398 - PHOENIX INNER CIRCLE ROUTE UNIT 1 — UNIT 13
FROM PHOENIX TAXI RANK NO.86 INTO PANDORA ROAD, PICK UP PASSENGERS, LEFT TO LONGCROFT ROAD, PICK UP PASSENGERS, RIGHT TO
PHOENIX HIGHWAY, PICK UP PASSENGERS, RIGHT TO LONG BURY, PICK UP PASSENGERS, CROSS PHOENIX HIGHWAY TO LENHAM DRIVE PICK UP
PASSENGERS, LEFT TO FERNHAM DRIE, PICK UP PASSENGERS INTO INDUSTRIAL PARK DRIVE PICK UP PASSENGERS LEFT TO HUNSLET DRIVE PICK
UP PASSENGERS, RIGHT TO ABERDARE DRIVE PICK UP PASSENGERS RIGHT TO PHOENIX HIGHWAY, PICK UP PASSENGERS TO HILLHEAD DRIVE
RIGHT TO WHITE HOUSE AND RETURN TO PHOENIX ON THE SAME ROUTE.

12.2

KZPRERC2759447 - INNER CIRCLE UNIT 1, 2, 3, 4, 7 AND 8
FROM PHOEMIX TAXI RANK NO.86, LEFT TO LONGCROFT PICK UP PASSENGERS, RIGHT TO PHOENIX HIGHWAY PICK UP PASSENGERS, RIGHT TO RIDGECRORT DRIVE PICK UP PASSENGERS, RIGHT TO LONGBURRY DRIVE PICK UP PASSENGERS, LEFT TO CROFTBURY DRIVE PICK UP PASSENGERS, LEFT TO CASTBURY DRIVE PICK UP PASSENGERS, RIGHT TO WHITE HOUSE SHOPPING CENTRE. FROM WHITE HOUSE SHOPPING CENTRE INTO RIOS LEFT INTO PHOENIX HIGHWAY, LEFT TO GREENBURY DRIVE, LEFT TO TO STONEBRIDGE DRIVE, LEFT TO RISEGATE DRIVE, LEFT TO STONEBRIDGE DRIVE AGAIN, RIGHT TO GREENBURY DRIVE, LEFT TO TOWER ROAD, LEFT TO CARDINAL ROAD, RIGHT TO STONEBRIDGE DRIVE, LEFT TO ACARA STREET, LEFT TO STONEBRIDGE DRIVE, LEFT TO PHOENIX HIGHWAY, RIGHT TO PANDORA INTO PHOENIX PLAZA TAXI RANK NO. 86 PLAZA TAXI RANK NO.86.

12.3

KZPRERC2759496 - INNER CIRCLE UNIT 1, 2, 3, 4, 5, 6, 7, 8, 9, 10, 11, 12 AND 13
FROM PHOENIX TAXI RANK NO. 86 TO PANDORA ROAD, RIGHT TO LONGCROFT PICK UP PASSENGERS, RIGHT TO LONGBURY DRIVE PICK UP
PASSENGERS, INTO LENHAM DRIVE PICK UP PASSENGERS, LEFT TO WHETSTONE DRIVE, PICK UP PASSENGERS, LEFT TO BROOKSTONE DRIVE PICK
UP PASSENGERS AND RETURN AT THE CLINIC, PICK UP PASSENGERS, LEFT TO FERNHAM DRIVE PICK UP PASSENGERS, LEFT TO PHOENIX
INDUTRIAL PARK PICK UP PASSENGERS RIGHT TO PHOENIX HIGHWAY PICK UP PASSENGERS LEFT TO CLAYFIELD DRIVE PICK UP PASSENGERS,
LEFT TO CRANBROOK DRIVE PICK UP PASSENGERS, RIGHT TO ROCKFORD DRIVE, LEFT TO REDBURY DRIVE, LEFT TO RUSTON PLACE PICK UP
PASSENGERS, LEFT TO PHOENIX HIGHWAY PICK UP PASSENGERS, RIGHT TO RIOS INTO WHITE HOUSE AND RETURN ON THE SAME ROUTE.

12.4

PASSENGERS, LEFT TO PHOENIX HIGHWAY PICK UP PASSENGERS, RIGHT TO R103 INTO WHITE HOUSE AND RETURN ON THE SAME ROUTE.

KZPRERC2759545 - INNER CIRCLE UNTI 13, 14, 15 AND 16

FROM PHOENIX PLAZA TAXI RANK NO.86, RIGHT TO PANDORA STREET PICK UP PASSENGERS, RIGHT TO PHATHEON STREET PICK UP PASSENGERS, RIGHT TO J G CHAMPION DRIVE PICK UP PASSENGERS, RIGHT TO BRAISFORD AVENUE PICK UP PASSENGERS INTO TATFORD AVENUE PICK UP PASSENGERS, LEFT TO RUEFORD AVENUE PICK UP PASSENGERS, RIGHT TO LENHAM DRIVE PICK UP PASSENGERS, RIGHT TO LENHAM DRIVE PICK UP PASSENGERS, RIGHT TO LENHAM DRIVE PICK UP PASSENGERS RIGHT TO NOBITH CROFT DRIVE PICK UP PASSENGERS RIGHT TO LESSENGERS RIGHT TO LESSENGERS RIGHT TO LESSENGERS RIGHT TO LESSENGERS, RIGHT TO LESSENGERS, LEFT TO WESTHAM DRIVE PICK UP PASSENGERS, LEFT TO WESTHAM DRIVE, PICK UP PASSENGERS RIGHT TO RUFFLEEN ROAD PICK UP PASSENGERS, LEFT TO IVERHAM ROAD, PICK UP PASSENGERS, LEFT TO WESTHAM DRIVE, PICK UP PASSENGERS RIGHT TO LESSENGERS, LEFT TO WESTHAM DRIVE, PICK UP PASSENGERS RIGHT TO LESSENGERS, LEFT TO WESTHAM ROAD PICK UP PASSENGERS RIGHT TO HEXHAM ROAD, PICK UP PASSENGERS RIGHT TO HEXHAM ROAD, PICK UP PASSENGERS RIGHT TO BROOKSFERN ROAD, PICK UP PASSENGERS RIGHT TO HEXHAM ROAD, PICK UP PASSENGERS RIGHT TO BROOKSFERN ROAD, PICK UP PASSENGERS RIGHT TO HEXHAM ROAD, PICK UP PASSENGERS RIGHT TO TOTTENHAM PLACE, PICK UP PASSENGERS RIGHT TO HEXHAM, LEFT TO TOTTENHAM PLACE, PICK UP PASSENGERS, LEFT TO LENHAM, LEFT TO TOTTENHAM PLACE PICK UP PASSENGERS RIGHT TO LENHAM PLACE PICK UP PASSENGERS RIGHT TO LENHAM PLACE PICK UP PASSENGERS RIGHT TO PHOENIX PLASSENGERS RIGHT TO

KZPRERC2759594 - PALM VIEW ROUTE INNER CIRCLE UNIT 20, 21, 23 AND 25 12.5

KZPRERC2759594 - PALM VIEW ROUTE INNER CIRCLE UNIT 20, 21, 23 AND 25
FROM PHOENIX PLAZA TAXI RANK NO.86 LEFT TO PERGUSUS ROAD PICK UP PASSENGERS, RIGHT TO PHOENIX HIGHWAY PICK UP PASSENGERS,
LEFT TO HANNAFORD DRIVE PICK UP PASSENGERS, RIGHT TO CANEHAVEN DRIVE PICK UP PASSENGERS, RIGHT TO JG CHAMPION DRIVE PICK UP
PASSENGERS, LEFT TO PALMVIEW DRIVE PICK UP PASSENGERS, RIGHT TO TRENANCE PARK DRIVE PICK UP PASSENGERS, LEFT TO CENTRAL PARK
DRIVE PICK UP PASSENGERS LEFT TO PALMVIEW DRIVE PICK UP PASSENGERS RIGHT TO JG CHAMPION DRIVE PICK UP PASSENGERS, LEFT TO
CANEHAVEN DRIVE PICK UP PASSENGERS, LEFT TO HANNAFORD DRIVE PICK UP PASSENGERS RIGHT TO PHOENIX HIGHWAY PICK UP
PASSENGERS, LEFT TO LONGCROFT, RIGHT TO PANDORA ROAD TO PHOENIX TAXI RANK NO.86 IN PHOENIX PLAZA.

12.6 KZPRERC2759643 - TERRANCE MANOR ROUTE UNTI 15, 19, 20, 23 AND 24

KZPRERC2759643 - TERRANCE MANOR ROUTE UNTI 15, 19, 20, 23 AND 24
FROM PHOENIX PLAZA RANK NO.86 PICK UP PASSENGERS, RIGHT TO PANDORA ROAD PICK UP PASSENGERS RIGHT TO PHARTHENON STREET PICK
UP PASSENGERS RIGHT TO CHARTFORD DRIVE PICK UP PASSENGERS, RIGHT TO CHARTFORD DRIVE PICK UP PASSENGERS, LEFT TO SUNFORD
DRIVE PICK UP PASSENGERS, RIGHT TO ALLENFORD DRIVE PICK UP PASSENGERS, LEFT TO DIPSIDE ROAD PICK UP PASSENGERS, LEFT TO
HANNAFORD DRIVE PICK UP PASSENGERS, LEFT TO CANEHAVEN DRIVE PICK UP PASSENGERS, INTO BROOKDALE DRIVE PICKUP PASSENGERS,
LEFT TO CARDHAM DRIVE AND RETURN ON CARDHAM DRIVE TO JOIN CRESTBROOK DRIVE, LEFT TO PALMVIEW DRIVE PICK UP PASSENGERS
TO TENANCE PARK DRIVE PICK UP PASSENGERS, RIGHT TO CENTRAL PARK DRIVE PICKUP PASSENGERS, RIGHT TO PALMVIEW DRIVE PICKUP
PASSENGERS, RIGHT TO CRESTBROOK DRIVE PICK UP PASSENGERS, LEFT TO BROOKDALE DRIVE PICK UP PASSENGERS TO CANEHAVEN DRIVE
PICK UP PASSENGERS, RIGHT TO HANNAFORD DRIVE PICK UP PASSENGERS, RIGHT TO PHOENIX HIGHWAY, PICK UP PASSENGERS, LEFT TO
LONGCROFT, RIGHT TO PANDORA STREET TO PHOENIX TAXI RANK NO.86 IN PHOENIX PLAZA.

KZPRERC2759692 - UNIT 17, 18, 19, 20, 21 AND 22
FROM PHOENIX TAXI RANK NO.86 IN PHOENIX PLAZA, PICK UP PASSENGERS, LEFT TO PARTHENON PICK UP PASSENGERS, RIGHT TO PHOENIX HIGHWAY PICK UP PASSENGERS, LEFT TO SROVE END DRIVE PICK UP PASSENGERS, LEFT TO ROVE END DRIVE PICK UP PASSENGERS, LEFT TO ROVE END DRIVE PICK UP PASSENGERS, LEFT TO ROVE END DRIVE PICK UP PASSENGERS, LEFT TO PASSENGERS, LEFT TO PASSENGERS, LEFT TO FORESTHAVEN DRIVE PICK UP PASSENGERS, RIGHT TO VIEWHAVEN DRIVE PICK UP PASSENGERS, LEFT TO GANEHAVEN DRIVE PICK UP PASSENGERS, LEFT TO FOREST HAVEN DRIVE PICK UP PASSENGERS, LEFT TO CANEHAVEN DRIVE PICK UP PASSENGERS, RIGHT TO PANDORA ROAD TO PHOENIX TAXI RANK IN PHOENIX PLAZA.



REGION: ALL

12.8

KZPRERC2759741 - PHOENIX TO VERULAM
FROM PHOENIX PLAZA TAXI RANK NO.86 TOPHOENIX HIGHWAY PCIK UP PASSENGER, TO RANK NO.103 PICK UP PASSENGERS, RIGHT TO
WHITEHOUSE PICK UP POINT, PICK UP PASSENGERS CONTINUE TO MT EDGECOMBE PICK UP POINT PICK UP PASSENGERS CONTINUE ON R103,
LEFT TO M27 (JABU NGCOBO DRIVE) INTO IRELAND STREET VERULAM AND RETURN ON THE SAME ROUTE.

PHOENIX TO VERULAM (ALTERNATIVE ROUTE)

FROM PHOENIX TAXI RANK NO.86 PICK UP PASSENGERS LEFT TO PEGASUS STREET PICK UP PASSENGERS LEFT TO PHOENIX HIGHWAY PCIK UP PASSENGERS RIGHT TO INDUSTRIAL PARK PICK UP PASSENGERS, RIGHT TO IED PASSENGERS, LEFT TO LENHAM DRIVE PICK UP PASSENGERS, LEFT TO JENHAM DRIVE PICK UP PASSENGERS, LEFT TO RIO2 (GOPALAL HURBANS) RIGHT TO M27, LEFT RO IRELNAD STREET TAXI RANK IN VERULAM.

FROM IRELAND STREET TAXI RANK IN VERULAM, INTO M27 (JABU NGCOBO) RIGHT TO OLD MAIN ROAD, RIGHT TO PHOENIX PLAZA TAXI RANK IN PHOENIX PLAZA.

12.9

KZPRERC2759790 - PHOENIX TO MT EDGECOMBE FROM PHOENIX TAXI RANK NO.86 IN PHOENIX PLAZA PICK UP PASSENGERS LEFT TO PANDORA STREET PICK UP PASSENGERS LEFT TO PARTHENON PICK UP PASSENGERS RIGHT TO PHOENIX HIGHWAY PICK UP PASSENGERS RIGHT TO R102, LEFT TO SIPHOSETHU ROAD, LEFT TO FLANDERS DRIVE TO FLANDERS MALL IN MT. EDGECOMBE AND RETURN TO PHOENIX PLAZA TAXI RANK NO.86 IN PHOENIX PLAZA ON THE SAME

12.10

EZPRERC2759839 - PHOENIX TO DURBAN
FROM PHOENIX TAXI RANK NO.86 IN PHOENIX PLAZA PICK UP PASSENGERS, LEFT TO PANDORA STREET PICK UP PASSENGERS, LEFT TO
PARTHENON PICK UP PASSENGERS, RIGHT TOPHOENIX HIGHWAY PICK UP PASSENGERS, RIGHT TO RIO2, LEFT TO SIPHOSETHU ROAD, LEFT TO
FLANDERS DRIVE, INTO M41, RIGHT INTO BRAMFISHER ROAD, LEFT TO SOLDIERS WAY LEFT TO DENNIS HURLEY STREET, LEFT TO INGCUCE
STREET, LEFT TO A B XUMA STREET INTO RANK NO.79 IN DURBAN.
RANK 39 IN DURBAN
FROM BRAMFISHER ROAD LEFT TO GREY STREET LEFT TO PRINCE EDWARD STREET TO RANK NO.39 IN DURBAN AND RETURN TO PHOENIX.
RANK 57 IN DURBAN
FROM JULIUS NYERERE AVENUE RIGHT TO MARKET ROAD RIGHT TO JOHANNES NKOSI STREET TO RANK57 IN DURBAN AND RETURN TO PHOENIX.

RANK 250 IN DURBAN
FROM BRAMFISHER ROAD INTO DAVID WEBSTER STREET RIGHT TO JULIUS NYERERE AVENUE, RIGHT TO MARKET ROAD TAXI RANKNO.250 AND

RETURN TO PHOENIX



LGKZNG34-2019-NOV

REGION: ALL

1) Application Number: APP0118666

Applicant: S BIYASE 3) ID NO. 7405095384081

Association: MTWALUME TAXI ASSOCIATION

Existing Licence Holder: NOT APPLICABLE 5)

ID NO. NOT APPLICABLE

Type of application: NEW OPERATING LICENCE 7)

Vehicle Type: MINIBUS 9)

Region: UGU-OGWINI 11)

Gazette Number: LGKZNG34-2019-NOV 2)

Applicant Address: 4) PO BOX 610 UMBOGITWINI 4125

Existing Licence Holder Address: 6)

NOT APPLICABLE

Operating Licence Number: NOTAVAILABLE 8)

1 X 13 (SEATED) + 0 (STANDING) 10)

12.1 22064C21004R10049099 - MTWALUME TO DURBAN METRO

> FROM MTWALUME TAXI RANK, TURTON, ALONG ISIPOFU ROAD UP TO THE N2 ALONG THE N2, INTO M4 (ALBERT LUTHULI FREEWAY), LEFT INTO MOORE ROAD OFF-RAMP. RIGHT INTO WARWICK AVENUE, LEFT INTO ETNA LANE AND PROCEED TO AN APPROVED TAXI RANK AT THE CORNER OF CANONGATE ROAD AND WARWICK AVENUE AND RETURN AS PER 1.1.

> FROM AN APPROVED TAXI RANK AT THE CORNER OF WARWICK AVENUE AND CAONGATE ROAD, LEFT INTO WARWICK AVENUE, RIGHT INTO ALICE ASTREET, RIGHT INTO MARKET ROAD, LEFT INTO MOORE ROAD, INTO M4 (ALBERT LUTHULI FREEWAY) ALONG THE M4, INTO THE M2 AND PROCEED AS DESCRIBED IN 1, TO THE MTWALUME TAXI RANK.

12.2 22064C2100HE00049100 - MTWALUME TO PORT SHEPSTONE

FROM MTWALUME TAXI RANK, ALONG ISIPOFU ROAD TO OLD MAIN ROAD (PORT SHEPSTONE AND HIBBERDENE) LEFT INTO HIBBERDENE SPAR TAXI RANK (DROP AND PICK UP) LEFT INTO PORT SHEPSTONE OLD MAIN ROAD, TURN RIGHT INTO BAISLY STREET, RIGHT INTO CONNOR STREET, LEFT INTO REYNOLD STREET, LEFT INTO NELSON MANDELA AVENUE, RIGHT INTO PORT SHEPSTONE TAXI RANK.

OIT ALONG MAIN ROAD, RIGHT INTO ANGLICAN CHURCH ROAD, LEFT INTO NELSON MANDELA AVENUE, RIGHT INTO PORT SHEPSTONE TAXI RANK. OR

ALONG MARBURGH ROAD INTO INDUSTRIAL AREA. DROP AND PICK AND RETURN INTO PORT SHEPSTONE TAXI BANK ALONG THE SAME ROUTE.

RETURN JOURNEY

ALONG NELSON MANDELA AVENUE RIGHT INTO REYNOLD STREET, LEFT INTO ACKEN STREET LEFT INTO DURBAN OLD MAIN ROAD TO HIBBERDENE AND INTO ISIPOFU OLD MAIN ROAD TO UMZUMBE MAGESTERIAL DISTRICT COURT AT TURTON INTO MTWALUME TAXI RANK. OR LEFT INTO ISIPOFU ROAD TO MABHELENI SHAYA MOYA TAXI RANK, DROP AND PICK UP, AND RETURN TO MTWALUME TAXI RANK.

OR FROM MTWALUME TAXI RANK ALONG KWAHLONGWA TRIBAL AUTHORITY ROAD, RIGHT INTO PORT SHEPSTONE OLD MAIN ROAD, RIGHT INTO PORT SHEPSTONE TAXI RANK AND RETURN ALONG BAISLY STREET, LEFT INTO CONNOR STREET ALONG RIGHT INTO REYNOLD STREET INTO PORT SHEPSTONE TAXI RANK AND RETURN ALONG SAME ROUTE INTO REVERSE.

12.3 22064C22063U00047688 - 1.7 FROM MTWAI LIME TAXI BANK TO LIMZUMBE

ALONG ISIPOFU ROAD P73 ALONG LEFT TURN INTO PEAKSTONE D895, ALONG LEFT TURN MSWILILI D946, ALONG RETURN FROM KWAHLONGWA STORE PICK AND DROP BACK TO MORRISONS CLINIC TAXI RANK D949 LEFT TURN INTO ETSHENI D950 PICK AND DROP ALONG KWAHLONGWA TRIBAL AUTHORITY TO HIBBERDENE.

ALONG KWAHLONGWA TRIBAL AUTHORITY ROAD RIGHT TURN INTO PORT SHEPSTONE OLD MAIN ROAD RIGHT TURN INTO BAISLY STREET ALONG LEFT TURN INTO CONNOR STREET ALONG RIGHT TURN TO REYNOLD STREET ALONG LEFT TURN TO PORT SHEPSTONE TAXI RANK.

RETURN JOURNEY USE THE SAME ROUTES AS ABOVE. ALL LOCAL ROUTES DROP AND PICK UPS.

12.4 22064C22063V00047687 - MTWALUME TO HIBBERDENE

> ALONG MTWALUME TAXI RANK TO HIBBERDENE LEFT TURN INTO UMZINTO OLD MAIN ROAD, RIGHT TURN INTO MTWALUME STATION'9 RIGHT TURN INTO N2 FREEWAY ALONG LEFT TURN INTO HIBBERDENE SPAR TAXI RANK

12.5

FROM MTWALUME TAXI RANK ALONG ISIPOFU OLD MAIN ROAD TO UMZINTO, RIGHT INTO MTWALUME STATION, NO 79, LEFT INTO N2 FREEWAY, LEFT INTO IFAFA BEACH, NO R84 (DROP AND PICK UP) AND RETURN TO N2 FREEWAY, ALONG N2, LEFT INTO PARK RYNIE AND PROCEED TO UMZINTO ALONG R104 WEST, RIGHT INTO UMZINTO AND PROCEED TO UMZINTO TAXI RANK.

FROM MTWALUME TAXI RANK LEFT INTO AND ALONG UMZINTO OLD MAIN ROAD, LEFT INTO ESPERANZA MAIN ROAD TO UMZINTO, RIGHT INTO UMZINTO MAIN ROAD AND PROCEED RIGHT INTO UMZINTO TAXI RANK

RIGHT INTO PARK RYNIE OLD MAIN ROAD AND PROCEED TO SCOTTBURGH HOSPITAL, RIGHT TURN INTO SCOTTBURGH TAXI RANK, DROP OFF, AND PROCEED ALONG THE SAME ROUTE TO UMZINTO.

HELIDIN JOURNET:
ALONG MAIN ROAD, R104 FROM UMZINTO, LEFT INTO PARK RYNIE ROAD RIGHT INTO N2 FREEWAY, LEFT INTO IFAFA BEACH, R84 DROP AND RETURN
INTO N2 FREEWAY, LEFT INTO UMZUMBE RIGHT TURN ALONG MTWALUME WEST SIDE OF MTWALUME R79 LEFT INTO PORT SHESPTONE OLD MAIN ROAD ALONG ISIPOFU ROAD, RIGHT INTO MTWALUME TAXI RANK.

OFFICE UNZINTO TAXI RANK ALONG MAIN ROAD RIGHT TURN INTO HIBBERDENE OLD MAIN RIGHT INTO MTWALUME TAXI RANK.



LGKZNG34-2019-NOV

REGION: ALL

12.6 2206LS22066V10047685 - MTWALUME TO UMZINTO

FROM MTWALUME ALONG OLD MAIN ROAD UMZINTO RIGHT TURN INTO MTWALUME STATION NO.79,LEFT TURN INTO N2 FREEWAY LEFT TURN INTO IFAFA BEACH NO.84 DROP AND PICK UP BACK TO N2 FREEWAY ALONG LEFT TURN INTO PARK RYNIE UMZINTO 104 ALONG WEST OF PARK RYNIE TO UMZINTO, RIGHT TURN INTO UMZINTO ALONG LEFT TURN INTO UMZINTO TAXI RANK.

-OR-

FROM MTWALUME TAXI RANK LEFT TURN INTO UMZINTO OLD MAIN ROAD ALONG LEFT TURN INTO ESPERANZA MAIN ROAD TO UMZINTO ALONG RIGHT INTO UMZINTO MAIN ROAD ALONG RIGHT TURN INTO UMZINTO TAXI RANK OR RIGHT TURN INTO PARK RYNIE OLD MAIN ROAD ALONG SCOTTBURGH HOSPITAL RIGHT TURN INTO SCOTTBURGH HOSPITAL RIGHT TURN INTO SCOTTBURGH TAXI RANK DROP OFF OR ALONG PENNINGTON DROP OFF RENISHAW STATION BACK TO UMZINTO TAXI RANK.

RETURN JOURNEY

ALONG MAIN ROAD UMZINTO LEFT TURN INTO PARK RYNIE ROAD RIGHT TURN INTO N2 FREEWAY ALONG LEFT TURN INTO IFAFA BEACH 84 DROP BACK INTO N2 FREEWAY LEFT TURN INTO UMZUMBE RIGHT TURN ALONG MTWALUME 79 LEFT TURN INTO PORT SHEPSTONE OLD MAIN ROAD ALONG RIGHT TURN INTO MTWALUME TAXI RANK.

OR-

RETURN FROM UMZINTO TAXI RANK ALONG MAIN ROAD RIGHT TURN INTO HIBBERDENE OLD MAIN ROAD ALONG RIGHT TURNS MTWALUME TAXI RANK.

12.7 2206LS22067A10047684 - MTWALUME TO PORT SHEPSTONE

1.2 FROM MTWALUME TAXI RANK, ALONG OLD MAIN ROAD PORT SHEPSTONE AND HIBBERDENE TURN LEFT INTO HIBBERDENE SPAR TAXI RANK DROP AND PICK UP THEN TURN LEFT INTO PORT SHEPSTONE OLD MAIN ROAD ALONG RIGHT TURN INTO BAISLY STREET RIGHT TURN INTO CONNOR STREET ALONG LEFT TURN INTO REYNOLD STREET ALONG LEFT TURN INTO NELSON MANDELA AVENUE ALONG RIGHT TURN INTO PORT SHEPSTONE TAXI RANK.

-OR-

ALONG OLD MAIN ROAD, RIGHT TURN INTO ANGLICAN CHURCH ROAD ALONG LEFT TURN INTO NELSON MANDELA AVENUE ALONG RIGHT TURN INTO PORT SHEPSTONE TAXI RANK OR ALONG MARBURGH ROAD INTO FACTORIES DROP AND PICK BACK INTO PORT SHEPSTONETAXI RANK.

12.8 2206P32206P300049198 - CHARTER SERVICE FROM MTWALUME TAXI ASSOSIATION TO POINT WITHIN THE THE PROVINCE OF KZN ONLY,NO PICKING UP OR SETTING DOWN OF PASSENGERS AT EN ROUTE.



LGKZNG34-2019-NOV

REGION: ALL

1) Application Number: APP0118670

Applicant: QS NGCOBO 3) ID NO. 7201025567089

Association: MTWALUME TAXI ASSOCIATION

Existing Licence Holder: NOT APPLICABLE 5)

ID NO. NOT APPLICABLE

Type of application: NEW OPERATING LICENCE 7)

Vehicle Type: MINIBUS 9)

Region: UGU-OGWINI 11)

Gazette Number: LGKZNG34-2019-NOV 2)

Applicant Address: 4) M 528 UMLAZI T/SHIP P O UMLAZI DURBAN KWA-7ULU NATAL 4031

Existing Licence Holder Address: 6) NOT APPLICABLE

Operating Licence Number: NOTAVAILABLE 8)

1 X 15 (SEATED) + 0 (STANDING) 10)

22064C21004R10049099 - MTWALUME TO DURBAN METRO 12.1

> FROM MTWALUME TAXI RANK, TURTON, ALONG ISIPOFU ROAD UP TO THE N2 ALONG THE N2, INTO M4 (ALBERT LUTHULI FREEWAY), LEFT INTO MOORE ROAD OFF-RAMP, RIGHT INTO WARWICK AVENUE, LEFT INTO ETNA LANE AND PROCEED TO AN APPROVED TAXI RANK AT THE CORNER OF CANONGATE ROAD AND WARWICK AVENUE AND RETURN AS PER 1.1.

> FROM AN APPROVED TAXI RANK AT THE CORNER OF WARWICK AVENUE AND CAONGATE ROAD LEFT INTO WARWICK AVENUE. RIGHT INTO ALICE STREET, RIGHT INTO MARKET ROAD, LEFT INTO MOORE ROAD, INTO M4 (ALBERT LUTHULI FREEWAY) ALONG THE M4, INTO THE M2 AND PROCEED AS DESCRIBED IN 1, TO THE MTWALUME TAXI RANK.

12.2 22064C2100HE00049100 - MTWALUME TO PORT SHEPSTONE

> FROM MTWALUME TAXI RANK, ALONG ISIPOFU ROAD TO OLD MAIN ROAD (PORT SHEPSTONE AND HIBBERDENE) LEFT INTO HIBBERDENE SPAR TAXI RANK (DROP AND PICK UP) LEFT INTO PORT SHEPSTONE OLD MAIN ROAD, TURN RIGHT INTO BAISLY STREET, RIGHT INTO CONNOR STREET, LEFT INTO REYNOLD STREET, LEFT INTO NELSON MANDELA AVENUE, RIGHT INTO PORT SHEPSTONE TAXI RANK.

OR ALONG MAIN ROAD, RIGHT INTO ANGLICAN CHURCH ROAD, LEFT INTO NELSON MANDELA AVENUE, RIGHT INTO PORT SHEPSTONE TAXI RANK.

ON ALONG MARBURGH ROAD INTO INDUSTRIAL AREA, DROP AND PICK AND RETURN INTO PORT SHEPSTONE TAXI RANK ALONG THE SAME ROUTE.

ALONG NELSON MANDELA AVENUE RIGHT INTO REYNOLD STREET. LEFT INTO ACKEN STREET LEFT INTO DURBAN OLD MAIN ROAD TO HIBBERDENE AND INTO ISIPOFU OLD MAIN ROAD TO UMZUMBE MAGESTERIAL DÍSTRICT COURT AT TURTON INTO MTWALUME TAXI RANK

DEFT INTO ISIPOFU ROAD TO MABHELENI SHAYA MOYA TAXI RANK, DROP AND PICK UP, AND RETURN TO MTWALUME TAXI RANK.

FROM MTWALUME TAXI RANK ALONG KWAHLONGWA TRIBAL AUTHORITY ROAD, RIGHT INTO PORT SHEPSTONE OLD MAIN ROAD, RIGHT INTO BAISLY STREET, LEFT INTO CONNOR STREET ALONG RIGHT INTO REYNOLD STREET INTO PORT SHEPSTONE TAXI RANK AND RETURN ALONG SAME ROUTE INTO REVERSE.

12.3 22064C22063U00047688 - 1.7 FROM MTWALUME TAXI RANK TO UMZUMBE

ALONG ISIPOFU ROAD P73 ALONG LEFT TURN INTO PEAKSTONE D895, ALONG LEFT TURN MSWILILI D946, ALONG RETURN FROM KWAHLONGWA STORE PICK AND DROP BACK TO MORRISONS CLINIC TAXI RANK D949 LEFT TURN INTO ETSHENI D950 PICK AND DROP ALONG KWAHLONGWA TRIBAL AUTHORITY TO HIBBERDENE.

-OR-ALONG KWAHLONGWA TRIBAL AUTHORITY ROAD RIGHT TURN INTO PORT SHEPSTONE OLD MAIN ROAD RIGHT TURN INTO BAISLY STREET ALONG LEFT TURN INTO CONNOR STREET ALONG RIGHT TURN TO REYNOLD STREET ALONG LEFT TURN TO PORT SHEPSTONE TAXI RANK

RETURN JOURNEY
USE THE SAME ROUTES AS ABOVE. ALL LOCAL ROUTES DROP AND PICK UPS.

12.4 22064C22063V00047687 - MTWALUME TO HIBBERDENE

> ALONG MTWALUME TAXI RANK TO HIBBERDENE LEFT TURN INTO UMZINTO OLD MAIN ROAD. RIGHT TURN INTO MTWALUME STATION 79 RIGHT TURN INTO N2 FREEWAY ALONG LEFT TURN INTO HIBBERDENE SPAR TAXI RANK.

12.5 22064C22066V10049101 - MTWALUME TO UMZINTO

> FROM MTWALUME TAXI RANK ALONG ISIPOFU OLD MAIN ROAD TO UMZINTO, RIGHT INTO MTWALUME STATION, NO 79, LEFT INTO N2 FREEWAY, LEFT INTO IFAFA BEACH, NO R84 (DROP AND PICK UP) AND RETURN TO N2 FREEWAY, ALONG N2, LEFT INTO PARK RYNIE AND PROCEED TO UMZINTO ALONG R104 WEST, RIGHT INTO UMZINTO AND PROCEED TO UMZINTO TAXI RANK.

FROM MTWALUME TAXI RANK LEFT INTO AND ALONG UMZINTO OLD MAIN ROAD, LEFT INTO ESPERANZA MAIN ROAD TO UMZINTO, RIGHT INTO UMZINTO MAIN ROAD AND PROCEED RIGHT INTO UMZINTO TAXI RANK.

OR RIGHT INTO PARK RYNIE OLD MAIN ROAD AND PROCEED TO SCOTTBURGH HOSPITAL, RIGHT TURN INTO SCOTTBURGH TAXI RANK, DROP OFF, AND PROCEED ALONG THE SAME ROUTE TO UMZINTO.

RETURN JOURNEY:

ALONG MAIN ROAD, R104 FROM UMZINTO, LEFT INTO PARK RYNIE ROAD RIGHT INTO N2 FREEWAY, LEFT INTO IFAFA BEACH, R84 DROP AND RETURN INTO N2 FREEWAY, LEFT INTO UMZUMBE RIGHT TURN ALONG MTWALUME WEST SIDE OF MTWALUME R79 LEFT INTO PORT SHESPTONE OLD MAIN ROAD ALONG ISIPOFU ROAD, RIGHT INTO MTWALUME TAXI RANK.

S. FROM UMZINTO TAXI RANK ALONG MAIN ROAD RIGHT TURN INTO HIBBERDENE OLD MAIN RIGHT INTO MTWALUME TAXI RANK



LGKZNG34-2019-NOV

REGION: ALL

12.6 2206LS22066V10047685 - MTWALUME TO UMZINTO

FROM MTWALUME ALONG OLD MAIN ROAD UMZINTO RIGHT TURN INTO MTWALUME STATION NO.79,LEFT TURN INTO N2 FREEWAY LEFT TURN INTO IFAFA BEACH NO.84 DROP AND PICK UP BACK TO N2 FREEWAY ALONG LEFT TURN INTO PARK RYNIE UMZINTO 104 ALONG WEST OF PARK RYNIE TO UMZINTO, RIGHT TURN INTO UMZINTO ALONG LEFT TURN INTO UMZINTO TAXI RANK.

-OR-

FROM MTWALUME TAXI RANK LEFT TURN INTO UMZINTO OLD MAIN ROAD ALONG LEFT TURN INTO ESPERANZA MAIN ROAD TO UMZINTO ALONG RIGHT INTO UMZINTO MAIN ROAD ALONG RIGHT TURN INTO UMZINTO TAXI RANK OR RIGHT TURN INTO PARK RYNIE OLD MAIN ROAD ALONG SCOTTBURGH HOSPITAL RIGHT TURN INTO SCOTTBURGH HOSPITAL RIGHT TURN INTO SCOTTBURGH TAXI RANK DROP OFF OR ALONG PENNINGTON DROP OFF RENISHAW STATION BACK TO UMZINTO TAXI RANK.

RETURN JOURNEY

ALONG MAIN ROAD UMZINTO LEFT TURN INTO PARK RYNIE ROAD RIGHT TURN INTO N2 FREEWAY ALONG LEFT TURN INTO IFAFA BEACH 84 DROP BACK INTO N2 FREEWAY LEFT TURN INTO UMZUMBE RIGHT TURN ALONG MTWALUME 79 LEFT TURN INTO PORT SHEPSTONE OLD MAIN ROAD ALONG RIGHT TURN INTO MTWALUME TAXI RANK.

OR-

RETURN FROM UMZINTO TAXI RANK ALONG MAIN ROAD RIGHT TURN INTO HIBBERDENE OLD MAIN ROAD ALONG RIGHT TURNS MTWALUME TAXI RANK.

12.7 2206LS22067A10047684 - MTWALUME TO PORT SHEPSTONE

1.2 FROM MTWALUME TAXI RANK, ALONG OLD MAIN ROAD PORT SHEPSTONE AND HIBBERDENE TURN LEFT INTO HIBBERDENE SPAR TAXI RANK DROP AND PICK UP THEN TURN LEFT INTO PORT SHEPSTONE OLD MAIN ROAD ALONG RIGHT TURN INTO BAISLY STREET RIGHT TURN INTO CONNOR STREET ALONG LEFT TURN INTO REYNOLD STREET ALONG LEFT TURN INTO NELSON MANDELA AVENUE ALONG RIGHT TURN INTO PORT SHEPSTONE TAXI RANK.

-OR-

ALONG OLD MAIN ROAD, RIGHT TURN INTO ANGLICAN CHURCH ROAD ALONG LEFT TURN INTO NELSON MANDELA AVENUE ALONG RIGHT TURN INTO PORT SHEPSTONE TAXI RANK OR ALONG MARBURGH ROAD INTO FACTORIES DROP AND PICK BACK INTO PORT SHEPSTONETAXI RANK.

12.8 2206P32206P300049198 - CHARTER SERVICE FROM MTWALUME TAXI ASSOSIATION TO POINT WITHIN THE THE PROVINCE OF KZN ONLY,NO PICKING UP OR SETTING DOWN OF PASSENGERS AT EN ROUTE.



LGKZNG34-2019-NOV

REGION: ALL

1) Application Number: APP0118686

Applicant: ZF MKHIZE 3)

ID NO. 5501080611082
Association: ISIPINGO-DURBAN TAXI ASSOCIATION

Existing Licence Holder: NOT APPLICABLE 5)

ID NO. NOT APPLICABLE

Type of application: NEW OPERATING LICENCE 7)

Vehicle Type: MINIBUS 9)

Region: NINGIZMU 1 11)

Gazette Number: LGKZNG34-2019-NOV 2)

Applicant Address: 4) N 469 UMLAZI T/SHIP P O UMLAZI DURBAN KWA-ZULU NATAL 4000

Existing Licence Holder Address: NOT APPLICABLE 6)

Operating Licence Number: LGKZN1103000318 8)

1 X 15 (SEATED) + 0 (STANDING) 10)

12.1

2209WC21004R00049472 - ISIPINGO TO DURBAN
FROM ISIPINGO TAXI RANK ON ALEXANDER AVENUE, TURN RIGHT INTO ALEXANDER AVENUE TURN LEFT INTO THOMAS LANE. RIGHT INTO CHURCH
LANE, LEFT INTO OLD MAIN ROAD, RIGHT INTO PROSPECTION ROAD (R102), LEFT INTO N2, LEFT INTO M4, LEFT INTO MOORE ROAD, RIGHT INTO
SYDNEY ROAD, INTO WARWICK AVENUE, RIGHT WEST STREET TO THEATRE LANE TAXI RANK (Z) OR PROCEED ALONG WEST STREET, LEFT INTO
FIELD STREET, RIGHT INTO COMMERCIAL ROAD. LEFT INTO ALIWAL STREET, LEFT INTO ORDINANCE ROAD, STRAIGHT INTO LEOPOLD STREET,
PROCEED TO MARKET ROAD: RANK 49 OFFLOAD.1.1. RETURN ROUTEDURBAN TO ISIPINGO FROM RANK 49 ON MARKET ROAD PROCEED ON
MARKET ROAD, PROCEED TO JOIN M4, LEFT N2, RIGHT INTO PROSPECTON ROAD (R102), LEFT INTO OLD MAIN ROAD, RIGHT INTO ALEXANDRA AVENUE, LEFT INTO ISIPINGO TAXI RANK.1.2.

ALTERNATE: FROM ISIPINGO TAXI RANK, ALEXANDRA AVENUE PROCEED AS PER ROUTE ONE TO TAXI RANK ON PROSPECTON ROAD OUTSIDE TOYOTA MAIN GATE, PROCEED ON PROSPECTON ROAD, LEFT INTO JOYNER ROAD, LEFT INTO THE EAST AVENUE ROAD, RIGHT INTO REFINERY DRIVE, RIGHT INTO AT SAPREF REFINERY GATES, AND PROCEED ON REFINERY DRIVE. RIGHT INTO THE EAST AVENUE, RIGHT INTO PROSPECTON ROAD, RIGHT INTO N2- AND PROCEED TO RANK 49 AS PER ROUTE 1 AND RETURN ALONG THE SAME ROUTE TO ISIPINGO TAXI

RETURN ROUTE DURBAN TO ISIPINGO: FROM TAXI RANK ON THEATRE LANE, LEFT INTO WEST STREET, LEFT INTO FIELD STREET, LEFT INTO LEOPOLD STREET, LEFT INTO MARKET ROAD, JOIN M4, AND PROCEED AS PER 1.1 TO ISIPINGO TAXI RANK.



LGKZNG34-2019-NOV REGION: ALL

	Province of RwaZulu-Natal		
1)	Application Number: APP0118697	2)	Gazette Number: LGKZNG34-2019-NOV
3)	Applicant: MA MBATHA	4)	Applicant Address:
	ID NO. 5612175187084 Association: VRYHEID TAXI ASSOCIATION		P O BOX 9774 VRYHEID
	ASSOCIATION. VITTLED TAX ACCOUNTION		KWAZULU- NATAL
			3100
5)	Existing Licence Holder: NOT APPLICABLE	6)	Existing Licence Holder Address:
,	ID NO. NOT APPLICABLE	٥,	NOT APPLICABLE
7)	Type of application: NEW OPERATING LICENCE	8)	Operating Licence Number: NOTAVAILABLE
9)	Vehicle Type: MINIBUS	10)	1 X 15 (SEATED) + 0 (STANDING)
11)	Region: ZULULAND		
12.1	2100M11000FT10047692 - VRYHEID TO WANDERERS & WOLMARANS (WAND	ERERS	& WOLMARANS)
	FROM RAILWAY STATION, TURN RIGHT INTO STRETCH CRESCENT, TO CHU STREET, LEFT INTO JOUBERT STREET, THEN RIGHT AGAIN INTO PIENAAR S PASSING GREYLINGSTAD THEN RIGHT TO R51 PASSING BALFOUR TO JOIN STREET, INTO DE VILLIERS, INTO WANDERERS STREET, TAXI RANK IN JOHA	STREET, N3 PAS	IN VOLKRUST, THEN CONTINUE WITH R23 PAST STANDERTON, SING HEIDELBERG TURN LEFT TO M2 WEST, TURN INTO RISSIK
12.2	2100M121004P10047700 - VRYHEID PLAZA TAXI RANK TO DUNDEE.	ININEOD	STIG, AND TIETOTIN GOING THE GAME HOUTE
	FROM VRYHEID PLAZA TAXI RANK, TURN RIGHT INTO CHURCH STREET, CC	NTINI	ALONG CHURCH STREET JOIN 834 RECOMING 833 INTO AND
	ALONG R33, TURN RIGHT INTO DUNDEE TAXI RANK AND RETURN.	INVE	ALEGINA CHORIOTI OTTILLET, DON'T HOW DECOMING 150, INTO AND
L	RETURN JOURNEY: SAME AS FORWARD JOURNEY.		
12.3	2100M121005B10047696 - VRYHEID PLAZA TAXI RANK TO EMPANGENI		
	FROM VRYHEID PLAZA TAXI RANK IN VRYHEID INTO STRETCH CRESCENT, ROAD, PASS MELMOTH TURN LEFT TO NKWALINI, CONTINUE THE SAME RC RETURN JOURNEY: SAME AS FORWARD JOURNEY.		
12.4	2100M12100F510047694 - VRYHEID PLAZA TAXI RANK TO NEWCASTLE.		
	FROM VRYHEID TAXI RANK INTO CHURCH STREET,INTO R33 TURN RIGHT A RIGHT AND JOINING ALLEN STREET, PROCEED INTO NEWCASTLE TAXI RAN		
	RETURN JOURNEY: SAME AS FORWARD JOURNEY.		
12.5	2100M12100HB10047698 - VRYHEID PLAZA TO PONGOLA		
	FROM VRYHEID PLAZA TAXI RANK INTO STRETCH CRESCENT, TURN LEFT I R69 THEN TURN LEFT INTO N2 AND PROCEED UNTIL REACHING PONGOLA		
	RETURN JOURNEY: SAME AS FORWARD.		
12.6	2100M12100M100047987 - VRYHEID PLAZA TO SKOLBERG		
	FROM VRYHEID PLAZA TAXI RANK INTO CHURCH STREET, TURN RIGHT INT LEFT INTO SKOLBERG TAXI RANK AND RETURN.	O EMME	T STREET, JOIN R33, CONTINUE WITH THE SAME ROAD AND TURN
12.7	2100M12206KG10047701 - VRYHEID PLAZA TAXI RANK TO MSAHWENI TAXI F	RANK	
	FROM VRYHEID PLAZA TAXI RANK TO MSAHWENI TAXI RANK FROM VRYHEI LEFT INTO R69, CONTINUE AND TURN RIGHT INTO P274, CONTINUE AND P/ RANK AND RETURN.		
12.8	2100M12206LS10047697 - VRYHEID PLAZA TAXI RANK TO DURBAN		
	FROM VRYHEID PLAZA TAXI RANK LEFT INTO EAST STREET INTO R34 AND PASS GINGINDLOVU TILL JOIN N2 PROCEED ALONG N2, PASS BALLITO THE AND TURN RIGHT INTO LEOPARD STREET THEN JOIN BEREA ROAD, CONTIL INTO UMGENI ROAD AGAIN INTO NEW DURBAN STATION TAXI RANK AND RI RETURN JOURNEY: SAME AS FORWARD JOURNEY	N CONT	INUE ALONG THE COAST THEN TURN LEFT INTO UMGENI ROAD
12.9	2100M12206YW10047695 - VRYHEID PLAZA TAXI RANK TO MAHLABATHINI		
	FROM PLAZA TAXI RANK INTO CHURCH STREET, INTO R34 CONTINUE WITH TURN RIGHT INTO MAHLABATHINI THEN PROCEED TO MASHONA TAXI RANI		
12.10	2100M12207J500047986 - VRYHEID PLAZA TO DANNY DALTON		
	FROM VRYHEID PLAZA TAXI RANK INTO CHURCH STREET, CONTINUE WITH DALTON AND RETURN ALONG THE SAME ROUTE.	THE SA	ME ROAD, JOIN F84, CONTINUE WITH THE SAME ROAD, TO DANNY
12.11	2100M12207J810047699 - VRYHEID PLAZA TO PAULPIETTERSBURG.		
	FROM VRYHEID PLAZA TAXI RANK INTO STRETCH CRESCENT ROAD, TURN AND TURN RIGHT INTO PAULPIETTERSBURG TAXI RANK.	LEFT IN	TO R69, TURN LEFT INTO P34/4, CONTINUE WITH THE SAME ROAD
	RETURN.		
	FROM VRYHEID PLAZA TAXI RANK, INTO CHURCH STREET, TURN RIGHT INT RIGHT INTO PAULPIETTERSBURG TAXI RANK AND RETURN. RETURN JOURNEY: SAME AS FORWARD JOURNEY.	О ЕММ	ET STREET, JOIN 183, CONTINUE WITH THE SAME ROAD AND TURN
_		_	·



GAZETTE LGKZNG34-2019-NOV REGION: ALL

12.12	2207J52100FK10047693 - VRYHEID PLAZA TAXI RANK TO NONGOMA
	PROM VRYHEID PLAZA TAXI RANK INTO STRETCH CRESCENT ROAD, TURN LEFT INTO R66, CONTINUE WITH THE SAME ROAD, TURN RIGHT INTO R618, PASS NGOME POLICE STATION THEN TURN RIGHT INTO R66, PROCEED ALONG R66 INTO NONGOMA TAXI RANK AND RETURN USING THE SAME ROUTE
12.13	2207J52100M100047988 - VRYHEID PLAZA TO HLOBANE.
	FROM VRYHEID PLAZA TAXI RANK INTO STRETCH CRESCENT ROAD, TURN LEFT INTO R69 AND TURN RIGHT INTO P49 AND PROCEED TO HLOBANE TAXI RANK.
12.14	2207J52202DH10121011 - VRYHEID TO LADYSMITH
	FROM VRYHEID PLAZA TAXI RANK INTO CHURCH STREET AND JOIN R34 WITH BECOME R33 CONTINUE WITH SAME ROAD PASS DUNDEE JOIN R602 PASS GLENCOE, CONTINUE WITH THE SAME ROAD AND JOIN N11 AND CONTINUE WITH THE SAME ROAD UNTIL REACHING LADYSMITH TAXI RANK, AND RETURN USING THE SAME ROUTE
12.15	2207J52207EP10121012 - VRYHEID TO NKANDLA.
	FROM VRYHEID PLAZA TAXI RANK INTO CHURCH STREET, AND JOIN R34, CONTINUE WITH THE SAME ROAD AND TURN LEFT INTO P54 AT BLOODRIVER, CONTINUE WITH THE SAME ROAD AND TURN RIGHT INTO FORT LUWIS, CONTINUE WITH THE SAME ROAD UNTIL NKANDLA TAXI RANK.
	RETURN JOURNEY: SAME AS FORWARD JOURNEY.
12.16	2207J52207GY10121010 - VRYHEID TO NQUTHU.
	FROM VRYHEID TAXI RANK INTO CHURCH STREET AND JOIN R34,CONTINUE WITH THE SAME ROAD AND TURN LEFT AT BLOOD RIVER INTO P54,CONTINUE WITH THE SAME ROAD AND TURN LEFT INTO NQUTHU TAXI RANK.
	RETURN JOURNEY: SAME AS FORWARD JOURNEY.
	FROM VRYHEID PLAZA TAXI RANK INTO CHURCH STREET THEN TURN LEFT INTO EAST STREET AND JOIN R\$4 CONTINUE WITH THE SAME ROAD AND TURN RIGHT INTO P463 CONTINUE WITH THE SAME ROAD INTO EMONDLO AND CONTINUE PASS MONDLO AND TURN LEFT INTO R\$4 CONTINUE WITH THE SAME ROAD AND TURN LEFT INTO NQUTHU TAXI RANK.
	RETURN JOURNEY SAME AS FORWARD JOURNEY.
12.17	2207J52207I800191940 - VRYHEID PLAZA TAXI RANK TO LAKE SIDE.
	FROM VRYHEID PLAZA TAXI RANK TURN RIGHT INTO CHURCH STREET CONTINUE WITH THE SAME ROAD TURN LEFT INTO WEST STREET, CONTINUE WITH THE SAME ROAD AND TURN INTO SOUTH STREET, CONTINUE WITH THE SAME ROAD TURN RIGHT INTO EAST STREET, CONTINUE AND JOIN R34 TURN RIGHT INTO LAKE SIDE PARK TURN LEFT INTO SECOND STREET AND COME BACK TO R43 AND TURN RIGHT INTO STRECT CRESCENT CONTINUE WITH THE SAME ROAD AND TURN RIGHT INTO VRYHEID PALZA.
12.18	2207J52207J500047993 - VRYHEID TO SKHWEBEZI
	FROM VRYHEID PLAZA TAXI RANK INTO CRESCENT ROAD TURN LEFT INTO R69 CONTINUE WITH THE SAME ROAD THEN TURN RIGHT INTO R618 THEN TURN RIGHT INTO SKHWEBEZI TAXI RANK DIRECT AND RETURN.
12.19	2207J52209R300047990 - VRYHEID PLAZA TO ZUNGWINI
	FROM VRYHEID PLAZA TAXI RANK, INTO UTRECHT STREET, CONTINUE WITH THE SAME ROAD AND JOIN P34/4 CONTINUE WITH THE SAME ROAD AND TURN LEFT INTO D349 TO ZUNGWINI TAXI RANK AND RETURN. CONDITION:
	PICKING UP OR SETTING DOWN OF PASSENGERS ONLY PERMITTED AT RANKS AND AUTHORISED TAXI STOPS.
12.20	2207J62207J500192577 - BHEKUZULU TAXI RANK TO VRYHEID.
	FROM BHEKUZULU TAXI RANK INTO R69 AND TURN RIGHT INTO STRETCH CRESCENT CONTINUE WITH THE SAME ROAD AND JOIN CHURCH STREET, AND TURN RIGHT INTO VRYHEID PLAZA TAXI RANK DIRECT AND RETURN, TURN RIGHT INTO CHURCH STREET, CONTINUE WITH THE SAME ROAD TURN LEFT INTO WEST STREET, CONTINUE WITH THE SAME ROAD AND TURN RIGHT INTO STRETCH CRESCENT AND TURN INTO BHEKUZULU TAXI RANK DIRECT AND RETURN.
12.21	KZN601NS10160 - VRYHEID TO ERMELO
	FROM VRYHEID TAXI RANK INTO STRECH CRESCENT ROAD, TURN LEFT INTO R69, TURN LEFT INTO P34/4 CONTINUE WITH PAULPIETERSBURGH PROCEED WITH R33 AND TURN LEFT INTO N2,CONTINUE WITH N2 INTO PIET RETIEF, CONTINUE WITH N2 INTO ERMELO, VOORTREKKER (N2) AND TURN LEFT TO BORDER STREET AND STRAIGHT TO THE END OF THAT STREET AND TURN RIGHT, THEN TURN LEFT WITH SLUITER STREET, THEN INTO ERMELO TAXI RANK AND RETURN.
12.22	KZPRERC2719169 - FROM VRYHEID PLAZA TAXI RANK INTO STRETCH CRESCENT ROAD TURN LEFT INTO R69 LEFT INTO P34/4 CONTINUE WITH THE ROAD INTO PAULPIETERSBURG PROCEED WITH R33, TURN LEFT INTO N2 CONTINUE WITH N2 TURN LEFT INTO PIET RITIEF TURN TAXI RANK AND RETURN AS FORWARD.
12.23	KZPRERC2788749 - VRYHEID PLAZA TAXI RANK TO DUDUSINI FROM VRYHEID PLAZA TAXI RANK TURN RIGHT INTO CHURCH STREET BECOMING R33 AND TURN RIGHT INTO D427 PROCEED UP TO LANDBOU SCHOOL TO DROP AND PICK PASSENGERS AND RETURN BACK USING D427 TURN RIGHT TO JOIN R33 AND TURN RIGHT INTO D236 PROCEED TO DUDUSINI DROP AND PICK PASSENGERS TO VRYHEID PLAZA TAXI RANK USING THE SAME ROUTE.



2202BQ2207XJ10189246 - NEWCASTLE TO EMPANGENI

GAZETTE

LGKZNG34-2019-NOV

	Province of KwaZulu-Natal		REGION: ALL	
1)	Application Number: APP0118709	2)	Gazette Number: LGKZNG34-2019-NOV	
3)	Applicant: NOMBONO EUNICE POLLY NXUMALO ID NO. 5611100987089 Association: OSIZWENI UTRECHT B.TAXI ASSOCIATION	4)	Applicant Address: P.O BOX 13016 OSIZWENI 2952	
5)	Existing Licence Holder: BB NXUMALO ID NO. 5109125231088	6)	Existing Licence Holder Address: P O BOX 13061 OSIZWENI KWAZULU-NATAL 2952	
7)	Type of application: DECEASED TRANSFER	8)	Operating Licence Number: LGKZN0103000197	
9)	Vehicle Type: MINIBUS	10)	1 X 14 (SEATED) + 0 (STANDING)	
11)	Region: AMAJUBA			
12.1	2100F52100F500047405 - NEWCASTLE (TERMINUS STREET) TO NEWC	CASTLE (ALLEN	STREET TAXI RANK)	
	FROM NEWCASTLE TAXI RANK, TERMINUS STREET, LEFT INTO KIRKL TUGELA STREET (INCANDU PARK), RIGHT INTO HJ VAN ECK STREET, DRAKENSBERG STREET, LEFT INTO VICTORIA ROAD, RIGHT INTO AL	, LEFT INTO AC	UAMARINE STREET, RIGHT AMETHYST STREET, RIGHT	
12.2	2100F62100F500047390 - KHUZANI TAXI RANK TO NEWCASTLE (TERM	IINUS STREET	TAXI RANK) ALTERNATIVE	
	FROM KHUZANI TAXI RANK IN OSIZWENI OSIZ 7 STREET, TURN RIGH STREET, TURN LEFT INTO P296 STREET, TURN LEFT INTO MR483, TL KIRKLAND STREET, RIGHT INTO VOORTREKKER STREET, RIGHT INTO	JRN LEFT INTO	N11 ROAD, TURN RIGHT INTO ALLEN STREET, TURN LEFT INTO	
12.3	2100F62100F500047392 - OSIZWENI POST OFFICE TO NEWCASTLE (TE	ERMINUS STRE	EET TAXI RANK)	
	FROM OSIZWENI POST OFFICE OSIZ3 STREET, TURN RIGHT INTO OS LEFT INTO MR483, TURN LEFT INTO N11 ROAD, RIGHT INTO ALLEN ST TO TERMINUS STREET TAXI RANK NEWCASTLE AND RETURN			
12.4	2100F52100M110047397 - NEWCASTLE TO DUMBE			
	FROM NEWCASTLE TAXI RANK, LEFT KIRKLAND RIGHT ALLEN LEFT N PAULPIETERSBURG AND RETURN.	N11 LEFT MR48	3 RIGHT R34 LEFT R33 RIGHT DUMBE TAXI RANK IN	
12.5	2100F521004R10047398 - NEWCASTLE TO VRYHEID			
	FROM NEWCASTLE TAXI RANK, LEFT INTO KIRKLAND RIGHT ALLEN S RETURN.	STREET LEFT M	IR483 RIGHT R34 LEFT R33 LEFT TO R33 VRYHEID TAXI RANK AND	
12.6	2202BQ2207BP10189241 - NEWCASTLE TO DUNDEE			
	FROM NEWCASTLE TAXI RANK, LEFT KIRKLAND, RIGHT ALLEN STREE	ET, RIGHT N11,	LEFT R621 LEFT R68 TO DUNDEE TAXI RANK AND RETURN	
12.7	2100F521003Q10047401 - NEWCASTLE TO DUNDEE FROM NEWCASTLE TAXI RANK, LEFT KIRKLAND RIGHT ALLEN STREE	ET RIGHT N11 L	EFT R621 LEFT R68 TO DUNDEE TAXI RANK AND RETURN.	
12.8	2100F62100F500047417 - GROOTGELUK SCHOOL TO NEWCASTLE (TE	RMINUS STRE	ET TAXI RANK)	
	FROM GROOTGELUK SCHOOL, TURN LEFT ONTO P209 ROAD, ONTO STREET, LEFT INTO KIRKLAND STREET, RIGHT INTO VOORTREKKER			
12.9	2100F62100F500047415 - UMNDOZO VILLAGE (MR483) TO NEWCASTLE	E (TERMINUS S	STREET TAXI RANK)	
	FROM UMNDOZO VILLAGE MR483, TURN LEFT INTO N11 ROAD RIGHT VOORTREKKER STREET, RIGHT INTO TERMINUS STREET TAXI RANK	NEWCASTLE A		
12.10	2202BS2100F600047418 - OSIZWENI TOP RANK P209 TO KWA-MDAKAI	NE TAXI RANK		
	FROM OSIZWENI TOP RANK P209 ROAD TO KWA-MDAKANE TAXI RAN	IK AND RETUR	N.	
12.11	2100F57100LX10047419 - OSIZWENI TO MADADENI			
40	FROM OSIZWENI TOWNSHIP ALL UNITS TO MADADENI TOWNSHIP ALL			
12.12	2100F62100F500047424 - MAKHANYA TAXI RANK OA75 TO NEWCASTL	,	,	
	FROM MAKHANYA TAXI RANK IN OSIZWENI ALONG OA75, TURN RIGH INTO ALBERT WESSELS STREET, TURN RIGHT INTO HARDWICK STRE KIRKLAND STREET, RIGHT INTO VOORTREKKER STREET TO TERMIN	EET, LEFT INTO	HARDING STREET, RIGHT INTO ALLEN STREET, LEFT INTO	
12.13	2202BQ2206LS10189243 - NEWCASTLE TO DURBAN			
	FROM NEWCASTLE TAXI RANK TURN LEFT INTO KIRKLAND THEN TUF LEFT INTO N3 THEN TURNS LEFT INTO ALICE STREET THEN TURNS L TAXI RANK AND RETURN.			
12.14	2202BQ22076I10189247 - NEWCASTLE TO NONGOMA			
	FROM NEWCASTLE TAXI RANK TURN LEFT INTO KIRKLAND THEN TURNS RIGHT INTO MR483 THEN TURNS RIGHT INTO R34 THEN TURNS LEFT RANK AND RETURN.			
12.15	2202BQ2207GY10189245 - NEWCASTLE TO NQUTHU			
	FROM NEWCASTLE TAXI RANK TURN LEFT INTO KIRKLAND THEN TUR RIGHT INTO MR483 THEN TURNS RIGHT INTO R34 ONTO NKANDE RO.			
10.10	0000DC0007V H040004C NEWCACTLE TO EMPANOENII		·	

FROM NEWCASTLE TAXI RANK, TURN LEFT INTO KIRKLAND STREET THEN TURN RIGHT INTO ALLEN STREET THEN TURN LEFT INTO N11 THEN TURN RIGHT INTO MR483 THEN TURN RIGHT INTO R34 THEN TO THE TAXI RANK IN EMPANGENI AND RETURN.



GAZETTE LGKZNG34-2019-NOV REGION: ALL

12.17

2100F521004P10047400 - NEWCASTLE TO PIETERMARITZBURG

FROM NEWCASTLE TAXI RANK, LEFT KIRKLAND, RIGHT ALLEN STREET, RIGHT N11, LEFT INTO N3 RIGHT INTO CHURCH STREET TO PIETERMARITZBURG TAXI RANK AND RETURN.

2)

4)

6)

8)

10)



GAZETTE

Gazette Number: LGKZNG34-2019-NOV

Existing Licence Holder Address:

1 X 15 (SEATED) + 0 (STANDING)

Operating Licence Number: NOTAVAILABLE

Applicant Address:

NOT APPLICABLE

PO BOX935

HOWICK 3290

LGKZNG34-2019-NOV **REGION: ALL**

1) Application Number: APP0118734

Applicant: KA SIBIYA 3) ID NO. 8705265973087

Association: MAFAKATHINI HAZA MGWAGWA TAXI ASSOC.

Existing Licence Holder: NOT APPLICABLE 5)

ID NO. NOT APPLICABLE

Type of application: NEW OPERATING LICENCE 7)

Vehicle Type: MINIBUS 9)

Region: UMGUNGUNDLOVU 11)

12.1 22068A21004R10053261 - HOWICK TO DURBAN.

INBOUND.

FROM SOMME STREET RANK- BEII TO HAVARD (KPH0003) TO DURBAN. SOMMEBELL, MAIN ZEEBERBERG N3.

OUTROUND

FROM DURBAN TO SOMME STREET RANK BELL TO HAWARD (KPH0003).

DISPUTES AGAINST MAKATHINI RANK ASSOCIATION NONE.

12.2 22068A22068A00053262 - MAFAKATHINI TO HOWICK

INBOUND: FROM MAFAKATHINI - MKHIZE - D1122/D1133 (KPV0005) TO SOMME STRETT RANKBELL TO HARVARD (KPH 0003).

12.3 22068A22068A00053263 - MGWAGWA TO HOWICK

INBOUND: FROM MGWAGWA-SILINTO P390-P402(KPV0014)TO (DESTINATION):SOMME STREET RANK-BELL TO HARVARD (KPH003)ROUT P390,D1129(TO DULELA-KPV0021),RETURN D1129,P390, KWASHIFU (KPH0069),P390,CHRIS HANI,MR135, R103MAIN, MORLING, SOMME. OUTBOUND FROM: SOMME STREET RANK-BELL TO HARVARD (KPH0003)TO MGWAGWA-SILINTO P390-P402 (KPV0014)ROUTE SOMME .BELL MAIN,R103,MR135,CHRIS HANI, P390, KWASHIFU(KPH0069), P390, D1129 (TO DULELA-KPV0021), RETURN D1129,P390.

12.4 22068A22068T10053264 - MGWAGWA TO PIETERMARITZBURG

> INBOUND: FROM (ORIGINAL): MGWAGWA SILINTO P390- P402 (KPV0014) TO (DESTINATION): HOSSEN HAFFEJJE (BERG) STRRANK NO.3 PATON TP INBOUND: FHOM (CHIGINAL): MGWAGWA SILINTO P390-P402 (RPV0014) TO (DESTINATION): HOSEN HAPFEJJE (BEHGJ) STRHANK NO.3 PATON TP JAMES (RPC0026) ROUTE: P390,D1129 (TO DULELA KPV0021), RETURN D1129 P390,KWASHIFU (KPH0069), P390,CHISIS HANI, MR135, R103, ZEEDERBER, N3, TOWN BUSH, CHATTERTON BOSHOFF, LANGALIBALELE, RITIEF, HOSSEN HAFFEJJEE (BERG)OUTBOUND: FROM (ORIGINAL): HOSSEN HAFFEJJEE (BERG) STR RANK NO.3-PATON TO JAMES (KPC0026) TO (DESTINATION): MGWAGWA-SILINTO P390-P402(KPV0014)ROUTE: HOSSEN HAFFEJJEE (BERG) STR MASUKWANA (EAST), CHURCH, GREYTOWN. N3, ZEEDERBERG, R103, MR135, CHRIS HANI, KP390 KWASHIFU (KPH0069), P390, D1129 (TO DULELA-KPV0021), RETURN D1129, P390 ALTERATE ROUTINGS INBOUND: A: P390,D1129 (TO DULELA-KPV0021),

RETURN D1139, P390 KWASHIFU (KPH0069), P390, CHRIS HANI, MR139, R103, ZEEDERBERG, N3, CEDARA INTERCHANGE, N3, HILTON COLLEGE INTERCHANGE, N3,TOWN BUSH, CHATTERTON, BOSHOFF, LANGALIBALELE, RITIEF, HOSSEN HAFFEJJEE (BERG)

12.5 22068A22068T10053265 - 5. MAFAKATHINI TO PIETERMARITZBURG

INBOUND: FROM MAFAKATINI - MKHIZE - D0033 (KPV0005) HOSSEN HAFEEJJEE (BERG) STR RANK NO.3 PATON TO (KPC0026) ROUTE :D1133, P402 (TO EMALANGENI-KPV0076), P402, D1140 (TO KHOBONGO-KPV0010).

D11339 VIA PHENDUKA (D1133, UNNAMED RD MR135, MR135, ZEEDERBERG, N3, TOWN BUSH CHATTERTON BOSHOFF, LANGALIBALELE, RITIEF, HOOSEN HAFFEJJEE.

FROM HOOSEN HAFFEJJEE MASUKWANA (EAST) CHURCH, GREYTOWN, N3, ZEEDERBERG, R103 MR135, UNNAMED RD OUTBOUND A D1129 (TO DULELA KPV0021).

RETURN.

D1129 P390 ROUTE: D1133, (TO EMALANGENI-KPV0076).

P402, D1140, (TO KHOBONGO- KPV0010) RETURN D1140, D1133 (VIA PHENDUKA- KPV008) D1133. UNNAMED RD MR135, R103 MAIN MORLING. SOMME.

FROM SOMME STR RANK-BELL TO HARVARD (KPV0003) TO MAFAKATHINI - MKHIZE - D11333 (KPV0005)

ALTERNATE ROUTINGS INBOUND.

A. D1133, P403, (TO EMALANGENI-KPV0076) RETURN P403 (TO KHOBONGO-KPV0010), RETURN D1140,D1133, MAIN, MORLING, SOMME.

RESTRICTION SPECIAL CONDITION DISPUTES AGAINST MAFAKATHINI TAXI ASSOCIATION.



LGKZNG34-2019-NOV

REGION: ALL

1) Application Number: APP0118738

Applicant: J NGWENYA 3) ID NO. 5203036406085

Association: MASIHAMBISANE BARA BUFFALO FLATS T.A

Existing Licence Holder: NOT APPLICABLE 5)

ID NO. NOT APPLICABLE

Type of application: NEW OPERATING LICENCE 7)

Vehicle Type: MIDIBUS 9)

Region: AMAJUBA 11)

Gazette Number: LGKZNG34-2019-NOV 2)

Applicant Address: 4) P.O BOX 197 DANNHAUSER KWAZULU-NATAL 3080

Existing Licence Holder Address: 6) NOT APPLICABLE

Operating Licence Number: LGKZN0103000472 8)

1 X 22 (SEATED) + 0 (STANDING) 10)

12.1 2202BQ2202BQ00055680 - MDAKANE TO NEWCASTLE

ZEGEDIZZEGEDIZZEGEDIZZEGE IN DELWOAT ILL.
FROM MDAKANE TAXI RANK JOIN ROAD P272, ANNADALE MINE, ROOI POINT FARM, SHARPSTONE LAKE, KALVLAKTE, MBABANE, EMOYENI,
NTENDEKA, HAALBOOM, JOIN P296 NINE MILES JOIN P283, CAVAN FARM, KWAMATHUKUZA JOIN N11 VIA EMMASOTSHENI ENTER ALLEN ST, TURN
LEFT KIRKLAND STREET, TURN RIGHT VOORTREKKER ST, TURN LEFT TERMINUS ST ENTER APPROVED NEWCASTLE TAXI RANK AND RETURN.

12.2 2202BQ2100HB10055687 - NEWCASTLE TO EMPANGENI

2202802100HB10055687 - NEWCASTLE TO EMPANGENI FROM NEWCASTLE TO EMPANGENI FOR MEWCASTLE TAXI RANK PROCEED ACROOS TERMINUS STREET INTO VOORTREKKER STREET, TURN LEFT AT KIRKLAND STREET, TURN RIGHT AT ALLEN STREET PROCEED STRAIGHT VIA ARBOR PARK SURBURB, TURN LEFT N11 ROAD PROCEED STRAIGHT TURN RIGHT TO P483 ROAD, VIA BLAAUBOSCH OSIZWENI TO UTRECHT, TURN RIGHT AT UTRECHT ROAD INTERSECTION ENTER R34 ROAD PROCEED STRAIGHT, TURN LEFT AT BLOODRIVER ENTER R33 ROAD AND CROSS ROADS STRAIGHT VIA STILWATER BP GARAGE ON ROAD TO VRYHEID, TURN RIGHT ACROSS ROADS BEFORE ENTERING VRYHEID PROCEED ON R34 ROAD VIA VRYHEID. PROCEED STRAIGHT VIA ULUNDI, VIA MELMOTH, TURN LEFT AT ENKWALINI NDUNDULU AREA. PROCEED STRAIGHT ON R34 ENTER EMPANGENI TAXI RANK. RETURN SAME ROUTE TO NEWCASTLE.

12.3 2202BQ22068T10055703 - NEWCASTLE TO PIETERMARITZBURG

FROM NEWCASTLE APPROVED TAXI RANK PROCEED ACROSS TERMINUS STREET, ENTER VOORTREKKER STREET, TURN LEFT TO KIRKLAND STREET, TURN RIGHT ENTER ALLEN STREET, TURN LEFT TO N11, TURN LEFT TO HELPMEKKAR ROAD, TURN RIGHT TO PETERS ROAD THROUGH INDUSTRIAL, TURN RIGHT TO PETERS ROAD TURN RIGHT TO COLENSO ROAD, ROAD TURN RIGHT TO N3, TURN LEFT TO EAST STREET ENTER PIETERMARITZBURG APPROVED TAXI RANK. RETURN WITH THE SAME ROUTE TO NEWCASTLE

2202BQ7203CE10055706 - NEWCASTLE TO QWAQWA

2202BQ7203CE10055706 - NEWCASTLE TO QWAQWA

FROM NEWCSTLE APPROVED TAXI RANK, PROCEED ACROSS TERMINUS STREET INTO VOORTREKKER STREET, TURN LEFT TO KIRKLAND STREET,
TURN RIGHT ENTER ALLEN STREET PROCEED STRAIGHT, TURN RIGHT TO N11 PASS LADYSMITH INTO N3 DROP OFF HARRISMITH AND STRAIGHT,
TURN RIGHT TO N11 PASS LADYSMITH INTO N3 DROP OFF HARRISMITH AND PROCEED TO QWAQWA TAXI RANK AND RETURN WITH PASSENGERS
VIA SAME ROUTE.

12.5 2202BQ1205S210055712 - NEWCASTLE TO VREENIGING

FROM NEWCASTLE TAXI RANK IN TERMINUS STREET LEFT VOORTREKKER STREET TURN LEFT KIRKLAND STREET INTO ALLEN STREET LEFT INTO R34 RIGHT INTO R103 LEFT INTO N3 LEFT INTO R54 LEFT INTO GENERAL HERTZORG ROAD LEFT INTO UNION LEFT TO VEREENING TAXI RANK AN RETURN.

12.6 2202BQ7201BZ10055713 - NEWCASTLE TO BLOEMFONTEIN.

FROM NEWCASTLE TAXI RANK IN TERMINUS STREET LEFT VOORTREKKER TURN LEFT KIRKLAND STREET INTO ALLEN STREET LEFT INTO R34 TURN LEFT INTO R103 TURN RIGHT INTO R714 TURN LEFT INTO R26 CORNER OF OXFORD & GOLD STREET TO BETHLEHEM PROCEED TO WELKOM AND TURN TO BLOEMFONTEIN TAXI RANK AND RETURN.

12.7 2202BQ2202BQ00055682 - MDAKANE TO NEWCASTLE

FROM MDAKANE APPROVED TAXI RANK JOIN P38 ROAD PICK AND DROP KILKEEL, MFUNDWENI, FAIBREEZE JOIN P296 JOKIS, SPRINGBOK, NAAS FARM, KWARAMLAN, MAFAHLAWANE, UBUHLEBOMZINYATHI, TOP RANK P296, 42 COMPLEX OFFLOADING AND LOADING AT ALL POINTS, NINE MILES JOIN P483, CAVAN FARM PICK AND DROP PROCEED TO KWAMATHIKUZA TURN RIGHT ASIPHEPHE DRIVE. ENTER INDUSTRIAL AREA PASS N11 JOIN ALBERT STREET, TURN LEFT KIRKLAND STREET, TURN RIGHT VOORTREKKER ST, TURN LEFT TERMINUS ST ENTER TAXI RANK AND RETURN TO SUTHERLAND ST, TURN LEFT KIRKLAND STREET, TURN AND HOURN TO SUTHERLAND ST, TURN LEFT YORK ST OR HOSPITAL ST AND TURN RIGHT VALLEN STREET. RESCTRICTIONS ? NO RESTRICTION TO AND FROM.

12.8 2202BQ2206LS10055685 - NEWCASTLE TO DURBAN

> FROM NEWCASTLE APPROVED TAXI RANK, PROCEED ACROSS TERMINUS ST, TURN RIGHT AT VOORTREKKER STREET, TURN LEFT TO KIRKLAND STREET, TURN RIGHT TO HIT, TURN LEFT TO HELPMEKKAR, TURN RIGHT TO PETERS ROAD, TURN RIGHT SOAD, TURN LEFT TO RIG, TURN LEFT TO RIG, TURN RIGHT SOAD, TURN LEFT TO RIG, TURN LEFT TO RIG, TURN RIGHT SOAD, TURN LEFT TO RIC, TO RIGHT SOAD, TURN LEFT TO RIC, TO RI **NEWCASTLE**

12.9 2202BQ2207WL10055701 - NEWCSATLE TO PONGOLA

> FROM NEWCASTLE TAXI RANK PROCEED STRAIGHT ACROSS TERMINUS STREET INTO VOORTREKKER STREET. TURN LEFT AT KIRKLAND STREET FROM NEWCASTLE TAXI HANK PROCEED STRAIGHT ACROSS TEMMINUS STREET INTO VOORTHEKKER STREET, TURN LEFT AT KIRKLAND STREET TURN RIGHT AT ALLEN STREET, MAIN STREET; PROCEED STRAIGHT VIA ARBOR PARK SURBURB, TURN LEFT ENTER N11 ROAD, PROCEED STRAIGHT, TURN LEFT TURN RIGHT TURN RIGHT INTO R483 VIA OSIZWENI TO UTRECH, TURN RIGHT UTRECHT ROAD INTERSECTION ENTER R34 ROAD PROCEED STRAIGHT, TURN LEFT AT BLOODRIVER ROAD INTERSECTION ENTER R33 AND R34 PROCEED STRAIGHT VIA STILWATER BP GARAGE, TURN RIGHT AT CROSS-ROAD BEFORE REACHING VRYHEID PROCEED ON R34 VIA BHEKUZULU TOWNSHIP ENTER R69 ROAD, LOUWSBURG, TURN LEFT AT ROAD INTERSECTION ENTER R66 ROAD VIA MAGUDU, TURN LEFT ENTER R 20 ROAD PROCEED STRAIGHT ENTER PONGOLA TAXI RANK, RETURN SAME ROUTE TO NEWCASTLE.

12.10 2202BQ2202DH10055702 - NEWCASTLE TO LADYSMITH.

> FROM NEWCASTLE APPROVED TAXI RANK PROCEED ACROSS TERMINUS STREET ENTER VOORTREKKER STREET, TURN LEFT AT KIRKLAND STREET, TURN RIGHT ENTER ALLEN STREET TURN RIGHT TO N11 JOIN CRAWCHAW STREET, TURN LEFT ENTERLADYSMITH APPROVED TAXI RANK RETURN WITH THE SAME ROUTE TO NEWCASTLE.

2202BQ1205GJ10055707 - NEWCASTLE TO JOHANNESBURG

NEWCASTLE TO JOHANNESBURG / BARAGWANATH

FROM NEWCASTLE APPROVED TAXI RANK, PROCEED ACROSS TERNINUS STREET INTO VOORTREKKER STREET, TURN LEFT TO KIRKLAND STREET, TURN LEFT TO ALLEN STREET, TURN LEFT TO MEMEL ROAD FROM MEMEL ROAD JOIN R34 AND THEN PROCEED UP TO N3 AND THEN RIGHT TO JOHANNESBURG. PROCEED WITH N3 LEFT INTO M2 WEST AND THEN OF-RAMP LEFT INTO HARROW ROAD AND THEN LEFT INTO MOSELEY ROAD, STREET, TURN RIGHT INTO END STREET INTO JEPPE STREET RIGHT INTO VONDELEN THEN LEFT INTO PLEIN STREET AND THEN TURN RISSIK STREET TURN RIGHT BEVIERS STREET TURN LEFT INTO WANDERERS STREET LEFT INTO PARK CITY TAXI RANK. FROM N3 TURN LEFT INTO N12 TURN LEFT INTO OLD POTCHESTROOM ROAD TURN LEFT INTO BARAGWANATH RANK



REGION: ALL

12.12	2202BQ2207WL10055708 - NEWCASTLE TAXI RANK TO PIET RETIEF.
	FROM NEWCASTLE TAXI RANK ENTER TERMINUS STREET, TURN RIGHT AT VOORTREKKER STREET, PROCEED STRAIGHT TURN LEFT AT KIRKLAND STREET, TURN LEFT INTO ALLEN STREET PROCEED STRAIGHT, TURN LEFT NEAR R T L OFFICE INTO N11 ROAD PROCEED STRAIGHT, TURN RIGHT A'DE KOCK STREET INTO R543, PROCEED STRAIGHT VIA VUKUZAKHE TOWNSHIP PROCEED ALONG R543 ENTER VAN REBEEK STREET AT WAKKERSTROOM ENTER R543 PROCEED STRAIGHT VIA ZUIDEND STREET PROCEED STRAIGHT TURN LEFT INTO WESTEND STREET ENTER APPROVED PIET RETIEF TAXI RANK. RETURN WITH SAME ROUTE TO NEWCASTLE.
12.13	2202BQ81005G10055709 - NEWCASTLE TO ERMELO.
	FROM NEWCASTLE TAXI RANK LEFT KIRKLAND LEFT ALLEN INTO N11 ERMELO TAXI RANK AND RETURN. NO LOADING AND OFFLOADING ALONG N11 UNTIL ERMELO TAXI TANK AND RETURN.
12.14	2202BQ8203DN10055710 - NEWCASTLE TO STANDERTON.
	FROM NEWCASTLE TAXI RANK LEFT VOORTREKKER STREET TURN LEFT KIRKLAND STREET INTO ALLEN STREET LEFT N11 INTO R23 LEFT TO STANDERTON TAXI RANK AND RETURN.
12.15	2202BQ1203D510055711 - NEWCASTLE TO SPRINGS.
	FROM NEWCASTLE TAXI RANK LEFT VOORTREKKER STREET TURN LEFT KIRKLAND STREET INTO ALLEN STREET LEFT N11 INTO R23 LEFT TO STANDERTON, PROCEED TO BULFOUR TURN LEFT NIGEL TO SPRINGS TAXI RANK AND RETURN.



LGKZNG34-2019-NOV

REGION: ALL 2)

> **Applicant Address:** 4) A674 MVEMVE RD MPOPHOMENI 3291

Existing Licence Holder Address: 6) NOT APPLICABLE

Operating Licence Number: NOTAVAILABLE 8)

Gazette Number: LGKZNG34-2019-NOV

1 X 15 (SEATED) + 0 (STANDING) 10)

1) Application Number: APP0118741

Applicant: TA NGUBANE 3) ID NO. 7703075900086

Association: MAFAKATHINI HAZA MGWAGWA TAXI ASSOC.

Existing Licence Holder: NOT APPLICABLE 5)

ID NO. NOT APPLICABLE

Type of application: NEW OPERATING LICENCE 7)

Vehicle Type: MINIBUS 9)

Region: UMGUNGUNDLOVU 11)

12.1 22068A21004R10053261 - HOWICK TO DURBAN.

FROM SOMME STREET RANK- BEII TO HAVARD (KPH0003) TO DURBAN. SOMMEBELL, MAIN ZEEBERBERG N3.

OUTROUND

FROM DURBAN TO SOMME STREET RANK BELL TO HAWARD (KPH0003).

DISPUTES AGAINST MAKATHINI RANK ASSOCIATION NONE.

12.2 22068A22068A00053262 - MAFAKATHINI TO HOWICK

INBOUND: FROM MAFAKATHINI - MKHIZE - D1122/D1133 (KPV0005) TO SOMME STRETT RANKBELL TO HARVARD (KPH 0003).

12.3 22068A22068A00053263 - MGWAGWA TO HOWICK

INBOUND: FROM MGWAGWA-SILINTO P390-P402(KPV0014)TO (DESTINATION):SOMME STREET RANK-BELL TO HARVARD (KPH003)ROUT P390,D1129(TO DULELA-KPV0021),RETURN D1129,P390, KWASHIFU (KPH0069),P390,CHRIS HANI,MR135, R103MAIN, MORLING, SOMME. OUTBOUND FROM: SOMME STREET RANK-BELL TO HARVARD (KPH0003)TO MGWAGWA-SILINTO P390-P402 (KPV0014)ROUTE SOMME .BELL MAIN,R103,MR135,CHRIS HANI, P390, KWASHIFU(KPH0069), P390, D1129 (TO DULELA-KPV0021), RETURN D1129,P390.

12.4 22068A22068T10053264 - MGWAGWA TO PIETERMARITZBURG

INBOUND: FROM (ORIGINAL): MGWAGWA SILINTO P390- P402 (KPV0014) TO (DESTINATION): HOSSEN HAFFEJJE (BERG) STRRANK NO.3 PATON TP JAMES (KPC0026) ROUTE: P390,D1129 (TO DULELA KPV0021), RETURN D1129 P390,KWASHIFU (KPH0069), P390, CHRIS HANI, MR135, R103, ZEEDERBER, N3. TOWN BUSH, CHATTERTON BOSHOFF, LANGALIBALELE, RITIEF, HOSSEN HAFFEJJEE (BERG)OUTBOUND: FROM (ORIGINAL): HOSSEN HAFFEJJEE (BERG) STR RANK NO.3-PATON TO JAMES (KPC0026) TO (DESTINATION): MGWAGWA-SILINTO P390-P402(KPV0014)ROUTE: HOSSEN HAFFEJJEE (BERG) STR MASUKWANA (EAST), CHURCH, GREYTOWN. N3, ZEEDERBERG, R103, MR135, CHRIS HANI, KP390 KWASHIFU (KPH0069), P390, D1129 (TO DULELA-KPV0021), RETURN D1129, P390 ALTERATE ROUTINGS INBOUND: A: P390,D1129 (TO DULELA-KPV0021),

RETURN D1139, P390 KWASHIFU (KPH0069), P390, CHRIS HANI, MR139, R103, ZEEDERBERG, N3, CEDARA INTERCHANGE, N3, HILTON COLLEGE INTERCHANGE, N3,TOWN BUSH, CHATTERTON, BOSHOFF, LANGALIBALELE, RITIEF, HOSSEN HAFFEJJEE (BERG)

12.5 22068A22068T10053265 - 5. MAFAKATHINI TO PIETERMARITZBURG

> INBOUND: FROM MAFAKATINI - MKHIZE - D0033 (KPV0005) HOSSEN HAFEEJJEE (BERG) STR RANK NO.3 PATON TO (KPC0026) ROUTE: D1133, P402 (TO EMALANGENI-KPV0076), P402, D1140 (TO KHOBONGO-KPV0010).

D11339 VIA PHENDUKA (D1133, UNNAMED RD MR135, MR135, ZEEDERBERG, N3, TOWN BUSH CHATTERTON BOSHOFF, LANGALIBALELE, RITIEF, HOOSEN HAFFEJJEE.

FROM HOOSEN HAFFEJJEE MASUKWANA (EAST) CHURCH, GREYTOWN, N3, ZEEDERBERG, R103 MR135, UNNAMED RD OUTBOUND A D1129 (TO

DULELA KPV0021).

RETURN. D1129 P390 ROUTE: D1133, (TO EMALANGENI-KPV0076).

P402, D1140, (TO KHOBONGO- KPV0010) RETURN D1140, D1133 (VIA PHENDUKA- KPV008) D1133, UNNAMED RD MR135, R103 MAIN MORLING, SOMME.

FROM SOMME STR RANK-BELL TO HARVARD (KPV0003) TO MAFAKATHINI - MKHIZE - D11333 (KPV0005).

ALTERNATE ROUTINGS INBOUND.

A. D1133, P403, (TO EMALANGENI-KPV0076) RETURN P403 (TO KHOBONGO-KPV0010), RETURN D1140,D1133, MAIN, MORLING, SOMME.

RESTRICTION SPECIAL CONDITION DISPUTES AGAINST MAFAKATHINI TAXI ASSOCIATION.



LGKZNG34-2019-NOV REGION: ALL

1)	Application Number: APP0118778	2)	Gazette Number: LGKZNG34-2019-NOV		
3)	Applicant: NOMBONO EUNICE POLLY NXUMALO ID NO. 5611100987089 Association: OSIZWENI UTRECHT B.TAXI ASSOCIATION	4)	Applicant Address: P.O BOX 13016 OSIZWENI 2952		
5)	Existing Licence Holder: BB NXUMALO ID NO. 5109125231088	6)	Existing Licence Holder Address: P O BOX 13061 OSIZWENI KWAZULU-NATAL 2952		
7)	Type of application: DECEASED TRANSFER	8)	Operating Licence Number: LGKZN0103000375		
9)	Vehicle Type: MINIBUS	10)	1 X 15 (SEATED) + 0 (STANDING)		
11)	Region: AMAJUBA				
12.1	2100F521005B10047394 - NEWCASTLE TO NONGOMA				
	FROM NEWCASTLE TAXI RANK, LEFT KIRKLAND, RIGHT ALLEN STREE' NONGOMA TAXI RANK AND RETURN.	T, LEFT N11,	RIGHT MR483, RIGHT R34 LEFT R33 ONTO R69 RIGHT INTO R618 TO		
12.2	2100F52100NE10047395 - NEWCASTLE TO EMPANGENI				
	FROM NEWCASTLE TAXI RANK TURN LEFT INTO KIRKLAND STREET, T MR483, TURN RIGHT INTO R34, INTO THE TAXI RANK IN EMPANGENI AI		NTO ALLEN STREET, TURN LEFT INTO N11, TURN RIGHT INTO		
12.3	2100F52100GN10047396 - NEWCASTLE TO NQUTHU				
	FROM NEWCASTLE TAXI RANK LEFT KIRKLAND RIGHT ALLEN STREET RANK AND RETURN.	LEFT N11 RIG	GHT MR483 RIGHT R34 ONTO NKANDE ROAD TO NQUTHU TAXI		
12.4	2100F52100M110047397 - NEWCASTLE TO DUMBE				
	FROM NEWCASTLE TAXI RANK, LEFT KIRKLAND RIGHT ALLEN LEFT N1 PAULPIETERSBURG AND RETURN.	11 LEFT MR48	33 RIGHT R34 LEFT R33 RIGHT DUMBE TAXI RANK IN		
12.5	2100F521004R10047398 - NEWCASTLE TO VRYHEID				
	FROM NEWCASTLE TAXI RANK, LEFT INTO KIRKLAND RIGHT ALLEN ST RETURN.	TREET LEFT N	MR483 RIGHT R34 LEFT R33 LEFT TO R33 VRYHEID TAXI RANK AND		
12.6	2100F52100H310047399 - NEWCASTLE TO DURBAN				
	FROM NEWCASTLE TAXI RANK, LEFT KIRKLAND, RIGHT ALLEN STREE' RIGHT TO UMGENI ROAD DURBAN TAXI RANK AND RETURN.	T, RIGHT N11	, LEFT N3, LEFT INTO ALICE STREET LEFT INTO ALBERT STREET		
12.7	2202BQ2207BP10189241 - NEWCASTLE TO DUNDEE				
	FROM NEWCASTLE TAXI RANK, LEFT KIRKLAND, RIGHT ALLEN STREE	T, RIGHT N11	, LEFT R621 LEFT R68 TO DUNDEE TAXI RANK AND RETURN		
12.8	2100F521003Q10047401 - NEWCASTLE TO DUNDEE				
	FROM NEWCASTLE TAXI RANK, LEFT KIRKLAND RIGHT ALLEN STREET	RIGHT N11 L	EFT R621 LEFT R68 TO DUNDEE TAXI RANK AND RETURN.		
12.9	2202BS2100F600047408 - OSIZWENI TAXI RANK TO UTRECHT TAXI RAN	١K			
	FROM OSIZWENI TAXI RANK, RIGHT INTO MR483, LEFT R34, RIGHT TO	UTRECHT TA	XI RANK AND RETURN.		
12.10	2202BS2100F600047418 - OSIZWENI TOP RANK P209 TO KWA-MDAKANE TAXI RANK				
	FROM OSIZWENI TOP RANK P209 ROAD TO KWA-MDAKANE TAXI RANK	AND RETUR	N.		
12.11	K2NPR32000882OL98665 - OSIZWENI TO NEWCASTLE MALL.				
	FROM OSIZWENI TAXI RANK PICK UP PASSENGERS AT OBI STREET, LI PICK UP PASSENGERS, PASS MADADENI INTERSECTION, LEFT TO N11 NEWCASTLE MALL AND RETURN ON THE SAME ROUTE.				



LGKZNG34-2019-NOV

REGION: ALL

1) Application Number: APP0118794

Applicant: DB NGIDI 3) ID NO. 8811305993083

Association: MIDLLOVO TAXI ASSOCIATION

Existing Licence Holder: NOT APPLICABLE 5)

ID NO. NOT APPLICABLE

Vehicle Type: MINIBUS 9)

Type of application: NEW OPERATING LICENCE 7)

Region: NINGIZMU 1 11)

Gazette Number: LGKZNG34-2019-NOV 2)

Applicant Address: 4) MADLANYOKA HIGH SCHOOL P.O. MIDILLOVO 3750

Existing Licence Holder Address: 6) NOT APPLICABLE

Operating Licence Number: NOTAVAILABLE 8)

1 X 15 (SEATED) + 0 (STANDING) 10)

12.1

2209WC2209WC00050589 - NHLAZUKA TO ISIPINGO
THE STARTING POINT AT KWAMAKHONTO SUPERMARKET ON THE ROAD D1035 CONTINUE AND PASS THE ROAD L1116 ON THE LEFT HAND SIDE
PASS MBUTHISWENI CLINIC ON THE RIGHT HAND SIDE CONTINUE AND PASS M.P.C.C ROAD D1036 TURN LEFT WITH THIS ROAD PASS NGUBANE
STORE RETURN BACK TO D1035 CONTINUE UNTIL YOU REACH D2169 TURN RIGHT WITH THIS ROAD ON YOUR RIGHT HAND SIDE STRAIGHT TO L818 FASS MBDTIFISWENT CLINIC ON THE HIGHT HAND SIDE CONTINUE AND PASS MISH. OF HOND TO JOUR RIGHT HAND SIDE ASS NIGHAND STORE RETURN BACK TO D1035 CONTINUE UNTIL YOU REACH D2169 TURN RIGHT WITH THIS ROAD ON YOUR RIGHT HAND SIDE STRAIGHT TO L818 TURN RIGHT AND TURN ON THE RING BACK TO D1035 AND CONTINUE, PASS ST BURNAD MISSION ON THE HAND SIDE UNTIL YOU REACH THE ROAD D1034 ON THE LEFT TURN ON THIS ROAD STRAIGHT TO NKUMANE HIGH SCHOOL AND RETURN BACK TO D1035 STRAIGHT TO T JUNCTION TURN ON THE LEFT ROAD GOING TO RICHMOND TURN RIGHT TAKE THE ROAD D733 STRAIGHT TO T JUNCTION AGAIN, GO STRAIGHT UNTIL YOU MEET D2169 AND TURN BACK TO THE T - JUNCTION TO ANOTHER T JUNCTION ON THE LEFT THERE IS ROAD GOING TO ROSEBANK AND RICHMOND TAKE RIGHT STRAIGHT TO MID ILLOVO PASS ESMONT ROAD ON THE RIGHT HAND SIDE PASS THE RIVER (MSUNDUZI RIVER) GOING STRAIGHT THERE IS A ROAD ON THE RIGHT HAND SIDE PASS THE RIVER (MSUNDUZI RIVER) GOING STRAIGHT THERE IS A ROAD ON YOUR LEFT ESTON ROAD PASS D148 WHICH IS GOING STRAIGHT WITH ESTON ROAD UNTIL YOU REACH RICHMOND ROAD WHICH IS R624 (R66) TAKE RIGHT WHICH IS R624 YOU WILL YOU WILL FIND TANBURG ROAD WHICH IS R603 AND D175 WHICH IS ON YOUR LEFT AND PASS GUNTREE STORE WHICH IS ON YOUR RIGHT IF YOU ARE GOING WITH KINGSBURG ROAD AND PASS EZIMWINI AT YOUR RIGHT HAND SIDE GO DOWN WITH TANGSBURG ROAD YOU WILL FIND D545 WHICH IS GOING TO EMAKHOLWENI AND TURN RIGHT AT THE RING AND JOIN KINGSBURG ROAD AND CONTINUE AND TAKE D2174 AND PASS ED111LA H.P. SCHOOLAND PASS D994 WHICH IS AT YOUR RIGHT AND PASS L633 AT YOUR RIGHT AND PASS B0116T AND PASS P740 AT YOUR RIGHT AND PASS B0116T AND PASS B0116T AND PASS POLUMEN POLICE STATION PASS SIBUSISWE HIGH SCHOOL AND PASS P740 AT YOUR RIGHT AND PASS BOSS WHICH TURNS AT YOUR RIGHT AND PASS BOSS WHICH IS AT YOUR RIGHT AND PASS BOOND AND PASS BOOND PASS BOOND

12.2 2209WC2209WC00050590 - KWAMKHONTO TO ISIPINGO

2209WC2209WC00050590 - KWAMKHONTO TO ISIPINGO
STARTING POINT AT KWAMKHONTO SUPERMARKET AND TURN RIGHT TO UMKHOMAZI ROAD WHICH IS L674 AND TURN RIGHT TO L675 WHICH IS
GOING TO EMATSHOLWANE HIGH SCHOOL TURN BACK TO THE ROAD L674 CONTINUE AND PASS YISE HIGH SCHOOL IN THAT ROAD CONTINUE UNTIL
YOU REACH EMATSHOLWANE HIGH SCHOOL TURN BACK TO THE ROAD L674 CONTINUE AND PASS YISE HIGH SCHOOL IN THAT ROAD CONTINUE UNTIL
YOU REACH EMATSHOLWANE AND PASS KWAMPOFANA HIGH PRIMARY UNTIL YOU REACH D1066 TURN WITH IT ON THE RING BACK AND JOIN THE
ROAD D1143 TURN LEFT AND REACH THE ROAD D158 PASS IT AND CROSS ULLOVU RIVER GOING STRAIGHT AND CONTINUE YOU WILL FIND JABULA
SUPERMARKET ON YOUR LEFT TURN LEFT BEFORE YOU REACH THE T. JUNCTION TAKE ESTON ROAD AND PASS MID ILLOVO WHERE WE MEET.
PASS ESTMONT ROAD ON THE RIGHT HAND SIDE PASS CALTEX GARAGE ON THE RIGHT ON YOUR LEFT THERE IS MID ILLOVO POLICE STATION
OPPOSITE POLICE STATION THERE IS A SPAR SUPERMARKET PASS THE RIVER (MSUNDUZI RIVER) GOING STRAIGHT THERE IS ROAD ON YOUR LEFT
ESTON ROAD PASS D148 WHICH IS GOING STRAIGHT WITH ESTON ROAD LANTLY YOU REACH RICHMOND ROAD WHICH IS R624 (R56) TAKE RIGHT
WHICH IS R624 YOU WILL FIND TANGBURGH ROAD WHICH IS R603 AND PASS D175 WHICH IS ON YOUR LEFT AND PASS GUNTREE STORE WHICH IS
ON YOUR RIGHT IF YOU ARE GOING WITH KINGSBURG ROAD AND PASS EZIMWIN AT YOUR RIGHT SHOW WITH TANGSBURG ROAD YOU
WILL FIND D545 WHICH IS GOING TO EMAKHOLWENI AND TURN AT THE RING AND JOIN KINGSBURG ROAD AND CONTINUE AND TAKE D2174 AND
PASS EPITILA H.P.SCHOOL AND PASS D2174 WHICH IS AT YOUR RIGHT AND PASS L633 AT YOUR RIGHT AND ENTER WE TAKE NEW LOADS AT
UMBUMBULU COURT AND WE PASS UMBUBURD POLICE STATION PASS SIBUSIWE HIGH SCHOOL AND PASS PAS YOUR YILL FIND PASS D983
WHICH TURNS AT YOUR RIGHT AND PASS D994 WHICH IS AT YOUR RIGHT AND PASS FOLWENI LOCATION AND PASS ENSIMBINI LOCATION WHICH IS
AT YOUR RIGHT AND CROSS THE RIVER IZIMBOKODO AND PASS MALUKAZI AND PASS SHELL GARAGE WHICH IS AT YOUR LEFT AND ENSEN BIBINI LOCATION WHICH IS
AT YOUR RIGHT AND CROSS THE RIVER

123

2209WC2209WC00050591 - MPEKULA TO ISIPINGO
FROM MPEKULA TURN ON THE RIGHT HAND SIDE TO MANGWANENI AND WE TURN BACK JOIN THE ROAD D143 WHICH IS GOING TO NGILANYONI AND
RETURN AND PASS UMBO CLINIC ON YOUR LEFT HAND SIDE AND NGILANYONI H.P. SCHOOL AND CONTINUE YOU WILL. FIND EMANGWANENI AND
EMPEKULA AND RETURN WITH D1143 UNTIL YOU REACH D1065 ENTER WITH D1065 IT COMES TO EMAHLAVINI AND TURN AT THE KWAMAKHONELA EMPEKULA AND RETURN WITH D1143 UNTIL YOU REACH D1065 ENTER WITH D1065 IT COMES TO EMAHLAVINI AND TURN AT THE KWAMAKHONELA STORE AND RETURN AND JOIN D1143 CROSS ILLOVU AND TURN AT L64 ON YOUR RIGHT WHICH IS GOING TO ISIGODI WHERE YOU REACH AN APPROVED TAXI RANK AND RETURN BACK AGAIN AND JOIN D1143 UNTIL WE REACH THE ROAD D158 ON THE LEFT HAND SIDE AND TURN WITH IT WHICH LEADS TO KWAPHUTHAZA AND CROSS ILLOVU RIVER AGAIN UNTIL YOU REACH L674 AT KWAMKONTO SUPERMARKET RETURN BACK TO D1143 JOIN IT UP TO KWAJABULA SUPERMARKET AND TAKE LEFT STRAIGHT TO MID ILLOVO PASS ESMONT ROAD ON THE RIGHT HAND SUIDE PASS CALTEX GARAGE ON THE RIGHT ON YOUR LEFT THERE IS MID ILLOVO POLICE STATION OPPOSITE POLICE STATION THERE IS SPAR SUPERMARKET PASS THE RIVER (MSUNDUZI RIVER) GOING STRAIGHT WITH ESTON ROAD PASS D148 WHICH IS GOING STRAIGHT WITH ESTON ROAD UNTIL YOU REACH LICHMOND ROAD WHICH IS R624 (R56) TAKE RIGHT WHICH IS R624 YOU WILL FIND TANGBURG WHICH IS R603 AND PASS D175 WHICH IS ON YOUR LEFT AND PASS GUNTREE STORE WHICH IS ON YOUR RIGHT IF YOU ARE GOING WITH KINGSBURG ROAD AND PASS EZIMWINI AT YOUR RIGHT HAND SIDE GO DOWN WITH TANGSBURG YOU WILL FIND D545 WHICH IS GOING TO EMAKHOLWENI AND TURN AT THE RING AND JOIN KINGSBURG ROAD AND PASS EZIMWINI AT YOUR RIGHT AND EASS LOSS AT YOUR RIGHT AND PASS ENJAP HAND EASS LOSS AT YOUR RIGHT AND PASS SIBUSISIWE HIGH SCHOOL AND PASS POLTA WHICH IS AT YOUR RIGHT AND PASS LOSS AT YOUR RIGHT AND PASS SIBUSISIWE HIGH SCHOOL AND PASS POLTA WHICH IS AT YOUR RIGHT B. WE LEAVE KINGSBURG R603 AND TAKE MSS WHICH IS GOING TO SIPING AND PASS POLWENI PLOCE STATION WHICH IS AT YOUR RIGHT B. AT YOUR RIGHT B. TAKE MSS WHICH IS GOING TO SIPING WHICH IS AT YOUR RIGHT B. TAKE MSS WHICH IS GOING TO SIPING AND PASS BOUNG WHICH IS AT YOUR RIGHT B. WE LEAVE KINGSBURG R603 AND TAKE MSS WHICH IS GOING TO SIPING AND PASS BOSING WHICH IS AT YOUR RIGHT B. WE LEAVE KINGSBURG R603 AND TAKE MSS WHICH IS GOING TO SIPING AND RETURN TO UMBUMBULU R603 AND PASS EFOLWENI LOCATION WHICH IS AT YOUR LEFT AND EFTER MITH LEFT JADWART STREET AND ENTER IN ALEXANDRA AVENE ENTER WITH LEFT WHERE YOU WILL FIND AN APPROVED TAXI AND RETURN.



LGKZNG34-2019-NOV

REGION: ALL

12.4 2209WC2209WC00050592 - KWADWENGU TO ISIPINGO

STARTING POINT AT KWADWENGU PASS DWENGU HIGH SCHOOL ON YOUR RIGHT HAND SIDE CONTINUE AND PASS MID ILLOVO PRIMARY ON YOUR LEFT CONTINUE TO MYALUZA STORE ON YOUR RIGHT YOU WILL FIND A T JUNCTION FROM ISMONT THEN TURN LEFT TO KWAJABULA STORE TO ANOTHER T- JUNCTION THERE IS ROSEBANK AND RICHMOND AND ESTON THEN TURN RIGHT TO ESTON ROAD PASS CALTEX GARAGE ON YOUR RIGHT YOU WILL FIND MID ILLOVO POLICE STATION OPPOSITE OPPOSITE POLICE STATION THERE IS A SPAR SUPERMARKET PASS THE RIVER (MSUNDUZI RIVER) GOING STRAIGHT WITH ESTON ROAD ON YOUR LEFT ESTON ROAD PASS DI48 WHICH IS GOING STRAIGHT WITH ESTON ROAD UNTIL YOU REACH RICHMOND ROAD WHICH IS R624 (R56) TAKE RIGHT WHICH IS R624 YOU WILL FIND TANGSBURG ROAD WGICH IS R603 AND PASS D175 WHICH IS ON YOUR LEFT AND PASS GUNTREE STORE WHICH IS ON YOUR RIGHT KINGSBURG ROAD AND PASS EZIMWINI AT YOUR RIGHT HAND SIDE GO DOWN WITH TANGSBURG YOU WILL FIND D545 WHICH IS GOING TO EMAKHOLWENI AND TURN AT THE RING AND JOIN KINGSBURG ROAD AND CONTINUE AND TAKE D2174 AND PASS EPITILA H.P SCHOOL AND PASS D2174 WHICH IS AT YOUR RIGHT AND PASS L633 AT YOUR RIGHT AND ENTER WE TAKE NEW LOADS AT UMBUMBULU COURT AND WE PASS UMBUMBULU POLICE STATION PASS SIBUSISIWE HIGH SCHOOL AND PASS P740 AT YOUR RIGHT AND PASS D983 WHICH TURNS AT YOUR RIGHT AND PASS D994 WHICH IS AT YOUR RIGHT TO WHICH IS AT YOUR RIGHT AND PASS D994 WHICH IS AT YOUR RIGHT WOUR DASS AND TAKE M35 WHICH IS GOING TO ISIPINGO AND PASS EPICILWENI TO UMBUMBULU LOCATION AND PASS ENSIMBINI LOCATION WHICH IS AT YOUR RIGHT AND PASS D994 WHICH IS AT YOUR RIGHT WE LEFT PASS FOLWENI LOCATION AND PASS ENSIMBINI LOCATION WHICH IS AT YOUR RIGHT AND PASS BP GARAGE AND RALLWAY SWHICH IS ADD ENTER M35 WHICH LEADS TO ISIPINGO RAIL OLD MIAN ROAD AND PASS KWAMAKUTHA ROAD M35 AND PASS BP GARAGE AND RALLWAY STATION IN JADWART STREET AND ENTER IN ALEXANDRA STREET ENTER WITH LEFT WHERE YOU WILL FIND AN APPROVED TAXI RANK AND RETURN. AND RETURN

12.5 2209WC2209WC00050593 - FROM KWAMKHONTO ISIPINGO.

FROM KWAMKHONTO SUPERMARKET GO DOWN AND PASS FUNUNDU ON THE RIGHT PASS ILLOVU RIVER OR CROSS ILLOVU RIVER CONTINUE TO JOIN D1143 TURN LEFT JABULA STORE ON THE LEFT WHERE YOU WILL FIND AN APPROVED TAXI RANK PASS ESMONT ROAD ON THE RIGHT HAND SIDE PASS THE CALTEX GARAGE ON THE RIGHT ON YOUR LEFT THERE IS MID ILLOVO POLICE STATION OPPOSITE THE POLICE STATION THERE IS A SPAR SUPERMARKET PASS THE RIVER (MSUNDUZI RIVER) GOING STRAIGHT THERE IS A ROAD ON YOUR LEFT ESTON ROAD PASS D148 WHICH IS GOING STRAIGHT WHICH IS R624 (R56) TAKE RIGHT WHICH IS R624 YOU WILL FIND TANGSBURG ROAD WHICH IS R603 AND PASS D175 WHICH IS ON YOUR LEFT AND PASS GUMTREE STORE WHICH IS ON YOUR RIGHT IF YOU ARE GOING WITH KINGSBURG ROAD AND PASS EZIMWINI AT YOUR RIGHT HAND SIDE GO DOWN WITH TANGSBURG YOU WILL FIND D545 WHICH IS GOING TO EMAKHOLWENI AND TURN AT THE RING AND JOIN KINGSBURG ROAD AND CONTINUE AND TAKE D2174 AND PASS L633 AT YOUR RIGHT AND ENTER WE TAKE NEW LOADS AT UMBUMBULU COURT AND WE PASS UMBUMBULU POLICE STATION PASS IBUSISIWE HIGH SCHOOL AND PASS D994 WHICH IS AT YOUR RIGHT. WE LEAVE KINGSBURGH R603 AND TAKE M35 WHICH IS GOING TO ISIPINGO AND RETURN TO UMBUMBULU R603 AND PASS EFOLWEENI POLICE STATION WHICH IS AT YOUR LEFT AND PASS FOLWENI POLICE STATION WHICH IS AT YOUR RIGHT AND PASS EJIMBINI LOCATION WHICH IS AT YOUR RIGHT FOR THE RIVER IZIBBOKODO AND PASS MALLUKAZI AND PASS BP GARAGE AND RAIL WAY STATION IN JADWART STREET AND ENTER ALEXANDRA STREET ENTER LEFT WHERE YOU WILL FIND AN APPROVED TAXI RANK AND RETURN.

12.6 2209WC2209WC00050594 - ISMONT TO ISIPINGO

APPROVED TAXI RANK FROM ISMONT TO ISIPINGO AND RETURN ON THE ROAD D410 FIND NGCONGO STORE ON THE RIGHT ONDINI PRIMARY SCHOOL ON YOUR LEFT ISMONT HIGH ON THE RIGHT CONTINUE TO KWAJABULA ON THE LEFT YOU TO MYALUZE STORE ON YOUR RIGHT YOU WILL FIND AT JUNCTION FROM ISMONT THEN TURN LEFT INTO KWAJABULA STORE TO ANOTHER T-JUNCTION THERE IS ROSEBANK AND RICHMOND AND ESTON THEN TURN RIGHT TO ESTON ROAD PASS CALTEX GARAGE ON YOUR RIGHT YOU WILL FIND MID ILLOVO POLICE STATION OPPOSITE POLICE STATION THERE IS A SPAR SUPERMARKET PASS THE RIVER (MSUNDUZI RIVER) GOING STRAIGHT THERE IS A ROAD ON YOUR LEFT ESTON ROAD PASS D148 WHICH IS GOING STRAIGHT WITH ESTON ROAD UNTIL YOU REACH RICHMOND ROAD WHICH IS R624 (R56) TAKE RIGHT WHICH IS R624 YOU WILL FIND TANGBURG ROAD WHICH IS R603 AND PASS D175 WHICH IS NO YOUR LEFT AND PASS GUNTREE STORE WHICH IS R624 YOU WILL FIND TANGBURG ROAD WHICH IS R603 AND PASS D175 WHICH IS ON YOUR LEFT AND PASS GUNTREE STORE WHICH IS R044 YOU WILL FIND D545 WHICH IS GOING TO EMAKHOLWENI AND TURN AT THE RING AND JOIN KINGSBURG ROAD AND CONTINUE AND TAKE D2174 AND PASS EPITILA H.P SCHOOL AND PASS D2174 WHICH IS AT YOUR RIGHT AND PASS LET WINGSBURG ROAD AND CONTINUE AND TAKE D2174 AND PASS EPITILA H.P SCHOOL AND PASS D304 WHICH IS AT YOUR RIGHT AND PASS P740 AT YOUR RIGHT AND PASS D983 WHICH TURN S AT YOUR RIGHT AND PASS P040 AT YOUR RIGHT AND PASS ENSIMBINI LOCATION WHICH IS AT YOUR RIGHT. WE LEAVE KINGSBURGH R603 AND TAKE M35 WHICH IS AT YOUR RIGHT WHICH IS AT YOUR PASS FOLLWEN! LOCATION AND PASS ENSIMBINI LOCATION WHICH IS AT YOUR RIGHT AND PASS SHELL GARAGE WHICH IS AT YOUR RIGHT AND PASS FOLLWEN! LOCATION AND PASS ENSIMBINI LOCATION WHICH IS AT YOUR RIGHT AND PASS HALUKAZI AND PASS SHELL GARAGE WHICH IS AT YOUR LEFT AND PASS WHICH LEADS TO ISIPINGO RAIL OUT LEFT AND PASS SHELL GARAGE WHICH IS AT YOUR RIGHT AND ENTER W35 WHICH LEADS TO ISIPINGO RAIL OUT LEFT AND PASS FOLLWEN! APPROVED TAXI RANK AND RETURN BACK.



LGKZNG34-2019-NOV

REGION: ALL

Gazette Number: LGKZNG34-2019-NOV

Existing Licence Holder Address:

1 X 22 (SEATED) + 0 (STANDING)

Operating Licence Number: NOTAVAILABLE

Applicant Address:

KWAZULU-NATAL

NOT APPLICABLE

PO BOX 494 KWANGWANASE

3973

1) Application Number: APP0118806

Applicant: ML MAPHUMULO 3) ID NO. 5706305531086

Association: KWANGWANASE TAXI ASSOCIATION

Existing Licence Holder: NOT APPLICABLE 5) **ID NO. NOT APPLICABLE**

Type of application: NEW OPERATING LICENCE 7)

Vehicle Type: MINIBUS 9)

Region: UMKHANYAKUDE 11)

12.1 22079A1205GJ10052209 - KWANGWANASE TO JOHANNESBURG

> FROM KWANGWANASE WE TAKE R22/5 WEST ROAD PASS PHELINDABA CYCLE, PROCEED STRAIGHT TO R522/5 PASS SKHEMELELE TO MAKWAKWA BOOM GATE STRAIGHT TO BHAMBANANA TO JOZINI DAM, PROCEED STRAIGHT TO NKONKONI AND RIGHT TO NZ, NORTH PASS PHONGOLA PASS TSHEJUBA HOSPITAL, PASS ERMELO WE PROCEED TO R17 BETHAL PASS TRICHARD VIA KING ROSE LESLEY, PASS SPRINGS, PASS BENONI VIA GERMISTON WE TAKE COMMERCIAL STREET STRAIGHT, TURN TO WALMARUS STREET, TURN TO WANDERES STREET TO THE PARK CITY TAXI RANK NO.1 AND RETURN USING THE SAME ROUTE

2)

4)

6)

8)

10)

12.2 22079A21004R10052191 - KWANGWANASE TO DURBAN

> FROM KWANGWANASE WE TAKE R22/5 WEST ROAD, STRAIGHT TO PHELINDABA CYCLE, TURN LEFT TO R22, PASS NGUTSHANE, PASS MSELENI, MBAZWANA, PASS LOWER MKUZE, MDUKU, PASS HLUHLUWE, STRAIGHT TO WEST ROAD, TURN LEFT TO 12, SOUTH PASS MFEKAYI, MTUBATUBA, PASS MBONAMBI, TO MANDENI AND ONLY DROP PASSENGERS, PASS STANGER TAXI RANK, EMPANGENI, MAHARINI, GINGINDLOVU, STANGER ROAD TO DURBAN, MHLANGA TO THE ROBOD NEAR CASINO, WE TAKE ARGUI STREET, WE PASS TRAIN BRIDGE, TURN LEFT R102, MNGENI ROAD, PASS DURBAN STATION TO THE YMCA TAXI AND RETURN USING THE SAME ROUTE.

12.3 22079A22077Z10052193 - KWANGWANASE TO MKUZE

FROM KWANGWANASE TAXI RANK WE TAKE R22/5 WEST ROAD, STRAIGHT TO PHELINDABA CYCLE, TAKE R522/5 WEST, PASS SCABAZINI, PASS SKHEMELELE, PASS MAKWAKWA, PASS BHAMBANANA, TURN INTO R22/51 PASS JOZINI, NKONKONI, TURN LEFT INTO N2 SOUTH, DRIVE 12KM, TURN LEFT INTO MKUZE TAXI RANK AND RETURN ON THE SAME ROUTE.

22079A22079A00052194 - KWANGWANASE TO INGWAVUMA 12.4

> FROM KWANGWANASE TAXI RANK WE TAKE R22/5 WEST ROAD. PASS PHELINDABA CYCLE, WE TAKE R522/5 STRAIGHT TO SCABAZINI, PASS SKHEMELELE PASS MAKWAKWA, BHAMBANANA AND PROCEED STRAIGHT INGWAVUMA ROPAD, PASS NTABEYENGWE TO INGWAVUMA TAXI RANK AND RETURN TO THE SAME ROUTE.

12.5 22079A22079A00052195 - KWANGWANASE TO SKHEMELELE

FROM KWANGWANASE TAXI RANK WE TAKE R22/5 WEST ROAD, PASS ZANGOMENI, PASS NONDWAYIZA, PASS PHELINDABA CYCLE, PROCEED STRAIGHT TO R522/5, PASS SCABAZINI, PASS MTIKINI AND SKHEMELELE AND RETURN TO THE SAME ROUTE

12.6 22079A22079A00052196 - KWANGWANASE TO EPHONDWENI

FROM KWANGWANASE TAXI RANK WE TAKE R22/5 WEST ROAD, PASS PHELINDABA CYCLE, PROCEED STRAIGHT TO R522/5, PASS SCABAZINI, SHANGWANA, MTIKINI, SKHEMELELE, TURN TO D1894, PASS NDABA CLINIC, OPHONDWENI MARKET, DIRECT AND RETURN USING THE SAME ROUTE

12.7 22079A22079A00052197 - KWANGWANASE TO MBAZWANA

FROM KWANGWANASE TAXI RANK WE TAKE R22/5 WEST ROAD, VIA PHELINDABA CYCLE, RETURN LEFT TO R22/0, PASS NSALAMANGA HIGH SCHOOL VIA GENERAL OR EGAGASINI, NGUTSHANA PASS MLAMULA, MSELENI HOSPITAL, MBAZWANA TAXI RANK, DIRECT AND RETURN ON THE SAME ROUTE

12.8 22079A22079A00052198 - KWANGWANASE TO MANZENGWENYA

> FROM KWANGWANASE TAXI RANK WE TAKE R22/5 WEST ROAD, PASS ZANGOMENI, KWA-NONDWAYIZA, PASS PHELINDABA CYCLE, TURN LEFT TO FRUM NWANGWANDAS TAXI RAIN WE TAKE R223 WEST BOAD, FASS ZANGOMENI, NAWANGHUMATIZA, FASS FRELINDADA CTOLE, TURIN LEFT T R2210, PASS KOFI PRIMARY, VILANCE NSALAMANGA HIGH SCHOOL, PASS EGAGASINI, NGUTSHANA, LEFT TO D1849 STRAIGHT TO D1849, PASS MAKATSINI, MAPHOVISENI, EMTHUZINI, PASS HLAHLAMBA STRAIGHT TO CHITHIMUZI AND MANZENGWENYA PRIMARY SCHOOL AND DIRECT AND RETURN USING THE SAME ROUTE

22079A22079A00052199 - KWANGWANASE TO EMFIHLWENI 12.9

FROM KWANGWANASE TAXI RANK WE TAKE R22/5 WEST ROAD, TURN RIGHT INTO D1881, PASS SHAYIANA HIGH SCHOOL, PASS ZAMALEKA TO MASINGA HOME STRAIGHT ROAD TO MFIHLWENI ROYAL AND RETURN TO THE SAME ROUTE

22079A22079A00052200 - KWANGWANASE TO KWAPHUZAMINI 12.10

FROM KWANGWANASE TAXI RANK WE TAKE R22/5 EASTERN / NORTH LALA LODGE, PASS STAR OF THE SEA HIGH SCHOOL NEAR BORDER RIGHT TO SOKA LEZANGOMA, TURN LEFT ROAD NO NUMBER TO KWAPHUZA BORDER, PASS NAZARETH CHURCH TEMPLE AND MTHWETHWA OLD SHOP, STRAIGHT KWAPHUZA MINI BORDER POST DIRECT AND RETURN ON THE SAME ROUTE

12.11 22079A2207XJ10052192 - KWANGWANASE TO EMPANGENI

> FROM KWANGWANASE WE TAKE R22/5 WEST ROAD, STRAIGHT TO EPHELINDABA CYCLE AND CONTINUE TO R522/5, PASS SKHEMELE AND CROSS PONGOLA RIVER, PASS MALWALWA BOOM GATE PASS BHAMBANANA AND TURN LEFT TO R522/1 TO JOZINI PASS NKOKONI, TURN LEFT TO N2 SOUTH, STRAIGHT N2, PASS MKUZE, PASS BABAYALAA HOTEL, PASS HLUHLUWE, PASS MTUBA, VIA MBONAMBI, PASS NSELENI STRAIGHT N2 Y-JUNCTION, TURN RIGHT TO R102, WE GO STRAIGHT TO THE SECOND ROBOT, TURN LEFT, TAKE RIGHT TO TANNER ROAD, TURN LEFT TO B-RANK AND RETURN TO SAME ROUTE.



LGKZNG34-2019-NOV REGION: ALL

1)	Application Number: APP0118836	2)	Gazette Number: LGKZNG34-2019-NOV
-,	Applicant: MT FAKUDE ID NO. 5605265652082 Association: MASIBAMBISANE TAXI OWNERS ASSOCIATION	4)	Applicant Address: P.O. BOX 158 MKUZE
	Existing Licence Holder: NOT APPLICABLE ID NO. NOT APPLICABLE	6)	3965 Existing Licence Holder Address: NOT APPLICABLE
7)	Type of application: NEW OPERATING LICENCE	8)	Operating Licence Number: NOTAVAILABLE
9)	Vehicle Type: MINIBUS	10)	1 X 13 (SEATED) + 0 (STANDING)
11)	Region: UMKHANYAKUDE		
12.1	2100DX11008Z10129551 - MKUZE TO ULUNDI FROM MKUZE TAXI RANK TO ULUNDI TURN LEFT TO KLEBE ROAD, TURN RIG TURN RIGHT TO R66 TO ULUNDI, PICK AND DROP AND RETURN TO THE SAM		
12.2	2100DX11008Z10129553 - MKUZE TO HLABISA		
	FROM MKUZE TAXI RANK TO HLABISA TAXI RANK TURN LEFT KLEBE ROAD T LEFT TO N2 TURN RIGHT TO P450 TURN LEFT TO P470 TURN LEFT TO P235/2 THE SAME ROUTE.	URN RI	GHT TO EAGLE AVE TURN RIGHT TO KINGFISHER ROAD TURN RIGHT TO HLABISA TAXI RANK PICK AND DROP AND RETURN TO
12.3	2100DX11008Z10140246 - NDUMO TO JOHANNESBURG		
	TURN LEFT TO P443, TURN RIGHT TO D 1841 MANYISENI STRAIGHT TURN LEFT TO P443, TURN BHAMBANANA, TURN RIGHT F522 TO JOZINI NKONKONI, TURN RIGHT TO N2 PONGOLA, PIET EMELO TURN RIGHT TO R23, TURN RIGHT TO R23, TURN LEFT TO MURRAY STREET, R29 TO BETHAL,TRICHARD, KINROSE DEVON SPRINGS, TURN RIGHT R51, PAUL KRUGER HOOFWEG, TURN LEFT TO VOORTREKKER TO BENONI RANK, TURN LEFT TO BOKSBURG TURN RIGHT TO R29, OR N17 TO GERMANY TAXI RANK, TURN TO LEFT PLANTATION STREET M2 TO JOHANNESBURG, TURN LEFT RISSIK AND TURN RIGHT TO DEVILLIERS TO PARK CITY AND RETURN,OR TURN TO JOE SLOVO TURN LEFT TO WOLMARANE TURN LEFT TO HARRISON TURN LEFT TO DEVILLIERS TO PARK CITY AND RETURN.		
12.4	2100DX1205D010140236 - MKUZE TO GERMISTON		
	FROM MKUZE TAXI RANK, TURN LEFT KLEBE ROAD, TURN RIGHT EAGLE AVI RETIEF, ERMELO TURN RIGHT R23, TURN LEFT MURRAY STREET R29 TO BE TURN LEFT TO VOORTREKKER, TO BENONI RANK TURN LEFT TO R21, OR R1	THAL, T	RICHARD, KINROSS, LEANDRA R51 PAUL KRUGER, HOUFWEG
12.5	2100DX21004R10129555 - MKUZE TO MASHAVANE FROM MKUZE TAXI RANK TO MASHAVANE TURN LEFT TO KLEBE ROAD TURI TURN RIGHT TO P522 TURN LEFT TO P522 TURN LEFT TO P443 TURN RIGHT		
12.6	2100DX21004R10140243 - MKUZE TO DURBAN		
	FROM MKUZE TAXI RANK TURN RIGHT EAGLE ROAD, TURN LEFT N2, TURN F SHAKASKRAAL, TONGAAT, VERULAM, MOUNT EDGECOMBE, AVOCA TO DUR		
12.7	2100DX2100DX00050601 - MKUZE TO MBAZWANE		
	FROM MKUZE TAXI RANK INTO P2-8 TURN RIGHT P236 TURN RIGHT P444 TU ON THE SAME ROUTES.	RN RIGH	HT TO P444 TO MBAZWANE AND RETURN BACK PICK AND DROP
12.8	2100DX2100DX00140224 - MKUZE TO BIVA		
	FROM MKUZE TAXI RANK TO BIVA TURN LEFT KLEBE ROAD TURN RIGHT EA TURN P522 TURN P449 TURN LEFT D9 TURN RIGHT D21 STRAIGHT TO BIVA F		
12.9	2100DX2100DX00140225 - MKUZE TO GOLELA FROM MKUZE TAXI RANK TO GOLELA TURN LEFT KLEBE ROAD, TURN RIGHT TURN RIGHT TO GOLELA PICK AND DROP OFF AND RETURN ON THE SAME F		GLE TURN AVE, TURN RIGHT TO KINGFISHER, TURN RIGHT N2,
12.10	2100DX2100DX00140227 - MKUZE TO MABUYAKHULU		
	FROM MKUZE TAXI RANK, TURN LEFT KLEBE ROAD, TURN RIGHT EAGLE AVI LEFT P443 TO MABUYAKHULU AND RETURN ON THE SAME ROUTE.		· · · · · · · · · · · · · · · · · · ·
12.11	2100DX2100DX00140229 - FROM MKUZE TAXI RANK, TURN LEFT KLEBE ROAL TO P23 TURN RIGHT TO P444 TURN LEFT TO R22 TURN RIGHT TO D1850 TO		
12.12	2100DX2100DX00140230 - MKUZE TO EBUHLENI FROM MKUZE TAXI RANK TO EBUHLENI TURN LEFT KLEBE ROAD TURN RIGHT EAGLEAVE TURN RIGHT KINGFISHER CROSS N2 TO R618 TURN LEFT D180 TURN RIGHT TOD240 TURN RIGHT D1812 PICK AND DROP AND RETURN ON THE SAME ROUTE.		
12.13	2100DX2100DX00140232 - MKUZE TO MANABA FROM MKUZE TAXI RANK, TURN LEFT KLEBE ROAD, TURN RIGHT EAGLE AVI TO P444, TURN LEFT D1882, PICK AND DROP AND RETURN ON THE SAME RO	E, TURN DUTE.	LEFT KINGFISHER, TURN LEFT P2-8 TURN TO P236, TURN RIGHT
12.14	2100DX2100DX00140233 - MKUZE TO EMKHONJENI		
	FROM MKUZE TAXI RANK TO EMKHONJENI, TURN LEFT KLEBE ROAD, TURN RIGHT P522, TURN RIGHT P449, 7KM PICK AND DROP AND RETURN ON THE :		
12.15	2100DX2100DX00140234 - MKUZE TO EKUKHANYENI		
	FROM MKUZE TAXI RANK, TURN LEFT KLEBE ROAD, TURN RIGHT EAGLE AVI LEFT P443 TO BHAMBANANA, TURN RIGHT P443D1842, PICK AND DROP AND		
12.16	2100DX2100DX00140237 - MKUZE TO NQUTSHINI		
	MKUZE TAXI RANK TO NQUTSHINI TURN LEFT KLEBE, TURN RIGHT EAGLE A D675, PICK AND DROP AND RETURN ON THE SAME ROUTE	VE, TUR	IN RIGHT KINGFISHER, TURN LEFT N2 TURN, R22 TURN RIGHT



REGION: ALL

,	Trovince of revaluation
12.17	2100DX2100DX00140242 - MKUZE TO EKUHLEHLENI FROM MKUZE TAXI RANK TO EKUHLEHLENI MKUZE N2, TURN RIGHT P522, BHAMBANANA TURN P443 TO D1841 TURN LEFT TO D1911, EKUHLEHLENI CLINIC AND PICK AND DROP OFF ON THE SAME ROUTES.
12.18	2100DX2100JU10140226 - MKUZE TO STANGER FROM MKUZE TAXI RANK TO STANGER TURN LEFT KLEBE ROAD TURN RIGHT EAGLE AVE TURN RIGHT KINGFISHER TURN LEFT N2 TURN RIGHT R102 A EMPANGENI, MTUNZINI, GINGINDLOVU, MANDENI TO MANDENI TO STANGER TAXI RANK AND RETURN ON THE SAME ROUTE.
12.19	2100DX2100M110140238 - MKUZE TO VRYHEID FROM MKUZE TAXI RANK, TURN LEFT KLEBE ROAD, TURN EAGLE AVE, TURN RIGHT N2, TURN LEFT R69, TURN LEFT R66,TURN RIGHT TO TAXI RANK AND RETURN ON THE SAME ROUTE.
12.20	2100DX2206YH10129557 - MKUZE TO MANGQUNGUBEZANA
	FROM MKUZE TAXI RANK TO MANGQUNGUBEZANA TURN LEFT KLEBE ROAD EAGLE AVE TURN LEFT TO KINGFISHER ROAD TURN LEFT TO P/8 TURN LEFT TO D 1887 PICK AND DROP AND RETURN TO THE SAME ROUTE.
12.21	2100DX5100KO10140231 - MKUZE TO THABAZIMBI FROM MKUZE TAXI RANK TAXI RANK, TURN LEFT KLEBE ROAD, TURN RIGHT EAGLE AVE, TURN RIGHT KINGFISHER, TURN RIGHT N2. JOIN N17 TURN RIGHT BETHAL R545 TURN LEFT N4 TURN RIGHT N1 TURN LEFT N4 TURNRIGHT R511 TURN R510 TURN RIGHT ELAND STREET, TURN LEFT TO VANDEEJL, TURN RIGHT TO THABAZIMBI TAXI RANK AND RETURN ON THE SAME ROUTE FROM MKUZE TAXI TO PRETORIA TAXI RANK, TURN LEFT KLEBE ROAD, TURN RIGHT EAGLE AVE, TURN RIGHT KINGFISHER, TURN RIGHT N2 JOIN N17 R545, TURN LEFT N4 JOIN M2 TURN RIGHT VENDEN STREET, TURN RIGHT TURN RIGHT IN PRETORIA TAXI RANK AND RETURN ON THE SAME ROUTE.
12.22	2100DX61009S10129556 - MKUZE TO NDONSA FROM MKUZE TAXI RANK TO NDONSA TURN LEFT TO KLEBE ROAD TURN RIGHT TO EAGLE AVE TURN RIGHT TO KINGFISHER ROAD TURN RIGHT TO N2 TURN RIGHT TO P522 TURN RIGHT TO P449 PICK AND DROP AND RETURN TO THE SAE ROUTE.
12.23	2100DX61009S10140245 - MKUZE RURAL TO KLERKSDORP FROM APPRPOVED TAXI RANK IN MKUZE, TURN LEFT KLEBE ROAD, TURN RIGHT EAGLE ROAD, TO RIGHT TO KINGFISHER, TURN RIGHT N2, STRAIGHT TO PONGOLO, PIET-RETIEF, ERMELO TURN RIGHT TO R23, TURN LEFT TO R21, TURN RIGHT TO R11, TURN LEFT TO MURRAY STREET, R29 TO BETHAL, TURN LEFT TO R29, TRIOCHARD, KINROSE ALENDRA TURN LEFT TO R50, TURN RIGHT TO N17, TURN LEFT TO N3, TURN LEFT TO N12, TURN LEFT TO ANDERSON.
12.24	2100DX7100MF10129538 - MKUZE TO NONGOMA FROM MKUZE TAXI RANK TO NONGOMA TURN LEFT TO KLEBE ROAD TURN RIGHT TO EAGLE AVE TURN RIGHT TO KINGFISHER ROAD CROSS N2 R618 TURN RIGHT TO R66 TO NONGOMA PICK AND DROP AND RETURN TO THE SAME ROUTE.
12.25	2100DX7100MF10140247 - MKUZE RURAL TO WELKOM FROM APPROVED TAXI RANK IN MKUZE TO WELKOM, TURN LEFT KLEBE ROAD, TURN EAGLE ROAD, TURN RIGHT TO R11, TURN LEFT TO MURRAY STREET R29, BETHAL TRICHARD KINROSS, ALENDRA, DEVON, SPRING N17 TURN LEFT TO N3, TURN LEFT TO N12 CARLTONVILLE, POTCHEFSTROOM TO WELKOM RANK AND RETURN.
12.26	22077Z1205GJ10054689 - MKHUZE TO CARLTONVILLE
	FROM MKUZE TURN LEFT KELBE ROAD TURN RIGHT EAGLE ROAD TO RIGHT TO KINGFISH ROADTURN RIGHT N2 STRAIGHT TO PONGOLA, PIET RETIEF ERMELO, TURN RIGHT EAGLE ROAD TO RIGHT TO KINGFISHER TURN RIGHT TO R23 TURN LEFT TO R21.
12.27	22077Z1205GJ10054691 - MKUZE TO JOHANNESBURG
	FROM APPROVED TAXI RANK IN MKUZE TURN LEFT KLEBE ROAD TURN RIGHT EAGLE ROAD TURN RIGHT TO KINGFISHER TURN TO N2 STRAIGHT TO PONGOLA, PIET RETIEF, EMELO TURN RIGHT R23 TURN LEFT R21 TURN RIGHT R11 TURN LEFT MURRAY STREET R29 TO BETHAL, TURN LEFT R29 TRIOCHARD KINROS ALENDRA, AND SPRINGS N17 TURN RIGHT VYFDELAAN R29, TURN RIGHT R51 PAUL KRUGER HOOFWEG TURN, LEFT TO BENONI R29 TURN LEFT TO VOORTREKKER STRAIGHT TO BENONI TAXI RANK TURN, TO PIANTATION STREET M2, TURN LEFT TO RISSIK TURN RIGHT DIVILLERS TO PARK CITY IN JOHANNESBURG OR TURN LEFT JEOXLOVO, TURN LEFT TO WOLMARNE AND TURN LEFT HARRISION TO DEVILLERS TO PARK CITY IN JOHANNESBURG AND RETURN.
12.28	22077Z22077Z00050620 - MKUZE TO MSELENI FROM MKUZE TAXI RANK TO MSELENI MKUZE P2-8 TURN RIGHT P236,TURN RIGHT P444 TO MSELENI D 1885 AND RETURN BACK PICK AND DROP ON THE SAME ROUTES.
12.29	22077Z22077Z00050622 - MKUZE TO KWAJOBE
10.00	FROM MKUZE TAXI RANK INTO P2-8 TURN RIGHT P236 TURN RIGHT P444 TURN RIGHT D820 TO KWAJOBE AND RETURN BACK AND DROP. 22077Z22077Z00050646 - MKUZE TO GUNJINI
12.30	
12.31	FROM MKUZE TAXI RANK TO GUJINI MKUZE P2-8 TURN RIGHT P236 TURN RIGHT A1138 GUJINI AND RETURN PICK AND DROP ON THE SAME ROUTES 22077Z22077Z00050649 - MKUZE TO MHLEKAZI
12.31	
12.32	FROM MKUZE TAXI RANK TO MHLEKAZI MKUZE P-2-8 TURN LEFT D1887 TO MHLEKAZI AND RETURN BACK TO THE SAME ROUTES PICK AND DROP 22077Z22077Z00050651 - MKUZE TO VELAKUKHANYA
12.32	FROM MKUZE TAXI RANK TO VELAKUKHANYA MKUZEN2 TURN LEFT D 464 TURN RIGHT P2-8 TURN LEFT A1160 TURN RIGHT A1153 TO VELUKUKHANYA AND RETURN PICK AND DROP ON THE SAME ROUTES.
12.33	22077Z22077Z00050652 - MKUZE TO TSHANENI
	FROM MKUZE TAXI RANK TO TSHANENI P2-8 TURN LEFT A 1158 TSHANENI RETURN BACK PICK AND DROP ON THE SAME ROUTES.
12.34	22077Z22077Z00050653 - MKUZE TO MAVELA
	FROM MKUZE TAXI RANK TO MAVELA STORE P2-8 TURN RIGHT P 236 TURN LEFT D1823 TO MAVEL AAND RETURN BACK PICK AND DROP ON THE SAME ROUTES.
12.35	22077Z22077Z00050656 - MKUZE TO PONGOLA
	FROM MKUZE TAXI RANK TO PONGOLA MKUZE N2 TO PONGOLA TOWN AND RETURN BACK PICK ON THE SAME ROUTES.
12.36	22077Z22077Z00050658 - FROM MKUZE TAXI RANK TO KWASIKHEMELE MKUZE N2 TURN RIGHT P522 TURN RIGHT P449 LEFT D9 TURN D1834 AND GO STRAIGHT TO KWASIKHEMELELE AND TURN PICK AND DROP TO MKUZE TAXI RANK SAME ROUTES.
12.37	22077Z22077Z00050662 - MKUZE TO EKUHLEHLENI
	FROM MKUZE TAXI RANK TO EKUHLEHLENI MKUZE N2 TURN RIGHT P522 BHAMBANANA TURN LEFT P443 TO D 1841 TURN LEFT TO D1911 EKUHLEHLENI CLINIC AND PICK AND DROP ON THE SAME ROUTES.



GAZETTE LGKZNG34-2019-NOV REGION: ALL

12.38	22077Z22077Z00050663 - MKUZE TO MANYISENI
	FROM MKUZE TO MANYISENI CLINIC MKUZE N2 TURN RIGHT BHAMBANANA TURN LEFT P443 TO D1841 TO MANYISENI CLINIC AND RETURN TO THE SAME ROUTES PICK AND DROP
12.39	22077Z22077Z00050666 - MKUZE TO NDUMO
	FROM MKUZE TAXI RANK TO NDUMO TOWN MKUZE N2 RIGHT P522 BHAMBANANA TURN RIGHT P443 TURN LRFT P435 TO NDUMO AND RETURN BACK TO THE SAME ROUTES PICK AND DROP.
12.40	22077Z22077Z00050667 - MKUZE TO HLUHLUWE
	FROM MKUZE TAXI RANK TO HLUHLUWE MKUZE N2 TURN LEFT TO HLUHLUWE AND RETURN PICK AND DROP TO MKUZE TAXI RANK AND SAME ROUTES.
12.41	220777Z20077Z00050668 - MKUZE TO MTUBATUBA FROM MKUZE TAXI RANK EAGLE TO N2 TURN R102 TO MTUBATUBA AND RETURN PICK AND DROP TO MKUZE TAXI RANK AND SAME ROUTES.
12.42	22077Z22077Z00050669 - MKUZE TO EMPANGENI
	FROM MKUZE TAXI RANK TO EMPANGENI MKUZE TAXI RANK EAGLE TO N2 R34 EMPANGENI STATION AND EMPANGENI TO NKWALINI P393 RETURN PICK AND DROP TO MKUZE TAXI RANK AND SAME ROUTES.
12.43	22077Z22077Z00050670 - MKUZE TO KWANGWANASE
	FROM MKUZE TAXI RANK TO KWANGWANASE, MKUZE N2 TURN RIGHT P522 BHAMBANANA TURN RIGHT TO KWANGWANASE AND RETURN BACK PICK AND DROP ON THE ROUTES.
12.44	22077Z22077Z00050671 - MKUZE TO JOZINI
	FROM MKUZE TAXI RANK TO JOZINI MKUZE P2-8 TURN RIGHT P236 TURN LEFT P449 TURN LEFT P522 TO JOZINI TOWN RETURN BACK PICK AND DROP ON THE SAME ROUTES.
12.45	22077Z22079O00050664 - MKUZE TO INGWAVUMA
	FROM MKUZE TAXI RANK TO INGWAVUMA MKUZE N2 TURN RIGHT P522 BHAMANANA TURN LEFT P443 TO INGWAVUMA AND RETURN BACK PICK AND DROP ON THE SAME ROUTES .MKUZE TO INGWAVUMA MKUZE N2 RIGHT P5232 TURN LEFT D850 P443 TO INGWAVUMA AND RETURN PICK AND DROP ON THE SAME ROUTES.
12.46	22077Z22079O00050665 - MKUZE TO INGWAVUMA
	FROM MKUZE TAXI RANK TO INGWAVUMA MKUZE N2 TURN RIGHT P522 TURN LEFT D 850 TURN LEFT D1837 TO INGWAVUMA AND RETURN PICK AND DROP ON THE SAME ROUTES.
12.47	KZPRERC2762240 - JOZINI TO MBAZWANA
	FROM JOZINI TAXI RANK TO MBAZWANA TURN RIGHT INTO P444, TURN RIGHT INTO P444 TO MBAZWANA AND RETURN, PICK AND DROP USING THE SAME ROUTE.
12.48	KZPRERC2762289 - JOZINI TO MSELENI
	FROM JOZINI TAXI RANK TO MSELENI TURN RIGHT INTO P444 TO MSELENI D1885 PICK AND DROP AND RETURN, PICK AND DROP USING THE SAME ROUTE.
12.49	KZPRERC2762338 - JOZINI TO KWAJOBE
	FROM JOZINI TAXI RANK TO KWAJOBE TURN RIGHT INTO P444 TURN RIGHT INTO D820 TO KWAJOBE PICK AND DROP AND RETURN BACK AND DROP OFF USING THE SAME ROUTE.
12.50	KZPRERC2762387 - JOZINI TO GUJINI
	FROM JOZINI TAXI RANK TO GUJINI TURN RIGHT INTO A1138 GUJINI PICK AND DROP AND RETURN USING THE SAME ROUTE.
12.51	KZPRERC2762436 - JOZINI TO MHLEKAZI
	FROM JOZINI TAXI RANK TO MHLEKAZI MKUZE P-2-8 TURN LEFT INTO D1887 TO MHLEKAZI AND RETURN ON THE SAME ROUTE PICK AND DROP.
12.52	KZPRERC2762485 - JOZINI TO VELAKUKHANYA
	FROM JOZINI TAXI RANK TO VELAKUKHANYA MKUZE N2 TURN LEFT INTO D464 TURN LEFT INTO D464 TURN RIGHT INTO P2-8 TURN LEFT INTO A1160 TURN RIGHT INTO A1153 TO VELAKUKHANYA AND RETURN PICK AND DROP ON THE SAME ROUTE.
12.53	KZPRERC2762534 - JOZINI TO TSHANENI
	FROM JOZINI TAXI RANK TO TSHANENI P2-8 TURN RIGHT INTO P236 TURN LEFT INTO D1823 TO MAVELA PICK AND DROP AND RETURN USING THE SAME ROUTE.
12.54	KZPRERC2762583 - JOZINI TO MAVELA
	FROM JOZINI TAXI RANK TO MAVELA STORE P2-8 TURN RIGHT INTO P236 TURN LEFT INTO K1823 TO MAVELA PICK AND DROP AND RETURN PICK AND DROP ON THE SAME ROUTE.
12.55	KZPRERC2762632 - JOZINI TO PONGOLA
	FROM JOZINI TAXI RANK TO PONGOLA TURN LEFT FROM TAXI RANK STRAIGHT AND TURN RIGHT INTO N2 TO PONGOLA TOWN PICK AND DROP AND RETURN USING THE SAME ROUTE.
12.56	KZPRERC2762681 - JOZINI TO KWASIKHEMELELE
	FROM JOZINI TAXI RANK TO KWASIKHEMELELE JOZINI N2 TURN RIGHT P522 TURN RIGHT INTO P449 LEFT D9 TURN D1834 AND GO STRAIGHT TO KWASIKHEMELELE PICK AND DROP AND RETURN USING THE SAME ROUTE.
12.57	KZPRERC2762730 - JOZINI TO EKUHLEHLENI
	FROM JOZINI TAXI RANK TO EKUHLEHLENI JOZINI N2 TURN RIGHT P522 BHAMBANANA TURN LEFT P443 TO D1841 TURN LEFT TO D1911 EKUHLEHLENI CLINIC PICK AND DROP AND RETURN USING THE SAME ROUTE.



GAZETTE LGKZNG34-2019-NOV REGION: ALL

	KZPRERC2762779 - JOZINI TO MANYISENI
	FROM JOZINI TAXI RANK TO MANYISENI CLINIC JOZINI N2 TURN RIGHT AT BHAMBANANA TURN LEFT INTO P443 TO D1841 TO MANYISENI CLINIC PICK JAND DROP AND RETURN USING THE SAME ROUTE.
12.59	KZPRERC2762828 - JOZINI TO INGWAVUMA
	FROM JOZINI TAXI RANK TO INGWAVUMA JOZINI N2 TURN RIGHT INTO P522 BHAMBANANA TURN LEFT INTO P443 TO INGWAVUMA PICK AND DROP AND RETURN USING THE SAME ROUTE.
	JOZINI TO INGWAVUMA (ALTERNATIVE)
	FROM JOZINI TAXI RANK TURN RIGHT INTO P522 TURN RIGHT INTO P522 TURN LEFT INTO D850 TURN LEFT INTO D1837 TO INGWAVUMA PICK AND DROP AND RETURN USING THE SAME ROUTE.
12.60	KZPRERC2762877 - JOZINI TO NDUMO
	FROM JOZINI TAXI RANK TURN RIGHT INTO P522 BHAMBANANA TURN RIGHT INTO P443 TURN LEFT INTO P435 UP TO NDUMO PICK AND DROP AND RETURN WITH PASSENGERS ON THE SAME ROUTE.
12.61	KZPRERC2762926 - JOZINI TO HLUHLUWE
	FROM JOZINI TAXI RANK TURN LEFT SRAIGHT WITH JOZINI ROAD AND ON N2 TURN LEFT STRAIGHT TO HLUHLUWE TAXI RANK AND RETURN WITH PASSENGERS USING THE SAME ROUTE.
12.62	KZPRERC2762975 - JOZINI TO MTUBATUBA
	FROM JOZINI TO MTUBATUBA TAXI RANK USING EAGLE TURN LEFT ON N2 TURN LEFT INTO R102 TO MTUBATUBA AND RETURN WITH PASSENGER USING THE SAME ROUTE.
12.63	KZPRERC2763024 - JOZINI TO EMPANGENI
	FROM JOZINI TAXI RANK TURN LEFT INTO P522 TURN LEFT INTO N2 STRAIGHT PASS HLUHLUWE, MTUBATUBA STRAIGHT THEN TURN RIGHT INTO P475 STRAIGHT AND TURN LEFT INTO MAIN ROAD THEN TURN RIGHT INTO TANNER ROAD UP TO B-RANK TAXI RANK AND RETURN WITH PASSENGERS USING THE SAME ROUTE.
12.64	KZPRERC2763073 - JOZINI TO MKHUZE
	FROM JOZINI TAXI RANK LEFT INTO N2 TAKE LEFT INTO KINGFISH LEFT INTO KLEBE UP TO MKHUZE TAXI RANK AND RETURN WITH PASSENGERS USING THE SAME ROUTE.
12.65	KZPRERC2763122 - JOZINI TO KWANGWANASE
	FROM JOZINI TAXI RANK TURN RIGHT INTO P522 IN T-JUCTION TURN RIGHT INTO P443 STRAIGHT TO KWANGWANASE TAXI RANK AND RETURN WITH PASSENGERS USING THE SAME ROUTE.
12.66	KZPRERC2763171 - JOZINI TO CALTONVILLE
	FROM JOZINI TAXI RANK TURN LEFT INTO P522, TURN RIGHT INTO N2 STRAIGHT PASS PONGOLA STRAIGHT PASS PIET RITIEF PASS ERMELO JOIN N17 TURN RIGHT INTO N3 STRAIGHT, TURN LEFT INTO R29 STRAIGHT PASS KLERSDORP THEN TURN RIGHT INTO R23 UP TO CARLTONVILLE AND RETURN WITH PASSENGERS USING THE SAME ROUTE.
12.67	KZPRERC2763220 - JOZINI TO JOHANNESBURG
	FROM JOZINI TAXI RANK TURN LEFT INTO P522 TURN RIGHT INTO N2 STRAIGHT INTO PONGOLA, PIET RETIEF TURN RIGHT TO R23, TURN LEFT TO MURRAY STREET R29 TO BETHAL, TRICHARD, KINROSE DEVON SPRINGS, TURN RIGHT R51, PAUL KRUGER HOOFWEG, TURN LEFT TO VOORTREKKER TO BENONI RANK, TURN LEFT TO R21 TO BOKSBURG TURN RIGHT TO R29, OR ERMELO JOIN N17 STRAIGHT THEN TURN RIGHT INTO N3 STRAIGHT, TURN RIGHT DEVILLERS TO PARK CITY AND RETURN OR TURN TO JOE SLOVO TURN LEFT TO WOLMARANE TURN LEFT HARRISSON TURN LEFT DEVILLIERS TO PARK CITY AND RETURN WITH PASSENGERS.
	JOZINI TO JOHANNESBURG (ALTERNATIVE)
	FROM JOZINI TAXI RANK TURN LEFT INTO P522 TURN RIGHT INTO N2 STRAIGHT INTO PONGOLA, PIET RETIEF TURN RIGHT TO R23, TURN LEFT R21 THEN TURN RIGHT R11, TURN LEFT TO MURRAY STREET R29 TO BETHAL, TRICHARD, KINROSE ALENDRA AND SPRINGS N17 TURN RIGHT VYFDELAAN R29, TURN RIGHT R51PAUL KRUGER HOOFWEG TURN LEFT TO BENONI R29 TURN LEFT TO VOORTREKKER STRAIGHT TO BENONI TAXI RANK TURN TO PIANTATION STREET M2, TURN LEFT TO RISSIK TURN RIGHT DEVILLIES TO PARK CITY IN JOHANNESBURG OR TURN LEFT JOE SLOVO, TURN LEFT TO WOLMARNE AND TURN LEFT HARRISSION TO DE VILLIES TO PARK CITY IN JOHANNESBURG AND RETURN WITH PASSENGERS USING THE SAME ROUTES.
12.68	KZPRERC2763269 - JOZINI TO ULUNDI
	FROM JOZINI TAXI RANK TURN LEFT INTO P522 TURN LEFT INTO N2 THEN TURN RIGHT INTO R618, TURN RIGHT INTO R66 STRAIGHT AND TURN RIGHT
12.69	AGAIN IN PRINCESS MAGOGO UP TO ULUNDI TAXI RANK DROP OFF AND RETURN WITH PASSENGERS USING THE SAME ROUTE. KZPRERC2763318 - JOZINI TO NONGOMA
	FROM JOZINI TAXI RANK TURN LEFT INTO P522, TURN LEFT ON N2 THEN TURN RIGHT INTO R618, TURN RIGHT INTO R66 UP TO NONGOMA TAXI RANK DROP OFF AND RETURN WITH PASSENGERS USING THE SAME ROUTE.
12.70	KZPRERC2763367 - JOZINI TO HLABISA
	FROM JOZINI TAXI RANK TURN LEFT INTO P522, TURN LEFT INTO N2 THEN TURN RIGHT INTO P450 UP TO HLABISA TAXI RANK DROP OFF AND RETURN WITH PASSENGERS USING THE SAME ROUTE.
12.71	KZPRERC2763416 - JOZINI TO GOLELA
	FROM JOZINI TAXI RANK TURN LEFT INTO P522, TURN RIGHT INTO N2 AND TURN RIGHT INTO NO NAME ROAD GRAVELL ROAD UP TO GOLELA AND RETURN USING THE SAME ROUTE.
12.72	KZPRERC2763465 - JOZINI TO STANGER
	FROM JOZINI TAXI RANK TURN LEFT INTO P522, TURN RIGHT INTO N2 STRAIGHT THEN TURN LEFT INTO NO NAME ROAD AND TURN LEFT INTO STANGER UP TO STANGER TAXI RANK AND RETURN WITH PASSENGERS USING THE SAME ROUTE.
12.73	KZPRERC2763514 - JOZINI TO MABIBI
	FROM JOZINI TAXI RANK TURN RIGHT INTO P532, TURN RIGHT INTO P449 AND TURN LEFT INTO D9, TURN RIGHT INTO 1850 UP TO MABIBI AND RETURN USING THE SAME ROUTE.



REGION: ALL

12.74	KZPRERC2763563 - JOZINI TO EBUHLENI
	FROM JOZINI TAXI RANK TURN LEFT INTO P522 TURN LEFT INTO N2 THEN TURN LEFT INTO R618, TURN LEFT INTO D180, TURN RIGHT INTO D240, TURN RIGHT D1812 PICK AND DROP UP TO EBUHLENI AND RETURN USING THE SAME ROUTE.
12.75	KZPRERC2763612 - JOZINI TO MASHAVANE
	FROM JOZINI TAXI RANK TURN RIGHT INTO P522 GO STRAIGHT UP TO T-JUNCTION THEN TURN LEFT INTO P443, TURN RIGHT INTO P1842 UP TO MASHAVANA PICK AND DROP AND RETURN WITH PASSENGERS USING THE SAME ROUTE.
12.76	KZPRERC2763661 - JOZINI TO MANGQUNGUBEZANA
	FROM JOZINI TAXI RANK TURN LEFT INTO P522, TURN LEFT INTO N2 THEN TURN LEFT INTO KING FISH, TURN RIGHT INTO P2/8 AND THEN TURN LEFT INTO D1887 UP TO MANGQUNGUBEZANA PICK AND DROP AND RETURN USING THE SAME ROUTE WITH PASSENGERS.
12.77	KZPRERC2763710 - JOZINI TO BIVA KLEBE
	FROM JOZINI TAXI RANK TURN RIGHT INTO P522, TURN RIGHT INTO P449 THEN TURN LEFT INTO D9, TURN RIGHT INTO D21 AND GO STRAIGHT UP TO BIZA PICK AND DROP AND RETURN USING THE SAME ROUTE.
12.78	KZPRERC2763759 - JOZINI TO MANABA
	FROM JOZINI TAXI RANK TURN RIGHT INTO P522 TURN RIGHT INTO P449 THEN TURN LEFT INTO D9, TURN RIGHT INTO D1850 TURN RIGHT INTO D1882 UP TO MANABA PICK AND DROP AND RETURN USING THE SAME ROUTE AND RETURN WITH PASSENGERS.
12.79	KZPRERC2763808 - JOZINI TO MKHONJENI
	FROM JOZINI TAXI RANK TURN RIGHT INTO P522, TURN RIGHT INTO P449 THEN TURN LEFT INTO D9 STRAIGHT UP TO MKHONJANENI PICK AND DROP AND RETURN BACK WITH PASSENGERS.
12.80	KZPRERC2763857 - JOZINI TO GERMISTON
	FROM JOZINI TAXI RANK TURN LEFT INTO P522 TURN RIGHT INTO N2 PASS PONGOLA, PIET RETIEF, ERMELO JOIN N17 TURN RIGHT INTO R29 PASS BETHAL TRICHARD, KINROSS, LEANDRA JOIN R51 PAUL KRUGER HOUFWEG, TURN LEFT INTO R21 VOORTREKKER PASS BENONI TURN LEFT INTO R21 UP TO GERMISTONE TAXI RANK AND RETURN USING THE SAME ROUTE WITH PASSENGERS.
12.81	KZPRERC2763906 - JOZINI TO NQUTSHINI
	FROM JOZINI TAXI RANK TURN LEFT INTO P522, TURN RIGHT INTO N2 TURN LEFT INTO ZULUNYANA THEN LEFT INTO R22, TURN RIGHT INTO D675 UP TO NQUTSHINI PICK AND DROP AND RETURN USING THE SAME ROUTE.
12.82	KZPRERC2763955 - JOZINI TO VRYHEID
	FROM JOZINI TAXI RANK TURN LEFT INTO P522, TURN RIGHT INTO N2, TURN LEFT INTO R69, TURN LEFT INTO R66 THEN TURN RIGHT AT TOTAL GARAGE UP TO VRYHEID TAXI RANK DROP OFF AND RETURN BACK WITH PASSENGERS USING THE SAME ROUTE.
12.83	KZPRERC2764004 - JOZINI TO DURBAN
	FROM JOZINI TAXI RANK TURN LEFT INTO P522, TURN LEFT INTO N2 PASS MKHUZE, HLUHLUWE, MTUBATUBA, RICHARDS BAY TURN RIGHT TO EMPANGENI, MTHUNZINI, GINGINDLOVU, STANGER, UMHLALI, SHAKASKRAAL, TONGAAT, VERULAM, MOUNT EDGECOMBE, AVOCA TO DURBAN AND RETURN WITH PASSENGERS USING THE SAME ROUTE.
12.84	KZPRERC2764053 - JOZINI TO KLERKDORP
	FROM JOZINI TAXI RANK TURN LEFT INTO P522, TURN RIGHT INTO N2 STRAIGHT TO PONGOLA, PIET RETIEF, ERMELO TURN RIGHT TO R23, TURN LEFT TO R21, TURN RIGHT TO R11, TURN LEFT TO MURRAY STREET, R29 TO BETHAL TURN LEFT TO R29 TRIOCHARD, KINROSE ALEXANDRA TURN LEFT TO R50, TURN RIGHT TO N17, TURN LEFT N3 TURN LEFT TO N12, TURN LEFT TO UNDERSON DROP OFF AND RETURN WITH PASSENGERS USING THE SAME ROUTE.
12.85	KZPRERC2764102 - JOZINI TO WELKOM
	FROM JOZINI TAXI RANK TURN LEFT INTO P522 TURN RIGHT INTO N2 STRAIGHT INTO PONGOLA, PIET RETIEF TURN RIGHT TO R23, TURN LEFT R21 THEN TURN RIGHT R11, TURN LEFT TO MURRAY STREET R29 TO BETHAL, TRICHARD, KINROSS, ALENDRA, DEVON, SPRING N17 TURN LEFT TO N3 THEN TURN LEFT TO N12 CALTONVILLE, POTCHEFSTROOM TO WELKOM TAXI RANK DROP OFF AND RETURN WITH PASSENGERS USING THE SAME ROUTE.
12.86	KZPRERC2764151 - JOZINI TO NDONSA
	FROM JOZINI TAXI RANK TURN RIGHT INTO P522 TURN RIGHT TO P449 PICK AND DROP AND RETURN USING THE SAME ROUTE PICK AND DROP.
12.87	KZPRERC2764200 - JOZINI TO MABUYAKHULU
	FROM JOZINI TAXI RANK TURN RIGHT INTO P522 TURN LEFT TO P443 TO MABUYAKHULU PICK AND DROP AND RETURN ON THE SAME ROUTE.
12.88	KZPRERC2764249 - JOZINI TO EKUKHANYENI
	FROM JOZINI TAXI RANK TURN RIGHT INTO P522, TURN LEFT INTO P443 STRAIGHT UP TO BHAMBANANA TURN RIGHT TO D1842 PICK AND DROP AND RETURN ON THE SAME ROUTE.
12.89	KZPRERC2764298 - JOZINI TO EMANYISENI
	FROM JOZINI TAXI RANK TURN RIGHT INTO P522 TURN LEFT INTO P443 TO D1841 MANYISENI CLINIC AND RETURN WITH THE SAME ROUTE PICK AND DROP.
12.90	KZPRERC2764347 - JOZINI TO BHAMBANANI
	FROM JOZINI TAXI RANK TURN RIGHT INTO P522 STRAIGHT TURN LEFT INTO P443 BHAMBANANI THEN RIGHT INTO D2375 UP TO BHAMBANANI PICK AND DROP AND RETURN WITH PASSENGERS USING THE SAME ROUTE.
12.91	KZPRERC2764396 - JOZINI TO JOZINI MALL
	FROM JOZINI TAXI RANK TURN RIGHT INTO P522 THEN TURN RIGHT ON THE T-JUNCTION STRAIGHT UP TO JOZINI MALL TAXI RANK PICK AND DROP AND RETURN USING THE SAME ROUTE.
12.92	KZPRERC2764445 - JOZINI TO MBOZA
	FROM JOZINI TAXI RANK TURN RIGHT INTO P522 TURN RIGHT INTO JOZINI MALL ROAD PASS MALL, TURN LEFT INTO P1834 STRAIGHT PASS MJINDI FARM GO STRAIGHT UP TO MBOZA PICK AND DROP AND RETURN USING THE SAME ROUTE.



GAZETTE LGKZNG34-2019-NOV REGION: ALL

12.93

KZPRERC2764494 - JOZINI TO MSIYANE

FROM JOZINI TAXI RANK TURN RIGHT INTO P522 STRAIGHT THEN TURN LEFT INTO D850 UP TO MSIYANE PICK AND DROP AND RETURN WITH PASSENGERS USING THE SAME ROUTE.



LGKZNG34-2019-NOV

REGION: ALL

1) Application Number: APP0118837

Applicant: CB SITHOLE 3) **ID NO**. 7707135826082

Association: MPUMALANGA AND DISTRICT TAXI ASSOCIATION

Existing Licence Holder: VT NKABINDE 5)

ID NO. 5311035540083

Gazette Number: LGKZNG34-2019-NOV 2)

Applicant Address: 4) C1081 DIMBA ROAD MPUMALANGA TOWNSHIP PMBURG 3201

Existing Licence Holder Address: 6)

P O BOX 430 HAMMERSDALE KWA-ZULU NATAL

Operating Licence Number: LGKZN1503000484 8)

1 X 21 (SEATED) + 0 (STANDING) 10)

Type of application: DECEASED TRANSFER 7)

Vehicle Type: MIDIBUS 9)

Region: DURBAN WEST 11)

12.1 22065P22065F10052033 - MPUMALANGA - CAMPERDOWN.

INBOUND: FROM MPUMALANGA

ROUTE: P385, N3, P418, CHURCH STREET, VR PLANK SQUARE TO CAMPERDOWN TAXI RANK - ADJACENT TO CAMPERDOWN STATION (KPC 0021).

OUTBOUND: FROM CAMPERDOWN TAXI RANK – ADJACENT TO CAMPERDOWN STATION (KPC0021) ROUTE: VR PLANK SQUARE, SHEPSTONE, BISHOP, P418, N3, P385 TO MPUMALANGA.

12.2 22065K22065K00052050 - CHARTER SERVICE

FROM MPUMALANGA TAXI RANK TO POINT WITHIN THE PROVINCE OF KZN ONLY.NO PICKING UP OR SETTING DOWN OF PASSENGERS EN ROUTE

12.3 22065P22068T10052032 - MPUMALANGA - PIETERMARITZBURG (VIA CHURCH STREET).

INBOUND: FROM MPUMALANGA, P385, N3, N3/P338 (UMLAAS ROAD) INTERCHANGE, N3, MARKET ROAD INTERCHANGE, N3, BHAMBATHA (GREYTOWN), CHURCH, MASUKWANA (EAST), BOOM STREET TO BOOM / RETIEF TAXI TERMINAL (KPC0013).

OUTBOUND: FROM BOOM / TAXI TERMINAL (KPC0013), BOOM STREET, MASUKWANA STREET (EAST), ECHO ROAD, ORTHMANN, N3, N3/P338 (UMLAAS ROAD), INTERCHANGE, N3, P385.

ALTERNATIVE - INBOUND

(A) P385, N3, P418, CHURCH STREET, VR PLANK SQUARE (CAMPERDOWN TAXI RANK KPX0021, VR PLANK SQUARE, SHEPSTONE, BISHOP, P418, N3 / P338 (UMLAAS ROAD) INTERCHANGE, N3, MARKET ROAD INTERCHANGE, N3, BHAMBATHA (GREYTOWN), CHURCH STREET, MASUKWANA (EAST), BOOM.
(B) P385, N3, P418, CHURCH STREET, VR PLANK SQUARE (CAMPERDOWN TAXI RANK KPX 0021), VR PLANK SQUARE, SHEPSTONE, BISHOP, P418, N3 /

P338 (UMLAAS ROAD), INTERCHANGE, N3, MARKET ROAD INTERCHANGE, N3, ARMITAGE, CHATTERTON, BOSHOFF, BOOM STREET, RETIEF STREET, PIETERMARITZ STREET, PINE STREET, BOOM STREET.

ALTERNATIVE - OUTBOUND.

(A) BOOM STREET, MASUKWANA (EAST), ECHO, ORTHMANN, N3, N3 / P338 (UMLAAS ROAD) INTERCHANGE, P418, CHURCH STREET, VR PLANK SQUARE, SHEPSTONE, BISHOP, P418, N3, P385.

RESTRICTIONS:

ALONG MARKET ROAD, OFF-RAMP TO MARKET ROAD, ON-RAMP, ONLY OFFLOADING OF PASSENGERS IS PERMITTED. THE LOADING OF PASSENGERS ALONG THIS SECTION OF THE ROUTE IS NOT PERMITTED.



LGKZNG34-2019-NOV

REGION: ALL

1) Application Number: APP0118841

Applicant: CB SITHOLE ID NO. 7707135826082 3)

Association: MPUMALANGA AND DISTRICT TAXI ASSOCIATION

Existing Licence Holder: VT NKABINDE 5)

ID NO. 5311035540083

Gazette Number: LGKZNG34-2019-NOV 2)

Applicant Address: 4) C1081 DIMBA ROAD MPUMALANGA TOWNSHIP PMBURG 3201

Existing Licence Holder Address: P O BOX11701 6)

HAMMERSDALE KWAZUI U NATAI KWA-ZULU NATAL 3700

Type of application: DECEASED TRANSFER AND NEW OPERATING 7) LICENCE

Vehicle Type: MINIBUS TAXI

10) 1 X 9-16 (SEATED) + 0 (STANDING)

Operating Licence Number: LKNKZN0120697

Region: DURBAN WEST 11)

22065P22068T10052032 - MPUMALANGA - PIETERMARITZBURG (VIA CHURCH STREET). 12.1

INBOUND: FROM MPUMALANGA, P385, N3, N3/P338 (UMLAAS ROAD) INTERCHANGE, N3, MARKET ROAD INTERCHANGE, N3, BHAMBATHA (GREYTOWN) CHURCH, MASUKWANA (EAST), BOOM STREET TO BOOM / RETIEF TAXI TERMINAL (KPC0013).

8)

OUTBOUND: FROM BOOM / TAXI TERMINAL (KPC0013), BOOM STREET, MASUKWANA STREET (EAST), ECHO ROAD, ORTHMANN, N3, N3/P338 (UMLAAS ROAD), INTERCHANGE, N3, P385.

(A) P385, N3, P418, CHURCH STREET, VR PLANK SQUARE (CAMPERDOWN TAXI RANK KPX0021, VR PLANK SQUARE, SHEPSTONE, BISHOP, P418, N3 / P338 (UMLAAS ROAD) INTERCHANGE, N3, MARKET ROAD INTERCHANGE, N3, BHAMBATHA (GREYTOWN), CHURCH STREET, MASUKWANA (EAST),

(B) P385, N3, P418, CHURCH STREET, VR PLANK SQUARE (CAMPERDOWN TAXI RANK KPX 0021), VR PLANK SQUARE, SHEPSTONE, BISHOP, P418, N3 / P338 (UMLAAS ROAD), INTERCHANGE, N3, MARKET ROAD INTERCHANGE, N3, ARMITAGE, CHATTERTON, BOSHOFF, BOOM STREET, RETIEF STREET, PIETERMARITZ STREET, PINE STREET, BOOM STREET.

(A) BOOM STREET, MASUKWANA (EAST), ECHO. ORTHMANN, N3. N3 / P338 (UMLAAS ROAD) INTERCHANGE, P418, CHURCH STREET, VR PLANK SQUARE, SHEPSTONE, BISHOP, P418, N3, P385

ALONG MARKET ROAD, OFF-RAMP TO MARKET ROAD, ON-RAMP, ONLY OFFLOADING OF PASSENGERS IS PERMITTED. THE LOADING OF PASSENGERS ALONG THIS SECTION OF THE ROUTE IS NOT PERMITTED.

12.2 22065P22065F10052033 - MPUMALANGA - CAMPERDOWN

INBOUND: FROM MPUMALANGA.
ROUTE: P385, N3, P418, CHURCH STREET, VR PLANK SQUARE TO CAMPERDOWN TAXI RANK – ADJACENT TO CAMPERDOWN STATION (KPC 0021).

OUTBOUND: FROM CAMPERDOWN TAXI RANK – ADJACENT TO CAMPERDOWN STATION (KPC0021) ROUTE: VR PLANK SQUARE, SHEPSTONE, BISHOP, P418, N3, P385 TO MPUMALANGA.

12.3 22065P22065Q00052034 - MPUMALANGA TAXI RANK TO CATO RIDGE AND ABBATOIR

FROM MPUMALANGA TAXI RANK – MEYIWA MAIN ROAD, TURN LEFT 2011 STREET, TURN RIGHT 74095 STREET, TURN LEFT P385 BECOMING R103/P1-3, TURN LEFT P423 / EDDY HAGAN, DRIVE INTO CATO RIDGE ABBATTOIR TAXI RANK AND RETURN BACK ON THE SAME ROUTE.

12.4 22065P22065P00052035 - MPUMALANGA TAXI RANK TO UMLAAS ROAD.

INBOUND: FROM MPUMALANGA TAXI RANK, TURN RIGHT TO MEYIWA MAIN ROAD, TURN LEFT 2011 STREET, TURN RIGHT 74095 STREET, TURN LEFT P385, TURN LEFT R603.
ROUTE: GEORGEDALE, CATO RIDGE, CAMPERDOWN DESTINATION UMLAAS ROAD.

OUTBOUND: FROM UMLAAS ROAD, R603, N3, MPUMALANGA / INCHANGA / CATO RIDGE OFF-RAMP – JOIN R103, TURN RIGHT GEORGEDALE ROAD,

ROUTE: CAMPERDOWN, CATO RIDGE, GEORGEDALE DESTINATION MPUMALANGA TOWNSHIP (ALL SECTIONS INCLUDING EMALANGENI).

12.5 22065P2202EN10052039 - MPUMALANGA TAXI RANK TO ESTCOURT

INBOUND: FROM MPUMALANGA TAXI RANK, TURN RIGHT TO MEYIWA MAIN ROAD, GEORGEDALE ROAD, JOIN R103,N3, OFF RAMP ESTCOURT, HARDING STREET, ALEXANDRA STREET TO ESTCOURT TAXI RANK.

OUTBOUND: FROM ESTCOURT TAXI RANK – ALEXANDRA STREET – HARDING STREET TO R103, JOIN N3 DURBAN, MPUMALANGA, INCHANGA, CATO RIDGE, OFF RANK JOIN R103, TURN RIGHT GEORGEDALE ROAD – MEYIWA MAIN ROAD TO MPUMALANGA TOWNSHIP (ALL SECTIONS AND EMALANGENI)

12.6 22065P22019O10052040 - MPUMALANGA TAXI RANK TO MATATIELE.

INBOUND: FROM MPUMALANGA TAXI RANK, TURN RIGHT TO MEYIWA ROAD, TURN LEFT TO GEORGEDALE ROAD, JOIN R103, N3 TO PIETERMARITZBURG, AND TURN OFF TO R56 UMLAAS ROAD. ROUTE: RICHMOND, IXOPO, UMZIMKHULU, KOSTAD TO OFFLOAD MATATIELE, MARKET STREET, STATION ROAD, INTO MATATIELE TAXI RANK.

OUTBOUND: FROM MATATIELE TAXI RANK, STATION ROAD, MARKET ROAD, 56 TO UMLAAS ROAD ROUTE: UMLAAS ROAD, CAMPERDOWN, CATO RIDGE GEORGEDALE TO MPUMALANGA TOWNSHIP AND EMALANGENI.

22065P22065P00052043 - MPUMALANGA TO HAMMERSDALE 12.7

> FROM (ORIGIN): MPUMALANGA TAXI RANK ON MEYIWA MAIN ROAD, TURN LEFT 2011 STREET, TURN RIGHT 74095 STREET, TURN RIGHT P385, RIGHT TURN KELY ROAD, TURN LEFT ANDERSON ROAD ELANGENI INDUSTRIES AND RETURN BACK ON THE SAME ROUTE TO ALL UNITS WITHIN MPUMALANGA (INCLUDING EMALANGENI)



LGKZNG34-2019-NOV

REGION: ALL

12.8 22065P2206RK00052046 - MPUMALANGA TAXI RANK TO PINETOWN.

8. FROM MPUMALANGA TAXI RANK ON MEYIWA MAIN ROAD, TURN LEFT 2011 STREET, TURN RIGHT 74095 STREET, TURN RIGHT P385, TURN RIGHT N3, LEFT M13, PASS EVERTON, MAYTIME STORES, KLOOF, LEFT TURN OLD MAIN ROAD, RIGHT ANDERSON ROAD, LEFT TURN STANFIELD LANE, RIGHT INTO HILL STREET BUS RANK AND RETURN BACK ON THE SAME ROUTE TO ALL UNITS WITHIN MPUMALANGA.

12.9 22065K2206R400052047 - MPUMALANGA TO WESTMEAD

FROM MPUMALANGA TAXI RANK ON MEYIWA MAIN ROAD, TURN LEFT 2011 STREET, TURN RIGHT 74095 STREET, TURN RIGHT P385, TURN RIGHT N3, PASS MARIANHILL TOLL PLAZA, LEFT RICHMOND ROAD, LEFT WESTMEAD ROAD, LEFT ALEXANDER ROAD, RIGHT TRAFFORD ROAD, LEFT RICHMOND ROAD, LEFT SWANFIELD ROAD, LEFT INTO TAXI HOLDING ON COMMERCIAL ROAD AND RETURN BACK ON THE SAME ROUTE TO ALL UNITS WITHIN MPUMALANGA

12.10 22065K2206LS00052048 - MPUMALANGA TAXI RANK TO DURBAN.

FROM MPUMALANGA TAXI RANK ON MEYIWA MAIN ROAD, TURN LEFT 2011 STREET, TURN RIGHT 74095 STREET, TURN RIGHT P385, TURN RIGHT N3, PASS MARRIANHILL TOLL PLAZA, OR N3, LEFT M13, LEFT OLD MAIN ROAD PINETOWN, RIGHT STAPLETON ROAD, LEFT M13, LEFT N3, TURN LEFT INTO BEREA ROAD NORTH, RIGHT INTO BEREA ROAD, INTO WEST STREET, LEFT TURN RUSSELL STREET AND RANK AT THE INTERSECTION OF RUSSELL STREET AND PINE STREET.

ALTERNATIVE ROUTE

FROM BEREA ROAD NORTH, INTO OLD DUTCH ROAD, INTO ALICE STREET, TURN RIGHT INTO GREY STREET, BECOMING BROAD STREET, RIGHT TURN SMITH STREET, RIGHT TURN RUSSELL STREET AND PROCEED TO RANK AS ABOVE, RETURN TRIP- FROM RANK AT THE INTERSECTION OF PINE STREET, LEFT TURN INTO N3, FROM THE N3 DRIVE BACKWARDS ON THE SAME ROUTE AS THE FORWARD TRIP.



REGION: ALL

1)	Application Number: APP0118843	2)	Gazette Number: LGKZNG34-2019-NOV	
3)	Applicant: AS MBOTHO ID NO. 8410210460088 Association: IZINGOLWENI TAXI OWNERS ASSOCIATION	4)	Applicant Address: P. O BOX 215 IZINGOLWENI 4260	
5)	Existing Licence Holder: NOT APPLICABLE ID NO. NOT APPLICABLE	6)	Existing Licence Holder Address: NOT APPLICABLE	
7)	Type of application: NEW OPERATING LICENCE	8)	Operating Licence Number: NOTAVAILABLE	
9)	Vehicle Type: MINIBUS	10)	1 X 15 (SEATED) + 0 (STANDING)	
11)	Region: UGU-OGWINI			
12.1	21008S21004R10050684 - IZINGOLWENI TO DURBAN			
	FROM APPROVED TAXI RANK IN IZINGOLWENI, TURN LEFT INTO N2-22, AI RANK. OFFLOAD, LOAD AND RETURN ALONG THE FORWARD ROUTE IN R		LEFT INTO M4. PROCEED ALONG M4 TO DURBAN APPROVED TAXI	
12.2	21008S21008S00050687 - IZINGOLWENI TO EDEN STORE			
	FROM IZINGOLWENI TAXI RANK TAKE P284 TO EDEN STORE APPROVED REVERSE.	TAXI RANI	C. OFFLOAD, LOAD AND RETURN ALONG THE FORWARD ROUTE IN	
12.3	21008S21008S00050709 - IZINGOLWENI RURAL TO HARDING			
	FROM IZINGOLWENI TAXI RANK TURN LEFT TO N2-22.PROCEED ALONG N FORWARD ROUTE IN REVERSE.	12-22 INTC	HARDING TAXI RANK OFFLOAD, LOAD AND RETURN ALONG THE	
12.4	21008S21008S00050719 - IZINGOLWENI TO MARGATE			
	FROM IZINGOLWENI TAXI RANK TAKE P284 AND TURN LEFT TO P732 AND ROUTE.	STRAIGH	IT TO MARGATE TAXI RANK AND RETURN ALONG THE SAME	
12.5	21008S21008S00050732 - FROM IZINGOLWENI TAXI RANK TAKE P284, TURN LEFT TO P57 ROAD AND INTO BIZANA TAXI RANK. OFFLOAD, LOAD AND RETURN ALONG THE FORWARD ROUTE IN REVERSE.			
12.6	21008S21008S00050736 - IZINGOLWENI TO ORIBI FLATS			
	FROM IZINGOLWENI TAXI RANK TURN TO N2-22 ORIBI FLATS AND RETUR	N ALONG	THE SAME ROUTE.	
12.7	21008S21008S00050769 - IZINGOLWENI TO THONJENI / MAHLABATHINI.			
	FROM IZINGOLWENI TAXI RANK, TURN LEFT TO N2-22, TURN RIGHT TO DE	860 TO TH	ONJENI / MAHLABATHINI AND RETURN ALONG THE SAME ROUTE.	
12.8	21008S21008S00050773 - IZINGOLWENI TO THUNGWA TAXI RANK.			
	FROM IZINGOLWENI TAXI RANK TURN LEFT TO N2-22, TURN RIGHT TO D1 FORWARD ROUTE IN REVERSE.	084 TO TI	HUNGWA TAXI RANK. OFFLOAD, LOAD AND RETURN ALONG THE	
12.9	21008S2100HE10050765 - IZINGOLWENI TO PORT SHEPSTONE TAXI RANK			
	FROM IZINGOLWENI TAXI RANK TAKE P284, THEN TURN LEFT TO N2-22 S THE SAME ROUTE.	TRAIGHT	THROUGH TO PORT SHEPSTONE TAXI RANK AND RETURN ALONG	
12.10	22064C2206LS10050681 - IZINGOLWENI TO CHIBINI			
	FROM APPROVED TAXI RANK IN IZINGOLWENI TURN RIGHT INTO P284,IN RETURN ALONG THE FORWARD ROUTE IN REVERSE.	TO N2,TUI	RN LEFT INTO P58, TO CHIBINI TAXI RANK. OFF LOAD, LOAD AND	
12.11	2209WC2209WC00050609 - IZINGOLWENI TO GCILIMA BAMBULA			

FROM APPROVED TAXI RANK IN IZINGOLWENI, INTO P284. PROCEED ALONG P284 INTO APPROVED TAXI RANK BAMBULA TAXI RANK, TURN LEFT TO P732 ROAD TO GCILIMA TAXI RANK, OFFLOAD, LOAD AND RETURN ALONG THE FORWARD ROUTE IN REVERSE.



Application Number: APP0118844

GAZETTE

REGION: ALL

LGKZNG34-2019-NOV

1)	Application Number. AFF0110044
3)	Applicant: JS MKHIZE ID NO. 7312125379083 Association: MGUGU TAXI OWNERS ASSOCIATION
5)	Existing Licence Holder: NOT APPLICABLE ID NO. NOT APPLICABLE

- 2) Gazette Number: LGKZNG34-2019-NOV
- Applicant Address: 4) 40195 KWANOFISANQUTSHINI AREA ADAMS MISSION AMANZIMTOTI 4126
- Existing Licence Holder Address: NOT APPLICABLE 6)
- 7) Type of application: NEW OPERATING LICENCE
- Vehicle Type: MINIBUS 9)
- Region: NINGIZMU 1

- Operating Licence Number: NOTAVAILABLE
- 1 X 15 (SEATED) + 0 (STANDING) 10)

- 11)
- 12.1 2209WC2206K900119305 - ISIPINGO TO UMBUMBULU

ISIPINGO TAXI RANK NEAR TAKE PICK N PAY SUPERMARKET PICK UP PASSENGERS , PROCEED WITH ISIPINGO OLD MAIN ROAD NO LOADING AND NO OFF ? LOADING, RIGHT INTO M35 PROCEEDING TO FOLWENI VIA MALUKAZI NO LOADING AND NO OFF ? LOADING, RIGHT JOIN R603 HIGHWAY PROCEEDING TO UMBUMBULU NO LOADING AND OFF ? LOADING , LEFT INTO P740 RIGHT D985 AND THEN START OFF LOADING OR LOADING.

8)

12.2 2209WC2209WC00119306 - MGUGU - ISIPINGO.

BEFORE NUNGWANE BRIDGE OFF RAMP TO D989 AND D985 PROCEED STILL OFF LOADING AND LOADING, AFTER NUNGWANE BRIDGE OFF RAMP TO D983 STILL OFF LOADING OR LOADING OR LOADING, ODIDINI LEFT TO MPULO FOLLOWING D984 AND RIGHT TO ESIWEBENI OR PROCEEDING WITH D985 STILL OFF LOADING OR LOADING, D989 AND D994 IS AN ALTERNATIVE TO D985 STILL OFF LOADING OR LOADING D983 AND D994 IS AN ALTERNATIVE ROUTE TO D985 STILL OFF LOADING OR LOADING OR LOADING, ODINIDIN OFF RAMP TO HWAYI STILL OFF LOADING P1070 PROCEEDING TO KWA- NAGALELA THEN TO ILLOVU RIVER STILL OFF LOADING, D985 AT KWA MGUGU RANK, FROM MGUGU, NGOLOSHINI , MPULO, HWAI , LOAD AND OFF LOADING ALL STOPS UNTIL THE END OFF RETURN ROUTE

P740, RIGHT ALONG R603, LEFT M35, LEFT OLD MAIN ROADF TO ISIPINGO ONLY OFF LOADING NO LOADING.



LGKZNG34-2019-NOV REGION: ALL

1)	Application Number: APP0118847	2)	Gazette Number: LGKZNG34-2019-NOV	
,	Applicant: BB MEMELA	4)	Applicant Address:	
	ID NO. 5412125969081	4)	PO BOX 42787	
	Association: BEKEZELA TAXI OWNERS ASSOCIATION		PORT SHEPSTONE	
			KWAZULU-NATAL	
			4240	
	Existing Licence Holder: NOT APPLICABLE	6)	Existing Licence Holder Address:	
	ID NO. NOT APPLICABLE		NOT APPLICABLE	
,	Type of application: NEW OPERATING LICENCE	8)	Operating Licence Number: NOTAVAILABLE	
	Vehicle Type: MINIBUS	10)	1 X 15 (SEATED) + 0 (STANDING)	
	Region: UGU-OGWINI			
12.1	22067A22067A00052413 - ST FAITHS TO PORT SHEPSTONE			
	FROM APPROVED TAXI RANK IN ST FAITHS TURN INTO P68/1 AND INTO P6 PORT SHEPSTONE. OFFLOAD, LOAD AND RETURN ALONG THE FORWARD			
12.2	22067A22067A00052414 - ENQANQALA TO PORT SHEPSTONE			
	FROM APPROVED TAXI RANK IN ENQANQALA TURN INTO D921, PROCEED ALONG P68/1, INTO P68/2. PROCEED ALONG P68/2, INTO P3-1 INTO APPROVALONG THE FORWARD ROUTE IN REVERSE.	ALONG D VED TAXI	921 AND AT THE T-JUNCTION, TURN RIGHT INTO P68/1. PROCEED RANK IN PORT SHEPSTONE. OFFLOAD, LOAD AND RETURN	
12.3	22067A22067A00052415 - EMVUZANA TO PORT SHEPSTONE			
	FROM APPROVED TAXI RANK IN EMVUZANA INTO A2366 AT THE T-JUNCTIC INTO P68/2. PROCEED ALONG INTO P68/2, INTO P3-1, INTO AN APPROVED THE FORWARD ROUTE IN REVERSE.			
12.4	22067A22067A00052417 - EMVUZANA TO PORT SHEPSTONE			
	FROM APPROVED TAXI RANK IN EMVUZANA INTO A2366 AT THE T-JUNCTIC INTO P68/2, PROCEED ALONG INTO P68/2, INTO P3-1, INTO AN APPROVED THE FORWARD ROUTE IN REVERSE.			
12.5	22067A22067A00052418 - NYAMANDE TO PORT SHEPSTONE			
	FROM APPROVED TAXI RANK IN NYAMANDE INTO D859, AT THE T-JUNCTIC JUNCTION TURN RIGHT INTO P68/2, PROCEED ALONG P68/2, INTO P3-1 INT RETURN ALONG FORWARD ROUTE IN REVERSE.			
12.6	22067A22067A00052419 - ST. FAITHS MISSION TO PORT SHEPSTONE			
	FROM APPROVED TAXI RANK IN ST. FAITHS MISSION TURN RIGHT INTO DO INTO APPROVED TAXI RANK IN PORT SHEPSTONE. OFFLOAD, LOAD AND F			
12.7	22067A22067A00052420 - MAHLOMENYAMA TO PORT SHEPSTONE	TE I UNIN /	ALONG THE FORWARD ROUTE IN REVERSE.	
		INITO DO	A INTO ADDROVED TAXI DANKIN DODT OUEDOTONE, OFFI OAD	
	FROM APPROVED TAXI RANK IN MAHLOMENYAMA INTO A2384 INTO, P68/2, LOAD AND RETURN ALONG THE FORWARD ROUTE IN REVERSE.	, INTO P3	1, INTO APPROVED TAXI HANK IN PORT SHEPSTONE. OFFLOAD,	
12.8	22067A22067A00052421 - NQCAZOLO TO PORT SHEPSTONE			
	APPROVED TAXI RANK IN NOCAZOLO PROCEED ALONG D933 ROAD A2338 ALONG P68/1 INTO P68/2, INTO P3-1, INTO APPROVED TAXI RANK TAXI RAN ROUTE IN REVERSE.			
12.9	22067A22067A00052422 - EMABHELENI TO PORT SHEPSTONE			
	FROM APPROVED TAX RANK IN EMABHELENI PROCEED ALONG D923, INTO P68/2, INTO P3-1, INTO APPROVED TAXI RANK IN PORT SHEPSTONE. OFFL			
12.10	22067A22067A00052423 - MAWULENI TO PORT SHEPSTONE			
	FROM MAWULENI TO PORT SHEPSTONE: FROM APPROVED TAXI RANK IN MAWULENI, INTO D859. PROCEED ALONG D859 AND PASS DWESHULU, AT THE T-JUNCTION, TURN RIGHT INTO P68/1, INTO P68/2. PROCEED ALONG P68/2 INTO P3-1, INTO APPROVED TAXI RANK IN PORT SHEPSTONE. OFFLOAD, LOAD AND RETURN ALONG FORWARD ROUTE IN REVERSE.			
12.11	22068T22068T00052141 - FROM MOPHELA ESTON TAXI RANK TO POINT WITHIN THE PROVINCE OF KZN ONLY. NO PICKING UP OR SETTING DOWN OF PASSENGERS EN ROUTE			
12.12	2206F12206LS10119263 - GUBHUZA TO DURBAN.			
	FROM GUBHUZA ON ROAD D1054 TO ITS JUNCTION WITH D924 BECOMING D923 TO ITS JUNCTION WITH P68/1 BECOMING P68/2 TO ITS JUNCTION WITH N2 (TOLL ROAD) ALONG THE N2 LEFT M4 (CHIEF ALBERT LUTHULI FREEWAY) LEFT TO MOORE ROAD OFF RAMP, ALONG MOORE ROAD RIGHT INTO WARWICK AVENUE, LEFT INTO ETNA LANE AND PROCEED TO THE RANK IN ETNA LANE AND RETURN.			
	RESTRICTION: RESTRICTED FROM PICKINGUP ON THE INRWARD JOURNE' DURBAN AND RESTRICTEDE FROM SETTING DOWN ON THE OUTWARD JO INTERSECTION.			
12.13	2206LS22067A10052412 - ST WILLIAMS TO PORT SHEPSTONE			
	FROM APPROVED TAXI RANK IN ST WILLIAM TURN INTO D924, AND PROCE INTO P68/2, INTO P3-1, INTO APPROVED TAXI RANK IN PORT SHEPSTONE.			



LGKZNG34-2019-NOV

REGION: ALL

1) Application Number: APP0118850

Applicant: TG NDIMANDE 3) ID NO. 7303195324083

Association: MALUKAZI TAXI ASSOCIATION

Existing Licence Holder: NOT APPLICABLE 5) **ID NO.** NOT APPLICABLE

Type of application: NEW OPERATING LICENCE 7)

Vehicle Type: MINIBUS 9) Region: NINGIZMU 2

11)

Gazette Number: LGKZNG34-2019-NOV 2)

Applicant Address: 4) Y 1748 UMLAZI P O UMLZI T/SHIP DURBAN KWA-ZULU NATAL 4031

Existing Licence Holder Address: NOT APPLICABLE 6)

Operating Licence Number: NOTAVAILABLE 8)

1 X 15 (SEATED) + 0 (STANDING) 10)

12.1

2206QE21004R00049626 - PHILANI VALLEY TO DURBAN
FROM PHILANI VALLEY TO M35 TURN RIGHT INTO JEFFELS ROAD, CONTINUE TO WILCOX ROAD, TURN RIGHT INTO PROSPECTON ROAD, CONTINUE
WITH PROSPECTON ROAD AND TURN RIGHT INTO N2, AND PROCEED LEFT INTO M4 (INKOSI ALBERT LUTHULI), TURN RIGHT INTO WEST STREET,
LEFT INTO FIELD STREET, INTO QUEEN STREET AND PROCEED TO RANK 104. FROM QUEEN STREET TAXI RANK, RIGHT INTO ALBERT STREET,
INTO LEOPOLD STREET, LEFT INTO MARKET ROAD, DIRECT INTO THE M4 AND RETURN TO PHILANI VALLEY ALONG THE REMAINDER OF THE FORWARD ROUTE IN REVERSE.

2206QE2209WC00049624 - FROM THE TAXI RANK, CORNER OF LOTUS AND POSTUM ROADS, ALONG POSTUM ROAD, PICKING UP AT THE TAXI STOPS NEAR THE INTERSECTION WITH ROADS, 6,5,4,3 AND 2 AND PROCEED ALONG POSTUM ROAD, RIGHT INTO M35 LEFT INTO OLD MAIN ROAD, LEFT INTO ALEXANDRA AVENUE, LEFT INTO RANK C NEAR REDBRO CENTRE, DROP OFF AND PICK UP PASSENGERS AND RETURN TO MALUKAZI TAXI RANK ALONG THE SAME ROUTE IN REVERSE. 12.2

12.3

2209WC2209WC00039625 - ISIPINGO TO ISIPINGO
FROM THE TAXI RANK ON ROAD 2456, NEAR EZIMBOKODWENI RIVER, ALONG ROADS 2456, LEFT INTO ROAD 2462, PICKING UP AT DESIGNATED TAXI
STOPS, PROCEED ALONG 2456, PASSING ROADS 2464, 2462, EMAFEYZINI PRIMARY SCHOOL, 2456 AND 2403. TURN RIGHT INTO ROAD 2403 AND
PROCEED TO PICK NEAR ROAD 2403, TURN LEFT INTO ROAD 2455, RIGHT INTO 2472 AND PROCEED PASSING ROADS 2403 INTO 2472 INTO 2474
PASSING 2475 AND CONTINUE ALONG 2474 TO SOUTH SPINAL ROAD. TURN RIGHT INTO SOUTH SPINAL ROAD, LEFT INTO MR 80, PICKING UP NEAR
ROAD 2448 AND M35. TURN LEFT INTO M35 AND PICK UP AT TAXI STOP ON M 35 AND PROCEED PASSING POAD 2103 (NEAR SHELL
GARAGE) AND PROCEED PASSING ROAD 108042, PASSING THE POWER STATION, LEFT AT THE FIRST ROBOT INTO OLD MAIN ROAD (ISIPINGO), LEFT
AT SECOND ROBOT INTO ALEXANDRA AVENUE AND PROCEED ALONG ALEXANDRA AVENUE TO RANK C IN ISIPINGO (NEAR REDBRO CENTRE). AND RETURN ALONG THE SAME ROUTE IN REVERSE.



LGKZNG34-2019-NOV

REGION: ALL

Gazette Number: LGKZNG34-2019-NOV

Operating Licence Number: NOTAVAILABLE

Existing Licence Holder Address:

1 X 14 (SEATED) + 0 (STANDING)

Applicant Address:

P O BOX 494 KWANGWANASE

NOT APPLICABLE

1) Application Number: APP0118852

Applicant: EB MATHENJWA 3)

ID NO. 6605125347088
Association: KWANGWANASE TAXI ASSOCIATION

Existing Licence Holder: NOT APPLICABLE 5)

ID NO. NOT APPLICABLE

7)

Vehicle Type: MINIBUS 9)

Region: UMKHANYAKUDE 11)

Type of application: NEW OPERATING LICENCE

12.1 22079A1205GJ10052209 - KWANGWANASE TO JOHANNESBURG

FROM KWANGWANASE WE TAKE R22/5 WEST ROAD PASS PHELINDABA CYCLE, PROCEED STRAIGHT TO R522/5 PASS SKHEMELELE TO MAKWAKWA BOOM GATE STRAIGHT TO BHAMBANANA TO JOZINI DAM, PROCEED STRAIGHT TO NKONKONI AND RIGHT TO ½, NORTH PASS PHONGOLA PASS TSHEJUBA HOSPITAL, PASS ERMELO WE PROCEED TO R17 BETHAL PASS TRICHARD VIA KING ROSE LESLEY, PASS SPRINGS, PASS BENONI VIA GERMISTON WE TAKE COMMERCIAL STREET STRAIGHT, TURN TO WALMARUS STREET, TURN TO WANDERES STREET TO THE PARK CITY TAXI RANK NO.1 AND RETURN USING THE SAME ROUTE.

2)

4)

6)

8)

10)

12.2 22079A21004R10052191 - KWANGWANASE TO DURBAN

> FROM KWANGWANASE WE TAKE R22/5 WEST ROAD, STRAIGHT TO PHELINDABA CYCLE, TURN LEFT TO R22, PASS NGUTSHANE, PASS MSELENI, MBAZWANA, PASS LOWER MKUZE, MDUKU, PASS HLUHLUWE, STRAIGHT TO WEST ROAD, TURN LEFT TO M2, SOUTH PASS MFEKAYI, MTUBATUBA, PASS MBONAMBI, TO MANDENI AND ONLY DROP PASSENGERS, PASS STANGER TAXI RANK, EMPANGENI, MAHARINI, GINGINDLOVU, STANGER ROAD TO DURBAN, MHLANGA TO THE ROBOD NEAR CASINO, WE TAKE ARGUI STREET, WE PASS TRAIN BRIDGE, TURN LEFT R102, MNGENI ROAD, PASS DURBAN STATION TO THE YMCA TAXI AND RETURN USING THE SAME ROUTE.

22079A22077Z10052193 - KWANGWANASE TO MKUZE 12.3

FROM KWANGWANASE TAXI RANK WE TAKE R22/5 WEST ROAD, STRAIGHT TO PHELINDABA CYCLE, TAKE R522/5 WEST, PASS SCABAZINI, PASS SKHEMELELE, PASS MAKWAKWA, PASS BHAMBANANA, TURN INTO R22/51 PASS JOZINI, NKONKONI, TURN LEFT INTO N2 SOUTH, DRIVE 12KM, TURN LEFT INTO MKUZE TAXI RANK AND RETURN ON THE SAME ROUTE.

22079A22079A00052194 - KWANGWANASE TO INGWAVUMA 12.4

FROM KWANGWANASE TAXI RANK WE TAKE R22/5 WEST ROAD, PASS PHELINDABA CYCLE, WE TAKE R522/5 STRAIGHT TO SCABAZINI, PASS SKHEMELELE PASS MAKWAKWA, BHAMBANANA AND PROCEED STRAIGHT INGWAVUMA ROPAD, PASS NTABEYENGWE TO INGWAVUMA TAXI RANK AND RETURN TO THE SAME ROUTE.

12.5 22079A22079A00052195 - KWANGWANASE TO SKHEMELELE

FROM KWANGWANASE TAXI RANK WE TAKE R22/5 WEST ROAD, PASS ZANGOMENI, PASS NONDWAYIZA, PASS PHELINDABA CYCLE, PROCEED STRAIGHT TO R522/5, PASS SCABAZINI, PASS MTIKINI AND SKHEMELELE AND RETURN TO THE SAME ROUTE

22079A22079A00052196 - KWANGWANASE TO EPHONDWENI 12.6

FROM KWANGWANASE TAXI RANK WE TAKE R22/5 WEST ROAD, PASS PHELINDABA CYCLE, PROCEED STRAIGHT TO R522/5, PASS SCABAZINI, SHANGWANA, MTIKINI, SKHEMELELE, TURN TO D1894, PASS NDABA CLINIC, OPHONDWENI MARKET, DIRECT AND RETURN USING THE SAME ROUTE

12.7 22079A22079A00052197 - KWANGWANASE TO MBAZWANA

FROM KWANGWANASE TAXI RANK WE TAKE R22/5 WEST ROAD, VIA PHELINDABA CYCLE, RETURN LEFT TO R22/0, PASS NSALAMANGA HIGH SCHOOL VIA GENERAL OR EGAGASINI, NGUTSHANA PASS MLAMULA, MSELENI HOSPITAL, MBAZWANA TAXI RANK, DIRECT AND RETURN ON THE SAME ROUTE

12.8 22079A22079A00052198 - KWANGWANASE TO MANZENGWENYA

> FROM KWANGWANASE TAXI RANK WE TAKE R22/5 WEST ROAD, PASS ZANGOMENI, KWA-NONDWAYIZA, PASS PHELINDABA CYCLE, TURN LEFT TO R22/0, PASS KOFI PRIMARY, VILANCE NSALAMANGA HIGH SCHOOL, PASS EGAGASINI, NGUTSHANA, LEFT TO D1849 STRAIGHT TO D1849, PASS MAKATSINI, MAPHOYISENI, EMTHUZINI, PASS HLAHLAMBA STRAIGHT TO CHITHIMUZI AND MANZENGWENYA PRIMARY SCHOOL AND DIRECT AND RETURN USING THE SAME ROUTE

12.9 22079A22079A00052199 - KWANGWANASE TO EMFIHLWENI

FROM KWANGWANASE TAXI RANK WE TAKE R22/5 WEST ROAD, TURN RIGHT INTO D1881, PASS SHAYIANA HIGH SCHOOL, PASS ZAMALEKA TO MASINGA HOME STRAIGHT ROAD TO MFIHLWENI ROYAL AND RETURN TO THE SAME ROUTE

22079A22079A00052200 - KWANGWANASE TO KWAPHUZAMINI 12.10

FROM KWANGWANASE TAXI RANK WE TAKE R22/5 EASTERN / NORTH LALA LODGE, PASS STAR OF THE SEA HIGH SCHOOL NEAR BORDER RIGHT TO SOKA LEZANGOMA, TURN LEFT ROAD NO NUMBER TO KWAPHUZA BORDER, PASS NAZARETH CHURCH TEMPLE AND MTHWETHWA OLD SHOP, STRAIGHT KWAPHUZA MINI BORDER POST DIRECT AND RETURN ON THE SAME ROUTE

12.11 22079A2207XJ10052192 - KWANGWANASE TO EMPANGENI

> FROM KWANGWANASE WE TAKE R22/5 WEST ROAD, STRAIGHT TO EPHELINDABA CYCLE AND CONTINUE TO R522/5, PASS SKHEMELE AND CROSS PONGOLA RIVER, PASS MALWALWA BOOM GATE PASS BHAMBANANA AND TURN LEFT TO R522/1 TO JOZINI PASS NKOKONI, TURN LEFT TO N2 SOUTH, STRAIGHT N2, PASS MKUZE, PASS BABAYALAA HOTEL, PASS HLUHLUWE, PASS MTUBA, VIA MBONAMBI, PASS NSELENI STRAIGHT N2 Y-JUNCTION, TURN RIGHT TO R102, WE GO STRAIGHT TO THE SECOND ROBOT, TURN LEFT, TAKE RIGHT TO TANNER ROAD, TURN LEFT TO B-RANK AND RETURN TO SAME ROUTE



LGKZNG34-2019-NOV **REGION: ALL**

1) Application Number: APP0118866

Applicant: SL LANGA 3) ID NO. 7107195424086

Association: DURBAN LONG DISTANCE TAXI ASSOCIATION

Existing Licence Holder: NOT APPLICABLE 5)

ID NO. NOT APPLICABLE

Gazette Number: LGKZNG34-2019-NOV 2)

Applicant Address: 4) PO BOX104 WEENEN 3325

Existing Licence Holder Address: 6)

NOT APPLICABLE

Type of application: INCREASE IN CARRYING CAPACITY AND COV 7)

Vehicle Type: MINIBUS 9)

Region: DURBAN CENTRAL 11)

Operating Licence Number: LGKZN1303001461

10) 1 X 22 (SEATED) + 0 (STANDING)

12.1 21004R22071P10049740 - DURBAN TO GINGINDLOVU

FROM APPROVED TAXI RANK IN DURBAN TO APPROVED TAXI RANK IN GINGINDLOVU DIRECT AND RETURN

FORWARD TRIP ROUTE: FROM CRABBE STREET TAXI RANK, INTO OSBORNE STREET, INTO FIRST AVENUE / STAMFORDHILL ROAD INTO ARGYLE ROAD JOIN M4 PROCEED TO N2 AT BALLITO, PROCEED ALONG THE N2 TO R258, INTO AND ALONG R258, INTO AND ALONG ROAD R102 TO MAIN STREET, GINGINDLOVU, CONTINUE ALONG MAIN STREET TO GINGINDLOVU TAXI RANK AND RETURN.

8)

RETURN TRIP ROUTE: FROM GINGINDLOVU TAXI RANK INTO MAIN STREET, INTO AND ALONG R102, INTO AND ALONG R258, INTO N2, JOIN M4 AT BALLITO, PROCEED ALONG M4 TO DURBAN, RIGHT INTO ARGYLE ROAD, LEFT INTO UMGENI ROAD, RIGHT INTO LEOPOLD STREET, RIGHT INTO WARWICK AVENUE, RIGHT INTO ALICE STREET, LEFT INTO ALBERT STREET, INTO UMGENI ROAD TO CRABBE STREET TAXI RANK.

12.2

21004R2207FP10049745 - DURBAN TO BABANANGO FROM APPROVED TAXI RANK IN DURBAN TO APPROVED TAXI RANK IN BABANANGO DIRECT AND RETURN.

FROM CARTWRIGHT FLATS TAXI RANK INTO UMGENI ROAD TURN INTO ARGYLE ROAD AND JOIN M4 PROCEED TO N2 AT BALLITO, INTO AND ALONG THE N2 TO R66, INTO AND ALONG R66, LEFT INTO AND ALONG R68 TO TAXI RANK AT BABANANGO AND RETURN.

FROM BABANANGO TAXI RANK INTO AND ALONG R68, INTO AND ALONG R66, INTO N2, JOIN M4 AT BALLITO; PROCEED ALONG M4 TO DURBAN, RIGHT INTO ARGYLE ROAD, LEFT INTO UMGENI ROAD, RIGHT INTO LEOPOLD STREET, RIGHT INTO WARWICK AVENUE, RIGHT INTO ALICE STREET, LEFT INTO ALBERT STREET, TO CARTWRIGHT FLATS TAXI RANK.

12.3

21004R21004R00049746 - DURBAN TO MANGUZA FROM APPROVED TAXI RANKS IN DURBAN TO APPROVED TAXI RANKS IN MANGUZA DIRECT AND RETURN.

FROM CARTWRIGHT FLATS TAXI RANK INTO UMGENI ROAD TURN INTO ARGYLE ROAD AND JOIN M4 PROCEED TO N2 AT BALLITO, INTO AND ALONG N2, INTO AND ALONG R38, INTO AND ALONG R38 BY PASSING JOZINI INTO AND ALONG R22 TO KWANGWANASE, INTO MAIN ROAD KWANGWANASE TO KWANGWANSE TAXI RANK AND RETURN.

FROM KWANGWANASE TAXI RANK INTO MAIN ROAD, INTO AND ALONG R22, INTO AND ALONG R38 PASSING JOZINI, INTO AND ALONG N2, JOIN M4 AT BALLITO, PROCEED ALONG M4 TO DURBAN, RIGHT INTO ARGYLE STREET, LEFT INTO UMGENI ROAD, RIGHT INTO LEOPOLD STREET, RIGHT INTO WARWICK AVENUE, RIGHT INTO ALICE STREET, LEFT INTO ALBERT STREET, TO CARTWRIGHT FLATS TAXI RANK.

12.4 2206LS22071T10049748 - DURBAN TO ESHOWE

FROM APPROVED TAXI RANK IN DURBAN TO APPROVED TAXI RANK IN ESHOWE DIRECT AND RETURN.

FROM CRABBE STREET TAXI RANK, LEFT INTO OSBORNE STREET INTO FIRST AVENUE / STAMFORDHILL ROAD INTO ARGYLE ROAD JOIN M4 PROCEED TO N2 AT BALLITO, CONTINUE ALONG N2 TO R66, INTO AND ALONG R66, TO ESHOWE, INTO AND ALONG JOHN ROSS HIGHWAY, INTO OSBORNE ROAD TO ESHOWE TAXI RANK AND RETURN.

FROM ESHOWE TAXI RANK INTO OSBORNE ROAD, INTO AND ALONG JOHN ROSS HIGHWAY, INTO AND ALONG R66, INTO AND ALONG N2, JOIN M4 AT BALLITO, PROCEED ALONG M4 TO DURBAN, RIGHT INTO ARGYLE ROAD, LEFT INTO UMGENI ROAD, RIGHT INTO LEOPOLD STREET, RIGHT INTO WARWICK AVENUE, RIGHT INTO ALICE STREET, LEFT INTO ALBERT STREET, UMGENI ROAD TO CRABBE STREET TAXI RANK.

12.5 21004B2206LS00049749 - DURBAN TO MKUZE

FROM APPROVED TAXI RANK IN DURBAN TO APPROVED TAXI RANK IN MKUZE DIRECT AND RETURN.

FROM CARTWRIGHT FLATS TAXI RANK INTO UMGENI ROAD TURN INTO ARGYLE ROAD AND JOIN M4 PROCEED TO N2 AT BALLITO, INTO AND ALONG N2 RIGHT INTO MKUZE MAIN ROAD, INTO EAGLE AVENUE TO MKUZE TAXI RANK AND RETURN.

FROM MKUZE TAXI RANK INTO EAGLE AVENUE, INTO MAIN ROAD, INTO AND ALONG N2, JOIN M4 AT BALLITO, PROCEED ALONG M4 TO DURBAN, RIGHT INTO ARGYLE ROAD, LEFT INTO UMGENI ROAD, RIGHT INTO LEOPOLD STREET, RIGHT INTO WARWICK AVENUE, RIGHT INTO ALICE STREET, LEFT INTO ALBERT STREET TO CARTWRIGHT FLATS TAXI RANK.

12.6 21004B21004B00049751 - DURBAN TO PONGOLA

APPROVED TAXI RANKS IN DURBAN TO APPROVED TAXI RANKS IN PONGOLA DIRECT AND RETURN.

FROM CARTWRIGHT FLATS TAXI RANK, INTO UMGENI ROAD, INTO ARGYLE ROAD JOIN M4 PROCEED TO N2 AT BALLITO, INTO AND ALONG N2 TO

PONGOLA, TURNING INTO PONGOLA TAXI RANK AND RETURN.

FROM PONGOLA TAXI RANK, INTO AND ALONG N2, JOIN M4 AT BALLITO, PROCEED ALONG M4 TO DURBAN, RIGHT INTO ARGYLE ROAD, LEFT INTO UMGENI ROAD, RIGHT INTO LEOPOLD STREET, RIGHT INTO WARWICK AVENUE, RIGHT INTO ALICE STREET LEFT INTO ALBERT STREET, INTO CARTWRIGHT FLATS TAXI RANK.



REGION: ALL

12.7

21004R21007X10049753 - DURBAN TO HLABISA FROM CRABBE STREET TAXI RANK LEFT INTO OSBORNE STREET, INTO FIRST AVENUE / STAMFORDHILL ROAD INTO ARGYLE ROAD JOIN M4 PROCEED TO N2 AT BALLITO, INTO AND ALONG N2 TO R618 AT MTUBATUBA, INTO AND ALONG R618 TO TAXI RANK AT HLABISA AND RETURN.

FROM HLABISA TAXI RANK INTO AND ALONG R618, INTO AND ALONG N2, JOIN M4 AT BALLITO, PROCEED ALONG M4 TO DURBAN, RIGHT INTO ARGYLE ROAD, LEFT INTO UMGENI ROAD, RIGHT INTO LEOPOLD STREET, RIGHT INTO WARWICK AVENUE, RIGHT INTO ALICE STREET, LEFT INTO ALBERT STREET, UMGENI ROAD TO CRABBE STREET TAXI RANK.

12.8

2206LS2206YW10049731 - DURBAN TO MAHLABATHINI
FROM CRABBE STREET TAXI RANK, INTO OSBORNE STREET, INTO FIRST AVENUE / STAMFORDHILL ROAD INTO ARGYLE ROAD AND JOIN M4
PROCEED TO N2 AT BALLITO, INTO AND ALONG N2 TO R66, INTO AND ALONG R66 BY PASSING ESHOWE, INTO AND ALONG R34, RIGHT INTO AND
ALONG R66 TO ULUNDI, INTO PRINCESS MAGOGO STREET TO ULUNDI TAXI RANK AND RETURN.

FROM ULUNDI TAXI RANK INTO PRINCESS MGOGO STREET, INTO AND ALONG R66, INTO AND ALONG R34, INTO AND ALONG R66 BY PASSING ESHOWE, INTO AND ALONG N2, JOIN M4 AT BALLITO, PROCEED ALONG M4 TO DURBAN, RIGHT INTO ARGYLE ROAD, LEFT INTO UMGENI ROAD, RIGHT INTO LEOPOLD STREET, RIGHT INTO WARWICK AVENUE, RIGHT INTO ALICE STREET, LEFT INTO ALBERT STREET, INTO UMGENI ROAD TO CRABBE STREET TAXI RANK.

12.9 21004B21004B00049732 - DUBBAN TO KRANSKOP

PROM CARTWRIGHT FLATS TAXI RANK, INTO UMGENI ROAD TURN INTO ARGYLE ROAD AND JOIN M4 PROCEED TO N2 AT BALLITO, PROCEED ALONG N2 INTO AND ALONG R74 BY PASSING STANGER TO KRANSKOP, RIGHT INTO MAIN ROAD KRANSKOP TO KRANSKOP TAXI RANK AND RETURN.

FROM KRANSKOP TAXI RANK, INTO MAIN ROAD, INTO AND ALONG R74 BY PASSING STANGER, INTO AND ALONG N2, JOIN M4 AT BALLITO, PROCEED ALONG M4 TO DURBAN, RIGHT INTO ARGYLE ROAD, LEFT INTO UMGENI ROAD, RIGHT INTO LEOPOLD STREET, RIGHT INTO WARWICK AVENUE, RIGHT INTO ALICE STREET, LEFT INTO ALBERT STREET TO CARTWRIGHT FLATS TAXI RANK.

12.10 21004R2207BP10049733 - DURBAN TO DUNDEE

> FROM CRABBE STREET TAXI RANK, INTO OSBORNE STREET, INTO FIRST AVENUE JOIN EPSOME ROAD, UMGENI ROAD INTO LEOPOLD STREET JOIN N3 AND PROCEED ALONG N3 TO R103 AT COLENSO, ALONG R103, JOIN N11 PROCEED TO R692 TO DUNDEE INTO AND ALONG R68, INTO DUNDEE AND TURN TO VICTORIA STREET TAXI BANK IN DUNDEE AND RETURN.

FROM VICTORIA STREET TAXI RANK INTO AND ALONG R68, INTO AND ALONG R692, INTO AND ALONG N11, INTO AND ALONG R103, JOIN N3 AT COLENSO, INTO AND ALONG N3 TO DURBAN, OLD DUTCH ROAD, ALICE STREET, LEFT INTO ALBERT STREET, UMGENI ROAD TO CRABBE STREET TAXI RANK

12.11 21004R2207W310049734 - DURBAN TO RICHARDS BAY

FROM CRABBE STREET TAXI RANK, INTO OSBORNE STREET, INTO FIRST AVENUE / STAMFORDHILL ROAD INTO ARGYLE ROAD JOIN M4 PROCEED TO N2 AT BALLITO, INTO AND ALONG N2 TO R34, INTO AND ALONG R34 (JOHN ROSS HIGHWAY), INTO AND ALONG BULLION ROAD, INTO KRUGER RAND ROAD TO RICHARDSBAY TAXI RANK AND RETURN.

FROM RICHARDSBAY TAXI RANK, INTO KRUGER RAND ROAD, INTO AND ALONG BULLION ROAD, ALONG ®4 (JOHN ROSS HIGHWAY), INTO AND ALONG N2, JOIN M4 AT BALLITO, PROCEED ALONG M4 TO DURBAN, RIGHT INTO ARGYLE ROAD, LEFT INTO UMGENI ROAD, RIGHT INTO LEOPOLD STREET, RIGHT INTO WARWICK AVENUE, RIGHT INTO ALICE STREET, LEFT INTO ALBERT STREET, INTO UMGENI ROAD INTO CRABBE STREET TAXI RANK.

12.12 21004R2207TM10049736 - DURBAN TO HLUHLUWE

FROM CRABBE STREET TAXI RANK, INTO OSBORNE STREET, INTO FIRST AVENUE / STAMFORDHILL ROAD INTO ARGYLE ROAD JOIN M4 PROCEED TO N2 AT BALLITO, INTO AND ALONG N2 TO R22 AT HLUHLUWE INTO MAIN ROAD HLULUWE, INTO HLULUWE TAXI RANK AND RETURN.

FROM HLULUWE TAXI RANK, INTO MAIN ROAD, INTO AND ALONG R22, INTO AND ALONG N2, JOIN M4 AT BALLITO; PROCEED ALONG M4 TO DURBAN, RIGHT INTO ARGYLE ROAD, LEFT INTO UMGENI ROAD, RIGHT INTO LEOPOLD STREET, RIGHT INTO WARWICK AVENUE, RIGHT INTO ALICE STREET, LEFT INTO ALBERT STREET, INTO UMGENI ROAD TO CRABBE STREET TAXI RANK

21004R2100F510049737 - DURBAN TO NEWCASTLE 12.13

FROM CRABBE STREET TAXI RANK, INTO OSBORNE STREET, INTO FIRST AVENUE INTO EPSOME ROAD AND TURN INTO LEOPOLD STREET, INTO AND ALONG N3 AND PROCEED TO R103 AT COLENSO INTO AND ALONG R103, INTO AND ALONG N11 TO NEWCASTLE, TURN INTO ALLEN STREET, INTO KIRKLAND STREET, VOORTREKKER STREET TO NEWCASTLE TAXI RANK AND RETURN.

FROM NEWCASTLE TAXI RANK INTO VOORTREKKER STREET, INTO KIRKLAND STREET, INTO ALLEN STREET, INTO AND ALONG N11, INTO AND ALONG R103, JOIN N3 AT COLENSO, INTO AND ALONG N3 TO DURBAN, INTO OLD DUTCH ROAD, ALICE STREET

12.14 21004B2100BE10049739 - DUBBAN TO LADYSMITH/ EMNAMBITHI

FROM CRABBE STREET TAXI RANK, INTO OSBORNE STREET INTO FIRST AVENUE, JOIN EPSOME ROAD, UMGENI ROAD INTO LEOPOLD STREET, JOIN N3 AND PROCEED ALONG N3, FROM N3 ONTO R103 AT COLENSO JOIN N11 INTO LADYSMITH AND TURN AT QUEEN STREET TO LADYSMITH TAXI RANK

AND RETURN.

FROM LADYSMITH TAXI RANK INTO QUEEN STREET, INTO N11, INTO AND ALONG R103, JOIN N3 AT COLENSO, INTO AND ALONG N3 TO DURBAN, INTO OLD DUTCH ROAD, ALICE STREET, LEFT INTO ALBERT STREET, UMGENI ROAD TO CRABBE STREET TAXI RANK



LGKZNG34-2019-NOV

REGION: ALL

12.15

21004R2207XJ10049741 - DURBAN TO EMPANGENI FROM APPROVED TAXI RANK IN DURBAN TO APPROVED TAXI RANKS IN EMPANGENI DIRECT AND RETURN.

FROM CRABBE STREET TAXI RANK, INTO OSBORNE STREET, INTO FIRST AVENUE / STAMFORDHILL ROAD INTO ARGYLE ROAD JOIN M4 PROCEED TO N2 AT BALLITO, INTO AND ALONG N2 TO R66, INTO AND ALONG R66 BY PASSING GINGINDLOVU, INTO ALONG R102 TO EMPANGENI, LEFT INTO AND ALONG JOHN ROSS HIGHWAY TO EMPANGENI "A" TAXI RANK AND RETURN.

FROM EMPANGENI "A" TAXI RANK INTO AND ALONG JOHN ROSS HIGHWAY, RIGHT INTO R102. INTO AND ALONG R66 BY PASSING GINGINDLOVU. INTO AND ALONG N2, JOIN M4 AT BALLITO, PROCEED ALONG M4 TO DURBAN, RIGHT INTO ARGYLE ROAD, LEFT INTO UMGENI ROAD, RIGHT INTO LEOPOLD STREET, RIGHT INTO WARWICK AVENUE, RIGHT INTO ALICE STREET, LEFT INTO ALBERT STREET, INTO UMGENI ROAD TO CRABBE STREET TAXI

FROM CRABBE STREET TAXI RANK, INTO OSBORNE STREET, INTO FIRST AVENUE / STAMFORDHILL ROAD INTO ARGYLE ROAD JOIN M4 PROCEED TO N2 AT BALLITO, INTO AND ALONG N2 TO R66, INTO AND ALONG R66 BY PASSING GINGINDLOVU INTO AND ALONG R102, INTO AND ALONG TANNER ROAD (EMPANGENI RAIL), TO "B" RANK EMPANGENI RAIL AND RETURN.

FROM "B" RANK EMPANGENI RAIL INTO AND ALONG TANNER ROAD, INTO AND ALONG R102, INTO AND ALONG R66 BY PASSING GINGINDLOVU, INTO N2, JOIN M4 AT BALLITO, PROCEED ALONG M4 TO DURBAN, RIGHT INTO ARGYLE ROAD, INTO UMGENI ROAD, RIGHT INTO LEOPOLD STREET, RIGHT INTO WARWICK AVENUE, RIGHT INTO ALICE STREET, LEFT INTO ALBERT STREET, INTO UMGENI ROAD TO CRABBE STREET TAXI RANK

12.16 21004R2206Y410049743 - DURBAN TO MELMOTH

FROM APPROVED TAXI RANKS IN DURBAN TO APPROVED TAXI RANK IN MELMOTH DIRECT AND RETURN

FROM CRABBE STREET TAXI RANK, LEFT INTO OSBORNE, INTO FIRST AVENUE / STAMFORDHILL ROAD INTO ARGYLE ROAD JOIN M4 PROCEED TO N2 AT BALLITO, INTO AND ALONG N2 TO R66, INTO AND ALONG R66 TO MELMOTH, INTO AND VICTORIA STREET TO MELMOTH TAXI RANK AND RETURN.

FROM MELMOTH TAXI RANK INTO VICTORIA STREET, INTO AND ALONG R66, INTO AND ALONG N2, JOIN M4 AT BALLITO; PROCEED ALONG M4 TO DURBAN, RIGHT INTO ARGYLE ROAD, LEFT INTO UMGENI ROAD, RIGHT INTO LEOPOLD STREET, RIGHT IN TO WARWICK AVENUE, RIGHT INTO ALICE STREET, LEFT INTO ALBERT STREET, INTO UMGENI ROAD TO CRABBE STREET TAXI RANK.

21004R2100CQ10049742 - DURBAN TO MANDENI 12.17

FROM APPROVED TAXI RANK IN DURBAN TO APPROVED TAXI RANK IN MANDINI DIRECT AND RETURN FORWARD TRIP

ROUTE: FROM CARTWRIGHT FLATS TAXI BANK INTO UMGENI BOAD TURN INTO ARGYLE BOAD AND JOIN M4 PROCEED TO N2 AT BALLITO, INTO AND ALONG N2 UNTIL R245, INTO AND ALONG R245 VIA DARNALL TO R102, INTO AND ALONG R102 TO R258 INTO MANDINI, INTO AND ALONG MAIN ROAD MANDINI TO AMATIKULU RANKING AT THE MANDINI TAXI RANK AND RETURN.

ROUTE: FROM MANDINI TAXI RANK INTO AND ALONG MAIN ROAD FROM AMATIKULU, INTO R258, INTO AND ALONG R102 VIA DARNALL INTO AND ALONG R245, INTO N2, JOIN M4 AT BALLITO, PROCEED ALONG M4 TO DURBAN, RIGHT INTO ARGYLE ROAD, LEFT INTO UMGENI ROAD, RIGHT INTO LEOPOLD STREET, RIGHT INTO WARWICK AVENUE, RIGHT INTO ALICE STREET, LEFT INTO ALBERT STREET TO CARTWRIGHT FLATS TAXI RANK.

12.18

21004R22074410049747 - DURBAN TO MTUBATUBA FROM APPROVED TAXI RANK IN DURBAN TO APPROVED TAXI RANK IN MTUBATUBA DIRECT AND RETURN FORWARD TRIP.

ROUTE: FROM CRABBE STREET TAXI RANK, LEFT INTO OSBORNE STREET INTO FIRST AVENUE / STAMFORDHILL ROAD INTO ARGYLE ROAD JOIN M4 PROCEED TO N2 AT BALLITO, INTO AND ALONG N2 TO BHOBOZA ROAD (MTUBATUBA) INTO AND ALONG BHOBOZA ROAD, INTO AND ALONG RIVERVIEW ROAD, INTO AND ALONG JOHN ROSS ROAD, INTO AND ALONG NYATHI ROAD TO MTUBATUBA TAXI RANK AND RETURN.

ROUTE: FROM MTUBATUBA TAXI RANK, INTO AND ALONG NYATHI ROAD, INTO AND ALONG JOHN ROSS ROAD, INTO AND ALONG RIVERVIEW ROAD, INTO AND ALONG BHOBOZA ROAD, INTO AND ALONG N2, JOIN M4 AT BALLITO, PROCEED ALONG M4 TO DURBAN, RIGHT INTO ARGYLE ROAD, LEFT INTO UMGENI ROAD, RIGHT INTO LEOPOLD STREET, RIGHT INTO WARWICK AVENUE, RIGHT INTO ALICE STREET, LEFT INTO ALBERT STREET, UMGENI ROAD TO CRABBE STREET TAXI RANK

12.19

21004R22027Q10049750 - DURBAN TO STANGER FROM APPROVED TAXI RANK IN DURBAN TO APPROVED TAXI RANK IN STANGER DIRECT AND RE TURN

ROUTE: FROM CARTWRIGHT FLATS TAXI RANK INTO UMGENI ROAD TURN INTO ARGYLE ROAD AND JOIN M, INTO AND ALONG M4, INTO R214 VIA UMHLALI, JOIN R102 VIA SHAKASKRAAL TURN INTO CHIEF ALBERT LUTHULI STREET INTO BALCOMBE ROAD TO KWA DUKUZA/STANGER TAXI RANK AND RETURN.

ROLITE: FROM KWADLIKUZA / STANGER TAXI RANK INTO BALCOMBE ROAD, INTO CHIEF ALBERT LUTHULL STREET, JOIN THE R102 VIA SHAKASKRAAL INTO R214 VIA UMHLALI, INTO AND ALONG M4 TO DURBAN, INTO ARGYLE ROAD, LEFT INTO UMGENI ROAD, RIGHT INTO LEOPOLD STREET, RIGHT INTO WARWICK AVENUE, RIGHT INTO ALICE STREET LEFT INTO ALBERT STREET, INTO CARTWRIGHT FLATS TAXI RANK.

12.20 21004B22076I10049752 - DUBBAN TO NONGOMA

FROM APPROVED TAXI RANK IN DURBAN TO APPROVED TAXI RANK IN NONGOMA.

ROUTE: FROM CRABBE STREET TAXI RANK LEFT INTO OSBORNE STREET, INTO FIRST AVENUE / STAMFORDHILL ROAD INTO ARGYLE ROAD AND JOIN M4 PROCEED TO N2 AT BALLITO, INTO AND ALONG N2 TO R66, INTO AND ALONG R66 BY PASSING ESHOWE, INTO AND ALONG R34, TURN TO R66 TO NONGOMA BY PASSING ULUNDI TO NONGOMA TAXI RANK AND RETURN.

ROUTE: FROM NONGOMA TAXI RANK, TURN INTO R66 BY PASSING ULUNDI, INTO AND ALONG R34, INTO AND ALONG R66 BY PASSING ESHOWE, INTO AND ALONG N2, JOIN M4 AT BALLITO, PROCEED ALONG M4 TO DURBAN, RIGHT INTO ARGYLE ROAD, LEFT INTO UMGENI ROAD, RIGHT INTO LEOPOLD STREET, RIGHT INTO WARWICK AVENUE, RIGHT INTO ALICE STREET, LEFT INTO ALBERT STREET, UMGENI ROAD, TO CRABBE STREET TAXI RANK.



REGION: ALL

12.21

21004R2207J510049756 - DURBAN TO VRYHEID FROM APPROVED TAXI RANK IN VRYHEID DIRECT AND RETURN FORWARD TRIP.

ROUTE: FROM CRABBE STREET TAXI RANK LEFT INTO OSBORNE STREET, INTO FIRST AVENUE, STAMFORDHILL ROAD JOIN M4 PROCEED TO N2 AT BALLITO INTO AND ALONG N2, TO R66 VIA GINGINDLOVU INTO AND ALONG R34 VIA MELMOTH AND CONTINUE TO VRYHEID EAST ON R34 JOIN STRETCH STREET AND TURN AT BOCRET STREET TO VRYHEID TAXI RANK AND RETURN.

ROUTE: FROM VRYHEID TAXI RANK INTO BOCRET STREET, INTO STRETCH STREET, INTO R34 WEST, INTO AND ALONG R34 VIA MELMOTH, INTO AND ALONG R66 VIA GINGINDLOVU, INTO AND ALONG N2, JOIN M4 AT BALLITO, PROCEED ALONG M4 TO DURBAN, RIGHT INTO ARGYLE ROAD, LEFT INTO UMGENI ROAD, RIGHT INTO LEOPOLD STREET, RIGHT INTO WARWICK AVENUE, RIGHT INTO ALICE STREET, LEFT INTO ALBERT STREET, UMGENI ROAD TO CRABBE STREET TAXI RANK

NB: RETURN JOURNEY
THE RETURN TRIP IS THE FORWARD TRIP IN REVERSE SAVE AND EXCEPT WHERE ONE WAY STREETS IN CITY AREAS DO NOT ALLOW THIS WHEREUPON THE ROUTE SHALL BE AS CLOSE AS POSSIBLE TO THAT OF THE FORWARD TRIP AND AS PRESCRIBED BY THE RELEVANT LOCAL

12.22

21004R21004R00049757 - DURBAN TO FICKSBURG FROM APPROVED TAXI RANK IN DURBAN TO APPROVED TAXI RANK IN FICKSBURG DIRECT AND RETURN

ROUTE: FROM CARTWRIGHT FLATS TAXI RANK INTO AND ALONG UMGENI ROAD RIGHT INTO AND ALONG LEOPOLD STREET INTO AND ALONG N3 TO HARRISMITH INTO AND ALONG R712, INTO AND ALONG R711 VIA FOURIESBERG, INTO AND ALONG R26 TO FICKSBURG, INTO MC CABE STREET, INTO AND ALONG TOORN STREET TO TAXI RANK IN FICKSBURG AND RETURN.

RETURN TRIP

ROUTE: FROM FICKSBURG TAXI RANK INTO AND ALONG TOORN STREET, INTO MCCABE STREET INTO AND ALONG R26, INTO AND ALONG R711 VIA FICKSBURG, INTO AND ALONG R712 TO HARRISMITH INTO AND ALONG N3 TO DURBAN, INTO OLD DUTCH ROAD, ALICE STREET, LEFT INTO ALBERT STREET. INTO CARTWRIGHT FLATS TAXI RANK.

ALTERNATIVELY: VIA PINETOWN ON RETURN TRIPS TO DURBAN (DROP PASSENGERS ONLY):
FROM FICKSBURG TAXI RANK...TO N3 INTO AND ALONG M13 TO PINETOWN INTO AND ALONG OLD MAIN ROAD RIGHT INTO CROMPTON STREET TO
M13, JOIN N3 AT PARADISE VALLEY INTO AND ALONG N3 TO DURBAN, INTO OLD DUTCH ROAD, ALICE STREET LEFT INTO ALBERT STREET TO CARTWRIGHT FLATS TAXI BANK

NO PASSENGERS TO BE PICKED UP IN PINETOWN

21004R11008Z10049758 - DURBAN TO JOHANNESBURG FROM APPROVED TAXI RANK IN DURBAN TO WANDERERS STREET, JOHANNESBURG TO PARK CITY TAXI RANK NO. 2 DIRECT AND RETURN.

ROUTE: FROM CRABBE STREET / OSBORNE STREET TAXI RANK INTO FIRST AVENUE, EPSOME ROAD, UMGENI ROAD, LEOPOLD STREET, INTO AND ALONG N3 BY PASSING PIETERMARTIZBURG, HARRISMITH TO M2 WEST JOHANNESBURG, INTO AND ALONG HARROW ROAD, ANDERSON STREET, TROY STREET, PLAIN STREET, WANDERERS STREET, TO WANDERERS STREET TAXI RANK JOHANNESBURG AND RETURN.

RETURN TRIP.

12.23

ROUTE: FROM WANDERERS STREET TAXI RANK INTO PLAIN STREET, TROY STREET, ANDERSON STREET, INTO AND ALONG HARROW ROAD, INTO AND ALONG M2 EAST, INTO AND ALONG M3 PASSING HARRISMITH, AND PIETERMARITZBURG TO DURBAN, INTO OLD DUTCH ROAD, ALICE STREET, LEFT INTO ALBERT STREET, UMGENI ROAD INTO CRABBE STREET / OSBORNE STREET TAXI RANK.

12.24 21004R7203CE10049759 - DURBAN TO QWA QWA

ROM APPROVED TAXI RANK IN DURBAN TO APPROVED TAXI RANK IN QWAQWA DIRECT AND RETURN

FORWARD TRIP.

ROUTE: FROM CARTWRIGHT FLATS TAXI RANK INTO AND ALONG UMGENI ROAD, INTO AND ALONG LEOPOLD STREET, INTO AND ALONG N3 TO HARRISMITH FROM HARRISMITH ALONG R712, INTO AND ALONG R57 TO PHUTHADITJABA INTO AND ALONG MAMPOI STREET TO QWAQWA TAXI RANK AND RETURN.

ALTERNATIVELY ...INTO AND ALONG N3 TO R74, INTO AND ALONG R74, TO R712, INTO AND ALONG R712, INTO AND ALONG R57 TO PHUTHADITJABA, MAMPOI STREET TO QWAQWA TAXI RANK AND RETURN.

RETURN TRIP

ROUTE: FROM QWAQWA TAXI RANK INTO AND ALONG MAMPOI STREET, INTO AND ALONG R57, INTO AND ALONG R712 TO HARRISMITH, INTO AND ALONG N3 TO DURBAN, INTO OLD DUTCH ROAD, ALICE STREET, LEFT INTO ALBERT STREET, INTO CARTWRIGHT FLATS TAXI RANK.

ALTERNATIVELY: VIA PINETOWN ON RETURN TRIPS TO DURBAN (DROP PASSENGERS ONLY).

FROM: QWAQWA TAXI RANK...TO N3 INTO AND ALONG M13 TO PINETOWN INTO AND ALONG OLD MAIN ROAD RIGHT INTO CROMPTON STREET TO M13, JOIN N3 AT PARADISE VALLEY INTO AND ALONG N3 TO DURBAN INTO OLD DUTCH ROAD, ALICE STREET LEFT INTO ALBERT STREET TO

CARTWRIGHT FLATS TAXI RANK.

NO PASSENGERS TO BE PICKED UP IN PINETOWN.



LGKZNG34-2019-NOV

REGION: ALL

12.25

21004R7100MF10049760 - DURBAN TO WELKOM.

ROUTE: FROM CARTWRIGHT FLATS TAXI RANK INTO AND ALONG UMGENI ROAD, RIGHT INTO AND ALONG LEOPOLD STREET INTO AND ALONG N3 TO HARRISMITH, INTO AND ALONG N5 VIA BETHLEHEM, SENEKAL, INTO AND ALONG R70 VIA VENTERSBERG, INTO AND ALONG R73 VIA VIRGINIA INTO AND ALONG POWER ROAD TO CONSTANTIA / MOTHUSI ROAD TO TAXI RANK IN WELKOM AND RETURN.

RETURN TRIP.

ROUTE: FROM WELKOM TAXI RANK INTO CONSTANTIA / MOTHUSI ROAD, INTO AND ALONG POWER ROAD, INTO AND ALONG R73 VIA VIRGINIA, INTO AND ALONG R70 VIA VENTERSBERG, INTO AND ALONG N5 VIA SENEKAL AND BETHLEHEM, INTO HARRISMITH, INTO AND ALONG N3 TO DURBAN, INTO OLD DUTCH ROAD, ALICE STREET, LEFT INTO ALBERT STREET, INTO CARTWRIGHT FLATS TAXI RANK.

ALTERNATIVELY: VIA PINETOWN ON RETURN TRIPS TO DURBAN (DROP PASSENGERS ONLY).

FROM WELKOM...TO N3 INTO AND ALONG M13 TO PINETOWN INTO AND ALONG OLD MAIN ROAD RIGHT INTO CROMPTON STREET TO M13, JOIN N3 AT PARADISE VALLEY INTO AND ALONG N3 TO DURBAN INTO OLD DUTCH ROAD, ALICE STREET TO CARTWRIGHT FLATS TAXI RANK.

NO PASSENGERS TO BE PICKED UP IN PINETOWN.

NB: RETURN JOURNEY

THE RETURN TRIP IS THE FORWARD TRIP IN REVERSE SAVE AND EXCEPT WHERE ONE WAY STREETS IN CITY AREAS DO NOT ALLOW THIS WHER EUPON THE ROUTE SHALL BE AS CLOSE AS POSSIBLE TO THAT OF THE FORWARD TRIP AND AS PRESCRIBED BY THE RELEVANT LOCAL AUTHORITY.



REGION: ALL

1) Application Number: APP0118869

Applicant: SL LANGA 3) ID NO. 7107195424086

Association: DURBAN LONG DISTANCE TAXI ASSOCIATION

Existing Licence Holder: NOT APPLICABLE 5)

ID NO. NOT APPLICABLE

Gazette Number: LGKZNG34-2019-NOV 2)

Applicant Address: 4) PO BOX104 WEENEN 3325

Existing Licence Holder Address: 6)

NOT APPLICABLE

Type of application: INCREASE IN CARRYING CAPACITY AND COV 7)

Vehicle Type: MINIBUS 9)

Operating Licence Number: LGKZN1303001452 8)

1 X 22 (SEATED) + 0 (STANDING) 10)

Region: DURBAN CENTRAL 11)

12.1 21004R22071P10049740 - DURBAN TO GINGINDLOVU

FROM APPROVED TAXI RANK IN DURBAN TO APPROVED TAXI RANK IN GINGINDLOVU DIRECT AND RETURN

FORWARD TRIP ROUTE: FROM CRABBE STREET TAXI RANK, INTO OSBORNE STREET, INTO FIRST AVENUE / STAMFORDHILL ROAD INTO ARGYLE ROAD JOIN M4 PROCEED TO N2 AT BALLITO, PROCEED ALONG THE N2 TO R258, INTO AND ALONG R258, INTO AND ALONG ROAD R102 TO MAIN STREET, GINGINDLOVU, CONTINUE ALONG MAIN STREET TO GINGINDLOVU TAXI RANK AND RETURN.

RETURN TRIP ROUTE: FROM GINGINDLOVU TAXI RANK INTO MAIN STREET, INTO AND ALONG R102, INTO AND ALONG R258, INTO N2, JOIN M4 AT BALLITO, PROCEED ALONG M4 TO DURBAN, RIGHT INTO ARGYLE ROAD, LEFT INTO UMGENI ROAD, RIGHT INTO LEOPOLD STREET, RIGHT INTO WARWICK AVENUE, RIGHT INTO ALICE STREET, LEFT INTO ALBERT STREET, INTO UMGENI ROAD TO CRABBE STREET TAXI RANK.

21004R2207FP10049745 - DURBAN TO BABANANGO 12.2

FROM APPROVED TAXI RANK IN DURBAN TO APPROVED TAXI RANK IN BABANANGO DIRECT AND RETURN

FROM CARTWRIGHT FLATS TAXI RANK INTO UMGENI ROAD TURN INTO ARGYLE ROAD AND JOIN M4 PROCEED TO N2 AT BALLITO, INTO AND ALONG THE N2 TO R66, INTO AND ALONG R66, LEFT INTO AND ALONG R68 TO TAXI RANK AT BABANANGO AND RETURN.

FROM BABANANGO TAXI RANK INTO AND ALONG R68, INTO AND ALONG R66, INTO N2, JOIN M4 AT BALLITO; PROCEED ALONG M4 TO DURBAN, RIGHT INTO ARGYLE ROAD, LEFT INTO UMGENI ROAD, RIGHT INTO LEOPOLD STREET, RIGHT INTO WARWICK AVENUE, RIGHT INTO ALICE STREET, LEFT INTO ALBERT STREET, TO CARTWRIGHT FLATS TAXI RANK.

12.3

21004R21004R00049746 - DURBAN TO MANGUZA FROM APPROVED TAXI RANKS IN DURBAN TO APPROVED TAXI RANKS IN MANGUZA DIRECT AND RETURN.

FROM CARTWRIGHT FLATS TAXI RANK INTO UMGENI ROAD TURN INTO ARGYLE ROAD AND JOIN M4 PROCEED TO N2 AT BALLITO, INTO AND ALONG N2, INTO AND ALONG R38, INTO AND ALONG R38 BY PASSING JOZINI INTO AND ALONG R22 TO KWANGWANASE, INTO MAIN ROAD KWANGWANASE TO KWANGWANSE TAXI RANK AND RETURN.

FROM KWANGWANASE TAXI RANK INTO MAIN ROAD, INTO AND ALONG R22, INTO AND ALONG R38 PASSING JOZINI, INTO AND ALONG N2, JOIN M4 AT BALLITO, PROCEED ALONG M4 TO DURBAN, RIGHT INTO ARGYLE STREET, LEFT INTO UMGENI ROAD, RIGHT INTO LEOPOLD STREET, RIGHT INTO WARWICK AVENUE, RIGHT INTO ALICE STREET, LEFT INTO ALBERT STREET, TO CARTWRIGHT FLATS TAXI RANK.

12.4 2206LS22071T10049748 - DURBAN TO ESHOWE

FROM APPROVED TAXI RANK IN DURBAN TO APPROVED TAXI RANK IN ESHOWE DIRECT AND RETURN.

FROM CRABBE STREET TAXI RANK, LEFT INTO OSBORNE STREET INTO FIRST AVENUE / STAMFORDHILL ROAD INTO ARGYLE ROAD JOIN M4 PROCEED TO N2 AT BALLITO, CONTINUE ALONG N2 TO R66, INTO AND ALONG R66, TO ESHOWE, INTO AND ALONG JOHN ROSS HIGHWAY, INTO OSBORNE ROAD TO ESHOWE TAXI RANK AND RETURN.

FROM ESHOWE TAXI RANK INTO OSBORNE ROAD, INTO AND ALONG JOHN ROSS HIGHWAY, INTO AND ALONG **8**6, INTO AND ALONG N2, JOIN M4 AT BALLITO, PROCEED ALONG M4 TO DURBAN, RIGHT INTO ARGYLE ROAD, LEFT INTO UMGENI ROAD, RIGHT INTO LEOPOLD STREET, RIGHT INTO WARWICK AVENUE, RIGHT INTO ALICE STREET, LEFT INTO ALBERT STREET, UMGENI ROAD TO CRABBE STREET TAXI RANK.

12.5 21004B2206LS00049749 - DURBAN TO MKUZE

FROM APPROVED TAXI RANK IN DURBAN TO APPROVED TAXI RANK IN MKUZE DIRECT AND RETURN.

FROM CARTWRIGHT FLATS TAXI RANK INTO UMGENI ROAD TURN INTO ARGYLE ROAD AND JOIN M4 PROCEED TO N2 AT BALLITO, INTO AND ALONG N2 RIGHT INTO MKUZE MAIN ROAD, INTO EAGLE AVENUE TO MKUZE TAXI RANK AND RETURN.

FROM MKUZE TAXI RANK INTO EAGLE AVENUE, INTO MAIN ROAD, INTO AND ALONG N2, JOIN M4 AT BALLITO, PROCEED ALONG M4 TO DURBAN, RIGHT INTO ARGYLE ROAD, LEFT INTO UMGENI ROAD, RIGHT INTO LEOPOLD STREET, RIGHT INTO WARWICK AVENUE, RIGHT INTO ALICE STREET, LEFT INTO ALBERT STREET TO CARTWRIGHT FLATS TAXI RANK.

12.6 21004B21004B00049751 - DURBAN TO PONGOLA

APPROVED TAXI RANKS IN DURBAN TO APPROVED TAXI RANKS IN PONGOLA DIRECT AND RETURN.

FROM CARTWRIGHT FLATS TAXI RANK, INTO UMGENI ROAD, INTO ARGYLE ROAD JOIN M4 PROCEED TO N2 AT BALLITO, INTO AND ALONG N2 TO PONGOLA, TURNING INTO PONGOLA TAXI RANK AND RETURN.

FROM PONGOLA TAXI RANK, INTO AND ALONG N2, JOIN M4 AT BALLITO, PROCEED ALONG M4 TO DURBAN, RIGHT INTO ARGYLE ROAD, LEFT INTO UMGENI ROAD, RIGHT INTO LEOPOLD STREET, RIGHT INTO WARWICK AVENUE, RIGHT INTO ALICE STREET LEFT INTO ALBERT STREET, INTO CARTWRIGHT FLATS TAXI RANK.



LGKZNG34-2019-NOV

REGION: ALL

12.7

21004R21007X10049753 - DURBAN TO HLABISA FROM CRABBE STREET TAXI RANK LEFT INTO OSBORNE STREET, INTO FIRST AVENUE / STAMFORDHILL ROAD INTO ARGYLE ROAD JOIN M4 PROCEED TO N2 AT BALLITO, INTO AND ALONG N2 TO R618 AT MTUBATUBA, INTO AND ALONG R618 TO TAXI RANK AT HLABISA AND RETURN.

FROM HLABISA TAXI RANK INTO AND ALONG R618, INTO AND ALONG N2, JOIN M4 AT BALLITO, PROCEED ALONG M4 TO DURBAN, RIGHT INTO ARGYLE ROAD, LEFT INTO UMGENI ROAD, RIGHT INTO LEOPOLD STREET, RIGHT INTO WARWICK AVENUE, RIGHT INTO ALICE STREET, LEFT INTO ALBERT STREET, UMGENI ROAD TO CRABBE STREET TAXI RANK

12.8

2206LS2206YW10049731 - DURBAN TO MAHLABATHINI
FROM CRABBE STREET TAXI RANK, INTO OSBORNE STREET, INTO FIRST AVENUE / STAMFORDHILL ROAD INTO ARGYLE ROAD AND JOIN M4
PROCEED TO N2 AT BALLITO, INTO AND ALONG N2 TO R66, INTO AND ALONG R66 BY PASSING ESHOWE, INTO AND ALONG R34, RIGHT INTO AND ALONG R66 TO ULUNDI, INTO PRINCESS MAGOGO STREET TO ULUNDI TAXI RANK AND RETURN.

FROM ULUNDI TAXI RANK INTO PRINCESS MGOGO STREET, INTO AND ALONG R66, INTO AND ALONG R34, INTO AND ALONG R66 BY PASSING ESHOWE, INTO AND ALONG N2, JOIN M4 AT BALLITO, PROCEED ALONG M4 TO DURBAN, RIGHT INTO ARGYLE ROAD, LEFT INTO UMGENI ROAD, RIGHT INTO LEOPOLD STREET, RIGHT INTO WARWICK AVENUE, RIGHT INTO ALICE STREET, LEFT INTO ALBERT STREET, INTO UMGENI ROAD TO CRABBE STREET TAXI RANK.

12.9 21004B21004B00049732 - DUBBAN TO KRANSKOP

PROM CARTWRIGHT FLATS TAXI RANK, INTO UMGENI ROAD TURN INTO ARGYLE ROAD AND JOIN M4 PROCEED TO N2 AT BALLITO, PROCEED ALONG N2 INTO AND ALONG R74 BY PASSING STANGER TO KRANSKOP, RIGHT INTO MAIN ROAD KRANSKOP TO KRANSKOP TAXI RANK AND RETURN.

FROM KRANSKOP TAXI RANK, INTO MAIN ROAD, INTO AND ALONG R74 BY PASSING STANGER, INTO AND ALONG N2, JOIN M4 AT BALLITO, PROCEED ALONG M4 TO DURBAN, RIGHT INTO ARGYLE ROAD, LEFT INTO UMGENI ROAD, RIGHT INTO LEOPOLD STREET, RIGHT INTO WARWICK AVENUE, RIGHT INTO ALICE STREET, LEFT INTO ALBERT STREET TO CARTWRIGHT FLATS TAXI RANK.

12.10 21004R2207BP10049733 - DURBAN TO DUNDEE

> FROM CRABBE STREET TAXI RANK, INTO OSBORNE STREET, INTO FIRST AVENUE JOIN EPSOME ROAD, UMGENI ROAD INTO LEOPOLD STREET JOIN N3 AND PROCEED ALONG N3 TO R103 AT COLENSO, ALONG R103, JOIN N11 PROCEED TO R692 TO DUNDEE INTO AND ALONG R68, INTO DUNDEE AND TURN TO VICTORIA STREET TAXI RANK IN DUNDEE AND RETURN.

FROM VICTORIA STREET TAXI RANK INTO AND ALONG R68, INTO AND ALONG R692, INTO AND ALONG N11, INTO AND ALONG R103, JOIN N3 AT COLENSO, INTO AND ALONG N3 TO DURBAN, OLD DUTCH ROAD, ALICE STREET, LEFT INTO ALBERT STREET, UMGENI ROAD TO CRABBE STREET

12.11 21004R2207W310049734 - DURBAN TO RICHARDS BAY

FROM CRABBE STREET TAXI RANK, INTO OSBORNE STREET, INTO FIRST AVENUE / STAMFORDHILL ROAD INTO ARGYLE ROAD JOIN M4 PROCEED TO N2 AT BALLITO, INTO AND ALONG N2 TO R34, INTO AND ALONG R34 (JOHN ROSS HIGHWAY), INTO AND ALONG BULLION ROAD, INTO KRUGER RAND ROAD TO RICHARDSBAY TAXI RANK AND RETURN.

FROM RICHARDSBAY TAXI RANK, INTO KRUGER RAND ROAD, INTO AND ALONG BULLION ROAD, ALONG 884 (JOHN ROSS HIGHWAY), INTO AND ALONG N2, JOIN M4 AT BALLITO, PROCEED ALONG M4 TO DURBAN, RIGHT INTO ARGYLE ROAD, LEFT INTO UMGENI ROAD, RIGHT INTO LEOPOLD STREET, RIGHT INTO WARWICK AVENUE, RIGHT INTO ALICE STREET, LEFT INTO ALBERT STREET, INTO UMGENI ROAD INTO CRABBE STREET TAXI RANK.

12.12 21004R2207TM10049736 - DURBAN TO HLUHLUWE

FROM CRABBE STREET TAXI RANK, INTO OSBORNE STREET, INTO FIRST AVENUE / STAMFORDHILL ROAD INTO ARGYLE ROAD JOIN M4 PROCEED TO N2 AT BALLITO, INTO AND ALONG N2 TO R22 AT HLUHLUWE INTO MAIN ROAD HLULUWE, INTO HLULUWE TAXI RANK AND RETURN.

HELUHN
FROM HLULUWE TAXI RANK, INTO MAIN ROAD, INTO AND ALONG R22, INTO AND ALONG N2, JOIN M4 AT BALLITO; PROCEED ALONG M4 TO DURBAN,
RIGHT INTO ARGYLE ROAD, LEFT INTO UMGENI ROAD, RIGHT INTO LEOPOLD STREET, RIGHT INTO WARWICK AVENUE, RIGHT INTO ALICE STREET, LEFT INTO ALBERT STREET, INTO UMGENI ROAD TO CRABBE STREET TAXI RANK

21004R2100F510049737 - DURBAN TO NEWCASTLE 12.13

FROM CRABBE STREET TAXI RANK, INTO OSBORNE STREET, INTO FIRST AVENUE INTO EPSOME ROAD AND TURN INTO LEOPOLD STREET, INTO AND ALONG N3 AND PROCEED TO R103 AT COLENSO INTO AND ALONG R103, INTO AND ALONG N11 TO NEWCASTLE, TURN INTO ALLEN STREET, INTO KIRKLAND STREET, VOORTREKKER STREET TO NEWCASTLE TAXI RANK AND RETURN.

FROM NEWCASTLE TAXI RANK INTO VOORTREKKER STREET, INTO KIRKLAND STREET, INTO ALLEN STREET, INTO AND ALONG N11, INTO AND ALONG R103, JOIN N3 AT COLENSO, INTO AND ALONG N3 TO DURBAN, INTO OLD DUTCH ROAD, ALICE STREET

12.14 21004R2100BF10049739 - DURBAN TO LADYSMITH/ EMNAMBITHI

> FROM CRABBE STREET TAXI RANK, INTO OSBORNE STREET INTO FIRST AVENUE, JOIN EPSOME ROAD, UMGENI ROAD INTO LEOPOLD STREET, JOIN N3 AND PROCEED ALONG N3, FROM N3 ONTO R103 AT COLENSO JOIN N11 INTO LADYSMITH AND TURN AT QUEEN STREET TO LADYSMITH TAXI RANK AND RETURN

FROM LADYSMITH TAXI RANK INTO QUEEN STREET, INTO N11, INTO AND ALONG R103, JOIN N3 AT COLENSO, INTO AND ALONG N3 TO DURBAN, INTO OLD DUTCH ROAD, ALICE STREET, LEFT INTO ALBERT STREET, UMGENI ROAD TO CRABBE STREET TAXI RANK



REGION: ALL

12.15

21004R2207XJ10049741 - DURBAN TO EMPANGENI FROM APPROVED TAXI RANK IN DURBAN TO APPROVED TAXI RANKS IN EMPANGENI DIRECT AND RETURN.

FROM CRABBE STREET TAXI RANK, INTO OSBORNE STREET, INTO FIRST AVENUE / STAMFORDHILL ROAD INTO ARGYLE ROAD JOIN M4 PROCEED TO N2 AT BALLITO, INTO AND ALONG N2 TO R66, INTO AND ALONG R66 BY PASSING GINGINDLOVU, INTO ALONG R102 TO EMPANGENI, LEFT INTO AND ALONG JOHN ROSS HIGHWAY TO EMPANGENI "A" TAXI RANK AND RETURN.

FROM EMPANGENI "A" TAXI RANK INTO AND ALONG JOHN ROSS HIGHWAY, RIGHT INTO R102, INTO AND ALONG R66 BY PASSING GINGINDLOVU, INTO AND ALONG N2, JOIN M4 AT BALLITO, PROCEED ALONG M4 TO DURBAN, RIGHT INTO ARGYLE ROAD, LEFT INTO UMGENI ROAD, RIGHT INTO LEOPOLD STREET, RIGHT INTO WARWICK AVENUE, RIGHT INTO ALICE STREET, LEFT INTO ALBERT STREET, INTO UMGENI ROAD TO CRABBE STREET TAXI

FROM CRABBE STREET TAXI RANK, INTO OSBORNE STREET, INTO FIRST AVENUE / STAMFORDHILL ROAD INTO ARGYLE ROAD JOIN M4 PROCEED TO N2 AT BALLITO, INTO AND ALONG N2 TO R66, INTO AND ALONG R66 BY PASSING GINGINDLOVU INTO AND ALONG R102, INTO AND ALONG TANNER ROAD (EMPANGENI RAIL), TO "B" RANK EMPANGENI RAIL AND RETURN.

FROM "B" RANK EMPANGENI RAIL INTO AND ALONG TANNER ROAD, INTO AND ALONG R102, INTO AND ALONG R66 BY PASSING GINGINDLOVU, INTO N2, JOIN M4 AT BALLITO, PROCEED ALONG M4 TO DURBAN, RIGHT INTO ARGYLE ROAD, INTO UMGENI ROAD, RIGHT INTO LEOPOLD STREET, RIGHT INTO WARWICK AVENUE, RIGHT INTO ALICE STREET, LEFT INTO ALBERT STREET, INTO UMGENI ROAD TO CRABBE STREET TAXI RANK

12.16 21004R2206Y410049743 - DURBAN TO MELMOTH

FROM APPROVED TAXI RANKS IN DURBAN TO APPROVED TAXI RANK IN MELMOTH DIRECT AND RETURN.

FROM CRABBE STREET TAXI RANK, LEFT INTO OSBORNE, INTO FIRST AVENUE / STAMFORDHILL ROAD INTO ARGYLE ROAD JOIN M4 PROCEED TO N2 AT BALLITO, INTO AND ALONG N2 TO R66, INTO AND ALONG R66 TO MELMOTH, INTO AND VICTORIA STREET TO MELMOTH TAXI RANK AND RETURN.

FROM MELMOTH TAXI RANK INTO VICTORIA STREET, INTO AND ALONG R66, INTO AND ALONG N2, JOIN M4 AT BALLITO; PROCEED ALONG M4 TO DURBAN, RIGHT INTO ARGYLE ROAD, LEFT INTO UMGENI ROAD, RIGHT INTO LEOPOLD STREET, RIGHT IN TO WARWICK AVENUE, RIGHT INTO ALICE STREET, LEFT INTO ALBERT STREET, INTO UMGENI ROAD TO CRABBE STREET TAXI RANK.

21004R2100CQ10049742 - DURBAN TO MANDENI 12.17

FROM APPROVED TAXI RANK IN DURBAN TO APPROVED TAXI RANK IN MANDINI DIRECT AND RETURN

ROUTE: FROM CARTWRIGHT FLATS TAXI BANK INTO UMGENI ROAD TURN INTO ARGYLE ROAD AND JOIN M4 PROCEED TO N2 AT BALLITO, INTO AND ALONG N2 UNTIL R245, INTO AND ALONG R245 VIA DARNALL TO R102, INTO AND ALONG R102 TO R258 INTO MANDINI, INTO AND ALONG MAIN ROAD MANDINI TO AMATIKULU RANKING AT THE MANDINI TAXI RANK AND RETURN.

ROUTE: FROM MANDINI TAXI RANK INTO AND ALONG MAIN ROAD FROM AMATIKULU, INTO R258, INTO AND ALONG R102 VIA DARNALL INTO AND ALONG R245, INTO N2, JOIN M4 AT BALLITO, PROCEED ALONG M4 TO DURBAN, RIGHT INTO ARGYLE ROAD, LEFT INTO UMGENI ROAD, RIGHT INTO LEOPOLD STREET, RIGHT INTO WARWICK AVENUE, RIGHT INTO ALICE STREET, LEFT INTO ALBERT STREET TO CARTWRIGHT FLATS TAXI RANK.

12.18

21004R22074410049747 - DURBAN TO MTUBATUBA FROM APPROVED TAXI RANK IN DURBAN TO APPROVED TAXI RANK IN MTUBATUBA DIRECT AND RETURN FORWARD TRIP.

ROUTE: FROM CRABBE STREET TAXI RANK, LEFT INTO OSBORNE STREET INTO FIRST AVENUE / STAMFORDHILL ROAD INTO ARGYLE ROAD JOIN M4 PROCEED TO N2 AT BALLITO, INTO AND ALONG N2 TO BHOBOZA ROAD (MTUBATUBA) INTO AND ALONG BHOBOZA ROAD, INTO AND ALONG RIVERVIEW ROAD, INTO AND ALONG JOHN ROSS ROAD, INTO AND ALONG NYATHI ROAD TO MTUBATUBA TAXI RANK AND RETURN.

ROUTE: FROM MTUBATUBA TAXI RANK, INTO AND ALONG NYATHI ROAD, INTO AND ALONG JOHN ROSS ROAD, INTO AND ALONG RIVERVIEW ROAD, INTO AND ALONG BHOBOZA ROAD, INTO AND ALONG N2, JOIN M4 AT BALLITO, PROCEED ALONG M4 TO DURBAN, RIGHT INTO ARGYLE ROAD, LEFT INTO UMGENI ROAD, RIGHT INTO LEOPOLD STREET, RIGHT INTO WARWICK AVENUE, RIGHT INTO ALICE STREET, LEFT INTO ALBERT STREET, UMGENI ROAD TO CRABBE STREET TAXI RANK

21004R22027Q10049750 - DURBAN TO STANGER 12.19

FROM APPROVED TAXI RANK IN DURBAN TO APPROVED TAXI RANK IN STANGER DIRECT AND RE TURN

ROUTE: FROM CARTWRIGHT FLATS TAXI RANK INTO UMGENI ROAD TURN INTO ARGYLE ROAD AND JOIN M4, INTO AND ALONG M4, INTO R214 VIA UMHLALI, JOIN R102 VIA SHAKASKRAAL TURN INTO CHIEF ALBERT LUTHULI STREET INTO BALCOMBE ROAD TO KWA DUKUZA/STANGER TAXI RANK AND RETURN.

ROUTE: FROM KWADUKUZA / STANGER TAXI RANK INTO BALCOMBE ROAD, INTO CHIEF ALBERT LUTHULI STREET, JOIN THE R102 VIA SHAKASKRAAL INTO R214 VIA UMHLALI, INTO AND ALONG M4 TO DURBAN, INTO ARGYLE ROAD, LEFT INTO UMGENI ROAD, RIGHT INTO LEOPOLD STREET, RIGHT INTO WARWICK AVENUE, RIGHT INTO ALICE STREET LEFT INTO ALBERT STREET, INTO CARTWRIGHT FLATS TAXI RANK.

12.20 21004B22076I10049752 - DURBAN TO NONGOMA

FROM APPROVED TAXI RANK IN DURBAN TO APPROVED TAXI RANK IN NONGOMA .

FORWARD TRIP.

ROUTE: FROM CRABBE STREET TAXI RANK LEFT INTO OSBORNE STREET, INTO FIRST AVENUE / STAMFORDHILL ROAD INTO ARGYLE ROAD AND JOIN M4 PROCEED TO N2 AT BALLITO, INTO AND ALONG N2 TO R66, INTO AND ALONG R66 BY PASSING ESHOWE, INTO AND ALONG R34, TURN TO R66 TO NONGOMA BY PASSING ULUNDI TO NONGOMA TAXI RANK AND RETURN.

ROUTE: FROM NONGOMA TAXI RANK. TURN INTO R66 BY PASSING ULUNDI. INTO AND ALONG R34. INTO AND ALONG R66 BY PASSING ESHOWE. INTO AND ALONG N2, JOIN M4 AT BALLITO, PROCEED ALONG M4 TO DURBAN, RIGHT INTO ARGYLE ROAD, LEFT INTO UMGENI ROAD, RIGHT INTO LEOPOLD STREET, RIGHT INTO WARWICK AVENUE, RIGHT INTO ALICE STREET, LEFT INTO ALBERT STREET, UMGENI ROAD, TO CRABBE STREET TAXI RANK.



LGKZNG34-2019-NOV

REGION: ALL

12.21

21004R2207J510049756 - DURBAN TO VRYHEID FROM APPROVED TAXI RANK IN DURBAN TO APPROVED TAXI RANK IN VRYHEID DIRECT AND RETURN FORWARD TRIP.

ROUTE: FROM CRABBE STREET TAXI RANK LEFT INTO OSBORNE STREET, INTO FIRST AVENUE, STAMFORDHILL ROAD JOIN M4 PROCEED TO N2 AT BALLITO INTO AND ALONG N2, TO R66 VIA GINGINDLOVU INTO AND ALONG R34 VIA MELMOTH AND CONTINUE TO VRYHEID EAST ON R34 JOIN STRETCH STREET AND TURN AT BOCRET STREET TO VRYHEID TAXI RANK AND RETURN.

ROUTE: FROM VRYHEID TAXI RANK INTO BOCRET STREET, INTO STRETCH STREET, INTO R34 WEST, INTO AND ALONG R34 VIA MELMOTH, INTO AND ALONG R66 VIA GINGINDLOVU, INTO AND ALONG N2, JOIN M4 AT BALLITO, PROCEED ALONG M4 TO DURBAN, RIGHT INTO ARGYLE ROAD, LEFT INTO UMGENI ROAD, RIGHT INTO LEOPOLD STREET, RIGHT INTO WARWICK AVENUE, RIGHT INTO ALICE STREET, LEFT INTO ALBERT STREET, UMGENI ROAD TO CRABBE STREET TAXI RANK

NB: RETURN JOURNEY

THE RETURN TRIP IS THE FORWARD TRIP IN REVERSE SAVE AND EXCEPT WHERE ONE WAY STREETS IN CITY AREAS DO NOT ALLOW THIS WHEREUPON THE ROUTE SHALL BE AS CLOSE AS POSSIBLE TO THAT OF THE FORWARD TRIP AND AS PRESCRIBED BY THE RELEVANT LOCAL

12.22

21004R21004R00049757 - DURBAN TO FICKSBURG FROM APPROVED TAXI RANK IN DURBAN TO APPROVED TAXI RANK IN FICKSBURG DIRECT AND RETURN

ROUTE: FROM CARTWRIGHT FLATS TAXI RANK INTO AND ALONG UMGENI ROAD RIGHT INTO AND ALONG LEOPOLD STREET INTO AND ALONG N3 TO HARRISMITH INTO AND ALONG R712, INTO AND ALONG R711 VIA FOURIESBERG, INTO AND ALONG R26 TO FICKSBURG, INTO MC CABE STREET, INTO AND ALONG TOORN STREET TO TAXI RANK IN FICKSBURG AND RETURN.

ROUTE: FROM FICKSBURG TAXI RANK INTO AND ALONG TOORN STREET, INTO MCCABE STREET INTO AND ALONG R26, INTO AND ALONG R711 VIA FICKSBURG, INTO AND ALONG R712 TO HARRISMITH INTO AND ALONG N3 TO DURBAN, INTO OLD DUTCH ROAD, ALICE STREET, LEFT INTO ALBERT STREET. INTO CARTWRIGHT FLATS TAXI RANK.

ALTERNATIVELY: VIA PINETOWN ON RETURN TRIPS TO DURBAN (DROP PASSENGERS ONLY):
FROM FICKSBURG TAXI RANK...TO N3 INTO AND ALONG M13 TO PINETOWN INTO AND ALONG OLD MAIN ROAD RIGHT INTO CROMPTON STREET TO
M13, JOIN N3 AT PARADISE VALLEY INTO AND ALONG N3 TO DURBAN, INTO OLD DUTCH ROAD, ALICE STREET LEFT INTO ALBERT STREET TO CARTWRIGHT FLATS TAXI RANK

NO PASSENGERS TO BE PICKED UP IN PINETOWN.

21004R11008Z10049758 - DURBAN TO JOHANNESBURG FROM APPROVED TAXI RANK IN DURBAN TO WANDERERS STREET, JOHANNESBURG TO PARK CITY TAXI RANK NO. 2 DIRECT AND RETURN.

ROUTE: FROM CRABBE STREET / OSBORNE STREET TAXI RANK INTO FIRST AVENUE, EPSOME ROAD, UMGENI ROAD, LEOPOLD STREET, INTO AND ALONG N3 BY PASSING PIETERMARTIZBURG, HARRISMITH TO M2 WEST JOHANNESBURG, INTO AND ALONG HARROW ROAD, ANDERSON STREET, TROY STREET, PLAIN STREET, WANDERERS STREET, TO WANDERERS STREET TAXI RANK JOHANNESBURG AND RETURN.

RETURN TRIP.

12.23

ROUTE: FROM WANDERERS STREET TAXI RANK INTO PLAIN STREET, TROY STREET, ANDERSON STREET, INTO AND ALONG HARROW ROAD, INTO AND ALONG M2 EAST, INTO AND ALONG M3 PASSING HARRISMITH, AND PIETERMARITZBURG TO DURBAN, INTO OLD DUTCH ROAD, ALICE STREET, LEFT INTO ALBERT STREET, UMGENI ROAD INTO CRABBE STREET / OSBORNE STREET TAXI RANK.

12.24

21004R7203CE10049759 - DURBAN TO QWA QWA FROM APPROVED TAXI RANK IN DURBAN TO APPROVED TAXI RANK IN QWAQWA DIRECT AND RETURN

FORWARD TRIP.

ROUTE: FROM CARTWRIGHT FLATS TAXI RANK INTO AND ALONG UMGENI ROAD, INTO AND ALONG LEOPOLD STREET, INTO AND ALONG N3 TO HARRISMITH FROM HARRISMITH ALONG R712, INTO AND ALONG R57 TO PHUTHADITJABA INTO AND ALONG MAMPOI STREET TO QWAQWA TAXI RANK AND RETURN

ALTERNATIVELY ...INTO AND ALONG N3 TO R74, INTO AND ALONG R74, TO R712, INTO AND ALONG R712, INTO AND ALONG R57 TO PHUTHADITJABA, MAMPOI STREET TO QWAQWA TAXI RANK AND RETURN.

RETURN TRIP

ROUTE: FROM QWAQWA TAXI RANK INTO AND ALONG MAMPOI STREET, INTO AND ALONG R57, INTO AND ALONG R712 TO HARRISMITH, INTO AND ALONG N3 TO DURBAN, INTO OLD DUTCH ROAD, ALICE STREET, LEFT INTO ALBERT STREET, INTO CARTWRIGHT FLATS TAXI RANK.

ALTERNATIVELY: VIA PINETOWN ON RETURN TRIPS TO DURBAN (DROP PASSENGERS ONLY).

FROM: QWAQWA TAXI RANK...TO N3 INTO AND ALONG M13 TO PINETOWN INTO AND ALONG OLD MAIN ROAD RIGHT INTO CROMPTON STREET TO M13, JOIN N3 AT PARADISE VALLEY INTO AND ALONG N3 TO DURBAN INTO OLD DUTCH ROAD, ALICE STREET LEFT INTO ALBERT STREET TO

CARTWRIGHT FLATS TAXI RANK.

NO PASSENGERS TO BE PICKED UP IN PINETOWN.



REGION: ALL

12.25

21004R7100MF10049760 - DURBAN TO WELKOM.

ROUTE: FROM CARTWRIGHT FLATS TAXI RANK INTO AND ALONG UMGENI ROAD, RIGHT INTO AND ALONG LEOPOLD STREET INTO AND ALONG N3 TO HARRISMITH, INTO AND ALONG N5 VIA BETHLEHEM, SENEKAL, INTO AND ALONG R70 VIA VENTERSBERG, INTO AND ALONG R73 VIA VIRGINIA INTO AND ALONG POWER ROAD TO CONSTANTIA / MOTHUSI ROAD TO TAXI RANK IN WELKOM AND RETURN.

RETURN TRIP.

ROUTE: FROM WELKOM TAXI RANK INTO CONSTANTIA / MOTHUSI ROAD, INTO AND ALONG POWER ROAD, INTO AND ALONG R73 VIA VIRGINIA, INTO AND ALONG R70 VIA VENTERSBERG, INTO AND ALONG N5 VIA SENEKAL AND BETHLEHEM, INTO HARRISMITH, INTO AND ALONG N3 TO DURBAN, INTO OLD DUTCH ROAD, ALICE STREET, LEFT INTO ALBERT STREET, INTO CARTWRIGHT FLATS TAXI RANK.

ALTERNATIVELY: VIA PINETOWN ON RETURN TRIPS TO DURBAN (DROP PASSENGERS ONLY).

FROM WELKOM...TO N3 INTO AND ALONG M13 TO PINETOWN INTO AND ALONG OLD MAIN ROAD RIGHT INTO CROMPTON STREET TO M13, JOIN N3 AT PARADISE VALLEY INTO AND ALONG N3 TO DURBAN INTO OLD DUTCH ROAD, ALICE STREET TO CARTWRIGHT FLATS TAXI RANK.

NO PASSENGERS TO BE PICKED UP IN PINETOWN.

NO FASSENGENT OF DETRICES OF MATHEMATICAL MINISTRUM.

BE RETURN JOURNEY

THE RETURN TRIP IS THE FORWARD TRIP IN REVERSE SAVE AND EXCEPT WHERE ONE WAY STREETS IN CITY AREAS DO NOT ALLOW THIS WHER EUPON THE ROUTE SHALL BE AS CLOSE AS POSSIBLE TO THAT OF THE FORWARD TRIP AND AS PRESCRIBED BY THE RELEVANT LOCAL AUTHORITY.



REGION: ALL

LGKZNG34-2019-NOV

1) Application Number: APP0118873

Applicant: NP DIMBA 3) ID NO. 7903200505087

Association: KWANDENGEZI TAXI OWNERS ASSOCIATION

Existing Licence Holder: NOT APPLICABLE ID NO. NOT APPLICABLE 5)

Type of application: NEW OPERATING LICENCE 7)

Vehicle Type: MINIBUS TAXI 9)

Region: DURBAN WEST 11)

Gazette Number: LGKZNG34-2019-NOV 2)

Applicant Address: 4) PO BOX18437 AUCKLAND

3604

Existing Licence Holder Address: 6) NOT APPLICABLE

Operating Licence Number: LKNKZN0130428

1 X 9-16 (SEATED) + 0 (STANDING) 10)

12.1 2206RK2206RK00048105 - KWANDENGEZI TO PINETOWN

FROM KWANDENGEZI TAXI RANK IN TOM-TOM ROAD, RIGHT INTO AND ALONG OLD RICHMOND ROAD (MR518 WHICH BECOMES MR468), TURN LEFT INTO THE M1, PROCEED INTO AND ALONG RICHMOND ROAD, INTO WESTMEAD AND BACK INTO RICHMOND ROAD, INTO AND ALONG OLD MAIN ROAD, TURN RIGHT INTO ANDERSON STREET TAXI RANK IN PINETOWN, AND RETURN TO KWANDENGEZI TAXI RANK AND RETURN USING THE SAME ROUTE.

8)

KWANDENGEZI TO NEW GERMANY AND RETURN: FROM KWANDENGEZI TAXI RANK IN TOM-TOM ROAD, RIGHT INTO AND ALONG OLD RICHMOND ROAD, TURN LEFT INTO THE M1, PROCEED INTO AND ALONG RICHMOND ROAD, INTO AND ALONG OLD MAIN ROAD, INTO CROMPTON STREET, INTO SHEPSTONE ROAD (M32), INTO ESTON ROAD AND PROCEED TO ANDERSON STREET TAXI RANK ALONG CROMPTON STREET, LAUTH ROAD, GLENUGIE ROAD, OLD MAIN ROAD INTO ANDERSON STREET AND RETURN TO KWANDENGEZI TAXI RANK USING THE SAME ROUTE.

2206RK21004R00048106 - KWANDENGEZI TO DURBAN METRO

FROM KWANDENGEZI TAXI RANK IN TOM-TOM ROAD, RIGHT INTO AND ALONG OLD MAIN ROAD, INTO THE M WHICH BEBOMCES HIGGINSON HIGHWAY IN AN EASTERLY DIRECTION AND PROCEED INTO GRIMSBY ROAD, INTO SOUTH COAST ROAD, INTO M7, INTO UMBILO ROAD, INTO WARWICK AVENUE, INTO ALICE STREET, LEFT INTO LEOPOLD STREET AND PROCEED TO CANNONGATE TAXI RANK, AND RETURN TO KWANDENGEZI TAXI RANK GENERALLY ALONG THE SAME ROOUTE IN THE OPPOSITE DIRECTION.

2.2 FROM KWANDENGEZI TAXI RANK IN TOM-TOM ROAD, RIGHT INTO AND ALONG OLD RICHMOND ROAD (MRS18 WHICH BECOMES MR468), TURN LEFT INTO M1, PROCEED INTO AND ALONG RICHMOND ROAD TO THE ON-RAMP TO THE N3, TURN RIGHT ONTO THE N3 AND PROCEED ALONG THE WESTERN FREEWAY (EAST) INTO OLD DUTCH ROAD, INTO ALICE STREET, INTO SOLDIERS' WAY, RIGHT INTO QUEEN STREET, INTO PINE STREET, INTO RUSSEL STREET, LEFT INTO LEOPOLD STREET AND PROCEED TO CANNONGATE TAXI RANK, AND RETURN TO KWANDE-NGEZI TAXI RANK (ERNERALLY ALONG THE SAME ROULTE IN THE OPPOSITE DIRECTION)

GENERALLY ALONG THE SAME ROUTE IN THE OPPOSITE DIRECTION.



LGKZNG34-2019-NOV

REGION: ALL

Gazette Number: LGKZNG34-2019-NOV

Existing Licence Holder Address:

Operating Licence Number: 250274

1 X 15 (SEATED) + 0 (STANDING)

Applicant Address:

HOUSE NO M1943

P.O BOX 14535 2951

SECTION 7 MADADENI 2951

1) Application Number: APP0118875 Applicant: FH SIKHAKHANE 3) ID NO. 7903081077081 Association: MADADENI TAXI OWNERS ASSOCIATION

Existing Licence Holder: B MTSHALI 5) ID NO. 5008175378080

Type of application: DECEASED TRANSFER AND NEW OPERATING LICENCE AND CONVERSION 7)

Vehicle Type: MINIBUS 9)

Region: AMAJUBA

11) 12.1 2100F521004P10057664 - NEWCASTLE TO DUNDEE.

> FROM NEWCASTLE APPROVED TAXI RANK PROCEED ACROSS TERMINUS STREET, ENTER VOORTREKKER STREET TURN LEFT TO KIRKLAND STREET, TURN RIGHT ENTER ALLEN STREET, PROCEED TURN LEFT TO N11 PROCEED STRAIGHT TURN LEFT TO R621 VIA NDH ENTER PROCEED STRAIGHT VIA HUTTERNSPRUT TURN LEFT TO DUNDEE ENTER LANDMAN STREET TURN LEFT ENTER DUNDEE APPROVED TAXI RANK RETURN WITH SAME ROUTE TO NEWCASTLE

2)

4)

6)

8)

10)

12.2

2100F521005B10057640 - NEWCASTLE TO EMPANGENI.
FROM MADADENI SECTION 6 AND NEWCASTLE TAXI RANK. FROM NEWCASTLE TAXI RANK PROCEED ACROSS TERMINUS STREET INTO
VOORTREKKER STREET, TURN LEFT AT KIRKLAND STREET, TURN RIGHT AT ALLEN STREET PROCEED STRAIGHT VIA ARBOR PARK SUBURB, TURN
LEFT INTO N11 ROAD PROCEED STRAIGHT TURN RIGHT TO P483 ROAD VIA BLAAUBOSCH OSIZWENI TO UTRECHT, TURN RIGHT AT UTRECHT ROAD
INTERSECTION ENTER R34 ROAD PROCEED STRAIGHT TURN LEFT AT BLOODRIVER ENTER R33 ROAD AND R34 PROCEED STRAIGHT VIA STILWATER
BP GARAGE ON ROAD TO VRYHEID, TURN RIGHT AT CROSS ROADS BEFORE ENTERING VRYHEID PROCEED ON R34 ROAD VIA VRYHEID PROCEED
STRAIGHT VIA MELMOTH, TURN LEFT AT ENKWALINI NDUNDULU AREA PROCEED STRAIGHT ON R34 ENTER EMPANGENI MAIN ROAD TURN RIGHT AT
EQUYED SHOPPING CERUTER ENTER 242 TAXI PARKI EMBANGENI BETLIBN SAME ROLITE TO MADADENI SECTION & REWCASTLE BOXER SHOPPING CENTER ENTER ?A? TAXI RANK EMPANGENI, RETURN SAME ROUTE TO MADADENI SECTION 6 NEWCASTLE

2100F52100BF10057627 - NEWCASTLE TO LADYSMITH. FROM NEWCASTLE APPROVED TAXI RANK PROCEED ACROSS TERMINUS STREET ENTER VOORTREKKER STREET TURN LEFT AT KIRKLAND STREET, 12.3 TURN RIGHT ENTER ALLEN STREET, TURN RIGHT TO N11 JOIN CRAWCHAW STREET, TURN LEFT ENTER LADYSMITH APPROVED TAXI RANK RETURN WITH THE SAME ROUTE TO NEWCASTLE.

12.4 2100F52202BQ00057623 - NEWCASTLE TO NEWCASTLE (IMPONDO/BAHLOKAZI)

FROM NEWCASTLE APPROVED TAXI RANK, TURN RIGHT AT TERMINUS STREET, TURN LEFT AT GURTHERLAND STREET, TURN RIGHT AT SCOTTS STREET, VIA PICK N PAY SHOPPING CENTRE, PROCEED STRAIGHT VIA CAPRICORNA HOTEL, ENTER BOUNDARY STREET AT LENOXTON TOWNSHIP, PROCEED VIA CALTEX GARAGE (PETROL), VIA RICHVIEW CIVIC HALL, VIA BABS SCRAP YARD, VIA NCANDU COMBINED SCHOOL, TURN LEFT AT CHEMSFORD ROAD, VIA FARMERS ASSOCIATION AUCTION SALE, TURN RIGHT TO ROAD D502 TO EKUSENI YOUTH DEVELOPMENT CENTRE, ENTER CHEMPSFORD ROAD, PROCEED STRAIGHT. AT CHEMPSFORD DAM, TURN RIGHT INTO ROAD R621 TO BAHLICKAZI HIGH SCHOOL, RETURN WITH THE SAME ROAD R621 FROM HAIGH SCHOOL VIA CHEMSFORD WATER WORKS. RETURN WITH THE SAME ROUTE FROM GIJIMA SCHOOL R621, TURN RIGHT AT CHEMSFORD DAM. RETURN WITH THE SAME ROUTE FROM DAM. RETURN WITH THE SAME ROUTE TO NEWCASTLE APPROVED TAXI RANK.

12.5 2100F52202BQ00057662 - NEWCASTLE TO NORMANDEEN

> FROM NEWCASTLE TAXI RANK EXIT WITH TERMINUS STREET TURN LEFT WITH SUTHERLAND STREET TURN RIGHT WITH SCOTT STREET TO LENNOXTON WITH ROAD P39 TO NORMANDIEN PICK AND DROP RETURNING USING SAME ROUTE

12.6 2100F52202EN10057626 - NEWCASTLE TO ESTCOURT

FROM NEWCASTLE APPROVED TAXI RANK, TURN RIGHT AT VOORTREKKER, TURN LEFT TO KIRKLAND STREET, TURN RIGHT ENTER ALLEN STREET, TURN RIGHT TO N11, TURN LEFT TO HELPMEKKAR, TURN TO PETERS ROAD, TURN RIGHT TO COLENSE ROAD, TURN LEFT TO R103, ENTER ALEXANDRA ROAD, TURN RIGHT TO HARDING STREET ENTER APPROVED ESTCOURT TAXI RANK. RETURN WITH THE SAME ROUTE TO NEWCASTLE.

12.7 2100F522068T10057628 - NEWCASTLE TO PITERMARITZBURG.

FROM NEWCASTLE APPROVED TAXI RANK PROCEED ACROSS TERMINUS STREET, ENTER VOORTREKKER STREET, TURN LEFT TO KIRKLAND STREET, TURN RIGHT ENTER ALLEN STREET, TURN LEFT TO N11, TURN LEFT TO HELPMEKKAR ROAD, TURN RIGHT TO PETERS ROAD THROUGH INDUSTRIAL, TURN LIGHT TO COLLENSO ROAD, TURN RIGHT TO MIGHT TO TO CHURCH STREET, TURN LEFT TO EAST STREET ENTER PIETERMARITZBURG APPROVED TAXI RANK. RETURN WITH THE SAME ROUTE TO NEWCASTLE.

12.8

2100F52206LS10057629 - NEWCASTLE TO DURBAN
FROM NEWCASTLE APPROVED TAXI RANK, PROCEED ACROSS TERMINUS STREET, TURN RIGHT AT VOORTREKKER STREET, TURN LEFT INTO
KIRKLAND STREET, TURN RIGHT ENTER ALLEN STREET PROCEED STRAIGHT, TURN RIGHT TO N11, TURN LEFT TO HELPMEKKAR, TURN RIGHT TO
PETERS ROAD, TURN RIGHT TO COLENSO ROAD, TURN LEFT TO R103, TURN LEFT TO N3, TURN LEFT TO ALICE STREET, TURN LEFT TO ALBERT
ROAD, TURN RIGHT TO MNGENI ROAD ENTER APPROVED DURBAN TAXI RANK CORNER OF UMNGENI ROAD AND OSBORN ROAD. RETURN WITH THE
SAME ROUTE TO NEWCASTLE.

12.9 2100E522076I10057639 - NEWCASTLE TO NONGOMA

2100F522076I10057639 - NEWCASTLE TO NONGOMA
MADADENI TO SECTION 6 IN NEWCASTLE TO NONGOMA.
FROM MADADENI SECTION 6 IN NEWCASTLE TO NONGOMA.
FROM MADADENI SECTION 6 PROCEED STRAIGHT TO CAVAN FARM ROBOT, TURN LEFT ROAD INTERSECTION ENTER P483 ROAD, VIA OSIZWENI TO
UTRECHT, TURN RIGHT AT UTRECHT ROAD INTERSECTION ENTER R34 ROAD PROCEED STRAIGHT VIA NHLAZADELO SCHOOL, TURN LEFT AT BLOOD
RIVER ENTER R33 AND R34 TO VRYHEID PROCEED STRAIGHT AT CROSS ROADS BEFORE REACHING VRYHEID ON REACHING R34 ROAD PROCEED
STRAIGHT VIA BHEKUZULU TOWNSHIP ENTER R69 ROAD LOUWSBURG, PROCEED STRAIGHT VIA DRIEFONTEIN, VIA CORONATION, TURN RIGHT
ENTER R618 ROAD VIA NGOME FOREST, VIA BENEDICT HOSPITAL TO NONGOMA TOWN PROCEED STRAIGHT ENTER NONGOMA TAXI RANK, RETURN
SAME ROUTE TO MADADENI SECTION 6 AND NEWCASTLE.

12.10

2100F52207GY10057636 - NEWCASTLE TO NQUTU
FROM APPROVES TAXI RANK IN NEWCASTLE PROCEED STRAIGHT ACROSS TERMINUS STREET INTO VOORTREKKER STREET, TURN LEFT AT
KIRKLAND STREET, TURN RIGHT AT ALLEN STREET PROCEED STRAIGHT, VIA ARBOR PARK SUBURB, TURN LEFT ENTER N11 ROAD THEN TURN
RIGHT INTO P483 ROAD VIA OSIZWENI ROAD TO UTRECHT, TURN RIGHT AT UTRECHT ROAD INTERSECTION ENTER R34 ROAD. PROCEED STRAIGHT
AT BLOOD RIVER CROSSROAD PROCEED ACROSS R33 ROAD ENTER P54 ROAD TO NQUTHU APPROVED TAXI RANK DESTINATION, RETURN SAME ROUTE TO NEWCASTLE.

12.11

2100F52207I010057635 - NEWCASTLE TO MONDLO
FROM APPROVED TAXI RANK IN NEWCASTLE PROCEED STRAIGHT ACROSS TERMINUS STREET INTO VOORTREKKER STREET, TURN LEFT AT
KIRKLAND STREET, TURN RIGHT AT ALLEN STREET PROCEED STRAIGHT, VIA ARBOR PARK SUBURB. TURN LEFT ENTER N11 ROAD, TURN RIGHT
INTO P483 ROAD VIA OSIZWENI TO UTRECHT, TURN RIGHT AT UTRECHT ROAD INTERSECTION ENTER ROAD R34 ROAD. PROCEED STRAIGHT AT
BLOOD RIVER PROCEED STRAIGHT ACROSS R33 ROAD ENTER P54 ROAD TO NQUTHU, TURN LEFT AT KWAGRACE SHOPPING CENTRE PROCEED STRAIGHT ON THAT ROAD ENTER MONDLO. TURN LEFT TO MONDLO TAXI RANK. RETURN SAME ROUTE TO NEWCASTLE.



LGKZNG34-2019-NOV

REGION: ALL

12.12

2100F52207J510057625 - NEWCASTLE (MADADENI 6) TO VRYHEID FROM NEWCASTLE TAXI RANK IN NEWCASTLE PROCEED STRAIGHT ACROSS TERMINUS STREET, INTO VOORTREKKER STREET, TURN LEFT AT KIRKLAND STREET, TURN RIGHT AT ALLAN STREET (MAIN STREET) PROCEED STRAIGHT VIA ARBOR PARK SUBURBS, TURN LEFT ENTER N11 ROOS TRAIGHT, TURN RIGHT INTO P483 PROCEED STRAIGHT TURN LEFT AT CAVERN ROBOT TO (PICK UP POINT) SECTION 6 RETURN THE SAME ROAD TO CAVERN ROBOT, TURN LEFT AT ROBOT, ENTER P483 ROAD, VIA OSIZWENI TO UTRECHT, TURN RIGHT AT UTRECHT ROAD INTERSECTION ENTER R34 ROAD PROCEED.

12.13

2202BQ2100F500057632 - NEWCASTLE TAXI RANK TO NEWCASTLE TOWNLANDS
FROM TAXI RANK INTO TERMINUS STREET TURN LEFT AT VOORTREKKER STREET TURN LEFT INTO KIRKLAND STREET, TURN LEFT INTO ALLEN
STREET, PROCEED STRAIGHT TURN RIGHT AT DRAKENSBURG DRIVE PROCEED STRAIGHT, VIA MONTE VISTA, TURN LEFT INTO AQUAMARINE DRIVE,
TURN RIGHT INTO AMETHYST ROAD PROCEED STRAIGHT TURN RIGHT AT DRAKENSBURG DRIVE, TURN LEFT INTO VICTORIA ROAD PROCEED
STRAIGHT VIA AMAJUBA LODGE, CHECKERS SHOPPING CENTRE, TURN RIGHT AT ROBOT INTO ALLEN STREET PICK AND DROP TO AND FROM.
RETURN WITH SAME ROUTE TO NEWCASTLE TAXI RANK.

2202BQ2100HB10057641 - NEWCASTLE TO PONGOLA 12.14

2202802100HB10057641 - NEWCASTLE TO PONGOLA FROM MEWCASTLE TO PONGOLA FROM NEWCASTLE TAXI RANK PROCEED STRAIGHT ACROSS TERMINUS STREET TURN LEFT AT KIRKLAND STREET TURN RIGHT AT ALLEN STREET (MAIN STREET) PROCEED STRAIGHT TO ARBOR PARK SUBURB TURN LEFT ENTER N11 ROAD, PROCEED STRAIGHT TURN RIGHT INTO R483 TO OSIZWENI, UTRECHT TURN RIGHT AT UTRECHT ROAD INTERSECTION ENTER R34 ROAD PROCEED STRAIGHT TURN LEFT AT BLOODRIVER ROAD INTERSECTION ENTER R354 ROAD PROCEED STRAIGHT TURN LEFT AT BLOODRIVER ROAD PROCEED ON R34 TO BHEKZULU TOWNSHIP ENTER R69 ROAD TO LOUWSBURG TURN LEFT AT ROAD INTERSECTION ENTER R66 ROAD TO MAGUDU, TURN LEFT ENTER N2 ROAD PROCEED STRAIGHT ENTER PONGOLA TAXI RANK RETURN SAME ROUTE TO NEWCASTLE.

12.15 2202BQ2202BQ00057642 - NEWCASTLE TO DANNHAUSER FROM NEWCASTLE TAX RANK ENTER TERMINUS STREET, TURN LEFT AT VOORTREKKER STREET TURN LEFT KIRKLAND STREET, TURN RIGHT INTO ALLEN STREET PROCEED STRAIGHT TO ARBOR PARK SUBURB, TURN RIGHT INTO N11 ROAD PROCEED STRAIGHT TO BALLENGICH TURN LEFT INTO R621 ROAD TO SKOBARIN SETTLEMENT PROCEED STRAIGHT TURN RIGHT ENTER DANNHAUSER TOWN TURN LEFT TO DANNHAUSER APPROVED

TAXI RANK, RETURN WITH SAME ROUTE TO NEWCASTLE. 2202BQ2207B500057663 - NEWCASTLE TO UTRECHT

FROM NEWCASTLE TAXI RANK WITH VOORTREKKER STREET TURN LEFT TO 34 KIRKLAND STREET AND TURN LEFT TO 31 ALLEN STREET AND TURN LEFT TO JOIN N11 ROAD TURN RIGHT TO UTRECHT ROAD AND TURN LEFT TO UTRECHT INTO APPROVED TAXI RANK AND RETURN BACK USING THE SAME ROUTE.

12.17 2202BQ2207J810057637 - NEWCASTLE TO PAULPIETERSBURG

FROM NEWCASTLE TAXI RANK, PROCEED STRAIGHT ACROSS TERMINUS STREET INTO VOORTREKKER STREET PROCEED STRAIGHT, TURN LEFT AT KIRKLAND STREET, TURN RIGHT AT ALLEN STREET PROCEED STRAIGHT VIA ARBOR PARK SUBURB, TURN LEFT ENTER N11 ROAD PROCEED STRAIGHT VIA ARBOR PARK SUBURB, TURN LEFT ENTER N11 ROAD PROCEED STRAIGHT, TURN RIGHT INTO P483 VIA OSIZWENI TO UTRECHT, TURN RIGHT AT UTRECHT ROAD INTERSECTION ENTER R34 ROAD PROCEED STRAIGHT, TURN LEFT AT BLOOD RIVER ENTER R33 ROAD AND R34 PROCEED STRAIGHT TO VRYHEID, TURN LEFT AT STILWATER BP GARAGE PROCEED STRAIGHT ENTER 833 ROAD TO PAULPIETERSBURG TURN RIGHT AT KRUGER STREET PROCEED STRAIGHT ENTER PAULPIETERSBURG TAXI RANK. RETURN SAME ROUTE TO NEWCASTLE.

12.18 2202BR2100F500057611 - MADADENI TO NEWCASTLE

FROM KWAHOFINA ECANAN SECTION NEW SETTLEMENT HOUSING AND THE RIVERSIDE PROCEED STRAIGHT ON ROAD BETWEEN SECTION 3 AND RIVERSIDE HOUSING AT FOUR WAY STOP PROCEED STRAIGHT VIA METHODIST CHURCH VIA SECTION 1 CLINIC AND TAXI RANK, TURN RIGHT AT SECTION 1 RANK PROCEED STRAIGHT, TURN LEFT AT KWAMAVUSO CORNER HOUSE PROCEED STRAIGHT, TURN LEFT AT LUTHERAN CHURCH, PROCEED STRAIGHT, TURN RIGHT EMBONGOLWENI CHURCH, VIA BP GARAGE, VIA AMAJUBA DISTRICT OFFICE IKHWEZI SECTION AND VIA SAPS STATION MADADENI AT ROBOT, TURN RIGHT TO INGGANE INTERSECTION, TURN RIGHT AT THE ROBOT CROSSING INGAGANE RIVER VIA RAILWAY STATION MATUKUSA NEW TOWNSHIP AT KEYWAY MOTORS (MATUKUSA) ROBOT PROCEED STRAIGHT VIA RAILWAY STATION KARBOCHEM, TURN LEFT ENTER ROAD N11 AND TURN RIGHT INTO ALLEN STREET TO NEWCASTLE, VIA ARBOR PARK TOWN HOUSES, PROCEED ON ALLEN STREET ENTER NEWCASTLE, TURN LEFT AT KIRKLAND STREET, TURN RIGHT AT VOORTREKKER STREET PROCEED STRAIGHT ACROSS TERMINUS STREET TAXI RANK. RETURN WITH THE SAME ROUTE TO MADADENI TOWNSHIP.

TURN RIGHT AT KEYWAY MOTORS ROBOT INTO ALBERT WESSELS ROAD VIA EMABHODINI NEWCASTLE TEXTILE INDUSTRIES AND HEAVY ENGINEERING INDUSTRY. PROCEED STRAIGHT VIA ENGINE GARAGE. VIA FOUR WAY STOP PROCEED STRAIGHT, TURN RIGHT AT ROBOT VIA KARDBRO TESTING STATION, TURN RIGHT ENTER HARDWICK STREET, TURN LEFT AT KINGS HOTEL INTO HARDING STREET PROCEED STRAIGHT, TURN RIGHT AT BP GARAGE AND BRAD LOWS FURNISHERS, INTO ALLEN STREET PROCEED STRAIGHT, TURN LEFT AT KIRKLAND STREET, TURN RIGHT INTO VOORTREKKER STREET PROCEED STRAIGHT ACROSS TERMINUS STREET ENTER NEWCASTLE APPROVED TAXI RANK. RETURN WITH SAME BROLLTET ON MADDENI TOWNISHIP SAME ROUTE TO MADADENI TOWNSHIP.

12.19

2202BR2100F500057612 - MADADENI (LIBRARY) TO NEWCASTLE
FROM MADADENI LIBRARY AND COMMUNITY HALL, TURN LEFT INTO BEER WHOLESALE, TURN RIGHT AT ROBOT, AND PROCEED TO AMAJUBA
COLLEGE, MAGISTRATE OFFICE. OR FROM MADADENI LIBRARY, TURN RIGHT TO ROAD INTERSECTION BETWEEN SECTION 2 AND 3, TURN LEFT TO
KWASBALI TAVERN (BETWEEN 2 AND 3), TURN LEFT METHODIST CHURCH, PROCEED TO SECTION 1 CLINIC, KHUZANI SHOPPING CENTRE, PROCEED
STRAIGHT TO BP GARAGE, AMAJUBA DISTRICT MUNICIPALITY OFFICE, IKHWEZI SECTION/POLICE STATION, TURN RIGHT AT ROBOT, TURN RIGHT TO
INGAGANE ROAD INTERSECTION. TURN RIGHT AT THE ROBOT CROSSING INGAGANE RIVER TO MATUKUSA NEW TOWNSHIP AT KEYWAY MOTORS
(MATUKUSA) ROBOT PROCEED STRAIGHT TO RAILWAY STATION KARBOCHEM. TURN LEFT ENTER ROAD NI AND RIGHT INTO ALLEN STREET TO
NEWCASTLE INTO ARBOR PARK TOWN HOUSES, PROCEED ON ALLEN STREET ENTER NEWCASTLE. TURN LEFT AT KIRKLAND STREET, TURN RIGHT
AT VOORTREKKER STREET PROCEED ACROSS TERMINUS STREET ENTER APPROVED NEWCASTLE TAXI RANK. RETURN WITH THE SAME ROUTE TO
MADADED IT TOWNSHIP MADADENI TOWNSHIP

12.20

2202BR2100F500057616 - MADADENI (KWAMSIMANGO) TO NEWCASTLE
FROM BREWERY (SORGHUM BEER) TOWN MILES TAVERN (KWAMSIMANGO), TURN LEFT AT BREWERY, VIA ITHALA INDUSTRIAL SITE AT SECTION 6,
TURN RIGHT ACROSS ROAD MOYOMUHLE TAXI RANK, TURN RIGHT AT KWADLAMINI CORNER HOUSE BETWEEN HOSPITAL AND SECTION 6, PROCEED
STRAIGHT, TURN LEFT ZENZELE SHOPPING CENTER AT SECTION 5, PROCEED BETWEEN SECTIONS AND MADADENI HOSPITAL. TURN RIGHT AT
ROAD INTERSECTION SHORT HOMES. VIA CRIPPLE CENTRE VIA EDUCATION (OFFICE CIRCUIT OFFICE) ROAD BETWEEN SECTION 5 OPENING VELD,
VIA AMAJUBA TECHNOLOGY CENTRE, LEFT ENTER ROAD FROM OLD KZT DEPOT, BEER WHOLESALER, VIA AMAJUBA COLLEGE, VIA MAGISTRATE
OFFICE PROCEED STRAIGHT TO INGAGANE RIVER, VIA MATUKUSA NEW TOWNSHIP. AT KEWAY MOTORS (MATUKUSA) ROBOT PROCEED STRAIGHT
VIA RAILWAY STATION, KARBOCHEM, TURN LEFT ENTER ROAD N11 AND RETURN RIGHT INTO ALLEN STREET TO NEWCASTLE, VIA ARBOR PARK
TOWN HOUSES, PROCEED ON ALLEN STREET ENTER NEWCASTLE, TURN LEFT AT KIRKLAND STREET, TURN RIGHT AT VOORTREKKER STREET,
PROCEED ACROSS TERMINUS ENTER APPROVED NEWCASTLE TAXI RANK. RETURN WITH SAME ROUTE TO MADADENI TOWNSHIP.

12.21 2202BR2100F500057617 - MADADENI (KWANYEMBE) TO NEWCASTLE

2202BR2100F500057617 - MADADENI (KWANYEMBE) TO NEWCASTLE
FROM N SECTION TAXI RANK KWANYEMBE, TURN RIGHT ENTER P SECTION ENTER ROAD FROM P1 STOP, VIA POST BOX, TURN LEFT AT STAFFORD
CLINIC OR RIGHT. TURN RIGHT ENTER M SECTION. TURN RIGHT AT ROAD INTERSECTION VIA DEDANGIFUNDE HIGH SCHOOL, TURN LEFT
MUZIKAYISE JUNIOR PRIMARY, TURN RIGHT ENTER L SECTION STRAIGHT TURN LEFT ON ROAD BETWEEN SECTION 7 AND SECTION 6 TO MADADENI
BREWERY VIA VIRGINIA SUPERMARKET, VIA MADADENI LIGHT INDUSTRIES, VIA BINDA HARDWARE MOYOMUHLE TAXI RANK AND COMMUNITY
CENTRE. AT ROBOT TURN RIGHT ENTER MAIN ROAD P483 FROM NEWCASTLE TO OSIZWENI, BUFFALO FLATS AND UTRECHT TO NEWCASTLE AT
INGAGANE ROBOT CROSS-OVER INGAGANE RIVER TURN LEFT AT KEYWAY MOTORS ROBOT INTO ASIPHEPHE ROAD ENTER ALBERT WESSELS
ROAD. VIA LIGHT AND TEXTILE INDUSTRIES EMABHODINI TO NEWCASTLE VIA PROTECTION SERVICE TURN RIGHT ALLEN STREET PROCEED TURN
LEFT AT KIRPH AND TEXTILE INDUSTRIES EMABHODINI TO NEWCASTLE VIA PROTECTION SERVICE TURN RIGHT ALLEN STREET PROCEED TURN
LEFT AT KIRPH AND TEXTILE INDUSTRIES EMABHODINI TO NEWCASTLE VIA PROTECTION SERVICE TURN RIGHT ALLEN STREET PROCEED TURN
LEFT AT KIRPH AND TEXTILE INDUSTRIES EMABHODINI TO NEWCASTLE VIA PROTECTION SERVICE TURN RIGHT ALLEN STREET PROCEED TURN
LEFT AT KIRPH AND TEXTILE INDUSTRIES EMABHODINI TO NEWCASTLE TAYLED ADDROVED NEWCASTLE AND LEFT AT KIRKLAND STREET, TURN RIGHT AT VOORTREKKER STREET PROCEED ACROSS TERMINUS STREET, ENTER APPROVED NEWCASTLE TAXI RANK. RETURN WITH SAME ROUTE TO MADADAENI TOWNSHIP.



LGKZNG34-2019-NOV

REGION: ALL

12.22

2202BR2100F500057618 - MADADENI TO NEWCASTLE
FROM R-SECTION TAXI RANK R826 HOUSE RIGHT, ENTER ROAD BETWEEN R-SECTION AND SECTION 6, TURN LEFT RASTA PAZZA SHOP, STRAIGHT,
VIA ZENZELE SHOPPING COMPLEX, VIA MADADENI HOSPITAL, TURN RIGHT AT INTERSECTION, VIA CRIPPLE CENTRE AND VIA CIRCUIT OFFICE, VIA
AMAJUBA TECHNOLOGY CENTRE, TURN LEFT ENTER SECTION 2, VIA AMAJUBA COLLEGE, VIA MAGISTRATES OFFICES AND MADADENI POLICE
SERVICE, TURN LEFT AT INGAGANE INTERSECTION ROBOT ROAD 483, VIA MATUKUSA NEW SETTLEMENT, AT AMATUKUSA ROBOT, TURN RIGHT INTO
ASIPHEPHE ROAD, PROCEED STRAIGHT ENTER ALBERT WESSELS ROAD, VIA EMABHODINI TEXTILE AND LIGHT INDUSTRIES. ALTERNATIVE BOLITE

ALTERNATIVE ROUTE
FROM EGESINI SECTION 7 R VIA KHULAKAHLE CRÈCHE, VIA MCEBOWOLWAZI PRIMARY SCHOOL, TURN RIGHT AT MCEBOWOLWAZI PRIMARY
SCHOOL, TURN LEFT AT L POST OFFICE BOX, TURN LEFT AT HOUSE L597, TURN RIGHT AT MAZULU HIGH SCHOOL, TURN LEFT AT ZENZELE
SUPERMARKET, VIA MADADENI HOSPITAL, TURN RIGHT AT ROAD INTERSECTION, VIA CRIPPLE CENTRE, VIA EDUCATION CIRCUIT OFFICE, VIA
AMAJUBA TECHNOLOGY, TURN LEFT, ENTER SECTION 2 ROAD, VIA AMAJUBA COLLEGE, VIA MAGISTRATES OFFICE AND SAPS STATION, PROCEED
STRAIGHT, VIA IKHWEZI STATION, TURN RIGHT AT ASIPHEPHE ROAD, ENTER ALBERT WESSELS ROAD, VIA AMABHODINI PROCEED STRAIGHT, VIA
PROTECTION SERVICES, TURN RIGHT, ENTER ALLEN STREET, PROCEED STRAIGHT, TURN LEFT AT KIRKLAND STREET, TURN RIGHT AT
VOORTREKKER STREET, PROCEED ACROSS TERMINAL STREET, ENTER NEWCASTLE APPROVED TAXI RANK AND RETURN WITH SAME ROUTE TO
MADADADENI SECTION. MADADENI SECTION.

2202BR2202BR00057620 - MADADENI (JOBSTOWN / EMASONDEZA) TO MADADENI

FROM KWADANISA STOP JOBSTOWN, TURN RIGHT ON ROAD D1335, VIA ZUKA TRUST FARM, TURN LEFT JOBSTOWN SCHOOL AND ISIKHALISEZWE S. PRIMARY SCHOOL, PROCEED ACROSS THEKU RIVIA MASKRAAL PROCEED STRAIGHT, ENTER SECTION MADADENI, TURN RIGHT AT ISCOR HOSTEL, VIA ISCOR HOSTEL (INGQAYI HOSTEL) PROCEED STRAIGHT TURN LEFT AT EMATSHENI AMHLOPHE, TURN RIGHT AT CORNER HOUSE KWAMDLALOSE PROCEED STRAIGHT TURN LEFT SHOPRITE CHECKERS ENTER CHECKERS APPROVED TAXI RANK OFF-LOAD AND RETURN WITH SAME ROUTE TO MASONDEZA. ALTERNAIVE ROUTE FROM KWAMDLALOSE CORNER HOUSE PROCEED STRAIGHT VIA CHECKERS SHOPPING CENTER, VIA SECTION 3 CLINIC, TURN RIGHT AT ROAD INTERSECTION PROCEED STRAIGHT VIA KWASIBALI TURN LEFT AT METHODIST CHURCH PROCEED STRAIGHT VIA SECTION 1 TAXI RANK VIA EKHUZANI, VIA EMBONGOLWENI, VIA BP GARAGE, VIA IKHWEZI SECTION, VIA MADADENI POLICE STATION AT THE ROBOT TURN LEFT PROCEED STRAIGHT ENTER MAGISTRATE AND WELFARE OFFICE PARKING AND LOAD / OFFLOAD. RETURN THE SAME ROUTE TO MADADENI CHECKERS

12.24 2202BR2202BR00057621 - MADADENI TO MADADENI (SIBHASHA KILBARCHAN)

FROM NEWCASTLE TAXI RANK, TURN LEFT INTO TERMINUS STREET, TURN RIGHT AT VOORTREKKER STREET, TURN LEFT AT KIRKLAND STREET, AND TURN RIGHT AT ALLEN STREET.

AI TERNATIVE

FROM NEWCASTLE TAXI RANK, TURN RIGHT AT TERMINUS STREET, TURN LEFT AT SUTHERLAND STREET, TURN LEFT AT HOSPITAL VIA PROVINCIAL HOSPITAL NEWCASTLE PRISON TURN RIGHT INTO ALLEN STREET, PROCEED TURN RIGHT INTON11 LADYSMITH ROAD, TURN RIGHT TO INDIAN VILLAGE RETURN SAME ROUTE ACROSS N11, LEFT INTO KILBARCHEN VILLAGE, TURN LEFT AT 4TH AVENUE RETURN SAME ROUTE TURN LEFT INTO KIRGAGANE ROAD, TURN LEFT TO KILBARCHEN GOLF CLUB RETURN SAME ROUTE TURN LEFT, AT BUTHELEZI STREET VIA OLD POWERSTATION. PROCEED STRAIGHT INTO INGAGANE TOWNSHIP TURN LEFT INTO INGAGANE CLUB INTO 3RD AVENUE AT INGAGANE TOWNSHIP OFFICE RETURN WITH SAME ROUTE TO MADADENI.

ROUTE FROM NEWCASTLE TAXI RANK PROCEED ACROSS TERMINUS STREET, TURN LEFT AT VOORTREKKER STREET, TURN RIGHT AT KIRKLAND STREET, PROCEED STRAIGHT TURN LEFT AT SUTHERLAND STREET VIA PICK N PAY SHOPPING CENTER VIA TECHNIKON SA. TURN LEFT AT HOSPITAL STREET PROCEED STRAIGHT TURN RIGHT ALLEN STREET VIA ARBOR PARK SUBURB, TURN LEFT ENTER N11 TURN RIGHT INTO P483 ROAD TO MADADENI, OSIZWENI AND UTRECHT, TURN RIGHT KARBOCHEM VIA KARBOCHEM PROCEED STRAIGHT VIA ROY POINT CEMETERY, PROCEED STRAIGHT ENTER VEZIBUHLE SETTLEMENT (KNOWN AS EMPONGPONGWENI) RETURN WITH THE SAME ROUTE TO NEWCASTLE APPROVED TAXI RANK. ALTERNATIVE TO ROUTE 11TURN RIGHT TO BALLANGEIGCH AND RETURN AND TURN LEFT TO VEZIBUHLE

2202BR2202BR00057631 - MADADENI TO ALL SECTIONS FROM MADADENI SHOPRITE SHOPPING CENTRE TO ALL SECTIONS WITHIN MADADENI TOWNSHIP, PICK AND DROP TO AND FROM AND TURN TO 12.25 MADADENI SHOPRITE SHOPPING CENTRE

12.26

MADADENI SHOPRITE SHOPPING CENTRE.

2202BR202BS00057622 - MADADENI TO OSIZWENI
FROM MADADENI TO OSIZWENI TOWNSHIP FROM MAGISTRATE OFFICE, MADADENI TOWNSHIP, TURN LEFT ENTER ROAD BETWEEN SECTION 2 AND
MUNICIPALITY OFFICES. TURN RIGHT AT BP GARAGE PROCEED STRAIGHT VIA IMBONGOLWENI CHURCH, VIA KHUZANI SHOPPING CENTRE VIA
METHODIST CHURCH. SECTIONS 1 PROCEED STRAIGHT AT FOUR WAY STOP ON ROAD BETWEEN RIVERSIDE HOUSES AND SECTION 3 TURN RIGHT
AT KWAMABOYA. VIA EHASHINI STOP. VIA ST HOHN CHURCH, TURN RIGHT AT CHECKERS SHOPPING CENTER VIA CLINIC SECTION, TURN LEFT AT
CLINIC, AND PROCEED VIA MADADENI LIBRARY, VIA BEER WHOLESALE DEPORT, VIA MAZIBUYE TESTING STATION. PROCEED STRAIGHT, AT ZENZELE
SHOPPING CENTER, TURN RIGHT AND TURN LEFT AT MADADENI HOSPITAL ROAD BETWEEN SECTION 6 AND MADADENI HOSPITAL, TURN LEFT AT
AMAZULU HIGH SCHOOL, TURN RIGHT AT ROAD INTERSECTION (ROAD BETWEEN SECTION 6 AND MADADENI HOSPITAL, TURN LEFT AT
MILE STOP, VIA BLAAUBOSCH AREA, TURN RIGHT AT EMPANGENI, TURN LEFT AT THE ROBOT ENTER ROAD TO OSIZWENI AND UTRECHT VIA NINE
MILE STOP, VIA BLAAUBOSCH AREA, TURN RIGHT AT EMPANGENI, TURN LEFT ENTER OSIZWENI TOWNSHIP (SOUTH), PROCEED STRAIGHT VIA
CHUBIMFUNDO S. P. SCHOOL AND VIA XOLANI HIGH SCHOOL. TURN RIGHT AT KWAMASHU STOP. TURN LEFT AT MPHAZIMA RESTAURANT AND
HLANGANANI SHOPPING CENTRE, PROCEED STRAIGHT, TURN RIGHT AT ROAD INTERSECTION VIA OSIZWENI BUSINESS ARE, VIA POST OFFICE
(OSIZWENI) AND S.A.P.S. STATION, TURN LEFT PROCEED STRAIGHT TO TOP TANK, TURN LEFT KWAMBHOKO (SAND SUPPLY DEPORT) VIA LONG
HOMES HOUSING, TURN RIGHT AT MATSHEKETSHENI SECTION, VIA KWA BOB SHOPPING CENTRE, AND MASKOPHASINI, TURN LEFT AT MET THE TOEPORT. ON
THE THIRD ROAD FROM KHUZANI SHOPPING CENTRE, TURN RIGHT AT TOAD INTERSECTION VIA OSIZWENI BUSINESS ARE, VIA POST OFFICE
HOUSE, VIA S STAR CENTRE AND FIRE STATION OSIZWENI, AND TURN RIGHT AT T.V. LIQUOR STORE PROCEED STRAIGHT VIA KAKALASPAN AREA
(RUBAL AREA) VIA MILLENNIUM CASH STORE. EMPOMPINI RETURN SAME ROUTE TO MADADENI TOWNSHIP.

12.27 2207GY2202DH10047662 - NQUTHU TO LADYSMITH

> FROM NQUTHU TAXI RANK, INTO AND ALONG P36/1 (R68), LEFT INTO R33 TO DUNDEE, PASSING THROUGH DUNDEE ALONG VICTORIA STREET, INTO KAREL LANDMAN STREET, JOINING R68 AND PROCEED ÁLONG R68, BYPASSING GLENCOE, LEFT INTO ALONG N11-2 TO LADYSMITH. AT THE FIRST ROBOT, TURN LEFT INTO ILLING ROAD, AND PROCEEDS TO ILLING ROAD TAXI RANK AND RETURN ALONG THE FORWARDS ROUTE IN REVERSE



LGKZNG34-2019-NOV

REGION: ALL

1) Application Number: APP0118877

Applicant: ZJ RADEBE 3)

ID NO. 4701145123088
Association: AMANGWE-BHEKUZULU TAXI ASSOCIATION

Existing Licence Holder: S MAZIBUKO 5)

ID NO. 5807175540080

Gazette Number: LGKZNG34-2019-NOV 2)

Applicant Address: 4) PO BOX 413 LOSKOP 3330

Existing Licence Holder Address: 6)

P O BOX 490 LOSKOP KWAZULU NATAL

Operating Licence Number: LGKZN0303001414 8)

1 X 14 (SEATED) + 0 (STANDING) 10)

Type of application: NORMAL TRANSFER 7)

Vehicle Type: MINIBUS 9)

Region: UTHUKELA 11)

12.1

2001A12202EN10053929 - LOSKOP - ESTCOURT
FROM AMANGWE TAXI RANK, LOSKOP ROAD P10 VIA VOVAY ROAD A1308, GONGO ROADA1307, EMANGWENI ROAD L468, NKOMOKAZINI ROAD D1252.
MOTEL A1310 NKOMAKAZINI VIA BLOSE D1252, MJWAELI & MOYENI D214, DLANGALAIA STORE, CHOTHWANE PRIMARY SCHOOL, MDUNTSHINI, BONKUHLE HIGH SCHOOL, BATA CO GO TO KWAMDAKANE, LINDOKUHLE STORE, JAFTA STORE, MAYISELA BOTTLE STORE GO TO P10
TOBROOMCLIFFE TO ALEXANDR STREET INTO TAXI RANK. FROM ESTCOURT TOWN PICK UP AT TAXI RANK, ALEXANDRA STREET, JOIN P10 TO
MAYISEIA BOTTLE STORE OF LOADING AND PICKING UP AT JAFTA STORE, LINDOKUHLE, BATA CO, JOINP214 MOYENI, BONOKUHLE, MJWAYELI,
DLANGALALA STORE, CHOTHWANE PRIMARY SCHOOL TO AMANGWE TAXI RANK

12.2 2202EN2202EN00053932 - CHARTER SERVICE

FROM AMANGWE TAXI RANK TO POINTS WITHIN THE PROVINCE OF KZN ONLY. NO PICKING UP OR SETTING DOWN OF PASSENGERS EN ROUTE.

12.3 2202EN2202EN00053909 - LOSKOP TO EMMAUS

FROM AMANGWE TRIBAL COURT (TAXI RANK), TAKE LEFT TO P10, LOADING AND OFFLOADING PASSENGERS, PROCEED STRAIGHT UNTIL TAKE LEFT TO EMMAUS HOSPITAL, OFFLOADING ONLY, TAKE RIGHT TO EMMAUS TAXI RANK, OFFLOADING, LOADING PASSENGERS AND RETURN, FROM EMMAUS TAKE P1752, TURN RIGHT TO P10, STRAIGHT TO AMANGWE TRIBAL COURT TAXI RANK.

2202EN2202EN00053916 - MNGONYANE TO ESTCOURT 12.4

> FROM MNGONYAMENI PASS KWAMAQWE TURN RIGHT TO JOIN D1282, PICK UP AT MADIPHIRI, BUTHELEZI GARAGE, MGANGENI AND OFF LOAD AT BATA SHOE COMPANY, LINDOHUHLE STORE, JAFTER STORE, ROSEDALE DRYCOAT , TESION, MERLY JOIN BROOMDIFF ROAD TO ALEXANDRA STREET AND ENTER ESTCOURT TAXI RANK AND RETURN ALONG THE SAME ROUTE.

12.5 2001A12202EN10053928 - LOSKOP TO DRAKENSBURG SUN

> FROM APPROVED TAXI RANK IN TRIBAL COURT TURN LEFT TO JOIN D128, TURN RIGHT TO CHURIC. SAVEMORE, BONKHULE HIGH SCHOOL MJUREYELI PRIMARY SCHOOL, BHENGU STORE AND TURN LEFT TO JOIN R600, LOADING AND OFF LOADING AT NESS HOTEL, CHAMPAGNÉ SPORT, TURN RIGHT TO JOIN SOUTHERN SUN ROAD.

12.6 2202EN2202EN00053917 - NGONYAMENI TO ESTCOURT

> FROM NGONYAMENI TAKE D1252, TURN LEFT TO VOVAYI ROAD, LOADING PASSENGERS AT KWAMTHEMBU STORE, MNGUNI STORE, PASS MAYISELA BOTTLE STORE, TURN RIGHT TO P10, OFFLOADING PASSENGERS, PASS BATA SHOE COMPANY, LINDOKUHLE STORE, JAFTER STORE, ROSEDALE, DRYCOTT, TENSION, MORLEGH, JOIN BROOMCLIFF ROAD TO ALEXANDRA STREET TOWARDS TAXI RANK, OFFLOADING, LOADING PASSENGERS AND RETURN ALONG THE SAME ROUTE

12.7 2001A12202EN10053912 - DRYCOTT TO ESTCOURT

> FROM DRYCOTT TAKE P28. KWA NATHAM. TURN RIGHT D75 COTINA, PICK UP PASSENGERS AND OFF LOADING PASSENGERS AT TATAZELA HIGH FROM DRYCOTT TAKE P28, KWA NATHAM, TURN RIGHT D75 COTINA, PICK UP PASSENGERS AND OFF LOADING PASSENGERS AT TATAZELA HIGH SCHOOL, CLINIC, TURN RIGHT JOIN P28, SKHAKHANE STORE, BHEKUZULU PRIMARY SCHOOL, JOIN LOMODE ROAD 1884/5, PICK UP PASSENGERS AT KWAMKHWANAZI STORE, NEW CANAAN SCHOOL, PASS ROSEDALE, TURN LEFT JOIN P10, PICK UP AT DRYCOTT STORE, EMKHUNJINI AND TENSION, TURN RIGHT TO MAHLUBI HIGH SCHOOL, LOADING AND OFF-LOADING PASSENGERS, TURN BACK TO P10, TURN RIGHT TO JOIN BHONDWE EPHANGWENI AND BACK JOIN P10, AGAIN LOADING AT ENNERSDALE, TURN RIGHT TO SATABANE STORE, LOADING AND OFF-LOADING PASSENGERS, TURN TO P10, MOORLEIGH, JOIN BROOMCLIFF ROAD, TONGAAT MASONITE, TURN RIGHT T, JOIN ALEXANDRA STREET, TURN RIGHT TO HARDING STREET TO ESTCOURT HOSPITAL, TURN TO ESTCOURT TAXI RANK, PICK UP PASSENGERS AND LOADING PASSENGERS.

FROM ESTCOURT TAXI RANK TURN LEFT TO ALEXANDRA STREET, JOIN BROOMCLIFFE ROAD, TURN RIGHT TO JOIN P10, NO PICKING UP PASSENEGSR AT MOERIGH, TENSION, DRYCOTT (CONDITION 3 TO APPLY)

12.8 2001A12202DH10053910 - LOSKOP TO LADYSMITH

> FROM AMANGWE TRIBAL COURT (TAXI RANK), TAKE LEFT JOIN P10, PROCEED STRAIGHT, TAKE RIGHT JOIN R600, STRAIGHT TO SPRINGFIELD (WINTERTON), TURN RIGHT STRAIGHT TO LADYSMITH, OFFLOADING PASSENGERS, LOADING AND RETURN, STRAIGHT TO WINTERTON, TAKE SPRINGFIELD, JOIN R600, PROCEED TO P10, TURN RIGHT TO AMANGWE TRIBAL COURT TAXI RANK, PICK UP PASSENGERS AND OFFLOADING PROCEDURE. **PASSENGERS**

12.9 2001A12202ER10053911 - LOSKOP TO BERGVILLE

FROM AMANGWE TRIBAL COURT (TAXI RANK), TAKE LEFT JOIN P10, LOADING AND TURN RIGHT TO R600, STRAIGHT PASS WINTERTON, NO LOADING PASSENGERS, STRAIGHT TO BERGVILLE TAXI RANK, OFFLOADING PASSENGERS..

RESTRICTION

FROM BERGVILLE, NO LOADING PASSENGERS, TAKE SPRINGFIELD ROAD TO WINTERTON, BACK TO R600, TURN LEFT TO P10 BACK TO AMANGWE TRIBAL COURT (TAXI RANK).

12.10 2202EN2202EN00053913 - WHITE MOUNTAIN POLICE STATION TO ESCOURT

FROM WHITE MOUNTAIN POLICE STATION, TAKE P28, LOADING PASSENGERS THERE, DRIVE THROUGH BHEKUZULU AREA, PASS TATAZELA HIGH SCHOOL, TURN RIGHT TO P10 TENSION, MORLEGH, JOIN BROOM CLIFF ROAD TO ALEXANDRA STREET, TOWARDS TAXI RANK, LOADING PASSENGERS AND RETURN.

2001A12202EF00053914 - LOSKOP TO WINTERTON 12.11

FROM AMANGWE TRIBAL COURT (TAXI RANK), TAKE LEFT JOIN P10, LOADING AND OFF LOADING, TURN RIGHT TO R600, STRAIGHT TO WINTERTON, LOADING AND OFFLOADING, LOADING AT WINTERTON AND RETURN ALONG THE SAME ROUTE.



REGION: ALL

12.12 2202EN2202EN00053915 - NKOMOKAZINI TO ESCOURT

FROM NKOMOKAZINI TAKE MOTEL ROAD, TURN LEFT TO P10, OFFLOADING PASSENGERS, BATA SHOE COMPANY, LINDOKUHLE STORE, JAFTER STORE, ROSEDALE, DRYCOTT, TENSION, MORLEGH, JOIN BROOMCLIFF ROAD TO ALEXANDRA STREET TOWARDS TAXI RANK, OFFLOADING, LOADING PASSENGERS AND RETURN ALONG THE SAME ROUTE.

12.13 2001A12202EN10053918 - ROSEDALE TO ESTCOURT

FROM ROSEDALE LOADING PASSENGERS, TURN RIGHT TO P10, PASS DRYCOTT, TENSION, MORLEGH, JOIN BROOMCLIFF ROAD TO ALEXANDRA STREET TOWARDS TAXI RANK, OFFLOADING, LOADING PASSENGERS AND RETURN ALONG THE SAME ROUTE.

12.14 2202EN2202EN00053919 - KWAVALA TO ESTCOURT

FROM KWAVALA, MANDABENI, MADIPHINI, TURN RIGHT TO JOIN D1252, BUTHELEZI GARAGE, PICK UP PASSENGERS AND LOADING TURN RIGHT JOIN P10, OFFLOADING PASSENGERS, NO LOADING PASSENGERS AT BATA SHOE COMPANY, LINDOKUHLE STORE, JAFTER STORE, ROSEDALE, DRYCOTT, TENSION, MORLEGH, JOIN BROOMCLIFF ROAD TO ALEXANDRA STREET TOWARDS TAXI RANK, OFFLOADING, LOADING PASSENGERS AND RETURN ALONG THE SAME ROUTE.

12.15 2202EN2202EN00053920 - MADOLOBHENI TO ESTCOURT

FROM MADOLOBHENI TAKE D1252, DLOTSHENI, MZONZWQANE, SIMANGAMEHLO, LOADING PASSENGERS THERE, PASS HADEBE STORE, MAGQAWE, MYANGWENI, EMADOLOBHENI, KWAYAL, MANDABENI, MADIPHINI, TURN RIGHT TO JOIN D1252, BUTHELEZI GARAGE, PICK UP PASSENGERS AND LOADING TURN RIGHT JOIN P10, OFFLOADING PASSENGERS, NO LOADING PIASSENGERS AT BATA SHOE COMPANY, LINDOKUHLE STORE, JAFTEER STORE, ROSEDALE, DRYCOTT, TENSION, MORLEGH, JOIN BROOMCLIFF ROAD TO ALEXANDRA STREET TOWARDS TAXI RANK, OFFLOADING, LOADING PASSENGERS AND RETURN ALONG THE SAME ROUTE.

12.16 | 2202EN2202EN00053921 - MANDEBENI TO ESTCOURT

FROM MANDABENI, MADIPHINI, TURN RIGHT TO JOIN D1252, BUTHELEZI GARAGE, PICK UP AND LOADING PASSENGERS, TURN RIGHT JOIN P10, OFFLOADING PASSENGERS, NO LOADING PASSENGERS AT BATA SHOE COMPANY, LINDOKUHLE STORE, JAFTER STORE, ROSEDALE, DRYCOTT, TENSION, MERLEGH, JOIN BROOMCLIFF ROAD TO ALEXANDRA STREET TOWARDS TAXI RANK OFFLOADING, LOADING PASSENGERS AND RETURN AND RETURN ALONG THE SAME ROUTE.

12.17 | 2202EN2202EN00053922 - MAKEKENI TO ESTCOURT

FROM MAKEKENI TO MADIPHINI, TURN RIGHT TO JOIN D1252, BUTHELEZI GARAGE, PICK UP PASSENGERS AND LOADING PASSENGERS, TURN RIGHT JOIN P10, OFFLOADING PASSENGERS, NO LOADING PASSENGERS AT BATA SHOE COMPANY, LINDOKUHLE STORE, JAFTER STORE, ROSEDALE, DRYCOTT, TENSION, MORLEGH, JOIN BROOMCLIFF ROAD TO ALEXANDRA STREET TOWARDS TAXI RANK, OFFLOADING, LOADING PASSENGERS AND RETURN AND RETURN ALONG THE SAME ROUTE.

12.18 2202EN2202EN00053923 - NGODINI TO ESTCOURT

FROM NGODINI TO MAKEKENI TO MADIPHINI, TURN RIGHT TO JOIN D1252, BUTHELEZI GARAGE, PICK UP PASSENGERS AND LOADING PASSENGERS, TURN RIGHT JOIN P10, OFFLOADING PASSENGERS, NO LOADING PASSENGERS AT BATA SHOE COMPANY, LINDOKUHLE STORE, JAFTER STORE, ROSEDALE, DRYCOTT, TENSION, MORLEGH, JOIN BROOMCLIFF ROAD TO ALEXANDRA STREET TOWARDS TAXI RANK, OFFLOADING, LOADING PASSENGERS AND RETURN.

FROM ESTCOURT TAXI RANK, TURN LEFT TO ALEXANDRA STREET, JOIN BROOMCLIFF ROAD, TURN RIGHT JOIN P10, NO PICKING PASSENGERS AT MOERIGH, TENSION, DRYCOTT, ROSEDALE, JAPHTAR STORE, BATA SHOE COMPANY, TURN LEFT JOIN \$252, PICK UP PASSENGERS AND OFFLOADING PASSENGERS AT KWABUTHELEZI STORE, MADIPHINI TO NGODINI. (TO PROVIDE A RANK PERMIT)

12.19 2202EN2202EN00053924 - NYEZANE TO ESTCOURT

FROM NYEZANE TAKE D1252 TO MADIPHINI, TURN RIGHT TO JOIN D1252, BUTHELEZI GARAGE, LOADING PASSENGERS, TURN RIGHT JOIN P10, OFFLOADING PASSENGERS, NO LOADING PASSENGERS AT BATA SHOE COMPANY, LINDOKUHLE STORE, JAFTER, STORE, ROSEDALE, DRYCOTT, TENSION, MORLEGH, JOIN BROOMCLIFF ROAD TO ALEXANDRA STREET TOWARDS TAXI RANK OFFLOADING, LOADING PASSENGERS AND RETURN ALONG THE SAME ROUTE.

12.20 2202EN2202EN00053925 - MOEDANDABA TO ESTCOURT

FROM MQEDANDABA TAKE MOTEL ROAD, LOADING PASSENGERS THERE, JOIN P10, PASS DLANGALALA STORE, MDUNTSHINI, MJWAYELI, BHENGU STORE, SAVEMORE, CLINIC, BATA SHOE COMPANY, KWAMDAKANE, LOSKOP POLICE STATION, LINDOKUHLE STORE, JAFTER STORE, ROSEDALE, DRYCOTT, TENSION, MORLEGH JOIN BROOMCLIFF ROAD TO ALEXANDRA STREET TOWARDS TAXI RANK, OFFLOADING, LOADING AND RETURN ALONG THE SAME ROUTE.

RETURN

FROM ESTCOURT TAXI RANK, TURN LEFT TO ALEXANDRA STREET, JOIN BROOMCLIFFE ROAD, TURN RIGHT P10, NO PICKING PASSENGERS AT MOERIGH, TENSION, DRYCOTT, PICK UP PASSENGERS AT ROSEDALE, JAPHTAR STORE, TURN RIGHT TO MQEDANDABA.

12.21 2202EN2202EN00053926 - TATANE TO ESTCOURT

FROM TATANE TAKE ROAD P10 TO ESTCOURT LOADING PASSENGERS AT AMANGWE TAXI RANK, PASS BATA SHOE COMPANY, ALONG THE WAY, PASS LINDOKUHLE STORE, JAFTER STORE, ROSEDALE, NO LOADING PASSENGERS AT DRYCOTT, TENSION, MORLEGH, JOIN BROOMCLIFF ROAD TO ALEXANDRA STREET TOWARDS TAXI RANK, OFFLOADING, LOADING PASSENGERS.

RETURN

FROM ESTCOURT TAXI RANK, TURN LEFT TO ALEXANDRA STREET, JOIN BROOMCLIFFE ROAD, TURN RIGHT JOIN P10, NO PICKING UP PASSENGERS AT MOERIGHT, TENSION, DRYCOTT, PICK UP PASSENGERS AT ROSEDALE, JAPTHAR STORE, BATA SHOE COMPANY, STRAIGHT TO AMANGWE TRIBAL COURT TAXI RANK.

12.22 2001A12202EN10053927 - LOSKOP TO ESTCOURT

FROM DLANGALALA STORE LOSKOP MDUTSHINI JOIN D214 MJWAYELI PRIMARY SCHOOL BHENGU STORE. SAVE MOR STORE, CLINIC JOIN P10 LOADING, BATA SHOE CO. KWAMDAKANE, LOSKOP POLICE STATION, LINDOKUHLE DRYCOTT STORE OFF- LOADING TENISIN MOONILIEGH TURN LEFT JOIN BROOMCLIFF ROAD, TONGAAT, MASONITE TURN RIGHT JOIN ALEXANDRA STREET TURN RIGHT COME TO ESTCOURT.

FROM ESTCOURT TAXI RANK TURN LEFT TO PHILIP STREET AND TURN RIGHT TO LOSKOP ROAD P10 TO AMANGWE TAXI RANK AND RETURN.

12.23 2202EN2202EN00053930 - MYANGWENI TO ESTCOURT

FROM AMANGWE TAXI RANK VIA D1252 MYANGWENI, SLIMANGAMEHLO, EMADOLOBHENI, MFOLOMA, NYAMAMBI, MANDABENI, NGODINI OFF LOADING AT LOSKOP AT THE P10 NO LOADING GO TO ESTCOURT TAXI RANK VIA BROOMCLIFF ROAD TO ALEXANDRA STREET INTO TAXI RANK

CONTINUES ON PAGE 130 - PART 2



KwaZulu-Natal Province KwaZulu-Natal Province Isifundazwe saKwaZulu-Natali

Provincial Gazette • Provinsiale Koerant • Igazethi Yesifundazwe

(Registered at the post office as a newspaper) • (As 'n nuusblad by die poskantoor geregistreer) (Irejistiwee njengephephandaba eposihhovisi)

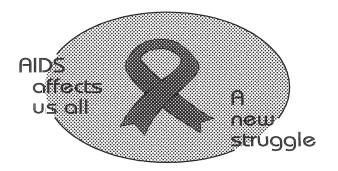
PIETERMARITZBURG

Vol. 13

19 DECEMBER 2019 19 DESEMBER 2019 19 KUZIBANDLELA 2019 No. 2149

Part 2 of 3

We all have the power to prevent AIDS



Prevention is the cure

AIDS HEWUNE

0800 012 322

DEPARTMENT OF HEALTH

N.B. The Government Printing Works will not be held responsible for the quality of "Hard Copies" or "Electronic Files" submitted for publication purposes







REGION: ALL

12.24

2202EN2202EN00053931 - CONDITIONS/RESTRICTIONS

1.PASSENGERS MAY BE PICKED UP AND/OR SET DOWN ONLY AT DESIGNATED TAXI RANK OR TAXI STOP, WHICH SHALL EXCLUDE BUS STOPS.

2.ENTRY OR RANKING ON PRIVATE PROPERTY IS NOT PERMITTED WITHOUT PERMISSION OF THE LANDLORD, A COPY OF WHICH MUST BE SUPPLIED TO THE BOARD BEFORE ISSUE OPERATING LICENSE.

3. WITHOUT HAVING ENTERED INTO AN AGREEMENT WITH OTHER OPERATORS ON A COMMON ROUTE, AS CONTEMPLATED BY SECTION 88 (2) (B) OF ACT 22 OF 2000, THE PICKING UP OR SETTING DOWN OF PASSENGERS ON SUCH ROUTE IS NOT PERMITTED. A COPY OF SUCH AGREEMENT MUST BE SUPPLIED TO THE BOARD.

4.AT RANKS, WHETHER ON -STREET OR OFF-STREET, ONLY THE TAXIS THAT CAN BE ACCOMMODATED IN THE DEMARCATED AREA MAY OCCUPY THE RANK, EXCESS VEHICLES MUST HOLD ELSEWHERE AT DESIGNATED HOLDING AREAS.

5.RANK PERMITS OR LETTERS OF AUTHORITY MUST BE PRODUCED IN RESPECT OF ALL RANKS IN MUNICIPAL ARREARS, IN PARTICULAR MAJOR TOWNS AND CITIES.

6.THE ALLOCATION OF ANY ROUTE OR PORTION OF A ROUTE IS SUBJECT TO THE CONDITION THAT IT HAS BEEN APPROVED AND ALLOCATED IN GOOD FAITH AND THAT SUCH ROUTE WILL BE INVALID SHOULD IT TRANSPIRE THAT THE ROUTE OR PORTION THEREOF WILL, OR HAS CAUSED CONFLICT DUE TO IT HAVING BEEN APPROVED BASED ON INCORRECT OR FALSE INFORMATION SUPPLIED TO THE BOARD OR AS A RESULT OF AN ERROR. IN SUCH INSTANCE THE OPERATING LICENSE MUST BE RETURNED TO THE BOARD FOR CORRECTION.

7.THE VEHICLE MUST BE COVERED BY MOTOR VEHICLE INSURANCE AS WELL AS PERSONAL LIABILITY INSURANCE.



LGKZNG34-2019-NOV

REGION: ALL

Gazette Number: LGKZNG34-2019-NOV

Existing Licence Holder Address:

1) Application Number: APP0118878

Applicant: SE MASIKO 3) ID NO. 6104065609087 Association: SOUTH & NORTH BEACH ADDINGTON TAXI

ASSOCIATION

Existing Licence Holder: NOT APPLICABLE **ID NO.** NOT APPLICABLE

Type of application: NEW OPERATING LICENCE 7)

Vehicle Type: MINIBUS 9)

5)

Operating Licence Number: NOTAVAILABLE 8)

Applicant Address:

KWAZULU NATAL

NOT APPLICABLE

P O BOX1342 UMKOMAAS

4170

1 X 15 (SEATED) + 0 (STANDING) 10)

Region: DURBAN CENTRAL 11)

12.1

21004R239JGS00142027 - ADDINGTON HOSPITAL (RANK 112) TO BEREA ROAD.
FROM RANK (112A) ON ERSKINE TERRACE ADDINGTON HOSPITAL, LEFT INTO RUTHERFORD STREET PICK AND DROP, RIGHT INTO GILLESPIE STREET PICK UP DROP, LEFT INTO BOSCOMBE PLACE AND ONTO MONTY NAICKER, PICK UP AND DROP ALONG THE WAY. RIGHT INTO STALWART SIMELANE PICK UP AND DROP OFF, ONTO DAVID WEBSTER, INTO STEVE BIKO ROAD, PICK UP AND DROP OFF. LEFT INTO BOTANIC GARDENS ROAD PICK UP AND DROP OFF, LEFT INTO KING DINIZULU ROAD PICK UP AND DROP OFF, LEFT INTO KING DINIZULU ROAD. RETURN TRIP FROM BEREA ROAD TO RANK 112 A ADDINGTON HOSPITAL FROM BEREA ROAD (KING DINIZULU ROAD) OPPOSITE BEREA CENTRE ON KING DINIZULU ROAD. RETURN TRIP FROM BEREA ROAD TO RANK 112 A ADDINGTON HOSPITAL FROM BEREA ROAD (KING DINIZULU ROAD) OPPOSITE BEREA CENTRE, ONTO PILLEY KASEME STREET, RIGHT INTO MAHATMA GHANDI ROAD, LEFT INTO BELL STREET, LEFT INTO PRINCE STREET RIGHT INTO SOUTH BEACH AVENUE, LEFT INTO ERSKINE TERRACE INTO RANK 112A AT ADDINGTON HOSPITAL. PICKING UP AND DROPPING OFF ALONG THE WAY.

2)

4)

6)

12.2 2206LS2206LS00142039 - BLUE LAGOON 112C TO BEREA ROAD THROUGH ST ANDREWS.

FROM RANK 112C ON SNELL PARADE, INTO SUNCOAST CASINO THE DESIGNATED STOP, PICK UP AND DROP OFF, LEFT INTO SNELL PARADE, RIGHT INTO ARGYLE, LEFT INTO PLAYFAIR ROAD, RIGHT INTO SANDOWN ROAD, PICK UP AND DROP OFF, LEFT INTO SOL HARRIS CRESCENT, LEFT INTO SOMTSEU ROAD, RIGHT INTO PLAYFAIR LEFT INTO K E MASINGA ROAD, RIGHT INTO BOSCOMBE, LEFT INTO GILLESPIE STREET, RIGHT INTO PLAYFAIR, RIGHT INTO DR. PRIXLEY KASEME ROAD, LEFT INTO MAHATMA GHANDI, RIGHT INTO ANTON LEMBEDE, LEFT INTO BROAD STREET, RIGHT INTO STANDREW'S STREET, STOP AT THE DESIGNATED STOP AREA, THEN LEFT INTO JOSEPH NDULI, LEFT INTO ANTO LEMBEDE STREET, ONTO RANK 112B. PICKING UP AND DROPPING OFF ALONG THE WAY ON DESIGNATED AREAS.

RETURN: FROM RANK 112B IN BEREA ROAD (KING DINIZULU ROAD), PICK UP AND DROP OFF, RIGHT INTO PARK STREET PICK UP AND DROP OFF, RIGHT INTO PARK STREET PICK UP AND DROP OFF, RIGHT INTO ALEXANDER STREET, LEFT INTO ST ANDREWS STREET, STOP AT THE DESIGNATED STOP FOR PICK UP'S AND DROP OFF'S, LEFT INTO JOSEPH NDULI STREET, RIGHT INTO DR PIXLEY KASEME DROP OFF AND PICK UP ALONG THE WAY, LEFT INTO GILLESPIE STREET, RIGHT INTO BOSCOMBE PLACE, LEFT INTO K.E. MASINGA ROAD, RIGHT INTO PLAYFAIR ROAD, LEFT INTO SOMTSEU ROAD, RIGHT INTO SOL HARRIS CRESCENT, RIGHT INTO SANDOWN ROAD, LEFT INTO PLAYFAIR ROAD, RIGHT INTO ARGYLE ROAD, LEFT INTO SNELL PARADE, RIGHT INTO DESIGNATED STOP AT SUNCOAST CASINO, THEN RIGHT INTO SNELL PARADE, LEFT INTO RANK 112C. PICKING UP AND DROPPING OFF ALONG THE WAY

ALTERNATIVE ROUTE

ACTERINATIVE AGOON THROUGH PINE STREET TO BEREA ROAD (KING DINIZULU)FROM RANK 112C ON SNELL PARADE, INTO SUN COAST CASINO THE DESIGNATED STOP, PICK UP AND DROP OFF, LEFT INTO SNELL PARADE, RIGHT INTO ARGYLE, LEFT INTO PLAYFAIR ROAD, RIGHT INTO SANDOWN ROAD, PICK UP AND DROP OFF, LEFT INTO SOL HARRIS CRESCENT, LEFT INTO SOMTSEU ROAD, RIGHT INTO PLAYFAIR, LEFT INTO K.E MASINGA ROAD, RIGHT INTO BOSCOMBE, ONTO MONTY NAICKER STREET, RIGHT INTO JOSEPH NDULI STREET, LEFT INTO DAVID WESSTER STREET, RIGHT INTO JULIUS NYERERE AVENUE, ONTO CENTENARY ROAD, LEFT INTO STEVE BIKO ROAD, LEFT INTO BOTANIC GARDENS ROAD, LEFT INTO STEVE BIKO ROAD, LEFT INTO BOTANIC GARDENS ROAD, LEFT INTO KING DINIZULU, DROPPING OFF ALONG THE WAY.

RETURN: FROM KING DINIZULU ROAD, OPPOSITE BEREA CENTRE ONTO DR. PIXLEY KASEME, LEFT INTO GILLESPIE STREET, RIGHT INTO BOSCOMBE PLACE, PICKING UP AND DROPPING OFF ALONG THE WAY. LEFT INTO K.E MASINGA ROAD, RIGHT INTO PLAYFAIR ROAD, LEFT INTO SOMTSEU, RIGHT

2206LS2206LS00142041 - RANK 112B BEREA ROAD TO 112A ADDINGTON HOSPITAL. 12.3

FROM RANK 112B IN BEREA ROAD (KING DINIZULU), PICK UP AND DROP OFF, RIGHT INTO PARK STREET PICK UP AND DROP OFF, RIGHT INTO ALEXANDER STREET, LEFT INTO ST ANDREWS STREET, STOP AT THE DESIGNATED STOP FOR PICK UPS AND DROP OFFS, LEFT INTO JOSEPH NDULI STREET, RIGHT INTO DR. PIXLEY KASEME DROP OFF AND PICK UP ALONG THE WAY, RIGHT INTO MAHATMA GHANDI ROAD, THEN LEFT BELL STREET INTO PRINCE STREET, RIGHT INTO SOUTH BEACH AVENUE, LEFT INTO ERSKINE TERRACE, ONTO RANK 112A ADDINGTON HOSPITAL. PICK UP AND DROP OFF ALONG THE WAY

.
RETURN: FROM RANK 112A ON ERSKINE TERRACE ADDINGTON HOSPITAL, LEFT INTO RUTHERFORD STREET PICK AND DROP, RIGHT INTO GILLESPIE
STREET PICK AND DROP, LEFT INTO DR. PIXLEY KASEME, LEFT INTO MAHATMA GHANDI, RIGHT INTO ANTON LEMBEDE, RIGHT INTO JULIUS NYERERE
AVENUE, PICK UP AND DROP OFF, LEFT INTO M.L SULTAN, LEFT INTO STEVE BIKO, LEFT INTO BOTANIC GARDENS ROAD PICK UP AND DROP OFF,
LEFT INTO KING DINIZULU ROAD PICK UP AND DROP OFF OPPOSITE BEREA CENTRE ON BEREA ROAD (KING DINIZULU ROAD).

2206LS2206LS00142044 - RANK 112B BEREA BOAD TO BANK 112 BLUE LAGOON 12.4

2206.52206.500142044 - HANK 112B BEHEA ROAD TO HANK 112 BLUE LAGOON FROM RANK 112B IN BEREA ROAD (KING DINIZULU ROAD), PICK UP AND DROP OFF, RIGHT INTO PARK STREET PICK UP AND DROP OFF, RIGHT INTO ALEXANDER STREET, LEFT INTO ST ANDREWS STOP AT THE DESIGNATED STOP FOR PICK UPS AND DROP OFFS, LEFT INTO JOSEPH NDULI STREET, RIGHT INTO DR PIXLEY KASEME DROP OFF AND PICK UP ALONG THE WAY, LEFT INTO GILLESPIE STREET, RIGHT INTO BOSCOMBE PLACE, LEFT INTO K.E. MASINGA ROAD, RIGHT INTO PLAYFAIR ROAD, LEFT INTO SANDOWN ROAD, LEFT INTO PLAYFAIR ROAD, RIGHT INTO ARGYLE ROAD, LEFT INTO SNELL PARADE, RIGHT INTO DESIGNATED STOP AT SUNCOAST CASINO, THEN RIGHT INTO SNELL PARADE, LEFT INTO RANK 112C.

RETURN
FROM RANK 112C ON SNELL PARADE, INTO SUNCOAST CASINO THE DESIGNATED STOP, PICK UP AND DROP OFF, LEFT INTO SNELL PARADE, RIGHT
INTO ARGYLE, LEFT INTO PLAYFAIR ROAD, RIGHT INTO SANDOWN ROAD, PICK UP AND DROP OFF, LEFT INTO SOL HARRIS CRESCENT LEFT INTO
SOMTSEU ROAD, RIGHT INTO PLAYFAIR, LEFT INTO K.E MASINGA ROAD, RIGHT INTO BOSCOMBE, LEFT INTO GILLESPIE STREET, RIGHT INTO
PLAYFAIR RIGHT INTO DR. PIXLEY KASEME ROAD, LEFT INTO MAHATMA GHANDI, RIGHT INTO ANTON LEMBEDE, LEFT INTO BROAD STREET, RIGHT
INTO ST ANDREWS STREET, STOP AT DESIGNATED STOP AREA, THEN LEFT INTO JOSEPH NDULI, LEFT INTO ANTON LEMBEDE STREET, RIGHT INTO
JULIUS NYERERE AVENUE, RIGHT INTO DR. PIXLEY KASEME STREET, ONTO RANK 112B.



LGKZNG34-2019-NOV

REGION: ALL

1) Application Number: APP0118879

Applicant: CN NGCONGO 3)

ID NO. 7411115921084 Association: MGUGU TAXI OWNERS ASSOCIATION

Existing Licence Holder: NOT APPLICABLE ID NO. NOT APPLICABLE 5)

7) Type of application: NEW OPERATING LICENCE

Vehicle Type: MINIBUS 9)

Region: NINGIZMU 1 11)

2) Gazette Number: LGKZNG34-2019-NOV

Applicant Address: 4) 2233GREEN FIELD MAYVILLE DURBAN 4091

Existing Licence Holder Address: NOT APPLICABLE 6)

8) Operating Licence Number: NOTAVAILABLE

1 X 15 (SEATED) + 0 (STANDING) 10)

12.1 2209WC2209WC00119306 - MGUGU - ISIPINGO.

BEFORE NUNGWANE BRIDGE OFF RAMP TO D989 AND D985 PROCEED STILL OFF LOADING AND LOADING, AFTER NUNGWANE BRIDGE OFF RAMP TO D983 STILL OFF LOADING OR LOADING, ODIDINI LEFT TO MPULO FOLLOWING D984 AND RIGHT TO ESIWEBENI OR PROCEEDING WITH D985 STILL OFF LOADING OR LOADING, D989 IS AN ALTERNATIVE TO D985 STILL OFF LOADING OR LOADING D983 AND D984 IS AN ALTERNATIVE ROUTE TO D985 STILL OFF LOADING OR LOADING ON LOADING, ODINDINI OFF RAMP TO HWAYI STILL FOR LOADING PROCEEDING TO KWA-NAGALELA THEN TO ILLOVU RIVER STILL OFF LOADING, P1070 ALSO PROCEEDING TO NGOLOSHINI OFF LOADING AND LOADING, D985 ENDS AT KWA MGUGU RANK, FROM MGUGU, NGOLOSHINI , MPULO, HWAI , LOAD AND OFF LOADING ALL STOPS UNTIL THE END OFF

P740, RIGHT ALONG R603, LEFT M35, LEFT OLD MAIN ROADF TO ISIPINGO ONLY OFF LOADING NO LOADING.



LGKZNG34-2019-NOV **REGION: ALL**

1) Application Number: APP0118880

Applicant: BL NGUBANE 3)

ID NO. 5401035328082 Association: ESTCOURT DISTRICT TAXI ASSOCIATION

Existing Licence Holder: NOT APPLICABLE **ID NO.** NOT APPLICABLE 5)

Type of application: NEW OPERATING LICENCE 7)

Vehicle Type: MINIBUS 9)

11) Region: UTHUKELA

2) Gazette Number: LGKZNG34-2019-NOV

Applicant Address: 4) P O BOX 212 LOSKOP ESTCOURT KWA-ZULU NATAL 3330

Existing Licence Holder Address: NOT APPLICABLE 6)

Operating Licence Number: NOTAVAILABLE 8)

1 X 15 (SEATED) + 0 (STANDING) 10)

12.1 2202EN1205GJ10050212 - ESCOURT TO JOHANNESBURG.

FROM APPROVED TAXI RANK IN ESCOURT LOADING INTO ALEXANDRA STREET, TO LOSKOP ROAD, TO 18, TO TUGELA PLAZA, VAN REENEN, PASS HARRISMITH, PASS WARDEN, VILLIERS, TOLL PLAZA, HEIDELBERG, JOHANNESBURG OFF RAMP, N3 EAST OFF RAMP GEORGE GOCH, JOHNPAGE, COMMISSIONER STREET, VAN VEILLIGH STREET, KLEIN STREET, PLANE STREET, LOVE DAY STREET TO SIMMONS STREET, INTO BREE STREET TAXI RANK AND RETURN ALONG THE FORWARD ROUTE IN REVERSE.

IMPORTANT

NO PASSENGERS MAY BE PICKED UP OR SET DOWN EN ROUTE. THIS ROUTE MAY NOT BE ISSUED UNLESS A RANK PERMIT FOR JOHANNESBURG IS PRODUCED.



LGKZNG34-2019-NOV

REGION: ALL

1) Application Number: APP0118883

Applicant: RR SABELA 3)

ID NO. 6109290405086 Association: ESTCOURT DISTRICT TAXI ASSOCIATION

Existing Licence Holder: NOT APPLICABLE ID NO. NOT APPLICABLE 5)

7) Type of application: NEW OPERATING LICENCE

Vehicle Type: MINIBUS 9)

Region: UTHUKELA 11)

2) Gazette Number: LGKZNG34-2019-NOV

Applicant Address: 4) P.O. BOX 50205 ESTCOURT KWA-ZULU NATAL 3310

Existing Licence Holder Address: NOT APPLICABLE 6)

8) Operating Licence Number: NOTAVAILABLE

1 X 15 (SEATED) + 0 (STANDING) 10)

12.1 2202EK2202EN00050211 - WEMBEZI TO ESCOURT

FROM APPROVED TAXI RANK IN WEMBEZI TO APPROVED TAXI RANK IN ESCOURT AND WEMBEZI RANK, INTO LONGHOMES, MAHHASHINI, KHWEZI, V. Q. DEPO, FIVE ROOM, NKWEZELA, TURN LEFT TO LOCKSLOY, NEWLANDS, LOADING AND OFFLOADING AND TURN INTO C SECTION LOADING AND OFFLOADING TURN RIGHT INTO P29 NTABAMHLOPHE ROAD INTO MARTIN ROAD, FLUET ROAD, CONNOR STREET AND TURN LEFT INTO ALEXANDRA STREET INTO TAXI RANK, OFFLOADING AND LOADING AND RETURN ALONG THE FORWARD ROUTE IN REVERSE.

ALTERNATIVE ROUTE

FROM P29 NTABAMHLOPHE ROAD, INTO HARRY MILLER ROAD, SUBWAY ROAD, ALBERT STREET, PHILLIP STREET, AND TURN RIGHT INTO ALEXANDRA STREET INTO TAXI RANK. OFFLOADING, LOADING AND RETURN THE FORWARD ROUTE IN REVERSE.

SETTING DOWN AND PICKING UP PASSENGERS:

1. BACON FACTORY ROAD R103 INTO CONNOR STREET INTO ALEXANDRA STREET INTO TAXI RANK.

2. NARROWTEX INTO LOSKOP ROAD.
3. MASONITE INTO BROOMCLIFFE ROAD.
4. MASONITE INTO BANK ROAD.
5. MOSAIC INTO BANK ROAD.



LGKZNG34-2019-NOV

REGION: ALL

1) Application Number: APP0118884

Applicant: SE MASIKO 3) ID NO. 6104065609087 Association: SOUTH & NORTH BEACH ADDINGTON TAXI **ASSOCIATION**

Existing Licence Holder: NOT APPLICABLE **ID NO.** NOT APPLICABLE 5)

Type of application: NEW OPERATING LICENCE 7)

Vehicle Type: MINIBUS 9)

Region: DURBAN CENTRAL 11)

Gazette Number: LGKZNG34-2019-NOV 2)

Applicant Address: 4) P O BOX1342 UMKOMAAS KWAZULU NATAL 4170

Existing Licence Holder Address: 6) NOT APPLICABLE

Operating Licence Number: NOTAVAILABLE 8)

1 X 13 (SEATED) + 0 (STANDING) 10)

12.1

21004R239JGS00142027 - ADDINGTON HOSPITAL (RANK 112) TO BEREA ROAD.
FROM RANK (112A) ON ERSKINE TERRACE ADDINGTON HOSPITAL, LEFT INTO RUTHERFORD STREET PICK AND DROP, RIGHT INTO GILLESPIE STREET PICK UP DROP, LEFT INTO BOSCOMBE PLACE AND ONTO MONTY NAICKER, PICK UP AND DROP ALONG THE WAY. RIGHT INTO STALWART SIMELANE PICK UP AND DROP OFF, ONTO DAVID WEBSTER, INTO STEVE BIKO ROAD, PICK UP AND DROP OFF. LEFT INTO BOTANIC GARDENS ROAD PICK UP AND DROP OFF, LEFT INTO KING DINIZULU ROAD PICK UP AND DROP OFF, LEFT INTO KING DINIZULU ROAD PICK UP AND DROP OFF, LEFT INTO KING DINIZULU ROAD. RETURN TRIP FROM BEREA ROAD TO RANK 112 A ADDINGTON HOSPITAL FROM BEREA ROAD (KING DINIZULU ROAD) OPPOSITE BEREA CENTRE, ONTO PILLEY KASEME STREET, RIGHT INTO MAHATMA GHANDI ROAD, LEFT INTO BELL STREET, LEFT INTO PRINCE STREET RIGHT INTO SOUTH BEACH AVENUE, LEFT INTO ERSKINE TERRACE INTO RANK 112A AT ADDINGTON HOSPITAL. PICKING UP AND DROPPING OFF ALONG THE WAY.

12.2 2206LS2206LS00142039 - BLUE LAGOON 112C TO BEREA ROAD THROUGH ST ANDREWS.

FROM RANK 112C ON SNELL PARADE, INTO SUNCOAST CASINO THE DESIGNATED STOP, PICK UP AND DROP OFF, LEFT INTO SNELL PARADE, RIGHT INTO ARGYLE, LEFT INTO PLAYFAIR ROAD, RIGHT INTO SANDOWN ROAD, PICK UP AND DROP OFF, LEFT INTO SOL HARRIS CRESCENT, LEFT INTO SOMTSEU ROAD, RIGHT INTO PLAYFAIR LEFT INTO K E MASINGA ROAD, RIGHT INTO BOSCOMBE, LEFT INTO GILLESPIE STREET, RIGHT INTO PLAYFAIR, RIGHT INTO DR. PRIXLEY KASEME ROAD, LEFT INTO MAHATMA GHANDI, RIGHT INTO ANTON LEMBEDE, LEFT INTO BROAD STREET, RIGHT INTO STANDREW'S STREET, STOP AT THE DESIGNATED STOP AREA, THEN LEFT INTO JOSEPH NDULI, LEFT INTO ANTO LEMBEDE STREET, ONTO RANK 112B. PICKING UP AND DROPPING OFF ALONG THE WAY ON DESIGNATED AREAS.

RETURN: FROM RANK 112B IN BEREA ROAD (KING DINIZULU ROAD), PICK UP AND DROP OFF, RIGHT INTO PARK STREET PICK UP AND DROP OFF, RIGHT INTO PARK STREET PICK UP AND DROP OFF, RIGHT INTO ALEXANDER STREET, LEFT INTO ST ANDREWS STREET, STOP AT THE DESIGNATED STOP FOR PICK UP'S AND DROP OFF'S, LEFT INTO JOSEPH NDULI STREET, RIGHT INTO DR PIXLEY KASEME DROP OFF AND PICK UP ALONG THE WAY, LEFT INTO GILLESPIE STREET, RIGHT INTO BOSCOMBE PLACE, LEFT INTO K.E. MASINGA ROAD, RIGHT INTO PLAYFAIR ROAD, LEFT INTO SOMTSEU ROAD, RIGHT INTO SOL HARRIS CRESCENT, RIGHT INTO SANDOWN ROAD, LEFT INTO PLAYFAIR ROAD, RIGHT INTO ARGYLE ROAD, LEFT INTO SNELL PARADE, RIGHT INTO DESIGNATED STOP AT SUNCOAST CASINO, THEN RIGHT INTO SNELL PARADE, LEFT INTO RANK 112C. PICKING UP AND DROPPING OFF ALONG THE WAY

ALTERNATIVE ROUTE

ACTERINATIVE AGOON THROUGH PINE STREET TO BEREA ROAD (KING DINIZULU)FROM RANK 112C ON SNELL PARADE, INTO SUN COAST CASINO THE DESIGNATED STOP, PICK UP AND DROP OFF, LEFT INTO SNELL PARADE, RIGHT INTO ARGYLE, LEFT INTO PLAYFAIR ROAD, RIGHT INTO SANDOWN ROAD, PICK UP AND DROP OFF, LEFT INTO SOL HARRIS CRESCENT, LEFT INTO SOMTSEU ROAD, RIGHT INTO PLAYFAIR, LEFT INTO K.E MASINGA ROAD, RIGHT INTO BOSCOMBE, ONTO MONTY NAICKER STREET, RIGHT INTO JOSEPH NDULI STREET, LEFT INTO DAVID WESSTER STREET, RIGHT INTO JULIUS NYERERE AVENUE, ONTO CENTENARY ROAD, LEFT INTO STEVE BIKO ROAD, LEFT INTO BOTANIC GARDENS ROAD, LEFT INTO STEVE BIKO ROAD, LEFT INTO BOTANIC GARDENS ROAD, LEFT INTO KING DINIZULU, DROPPING OFF ALONG THE WAY.

RETURN: FROM KING DINIZULU ROAD, OPPOSITE BEREA CENTRE ONTO DR. PIXLEY KASEME, LEFT INTO GILLESPIE STREET, RIGHT INTO BOSCOMBE PLACE, PICKING UP AND DROPPING OFF ALONG THE WAY. LEFT INTO K.E MASINGA ROAD, RIGHT INTO PLAYFAIR ROAD, LEFT INTO SOMTSEU, RIGHT

2206LS2206LS00142041 - RANK 112B BEREA ROAD TO 112A ADDINGTON HOSPITAL. 12.3

FROM RANK 112B IN BEREA ROAD (KING DINIZULU), PICK UP AND DROP OFF, RIGHT INTO PARK STREET PICK UP AND DROP OFF, RIGHT INTO ALEXANDER STREET, LEFT INTO ST ANDREWS STREET, STOP AT THE DESIGNATED STOP FOR PICK UPS AND DROP OFFS, LEFT INTO JOSEPH NDULI STREET, RIGHT INTO DR. PIXLEY KASEME DROP OFF AND PICK UP ALONG THE WAY, RIGHT INTO MAHATMA GHANDI ROAD, THEN LEFT BELL STREET INTO PRINCE STREET, RIGHT INTO SOUTH BEACH AVENUE, LEFT INTO ERSKINE TERRACE, ONTO RANK112A ADDINGTON HOSPITAL. PICK UP AND DROP OFF ALONG THE WAY

.
RETURN: FROM RANK 112A ON ERSKINE TERRACE ADDINGTON HOSPITAL, LEFT INTO RUTHERFORD STREET PICK AND DROP, RIGHT INTO GILLESPIE
STREET PICK AND DROP, LEFT INTO DR. PIXLEY KASEME, LEFT INTO MAHATMA GHANDI, RIGHT INTO ANTON LEMBEDE, RIGHT INTO JULIUS NYERERE
AVENUE, PICK UP AND DROP OFF, LEFT INTO M.L SULTAN, LEFT INTO STEVE BIKO, LEFT INTO BOTANIC GARDENS ROAD PICK UP AND DROP OFF,
LEFT INTO KING DINIZULU ROAD PICK UP AND DROP OFF OPPOSITE BEREA CENTRE ON BEREA ROAD (KING DINIZULU ROAD).

2206LS2206LS00142044 - RANK 112B BEREA BOAD TO BANK 112 BLUE LAGOON 12.4

2206.52206.500142044 - HANK 112B BEHEA ROAD TO HANK 112 BLUE LAGOON FROM RANK 112B IN BEREA ROAD (KING DINIZULU ROAD), PICK UP AND DROP OFF, RIGHT INTO PARK STREET PICK UP AND DROP OFF, RIGHT INTO ALEXANDER STREET, LEFT INTO ST ANDREWS STOP AT THE DESIGNATED STOP FOR PICK UPS AND DROP OFFS, LEFT INTO JOSEPH NDULI STREET, RIGHT INTO DR PIXLEY KASEME DROP OFF AND PICK UP ALONG THE WAY, LEFT INTO GILLESPIE STREET, RIGHT INTO BOSCOMBE PLACE, LEFT INTO K.E. MASINGA ROAD, RIGHT INTO PLAYFAIR ROAD, LEFT INTO SANDOWN ROAD, LEFT INTO PLAYFAIR ROAD, RIGHT INTO ARGYLE ROAD, LEFT INTO SNELL PARADE, RIGHT INTO DESIGNATED STOP AT SUNCOAST CASINO, THEN RIGHT INTO SNELL PARADE, LEFT INTO RANK 112C.

RETURN
FROM RANK 112C ON SNELL PARADE, INTO SUNCOAST CASINO THE DESIGNATED STOP, PICK UP AND DROP OFF, LEFT INTO SNELL PARADE, RIGHT
INTO ARGYLE, LEFT INTO PLAYFAIR ROAD, RIGHT INTO SANDOWN ROAD, PICK UP AND DROP OFF, LEFT INTO SOL HARRIS CRESCENT LEFT INTO
SOMTSEU ROAD, RIGHT INTO PLAYFAIR, LEFT INTO K.E MASINGA ROAD, RIGHT INTO BOSCOMBE, LEFT INTO GILLESPIE STREET, RIGHT INTO
PLAYFAIR RIGHT INTO DR. PIXLEY KASEME ROAD, LEFT INTO MAHATMA GHANDI, RIGHT INTO ANTON LEMBEDE, LEFT INTO BROAD STREET, RIGHT
INTO ST ANDREWS STREET, STOP AT DESIGNATED STOP AREA, THEN LEFT INTO JOSEPH NDULI, LEFT INTO ANTON LEMBEDE STREET, RIGHT INTO
JULIUS NYERERE AVENUE, RIGHT INTO DR. PIXLEY KASEME STREET, ONTO RANK 112B.



LGKZNG34-2019-NOV

REGION: ALL

1) Application Number: APP0118887

Applicant: AMM MBANJWA 3)

ID NO. 6308265652082 Association: PINETOWN TAXI OWNERS ASSOCIATION(LINKRD)

Existing Licence Holder: NOT APPLICABLE **ID NO.** NOT APPLICABLE 5)

Type of application: NEW OPERATING LICENCE 7)

Vehicle Type: MINIBUS 9)

Region: DURBAN WEST 11)

Gazette Number: LGKZNG34-2019-NOV 2)

Applicant Address: 4) 748 NAZARETH DRIVE PINJETOWN KWAZULU NATAL KWA-ZULU NATAL

Existing Licence Holder Address: NOT APPLICABLE 6)

Operating Licence Number: LKNKZN0151170 8)

1 X 12 (SEATED) + 0 (STANDING) 10)

12.1 2206RK21004R00049630 - PINETOWN TO DURBAN

> FROM LINK ROAD TAXI RANK IN PINETOWN, LEFT INTO FORD ROAD, INTO CHAPEL STREET, RIGHT INTO CROMPTON STREET, LEFT INTO UNDERWOOD ROAD ALONG BARTLETT ROAD, STAPPLETON ROAD, ENTABENI ROAD AND CARVELL ROAD TO MAIN ROAD (MS) AND PROCEED ALONG MS WHICH BECOMES SARNIA ROAD INTO UMBILO (R102), RIGHT INTO BEREA ROAD, INTO LANCERS ROAD, LEFT INTO WARWICK AVENUE, RIGHT INTO SOLDIERS WAY, LEFT INTO COMMERCIAL ROAD LEFT INTO ALIWAL STREET, LEFT INTO ORDNANCE ROAD, INTO LEOPOLD STREET, LEFT INTO MARKET ROAD AND PROCEED TO RANK 95 ON MARKET ROAD.

1.1. FROM RANK 95 IN MARKET ROAD, LEFT INTO MOORE ROAD, RIGHT INTO (M4) SOUTHERN FREEWAY, TAKE OFF RAMP RIGHT INTO M7 (EDWIN SWALES DRIVE), RIGHT INTO SARNIA ROAD (M5) TO ROSSBURGH TAXI RANK 95 AND RETURN ALONG SARNIA ROAD (M5) WHICH BECOMES MAIN ROAD, UNDERWOOD ROAD, LEFT INTO LD MAIN ROAD, LEFT INTO MOODIE STREET, RIGHT INTO HILL STREET, LEFT INTO LINK ROAD AND PROCEED TO THE LINK ROAD TAXI RANK IN PINETOWN.

ALTERNATIVE.

1.2. FROM RANK 95 IN MARKET ROAD FOLLOW THE SAME ROUTE AS IN 1.1 UP TO THE INTERSECTION BETWEEN SARNIA AND STELLA ROAD THEN PROCEED LEFT INTO AND ALONG STELLA ROAD UNTIL ITS JUNCTION WITH SARNIA ROAD AND PROCEED TO LINK ROAD TAXI RANK AS IN 1.1.



REGION: ALL

LGKZNG34-2019-NOV

1) Application Number: APP0118892

Applicant: BA NENE ID NO. 6001275463083 3)

Association: COPSVILLE ALLANDALE TAXI ASSOCIATION

Existing Licence Holder: NOT APPLICABLE 5)

ID NO. NOT APPLICABLE

Type of application: NEW OPERATING LICENCE 7)

Vehicle Type: MINIBUS 9)

Region: UMGUNGUNDLOVU 11)

Gazette Number: LGKZNG34-2019-NOV 2)

Applicant Address: 4) 23 LAZURUS ROAD COPSVILLE PIETERMARITZBURG KWA-ZULU NATAL 3201

Existing Licence Holder Address: NOT APPLICABLE 6)

Operating Licence Number: NOTAVAILABLE 8)

1 X 13 (SEATED) + 0 (STANDING) 10)

12.1 2202KO2202KO00135972 - EZAKETHENI

> INBOUND FROM: EZINKETHENI TERMINUS (KPR0196) TO FREEDOM SQUARE TERMINAL NO2 - OFF CHURCH (KPC001). FROM UNNAMED ROAD, MR6, BHAMBATHA (GREYTOWN), CHURCH

OUTBOUND FROM: FREEDOM SQUARE TERMINAL NO2 -OFF CHURCH (KPC0001) TO EZINKETHENI TERMINAL (KPR0196). FROM OLD MARKET,LANGALIBALELE (LONGMARKET),MURPHY,CHURCH,BHAMBATHA (GREYTOWN),MR6,UNNAMED ROAD.

ALTERNATIVE ROUTINGS INBOUND:

INISOUND:
A. UNNAMED ROAD, HANNIVILLE, COPESVILLE, LAZARUS, TRIUMPH, ALABASTER, AMETHYST, SATINSPAR, AMETHYST, COPESVILLE, BHAMBATHA, (GREYTOWN), CHURCH
B. UNNAMED ROAD, P25, BAYNES DRIFT (CHIEF MHLABUNZIMA, MANNING, EAST, CHURCH
C. UNNAMED ROAD, P25, BAYYNES DRIFT (CHIEF MHLABUNZIMA), MANNING, LOOP, RETIEF, CHURCH
D. UNNAMED ROAD, P25, BAYNES DRIFT (CHIEF MHLABUNZIMA), MANNING, LOOP, BOSHOFF, CHURCH
D. UNNAMED ROAD, P25, BAYNES DRIFT (CHIEF MHLABUNZIMA), MANNING, LOOP, BOSHOFF, CHURCH

D. UNNAMED ROAD, P25, BAYNES DRIFT (ORIGINAL MILLED ON ALTERNAMED PROAD).

A. OLD MARKET, LANGALIBALELE (LONGMARKET), MUPHY, CHURCH, BHAMBATHA (GREYTOWN, COPESVILLE, AMETHYST, SATINSPAR, AMETHYST, ALABASTER, TRIUMPH, LAZARUS, COPESVILLE HANNIVILLE P25 UNNAMMED ROAD

B. OLD MARKET, LANGALIBALELE (LONGMARKET), MURPHY, CHURCH, EAST MANNING, BAYNES DRIFT (CHIEF MHLABUNZIMA) P25. UNNAMED ROAD

C. OLD MARKET, LANGALIBALELE MURPHY, CHURCH, BOSHOFF MANNING, BAYNES DRIFT (CHIEF MHLABUNZIMA), P25, UNNAMED ROAD

D. OLD MARKET LANGALIBALELE (LONGMARKET) MURPHY, CHURCH, BOSHOFF MANNING, BAYNES DRIFT (CHIEF MHLABUNZIMA). P25, UNNAMED ROAD.

RESTRICTIONS: ALONG BAYNES DRIFT (CHIEF MHLABUNZIMA) ROAD AND ALONG P25 BETWEEN MANNING AVENUE AND COPESVILLE DRIVE ONLY OFF-LOADING OF PASSENGERS IS PERMITTED. ALONG THIS SECTION OF THE ROUTE THE LOADING OF PASSENGERS IS NOT PERMITTED SPECIAL CONDITIONSDISPUTES AGAINTS COPESVILLE/ALLANDALE TAXI ASSOCIATIONNONE.

12.2 2202KO22068T00053119 - COPSVILLE TO CITY SQUARE.

FROM COPESVILLE, GREYTOWN, AQUARIUS, BRIXHAM, MANUEL, KHAN ROAD, OLD GREYTOWN, GREYTOWN ROAD, INTO CHURCH, TO CITY SQUARE.

RETURN AS ABOVE.

12.3 22068T22068T00053118 - HANVILLE TO CITY SQUARE (VIA ORIENT HEIGHTS)

INBOUND: FROM HANIVILLE TERMINUS (KPR0150) VIA HANIVILLE, COPESVILLE, LAZARUS, TRIUMPH, ALABASTER, AMETHYST, SATINSPAR, AMETHYST, COPESVILLE, GREYTOWN, AQUARIUS, BRIXHAM, MANUEL, KHAN, OLD GREYTOWN, GREYTOWN, CHURCH TO FREEDOM SQUARE TERMINAL NO.2 – OFF CHURCH (KPC0001).

OUTBOUND FROM: FREEDOM SQUARE TERMINAL NO. 2 – OFF CHURCH (KPC0001)VIA OLD MARKET, MURPHY, CHURCH, GREYTOWN, OLD GREYTOWN, KHAN, MANUEL, BRIXHAM, AQUARIUS, GREYTOWN, COPESVILLE, AMETHYST, SATINSPAR, AMETHYST, ALABASTER, TRIUMPH, LAZARUS, COPESVILLE, HANIVILLE TO HANIVILLE TERMINUS (KPR0150).

ALTERNATIVE ROUTE

INBOUND FROM: HANIVILLE TERMINUS (KPR0150) VIA HANIVILLE. COPESVILLE. LAZARUS. ALABASTER. AMETHYST. SATINSPAR. AMETHYST. COPESVILLE, GREYTOWN, AQUARIUS, BRIXHAM, PLYMOUTH, ALLANDALE, OLD GREYTOWN, GREYTOWN, CHURCH TO FREEDOM SQUARE TERMINAL NO. 2 – OFF CHURCH (KPC0001).

OUTBOUND FROM: FREEDOM SQUARE TERMINAL NO.2 – OFF CHURCH (KPC0001) VIA OLD MARKET, LONGMARKET, MURPHY, CHURCH, GREYTOWN, OLD, GREYTOWN, ALLANDALE, PLYMOUTH, BRIXHAM, AQUARIUS, GREYTOWN, COPESVILLE, AMETHYST, SATINSPAR, AMETHYST, ALABASTER, TRIUMPH, LAZARUS, COPESVILLE, HANIVILLE TO HANIVILLE TERMINUS (KP0150).

12.4 22068T22068T00053121 - CHARTER SERVICE

FROM COPESVILLE TAXI RANK TO POINTS WITHIN THE PROVINCE OF KWAZULU-NATAL ONLY. NO PICKING UP OR SETTING DOWN OF PASSENGERS



REGION: ALL

LGKZNG34-2019-NOV

12.5 KZPRERC2719120 - INBOUND

FROM EZINKETHENI TERMINAL ALONG AN UNNAMED ROAD PICK UP PASSENGERS AND PROCEED ALONG THE ROAD TURN LEFT TO MR6
(GREYTOWN ROAD) PROCEED JOIN CHOTA MOTALA PROCEED INTO CHURCH STREET, DROP OFF PASSENGERS OPPOSITE ASMALS PROCEED AND
TURN LEFT INTO FREEDOM SQUARE TERMINAL. DROP OFF PASSENGERS AND PICK UP PASSENGERS.

OUTROUND

FROM FREEDOM SQUARE TERMINAL TURN LEFT INTO LANGALIBALELE STREET TURN LEFT TO MURPHY, TURN RIGHT TO CHURCH STREET PICK UP PASSENGERS OPPOSITE ASMALS PROCEED AND JOIN CHOTA MOTALA TURN RIGHT TO MR6 (GREYTOWN ROAD)PROCEED AND TURN TO AN UNNAMED ROAD LEADING TO EZINKETHENI TERMINAL.DROP OFF PASSENGERS AND PICK PASSENGERS.

ALTERNATIVE ROUTES:

INBOUND

FROM EZINKETHENI TERMINAL ALONG AN UNNAMED ROAD PROCEED AND TURN RIGHT TO P25 BECOMING BAYNES DRIFT (CHIEF MHLABUNZIMA)
TURN RIGHT TO HANNIVILLE TURN LEFT TO COPESVILLE TURN RIGHT TO LAZURUS RIGHT TO TRIUMPH, RIGHT TO ALABASTER, LEFT AMETHYST,
LEFT SATINSPAR, LEFT AMETHYST LEFT COPESVILLE, LEFT BHAMBATHA (GREYTOWN ROAD), LEFT CHOTA MOTALA BECOMING CHURCH
STREET, LEFT FREEDOM SQUARE TERMINAL.

FROM EZINKETHENI TERMINAL ALONG AN UNNAMED ROAD PROCEED AND TURN RIGHT TP P25 BECOMING BAYNES DRIFT (CHIEF MHLABUNZIMA)
TURN RIGHT TO MANNING ROAD, TURN RIGHT TO EAST STREET AND TURN LEFT TO CHURCH STREET AND TURN LEFT FREEDOM SQUARE
TERMINAL.

FROM EZINKETHENI TERMINAL ALONG AN UNNAMED ROAD PROCEED AND TURN RIGHT TO P25 BECOMING BAYNES DRIFT (CHIEF MHLABUNZIMA)TURN RIGHT TO MANNING JOIN LOOP STREET (JABU NDLOVU STREET) TURN RIGHT TO BOSHOFF STREET, TURN LEFT TO CHURCH STREET AND TURN LEFT TO FREEDON SQUARE TERMINAL.

ALTERNATIVE ROUTES: OUTBOUND

FROM FREEDOM SQUARE TERMINAL TURN RIGHT TO CHURCH STREET BECOMING CHOTA MOTALA TURN RIGHT TO GREYTOWN (BHAMBATHA) ROAD TURN RIGHT TO COPESVILLE, TURN RIGHT TO AMETHYST, TURN RIGHT TO SATINSPAR, TURN RIGHT AMETHYST, TURN LEFT TO ALABASTER, TURN LEFT TO TO TO ALABASTER, TURN LEFT TO TO TO ALABASTER, TURN LEFT TO TO ALABASTER, TURN LEFT TO BAYNES DRIFT (CHIEF MHLABUNZIMA ROAD)BECOMING P25 TURN LEFT TO UNNAMED ROAD LEADING TO EZINKETHENI TERMINAL.

FROM FREEDON SQUARE TERMINAL TURN RIGHT TO CHURCH STREET, TURN RIGHT TO RETIEF STREET,TURN LEFT TO LOOP (JABU NDLOVU) STREET, JOIN MANNING ROAD,TURN LEFT TO BAYNES DRIFT (CHIEF MHLABUNZIMA ROAD) BCOMING 125 TURN LEFT TO UNNAMED ROAD LEADING TO EZINKETHENI TERMINAL.

FROM FREEDOM SQUARE TERMINAL TURN RIGHT TO CHURCH STREET, TURN RIGHT TO BOSHOFF STREET, TURN LEFT TO LOOP STREET (JABU NDLOVU).

12.6 KZPRERC2719512 - INBOUND.

FROM EZINKETHENI TERMINAL ALONG AN UNNAMED ROAD PICK UP PASSENGERS AND PROCEED ALONG THE ROAD TURN LEFT TO MR6 (GREYTOWN ROAD) PROCEED JOIN CHOTA MOTALA PROCEED INTO CHURCH STREET, DROP OFF PASSENGERS OPPOSITE ASMALS PROCEED AND TURN LEFT INTO FREEDOM SQUIRE TERMINAL. DROP OFF PASSENGERS AND PICK UP PASSENGERS

OLITBOLIND

FROM FREEDOM SQUIRE TERMINAL TURN LEFT INTO LANGALIBALELE STREET TURN LEFT TO MURPHY, TURN RIGHT TO CHURCH STREETPĮICK UP PASSENGERS OPPOSITE ASMALS PROCEED AND JOIN CHOTA MOTALATURN RIGHT TO MR6 (GREYTOWN ROAD) PROCEED AND TURN RIGHT TO AN UNNNAMED ROAD LEEDING TO EZINKETHENI TERMINAL. DROP OFF PASSENGERS AND PICK PASSENGERS.

ALTERNATIVE ROUTES:

INBOUND.

FROM EZINKETHENI TERMINAL ALONG AN UNNNAMED ROAD PROCEED AND TURN RIGHT TO P25 BECOMING BAYNES DRIFT(CHIEF MHLABUNZIMA)
TURN RIGHT TO HANNIVILLE TURN LEFT TO COPESVILLETURN RIGHT TO LAZURUS RIGHT TO TRIUMPH, RIGHT TO ALIBASTER, LEFT AMETHYST, LEFT
SATINSPAR, LEFT AMETHYST, LEFT COPESVILLE, LEFT BHAMBATHA (GREYTOWN RD, LEFT CHOTA MOTALA BECOMING CHURCH STREET, LEFT
FREEDOM SQUIRE TERMINAL.

FROM EZINKETHENI TERMINAL ALONG AN UNNNAMED ROAD PROCEED AND TURN RIGHT TO P25 BECOMING BAYNES DRIFT(CHIEF MHLABUNZIMA) TURN RIGHT TO MANNING RD, TURN RIGHT TO EAST STREET AND TURN LEFT TO CHURCH STREETAND TURN LEFT TO FREEDOM SQUIRE TERMINAL

FROM EZINKETHENI TERMINAL ALONG AN UNNNAMED ROAD PROCEED AND TURN RIGHT TO P25 BECOMING BAYNES DRIFT(CHIEF MHLABUNZIMA)
TURN RIGHT TO MANNING JOIN LOOP STREET (JABU NDLOVU STREET) TURN RIGHT TO RETIEF STREET, TURN LEFT TO CHURCH STREETAND TURN
LEFT TO FREEDOM SQUIRE TERMINAL

FROM EZINKETHENI TERMINAL ALONG AN UNNNAMED ROAD PROCEED AND TURN RIGHT TO P25 BECOMING BAYNES DRIFT(CHIEF MHLABUNZIMA) TURN RIGHT TO MANNING, JOIN LOOP STREET (JABU NDLOVU STREET) TURN RIGHT TO BOSCHOFF STREET TURN LEFT TO CHURCH STREET AND TURN LEFT TO FREEDOM SQUIRE TERMINAL.

ALTERNATIVE ROUTES :

OUTBOUND

FROM FREEDOM SQUIRE TERMINAL TURN RIGHT TO CHURCH STREET BECOMING CHOTA MOTALA TURN RIGHT TO GREYTOWN (BHAMBATHA) ROAD TURN RIGHT TO COPESVILLE, TURN RIGHT TO AMETHYST, TURN RIGHT TO SATINSPAR, TURN RIGHT TO AMETHYST, TURN LEFT TO ALABASTER, TURN LEFT TO TRIUMPH, TURN LEFT TO LAZARUS, TURNIGHT TO COPESVILLE TURN RIGHT TO HANNIVILLE, TURN LEFT TO BAYNES DRIFT(CHIEF MHLABUNZIMA ROAD) BECOMING P25 TURN LEFT TO UNNNAMED ROADLEADING TO EZINKETHENI TERMINAL.

FROM FREEDOM SQUIRE TERMINAL TURN RIGHT TO CHURCH STREET, TURN RIGHT TO EAST STREET, TURN LEFT TO MANNIN.



REGION: ALL

12.7 KZPRERC2719855 - COPESVILLE (VIA ORIENT HEIGHTS)

INBOUND

HANNIVILLE TERMINUS (KPR0150) TO FREEDOM SQUARE TERMINAL NO.2- CHURCH (KPC0001)

HANNIVILLE, COPESVILLE, LAZARUS, TRIUMPH, ALABASTER, AMETHYST, SATINSPAR, AMETHYST, COPESVILLE, BHAMBATHA (GREYTOWN), AQUARIUS, BRIXHAM, MAŃUEL, KHAŃ, CHOTA MOTALA (OLD GREYTOWN), BHAMBATHA (GREYTOWN), CHURCH.

OUTBOUND FREEDOM SQUARE TERMINAL NO.2-OFF CHURCH (KPC0001) TO HANNIVILE TERMINUS (KPR0150)

OLD MARKET, LANGALIBALELE (LONGMARKET), MURPHY, CHURCH, BHAMBATHA (GREYTOWN), CHOTA MOTALA (OLDGREYTOWN), COPESVILLE, AMETHYST, SATINSPAR, AMETHYST, ALABASTER, TRIUMPH, LAZARUS, COPESVILLE, HANNIVILLE.

12.8 KZPRERC2719904 - COPESVILLE (VIA DUNVERIA)

HANNIVILLE TERMINUS (KPR0150) TO FREEDOM SQUARE TERMINAL NO.2- OFF CHURCH (KPC0001)

HANNIVILE, COPESVILLE, LAZARUS, TRIUMPH, ALABASTER, AMETHYST, SATINSPAR, AMETHYST, COPSVILLE, BHAMBATHA (GREYTOWN), CHOTA MOTALA (OLD GREYTOWN), ALLANDALE, PLYMOUTH, BRIXHAM, AQUARIUS, BHAMBATHA (GREYTOWN), COPESVILLE, AMETHYST, SATINSPAR, AMETHYST, ALABASTER, TRIUMPH, LAZARUS, COPESVILLE, HANNIVILLE.

12.9

COPESVILLE (VIA ALLANDALE)

INBOUND

HANNIVILLE TERMINUS (KPR0150)TO FREEDOM SQUARE TERMINAL NO.2-OFF CHURCH (KPC0001)

HANNIVILLE, COPESVILLE, LAZARUS, TRIUMPH, ALABASTER, AMETHYST, SATINSPAR, AMETHYST, COPESVILLE, BHAMBATHA (GREYTOWN), BRIXHAM, ARTHUR, TRICHY, CHOTA MOTALA (OLD GREYTOWN), BHAMBATHA (GREYTOWN), CHURCH.

HANNIVILLE TERMINUS (KPR0150) TO FREEDOM SQUARE TERMINAL NO.2-OFF CHURCH (KPC0001)

HANNIVILLE, COPESVILLE, LAZARUS, TRIUMPH, ALABASTER, AMETHYST, SATINSPAR, AMETHYST, COPESVILLE, BHAMBATHA (GREYTOWN), BRIXHAM, ARTHUR, TRICHY, CHOTA MOTALA (OLD GREYTOWN), BHANBATHA (GREYTOWN), CHURCH.

FREEDOM SQUARE TERMINAL NO.2-OFF CHURCH (KPC0001) TO HANNIVILLE TERMINUS (KPR0150)

OLD MARKET, LANGALIBALELE (LONGMARKET), MURPHY, CHURCH, BHAMBATHA (GREYTOWN), CHOTA MOTALA (OLD MOTALA (OLD GRETOWN), ALLANDALE, PLYMOUTH, BRIXHAM, AQUARIUS, BHAMBATHA (GREYTOWN), COPESVILLE, AMETHYST, SATINSPAR, AMETHYST, ALABASTER, TRIUMPH, LAZARUS, COPESVILLE, HANNIVILLE.

12.10 KZPRERC2724902 - EZINKETHENI.

INBOUND EZINKETHENI TERMINUS (KPR0196) TO FREEDOM SQUARE TERMINAL NO.2-OFF CHURCH (KPC0001)

UNNAMED ROAD, MR6, BHAMBATHA (GREYTOWN), CHURCH.

FREEDOM SQUARE TERMINAL NO.2-OFF CHURCH (KPC0001) TO OLD MARKET, LANGALIBALELE (LONGMARKET), MURPHY, CHURCH, BHAMBATHA (GREYTOWN), MR6, UNNAMED ROAD.

ALTERNATE ROUTE

INBOUND

A. UNNAMED ROAD, P25, HANNIVILLE, COPESVILLE, LAZARUS, TRIUMPH, ALABASTER, AMETHYST, SATINSPAR, AMETHYST, COPESVILLE, BHAMBATHA

B. UNNAMED ROAD, P25, BAYENS DRIFT (CHIEF MHLABUNZIMA), MANNING, EAST, CHURCH,

C.UNNAMED ROAD, P25, BAYENS DRIFT (CHIEF MHLABUNZIMA), MANNING, LOOP, RETIEF, CHURCH.

D. UNNAMED ROAD, P25, BAYENS DRIFT (CHIEF MHLABUNZIMA), MANNING, LOOP, BOSHOFF, CHURCH.

A. OLD MARKET, LANGALIBALELE (LONGMARKET), MURPHY, CHURCH, BHAMBATHA (GREYTOWN), COPESVILLE, AMETHYST, ALABASTER, TRIUMPH, LAZARUS, COPESVILLE, HANNIVILLE, P25, UNNAMED ROAD

B. OLD MARKET, LANGALIBALELE (LONGMARKET), EAST, MANNING, BAYENS DRIFT (CHIEF MHLABUNZIMA), P25, UNNAMED ROAD.

C. OLD MARKET, LANGALIBALELE (LONGMARKET), MURPHY, CHURCH, EAST, MANNING, BAYENS DRIFT (CHIEF MHLABUNZIMA), P25, UNNAMED ROAD.

D. OLD MARKET, LANGALIBALELE (LONGMARKET), MURPHY, CHURCH, BOSSHOFF, MANNING, BAYENS DRIFT (CHIEF MHLABUNZIBA), P25, UNNAMED



LGKZNG34-2019-NOV

REGION: ALL

12.11 KZPRERC2770276 - EZINKETHENI TERMINAL TO FREEDOM SQUIRE TERMINAL

INDUVIDLE.

FROM EZINKETHENI TERMINAL ALONG AN UNNAMED ROAD PICK UP PASSENGERS AND PROCEED ALONG THE ROAD TURN LEFT TO MR6
(GREYTOWN ROAD) PROCEED JOIN CHOTA MOTALA PROCEED INTO CHURCH STREET, DROP OFF PASSENGERS OPPOSITE ASMALS PROCEED AND TURN LEFT INTO FREEDOM SQUIRE TERMINAL. DROP OFF PASSENGERS AND PICK UP PASSENGERS OUTBOUND:

PASSENGERS OPPOSITE ASMALS PROCEED AND JOIN CHOTA MOTALATURN RIGHT TO MURPHY, TURN RIGHT TO CHURCH STREET PICK UP PASSENGERS OPPOSITE ASMALS PROCEED AND JOIN CHOTA MOTALATURN RIGHT TO MR6 (GREYTOWN ROAD) PROCEED AND TURN RIGHT TO AN UNNAMED ROAD LEEDING TO EZINKETHENI TERMINAL. DROP OFF PASSENGERS AND PICK PASSENGERS. ALTERNATIVE ROUTES:

ALTERINATIVE RIGHT.

INBOUND.

FROM EZINKETHENI TERMINAL ALONG AN UNNNAMED ROAD PROCEED AND TURN RIGHT TO P25 BECOMING BAYNES DRIFT (CHIEF MHLABUNZIMA)
TURN RIGHT TO HANNIVILLE TURN LEFT TO COPESVILLE TURN RIGHT TO LAZURUS RIGHT TO TRIUMPH, RIGHT TO ALIBASTER, LEFT AMETHYST,
LEFT SATINSPAR, LEFT AMETHYST, LEFT COPESVILLE, LEFT BHAMBATHA (GREYTOWN RD, LEFT CHOTA MOTALA BECOMING CHURCH STREET, LEFT

LEFT SATINSPAR, LEFT AMETHYST, LEFT COPESVILLE, LEFT BHAMBATHA (GREYTOWN RD, LEFT CHOTA MOTALA BECOMING CHURCH STREET, LEFT FREEDOM SQUIRE TERMINAL.
FROM EZINKETHENI TERMINAL ALONG AN UNNAMED ROAD PROCEED AND TURN RIGHT TO P25 BECOMING BAYNES DRIFT (CHIEF MHLABUNZIMA)
TURN RIGHT TO MANNING RD, TURN RIGHT TO EAST STREET AND TURN LEFT TO CHURCH STREET AND TURN LEFT TO FREEDOM SQUIRE TERMINAL
FROM EZINKETHENI TERMINAL ALONG AN UNNAMED ROAD PROCEED AND TURN RIGHT TO P25 BECOMING BAYNES DRIFT (CHIEF MHLABUNZIMA)
TURN RIGHT TO MANNING JOIN LOOP STREET (JABU NDLOVU STREET) TURN RIGHT TO RETIEF STREET, TURN LEFT TO CHURCH STREET AND TURN
LEFT TO FREEDOM SQUIRE TERMINAL.
FROM EZINKETHENI TERMINAL ALONG AN UNNAMED ROAD PROCEED AND TURN RIGHT TO P25 BECOMING BAYNES DRIFT (CHIEF MHLABUNZIMA)
TURN RIGHT TO MANNING, JOIN LOOP STREET (JABU NDLOVU STREET) TURN RIGHT TO BOSCHOFF STREET TURN LEFT TO CHURCH STREET AND
TURN RIGHT TO FREEDOM SQUIRE TERMINAL.
ALTERNATIVE ROUTES:
OUTBOUND:

OUTBOUND:

OUTBOUND:
FROM FREEDOM SQUIRE TERMINAL TURN RIGHT TO CHURCH STREET BECOMING CHOTA MOTALA TURN RIGHT TO GREYTOWN (BHAMBATHA) ROAD
TURN RIGHT TO COPESVILLE, TURN RIGHT TO AMETHYST, TURN RIGHT TO SATINSPAR, TURN RIGHT TO AMETHYST, TURN LEFT TO ALABASTER, TURI
LEFT TO TRIUMPH, TURN LEFT TO LAZARUS, TURN RIGHT TO COPESVILLE TURN RIGHT TO HANNIVILLE, TURN LEFT TO BAYNES DRIFT (CHIEF
MHLABUNZIMA ROAD) BECOMING P25 TURN LEFT TO UNNAMED ROAD LEADING TO EZINKETHENI TERMINAL.
FROM FREEDOM SQUIRE TERMINAL TURN RIGHT TO CHURCH STREET, TURN RIGHT TO EAST STREET, TURN LEFT TO MANNIG ROAD, TURN LEFT TO
BAYNES DRIFT (CHIEF MHLABUNZIMA ROAD) BECOMING P25 TURN LEFT TO UNNAMED ROAD LEADING TO EZINKETHENI TERMINAL
FROM FREEDOM SQUIRE TERMINAL TURN RIGHT TO CHURCH STREET, TURN RIGHT TO RETIEF STREET, TURN LEFT TO LOOP (JABU NDLOVU)
STREET, JOIN MANNING ROAD, TURN LEFT TO BAYNES DRIFT (CHIEF MHLABUNZIMA ROAD) BECOMING P25 TURN LEFT TO UNNAMED ROAD LEADING
TO EZINKETHENI TERMINAL

STREET, JUIN MAINTING ROAD, TOTAL LET TO BETTE BETTE (STREET). TO EZINKETHEN TERMINAL.
FROM FREEDOM SQUIRE TERMINAL TURN RIGHT TO CHURCH STREET, TURN RIGHT TO BOSCHOFF STREET, TURN LEFT TO LOOP (JABU NDLOVU)
STREET JOIN MANNING ROAD, TURN LEFT TO BAYNES DRIFT (CHIEF MHLABUNZIMA ROAD) BECOMING P25 TURN LEFT TO UNNAMED ROAD LEADING TO EZINKETHENI TERMINAL



LGKZNG34-2019-NOV

REGION: ALL

1) Application Number: APP0118895

Applicant: AMM MBANJWA 3)

ID NO. 6308265652082 Association: PINETOWN TAXI OWNERS ASSOCIATION(LINKRD)

Existing Licence Holder: NOT APPLICABLE 5)

ID NO. NOT APPLICABLE

Type of application: NEW OPERATING LICENCE 7)

Vehicle Type: MINIBUS 9)

Region: DURBAN WEST 11)

Gazette Number: LGKZNG34-2019-NOV 2)

Applicant Address: 4) 748 NAZARETH DRIVE PINJETOWN KWAZULU NATAL KWA-ZULU NATAL 3610

Existing Licence Holder Address: NOT APPLICABLE 6)

Operating Licence Number: LKNKZN0142459 8)

1 X 15 (SEATED) + 0 (STANDING) 10)

12.1 2206RK21004R00049630 - PINETOWN TO DURBAN

> FROM LINK ROAD TAXI RANK IN PINETOWN. LEFT INTO FORD ROAD. INTO CHAPEL STREET. RIGHT INTO CROMPTON STREET. LEFT INTO UNDERWOOD ROAD ALONG BARTLETT ROAD, STAPPLETON ROAD, ENTABENI ROAD AND CARVELL ROAD TO MAIN ROAD (M.) AND PROCEED ALONG M5 WHICH BECOMES SANNIA ROAD INTO UMBILO (R102), RIGHT INTO BEREA ROAD, INTO LANCERS ROAD, LEFT INTO WARWICK AVENUE, RIGHT INTO RICE STREET, RIGHT INTO SOLDIERS WAY, LEFT INTO COMMERCIAL ROAD. LEFT INTO ALIWAL STREET, LEFT INTO ORDNANCE ROAD, INTO LEOPOLD STREET, LEFT INTO MARKET ROAD AND PROCEED TO RANK 95 ON MARKET ROAD.

1.1. FROM RANK 95 IN MARKET ROAD, LEFT INTO MOORE ROAD, RIGHT INTO (M4) SOUTHERN FREEWAY, TAKE OFF RAMP RIGHT INTO M7 (EDWIN SWALES DRIVE), RIGHT INTO SARNIA ROAD (M5) TO ROSSBURGH TAXI RANK 95 AND RETURN ALONG SARNIA ROAD (M5) WHICH BECOMES MAIN ROAD, UNDERWOOD ROAD, LEFT INTO OLD MAIN ROAD, LEFT INTO MOODIE STREET, RIGHT INTO HILL STREET, LEFT INTO LINK ROAD AND PROCEED TO THE LINK ROAD TAXI RANK IN PINETOWN.

ALTERNATIVE.

1.2. FROM RANK 95 IN MARKET ROAD FOLLOW THE SAME ROUTE AS IN 1.1 UP TO THE INTERSECTION BETWEEN SARNIA AND STELLA ROAD THEN PROCEED LEFT INTO AND ALONG STELLA ROAD UNTIL ITS JUNCTION WITH SARNIA ROAD AND PROCEED TO LINK ROAD TAXI RANK AS IN 1.1.

7)



GAZETTE

LGKZNG34-2019-NOV

REGION: ALL

1) Application Number: APP0118898

 Applicant: E KASSIM ID NO. 8707285081081

Association: PINETOWN TAXI OWNERS ASSOCIATION(LINKRD)

5) Existing Licence Holder: IK KASSIM

ID NO. 6602165064087

- 2) Gazette Number: LGKZNG34-2019-NOV
- 4) Applicant Address: PO BOX56043 CHATSWORTH 4030
- 6) Existing Licence Holder Address:
 92 GOLDEN POPPY CRESCENT
 CROSSMOOR
 CHATSWORTH
 KWA-ZULU NATAL
- 8) Operating Licence Number: LGKZN1503001045
- 10) 1 X 15 (SEATED) + 0 (STANDING)

9) Vehicle Type: MINIBUS

11) Region: DURBAN WEST

12.1 2206RK21004R00049630 - PINETOWN TO DURBAN

Type of application: DECEASED TRANSFER

FROM LINK ROAD TAXI RANK IN PINETOWN, LEFT INTO FORD ROAD, INTO CHAPEL STREET, RIGHT INTO CROMPTON STREET, LEFT INTO UNDERWOOD ROAD ALONG BARTLETT ROAD, STAPPLETON ROAD, ENTABENI ROAD AND CARVELL ROAD TO MAIN ROAD (M5) AND PROCEED ALONG M5 WHICH BECOMES SARNIA ROAD INTO UMBILO (R102), RIGHT INTO BEREA ROAD, INTO LANCERS ROAD, LEFT INTO WARWICK AVENUE, RIGHT INTO ALICE STREET, RIGHT INTO SOLDIERS WAY, LEFT INTO COMMERCIAL ROAD. LEFT INTO ALIWAL STREET, LEFT INTO ORDNANCE ROAD, INTO LEOPOLD STREET, LEFT INTO MARKET ROAD AND PROCEED TO RANK 95 ON MARKET ROAD.

RETURN

1.1. FROM RANK 95 IN MARKET ROAD, LEFT INTO MOORE ROAD, RIGHT INTO (M4) SOUTHERN FREEWAY, TAKE OFF RAMP RIGHT INTO M7 (EDWIN SWALES DRIVE), RIGHT INTO SARNIA ROAD (M5) TO ROSSBURGH TAXI RANK 95 AND RETURN ALONG SARNIA ROAD (M5) WHICH BECOMES MAIN ROAD, UNDERWOOD ROAD, LEFT INTO LD MAIN ROAD, LEFT INTO MOODIE STREET, RIGHT INTO HILL STREET, LEFT INTO LINK ROAD AND PROCEED TO THE LINK ROAD TAXI RANK IN PINETOWN.

ALTERNATIVE.

1.2. FROM RANK 95 IN MARKET ROAD FOLLOW THE SAME ROUTE AS IN 1.1 UP TO THE INTERSECTION BETWEEN SARNIA AND STELLA ROAD THEN PROCEED LEFT INTO AND ALONG STELLA ROAD UNTIL ITS JUNCTION WITH SARNIA ROAD AND PROCEED TO LINK ROAD TAXI RANK AS IN 1.1.



LGKZNG34-2019-NOV

REGION: ALL

1) Application Number: APP0118906

Applicant: ZJ MTHEMBU 3) ID NO. 6505165354087

Association: GAMALAKHE TAXI OWNERS ASSOCIATION

Existing Licence Holder: NOT APPLICABLE 5) **ID NO. NOT APPLICABLE**

Type of application: NEW OPERATING LICENCE 7)

Vehicle Type: MINIBUS 9)

Region: UGU-OGWINI 11)

Gazette Number: LGKZNG34-2019-NOV 2)

Applicant Address: 4) P.O BOX 20535 QINABOUT GAMALAKHE 4249

Existing Licence Holder Address: 6)

NOT APPLICABLE

Operating Licence Number: NOTAVAILABLE 8)

1 X 15 (SEATED) + 0 (STANDING) 10)

12.1 2206EX22067A00055114 - GAMALAKHE TO PORT SHEPSTONE VIA SHELLY BEACH ROUTE DESRIPTION:

FROM GAMALAKHE TOWNSHIP, OUR TAXIS PROCEED STRAIGHT TO ST MICHAELS USING KNOX GORE ROAD, TURN LEFT ONTO MARINE DRIVE, PROCEED TO R620, TURN RIGHT ONTO R012, TURN LEFT ONTO BAZLEY STREET, TURN RIGHT ONTO REYNOLD STREET, TURN LEFT ONTO DENNIS SHEPSTONE STREET AND BACK, TURN LEFT ONTO RYDER STREET, TURN LEFT ONTO BAZLEY STREET, TURN LEFT ONTO REYNOLD STREET, TURN LEFT ONTO MBANGO VALLEY AND BACK, TURN LEFT ONTO ALBERVILLE ROAD, TURN LEFT ONTO UMZIMKHULU SUGAR MILL ROAD /OLD DURBAN ROAD, TURN RIGHT ONTO N2 AND BACK TO R102, TURN LEFT ONTO MAIN HARDING THROUGH ESCOMBE STREET, TURN RIGHT ONTO REYNOLD STREET OR STRAIGHT TO AIKEN STREET, TURN RIGHT ONTO R102/ N2, TURN LEFT ONTO R620 BACK TO GAMALAKHE USING THE ROUTE MENTIONED ABOVE.

STOPPING POINTS

FROM GAMALAKHE TOWNSHIP, INKULU, EMQOLOMBENI, QINABOUT, ESIGEDLENI, KWAXABA AND THEMBELIHLE PICKING AND DROPPING OFF PASSENGERS IN THE FOLLOWING AREA:- ST MICHAELS, SURF BAY, MYOLA, BEAXH TERMINUS, DAWN VIEW, OLD MAC DONALD, SHELLY BEACH, DRIVE IN NASH SERVICE STATION, ESAVIDI TECHNICAL COLLEGE, ZEBRA-MBANGO VALLEY, OGWINI REGIONAL OFFICE, PICKS PAY, PORT SHEPSTONE PROVINCIAL HOSPITAL, PORT SHEPSTONE POST OFFICE SHOPRITE CHECKERS, O.K. FURNITURE STORE, PORT SHEPSTONE HIGH SCHOOL, PORT SHEPSTONE JUNIOR PRIMARY, PORT SHEPSTONE SENIOR PRIMARY, SUID-NATAL HOERSKOOL, SUID-NATAL PRIMERE SKOOL, PORT SHEPSTONE PRIMARY, PORT SHEPSTONE SECONDARY SCHOOL, JAI HINDU PRIMARY, R.A. ENGAR PRIMARY, MARBURG PRIMARY, MERLEWOOD PRIMARY, MERLEWOOD PRIMARY, MERLEWOOD PRE-PRIMARY SCHOOL. DECISION:

12.2 2206EX22067A00056412 - GAMALAKHE TO PORT SHEPSTONE ROUTE DESCRIPTION:

FROM GAMALAKHE TOWNSHIP, TURN LEFT ONTO IZOTSHA/ OLD MAIN BUSHVALE ROAD, TURN RIGHT ONTO R102, TURN LEFT ONTO MAIN HARDING ROAD TO ESCOMBE STREET, TURN RIGHT ONTO AIKEN STREET, TURN LEFT ONTO MAIN BUSHVALE ROAD, TURN LEFT ONTO BAZLEY STREET, TURN RIGHT ONTO N2/R102, TURN LEFT ONTO R620, TURN LEFT ONTO MARINE DRIVE, TURN LEFT ONTO REYNOLD STREET, TURN LEFT ONTO BAZLEY STREET, TURN RIGHT ONTO N2/R102, TURN LEFT ONTO R620, TURN LEFT ONTO MARINE DRIVE, TURN LEFT ONTO TEDDER ROAD AND RIGHT ONTO BOBBY LOCK ROAD, TURN ONTO LOUIS BOTH AVENUE, TURN LEFT ONTO LINKS ROAD, TURN LEFT ONTO TEDDER ROAD, AND TURN RIGHT ONTO BUSHVALE ROAD OR FROM BOBBY LOCK ROAD TURN RIGHT TO LINKS ROAD, TURN LEFT OT TEDDER ROAD, PROCEED TO ALEXANDER ROAD, TURN LEFT ONTO BUSHVALE ROAD TO GAMALAKHE OR BACK TO PORT SHEPSTONE. STOPPING POINTS: PICK UP AND DROP OF PASSENGERS FROM THE FOLLOWING AREAS: GAMALAKHE TOWNSHIP, INKULU, QINABOUT, ESIGEDLENI, KWAXABA, EMQOLOMBENI, MARBURG, PORT SHEPSTONE TOWN, ZEBRA / MBANGO VALLEY, OGWINI REGIONAL OFFICE, NASH SERVICE STATION, PORT SHEPSTONE / ESAVIDI TECHNICAL COLLEGE, PORT SHEPSTONE HOSPITAL, PICK TO PAY, PORT SHEPSTONE POST OFFICE, O.K PUNITURE, SHOPRITE CHECKERS, OLD MAC DONALD, DAWN VIEW, BEACH TERMINUS, MYOLA, SURF BAY, ST MICHAEL'S SHELLY BEACH, ESKOM, IVUNGU, IKOMITI EZINYONINI, MANBAB FEDERATED TIMBERS, BP GARAGE, EPRG SUPERMARKET, MANABA, ENKONGWENI, MARGATE FOON, CHECKERS, SHOPRITE TOWN, CHECKERS, SHOPRITE T

12.3 2206EX22067A00056413 - GAMALAKHE TO PORT SHEPSTONE VIA IZOTSHA

FROM GAMALAKHE TOWNSHIP PROCEED TO LAMALIA, TURN LEFT ONTO IZOTSHA/ BUSHVALE ROAD, PROCEED TO MARBURG, TURN LEFT ONTO HARDING ROAD/ N2 AND BACK, TURN LEFT ONTO UMZIMKHULU SUGAR MILL ROAD, TURN RIGHT ONTO ALBERSVILLE ROAD, TURN RIGHT ONTO ALBERSVILLE ROAD, TURN RIGHT ONTO ALBERSVILLE ROAD, TURN RIGHT ONTO DENNIS PORT SHEPSTONE STREET, PROCEED TO MARINE DRIVE AND BACK, TURN RIGHT ONTO REYNOLD STREET, TURN LEFT ONTO BAZLEY STREET, TO BAZLEY STREET,

12.4 2206EX22067A00056418 - GAMALAKHE VIA MARGATE TO PORT SHEPSTONE ROUTE DESCRIPTION

MARGATE - GAMALAKHE TAXI OWNERS ASSOCIATION TAXIS FROM THEIR PICK UP POINT IN MARGATE TOWN PICK UP PASSENGERS FROM MARGATE USING MARINE DRIVE, TURN RIGHT ONTO ERAMUS ROAD, PROCEED TO WARSTKI DRIVE, ROOSEVELDT STREET, TURN RIGHT ONTO ALEXANDER ROAD, TURN RIGHT ONTO TEDDER STREET, PROCEED TO LOUIS BOTHA AVENUE, LINKS ROAD, BOBBY LOCK AND BACK TO PETER ROAD, PROCEED TO ROOSEVELDT STREET, WARSTKI DRIVE, TURN LEFT ONTO RE20, PROCEED TO MARINE DRIVE, TURN RIGHT ONTO R102, TURN LEFT ONTO BAZLEY STREET, TURN RIGHT ONTO CONNER STREET, TURN LEFT ONTO REVINLO STREET, TURN LEFT ONTO ROBINIS SHEPSTONE STREET, AND BACK TO RYDER STREET, TURN RIGHT ONTO ESCOMBE STREET, TURN LEFT ONTO ROBINSON STREET, TURN LEFT ONTO REVINLO STREET, TURN LEFT ONTO REVINLO STREET, TURN LEFT ONTO MARINE DRIVE, TURN LEFT ONTO REVINLO STREET, TURN LEFT ONTO MARINE DRIVE, TURN LEFT ONTO REVINLO STREET, TURN LEFT ONTO MARINE DRIVE, TURN LEFT ONTO RESPONDE STREET, TURN LEFT ONTO REVINLO WALLEY ROAD AND BACK, TURN LEFT ONTO ALBERSVILLE ROAD, TURN LEFT ONTO MARINHAUL/OLD DURBAN ROAD, TURN RIGHT ONTO N2 AND BACK. TURN LEFT ONTO MAIN HARDING ROAD, PROCEED TO ESCOMBE STREET, RETURN TO MARGATE USING THE SAME ROUTE AS MENTIONED ABOVE. STOPPING POINTS: OUR TAXIS FROM OUR PICK UP POINTS IN MARGATE PICK UP AND DROP OFF PASSENGERS FROM THE FOLLOWING ARREAS: CHECKERS, PRIDE AND PRIDE, AND PRIDE, AND RAGATE POILCE STATION, PICK 'N PAY, SHOPRITE CHECKERS, MARGATE SPORTS SCHOOL, MARGATE PRE - PRIMARY, VILLAGE OF HAPPINESS, MARGATE PRIVATE HOSPITAL, EXTENSION 3&7, MARGATE AIRPORT, EZIMSMBINI, JUJSTRE PLATINU, KWAMALANDELA, KWAGXAGXA, SOUTH COAST ACADEMY, ENKONGWENI, MANABA, EZINYOWINI, KOMITI, ST MICHAEL'S, SURF BAY, ESKOM, SHELLY BEACH, MYOLA, BEACH TERMINUS, DRIVE IND, DAWN VIEWOLD MAC DONALD, NASH SERVICE STATION, PORT SHEPSTONESYIDI TECHNICAL COLLEGE, DUWINI REGIONAL OFFICE, OSLO BEACH, ZEBRA/ UMBAUGO VALLEY, PICK NPAY, PORT SHEPSTONE HIGH SCHOOL, PORT SHEPSTONE PROVINCIAL HOSPITAL, PORT SHEPSTONE PRIMARY, PORT SHEPSTONE SECONDARY, AND BACK TO MARGATE USING THE AB



LGKZNG34-2019-NOV

REGION: ALL

12.5 2206EX2206EZ00055111 - GAMALAKHE TO MARGATE.

FROM GAMALAKHE TAXI RANK, TURN RIGHT INTO BUSHVALE ROAD, TURN LEFT INTO BOBBY LOCK, TURN RIGHT INTO TEDDER ROAD AND BACK, TURN LEFT ONTO LOUIS BOTHA AVENUE, TURN RIGHT INTO BOBBY LOCK, TURN, RIGHT ONTO LINKS ROAD, TURN RIGHT ONTO ROOSEVELDT ROAD, PASS SEASLOPES, PROCEED TO WARTSKI DRIVE, THROUGH ERASMUS ROAD, TURN RIGHT ONTO MARINE DRIVE, PROCEED TO R620 THROUGH TO MARINE DRIVE, TURN RIGHT ONTO R102, TURN LEFT ONTO BEAVLEY STREET, TURN LEFT ONTO REYNOLD STREET, TURN LEFT ONTO DENNIS SHEPSTONE STREET AND BACK, TURN LEFT ONTO RYDER STREET, TURN RIGHT ONTO ESCOMBE STREET, TURN LEFT ONTO REYNOLD, TURN LEFT ONTO MBANGO VALLEY ROAD AND BACK TO ALBERSVILLE ROAD, TURN LEFT ONTO UMZIMKHULU SUGAR MILL ROAD PROCEED TO MARBURG, TURN RIGHT ONTO R102 AND BACK, TURN LEFT ONTO MAIN HARDING ROAD OR PROCEED TO R102 AND BACK TO PORT SHEPSTONE.

STOPPING POINTS

FROM GAMALAKHE TOWNSHIP, INKULU, QINABOUT, ESIGEDLENI, EMQOLOMBENI, ESIKHALENI, THEMBALIHLE AND KWAXABA TO MARGATE, PICKING UP AND DROPPING OFF PASSENGERS IN THE FOLLOWING AREA: MARGATE EXTENSION 3&7, EZINSIMBI/ LUSTRE PLATING, MARGATE PRIVATE HOSPITAL MARGATE SPORT SCHOOL, MARGATE PRIPARY SCHOOL, MARGATE PRIMARY SCHOOL, SOUTH COAST ACADEMY, MARGATE POLICE STATION, VILLAGE OF HAPPINESS, CHECKERS, PICK N PAY, SHOPRITE CHECKERS, KWAMALANDELA, KWAGXAGXA, ENKONGWENI, MANABA, EZINYONINI, IVUNGU, IKOMITI ST MICHAEL'S SURF BAY, SHELLY BEACH, MYOLA BEACH TERMINUS, OLD MAC DONALD, DRIVE-IN, DAWN VIEW, NASH SERVICE STATION, PORT SHEPSTONE / ESAVIDI TECHNICAL COLLEGE, OGWINI REGIONAL OFFICE, OSLO BEACH, ZEBRAMBANGO VALLEY, PICK 'N PAY, PORT SHEPSTONE PROVINCIAL HOSPITAL, PORT SHEPSTONE POST OFFICE, SHOPRITE CHECKERS IN PORT SHEPSTONE TOWN, PORT SHEPSTONE PIMARY SCHOOL, PORT SHEPSTONE PIMARY SCHOOL, PORT SHEPSTONE SECONDARY SCHOOL, PORT SHEPSTONE PIMARY SCHOOL, ARBURG SECONDARY SCHOOL, MARBURG PRIMARY SCHOOL, MARBURG SECONDARY SCHOOL, MERLEWOOD PRIMARY SCHOOL AND SUID-NATAL PRIMERE SKOOL, AND BACK.

12.6 2206EX2206EZ00056417 - GAMALAKHE VIA MARGATE VIA IVUNGU/ST MICHAEL/SHELLY BEACH/IZOTSHA ROUTE DESCRIPTION:

FROM GAMALAKHE TOWNSHIP OUR TAXIS PROCEED ONTO LAMALIA STRAIGHT TO ST MICHAEL'S, TURN LEFT ONTO MARINE DRIVE, PAST SURF BAY, ESKOM, SHELLY BEACH AND BACK STILL USING MARINE DRIVE, TURN LEFT INTO MARGATE TOWN, TURN RIGHT ONTO FRASMUS ROAD, PROCEED TO WARSTKI DRIVE ONTO ROOSEVELDT STREET PICKING UP AND DROPPING PRASSENGERS, PROCEED ONTO TEDDER STREET, ACROSS BOBBY LOCK AND BACK, USING THE SAME ROUTE AS MENTIONED - ABOVE BACK TO GAMALAKHE TOWNSHIP, STOPPING POINTS: MARGATE - GAMALKHE ASSOCIATION'S TAXIS PICK UP AND DROP OFF PASSENGERS FROM GAMALAKHE TOWNSHIP, INKULU, THEMBALIHLE, EMOOLOMBENI, ENSAMUWINI, OIMAABOUT, ESIGEDLENI, KWAXABA, ST MICHAELS, SHELLY BEACH, IVUNGU EZINYONINI, MANBA, ENKONGWENI, MARGATE INTOWN, VILLAGE OF HAPPINESS, MARGATE PRIVATE HOSPITAL, MARGATE SPORT SCHOOL, MARGATE PRE-PRIMARY, MARGATE PRIMARY, SOUTH COAST ACADEMY, AND EZINSMININI DRIVE ORDER OF THE ORDER OF TOWN AND TREASE AND LEVER BRIVELY BEACH COMMENT. AND EZINSIMBINI, LUSTRE PLATING OR VIA ZOTSHA USING BUSHYVALE ROAD ZOTSHA, TURN RIGHT ONTO R39, IE SHELLY BEACH, JOIN MARINE



LGKZNG34-2019-NOV

REGION: ALL

1) Application Number: APP0118910

Applicant: VS MSELEKU 3) ID NO. 7005075481087

Association: GAMALAKHE TAXI OWNERS ASSOCIATION

Gazette Number: LGKZNG34-2019-NOV 2)

Applicant Address: 4) PO BOX 303 NTOMBELA ROAD GAMALAKHE PORT SHEPSTONE

Existing Licence Holder Address: 6) NOT APPLICABLE

Type of application: NEW OPERATING LICENCE

Existing Licence Holder: NOT APPLICABLE ID NO. NOT APPLICABLE

Vehicle Type: MINIBUS 9)

8) **Operating Licence Number: NOTAVAILABLE**

1 X 15 (SEATED) + 0 (STANDING) 10)

Region: UGU-OGWINI 11)

5)

7)

12.1 2206EX22067A00055114 - GAMALAKHE TO PORT SHEPSTONE VIA SHELLY BEACH BOLITE DESRIPTION:

FROM GAMALAKHE TOWNSHIP, OUR TAXIS PROCEED STRAIGHT TO ST MICHAELS USING KNOX GORE ROAD, TURN LEFT ONTO MARINE DRIVE PROCEED TO R620, TURN RIGHT ONTO R012, TURN LEFT ONTO BAZLEY STREET, TURN RIGHT ONTO REYNOLD STREET, TURN LEFT ONTO DENNIS SHEPSTONE STREET AND BACK, TURN LEFT ONTO RYDER STREET, TURN LEFT ONTO BAZLEY STREET, TURN LEFT ONTO MEANGO VALLEY AND BACK, TURN LEFT ONTO MEANGO VALLEY AND BACK, TURN LEFT ONTO MEANGO VALLEY AND BACK TOR TOTO ALBERVILLE ROAD, TURN LEFT ONTO MORE STREET, TURN RIGHT ONTO REVNOLD BURBAN ROAD, TURN RIGHT ONTO N2 AND BACK TO R102, TURN LEFT ONTO MAIN HARDING THROUGH ESCOMBE STREET, TURN RIGHT ONTO REYNOLD STREET OR STRAIGHT TO AIKEN STREET, TURN RIGHT ONTO R102/ N2, TURN LEFT ONTO R620 BACK TO GAMALAKHE USING THE ROUTE MENTIONED ABOVE

STOPPING POINTS.

FROM GAMALAKHE TOWNSHIP, INKULU, EMQOLOMBENI, QINABOUT, ESIGEDLENI, KWAXABA AND THEMBELIHLE PICKING AND DROPPING OFF PASSENGERS IN THE FOLLOWING AREA:- ST MICHAELS, SURF BAY, MYOLA, BEAXH TERMINUS, DAWN VIEW, OLD MAC DONALD, SHELLY BEACH, DRIVE IN NASH SERVICE STATION, ESAVIDI TECHNICAL COLLEGE, ZEBRA-MBANGO VALLEY, OGWINI REGIONAL OFFICE, PICKS PAY, PORT SHEPSTONE PROVINCIAL HOSPITAL, PORT SHEPSTONE POST OFFICE SHOPRITE CHECKERS, O.K. FURNITURE STORE, PORT SHEPSTONE HIGH SCHOOL, PORT SHEPSTONE JUNIOR PRIMARY, PORT SHEPSTONE SENIOR PRIMARY, SUID-NATAL HOERSKOOL, SUID-NATAL PRIMERE SKOOL, PORT SHEPSTONE PRIMARY, MERLEWOOD PRIMARY, R.A. ENGAR PRIMARY, MARBURG PRIMARY, MERLEWOOD PRIMARY, MERLEWOOD PRE-PRIMARY SCHOOL. DECISION: APPROVED

12.2 2206EX22067A00056412 - GAMALAKHE TO PORT SHEPSTONE ROUTE DESCRIPTION:

FROM GAMALAKHE TOWNSHIP, TURN LEFT ONTO IZOTSHA/ OLD MAIN BUSHVALE ROAD, TURN RIGHT ONTO R102, TURN LEFT ONTO MAIN HARDING ROAD TO ESCOMBE STREET, TURN RIGHT ONTO AIKEN STREET, TURN LEFT ONTO REYNOLD STREET, TURN LEFT ONTO BAZLEY STREET, TURN RIGHT ONTO N2/R102, TURN LEFT ONTO R620, TURN LEFT ONTO MARINE DRIVE, TURN LEFT TO MARGATE TOWN, TURN RIGHT ONTO BAZLEY STREET, TURN RIGHT ONTO N2/R102, TURN LEFT ONTO R620, TURN LEFT ONTO MARINE DRIVE, TURN LEFT TO MARGATE TOWN, TURN RIGHT ONTO GRASMUS ROAD, PROCEED ONTO WARTSKI DRIVE, PROCEED TO ROOSEVELDT ROAD, TURN LEFT ONTO TEDDER ROAD AND BACK, TURN LEFT ONTO BOBBY LOCK ROAD, AND TURN RIGHT ONTO BUSHVALE ROAD OR FROM BOBBY LOCK ROAD TURN RIGHT TO LINKS ROAD, PROCEED TO BOBBY LOCK ROAD, AND TURN RIGHT ONTO BUSHVALE ROAD TO GAMALAKHE OR BACK TO PORT SHEPSTONE. STOPPING POINTS: PICK UP AND DROP OF PASSENGERS FROM THE FOLLOWING AREAS: GAMALAKHE TOWNSHIP, INKULU, QINABOUT, ESIGEDLENI, KWAXABA, EMQOLOMBENI, MARBURG, PORT SHEPSTONE TOWN, ZEBRA / MBANGO VALLEY, OGWINI REGIONAL OFFICE, MASH SERVICE STATION, PORT SHEPSTONE / ESAVIDI TECHNICAL COLLEGE, PORT SHEPSTONE HOSPITAL, PICK TO AY, PORT SHEPSTONE POST OFFICE, O.K. FURNITURE, SHOPPITE CHECKERS, OLD MAC DONALD, DAWN VIEW, BEACH TERMINUS, MYOLA, SURF BAY, ST MICHAEL'S SHELLY BEACH, ESKOM, IVUNGU, IKOMITI EZINYONINI, MANABA FEDERATED TIMBERS, BP GARAGE, ENGINE GARAGE, SPAR SUPERMARKET, MANABA, ENKONGWENI, MARGATE TOWN, CHECKERS, SHOPRITE TOWN, CHECKERS, CHECKERS, CHECKERS, MARGATE POLICE STATION, PICK 'N PAY, VILLAGE OF HAPPINESS, MARGATE SPORTS SCHOOL, MARGATE PROVINCIAL HOSPITAL, MARGATE PRE-PRIMARY, MARGATE PRIMARY, MARGATE AIRPORT, SOUTH COAST ACADEMY, KWAGXAGXA, EZINSIMBINI/ LUSTRE PLATING, KWAMALANDELA, MARGATE PRIMARY, MARGATE AIRPORT, SOUTH COAST ACADEMY, KWAGXAGXA, EZINSIMBINI/ LUSTRE PLATING, KWAMALANDELA, MARGATE PROVINCIAL

12.3 2206EX22067A00056413 - GAMALAKHE TO PORT SHEPSTONE VIA IZOTSHA

FROM GAMALAKHE TOWNSHIP PROCEED TO LAMALIA, TURN LEFT ONTO IZOTSHA/ BUSHVALE ROAD, PROCEED TO MARBURG, TURN LEFT ONTO HARDING ROAD/ N2 AND BACK, TURN LEFT ONTO UMZIMKHULU SUGAR MILL ROAD, TURN RIGHT ONTO ALBERSVILLE ROAD, TURN RIGHT ONTO ALBERSVILLE ROAD, PROCEED ONTO REYNOLD STREET, TURN RIGHT ONTO DENNIS PORT SHEPSTONE STREET, PROCEED TO MARINE DRIVE AND BACK, TURN RIGHT ONTO REYNOLD STREET, TURN LEFT ONTO BAZLEY STREET,



LGKZNG34-2019-NOV

REGION: ALL

12.4 2206EX22067A00056418 - GAMALAKHE VIA MARGATE TO PORT SHEPSTONE ROUTE DESCRIPTION

MARGATE - GAMALAKHE TAXI OWNERS ASSOCIATION TAXIS FROM THEIR PICK UP POINT IN MARGATE TOWN PICK UP PASSENGERS FROM MARGATE USING MARINE DRIVE, TURN RIGHT ONTO ERAMUS ROAD, PROCEED TO WARSTKI DRIVE, ROOSEVELDT STREET, TURN RIGHT ONTO ALEXANDER ROAD, TURN RIGHT ONTO TEDDER STREET, PROCEED TO LOUIS BOTHA AVENUE, LINKS ROAD, BOBBY LOCK AND BACK TO PETER ROAD, PROCEED TO ROOSEVELDT STREET, WARSTKI DRIVE, TURN LEFT ONTO ROBE ON MARINE DRIVE, TURN RIGHT ONTO TO 102, TURN LEFT ONTO BAZLEY STREET, TURN RIGHT ONTO CONNER STREET, TURN LEFT ONTO REYNOLD STREET, TURN LEFT ONTO DENNIS SHEPSTONE STREET, AND BACK TO RYDER STREET, TURN RIGHT ONTO ESCOMBE STREET, TURN LEFT ONTO ROBINSON STREET, TURN LEFT ONTO MEANUE ON TO REYNOLD STREET, TURN LEFT ONTO MEANUE ON TO REYNOLD STREET, TURN LEFT ONTO MEANUE ON AND BACK, TURN LEFT ONTO ALBERSVILLE ROAD, TURN LEFT ONTO UMZIMKHULU/OLD DURBAN ROAD, TURN RIGHT ONTO N2 AND BACK. TURN LEFT ONTO MAIN HARDING ROAD, PROCEED TO ESCOMBE STREET, RETURN TO MARGATE USING THE SAME ROUTE AS MENTIONED ABOVE. STOPPING POINTS: OUR TAXIS FROM OUR PICK UP POINTS IN MARGATE PICK UP AND DROP OFF PASSENGERS FROM THE FOLLOWING AREAS: CHECKERS, PRIDE AND PRIDE, MARGATE TOWN, MARGATE POLICE STATION, PICK 'N PAY, SHOPRITE CHECKERS, MARGATE SPORTS SCHOOL, MARGATE PRE - PRIMARY, VILLAGE OF HAPPINESS, MARGATE PRIVATE HOSPITAL, EXTENSION 3&7, MARGATE AIRPORT, EZIMSIMBINI, JUSTBE PLATINU, WAMMALANDELA, KWAGXAGXA, SOUTH COAST ACADEMY, ENKONGWENI, MANABA, EZINYOWINI, KOMITI, ST MICHAEL'S, SURF BAY, ESKOM, SHELLY BEACH, MYOLA, BEACH TERMINUS, DRIVE INN, DAWN VIEWOLD MAC DONALD, NASH SERVICE STATION, PORT SHEPSTONE FISTONE HERSTONE PSTONE HERSTONE PSTONE HERSTONE PROTINGAL COLLEGE, DUWINI REGIONAL OFFICE, OSLO BEACH, /ZEBRA/ UMBAUGO VALLEY, PICK N'PAY, PORT SHEPSTONE HIGH SCHOOL, PORT SHEPSTONE SENIOR PRIMARY, PORT SHEPSTONE PRIMARY, PORT SHEPSTONE SECONDARY, AND BACK TO MARGATE USING THE ABOVE MENTIONED ROUTE. DECISION: APPROVED. MARGATE - GAMALAKHE TAXI OWNERS ASSOCIATION TAXIS FROM THEIR PICK UP POINT IN MARGATE TOWN PICK UP PASSENGERS FROM

12.5 2206EX2206EZ00055111 - GAMALAKHE TO MARGATE

FROM GAMALAKHE TAXI RANK, TURN RIGHT INTO BUSHVALE ROAD, TURN LEFT INTO BOBBY LOCK, TURN RIGHT INTO TEDDER ROAD AND BACK, TURN LEFT ONTO LOUIS BOTHA AVENUE, TURN RIGHT INTO BOBBY LOCK, TURN, RIGHT ONTO LINKS ROAD, TURN RIGHT ONTO ROOSEVELDT ROAD, PASS SEASLOPES, PROCEED TO WARTSKI DRIVE, THROUGH ERASMUS ROAD, TURN RIGHT ONTO MARINE DRIVE, PROCEED TO R620 THROUGH TO MARINE DRIVE, TURN RIGHT ONTO R102, TURN LEFT ONTO BAZLEY STREET, TURN LEFT ONTO REVNOLD STREET, TURN LEFT ONTO DENNIS SHEPSTONE STREET AND BACK, TURN LEFT ONTO RYDER STREET, TURN RIGHT ONTO ESCOMBE STREET, TURN LEFT ONTO REYNOLD, TURN LEFT ONTO MARINE DRIVE ROAD AND BACK TO ALBERSVILLE ROAD, TURN LEFT ONTO UMZIMKHULU SUGAR MILL ROAD PROCEED TO MARBURG, TURN RIGHT ONTO R102 AND BACK, TURN LEFT ONTO MAIN HARDING ROAD OR PROCEED TO R102 AND BACK TO PORT SHEPSTONE.

FROM GAMALAKHE TOWNSHIP, INKULU, QINABOUT, ESIGEDLENI, EMQOLOMBENI, ESIKHALENI, THEMBALIHLE AND KWAXABA TO MARGATE, PICKING UP AND DROPPING OFF PASSENGERS IN THE FOLLOWING AREA: MARGATE EXTENSION 3&7, EZINSIMBI/ LUSTRE PLATING, MARGATE PRIVATE HOSPITAL MARGATE SPORT SCHOOL, MARGATE PRE-PRIMARY SCHOOL, MARGATE PRIWARY SCHOOL, SOUTH COAST ACADEMY, MARGATE POLICE STATION, VILLAGE OF HAPPINESS, CHECKERS, PICK N PAY, SHOPRITE CHECKERS, KWAMALANDELA, KWAGXAGXA, ENKONGWENI, MANABA, EZINYONINI, IVUNGU, IKOMITI ST MICHAEL'S SURF BAY, SHELLY BEACH, MYOLA BEACH TERMINUS, OLD MAC DONALD, DRIVE-IN, DAWN VIEW, NASH SERVICE STATION, PORT SHEPSTONE / ESAVIDI TECHNICAL COLLEGE, OGWINI REGIONAL OFFICE, OSLO BEACH, ZEBRAMBANGO VALLEY, PICK 'N PAY, PORT SHEPSTONE PROVINCIAL HOSPITAL, PORT SHEPSTONE POST OFFICE, SHOPRITE CHECKERS IN PORT SHEPSTONE TONE TOWN, PORT SHEPSTONE HIGH SCHOOL, PORT SHEPSTONE JUNIOR PRIMARY SCHOOL, PORT SHEPSTONE SECONDARY SCHOOL, JAIHINDU PRIMARY SCHOOL, MARBURG SECONDARY SCHOOL, MARBURG PRIMARY SCHOOL, RA ENGAR PRIMARY SCHOOL, MERLEWOOD SECONDARY SCHOOL, MERLEWOOD PRIMARY SCHOOL AND SUID-NATAL PRIMERE SKOOL. AND BACK. SKOOL, AND BACK

12.6 2206EX2206EZ00056417 - GAMALAKHE VIA MARGATE VIA IVUNGU/ST MICHAEL/SHELLY BEACH/IZOTSHA ROUTE DESCRIPTION:

FROM GAMALAKHE TOWNSHIP OUR TAXIS PROCEED ONTO LAMALIA STRAIGHT TO ST MICHAEL'S, TURN LEFT ONTO MARINE DRIVE, PAST SURF BAY, ESKOM, SHELLY BEACH AND BACK STILL USING MARINE DRIVE, TURN LEFT INTO MARGATE TOWN, TURN RIGHT ONTO ERASMUS ROAD, PROCEED TO WARSTKI DRIVE ONTO ROOSEVELDT STREET PICKING UP AND DROPPING OF PASSENGERS, PROCEED ONTO TEDDER STREET, ACROSS BOBBY LOCK AND BACK, USING THE SAME ROUTE AS MENTIONED - ABOVE BACK TO GAMALAKHE TOWNSHIP, STOPPING POINTS: MARGATE - GAMALKHE ASSOCIATION'S TAXIS PICK UP AND DROP OFF PASSENGERS FROM GAMALAKHE TOWNSHIP, INKULU, THEMBALIHLE, EMQOLOMBENI, ENSAMUWINI, QIMAABOUT, ESIGEDLENI, KWAXABA, ST MICHAELS, SHELLY BEACH, IVUNGU EZINYONINI, MANABA, ENKONGWENI, MARGATEIN TOWN, VILLAGE OF HAPPINESS, MARGATE PRIVATE HOSPITAL, MARGATE SPORT SCHOOL, MARGATE PRE-PRIMARY, MARGATE PRIMARY, SOUTH COAST ACADEMY, AND EZINSIMBINI, LUSTRE PLATING OR VIA ZOTSHA USING BUSHYVALE ROAD ZOTSHA, TURN RIGHT ONTO R39, IE SHELLY BEACH, JOIN MARINE DRIVE TO MARGATE



LGKZNG34-2019-NOV REGION: ALL

1)	Application Number: APP0118912	2)	Gazette Number: LGKZNG34-2019-NOV		
3)	Applicant: MPHENDULWA SIBISI ID NO. 6412085298082 Association: WEENEN & DISTRICT TAXI ASSOCIATION	4)	Applicant Address: P.O BOX 121 WEENEN 3325		
5)	Existing Licence Holder: NOT APPLICABLE ID NO. NOT APPLICABLE	6)	Existing Licence Holder Address: NOT APPLICABLE		
7)	Type of application: NEW OPERATING LICENCE	8)	Operating Licence Number: NOTAVAILABLE		
9)	Vehicle Type: MINIBUS	10)	1 X 15 (SEATED) + 0 (STANDING)		
11)	Region: UTHUKELA				
12.1	2202DU1205GJ10052773 - WEENEN TAXI RANK TO JOHANNESBURG				
l	TURN RIGHT INTO VALLEY STREET, TURN LEFT INTO BOSHOFF STREET, TURN LEFT INTO ANDRIES PRETRIOUS STREET, TURN RIGHT TO R74, PROCEED TO COLENSO AT COLENSO TURN RIGHT INTO R103 TO N3, RIGHT TO JOHANNESBURG TAXI RANK AND RETURN.				
12.2	2.22 2202DU2202C710052756 - WEENEN TO GREYTOWN WEENEN TAXI RANK TURN RIGHT INTO VALLEY STREET, TURN LEFT INTO BOSHOFF STREET, TURN RIGHT INTO ANDRIES PRETORIUS STREE LEFT ON R74, PROCEED ON R74 TO GREYTOWN, PROCEED ALONG DURBAN STREET, TO GREYTOWN TAXI RANK: OFFLOAD, LOAD AND RETU				
	ALONG FORWARD ROUTE IN REVERSE				
12.3	2202DU2202DU00052758 - WEENEN TAXI RANK TO COLENSO TAXI RANK. TURN RIGHT INTO VALLEY STREET, TURN LEFT INTO BOSHOFF STREET, TURN RIGHT INTO ANDRIES PRETORIUS STREET, TURN RIGHT INTO R74, PROCEED ON R74 TO COLENSO, TURN RIGHT INTO SIR GEORGE STREET AND PROCEED TO COLENSO TAXI RANK, OFF LOAD, LOAD AND RETURN ALONG FORWARD ROUTE IN REVERSE.				
12.4	2202DU2202DU00052770 - WEENEN TAXI RANK TO LADYSMITH TURN RIGHT INTO VALLEY STREET, TURN LEFT INTO BOSHOFF STREET, TURN RIGHT INTO ANDRIES PRETORIUS STREET, TURN RIGHT ON R74 PROCEED TO COLENSO AT COLENSO TURN RIGHT ON THE R103 TO LADYSMITH TURN LEFT FROM THE R103 TO N11- NEWCASTLE ROAD, TURN RIGHT TO ALEXANDRA STREET TAXI RANK.				
12.5	2202DU2202EN00052757 - WEENEN TAXI RANK TO ESTCOURT TAXI RANK				
	TURN LEFT INTO VALLEY STREET, TURN RIGHT INTO BELL STREET, TUR STREET, TURN RIGHT INTO 874, PROCEED ALONG R74 TO ESTCOURT B R103, INTO HARDING STREET, TURN RIGHT INTO ALEXANDRA STREET, ALONG FORWARD ROUTE IN REVERSE.	JRN LEFT ONTO P13, TURN LEFT ONTO R103, PROCEED ALONG			
12.6	2202DU22068T10052767 - WEENEN TAXI RANK TO PIETERMARITZBURG TAXI RANK				
	TURN LEFT INTO VALLEY STREET, TURN RIGHT INTO BELL STREET, TUR STREET, TURN RIGHT INTO ANDRIES PRETORIUS STREET, TURN RIGHT TURN LEFT ON R103, PROCEED ALONG THE R103 INTO HARDING STREE LEFT ON THE N3, PROCEED ALONG THE N3 TO PIETERMARITZBURG, TU INTO BOOM STREET, TURN LEFT INTO RETIEF STREET, TURN RIGHT INT THE FORWARD ROUTE IN REVERSE.	ON R74, PI ET, INTO LO IRN RIGHT	ROCEED ALONG R74 TO ESTCOURT BRANCH, TURN LEFT ON P13, IRNE STREET AND THEN PROCEED UP TO HOSPITAL HILL, TURN INTO CHURCH STREET, TURN RIGHT TO EAST STREET, TURN LEFT		
12.7	2202DU2206LS10052763 - WEENEN TAXI RANK TO DURBAN TAXI RANK VI	IA ESTCOU	RT		

PROCEED FROM WEENEN TAXI RANK AS TO ESTCOURT, TAKE R103 TO HOSPITAL HILL, TURN LEFT TO N3 PROCEED ON N3 TO DURBAN, TAKE ALICE STREET TAXI RANK OFF-RAMP, FROM N3 PROCEED TO ALICE STREET TAXI RANK, OFFLOAD, LOAD AND RETURN ALONG THE FORWARD ROUTE IN REVERSE.



REGION: ALL

LGKZNG34-2019-NOV

1	Application	Number:	APP0118916
---	-------------	---------	------------

3) Applicant: MS SHELEMBE ID NO. 6803036707082

ID NO. 6803036707082 Association: ESTCOURT DISTRICT TAXI ASSOCIATION

5) Existing Licence Holder: NOT APPLICABLE ID NO. NOT APPLICABLE

7) Type of application: NEW OPERATING LICENCE

9) Vehicle Type: MINIBUS

11) Region: UTHUKELA

2) Gazette Number: LGKZNG34-2019-NOV

4) Applicant Address: P O BOX 154 ESTCOURT KWA-ZULU NATAL 3310

6) Existing Licence Holder Address: NOT APPLICABLE

1401 / II LIO/IBEE

8) Operating Licence Number: NOTAVAILABLE

10) 1 X 15 (SEATED) + 0 (STANDING)

12.1 2202EN2202EN00050184 - ESIGODLWENI TO ESTCOURT FROM APPROVED TAXI RANK IN ESIGODLWENI, INTO R17, INTO AND ALONG R103, INTO LORNE STREET, INTO HARDING STREET, INTO ALEXANDRA STREET, INTO ALEXANDRA TAXI RANK AND RETURN ALONG FORWARD ROUTE IN REVERSE.

12.2 2202EN2202EN00050206 - PHAPHAKHULU TO ESCOURT

FROM APPROVED TAXI RANK IN PHAPHAKHULU, INTO SAGITTARIUS AVENUE, PHAPHAKHULU INTO R74, WEENEN ROAD AND LEFT TO ESIGODLWENI, LOADING AND OFFLOADING AND TURN RIGHT INTO R74, INTO R103, INTO LORNE STREET, INTO HARDING STREET AND TURN RIGHT INTO ALEXANDRA STREET INTO THE TAXI RANK, OFFLOADING, LOADING AND RETURN ALONG THE FORWARD ROUTE IN REVERSE.



LGKZNG34-2019-NOV

REGION: ALL

11) Application Number: APP011891	1)	Application Number: APP0118919
-----------------------------------	----	--------------------------------

3) Applicant: MS SHELEMBE ID NO. 6803036707082

ID NO. 6803036707082
Association: ESTCOURT DISTRICT TAXI ASSOCIATION

5) Existing Licence Holder: NOT APPLICABLE ID NO. NOT APPLICABLE

7) Type of application: NEW OPERATING LICENCE

9) Vehicle Type: MINIBUS

11) Region: UTHUKELA

12.1

2) Gazette Number: LGKZNG34-2019-NOV

4) Applicant Address: P O BOX 154 ESTCOURT KWA-ZULU NATAL 3310

6) Existing Licence Holder Address: NOT APPLICABLE

8) Operating Licence Number: NOTAVAILABLE

10) 1 X 13 (SEATED) + 0 (STANDING)

2202EN2202EN00050184 - ESIGODLWENI TO ESTCOURT
FROM APPROVED TAXI RANK IN ESIGODLWENI, INTO R17, INTO AND ALONG R103, INTO LORNE STREET, INTO HARDING STREET, INTO ALEXANDRA
STREET, INTO ALEXANDRA TAXI RANK AND RETURN ALONG FORWARD ROUTE IN REVERSE.

12.2 2202EN2202EN00050206 - PHAPHAKHULU TO ESCOURT

FROM APPROVED TAXI RANK IN PHAPHAKHULU, INTO SAGITTARIUS AVENUE, PHAPHAKHULU INTO R74, WEENEN ROAD AND LEFT TO ESIGODLWENI, LOADING AND OFFLOADING AND TURN RIGHT INTO R74, INTO R103, INTO LORNE STREET, INTO HARDING STREET AND TURN RIGHT INTO ALEXANDRA STREET INTO THE TAXI RANK, OFFLOADING, LOADING AND RETURN ALONG THE FORWARD ROUTE IN REVERSE.

5)



GAZETTE

LGKZNG34-2019-NOV

of KwaZulu-Natal REGION: ALL

2)

1) Application Number: APP0118920

3) Applicant: SD MBELE ID NO. 7310105459081

Association: ST WENDOLINS KLAARWATER TAXI OWNERS ASS.

4) Applicant Address: 702 MZILIKAZI ROAD MOLWENI HILLCREST

3650

6) Existing Licence Holder Address: NOT APPLICABLE

7) Type of application: NEW OPERATING LICENCE

Existing Licence Holder: NOT APPLICABLE

9) Vehicle Type: MINIBUS

11) Region: DURBAN WEST

ID NO. NOT APPLICABLE

8) Operating Licence Number: NOTAVAILABLE

Gazette Number: LGKZNG34-2019-NOV

10) 1 X 15 (SEATED) + 0 (STANDING)

12.1 2206R621004R00048150 - ST WENDOLINS TO DURBAN

2.1 FROM APPROVED TAXI RANK IN ST WENDOLINS, TURN RIGHT INTO M1 (RICHMOND ROAD) TURN RIGHT INTO N3 TURN LEFT INTO OLD DUCHT ROAD, TURN RIGHT INTO MARKET ROAD, RIGHT INTO SERVICE ROAD BEHIND ENGLISH MARKET, RIGHT INTO WARWICK AVENUE RANK NO.107 AND RETURN.

2.2 FROM ST WENDOLINS TAXI RANK ALONG KLAARWATER ROAD TO KLAARWATER, TURN LEFT INTO M1 (RICHMOND ROAD) TURN RIGHT INTO N3
TURN LEFT INTO OLD DUTCH ROAD, JOINING ALICE STREET TURN RIGHT INTO SOLDIERS WAY, RIGHT INTO PINE STREET, TURN RIGHT INTO RUSSEL
STREET, TURN LEFT INTO LEOPOLD STREET, LEFT MARKET ROAD, RIGHT SERVICE ROAD TO ENGLISH MARKET, RIGHT INTO WARWICK AVENUE
RANK NO.107 AND BACK TO KLAARWATER AND ST WENDOLINS TAXI RANK.

2.3 FROM ST WENDOLINS TAXI RANK ALONG KLAARWATER ROAD, DERMAT ROAD TO LUGANDA, TURN LEFT INTO INTAKE ROAD, TURN LEFT M1 TURN RIGHT INTO N3, TURN LEFT INTO OLD DUTCH ROAD, RIGHT MARKET ROAD, RIGHT SERVICE ROAD BEHIND ENGLISH MARKET, TURN LEFT INTO WARWICK PLACE PROCEED TO TAXI RANK NO.107 AND BACK TO LUGANDA AND ST WENDOLINS TAXI RANK.

2.4 FROM ST WENDOLINS TAXI RANK TO WELBEDATCH WEST INTO DERMAT ROAD TO LUGANDA TURN RIGHT INTO THORNTREE AVENUE JOINING SAVANNA DRIVE, TURN RIGHT INTO M1, TURN LEFT INTO HANS DETTMAN HIGHWAY (M34) INTO LIMPUS ROAD, LEFT INTO (M5) UNDERWOOD ROAD, TURN RIGHT INTO STAPLETON ROAD, TURN RIGHT M13, TURN LEFT INTO N3, TURN LEFT INTO OLD DUTCH ROAD, RIGHT MARKET ROAD, RIGHT SERVICE ROAD BEHIND ENGLISH MARKET, RIGHT INTO WARWICK AVENUE TAXI RANK NO.107 AND BACK TO WELBEDATCH WEST AND ST WENDOLINS TAXI RANK.

12.2 2206R621004R00048151 - ST WENDOLINS - DURBAN VIA JACOBS

FROM ST WENDOLINS TAXI RANK TO WELBEDATCH WEST INTO DERMAR ROAD TURN RIGHT INTO THORNTREE AVENUE JOINING SAVANNA DRIVE, TURN RIGHT INTO M1 (HIGGINSON HIGHWAY), TURN LEFT INTO SOUTH COAST ROAD (R102) TURN LEFT INTO BARRIER LANE, TURN LEFT INTO QUALITY STREET, TURN LEFT INTO BALFOUR ROAD INTO JACOBS ROAD, TURN RIGHT INTO M4 PROCEED TO DURBAN, TURN LEFT INTO SMITH STREET, TURN RIGHT INTO WARWICK AVENUE TAXI RANK NO.107 WARWICK AVENUE AND RETURN TO ST WENDOLINS TAXI RANK.

12.3 2206R62206RK00051171 - ST WENDOLINS TO PINETOWN

FROM APPROVED TAXI RANK IN ST WENDOLINS TURN RIGHT INTO M1 (RICHMOND ROAD) TURN LEFT INTO ABBOT FRANCIS ROAD, TURN RIGHT INTO HOSPITAL ROAD, LEFT INTO MARIANHILL HOSPITAL TAXI RANK AND BACK INTO HOSPITAL ROAD, TURN LEFT INTO ABBOT FRANCIS ROAD, TURN LEFT INTO M1 (RICHMOND ROAD) TURN LEFT INTO WESTMEAD ROAD, TURN RIGHT INTO CIRCUIT ROAD, TURN RIGHT INTO CLARK ROAD, TURN RIGHT INTO ALEXANDER ROAD, TURN LEFT INTO M1 (RICHMOND ROAD) BECOMING OLD MAIN ROAD, TURN RIGHT INTO ANDERSON ROAD STRAIGHT INTO ANDERSON TAXI RANK AND BACK TO ST WENDOLINS TAXI RANK.

FROM ST WENDOLINS TAXI RANK ALONG KLAARWATER ROAD TO KLAARWATER, TURN RIGHT INTO INTAKE ROAD, TURN LEFT INTO M1 (RICHMOND ROAD), TURN LEFT INTO ABBOT FRANCIS ROAD, TURN RIGHT INTO HOSPITAL ROAD, LEFT INTO MARIANHILL HOSPITAL TAXI RANK AND BACK INTO HOSPITAL ROAD, TURN LEFT INTO M1 (RICHMOND ROAD) TURN LEFT INTO WESTMEAD ROAD, TURN RIGHT INTO CIRCUIT ROAD, TURN RIGHT INTO CIRCUIT ROAD, TURN RIGHT INTO CLARK ROAD, TURN RIGHT INTO ALEXANDER ROAD, TURN LEFT INTO M1 (RICHMOND ROAD) BECOMING OLD MAIN ROAD, TURN RIGHT INTO ANDERSON ROAD STRAIGHT INTO ANDERSON TAXI RANK AND BACK TO KLAARWATER TAXI RANK AND ST WENDOLINS TAXI RANK.

FROM ST WENDOLINS TAXI RANK TO WELDEDATCH WEST INTO DERMAT ROAD TURN RIGHT TO THORNTREE AVENUE JOINING SAVANNA DRIVE, TURN LEFT INTO M1 (RICHMOND ROAD) TURN LEFT INTO ABBOT FRANCIS ROAD, TURN RIGHT INTO HOSPITAL ROAD, LEFT INTO MARIANHILL HOSPITAL TAXI RANK AND BACK INTO HOSPITAL ROAD, TURN LEFT INTO ABBOT FRANCIS ROAD, TURN LEFT INTO M1 (RICHMOND ROAD) TURN LEFT INTO WESTMEAD ROAD, TURN RIGHT INTO CIRCUIT ROAD, TURN RIGHT INTO CLARK ROAD, TURN RIGHT INTO ALEXANDER ROAD, TURN LEFT INTO M1 (RICHMOND ROAD) BECOMING OLD MAIN ROAD.

12.4 2206R62209WC00048152 - ST WENDOLINS TO ISIPINGO

FROM ST WENDOLINS TAXI RANK TO WELBEDACTH WEST INTO DERMAT ROAD TURN RIGHT INTO THORNTREE AVENUE JOINING SAVANNA DRIVE, TURN RIGHT INTO M1 (HIGGINSON HIGHWAY), TURN LEFT INTO SOUTH COAST ROAD (R102) TURN LEFT INTO PRINCE MCWAYIZENI DRIVE, LEFT INTO OLD MAIN ROAD (M35), RIGHT ALEXANDER AVENUE INTO TAXI RANK AND BACK TO WELBEDATCH WEST AND ST WENDOLINS TAXI RANK.



LGKZNG34-2019-NOV

REGION: ALL

1) Application Number: APP0118925

3) Applicant: E KASSIM ID NO. 8707285081081

ID NO. 8707285081081
Association: PINETOWN TAXI OWNERS ASSOCIATION(LINKRD)

5) Existing Licence Holder: IK KASSIM

ID NO. 6602165064087

2) Gazette Number: LGKZNG34-2019-NOV

4) Applicant Address: PO BOX56043 CHATSWORTH 4030

6) Existing Licence Holder Address: 92 GOLDEN POPPY CRESCENT CROSSMOOR CHATSWORTH KWA-ZULU NATAL

8) Operating Licence Number: LGKZN1503002176

10) 1 X 13 (SEATED) + 0 (STANDING)

7) Type of application: DECEASED TRANSFER

9) Vehicle Type: MINIBUS

11) Region: DURBAN WEST

12.1 2206RK21004R00049630 - PINETOWN TO DURBAN

FROM LINK ROAD TAXI RANK IN PINETOWN, LEFT INTO FORD ROAD, INTO CHAPEL STREET, RIGHT INTO CROMPTON STREET, LEFT INTO UNDERWOOD ROAD ALONG BARTLETT ROAD, STAPPLETON ROAD, ENTABENI ROAD AND CARVELL ROAD TO MAIN ROAD (M5) AND PROCEED ALONG M5 WHICH BECOMES SARNIA ROAD INTO UMBILO (R102), RIGHT INTO BEREA ROAD, INTO LANCERS ROAD, LEFT INTO WARWICK AVENUE, RIGHT INTO ALICE STREET, RIGHT INTO SOLDIERS WAY, LEFT INTO COMMERCIAL ROAD, LEFT INTO ALIWAL STREET, LEFT INTO ORDNANCE ROAD, INTO LEOPOLD STREET, LEFT INTO MARKET ROAD AND PROCEED TO RANK 95 ON MARKET ROAD.

RETURN

1.1. FROM RANK 95 IN MARKET ROAD, LEFT INTO MOORE ROAD, RIGHT INTO (M4) SOUTHERN FREEWAY, TAKE OFF RAMP RIGHT INTO M7 (EDWIN SWALES DRIVE), RIGHT INTO SARNIA ROAD (M5) TO ROSSBURGH TAXI RANK 95 AND RETURN ALONG SARNIA ROAD (M5) WHICH BECOMES MAIN ROAD, UNDERWOOD ROAD, LEFT INTO OLD MAIN ROAD, LEFT INTO MOODIE STREET, RIGHT INTO HILL STREET, LEFT INTO LINK ROAD AND PROCEED TO THE LINK ROAD TAXI RANK IN PINETOWN.

ALTERNATIVE.

1.2. FROM RANK 95 IN MARKET ROAD FOLLOW THE SAME ROUTE AS IN 1.1 UP TO THE INTERSECTION BETWEEN SARNIA AND STELLA ROAD THEN PROCEED LEFT INTO AND ALONG STELLA ROAD UNTIL ITS JUNCTION WITH SARNIA ROAD AND PROCEED TO LINK ROAD TAXI RANK AS IN 1.1.

7)

9)



GAZETTE

REGION: ALL

LGKZNG34-2019-NOV

1) Application Number: APP0118931

3) Applicant: T MBHELE ID NO. 9810276111088

Association: NYANDEZULU TAXI ASSOCIATION

5) Existing Licence Holder: ME MBHELE

ID NO. 7105195462080

2) Gazette Number: LGKZNG34-2019-NOV

4) Applicant Address: PO BOX 474 SHELLY BEACH

6) Existing Licence Holder Address:

PO BOX 474 SHELLY BEACH

4265

Type of application: NORMAL TRANSFER 8) Operating Licence Number: LGKZN1003000876

Vehicle Type: MINIBUS 10) 1 X 15 (SEATED) + 0 (STANDING)

11) Region: UGU-OGWINI

12.1 2206LS22067A10054998 - GUGULETHU TO PORT SHEPSTONE

1. GUGULETHU D916, OKHALWENI, MADLALA, RAILWAY TRACKING, TURN RIGHT TO P55 NORTON FARM. NYANDEZULU RANK, KWANTAKA, BOMELA CHURCH, FAITH CHURCH, KWATATA, NOOKO BOTTLE STORE, MDLUNGWANA, SANGWENI RANK, BETENIA, SPORT GROUND, FLUSNER FARM SETTLEMENT STORE, TURN LEFT IZOTSHA ROBOTS, ZEST, APOSTODEN, MEMEZI, NORWEGIAN CHURCH, KZT, JOIN 12 MARBURG AND TURN RIGHT MANDELA DRIVE GATES, PORT NATAL, TAJ HOTEL, TURN LEFT ROBOTS AND RIGHT INTO PORT SHEPSTONE RANK DIRECT AND RETURN.

(THESE ARE PICKING AND DROPPINGS).

ALTERNATIVE 1.

GUGULETHU D916 OKHALWENI, MADLALA, RAILWAY TRACKING, TURN LEFT ON P55 PADDOCK ROAD, TURN LEFT AT PLANGWENI, MATHANGE, MADLALA, MANSFIELD FARM, LAYNETTE ROAD, D178 MCHUNU STORE, MBUMBAZI, TURN OFF NORTON FARM, NYANDEZULU TAXI RANK, PROCEED WITH PICKUPS AND DROPS ON PARAGRAPH 01 TURN LEFT AT ROBOT T O RIDER STREET TO PORT SHEPSTONE TAXI RANK DIRECT AND RETURN.

ALTERNATIVE 2

GUGULETHU D916 OKHALWENI SPORT GROUNDS, COMMUNITY HALL ESIKHALENI, MZINDLE, KWA MAFU, NO1. THINGWANA BRIDGE, MADWALENI, MZINDLE, KWA MAFU, NO. 1 THINGWANA BRIDGE, MADWALENI, KWAMAFU NO.2, RAILWAY TRACKING TURN RIGHT P55 USING ROUTE STATE ON PARAGRAPH 02.

ALTERNATIVE 3.

GUGULETHU D916 OKHALWENI, MADLALA, NSANGWINI, MADLALA TURN RIGHT TO P55 NYANDEZULU, KWANTAKA, BOMELA, KWATATA, ASSEMBLIES OF GOD, SANGWENI, BUYANI, CROSS IZOTSHA ROBOTS P55, FOSI, TURN LEFT MYOLA, DRIVE INN, MC DONALD FARM, NASH GARAGE, BOBOYI RIVER, OSLO BEACH 01, OLSO BEACH 02, DAWN VIEW, SHIP WRECK, HOSPITAL, CORNER STREET, MCARTHUR STREET REYNOLD STREET, DENNIS SHEPSTONE STREET, QUARRY ROAD CROSS ROBOT AT NELSON MANDELA DRIVE INTO RIDER STREET INTO PORT SHEPSTONE TAXI RANK DIRECT AND RETURN.

12.2 22067A22067A00054999 - NYANDEZULU TO PORT SHEPSTONE

NYANDEZULU TAXI RANK, MBUTHWENI, SHABENI, THINGWANA RIVER, DAFELENI STORE ROAD A442, MAPHUMULO, NKOMO, DLANGENI ESIKHALENI, NDUMENI FARM TURN OFF DIP TANK, WESELI, BHULUNGA, THAFENI KWAHLONGWA, BHEQU, BRIDGE, INSINGIZI SCHOOL D1055 BACK TO P55 PROCEED TO PORT SHEPSTONE USING PARAGRAPH 01 DIRECT AND RETURN NYANDEZULU P55 PROCEED TO PORT SHEPSTONE TURN RIGHT TO KWAMAMTOLO STORE ROAD A2408, SHIBE TO MASELE, MBELE MKHIZE, MATOTO TURN AROUND PROCEED AND JOIN P55 TO PORT SHEPSTONE TAXI

12.3 2206F42206EZ00055000 - NYANDEZULU TO MARGATE

FROM OHLANGENI (BOUNDARIES), EZIMANGWENI, MAVUNDLA SCHOOL TURN SHELEMBE FLUSNERS FARM, STAND PIPE, MSIKABA A2410, SANGWENI TAXI RANK, BETHANI SPORT GROUND, BUYANI, CROSS ROBOTS P55, FOSI, SHELLY BEACH BUS STOP, TURN RIGHT AND JOIN R620. PICK & PAY, UNION MOTORS, ST MIKES DROP OFF R620, UVONGO BUS STOP, DOUGLAS MITCHEL BIRD PARK DROP OFF, FEDERATED TIMBERS, MANABA, LUCKYS LOMAN, MIDAS, INTO MARINE DRIVE, ROAD, INTO R620, TO MARGATE TAXI.

12.4 2206EZ2206EZ00055001 - SANGWENI TO MARGATE

FROM SANGWENI TAXI RANK TURN LEFT TO ROAD D1014, MZOTHO PICK UP, ZULU GUMBI, MTOLO PICK UP, NKOSI NDWALANE, IZOTSHA RIVER BOUNDARY TURN AROUND TO P55 TOWARDS, MARGATE DIRECT AND RETURN.

12.5 22067A22067A00055002 - ESIGQONGWENI TO PORT SHEPSTONE

ESIGQOKWENI CRÈCHE, MACHI, TURN RIGHT INTO P55 INYANDEZULU KWANTAKA, BOMELA CHURCH, FAITH MISSION, KWATATA, NQOKO BOTTLE STORE, MDLUNGWANA, SANGWENI, RANK, BETINIA, SPORT GROUND, KLUSNER FARM SETTLEMENT STORE, TURN LEFT IZOTSHA ROBOTS, ZEST, APOSTOLIDEN, MEMEZI, NORWEGIAN CHURCH, KZT JOIN N2 MARBURG AND TURN RIGHT INTO MANDELA DRIVE, BATES, PORT SHEPSTONE TAXI RANK DIRECT AND RETURN.

12.6 22067A2206EZ00055003 - ESIGQONGWENI TO MARGATE

FROM ESIGGOKWENI CRÈCHE MACHU TURN RIGHT INTO P55 INYANDEZULU KWANTAKA, BOMELA CHURCH, FAITH MISSION, KWATATA, NOOKO BOTTLE STORE, MDLUNGWANA, SANGWENI RANK, BETINA SPORT GROUND, KLUSNER FARM SETTLEMENT STORE, GO THROUGH IZOTSHA ROBOTS, KWAFOSI, SOUTH COAST MALL, JOIN R620. SHELLY BEACH BUS STOP, UNION MOTORS, ST MITCHEL, UVONGO BUS STOP, DOUGLAS MITCHEL, BIRD PARK DROP OFF, FEDERATED TIMBERS, MANABA, LUCKY LOMATI, MIDAS, TURN LEFT AT ROBOT INTO MARINE DRIVE, MARGATE HOTEL, MARGATE SANDS, TURN RIGHT INTO UPLAND ROAD AND TURN RIGHT INTO BRASMUS ROAD, SAPS, AND TURN LEFT INTO R620 TO MARGATE TAXI RANK DIRECT AND RETURN USING THE SAME ROUTE.



LGKZNG34-2019-NOV

REGION: ALL

1) Application Number: APP0118932

3) Applicant: E KASSIM ID NO. 8707285081081

Association: PINETOWN TAXI OWNERS ASSOCIATION(LINKRD)

5) Existing Licence Holder: IK KASSIM

ID NO. 6602165064087

2) Gazette Number: LGKZNG34-2019-NOV

4) Applicant Address: 90 GOLDEN POPPY CRESCENT CROSSMOOR 4092

6) Existing Licence Holder Address: 92 GOLDEN POPPY CRESCENT CROSSMOOR CHATSWORTH KWA-ZULU NATAL

8) Operating Licence Number: LGKZN1503002177

10) 1 X 15 (SEATED) + 0 (STANDING)

7) Type of application: DECEASED TRANSFER

9) Vehicle Type: MINIBUS

11) Region: DURBAN WEST

12.1 2206RK21004R00049630 - PINETOWN TO DURBAN

FROM LINK ROAD TAXI RANK IN PINETOWN, LEFT INTO FORD ROAD, INTO CHAPEL STREET, RIGHT INTO CROMPTON STREET, LEFT INTO UNDERWOOD ROAD ALONG BARTLETT ROAD, STAPPLETON ROAD, ENTABENI ROAD AND CARVELL ROAD TO MAIN ROAD (M5) AND PROCEED ALONG M5 WHICH BECOMES SARNIA ROAD INTO UMBILO (R102), RIGHT INTO BEREA ROAD, INTO LANCERS ROAD, LEFT INTO WARWICK AVENUE, RIGHT INTO ALICE STREET, RIGHT INTO SOLDIERS WAY, LEFT INTO COMMERCIAL ROAD, LEFT INTO ALIWAL STREET, LEFT INTO ORDNANCE ROAD, INTO LEOPOLD STREET, LEFT INTO MARKET ROAD AND PROCEED TO RANK 95 ON MARKET ROAD.

RETURN

1.1. FROM RANK 95 IN MARKET ROAD, LEFT INTO MOORE ROAD, RIGHT INTO (M4) SOUTHERN FREEWAY, TAKE OFF RAMP RIGHT INTO M7 (EDWIN SWALES DRIVE), RIGHT INTO SARNIA ROAD (M5) TO ROSSBURGH TAXI RANK 95 AND RETURN ALONG SARNIA ROAD (M5) WHICH BECOMES MAIN ROAD, UNDERWOOD ROAD, LEFT INTO OLD MAIN ROAD, LEFT INTO MOODIE STREET, RIGHT INTO HILL STREET, LEFT INTO LINK ROAD AND PROCEED TO THE LINK ROAD TAXI RANK IN PINETOWN.

ALTERNATIVE.

1.2. FROM RANK 95 IN MARKET ROAD FOLLOW THE SAME ROUTE AS IN 1.1 UP TO THE INTERSECTION BETWEEN SARNIA AND STELLA ROAD THEN PROCEED LEFT INTO AND ALONG STELLA ROAD UNTIL ITS JUNCTION WITH SARNIA ROAD AND PROCEED TO LINK ROAD TAXI RANK AS IN 1.1.



LGKZNG34-2019-NOV

REGION: ALL

Gazette Number: LGKZNG34-2019-NOV

1) Application Number: APP0118935

Applicant: S B GUMEDE 3) ID NO. 5908030781081

Association: KWA-MASHU TAXI OWNERS ASSOCIATION

Existing Licence Holder: PP GUMEDE 5)

ID NO. 5312065645081

Existing Licence Holder Address: 74 F HANGBURGER 6)

131 BARRACUDA ROAD NEWLANDS EAST

NEWLANDS EAST 4037

Applicant Address:

MARBLERAY 3576

Operating Licence Number: LGKZN1403000992 8)

2)

4)

Type of application: DECEASED TRANSFER 7)

Vehicle Type: MINIBUS 9)

1 X 15 (SEATED) + 0 (STANDING) 10)

Region: GREATER NORTH 11)

2206UW2206RK00048170 - KWA-MASHU TO PINETOWN 12.1

MALANDELA ROAD, INANDA ROAD, INANDA HIGHWAY, RIGHT INTO THE M19, ALONG M19,LEFT INTO SHEPSTONE ROAD, INTO BEVISS ROAD, RIGHT INTO OLD MAIN ROAD (M31),LEFT INTO CROMPTON STREET, RIGHT INTO HILL STREET AND PROCEED TO THE TAXI RANK IN HILL STREET.

12.2 2206UB21004R00048164 - FROM KWAMASHU SECTIONS C.D.& B.K & J AND L & M TO DURBAN

2.1 C, D & B:

UBUBANE ROAD, RIGHT INTO ISIGWEGWE ROAD, INTO ISIPINGO ROAD, LEFT INTO AMANZIMTOTI ROAD, LEFT INTO MALANDELA ROAD, INTO INANDA ROAD, INTO INANDA HIGHWAY, RIGHT INTO N2, INTO WESTERN FREEWAY (N3) ALONG WESTERN FREEWAY (N3), LEFT TO BEREA ROAD NORTH, OLD DUTCH ROAD, ALICE STREET, RIGHT INTO GREY STREET, LEFT INTO COMMERCIAL, LEFT INTO FIELD TO SOLDIER'S WAY TAXI RANK.

ALTERNATIVELY.

FROM COMMERCIAL ROAD, RIGHT GARDNER STREET, RIGHT INTO PINE STREET INTO WESTERN FREEWAY.

MALANDELA ROAD, M25, N2, INTO WESTERN FREEWAY (N3).

2.2 K & J

NKONJANE ROAD, LEFT INTO SIGWACA ROAD, RIGHT INTO PHOTHWE ROAD, RIGHT INTO MPANGELE ROAD, LEFT INTO MCAKA ROAD, LEFT INTO MICHAIN ON BIGHT INTO SIGWAGA ROAD, INTO UNDLONDLO ROAD, RIGHT INTO MICHAIN CHERT INTO MICHAIN AND LET TIM SIGMAN MICHAIN WE ROAD, RIGHT INTO NYALA ROAD, INTO UNDLONDLO ROAD, RIGHT INTO MALANDELA ROAD, INANDA ROAD, INTO INDANDA HIGHWAY, RIGHT INTO NESTERN FREEWAY (N3), LEFT TO BEREA ROAD NORTH, INTO OLD DUTCH ROAD, ALICE STREET, RIGHT INTO GREY STREET, LEFT INTO COMMERCIAL, LEFT INTO FIELD, TO SOLDIER'S WAY TAXI RANK.

ALTERNATIVELY

FROM COMMERCIAL ROAD, RIGHT INTO GARDNER STREET, RIGHT INTO PINE STREET TO WESTERN FREEWAY.

ALTERNATIVELY.

MALANDELA ROAD, M25, N2, INTO WESTERN FREEWAY (N3).

BHEJANE ROAD, RIGHT INTO HLOBANE ROAD, LEFT INTO LUTHULI ROAD, RIGHT INTO ZULU ROAD, LEFT INTO NTOMBELA ROAD, RIGHT INTO MALANDELA ROAD, INTO INANDA ROAD, INTO INANDA HIGHWAY, RIGHT INTO N2 WESTERN FREEWAY (N3) EAST BOUND, ALONG TO WESTERN IMALANDELA GOAD, INTO INANDA GOAD, INTO INANDA RIGHWAT, HIGHT INTO NE WESTERN FREEWAT (NS) EAST BOUND, ALONG TO WESTERN FREEWAY (NS), LEFT TO BEREA ROAD, INTO OLD DUTCH ROAD, ALICE STREET, RIGHT INTO GREY STREET, LEFT INTO COMMERCIAL, LEFT INTO FIELD STREET, TO SOLDIER'S WAY TAXI RANK.

ALTERNATIVELY.

FROM COMMERCIAL ROAD, RIGHT INTO GARDNER STREET, RIGHT INTO PINE STREET TO WESTERN FREEWAY.

AI TERNATIVEI Y

MALANDELA ROAD, M25, N2, INTO WESTERN FREEWAY (N3),

NYALA ROAD, LEFT INTO PHITHI, INTO MDONI ROAD, NYALA, INTO MBONDWE ROAD, RIGHT INTO SIBISI ROAD, INTO MKHWANAZI ROAD, LEFT INTO MAKHATHINI ROAD, LEFT INTO MENTENTENTENTO NOTOMBELA ROAD INTO INANDA ROAD, INTOINANDA HIGHWAY, RIGHT INTO N2 INTO WESTERN FREEWAY (N3), LEFT INTO OLD DUTCH ROAD, ALICE STREET, RIGHT INTO GREY STREET, LEFT INTO COMMERCIAL, LEFT INTO FIELD STREET, TO SOLDIER'S WAY TAXI RANK.

ALTERNATIVELY

FROM COMMERCIAL ROAD, RIGHT INTO GARDNER STREET, RIGHT INTO PINE STREET TO WESTERN FREEWAY.

ALTERNATIVELY.

MALANDELA ROAD, M25, N2 INTO WESTERN FREEWAY (N3).



GAZETTE LGKZNG34-2019-NOV

REGION: ALL

| 12.3 | 2206UW21004R00048158 - KWA-MASHU TOWNSHIP TO DURBAN

FROM KWA-MASHU TAXI RANK, INTO MALANDELA ROAD, INTO INANDA ROAD, INTO INANDA HIGHWAY, RIGHT INTO N2, INTO WESTERN FREEWAY (N3) ALONG THE WESTERN FREEWAY (N3), LEFT INTO BEREA ROAD NORTH, INTO OLD DUTCH ROAD, ALICE STREET, RIGHT INTO GREY STREET, LEFT INTO COMMERCIAL, LEFT INTO FIELD STREET TO SOLDIER'S WAY TAXI RANK.

FROM COMMERCIAL ROAD, TURN RIGHT INTO GARDNER STREET, RIGHT INTO PINE STREET TO WESTERN FREEWAY.

FROM SOLDIER'S WAY TAXI RANK, TO FIELD STREET, LEFT INTO LEOPOLD STREET, TO CANNONGATE ROAD, INTO WESTERN FREEWAY (N3), INTO N2, INANDA ROAD OFF-RAMP, INANDA HIGHWAY, MALANDELA ROAD.

12.4 2206UW2206UW00048169 - KWA-MASHU TO STANGER

FROM APPROVED TAXI RANK IN KWA-MASHU TO APPROVED TAXI RANK IN STANGER TO VERULAM
ALONG MALANDELA ROAD, RIGHT INTO M25, LEFT INTO THE N2, ALONG THE N2 LEFT INTO M41, ALONG THE M41 RIGHT INTO WICK STREET, LEFT
INTO IRELAND STREET, RIGHT INTO WICK STREET, RIGHT INTO R102, PROCEED ALONG R102, PROCEED ALONG R102 TO STANGER DIRECT AND
RETURN.

12.5 2206UW2206M100048173 - KWA-MASHU TO POINT

INWARDS: FROM KWA-MASHU TAXI RANK INTO MALANDELA ROAD, INTO M25 INTO NORTH COAST ROAD, INTO UMGENI ROAD, LEFT INTO ARGYLE ROAD, RIGHT INTO BRICKHILL ROAD, INTO POINT ROAD, DIRECT AND RETURN.

OUTWARDS: FROM POINT ROAD, RIGHT INTO BAY TERRACE ROAD, RIGHT INTO STANGER STREET, INTO ARGYLE ROAD, INTO UMGENI ROAD, INTO M25, LEFT INTO MALANDELA ROAD, INTO KWA-MASHU TAXI RANK.

12.6 2206UW2206UD00048176 - KWA-MASHU TOWNSHIP TO KWA-MASHU L & M

FROM KWA-MASHU TO CROSSROADS.

KWA-MASHU TAXI RANK TO CROSSROAD VIA MALANDELA ROAD, LEFT INTO BHEJANE ROAD, RIGHT INTO HLOBANE ROAD, LEFT INTO NDLONDLO ROAD, LEFT INTO LUTHULI ROAD, RIGHT INTO ZULU ROAD, LEFT INTO NTOMBELA ROAD INTO MALANDELA ROAD (CROSSROAD TAXI RANK).

10.2 FROM KWA-MASHU TO M SECTION (NHLUNGWANE).

FROM KWA-MASHU TAXI RANK VIA MALANDELA ROAD LEFT INTO BHEJANE ROAD, LEFT INTO NYALA ROAD LEFT INTO MPUKANE ROAD, RIGHT INTO NYALA ROAD, LEFT INTO BUNGEZI ROAD, RIGHT INTO NTUZUMA ACCESS ROAD, RIGHT INTO M25, INTO BESTER TAXI RANK AND RETURN ALONG THE SAME ROUTE.

10.3 FROM KWA-MASHU TO BESTER

FROM KWA-MASHU TAXI RANK TO BESTER VIA MALANDELA ROAD, INTO BHEJANE ROAD, LEFT INTO SIBISI ROAD, RIGHT INTO NYALA ROAD, RIGHT INTO BUNGEZI ROAD, RIGHT INTO NTUZUMA ACESS ROAD, TO BESTER RANK AND RETURN ALONG THE SAME ROUTE.

10.4 FROM KWA-MASHU TO L SECTION

KWA-MASHU TAXI RANK INTO MALANDELA ROAD, INTO BHEJANE ROAD, LEFT INTO NYALA ROAD, INTO MBONDWE ROAD,RIGHT INTO INGCEBO DRIVE, LEFT INTO IMBONDWE ROAD, LEFT INTO PHITHI ROAD,DIRECT AND RETURN.

10.5 FROM KWA-MASHU TAXI RANK TO N SECTION.

FROM KWA-MASHU TAXI RANK INTO MALANDELA ROAD, INTO BHEJANE ROAD, LEFT INTO NYALA ROAD, INTO UNDIYAZANA DRIVE, LEFT INTO MBONDWE ROAD, LEFT INTO EGUGWINI STREET, LEFT INTO UMATHINTA DRIVE, LEFT INTO IBOHLOLOLO DRIVE, AND RETURN ALONG THE SAME

10.6 KWA-MASHU TAXI RANK TO K & J.

FROM KWA-MASHU TAXI RANK INTO MALANDELA ROAD, RIGHT INTO MKHIWANE ROAD, LEFT INTO MCAKA ROAD, RIGHT INTO MPANGELE ROAD, LEFT INTO PHOTHWE ROAD, LEFT INTO QOPHAMUTHI ROAD, LEFT INTO SAGWACA ROAD, RIGHT INTO NKONJANE ROAD LEFT INTO MALANDELA ROAD, AND RETURN TO THE RANK.

12.7 2206UW2206RK00048168 - KWA-MASHU TO PINETOWN

3 A. FROM APPROVED TAXI RANK IN KWA-MASHU TO APPROVED TAXI RANK IN PINETOWN VIA BESTER, CROSSROADS DIRECT AND RETURN.ALONG MALANDELA ROAD, LEFT INTO BHEJANE ROAD, ALONG BHEJANE ROAD, LEFT INTO SIBISI ROAD, RIGHT INTO NYALA ROAD, RIGHT INTO BHUNGEZI ROAD, RIGHT INTO NTUZUMA ACCESS, RIGHT INTO M25 ON-RAMP AND PROCEED TO BESTER'S TAXI RANK.

ALONG MALANDELA ROAD, LEFT INTO BHEJANE ROAD, RIGHT INTO ZULU ROAD, LEFT INTO NTOMBELA ROAD, LEFT INTO MALANDELA ROAD AND PROCEED TO CROSSROADS TAXI RANK.

FROM THE RANK AT KWA-MASHU STATION ALONG ANY OF THE ROUTES ABOVE INTO AND ALONG MALANDELA ROAD, INTO INANDA ROAD, RIGHT INTO THE N2, RIGHT INTO M19, ALONG THE M19, INTO ST.JOHN AVENUE, RIGHT INTO OLD MAIN ROAD (M31), LEFT INTO CROMPTON ROAD, RIGHT INTO HILL STREET AND PROCEED TO THE TAXI RANK.

12.8 2206UW2206U200048172 - KWA-MASHU TO VERULAM

KWA-MASHU STATION, INTO MALANDELA ROAD, INTO HUNSLET ROAD, RIGHT INTO ABERDARE DRIVE, LEFT INTO PHOENIX HIGHWAY, LEFT INTO R102, ALONG R102, RIGHT INTO WICKS STREET, LEFT INTO IRELAND STREET, RIGHT INTO MOSS STREET RIGHT INTO WICKS STREET, LEFT INTO R102, ALONG R102, RIGHT INTO NORTHERN DRIVE, RIGHT INTO PHOENIX HIGHWAY, RIGHT INTO INDUSTRIAL PARK ROAD, INTO NTUZUMA ACCESS ROAD, LEFT INTO BHUNGEZI ROAD, LEFT INTO NYALA, RIGHT INTO BHEJANE ROAD AND PROCEED TO THE RANK ON MALANDELA ROAD AT KWAMASHU STATION.

12.9 2206UW2206UJ00048174 - KWA-MASHU TO KWA-MASHU B D

FROM KWA-MASHU B RANK TO KWA-MASHU TAXI RANK (UMSUNDUZI ROAD) INTO AMANZIMTOTI ROAD, UBUBANE ROAD, LEFT INTO ISIHLABELELO ROAD, LEFT INTO SIKHINDI ROAD, LEFT INTO GIYA ROAD, RIGHT INTO PHEPHELO ROAD, RIGHT INTO MOHINO ROAD, RIGHT INTO THABATHA ROAD, RIGHT INTO SIKHINDI ROAD AND BACK TO ISIHLABELELO ROAD, VIA UMBANDO ROAD, INTO SIGWEGWE ROAD, INTO UMSUNDUZI ROAD TO KWA-MASHU TAXI RANK (UMSUNDUZI RANK) AND BACK WITH THE SAME



GAZETTE LGKZNG34-2019-NOV

REGION: ALL

12.10

2206UW2206UW00048175 - CROSSROADS TO KWA-MASHU

FROM CROSSROADS TAXI RANK TO C & D VIA MALANDELA ROAD, INTO UBUBANE ROAD, RIGHT INTO SIGWEGWE ROAD, LEFT INTO INGOME ROAD, RIGHT INTO AMANZIMTOTI ROAD, RIGHT INTO ISIPINGO ROAD AND RETURN BACK ALONG THE SAME ROUTE.

FROM CROSSROADS TAXI RANK TO KWA-MASHU STATION VIA MALANDELA ROAD, RIGHT INTO NTOMBELA ROAD, RIGHT INTO ZULU ROAD, LEFT INTO LUTHULI ROAD, RIGHT INTO NDLONDLO ROAD, RIGHT INTO HLOBANI ROAD, LEFT INTO BHEJANE ROAD INTO KWA-MASHU TAXI RANK (MALANDELA ROAD) AND RETURN ALONG THE SAME ROUTE.



LGKZNG34-2019-NOV **REGION: ALL**

1) Ap	olication	Number:	APP0118938
---	------	-----------	---------	------------

Applicant: L MCHUNU 3) ID NO. 6103045954084

Association: MOOI-RIVER AND DISTRICT TAXI ASSOCIATION

Existing Licence Holder: NOT APPLICABLE 5)

ID NO. NOT APPLICABLE

Gazette Number: LGKZNG34-2019-NOV 2)

Applicant Address: 4) P O BOX 1038 MOOI RIVER KWA-ZULU NATAL 3300

Existing Licence Holder Address: 6)

NOT APPLICABLE

Type of application: NEW OPERATING LICENCE 7)

Vehicle Type: MINIBUS 9)

Operating Licence Number: NOTAVAILABLE 8)

1 X 13 (SEATED) + 0 (STANDING) 10)

Region: UMGUNGUNDLOVU 11)

12.1 2202DQ2202DR00051937 - BRUNTVILLE TO MOOIRIVIER

FROM BRUNTVILLE CLUSTER BOX, PROCEED ALONG MAIN ROAD AND TURN RIGHT INTO R103, AND TURN LEFT TO LAWLENCE ROAD INTO TAXI RANK KPX0064, LOADING AND OFF LOADING ALONG THE ROUTE AND RETURN.

PROCEED WITH 14.1 AND TURN RIGHT TO MAIN ROAD INTO KPX0085, BRUNTVILLE CLUSTER BOX.

12.2 2202DR2202C710051934 - FROM APPROVED TAXI RANK IN MOOI RIVER TO APPROVED TAXI RANK IN GREYTOWN DIRECT AND RETURN

FROM MOOI RIVER TAXI RANK KPX0064 TO P1-7, PROCEED ALONG P14.1 TO P14.2 TO GREYTOWN AND RETURN WITH THE SAME ROUTE, LOADING AND OFF LOADING ALONG THE ROUTE

12.3 2202DR2202DR00051930 - CONDITIONS / RESTRICTIONS

1.PASSENGERS MAY BE PICKED UP AND / OR SET DOWN ONLY AT DESIGNATED TAXI RANKS OR TAXI STOPS, WHICH SHALL EXCLUDE BUS STOPS 2.ENTRY OR RANKING ON PRIVATE PROPERTY IS NOT PERMITTED WITHOUT THE WRITTEN PERMISSION OF THE LANDLORD, A COPY OF WHICH MUST BE SUPPLIED TO THE BOARD.

SWITHOUT HAVING ENTERED INTO AN AGREEMENT WITH OTHER OPERATORS ON A COMMON ROUTE, AS CONTEMPLATED BY SECTION 88 (2)(B) OF ACT 22 OF 2000, THE PICKING UP OR SETTING DOWN OF PASSENGERS ON SUCH ROUTE IS NOT PERMITTED. A COPY OF SUCH AGREEMENT MUST BE SUPPLIED TO THE BOARD.

4.AT RANKS, WHETHER ON-STREET OR OFF-STREET, ONLY THE TAXIS THAT CAN BE ACCOMMODATED IN THE DEMARCATED ARE MAY OCCUPY THE

4.AT NAMES, WHETHER OF STREET ON OFF-STREET, ONCE THE TAXIS THAT CAN BE ACCOMMODATED BY THE DEMARCATED ARE MAY OCCUP RANK, EXCESS VEHICLES MUST BE PARKED ELSEWHERE AT DESIGNATED HOLDING AREAS 5.RANK PERMITS OR LETTERS OF AUTHORITY MUST BE PRODUCED IN RESPECT OF ALL RANKS IN MUNICIPAL AREAS, IN PARTICULAR MAJOR TOWNS AND CITIES AND IN PARTICULAR PIETERMARITZBURG AND GREYTOWN

TOWNS AND CITIES AND IN PARTICULAR PIETEMMARITZBURG AND GREYTOWN
6.THE ALLOCATION OF ANY ROUTE OR PORTION OF A ROUTE IS SUBJECT TO THE CONDITION THAT IT HAS BEEN APPROVED AND ALLOCATED IN
GOOD FAITH AND THAT SUCH ROUTE WILL BE INVALID SHOULD IT TRANSPIRE THAT THE ROUTE OR PORTION THEREOF WILL, OR HAS CAUSED
CONFLICT DUE TO IT HAVING BEEN APPROVED BASED ON INCORRECT OR FALSE INFORMATION SUPPLIED TO THE BOARD, OR AS A RESULT OF AN
ERROR. IN SUCH INSTANCE THE OPERATING LICENSE MUST BE RETURNED TO THE BOARD FOR CORRECTION.

7.INSURANCE ETC 12.4 2202DR2202DR00051931 - CHARTER SERVICE

FROM MOOI-RIVER TAXI RANK TO POINT WITHIN THE PROVINCE OF KZN ONLY. NO PICKING UP OR SETTING DOWN OF PASSENGERS END ROUTE.

2202DR2202DR00051932 - FROM APPROVED TAXI RANK IN MOOI RIVER TO APPROVED TAXI RANK IN RIETVLEI DIRECT AND RETURN 12.5

FROM MOOI RIVER KPX 0064 TO P17. PROCEED ALONG P14.2 TO KPX 0085 RIETVLEI OFF LOADING AND LOADING ALONG THE ROUTE AND RETURN WITH THE SAME ROUTE TO TAXI RANK KPX0064

12.6 2202DR2202DR00051933 - FROM APPROVED TAXI RANK IN MOOI RIVER TO APPROVED TAXI RANK IN HIDCOTE DIRECT AND RETURN

FROM MOOI RIVER PKX0061, TURN TO MARKET STREET AND TURN TO BRICKFIELD ROAD, TURN RIGHT TO LAWRENCE ROAD AND ALONG P172 AND TURN RIGHT TO D167 INTO HIDCOTE KPX0087 LOADING ALONG THE ROUTE AND RETURN VIA THE SAME ROUTE.

2202DR2202DR00051935 - FROM APPROVED TAXI RANK IN MOOI RIVER TO APPROVED TAXI RANK IN HLATHIKHULU DIRECT AND RETURN. 12.7

FROM MOOI RIVER TAXI RANK KPX 0088 TO P1-7,PROCEED ALONG P19 ALONG P169 TO HLATHIKHULU TAXI RANK AND RETURN OFF LOADING AND LOADING ALONG THE ROUTE.

12.8 2202DR2202DR00051936 - FROM APPROVED TAXI RANK IN MOOI RIVER TO APPROVED TAXI RANK IN NOTTINGHAM ROAD DIRECT AND RETURN

FROM MOOI RIVER KPX0063, PROCEED ALONG P1-7 TO MR16 INTO NOTTINGHAM ROAD TAXI RANK KPX0041, LOADING AND OFF LOADING ALONG THE ROUTE AND RETURN WITH THE SAME ROUTE

12.9 2202DR2202EN10051938 - FROM APPROVED TAXI RANK IN MOOI RIVER TO APPROVED TAXI RANK IN ESCOURT AND RETURN.

FROM MOOI RIVER TAXI RANK KPX0064 TO P1-7,PROCEED ALONG P1-8 ALONG LONE STREET AND TURN RIGHT TO CORNER STREET AND TURN LEFT INTO ALEXANDRA STREET TAXI RANK, ESTCOURT

FROM P1/8 ALONG LOWN STREET, TURN RIGHT TO DRUMMOND AND TURN RIGHT TO CORNER STREET INTO ALEXANDRA STREET TAXI RANK, LOADING AND LOADING ALONG THE ROUTE AND RETURN WITH THE SAME ROUTE.

12.10 2202DR22068T10051939 - FROM APPROVED TAXI RANK IN MOOI RIVER TO APPROVED TAXI RANK IN PIETERMARITZBURG DIRECT AND RETURN.

FROM MOOI-RIVER STATION ROAD RANK (KPX 0061) INTO AND ALONG LAWRENCE ROAD, INTO P1-7,INTO N3 AND PROCEED TO HOWICK. LEAVE THE N3 AT R103 WHICH BECOMES MAIN ROAD AND PROCEED TO THE TAXI RANK GENERALLY ALONG BELL STREET AND SOMMER STREET (DROPPING OFF PASSENGERS ON THE FORWARD JOURNEY AND PICKING UP OF PASSENGERS ON THE RETURN JOURNEY ONLY.

RETURN TO MAIN ROAD INTO R617 (P162) WHICH BECOMES ZEEDERBERG ROAD, LEFT INTO N3 AND PROCEED TO PIETERMARITZBURG DIRECT, LEAVING THE N3 LEFT INTO CHATTERTON ROAD (R56) INTO BOSHOFF STREET, LEFT INTO LONGMARKET STREET, LEFT INTO GARFIELD STREET, RIGHT INTO CHURCH STREET AND PROCEED TO THE DORPSPRUIT RANK (KPC0033) OFF GREYTOWN ROAD.

8.1 MOOI-RIVER TO PIETERMARITZBURG - RETURN ROUTE

FROM DORPSPRUIT RANK (KPC 0033) INTO AND ALONG GREYTOWN ROAD, LEFT INTO THE N3 AND PROCEED TO MOOI-RIVER ALONG THE FORWARD ROUTE IN RESERVE

7)



GAZETTE

LGKZNG34-2019-NOV

REGION: ALL

1) Application Number: APP0118939

 Applicant: E KASSIM ID NO. 8707285081081

Association: PINETOWN TAXI OWNERS ASSOCIATION(LINKRD)

5) Existing Licence Holder: R KASSIM

ID NO. 6403130003080

2) Gazette Number: LGKZNG34-2019-NOV

4) Applicant Address: PO BOX56043 CHATSWORTH 4030

6) Existing Licence Holder Address:
92 GOLDEN POPPY CRESCENT
CROSSMORE,
CHATSWORTH
DURBAN
KWA-ZULU NATAL

4092

Type of application: NORMAL TRANSFER 8) Operating Licence Number: LGKZN1503001600

9) Vehicle Type: MINIBUS 10) 1 X 15 (SEATED) + 0 (STANDING)

11) Region: DURBAN WEST

12.1 2206RK21004R00049630 - PINETOWN TO DURBAN

FROM LINK ROAD TAXI RANK IN PINETOWN, LEFT INTO FORD ROAD, INTO CHAPEL STREET, RIGHT INTO CROMPTON STREET, LEFT INTO UNDERWOOD ROAD ALONG BARTLETT ROAD, STAPPLETON ROAD, ENTABENI ROAD AND CARVELL ROAD TO MAIN ROAD (M5) AND PROCEED ALONG M5 WHICH BECOMES SARNIA ROAD INTO UMBILO (R102), RIGHT INTO BEREA ROAD, INTO LANCERS ROAD, LEFT INTO WARWICK AVENUE, RIGHT INTO ALICE STREET, RIGHT INTO SOLDIERS WAY, LEFT INTO COMMERCIAL ROAD, LEFT INTO ALIWAL STREET, LEFT INTO ORDNANCE ROAD, INTO LEOPOLD STREET, LEFT INTO MARKET ROAD AND PROCEED TO RANK 95 ON MARKET ROAD.

RETURN.

1.1. FROM RANK 95 IN MARKET ROAD, LEFT INTO MOORE ROAD, RIGHT INTO (M4) SOUTHERN FREEWAY, TAKE OFF RAMP RIGHT INTO M7 (EDWIN SWALES DRIVE), RIGHT INTO SARNIA ROAD (M5) TO ROSSBURGH TAXI RANK 95 AND RETURN ALONG SARNIA ROAD (M5) WHICH BECOMES MAIN ROAD, UNDERWOOD ROAD, LEFT INTO OLD MAIN ROAD, LEFT INTO MOODIE STREET, RIGHT INTO HILL STREET, LEFT INTO LINK ROAD AND PROCEED TO THE LINK ROAD TAXI RANK IN PINETOWN.

ALTERNATIVE.

1.2. FROM RANK 95 IN MARKET ROAD FOLLOW THE SAME ROUTE AS IN 1.1 UP TO THE INTERSECTION BETWEEN SARNIA AND STELLA ROAD THEN PROCEED LEFT INTO AND ALONG STELLA ROAD UNTIL ITS JUNCTION WITH SARNIA ROAD AND PROCEED TO LINK ROAD TAXI RANK AS IN 1.1.



LGKZNG34-2019-NOV

REGION: ALL

1) Application Number: APP0118943

Applicant: AN NTOBELA 3) ID NO. 7010255551089

Association: KWAMNYANDU TAXI OWNERS ASSOCIATION

Existing Licence Holder: NOT APPLICABLE 5)

ID NO. NOT APPLICABLE

Gazette Number: LGKZNG34-2019-NOV 2)

Applicant Address: 4) UNUT T 765 UMLAZI P O UMLAZI T/SHIP 3578 MANGO CLS KWA-ZULU NATAL

Existing Licence Holder Address: NOT APPLICABLE 6)

Type of application: NEW OPERATING LICENCE 7)

Vehicle Type: MINIBUS 9) Region: NINGIZMU 2

11)

Operating Licence Number: NOTAVAILABLE 8)

1 X 15 (SEATED) + 0 (STANDING) 10)

12.1

2206QB21004R00049765 - UMLAZI SECTION Z TO DURBAN METRO
FROM Z RANK, JOIN SPINAL ROAD, TURN RIGHT INTO SIMELNANE ROAD, TURN RIGHT INTO DINIZULU GROVE, TURN RIGHT INTO BHUBESI PLACE AA,
TURN RIGHT INTO NGWENYA GROVE, TURN RIGHT INTO BOYI SIMELANE AVENUE, LEFT INTO MUGABE ROAD, LEFT INTO SOUTH SPINAL ROAD AND PROCEED AS PER ROUTE 5.

12.2 2206QB21004R00049766 - UMLAZI SECTION Z TO DURBAN METRO

FROM Z RANK, JOIN SOUTH SPINAL ROAD, TURN RIGHT INTO CHICAGO CRESCENT AA AND RETURN RIGHT INTO SOUTH SPINAL ROAD TO CC SECTION, SOUTH SPINAL ROAD, TURN INTO BHAMBATHA STREET, TURN INTO SHAKA CIRCLE (BB). TURN RIGHT INTO BHAMBATHA STREET, TURN LEFT INTO JEQE LN, TURN RIGHT INTO MAFUKUZELA STREET, TURN LEFT INTO MSQHOBOZA CRESCENT, TURN LEFT INTO MNYANDU ROAD, TURN RIGHT INTO NANDI ROAD, LEFT INTO MAFUKUZELA STREET, RIGHT INTO JEQE LN, LEFT INTO SOUTH SPINAL ROAD AND PROCEED AND PROCEED AS

12.3 2206QB21004R00049767 - UMLAZI SECTION Z TO DURBAN METRO

> FROM Z RANK JOIN ROAD 2403 TO PHASE 4.5.6.7.8. LEFT INTO ROAD 2456 INTO ROAD 2474 AND RETURN ALONG ROAD 2456. RIGHT INTO ROAD 2403. RIGHT INTO 107159, RIGHT INTO SOUTH SPINAL ROAD, TURN INTO (MR60), UMBUMBULU ROAD TO Y SECTION PHILANI AREA AND RETURN, TUR LEFT INTO MR60, RIGHT INTO ROAD 2103 U SECTION, TURN LEFT INTO ROAD 2108, RIGHT INTO MAYIBUYE DRIVE, TURN LEFT INTO GUM TREE CRESCENT, JOIN MAYIBUYE DRIVE AND PROCEED AS PER ROUTE 5.

12.4 2206QB21004R00049768 - UMLAZI SECTION Z TO DURBAN METRO

> FROM Z RANK JOIN MKHIWANE STREET, LEFT INTO MAYIBUYE DRIVE, TURN RIGHT INTO ROAD 1603, TURN RIGHT INTO UMDLEBE ROAD, RIGHT INTO BANANA ROAD, LEFT JOIN UMDLEBE ROAD, RIGHT INTO ROAD 1603 INTO ROAD 1703, 1702, UNIT 17, TURN RIGHT, JOIN MANGOSUTHU HIGHWAY AND PROCEED AS PER ROUTE 5.

12.5 2206QB21004R00049769 - UMLAZI SECTION Z TO DURBAN METRO

5.1. FROM Z RANK, JOIN SOUTH SPINAL ROAD, LEFT INTO ROAD 2631 INTO KING SENZANGAKHONA CLOSE AND RETURN RIGHT INTO SOUTH SPINAL ROAD, TURN RIGHT INTO ROAD 2403, INTO MAYIBUYE STREET, TURN LEFT INTO PHAMBILI ROAD, P SECTION, TURN RIGHT INTO MAYIBUYE DRIVE, TURN LEFT INTO ROAD 421 AND JOIN MANGOSUTHU HIGHWAY, V ROBOT, PASS EZIMBUZINI, PASS MSHIYENI HOSPITAL, PASS REUNION, JOIN M30, JOIN M4 FREEWAY TO DURBAN INTO WEST STREET TO POINT ROAD, TURN LEFT INTO FIELD STREET, TURN LEFT INTO PINE STREET, ALONG KINGSGATE TO MARKET, TO RANK 101/50 AND RETURN ALONG THE SAME ROUTE IN REVERSE.

5.2. FROM Z RANK JOIN MKHIWANE STREET, LEFT INTOMAYIBUYE DRIVE, TURN RIGHT INTO ROAD 1603, INTOEPHRAIM MDALA INTO MAPHUMULO ROAD, RIGHT INTOMANGOSUTHU HIGHWAY TO SOUTH COAST ROAD PASS WEMA, MOBENI, CLAIRWOOD, LEFT INTO EDWIN SWALES VCDRIVE RIGHT INTO SARNIA ROAD, INTO UMBILO ROAD, RIGHTINTO BEREA ROAD, LEFT INTO WARWICK AVENUE, RIGHT INTO ALICE STREET, RIGHT INTO MARKET ROAD AND PROCEED TO MARKET RANK 101/50, AND RETURN.

5.3. FROM MANGOSUTHU HIGHWAY, RIGHT INTO ROAD NO.12 AND PROCEED TURNING LEFT INTO EZIMBUZINI TAXI RANK OR PROCEED JOINING OLD SOUTH COAST ROAD, RIGHT INTO SOUTH COAST ROAD, PROCEED TO RANK 101/50.

5.4. FROM MANGOSUTHU HIGHWAY TURN LEFT INTO OFF RAMP "TO MSHIYENI HOSPITAL AND TURNING LEFT INTO AN ONRAMP TO MANGOSUTHU HIGHWAY INTO SOUTH COAST ROAD AND PROCEED TO THE M4 (INKOSI ALBERT LUTHULI FREEWAY). LEFT INTO MOORE ROAD OFF RAMP INTO WARWICK AVENUE, RIGHT INTO ALICE STREET, RIGHT INTO MARKET ROAD AND PROCEED TO RANK 101/50 ON MARKET ROAD.

ALTERNATIVE

5.5. FROM M4 RIGHT INTO WEST STREET INTO POINT ROAD, RIGHT "INTO BAY TERRACE, RIGHT INTO STANGER STREET, LEFT INTO ORDNANCE ROAD, INTO LEOPARD STREET, INTO WARWICK AVENUE, RIGHT INTO ALICE STREET, RIGHT INTO MARKET ROAD AND PROCEED TO RANK 101/50 ON MARKET ROAD AND RETURN SUBSTANTIALLY ALONG THE SAME ROUTE IN REVERSE.

5.6. FROM M4 LEFT INTO MOORE ROAD OFF RAMP INTO WARWICK "AVENUE, RIGHT INTO ALICE STREET, RIGHT INTO GREYSTREET, RIGHT INTO QUEEN STREET AND PROCEED TO RANK ON QUEEN OUTSIDE THE CATHEDRAL, RANK 101 AND RETURN SUBSTANTIALLY ALONG THE SAME ROUTE



LGKZNG34-2019-NOV

REGION: ALL

1) Application Number: APP0118945

Applicant: PD MZIMBOMVU 3) ID NO. 6602045414080

Association: MTWALUME TAXI ASSOCIATION

Existing Licence Holder: NOT APPLICABLE 5)

ID NO. NOT APPLICABLE

Type of application: NEW OPERATING LICENCE 7)

Vehicle Type: MINIBUS 9)

Region: UGU-OGWINI 11)

Gazette Number: LGKZNG34-2019-NOV 2)

Applicant Address: 4) PO BOX 122 HIBBERDENE 4220

Existing Licence Holder Address: 6)

NOT APPLICABLE

Operating Licence Number: NOTAVAILABLE 8)

1 X 15 (SEATED) + 0 (STANDING) 10)

12.1 22064C21004R10049099 - MTWALUME TO DURBAN METRO

> FROM MTWALUME TAXI RANK, TURTON, ALONG ISIPOFU ROAD UP TO THE N2 ALONG THE N2, INTO M4 (ALBERT LUTHULI FREEWAY), LEFT INTO MOORE ROAD OFF-RAMP, RIGHT INTO WARWICK AVENUE, LEFT INTO ETNA LANE AND PROCEED TO AN APPROVED TAXI RANK AT THE CORNER OF CANONGATE ROAD AND WARWICK AVENUE AND RETURN AS PER 1.1.

> FROM AN APPROVED TAXI RANK AT THE CORNER OF WARWICK AVENUE AND CAONGATE ROAD, LEFT INTO WARWICK AVENUE, RIGHT INTO ALICE STREET, RIGHT INTO MARKET ROAD, LEFT INTO MOORE ROAD, INTO M4 (ALBERT LUTHULI FREEWAY) ALONG THE M4, INTO THE M2 AND PROCEED AS DESCRIBED IN 1, TO THE MTWALUME TAXI RANK.

12.2 22064C2100HE00049100 - MTWALUME TO PORT SHEPSTONE

FROM MTWALUME TAXI RANK, ALONG ISIPOFU ROAD TO OLD MAIN ROAD (PORT SHEPSTONE AND HIBBERDENE) LEFT INTO HIBBERDENE SPAR TAXI RANK (DROP AND PICK UP) LEFT INTO PORT SHEPSTONE OLD MAIN ROAD, TURN RIGHT INTO BAISLY STREET, RIGHT INTO CONNOR STREET, LEFT INTO REYNOLD STREET, LEFT INTO NELSON MANDELA AVENUE, RIGHT INTO PORT SHEPSTONE TAXI RANK.

OIT ALONG MAIN ROAD, RIGHT INTO ANGLICAN CHURCH ROAD, LEFT INTO NELSON MANDELA AVENUE, RIGHT INTO PORT SHEPSTONE TAXI RANK. OR

ALONG MARBURGH ROAD INTO INDUSTRIAL AREA. DROP AND PICK AND RETURN INTO PORT SHEPSTONE TAXI RANK ALONG THE SAME ROUTE.

ALONG NELSON MANDELA AVENUE RIGHT INTO REYNOLD STREET, LEFT INTO ACKEN STREET LEFT INTO DURBAN OLD MAIN ROAD TO HIBBERDENE AND INTO ISIPOFU OLD MAIN ROAD TO UMZUMBE MAGESTERIAL DISTRICT COURT AT TURTON INTO MTWALUME TAXI RANK.

OFF INTO ISIPOFU ROAD TO MABHELENI SHAYA MOYA TAXI RANK, DROP AND PICK UP, AND RETURN TO MTWALUME TAXI RANK.

SHOW MTWAI LIME TAXI BANK ALONG KWAHI ONGWA TRIBAL ALITHORITY BOAD. RIGHT INTO PORT SHEPSTONE, OLD MAIN ROAD, RIGHT INTO BAISLY STREET, LEFT INTO CONNOR STREET ALONG RIGHT INTO REYNOLD STREET INTO PORT SHEPSTONE TAXI RANK AND RETURN ALONG SAME ROUTE INTO REVERSE.

12.3 22064C22063U00047688 - 1 7 FROM MTWAI UMF TAXI BANK TO UMZUMBE

ALONG ISIPOFU ROAD P73 ALONG LEFT TURN INTO PEAKSTONE D895, ALONG LEFT TURN MSWILILI D946, ALONG RETURN FROM KWAHLONGWA STORE PICK AND DROP BACK TO MORRISONS CLINIC TAXI RANK D949 LEFT TURN INTO ETSHENI D950 PICK AND DROP ALONG KWAHLONGWA TRIBAL AUTHORITY TO HIBBERDENE.

ALONG KWAHLONGWA TRIBAL AUTHORITY ROAD RIGHT TURN INTO PORT SHEPSTONE OLD MAIN ROAD RIGHT TURN INTO BAISLY STREET ALONG LEFT TURN INTO CONNOR STREET ALONG RIGHT TURN TO REYNOLD STREET ALONG LEFT TURN TO PORT SHEPSTONE TAXI RANK.

USE THE SAME ROUTES AS ABOVE. ALL LOCAL ROUTES DROP AND PICK UPS.

12.4 22064C22063V00047687 - MTWALUME TO HIBBERDENE

ALONG MTWALUME TAXI RANK TO HIBBERDENE LEFT TURN INTO UMZINTO OLD MAIN ROAD, RIGHT TURN INTO MTWALUME STATION 79 RIGHT TURN INTO N2 FREEWAY ALONG LEFT TURN INTO HIBBERDENE SPAR TAXI RANK.

12.5 22064C22066V10049101 - MTWALUME TO UMZINTO

FROM MTWALUME TAXI RANK ALONG ISIPOFU OLD MAIN ROAD TO UMZINTO, RIGHT INTO MTWALUME STATION, NO 79, LEFT INTO N2 FREEWAY, LEFT INTO IFAFA BEACH, NO R84 (DROP AND PICK UP) AND RETURN TO N2 FREEWAY, ALONG N2, LEFT INTO PARK RYNIE AND PROCEED TO UMZINTO ALONG R104 WEST, RIGHT INTO UMZINTO AND PROCEED TO UMZINTO TAXI RANK.

OR

FROM MTWALUME TAXI RANK LEFT INTO AND ALONG UMZINTO OLD MAIN ROAD, LEFT INTO ESPERANZA MAIN ROAD TO UMZINTO, RIGHT INTO UMZINTO MAIN ROAD AND PROCEED RIGHT INTO UMZINTO TAXI RANK

OIL RIGHT INTO PARK RYNIE OLD MAIN ROAD AND PROCEED TO SCOTTBURGH HOSPITAL, RIGHT TURN INTO SCOTTBURGH TAXI RANK, DROP OFF, AND PROCEED ALONG THE SAME ROUTE TO UMZINTO.

HELIDHN JOURNET:
ALONG MAIN ROAD, R104 FROM UMZINTO, LEFT INTO PARK RYNIE ROAD RIGHT INTO N2 FREEWAY, LEFT INTO IFAFA BEACH, R84 DROP AND RETURN
INTO N2 FREEWAY, LEFT INTO UMZUMBE RIGHT TURN ALONG MTWALUME WEST SIDE OF MTWALUME R79 LEFT INTO PORT SHESPTONE OLD MAIN ROAD ALONG ISIPOFU ROAD, RIGHT INTO MTWALUME TAXI RANK.

STROM UMZINTO TAXI RANK ALONG MAIN ROAD RIGHT TURN INTO HIBBERDENE OLD MAIN RIGHT INTO MTWALUME TAXI RANK.



GAZETTE LGKZNG34-2019-NOV

REGION: ALL

12.6 2206LS22066V10047685 - MTWALUME TO UMZINTO

FROM MTWALUME ALONG OLD MAIN ROAD UMZINTO RIGHT TURN INTO MTWALUME STATION NO.79,LEFT TURN INTO N2 FREEWAY LEFT TURN INTO IFAFA BEACH NO.84 DROP AND PICK UP BACK TO N2 FREEWAY ALONG LEFT TURN INTO PARK RYNIE UMZINTO 104 ALONG WEST OF PARK RYNIE TO UMZINTO, RIGHT TURN INTO UMZINTO ALONG LEFT TURN INTO UMZINTO ALONG LEFT TURN INTO UMZINTO TAXI RANK.

-OR-

FROM MTWALUME TAXI RANK LEFT TURN INTO UMZINTO OLD MAIN ROAD ALONG LEFT TURN INTO ESPERANZA MAIN ROAD TO UMZINTO ALONG RIGHT INTO UMZINTO MAIN ROAD ALONG RIGHT TURN INTO UMZINTO TAXI RANK OR RIGHT TURN INTO PARK RYNIE OLD MAIN ROAD ALONG SCOTTBURGH HOSPITAL RIGHT TURN INTO SCOTTBURGH HOSPITAL RIGHT TURN INTO SCOTTBURGH TAXI RANK DROP OFF OR ALONG PENNINGTON DROP OFF RENISHAW STATION BACK TO UMZINTO TAXI RANK.

RETURN JOURNEY

ALONG MAIN ROAD UMZINTO LEFT TURN INTO PARK RYNIE ROAD RIGHT TURN INTO N2 FREEWAY ALONG LEFT TURN INTO IFAFA BEACH 84 DROP BACK INTO N2 FREEWAY LEFT TURN INTO UMZUMBE RIGHT TURN ALONG MTWALUME 79 LEFT TURN INTO PORT SHEPSTONE OLD MAIN ROAD ALONG RIGHT TURN INTO MTWALUME TAXI RANK.

OR.

RETURN FROM UMZINTO TAXI RANK ALONG MAIN ROAD RIGHT TURN INTO HIBBERDENE OLD MAIN ROAD ALONG RIGHT TURNS MTWALUME TAXI RANK.

12.7 2206LS22067A10047684 - MTWALUME TO PORT SHEPSTONE

1.2 FROM MTWALUME TAXI RANK, ALONG OLD MAIN ROAD PORT SHEPSTONE AND HIBBERDENE TURN LEFT INTO HIBBERDENE SPAR TAXI RANK DROP AND PICK UP THEN TURN LEFT INTO PORT SHEPSTONE OLD MAIN ROAD ALONG RIGHT TURN INTO BAISLY STREET RIGHT TURN INTO CONNOR STREET ALONG LEFT TURN INTO REYNOLD STREET ALONG LEFT TURN INTO NELSON MANDELA AVENUE ALONG RIGHT TURN INTO PORT SHEPSTONE TAXI RANK.

-OR-

ALONG OLD MAIN ROAD, RIGHT TURN INTO ANGLICAN CHURCH ROAD ALONG LEFT TURN INTO NELSON MANDELA AVENUE ALONG RIGHT TURN INTO PORT SHEPSTONE TAXI RANK OR ALONG MARBURGH ROAD INTO FACTORIES DROP AND PICK BACK INTO PORT SHEPSTONETAXI RANK.

12.8 2206P32206P300049198 - CHARTER SERVICE FROM MTWALUME TAXI ASSOSIATION TO POINT WITHIN THE THE PROVINCE OF KZN ONLY,NO PICKING UP OR SETTING DOWN OF PASSENGERS AT EN ROUTE.



LGKZNG34-2019-NOV

REGION: ALL

Gazette Number: LGKZNG34-2019-NOV

Existing Licence Holder Address:

1 X 15 (SEATED) + 0 (STANDING)

Operating Licence Number: NOTAVAILABLE

Applicant Address:

PO BOX 122 HIBBERDENE

4220

1) Application Number: APP0118946

Applicant: PD MZIMBOMVU 3) ID NO. 6602045414080

Association: MTWALUME TAXI ASSOCIATION

Existing Licence Holder: NOT APPLICABLE 5)

ID NO. NOT APPLICABLE

NOT APPLICABLE

Type of application: NEW OPERATING LICENCE 7)

Vehicle Type: MINIBUS 9)

Region: UGU-OGWINI 11)

12.1 22064C21004R10049099 - MTWALUME TO DURBAN METRO

> FROM MTWALUME TAXI RANK, TURTON, ALONG ISIPOFU ROAD UP TO THE N2 ALONG THE N2, INTO M4 (ALBERT LUTHULI FREEWAY), LEFT INTO MOORE ROAD OFF-RAMP, RIGHT INTO WARWICK AVENUE, LEFT INTO ETNA LANE AND PROCEED TO AN APPROVED TAXI RANK AT THE CORNER OF CANONGATE ROAD AND WARWICK AVENUE AND RETURN AS PER 1.1.

2)

4)

6)

8)

10)

FROM AN APPROVED TAXI RANK AT THE CORNER OF WARWICK AVENUE AND CAONGATE ROAD, LEFT INTO WARWICK AVENUE, RIGHT INTO ALICE STREET, RIGHT INTO MARKET ROAD, LEFT INTO MOORE ROAD, INTO M4 (ALBERT LUTHULI FREEWAY) ALONG THE M4, INTO THE M2 AND PROCEED AS DESCRIBED IN 1, TO THE MTWALUME TAXI RANK.

12.2 22064C2100HE00049100 - MTWALUME TO PORT SHEPSTONE

FROM MTWALUME TAXI RANK, ALONG ISIPOFU ROAD TO OLD MAIN ROAD (PORT SHEPSTONE AND HIBBERDENE) LEFT INTO HIBBERDENE SPAR TAXI RANK (DROP AND PICK UP) LEFT INTO PORT SHEPSTONE OLD MAIN ROAD, TURN RIGHT INTO BAISLY STREET, RIGHT INTO CONNOR STREET, LEFT INTO REYNOLD STREET, LEFT INTO NELSON MANDELA AVENUE, RIGHT INTO PORT SHEPSTONE TAXI RANK.

OIT ALONG MAIN ROAD, RIGHT INTO ANGLICAN CHURCH ROAD, LEFT INTO NELSON MANDELA AVENUE, RIGHT INTO PORT SHEPSTONE TAXI RANK. OR

ALONG MARBURGH ROAD INTO INDUSTRIAL AREA. DROP AND PICK AND RETURN INTO PORT SHEPSTONE TAXI RANK ALONG THE SAME ROUTE.

ALONG NELSON MANDELA AVENUE RIGHT INTO REYNOLD STREET, LEFT INTO ACKEN STREET LEFT INTO DURBAN OLD MAIN ROAD TO HIBBERDENE AND INTO ISIPOFU OLD MAIN ROAD TO UMZUMBE MAGESTERIAL DISTRICT COURT AT TURTON INTO MTWALUME TAXI RANK.

OFF INTO ISIPOFU ROAD TO MABHELENI SHAYA MOYA TAXI RANK, DROP AND PICK UP, AND RETURN TO MTWALUME TAXI RANK.

SHOW MTWAI LIME TAXI BANK ALONG KWAHI ONGWA TRIBAL ALITHORITY BOAD. RIGHT INTO PORT SHEPSTONE, OLD MAIN ROAD, RIGHT INTO BAISLY STREET, LEFT INTO CONNOR STREET ALONG RIGHT INTO REYNOLD STREET INTO PORT SHEPSTONE TAXI RANK AND RETURN ALONG SAME ROUTE INTO REVERSE.

12.3 22064C22063U00047688 - 1 7 FROM MTWAI UMF TAXI BANK TO UMZUMBE

ALONG ISIPOFU ROAD P73 ALONG LEFT TURN INTO PEAKSTONE D895, ALONG LEFT TURN MSWILILI D946, ALONG RETURN FROM KWAHLONGWA STORE PICK AND DROP BACK TO MORRISONS CLINIC TAXI RANK D949 LEFT TURN INTO ETSHENI D950 PICK AND DROP ALONG KWAHLONGWA TRIBAL AUTHORITY TO HIBBERDENE.

ALONG KWAHLONGWA TRIBAL AUTHORITY ROAD RIGHT TURN INTO PORT SHEPSTONE OLD MAIN ROAD RIGHT TURN INTO BAISLY STREET ALONG LEFT TURN INTO CONNOR STREET ALONG RIGHT TURN TO REYNOLD STREET ALONG LEFT TURN TO PORT SHEPSTONE TAXI RANK.

USE THE SAME ROUTES AS ABOVE. ALL LOCAL ROUTES DROP AND PICK UPS.

12.4 22064C22063V00047687 - MTWALUME TO HIBBERDENE

ALONG MTWALUME TAXI RANK TO HIBBERDENE LEFT TURN INTO UMZINTO OLD MAIN ROAD, RIGHT TURN INTO MTWALUME STATION 79 RIGHT TURN INTO N2 FREEWAY ALONG LEFT TURN INTO HIBBERDENE SPAR TAXI RANK.

12.5 22064C22066V10049101 - MTWALUME TO UMZINTO

FROM MTWALUME TAXI RANK ALONG ISIPOFU OLD MAIN ROAD TO UMZINTO, RIGHT INTO MTWALUME STATION, NO 79, LEFT INTO N2 FREEWAY, LEFT INTO IFAFA BEACH, NO R84 (DROP AND PICK UP) AND RETURN TO N2 FREEWAY, ALONG N2, LEFT INTO PARK RYNIE AND PROCEED TO UMZINTO ALONG R104 WEST, RIGHT INTO UMZINTO AND PROCEED TO UMZINTO TAXI RANK.

OR

FROM MTWALUME TAXI RANK LEFT INTO AND ALONG UMZINTO OLD MAIN ROAD, LEFT INTO ESPERANZA MAIN ROAD TO UMZINTO, RIGHT INTO UMZINTO MAIN ROAD AND PROCEED RIGHT INTO UMZINTO TAXI RANK

OIL RIGHT INTO PARK RYNIE OLD MAIN ROAD AND PROCEED TO SCOTTBURGH HOSPITAL, RIGHT TURN INTO SCOTTBURGH TAXI RANK, DROP OFF, AND PROCEED ALONG THE SAME ROUTE TO UMZINTO.

HELIDHN JOURNET:
ALONG MAIN ROAD, R104 FROM UMZINTO, LEFT INTO PARK RYNIE ROAD RIGHT INTO N2 FREEWAY, LEFT INTO IFAFA BEACH, R84 DROP AND RETURN
INTO N2 FREEWAY, LEFT INTO UMZUMBE RIGHT TURN ALONG MTWALUME WEST SIDE OF MTWALUME R79 LEFT INTO PORT SHESPTONE OLD MAIN ROAD ALONG ISIPOFU ROAD, RIGHT INTO MTWALUME TAXI RANK.

STROM UMZINTO TAXI RANK ALONG MAIN ROAD RIGHT TURN INTO HIBBERDENE OLD MAIN RIGHT INTO MTWALUME TAXI RANK.



GAZETTE LGKZNG34-2019-NOV

REGION: ALL

12.6 2206LS22066V10047685 - MTWALUME TO UMZINTO

FROM MTWALUME ALONG OLD MAIN ROAD UMZINTO RIGHT TURN INTO MTWALUME STATION NO.79,LEFT TURN INTO N2 FREEWAY LEFT TURN INTO IFAFA BEACH NO.84 DROP AND PICK UP BACK TO N2 FREEWAY ALONG LEFT TURN INTO PARK RYNIE UMZINTO 104 ALONG WEST OF PARK RYNIE TO UMZINTO, RIGHT TURN INTO UMZINTO ALONG LEFT TURN INTO UMZINTO ALONG LEFT TURN INTO UMZINTO TAXI RANK.

-OR-

FROM MTWALUME TAXI RANK LEFT TURN INTO UMZINTO OLD MAIN ROAD ALONG LEFT TURN INTO ESPERANZA MAIN ROAD TO UMZINTO ALONG RIGHT INTO UMZINTO MAIN ROAD ALONG RIGHT TURN INTO UMZINTO TAXI RANK OR RIGHT TURN INTO PARK RYNIE OLD MAIN ROAD ALONG SCOTTBURGH HOSPITAL RIGHT TURN INTO SCOTTBURGH HOSPITAL RIGHT TURN INTO SCOTTBURGH TAXI RANK DROP OFF OR ALONG PENNINGTON DROP OFF RENISHAW STATION BACK TO UMZINTO TAXI RANK.

RETURN JOURNEY

ALONG MAIN ROAD UMZINTO LEFT TURN INTO PARK RYNIE ROAD RIGHT TURN INTO N2 FREEWAY ALONG LEFT TURN INTO IFAFA BEACH 84 DROP BACK INTO N2 FREEWAY LEFT TURN INTO UMZUMBE RIGHT TURN ALONG MTWALUME 79 LEFT TURN INTO PORT SHEPSTONE OLD MAIN ROAD ALONG RIGHT TURN INTO MTWALUME TAXI RANK.

OR.

RETURN FROM UMZINTO TAXI RANK ALONG MAIN ROAD RIGHT TURN INTO HIBBERDENE OLD MAIN ROAD ALONG RIGHT TURNS MTWALUME TAXI RANK.

12.7 2206LS22067A10047684 - MTWALUME TO PORT SHEPSTONE

1.2 FROM MTWALUME TAXI RANK, ALONG OLD MAIN ROAD PORT SHEPSTONE AND HIBBERDENE TURN LEFT INTO HIBBERDENE SPAR TAXI RANK DROP AND PICK UP THEN TURN LEFT INTO PORT SHEPSTONE OLD MAIN ROAD ALONG RIGHT TURN INTO BAISLY STREET RIGHT TURN INTO CONNOR STREET ALONG LEFT TURN INTO REYNOLD STREET ALONG LEFT TURN INTO NELSON MANDELA AVENUE ALONG RIGHT TURN INTO PORT SHEPSTONE TAXI RANK.

-OR

ALONG OLD MAIN ROAD, RIGHT TURN INTO ANGLICAN CHURCH ROAD ALONG LEFT TURN INTO NELSON MANDELA AVENUE ALONG RIGHT TURN INTO PORT SHEPSTONE TAXI RANK OR ALONG MARBURGH ROAD INTO FACTORIES DROP AND PICK BACK INTO PORT SHEPSTONETAXI RANK.

12.8 2206P32206P300049198 - CHARTER SERVICE FROM MTWALUME TAXI ASSOSIATION TO POINT WITHIN THE THE PROVINCE OF KZN ONLY,NO PICKING UP OR SETTING DOWN OF PASSENGERS AT EN ROUTE.



REGION: ALL

LGKZNG34-2019-NOV

ı	1)	Annlication	Number:	APP0118949

Applicant: TM SHINGA 3) ID NO. 6410075276084

Association: MTWALUME TAXI ASSOCIATION

Gazette Number: LGKZNG34-2019-NOV 2)

Applicant Address: 4) PO BOX 46091 HIBBERDENE KWAZULU-NATAL

Existing Licence Holder Address: NOT APPLICABLE 6)

1 X 15 (SEATED) + 0 (STANDING)

Operating Licence Number: NOTAVAILABLE

5) **ID NO.** NOT APPLICABLE

Type of application: NEW OPERATING LICENCE 7)

Existing Licence Holder: NOT APPLICABLE

Vehicle Type: MINIBUS 9) Region: UGU-OGWINI 11)

22064C21004R10049099 - MTWALUME TO DURBAN METRO 12.1

> FROM MTWALUME TAXI RANK, TURTON, ALONG ISIPOFU ROAD UP TO THE N2 ALONG THE N2, INTO M4 (ALBERT LUTHULI FREEWAY), LEFT INTO MOORE ROAD OFF-RAMP, RIGHT INTO WARWICK AVENUE, LEFT INTO ETNA LANE AND PROCEED TO AN APPROVED TAXI RANK AT THE CORNER OF CANONGATE ROAD AND WARWICK AVENUE AND RETURN AS PER 1.1.

8)

10)

FROM AN APPROVED TAXI BANK AT THE CORNER OF WARWICK AVENUE AND CAONGATE ROAD LEFT INTO WARWICK AVENUE. RIGHT INTO ALICE STREET, RIGHT INTO MARKET ROAD, LEFT INTO MOORE ROAD, INTO M4 (ALBERT LUTHULI FREEWAY) ALONG THE M4, INTO THE M2 AND PROCEED AS DESCRIBED IN 1, TO THE MTWALUME TAXI RANK.

12.2 22064C2100HE00049100 - MTWALUME TO PORT SHEPSTONE

> FROM MTWALUME TAXI RANK, ALONG ISIPOFU ROAD TO OLD MAIN ROAD (PORT SHEPSTONE AND HIBBERDENE) LEFT INTO HIBBERDENE SPAR TAXI RANK (DROP AND PICK UP) LEFT INTO PORT SHEPSTONE OLD MAIN ROAD, TURN RIGHT INTO BAISLY STREET, RIGHT INTO CONNOR STREET, LEFT INTO REYNOLD STREET, LEFT INTO NELSON MANDELA AVENUE, RIGHT INTO PORT SHEPSTONE TAXI RANK.

OR ALONG MAIN ROAD, RIGHT INTO ANGLICAN CHURCH ROAD, LEFT INTO NELSON MANDELA AVENUE, RIGHT INTO PORT SHEPSTONE TAXI RANK.

ON ALONG MARBURGH ROAD INTO INDUSTRIAL AREA, DROP AND PICK AND RETURN INTO PORT SHEPSTONE TAXI RANK ALONG THE SAME ROUTE.

ALONG NELSON MANDELA AVENUE RIGHT INTO REYNOLD STREET, LEFT INTO ACKEN STREET LEFT INTO DURBAN OLD MAIN ROAD TO HIBBERDENE AND INTO ISIPOFU OLD MAIN ROAD TO UMZUMBE MAGESTERIAL DÍSTRICT COURT AT TURTON INTO MTWALUME TAXI RANK.

LEFT INTO ISIPOFU ROAD TO MABHELENI SHAYA MOYA TAXI RANK, DROP AND PICK UP, AND RETURN TO MTWALUME TAXI RANK.

FROM MTWALUME TAXI RANK ALONG KWAHLONGWA TRIBAL AUTHORITY ROAD, RIGHT INTO PORT SHEPSTONE OLD MAIN ROAD, RIGHT INTO BAISLY STREET, LEFT INTO CONNOR STREET ALONG RIGHT INTO REYNOLD STREET INTO PORT SHEPSTONE TAXI RANK AND RETURN ALONG SAME ROUTE INTO REVERSE.

12.3 22064C22063U00047688 - 1.7 FROM MTWALUME TAXI RANK TO UMZUMBE

ALONG ISIPOFU ROAD P73 ALONG LEFT TURN INTO PEAKSTONE D895, ALONG LEFT TURN MSWILILI D946, ALONG RETURN FROM KWAHLONGWA STORE PICK AND DROP BACK TO MORRISONS CLINIC TAXI RANK D949 LEFT TURN INTO ETSHENI D950 PICK AND DROP ALONG KWAHLONGWA TRIBAL AUTHORITY TO HIBBERDENE.

-OR-ALONG KWAHLONGWA TRIBAL AUTHORITY ROAD RIGHT TURN INTO PORT SHEPSTONE OLD MAIN ROAD RIGHT TURN INTO BAISLY STREET ALONG LEFT TURN INTO CONNOR STREET ALONG RIGHT TURN TO REYNOLD STREET ALONG LEFT TURN TO PORT SHEPSTONE TAXI RANK

RETURN JOURNEY
USE THE SAME ROUTES AS ABOVE. ALL LOCAL ROUTES DROP AND PICK UPS.

12.4 22064C22063V00047687 - MTWALUME TO HIBBERDENE

> ALONG MTWALUME TAXI RANK TO HIBBERDENE LEFT TURN INTO UMZINTO OLD MAIN ROAD. RIGHT TURN INTO MTWALUME STATION 79 RIGHT TURN INTO N2 FREEWAY ALONG LEFT TURN INTO HIBBERDENE SPAR TAXI RANK.

12.5 22064C22066V10049101 - MTWALUME TO UMZINTO

> FROM MTWALUME TAXI RANK ALONG ISIPOFU OLD MAIN ROAD TO UMZINTO. RIGHT INTO MTWALUME STATION. NO 79. LEFT INTO N2 FREEWAY, LEFT INTO IFAFA BEACH, NO R84 (DROP AND PICK UP) AND RETURN TO N2 FREEWAY, ALONG N2, LEFT INTO PARK RYNIE AND PROCEED TO UMZINTO ALONG R104 WEST, RIGHT INTO UMZINTO AND PROCEED TO UMZINTO TAXI RANK.

FROM MTWALUME TAXI RANK LEFT INTO AND ALONG UMZINTO OLD MAIN ROAD. LEFT INTO ESPERANZA MAIN ROAD TO UMZINTO. RIGHT INTO UMZINTO MAIN ROAD AND PROCEED RIGHT INTO UMZINTO TAXI RANK.

RIGHT INTO PARK RYNIE OLD MAIN ROAD AND PROCEED TO SCOTTBURGH HOSPITAL, RIGHT TURN INTO SCOTTBURGH TAXI RANK, DROP OFF, AND PROCEED ALONG THE SAME ROUTE TO UMZINTO.

RETURN JOURNEY:

ALONG MAIN ROAD, R104 FROM UMZINTO, LEFT INTO PARK RYNIE ROAD RIGHT INTO N2 FREEWAY, LEFT INTO IFAFA BEACH, R84 DROP AND RETURN INTO N2 FREEWAY, LEFT INTO UMZUMBE RIGHT TURN ALONG MTWALUME WEST SIDE OF MTWALUME R79 LEFT INTO PORT SHESPTONE OLD MAIN ROAD ALONG ISIPOFU ROAD, RIGHT INTO MTWALUME TAXI RANK.

S. FROM UMZINTO TAXI RANK ALONG MAIN ROAD RIGHT TURN INTO HIBBERDENE OLD MAIN RIGHT INTO MTWALUME TAXI RANK



GAZETTE LGKZNG34-2019-NOV

REGION: ALL

12.6 2206LS22066V10047685 - MTWALUME TO UMZINTO

FROM MTWALUME ALONG OLD MAIN ROAD UMZINTO RIGHT TURN INTO MTWALUME STATION NO.79,LEFT TURN INTO N2 FREEWAY LEFT TURN INTO IFAFA BEACH NO.84 DROP AND PICK UP BACK TO N2 FREEWAY ALONG LEFT TURN INTO PARK RYNIE UMZINTO 104 ALONG WEST OF PARK RYNIE TO UMZINTO, RIGHT TURN INTO UMZINTO ALONG LEFT TURN INTO UMZINTO ALONG LEFT TURN INTO UMZINTO TAXI RANK.

-OR-

FROM MTWALUME TAXI RANK LEFT TURN INTO UMZINTO OLD MAIN ROAD ALONG LEFT TURN INTO ESPERANZA MAIN ROAD TO UMZINTO ALONG RIGHT INTO UMZINTO MAIN ROAD ALONG RIGHT TURN INTO UMZINTO TAXI RANK OR RIGHT TURN INTO PARK RYNIE OLD MAIN ROAD ALONG SCOTTBURGH HOSPITAL RIGHT TURN INTO SCOTTBURGH HOSPITAL RIGHT TURN INTO SCOTTBURGH TAXI RANK DROP OFF OR ALONG PENNINGTON DROP OFF RENISHAW STATION BACK TO UMZINTO TAXI RANK.

RETURN JOURNEY

ALONG MAIN ROAD UMZINTO LEFT TURN INTO PARK RYNIE ROAD RIGHT TURN INTO N2 FREEWAY ALONG LEFT TURN INTO IFAFA BEACH 84 DROP BACK INTO N2 FREEWAY LEFT TURN INTO UMZUMBE RIGHT TURN ALONG MTWALUME 79 LEFT TURN INTO PORT SHEPSTONE OLD MAIN ROAD ALONG RIGHT TURN INTO MTWALUME TAXI RANK.

OR.

RETURN FROM UMZINTO TAXI RANK ALONG MAIN ROAD RIGHT TURN INTO HIBBERDENE OLD MAIN ROAD ALONG RIGHT TURNS MTWALUME TAXI RANK.

12.7 2206LS22067A10047684 - MTWALUME TO PORT SHEPSTONE

1.2 FROM MTWALUME TAXI RANK, ALONG OLD MAIN ROAD PORT SHEPSTONE AND HIBBERDENE TURN LEFT INTO HIBBERDENE SPAR TAXI RANK DROP AND PICK UP THEN TURN LEFT INTO PORT SHEPSTONE OLD MAIN ROAD ALONG RIGHT TURN INTO BAISLY STREET RIGHT TURN INTO CONNOR STREET ALONG LEFT TURN INTO REYNOLD STREET ALONG LEFT TURN INTO NELSON MANDELA AVENUE ALONG RIGHT TURN INTO PORT SHEPSTONE TAXI RANK.

-OR

ALONG OLD MAIN ROAD, RIGHT TURN INTO ANGLICAN CHURCH ROAD ALONG LEFT TURN INTO NELSON MANDELA AVENUE ALONG RIGHT TURN INTO PORT SHEPSTONE TAXI RANK OR ALONG MARBURGH ROAD INTO FACTORIES DROP AND PICK BACK INTO PORT SHEPSTONETAXI RANK.

12.8 2206P32206P300049198 - CHARTER SERVICE FROM MTWALUME TAXI ASSOSIATION TO POINT WITHIN THE THE PROVINCE OF KZN ONLY,NO PICKING UP OR SETTING DOWN OF PASSENGERS AT EN ROUTE.



LGKZNG34-2019-NOV

REGION: ALL

Operating Licence Number: LGKZN1403001410

Gazette Number: LGKZNG34-2019-NOV

Existing Licence Holder Address:

1 X 15 (SEATED) + 0 (STANDING)

Applicant Address:

4037

4037

113 BARACUDA ROAD NEWLANDS EAST

74 F HANGBURGER

NEWLANDS EAST

1) Application Number: APP0118953

Applicant: SB GUMEDE 3) ID NO. 5908030781081

Association: KWA-MASHU TAXI OWNERS ASSOCIATION

Existing Licence Holder: PP GUMEDE 5)

ID NO. 5312065645081

7)

Vehicle Type: MINIBUS 9)

Region: GREATER NORTH 11)

Type of application: DECEASED TRANSFER

12.1 2206UW2206RK00048170 - KWA-MASHU TO PINETOWN

MALANDELA ROAD, INANDA ROAD, INANDA HIGHWAY, RIGHT INTO THE M19, ALONG M19,LEFT INTO SHEPSTONE ROAD, INTO BEVISS ROAD, RIGHT INTO OLD MAIN ROAD (M31),LEFT INTO CROMPTON STREET, RIGHT INTO HILL STREET AND PROCEED TO THE TAXI RANK IN HILL STREET.

2)

4)

6)

8)

10)

12.2 2206UB21004R00048164 - FROM KWAMASHU SECTIONS C,D,& B,K & J AND L & M TO DURBAN

21C D&B

UBUBANE ROAD, RIGHT INTO ISIGWEGWE ROAD, INTO ISIPINGO ROAD, LEFT INTO AMANZIMTOTI ROAD, LEFT INTO MALANDELA ROAD, INTO INANDA ROAD, INTO INANDA HIGHWAY, RIGHT INTO N2, INTO WESTERN FREEWAY (N3) ALONG WESTERN FREEWAY (N3), LEFT TO BEREA ROAD NORTH, OLD DUTCH ROAD, ALICE STREET, RIGHT INTO GREY STREET, LEFT INTO COMMERCIAL, LEFT INTO FIELD TO SOLDIER'S WAY TAXI RANK.

FROM COMMERCIAL ROAD, RIGHT GARDNER STREET, RIGHT INTO PINE STREET INTO WESTERN FREEWAY.

ALTERNATIVELY.

MALANDELA ROAD, M25, N2, INTO WESTERN FREEWAY (N3).

2.2 K & J

NKONJANE ROAD, LEFT INTO SIGWACA ROAD, RIGHT INTO PHOTHWE ROAD, RIGHT INTO MPANGELE ROAD, LEFT INTO MCAKA ROAD, LEFT INTO MKHIWANE ROAD, RIGHT INTO NYALA ROAD, INTO INDANDA HIGHWAY, RIGHT INTO MINTO WESTERN FREEWAY (NB) EAST BOUND, ALONG TO WESTERN FREEWAY (NB) LEFT TO BEREA ROAD NORTH,INTO OLD DUTCH ROAD, ALICE STREET, RIGHT INTO GREY STREET, LEFT INTO COMMERCIAL, LEFT INTO FIELD, TO SOLDIER'S WAY TAXI RANK.

FROM COMMERCIAL ROAD, RIGHT INTO GARDNER STREET, RIGHT INTO PINE STREET TO WESTERN FREEWAY.

MALANDELA ROAD, M25, N2, INTO WESTERN FREEWAY (N3).

2.3. L & M:

BHEJANE ROAD, RIGHT INTO HLOBANE ROAD, LEFT INTO LUTHULI ROAD, RIGHT INTO ZULU ROAD, LEFT INTO NTOMBELA ROAD, RIGHT INTO MALANDELA ROAD, INTO INANDA ROAD, INTO INANDA HIGHWAY, RIGHT INTO N2 WESTERN FREEWAY (N3) EAST BOUND, ALONG TO WESTERN FREEWAY (N3), LEFT TO BEREA ROAD, INTO OLD DUTCH ROAD, ALICE STREET, RIGHT INTO GREY STREET, LEFT INTO COMMERCIAL, LEFT INTO FIELD STREET, TO SOLDIER'S WAY TAXI RANK.

ALTERNATIVELY.

FROM COMMERCIAL BOAD RIGHT INTO GARDNER STREET, RIGHT INTO PINE STREET TO WESTERN FREEWAY

MALANDELA ROAD, M25, N2, INTO WESTERN FREEWAY (N3).

ALTERNATIVELY.

NYALA ROAD, LEFT INTO PHITHI, INTO MDONI ROAD, NYALA, INTO MBONDWE ROAD, RIGHT INTO SIBISI ROAD, INTO MKHWANAZI ROAD, LEFT INTO MAKHATHINI ROAD, LEFT INTO MLANGENI ROAD, LEFT INTO NTOMBELA ROAD INTO INANDA ROAD, INTOINANDA HIGHWAY, RIGHT INTO N2 INTO WESTERN FREEWAY (N3), LEFT TO BEREA ROAD NORTH, INTO OLD DUTCH ROAD, ALICE STREET, RIGHT INTO GREY STREET, LEFT INTO COMMERCIAL, LEFT INTO FIELD STREET, TO SOLDIER'S WAY TAXI RANK.

ALTERNATIVELY.

FROM COMMERCIAL ROAD, RIGHT INTO GARDNER STREET, RIGHT INTO PINE STREET TO WESTERN FREEWAY.

ALTERNATIVELY.

MALANDELA ROAD, M25, N2 INTO WESTERN FREEWAY (N3).



GAZETTE LGKZNG34-2019-NOV

REGION: ALL

| 12.3 | 2206UW21004R00048158 - KWA-MASHU TOWNSHIP TO DURBAN

FROM KWA-MASHU TAXI RANK, INTO MALANDELA ROAD, INTO INANDA ROAD, INTO INANDA HIGHWAY, RIGHT INTO 🗷 INTO WESTERN FREEWAY (N3) ALONG THE WESTERN FREEWAY (N3), LEFT INTO BEREA ROAD NORTH, INTO OLD DUTCH ROAD, ALICE STREET, RIGHT INTO GREY STREET, LEFT INTO COMMERCIAL, LEFT INTO FIELD STREET TO SOLDIER'S WAY TAXI RANK.

FROM COMMERCIAL ROAD, TURN RIGHT INTO GARDNER STREET, RIGHT INTO PINE STREET TO WESTERN FREEWAY.

FROM SOLDIER'S WAY TAXI RANK, TO FIELD STREET, LEFT INTO LEOPOLD STREET, TO CANNONGATE ROAD, INTO WESTERN FREEWAY (N3), INTO N2, INANDA ROAD OFF-RAMP, INANDA HIGHWAY, MALANDELA ROAD.

12.4 2206UW2206UW00048169 - KWA-MASHU TO STANGER

FROM APPROVED TAXI RANK IN KWA-MASHU TO APPROVED TAXI RANK IN STANGER TO VERULAM
ALONG MALANDELA ROAD, RIGHT INTO M25, LEFT INTO THE N2, ALONG THE N2 LEFT INTO M41, ALONG THE M41 RIGHT INTO WICK STREET, LEFT
INTO IRELAND STREET, RIGHT INTO WICK STREET, RIGHT INTO R102, PROCEED ALONG R102, PROCEED ALONG R102 TO STANGER DIRECT AND
RETURN

12.5 2206UW2206M100048173 - KWA-MASHU TO POINT

INWARDS: FROM KWA-MASHU TAXI RANK INTO MALANDELA ROAD, INTO M25 INTO NORTH COAST ROAD, INTO UMGENI ROAD, LEFT INTO ARGYLE ROAD, RIGHT INTO BRICKHILL ROAD, INTO POINT ROAD, DIRECT AND RETURN.

OUTWARDS: FROM POINT ROAD, RIGHT INTO BAY TERRACE ROAD, RIGHT INTO STANGER STREET, INTO ARGYLE ROAD, INTO UMGENI ROAD, INTO M25, LEFT INTO MALANDELA ROAD, INTO KWA-MASHU TAXI RANK.

12.6 2206UW2206UD00048176 - KWA-MASHU TOWNSHIP TO KWA-MASHU L & M

FROM KWA-MASHU TO CROSSROADS.

KWA-MASHU TAXI RANK TO CROSSROAD VIA MALANDELA ROAD, LEFT INTO BHEJANE ROAD, RIGHT INTO HLOBANE ROAD, LEFT INTO NDLONDLO ROAD, LEFT INTO LUTHULI ROAD, RIGHT INTO ZULU ROAD, LEFT INTO NTOMBELA ROAD INTO MALANDELA ROAD (CROSSROAD TAXI RANK).

10.2 FROM KWA-MASHU TO M SECTION (NHLUNGWANE).

FROM KWA-MASHU TAXI RANK VIA MALANDELA ROAD LEFT INTO BHEJANE ROAD, LEFT INTO NYALA ROAD LEFT INTO MPUKANE ROAD, RIGHT INTO NYALA ROAD, LEFT INTO BUNGEZI ROAD, RIGHT INTO NTUZUMA ACCESS ROAD, RIGHT INTO M25, INTO BESTER TAXI RANK AND RETURN ALONG THE SAME ROUTE.

10.3 FROM KWA-MASHU TO BESTER

FROM KWA-MASHU TAXI RANK TO BESTER VIA MALANDELA ROAD, INTO BHEJANE ROAD, LEFT INTO SIBISI ROAD, RIGHT INTO NYALA ROAD, RIGHT INTO BUNGEZI ROAD, RIGHT INTO NTUZUMA ACESS ROAD, TO BESTER RANK AND RETURN ALONG THE SAME ROUTE.

10.4 FROM KWA-MASHU TO L SECTION

KWA-MASHU TAXI RANK INTO MALANDELA ROAD, INTO BHEJANE ROAD, LEFT INTO NYALA ROAD, INTO MBONDWE ROAD,RIGHT INTO INGCEBO DRIVE, LEFT INTO IMBONDWE ROAD, LEFT INTO PHITHI ROAD,DIRECT AND RETURN.

10.5 FROM KWA-MASHU TAXI RANK TO N SECTION.

FROM KWA-MASHU TAXI RANK INTO MALANDELA ROAD, INTO BHEJANE ROAD, LEFT INTO NYALA ROAD, INTO UNDIYAZANA DRIVE, LEFT INTO MBONDWE ROAD, LEFT INTO EGUGWINI STREET, LEFT INTO UMATHINTA DRIVE, LEFT INTO IBOHLOLOLO DRIVE, AND RETURN ALONG THE SAME ROUTE.

10.6 KWA-MASHU TAXI RANK TO K & J.

FROM KWA-MASHU TAXI RANK INTO MALANDELA ROAD, RIGHT INTO MKHIWANE ROAD, LEFT INTO MCAKA ROAD, RIGHT INTO MPANGELE ROAD, LEFT INTO PHOTHWE ROAD, LEFT INTO QOPHAMUTHI ROAD, LEFT INTO SAGWACA ROAD, RIGHT INTO NKONJANE ROAD LEFT INTO MALANDELA ROAD, AND RETURN TO THE RANK.

12.7 2206UW2206RK00048168 - KWA-MASHU TO PINETOWN

3 A. FROM APPROVED TAXI RANK IN KWA-MASHU TO APPROVED TAXI RANK IN PINETOWN VIA BESTER, CROSSROADS DIRECT AND RETURN.ALONG MALANDELA ROAD, LEFT INTO BHEJANE ROAD, ALONG BHEJANE ROAD, LEFT INTO SIBISI ROAD, RIGHT INTO NYALA ROAD, RIGHT INTO BHUNGEZI ROAD, RIGHT INTO NTUZUMA ACCESS, RIGHT INTO M25 ON-RAMP AND PROCEED TO BESTER'S TAXI RANK.

ALONG MALANDELA ROAD, LEFT INTO BHEJANE ROAD, RIGHT INTO ZULU ROAD, LEFT INTO NTOMBELA ROAD, LEFT INTO MALANDELA ROAD AND PROCEED TO CROSSROADS TAXI RANK.

FROM THE RANK AT KWA-MASHU STATION ALONG ANY OF THE ROUTES ABOVE INTO AND ALONG MALANDELA ROAD, INTO INANDA ROAD, RIGHT INTO THE N2, RIGHT INTO M19, ALONG THE M19, INTO ST.JOHN AVENUE, RIGHT INTO OLD MAIN ROAD (M31), LEFT INTO CROMPTON ROAD, RIGHT INTO HILL STREET AND PROCEED TO THE TAXI RANK.

12.8 2206UW2206U200048172 - KWA-MASHU TO VERULAM

KWA-MASHU STATION, INTO MALANDELA ROAD, INTO HUNSLET ROAD, RIGHT INTO ABERDARE DRIVE, LEFT INTO PHOENIX HIGHWAY, LEFT INTO R102, ALONG R102, RIGHT INTO WICKS STREET, LEFT INTO IRELAND STREET, RIGHT INTO MOSS STREET RIGHT INTO WICKS STREET, LEFT INTO R102, ALONG R102, RIGHT INTO NORTHERN DRIVE, RIGHT INTO PHOENIX HIGHWAY, RIGHT INTO INDUSTRIAL PARK ROAD, INTO NTUZUMA ACCESS ROAD, LEFT INTO BHUNGEZI ROAD, LEFT INTO NYALA, RIGHT INTO BHEJANE ROAD AND PROCEED TO THE RANK ON MALANDELA ROAD AT KWAMASHU STATION.

12.9 2206UW2206UJ00048174 - KWA-MASHU TO KWA-MASHU B D

FROM KWA-MASHU B RANK TO KWA-MASHU TAXI RANK (UMSUNDUZI ROAD) INTO AMANZIMTOTI ROAD, UBUBANE ROAD, LEFT INTO ISIHLABELELO ROAD, LEFT INTO SIKHINDI ROAD, LEFT INTO GIYA ROAD, RIGHT INTO PHEPHELO ROAD, RIGHT INTO MOHINO ROAD, RIGHT INTO THABATHA ROAD, RIGHT INTO SIKHINDI ROAD AND BACK TO ISIHLABELELO ROAD, VIA LUMBANDO ROAD, INTO SIGWEGWE ROAD, INTO UMSUNDUZI ROAD TO KWA-MASHU TAXI RANK (UMSUNDUZI RANK) AND BACK WITH THE SAME



GAZETTE LGKZNG34-2019-NOV

REGION: ALL

12.10 2206UW2206UW00048175 - CROSSROADS TO KWA-MASHU

FROM CROSSROADS TAXI RANK TO C & D VIA MALANDELA ROAD, INTO UBUBANE ROAD, RIGHT INTO SIGWEGWE ROAD, LEFT INTO INGOME ROAD, RIGHT INTO AMANZIMTOTI ROAD, RIGHT INTO ISIPINGO ROAD AND RETURN BACK ALONG THE SAME ROUTE.

FROM CROSSROADS TAXI RANK TO KWA-MASHU STATION VIA MALANDELA ROAD, RIGHT INTO NTOMBELA ROAD, RIGHT INTO ZULU ROAD, LEFT INTO LUTHULI ROAD, RIGHT INTO NDLONDLO ROAD, RIGHT INTO HLOBANI ROAD, LEFT INTO BHEJANE ROAD INTO KWA-MASHU TAXI RANK (MALANDELA ROAD) AND RETURN ALONG THE SAME ROUTE.

12.11

2206UW2206UW00049427 - CONDITIONS:
1. PASSENGERS MAY BE PICKED UP AND /OR SET DOWN ONLY AT DESIGNATED TAXI RANKS OR TAXI STOPS. WHICH SHALL EXCLUDE BUS STOPS 2. ENTRY OR RANKING ON PRIVATE PROPERTY IS NOT PERMITED WITHOUT THE WRITTEN PERMISSION OF THE LANDLORD, A COPY OF WHICH MUST BE SUPPLIED TO THE BOARD.

BE SUPPLIED TO THE BOARD.

3. WITHOUT HAVING ENTERED INTO AN AGREEMENT WITH OTHER OPERATORS ON A COMMON ROUTE AS CONTEMPLATED BY SECTION 88(2)(B)OF ACT 22 OF 2000, THE PICKING UP OR SETTING DOWN OF PASSENGERS ON SUCH ROUTE IS NOT PERMITTED. A COPY OF SUCH AGREEMENT MUST BE SUPPLIED TO THE BOARD.

4. A RANKS, WHETHER ON-STREET OR OFF-STREET, ONLY THE TAXIS THAT CAN BE ACCOMODATED IN THE DEMARCATED AREA MAY OCCUPY THE RANK. EXCESS VEHICLES MUST HOLD ELSEWHERE.

5. RANK PERMITS OR LETTERS OF AUTHORITY MUST BE PRODUCED IN RESPECT OF ALL RANKS IN MUNICIPAL AREA, IN PARTICULAR MAJOR TOWNS AND CITIES AND IN PARTICULAR INTER-PROVINCIAL DESTINATIONS.

6. THE ALLOCATION OF ANY ROUTE OR PORTION OF A ROUTE IS SUBJECT TO THE CONDITION THAT IT HAS BEEN APPROVED AND ALLOCATED IN GOOD FAITH AND THAT SUCH ROUTE WILL BE INVALID SHOULD IT TRANSPIRE THAT THE ROUTE OR PORTION THEREOF WILL, OR HAS CAUSED CONFLICT DUE TO IT HAVING BEEN APPROVED BASED ON INCORRECT OR FALSE INFORMATION SUPPLIED TO THE BOARD OR AS A RESULT OF AN ERRORS. IN SUCH INSTANCE THE OPERATING LICENCE MUST BE RETURNED TO THE BOARD FOR CORRECTION.

7. THE VEHICLE MUST BE COVERED BY MOTOR VEHICLE INSURANCE AS WELL AS PERSONAL LIABILITY INSURANCE.



LGKZNG34-2019-NOV

REGION: ALL

1) Application Number: APP0118954

3) Applicant: DS HLELA ID NO. 7501205645088

Association: NTUZUMA TAXI ASSOCIATION

5) Existing Licence Holder: NOT APPLICABLE ID NO. NOT APPLICABLE

7) Type of application: NEW OPERATING LICENCE

7) Type of application: NEW OPERATING LICENCE
9) Vehicle Type: MINIBUS

11) Region: GREATER NORTH

2) Gazette Number: LGKZNG34-2019-NOV

4) Applicant Address:
G 3015 MFUNDISI ROAD
NTUZUMA T/SHIP
DURBAN
KWA-ZULU NATAL
4360

6) Existing Licence Holder Address: NOT APPLICABLE

8) Operating Licence Number: NOTAVAILABLE

10) 1 X 15 (SEATED) + 0 (STANDING)

12.1 21004R2206MY00049299 - DURBAN TO NTUZUMA

FROM SOLDIER'S WAY TAXI RANK RIGHT INTO FIELD STREET INTO ALBERT STREET INTO UMGENI ROAD INTO NORTH COAST ROAD INTO KWAMASHU HIGHWAY (M29) LEFT INTO NTUZUMA ACCESS ROAD ALONG NTUZUMA ACCESS ROAD RIGHT INTO ITHENDELE DRIVE AND PROCEED TO NTUZUMA ALONG ANY OF THE INNER CIRLE ROUTES WITHIN NTUZUMA.

FROM CENTENARY ROAD TAXI RANK RIGHT INTO MARKET ROAD LEFT INTO ALICE STREET LEFT INTO ALBERT STREET INTO UMGENI ROAD INTO NORTH COAST ROAD INTO KWAMASHU HIGHWAY (M25) AND PROCEED TO THE END POINT ALONG ROUTES IN 5.1 ABOVE.

FROM SOLDIER'S WAY TAXI RANK RIGHT INTO FIELD STREET LEFT INTO LEOPOLD STREET INTO CANONGATE ROAD OR FROM CENTENARY ROAD TAXI RANK RIGHT INTO MARKET ROAD RIGHT INTO LEOPOLD STREET INTO CANONGATE ROAD INTO THE WESTERN FREEWAY (N3) INTO THE N2 LEFT INTO KWAMASHU HIGHWAY (M25) AND PROCEED TO THE END POINT ALONG ROUTES IN 5.1 ABOVE.

12.2 KZN601NS118104 - NTUZUMA TO CROSSROAD

FROM NTUZUMA TAXI RANK TO LHOBHE ROAD LEFT TO MBALANE ROAD (PICK UP PASSENGERS), LEFT TO IBHUCE DRIVE PICK AND DROP, RIGHT TO INGCEBO DRIVE PICK AND DROP, RIGHT TO MTHELEKISI (PICK AND DROP), RIGHT TO MADAMFANA (PICK AND DROP), RIGHT TO IBHUCE DRIVE (PICK AND DROP), LEFT TO INGCEBO DRIVE (PICK UP PASSENGERS), RIGHT TO INTSISHO PASS NTUZUMA POLICE STATION LEFT TO UNNAMED ROAD RIGHT TO IBHUCE (PICK UP PASSENGERS) RIGHT TO XAMU (PICK UP PASSENGERS), LEFT TO THENDELLE DRIVE (PICK AND DROP) AND TURN BACK TO ENGEN GARAGE WITH ITHENDELE DRIVE (PICK AND DROP) AND TURN BACK TO ENGEN GARAGE WITH ITHENDELE DRIVE (PICK AND DROP) AND TURN BACK TO ENGEN GARAGE WITH ITHENDELE DRIVE (PICK AND DROP) AND TURN BACK TO ENGEN GARAGE WITH ITHENDELE DRIVE (PICK AND DROP) LEFT TO INFORMED TO STATE OF THE STATE

12.3 KZN601NS118153 - NTUZUMA TO INDUSTRIAL PARK

FROM NTUZUMA TAXI RANK TO IHOBHE ROAD LEFT TO MBALANE ROAD (PICK UP PASSENGERS), LEFT TO IBHUCE DRIVE PICK AND DROP, RIGHT TO INGCEBO DRIVE PICK AND DROP, RIGHT TO MTHELEKISI (PICK AND DROP), RIGHT TO MADAMFANA (PICK AND DROP), RIGHT TO IBHUCE DRIVE (PICK AND DROP), LEFT TO INGCEBO DRIVE (PICK UP PASSENGERS), RIGHT TO INTSISHO PASS NTUZUMA POLICE STATION LEFT TO UNNAMED ROAD RIGHT TO IBHUCE (PICK UP PASSENGERS) RIGHT TO XAMU (PICK UP), LEFT TO IHOBHE PICK AND DROP) AND TURN BACK TO ENGER GARAGE WITH ITHENDELE DRIVE (PICK AND DROP) AND TURN BACK TO ENGER GARAGE WITH ITHENDELE DRIVE (PICK AND DROP) AND TURN BACK TO ENGER MITH ITHENDELE DRIVE (PICK AND DROP) AND TURN BACK TO ENGER MITH ITHENDELE DRIVE (PICK AND DROP) AND TURN BACK AND DROP), RETURN WITH BUHLE BODWA WALK (PICK AND DROP) LEFT TO IVONDWE (PICK AND DROP), RIGHT TO BHEKUZULU DRIVE (PICK AND DROP), RETURN AND WHEN REACHING SANDLWANA DRIVE, LEFT TO ITHENDELE DRIVE (PICK AND DROP) LEFT TO BHEKUZULU DRIVE (PICK AND DROP), RETURN AND WHEN REACHING SANDLWANA DRIVE, LEFT TO ITHENDELE DRIVE (PICK AND DROP) ASS NTUZUMA TAXI RANK, LEFT TO KING DINUZULU DRIVE (PICK AND DROP), AND TURN TO SINAMUVA DRIVE (PICK AND DROP), RETURN TO KING DINUZULU DRIVE (PICK AND DROP), RETURN TO KING DINUZULU DRIVE (PICK AND DROP), RETURN TO KING DINUZULU DRIVE (PICK AND DROP), RIGHT TO SINAMUVA DRIVE (PICK AND DROP), RIGHT TO UNNAMED ROAD (PICK AND DROP), RIGHT TO NKATHAZO ROAD (NEW ROAD- PICK AND DROP), RIGHT TO NEDROP), RIGHT TO NTUZUMA ACCESS (NHLUNGWANE) PICK AND DROP, RIGHT TO M25 ,TO HUNSLET ROAD AND RIGHT TO ABERDINE ROAD , PICK AND DROP AND RETURN TO NTUZUMA ON THE SAME ROUTE.

12.4 KZN601NS118202 - NTUZUMA TO KWAMASHU

FROM NTUZUMA TAXI RANK TO IHOBHE ROAD LEFT TO MBALANE ROAD (PICK UP PASSENGERS), LEFT TO IBHUCE DRIVE PICK AND DROP, RIGHT TO INGCEBO DRIVE PICK AND DROP, RIGHT TO MADAMFANA (PICK AND DROP), RIGHT TO IBHUCE DRIVE (PICK AND DROP), LEFT TO INGCEBO DRIVE (PICK AND DROP), RIGHT TO NDIYAZANA (PICK AND DROP), LEFT TO INGCEBO DRIVE (PICK UP PASSENGERS), RIGHT TO INTOSISHO PASS NTUZUMA POLICE STATION LEFT TO UNNAMED ROAD RIGHT TO IBHUCE (PICK UP PASSENGERS) RIGHT TO XAMU (PICK UP), LEFT TO IHOBHE PICK AND DROP PASSENGERS, LEFT TO ITHENDELE DRIVE (PICK AND DROP) AND TURN BACK TO ENGER GARAGE WITH ITHENDELE DRIVE (PICK UP PASSENGERS), LEFT TO INTONDWE (PICK AND DROP), RIGHT TO BUHLE BODWA WALK (PICK AND DROP), RETURN WITH BUHLE BODWA WALK (PICK AND DROP) LEFT TO IVONDWE (PICK AND DROP), RIGHT TO BUFLE DRIVE (PICK AND DROP), RETURN AND WHEN REACHING SANDLWAND DRIVE, LEFT TO ITHENDELE DRIVE (PICK AND DROP) PASS NTUZUMA TAXI RANK, LEFT TO KING DINUZULU DRIVE (PICK AND DROP), AND TURN BACK TO SINAMUVA DRIVE (PICK AND DROP), RETURN TO KING DINUZULU DRIVE (PICK AND DROP), RETURN TO KING DINUZULU DRIVE (PICK AND DROP), RIGHT TO XOLANI NGCOBO WALK (PICK AND DROP) RIGHT TO SIQUBUQUBU ROAD (PICK AND DROP), RIGHT TO UNNAMED ROAD (PICK AND DROP), RIGHT TO NINAMED ROAD (NEW ROAD-PICK AND DROP), TIGHT TO NITURUMA ACCESS (NHLUNGWANE) PICK AND DROP, TURN RIGHT THEN IMMEDIATE LEFT TO ITHENDELE DRIVE (PICK UP AND DROP), THEN LEFT TO NTUZUMA ACCESS (NHLUNGWANE) PICK AND DROP, TURN RIGHT THEN IMMEDIATE LEFT TO ITHENDELE DRIVE (PICK UP AND DROP), THEN LEFT TO NTUZUMA ACCESS (NHLUNGWANE) PICK AND DROP, INTO ITHENDELE DRIVE , JOIN LINDA ROAD (NO PICKING UP AND DROP) ROSSENGERS), RIGHT TO BHEJANE ROAD (NO PICKING AND DROP) RIGHT TO LINDA ROAD (NO PICKING UP AND DROP) ROSSENGERS). RIGHT TO BHEJANE ROAD (NO PICKING AND DROP) RIGHT TO LINDA ROAD (NO PICKING AND DROP) RASSENGERS). RIGHT TO BHEJANE ROAD (NO PICKING AND DROP) RIGHT TO LINDA ROAD (NO PICKING AND DROP) RIGHT TO LINDA ROAD (NO PICKING AND DROP).



LGKZNG34-2019-NOV

REGION: ALL

12.5 KZN601NS118251 - NTUZUMA TO UMHLANGA ROCKS

FROM NTUZUMA TAXI RANK TO IHOBHE ROAD LEFT TO MBALANE ROAD (PICK UP PASSENGERS), LEFT TO IBHUCE DRIVE PICK AND DROP, RIGHT TO INGCEBO DRIVE PICK AND DROP, RIGHT TO MTHELEKISI (PICK AND DROP), RIGHT TO MADAMFANA (PICK AND DROP), RIGHT TO IBHUCE DRIVE (PICK AND DROP), LEFT TO INGCEBO DRIVE (PICK UP PASSENGERS), RIGHT TO DRIVE AND DROP) LEFT TO INGCEBO DRIVE (PICK UP PASSENGERS), RIGHT TO INTSISHO PASS NTUZUMA POLICE STATION LEFT TO UNNAMED ROAD RIGHT TO IBHUCE (PICK UP PASSENGERS) RIGHT TO XAMU (PICK UP), LEFT TO IHOBHE PICK AND DROP PASSENGERS), LEFT TO ITHENDELE DRIVE (PICK AND DROP) AND TURN TO ENGEN GARAGE WITH ITHENDELE DRIVE (PICK UP PASSENGERS) LEFT TO IVONDWE (PICK AND DROP), RIGHT TO BUHLE BODWA WALK (PICK AND DROP), RETURN WITH BUHLE BODWA WALK (PICK AND DROP) LEFT TO BY LEFT TO ITHENDELE DRIVE (PICK AND DROP) LEFT TO BY LEFT TO ITHENDELE DRIVE (PICK AND DROP) LEFT TO BY (PICK AND DROP), HE IORN AND WHEN HEACHING SANDLWAND DRIVE, LEFT TO THENDELE DRIVE (PICK AND DROP) PASS N 1020MA TAXT HANK, LEFT TO KING DINUZULU DRIVE (PICK AND DROP), ABTORN TO KING DINUZULU DRIVE (PICK AND DROP), RETURN TO KING DINUZULU DRIVE (PICK AND DROP), RETURN TO KING DINUZULU DRIVE (PICK AND DROP), LEFT TO XOLANI NGCOBO WALK (PICK AND DROP) RIGHT TO SIQUBUQUBU ROAD (PICK AND DROP), RIGHT TO UNNAMED ROAD (NEW ROAD-PICK AND DROP), TURN RIGHT THEN IMMEDIATE LEFT TO ITHENDELE DRIVE (PICK UP AND DROP), THEN LEFT TO NTUZUMA ACCESS (NHLUNGWANE) PICK AND DROP, RIGHT TO M2, LEFT TO M2, LEFT TO M41, RIGHT WITH M41 AND OFF RAMP TO M12, LEFT WITH M12, INTO TRAFFIC CIRCLE, RIGHT TO UMHLANGA ROCKS DRIVE LEFT TO TANAGER WAY INTO UMHLANGA TAXI RANK AND DETURN TO ANTIQUIMA ON THE SAME POULTE. AND RETURN TO NTUZUMA ON THE SAME ROUTE.

RETURN 2

FROM UMHLANGA TAXI RANK RIGHT TO CHATWEL, RIGHT TO UMHLANGA ROCKS DRIVE, BECOMES LIGHTHOUSE STREET, LEFT TO M12, RIGHT TO M41, INTO N2, OFF RAMP, RIGHT TO M25.

KZN601NS118447 - NTUZUMA TO VERULAM. 12.6

FROM NTUZUMA TAXI RANK TO IHOBHE ROAD LEFT TO MBALANE ROAD (PICK UP PASSENGERS), LEFT TO IBHUCE DRIVE PICK AND DROP, RIGHT TO INGCEBO DRIVE PICK AND DROP, RIGHT TO MTHELEKISI (PICK AND DROP), RIGHT TO MADAMFANA (PICK AND DROP), RIGHT TO IBHUCE DRIVE (PICK AND DROP), RIGHT TO INGCEBO DRIVE (PICK AND DROP), RIGHT TO INDIVAZANA (PICK AND DROP), LEFT TO INGCEBO DRIVE (PICK UP PASSENGERS), RIGHT TO INTSISHO PASS NTUZUMA POLICE STATION LEFT TO UNNAMED ROAD RIGHT TO IBHUCE (PICK UP PASSENGERS) RIGHT TO XAMU (PICK UP), LEFT TO IHOBHE PICK AND DROP) AND TURN BACK TO ENGEN GARAGE WITH ITHENDELE DRIVE (PICK AND DROP) AND TURN BACK TO ENGEN GARAGE WITH ITHENDELE DRIVE (PICK AND DROP) AND TURN BACK TO ENGEN GARAGE WITH ITHENDELE DRIVE (PICK AND DROP) AND TURN BACK TO ENGEN WITH ITHENDELE DRIVE (PICK AND DROP) AND TURN BACK TO ENGEN WITH ITHENDELE DRIVE (PICK AND DROP), RETURN WITH BUHLE BODWA WALK (PICK AND DROP), LEFT TO IVONDWE (PICK AND DROP), RIGHT TO ITHENDELE DRIVE (PICK AND DROP), LEFT TO BHEKUZULU DRIVE (PICK AND DROP), RETURN AND WHEN REACHING SANDLWAND ADRIVE, LEFT TO ITHENDELE DRIVE (PICK AND DROP) ASS NTUZURNATAXI RANK, LEFT TO KING DINUZULU DRIVE (PICK AND DROP) AND TURN TO SINAMUVA DRIVE (PICK AND DROP), RETURN TO KING DINUZULU DRIVE (PICK AND DROP), RETURN TO KING DINUZULU DRIVE (PICK AND DROP), RIGHT TO NONAMED ROAD (PICK AND DROP), RIGHT TO NKATHAZO ROAD (NEW ROAD-PICK ANDDROP), TURN RIGHT THEN IMMEDIATE LEFT TO ITHENDELE DRIVE (PICK UP AND DROP), RIGHT TO NKATHAZO ROAD (NEW ROAD-PICK ANDDROP), TURN RIGHT THEN IMMEDIATE LEFT TO ITHENDELE DRIVE (PICK UP AND DROP), THEN LEFT TO NTUZUMA ACCESS (NHLUNGWANE) PICK AND DROP, RIGHT TO M25 OFF RAMP AND TURN TO R102 (MT. EDGE COME) PASS OTTAMBORD TO RETURN ON THE SAME ROUTE.

12.7 KZN601NS118496 - NTUZUMA TO PINETOWN

FROM NTUZUMA TAXI RANK TO IHOBHE ROAD LEFT TO MBALANE ROAD (PICK UP PASSENGERS), LEFT TO IBHUCE DRIVE PICK AND DROP, RIGHT TO INGCEBO DRIVE PICK AND DROP, RIGHT TO MTHELEKISI (PICK AND DROP), RIGHT TO MADAMFANA (PICK AND DROP), RIGHT TO IBHUCE DRIVE (PICK AND DROP), RIGHT TO INGCEBO DRIVE (PICK AND DROP), RIGHT TO NDIYAZANA (PICK AND DROP), LEFT TO INGCEBO DRIVE (PICK UP PASSENGERS), RIGHT TO INTISISHO PASS NTUZUMA POLICE STATION LEFT TO UNNAMED ROAD RIGHT TO IBHUCE (PICK UP PASSENGERS) RIGHT TO XAMU (PICK UP), LEFT TO IHOBHE (PICK AND DROP) AND TURN TO ENGEN GARRAGE WITH ITHENDELE DRIVE (PICK AND DROP) AND TURN TO ENGEN GARRAGE WITH ITHENDELE DRIVE (PICK AND DROP) AND TURN TO ENGEN GARRAGE WITH ITHENDELE DRIVE (PICK UP PASSENGERS), LEFT TO IVONDWE (PICK AND DROP), RIGHT TO BUHLE BODWA WALK (PICK AND DROP), RETURN WITH BUHLE BODWA WALK (PICK AND DROP), LEFT TO IVONDWE (PICK AND DROP), LEFT TO ITHENDELE DRIVE (PICK AND DROP), LEFT TO BHEKUZULU DRIVE (PICK AND DROP), RETURN AND WHEN REACHING SANDLWANA DRIVE, LEFT TO ITHENDELE DRIVE (PICK AND DROP), PASS NTUZUMA TAXI RANK, LEFT TO KING DINUZULU DRIVE (PICK AND DROP), AND TURN TO SINAMUVA DRIVE (PICK AND DROP), RETURN TO KING DINUZULU DRIVE (PICK AND DROP), RETURN TO KING DINUZULU DRIVE (PICK AND DROP), LEFT TO XOLANI NGCOBO WALK (PICK AND DROP) RIGHT TO SIQUBUQUBU ROAD (PICK AND DROP), RIGHT TO UNNAMED ROAD (PICK AND DROP), TURN RIGHT THEN IMMEDIATE LEFT TO ITHENDELE DRIVE (PICK UP AND DROP), THEN LEFT TO NTUZUMA ACCESS (NHLUNGWANE) PICK AND DROP), RIGHT TO MIZO OFF RAMP TO M19, INTO ST. JOHNS AVENUE RIGHT TO JOSIAH GUMBED ROAD LEFT TO MOODIE STREET, RIGHT TO HILL STREET TAXI RANK AND RETURN ON THE SAME ROUTE.

FROM HILL STREET TAXI RANK, LEFT TO MOODIE STREET, RIGHT TO JOSIAH GUMEDE STREET, LEFT TO BERMS ROAD, RIGHT TO M19, OFF RAMP TO N2, OFF RAMP TO M25, LEFT TO NTUZUMA ACCESS, PICK AND DROP, RIGHT TO ITHENDELE DRIVE, PICK AND DROP PASS NKATHAZO ROAD, PICK AND DROP AROUND NTUZUMA UNITS UNTLL REACHING NTUZUMA TAXI RANK.



LGKZNG34-2019-NOV

REGION: ALL

1) Application Number: APP0118957

Applicant: SS XULU 3)

ID NO. 6602045912083
Association: SINATHING TAXI ASSOCIATION

Existing Licence Holder: NOT APPLICABLE 5)

ID NO. NOT APPLICABLE

Type of application: NEW OPERATING LICENCE 7)

Vehicle Type: MINIBUS 9)

Region: UMGUNGUNDLOVU 11)

12.1 22068T22068T00053673 - SINATHING TO RETIEF STREET TERMINAL

INBOUND FROM: SINATHING TERMINUS? MPUNGOSE (KPE0018) VIA MPUNGOSE, SINATHING, DAMBUZA, SITEBHSINI, MR7, EDENDALE, LONGMARKET TO RETIEF STREET TERMINAL (KPC0022)

OUTBOUND FROM: RETIEF STREET TERMINAL (KPC0022) VIA RETIEF, PIETERMARITZ, WEST STREET BUS/ TAXI STATION, WEST, LOOP, EDENDALE, MR7, SITEBHSINI, DAMBUZA, SINATHING, MPUNGOSE TO SINATHING TERMINUS- MPUNGOSE (KPE0018).

12.2 22068T22068T00053675 - SINATHING TO SLATTER STREET TAXI TERMINAL

INBOUND FROM: SINATHING TERMINUS- MPUNGOSE (KPE0018) VIA MPUNGOSE, SINATHING, DAMBUZA, SITEBHSINI, MR7, EDENDALE, LONGMARKET, RETIEF, PIETERMARITZ TO SLATTER STREET TAXI TERMINAL (KPC0023).

OUTBOUND FROM: SLATTER STREET TAXI TERMINAL (KPC0023) VIA PIETERMARITZ, WEST STREET BUS/ TAXI STATION, WEST LOOP, EDENDALE, MR7, SITEBHSINI, DAMBUZA, SINATHING, MPUNGOSE TO SINATHING TERMINUS (KPE0018).

Gazette Number: LGKZNG34-2019-NOV 2) **Applicant Address:** 4)

9 BOUGHTON PLACE PIETERMARITZBURG 3201

Existing Licence Holder Address: 6)

NOT APPLICABLE

Operating Licence Number: LGKZN0403000909 8)

1 X 15 (SEATED) + 0 (STANDING) 10)



LGKZNG34-2019-NOV

REGION: ALL

Gazette Number: LGKZNG34-2019-NOV

Existing Licence Holder Address:

1 X 15 (SEATED) + 0 (STANDING)

Operating Licence Number: NOTAVAILABLE

Applicant Address:

V445 UMLAZI T/SHIP UMLAZI, DURBAN

KWA ZULU NATAL

NOT APPLICABLE

4031

1) Application Number: APP0118960

Applicant: MP NKOMO 3) ID NO. 7002115337080

Association: KWAMNYANDU TAXI OWNERS ASSOCIATION

Existing Licence Holder: NOT APPLICABLE 5) **ID NO. NOT APPLICABLE**

Type of application: NEW OPERATING LICENCE 7)

Vehicle Type: MINIBUS 9)

PROCEED AS PER ROUTE 5.

Region: NINGIZMU 2 11)

2206QB21004R00049765 - UMLAZI SECTION Z TO DURBAN METRO 12.1 FROM Z RANK, JOIN SPINAL ROAD, TURN RIGHT INTO BOYI SIMELANE ROAD, TURN RIGHT INTO DINIZULU GROVE, TURN RIGHT INTO BHUBESI PLACE AA TURN RIGHT INTO NGWENYA GROVE, TURN RIGHT INTO BOYI SIMELANE AVENUE, LEFT INTO MUGABE ROAD, LEFT INTO SOUTH SPINAL ROAD AND

12.2 2206QB21004R00049766 - UMLAZI SECTION Z TO DURBAN METRO

> FROM Z RANK, JOIN SOUTH SPINAL ROAD, TURN RIGHT INTO CHICAGO CRESCENT AA AND RETURN RIGHT INTO SOUTH SPINAL ROAD TO CC SECTION, SOUTH SPINAL ROAD, TURN INTO BHAMBATHA STREET, TURN INTO SHAKA CIRCLE (BB). TURN RIGHT INTO BHAMBATHA STREET, TURN LEFT INTO JEQE LN, TURN RIGHT INTO MAFUKUZELA STREET, TURN LEFT INTO MSQHOBOZA CRESCENT, TURN LEFT INTO MYANDU ROAD, TURN RIGHT INTO NANDI ROAD, LEFT INTO MAFUKUZELA STREET, RIGHT INTO JEQE LN, LEFT INTO SOUTH SPINAL ROAD AND PROCEED AND PROCEED AS PER ROUTE 5.

2)

4)

6)

8)

10)

12.3 2206QB21004R00049767 - UMLAZI SECTION Z TO DURBAN METRO

FROM Z RANK JOIN ROAD 2403 TO PHASE 4.5.6.7.8, LEFT INTO ROAD 2456 INTO ROAD 2474 AND RETURN ALONG ROAD 2456, RIGHT INTO ROAD 2403, RIGHT INTO 107159, RIGHT INTO SOUTH SPINAL ROAD, TURN INTO (MR60), UMBUMBULU ROAD TO Y SECTION PHILANI AREA AND RETURN, TURN LEFT INTO MR60, RIGHT INTO ROAD 2103 U SECTION, TURN LEFT INTO ROAD 2108, RIGHT INTO MAYIBUYE DRIVE, TURN LEFT INTO GUM TREE CRESCENT, JOIN MAYIBUYE DRIVE AND PROCEED AS PER ROUTE 5.

2206QB21004R00049768 - UMLAZI SECTION Z TO DURBAN METRO 12.4

FROM Z RANK JOIN MKHIWANE STREET, LEFT INTO MAYIBUYE DRIVE, TURN RIGHT INTO ROAD 1603, TURN RIGHT INTO UMDLEBE ROAD, RIGHT INTO BANANA ROAD, LEFT JOIN UMDLEBE ROAD, RIGHT INTO ROAD 1603 INTO ROAD 1703, 1702, UNIT 17, TURN RIGHT, JOIN MANGOSUTHU HIGHWAY AND PROCEED AS PER ROUTE 5.

12.5 2206QB21004R00049769 - UMLAZI SECTION Z TO DURBAN METRO

5.1. FROM Z RANK, JOIN SOUTH SPINAL ROAD, LEFT INTO ROAD 2631 INTO KING SENZANGAKHONA CLOSE AND RETURN RIGHT INTO SOUTH SPINAL ROAD, TURN RIGHT INTO ROAD 2403, INTO MAYIBUYE STREET, TURN LEFT INTO PHAMBILI ROAD, P SECTION, TURN RIGHT INTO MAYIBUYE DRIVE, TURN LEFT INTO ROAD 421 AND JOIN MANGOSUTHU HIGHWAY, V ROBOT, PASS EZIMBUZINI, PASS MSHIYENI HOSPITAL, PASS REUNION, JOIN M30, JOIN M4 FREEWAY TO DURBAN INTO WEST STREET TO POINT ROAD, TURN LEFT INTO FIELD STREET, TURN LEFT INTO PINE STREET, ALONG KINGSGATE TO MARKET, TO RANK 101/50 AND RETURN ALONG THE SAME ROUTE IN REVERSE.

5.2. FROM Z RANK JOIN MKHIWANE STREET, LEFT INTOMAYIBUYE DRIVE, TURN RIGHT INTO ROAD 1603, INTOEPHRAIM MDALA INTO MAPHUMULO ROAD, RIGHT INTOMANGOSUTHU HIGHWAY TO SOUTH COAST ROAD PASS WEMA, MOBENI, CLAIRWOOD, LEFT INTO EDWIN SWALES VCDRIVE RIGHT INTO SARNIA ROAD, INTO UMBILO ROAD, RIGHTINTO BEREA ROAD, LEFT INTO WARWICK AVENUE, RIGHT INTO ALICE STREET, RIGHT INTO MARKET ROAD AND PROCEED TO MARKET RANK 101/50, AND RETURN.

5.3. FROM MANGOSUTHU HIGHWAY, RIGHT INTO ROAD NO.12 AND PROCEED TURNING LEFT INTO EZIMBUZINI TAXI RANK OR PROCEED JOINING OLD SOUTH COAST ROAD, RIGHT INTO SOUTH COAST ROAD, PROCEED TO JOIN M4 INKOSI ALBERTLUTHULI FREEWAY AND PROCEED TO RANK 101/50.

5.4. FROM MANGOSUTHU HIGHWAY TURN LEFT INTO OFF RAMP "TO MSHIYENI HOSPITAL AND TURNING LEFT INTO AN ONRAMP TO MANGOSUTHU HIGHWAY INTO SOUTH COAST ROAD AND PROCEED TO THE M4 (INKOSI ALBERT LUTHULI FREEWAY). LEFT INTO MOORE ROAD OFF RAMP INTO WARWICK AVENUE, RIGHT INTO ALICE STREET, RIGHT INTO MARKET ROAD AND PROCEED TO RANK 101/50 ON MARKET ROAD.

ALTERNATIVE

5.5. FROM M4 RIGHT INTO WEST STREET INTO POINT ROAD, RIGHT "INTO BAY TERRACE, RIGHT INTO STANGER STREET, LEFT INTO ORDNANCE ROAD, INTO LEOPARD STREET, INTO WARWICK AVENUE, RIGHT INTO ALICE STREET, RIGHT INTO MARKET ROAD AND PROCEED TO RANK 101/50 ON MARKET ROAD AND RETURN SUBSTANTIALLY ALONG THE SAME ROUTE IN REVERSE.

5.6. FROM M4 LEFT INTO MOORE ROAD OFF RAMP INTO WARWICK "AVENUE, RIGHT INTO ALICE STREET, RIGHT INTO GREYSTREET, RIGHT INTO QUEEN STREET AND PROCEED TO RANK ON QUEEN OUTSIDE THE CATHEDRAL, RANK 101 AND RETURN SUBSTANTIALLY ALONG THE SAME ROUTE IN REVERSE.



REGION: ALL

LGKZNG34-2019-NOV

1) Application Number: APP0118963

3) Applicant: MM MDLEKO ID NO. 6701105704081

ID NO. 6701105704081
Association: KWAMNYANDU TAXI OWNERS ASSOCIATION

5) Existing Licence Holder: NOT APPLICABLE

ID NO. NOT APPLICABLE

7) Type of application: NEW OPERATING LICENCE

9) Vehicle Type: MINIBUS

11) Region: NINGIZMU 2

2) Gazette Number: LGKZNG34-2019-NOV

4) Applicant Address:
P 356 UMLAZI T/SHIP
P O UMLAZI
DURBAN
KWA-ZULU NATAL
4066

6) Existing Licence Holder Address: NOT APPLICABLE

8) Operating Licence Number: NOTAVAILABLE

10) 1 X 15 (SEATED) + 0 (STANDING)

12.1 2206QB21004R00049765 - UMLAZI SECTION Z TO DURBAN METRO FROM Z RANK, JOIN SPINAL ROAD, TURN RIGHT INTO SIMELNANE ROAD, TURN RIGHT INTO DINIZULU GROVE, TURN RIGHT INTO BHUBESI PLACE AA, TURN RIGHT INTO NGWENYA GROVE, TURN RIGHT INTO BOYI SIMELANE AVENUE, LEFT INTO MUGABE ROAD, LEFT INTO SOUTH SPINAL ROAD AND PROCEED AS PER ROUTE 5.

12.2 2206QB21004R00049766 - UMLAZI SECTION Z TO DURBAN METRO

FROM Z RANK, JOIN SOUTH SPINAL ROAD, TURN RIGHT INTO CHICAGO CRESCENT AA AND RETURN RIGHT INTO SOUTH SPINAL ROAD TO CC SECTION, SOUTH SPINAL ROAD, TURN INTO BHAMBATHA STREET, TURN INTO SHAKA CIRCLE (BB). TURN RIGHT INTO BHAMBATHA STREET, TURN LEFT INTO JEOE LN, TURN RIGHT INTO MAFUKUZELA STREET, TURN LEFT INTO MSQHOBOZA CRESCENT, TURN LEFT INTO MNYANDU ROAD, TURN RIGHT INTO NAD, LEFT INTO MAFUKUZELA STREET, RIGHT INTO JEOE LN, LEFT INTO SOUTH SPINAL ROAD AND PROCEED AND PROCEED AS PER ROLITE 5.

12.3 2206QB21004R00049767 - UMLAZI SECTION Z TO DURBAN METRO

FROM Z RANK JOIN ROAD 2403 TO PHASE 4.5.6.7.8, LEFT INTO ROAD 2456 INTO ROAD 2474 AND RETURN ALONG ROAD 2456, RIGHT INTO ROAD 2403, RIGHT INTO 107159, RIGHT INTO SOUTH SPINAL ROAD, TURN INTO (MR60), UMBUMBULU ROAD TO Y SECTION PHILANI AREA AND RETURN, TURN LEFT INTO MR60, RIGHT INTO ROAD 2103 U SECTION, TURN LEFT INTO ROAD 2108, RIGHT INTO MAYIBUYE DRIVE, TURN LEFT INTO GUM TREE CRESCENT, JOIN MAYIBUYE DRIVE AND PROCEED AS PER ROUTE 5.

12.4 2206QB21004R00049768 - UMLAZI SECTION Z TO DURBAN METRO

FROM Z RANK JOIN MKHIWANE STREET, LEFT INTO MAYIBUYE DRIVE, TURN RIGHT INTO ROAD 1603, TURN RIGHT INTO UMDLEBE ROAD, RIGHT INTO BANANA ROAD, LEFT JOIN UMDLEBE ROAD, RIGHT INTO ROAD 1603 INTO ROAD 1703, 1702, UNIT 17, TURN RIGHT, JOIN MANGOSUTHU HIGHWAY AND PROCEED AS PER ROUTE 5.

12.5 2206QB21004R00049769 - UMLAZI SECTION Z TO DURBAN METRO

5.1. FROM Z RANK, JOIN SOUTH SPINAL ROAD, LEFT INTO ROAD 2631 INTO KING SENZANGAKHONA CLOSE AND RETURN RIGHT INTO SOUTH SPINAL ROAD, TURN RIGHT INTO ROAD 2403, INTO MAYIBUYE STREET, TURN LEFT INTO PHAMBILI ROAD, P SECTION, TURN RIGHT INTO MAYIBUYE DRIVE, TURN LEFT INTO ROAD 421 AND JOIN MANGOSUTHU HIGHWAY, V ROBOT, PASS EZIMBUZINI, PASS MSHIYENI HOSPITAL, PASS REUNION, JOIN M30, JOIN M4 FREEWAY TO DURBAN INTO WEST STREET TO POINT ROAD, TURN LEFT INTO FIELD STREET, TURN LEFT INTO PINE STREET, ALONG KINGSGATE TO MARKET, TO RANK 101/50 AND RETURN ALONG THE SAME ROUTE IN REVERSE.

5.2. FROM Z RANK JOIN MKHIWANE STREET, LEFT INTOMAYIBUYE DRIVE, TURN RIGHT INTO ROAD 1603, INTOEPHRAIM MDALA INTO MAPHUMULO ROAD, RIGHT INTOMANGOSUTHU HIGHIWAY TO SOUTH COAST ROAD PASS WEMA, MOBENI, CLAIRWOOD, LEFT INTO EDWIN SWALES VCDRIVE RIGHT INTO SARNIA ROAD, INTO UMBILO ROAD, RIGHTINTO BEREA ROAD, LEFT INTO WARWICK AVENUE, RIGHT INTO ALICE STREET, RIGHT INTO MARKET IROAD AND PROCEED TO MARKET RANK 101/50. AND RETURN.

5.3. FROM MANGOSUTHU HIGHWAY, RIGHT INTO ROAD NO.12 AND PROCEED TURNING LEFT INTO EZIMBUZINI TAXI RANK OR PROCEED JOINING OLD SOUTH COAST ROAD, RIGHT INTO SOUTH COAST ROAD, PROCEED TO RANK 101/50.

5.4. FROM MANGOSUTHU HIGHWAY TURN LEFT INTO OFF RAMP "TO MSHIYENI HOSPITAL AND TURNING LEFT INTO AN ONRAMP TO MANGOSUTHU HIGHWAY INTO SOUTH COAST ROAD AND PROCEED TO THE M4 (INKOSI ALBERT LUTHULI FREEWAY). LEFT INTO MOORE ROAD OFF RAMP INTO WARWICK AVENUE, RIGHT INTO ALICE STREET, RIGHT INTO MARKET ROAD AND PROCEED TO RANK 101/50 ON MARKET ROAD.

ALTERNATIVE

5.5. FROM M4 RIGHT INTO WEST STREET INTO POINT ROAD, RIGHT "INTO BAY TERRACE, RIGHT INTO STANGER STREET, LEFT INTO ORDNANCE ROAD, INTO LEOPARD STREET, INTO WARWICK AVENUE, RIGHT INTO ALICE STREET, RIGHT INTO MARKET ROAD AND PROCEED TO RANK 101/50 ON MARKET ROAD AND RETURN SUBSTANTIALLY ALONG THE SAME ROUTE IN REVERSE.

5.6. FROM M4 LEFT INTO MOORE ROAD OFF RAMP INTO WARWICK "AVENUE, RIGHT INTO ALICE STREET, RIGHT INTO GREYSTREET, RIGHT INTO QUEEN STREET AND PROCEED TO RANK ON QUEEN OUTSIDE THE CATHEDRAL, RANK 101 AND RETURN SUBSTANTIALLY ALONG THE SAME ROUTE



LGKZNG34-2019-NOV

REGION: ALL

1) Application Number: APP0118965

Applicant: MM MDLEKO 3)

ID NO. 6701105704081 Association: KWAMNYANDU TAXI OWNERS ASSOCIATION

Existing Licence Holder: NOT APPLICABLE 5) **ID NO.** NOT APPLICABLE

Type of application: NEW OPERATING LICENCE 7)

Vehicle Type: MINIBUS 9)

Region: NINGIZMU 2 11)

Gazette Number: LGKZNG34-2019-NOV 2)

Applicant Address: 4) P 356 UMLAZI T/SHIP P O UMLAZI DURBAN KWA-ZULU NATAL 4066

Existing Licence Holder Address: NOT APPLICABLE 6)

Operating Licence Number: NOTAVAILABLE 8)

1 X 15 (SEATED) + 0 (STANDING) 10)

12.1 2206QB21004R00049765 - UMLAZI SECTION Z TO DURBAN METRO
FROM Z RANK, JOIN SPINAL ROAD, TURN RIGHT INTO SIMELNANE ROAD, TURN RIGHT INTO DINIZULU GROVE, TURN RIGHT INTO BHUBESI PLACE AA,
TURN RIGHT INTO NGWENYA GROVE, TURN RIGHT INTO BOYI SIMELANE AVENUE, LEFT INTO MUGABE ROAD, LEFT INTO SOUTH SPINAL ROAD AND PROCEED AS PER ROUTE 5.

12.2 2206QB21004R00049766 - UMLAZI SECTION Z TO DURBAN METRO

FROM Z RANK, JOIN SOUTH SPINAL ROAD, TURN RIGHT INTO CHICAGO CRESCENT AA AND RETURN RIGHT INTO SOUTH SPINAL ROAD TO CC SECTION, SOUTH SPINAL ROAD, TURN INTO BHAMBATHA STREET, TURN INTO SHAKA CIRCLE (BB). TURN RIGHT INTO BHAMBATHA STREET, TURN LEFT INTO JECE LN, TURN RIGHT INTO MAYNADU ROAD, TURN LEFT INTO MASCHOBOZA CRESCENT, TURN LEFT INTO MAYNADU ROAD, TURN RIGHT INTO MANDI ROAD, TURN RIGHT INTO MANDI ROAD, LEFT INTO MARTUKUZELA STREET, RIGHT INTO JEQE LN, LEFT INTO SOUTH SPINAL ROAD AND PROCEED AND PROCEED AS

12.3 2206QB21004R00049767 - UMLAZI SECTION Z TO DURBAN METRO

> FROM Z RANK JOIN ROAD 2403 TO PHASE 4.5.6.7.8. LEFT INTO ROAD 2456 INTO ROAD 2474 AND RETURN ALONG ROAD 2456. RIGHT INTO ROAD 2403. RIGHT INTO 107159, RIGHT INTO SOUTH SPINAL ROAD, TURN INTO (MR60), UMBUMBULU ROAD TO Y SECTION PHILANI AREA AND RETURN, TUR LEFT INTO MR60, RIGHT INTO ROAD 2103 U SECTION, TURN LEFT INTO ROAD 2108, RIGHT INTO MAYIBUYE DRIVE, TURN LEFT INTO GUM TREE CRESCENT, JOIN MAYIBUYE DRIVE AND PROCEED AS PER ROUTE 5.

12.4 2206QB21004R00049768 - UMLAZI SECTION Z TO DURBAN METRO

> FROM Z RANK JOIN MKHIWANE STREET, LEFT INTO MAYIBUYE DRIVE, TURN RIGHT INTO ROAD 1603, TURN RIGHT INTO UMDLEBE ROAD, RIGHT INTO BANANA ROAD, LEFT JOIN UMDLEBE ROAD, RIGHT INTO ROAD 1603 INTO ROAD 1703, 1702, UNIT 17, TURN RIGHT, JOIN MANGOSUTHU HIGHWAY AND PROCEED AS PER ROUTE 5.

12.5 2206QB21004R00049769 - UMLAZI SECTION Z TO DURBAN METRO

> 5.1. FROM Z RANK, JOIN SOUTH SPINAL ROAD, LEFT INTO ROAD 2631 INTO KING SENZANGAKHONA CLOSE AND RETURN RIGHT INTO SOUTH SPINAL ROAD, TURN RIGHT INTO ROAD 2403, INTO MAYIBUYE STREET, TURN LEFT INTO PHAMBILI ROAD, P SECTION, TURN RIGHT INTO MAYIBUYE DRIVE, TURN LEFT INTO ROAD 421 AND JOIN MANGOSUTHU HIGHWAY, V ROBOT, PASS EZIMBUZINI, PASS MSHIYENI HOSPITAL, PASS REUNION, JOIN M30, JOIN M4 FREEWAY TO DURBAN INTO WEST STREET TO POINT ROAD, TURN LEFT INTO FIELD STREET, TURN LEFT INTO PINE STREET, ALONG KINGSGATE TO MARKET, TO RANK 101/50 AND RETURN ALONG THE SAME ROUTE IN REVERSE.

> 5.2. FROM Z RANK JOIN MKHIWANE STREET, LEFT INTOMAYIBUYE DRIVE, TURN RIGHT INTO ROAD 1603, INTOEPHRAIM MDALA INTO MAPHUMULO ROAD, RIGHT INTOMANGOSUTHU HIGHWAY TO SOUTH COAST ROAD PASS WEMA, MOBENI, CLAIRWOOD, LEFT INTO EDWIN SWALES VCDRIVE RIGHT INTO SARNIA ROAD, INTO UMBILO ROAD, RIGHTINTO BEREA ROAD, LEFT INTO WARWICK AVENUE, RIGHT INTO ALICE STREET, RIGHT INTO MARKET ROAD AND PROCEED TO MARKET RANK 101/50, AND RETURN.

> 5.3. FROM MANGOSUTHU HIGHWAY, RIGHT INTO ROAD NO.12 AND PROCEED TURNING LEFT INTO EZIMBUZINI TAXI RANK OR PROCEED JOINING OLD SOUTH COAST ROAD, RIGHT INTO SOUTH COAST ROAD, PROCEED TO RANK 101/50.

5.4. FROM MANGOSUTHU HIGHWAY TURN LEFT INTO OFF RAMP "TO MSHIYENI HOSPITAL AND TURNING LEFT INTO AN ONRAMP TO MANGOSUTHU HIGHWAY INTO SOUTH COAST ROAD AND PROCEED TO THE M4 (INKOSI ALBERT LUTHULI FREEWAY). LEFT INTO MOORE ROAD OFF RAMP INTO WARWICK AVENUE, RIGHT INTO ALICE STREET, RIGHT INTO MARKET ROAD AND PROCEED TO RANK 101/50 ON MARKET ROAD.

ALTERNATIVE

5.5. FROM M4 RIGHT INTO WEST STREET INTO POINT ROAD, RIGHT "INTO BAY TERRACE, RIGHT INTO STANGER STREET, LEFT INTO ORDNANCE ROAD, INTO LEOPARD STREET, INTO WARWICK AVENUE, RIGHT INTO ALICE STREET, RIGHT INTO MARKET ROAD AND PROCEED TO RANK 101/50 ON MARKET ROAD AND RETURN SUBSTANTIALLY ALONG THE SAME ROUTE IN REVERSE.

5.6. FROM M4 LEFT INTO MOORE ROAD OFF RAMP INTO WARWICK "AVENUE, RIGHT INTO ALICE STREET, RIGHT INTO GREYSTREET, RIGHT INTO QUEEN STREET AND PROCEED TO RANK ON QUEEN OUTSIDE THE CATHEDRAL, RANK 101 AND RETURN SUBSTANTIALLY ALONG THE SAME ROUTE



LGKZNG34-2019-NOV

REGION: ALL

1) Application Number: APP0118971

Applicant: ME TSHABALALA 3) ID NO. 9804116072089

Association: MADADENI TAXI OWNERS ASSOCIATION

Existing Licence Holder: CP HLATSHWAYO 5) ID NO. 5407140417082

Type of application: NORMAL TRANSFER 7)

Vehicle Type: MINIBUS 9)

Region: AMAJUBA 11)

Gazette Number: LGKZNG34-2019-NOV 2)

Applicant Address: 4) PO BOX 50700 OSIZWENI 2952

Existing Licence Holder Address: 6) P.O. BOX 50700

OSIZWENI NEWCASTLE KWA-ZULU NATAL

Operating Licence Number: LGKZN0103000778 8)

1 X 15 (SEATED) + 0 (STANDING) 10)

12.1

2202BR2202BR00047653 - KWAHOFINA ECANAN SECTION TO MADADENI TOWNSHIP
FROM KWAHOFINA CANAN SECTION NEW SETTLEMENT HOUSING AND THE RIVERSIDE PROCEED STRAIGHT ON ROAD BETWEEN SECTION 3 AND
RIVERSIDE HOUSING AT FOUR WAY STOP PROCEED STRAIGHT VIA METHODIST CHURCH VIA SECTION 1 CLINIC AND TAXI RANK, TURN RIGHT AT RIVERSIDE HOUSING AT FOUR WAY STOP PROCEED STRAIGHT VIA METHODIST CHURCH VIA SECTION 1 CLINIC AND TAXI RANK, TURN RIGHT AT SECTION 1 RANK PROCEED STRAIGHT TURN LEFT AT LUTHERAN CHURCH PROCEED STRAIGHT TURN LEFT AT LUTHERAN CHURCH PROCEED STRAIGHT TURN LEFT AT LUTHERAN CHURCH PROCEED STRAIGHT TURN RIGHT AT EMBONGOLWENI CHURCH, VIA BP GARAGE VIA AMAJUBA DISTRICT OFFICE IKHWEZI SECTION AND VIA SAPS STATION MADADENI AT ROBOT TURN RIGHT TO INGAGANE RIVER VIA MATUKUSA NEW TOWNSHIP AT KEYWAY MOTORS (MASTUKUSA) ROBOT PROCEED STRAIGHT VIA RAILWAY STATION KARBOCHEM, TURN LEFT ENTER ROAD NI1 AND TURN RIGHT INTO ALLEN STREET TO NEWCASTLE, VIA ARBOR PARK TOWN HOUSES, PROCEED ON ALLEN STREET ENTER NEWCASTLE, TURN LEFT AT KIRKLAND STREET, TURN RIGHT AT VOORTREKKER STREET PROCEED STRAIGHT ACROSS TERMINUS STREET TAXI RANK RETURN WITH SAME ROUTE TO MADADENI TOWNSHIP. TURN RIGHT AT KEYWAY MOTORS ROBOT INTO ALBERT WESSWLS ROAD VIA EMBHODINI(NEWCASLE TEXTILE INDUSTRIES AND HEAVY ENGINEERING INDUSTRY), PROCEED STRAIGHT ENGEN GARBGE VIA FOUR WAY STOP PROCEED STRAIGHT, TURN RIGHT AT ROBOT VIA KARDBROT ETSTING STATION, TURN RIGHT ENTER HARDWICK STREET, TURN LEFT AT KINGS HOTEL INTO HARDING STREET PROCEED STRAIGHT, TURN RIGHT TURN RIGHT STREET TO KIRKLANDS STREET TO KIRKLANDS STREET TO MADADENI TOWNSHIP. RETURN WITH SAME ROUTE TO MADADENI TOWNSHIP.

2202BR2202BQ00057614 - MADADENI (KWABESTER) TO NEWCASTLE

2202BR2202BQ00057614 - MADADENI (KWABESTER) TO NEWCASTLE FROM KWABESTER (TURN OFF TO ISCOR), VIA HOSTEL, VIA EGESINI, RIGHT AT ROAD INTERSECTION, RIGHT AT ZENZELE T-JUNCTION (BETWEEN 4 AND 5), VIA WALL TO WALL SHOP, VIA SURGERY, VIA EZINCWADINI, VIA MAZIBUYE TESTING STATION, LEFT OF RIGHT VIA AMAJUBA COLLEGE, VIA MAGISTRATES OFFICE, VIA POLICE STATION, TURN RIGHT AT INGAGANE INTERSECTION AND ROBOT. AT KEYWAY MOORS PROCEED STRAIGHT VIA RAILWAY STATION, VIA KARBOCHEM, TURN LEFT OR ENTER N11 ROAD, TURN RIGHT AT ALLEN STREET, VIA ABBOR PARK, POLICE STATIONNEWCASTLE HIGH SCHOOL, TURN LEFT AT KIRKLAND STREET, TURN RIGHT AT VOORTREKKER STREET PROCEED ACROSS TERMINUS STREET ENTER APPROVED NEWCASTLE TAXI RANK. RETURN WITH SAME ROUTE TO MADADENI TOWNSHIP OR FROM BESTER STOP T-DISJUNCTION (ISCOR PTY LTD), TURN OFF. TURN LEFT AT ROBOT BEER WHOLESSALE, ENTER ROAD BETWEEN SECTION 2 EAST AND SECTION 5 WEST, TURN RIGHT AT T-JUNCTION, VIA WORLD OF PRAISE CHURCH, TURN RIGHT AT T-JUNCTION, VIA SECTION 5, AMAJUBA COLLEGE, MAGISTRATES OFFICE AND POLICE STRAIGHT VIA AND SECTION 5 WEST, TURN TURN RIGHT TO INGAGANE INTERSECTION. AT KEWWAY MOTORS (MATUKUSA) ROBOT PROCEED STRAIGHT VIA RAILWAY STATION KARBOCHEM, TURN LEFT AT KIRKLAND STREET. TURN RIGHT AT VOORTREKER ROAD 11 AND TURN RIGHT INTO ALLEN STREET TO NEWCASTLE. VIA ARBOR PARK TOWN HOUSES, PROCEED ON ALLEN STREET ENTER NEWCASTLE, TURN LEFT AT KIRKLAND STREET, TURN RIGHT AT VOORTREKKER STREET PROCEED ACROSS TERMINUS STREET ENTER APPROVED NEWCASTLE. TAXI RANK. RETURN WITH SAME ROUTE TO MADADENI (KWAANYEMBE) TO NEWCASTLE.

12.3

APPROVED NEWCASTLE TAXT HANN. RETURN WITH SAME HOUTE TO MADADENI TOWNSHIP.

2202BR2100F500057617 - MADADENI (KWANYEMBE) TO NEWCASTLE
FROM N SECTION TAXI RANK KWANYEMBE, TURN RIGHT ENTER P SECTION ENTER ROAD FROM P1 STOP, VIA POST BOX, TURN LEFT AT STAFFORD
CLINIC OR RIGHT. TURN RIGHT ENTER M SECTION. TURN RIGHT AT ROAD INTERSECTION VIA DEDANGIFUNDE HIGH SCHOOL, TURN LEFT
MUZIKAYISE JUNIOR PRIMARY, TURN RIGHT ENTER L SECTION STRAIGHT TURN LEFT ON ROAD BETWEEN SECTION 7 AND SECTION 6 TO MADADENI
BREWERY VIA VIRGINIA SUPERMARKET, VIA MADADAENI LIGHT INDUSTRIES, VIA BINDA HARDWARE MOYDOMUHLE TAXI RANK AND COMMUNITY
CENTRE. AT ROBOT TURN RIGHT ENTER MAIN ROAD P483 FROM NEWCASTLE TO OSIZWENI, BUFFALO FLATS AND UTRECHT TO NEWCASTLE AT
INGAGANE ROBOT CROSS-OVER INGAGANE RIVER TURN LEFT AT KEYWAY MOTORS ROBOT INTO ASIPHEPHE ROAD ENTER ALBERT WESSELS
ROAD. VIA LIGHT AND TEXTILE INDUSTRIES EMBAHODINI TO NEWCASTLE VIA PROTECTION SERVICE TURN RIGHT ALLEN STREET PROCEED TURN
LEFT AT KIRKLAND STREET, TURN RIGHT AT VOORTREKKER STREET PROCEED ACROSS TERMINUS STREET, ENTER APPROVED NEWCASTLE TAXI
RANK. RETURN WITH SAME ROUTE TO MADADAENI TOWNSHIP.

12.4

2202BR2100F500057618 - MADADENI TO NEWCASTLE
FROM R-SECTION TAXI RANK R826 HOUSE RIGHT, ENTER ROAD BETWEEN R-SECTION AND SECTION 6, TURN LEFT RASTA PAZZA SHOP, STRAIGHT,
VIA ZENZELE SHOPPING COMPLEX, VIA MADADENI HOSPITAL, TURN RIGHT AT INTERSECTION, VIA CRIPPLE CENTRE AND VIA CIRCUIT OFFICE, VIA
AMAJUBA TECHNOLOGY CENTRE, TURN LEFT ENTER SECTION 2, VIA AMAJUBA COLLEGE, VIA MAGISTRATES OFFICES AND MADADENI POLICE
SERVICE, TURN LEFT AT INGAGANE INTERSECTION ROBOT ROAD 483, VIA MATUKUSA NEW SETTLEMENT, AT AMATUKUSA ROBOT, TURN RIGHT INTO
ASIPHEPHE ROAD, PROCEED STRAIGHT ENTER ALBERT WESSELS ROAD, VIA EMABHODINI TEXTILE AND LIGHT INDUSTRIES. ALTERNATIVE ROUTE

ALTERNATIVE ROUTE
FROM EGESINI SECTION 7 R VIA KHULAKAHLE CRÈCHE, VIA MCEBOWOLWAZI PRIMARY SCHOOL, TURN RIGHT AT MCEBOWOLWAZI PRIMARY
SCHOOL, TURN LEFT AT L POST OFFICE BOX, TURN LEFT AT HOUSE LS97, TURN RIGHT AT MAZULU HIGH SCHOOL, TURN LEFT AT ZENZELE
SUPERMARKET, VIA MADADENI HOSPITAL, TURN RIGHT AT ROAD INTERSECTION, VIA CRIPPLE CENTRE, VIA EDUCATION CIRCUIT OFFICE, VIA
AMAJUBA TECHNOLOGY, TURN LEFT, ENTER SECTION 2 ROAD, VIA AMAJUBA COLLEGE, VIA MAGISTRATES OFFICE AND SAPS STATION, PROCEED
STRAIGHT, VIA IKHWEZI STATION, TURN RIGHT AT ASIPHEPHE ROAD, ENTER ALBERT WESSELS ROAD, VIA AMABHODINI PROCEED STRAIGHT, VIA
PROTECTION SERVICES, TURN RIGHT, ENTER ALLEN STREET, PROCEED STRAIGHT, TURN LEFT AT KIRKLAND STREET, TROR RIGHT AT
VOORTREKKER STREET, PROCEED ACROSS TERMINAL STREET, ENTER NEWCASTLE APPROVED TAXI RANK AND RETURN WITH SAME ROUTE TO MADADENI SECTION.

12.5

2202BR2100F500057619 - MADADENI (LISTER FARM) TO NEWCASTLE
LISTER FARM/SIZANANI SCHOOL GRAVEL ROAD, VIA SIZAMOKUHLE PRIMARY, VIA FAMILY PACK STORE, TURN RIGHT STRAIGHT, ACROSS THE
THEKU RIVER/BUTHELEZI SHOP 1087, VIA HLONIPHANI REST ON THE RIGHT, ENTER P I SECTION (MTN ARIAL) BUHLEBOMSHADO SHOP, TURN LEFT
AT MKHULUKHULU STORE, TURN RIGHT AT KUSAKUSA/SOMETHING XM SECTION, VIA EYAKHO COMPLEX GO STRAIGHT VIA EKUPHAKAMENI STORE,
TURN LEFT AT LOKOTHWAYO BRICK BLOCKS, TURN RIGHT AT EKHAMDUZE LIQUOR STORE L SECTION, VIA MADDOBA BUTCHERY AND CAFÉ
ENTERPRISE; TURN RIGHT AT MADADENI BREWERY VIA VIRGINIA SUPERMARKET, VIA MADADENI LIGHT TEXTILE INDUSTRIES, VIA BINDA BUILDING
MATERIAL SUPPLY STORE, STRAIGHT MOYOMUHLE TAXI RANK VIA COMMUNITY CENTRE. AT ROBOT TURN RIGHT ENTER MAIN ROAD FROM
NEWCASTLE TO OSIZWENI UTRECHT- STRAIGHT ACROSS INGAGANE RIVER ROBOT TO THE NEXT ROBOT VIA KEYWAY MOTORS, RETURN RIGHT TO
ALBERT WESSELS DRIVE OR STRAIGHT, VIA RAIK WAY STATION KARBOCHEM OFF-RAMP, TURN LEFT ENTER N11 ABOUT 1 KILOMETER DRIVE TURN
RIGHT INTO ALLEN STREET, VIA ARBOR PARK STRAIGHT INTO TOWN (ALLEN STREET) TURN LEFT AT KIRKLAND STREET, TURN RIGHT AND DRIVE
ACROSS STREET ENTER APPROVED NEWCASTLE TAXI RANK.



LGKZNG34-2019-NOV

REGION: ALL

2100F52207J510057625 - NEWCASTLE (MADADENI 6) TO VRYHEID FROM NEWCASTLE TAXI RANK IN NEWCASTLE PROCEED STRAIGHT ACROSS TERMINUS STREET, INTO VOORTREKKER STREET, TURN LEFT AT KIRKLAND STREET, TURN RIGHT AT ALLAN STREET (MAIN STREET) PROCEED STRAIGHT VIA ARBOR PARK SUBURBS, TURN LEFT ENTER N11 ROOS TRAIGHT, TURN RIGHT INTO P483 PROCEED STRAIGHT TURN LEFT AT CAVERN ROBOT TO (PICK UP POINT) SECTION 6 RETURN THE SAME ROAD TO CAVERN ROBOT, TURN LEFT AT ROBOT, ENTER P483 ROAD, VIA OSIZWENI TO UTRECHT, TURN RIGHT AT UTRECHT ROAD INTERSECTION ENTER R34 ROAD PROCEED. 12.6 2100F52202EN10057626 - NEWCASTLE TO ESTCOURT
FROM NEWCASTLE APPROVED TAXI RANK, TURN RIGHT AT VOORTREKKER, TURN LEFT TO KIRKLAND STREET, TURN RIGHT ENTER ALLEN STREET,
TURN RIGHT TO N11, TURN LEFT TO HELPMEKKAR, TURN TO PETERS ROAD, TURN RIGHT TO COLENSE ROAD, TURN LEFT TO R103, ENTER
ALEXANDRA ROAD, TURN RIGHT TO HARDING STREET ENTER APPROVED ESTCOURT TAXI RANK. RETURN WITH THE SAME ROUTE TO NEWCASTLE. 12.7 2100F52100BF10057627 · NEWCASTLE TO LADYSMITH.
FROM NEWCASTLE APPROVED TAXI RANK PROCEED ACROSS TERMINUS STREET ENTER VOORTREKKER STREET TURN LEFT AT KIRKLAND STREET,
TURN RIGHT ENTER ALLEN STREET, TURN RIGHT TO N11 JOIN CRAWCHAW STREET, TURN LEFT ENTER LADYSMITH APPROVED TAXI RANK RETURN 12.8 WITH THE SAME ROUTE TO NEWCASTLE. 2100F522088T10057628 - NEWCASTLE TO PITERMARITZBURG.
FROM NEWCASTLE APPROVED TAXI RANK PROCEED ACROSS TERMINUS STREET, ENTER VOORTREKKER STREET, TURN LEFT TO KIRKLAND
STREET, TURN RIGHT ENTER ALLEN STREET, TURN LEFT TO N11, TURN LEFT TO HELPMEKKAR ROAD, TURN RIGHT TO PETERS ROAD THROUGH
INDUSTRIAL, TURN RIGHT TO COLENSO ROAD, TURN RIGHT TONS, TURN LEFT TO CHURCH STREET, TURN LEFT TO EAST STREET ENTER
PIETERMARITZBURG APPROVED TAXI RANK. RETURN WITH THE SAME ROUTE TO NEWCASTLE. 12.9 12.10 2100F52206LS10057629 - NEWCASTLE TO DURBAN 2100F52206LS10057629 - NEWCASTLE TO DURBAN
FROM NEWCASTLE APPROVED TAXI RANK, PROCEED ACROSS TERMINUS STREET, TURN RIGHT AT VOORTREKKER STREET, TURN LEFT INTO
KIRKLAND STREET, TURN RIGHT ENTER ALLEN STREET PROCEED STRAIGHT, TURN RIGHT TO N11, TURN LEFT TO HELPMEKKAR, TURN RIGHT TO
PETERS ROAD, TURN RIGHT TO COLENSO ROAD, TURN LEFT TO R103, TURN LEFT TO N3, TURN LEFT TO ALICE STREET, TURN LEFT TO ALBERT
ROAD, TURN RIGHT TO MNOGENI ROAD ENTER APPROVED DURBAN TAXI RANK CORNER OF UMNGENI ROAD AND OSBORN ROAD. RETURN WITH THE SAME ROUTE TO NEWCASTLE. 2202BR2202BR00057631 - MADADENI TO ALL SECTIONS 12.11 FROM MADADENI SHOPRITE SHOPPING CENTRE TO ALL SECTIONS WITHIN MADADENI TOWNSHIP. PICK AND DROP TO AND FROM AND TURN TO MADADENI SHOPRITE SHOPPING CENTRE 2202BQ2100F500057632 - NEWCASTLE TAXI RANK TO NEWCASTLE TOWNLANDS 12.12 22020210090090325 - NEWOASTEE TAATHANT TO NEWOASTEE TOWNLANDS
FROM TAXI RANK INTO TERMINUS STREET TURN LEFT AT VOORTREKKER STREET TURN LEFT INTO KIRKLAND STREET, TURN LEFT INTO ALLEN
STREET, PROCEED STRAIGHT TURN RIGHT AT DRAKENSBURG DRIVE PROCEED STRAIGHT, VIA MONTE VISTA, TURN LEFT INTO AQUAMARINE DRIVE,
TURN RIGHT INTO AMETHYST ROAD PROCEED STRAIGHT TURN RIGHT AT DRAKENSBURG DRIVE, TURN LEFT INTO VICTORIA ROAD PROCEED
STRAIGHT VIA AMAJUBA LODGE, CHECKERS SHOPPING CENTRE, TURN RIGHT AT ROBOT INTO ALLEN STREET PICK AND DROP TO AND FROM. RETURN WITH SAME ROUTE TO NEWCASTLE TAXI RANK 2100F522076I10057639 - NEWCASTLE TO NONGOMA
MADADENI TO SECTION 6 IN NEWCASTLE TO NONGOMA.
MADADENI TO SECTION 6 IN NEWCASTLE TO NONGOMA.
FROM MADADENI SECTION 6 PROCEED STRAIGHT TO CAVAN FARM ROBOT, TURN LEFT ROAD INTERSECTION ENTER P483 ROAD, VIA OSIZWENI TO
UTRECHT, TURN RIGHT AT UTRECHT ROAD INTERSECTION ENTER R34 ROAD PROCEED STRAIGHT VIA NHLAZADELO SCHOOL, TURN LEFT AT BLOOD
RIVER ENTER R33 AND R34 TO VRYHEID PROCEED STRAIGHT AT CROSS ROADS BEFORE REACHING VRYHEID ON REACHING R34 ROAD PROCEED 12.13 STRAIGHT VIA BHEKUZULU TOWNSHIP ENTER R69 ROAD LOUWSBURG, PROCEED STRAIGHT VIA DRIEFONTEIN, VIA CORONATION, TURN RIGHT ENTER R618 ROAD VIA NGOME FOREST, VIA BENEDICT HOSPITAL TO NONGOMA TOWN PROCEED STRAIGHT ENTER NONGOMA TAXI RANK, RETURN SAME ROUTE TO MADADENI SECTION 6 AND NEWCASTLE. 12.14 2100F521005B10057640 - NEWCASTLE TO EMPANGENI. 2100F521005B10057640 - NEWCASTLE TO EMPANGENI.
FROM MADADENI SECTION 6 AND NEWCASTLE TAXI RANK. FROM NEWCASTLE TAXI RANK PROCEED ACROSS TERMINUS STREET INTO
VOORTREKKER STREET, TURN LEFT AT KIRKLAND STREET, TURN RIGHT AT ALLEN STREET PROCEED STRAIGHT VIA ARBOR PARK SUBURB, TURN
LEFT INTO N11 ROAD PROCEED STRAIGHT TURN RIGHT TO P483 ROAD VIA BLAAUBOSCH OSIZWENI TO UTRECHT, TURN RIGHT AT UTRECHT ROAD
INTERSECTION ENTER R34 ROAD PROCEED STRAIGHT TURN LEFT AT BLOODRIVER HITER R33 ROAD AND R34 PROCEED STRAIGHT VIA STILWATER
BP GARAGE ON ROAD TO VRYHEID, TURN RIGHT AT CROSS ROADS BEFORE ENTERING VRYHEID PROCEED ON R34 ROAD VIA VRYHEID PROCEED
STRAIGHT VIA MELMOTH, TURN LEFT AT ENKWALINI NDUNDULU AREA PROCEED STRAIGHT ON R34 ENTER EMPANGENI MAIN ROAD TURN RIGHT AT
BOXER SHOPPING CENTER ENTER ?A? TAXI RANK EMPANGENI, RETURN SAME ROUTE TO MADADENI SECTION 6 NEWCASTLE. 12.15 2100F52202BQ00057662 - NEWCASTLE TO NORMANDEEN FROM NEWCASTLE TAXI RANK EXIT WITH TERMINUS STREET TURN LEFT WITH SUTHERLAND STREET TURN RIGHT WITH SCOTT STREET TO LENNOXTON WITH ROAD P39 TO NORMANDIEN PICK AND DROP RETURNING USING SAME ROUTE. 12.16 2100F521004P10057664 - NEWCASTLE TO DUNDEE FROM NEWCASTLE APPROVED TAXI BANK PROCEED ACROSS TERMINUS STREET. ENTER VOORTREKKER STREET TURN LEFT TO KIRKLAND STREET, TURN RIGHT ENTER ALLEN STREET, PROCEED TURN LEFT TO N11 PROCEED STRAIGHT TURN LEFT TO R621 VIA NDH ENTER PROCEED STRAIGHT TURN LEFT TO R621 VIA NDH ENTER PROCEED STRAIGHT TURN LEFT TO TURN LEFT TO DUNDEE ENTER LANDMAN STREET TURN LEFT ENTER DUNDEE APPROVED TAXI RANK RETURN WITH SAME ROUTE TO NEWCASTLE. 2202BR2100F500057612 - MADADENI (LIBRARY) TO NEWCASTLE
FROM MADADENI LIBRARY AND COMMUNITY HALL, TURN LEFT INTO BEER WHOLESALE, TURN RIGHT AT ROBOT, AND PROCEED TO AMAJUBA
COLLEGE, MAGISTRATE OFFICE. OR FROM MADADENI LIBRARY, TURN RIGHT TO ROAD INTERSECTION BETWEEN SECTION 2 AND 3, TURN LEFT TO
KWASBALI TAVERN (BETWEEN 2 AND 3), TURN LEFT METHODIST CHURCH, PROCEED TO SECTION 1 CLINIC, KHUZANI SHOPPING CENTRE, PROCEED
STRAIGHT TO BP GARAGE, AMAJUBA DISTRICT MUNICIPALITY OFFICE, IKHWEZI SECTION/POLICE STATION, TURN RIGHT AT ROBOT, TURN RIGHT TO
INGAGANE ROAD INTERSECTION. TURN RIGHT AT THE ROBOT CROSSING INGAGANE RIVER TO MATUKUSA NEW TOWNSHIP AT KEYWAY MOTORS
(MATUKUSA) ROBOT PROCEED STRAIGHT TO RAILWAY STATION KARBOCHEM. TURN LEFT ENTER ROAD NI AND RIGHT INTO ALLEN STREET TO
NEWCASTLE INTO ARBOR PARK TOWN HOUSES, PROCEED ON ALLEN STREET ENTER NEWCASTLE. TURN LEFT AT KIRKLAND STREET, TURN RIGHT 12.17 AT VOORTREKKER STREET PROCEED ACROSS TERMINUS STREET ENTER APPROVED NEWCASTLE TAXI RANK. RETURN WITH THE SAME ROUTE TO MADADENI TOWNSHIP 12.18 2202BR2100F500057613 - MADADENI (HIGH SCHOOL) TO NEWCASTLE

22028R2100F500057613 - MADADENI (HIGH SCHOOL) TO NEWCASTLE
FROM MADADENI HIGH SCHOOL, TURN RIGHT AT EMATSHENI AMHLOPHE TO ENYOKENI SECTION 3, TURN LEFT VODACOM CONTAINERS TO
BHEKUKUPHIWA RESTAURANT, LEFT AT EHASHINI STOP TO ST JOHN CHURCH, TURN RIGHT TOWARDS SHOPRITE CENTRE, RIGHT AT CLINIC NO.7,
TO KWASBALI TAVERN, TURN LEFT AT METHODIST CHURCH, TO CLINIC NO.1 AT SECTION 1 TO SECTION1, TURN LEFT AT BP GARAGE, TO AMAJUBA
MUNICIPALITY OFFICE, INTO IKHWEZI SECTION, TO MADADENI POLICE STATION, TURN RIGHT AT ROBOT, RIGHT AT INGAGANE INTERSECTION
ROBOT, ENTER ROAD 0483 FROM UTRECHT, OSIZWENI TO NEWCASTLE, TURN RIGHT AT KEYWAY MOTORS TO EMABHODI, PROTECTION SERVICE
TURN ENTER RIGHT ALLEN STREET AT KEYWAY MOTORS PROCEED STRAIGHT, INTO RAILWAY STATION, KARBOCHEM OFF-RAMP TURN LEFT ENTER
N11, TURN RIGHT AT ALLEN STREET TO NEWCASTLE, PROCEED ON ALLEN STREET, TURN LEFT AT KIRKLAND STREET, TURN RIGHT AT
VOORTREKKER STREET, PROCEED ACROSS TERMINUS STREET ENTER APPROVED NEWCASTLE TAXI RANK. RETURN WITH SAME ROUTE TO
MADADADENIED

ALTERNATE: ROUTE

STARTING POINT SAME AS ABOVE BUT AT KEYWAY MOTORS PROCEED STRAIGHT, TO RAILWAY STATION, TO KARBOCHEM OFF-RAMP, TURN LEFT ENTER N11, TURN RIGHT AT ALLEN STREET TO NEWCASTLE, PROCEED STRAIGHT INTO ARBOR PARK SUBURBS PROCEED ALONG TERMINUS STREET ENTER NEWCASTLE APPROVED TAXI RANK. RETURN SAME ROUTE TO MADADENI TOWNSHIP.



LGKZNG34-2019-NOV

REGION: ALL

12.19

2202BR2100F500057615 - MADADENI TO NEWCASTLE (TEXTILE INDUSTRY)
FROM ZENZELE SHOPPING CENTRE, TURN RIGHT AT MADADENI HOSPITAL, TURN LEFT AT THOKOZA SHOPPING CENTRE, TURN RIGHT AT SCHOOL
FOR DEAF, TURN LEFT CLINIC NO.5, SECTIONS, VIA NTOBEKO L. P. SCHOOL, TURN LEFT OR RIGHT AMAJUBA COLLEGE, VIA MAGISTRATE OFFICE, VIA
POLICE STATION, TURN RIGHT TO INGAGANE INTERSECTION, TURN RIGHT AT THE ROBOT CROSSING INGAGANE RIVER, VIA MATUKUSA NEW
TOWNSHIP. AT KEWAY MOTORS (MATUKUSA) ROBOT TURN RIGHT AT INTERSECTION BETWEEN 5 AND 2 TOWARDS BEER WHOLESALE, TURN LEFT
AT ROBOT, PROCEED. TURN LEFT AT CLINIC 3 SECTION 3 VIA KWASIBALI TAVERN, TURN LEFT AT METHODIST, VIA SECTION, I, VIA AMAJUBA DISTRICT
OFFICE, VIA KHUZANI SHOPPING CENTER, LEFT AT BP GARAGE, VIA MAGISTRATE VIA AMAJUBA DISTRICT, VIA IKHWEZI SECTION, TURN RIGHT AT
MADADENI POLICE STATION ROBOT, PROCEED STRAIGHT TURN RIGHT INTO 7443 ROAD TO MATUKUSA NEW SETTLEMENT (PICK AND DROP)
PROCEED STRAIGHT, TURN AT KEWAY MOTORS INTO ASIPHEPHE ROAD PROCEED STRAIGHT ENTER ALBERT WESSELS DRIVE TO NEWCASTLE
TEXTILE INDUSTRIES OFFLOAD AND LOAD ALL AROUND TEXTILE INDUSTRIES OR RETURN WITH SAME ROUTE TO MADADENI APPROVED TAXI RANK.
PROCEED TURN LEFT AT CLINIC 3 SECTION 3 VIA KWASBALI TAVERN, LEFT AT METHODIST, VIA SECTION 1, VIA AMAJUBA DISTRICT OFFICE, VIA
KHUZANI SHOPPING CENTER, LEFT AT BP GARAGE VIA MAGISTRATES OFFICE VIA AMAJUBA DISTRICT VIA IKHWEZI SECTION, RIGHT AT MADADENI
POLICE STATION ROBOT, PROCEED TO NEWCASTLE OR RETURN WITH SAME ROUTE TO APPROVED CHECKERS TAXI RANK.

12.20

2020BR2100F500057616 - MADADENI (KWAMSIMANGO) TO NEWCASTLE
FROM BREWERY (SORGHUM BEER) TOWN MILES TAVERN (KWAMSIMANGO), TURN LEFT AT BREWERY, VIA ITHALA INDUSTRIAL SITE AT SECTION 6,
TURN RIGHT ACROSS ROAD MOYOMUHLE TAXI RANK, TURN RIGHT AT KWADLAMINI CORNER HOUSE BETWEEN HOSPITAL AND SECTION 6, PROCEED
STRAIGHT, TURN LEFT ZENZELE SHOPPING CENTER AT SECTION 5, PROCEED BETWEEN SECTION5 AND MADADENI HOSPITAL. TURN RIGHT AT
ROAD INTERSECTION SHORT HOMES. VIA CRIPPLE CENTRE VIA EDUCATION (OFFICE CIRCUIT OFFICE) ROAD BETWEEN SECTION 5 OPENING VELD,
VIA AMAJUBA TECHNOLOGY CENTRE, LEFT ENTER ROAD FROM OLD KZT DEPOT, BEER WHOLESALER, VIA AMAJUBA COLLEGE, VIA MAGISTRATE
OFFICE PROCEED STRAIGHT TO INGAGANE RIVER, VIA MATUKUSA NEW TOWNSHIP. AT KEWAY MOTORS (MATUKUSA) ROBOT PROCEED STRAIGHT
VIA RAILWAY STATION, KARBOCHEM, TURN LEFT ENTER ROAD N 1 AND RETURN RIGHT INTO ALLEN STREET TO NEWCASTLE, VIA ARBOR PARK
TOWN HOUSES, PROCEED ON ALLEN STREET ENTER NEWCASTLE, TURN LEFT AT KIRKLAND STREET, TURN RIGHT AT VOORTREKKER STREET,
PROCEED ACROSS TERMINUS ENTER APPROVED NEWCASTLE TAXI RANK. RETURN WITH SAME ROUTE TO MADADENI TOWNSHIP.

12.21 2202BR2202BR00057620 - MADADENI (JOBSTOWN / EMASONDEZA) TO MADADENI

FROM KWADANISA STOP JOBSTOWN, TURN RIGHT ON ROAD D1335, VIA ZUKA TRUST FARM, TURN LEFT JOBSTOWN SCHOOL AND ISIKHALISEZWE S. PRIMARY SCHOOL, PROCEED ACROSS THEKU RIVIA MASKRAAL PROCEED STRAIGHT, ENTER SECTION MADADENI, TURN RIGHT AT ISCOR HOSTEL, VIA ISCOR HOSTEL (INGQAYI HOSTEL) PROCEED STRAIGHT TURN LEFT AT EMATSHENI AMHLOPHE, TURN RIGHT AT CORNER HOUSE KWAMDLALOSE VIA ISCOR HOSTEL (INGGATH HOSTEL) PROCEED STRAIGHT I TURN LEFT A LEMATSHEIN AMHLOPHE, TORN HIGHT AT CORNER HOUSE KWAMDLALOSI PROCEED STRAIGHT TURN LEFT SHOPRITE CHECKERS ENTER CHECKERS APPROVED TAXI RANK OFF-LOAD AND RETURN WITH SAME ROUTE TO MASONDEZA. ALTERNAIVE ROUTE FROM KWAMDLALOSE CORNER HOUSE PROCEED STRAIGHT VIA CHECKERS SHOPPING CENTER, VIA SECTION 3 CLINIC, TURN RIGHT AT ROAD INTERSECTION PROCEED STRAIGHT VIA KWASIBALI TURN LEFT AT METHODIST CHURCH PROCEED STRAIGHT VIA SECTION 1 TAXI RANK VIA EKHUZANI, VIA EMBONGOLWENI, VIA BP GARAGE, VIA IKHWEZI SECTION, VIA MADADENI POLICE STATION AT THE ROBOT TURN LEFT PROCEED STRAIGHT ENTER MAGISTRATE AND WELFARE OFFICE PARKING AND LOAD / OFFLOAD. RETURN THE SAME ROUTE TO MADADENI CHECKERS.

12.22 2202BR2202BR00057621 - MADADENI TO MADADENI (SIBHASHA KILBARCHAN)

FROM NEWCASTLE TAXI RANK, TURN LEFT INTO TERMINUS STREET, TURN RIGHT AT VOORTREKKER STREET, TURN LEFT AT KIRKLAND STREET, AND TURN RIGHT AT ALLEN STREET.

AI TERNATIVE

FROM NEWCASTLE TAXI RANK, TURN RIGHT AT TERMINUS STREET, TURN LEFT AT SUTHERLAND STREET, TURN LEFT AT HOSPITAL VIA PROVINCIAL HOSPITAL NEWCASTLE PRISON TURN RIGHT INTO ALLEN STREET, PROCEED TURN RIGHT INTON11 LADYSMITH ROAD, TURN RIGHT TO INDIAN VILLAGE RETURN SAME ROUTE ACROSS N11, LEFT INTO KILBARCHEN VILLAGE, TURN LEFT AT 4TH AVENUE RETURN SAME ROUTE TURN LEFT TURN LEFT INTO KILBARCHEN GOLF CLUB RETURN SAME ROUTE TURN LEFT, AT BUTHELEZI STREET VIA OLD POWERSTATION. PROCEED STRAIGHT INTO INGAGANE TOWNSHIP TURN LEFT INTO INGAGANE CLUB INTO 3RD AVENUE AT INGAGANE TOWNSHIP OFFICE RETURN WITH SAME ROUTE TO MADADENI.

ALTERNATIVE.

ROUTE FROM NEWCASTLE TAXI RANK PROCEED ACROSS TERMINUS STREET, TURN LEFT AT VOORTREKKER STREET, TURN RIGHT AT KIRKLAND STREET, PROCEED STRAIGHT TURN LEFT AT SUTHERLAND STREET VIA PICK N PAY SHOPPING CENTER VIA TECHNIKON SA. TURN LEFT AT HOSPITAL STREET PROCEED STRAIGHT TURN RIGHT ALLEN STREET VIA ARBOO PARK SUBURB, TURN LEFT ENTER N11 TURN RIGHT INTO P483 ROAD TO MADADENI, OSIZWENI AND UTRECHT, TURN RIGHT KARBOCHEM VIA KARBOCHEM PROCEED STRAIGHT VIA ROY POINT CEMETERY, PROCEED STRAIGHT ENTER VEZIBUHLE SETTLEMENT (KNOWN AS EMPONGPONGWENI) RETURN WITH THE SAME ROUTE TO NEWCASTLE APPROVED TAXI RANK. ALTERNATIVE TO ROUTE 11TURN RIGHT TO BALLANGEIGCH AND RETURN AND TURN LEFT TO VEZIBUHLE.

12.23 2202BR2202BS00057622 - MADADENI TO OSIZWENI

2202BR2202BS00057622 - MADADENI TO OSIZWENI
FROM MADADENI TO OSIZWENI TOWNSHIP FROM MAGISTRATE OFFICE, MADADENI TOWNSHIP, TURN LEFT ENTER ROAD BETWEEN SECTION 2 AND
MUNICIPALITY OFFICES. TURN RIGHT AT BP GARAGE PROCEED STRAIGHT VIA IMBONGOLWENI CHURCH, VIA KHUZANI SHOPPING CENTRE VIA
METHODIST CHURCH. SECTIONS 1 PROCEED STRAIGHT AT FOUR WAY STOP ON ROAD BETWEEN RIVERSIDE HOUSES AND SECTION 3 TURN RIGHT
AT KWAMABOYA. VIA EHASHINI STOP. VIA ST HOHN CHURCH, TURN RIGHT AT CHECKERS SHOPPING CENTER VIA CLINIC, SECTION 3, TURN LEFT AT
CLINIC, AND PROCEED VIA MADADENI LIBRARY, VIA BEER WHOLESALE DEPORT, VIA MAZIBUYE TESTING STATION. PROCEED STRAIGHT, AT
ZENZELE SHOPPING CENTER, TURN RIGHT AND TURN LEFT VIA MADADENI HOSPITAL ROAD BETWEEN SECTION6 AND MADADENI HOSPITAL, TURN
LEFT AT AMAZULU HIGH SCHOOL, TURN RIGHT AT ROAD INTERSECTION (ROAD BETWEEN SECTION6 AND SECTION7), VIA MADADDENI HOSPITAL, TURN
LEFT AT AMAZULU HIGH SCHOOL, TURN RIGHT AT ROAD INTERSECTION (ROAD BETWEEN SECTION 6 AND SECTION7), VIA MADODA SHOPPING
ENTERPRISE, TURN RIGHT AT MADADENI BREWERY VIA MOYOMUHLE TAXI RANK, TURN LEFT AT THE ROBOT ENTER ROAD TO OSIZWENI AND
UTRECHT VIA NINE MILE STOP, VIA BLAAUBOSCH AREA, TURN RIGHT AT EMPANGENI, TURN LEFT AT KWAMASHU STOP, TURN LEFT AT MPHAZIMA
RESTAURANT AND HLANGANANI SHOPPING CENTRE, PROCEED STRAIGHT, TURN RIGHT AT ROAD INTERSECTION VIA OSIZWENI BUSINESS ARE, VIA
POST OFFICE (OSIZWENI) AND S.A.P.S. STATION, TURN LEFT TR PROCEED STRAIGHT, TURN RIGHT AT ROAD INTERSECTION VIA OSIZWENI BUSINESS ARE, VIA
POST OFFICE (OSIZWENI) AND S.A.P.S. STATION, TURN LEFT TR MATSHEKETSHENI SECTION, VIA KWAM BOB SHOPPING CENTRE, AUD MASKOPHASINI, TURN LEFT AT
DEPOT. ON THE THIRD ROAD FROM KHUZANI SHOPPING CENTRE, FURN RIGHT AT KWAM
VILAKAZI CORNER HOUSING, TURN RIGHT AT MATSHEKETSHENI SECTION, VIA KWAM BOB SHOPPING CENTRE, AUD MASKOPHASINI, TURN LEFT AT
DEPOT. ON THE THIRD ROAD FROM KHUZANI SHOPPING CENTRE, FURN RIGHT AT KWA
VILAKAZI CORNER HOUSE, VIA 5 STAR CENTRE AND FIRE STATION OSIZWENI, AND TURN RIGHT AT T.V. LIQUOR STORE KAKALASPAN AREA (RURAL AREA) VIA MILLENNIUM CASH STORE. EMPOMPINI RETURN SAME ROUTE TO MADADENI TOWNSHIP.

2100F52202BQ00057623 - NEWCASTLE TO NEWCASTLE (IMPONDO/BAHLOKAZI)

FROM NEWCASTLE APPROVED TAXI RANK, TURN RIGHT AT TERMINUS STREET, TURN LEFT AT GURTHERLAND STREET, TURN RIGHT AT SCOTTS STREET, VIA PICK N PAY SHOPPING CENTRE, PROCEED STRAIGHT VIA CAPRICORNA HOTEL, ENTER BOUNDARY STREET AT LENOXTON TOWNSHIP, PROCEED VIA CALTEX GARAGE (PETROL), VIA RICHVIEW CIVIC HALL, VIA BABS SCRAP YARD, VIA NCANDU COMBINED SCHOOL, TURN LEFT AT CHEMSFORD ROAD, VIA FARMERS ASSOCIATION AUCTION SALE, TURN RIGHT TO ROAD D502 TO EKUSEN! YOUTH DEVELOPMENT CENTRE, ENTER CHEMPSFORD ROAD, PROCEED STRAIGHT. AT CHEMPSFORD DAM, TURN RIGHT INTO ROAD R621 TO BAHLOKAZI HIGH SCHOOL RETURN WITH THE SAME ROAD R621 FROM HAIGH SCHOOL VIA CHEMSFORD WATER WORKS. RETURN WITH THE SAME ROUTE FROM GIJIMA SCHOOL R621, TURN RIGHT AT CHEMSFORD DAM. RETURN WITH THE SAME ROUTE APPROVED TAXI RANK.



LGKZNG34-2019-NOV

REGION: ALL

12.25 | 2202BR2100F500057624 - MADADENI TO NEWCASTLE

FROM P1 SECTION 7(P) PROCEED STRAIGHT TO KWAMAKHULUKHULU SUPERMARKET, TURN LEFT AT THE CORNER PROCEED STRAIGHT, TURN RIGHT ENGULUBENI OR KUSAKUSA ENTER M-SECTION 7, VIA EYAKHO SHOPPING COMPLEX PROCEED STRAIGHT VIA EKHAMDUZE STORE, TURN LEFT AT LOKOTHWAYO BRICK & TILE SUPPLY, TURN RIGHT AT EKHAMDUZELIQUOR STORE ENTER L SECTION PROCEED, STRAIGHT TURN RIGHT, AT INTERSECTION, ENTER ROAD BETWEEN SECTION 7 (LO AND SECTION 6, TURN LEFT PROCEED STRAIGHT, VIA AMAZULU HIGH SCHOOL, TURN LEFT AT EYETHU MOTORS SPARES. PROCEED STRAIGHT ON ROAD BETWEEN MADADENI HOSPITAL AND SECTION6, TURN LEFT AT ZENZELE SHOPPING CENTRE ENTER ROAD BETWEEN SECTION 5 MADADENI HOSPITAL, PROCEED STRAIGHT TURN RIGHT ENTER ROAD SECTION 5 AND OPEN VELD, VIA CRIPPLE CENTRE, VIA CIRCUIT OFFICE, VIA AMAJUBA TECHNOLOGY CENTRE PROCEED STRAIGHT TURN RIGHT ENTER ROAD SECTION 5 AND OPEN VELD, VIA MAGISTRATES OFFICE, VIA MADADENI POLICE STATION PROCEED STRAIGHT ACROSS ROBOT, TURN RIGHT ON P483 ROAD, TO NEWCASTLE, VIA MATUKUSA NEW SETTLEMENT, TURN RIGHT KEYWAY ROBOT ENTER ASPHEPHE ROAD PROCEED STRAIGHT ENTER ALBERT WESSELS DRIVE, VIA EMABHODINI PROCEED STRAIGHT VIA ENGINE GARAGE, PROCEED STRAIGHT ACROSS 4 WAY STOP TURN RIGHT AT ROBOT INTO FARADAY STREET, VIA KADBRO VEHICLE TESTING ENTER HARDWICK STREET, TURN OR PROCEED STRAIGHT, VIA VLAM CRESCENT TURN RIGHT AT HARDWICK STREET, TURN OR PROCEED STRAIGHT, TURN LEFT. ALLEN STREET PROCEED STRAIGHT, TURN LEFT AT KIRKLAND STREET, TURN RIGHT AT VOORTREKKER STREET PROCEED STRAIGHT, TURN LEFT ALLEN STREET PROCEED STRAIGHT, TURN LEFT AT KIRKLAND STREET, TURN RIGHT AT VOORTREKKER STREET PROCEED STRAIGHT TERMINUS ENTER APPROVED NEWCASTLE TAXI RANK. RETURN SAME ROUTE TO P1 SECTIONY.

- 12.26
 2100F52207I010057635 NEWCASTLE TO MONDLO
 FROM APPROVED TAXI RANK IN NEWCASTLE PROCEED STRAIGHT ACROSS TERMINUS STREET INTO VOORTREKKER STREET, TURN LEFT AT
 KIRKLAND STREET, TURN RIGHT AT ALLEN STREET PROCEED STRAIGHT, VIA ARBOR PARK SUBURB. TURN LEFT ENTER N11 ROAD, TURN RIGHT
 INTO P483 ROAD VIA OSIZWENI TO UTRECHT, TURN RIGHT AT UTRECHT ROAD INTERSECTION ENTER ROAD R34 ROAD. PROCEED STRAIGHT AT
 BLOOD RIVER PROCEED STRAIGHT ACROSS R33 ROAD ENTER P54 ROAD TO NOUTHU, TURN LEFT AT KWAGRACE SHOPPING CENTRE PROCEED
 STRAIGHT ON THAT ROAD ENTER MONDLO. TURN LEFT TO MONDLO TAXI RANK. RETURN SAME ROUTE TO NEWCASTLE.
- 12.27 2100F52207GY10057636 NEWCASTLE TO NQUTU FROM APPROVES TAXI RANK IN NEWCASTLE PROCEED STRAIGHT ACROSS TERMINUS STREET INTO VOORTREKKER STREET, TURN LEFT AT KIRKLAND STREET, TURN RIGHT AT ALLEN STREET PROCEED STRAIGHT, VIA ARBOR PARK SUBURB, TURN LEFT ENTER NI1 ROAD THEN TURN RIGHT INTO P483 ROAD VIA OSIZWENI ROAD TO UTRECHT, TURN RIGHT AT UTRECHT ROAD INTERSECTION ENTER R34 ROAD, PROCEED STRAIGHT AT BLOOD RIVER CROSSROAD PROCEED ACROSS R33 ROAD ENTER P54 ROAD TO NQUTHU APPROVED TAXI RANK DESTINATION, RETURN SAME ROUTE TO NEWCASTLE.
- 12.28

 2202B02207J810057637 NEWCASTLE TO PAULPIETERSBURG
 FROM NEWCASTLE TAXI RANK, PROCEED STRAIGHT ACROSS TERMINUS STREET INTO VOORTREKKER STREET PROCEED STRAIGHT, TURN LEFT AT
 KIRKLAND STREET, TURN RIGHT INTO PA98 VIA OSIZWENI TO UTRECHT, TURN RIGHT TAT UTRECHT ROAD INTERSECTION ENTER R34 ROAD PROCEED
 STRAIGHT, TURN LEFT AT BLOOD RIVER ENTER R33 ROAD AND R34 PROCEED STRAIGHT TO VRYHEID, TURN LEFT AT STILWATER BP GARAGE
 PROCEED STRAIGHT ENTER R33 ROAD TO PAULPIETERSBURG TURN RIGHT AT KRUGER STREET PROCEED STRAIGHT ENTER PAULPIETERSBURG
 TAXI RANK, RETURN SAME ROUTE TO NEWCASTLE.
- 12.29

 2022BQ2207J810057638 FROM NEWCASTLE TAXI RANK, PROCEED STRAIGHT ACROSS TERMINUS STREET INTO VOORTREKKER STREET PROCEED STRAIGHT, TURN LEFT AT KIRKLAND STREET, TURN RIGHT AT ALLEN STREET PROCEED STRAIGHT VIA ARBOR PARK SUBURB, TURN LEFT ENTER N11 ROAD PROCEED STRAIGHT, TURN RIGHT INTO P483 VIA OSIZWENI TO UTRECHT, TURN RIGHT AT UTRECHT ROAD INTERSECTION ENTER R34 ROAD PROCEED STRAIGHT, TURN LEFT AT BLOOD RIVER ENTER R33 ROAD AND R34 PROCEED STRAIGHT TO VRYHEID, TURN LEFT AT STILWATER BP GARAGE PROCEED STRAIGHT ENTER R33 ROAD TO PAULPIETERSBURG TURN RIGHT AT KRUGER STREET PROCEED STRAIGHT ENTER PAULPIETERSBURG TAXI RANK. RETURN SAME ROUTE TO NEWCASTLE.
- 12.30

 2202BQ2100HB10057641 NEWCASTLE TO PONGOLA
 FROM NEWCASTLE TAXI RANK PROCEED STRAIGHT ACROSS TERMINUS STREET TURN LEFT AT KIRKLAND STREET TURN RIGHT AT ALLEN STREET
 (MAIN STREET) PROCEED STRAIGHT TO ARBOR PARK SUBURB TURN LEFT ENTER N11 ROAD, PROCEED STRAIGHT TURN RIGHT INTO R483 TO
 OSIZWENI, UTRECHT TURN RIGHT AT UTRECHT ROAD INTERSECTION ENTER R34 ROAD PROCEED STRAIGHT TURN LEFT AT BLOODRIVER ROAD
 INTERSECTION ENTER R33 AND R34 PROCEED STRAIGHT TO STILWATER B9 GARAGE TURN RIGHT AT CROSS ROAD BEFORE REACHING VRYHEID
 PROCEED ON R34 TO BHEKZULU TOWNSHIP ENTER R69 ROAD TO LOUWSBURG TURN LEFT AT ROAD INTERSECTION ENTER R66 ROAD TO MAGUDU,
 TURN LEFT ENTER N2 ROAD PROCEED STRAIGHT ENTER PONGOLA TAXI RANK RETURN SAME ROUTE TO NEWCASTLE.
- 12.31 2202BR2100F500057611 MADADENI TO NEWCASTLE

FROM KWAHOFINA ECANAN SECTION NEW SETTLEMENT HOUSING AND THE RIVERSIDE PROCEED STRAIGHT ON ROAD BETWEEN SECTION 3 AND RIVERSIDE HOUSING AT FOUR WAY STOP PROCEED STRAIGHT VIA METHODIST CHURCH VIA SECTION 1 CLINIC AND TAXI RANK, TURN RIGHT AT SECTION 1 RANK PROCEED STRAIGHT, TURN LEFT AT KWAMAVUSO CORNER HOUSE PROCEED STRAIGHT, TURN LEFT AT LUTHERAN CHURCH PROCEED STRAIGHT, TURN RIGHT EMBONGOLWENI CHURCH, VIA BP GARAGE, VIA AMAJUBA DISTRICT OFFICE IKHWEZI SECTION AND VIA SAPS STATION MADADENI AT ROBOT, TURN RIGHT TO INGAGANE INTERSECTION, TURN RIGHT AT THE ROBOT CROSSING INGAGANE RIVER VIA RAILWAY STATION MATUKUSA NEW TOWNSHIP AT KEYWAY MOTORS (MATUKUSA) ROBOT PROCEED STRAIGHT VIA RAILWAY STATION KARBOCHEM, TURN LEFT ENTER ROAD N11 AND TURN RIGHT INTO ALLEN STREET TO NEWCASTLE, VIA ARBOR PARK TOWN HOUSES, PROCEED ON ALLEN STREET TAXI RANK. RETURN WITH THE SAME ROUTE TO MADADENI TOWNSHIP.

OR

TURN RIGHT AT KEYWAY MOTORS ROBOT INTO ALBERT WESSELS ROAD VIA EMABHODINI NEWCASTLE TEXTILE INDUSTRIES AND HEAVY ENGINEERING INDUSTRY. PROCEED STRAIGHT VIA ENGINE GARAGE. VIA FOUR WAY STOP PROCEED STRAIGHT, TURN RIGHT AT ROBOT VIA KARDBRO TESTING STATION, TURN RIGHT ENTER HARDWICK STREET, TURN LEFT AT KINGS HOTEL INTO HARDING STREET PROCEED STRAIGHT, TURN RIGHT AT BP GARAGE AND BRAD LOWS FURNISHERS, INTO ALLEN STREET PROCEED STRAIGHT, TURN LEFT AT KIRKLAND STREET, TURN RIGHT INTO VOORTREKKER STREET PROCEED STRAIGHT ACROSS TERMINUS STREET ENTER NEWCASTLE APPROVED TAXI RANK. RETURN WITH SAME ROUTE TO MADADENI TOWNSHIP.



LGKZNG34-2019-NOV

REGION: ALL

1) Application Number: APP0118972

Applicant: AT MBENSE 3) ID NO. 7503295374082

Association: ESTCOURT DISTRICT TAXI ASSOCIATION

Existing Licence Holder: NOT APPLICABLE ID NO. NOT APPLICABLE 5)

7) Type of application: NEW OPERATING LICENCE

Vehicle Type: MINIBUS 9)

Region: UTHUKELA 11)

Gazette Number: LGKZNG34-2019-NOV 2)

Applicant Address: 4) PO BOX 777 ESTCOURT KWAZULU-NATAL 3310

Existing Licence Holder Address: NOT APPLICABLE 6)

8) Operating Licence Number: NOTAVAILABLE

1 X 15 (SEATED) + 0 (STANDING) 10)

12.1 2202EK2202EN00050211 - WEMBEZI TO ESCOURT

FROM APPROVED TAXI RANK IN WEMBEZI TO APPROVED TAXI RANK IN ESCOURT AND WEMBEZI RANK, INTO LONGHOMES, MAHHASHINI, KHWEZI, V. Q. DEPO, FIVE ROOM, NKWEZELA, TURN LEFT TO LOCKSLOY, NEWLANDS, LOADING AND OFFLOADING AND TURN INTO C SECTION LOADING AND OFFLOADING TURN RIGHT INTO P29 NTABAMHLOPHE ROAD INTO MARTIN ROAD, HELLET ROAD, CONNOR STREET AND TURN LEFT INTO ALEXANDRA STREET INTO TAXI RANK, OFFLOADING AND LOADING AND RETURN ALONG THE FORWARD ROUTE IN REVERSE.

ALTERNATIVE ROUTE

FROM P29 NTABAMHLOPHE ROAD, INTO HARRY MILLER ROAD, SUBWAY ROAD, ALBERT STREET, PHILLIP STREET, AND TURN RIGHT INTO ALEXANDRA STREET INTO TAXI RANK. OFFLOADING, LOADING AND RETURN THE FORWARD ROUTE IN REVERSE.

SETTING DOWN AND PICKING UP PASSENGERS:

1. BACON FACTORY ROAD R103 INTO CONNOR STREET INTO ALEXANDRA STREET INTO TAXI RANK.

2. NARROWTEX INTO LOSKOP ROAD.
3. MASONITE INTO BROOMCLIFFE ROAD.
4. MASONITE INTO BANK ROAD.
5. MOSAIC INTO BANK ROAD.



LGKZNG34-2019-NOV

REGION: ALL

1) Application Number: APP0118974

3) Applicant: ME TSHABALALA ID NO. 9804116072089

Association: MADADENI TAXI OWNERS ASSOCIATION

5) Existing Licence Holder: CP HLATSHWAYO

ID NO. 5407140417082

7) Type of application: NORMAL TRANSFER

9) Vehicle Type: MINIBUS

11) Region: AMAJUBA

2) Gazette Number: LGKZNG34-2019-NOV

4) Applicant Address: PO BOX 50700 OSIZWENI 2952

6) Existing Licence Holder Address:

P.O. BOX 50700 OSIZWENI NEWCASTLE KWA-ZULU NATAL 2952

8) Operating Licence Number: LGKZN0103000779

10) 1 X 15 (SEATED) + 0 (STANDING)

12.1

2100F52207J510057625 - NEWCASTLE (MADADENI 6) TO VRYHEID
FROM NEWCASTLE TAXI RANK AND FROM MADADENI SECTION 6 TO VRYHEID FROM NEWCASTLE TAXI RANK IN NEWCASTLE PROCEED STRAIGHT
ACROSS TERMINUS STREET, INTO VOORTREKKER STREET, TURN LEFT AT KIRKLAND STREET, TURN RIGHT AT ALLAN STREET (MAIN STREET)
PROCEED STRAIGHT VIA ARBOR PARK SUBURBS, TURN LEFT ENTER N11 ROAD PROCEED STRAIGHT, TURN RIGHT INTO P483 PROCEED STRAIGHT
TURN LEFT AT CAVERN ROBOT TO (PICK UP POINT) SECTION 6 RETURN THE SAME ROAD TO CAVERN ROBOT, TURN LEFT AT ROBOT, ENTER P483
ROAD, VIA OSIZWENI TO UTRECHT, TURN RIGHT AT UTRECHT ROAD INTERSECTION ENTER R34 ROAD PROCEED.

12.2 2100F52202EN10057626 - NEWCASTLE TO ESTCOURT
FROM NEWCASTLE APPROVED TAXI RANK, TURN RIGHT AT VOORTREKKER, TURN LEFT TO KIRKLAND STREET, TURN RIGHT ENTER ALLEN STREET,
TURN RIGHT TO N11, TURN LEFT TO HELPMEKKAR, TURN TO PETERS ROAD, TURN RIGHT TO COLENSE ROAD, TURN LEFT TO R103, ENTER
ALEXANDRA ROAD, TURN RIGHT TO HARDING STREET ENTER APPROVED ESTCOURT TAXI RANK. RETURN WITH THE SAME ROUTE TO NEWCASTLE.

12.3 2100F52100BF10057627 - NEWCASTLE TO LADYSMITH.
FROM NEWCASTLE APPROVED TAXI RANK PROCEED ACROSS TERMINUS STREET ENTER VOORTREKKER STREET TURN LEFT AT KIRKLAND STREET.
TURN RIGHT ENTER ALLEN STREET, TURN RIGHT TO N11 JOIN CRAWCHAW STREET, TURN LEFT ENTER LADYSMITH APPROVED TAXI RANK RETURN WITH THE SAME ROUTE TO NEWCASTLE.

12.4 2100F522068T10057628 - NEWCASTLE TO PITERMARITZBURG.
FROM NEWCASTLE APPROVED TAXI RANK PROCEED ACROSS TERMINUS STREET, ENTER VOORTREKKER STREET, TURN LEFT TO KIRKLAND
STREET, TURN RIGHT ENTER ALLEN STREET, TURN LEFT TO N11, TURN LEFT TO HELPMEKKAR ROAD, TURN RIGHT TO PETERS ROAD THROUGH
INDUSTRIAL, TURN RIGHT TO COLENSO ROAD, TURN RIGHT TON3, TURN LEFT TO CHURCH STREET, TURN LEFT TO EAST STREET ENTER
PIETERMARITZBURG APPROVED TAXI RANK. RETURN WITH THE SAME ROUTE TO NEWCASTLE.

12.5 2100F52206LS10057629 - NEWCASTLE TO DURBAN FROM NEWCASTLE APPROVED TAXI RANK, PROCEED ACROSS TERMINUS STREET, TURN RIGHT AT VOORTREKKER STREET, TURN LEFT INTO KIRKLAND STREET, TURN RIGHT TO TO HELPMEKKAR, TURN RIGHT TO PETERS ROAD, TURN RIGHT TO COLENSO ROAD, TURN LEFT TO RIO, TURN LEFT TO N3, TURN LEFT TO ALICE STREET, TURN LEFT TO ALBERT ROAD, TURN RIGHT TO MOGENI ROAD ENTER APPROVED DURBAN TAXI RANK CORNER OF UMNGENI ROAD AND OSBORN ROAD. RETURN WITH THE SAME BOLITE TO NEWCASTLE

12.6 2202BR202BR00057631 - MADADENI TO ALL SECTIONS
FROM MADADENI SHOPRITE SHOPPING CENTRE TO ALL SECTIONS WITHIN MADADENI TOWNSHIP. PICK AND DROP TO AND FROM AND TURN TO MADADENI SHOPRITE SHOPPING CENTRE.

12.7 2202BQ2100F500057632 - NEWCASTLE TAXI RANK TO NEWCASTLE TOWNLANDS
FROM TAXI RANK INTO TERMINUS STREET TURN LEFT AT VOORTREKKER STREET TURN LEFT INTO KIRKLAND STREET, TURN LEFT INTO ALLEN
STREET, PROCEED STRAIGHT TURN RIGHT AT DRAKENSBURG DRIVE PROCEED STRAIGHT, VIA MONTE VISTA, TURN LEFT INTO AQUAMARINE DRIVE,
TURN RIGHT INTO AMETHYST ROAD PROCEED STRAIGHT TURN RIGHT AT DRAKENSBURG DRIVE, TURN LEFT INTO VICTORIA ROAD PROCEED
STRAIGHT VIA AMAJUBA LODGE, CHECKERS SHOPPING CENTRE, TURN RIGHT AT ROBOT INTO ALLEN STREET PICK AND DROP TO AND FROM.
RETURN WITH SAME ROUTE TO NEWCASTLE TAXI RANK.

12.8 2100F522076I10057639 - NEWCASTLE TO NONGOMA
MADADENI TO SECTION 6 IN NEWCASTLE TO NONGOMA.
FROM MADADENI SECTION 6 IN NEWCASTLE TO NONGOMA.
FROM MADADENI SECTION 6 PROCEED STRAIGHT TO CAVAN FARM ROBOT, TURN LEFT ROAD INTERSECTION ENTER P483 ROAD, VIA OSIZWENI TO
UTRECHT, TURN RIGHT AT UTRECHT ROAD INTERSECTION ENTER R34 ROAD PROCEED STRAIGHT VIA NHLAZADELO SCHOOL, TURN LEFT AT BLOOD
RIVER ENTER R33 AND R34 TO VRYHEID PROCEED STRAIGHT AT CROSS ROADS BEFORE REACHING VRYHEID ON REACHING R34 ROAD PROCEED
STRAIGHT VIA BHEKUZULU TOWNSHIP ENTER R69 ROAD LOUWSBURG, PROCEED STRAIGHT VIA DRIEFONTEIN, VIA CORONATION, TURN RIGHT
ENTER R618 ROAD VIA NGOME FOREST, VIA BENEDICT HOSPITAL TO NONGOMA TOWN PROCEED STRAIGHT ENTER NONGOMA TAXI RANK, RETURN
SAME ROUTE TO MADADENI SECTION 6 AND NEWCASTLE.

12.9 2100F521005B10057640 - NEWCASTLE TO EMPANGENI.
FROM MADADENI SECTION 6 AND NEWCASTLE TAXI RANK. FROM NEWCASTLE TAXI RANK PROCEED ACROSS TERMINUS STREET INTO
VOORTREKKER STREET, TURN LEFT AT KIRKLAND STREET, TURN RIGHT AT ALLEN STREET PROCEED STRAIGHT VIA ARBOR PARK SUBURB, TURN
LEFT INTO N11 ROAD PROCEED STRAIGHT TURN RIGHT TO P483 ROAD VIA BLAAUBOSCH OSIZWENI TO UTRECHT, TURN RIGHT AT UTRECHT ROAD
INTERSECTION ENTER R34 ROAD PROCEED STRAIGHT TURN LEFT AT BLOODRIVER ENTER R33 ROAD AND R34 PROCEED STRAIGHT VIA STILWATER
BP GARAGE ON ROAD TO VRYHEID, TURN RIGHT AT CROSS ROADS BEFORE ENTERING VRYHEID PROCEED ON R34 ROAD VIA VRYHEID PROCEED
STRAIGHT VIA MELMOTH, TURN LEFT AT ENKWALINI NDUNDULU AREA PROCEED STRAIGHT ON R34 ENTER EMPANGENI MAIN ROAD TURN RIGHT AT
BOXER SHOPPING CENTER ENTER ?A? TAXI RANK EMPANGENI, RETURN SAME ROUTE TO MADADENI SECTION 6 NEWCASTLE.

12.10 2202BQ2207B500057663 - NEWCASTLE TO UTRECHT

FROM NEWCASTLE TAXI RANK WITH VOORTREKKER STREET TURN LEFT TO 34 KIRKLAND STREET AND TURN LEFT TO 31 ALLEN STREET AND TURN LEFT TO JOIN N11 ROAD TURN RIGHT TO UTRECHT ROAD AND TURN LEFT TO UTRECHT INTO APPROVED TAXI RANK AND RETURN BACK USING THE SAME ROUTE.

12.11 2202BR2202BR00057620 - MADADENI (JOBSTOWN / EMASONDEZA) TO MADADENI

FROM KWADANISA STOP JOBSTOWN, TURN RIGHT ON ROAD D1335, VIA ZUKA TRUST FARM, TURN LEFT JOBSTOWN SCHOOL AND ISIKHALISEZWE S. PRIMARY SCHOOL, PROCEED ACROSS THEKU RIVIA MASKRAAL PROCEED STRAIGHT, ENTER SECTION MADADENI, TURN RIGHT AT ISCOR HOSTEL, VIA ISCOR HOSTEL (INGQAYI HOSTEL) PROCEED STRAIGHT TURN LEFT AT HAMTSHENI AMHLOPHE, TURN RIGHT AT CORNER HOUSE KWAMDLALOSE PROCEED STRAIGHT TURN LEFT SHOPRITE CHECKERS ENTER CHECKERS APPROVED TAXI RANK OFF-LOAD AND RETURN WITH SAME ROUTE TO MASONDEZA. ALTERNAIVE ROUTE FROM KWAMDLALOSE CORNER HOUSE PROCEED STRAIGHT VIA CHECKERS SHOPPING CENTER, VIA SECTION 3 CLINIC, TURN RIGHT AT ROAD INTERSECTION PROCEED STRAIGHT VIA KWASIBLI TURN LEFT AT METHODIST CHURCH PROCEED STRAIGHT VIA SECTION 1 TAXI RANK VIA EKHUZANI, VIA EMBONGOLWENI, VIA BP GARAGE, VIA IKHWEZI SECTION, VIA MADADENI POLICE STATION AT THE ROBOT TURN LEFT PROCEED STRAIGHT ENTER MAGISTRATE AND WELFARE OFFICE PARKING AND LOAD / OFFLOAD. RETURN THE SAME ROUTE TO MADADENI CHECKERS.



REGION: ALL

12.12 2202BR2202BR00057621 - MADADENI TO MADADENI (SIBHASHA KILBARCHAN)

> FROM NEWCASTLE TAXI RANK, TURN LEFT INTO TERMINUS STREET, TURN RIGHT AT VOORTREKKER STREET, TURN LEFT AT KIRKLAND STREET, AND TURN RIGHT AT ALLEN STREET

FROM NEWCASTLE TAXI RANK, TURN RIGHT AT TERMINUS STREET, TURN LEFT AT SUTHERLAND STREET, TURN LEFT AT HOSPITAL VIA PROVINCIAL HOSPITAL NEWCASTLE PRISON TURN RIGHT INTO ALLEN STREET, PROCEED TURN RIGHT INTON11 LADYSMITH ROAD, TURN RIGHT TO INDIAN VILLAGE RETURN SAME ROUTE ACROSS N11, LEFT INTO KILBARCHEN VILLAGE, TURN LEFT AT 4TH AVENUE RETURN SAME ROUTE TURN LEFT INTO KIRGAGANE ROAD, TURN LEFT TOK KILBARCHEN GOLF CLUB RETURN SAME ROUTE TURN LEFT, AT BUTHELEZI STREET VIA OLD POWERSTATION. PROCEED STRAIGHT INTO INGAGANE TOWNSHIP TURN LEFT INTO INGAGANE CLUB INTO 3RD AVENUE AT INGAGANE TOWNSHIP OFFICE RETURN WITH SAME ROUTE TO MADADENI.

AI TERNATIVE

ROUTE FROM NEWCASTLE TAXI RANK PROCEED ACROSS TERMINUS STREET, TURN LEFT AT VOORTREKKER STREET, TURN RIGHT AT KIRKLAND STREET, PROCEED STRAIGHT TURN LEFT AT SUTHERLAND STREET VIA PICK N PAY SHOPPING CENTER VIA TECHNIKON SA. TURN LEFT AT HOSPITAL STREET PROCEED STRAIGHT TURN RIGHT ALLEN STREET VIA ARBOO PARK SUBURB, TURN LEFT ENTER N11 TURN RIGHT INTO P483 ROAD TO MADADENI, OSIZWENI AND UTRECHT, TURN RIGHT KARBOCHEM VIA KARBOCHEM PROCEED STRAIGHT VIA ROY POINT CEMETERY, PROCEED STRAIGHT ENTER VEZIBUHLE SETTLEMENT (KNOWN AS EMPONGPONGWENI) RETURN WITH THE SAME ROUTE TO NEWCASTLE APPROVED TAXI RANK. ALTERNATIVE TO ROUTE 11TURN RIGHT TO BALLANGEIGCH AND RETURN AND TURN LEFT TO VEZIBUHLE

APPROVED TAXI RANK. ALTERNATIVE TO ROUTE 11TURN RIGHT TO BALLANGEIGCH AND RETURN AND TURN LEFT TO VEZIBUHLE.

2202BR2202BS00057622 - MADADENI TO OSIZWENI
FROM MADADENI TO OSIZWENI TOWNSHIP FROM MAGISTRATE OFFICE, MADADENI TOWNSHIP, TURN LEFT ENTER ROAD BETWEEN SECTION 2 AND MUNICIPALITY OFFICES. TURN RIGHT AT BP GARAGE PROCEED STRAIGHT VIA IMBONGOLWENI CHURCH, VIA KHUZANI SHOPPING CENTRE VIA METHODIST CHURCH. SECTIONS 1 PROCEED STRAIGHT AT FOUR WAY STOP ON ROAD BETWEEN RIVERSIDE HOUSES AND SECTION 3 TURN RIGHT AT KWAMABOYA. VIA EHASHINI STOP, VIA ST HOHN CHURCH, TURN RIGHT AT CHECKERS SHOPPING CENTER VIA CLINIC SECTION 3, TURN LEFT AT CLINIC, AND PROCEED VIA MADADENI LIBRARY, VIA BEER WHOLESALE DEPORT, VIA MAZIBUYE TESTING STATION. PROCEED STRAIGHT, AT ZENZELE SHOPPING CENTER, TURN RIGHT AND TURN LEFT AT MADADENI HOSPITAL, TURN LEFT AT THA SCHOOL, TURN RIGHT AT ROAD INTERSECTION (ROAD BETWEEN SECTION 6 AND MADADENI HOSPITAL, TURN LEFT AT THA ROAD SECTION?), VIA MADODA SHOPPING ENTERPRISE, TURN RIGHT AT MADADENI HOSPITAL TURN LEFT AT THE ROBOT ENTER ROAD TO OSIZWENI AND UTRECHT VIA NINE MILE STOP, VIA BLAAUBOSCH AREA, TURN RIGHT AT RAY RANK, TURN LEFT AT THE ROBOT ENTER ROAD TO OSIZWENI AND UTRECHT VIA NINE MILE STOP, VIA BLAAUBOSCH AREA, TURN RIGHT AT EMPANGENI, TURN LEFT AT THE ROBOT ENTER ROAD TO OSIZWENI AND UTRECHT VIA NINE HILANGANANI SHOPPING CENTER, PROCEED STRAIGHT, TURN RIGHT AT KWAMASHU STOP. TURN LEFT AT MPHAZIMA RESTAURANT AND HILANGANANI SHOPPING CENTER, PROCEED STRAIGHT, TURN RIGHT AT KWAMASHU STOP. TURN LEFT AT MPHAZIMA RESTAURANT AND HILANGANANI SHOPPING CENTER, PROCEED STRAIGHT, TURN RIGHT AT TOAD INTERSECTION VIA OSIZWENI BUSINESS ARE, VIA POST OFFICE (OSIZWENI) AND S.A.P.S. STATION, TURN LEFT AT MEDITA TO TOP TANK, TURN LEFT KWAMBHOKO (SAND SUPPLY DEPORT) VIA LONG HOMES HOUSING, TURN RIGHT AT MATSHEKETSHENI SECTION, VIA KWA BOB SHOPPING CENTER, AND MASKOPHASINI, TURN LEFT AT DEPOT. ON THE THIRD ROAD FROM KHUZANI SHOPPING CENTER, TURN RIGHT AT KWA VILLAKAZI CORNER HOUSE, VIA 5 STAR CENTRE AND

12.14 2100F52202BQ00057623 - NEWCASTLE TO NEWCASTLE (IMPONDO/BAHLOKAZI)

FROM NEWCASTLE APPROVED TAXI RANK, TURN RIGHT AT TERMINUS STREET, TURN LEFT AT GURTHERLAND STREET, TURN RIGHT AT SCOTTS STREET, VIA PICK N PAY SHOPPING CENTRE, PROCEED STRAIGHT VIA CAPRICORNA HOTEL, ENTER BOUNDARY STREET AT LENOXTON TOWNSHIP, PROCEED VIA CALTEX GARAGE (PETROL), VIA RICHVIEW CIVIC HALL, VIA BABS SCRAP YARD, VIA NCANDU COMBINED SCHOOL, TURN LEFT AT CHEMSFORD ROAD, VIA FARMERS ASSOCIATION AUCTION SALE, TURN RIGHT TO ROAD D502 TO EKUSENI YOUTH DEVELOPMENT CENTRE, ENTER CHEMPSFORD ROAD, PROCEED STRAIGHT. AT CHEMPSFORD DAM, TURN RIGHT INTO ROAD R621 TO BAHLOKAZI HIGH SCHOOL, RETURN WITH THE SAME ROAD R621 FROM HAIGH SCHOOL VIA CHEMSFORD WATER WORKS. RETURN WITH THE SAME ROUTE FROM GIJIMA SCHOOL R621, TURN RIGHT AT CHELMSFORD DAM. RETURN WITH THE SAME ROUTE TO NEWCASTLE APPROVED TAXI RANK

12.15

2100F52207i010057635 - NEWCASTLE TO MONDLO FROM APPROVED TAXI RANK IN NEWCASTLE PROCEED STRAIGHT ACROSS TERMINUS STREET INTO VOORTREKKER STREET. TURN LEFT AT KIRKLAND STREET, TURN RIGHT AT ALLEN STREET PROCEED STRAIGHT ACHOSS TENNINOS STREET INTO WOOM THERRER STREET, TOM LEFT AT KIRKLAND STREET, TURN RIGHT AT ALLEN STREET PROCEED STRAIGHT, VIA ABBOR PARK SUBURB. TURN LEFT ENTER N'11 ROAD, TURN RIGHT INTO P483 ROAD VIA OSIZWENI TO UTRECHT, TURN RIGHT AT UTRECHT ROAD INTERSECTION ENTER ROAD R'34 ROAD. PROCEED STRAIGHT AT BLOOD RIVER PROCEED STRAIGHT ACROSS R'38 ROAD ENTER PS4 ROAD TO NOTUTHU, TURN LEFT AT KWAGRACE SHOPPING CENTRE PROCEED STRAIGHT ON THAT ROAD ENTER MONDLO. TURN LEFT TO MONDLO TAXI RANK. RETURN SAME ROUTE TO NEWCASTLE.

12.16

2100F52207GY10057636 - NEWCASTLE TO NQUTU
FROM APPROVES TAXI RANK IN NEWCASTLE PROCEED STRAIGHT ACROSS TERMINUS STREET INTO VOORTREKKER STREET, TURN LEFT AT
KIRKLAND STREET, TURN RIGHT AT ALLEN STREET PROCEED STRAIGHT, VIA ARBOR PARK SUBURB, TURN LEFT ENTER N11 ROAD THEN TURN
RIGHT INTO P483 ROAD VIA OSIZWENI ROAD TO UTRECHT, TURN RIGHT AT UTRECHT ROAD INTER R54 ROAD. PROCEED STRAIGHT
AT BLOOD RIVER CROSSROAD PROCEED ACROSS R33 ROAD ENTER P54 ROAD TO NQUTHU APPROVED TAXI RANK DESTINATION, RETURN SAME ROUTE TO NEWCASTLE

12.17 2202BQ2100HB10057641 - NEWCASTLE TO PONGOLA

2202802100HB10057641 - NEWCASTLE TO PONGOLA FROM HOUSE TO HAVE AN ANY PROCEED STRAIGHT ACROSS TERMINUS STREET TURN LEFT AT KIRKLAND STREET TURN RIGHT AT ALLEN STREET (MAIN STREET) PROCEED STRAIGHT TO ARBOR PARK SUBURB TURN LEFT ENTER N11 ROAD, PROCEED STRAIGHT TURN RIGHT INTO R483 TO OSIZWENI, UTRECHT TURN RIGHT AT UTRECHT ROAD INTERSECTION ENTER R34 ROAD PROCEED STRAIGHT TURN LEFT AT BLOODRIVER ROAD INTERSECTION ENTER R33 AND R34 PROCEED STRAIGHT TO STILWATER BP GARAGE TURN RIGHT AT CROSS ROAD BEFORE REACHING VRYHEID PROCEED ON R34 TO BHEKZULU TOWNSHIP ENTER R69 ROAD TO LOUWSBURG TURN LEFT AT ROAD INTERSECTION ENTER R66 ROAD TO MAGUDU, TURN LEFT ENTER N2 ROAD PROCEED STRAIGHT ENTER PONGOLA TAXI RANK RETURN SAME ROUTE TO NEWCASTLE.



REGION: ALL

LGKZNG34-2019-NOV

1) Application Number: APP0118975

Applicant: AT MBENSE 3) ID NO. 7503295374082

Association: ESTCOURT DISTRICT TAXI ASSOCIATION

Existing Licence Holder: NOT APPLICABLE ID NO. NOT APPLICABLE 5)

7) Type of application: NEW OPERATING LICENCE

Vehicle Type: MINIBUS 9)

Region: UTHUKELA 11)

2) Gazette Number: LGKZNG34-2019-NOV

Applicant Address: 4) PO BOX 777 ESTCOURT KWAZULU-NATAL 3310

Existing Licence Holder Address: NOT APPLICABLE 6)

8) Operating Licence Number: NOTAVAILABLE

1 X 15 (SEATED) + 0 (STANDING) 10)

12.1 2202EK2202EN00050211 - WEMBEZI TO ESCOURT

FROM APPROVED TAXI RANK IN WEMBEZI TO APPROVED TAXI RANK IN ESCOURT AND WEMBEZI RANK, INTO LONGHOMES, MAHHASHINI, KHWEZI, V. Q. DEPO, FIVE ROOM, NKWEZELA, TURN LEFT TO LOCKSLOY, NEWLANDS, LOADING AND OFFLOADING AND TURN INTO C SECTION LOADING AND OFFLOADING TURN RIGHT INTO P29 NTABAMHLOPHE ROAD INTO MARTIN ROAD, FLUET ROAD, CONNOR STREET AND TURN LEFT INTO ALEXANDRA STREET INTO TAXI RANK, OFFLOADING AND LOADING AND RETURN ALONG THE FORWARD ROUTE IN REVERSE.

ALTERNATIVE ROUTE

FROM P29 NTABAMHLOPHE ROAD, INTO HARRY MILLER ROAD, SUBWAY ROAD, ALBERT STREET, PHILLIP STREET, AND TURN RIGHT INTO ALEXANDRA STREET INTO TAXI RANK. OFFLOADING, LOADING AND RETURN THE FORWARD ROUTE IN REVERSE.

SETTING DOWN AND PICKING UP PASSENGERS:

1. BACON FACTORY ROAD R103 INTO CONNOR STREET INTO ALEXANDRA STREET INTO TAXI RANK.

2. NARROWTEX INTO LOSKOP ROAD. 3. MASONITE INTO BROOMCLIFFE ROAD. 4. MASONITE INTO BANK ROAD. 5. MOSAIC INTO BANK ROAD.



LGKZNG34-2019-NOV

REGION: ALL

Gazette Number: LGKZNG34-2019-NOV

ı	1)	Application Number: APP0118976

Applicant: ME TSHABALALA 3) ID NO. 9804116072089

Association: MADADENI TAXI OWNERS ASSOCIATION

Existing Licence Holder: CP HLATSHWAYO 5)

ID NO. 5407140417082

4)

Applicant Address: PO BOX 50700 OSIZWENI 2952

2)

Existing Licence Holder Address: 6)

P.O. BOX 50700 OSIZWENI NEWCASTLE KWA-ZULU NATAL

Type of application: NORMAL TRANSFER 7)

Vehicle Type: MINIBUS 9)

Region: AMAJUBA 11)

Operating Licence Number: LGKZN0103001083 8)

1 X 15 (SEATED) + 0 (STANDING) 10)

2100F52207J510057625 - NEWCASTLE (MADADENI 6) TO VRYHEID
FROM NEWCASTLE TAXI RANK AND FROM MADADENI SECTION 6 TO VRYHEID FROM NEWCASTLE TAXI RANK IN NEWCASTLE PROCEED STRAIGHT
ACROSS TERMINUS STREET, INTO VOORTREKKER STREET, TURN LEFT AT KIRKLAND STREET, TURN RIGHT AT ALLAN STREET (MAIN STREET)
PROCEED STRAIGHT VIA ARBOR PARK SUBURBS, TURN LEFT ENTER N11 ROAD PROCEED STRAIGHT, TURN RIGHT INTO P483 PROCEED STRAIGHT
TURN LEFT AT CAVERN ROBOT TO (PICK UP POINT) SECTION 6 RETURN THE SAME ROAD TO CAVERN ROBOT, TURN LEFT AT ROBOT, ENTER P483 12.1 ROAD, VIA OSIZWENI TO UTRECHT, TURN RIGHT AT UTRECHT ROAD INTERSECTION ENTER R34 ROAD PROCÉED.

2100F52202EN10057626 - NEWCASTLE TO ESTCOURT
FROM NEWCASTLE APPROVED TAXI RANK, TURN RIGHT AT VOORTREKKER, TURN LEFT TO KIRKLAND STREET, TURN RIGHT ENTER ALLEN STREET,
TURN RIGHT TO N11, TURN LEFT TO HELPMEKKAR, TURN TO PETERS ROAD, TURN RIGHT TO COLENSE ROAD, TURN LEFT TO R103, ENTER
ALEXANDRA ROAD, TURN RIGHT TO HARDING STREET ENTER APPROVED ESTCOURT TAXI RANK. RETURN WITH THE SAME ROUTE TO NEWCASTLE. 12.2

2100F52100BF10057627 - NEWCASTLE TO LADYSMITH. FROM NEWCASTLE APPROVED TAXI RANK PROCEED ACROSS TERMINUS STREET ENTER VOORTREKKER STREET TURN LEFT AT KIRKLAND STREET, TURN RIGHT ENTER ALLEN STREET, TURN RIGHT TO N11 JOIN CRAWCHAW STREET, TURN LEFT ENTER LADYSMITH APPROVED TAXI RANK RETURN 12.3 WITH THE SAME ROUTE TO NEWCASTLE.

12.4 2100F522068T10057628 - NEWCASTLE TO PITERMARITZBURG. 21U0F522068110U5F626 - NEWCASTLE TO PITEMMATIZBURG.
FROM NEWCASTLE APPROVED TAXI RANK PROCEED ACROSS TERMINUS STREET, ENTER VOORTREKKER STREET, TURN LEFT TO KIRKLAND
STREET, TURN RIGHT ENTER ALLEN STREET, TURN LEFT TO N11, TURN LEFT TO HELPMEKKAR ROAD, TURN RIGHT TO PETERS ROAD THROUGH
INDUSTRIAL, TURN RIGHT TO COLENSO ROAD, TURN RIGHT TON3, TURN LEFT TO CHURCH STREET, TURN LEFT TO EAST STREET ENTER
PIETERMARITZBURG APPROVED TAXI RANK. RETURN WITH THE SAME ROUTE TO NEWCASTLE.

12.5 2100F52206LS10057629 - NEWCASTLE TO DURBAN FROM NEWCASTLE APPROVED TAXI RANK, PROCEED ACROSS TERMINUS STREET, TURN RIGHT AT VOORTREKKER STREET, TURN LEFT INTO KIRKLAND STREET, TURN RIGHT ENTER ALLEN STREET PROCEED STRAIGHT, TURN RIGHT TO N11, TURN LEFT TO HELPMEKKAR, TURN RIGHT TO PETERS ROAD, TURN RIGHT TO COLENSO ROAD, TURN LEFT TO R103, TURN LEFT TO N3, TURN LEFT TO ALICE STREET, TURN LEFT TO ALBERT ROAD, TURN RIGHT TO MNGENI ROAD ENTER APPROVED DURBAN TAXI RANK CORNER OF UMNGENI ROAD AND OSBORN ROAD. RETURN WITH THE SAME ROUTE TO NEWCASTLE

12.6 2202BR2202BR00057631 - MADADENI TO ALL SECTIONS FROM MADADENI SHOPRITE SHOPPING CENTRE TO ALL SECTIONS WITHIN MADADENI TOWNSHIP. PICK AND DROP TO AND FROM AND TURN TO MADADENI SHOPRITE SHOPPING CENTRE

2202B02100F500057632 - NEWCASTLE TAXI RANK TO NEWCASTLE TOWNLANDS
FROM TAXI RANK INTO TERMINUS STREET TURN LEFT AT VOORTREKKER STREET TURN LEFT INTO KIRKLAND STREET, TURN LEFT INTO ALLEN
STREET, PROCEED STRAIGHT TURN RIGHT AT DRAKENSBURG DRIVE PROCEED STRAIGHT, VIA MONTE VISTA, TURN LEFT INTO AQUAMARINE DRIVE,
TURN RIGHT INTO AMETHYST ROAD PROCEED STRAIGHT TURN RIGHT AT DRAKENSBURG DRIVE, TURN LEFT INTO VICTORIA ROAD PROCEED
STRAIGHT VIA AMAJUBA LODGE, CHECKERS SHOPPING CENTRE, TURN RIGHT AT ROBOT INTO ALLEN STREET PICK AND DROP TO AND FROM. 12.7

RETURN WITH SAME ROUTE TO NEWCASTLE TAXI RANK 2100F522076I10057639 - NEWCASTLE TO NONGOMA
MADADENI TO SECTION 6 IN NEWCASTLE TO NONGOMA.
MADADENI TO SECTION 6 IN NEWCASTLE TO NONGOMA.
MADADENI TO SECTION 6 IN NEWCASTLE TO NONGOMA.
FROM MADADENI SECTION 6 PROCEED STRAIGHT TO CAVAN FARM ROBOT, TURN LEFT ROAD INTERSECTION ENTER P483 ROAD, VIA OSIZWENI TO
UTRECHT, TURN RIGHT AT UTRECHT ROAD INTERSECTION ENTER R34 ROAD PROCEED STRAIGHT VIA NHLAZADELO SCHOOL, TURN LEFT AT BLOOD
RIVER ENTER R33 AND R34 TO VRYHEID PROCEED STRAIGHT AT CROSS ROADS BEFORE REACHING VRYHEID ON REACHING R34 ROAD PROCEED
STRAIGHT VIA BHEKUZULU TOWNSHIP ENTER R69 ROAD LOUWSBURG, PROCEED STRAIGHT VIA DRIEFONTEIN, VIA CORONATION, TURN RIGHT
ENTER R618 ROAD VIA NGOME FOREST, VIA BENEDICT HOSPITAL TO NONGOMA TOWN PROCEED STRAIGHT ENTER NONGOMA TAXI RANK, RETURN
SAME ROUTE TO MADADENI SECTION 6 AND NEWCASTLE. 12.8

2100F521005B10057640 - NEWCASTLE TO EMPANGENI. 12.9 FROM MADADENI SECTION 6 AND NEWCASTLE TAXI RANK. FROM NEWCASTLE TAXI RANK PROCEED ACROSS TERMINUS STREET INTO VOORTREKKER STREET, TURN LEFT AT KIRKLAND STREET, TURN RIGHT AT ALLEN STREET PROCEED STRAIGHT VIA ARBOR PARK SUBURB, TURN LEFT INTO N11 ROAD PROCEED STRAIGHT TURN RIGHT TO P483 ROAD VIA BLAAUBOSCH OSIZWENI TO UTRECHT, TURN RIGHT AT UTRECHT ROAD INTERSECTION ENTER R34 ROAD PROCEED STRAIGHT TURN LIGHT TO P483 ROAD VIA BLAAUBOSCH OSIZWENI TO UTRECHT, TURN RIGHT AT UTRECHT ROAD INTERSECTION ENTER R34 ROAD PROCEED STRAIGHT TURN LEFT AT BLOODRIVER ENTER R33 ROAD AND R34 PROCEED STRAIGHT VIA STILWATER BP GARAGE ON ROAD TO VRYHEID, TURN RIGHT AT CROSS ROADS BEFORE ENTERING VRYHEID PROCEED ON R34 ROAD VIA VRYHEID PROCEED STRAIGHT VIA MELMOTH, TURN LEFT AT ENKWALINI NDUNDULU AREA PROCEED STRAIGHT ON R34 ENTER EMPANGENI MAIN ROAD TURN RIGHT AT BOXER SHOPPING CENTER ENTER ?A? TAXI RANK EMPANGENI, RETURN SAME ROUTE TO MADADENI SECTION 6 NEWCASTLE.

12.10 2100E52202BQ00057662 - NEWCASTLE TO NORMANDEEN

FROM NEWCASTLE TAXI RANK EXIT WITH TERMINUS STREET TURN LEFT WITH SUTHERLAND STREET TURN RIGHT WITH SCOTT STREET TO LENNOXTON WITH ROAD P39 TO NORMANDIEN PICK AND DROP RETURNING USING SAME ROUTE.

2202BQ2207B500057663 - NEWCASTLE TO UTRECHT 12.11

> FROM NEWCASTLE TAXI RANK WITH VOORTREKKER STREET TURN LEFT TO 34 KIRKLAND STREET AND TURN LEFT TO 31 ALLEN STREET AND TURN LEFT TO JOIN N11 ROAD TURN RIGHT TO UTRECHT ROAD AND TURN LEFT TO UTRECHT INTO APPROVED TAXI RANK AND RETURN BACK USING THE

2100F521004P10057664 - NEWCASTLE TO DUNDEE. 12.12

> FROM NEWCASTLE APPROVED TAXI RANK PROCEED ACROSS TERMINUS STREET, ENTER VOORTREKKER STREET TURN LEFT TO KIRKLAND STREET TURN RIGHT ENTER ALLEN STREET, PROCEED TURN LEFT TO N11 PROCEED STRAIGHT TURN LEFT TO R621 VIA NDH ENTER PROCEED STRAIGHT VIA HUTTERNSPRUT TURN LEFT TO DUNDEE ENTER LANDMAN STREET TURN LEFT ENTER DUNDEE APPROVED TAXI RANK RETURN WITH SAME ROUTE TO NEWCASTLE



LGKZNG34-2019-NOV

REGION: ALL

12.13 2202BR2202BR00057620 - MADADENI (JOBSTOWN / EMASONDEZA) TO MADADENI

FROM KWADANISA STOP JOBSTOWN, TURN RIGHT ON ROAD D1335, VIA ZUKA TRUST FARM, TURN LEFT JOBSTOWN SCHOOL AND ISIKHALISEZWE S. FROM KWADANISA STOP JOBSTOWN, TURN RIGHT ON ROAD D1335, VIA ZUKA TRUST FARM, TURN LEFT JOBSTOWN SCHOOL. AND ISIKHALISEZWE S. PRIMARY SCHOOL, PROCEED ACROSS THEKU RIVIA MASKRAAL PROCEED STRAIGHT, ENTER SECTION MADADENI, TURN RIGHT AT ISCOR HOSTEL, VIA ISCOR HOSTEL (INGOAYI HOSTEL), PROCEED STRAIGHT TURN LEFT AT EMATSHENI AMHLOPHE, TURN RIGHT AT CORNER HOUSE KWAMDLALOSE PROCEED STRAIGHT TURN LEFT SHOPRITE CHECKERS ENTER CHECKERS APPROVED TAXI RANK OFF-LOAD AND RETURN WITH SAME ROUTE TO MASONDEZA. ALTERNAIVE ROUTE FROM KWAMDLALOSE CORNER HOUSE PROCEED STRAIGHT VIA CHECKERS SHOPPING CENTER, VIA SECTION 3 CLINIC, TURN RIGHT AT ROAD INTERSECTION PROCEED STRAIGHT VIA KWASIBALI TURN LEFT AT METHODIST CHURCH PROCEED STRAIGHT VIA SECTION 1 TAXI RANK VIA EKHUZANI, VIA EMBONGOLWENI, VIA BP GARAGE, VIA HIVEZI SECTION, VIA MADADENI POLICE STATION AT THE ROBOT TURN LEFT PROCEED STRAIGHT ENTER MAGISTRATE AND WELFARE OFFICE PARKING AND LOAD / OFFLOAD. RETURN THE SAME ROUTE TO MADADENI CHECKERS

2202BR2202BR00057621 - MADADENI TO MADADENI (SIBHASHA KILBARCHAN)

FROM NEWCASTLE TAXI RANK, TURN LEFT INTO TERMINUS STREET, TURN RIGHT AT VOORTREKKER STREET, TURN LEFT AT KIRKLAND STREET, AND TURN RIGHT AT ALLEN STREET.

AI TERNATIVE

FROM NEWCASTLE TAXI RANK, TURN RIGHT AT TERMINUS STREET, TURN LEFT AT SUTHERLAND STREET, TURN LEFT AT HOSPITAL VIA PROVINCIAL HOSPITAL NEWCASTLE PRISON TURN RIGHT INTO ALLEN STREET, PROCEED TURN RIGHT INTON'11 LADYSMITH ROAD, TURN RIGHT TO INDIAN VILLAGE RETURN SAME ROUTE ACROSS N'11, LEFT INTO KILBARCHEN VILLAGE, TURN LEFT AT 4TH AVENUE RETURN SAME ROUTE TURN LEFT INTO INGAGANE ROAD, TURN LEFT TO KILBARCHEN GOLF CLUB RETURN SAME ROUTE TURN LEFT, AT BUTHELEZI STREET VIA OLD POWERSTATION. PROCEED STRAIGHT INTO INGAGANE TOWNSHIP TURN LEFT INTO INGAGANE CLUB INTO 3RD AVENUE AT INGAGANE TOWNSHIP OFFICE RETURN NUTLE FOR THE PROLITE OF MANAGEN. WITH SAME ROUTE TO MADADENI.

ROUTE FROM NEWCASTLE TAXI RANK PROCEED ACROSS TERMINUS STREET, TURN LEFT AT VOORTREKKER STREET, TURN RIGHT AT KIRKLAND STREET, PROCEED STRAIGHT TURN LEFT AT SUTHERLAND STREET VIA PICK N PAY SHOPPING CENTER VIA TECHNIKON SA. TURN LEFT AT HOSPITAL STREET PROCEED STRAIGHT TURN RIGHT ALLEN STREET VIA ARBOO PARK SUBURB, TURN LEFT ENTER N11 TURN RIGHT INTO P483 ROAD TO MADADENI, OSIZWENI AND UTRECHT, TURN RIGHT KARBOCHEM VIA KARBOCHEM PROCEED STRAIGHT VIA ROY POINT CEMETERY, PROCEED STRAIGHT ENTER VEZIBUHLE SETTLEMENT (KNOWN AS EMPONGPONGWENI) RETURN WITH THE SAME ROUTE TO NEWCASTLE APPROVED TAXI RANK. ALTERNATIVE TO ROUTE 11TURN RIGHT TO BALLANGEIGCH AND RETURN AND TURN LEFT TO VEZIBUHLE

APPROVED TAXI RANK. ALTERNATIVE TO ROUTE 11TURN RIGHT TO BALLANGEIGCH AND RETURN AND TURN LEFT TO VEZIBUHLE.

2202BR2202BS00057622 - MADADENI TO OSIZWENI
FROM MADADENI TO OSIZWENI TOWNSHIP FROM MAGISTRATE OFFICE, MADADENI TOWNSHIP, TURN LEFT ENTER ROAD BETWEEN SECTION 2 AND
MUNICIPALITY OFFICES. TURN RIGHT AT BP GARAGE PROCEED STRAIGHT VIA IMBONGOLWENI CHURCH, VIA KHUZANI SHOPPING CENTRE VIA
METHODIST CHURCH. SECTIONS 1 PROCEED STRAIGHT AT FOUR WAY STOP ON ROAD BETWEEN RIVERSIDE HOUSES AND SECTION 3 TURN RIGHT
AT KWAMABOYA. VIA EHASHINI STOP. VIA ST HOHN CHURCH, TURN RIGHT AT CHECKERS SHOPPING CENTER VIA CLINIC, SECTION 3, TURN LEFT AT
CLINIC, AND PROCEED VIA MADADENI LIBRARY, VIA BEER WHOLESALE DEPORT, VIA MAZIBUYE TESTING STATION. PROCEED STRAIGHT, AT
ZENZELE SHOPPING CENTER, TURN RIGHT AND TURN LEFT VIA MADADENI HOSPITAL, ROAD BETWEEN SECTION 6 AND MADADENI HOSPITAL, TURN
LEFT AT AMAZULU HIGH SCHOOL, TURN RIGHT AT ROAD INTERSECTION (ROAD BETWEEN SECTION 6 AND SECTION?), VIA MADODA SHOPPING
ENTERPRISE, TURN RIGHT AT MADADENI BREWERY VIA MOYOMUHLE TAXI RANK, TURN LEFT AT THE ROBOT ENTER ROAD TO OSIZWENI AND
UTRECHT VIA NINE MILE STOP, VIA BLAAUBOSCH AREA, TURN RIGHT AT EMPANGENI, TURN LEFT AT THE ROBOT ENTER ROAD TO OSIZWENI AND
UTRECHT VIA NINE MILE STOP, VIA BLAAUBOSCH AREA, TURN RIGHT AT EMPANGENI, TURN LEFT ENTER OSIZWENI TOWNSHIP (SOUTH), PROCEED
STRAIGHT VIA QHUBIMFUNDO S. P. SCHOOL AND VIA XOLANI HIGH SCHOOL. TURN RIGHT AT ROAD INTERSECTION VIA OSIZWENI BUSINESS ARE, VIA
POST OFFICE (OSIZWENI) AND S.A.P.S. STATION, TURN LEFT PROCEED STRAIGHT, TURN RIGHT AT ROAD INTERSECTION VIA OSIZWENI BUSINESS ARE, VIA
POST OFFICE (OSIZWENI) AND S.A.P.S. STATION, TURN LEFT PROCEED STRAIGHT, TURN RIGHT AT ROAD INTERSECTION VIA OSIZWENI BUSINESS ARE, VIA
POST OFFICE (OSIZWENI) AND S.A.P.S. STATION, TURN LEFT PROCEED STRAIGHT, TURN RIGHT AT ROAD INTERSECTION VIA OSIZWENI BUSINESS ARE, VIA
POST OFFICE (OSIZWENI) AND SA.P.S. STATION, TURN LEFT PROCEED STRAIGHT, TURN RIGHT AT ROAD INTERSECTION VIA OSIZWENI BUSINESS ARE, VIA

2100F52202BQ00057623 - NEWCASTLE TO NEWCASTLE (IMPONDO/BAHLOKAZI) 12.16

FROM NEWCASTLE APPROVED TAXI RANK, TURN RIGHT AT TERMINUS STREET, TURN LEFT AT GURTHERLAND STREET, TURN RIGHT AT SCOTTS STREET, VIA PICK N PAY SHOPPING CENTRE, PROCEED STRAIGHT VIA CAPRICORNA HOTEL, ENTER BOUNDARY STREET AT LENOXTON TOWNSHIP, PROCEED VIA CALTEX GARAGE (PETROL), VIA RICHVIEW CIVIC HALL, VIA BABS SCRAP YARD, VIA NCANDU COMBINED SCHOOL, TURN LEFT AT CHEMSFORD ROAD, VIA FARMERS ASSOCIATION AUCTION SALE, TURN RIGHT TO ROAD D502 TO EKUSENI YOUTH DEVELOPMENT CENTRE, ENTER CHEMPSFORD ROAD, PROCEED STRAIGHT. AT CHEMPSFORD DAM, TURN RIGHT INTO ROAD R621 TO BAHLOKAZI HIGH SCHOOL. RETURN WITH THE SAME ROAD R621 FROM HAIGH SCHOOL VIA CHEMSFORD WATER WORKS. RETURN WITH THE SAME ROUTE FROM GIJIMA SCHOOL R621, TURN RIGHT AT CHELMSFORD DAM. RETURN WITH THE SAME ROUTE TO NEWCASTLE APPROVED TAXI RANK.

12.17 2100F52207I010057635 - NEWCASTLE TO MONDLO

ZIODF322J/IDIOS/1693 - NEWOAS ILE I'O MONDUO.

FROM APPROVED TAXI RANK IN NEWCASTLE PROCEED STRAIGHT ACROSS TERMINUS STREET INTO VOORTREKKER STREET, TURN LEFT AT KIRKLAND STREET, TURN RIGHT AT ALLEN STREET PROCEED STRAIGHT, VIA ARBOR PARK SUBURB. TURN LEFT ENTER N11 ROAD, TURN RIGHT INTO P483 ROAD VIA OSIZWENI TO UTRECHT, TURN RIGHT AT UTRECHT ROAD INTERSECTION ENTER ROAD R34 ROAD. PROCEED STRAIGHT AT BLOOD RIVER PROCEED STRAIGHT ACROSS R33 ROAD ENTER P54 ROAD TO NQUTHU, TURN LEFT AT KWAGRACE SHOPPING CENTRE PROCEED STRAIGHT ON THAT ROAD ENTER MONDLO. TURN LEFT TO MONDLO TAXI RANK. RETURN SAME ROUTE TO NEWCASTLE

12.18

2100F52207GY10057636 - NEWCASTLE TO NQUTU
FROM APPROVES TAXI RANK IN NEWCASTLE PROCEED STRAIGHT ACROSS TERMINUS STREET INTO VOORTREKKER STREET, TURN LEFT AT
KIRKLAND STREET, TURN RIGHT AT ALLEN STREET PROCEED STRAIGHT, VIA ARBOR PARK SUBURB, TURN LEFT ENTER N11 ROAD THEN TURN
RIGHT INTO P483 ROAD VIA OSIZWENI ROAD TO UTRECHT, TURN RIGHT AT UTRECHT ROAD INTERSECTION ENTER R34 ROAD, PROCEED STRAIGHT
AT BLOOD RIVER CROSSROAD PROCEED ACROSS R33 ROAD ENTER P54 ROAD TO NQUTHU APPROVED TAXI RANK DESTINATION, RETURN SAME ROUTE TO NEWCASTLE

12.19

2202BQ2207J810057637 - NEWCASTLE TO PAULPIETERSBURG
FROM NEWCASTLE TAXI RANK, PROCEED STRAIGHT ACROSS TERMINUS STREET INTO VOORTREKKER STREET PROCEED STRAIGHT, TURN LEFT AT
KIRKLAND STREET, TURN RIGHT AT ALLEN STREET PROCEED STRAIGHT VIA ARBOR PARK SUBURB, TURN LEFT ENTER N11 ROAD PROCEED
STRAIGHT, TURN RIGHT INTO P483 VIA OSIZWENI TO UTRECHT, TURN RIGHT AT UTRECHT ROAD INTERSECTION ENTER R34 ROAD PROCEED
STRAIGHT, TURN LEFT AT BLOOD RIVER ENTER R33 ROAD AND R34 PROCEED STRAIGHT TO VRYHEID, TURN LEFT AT STILWATER BP GARAGE
PROCEED STRAIGHT ENTER R33 ROAD TO PAULPIETERSBURG TURN RIGHT AT KRUGER STREET PROCEED STRAIGHT ENTER PAULPIETERSBURG
TAXI RANK. RETURN SAME ROUTE TO NEWCASTLE.

12.20 2202BQ2100HB10057641 - NEWCASTLE TO PONGOLA

2202802100HB10057641 - NEWCASTLE TO PONGOLA FROM NEWCASTLE TO PONGOLA FROM NEWCASTLE TAXI RANK PROCEED STRAIGHT ACROSS TERMINUS STREET TURN LEFT AT KIRKLAND STREET TURN RIGHT AT ALLEN STREET (MAIN STREET) PROCEED STRAIGHT TO ARBOR PARK SUBURB TURN LEFT ENTER N11 ROAD, PROCEED STRAIGHT TURN RIGHT INTO R483 TO OSIZWENI, UTRECHT TURN RIGHT AT UTRECHT ROAD INTERSECTION ENTER R34 ROAD PROCEED STRAIGHT TURN LEFT AT BLOODRIVER ROAD INTERSECTION ENTER R35 ROAD BEFORE REACHING VRYHEID PROCEED ON R34 TO BHEKZULU TOWNSHIP ENTER R69 ROAD TO LOUWSBURG TURN LEFT AT ROAD INTERSECTION ENTER R66 ROAD TO MAGUDU, TURN LEFT ENTER N2 ROAD PROCEED STRAIGHT ENTER PONGOLA TAXI RANK RETURN SAME ROUTE TO NEWCASTLE.



LGKZNG34-2019-NOV

REGION: ALL

1) Application	n Number:	: APP0118978

Applicant: A SITHOLE 3)

ID NO. 5904100724085
Association: ESTCOURT DISTRICT TAXI ASSOCIATION

Existing Licence Holder: NOT APPLICABLE ID NO. NOT APPLICABLE 5)

Type of application: NEW OPERATING LICENCE 7)

Vehicle Type: MINIBUS 9)

Region: UTHUKELA 11)

Gazette Number: LGKZNG34-2019-NOV 2)

Applicant Address: 4) PO BOX 844 ESTCOURT KWA-ZULU NATAL 3310

Existing Licence Holder Address: NOT APPLICABLE 6)

8) Operating Licence Number: NOTAVAILABLE

1 X 15 (SEATED) + 0 (STANDING) 10)

12.1 2202EN1205S210050213 - ESTCOURT TO VEREENIGING.

FROM ALEXANDRA STREET TAXI RANK LOADING INTO LOSKOP ROAD PASS ULTRA CITY INTO N3, LEFT INTO R74 BERGVILLE, OFFLOADING ONLY, PROCEED ALONG R74 TO HARRISMITH, OFF LOADING ONLY INTO N5, PASS KASTEL, TO RIETS ALONG R57 TO PETRUS STEYN, HEILBRON INTO R82 DIRECT TO VEREENIGING, INTO THE APPROVED TAXI RANK AND RETURN ALONG THE FORWARD ROUTE IN REVERSE.

IMPORTANT
THIS ROUTE MAY NOT BE ISSUED UNLESS A RANK PERMIT FOR VEREENIGING IS PRODUCED.

12.2 2202EN2202C710050193 - ESTCOURT TO GREYTOWN

PROM APPROVED TAXI RANK IN ESCOURT INTO ALEXANDRA STREET, TURN RIGHT INTO HARDING STREET, LEFT INTO ALBERT STREET, RIGHT INTO DRUMMOND ROAD, LEFT INTO R103 AND LEFT INTO R74 AND THEN R622 INTO DURBAN STREET AND TURN RIGHT TO BELL STREET TO GREYTOWN TAXI RANK OFFLOADING, LOADING AND RETURN ALONG FORWARD ROUTE IN REVERSE.

12.3 2202EN2202EN00050205 - MDWEBU TO ESCOURT

FROM APPROVED TAXI RANK IN NDWEBU INTO AND ALONG D1382, LEFT INTO P29, PASS EMTSHEZI HIGH SCHOOL, SHAYAMOYA, NEWLANDS, LOCHSLOY, WEMBEZI, INTO MARTIN ROAD, HELLET ROAD, RICHMOND ROAD, CONNOR STREET, LEFT INTO ALEXANDRA STREET, INTO TAXI RANK AND RETURN ALONG THE FORWARD IN REVERSE.

12.4 2202EN7100H010050214 - ESCOURT TO QWAQWA

FROM ALEXANDRA STREET TAXI RANK LOADING INTO LOSKOP ROAD, PASS ULTRA CITY TO N3 LEFT TO R74 WINTERTON INTO R74 BERGVILLE AND PROCEED DIRECT TO QWAQWA TAXI RANK OFFLOADING AND LOADING AND RETURN ALONG THE FORWARD ROUTE IN REVERSE.

IMPORTANT

THIS ROUTE MAY NOT BE ISSUED UNLESS A RANK PERMIT FOR VEREENIGING IS PRODUCED.



2202EN7100H010050214 - ESCOURT TO QWAQWA

IMPORTANT THIS ROUTE MAY NOT BE ISSUED UNLESS A RANK PERMIT FOR VEREENIGING IS PRODUCED.

GAZETTE

LGKZNG34-2019-NOV REGION: ALL

1)	Application Number: APP0118983	2)	Gazette Number: LGKZNG34-2019-NOV		
3)	Applicant: A SITHOLE ID NO. 5904100724085 Association: ESTCOURT DISTRICT TAXI ASSOCIATION	4)	Applicant Address: PO BOX 844 ESTCOURT KWA-ZULU NATAL 3310		
5)	Existing Licence Holder: NOT APPLICABLE ID NO. NOT APPLICABLE	6)	Existing Licence Holder Address: NOT APPLICABLE		
7)	Type of application: NEW OPERATING LICENCE	8)	Operating Licence Number: NOTAVAILABLE		
9)	Vehicle Type: MINIBUS	10)	1 X 13 (SEATED) + 0 (STANDING)		
11)	Region: UTHUKELA				
12.1	2202EN1205S210050213 - ESTCOURT TO VEREENIGING.				
	FROM ALEXANDRA STREET TAXI RANK LOADING INTO LOSKOP ROAD PASS ULTRA CITY INTO N3, LEFT INTO R74 BERGVILLE, OFFLOADING ON PROCEED ALONG R74 TO HARRISMITH, OFF LOADING ONLY INTO N5, PASS KASTEL, TO RIETS ALONG R57 TO PETRUS STEYN, HEILBRON INTO DIRECT TO VEREENIGING, INTO THE APPROVED TAXI RANK AND RETURN ALONG THE FORWARD ROUTE IN REVERSE.				
	IMPORTANT THIS ROUTE MAY NOT BE ISSUED UNLESS A RANK PERMIT FOR VEREENIGING IS PRODUCED.				
12.2	2202EN2202C710050193 - ESTCOURT TO GREYTOWN FROM APPROVED TAXI RANK IN ESCOURT INTO ALEXANDRA STREE' DRUMMOND ROAD, LEFT INTO R103 AND LEFT INTO R74 AND THEN F TAXI RANK OFFLOADING, LOADING AND RETURN ALONG FORWARD I	622 INTO DUR	BAN STREET AND TURN RIGHT TO BELL STREET TO GREYTOWN		
12.3	2202EN2202EN00050205 - MDWEBU TO ESCOURT				
	FROM APPROVED TAXI RANK IN NDWEBU INTO AND ALONG D1382, LI LOCHSLOY, WEMBEZI, INTO MARTIN ROAD, HELLET ROAD, RICHMON AND RETURN ALONG THE FORWARD IN REVERSE.				

FROM ALEXANDRA STREET TAXI RANK LOADING INTO LOSKOP ROAD, PASS ULTRA CITY TO N3 LEFT TO R74 WINTERTON INTO R74 BERGVILLE AND PROCEED DIRECT TO QWAQWA TAXI RANK OFFLOADING AND LOADING AND RETURN ALONG THE FORWARD ROUTE IN REVERSE.



REGION: ALL

LGKZNG34-2019-NOV

1)	Application	Number:	APP0118986
11)	Application	Number:	APP01189

Applicant: A SITHOLE 3)

ID NO. 5904100724085
Association: ESTCOURT DISTRICT TAXI ASSOCIATION

Existing Licence Holder: NOT APPLICABLE ID NO. NOT APPLICABLE 5)

Type of application: NEW OPERATING LICENCE 7)

Vehicle Type: MINIBUS 9)

Region: UTHUKELA 11)

Gazette Number: LGKZNG34-2019-NOV 2)

Applicant Address: 4) PO BOX 844 ESTCOURT KWA-ZULU NATAL 3310

Existing Licence Holder Address: NOT APPLICABLE 6)

Operating Licence Number: NOTAVAILABLE

8) 1 X 14 (SEATED) + 0 (STANDING) 10)

12.1 2202EN1205S210050213 - ESTCOURT TO VEREENIGING.

FROM ALEXANDRA STREET TAXI RANK LOADING INTO LOSKOP ROAD PASS ULTRA CITY INTO N3, LEFT INTO R74 BERGVILLE, OFFLOADING ONLY, PROCEED ALONG R74 TO HARRISMITH, OFF LOADING ONLY INTO N5, PASS KASTEL, TO RIETS ALONG R57 TO PETRUS STEYN, HEILBRON INTO R82 DIRECT TO VEREENIGING, INTO THE APPROVED TAXI RANK AND RETURN ALONG THE FORWARD ROUTE IN REVERSE.

IMPORTANT
THIS ROUTE MAY NOT BE ISSUED UNLESS A RANK PERMIT FOR VEREENIGING IS PRODUCED.

12.2 2202EN2202C710050193 - ESTCOURT TO GREYTOWN

PROM APPROVED TAXI RANK IN ESCOURT INTO ALEXANDRA STREET, TURN RIGHT INTO HARDING STREET, LEFT INTO ALBERT STREET, RIGHT INTO DRUMMOND ROAD, LEFT INTO R103 AND LEFT INTO R74 AND THEN R622 INTO DURBAN STREET AND TURN RIGHT TO BELL STREET TO GREYTOWN TAXI RANK OFFLOADING, LOADING AND RETURN ALONG FORWARD ROUTE IN REVERSE.

12.3 2202EN2202EN00050205 - MDWEBU TO ESCOURT

FROM APPROVED TAXI RANK IN NDWEBU INTO AND ALONG D1382, LEFT INTO P29, PASS EMTSHEZI HIGH SCHOOL, SHAYAMOYA, NEWLANDS, LOCHSLOY, WEMBEZI, INTO MARTIN ROAD, HELLET ROAD, RICHMOND ROAD, CONNOR STREET, LEFT INTO ALEXANDRA STREET, INTO TAXI RANK AND RETURN ALONG THE FORWARD IN REVERSE.

12.4 2202EN7100H010050214 - ESCOURT TO QWAQWA

FROM ALEXANDRA STREET TAXI RANK LOADING INTO LOSKOP ROAD, PASS ULTRA CITY TO N3 LEFT TO R74 WINTERTON INTO R74 BERGVILLE AND PROCEED DIRECT TO QWAQWA TAXI RANK OFFLOADING AND LOADING AND RETURN ALONG THE FORWARD ROUTE IN REVERSE.

IMPORTANT

THIS ROUTE MAY NOT BE ISSUED UNLESS A RANK PERMIT FOR VEREENIGING IS PRODUCED.



REGION: ALL

LGKZNG34-2019-NOV

1) Application Number: APP0118990

Applicant: BP MBONA 3) ID NO. 8003205309087

Association: ESTCOURT DISTRICT TAXI ASSOCIATION

Existing Licence Holder: NOT APPLICABLE ID NO. NOT APPLICABLE 5)

Type of application: NEW OPERATING LICENCE 7)

Vehicle Type: MINIBUS 9)

Region: UTHUKELA 11)

2) Gazette Number: LGKZNG34-2019-NOV

Applicant Address: 4) PO BOX 896 ESTCOURT KWA-ZULU NATAL 3310

Existing Licence Holder Address: NOT APPLICABLE 6)

8) Operating Licence Number: NOTAVAILABLE

1 X 16 (SEATED) + 0 (STANDING) 10)

12.1

2202EN2202EN00050204 - MHUBHENI TO ESTCOURT
FROM MHUBHENI TAXI RANK INTO D1381 LOADING AND OFFLOADING ALONG THE WAY. PASS GREYSTONE, HILTON FARM, WEMBEZI OFFLOADING
AND TURN RIGHT INTO P29 NTABAMHLOPHE ROAD, OFFLOADING, INTO MARTIN ROAD, HELLET ROAD, RICHMOND ROAD, CONNOR STREET, AND
TURN LEFT INTO ALEXANDRA STREET INTO TAXI RANK AND RETURN ALONG THE FORWARD ROUTE IN REVERSE.
FROM MHUBHENI ALONG P17, DALTON, LOADING AND OFFLOADING ALONG THE WAY, PASS GREYSTONE, BLUE HAZE, INTO P29 NTABAMHLOPHE
ROAD, INTO MARTIN ROAD, HELLET ROAD, CONNOR STREET, AND TURN LEFT INTO ALEXANDRA STREET, INTO TAXI RANK, OFFLOADING, LOADING

FROM P29 INTO HARRY MILLER ROAD, RIGHT INTO SUBWAY ROAD, RIGHT INTO ALBERT STREET, LEFT INTO PHILLIP STREET, INTO ALEXANDRA STREET, INTO THE TAXI RANK AND RETURN.

FROM P29, INTO HARY MILLER ROAD, INTO SUBWAY ROAD, INTO ALBERT STREET INTO PHILLIPS STREET INTO ALEXANDRA STREET INTO TAXI RANK



LGKZNG34-2019-NOV

REGION: ALL

1) Application Number: APP0118991

 Applicant: B MSOMI ID NO. 6209115796089

Association: MPUMALANGA AND DISTRICT TAXI ASSOCIATION

5) Existing Licence Holder: NOT APPLICABLE

ID NO. NOT APPLICABLE

7) Type of application: NEW OPERATING LICENCE

9) Vehicle Type: MINIBUS

11) Region: DURBAN WEST

2) Gazette Number: LGKZNG34-2019-NOV

4) Applicant Address: D576 XIMBA RD MPUMALANGA HAMMERSDALE

3699

6) Existing Licence Holder Address: NOT APPLICABLE

8) Operating Licence Number: 254628

10) 1 X 15 (SEATED) + 0 (STANDING)

12.1 MPUMALANGA TAXI RANK TO EMALANGENI

FROM MPUMALANGA TAXI RANK (KWAMCOYI) TO 3001 STREET PICK UP PASSENGERS, RIGHT TO MEYIWA ROAD, PICK UP PASSENGERS, LEFT TO SHEZI STREET, PICK UP PASSENGERS, RIGHT TO MEYIWA STREET, LEFT TO SHEZI MAIN ROAD, PICK AND DROP PASSENGERS, RIGHT TO 74085IGHT TO P385. PICK AND DROP, RIGHT TO BUCK MAN BOULEVARD, PICK AND DROP, RIGHT TO LUBEX ROAD, PICK AND DROP, RIGHT TO SIBISI ROAD, PICK AND DROP, SIBISI BECOMES MEYIWA ROAD, PICK AND DROP INTO MPUMALANGA TAXI RANK(KWAMCOYI).

12.2 MPUMALANGA TAXI RANK TO HILLCREST

FROM MPUMALANGA TAXI RANK (KWAMCOYI), TO 3001 STREET, PICK AND DROP, PASSENGERS, RIGHT TO MEYIWA ROAD, PICK UP PASSENGERS, RIGHT TO MEYIWA ROAD, PICK UP PASSENGERS, RIGHT TO MEYIWA STREET, PICK AND DROP PASSENGERS, RIGHT TO MEYIWA STREET, PICK AND DROP PASSENGERS, RIGHT TO 74085 STREET, PICK AND DROP PASSENGERS, RIGHT TO 74085 STREET, PICK AND DROP PASSENGERS, RIGHT TO 78085, PICK UP PASSENGERS, JOIN N3 (NO PICKING UP OF PASSENGERS), LEFT TO M13, OFF-RAMP AND TURN LEFT KASSIER ROAD ROAD (M46), RIGHT TO OLD MAIN ROAD, DROP OFF PASSENGERS ON OLD MAIN ROAD, LEFT TO INANDA ROAD, DROP OFF PASSENGERS, TURN RIGHT TO HILLCREST TAXI RANK AND RETURN ON THE SAME ROUTE.

12.3 MPUMALANGA TAXI RANK TO MPUMALANGA MALL

FROM MPUMALANGA TAXI RANK (KWAMCOYI), TO 3001 STREET, PICK UP PASSENGERS, RIGHT TO MEYIWA ROAD, PICK UP PASSENGERS, LEFT TO SHEZI MAIN ROAD, PICK UP PASSENGERS, RIGHT TO 74095 STREET, PICK UP PASSENGERS, RIGHT TO KUNENE STREET, PICK UP PASSENGERS, RIGHT TO HAMMARSDALE MALL AND RETURN ON THE SAME ROUTE TO MPUMALANGA TAXI RANK (KWAMCOYI)

12.4 MPUMALANGA TAXI RANK TO MLABA VILLAGE

FROM MPUMALANGA TAXI RANK (KWAMCOYI), TO 3001 STREET, PICK UP PASSENGERS, RIGHT TO MEYIWA ROAD, PICK UP TO SHEZI STREET, PICK UP PASSENGERS, RIGHT TO 74095 STREET, PICK AND DROP PASSENGERS, RETURN BACK AT SINENZUZO PRIMARY SCHOOL TO MPUMALANGA TAXI RANK ON THE SAME ROUTE TO MPUMALANGA TAXI RANK (KWAMCOYI).

12.5 22065K22065K00052050 - CHARTER SERVICE

FROM MPUMALANGA TAXI RANK TO POINT WITHIN THE PROVINCE OF KZN ONLY.NO PICKING UP OR SETTING DOWN OF PASSENGERS EN ROUTE.

12.6 22065K2206LS00052048 - MPUMALANGA TAXI RANK TO DURBAN.

FROM MPUMALANGA TAXI RANK ON MEYIWA MAIN ROAD, TURN LEFT 2011 STREET, TURN RIGHT 74095 STREET, TURN RIGHT P385, TURN RIGHT N3, PASS MARRIANHILL TOLL PLAZA, OR N3, LEFT M13, LEFT OLD MAIN ROAD PINETOWN, RIGHT STAPLETON ROAD, LEFT M13, LEFT N3, TURN LEFT INTO BEREA ROAD NORTH, RIGHT INTO BEREA ROAD, INTO WEST STREET, LEFT TURN RUSSELL STREET AND RANK AT THE INTERSECTION OF RUSSELL STREET AND PINE STREET.

ALTERNATIVE ROUTE

FROM BEREA ROAD NORTH, INTO OLD DUTCH ROAD, INTO ALICE STREET, TURN RIGHT INTO GREY STREET, BECOMING BROAD STREET, RIGHT TURN SMITH STREET, RIGHT TURN RUSSELL STREET AND PROCEED TO RANK AS ABOVE, RETURN TRIP- FROM RANK AT THE INTERSECTION OF PINE STREET, LEFT TURN INTO N3, FROM THE N3 DRIVE BACKWARDS ON THE SAME ROUTE AS THE FORWARD TRIP.

12.7 22065K2206R400052047 - MPUMALANGA TO WESTMEAD

FROM MPUMALANGA TAXI RANK ON MEYIWA MAIN ROAD, TURN LEFT 2011 STREET, TURN RIGHT 74095 STREET, TURN RIGHT P385, TURN RIGHT N3, PASS MARIANHILL TOLL PLAZA, LEFT RICHMOND ROAD, LEFT WESTMEAD ROAD, LEFT ALEXANDER ROAD, RIGHT TRAFFORD ROAD, LEFT RICHMOND ROAD, LEFT SWANFIELD ROAD, LEFT INTO TAXI HOLDING ON COMMERCIAL ROAD AND RETURN BACK ON THE SAME ROUTE TO ALL UNITS WITHIN

12.8 22065P22019O10052040 - MPUMALANGA TAXI RANK TO MATATIELE.

INBOUND: FROM MPUMALANGA TAXI RANK, TURN RIGHT TO MEYIWA ROAD, TURN LEFT TO GEORGEDALE ROAD, JOIN R103, N3 TO PIETERMARITZBURG, AND TURN OFF TO R56 UMLAAS ROAD. ROUTE: RICHMOND, IXOPO, UMZIMKHULU, KOSTAD TO OFFLOAD MATATIELE, MARKET STREET, STATION ROAD, INTO MATATIELE TAXI RANK.

TOOTE. HIGHWORD, INCLOSE, WILLIAM TOOTE EAST WATATILLE, MATRICET, STATION HOAD, INTO WATATILLE TAXTILL

OUTBOUND: FROM MATATIELE TAXI RANK, STATION ROAD, MARKET ROAD, 56 TO UMLAAS ROAD ROUTE: UMLAAS ROAD, CAMPERDOWN, CATO RIDGE GEORGEDALE TO MPUMALANGA TOWNSHIP AND EMALANGENI.

12.9 22065P2202EN10052039 - MPUMALANGA TAXI RANK TO ESTCOURT.

INBOUND: FROM MPUMALANGA TAXI RANK, TURN RIGHT TO MEYIWA MAIN ROAD, GEORGEDALE ROAD, JOIN R103,N3, OFF RAMP ESTCOURT, HARDING STREET, ALEXANDRA STREET TO ESTCOURT TAXI RANK.

OUTBOUND: FROM ESTCOURT TAXI RANK – ALEXANDRA STREET – HARDING STREET TO R103, JOIN N3 DURBAN, MPUMALANGA, INCHANGA, CATO RIDGE, OFF RANK JOIN R103, TURN RIGHT GEORGEDALE ROAD – MEYIWA MAIN ROAD TO MPUMALANGA TOWNSHIP (ALL SECTIONS AND EMALANGENI).



REGION: ALL

12.10 22065P22065F10052033 - MPUMALANGA - CAMPERDOWN.

INBOUND: FROM MPUMALANGA

ROUTE: P385, N3, P418, CHURCH STREET, VR PLANK SQUARE TO CAMPERDOWN TAXI RANK - ADJACENT TO CAMPERDOWN STATION (KPC 0021).

OUTBOUND: FROM CAMPERDOWN TAXI RANK - ADJACENT TO CAMPERDOWN STATION (KPC0021) ROUTE: VR PLANK SQUARE, SHEPSTONE, BISHOP, P418, N3, P385 TO MPUMALANGA

22065P22065P00052035 - MPUMALANGA TAXI RANK TO UMLAAS ROAD. 12.11

INBOUND: FROM MPUMALANGA TAXI RANK, TURN RIGHT TO MEYIWA MAIN ROAD, TURN LEFT 2011 STREET, TURN RIGHT 74095 STREET, TURN LEFT

P385, TURN LEFT R603.
ROUTE: GEORGEDALE, CATO RIDGE, CAMPERDOWN DESTINATION UMLAAS ROAD.

OUTBOUND: FROM UMLAAS ROAD, R603, N3, MPUMALANGA / INCHANGA / CATO RIDGE OFF-RAMP - JOIN R103, TURN RIGHT GEORGEDALE ROAD, MEYIWA MAIN ROAD.
ROUTE: CAMPERDOWN, CATO RIDGE, GEORGEDALE DESTINATION MPUMALANGA TOWNSHIP (ALL SECTIONS INCLUDING EMALANGENI).

12.12 22065P22065P00052043 - MPUMALANGA TO HAMMERSDALE

> FROM (ORIGIN): MPUMALANGA TAXI RANK ON MEYIWA MAIN ROAD, TURN LEFT 2011 STREET, TURN RIGHT 74095 STREET, TURN RIGHT P385, RIGHT TURN KELY RÓAD, TURN LEFT ANDERSON ROAD ELANGENI INDUSTRIES AND RETURN BACK ON THE SAME ROUTE TO ALL UNITS WITHIN MPUMALANGA (INCLUDING EMALANGENI)

12.13 22065P22065Q00052034 - MPUMALANGA TAXI RANK TO CATO RIDGE AND ABBATOIR

FROM MPUMALANGA TAXI RANK - MEYIWA MAIN ROAD, TURN LEFT 2011 STREET, TURN RIGHT 74095 STREET, TURN LEFT P385 BECOMING R103/P1-3, TURN LEFT P423 / EDDY HAGAN, DRIVE INTO CATO RIDGE ABBATTOIR TAXI RANK AND RETURN BACK ON THE SAME ROUTE.

12.14 22065P22068T10052032 - MPUMALANGA - PIETERMARITZBURG (VIA CHURCH STREET).

INBOUND: FROM MPUMALANGA, P385, N3, N3/P338 (UMLAAS ROAD) INTERCHANGE, N3, MARKET ROAD INTERCHANGE, N3, BHAMBATHA (GREYTOWN), CHURCH, MASUKWANA (EAST), BOOM STREET TO BOOM / RETIEF TAXI TERMINAL (KPC0013).

OUTBOUND: FROM BOOM / TAXI TERMINAL (KPC0013), BOOM STREET, MASUKWANA STREET (EAST), ECHO ROAD, ORTHMANN, N3, N3/P338 (UMLAAS ROAD), INTERCHANGE, N3, P385.

ALTERNATIVE - INBOUND

(A) P385, N3, P418, CHURCH STREET, VR PLANK SQUARE (CAMPERDOWN TAXI RANK KPX0021, VR PLANK SQUARE, SHEPSTONE, BISHOP, P418, N3 / P338 (UMLAAS ROAD) INTERCHANGE, N3, MARKET ROAD INTERCHANGE, N3, BHAMBATHA (GREYTOWN), CHURCH STREET, MASUKWANA (EAST),

(B) P385, N3, P418, CHURCH STREET, VR PLANK SQUARE (CAMPERDOWN TAXI RANK KPX 0021), VR PLANK SQUARE, SHEPSTONE, BISHOP, P418, N3 / P338 (UMLAAS ROAD), INTERCHANGE, N3, MARKET ROAD INTERCHANGE, N3, ARMITAGE, CHATTERTON, BOSHOFF, BOOM STREET, RETIEF STREET, PIETERMARITZ STREET, PINE STREET, BOOM STREET.

ALTERNATIVE - OUTBOUND,

(A) BOOM STREET, MASUKWANA (EAST), ECHO, ORTHMANN, N3, N3 / P338 (UMLAAS ROAD) INTERCHANGE, P418, CHURCH STREET, VR PLANK SQUARE, SHEPSTONE, BISHOP, P418, N3, P385.

ALONG MARKET ROAD, OFF-RAMP TO MARKET ROAD, ON-RAMP, ONLY OFFLOADING OF PASSENGERS IS PERMITTED. THE LOADING OF PASSENGERS ALONG THIS SECTION OF THE ROUTE IS NOT PERMITTED.

22065P2206RK00052046 - MPUMALANGA TAXI RANK TO PINETOWN.

8. FROM MPUMALANGA TAXI RANK ON MEYIWA MAIN ROAD, TURN LEFT 2011 STREET, TURN RIGHT 74095 STREET, TURN RIGHT P385, TURN RIGHT N3, LEFT M13, PASS EVERTON, MAYTIME STORES, KLOOF, LEFT TURN OLD MAIN ROAD, RIGHT ANDERSON ROAD, LEFT TURN STANFIELD LANE, RIGHT INTO HILL STREET BUS RANK AND RETURN BACK ON THE SAME ROUTE TO ALL UNITS WITHIN MPUMALANGA.



LGKZNG34-2019-NOV

REGION: ALL

1) Application Number: APP0118992

Applicant: S MTHETHWA 3) ID NO. 5209175816083

Association: NTUZUMA TAXI ASSOCIATION

Existing Licence Holder: NOT APPLICABLE **ID NO.** NOT APPLICABLE 5)

Type of application: NEW OPERATING LICENCE 7)

Vehicle Type: MINIBUS 9)

Region: GREATER NORTH 11)

Gazette Number: LGKZNG34-2019-NOV 2)

Applicant Address: 4) E 621 MZILIKAZI ROAD KWAMASHU KWAZULU NATAL 4359

Existing Licence Holder Address: 6) NOT APPLICABLE

Operating Licence Number: NOTAVAILABLE

8)

1 X 15 (SEATED) + 0 (STANDING) 10)

12.1 21004R2206MY00049299 - DURBAN TO NTUZUMA

> FROM SOLDIER'S WAY TAXI RANK RIGHT INTO FIELD STREET INTO ALBERT STREET INTO UMGENI ROAD INTO NORTH COAST ROAD INTO KWAMASHU HIGHWAY (M25) LEFT INTO NTUZUMA ACCESS ROAD ALONG NTUZUMA ACCESS ROAD RIGHT INTO ITHENDELE DRIVE AND PROCEED TO NTUZUMA ALONG ANY OF THE INNER CIRLE ROUTES WITHIN NTUZUMA.

FROM CENTENARY ROAD TAXI RANK RIGHT INTO MARKET ROAD LEFT INTO ALICE STREET LEFT INTO ALBERT STREET INTO UMGENI ROAD INTO NORTH COAST ROAD INTO KWAMASHU HIGHWAY (M25) AND PROCEED TO THE END POINT ALONG ROUTES IN 5.1 ABOVE.

FROM SOLDIER'S WAY TAXI RANK RIGHT INTO FIELD STREET LEFT INTO LEOPOLD STREET INTO CANONGATE ROAD OR FROM CENTENARY ROAD TAXI RANK RIGHT INTO MARKET ROAD RIGHT INTO LEOPOLD STREET INTO CANONGATE ROAD INTO THE WESTERN FREEWAY (N3) INTO THE N2 LEFT INTO KWAMASHU HIGHWAY (M25) AND PROCEED TO THE END POINT ALONG ROUTES IN 5.1 ABOVE.

12.2

2206MY21004R00049295 - NTUZUMA TO DURBAN
FROM ITHENDELE DRIVE TAXI RANK NEAR KWANOZAZA SHOPPING CENTRE ALONG ANY OF ROUTES (S)1 TO 4 ABOVE INTO NTUZUMA ACESS ROAD
RIGHT INTO KWAMASHU HIGHWAY (M25) INTO NORTH COAST ROAD INTO UMGENI ROAD (PROCEED TO SOLDIER'S WAY AND TO SOLDIER'S WAY TA)
RANK OR RIGHT INTO LEOPOLD STREET RIGHT INTO WARWICK AVENUE INTO CENTENARY ROAD AND PROCEED TO CENTENARY ROAD TAXI RANK.

FROM ITHENDELE DRIVE TAXI RANK NEAR KWANOZAZA SHOPPING CENTRE ALONG ANY OF THE INNER CIRCLE ROUTES WITHIN NTUZUMA AS PER ROUTES 1 TO 4 ABOVE INTO KWAMASHU HIGHWAY(M25) RIGHT INTO THE N2 LEFT INTO INANDA ROAD (M21) INTO SEA COW LAKE ROAD RIGHT INTO NORTH COAST ROAD AND PROCEED TO THE END POINTS AS IN 1.1 ABOVE.

FROM THE STATING POINT IN 1.1 ABOVE INTO KWAMASHU HIGHWAY (M25 RIGHT INTO THE N2 LEFT INTO INANDA ROAD (M21) OFF RAMP LEFT INTO UMGENI ROAD (M19) ALONG UMGENI ROAD AND PROCEED TO THE END POINTS AS IN 1.1

FROM THE STARTING POINT IN 1.1 ABOVE INTO KWAMASHU HIGHWAY RIGHT INTO THE N2 ALONG THE N2 LEFT INTO THE N3 ALONG THE N3 INTO OLD DUTCH ROAD (LEFT INTO CENTENARY ROAD AND PROCEED TO CENTENARY ROAD TAXI RANK OR INTO ALICE STREET RIGHT INTO SOLDIER'S WAY AND PROCEED TO SOLDIER'S WAY TAXI RANK.

FROM THE STARTING POINT IN 1.1 ABOVE INTO KWAMASHU HIGHWAY (M25) INTO NORTH COAST ROAD INTO UMGENI ROAD LEFT INTO ARGYLE ROAD RIGHT INTO BRICKHILL ROAD INTO POINT ROAD RIGHT INTO BAY TERRACE RIGHT INTO STANGER STREET LEFT INTO ORDNANCE ROAD LEFT INTO SOLDIER'S WAY RIGHT INTO QUEEN STREET RIGHT INTO FIELD STREET AND PROCEED TO SOLDIER'S WAY TAXI RANK OR INTO LEOPOLD STREET RIGHT INTO WARWICK AVENUE INTO CENTENARY ROAD AND PROCEED TO CENTENARY ROAD TAXI RANK.

12.3 2206MY2206RK00049296 - NTUZUMA TO PINETOWN

FROM THE STARTING POINT ON ITHENDELE DRIVE NEAR KWANOZAZA SHOPPING CENTRE ALONG ANY OF THE INNER CIRCLE ROUTES 1 TO 4 WITHIN NTUZUMA TOWNSHIP ALONG ITHENDELE DRIVE LEFT INTO NTUZUMA ACCEDD ROAD RIGHT INTO KWAMASHU HIGHWAY (M25) TURN RIGHT INTO THE N2 LEFT INTO INANDA ROAD (M21) OFF RAMP RIGHT INTO UMGENI ROAD (M19) INTO ST JOHNS AVENUE RIGHT INTO OLD MAIN ROAD LEFT INTO MOODIE STREET RIGHT INTO HILL STREET AND PROCEED TO THE END POINT ON HILL STREET.

FROM THE STARTING POINT ABOVE ALONG THE ROUTES INDICATED ABOVE RIGHT INTO THE N2 ALONG THE N2 INTO THE N3 INTO THE M13 RIGHT INTO OLD MAIN ROAD RIGHT INTO MOODIE STREET RIGHT INTO HILL STREET AND PROCEED TO THE END POINT ON HILL STREET.

AND
FROM THE STARTING POINT ABOVE ALONG THE ROUTES INDICATED ABOVE RIGHT INTO UMGENI ROAD (M9) ALONG THE M19 RIGHT INTO OTTO
VOLEK ROAD LEFT INTO SHEPSTONE ROAD LEFT INTO REGENT STREET RIGHT INTO CHELSEA AVENUE LEFT INTO CHELSEA AVENUE LEFT INTO
ESCOM ROAD RIGHT INTO OLD MAIN ROAD RIGHT INTO THATFOORD ROAD LEFT INTO HILLCLIMB ROAD LEFT INTO KYALAMI ROAD INTO CIRCUIT ROAD
LEFT INTO MALCOLM ROAD LEFT INTO ALBERT ROAD LEFT INTO ALEXANDER ROAD LEFT INTO OLD MAIN ROAD RIGHT INTO MOODIE STREET RIGHT
INTO HILL STREET AND PROCEED TO THE TAXI RANK ON HILL STREET.

12.4 2206MY2206SA00049298 - NTUZUMA TO PHOENIX (UMHLANGA)

> FROM THE STARTING POINT (ITHENDELE DRIVE TAXI RANK)NEAR KWANOZAZA SHOPPING CENTRE ALONG ANY OF THE INNER CIRCLE ROUTES 1 TO 4 WITHIN NTUZUMA TOWNSHIP ALONG ITHENDELE DRIVE LEFT INTO NTUZUMA ACCESS ROAD INTO INDUSTRIAL PARK ROAD LEFT INTO PHOENIX HIGHWAY RIGHT INTO INTO M41 LEFT INTO UMHLANGA ROCKS DRIVE INTO LIGHTHOUSE ROAD LEFT INTO TANAGER WAY RIGHT INTO LAGOON DRIVE RIGHT INTO LIGHT HOUSE ROAD LEFT INTO AN ON RAMP TO THE MA RIGHT INTO ARGYLE ROAD LEFT INTO UMGENI ROAD LEFT INTO UMGENI ROAD LAST INTO UMGENI ROAD LAST INTO UMGENI ROAD LAST INTO UMGENI ROAD LAST INTO THE RANK (S) AS PER ANY OF THE ROUTES (1.1 TO 1.5) ALTERNATIVE ROUTE ALONG THE M25 LEFT INTO THE N2 RIGHT INTO THE M41 AND PROCEED AS PER THE ABOVE ROUTE.

12.5 2206MY2206U200049297 - NTUZUMA TO VERULAM

> FROM THE STARTING POINT (ITHENDELE DRIVE TAXI RANK) NEAR KWANOZAZA SHOPPING CENTRE ALONG ANY OF THE INNER CIRCLE ROUTES WITHIN NTUZUMA TOWNSHIP ALONG ITHENDELE DRIVE LEFT INTO NTUZUMA ACCESS ROAD RIGHT INTO KWAMASHU HIGHWAY (M25) ALONG THE M25 LEFT INTO R102 PASS WHITE HOUSE SHOPPING CENTRE ALONG R102 RIGHT INTO WICK STREET LEFT INTO IRELAND STREET AND PROCEED TO AN APPROVED TAXI RANK ON IRELAND STREET.

ALTERNATIVE ROUTE

ALONG THE SAME ROUTE ABOVE INTO NTUZUMA ACCESS ROAD INTO INDUSTRIAL PARK ROAD LEFT INTO PHOENIX HIGHWAY LEFT INTO R102 AND PROCEED TO VERULAM AS PER THE ABOVE ROUTE.

RESTRICTION: NO PICKING UP OF PASSENGERS ON PHOENIX HIGHWAY



LGKZNG34-2019-NOV

REGION: ALL

12.6 2206S92206MY00049300 - KWAMASHU TO NTUZUMA

FROM KWAMASHU MAIN TAXI RANK ON MALANDELA ROAD, INTO BHEJANE ROAD, LEFT INTO NYALA ROAD, INTO ITHENDELE DRIVE AND PROCEED TO THE INNER CIRCLE ROUTES WITHIN NTUZUMA AND TO THE RANK ON ITHENDELE DRIVE NEAR BHEKUZULU DRIVE.
6.1.1 ALTERNATIVE ROUTE

FROM KWAMASHU MAIN TAXI RANK ON MALANDELA ROAD. INTO BHEJANE ROAD. LEFT INTO NYALA ROAD. INTO UNDIYAZANA GROVE. INTO INGCEBO DRIVE, RIGHT INTO IBHUCU DRIVE, RIGHT INTO UMBHALANE, RIGHT INTO IHOBHE AVENUE, LEFT INTO ITHENDELE DRIVE AND PROCEED TO THE INNER CIRCLE ROUTES WITHIN NTUZUMA TAKE-OUT AND TO THE END POINT ON ITHENDELE DRIVE NEAR BHEKUZULU DROVE. 6.2. BESTER'S TAXI RANK TO NTUZUMA FROM BESTER'S TAXI RANK, LEFT INTO NTUZUMA ACCESS ROAD, RIGHT INTO ITHENDELE DRIVE AND PROCEED TO ANY OF THE INNER CIRCLE

ROUTE(S) 1 TO 4 ABOVE, AND TO THE END POINT ON ITHENDELE DRIVE AND BHEKUZULU DRIVE TAXI RANK. 6.3. KWAMASHU CROSSROADS TO NTUZUMA

FROM KWAMASHU CROSSROADS TAXI RANK, LEFT INTO MALANDELA ROAD, LEFT INTO KWAMASHU HIGHWAY (M25), LEFT INTO NTUZUMA ACCESS ROAD, RIGHT INTO ITHENDELE DRIVE AND PROCEED TO ANY OF THE INNER CIRCLE ROUTE(S) 1 TO 4 ABOVE, UNTIL THE END POINT ON ITHENDELE NEAR BHEKUZULU DRIVE TAXI RANK.

KZN601NS118055 - NTUZUMA TO DURBAN

FROM NTUZUMA TAXI RANK TO LHOBHE ROAD LEFT TO MBALANE ROAD (PICK UP PASSENGERS), LEFT TO LBHUCE DRIVE PICK AND DROP, RIGHT TO INGCEBO DRIVE PICK AND DROP, RIGHT TO MORE PICK AND DROP, RIGHT TO MORE PICK AND DROP, RIGHT TO MORE PICK AND DROP), LEFT TO INGCEBO DRIVE (PICK AND DROP), RIGHT TO NDIVAZANA (PICK AND DROP), LEFT TO INGCEBO DRIVE (PICK UP PASSENGERS), RIGHT TO NOT SHORT TO INTSISHO PASS NTUZUMA POLICE STATION LEFT TO UNNAMED ROAD RIGHT TO LBHUCE (PICK UP PASSENGERS) RIGHT TO XAMU (PICK UP), LEFT TO LHOBHE PICK AND DROP PASSENGERS), LEFT TO ITHENDELE DRIVE (PICK AND DROP) AND TURN BACK TO ENGEN GARAGE WITH ITHENDELE DRIVE (PICK UP PASSENGERS) LEFT TO IVONDWE (PICK AND DROP), RIGHT TO BUHLE BODWA WALK (PICK AND DROP) LEFT TO IVONDWE (PICK AND DROP), LEFT TO ITHENDELE DRIVE (PICK AND DROP), LEFT TO BHEKUZULU DRIVE (PICK AND DROP), RETURN AND WHEN REACHING SANDLWANA DRIVE, LEFT TO ITHENDELE DRIVE (PICK AND DROP) PASS NTUZUMA TAXI RANK, LEFT TO KING DINUZULU DRIVE (PICK AND DROP), LEFT TO SOLANI NGCOBO WALK (PICK AND DROP) RIGHT TO SIGNAMUVA DRIVE (PICK AND DROP), RETURN TO KING DINUZULU DRIVE (PICK AND DROP), LEFT TO SOLANI NGCOBO WALK (PICK AND DROP) RIGHT TO SIGNAMUVA DRIVE (PICK AND DROP), RIGHT TO UNNAMED ROAD (PICK AND DROP), RIGHT TO UNNAMED ROAD (PICK AND DROP), RIGHT TO HILL DRIVE (PICK AND DROP), RIGHT TO MICCOBO WALK (PICK AND DROP) RIGHT TO SIGNAUVA DRIVE (PICK AND DROP), RIGHT TO MICCOBO WALK (PICK AND DROP) RIGHT TO SIGNAUVA DRIVE (PICK AND DROP), RIGHT TO HILL DRIVE (PICK AND DROP), RIGHT TO MICCOBO WALK (PICK AND DROP) RIGHT TO SIGNAUVA DRIVE (PICK AND DROP), RIGHT TO MICCOBO WALK (PICK AND DROP) RIGHT TO SIGNAUVA DRIVE (PICK AND DROP), RIGHT TO MICCOBO WALK (PICK AND DROP) RIGHT TO SIGNAUVA DRIVE (PICK AND DROP), RIGHT TO MICCOBO WALK (PICK AND DROP) RIGHT TO SIGNAUVA DRIVE (PICK AND DROP), RIGHT TO MICCOBO WALK (PICK AND DROP) RIGHT TO SIGNAUVA DRIVE (PICK AND DROP), RIGHT TO MICCOBO WALK (PICK AND DROP) RIGHT TO SIGNAUVA DRIVE (PICK AND DROP).

FROM NTUZUMA ACCESS (NHLUNGWANE) TURN RIGHT TO M25, RIGHT TO N2, LEFT TO INANDA ROAD (M21), INTO SEA COW LAKE, RIGHT TO NORTH COAST ROAD AND PROCEED TO CENTENARY ROAD TAXI RANK AND RETURN TO NTUZUMA ON THE SAME ROUTE.

ALTERNATIVE TWO:

FROM NTUZUMA ACCESS, TURN RIGHT TO M25, INTO N2, LEFT TO INANDA ROAD (M21) OFF RAMP AND LEFT TO UMNGENI ROAD (M19), AND PROCEED TO CENTENARY ROAD TAXI RANK AND RETURN TO NTUZUMA ON THE SAME ROUTE.

FROM NTUZUMA ACCESS TURN RIGHT TO M25, RIGHT TO N2, LEFT TO N3 INTO OLD DUTCH ROAD, INTO ALICE STREET, RIGHT TO SOLDIERS WAY AND PROCCED TO SOLDIERS WAY TAXI RANK AND RETURN TO NTUZUMA ON THE SAME ROUTE

FROM NTUZUMA ACCESS (NHLUNGWANE), RIGHT TO M25, RIGHT TO N2, RIGHT TO NORTH COAST ROAD, TO UMNGENI LEFT TO ARGYLE ROAD, RIGHT TO BRICKFIELD, INTO POINT ROAD, RIGHT TO BAY TERRACE, RIGHT TO STANGER STREET, LEFT TO ORDINANCE ROAD, LEFT TO SOLDIE WAY, RIGHT TO QUEEN STREET, RIGHT TO FIELD STREET AND PROCEED TO SOLDIERS WAY TAXI RANK AND RETURN ON THE SAME ROUTE.

12.8 KZN601NS118104 - NTUZUMA TO CROSSBOAD

FROM NTUZUMA TAXI RANK TO LHOBHE ROAD LEFT TO MBALANE ROAD (PICK UP PASSENGERS), LEFT TO IBHUCE DRIVE PICK AND DROP, RIGHT TO INGCEBO DRIVE PICK AND DROP, RIGHT TO MTHELEKISI (PICK AND DROP), RIGHT TO MADAMFANA (PICK AND DROP), RIGHT TO IBHUCE DRIVE (PICK AND DROP), LEFT TO INGCEBO DRIVE (PICK UP PASSENGERS), RIGHT TO INTSISHO PASS NTUZUMA POLICE STATION LEFT TO UNNAMED ROAD RIGHT TO IBHUCE (PICK UP PASSENGERS) RIGHT TO XAMU (PICK UP), LEFT TO ITHENDELE DRIVE (PICK AND DROP) AND TURN BACK TO ENGEN GARAGE WITH ITHENDELE DRIVE (PICK AND DROP) AND TURN BACK TO ENGEN GARAGE WITH ITHENDELE DRIVE (PICK AND DROP) AND TURN BACK TO ENGEN GARAGE WITH ITHENDELE DRIVE (PICK AND DROP) AND TURN BACK AND DROP), RETURN WITH BUHLE BODWA WALK (PICK AND DROP) LEFT TO IVONDWE (PICK AND DROP), RIGHT TO BURLE BODWA WALK (PICK AND DROP) LEFT TO IVONDWE (PICK AND DROP), LEFT TO ITHENDELE DRIVE (PICK AND DROP), LEFT TO BHEKUZULU DRIVE (PICK AND DROP), RETURN AND WHEN REACHING SANDLWAND DRIVE, LEFT TO ITHENDELE DRIVE (PICK AND DROP) ASS NTUZUMA TAXI RANK, LEFT TO KING DINUZULU DRIVE (PICK AND DROP), RETURN TO KING DINUZULU DRIVE (PICK AND DROP), RETURN TO KING DINUZULU DRIVE (PICK AND DROP), RETURN TO KING DINUZULU DRIVE (PICK AND DROP), RIGHT TO NOLANI NGCOBO WALK (PICK AND DROP) RIGHT TO SIQUBUQUBU ROAD (PICK AND DROP), RIGHT TO NIMAMED ROAD (PICK AND DROP), RIGHT TO NIMAMED ROAD (PICK AND DROP), THEN LEFT TO THENDELE DRIVE (PICK UP AND DROP), THEN LEFT TO THENDELE DRIVE (PICK UP AND DROP), THEN LEFT TO THENDELE DRIVE (PICK UP AND DROP), THEN LEFT TO NITHENDELE DRIVE (PICK UP AND DROP), THEN LEFT TO NITHENDELE DRIVE (PICK UP AND DROP), THEN LEFT TO NITHENDELE DRIVE (PICK UP AND DROP), THEN LEFT TO NITHENDELE DRIVE (PICK UP AND DROP), THEN LEFT TO NITHENDELE DRIVE (PICK UP AND DROP), THEN LEFT TO NITHENDELE DRIVE (PICK UP AND DROP), THEN LEFT TO NITHENDELE DRIVE (PICK UP AND DROP), THEN LEFT TO NITHENDELE DRIVE (PICK UP AND DROP), THEN LEFT TO NITHENDELE DRIVE (PICK UP AND DROP), THEN LEFT TO NITHENDELE DRIVE (PICK UP AND DROP), THEN

12.9 KZN601NS118153 - NTUZUMA TO INDUSTRIAL PARK

FROM NTUZUMA TAXI RANK TO IHOBHE ROAD LEFT TO MBALANE ROAD (PICK UP PASSENGERS), LEFT TO IBHUCE DRIVE PICK AND DROP, RIGHT TO INGCEBO DRIVE PICK AND DROP, RIGHT TO MTHELEKISI (PICK AND DROP), RIGHT TO MADAMFANA (PICK AND DROP), RIGHT TO IBHUCE DRIVE (PICK AND DROP), LEFT TO INGCEBO DRIVE (PICK UP PASSENGERS), RIGHT TO INTSISHO PASS NTUZUMA POLICE STATION LEFT TO UNNAMED ROAD RIGHT TO IBHUCE (PICK UP PASSENGERS) RIGHT TO XAMU (PICK UP), LEFT TO IHOBHE PICK AND DROP PASSENGERS), LEFT TO ITHENDELE DRIVE (PICK AND DROP) AND TURN BACK TO ENGEN GARAGE WITH ITHENDELE DRIVE (PICK AND DROP) ASSENGERS), LEFT TO IVONDWE (PICK AND DROP), LEFT TO BUHLLE BODWA WALK (PICK AND DROP), RETURN WITH BUHLE BODWA WALK (PICK AND DROP), LEFT TO INDOWE (PICK AND DROP) LEFT TO ITHENDELE DRIVE (PICK AND DROP) PASS NTUZUMA TAXI RANK, LEFT TO KING DINUZULU DRIVE (PICK AND DROP), LEFT TO SINAMUVA DRIVE, LEFT TO ITHENDELE DRIVE (PICK AND DROP) PASS NTUZUMA TAXI RANK, LEFT TO KING DINUZULU DRIVE (PICK AND DROP), RETURN TO KING DINUZULU DRIVE (PICK AND DROP), RIGHT TO SINAMUVA DRIVE, LEFT TO ITHENDELE DRIVE (PICK AND DROP), RIGHT TO NINAMED BROAD (PICK AND DROP), RIGHT TO UNNAMED ROAD (PICK AND DROP), RIGHT TO UNNAMED ROAD (PICK AND DROP), RIGHT TO UNNAMED ROAD (PICK AND DROP), RIGHT TO NINAMED ROAD (PICK AND DROP), RIGHT TO ABERDINE ROAD , PICK AND DROP), THEN LEFT TO NITUZUMA ACCESS (MHLUNGWANE) PICK AND DROP, RIGHT TO M25, TO HUNSLET ROAD AND RIGHT TO ABERDINE ROAD , PICK AND DROP AND BETURN TO NITUZUMA TO THE SAME ROUTE. AND DROP AND RETURN TO NTUZUMA ON THE SAME ROUTE.



LGKZNG34-2019-NOV

REGION: ALL

12.10 KZN601NS118202 - NTUZUMA TO KWAMASHU

FROM NTUZUMA TAXI RANK TO IHOBHE ROAD LEFT TO MBALANE ROAD (PICK UP PASSENGERS), LEFT TO IBHUCE DRIVE PICK AND DROP, RIGHT TO INGCEBO DRIVE PICK AND DROP, RIGHT TO MTHELEKISI (PICK AND DROP), RIGHT TO MADAMFANA (PICK AND DROP), RIGHT TO IBHUCE DRIVE (PICK AND DROP), LEFT TO INGCEBO DRIVE (PICK AND DROP), RIGHT TO NDIVAZANA (PICK AND DROP), LEFT TO INGCEBO DRIVE (PICK UP PASSENGERS), RIGHT TO INSTSHO PASS NTUZUMA POLICE STATION LEFT TO UNNAMED ROAD RIGHT TO IBHUCE (PICK UP PASSENGERS) RIGHT TO XAMU (PICK UP), LEFT TO INTSISHO PASS NTUZUMA POLICE STATION LEFT TO UNNAMED ROAD RIGHT TO BHUCE (PICK UP PASSENGERS) RIGHT TO XAMU (PICK UP), LEFT TO IHOBHE PICK AND DROP PASSENGERS), LEFT TO IVONDWE (PICK AND DROP), RIGHT TO BUHLE BODWA WALK (PICK AND DROP), RETURN WITH BUHLE BODWA WALK (PICK AND DROP) LEFT TO IVONDWE (PICK AND DROP), RIGHT TO BUHLE BODWA WALK (PICK AND DROP), LEFT TO INONDWE (PICK AND DROP), LEFT TO ITHENDELE DRIVE (PICK AND DROP), LEFT TO BHEKUZULU DRIVE (PICK AND DROP), RETURN NOTH REACHING SANDLWANA DRIVE, LEFT TO ITHENDELE DRIVE (PICK AND DROP), PASS NTUZUMA TAXI RANK, LEFT TO KING DINUZULU DRIVE (PICK AND DROP), RETURN TO KING DINUZULU DRIVE (PICK AND DROP), RETURN TO KING DINUZULU DRIVE (PICK AND DROP), RETURN TO KING DINUZULU DRIVE (PICK AND DROP), RIGHT TO VINAMED ROAD (PICK AND DROP), RIGHT TO VINAMED ROAD (PICK AND DROP), RIGHT TO INTENDELE DRIVE (PICK AND DROP), RIGHT TO UNNAMED ROAD (PICK AND DROP), RIGHT TO INTENDELE DRIVE (PICK UP AND DROP), RIGHT TO NTUZUMA ACCESS (NHLUNGWANE) PICK AND DROP, INTO ITHENDELE DRIVE , JOIN LINDA ROAD (NO PICKING UP AND DROP), RIGHT TO BHEJANE ROAD (NO PICKING AND DROP), RIGHT TO INTENDELE DRIVE (PICK WAND AND ROP) RIGHT TO BHEJANE ROAD (NO PICKING AND DROP), RIGHT TO INTENDELE DRIVE (PICK WAND AND ROP) RIGHT TO SECURITION RETURN TO NTUZUMA ACCESS (NHLUNGWANE) PICK AND DROP), RIGHT TO INTENDELE DRIVE (PICK UP AND DROP), RIGHT TO BHEJANE ROAD (NO PICKING AND DROP), RIGHT TO LINDA ROAD (NO PICKING UP AND DROP) RIGHT TO SECURITION ROAD ROAD (NO PICKING AND DROP

12.11 KZN601NS118251 - NTUZUMA TO UMHLANGA ROCKS

FROM NTUZUMA TAXI RANK TO IHOBHE ROAD LEFT TO MBALANE ROAD (PICK UP PASSENGERS), LEFT TO IBHUCE DRIVE PICK AND DROP, RIGHT TO INGCEBO DRIVE PICK AND DROP, RIGHT TO MTHELEKISI (PICK AND DROP), RIGHT TO MADAMFANA (PICK AND DROP), RIGHT TO IBHUCE DRIVE (PICK AND DROP), RIGHT TO INGCEBO DRIVE (PICK AND DROP), RIGHT TO NDIYAZANA (PICK AND DROP), LEFT TO INGCEBO DRIVE (PICK UP PASSENGERS), RIGHT TO XAMU (PICK AND DROP), LEFT TO INGCEBO DRIVE (PICK UP PASSENGERS) RIGHT TO XAMU (PICK UP INDEX PICK AND DROP) AND TURN TO ENGEN GARAGE WITH ITHENDELE DRIVE (PICK AND DROP) AND TURN TO ENGEN GARAGE WITH ITHENDELE DRIVE (PICK AND DROP), RIGHT TO INDEX PICK AND DROP), RETURN WITH BUHLE DRIVE (PICK UP PASSENGERS), LEFT TO IVONDWE (PICK AND DROP), RIGHT TO BUHLE BODWA WALK (PICK AND DROP), RETURN WITH BUHLE BODWA WALK (PICK AND DROP), LEFT TO INDEX (PICK AND DROP), LEFT TO BHEXUZULU DRIVE (PICK AND DROP), RIGHT TO STAND WHEN REACHING SANDLWANA DRIVE, LEFT TO ITHENDELE DRIVE (PICK AND DROP) PASS NTUZUMA TAXI RANK, LEFT TO KING DINUZULU DRIVE (PICK AND DROP), AND TURN BACK TO SINAMUVA DRIVE (PICK AND DROP), RETURN TO KING DINUZULU DRIVE (PICK AND DROP), RETURN TO KING DINUZULU DRIVE (PICK AND DROP), RIGHT TO WALK (PICK AND DROP), RIGHT TO WALK (PICK AND DROP), RIGHT TO WALK (PICK AND DROP), RIGHT TO NICK AND DROP), RIGH

RETURN 2

FROM UMHLANGA TAXI RANK RIGHT TO CHATWEL, RIGHT TO UMHLANGA ROCKS DRIVE, BECOMES LIGHTHOUSE STREET, LEFT TO M12, RIGHT TO M41, INTO N2, OFF RAMP, RIGHT TO M25.

12.12 KZN601NS118447 - NTUZUMA TO VERULAM.

12.13 KZN601NS118496 - NTUZUMA TO PINETOWN

FROM NTUZUMA TAXI RANK TO IHOBHE ROAD LEFT TO MBALANE ROAD (PICK UP PASSENGERS), LEFT TO IBHUCE DRIVE PICK AND DROP, RIGHT TO INGCEBO DRIVE PICK AND DROP, RIGHT TO MTHELEKISI (PICK AND DROP), RIGHT TO MADAMFANA (PICK AND DROP), RIGHT TO IBHUCE DRIVE (PICK AND DROP), LEFT TO INGCEBO DRIVE (PICK UP PASSENGERS), RIGHT TO INTISISHO PASS NTUZUMA POLICE STATION LEFT TO UNNAMED ROAD RIGHT TO IBHUCE (PICK UP PASSENGERS) RIGHT TO XAMU (PICK UP), LEFT TO IHOBHE (PICK AND DROP) AND TURN TO ENGEN GARAGE WITH ITHENDELE DRIVE (PICK AND DROP) AND TURN TO ENGEN GARAGE WITH ITHENDELE DRIVE (PICK AND DROP) AND TURN TO ENGEN GARAGE WITH ITHENDELE DRIVE (PICK AND DROP) AND TURN TO ENGEN GARAGE WITH ITHENDELE DRIVE (PICK AND DROP) AND TURN TO BURLE BODWA WALK (PICK AND DROP), LEFT TO IVONDWE (PICK AND DROP), RETURN AND WHEN REACHING SANDLWANA DRIVE, LEFT TO ITHENDELE DRIVE (PICK AND DROP), LEFT TO BHEKUZULU DRIVE (PICK AND DROP), RETURN AND WHEN REACHING SANDLWANA DRIVE, LEFT TO ITHENDELE DRIVE (PICK AND DROP) PASS NTUZUMA TAXI RANK, LEFT TO KING DINUZULU DRIVE (PICK AND DROP) AND TURN TO SINAMUVA DRIVE (PICK AND DROP), RETURN TO KING DINUZULU DRIVE (PICK AND DROP) AND TURN TO SINAMUVA DRIVE (PICK AND DROP), RETURN TO KING DINUZULU DRIVE (PICK AND DROP), RIGHT TO SIQUBUQUBU ROAD (PICK AND DROP

RETURN.

FROM HILL STREET TAXI RANK, LEFT TO MOODIE STREET, RIGHT TO JOSIAH GUMEDE STREET, LEFT TO BERMS ROAD, RIGHT TO M19, OFF RAMP TO N2, OFF RAMP TO M25, LEFT TO NTUZUMA ACCESS, PICK AND DROP, RIGHT TO ITHENDELE DRIVE, PICK AND DROP PASS NKATHAZO ROAD, PICK AND DROP AROUND NTUZUMA UNITS UNTLL REACHING NTUZUMA TAXI RANK.



LGKZNG34-2019-NOV

		Transport Province of KwaZulu-Natal			REGION: ALL
1)	Application Num	ber: APP0118997	2)		Gazette Number: LGKZNG34-2019-NOV
3)	Applicant: MNG0 ID NO. 54072207 Association: KO		4)		Applicant Address: P O BOX 952 KOKSTAD 4700
5)	Existing Licence ID NO. NOT APP	Holder: NOT APPLICABLE LICABLE	6)		Existing Licence Holder Address: NOT APPLICABLE
7)	Type of applicati	on: NEW OPERATING LICENCE	8)		Operating Licence Number: NOTAVAILABLE
9)	Vehicle Type: MI		10)	1 X 15 (SEATED) + 0 (STANDING)
11)	Region: SISONK	E			
12.1	FROM DOWER S' UMZIMKULU, IXO STREET INTO BE	PO, RICHMOND AND THORNVILLE JOIN U	IMLAAS ROAD TO N3 TO FROM BEREA TAXI RA	O GR	TREET, AND JOIN HOPE STREET, JOIN R56 DROP AND PASS IEY/ BROAD STREET TO SMITH STREET TO M4 TO BROOK O THEATRE LANE, JOIN WEST STREET INTO RUSSEL STREET
12.2	FROM DOWER S R56 TO UMZIMKU HOWICK, MOOI F BREE STREET TO	RIVER, HARRISMITH, WARDEN, VILLERS, F	LEXANDRA ROAD TO (HELDELBERG, BOKSBU	COMN URG,	HOPE STREET, MERCIAL ROAD IN PIETERMARITZBURG, JOIN N3 DROP AND PASS SPRUIT AND ALBERTON STREET JOIN M2 TO RISSIK STREET TO JOIN WOLMARANS STREET TO M2 HIGHWAY AND JOIN N3 AND
12.3	FROM DOWER'S BOSTON, MPOPI REJOIN THE N11 AND ALONG R54 TO RISSIK STRE	HOMENI, JOIN N3 AT HOWICK THEN DROP THEN DROP AND PASS LADYSMITH, DAN 6 DROP AND PASS EMBALENHLE SECUNI	PAND PASS MOOIRIVEI IHAUSER, NEWCASTLE DA TO LEANDRA,JOIN I TREET TO PARK STATIO	R, ES E, VOL N17 D ON TA	NKLIN, TO SWARTBERG, DROP AND PASS UNDERBURG, BULWER ITCOURT, JOIN N11 TO LADYSMITH THROUGH MAIN STREET LKRUST, JOIN R23 TO STANDERTON ALONG R23/ R546/R547/R50 IROP AND PASS DEVON, SPRINGS, BRAKPAN, GERMISTON TO M2 AXI RANK IN JOHANNESBURG AND ON RETURN JOIN AD IN REVERSE.
12.4	FROM DOWER S BOSTON, MPOPI ALBERTON, JOIN	HOMENI, JOIN N3 AT HOWICK DROP AND I	PASS MOOI RIVER, HAI S STREET TO JOHANNE	RRISI ESBU	ANKLIN, SWARTBERG AND JOIN R617 TO UNDERBERG, BULWER, WITH, WARDEN, VILLERS, HEILDBERG, BOKSBURG, SPRUIT, RG TAXI RANK AT PARK STATION IN GAUTENG, AND ON RETURN TAD IN REVERSE.
12.5	22024E1205GJ10	127435 - KOKSTAD TO CARLTONVILLE.			
	BULWER,BOSTO DEVON,SPRINGS JOHANNESBURG	N,MPHOPHOMENI,JOIN N3 AT HOWICK DF S,BRAKPAN,GERMISTON TO M2 TO RISSIK	ROP OFF PASSENGERS STREET TO BREE STE EKKERSDALE TO CARI	S AND REET LTON	TO WANDERERS STREET TO PARK STATION TAXI RANK IN IVILLE TAXI RANK AND BACK THE SAME ROUTE TO
12.6	FROM KOKSTAD				EET REJOIN R56 TO N2 DROP AND PASS PAKADE R61 TO PORT ST JOHNS AND ON RETURN SAME ROUTE TO KOKSTAD IN
12.7	22024E2100H310	052944 - KOKSTAD TO PIETERMARITZBUF	RG.		
	STREET REJOIN ALEXANDRA STR	TREET (KOKSTAD TAXI RANK) JOIN MAIN R56 DROP AND PASS UMZIMKULU, IXOPC REET / ROAD TO FRENCH ROAD TO EDENI ETERMARITZBURG AND ON RETURN SAM	D, RICHMOND, THORN\ DALE ROAD/R103/M70	VILLE TO S	, JOIN TATION ROAD
12.8	22024E2100H310	052945 - KOKSTAD TO PIETERMARITZBUF	RG.		
	AND PASS UNDE JOIN M70/ EDENI	TREET (KOKSTAD TAXI RANK) ALONG MA RBERG R617 BULWER AND BOSTON DALE ROAD TO STATION ROAD TO TAXI R ROUTE TO KOKSTAD			P AND PASS R617 FRANKLIN TO SWARTBERG JOIN R617 DROP G AND ON
12.9	FROM DOWER S' PASS PAKADE S'	TATION N2 TURN OFF TO NTSIZWE ROAD	IN MOUNT AYLIFF TAX	KI RAI	I STREET JOIN HOPE STREET, REJOIN R56 TO N2 DROP AND NK, JOIN R56 TO MOUNT FRERE TAXI RANK AT MAIN ROAD, N2 TO D MAIN RANK IN UMTATA AND RETURN ALONG THE SAME ROUTE
12.10	FROM DOWER S	052935 - KOKSTAD TO MATATIELE TREET (KOKSTAD TAXI RANK) JOIN MAIN 3 TO MAIN STREET TAXI RANK IN MATATIE	STREET, JOIN BARKER	R STR	REET, JOIN HOPE STREET TURN TO R56 DROP AND PASS G THE SAME ROUTE TO KOKSTAD IN REVERSE.
12.11	FROM KOKSTAD PASS PAKADE S	052943 - KOKSTAD TO TABANKULU TAXI RANK DOWER STREET JOIN MAIN S TATION TURN OFF TO NTSIZWA STREET I I SAME ROUTE TO KOKSTAD IN REVERSE	DROP ÁT TAXI RANK JO	OM S	STREET JOIN HOPE STREET R56 REJOIN R56 TO N2 DROP AND 56 TURN OFF PUTHI TO TABANKULU TAXI RANK AT MAIN STREET
12.12	FROM DOWER S				TREET, AND JOIN HOPE STREET, JOIN R56, INTO N2 (DROP OF AXI RANK AND RETURN SAME ROUTE TO KOKSTAD.
12.13		052949 - 11.FROM KOKSTAD TO OTHER P	•		

FROM DOWER STREET (KOKSTAD TAXI RANK) REJOIN MAIN STREET, JOIN HOPE STREET, REJOIN 186 TO UMZIMKULU DROP AND PASS IXOPO, RICHMOND, THORNVILLE JOIN ALEXANDRA ROAD TO COMMERCIAL ROAD IN PIETERMARITZBURG, JOIN 18 DROP AND PASS HOWICK, HARRISMITH, WARDEN TO R103 TO R546 VREDE, PERDEKOP TO STANDERTON THROUGH R50/R546/R547/R25 AND ALONG R547 TO EMBALENHLE TAXI RANK IN MPUMALANGA AND ON RETURN BY THE SAME ROUTE TO KOKSTAD.



DRIVE AND RETURN TO KOKSTAD TAXI RANK

GAZETTE LGKZNG34-2019-NOV

REGION: ALL

12.14 22024E22024E00052955 - KOKSTAD TO GCADINJA FROM DOWER STREET TAXI RANK INTO MURRAY STREET, INTO MAKAE ROAD, INTO STEMERE STREET, INTO MATHE STREET, INTO MASINYANE ROAD, INTO MOYANA ROAD, INTO JULY ROAD, INTO SIWELA LANE, INTO NKOYNA ROAD, INTO GCADINJA ROAD AND RETURN. 22024E22024E00052956 - KOKSTAD TO FRANKLIN
FROM (KOKSTAD TAXI RANK) DOWER STREET ALONG MAIN STREET, HOPE STREET, JOIN R56 TO PAKADE STATION, JOIN R61 TO FORT DONALD AND
RETURN ALONG THE SAME ROUTE TO KOKSTAD. FROM KOKSTAD TAXI RANK DOWER STREET, JOIN MAIN STREET, JOIN R394 TO FRANKLIN R617 12.15 AND BACK ON THE SAME ROUTE TO KOKSTAD. 22024E22024E00052957 - KOKSTAD TO GOGELA FROM KOKSTAD TAXI RANK DOWER STREET JOIN MAIN STREET JOIN R56 PASS THE MAXIMUM PRISION TO GOGELA TAXI RANK AND ON RETURN 12.16 SAME ROUTE TO KOKSTAD. FROM KOKSTAD TAXI RANK DOWER STREET JOIN MAIN STREET TO HOPE STREET TO R56 TO PAKKIES TAXI RANK AND ON RETURN SAME ROUTE TO KOKSTAD.KOKSTAD - NTSIKENI. FROM KOKSTAD TAXI RANK DOWER STREET JOIN HOPE STREET TO R56 TO NTSIKENI TAXI RANK AND RETURN ALONG THE SAME ROUTE TO KOKSTAD. 12.17 22024E22024E00052958 - KOKSTAD TO PAKKIES ROM KOKSTAD TAXI RANK DOWER STREET JOIN MAIN STREET TO HOPE STREET TO R56 TO PAKKIES TAXI RANK AND ON RETURN SAME ROUTE TO KOKSTAD 12.18 22024E22024E00052960 - KOKSTAD TO UMZIMKULU FROM KOKSTAD TAXI RANK DOWER STREET JOIN HOPE STREET TO R56 TO NTSIKENI TAXI RANK RETURN ALONG THE SAME ROUTE TO KOKSTAD. 12.19 22024E22024E00052962 - KOKSTAD TO UMZIMKULU FROM DOWER STREET (KOKSTAD TAXI RANK)MAIN STREET,GROOM STREET HOPE STREET JOIN R56 TO UMZIMKULU TAXI RANK AND BACK SAME 22024E22024E00052963 - CHARTER SERVICE 12.20 FROM KOKSTAD TAXI RANK TO POINT WITHIN THE PROVINCE OF KZN ONLY. NO PICKING UP OR SETTING DOWN OF PASSENGERS EN ROUTE 22024E22024E00127316 - KOKSTAD TO MOUNT FLETCHER
FROM DOWER STREET, MAIN STREET, JOIN BARKER STREET, JOIN HOPE STREET, TURN TO R56, DROP OFF PASSWNGERS AND PASS CERDAVILLE
R56 TO MAIN STREET, DROP OFF PASSENGERS AND PASS STATION ROAD IN MATATIELE, JOIN MAIN STREET TO R56 TO MAIN STREET IN MOUNT 12.21 FLETCHER AND BACK SAME ROUTE TO KOKSTAD. 22024E22024E00127317 - KOKSTAD TO CEDARVILLE FROM DOWER STREET, JOIN MAIN STREET, JOIN BARKER STREET, JOIN HOPE STREET, TURN TO R56 TO CEDARVILLE R56 TO MAIN STREET TAXI 12.22 AND BACK SAME ROUTE TO KOKSTAD. 22024E22024E00127322 - KOKSTAD TO MT FRERE FROM DOWER STREET, MAIN STREET, TURN TO GROOM STREET, JOIN HOPE STREET.REJOIN R56 TO N2, DROP PASSENGERS AND PASS PAKADE 12.23 STATION N2 TO MT AYLIFF, JOIN R56 TO MT FRERE TAXI RANK AND BACK SAME ROUTE TO KOKSTAD. 22024E22024E00127427 - KOKSTAD TO SWARTBERG
FROM DOWER STREET, MAIN STREET, JOIN R394, DROP OFF PASSENGERS AND PASS R617, DROP OFF PASSENGERS AND PASS FRANKLIN TO
SWARTBERG TAXI RANK AND BACK SAME ROUTE TO KOKSTAD. 12.24 22024E22024E00127428 - KOKSTAD TO TIGER HOEK FROM DOWER STREET, MAIN STREET JOIN GROOM STREET, JOIN HOPE STREET TO R56 TURN LEFT TO SINGISI ROAD, DROP OFF PASSENGERS AND 12.25 PASS NGWINJINI TO TIGERHOEK TAXI RANK AND BACK SAME ROUTE TO KOKSTAD. 12.26 22024E22024E00127431 - KOKSTAD TO NGWINJINI FROM DOWER STREET, MAIN STREET, REJOIN HOPE STREET TO R56, TURN LEFT TO SINGISI ROAD TO NGWINJINI TAXI RANK AND BACK SAME ROUTE TO KOKSTAD. 12.27 22024E22026D10127323 - 26. KOKSTAD TO HARDING FROM DOWER STREET, MAIN STREET, TURN TO GROOM STREET, JOIN HOPE STREET, REJOIN R56 PASS STAFFORD'S POST, JOIN N2 TO HARDING RANK IN MAIN STREET AND ON RETURN SAME ROUTE TO KOKSTAD. 22024E22065P10052946 - 8.KOKSTAD TO HAMMERSDALE. 12.28 FROM DOWER STREET (KOKSTAD TAXI RANK) ALONG MAIN STREET JOIN GROOM STREET AND JOIN HOPE STREET REJOIN R56 TO UMZIMKULU DROP AND PASS IXOPO, RICHMOND, THORNVILLE, JOIN UMLAAS ROAD TO N3 JOIN R103 TO NTSIMBINI ROAD TO GEORGEDALE/ OLD MAIN ROAD MEYIWA ROAD TO MCOYI RANK IN MPUMALANGA IN HAMMARSDALE AND ON RETURN SAME ROUTE TO 12.29 22024E22067A10127324 - KOKSTAD TO PORT SHEPSTONE PROM DOWER STREET, MAIN STREET, TURN TO GROOM STREET, JOIN HOPE STREET, REJOIN R56, PASS STAFFORD'S POST, JOIN N2, DROP OFF PASSENGERS AND PASS HARDING, PASS IZINGOLWENI TO MARBURG TO POST SHEPSTONE AND BACK SAME ROUTE TO KOKSTAD. 12.30 22024E31001F10052940 - 3.KOKSTAD TO BIZANA PASS R61 PAKADE STATION TURN MAGUSHENI R61 TO BIZANA TAXI RANK IN MAIN STREET, JOIN HOPE STREET, REJOIN R56 TO N2 DROP AND PASS R61 PAKADE STATION TURN MAGUSHENI R61 TO BIZANA TAXI RANK IN MAIN STREET AND ON RETURN SAME ROUTE TO KOKSTAD. 22024E3203JI10127314 - KOKSTAD TO FLAGSTAFF FROM DOWER STREET, MAIN STREET,TO GROOM STREET JOIN HOPE STREET, REJOIN R56 TO N2, DROP OFF PASSENGERS AND PASS R61 PAKADE 12.31 STATION JOIN R61, PASS MAGUSHENI TO FLAGSTAFF TAXI RANK AND BACK SAME ROUTE TO KOKSTAD 22024E7204W610052954 - KOKSTAD TO WELKOM FROM DOWER STREET (KOKSTAD TAXI RANK) INTO MAIN STREET JOIN R394 DROP AND PASS FRANKLIN TO SWARTBURG, JOIN R617 VIA 12.32 PROVINCE AND ON RETURN USE THE SAME ROUTE TO KOKSTAD IN A SAME PROVINCE AND PASS FRANKLIN TO SWARI BOAG, 30 IN ROT? VIA UNDERBURG, BULWER, BISTON, MPOPHOMENI JOIN NS AT HOWICK DROP AND POSS SETCOURT TO HARRISMITH JOIN NS DROP AND PASS BETHLEHEM, SENEKAL TO R70 DROP AND PASS VENTERSBURG HENNEMMAN TO THABONG MOTHUSI TAXI RANK IN WELKOM IN THE FREE STATE PROVINCE AND ON RETURN USE THE SAME ROUTE TO KOKSTAD IN REVERSE. 12.33 2206WA2206WA00053271 - THEMBENI TO ISITHEBE 22/09WA2209WA200W32271 - I HEMBERI TO 131 HIBBER AND PROCEED TO GRAVEL ROAD PICKING UP AND DROPPING PASSENGERS AT NGUBANDE, RSIMBINI, TSHENI, SINETHEMBA, MAPHATHA STORE, EZIHLABATHINI, MBOKAZI AND EPOSINI, TURN LEFT INTO NEMBE ROAD AND KWA-MANGELES AND FOLLOW THE SAME AS ON ROUTE NO.3, PROP-OFF PASSENGERS AT ISITHEBE DIRECT AND RETURN, ALTERNATIVELY, PICK UP PASSENGERS AT NSIMBINI, NGUBANDE, CORNER HOUSE, THEMBENI, MAGWAZA AND TURN RIGHT TO NDULINDE GRAVEL ROAD AND RIGHT ON MAIN ROAD P459 DROP-OFF AND PICK-UP PASSENGERS AT ISITHEBE DIRECT AND RETURN KZPRERC2770668 - KOKSTAD TO EXTENSION 7 12.34 REPHENCE/T/10008 - NORSTAD TO EXTENSION 7
FROM KOKSTAD TAXI RANK IN DOWER STREET, TURN LEFT INTO MAIN STREET, LEFT INTO BARKER STREET, TURN RIGHT INTO HOPE STREET, TURN LEFT INTO WYLDE ROAD INTO ELLIOT STREET TO THE HOSPITAL, TURN LEFT TO R56 TOWARDS BONGWENI CMAX PRISON, BACK IN TO R56 TURN LEFT INTO ELLIOT STREET JOIN STRACHAN STREET, THEN TURN LEFT TO JOIN HOPE STREET, TURN LEFT TO EXTENSION AND JOIN MT CURRIE



12.35	KZPRERC2770717 - KOKSTAD TO SHAYAMOYA FROM KOKSTAD TAXI RANK IN DOWER STREET, TURN LEFT INTO MAIN STREET TURN LEFT TO BARKER STREET, JOIN HOPE STREET, TURN LEFT INTO AVENUE STREET TURN LEFT TO MURRAY STREET INTO MT CURRIE ROAD TURN LEFT TO NKOSI ALBERT LUTHULI ROAD JOIN JOE SLOVO, TURN RIGHT TO ROBERT SOBUKWE ROAD TURN RIGHT TO SOLOMON MAHLANGU ROAD TURN LEFT TO STEVE BIKO ROAD, TURN RIGHT TO CHRIS HANI JOIN THABO MBEKI ROAD, TURN RIGHT JOIN CHRIS HANI STREET AND TURN LEFT JOIN R617, JOIN HOPE STREET BACK TO KOKSTAD TAXI RANK.
12.36	KZPRERC2770766 - KOKSTAD TO KRANSDRAAI FROM KOKSTAD TAXI RANK IN DOWER STREET, MAIN STREET , JOIN HOPE STREET, R617 PROCEED AND TURN RIGHT INTO D609, TURN LEFT INTO D631, TURN RIGHT INTO D644 (KRANSDRAAI) AND RETURN TO KOKSTAD TAXI RANK.
12.37	KZPRERC2770815 - KOKSTAD TO WYNSBURG FROM KOKSTAD TAXI RANK IN DOWER STREET, MAIN STREET, JOIN HOPE STREET, R617 PROCEED AND TURN RIGHT TO D609 TURN RIGHT INTO D662 TO WYNSBURG AND RETURN TO KOKSTAD TAXI RANK.
12.38	KZPRERC2770864 - KOKSTAD TO MAKHOBA FROM KOKSTAD TAXI RANK IN DOWER STREET, MAIN STREET JOIN HOPE STREET, R617 PROCEED AND TURN LEFT INTO P604 TO MAKHOBA AND RETURN TO KOKSTAD TAXI RANK.
12.39	KZPRERC2770913 - KOKSTAD TO MARAISKOP FROM KOKSTAD TAXI RANK IN DOWER STREET, MAIN STREET JOIN HOPE STREET, R617 PROCEED AND TURN LEFT INTO P604 TO MARIASKOP AND RETURN TO KOKSTAD TAXI RANK.
12.40	KZPRERC2770962 - KOKSTAD TO HORSE-SHOE LOCATION FROM DOWER TAXI RANK, TURN RIGHT INTO NQUBELA ROAD AND PROCEED TO HORSE-SHOE TAXI RANK AND RETURN.



LGKZNG34-2019-NOV

REGION: ALL

1) Application Number: APP0118998

Applicant: FS MAPHUMULO 3) ID NO. 6911215581085

Association: UZIMELENI TAXI ASSOCIATION

Existing Licence Holder: NOT APPLICABLE **ID NO.** NOT APPLICABLE 5)

7)

Vehicle Type: MINIBUS 9)

Region: UMGUNGUNDLOVU 11)

Type of application: NEW OPERATING LICENCE

22068322068T10051237 - MPOPHOMENI TO PIETERMARITZBURG 12.1

FROM MPOPHOMENI TAXI RANK PROCEED INTO MANDELA HIGHWAY, TURN RIGHT INTO (R617) BOSTON ROAD AND THEN PROCEED TILL TURN RIGHT TO JOIN (N3) FREEWAY (EAST BOUND) AND THEN OPERATE AS PER ROUTE (2) TO MASUKWANE TAXI RANK IN PIETERMARITZBURG.

FROM MASUKWANE TAXI RANK, TURN LEFT INTO (M70) CHURCH STREET, TURN LEFT TO JOIN (N3) FREEWAY (WEST BOUND) AND THEN PROCEED TILL HOWICK AND UNDERBERG OFF RAMP, AT THE STOP SIGN, TURN LEFT INTO (R617) BOSTON ROAD AND THEN OPERATE AS PER FORWARD ROUTE BACK TO MPOPHOMENI.

2)

NB: RESTRICTED FROM PICKING UP ON FORWARD ROUTE BETWEEN CHATTERTON ROAD AND CHURCH STREET, BUT AT SELGRO CENTRE ALONG BOSHOFF STREET, ONLY PICK UP MPOPHOMENI AND INTENDED PASSENGERS ONLY AND CONVEY THEM TO MASUKWANE TAXI RANK FREE OF CHARGE, BUT PASSENGERS TO BE DROPPED OFF ALONG THE ROUTE, ONLY AT THE TAXI STOPS DESIGNATED BY THE MUNICIPALITY.

12.2 22068A22068300051236 - HOWICK TO MPOPHOMENI

> FROM APPROVED TAXI RANK IN HOWICK, SOMME STREET TURN RIGHT INTO HARVARD STREET, TURN RIGHT INTO R103 MAIN STREET AND THEN PASS THE FOLLOWING LOCATIONS SARMCOL, MIDLANDS HOSPITAL (ENKAMBINI), GREENFIELD, ESOKENI AND THEN PROCEED INTO ZEEDERBERG ROAD, TURN RIGHT AT TRAFFIC LIGHTS AT MERRIVALE SHELL SERVICE STATION, TURN RIGHT INTO R617 BOSTON ROAD AND THEN PASS SATAN STORES, TUMBLE ROAD, EMAKANINI, N.P.B. AND THEN TURN RIGHT INTO MANDELA HIGHWAY, TURN RIGHT INTO TAMBO ROAD, TURN LEFT INTO CHRIS HANI HIGHWAY THEN TURN LEFT INTO MHLONGO ROAD AT ST. ANNE TRANSITS TAXI RANK, TURN RIGHT INTO MANDELA HIGHWAY THEN PASS MPOPHOMENI TAXI RANK PROCEED ALONG THE SAME ROAD TILL PASS TRANSITS TAXI RANK AT ANGLICAN CHURCH THEN PROCEED TO EBUMNANDINI, MPOPHOMENI CEMENTARY AND WARD 8 (EMASHINGENI).

> FROM WARD 8 (FMASHINGENI). MPOPHOMENI CEMENTARY AND EBUMNANDINI OPERATE ALONG MANDELA HIGHWAY TILL PASS MPOPHOMENI TAXI RANK AND EMILANGENI THEN TURN RIGHT INTO (R617) BOSTON ROAD AND THEN FOLLOW FORWARD ROUTE TILL CROSS UMNGENI BRIDGE AND THEN TURN LEFT INTO MORLING STREET, TURN RIGHT INTO SOMME STREET TAXI RANK THEN PROCEED STRAIGHT CROSS HARVARD STREET, BELL STREET AND THEN TURN LEFT INTO MAIN STREET PASS HALFWAY TOYOTA, MINI MARKET, ROMAN CATHOLIC CHURCH, SUNFIELD AND THEN TURN LEFT INTO GREENDALE SHOPPING CENTRE AND THEN RETURN ALONG MAIN STREET TILL TURN LEFT INTO GUSH AVE AT MINI MARKET, TURN RIGHT INTO MARE STREET, TURN RIGHT INTO KARKLOOF ROAD AND PROCEED LEFT INTO MAIN STREET AND TURN RIGHT INTO MORLING STREET AND TURN INTO SOMME STREET TAXI RANK.

12.3 22068A22068A00051961 - CONDITIONS/RESTRICTIONS

1.PASSENGERS MAY BE PICKED UP AND/OR SET DOWN ONLY AT DESIGNATED TAXI RANK OR TAXI STOP, WHICH SHALL EXCLUDE BUS

2.ON THE INBOUND TRIP TO DURBAN, VOSLOORUS, NEWCASTLE

2.ON THE INBOUND TRIP TO DURBAN, VOSLOORUS, NEWCASTLE,
LADYSMITH, EMPANGENI, MANDINI AND ULUNDI, NO PASSENGERS MAY
BE PICKED UP END ROUTE FROM LEAVING THE MAGISTERIAL OF NONGOMA
UNTIL REACHING THE DESTINATION RANK.

3.ON THE RETURN TRIP TO NONGOMA, NO PASSENGERS MAY BE SET DOWN
UNTIL REACHING THE MAGISTERIAL DISTRICT OF NONGOMA.

4.ENTRY OR RANKING ON PRIVATE PROPERTY IS NOT PERMITTED WITHOUT
PERMISSION OF THE LANDLORD, A COPY OF WHICH MUST BE SUPPLIED
TO THE BOARD BEFORE ISSUE OPERATING LICENCE.

5.WITHOUT HAVING ENTERED INTO AN AGREEMENT WITH OTHER OPERATORS
ON A COMMON ROUTE, AS CONTEMPLATED BY SECTION 88 (2) (8) OF
ACT 22 OF 2000, THE PICKING UP OR SETTING DOWN OF PASSENGERS
ON SUCH ROUTE IS NOT PERMITTED. A COPY OF SUCH AGREEMENT MUST
BE SUPPLIED TO THE BOARD.

6.AT RANKS, WHETHER ON -STREET OR OFF-STREET, ONLY THE TAXIS
THAT CAN BE ACCOMMODATED IN THE DEMARCATED AREA MAY OCCUPY
THE RANK, EXCESS VEHICLES MUST HOLD ELSEWHERE AT DESIGNATED

THE RANK, EXCESS VEHICLES MUST HOLD ELSEWHERE AT DESIGNATED HOLDING AREAS.

PANK PERMITS OR LETTERS OF AUTHORITY MUST BE PRODUCED IN RESPECT OF ALL RANKS IN MUNICIPAL ARREARS, IN PARTICULAR

RESPECT OF ALL RANKS IN MUNICIPAL ARREARS, IN PARTICULAR MAJOR TOWNS AND CITIES.

8.THE ALLOCATION OF ANY ROUTE OR PORTION OF A ROUTE IS SUBJECT TO THE CONDITION THAT IT HAS BEEN APPROVED AND ALLOCATED IN GOOD FAITH AND THAT SUCH ROUTE WILL BE INVALID SHOULD IT TRANSPIRE THAT THE ROUTE OR PORTION THEREOF WILL, OR HAS CAUSED CONFLICT DUE TO IT HAVING BEEN APPROVED BASED ON INCORRECT OR FALSE INFORMATION SUPPLIED TO THE BOARD OR AS A RESULT OF AN ERROR. IN SUCH INSTANCE THE OPERATING LICENCE MUST BE RETURNED TO THE BOARD FOR CORRECTION.

9.THE VEHICLE MUST BE COVERED BY MOTOR VEHICLE INSURANCE AS WELL AS PERSONAL LIABILITY INSURANCE.

Gazette Number: LGKZNG34-2019-NOV

Applicant Address: 4) PO BOX 10541 MERRIVALE, HOWICK KWA-ZULU NATAL 3291

Existing Licence Holder Address: 6) NOT APPLICABLE

Operating Licence Number: NOTAVAILABLE 8)

1 X 14 (SEATED) + 0 (STANDING) 10)



LGKZNG34-2019-NOV

REGION: ALL

12.4 22068A22068A00146107 - SZ SIBISI ADDITIONAL AUTHORITY

FROM HOME TURN RIGHT INTO RAILWAY STREET TURN LEFT TO KLASEN STREET TURN RIGHT INTO GEEK ROAD TURN LEFT INTO HOLIDAY ROAD TURN LEFT INTO ZEEDERBERG ROAD TURN LEFT TO JOIN (N3) FREEWAY EASTBOUND TURN LEFT INTO M40 CHARTERTON ROAD IN PIETERMARIITZBURG PROCEED STREET TURN RIGHT INTO CHURCH STREET TURN LEFT IOLD MARKET ROAD IN FREEDOMS SQUARE PICK UP AT 168115, FROM FREEDOM SQUARE TURN LEFT INTO OLD MARKET TURN RIGHT CHURCH STREET THE PROCCED STRAIGHT TURN INTO NEW GREYTOWN ROAD R33 PROCEED STRAIGHT PICK UP AT MOUNTAIN RISE PROCEED STRAIGHT TURN LEFT TO WARTBURG ROAD R614 PASS WARTBURG PROCEED STRAIGHT TURN RIGHT TO JOIN TONGAT ROAD TURN LEFT TO MOUNT ELIAS ROAD, PROCEED STRAIGHT TURN RIGHT INTO D348 PROCEED STRAIGHT TO FAYE LOCATION AND BAMBANANI SETTING DOWN AT FEAYE FRIMARY SCHOOL, THOLISIZWE HIGH SCHOOL AND PARK OF AT ISIPHOSAKHE GENERAL DEALER STORE. DEPART FROM ISIPHOSAKHE GENERAL DEALER STORE AT 14H40 THOLISIZWE HIGH SCHOOL AND TURN RIGHT TO TONGAAT ROAD R614 TURN LEFT INTO MOUNT ELIAS ROAD THO TO TONGAAT ROAD R614 TURN LEFT COOL AIR ROAD AND TURN RIGHT TO TONGAAT ROAD R614 TURN LEFT INTO MOUNT ELIAS ROAD TO TO TONGAAT ROAD R614 TURN LEFT COOL AIR ROAD AND TURN RIGHT TO TONGAAT ROAD R614 TURN LEFT COOL AIR ROAD AND TURN RIGHT TO TONGAAT ROAD R614 TURN LEFT COOL AIR ROAD AND TURN RIGHT STORE AT THE STRAIGHT TURN LEFT INTO MOUNT ELIAS ROAD THAN RIGHT TO TONGAAT ROAD R614 TURN LEFT COOL AIR ROAD AND TURN RIGHT STORE AT THE STRAIGHT TURN LEFT INTO SQUARE.

12.5 22068A22068T10051238 - HOWICK TO HILTON COLLEGE

FROM SOMME STREET TAXI RANK IN HOWICK TURN RIGHT INTO HARVARD STREET, TURN RIGHT INTO (R103) MAIN STREET AND THEN OPERATE AS ROUTE (2) TILL CEDARA INTERCHANGE AND TURN INTO (R103) OLD HOWICK ROAD AND TURN LEFT INTO (M80) HILTON AVENUE PASS HILTON CENTRE AND PROCEED TILL HILTON COLLEGE MAIN ENTRANCE.

FROM HILTON COLLEGE (MAIN ENTRANCE) PROCEED ALONG (M80) HILTON AVENUE TILL TURN RIGHT INTO (R103) OLD HOWICK ROAD AND TURN LEFT TO JOIN (N3) FREEWAY (WEST BOUND) AND THE PROCEED TILL HOWICK AND UNDERBERG OFF RAMP AT THE STOP SIGN TURN RIGHT INTO ZEERDERBERG ROAD AND THEN OPERATE AS PER FORWARD ROUTE TILL CROSS UMNGENI BRIDGE AND TURN LEFT INTO MORLING STREET, TURN RIGHT INTO SOMME STREET TAXI RANK AND THEN OPERATE AS PER RETURN ROUTE OF (1.1) TO THE AFFECTED AREAS



12.12

22024E22024E00052947 - 9.KOKSTAD TO MOUNT AYLIFF

GAZETTE

LGKZNG34-2019-NOV

REGION: ALL

	Province of KwaZulu-Natal		112313111 7122
1)	Application Number: APP0119001	2)	Gazette Number: LGKZNG34-2019-NOV
3)	Applicant: NW MANGXANGAZA ID NO. 5210265393082 Association: KOKSTAD TAXI OWNERS ASSOCIATION	4)	Applicant Address: P.O BOX 478 KOKSTAD
5)	Existing Licence Holder: NOT APPLICABLE ID NO. NOT APPLICABLE	6)	4700 Existing Licence Holder Address: NOT APPLICABLE
7)	Type of application: NEW OPERATING LICENCE	8)	Operating Licence Number: NOTAVAILABLE
9)	Vehicle Type: MINIBUS	10)	1 X 15 (SEATED) + 0 (STANDING)
11)	Region: SISONKE		
12.1	21009Z21004R10052948 - KOKSTAD TO DURBAN FROM DOWER STREET (KOKSTAD TAXI RANK) ALONG MAIN STREET, UMZIMKULU, IXOPO, RICHMOND AND THORNVILLE JOIN UMLAAS ROA STREET INTO BEREA TAXI RANK IN DURBAN. ON RETURN FROM BERI INTO N3 AND USE THE FORWARD ROUTE TO KOKSTAD IN REVERSE.	AD TO N3 TO G	REY/ BROAD STREET TO SMITH STREET TO M4 TO BROOK
12.2	22024E11008Z10052951 - KOKSTAD TO JOHANNESBURG FROM DOWER STREET (KOKSTAD TAXI RANK) JOIN MAIN STREET, GF R56 TO UMZIMKULU, IXOPO, RICHMOND JOIN R617 JOIN ALEXANDRA HOWICK, MOOI RIVER, HARRISMITH, WARDEN, VILLERS, HIELDELBER BREE STREET TO WANDERERS STREET TO PARK STATION TAXI RANI USE THE SAME ROUTE TO KOKSTAD IN REVERSE.	ROAD TO COM	IMERCIAL ROAD IN PIETERMARITZBURG, JOIN N3 DROP AND PASS B, SPRUIT AND ALBERTON STREET JOIN M2 TO RISSIK STREET TO
12.3	22024E11008Z10052953 - KOKSTAD TO JOHANNESBURG FROM DOWER STREET (KOKSTAD TAXI RANK) INTO MAIN STREET JO BOSTON, MPOPHOMENI, JOIN N3 AT HOWICK THEN DROP AND PASS REJOIN THE N11 THEN DROP AND PASS LADYSMITH, DANHAUSER, NI AND ALONG R546 DROP AND PASS EMBALENHLE SECUNDA TO LEAN TO RISKI STREET TO BREE STREET TO WANDERERS STREET TO PKOMNOFERS STREET TO PWOLMARANS STREET TO M2 HIGHWAY TO N3 AND VIA THE SAME RO	MOOIRIVER, E EWCASTLE, VO DRA,JOIN N17 ARK STATION	STCOURT, JOIN N11 TO LADYSMITH THROUGH MAIN STREET DLKRUST, JOIN R23 TO STANDERTON ALONG R23/ R546/R547/R50 DROP AND PASS DEVON, SPRINGS, BRAKPAN, GERMISTON TO M2 TAXI RANK IN JOHANNESBURG AND ON RETURN JOIN
12.4	22024E1205GJ10052950 - KOKSTAD TO JOHANNESBURG FROM DOWER STREET (KOKSTAD TAXI RANK) INTO MAIN STREET, JC BOSTON, MPOPHOMENI, JOIN N3 AT HOWICK DROP AND PASS MOOI ALBERTON, JOIN M2 TO RISSIK STREET, INTO DE VILLERS STREET TO JOIN WOLMARANS STREET TO M2 HIGHWAY TO N3 AND USE SAME R	RIVER, HARRI D JOHANNESB	SMITH, WARDEN, VILLERS, HEILDBERG, BOKSBURG, SPRUIT, URG TAXI RANK AT PARK STATION IN GAUTENG, AND ON RETURN
12.5	22024E1205GJ10127435 - KOKSTAD TO CARLTONVILLE.		
	FROM DOWER STREET,MAIN STREET JOIN R394 TO FRANKLIN TO SW BULWER,BOSTON,MPHOPHOMENI,JOIN N3 AT HOWICK DROP OFF PA DEVON,SPRINGS,BRAKPAN,GERMISTON TO M2 TO RISSIK STREET TO JOHANNESBURG TO KRUGERSDORP TO WESTONORIA,BEKKERSDAL JOHANNESBURG AND JOIN WOLMARANS STREET TO M2 HIGHWAY TO	SSENGERS AND BREE STREE LE TO CARLTO	ND PASS MOOI RIVER.ESTCOURT.PASS IT TO WANDERERS STREET TO PARK STATION TAXI RANK IN INVILLE TAXI RANK AND BACK THE SAME ROUTE TO
12.6	22024E21009Z00052941 - KOKSTAD TO LUSIKISIKI FROM KOKSTAD TAXI RANK IN DOWER STREET JOIN MAIN STREET, J FLAGSTAFF TAXI RANK IN MAIN STREET PASS R61 TO LUSIKISIKI TAX REVERSE.		
12.7	22024E2100H310052944 - KOKSTAD TO PIETERMARITZBURG.		
	FROM DOWER STREET (KOKSTAD TAXI RANK) JOIN MAIN STREET, GF STREET REJOIN R56 DROP AND PASS UMZIMKULU, IXOPO, RICHMON ALEXANDRA STREET / ROAD TO FRENCH ROAD TO EDENDALE ROAD. TAXI RANK IN PIETERMARITZBURG AND ON RETURN SAME ROUTE TO	D, THORNVILL /R103/M70 TO	E, JOIN STATION ROAD
12.8	22024E2100H310052945 - KOKSTAD TO PIETERMARITZBURG.		
	FROM DOWER STREET (KOKSTAD TAXI RANK) ALONG MAIN STREET AND PASS UNDERBERG R617 BULWER AND BOSTON JOIN M70/ EDENDALE ROAD TO STATION ROAD TO TAXI RANK IN PIET RETURN SAME ROUTE TO KOKSTAD		
12.9	22024E22019O10052934 - 1.KOKSTAD TO UMTATA FROM DOWER STREET (KOKSTAD TAXI RANK), JOIN MAIN STREET, TU PASS PAKADE STATION N2 TURN OFF TO NTSIZWE ROAD IN MOUNT / QUMBU, N2 TO TSOLO N2 UMTATA THROUGH MADERIA STREET TO Y TO KOKSTAD.	AYLIFF TAXI R	ANK, JOIN R56 TO MOUNT FRERE TAXI RANK AT MAIN ROAD, N2 TO
12.10	22024E22019O10052935 - KOKSTAD TO MATATIELE FROM DOWER STREET (KOKSTAD TAXI RANK) JOIN MAIN STREET, JO CEDARVILLE R56 TO MAIN STREET TAXI RANK IN MATATIELE AND ON	DIN BARKER ST RETURN ALO	TREET, JOIN HOPE STREET TURN TO R56 DROP AND PASS NG THE SAME ROUTE TO KOKSTAD IN REVERSE.
12.11	22024E22024E00052943 - KOKSTAD TO TABANKULU FROM KOKSTAD TAXI RANK DOWER STREET JOIN MAIN STREET, TUF PASS PAKADE STATION TURN OFF TO NTSIZWA STREET DROP AT TA AND ON RETURN SAME ROUTE TO KOKSTAD IN REVERSE.		
	- 		

FROM DOWER STREET (KOKSTAD TAXI RANK) ALONG MAIN STREET, JOIN GROOM STREET, AND JOIN HOPE STREET, JOIN R56, INTO N2 (DROP OF PASSENGERS), PASS PAKADE STATION INTO NTSIZWA ROAD, INTO MOUNT AYLIFF TAXI RANK AND RETURN SAME ROUTE TO KOKSTAD.



12.13	22024E22024E00052949 - 11.FROM KOKSTAD TO OTHER PROVINCES: FREESTATE, GAUTENG, CAPE, ETC.
	FROM DOWER STREET (KOKSTAD TAXI RANK) REJOIN MAIN STREET, JOIN HOPE STREET, REJOIN R56 TO UMZIMKULU DROP AND PASS IXOPO, RICHMOND, THORNVILLE JOIN ALEXANDRA ROAD TO COMMERCIAL ROAD IN PIETERMARITZBURG, JOIN N3 DROP AND PASS HOWICK, HARRISMITH, WARDEN TO R103 TO R546 VREDE, PERDEKOP TO STANDERTON THROUGH R50/R546/R547/R25 AND ALONG R547 TO EMBALENHLE TAXI RANK IN MPUMALANGA AND ON RETURN BY THE SAME ROUTE TO KOKSTAD.
12.14	22024E22024E00052955 - KOKSTAD TO GCADINJA FROM DOWER STREET TAXI RANK INTO MURRAY STREET, INTO MAKAE ROAD, INTO STEMERE STREET, INTO MATHE STREET, INTO MASINYANE ROAD, INTO MOYANA ROAD, INTO JULY ROAD, INTO SIWELA LANE, INTO NKOYNA ROAD, INTO GCADINJA ROAD AND RETURN.
12.15	22024E22024E00052956 - KOKSTAD TO FRANKLIN FROM (KOKSTAD TAXI RANK) DOWER STREET ALONG MAIN STREET, HOPE STREET, JOIN R56 TO PAKADE STATION, JOIN R61 TO FORT DONALD AND RETURN ALONG THE SAME ROUTE TO KOKSTAD. FROM KOKSTAD TAXI RANK DOWER STREET, JOIN MAIN STREET, JOIN R394 TO FRANKLIN R617 AND BACK ON THE SAME ROUTE TO KOKSTAD.
12.16	22024E22024E00052957 - KOKSTAD TO GOGELA FROM KOKSTAD TAXI RANK DOWER STREET JOIN MAIN STREET JOIN R56 PASS THE MAXIMUM PRISION TO GOGELA TAXI RANK AND ON RETURN SAME ROUTE TO KOKSTAD.
	FROM KOKSTAD TAXI RANK DOWER STREET JOIN MAIN STREET TO HOPE STREET TO R56 TO PAKKIES TAXI RANK AND ON RETURN SAME ROUTE TO KOKSTAD.KOKSTAD - NTSIKENI.
	FROM KOKSTAD TAXI RANK DOWER STREET JOIN HOPE STREET TO R56 TO NTSIKENI TAXI RANK AND RETURN ALONG THE SAME ROUTE TO KOKSTAD.
12.17	22024E22024E00052958 - KOKSTAD TO PAKKIES FROM KOKSTAD TAXI RANK DOWER STREET JOIN MAIN STREET TO HOPE STREET TO R56 TO PAKKIES TAXI RANK AND ON RETURN SAME ROUTE TO KOKSTAD.
12.18	22024E22024E00052960 - KOKSTAD TO UMZIMKULU FROM KOKSTAD TAXI RANK DOWER STREET JOIN HOPE STREET TO R56 TO NTSIKENI TAXI RANK RETURN ALONG THE SAME ROUTE TO KOKSTAD.
12.19	22024E22024E00052962 - KOKSTAD TO UMZIMKULU FROM DOWER STREET (KOKSTAD TAXI RANK)MAIN STREET,GROOM STREET HOPE STREET JOIN R56 TO UMZIMKULU TAXI RANK AND BACK SAME ROUTE TO KOKSTAD.
12.20	22024E22024E00127316 - KOKSTAD TO MOUNT FLETCHER FROM DOWER STREET, MAIN STREET, JOIN BARKER STREET, JOIN HOPE STREET, TURN TO R56, DROP OFF PASSWNGERS AND PASS CERDAVILLE R56 TO MAIN STREET, DROP OFF PASSENGERS AND PASS STATION ROAD IN MATATIELE, JOIN MAIN STREET TO R56 TO MAIN STREET IN MOUNT FLETCHER AND BACK SAME ROUTE TO KOKSTAD.
12.21	22024E22024E00127317 - KOKSTAD TO CEDARVILLE FROM DOWER STREET, JOIN MAIN STREET, JOIN BARKER STREET, JOIN HOPE STREET, TURN TO R56 TO CEDARVILLE R56 TO MAIN STREET TAXI AND BACK SAME ROUTE TO KOKSTAD.
12.22	22024E22024E00127322 - KOKSTAD TO MT FRERE FROM DOWER STREET, MAIN STREET, TURN TO GROOM STREET, JOIN HOPE STREET.REJOIN R56 TO N2, DROP PASSENGERS AND PASS PAKADE STATION N2 TO MT AYLIFF, JOIN R56 TO MT FRERE TAXI RANK AND BACK SAME ROUTE TO KOKSTAD.
12.23	22024E22024E00127427 - KOKSTAD TO SWARTBERG FROM DOWER STREET, MAIN STREET, JOIN R394, DROP OFF PASSENGERS AND PASS R617, DROP OFF PASSENGERS AND PASS FRANKLIN TO SWARTBERG TAXI RANK AND BACK SAME ROUTE TO KOKSTAD.
12.24	22024E22024E00127428 - KOKSTAD TO TIGER HOEK FROM DOWER STREET, MAIN STREET JOIN GROOM STREET, JOIN HOPE STREET TO R56 TURN LEFT TO SINGISI ROAD, DROP OFF PASSENGERS AND PASS NGWINJINI TO TIGERHOEK TAXI RANK AND BACK SAME ROUTE TO KOKSTAD.
12.25	22024E22024E00127431 - KOKSTAD TO NGWINJINI FROM DOWER STREET, MAIN STREET, REJOIN HOPE STREET TO R56, TURN LEFT TO SINGISI ROAD TO NGWINJINI TAXI RANK AND BACK SAME ROUTE TO KOKSTAD.
12.26	22024E22026D10127323 - 26. KOKSTAD TO HARDING FROM DOWER STREET, MAIN STREET, TURN TO GROOM STREET, JOIN HOPE STREET, REJOIN R56 PASS STAFFORD'S POST, JOIN N2 TO HARDING
12.27	RANK IN MAIN STREET AND ON RETURN SAME ROUTE TO KOKSTAD. 22024E22065P10052946 - 8.KOKSTAD TO HAMMERSDALE.
	FROM DOWER STREET (KOKSTAD TAXI RANK) ALONG MAIN STREET JOIN GROOM STREET AND JOIN HOPE STREET REJOIN RS6 TO UMZIMKULU DROP AND PASS IXOPO, RICHMOND, THORNVILLE, JOIN UMLAAS ROAD TO N3 JOIN R103 TO NTSIMBINI ROAD TO GEORGEDALE/ OLD MAIN ROAD MEYIWA ROAD TO MCOYI RANK IN MPUMALANGA IN HAMMARSDALE AND ON RETURN SAME ROUTE TO KOKSTAD.
12.28	22024E22067A10127324 - KOKSTAD TO PORT SHEPSTONE FROM DOWER STREET, MAIN STREET, TURN TO GROOM STREET, JOIN HOPE STREET, REJOIN R56, PASS STAFFORD'S POST, JOIN N2, DROP OFF PASSENGERS AND PASS HARDING, PASS IZINGOLWENI TO MARBURG TO POST SHEPSTONE AND BACK SAME ROUTE TO KOKSTAD.
12.29	22024E31001F10052940 - 3.KOKSTAD TO BIZANA FROM DOWER STREET (KOKSTAD TAXI RANK) JOIN MAIN STREET, TURN TO GROOM STREET, JOIN HOPE STREET, REJOIN R56 TO N2 DROP AND PASS R61 PAKADE STATION TURN MAGUSHENI R61 TO BIZANA TAXI RANK IN MAIN STREET AND ON RETURN SAME ROUTE TO KOKSTAD.
12.30	22024E3203JI10127314 - KOKSTAD TO FLAGSTAFF FROM DOWER STREET, MAIN STREET,TO GROOM STREET JOIN HOPE STREET, REJOIN R56 TO N2, DROP OFF PASSENGERS AND PASS R61 PAKADE STATION JOIN R61, PASS MAGUSHENI TO FLAGSTAFF TAXI RANK AND BACK SAME ROUTE TO KOKSTAD.
12.31	22024E7204W610052954 - KOKSTAD TO WELKOM FROM DOWER STREET (KOKSTAD TAXI RANK) INTO MAIN STREET JOIN R394 DROP AND PASS FRANKLIN TO SWARTBURG, JOIN R617 VIA UNDERBURG, BULWER, BISTON, MPOPHOMENI JOIN N3 AT HOWICK DROP AND MOOI RIVER, ESTCOURT TO HARRISMITH JOIN N5 DROP AND PASS BETHLEHEM, SENEKAL TO R70 DROP AND PASS VENTERSBURG HENNEMMAN TO THABONG MOTHUSI TAXI RANK IN WELKOM IN THE FREE STATE PROVINCE AND ON RETURN USE THE SAME ROUTE TO KOKSTAD IN REVERSE.
12.32	2206WA2206WA00053271 - THEMBENI TO ISITHEBE FROM THEMBENI TAXI RANK PICK UP PASSENGERS AND PROCEED TO GRAVEL ROAD PICKING UP AND DROPPING PASSENGERS AT NGUBANDE, NSIMBINI, TSHENI, SINETHEMBA, MAPHATHA STORE, EZIHLABATHINI, MBOKAZI AND EPOSINI, TURN LEFT INTO NEMBE ROAD AND KWA-MANQELE AND FOLLOW THE SAME AS ON ROUTE NO.3, DROP-OFF PASSENGERS AT ISITHEBE DIRECT AND RETURN, ALTERNATIVELY, PICK UP PASSENGERS AT NSIMBINI, NGUBANDE, CORNER HOUSE, THEMBENI, MAGWAZA AND TURN RIGHT TO NDULINDE GRAVEL ROAD AND RIGHT ON MAIN ROAD P459 DROP-OFF AND PICK-UP PASSENGERS AT ISITHEBE DIRECT AND RETURN



12.33	KZPRERC2770668 - KOKSTAD TO EXTENSION 7 FROM KOKSTAD TAXI RANK IN DOWER STREET, TURN LEFT INTO MAIN STREET, LEFT INTO BARKER STREET, TURN RIGHT INTO HOPE STREET, TURN LEFT INTO WYLDE ROAD INTO ELLIOT STREET TO THE HOSPITAL, TURN LEFT TO R56 TOWARDS BONGWENI CMAX PRISON, BACK IN TO R56 TURN LEFT INTO ELLIOT STREET JOIN STRACHAN STREET, THEN TURN LEFT TO JOIN HOPE STREET, TURN LEFT TO EXTENSION 7 AND JOIN MT CURRIE DRIVE AND RETURN TO KOKSTAD TAXI RANK.
12.34	KZPRERC2770717 - KOKSTAD TO SHAYAMOYA FROM KOKSTAD TAXI RANK IN DOWER STREET, TURN LEFT INTO MAIN STREET TURN LEFT TO BARKER STREET, JOIN HOPE STREET, TURN LEFT INTO AVENUE STREET TURN LEFT TO MURRAY STREET INTO MT CURRIE ROAD TURN LEFT TO NKOSI ALBERT LUTHULI ROAD JOIN JOE SLOVO, TURN RIGHT TO ROBERT SOBUKWE ROAD TURN RIGHT TO SOLOMON MAHLANGU ROAD TURN LEFT TO STEVE BIKO ROAD, TURN RIGHT TO CHRIS HANI JOIN THABO MBEKI ROAD, TURN RIGHT JOIN CHRIS HANI STREET AND TURN LEFT JOIN R617, JOIN HOPE STREET BACK TO KOKSTAD TAXI RANK.
12.35	KZPRERC2770766 - KOKSTAD TO KRANSDRAAI FROM KOKSTAD TAXI RANK IN DOWER STREET, MAIN STREET , JOIN HOPE STREET, R617 PROCEED AND TURN RIGHT INTO D609, TURN LEFT INTO D631, TURN RIGHT INTO D644 (KRANSDRAAI) AND RETURN TO KOKSTAD TAXI RANK.
12.36	KZPRERC2770815 - KOKSTAD TO WYNSBURG FROM KOKSTAD TAXI RANK IN DOWER STREET, MAIN STREET, JOIN HOPE STREET, R617 PROCEED AND TURN RIGHT TO D609 TURN RIGHT INTO D662 TO WYNSBURG AND RETURN TO KOKSTAD TAXI RANK.
12.37	KZPRERC2770864 - KOKSTAD TO MAKHOBA FROM KOKSTAD TAXI RANK IN DOWER STREET, MAIN STREET JOIN HOPE STREET, R617 PROCEED AND TURN LEFT INTO P604 TO MAKHOBA AND RETURN TO KOKSTAD TAXI RANK.
12.38	KZPRERC2770913 - KOKSTAD TO MARAISKOP FROM KOKSTAD TAXI RANK IN DOWER STREET, MAIN STREET JOIN HOPE STREET, R617 PROCEED AND TURN LEFT INTO P604 TO MARIASKOP AND RETURN TO KOKSTAD TAXI RANK.
12.39	KZPRERC2770962 - KOKSTAD TO HORSE-SHOE LOCATION FROM DOWER TAXI RANK, TURN RIGHT INTO NQUBELA ROAD AND PROCEED TO HORSE-SHOE TAXI RANK AND RETURN.



LGKZNG34-2019-NOV REGION: ALL

1)	Application Number: APP0119002	2)	Gazette Number: LGKZNG34-2019-NOV
3)	Applicant: M JALI ID NO. 6303195858081 Association: KOKSTAD TAXI OWNERS ASSOCIATION	4)	Applicant Address: P.O. BOX 828 KOKSTAD
5)	Existing Licence Holder: NOT APPLICABLE ID NO. NOT APPLICABLE	6)	4700 Existing Licence Holder Address: NOT APPLICABLE
7)	Type of application: NEW OPERATING LICENCE	8)	Operating Licence Number: NOTAVAILABLE
9)	Vehicle Type: MINIBUS	10)	1 X 12 (SEATED) + 0 (STANDING)
11)	Region: SISONKE		
12.1	21009Z21004R10052948 - KOKSTAD TO DURBAN FROM DOWER STREET (KOKSTAD TAXI RANK) ALONG MAIN STREET, JOIN G UMZIMKULU, IXOPO, RICHMOND AND THORNVILLE JOIN UMLAAS ROAD TO I STREET INTO BEREA TAXI RANK IN DURBAN. ON RETURN FROM BEREA TAX INTO N3 AND USE THE FORWARD ROUTE TO KOKSTAD IN REVERSE.	N3 TO G	REY/ BROAD STREET TO SMITH STREET TO M4 TO BROOK
12.2	22024E11008Z10052951 - KOKSTAD TO JOHANNESBURG FROM DOWER STREET (KOKSTAD TAXI RANK) JOIN MAIN STREET, GROOM : R56 TO UMZIMKULU, IXOPO, RICHMOND JOIN R617 JOIN ALEXANDRA ROAD HOWICK, MOOI RIVER, HARRISMITH, WARDEN, VILLERS, HIELDELBERG, BOI BREE STREET TO WANDERERS STREET TO PARK STATION TAXI RANK. ON I USE THE SAME ROUTE TO KOKSTAD IN REVERSE.	TO CON	IMERCIAL ROAD IN PIETERMARITZBURG, JOIN N3 DROP AND PASS I, SPRUIT AND ALBERTON STREET JOIN M2 TO RISSIK STREET TO
12.3	22024E11008Z10052953 - KOKSTAD TO JOHANNESBURG FROM DOWER STREET (KOKSTAD TAXI RANK) INTO MAIN STREET JOIN R39 BOSTON, MPOPHOMENI, JOIN N3 AT HOWICK THEN DROP AND PASS MOOIR REJOIN THE N11 THEN DROP AND PASS LADYSMITH, DANHAUSER, NEWCAS AND ALONG R546 DROP AND PASS EMBALENHLE SECUNDA TO LEANDRA JU TO RISSIK STREET TO BREE STREET TO WANDERERS STREET TO PARK ST WOLMARANS STREET TO M2 HIGHWAY TO N3 AND VIA THE SAME ROUTE TO	RIVER, E STLE, VO DIN N17 FATION	STCOURT, JOIN N11 TO LADYSMITH THROUGH MAIN STREET DLKRUST, JOIN R23 TO STANDERTON ALONG R23/ R546/R547/R50 DROP AND PASS DEVON, SPRINGS, BRAKPAN, GERMISTON TO M2 TAXI RANK IN JOHANNESBURG AND ON RETURN JOIN
12.4	22024E1205GJ10052950 - KOKSTAD TO JOHANNESBURG FROM DOWER STREET (KOKSTAD TAXI RANK) INTO MAIN STREET, JOIN R3S BOSTON, MPOPHOMENI, JOIN N3 AT HOWICK DROP AND PASS MOOI RIVER ALBERTON, JOIN M2 TO RISSIK STREET, INTO DE VILLERS STREET TO JOHA JOIN WOLMARANS STREET TO M2 HIGHWAY TO N3 AND USE SAME ROUTE	, HARRIS	SMITH, WARDEN, VILLERS, HEILDBERG, BOKSBURG, SPRUIT, URG TAXI RANK AT PARK STATION IN GAUTENG, AND ON RETURN
12.5	22024E1205GJ10127435 - KOKSTAD TO CARLTONVILLE. FROM DOWER STREET,MAIN STREET JOIN R394 TO FRANKLIN TO SWARTBE BULWER,BOSTON,MPHOPHOMENI,JOIN N3 AT HOWICK DROP OFF PASSENC DEVON,SPRINGS,BRAKPAN,GERMISTON TO M2 TO RISSIK STREET TO BREE JOHANNESBURG TO KRUGERSDORP TO WESTONORIA,BEKKERSDALE TO JOHANNESBURG AND JOIN WOLMARANS STREET TO M2 HIGHWAY TO N3 A	GERS AN STREE CARLTO	ID PASS MOOI RIVER,ESTCOURT,PASS T TO WANDERERS STREET TO PARK STATION TAXI RANK IN NVILLE TAXI RANK AND BACK THE SAME ROUTE TO
12.6	22024E21009Z00052941 - KOKSTAD TO LUSIKISIKI FROM KOKSTAD TAXI RANK IN DOWER STREET JOIN MAIN STREET, JOIN HO FLAGSTAFF TAXI RANK IN MAIN STREET PASS R61 TO LUSIKISIKI TAXI RANK REVERSE.		
12.7	22024E2100H310052944 - KOKSTAD TO PIETERMARITZBURG.		
	FROM DOWER STREET (KOKSTAD TAXI RANK) JOIN MAIN STREET, GROOM STREET REJOIN R56 DROP AND PASS UMZIMKULU, IXOPO, RICHMOND, THC ALEXANDRA STREET / ROAD TO FRENCH ROAD TO EDENDALE ROAD/R103/ITAXI RANK IN PIETERMARITZBURG AND ON RETURN SAME ROUTE TO KOKS	RNVILL M70 TO	E, JOIN STATION ROAD
12.8	22024E2100H310052945 - KOKSTAD TO PIETERMARITZBURG. FROM DOWER STREET (KOKSTAD TAXI RANK) ALONG MAIN STREET JOIN R AND PASS UNDERBERG R617 BULWER AND BOSTON		
	JOIN M70/ EDENDALE ROAD TO STATION ROAD TO TAXI RANK IN PIETERMA RETURN SAME ROUTE TO KOKSTAD	RHZBU	HG AND ON
12.9	22024E22019O10052934 - 1.KOKSTAD TO UMTATA FROM DOWER STREET (KOKSTAD TAXI RANK), JOIN MAIN STREET, TURN TO PASS PAKADE STATION N2 TURN OFF TO NTSIZWE ROAD IN MOUNT AYLIFF QUMBU, N2 TO TSOLO N2 UMTATA THROUGH MADERIA STREET TO YOLK S' TO KOKSTAD.	TAXI R	ANK, JOIN R56 TO MOUNT FRERE TAXI RANK AT MAIN ROAD, N2 TO
12.10	22024E22019O10052935 - KOKSTAD TO MATATIELE FROM DOWER STREET (KOKSTAD TAXI RANK) JOIN MAIN STREET, JOIN BAF CEDARVILLE R56 TO MAIN STREET TAXI RANK IN MATATIELE AND ON RETU		
12.11	22024E22024E00052943 - KOKSTAD TO TABANKULU FROM KOKSTAD TAXI RANK DOWER STREET JOIN MAIN STREET, TURN TO (PASS PAKADE STATION TURN OFF TO NTSIZWA STREET DROP AT TAXI RAN AND ON RETURN SAME ROUTE TO KOKSTAD IN REVERSE.		
12.12	22024E22024E00052947 - 9.KOKSTAD TO MOUNT AYLIFF		
	FROM DOWER STREET (KOKSTAD TAXI RANK) ALONG MAIN STREET, JOIN G PASSENGERS), PASS PAKADE STATION INTO NTSIZWA ROAD, INTO MOUNT	ROOM AYLIFF	STREET, AND JOIN HOPE STREET, JOIN R56, INTO N2 (DROP OF TAXI RANK AND RETURN SAME ROUTE TO KOKSTAD.



12.13	22024E22024E00052949 - 11.FROM KOKSTAD TO OTHER PROVINCES: FREESTATE, GAUTENG, CAPE, ETC.
	FROM DOWER STREET (KOKSTAD TAXI RANK) REJOIN MAIN STREET, JOIN HOPE STREET, REJOIN R56 TO UMZIMKULU DROP AND PASS IXOPO, RICHMOND, THORNVILLE JOIN ALEXANDRA ROAD TO COMMERCIAL ROAD IN PIETERMARITZBURG, JOIN NO DROP AND PASS HOWICK, HARRISMITH, WARDEN TO R103 TO R546 VREDE, PERDEKOP TO STANDERTON THROUGH R50/R546/R547/R25 AND ALONG R547 TO EMBALENHLE TAXI RANK IN MPUMALANGA AND ON RETURN BY THE SAME ROUTE TO KOKSTAD.
12.14	22024E22024E00052955 - KOKSTAD TO GCADINJA FROM DOWER STREET TAXI RANK INTO MURRAY STREET, INTO MAKAE ROAD, INTO STEMERE STREET, INTO MATHE STREET, INTO MASINYANE ROAD, INTO MOYANA ROAD, INTO JULY ROAD, INTO SIWELA LANE, INTO NKOYNA ROAD, INTO GCADINJA ROAD AND RETURN.
12.15	22024E22024E00052956 - KOKSTAD TO FRANKLIN FROM (KOKSTAD TAXI RANK) DOWER STREET ALONG MAIN STREET, HOPE STREET, JOIN R56 TO PAKADE STATION, JOIN R61 TO FORT DONALD AND RETURN ALONG THE SAME ROUTE TO KOKSTAD. FROM KOKSTAD TAXI RANK DOWER STREET, JOIN MAIN STREET, JOIN R394 TO FRANKLIN R617 AND BACK ON THE SAME ROUTE TO KOKSTAD.
12.16	22024E22024E00052957 - KOKSTAD TO GOGELA FROM KOKSTAD TAXI RANK DOWER STREET JOIN MAIN STREET JOIN R56 PASS THE MAXIMUM PRISION TO GOGELA TAXI RANK AND ON RETURN SAME ROUTE TO KOKSTAD.
	FROM KOKSTAD TAXI RANK DOWER STREET JOIN MAIN STREET TO HOPE STREET TO R56 TO PAKKIES TAXI RANK AND ON RETURN SAME ROUTE TO KOKSTAD.KOKSTAD - NTSIKENI.
	FROM KOKSTAD TAXI RANK DOWER STREET JOIN HOPE STREET TO R56 TO NTSIKENI TAXI RANK AND RETURN ALONG THE SAME ROUTE TO KOKSTAD.
12.17	22024E22024E00052956 - KOKSTAD TO PAKKIES FROM KOKSTAD TAXI RANK DOWER STREET JOIN MAIN STREET TO HOPE STREET TO R56 TO PAKKIES TAXI RANK AND ON RETURN SAME ROUTE TO KOKSTAD.
12.18	22024E22024E00052960 - KOKSTAD TO UMZIMKULU FROM KOKSTAD TAXI RANK DOWER STREET JOIN HOPE STREET TO R56 TO NTSIKENI TAXI RANK RETURN ALONG THE SAME ROUTE TO KOKSTAD.
12.19	22024E22024E00052962 - KOKSTAD TO UMZIMKULU FROM DOWER STREET (KOKSTAD TAXI RANK)MAIN STREET,GROOM STREET HOPE STREET JOIN R56 TO UMZIMKULU TAXI RANK AND BACK SAME ROUTE TO KOKSTAD.
12.20	22024E22024E00052963 - CHARTER SERVICE FROM KOKSTAD TAXI RANK TO POINT WITHIN THE PROVINCE OF KZN ONLY. NO PICKING UP OR SETTING DOWN OF PASSENGERS EN ROUTE.
12.21	22024E22024E00127316 - KOKSTAD TO MOUNT FLETCHER FROM DOWER STREET, MAIN STREET, JOIN BARKER STREET, JOIN HOPE STREET, TURN TO R56, DROP OFF PASSWNGERS AND PASS CERDAVILLE R56 TO MAIN STREET, DROP OFF PASSENGERS AND PASS STATION ROAD IN MATATIELE, JOIN MAIN STREET TO R56 TO MAIN STREET IN MOUNT FLETCHER AND BACK SAME ROUTE TO KOKSTAD.
12.22	22024E22024E00127317 - KOKSTAD TO CEDARVILLE FROM DOWER STREET, JOIN MAIN STREET, JOIN BARKER STREET, JOIN HOPE STREET, TURN TO R56 TO CEDARVILLE R56 TO MAIN STREET TAXI AND BACK SAME ROUTE TO KOKSTAD.
12.23	22024E22024E00127322 - KOKSTAD TO MT FRERE FROM DOWER STREET, MAIN STREET, TURN TO GROOM STREET, JOIN HOPE STREET.REJOIN R56 TO N2, DROP PASSENGERS AND PASS PAKADE STATION N2 TO MT AYLIFF, JOIN R56 TO MT FRERE TAXI RANK AND BACK SAME ROUTE TO KOKSTAD.
12.24	22024E22024E00127427 - KOKSTAD TO SWARTBERG FROM DOWER STREET, MAIN STREET,JOIN R394, DROP OFF PASSENGERS AND PASS R617, DROP OFF PASSENGERS AND PASS FRANKLIN TO SWARTBERG TAXI RANK AND BACK SAME ROUTE TO KOKSTAD.
12.25	22024E22024E00127428 - KOKSTAD TO TIGER HOEK FROM DOWER STREET, MAIN STREET JOIN GROOM STREET, JOIN HOPE STREET TO R56 TURN LEFT TO SINGISI ROAD, DROP OFF PASSENGERS AND PASS NGWINJINI TO TIGERHOEK TAXI RANK AND BACK SAME ROUTE TO KOKSTAD.
12.26	22024E22024E00127431 - KOKSTAD TO NGWINJINI FROM DOWER STREET, MAIN STREET, REJOIN HOPE STREET TO R56, TURN LEFT TO SINGISI ROAD TO NGWINJINI TAXI RANK AND BACK SAME ROUTE TO KOKSTAD.
12.27	22024E22026D10127323 - 26. KOKSTAD TO HARDING
	FROM DOWER STREET, MAIN STREET, TURN TO GROOM STREET, JOIN HOPE STREET, REJOIN R56 PASS STAFFORD'S POST, JOIN N2 TO HARDING RANK IN MAIN STREET AND ON RETURN SAME ROUTE TO KOKSTAD.
12.28	22024E22065P10052946 - 8.KOKSTAD TO HAMMERSDALE.
	FROM DOWER STREET (KOKSTAD TAXI RANK) ALONG MAIN STREET JOIN GROOM STREET AND JOIN HOPE STREET REJOIN R56 TO UMZIMKULU DROP AND PASS IXOPO, RICHMOND, THORNVILLE, JOIN UMLAAS ROAD TO N3 JOIN R103 TO NTSIMBINI ROAD TO GEORGEDALE/ OLD MAIN ROAD MEYIWA ROAD TO MCOYI RANK IN MPUMALANGA IN HAMMARSDALE AND ON RETURN SAME ROUTE TO KOKSTAD.
12.29	22024E22067A10127324 - KOKSTAD TO PORT SHEPSTONE FROM DOWER STREET, MAIN STREET, TURN TO GROOM STREET, JOIN HOPE STREET, REJOIN R56, PASS STAFFORD'S POST, JOIN N2, DROP OFF PASSENGERS AND PASS HARDING, PASS IZINGOLWENI TO MARBURG TO POST SHEPSTONE AND BACK SAME ROUTE TO KOKSTAD.
12.30	22024E31001F10052940 - 3.KOKSTAD TO BIZANA FROM DOWER STREET (KOKSTAD TAXI RANK) JOIN MAIN STREET, TURN TO GROOM STREET, JOIN HOPE STREET, REJOIN R56 TO N2 DROP AND PASS R61 PAKADE STATION TURN MAGUSHENI R61 TO BIZANA TAXI RANK IN MAIN STREET AND ON RETURN SAME ROUTE TO KOKSTAD.
12.31	22024E3203JI10127314 - KOKSTAD TO FLAGSTAFF FROM DOWER STREET, MAIN STREET, TO GROOM STREET JOIN HOPE STREET, REJOIN R56 TO N2, DROP OFF PASSENGERS AND PASS R61 PAKADE STATION JOIN R61, PASS MAGUSHENI TO FLAGSTAFF TAXI RANK AND BACK SAME ROUTE TO KOKSTAD.
12.32	22024E7204W610052954 - KOKSTAD TO WELKOM FROM DOWER STREET (KOKSTAD TAXI RANK) INTO MAIN STREET JOIN R394 DROP AND PASS FRANKLIN TO SWARTBURG, JOIN R617 VIA UNDERBURG, BULWER, BISTON, MPOPHOMENI JOIN N3 AT HOWICK DROP AND MOOI RIVER, ESTCOURT TO HARRISMITH JOIN N5 DROP AND PASS BETHLEHEM, SENEKAL TO R70 DROP AND PASS VENTERSBURG HENNEMMAN TO THABONG MOTHUSI TAXI RANK IN WELKOM IN THE FREE STATE PROVINCE AND ON RETURN USE THE SAME ROUTE TO KOKSTAD IN REVERSE.



12.33	2206WA2206WA00053271 - THEMBENI TO ISITHEBE FROM THEMBENI TAXI RANK PICK UP PASSENGERS AND PROCEED TO GRAVEL ROAD PICKING UP AND DROPPING PASSENGERS AT NGUBANDE, NSIMBINI, TSHENI, SINETHEMBEA, MAPHATHA STORE, EZIHLABATHINI, MBOKAZI AND EPOSINI, TURN LEFT INTO NEMBE ROAD AND KWA-MANQELE AND FOLLOW THE SAME AS ON ROUTE NO.3, DROP-OFF PASSENGERS AT ISITHEBE DIRECT AND RETURN, ALTERNATIVELY, PICK UP PASSENGERS AT NSIMBINI, NGUBANDE, CORNER HOUSE, THEMBENI, MAGWAZA AND TURN RIGHT TO NDULINDE GRAVEL ROAD AND RIGHT ON MAIN ROAD P459 DROP-OFF AND PICK-UP PASSENGERS AT ISITHEBE DIRECT AND RETURN
12.34	KZPRERC2770668 - KOKSTAD TO EXTENSION 7 FROM KOKSTAD TAXI RANK IN DOWER STREET, TURN LEFT INTO MAIN STREET, LEFT INTO BARKER STREET, TURN RIGHT INTO HOPE STREET, TURN LEFT INTO WYLDE ROAD INTO ELLIOT STREET TO THE HOSPITAL, TURN LEFT TO R56 TOWARDS BONGWENI CMAX PRISON, BACK IN TO R56 TURN LEFT INTO ELLIOT STREET JOIN STRACHAN STREET, THEN TURN LEFT TO JOIN HOPE STREET, TURN LEFT TO EXTENSION 7 AND JOIN MT CURRIE DRIVE AND RETURN TO KOKSTAD TAXI RANK.
12.35	KZPRERC2770717 - KOKSTAD TO SHAYAMOYA FROM KOKSTAD TAXI RANK IN DOWER STREET, TURN LEFT INTO MAIN STREET TURN LEFT TO BARKER STREET, JOIN HOPE STREET, TURN LEFT INTO AVENUE STREET TURN LEFT TO MURRAY STREET INTO MT CURRIE ROAD TURN LEFT TO NKOSI ALBERT LUTHULI ROAD JOIN JOE SLOVO, TURN RIGHT TO ROBERT SOBUKWE ROAD TURN RIGHT TO SOLOMON MAHLANGU ROAD TURN LEFT TO STEVE BIKO ROAD, TURN RIGHT TO CHRIS HANI JOIN THABO MBEKI ROAD, TURN RIGHT JOIN CHRIS HANI STREET AND TURN LEFT JOIN R617, JOIN HOPE STREET BACK TO KOKSTAD TAXI RANK.
12.36	KZPRERC2770766 - KOKSTAD TO KRANSDRAAI FROM KOKSTAD TAXI RANK IN DOWER STREET, MAIN STREET , JOIN HOPE STREET, R617 PROCEED AND TURN RIGHT INTO D609, TURN LEFT INTO D631, TURN RIGHT INTO D644 (KRANSDRAAI) AND RETURN TO KOKSTAD TAXI RANK.
12.37	KZPRERC2770815 - KOKSTAD TO WYNSBURG FROM KOKSTAD TAXI RANK IN DOWER STREET, MAIN STREET, JOIN HOPE STREET, R617 PROCEED AND TURN RIGHT TO D609 TURN RIGHT INTO D662 TO WYNSBURG AND RETURN TO KOKSTAD TAXI RANK.
12.38	KZPRERC2770864 - KOKSTAD TO MAKHOBA FROM KOKSTAD TAXI RANK IN DOWER STREET, MAIN STREET JOIN HOPE STREET, R617 PROCEED AND TURN LEFT INTO P604 TO MAKHOBA AND RETURN TO KOKSTAD TAXI RANK.
12.39	KZPRERC2770913 - KOKSTAD TO MARAISKOP FROM KOKSTAD TAXI RANK IN DOWER STREET, MAIN STREET JOIN HOPE STREET, R617 PROCEED AND TURN LEFT INTO P604 TO MARIASKOP AND RETURN TO KOKSTAD TAXI RANK.
12.40	KZPRERC2770962 - KOKSTAD TO HORSE-SHOE LOCATION FROM DOWER TAXI RANK, TURN RIGHT INTO NQUBELA ROAD AND PROCEED TO HORSE-SHOE TAXI RANK AND RETURN.



LGKZNG34-2019-NOV

REGION: ALL

1) Application Number: APP0119005

Applicant: MJ MFUPHI 3)

ID NO. 5110055454088 Association: ESTCOURT DISTRICT TAXI ASSOCIATION

Existing Licence Holder: NOT APPLICABLE 5) **ID NO. NOT APPLICABLE**

Type of application: NEW OPERATING LICENCE 7)

Vehicle Type: MINIBUS 9)

Region: UTHUKELA 11)

Gazette Number: LGKZNG34-2019-NOV 2)

Applicant Address: 4) P.O BOX 50006 ESTCOURT 3310

Existing Licence Holder Address: 6)

NOT APPLICABLE

Operating Licence Number: NOTAVAILABLE 8)

1 X 13 (SEATED) + 0 (STANDING) 10)

12.1 2202EK2202EN00050211 - WEMBEZI TO ESCOURT

FROM APPROVED TAXI RANK IN WEMBEZI TO APPROVED TAXI RANK IN ESCOURT AND WEMBEZI RANK, INTO LONGHOMES, MAHHASHINI, KHWEZI, V. Q. DEPO, FIVE ROOM, NKWEZELA, TURN LEFT TO LOCKSLOY, NEWLANDS, LOADING AND OFFLOADING AND TURN INTO C SECTION LOADING AND OFFLOADING TURN RIGHT INTO P29 NTABAMHLOPHE ROAD INTO MARTIN ROAD, HELLET ROAD, CONNOR STREET AND TURN LEFT INTO ALEXANDRA STREET INTO TAXI RANK, OFFLOADING AND LOADING AND RETURN ALONG THE FORWARD ROUTE IN REVERSE.

ALTERNATIVE BOUTE

FROM P29 NTABAMHLOPHE ROAD, INTO HARRY MILLER ROAD, SUBWAY ROAD, ALBERT STREET, PHILLIP STREET, AND TURN RIGHT INTO ALEXANDRA STREET INTO TAXI RANK. OFFLOADING, LOADING AND RETURN THE FORWARD ROUTE IN REVERSE.

SETTING DOWN AND PICKING UP PASSENGERS:

BACON FACTORY ROAD R103 INTO CONNOR STREET INTO ALEXANDRA STREET INTO TAXI RANK.
 NARROWTEX INTO LOSKOP ROAD.
 MASONITE INTO BROOMCLIFFE ROAD.
 MASONITE INTO BANK ROAD.

5. MOSAIC INTO BANK ROAD

5)



GAZETTE

REGION: ALL

LGKZNG34-2019-NOV

1) Application Number: APP0119006

ID NO. NOT APPLICABLE

Applicant: BB MTSHALI 3) ID NO. 5108205320084

Association: ESTCOURT DISTRICT TAXI ASSOCIATION

2)

4)

Applicant Address: P.O. BOX 62614 ESTCOURT KWAZULU-NATAL

Existing Licence Holder Address: NOT APPLICABLE 6)

Type of application: NEW OPERATING LICENCE 7)

Existing Licence Holder: NOT APPLICABLE

Vehicle Type: MINIBUS 9)

Region: UTHUKELA 11)

Operating Licence Number: NOTAVAILABLE 8)

Gazette Number: LGKZNG34-2019-NOV

1 X 15 (SEATED) + 0 (STANDING) 10)

12.1

2202EN2202EN00050182 - DUTCH GOODHOME - ESTCOURT
FROM APPROVED TAXI RANK IN D1246, DUTCH GOODHOME TURN RIGHT TO P29 LOADING TOWARDS ESCOURT PASS UMTSHEZI HIGH SCHOOL,
PROCEED ALONG P29 OFFLOADING, PASS SHAYAMOYA, NEWLANDS, LOCKSLOY, WEMBEZI TOWNSHIP ALONG P29 INTO MARTIN ROAD, HELLET ROAD, RICHMOND ROAD, CONNOR STREET, TURN LEFT TO ALEXANDRA STREET INTO TAXI RANK OFFLOAD AND LOAD AND RETURN ALONG FORWARD ROUTE IN REVERSE.

ALTERNATIVE BOUTE

FROM P29 INTO HARRY MILLER ROAD, ALBERT STREET, INTO PHILLIP STREET AND ALONG ALEXANDRA STREET, INTO TAXI RANK.

12.2 2202EN2202EN00050197 - GCINUSIZI TO ESCOURT

> FROM APPROVED TAXI RANK IN KWA-GCINUSIZI TURN RIGHT INTO P29, LOADING AND OFFLOADING TOWARDS ESCOURT PASS MTSHEZI HIGH SCHOOL, PROCEED ALONG P29 INTO MARTIN ROAD, INTO HELLET ROAD, INTO CONNOR STREET, LEFT INTO ALEXANDRA STREET, INTO TAXI RANK AND RETURN ALONG THE FORWARD ROUTE IN REVERSE.

ALTERNATIVE ROUTE.

FROM P29 LEFT INTO HARRY MILLER ROAD, RIGHT INTO SUBWAY ROAD, RIGHT INTO ALBERT STREET, LEFT INTO PHILLIP STREET INTO ALEXANDRA STREET TAXI RANK AND RETURN ALONG FORWARD ROTE IN REVERSE.

SETTING DOWN AND PICKING UP PASSENGERS:

- 1. BACON FACTORY ROAD R103 INTO CONNOR STREET INTO ALEXANDRA STREET INTO TAXI RANK. 2. NARROWTEX INTO LOSKOP ROAD; 3. MASONITE INTO BROOMCLIFFE ROAD;
- 4. MOSAIC INTO BANK ROAD



LGKZNG34-2019-NOV

REGION: ALL

1) Application Number: APP0119007

Applicant: MJ MFUPHI 3)

ID NO. 5110055454088 Association: ESTCOURT DISTRICT TAXI ASSOCIATION

Existing Licence Holder: NOT APPLICABLE 5) **ID NO. NOT APPLICABLE**

Type of application: NEW OPERATING LICENCE 7)

Vehicle Type: MINIBUS 9)

Region: UTHUKELA 11)

Gazette Number: LGKZNG34-2019-NOV 2)

Applicant Address: 4) P.O BOX 50006 ESTCOURT 3310

Existing Licence Holder Address: 6)

NOT APPLICABLE

Operating Licence Number: NOTAVAILABLE 8)

1 X 15 (SEATED) + 0 (STANDING) 10)

12.1 2202EK2202EN00050211 - WEMBEZI TO ESCOURT

FROM APPROVED TAXI RANK IN WEMBEZI TO APPROVED TAXI RANK IN ESCOURT AND WEMBEZI RANK, INTO LONGHOMES, MAHHASHINI, KHWEZI, V. Q. DEPO, FIVE ROOM, NKWEZELA, TURN LEFT TO LOCKSLOY, NEWLANDS, LOADING AND OFFLOADING AND TURN INTO C SECTION LOADING AND OFFLOADING TURN RIGHT INTO P29 NTABAMHLOPHE ROAD INTO MARTIN ROAD, HELLET ROAD, CONNOR STREET AND TURN LEFT INTO ALEXANDRA STREET INTO TAXI RANK, OFFLOADING AND LOADING AND RETURN ALONG THE FORWARD ROUTE IN REVERSE.

ALTERNATIVE BOUTE

FROM P29 NTABAMHLOPHE ROAD, INTO HARRY MILLER ROAD, SUBWAY ROAD, ALBERT STREET, PHILLIP STREET, AND TURN RIGHT INTO ALEXANDRA STREET INTO TAXI RANK. OFFLOADING, LOADING AND RETURN THE FORWARD ROUTE IN REVERSE.

SETTING DOWN AND PICKING UP PASSENGERS:

BACON FACTORY ROAD R103 INTO CONNOR STREET INTO ALEXANDRA STREET INTO TAXI RANK.
 NARROWTEX INTO LOSKOP ROAD.
 MASONITE INTO BROOMCLIFFE ROAD.
 MASONITE INTO BANK ROAD.

5. MOSAIC INTO BANK ROAD



REGION: ALL

LGKZNG34-2019-NOV

1) Application Number: APP0119009

Applicant: WT NXELE 3)

ID NO. 6903095346085 Association: MGUGU TAXI OWNERS ASSOCIATION

Existing Licence Holder: NOT APPLICABLE ID NO. NOT APPLICABLE 5)

Type of application: NEW OPERATING LICENCE 7)

Vehicle Type: MINIBUS 9)

11) Region: NINGIZMU 1 2) Gazette Number: LGKZNG34-2019-NOV

4) Applicant Address: PO BOX 35020 UMBUMBULU KWA ZULU NATAL **KWA-ZULU NATAL**

Existing Licence Holder Address: NOT APPLICABLE 6)

Operating Licence Number: NOTAVAILABLE 8)

1 X 12 (SEATED) + 0 (STANDING) 10)

12.1 2209WC2209WC00119306 - MGUGU - ISIPINGO.

> BEFORE NUNGWANE BRIDGE OFF RAMP TO D989 AND D985 PROCEED STILL OFF LOADING AND LOADING, AFTER NUNGWANE BRIDGE OFF RAMP TO D983 STILL OFF LOADING OR LOADING, ODIDINI LEFT TO MPULO FOLLOWING D984 AND RIGHT TO ESIWEBENI OR PROCEEDING WITH D985 STILL OFF LOADING OR LOADING, D989 IS AN ALTERNATIVE TO D985 STILL OFF LOADING OR LOADING OB93 AND D984 IS AN ALTERNATIVE ROUTE TO D985 STILL OFF LOADING OR LOADING, ODIDIDINI OFF RAMP TO HWAYI STILL OFF LOADING P1070 PROCEEDING TO KWA- NAGALELA THEN TO ILLOW RIVER STILL OFF LOADING, P1070 ALSO PROCEEDING TO NGOLOSHINI OFF LOADING AND LOADING, D985 ENDS AT KWA MGUGU RANK, ILLOVENIVE TILL OFF LOADING, FIVE ALSO PROCEEDING TO NGCLOSHINI OFF LOADING AND LOADING FROM MGUGU, NGOLOSHINI, MPULO, HWAI, LOAD AND OFF LOADING ALL STOPS UNTIL THE END OFF RETURN ROUTE
>
> P740, RIGHT ALONG R603, LEFT M35, LEFT OLD MAIN ROADF TO ISIPINGO ONLY OFF LOADING NO LOADING.



LGKZNG34-2019-NOV

REGION: ALL

1) Application Number: APP0119010

Applicant: HM SHABALALA 3) ID NO. 6602035270088

Association: ESTCOURT DISTRICT TAXI ASSOCIATION

Existing Licence Holder: NOT APPLICABLE ID NO. NOT APPLICABLE 5)

Type of application: NEW OPERATING LICENCE 7)

Vehicle Type: MINIBUS 9)

Region: UTHUKELA 11)

Gazette Number: LGKZNG34-2019-NOV 2)

Applicant Address: 4) P.O BOX 1642 ESCTOURT KWAZULU-NATAL 3310

Existing Licence Holder Address: 6) NOT APPLICABLE

Operating Licence Number: NOTAVAILABLE 8)

1 X 14 (SEATED) + 0 (STANDING) 10)

12.1

2202EN2202EN00050182 - DUTCH GOODHOME - ESTCOURT
FROM APPROVED TAXI RANK IN D1246, DUTCH GOODHOME TURN RIGHT TO P29 LOADING TOWARDS ESCOURT PASS UMTSHEZI HIGH SCHOOL,
PROCEED ALONG P29 OFFLOADING, PASS SHAYAMOYA, NEWLANDS, LOCKSLOY, WEMBEZI TOWNSHIP ALONG P29 INTO MARTIN ROAD, HELLET
ROAD, RICHMOND ROAD, CONNOR STREET, TURN LEFT TO ALEXANDRA STREET INTO TAXI RANK OFFLOAD AND LOAD AND RETURN ALONG FORWARD ROUTE IN REVERSE.

ALTERNATIVE ROUTE
FROM P29 INTO HARRY MILLER ROAD, ALBERT STREET, INTO PHILLIP STREET AND ALONG ALEXANDRA STREET, INTO TAXI RANK.

12.2 2202EN2202EN00050197 - GCINUSIZI TO ESCOURT

> FROM APPROVED TAXI RANK IN KWA-GCINUSIZI TURN RIGHT INTO P29, LOADING AND OFFLOADING TOWARDS ESCOURT PASS MTSHEZI HIGH SCHOOL, PROCEED ALONG P29 INTO MARTIN ROAD, INTO HELLET ROAD, INTO CONNOR STREET, LEFT INTO ALEXANDRA STREET, INTO TAXI RANK AND RETURN ALONG THE FORWARD ROUTE IN REVERSE.

FROM P29 LEFT INTO HARRY MILLER ROAD, RIGHT INTO SUBWAY ROAD, RIGHT INTO ALBERT STREET, LEFT INTO PHILLIP STREET INTO ALEXANDRA STREET TAXI RANK AND RETURN ALONG FORWARD ROTE IN REVERSE.

SETTING DOWN AND PICKING UP PASSENGERS:

- 1. BACON FACTORY ROAD R103 INTO CONNOR STREET INTO ALEXANDRA STREET INTO TAXI RANK. 2. NARROWTEX INTO LOSKOP ROAD;
- 3. MASONITE INTO BROOMCLIFFE ROAD; 4. MOSAIC INTO BANK ROAD.

12.3 2202EN2202EN00050204 - MHUBHENI TO ESTCOURT

ZEVEZIVEZUCE/NUCUSORA PAR INTO D1381 LOADING AND OFFLOADING ALONG THE WAY. PASS GREYSTONE, HILTON FARM, WEMBEZI OFFLOADING AND TURN RIGHT INTO P29 NTABAMHLOPHE ROAD, OFFLOADING, INTO MARTIN ROAD, HELLET ROAD, RICHMOND ROAD, CONNOR STREET, AND TURN LEFT INTO ALEXANDRA STREET INTO TAXI RANK AND RETURN ALONG THE PORWARD ROUTE IN REVERSE. FROM MHUBHENI ALONG THE WAY, PASS GREYSTONE, BLUE HAZE, INTO P29 NTABAMHLOPHE ROAD, INTO MARTIN ROAD, HELLET ROAD, CONNOR STREET, AND TURN LEFT INTO ALEXANDRA STREET, INTO TAXI RANK, OFFLOADING, LOADING

FROM P29 INTO HARRY MILLER ROAD, RIGHT INTO SUBWAY ROAD, RIGHT INTO ALBERT STREET, LEFT INTO PHILLIP STREET, INTO ALEXANDRA STREET, INTO THE TAXI RANK AND RETURN

FROM P29. INTO HARY MILLER ROAD, INTO SUBWAY ROAD,INTO ALBERT STREET INTO PHILLIPS STREET INTO ALEXANDRA STREET INTO TAXI RANK



LGKZNG34-2019-NOV REGION: ALL

	Province of KwaZulu-Natal			
1)	Application Number: APP0119011	2)	Gazette Number: LGKZNG34-2019-NOV	
3)	Applicant: NONDUMISO PATIENCE RADEBE ID NO. 5612290782082	4)	Applicant Address: P O BOX 261	
	Association: KOKSTAD TAXI OWNERS ASSOCIATION		KOKSTAD	
5)	Existing Licence Holder: NOT APPLICABLE	6)	4700 Existing Licence Holder Address:	
-,	ID NO. NOT APPLICABLE	-,	NOT APPLICABLE	
7)	Type of application: NEW OPERATING LICENCE	8)	Operating Licence Number: NOTAVAILABLE	
9) 11)	Vehicle Type: MINIBUS Region: SISONKE	10)	1 X 14 (SEATED) + 0 (STANDING)	
12.1	21009Z21004R10052948 - KOKSTAD TO DURBAN			
	FROM DOWER STREET (KOKSTAD TAX) RANK) ALONG MAIN STREET, JOIN UMZIMKULU, IXOPO, RICHMOND AND THORNVILLE JOIN UMLAAS ROAD T'S STREET INTO BEREA TAXI RANK IN DUBBAN. ON RETURN FROM BEREA T INTO N3 AND USE THE FORWARD ROUTE TO KOKSTAD IN REVERSE.	O N3 TO G	BREY/ BROAD STREET TO SMITH STREET TO M4 TO BROOK	
12.2	22024E11008Z10052951 - KOKSTAD TO JOHANNESBURG FROM DOWER STREET (KOKSTAD TAXI RANK) JOIN MAIN STREET, GROOI R56 TO UMZIMKULU, IXOPO, RICHMOND JOIN R617. JOIN ALEXANDRA ROA HOWICK, MOOI RIVER, HARRISMITH, WARDEN, VILLERS, HIELDELBERG, B BREE STREET TO WANDERERS STREET TO PARK STATION TAXI RANK. OI USE THE SAME ROUTE TO KOKSTAD IN REVERSE.	D TO COM	MMERCIAL ROAD IN PIETERMARITZBURG, JOIN N3 DROP AND PASS 3, SPRUIT AND ALBERTON STREET JOIN M2 TO RISSIK STREET TO	
12.3	22024E11008Z10052953 - KOKSTAD TO JOHANNESBURG FROM DOWER STREET (KOKSTAD TAXI RANK) INTO MAIN STREET JOIN R394 TO FRANKLIN, TO SWARTBERG, DROP AND PASS UNDERBURG, BULWER BOSTON, MPOPHOMENI, JOIN N3 AT HOWICK THEN DROP AND PASS MOOIRIVER, ESTCOURT, JOIN N11 TO LADYSMITH THROUGH MAIN STREET REJOIN THE N11 THEN DROP AND PASS LADYSMITH, DANHAUSER, NEWCASTLE, VOLKRUST, JOIN R23 TO STANDERTON ALONG R23/ R546/R547/R50 AND ALONG R546 DROP AND PASS EMBALENHLE SECUNDA TO LEANDRA, JOIN N17 DROP AND PASS DEVON, SPRINGS, BRAKPAN, GERMISTON TO M2 TO RISSIK STREET TO BREE STREET TO WANDERERS STREET TO PARK STATION TAXI RANK IN JOHANNESBURG AND ON RETURN JOIN WOLMARANS STREET TO M2 HIGHWAY TO N3 AND VIA THE SAME ROUTE TO KOKSTAD IN REVERSE.			
12.4	22024E1205GJ10052950 - KOKSTAD TO JOHANNESBURG FROM DOWER STREET (KOKSTAD TAXI RANK) INTO MAIN STREET, JOIN F BOSTON, MPOPHOMENI, JOIN N3 AT HOWICK DROP AND PASS MOOI RIVE ALBERTON, JOIN M2 TO RISSIK STREET, INTO DE VILLERS STREET TO JO JOIN WOLMARANS STREET TO M2 HIGHWAY TO N3 AND USE SAME ROUT	R, HARRI HANNESB	SMITH, WARDEN, VILLERS, HEILDBERG, BOKSBURG, SPRUIT, BURG TAXI RANK AT PARK STATION IN GAUTENG, AND ON RETURN	
12.5	22024E1205GJ10127435 - KOKSTAD TO CARLTONVILLE.			
	FROM DOWER STREET, MAIN STREET JOIN R394 TO FRANKLIN TO SWART BULWER, BOSTON, MPHOPHOMENI, JOIN N3 AT HOWICK DROP OFF PASSE DEVON, SPRINGS, BRAKPAN, GERMISTON TO M2 TO RISSIK STREET TO BR JOHANNESBURG TO KRUGERSDORP TO WESTONORIA, BEKKERSDALE TI JOHANNESBURG AND JOIN WOLMARANS STREET TO M2 HIGHWAY TO N3	NGERS AI EE STREE D CARLTO	ND PASS MOOI RIVER,ESTCOURT,PASS ET TO WANDERERS STREET TO PARK STATION TAXI RANK IN INVILLE TAXI RANK AND BACK THE SAME ROUTE TO	
12.6	22024E21009Z00052941 - KOKSTAD TO LUSIKISIKI FROM KOKSTAD TAXI RANK IN DOWER STREET JOIN MAIN STREET, JOIN FLAGSTAFF TAXI RANK IN MAIN STREET PASS R61 TO LUSIKISIKI TAXI RA REVERSE.			
12.7	22024E2100H310052944 - KOKSTAD TO PIETERMARITZBURG.			
	FROM DOWER STREET (KOKSTAD TAXI RANK) JOIN MAIN STREET, GROOI STREET REJOIN RS6 DROP AND PASS UMZIMKULU, IXOPO, RICHMOND, TI ALEXANDRA STREET / ROAD TO FRENCH ROAD TO EDENDALE ROAD/R10 TAXI RANK IN PIETERMARITZBURG AND ON RETURN SAME ROUTE TO KO	HORNVILL 3/M70 TO	.E, JOIN STATION ROAD	
12.8	22024E2100H310052945 - KOKSTAD TO PIETERMARITZBURG.			
	FROM DOWER STREET (KOKSTAD TAXI RANK) ALONG MAIN STREET JOIN AND PASS UNDERBERG R617 BULWER AND BOSTON JOIN M70; EDENDALE ROAD TO STATION ROAD TO TAXI RANK IN PIETERN RETURN SAME ROUTE TO KOKSTAD			
12.9	22024E22019O10052934 - 1.KOKSTAD TO UMTATA FROM DOWER STREET (KOKSTAD TAXI RANK), JOIN MAIN STREET, TURN TO GROOM STREET JOIN HOPE STREET, REJOIN R56 TO N2 DROP AND PASS PAKADE STATION N2 TURN OFF TO NTSIZWE ROAD IN MOUNT AYLIFF TAXI RANK, JOIN R56 TO MOUNT FRERE TAXI RANK AT MAIN ROAD, N2 TO QUMBU, N2 TO TSOLO N2 UMTATA THROUGH MADERIA STREET TO YOLK STREET TO MAIN RANK IN UMTATA AND RETURN ALONG THE SAME ROUTE TO KOKSTAD.			
12.10	22024E22019O10052935 - KOKSTAD TO MATATIELE FROM DOWER STREET (KOKSTAD TAXI RANK) JOIN MAIN STREET, JOIN B CEDARVILLE R56 TO MAIN STREET TAXI RANK IN MATATIELE AND ON RET			
12.11	22024E22024E00052943 - KOKSTAD TO TABANKULU FROM KOKSTAD TAXI RANK DOWER STREET JOIN MAIN STREET, TURN TO PASS PAKADE STATION TURN OFF TO NTSIZWA STREET DROP AT TAXI R AND ON RETURN SAME ROUTE TO KOKSTAD IN REVERSE.	22024E22024E00052943 - KOKSTAD TO TABANKULU FROM KOKSTAD TAXI RANK DOWER STREET JOIN MAIN STREET, TURN TO GROOM STREET JOIN HOPE STREET R56 REJOIN R56 TO N2 DROP AND PASS PAKADE STATION TURN OFF TO NTSIZWA STREET DROP AT TAXI RANK JOIN R56 TURN OFF PUTHI TO TABANKULU TAXI RANK AT MAIN STREET		
12.12	22024E22024E00052947 - 9.KOKSTAD TO MOUNT AYLIFF FROM DOWER STREET (KOKSTAD TAXI RANK) ALONG MAIN STREET, JOIN			
12.13	PASSENGERS), PASS PAKADE STATION INTO NTSIZWA ROAD, INTO MOUN 22024E22024E00052949 - 11.FROM KOKSTAD TO OTHER PROVINCES: FRE			
	FROM DOWER STREET (KOKSTAD TAXI RANK) REJOIN MAIN STREET, JOII RICHMOND, THORNVILLE JOIN ALEXANDRA ROAD TO COMMERCIAL ROAL WARDEN TO R103 TO R546 VREDE, PERDEKOP TO STANDERTON THROUG MPUMALANGA AND ON RETURN BY THE SAME ROUTE TO KOKSTAD.	N HOPE S	TREET, REJOIN R56 TO UMZIMKULU DROP AND PASS IXOPO, FRMARITZBURG, JOIN 18 DROP AND PASS HOWICK, HARRISMITH,	



	Province of Rwazulu-Natai	
12.14	22024E22024E00052955 - KOKSTAD TO GCADINJA FROM DOWER STREET TAXI RANK INTO MURRAY STREET, INTO MAKAE ROAD, INTO STEMERE STREET, INTO MATHE STREET, INTO MASINYANE ROAD, INTO MOYANA ROAD, INTO JULY ROAD, INTO SIWELA LANE, INTO NKOYNA ROAD, INTO GCADINJA ROAD AND RETURN.	
12.15	22024E22024E00052956 - KOKSTAD TO FRANKLIN FROM (KOKSTAD TAXI RANK) DOWER STREET ALONG MAIN STREET, HOPE STREET, JOIN R56 TO PAKADE STATION, JOIN R61 TO FORT DONALD AND RETURN ALONG THE SAME ROUTE TO KOKSTAD. FROM KOKSTAD TAXI RANK DOWER STREET, JOIN MAIN STREET, JOIN R394 TO FRANKLIN R617 AND BACK ON THE SAME ROUTE TO KOKSTAD.	
12.16	22024E22024E00052957 - KOKSTAD TO GOGELA FROM KOKSTAD TAXI RANK DOWER STREET JOIN MAIN STREET JOIN R56 PASS THE MAXIMUM PRISION TO GOGELA TAXI RANK AND ON RETURN SAME ROUTE TO KOKSTAD.	
	FROM KOKSTAD TAXI RANK DOWER STREET JOIN MAIN STREET TO HOPE STREET TO R56 TO PAKKIES TAXI RANK AND ON RETURN SAME ROUTE TO KOKSTAD.KOKSTAD - NTSIKENI.	
	FROM KOKSTAD TAXI RANK DOWER STREET JOIN HOPE STREET TO R56 TO NTSIKENI TAXI RANK AND RETURN ALONG THE SAME ROUTE TO KOKSTAD.	
12.17	22024E22024E00052958 - KOKSTAD TO PAKKIES FROM KOKSTAD TAXI RANK DOWER STREET JOIN MAIN STREET TO HOPE STREET TO R56 TO PAKKIES TAXI RANK AND ON RETURN SAME ROUTE TO KOKSTAD.	
12.18	22024E22024E00052960 - KOKSTAD TO UMZIMKULU FROM KOKSTAD TAXI RANK DOWER STREET JOIN HOPE STREET TO R56 TO NTSIKENI TAXI RANK RETURN ALONG THE SAME ROUTE TO KOKSTAD.	
12.19	22024E22024E00052962 - KOKSTAD TO UMZIMKULU FROM DOWER STREET (KOKSTAD TAXI RANK)MAIN STREET,GROOM STREET HOPE STREET JOIN R56 TO UMZIMKULU TAXI RANK AND BACK SAME ROUTE TO KOKSTAD.	
12.20	22024E22024E00052963 - CHARTER SERVICE FROM KOKSTAD TAXI RANK TO POINT WITHIN THE PROVINCE OF KZN ONLY. NO PICKING UP OR SETTING DOWN OF PASSENGERS EN ROUTE.	
12.21	22024E22024E00127316 - KOKSTAD TO MOUNT FLETCHER FROM DOWER STREET, MAIN STREET, JOIN BARKER STREET, JOIN HOPE STREET, TURN TO R56, DROP OFF PASSWNGERS AND PASS CERDAVILLE R56 TO MAIN STREET, DROP OFF PASSENGERS AND PASS STATION ROAD IN MATATIELE, JOIN MAIN STREET TO R56 TO MAIN STREET IN MOUNT FLETCHER AND BACK SAME ROUTE TO KOKSTAD.	
12.22	22024E22024E00127317 - KOKSTAD TO CEDARVILLE FROM DOWER STREET, JOIN MAIN STREET, JOIN BARKER STREET, JOIN HOPE STREET, TURN TO R56 TO CEDARVILLE R56 TO MAIN STREET TAXI AND BACK SAME ROUTE TO KOKSTAD.	
12.23	22024E22024E00127322 - KOKSTAD TO MT FRERE FROM DOWER STREET, MAIN STREET, TURN TO GROOM STREET, JOIN HOPE STREET.REJOIN R56 TO N2, DROP PASSENGERS AND PASS PAKADE STATION N2 TO MT AYLIFF, JOIN R56 TO MT FRERE TAXI RANK AND BACK SAME ROUTE TO KOKSTAD.	
12.24	22024E22024E00127427 - KOKSTAD TO SWARTBERG FROM DOWER STREET, MAIN STREET,JOIN R394, DROP OFF PASSENGERS AND PASS R617, DROP OFF PASSENGERS AND PASS FRANKLIN TO SWARTBERG TAXI RANK AND BACK SAME ROUTE TO KOKSTAD.	
12.25	22024E22024E00127428 - KOKSTAD TO TIGER HOEK FROM DOWER STREET, MAIN STREET JOIN GROOM STREET, JOIN HOPE STREET TO R56 TURN LEFT TO SINGISI ROAD, DROP OFF PASSENGERS AND PASS NGWINJINI TO TIGERHOEK TAXI RANK AND BACK SAME ROUTE TO KOKSTAD.	
12.26	22024E22024E00127431 - KOKSTAD TO NGWINJINI FROM DOWER STREET, MAIN STREET, REJOIN HOPE STREET TO R56, TURN LEFT TO SINGISI ROAD TO NGWINJINI TAXI RANK AND BACK SAME ROUTE TO KOKSTAD.	
12.27	22024E22026D10127323 - 26. KOKSTAD TO HARDING	
	FROM DOWER STREET, MAIN STREET, TURN TO GROOM STREET, JOIN HOPE STREET, REJOIN R56 PASS STAFFORD'S POST, JOIN N2 TO HARDING RANK IN MAIN STREET AND ON RETURN SAME ROUTE TO KOKSTAD.	
12.28	22024E22065P10052946 - 8.KOKSTAD TO HAMMERSDALE. FROM DOWER STREET (KOKSTAD TAXI RANK) ALONG MAIN STREET JOIN GROOM STREET AND JOIN HOPE STREET REJOIN R56 TO UMZIMKULU DROP AND PASS IXOPO, RICHMOND, THORNVILLE, JOIN UMLAAS ROAD TO N3 JOIN R103 TO NTSIMBINI ROAD TO GEORGEDALE/ OLD MAIN ROAD MEYIWA ROAD TO MCOYI RANK IN MPUMALANGA IN HAMMARSDALE AND ON RETURN SAME ROUTE TO KOKSTAD.	
12.29	22024E22067A10127324 - KOKSTAD TO PORT SHEPSTONE FROM DOWER STREET, MAIN STREET, TURN TO GROOM STREET, JOIN HOPE STREET, REJOIN R56, PASS STAFFORD'S POST, JOIN N2, DROP OFF PASSENGERS AND PASS HARDING, PASS IZINGOLWENI TO MARBURG TO POST SHEPSTONE AND BACK SAME ROUTE TO KOKSTAD.	
12.30	22024E31001F10052940 - 3.KOKSTAD TO BIZANA FROM DOWER STREET (KOKSTAD TAXI RANK) JOIN MAIN STREET, TURN TO GROOM STREET, JOIN HOPE STREET, REJOIN R56 TO N2 DROP AND PASS R61 PAKADE STATION TURN MAGUSHENI R61 TO BIZANA TAXI RANK IN MAIN STREET AND ON RETURN SAME ROUTE TO KOKSTAD.	
12.31	22024E3203JI10127314 - KOKSTAD TO FLAGSTAFF FROM DOWER STREET, MAIN STREET, TO GROOM STREET JOIN HOPE STREET, REJOIN R56 TO N2, DROP OFF PASSENGERS AND PASS R61 PAKADE STATION JOIN R61, PASS MAGUSHENI TO FLAGSTAFF TAXI RANK AND BACK SAME ROUTE TO KOKSTAD.	
12.32	22024E7204W610052954 - KOKSTAD TO WELKOM FROM DOWER STREET (KOKSTAD TAXI RANK) INTO MAIN STREET JOIN R394 DROP AND PASS FRANKLIN TO SWARTBURG, JOIN R617 VIA UNDERBURG, BULWER, BISTON, MPOPHOMENI JOIN N3 AT HOWICK DROP AND MOOI RIVER, ESTCOURT TO HARRISMITH JOIN N5 DROP AND PASS BETHLEHEM, SENEKAL TO R70 DROP AND PASS VENTERSBURG HENNEMMAN TO THABONG MOTHUSI TAXI RANK IN WELKOM IN THE FREE STATE PROVINCE AND ON RETURN USE THE SAME ROUTE TO KOKSTAD IN REVERSE.	
12.33	2206WA2206WA00053271 - THEMBENI TO ISITHEBE FROM THEMBENI TAXI RANK PICK UP PASSENGERS AND PROCEED TO GRAVEL ROAD PICKING UP AND DROPPING PASSENGERS AT NGUBANDE, NSIMBINI, TSHENI, SINETHEMBA, MAPHATHA STORE, EZIHLABATHINI, MBOKAZI AND EPOSINI, TURN LEFT INTO NEMBE ROAD AND KWA-MANOELE AND FOLLOW THE SAME AS ON ROUTE NO.3, DROP-OFF PASSENGERS AT ISITHEBE DIRECT AND RETURN, ALTERNATIVELY, PICK UP PASSENGERS AT NSIMBINI, NGUBANDE, CORNER HOUSE, THEMBENI, MAGWAZA AND TURN RIGHT TO NDULINDE GRAVEL ROAD AND RIGHT ON MAIN ROAD P459 DROP-OFF AND PICK-UP PASSENGERS AT ISITHEBE DIRECT AND RETURN	
12.34	KZPRERC2770668 - KOKSTAD TO EXTENSION 7 FROM KOKSTAD TAXI RANK IN DOWER STREET, TURN LEFT INTO MAIN STREET, LEFT INTO BARKER STREET, TURN RIGHT INTO HOPE STREET, TURN LEFT INTO WYLDE ROAD INTO ELLIOT STREET TO THE HOSPITAL, TURN LEFT TO R56 TOWARDS BONGWENI CMAX PRISON, BACK IN TO R56 TURN LEFT INTO ELLIOT STREET JOIN STRACHAN STREET, THEN TURN LEFT TO JOIN HOPE STREET, TURN LEFT TO EXTENSION 7 AND JOIN MT CURRIE DRIVE AND RETURN TO KOKSTAD TAXI RANK.	



12.		KZPRERC2770717 - KOKSTAD TO SHAYAMOYA FROM KOKSTAD TAXI RANK IN DOWER STREET, TURN LEFT INTO MAIN STREET TURN LEFT TO BARKER STREET, JOIN HOPE STREET, TURN LEFT INTO AVENUE STREET TURN LEFT TO MURRAY STREET INTO MT CURRIE ROAD TURN LEFT TO NKOSI ALBERT LUTHULI ROAD JOIN JOE SLOVO, TURN RIGHT TO ROBERT SOBUKWE ROAD TURN RIGHT TO SOLOMON MAHLANGU ROAD TURN LEFT TO STEVE BIKO ROAD, TURN RIGHT TO CHRIS HANI JOIN THABO MBEKI ROAD, TURN RIGHT JOIN CHRIS HANI STREET AND TURN LEFT JOIN R617, JOIN HOPE STREET BACK TO KOKSTAD TAXI RANK.
12.		KZPRERC2770766 - KOKSTAD TO KRANSDRAAI FROM KOKSTAD TAXI RANK IN DOWER STREET, MAIN STREET , JOIN HOPE STREET, R617 PROCEED AND TURN RIGHT INTO D609, TURN LEFT INTO D631, TURN RIGHT INTO D644 (KRANSDRAAI) AND RETURN TO KOKSTAD TAXI RANK.
12.		KZPRERC2770815 - KOKSTAD TO WYNSBURG FROM KOKSTAD TAXI RANK IN DOWER STREET, MAIN STREET, JOIN HOPE STREET, R617 PROCEED AND TURN RIGHT TO D609 TURN RIGHT INTO D662 TO WYNSBURG AND RETURN TO KOKSTAD TAXI RANK.
12.		KZPRERC2770864 - KOKSTAD TO MAKHOBA FROM KOKSTAD TAXI RANK IN DOWER STREET, MAIN STREET JOIN HOPE STREET, R617 PROCEED AND TURN LEFT INTO P604 TO MAKHOBA AND RETURN TO KOKSTAD TAXI RANK.
12.	-	KZPRERC2770913 - KOKSTAD TO MARAISKOP FROM KOKSTAD TAXI RANK IN DOWER STREET, MAIN STREET JOIN HOPE STREET, R617 PROCEED AND TURN LEFT INTO P604 TO MARIASKOP AND RETURN TO KOKSTAD TAXI RANK.
12.		KZPRERC2770962 - KOKSTAD TO HORSE-SHOE LOCATION FROM DOWER TAXI RANK, TURN RIGHT INTO NQUBELA ROAD AND PROCEED TO HORSE-SHOE TAXI RANK AND RETURN.



1)	Application Number: APP0119013	2)	Gazette Number: LGKZNG34-2019-NOV		
3)	Applicant: MS MHLAMBI	4)	Applicant Address:		
	ID NO. 5507315494087		P O BOX 50130		
	Association: OSIZWENI UTRECHT B.TAXI ASSOCIATION		OSIZWENI		
			KWAZULU- NATAL		
			2952		
5)	Existing Licence Holder: NOT APPLICABLE	6)	Existing Licence Holder Address:		
'	ID NO. NOT APPLICABLE	-,	NOT APPLICABLE		
7)	Type of application: NEW OPERATING LICENCE	8)	Operating Licence Number: NOTAVAILABLE		
9)	Vehicle Type: MINIBUS	10)	1 X 15 (SEATED) + 0 (STANDING)		
	· · · · · · · · · · · · · · · · · · ·	10)	TX TO (SEXTED) TO (STATEMA)		
11)	Region: AMAJUBA				
12.1	2100F57100LX10047419 - OSIZWENI TO MADADENI				
	FROM OSIZWENI TOWNSHIP ALL UNITS TO MADADENI TOWNSHIP ALL	SECTIONS A	ND RETURN.		
12.2	2 2100F62100F500047390 - KHUZANI TAXI RANK TO NEWCASTLE (TERMINUS STREET TAXI RANK) ALTERNATIVE		TAXI RANK) ALTERNATIVE		
	TOOM WILLIAM TANK DANK IN COLUMN TO THE THIND DOLL INTO COLUMN TO				
	FROM KHUZANI TAXI RANK IN OSIZWENI OSIZ 7 STREET, TURN RIGHT INTO OSIZ 8 STREET, TURN LEFT INTO OSIZ5 STREET, TURN RIGHT INTO OSIZ 2 STREET, TURN LEFT INTO P296 STREET, TURN LEFT INTO MR483, TURN LEFT INTO N11 ROAD, TURN RIGHT INTO ALLEN STREET, TURN LEFT INTO				
	KIRKLAND STREET, RIGHT INTO VOORTREKKER STREET, RIGHT INTO				
12.3	· · · · · · · · · · · · · · · · · · ·				
12.3	2202BS2100F500047420 - OSIZWENI TOP RANK P209 TO NEWCASTLE ((I EUINIINUS S I	INEET TAAT NAINN)		
	FROM OSIZWENI TOP RANK P209, ONTO P296 STREET, TURN LEFT IN	TO MR483, LE	FT INTO N11 ROAD, RIGHT INTO ALLEN STREET, INTO KIRKLAND		
	STREET, RIGHT INTO VOORTREKKER STREET, RIGHT TO TERMINUS S	STREET TAXLE	RANK NEWCASTLE AND RETURN.		

12.7



GAZETTE

LGKZNG34-2019-NOV

REGION: ALL

1)	Application Number: APP0119015	2)	Gazette Number: LGKZNG34-2019-NOV
3)	Applicant: WILSON CINDI ID NO. 6203295463081 Association: WEENEN & DISTRICT TAXI ASSOCIATION	4)	Applicant Address: P.O BOX 121 WEENEN 3325
5)	Existing Licence Holder: NOT APPLICABLE ID NO. NOT APPLICABLE	6)	Existing Licence Holder Address: NOT APPLICABLE
7)	Type of application: NEW OPERATING LICENCE	8)	Operating Licence Number: NOTAVAILABLE
9)	Vehicle Type: MINIBUS	10)	1 X 15 (SEATED) + 0 (STANDING)
11)	Region: UTHUKELA		
12.1	2202DU2202C710052756 - WEENEN TO GREYTOWN		
	WEENEN TAXI RANK TURN RIGHT INTO VALLEY STREET, TURN LEFT INTO BOSHOFF STREET, TURN RIGHT INTO ANDRIES PRETORIUS STREET, TURN LEFT ON R74, PROCEED ON R74 TO GREYTOWN, PROCEED ALONG DURBAN STREET, TO GREYTOWN TAXI RANK: OFFLOAD, LOAD AND RETURN ALONG FORWARD ROUTE IN REVERSE		
12.2	2 2202DU2202DU00052758 - WEENEN TAXI RANK TO COLENSO TAXI RANK.		
	TURN RIGHT INTO VALLEY STREET, TURN LEFT INTO BOSHOFF STREET, TURN RIGHT INTO ANDRIES PRETORIUS STREET, TURN RIGHT INTO R74, PROCEED ON R74 TO COLENSO, TURN RIGHT INTO SIR GEORGE STREET AND PROCEED TO COLENSO TAXI RANK, OFF LOAD, LOAD AND RETURN ALONG FORWARD ROUTE IN REVERSE.		
12.3	2202DU2202DU00052761 - WEENEN TAXI RANK TO TUGELA – FERRY TAXI R	ANK	
	TURN RIGHT IN VALLEY STREET, TURN RIGHT INTO PATTERSON STREET, OFF LOAD, LOAD AND RETURN ALONG FORWARD ROUTE IN REVERSE.	TURN RI	GHT INTO D280 – NKASENI ROAD, PROCEED TO TUGELA FERRY.
12.4	2202DU2202DU00052770 - WEENEN TAXI RANK TO LADYSMITH TURN RIGHT INTO VALLEY STREET, TURN LEFT INTO BOSHOFF STREET, TURN RIGHT INTO ANDRIES PRETORIUS STREET, TURN RIGHT ON R74 PROCEED TO COLENSO AT COLENSO TURN RIGHT ON THE R103 TO LADYSMITH TURN LEFT FROM THE R103 TO N11- NEWCASTLE ROAD, TURN RIGHT TO ALEXANDRA STREET TAXI RANK.		
12.5	2202DU2202EN00052757 - WEENEN TAXI RANK TO ESTCOURT TAXI RANK		
	TURN LEFT INTO VALLEY STREET, TURN RIGHT INTO BELL STREET, TURN RIGHT INTO RETIEF STREET, TURN RIGHT INTO ANDRIES PRETORIUS STREET, TURN RIGHT INTO R74, PROCEED ALONG R74 TO ESTCOURT BRANCH, TURN LEFT ONTO P13, TURN LEFT ONTO R103, PROCEED ALONG R103, INTO HARDING STREET, TURN RIGHT INTO ALEXANDRA STREET, TURN LEFT INTO ESTCOURT TAXI RANK, OFF LOAD, LOAD AND RETURN ALONG FORWARD ROUTE IN REVERSE.		
12.6	2202DU22068T10052767 - WEENEN TAXI RANK TO PIETERMARITZBURG TAX	(I RANK	
	TURN LEFT INTO VALLEY STREET, TURN RIGHT INTO BELL STREET, TURN RIGHT INTO RETIEF STREET, TURN RIGHT INTO ANDRIES PRETORIUS STREET, TURN RIGHT INTO ANDRIES PRETORIUS STREET, TURN RIGHT ON R103, PROCEED ALONG THE R103 INTO HARDING STREET, INTO LORNE STREET AND THEN PROCEED UP TO HOSPITAL HILL, TURN LEFT ON THE N3, PROCEED ALONG THE R103 INTO HARDING STREET, INTO LORNE STREET AND THEN PROCEED UP TO HOSPITAL HILL, TURN LEFT ON THE N3, PROCEED ALONG THE N3 TO PIETERMARITZBURG, TURN RIGHT INTO CHURCH STREET, TURN RIGHT TO EAST STREET, TURN LEFT INTO BOOM STREET, TURN LEFT INTO RETIEF STREET, TURN RIGHT INTO PIETERMARITZBURG TAXI RANK, OFF LOAD, LOAD AND RETURN ALONG THE FORWARD ROUTE IN REVERSE.		
1			

PROCEED FROM WEENEN TAXI RANK AS TO ESTCOURT, TAKE R103 TO HOSPITAL HILL, TURN LEFT TO N3 PROCEED ON N3 TO DURBAN, TAKE ALICE STREET TAXI RANK OFF-RAMP, FROM N3 PROCEED TO ALICE STREET TAXI RANK, OFFLOAD, LOAD AND RETURN ALONG THE FORWARD ROUTE IN REVERSE.

2202DU2206LS10052763 - WEENEN TAXI RANK TO DURBAN TAXI RANK VIA ESTCOURT



LGKZNG34-2019-NOV REGION: ALL

1)	Application Number: APP0119030	2)	Gazette Number: LGKZNG34-2019-NOV	
3)	Applicant: TA MSIMANGO ID NO. 5910075295084 Association: MANDINI-SUNDUMBILI AND TUGELA TAXI O.A	4)	Applicant Address: P.O. BOX 5083 SUNDUMBILI	
5)	Existing Licence Holder: NOT APPLICABLE ID NO. NOT APPLICABLE	6)	4490 Existing Licence Holder Address: NOT APPLICABLE	
7)	Type of application: NEW OPERATING LICENCE	8)	Operating Licence Number: NOTAVAILABLE	
9)	Vehicle Type: MINIBUS	10)	1 X 15 (SEATED) + 0 (STANDING)	
11)	Region: ILEMBE			
12.1	196RCN8500T508 - MANDINI TO OTHINI FROM MANDENI TAXI RANK TURNS LEFT TO P 459, RIGHT TO UNNAMED RO LEFT TO P459 AND THEN TURN RIGHT AND IMMEDIATE LEFT TO MANDENI ' NOTE: TO ALL ROADS THAT HAVE BEEN MENTIONED ABOVE ARE LOCAL O UNTIL REACHING MANDENI TAXI RANK.	TAXI RAN	NK.	
12.2	196RCN8500T516 - MANDINI TO VUTHA FROM MANDENI TAXI RANK LEFT TO P 459, LEFT TO UNNAMED ROAD AND RETURN ON AN UNNAMED ROAD, TURN RIGHT TO P459 PASS ISITHEBE CLINIC. PASS NYONI UNTIL REACHING VUTHA AND RETURN BACK WITH P459 TO MANDENI TAXI RANK. NOTE: TO ALL ROADS THAT HAVE BEEN MENTIONED ABOVE ARE LOCAL OPERATION, THERE IS PICKING AND SETTING DOWN OF PASSENGERS UNTIL REACHING MANDENI TAXI RANK.			
12.3	196RCN8500T532 - MANDENI TO KWATASI FROM MANDENI TAXI RANK RIGHT TO P459, AND RIGHT TO ROAD 258, RIGI UNNAMED ROAD LEFT TO P458 LEFT TO P569 AND RETURN TO MANDENI T NOTE: TO ALL ROADS THATHAVE BEEN MENTIONED ABOVE ARE LOCAL OF REACHING MANDENITAXI RANK.	AXI RAN	K ON THE SAME ROUTE.	
12.4	196RCN8500T540 - MANDINI TO PMB/MSUNDUZI FROM MANDENI TAXI RANK LEFT TO P459, LEFT TO BROXWN STREET, RIG RIVER AND RETURN TO UNNAMED STREET, TO YELLOW STREET RIGHTTO NOTE: TO ALL ROADS THAT HAVE BEEN MENTIONED ABOVE ARE LOCAL O UNTIT REACHING MANDENI TAXI RANK.	GREEN	STREET, RIGHT TO F459 INTO MANDENI TAXI RANK.	
12.5	196RCN8500T548 - MANDINI TO MASOMONCO FROM MANDENI TAXI RANK LEFT TO P459, LEFT TO MASOMONCO ROAD, P RANK. NOTE: TO ALL ROADS THAT HAVE BEEN MENTIONED ABOVE ARE LOCAL O UNTIL REACHING MANDENI TAXI RANK.			
12.6	196RCN8500T564 - MANDINI TO WHITE CITY FROM MANDENI TAXI RANK LEFTTO P459 LEFTTO LNKONJANE ROAD, RIGH RIGHT TO MALANDELA ROAD INTO P459 AND TURN RIGHT TO MANDENI TA NOTE: TO'ALL ROADS THAT HAVE BEEN MENTIONED ABOVE ARE IOCAL OF REACHING MANDENITAXI RANK.	XI RANK	•	
12.7	196RCN8500T572 - MANDINI TO CHAPPIES FROM MANDENI TAXI RANK LEFT TO P459, LEFT TO NKONJANE ROAD, RIGI ROAD LEFT TO ROAD R116, LEFT TO, GCUMASHE ROAD, RIGHT TO INTSHE LEFT TO ROAD 92, RIGHT TO EKUTHULENI ROAD, LEFT TO MASAKHANE RC NOTE: TO ALL ROADS THAT HAVEBEEN MENTIONED ABOVE ARE LOCAL OF REACHING MANDENITAXI RANK.	ROAD, F DAD, LNT	RIGHT TO MABHENGWANE ROAD, LEFT TO MASAKHANE ROAD, O P459 AND RIGHT TO MANDENI TAXI RANK	
12.8	196RCN8500T596 - MANDINI TO IRELAND STREET FROM MANDENI TAXI RANK LEFT TO P459 LEFT TO NKONJANE STREET, RIG SALVESH ROAD, IEFT TO UNEWAYE, RIGHT TO IMBILA ROAD, LEFT TO SIY ROAD 61, LEFT TO PHUMULA ROAD AND RETURN ON THE SAME ROUTE TO NOTE: TO ALL ROADS THAT HAVE BEEN MENTIONED ABOVE ARE LOCAL O UNTIL REACHING MANDENI TAXI RANK.	AKHULA MANDE	ROAD RIGHT TO ROAD 67, RIGHT TO NDUMO ROAD, LEFT TO NI TAXI RANK.	
12.9	2206WA1205GJ10047523 - MANDINI TO STANGER			
	FROM MANDINI TAXI RANK MAKE USE OF OUTWARD ROUTES AS DETAILED BLYTHEDALE BEACH IN STANGER TURN RIGHT INTO LINK STREET AND RI RANK. RETURN USING THE SAME ROUTE			
12.10	2206WA2100DX10047487 - MANDINI TAXI RANK TO MELMOTH TAXI RANK FROM MANDINI TAXI RANK USE THE OUTWARD ROUTES AS STATED IN RO STREET TURN RIGHT INTO VICTORIA STREET AND THEN TURN LEFT INTO			
	FROM MELMOTH TAXI RANK TURN RIGHT INTO VICTORIA STREET AND LEF BACKWARDS TO THE STARTING POINT USING THE SAME FORWARD ROUT		PIET RETIEF STREET BECOMING R66 PROCEED ALONG	
12.11	2206WA2202H110047518 - MANDINI TO EMPANGENI			
	FROM MANDINI TAXI RANK EITHER DRIVE ALONG ROAD NO.P459 THEN JOI NO.P459 BECOMING WHITE STREET AT ISITHEBE AND PROCEED ALONG AS BECOMES GRANTHAM HIGHWAY THEN TURN RIGHT TOWARDS FOURTH AS INTO A DRIVE-WAY WHICH LEADS TO EMPANGENI TAXI RANK A AND FINAL	S DETAIL VENUE C	LED ABOVE IN ROUTE 2 TOWARDS R102,AT EMPANGENI R102 CIRCLE THEN LEFT AND DRIVE ALONG TANNER ROAD THEN RIGHT	
	REVERSE ROUTE.			

FROM EMPANGENI TAXI RANK JOIN TANNER ROAD THEN TURN LEFT AND DRIVE INTO FOURTH AVENUE CIRCLE AND PROCEED ALONG R102, USE THE SAME FORWARD ROUTE TO DRIVE BACK TO THE STARTING POINT.



LGKZNG34-2019-NOV

REGION: ALL

12.12

2206WA2206LS10047529 - MANDINI TAXI RANK TO DURBAN TAXI RANK
FROM MANDINI TAXI RANK PROCEED ALONG AN OUTWARD ROAD FROM THE RANK THEN TURN RIGHT INTO ROAD NO.P459, DRIVE ALONG THEN
TURN LEFT INTO ROAD NO.258 THEN PROCEED ONTO AN ON RAMP TO R102, TURN LEFT SOUTHWARDS ALONG R102.AT STANGER TURN LEFT INTO
BLYTHEDALE BEACH DRIVE ALONG R74 AND THEN JOIN INTO N2 FREEWAY. PROCEED ALONG N2 FREEWAY AND TURN LEFT AT UMHLANGA INTO M41
LEFT INTO M4, THEN PROCEED TOWARDS THE CITY CENTRE ALONG M4 AND TURN RIGHT INTO M17W ARGYLE ROAD THEN LEFT INTO R102 UMGENI
ROAD. PROCEED ALONG AND TURN RIGHT INTO LEOPOLD STREET THEN LEFT MARKET ROAD AND THEN JOIN WILLIAMS ROAD. TURN RIGHT INTO SMITH STREET THEN RIGHT INTO WARWICK AVENUE. RIGHT INTO ALICE STREET AND THEN LEFT INTO ALBERT STREET AND PARK ON THE RIGHT INTO THE TEACHER'S CENTRE TAXI RANK.

ALTERNATIVE ROUTE

FROM MANDINI TAXI RANK PROCEED AS STATED ABOVE IN ROUTE 1.ALONG ROAD NO.258 TURN RIGHT INTO N2 FREEWAY DRIVE ALONG AND AT E.B. CLOETE JUNCTION TURN LEFT INTO N3 TOWARDS EAST THEN JOIN OLD DUTCH ROAD BECOMING ALICE STREET THEN RIGHT INTO MARKET ROAD PROCEED ALONG AND DROP OFF PASSENGERS AT BEREA STATION THEN PROCEED ALONG WILLIAMS ROAD AND TURN RIGHT INTO SMIT STREET AND PROCEED AS STATED ABOVE TO THE FINAL DESTINATION.

FROM TEACHER'S CENTRE TAXI RANK EITHER RIGHT INTO UMGENI ROAD TURN RIGHT INTO LEOPOLD STREET AND JOIN CANONGATE ROAD THEN PROCEED STRAIGHT INTO N3 FREEWAY AND DRIVE BACKWARDS USING THE SAME FORWARD ROUTE AS STATED ABOVE OR DRIVE ALONG UMGENI ROAD THEN PROCEED AS STATED IN THE FORWARD ROUTE ABOVE.

12.13 2206WA2206W900047516 - MANDINI TAXI RANK TO MTUBATUBA TAXI RANK

ALONG N2 FREE WAY. DRIVE ALONG N2 AND AFTER PASSING KWAMSANE TOWNSHIP TURN RIGHT INTO RIOAD NO. 258 TURN LEFT AND PROCEED ALONG N2 FREE WAY. DRIVE ALONG N2 AND AFTER PASSING KWAMSANE TOWNSHIP TURN RIGHT INTO RIOAD NO. P237/ R618 PROCEED ALONG THEN TURN LEFT INTO RIVERVIEW ROAD AND THEN RIGHT INTO RIVERVIEW ROAD AND THEN RIGHT INTO RIVERVIEW ROAD AND THEN RIGHT INTO RIVERVIEW ROAD THEN PROCEED STRAIGHT TO THE TAXI RANK

RETURN ROUTE

ROM MTUBATUBA TAXI RANK DRIVE ALONG INKOSI MTUBATUBA ROAD THE TURN LEFT INTO INYATHI ROAD AND THEN DRIVE BACKWARDS USING THE SAME FORWARD ROUTE.

12.14 2206WA2206W900047517 - MANDINI TAXI RANK TO NONGOMA

> FROM MANDINI TAXI RANK USE THE OUTWARDS ROUTES AS STATED IN ROUTE 2 ABOVE THEN ALONG R66 BECOMING KING DINIZULU HIGHWAY IN ULUNDI WHICH CHANGES BACK TO R66 AFTER PASSING ULUNDI. THEN IN NONGOMA STILL ALONG THE SAME ROUTE TURN LEFT INTO NONGOMA TAXI RANK.

FROM NONGOMA TAXI RANK TURN RIGHT INTO R66 THEN PROCEED STRAIGHT TO THE STARTING POINT USING THE SAME FORWARD ROUTE

12.15 2206WA22071T10047514 - MANDINI TO ESHOWE

> FROM MANDINI TAXI RANK TURN LEFT INTO ROAD NO.P459 BECOMING WHITE STREET AT ISITHEBE WHICH ALSO CHANGES INTO ROAD NO.P265, PROCEED ALONG AND TURN LEFT AND JOIN R102.TURN LEFT AND PROCEED ALONG R66, TURN LEFT INTO ROAD NO.P323 BECOMING JOHN ROSS HIGHWAY THEN RIGHT INTO OSBORNE ROAD AND INTO A ROAD WHICH LEADS TO ESHOWE TAXI RANK

FROM MANDINI TAXI RANK TURN RIGHT INTO ROAD NO.459 TURN LEFT INTO ROAD NO. 258 PROCEED STRAIGHT AND TURN LEFT INTO R102 THEN DRIVE ALONG AS STATED ABOVE TO THE FINAL DESTINATION.

DRIVE ALONG ROAD NO.258 AND TURN LEFT INTO N2 FREE WAY THEN LEFT INTO R66 ESHOWE DIRECTION AND PROCEED ALONG R66 THEN LEFT TURN INTO KANGELA ROAD AND LEFT TURN IN TO MANGOSUTHU BUTHELEZI DRIVE AND LEFT INTO OSBORNE ROAD THEN RIGHT INTO A ROAD WHICH LEADS TO ESHOWE TAXI RANK.

REVERSE ROUTE: FROM ESHOWE TAXI RANK TURN LEFT INTO MAIN ROAD THEN RIGHT INTO JOHN ROSS HIGHWAY BECOMING ROAD NO.P323 AND THEN DRIVE BACKWARDS USING THE SAME FORWARD ROUTE OR FROM JOHN ROSS HIGHWAY PROCEED INTO OSBORNE ROAD, THEN RIGHT INTO MANGOSUTHU BUTHELEZI DRIVE AND RIGHT INTO KANGELA ROAD THEN RIGHT INTO R66 AND DRIVE BACKWARDS USING THE SAME FORWARD

12.16 2206WA22074410047527 - MANDINI TAXI RANK TO MKUZE TAXI RANK

FROM MANDINI TAXI RANK MAKE USE OF OUTWARDS ROUTES AS DETAILED IN ROUTES 8 & 9 ABOVE, THEN ALONG R102 PROCEED ALONG AS STATED IN ROUTE 14 ABOVE AND ARRIVE AT MKUZE TAXI RANK

2206WA22076I10047489 - MANDINI TAXI RANK TO ULUNDI TAXI RANK 12.17

FROM MANDINI TAXI BANK USE THE OUTWARD BOUTES AS STATED IN BOUTE 2 ABOVE THEN ALONG B66/ B34 BECOMING B66 WHICH CHANGES INTO KING DINIZULU HIGHWAY IN ULUNDI TURN RIGHT INTO PRINCESS MAGOGO STREET THEN LEFT INTO ULUNDI TAXI RANK

FROM ULUNDI TAXI RANK TURN RIGHT INTO PRINCESS MAGOGO STREET THEN LEFT INTO KING DINIZULU HIGHWAY BECOMING R66 THEN DRIVE

BACKWARDS ALONG THE SAME FORWARD ROUTE. 12.18

2206WA2207XJ10047520 - MANDINI TAXI RANK TO EMPANGENI TAXI RANK FROM MANDINI TAXI RANK TO EMPANGENI TAXI RANK, TURN RIGHT FROM MANDINI ROBOT, TURN LEFT INTO R102 (N2), TURN RIGHT USING TANNER ROAD TO EMPANGENI TAXI RANK DROP OFF AND PICK UP AT THE RANK, BACK TO MANDINI USING THE SAME ROUTE

2206WA2209QT00047515 - UNIVERSITY PARK TO REKENS/ISITHEBE, SUNDUMBILI TO ISITHEBE INDUSTRIAL AREA FROM MANDINI TAXI RANK DRIVE ALONG AS DETAILED IN ROUTE 2 ABOVE THEN AT ISITHEBE TURN LEFT INTO BLUE STREET THEN GO ALONG 12.19

GREEN STREET THEN DRIVE ALONG ALL THE MAIN STREETS SUCH AS YELLOW STREET, BROWN STREET, ORANGE STREET AND RED STREET.

RETURN ROUTE

FROM AGREED UPON PICK-UP POINTS IN ISITHEBE INDUSTRIAL AREA DRIVE ALONG ALL MAIN STREETS BACK TO THE STARTING POINT USING THE SAME FORWARD ROUTE.

12.20 KZNNRCBC601NS110596 - MANDENI TO REDHILL

FROM MANDENI TAXI RANK LEFT TO P459, RIGHT TO NKONJANE ROAD, RIGHT TO MAFUNDA ROAD, LEFT TO BAMBANANI ROAD, LEFT TO INSIMBA ROAD, LEFT TO IMVUBU ROAD, RIGHT TO ROAD 55, LEFT TO NEMBE ROAD, INTO P459, RIGHT TO MANDENI TAXI RANK.



LGKZNG34-2019-NOV

REGION: ALL

1) Application Number: APP0119032

Applicant: MO MBEJE 3) ID NO. 6611245380082

Association: NTSHONGWENI TAXI ASSOCIATION

Existing Licence Holder: NOT APPLICABLE **ID NO.** NOT APPLICABLE 5)

Vehicle Type: MINIBUS 9)

Type of application: NEW OPERATING LICENCE 7)

Region: DURBAN WEST 11)

12.1

Gazette Number: LGKZNG34-2019-NOV 2)

Applicant Address: 4) C715 DIMBA ROAD MPUMALANGA T/SHIP HAMMARSDALE 3700

Existing Licence Holder Address: 6) NOT APPLICABLE

Operating Licence Number: NOTAVAILABLE 8)

1 X 13 (SEATED) + 0 (STANDING) 10)

ROAD DIRECT AND RETURN. 1.2 ABOVE, AND RETURN 2202L622065P00169925 - NTSHONGWENI TO HAMMARSDALE

2202L622065P00050315 - FROM NTSHONGWENI TO KELLY ROAD TAXI RANK,HAMMERSDALE DIRECT,ALONG MPUMALANGA/HAMMERSDALE MAIN

FROM NTSHONGWENI TAXI RANK.RIGHT TURN INTO D210 NTSHONGWENI MAIN ROAD.PASS MATHE STORE.LUTHULI

STORE, KWASHENGU, EKWANDENI, PASS EMALANGENI CEMETERY, PASS ERASTENI WHERE NTSHONGWENI AREA ENDS AND NTSHONGWENI MAIN ROAD ENDS, BECOMING SIBISI ROAD, PROCEED PASS UNIT 6 AS IT BEGINS, NO PICKING UP OF PASSENGERS DROP OFF ONLY, PASS FIRST TRAFFIC CIRCLE, PASS MAGISTRATE COURT, TURN RIGHT INTO BUTHELEZI ROAD, RIGHT TURN INTO HAMMERSDALE OLD MAIN ROAD, RIGHT TURN INTO KELLY ROAD TAXI RANK, AND RETURN TO NTSHONGWENI.

AE 2. ALONG NTSHONGWENI MAIN ROAD, PASS MATHE STORE, LUTHULI STORE, KWABHENGU, EMALANGENI, RIGHT TURN INTO UNNAMED ROAD BECOMING BUCKAM ROAD, PASS LUBEX FACTORY, RIGHT TURN INTO HAMMERSDALE MAIN ROAD, LEFT INTO RAINBOW CHICKEN FACTORY, RETURN BACK TO HAMMERSDALE MAIN ROAD, RIGHT TURN INTO KELLY ROAD TAXI RANK, DROP OFF PICK UP TO ALL ABOVEMENTIONED ROUTES AND RETURNED SAME ROUTES.

2202L62206LS00169926 - NTSHONGWENI TO DURBAN 12.3

> FROM NTSHONGWENI TAXI RANK I FET TURN INTO D210 NTSHONGWENI MAIN ROAD PASS MNCADODO BRIDGE PASS D359 BECOMING P551 INTO FAUNI NI SHOUWENI TAA RAIN, LEFT TURNI NITO DZ ID NI TOONOGWENI MAIN HOAD, PASS MINCADUDO BAIDEGE, PASS DESIDE BENERAL PASS AS MINCADUDO BAIDEGE, PASS DESIDE BENERAL PASS AS MINCADUDO BAIDEGE, PASS DESIDE BENERAL PASS AS LIVERSTONE, GILLITTS, MAYTIME STORE, KLOOF VILLAGE ROAD, PROCEED INTO M13, LEFT TURN INTO BEREA ROAD NORTH, PASS MUSGRAVE ROAD, PROCEED TO BEREA ROAD RIGHT TURN INTO UNUVERSITY AVENUE TAXI RANK (RANK 142) DROP OFF ONLY THE ROUTE. NO PICKING UP PASSENGERS.

AI TERNATIVE

ALTERNATIVE
6.2.FROM NTSHONGWENI TO DURBAN AND RETURN:
6.2.FROM NTSHONGWENI TO DURBAN AND RETURN:
6.2.FROM NTSHONGWENI MAIN ROAD,PASS MNCADODO BRIDGE,RIGHT TURN INTO P551,BECOMING KASSIER ROAD,PASS
SUMMERVELD,RIGHT TURN INTO N3 ON RAMP,PASS MARRIANHILL TOLL PLAZA,NO PICKING UP OR DROP OFF ALONG N3,RIGHT TURN INTO SPINE
ROAD DROP OFF AT PAVILION CENTRE AND RETURN TO DURBAN N3 LEFT TURN INTO BEREA ROAD,PASS MUSGRAVE ROAD,RIGHT TURN INTO
UNIVERSITY AVENUE TAXI RANK AND RETURNED TO NTSHONGWENI.

12.4 2202L62206RK00169923 - NTSHONGWENI TO PINETOWN

FROM NTSHONGWENI TAXI RANK LEFT TURN INTO D210 NTSHONGWENI MAIN ROAD PASS MNCADODO BRIDGE, LEFT TURN INTO D359, RIGHT TURN INTO D510 ROAD SUMMERVELD DROP OFF AND PICK UP AND RETURN BACK INTO KASSIER ROAD, PASS N3 BRIDGE, PASS POLO POLY GARAGE DROP OFF AND PICK UP, PASS M13 BRIDGE DROP OFF AND PICK UP, LEFT TURN INTO KASSIER ROAD DROP OFF AND PICK UP AND BACK, PROCEED ALONG KASSIER ROAD PASS ASSAGAY AND HILLCREST RIGHT TURN INTO B103/OLD MAIN ROAD, RIGHT TURN INTO ALALIA ROAD AND PASS INTO INANDA ROAD HILLCREST TAXI RANKBROP OFF AND PICK UP PROCEED ALONG R103/OLD MAIN ROAD, LEFT TURN INTO M13 EMBERTON STOP DROP OFF AND PICK UP, AND PROCEED ALONG M13 TO PINETOWN PASS ELVERSTONE STOP DROP OFF AND PICK UP, GILLITITS STOP OFF AND PICK UP, MAYTIME STOP DROP OFF AND PICK UP, KLOOF VILLAGE ROAD OFF RAMP DROP OFF AND PICK UP, ROM M13 LEFT TURN INTO M31/OLD MAIN ROAD, RIGHT TURN INTO M31/OLD MAIN ROAD FF AND PICK UP, PROCEED STRAIGHT PASS ELVERSTONE DROP OFF AND PICK UP, LEFT TURN INTO M31/OLD MAIN ROAD, RIGHT TURN INTO ANDERSON ROAD AND RIGHT TINTO ANDERSON ROAD AND RIGHT TINN ROAD, RIGHT TURN INTO ANDERSON ROAD AND RIGHT TINTO ANDERSON ROAD AND RIGHT TINTO ANDERSON ROAD ROAD AND RIGHT TINTO ANDERSON ROAD ROAD AND RIGHT TINTO ANDERSON ROAD ROAD RIGHT

ROAD USERS, AND RETURN BACK ON THE SAME ROUTES DROP OFF AND PICK UP.

A.3.FROM NTSHONGWENI TO PINETOWN AND RETURN TO ALTERNATIVE ROUTES

1.FROM NTSHONGWENI TAXI RANK,LEFT INTO D210 NTSHONGWENI MAIN ROAD PASS MNCADODO BRIDGE,LEFT TURN INTO D359,RIGHT INTO P551
BECOMING KASSIER ROAD SUMMERVELD,RIGHT TURN INTO N3 ON RAMP,PASS MARIANNHILL TOLL PLAZA,LEFT TURN INTO M1/OLD RICHMOND ROAD,PASS WEASTMEAD ROAD,PASS CID RICHMOND ROAD PROCEED TO OLD MAIN ROAD AND RIGHT
TO ANDERSON ROAD TAXSI RANK.ALSO DROP OFF AND PICK UP TO ALL STOP AND WHERE IS NOT INCONVENIENCING OTHER ROAD USERS AND RETURN ON THE SAME ROUTES.

12.5 2206LS2206LS00054617 - CHARTER SERVICE

12.6

FROM NTSHONGWENI TAXI RANK TO POINT WITHIN THE PROVINCE OF KZN ONLY. NO PICKING UP OR SETTING DOWN OF PASSENGERS EN ROUTE.

2206RK2206RK00050314 - NTSHONGWENI - PINETOWN:
FROM NTSHONGWENI TAXI RAINK TO POINT WITHIN THE PROVINCE OF KEN ONLY: NO PICKING OF OR SETTING DOWN OF PASSENGERS EN ROUTE.
FROM NTSHONGWENI TAXI RANK, LEFT INTO D210 NTSHONGWENI ROAD PASS MNCADODO BRIDGE, LEFT INTO D359, RIGHT INTO P551 BECOMING
KASSIER ROAD, LEFT TURN P454 / J.B. MCINTOSH ROAD SUMMERVELD AND RETURN BACK INTO KASSIER ROAD, PASS NB BRIDGE, PASS POLO PONY
GARAGE, PASS M13, LEFT TURN INTO FRASER ROAD AND BACK, PROCEED ALONG KASSIER ROAD AND TO ASSAGAY AND HILLCREST, RIGHT TURN
INTO R103/ OLD MAIN ROAD, RIGHT TURN INTO AZALIA ROAD TO PETROL FILING STATION (PICK UP AND DROP OFF) AND PROCEED, LEFT INTO
MARGARETS STREET RIGHT INTO R103/ OLD MAIN ROAD, LEFT TURN INTO M13, FROM KASSIER ROAD RIGHT TURN INTO M13, LEFT TURN OFF RAMP
INTO SHONGWENI ROAD INTO HILLCREST TURN AROUND AZALIA ROAD LEFT INTO R103/ OLD MAIN ROAD, LEFT TURN INTO M13, PASS
EVERTON, GILLITS, PASS MAYTIME STORES KLOOF, LEFT TURN INTO VILLAGE ROAD, RIGHT ON - RAMP INTO M13, LEFT TURN INTO M31/OLD MAIN
ROAD, RIGHT TURN INTO ANDERSON ROAD AND RIGHT INTO ANDERSON ROAD TAXI RANK, PICK AND DROP AND RETURN ALONG THE SAME ROUTE
IN REVERSE.

ALTERNATIVE ROUTE

ACLINATIVE HOLD AREA TURN INTO PIONNEER ROAD,INTO WYEBANK ROAD(M39),RIGHT TURN INTO GLAMIS ROAD (M39),RIGHT TURN INTO BOSSE STREET,RIGHT TURN INTO BOHMER ROAD,STRAIGHT INTO HIGH STREET,RIGHT TURN INTO CAMPBELL ROAD,BECOMING GLENUGIE ROAD,RIGHT INTO KINTO KINDERSON ROAD ROAD ROAD ROAD ROAD TAXI RANK AND RITO RANDERSON ROAD ROAD TAXI RANK AND RETURN ALONG THE SAME ROUTE IN REVERSE.BUX FARM TO PINETOWNFROM BUX FARM TAXI RANK,RIGHT TURN INTO D755,RIGHT TURN INTO CLIFFDDALE ROAD/ P504,LEFT TURN INTO KASSIER ROAD AND PROCEED TO PINETOWN ALONG ALL MENTIONED ROUTES



LGKZNG34-2019-NOV REGION: ALL

12.7 220B5V2206RK00169924 - BUX FARM TO PINETOWN

FROM BUX FARM TAXI RANK, RIGHT TURN INTO D755, RIGHT INTO CLIFFDALE ROAD, P504 PASS PEACEVALLE, LEFT TURN INTO KASSIER ROAD, RIGHT INTO R103 DROP OFF AND PICK UP AT HILLCREST INANDA ROAD TAX RANK, LEFT INTO M13 OFF RAMP DROP OFF AND PICK UP AND PROCEED TO PINETOWN VIA ALL MENTIONED ROUTES PICK UP AND DROP OF GILLITTS SPOT, EVERSTONE STOP, MAYTIME STOP, KLOOF VILLAGE ROAD OFF RAMP, PIONEER ROAD OFF RAMP AND PROCEED ALONG M13, LEFT INTO M10, MAIN ROAD RIGHT INTOANDERSON ROAD PINETOWN TAX RANK DROP OFF AND PICK UP AND RETURNED THE SAME ROUTES TO BUX FARM VIA SUMMERELD. FROM BUX FARM TAXI RANK, RIGHT TURN INTO D775, PROCEED INTO P504 CLIFFDALE ROAD, INTO PEACEVALE UNDER THE N3 BRIDGE LEFT TURN INTO P385, PASS CALTEX FILLING STATION LEFT INTO UNDERSON ROAD, RIGHT TURN INTO VAN ECK ROAD, PICK UP AND DROP OFF TO ALL ABOVE MENTIONED ROUTES TO ALL ABOVE MENTIONED ROUTES TO AND RETURN BACK TO KELLY ROAD TAXI RANK.



LGKZNG34-2019-NOV REGION: ALL

1) Application Number: APP0119034

3) Applicant: ZF MAKHANYA ID NO. 6507295342081

Association: FREDVILLE TAXI OWNERS ASSOCIATION

5) Existing Licence Holder: NOT APPLICABLE

ID NO. NOT APPLICABLE

7) Type of application: NEW OPERATING LICENCE

9) Vehicle Type: MINIBUS

11) Region: DURBAN WEST

2) Gazette Number: LGKZNG34-2019-NOV

4) Applicant Address: P.O. BOX148 CAMPERDOWN 3720

6) Existing Licence Holder Address: NOT APPLICABLE

NOT ALL LICABLE

8) Operating Licence Number: NOTAVAILABLE

10) 1 X 13 (SEATED) + 0 (STANDING)

12.1 22068T21004R10049318 - FREDVILLE INCHANGA TO DURBAN FROM FREDVILLE TAXI RANK, TURN RIGHT INTO P1-3, TURN LEFT INTO P 245 LEFT INTO N3 AND PROCEED ALONG N3 TOWARDS DURBAN, PASS MARIANHILL TOLL PLAZA, LEFT INTO BEREA ROAD NORTH, DROPPING PASSENGERS, BECOMING OLD DUTCH ROAD, RIGHT INTO MARKET ROAD RIGHT INTO SERVICE ROAD BEHIND ENGLISH MARKET, JOIN UNIVERSITY AVENUE, RIGHT INTO LANCERS ROAD, LEFT INTO WILLS ROAD AND RANK AT APPROVED RANKS FOR WHICH RANK PERMITS HAVE BEEN ISSUED (500/289, 600/609) AND RETURN FROM WILLS ROAD, LEFT INTO LANCERS ROAD, LEFT INTO WARWICK AVENUE, LEFT INTO CANONGATE ROAD, RIGHT TO JOIN N3 AND DRIVE BACK AS PER THE FORWARD ROUTE IN REVERS

12.2 22068T22065P10049315 - FREDVILLE INCHANGA TO HAMMARSDALE

FROM FREDVILLE TAXI RANK, TURN RIGHT INTO P1-3, TURN LEFT INTO P245, TURN RIGHT INTO P385, PROCEED ALONG P385 TOWARDS HAMMARSDALE, TURN LEFT INTO KELLY ROAD AND RANK OUTSIDE BEE GEE AND RETURN ALONG THE SAME ROUTE TO FREDVILLE IN REVERSE.

12.3 22068T22068T00049313 - FREDVILLE INCHANGA TO CATO RIDGE ABATTOIR
FROM FREDVILLE TAXI RANK TURN RIGHT INTO P1-3/ R103 TURN RIGHT INTO P423/ EDDIE HAGAN DRIVE TOWARD CATO RIDGE ABATTOIR AND RANK
AT THE ABATTOIR,

RETURN ALONG THE SAME ROUTE TO FREDVILLE IN REVERSE

12.4 22068T22068T00049314 - FREDVILLE INCHANGA TO PIETERMARITZBURG

FROM FREDVILLE TAXI RANK, TURN RIGHT INTO P1-3 / R103 PASS RADNOR CALTEX FILLING STATION, CATO RIDGE DROPPING PASSENGERS, RIGHT INTO N3, RIGHT INTO P418, RIGHT INTO P1-3, TURN AROUND AT CAMPERDOWN MAGISTRATE COURT PROCEED ALONG P1, REJOIN N3 AT UMLAAS ROAD TOWARDS PIETERMARITZBURG, FROM THE N3 TURN LEFT INTO OLD GREYTOWN ROAD/ CHURCH STREET, RIGHT INTO EAST STREET, LEFT INTO PIETERMARITZ STREET, RIGHT INTO PINE STREET, RIGHT INTO BERG STREET AND PROCEED TO THE TAXI RANK AT CORNER OF BERG AND RETIEF STREET AND RETURN INTO AND ALONG BERG STREET, RIGHT INTO EAST STREET, LEFT INTO OLD GREYTOWN ROAD, RIGHT INTO ON RAMP INTO AND ALONG THE N3 TOWARDS CAMPERDOWN AND FOLLOW THE FORWARD ROUTE IN REVERSE TO FREDVILLE.

12.5
22068T2206NE10049316 - 4. FREDVILLE INCHANGA TO HILLCREST
4.1.FROM FREDVILLE TAXI RANK, TURN RIGHT INTO P1-3M, LEFT INTO P245, LEFT INTO N3, LEFT INTO M13, LEFT INTO KASSIER ROAD DROPPING
PASSENGERS, RIGHT INTO OLD MAIN ROAD (R103) TOWARDS HILLCREST, LEFT INTO INANDA ROAD (M33), RIGHT INTO HILLCREST TAXI RANK AND
RETURN ALONG THE SAME ROUTE TO FREDVILLE IN REVERSE.
4.2 FROM FREDVILLE TAXI RANK, TURN LEFT INTO P1-3 PROCEED ALONG P1-3/ R103 TOWARDS HILLCREST PASS DRUMMOND, BOTHA'S HILL
DROPPING PASSENGERS LEFT INTO INANDA ROAD, RIGHT INTO HILLCREST TAXI RANK AND RETURN ALONG THE SAME ROUTE TO FREDVILLE IN

12.6

22068T2206RK10049317 - FROM FREDVILLE INCHANGA TO PINETOWN
FROM FREDVILLE TAXI RANK, TURN RIGHT INTO P1-3, TURN LEFT INTO P245, LEFT INTO N3, LEFT INTO M13, PASS EMBERTON GILLITS, MAYTIME
STORES, KLOOF DROPPING PASSENGERS PASS FIELDS HILL LEFT INTO OLD MAIN ROAD, RIGHT INTO ANDERSON ROAD INTO ANDERSON ROAD TAXI
RANK AND RETURN ALONG THE SAME ROUTE TO FREDVILLE IN REVERSE.



LGKZNG34-2019-NOV REGION: ALL

1)	Application Number: APP0119038	2)	Gazette Number: LGKZNG34-2019-NOV
3)	Applicant: NM SIBIYA ID NO. 7604040616080 Association: MANDINI-SUNDUMBILI AND TUGELA TAXI O.A	4)	Applicant Address: 37 PATRYS ROAD MANDENI KWA-ZULU NATAL 4490
5)	Existing Licence Holder: NOT APPLICABLE ID NO. NOT APPLICABLE	6)	Existing Licence Holder Address: NOT APPLICABLE
7)	Type of application: NEW OPERATING LICENCE	8)	Operating Licence Number: NOTAVAILABLE
9)	Vehicle Type: MINIBUS	10)	1 X 14 (SEATED) + 0 (STANDING)
11)	Region: ILEMBE		
12.1	196RCN8500T508 - MANDINI TO OTHINI FROM MANDENI TAXI RANK TURNS LEFT TO P 459, RIGHT TO UNNAMED ROAD, UNTIL REACHING KHENANA, AND RETURN ON THE UNNAMED ROAD, LEFT TO P459 AND THEN TURN RIGHT AND IMMEDIATE LEFT TO MANDENI TAXI RANK. NOTE: TO ALL ROADS THAT HAVE BEEN MENTIONED ABOVE ARE LOCAL OPERATION, THERE IS PICKING AND SETTING DOWN OF PASSENGERS UNTIL REACHING MANDENI TAXI RANK.		
12.2	196RCN8500T516 - MANDINI TO VUTHA FROM MANDENI TAXI RANK LEFT TO P 459, LEFT TO UNNAMED ROAD AND RETURN ON AN UNNAMED ROAD, TURN RIGHT TO P459 PASS ISITHEBE CLINIC .PASS NYONI UNTIL REACHING VUTHA AND RETURN BACK WITH P459 TO MANDENI TAXI RANK. NOTE: TO ALL ROADS THAT HAVE BEEN MENTIONED ABOVE ARE LOCAL OPERATION, THERE IS PICKING AND SETTING DOWN OF PASSENGERS UNTIL REACHING MANDENI TAXI RANK.		
12.3	196RCN8500T532 - MANDENI TO KWATASI FROM MANDENI TAXI RANK RIGHT TO P459, AND RIGHT TO ROAD 258, RIGHT TO UNNAMED ROAD AND REACH INDIAN VILLAGE, RETURN TO UNNAMED ROAD LEFT TO P458 LEFT TO P569 AND RETURN TO MANDENI TAXI RANK ON THE SAME ROUTE. NOTE: TO ALL ROADS THATHAVE BEEN MENTIONED ABOVE ARE LOCAL OPERATION, THERE IS PICKING AND SETTING DOWN OF PASSENGERS UNTIL REACHING MANDENITAXI RANK.		
12.4	196RCN8500T540 - MANDINI TO PMB/MSUNDUZI FROM MANDENI TAXI RANK LEFT TO P459, LEFT TO BROXWN STREET, R RIVER AND RETURN TO UNNAMED STREET, TO YELLOW STREET RIGHT NOTE: TO ALL ROADS THAT HAVE BEEN MENTIONED ABOVE ARE LOCAL UNTIT REACHING MANDENI TAXI RANK.	TO GREEN S	STREET, RIGHT TO 1459 INTO MANDENI TAXI RANK.
12.5	196RCN8500T548 - MANDINI TO MASOMONCO FROM MANDENI TAXI RANK LEFT TO P459, LEFT TO MASOMONCO ROAD RANK. NOTE: TO ALL ROADS THAT HAVE BEEN MENTIONED ABOVE ARE LOCAL UNTIL REACHING MANDENI TAXI RANK.		
12.6	196RCN8500T564 - MANDINI TO WHITE CITY FROM MANDENI TAXI RANK LEFTTO P459 LEFTTO LNKONJANE ROAD, RI RIGHT TO MALANDELA ROAD INTO P459 AND TURN RIGHT TO MANDENI NOTE: TO'ALL ROADS THAT HAVE BEEN MENTIONED ABOVE ARE IOCAL REACHING MANDENITAXI RANK.	TAXI RANK.	
12.7	196RCN8500T572 - MANDINI TO CHAPPIES FROM MANDENI TAXI RANK LEFT TO P459, LEFT TO NKONJANE ROAD, R ROAD LEFT TO ROAD R116, LEFT TO, GCUMASHE ROAD, RIGHT TO INTS LEFT TO ROAD 92, RIGHT TO EKUTHULENI ROAD. LEFT TO MASAKHANE NOTE: TO ALL ROADS THAT HAVEBEEN MENTIONED ABOVE ARE LOCAL REACHING MANDENITAXI RANK.	HE ROAD, F ROAD, LNT	RIGHT TO MABHENGWANE ROAD, LEFT TO MASAKHANE ROAD, O P459 AND RIGHT TO MANDENI TAXI RANK
12.8	196RCN8500T596 - MANDINI TO IRELAND STREET FROM MANDENI TAXI RANK LEFT TO P459 LEFT TO NKONJANE STREET, SALVESH ROAD, IEFT TO UNVEMVE, RIGHT TO IMBILA ROAD, LEFT TO S ROAD 61, LEFT TO PHUMULA ROAD AND RETURN ON THE SAME ROUTE NOTE: TO ALL ROADS THAT HAVE BEEN MENTIONED ABOVE ARE LOCAL UNTIL REACHING MANDENI TAXI RANK.	SIYAKHULA I TO MANDEI	ROAD RIGHT TO ROAD 67, RIGHT TO NDUMO ROAD, LEFT TO NI TAXI RANK.
12.9	2206WA1205GJ10047523 - MANDINI TO STANGER		
	FROM MANDINI TAXI RANK MAKE USE OF OUTWARD ROUTES AS DETAIL BLYTHEDALE BEACH IN STANGER TURN RIGHT INTO LINK STREET AND RANK. RETURN USING THE SAME ROUTE		
12.10	2206WA2100DX10047487 - MANDINI TAXI RANK TO MELMOTH TAXI RANK FROM MANDINI TAXI RANK USE THE OUTWARD ROUTES AS STATED IN F STREET TURN RIGHT INTO VICTORIA STREET AND THEN TURN LEFT INT	ROUTE 2 AB	
	FROM MELMOTH TAXI RANK TURN RIGHT INTO VICTORIA STREET AND L BACKWARDS TO THE STARTING POINT USING THE SAME FORWARD ROI		IET RETIEF STREET BECOMING R66 PROCEED ALONG
12.11	2206WA2202H110047518 - MANDINI TO EMPANGENI		
	FROM MANDINI TAXI RANK EITHER DRIVE ALONG ROAD NO.P459 THEN J NO.P459 BECOMING WHITE STREET AT ISITHEBE AND PROCEED ALONG BECOMES GRANTHAM HIGHWAY THEN TURN RIGHT TOWARDS FOURTH INTO A DRIVE-WAY WHICH LEADS TO EMPANGENI TAXI RANK A AND FIN	AS DETAIL AVENUE C	ED ABOVE IN ROUTE 2 TOWARDS R102,AT EMPANGENI R102 IRCLE THEN LEFT AND DRIVE ALONG TANNER ROAD THEN RIGHT
	REVERSE ROUTE.		
	FROM EMPANGENI TAXI RANK JOIN TANNER ROAD THEN TURN LEFT AN THE SAME FORWARD ROUTE TO DRIVE BACK TO THE STARTING POINT.		TO FOURTH AVENUE CIRCLE AND PROCEED ALONG R102, USE



LGKZNG34-2019-NOV

REGION: ALL

12.12

2206WA2206LS10047529 - MANDINI TAXI RANK TO DURBAN TAXI RANK
FROM MANDINI TAXI RANK PROCEED ALONG AN OUTWARD ROAD FROM THE RANK THEN TURN RIGHT INTO ROAD NO.P459, DRIVE ALONG THEN
TURN LEFT INTO ROAD NO.258 THEN PROCEED ONTO AN ON RAMP TO R102, TURN LEFT SOUTHWARDS ALONG R102.AT STANGER TURN LEFT INTO
BLYTHEDALE BEACH DRIVE ALONG R74 AND THEN JOIN INTO N2 FREEWAY. PROCEED ALONG N2 FREEWAY AND TURN LEFT AT UMHLANGA INTO M41
LEFT INTO M4, THEN PROCEED TOWARDS THE CITY CENTRE ALONG M4 AND TURN RIGHT INTO M17W ARGYLE ROAD THEN LEFT INTO R102 UMGENI
ROAD, PROCEED ALONG AND TURN RIGHT INTO LEOPOLD STREET THEN LEFT MARKET ROAD AND THEN JOIN WILLIAMS ROAD. TURN RIGHT INTO SMITH STREET THEN RIGHT INTO WARWICK AVENUE. RIGHT INTO ALICE STREET AND THEN LEFT INTO ALBERT STREET AND PARK ON THE RIGHT INTO THE TEACHER'S CENTRE TAXI RANK.

ALTERNATIVE ROUTE

FROM MANDINI TAXI RANK PROCEED AS STATED ABOVE IN ROUTE 1.ALONG ROAD NO.258 TURN RIGHT INTO N2 FREEWAY DRIVE ALONG AND AT E.B. CLOETE JUNCTION TURN LEFT INTO N3 TOWARDS EAST THEN JOIN OLD DUTCH ROAD BECOMING ALICE STREET THEN RIGHT INTO MARKET ROAD PROCEED ALONG AND DROP OFF PASSENGERS AT BEREA STATION THEN PROCEED ALONG WILLIAMS ROAD AND TURN RIGHT INTO SMIT STREET AND PROCEED AS STATED ABOVE TO THE FINAL DESTINATION.

FROM TEACHER'S CENTRE TAXI RANK EITHER RIGHT INTO UMGENI ROAD TURN RIGHT INTO LEOPOLD STREET AND JOIN CANONGATE ROAD THEN PROCEED STRAIGHT INTO N3 FREEWAY AND DRIVE BACKWARDS USING THE SAME FORWARD ROUTE AS STATED ABOVE OR DRIVE ALONG UMGENI ROAD THEN PROCEED AS STATED IN THE FORWARD ROUTE ABOVE.

12.13 2206WA2206W900047516 - MANDINI TAXI RANK TO MTUBATUBA TAXI RANK

FROM MANDINI TAXI RANK USE THE OUTWARD ROUTES MENTIONED IN ROUTE 2 ABOVE THEN ALONG ROAD NO. 258 TURN LEFT AND PROCEED ALONG N2 FREE WAY. DRIVE ALONG N2 AND AFTER PASSING KWAMSANE TOWNSHIP TURN RIGHT INTO ROAD NO. P237/ R618 PROCEED ALONG THEN TURN LEFT INTO RIVERVIEW ROAD AND THEN RIGHT INTO INVATHI ROAD RIGHT AGAIN INTO INKOSI MTUBATUBA ROAD THEN PROCEED STRAIGHT TO THE TAXI RANK.

RETURN ROUTE

FROM MTUBATUBA TAXI RANK DRIVE ALONG INKOSI MTUBATUBA ROAD THE TURN LEFT INTO INYATHI ROAD AND THEN DRIVE BACKWARDS USING THE SAME FORWARD ROUTE.

2206WA2206W900047517 - MANDINI TAXI RANK TO NONGOMA 12.14

> FROM MANDINI TAXI RANK USE THE OUTWARDS ROUTES AS STATED IN ROUTE 2 ABOVE THEN ALONG R66 BECOMING KING DINIZULU HIGHWAY IN ULUNDI WHICH CHANGES BACK TO R66 AFTER PASSING ULUNDI THEN IN NONGOMA STILL ALONG THE SAME ROUTE TURN LEFT INTO NONGOMA TAXI RANK.

FROM NONGOMA TAXI RANK TURN RIGHT INTO R66 THEN PROCEED STRAIGHT TO THE STARTING POINT USING THE SAME FORWARD ROUTE

12.15 2206WA22071T10047514 - MANDINI TO ESHOWE

> FROM MANDINI TAXI RANK TURN LEFT INTO ROAD NO P459 BECOMING WHITE STREET AT ISITHEBE WHICH ALSO CHANGES INTO ROAD NO P265, PROCEED ALONG AND TURN LEFT AND JOIN R102.TURN LEFT AND PROCEED ALONG R66, TURN LEFT INTO ROAD NO P323 BECOMING JOHN ROSS HIGHWAY THEN RIGHT INTO OSBORNE ROAD AND INTO A ROAD WHICH LEADS TO ESHOWE TAXI RANK

FROM MANDINI TAXI RANK TURN RIGHT INTO ROAD NO.459 TURN LEFT INTO ROAD NO. 258 PROCEED STRAIGHT AND TURN LEFT INTO R102 THEN DRIVE ALONG AS STATED ABOVE TO THE FINAL DESTINATION.

ALTERNATIVELY

DRIVE ALONG ROAD NO.258 AND TURN LEFT INTO N2 FREE WAY THEN LEFT INTO R66 ESHOWE DIRECTION AND PROCEED ALONG R66 THEN LEFT TURN INTO KANGELA ROAD AND LEFT TURN IN TO MANGOSUTHU BUTHELEZI DRIVE AND LEFT INTO OSBORNE ROAD THEN RIGHT INTO A ROAD WHICH LEADS TO ESHOWE

REVERSE ROUTE:
FROM ESHOWE TAXI RANK TURN LEFT INTO MAIN ROAD THEN RIGHT INTO JOHN ROSS HIGHWAY BECOMING ROAD NO.P323 AND THEN DRIVE
BACKWARDS USING THE SAME FORWARD ROUTE OR FROM JOHN ROSS HIGHWAY PROCEED INTO OSBORNE ROAD, THEN RIGHT INTO MANGOSUTHU BUTHELEZI DRIVE AND RIGHT INTO KANGELA ROAD THEN RIGHT INTO R66 AND DRIVE BACKWARDS USING THE SAME FORWARD

12.16 2206WA22074410047527 - MANDINI TAXI RANK TO MKUZE TAXI RANK

FROM MANDINI TAXI RANK MAKE USE OF OUTWARDS ROUTES AS DETAILED IN ROUTES 8 & 9 ABOVE, THEN ALONG R102 PROCEED ALONG AS STATED IN ROUTE 14 ABOVE AND ARRIVE AT MKUZE TAXI RANK

2206WA22076I10047489 - MANDINI TAXI RANK TO ULUNDI TAXI RANK 12.17

FROM MANDINI TAXI RANK USE THE OUTWARD ROUTES AS STATED IN ROUTE 2 ABOVE THEN ALONG R66/ R34 BECOMING R66 WHICH CHANGES INTO KING DINIZULU HIGHWAY IN ULUNDI TURN RIGHT INTO PRINCESS MAGOGO STREET THEN LEFT INTO ULUNDI TAXI RANK

FROM ULUNDI TAXI RANK TURN RIGHT INTO PRINCESS MAGOGO STREET THEN LEFT INTO KING DINIZULU HIGHWAY BECOMING R66 THEN DRIVE BACKWARDS ALONG THE SAME FORWARD ROUTE.

12.18

2206WA2207XJ10047520 - MANDINI TAXI RANK TO EMPANGENI TAXI RANK FROM MANDINI TAXI RANK TO EMPANGENI TAXI RANK, TURN RIGHT FROM MANDINI ROBOT, TURN LEFT INTO R02 (N2), TURN RIGHT USING TANNER ROAD TO EMPANGENI TAXI RANK DROP OFF AND PICK UP AT THE RANK, BACK TO MANDINI USING THE SAME ROUTE

12.19 2206WA2209QT00047515 - UNIVERSITY PARK TO REKENS/ISITHEBE, SUNDUMBILI TO ISITHEBE INDUSTRIAL AREA
FROM MANDINI TAXI RANK DRIVE ALONG AS DETAILED IN ROUTE 2 ABOVE THEN AT ISITHEBE TURN LEFT INTO BLUE STREET THEN GO ALONG

GREEN STREET THEN DRIVE ALONG ALL THE MAIN STREETS SUCH AS YELLOW STREET , BROWN STREET, ORANGE STREET AND RED STREET.

RETURN ROUTE

FROM AGREED UPON PICK-UP POINTS IN ISITHEBE INDUSTRIAL AREA DRIVE ALONG ALL MAIN STREETS BACK TO THE STARTING POINT USING THE SAME FORWARD ROUTE

12.20 KZNNRCBC601NS110596 - MANDENI TO REDHILL

FROM MANDENI TAXI RANK LEFT TO P459, RIGHT TO NKONJANE ROAD, RIGHT TO MAFUNDA ROAD, LEFT TO BAMBANANI ROAD, LEFT TO INSIMBA ROAD, LEFT TO IMVUBU ROAD, RIGHT TO ROAD 55, LEFT TO NEMBE ROAD, INTO P459, RIGHT TO MANDENI TAXI RANK.



REVERSE ROUTE.

GAZETTE

LGKZNG34-2019-NOV REGION: ALL

	Flovilice of Rwazulu-Natal				
1)	Application Number: APP0119043	2)	Gazette Number: LGKZNG34-2019-NOV		
3)	Applicant: SENZO NTULI ID NO. 8409086015083 Association: MANDINI-SUNDUMBILI AND TUGELA TAXI O.A	4)	Applicant Address: 37 PATRYS ROAD MANDENI 4490		
5)	Existing Licence Holder: NOT APPLICABLE ID NO. NOT APPLICABLE	6)	Existing Licence Holder Address: NOT APPLICABLE		
7)	Type of application: NEW OPERATING LICENCE	8)	Operating Licence Number: NOTAVAILABLE		
9)	Vehicle Type: MINIBUS	10)	1 X 15 (SEATED) + 0 (STANDING)		
11)	Region: ILEMBE				
12.1	196RCN8500T508 - MANDINI TO OTHINI FROM MANDENI TAXI RANK TURNS LEFT TO P 459, RIGHT TO UNNAMED F LEFT TO P459 AND THEN TURN RIGHT AND IMMEDIATE LEFT TO MANDEN NOTE: TO ALL ROADS THAT HAVE BEEN MENTIONED ABOVE ARE LOCAL (UNTIL REACHING MANDENI TAXI RANK.	I TAXI RAN	IK.		
12.2	196RCN8500T516 - MANDINI TO VUTHA FROM MANDENI TAXI RANK LEFT TO P 459, LEFT TO UNNAMED ROAD ANI CLINIC .PASS NYONI UNTIL REACHING VUTHA AND RETURN BACK WITH P NOTE: TO ALL ROADS THAT HAVE BEEN MENTIONED ABOVE ARE LOCAL (UNTIL REACHING MANDENI TAXI RANK.	459 TO MA	ANDENI TAXI RANK.		
12.3	196RCN8500T532 - MANDENI TO KWATASI FROM MANDENI TAXI RANK RIGHT TO P459, AND RIGHT TO ROAD 258, RIG UNNAMED ROAD LEFT TO P458 LEFT TO P569 AND RETURN TO MANDENI NOTE: TO ALL ROADS THATHAVE BEEN MENTIONED ABOVE ARE LOCAL C REACHING MANDENITAXI RANK.	TAXI RANI	K ON THE SAME ROUTE.		
12.4	196RCN8500T540 - MANDINI TO PMB/MSUNDUZI FROM MANDENI TAXI RANK LEFT TO P459, LEFT TO BROXWN STREET, RI RIVER AND RETURN TO UNNAMED STREET, TO YELLOW STREET RIGHTT NOTE: TO ALL ROADS THAT HAVE BEEN MENTIONED ABOVE ARE LOCAL OUNTIT REACHING MANDENI TAXI RANK.	O GREEN	STREET, RIGHT TO P459 INTO MANDENI TAXI RANK.		
12.5	196RCN8500T548 - MANDINI TO MASOMONCO FROM MANDENI TAXI RANK LEFT TO P459, LEFT TO MASOMONCO ROAD, RANK. NOTE: TO ALL ROADS THAT HAVE BEEN MENTIONED ABOVE ARE LOCAL UNTIL REACHING MANDENI TAXI RANK.				
12.6	196RCN8500T564 - MANDINI TO WHITE CITY FROM MANDENI TAXI RANK LEFTTO P459 LEFTTO LNKONJANE ROAD, RIG RIGHT TO MALANDELA ROAD INTO P459 AND TURN RIGHT TO MANDENI T NOTE: TO'ALL ROADS THAT HAVE BEEN MENTIONED ABOVE ARE IOCAL C REACHING MANDENITAXI RANK.	AXI RANK.			
12.7	196RCN8500T572 - MANDINI TO CHAPPIES FROM MANDENI TAXI RANK LEFT TO P459, LEFT TO NKONJANE ROAD, RIG ROAD LEFT TO ROAD R116, LEFT TO, GCUMASHE ROAD, RIGHT TO INTSH LEFT TO ROAD 92, RIGHT TO EKUTHÜLENI ROAD. LEFT TO MASAKHANE F NOTE: TO ALL ROADS THAT HAVEBEEN MENTIONED ABOVE ARE LOCAL C REACHING MANDENITAXI RANK.	IE ROAD, F ROAD, LNT	RIGHT TO MABHENGWANE ROAD, LEFT TO MASAKHANE ROAD, O P459 AND RIGHT TO MANDENI TAXI RANK		
12.8	196RCN8500T596 - MANDINI TO IRELAND STREET FROM MANDENI TAXI RANK LEFT TO P459 LEFT TO NKONJANE STREET, F SALVESH ROAD, IEFT TO UMVEMVE, RIGHT TO IMBILA ROAD, LEFT TO SI ROAD 61, LEFT TO PHUMULA ROAD AND RETURN ON THE SAME ROUTE T NOTE: TO ALL ROADS THAT HAVE BEEN MENTIONED ABOVE ARE LOCAL UNTIL REACHING MANDENI TAXI RANK.	YAKHULA O MANDEI	ROAD RIGHT TO ROAD 67, RIGHT TO NDUMO ROAD, LEFT TO NI TAXI RANK.		
12.9	2206WA1205GJ10047523 - MANDINI TO STANGER				
	FROM MANDINI TAXI RANK MAKE USE OF OUTWARD ROUTES AS DETAILE BLYTHEDALE BEACH IN STANGER TURN RIGHT INTO LINK STREET AND FRANK. RETURN USING THE SAME ROUTE				
12.10	2206WA2100DX10047487 - MANDINI TAXI RANK TO MELMOTH TAXI RANK FROM MANDINI TAXI RANK USE THE OUTWARD ROUTES AS STATED IN R STREET TURN RIGHT INTO VICTORIA STREET AND THEN TURN LEFT INTO				
	FROM MELMOTH TAXI RANK TURN RIGHT INTO VICTORIA STREET AND LE BACKWARDS TO THE STARTING POINT USING THE SAME FORWARD ROU		IET RETIEF STREET BECOMING R66 PROCEED ALONG		
12.11	2206WA2202H110047518 - MANDINI TO EMPANGENI				
	FROM MANDINI TAXI RANK EITHER DRIVE ALONG ROAD NO.P459 THEN JC NO.P459 BECOMING WHITE STREET AT ISITHEBE AND PROCEED ALONG A BECOMES GRANTHAM HIGHWAY THEN TURN RIGHT TOWARDS FOURTH A INTO A DRIVE-WAY WHICH LEADS TO EMPANGENI TAXI RANK A AND FINA	AS DETAIL AVENUE C	ED ABOVE IN ROUTE 2 TOWARDS R102,AT EMPANGENI R102 IRCLE THEN LEFT AND DRIVE ALONG TANNER ROAD THEN RIGHT		

FROM EMPANGENI TAXI RANK JOIN TANNER ROAD THEN TURN LEFT AND DRIVE INTO FOURTH AVENUE CIRCLE AND PROCEED ALONG R102, USE THE SAME FORWARD ROUTE TO DRIVE BACK TO THE STARTING POINT.



LGKZNG34-2019-NOV

REGION: ALL

12.12

2206WA2206LS10047529 - MANDINI TAXI RANK TO DURBAN TAXI RANK
FROM MANDINI TAXI RANK PROCEED ALONG AN OUTWARD ROAD FROM THE RANK THEN TURN RIGHT INTO ROAD NO.P459, DRIVE ALONG THEN
TURN LEFT INTO ROAD NO.258 THEN PROCEED ONTO AN ON RAMP TO R102, TURN LEFT SOUTHWARDS ALONG R102.AT STANGER TURN LEFT INTO
BLYTHEDALE BEACH DRIVE ALONG R74 AND THEN JOIN INTO N2 FREEWAY. PROCEED ALONG N2 FREEWAY AND TURN LEFT AT UMHLANGA INTO M41
LEFT INTO M4, THEN PROCEED TOWARDS THE CITY CENTRE ALONG M4 AND TURN RIGHT INTO M17W ARGYLE ROAD THEN LEFT INTO R102 UMGENI
ROAD, PROCEED ALONG AND TURN RIGHT INTO LEOPOLD STREET THEN LEFT MARKET ROAD AND THEN JOIN WILLIAMS ROAD. TURN RIGHT INTO SMITH STREET THEN RIGHT INTO WARWICK AVENUE. RIGHT INTO ALICE STREET AND THEN LEFT INTO ALBERT STREET AND PARK ON THE RIGHT INTO THE TEACHER'S CENTRE TAXI RANK.

ALTERNATIVE ROUTE

FROM MANDINI TAXI RANK PROCEED AS STATED ABOVE IN ROUTE 1.ALONG ROAD NO.258 TURN RIGHT INTO N2 FREEWAY DRIVE ALONG AND AT E.B. CLOETE JUNCTION TURN LEFT INTO N3 TOWARDS EAST THEN JOIN OLD DUTCH ROAD BECOMING ALICE STREET THEN RIGHT INTO MARKET ROAD PROCEED ALONG AND DROP OFF PASSENGERS AT BEREA STATION THEN PROCEED ALONG WILLIAMS ROAD AND TURN RIGHT INTO SMIT STREET AND PROCEED AS STATED ABOVE TO THE FINAL DESTINATION.

FROM TEACHER'S CENTRE TAXI RANK EITHER RIGHT INTO UMGENI ROAD TURN RIGHT INTO LEOPOLD STREET AND JOIN CANONGATE ROAD THEN PROCEED STRAIGHT INTO N3 FREEWAY AND DRIVE BACKWARDS USING THE SAME FORWARD ROUTE AS STATED ABOVE OR DRIVE ALONG UMGENI ROAD THEN PROCEED AS STATED IN THE FORWARD ROUTE ABOVE.

12.13 2206WA2206W900047516 - MANDINI TAXI RANK TO MTUBATUBA TAXI RANK

FROM MANDINI TAXI RANK USE THE OUTWARD ROUTES MENTIONED IN ROUTE 2 ABOVE THEN ALONG ROAD NO. 258 TURN LEFT AND PROCEED ALONG N2 FREE WAY. DRIVE ALONG N2 AND AFTER PASSING KWAMSANE TOWNSHIP TURN RIGHT INTO ROAD NO. P237/ R618 PROCEED ALONG THEN TURN LEFT INTO RIVERVIEW ROAD AND THEN RIGHT INTO INVATHI ROAD RIGHT AGAIN INTO INKOSI MTUBATUBA ROAD THEN PROCEED STRAIGHT TO THE TAXI RANK.

RETURN ROUTE

FROM MTUBATUBA TAXI RANK DRIVE ALONG INKOSI MTUBATUBA ROAD THE TURN LEFT INTO INYATHI ROAD AND THEN DRIVE BACKWARDS USING THE SAME FORWARD ROUTE.

2206WA2206W900047517 - MANDINI TAXI RANK TO NONGOMA 12.14

> FROM MANDINI TAXI RANK USE THE OUTWARDS ROUTES AS STATED IN ROUTE 2 ABOVE THEN ALONG R66 BECOMING KING DINIZULU HIGHWAY IN ULUNDI WHICH CHANGES BACK TO R66 AFTER PASSING ULUNDI THEN IN NONGOMA STILL ALONG THE SAME ROUTE TURN LEFT INTO NONGOMA TAXI RANK.

FROM NONGOMA TAXI RANK TURN RIGHT INTO R66 THEN PROCEED STRAIGHT TO THE STARTING POINT USING THE SAME FORWARD ROUTE

12.15 2206WA22071T10047514 - MANDINI TO ESHOWE

> FROM MANDINI TAXI RANK TURN LEFT INTO ROAD NO P459 BECOMING WHITE STREET AT ISITHEBE WHICH ALSO CHANGES INTO ROAD NO P265, PROCEED ALONG AND TURN LEFT AND JOIN R102.TURN LEFT AND PROCEED ALONG R66, TURN LEFT INTO ROAD NO P323 BECOMING JOHN ROSS HIGHWAY THEN RIGHT INTO OSBORNE ROAD AND INTO A ROAD WHICH LEADS TO ESHOWE TAXI RANK

FROM MANDINI TAXI RANK TURN RIGHT INTO ROAD NO.459 TURN LEFT INTO ROAD NO. 258 PROCEED STRAIGHT AND TURN LEFT INTO R102 THEN DRIVE ALONG AS STATED ABOVE TO THE FINAL DESTINATION.

ALTERNATIVELY

DRIVE ALONG ROAD NO.258 AND TURN LEFT INTO N2 FREE WAY THEN LEFT INTO R66 ESHOWE DIRECTION AND PROCEED ALONG R66 THEN LEFT TURN INTO KANGELA ROAD AND LEFT TURN IN TO MANGOSUTHU BUTHELEZI DRIVE AND LEFT INTO OSBORNE ROAD THEN RIGHT INTO A ROAD WHICH LEADS TO ESHOWE

REVERSE ROUTE:
FROM ESHOWE TAXI RANK TURN LEFT INTO MAIN ROAD THEN RIGHT INTO JOHN ROSS HIGHWAY BECOMING ROAD NO.P323 AND THEN DRIVE
BACKWARDS USING THE SAME FORWARD ROUTE OR FROM JOHN ROSS HIGHWAY PROCEED INTO OSBORNE ROAD, THEN RIGHT INTO MANGOSUTHU BUTHELEZI DRIVE AND RIGHT INTO KANGELA ROAD THEN RIGHT INTO R66 AND DRIVE BACKWARDS USING THE SAME FORWARD

12.16 2206WA22074410047527 - MANDINI TAXI RANK TO MKUZE TAXI RANK

FROM MANDINI TAXI RANK MAKE USE OF OUTWARDS ROUTES AS DETAILED IN ROUTES 8 & 9 ABOVE, THEN ALONG R102 PROCEED ALONG AS STATED IN ROUTE 14 ABOVE AND ARRIVE AT MKUZE TAXI RANK

2206WA22076I10047489 - MANDINI TAXI RANK TO ULUNDI TAXI RANK 12.17

FROM MANDINI TAXI RANK USE THE OUTWARD ROUTES AS STATED IN ROUTE 2 ABOVE THEN ALONG R66/ R34 BECOMING R66 WHICH CHANGES INTO KING DINIZULU HIGHWAY IN ULUNDI TURN RIGHT INTO PRINCESS MAGOGO STREET THEN LEFT INTO ULUNDI TAXI RANK

FROM ULUNDI TAXI RANK TURN RIGHT INTO PRINCESS MAGOGO STREET THEN LEFT INTO KING DINIZULU HIGHWAY BECOMING R66 THEN DRIVE BACKWARDS ALONG THE SAME FORWARD ROUTE.

12.18

2206WA2207XJ10047520 - MANDINI TAXI RANK TO EMPANGENI TAXI RANK FROM MANDINI TAXI RANK TO EMPANGENI TAXI RANK, TURN RIGHT FROM MANDINI ROBOT, TURN LEFT INTO R102 (N2), TURN RIGHT USING TANNER ROAD TO EMPANGENI TAXI RANK DROP OFF AND PICK UP AT THE RANK, BACK TO MANDINI USING THE SAME ROUTE

12.19 2206WA2209QT00047515 - UNIVERSITY PARK TO REKENS/ISITHEBE, SUNDUMBILI TO ISITHEBE INDUSTRIAL AREA FROM MANDINI TAXI RANK DRIVE ALONG AS DETAILED IN ROUTE 2 ABOVE THEN AT ISITHEBE TURN LEFT INTO BLUE STREET THEN GO ALONG

GREEN STREET THEN DRIVE ALONG ALL THE MAIN STREETS SUCH AS YELLOW STREET, BROWN STREET, ORANGE STREET AND RED STREET.

RETURN ROUTE

FROM AGREED UPON PICK-UP POINTS IN ISITHEBE INDUSTRIAL AREA DRIVE ALONG ALL MAIN STREETS BACK TO THE STARTING POINT USING THE SAME FORWARD ROUTE

12.20 KZNNRCBC601NS110596 - MANDENI TO REDHILL

FROM MANDENI TAXI RANK LEFT TO P459, RIGHT TO NKONJANE ROAD, RIGHT TO MAFUNDA ROAD, LEFT TO BAMBANANI ROAD, LEFT TO INSIMBA ROAD, LEFT TO IMVUBU ROAD, RIGHT TO ROAD 55, LEFT TO NEMBE ROAD, INTO P459, RIGHT TO MANDENI TAXI RANK.



LGKZNG34-2019-NOV REGION: ALL

1)	Application Number: APP0119045	2)	Gazette Number: LGKZNG34-2019-NOV		
3)	Applicant: NM SIBIYA	4)	Applicant Address:		
,	ID NO. 7604040616080	٦,	37 PATRYS ROAD		
	Association: MANDINI-SUNDUMBILI AND TUGELA TAXI O.A		MANDENI KWA-ZULU NATAL		
			4490		
5)	Existing Licence Holder: NOT APPLICABLE	6)	Existing Licence Holder Address:		
	ID NO. NOT APPLICABLE		NOT APPLICABLE		
7)	Type of application: NEW OPERATING LICENCE	8)	Operating Licence Number: NOTAVAILABLE		
9)	Vehicle Type: MINIBUS	10)	1 X 15 (SEATED) + 0 (STANDING)		
11)	Region: ILEMBE				
12.1	196RCN8500T508 - MANDINI TO OTHINI FROM MANDENI TAXI RANK TURNS LEFT TO P 459, RIGHT TO UNNAMED ROAD, UNTIL REACHING KHENANA, AND RETURN ON THE UNNAMED ROAD,				
	LEFT TO P459 AND THEN TURN RIGHT AND IMMEDIATE LEFT TO MANDENI NOTE: TO ALL ROADS THAT HAVE BEEN MENTIONED ABOVE ARE LOCAL O	TAXI RAN	IK.		
	UNTIL REACHING MANDENI TAXI RANK.	PERATIO	N, THERE IS FIGNING AND SETTING DOWN OF FASSEINGERS		
12.2	196RCN8500T516 - MANDINI TO VUTHA FROM MANDENI TAXI RANK LEFT TO P 459, LEFT TO UNNAMED ROAD AND	DETUDN	ON AN LININAMED DOAD. TUDN DIGHT TO DATE DACC ISITHERE		
	CLINIC .PASS NYONI UNTIL REACHING VUTHA AND RETURN BACK WITH P4	459 TO MA	ANDENI TAXI RANK.		
	NOTE: TO ALL ROADS THAT HAVE BEEN MENTIONED ABOVE ARE LOCAL CUNTIL REACHING MANDENI TAXI RANK.	PERATIO	N, THERE IS PICKING AND SETTING DOWN OF PASSENGERS		
12.3	196RCN8500T532 - MANDENI TO KWATASI				
	FROM MANDENI TAXI RANK RIGHT TO P459, AND RIGHT TO ROAD 258, RIG UNNAMED ROAD LEFT TO P458 LEFT TO P569 AND RETURN TO MANDENI T				
	NOTE: TO ALL ROADS THATHAVE BEEN MENTIONED ABOVE ARE LOCAL OF REACHING MANDENITAXI RANK.				
12.4	196RCN8500T540 - MANDINI TO PMB/MSUNDUZI				
	FROM MANDENI TAXI RANK LEFT TO P459, LEFT TO BROXWN STREET, RIG				
	RIVER AND RETURN TO UNNAMED STREET, TO YELLOW STREET RIGHTTC NOTE: TO ALL ROADS THAT HAVE BEEN MENTIONED ABOVE ARE LOCAL C				
	UNTIT REACHING MANDENI TAXI RANK.				
12.5	196RCN8500T548 - MANDINI TO MASOMONCO FROM MANDENI TAXI RANK LEFT TO P459, LEFT TO MASOMONCO ROAD, F	PASS ZITH	IULELE STORE RIGHT TO P459 AND RIGHT TO MANDENI TAXI		
	RANK. NOTE: TO ALL ROADS THAT HAVE BEEN MENTIONED ABOVE ARE LOCAL C	PERATIO	N THERE IS PICKING AND SETTING DOWN OF PASSENGERS		
	UNTIL REACHING MANDENI TAXI RANK.	JI LIIATIO	N, THERE IS FISHING AND SETTING DOWN OF TASSENGERS		
12.6	196RCN8500T564 - MANDINI TO WHITE CITY FROM MANDENI TAXI RANK LEFTTO P459 LEFTTO LNKONJANE ROAD, RIGH	НТТО МАЕ	FUNDA ROAD I FET TO NEMBE ROAD RIGHT TO PHUMUU A ROAD		
	RIGHT TO MALANDELA ROAD INTO P459 AND TURN RIGHT TO MANDENI TA	XI RANK.			
	NOTE: TO'ALL ROADS THAT HAVE BEEN MENTIONED ABOVE ARE IOCAL OF REACHING MANDENITAXI RANK.	PERATIO	N, THERE IS PICKING AND SETTING DOWN OF PASSENGERS UNTIL		
12.7	196RCN8500T572 - MANDINI TO CHAPPIES		ISTINIDA DOAD LEST TO NEMPE DOAD LEST TO MACAVAMANE		
	FROM MANDENI TAXI RANK LEFT TO P459, LEFT TO NKONJANE ROAD, RIG ROAD LEFT TO ROAD R116, LEFT TO, GCUMASHE ROAD, RIGHT TO INTSHE	ROAD, F	RIGHT TO MABHENGWANE ROAD, LEFT TO MASAKHANE ROAD,		
	LEFT TO ROAD 92, RIGHT TO EKUTHULENI ROAD. LEFT TO MASAKHANE RONOTE: TO ALL ROADS THAT HAVEBEEN MENTIONED ABOVE ARE LOCAL OF				
	REACHING MANDENITAXI RANK.		,		
12.8	196RCN8500T596 - MANDINI TO IRELAND STREET FROM MANDENI TAXI RANK LEFT TO P459 LEFT TO NKONJANE STREET, RI	IGHT TO N	MAFUNDA STREET, LEFT TO BAMBANANI STREET, RIGHT TO		
	SALVESH ROAD, IEFT TO UMVEMVE, RIGHT TO IMBILA ROAD, LEFT TO SIY ROAD 61, LEFT TO PHUMULA ROAD AND RETURN ON THE SAME ROUTE TO	'AKHULA I	ROAD RIGHT TO ROAD 67, RIGHT TO NDUMO ROAD, LEFT TO		
	NOTE: TO ALL ROADS THAT HAVE BEEN MENTIONED ABOVE ARE LOCAL C				
12.9	UNTIL REACHING MANDENI TAXI RANK. 2206WA1205GJ10047523 - MANDINI TO STANGER				
12.9					
	FROM MANDINI TAXI RANK MAKE USE OF OUTWARD ROUTES AS DETAILEI BLYTHEDALE BEACH IN STANGER TURN RIGHT INTO LINK STREET AND RI				
	RANK. RETURN USING THE SAME ROUTE				
12.10	2206WA2100DX10047487 - MANDINI TAXI RANK TO MELMOTH TAXI RANK FROM MANDINI TAXI RANK USE THE OUTWARD ROUTES AS STATED IN RO	UTE 2 AR	OVE THEN ALONG R66/ R34 MELMOTH BECOMING PIET RETIFF		
	STREET TURN RIGHT INTO VICTORIA STREET AND THEN TURN LEFT INTO				
	FROM MELMOTH TAXI RANK TURN RIGHT INTO VICTORIA STREET AND LEF		IET RETIEF STREET BECOMING R66 PROCEED ALONG		
12.11	BACKWARDS TO THE STARTING POINT USING THE SAME FORWARD ROUT 2206WA2202H110047518 - MANDINI TO EMPANGENI	rE.			
12.11					
FROM MANDINI TAXI RANK EITHER DRIVE ALONG ROAD NO.P459 THEN JOIN ROAD NO.258 TOWARDS R102 NORTHWARDS O NO.P459 BECOMING WHITE STREET AT ISITHEBE AND PROCEED ALONG AS DETAILED ABOVE IN ROUTE 2 TOWARDS R102.A					
	BECOMES GRANTHAM HIGHWAY THEN TURN RIGHT TOWARDS FOURTH A INTO A DRIVE-WAY WHICH LEADS TO EMPANGENI TAXI RANK A AND FINAL	VENUE C	IRCLE THEN LEFT AND DRIVE ALONG TANNER ROAD THEN RIGHT		
		LILEFII	INTO A LONG DISTANCE TAXI HANK.		
	REVERSE ROUTE.				
	FROM EMPANGENI TAXI RANK JOIN TANNER ROAD THEN TURN LEFT AND THE SAME FORWARD ROUTE TO DRIVE BACK TO THE STARTING POINT.	DRIVE IN	TO FOURTH AVENUE CIRCLE AND PROCEED ALONG R102, USE		



LGKZNG34-2019-NOV

REGION: ALL

12.12

2206WA2206LS10047529 - MANDINI TAXI RANK TO DURBAN TAXI RANK
FROM MANDINI TAXI RANK PROCEED ALONG AN OUTWARD ROAD FROM THE RANK THEN TURN RIGHT INTO ROAD NO.P459, DRIVE ALONG THEN
TURN LEFT INTO ROAD NO.258 THEN PROCEED ONTO AN ON RAMP TO R102, TURN LEFT SOUTHWARDS ALONG R102.AT STANGER TURN LEFT INTO
BLYTHEDALE BEACH DRIVE ALONG R74 AND THEN JOIN INTO N2 FREEWAY. PROCEED ALONG N2 FREEWAY AND TURN LEFT AT UMHLANGA INTO M41
LEFT INTO M4, THEN PROCEED TOWARDS THE CITY CENTRE ALONG M4 AND TURN RIGHT INTO M17W ARGYLE ROAD THEN LEFT INTO R102 UMGENI
ROAD, PROCEED ALONG AND TURN RIGHT INTO LEOPOLD STREET THEN LEFT MARKET ROAD AND THEN JOIN WILLIAMS ROAD. TURN RIGHT INTO SMITH STREET THEN RIGHT INTO WARWICK AVENUE. RIGHT INTO ALICE STREET AND THEN LEFT INTO ALBERT STREET AND PARK ON THE RIGHT INTO THE TEACHER'S CENTRE TAXI RANK.

ALTERNATIVE ROUTE

FROM MANDINI TAXI RANK PROCEED AS STATED ABOVE IN ROUTE 1.ALONG ROAD NO.258 TURN RIGHT INTO N2 FREEWAY DRIVE ALONG AND AT E.B. CLOETE JUNCTION TURN LEFT INTO N3 TOWARDS EAST THEN JOIN OLD DUTCH ROAD BECOMING ALICE STREET THEN RIGHT INTO MARKET ROAD PROCEED ALONG AND DROP OFF PASSENGERS AT BEREA STATION THEN PROCEED ALONG WILLIAMS ROAD AND TURN RIGHT INTO SMIT STREET AND PROCEED AS STATED ABOVE TO THE FINAL DESTINATION.

FROM TEACHER'S CENTRE TAXI RANK EITHER RIGHT INTO UMGENI ROAD TURN RIGHT INTO LEOPOLD STREET AND JOIN CANONGATE ROAD THEN PROCEED STRAIGHT INTO N3 FREEWAY AND DRIVE BACKWARDS USING THE SAME FORWARD ROUTE AS STATED ABOVE OR DRIVE ALONG UMGENI ROAD THEN PROCEED AS STATED IN THE FORWARD ROUTE ABOVE.

12.13 2206WA2206W900047516 - MANDINI TAXI RANK TO MTUBATUBA TAXI RANK

FROM MANDINI TAXI RANK USE THE OUTWARD ROUTES MENTIONED IN ROUTE 2 ABOVE THEN ALONG ROAD NO. 258 TURN LEFT AND PROCEED ALONG N2 FREE WAY. DRIVE ALONG N2 AND AFTER PASSING KWAMSANE TOWNSHIP TURN RIGHT INTO ROAD NO. P237/ R618 PROCEED ALONG THEN TURN LEFT INTO RIVERVIEW ROAD AND THEN RIGHT INTO INVATHI ROAD RIGHT AGAIN INTO INKOSI MTUBATUBA ROAD THEN PROCEED STRAIGHT TO THE TAXI RANK.

RETURN ROUTE

FROM MTUBATUBA TAXI RANK DRIVE ALONG INKOSI MTUBATUBA ROAD THE TURN LEFT INTO INYATHI ROAD AND THEN DRIVE BACKWARDS USING THE SAME FORWARD ROUTE.

2206WA2206W900047517 - MANDINI TAXI RANK TO NONGOMA 12.14

> FROM MANDINI TAXI RANK USE THE OUTWARDS ROUTES AS STATED IN ROUTE 2 ABOVE THEN ALONG R66 BECOMING KING DINIZULU HIGHWAY IN ULUNDI WHICH CHANGES BACK TO R66 AFTER PASSING ULUNDI THEN IN NONGOMA STILL ALONG THE SAME ROUTE TURN LEFT INTO NONGOMA TAXI RANK.

FROM NONGOMA TAXI RANK TURN RIGHT INTO R66 THEN PROCEED STRAIGHT TO THE STARTING POINT USING THE SAME FORWARD ROUTE

12.15 2206WA22071T10047514 - MANDINI TO ESHOWE

> FROM MANDINI TAXI RANK TURN LEFT INTO ROAD NO P459 BECOMING WHITE STREET AT ISITHEBE WHICH ALSO CHANGES INTO ROAD NO P265, PROCEED ALONG AND TURN LEFT AND JOIN R102.TURN LEFT AND PROCEED ALONG R66, TURN LEFT INTO ROAD NO P323 BECOMING JOHN ROSS HIGHWAY THEN RIGHT INTO OSBORNE ROAD AND INTO A ROAD WHICH LEADS TO ESHOWE TAXI RANK

FROM MANDINI TAXI RANK TURN RIGHT INTO ROAD NO.459 TURN LEFT INTO ROAD NO. 258 PROCEED STRAIGHT AND TURN LEFT INTO R102 THEN DRIVE ALONG AS STATED ABOVE TO THE FINAL DESTINATION.

ALTERNATIVELY

DRIVE ALONG ROAD NO.258 AND TURN LEFT INTO N2 FREE WAY THEN LEFT INTO R66 ESHOWE DIRECTION AND PROCEED ALONG R66 THEN LEFT TURN INTO KANGELA ROAD AND LEFT TURN IN TO MANGOSUTHU BUTHELEZI DRIVE AND LEFT INTO OSBORNE ROAD THEN RIGHT INTO A ROAD WHICH LEADS TO ESHOWE

REVERSE ROUTE:
FROM ESHOWE TAXI RANK TURN LEFT INTO MAIN ROAD THEN RIGHT INTO JOHN ROSS HIGHWAY BECOMING ROAD NO.P323 AND THEN DRIVE
BACKWARDS USING THE SAME FORWARD ROUTE OR FROM JOHN ROSS HIGHWAY PROCEED INTO OSBORNE ROAD, THEN RIGHT INTO MANGOSUTHU BUTHELEZI DRIVE AND RIGHT INTO KANGELA ROAD THEN RIGHT INTO R66 AND DRIVE BACKWARDS USING THE SAME FORWARD

12.16 2206WA22074410047527 - MANDINI TAXI RANK TO MKUZE TAXI RANK

FROM MANDINI TAXI RANK MAKE USE OF OUTWARDS ROUTES AS DETAILED IN ROUTES 8 & 9 ABOVE, THEN ALONG R102 PROCEED ALONG AS STATED IN ROUTE 14 ABOVE AND ARRIVE AT MKUZE TAXI RANK

2206WA22076I10047489 - MANDINI TAXI RANK TO ULUNDI TAXI RANK 12.17

FROM MANDINI TAXI RANK USE THE OUTWARD ROUTES AS STATED IN ROUTE 2 ABOVE THEN ALONG R66/ R34 BECOMING R66 WHICH CHANGES INTO KING DINIZULU HIGHWAY IN ULUNDI TURN RIGHT INTO PRINCESS MAGOGO STREET THEN LEFT INTO ULUNDI TAXI RANK

FROM ULUNDI TAXI RANK TURN RIGHT INTO PRINCESS MAGOGO STREET THEN LEFT INTO KING DINIZULU HIGHWAY BECOMING R66 THEN DRIVE BACKWARDS ALONG THE SAME FORWARD ROUTE.

12.18

2206WA2207XJ10047520 - MANDINI TAXI RANK TO EMPANGENI TAXI RANK FROM MANDINI TAXI RANK TO EMPANGENI TAXI RANK, TURN RIGHT FROM MANDINI ROBOT, TURN LEFT INTO R102 (N2), TURN RIGHT USING TANNER ROAD TO EMPANGENI TAXI RANK DROP OFF AND PICK UP AT THE RANK, BACK TO MANDINI USING THE SAME ROUTE

12.19 2206WA2209QT00047515 - UNIVERSITY PARK TO REKENS/ISITHEBE, SUNDUMBILI TO ISITHEBE INDUSTRIAL AREA FROM MANDINI TAXI RANK DRIVE ALONG AS DETAILED IN ROUTE 2 ABOVE THEN AT ISITHEBE TURN LEFT INTO BLUE STREET THEN GO ALONG

GREEN STREET THEN DRIVE ALONG ALL THE MAIN STREETS SUCH AS YELLOW STREET, BROWN STREET, ORANGE STREET AND RED STREET.

RETURN ROUTE

FROM AGREED UPON PICK-UP POINTS IN ISITHEBE INDUSTRIAL AREA DRIVE ALONG ALL MAIN STREETS BACK TO THE STARTING POINT USING THE SAME FORWARD ROUTE

12.20 KZNNRCBC601NS110596 - MANDENI TO REDHILL

FROM MANDENI TAXI RANK LEFT TO P459, RIGHT TO NKONJANE ROAD, RIGHT TO MAFUNDA ROAD, LEFT TO BAMBANANI ROAD, LEFT TO INSIMBA ROAD, LEFT TO IMVUBU ROAD, RIGHT TO ROAD 55, LEFT TO NEMBE ROAD, INTO P459, RIGHT TO MANDENI TAXI RANK.



LGKZNG34-2019-NOV

REGION: ALL

1)	Application Number: APP0119046	2)	Gazette Number: LGKZNG34-2019-NOV
3)	Applicant: JV KHUMALO ID NO. 5708080997086 Association: AZALEA TAXI ASSOCIATION	4)	Applicant Address: 07 OOSTHUIZEN DRIVE WESTGATE, PMBURG KWA ZULU NATAL 3201
5)	Existing Licence Holder: NOT APPLICABLE ID NO. NOT APPLICABLE	6)	Existing Licence Holder Address: NOT APPLICABLE
7)	Type of application: NEW OPERATING LICENCE	8)	Operating Licence Number: NOTAVAILABLE
9)	Vehicle Type: MINIBUS	10)	1 X 15 (SEATED) + 15 (STANDING)
11)	Region: UMGUNGUNDLOVU		
12.1	2100GG2A6ERH00047289 - AZALEA TO SLATTER STREET		
	AZALEA TO PIETERMARITZBURG VIA UNIT 18, FEZOKUHLE SCHOOL, BETWEEN 30 AND PIETERMARITZBURG, RESTRICTED FROM SETTING		
12.2	22068T2100H300051144 - BULWER TO PIETERMARITZBURG.		
	INBOUND: FROM BULWER. ROUTE: MR7, MOSES MABHIDA (EDENDALE) ROAD, LANGALIBALELE (LONGMARKET) STREET, RETIEF STREET, PIETERMARITZ STREET, HAVELOCK STREET TO BAVERSTOCK TAXI TERMINAL-OFF PINE/HAVELOCK (KPC0037).		
	OUTBOUND: FROM BAVERSTOCK TAXI TERMINAL-OFF PINE/HAVELO ROUTE -PASSING: HAVELOCK STREET,PINE STREET,MOSES MABHID		ROAD, MR7 TO BULWER.
12.3	KZPRERC2739357 - THE CONVEYANCE OF PASSENGERS.		
	FROM AZALEA TO PIETERMARITZBURG VIA UNIT 18, FEZOKUHLE SC FORWARD LEG BETWEEN 30 AND PIETERMARITZBURG) (RESTRICTE		



LGKZNG34-2019-NOV

REGION: ALL

1) Application Number: APP0119048

Applicant: B NGUBANE 3) ID NO. 4801085277082

Association: NTSHONGWENI TAXI ASSOCIATION

Existing Licence Holder: NOT APPLICABLE **ID NO.** NOT APPLICABLE 5)

Type of application: NEW OPERATING LICENCE 7)

Vehicle Type: MINIBUS 9)

Region: DURBAN WEST 11)

Gazette Number: LGKZNG34-2019-NOV 2)

Applicant Address: 4) 1300 ZOLWEMBE ROAD NTSHONGWENI KWAZULU-NATAL 3700

Existing Licence Holder Address: 6) NOT APPLICABLE

Operating Licence Number: NOTAVAILABLE 8)

1 X 13 (SEATED) + 0 (STANDING) 10)

12.1 2202L622065P00050315 - FROM NTSHONGWENI TO KELLY ROAD TAXI RANK,HAMMERSDALE DIRECT,ALONG MPUMALANGA/HAMMERSDALE MAIN ROAD DIRECT AND RETURN. 1.2 ABOVE, AND RETURN

2202L622065P00169925 - NTSHONGWENI TO HAMMARSDALE

FROM NTSHONGWENI TAXI RANK.RIGHT TURN INTO D210 NTSHONGWENI MAIN ROAD.PASS MATHE STORE.LUTHULI STORE, KWASHENGU, EKWANDENI, PASS EMALANGENI CEMETERY, PASS ERASTENI WHERE NTSHONGWENI AREA ENDS AND NTSHONGWENI MAIN ROAD ENDS, BECOMING SIBISI ROAD, PROCEED PASS UNIT 6 AS IT BEGINS, NO PICKING UP OF PASSENGERS DROP OFF ONLY, PASS FIRST TRAFFIC CIRCLE, PASS MAGISTRATE COURT, TURN RIGHT INTO BUTHELEZI ROAD, RIGHT TURN INTO HAMMERSDALE OLD MAIN ROAD, RIGHT TURN INTO KELLY ROAD TAXI RANK, AND RETURN TO NTSHONGWENI.

AE 2. ALONG NTSHONGWENI MAIN ROAD, PASS MATHE STORE, LUTHULI STORE, KWABHENGU, EMALANGENI, RIGHT TURN INTO UNNAMED ROAD BECOMING BUCKAM ROAD, PASS LUBEX FACTORY, RIGHT TURN INTO HAMMERSDALE MAIN ROAD, LEFT INTO RAINBOW CHICKEN FACTORY, RETURN BACK TO HAMMERSDALE MAIN ROAD, RIGHT TURN INTO KELLY ROAD TAXI RANK, DROP OFF PICK UP TO ALL ABOVEMENTIONED ROUTES AND RETURNED SAME ROUTES.

2202L62206LS00169926 - NTSHONGWENI TO DURBAN 12.3

> FROM NTSHONGWENI TAXI RANK I FET TURN INTO D210 NTSHONGWENI MAIN ROAD PASS MNCADODO BRIDGE PASS D359 BECOMING P551 INTO FAUNI NI SHOUWENI TAA RAIN, LEFT TURNI NITO DZ ID NI TOONOGWENI MAIN HOAD, PASS MINCADUDO BAIDEGE, PASS DESIDE BENERAL PASS AS MINCADUDO BAIDEGE, PASS DESIDE BENERAL PASS AS MINCADUDO BAIDEGE, PASS DESIDE BENERAL PASS AS LIVERSTONE, GILLITTS, MAYTIME STORE, KLOOF VILLAGE ROAD, PROCEED INTO M13, LEFT TURN INTO BEREA ROAD NORTH, PASS MUSGRAVE ROAD, PROCEED TO BEREA ROAD RIGHT TURN INTO UNUVERSITY AVENUE TAXI RANK (RANK 142) DROP OFF ONLY THE ROUTE. NO PICKING UP PASSENGERS.

AI TERNATIVE

ALTERNATIVE
6.2.FROM NTSHONGWENI TO DURBAN AND RETURN:
6.2.FROM NTSHONGWENI TO DURBAN AND RETURN:
6.2.FROM NTSHONGWENI MAIN ROAD,PASS MNCADODO BRIDGE,RIGHT TURN INTO P551,BECOMING KASSIER ROAD,PASS
SUMMERVELD,RIGHT TURN INTO N3 ON RAMP,PASS MARRIANHILL TOLL PLAZA,NO PICKING UP OR DROP OFF ALONG N3,RIGHT TURN INTO SPINE
ROAD DROP OFF AT PAVILION CENTRE AND RETURN TO DURBAN N3 LEFT TURN INTO BEREA ROAD,PASS MUSGRAVE ROAD,RIGHT TURN INTO
UNIVERSITY AVENUE TAXI RANK AND RETURNED TO NTSHONGWENI.

12.4 2202L62206RK00169923 - NTSHONGWENI TO PINETOWN

FROM NTSHONGWENI TAXI RANK LEFT TURN INTO D210 NTSHONGWENI MAIN ROAD PASS MNCADODO BRIDGE,LEFT TURN INTO D359,RIGHT TURN INTO P551 BECOMING KASSIER ROAD LEFT TURN P9454/J.B. MCINTOSH ROAD SUMMERVELD DROP OFF AND PICK UP AND RETURN BACK INTO KASSIER ROAD PASS N3 BRIDGE,PASS POLO POLY GARAGE DROP OFF AND PICK UP,PASS M13 BRIDGE DROP OFF AND PICK UP,LEFT TURN INTO KASSIER ROAD DROP OFF AND PICK UP AND BACK,PROCEED ALONG KASSIER ROAD PASS ASSAGY AND HILLCREST RIGHT TURN INTO R103/OLD MAIN ROAD,RIGHT TURN INTO ALALIA ROAD AND PASS INTO INANDA ROAD HICKEST TAXI RANKDROP OFF AND PICK UP PROCEED ALONG R103/OLD MAIN ROAD,LEFT TURN INTO M13 EMBERTON STOP DROP OFF AND PICK UP. AND PROCEED ALONG M3 TO PINETOWN PASS ELVERSTONE STOP DROP OFF AND PICK UP, GLILLITTS STOP OFF AND PICK UP, MLOOF VILLAGE ROAD OFF RAMP DROP OFF AND PICK UP, FROM M13 LEFT TURN INTO M31/OLD MAIN ROAD,RIGHT TURN INTO AND RETURN BACK SAME ROUTES PICK UP AND DROP OFF.

A.2. PASS KASSIER ROAD,RIGHT TURN INTO M13 ON RAMP DROP OFF AND PICK UP, PROCEED STRAIGHT RASS ELVERSTONE DROP OFF AND PICK UP, LEFT TURN INTO M13 ON RAMP DROP OFF AND PICK UP, PROCEED STRAIGHT RIGHT TURN INTO M31/OLD MAIN ROAD,RIGHT TURN INTO M19 ON RAMP DROP OFF AND PICK UP, LEFT TURN INTO M19 ON RAMP DROP OFF AND PICK UP, LEFT TURN INTO M19 ON RAMP DROP OFF AND PICK UP, LEFT TURN INTO M19 ON RAMP DROP OFF AND PICK UP, LEFT TURN INTO M19 ON PROCEED STRAIGHT RIGHT INTO ON RAMP INTO M13,LEFT TURN INTO M31/OLD MAIN ROAD,RIGHT TURN INTO ANDERSON ROAD AND RIGHT TURN INTO ANDERSON ROAD AND RIGHT TURN INTO ANDERSON TAXI RANK,PICK UP AND DROP OFF AND PICK UP. AND WHERE NOT INCONVENIENCING OTHER ROAD USERS,AND RETURN BACK ON THE SAME ROUTES DROP OFF AND PICK UP.

ROAD USERS, AND RETURN BACK ON THE SAME ROUTES DROP OFF AND PICK UP.

A.3.FROM NTSHONGWENI TO PINETOWN AND RETURN TO ALTERNATIVE ROUTES

1.FROM NTSHONGWENI TAXI RANK,LEFT INTO D210 NTSHONGWENI MAIN ROAD PASS MNCADODO BRIDGE,LEFT TURN INTO D359,RIGHT INTO P551
BECOMING KASSIER ROAD SUMMERVELD,RIGHT TURN INTO N3 ON RAMP,PASS MARIANNHILL TOLL PLAZA,LEFT TURN INTO M1/OLD RICHMOND ROAD,PASS WEASTMEAD ROAD,PASS CID RICHMOND ROAD PROCEED TO OLD MAIN ROAD AND RIGHT
TO ANDERSON ROAD TAXSI RANK.ALSO DROP OFF AND PICK UP TO ALL STOP AND WHERE IS NOT INCONVENIENCING OTHER ROAD USERS AND RETURN ON THE SAME ROUTES.

12.5 2206LS2206LS00054617 - CHARTER SERVICE

FROM NTSHONGWENI TAXI RANK TO POINT WITHIN THE PROVINCE OF KZN ONLY. NO PICKING UP OR SETTING DOWN OF PASSENGERS EN ROUTE.

12.6

2206RK2206RK00050314 - NTSHONGWENI - PINETOWN:
FROM NTSHONGWENI TAXI RANK,LEFT INTO D210 NTSHONGWENI ROAD PASS MNCADODO BRIDGE,LEFT INTO D359,RIGHT INTO P551 BECOMING
KASSIER ROAD,LEFT TURN P454 / J.B. MCINTOSH ROAD SUMMERVELD AND RETURN BACK INTO KASSIER ROAD,PASS N3 BRIDGE,PASS POLO PONY
GARAGE,PASS N13,LEFT TURN INTO FRASER ROAD AND BACK,PROCEED ALONG KASSIER ROAD AND TO ASSAGAY AND HILLCREST, RIGHT TURN
INTO R103/ OLD MAIN ROAD,RIGHT TURN INTO AZALIA ROAD TO PETROL FILING STATION (PICK UP AND DROP OFF) AND PROCEED,LEFT INTO
MARGARETS STREET RIGHT INTO R103/ OLD MAIN ROAD,LEFT TURN INTO M13FROM KASSIER ROAD RIGHT TURN INTO M13,LEFT TURN OFF RAMP
INTO SHONGWENI ROAD INTO HILLCREST TURN AROUND AZALIA ROAD LEFT INTO R103/ OLD MAIN ROAD,LEFT TURN INTO M13,LEFT TURN OFF RAMP
EVERTON,GILLITS,PASS MAYTIME STORES KLOOF,LEFT TURN INTO VILLAGE ROAD, RIGHT ON - RAMP INTO M13,LEFT TURN INTO M31/CLD MAIN
ROAD, RIGHT TURN INTO ANDERSON ROAD AND RIGHT INTO ANDERSON ROAD TAXI RANK,PICK AND DROP AND RETURN ALONG THE SAME ROUTE
IN REVERSE.

ALTERNATIVE ROUTF

ALTERNATIVE ROUTE

ACLINATIVE HOLD AREA TURN INTO PIONNEER ROAD,INTO WYEBANK ROAD(M39),RIGHT TURN INTO GLAMIS ROAD (M39),RIGHT TURN INTO BOSSE STREET,RIGHT TURN INTO BOHMER ROAD,STRAIGHT INTO HIGH STREET,RIGHT TURN INTO CAMPBELL ROAD,BECOMING GLENUGIE ROAD,RIGHT INTO KINTO KINDERSON ROAD ROAD ROAD ROAD ROAD TAXI RANK AND RITO RANDERSON ROAD ROAD TAXI RANK AND RETURN ALONG THE SAME ROUTE IN REVERSE.BUX FARM TO PINETOWNFROM BUX FARM TAXI RANK,RIGHT TURN INTO D755,RIGHT TURN INTO CLIFFDDALE ROAD/ P504,LEFT TURN INTO KASSIER ROAD AND PROCEED TO PINETOWN ALONG ALL MENTIONED ROUTES



LGKZNG34-2019-NOV REGION: ALL

12.7 220B5V2206RK00169924 - BUX FARM TO PINETOWN

FROM BUX FARM TAXI RANK, RIGHT TURN INTO D755, RIGHT INTO CLIFFDALE ROAD, P504 PASS PEACEVALLE, LEFT TURN INTO KASSIER ROAD, RIGHT INTO R103 DROP OFF AND PICK UP AT HILLCREST INANDA ROAD TAX RANK, LEFT INTO M13 OFF RAMP DROP OFF AND PICK UP AND PROCEED TO PINETOWN VIA ALL MENTIONED ROUTES PICK UP AND DROP OF GILLITTS SPOT, EVERSTONE STOP, MAYTIME STOP, KLOOF VILLAGE ROAD OFF RAMP, PIONEER ROAD OFF RAMP AND PROCEED ALONG M13, LEFT INTO M10, MAIN ROAD RIGHT INTOANDERSON ROAD PINETOWN TAX RANK DROP OFF AND PICK UP AND RETURNED THE SAME ROUTES TO BUX FARM VIA SUMMERELD. FROM BUX FARM TAXI RANK, RIGHT TURN INTO D775, PROCEED INTO P504 CLIFFDALE ROAD, INTO PEACEVALE UNDER THE N3 BRIDGE LEFT TURN INTO P385, PASS CALTEX FILLING STATION LEFT INTO UNDERSON ROAD, RIGHT TURN INTO VAN ECK ROAD, PICK UP AND DROP OFF TO ALL ABOVE MENTIONED ROUTES TO ALL ABOVE MENTIONED ROUTES TO AND RETURN BACK TO KELLY ROAD TAXI RANK.



LGKZNG34-2019-NOV

REGION: ALL

1) Application Number: APP0119054

Applicant: RB SHAZI
 ID NO. 6003245935083

Association: UMZIMKHULU TAXI OWNERS ASSOCIATION

5) Existing Licence Holder: NOT APPLICABLE ID NO. NOT APPLICABLE

7) Type of application: NEW OPERATING LICENCE

9) Vehicle Type: MINIBUS

11) Region: SISONKE

2) Gazette Number: LGKZNG34-2019-NOV

4) Applicant Address: P O BOX 324 UMZIMKHULU KWA-ZULU NATAL 3297

6) Existing Licence Holder Address: NOT APPLICABLE

8) Operating Licence Number: NOTAVAILABLE

10) 1 X 15 (SEATED) + 0 (STANDING)

12.1 2202D422024E10136609 - UMZIMKHULU RIVERSIDE TO KOKSTAD.

FROM UMZIMKHULU(RIVERSIDE) TAXI RANK PROCEED AND PASS NYANISWENI LOCATION CROSS RAILWAY LINE PROCEED SIDIKEDENI LOCATION PROCEED AND PASS EGITON LOCATION PROCEED AND PASS MALENGE BRIDGE PROCEED AND NTSIKENI POLICE STATION PROCEED AND PASS BAWINILE STORE AND PASS BHISHOBI PROCEED AND PASS ZAMA STORE AND CROSS MARHEWENI BRIDGE PROCEED AND PASS NOMARHANKANA LOCATION, DONTSU MLEZANA PROCEED AND PASS DRISSIN LOCATION AND PASS MABHOKISI FARM PROCEED AND PASS MARHELANE GARAGE PROCEED AND PASS DIKOKO FARM PROCEED AND PASS ETRICK PROCEED AND PASS KWAKHATHI FARM PROCEED AND PASS KARK POST PROCEED AND PASS TSHAYAMOYA ROAD PROCEED AND PASS MT CARRY SCHOOL AND PASS SHELL GARAGE PROCEED AND PASS POLICE STATION TURN LEFT TO KOKSTAD TAXI RANK AND RETURN ON THE SAME ROUTE.THERE ARE PICK-UPS AND DROP-OFF ALONG THE WAY.

- 12.2 3100LL21007710047955 FROM UMZIMKULU TO DESTINATION :HARDING FROM UMZIMKULU TAXI RANK TURN RIGHT JOIN R56 PROCEED AND PASS CLYDESDALE PROCEED AND PASS IBISI TOWNSHIP PROCEED AND PASS RIETVLEI SECONDARY SENIOR SECONDARY SCHOOL PROCEED AND TURN RIGHT TO RIETVLEI TAXI RANK AND HOSPITAL THERE ARE DROP-OFF AND PICK-UPS RETURN BACK AND TURN RIGHT JOIN R56 PROCEED ABND TURN LEFT AT MAGALELA JOIN N2 DROP-OFF AND PICK-UPS PROCEED AND TURN RIGHT JOIN MARCHISON STREET AND CROSS MASGRAVE STREET PROCEED AND TURN LEFT JOIN FIELD STREET TO HARDING TAXI RANK AND RETURN ON THE SAME ROUTE.
- 12.3 3100LL21009Z10047056 FROM UMZIMKULU TAXI RANK TURN RIGHT JOIN R576 PROCEED PASS CLYDSDALE J.S.S. PROCEED AND PASS IBISI/ SHIP PROCEED AND PASS RIETVLEI LOCATION PROCEED AND PASS NGQUMARHENI JUCTION PROCEED AND TURN RIGHT JOIN R56, PASS WIMPY PROCEED AND JOIN HOPE STREET TURN RIGHT JOIN DOWER STREET TO KOKSTAD TAXI RANK AND RETURN ON THE SAME ROUTE.
- 12.4 3100LL21009Z10047953 FROM UMZIMKULU TAXI RANK TURN RIGHT JOIN R576 PROCEED AND PASS CLYDSDALE J.S.S. PROCEED AND PASS IBISI/SHIP PROCEED PASS RIETVLEI LOCATION PROCEED AND PASS, NGQUMARHENI JUNCTION PROCEED AND TURN RIGHT JOIN R56, PASS WIMPY PROCEED AND JOIN HOPE STREET PROCEED TURN RIGHT JOIN DOWER STREET TO KOKSTAD TAXI RANK AND RETURN ON THE SAME ROUTE.
- 12.5 3100LL2100D510047050 UMZIMKULU TO MATATIELE FROM UMZIMKULU TAXI RANK TURN RIGHT JOIN R56 PASS CLYDESDALE PROCEED AND PASS IBISI TOWNSHIP, RIETVLEI LOCATION PROCEED AND TURN RIGHT JOIN R56 PASS WIMPY, PROCEED JOIN HOPE STREET PROCEED AND TURN LEFT JOIN R56 PASS CEDAVILLE PROCEED AND TURN RIGHT JOIN MARKET STREET TO MATATIELE TAXI RANK AND RETURN ON THE SAME ROUTE.
- 12.6 3100LL22068T10047952 UMZIMKULU PIETERMARITZBURG

FROM UMZIMKHULU TAXI RANK TURN LEFT JOIN R56 PASS IXOPO PROCEED AND PASS RICHMOND PROCEED AND PASS THORNVILLE PROCEED AND JOIN ALEXANDER PROCEED TURN LEFT JOIN CHIEF ALBERT STREET PROCEED TURN RIGHT JOIN LANGALIBALELE STREET PROCEED TURN LEFT JOIN BOSCHOF TURN LEFT TO SHOPRITE PIETERMARITZBURG TAXI RANK AND RETURN ON THE SAME ROUTE.

12.7 3100LL2206LS10047062 - UMZIMKHULU TO DURBAN UMZIMKHULU TAXI RANK TURN LEFT JOIN R56 PROCEED PASS IXOPO PASS RICHMOND PROCEED AND TURN RIGHT JOIN UMLAAS ROAD AND JOIN N3 PASS CAMPERDOWN PASS MARIAN HILL TOLL PLAZA PROCEED AND TURN LEFT TO M1 RICHMOND ROAD OFF RAMP TURN LEFT TO RICHMOND ROAD PROCEED JOIN M31 OLD MAIN ROAD (DROP OFF) AND PROCEED AND TURN RIGHT TO CROMPTON ROAD TURN LEFT TO M13 PROCEED AND TURN RIGHT TO BEREA ROAD JOIN WEST STREET AND TURN LEFT TO BROOK ROAD AND TURN TO DURBAN THEATRE LANE TAXI RANK.

PINETOWN ALTERNATIVE ROUTE:FROM UMZIMKULU TAXI RANK TURN RIGHT JOIN R56 PASS IXOPO,PASS RICHMOND TURN RIGHT TO UMLAAS ROAD JOIN N3 TAKE M13 OFF RAMP PROCEED ON M13 TURN LEFT TO M31 OLD MAIN ROAD (DROP OFF PROCEED AND TURN RIGHT TO CROMPTON TURN LEFT TO M13 JOIN N3 PROCEED TURN RIGHT TO BEREA ROAD JOIN WEST STREET AND TURN LEFT TO BROOK ROAD AND TURN RIGHT TO DURBAN THEATRE LANE TAXI RANK.

RETURN ROUTE:FROM THEATRE LANE TAXI RANK JOIN WEST STREET TURN LEFT TO RUSSELL STREET TURN LEFT TO PINE STREET JOIN N3 PASS MARIAN HILL,PASS CAMPER DOWN TURN LEFT TO UMLAAS ROAD TURN LEFT TO R56 PASS RICHMOND PASS IXOPO PROCEED TURN RIGHT TO UMZIMKHULU TAXI RANK.

12.8 3100LL3100Ll10047063 - UMZIMKULU - UMTATA

FROM UMZIMKULU TAXI RANK TURN RIGHT JOIN R56 PASS CLYDESDALE LOCATION PROCEED AND PASS IBISI LOCATION PROCEED AND PASS RIETVLEI LOCATION AND HOSPITAL PROCEED AND TURN LEFT JOIN N2 PASS MT. AYLIFF PASS MT. FRERE. THERE ARE DROP OFFS, PASS QUMBU. THERE ARE DROP OFFS PROCEED AND ASS TSOLO BRANCH PROCEED PASS NORTH CREST CROSS UMTATA BRIDGE PROCEED AND TURN RIGHT. JOIN EAGLE STREET TO UMTATA MAIN TAXI RANK AND RETURN ON THE SAME ROUTE.

12.9 3100LL3100LL00047956 - UMZIMKULU - RIETVLEI

FROM UMZIMKHULU TAXI RANK TURN RIGHT JOIN R56 PROCEED AND PASS CLYDESDALE PASS MABHOLIDI BRANCH AND THERE ARE DROP-OFFS & PICK-UPS) PROCEED TO ELUTHUMENI THERE ARE (DROP-OFFS & PICK UPS) PROCESS TO VKWAZULU AND SLOVAS (DROP-OFFS & PICK-UPS) PROCESS TO DUZE & S DAMOYI THERE ARE (DROP-OFFS & PICK-UPS) PROCEED AND CROSS MATUGULU BRIDGE, TO MLOZANA (DROP-OFFS &PICK-UPS) PROCEED AND CROSS IBISI LOCATION TO ESIMPINTSHWENI & ESIHLAHLENI (DROP-OFFS & PICK-UPS) PROCEED & CROSS ELUCINGWENI BRIDGE TO KOKSHILL STOP (DROP-OFF & PICKUPS) PROCEED TO KWANKOSI STOP (DROP-OFF & PICKUPS) PROCEED TO KWANKOSI STOP (DROP-OFFS & PICK-UPS) PROCEED TO KWANKOSI STOP (DROP-OFFS & PICK-UPS) PROCEED TO HOLAPAKI & MAHOBE BRANCH (DROP-OFFS & PICK-UPS) PROCEED AND CROSS DONKERHOEK BRIDGE & PASS BRIDGE PASS ERHAWUKA BRANCH TURN RIGHT TAXI RANK AND RETURN ON THE SAME ROUTE.



LGKZNG34-2019-NOV

REGION: ALL

1) Application Number: APP0119067

Applicant: SV NZUZA 3) ID NO. 4903035775080

Association: KWAMAKHUTHA UTD TAXI OWNERS ASSOCIATION

Existing Licence Holder: NOT APPLICABLE 5) **ID NO. NOT APPLICABLE**

Type of application: NEW OPERATING LICENCE 7)

Vehicle Type: MINIBUS 9)

Region: NINGIZMU 1 11)

Gazette Number: LGKZNG34-2019-NOV 2)

Applicant Address: 4) 1134 STREET 510069 SECTION ISIPINGO 4110

Existing Licence Holder Address: NOT APPLICABLE 6)

Operating Licence Number: NOTAVAILABLE 8)

1 X 15 (SEATED) + 0 (STANDING) 10)

12.1 2206QO2209WC00050300 - KWAMAKHUTHA TO ISIPINGO

22U0U22U9WCUUUUUUUUUU ITA IU ISIINIGU
FROM KWAMAKHUTHA TAXI RANK MTHAMBO ROAD PASSING KWAMAKHUTHA WASTE WATER TURN RIGHT TO SECTION 9,10,11 TURN LEFT TO
KWAMAKHUTHA COMPREHENSIVE HIGH SCHOOL PASSING SIFISO SUPERMARKET TO KWAMAKHUTHA COMPREHENSIVE HIGH SCHOOL PASSING
KWAMAKHUTHA SPORTS GROUND PROCEED TO SECTION 19,20,21,22,23 PASSING GOSPEL CHURCH TURN RIGHT USING SOMPUKANE ROAD TO
TIOXIDE, EZIMBOKODWENI PASSING KUSAKUSA PRIMARY SCHOOL, ZUZUMOHUELE HIGH SCHOOL, PASSING EKUHLENGI HOSPITAL, ORIENT PRIMARY SCHOOL LEFT INTO OLD MAIN ROAD, LEFT INTO PARDY ROAD AND PROCEED TO THE TAXI RANK IN PARDY ROAD, ISIPINGO, AND RETURN ALONG THE SAME ROUTE IN REVERSE

12.2

2206QO2209WC00050301 - MAKHUTHA TO ISIPINGO
FROM WADE ROAD EZIMANGWENI TURN RIGHT TO ADAMS ROAD STRAIGHT TO WOODHOUSE SUPERMARKET THEN TURN RIGHT M35, PASSING
KWAMAKHUTHA CEMETERY, KWAMBONWA, TIOXIDE, EKHLENGENI HOSPITAL, ORIENT PRIMARY SCHOOL IN LOTUS PARK STRAIGHT TO ISIPINGO
PARDY ROAD TAXI RANK DIRECT AND RETURN.

12.3

2206QO2209WC00050303 · KWAMAKHUTHA TO ISIPINGO
FROM KWAMAKHUTHA TAXI RANK, MTHAMBO ROAD TO KWASHABALALA USING OLD MAIN ROAD (M35), TURN TO AMANZIMTOTI ROAD TURN LEFT TO
M37 PROCEED TO MOSS KOLNICK ROAD TURN LEFT TO LAVENDER GATE DRIVE TO INDUSTRIAL PARK AUNDE FACTORY AND RETURN ALONG THE SAME ROUTE IN REVERSE

12.4 2209WC2206LS00148155 - FROM KWAMAKHUTHA TO DURBAN VIA ABOURTOWN.

FROM A REGISTERED TAXI RANK IN KWAMAKHUTHA TURN RIGHT INTO M14N, PASS COASTAL COLLEGE ON THE LEFT, PASS KWAMAKHUTHA CLINICON THE RIGHT, PASS KWASHABALALA ON THE RIGHT, PASS KWAMAKHUTHA SERVICE STATION ON THE LEFT, TURN RIGHT INTO MASON ROADTURN LEFT TO JOIN M37 PASS SOUTHGATE INDUSTRIAL AREA, PROCEED TO CROSS THE FREEWAY OVER THE BRIDGE PASS MOSSKOLNIK ON RAMP, TURN LEFT TO JOIN KINGSWAY ROAD, (PROCEED TO PASS KINGSWAY HOSPITAL) TURN LEFT INTO OPPENHEIMER ROAD AND PROCEED STRAIGHT INTO THE TAXI RANK IN ABOURTOWN. FROM ABOURTOWN MALL TURN LEFT INTO ABOUR ROAD, TURN RIGHT INTO DICKENS ROAD, TURN LEFT INTO M4 FREEWAYNORTH BOUND, PROCEED AND TURN LEFT INTO JACOBS OFF RAMP (DROP ONLY) BACK TO FREEWAY, TURN LEFT INTO MOORE ROAD, RIGHT INTO WITH STREET, RIGHT INTO ALICE STREET, RIGHT INTO GROUP STREET, RIGHT INTO SMITH STREET, RIGHT INTO RUSSEL STREET, LEFT INTO ALEXANDRA STREET, AND PROCEED TO THE TAXI RANK IN NO: 108 AND RETURN USING THE SAME APPROVED ROUTE.

12.5 2209WC2206ME00148160 - KWAMAKHUTHA TO ATHLONE PARK VIA ARBOURTOWN

FROM A REGISTERED TAXI RANK IN KWAMAKHUTHA TURN LEFT INTO M14S, TURN LEFT INTO M37E, PROCEED STRAIGHT PASS WOODHOUSE GARAGE, PASS THE SOUTH GATE INDUSTRIAL AREA ON THE RIGHT HAND SIDE, TURN LEFT TO CROSS OVER THE FREEWAY AND TURN LEFT INTO KINGSWAY ROAD, PASSKINGSWAY HOSPITAL ON THE LEFT. TURN LEFT INTO KING ROAD TURN LEFT INTO WARNER ROAD, TO ATHLONE PARK CENTRE IN RANK 66, FROM ATHLONE PARK CENTRE IN ADMINISTRATION OF THE RANK 66, TURN LEFT INTO LINXOUT ROAD, TURN RIGHT INTO DICKING ROAD, CROSS OVER THE FREEWAY, TURN RIGHT INTO ABOUR ROAD AND PROCEED TO TAXI RANK IN ARBOUTOWN, TURN TO KWAMAKHUTHA USING THE SAME ROUTEAPPROVEDCONDITIONS:THE APPLICANTS ARE ALLOWED TO RANK/PARK VEHICLES ACCORDING TO THE NUMBER OF BAYS ALLOCATED BY APPLICATIONS MALL ARBOURTOWN MALL

12.6 2209WC2209WC00148158 - FROM KWAMAKHUTHA TO ISIPINGO VIA ARBOURTOWN

FROM AN APPROVED TAXI RANK IN KWAMAKHUTHA TURN RIGHT INTO M14N PASS COASTAL COLLEGE ON THE LEFT PASS KWAMAKHUTHA CLINIC ON THE RIGHT, PASS KWASHABALALA, TURN LEFT INTO SOMPUKANE ROAD, PASS KWAMAKHUTHA SERVICE STATION ON THE RIGHT, TURN RIGHT NEXT TO THE FULL GOSPEL CHURCH (KWAMAKHUTHA CEMETERY ON THE RIGHT), PROCEED STRAIGHT TILL PASSING ZUZUMQHELE HIGH SCHOOL ON THE LEFT JOIN M37, TURN RIGHT INTO PARKS BRIDGE INTO KYNOCHROAD, PASS SIYADUMA DEPOT ON THE RIGHT, TURN LEFT INTO DICKEN ROAD, TURN RIGHT INTO OPPENHEIMER, PASS EZIMBOKODWENI RAILWAY STATION, TURN RIGHT INTO ARBOUR ROAD, AND PROCEED TO TAXI RANK IN ARBOUR TOWN. FROM ARBOUR TOWN TAXI RANK CROSS ARBOUR ROAD TO JOIN OPPENHEIMER ROAD, PASS CHICKEN LICKEN ON THE RIGHT, PASS SHELL GARAGE (GRANTS), ON THE LEFT, CROSS OVER THE FREEWAY, TURN LEFT INTO KINGS WAY ROAD, PROCEED TO PROSPECTOON ROAD, PASS DEPT OF HOME AFFAIRS ON THE LEFT, PASS TRADE CENTRE ON THE LEFT, TURN INTO ISIPINGO OLD MAIN ROAD, TURN RIGHT TO PARDY ROAD INTO KWAMAKHUTHA TAXI RANK NO:610. AND RETURN USING THE SAME ROUTE. NO PICKING UP OF PASSENGERS BETWEEN PROSPECTON ROAD AND PARDY ROAD ON THE ROUTE TO ISIPINGO.APPROVED.

12.7 2209WC2209WC00148159 - ARBOURTOWN TO KWAMAKHUTHA

> FROM APPROVED TAXI IN ARBOURTOWN TURN RIGHT INTO M37, PASSING AUNDE FACTORY PROCEED STRAIGHT, PASS WOODHOUSE USING M37 PROCEED STRAIGHT AND TURN TO P14, THEN RIGHT INTO M37 KWAMAKHUTHA, TURN LEFT TO MAIN ROAD AND PROCEED TO KWA MAKHUTHA TAXI RANK DIRECT AND RETURN USING THE SAME APPROVED ROUTE.



LGKZNG34-2019-NOV

REGION: ALL

1) Application Number: APP0119068

Applicant: BE GUMEDE 3)

ID NO. 7909255622081
Association: ESTCOURT DISTRICT TAXI ASSOCIATION

Existing Licence Holder: NOT APPLICABLE ID NO. NOT APPLICABLE 5)

Type of application: NEW OPERATING LICENCE 7)

Vehicle Type: MINIBUS 9)

Region: UTHUKELA 11)

Gazette Number: LGKZNG34-2019-NOV 2)

Applicant Address: 4) P.O BOX 168 ESTCOURT KWAZULU-NATAL 3310

Existing Licence Holder Address: NOT APPLICABLE 6)

8) Operating Licence Number: NOTAVAILABLE

1 X 15 (SEATED) + 0 (STANDING) 10)

12.1

2202EN2202EN00050181 - CORNFIELDS TO ESCOURT
FROM APPROVED TAXI RANK IN CORNFIELDS ALONG D489 LEFT INTO R74, LEFT INTO R103, INTO LORNE STREET, INTO HARDING STREET, INTO
ALEXANDRA STREET TO APPROVED TAXI RANK IN ALEXANDRA STREET AND RETURN ALONG THE FORWARD ROUTE IN REVERSE (SUBJECT TO
RESTRICTION NUMBER 5, PICKING UP AND SETTING DOWN ENROUTE).

ALTERNATIVE ROUTE.
FROM APPROVED TAXI RANK IN FRERE, TURN RIGHT INTO R103, INTO LORNE STREET, INTO HARDING STREET, TURN INTO ALEXANDRA STREET INTO APPROVED TAXI RANK IN ALEXANDRA STREET AND RETURN ALONG FORWARD ROUTE IN REVERSE.
SETTING DOWN AND PICKING UP PASSENGERS.
1. BACON FACTORY ROAD R103 INTO CONNOR STREET INTO ALEXANDRA STREET INTO TAXI RANK.
2. NARROWTEX INTO LOSKOP ROAD.
3. MASONITE INTO BROWNCLIFFE ROAD.
4. MASONITE INTO BANK ROAD.
5. MOSAIC INTO RANK ROAD.

12.2

2202EN2202EN00050183 - ESTCOURT TO MABHALONINI IFROM APPROVED TAXI RANK IN MABHALONINI. INTO AND ALONG R103. INTO DRUMMOND ROAD, LEFT INTO ALBERT STREET, RIGHT INTO PHILLIP STREET, INTO ALEXANDRA STREET, INTO ALEXANDRA STREET TAXI RANK AND RETURN ALONG THE FORWARD ROUTE IN REVERSE



LGKZNG34-2019-NOV

REGION: ALL

1) Application Number: APP0119072

Applicant: NW HLELA 3) ID NO. 8012205785089

Association: IMBALI UNIT 13 AND 15 TAXI ASSOCIATION

Existing Licence Holder: NOT APPLICABLE 5) **ID NO. NOT APPLICABLE**

Type of application: NEW OPERATING LICENCE 7)

Vehicle Type: MINIBUS 9)

Region: UMGUNGUNDLOVU 11)

Gazette Number: LGKZNG34-2019-NOV 2)

Applicant Address: 4) PO BOX73537 PIETERMARTZBURG 3200

Existing Licence Holder Address: 6) NOT APPLICABLE

Operating Licence Number: NOTAVAILABLE 8)

1 X 15 (SEATED) + 0 (STANDING) 10)

12.1 22069J22068T00052426 - IMBALI TO PIETERMARITZBURG

INBOUND

PHEZULU / NOZULU ROAD TERMINUS (KPE0006) TO SLATTER STREET TAXI TERMINAL (KPC0023).

FROM PHEZULU, N30, UNNAMED ROAD, N20, RETURN N30, PHEZULU, NOZULU, WILLOWFONTEIN, F.J. SITHOLE, SUTHERLAND, MOSES MABHIDA (EDENDALE), LANGALIBALELE (LONGMARKET), RETIEF, PIETERMARITZ, SLATTER STREET TAXI TERMINAL

SLATTER STREET TAXI TERMINAL (KPC0023) TO PHEZULU / NOZULU ROAD TERMINUS. (KPE0006)

FROM SLATTER STREET, PIETERMARITZ, PINE, MOSES MABHIDA (EDENDALE), SUTHERLAND, F.J. SITHOLE, WILLOWFONTEIN, NOZULU, PHEZULU

ALTERNATE ROUTINGS

A. PIETERMARITZ, WEST STREET BUS / TAXI STATION, WEST, JABU NDLOVU (LOOP), MOSES MABHIDA (EDENDALE), SUTHERLAND, F.J. SITHOLE, WILLOWFONTEIN, ROUTE 9, ROUTE 6, N30, UNNAMED, N30, PHEZULU.

B. PIETERMARITZ, WEST STREET BUS / TAXI STATION, WEST, BURGER, MOSES MABHIDA (EDENDALE), SUTHERLAND, F.J. SITHOLE, WILLOWFONTEIN. BOUTE 9, BOUTE 6, N30, UNNAMED, PHEZULU

C. PIETERMARITZ, WEST STREET BUS / TAXI STATION, WEST, PRINCE ALFRED, CAMPSDRIFT, MOSES MABHIDA (EDENDALE), SUTHERLAND, F.J. SITHOLE, WILLOWFONTEIN, ROUTE 9, ROUTE 6, N30, UNNAMED, N30, PHEZULU.

22069J22068T00052427 - IMBALI 13 & 15 TO PIETERMARITZBURG 12.2

STOCKS PHASE 2,3 & 4

INBOUND: FROM PHEZULU / NOZULU ROAD TERMINUS (KPE0006) TO SLATTER STREET TAXI TERMINAL (KPC0023).

FROM: PHEZULU, N42, UNNAMED ROAD, UNNAMED ROAD, RETURN UNNAMEND ROAD, N43, PHEZULU, NOZULU, WILLOFONTEIN F.J. SITHOLE, SUTHERLAND, MOSES MABHIDA (EDENDALE), LANGALIBALELE (LONGMARKET), RETIEF, PIETERMARITZ, SLATTER STREET.

OUTBOUND: FROM SLATTER STREET TAXI TERMINAL (KPC0023) TO PHEZULU / NOZULU ROAD TERMINUS(KPE0006).

FROM: PIETERMARITZ, PINE, MOSES MABHIDA (EDENDALE), SUTHERLAND, F.J. SITHOLE, WILLOWFONTEIN, NOZULU, PHEZULU.

ALTERNATE ROUTINGS

A. OUTBOUND FROM: PIETERMARITZ, WEST STREET BUS / TAXI STRATION, WEST, JABU NDLOVU (LOOP), MOSES MABHIDA (EDENDALE),

B. FROM: PIETERMARITZ. WEST STREET BUS/TAXI STATION. BURGER. MOSES MABHIDA (EDENDALE). SUTHERLAND. F. J. SITHOLE. WILLOWFONTEIN.

C. FROM: PIETERMARITZ, WEST STREET BUS/TAXI STATION, WEST, PRINCE ALFRED, CAMPSDRIFT, MOSES MABHIDA (EDENDALE), SUTHERLAND, F.J. SITHOLE, WILLOWFONTEIN, NOZULU.

12.3 22069J22068T00052428 - IMBALI 13 & 15 TO PIETERMARITZBURG

INBOUND: FROM EKUTHULENI ROAD TERMINUS (KPE0195) TO SLATTER STREET TAXI TERMINAL (KPC0023)

FROM: EKUTHULENI, SAMELA, PHEZULU, NOZULU, SAMELA, EKUTHULENI, ROUTE9, WILLOWFONTEIN, F.J. SITHOLE, SUTHERLAND, MOSES MABHIDA (EDENDALE), LANGALIBALELE (LONGMARKET), RETIEF, PIETERMARITZ, SLATTER STREET.

OUTBOUND: FROM SLATTER STREET TAXI TERMINAL (KPC0023) TO EKUTHULENI ROAD TERMINUS (KPE0195).

FROM: PIETERMARITZ, PINE, MOSES MABHIDA (EDENDALE), SUTHERLAND, F.J. SITHOLE, WILLOWFONTEIN, ROUTE 9, EKUTHULENI,

ALTERNATE ROUTINGS

OUTBOUND:

A. FROM PIETERMARITZ, WEST STREET BUS / TAXI STATION, WEST, JABU NDLOVU (LOOP), MOSES MABHIDA (EDENDALE), SUTHERLAND, F.J. SITHOLE, WILLOWFONTEIN ROUTE 9, EKUTHULENI.
B. FROM. PIETERMARITZ, WEST STREET BUS / TAXI STATION, WEST, BURGER, MOSES MABHIDA (EDENDALE), SUTHERLAND, F.J. SITHOLE,

B. FROM: PIETERMANITZ, WEST STREET BUS / TAXI STATION, WEST, BUNGEN, MOSES MABRIDA (EDENDALE), SUTRENLAND, F.J. STITIOLE, WILLOWFONTEIN, ROUTE 9, EKUTHULENI.
C. FROM PIETERMANITZ, WEST STREET BUS / TAXI STATION, WEST, PRINCE ALFRED, CAMPSDRIFT, MOSES MABHIDA (EDENDALE), SUTHERLAND, F.J. SITHOLE, WILLOWFONTEIN, ROUTE 9, EKUTHULENI.



GAZETTE LGKZNG34-2019-NOV

REGION: ALL

12.4 22069J22068T00052429 - IMBALI 13 & 15 TO PIETERMARITZBURG

4. UNIT 15

INBOUND: FROM EKUTHULENI ROAD TERMINUS (KPE0195) TO SLATTER STREET TAXI TERMINAL (KPC0023).

ROUTE: EKUTHULENI, NGCWE, HLOMUKA, NGCWE, EKUTHULENI, ROUTE 9, Q7,Q5,Q4, CEDAR, RETURN CEDAR, YELLOWOOD, CEDAR, Q7, ROUTE 9, WILLOFONTEIN, F.J. SITHOLE, SUTHERLAND, MOSES MABHIDA (EDENDALE), LANGALIBALELE (LONGMARKET), RETIEF, PIETERMARITZ, SLATTER

OUTBOUND: FROM SLATTER STREET TAXI TERMINAL (KPC0023) TO EKUTHULENI ROAD TERMINUS (KPE0195) ROUTE: PIETERMARITZ, PINE, MOSES MABHIDA (EDENDALE), SUTHERLAND, F.J. SITHOLE, WILLOWFONTEIN, ROUTE9, EKUTHULENI.

ALTERNATE ROUTINGS

OUTBOUND

A PIETERMARITZ, WEST STREET BUS / TAXI STATION, WEST, JABU NDLOVU (LOOP), MOSES MABHIDA (EDENDALE), SUTHERLAND, F.J. SITHOLE, WILLOWFONTEIN, ROUTE 9, EKUTHULENI.
B. PIETERMARITZ, WEST STREET BUS/TAXI STATION, WEST, BURGER, MOSES MABHIDA (EDENDALE), SUTHERLAND, F.J. SITHOLE, WILLOWFONTEIN,

ROUTE 9. EKUTHÚLENI.

HOUTE 9, END HULENI.
C. PIETERMARITZ, WEST STREET BUS/TAXI STATION, WEST, PRINCE ALFRED, CAMPSDRIFT, MOSES MABHIDA (EDENDALE), SUTHERLAND, F.J.
SITHOLE, WILLOWFONTEIN, ROUTE9, EKUTHULENI.

12.5 22069J22068T00052430 - IMBALI 13 & 15 TO PIETERMARITZBURG

5. SHATAMMUYA INBOUND: FROM PHEZULU / NOZULU ROAD TERMINUS (KPE0006) TO SLATTER STREET TAXI TERMINAL (KPC0023). ROUTE: PHEZULU, N30, SIWELA, N33, N31 PHEZULU, NOZULU, WILLOWFONTEIN, F.J. SITHOLE, SUTHERLAND, EDENDALE, LONGMARKET, RETIEF,

OUTBOUND: FROM SLATTER STREET TAXI TERMINAL (KPC0023) TO PHEZULU / NOZULU ROAD TERMINUS (KPE0006). ROUTE: PIETERMARITZ, PINE, MOSES MABHIDA (EDENDALE), SUTHERLAND, F.J. SITHOLE, WILLOWFONTEIN, NOZULU.

ALTERNATE ROUTINGS

OUTBOUND

OUTBOUND.
A. PIETERMARITZ, WEST STREET BUS / TAXI STATION, WEST, JABU NDLOVU (LOOP), MOSES MABHIDA (EDENDALE), SUTHERLAND, F.J. SITHOLE, WILLOFONTEIN, NOZULU.
B. PIETERMARITZ, WEST STREET BUS / TAXI STATION, WEST, PRINCE ALFRED, CAMSDRIFT, MOESES MABHIDA (EDENDALE), SUTHERLAND, F.J. SITHOLE, WILLOWFONTEIN, NOZULU.
C. PIETERMARITZ, WEST STREET BUS / TAXI STATION, WEST, PRINCE ALFRED, CAMPSDRIFT, MOSES MABHIDA (EDENDALE), SUTHERLAND, F.J. SITHOLE, WILLOFONTEIN, NOZULU.



LGKZNG34-2019-NOV REGION: ALL

1)	Application Number: APP0119075	2)	Gazette Number: LGKZNG34-2019-NOV	
3)	Applicant: MO KHUMALO ID NO. 5611165286088 Association: WEENEN & DISTRICT TAXI ASSOCIATION	4)	Applicant Address: PO BOX 21 COLENCO 0336	
5)	Existing Licence Holder: NOT APPLICABLE ID NO. NOT APPLICABLE	6)	Existing Licence Holder Address: NOT APPLICABLE	
7)	Type of application: NEW OPERATING LICENCE	8)	Operating Licence Number: NOTAVAILABLE	
9)	Vehicle Type: MINIBUS	10)	1 X 15 (SEATED) + 0 (STANDING)	
11)	Region: UTHUKELA			
12.1	2202DU1205GJ10052773 - WEENEN TAXI RANK TO JOHANNESBURG			
	TURN RIGHT INTO VALLEY STREET, TURN LEFT INTO BOSHOFF STREET, PROCEED TO COLENSO AT COLENSO TURN RIGHT INTO R103 TO N3, RIG			
12.2	2202DU2202C710052756 - WEENEN TO GREYTOWN			
	WEENEN TAXI RANK TURN RIGHT INTO VALLEY STREET, TURN LEFT INTO BOSHOFF STREET, TURN RIGHT INTO ANDRIES PRETORIUS STREET, TURI LEFT ON R74, PROCEED ON R74 TO GREYTOWN, PROCEED ALONG DURBAN STREET, TO GREYTOWN TAXI RANK: OFFLOAD, LOAD AND RETURN ALONG FORWARD ROUTE IN REVERSE			
12.3	2202DU2202C710052771 - MHLANGANO TO GREYTOWN TAXI RANK			
	TURN LEFT TO R74, PROCEED ON R74 TO GREYTOWN, PROCEED ALONG DURBAN STREET, DIRECT AND RETURN.			
12.4	2202DU2202DU00052758 - WEENEN TAXI RANK TO COLENSO TAXI RANK.			
	TURN RIGHT INTO VALLEY STREET, TURN LEFT INTO BOSHOFF STREET, PROCEED ON R74 TO COLENSO, TURN RIGHT INTO SIR GEORGE STREE ALONG FORWARD ROUTE IN REVERSE.			
12.5	2202DU2202DU00052770 - WEENEN TAXI RANK TO LADYSMITH TURN RIG INTO ANDRIES PRETORIUS STREET, TURN RIGHT ON R74 PROCEED TO C FROM THE R103 TO N11- NEWCASTLE ROAD, TURN RIGHT TO ALEXANDR	OLENSO A	AT COLENSO TURN RIGHT ON THE R103 TO LADYSMITH TURN LEFT	
12.6	2202DU2202EN00052757 - WEENEN TAXI RANK TO ESTCOURT TAXI RANK			
	TURN LEFT INTO VALLEY STREET, TURN RIGHT INTO BELL STREET, TUR STREET, TURN RIGHT INTO R74, PROCEED ALONG R74 TO ESTCOURT BI R103, INTO HARDING STREET, TURN RIGHT INTO ALEXANDRA STREET, T ALONG FORWARD ROUTE IN REVERSE.	RANCH, TU	JRN LEFT ONTO P13, TURN LEFT ONTO R103, PROCEED ALONG	
12.7	2202DU22068T10052767 - WEENEN TAXI RANK TO PIETERMARITZBURG TAXI RANK			
	TURN LEFT INTO VALLEY STREET, TURN RIGHT INTO BELL STREET, TUR STREET, TURN RIGHT INTO ANDRIES PRETORIUS STREET, TURN RIGHT TURN LEFT ON R103, PROCEED ALONG THE R103 INTO HARDING STREE LEFT ON THE N3, PROCEED ALONG THE N3 TO PIETERMARITZBURG, TUI INTO BOOM STREET, TURN LEFT INTO RETIEF STREET, TURN RIGHT INTO THE FORWARD ROUTE IN REVERSE.	ON R74, P T, INTO LC RN RIGHT	ROCEED ALONG R74 TO ESTCOURT BRANCH, TURN LEFT ON P13, IRNE STREET AND THEN PROCEED UP TO HOSPITAL HILL, TURN INTO CHURCH STREET, TURN RIGHT TO EAST STREET, TURN LEFT	

PROCEED FROM WEENEN TAXI RANK AS TO ESTCOURT, TAKE R103 TO HOSPITAL HILL, TURN LEFT TO N3 PROCEED ON N3 TO DURBAN, TAKE ALICE STREET TAXI RANK OFF-RAMP, FROM N3 PROCEED TO ALICE STREET TAXI RANK, OFFLOAD, LOAD AND RETURN ALONG THE FORWARD ROUTE IN REVERSE.

2202DU2206LS10052763 - WEENEN TAXI RANK TO DURBAN TAXI RANK VIA ESTCOURT



LGKZNG34-2019-NOV

REGION: ALL

1) Application Number: APP0119076

Applicant: SV NZUZA 3)

ID NO. 4903035775080 Association: KWAMAKHUTHA UTD TAXI OWNERS ASSOCIATION

Existing Licence Holder: NOT APPLICABLE 5) **ID NO. NOT APPLICABLE**

Type of application: NEW OPERATING LICENCE 7)

Vehicle Type: MINIBUS 9)

Region: NINGIZMU 1 11)

Gazette Number: LGKZNG34-2019-NOV 2)

Applicant Address: 4) 1134 STREET 510069 SECTION ISIPINGO 4110

Existing Licence Holder Address: 6)

NOT APPLICABLE

Operating Licence Number: NOTAVAILABLE 8)

1 X 13 (SEATED) + 0 (STANDING) 10)

12.1 2206QO2209WC00050300 - KWAMAKHUTHA TO ISIPINGO

220GO2209WC00050300 - KWAMAKHUTHA TO ISIPINGO
FROM KWAMAKHUTHA TAXI RANK MTHAMBO ROAD PASSING KWAMAKHUTHA WASTE WATER TURN RIGHT TO SECTION 9,10,11 TURN LEFT TO
KWAMAKHUTHA TAXI RANK MTHAMBO ROAD PASSING SIFISO SUPERMARKET TO KWAMAKHUTHA COMPREHENSIVE HIGH SCHOOL PASSING
KWAMAKHUTHA SPORTS GROUND PROCEED TO SECTION 19,20,21,22,23 PASSING GOSPEL CHURCH TURN RIGHT USING SOMPUKANE ROAD TO
TIOXIDE, EZIMBOKODWENI PASSING KUSAKUSA PRIMARY SCHOOL, ZUZUMCHUELE HIGH SCHOOL, PASSING EKUHLENGI HOSPITAL, ORIENT
PRIMARY SCHOOL LEFT INTO OLD MAIN ROAD, LEFT INTO PARDY ROAD AND PROCEED TO THE TAXI RANK IN PARDY ROAD, ISIPINGO, AND RETURN ALONG THE SAME ROUTE IN REVERSE

12.2 2206QO2209WC00050301 - MAKHUTHA TO ISIPINGO

FROM WADE ROAD EZIMANGWENI TURN RIGHT TO ADAMS ROAD STRAIGHT TO WOODHOUSE SUPERMARKET THEN TURN RIGHT M35, PASSING KWAMAKHUTHA CEMETERY, KWAMBONWA, TIOXIDE, EKHLENGENI HOSPITAL, ORIENT PRIMARY SCHOOL IN LOTUS PARK STRAIGHT TO ISIPINGO PARDY ROAD TAXI RANK DIRECT AND RETURN.

12.3 2206QO2209WC00050303 - KWAMAKHUTHA TO ISIPINGO

FROM KWAMAKHUTHA TAXI RANK, MTHAMBO ROAD TO KWASHABALALA USING OLD MAIN ROAD (M35), TURN TO AMANZIMTOTI ROAD TURN LEFT TO M37 PROCEED TO MOSS KOLNICK ROAD TURN LEFT TO LAVENDER GATE DRIVE TO INDUSTRIAL PARK AUNDE FACTORY AND RETURN ALONG THE SAME ROUTE IN REVERSE

12.4 2209WC2206LS00148155 - FROM KWAMAKHUTHA TO DURBAN VIA ABOURTOWN

FROM A REGISTERED TAXI RANK IN KWAMAKHUTHA TURN RIGHT INTO M14N, PASS COASTAL COLLEGE ON THE LEFT, PASS KWAMAKHUTHA CLINICON THE RIGHT, PASS KWASHABALALA ON THE RIGHT, PASS KWAMAKHUTHA SERVICE STATION ON THE LEFT, TURN RIGHT INTO MASON ROADTURN LEFT TO JOIN M37 PASS SOUTHGATE INDUSTRIAL AREA, PROCEED TO CROSS THE FREEWAY OVER THE BRIDGE PASS MOSSKOLNIK ON RAMP, TURN LEFT TO JOIN KINGSWAY ROAD, (PROCEED TO PASS KINGSWAY HOSPITAL) TURN LEFT INTO OPPENHEIMER ROAD AND PROCEED STRAIGHT INTO THE TAXI RANK IN ABOURTOWN. FROM ABOURTOWN MALL TURN LEFT INTO ABOUR ROAD, TURN RIGHT INTO DICKENS ROAD, TURN LEFT INTO M4 FREEWAYNORTH BOUND, PROCEED AND TURN LEFT INTO JACOBS OFF RAMP (DROP ONLY) BACK TO FREEWAY, TURN LEFT INTO MOORE ROAD, RIGHT INTO WITH STREET, RIGHT INTO ALICE STREET, RIGHT INTO GREY STREET, RIGHT INTO SMITH STREET, RIGHT INTO RUSSEL STREET, LEFT INTO ALEXANDRA STREET, AND PROCEED TO THE TAXI RANK IN NO: 108 AND RETURN USING THE SAME APPROVED ROUTE.

12.5 2209WC2206ME00148160 - KWAMAKHUTHA TO ATHLONE PARK VIA ARBOURTOWN

FROM A REGISTERED TAXI RANK IN KWAMAKHUTHA TURN LEFT INTO M14S, TURN LEFT INTO M37E, PROCEED STRAIGHT PASS WOODHOUSE GARAGE, PASS THE SOUTH GATE INDUSTRIAL AREA ON THE RIGHT HAND SIDE, TURN LEFT TO CROSS OVER THE FREEWAY AND TURN LEFT INTO KINGSWAY ROAD, PASSKINGSWAY HOSPITAL ON THE LEFT. TURN LEFT INTO KING ROAD TURN LEFT INTO WARNER ROAD, TO ATHLONE PARK CENTRE IN RANK 66, FROM ATHLONE PARK CENTRE RANK 66, TURN LEFT INTO LINXOUT ROAD, TURN RIGHT INTO DICKING ROAD, CROSS OVER THE FREEWAY, TURN RIGHT INTO ABOUR ROAD AND PROCEED TO TAXI RANK IN ARBOUTOWN, TURN TO KWAMAKHUTHA USING THE SAME ROUTEAPPROVEDCONDITIONS:THE APPLICANTS ARE ALLOWED TO RANK/PARK VEHICLES ACCORDING TO THE NUMBER OF BAYS ALLOCATED BY ARBOURTOWN MALL.

12.6 2209WC2209WC00148158 - FROM KWAMAKHUTHA TO ISIPINGO VIA ARBOURTOWN

FROM AN APPROVED TAXI RANK IN KWAMAKHUTHA TURN RIGHT INTO M14N PASS COASTAL COLLEGE ON THE LEFT PASS KWAMAKHUTHA CLINIC ON THE RIGHT, PASS KWASHABALALA, TURN LEFT INTO SOMPUKANE ROAD, PASS KWAMAKHUTHA SERVICE STATION ON THE RIGHT, TURN RIGHT NEXT TO THE FULL GOSPEL CHURCH (KWAMAKHUTHA CEMETERY ON THE RIGHT), PROCEED STRAIGHT TILL PASSING ZUZUMOHELE HIGH SCHOOL ON THE LEFT JOIN M37, TURN RIGHT INTO PARKS BRIDGE INTO KYNOCHROAD, PASS SIYADUMA DEPOT ON THE RIGHT, TURN LEFT INTO DICKEN ROAD, TURN RIGHT INTO OPPENHEIMER, PASS EZIMBOKODWENI RAILWAY STATION, TURN RIGHT INTO ARBOUR ROAD, AND PROCEED TO TAXI RANK IN ARBOUR TOWN. FROM ARBOUR TOWN TAXI RANK CROSS ARBOUR ROAD TO JOIN OPPENHEIMER ROAD, PASS CHICKEN LICKEN ON THE RIGHT, PASS SHELL GARAGE (GRANTS), ON THE LEFT, CROSS OVER THE FREEWAY, TURN LEFT INTO KINGS WAY ROAD, PROCEED TO PROSPECTOON ROAD, PASS DEPT OF HOME AFFAIRS ON THE LEFT, PASS TRADE CENTRE ON THE LEFT, TURN INTO ISIPINGO OLD MAIN ROAD, TURN RIGHT TO PARDY ROAD INTO KWAMAKHUTHA TAXI RANK NO:610. AND RETURN USING THE SAME ROUTE. NO PICKING UP OF PASSENGERS BETWEEN PROSPECTON ROAD AND PARDY ROAD ON THE ROUTE TO ISIPINGO.APPROVED.

12.7 2209WC2209WC00148159 - ARBOURTOWN TO KWAMAKHUTHA

> FROM APPROVED TAXI IN ARBOURTOWN TURN RIGHT INTO M37, PASSING AUNDE FACTORY PROCEED STRAIGHT, PASS WOODHOUSE USING M37 PROCEED STRAIGHT AND TURN TO P14, THEN RIGHT INTO M37 KWAMAKHUTHA, TURN LEFT TO MAIN ROAD AND PROCEED TO KWA MAKHUTHA TAXI RANK DIRECT AND RETURN USING THE SAME APPROVED ROUTE



LGKZNG34-2019-NOV

REGION: ALL

1) Application Number: APP0119077

Applicant: NW HLELA 3) ID NO. 8012205785089

Association: IMBALI UNIT 13 AND 15 TAXI ASSOCIATION

Existing Licence Holder: NOT APPLICABLE 5) **ID NO. NOT APPLICABLE**

Type of application: NEW OPERATING LICENCE 7)

Vehicle Type: MINIBUS 9)

Region: UMGUNGUNDLOVU 11)

Gazette Number: LGKZNG34-2019-NOV 2)

Applicant Address: 4) PO BOX73537 PIETERMARTZBURG 3200

Existing Licence Holder Address: 6) NOT APPLICABLE

Operating Licence Number: NOTAVAILABLE 8)

1 X 15 (SEATED) + 0 (STANDING) 10)

12.1 22069J22068T00052426 - IMBALI TO PIETERMARITZBURG

INBOUND

PHEZULU / NOZULU ROAD TERMINUS (KPE0006) TO SLATTER STREET TAXI TERMINAL (KPC0023).

FROM PHEZULU, N30, UNNAMED ROAD, N20, RETURN N30, PHEZULU, NOZULU, WILLOWFONTEIN, F.J. SITHOLE, SUTHERLAND, MOSES MABHIDA (EDENDALE), LANGALIBALELE (LONGMARKET), RETIEF, PIETERMARITZ, SLATTER STREET TAXI TERMINAL

SLATTER STREET TAXI TERMINAL (KPC0023) TO PHEZULU / NOZULU ROAD TERMINUS. (KPE0006)

FROM SLATTER STREET, PIETERMARITZ, PINE, MOSES MABHIDA (EDENDALE), SUTHERLAND, F.J. SITHOLE, WILLOWFONTEIN, NOZULU, PHEZULU

ALTERNATE ROUTINGS

A. PIETERMARITZ, WEST STREET BUS / TAXI STATION, WEST, JABU NDLOVU (LOOP), MOSES MABHIDA (EDENDALE), SUTHERLAND, F.J. SITHOLE, WILLOWFONTEIN, ROUTE 9, ROUTE 6, N30, UNNAMED, N30, PHEZULU.

B. PIETERMARITZ, WEST STREET BUS / TAXI STATION, WEST, BURGER, MOSES MABHIDA (EDENDALE), SUTHERLAND, F.J. SITHOLE, WILLOWFONTEIN. BOUTE 9, BOUTE 6, N30, UNNAMED, PHEZULU

C. PIETERMARITZ, WEST STREET BUS / TAXI STATION, WEST, PRINCE ALFRED, CAMPSDRIFT, MOSES MABHIDA (EDENDALE), SUTHERLAND, F.J. SITHOLE, WILLOWFONTEIN, ROUTE 9, ROUTE 6, N30, UNNAMED, N30, PHEZULU.

22069J22068T00052427 - IMBALI 13 & 15 TO PIETERMARITZBURG 12.2

STOCKS PHASE 2,3 & 4

INBOUND: FROM PHEZULU / NOZULU ROAD TERMINUS (KPE0006) TO SLATTER STREET TAXI TERMINAL (KPC0023).

FROM: PHEZULU, N42, UNNAMED ROAD, UNNAMED ROAD, RETURN UNNAMEND ROAD, N43, PHEZULU, NOZULU, WILLOFONTEIN F.J. SITHOLE, SUTHERLAND, MOSES MABHIDA (EDENDALE), LANGALIBALELE (LONGMARKET), RETIEF, PIETERMARITZ, SLATTER STREET.

OUTBOUND: FROM SLATTER STREET TAXI TERMINAL (KPC0023) TO PHEZULU / NOZULU ROAD TERMINUS(KPE0006).

FROM: PIETERMARITZ, PINE, MOSES MABHIDA (EDENDALE), SUTHERLAND, F.J. SITHOLE, WILLOWFONTEIN, NOZULU, PHEZULU.

ALTERNATE ROUTINGS

A. OUTBOUND FROM: PIETERMARITZ, WEST STREET BUS / TAXI STRATION, WEST, JABU NDLOVU (LOOP), MOSES MABHIDA (EDENDALE),

B. FROM: PIETERMARITZ. WEST STREET BUS/TAXI STATION. BURGER. MOSES MABHIDA (EDENDALE). SUTHERLAND. F. J. SITHOLE. WILLOWFONTEIN.

C. FROM: PIETERMARITZ, WEST STREET BUS/TAXI STATION, WEST, PRINCE ALFRED, CAMPSDRIFT, MOSES MABHIDA (EDENDALE), SUTHERLAND, F.J. SITHOLE, WILLOWFONTEIN, NOZULU.

12.3 22069J22068T00052428 - IMBALI 13 & 15 TO PIETERMARITZBURG

INBOUND: FROM EKUTHULENI ROAD TERMINUS (KPE0195) TO SLATTER STREET TAXI TERMINAL (KPC0023)

FROM: EKUTHULENI, SAMELA, PHEZULU, NOZULU, SAMELA, EKUTHULENI, ROUTE9, WILLOWFONTEIN, F.J. SITHOLE, SUTHERLAND, MOSES MABHIDA (EDENDALE), LANGALIBALELE (LONGMARKET), RETIEF, PIETERMARITZ, SLATTER STREET.

OUTBOUND: FROM SLATTER STREET TAXI TERMINAL (KPC0023) TO EKUTHULENI ROAD TERMINUS (KPE0195).

FROM: PIETERMARITZ, PINE, MOSES MABHIDA (EDENDALE), SUTHERLAND, F.J. SITHOLE, WILLOWFONTEIN, ROUTE 9, EKUTHULENI,

ALTERNATE ROUTINGS

OUTBOUND:

A. FROM PIETERMARITZ, WEST STREET BUS / TAXI STATION, WEST, JABU NDLOVU (LOOP), MOSES MABHIDA (EDENDALE), SUTHERLAND, F.J. SITHOLE, WILLOWFONTEIN ROUTE 9, EKUTHULENI.
B. FROM. PIETERMARITZ, WEST STREET BUS / TAXI STATION, WEST, BURGER, MOSES MABHIDA (EDENDALE), SUTHERLAND, F.J. SITHOLE,

B. FROM: PIETERMANITZ, WEST STREET BUS / TAXI STATION, WEST, BUNGEN, MOSES MABRIDA (EDENDALE), SUTRENLAND, F.J. STITIOLE, WILLOWFONTEIN, ROUTE 9, EKUTHULENI.
C. FROM PIETERMANITZ, WEST STREET BUS / TAXI STATION, WEST, PRINCE ALFRED, CAMPSDRIFT, MOSES MABHIDA (EDENDALE), SUTHERLAND, F.J. SITHOLE, WILLOWFONTEIN, ROUTE 9, EKUTHULENI.



GAZETTE LGKZNG34-2019-NOV

REGION: ALL

12.4 22069J22068T00052429 - IMBALI 13 & 15 TO PIETERMARITZBURG

4. UNIT 15

INBOUND: FROM EKUTHULENI ROAD TERMINUS (KPE0195) TO SLATTER STREET TAXI TERMINAL (KPC0023).

ROUTE: EKUTHULENI, NGCWE, HLOMUKA, NGCWE, EKUTHULENI, ROUTE 9, Q7,Q5,Q4, CEDAR, RETURN CEDAR, YELLOWOOD, CEDAR, Q7, ROUTE 9, WILLOFONTEIN, F.J. SITHOLE, SUTHERLAND, MOSES MABHIDA (EDENDALE), LANGALIBALELE (LONGMARKET), RETIEF, PIETERMARITZ, SLATTER

OUTBOUND: FROM SLATTER STREET TAXI TERMINAL (KPC0023) TO EKUTHULENI ROAD TERMINUS (KPE0195) ROUTE: PIETERMARITZ, PINE, MOSES MABHIDA (EDENDALE), SUTHERLAND, F.J. SITHOLE, WILLOWFONTEIN, ROUTE9, EKUTHULENI.

ALTERNATE ROUTINGS

OUTBOUND

A PIETERMARITZ, WEST STREET BUS / TAXI STATION, WEST, JABU NDLOVU (LOOP), MOSES MABHIDA (EDENDALE), SUTHERLAND, F.J. SITHOLE, WILLOWFONTEIN, ROUTE 9, EKUTHULENI.
B. PIETERMARITZ, WEST STREET BUS/TAXI STATION, WEST, BURGER, MOSES MABHIDA (EDENDALE), SUTHERLAND, F.J. SITHOLE, WILLOWFONTEIN,

ROUTE 9. EKUTHÚLENI.

HOUTE 9, END HULENI.
C. PIETERMARITZ, WEST STREET BUS/TAXI STATION, WEST, PRINCE ALFRED, CAMPSDRIFT, MOSES MABHIDA (EDENDALE), SUTHERLAND, F.J.
SITHOLE, WILLOWFONTEIN, ROUTE9, EKUTHULENI.

12.5 22069J22068T00052430 - IMBALI 13 & 15 TO PIETERMARITZBURG

5. SHATAMMUYA INBOUND: FROM PHEZULU / NOZULU ROAD TERMINUS (KPE0006) TO SLATTER STREET TAXI TERMINAL (KPC0023). ROUTE: PHEZULU, N30, SIWELA, N33, N31 PHEZULU, NOZULU, WILLOWFONTEIN, F.J. SITHOLE, SUTHERLAND, EDENDALE, LONGMARKET, RETIEF,

OUTBOUND: FROM SLATTER STREET TAXI TERMINAL (KPC0023) TO PHEZULU / NOZULU ROAD TERMINUS (KPE0006). ROUTE: PIETERMARITZ, PINE, MOSES MABHIDA (EDENDALE), SUTHERLAND, F.J. SITHOLE, WILLOWFONTEIN, NOZULU.

ALTERNATE ROUTINGS

OUTBOUND

OUTBOUND.
A. PIETERMARITZ, WEST STREET BUS / TAXI STATION, WEST, JABU NDLOVU (LOOP), MOSES MABHIDA (EDENDALE), SUTHERLAND, F.J. SITHOLE, WILLOFONTEIN, NOZULU.
B. PIETERMARITZ, WEST STREET BUS / TAXI STATION, WEST, PRINCE ALFRED, CAMSDRIFT, MOESES MABHIDA (EDENDALE), SUTHERLAND, F.J. SITHOLE, WILLOWFONTEIN, NOZULU.
C. PIETERMARITZ, WEST STREET BUS / TAXI STATION, WEST, PRINCE ALFRED, CAMPSDRIFT, MOSES MABHIDA (EDENDALE), SUTHERLAND, F.J. SITHOLE, WILLOFONTEIN, NOZULU.



REGION: ALL

LGKZNG34-2019-NOV

1) **Application Number: APP0119078**

Applicant: NW HLELA 3) ID NO. 8012205785089

Association: IMBALI UNIT 13 AND 15 TAXI ASSOCIATION

Existing Licence Holder: NOT APPLICABLE 5) **ID NO. NOT APPLICABLE**

Type of application: NEW OPERATING LICENCE 7)

Vehicle Type: MINIBUS 9)

Region: UMGUNGUNDLOVU 11)

Gazette Number: LGKZNG34-2019-NOV 2)

Applicant Address: 4) PO BOX73537 PIETERMARTZBURG 3200

Existing Licence Holder Address: 6) NOT APPLICABLE

Operating Licence Number: NOTAVAILABLE 8)

1 X 15 (SEATED) + 0 (STANDING) 10)

12.1 22069J22068T00052426 - IMBALI TO PIETERMARITZBURG

INBOUND

PHEZULU / NOZULU ROAD TERMINUS (KPE0006) TO SLATTER STREET TAXI TERMINAL (KPC0023).

FROM PHEZULU, N30, UNNAMED ROAD, N20, RETURN N30, PHEZULU, NOZULU, WILLOWFONTEIN, F.J. SITHOLE, SUTHERLAND, MOSES MABHIDA (EDENDALE), LANGALIBALELE (LONGMARKET), RETIEF, PIETERMARITZ, SLATTER STREET TAXI TERMINAL

SLATTER STREET TAXI TERMINAL (KPC0023) TO PHEZULU / NOZULU ROAD TERMINUS. (KPE0006)

FROM SLATTER STREET, PIETERMARITZ, PINE, MOSES MABHIDA (EDENDALE), SUTHERLAND, F.J. SITHOLE, WILLOWFONTEIN, NOZULU, PHEZULU

ALTERNATE ROUTINGS

A. PIETERMARITZ, WEST STREET BUS / TAXI STATION, WEST, JABU NDLOVU (LOOP), MOSES MABHIDA (EDENDALE), SUTHERLAND, F.J. SITHOLE, WILLOWFONTEIN, ROUTE 9, ROUTE 6, N30, UNNAMED, N30, PHEZULU.

B. PIETERMARITZ, WEST STREET BUS / TAXI STATION, WEST, BURGER, MOSES MABHIDA (EDENDALE), SUTHERLAND, F.J. SITHOLE, WILLOWFONTEIN. BOUTE 9, BOUTE 6, N30, UNNAMED, PHEZULU

C. PIETERMARITZ, WEST STREET BUS / TAXI STATION, WEST, PRINCE ALFRED, CAMPSDRIFT, MOSES MABHIDA (EDENDALE), SUTHERLAND, F.J. SITHOLE, WILLOWFONTEIN, ROUTE 9, ROUTE 6, N30, UNNAMED, N30, PHEZULU.

22069J22068T00052427 - IMBALI 13 & 15 TO PIETERMARITZBURG 12.2

STOCKS PHASE 2,3 & 4

INBOUND: FROM PHEZULU / NOZULU ROAD TERMINUS (KPE0006) TO SLATTER STREET TAXI TERMINAL (KPC0023).

FROM: PHEZULU, N42, UNNAMED ROAD, UNNAMED ROAD, RETURN UNNAMEND ROAD, N43, PHEZULU, NOZULU, WILLOFONTEIN F.J. SITHOLE, SUTHERLAND, MOSES MABHIDA (EDENDALE), LANGALIBALELE (LONGMARKET), RETIEF, PIETERMARITZ, SLATTER STREET.

OUTBOUND: FROM SLATTER STREET TAXI TERMINAL (KPC0023) TO PHEZULU / NOZULU ROAD TERMINUS(KPE0006).

FROM: PIETERMARITZ, PINE, MOSES MABHIDA (EDENDALE), SUTHERLAND, F.J. SITHOLE, WILLOWFONTEIN, NOZULU, PHEZULU.

ALTERNATE ROUTINGS

A. OUTBOUND FROM: PIETERMARITZ, WEST STREET BUS / TAXI STRATION, WEST, JABU NDLOVU (LOOP), MOSES MABHIDA (EDENDALE),

B. FROM: PIETERMARITZ. WEST STREET BUS/TAXI STATION. BURGER. MOSES MABHIDA (EDENDALE). SUTHERLAND. F. J. SITHOLE. WILLOWFONTEIN.

C. FROM: PIETERMARITZ, WEST STREET BUS/TAXI STATION, WEST, PRINCE ALFRED, CAMPSDRIFT, MOSES MABHIDA (EDENDALE), SUTHERLAND, F.J. SITHOLE, WILLOWFONTEIN, NOZULU.

12.3 22069J22068T00052428 - IMBALI 13 & 15 TO PIETERMARITZBURG

INBOUND: FROM EKUTHULENI ROAD TERMINUS (KPE0195) TO SLATTER STREET TAXI TERMINAL (KPC0023)

FROM: EKUTHULENI, SAMELA, PHEZULU, NOZULU, SAMELA, EKUTHULENI, ROUTE9, WILLOWFONTEIN, F.J. SITHOLE, SUTHERLAND, MOSES MABHIDA (EDENDALE), LANGALIBALELE (LONGMARKET), RETIEF, PIETERMARITZ, SLATTER STREET.

OUTBOUND: FROM SLATTER STREET TAXI TERMINAL (KPC0023) TO EKUTHULENI ROAD TERMINUS (KPE0195).

FROM: PIETERMARITZ, PINE, MOSES MABHIDA (EDENDALE), SUTHERLAND, F.J. SITHOLE, WILLOWFONTEIN, ROUTE 9, EKUTHULENI,

ALTERNATE ROUTINGS

OUTBOUND:

A. FROM PIETERMARITZ, WEST STREET BUS / TAXI STATION, WEST, JABU NDLOVU (LOOP), MOSES MABHIDA (EDENDALE), SUTHERLAND, F.J. SITHOLE, WILLOWFONTEIN ROUTE 9, EKUTHULENI.
B. FROM. PIETERMARITZ, WEST STREET BUS / TAXI STATION, WEST, BURGER, MOSES MABHIDA (EDENDALE), SUTHERLAND, F.J. SITHOLE,

B. FROM: PIETERMANITZ, WEST STREET BUS / TAXI STATION, WEST, BUNGEN, MOSES MABRIDA (EDENDALE), SUTRENLAND, F.J. STITIOLE, WILLOWFONTEIN, ROUTE 9, EKUTHULENI.
C. FROM PIETERMANITZ, WEST STREET BUS / TAXI STATION, WEST, PRINCE ALFRED, CAMPSDRIFT, MOSES MABHIDA (EDENDALE), SUTHERLAND, F.J. SITHOLE, WILLOWFONTEIN, ROUTE 9, EKUTHULENI.



GAZETTE LGKZNG34-2019-NOV

REGION: ALL

12.4 22069J22068T00052429 - IMBALI 13 & 15 TO PIETERMARITZBURG

4. UNIT 15

INBOUND: FROM EKUTHULENI ROAD TERMINUS (KPE0195) TO SLATTER STREET TAXI TERMINAL (KPC0023).

ROUTE: EKUTHULENI, NGCWE, HLOMUKA, NGCWE, EKUTHULENI, ROUTE 9, Q7,Q5,Q4, CEDAR, RETURN CEDAR, YELLOWOOD, CEDAR, Q7, ROUTE 9, WILLOFONTEIN, F.J. SITHOLE, SUTHERLAND, MOSES MABHIDA (EDENDALE), LANGALIBALELE (LONGMARKET), RETIEF, PIETERMARITZ, SLATTER

OUTBOUND: FROM SLATTER STREET TAXI TERMINAL (KPC0023) TO EKUTHULENI ROAD TERMINUS (KPE0195) ROUTE: PIETERMARITZ, PINE, MOSES MABHIDA (EDENDALE), SUTHERLAND, F.J. SITHOLE, WILLOWFONTEIN, ROUTE9, EKUTHULENI.

ALTERNATE ROUTINGS

OUTBOUND

A PIETERMARITZ, WEST STREET BUS / TAXI STATION, WEST, JABU NDLOVU (LOOP), MOSES MABHIDA (EDENDALE), SUTHERLAND, F.J. SITHOLE, WILLOWFONTEIN, ROUTE 9, EKUTHULENI.
B. PIETERMARITZ, WEST STREET BUS/TAXI STATION, WEST, BURGER, MOSES MABHIDA (EDENDALE), SUTHERLAND, F.J. SITHOLE, WILLOWFONTEIN,

ROUTE 9. EKUTHÚLENI.

HOUTE 9, END HULENI.
C. PIETERMARITZ, WEST STREET BUS/TAXI STATION, WEST, PRINCE ALFRED, CAMPSDRIFT, MOSES MABHIDA (EDENDALE), SUTHERLAND, F.J.
SITHOLE, WILLOWFONTEIN, ROUTE9, EKUTHULENI.

12.5 22069J22068T00052430 - IMBALI 13 & 15 TO PIETERMARITZBURG

5. SHATAMMUYA INBOUND: FROM PHEZULU / NOZULU ROAD TERMINUS (KPE0006) TO SLATTER STREET TAXI TERMINAL (KPC0023). ROUTE: PHEZULU, N30, SIWELA, N33, N31 PHEZULU, NOZULU, WILLOWFONTEIN, F.J. SITHOLE, SUTHERLAND, EDENDALE, LONGMARKET, RETIEF,

OUTBOUND: FROM SLATTER STREET TAXI TERMINAL (KPC0023) TO PHEZULU / NOZULU ROAD TERMINUS (KPE0006). ROUTE: PIETERMARITZ, PINE, MOSES MABHIDA (EDENDALE), SUTHERLAND, F.J. SITHOLE, WILLOWFONTEIN, NOZULU.

ALTERNATE ROUTINGS

OUTBOUND

OUTBOUND.
A. PIETERMARITZ, WEST STREET BUS / TAXI STATION, WEST, JABU NDLOVU (LOOP), MOSES MABHIDA (EDENDALE), SUTHERLAND, F.J. SITHOLE, WILLOFONTEIN, NOZULU.
B. PIETERMARITZ, WEST STREET BUS / TAXI STATION, WEST, PRINCE ALFRED, CAMSDRIFT, MOESES MABHIDA (EDENDALE), SUTHERLAND, F.J. SITHOLE, WILLOWFONTEIN, NOZULU.
C. PIETERMARITZ, WEST STREET BUS / TAXI STATION, WEST, PRINCE ALFRED, CAMPSDRIFT, MOSES MABHIDA (EDENDALE), SUTHERLAND, F.J. SITHOLE, WILLOFONTEIN, NOZULU.



REGION: ALL

LGKZNG34-2019-NOV

1) Application Number: APP0119079

Applicant: SV NZUZA 3) ID NO. 4903035775080

Association: KWAMAKHUTHA UTD TAXI OWNERS ASSOCIATION

Existing Licence Holder: NOT APPLICABLE 5) **ID NO. NOT APPLICABLE**

Type of application: NEW OPERATING LICENCE 7)

Vehicle Type: MINIBUS 9)

Region: NINGIZMU 1 11)

Gazette Number: LGKZNG34-2019-NOV 2)

Applicant Address: 4) 1134 STREET 510069 SECTION ISIPINGO 4110

Existing Licence Holder Address: NOT APPLICABLE 6)

Operating Licence Number: NOTAVAILABLE 8)

1 X 13 (SEATED) + 0 (STANDING) 10)

12.1 2206QO2209WC00050300 - KWAMAKHUTHA TO ISIPINGO

22U0U22U9WCUUUUUUUUUU ITA IU ISIINIGU
FROM KWAMAKHUTHA TAXI RANK MTHAMBO ROAD PASSING KWAMAKHUTHA WASTE WATER TURN RIGHT TO SECTION 9,10,11 TURN LEFT TO
KWAMAKHUTHA COMPREHENSIVE HIGH SCHOOL PASSING SIFISO SUPERMARKET TO KWAMAKHUTHA COMPREHENSIVE HIGH SCHOOL PASSING
KWAMAKHUTHA SPORTS GROUND PROCEED TO SECTION 19,20,21,22,23 PASSING GOSPEL CHURCH TURN RIGHT USING SOMPUKANE ROAD TO
TIOXIDE, EZIMBOKODWENI PASSING KUSAKUSA PRIMARY SCHOOL, ZUZUMOHUELE HIGH SCHOOL, PASSING EKUHLENGI HOSPITAL, ORIENT PRIMARY SCHOOL LEFT INTO OLD MAIN ROAD, LEFT INTO PARDY ROAD AND PROCEED TO THE TAXI RANK IN PARDY ROAD, ISIPINGO, AND RETURN ALONG THE SAME ROUTE IN REVERSE

12.2

2206QO2209WC00050301 - MAKHUTHA TO ISIPINGO
FROM WADE ROAD EZIMANGWENI TURN RIGHT TO ADAMS ROAD STRAIGHT TO WOODHOUSE SUPERMARKET THEN TURN RIGHT M35, PASSING
KWAMAKHUTHA CEMETERY, KWAMBONWA, TIOXIDE, EKHLENGENI HOSPITAL, ORIENT PRIMARY SCHOOL IN LOTUS PARK STRAIGHT TO ISIPINGO
PARDY ROAD TAXI RANK DIRECT AND RETURN.

12.3 2206QO2209WC00050303 - KWAMAKHUTHA TO ISIPINGO

FROM KWAMAKHUTHA TAXI RANK, MTHAMBO ROAD TO KWASHABALALA USING OLD MAIN ROAD (M35), TURN TO AMANZIMTOTI ROAD TURN LEFT TO M37 PROCEED TO MOSS KOLNICK ROAD TURN LEFT TO LAVENDER GATE DRIVE TO INDUSTRIAL PARK AUNDE FACTORY AND RETURN ALONG THE SAME ROUTE IN REVERSE

12.4 2209WC2206LS00148155 - FROM KWAMAKHUTHA TO DURBAN VIA ABOURTOWN.

FROM A REGISTERED TAXI RANK IN KWAMAKHUTHA TURN RIGHT INTO M14N, PASS COASTAL COLLEGE ON THE LEFT, PASS KWAMAKHUTHA CLINICON THE RIGHT, PASS KWASHABALALA ON THE RIGHT, PASS KWAMAKHUTHA SERVICE STATION ON THE LEFT, TURN RIGHT INTO MASON ROADTURN LEFT TO JOIN M37 PASS SOUTHGATE INDUSTRIAL AREA, PROCEED TO CROSS THE FREEWAY OVER THE BRIDGE PASS MOSSKOLNIK ON RAMP, TURN LEFT TO JOIN KINGSWAY ROAD, (PROCEED TO PASS KINGSWAY HOSPITAL) TURN LEFT INTO OPPENHEIMER ROAD AND PROCEED STRAIGHT INTO THE TAXI RANK IN ABOURTOWN. FROM ABOURTOWN MALL TURN LEFT INTO ABOUR ROAD, TURN RIGHT INTO DICKENS ROAD, TURN LEFT INTO M4 FREEWAYNORTH BOUND, PROCEED AND TURN LEFT INTO JACOBS OFF RAMP (DROP ONLY) BACK TO FREEWAY, TURN LEFT INTO MOORE ROAD, RIGHT INTO WITH STREET, RIGHT INTO ALICE STREET, RIGHT INTO GROUP STREET, RIGHT INTO SMITH STREET, RIGHT INTO RUSSEL STREET, LEFT INTO ALEXANDRA STREET, AND PROCEED TO THE TAXI RANK IN NO: 108 AND RETURN USING THE SAME APPROVED ROUTE.

12.5 2209WC2206ME00148160 - KWAMAKHUTHA TO ATHLONE PARK VIA ARBOURTOWN

FROM A REGISTERED TAXI RANK IN KWAMAKHUTHA TURN LEFT INTO M14S, TURN LEFT INTO M37E, PROCEED STRAIGHT PASS WOODHOUSE GARAGE, PASS THE SOUTH GATE INDUSTRIAL AREA ON THE RIGHT HAND SIDE, TURN LEFT IN COUNTY, PROCEED STRAIGHT PASS WOODHOUSE GARAGE, PASS THE SOUTH GATE INDUSTRIAL AREA ON THE RIGHT HAND SIDE, TURN LEFT TO CROSS OVER THE FREEWAY AND TURN LEFT INTO KINGSWAY ROAD, PASSKINGSWAY HOSPITAL ON THE LEFT. TURN LEFT INTO KING ROAD TURN LEFT INTO WARNER ROAD, TO ATHLONE PARK CENTRE IN RANK 66.FROM ATHLONE PARK CENTRE RANK 66, TURN LEFT INTO LINXOUT ROAD, TURN RIGHT INTO DICKING ROAD, CROSS OVER THE FREEWAY, TURN RIGHT INTO ABOUR ROAD AND PROCEED TO TAXI RANK IN ARBOUTOWN, TURN TO KWAMAKHUTHA USING THE SAME ROUTEAPPROVEDCONDITIONS:THE APPLICANTS ARE ALLOWED TO RANK/PARK VEHICLES ACCORDING TO THE NUMBER OF BAYS ALLOCATED BY ARBOURTOWN MALL

12.6 2209WC2209WC00148158 - FROM KWAMAKHUTHA TO ISIPINGO VIA ARBOURTOWN

FROM AN APPROVED TAXI RANK IN KWAMAKHUTHA TURN RIGHT INTO M14N PASS COASTAL COLLEGE ON THE LEFT PASS KWAMAKHUTHA CLINIC ON THE RIGHT, PASS KWASHABALALA, TURN LEFT INTO SOMPUKANE ROAD, PASS KWAMAKHUTHA SERVICE STATION ON THE RIGHT, TURN RIGHT NEXT TO THE FULL GOSPEL CHURCH (KWAMAKHUTHA CEMETERY ON THE RIGHT), PROCEED STRAIGHT TILL PASSING ZUZUMQHELE HIGH SCHOOL ON THE LEFT JOIN M37, TURN RIGHT INTO PARKS BRIDGE INTO KYNOCHROAD, PASS SIYADUMA DEPOT ON THE RIGHT, TURN LEFT INTO DICKEN ROAD, TURN RIGHT INTO OPPENHEIMER, PASS EZIMBOKODWENI RAILWAY STATION, TURN RIGHT INTO ARBOUR ROAD, AND PROCEED TO TAXI RANK IN ARBOUR TOWN. FROM ARBOUR TOWN TAXI RANK CROSS ARBOUR ROAD TO JOIN OPPENHEIMER ROAD, PASS CHICKEN LICKEN ON THE RIGHT, PASS SHELL GARAGE (GRANTS), ON THE LEFT, CROSS OVER THE FREEWAY, TURN LEFT INTO KINGS WAY ROAD, PROCEED TO PROSPECTOON ROAD, PASS DEPT OF HOME AFFAIRS ON THE LEFT, PASS TRADE CENTRE ON THE LEFT, TURN INTO ISIPINGO OLD MAIN ROAD, TURN RIGHT TO PARDY ROAD INTO KWAMAKHUTHA TAXI RANK NO:610. AND RETURN USING THE SAME ROUTE. NO PICKING UP OF PASSENGERS BETWEEN PROSPECTON ROAD AND PARDY ROAD ON THE ROUTE TO ISIPINGO.APPROVED.

12.7 2209WC2209WC00148159 - ARBOURTOWN TO KWAMAKHUTHA

> FROM APPROVED TAXI IN ARBOURTOWN TURN RIGHT INTO M37, PASSING AUNDE FACTORY PROCEED STRAIGHT, PASS WOODHOUSE USING M37 PROCEED STRAIGHT AND TURN TO P14, THEN RIGHT INTO M37 KWAMAKHUTHA, TURN LEFT TO MAIN ROAD AND PROCEED TO KWA MAKHUTHA TAXI RANK DIRECT AND RETURN USING THE SAME APPROVED ROUTE.



LGKZNG34-2019-NOV

REGION: ALL

Gazette Number: LGKZNG34-2019-NOV

Existing Licence Holder Address:

1 X 22 (SEATED) + 0 (STANDING)

Operating Licence Number: NOTAVAILABLE

Applicant Address:

10 SHUTER DRIVE MARRIANHILL PARK PINETOWN 3610

NOT APPLICABLE

1) Application Number: APP0119081

3) Applicant: CB MTHIYANE ID NO. 5703235771080

ID NO. 5703235771080
Association: KWAMNYANDU TAXI OWNERS ASSOCIATION

5) Existing Licence Holder: NOT APPLICABLE ID NO. NOT APPLICABLE

- 7) Type of application: NEW OPERATING LICENCE
- 9) Vehicle Type: MINIBUS
- 11) Region: NINGIZMU 2
- Type of application. NEW of ERATING EIGENGE
- 12.1 2206QB21004R00049765 UMLAZI SECTION Z TO DURBAN METRO FROM Z RANK, JOIN SPINAL ROAD, TURN RIGHT INTO SIMELNANE ROAD, TURN RIGHT INTO DINIZULU GROVE, TURN RIGHT INTO BHUBESI PLACE AA TURN RIGHT INTO NGWENYA GROVE, TURN RIGHT INTO BOYI SIMELANE AVENUE, LEFT INTO MUGABE ROAD, LEFT INTO SOUTH SPINAL ROAD AND PROCEED AS PER ROUTE 5.
- 12.2 2206QB21004R00049766 UMLAZI SECTION Z TO DURBAN METRO

FROM Z RANK, JOIN SOUTH SPINAL ROAD, TURN RIGHT INTO CHICAGO CRESCENT AA AND RETURN RIGHT INTO SOUTH SPINAL ROAD TO CC SECTION, SOUTH SPINAL ROAD, TURN INTO BHAMBATHA STREET, TURN INTO SHAKA CIRCLE (BB). TURN RIGHT INTO BHAMBATHA STREET, TURN LEFT INTO JEQE LN, TURN RIGHT INTO MAFUKUZELA STREET, TURN LEFT INTO MSQHOBOZA CRESCENT, TURN LEFT INTO MNYANDU ROAD, TURN RIGHT INTO MAFUKUZELA STREET, RIGHT INTO JEQE LN, LEFT INTO SOUTH SPINAL ROAD AND PROCEED AND PROCEED AS JER ROUTE 5.

2)

4)

6)

8)

10)

12.3 2206QB21004R00049767 - UMLAZI SECTION Z TO DURBAN METRO

FROM Z RANK JOIN ROAD 2403 TO PHASE 4.5.6.7.8, LEFT INTO ROAD 2456 INTO ROAD 2474 AND RETURN ALONG ROAD 2456, RIGHT INTO ROAD 2403, RIGHT INTO 107159, RIGHT INTO SOUTH SPINAL ROAD, TURN INTO (MR60), UMBUMBULU ROAD TO Y SECTION PHILANI AREA AND RETURN, TURN LEFT INTO MR60, RIGHT INTO ROAD 2103 U SECTION, TURN LEFT INTO ROAD 2108, RIGHT INTO MAYIBUYE DRIVE, TURN LEFT INTO GUM TREE CRESCENT, JOIN MAYIBUYE DRIVE AND PROCEED AS PER ROUTE 5.

12.4 2206QB21004R00049768 - UMLAZI SECTION Z TO DURBAN METRO

FROM Z RANK JOIN MKHIWANE STREET, LEFT INTO MAYIBUYE DRIVE, TURN RIGHT INTO ROAD 1603, TURN RIGHT INTO UMDLEBE ROAD, RIGHT INTO BANANA ROAD, LEFT JOIN UMDLEBE ROAD, RIGHT INTO ROAD 1603 INTO ROAD 1703, 1702, UNIT 17, TURN RIGHT, JOIN MANGOSUTHU HIGHWAY AND PROCEED AS PER ROUTE 5.

12.5 2206QB21004R00049769 - UMLAZI SECTION Z TO DURBAN METRO

5.1. FROM Z RANK, JOIN SOUTH SPINAL ROAD, LEFT INTO ROAD 2631 INTO KING SENZANGAKHONA CLOSE AND RETURN RIGHT INTO SOUTH SPINAL ROAD, TURN RIGHT INTO ROAD 2403, INTO MAYIBUYE STREET, TURN LEFT INTO PHAMBILI ROAD, P SECTION, TURN RIGHT INTO MAYIBUYE DRIVE, TURN LEFT INTO ROAD 421 AND JOIN MANGOSUTHU HIGHWAY, V ROBOT, PASS EZIMBUZINI, PASS MSHIYENI HOSPITAL, PASS REUNION, JOIN M30, JOIN M4 FREEWAY TO DURBAN INTO WEST STREET TO POINT ROAD, TURN LEFT INTO FIELD STREET, TURN LEFT INTO PINE STREET, ALONG KINGSGATE TO MARKET, TO RANK 101/50 AND RETURN ALONG THE SAME ROUTE IN REVERSE.

5.2. FROM Z RANK JOIN MKHIWANE STREET, LEFT INTOMAYIBUYE DRIVE, TURN RIGHT INTO ROAD 1603, INTOEPHRAIM MDALA INTO MAPHUMULO ROAD, RIGHT INTOMANGOSUTHU HIGHWAY TO SOUTH COAST ROAD PASS WEMA, MOBENI, CLAIRWOOD, LEFT INTO EDWIN SWALES VCDRIVE RIGHT INTO SARNIA ROAD, INTO UMBILO ROAD, RIGHTINTO BEREA ROAD, LEFT INTO WARWICK AVENUE, RIGHT INTO ALICE STREET, RIGHT INTO MARKET ROAD AND PROCEED TO MARKET RANK 101/50, AND RETURN.

5.3. FROM MANGOSUTHU HIGHWAY, RIGHT INTO ROAD NO.12 AND PROCEED TURNING LEFT INTO EZIMBUZINI TAXI RANK OR PROCEED JOINING OLD SOUTH COAST ROAD, RIGHT INTO SOUTH COAST ROAD, PROCEED TO JOIN M4 INKOSI ALBERTLUTHULI FREEWAY AND PROCEED TO RANK 101/50.

5.4. FROM MANGOSUTHU HIGHWAY TURN LEFT INTO OFF RAMP "TO MSHIYENI HOSPITAL AND TURNING LEFT INTO AN ONRAMP TO MANGOSUTHI HIGHWAY INTO SOUTH COAST ROAD AND PROCEED TO THE M4 (INKOSI ALBERT LUTHULI FREEWAY). LEFT INTO MOORE ROAD OFF RAMP INTO WARWICK AVENUE, RIGHT INTO ALICE STREET, RIGHT INTO MARKET ROAD AND PROCEED TO RANKO1/50 ON MARKET ROAD.

ALTERNATIVE

5.5. FROM M4 RIGHT INTO WEST STREET INTO POINT ROAD, RIGHT "INTO BAY TERRACE, RIGHT INTO STANGER STREET, LEFT INTO ORDNANCE ROAD, INTO LEOPARD STREET, INTO WARWICK AVENUE, RIGHT INTO ALICE STREET, RIGHT INTO MARKET ROAD AND PROCEED TO RANK 101/50 ON MARKET ROAD AND RETURN SUBSTANTIALLY ALONG THE SAME ROUTE IN REVERSE.

5.6. FROM M4 LEFT INTO MOORE ROAD OFF RAMP INTO WARWICK "AVENUE, RIGHT INTO ALICE STREET, RIGHT INTO GREYSTREET, RIGHT INTO QUEEN STREET AND PROCEED TO RANK ON QUEEN OUTSIDE THE CATHEDRAL, RANK 101 AND RETURN SUBSTANTIALLY ALONG THE SAME ROUTE IN REVERSE.



LGKZNG34-2019-NOV

REGION: ALL

1) Application Number: APP0119084

Applicant: MS ZUNGU 3) ID NO. 5311015244086

Association: MOPHELA ESTON TAXI OWNERS ASSOCIATION

Existing Licence Holder: NOT APPLICABLE 5)

ID NO. NOT APPLICABLE

Type of application: NEW OPERATING LICENCE 7)

Vehicle Type: MINIBUS 9)

Region: DURBAN WEST 11)

Operating Licence Number: NOTAVAILABLE 8)

Existing Licence Holder Address:

Gazette Number: LGKZNG34-2019-NOV

1 X 15 (SEATED) + 0 (STANDING) 10)

Applicant Address:

P.O. BOX 35993 HAMMERSDALE

NOT APPLICABLE

3700

12.1 2100H322068T00050937 - FROM ESTON RANK (P21) TO MOPHELA.

> OUTBOUND: FROM APPROVED TAXI RANK IN ESTON (P21), TURN RIGHT INTO (D72) MOPHELA ROAD, VIA NJOBOKAZI DRIVE, PROCEED TO MOPHELA TAXI RANK (P430)

2)

4)

6)

ALTERNATIVELY, TURN RIGHT TO MEYIWA ROAD TO MCOYI AT MPUMALANGA TAXI RANK, DIRECT AND RETURN.

INBOUND: FROM APPROVED TAXI RANK IN MOPHELA (430), INTO MOPHELA ROAD VIA NJOBOKAZI, INTO P489, PROCEED TOWARDS TAXI RANK AT

12.2 22065H2206LS00165791 - MOPHELA TO DURBAN

IZUDOTICZUDI.SUJ105/91 - MUPHELA I U DUHBAN FROM APPROVED TAXI RANK AT TURN LEFT TO MR430 MAIN ROAD, TURN RIGHT TO HAMMARSDALE MAIN ROAD (M50N) PASS HAMMARSDALE INDUSTRIAL AREA PROCEED AND TURN RIGHT TO N3 STRAIGHT TO DURBAN, DROP PASSENGERS AT BRICKFIELD, PROCEED TO TOLLGATE ROAD. AFTER TOLLGATE ROAD AT THE BUS STOP, DROP PASSENGERS THEN TURN RIGHT TO CENTENARY ROAD DROP PASSENGERS AT BEREA ROAD (STATION) THEN TURN TO SYDNEY ROAD, TURN LEFT TO WEST STRAAT TO THEATRE LANK (STAND NO 137) MOPHELA TAXI RANK OFF AND LOAD PASSENGERS.

12.3 22065H2206RK00165794 - MOPHELA TO PINETOWN

FROM APPROVED TAXI RANK AT MOPHELA TURN LEFT TO MR430 MAIN ROAD TURN RIGHT TO HAMMARSDALE MAIN ROAD (M50N) AND PASS GEORGEDALE RIGHT TO N3 TO DURBAN, TURN LEFT TO M13 OFF RAMP TO PINETOWN TURN LEFT TO OLD MAIN ROAD, CROSS THE ROBOT THEN DROP PASSENGERS AT THE BUS STOP OPPOSITE MIDAS (NORTHLANE BUILDING) THE TURN BACK TO MOPHELA TAXI RANK.

12.4 22068T2100H300050934 - MOPHELA TO RICHMOND

FROM APPROVED TAXI RANK AT ESTON (P21), INTO P24, TURN LEFT TO R624 TO RICHMOND, TURN RIGHT TO R56 RICHMOND AND IXOPO MAIN ROAD, TURN LEFT TO SHEPSTONE STREET TO TOWN, TURN RIGHT TO CHILLY STREET, RIGHT INTO NELSON STREET TO APPROVED TAXI RANK IN RICHMOND (CORNER OF CHILLY STREET AND NELSON STREET), DIRECT AND RETURN.

FROM APPROVED TAXI RANK IN RICHMOND (CORNER CHILLY STREET AND NELSON STREET), INTO NELSON STREET, INTO CHILLY STREET, LEFT INTO SHEPSTONE STREET, RIGHT INTO R56 RICHMOND AND IXOPO MAIN ROAD, INTO P24, PROCEED TO APPROVED TAXI RANK IN ESTON (P21), DIRECT AND RETURN.

22068T2100H300050936 - MOPHELA TO PIETERMARITZBURG

FROM MOPHELA TO APPROVED TAXI RANK IN BERG STREET RANK NO. 2 - BELOW RETIEF STREET.

FROM APPROVED TAXI RANK IN MOPHELA WHICH IS SITUATED AT THE CORNER OF MEYIWA ROAD AND SANKOTSHE AND MOPHELA ROAD, INTO P430, INTO P385, WHICH BECOMES UITKOMST STREET, CROSS OVER TO VAN DE PLANK SQUARE (PICK UP PASSENGERS ONLY, NO OFF LOADING PASSENGERS), BACK ONTO R103 TOWARDS UMLAAS ROAD, TURN RIGHT INTO R603, TOWARDS UMLAAS ROAD AND JOIN N3, TURN LEFT INTO CHURCH STREET / LOLD GREVTOWN ROAD (R33), TURN RIGHT INTO EAST STREET, TURN LEFT INTO PIETERMARITZ STREET, TURN RIGHT INTO PINE STREET, TURN RIGHT INTO BERG STREET, TO THE RANK AT THE CORNER OF RETIEF AND BERG STREET, DIRECT AND RETURN.

FROM APPROVED TAXI RANK IN BERG STREET (RANK NO.2) TO APPROVED TAXI RANK IN MOPHELA.

FROM BERG STREET RANK (NO. 2), RIGHT INTO EAST STREET, WHICH BECOMES ECHO ROAD, INTO AND ALONG ORTHMANN ROAD, INTO AND ALONG N3, INTO PASO AND INTO PASO AND PROCEED TO APPROVED TAXI RANK IN MOPHELA (AT THE CORNER OF MEYIWA ROAD AND SANKONTSHE AND MOPHELA ROAD), DIRECT AND RETURN.

12.6 220B5822068T10165806 - ESTON TO PIETERMARITZBURG

FROM APPROVED TAXI RANK AT ESTON AT D72 TURN RIGHT TO R603 TURN RIGHT TO D103 OLD MAIN ROAD CAMPERDOWN, CROSS OVER TO VANDER PLANK SQUARE PROCEED TO CAMPERDOWN TAXI RANK PICK UP AND DROP OFF PASSENGERS, BACK ONTO R103 TOWARDS UMLAAS ROAD JOIN N3 TURN LEFT INTO CHURCH STREET OLD GREYTOWN ROAD R33 TURN RIGHT INTO EAST STREET, RETIEF AND BERG STREET (EMATSHEN) PICK UP PASSENGERS AND RE-TURN.

FROM APPROVED TAXI RANK IN BERG STREET (RANK NO2) TO APPROVED TAXI RANK IN MOPHELA.

12.7 220B582206LS00165804 - ESTON TO DURBAN

> FROM APPROVED TAXI RANK AT ESTON TURN RIGHT TO D72 AND TURN LEFT TO MR430 PASS MOPHELA, SANKONTSHE, GEORGEDALE AND HAMMERSDALE (M50N) INDUSTRIAL AREA STRAIGHT TO R3 DRIVE TO OFF LOADING AT BRICKFIELD BUS STOP, PROCEED TO TOLL GATE AND THEN CROSS TILL GATE ROAD AND DROP PASSENGERSK, THEN TURN LEFT TO SYDNEY ROAD, TURN LEFT TO BYEN STREET, TURN LEFT TO BROOK STREET, THEN RIGHT TO THEATRE LANE (STAND NO 137) MOPHELA ESTON RANK OFF LOAD AND LOAD PASSENGERS, THEN TURN BACK AND JOIN WEST STREET, TURN LEFT TO RUSSEL STREET THEN BACK TO ESTON TAXI RANK

12.8 220B582206RK00165797 - ESTON TO PINETOWN

> FROM APPROVED TAXI RANK AT ESTON TURN RIGHT TO D72 THEN TURN LEFT TO MR430 PASS MOPHELA, SANKONTSHE, TURN RIGHT TO HAMMERSDALE MAIN ROAD (M50N) PASS GEORGEDALE, HAMMERDALE INDUSTRIAL AREA, STRAIGHT TO N3, TURN RIGHT TO DURBAN, TURN LEFT TO M13 OLD MAIN ROAD PINETOWN AND CROSS ANDERSON ROAD AFTER ROBOT AT THE BUS STOP OPPOSITE MIDAS AT (NORTHLANE BUILDING) DROP PASSENGERS THEN TURN BACK AT ESTON TAXI RANK

220B58220B5900165789 - ESTON TAXI RANK TO CAMPERDOWN 12.9

> FROM APPROVED TAXI RANK AT ESTON CORNER OF D72 AND R603 TURN RIGHT AT R603. PICK UP PASSENGERS AT 1 THAI A TREVERTON FARM INGOMANKULU, KILLARNEY AND THEN TURN RIGHT TO D103 OLD MAIN ROAD TO CAMPERDOWN CROSS OVER TO VANDER PLAK SQUARE PROCEED TO CAMPERDOWN TAXI RANK, DROP OFF AND PICK UP PASSENGERS TO ESTON TAXI RANK.



LGKZNG34-2019-NOV

REGION: ALL

1) Application Number: APP0119085

Applicant: SF LUTHULI 3)

ID NO. 6411305749080 Association: MOPHELA ESTON TAXI OWNERS ASSOCIATION

Gazette Number: LGKZNG34-2019-NOV 2)

Applicant Address: 4) P.O BOX 31076 MOPHELA HAMMARSDALE KWAZULU NATAL

3699

Existing Licence Holder Address: 6)

NOT APPLICABLE

Type of application: NEW OPERATING LICENCE 7)

Existing Licence Holder: NOT APPLICABLE ID NO. NOT APPLICABLE

Vehicle Type: MINIBUS 9)

5)

8) Operating Licence Number: NOTAVAILABLE

1 X 15 (SEATED) + 0 (STANDING) 10)

Region: DURBAN WEST 11)

12.1 2100H322068T00050937 - FROM ESTON RANK (P21) TO MOPHELA.

> OUTBOUND: FROM APPROVED TAXI RANK IN ESTON (P21), TURN RIGHT INTO (D72) MOPHELA ROAD, VIA NJOBOKAZI DRIVE, PROCEED TO MOPHELA TAXI BANK (P430)

ALTERNATIVELY, TURN RIGHT TO MEYIWA ROAD TO MCOYI AT MPUMALANGA TAXI RANK, DIRECT AND RETURN.

INBOUND: FROM APPROVED TAXI RANK IN MOPHELA (430), INTO MOPHELA ROAD VIA NJOBOKAZI, INTO P489, PROCEED TOWARDS TAXI RANK AT

12.2

22065H2206LS00165791 - MOPHELA TO DURBAN FROM APPROVED TAXI RANK AT MOPHELA TURN LEFT TO MR430 MAIN ROAD, TURN RIGHT TO HAMMARSDALE MAIN ROAD (M50N) PASS HAMMARSDALE INDUSTRIAL AREA PROCEED AND TURN RIGHT TO N3 STRAIGHT TO DURBAN, DROP PASSENGERS AT BRICKFIELD, PROCEED TO TOLLGATE INTO TOLLGATE ROAD. AFTER TOLLGATE ROAD AT THE BUS STOP, DROP PASSENGERS THEN TURN RIGHT TO CENTENARY ROAD DROP PASSENGERS AT BEREA ROAD (STATION) THEN TURN TO SYDNEY ROAD, TURN LEFT TO WEST STRAAT TO THEATRE LANK (STAND NO 137) MOPHELA TAXI RANK OFF AND LOAD PASSENGERS.

12.3 22065H2206RK00165794 - MOPHELA TO PINETOWN

FROM APPROVED TAXI RANK AT MOPHELA TURN LEFT TO MR430 MAIN ROAD TURN RIGHT TO HAMMARSDALE MAIN ROAD (M50N) AND PASS GEORGEDALE RIGHT TO N3 TO DURBAN, TURN LEFT TO M13 OFF RAMP TO PINETOWN TURN LEFT TO OLD MAIN ROAD, CROSS THE ROBOT THEN DROP PASSENGERS AT THE BUS STOP OPPOSITE MIDAS (NORTHLANE BUILDING) THE TURN BACK TO MOPHELA TAXI RANK.

12.4 22068T2100H300050936 - MOPHELA TO PIETERMARITZBURG

FROM MOPHELA TO APPROVED TAXI RANK IN BERG STREET RANK NO. 2 – BELOW RETIEF STREET.

FROM APPROVED TAXI BANK IN MOPHELA WHICH IS SITUATED AT THE CORNER OF MEYIWA ROAD AND SANKOTSHE AND MOPHELA ROAD. INTO P430, INTO P385, WHICH BECOMES UITKOMST STREET, CROSS OVER TO VAN DE PLANK SQUARE (PICK UP PASSENGERS ONLY, NO OFF LOADING PASSENGERS), BACK ONTO R103 TOWARDS UMLAAS ROAD, TURN RIGHT INTO R603, TOWARDS UMLAAS ROAD AND JOIN N3, TURN LEFT INTO CHURCH STREET, JOLD GREYTOWN ROAD (R33), TURN RIGHT INTO EAST STREET, TURN LEFT INTO PITETERMARITZ STREET, TURN RIGHT INTO PINE STREET, TURN LEFT INTO PINE STREET, TURN BIGHT INTO BERG STREET, TO THE RANK AT THE CORNER OF RETIEF AND BERG STREET, DIRECT AND RETURN.

FROM APPROVED TAXI RANK IN BERG STREET (RANK NO.2) TO APPROVED TAXI RANK IN MOPHELA.

FROM BERG STREET RANK (NO. 2), RIGHT INTO EAST STREET, WHICH BECOMES ECHO ROAD, INTO AND ALONG ORTHMANN ROAD, INTO AND ALONG N3, INTO P385 AND INTO P430 AND PROCEED TO APPROVED TAXI RANK IN MOPHELA (AT THE CORNER OF MEYIWA ROAD AND SANKONTSHE AND MOPHELA ROAD), DIRECT AND RETURN.

12.5 220B5822068T10165806 - ESTON TO PIETERMARITZBURG

FROM APPROVED TAXI RANK AT ESTON AT D72 TURN RIGHT TO R603 TURN RIGHT TO D103 OLD MAIN ROAD CAMPERDOWN, CROSS OVER TO VANDER PLANK SQUARE PROCEED TO CAMPERDOWN TAXI RANK PICK UP AND DROP OFF PASSENGERS, BACK ONTO R103 TOWARDS UMLAAS ROAD AND JOIN N3 TURN LEFT INTO CHURCH STREET OLD GREYTOWN ROAD R33 TURN RIGHT INTO EAST STREET, RETIEF AND BERG STREET (EMATSHENI) PICK UP PASSENGERS AND RE-TURN. FROM APPROVED TAXI RANK IN BERG STREET (RANK N02) TO APPROVED TAXI RANK IN MOPHELA.

12.6 220B582206LS00165804 - ESTON TO DURBAN

FROM APPROVED TAXI RANK AT ESTON TURN RIGHT TO D72 AND TURN LEFT TO MR430 PASS MOPHELA, SANKONTSHE, GEORGEDALE AND HAMMERSDALE (M50N) INDUSTRIAL AREA STRAIGHT TO N3 DRIVE TO OFF LOADING AT BRICKFIELD BUS STOP, PROCEED TO TOLL GATE AND THEN CROSS TILL GATE ROAD AND DROP PASSENGERSK, THEN TURN LEFT TO SYDNEY ROAD, TURN LEFT TO WEST STREET, TURN LEFT TO BROOK STREET, THEN RIGHT TO THEATRE LANE (STAND NO 137) MOPHELA ESTON RANK OFF LOAD AND LOAD PASSENGERS, THEN TURN BACK AND JOIN WEST STREET, TURN LEFT TO RUSSEL STREET THEN BACK TO ESTON TAXI RANK.

12.7 220B582206RK00165797 - ESTON TO PINETOWN

> FROM APPROVED TAXI RANK AT ESTON TURN RIGHT TO D72 THEN TURN LEFT TO MR430 PASS MOPHELA, SANKONTSHE, TURN RIGHT TO HAMMERSDALE MAIN ROAD (M50N) PASS GEORGEDALE, HAMMERDALE INDUSTRIAL AREA, STRAIGHT TO N3, TURN RIGHT TO DURBAN, TURN LEFT TO M13 OLD MAIN ROAD PINETOWN AND CROSS ANDERSON ROAD AFTER ROBOT AT THE BUS STOP OPPOSITE MIDAS AT (NORTHLANE BUILDING) DROP PASSENGERS THEN TURN BACK AT ESTON TAXI RANK.

220B58220B5900165789 - ESTON TAXI RANK TO CAMPERDOWN 12.8

FROM APPROVED TAXI RANK AT ESTON CORNER OF D72 AND R603 TURN RIGHT AT R603, PICK UP PASSENGERS AT 1 THALA TREVERTON FARM, INGOMANKULU, KILLARNEY AND THEN TURN RIGHT TO D103 OLD MAIN ROAD TO CAMPERDOWN CROSS OVER TO VANDER PLAK SQUARE PROCEED TO CAMPERDOWN TAXI RANK, DROP OFF AND PICK UP PASSENGERS TO ESTON TAXI RANK.

1)

5)



GAZETTE

LGKZNG34-2019-NOV

REGION: ALL

Applicant: SF LUTHULI 3)

ID NO. NOT APPLICABLE

Application Number: APP0119092

ID NO. 6411305749080 Association: MOPHELA ESTON TAXI OWNERS ASSOCIATION

Gazette Number: LGKZNG34-2019-NOV 2)

Applicant Address: 4) P.O BOX 31076 MOPHELA HAMMARSDALE KWAZULU NATAL

3699

Existing Licence Holder Address: 6)

NOT APPLICABLE

Type of application: NEW OPERATING LICENCE 7)

Existing Licence Holder: NOT APPLICABLE

Vehicle Type: MINIBUS 9)

Operating Licence Number: NOTAVAILABLE 8)

1 X 14 (SEATED) + 0 (STANDING) 10)

Region: DURBAN WEST 11)

2100H322068T00050937 - FROM ESTON RANK (P21) TO MOPHELA. 12.1

> OUTBOUND: FROM APPROVED TAXI RANK IN ESTON (P21), TURN RIGHT INTO (D72) MOPHELA ROAD, VIA NJOBOKAZI DRIVE, PROCEED TO MOPHELA TAXI BANK (P430).

ALTERNATIVELY, TURN RIGHT TO MEYIWA ROAD TO MCOYI AT MPUMALANGA TAXI RANK, DIRECT AND RETURN.

INBOUND: FROM APPROVED TAXI RANK IN MOPHELA (430), INTO MOPHELA ROAD VIA NJOBOKAZI, INTO P489, PROCEED TOWARDS TAXI RANK AT

FROM APPROVED TAXI RANK AT MOPHELA 10 DURBAN
FROM APPROVED TAXI RANK AT MOPHELA TURN LEFT TO MR430 MAIN ROAD, TURN RIGHT TO HAMMARSDALE MAIN ROAD (M50N) PASS
HAMMARSDALE INDUSTRIAL AREA PROCEED AND TURN RIGHT TO N3 STRAIGHT TO DURBAN, DROP PASSENGERS AT BRICKFIELD, PROCEED TO
TOLLGATE INTO TOLLGATE ROAD. AFTER TOLLGATE ROAD AT THE BUS STOP, DROP PASSENGERS THEN TURN RIGHT TO CENTENARY ROAD DROP
PASSENGERS AT BEREA ROAD (STATION) THEN TURN TO SYDNEY ROAD, TURN LEFT TO WEST STRAAT TO THEATRE LANK (STAND NO 137)
MOPHELA TAXI RANK OFF AND LOAD PASSENGERS. 12.2

12.3 22065H2206RK00165794 - MOPHELA TO PINETOWN

FROM APPROVED TAXI RANK AT MOPHELA TURN LEFT TO MR430 MAIN ROAD TURN RIGHT TO HAMMARSDALE MAIN ROAD (M50N) AND PASS GEORGEDALE RIGHT TO N3 TO DURBAN, TURN LEFT TO M13 OFF RAMP TO PINETOWN TURN LEFT TO OLD MAIN ROAD, CROSS THE ROBOT THEN DROP PASSENGERS AT THE BUS STOP OPPOSITE MIDAS (NORTHLANE BUILDING) THE TURN BACK TO MOPHELA TAXI RANK.

12.4 22068T2100H300050936 - MOPHELA TO PIETERMARITZBURG

FROM MOPHELA TO APPROVED TAXI RANK IN BERG STREET RANK NO. 2 - BELOW RETIEF STREET.

FROM APPROVED TAXI RANK IN MOPHELA WHICH IS SITUATED AT THE CORNER OF MEYIWA ROAD AND SANKOTSHE AND MOPHELA ROAD. INTO P430, INTO P385, WHICH BECOMES UITKOMST STREET, CROSS OVER TO VAN DE PLANK SQUARE (PICK UP PASSENGERS ONLY, NO OFF LOADING PASSENGERS), BACK ONTO R103 TOWARDS UMLAAS ROAD, TURN RIGHT INTO R603, TOWARDS UMLAAS ROAD AND JOIN N3, TURN LEFT INTO CHURCH STREET / OLD GREYTOWN ROAD (R33), TURN RIGHT INTO EAST STREET, TURN LEFT INTO PIETERMARITZ STREET, TURN RIGHT INTO PINE STREET, TURN RIGHT INTO BERG STREET, TO THE RANK AT THE CORNER OF RETIEF AND BERG STREET, DIRECT AND RETURN.

FROM APPROVED TAXI RANK IN BERG STREET (RANK NO.2) TO APPROVED TAXI RANK IN MOPHELA

FROM BERG STREET RANK (NO. 2), RIGHT INTO EAST STREET, WHICH BECOMES ECHO ROAD, INTO AND ALONG ORTHMANN ROAD, INTO AND ALONG N3, INTO P385 AND INTO P430 AND PROCEED TO APPROVED TAXI RANK IN MOPHELA (AT THE CORNER OF MEYIWA ROAD AND SANKONTSHE AND MOPHELA ROAD), DIRECT AND RETURN.

12.5 220B5822068T10165806 - ESTON TO PIETERMARITZBURG

FROM APPROVED TAXI RANK AT ESTON AT D72 TURN RIGHT TO R603 TURN RIGHT TO D103 OLD MAIN ROAD CAMPERDOWN, CROSS OVER TO VANDER PLANK SQUARE PROCEED TO CAMPERDOWN TAXI RANK PICK UP AND DROP OFF PASSENGERS, BACK ONTO R103 TOWARDS UMLAAS ROAD AND JOIN N3 TURN LEFT INTO CHURCH STREET OLD GREYTOWN ROAD R33 TURN RIGHT INTO EAST STREET, RETIEF AND BERG STREET (EMATSHENI) PICK UP PASSENGERS AND RE-TURN. FROM APPROVED TAXI RANK IN BERG STREET (RANK N02) TO APPROVED TAXI RANK IN MOPHELA.

12.6 220B582206LS00165804 - ESTON TO DURBAN

FROM APPROVED TAXI RANK AT ESTON TURN RIGHT TO D72 AND TURN LEFT TO MR430 PASS MOPHELA, SANKONTSHE, GEORGEDALE AND HAMMERSDALE (M50N) INDUSTRIAL AREA STRAIGHT TO N3 DRIVE TO OFF LOADING AT BRICKFIELD BUS STOP, PROCEED TO TOLL GATE AND THEN CROSS TILL GATE ROAD AND DROP PASSENGERSK, THEN TURN LEFT TO SYDNEY ROAD, TURN LEFT TO WEST STREET, TURN LEFT TO BROOK STREET, THEN RIGHT TO THEATRE LANE (STAND NO 137) MOPHELA ESTON RANK OFF LOAD AND LOAD PASSENGERS, THEN TURN BACK AND JOIN WEST STREET, TURN LEFT TO RUSSEL STREET THEN BACK TO ESTON TAXI RANK.

12.7 220B582206RK00165797 - ESTON TO PINETOWN

> FROM APPROVED TAXI RANK AT ESTON TURN RIGHT TO D72 THEN TURN LEFT TO MR430 PASS MOPHELA, SANKONTSHE, TURN RIGHT TO HAMMERSDALE MAIN ROAD (M50N) PASS GEORGEDALE, HAMMERDALE INDUSTRIAL AREA, STRAIGHT TO N3, TURN RIGHT TO DURBAN, TURN LEFT TO M13 OLD MAIN ROAD PINETOWN AND CROSS ANDERSON ROAD AFTER ROBOT AT THE BUS STOP OPPOSITE MIDAS AT (NORTHLANE BUILDING) DROP PASSENGERS THEN TURN BACK AT ESTON TAXI RANK.

220B58220B5900165789 - ESTON TAXI RANK TO CAMPERDOWN 12.8

FROM APPROVED TAXI RANK AT ESTON CORNER OF D72 AND R603 TURN RIGHT AT R603, PICK UP PASSENGERS AT 1 THALA TREVERTON FARM, INGOMANKULU, KILLARNEY AND THEN TURN RIGHT TO D103 OLD MAIN ROAD TO CAMPERDOWN CROSS OVER TO VANDER PLAK SQUARE PROCEED TO CAMPERDOWN TAXI RANK, DROP OFF AND PICK UP PASSENGERS TO ESTON TAXI RANK.



LGKZNG34-2019-NOV

REGION: ALL

1) Application Number: APP0119093

Applicant: PHT SOSIBO 3) ID NO. 5503200749081

Association: MOPHELA ESTON TAXLOWNERS ASSOCIATION

Existing Licence Holder: NOT APPLICABLE 5)

ID NO. NOT APPLICABLE

Gazette Number: LGKZNG34-2019-NOV 2)

Applicant Address: 4) 104 ROSEWOOD FARM ESTON 3740

Existing Licence Holder Address: 6)

NOT APPLICABLE

Type of application: NEW OPERATING LICENCE 7)

Vehicle Type: MINIBUS 9)

Operating Licence Number: NOTAVAILABLE 8)

1 X 15 (SEATED) + 0 (STANDING) 10)

Region: DURBAN WEST 11)

12.1 2100H322068T00050937 - FROM ESTON RANK (P21) TO MOPHELA.

> OUTBOUND: FROM APPROVED TAXI RANK IN ESTON (P21), TURN RIGHT INTO (D72) MOPHELA ROAD, VIA NJOBOKAZI DRIVE, PROCEED TO MOPHELA TAXI RANK (P430)

ALTERNATIVELY, TURN RIGHT TO MEYIWA ROAD TO MCOYI AT MPUMALANGA TAXI RANK, DIRECT AND RETURN

INBOUND: FROM APPROVED TAXI RANK IN MOPHELA (430), INTO MOPHELA ROAD VIA NJOBOKAZI, INTO P489, PROCEED TOWARDS TAXI RANK AT

12.2 22065H2206LS00165791 - MOPHELA TO DURBAN

FROM APPROVED TAXI RANK AT MOPHELA TURN LEFT TO MR430 MAIN ROAD, TURN RIGHT TO HAMMARSDALE MAIN ROAD (M50N) PASS FROM APPROVED TAXI RANK AT MOPHELA TURN LEFT TO MIR430 MAIN ROAD, TURN HIGHT TO HAMMARSDALE MAIN HOAD (MOUN) PASS HAMMARSDALE INDUSTRIAL AREA PROCEED AND TURN RIGHT TO N3 STRAIGHT TO DURBAN, DROP PASSENGERS AT BRICKFIELD, PROCEED TO TOLLGATE ROAD. AFTER TOLLGATE ROAD AT THE BUS STOP, DROP PASSENGERS THEN TURN RIGHT TO CENTENARY ROAD DROP PASSENGERS AT BEREA ROAD (STATION) THEN TURN TO SYDNEY ROAD, TURN LEFT TO WEST STRAAT TO THEATRE LANK (STAND NO 137) MOPHELA TAXI RANK OFF AND LOAD PASSENGERS.

12.3 22065H2206RK00165794 - MOPHELA TO PINETOWN

FROM APPROVED TAXI RANK AT MOPHELA TURN LEFT TO MR430 MAIN ROAD TURN RIGHT TO HAMMARSDALE MAIN ROAD (M50N) AND PASS GEORGEDALE RIGHT TO N3 TO DURBAN, TURN LEFT TO M13 OFF RAMP TO PINETOWN TURN LEFT TO OLD MAIN ROAD, CROSS THE ROBOT THEN DROP PASSENGERS AT THE BUS STOP OPPOSITE MIDAS (NORTHLANE BUILDING) THE TURN BACK TO MOPHELA TAXI RANK.

12.4 22068T2100H300050936 - MOPHELA TO PIETERMARITZBURG

FROM MOPHELA TO APPROVED TAXI RANK IN BERG STREET RANK NO. 2 – BELOW RETIEF STREET.

FROM APPROVED TAXI RANK IN MOPHELA WHICH IS SITUATED AT THE CORNER OF MEYIWA ROAD AND SANKOTSHE AND MOPHELA ROAD, INTO P430, INTO P385, WHICH BECOMES UITKOMST STREET, CROSS OVER TO VAN DE PLANK SQUARE (PICK UP PASSENGERS ONLY, NO OFF LOADING PASSENGERS), BACK ONTO R103 TOWARDS UMLAAS ROAD, TURN RIGHT INTO HOROS, TOWARDS UMLAAS ROAD AND JOIN N3, TURN LEFT INTO CHURCH STREET / OLD GREYTOWN ROAD (R33), TURN RIGHT INTO EAST STREET, TURN LEFT INTO PIETERMARITZ STREET, TURN RIGHT INTO PIETERMARITZ STREET, TURN LEFT INTO PIETERMARITZ STREET, TURN RIGHT INTO BERG STREET, TO THE RANK AT THE CORNER OF RETIEF AND BERG STREET, DIRECT AND RETURN.

FROM APPROVED TAXI RANK IN BERG STREET (RANK NO.2) TO APPROVED TAXI RANK IN MOPHELA.

FROM BERG STREET RANK (NO. 2), RIGHT INTO EAST STREET, WHICH BECOMES ECHO ROAD, INTO AND ALONG ORTHMANN ROAD, INTO AND ALONG N3, INTO P385 AND INTO P430 AND PROCEED TO APPROVED TAXI RANK IN MOPHELA (AT THE CORNER OF MEYIWA ROAD AND SANKONTSHE AND MOPHELA ROAD), DIRECT AND RETURN.

12.5 220B5822068T10165806 - ESTON TO PIETERMARITZBURG

> FROM APPROVED TAXI RANK AT ESTON AT D72 TURN RIGHT TO R603 TURN RIGHT TO D103 OLD MAIN ROAD CAMPERDOWN, CROSS OVER TO VANDER PLANK SQUARE PROCEED TO CAMPERDOWN TAXI RANK PICK UP AND DROP OFF PASSENGERS, BACK ONTO R103 TOWARDS UMLAAS ROAD AND JOIN N3 TURN LEFT INTO CHURCH STREET OLD GREYTOWN ROAD R33 TURN RIGHT INTO EAST STREET, RETIEF AND BERG STREET (EMATSHEN) PICK UP PASSENGERS AND RE-TURN. FROM APPROVED TAXI RANK IN BERG STREET (RANK N02) TO APPROVED TAXI RANK IN MOPHELA.

12.6 220B582206LS00165804 - ESTON TO DURBAN

> FROM APPROVED TAXI RANK AT ESTON TURN RIGHT TO D72 AND TURN LEFT TO MR430 PASS MOPHELA, SANKONTSHE, GEORGEDALE AND HAMMERSDALE (M50N) INDUSTRIAL AREA STRAIGHT TO N3 DRIVE TO OFF LOADING AT BRICKFIELD BUS STOP, PROCEED TO TOLL GATE AND THEN CROSS TILL GATE ROAD AND TROP PASSENGERSK, THEN TURN LEFT TO SYDNEY ROAD, TURN LEFT TO WEST STREET, TURN LEFT TO BROOK STREET, THEN RIGHT TO THEATRE LANE (STAND NO 137) MOPHELA ESTON RANK OFF LOAD AND LOAD PASSENGERS, THEN TURN BACK AND JOIN WEST STREET, TURN LEFT TO RUSSEL STREET THEN BACK TO ESTON TAXI RANK

12.7 220B582206RK00165797 - ESTON TO PINETOWN

FROM APPROVED TAXI RANK AT ESTON TURN RIGHT TO D72 THEN TURN LEFT TO MR430 PASS MOPHELA, SANKONTSHE, TURN RIGHT TO HAMMERSDALE MAIN ROAD (M50N) PASS GEORGEDALE, HAMMERDALE INDUSTRIAL AREA, STRAIGHT TO N3, TURN RIGHT TO DURBAN, TURN LEFT TO M13 OLD MAIN ROAD PINETOWN AND CROSS ANDERSON ROAD AFTER ROBOT AT THE BUS STOP OPPOSITE MIDAS AT (NORTHLANE BUILDING) DROP PASSENGERS THEN TURN BACK AT ESTON TAXI RANK.

12.8 220B58220B5900165789 - ESTON TAXI RANK TO CAMPERDOWN

FROM APPROVED TAXI RANK AT ESTON CORNER OF D72 AND R603 TURN RIGHT AT R603, PICK UP PASSENGERS AT 1 THALA TREVERTON FARM, INGOMANKULU, KILLARNEY AND THEN TURN RIGHT TO D103 OLD MAIN ROAD TO CAMPERDOWN CROSS OVER TO VANDER PLAK SQUARE PROCEED TO CAMPERDOWN TAXI RANK, DROP OFF AND PICK UP PASSENGERS TO ESTON TAXI RANK.



LGKZNG34-2019-NOV

REGION: ALL

1) Application Number: APP0119127

Applicant: GI DLAMINI 3) ID NO. 3908260262085

Association: MADADENI TAXI OWNERS ASSOCIATION

Existing Licence Holder: NOT APPLICABLE 5) **ID NO. NOT APPLICABLE**

Type of application: NEW OPERATING LICENCE 7)

Vehicle Type: MINIBUS 9)

Region: AMAJUBA 11)

Gazette Number: LGKZNG34-2019-NOV 2)

Applicant Address: 4) P.O BOX 291 NECASTLE KWA-ZULU NATAL 2940

Existing Licence Holder Address: NOT APPLICABLE 6)

Operating Licence Number: NOTAVAILABLE

1 X 13 (SEATED) + 0 (STANDING) 10)

12.1 2100F52202BQ00057662 - NEWCASTLE TO NORMANDEEN

FROM NEWCASTLE TAXI RANK EXIT WITH TERMINUS STREET TURN LEFT WITH SUTHERLAND STREET TURN RIGHT WITH SCOTT STREET TO LENNOXTON WITH ROAD P39 TO NORMANDIEN PICK AND DROP RETURNING USING SAME ROUTE.

12.2 2202BQ2100F500057632 - NEWCASTLE TAXI RANK TO NEWCASTLE TOWNLANDS

2202BQ2100F30037632 - NEWCASTLE FAAT HANK TO NEWCASTLE TOWNLANDS
FROM TAXI RANK INTO TERMINUS STREET TURN LEFT AT VOORTREKKER STREET TURN LEFT INTO KIRKLAND STREET, TURN LEFT INTO ALLEN
STREET, PROCEED STRAIGHT TURN RIGHT AT DRAKENSBURG DRIVE PROCEED STRAIGHT, VIA MONTE VISTA, TURN LEFT INTO AQUAMARINE DRIVE,
TURN RIGHT INTO AMETHYST ROAD PROCEED STRAIGHT TURN RIGHT AT DRAKENSBURG DRIVE, TURN LEFT INTO VICTORIA ROAD PROCEED STRAIGHT VIA AMAJUBA LODGE, CHECKERS SHOPPING CENTRE, TURN RIGHT AT ROBOT INTO AĹLEN STREET PICK AND DROP TO AND FROM. RETURN WITH SAME ROUTE TO NEWCASTLE TAXI RANK

8)

12.3

2202BQ2202BQ00057642 - NEWCASTLE TO DANNHAUSER
FROM NEWCASTLE TAXI RANK ENTER TERMINUS STREET, TURN LEFT AT VOORTREKKER STREET TURN LEFT KIRKLAND STREET, TURN RIGHT INTO
ALLEN STREET PROCEED STRAIGHT TO ARBOR PARK SUBURB, TURN RIGHT INTO N11 ROAD PROCEED STRAIGHT TO BALLENGICH TURN LEFT INTO
R621 ROAD TO SKOBARIN SETTLEMENT PROCEED STRAIGHT TURN RIGHT ENTER DANNHAUSER TOWN TURN LEFT TO DANNHAUSER APPROVED TAXI RANK, RETURN WITH SAME ROUTE TO NEWCASTLE.

12.4

2202BR2100F500057612 - MADADENI (LIBRARY) TO NEWCASTLE
FROM MADADENI LIBRARY AND COMMUNITY HALL, TURN LEFT INTO BEER WHOLESALE, TURN RIGHT AT ROBOT, AND PROCEED TO AMAJUBA
COLLEGE, MAGISTRATE OFFICE. OR FROM MADADENI LIBRARY, TURN RIGHT TO ROAD INTERSECTION BETWEEN SECTION 2 AND 3, TURN LEFT TO
KWASBALI TAVERN (BETWEEN 2 AND 3), TURN LEFT METHODIST CHURCH, PROCEED TO SECTION 1 CLINIC, KHUZANI SHOPPING CENTRE, PROCEED
STRAIGHT TO BP GARAGE, AMAJUBA DISTRICT MUNICIPALITY OFFICE, IKHWEZI SECTION/POLICE STATION, TURN RIGHT AT ROBOT, TURN RIGHT TO
INGAGANE ROAD INTERSECTION. TURN RIGHT AT THE ROBOT CROSSING INGAGANE RIVER TO MATUKUSA NEW TOWNSHIP AT KEYWAY MOTORS
(MATUKUSA) ROBOT PROCEED STRAIGHT TO RAILWAY STATION KARBOCHEM. TURN LEFT ENTER ROAD NI AND RIGHT INTO ALLEN STREET TO
NEWCASTLE INTO ARBOR PARK TOWN HOUSES, PROCEED ON ALLEN STREET ENTER NEWCASTLE. TURN LEFT AT KIRKLAND STREET, TURN RIGHT
AT VOORTREKKER STREET PROCEED ACROSS TERMINUS STREET ENTER APPROVED NEWCASTLE TAXI RANK. RETURN WITH THE SAME ROUTE TO
MADADDENI TOWNSHIP MADADENI TOWNSHIP

12.5

2202BR2100F500057613 - MADADENI (HIGH SCHOOL) TO NEWCASTLE
FROM MADADENI HIGH SCHOOL, TURN RIGHT AT EMATSHENI AMHLOPHE TO ENYOKENI SECTION 3, TURN LEFT VODACOM CONTAINERS TO
BHEKUKUPHIWA RESTAURANT, LEFT AT EHASHINI STOP TO ST JOHN CHURCH, TURN RIGHT TOWARDS SHOPRITE CENTRE, RIGHT AT CLINIC NOT, TO
KWASBALI TAYERN, TURN LEFT AT METHODIST CHURCH, TO CLINIC NO.1 AT SECTION 1 TO SECTION1, TURN LEFT AT BP GARAGE, TO AMAJUBA
MUNICIPALITY OFFICE, INTO IKHWEZI SECTION, TO MADADENI POLICE STATION, TURN RIGHT AT ROBOT, RIGHT AT INGAGANE INTERSECTION
ROBOT, ENTER ROAD 0483 FROM UTRECHT, OSIZWENI TO NEWCASTLE, TURN RIGHT AT KEYWAY MOTORS TO EMABHODI, PROTECTION SERVICE
TURN ENTER RIGHT ALLEN STREET AT KEYWAY MOTORS PROCEED STRAIGHT, INTO RAILWAY STATION, KARBOCHEM OFF-RAMP TURN LEFT ENTER
N11, TURN RIGHT AT ALLEN STREET TO NEWCASTLE, PROCEED ON ALLEN STREET, TURN LEFT AT KIRKLAND STREET, TURN RIGHT AT
VOORTBECKED ROPOLES TERMINIS STEEDET TO NEWCASTLE, PROCEED ON ALLEN STREET, TURN LEFT AT KIRKLAND STREET, TURN RIGHT AT
VOORTBECKED ROPOLES TERMINIS STEEDET BADDOLES TERMINIS STEEDET BADDOLES TERMINIS STEEDET TO NEW AGNE DOLLTE TO VOORTREKKER STREET, PROCEED ACROSS TERMINUS STREET ENTER APPROVED NEWCASTLE TAXI RANK. RETURN WITH SAME ROUTE TO

ALTERNATE: BOUTE

ALLERINATE. NOTE
STARTING POINT SAME AS ABOVE BUT AT KEYWAY MOTORS PROCEED STRAIGHT, TO RAILWAY STATION, TO KARBOCHEM OFF-RAMP, TURN LEFT
ENTER N11, TURN RIGHT AT ALLEN STREET TO NEWCASTLE, PROCEED STRAIGHT INTO ARBOR PARK SUBURBS PROCEED ALONG TERMINUS STREET
ENTER NEWCASTLE APPROVED TAXI RANK. RETURN SAME ROUTE TO MADADENI TOWNSHIP.

12.6

ENTER NEWCASTLE APPROVED TAXI HANK. RETURN SAME ROUTE TO MADADENI TOWNSHIP.

2202BR2100F500057615 - MADADENI TO NEWCASTLE (TEXTILE INDUSTRY)
FROM ZENZELE SHOPPING CENTRE, TURN RIGHT AT MADADENI HOSPITAL, TURN LEFT AT THOKOZA SHOPPING CENTRE, TURN RIGHT AT SCHOOL
FOR DEAF, TURN LEFT CLINIC NO.5, SECTION5, VIA NTOBEKO L. P. SCHOOL, TURN LEFT OR RIGHT AMAJUBA COLLEGE, VIA MAGISTRATE OFFICE, VIA
POLICE STATION, TURN RIGHT TO INGAGANE INTERSECTION, TURN RIGHT AT THE ROBOT CROSSING INGAGANE RIVER, VIA MATUKUSA NEW
TOWNSHIP. AT KEWAY MOTORS (MATUKUSA) ROBOT TURN RIGHT AT INTERSECTION BETWEEN 5 AND 2 TOWARDS BEER WHOLESALE, TURN LEFT
AT ROBOT, PROCEED. TURN LEFT AT CLINIC 3 SECTION 3 VIA KWASIBALI TAVERN, TURN LEFT AT METHODIST, VIA SECTION I, VIA AMAJUBA DISTRICT
OFFICE, VIA KHUZANI SHOPPING CENTER, LEFT AT BP GARAGE, VIA MAGISTRATE VIA AMAJUBA DISTRICT VIA IKHWEZI SECTION, TURN RIGHT AT
MADADENI POLICE STATION ROBOT, PROCEED STRAIGHT TURN RIGHT INTO 9483 ROAD TO MATUKUSA NEW SETTLEMENT (PICK AND DROP)
PROCEED STRAIGHT, TURN AT KEWAY MOTORS INTO ASIPHEPHE ROAD PROCEED STRAIGHT ENTER ALBERT WESSELS DRIVE TO NEWCASTLE
TEXTILE INDUSTRIES OFFLOAD AND LOAD ALL AROUND TEXTILE INDUSTRIES OR RETURN WITH SAME ROUTE TO MADADENI APPROVED TAXI RANK.
PROCEED TURN LEFT AT CLINIC 3 SECTION 3 VIA KWASBALI TAVERN, LEFT AT METHODIST, VIA SECTION 1, VIA AMAJUBA DISTRICT OFFICE, VIA
KHUZANI SHOPPING CENTER, LEFT AT BP GARAGE VIA MAGISTRATES OFFICE VIA AMAJUBA DISTRICT VIA IKHWEZI SECTION, RIGHT AT MADADENI
POLICE STATION ROBOT, PROCEED TO NEWCASTLE OR RETURN WITH SAME ROUTE TO APPROVED CHECKERS TAXI RANK.

12.7 2202BR2100F500057617 - MADADENI (KWANYEMBE) TO NEWCASTLE

22028R2100F500057617 - MADADENI (KWANYEMBE) TO NEWCASTLE FROM NESCRIVE TO SECTION FOR P1 STOP, VIA POST BOX, TURN LEFT AT STAFFORD CLINIC OR RIGHT. TURN RIGHT ENTER P SECTION ENTER ROAD FROM P1 STOP, VIA POST BOX, TURN LEFT AT STAFFORD CLINIC OR RIGHT. TURN RIGHT ENTER M SECTION. TURN RIGHT AT ROAD INTERSECTION VIA DEDANGIFUNDE HIGH SCHOOL, TURN LEFT MUZIKAYISE JUNIOR PRIMARY, TURN RIGHT ENTER L SECTION STRAIGHT TURN LEFT ON ROAD BETWEEN SECTION 7 AND SECTION 6 TO MADADENI BREWERY VIA VIRIGHIA SUPERMARKET, VIA MADADENI LIGHT INDUSTRIES, VIA BINDA HARDWARE MOYOMUHLE TAXI RANK AND COMMUNITY CENTRE. AT ROBOT TURN RIGHT ENTER MAIN ROAD P483 FROM NEWCASTLE TO OSIZWENI, BUFFALO FLATS AND UTRECHT TO NEWCASTLE AT INGAGANE ROBOT CROSS-OVER INGAGANE RIVER TURN LEFT AT KEYWAY MOTORS ROBOT INTO ASIPHEPHE ROAD ENTER ALBERT WESSELS ROAD. VIA LIGHT AND TEXTILE INDUSTRIES EMABHODINI TO NEWCASTLE VIA PROTECTION SERVICE TURN RIGHT ALLEN STREET PROCEED TURN LEFT AT KIRKLAND STREET, TURN RIGHT AT VOORTREKKER STREET PROCEED ACROSS TERMINUS STREET, ENTER APPROVED NEWCASTLE TAXI RANK RITILEN WITH SAME ROLLIFE TO MADADEN I TOWNSHIP RANK. RETURN WITH SAME ROUTE TO MADADAENI TOWNSHIP.



GAZETTE LGKZNG34-2019-NOV

REGION: ALL

12.8 2202BR2100F500057624 - MADADENI TO NEWCASTLE

12.9

FROM P1 SECTION 7(P) PROCEED STRAIGHT TO KWAMAKHULUKHULU SUPERMARKET, TURN LEFT AT THE CORNER PROCEED STRAIGHT, TURN RIGHT ENGULUBENI OR KUSAKUSA ENTER M-SECTION 7, VIA EYAKHO SHOPPING COMPLEX PROCEED STRAIGHT VIA EKHAMDUZE STORE, TURN LEFT AT LOKOTHWAYO BRICK & TILE SUPPLY, TURN RIGHT AT EKHAMDUZELIQUOR STORE ENTER L SECTION PROCEED, STRAIGHT TURN RIGHT, AT INTERSECTION, ENTER ROAD BETWEEN SECTION 7 (LO AND SECTION 6, TURN LEFT AT EYETHU MOTORS SPARES, PROCEED STRAIGHT ON ROAD BETWEEN MADADENI HOSPITAL AND SECTION 6, TURN LEFT AT EYETHU MOTORS SPARES, PROCEED STRAIGHT ON ROAD BETWEEN MADADENI HOSPITAL AND SECTION 6, TURN LEFT AT ZENZELE SHOPPING CENTRE ENTER ROAD BETWEEN SECTION 5 MADADENI HOSPITAL, PROCEED STRAIGHT TURN RIGHT ENTER ROAD SECTION 5 AND OPEN VELD, VIA CRIPPLE CENTRE, VIA CIRCUIT OFFICE, VIA AMAJUBA TECHNOLOGY CENTRE PROCEED STRAIGHT TURN LEFT, VIA AMAJUBA COLLEGE, VIA MAGISTRATES OFFICE, VIA MADADENI POLICE STATION PROCEED STRAIGHT ACROSS ROBOT, TURN RIGHT ON P483 ROAD, TO NEWCASTLE, VIA MATUKUSA NEW SETTLEMENT, TURN RIGHT KEYWAY ROBOT ENTER ASIPHEPHE ROAD PROCEED STRAIGHT ENTER ALBERT WESSELS DRIVE, VIA EMABHODINI PROCEED STRAIGHT VIA ENGINE GARAGE, PROCEED STRAIGHT AND STREET ROBOT INTO FARADAY STREET, VIA KADBRO VEHICLE TESTING ENTER HARDWICK STREET, TURN OR PROCEED STRAIGHT, VIA VLAM CRESCENT TURN RIGHT AT HARDWICK STREET PROCEED STRAIGHT, TURN LEFT ALLEN STREET PROCEED STRAIGHT, TURN LEFT AT KIRKLAND STREET, TURN RIGHT AT VOORTREKKER STREET PROCEED STRAIGHT, TURN LEFT ALLEN STREET PROCEED STRAIGHT, TURN LEFT AT KIRKLAND STREET, TURN RIGHT AT VOORTREKKER STREET PROCEED STRAIGHT TERMINUS ENTER APPROVED NEWCASTLE TAXI RANK. RETURN SAME ROUTE TO P1 SECTION?

2202BR2202BS00057622 - MADADENI TO OSIZWENI
FROM MADADENI TO OSIZWENI TOWNSHIP FROM MAGISTRATE OFFICE, MADADENI TOWNSHIP, TURN LEFT ENTER ROAD BETWEEN SECTION 2 AND
MUNICIPALITY OFFICES. TURN RIGHT AT BP GARAGE PROCEED STRAIGHT VIA IMBONGOLWENI CHURCH, VIA KHUZANI SHOPPING CENTRE VIA
METHODIST CHURCH. SECTIONS 1 PROCEED STRAIGHT AT FOUR WAY STOP ON ROAD BETWEEN RIVERSIDE HOUSES AND SECTION 3 TURN RIGHT
AT KWAMABOYA. VIA EHASHINI STOP. VIA ST HOHN CHURCH, TURN RIGHT AT CHECKERS SHOPPING CENTER VIA CLINIC SECTION 3, TURN LEFT AT
CLINIC, AND PROCEED VIA MADADENI LIBRARY, VIA BEER WHOLESALE DEPORT, VIA MAZIBUYE TESTING STATION. PROCEED STRAIGHT, AT
ZENZELE SHOPPING CENTER, TURN RIGHT AND TURN LEFT VIA MADADENI HOSPITAL ROAD BETWEEN SECTION 6 AND MADADENI HOSPITAL, TURN
LEFT AT AMAZULU HIGH SCHOOL, TURN RIGHT AT ROAD INTERSECTION (ROAD BETWEEN SECTION 6 AND SECTION7), VIA MADADENI HOSPITAL, TURN
LEFT AT AMAZULU HIGH SCHOOL, TURN RIGHT AT ROAD INTERSECTION (ROAD BETWEEN SECTION 6 AND SECTION7), VIA MADODA SHOPPING
ENTERPRISE, TURN RIGHT AT MADADENI BREWERY VIA MOYOMUHLE TAXI RANK, TURN LEFT AT THE ROBOT ENTER ROAD TO OSIZWENI AND
UTRECHT VIA NINE MILE STOP, VIA BLAAUBOSCH AREA, TURN RIGHT AT EMPANGENI, TURN LEFT ENTER OSIZWENI TOWNSHIP (SOUTH), PROCEED
STRAIGHT VIA OHUBIMFUNDO S. P. SCHOOL AND VIA XOLANI HIGH SCHOOL. TURN RIGHT AT KWAMASHU STOP. TURN LEFT AT MPHAZIMA
RESTAURANT AND HLANGANANI SHOPPING CENTRE, PROCEED STRAIGHT, TURN RIGHT AT ROAD INTERSECTION VIA OSIZWENI BUSINESS ARE, VIA
POST OFFICE (OSIZWENI) AND S.A.P.S. STATION, TURN LEFT PROCEED STRAIGHT TO TOP TANK, TURN LEFT KWAMBHOKO (SAND SUPPLY DEPORT)
VIA LONG HOMES HOUSING, TURN RIGHT AT MATSHEKETSHENI SECTION, VIA KWA BOB SHOPPING CENTRE, TURN RIGHT AT KWA
VILAKAZI CORNER HOUSE, VIA 5 STAR CENTRE AND FIRE STATION OSIZWENI, AND TURN RIGHT AT T.V. LIQUOR STORE. PROCEED STRAIGHT VIA
KKAKALASPAN AREA (RURAL AREA) VIA MILLENNIUM CASH STORE. EMPOMPINI RETURN SAME ROUTE TO MADADENI TOWNSHIP.



REGION: ALL

LGKZNG34-2019-NOV

1) Application Number: APP0119133

Applicant: ZP SIBIYA 3) ID NO. 5709096059085

Association: NAZARETH TAXI ASSOCIATION

Existing Licence Holder: NOT APPLICABLE 5) **ID NO. NOT APPLICABLE**

Type of application: NEW OPERATING LICENCE 7)

Vehicle Type: MINIBUS 9)

Region: DURBAN WEST 11)

Gazette Number: LGKZNG34-2019-NOV 2)

Applicant Address: 4) 11 MAGNOLIA PLACE CAVERSHAM GLEN **PINETOWN** 3610

Existing Licence Holder Address: NOT APPLICABLE 6)

Operating Licence Number: NOTAVAILABLE 8)

1 X 14 (SEATED) + 0 (STANDING) 10)

2206R72206LS00047679 - NAZARETH TO DURBAN 12.1

> FROM NAZARETH INTO WILSON DRIVE, RIGHT INTO IFAFA DRIVE, LEFT INTO WINSTON CHURCHILL DRIVE, RIGHT INTO CAVERSHAM, RIGHT INTO THE M13, INTO THE N3, ALONG THE N3, LEFT INTO AN OFF-RAMP TO BEREA ROAD NORTH, ALONG SOLDIER'S WAY, RIGHT INTO PINE STREET, ALONG PINE STREET, AND PROCEED TO THE TAXI RANK ALLOCATED BY THE MUNICIPALITY. RETURN BOUTE

FROM AN APPROVED TAXI RANK, ALONG THE N3, INTO THE M13, LEFT INTO AN OFF-RAMP TO M7, LEFT INTO UNDERWOOD ROAD, LEFT INTO CAVERSHAM, LEFT INTO WILSON DRIVE, AND PROCEED TO NAZARETH.

2206R72206PA00047682 - NAZARETH TO NEW GERMANY VIA PINESIDE AND RETURN: (AMENDMENTS)
FROM NAZARETH INTO WILSON DRIVE, LEFT INTO FRARA DRIVE, LEFT INTO LESTER ROAD, RIGHT INTO MARITZ ROAD, RIGHT INTO CAVERSHAM,
INTO CROMPTON STREET - RIGHT INTO OLD MAIN ROAD, LEFT INTO ESCOM ROAD, RIGHT INTO CHALSEA AVENUE, LEFT INTO REGENT STREET, LEFT
INTO SHEPSTONE ROAD, RIGHT INTO CROMPTON STREET 12.2

ALTERNATIVE: LEFT INTO SHEPSTONE ROAD, RIGHT INTO REGENT STREET, RIGHT INTO CHALSEA AVENUE, LEFT INTO ESCOM ROAD, RIGHT INTO OLD MAIN ROAD, LEFT INTO CROMPTON STREET - INTO CAVERSHAM, LEFT INTO MARITZ ROAD, LEFT INTO LESTER ROAD, RIGHT INTO FRARA DRIVE, RIGHT INTO WILSON DRIVE, INTO NAZARETH.

12.3

2206R72206R400047681 - NAZARETH TO WESTMEAD AND RETURN:
FROM NAZARETH INTO WILSON DRIVE, LEFT INTO ACACIA ROAD, INTO MARIAN RIDGE DRIVE, RIGHT INTO ADAMS ROAD, LEFT INTO SEVENTH
AVENUE, RIGHT INTO RICHMOND ROAD (M1), LEFT INTO WESTMEAD ROAD, RIGHT INTO CIRCUIT ROAD, RIGHT INTO LARK ROAD, LEFT INTO
ALEXANDER ROAD, LEFT INTO TAFFORD ROAD, LEFT INTO HILLCLIMB ROAD, RIGHT INTO MONZA ROAD, RIGHT INTO MONTE CARLO ROAD, RIGHT ALEXANDER NOAD, LEFT INTO TAPPOR ROAD, LEFT INTO HILLOLIMB ROAD, RIGHT INTO MONZA ROAD, LEFT INTO GILLITS ROAD, RIGHT INTO RICHMOND ROAD, LEFT INTO SEVENTH AVENUE, RIGHT INTO ADAMS ROAD, LEFT INTO MARIAN RIDGE DRIVE, INTO ACACIA ROAD, RIGHT INTO WILSON DRIVE, AND PROCEED TO NAZARETH.

12.4

2206R72206RK00047680 - NAZARETH TO PINETOWN
FROM NAZARETH, INTO WILSON DRIVE, LEFT INTO ACACIA ROAD, INTO MARIAN RIDGE DRIVE, RIGHT INTO CAVERSHAM, LEFT INTO CREAK STREET, INTO VOORTREKKER STREET, RIGHT INTO MARIANHILL ROAD, RIGHT INTO FORRESTER ROAD, LEFT INTO CROMPTON STREET, LEFT INTO DALES AVENUE, INTO PINETOWN RANK IN THE VICINITY OF MOODIE, HILL AND ANDERSON ROAD.
2.1 PINETOWN TO NAZARETH AND ISLAND VIA ASHLEY RETURN ROUTE 1
FROM PINETOWN TAXI RANK, INTO DALES AVENUE, RIGHT INTO CROMPTON STREET, RIGHT INTO FORREST ROAD, LEFT INTO MARIANHILL ROAD, LEFT INTO VOORTREKKER STREET INTO MARIANHILL ROAD, LEFT INTO VOORTREKKER STREET INTO MARIANHILL ROAD, LEFT INTO MARIANHILL ROAD, LEFT INTO VOORTREKKER STREET LEET INTO MARIANHILL ROAD, LEFT INTO CROMPTON STREET, RIGHT INTO FORREST ROAD, LEFT INTO MARIANHILL ROAD, LEFT INT

LEFT INTO VOORTREKKER STREET, INTO PROMET SCHOOL AND RETURN ALONG VOORTREKKER STREET, LEFT INTO MARIANHILL ROAD, LEFT INTO RICHMOND ROAD (M1), LEFT INTO SEVENTH AVENUE, RIGHT INTO ADAMS ROAD, RIGHT INTO MARIAN RIDGE DRIVE, LEFT INTO HOLZNER ROAD, RIGHT INTO RUDLOFF ROAD, AND PROCEED TO ISLAND.

RETURN ROUTE 2 REFUND NO STREICHE PLACE, LEFT INTO PANNER ROAD, RIGHT INTO CROMPTON STREET, INTO CAVERSHAM, RIGHT INTO MARIAN RIDGE DRIVE, LEFT INTO AZALEA ROAD, RIGHT INTO JAMES HERBERT ROAD, LEFT INTO MARIAN RIDGE DRIVE, LEFT INTO HOLZNER ROAD, RIGHT INTO RUDLOFF ROAD, LEFT INTO STREICHER PLACE, LEFT INTO PFANNER ROAD, RIGHT INTO SAUTER DRIVE, RIGHT INTO JAMES HERBERT DRIVE, RIGHT INTO ACACIA ROAD, INTO WILSON ROAD AND PROCEED TO NAZARETH.

BETURN BOUTE 3

HETURN ROUTE 3
FROM PINETOWN TAXI RANK, INTO DALES AVENUE, RIGHT INTO CROMPTON STREET, INTO CAVERSHAM, LEFT INTO WINSTON CHURCHILL DRIVE, RIGHT INTO MERRIFIELD ROAD, LEFT INTO JELICO STREET, RIGHT INTO BLENHEIM ROAD, INTO BRENT ROAD, VIA TRAFALGAR CIRCLE, MOSLEY PARK, BACK ALONG BRENT ROAD, INTO BLENHEIM ROAD, LEFT INTO JELICO STREET, LEFT INTO MERRIFIELD ROAD, RIGHT INTO COLLINS ROAD, LEFT INTO LESTER ROAD, LEFT INTO FRARA DRIVE, RIGHT INTO WILSON DRIVE, AND PROCEED TO NAZARETH.



LGKZNG34-2019-NOV

REGION: ALL

1) Application Number: APP0119136

Applicant: NE DHLAMINI 3) ID NO. 6412070244083

Association: MADADENI TAXI OWNERS ASSOCIATION

Existing Licence Holder: NOT APPLICABLE 5)

ID NO. NOT APPLICABLE

Type of application: NEW OPERATING LICENCE 7)

Vehicle Type: MINIBUS 9)

Region: AMAJUBA 11)

Gazette Number: LGKZNG34-2019-NOV 2)

Applicant Address: 4) HOUSE NO C4060 SECTION 3 MADADENI

Existing Licence Holder Address: 6) NOT APPLICABLE

Operating Licence Number: NOTAVAILABLE 8)

1 X 15 (SEATED) + 0 (STANDING) 10)

2100F52202BQ00057662 - NEWCASTLE TO NORMANDEEN 12.1

> FROM NEWCASTLE TAXI RANK EXIT WITH TERMINUS STREET TURN LEFT WITH SUTHERLAND STREET TURN RIGHT WITH SCOTT STREET TO LENNOXTON WITH ROAD P39 TO NORMANDIEN PICK AND DROP RETURNING USING SAME ROUTE.

2202BQ2100F500057632 - NEWCASTLE TAXI RANK TO NEWCASTLE TOWNLANDS FROM TAXI RANK INTO TERMINUS STREET TURN LEFT AT VOORTREKKER STREET TURN LEFT INTO KIRKLAND STREET, TURN LEFT INTO ALLEN 12.2 STREET, PROCEED STRAIGHT TURN RIGHT AT DRAKENSBURG DRIVE PROCEED STRAIGHT, VIA MONTE VISTA, TURN LEFT INTO AQUAMARINE DRIVE, TURN RIGHT INTO AMETHYST ROAD PROCEED STRAIGHT TURN RIGHT AT DRAKENSBURG DRIVE, TURN LEFT INTO VICTORIA ROAD PROCEED STRAIGHT VIA MAJUBA LODGE, CHECKERS SHOPPING CENTRE, TURN RIGHT AT ROBOT INTO ALLEN STREET PICK AND DROP TO AND FROM. RETURN WITH SAME ROUTE TO NEWCASTLE TAXI RANK.

2202BQ2202BQ00057642 - NEWCASTLE TO DANNHAUSER
FROM NEWCASTLE TAXI RANK ENTER TERMINUS STREET, TURN LEFT AT VOORTREKKER STREET TURN LEFT KIRKLAND STREET, TURN RIGHT INTO
ALLEN STREET PROCEED STRAIGHT TO ARBOR PARK SUBURB, TURN RIGHT INTO N11 ROAD PROCEED STRAIGHT TO BALLENGICH TURN LEFT INTO
R621 ROAD TO SKOBARIN SETTLEMENT PROCEED STRAIGHT TURN RIGHT ENTER DANNHAUSER TOWN TURN LEFT TO DANNHAUSER APPROVED
TAXI RANK, RETURN WITH SAME ROUTE TO NEWCASTLE. 12.3

2202BR2100F500057612 - MADADENI (LIBRARY) TO NEWCASTLE
FROM MADADENI LIBRARY AND COMMUNITY HALL, TURN LEFT INTO BEER WHOLESALE, TURN RIGHT AT ROBOT, AND PROCEED TO AMAJUBA
COLLEGE, MAGISTRATE OFFICE. OR FROM MADADENI LIBRARY, TURN RIGHT TO ROAD INTERSECTION BETWEEN SECTION 2 AND 3, TURN LEFT TO
KWASBALI TAVERN (BETWEEN 2 AND 3), TURN LEFT METHODIST CHURCH, PROCEED TO SECTION 1 CLINIC, KHUZANI SHOPPING CENTRE, PROCEED
STRAIGHT TO BP GARAGE, AMAJUBA DISTRICT MUNICIPALITY OFFICE, IKHWEZI SECTION/POLICE STATION, TURN RIGHT AT ROBOT, TURN RIGHT TO
INGAGANE ROAD INTERSECTION. TURN RIGHT AT THE ROBOT CROSSING INGAGANE RIVER TO MATUKUSA NEW TOWNSHIP AT KEYWAY MOTORS
(MATUKUSA) ROBOT PROCEED STRAIGHT TO RAILWAY STATION KARBOCHEM. TURN LEFT ENTER ROAD IN1 AND RIGHT INTO ALLEN STREET TO
NEWCASTLE INTO ARBOR PARK TOWN HOUSES, PROCEED ON ALLEN STREET FORTER ROWAGSTLE. TURN LEFT AT IRRIKLAND STREET, TURN RIGHT
AT VOORTREKKER STREET PROCEED ACROSS TERMINUS STREET ENTER APPROVED NEWCASTLE TAXI RANK. RETURN WITH THE SAME ROUTE TO
MADADENI TOWNSHIP 12.4

2202BR2100F500057613 - MADADENI (HIGH SCHOOL) TO NEWCASTLE
FROM MADADENI HIGH SCHOOL, TURN RIGHT AT EMATSHENI AMHLOPHE TO ENYOKENI SECTION 3, TURN LEFT VODACOM CONTAINERS TO
BHEKUKUPHIWA RESTAURANT, LEFT AT EHASHINI STOP TO ST JOHN CHURCH, TURN RIGHT TOWARDS SHOPRITE CENTRE, RIGHT AT CLINIC NO, TO
KWASBALI TAVERN, TURN LEFT AT METHODIST CHURCH, TO CLINIC NO.1 AT SECTION 1 TO SECTION1, TURN LEFT AT BP GARAGE, TO AMAJUBA
MUNICIPALITY OFFICE, INTO IKHWEZI SECTION, TO MADADENI POLICE STATION, TURN RIGHT AT ROBOT, RIGHT AT INGAGANE INTERSECTION
ROBOT, ENTER ROAD 0483 FROM UTRECHT, OSIZWENI TO NEWCASTLE, TURN RIGHT AT KEYWAY MOTORS TO EMABHODI, PROTECTION SERVICE
TURN ENTER RIGHT ALLEN STREET AT KEYWAY MOTORS PROCEED STRAIGHT, INTO RAILWAY STATION, KARBOCHEM OFF-RAMP TURN LEFT ENTER
N11, TURN RIGHT AT ALLEN STREET TO NEWCASTLE, PROCEED ON ALLEN STREET, TURN LEFT AT KIRKLAND STREET, TURN RIGHT AT
VOORTREKKER STREET, PROCEED ACROSS TERMINUS STREET ENTER APPROVED NEWCASTLE TAXI RANK. RETURN WITH SAME ROUTE TO
MADADADENIED 12.5 MADADENI TOWNSHIF

.ALTERNATE: ROUTE STARTING POINT SAME AS ABOVE BUT AT KEYWAY MOTORS PROCEED STRAIGHT, TO RAILWAY STATION, TO KARBOCHEM OFF-RAMP, TURN LEFT ENTER N11, TURN RIGHT AT ALLEN STREET TO NEWCASTLE, PROCEED STRAIGHT INTO ARBOR PARK SUBURBS PROCEED ALONG TERMINUS STREET ENTER NEWCASTLE APPROVED TAXI RANK. RETURN SAME ROUTE TO MADADENI TOWNSHIP.

STREET ENTER NEWCASTLE APPROVED TAXI RANK. RETURN SAME ROUTE TO MADADENI TOWNSHIP.

2202BR2100F500057615 - MADADENI TO NEWCASTLE (TEXTILE INDUSTRY)

FROM ZENZELE SHOPPING CENTRE, TURN RIGHT AT MADADENI HOSPITAL, TURN LEFT AT THOKOZA SHOPPING CENTRE, TURN RIGHT AT SCHOOL

FOR DEAF, TURN LEFT CLINIC NO.5, SECTIONS, VIA NTOBEKO L. P. SCHOOL, TURN LEFT OR RIGHT AMAJUBA COLLEGE, VIA MAGISTRATE OFFICE, VIA

POLICE STATION, TURN RIGHT TO INGAGANE INTERSECTION, TURN RIGHT AT THE ROBOT CROSSING INGAGANE RIVER, VIA MATUKUSA NEW

TOWNSHIP. AT KEWAY MOTORS (MATUKUSA) ROBOT TURN RIGHT AT INTERSECTION BETWEEN 5 AND 2 TOWARDS BEER WHOLESALE, TURN LEFT

AT ROBOT, PROCEED. TURN LEFT AT CLINIC 3 SECTION 3 VIA KWASIBALI TAVERN, TURN LEFT AT METHODIST, VIA SECTION I, VIA AMAJUBA DISTRICT

OFFICE, VIA KHUZANI SHOPPING CENTER, LEFT AT BP GARAGE, VIA MAGISTRATE VIA AMAJUBA DISTRICT, VIA IKHWEZI SECTION, TURN RIGHT AT

MADADENI POLICE STATION ROBOT, PROCEED STRAIGHT TURN RIGHT INTO P483 ROAD TO MATUKUSA NEW SETTLEMENT (PICK AND DROP)

PROCEED STRAIGHT, TURN AT KEWAY MOTORS INTO ASIPHEPHE ROAD PROCEED STRAIGHT ENTER ALBERT WESSELS DRIVE TO NEWCASTLE

TEXTILE INDUSTRIES OFFLOAD AND LOAD ALL AROUND TEXTILE INDUSTRIES OR RETURN WITH SAME ROUTE TO MADADENI APPROVED TAXI RANK.

PROCEED TURN LEFT AT CLINIC 3 SECTION 3 VIA KWASBALI TAVERN, LEFT AT METHODIST, VIA SECTION 1, VIA AMAJUBA DISTRICT OFFICE, VIA

KHUZANI SHOPPING CENTER, LEFT AT BP GARAGE VIA MAGISTRATES OFFICE VIA AMAJUBA DISTRICT VIA IKHWEZI SECTION, RIGHT AT MADADENI

POLICE STATION ROBOT, PROCEED TO NEWCASTLE OR RETURN WITH SAME ROUTE TO APPROVED CHECKERS TAXI RANK. 12.6

2022BR2100F500057617 - MADADENI (KWANYEMBE) TO NEWCASTLE FROM N SECTION TAXI RANK.

2020BR2100F500057617 - MADADENI (KWANYEMBE) TO NEWCASTLE FROM N SECTION TAXI RANK KWANYEMBE, TURN RIGHT ENTER P SECTION ENTER ROAD FROM P1 STOP, VIA POST BOX, TURN LEFT AT STAFFORD CLINIC OR RIGHT. TURN RIGHT ENTER M SECTION. TURN RIGHT AT ROAD INTERSECTION VIA DEDANGIFUNDE HIGH SCHOOL, TURN LEFT MUZIKAYISE JUNIOR PRIMARY, TURN RIGHT ENTER L SECTION STRAIGHT TURN LEFT ON ROAD BETWEEN SECTION 7 AND SECTION 6 TO MADADENI BREWERY VIA VIRGINIA SUPERMARKET, VIA MADADENI LIGHT INDUSTRIES, VIA BINDA HARDWARE MOYDOWUHLE TAXI RANK AND COMMUNITY CENTRE. AT ROBOT TURN RIGHT ENTER MAIN ROAD P483 FROM NEWCASTLE TO OSIZWENI, BUFFALO FLATS AND UTRECHT TO NEWCASTLE AT INGAGANE ROBOT CROSS-OVER INGAGANE RIVER TURN LEFT AT KEYWAY MOTORS ROBOT INTO ASIPHEPHE ROAD ENTER ALBERT WESSELS ROAD. VIA LIGHT AND TEXTILE INDUSTRIES EMABHODINI TO NEWCASTLE VIA PROTECTION SERVICE TURN RIGHT ALLEN STREET PROCEED TURN LEFT AT KIRKLAND STREET, TURN RIGHT AT VOORTREKKER STREET PROCEED ACROSS TERMINUS STREET, ENTER APPROVED NEWCASTLE TAXI RANK. RETURN WITH SAME ROUTE TO MADADAENI TOWNSHIP. 12.7

12.9



GAZETTE

LGKZNG34-2019-NOV

REGION: ALL

12.8 | 2202BR2100F500057624 - MADADENI TO NEWCASTLE

FROM P1 SECTION 7(P) PROCEED STRAIGHT TO KWAMAKHULUKHULU SUPERMARKET, TURN LEFT AT THE CORNER PROCEED STRAIGHT, TURN RIGHT ENGULUBENI OR KUSAKUSA ENTER M-SECTION 7, VIA EYAKHO SHOPPING COMPLEX PROCEED STRAIGHT VIA EKHAMDUZE STORE, TURN LEFT AT LOKOTHWAYO BRICK & TILE SUPPLY, TURN RIGHT AT EKHAMDUZELIQUOR STORE ENTER L SECTION PROCEED, STRAIGHT TURN RIGHT, AT INTERSECTION, ENTER ROAD BETWEEN SECTION 7 (LO AND SECTION 6, TURN LEFT PROCEED STRAIGHT, VIA AMAZULU HIGH SCHOOL, TURN LEFT AT EYETHU MOTORS SPARES. PROCEED STRAIGHT ON ROAD BETWEEN MADADENI HOSPITAL AND SECTION 6, TURN LEFT AT ZENZELE SHOPPING CENTRE ENTER ROAD BETWEEN SECTION 5 MADADENI HOSPITAL, PROCEED STRAIGHT TURN RIGHT ENTER ROAD SECTION 5 AND OPEN VELD, VIA CRIPPLE CENTRE, VIA CIRCUIT OFFICE, VIA AMAJUBA TECHNOLOGY CENTRE PROCEED STRAIGHT TURN RIGHT ENTER ROAD SECTION 5 AND OPEN VELD, VIA MAGISTRATES OFFICE, VIA MADADENI POLICE STATION PROCEED STRAIGHT ACROSS ROBOT, TURN RIGHT ON P483 ROAD, TO NEWCASTLE, VIA MATUKUSA NEW SETTLEMENT, TURN RIGHT KEYWAY ROBOT ENTER ASIPHEPHE ROAD PROCEED STRAIGHT ENTER ALBERT WESSELS DRIVE, VIA EMABHODINI PROCEED STRAIGHT VIA ENGINE GARAGE, PROCEED STRAIGHT ACROSS 4 WAY STOP TURN RIGHT AT ROBOT INTO FARADAY STREET, VIA KADBRO VEHICLE TESTING ENTER HARDWICK STREET, TURN OR PROCEED STRAIGHT, VIA VLAM CRESCENT TURN RIGHT AT HARDWICK STREET, TURN LEFT AT KIRKLAND STREET, TURN SHOTEL ENTER HARDWICK STREET PROCEED STRAIGHT, TURN LEFT ALLEN STREET PROCEED STRAIGHT, TURN LEFT ALLEN STREET PROCEED STRAIGHT, TURN LEFT AT KIRKLAND STREET, TURN CHECKER STREET PROCEED STRAIGHT, TURN LEFT ALLEN STREET PROCEED STRAIGHT, TURN LEFT ALLEN STREET PROCEED STRAIGHT, TURN LEFT AT KIRKLAND STREET, TURN CHECKER STREET PROCEED STRAIGHT, TURN LEFT APPROVED NEWCASTLE TAXI RANK. RETURN SAME ROUTE TO P1 SECTION7.

2202BR2202BS00057622 - MADADENI TO OSIZWENI
FROM MADADENI TO OSIZWENI TOWNSHIP FROM MAGISTRATE OFFICE, MADADENI TOWNSHIP, TURN LEFT ENTER ROAD BETWEEN SECTION 2 AND
MUNICIPALITY OFFICES. TURN RIGHT AT BP GARAGE PROCEED STRAIGHT VIA IMBONGOLWENI CHURCH, VIA KHUZANI SHOPPING CENTRE VIA
METHODIST CHURCH. SECTIONS 1 PROCEED STRAIGHT AT FOUR WAY STOP ON ROAD BETWEEN RIVERSIDE HOUSES AND SECTION 3 TURN RIGHT
AT KWAMABOYA. VIA EHASHINI STOP. VIA ST HOHN CHURCH, TURN RIGHT AT CHECKERS SHOPPING CENTER VIA CLINIC SECTION 3, TURN LEFT AT
CLINIC, AND PROCEED VIA MADADENI LIBRARY, VIA BEER WHOLESALE DEPORT, VIA MAZIBUYE TESTING STATION. PROCEED STRAIGHT, AT ZENZELE
SHOPPING CENTER, TURN RIGHT AND TURN LEFT VIA MADADENI HOSPITAL ROAD BETWEEN SECTION 6 AND MADADENI HOSPITAL, TURN LEFT AT
AMAZULU HIGH SCHOOL, TURN RIGHT AT ROAD INTERSECTION (ROAD BETWEEN SECTION), VIA MADADDENI HOSPITAL, TURN LEFT AT
TURN RIGHT AT MADADENI BREWERY VIA MOYOMUHLE TAXI RANK, TURN LEFT AT THE ROBOT ENTER ROAD TO OSIZWENI AND UTRECHT VIA NINE
MILE STOP, VIA BLAAUBOSCH AREA, TURN RIGHT AT EMPANGENI, TURN LEFT ENTER OSIZWENI TOWNSHIP (SOUTH), PROCEED STRAIGHT VIA
CHUBIMFUNDO S. P. SCHOOL AND VIA XOLANI HIGH SCHOOL. TURN RIGHT AT ROAD INTERSECTION VIA OSIZWENI BUSINESS ARE, VIA POST OFFICE
(OSIZWENI) AND S.A.P.S. STATION, TURN LEFT PROCEED STRAIGHT TO TOP TANK, TURN LEFT KWAMBHOKO (SAND SUPPLY DEPORT) VIA LONG
HOMES HOUSING, TURN RIGHT AT MATSHEKETSHENI SECTION, VIA KWA BOS HOPPING CENTRE, AND MASKOPHASINI, TURN LEFT AT DEPOT. ON
THE THIRD ROAD FROM KHUZANI SHOPPING CENTRE, TURN RIGHT VIA KWAMAKHANYA SHOPPING CENTER, TURN RIGHT AT TERPOR.
(RURAL AREA) VIA MILLENNIUM CASH STORE. EMPOMPINI RETURN SAME ROUTE TO MADADENI TOWNSHIP.

MUNICIPAL NOTICES • MUNISIPALE KENNISGEWINGS

MUNICIPAL NOTICE 146 OF 2019

ETHEKWINI MUNICIPALITY

STATUTORY NOTICE NO. 2815

NOTICE OF EXPROPRIATION

Issued by the eThekwini Municipality ("the Municipality") in terms of Section 9(3) of the Housing Act, 1997 (Act No. 63 of 1997); the Expropriation Act (Act No. 63 of 1975) as amended ("the Act") and Section 25 of the Constitution of the Republic of South Africa, 1996 ("the Constitution").

TO: The owner(s) (within the meaning of that term as defined in Section 1 of the Act)

of the property described in the schedule hereto;

AND TO: All other persons claiming any right to or interest in the properties described in the

schedule hereto, whether by virtue of registration or otherwise and particularly any lessee, buyer or builder contemplated in terms of Section 9 (1) (d) of the Act.

EXPROPRIATION OF VARIOUS PROPERTIES COMPRISING OF THE PROPOSED MOPHELA PHASE 1 & 2 AND GEORGEDALE PHASE 1 & 2 HOUSING DEVELOPMENT PROJECTS

- 1. Notice is hereby given in terms of Section 7, read with Section 5(2) of the Expropriation Act No. 63 of 1975 (the Act) that the Municipality, being unable to purchase the properties described in the schedule hereto on reasonable terms through negotiation with the owners of the properties and having obtained the permission of the Member of the Executive Committee of the Province of KwaZulu-Natal responsible for Housing matters in the province on 24 May 2019, respectively, hereby expropriates the said properties under powers vested in it by Section 9(3) of the Housing Act No. 107 of 1997 (the Housing Act) and Section 5 of the Act, for public purposes, in particular for the purposes of a national housing programme as defined in Section 1 of the Housing Act.
- 2. The date of expropriation shall be 1 December 2019 with effect from which date, ownership of the said properties will vest in the Municipality.
- 3. The Municipality shall take possession of the said properties on 1 December 2019, in terms of Section 8(3) of the Act.
- 4. Your attention is directed to the provisions of Sections 9(1) of the Act and Section 25 (3) of the Constitution, which read as follows:
 - "9 <u>Duties of owner of property expropriated or which is to be used by (the Municipality)</u>

- (1) An owner whose property has been expropriated in terms of the Act, shall, within sixty days from the date of notice in question, deliver or cause to be delivered to the (Municipality) a written statement indicating -
 - (a)
 - (b) the amount claimed by him as compensation and full particulars as to how such amount determined taking into account Section 25 (3) of the Constitution;
 - (c) if the property expropriated is land and any amount is claimed in terms of paragraph ...(b), full particulars of all improvements thereon which, in the opinion of the owner, affect the value of such land;
 - (d) if the property being expropriated is land -
 - (i) which prior to the date of notice was leased as a whole or in part by unregistered lease, the name and address of the lessee, and accompanied by the lease or a certified copy thereof, if it is in writing, or full particulars of the lease, if it is not in writing;
 - (ii) which, prior to the date of notice, was sold by the owner, the name and address of the buyer, and accompanied by the contract of purchase and sale or a certified copy thereof;
 - (iii) on which a building has been erected which is subject to a builder's lien by virtue of a written building contract, the name and address of the builder, and accompanied by the building contract or a certified copy thereof.
 - (e) the address to or at which the owner desires that further documents in connection with the expropriation may be posted or delivered or tendered.

Provided that the (Municipality) may at (its) discretion extend the said period of sixty days, and that, if the owner requests the (Municipality) in writing within thirty days as from the date of notice to extend the said period of sixty days, the (Municipality) shall extend such period by a further sixty days."

"25 (3) Basis on which compensation is to be determined

- (3) The amount of the compensation and the time and manner of payment must be just and equitable, reflecting an equitable balance between the public interest and the interests of those affected, having regard to all relevant circumstances, including—
- (a) the current use of the property;
- (b) the history of the acquisition and use of the property;
- (c) the market value of the property;

- (d) the extent of direct state investment and subsidy in the acquisition and beneficial capital improvement of the property; and
- (e) the purpose of the expropriation."
- 5. If the title deed to the land is not in the possession or under the control of the Owner(s), you are further requested in terms of Section 9(3)(a) of the Act to provide within sixty days of the date of this notice written particulars of the name and address of the person in whose possession or under whose control it is.

ENQUIRIES can be directed to Gift Doncabe on Tel. No. 031-311 6516 or Jeffrey Naidoo on 031-311 3433 or Deeran Govender on 031-311 4416.

SCHEDULE A

(To Notice of Expropriation in terms of the Expropriation Act 63 of 1975, as amended)

No.	PROPERTY DESCRIPTION	APPROXIMATE EXTENT IN
		HECTARES
1	Erf 1 Myeza	0.4047
2	Erf 2 Myeza	0.4047
3	Erf 2 Myeza	0.4047
4	Erf 4 Myeza	0.4047
5	Erf 5 Myeza	2.0234
6	Erf 10 Myeza	0.4047
7	Erf 11 Myeza	0.4047
8	Erf 12 Myeza	0.4047
9	Erf 13 Myeza	0.5023
10	Erf 14 Myeza	0.3135
11	Erf 15 Myeza	0.3886
12	Erf 16 Myeza	0.4047
13	Erf 17 Myeza	0.4047
14	Erf 18 Myeza	0.4047
15	Erf 19 Myeza	0.4047
16	Erf 20 Myeza	0.4047
17	Erf 21 Myeza	0.4047
18	Erf 22 Myeza	0.4047

Erf 24 Myeza	19	Erf 23 Myeza	0.4047
22 Erf 26 Myeza 0.4047 23 Erf 27 Myeza 0.4047 24 Erf 28 Myeza 0.4047 25 Erf 29 Myeza 0.4047 26 Erf 30 Myeza 0.4047 27 Erf 31 Myeza 0.4972 28 Erf 32 Myeza 0.3318 29 Erf 33 Myeza 0.4047 30 Erf 34 Myeza 0.4047 31 Erf 35 Myeza 0.6318 32 Erf 36 Myeza 0.6330 34 Erf 37 Myeza 0.6230 34 Erf 38 Myeza 0.6230 35 Remainder of Portion 1 of the farm Woody Glen No. 1247 3.2306 36 Remainder of Portion 2 of the farm Woody Glen No. 1247 4.0468 37 Remainder of Portion 3 of the farm Woody Glen No. 1247 4.0472 38 Portion 4 of the farm Woody Glen No. 1247 4.0472 39 Portion 5 of the farm Woody Glen No. 1247 5.4416 40 Portion 6 of the farm Woody Glen No. 1247 3.5628 41 Portion 7 of the farm W	20	Erf 24 Myeza	0.3455
23 Erf 27 Myeza 0.4047 24 Erf 28 Myeza 0.4047 25 Erf 29 Myeza 0.4047 26 Erf 30 Myeza 0.4047 27 Erf 31 Myeza 0.4972 28 Erf 32 Myeza 0.3318 29 Erf 33 Myeza 0.4047 30 Erf 34 Myeza 0.4047 31 Erf 35 Myeza 0.6318 32 Erf 36 Myeza 0.6230 34 Erf 38 Myeza 0.6230 34 Erf 38 Myeza 0.5712 35 Remainder of Portion 1 of the farm Woody Glen No. 1247 3.2306 36 Remainder of Portion 3 of the farm Woody Glen No. 1247 4.0468 37 Remainder of Portion 3 of the farm Woody Glen No. 1247 4.0472 38 Portion 4 of the farm Woody Glen No. 1247 4.0472 39 Portion 5 of the farm Woody Glen No. 1247 5.4416 40 Portion 6 of the farm Woody Glen No. 1247 3.5628 41 Portion 7 of the farm Woody Glen No. 1247 3.720 42	21	Erf 25 Myeza	0.6910
24 Erf 28 Myeza 0.4047 25 Erf 29 Myeza 0.4047 26 Erf 30 Myeza 0.4047 27 Erf 31 Myeza 0.4972 28 Erf 32 Myeza 0.3318 29 Erf 33 Myeza 0.3734 30 Erf 34 Myeza 0.4047 31 Erf 35 Myeza 0.6318 33 Erf 37 Myeza 0.6230 34 Erf 38 Myeza 0.5712 35 Remainder of Portion 1 of the farm Woody Glen No. 1247 3.2306 36 Remainder of Portion 2 of the farm Woody Glen No. 1247 4.0468 37 Remainder of Portion 3 of the farm Woody Glen No. 1247 4.0472 38 Portion 4 of the farm Woody Glen No. 1247 4.0472 39 Portion 5 of the farm Woody Glen No. 1247 5.4416 40 Portion 6 of the farm Woody Glen No. 1247 3.5628 41 Portion 7 of the farm Woody Glen No. 1247 3.3557 42 Portion 8 of the farm Woody Glen No. 1247 3.3720 43 Portion 10 of the farm Woody Glen No. 1247 <t< td=""><td>22</td><td>Erf 26 Myeza</td><td>0.4047</td></t<>	22	Erf 26 Myeza	0.4047
25 Erf 29 Myeza 0.4047 26 Erf 30 Myeza 0.4047 27 Erf 31 Myeza 0.4972 28 Erf 32 Myeza 0.3318 29 Erf 33 Myeza 0.3734 30 Erf 34 Myeza 0.4047 31 Erf 35 Myeza 0.6047 32 Erf 36 Myeza 0.6318 33 Erf 37 Myeza 0.6230 34 Erf 38 Myeza 0.5712 35 Remainder of Portion 1 of the farm Woody Glen No. 1247 3.2306 36 Remainder of Portion 2 of the farm Woody Glen No. 1247 4.0468 37 Remainder of Portion 3 of the farm Woody Glen No. 1247 4.0472 39 Portion 4 of the farm Woody Glen No. 1247 5.4416 40 Portion 5 of the farm Woody Glen No. 1247 3.5628 41 Portion 7 of the farm Woody Glen No. 1247 3.5960 42 Portion 8 of the farm Woody Glen No. 1247 3.3557 44 Portion 9 of the farm Woody Glen No. 1247 3.3720 45 Portion 11 of the farm Woody Glen No. 1247 <t< td=""><td>23</td><td>Erf 27 Myeza</td><td>0.4047</td></t<>	23	Erf 27 Myeza	0.4047
26 Erf 30 Myeza 0.4047 27 Erf 31 Myeza 0.4972 28 Erf 32 Myeza 0.3318 29 Erf 33 Myeza 0.3734 30 Erf 34 Myeza 0.4047 31 Erf 35 Myeza 0.4047 32 Erf 36 Myeza 0.6318 33 Erf 37 Myeza 0.6230 34 Erf 38 Myeza 0.5712 35 Remainder of Portion 1 of the farm Woody Glen No. 1247 3.2306 36 Remainder of Portion 3 of the farm Woody Glen No. 1247 4.0468 37 Remainder of Portion 3 of the farm Woody Glen No. 1247 4.0472 38 Portion 4 of the farm Woody Glen No. 1247 4.0472 39 Portion 5 of the farm Woody Glen No. 1247 3.5628 40 Portion 6 of the farm Woody Glen No. 1247 3.5960 41 Portion 7 of the farm Woody Glen No. 1247 3.5960 42 Portion 8 of the farm Woody Glen No. 1247 3.3720 43 Portion 10 of the farm Woody Glen No. 1247 3.9745 44 Portion 12 of the farm Woody	24	Erf 28 Myeza	0.4047
27 Erf 31 Myeza 0.4972 28 Erf 32 Myeza 0.3318 29 Erf 33 Myeza 0.3734 30 Erf 34 Myeza 0.4047 31 Erf 35 Myeza 0.6318 32 Erf 36 Myeza 0.6230 34 Erf 38 Myeza 0.6230 35 Remainder of Portion 1 of the farm Woody Glen No. 1247 3.2306 36 Remainder of Portion 2 of the farm Woody Glen No. 1247 4.0468 37 Remainder of Portion 3 of the farm Woody Glen No. 1247 4.0472 38 Portion 4 of the farm Woody Glen No. 1247 4.0472 39 Portion 5 of the farm Woody Glen No. 1247 5.4416 40 Portion 6 of the farm Woody Glen No. 1247 3.5628 41 Portion 7 of the farm Woody Glen No. 1247 3.5960 42 Portion 8 of the farm Woody Glen No. 1247 3.4720 43 Portion 9 of the farm Woody Glen No. 1247 3.8763 45 Portion 10 of the farm Woody Glen No. 1247 3.9745 46 Portion 11 of the farm Woody Glen No. 1247 3.0845	25	Erf 29 Myeza	0.4047
28 Erf 32 Myeza 0.3318 29 Erf 33 Myeza 0.3734 30 Erf 34 Myeza 0.4047 31 Erf 35 Myeza 0.4047 32 Erf 36 Myeza 0.6318 33 Erf 37 Myeza 0.6230 34 Erf 38 Myeza 0.5712 35 Remainder of Portion 1 of the farm Woody Glen No. 1247 3.2306 36 Remainder of Portion 2 of the farm Woody Glen No. 1247 4.0468 37 Remainder of Portion 3 of the farm Woody Glen No. 1247 0.9785 38 Portion 4 of the farm Woody Glen No. 1247 4.0472 39 Portion 5 of the farm Woody Glen No. 1247 3.5628 41 Portion 6 of the farm Woody Glen No. 1247 3.5628 41 Portion 8 of the farm Woody Glen No. 1247 3.4720 42 Portion 9 of the farm Woody Glen No. 1247 3.8763 44 Portion 10 of the farm Woody Glen No. 1247 3.8763 45 Portion 11 of the farm Woody Glen No. 1247 4.0798 46 Portion 13 of the farm Woody Glen No. 1247 3.8207	26	Erf 30 Myeza	0.4047
Erf 33 Myeza	27	Erf 31 Myeza	0.4972
30 Erf 34 Myeza 0.4047 31 Erf 35 Myeza 0.4047 32 Erf 36 Myeza 0.6318 33 Erf 37 Myeza 0.6230 34 Erf 38 Myeza 0.5712 35 Remainder of Portion 1 of the farm Woody Glen No. 1247 3.2306 36 Remainder of Portion 2 of the farm Woody Glen No. 1247 4.0468 37 Remainder of Portion 3 of the farm Woody Glen No. 1247 0.9785 38 Portion 4 of the farm Woody Glen No. 1247 4.0472 39 Portion 5 of the farm Woody Glen No. 1247 5.4416 40 Portion 6 of the farm Woody Glen No. 1247 3.5628 41 Portion 7 of the farm Woody Glen No. 1247 3.5960 42 Portion 8 of the farm Woody Glen No. 1247 3.3557 44 Portion 9 of the farm Woody Glen No. 1247 3.8763 45 Portion 10 of the farm Woody Glen No. 1247 4.0798 46 Portion 12 of the farm Woody Glen No. 1247 3.9745 47 Portion 13 of the farm Woody Glen No. 1247 3.0845 48 Portion 14 of the farm Woody Gle	28	Erf 32 Myeza	0.3318
31 Erf 36 Myeza 0.4047 32 Erf 36 Myeza 0.6318 33 Erf 37 Myeza 0.6230 34 Erf 38 Myeza 0.5712 35 Remainder of Portion 1 of the farm Woody Glen No. 1247 3.2306 36 Remainder of Portion 2 of the farm Woody Glen No. 1247 4.0468 37 Remainder of Portion 3 of the farm Woody Glen No. 1247 0.9785 38 Portion 4 of the farm Woody Glen No. 1247 4.0472 39 Portion 5 of the farm Woody Glen No. 1247 5.4416 40 Portion 6 of the farm Woody Glen No. 1247 3.5628 41 Portion 7 of the farm Woody Glen No. 1247 3.4720 42 Portion 8 of the farm Woody Glen No. 1247 3.3557 44 Portion 9 of the farm Woody Glen No. 1247 3.8763 45 Portion 10 of the farm Woody Glen No. 1247 3.9745 46 Portion 12 of the farm Woody Glen No. 1247 3.0845 47 Portion 13 of the farm Woody Glen No. 1247 3.8207 50 Portion 16 of the farm Woody Glen No. 1247 4.3303 52 Portion 18 of the farm Woody Glen No. 1247 4.3688 <td< td=""><td>29</td><td>Erf 33 Myeza</td><td>0.3734</td></td<>	29	Erf 33 Myeza	0.3734
32 Erf 36 Myeza 0.6318 33 Erf 37 Myeza 0.6230 34 Erf 38 Myeza 0.5712 35 Remainder of Portion 1 of the farm Woody Glen No. 1247 3.2306 36 Remainder of Portion 2 of the farm Woody Glen No. 1247 4.0468 37 Remainder of Portion 3 of the farm Woody Glen No. 1247 0.9785 38 Portion 4 of the farm Woody Glen No. 1247 4.0472 39 Portion 5 of the farm Woody Glen No. 1247 5.4416 40 Portion 6 of the farm Woody Glen No. 1247 3.5628 41 Portion 7 of the farm Woody Glen No. 1247 3.5960 42 Portion 8 of the farm Woody Glen No. 1247 3.4720 43 Portion 9 of the farm Woody Glen No. 1247 3.8763 44 Portion 10 of the farm Woody Glen No. 1247 3.8763 45 Portion 11 of the farm Woody Glen No. 1247 4.0798 46 Portion 12 of the farm Woody Glen No. 1247 3.9745 47 Portion 13 of the farm Woody Glen No. 1247 3.9745 48 Portion 13 of the farm Woody Glen No. 1247 3.9745 49 Portion 15 of the farm Woody Glen No. 1247 3.8207 50 Portion 16 of the farm Woody Glen No. 1247 4.3303 52 Portion 17 of the farm Woody Glen No. 1247 4.3303 52 Portion 18 of the farm Woody Glen No. 1247 4.3688 54 Portion 20 of the farm Woody Glen No. 1247 4.3688 55 Portion 21 of the farm Woody Glen No. 1247 4.8225 55 Portion 21 of the farm Woody Glen No. 1247 4.8225	30	Erf 34 Myeza	0.4047
33 Erf 37 Myeza 0.6230 34 Erf 38 Myeza 0.5712 35 Remainder of Portion 1 of the farm Woody Glen No. 1247 3.2306 36 Remainder of Portion 2 of the farm Woody Glen No. 1247 4.0468 37 Remainder of Portion 3 of the farm Woody Glen No. 1247 0.9785 38 Portion 4 of the farm Woody Glen No. 1247 4.0472 39 Portion 5 of the farm Woody Glen No. 1247 5.4416 40 Portion 6 of the farm Woody Glen No. 1247 3.5628 41 Portion 7 of the farm Woody Glen No. 1247 3.5960 42 Portion 8 of the farm Woody Glen No. 1247 3.4720 43 Portion 9 of the farm Woody Glen No. 1247 3.8763 44 Portion 10 of the farm Woody Glen No. 1247 3.8763 45 Portion 11 of the farm Woody Glen No. 1247 4.0798 46 Portion 12 of the farm Woody Glen No. 1247 3.9745 47 Portion 13 of the farm Woody Glen No. 1247 3.0845 48 Portion 14 of the farm Woody Glen No. 1247 3.8207 50 Portion 15 of the farm Woody Glen No. 1247 4.3303 52 Portion 18 of the farm Woody Glen No. 1247 4.3688 54 Portion 20 of the farm Woody Glen No. 1247 4.8225 55 Portion 21 of the farm Woody Glen No. 1247 4.0147	31	Erf 35 Myeza	0.4047
34 Erf 38 Myeza 0.5712 35 Remainder of Portion 1 of the farm Woody Glen No. 1247 3.2306 36 Remainder of Portion 2 of the farm Woody Glen No. 1247 4.0468 37 Remainder of Portion 3 of the farm Woody Glen No. 1247 0.9785 38 Portion 4 of the farm Woody Glen No. 1247 4.0472 39 Portion 5 of the farm Woody Glen No. 1247 5.4416 40 Portion 6 of the farm Woody Glen No. 1247 3.5628 41 Portion 7 of the farm Woody Glen No. 1247 3.5960 42 Portion 8 of the farm Woody Glen No. 1247 3.4720 43 Portion 9 of the farm Woody Glen No. 1247 3.8763 44 Portion 10 of the farm Woody Glen No. 1247 3.8763 45 Portion 11 of the farm Woody Glen No. 1247 4.0798 46 Portion 12 of the farm Woody Glen No. 1247 3.0845 47 Portion 13 of the farm Woody Glen No. 1247 3.8207 50 Portion 15 of the farm Woody Glen No. 1247 4.3303 51 Portion 16 of the farm Woody Glen No. 1247 4.3303 52 Portion 18 of the farm Woody Glen N	32	Erf 36 Myeza	0.6318
34 Erf 38 Myeza 0.5712 35 Remainder of Portion 1 of the farm Woody Glen No. 1247 3.2306 36 Remainder of Portion 2 of the farm Woody Glen No. 1247 4.0468 37 Remainder of Portion 3 of the farm Woody Glen No. 1247 0.9785 38 Portion 4 of the farm Woody Glen No. 1247 4.0472 39 Portion 5 of the farm Woody Glen No. 1247 5.4416 40 Portion 6 of the farm Woody Glen No. 1247 3.5628 41 Portion 7 of the farm Woody Glen No. 1247 3.5960 42 Portion 8 of the farm Woody Glen No. 1247 3.4720 43 Portion 9 of the farm Woody Glen No. 1247 3.8763 44 Portion 10 of the farm Woody Glen No. 1247 3.8763 45 Portion 11 of the farm Woody Glen No. 1247 4.0798 46 Portion 12 of the farm Woody Glen No. 1247 3.0845 47 Portion 13 of the farm Woody Glen No. 1247 3.8207 50 Portion 15 of the farm Woody Glen No. 1247 4.3303 51 Portion 16 of the farm Woody Glen No. 1247 4.3303 52 Portion 18 of the farm Woody Glen N	33	Erf 37 Myeza	0.6230
35 Remainder of Portion 1 of the farm Woody Glen No. 1247 3.2306 36 Remainder of Portion 2 of the farm Woody Glen No. 1247 4.0468 37 Remainder of Portion 3 of the farm Woody Glen No. 1247 0.9785 38 Portion 4 of the farm Woody Glen No. 1247 4.0472 39 Portion 5 of the farm Woody Glen No. 1247 5.4416 40 Portion 6 of the farm Woody Glen No. 1247 3.5628 41 Portion 7 of the farm Woody Glen No. 1247 3.5960 42 Portion 8 of the farm Woody Glen No. 1247 3.4720 43 Portion 9 of the farm Woody Glen No. 1247 3.8763 44 Portion 10 of the farm Woody Glen No. 1247 3.8763 45 Portion 11 of the farm Woody Glen No. 1247 4.0798 46 Portion 12 of the farm Woody Glen No. 1247 3.0845 47 Portion 13 of the farm Woody Glen No. 1247 3.8207 50 Portion 14 of the farm Woody Glen No. 1247 5.1021 51 Portion 16 of the farm Woody Glen No. 1247 4.3303 52 Portion 18 of the farm Woody Glen No. 1247 4.3688 54 Portion 20 of the farm Woody Glen No. 1247 4.3688	34	Erf 38 Myeza	0.5712
37 Remainder of Portion 3 of the farm Woody Glen No. 1247 0.9785 38 Portion 4 of the farm Woody Glen No. 1247 4.0472 39 Portion 5 of the farm Woody Glen No. 1247 5.4416 40 Portion 6 of the farm Woody Glen No. 1247 3.5628 41 Portion 7 of the farm Woody Glen No. 1247 3.5960 42 Portion 8 of the farm Woody Glen No. 1247 3.4720 43 Portion 9 of the farm Woody Glen No. 1247 3.3557 44 Portion 10 of the farm Woody Glen No. 1247 3.8763 45 Portion 11 of the farm Woody Glen No. 1247 3.9745 46 Portion 12 of the farm Woody Glen No. 1247 3.0845 47 Portion 13 of the farm Woody Glen No. 1247 3.0845 48 Portion 14 of the farm Woody Glen No. 1247 3.8207 50 Portion 15 of the farm Woody Glen No. 1247 5.1021 51 Portion 17 of the farm Woody Glen No. 1247 4.3303 52 Portion 18 of the farm Woody Glen No. 1247 4.3688 53 Portion 19 of the farm Woody Glen No. 1247 4.3688 54 Portion 20 of the farm Woody Glen No. 1247 4.8225 55 Po	35		3.2306
38 Portion 4 of the farm Woody Glen No. 1247 4.0472 39 Portion 5 of the farm Woody Glen No. 1247 5.4416 40 Portion 6 of the farm Woody Glen No. 1247 3.5628 41 Portion 7 of the farm Woody Glen No. 1247 3.5960 42 Portion 8 of the farm Woody Glen No. 1247 3.4720 43 Portion 9 of the farm Woody Glen No. 1247 3.3557 44 Portion 10 of the farm Woody Glen No. 1247 3.8763 45 Portion 11 of the farm Woody Glen No. 1247 4.0798 46 Portion 12 of the farm Woody Glen No. 1247 3.9745 47 Portion 13 of the farm Woody Glen No. 1247 3.0845 48 Portion 14 of the farm Woody Glen No. 1247 3.8207 50 Portion 15 of the farm Woody Glen No. 1247 5.1021 51 Portion 17 of the farm Woody Glen No. 1247 4.3303 52 Portion 18 of the farm Woody Glen No. 1247 4.2460 53 Portion 19 of the farm Woody Glen No. 1247 4.3688 54 Portion 20 of the farm Woody Glen No. 1247 4.0147	36	Remainder of Portion 2 of the farm Woody Glen No. 1247	4.0468
39	37	Remainder of Portion 3 of the farm Woody Glen No. 1247	0.9785
40 Portion 6 of the farm Woody Glen No. 1247 3.5628 41 Portion 7 of the farm Woody Glen No. 1247 3.5960 42 Portion 8 of the farm Woody Glen No. 1247 3.4720 43 Portion 9 of the farm Woody Glen No. 1247 3.3557 44 Portion 10 of the farm Woody Glen No. 1247 3.8763 45 Portion 11 of the farm Woody Glen No. 1247 4.0798 46 Portion 12 of the farm Woody Glen No. 1247 3.9745 47 Portion 13 of the farm Woody Glen No. 1247 3.0845 48 Portion 14 of the farm Woody Glen No. 1247 2.9714 49 Portion 15 of the farm Woody Glen No. 1247 3.8207 50 Portion 16 of the farm Woody Glen No. 1247 5.1021 51 Portion 17 of the farm Woody Glen No. 1247 4.3303 52 Portion 18 of the farm Woody Glen No. 1247 4.2460 53 Portion 19 of the farm Woody Glen No. 1247 4.3688 54 Portion 20 of the farm Woody Glen No. 1247 4.8225 55 Portion 21 of the farm Woody Glen No. 1247 4.0147	38	Portion 4 of the farm Woody Glen No. 1247	4.0472
41 Portion 7 of the farm Woody Glen No. 1247 3.5960 42 Portion 8 of the farm Woody Glen No. 1247 3.4720 43 Portion 9 of the farm Woody Glen No. 1247 3.3557 44 Portion 10 of the farm Woody Glen No. 1247 3.8763 45 Portion 11 of the farm Woody Glen No. 1247 4.0798 46 Portion 12 of the farm Woody Glen No. 1247 3.9745 47 Portion 13 of the farm Woody Glen No. 1247 3.0845 48 Portion 14 of the farm Woody Glen No. 1247 2.9714 49 Portion 15 of the farm Woody Glen No. 1247 3.8207 50 Portion 16 of the farm Woody Glen No. 1247 5.1021 51 Portion 17 of the farm Woody Glen No. 1247 4.3303 52 Portion 18 of the farm Woody Glen No. 1247 4.2460 53 Portion 19 of the farm Woody Glen No. 1247 4.3688 54 Portion 20 of the farm Woody Glen No. 1247 4.8225 55 Portion 21 of the farm Woody Glen No. 1247 4.0147	39	Portion 5 of the farm Woody Glen No. 1247	5.4416
42 Portion 8 of the farm Woody Glen No. 1247 3.4720 43 Portion 9 of the farm Woody Glen No. 1247 3.3557 44 Portion 10 of the farm Woody Glen No. 1247 3.8763 45 Portion 11 of the farm Woody Glen No. 1247 4.0798 46 Portion 12 of the farm Woody Glen No. 1247 3.9745 47 Portion 13 of the farm Woody Glen No. 1247 3.0845 48 Portion 14 of the farm Woody Glen No. 1247 2.9714 49 Portion 15 of the farm Woody Glen No. 1247 3.8207 50 Portion 16 of the farm Woody Glen No. 1247 5.1021 51 Portion 17 of the farm Woody Glen No. 1247 4.3303 52 Portion 18 of the farm Woody Glen No. 1247 4.2460 53 Portion 19 of the farm Woody Glen No. 1247 4.3688 54 Portion 20 of the farm Woody Glen No. 1247 4.8225 55 Portion 21 of the farm Woody Glen No. 1247 4.0147	40	Portion 6 of the farm Woody Glen No. 1247	3.5628
43 Portion 9 of the farm Woody Glen No. 1247 3.3557 44 Portion 10 of the farm Woody Glen No. 1247 3.8763 45 Portion 11 of the farm Woody Glen No. 1247 4.0798 46 Portion 12 of the farm Woody Glen No. 1247 3.9745 47 Portion 13 of the farm Woody Glen No. 1247 3.0845 48 Portion 14 of the farm Woody Glen No. 1247 2.9714 49 Portion 15 of the farm Woody Glen No. 1247 3.8207 50 Portion 16 of the farm Woody Glen No. 1247 5.1021 51 Portion 17 of the farm Woody Glen No. 1247 4.3303 52 Portion 18 of the farm Woody Glen No. 1247 4.2460 53 Portion 19 of the farm Woody Glen No. 1247 4.3688 54 Portion 20 of the farm Woody Glen No. 1247 4.8225 55 Portion 21 of the farm Woody Glen No. 1247 4.0147	41	Portion 7 of the farm Woody Glen No. 1247	3.5960
44 Portion 10 of the farm Woody Glen No. 1247 3.8763 45 Portion 11 of the farm Woody Glen No. 1247 4.0798 46 Portion 12 of the farm Woody Glen No. 1247 3.9745 47 Portion 13 of the farm Woody Glen No. 1247 3.0845 48 Portion 14 of the farm Woody Glen No. 1247 2.9714 49 Portion 15 of the farm Woody Glen No. 1247 3.8207 50 Portion 16 of the farm Woody Glen No. 1247 5.1021 51 Portion 17 of the farm Woody Glen No. 1247 4.3303 52 Portion 18 of the farm Woody Glen No. 1247 4.2460 53 Portion 19 of the farm Woody Glen No. 1247 4.3688 54 Portion 20 of the farm Woody Glen No. 1247 4.8225 55 Portion 21 of the farm Woody Glen No. 1247 4.0147	42	Portion 8 of the farm Woody Glen No. 1247	3.4720
45 Portion 11 of the farm Woody Glen No. 1247 4.0798 46 Portion 12 of the farm Woody Glen No. 1247 3.9745 47 Portion 13 of the farm Woody Glen No. 1247 3.0845 48 Portion 14 of the farm Woody Glen No. 1247 2.9714 49 Portion 15 of the farm Woody Glen No. 1247 3.8207 50 Portion 16 of the farm Woody Glen No. 1247 5.1021 51 Portion 17 of the farm Woody Glen No. 1247 4.3303 52 Portion 18 of the farm Woody Glen No. 1247 4.2460 53 Portion 19 of the farm Woody Glen No. 1247 4.3688 54 Portion 20 of the farm Woody Glen No. 1247 4.8225 55 Portion 21 of the farm Woody Glen No. 1247 4.0147	43	Portion 9 of the farm Woody Glen No. 1247	3.3557
46 Portion 12 of the farm Woody Glen No. 1247 3.9745 47 Portion 13 of the farm Woody Glen No. 1247 3.0845 48 Portion 14 of the farm Woody Glen No. 1247 2.9714 49 Portion 15 of the farm Woody Glen No. 1247 3.8207 50 Portion 16 of the farm Woody Glen No. 1247 5.1021 51 Portion 17 of the farm Woody Glen No. 1247 4.3303 52 Portion 18 of the farm Woody Glen No. 1247 4.2460 53 Portion 19 of the farm Woody Glen No. 1247 4.3688 54 Portion 20 of the farm Woody Glen No. 1247 4.8225 55 Portion 21 of the farm Woody Glen No. 1247 4.0147	44	Portion 10 of the farm Woody Glen No. 1247	3.8763
47 Portion 13 of the farm Woody Glen No. 1247 3.0845 48 Portion 14 of the farm Woody Glen No. 1247 2.9714 49 Portion 15 of the farm Woody Glen No. 1247 3.8207 50 Portion 16 of the farm Woody Glen No. 1247 5.1021 51 Portion 17 of the farm Woody Glen No. 1247 4.3303 52 Portion 18 of the farm Woody Glen No. 1247 4.2460 53 Portion 19 of the farm Woody Glen No. 1247 4.3688 54 Portion 20 of the farm Woody Glen No. 1247 4.8225 55 Portion 21 of the farm Woody Glen No. 1247 4.0147	45	Portion 11 of the farm Woody Glen No. 1247	4.0798
48 Portion 14 of the farm Woody Glen No. 1247 49 Portion 15 of the farm Woody Glen No. 1247 50 Portion 16 of the farm Woody Glen No. 1247 51 Portion 17 of the farm Woody Glen No. 1247 52 Portion 18 of the farm Woody Glen No. 1247 4.2460 53 Portion 19 of the farm Woody Glen No. 1247 4.3688 54 Portion 20 of the farm Woody Glen No. 1247 4.8225 55 Portion 21 of the farm Woody Glen No. 1247 4.0147	46	Portion 12 of the farm Woody Glen No. 1247	3.9745
49 Portion 15 of the farm Woody Glen No. 1247 3.8207 50 Portion 16 of the farm Woody Glen No. 1247 5.1021 51 Portion 17 of the farm Woody Glen No. 1247 4.3303 52 Portion 18 of the farm Woody Glen No. 1247 4.2460 53 Portion 19 of the farm Woody Glen No. 1247 4.3688 54 Portion 20 of the farm Woody Glen No. 1247 4.8225 55 Portion 21 of the farm Woody Glen No. 1247 4.0147	47	Portion 13 of the farm Woody Glen No. 1247	3.0845
50 Portion 16 of the farm Woody Glen No. 1247 5.1021 51 Portion 17 of the farm Woody Glen No. 1247 4.3303 52 Portion 18 of the farm Woody Glen No. 1247 4.2460 53 Portion 19 of the farm Woody Glen No. 1247 4.3688 54 Portion 20 of the farm Woody Glen No. 1247 4.8225 55 Portion 21 of the farm Woody Glen No. 1247 4.0147	48	Portion 14 of the farm Woody Glen No. 1247	2.9714
51 Portion 17 of the farm Woody Glen No. 1247 4.3303 52 Portion 18 of the farm Woody Glen No. 1247 4.2460 53 Portion 19 of the farm Woody Glen No. 1247 4.3688 54 Portion 20 of the farm Woody Glen No. 1247 4.8225 55 Portion 21 of the farm Woody Glen No. 1247 4.0147	49	Portion 15 of the farm Woody Glen No. 1247	3.8207
52 Portion 18 of the farm Woody Glen No. 1247 4.2460 53 Portion 19 of the farm Woody Glen No. 1247 4.3688 54 Portion 20 of the farm Woody Glen No. 1247 4.8225 55 Portion 21 of the farm Woody Glen No. 1247 4.0147	50	Portion 16 of the farm Woody Glen No. 1247	5.1021
53 Portion 19 of the farm Woody Glen No. 1247 4.3688 54 Portion 20 of the farm Woody Glen No. 1247 4.8225 55 Portion 21 of the farm Woody Glen No. 1247 4.0147	51	Portion 17 of the farm Woody Glen No. 1247	4.3303
54 Portion 20 of the farm Woody Glen No. 1247 4.8225 55 Portion 21 of the farm Woody Glen No. 1247 4.0147	52	Portion 18 of the farm Woody Glen No. 1247	4.2460
55 Portion 21 of the farm Woody Glen No. 1247 4.0147	53		4.3688
56 Remainder of Portion 22 of the farm Woody Glen No. 1247 5.2646	55	Portion 21 of the farm Woody Glen No. 1247	4.0147
	56	Remainder of Portion 22 of the farm Woody Glen No. 1247	5.2646
From Street, S	57		
Remainder of Portion 29 of the farm Woody Glen No. 1247 16.9967	58	Remainder of Portion 29 of the farm Woody Glen No. 1247	16.9967

60	Remainder of Portion 31 of the farm Woody Glen No. 1247	3.6606
61	Portion 38 of the farm Woody Glen No. 1247	24.9627
62	Remainder of Portion 39 of the farm Woody Glen No. 1247	13.9410
63	Remainder of Portion 40 of the farm Woody Glen No. 1247	1.7356
64	Remainder of Portion 41 of the farm Woody Glen No. 1247	8.0564
65	Remainder of Portion 42 of the farm Woody Glen No. 1247	12.5465
66	Remainder of Portion 43 of the farm Woody Glen No. 1247	2.6404
67	Remainder of Portion 44 of the farm Woody Glen No. 1247	1.6988
68	Portion 216 of the farm Woody Glen No. 1247	0.0465
69	Portion 217 of the farm Woody Glen No. 1247	0.0232
70	Portion 218 of the farm Woody Glen No. 1247	0.0465
71	Portion 219 of the farm Woody Glen No. 1247	0.0232
72	Portion 220 of the farm Woody Glen No. 1247	0.0232
73	Portion 221 of the farm Woody Glen No. 1247	0.0232
74	Portion 247 of the farm Woody Glen No. 1247	0.0465
75	Portion 316 of the farm Woody Glen No. 1247	1.6131
76	Portion 317 of the farm Woody Glen No. 1247	0.8094
77	Portion 334 of the farm Woody Glen No. 1247	5.0512
78	Portion 335 of the farm Woody Glen No. 1247	0.4249
79	Portion 336 of the farm Woody Glen No. 1247	0.8094
80	Portion 337 of the farm Woody Glen No. 1247	3.3367
81	Portion 342 of the farm Woody Glen No. 1247	0.4249
82	Portion 354 of the farm Woody Glen No. 1247	0.8094
83	Portion 360 of the farm Woody Glen No. 1247	2.6360
84	Portion 361 of the farm Woody Glen No. 1247	2.0189
85	Portion 362 of the farm Woody Glen No. 1247	1.5624
86	Portion 371 of the farm Woody Glen No. 1247	2.1246
87	Portion 380 of the farm Woody Glen No. 1247	0.4047
88	Portion 382 of the farm Woody Glen No. 1247	0.4047
89	Portion 384 of the farm Woody Glen No. 1247	0.8094
90	Portion 386 of the farm Woody Glen No. 1247	9.2597
91	Portion 387 of the farm Woody Glen No. 1247	0.4047
92	Portion 396 of the farm Woody Glen No. 1247	0.4249
93	Portion 397 of the farm Woody Glen No. 1247	0.8498
94	Portion 417 of the farm Woody Glen No. 1247	0.5824
95	Portion 418 of the farm Woody Glen No. 1247	0.7635
96	Portion 424 of the farm Woody Glen No. 1247	2.8561
97	Portion 425 of the farm Woody Glen No. 1247	0.4047
98	Portion 426 of the farm Woody Glen No. 1247	3.2943

CONTINUES ON PAGE 258 - PART 3



KwaZulu-Natal Province KwaZulu-Natal Province Isifundazwe saKwaZulu-Natali

Provincial Gazette • Provinsiale Koerant • Igazethi Yesifundazwe

(Registered at the post office as a newspaper) • (As 'n nuusblad by die poskantoor geregistreer) (Irejistiwee njengephephandaba eposihhovisi)


PIETERMARITZBURG

Vol. 13

19 DECEMBER 2019 19 DESEMBER 2019 19 KUZIBANDLELA 2019 No. 2149

Part3 of 3

We all have the power to prevent AIDS



Prevention is the cure

AIDS HEWUNE

0800 012 322

DEPARTMENT OF HEALTH

N.B. The Government Printing Works will not be held responsible for the quality of "Hard Copies" or "Electronic Files" submitted for publication purposes





	T	T 0 00 4 0
99	Portion 427 of the farm Woody Glen No. 1247	3.3312
100	Portion 428 of the farm Woody Glen No. 1247	2.7408
101	Portion 429 of the farm Woody Glen No. 1247	2.1107
102	Portion 430 of the farm Woody Glen No. 1247	0.9030
103	Portion 431 of the farm Woody Glen No. 1247	0.8498
104	Portion 443 of the farm Woody Glen No. 1247	2.1517
105	Portion 475 of the farm Woody Glen No. 1247	3.0221
106	Portion 476 of the farm Woody Glen No. 1247	4.0393
107 108	Portion 1 of the farm Woody Glen No. 1247 Portion 477 of the farm Woody Glen No. 1247	0.4047 1.9397
108	Portion 447 of the farm Woody Glen No. 1247 Portion 484 of the farm Woody Glen No. 1247	3.2541
110	Portion 485 of the farm Woody Glen No. 1247	0.4047
111	Portion 486 of the farm Woody Glen No. 1247	0.8094
112	Portion 487 of the farm Woody Glen No. 1247	0.8094
113	Portion 488 of the farm Woody Glen No. 1247	1.8954
114	Portion 489 of the farm Woody Glen No. 1247	0.4553
115	Portion 498 of the farm Woody Glen No. 1247	4.6448
116	Portion 499 of the farm Woody Glen No. 1247	3.9378
117	Portion 500 of the farm Woody Glen No. 1247	0.4249
118	Portion 501 of the farm Woody Glen No. 1247	1.2141
119	Portion 520 of the farm Woody Glen No. 1247	0.4047
120	Portion 521 of the farm Woody Glen No. 1247	2.7620
121	Portion 522 of the farm Woody Glen No. 1247	8.6411
123	Portion 523 of the farm Woody Glen No. 1247	6.5435
124	Portion 524 of the farm Woody Glen No. 1247	0.4249
125	Portion 533 of the farm Woody Glen No. 1247	0.4047
126	Portion 534 of the farm Woody Glen No. 1247	5.8457
127	Portion 535 of the farm Woody Glen No. 1247	5.2820
128	Portion 536 of the farm Woody Glen No. 1247	0.4047
129	Portion 537 of the farm Woody Glen No. 1247	1.7528
130	Portion 544 of the farm Woody Glen No. 1247	2.0288
131	Portion 554 of the farm Woody Glen No. 1247	1.9558
132	Portion 559 of the farm Woody Glen No. 1247	0.4047
133	Portion 561 of the farm Woody Glen No. 1247	1.5085
134	Portion 562 of the farm Woody Glen No. 1247	4.4515
135	Portion 564 of the farm Woody Glen No. 1247	2.2798
136	Portion 566 of the farm Woody Glen No. 1247	1.2546
137	Portion 569 of the farm Woody Glen No. 1247	0.4553
138	Portion 570 of the farm Woody Glen No. 1247	0.4249
139	Portion 571 of the farm Woody Glen No. 1247	0.4047
140	Portion 580 of the farm Woody Glen No. 1247	2.4281

444	D-4: 500 -546- 5 M 1 - Cl - M - 4047	0.4047
141	Portion 583 of the farm Woody Glen No. 1247	0.4047
142	Portion 584 of the farm Woody Glen No. 1247	0.4047
143	Portion 585 of the farm Woody Glen No. 1247	0.4047
144	Portion 589 of the farm Woody Glen No. 1247	1.6201
145	Portion 590 of the farm Woody Glen No. 1247	1.4918
146	Portion 593 of the farm Woody Glen No. 1247	0.4249
147	Portion 594 of the farm Woody Glen No. 1247	0.4553
148	Portion 597 of the farm Woody Glen No. 1247	4.0469
149	Portion 611 of the farm Woody Glen No. 1247	1.7252
150	Portion 612 of the farm Woody Glen No. 1247	1.7419
151	Portion 616 of the farm Woody Glen No. 1247	0.9516
152	Portion 617 of the farm Woody Glen No. 1247	1.6594
153	Portion 621 of the farm Woody Glen No. 1247	0.4164
154	Portion 622 of the farm Woody Glen No. 1247	0.4780
155	Portion 647 of the farm Woody Glen No. 1247	4.5437
156	Portion 648 of the farm Woody Glen No. 1247	1.7178
157	Portion 651 of the farm Woody Glen No. 1247	1.7510
158	Portion 652 of the farm Woody Glen No. 1247	2.7564
159	Portion 655 of the farm Woody Glen No. 1247	1.8147
160	Portion 656 of the farm Woody Glen No. 1247	4.5845
161	Portion 676 of the farm Woody Glen No. 1247	1.6047
162	Portion 681 of the farm Woody Glen No. 1247	0.8547
163	Portion 693 of the farm Woody Glen No. 1247	0.4553
164	Portion 694 of the farm Woody Glen No. 1247	0.4039
165	Portion 696 of the farm Woody Glen No. 1247	0.3982
166	Portion 697 of the farm Woody Glen No. 1247	4.0282
167	Portion 700 of the farm Woody Glen No. 1247	4.0469
168	Portion 703 of the farm Woody Glen No. 1247	0.3526
169	Portion 715 of the farm Woody Glen No. 1247	0.4047
170	Portion 716 of the farm Woody Glen No. 1247	0.4047
171	Portion 717 of the farm Woody Glen No. 1247	1.7604
172	Portion 719 of the farm Woody Glen No. 1247	0.4054
173	Portion 720 of the farm Woody Glen No. 1247	0.4054
174	Portion 721 of the farm Woody Glen No. 1247	0.4054
175	Portion 725 of the farm Woody Glen No. 1247	0.6596
176	Portion 726 of the farm Woody Glen No. 1247	0.3165
177	Portion 727 of the farm Woody Glen No. 1247	0.6968
178	Portion 728 of the farm Woody Glen No. 1247	0.4553
179	Portion 729 of the farm Woody Glen No. 1247	0.8548
		•

180	Portion 730 of the farm Woody Glen No. 1247	0.4047
181	Portion 736 of the farm Woody Glen No. 1247	0.9654
182	Portion 737 of the farm Woody Glen No. 1247	4.1331
183	Portion 738 of the farm Woody Glen No. 1247	1.8376
184	Portion 739 of the farm Woody Glen No. 1247	0.8492
185	Portion 741 of the farm Woody Glen No. 1247	0.9808
186	Portion 742 of the farm Woody Glen No. 1247	0.4590
187	Portion 743 of the farm Woody Glen No. 1247	0.9188
188	Portion 744 of the farm Woody Glen No. 1247	0.3957
189	Portion 745 of the farm Woody Glen No. 1247	3.2122
190	Portion 750 of the farm Woody Glen No. 1247	3.2223
191	Portion 753 of the farm Woody Glen No. 1247	3.7937
192	Portion 754 of the farm Woody Glen No. 1247	1.7659
193	Portion 756 of the farm Woody Glen No. 1247	0.8547
194	Portion 762 of the farm Woody Glen No. 1247	4.0469
195	Portion 773 of the farm Woody Glen No. 1247	2.0234
196	Portion 774 of the farm Woody Glen No. 1247	4.0469
197	Portion 775 of the farm Woody Glen No. 1247	4.0469
198	Portion 809 of the farm Woody Glen No. 1247	0.8963
199	Portion 810 of the farm Woody Glen No. 1247	0.8636
200	Portion 811 of the farm Woody Glen No. 1247	0.7360
201	Portion 812 of the farm Woody Glen No. 1247	0.9188
202	Portion 813 of the farm Woody Glen No. 1247	0.8547
203	Portion 814 of the farm Woody Glen No. 1247	0.8547
204	Portion 815 of the farm Woody Glen No. 1247	0.8315
205	Portion 816 of the farm Woody Glen No. 1247	0.8547
206	Portion 817 of the farm Woody Glen No. 1247	0.8547
207	Portion 818 of the farm Woody Glen No. 1247	0.8547
208	Portion 819 of the farm Woody Glen No. 1247	0.8547
209	Portion 826 of the farm Woody Glen No. 1247	0.4780
210	Portion 835 of the farm Woody Glen No. 1247	5.0552
211	Portion 836 of the farm Woody Glen No. 1247	0.1187
212	Portion 869 of the farm Woody Glen No. 1247	2.0330
213	Portion 360 of the farm Uitkomst & Doornrug No. 957	14.9225
214	Remainder of Portion 3 of the farm Woody Glen No. 1247	20.8254
215	Remainder of Portion 4 of the farm Woody Glen No. 1247	22.2637
216	Portion 67 of the farm Woody Glen No. 1247	3.8757
217	Remainder of Portion 72 of the farm Woody Glen No. 1247	21.5913
218	Portion 73 of the farm Woody Glen No. 1247	5.4312

219	Remainder of Portion 74 of the farm Woody Glen No. 1247	6.58
220	Remainder of Portion 75 of the farm Woody Glen No. 1247	3.034
221	Remainder of Portion 76 of the farm Woody Glen No. 1247	6.0927
222	Portion 83 of the farm Woody Glen No. 1247	3.6141
223	Portion 84 of the farm Woody Glen No. 1247	17.2957
224	Remainder of Portion 85 of the farm Woody Glen No. 1247	1.7887
225	Portion 86 of the farm Woody Glen No. 1247	6.8797
226	Remainder of Portion 92 of the farm Woody Glen No. 1247	3.044
227	Portion 95 of the farm Woody Glen No. 1247	0.3946
228	Portion 96 of the farm Woody Glen No. 1247	0.4046
229	Portion 97 of the farm Woody Glen No. 1247	0.295
230	Portion 98 of the farm Woody Glen No. 1247	0.4047
231	Portion 99 of the farm Woody Glen No. 1247	0.4047
232	Portion 100 of the farm Woody Glen No. 1247	0.4047
233	Portion 101 of the farm Woody Glen No. 1247	0.4047
234	Portion 102 of the farm Woody Glen No. 1247	0.257
235	Portion 103 of the farm Woody Glen No. 1247	0.5807
236	Portion 104 of the farm Woody Glen No. 1247	0.4047
237	Portion 105 of the farm Woody Glen No. 1247	0.4047
238	Portion 106 of the farm Woody Glen No. 1247	0.4047
239	Portion 107 of the farm Woody Glen No. 1247	0.4047
240	Portion 108 of the farm Woody Glen No. 1247	0.4047
241	Portion 109 of the farm Woody Glen No. 1247	0.4047
242	Portion 110 of the farm Woody Glen No. 1247	0.4047
243	Portion 111 of the farm Woody Glen No. 1247	0.4047
244	Portion 112 of the farm Woody Glen No. 1247	0.4545
245	Portion 113 of the farm Woody Glen No. 1247	0.4047
246	Portion 114 of the farm Woody Glen No. 1247	0.4047
247	Portion 115 of the farm Woody Glen No. 1247	0.4047
248	Portion 116 of the farm Woody Glen No. 1247	0.4047
249	Portion 117 of the farm Woody Glen No. 1247	0.4047
250	Portion 118 of the farm Woody Glen No. 1247	0.4047
251	Portion 119 of the farm Woody Glen No. 1247	0.4047
252	Portion 120 of the farm Woody Glen No. 1247	0.4047
253	Portion 121 of the farm Woody Glen No. 1247	0.4047
254	Portion 122 of the farm Woody Glen No. 1247	0.4047
255	Remainder of Portion 123 of the farm Woody Glen No. 1247	0.2023
256	Portion 124 of the farm Woody Glen No. 1247	0.4047
257	Portion 125 of the farm Woody Glen No. 1247	0.4047
258	Portion 126 of the farm Woody Glen No. 1247	0.4047
259	Portion 127 of the farm Woody Glen No. 1247	0.4047
260	Portion 128 of the farm Woody Glen No. 1247	0.4047
	<u> </u>	

261	Portion 129 of the farm Woody Glen No. 1247	0.4047
262	Portion 130 of the farm Woody Glen No. 1247	0.4047
263	Portion 131 of the farm Woody Glen No. 1247	0.4222
264	Portion 132 of the farm Woody Glen No. 1247	0.4047
265	Portion 133 of the farm Woody Glen No. 1247	0.5059
266	Portion 134 of the farm Woody Glen No. 1247	0.5059
267	Portion 135 of the farm Woody Glen No. 1247	0.5059
268	Portion 136 of the farm Woody Glen No. 1247	0.5596
269	Portion 137 of the farm Woody Glen No. 1247	0.8147
270	Portion 138 of the farm Woody Glen No. 1247	0.8054
271	Portion 139 of the farm Woody Glen No. 1247	0.7962
272	Portion 140 of the farm Woody Glen No. 1247	0.7869
273	Portion 141 of the farm Woody Glen No. 1247	0.7777
274	Remainder of Portion 142 of the farm Woody Glen No. 1247	4.4691
275	Remainder of Portion 143 of the farm Woody Glen No. 1247	4.0469
276	Remainder of Portion 147 of the farm Woody Glen No. 1247	81.1987
277	Portion 154 of the farm Woody Glen No. 1247	0.4047
278	Portion 155 of the farm Woody Glen No. 1247	0.4047
279	Portion 156 of the farm Woody Glen No. 1247	0.4047
280	Portion 157 of the farm Woody Glen No. 1247	0.4047
281	Portion 158 of the farm Woody Glen No. 1247	0.4047
282	Portion 159 of the farm Woody Glen No. 1247	0.4047
283	Portion 160 of the farm Woody Glen No. 1247	0.4047
284	Portion 161 of the farm Woody Glen No. 1247	0.4047
285	Portion 162 of the farm Woody Glen No. 1247	0.4047
286	Portion 163 of the farm Woody Glen No. 1247	0.4047
287	Portion 164 of the farm Woody Glen No. 1247	0.4047
289	Portion 165 of the farm Woody Glen No. 1247	0.4047
290	Portion 166 of the farm Woody Glen No. 1247	0.4047
291	Portion 167 of the farm Woody Glen No. 1247	0.4047
292	Portion 168 of the farm Woody Glen No. 1247	0.4047
293	Portion 169 of the farm Woody Glen No. 1247	0.4047
294	Portion 170 of the farm Woody Glen No. 1247	0.4047
295	Portion 171 of the farm Woody Glen No. 1247	0.6559
296	Portion 172 of the farm Woody Glen No. 1247	0.6803
297	Portion 173 of the farm Woody Glen No. 1247	0.6967
298	Portion 174 of the farm Woody Glen No. 1247	0.7293
299	Portion 176 of the farm Woody Glen No. 1247	3.2178
300	Portion 203 of the farm Woody Glen No. 1247	0.4047
301	Portion 204 of the farm Woody Glen No. 1247	0.4047
302	Portion 205 of the farm Woody Glen No. 1247	0.4047
303	Portion 206 of the farm Woody Glen No. 1247	0.4047
304	Portion 207 of the farm Woody Glen No. 1247	0.4375
305	Portion 208 of the farm Woody Glen No. 1247	0.4137
306	Portion 209 of the farm Woody Glen No. 1247	0.4128

302	Portion 210 of the farm Woody Glen No. 1247	0.4059
303	Portion 211 of the farm Woody Glen No. 1247	0.4192
	_	
304	Portion 212 of the farm Woody Glen No. 1247	0.418
305	Portion 213 of the farm Woody Glen No. 1247	0.4217
306	Portion 214 of the farm Woody Glen No. 1247	0.2906
307	Portion 215 of the farm Woody Glen No. 1247	0.4035
308	Portion 234 of the farm Woody Glen No. 1247	3.2375
309	Portion 235 of the farm Woody Glen No. 1247	15.1556
310	Remainder of Portion 235 of the farm Woody Glen No. 1247	16.1156
311	Portion 236 of the farm Woody Glen No. 1247	0.4047
312	Portion 237 of the farm Woody Glen No. 1247	0.4047
313	Portion 238 of the farm Woody Glen No. 1247	0.3822
314	Portion 239 of the farm Woody Glen No. 1247	0.4047
315	Portion 240 of the farm Woody Glen No. 1247	0.4047
316	Portion 241 of the farm Woody Glen No. 1247	0.5107
317	Portion 242 of the farm Woody Glen No. 1247	0.4047
318	Portion 248 of the farm Woody Glen No. 1247	0.9318
319	Portion 249 of the farm Woody Glen No. 1247	0.4047
320	Portion 250 of the farm Woody Glen No. 1247	0.3664
321	Portion 252 of the farm Woody Glen No. 1247	0.4047
322	Portion 253 of the farm Woody Glen No. 1247	0.4047
323	Portion 254 of the farm Woody Glen No. 1247	0.8094
324	Portion 256 of the farm Woody Glen No. 1247	0.8094
325	Portion 257 of the farm Woody Glen No. 1247	0.4047
326	Portion 258 of the farm Woody Glen No. 1247	0.4047
327	Portion 260 of the farm Woody Glen No. 1247	1.6187
328	Portion 261 of the farm Woody Glen No. 1247	0.4047
329	Portion 268 of the farm Woody Glen No. 1247	0.4047
330	Portion 269 of the farm Woody Glen No. 1247	0.4047
331	Portion 270 of the farm Woody Glen No. 1247	0.2215
332	Portion 272 of the farm Woody Glen No. 1247	0.4047
333	Portion 274 of the farm Woody Glen No. 1247	0.4047
334	Portion 275 of the farm Woody Glen No. 1247	0.4047
335	Portion 276 of the farm Woody Glen No. 1247	0.4047
336	Portion 277 of the farm Woody Glen No. 1247	0.8093
337	Portion 278 of the farm Woody Glen No. 1247	1.0929
338	Portion 279 of the farm Woody Glen No. 1247	0.4047
339	Portion 280 of the farm Woody Glen No. 1247	0.4047
340	Portion 281 of the farm Woody Glen No. 1247	0.4047
341	Portion 360 of the farm Woody Glen No. 1247	2.6356
342	Portion 393 of the farm Woody Glen No. 1247	0.24
343	Portion 398 of the farm Woody Glen No. 1247	0.4047
344	Portion 399 of the farm Woody Glen No. 1247	0.4047
	<u> </u>	

	T = 11 142 411 4 141 1 141 141 141	
345	Portion 400 of the farm Woody Glen No. 1247	0.4047
346	Portion 401 of the farm Woody Glen No. 1247	0.4047
347	Portion 402 of the farm Woody Glen No. 1247	0.4047
348	Portion 403 of the farm Woody Glen No. 1247	0.3401
349	Portion 404 of the farm Woody Glen No. 1247	0.4477
350	Portion 405 of the farm Woody Glen No. 1247	0.4047
351	Portion 406 of the farm Woody Glen No. 1247	0.4047
352	Portion 407 of the farm Woody Glen No. 1247	0.4047
353	Portion 410 of the farm Woody Glen No. 1247	0.4047
354	Portion 411 of the farm Woody Glen No. 1247	0.4047
355	Portion 412 of the farm Woody Glen No. 1247	0.6767
356	Portion 444 of the farm Woody Glen No. 1247	0.3152
357	Portion 445 of the farm Woody Glen No. 1247	0.2234
358	Portion 446 of the farm Woody Glen No. 1247	0.2235
359	Portion 447 of the farm Woody Glen No. 1247	0.2236
360	Portion 448 of the farm Woody Glen No. 1247	0.2236
361	Portion 449 of the farm Woody Glen No. 1247	0.2237
362	Portion 450 of the farm Woody Glen No. 1247	0.224
363	Portion 451 of the farm Woody Glen No. 1247	0.224
367	Portion 452 of the farm Woody Glen No. 1247	0.2241
368	Portion 453 of the farm Woody Glen No. 1247	0.2241
369	Portion 454 of the farm Woody Glen No. 1247	0.2242
370	Portion 455 of the farm Woody Glen No. 1247	0.1618
371	Portion 456 of the farm Woody Glen No. 1247	0.2003
372	Portion 457 of the farm Woody Glen No. 1247	0.2388
373	Portion 458 of the farm Woody Glen No. 1247	0.2772
374	Portion 459 of the farm Woody Glen No. 1247	0.158
375	Portion 460 of the farm Woody Glen No. 1247	0.1901
376	Portion 461 of the farm Woody Glen No. 1247	0.2217
377	Portion 462 of the farm Woody Glen No. 1247	0.2534
378	Portion 463 of the farm Woody Glen No. 1247	0.2034
379	Portion 464 of the farm Woody Glen No. 1247	0.2033
380	Portion 465 of the farm Woody Glen No. 1247	0.2031
381	Portion 466 of the farm Woody Glen No. 1247	0.203
382	Portion 467 of the farm Woody Glen No. 1247	0.2029
383	Portion 468 of the farm Woody Glen No. 1247	0.2028
384	Portion 469 of the farm Woody Glen No. 1247	0.2027
385	Portion 470 of the farm Woody Glen No. 1247	0.2027
386	Portion 471 of the farm Woody Glen No. 1247	0.3082
387	Portion 502 of the farm Woody Glen No. 1247	0.145
388	Portion 503 of the farm Woody Glen No. 1247	0.1767
389	Portion 504 of the farm Woody Glen No. 1247	0.2083
	Table 1 St. Co. Co. Co. Co. Co. Co. Co. Co. Co. Co	

390	Portion 505 of the farm Woody Glen No. 1247	0.203
391	Portion 506 of the farm Woody Glen No. 1247	0.203
392	Portion 507 of the farm Woody Glen No. 1247	0.203
393	Portion 508 of the farm Woody Glen No. 1247	0.2031
394	Portion 509 of the farm Woody Glen No. 1247	0.203
395	Portion 510 of the farm Woody Glen No. 1247	0.203
396	Portion 511 of the farm Woody Glen No. 1247	0.2029
397	Portion 512 of the farm Woody Glen No. 1247	0.2029
398	Portion 513 of the farm Woody Glen No. 1247	0.2026
399	Portion 514 of the farm Woody Glen No. 1247	0.2026
400	Portion 515 of the farm Woody Glen No. 1247	0.2025
401	Portion 516 of the farm Woody Glen No. 1247	0.2025
402	Portion 517 of the farm Woody Glen No. 1247	0.2634
403	Portion 581 of the farm Woody Glen No. 1247	0.2023
404	Portion 673 of the farm Woody Glen No. 1247	0.4047
405	Portion 674 of the farm Woody Glen No. 1247	0.4047
406	Portion 765 of the farm Woody Glen No. 1247	0.4047
407	Portion 766 of the farm Woody Glen No. 1247	0.4047
408	Portion 767 of the farm Woody Glen No. 1247	0.2833
409	Portion 768 of the farm Woody Glen No. 1247	0.3004
410	Portion 769 of the farm Woody Glen No. 1247	0.4104
411	Portion 770 of the farm Woody Glen No. 1247	0.4047
412	Portion 771 of the farm Woody Glen No. 1247	0.2513
413	Portion 772 of the farm Woody Glen No. 1247	0.3989
414	Portion 806 of the farm Woody Glen No. 1247	2.0234
415	Portion 841 of the farm Woody Glen No. 1247	0.4038

SC Nzuza City Manager

1st Floor, City Hall Dr Pixley Ka-Isaka Seme Street Durban

UMASIPALA WASETHEKWINI

Isaziso No. 2815

Isaziso sokudliwa ngokomthetho komhlaba

Sikhishwa uMasipala waseThekwini ("uMasipala) ngaphansi kweSigaba 9(3) soMthetho weZezindlu, ka-1997 (Umthetho No. 63 ka-1997); uMthetho i-Expropriation Act, ka-1975 (Umthetho No. 63 ka-1975) nezichibiyelo zawo ("uMthetho") neSigaba 25 soMthethosisekelo waseRiphabhliki yaseNingizimu Afrika, ka-1996 ("uMthethosisekelo")

SIYA: Kubanikazi (ngokwencazelo yaleli gama kanjengoba lichazwe eSigabeni 1 soMthetho) bale mihlaba/izakhiwo ezichazwe kule sheduli ehambisana nalesi saziso;

KANYE: Nakubo bonke abanye abantu abathi bananoma yimaphi amalungelo noma amagunya kulo mhlaba ochazwe kulesi saziso, ngenxa yokuba babhalisile noma ngenye indlela, futhi ikakhulukazi noma yisiphi isiqashi, umthengi noma umakhi ophathekayo ngokwemibandela yeSigaba 9(1)(d) somthetho i-Expropriation Act ka-1975.

ISAZISO SOKUDLIWA NGOKOMTHETHO KWEMIHLABA EHLUKAHLUKENE UKUZE KWAKHIWE IZINDLU: ISIGABA 1 NO-2 SEPHROJEKTHI YEZINDLU EMOPHELA KANYE NESIGABA 1 NO-2 SEPHROJEKTHI YEZINDLU E-GEORGEDALE

- 1. Lesi yisaziso ngaphansi kweSigaba 7, sifundwa neSigaba 5(2) soMthetho i-Expropriation Act No. 63 ka-1975 (uMthetho) sokuthi uMasipala, ngenxa yokungakwazi ukuthenga le mihlaba echazwe kule sheduli ephelezela lesi saziso ngokuxoxisana nabanikazi bayo nasemva kokuba ethole igunya kuNgqongqoshe weZezindlu eSifundazweni saKwaZulu-Natali mhla ka-24 Meyi 2019, ngalokhu uyazidla ngokomthetho lezi ziqephu zomhlaba ngegunya alinikwe yiSigaba 9(3) somthetho i-Housing Act No. 107 ka-1997 sifundwa neSigaba 5 soMthetho i-Expropriation Act, ngenjongo yokuba kusizakale umphakathi ngaphansi kohlelo lukazwelonke lokwakhela umphakathi izindlu kanjengoba kuchaziwe eSigabeni 1 soMthetho i-Housing Act.
- 2. Usuku lokudla lo mhlaba umhla ka-1 Disemba 2019 kanti kusukela ngalolo suku ubunikazi balo mhlaba buzodlulela kuMasipala.
- 3. Usuku uMasipala azothatha ngalo lo mhlaba oshiwo umhla ka-1 Disemba 2019, ngaphansi kweSigaba 8(3) soMthetho.
- 4. Niyanxuswa ukuba niqaphele le mibandela elandelayo yeSigaba 9(1) soMthetho, neSigaba 25 (3) soMthethosisekelo, ezifundeka kanje:
 - "9 <u>Izibopho zomnikazi womhlaba odliwe noma ozosetshenziswa (uMasipala)</u>
 - (1) Umnikazi umhlaba wakhe odliwe ngokulawula koMthetho, kuyothi, zingakapheli izinsuku ezingama-60 kusukela osukwini okuphume ngalo lesi

saziso, athumele noma enze ukuba kuthunyelwe kuMasipala isitatimende esibhaliwe esikhombisa -

- (a)
- (b) imali ayibizayo njengesinxephezelo nokuthi le mali ibalwe kanjani ebe ebeke emqondweni iSigaba 25(3) soMthethosisekelo;
- (c) uma okudliwa ngokomthetho kungumhlaba futhi kubizwa noma yisiphi isamba sibizwa njengokulawula kwesigatshana ...(b), imininingwane ephelele ephathelene nokwakhiwe kulo mhlaba/nokulungiswa okwenziwe kuwo, ngokubona komnikazi, okunomthelela enanini lalowo mhlaba;
- (d) uma okudliwa ngokomthetho kungumhlaba -
 - (i) okwathi ngaphambi kosuku lwesaziso wawuqashisiwe, wona wonke noma ingxenye yawo, ngesivumelwano esingabhalisiwe, igama nekheli lesiqashi, bese lokhu kuphelezelwa yisivumelwano noma ikhophi yaso eqinisekisiwe, uma sibhalwe phansi, noma imininingwane ephelele yesivumelwano, uma singabhaliwe phansi;
 - (ii) okwathi ngaphambi kosuku lwesaziso, wadayiswa ngumniniwo, igama nekheli lomthengi, liphelezelwe yisivumelwano sokuthengiselana noma ikhophi yaso eqinisekisiwe;
 - (iii) okwakhiwe kuwo ibhilidi elingaphansi kwesibambiso sikamakhi kuze kukhokhwe imali akweletwa yona ngaphansi kwesivumelwano sokwakha esibhalwe phansi, igama nekheli likamakhi futhi lokhu kuphelezelwe yisivumelwano sokwakha noma yikhophi yaso eqinisekisiwe.
- (e) ikheli lalapho umnikazi afisa ukuba ezinye izincwadi eziphathelene nokudliwa ziposelwe, zihanjiswe noma zithunyelwe khona.

Kweyame ekuthini uMasipala ngokubona kwakhe angasengeza lesi sikhathi esishiwo esiyizinsuku ezingamashumi ayisithupha, nokuthi futhi uma umnikazi embhalela uMasipala emcela zingakapheli izinsuku ezingamashumi amathathu kusukela osukwini lokuphuma kwesaziso, ukuba uMasipala aselule lesi sikhathi esesishiwo esiyizinsuku ezingamashumi ayisithupha, uMasipala uyoselula lesi sikhathi ngokwengeza ezinye izinsuku ezingamashumi ayisithupha."

"25(3) Isisekelo okuklanyelwa phezu kwaso isinxephezelo

(3) Inani lesinxephezelo kanye nesikhathi nendlela esikhokhwa ngayo kufanele kube nobulungiswa nokulingana, kukhombise imizamo yokulunganisa izidingo zomphakathi kanye nezalabo abathintekayo, kubhekwe konke okuthintekayo, phakathi kwako okungabalwa –

- (a) indlela umhlaba osetshenziswa ngayo ngaleso sikhathi;
- (b) umlando wokuthengwa kwalowo mhlaba nowokusetshenziswa kwawo;
- (c) intengo yomhlaba ngokwezimakethe;
- (d) ubungako botshalomali noxhasomali olwenziwe umbuso ekutholakaleni kwalowo mhlaba nasekuthuthukisweni kwawo ukuze ube nenzuzo; kanye
- (e) nenhloso yokudliwa kwalowo mhlaba."
- 5. Uma itayitela lobunikazi balo mhlaba lingekho kumnikazi noma lingekho ngaphansi kolawulo lwakhe, uyanxuswa futhi ngaphansi kweSigaba 9(3)(a) soMthetho ukuba zingakapheli izinsuku ezingamashumi ayisithupha kusukela osukwini lwalesi saziso anikeze imininingwane ebhalwe phansi yegama nekheli lalowo elikuye noma lowo elingaphansi kolawulo lwakhe leli tayitela.

IMIBUZO kufanele ibhekiswe kuGift Doncabe kule nombolo: 031-311 6516 noma kuJeffrey Naidoo: 031-311 3433 noma kuDeeran Govender: 031-311 4416.

ISHEDULI A

(Yesaziso sokudliwa ngokomthetho komhlaba ngaphansi komthetho u-Expropriation Act, uMthetho 63 ka-1975, nezichibiyelo zawo)

IMIHLABA EYAHLUKAHLUKENE EHLANGANISE ISIGABA 1 NO-2 SEPHROJEKTHI YOKWAKHIWA KWEZINDLU E-GEORGEDALE NESIGABA 1		
NO-2 S	EPHROJEKTHI YOKWAKHIWA KWEZINDLU INCAZELO YOMHLABA	ISILINGANISO SOBUKHULU
1	Erf 1 Myeza	NGAMAHEKTHARE 0.4047
2	Erf 2 Myeza	0.4047
3	Erf 2 Myeza	0.4047
4	Erf 4 Myeza	0.4047
5	Erf 5 Myeza	2.0234
6	Erf 10 Myeza	0.4047
7	Erf 11 Myeza	0.4047
8	Erf 12 Myeza	0.4047
9	Erf 13 Myeza	0.5023
10	Erf 14 Myeza	0.3135
11	Erf 15 Myeza	0.3886
12	Erf 16 Myeza	0.4047

13	Erf 17 Myeza	0.4047
14	Erf 18 Myeza	0.4047
15	Erf 19 Myeza	0.4047
16	Erf 20 Myeza	0.4047
17	Erf 21 Myeza	0.4047
18	Erf 22 Myeza	0.4047
19	Erf 23 Myeza	0.4047
20	Erf 24 Myeza	0.3455
21	Erf 25 Myeza	0.6910
22	Erf 26 Myeza	0.4047
23	Erf 27 Myeza	0.4047
24	Erf 28 Myeza	0.4047
25	Erf 29 Myeza	0.4047
26	Erf 30 Myeza	0.4047
27	Erf 31 Myeza	0.4972
28	Erf 32 Myeza	0.3318
29	Erf 33 Myeza	0.3734
30	Erf 34 Myeza	0.4047
31	Erf 35 Myeza	0.4047
32	Erf 36 Myeza	0.6318
33	Erf 37 Myeza	0.6230
34	Erf 38 Myeza	0.5712
35	Remainder of Portion 1 of the farm Woody Glen No. 1247	3.2306
36	Remainder of Portion 2 of the farm Woody Glen No. 1247	4.0468
37	Remainder of Portion 3 of the farm Woody Glen No. 1247	0.9785
38	Portion 4 of the farm Woody Glen No. 1247	4.0472
39	Portion 5 of the farm Woody Glen No. 1247	5.4416
40	Portion 6 of the farm Woody Glen No. 1247	3.5628
41	Portion 7 of the farm Woody Glen No. 1247	3.5960
42	Portion 8 of the farm Woody Glen No. 1247	3.4720
43	Portion 9 of the farm Woody Glen No. 1247	3.3557
44	Portion 10 of the farm Woody Glen No. 1247	3.8763
45	Portion 11 of the farm Woody Glen No. 1247	4.0798
46	Portion 12 of the farm Woody Glen No. 1247	3.9745
47	Portion 13 of the farm Woody Glen No. 1247	3.0845
48	Portion 14 of the farm Woody Glen No. 1247	2.9714
49	Portion 15 of the farm Woody Glen No. 1247	3.8207
50	Portion 16 of the farm Woody Glen No. 1247	5.1021

51	Portion 17 of the farm Woody Glen No. 1247	4.3303
52	Portion 18 of the farm Woody Glen No. 1247	4.2460
53	Portion 19 of the farm Woody Glen No. 1247	4.3688
54	Portion 20 of the farm Woody Glen No. 1247	4.8225
55	Portion 21 of the farm Woody Glen No. 1247	4.0147
56	Remainder of Portion 22 of the farm Woody Glen No. 1247	5.2646
57	Remainder of Portion 23 of the farm Woody Glen No. 1247	5.3406
58	Remainder of Portion 29 of the farm Woody Glen No. 1247	16.9967
60	Remainder of Portion 31 of the farm Woody Glen No. 1247	3.6606
61	Portion 38 of the farm Woody Glen No. 1247	24.9627
62	Remainder of Portion 39 of the farm Woody Glen No. 1247	13.9410
63	Remainder of Portion 40 of the farm Woody Glen No. 1247	1.7356
64	Remainder of Portion 41 of the farm Woody Glen No. 1247	8.0564
65	Remainder of Portion 42 of the farm Woody Glen No. 1247	12.5465
66	Remainder of Portion 43 of the farm Woody Glen No. 1247	2.6404
67	Remainder of Portion 44 of the farm Woody Glen No. 1247	1.6988
68	Portion 216 of the farm Woody Glen No. 1247	0.0465
69	Portion 217 of the farm Woody Glen No. 1247	0.0232
70	Portion 218 of the farm Woody Glen No. 1247	0.0465
71	Portion 219 of the farm Woody Glen No. 1247	0.0232
72	Portion 220 of the farm Woody Glen No. 1247	0.0232
73	Portion 221 of the farm Woody Glen No. 1247	0.0232
74	Portion 247 of the farm Woody Glen No. 1247	0.0465
75	Portion 316 of the farm Woody Glen No. 1247	1.6131
76	Portion 317 of the farm Woody Glen No. 1247	0.8094
77	Portion 334 of the farm Woody Glen No. 1247	5.0512
78	Portion 335 of the farm Woody Glen No. 1247	0.4249
79	Portion 336 of the farm Woody Glen No. 1247	0.8094
80	Portion 337 of the farm Woody Glen No. 1247	3.3367
81	Portion 342 of the farm Woody Glen No. 1247	0.4249
82	Portion 354 of the farm Woody Glen No. 1247	0.8094
83	Portion 360 of the farm Woody Glen No. 1247	2.6360
84	Portion 361 of the farm Woody Glen No. 1247	2.0189
85	Portion 362 of the farm Woody Glen No. 1247	1.5624
86	Portion 371 of the farm Woody Glen No. 1247	2.1246
87	Portion 380 of the farm Woody Glen No. 1247	0.4047
88	Portion 382 of the farm Woody Glen No. 1247	0.4047

89	Portion 384 of the farm Woody Glen No. 1247	0.8094
90	Portion 386 of the farm Woody Glen No. 1247	9.2597
91	Portion 387 of the farm Woody Glen No. 1247	0.4047
92	Portion 396 of the farm Woody Glen No. 1247	0.4249
93	Portion 397 of the farm Woody Glen No. 1247	0.8498
94	Portion 417 of the farm Woody Glen No. 1247	0.5824
95	Portion 418 of the farm Woody Glen No. 1247	0.7635
96	Portion 424 of the farm Woody Glen No. 1247	2.8561
97	Portion 425 of the farm Woody Glen No. 1247	0.4047
98	Portion 426 of the farm Woody Glen No. 1247	3.2943
99	Portion 427 of the farm Woody Glen No. 1247	3.3312
100	Portion 428 of the farm Woody Glen No. 1247	2.7408
101	Portion 429 of the farm Woody Glen No. 1247	2.1107
102	Portion 430 of the farm Woody Glen No. 1247	0.9030
103	Portion 431 of the farm Woody Glen No. 1247	0.8498
104	Portion 443 of the farm Woody Glen No. 1247	2.1517
105	Portion 475 of the farm Woody Glen No. 1247	3.0221
106	Portion 476 of the farm Woody Glen No. 1247	4.0393
107	Portion 1 of the farm Woody Glen No. 1247	0.4047
108	Portion 477 of the farm Woody Glen No. 1247	1.9397
109	Portion 484 of the farm Woody Glen No. 1247	3.2541
110	Portion 485 of the farm Woody Glen No. 1247	0.4047
111	Portion 486 of the farm Woody Glen No. 1247	0.8094
112	Portion 487 of the farm Woody Glen No. 1247	0.8094
113	Portion 488 of the farm Woody Glen No. 1247	1.8954
114	Portion 489 of the farm Woody Glen No. 1247	0.4553
115	Portion 498 of the farm Woody Glen No. 1247	4.6448
116	Portion 499 of the farm Woody Glen No. 1247	3.9378
117	Portion 500 of the farm Woody Glen No. 1247	0.4249
118	Portion 501 of the farm Woody Glen No. 1247	1.2141
119	Portion 520 of the farm Woody Glen No. 1247	0.4047
120	Portion 521 of the farm Woody Glen No. 1247	2.7620
121	Portion 522 of the farm Woody Glen No. 1247	8.6411
123	Portion 523 of the farm Woody Glen No. 1247	6.5435
124	Portion 524 of the farm Woody Glen No. 1247	0.4249
125	Portion 533 of the farm Woody Glen No. 1247	0.4047
126	Portion 534 of the farm Woody Glen No. 1247	5.8457
127	Portion 535 of the farm Woody Glen No. 1247	5.2820
128	Portion 536 of the farm Woody Glen No. 1247	0.4047
129	Portion 537 of the farm Woody Glen No. 1247	1.7528
	•	,

130	Portion 544 of the farm Woody Glen No. 1247	2.0288
131	Portion 554 of the farm Woody Glen No. 1247	1.9558
132	Portion 559 of the farm Woody Glen No. 1247	0.4047
133	Portion 561 of the farm Woody Glen No. 1247	1.5085
134	Portion 562 of the farm Woody Glen No. 1247	4.4515
135	Portion 564 of the farm Woody Glen No. 1247	2.2798
136	Portion 566 of the farm Woody Glen No. 1247	1.2546
137	Portion 569 of the farm Woody Glen No. 1247	0.4553
138	Portion 570 of the farm Woody Glen No. 1247	0.4249
139	Portion 571 of the farm Woody Glen No. 1247	0.4047
140	Portion 580 of the farm Woody Glen No. 1247	2.4281
141	Portion 583 of the farm Woody Glen No. 1247	0.4047
142	Portion 584 of the farm Woody Glen No. 1247	0.4047
143	Portion 585 of the farm Woody Glen No. 1247	0.4047
144	Portion 589 of the farm Woody Glen No. 1247	1.6201
145	Portion 590 of the farm Woody Glen No. 1247	1.4918
146	Portion 593 of the farm Woody Glen No. 1247	0.4249
147	Portion 594 of the farm Woody Glen No. 1247	0.4553
148	Portion 597 of the farm Woody Glen No. 1247	4.0469
149	Portion 611 of the farm Woody Glen No. 1247	1.7252
150	Portion 612 of the farm Woody Glen No. 1247	1.7419
151	Portion 616 of the farm Woody Glen No. 1247	0.9516
152	Portion 617 of the farm Woody Glen No. 1247	1.6594
153	Portion 621 of the farm Woody Glen No. 1247	0.4164
154	Portion 622 of the farm Woody Glen No. 1247	0.4780
155	Portion 647 of the farm Woody Glen No. 1247	4.5437
156	Portion 648 of the farm Woody Glen No. 1247	1.7178
157	Portion 651 of the farm Woody Glen No. 1247	1.7510
158	Portion 652 of the farm Woody Glen No. 1247	2.7564
159	Portion 655 of the farm Woody Glen No. 1247	1.8147
160	Portion 656 of the farm Woody Glen No. 1247	4.5845
161	Portion 676 of the farm Woody Glen No. 1247	1.6047
162	Portion 681 of the farm Woody Glen No. 1247	0.8547
163	Portion 693 of the farm Woody Glen No. 1247	0.4553
164	Portion 694 of the farm Woody Glen No. 1247	0.4039
	_	

166	Portion 697 of the farm Woody Glen No. 1247	4.0282
167	Portion 700 of the farm Woody Glen No. 1247	4.0469
168	Portion 703 of the farm Woody Glen No. 1247	0.3526
169	Portion 715 of the farm Woody Glen No. 1247	0.4047
170	Portion 716 of the farm Woody Glen No. 1247	0.4047
171	Portion 717 of the farm Woody Glen No. 1247	1.7604
172	Portion 719 of the farm Woody Glen No. 1247	0.4054
173	Portion 720 of the farm Woody Glen No. 1247	0.4054
174	Portion 721 of the farm Woody Glen No. 1247	0.4054
175	Portion 725 of the farm Woody Glen No. 1247	0.6596
176	Portion 726 of the farm Woody Glen No. 1247	0.3165
177	Portion 727 of the farm Woody Glen No. 1247	0.6968
178	Portion 728 of the farm Woody Glen No. 1247	0.4553
179	Portion 729 of the farm Woody Glen No. 1247	0.8548
180	Portion 730 of the farm Woody Glen No. 1247	0.4047
181	Portion 736 of the farm Woody Glen No. 1247	0.9654
182	Portion 737 of the farm Woody Glen No. 1247	4.1331
183	Portion 738 of the farm Woody Glen No. 1247	1.8376
184	Portion 739 of the farm Woody Glen No. 1247	0.8492
185	Portion 741 of the farm Woody Glen No. 1247	0.9808
186	Portion 742 of the farm Woody Glen No. 1247	0.4590
187	Portion 743 of the farm Woody Glen No. 1247	0.9188
188	Portion 744 of the farm Woody Glen No. 1247	0.3957
189	Portion 745 of the farm Woody Glen No. 1247	3.2122
190	Portion 750 of the farm Woody Glen No. 1247	3.2223
191	Portion 753 of the farm Woody Glen No. 1247	3.7937
192	Portion 754 of the farm Woody Glen No. 1247	1.7659
193	Portion 756 of the farm Woody Glen No. 1247	0.8547
194	Portion 762 of the farm Woody Glen No. 1247	4.0469
195	Portion 773 of the farm Woody Glen No. 1247	2.0234
196	Portion 774 of the farm Woody Glen No. 1247	4.0469
197	Portion 775 of the farm Woody Glen No. 1247	4.0469
198	Portion 809 of the farm Woody Glen No. 1247	0.8963
199	Portion 810 of the farm Woody Glen No. 1247	0.8636
200	Portion 811 of the farm Woody Glen No. 1247	0.7360
201	Portion 812 of the farm Woody Glen No. 1247	0.9188
202	Portion 813 of the farm Woody Glen No. 1247	0.8547

000	D. C. O44 - CH - C M 1 OL - N - 4047	0.0547
203	Portion 814 of the farm Woody Glen No. 1247	0.8547
204	Portion 815 of the farm Woody Glen No. 1247	0.8315
205	Portion 816 of the farm Woody Glen No. 1247	0.8547
206	Portion 817 of the farm Woody Glen No. 1247	0.8547
207	Portion 818 of the farm Woody Glen No. 1247	0.8547
208	Portion 819 of the farm Woody Glen No. 1247	0.8547
209	Portion 826 of the farm Woody Glen No. 1247	0.4780
210	Portion 835 of the farm Woody Glen No. 1247	5.0552
211	Portion 836 of the farm Woody Glen No. 1247	0.1187
212	Portion 869 of the farm Woody Glen No. 1247	2.0330
213	Portion 360 of the farm Uitkomst & Doornrug No. 957	14.9225
214	Remainder of Portion 3 of the farm Woody Glen No. 1247	20.8254
215	Remainder of Portion 4 of the farm Woody Glen No. 1247	22.2637
216	Portion 67 of the farm Woody Glen No. 1247	3.8757
217	Remainder of Portion 72 of the farm Woody Glen No. 1247	21.5913
218	Portion 73 of the farm Woody Glen No. 1247	5.4312
219	Remainder of Portion 74 of the farm Woody Glen No. 1247	6.58
220	Remainder of Portion 75 of the farm Woody Glen No. 1247	3.034
221	Remainder of Portion 76 of the farm Woody Glen No. 1247	6.0927
222	Portion 83 of the farm Woody Glen No. 1247	3.6141
223	Portion 84 of the farm Woody Glen No. 1247	17.2957
224	Remainder of Portion 85 of the farm Woody Glen No. 1247	1.7887
225	Portion 86 of the farm Woody Glen No. 1247	6.8797
226	Remainder of Portion 92 of the farm Woody Glen No. 1247	3.044
227	Portion 95 of the farm Woody Glen No. 1247	0.3946
228	Portion 96 of the farm Woody Glen No. 1247	0.4046
229	Portion 97 of the farm Woody Glen No. 1247	0.295
230	Portion 98 of the farm Woody Glen No. 1247	0.4047
231	Portion 99 of the farm Woody Glen No. 1247	0.4047
232	Portion 100 of the farm Woody Glen No. 1247	0.4047
233	Portion 101 of the farm Woody Glen No. 1247	0.4047
234	Portion 102 of the farm Woody Glen No. 1247	0.257
235	Portion 103 of the farm Woody Glen No. 1247	0.5807
236	Portion 104 of the farm Woody Glen No. 1247	0.4047
237	Portion 105 of the farm Woody Glen No. 1247	0.4047
238	Portion 106 of the farm Woody Glen No. 1247	0.4047
239	Portion 107 of the farm Woody Glen No. 1247	0.4047
240	Portion 108 of the farm Woody Glen No. 1247	0.4047
241	Portion 109 of the farm Woody Glen No. 1247	0.4047

243 Portion 111 of th	ne farm Woody Glen No. 1247 ne farm Woody Glen No. 1247	0.4047
	no form Woody Glop No. 1247	
	le lailli Woody Gleil No. 1247	0.4047
244 Portion 112 of the	ne farm Woody Glen No. 1247	0.4545
245 Portion 113 of th	ne farm Woody Glen No. 1247	0.4047
246 Portion 114 of th	ne farm Woody Glen No. 1247	0.4047
247 Portion 115 of th	ne farm Woody Glen No. 1247	0.4047
248 Portion 116 of th	ne farm Woody Glen No. 1247	0.4047
249 Portion 117 of th	ne farm Woody Glen No. 1247	0.4047
250 Portion 118 of th	ne farm Woody Glen No. 1247	0.4047
251 Portion 119 of th	ne farm Woody Glen No. 1247	0.4047
252 Portion 120 of th	ne farm Woody Glen No. 1247	0.4047
253 Portion 121 of th	ne farm Woody Glen No. 1247	0.4047
254 Portion 122 of th	ne farm Woody Glen No. 1247	0.4047
255 Remainder of Po	ortion 123 of the farm Woody Glen No. 1247	0.2023
256 Portion 124 of th	ne farm Woody Glen No. 1247	0.4047
257 Portion 125 of th	ne farm Woody Glen No. 1247	0.4047
258 Portion 126 of the	ne farm Woody Glen No. 1247	0.4047
259 Portion 127 of th	ne farm Woody Glen No. 1247	0.4047
260 Portion 128 of th	ne farm Woody Glen No. 1247	0.4047
261 Portion 129 of th	ne farm Woody Glen No. 1247	0.4047
262 Portion 130 of th	ne farm Woody Glen No. 1247	0.4047
263 Portion 131 of th	ne farm Woody Glen No. 1247	0.4222
264 Portion 132 of th	ne farm Woody Glen No. 1247	0.4047
265 Portion 133 of th	ne farm Woody Glen No. 1247	0.5059
266 Portion 134 of th	ne farm Woody Glen No. 1247	0.5059
267 Portion 135 of th	ne farm Woody Glen No. 1247	0.5059
268 Portion 136 of th	ne farm Woody Glen No. 1247	0.5596
269 Portion 137 of th	ne farm Woody Glen No. 1247	0.8147
270 Portion 138 of th	ne farm Woody Glen No. 1247	0.8054
271 Portion 139 of th	ne farm Woody Glen No. 1247	0.7962
272 Portion 140 of th	ne farm Woody Glen No. 1247	0.7869
273 Portion 141 of th	ne farm Woody Glen No. 1247	0.7777
274 Remainder of Po	ortion 142 of the farm Woody Glen No. 1247	4.4691
275 Remainder of Po	ortion 143 of the farm Woody Glen No. 1247	4.0469
276 Remainder of Po	ortion 147 of the farm Woody Glen No. 1247	81.1987
	ne farm Woody Glen No. 1247	0.4047
	ne farm Woody Glen No. 1247	0.4047
	ne farm Woody Glen No. 1247	0.4047
280 Portion 157 of th	ne farm Woody Glen No. 1247	0.4047
	ne farm Woody Glen No. 1247	0.4047
Portion 159 of the	ne farm Woody Glen No. 1247	0.4047

283	Portion 160 of the farm Woody Glen No. 1247	0.4047
284	Portion 161 of the farm Woody Glen No. 1247	0.4047
285	Portion 162 of the farm Woody Glen No. 1247	0.4047
286	Portion 163 of the farm Woody Glen No. 1247	0.4047
287	Portion 164 of the farm Woody Glen No. 1247	0.4047
289	Portion 165 of the farm Woody Glen No. 1247	0.4047
290	Portion 166 of the farm Woody Glen No. 1247	0.4047
291	Portion 167 of the farm Woody Glen No. 1247	0.4047
292	Portion 168 of the farm Woody Glen No. 1247	0.4047
293	Portion 169 of the farm Woody Glen No. 1247	0.4047
294	Portion 170 of the farm Woody Glen No. 1247	0.4047
295	Portion 171 of the farm Woody Glen No. 1247	0.6559
296	Portion 172 of the farm Woody Glen No. 1247	0.6803
297	Portion 173 of the farm Woody Glen No. 1247	0.6967
298	Portion 174 of the farm Woody Glen No. 1247	0.7293
299	Portion 176 of the farm Woody Glen No. 1247	3.2178
300	Portion 203 of the farm Woody Glen No. 1247	0.4047
301	Portion 204 of the farm Woody Glen No. 1247	0.4047
302	Portion 205 of the farm Woody Glen No. 1247	0.4047
303	Portion 206 of the farm Woody Glen No. 1247	0.4047
304	Portion 207 of the farm Woody Glen No. 1247	0.4375
305	Portion 208 of the farm Woody Glen No. 1247	0.4137
306	Portion 209 of the farm Woody Glen No. 1247	0.4128
302	Portion 210 of the farm Woody Glen No. 1247	0.4059
303	Portion 211 of the farm Woody Glen No. 1247	0.4192
304	Portion 212 of the farm Woody Glen No. 1247	0.418
305	Portion 213 of the farm Woody Glen No. 1247	0.4217
306	Portion 214 of the farm Woody Glen No. 1247	0.2906
307	Portion 215 of the farm Woody Glen No. 1247	0.4035
308	Portion 234 of the farm Woody Glen No. 1247	3.2375
309	Portion 235 of the farm Woody Glen No. 1247	15.1556
310	Remainder of Portion 235 of the farm Woody Glen No. 1247	16.1156
311	Portion 236 of the farm Woody Glen No. 1247	0.4047
312	Portion 237 of the farm Woody Glen No. 1247	0.4047
313	Portion 238 of the farm Woody Glen No. 1247	0.3822
314	Portion 239 of the farm Woody Glen No. 1247	0.4047
315	Portion 240 of the farm Woody Glen No. 1247	0.4047
316	Portion 241 of the farm Woody Glen No. 1247	0.5107
317	Portion 242 of the farm Woody Glen No. 1247	0.4047
318	Portion 248 of the farm Woody Glen No. 1247	0.9318
319	Portion 249 of the farm Woody Glen No. 1247	0.4047
	<u> </u>	

320	Portion 250 of the farm Woody Glen No. 1247	0.3664
321	Portion 252 of the farm Woody Glen No. 1247	0.4047
322	Portion 253 of the farm Woody Glen No. 1247	0.4047
323	Portion 254 of the farm Woody Glen No. 1247	0.8094
324	Portion 256 of the farm Woody Glen No. 1247	0.8094
325	Portion 257 of the farm Woody Glen No. 1247	0.4047
326	Portion 258 of the farm Woody Glen No. 1247	0.4047
327	Portion 260 of the farm Woody Glen No. 1247	1.6187
328	Portion 261 of the farm Woody Glen No. 1247	0.4047
329	Portion 268 of the farm Woody Glen No. 1247	0.4047
330	Portion 269 of the farm Woody Glen No. 1247	0.4047
331	Portion 270 of the farm Woody Glen No. 1247	0.2215
332	Portion 272 of the farm Woody Glen No. 1247	0.4047
333	Portion 274 of the farm Woody Glen No. 1247	0.4047
334	Portion 275 of the farm Woody Glen No. 1247	0.4047
335	Portion 276 of the farm Woody Glen No. 1247	0.4047
336	Portion 277 of the farm Woody Glen No. 1247	0.8093
337	Portion 278 of the farm Woody Glen No. 1247	1.0929
338	Portion 279 of the farm Woody Glen No. 1247	0.4047
339	Portion 280 of the farm Woody Glen No. 1247	0.4047
340	Portion 281 of the farm Woody Glen No. 1247	0.4047
341	Portion 360 of the farm Woody Glen No. 1247	2.6356
342	Portion 393 of the farm Woody Glen No. 1247	0.24
343	Portion 398 of the farm Woody Glen No. 1247	0.4047
344	Portion 399 of the farm Woody Glen No. 1247	0.4047
345	Portion 400 of the farm Woody Glen No. 1247	0.4047
346	Portion 401 of the farm Woody Glen No. 1247	0.4047
347	Portion 402 of the farm Woody Glen No. 1247	0.4047
348	Portion 403 of the farm Woody Glen No. 1247	0.3401
349	Portion 404 of the farm Woody Glen No. 1247	0.4477
350	Portion 405 of the farm Woody Glen No. 1247	0.4047
351	Portion 406 of the farm Woody Glen No. 1247	0.4047
352	Portion 407 of the farm Woody Glen No. 1247	0.4047
353	Portion 410 of the farm Woody Glen No. 1247	0.4047
354	Portion 411 of the farm Woody Glen No. 1247	0.4047
355	Portion 412 of the farm Woody Glen No. 1247	0.6767
356	Portion 444 of the farm Woody Glen No. 1247	0.3152
357	Portion 445 of the farm Woody Glen No. 1247	0.2234
358	Portion 446 of the farm Woody Glen No. 1247	0.2235
359	Portion 447 of the farm Woody Glen No. 1247	0.2236
360	Portion 448 of the farm Woody Glen No. 1247	0.2236
361	Portion 449 of the farm Woody Glen No. 1247	0.2237

362	Portion 450 of the farm Woody Glen No. 1247	0.224
363	Portion 451 of the farm Woody Glen No. 1247	0.224
367	Portion 452 of the farm Woody Glen No. 1247	0.2241
368	Portion 453 of the farm Woody Glen No. 1247	0.2241
369	Portion 453 of the farm Woody Glen No. 1247 Portion 454 of the farm Woody Glen No. 1247	0.2241
370	Portion 455 of the farm Woody Glen No. 1247	0.1618
371	Portion 456 of the farm Woody Glen No. 1247	0.2003
372	Portion 457 of the farm Woody Glen No. 1247	0.2388
373	Portion 458 of the farm Woody Glen No. 1247	0.2772
374	Portion 459 of the farm Woody Glen No. 1247	0.158
375	Portion 460 of the farm Woody Glen No. 1247	0.1901
376	Portion 461 of the farm Woody Glen No. 1247	0.2217
	·	
377	Portion 462 of the farm Woody Glen No. 1247	0.2534
378	Portion 463 of the farm Woody Glen No. 1247	0.2034
379	Portion 464 of the farm Woody Glen No. 1247	0.2033
380	Portion 465 of the farm Woody Glen No. 1247	0.2031
381	Portion 466 of the farm Woody Glen No. 1247	0.203
382	Portion 467 of the farm Woody Glen No. 1247	0.2029
383	Portion 468 of the farm Woody Glen No. 1247	0.2028
384	Portion 469 of the farm Woody Glen No. 1247	0.2027
385	Portion 470 of the farm Woody Glen No. 1247	0.2027
386	Portion 471 of the farm Woody Glen No. 1247	0.3082
387	Portion 502 of the farm Woody Glen No. 1247	0.145
388	Portion 503 of the farm Woody Glen No. 1247	0.1767
389	Portion 504 of the farm Woody Glen No. 1247	0.2083
390	Portion 505 of the farm Woody Glen No. 1247	0.203
391	Portion 506 of the farm Woody Glen No. 1247	0.203
392	Portion 507 of the farm Woody Glen No. 1247	0.203
393	Portion 508 of the farm Woody Glen No. 1247	0.2031
394	Portion 509 of the farm Woody Glen No. 1247	0.203
395	Portion 510 of the farm Woody Glen No. 1247	0.203
396	Portion 511 of the farm Woody Glen No. 1247	0.2029
397	Portion 512 of the farm Woody Glen No. 1247	0.2029
398	Portion 513 of the farm Woody Glen No. 1247	0.2026
399	Portion 514 of the farm Woody Glen No. 1247	0.2026
400	Portion 515 of the farm Woody Glen No. 1247	0.2025
401	Portion 516 of the farm Woody Glen No. 1247	0.2025
402	Portion 517 of the farm Woody Glen No. 1247	0.2634
403	Portion 581 of the farm Woody Glen No. 1247	0.2023
404	Portion 673 of the farm Woody Glen No. 1247	0.4047
404	Portion 673 of the farm Woody Glen No. 1247	0.4047

405	Portion 674 of the farm Woody Glen No. 1247	0.4047
406	Portion 765 of the farm Woody Glen No. 1247	0.4047
407	Portion 766 of the farm Woody Glen No. 1247	0.4047
408	Portion 767 of the farm Woody Glen No. 1247	0.2833
409	Portion 768 of the farm Woody Glen No. 1247	0.3004
410	Portion 769 of the farm Woody Glen No. 1247	0.4104
411	Portion 770 of the farm Woody Glen No. 1247	0.4047
412	Portion 771 of the farm Woody Glen No. 1247	0.2513
413	Portion 772 of the farm Woody Glen No. 1247	0.3989
414	Portion 806 of the farm Woody Glen No. 1247	2.0234
415	Portion 841 of the farm Woody Glen No. 1247	0.4038

SC Nzuza IMenenja yeDolobha

1st Floor, City Hall Dr Pixley Ka-Isaka Seme Street eThekwini

Printed by and obtainable from the Government Printer, Bosman Street, Private Bag X85, Pretoria, 0001. Contact Centre Tel: 012-748 6200. eMail: info.egazette@gpw.gov.za Publications: Tel: (012) 748 6053, 748 6061, 748 6065