

KwaZulu-Natal Province KwaZulu-Natal Provinsie

ISIFUNDAZWE SAKWAZULU-NATALI

Provincial Gazette • Provinsiale Koerant • Igazethi Yesifundazwe


(Registered at the post office as a newspaper) • (As 'n nuusblad by die poskantoor geregistreer) (Irejistiwee njengephephandaba eposihhovisi)

PIETERMARITZBURG

Vol. 14

30 JANUARY 2020 30 JANUARIE 2020 30 KUMASINGANA 2020 No. 2161

PART1 OF 2



IMPORTANT NOTICE OF OFFICE RELOCATION



government printing Department: Government Printing Works REPUBLIC OF SOUTH AFRICA

Private Bag X85, PRETORIA, 0001 149 Bosman Street, PRETORIA Tel: 012 748 6197, Website: www.gpwonline.co.za

URGENT NOTICE TO OUR VALUED CUSTOMERS: PUBLICATIONS OFFICE'S RELOCATION HAS BEEN TEMPORARILY SUSPENDED.

Please be advised that the GPW Publications office will no longer move to 88 Visagie Street as indicated in the previous notices.

The move has been suspended due to the fact that the new building in 88 Visagie Street is not ready for occupation yet.

We will later on issue another notice informing you of the new date of relocation.

We are doing everything possible to ensure that our service to you is not disrupted.

As things stand, we will continue providing you with our normal service from the current location at 196 Paul Kruger Street, Masada building.

Customers who seek further information and or have any questions or concerns are free to contact us through telephone 012 748 6066 or email Ms Maureen Toka at <u>Maureen.Toka@gpw.gov.za</u> or cell phone at 082 859 4910.

Please note that you will still be able to download gazettes free of charge from our website <u>www.gpwonline.co.za</u>.

We apologies for any inconvenience this might have caused.

Issued by GPW Communications

No. 2161 3

IMPORTANT NOTICE:

THE GOVERNMENT PRINTING WORKS WILL NOT BE HELD RESPONSIBLE FOR ANY ERRORS THAT MIGHT OCCUR DUE TO THE SUBMISSION OF INCOMPLETE / INCORRECT / ILLEGIBLE COPY.

NO FUTURE QUERIES WILL BE HANDLED IN CONNECTION WITH THE ABOVE.

CONTENTS

		Gazette	Page
		No.	No.
	GENERAL NOTICES • ALGEMENE KENNISGEWINGS		
2	KwaZulu-Natal Gaming and Betting Act, 2010 (Act No. 08 of 2010): Notice of applications received for Type "A" Site Operator licensees	2161	14
2	KwaZulu-Natal Dobbelary en Weddery, 2010 (Wet No. 08 van 2010): Kennisgewing van aansoek ontvang		
3	om beherende belang of finansiele belangstelling in 'n lisensie te verkry Tipe "A" Perseeloperateurs lisensie. KwaZulu-Natal Gaming and Betting Act (8/2010), as amended: Amendment of details of an application:	2161	15
	Various applicants	2161	17
3	KwaZulu-Natal Dobbelary en Weddery (8/2010): Wysiging van besonderhede van 'n aansoek: Verskeie		
	aansoekers	2161	19
3	Road Carrier Permits: KwaZulu-Natal	2161	23



HIGH ALERT: SCAM WARNING!!!

TO ALL SUPPLIERS AND SERVICE PROVIDERS OF THE GOVERNMENT PRINTING WORKS

It has come to the attention of the GOVERNMENT PRINTING WORKS that there are certain unscrupulous companies and individuals who are defrauding unsuspecting businesses disguised as representatives of the Government Printing Works (GPW).

The scam involves the fraudsters using the letterhead of *GPW* to send out fake tender bids to companies and requests to supply equipment and goods.

Although the contact person's name on the letter may be of an existing official, the contact details on the letter are not the same as the *Government Printing Works*'. When searching on the Internet for the address of the company that has sent the fake tender document, the address does not exist.

The banking details are in a private name and not company name. Government will never ask you to deposit any funds for any business transaction. *GPW* has alerted the relevant law enforcement authorities to investigate this scam to protect legitimate businesses as well as the name of the organisation.

Example of e-mails these fraudsters are using:

PROCUREMENT@GPW-GOV.ORG

Should you suspect that you are a victim of a scam, you must urgently contact the police and inform the *GPW*.

GPW has an official email with the domain as @gpw.gov.za

Government e-mails DO NOT have org in their e-mail addresses. All of these fraudsters also use the same or very similar telephone numbers. Although such number with an area code 012 looks like a landline, it is not fixed to any property.

GPW will never send you an e-mail asking you to supply equipment and goods without a purchase/order number. *GPW* does not procure goods for another level of Government. The organisation will not be liable for actions that result in companies or individuals being resultant victims of such a scam.

Government Printing Works gives businesses the opportunity to supply goods and services through RFQ / Tendering process. In order to be eligible to bid to provide goods and services, suppliers must be registered on the National Treasury's Central Supplier Database (CSD). To be registered, they must meet all current legislative requirements (e.g. have a valid tax clearance certificate and be in good standing with the South African Revenue Services - SARS).

The tender process is managed through the Supply Chain Management (SCM) system of the department. SCM is highly regulated to minimise the risk of fraud, and to meet objectives which include value for money, open and effective competition, equitability, accountability, fair dealing, transparency and an ethical approach. Relevant legislation, regulations, policies, guidelines and instructions can be found on the tender's website.

Fake Tenders

National Treasury's CSD has launched the Government Order Scam campaign to combat fraudulent requests for quotes (RFQs). Such fraudulent requests have resulted in innocent companies losing money. We work hard at preventing and fighting fraud, but criminal activity is always a risk.

How tender scams work

There are many types of tender scams. Here are some of the more frequent scenarios:

Fraudsters use what appears to be government department stationery with fictitious logos and contact details to send a fake RFQ to a company to invite it to urgently supply goods. Shortly after the company has submitted its quote, it receives notification that it has won the tender. The company delivers the goods to someone who poses as an official or at a fake site. The Department has no idea of this transaction made in its name. The company is then never paid and suffers a loss.

OR

Fraudsters use what appears to be government department stationery with fictitious logos and contact details to send a fake RFQ to Company A to invite it to urgently supply goods. Typically, the tender specification is so unique that only Company B (a fictitious company created by the fraudster) can supply the goods in question.

Shortly after Company A has submitted its quote it receives notification that it has won the tender. Company A orders the goods and pays a deposit to the fictitious Company B. Once Company B receives the money, it disappears. Company A's money is stolen in the process.

Protect yourself from being scammed

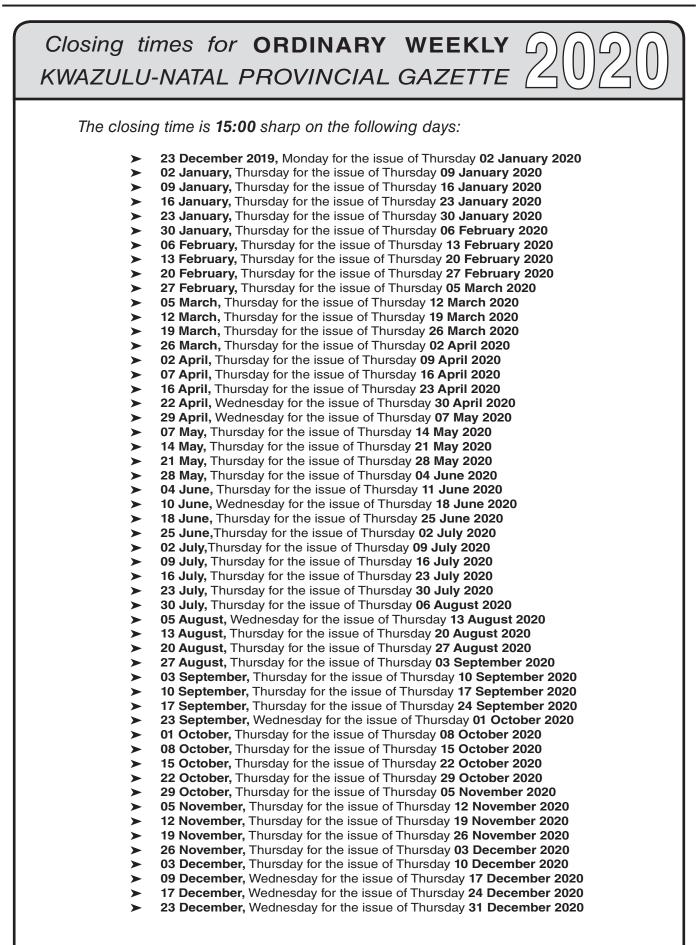
- If you are registered on the supplier databases and you receive a request to tender or quote that seems to be from a government department, contact the department to confirm that the request is legitimate. Do not use the contact details on the tender document as these might be fraudulent.
- Compare tender details with those that appear in the Tender Bulletin, available online at <u>www.gpwonline.co.za</u>
- Make sure you familiarise yourself with how government procures goods and services. Visit the tender website for more information on how to tender.
- If you are uncomfortable about the request received, consider visiting the government department and/or the place of delivery and/or the service provider from whom you will be sourcing the goods.
- In the unlikely event that you are asked for a deposit to make a bid, contact the SCM unit of the department in question to ask whether this is in fact correct.

Any incidents of corruption, fraud, theft and misuse of government property in the *Government Printing Works* can be reported to:

Supply Chain Management: Ms. Anna Marie Du Toit, Tel. (012) 748 6292. Email: <u>Annamarie.DuToit@gpw.gov.za</u>

Marketing and Stakeholder Relations: Ms Bonakele Mbhele, at Tel. (012) 748 6193. Email: Bonakele.Mbhele@gpw.gov.za

Security Services: Mr Daniel Legoabe, at tel. (012) 748 6176. Email: Daniel.Legoabe@gpw.gov.za



LIST OF TARIFF RATES FOR PUBLICATION OF NOTICES

COMMENCEMENT: 1 APRIL 2018

NATIONAL AND PROVINCIAL

Notice sizes for National, Provincial & Tender gazettes 1/4, 2/4, 3/4, 4/4 per page. Notices submitted will be charged at R1008.80 per full page, pro-rated based on the above categories.

Pricing for National, Provincial - Variable Priced Notices				
Notice Type Page Space New Price (R)				
Ordinary National, Provincial	1/4 - Quarter Page	252.20		
Ordinary National, Provincial	2/4 - Half Page	504.40		
Ordinary National, Provincial	3/4 - Three Quarter Page	756.60		
Ordinary National, Provincial	4/4 - Full Page	1008.80		

EXTRA-ORDINARY

All Extra-ordinary National and Provincial gazette notices are non-standard notices and attract a variable price based on the number of pages submitted.

The pricing structure for National and Provincial notices which are submitted as **Extra ordinary submissions** will be charged at R3026.32 per page.

The **Government Printing Works** (**GPW**) has established rules for submitting notices in line with its electronic notice processing system, which requires the use of electronic *Adobe* Forms. Please ensure that you adhere to these guidelines when completing and submitting your notice submission.

CLOSING TIMES FOR ACCEPTANCE OF NOTICES

- 1. The *Government Gazette* and *Government Tender Bulletin* are weekly publications that are published on Fridays and the closing time for the acceptance of notices is strictly applied according to the scheduled time for each gazette.
- 2. Please refer to the Submission Notice Deadline schedule in the table below. This schedule is also published online on the Government Printing works website <u>www.gpwonline.co.za</u>

All re-submissions will be subject to the standard cut-off times. All notices received after the closing time will be rejected.

Government Gazette Type	Publication Frequency	Publication Date	Submission Deadline	Cancellations Deadline
National Gazette	Weekly	Friday	Friday 15h00 for next Friday	Tuesday, 15h00 - 3 working days prior to publication
Regulation Gazette	Weekly	Friday	Friday 15h00 for next Friday	Tuesday, 15h00 - 3 working days prior to publication
Petrol Price Gazette	Monthly	Tuesday before 1st Wednesday of the month	One day before publication	1 working day prior to publication
Road Carrier Permits	Weekly	Friday	Thursday 15h00 for next Friday	3 working days prior to publication
Unclaimed Monies (Justice, Labour or Lawyers)	January / September 2 per year	Last Friday	One week before publication	3 working days prior to publication
Parliament (Acts, White Paper, Green Paper)	As required	Any day of the week	None	3 working days prior to publication
Manuals	Bi- Monthly	2nd and last Thursday of the month	One week before publication	3 working days prior to publication
State of Budget (National Treasury)	Monthly	30th or last Friday of the month	One week before publication	3 working days prior to publication
Extraordinary Gazettes	As required	Any day of the week	Before 10h00 on publication date	Before 10h00 on publication date
Legal Gazettes A, B and C	Weekly	Friday	One week before publication	Tuesday, 15h00 - 3 working days prior to publication
Tender Bulletin	Weekly	Friday	Friday 15h00 for next Friday	Tuesday, 15h00 - 3 working days prior to publication
Gauteng	Weekly	Wednesday	Two weeks before publication	3 days after submission deadline
Eastern Cape	Weekly	Monday	One week before publication	3 working days prior to publication
Northern Cape	Weekly	Monday	One week before publication	3 working days prior to publication
North West	Weekly	Tuesday	One week before publication	3 working days prior to publication
KwaZulu-Natal	Weekly	Thursday	One week before publication	3 working days prior to publication
Limpopo	Weekly	Friday	One week before publication	3 working days prior to publication
Mpumalanga	Weekly	Friday	One week before publication	3 working days prior to publication

Government Gazette Type	Publication Frequency	Publication Date	Submission Deadline	Cancellations Deadline
Gauteng Liquor License Gazette	Monthly	Wednesday before the First Friday of the month	Two weeks before publication	3 working days after submission deadline
Northern Cape Liquor License Gazette	Monthly	First Friday of the month	Two weeks before publication	3 working days after submission deadline
National Liquor License Gazette	Monthly	First Friday of the month	Two weeks before publication	3 working days after submission deadline
Mpumalanga Liquor License Gazette	Bi-Monthly	Second & Fourth Friday	One week before publication	3 working days prior to publication

EXTRAORDINARY GAZETTES

3. *Extraordinary Gazettes* can have only one publication date. If multiple publications of an *Extraordinary Gazette* are required, a separate Z95/Z95Prov *Adobe* Forms for each publication date must be submitted.

NOTICE SUBMISSION PROCESS

- 4. Download the latest *Adobe* form, for the relevant notice to be placed, from the **Government Printing Works** website <u>www.gpwonline.co.za</u>.
- 5. The *Adobe* form needs to be completed electronically using *Adobe Acrobat / Acrobat Reader*. Only electronically completed *Adobe* forms will be accepted. No printed, handwritten and/or scanned *Adobe* forms will be accepted.
- 6. The completed electronic *Adobe* form has to be submitted via email to <u>submit.egazette@gpw.gov.za</u>. The form needs to be submitted in its original electronic *Adobe* format to enable the system to extract the completed information from the form for placement in the publication.
- 7. Every notice submitted **must** be accompanied by an official **GPW** quotation. This must be obtained from the *eGazette* Contact Centre.
- 8. Each notice submission should be sent as a single email. The email **must** contain **all documentation relating to a particular notice submission**.
 - 8.1. Each of the following documents must be attached to the email as a separate attachment:
 - 8.1.1. An electronically completed *Adobe* form, specific to the type of notice that is to be placed.
 - 8.1.1.1. For National *Government Gazette* or *Provincial Gazette* notices, the notices must be accompanied by an electronic Z95 or Z95Prov *Adobe* form
 - 8.1.1.2. The notice content (body copy) **MUST** be a separate attachment.
 - 8.1.2. A copy of the official **Government Printing Works** quotation you received for your notice. (*Please see Quotation section below for further details*)
 - 8.1.3. A valid and legible Proof of Payment / Purchase Order: **Government Printing Works** account customer must include a copy of their Purchase Order. **Non-Government Printing Works** account customer needs to submit the proof of payment for the notice
 - 8.1.4. Where separate notice content is applicable (Z95, Z95 Prov and TForm 3, it should **also** be attached as a separate attachment. (*Please see the Copy Section below, for the specifications*).
 - 8.1.5. Any additional notice information if applicable.

- 9. The electronic *Adobe* form will be taken as the primary source for the notice information to be published. Instructions that are on the email body or covering letter that contradicts the notice form content will not be considered. The information submitted on the electronic *Adobe* form will be published as-is.
- 10. To avoid duplicated publication of the same notice and double billing, Please submit your notice ONLY ONCE.
- 11. Notices brought to **GPW** by "walk-in" customers on electronic media can only be submitted in *Adobe* electronic form format. All "walk-in" customers with notices that are not on electronic *Adobe* forms will be routed to the Contact Centre where they will be assisted to complete the forms in the required format.
- 12. Should a customer submit a bulk submission of hard copy notices delivered by a messenger on behalf of any organisation e.g. newspaper publisher, the messenger will be referred back to the sender as the submission does not adhere to the submission rules.

QUOTATIONS

- 13. Quotations are valid until the next tariff change.
 - 13.1. Take note: GPW's annual tariff increase takes place on 1 April therefore any quotations issued, accepted and submitted for publication up to 31 March will keep the old tariff. For notices to be published from 1 April, a quotation must be obtained from GPW with the new tariffs. Where a tariff increase is implemented during the year, GPW endeavours to provide customers with 30 days' notice of such changes.
- 14. Each quotation has a unique number.
- 15. Form Content notices must be emailed to the eGazette Contact Centre for a quotation.
 - 15.1. The *Adobe* form supplied is uploaded by the Contact Centre Agent and the system automatically calculates the cost of your notice based on the layout/format of the content supplied.
 - 15.2. It is critical that these *Adobe* Forms are completed correctly and adhere to the guidelines as stipulated by **GPW**.

16. APPLICABLE ONLY TO GPW ACCOUNT HOLDERS:

- 16.1. GPW Account Customers must provide a valid GPW account number to obtain a quotation.
- 16.2. Accounts for **GPW** account customers **must** be active with sufficient credit to transact with **GPW** to submit notices.
 - 16.2.1. If you are unsure about or need to resolve the status of your account, please contact the GPW Finance Department prior to submitting your notices. (If the account status is not resolved prior to submission of your notice, the notice will be failed during the process).

17. APPLICABLE ONLY TO CASH CUSTOMERS:

- 17.1. Cash customers doing **bulk payments** must use a **single email address** in order to use the **same proof of payment** for submitting multiple notices.
- 18. The responsibility lies with you, the customer, to ensure that the payment made for your notice(s) to be published is sufficient to cover the cost of the notice(s).
- 19. Each quotation will be associated with one proof of payment / purchase order / cash receipt.

19.1. This means that the quotation number can only be used once to make a payment.

COPY (SEPARATE NOTICE CONTENT DOCUMENT)

- 20. Where the copy is part of a separate attachment document for Z95, Z95Prov and TForm03
 - 20.1. Copy of notices must be supplied in a separate document and may not constitute part of any covering letter, purchase order, proof of payment or other attached documents.

The content document should contain only one notice. (You may include the different translations of the same notice in the same document).

20.2. The notice should be set on an A4 page, with margins and fonts set as follows:

Page size = A4 Portrait with page margins: Top = 40mm, LH/RH = 16mm, Bottom = 40mm; Use font size: Arial or Helvetica 10pt with 11pt line spacing;

Page size = A4 Landscape with page margins: Top = 16mm, LH/RH = 40mm, Bottom = 16mm; Use font size: Arial or Helvetica 10pt with 11pt line spacing;

CANCELLATIONS

- 21. Cancellation of notice submissions are accepted by GPW according to the deadlines stated in the table above in point 2. Non-compliance to these deadlines will result in your request being failed. Please pay special attention to the different deadlines for each gazette. Please note that any notices cancelled after the cancellation deadline will be published and charged at full cost.
- 22. Requests for cancellation must be sent by the original sender of the notice and must accompanied by the relevant notice reference number (N-) in the email body.

AMENDMENTS TO NOTICES

23. With effect from 01 October 2015, **GPW** will not longer accept amendments to notices. The cancellation process will need to be followed according to the deadline and a new notice submitted thereafter for the next available publication date.

REJECTIONS

- 24. All notices not meeting the submission rules will be rejected to the customer to be corrected and resubmitted. Assistance will be available through the Contact Centre should help be required when completing the forms. (012-748 6200 or email info.egazette@gpw.gov.za). Reasons for rejections include the following:
 - 24.1. Incorrectly completed forms and notices submitted in the wrong format, will be rejected.
 - 24.2. Any notice submissions not on the correct Adobe electronic form, will be rejected.
 - 24.3. Any notice submissions not accompanied by the proof of payment / purchase order will be rejected and the notice will not be processed.
 - 24.4. Any submissions or re-submissions that miss the submission cut-off times will be rejected to the customer. The Notice needs to be re-submitted with a new publication date.

APPROVAL OF NOTICES

- 25. Any notices other than legal notices are subject to the approval of the Government Printer, who may refuse acceptance or further publication of any notice.
- 26. No amendments will be accepted in respect to separate notice content that was sent with a Z95 or Z95Prov notice submissions. The copy of notice in layout format (previously known as proof-out) is only provided where requested, for Advertiser to see the notice in final Gazette layout. Should they find that the information submitted was incorrect, they should request for a notice cancellation and resubmit the corrected notice, subject to standard submission deadlines. The cancellation is also subject to the stages in the publishing process, i.e. If cancellation is received when production (printing process) has commenced, then the notice cannot be cancelled.

GOVERNMENT PRINTER INDEMNIFIED AGAINST LIABILITY

- 27. The Government Printer will assume no liability in respect of-
 - 27.1. any delay in the publication of a notice or publication of such notice on any date other than that stipulated by the advertiser;
 - 27.2. erroneous classification of a notice, or the placement of such notice in any section or under any heading other than the section or heading stipulated by the advertiser;
 - 27.3. any editing, revision, omission, typographical errors or errors resulting from faint or indistinct copy.

LIABILITY OF ADVERTISER

28. Advertisers will be held liable for any compensation and costs arising from any action which may be instituted against the Government Printer in consequence of the publication of any notice.

CUSTOMER INQUIRIES

Many of our customers request immediate feedback/confirmation of notice placement in the gazette from our Contact Centre once they have submitted their notice – While **GPW** deems it one of their highest priorities and responsibilities to provide customers with this requested feedback and the best service at all times, we are only able to do so once we have started processing your notice submission.

GPW has a 2-working day turnaround time for processing notices received according to the business rules and deadline submissions.

Please keep this in mind when making inquiries about your notice submission at the Contact Centre.

- 29. Requests for information, quotations and inquiries must be sent to the Contact Centre ONLY.
- 30. Requests for Quotations (RFQs) should be received by the Contact Centre at least **2 working days** before the submission deadline for that specific publication.

PAYMENT OF COST

- 31. The Request for Quotation for placement of the notice should be sent to the Gazette Contact Centre as indicated above, prior to submission of notice for advertising.
- 32. Payment should then be made, or Purchase Order prepared based on the received quotation, prior to the submission of the notice for advertising as these documents i.e. proof of payment or Purchase order will be required as part of the notice submission, as indicated earlier.
- 33. Every proof of payment must have a valid **GPW** quotation number as a reference on the proof of payment document.
- 34. Where there is any doubt about the cost of publication of a notice, and in the case of copy, an enquiry, accompanied by the relevant copy, should be addressed to the Gazette Contact Centre, **Government Printing Works**, Private Bag X85, Pretoria, 0001 email: <u>info.egazette@gpw.gov.za</u> before publication.
- 35. Overpayment resulting from miscalculation on the part of the advertiser of the cost of publication of a notice will not be refunded, unless the advertiser furnishes adequate reasons why such miscalculation occurred. In the event of underpayments, the difference will be recovered from the advertiser, and future notice(s) will not be published until such time as the full cost of such publication has been duly paid in cash or electronic funds transfer into the **Government Printing Works** banking account.
- 36. In the event of a notice being cancelled, a refund will be made only if no cost regarding the placing of the notice has been incurred by the **Government Printing Works**.
- 37. The **Government Printing Works** reserves the right to levy an additional charge in cases where notices, the cost of which has been calculated in accordance with the List of Fixed Tariff Rates, are subsequently found to be excessively lengthy or to contain overmuch or complicated tabulation.

PROOF OF PUBLICATION

- 38. Copies of any of the *Government Gazette* or *Provincial Gazette* can be downloaded from the **Government Printing Works** website <u>www.gpwonline.co.za</u> free of charge, should a proof of publication be required.
- 39. Printed copies may be ordered from the Publications department at the ruling price. The **Government Printing Works** will assume no liability for any failure to post or for any delay in despatching of such *Government Gazette*(s)

GOVERNMENT PRINTING WORKS CONTACT INFORMATION

Physical Address:	Postal Address:	GPW Banking Details:
Government Printing Works	Private Bag X85	Bank: ABSA Bosman Street
149 Bosman Street	Pretoria	Account No.: 405 7114 016
Pretoria	0001	Branch Code: 632-005
For Gazette and Notice submiss	E-mail: submit.egazette@gpw.gov.za	
For queries and quotations, con	tact: Gazette Contact Centre:	E-mail: info.egazette@gpw.gov.za
		Tel: 012-748 6200
Contact person for subscribers:	Mrs M. Toka:	E-mail: subscriptions@gpw.gov.za
		Tel: 012-748-6066 / 6060 / 6058
		Fax: 012-323-9574

GENERAL NOTICES • ALGEMENE KENNISGEWINGS

NOTICE 2 OF 2020



KWAZULU-NATAL GAMING AND BETTING BOARD

NOTICE OF APPLICATIONS RECEIVED FOR

1. ACQUISITION OF CONTROLLING INTEREST OR FINANCIAL INTEREST IN THE TYPE "A" SITE OPERATOR LICENSEEs

In terms of Section **34** of the KZN Gaming and Betting Act No. 08 of 2010 as amended, read with Regulation **14** of the Regulations published under the KwaZulu-Natal Gaming and Betting Act, 2010 (Act No. 08 of 2010), notice is hereby given of an applications in terms of Section **43A** of the Act aforesaid for Consent to Acquire a Controlling or Financial Interest in the Type "A" Site Operator licensees received from the applicants mentioned below:

APPLICANT	PERCENTAGE INTEREST SOUGHT	LICENSEE	ROUTE OPERATOR
Dayalan Pillay: 30 Lighthouse Road, Bluff	100%	Kaylyn DN Courier Services CC t/a Hot Shots Sports Bar & Curry Den: 10A Kingsley Gardens, Kingsley Road, Bluff in Durban.	Vukani Gaming KZN (Pty) Ltd t/a V Slots
Track and Ball (Pty) Ltd: 150 Avondale Road, Greyville, Durban	100%	Gold Circle (Pty) Ltd t/a Overport City Branch: Shop 301, 430 Ridge Road, Overport, Durban	Grand Gaming KZN Slots (RF) (Pty) Ltd t/a KZN Slots

2. Public inspection of application

The above mentioned applications will, subject to any ruling by the Board to the contrary in accordance with the provisions of section **34** of the KwaZulu-Natal Gaming and Betting Act, 2010 (Act No. 08 of 2010), be open for public inspection at the offices of the Board at the address mentioned below for the period from **30 January 2020 to 28 February 2020**.

The KZN Gaming & Betting Board Redlands Estate 1 George MacFarlane Wembley Pietermaritzburg

5. Invitation to lodge representations

Interested persons are hereby invited to lodge any representations in respect of applications by no later than **16:00** on **28 February 2020**. Representations should be in writing and must contain at least the following information:

- (a) The name of the applicant to whom the representations relate
- (b) The ground(s) on which representations are made.
- (c) The name, address and telephone number of the person submitting the representations.
- (d) An indication as to whether or not the person making the representations wishes to make oral representations when the Board hears the application.

Any representations that do not contain all of the information referred to in paragraph 3 above, will be deemed not to have been lodged with the Board and will not be considered by the Board. Representations should be addressed to:

By Post:	The Chief Executive Officer
	KwaZulu-Natal Gaming and Betting Board
	Private Bag X9102
	PIETERMÄRITZBURG
	3200

Hand delivered: The Chief Executive Officer The KZN Gaming & Betting Board Redlands Estate 1 George MacFarlane Wembley Pietermaritzburg

No. 2161 15

KENNISGEWING 2 VAN 2020



KWAZULU-NATAL DOBBELARY EN WEDDERY RAAD

2. KENNSIGEWING VAN AANSOEK ONTVANG OM BEHERENDE BELANG OF FINANSIELE BELANGSTELLING IN 'N LISENSIE **TE VERKRY**

In terme van Artikel 34 van die KZN Dobbelary en Weddery Wet No. 08 van 2010 soos gewysig, saamgelees met regulasie 14 van die regulasies afgekondig kragtens die KwaZulu-Natal Dobbelary en Weddery, 2010 (Wet No. 08 van 2010) Regulasies, word hierby kennis gegee van die aansoeke in terme van Artikel 43A van die genoemde Wet te Tipe oordra "A" Perseeloperateurs lisensie ontvang van die ondergenoemde aansoekers:

APPLIKAANT	PERSENTASIE BELANG GEVRAAGDE	LISENSIE	ROUTE OPERATOR
Dayalan Pillay: 30 Lighthouse Road, Bluff	100%	Kaylyn DN Courier Services CC t/a Hot Shots Sports Bar & Curry Den: 10A Kingsley Gardens, Kingsley Road, Bluff in Durban.	Vukani Gaming KZN (Edms) Bpk h/a V Slots
Track and Ball (Edms) Bpk: 150 Avondale Road, Greyville, Durban	100%	Gold Circle (Pty) Ltd t/a Overport City Branch: Shop 301, 430 Ridge Road, Overport, Durban	Grand Gaming KZN Slots (RF) (Edms) Bpk h/a KZN Slots

4. Openbare inspeksie van aansoeks

Die aansoekes lê, behoudens enige teenstrydige reëling deur die raad in ooreenstemming met die bepalings van artikel 34 van die KwaZulu-Natal Dobbelary en Weddery Wet, 2010 (Wet No. 08 van 2010), vir openbare inspeksie ter insae by die kantoor van die Raad by die ondergemelde adres vir die tydperk van 30 Januarie 2020 tot 28 Februarie 2020.

KwaZulu-Natal Dobbelary en Weddery Raad **Redlands Estate** 1 George MacFarlane Wembley Pietermaritzburg

5. Uitnodiging om vertoë te rig

Belanghebbende persone word hierby uitgenooi om enige vertoë ten opsigte van die aansoekers te rig teen nie later as 16:00 op 28 Februarie 2020. Vertoë moet skriftelik geskied en moet minstens die volgende inligting bevat:

- Die name van die aansoeker waarop die vertoë betrekking het; (a) (b)
- Die grond(e) waarop die vertoë berus;
- (c) Die naam, adres en telefoonnommer van die persoon wat die vertoë rig en
- (d) 'n Aanduiding of die persoon wat die vertoë rig ook mondelikse vertoë wil rig, aldan nie, wanneer die raad die aansoek aanhoor.

Enige vertoë wat nie al die besonderhede bevat wat in paragraaf 3 vermeld word nie, sal geag word nie by die raad ingedien te wees nie en sal nie deur die raad oorweeg word nie.

Vertoë moet gerig word aan:

ł

Per Pos:	Die Hoof- Uitvoerende Beampte KwaZulu-Natal Dobbelary en Weddery Raad Private sak 9102 Pietermaritzburg 3200
handaftlewerings:	Die Hoof- Uitvoerende Beampte KZN Gaming & Betting Board Redlands Estate 1 George MacFarlane Wembley Pietermaritzburg



ISAZISO NGESICELO ESAMUKELIWE

1. SELUNGELO LOKULAWULA NOMA LOKUHLOMULA NGOKWEZIMALI KWINDAWO ENGU "A" ZOHLOBO LWELAYISENSI OKUQHUBA IBHIZINISI LOKUGEMBULA

Ngokwesigaba **34** somthetho wezokuGembula waKwaZulu-Natali, (uMthetho No. 08 ka 2010 osuchitshiyelwe, sifundwa nesigaba **14** soMthethonqubo ngaphansi koMthetho wezokuGembula waKwaZulu-Natali, (uMthetho No. 08 ka 2010), ngalokhu lapha kunikezwa isaziso ngezicelo ngaphansi kwesigaba **43A** somthetho obalulwe ngenhla selungelo lokulawula noma lokuhlomula ngokwezimali endaweni engu "A" yohlobo lwelayisensi okuqhuba ibhizinisi lokugembula. Ngenzansi amagama ezinkampani ezifake izicelo kanye namakheli azo:

UMFAKISICELO	ISILINGANISO SOMHLOMULO	UMNINI WELAYISENSI	UMNIKAZI WEMISHINI OGUNYAZIWE
Dayalan Pillay: 30 Lighthouse Road, Bluff	100%	Kaylyn DN Courier Services CC t/a Hot Shots Sports Bar & Curry Den: 10A Kingsley Gardens, Kingsley Road, Bluff in Durban.	Vukani Gaming KZN (Pty) Ltd t/a V Slots
Track and Ball (Pty) Ltd: 150 Avondale Road, Greyville, Durban	100%	Gold Circle (Pty) Ltd t/a Overport City Branch: Shop 301, 430 Ridge Road, Overport, Durban	Grand Gaming KZN Slots (RF) (Pty) Ltd t/a KZN Slots

4. Ukuhlolwa kwezicelo ngumphakathi

Lesi zicelo ezibalulwe ngenhla, kuye ngokuhambisana nanoma yisiphi isinqumo seBhodi esiphikisayo ngokwezinhlinzeko zesigaba 34 soMthetho wezokuGembula waKwaZulu-Natali ka2010 (uMthetho No. 08 ka 2010), izicelo zizokwazi ukubonwa ngumphakathi emahhovisi eBhodi kuleli kheli elibhalwe ngezansi esikhathini esisukela kumhla zingu 30 kuMasingana 2020 kuya mhla zingu 28 kuNhlolanja 2020.

The KZN Gaming & Betting Board Redlands Estate 1 George MacFarlane Wembley Pietermaritzburg

5. Isimemo sokwenza izethulo

Abantu abanentshisekelo bayamenywa ukuba benze izethulo lungakadluli mhla zinga **28 kuNhlolanja 2020** ngaphambi **kwehora lesine ntambama**. Izethulo kufanele zibhalwe futhi zibe nalemininingwane elandelayo:

- (a) Igama lomfakisicelo izethulo eziqondene naye;
- (b) Izizathu izethulo ezenziwa ngaphansi kwazo;
- (c) Igama, ikheli kanye nenombolo yocingo yomuntu oletha izethulo; kanye;
- (d) Nokubalula ukuthi umuntu owenza izethulo ufisa ukwenza izethulo ngomlomo uma iBhodi isilalela isicelo.

Noma iziphi izethulo ezingaluqukethe lonke lolu lwazi olubalulwe endimeni 3 ngenhla zizothathwa ngokuthi azikaze zethulwe kwiBhodi futhi iBhodi angeke izicubungule.

Izethulo kufanele zithunyelwe ku:

Ngeposi: The Chief Executive Officer KwaZulu-Natal Gaming and Betting Board Private Bag X9102 PIETERMARITZBURG 3200

Ngesandla: The Chief Executive Officer The KZN Gaming & Betting Board Redlands Estate 1 George MacFarlane Wembley Pietermaritzburg

NOTICE 3 OF 2020



AMENDMENT OF DETAILS OF AN APPLICATION

 In terms of Section 34, read with Regulation 14 of the KwaZulu-Natal Gaming and Betting Act, 2010 (Act No. 8 of 2010) as amended (The Act), notice is hereby given of amendments that have been made to applications received for consent to acquire a financial interest in a licensee in terms of Section 43A of the Act, which were published for notice of receipt on 30 May 2019 and public hearings on 20 November 2019.

DETAILS OF APPLICANTS AS PER INITIAL NOTICES

APPLICANT / CORPORATE BODY / ENTITY	APPLICANT'S ADDRESS	CURRENT LICENSEE	LICENSEE'S ADDRESS	INTEREST ACQUIRED
United Bet Investments (Pty) Ltd	Suite 2 FMI House Ocean Dunes 2 Heleza Boulevard Sibaya Durban	United Bet (Pty) Ltd Bookmaker Licensee	Suite 2 FMI House Ocean Dunes 2 Heleza Boulevard Sibaya Durban	70%
Orren Family Holdings (Pty) Ltd	12 Richard Road Industria North Roodepoort Gauteng	United Bet (Pty) Ltd Bookmaker Licensee	Suite 2 FMI House Ocean Dunes 2 Heleza Boulevard Sibaya Durban	30%

AMENDED DETAILS OF APPLICANTS

APPLICANT / CORPORATE BODY / ENTITY	APPLICANT'S ADDRESS	CURRENT LICENSEE	LICENSEE'S ADDRESS	INTEREST ACQUIRED
United Bet Investments (Pty) Ltd	Suite 2, FMI House Ocean Dunes 2 Heleza Boulevard Sibaya KwaZulu-Natal	United Bet (Pty) Ltd	Suite 2, FMI House Ocean Dunes 2 Heleza Boulevard Sibaya KwaZulu-Natal	74%
Omame United Bets (Pty) Ltd	13 Green Meadow Lane 14 Meadow Manor Hillcrest Durban	United Bet (Pty) Ltd	Suite 2, FMI House Ocean Dunes 2 Heleza Boulevard Sibaya KwaZulu-Natal	13%
Dynamite Gaming (Pty) Ltd	65 Bradshaw Road Bisley Pietermaritzburg	United Bet (Pty) Ltd	Suite 2, FMI House Ocean Dunes 2 Heleza Boulevard Sibaya KwaZulu-Natal	13%

2. Invitation to Lodge Representations

Interested persons are hereby invited to lodge any representations in respect of any of the applicants by **no** later than **16:00** on **18 February 2020**. Representations should be in writing and must contain at least the following information:

- (a) The name of the applicant to whom the representations relate
- (b) The ground(s) on which representations are made.
- (c) The name, address telephone number of the person submitting the representations.
- (d) An indication as to whether or not the person making the representations wishes to make oral representations when the Board hears the application.

Any representations that do not contain all of the information referred to in paragraph 3 above, will be deemed not to have been lodged with the Board and will not be considered by the Board.

Representations should be addressed to: The Chief Executive Officer KwaZulu-Natal Gaming and Betting Board Private Bag X9102 PIETERMARITZBURG 3200

Or faxed to: (033) 3427853.

No. 2161 19

KENNISGEWING 3 VAN 2020



WYSIGING VAN BESONDERHEDE VAN 'N AANSOEK

 In terme van Artikel 34, gelees met Regulasie 14 van die KwaZulu-Natal Dobbelary en Weddery, 2010 (Wet No 8 van 2010), hiermee word kennis gegee van wysigings aan die aansoeke waarvoor aansoek gedoen is vir 'n toestemming om 'n finansiële belang in 'n boekmaker lisensiehouer korporatiewe entiteit in terme van Artikel 43A van die Wet, dit is gepubliseer vir kennisgewing van ontvangs op 30 Mei 2019 en openbare verhore op 20 November 2019:

BESONDERHEDE VAN AANSOEKERS VOLGENS AANVANKLIKE KENNISGEWINGS

AANSOEKER	AANSOEKER ADRES	HUIDIGE LISENSIE	HUIDIGE LISENSIES ADRES	GESOEKTE PERSENTASIE
United Bet Investments (Pty) Ltd	Suite 2 FMI House Ocean Dunes 2 Heleza Boulevard Sibaya Durban	United Bet (Pty) Ltd Bookmaker Licensee	Suite 2 FMI House Ocean Dunes 2 Heleza Boulevard Sibaya Durban	70%
Orren Family Holdings (Pty) Ltd	12 Richard Road Industria North Roodepoort Gauteng	United Bet (Pty) Ltd Bookmaker Licensee	Suite 2 FMI House Ocean Dunes 2 Heleza Boulevard Sibaya Durban	30%

GEWYSIGDE BESONDERHEDE VAN ANNSOEKERS

AANSOEKER	AANSOEKER ADRES	HUIDIGE LISENSIE	HUIDIGE LISENSIES ADRES	GESOEKTE PERSENTASIE
United Bet Investments (Pty) Ltd	Suite 2, FMI House Ocean Dunes 2 Heleza Boulevard Sibaya KwaZulu-Natal	United Bet (Pty) Ltd	Suite 2, FMI House Ocean Dunes 2 Heleza Boulevard Sibaya KwaZulu-Natal	74%
Omame United Bets (Pty) Ltd	13 Green Meadow Lane 14 Meadow Manor Hillcrest Durban	United Bet (Pty) Ltd	Suite 2, FMI House Ocean Dunes 2 Heleza Boulevard Sibaya KwaZulu-Natal	13%
Dynamite Gaming (Pty) Ltd	65 Bradshaw Road Bisley Pietermaritzburg	United Bet (Pty) Ltd	Suite 2, FMI House Ocean Dunes 2 Heleza Boulevard Sibaya KwaZulu-Natal	13%

3. Uitnodiging om vertoë te rig

Belanghebbende persone word hierby uitgenooi om enige vertoë ten opsigte van die aansoeker te rig teen nie later as **16:00** op **18 Februarie 2020**. Vertoë moet skriftelik geskied en moet minstens die volgende inligting bevat:

- (a) Die name van die aansoeker waarop die vertoë betrekking het;
- (b) Die grond(e) waarop die vertoë berus;
- (c) Die naam, adres en telefoonnommer van die persoon wat die vertoë rig en
- (d) 'n Aanduiding of die persoon wat die vertoë rig ook mondelikse vertoë wil rig, aldan nie, wanneer die raad die aansoek aanhoor.

Enige vertoë wat nie al die besonderhede bevat wat in paragraaf 3 vermeld word nie, sal geag word nie by die raad ingedien te wees nie en sal nie deur die raad oorweeg word nie.

Vertoë moet gerig word aan: Die Hoof- Uitvoerende Beampte KwaZulu-Natal Dobbelary en Weddery Raad Private sak 9102 Pietermaritzburg 3200

Of per faks gestuur word na: (033) 342-7853



UKUCHITSHIYELWA KWEMINININGWANE YESICELO

 NgokweSigaba 34, esifundwe noMthethonqubo 14 we-KwaZulu-Natali Gaming and Betting Act, 2010 (Umthetho Nombolo 8 ka-2010) njengoba kuchitshiyelwe (Umthetho), ngalokhu kunikezwa isaziso ngeziichibiyelo ezenziwe kwizicelo etholwe ngemvume yokuthola inzalo yezezimali kumnikazi welayisensi ngokuya ngeSigaba 43A soMthetho, eyashicilelwa ukuthola isaziso sokutholwa mhlaka 30 ku Nhlaba 2019 kanye nokulalelwa komphakathi ngomhlaka 20 ku Lwezi 2019.

UMFAKISICEL O	IKHELI LOMFAKI SICELO	UMNINILAYISEN SI	INDAWO YOKUSEBENZELA YAMANJE	UBUNGAKO BOKUHLOMULA
United Bet Investments (Pty) Ltd	Suite 2 FMI House Ocean Dunes 2 Heleza Boulevard Sibaya Durban	United Bet (Pty) Ltd Bookmaker Licensee	Suite 2 FMI House Ocean Dunes 2 Heleza Boulevard Sibaya Durban	70%
Orren Family Holdings (Pty) Ltd	12 Richard Road Industria North Roodepoort Gauteng	United Bet (Pty) Ltd Bookmaker Licensee	Suite 2 FMI House Ocean Dunes 2 Heleza Boulevard Sibaya Durban	30%

IMINININGWANE ECHITSHIYELWE YEZICELO

UMFAKISICELO	IKHELI LOMFAKI SICELO	UMNINILAYISENSI	INDAWO YOKUSEBENZELA YAMANJE	UBUNGAKO BOKUHLOMULA
United Bet Investments (Pty) Ltd	Suite 2, FMI House Ocean Dunes 2 Heleza Boulevard Sibaya KwaZulu-Natal	United Bet (Pty) Ltd	Suite 2, FMI House Ocean Dunes 2 Heleza Boulevard Sibaya KwaZulu-Natal	74%
Omame United Bets (Pty) Ltd	13 Green Meadow Lane 14 Meadow Manor Hillcrest Durban	United Bet (Pty) Ltd	Suite 2, FMI House Ocean Dunes 2 Heleza Boulevard Sibaya KwaZulu-Natal	13%
Dynamite Gaming (Pty) Ltd	65 Bradshaw Road Bisley Pietermaritzburg	United Bet (Pty) Ltd	Suite 2, FMI House Ocean Dunes 2 Heleza Boulevard Sibaya KwaZulu-Natal	13%



2. Isimemo sokwenza izethulo

Abantu abanentshisekelo bayamenywa ukuba benze izethulo kungakadluli **18 kuHlolanja 2020.** ngaphambi **kwehora lesine ntambama**. Izethulo kufanele zibhalwe futhi zibe nalemininingwane elandelayo:

- (a) Igama lomfakisicelo izethulo eziqondene naye;
- (b) Izizathu izethulo ezenziwa ngaphansi kwazo;
- (c) Igama, ikheli kanye nenombolo yocingo yomuntu oletha izethulo; kanye;
- (d) Nokubalula ukuthi umuntu owenza izethulo ufisa ukwenza izethulo ngomlomo uma iBhodi isilalela isicelo.

Noma iziphi izethulo ezingaluqukethe lonke lolu lwazi olubalulwe endimeni 3 ngenhla zizothathwa ngokuthi azikaze zethulwe kwiBhodi futhi iBhodi angeke izicubungule.

Izethulo kufanele zithunyelwe ku:

The Chief Executive Officer KwaZulu-Natal Gaming and Betting Board Private Bag X9102 PIETERMARITZBURG 3200

Noma zithunyelwe ngesikhahlamezi kule nombolo: (033) 3427853

	transport Department: Transport Province of KwaZulu-Natal		GAZETTE LGKZNG38-2019-DEC REGION: ALL
1)	Application Number: APP0110546	2)	Gazette Number: LGKZNG38-2019-DEC
3)	Applicant: M DLADLA ID NO. 7312125774085 Association: GREYS & CHASEVALLEY TAXIS ASSOCIATION	4)	Applicant Address: BOX 153 UMSUNDUZI PIETERMARITZBURG 3201
5)	Existing Licence Holder: NOT APPLICABLE ID NO. NOT APPLICABLE	6)	Existing Licence Holder Address: NOT APPLICABLE
7)	Type of application: ADD AUTHORISATIONS/ROUTES	8)	Operating Licence Number: LGKZN0403000757
9)	Vehicle Type: MINIBUS	10)	1 X 15 (SEATED) + 0 (STANDING)
11)	Region: UMGUNGUNDLOVU		
12.1	2100GG2100GG00047283 - CHASE VALLEY TO FREEDOM SQUARE		
	CHASE VALLEY TERMINUS - OLD TOM MORRIS (KPR0046) TO FREEDO	M SQUARE T	AXI TERMINUS NO.1-OFF LONGMARKET STREET.
	FOWARD ROUTE:		
	OLD TOM MORRIS, LEFT CHASE VALLEY, RIGHT MCCARTHY (CASCAD VICTORIA, RIGHT RETIEF, RIGHT PIETERMARITZ, LEFT BOSHOFF, RIG		
	RETURN ROUTE: LONGMARKET, LEFT BOSHOFF, BECOMES CHATTER VALLEY, RIGHT OLD TOM MORRIS.	TON, RIGHT	ARMITAGE, LEFT SANCTUARY, LEFT CONNOR, RIGHT CHASE
12.2	2100GG2100GG00047284 - MONTROSE TO FREEDOM SQUARE		
	MONTROSE FROM (ORIGIN): MONTROSE TERMINUS - DUNCAN MCKEN TERMINUS NO.1 - OFF LONGMARKET (KPC0007).	NZIE/COUNTR	Y CLUB (KPR0186). TO (DESTINATION): FREEDOM SQUARE TAXI
	FOWARD ROUTE: DUNCAN MCKENZIE, L.FRANCES STANILAND - PROC NEEDEN, TOWN BUSH, BECOMES CHATTERTON, VICTORIA, RETIEF, P		
	RETURN ROUTE: LONGMARKET, L.BOSHOFF, BECOMES CHATTERTON MCKENZIE.	N, BECOMES	FOWN BUSH, L.CRAIGIE, R.FANCES STANILAND, R.DUNCAN
12.3	2100GG2100GG00047285 - ATHLONE TO FREEDOM SQUARE		
	ATHLONE FROM (ORIGIN): TOWN BUSH ROAD - VICINITY GREYS HOSP OFF LONGMARKET (KPC007)	PITAL (KPR005	30). TO (DESTINATION): FREEDOM SQURE TAXI TERMINAL NO.1 -
	FORWARD ROUTE: TOWN BUSH, LEFT MONTGOMERY, LEFT CATER (CATER HIGH SCHOC RETURN MONTGOMERY, LEFT TOWN BUSH, BECOMES CHATTERTON, CHURCH, LEFT OLD MARKET.		
	RETURN ROUTE: LONGMARKET, LEFT BOSHOFF, BECOMES CHATTERTON, BECOMES T	OWN BUSH.	
12.4	2100GG2100GG00047286 - TOWN HILL HOSPITAL TO FREEDOM SQUAF	RE	
	FROM TOWN HILL HOSPITAL - OFF HYSLOP (KPR0187). TO FREEDOM	SQUARE TAX	TERMINAL NO.1, OFF LONGMARKET (KPC0007).
	FORWARD ROUTE: UN-NAMED ROAD, LEFT HYSLOP, RIGHT CHATTERTON, LEFT VICTORI OLD MARKET.	A, RIGHT RET	IEF, RIGHT PIETERMARITZ, LEFT BOSHOFF, RIGHT CHURCH, LEFT
	RETURN ROUTE: LONGMARKET, LEFT BOSHOFF, BECOMES CHATTERTON, LEFT HYSIC	OP, RIGHT UN	-NAMED ROAD.

		transport		GAZETTE
2		Transport		LGKZNG38-2019-DEC
-	Allenant State	Province of KwaZulu-Natal		REGION: ALL
1)	Application Nun	nber: APP0110887	2)	Gazette Number: LGKZNG38-2019-DEC
3)	Applicant: BM D ID NO. 49072553 Association: GF		4)	Applicant Address: 153 UMSUNDUZI KWAZULU-NATAL
5)	Existing Licence ID NO. NOT APF	e Holder: NOT APPLICABLE PLICABLE	6)	3201 Existing Licence Holder Address: NOT APPLICABLE
7)	Type of applicat	ion: ADD AUTHORISATIONS/ROUTES	8)	Operating Licence Number: LGKZN0403001949
9)	Vehicle Type: M	INIBUS	10)	1 X 15 (SEATED) + 0 (STANDING)
11)	Region: UMGUN	IGUNDLOVU		
12.1	2100GG2100GG	00047283 - CHASE VALLEY TO FREEDOM SQUARE		
	CHASE VALLEY	TERMINUS - OLD TOM MORRIS (KPR0046) TO FREEDOM	I SQUARE T	AXI TERMINUS NO.1-OFF LONGMARKET STREET.
	FOWARD ROUTE	E:		
		IS, LEFT CHASE VALLEY, RIGHT MCCARTHY (CASCADE T RETIEF, RIGHT PIETERMARITZ, LEFT BOSHOFF, RIGH		G CENTRE), LEFT TOWN BUSH, BECOMES CHATTERTON, LEFT LEFT OLD MARKET.
		:: LONGMARKET, LEFT BOSHOFF, BECOMES CHATTER OLD TOM MORRIS.	FON, RIGHT	ARMITAGE, LEFT SANCTUARY, LEFT CONNOR, RIGHT CHASE
12.2	2100GG2100GG0	00047284 - MONTROSE TO FREEDOM SQUARE		
	MONTROSE FRO TERMINUS NO.1	DM (ORIGIN): MONTROSE TERMINUS - DUNCAN MCKEN - OFF LONGMARKET (KPC0007).	ZIE/COUNTF	Y CLUB (KPR0186). TO (DESTINATION): FREEDOM SQUARE TAXI
	FOWARD ROUTE NEEDEN, TOWN	E: DUNCAN MCKENZIE, L.FRANCES STANILAND - PROC BUSH, BECOMES CHATTERTON, VICTORIA, RETIEF, PI	EED VIA FRA ETERMARITZ	NCES STANILAND OR BRAITHWAITE - FANCES STANILAND, Z, BOSHOFF, CHURCH, OLD MARKET.
	MCKENZIE.		, BECOMES	TOWN BUSH, L.CRAIGIE, R.FANCES STANILAND, R.DUNCAN
12.3	2100GG2100GG	00047285 - ATHLONE TO FREEDOM SQUARE		
	ATHLONE FROM OFF LONGMARK		TAL (KPR00	50). TO (DESTINATION): FREEDOM SQURE TAXI TERMINAL NO.1 -
		FT MONTGOMERY, LEFT CATER (CATER HIGH SCHOOL GOMERY, LEFT TOWN BUSH, BECOMES CHATTERTON,		CATER, LEFT MONTGOMERY (TOWN HILL POLICE STATION), RIA, RIGHT RETIEF, RIGHT PIETERMARITZ, LEFT BOSHOFF, RIGHT
	RETURN ROUTE LONGMARKET, I	:: LEFT BOSHOFF, BECOMES CHATTERTON, BECOMES TO	OWN BUSH.	
12.4	2100GG2100GG	00047286 - TOWN HILL HOSPITAL TO FREEDOM SQUAR	E	
	FROM TOWN HIL	LL HOSPITAL - OFF HYSLOP (KPR0187). TO FREEDOM S	QUARE TAX	TERMINAL NO.1, OFF LONGMARKET (KPC0007).
	FORWARD ROU UN-NAMED ROA OLD MARKET.		A, RIGHT RET	IEF, RIGHT PIETERMARITZ, LEFT BOSHOFF, RIGHT CHURCH, LEFT
	RETURN ROUTE LONGMARKET, I	:: LEFT BOSHOFF, BECOMES CHATTERTON, LEFT HYSLO	P, RIGHT UN	-NAMED ROAD.

1) Application Number: APP0112893 2) Gazette Number: LIGKZNG38-2019-DEC 3) Application: INTNDEEELE 4) Application Address: P 0 BOX 13 LAMONTYULE TAXI OWNERS ASSOCIATION 4 4 Association: LAMONTYULE TAXI OWNERS ASSOCIATION 4 5 Existing Licence Molder: SV NDEBELE ID NO. 6208045550081 6) Existing Licence Molder Address: LAMONTYULE DUBRAN KWA2ULU NATAL 4027 7) Type of application: DECEASED TRANSFER AND NEW OPERATING 9) Vehicle Type: MINIBUS 0) 1 X 15 (SEATED) + 0 (STANDING) 111 Region: NINGIZMU 2 10) 1 X 15 (SEATED) + 0 (STANDING) 121 22020W2208L30005719 - LAMONTVULE TO DURBAN 4007 12.0 12.021W2064 10) 1 X 15 (SEATED) + 0 (STANDING) 12.1 22020W2208L30005719 - LAMONTVULE TO DURBAN 4007 12.2 22020W2208L30005719 - LAMONTVULE TO MURBAN 4.000 TWIN THEET MORE RAD, THOR HELE STREET JOIN MHLONGO ROAD, TURN LEFT INTO THE ON-ARAW TO INKOSI ALERT LITHAU REEVAN MM, LET NTO HOLD RAD, RICH TWO AUGE RAD, DURBAN KALLERAN MARKET AND PROCEED TO SOLDERS WAY AND PROCEED TO SOLDERS WAY TAXI RANK ALTERNATIVE (I) (MM, RIGHT INTO HULL TAXI RANK IN ARAWICK AVENUE. 2.3 SAME AS ADOVE, WARWICK AVENUE (ET MOT MORE STREET, RIGHT INTO SOLDERS WAY AND PROCEED TO SOLDERS WAY TAXI RANK ALTERNATIVE (I) (MM, RIGHT INTO HULL TAXI RANK IN ARAWICK AVENUE. 2.3 SAME AS ADOVE, WA			transport Department: Transport Province of KwaZulu-Natal		GAZETTE LGKZNG38-2019-DEC REGION: ALL
 PÖ NO. 6403130346083 Association: LAMONTVILLE TAXI OWNERS ASSOCIATION Existing Licence Holder: SV NDEBELE Type of application: DECEASED TRANSFER AND NEW OPERATING Operating Licence Number: LKNKZN0114871 USCHOOR Vehicle Type: MINIBUS 10) 1 X 15 (SEATED) + 0 (STANDING SUBJECT ON THE STREET, RIGHT INTO HULL ROAD, INTO PENDLEBURY ROAD, INTO HIMALOYAS ROAD, DEFN WAY, TAXI RAMK 2020/20206LS00053719 - LAMONTVILLE TO DURBAN LUBHEZ ROAD, TURN LEFT HADEBE STREET MBHELE STREET. JOIN MHLONGO ROAD, TURN LEFTHUL ROAD, RIGHT KAULA ROAD, LEFT TO NUMBER ROAD, INTO HIMALOYAS ROAD, TURN LEFT INTO HULL ROAD, NITO PENDLEBURY ROAD, INTO HIMALOYAS ROAD, TURN LEFT INTO HOUR RAMP TO THING STREET, RIGHT INTO HULL ROAD, RIGHT KAULA ROAD, LEFT TO THE ON-RAMP TO THING STREET, RIGHT INTO HULL ROAD, RIGHT KAULA ROAD, RIGHT KAULA ROAD, LEFT TO THE ON-RAMP TO THING STREET, RIGHT INTO HULL ROAD, RIGHT INTO SAUDERS WAY AN RAMK. ALONG PROSENDER STREET, RIGHT INTO SAUDER ROAD PROCEED TO SOLDIERS WAY AND ROAD, RIGHT INTO BUSSELI STREET, RIGHT INTO AND RIGHT INTO ASK RIGHT INTO SAUDERS WAY AND ROAD, RIGHT INTO SUBJEST STREET, LEFT INTO HURL ROAD, RIGHT INTO AND RIGHT ROAD, RIGHT INTO ASK RIGHT INTO SAUDERS WAY AND ROAD RAMK ET AND PROCEED TO TOMATO HALL TAXI RAMK IN WARKING WAY AND RAMK. ALONG PROSES TO LECES TER ROAD, RIGHT UMBLO ROAD, RIGHT INTO AND RIGHT ROAD, RIGHT INTO AND RIG	1)	••		2)	Gazette Number: LGKZNG38-2019-DEC
 ID NO. 6206045550081 1741 LUSHOZI RADD LAMONTVILLE, DURBAN KWAZULU NATAL AMONTVILLE, DURBAN KWAZULU NATAL AUZ 7) Type of application: DECEASED TRANSFER AND NEW OPERATING 8) Operating Licence Number: LKNKZN0114871 LICENCE 9) Vehicle Type: MINIBUS 10) 1 X 15 (SEATED) + 0 (STANDING) 11 Region: INNGIZMU 2 12.1 2202W2206L500053719 - LAMONTVILLE TO DURBAN KUNU Z 12.1 2202W2206L500053719 - LAMONTVILLE TO DURBAN KUNU STREET, GWALA STREET, RIGHT INTO HULA DAD, INTO PENDLEBURY RAD, INTO HIMALAYAS FRAD, TINTO THE ON-RAMP TO INKOSI ALBERT LUTHULI FREEWAY MM, LEFT HADEBE STREET MBHLLE STREET, JOIN MHUONGO ROAD, TURN LEFT INTO THE ON-RAMP TO INKOSI ALBERT LUTHULI FREEWAY MM, LEFT INTO MOORE ROAD OFF-RAMP, ALONG MOORE ROAD, TIGN HIMALAYAS FRAD, TINTO THE ON-RAMP TO INKOSI ALBERT (JUNA) STREET, RIGHT INTO ALLCE STREET, RIGHT INTO SOLDIERS WAY AND PROCEED TO SOLDIERS WAY TAXI RANK ALTERNATIVE (1) (MM, RIGHT INTO HALL TAXI RANK IN WARWICK AVENUE. 2 SAME AS ABOVE, WARWICK AVENUE, RIGHT INTO ALCE STREET, RIGHT INTO SOLDIERS WAY AND PROCEED TO SOLDIERS WAY TAXI RANK ALTERNATIVE (1) (MM, RIGHT INTO DEST STREET, RIGHT INTO O SOLDIERS WAY AND PROCEED TO SOLDIERS WAY TAXI RANK ALTERNATIVE (1) (MM, RIGHT INTO WEST STREET, RIGHT INTO O SOLDIERS WAY AND PROCEED TO SOLDIERS WAY TAXI RANK ALONG WEST STREET. 3. SWINTON ROAD (S.J. SMITH HOSTEL) TO DURBAN FROM SWINTON ROAD RANK ETHERA ACONS TO LEICESTER ROAD, RIGHT MIRD SHEDEL TO BAD, RIGHT GRIMSPE ROAD, DET NOAD, RIGHT GRIMSPE ROAD, DET NOAT ORAD, RIGHT GRIMSPE ROAD, DET NOAT ORAD, RIGHT GRIMSPE ROAD, DET NITO ALETT INTO MARKET AND PROCEED TO SOLDIERS WAY TAXI RANK (WARWICK AVENUE) WEST STREET, RIGHT INTO NULLANS ROAD, OR RIGHT ALCE STREET, RIGHT SOLDIERS WAY TAXI RANK (MARWICK AVENUE) WEST STREET, RIGHT INTO NULLANS ROAD, RIGHT ALCE STREET, RIGHT INTO MALL TAXI RANK (WARWICK AVENUE) WEST STREET, RIGHT INTO MULLAN	3)	ID NO. 64031303	346083	4)	P O BOX 13 LAMONTVILLE KWAZULU NATAL
 LÍČENCE[®] Vehicle Type: MINIBUS 10) 1 X 15 (SEATED) + 0 (STANDING) Region: NINGIZMU 2 12.1 2202/W2206LS00053719 - LAMONTVILLE TO DURBAN 1.JOIN LUSHEZI ROAD, TURN LEFT HADEBE STREET MBHELE STREET. JOIN MHLONGO ROAD, TURN LEFTHULL ROAD, RIGHT KAULA ROAD, LEFT TO KULU STREET, GWALA STREET, RIGHT INTO HULL ROAD, NITO PENDLEBURY ROAD, INTO HIMALAYAS ROAD, TURN LEFT INTO THE ON-RAMP TO INKOSI ALBERT LUTHULI FREEWAY (MA). LEFT INTO MOORE ROAD OFF-RAMP, ALONG MOORE ROAD, RIGHT KAULA ROAD, NEMP TO INKOSI ALBERT LUTHULI FREEWAY (MA). LEFT INTO MOORE ROAD OFF-RAMP, ALONG MOORE ROAD, RIGHT INTO SARWICK AVENUE AND PROCEED TURNING RIGHT INTO TOMOTO HALL TAXI RANK IN WARWICK AVENUE. 2 SAME AS ABOVE, WARWICK AVENUE, RIGHT INTO ALICE STREET, RIGHT INTO SOLDIERS WAY AND PROCEED TO SOLDIERS WAY TAXI RANK, ALTERNATIVE (1) (MA), RIGHT INTO WEST STREET, RIGHT INTO A SUDJERS WAY TAXI RANK. ALONG PINE STREET, RIGHT INTO SUBJESTEET, LEFT INTO PINE STREET, RIGHT INTO FILD STREET LAFT TINTO ARKER TAOD PROCEED TO SOLDIERS WAY TAXI RANK, ALONG PINE STREET, RIGHT INTO RUSSELL STREET, LEFT INTO LEOPOLD STREET, LEFT INTO ARKER TAOD, PICOLED TO SOLDIERS WAY TAXI RANK, ALTONG PINE STREET, ALET INTO DIN SOUTH COAST ROAD, OR RIGHT PENDLEBURY ROAD, LEFT TO SOUTH COAST ROAD, LEFT MT, RIGHT SARNIA ROAD, RIGHT INTO JOIN SOUTH COAST ROAD, OR RIGHT PENDLEBURY ROAD, LEFT TO SOLDIERS WAY, TURN LEFT TO COMMERCIAL ROAD, RIGHT INTO WALAUT ROAD, RIGHT INTO PINE STREET, RIGHT SOLDIERS WAY, TURN LEFT NOT HALLAXI RANK (MARWICK AVENUE, RIGHT ALICE STREET, RIGHT SOLDIERS WAY, TURN LEFT NOT HAMAN ONAD TO HALL TAXI RANK USING ALTERNATIVE ROUTE (1) ABOVE. RETURN JOURNEY, DUBBAN TO LAMONTVILLE TOMATO HALL TAXI RANK (WARWICK AVENUE) WEST STREET, RIGHT INTO WILLAWS AROAD, LEFT INTO PROLEBURY POAD, INTO INKOSI ALBERT LUTHUL FREEWAY (WA, LEFT NITO HIMALAYAS ROAD, OFF- RAMP, RIGHT INTO MILLAYAS ROAD, LEFT INTO PROLEBURY POAD, LEFT INTO HADEBE STREET, RIGHT INTO MBHELE	5)			6)	1741 LÜSHOZI ROAD LAMONTVILLE, DURBAN KWAZULU-NATAL KWA-ZULU NATAL
 11) Region: NINGIZMU 2 12.1 12.202IW2206LS00053719 - LAMONTVILLE TO DURBAN 1.JOIN LUSHEZI ROAD, TURN LEFT HADEBE STREET MEHELE STREET JOIN MHLONGO ROAD, TURN LEFTHULL ROAD, RIGHT KAULA ROAD, LEFT TO KULU STREET, GWALA STREET, RIGHT INTO HULL ROAD. NTO PENDLEBURY ROAD, INTO HIMALAYAS ROAD, TURN LEFT NTO THE ON-RAMP TO INKOSI ALBERT LUTHULI FREEWAY (M4), LEFT INTO MOORE ROAD OFF-RAMP, ALONG MOORE ROAD, RIGHT INTO WARNICK AVENUE AND PROCEED TURNING RIGHT INTO TOMATO HALL TAXI RANK IN WARNICK AVENUE. 2.SAME AS ABOVE, WARNICK AVENUE, RIGHT INTO ALUC STREET, RIGHT INTO SOLDIERS WAY AND PROCEED TO SOLDIERS WAY TAXI RANK. ALTERNATIVE (1) (M4), RIGHT INTO MENDEST STREET, RIGHT INTO POINT ROAD, RIGHT INTO BAYTERRACE, RIGHT INTO SHEPSTONE STREET, LEFT INTO PINE, WARNICK AVENUE, RIGHT INTO ALUC STREET, RIGHT INTO SOLDIERS WAY AND PROCEED TO SOLDIERS WAY TAXI RANK. ALTERNATIVE (1) (M4), RIGHT INTO MENDEST STREET, RIGHT INTO POINT ROAD, RIGHT INTO BAYTERRACE, RIGHT INTO SHEPSTONE STREET, LEFT INTO TINC LOFOLD STREET, LEFT INTO MARKET FOAD, RIGHT INTO A SERVICE ROAD BEINNE ENGLISH MARKET AND PROCEED TO SOLDIERS WAY TAXI RANK. 3.SWINTON ROAD, GL.J SMITH HOSTEL) TO DUIBAN FROM SWINTON ROAD RANK ETHERA RCOSS TO LEICESTER ROAD, RIGHT GRIMSBY POAD TO JOIN SOUTH COAST ROAD, OR RIGHT PENDLEBURY ROAD, LEFT TO SOUTH COAST ROAD, LEFT MT, RIGHT SARNIA ROAD, RIGHT UMBILO ROAD, RIGHT BEREA ROAD, LEFT INTO MIEAN FROM SWINTON ROAD RANK ETHERA RCOSS TO LEICESTER ROAD, RIGHT INTO JOIN SOUTH COAST ROAD, OR RIGHT PENDLEBURY ROAD, LEFT TO SOUTH COAST ROAD, LEFT MARNICK AVENUE, WEST STREET, RIGHT INTO WILLLANG ROAD, LEFT INTO MORRE ROAD, NITH TO HULL ROAD AND PROCEED TO SOLDERS WAY TAXI RANK (MARWICK AVENUE) WEST STREET, RIGHT INTO WILLLANG ROAD, LEFT INTO MOORE ROAD, INTO INCLUE TO MARKET AND PROCEED TO LAMONTVILLE TO MATO HALL TAXI RANK MHLONGO ROAD, LEFT INTO MULL ROAD OR READ, LEFT INTO MOORE ROAD, LEFT INTO MULL ROAD ON TO HIMALAYAS ROAD, OFF- RAMP, RIGHT INTO HIMA	7)		ion: DECEASED TRANSFER AND NEW OPERATING	8)	Operating Licence Number: LKNKZN0114871
 12.1 12.2021W2206LS00053719 - LAMONTVILLE TO DURBAN 1.JOIN LUSHEZI ROAD, TURN LEFT HADEBE STREET MBHELE STREET. JOIN MHLONGO ROAD, TURN LEFTHULL ROAD, RIGHT KAULA ROAD, LEFT TO KULU STREET, GWALA STREET, RIGHT INTO HULL ROAD, INTO PENDLEBURY ROAD, INTO HIMALAYAS ROAD, TURN LEFT INTO THE ON-RAMP TO INKOSI ALBERT LUTHULI FREEWAY (M4), LEFT INTO MOORE ROAD OF-RAMP, ALONG MOORE ROAD, RIGHT INTO WARWICK AVENUE AND PROCEED TURNING RIGHT INTO TOMATO HALL TAXI RANK IN WARWICK AVENUE. 2 SAME AS ABOVE, WARWICK AVENUE, RIGHT INTO ALICE STREET, RIGHT INTO BONT DEAYTERRACE, RIGHT INTO SHEPSTONE STREET, LEFT INTO PINE STREET, RIGHT INTO VEST STREET, RIGHT INTO POINT ROAD, RIGHT INTO BAYTERRACE, RIGHT INTO SHEPSTONE STREET, LEFT INTO PINE STREET, RIGHT INTO FIELD STREET AND PROCEED TO SOLDIERS WAY TAXI RANK. ALONG PINE STREET, RIGHT INTO ASTERNATUKE (1) (M4), RIGHT INTO NESTERET, RIGHT INTO TO SOLT DASTREY TAXI RANK. ALONG PINE STREET, RIGHT INTO ASTERNATURE TAND PROCEED TO TO MATO HALL TAXI RANK IN WARWICK AVENUE. RESTRICTION: NO PICKING UP OF PASSENGERS ALONG WEST STREET. 3. SWINTON ROAD (S.J. SMITH HOSTEL) TO DURBAN FROM SWINTON ROAD RANK ETHER ACROSS TO LEICESTER ROAD, RIGHT GRIMSBY ROAD TO JOIN SOUTH COAST ROAD, OR RIGHT PROLEBURY ROAD, LEFT TO SOUTH COAST ROAD, LEFT M7, RIGHT SARNIA ROAD, RIGHT UMBILO ROAD, RIGHT BEREA ROAD, LEFT WARWICK AVENUE, RIGHT ALICE STREET, RIGHT SOLDIERS WAY XI, TANI, LEFT TO COMMERCIAL ROAD, RIGHT UMBILO ROAD, RIGHT BEREA ROAD, LEFT WARWICK AVENUE, RIGHT INTO FIELD STREET, RIGHT SOLDIERS WAY, TURN LEFT TO COMMERCIAL ROAD, RIGHT INTO WALNUT ROAD, RIGHT INTO PINE STREET, RIGHT INTO FIELD STREET, RIGHT SOLDIERS WAY, TANI RANK (0H TOMATO HALL TAXI RANK USING AUTENTO PINE STREET, RIGHT INTO FIELD STREET, RIGHT SOLDIERS WAY, TURN LEFT INTO COMMERCIAL ROAD, RIGHT INTO WALNUT ROAD, LEFT INTO FIRED, RIGHT INTO FIELD STREET, RIGHT SOLDIERS WAY, THANK CH TOMATO HALL TAXI RANK USING AUTENTO PINUE STREET, RIGHT INTO FIELD STREET, RIGHT INTO M				10)	1 X 15 (SEATED) + 0 (STANDING)
 LJOIN LUSHEZI ROAD, TURN LEFT HADEBE STREET MBHELE STREET. JOIN MHLONGO ROAD, TURN LEFT HULL ROAD, RIGHT KAULA ROAD, LEFT TO KULU STREET, GWALA STREET, RIGHT INTO HULL ROAD, INTO PENDLEBURY ROAD, INTO HIMALAYAS ROAD, TURN LEFT INTO THE ON-RAMP TO INKOSI ALBERT JUTHULI FREEWAY (MA), LEFT INTO MOORE ROAD OFER ROAD OFF.RAMP, ALONG MOORE ROAD, RIGHT INTO MARWICK AVENUE AND PROCEED TURNING RIGHT INTO TOMATO HALL TAXI RANK IN WARWICK AVENUE. 2 SAME AS ABOVE, WARWICK AVENUE, RIGHT INTO ALICE STREET, RIGHT INTO SOLDIERS WAY AND PROCEED TO SOLDIERS WAY TAXI RANK ALTERNATIVE (1) (M4), RIGHT INTO WEST STREET, RIGHT INTO POINT ROAD, RIGHT INTO BAYTERRACE, RIGHT INTO SHEPSTONE STREET, LEFT INTO PINE STREET, RIGHT INTO WEST STREET, RIGHT INTO POINT ROAD, RIGHT WITO BAYTERRACE, RIGHT INTO SHEPSTONE STREET, LEFT INTO PINE STREET, RIGHT INTO MENT STREET AND PROCEED TO SOLDIERS WAY TAXI RANK. ALONG PINE STREET, RIGHT INTO RUSSELL STREET, LEFT INTO LEOPOLD STREET, LEFT INTO MARKET ROAD, RIGHT INTO POINT ROAD RIGHT CROB BEHTIND ENGLISH MARKET AND PROCEED TO TOMATO HALL TAXI RANK IN WARWICK AVENUE. RESTRICTION: NO PICKING UP OF PASSENGERS ALONG WEST STREET. 3. SWINTON ROAD (S.J. SMITH HOSTEL) TO DURBAN FROM SWINTON ROAD RANK EITHER ACROSS TO LEICESTER ROAD, RIGHT GRIMSBY ROAD TO JOIN SOUTH COAST ROAD, DE RIGHT PENDLEBURY ROAD, LEFT TO SOUTHERS WAY TAXI RANK. MARWICK AVENUE, WEST STREET, RIGHT INTO PINE STREET, RIGHT INTO FIELD STREET, AND PROCEED TO SOLDIERS WAY TAXI RANK OR TOMATO HALL TAXI RANK USING ALTERNATIVE ROUTE (1) ABOYE. RETURN JOURNEY. DURBAN TO LAMONTYLLE TOMATO HALL TAXI RANK (WARWICK AVENUE) WEST STREET, RIGHT INTO MILLAMAS ROAD, LEFT INTO MOORE ROAD, INTO INKOSI ALBERT LUTHULU FREEWAY (M4), LEFT INTO HIMALAYAS ROAD, OFF. RAMP, RIGHT INTO MILLAMAS ROAD, LEFT INTO MOORE ROAD, INTO INKOSI ALBERT LUTHULU FREEWAY (M4), LEFT INTO HIMALAYAS ROAD, OFF. RAMP, RIGHT INTO MULL ROAD DOR RIGHT INTO KAULA ROAD, LEFT INTO ALLE STREET, RIGHT INTO MILLAWAS ROAD, LEFT INTO HIMALAYAS ROAD, LEFT IN	<u> </u>				
 TAXI RANK IN WARWICK AVENUE. RESTRICTION: NO PICKING UP OF PASSENGERS ALONG WEST STREET. 3. SWINTON ROAD (S.J. SMITH HOSTEL) TO DURBAN FROM SWINTON ROAD RANK EITHER ACROSS TO LEICESTER ROAD, RIGHT GRIMSBY ROAD TO JOIN SOUTH COAST ROAD, LEFT TO SOUTH COAST ROAD, LEFT TM7, RIGHT SARNIA ROAD, RIGHT UMBILO ROAD, RIGHT BEREA ROAD, LEFT MOLEBURY ROAD, LEFT INTO SOUTH COAST ROAD, LEFT M7, RIGHT SARNIA ROAD, RIGHT IMBILO ROAD, RIGHT INTO PINE STREET, RIGHT INTO FILD STREET, AND PROCEED TO SOLDIERS WAY, TURN LEFT TO COMMERCIAL ROAD, RIGHT INTO WALNUT ROAD, RIGHT INTO PINE STREET, RIGHT INTO FILD STREET, AND PROCEED TO SOLDIERS WAY TAXI RANK (WARWICK AVENUE) WEST STREET, RIGHT INTO PORT ET INTO MORE ROAD, INTO INKOSI ALBERT LUTHULU FREEWAY (WAI). LEFT INTO HALL TAXI RANK (WARWICK AVENUE) WEST STREET, RIGHT INTO HILLANS ROAD, LEFT INTO MORE ROAD, INTO INKOSI ALBERT LUTHULU FREEWAY (WAI). LEFT INTO HIMALAYAS ROAD, OFF-RAMP, RIGHT INTO HIMALAYAS ROAD, INTO PENDLEBURY ROAD, INTO INKOSI ALBERT LUTHULU FREEWAY (WAI). LEFT INTO HIMALAYAS ROAD, OFF-RAMP, RIGHT INTO HIMALAYAS ROAD, JOIN LUSHEZI ROAD, INTO INKOSI ALBERT LUTHULU FREEWAY (WAI). LEFT INTO HIMALAYAS ROAD, OFF-RAMP, RIGHT INTO HIMALAYAS ROAD, JOIN LUSHEZI ROAD, TURN LEFT INTO HADEBE STREET, RIGHT INTO MBHELE STREET AND JOING MHLONGO ROAD, LEFT INTO HULL ROAD AND, LEFT INTO GRUMAS STREET, RIGHT INTO MULL ROAD AND INTO PENDLEBURY ROAD, LEFT INTO CAULA ROAD, LEFT INTO CREWE ROAD, DROP OFF AND BACK TO LEICESTER ROAD, LEFT INTO SOUTH COAST ROAD, LEFT INTO GRIMSBY ROAD, LEFT INTO LEICESTER, RIGHT INTO WILLIAMS ROAD, RIGHT INTO SOUTH COAST ROAD, LEFT INTO SOUTH COAST ROAD, LEFT INTO GRIMSBY ROAD, LEFT INTO SOUTH COAST ROAD, DROPCEED TO A AN APPROVED TAXI RANK (WARWICK AVENUE) WEST STREET, RIGHT INTO WILLIAMS ROAD, RIGHT INTO MIDALAYAS ROAD, OFF-RAMP,		KULU STREET, (INKOSI ALBERT TURNING RIGHT 2 SAME AS ABO ALTERNATIVE (INTO PINE STRE	GWALA STREET, RIGHT INTO HULL ROAD, INTO PENDLEBUR LUTHULI FREEWAY (M4), LEFT INTO MOORE ROAD OFF-RAN INTO TOMATO HALL TAXI RANK IN WARWICK AVENUE. VE, WARWICK AVENUE, RIGHT INTO ALICE STREET, RIGHT I I) (M4), RIGHT INTO WEST STREET, RIGHT INTO POINT ROAL IGT, RIGHT INTO FIELD STREET AND PROCEED TO SOLDIER	IY ROAD MP, ALO NTO SO D, RIGHT S WAY 1	I, INTO HIMALAYAS ROAD, TURN LÉFT INTO THE ON-RAMP TO NG MOORE ROAD, RIGHT INTO WARWICK AVENUE AND PROCEED LDIERS WAY AND PROCEED TO SOLDIERS WAY TAXI RANK. I INTO BAYTERRACE, RIGHT INTO SHEPSTONE STREET, LEFT TAXI RANK. ALONG PINE STREET, RIGHT INTO RUSSELL STREET,
FROM LAMONTVILLE / GUIMA / MATHEBULA ROAD, JOIN LUSHEZI ROAD, TURN LEFT INTO HADEBE STREET, RIGHT INTO MBHELE STREET AND JOING MHLONGO ROAD, LEFT INTO HULL ROAD OR RIGHT INTO KAULA ROAD, LEFT INTO KULU STREET, LEFT INTO GWALA STREET, RIGHT INTO HULL ROAD AND INTO PENDLEBURY ROAD, TURN LEFT INTO LEICESTER ROAD, LEFT INTO CREWE ROAD, DROP OFF AND BACK TO LEICESTER ROAD, LEFT INTO PENDLEBURY ROAD, LEFT INTO SOUTH COAST ROAD, LEFT INTO GRIMSBY ROAD, LEFT INTO LEICESTER, RIGHT INTO GRIMSBY ROAD, RIGHT INTO SOUTH COAST ROAD AND PROCEED TO AN APPROVED TAXI RANK ON SOUTH COAST ROAD. RETURN JOURNEY - DURBAN TO LAMONTVILLE TAMATO HALL TAXI RANK (WARWICK AVENUE) WEST STREET, RIGHT INTO WILLIAMS ROAD, LEFT INTO MOORE ROAD, INTO INKOSI ALBERT LUTHULI FREEWAY (M4), LEFT INTO HIMALAYAS ROAD, OFF RAMP, RIGHT INTO HIMALAYAS ROAD, INTO PENDLEBURY ROAD, INTO HULL ROAD AND PROCEED TO LAMONTVILLE OR IN REVERSE SOLDIERS WAY, RIGHT INTO PINE STREET, LEFT INTO BROAD STREET, RIGHT INTO SMITH STREET INTO INKOSI ALBERT LUTHULI FREEWAY (M4) FIELD STREET, LEFT INTO LEOPOLD STREET, LEFT INTO MARKET ROAD, INTO WILLIAMS ROAD, LEFT INTO MOORE ROAD, INTO INKOSI ALBERT LUTHULI (M4), LEFT INTO LEOPOLD STREET, LEFT INTO MARKET ROAD, INTO WILLIAMS ROAD, LEFT INTO MOORE ROAD, INTO INKOSI ALBERT LUTHULI (M4), LEFT INTO HIMALAYAS ROAD, OFF-RAMP RIGHT INTO MARKET ROAD, INTO WILLIAMS ROAD, LEFT INTO MOORE ROAD, INTO INKOSI ALBERT LUTHULI (M4), LEFT INTO HIMALAYAS ROAD, OFF-RAMP RIGHT INTO MARKET ROAD, INTO WILLIAMS ROAD, LEFT INTO MOORE ROAD, INTO INKOSI ALBERT LUTHULI (M4), LEFT INTO HIMALAYAS ROAD, OFF-RAMP RIGHT INTO HIMALAYAS ROAD, PENDLEBURY ROAD, INTO HIMALAYAS ROAD AND PROCEED TO		TAXI RANK IN W 3. SWINTON RO JOIN SOUTH CC RIGHT BEREA R WALNUT ROAD, USING ALTERN/ STREET, RIGHT RAMP, RIGHT IN REVERSE.	ARWICK AVENUE. RESTRICTION: NO PICKING UP OF PASSE AD (S.J. SMITH HOSTEL) TO DURBAN FROM SWINTON ROAD IAST ROAD, OR RIGHT PENDLEBURY ROAD, LEFT TO SOUTH OAD, LEFT WARWICK AVENUE, RIGHT ALICE STREET, RIGH RIGHT INTO PINE STREET, RIGHT INTO FIELD STREET, AND ATIVE ROUTE (1) ABOVE. RETURN JOURNEY. DURBAN TO LA INTO WILLIAMS ROAD, LEFT INTO MOORE ROAD, INTO INKC ITO HIMALAYAS ROAD, LITO PENDLEBURY ROAD, INTO HUL	RANK E COAST SOLDI PROCE MONTV SI ALBE	ALONG WEST STREET. EITHER ACROSS TO LEICESTER ROAD, RIGHT GRIMSBY ROAD TO ROAD, LEFT M7, RIGHT SARNIA ROAD, RIGHT UMBILO ROAD, ERS WAY, TURN LEFT TO COMMERCIAL ROAD, RIGHT INTO ED TO SOLDIERS WAY TAXI RANK OR TOMATO HALL TAXI RANK ILLE TOMATO HALL TAXI RANK (WARWICK AVENUE) WEST ETT LUTHULU FREEWAY (M4), LEFT INTO HIMALAYAS ROAD, OFF-
MHLONGO ROAD, LEFT INTO HULL ROAD OR RIGHT INTO KAULA ROAD, LEFT INTO KULU STREET, LEFT INTO GWALA STREET, RIGHT INTO HULL ROAD AND INTO PENDLEBURY ROAD, TURN LEFT INTO LEICESTER ROAD, LEFT INTO CREWE ROAD, DROP OFF AND BACK TO LEICESTER ROAD, LEFT INTO PENDLEBURY ROAD, LEFT INTO SOUTH COAST ROAD, LEFT INTO GRIMBSBY ROAD, LEFT INTO CREWE ROAD, DROP OFF AND BACK TO LEICESTER, ROAD, LEFT INTO SOUTH COAST ROAD AND PROCEED TO AN APPROVED TAXI RANK ON SOUTH COAST ROAD. RETURN JOURNEY - DURBAN TO LAMONTVILLE TAMATO HALL TAXI RANK (WARWICK AVENUE) WEST STREET, RIGHT INTO WILLIAMS ROAD, LEFT INTO MOORE ROAD, INTO INKOSI ALBERT LUTHULI FREEWAY (M4), LEFT INTO HIMALAYAS ROAD, OFF RAMP, RIGHT INTO HIMALAYAS ROAD, INTO PENDLEBURY ROAD, INTO HULL ROAD AND PROCEED TO LAMONTVILLE OR IN REVERSE SOLDIERS WAY, RIGHT INTO PINE STREET, LEFT INTO BROAD STREET, RIGHT INTO SMITH STREET INTO INKOSI ALBERT LUTHULI FREEWAY (M4) FIELD STREET, LEFT INTO LEOPOLD STREET, LEFT INTO MARKET ROAD, INTO WILLIAMS ROAD, LEFT INTO MOORE ROAD, INTO INKOSI ALBERT LUTHOT BROAD STREET, RIGHT INTO SMITH STREET INTO INKOSI ALBERT LUTHULI FREEWAY (M4) FIELD STREET, LEFT INTO LEOPOLD STREET, LEFT INTO MARKET ROAD, INTO WILLIAMS ROAD, LEFT INTO MOORE ROAD, INTO INKOSI ALBERT LUTHOT MARKET ROAD, INTO WILLAWA DADA, DEPT LUTHULI (M4), LEFT INTO MOORE ROAD, INTO INKOSI ALBERT LEFT INTO MARKET ROAD, INTO MILLAWA ROAD, PROLEBURY ROAD, INTO INKOSI ALBERT LEFT INTO MARKET ROAD AND PROCEED TO TO	12.2	2202IW2202IU00	053720 - LAMONTVILLE TO MEREBANK		
INTO MOORE ROAD, INTO INKOSI ALBERT LUTHULI FREEWAY (M4), LEFT INTO HIMALAYAS ROAD, OFF RAMP, RIGHT INTO HIMALAYAS ROAD, INTO PENDLEBURY ROAD, INTO HULL ROAD AND PROCEED TO LAMONTVILLE OR IN REVERSE SOLDIERS WAY, RIGHT INTO PINE STREET, LEFT INTO BROAD STREET, RIGHT INTO SMITH STREET INTO INKOSI ALBERT LUTHULI FREEWAY (M4) FIELD STREET, LEFT INTO LEOPOLD STREET, LEFT INTO MARKET ROAD, INTO WILLIAMS ROAD, LEFT INTO MOORE ROAD, INTO INKOSI ALBERT LUTHULI (M4), LEFT INTO HIMALAYAS ROAD, OFF-RAMP RIGHT INTO HIMALAYA ROAD, PENDLEBURY ROAD, INTO HULL ROAD AND PROCEED TO		MHLONGO ROA AND INTO PEND PENDLEBURY R	D, LEFT INTO HULL ROAD OR RIGHT INTO KAULA ROAD, LEF LEBURY ROAD, TURN LEFT INTO LEICESTER ROAD, LEFT IN OAD, LEFT INTO SOUTH COAST ROAD, LEFT INTO GRIMSBY	T INTO I ITO CRE ROAD,	KULU STREET, LEFT INTO GWALA STREET, RIGHT INTO HULL ROAD WE ROAD, DROP OFF AND BACK TO LEICESTER ROAD, LEFT INTO LEFT INTO LEICESTER, RIGHT INTO GRIMSBY ROAD, RIGHT INTO
FIELD STREET, LEFT INTO LEOPOLD STREET, LEFT INTO MARKET ROAD, INTO WILLIAMS ROAD, LEFT INTO MOORE ROAD, INTO INKOSI ALBERT LUTHULI (M4), LEFT INTO HIMALAYAS ROAD, OFF-RAMP RIGHT INTO HIMALAYA ROAD, PENDLEBURY ROAD, INTO HULL ROAD AND PROCEED TO		INTO MOORE RO	DAD, INTO INKOSI ALBERT LUTHULI FREEWAY (M4), LEFT IN	TO HIMA	LAYAS ROAD, OFF RAMP, RIGHT INTO HIMALAYAS ROAD, INTO
LUTHULI (M4), LEFT INTO HIMALAYAS ROAD, OFF-RAMP RIGHT INTO HIMALAYA ROAD, PENDLEBURY ROAD, INTO HULL ROAD AND PROCEED TO		SOLDIERS WAY	RIGHT INTO PINE STREET, LEFT INTO BROAD STREET, RIG	HT INTC	SMITH STREET INTO INKOSI ALBERT LUTHULI FREEWAY (M4)
		LUTHULI (M4), L			

		transport Department: Transport Province of KwaZulu-Natal		GAZETTE LGKZNG38-2019-DEC REGION: ALL
1.,		nber: APP0116244	2)	Gazette Number: LGKZNG38-2019-DEC
	Applicant: NM K ID NO. 68010305 Association: CL		4)	Applicant Address: 06 GREENFIELDS CRESCENT ASHLEY PINETOWN 3610
	Existing Licence ID NO. 58022557	e Holder: ZC KHUZWAYO 75086	6)	Existing Licence Holder Address: 06 GREENFIELDS CRESCENT ASHLEY PINETOWN 3610
	Type of applicat	ion: DECEASED TRANSFER AND NEW OPERATING	8)	Operating Licence Number: 1264190
	Vehicle Type: M		10)	1 X 9-16 (SEATED) + 0 (STANDING)
11)	Region: DURBA	N WEST		
12.1	21004R2206P900	0048120 - CLERMONT TO WESTMEAD		
	TURN RIGHT IN TRAFFORD ROA	O LAUGHT STREET, TURN LEFT INTO GLENUGIE ROAD, TU	RN LEFT	DIN SHEPSTONE ROAD, TURN RIGHT INTO CROMPTON STREET, INTO OLD MAIN ROAD, JOIN RICHMOND ROAD, TURN RIGHT INTO O A DESIGNATED TAXI STOP AND RETURN ALONG THE SAME
	STREET, TURN I	RIGHT INTO LAUTH STREET, TURN LEFT INTO GLENUGIE RO	DAD, TUI	ROAD JOIN SHEPSTONE ROAD, TURN RIGHT INTO CROMPTON N RIGHT INTO OLD MAIN ROAD JOIN RICHMOND ROAD, TURN TAXI STOP AND RETURN TO CLERMONT TAXI RANK ALONG THE
	TURN RIGHT IN ALEXANDER RO	O LAUTH STREET, TURN LEFT INTO GLENUGIE ROAD TUR	N RIGHT	NAD SHEPSTONE ROAD, TURN RIGHT INTO CROMPTON STREET, INTO OLD MAIN ROAD JOIN RICHMOND ROAD, TURN RIGHT INTO AD, TURN RIGHT INTO CLARK ROAD, TURN LEFT INTO ALEXANDER ERMONT TAXI RANK.
12.2	GENERAL COND 1).PASSENGERS 2) ON THE INBO AVENUE TAXI R, 3) ON THE TRIP 4) ENTRY OR RA MUST BE SUPPI 5) WITHOUT HAY ACT 2000, THE F 6) AT RANKS, W RANK. EXCESS 7)RANK PERMIT TOWNS AND CII 8) THE ALLOCAT GOOD FAITH AM CONFLICT DUE ERROR.IN SUCH	UND TRIP TO DURBAN, NO PASSENGERS MAY BE PICKED L ANK NO.231 TO MOLWENI WYEBANK, NO PASSENGERS MAY BE SET DC INKING ON PRIVATE PROPERTY IS NOT PERMITTED WITHO JED TO THE BOARD. JING ENTERED INTO AN AGREEMENT WITH OTHER OPERA' PICKING UP OR SETTING OF PASSENGERS ON SUCH AGREI HETHER ON-STREET OR OFF-STREET, ONLY THE TAXIS TH VEHICLES MUST HOLD ELSEWHERE. S OR LETTERS OF AUTHORITY MUST BE PRODUCED IN RES IES AND IN PARTICULAR INTER-PROVINCIAL DESTINATION TON OF ANY ROUTE OR PORTION OF ROUTE IS SUBJECT T D THAT SUCH ROUTE WILL BE INVALID SHOULD IT TRANSF	JPEN RO JWN UNT TORS ON EMENT N AT CAN I SPECT C S. O THE CA I'RE THA FALSE I D TO THE	WRITTEN PERMISSION OF THE LANDLORD, A COPY OF WHICH I A COMMON ROUTE, AS CONTEMPLATED BY SECTION 88(2) OF IUST DE SUPPLIED TO THE BOARD. BE ACCOMADATED IN THE DEMARCATED AREA MAY OCCUPY THE F ALL RANKS IN MUNICIPAL AREAS, IN PARTICULAR MAJOR ONDITION THAT IT HAS BEEN APPROVED AND ALLOCATED IN T THE ROUTE OR PORTION THERE OF WILL, OR HAS CAUSED NFORMATION SUPPLIED TO THE BOARD OR AS RESULT OF AN BOARD FOR CORRECTION.
12.3	21004R2206RK0	0048118 - CLERMONT TO DURBAN		
	ROAD, TURN RIG ALIWAL STREET UNIVERSITY AV	GHT INTO M13 JOIN N3, WESTERN FREE WAY, TURN RIGHT , TURN LEFT INTO PINE STREET, TURN RIGHT INTO RUSSE	INTO GF LL STRE AND RET	ROAD, TURN LEFT INTO OTTO VOLEK ROAD JOIN STAPLETON IEY STREET, TURN LEFT INTO WEST STREET, TURN LEFT INTO ET, TURN LEFT INTO LEOPOLD STREET, JOIN MARKET STREET, JRN WITH WARWICK AVENUE, TURN LEFT INTO CANNONGATE
12.4	21004R2206RK0	0048119 - CLERMONT TO PINETOWN		
				ROAD JOIN SHEPSTONE ROAD, TURN RIGHT INTO CROMPTON OODIE STREET, TURN RIGHT INTO HILL STREET INTO HILL STREET
	RETURN			
				N RIGHT INTO LAUTH STREET, TURN LEFT INTO CROMPTON T ROAD TURN RIGHT INTO NORTH ROAD TO CLERMONT TAXI
12.5	2206LS2206P900	0050254 - DURBAN TO WESTVILLE PRISON		
	RAMP TO SPINE	ROAD ALONG SPINE ROAD, RIGHT INTO SPINE ROAD EXT. E ROAD, TURN TO N3, JOIN WESTERN FREE WAY, TURN RIG	LEADIN	NGATE ROAD, INTO WESTERN FREEWAY (N3) LEFT INTO OFF- 3 TO THE WESTVILLE PRISON. FROM WESTVILLE PRISON TURN MARKET STREET, UNIVERSITY AVENUE TURN RIGHT TO RANK
12.6	2206LS2206RK0	0050252 - DURBAN TO PINETOWN		
				3 TO JOIN UNDERWOOD ROAD TURN INTO CAVERSHAME TURN TAXI RANK AND RETURN ALONG THE SAME ROUTE IN REVERSE

transport GAZETT Department: Transport LGKZNG38-2019 Province of KwaZulu-Natal REGION: ALL 12.7 2206LS2207GY10053385 - DURBAN TO NQUTU FROM UNIVERSITY PARK TAXI RANK NO. 233 IN DURBAN, TURN RIGHT TO WILLS ROAD, TURN LEFT TO WARWICK AVENUE, TUI CANNONGATE ROAD, RIGHT NS, RIGHT TO NZ STANGER, OFF RAMP TO DOKODWENI ON R66, TURN LEFT TO MELMOTH ON R34 TO BABANANGO, PROCEED TO NQUTU, OFFLOAD AT NQUTU TAXI RANK AND RETURN TO OUTBOUND OUTBOUND RETURN TO DURBAN, PASS MELMOTH AND ESHOWE, DROPPING OFF PASSENGERS, PROCEED ON R66 TOWARDS DOKODWEIT RIO2, PASS MANDENI, STANGER, MAY DROP OFF PASSENGERS, BACK TO R66, TURN RIGHT TO N2, PROCEED AND TURN LEFT BALLITO TOWARDS DURBAN NORTH, GO THROUGH M4 TO STANGER STREET INTO PRINCE ALFRED STREET, TURN RIGHT TO PROCEED TO LEOPOLD STREET, TURN LEFT TO MARKET ROAD, RIGHT INTO ASERVICE ROAD, BEHIND ENGLISH MARKET, RIG SERVICE ROAD INTO UNIVERSITY AVENUE, URN RIGHT INTO UNIVERSITY PARK TAXI RANK IN DURBAN 12.8 2209PB21004R00048115 - CLERMONT TO DURBAN FROM CLERMONT TAXI RANK TURN RIGHT INTO CLERMONT ROAD TURN LEFT INTO VOLEK ROAD JOIN STAPLETON ROA M13 JOIN N3, WESTERN FREE WAY TURN RIGHT INTO GREY STREET TURN LEFT INTO VOLEK ROAD JOIN STAPLETON ROA RANK NO. 231 WARWICK AVENUE AND RETURN WITH WARWICK AVENUE TURN LEFT INTO CANNONGATE ROAD INTO NY OFF ROUTE TO CLERMONT TAXI RANK.	9-DEC RN LEFT TO 4, TURN LEFT TO R68 NI, TURN RIGHT TO I P445, RIGHT M4, PASS ORDINANCE ROAD, 3HT AGAIN INTO A AD, TURN RIGHT INTO . STREET TURN LEFT UGE TURN RIGHT INTO
Transport REGION: ALL 12.7 2206LS2207GY10053385 - DURBAN TO NQUTU FROM UNIVERSITY PARK TAXI RANK NO. 233 IN DURBAN, TURN RIGHT TO WILLS ROAD, TURN LEFT TO WARWICK AVENUE, TUR CANNONGATE ROAD, RIGHT N3, RIGHT TO N2 STANGER, OFF RAMP TO DOKODWENI ON R66, TURN LEFT TO MELMOTH ON R34 TO BABANANGO, PROCEED TO NQUTU, OFFLOAD AT NQUTU TAXI RANK AND RETURN TO OUTBOUND RETURN TO DURBAN, PASS MELMOTH AND ESHOWE, DROPPING OFF PASSENGERS, PROCEED ON R66 TOWARDS DOKODWEIT R102, PASS MANDENI, STANGER, MAY DROP OFF PASSENGERS, BACK TO R66, TURN RIGHT TO N2, PROCEED AND TURN LEFT BALLITO TOWARDS DURBAN NORTH, GO THROUGH MA TO STANGER STREET INTO PRINCE ALFRED STREET, TURN RIGHT TO PROCEED TO LEOPOLD STREET, TURN LEFT TO MARKET ROAD, RIGHT INTO A SERVICE ROAD, BEHIND ENGLISH MARKET, RIG SERVICE ROAD INTO UNIVERSITY AVENUE, TURN RIGHT INTO UNIVERSITY PARK TAXI RANK IN DURBAN 12.8 2206PB21004R00048115 - CLERMONT TO DURBAN FROM CLERMONT TAXI RANK TURN RIGHT INTO CLERMONT ROAD TURN LEFT INTO OTTO VOLEK ROAD JOIN STAPLETON ROA M13 JOIN N3, WESTERN FREE WAY TURN RIGHT INTO GREY STREET TURN LEFT INTO WEST STREET TURN LEFT INTO ALIWAL INTO PINE STREET, TURN RIGHT INTO RUSSEL STREET, TURN LEFT INTO VOLEK ROAD JOIN STAPLETON ROA M13 JOIN N3, WESTERN FREE WAY TURN RIGHT INTO GREY STREET TURN LEFT INTO VOLEK ROAD JOIN STAPLETON NO RANK NO. 231 WARWICK AVENUE AND RETURN WITH WARWICK AVENUE TURN LEFT INTO CONDONADATE ROAD INTO NINGSTER RANK NO. 231 WARWICK AVENUE AND RETURN WITH WARWICK AVENUE TURN LEFT INTO CADAD NORATE ROAD INTO N3 OFF	RN LEFT TO 4, TURN LEFT TO R68 NI, TURN RIGHT TO F P445, RIGHT M4, PASS ORDINANCE ROAD, 3HT AGAIN INTO A AD, TURN RIGHT INTO . STREET TURN LEFT UGE TURN RIGHT INTO
 12.7 2206LS2207GY10053385 - DURBAN TO NQUTU FROM UNIVERSITY PARK TAXI RANK NO. 233 IN DURBAN, TURN RIGHT TO WILLS ROAD, TURN LEFT TO WARWICK AVENUE, TUR CANNONGATE ROAD, RIGHT NS, RIGHT TO NZ STANGER, OFF RAMP TO DOKODWENI ON R66, TURN LEFT TO MELMOTH ON R34 TO BABANANGO, PROCEED TO NQUTU, OFFLOAD AT NQUTU TAXI RANK AND RETURN TO OUTBOUND RETURN TO DURBAN, PASS MELMOTH AND ESHOWE, DROPPING OFF PASSENGERS, PROCEED ON R66 TOWARDS DOKODWEIT R102, PASS MANDENI, STANGER, MAY DROP OFF PASSENGERS, BACK TO R66, TURN RIGHT TO N2, PROCEED AND TURN LEFT BALLITO TOWARDS DURBAN NORTH, GO THROUGH M4 TO STANGER STREET INTO PRINCE ALFRED STREET, TURN RIGHT TO PROCEED TO LEOPOLD STREET, TURN LEFT TO MARKET ROAD, RIGHT INTO ASERVICE ROAD, BEHIND ENGLISH MARKET, RIG SERVICE ROAD INTO UNIVERSITY AVENUE, TURN RIGHT INTO UNIVERSITY PARK TAXI RANK IN DURBAN 12.8 2206PB21004R00048115 - CLERMONT TO DURBAN FROM CLERMONT TAXI RANK TURN RIGHT INTO CLERMONT ROAD TURN LEFT INTO OTTO VOLEK ROAD JOIN STAPLETON ROA M13 JOIN N3, WESTERN FREE WAY TURN RIGHT INTO GREY STREET TURN LEFT INTO WEST STREET TURN LEFT INTO ALIWAL INTO PINE STREET, TURN RIGHT INTO RUSSEL STREET, TURN LEFT INTO LEOPOLD, JOIN MARKET STREET UNIVERSITY AVEN RANK NO. 231 WARWICK AVENUE AND RETURN WITH WARWICK AVENUE TURN LEFT INTO CADAD INTO NORGATE ROAD INTO AND RATKET STREET, TURN RIGHT INTO RUSSEL STREET, TURN LEFT INTO LEOPOLD, JOIN MARKET STREET, TURN RIGHT INTO RUSSEL STREET, TURN LEFT INTO LEOPOLD, JOIN MARKET STREET, UNIVERSITY AVEN RANK NO. 231 WARBWICK AVENUE AND RETURN WITH WARWICK AVENUE TURN LEFT INTO CADAD INTO NON SAFE 	4, TURN LEFT TO R68 NI, TURN RIGHT TO I P445, RIGHT M4, PASS ORDINANCE ROAD, 3HT AGAIN INTO A AD, TURN RIGHT INTO . STREET TURN LEFT JUE TURN NIGHT INTO
 FROM UNIVERSITY PARK TAXI RANK NO. 233 IN DURBAN, TURN RIGHT TO WILLS ROAD, TURN LEFT TO WARWICK AVENUE, TUR CANNONGATE ROAD, RIGHT N3, RIGHT TO N2 STANGER, OFF RAMP TO DOKODWENI ON R66, TURN LEFT TO MELMOTH ON R34 TO BABANANGO, PROCEED TO NQUTU, OFFLOAD AT NQUTU TAXI RANK AND RETURN TO OUTBOUND OUTBOUND RETURN TO DURBAN, PASS MELMOTH AND ESHOWE, DROPPING OFF PASSENGERS, PROCEED ON R66 TOWARDS DOKODWEIT R102, PASS MANDENI, STANGER, MAY DROP OFF PASSENGERS, BACK TO R66, TURN RIGHT TO N2, PROCEED AND TURN LEFT BALLITO TOWARDS DURBAN NORTH, GO THROUGH M4 TO STANGER STREET INTO PRINCE ALFRED STREET, TURN RIGHT TO PROCEED TO USPOND SURBAN NORTH, GO THROUGH M4 TO STANGER STREET INTO PRINCE ALFRED STREET, TURN RIGHT FO PROCEED TO USPOND SURBAN NORTH, GO THROUGH M4 TO STANGER STREET INTO A SERVICE ROAD BEHIND ENGLISH MARKET, RIG SERVICE ROAD INTO UNIVERSITY AVENUE, TURN RIGHT INTO UNIVERSITY PARK TAXI RANK IN DURBAN 12.8 2206PB21004R00048115 - CLERMONT TO DURBAN FROM CLERMONT TAXI RANK TURN RIGHT INTO CLERMONT ROAD TURN LEFT INTO OTTO VOLEK ROAD JOIN STAPLETON ROA M13 JOIN N3, WESTERN FREE WAY TURN RIGHT INTO CLERMONT ROAD TURN LEFT INTO VOLEK ROAD JOIN STAPLETON ROA M13 JOIN N3, WESTERN FREE WAY TURN RIGHT INTO GREY STREET TURN LEFT INTO WEST STREET, TURN LEFT INTO ALIVAL INTO PINCE STREET, TURN RIGHT INTO RUSSEL STREET, TURN LEFT INTO WEST STREET, TURN LEFT INTO ALIVAL INTO PINCE STREET, TURN RIGHT INTO RUSSEL STREET, TURN LEFT INTO MARKET STREET, ROAD M13 JOIN N3, WESTERN FREE WAY TURN RIGHT WARWICK AVENUE TURN LEFT INTO MARKET STREET, ROAD RIGHT INTO ON OTO VOLEK ROAD JOIN STAPLETON ROA M13 JOIN N3, WESTERN FREE MAY TURN RIGHT WITH WARWICK AVENUE TURN LEFT INTO ANNONGATE ROAD INTO N3 OFF FRANK NO. 231 WARWICK AVENUE AND RETURN WITH WARWICK AVENUE TURN LEFT INTO CANNONGATE ROAD INTO N3 OFF FRANK NO. 231 WARWICK AVENUE AND RETURN WITH WARWICK AVENUE TURN LEFT INTO CANNONGATE ROAD INTO N3 OFF 	4, TURN LEFT TO R68 NI, TURN RIGHT TO I P445, RIGHT M4, PASS ORDINANCE ROAD, 3HT AGAIN INTO A AD, TURN RIGHT INTO . STREET TURN LEFT JUE TURN NIGHT INTO
RETURN TO DURBAN, PASS MELMOTH AND ESHOWE, DROPPING OFF PASSENGERS, PROCEED ON R66 TOWARDS DOKODWEI R102, PASS MANDENI, STANGER, MAY DROP OFF PASSENGERS, BACK TO R66, TURN RIGHT TO N2, PROCEED AND TURN LEFT BALLITO TOWARDS DURBAN NORTH, GO THROUGH M4 TO STANGER STREET INTO PRINCE ALFRED STREET, TURN NIGHT TO PROCEED TO LEOPOLD STREET, TURN LEFT TO MARKET ROAD, RIGHT INTO A SERVICE ROAD, BEHIND ENGLISH MARKET, RIG SERVICE ROAD INTO UNIVERSITY AVENUE, TURN RIGHT INTO UNIVERSITY PARK TAXI RANK IN DURBAN 12.8 2200FD81004R00048115 - CLERMONT TO DURBAN FROM CLERMONT TAXI RANK TURN RIGHT INTO CLERMONT ROAD TURN LEFT INTO OTTO VOLEK ROAD JOIN STAPLETON ROA M13 JOIN N3, WESTERN FREE WAY TURN RIGHT INTO GREY STREET TURN LEFT INTO WEST STREET TURN LEFT INTO ALIWAL INTO PINE STREET, TURN RIGHT INTO RUSSEL STREET, TURN LEFT INTO LEOPOLD, JOIN MARKET STREET, UNIVERSITY AVEN RANK NO. 231 WARWICK AVENUE AND RETURN WITH WARWICK AVENUE TURN LEFT INTO CAND ROAD INTO N3 OFF	I P445, RIGHT M4, PASS ORDINANCE ROAD, 3HT AGAIN INTO A AD, TURN RIGHT INTO . STREET TURN LEFT JUE TURN NIGHT INTO
FROM CLERMONT TAXI RANK TURN RIGHT INTO CLERMONT ROAD TURN LEFT INTO OTTO VOLEK ROAD JOIN STAPLETON ROA M13 JOIN N3, WESTERN FREE WAY TURN RIGHT INTO GREY STREET TURN LEFT INTO WEST STREET TURN LEFT INTO ALIWAL INTO PINE STREET, TURN RIGHT INTO RUSSEL STREET, TURN LEFT INTO LEOPOLD, JOIN MARKET STREET, UNIVERSITY AVEN RANK NO. 231 WARWICK AVENUE AND RETURN WITH WARWICK AVENUE TURN LEFT INTO CANNONGATE ROAD INTO N3 OFF F	STREET TURN LEFT
M13 JOIN N3, WESTERN FREE WAY TURN RIGHT INTO GREY STREET TURN LEFT INTO WEST STREET TURN LEFT INTO ALIVALI INTO PINE STREET, TURN RIGHT INTO RUSSEL STREET, TURN LEFT INTO LEOPOLD, JOIN MARKET STREET, UNIVERSITY AVEN RANK NO. 231 WARWICK AVENUE AND RETURN WITH WARWICK AVENUE TURN LEFT INTO CANNONGATE ROAD INTO N3 OFF F	STREET TURN LEFT
12.9 2206PB2206R400048117 - CLERMONT TO WESTMEAD	
FROM CLERMONT TAXI RANK TURN RIGHT INTO CLERMONT ROAD JOIN POSSELT ROAD SHEPSTONE ROAD, TURN RIGHT INTO TURN RIGHT INTO LAUGHT STREET TURN LEFT INTO GLENUGIE ROAD, TURN LEFT INTO OLD MAIN ROAD, JOIN RICHMOND RO TRAFFORD ROAD JOIN GOODWOOD ROAD, TURN LEFT INTO MAHOGANY ROAD A TO A DESIGNATED TAXI STOP AND RETURN ROUTE TO CLERMONT TAXI RANK. (II)CLERMONT TO WESTMEAD/ METROFILE AND RETURN FROM CLERMONT TAXI RANK TU CLERMONT ROAD JOIN POSSELT ROAD JOIN SHEPSTONE ROAD TURN RIGHT INTO CROMPTON STREET TURN RIGHT INTO LA LEFT INTO GLENUGIE ROAD TURN RIGHT INTO OLD MAIN ROAD JOIN RICHMOND ROAD TURN RIGHT INTO TRAFFORD ROAD JU WESTMEAD/BAKERY AND RETURN FROM CLERMONT TAXI RANK TURN RIGHT INTO CLERMONT ROAD JOIN POSSELT ROAD JOIN STREET TURN WESTMEAD/BAKERY AND RETURN FROM CLERMONT TAXI RANK TURN RIGHT INTO CLERMONT ROAD JOIN POSSELT ROAD JOIN TURN RIGHT INTO CROMPTON STREET TURN RIGHT INTO CLERMONT ROAD JOIN POSSELT ROAD JOIN JOIN RICHMOND ROAD TURN RIGHT INTO ALEXANDER ROAD TURN LEFT INTO GLENUGIE ROAD TURN RIGHT INTO CLERMONT ROAD JOIN POSSELT ROAD JOIN JOIN RICHMOND ROAD TURN RIGHT INTO ALEXANDER ROAD TURN LEFT TO MALCOLM ROAD TURN RIGHT INTO CLERMONT ROAD JOIN POSSELT ROAD JOIN CLARK ROAD TURN RIGHT INTO ALEXANDER ROAD TURN LEFT INTO ALENUN RIGHT INTO CLERMONT ROAD TURN RIGHT INTO CLEAND ROAD TURN RIGHT ROAD TO A DESIGNATED TAXI STOP AND RETURN ALONG THE SAME ROUTE TO C	AD, TURN RIGHT INTO ALONG THE SAME RN RIGHT INTO UGHT STREET TURN OIN HILLCLIMB ROAD TO NT TO DIN SHEPSTONE ROAD TO OLD MAIN ROAD D TURN RIGHT INTO
12.10 2206PB2206RK00048116 - CLERMONT TO PINETOWN	
FROM CLERMONT TAXI RANK TURN RIGHT INTO CLERMONT ROAD JOIN POSSELT ROAD JOIN SHEPSTONE ROAD, TURN RIGHT STREET, TURN RIGHT INTO UNION LANE, TURN LEFT INTO GLENUGIE ROAD JOIN MOODIE, TURN RIGHT INTO HILL STREET INT RANK AND RETURN WITH HILL STREET TURN LEFT INTO MOODIE STREET JOIN GLENUGIE ROAD TURN RIGHT INTO LAUGHT S' INTO CROMPTON STREET, TURN LEFT INTO SHEPSTONE ROAD JOIN POLSSELT ROAD CLERMONT ROAD JOIN CLERMONT ROA NORTH TO CLERMONT TAXI RANK.	TO HILL STREET TAXI TREET, TURN LEFT
12.11 2206PC21004R00048108 - KWADABEKA TO DURBAN	
FROM KWADABEKA A TAXI RANK, PASSING KK HOSTEL TURN LEFT INTO NORTH ROAD, TURN RIGHT INTO 3RD AVENUE JOIN D JOINING OTTO VOLEK ROAD, JOIN STAPLETON ROAD, JOIN M13, JOIN N3 TURN RIGHT INTO WESTERN FREEWAY, TURN RIGHT TURN LEFT INTO WEST STREET, TURN LEFT INTO ALIWAL STREET, TURN LEFT INTO PINE STREET, TURN RIGHT INTO RUSSEL INTO LEOPOLD STREET, TO CITY MARKET, UNIVERSITY AVENUE TURN RIGHT INTO RANK NO. 231 WARWICK AVENUE AND RET AVENUE TURN LEFT INTO CANNONGATE ROAD ALONG N3 OFF RAMP AND USING THE SAME ROUTE IN THE OPPOSITE DIRECT KWA-DABEKA "A" TAXI RANK.	T INTO GREY STREET STREET, TURN LEFT TURN WITH WARWICK
12.12 2206PC21004R00048109 - KWADABEKA A TO DURBAN	
FROM KWADABEKA A TAXI RANK, PASSING KK HOSTEL TURN LEFT INTO NORTH ROAD, TURN RIGHT INTO 3RD AVENUE JOIN D JOINING OTTO VOLEK ROAD, JOIN STAPLETON ROAD, JOIN M13, JOIN N3 TURN RIGHT INTO WESTERN FREEWAY, TURN RIGHT TURN LEFT INTO WEST STREET, TURN LEFT INTO ALIWAL STREET, TURN LEFT INTO PINE STREET, TURN RIGHT INTO RUSSEL INTO LEOPOLD STREET, TO CITY MARKET, UNIVERSITY AVENUE TURN RIGHT INTO RANK NO. 231 WARWICK AVENUE AND RET AVENUE TURN LEFT INTO CANNONGATE ROAD ALONG N3 OFF RAMP AND USING THE SAME ROUTE IN THE OPPOSITE DIRECT KWA-DABEKA "A" TAXI RANK.	T INTO GREY STREET STREET, TURN LEFT TURN WITH WARWICK
12.13 2206PC21004R00048111 - KWADABEKA D TO DURBAN	
FROM KWA-DABEKA D TAXI RANK, PASSING KWA-DABEKA CLINIC TURN RIGHT INTO NORTH ROAD TURN RIGHT INTO 3RD AVE ROAD, JOIN OTTO VOLEK ROAD JOIN STAPLETON ROAD, TURN LEFT TO M13 JOIN WESTERN FREE WAY, TURN RIGHT INTO GRI INTO WEST STREET TURN LEFT INTO ALIWAL STREET TURN LEFT INTO PINE STREET, TURN RIGHT INTO GUSSEL STREET TUR STREET TURN RIGHT INTO CITY MARKET UNIVERSITY AVENUE TURN RIGHT INTO RANK NO.231 WARWICK AVENUE AND RETU AVENUE TURN LEFT INTO CANNONGATE ROAD ALONG N3 OFF RAMP AND USING THE SAME ROUTE IN THE OPPOSITE DIRECT KWA-DABEKA "D" TAXI RANK.	REY STREET TURN LEFT RN LEFT INTO LEOPOLD RN WITH WARWICK
12.14 2206PC21004R00048112 - KWADABEKA KK HOSTEL TO DURBAN	
FROM KK TAXI RANK TURN LEFT INTO NORTH ROAD TURN RIGHT INTO 12TH STREET JOIN DINKELMAN ROAD OTTO VOLEK RO ROAD TURN RIGHT INTO M13 JOIN N3 TURN RIGHT INTO WESTERN FREEWAY, TURN RIGHT INTO GREY STREET TURN LEFT INT TURN LEFT INTO ALIWAY STREET TURN LEFT INTO PINE STREET, TURN RIGHT INTO RUSSEL STREET, TURN LEFT INTO MARKET, UNIVERSITY AVENUE TURN RIGHT INTO RANK NO.231/WARWICK AVENUE AND RETURN AND RETURN WITH WARWIC LEFT INTO CANNONGATE ROAD ALONG N3 OFF RAMP AND USING THE SAME ROUTE PROCEEDING TO KK HOSTEL TAXI RANK.	ITO WEST STREET OLD STREET, TO CITY CK AVENUE TURNING
12.15 2206PC2206LS00050241 - KWADABEKA D TO DURBAN	
FROM KWADABEKA D TAXI RANK, PASSING KWADABEKA CLINIC TURN RIGHT INTO NORTH ROAD, TURN RIGHT INTO 3RD AVEN ROAD, JOIN OTTO VOLEK ROAD, JOIN STAPLETON ROAD, TURN LEFT TO M13, JOIN N3, WESTERN FREE WAY, TURN RIGHT INT LEFT INTO WEST STREET, TURN LEFT INTO ALIWAL STREET, TURN LEFT INTO PINE STREET, TURN RIGHT INTO RUSSEL STREE LEOPOLD STREET, TURN RIGHT INTO CITY MARKET, UNIVERSITY AVENUE, TURN RIGHT INTO RANK NO. 231 WARWICK AVENUI WARWICK AVENUE, TURN LEFT INTO CANNONGATE ROAD ALONG N3 OFF RAMP AND USING THE SAME ROUTE IN THE OPPOSI PROCEED TO KWADABEKA D TAXI RANK.	TO GREY STREET, TURN ET, TURN LEFT INTO IE AND RETURN WITH
12.16 2206PC2206LS00050243 - KK HOSTEL TO DURBAN	
FROM KK TAXI RANK TURN LEFT INTO NORTH ROAD, TURN RIGHT INTO 12TH STREET JOIN DINKELMAN ROAD JOIN OTTO VOLE STAPLETON ROAD, TURN RIGHT INTO M13 JOIN N3, TURN RIGHT INTO WESTERN FREEWAY, TURN RIGHT INTO GREY STREET, STREET, TURN LEFT INTO AILWAL STREET, TURN LEFT INTO PINE STREET, TURN RIGHT INTO RUSSEL STREET, TURN LEFT INT TO CITY MARKET, UNIVERSITY AVENUE, TURN RIGHT INTO RANK NO. 231/WARWICK AVENUE AND RETURN WITH WARWICK AN INTO CANNONGATE ROAD ALONG N3 OFF RAMP AND USING THE SAME ROUTE PROCEEDING TO KK HOSTEL TAXI RANK.	, TURN LEFT INTO WEST TO LEOPOLD STREET,

*	× 2		
		transport	GAZETTE
- Gh		Department:	LGKZNG38-2019-DEC
4		Transport Province of KwaZulu-Nata	REGION: ALL
1			
12.17		0048114 - KWADABEKA KK TO WESTM	
	TURN LEFT INTC RICHMOND ROA AND RETURN AI TURN RIGHT INT INTO LAUGHT S' JOIN HILLCLIMB WESTMEAD / BA SHEPSTONE RO OLD MAIN ROAD RIGHT INTO CLA RANK.	D CROMPTON STREET TURN RIGHT IN D TURN RIGHT INTO TRAFFORD STRE JONG THE SAME ROUTE TO KK TAXI R TO 12TH STREET JOIN DINKELMAN RO TREET TURN LEFT INTO GLENUGIE RC ROAD TO MONZA ROAD TO A DESIGN KERYFROM KK TAXI RANK TURN LEFT JAD TURN RIGHT INTO CROMPTON STI D RICHMOND ROAD TURN RIGHT INTO IRK ROAD TURN LEFT INTO ALEXANDE	TURN RIGHT INTO 12TH STREET, JOIN DINKELMAN ROAD TURN RIGHT INTO SHEPSTONE ROAD TO LAUTH STREET TURN LEFT INTO GLENUGIE ROAD TURN RIGHT INTO OLD MAIN ROAD, ET JOIN GOODWOOD ROAD TURN LEFT INTO MAHOGANY ROAD TO A DESIGNATED TAXI STOP ANK. (11) KK TO WESTMEAD / METROFILE FROM KK TAXI RANK TURN LEFT INTO NORTH ROAD AD TURN RIGHT INTO SHEPSTONE ROAD TURN RIGHT INTO CROMPTON STREET TURN RIGHT AD TURN RIGHT INTO OLD MAIN ROAD RICHMOND ROAD TURN RIGHT INTO TRAFFORD STREET ATED TAXI STOP AND RETURN ALONG THE SAME ROUTE TO KK TAXI RANK. (111) KK TO INTO NORTH ROAD, TURN RIGHT INTO 3RD AVENUE JOIN DINKELMAN ROAD TURN RIGHT INTO RETTURN RIGHT INTO LAUGHT ROAD, TURN LEFT INTO GLENUGIE ROAD, TURN RIGHT INTO ALEXANDE ROAD, TURN LEFT INTO MALCOM ROAD TURN RIGHT INTO CIRCUIT ROAD TURN RIGHT INTO AD TAXI STOP AND RETURN LEFT INTO GLENUGIE ROAD, TURN RIGHT INTO ALEXANDE ROAD, TURN LEFT INTO MALCOM ROAD TURN RIGHT INTO CIRCUIT ROAD TURN RIGHT INTO AD TAXI STOP AND RETURN ALONG THE SAME ROUTE TO KK TAXI
12.18	2206PC2206RK0	0048107 - KWADABEKA TO PINETOWN	
	TURN RIGHT INT JOINING MOODI STREET JOIN ST ROAD TURN RIG	TO SHEPSTONE ROAD, TURN RIGHT IN E STREET, TURN LEFT INTO HILL STRE TREET JOIN GLENUGIE ROAD TURN RI THT INTO DINKELMAN ROAD TURN LEF	L TURN LEFT INTO NORTH ROAD, TURN LEFT INTO 3RD AVENUE, JOINING DINKELMAN ROAD, TO CROMPTON STREET, TURN RIGHT INTO UNION LANE, TURN LEFT INTO GLENUGIE ROAD ET, INTO HILL STREET TAXI RANK AND RETURN WITH HILL STREET, TURN LEFT INTO MODDIE 3HT INTO LAUTH STREET, TURN LEFT INTO CROMPTON STREET, TURN LEFT INTO SHEPSTONE T INTO NORTH ROAD, AND PROCEED TO KWA-DABEKA "A" TAXI RANK.
12.19		0048110 - KWADABEKA TO PINETOWN	
	ROAD, TURN RIG JOIN MOODIE ST JOIN GLENUGIE	GHT INTO SHEPSTONE ROAD, TURN R TREET, TURN RIGHT INTO HILL STREE ROAD, TURN RIGHT INTO LAUTH STRI	EKA CLINIC TURN RIGHT INTO NORTH ROAD, TURN RIGHT INTO 3RD AVENUE JOIN DINKELMAN GHT CROMPTON STREET, TURN RIGHT INTO UNION LANE, TURN LEFT INTO GLENUGIE ROAD T, INTO HILL TAXI RANK AND RETURN WITH HILL STREET, TURN LEFT INTO MOODIE STREET 'ET, TURN LEFT INTO CROMPTON STREET, TURN LEFT INTO SHEPTONE ROAD, TURN RIGHT E LEFT INTO NORTH ROAD AND PROCEED TO KWA-DABEKA "D" TAXI RANK.
12.20	2206PC2206RK0	0048113 - KWADABEKA KK HOSTEL TC	PINETOWN
	RIGHT INTO CRO STREET INTO HI LAUTH STREET 1ST AVENUE TU	DMPTON STREET TURN RIGHT INTO U ILL STREET TAXI RANK AND RETURN V TURN LEFT INTO CROMPTON STREET IRN LEFT INTO NORTH ROAD TURN RIG	
12.21		0050236 - KWADABEKA A TO PINETOW	
	TURN RIGHT INT JOINING MOODI STREET JOIN GI	FO SHEPSTONE ROAD, TURN RIGHT IN E STREET, TURN LEFT INTO HILL STRE LENUGIE ROAD TURN RIGHT INTO LAU	L TURN LEFT INTO NORTH ROAD, TURN LEFT INTO 3RD AVENUE JOINING DINKLEMAN ROAD, TO CROMPTON STREET, TURN RIGHT INTO UNION LANE, TURN LEFT INTO GLENUGIE ROAD ET, INTO HILL STREET TAXI RANK AND RETURN WITH HILL STREET, TURN LEFT INTO MOODIE TH STREET, TURN LEFT INTO CROMPTON STREET, TURN LEFT INTO SHEPSTONE ROAD TURN 'H ROAD, AND PROCEED TO KWA-DABEKA A TAXI RANK.
12.22	2206PC2206RK0	0050238 - KWADABEKA D TO PINETOW	N
	ROAD, TURN RIC ROAD JOIN MOO STREET JOIN GI	GHT INTO SHEPSTONE ROAD, TURN R DDIE STREET, TURN RIGHT INTO HILL S LENUGIE ROAD, TURN RIGHT INTO LAU	BEKA CLINIC TURN RIGHT INTO NORTH ROAD, TURN RIGHT INTO 3RD AVENUE JOIN DINKELMAN GHT INTO CROMPTON STREET, TURN RIGHT INTO UNION LANE, TURN LEFT INTO GLENUGIE STREET, INTO HILL TAXI RANK AND RETURN WITH HILL STREET, TURN LEFT INTO MOODIE JTH STREET, TURN LEFT INTO CROMPTON STREET, TURN LEFT INTO SHEPSTONE ROAD, TURN AVENUE, LEFT INTO NORTH ROAD AND PROCEED TO KWA DABEKA "D" TAXI RANK.
12.23	2206PC2206RK0	0050246 - KK HOSTEL TO PINETOWN	
	TURN RIGHT INT HILL STREET IN INTO LAUTH STR	TO CROMPTON STREET, TURN RIGHT TO HILL STREET TAXI RANK AND RETU REET, TURN LEFT INTO CROMPTON ST	RIGHT INTO 12TH STREET, JOIN DINKELMAN ROAD, TURN RIGHT INTO SHEPSTONE ROAD, NTO UNION LANE, TURN LEFT INTO GLENUGIE ROAD, JOIN MOODIE STREET, TURN LEFT INTO IRN WITH HILL STREET, TURN LEFT INTO MOODIE STREET, JOIN GLENUGIE ROAD, TURN RIGHT REET, TURN LEFT INTO SHEPSTONE ROAD, TURN RIGHT INTO DINKELMAN ROAD, TURN RIGHT RN RIGHT INTO AND INTO KK TAXI RANK.
12.24	2206PC2206RK0	0050247 - KK HOSTEL TO WESTMEAD	
	TURN LEFT INTO RICHMOND ROA	CROMPTON STREET, TURN RIGHT IN	TURN RIGHT INTO 12TH STREET, JOIN DINKELMAN ROAD, TURN RIGHT INTO SHEPSTONE ROAD, TO LAUTH STREET, TURN LEFT INTO GLENUGIE ROAD, TURN RIGHT INTO OLD MAIN ROAD, EET, JOIN GOODWOOD ROAD, TURN LEFT INTO MAHOGANY ROAD TO A DESIGNATED TAXI STOP ANK.
	ROAD, TURN RIG GLENUGIE ROAI	GHT INTO SHEPSTONE ROAD, TURN R D, TURN RIGHT INTO OLD MAIN ROAD,	TURN RIGHT INTO 12TH STREET JOIN DINKELMAN GHT INTO CROMPTON STREET, TURN RIGHT INTO LAUGHT STREET, TURN LEFT INTO RICHMOND ROAD, TURN RIGHT INTO TRAFFORD STREET JOIN HILLCLIMB ROAD, TO MONZA ONG THE SAME ROUTE TO KK TAXI RANK.
	ROAD, TURN RIG ROAD, TURN RIG INTO CIRCUIT R	GHT INTO SHEPSTONE ROAD, TURN R GHT INTO OLD MAIN ROAD, RICHMONE	TURN RIGHT INTO 3RD AVENUE JOIN DINKELMAN GHT INTO CROMPTON STREET, TURN RIGHT INTO LAUGHT ROAD, TURN LEFT INTO GLENUGIE ROAD, TURN RIGHT INTO ALEXANDER ROAD, TURN LEFT INTO MALCOM ROAD, TURN RIGHT TURN LEFT UNTO ALEXANDER ROAD TO A DESIGNATED TAXI STOP, AND RETURN ALONG THE
12.25		0050231 - CHARTER SERVICE	
	FROM CLERMON	NT TAXI RANK WITHIN THE PROVINCE	OF KZN ONLY.NO PICKING OR SETTING DOWN OF PASSENGERS EN ROUTE.

		transport Department: Transport Province of KwaZulu-Natal		GAZETTE LGKZNG38-2019-DEC REGION: ALL
1)	Application Nun	nber: APP0117059	2)	Gazette Number: LGKZNG38-2019-DEC
3)	Applicant: MW N ID NO. 72021359 Association: NC	39085	4)	Applicant Address: 108 ST ANDREWS STREET 165 PARK GATE FLAT DURBAN 4001
5)	Existing Licence ID NO. NOT APP	• Holder: NOT APPLICABLE LICABLE	6)	Existing Licence Holder Address: NOT APPLICABLE
7)	Type of applicat	ion: NEW OPERATING LICENCE	8)	Operating Licence Number: NOTAVAILABLE
9)	Vehicle Type: O	THER	10)	1 X 0 (SEATED)
11)	Region: DURBA	N WEST		
12.1	108 ST ANDREW THE VEHICLE ST PARKGATE FLAT CITY LIFE BUILD LEFT TO BROAD TURN BY BEREA THEN GO STRAI PRIMARY SCHO	I THEN GO STRAIGHT TO PICK UP 1 LEARNER AT RIWEN ING THEN TURN LEFT TO JOIN SMITH STREET THEN TUP ROAD TO PICK UP 1 LEARNER AT DENVAN PORT FLAT T ROAD TO PICK UP 1 LEARNER AT BRIGHTON HEIGHT FL GHT TURN LEFT SOUTHRIDGE ROAD TO OVERPORT CEN	ZORI FLAT RN LEFT TC IURN RIGH LAT CARRY NTRE TURN CKFEILD RO	A LEFT TURN TO ST ANDREWS TO PICK UP 2 LEARNERS AT TURN LEFT TO JOIN RUSSEL ROAD TO PICK UP 3 LEARNERS AT JOIN SYNDNY ROAD, TURN RIGHT TO JOIN MOORE ROAD, TURN T TO JOIN BRAIN ROAD THEN GO STRAIGHT TO BEREA CENTRE ON WITH BEREA ROAD TURN RIGHT WITH MUSGRAVE ROAD I LEFT BY CRESENT ROAD THEN GO STRAIGHT TO OVERPORT SRS DAD TURN RIGHT TO CLEYTON ROAD THEN GO STRAIGHT TURN ARY SCHOOL.

		transport Department: Transport Province of KwaZulu-Natal		GAZETTE LGKZNG38-2019-DEC REGION: ALL
1)	Application Num	iber: APP0117077	2)	Gazette Number: LGKZNG38-2019-DEC
3)	Applicant: JR W. ID NO. 58020450 Association: NO	42086	4)	Applicant Address: 45 JOHN DORY DRIVE NEWLANDS EAST DURBAN 4037
5)	Existing Licence ID NO. NOT APP	Holder: NOT APPLICABLE LICABLE	6)	Existing Licence Holder Address: NOT APPLICABLE
7)	Type of applicat	ion: NEW OPERATING LICENCE	8)	Operating Licence Number: NOTAVAILABLE
9)	Vehicle Type: O	THER	10)	1 X 0 (SEATED)
11)	Region: DURBAI	N WEST		
12.1	NO.45 JOHN DOI THE VEHICLE ST LEARNERS AT H MAASBANKER A SCHOOL. SECOND LOAD FROM FERNDAL AVE TO PICK UP UP 6 LEARNERS TO JOHN DORY THIRD LOAD FROM FERNDAL AVETHEN TURN PROCEED TO PI- INTO KINGKLIP T FERNDALE PRIM FOURTH LOAD FROM FERNDAL AVE TO PICK UP PICK UP 2 LEARI 4 LEARNERS AT DROP OFF ALL L THE GO BACK H	OUSE NO.12 THEN PROCEES STRAIGHT TO PICK U OUSE NO.86 THEN TURN RIGHT INTO HAKE PLACE VE THEN PROCEED STRAIGHT AND TURN LEFT INT E PRIMARY SCHOOL TURN RIGHT INTO GALJOEN T 1 LEARNER AT HOUSE NO.116 THEN PROCEED TO AT HOUSE NO.6 THEN PROCEED AND TURN LEFT DRIVE THEN PROCEED AND TURN LEFT DRIVE THEN PROCEED AND TURN LEFT DRIVE THEN PROCEED AND TURN LEFT CRIVE THEN PROCEED AND TURN LEFT DRIVE THEN PROCEED AND TURN DALLEARNERS A CK UP 3 LEARNERS AT HOUSE NO.89 THEN TURN L HEN TURN RIGHT INTO JOHN DORY DRIVE THEN P ARY SCHOOL. E PRIMARY SCHOOL TURN RIGHT INTO GALJOEN A 2 IEARNERS AT HOUSE NO.33 THEN PROCEED TO PICK U	NEWLANDS EAST P 5 LEARNERS A THEN TURN RIGH O GALJOEN AVE HEN TURN RIGH PICK UP 2 LEAR TO MSSBANKER , EN AVE TO DROP HEN TURN RIGH THOUSE NO.43 .EFT INTO RIBBOI ROCEED AND TU VE THE N TURN F NTO WHIPTAILS. P 1 LEARNER AT EN TURN RIGHT	AND THEN TURN RIGHT INTO HANGBEAGER ROAD TO PICK UP 3 T HOUSE NO.16 THEN PROCEED STRAIGHT TO PICK UP 3 HT INTO HANGBEAKER ROAD THEN TURN RIGHT INTO NUE TO DROP OFF ALL LEARNERS AT FERNDALE PRIMARY T INTO JOHN DORY DRIVE THEN TURN RIGHT INTO MAASBANKER NERS AT HOUSE NO.105 THEN TURN RIGHT TO TRASHER TO PICK AVE TO PICK UP 3 LEARNERS AT HOUSE NO.124 THEN TURN LEFT OFF ALL LEARNERS AT FERNDALE PRIMARY SCHOOL. T INTO JOHN DORY DRIVE THEN TURN LEFT INTO KINGKLIP THEN PROCEED TO PICK UP 2 LEARNERS AT HOUSE NO.51 THEN N ROAD THEN TURN LEFT INTO GALJOEN AVE TO PICK UP 3 LEARNERS AT HOUSE NO.51 THEN TURN LEFT INTO KINGKLIP THEN TURN LEFT INTO GURNADE ROAD AND TURN RIGHT IRN LEFT TO GALJOEN AVE TO DROP OFF ALL LEARNERS AT AVE TO PICK UP 3 LEARNERS AT HOUSE NO.3 THEN PROCEED TO HOUSE NO.29 THEN TURN RIGHT INTO SHINER PLACE TO PICK UP INTO JOHN DORY DRIVE THEN TURN LEFT INTO KINGKLIP AVE TO PICK UP 3 LEARNERS AT HOUSE NO.3 THEN PROCEED TO HOUSE NO.29 THEN TURN RIGHT INTO SHINER PLACE TO PICK UP INTO JOHN DORY DRIVE THEN TURN LEFT INTO GALJOEN AVE TO DROP THEM AT THEIR STATION.

		transport Department: Transport Province of KwaZulu-Natal		GAZETTE LGKZNG38-2019-DEC REGION: ALL
1)	Application Nun	ber: APP0117087	2)	Gazette Number: LGKZNG38-2019-DEC
3)	Applicant: R WA ID NO. 62080801 Association: NC	78083	4)	Applicant Address: 45 JOHN DORY DRIVE NEWLANDS EAST DURBAN 4037
5)	Existing Licence ID NO. NOT APP	B Holder: NOT APPLICABLE LICABLE	6)	Existing Licence Holder Address: NOT APPLICABLE
7)	Type of applicat	ion: NEW OPERATING LICENCE	8)	Operating Licence Number: NOTAVAILABLE
9)	Vehicle Type: O	THER	10)	1 X 0 (SEATED)
11)	Region: DURBA	N WEST		
12.1	NO.45 JOHN DOI FIRST LOAD THE VEHICLE ST STRAIGHT TO PI AT HOUSE NO.0 PROCEED AND LEARNERS AT H LEARNERS AT H LEARNERS AT H LEARNERS AT H AT HOUSE NO.7 PROCEED STRA AT HOUSE NO.1 SECOND LOAD THEN FROM RO: PROCEED STRA TURN RIGHT TO ALBERCORE TO BARRDCUDA RC HOUSE NO.12 T RIGHT TO JOINI ROAD TO DROP	CK UP 3 LEARNERS AT HOUSE NO.12 THEN PROC 1 THEN PROCEED AND TURN LEFT TO JOIN HANC 1 TURN RIGHT TO JOIN KINGKLIP AVENUE THEN PR OUSE NO.05 THEN PROCEED STRAIGHT AND TURN 3 THEN PROCEED AND TURN LEFT TO JOIN SHINC 1GHT AND TURN RIGHT TO JOIN SAWFISH ROAD, 9 THEN MAKE A U-TURN AND TURN LEFT TO CON PROCEED AND TURN AND TURN LEFT TO CON PROCEED AND TURN LEFT TO JOIN SHINC 1GHT AND TURN LEFT TO JOIN SHINC	, NEWLANDS EAS SEED STRAIGHT A BBERGER ROAD T OCEED STRAIGHT IGHT TO JOIN KING BER PLACE PROCI THEN PROCEED A TINUE WITH GURN PROCEED & TURN TO JOIN GRUPPA J NEWLANDS EAST O PICK UP 2 LEAF N LEFT TO JOIN NE OCEED AND TURN ROCEED AND TUR RROCED AND TUR ROCEED AND TUR ROCEED AND TUR ARRACUDA ROAD OUSE NO.63 THEN JHOOL.	T TURN RIGHT TO JOIN HANGBERGER ROAD AND PROCEED ND TURN RIGHT TO JOIN MANTA PLACE TO PICK UP 4 LEARNERS HEN PROCEED STRAIGHT AND TURN TO JOIN JOHN DORI DRIVE 'AND TURN RIGHT TO JOIN BRUSHER PLACE AND PICK UP 3 SALIP AVENUE THEN PROCEED STRAIGHT TO PICK UP 4 VHIPTAIL AVENUE PROCEED STRAIGHT TO PICK UP 3 LEARNERS EED STRAIGHT AND TURN LEFT TO JOIN KINGKLIP AVENUE THEN ND TURN RIGHT TO GURNARD GROVE TO PICK UP 3 LEARNERS IARD GROVE AND PROCEED STRAIGHT THEN TURN LEFT TO JOIN RIGHT TO JOIN MAASBANKER AVENUE AND PICK UP 2 LEARNERS AVENUE TO DROP OFF ROSELAND PRIMARY SCHOOL. DRIVE THEN PROCEED AND TURN TO JOIN DUCKBILL ROAD INNERS AT HOUSE NO.09 THEN MAKE A U-TURN PROCEED AND EWLANDS EAST DRIVE THEN PROCEED AND TURN RIGHT TO JOIN I LEFT TO NEWLANDS EAST DRIVE PROCEED AND TURN RIGHT TO JOIN AND PICK UP 3 LEARNERS AT HOUSE NO.35 PROCEED AND TURN I PROCEED STRAIGHT AND TURN LEFT TO JOIN BARRACUDA

	transport Department: Transport Province of KwaZulu-Natal		GAZETTE LGKZNG38-2019-DEC REGION: ALL
1)	Application Number: APP0117101	2)	Gazette Number: LGKZNG38-2019-DEC
3)	Applicant: AB MBHELE ID NO. 4611065537086 Association: NOT AVAILABLE	4)	Applicant Address: 020372 AMAOTANA AREA INANDA VERULAM 4309
5)	Existing Licence Holder: NOT APPLICABLE ID NO. NOT APPLICABLE	6)	Existing Licence Holder Address: NOT APPLICABLE
7)	Type of application: NEW OPERATING LICENCE	8)	Operating Licence Number: NOTAVAILABLE
9)	Vehicle Type: OTHER	10)	1 X 0 (SEATED)
11)	Region: DURBAN WEST		
12.1	KZPRERC2812710 - SCHOLARS AND THEIR PERSONAL EFFECTS: NO.020372 AMAOTANA AREA INANDA TO ACACIA PRIMARY SCHOOL THE VEHICIE STARTS AT FROM HOUSE NO.020372 AMAOTANA AREA INAN THEN PROCEED AND TURN LEFT TO PICK UP 1 LEARNER AT LANGA RESI TO PICK UP 2 LEARNERS AT NGUBANE RESIDENT THEN PROCEED AND T TO PICK UP 2 LEARNERS AT MYEZA RESIDENTS THEN PROCEED TO PICK AND TURN RIGHT TO PICK UP 3 LEARNERS AT MFEKA RESIDENTS THEN PROCEED TO PICK AND TURN RIGHT AND TAKE RIGHT TO DROP OFF LEARNERS AT ACAC DEPARTURES. USE THE SAME ROUTE IN THE AFTERNSON I WHEN PICK UP LEARNERS F	DENTS TH URN LEFT UP 3 LEA PROCEED CIA PRIMA	IE PROCEED STRAIGHT PASS ALEXIS TUCK SHOP THEN PROCEED TO PICK UP 1 LEARNER AT NGCOBO RESIDENTS THEN PROCEED RNERS AT CEBEKHULU RESIDENTS THEN PROCEED STRAIGHT STRAIGHT AND TURN RIGHT TO JABU NGCOBO ROAD THEN IRY SCHOOL THEN GO BACK HOME TO PARK WAIT FOR SCHOOL

		transport Department: Transport Province of KwaZulu-Natal		GAZETTE LGKZNG38-2019-DEC REGION: ALL
1)	Application Nur	nber: APP0117111	2)	Gazette Number: LGKZNG38-2019-DEC
3)	Applicant: MS F ID NO. 56110252 Association: NC	244087	4)	Applicant Address: D550 KOPI WAY NTUZUMA KWAMASHU 4360
5)	Existing Licence ID NO. NOT APP	e Holder: NOT APPLICABLE PLICABLE	6)	Existing Licence Holder Address: NOT APPLICABLE
7)	Type of applicat	ion: NEW OPERATING LICENCE	8)	Operating Licence Number: NOTAVAILABLE
9)	Vehicle Type: O	THER	10)	1 X 0 (SEATED)
11)	Region: DURBA	N WEST		
12.1	NO. D550 KOPI THE VEHICLE S' PROCEED STRA MTHEKELISI RO ITH MTHEKELISI BACK TO SIYAN LEARNER AT HC RABASUTHU RC IKOPI ROAD TO RESIDENT THEN MAPHUMULO RI LEARNER AT HC CHURCH THEN THEN PROCEED LEARNERS THE THEN GO BACK	JIGHT PASS SCHOOLS PROCEED TILL REACH JILO ROA AD TO PICK UP 1 LEARNER AT KHUMALO RESIDENT TH ROAD TO PICK UP 3 LEARNERS AT HOUSE NO.C451 TH GENA DRIVE THEN TURN RIGHT TO AMAZINYANE ROAD JUSENO.D452 THEN TURN LEFT TO IKHWANI ROAD TO JAD TO PICK UP 2 LEARNERS AT HOUSE NO.D578 THEN PICK UP 1 LEARNER AT HOUSE NO.D550 THEN GO UP 1 GO BACK PASS TEMBENI BOTTLE STORE TO PICK UP ESIDENT THEN PROCEED TO PICK UP 1 LEARNER AT N JUSE NO.D431 THEN TURN LEFT TO KHOTHAMA ROAD TURN LEFT TO GWABABA ROAD PROCEED TILL REACH	D TO PICK UF EN PROCEEL IEN DROP OF D TO PICK UP PICK UP 1 LE. I PROCEED ST 1 LEARNER / YNKABAU RE TO PICK UP 2 SCHOOL TO IECHE THEN I ROP OFF 1 LI	

		transport Department: Transport Province of KwaZulu-Natal		GAZETTE LGKZNG38-2019-DEC REGION: ALL
1)	Application Nun	nber: APP0117142	2)	Gazette Number: LGKZNG38-2019-DEC
3)	Applicant: GB M ID NO. 60101011 Association: NC	64088	4)	Applicant Address: PO BOX 12206 KWAZIMELE 4309
5)	Existing Licence ID NO. NOT APP	e Holder: NOT APPLICABLE 'LICABLE	6)	Existing Licence Holder Address: NOT APPLICABLE
7)	Type of applicat	ion: NEW OPERATING LICENCE	8)	Operating Licence Number: NOTAVAILABLE
9)	Vehicle Type: O	THER	10)	1 X 0 (SEATED)
11)	Region: DURBA	N WEST		
12.1	2.1 KZPRERC2812857 - SCHOLARS AND THEIR PERSONAL EFFECTS: NO.206 INANDA GLEBE TO STANMORE HEIGHTS SCHOOL THE VEHICLE STARTS AT HOME HOUSE NO.206 INANDA GLEBE THEN TURN RIGHT DRIVE TO STOP STREET THEN CROSS THE ROAD TO PICK UP 4 LEARNERS AT HOUSE NO.1 THEN PROCEED TO MBOKODO ROAD TO PICK UP 3 LEARNERS AT HOUSE NO.17 THEN GO TO MAIN ROAD THEN TURN MZINYATHI ROAD THEN TURN LEFT GO STRAIGHT TO INANDA ROAD THEN TAKE LEFT ABOUT 1 KILOMETRE THEN TURN RIGHT THEN TAKE SHORT LEFT TO UNNAMED ROAD TO PICK UP 3 LEARNERS AT HOUSE NO.1873 THEN DRIVE BACK TO MAIN ROAD PASS INANDA SAPS TURN TO THE CIRCLE THEN GO STRAIGHT TO OHLANGE ROBOT THEN TURN LEFT GO STRAIGHT PASS MAMBA SHOPPING CENTRE THEN GO UP TO J.G CHAMPION ROAD PHOENIX THEN TAKE RIGHT AND TURN SHORT TO SHORT LEFT GO DROP OFF 3 LEARNERS AT BRAILTS PRIMARY SCHOOL THEN DRIVE BACK TO STOP STREET THEN TAKE RIGHT TO THE SECOND ROBOTS PROCEED THEN TURN RIGHT PASS PRINON TO DROP OFF 3 LEARNERS AT SKYLACK PRIMARY SCHOOL THEN GO STRAIGHTTURN TO THE SECOND RIGHT DRIVE STRAIGHT UP TO RUDHEIGHT ROAD THEN TURN LEFT PROCEED AND TURN LEFT AGAIN STOP TO DROP OFF 4 LEARNERS AT STANMORE HEIGHTS SCHOOL. THEN GO BACK HOME TO PARK WAIT FOR SCHOOL DEPARTURES. USE THE SAME ROUTE IN THE AFTERNOON WHEN I PICK UP LEARNERS FROM SCHOOL TO DROP OFF HEM AT THEIR STATION.			

A CONTRACTOR		transport Department: Transport Province of KwaZulu-Natal		GAZETTE LGKZNG38-2019-DEC REGION: ALL
1)	Application Nun	nber: APP0117170	2)	Gazette Number: LGKZNG38-2019-DEC
3)	Applicant: Q ME ID NO. 90060150 Association: NC	049081	4)	Applicant Address: 195843 ESIKEBHENI AREA INANDA 4309
5)	Existing Licence ID NO. NOT APP	e Holder: NOT APPLICABLE PLICABLE	6)	Existing Licence Holder Address: NOT APPLICABLE
7)	Type of applicat	ion: NEW OPERATING LICENCE	8)	Operating Licence Number: NOTAVAILABLE
9)	Vehicle Type: O	THER	10)	1 X 0 (SEATED)
11)	Region: DURBA	N WEST		
12.1	2.1 KZPRERC2813102 - SCHOLARS ANDTHEIR PERSONAL EFFECTS: NO. 195843 ESKEBHENI AREA TO AVOCA PRIMARY SCHOOL THE VEHICLE STARTS AT HOME HOUSE NO. 196843 ESKEBHENI AREA THEN TURN LEFT THEN PROCEED STRAIGHT THEN TURN LEFT TO PICK UP 5 LEARNERS AT HOUSE NO. 195844 THEN PROCEED TO PICK UP 2 LEARNERS AT HOUSE NO. 195845 THEN PROCEED STRAIGHT TILL REACH MQOBOLWENI T-JUNCTION THEN TURN RIGHT TO PICK UP 3 LEARNERS AT HOUSE NO. 195100 THEN PROCEED US STRAIGHT TILL REACH MAZITHANQAZE T-JUNCTION THEN TURN LEFT PROCEED STRAIGHT TILL REACH SEME STOP STREET THEN TURN RIGHT PROCEED PASS HE BRIDGE THEN JOIN DR MZONJANA DR THEN PROCEED STRAIGHT PASS BESTER ROBOT PROCEED STRAIGHT THEN PASS SASOL GARAGE THEN PROCEED STRAIGHT TILL JOIN BENBOW ROAD TO DROP OFF 4 LEARNERS AT NORTHCREST PRIMARY SCHOOL. THEN PROCEED STRAIGHT AND JOIN 20 POMMERN LANE AVOCA REDHILL TO DROP OFF 6 LEARNERS AT AVOCA PRIMARY SCHOOL. THEN GO BACK HOME TO PARK WAIT FOR SCHOOL DEPARTURES. USE THE SAME ROUTE IN THE AFTERNOON WHEN I PICK UP LEARNERS FROM SCHOOL TO DROP THEM AT THEIR STATION.			

	transport			GAZETTE
	Department: Transport			LGKZNG38-2019-DEC
Addreamy Shart	Province of KwaZulu-Nata	al		REGION: ALL
Application Nu	mber: APP0117852	2)		Gazette Number: LGKZNG38-2019-DEC
Applicant: SV ID NO. 2017/219 Association: NO		4)		Applicant Address: 9 CRESTVALE ROAD RYDALVALE PHOENIX 4068
	e Holder: MS BUS T/A FAIRDEAL EAL COACH LINES 196056	COACH LINES MS 6)		Existing Licence Holder Address: 39 DANGELO PLACE RESERVOIR HILLS 4091
Type of applica Vehicle Type: B	tion: NORMAL TRANSFER AND Co	ONVERSION 8) 10		Operating Licence Number: 1308445 1 X 36+ (SEATED) + 0 (STANDING)
Region: DURBA	N CENTRAL			
CONVEYANCE : 1. FROM UNITS AND VICE VERS 2. FROM UNITS ROAD AND VIC THE SERVICES MAYVILLE COA SPRINGFIELD C 0. BUX ROUTE 2 - UNIT PERSONS AND FROM PHOENIX INWARDS FROM THE JUN	3A ALONG THE PRESCRIBED BUS ROI 5 10 AND 11 (SITUATED IN PHOENIX 5 VERSA ALONG THE PRESCRIBED R ARE TO BE OPERATED ON COMMUN/ CH LINES CC MINIBUS SERVICE (PTY) LTD 5 2 AND 3 TO DURBAN LORNE STREE THEIR PERSONAL EFFECTS: (TOWNSHIP UNITS 2 AND 3 TO DURB. CTION OF SPINE ROAD (PHOENIX HIG	EFFECTS WITHIN THE INNE FOWNSHIP) TO PHOENIX ST JTES TOWNSHIP) TO PHOENIX OUTE. AL TIME TABLE BETWEEN: ET BUS RANK AN LORNE STREET BUS RA GHWAY) INTO AND ALONG G	ATIO STA NK. AREE	RCLE OF PHOENIX: IN AND MOUNT EDGECOMBE STATION ALONG THE SPINE ROAD TION AND TO MOUNT EDGECOMBE STATION ALONG THE SPINE NBURY DRIVE (ROAD 202), DALEVIEW ROAD (ROAD 304), 2AD 2 (ROAD 102), SLIPWAY TO MAIN ROAD 93 (MAIN LNANDA
OUTWARDS FROM LORNE S COAST ROAD, I DALEVIEW ROA ROUTE 3 - UNIT PERSONS AND FROM PHOENID INWARDS FROM PHOENID JUNCTION OF F ROAD, UMGENI	AAIN LNANDA ROAD (MAIN ROAD 33), D, STONEBRIDGE DRIVE TO THE JUN S 7, 8 AND 9 THEIR PERSONAL EFFECTS; (TOWNSHIP TO DURBAN CENTENAR') (TOWNSHIP, JUNCTION OF ROADS 7((OADS 703, 803, AND 804, ALONG ROA	CARLISLE STREET, GREY ST SLIPWAY TO MAIN ROAD 2 ICTION OF GREENBURY DR Y ROAD BUS TERMINUS ANI 03, 803 AND 804 ALONG RO/ AD 802, ROAD 901, PHOENIJ TREET, CARLISLE STREET,	TREE (R10) IVE A D VIC	T, BEATRICE STREET, ALBERT STREET, UMGENI ROAD, NORTH 2), MAIN ROAD (R102), PHOENIX HIGHWAY, GREENBURY DRIVE, ND PHOENIX HIGHWAY.
OUTWARDS FROM CENTENARY ROAD BUS TERMINUS ALONG CENTENARY ROAD, INTO AND ALONG CARLISLE, GREY, BEATRICE, ALBERT STREETS, UMGENI ROAD, NORTH COAST ROAD, MAIN LNANDA ROAD, INDUSTRIAL ROAD, PHOENIX HIGH, ROADS 901, 803, TO THE JUNCTION OF ROADS 703, 803, AND 804, ALTERNATIVE ROADS 803, 811, 804 AND THE JUNCTION OF ROADS 703, 803, 804. ROUTE 4 - UNITS 10, 11 AND 12 TO DURBAN PERSONS AND THEIR PERSONAL EFFECTS; FROM PHOENIX TOWNSHIP TO DURBAN MANSFIELD ROAD BUS TERMINUS AND VICE VERSA.				
FROM ROAD 12 ROAD, NORTH	10 (OLD MAMBA STORES), ALONG RO	OAD 1210, ÍNTO AND ALONG ICE STREET, CROSS STREE	RÓA ET, C	INTO AND ALONG ROADS 1203, 1201, 1101, 1001, ALTERNATIVE DS 1203, 1103, 1102, 1001, INDUSTRIAL ROAD, MAIN LNANDA ARLISLE STREET, CENTENARY ROAD, MARKET ROAD, LEOPOLD ROAD BUS RANK.
OUTWARDS FROM MANSFIELD ROAD BUS RANK, ALONG WARWICK AVENUE INTO CENTENARY ROAD, INTO AND ALONG CARLISLE STREET, GREY STREET, BEATRICE STREET, ALBERT STREET, UMGENI ROAD, NORTH COAST ROAD, MAIN LNANDA ROAD, INDUSTRIAL ROAD, TO PHOENIX TOWNSHIP ROADS 1001, 1102, 1103, 1203, 1210 (OLD MAMBA STORES), ALTERNATIVE - ROADS 1001, 1101, 1201, 1203, 1210 (OLD MAMBA STORES). ROUTE 5 - UNITS 13 AND 14 TO DURBAN PERSONS AND THEIR PERSONAL EFFECTS; FROM PHOENIX TOWNSHIP TO DURBAN MANSFIELD ROAD BUS RANK AND RETURN.				
DRIVE (ROAD 13 WESTHAM DRIV PARK ROAD, M	301) INTO AND ALONG LENHAM DRIVE /E (ROAD 1210) AND LENHAM DRIVE, A AIN LNANDA ROAD, NORTH COAST RO	E INTO ÁND ALONG PHOEN ALONG LENHAM DRIVE INT DAD, UMGENI ROAD, BEATF	ix hig d an rice s	LONG LENHAM DRIVE, THEN INTO AND ALONG NORTHCROFT 3HWAY. ALTERNATIVELY - FROM THE INTERSECTION OF 0 ALONG NORTHERN DRIVE, PHOENIX HIGHWAY, INDUSTRIAL STREET, CROSS STREET, CARLISLE STREET, CENTENARY ROAD D ROAD TO MANSFIELD ROAD BUS RANK AND RETURN.
GREY STREET, (ROAD 93), INDI WESTHAM DRIV	, BEATRICE STREET, ALBERT STREET JSTRIAL PARK ROAD, PHOENIX HIGH	Γ, LINK ROAD TO LORNE ST IWAY, NORTHERN DRIVE, LI DENIX HIGHWAY, LENHAM Ι	REE ENHA	AD INTO CENTENARY ROAD AND ALONG CARLISLE STREET, T, UMGENI ROAD, NORTH COAST ROAD, MAIN LNANDA ROAD M DRIVE TO THE INTERSECTION OF LENHAM DRIVE AND E, NORTHCROFT DRIVE (ROAD 1301), LENHAM DRIVE TO THE
	THEIR PERSONAL EFFECTS: (TOWNSHIP, UNITS 15 AND 21 TO DUI	RBAN, MANSFIELD ROAD. B	US T	ERMINUS AND RETURN.



Department: Transport

Province of KwaZulu-Natal



REGION: ALL

CAVEHAVEN DRIVE, FORESTHAVEN DRIVE, LEFT INTO AND ALONG HANNAFORD DRIVE, INTO AND ALONG SUNFORD DRIVE, CHARTFORD DRIVE, PHOENIX HIGHWAY, HONDSTRIAL PARK ROAD, (MAIN LNANDA ROAD), NORTH COAST ROAD, UMGENI ROAD, BEATRICE STREET, CROSS STREET, CARLISLE STREET, CENTENARY ROAD, MARKET ROAD, LEOPOLD STREET, WARWICK AVENUE, CENTENARY ROAD, MANSFIELD ROAD TO MANSFIELD ROAD BUS TERMINUS.

ALTERNATIVELY: ALTERNATIVELY: INDUSTRIAL PARK ROAD, TURN LEFT AND PROCEED ALONG ABERDARE DRIVE, TURN LEFT AND PROCEED ALONG HUNSLETT ROAD, TURN LEFT INTO (MAIN LIVANDA ROAD), NORTH COAST ROAD, UMGENI ROAD, BEATRICE STREET, CROSS STREET, CARLISLE STREET, CENTENARY ROAD, MARKET ROAD, LEOPOLD STREET, WARWICK AVENUE, CENTENARY ROAD, MANSFIELD ROAD, TO MANSFIELD ROAD BUS TERMINUS.

OUTWARDS

FROM MANSFIELD ROAD BUS TERMINUS INTO AND ALONG WARWICK AVENUE, MANSFIELD ROAD, CENTENARY ROAD, CARLISLE STREET, GREY STREET, BEATRICE STREET, ALBERT STREET, LINK ROAD TO LORNE STREET, UMGENI ROAD, NORTH COAST ROAD, MAIN LNANDA ROAD, INDUSTRIAL PARK ROAD, PHOENIX HIGHWAY, CHARTFORD DRIVE, SUNFORD DRIVE, LEFT INTO AND ALONG HANNAFORD DRIVE, RIGHT INTO AND ALONG FORESTHAVEN DRIVE, LEFT INTO AND ALONG CAVEHAVEN DRIVE, LEFT INTO AND ALONG HANNAFORD DRIVE TO THE INTERSECTION OF HANNAFORD AND FORESTHAVEN DRIVE.

BOUTE-7 - UNITS 17 & 18 TO DUBBAN

HOUTE-/ = UNITS 1/ & 18 TO DUNDAN PERSONS AND THEIR PERSONAL EFFECTS: FROM PHOENIX TOWNSHIP TO DURBAN, MANSFIELD ROAD BUS RANK AND RETURN.

INWARDS FROM THE INTERSECTION OF STERNGROVE DRIVE AND GROVE END DRIVE, PHOENIX TOWNSHIP, PROCEED ALONG GROVE END DRIVE, TURN RIGHT PROCEED ALONG STANMORE DRIVE, TURN RIGHT ONTO THE PHOENIX HIGHWAY ALONG SPINE ROAD INTO INDUSTRIAL PARK ROAD, MAIN ROAD, (93) (MAIN LNANDA ROAD), NORTH COAST ROAD, UMGENI ROAD, BEATRICE STREET, CROSS STREET, CARLISLE STREET, CENTENARY ROAD, MARKET ROAD, LEOPOLD STREET, WARWICK AVENUE, CENTENARY ROAD, INTO MANSFIELD ROAD, INTO MANSFIELD ROAD BUS RANK

OUTWARDS

FROM MANSFIELD ROAD BUS RANK ALONG WARWICK AVENUE INTO MANSFIELD ROAD, INTO CENTENARY ROAD, INTO AND ALONG CARLISLE STREET, GREY STREET, BEATRICE STREET, ALBERT STREET, LINK ROAD TO LORNE STREET, UMGENI ROAD, NORTH COAST ROAD, MAIN INANDA ROAD (33) (MAIN LNANDA ROAD), INDUSTRIAL PARK ROAD, ALONG SPINE ROAD, PROCEED ALONG PHOENIX HIGHWAY, TURN LEFT INTO STANMORE DRIVE, PROCEED ALONG INWARDS ROUTE INTO PHOENIX TOWNSHIP.

POUTE 8 - UNITS 20 AND 22 TO DURBAN PERSONS AND THEIR PERSONAL EFFECTS: FROM PHOENIX TOWNSHIP UNITS 20 & 22 (WOODVIEW) AND CANEHAVEN TO MANSFIELD ROAD BUS RANK AND RETURN.

INWARDS

INWARDS FROM NORTHERN DRIVE RIGHT INTO CANEHAVEN DRIVE, RIGHT INTO NORTHERN DRIVE, RIGHT INTO AND PROCEED ALONG VIEWHAVEN DRIVE, LEFT INTO AND PROCEED ALONG WOODVIEW DRIVE, INTO AND ALONG (R102) TURN LEFT INTO LINK ROAD, INTO AND ALONG (MAIN ROAD 93) TURN RIGHT INTO SLIPWAY, INTO NATIONAL ROAD, (N2) (SOUTH) TURN LEFT AND PROCEED ALONG NATIONAL ROAD (N3) INTO AND ALONG WESTERN FREEWAY, GLIDE OFF WESTERN FREEWAY, LEFT ONTO RAMSAY AVENUE, INTO AND ALONG BEREA NORTH ROAD, OLD DUTCH ROAD, CENTENARY ROAD, MANSFIELD ROAD, TO MANSFIELD ROAD BUS RANK AND RETURN.

OUTWARDS

COUVARIDS. FROM MANSFIELD ROAD BUS RANK ALONG WARWICK AVENUE, INTO MANSFIELD ROAD, TURN RIGHT INTO CENTENARY ROAD, MARKET ROAD, LEOPOLD STREET, CANONGATE ROAD, INTO AND PROCEED ALONG THE WESTERN FREEWAY, NATIONAL ROAD (N2), NATIONAL ROAD (N2) (NORTH), TURN LEFT INTO SLIPWAY, TURN LEFT AND PROCEED ALONG MAIN ROAD 93, TURN LEFT ONTO SLIPWAY, TURN RIGHT INTO RIO, DU NORTH COAST ROAD TOWARDS OTTAWA, TURN LEFT INTO LINK WAY WHICH JOINS INTO WOODVIEW DRIVE, TURN RIGHT AND PROCEED ALONG VIEWHAVEN DRIVE, TURN LEFT AND PROCEED ALONG NORTHERN DRIVE TO BUS TERMINUS.

ROUTE 9

FROM PHOENIX TOWNSHIP UNITS 20 / 22 (WOODVIEW & CANESIDE) TO MANSFIELD ROAD BUS TERMINUS AND RETURN.

INWARDS. FROM WOODVIEW DRIVE, RIGHT INTO VIEWHAVEN DRIVE, LEFT INTO NORTHERN DRIVE, LEFT INTO CANEHAVEN DRIVE, LEFT INTO NORTHERN DRIVE, RIGHT INTO PHOENIX HIGHWAY, INDUSTRIAL PARK ROAD, MAIN LNANDA ROAD (MAIN ROAD), NORTH COAST ROAD, UMGENI ROAD, BEATRICE DATE, HOLD INTO THOURING HIGHWAT, INDUSTRIAL FARE ROAD, WAIN LIVING HOAD, WAIN ROAD, WORTH COAST ROAD, UNDERN ROAD, BEAT STREET, CROSS STREET, CARLEST, CERTENARY ROAD, MARKET ROAD, LEOPOLD STREET, WARWICK AVENUE, CENTENARY ROAD TO MANSFIELD ROAD BUS TERMINUS AND RETURN.

ALTERNATIVELY NORTHERN DRIVE RIGHT INTO PHOENIX HIGHWAY, RIGHT INTO ABERDARE DRIVE, LEFT INTO HUNSLETT ROAD, LEFT INTO MAIN ROAD 93, (MAIN LNANDA ROAD) NORTH COAST ROAD, UMGENI ROAD, BEATRICE STREET, CROSS STREET, CARLISLE - STREET, CENTENARY ROAD, MARKET ROAD, LEOPOLD STREET, WARWICK AVENUE, CENTENARY ROAD, MANSFIELD ROAD TO MANSFIELD ROAD BUS TERMINUS AND RETURN.

OUTWARDS

FROM MANUSFIELD ROAD BUS RANK ALONG WARWICK AVENUE INTO MANSFIELD ROAD INTO CENTENARY ROAD INTO AND ALONG CARLISLE STREET, GREY STREET, BEATRICE STREET, ALBERT STREET, UMGENI ROAD, NORTH COAST ROAD, (MAIN ROAD 93) RIGHT INTO INDUSTRIAL PARK ROAD, LEFT INTO PHOENIX HIGHWAY, LEFT INTO NORTHERN DRIVE, RIGHT INTO CANEHAVEN DRIVE, RIGHT INTO NORTHERN DRIVE, RIGHT INTO VIEWHAVEN DRIVE, LEFT INTO WOODVIEW DRIVE. ALTERNATIVELY

NORTH COAST ROAD, (MAIN ROAD 93) RIGHT INTO HUNSLETT ROAD, RIGHT INTO ABERDARE DRIVE, RIGHT INTO INDUSTRIAL PARK ROAD, LEFT INTO PHOENIX HIGHWAY, LEFT INTO WOODVIEW DRIVE

ROUTE 10 EMPLOYEES EMPLOYED BY DAVINSCOT MANUFACTURERS AND THEIR PERSONAL EFFECTS:

FROM WHITEHOUSE SHOPPING CENTRE TO DAVINSCOT MANUFACURERS (PTY) LTD, TONGAAT.

INWARDS

INWARDS. FROM WHITE HOUSE SHOPPING CENTRE INTO AND ALONG R102, PHOENIX HIGHWAY, INDUSTRIAL PARK ROAD, FEMHAM DRIVE, LENHAM DRIVE, NORTHCROFT DRIVE, LENHAM DRIVE, LONGBURY DRIVE, PHOENIX HIGHWAY, GROVE END DRIVE, STANMORE DRIVE, PHOENIX HIGHWAY, HANNAFORD DRIVE, FORESTHAVEN DRIVE, CANE HAVEN DRIVE, R102, INTO AND ALONG GAINE STREET, TO TRUROLAND INDUSTRIAL TOWNSHIP, ALONG EDMUND MOREWOOD STREET TO DAVINSCOT MANUFACTURERS (PTY) LTD AND RETURN.

ALDING EDMOND MONEWOOD OTHER TO DAVINGO THINK OF NOTATELIS (FT) 2020 THE TO DAVINGO THE TO DAVINGO THINK OF THE TO DAVINGO THE TO TO TO TO TO TO TO TO TO SHOPPING CENTRE. ROUTE 11

STUDENTS AND STAFF OF SPRINGFIELD COLLEGE OF EDUCATION AND THEIR PERSONAL EFFECTS FROM VERULAM BUS RANK TO SPRINGFIELD COLLEGE OF EDUCATION AND RETURN INWARDS

INWARDS: FROM VERULAM BUS RANK, INTO AND ALONG IRELAND STREET, ROAD 79 (ALSO KNOWN AS MR 96), TURN LEFT ON LINK ROAD MR 96 WITH 2/1, TURN LEFT INTO ROAD 2/1, TURN RIGHT INTO NEW FARM ROAD, SPINE ROAD, (PHOENIX HIGHWAY) TURN RIGHT INTO AND ALONG LENHAM DRIVE, TURN LEFT INTO FERNHAM DRIVE, INDUSTRIAL PARK ROAD, MAIN LNANDA ROAD, TURN RIGHT INTO SLIPWAY, INTO AND ALONG NE (SOUTH), TURN LEFT INTO SLIPWAY, CROSSING LNANDA ROAD INTO SLIPWAY, TURN LEFT INTO AND ALONG UMEDIA TO SLIPWAY, INTO AND ALONG ALONG ALONG ALPINE ROAD, TURN RIGHT INTO AND ALONG STANLEY COPLEY DRIVE, TURN LEFT INTO DAINTREE AVENUE TO THE SPRINGFIELD COLLEGE OF EDUCATION. ALTERNATIVELY:



transport GAZETTE Department: LGKZNG38-2019-DEC Transport **REGION: ALL** Province of KwaZulu-Natal INTO AND PROCEED ALONG ABERDARE DRIVE, LEFT INTO HUHSLETT ROAD OR INDUSTRIAL PARK ROAD, TURN LEFT INTO ABERDARE DRIVE, AND BEAR RIGHT ALONG ABERDARE DRIVE, LET INTO HOUSEETT HOAD ON INDUSTRIAL PARK HOAD, TONNELET HINTO ABERDARE DRIVE, A BEAR RIGHT ALONG ABERDARE DRIVE, LET INTO HUNSLETT ROAD TO TERMINAL POINT AT CORNER OF PARAGON PLACE IN HUNSLETT ROAD. ROUTE 18 - UNITS 2, 3, 4, AND 5 TO VERULAM CONVEYANCE OF PERSONS AND THEIR PERSONAL EFFECTS: FROM PHOENIX TOWNSHIP UNITS 2, 3, 4, AND 5 TO VERULAM BUS RANK AND RETURN: VIA TERMINAL POINT AT ROAD 601, INTO ROAD 501 INTO FROM PHOENIX TOWNSHIP UNITS 2, 3, 4, AND 5 10 VEHULAM BUS HAWN AND FLETONIX. VIA LETONIX TOWNSHIP UNITS 2, 3, 4, AND 5 10 VEHULAM BUS HAWN AND FLETONIX. VIA LETONIX TO SUTTATION OF SERVICE OF ADD. ALONG SPINE ROAD INTO AND ALONG ROADS 401, 405, 407, 307, 302, 204 AND 203, ALONG ROAD 202 INTO SPINE ROAD ALONG SPINE ROAD, INTO NORTH COAST ROAD, AND ALONG NORTH COAST ROAD, INTO NEW PROVINCIAL ROAD R102, ALONG RTO (VERULAM) WICK STREET, ALONG WICK STREET, INTO MOSS STREET, TO TERMINUS AT VERULAM BUS RANK AND RETURN ALONG MOSS STREET, TO VERULAM MARKET, THENCE ALONG MOSS STREET, INTO WICK STREET, ALONG WICK STREET INTO NEW PROVINCIAL ROAD R102, AND RETURN TO PHOENIX VICE VERSA. THE SERVICES ARE TO BE OPERATED ON COMMUNAL TIME-TABLE BETWEEN MAYVILLE COACH LINES CC AND O RUY SPRINGFIELD OMNIBUS SPRINGFIELD SERVICE (PTY) LIMITED. BOUTE 19 PERSONS AND THEIR PERSONAL EFFECTS: FROM MOUNT EDGECOMBE AND PHOENIX TOWNSHIP UNITS 2, 3, 4 AND 5 TO PHOENIX STATION AND PHOENIX INDUSTRIAL PARK AND RETURN. INWARDS FROM WHITE HOUSE SERVICE STATION INTO AND ALONG R102, TO MOUNT EDGECOMBE BUS TERMINUS BACK, ALONG R102, INTO AND ALONG PHOENIX HIGHWAY, GREENBURY DRIVE, STONE BRIDGE DRIVE, PHOENIX HIGHWAY, ROCKFORD DRIVE, CLAYFIELD DRIVE, PHOENIX HIGHWAY, EASTBURY DRIVE TO PHOENIX STATION, FROM PHOENIX STATION INTO AND ALONG EASTBURY DRIVE, PHOENIX HIGHWAY, ABERDARE DRIVE, HUNSLETT ROAD, HUNSLETT ROAD, ABERDARE DRIVE, PHOENIX HIGHWAY TO PHOENIX STATION AND RETURN. OUTWARDS FROM PHOENIX STATION INTO AND ALONG EASTBURY DRIVE, PHOENIX HIGHWAY, CLAYFIELD DRIVE, ROCKFORD DRIVE, PHOENIX HIGHWAY, STONEBRIDGE DRIVE, GREENBURY DRIVE, PHOENIX HIGHWAY, R102, MOUNT EDGECOMBE BUS TERMINUS, BACK INTO R102, TO WHITE HOUSE SERVICE STATION. ROUTE 20 PERSONS AND THEIR PERSONAL EFFECTS: FROM PHOENIX TOWNSHIP, UNITS 10, 11, AND 12 TO PHOENIX STATION VIA PHOENIX INDUSTRIAL PARK AND RETURN. INWARDS: INVANDO. FROM PHOENIX TOWNSHIP, WESTHAM DRIVE (MAMBA STORES), INTO AND ALONG LENHAM DRIVE, FERNHAM DRIVE (ROAD 1201, 1101, 1001) ALTERNATIVELY WESTHAM DRIVE (ROAD 1203, 1103), WHETSTONE DRIVE (ROAD 1102), FERNHAM DRIVE (ROAD 1001), INDUSTRIAL PARKROAD. EITHER 1) ABERDARE DRIVE, HUNSLETT ROAD, ABERDARE DRIVE, PHOENIX HIGHWAY, EASTBURY DRIVE, TO PHOENIX STATION AND RETURN. II) PHOENIX HIGHWAY, EASTBURY DRIVE, OR TO PHOENIX STATION AND RETURN. OUTWARDS: FROM PHOENIX STATION, INTO AND ALONG EASTBURY DRIVE, PHOENIX HIGHWAY, FITHER (ROAD 1210), ALTERNATIVELY FERNHAM DRIVE (ROAD 1001), WHETSTONE DRIVE (ROAD 1102), LENHAM DRIVE (ROADS 1103, 1203), WESTHAM DRIVE (ROAD 1210), ALTERNATIVELY FERNHAM DRIVE ROADS 1001, 1101, 1201), LENHAM DRIVE (ROAD 1203), TO WESTHAM DRIVE (ROAD 1210) (MAMBA STORES). **OR** II) ABERDARE DRIVE, HUNSLETT ROAD, ABERDARE DRIVE, INDUSTRIAL PARK ROAD, FERNHAM DRIVE (ROAD 1001) WHETSTONE DRIVE (ROAD 1102) LENHAM DRIVE (ROADS 1103, 1203) WESTHAM DRIVE (ROAD 1210), ALTERNATIVELY FERNHAM DRIVE (ROADS 1001, 1101, 1201) LENHAM DRIVE (ROAD 1203) TO WESTHAM DRIVE (ROAD 1210). ROUTE 21 PERSONS AND THEIR PERSONAL EFFECTS: FROM PHOENIX TOWNSHIP UNITS 7, 8 AND 9 TO PHOENIX STATION AND PHOENIX INDUSTRIAL PARK AND RETURN. INWARDS TROM THE INTERSECTION OF RIDGECROFT DRIVE AND LONGBURY DRIVE, INTO AND ALONG LONGBURY DRIVE, PHOENIX HIGHWAY, ALTERNATIVELY FROM THE INTERSECTION OF RIDGECROFT DRIVE AND LONGBURY DRIVE, ALONG LONGBURY DRIVE, LONGCROFT DRIVE, RYDALVALEDRIVE, PHOENIX HIGHWAY, FITHER I) EASTBURY DRIVE, TO PHOENIX STATION AND RETURN. OR II) INDUSTRIAL PARK ROAD, ABERDARE DRIVE, HUNSLETT ROAD, ABERDARE DRIVE, PHOENIX HIGHWAY, EASTBURY DRIVE, TO PHOENIX STATION AND RETURN. OUTWARDS: I) FROM PHOENIX STATION INTO AND ALONG EASTBURY DRIVE, PHOENIX HIGHWAY ID FROM PHOENIX STATION, INTO AND ALONG EASTBURY . DRIVE, PHOENIX HIGHWAY, ABERDARE DRIVE, HUNSLETT ROAD, ABERDARE DRIVE, INDUSTRIAL PARK ROAD, PHOENIX HIGHWAY, TO RYDALVALE DRIVE, LONGCROFT DRIVE, LONGBURY DRIVE, TO THE INTERSECTION OF LONGBURY DRIVE AND RIDGECROFT DRIVE, ALTERNATIVELY ALONG LONGBURY DRIVE TO THE INTERSECTION OF LONGBURY DRIVE AND RIDGECROFT DRIVE. ROUTE 22 PASSENGERS AND THEIR PERSONAL EFFECTS FROM PHOENIX TOWNSHIP UNITS 13 AND 14 TO PHOENIX STATION VIA PHOENIX INDUSTRIAL PARK AND RETURN. INWARDS FROM THE INTERSECTION OF WESTHAM DRIVE AND LENHAM DRIVE, ALONG LENHAM DRIVE, NORTHCROFT DRIVE, LENHAM DRIVE, NORTHERN DRIVE, PHOENIX HIGHWAY, ALTERNATIVELY FROM THE INTERSECTION OF WESTHAM DRIVE AND LENHAM DRIVE, ALONG LENHAM DRIVE, NORTHERN DRIVE, PHOENIX HIGHWAY. EITHER: I) EASTBURY DRIVE, TO PHOENIX STATION AND RETURN. II) INDUSTRIAL PARK ROAD, ABERDARE DRIVE, HUNSLETT ROAD, ABERDARE DRIVE, PHOENIX HIGHWAY, EASTBURY DRIVE, TO PHOENIX STATION AND RETURN. OUTWARDS: I) FROM PHOENIX STATION, INTO AND ALONGEASTBURY DRIVE.PHOENIX HIGHWAY, NORTHEM DRIVE. OR II) FROM PHOENIX STATION, INTO AND ALONG EASTBURY DRIVE, PHOENIX HIGHWAY, ABERDARE DRIVE, HUNSLETT DRIVE, ABERDARE DRIVE, INDUSTRICT PARK ROAD, PHOENIX HIGHWAY, NORTHERD DRIVE, INTO AND ALONG LENHAM DRIVE, TO THE INTERSECTION OF LENHAM DRIVE AND WESTHAM DRIVE ALTERNATIVELY, LENHAM DRIVE, NORTHCRAFT DRIVE, LENHAM DRIVE TO THE INTERSECTION OF LENHAM DRIVE AND WESTHAM DRIVE. ROUTE 23 PASSENGERS AND THEIR PERSONAL EFFECTS FROM PHOENIX TOWNSHIP UNITS 15 AND 21 TO PHOENIX STATION VIA PHOENIX INDUSTRIAL PARK AND RETURN. INWARDS: FROM THE INTERSECTION OF NORTHERN DRIVE AND SUNFORD DRIVE. INTO AND ALONG SUNFORD DRIVE, HANNAFORD DRIVE, CANEHAVEN DRIVE. FORESTHAVEN DRIVE, HANNAFORD DRIVE, PHOENIX HIGHWAY. I) EASTBURY DRIVE TO PHOENIX STATION. OR II) INDUSTRIAL PARK ROAD, ABERDARE DRIVE, HUNSLETT ROAD, ABERDARE DRIVE, PHOENIX HIGHWAY, EASTBURY DRIVE, TO PHOENIX STATION AND RETURN. OUTWARDS I) FROM PHOENIX STATION INTO AND ALONG EASTBURY DRIVE, PHOENIX HIGHWAY, HANNAFORD DRIVE.

GAZETTE transport Department: LGKZNG38-2019-DEC Transport **REGION: ALL** Province of KwaZulu-Natal II) FROM PHOENIX STATION INTO AND ALONG EASTBURY DRIVE, PHOENIX HIGHWAY, ABERDARE DRIVE, HUNSLETT ROAD, ABERDARE DRIVE, INDUSTRIAL PARK ROAD, PHOENIX HIGHWAY, HANNAFORD DRIVE, TO FORESTHAVEN DRIVE, CANEHAVEN DRIVE, HANNAFORD DRIVE, SUNFORD DRIVE, TO THE INTERSECTION OF SUNFORD DRIVE AND NORTHERN DRIVE. **BOUTE 24** PASSENGERS AND THEIR PERSONAL EFFECTS: FROM PHOENIX TOWNSHIP UNITS 17 AND 18 TO PHOENIX STATION VIA PHOENIX INDUSTRIAL PARK AND RETURN. INWARDS EROM THE INTERSECTION OF PHOENIX HIGHWAY AND GROVE END DRIVE. PHOENIX HIGHWAY, AI TERNATIVELY FROM THE INTERSECTION OF PHOENIX HIGHWAY AND GROVE END DRIVE, ALONG GROVE END DRIVE, STANMORE DRIVE, PHOENIX HIGHWAY, LONGBURY DRIVE ELITHEH: 1. PHOENIX HIGHWAY, EASTBURY DRIVE, TO PHOENIX STATION AND RETURN. 2. PHOENIX HIGHWAY, INDUSTRIAL PARK ROAD, ABERDARE DRIVE, HUNSLETT ROAD, ABERDARE DRIVE, PHOENIX HIGHWAY, EASTBURY DRIVE TO PHOENIX STATION AND RETURN. OUTWARDS: 4. FROM NUCCHIY OF TATION. 1. FROM PHOENIX STATION, INTO AND ALONG EASTBURY DRIVE, PHOENIX HIGHWAY. 2. FROM PHOENIX STATION, INTO AND ALONG EASTBURY DRIVE, PHOENIX HIGHWAY, ABERDARE DRIVE, INDUSTRIAL PARK ROAD; PHOENIX HIGHWAY TO LONGBURY DRIVE, STANMORE DRIVE, GROVE END DRIVE, TO THE INTERSECTION OF GROVE END DRIVE AND PHOENIX ALTERNATIVELY FROM PHOENIX HIGHWAY, STANMORE DRIVE, GROVE END DRIVE TO THE INTERSECTION OF GROVE END DRIVE AND PHOENIX HIGHWAY BOUTE 25 ROUTE 25 PERSONS WHO HAVE ORGANISED THEMSELVES INTO A GROUP AND THEIR PERSONAL EFFECTS: FROM POINTS WITHIN A RADIUS OF 35 (THIRTY FIVE) KILOMETERS FROM DURBAN POST OFFICE TO POINTS WITHIN 560 (FIVE HUNDRED AND SIXTY) KILOMETERS THEREFROM AND RETURN TO POINTS WITHIN A RADIUS OF 35 (THIRTY FIVE) KILOMETRES FROM DURBAN POST OFFICE. SUBJECT TO THE EXPLICIT CONDITION THAT THE CONVEYANCE OF SUCH A GROUP OF PERSONS MAY ONLY BE UNDERTAKEN IF THE SAME GROUP OF PERSONS UNDERTAKE THE RETURN AND FORWARD JOURNEY AS A PARTY FOR THE EXCLUSIVE MUTUAL PURPOSE TO ATTEND ONE OR MORE OF THE FOLLOWING: (1) A WEDDING (1) A WEDDING
(2) A FUNERAL
(3) A RELIGIOUS GATHERING
(4) A SPORTS MEETING AS COMPETITORS OR AS SPECTATORS
(5) A PICNIC OR ANY OTHER SIMILAR FORM OF ORGANISED AMUSEMENT OR RECREATION. ROUTE 26: FROM DURBAN (WINTERTON WALK BUS RANK) TO: 1. SECOND RIVER ON BELLAIR ROAD, SOUTH SIDE OF RIVER 2. BANK ROAD TERMINUS VIA: 2. BAIN HOAD TENNINGS VA. OUTWARDS: MANSFIELD ROAD, CENTENARY ROAD, OLD DUTCH ROAD, VERBENA ROAD, BEREA ROAD, ALONG THE FREEWAY N3, GLIDE OFF TO BRICKFIELD ROAD, RANDLES ROAD, JAN SMUTS HIGHWAY, BELLAIR ROAD, NORTH BANK ROAD, TO RESPECTIVE BUS TERMINUS. INWARDS. FROM OUTER TERMINALS VIA ROUTES TO RANDLES ROAD, THENCE TO TILLS CRESCENT, GLIDE ONTO FREEWAY, BEREA ROAD, OLD DUTCH ROAD, LEATHERN ROAD, MANSFIELD ROAD TO BUS RANK. ROUTE 27 (A) INWARDS INWARDS FROM THE INTERSECTION OF NORTHERN DRIVE AND PALMVIEW DRIVE, ALONG PALMVIEW DRIVE, TURN RIGHT INTO AND ALONG TRENANCE PARK DRIVE, CENTRAL PARK DRIVE, PALMVIEW DRIVE, SHASTRI PARK DRIVE, NORTHERN DRIVE, BROOKHAVEN DRIVE, CANESIDE DRIVE, CANEHAVEN DRIVE, NORTHSIDE DRIVE, SUNFORD DRIVE, HANNAFORD DRIVE, PHOENIX HIGHWAY, RIGHT TURN INTO AND ALONG MOUNT EDGECOMBE (OLD NORTH COAST ROAD), (R102) TURN LEFT INTO LINK ROAD, INTO AND ALONG (MR 93), TURN RIGHT INTO SLIPWAY, INTO AND ALONG NATIONAL ROAD (N2 (SOUTH), TURN LEFT AND PROCEED ALONG NATIONAL ROAD (N3) INTO AND ALONG WESTERN FREEWAY, OLD DUTCH ROAD CENTENARY ROAD, MANSFIELD ROAD TO MANSFIELD ROAD BUS TERMINUS AND RETURN. ROAD MANSFIELD ROAD TO MANSFIELD ROAD BUS TERMINUS AND RETURN. OUTWARDS FROM MANSFIELD ROAD BUS TERMINUS, ALONG WARWICK AVENUE, INTO MANSFIELD ROAD, RIGHT INTO CENTENARY ROAD, MARKET ROAD, LEOPOLD STREET, CANONGATE ROAD, INTO AND PROCEED ALONG THE WESTERN FREEWAY, NATIONAL ROAD (N3), NATIONAL ROAD N2 (NORTH), TURN LEFT AND PROCEED ALONG MAIN ROAD 93, TURN LEFT ONTO SLIPWAY, TURN RIGHT INTO (R102) OLD NORTH COAST ROAD PASSING MOUNT EDGECOMBE, LEFT INTO PHOENIX HIGHWAY, HANNAFORD DRIVE, SUNFORD DRIVE, NORTHSIDE DRIVE, CANEHAVEN DRIVE, CANESIDE DRIVE, BROOKHAVEN DRIVE, NORTHERN DRIVE, SHASTRI PARK DRIVE, PALMVIEW DRIVE, CENTRAL PARK DRIVE, TRENANCE PARK DRIVE, PALMVIEW DRIVE, TURN LEFT AND PROCEED ALONG NORTHERN DRIVE TO BUS TERMINUS . BOUTE 27 (B) PASSENGERS AND THEIR PERSONAL EFFECTS: FROM PHOENIX (PALMVIEW) TO MANSFIELD ROAD BUS TERMINUS AND RETURN. INWARDS FROM THE INTERSECTION OF NORTHERN DRIVE AND PALMVIEW DRIVE, ALONG PALMVIEW DRIVE, TURN RIGHT INTO AND ALONG TRENANCE PARK DRIVE, CENTRAL PARK DRIVE, PALMVIEW DRIVE, SHASTRI DRIVE, INTO AND ALONG NORTHERN DRIVE, PHOENIX HIGHWAY, INDUSTRIAL PARK ROAD, (MAIN ROAD 93), NORTH COAST ROAD, ACROSS CONNAUGHT BRIDGE INTERCHANGE, INTO AND ALONG UMGENI ROAD, BEATRICE STREET, CROSS STREET, CARLISLE STREET, CENTENARY ROAD, MARKET ROAD, LEOPOLD STREET, WARWICK AVENUE, CENTENARY ROAD, MANSFIELD ROAD BUS TERMINUS AND RETURN. OUTWARDS OUTWARDS FROM MANSFIELD ROAD BUS TERMINUS, ALONG WARWICK AVENUE, INTO MANSFIELD ROAD, LEFT INTO CENTENARY ROAD, CARLISLE STREET, GREY STREET, LINK ROAD TO ALBERT STREET, UMGENI ROAD, ACROSS CONNAUGHT BRIDGE INTERCHANGE, INTO AND ALONG NORTH COAST ROAD, MAIN ROAD 93, RIGHT INTO INDUSTRIAL PARK ROAD, PHOENIX HIGHWAY, LEFT INTO AND ALONG NORTHERN DRIVE, LEFT INTO AND SHASTRI PARK DRIVE, PALMVIEW DRIVE, CENTRAL PARK DRIVE, TRENANCE PARK DRIVE, PALMVIEW DRIVE, TURN LEFT AND PROCEED ALONG NORTHERN DRIVE TO BUS TERMINUS . BOUTE 28 ROUTE 28 PERSONS AND THEIR PERSONAL EFFECTS: FROM PHOENIX TOWNSHIP BROOKDALE TO VICTORIA BUS RANK AND RETURN. INWARDS: FROM CRESTBROOK DRIVE, TURN RIGHT INTO BROOKDALE DRIVE, PROCEED TO END OF BROOKDALE DRIVE AND RETURN ALONG THE SAME ROUTE, TURN RIGHT INTO CARDHAM DRIVE, TURN RIGHT AND PROCEED ALONG LENHAM DRIVE, PHOENIX HIGHWAY, INDUSTRIAL PARK ROAD, KWA MASHU HIGHWAY, (MSJ) NORTH COAST ROAD, ACROSS CONNAUGHT INTERCHANGE, INTO AND ALONG UMGENI ROAD, BEATRICE STREET, CROSS STREET, CARLISLE STREET, CENTENARY ROAD, MARKET ROAD, WARWICK ROAD, WARWICK AVENUE, TO VICTORIA BUS RANK AND RETURN. OUTWARDS: EDOM VICTORIA BUIS BANK ALONG WARWICK AVENUE, CENTENARY ROAD, CARD STREET, CROSS STREET, CARLISLE STREET, AND ALONG UNGENI ROAD, BEATRICE STREET AL BERT STREET. OU WARDS. FROM VICTORIA BUS RANK, ALONG WARWICK AVENUE, CENTENARY ROAD, CARLISLE STREET, GREY STREET, BEATRICE STREET, ALBERT STREET, UMGENI ROAD, ACROSS CONNAUGHT INTERCHANGE, INTO AND ALONG NORTH COAST ROAD, KWA MASHU HIGHWAY, (M25) RIGHT INTO INDUSTRIAL PARK ROAD, PHOENIX HIGHWAY, LENHAM DRIVE, CARDHAM DRIVE, BROOKDALE DRIVE, CRESTBROOK DRIVE, TO THE INTERSECTION OF CRESTBROOK DRIVE, AND PALMVIEW DRIVE. POLTE 29 PERSONS AND THEIR PERSONAL EFFECTS: FROM (PHOENIX TOWNSHIP), MAMBA STORES, BROOKDALE AND PALMVIEW TO VICTORIA BUS RANK AND RETURN. INWARDS INWARDS. FROM TERMINAL POINT AT MAMBA STORES, WESTHAM DRIVE, LENHAM DRIVE, CARDHAM DRIVE, BROOKDALE DRIVE AND RETURN ALONG THE SAME ROUTE INTO CRESTBROOK DRIVE, PALMVIEW DRIVE, NORTHERN DRIVE, RIGHT INTO MR2 (R102) TURN LEFT INTO LINK ROAD AND ALONG KWA MASHU HIGHWAY, (M25) TURN RIGHT INTO SLIPWAY; INTO AND ALONG NATIONAL ROAD (N2 SOUTH), TURN LEFT INTO CRED ALONG NATIONAL ROAD (N3) INTO AND ALONG WESTERN FREEWAY GLIDE OFF WESTERN FREEWAY, LEFT INTO RAMSAY AVENUE, INTO AND ALONG BEREA

transport GAZETTE Department: LGKZNG38-2019-DEC Transport **REGION: ALL** Province of KwaZulu-Natal ROAD NORTH, OLD DUTCH ROAD, CROSSING CENTENARY ROAD, MARKET ROAD, LEOPOLD STREET, WARWICK AVENUE, INTO VICTORIA BUS RANK AND RETURN ALTERNATIVELY ALTERNATIVELY: ALONG OLD DUTCH ROAD, CROSSING CENTENARY ROAD, ALICE STREET, VICTORIA STREET, TO SOLDIERS WAY BUS RANK AND RETURN. OUTWARDS: FROM SOLDIERS WAY BUS RANK, QUEEN STREET, RUSSELL STREET, LEOPOLD STREET CROSSING WARWICK AVENUE, ALTERNATIVELY FROM VICTORIA BUS RANK, CROSSING WARWICK AVENUE, INTO CANONGATE ROAD, PROCEED INTO AND ALONG THE WESTERN FREEWAY, NATIONAL ROAD (N3) NATIONAL ROAD (N2 NORTH) TURN LEFT INTO SLIPWAY, TURN LEFT AND PROCEED ALONG KWA MASHU HIGHWAY, (M25) TURN LEFT INTO SLIPWAY, TURN RIGHT INTO R102 OLD NORTH COAST ROAD, TURN RIGHT AND THEN LEFT INTO R102 (VERULAM), TURN LEFT INTO AND ALONG NORTHERN DRIVE, PALMVIEW DRIVE, CRESTBROOK DRIVE, PROCEED TO END OF BROOKDALE DRIVE, AND RETURN ALONG THE SAME ROUTE INTO AND ALONG CARDHAM DRIVE, LENHAM DRIVE, WESTHAM DRIVE TO TERMINAL POINT AT MAMBA STORES. BOUTE 30 PERSONS AND THEIR PERSONAL EFFECTS FROM: PALMVIEW, BROOKDALE TO SOLDIERS WAY BUS RANK AND RETURN. INWARDS TROM THE INTERSECTION OF NORTHERN DRIVE AND PALMVIEW DRIVE, CRESTBROOK DRIVE, TURN RIGHT INTO BROOKDALE DRIVE, PROCEED TO END OF BROOKDALE DRIVE AND RETURN ALONG SAME ROUTE, TURN RIGHT INTO CARDHAM DRIVE, TURN RIGHT AND PROCEED ALONG LENHAM DRIVE, PHOENIX HIGHWAY, INDUSTRIAL PARK ROAD, KWA MASHU HIGHWAY (M25), NORTH COAST ROAD, ACROSS CONNAUGHT INTERCHANGE INTO AND ALONG UMGENI ROAD, BEATRICE STREET, GREY STREET, ALICE STREET, GREY STREET, VICTORIA STREET TO SOLDIERS WAY BUS RANK AND RETURN OUTWARDS FROM SOLDIERS WAY BUS RANK, QUEEN STREET, FIELD STREET, ALBERT STREET, UMGENI ROAD, ACROSS CONNAUGHT INTERCHANGE, INTO AND ALONG NORTH COAST ROAD, KWA MASHU HIGHWAY (M25) RIGHT INTO INDUSTRIAL PARK ROAD, PHOENIX HIGHWAY, LENHAM DRIVE, CARDHAM DRIVE, BROOKDALE DRIVE, CRESTBROOK DRIVE, PALMVIEW DRIVE, TO THE INTERSECTION OF NORTHERN DRIVE AND PALMVIEW DRIVE 31 PERSONS WHO ARE IN POSSESSION OF RAIL OR SOUTH AFRICAN TRANSPORT SERVICES TICKETS AND PARCELS ON A VEHICLE HIRE BASIS ON BEHALF OF THE SOUTH AFRICAN TRANSPORT SERVICES. ON ROUTES OR WITHIN AREAS COVERED BY THE PERMITS ISSUED TO SOUTH AFRICAN TRANSPORT SERVICES BY THE LOCAL ROAD TRANSPORT SERVICES. ON ROUTES OR WITHIN AREAS COVERED BY THE PERMITS ISSUED TO SOUTH AFRICAN ROUTE 32 (A) PASSENGERS AND THEIR PERSONAL EFFECTS: FROM DURBAN (LORNE STREET BUS RANK) TO: 1. MOUNT EDGECOMBE MILL BARRACKS, CAMBELLTOWN, WESTBROOK ESTATE (HULETTS HOLDING). VIA LORNE, CARLISLE, GREY, BEATRICE AND ALBERT STREETS, UMGENI, NORTH COAST ROADS TO TERMINAL. INWARDS VIA ABOVE ROUTE TO UMGENI ROAD, HENCE BEATRICE, GREY AND CARLISLE STREETS AND CENTENARY ROAD TO LORNE STREET BUS RANK. 2. S.O.S. SERVICE STATION VIA AVOCA AND RETURN VIA: INWARDS LORNE, CARLISLE, BEATRICE AND ALBERT STREETS, UMGENI, NORTH COAST ROADS TO TERMINAL. OUTWARDS FROM OUTER TERMINAL VIA AFOREMENTIONED ROUTE TO UMGENI ROAD, HENCE VIA BEATRICE, GREY AND CARLISLE STREETS, CENTENARY ROAD GROM OUTER TERMINAL VIA AFOREMENTIONED ROUTE TO UMGENI ROAD, HENCE VIA BEATRICE, GREY AND CARLISLE STREETS, CENTENARY ROAD TO LORNE STREET BUS RANK.
(B) EMPLOYEES AND THEIR PERSONAL EFFECTS OF HULETTS PROPERTY HOLDINGS FROM CORNUBIA AND UMHLANGA ROCKS AND RETURN.
(C) CONVEYANCE OF PARTY OF SCHOLARS AND STUDENTS FROM EDUCATIONAL INSTITUTIONS, OR BOY SCOUTS, VOORTREKKERS OR MEMBERS OF ANSINITING TAXELING TOGETHER OR ATTENDING A CAMP, PICNIC OR OTHER GATHERING OR A PARTY OF PERSONS VISITING ANY PLACE FOR THE PURPOSE OF
(I) ATTENDING ANY RELIGIOUS GATHERING OR A WEDDING OR A FUNERAL;
(III) TAKING PART IN A PICNIC, CONCERT OR OTHER FORM OF AMUSEMENT OR;
(IIII) JOINTLY TAKING PART IN OR ATTENDING ANY COMPETITION OR GAME.
WITHIN A RADIUS OF 80 (EIGHT) KILOMETRES FROM MOUNT EDGECOMBE POST OFFICE, PROVIDED THAT THE SAME PASSENGERS CONVEYED ON THE FORWARD JOURNEY BE CONVEYED ON THE RETURN JOURNEY TO THE POINT OF COMMENCEMENT AND PROVIDED THAT NO PASSENGERS BE PICKED UP OR SET DOWN ON ROUTE.
(D) CINEMA GOERS, BUT ONLY WHEN A SUFFICIENT NUMBER OFFERS, FROM ALBERT STREET VIA VICTORIA, GREY AND BEATRICE STREETS AND THENCE TO ANY OTHER TERMINAL SERVED BY THE HOLDERS OF DUST. ROUTE 33 PERSONS AND THEIR PERSONAL EFFECTS: EMPLOYEES OF TWIN CLOTHING AND THEIR PERSONAL EFFECTS: FROM (NEW AND OLD PHASE) TRENANCE PARK TO TWIN CLOTHING FACTORY AND RETURN. INWARD FROM COTTONWOOD DRIVE RIGHT INTO MADRONA DRIVE, BACK INTO AND ALONG COTTONWOOD DRIVE, RIGHT INTO AND ALONG LNANDA ROAD, RIGHT INTO AND ALONG TRENANCE PARK DRIVE, (OLD PHASE) LEFT INTO AND ALONG MARULA CIRCLE RIGHT BACK INTO MARULA CIRCLE INTO MAPLE ROAD LEFT INTO TRENANCE PARK DRIVE RIGHT INTO AND ALONG LNANDA ROAD, RIGHT INTO AND ALONG JACARANDA AVENUE (MOUNT VIEW) AROUND THE CIRCLE RIGHT INTO AND ALONG BRIDGEFORD DRIVE LEFT INTO AND ALONG KATZKOP DRIVE LEFT INTO AMORA DRIVE RIGHT INTO AND ALONG LNANDA ROAD CROSSING R102 LINK ROAD (M41 DURBAN) INTO AND ALONG M4 LEO BOYD HIGHWAY, NORTHERN FREEWAY LEFT INTO SLIPWAY ATHLONE DRIVE, RIGHT INTO AND ALONG ATHLONE DRIVE, RIGHT INTO AND ALONG N M R AVENUE, RIGHT INTO AND ALONG WALTER GILBERT ROAD TO TWIN CLOTHING FACTORY. OUTWARDS OUTWARDS FROM TWIN CLOTHING FACTORY WALTER GILBERT ROAD LEFT INTO AND ALONG N M R AVENUE RIGHT INTO AND ALONG ATHLONE DRIVE LEFT INTO SLIPWAY NORTHERN FREEWAY, LEO BOYD HIGHWAY, LEFT INTO AND ALONG M41 NORTH R102 INTO LNANDA ROAD LEFT INTO AMORA DRIVE RIGHT INTO AND ALONG KATZKOP DRIVE RIGHT INTO AND ALONG BRIDGEFORD DRIVE LEFT INTO JACARANDA AVENUE, AROUND THE CIRCLE (MOUNT VIEW) LEFT INTO AND ALONG LNANDA ROAD LEFT INTO AND ALONG TRENANCE PARK DRIVE (OLD PHASE) RIGHT INTO MARULA CIRCLE RIGHT INTO MAPLE ROAD LEFT INTO TRENANCE PARK DRIVE LEFT INTO AND ALONG LNANDA ROAD, RIGHT INTO AND ALONG COTTONWOOD DRIVE, RIGHT INTO MAPLE ROAD LEFT INTO TRENANCE PARK DRIVE LEFT INTO AND ALONG LNANDA ROAD, RIGHT INTO AND ALONG COTTONWOOD DRIVE, RIGHT INTO MADRONA DRIVE, RIGHT INTO AND ALONG COTTONWOOD DRIVE. ROUTE 34 PERSONS AND THEIR PERSONAL EFFECTS: FROM PHOENIX (PALMVIEW) TO MANSFIELD ROAD BUS TERMINUS AND RETURN. PERSONS AND THEIR PERSONAL EFFECTS: FROM PHOENIX (PALMVIEW) TO MANSFIELD ROAD BUS TERMINUS AND RETURN. INWARDS: FROM THE INTERSECTION OF NORTHERN DRIVE AND PALMVIEW DRIVE, ALONG PALMVIEW DRIVE, TURN RIGHT INTO AND ALONG TRENANCE PARK DRIVE, TURN LEFT INTO AND ALONG PALMVIEW DRIVE, TURN LEFT INTO AND ALONG NORTHERN DRIVE, TURN RIGHT INTO AND ALONG MT EDGECOMBE, OLD NORTH COAST ROAD (R102), TURN LEFT INTO LINK ROAD, INTO AND ALONG (MAIN ROAD 93), TURN RIGHT INTO SLIPWAY, INTO AND ALONG NATIONAL ROAD (N2 SOUTH), TURN LEFT INTO LINK ROAD, INTO AND ALONG (MAIN ROAD 93), TURN RIGHT INTO SLIPWAY, INTO AND ALONG NATIONAL ROAD (N2 SOUTH), TURN LEFT AND PROCEED ALONG NATIONAL ROAD (N3) INTO AND WESTERN FREEWAY, GLIDE OFF WESTERN FREEWAY, LEFT ONTO RAMSAY AVENUE, INTO AND ALONG BEREA NORTH ROAD, OLD DUTCH ROAD, CENTENARY ROAD, MANSFIELD ROAD, TO MANSFIELD ROAD BUS RANK AND RETURN. ALTERNATIVELY. ALTERNATIVELY: ALONG NORTHERN DRIVE, LEFT INTO CANEHAVEN DRIVE, RIGHT INTO CANESIDE DRIVE, LEFT INTO NORTHERN DRIVE, RIGHT INTO AND ALONG PHOENIX HIGHWAY, RIGHT INTO AND ALONG INDUSTRIAL PARK ROAD, (MAIN ROAD 93), NORTH COAST ROAD, ACROSS CONNAUGHT INTERCHANGE, INTO AND ALONG UMGENI ROAD, BEATRICE STREET, CROSS STREET, CARLISLE STREET, CENTENARY ROAD, MANSFIELD ROAD BUS TERMINUS AND RETURN. OUTWARDS

FROM MANSFIELD ROAD BUS RANK, ALONG WARWICK AVENUE, INTO MANSFIELD ROAD, LEFT INTO CENTENARY ROAD, CARLISLE STREET, GREY STREET, BEATRICE STREET, LINK ROAD, TO ALBERT STREET, UMGENI ROAD, ACROSS CONNAUGHT INTERCHANGE, INTO AND ALONG NORTH COAST



FOUN MANSFIELD HOAD SUS HAINA ALONG WARWIGK AVENUE, INTO MANSFIELD HOAD, IDNIN NIGHT INTO CENTENANT HOAD, MANKET HOAD, IEOPOLD STREET, CANONGATE ROAD, WESTERN FREEWAY, GLIDE OFF THE WESTERN FREEWAY, TURN RIGHT INTO BRICKFIELD ROAD CROSSING (SPARKS ROAD) INTO AND ALONG BRICKFIELD ROAD, INTO AND ALONG ALPINE ROAD, LEFT INTO AND ALONG UMGENI ROAD, RIGHT INTO SLIPWAY CROSSING (LNANDA ROAD) INTO THE SLIPWAY ONTO THE NATIONAL ROAD X2 (NORTH), TURN LEFT INTO SLIPWAY, TURN LEFT AND PROCEED ALONG MAIN ROAD 93 (M25) RIGHT INTO AND ALONG INDUSTRIAL PARK ROAD, LEFT INTO AND ALONG FERNHAM DRIVE, RIGHT INTO AND ALONG



Department: Transport



REGION: ALL

Province of KwaZulu-Natal

LENHAM DRIVE, LEFT INTO AND ALONG PHOENIX HIGHWAY, LEFT INTO AND ALONG GROVE END DRIVE TO THE INTERSECTION OF GROVE END DRIVE AND PHOENIX HIGHWAY. ROUTE 38 - (UNITS 20 / 21 DURBAN MANSFIELD ROAD BUS RANK AND RETURN) PERSONS AND THEIR PERSONAL EFFECTS:

FROM PHOENIX TOWNSHIP UNITS 20 / 21 TO DURBAN MANSFIELD ROAD BUS RANK AND RETURN. INWARDS

INWARDS (I) FROM TERMINAL POINT AT INTERSECTION OF NORTHERN DRIVE AND CANEHAVEN DRIVE, ALONG CANEHAVEN DRIVE, LEFT INTO FOREST HAVEN DRIVE, LEFT INTO HANNAFORD DRIVE, LEFT INTO PHOENIX HIGHWAY, LEFT INTO GROVE END DRIVE, RIGHT INTO PHOENIX HIGHWAY, LEFT INTO LONGBURY DRIVE, LEFT INTO PHOENIX HIGHWAY, RIGHT INTO MAIN ROAD 2 (R102), LEFT INTO SLIPWAY, INTO AND ALONG MAIN ROAD 93 (M25), RIGHT INTO SLIPWAY, RIGHT INTO AND ALONG UMGENI ROAD, RIGHT INTO AND ALONG ALPINE ROAD, INTO AND ALONG BRICKFIELD ROAD, RIGHT INTO SLIPWAY, RIGHT INTO AND ALONG UMGENI ROAD, RIGHT INTO AND ALONG ALPINE ROAD, INTO AND ALONG BRICKFIELD ROAD, RIGHT INTO SLIPWAY, RIGHT INTO AND ALONG WESTERN FREEWAY, GLIDE OFF WESTERN FREEWAY, LEFT INTO RAMSAY AVENUE, INTO AND ALONG BRICKFIELD NORTH ROAD, OLD DUTCH ROAD, CENTENARY ROAD, MANSFIELD ROAD TO MANSFIELD ROAD BUS RANK. ALTERNATIVELY

(II) ALONG BRICKFIELD ROAD, INTO AND ALONG JAN SMUTS HIGHWAY, WEST RIDGE, OVERPASS, INTO AND ALONG RAMSAY AVENUE, INTO AND ALONG BEREA NORTH ROAD, OLD DUTCH ROAD, CENTENARY ROAD, MANSFIELD ROAD, TO MANSFIELD ROAD BUS RANK. OUTIVARDS

(I) FROM MANSFIELD ROAD BUS RANK, ALONG WARWICK AVENUE, INTO MANSFIELD ROAD, RIGHT INTO CENTENARY ROAD, MARKET ROAD, LEOPOLD STREET, CANONGATE ROAD, INTO AND ALONG WESTERN FREEWAY, GLIDE OFF THE WESTERN FREEWAY, RIGHT TURN INTO BRICKFIELD ROAD

ALTERNATIVELY

ALTERNATIVELY FROM MANSFIELD ROAD BUS RANK, ALONG WARWICK AVENUE, INTO MANSFIELD ROAD, RIGHT INTO AND ALONG CENTENARY ROAD, MARKET ROAD, LEOPOLD STREET, CANONGATE ROAD, RIGHT INTO BEREA ROAD, BEREA ROAD SOUTH, INTO AND ALONG JAN SMUTS HIGHWAY, RIGHT INTO BRICKFIELD ROAD, INTO AND ALONG ALPINE ROAD, LEFT INTO UMGENI ROAD, RIGHT INTO AND ALONG SLIPWAY CROSSING LNANDA ROAD, INTO AND ALONG NATIONAL ROAD N2 (NORTH), LEFT INTO SLIPWAY INTO AND ALONG MAIN ROAD 33 (M25), LEFT INTO SLIPWAY, RIGHT INTO MAIN ROAD 2 (R102) LEFT INTO AND ALONG ALANNAFORD DRIVE, RIGHT INTO AND ALONG GOREST HAVEN DRIVE, RIGHT INTO CANEHAVEN DRIVE TO THE TERMINAL POINT AT NORTHERN DRIVE AND CANEHAVEN DRIVE INTERSECTION. SUBJECT TO THE RESTRICTION THAT ON THE FORWARD TRIP TO DURBAN NO PASSENGERS BE PICKED UP AFTER LEAVING PHOENIX TOWNSHIP POLINDARY AND ON THE POLENDARY.

BOUNDARY AND ON THE RETURN TRIP TO PHOENIX NO PASSENGERS BE SET DOWN BEFORE REACHING PHOENIX TOWNSHIP BOUNDARY FROM HUNSLETT ROAD PASSING OTTAWA STATION TO VERULAM BUS RANK & RETURN)

INWARDS

FROM TERMINAL POINT IN HUNSLETT ROAD AT THE CORNER OF PARAGON PLACE. RIGHT INTO MAIN ROAD 93, RIGHT TURN INTO ABERDARE DRIVE. RIGHT TURN INTO HUNSLETT ROAD, LEFT TURN INTO ABERDARE DRIVE, TURN RIGHT INTO INDUSTRIAL PARK, ROAD ALTERNATIVELY

AL LEMAN LIVELY MAIN ROAD 93, TURN RIGHT INTO ABERDARE DRIVE, RIGHT INTO INDUSTRIAL PARK ROAD, LEFT INTO PHOENIX HIGHWAY, LEFT INTO NORTHERN DRIVE, RIGHT INTO CANE HAVEN DRIVE, RIGHT INTO NORTH SIDE DRIVE, LEFT INTO SUNFORD DRIVE, LEFT INTO HANNAFORD DRIVE, RIGHT INTO CANE HAVEN DRIVE, RIGHT INTO NORTHERN DRIVE, RIGHT INTO VIEW HAVEN DRIVE, LEFT INTO WOODVIEW DRIVE, LEFT INTO OLD NORTH COAST ROAD, (OLD MAIN ROAD PASSING OTTAWA STATION), LEFT INTO MR 97, CROSSING MP 98, INTO INELAND STREET, CROSSING TODD STREET, INTO IRELAND STREET BUS RANK AND RETURN. OUTWARDS

OUTWARDS FROM VERULAM BUS RANK INTO IRELAND STREET, CROSING TODD STREET, INTO IRELAND STREET, CROSSING MR 98, INTO MR 97, RIGHT TURN INTO OLD MAIN ROAD, (PASSING OTTAWA STATION), OLD NORTH COAST ROAD, TURN RIGHT INTO WOODVIEW DRIVE, RIGHT INTO VIEW HAVEN DRIVE, LEFT INTO NORTHERN DRIVE, LEFT INTO CANE HAVEN DRIVE, LEFT INTO HANNAFORD DRIVE, RIGHT INTO SUMFORD DRIVE, RIGHT INTO NORTHSIDE DRIVE, LEFT INTO CANE HAVEN DRIVE, LEFT INTO MORTHERN DRIVE, RIGHT INTO PHOENX HIGHWAY, RIGHT INTO INDUSTALA PARK ROAD, LEFT INTO ABERDARE DRIVE BEAR RIGHT ALONG ABERDARE DRIVE, LEFT INTO HUNSLETT ROAD, TO TERMINAL POINT AT THE CORNER OF PARAGON PLACE IN HUNSLETT ROAD. AI TERNATIVELY

ALLENGTIVELI INDUSTRIAL PARK ROAD, LEFT INTO ABERDARE DRIVE, BEAR LEFT ALONG ABERDARE DRIVE, LEFT INTO HUNSLETT ROAD TO TERMINAL POINT AT THE CORNER OF PARAGON PLACE IN HUNSLETT ROAD. ROUTE 40

(FROM PHOENIX (CA 20/21) TO PROSPECTON INDUSTRIAL AREA AND RETURN)

INWARDS FROM TERMINAL POINT AT INTERSECTION OF NORTHERN DRIVE AND CANEHAVEN DRIVE, ALONG CANEHAVEN DRIVE, RIGHT INTO AND ALONG NORTHERN DRIVE, RIGHT INTO CANEHAVEN DRIVE, LEFT INTO AND ALONG FOREST HAVEN DRIVE. LEFT INTO AND ALONG HANNAFORD DRIVE, LEFT INTO AND ALONG PHOENIX HIGHWAY, LEFT INTO AND ALONG GROVE END DRIVE, TURN RIGHT INTO PHOENIX HIGHWAY, LEFT INTO AND ALONG LONGBURY DRIVE, CROSSING PHOENIX HIGHWAY, INTO AND ALONG LENHAM DRIVE, LEFT INTO AND ALONG FERNHAM DRIVE, LEFT INTO AND ALONG INDUSTRIAL PARK ROAD, RIGHT INTO AND ALONG PHOENIX HIGHWAY, RIGHT INTO AND ALONG MAIN ROAD 2 (RIG2) INTO SLIPWAY, INTO AND ALONG MAIN ROAD 93 (M25), TURN RIGHT INTO SLIPWAY, INTO AND ALONG NATIONAL ROAD N2 (SOUTH) TURN LEFT INTO SLIPWAY, TURN LEFT INTO AND ALONG PROSPECTON ROAD, TURN LEFT INTO AND ALONG JOYNER ROAD, TURN LEFT INTO AND ALONG AVENUE EAST, TURN RIGHT INTO DROPORTON AND DRUTING AVENUE. PROSPECTON AND RETURN

OUTWARDS

ALONG PROSPECTON ROAD, TURN RIGHT INTO SLIPWAY LEADING TO NATIONAL ROAD N2 (NORTH) PROCEED NATIONAL ROAD N2 (NORTH) LEFT INTO SLIPWAY, LEFT INTO AND ALONG MAIN ROAD 93 (M25) TURN LEFT, TURN RIGHT INTO AND ALONG MAIN ROAD 2 (R102), TURN LEFT INTO AND ALONG PHOENIX HIGHWAY, LEFT INDUSTRIAL PARK ROAD, RIGHT INTO AND ALONG FERNHAM DRIVE, RIGHT INTO AND ALONG LENHAM DRIVE, PHOENIX HIGHWAY, INTO AND ALONG LONGBURY DRIVE, LEFT INTO AND ALONG PHOENIX HIGHWAY, TURN RIGHT INTO AND ALONG GROVE END DRIVE, TURN RIGHT INTO AND ALONG PHOENIX HIGHWAY, TURN RIGHT INTO AND ALONG HANNAFORD DRIVE, TURN RIGHT INTO AND ALONG GROVE END FOREST HAVEN DRIVE, RIGHT INTO CANEHAVEN DRIVE, LEFT INTO NORTHERN DRIVE, LEFT INTO AND ALONG CANEHAVEN DRIVE, TO THE TERMINAL POINT AT NORTHERN DRIVE AND CANEHAVEN DRIVE INTERSECTION. **BOUTE 41**

PERSONS AND THEIR PERSONAL EFFECTS:

PERSONS AND THEIR PERSONAL EFFECTS: FROM PHOENIX TOWNSHIP UNITS 2, 3, 4 AND 5 TO JACOBS / MOBENI INDUSTRIAL AREA AND RETURN FROM THE INTERSECTION OF PHOENIX HIGHWAY AND ROCKFORD DRIVE INTO AND ALONG ROCKFORD DRIVE, CLAYFIELD DRIVE, PHOENIX HIGHWAY, STONEBRIDGE DRIVE, CARDINAL ROAD, TOWER ROAD, GREENBURY DRIVE, STONEBRIDGE DRIVE, DALEVIEW ROAD, GREENBURY DRIVE, PHOENIX HIGHWAY MAIN ROAD 2 (R102), SLIPWAY TO MAIN ROAD 93 ALONG MAIN ROAD 93, RIGHT INTO SLIPWAY, INTO AND ALONG NATIONAL ROAD X2 (SOUTH) LEFT INTO SLIPWAY, INTO AND ALONG HIGGINSON HIGHWAY, SLIPWAY TO SOUTH COAST ROAD, SOUTH COAST ROAD, BARRIER LANE, QUALITY STREET, BALFOUR ROAD, BLUFF ROAD, SOUTH COAST ROAD, EDWIN SWALES VC DRIVE, (R610), RIGHT INTO SLIPWAY MATIONAL ROAD N2 (NORTH) LEFT INTO SLIPWAY, MAIN ROAD 93, LEFT INTO SLIPWAY MR2 (R102) PHOENIX HIGHWAY, GREENBURY DRIVE, DALEVIEW ROAD, STONEBRIDGE DRIVE, GREENBURY DRIVE, TOWER ROAD, CARDINAL ROAD, STONEBRIDGE DRIVE, PHOENIX HIGHWAY, CLAYFIELD DRIVE, ROCKFORD DRIVE, TO THE INTERSECTION OF ROCKFORD DRIVE AND PHOENIX HIGHWAY.

ALTERNATIVELY

ALLONG HUEF ROAD, SOUTH COAST ROAD, GRIMSBY ROAD, HIGGINSON HIGHWAY, RIGHT INTO SLIPWAY, INTO AND ALONG NATIONAL ROAD N2 (NORTH), LEFT INTO SLIPWAY, MAIN ROAD 93 LEFT INTO SLIPWAY, MR2 (R102) PHOENIX HIGHWAY, GREENBURY DRIVE, DALEVIEW ROAD, STONEBURY DRIVE, GREENBURY DRIVE, TOWER ROAD, CARDINAL ROAD, STONEBRIDGE DRIVE, PHOENIX HIGHWAY, CLAYFIELD DRIVE, ROCKFORD DRIVE, TO THE INTERSECTION OF ROCKFORD DRIVE AND PHOENIX HIGHWAY ROUTE 42

PERSONS AND THEIR PERSONAL EFFECTS:

PERSONS AND THEIR PERSONAL EFFECTS: FROM PHOENIX TOWNSHIP, UNIT 15, 20, 21, 17, 18, 7, 8, 9 TO JACOBS / MOBENI INDUSTRIAL AREA AND RETURN. FROM THE INTERSECTION OF NORTHERN DRIVE AND SUNFORD DRIVE, INTO AND ALONG SUNFORD DRIVE, HANNAFORD DRIVE, CANEHAVEN DRIVE, FORESTHAVEN DRIVE, HANNAFORD DRIVE, PHOENIX HIGHWAY, STANMORE DRIVE, GROVE END DRIVE, PHOENIX HIGHWAY, LONGBURD DRIVE, PHOENIX HIGHWAY, INDUSTRIAL PARK ROAD, MAIN ROAD 93, RIGHT INTO SLIPWAY, INTO AND ALONG NATIONAL ROAD N2 (SOUTH) LEFT INTO SLIPWAY, INTO AND ALONG HIGGINSONS HIGHWAY, GRIMSBY ROAD, LEICESTER ROAD, PENDLEBURY ROAD, LEFT INTO SLIPWAY, TO SOUTH

transport GAZETTE Department: LGKZNG38-2019-DEC Transport **REGION: ALL** Province of KwaZulu-Natal COAST ROAD, ALONG SOUTH COAST ROAD, BARRIER LANE, QUALITY STREET, BALFOUR ROAD, BLUFF ROAD, SOUTH COAST ROAD, EDWIN SWALES VC DRIVE (R610), RIGHT INTO SLIPWAY NATIONAL ROAD N2 (NORTH), LEFT INTO SLIPWAY, MAIN ROAD 93, INDUSTRIAL PARK ROAD, PHOENIX HIGHWAY, LONGBURY DRIVE, PHOENIX HIGHWAY, GROVE END DRIVE, STANMORE DRIVE, PHOENIX HIGHWAY, HANNAFORD DRIVE, FORESTHAVEN DRIVE, CANEHAVEN DRIVE, HANNAFORD DRIVE, SUNFORD DRIVE, TO THE INTERSECTION OF SUNFORD DRIVE AND NORTHERN DRIVE. ALTERNATIVELY ALONG BLUFF ROAD, SOUTH COAST ROAD, GRIMSBY ROAD, HIGGINSONS HIGHWAY, NATIONAL ROAD, N2 (NORTH), LEFT INTO SLIPWAY, MAIN ROAD 93, RIGHT INTO INDUSTRIAL PARK ROAD, PHOENIX HIGHWAY, LONGBURY DRIVE, PHOENIX HIGHWAY, GROVE END DRIVE, STANMORE DRIVE, PHOENIX HIGHWAY, HANNAFORD DRIVE, FORESTHAVEN DRIVE, CANEHAVEN DRIVE, HANNAFORD DRIVE, SUNFORD DRIVE, TO THE INTERSECTION OF SUNFORD DRIVE AND NORTHERN DRIVE. ROUTE 43 PERSONS AND THEIR PERSONAL EFFECTS PERSONS AND THEIR PERSONAL EFFECTS: FROM PHOENIX TOWNSHIPS UNIT 14, 13, 12, 11, 10 TO JACOBS/ MOBENI INDUSTRIAL AREA AND RETURN. FROM PHOENIX TOWNSHIPS UNIT 14, 13, 12, 11, 10 TO JACOBS/ MOBENI INDUSTRIAL AREA AND RETURN. FROM PHOENIX TOWNSHIP, INTERSECTION OF PHOENIX HIGHWAY AND NORTHERN DRIVE, INTO AND ALONG FERNHAM DRIVE, LENHAM DRIVE, NORTH CROFT DRIVE, LENHAM DRIVE, FERNHAM DRIVE, INDUSTRIAL PARK ROAD, MAIN ROAD 93, RIGHT INTO SLIPWAY INTO AND ALONG NATIONAL ROAD N2 (SOUTH) LEFT INTO SLIPWAY, INTO AND ALONG HIGGINSON HIGHWAY, GRIMSBY ROAD, LEICESTER ROAD, PENDLEBURY ROAD, LEFT INTO SLIPWAY TO SOUTH COAST ROAD, BARRIER LANE, QUALITY STREET, BALFOUR ROAD, BLUFF ROAD, SOUTH COAST ROAD, EDWIN SWALES VC DRIVE, (R610) RIGHT INTO SLIPWAY, ALONG NATIONAL ROAD N2 (NORTH, LEFT INTO SLIPWAY MAIN ROAD, 93, RIGHT INTO INDUSTRIAL PARK ROAD, FERNHAM DRIVE, LENHAM DRIVE, NORTH CROFT DRIVE, LENHAM DRIVE, NORTHERN DRIVE, TO THE INTERSECTION OF NORTHERN DRIVE AND PHOENIX HIGHWAY. PHOENIX HIGHWAY PHOENIX HIGHWAT. ALTERNATIVELY ALONG BLUFF ROAD, SOUTH COAST ROAD, GRIMSBY ROAD, HIGGINSON HIGHWAY, RIGHT INTO SLIPWAY, INTO AND ALONG NATIONAL ROAD N2 (NORTH), LEFT INTO SLIPWAY, MAIN ROAD 93 RIGHT INTO INDUSTRIAL PARK ROAD, FERNHAM DRIVE, LENHAM DRIVE, NORTH CROFT DRIVE, LENHAM (NORTH), LEFT INTO SLIPWAY, MAIN ROAD 93 RIGHT INTO INDUSTRIAL PARK ROAD, FERNHAM DRIVE, LENHAM DRIVE, NORTH CROFT DRIVE, LENHAM DRIVE, NORTHERN DRIVE TO THE INTERSECTION OF NORTHERN DRIVE AND PHOENIX HIGHWAY ROUTE 44 PERSONS, STUDENTS AND EMPLOYEES OF SPRINGFIELD COLLEGE OF EDUCATION AND THEIR PERSONAL EFFECTS: FROM TONGAAT BUS RANK TO SPRINGFIELD COLLEGE OF EDUCATION AND RETURN FROM TONGAAT BUS HANK TO SPHINGFIELD COLLEGE OF LEGGING, THE THE TERM OF THE SECOND STREET, BELVEDERE DRIVE, CORONATION FROM TONGAAT BUS RANK, AROUND THE TOWN BOARD, INTO AND ALONG MAIN ROAD, HILLVIEW CRESCENT, BELVEDERE DRIVE, CORONATION ROAD, DAHLIA DRIVE, R102, RIGHT INTO SLIPWAY, SUNFIELD DRIVE, MOSS STREET, IRELAND STREET, WICK STREET, NATIONAL ROAD N2 (SOUTH), LEFT INTO SLIPWAY, UMGENI ROAD, ALPINE ROAD, STANLEY COPLEY DRIVE, DAINTREE AVENUE; TO SPRINGFIELD COLLEGE OF EDUCATION AND DESTING RETURN. OUTWARDS FROM SPRINGFIELD COLLEGE OF EDUCATION IN DAINTREE AVENUE, INTO AND ALONG DAINTREE AVENUE, VIOLA ROAD, STANLEY COPLEY DRIVE, ALPINE ROAD, UMGENI ROAD, MAIN ROAD 448, RIGHT INTO SLIPWAY, NATIONAL ROAD N2 (NORTH), LEFT INTO SLIPWAY, R102, WICK STREET, IRELAND STREET, MOSS STREET, SUNFIELD DRIVE, RIGHT INTO SLIPWAY, R102, DAHLIA ROAD, CORONATION ROAD, BELVEDERE DRIVE, HILLVIEW CRESCENT, MAIN ROAD, TO TONGAAT BUS RANK. **BOUTE 45** PERSONS AND THEIR PERSONAL EFFECTS: FROM WOODVIEW AND PALMVIEW TO MISSIONLANDS AND RETURN INWARDS INWARDS FROM WOODVIEW DRIVE INTO AND ALONG VIEW HAVEN DRIVE, INTO AND ALONG NORTHERN DRIVE LEFT INTO PALMVIEW DRIVE, ALONG PALMVIEW DRIVE, TURN RIGHT INTO AND ALONG THENANCE PARK DRIVE, TURN LEFT INTO AND ALONG PALMVIEW DRIVE, TURN LEFT INTO AND ALONG NORTHERN DRIVE, LEFT INTO (RD 79), (R102) (OLD NORTH COAST ROAD), TURN LEFT INTO NDWEDWE ROAD, LEFT INTO SUNFIELD DRIVE, INTO (OLD NORTH COAST ROAD), RIGHT INTO DORE STREET, RIGHT INTO RUSSOM STREET, RIGHT INTO EAGLE ROAD, INDUSTRIAL AREA AND RETURN. OU I WARDS FROM EAGLE ROAD, LEFT INTO AND ALONG RUSSOM STREET, LEFT INTO DORE STREET, LEFT INTO OLD NORTH COAST ROAD, INTO SUNFIELD DRIVE, TURN RIGHT AND PROCEED ALONG NDWEDWE ROAD, TURN RIGHT AND PROCEED ALONG OLD NORTH COAST ROAD (RD 79), (R102), TURN RIGHT INTO NORTHERN DRIVE, RIGHT INTO AND ALONG PALMVIEW DRIVE, TURN RIGHT INTO AND ALONG TRENANCE PARK DRIVE, TURN LEFT INTO AND ALONG PALMVIEW DRIVE, TURN RIGHT INTO AND ALONG NORTHERN DRIVE, LEFT INTO AND ALONG VIEW HAVEN DRIVE, LEFT INTO AND ALONG WOODVIEW DRIVE BUS TERMINUS. OUTWARDS ROUTE 46 PERSONS AND THEIR PERSONAL EFFECTS FROM PHOENIX, PALMVIEW TO MANSFIELD ROAD BUS RANK AND RETURN FROM FIDENTIAL PALINVIEW TO MANGETIELD ROAD DOG FROM AND THE TOTAL AND THE TOTAL PALINVIEW DRIVE, TURN RIGHT INTO AND ALONG TRENANCE PARK FROM THE INTERSECTION OF NORTHERN DRIVE AND PALINVIEW DRIVE, AND PALINVIEW DRIVE, TURN RIGHT INTO AND ALONG TRENANCE PARK PALINVIEW DRIVE, TURN RIGHT INTO AND ALONG TRENANCE PARK TORING INCLUSION OF A DRIVE, PALMVIEW DRIVE, SHASTRI DRIVE, INTO AND ALONG NORTHERN DRIVE, PHOENIX HIGHWAY, INDUSTRIAL PARK ROAD, (MAIN ROAD 93), NORTH COAST ROAD, ACROSS CONNAUGHT BRIDGE INTERCHANGE, INTO AND ALONG UMGENI ROAD, BEATRICE STREET, CROSS STREET, CARLISLE STREET, CENTENARY ROAD, MARKET ROAD, LEOPOLD STREET, WARWICK AVENUE, CENTENARY ROAD, MANSFIELD ROAD BUS TERMINUS AND RETURN. OUTWARDS OUI WARDS FROM MANSFIELD ROAD BUS RANK, ALONG WARWICK AVENUE, INTO MANSFIELD ROAD, LEFT INTO CENTENARY ROAD, CARLISLE STREET, GREY STREET, LINK ROAD TO ALBERT STREET, UMGENI ROAD, ACROSS CONNAUGHT BRIDGE INTERCHANGE, INTO AND ALONG NORTH COAST ROAD, MAIN ROAD 33, RIGHT INTO INDUSTRIAL PARK ROAD, PHOENIX HIGHWAY, LEFT INTO AND ALONG NORTHERN DRIVE, LEFT INTO AND SHASTRI PARK DRIVE, PALMVIEW DRIVE, CENTRAL PARK, TRENANCE PARK DRIVE, PALMVIEW DRIVE, TURN LEFT AND PROCEED ALONG NORTHERN DRIVE TO BUS TERMINUS. ROUTE 47 INWARDS INVAADS FROM THE INTERSECTION OF NORTHERN DRIVE AND PALMVIEW DRIVE, PROCEED ALONG PALMVIEW, TURN RIGHT INTO AND ALONG TRENANCE PARK DRIVE, TURN LEFT INTO AND ALONG PALMVIEW DRIVE, TURN LEFT INTO AND ALONG NORTHERN DRIVE, TURN LEFT INTO AND ALONG RIOZ (2/1), TURN RIGHT INTO AND ALONG KISSOON ROAD, TURN RIGHT INTO AND ALONG OLD NORTH COAST ROAD, TURN LEFT INTO OTTAWA STATION, TURN RIGHT AND PROCEED ALONG OLD NORTH COAST ROAD, TUM LEFT INTO MR 96 INTO IRELAND STREET TO VERULAM BUS RANK AND RETURN. OUTWARDS FROM VERULAM BUS RANK INTO AND ALONG IRELAND STREET, RIGHT INTO MR 96 INTO IRELAND STREET TO VERULAM BUS RANK AND RETUR FROM VERULAM BUS RANK INTO AND ALONG IRELAND STREET, RIGHT INTO MR 96 TURN RIGHT INTO AND ALONG OLD NORTH COAST ROAD TO OTTAWA STATION, FROM OTTAWA STATION, RIGHT INTO OLD NORTH COAST ROAD, LEFT INTO KISSOON ROAD, LEFT INTO R102 (2/1) RIGHT INTO NORTHERN DRIVE, RIGHT INTO AND ALONG PALMVIEW DRIVE, RIGHT INTO AND ALONG TRENANCE PARK DRIVE, TURN LEFT INTO AND PROCEED ALONG PALMVIEW DRIVE TURN LEFT AND PROCEED ALONG NORTHERN DRIVE TO BUS TERMINUS. PERSONS AND THEIR PROCESSION STREET PERSONS AND THEIR PERSONAL EFFECTS: FROM PALMVIEW TO VERULAM AND RETURN FROM PALINVIEW TO VEROLAW AND BETORING INWARDS FROM THE INTERSECTION OF NORTHERN DRIVE AND PALMVIEW DRIVE, ALONG PALMVIEW DRIVE, TURN RIGHT INTO AND ALONG TRENANCE PARK DRIVE, CENTRAL PARK DRIVE, PALMVIEW DRIVE, SHASTRI PARK DRIVE, INTO AND ALONG NORTHERN DRIVE, LEFT INTO (RD 79) (ALSO KNOWN AS UU I WARDS FROM VERULAM BUS RANK INTO AND ALONG IRELAND STREET, INTO ROAD 79 (ALSO KNOWN AS MR 96) TURN RIGHT INTO NORTHERN DRIVE, RIGHT INTO PALMVIEW DRIVE, TRENANCE PARK DRIVE, CENTRAL PARK DRIVE, PALMVIEW DRIVE, SHASTRI PARK DRIVE, TURN LEFT AND PROCEED ALONG NORTHERN DRIVE TO BUS TERMINUS . ROUTE 49 BEDERONG AND THEM PERSONS AND THEIR PERSONAL EFFECTS: FROM PALMVIEW UNITS 23, 15, 21, 17, 18, 7, 8, AND 9 TO POINT ROAD AND RETURN



Department: Transport Province of KwaZulu-Natal



REGION: ALL

INWARDS INWARDS: FROM THE INTERSECTION OF NORTHERN DRIVE AND PALM VIEW DRIVE, PROCEED ALONG PALMVIEW DRIVE INTO AND ALONG TRENANCE PARK DRIVE TURN RIGHT INTO AND ALONG TRENANCE PARK DRIVE, TURN LEFT INTO AND ALONG PALMVIEW DRIVE, TURN RIGHT INTO AND ALONG NORTHERN DRIVE INTO AND ALONG NORTHERN DRIVE, INTO AND ALONG SUNFORD DRIVE, HANNAFORD DRIVE, CANEHAVEN DRIVE, FOREST HAVEN DRIVE, HANNAFORD DRIVE, PHOENIX HIGHWAY, STANMORE DRIVE, GROVE END DRIVE, PHOENIX HIGHWAY, LONGBURY DRIVE, PHOENIX HIGHWAY, INDUSTRIAL PARK ROAD, KWA MASHU HIGHWAY, NORTH COAST ROAD, PASSING CONNAUGHT BRIDGE, UMGENI ROAD, ARGYLE ROAD, NMR AVENUE, SOMTSEU ROAD, PRINCE ALFRED STREET, CATO STREET, WINDER STREET, POINT ROAD TO TERMINAL POINT AT END OF POINT ROAD IN THE VICINITY OF SIGNAL POAD AND PETIOR THE VICINITY OF SIGNAL ROAD AND RETURN.

OUTWARDS OUTWARDS FROM TERMINAL POINT ALONG POINT ROAD, BAY TERRACE, VICTORIA EMBANKMENT, STANGER STREET, SOMTSEU ROAD, NMR AVENUE, ARGYLE ROAD, UMGENI ROAD, PASSING CONNAUGHT BRIDGE, NORTH COAST ROAD, KWA MASHU HIGHWAY, INDUSTRIAL PARK ROAD, PHOENIX HIGHWAY, LONGBURY DRIVE, PHOENIX HIGHWAY, GROVE END DRIVE, STANMORE DRIVE, PHOENIX HIGHWAY, HANNAFORD DRIVE, FOREST HAVEN DRIVE, CANEHAVEN DRIVE, HANNAFORD DRIVE, SUNFORD DRIVE, INTO AND ALONG NORTHERN DRIVE, LEFT INTO AND ALONG PALMVIEW DRIVE, RIGHT INTO AND ALONG TRENANCE PARK DRIVE, LEFT INTO AND ALONG PALMVIEW DRIVE, TURN LEFT AND PROCEED ALONG NORTHERN DRIVE TO BUS TERMINUS.

SUBJECT TO THE CONDITION THAT NOT MORE THAN FOUR BUSES BEING OPERATED AT ANY ONE TIME.

BOUTE 50

PERSONS AND THEIR PERSONAL EFFECTS: FROM PHOENIX TOWNSHIP UNITS 2, 3, 4, AND 5 TO POINT ROAD AND RETURN

INWARDS FROM THE INTERSECTION OF PHOENIX HIGHWAY AND ROCKFORD DRIVE, INTO AND ALONG ROCKFORD DRIVE, CLAYFIELD DRIVE, PHOENIX HIGHWAY, STONEBRIDGE DRIVE, CARDINAL ROAD, TOWER ROAD, GREENBURY DRIVE, STONEBRIDGE DRIVE, DALEVIEW ROAD, GREENBURY DRIVE, PHOENIX HIGHWAY, MAIN ROAD 2 (R102), SLIPWAY TO KWA MASHU HIGHWAY, NORTH COAST ROAD, PASSING CONNAUGHT BRIDGE, UMGENI ROAD, апотье номо, имін AVENUE, SOMTSEU ROAD, PRINCE ALFRED STRI END OF POINT ROAD IN THE VICINITY OF SIGNAL ROAD AND RETURN. OUTWARDS ARGYLE ROAD, NMR AVENUE, SOMTSEU ROAD, PRINCE ALFRED STREET, CATO STREET, WINDER STREET, POINT ROAD, TO TERMINAL POINT AT

FROM TERMINAL POINT ALONG POINT ROAD, BAY TERRACE, VICTORIA EMBANKMENT, STANGER STREET, SOMTSEU ROAD, NMR AVENUE, ARGYLE ROAD, UMGENI ROAD, PASSING CONNAUGHT BRIDGE, NORTH COART ROAD, KWA MASHU HIGHWAY, LEFT INTO SLIPWAY, MR 2 (R102), PHOENIX HIGHWAY, GREENBURY DRIVE, DALEVIEW ROAD, STONEBRIDGE DRIVE, GREENBURY DRIVE, TOWER ROAD, CARDINAL ROAD, STONEBRIDGE DRIVE, PHOENIX HIGHWAY, CLAYFIELD DRIVE, ROCKFORD DRIVE, TO THE INTERSECTION OF ROCKFORD DRIVE AND PHOENIX HIGHWAY. ROUTE 51

י באויסאויע דואבוא PERSONAL EFFECTS FROM: PHOENIX TOWNSHIP UNITS 15, 20 ,21;17,18,7,8, AND 9 TO POINT ROAD AND RETURN. INWARDS

FROM THE INTERSECTION OF NORTHERN DRIVE AND SUNFORD DRIVE. INTO AND ALONG SUNFORD DRIVE, HANNAFORD DRIVE, CANEHAVEN DRIVE FORESTHAVEN DRIVE, HANNAFORD DRIVE, PHOENIX HIGHWAY, STANMORE DRIVE, GROVE END DRIVE, PHOENIX HIGHWAY, LONGBURY DRIVE, PHOENIX HIGHWAY, INDUSTRIAL PARK ROAD, KWA MASHU HIGHWAY, NORTH COAST ROAD, PASSING CONNAUGHT BRIDGE, UMGENI ROAD, ARGYLE ROAD, NMR AVENUE, SOMTSEU ROAD, PRINCE ALFRED STREET, CATO STREET, WINDER STREET, POINT ROAD TO TERMINAL POINT AT END OF POINT ROAD IN THE VICINITY OF SIGNAL ROAD AND RETURN. OUTWARDS

OUTWARDS FROM TERMINAL POINT ALONG POINT ROAD, BAY TERRACE, VICTORIA EMBANKMENT, STANGER STREET, SOMTSEU ROAD, NMR AVENUE, ARGYLE ROAD, UMGENI ROAD, PASSING CONNAUGHT BRIDGE, NORTH COAST ROAD, KWA MASHU HIGHWAY, INDUSTRIAL PARK ROAD, PHOENIX HIGHWAY, LONGBURY DRIVE, PHOENIX HIGHWAY, GROVE END DRIVE, STANMORE DRIVE, PHOENIX HIGHWAY, HANNAFORD DRIVE, FOREST HAVEN DRIVE, CANEHAVEN DRIVE, HANNAFORD DRIVE, SUNFORD DRIVE, TO THE INTERSECTION OF NORTHERN DRIVE AND SUNFORD DRIVE.

ROUTE 52 PERSONS AND THEIR PERSONAL EFFECTS:

FROM PHOENIX TOWNSHIP UNITS 14, 13, 12, 11, 10 TO POINT ROAD AND RETURN

INWARDS INWARDS FROM THE INTERSECTION OF PHOENIX HIGHWAY AND NORTHERN DRIVE, INTO AND ALONG NORTHERN DRIVE, LENHAM DRIVE, NORTH CROFT DRIVE, LENHAM DRIVE, FERNHAM DRIVE, INDUSTRIAL PARK ROAD, KWA MASHU HIGHWAY, NORTH COAST ROAD, PASSING CONNAUGHT BRIDGE, UMGENI ROAD, ARGYLE ROAD, NMR AVENUE, SOMTSEU ROAD, PRINCE ALFRED STREET, CATO STREET, WINDER STREET, POINT ROAD TO TERMINAL POINT AT END OF POINT ROAD IN THE VICINITY OF SIGNAL ROAD AND RETURN.

OUTWARDS FROM TERMINAL POINT ALONG POINT ROAD, BAY TERRACE, VICTORIA EMBANKMENT, STANGER STREET, SOMTSEU ROAD, NMR AVENUE, ARGYLE ROAD, UMGENI ROAD, PASSING CONNAUGHT BRIDGE, NORTH COAST ROAD, KWA MASHU HIGHWAY, INDUSTRIAL PARK ROAD, FERNHAM DRIVE LENHAM DRIVE NORTHERN DRIVE, NORTH CROFT DRIVE, TO THE INTERSECTION OF NORTHERN DRIVE AND PHOENIX HIGHWAY. ROUTE 53 (A)

PERSONS AND THEIR PERSONAL EFFECTS:

FROM BONELLA ROAD TO SOLDIERS WAY BUS RANK AND RETURN.

INWARDS INWARDS FROM TERMINAL AT BONELLA ROAD, ALONG BLINKBONNIE ROAD, BELLAIR ROAD, INTO AND ALONG JAN SMUTS HIGHWAY, BRICKFIELD ROAD, RANDLES ROAD, WESTERN FREEWAY, N3, RAMSAY AVENUE, BEREA ROAD NORTH, OLD DUTCH ROAD, CROSSING CENTENARY ROAD, ALICE STREET, SOLDIERS WAY TO SOLDIERS WAY BUS RANK. ALTERNATIVELY

ALONG JAN SMUTS HIGHWAY, WESTRIDGE OVERPASS, ONTO RAMSAY AVENUE, INTO AND ALONG BEREA ROAD NORTH, OLD DUTCH ROAD, CROSSING CENTENARY ROAD, INTO ALICE STREET MARKET ROAD, INTO VICTORIA BUS RANK AND RETURN. OUTWARDS

FROM SOLDIERS WAY BUS TERMINUS, FIELD STREET, LEOPOLD STREET, CROSSING WARWICK AVENUE, ALTERNATIVELY FROM VICTORIA BUS RANK, CROSSING WARWICK AVENUE INTO CANONGATE ROAD, BEREA ROAD, BEREA ROAD SOUTH, WESTERN FREEWAY N3, BRICKFIELD ROAD, JAN SMUTS HIGHWAY, BELLAIR ROAD, RIGHT INTO AND ALONG BLINKBONNIE ROAD TO TERMINAL AT BONELLA ROAD. ROUTE 53 (B)

PERSONS AND THEIR PERSONAL EFFECTS

FROM CANDELLA ROAD TOWNSHIP, (CATO MANOR) TO VICTORIA BUS RANK AND RETURN INWARDS

FROM TERMINAL POINT IN WEST MEATH AVENUE, ALONG WEST MEATH AVENUE, RIGHT INTO CANDELLA ROAD, LEFT INTO WIGGINS ROAD, BELLAIR ROAD, JAN SMUTS HIGHWAY, BRICKFIELD ROAD, WESTERN FREEWAY ONTO RAMSAY AVENUE, BEREA ROAD NORTH, OLD DUTCH ROAD, CROSSING CENTENARY ROAD INTO ALICE STREET, MARKET ROAD, TO VICTORIA BUS RANK AND RETURN.

ALTERNATIVELY ALTERNATIVELY OLD DUTCH ROAD, CROSSING CENTENARY ROAD, ALICE STREET, SOLDIERS WAY TO SOLDIERS WAY BUS RANK.

OUTWARDS

FROM SOLDIERS WAY BUS RANK, FIELD STREET, LEOPOLD STREET, CROSSING WARWICK AVENUE (ALTERNATIVELY) FROM VICTORIA STREET BUS RANK CROSSING WARWICK AVENUE INTO CANONGATE ROAD, BEREA ROAD, BEREA ROAD SOUTH, WESTERN FREEWAY N3, BRICKFIELD ROAD, JAN SMUTS HIGHWAY, BELLAIR ROAD, WIGGINS ROAD, RIGHT INTO CANDELLA ROAD, FIRST LEFT INTO WEST MEATH AVENUE. ROUTE 54 A

PERSONS AND THEIR PERSONAL EFFECTS: FROM PHOENIX TOWNSHIP (PALMVIEW) TO MANSFIELD ROAD BUS RANK AND RETURN

INWARDS INVANDO FROM THE INTERSECTION OF NORTHERN DRIVE AND PALMVIEW DRIVE, CRESTBROOK DRIVE, TURN RIGHT INTO BROOKDALE DRIVE, PROCEED TO END OF BROCKDALE DRIVE AND RETURN AND FALWIVEW DRIVE, DRIVE DRIVE, DRIVE HUNN HIGHT INTO BROCKDALE DRIVE, FROEDE END OF BROCKDALE DRIVE AND RETURN ALONG THE SAME ROUTE, TURN RIGHT INTO CARDHAM DRIVE, TURN RIGHT AND PROCEED ALONG LENHAM DRIVE, PHOENIX HIGHWAY INDUSTRIAL PARK ROAD, (MAIN ROAD 93) NORTH COAST ROAD, ACROSS CONNAUGHT INTERCHANGE, IN AND ALONG UMGENI ROAD, BEATRICE STREET, CROSS STREET, CARLISLE STREET, CENTENARY ROAD, MARKET ROAD, LEOPOLD STREET, WARWICK AVENUE, CENTENARY ROAD, MANSFIELD ROAD TO MANSFIELD ROAD BUS RANK AND RETURN. E, INTO



This gazette is also available free online at www.gpwonline.co.za



transport Department:

Province of KwaZulu-Natal

Transport



REGION: ALL

ALTERNATIVELY

ALONG UMGENI ROAD, BEATRICE STREET, CROSS STREET, CARLISLE STREET, CENTENARY ROAD, MARKET ROAD, LEOPOLD STREET, WARWICK AVENUE TO VICTORIA BUS RANK AND RETURN OUTWARDS

FROM SOLDIERS WAY BUS RANK, FIELD STREET, ALBERT STREET, UMGENI ROAD, (ALTERNATIVELY) FROM VICTORIA BUS RANK, WARWICK AVENUE, CENTENARY ROAD, CARLISLE STREET, GREY STREET, BEATRICE STREET, UMGENI ROAD, ACROSS CONNAUGHT INTERCHANGE, NORTH COAST ROAD, KWA MASHU HIGHWAY LEFT INTO SLIPWAY, RIGHT INTO AND ALONG (2/1 R102) OLD NORTH COAST ROAD, TURN RIGHT AND THEN LEFT INTO R 102 VERULAM, TURN LEFT INTO KISSOON ROAD, LEFT INTO OLD NORTH COAST ROAD, TURN LEFT INTO MR 96 IRELAND STREET TO VERULAM BUS RANK. ALTERNATIVELY

ALONG R102 VERULAM RIGHT INTO RD 79 (ALSO KNOWN AS MR 96), IRELAND STREET TO VERULAM BUS RANK. ROUTE 57

PERSONS AND THEIR PERSONAL EFFECTS:

FROM PALMVIEW, BROOKDALE TO SOLDIERS WAY BUS RANK AND RETURN INWARDS

INWARDS FROM THE INTERSECTION OF NORTHERN DRIVE AND PALMVIEW DRIVE, CRESTBROOK DRIVE, TURN RIGHT INTO BROOKDALE DRIVE, PROCEED TO THE END OF BRROKDALE DRIVE AND RETURN ALONG THE SAME ROUTE, TURN RIGHT INTO CARDHAM DRIVE, TURN RIGHT AND PROCEED ALONG LENHAM DRIVE, PHOENIX HIGHWAY, LNDUSTRIAL PARK ROAD, KWA MASHU HIGHWAY (M25), NORTH COAST ROAD, ACROSS CONNAUGHT INTERCHANGE INTO AND ALONG UMGENI ROAD, BEATRICE STREET, GREY STREET, ALICE STREET, GREY STREET, VICTORIA STREET TO SOLDIERS WAY BUS RANK AND RETURN.

OUTWARDS

FROM SOLDIERS WAY BUS RANK, QUEEN STREET, FIELD STREET, ALBERT STREET, UMGENI ROAD, ACROSS CONNAUGHT INTERCHANGE, INTO AND ALONG NORTH COAST ROAD, KWA MASHU HIGHWAY (M25) RIGHT INTO INDUSTRIAL PARK ROAD, PHOENIX HIGHWAY, LENHAM DRIVE, CARDHAM DRIVE, BROOKDALE DRIVE, CRESTBROOK DRIVE, PALMVIEW DRIVE TO THE INTERSECTION OF NORTHERN DRIVE AND PALMVIEW DRIVE. ROUTE 58 (A)

PERSONS AND THEIR PERSONAL EFFECTS

FROM PHOENIX TOWNSHIP UNITS 24, 23, 21, 20, 17 AND 18 TO PINETOWN INDUSTRIAL AREA AND RETURN

TROW THE INTERSECTION OF NORTHERN DRIVE AND PALMVIEW DRIVE, ALONG PALMVIEW DRIVE, RIGHT INTO AND ALONG TRENANCE PARK DRIVE, CENTRAL PARK DRIVE, PALMVIEW DRIVE, SHADTRI PALMVIEW DRIVE, AUDIG PALMVIEW DRIVE, HIGHT INTO AND ALONG THEINKINGE PARK DRIVE, NORTHSIDE DRIVE, SUNFORD DRIVE, HANNAFORD DRIVE, PHOENIX HIGHWAY, STANMORE DRIVE, GROVE END DRIVE, CANEHAVEN DRIVE, NORTHSIDE DRIVE, SUNFORD DRIVE, HANNAFORD DRIVE, PHOENIX HIGHWAY, STANMORE DRIVE, GROVE END DRIVE, PHOENIX HIGHWAY, RIGHT INTO AND ALONG MOUNT EDGECOMBE, OLD NORTH COAST ROAD, (R122), TURN LEFT INTO LINK ROAD TO MR 33, RIGHT INTO SLIPWAY INTO AND ALONG NATIONAL ROAD (N2 SOUTH), LEFT INTO SLIPWAY INTO AND 00170 R613, GLIDE OFF AT STAPLETON ROAD, LEFT INTO OLD MAIN ROAD, RIGHT INTO ESCOM ROAD, BOROUGH OF NEW GERMANY, SHEPSTONE ROAD, RIGHT INTO CROMPTON STREET, RIGHT INTO ALD MAIN ROAD, RICHMOND ROAD, RIGHT INTO ALEXANDER ROAD, LEFT INTO ALBERT ROAD, RIGHT INTO MALCOLM ROAD TO THE BUS TERMINUS. OUTWARDS

FROM MALCOLM ROAD BUS TERMINUS RIGHT INTO CIRCUIT ROAD RIGHT INTO CLARK ROAD, LEFT INTO ALEXANDER ROAD, LEFT INTO TRAFFORT FROM MALCOLM ROAD BUS TERMINUS RIGHT INTO CIRCUIT ROAD RIGHT INTO CLARK ROAD, LEFT INTO ALEXANDER ROAD, LEFT INTO TRAFFORT ROAD, RIGHT INTO GILLITS ROAD, LEFT INTO RICHMOND ROAD, OLD MAIN ROAD, LEFT INTO CROMPTON STREET, LEFT INTO SHEPSTONE STREET (BOROUGH OF NEW GERMANY),ESCOM ROAD, LEFT INTO OLD MAIN ROAD, RIGHT INTO STAPLETON ROAD, LEFT INTO ROAD, STREET ONTO N2, LEFT INTO SLIPWAY (MR 93), ONTO SLIPWAY ALONG R102, OLD NORTH COAST ROAD, MT EDGECOMBE, PHOENIX HIGHWAY, GROVE END DRIVE, STANMORE DRIVE, PHOENIX HIGHWAY, HANNAFORD DRIVE, SUNFORD DRIVE, NORTHSIDE DRIVE, CANEHAVEN DRIVE, CANESIDE DRIVE, BROOKHAVEN ROAD, NORTHERN DRIVE, SHASTRI PARK DRIVE, PALMVIEW DRIVE, CENTRAL PARK DRIVE, TRENANCE PARK DRIVE, PALMVIEW DRIVE, TURN LEFT AND PROCEED ALONG NORTHERN DRIVE TO THE BUS TERMINUS. ROUTE 58 (B) BEROSNAME AND THEIR DERSONAL EEECTS:

PERSONS AND THEIR PERSONAL EFFECTS

FROM PHOENIX TOWNSHIPS UNITS 24, 23, 14, 13, 12, 11, 10 TO PINETOWN INDUSTRIAL AREA AND RETURN.

INWARDS FROM THE INTERSECTION OF NORTHERN DRIVE AND PALMVIEW DRIVE, ALONG PALMVIEW DRIVE, BIGHT INTO AND ALONG TRENANCE PARK CENTRAL PARK DRIVE, PALMVIEW DRIVE, SHASTRI PARK DRIVE, NORTHERN DRIVE, LENHAM DRIVE, NORTHCRAFT DRIVE, LENHAM DRIVE, FERNHAM DRIVE, INDUSTRIAL PARK ROAD, MAIN ROAD 93, RIGHT INTO SULPWAY, INTO AND ALONG NATIONAL ROAD N2 (N2 (SOUTH), LEFT ONTS SULPWAY N3 ONTO RRIJS, GLIDE OFF AT STAPLETON ROAD, LEFT INTO OLD MAIN ROAD, RIGHT INTO SECOM ROAD (BOROUGH OF NEW GERMANY), SHEPSTONE ROAD, RIGHT INTO CROMPTON ROAD, RIGHT INTO OLD MAIN ROAD, RIGHT INTO SULPWAY N3 RIGHT INTO MALCOLM ROAD TO THE BUS TERMINUS.

UTWARDS OUTWARDS FROM MALCOLM ROAD BUS TERMINUS RIGHT INTO CIRCUIT ROAD, RIGHT INTO CLARK ROAD, LEFT INTO ALEXANDER ROAD, LEFT INTO TRAFFORD ROAD, RIGHT INTO GILLITS ROAD, LEFT INTO RICHMOND ROAD, OLD MAIN ROAD, LEFT INTO CROMPTON STREET, LEFT INTO SHEPSTONE ROAD, (BOROUGH OF NEW GERMANY), ESCOM ROAD, LEFT INTO OLD MAIN ROAD, RIGHT INTO STAPLETON ROAD, LEFT ONTO R613, GLIDE ONTO N3, LEFT ONTO N2, LEFT INTO SLIPWAY, MAIN ROAD 93, INDUSTRIAL PARK ROAD, FERNHAM DRIVE, LENHAM DRIVE, NORTHCRFT DRIVE, LENHAM DRIVE, NORTHERN DRIVE, SHASTRI PARK DRIVE, PALMVIEW DRIVE, TURN LEFT AND PROCEED ALONG NORTHERN DRIVE TO THE BUS TERMINUS. **BOUTE 59**

ROUTE 59 PERSONS AND THEIR PERSONAL EFFECTS: FROM WHITE HOUSE SHOPPING CENTRE F102, LEFT INTO AND ALONG PHOENIX HIGHWAY, LEFT INTO AND ALONG INDUSTRIAL PARK ROAD, RIGHT INTO FERNHAM DRIVE, LENHAM DRIVE, CROSSING PHOENIX HIGHWAY INTO AND ALONG LONGBURY DRIVE, PHOENIX HIGHWAY INTO GROVE END DRIVE, INTO AND ALONG STANMORE DRIVE, PHOENIX HIGHWAY, INTO AND ALONG PARTHENON STREET, INTO AND ALONG PANDORA STREET, AND ALONG PEGASUS STREET, AND RETURN. ALTERNATIVELY EITHER I OR II. I. PHOENIX HIGHWAY, NORTHERN DRIVE, LENHAM DRIVE, CARDHAM DRIVE, CRESTBROOK DRIVE, PALMVIEW DRIVE, CENTRAL PARK DRIVE, I. MANDEN DRIVE, DRIVER, DRIVE, LENHAM DRIVE, CARDHAM DRIVE, CRESTBROOK DRIVE, PALMVIEW DRIVE, CENTRAL PARK DRIVE, I. MANDEN DRIVE, DRIVER, DRIVE, LENHAM DRIVE, CARDHAM DRIVE, TREVANDROK DRIVE, PALMVIEW DRIVE, CENTRAL PARK DRIVE, I. MANDEN DRIVE, DRIVER, DRIVE, LENHAM DRIVE, CARDHAM DRIVE, TREVANDROK DRIVE, PALMVIEW DRIVE, CENTRAL PARK DRIVE, I. MANDEN DRIVE, DRIVER, DRIVE, LENHAM DRIVE, CARDHAM DRIVE, TREVANDROK DRIVE, DRIVE DRIVE, DRIVE

I. PHOENIX HIGHWAY, NORTHERN DRIVE, LENHAM DRIVE, CANDRAM DRIVE, CRESTBROOK DRIVE, PALMVIEW DRIVE, CONTRACT NORTHERN DRIVE, LENHAM DRIVE, CHESTBROOK DRIVE, INDUSTRIAL PARK ROAD, PHOENIX HIGHWAY R102 TO TERMINAL POINT OPPOSITE WHITE CLOUSE CENTRE. II. PHOENIX HIGHWAY, INTO AND ALONG PARTHENON STREET, INTO AND ALONG PANDORA STREET, INTO AND ALONG PEGASUS STREET, LONGCROFT DRIVE, LONGBURY DRIVE, CROSSING PHOENIX HIGHWAY, LENHAM DRIVE, WHETSTONE DRIVE, FERNHAM DRIVE, INDUSTRIAL PARK ROAD, PHOENIX HIGHWAY, R102 TO TERMINAL POINT OPPOSITE WHITE HOUSE SHOPPING CENTRE. NOT MORE THAN 10 BUSES TO BE OPERATED AT ANY ONE TIME

ROUTE 60

PASSENGERS AND THEIR PERSONAL EFFECTS:

INWARDS FROM WOODVIEW DRIVE, RIGHT INTO WOODHAVEN DRIVE, LEFT INTO CANEHAVEN DRIVE, NORTHERN DRIVE, PALMVIEW DRIVE, TRENANCE PARK DRIVE, CENTRAL PARK DRIVE, PALMVIEW DRIVE, SHASTRI PARK DRIVE INTO AND ALONG NORTHERN DRIVE, PHOENIX HIGHWAY, PARTHENON STREET, PANDORA STREET, BUS TERMINUS NEAR CITY AND RETURN.

OUTWARDS PARTHENON STREET, PANDORA STREET, PEGASUS STREET, PHOENIX HIGHWAY, NORTHERN DRIVE, SHASTRI PARK DRIVE, PALMVIEW DRIVE, CENTRAL PARK DRIVE, TRENANCE PARK DRIVE, PALMVIEW DRIVE, NORTHERN DRIVE, CANEHAVEN DRIVE, VIEWHAVEN DRIVE INTO WOODVIEW DRIVE BUS TERMINUS.

ROUTE 61 INWARDS

FROM WHITE HOUSE SHOPPING CENTRE B102 INTO AND ALONG PHOENIX HIGHWAY, INDUSTRIAL PARK BOAD, FERNHAM DRIVE, LENHAM DRIVE PHOENIX HIGHWAY, PARTHENON STREET, PANDORA STREET, PEGASUS STREET, PHOENIX HIGHWAY NORTHERN DRIVE R102, IRELAND STREET CROSSING TODD STREET INTO IRELAND STREET BUS RANK AND RETURN. OUTWARDS

FROM IRELAND STREET BUS RANK CROSSING TODD STREET, R102, NORTHERN DRIVE, PHOENIX HIGHWAY, PARTHENON STREET, PANDORA

	transport Department:	GAZETTE LGKZNG38-2019-DEC
	Transport	
SAUR SAUR	Province of KwaZulu-Natal	REGION: ALL
ROUTE 62	SUS STREET, PHOENIX HIGHWAY, R102 TO TERMINAL POINT	OPPOSITE WHITE HOUSE SHOPPING CENTRE.
FROM PHOENIX	ND THEIR PERSONAL EFFECTS: TOWNSHIP TO SOLDIER'S WAY, MANSFIELD ROAD BUS RAN	K AND C.B.D AREA AND RETURN
WESTHAM DRIV INTO AND ALON INTO AND ALON	E, INTO AND ALONG LENHAM DRIVE, ALONG WESTHAM DRIV G BROOKDALE DRIVE, LEFT INTO NORTHERN DRIVE, INTO A	WESTHAM DRIVE, INTO AND ALONG HEXHAM ROAD, INTO AND A E, INTO AND ALONG LENHAM DRIVE, INTO AND ALONG CARDHAM ND ALONG PALMVIEW DRIVE, INTO AND ALONG TRENANCE PARK BAN), (M4) LEO BOYD HIGHWAY, NORTHERN FREEWAY, STANGE WAY, INTO SOLDIERS WAY BUS RANK.
WARWICK AVEN		BREY STREET, WEST STREET, FIELD STREET, LEOPOLD STREET, OAD BUS RANK AND RETURN.
STREET, PINE S	TREET, WESTERN FREEWAY (N3) (NATIONAL ROAD N2), LEF	CENTENARY ROAD, ALICE STREET, GREY STREET, WEST STREET TINTO (M41), (R102), LEFT INTO NORTHERNDRIVE.
NORTHERN FRE HEXHAM DRIVE NOT MORE THA	BUŚ RANK INTO VICTORIA STREET, QUEEN STREET, RUSSE	L STREET, ALICE STREET, OLD FORT ROAD, STANGER STREET, RTHERN DRIVE, BROOKDALE DRIVE, LENHAM DRIVE, WESTHAM I
(THIRTY FIVE) H		AND THEIR PERSONAL EFFECTS, FROM POINTS WITHIN A RADIUN THE REPUBLIC OF SOUTH AFRICA AND RETURN TO POINTS WI
SUBJECT TO TH OF PERSONS U OF THE FOLLOW (1) A WEDDING	E EXPLICIT CONDITION THAT THE CONVEYANCE OF SUCH A NDERTAKE THE RETURN AND FORWARD JOURNEY AS A PAR	GROUP OF PERSONS MAY ONLY BE UNDERTAKEN IF THE SAME (TY FOR THE EXCLUSIVE MUTUAL PURPOSE TO ATTEND ONE OR
(5) A PICNIC OR	GATHERING EETING AS COMPETITORS OR AS SPECTATORS ANY OTHER FORM OF ORGANISED AMUSEMENT OR RECRE/	TION
ROUTE 64 FROM BURLING OUTWARDS:	TON HEIGHTS, CORNER OF MIDMAR AND HENLY ROAD TO PA	ARACHUTE INDUSTRIES, CANELANDS INDUSTRIAL AREA.
DRIVE TURN RIL LEFT INTO GRA TERRACE, ALOI TURN RIGHT IN ROAD 701, ALOI CHATSWORTH DRIVE, ALONG I MERANTI STREI HIGHWAY, ALOI ROAD TURN LEI NORTH), ALONG TURN RIGHT IN ROAD TURN LEI	SHT INTO SHALLCROSS ROAD, ALONG SHALLCROSS ROAD T VADA STREET, ALONG GRANADA STREET TURN LEFT INTO GA HIGH TERRACE TURN LEFT INTO MOORCROSS DRIVE, AL TO MOORTON DRIVE, ALONG MOORTON DRIVE TURN LEFT IN NG ROAD 701, TURN RIGHT INTO ARENA PARK DRIVE, ALONG SIRCLE TURN RIGHT INTO FLORENCE NIGHTINGALE ROAD, A WESTCLIFFE DRIVE INTO PELICAN DRIVE, ALONG PELICAN D ET, ALONG MERANTI STREET, INTO MOBENI HEIGHTS DRIVE, IG HIGGINSON HIGHWAY INTO GRIMSBY ROAD, ALONG GRIM FT INTO EDWIN SWALES V C DRIVE, ALONG BEDWIN SWALES J ANTIONAL ROAD (N2 NORTH) TURN LEFT INTO SLIPWAY, TH TO R102 (OLD NORTH COAST ROAD), ALONG R102 (OLD NOR	ROAD, TURN LEFT INTO BURLINGTON DRIVE, ALONG BURLINGTO URN LEFT INTO KLAARWATER ROAD ALONG KLAARWATER ROAD ROSSMOOR DRIVE, ALONG CROSSMOOR DRIVE TURN RIGHT INT ING MOORCROSS DRIVE INTO ARENA PARK, ALONG ARENA PAR ITO WELBEDACHT ROAD ALONG WELBEDACHT ROAD TURN LEFT ARENA PARK DRIVE TURN RIGHT INTO CHATSWORTH CIRCLE, A LONG FLORENCE NIGHTINGALE ROAD, TURN RIGHT INTO WESTC 31VE TURN RIGHT INTO IMPALA DRIVE, ALONG IMPALA DRIVE INTI ALONG MOBENI HEIGHTS DRIVE TURN RIGHT INTO HIGGINSON SBY ROAD TURN LEFT INTO SOUTH COAST ROAD, ALONG SOUTH (C DRIVE, TURN RIGHT INTO SUIPWAY THEN INTO NATIONAL ROA EN TURN LEFT INTO MR 93 TURN LEFT INTO SLIPWAY ALONG SLI TH COAST ROAD) TURN LEFT INTO NDWEDWE ROAD, ALONG NDW , TURN LEFT INTO NYALA ROAD, ALONG NYALA ROAD TO PARAC
FROM PARACHI ROAD, ALONG N SLIPWAY, ALON N2 SOUTH, ALO EDWIN SWALES MOBENI HEIGH DRIVE, TURN LE DRIVE LEFT INT CHATSWORTH I INTO WELBEDA PARK DRIVE, AL TERRACE, TURI TURN RIGHT IN INTO BURLINGT MIDMAR ROAD,	IDWEDWE ROAD, TURN RIGHT INTO R102 (OLD NORTH COAS G SLIPWAY TURN LEFT INTO MR 93, ALONG MR 93 TURN RIG NG NATIONAL ROAD N2 SOUTH, TURN LEFT INTO SLIPWAY, A V C DRIVE INTO GRIMSBY ROAD, ALONG GRIMSBY ROAD IN TS DRIVE, ALONG MOBENI HEIGHTS DRIVE INTO MERANTI ST FT INTO HAVENSIDE DRIVE, ALONG HAVENSIDE DRIVE TUM O FLORENCE NIGHTINGALE DRIVE, ALONG FLORENCE NIGH- CIRCLE TURN LEFT INTO ARENA PARK DRIVE, ALONG ARENA CHT ROAD, ALONG WELBEDACHT ROAD, TURN RIGHT INTO N ONG ARENA PARK DRIVE INTO MOORCROSS DRIVE, ALONG V LEFT INTO CROSSMOOR DRIVE, ALONG CROSSMOOR DRIV INTO KLAARWATER ROAD, ALONG KLAARWATER ROAD TURN FI	D, TURN RIGHT AT NEW GLASCOW ROAD, TURN RIGHT INTO NDW T ROAD), ALONG R102 (OLD NORTH COAST ROAD), TURN LEFT IN T INTO SLIPWAY, ALONG SLIPWAY THEN RIGHT INTO NATIONAL LONG SLIPWAY TURN LEFT INTO EDWIN SWALES V C DRIVE, ALO TO HIGGINSON HIGHWAY, ALONG HIGGINSON HIGHWAY TURN LEI REET, ALONG MERANTI STREET INTO IMPALA DRIVE, ALONG IMPA LEFT INTO NE METANTI STREET INTO MESTCLIFFE DRIVE, ALONG GWE INGALE DRIVE TURN LEFT INTO CHATSWORTH CIRCLE, ALONG WE PARK DRIVE TURN LEFT INTO ROAD 701, ALONG ROAD 701, TURN IOORTON DRIVE, ALONG MOORTON DRIVE, TURN LEFT INTO ARE MOORGROSS DRIVE TURN RIGHT INTO HIGH TERRACE, ALONG S INTO SHALLCROSS ROAD, ALONG SHALLCROSS ROAD TUR NLY ROAD, ALONG HENLY ROAD TO THE CORNER OF HENLY ROA
	THEIR PERSONAL EFFECTS: TOWNSHIP UNIT 15 & 21 TO POINT ROAD AND RETURN	
FROM THE INTE CANEHAVEN DF PHOENIX HIGHV ROAD, N.M.R A' POINT ROAD IN STREET, SOMT ROAD, INDUSTF DRIVE, RIGHT I. THE INTERSEC	RSECTION OF HANNAFORD DRIVE AND FORESTHAVEN DRIV NIVE, FORESTHAVEN DRIVE, LEFT INTO AND ALONG HANNAF' VAY, INDUSTRIAL PARK ROAD, MAIN LNANDA ROAD, NORTH ' VENUE, SOMTSEU ROAD, PRINCE ALFRED STREET, CATO RC THE VICINITY OF SIGNAL ROAD AND RETURN FROM TERMIN, SEU ROAD, N.M.R. AVENUE, ARGYLE ROAD, UMGENI ROAD P, NIAL PARK ROAD, PHOENIX HIGHWAY, CHARTFORD DRIVE, IN	E, INTO AND ALONG HANNAFORD DRIVE, RIGHT INTO AND ALONG DRD DRIVE, INTO AND ALONG SUNFORD DRIVE, CHARTFORD DRI COAST ROAD PASSING CONNAUGHT BRIDGE, UMGENI ROAD, ARG AD, WINDER ROAD, POINT ROAD TO TERMINAL POINT AT THE EN SUSING CONNAUGHT BRIDGE, NORTH COAST ROAD, MAIN LINAND TO AND ALONG SUNFORD DRIVE, LEFT INTO AND ALONG HANNAF NG CANEHAVEN DRIVE, LEFT INTO AND ALONG HANNAFORD DRIV PERATE AT ANY ONE TIME.
ROUTE 66 FROM INTERSE	CTION OF MIDMAR AND HENLY ROADS, BURLINGTON HEIGHT	S TO SPRINGFIELD PARK AND INDUSTRIAL AREA, SPRINGFIELD
INWARDS	,	



Department: Transport Province of KwaZulu-Natal



REGION: ALL

ARENA PARK DRIVE, TURN RIGHT INTO MOORTON DRIVE, ALONG MOORTON DRIVE TURN RIGHT INTO WELBEDACHT ROAD, ALONG WELBEDACHT ROAD TURN LEFT INTO ROAD 701, ALONG ROAD 701, TURN RIGHT INTO ARENA PARK DRIVE, ALONG ARENA PARK DRIVE, TURN RIGHT INTO MONTDENE DRIVE, ALONG MONTDENE DRIVE, TURN LEFT INTO CROFTDENE DRIVE, ALONG CROFTDENE DRIVE, TURN LEFT INTO ARENA PARK DRIVE, ALONG ARENA PARK DRIVE, INTO CHATSWORTH CIRCLE (ALONG CHATSWORTH CIRCLE (R.K. KHAN HOSPITAL) PROCEED ALONG CHATSWORTH CIRCLE, TURN RIGHT INTO FLORENCE NIGHTINGALE DRIVE, ALONG FLORENCE NIGHTINGALE DRIVE, TURN RIGHT INTO WESTCLIFFE DRIVE, ALONG WESTCLIFFE DRIVE INTO PELICAN DRIVE, ALONG PELICAN DRIVE INTO HAVENSIDE DRIVE, ALONG PELICAN DRIVE INTO IMPALA DRIVE, ALONG IMPALA DRIVE INTO MERANTI STREET, ALONG MERANTI STREET INTO NATIONAL ROAD (N2) (NORTH) ALONG MATIONAL ROAD N2 (NORTH) RIGHT INTO HIGGINSON HIGHWAY, ALONG HIGGINSON HIGHWAY, TURN LEFT INTO NATIONAL ROAD (N2) (NORTH) ALONG MATIONAL ROAD N2 (NORTH) RIGHT INTO AND ALONG LNANDA ROAD, TURN RIGHT INTO WILLOWFIELD ROAD, ALONG WILLOWFIELD CRESCENT, TURN RIGHT INTO PAIL MEIEL D ROAD THEN INTO THE INREET RETER TRIDA UPONT UNTO PALMFIELD ROAD THEN INTO THE INNER TERMINAL POINT. OUTWARDS

FROM THE INNER TERMINAL POINT TURN LEFT INTO ALOEFIELD CRESCENT, ALONG ALOEFIELD CRESCENT, TURN LEFT INTO WILLOWFIELD FROM THE INNER TERMINAL POINT TURN LEFT INTO ALOEFIELD CRESCENT, ALONG ALOEFIELD CRESCENT, TURN LEFT INTO WILLOWFIELD CRESCENT, TURN LEFT INTO NATIONAL ROAD (N2) (SOUTH) ALONG NATIONAL ROAD (N2) (SOUTH) ALONG NATIONAL ROAD (N2) (SOUTH) ALONG ANTIONAL ROAD (N2) (SOUTH) ALONG ANTIONAL ROAD (N2) (SOUTH) ALONG ANTIONAL ROAD (N2) (SOUTH) ALONG MATIONAL ROAD (N2) (SOUTH) ALONG MERIATI STREET, ALONG MERANTI STREET INTO IMPALA DRIVE, ALONG IMPALA DRIVE, ALONG MAVENSIDE DRIVE, ALONG MAVENSIDE DRIVE, ALONG MAVENSIDE DRIVE, ALONG MAVENSIDE DRIVE, ALONG MERANTI STREET INTO IMPALA DRIVE, ALONG IMPALA DRIVE, ALONG MESTCLIFFE DRIVE, ALONG HAVENSIDE DRIVE, ALONG HOTAL) INTO AND ALONG ARENA PARK DRIVE, ALONG DRIVE, TURN LEFT INTO CHOSTWORTH CIRCLE, (R K HOPITAL) INTO AND ALONG ARENA PARK DRIVE, TURN LEFT INTO CROFTDENE DRIVE, ALONG GONTOENE DRIVE, ALONG MONTDENE DRIVE, TURN LEFT INTO ACRENA PARK DRIVE, TURN LEFT INTO ACINA BONTO PENE DRIVE, ALONG MONTDENE DRIVE, TURN LEFT INTO ACINA BONT PALA DRIVE, TURN LEFT INTO ACINA BONT PALA DRIVE, ALONG ADORTON DRIVE, ALONG ROAD 701, TURN RIGHT INTO WELBEDACHT ROAD, ALONG WELBEDACHT ROAD, TURN RIGHT INTO MOORTON DRIVE, TURN LEFT INTO ARENA PARK DRIVE, ALONG MOORTON DRIVE, ALONG MOORTON DRIVE, ALONG CROSSMOOR DRIVE, ALONG GRANADA STREET, TURN RIGHT INTO KLAARWATER ROAD, ALONG KLAARWATER ROAD, TUM RIGHT INTO BURLINGTON DRIVE, ALONG BURLINGTON DRIVE, TURN RIGHT INTO HENLY ROAD AND PROCEED TO THE CORNER OF HELY AND MIDMAR ROADS STREET, ALONG GRANADA STREET, ALONG BURLINGTON DRIVE, TURN RIGHT INTO HENLY ROAD AND PROCEED TO THE CORNER OF HELY AND MIDMAR ROADS STREET, ALONG GRANADA STREET, ALONG BURLINGTON DRIVE, TURN RIGHT INTO HENLY ROAD AND PROCEED TO T TO THE CORNER OF HENLY AND MIDMAR ROADS TERMINAL POINTS ROUTE 67

FROM PHOENIX TOWNSHIPS SOUTH GATE TO LORNE STREET BUS RANK AND RETURN PASSENGERS AND THEIR PERSONAL EFFECTS FROM PHOENIX UNIT 2 & 3 TO DUBBAN LORNE STREET BUS RANK AND RETURN

INWARDS FROM STONEBRIDGE DRIVE, INTO AND ALONG RISE GATE ROAD, INTO AND ALONG SOUTH GATE DRIVE CROSSING BISHOP GATE ROAD INTO AND ALONG SOUTH GATE DRIVE, INTO AND ALONG STONEBRIDGE DRIVE INTO AND ALONG GREENBURY DRIVE, PHOENIX HIGHWAY, INTO AND ALONG (R102, DURBAN), INTO AND ALONG GLEN ANIL, KWA MASHU HIGHWAY, NORTH COAST ROAD ACROSS CONNAUGHT INTERCHANGE INTO AND ALONG UMGENI ROAD, BEATRICE STREET, CROSS STREET, CARLISLE STREET, INTO LORNE STREET BUS RANK AND RETURN. ALTERNATIVELY

(1) UMGENI ROAD CROSSING ALICE STREET INTO AND ALONG SOLDIERS WAY BUS BANK AND BETURN. OUTWARDS

OUTWARDS FROM LORNE STREET BUS RANK, LORNE STREET, CARLISLE STREET, GREY, STREET, BEATRICE STREET, ALBERT STREET, UMGENI ROAD, ACROSS CONNAUGHT INTERCHANGE, NORTH COAST ROAD, KWA MASHU HIGHWAY, INTO AND ALONG GLEN ANIL AND ALONG (R102 PHOENIX), INTO AND ALONG STONEBRIDGE DRIVE, INTO AND ALONG REST GATE ROAD, INTO AND ALONG SOUTH GATE DRIVE, CROSSING BISHOP GATE ROAD, INTO AND ALONG SOUTH GATE DRIVE, INTO AND ALONG STONEBRIDGE DRIVE, INTO AND ALONG GREENBURY DRIVE BUS TERMINUS. NOT MORE THAN 4 VEHICLES TO BE OPERATED AT ANY ONE TIME.

ROUTE 68 (A) PERSONS AND THEIR PERSONAL EFFECTS:

FROM PHOENIX TOWNSHIP (INNER CIRCLE ROUTE) TO SPRINGFIELD INDUSTRIAL PARK AND RETURN

INWARDS FROM THE INTERSECTION OF NORTHERN DRIVE AND PALMVIEW DRIVE, ALONG PALMVIEW DRIVE, RIGHT INTO AND ALONG TRENANCE PARK DRIVE. CENTRAL PARK DRIVE, PALMVIEW DRIVE, SHASTRI PARK DRIVE, NORTHERN DRIVE, LENHAM DRIVE, NORTH CROFT DRIVE, LENHAM DRIVE, FERNHAM DRIVE, INDUSTRIAL PARK ROAD, KWA MASHU HIGHWAY, INTO SLIPWAY, INTO AND ALONG NATIONAL ROAD N2 (N2 SOUTH), LEFT INTO SLIPWAY, INTO AND ALONG LNANDA ROAD (SPRINGFIELD INDUSTRIAL PARK) AND RETURN. OUTWARDS

FROM SPRINGFIELD INDUSTRIAL PARK, INTO AND ALONG LNANDA ROAD, RIGHT INTO AND ALONG (N2 NORTH) LEFT INTO SLIPWAY INTO KWA MASHU HIGHWAY, LEFT INTO SLIPWAY, INTO INDUSTRIAL PARK ROAD, FERNHAM DRIVE, LENHAM DRIVE, NORTHCROFT DRIVE, LENHAM DRIVE, NORTHERN DRIVE, SHASTRI PARK DRIVE, PALMVIEW DRIVE, TURN LEFT AND PROCEED ALONG NORTHERN DRIVE TO THE BUS TERMINUS. NOT MORETHAN HL BUSES TO BE.OPERATED AT ANY ONE TIME. ROUTE 68 (B)

PERSONS AND THEIR PERSONAL EFFECTS: FROM PHOENIX TOWNSHIP (INNER CIRCLE ROUTE) TO SPRINGFIELD INDUSTRIAL PARK AND RETURN

INWARDS FROM THE INTERSECTION OF NORTHERN DRIVE AND PALMVIEW DRIVE, ALONG PALMVIEW DRIVE, RIGHT INTO AND ALONG TRENANCE PARK DRIVE, CENTRAL PARK DRIVE, PALMVIEW DRIVE, SHASTRI PARK DRIVE, NORTHERN DRIVE, BROXHAVEN DRIVE, CANESIDE DRIVE, CANEHAVEN DRIVE, NORTHSIDE DRIVE, STANFORD DRIVE, HANNAFORD DRIVE, PHOENIX HIGHWAY, STANMORE DRIVE, GROVE END DRIVE, PHOENIX HIGHWAY, RIGHT INTO AND ALONG MOUNT EDGECOMBE, OLD NORTH COAST ROAD (R102), TURN LEFT INTO GLEN ANIL ROAD, RIGHT INTO SLIPWAY AND ALONG NATIONAL ROAD (N2 SOUTH) LEFT INTO SLIPWAY, INTO AND ALONG LNANDA ROAD, NORTH COAST ROAD, RIGHT INTO AND ALONG GIEN ANIL ROAD, COAST ROAD (N2 SOUTH) LEFT INTO SLIPWAY, INTO AND ALONG LNANDA ROAD, NORTH COAST ROAD, RIGHT INTO AND ALONG GIEN ANIL ROAD, COAST ROAD (N2 SOUTH) LEFT INTO SLIPWAY, INTO AND ALONG LNANDA ROAD, NORTH COAST ROAD, RIGHT INTO AND ALONG GIEN ANIL ROAD, COAST ROAD (N2 SOUTH) LEFT INTO SLIPWAY, INTO AND ALONG CONSTRUCTIONAL ROAD, ROAD, RIGHT INTO AND ALONG GIEN ANIL ROAD, COAST ROAD, COAST ROAD (N2 SOUTH) LEFT INTO AND ALONG REST GATE ROAD, INTO AND ALONG SOUTH GATE DRIVE, CROSSING BISHOP GATE ROAD, INTO AND ALONG STONEBRIDGE DRIVE, INTO AND ALONG REST GATE ROAD, INTO AND ALONG STONEBRIDGE DRIVE, PHOENIX HIGHWAY, GROVE END DRIVE, STANMORE DRIVE, PHOENIX HIGHWAY, HANNAFORD DRIVE, SUNFORD DRIVE, CONTHISIDE DRIVE, CANESIDE DRIVE, CANESIDE DRIVE, BOOKHAVEN ROAD, NORTHERN DRIVE, SHASTRI PARK DRIVE, PALMVIEW DRIVE, CENTRAL PARK DRIVE, TRENANCE PARK DRIVE, PALMVIEW DRIVE, TURN LEFT AND PROCEED ALONG NORTHERN DRIVE TO THE BUS TERMINUS. NOT MORE THAN 10 BUSES TO BE OPERATED AT ANY ONE TIME. ROUTE 69 FROM THE INTERSECTION OF NORTHERN DRIVE AND PALMVIEW DRIVE. ALONG PALMVIEW DRIVE, BIGHT INTO AND ALONG TRENANCE PARK DRIVE

ROUTE 69 PERSONS AND THEIR PERSONAL EFFECTS: FROM PHOENIX TOWNSHIP 7/8/9 TO DURBAN MANSFIELD ROAD AND SOLDIERS WAY BUS TERMINUS AND RETURN.

1) INWARDS

1) INWARDS FROM PHOENIX HIGHWAY BUS RANK, LEFT INTO LONGBURY DRIVE, PHOENIX HIGHWAY, LNDUSTRIAL PARK ROAD, KWA MASHU HIGHWAY (M25) GLIDE INTO SLIPWAY, LEFT INTO R102, RIGHT INTO OLD NORTH COAST ROAD (GLEN ANIL) NORTH COAST ROAD ACROSS CONNOUGHT BRIDGE INTO ALONG UMGENI ROAD, BEATRICE STREET, CROSS STREET, CARLISE STREET, CENTENARY ROAD, MARKET ROAD, WARWICK AVENUE, CENTENARY

ROAD, MANSFIELD ROAD BUS RANK AND RETURN. 2) ALTERNATIVELY UMGENI ROAD CROSSING ALICE STREET, INTO SOLDIERS WAY BUS RANK, VICTORIA STREET, QUEEN STREET, GREY STREET, COMMERCIAL ROAD, FIELD STREET, LEOPOLD STREET, CROSSING MARKET ROAD, WARWICK AVENUE, CENTENARY ROAD, MANSFIELD ROAD, INTO MANSFIELD ROAD

HIELD STREET, LEOFOLD STREET, CROSSING MARKET ROAD, WARWICK AVENDE, CENTENART ROAD, MANSFIELD ROAD, INTO MANSFIELD ROAD BUS RANK AND RETURN. 3) ALTERNATIVELY PHOENIX HIGHWAY, NORTHERN DRIVE, RIGHT INTO AND ALONG (RI 02) (M41 DURBAN) (M4) LEO BOYD HIGHWAY, NORTHERN FREEWAY, STANGER STREET, PRINCE ALFRED STREET, ORDINANCE ROAD, LEFT INTO SOLDIERS WAY, INTO SOLDIERS WAY BUS RANK. 1) OUTWARDS

1) OUTWARDS ALTERNATIVELY FROM MANSFIELD ROAD BUS RANK, WARWICK AVENUE, MANSFIELD ROAD, CENTENARY ROAD, ALICE STREET, GREY STREET COMMERCIAL ROAD, FIELD STREET, QUEEN STREET, GREY STREET, PINE STREET INTO AND ALONG WESTERN FREEWAY (N3 NATIONAL ROAD), (N2 NORTH) LEFT INTO KWA MASHU HIGHWAY (M25). 2) SOLDIERS WAY BUS RANK INTO VICTORIA STREET, QUEEN STREET, RUSSELI STREET, ALICE STREET, OLD FORT ROAD, STANGER STREET, NORTHERN FREEWAY (M4) LEO BOYD HIGHWAY, LEFT INTO AND ALONG (M41 NORTH) (PHOENIX) R102 LEFT INTO AND ALONG NORTHERN DRIVE, NORTHERN FREEWAY (M4) LEO BOYD HIGHWAY, LEFT INTO AND ALONG (M41 NORTH) (PHOENIX) R102 LEFT INTO AND ALONG NORTHERN DRIVE,

INTO PHOENIX HIGHWAY

3) FROM MANSFIELD ROAD BUS RANK, WARWICK AVENUE, MANSFIELD ROAD, CENTENARY ROAD, CARLISE STREET, GREY STREET, BEATRICE

transport GAZETTE Department: LGKZNG38-2019-DEC Transport **REGION: ALL** Province of KwaZulu-Natal STREET, UMGENI ROAD, CROSSING CONNOUGHT BRIDGE, NORTH COAST ROAD, RIGHT INTO OLD NORTH COAST ROAD (GLEN ANIL) LEFT INTO R102, RIGHT INTO SLIPWAY, KWA MASHU HIGHWAY (M25) INDUSTRIAL PARK ROAD, PHOENIX HIGHWAY, LONGBURY DRIVE, LEFT INTO AND ALONG PHOENIX HIGHWAY INTO PHOENIX HIGHWAY BUS RANK. ROUTE 70 PERSONS AND THEIR PERSONAL EFFECTS: FROM PHOENIX TOWNSHIP 10/11/12 TO DURBAN MANSFIELD ROAD AND SOLDIERS WAY BUS TERMINUS AND RETURN 1) INWARDS (1) INWARDS FROM FERNHAM DRIVE BUS TERMINUS, WHETSTONE DRIVE, LENHAM DRIVE, FERNHAM DRIVE, INDUSTRIAL PARK ROAD, KWA MASHU HIGHWAY (M25) GLIDE INTO SLIPWAY, LEFT INTO R102, RIGHT INTO OLD NORTH COAST ROAD (GLEN ANIL) NORTH COAST ROAD ACROSS CONNOUGHT BRIDGE INTO AND ALONG UMGENI ROAD, BEATRICE STREET, CROSS STREET, CARLISE STREET, CENTENARY ROAD, MARKET ROAD, WARWICK AVENUE, CENTENARY ROAD, MANSFIELD ROAD BUS RANK AND RETURN. 2) ALTERNATIVELY 2) ALTERING TVELT UMGENI ROAD CROSSING ALICE STREET, INTO SOLDIERS WAY BUS RANK, VICTORIA STREET, QUEEN STREET, GREY STREET, COMMERCIAL ROAD, FIELD STREET, LEOPOLD STREET, CROSSING MARKET ROAD, WARWICK AVENUE, CENTENARY ROAD, MANSFIELD ROAD, INTO MANSFIELD ROAD BUS RANK AND RETURN. US ALLERINALIVELT INDUSTRIAL PARK ROAD, PHOENIX HIGHWAY, NORTHERN DRIVE, RIGHT INTO AND ALONG (R102) (M41 DURBAN) (M4) LEO BOYD HIGHWAY, NORTHERN FREEWAY, STANGER STREET, PRINCE ALFRED STREET, ORDINANCE ROAD, LEFT INTO SOLDIERS WAY; INTO SOLDIERS WAY BUS RANK. 1) OUTWARDS ALTERNATIVELY FROM MANSFIELD ROAD BUS RANK, WARWICK AVENUE, MANSFIELD ROAD, CENTENARY ROAD, ALICE STREET, GREY STREET, COMMERCIAL ROAD, FIELD STREET, QUEEN STREET, GREY STREET, PINE STREET INTO AND ALONG WESTERN FREEWAY (N3 NATIONAL ROAD) (N2 NORTH) LEFT INTO KWA MASHU HIGHWAY (M25). 2) SOLDIERS WAY BUS RANK INTO VICTORIA STREET, QUEEN STREET, RUSSELL STREET, ALICE STREET, OLD FORT ROAD, STANGER STREET, NORTHERN FREEWAY (M4) LEO BOYD HIGHWAY, LEFT INTO AND ALONG (M41 NORTH) (PHOENIX) R102 LEFT INTO AND ALONG PHOENIX HIGHWAY INDUSTRIAL PARK ROAD. 3) FROM MANSFIELD ROAD BUS RANK, WARWICK AVENUE, MANSFIELD ROAD, CENTENARY ROAD, CARLISE STREET, GREY STREET, BEATRICE STREET, UMGENI ROAD, CROSSING CONNOUGHT BRIDGE, NORTH COAST ROAD, RIGHT INTO OLD NORTH COAST ROAD (GLEN ANIL) LEFT INTO R102, RIGHT INTO KWA MASHÚ HIGHWAY (M25) INDUSTRIAL PARK ROAD, FERNHAM DRIVE, LENHAM DRIVE, WHETSTONE DRIVÈ INTO AND ALONG FERNHAM DRIVE BUS TERMINUS. ROUTE 71 PERSONS AND THEIR PERSONAL EFFECTS: FROM PHOENIX TOWNSHIP 13/14 TO DURBAN MANSFIELD ROAD AND SOLDIERS WAY BUS TERMINUS AND RETURN. HOW PROLING TO WING IN TO THE TO BOTH TO BOTH MARKET THE TRUE THE THE THE THE AND ALONG NORTHCROFT DRIVE, INTO AND ALONG LENHAM DRIVE THE AND ALONG LENHAM DRIVE AND ALONG LENHAM INTO AND ALONG PHOENIX HIGHWAY, ALTERNATIVELY FROM THE INTERSECTION OF WESTHAM DRIVE, LENHAM DRIVE INTO AND ALONG LENHAM DRIVE INTO AND ALONG NORTHERN DRIVE, PHOENIX HIGHWAY, INDUSTRIAL PARK ROAD, KWA MASHU HIGHWAY (M25) GLIDE INTO SLIPWAY, LEFT INTO RI02, RIGHT INTO OLD NORTH COAST ROAD (GLEN ANIL) NORTH COAST ROAD ACROSS CONNOUGHT BRIGE INTO AND ALONG UMGENI ROAD, BEATRICE STREET, CROSS STREET, CARLISE STREET, CENTENARY ROAD, MARKET ROAD, WARWICK AVENUE, CENTENARY ROAD, MANSFIELD ROAD BUS RANK AND RETURN 2) ALTERNATIVELY UMGENI ROAD CROSSING ALICE STREET INTO SOLDIER'S WAY BUS RANK, VICTORIA STREET, QUEEN STREET, GREY STREET, COMMERCIAL ROAD, FIELD STREET, LEOPOLD STREET, CROSSING MARKET ROAD, WARWICK AVENUE, CENTENARY ROAD, MANSFIELD ROAD, INTO MANSFIELD ROAD BUS RANK AND RETURN. 3) ALTERNATIVELY PHOENIX HIGHWAY, NORTHERN DRIVE, RIGHT INTO AND ALONG (R102) (M41 DURBAN) (M4) LEO BOYD HIGHWAY, NORTHERN FREEWAY, STANGER STREET, PRINCE ALFRED STREET, ORDINANCE ROAD, LEFT INTO SOLDIERS WAY, INTO SOLDIERS WAY BUS RANK. 1) OUTWARDS 1) OUTWARDS ALTERNATIVELY FROM MANSFIELD ROAD BUS RANK, WARWICK AVENUE, MANSFIELD ROAD, CENTENARY ROAD, ALICE STREET, GREY STREET, COMMERCIAL ROAD, SOLDIERS WAY, QUEEN STREET, GREY STREET, PINE STREET INTO AND ALONG WESTERN FREEWAY (N3 NATIONAL ROAD) (N2 NORTH) LEFT INTO KWA MASHU HIGHWAY (M25). 2) SOLDIERS WAY BUS RANK INTO VICTORIA STREET, QUEEN STREET, RUSSELL STREET, ALICE STREET, OLD FORT ROAD, STANGER STREET, NORTHERN FREEWAY (M4), LEO BOYD HIGHWAY, LEFT INTO AND ALONG (M41 NORTH) (PHOENIX) R102 LEFT INTO AND ALONG NORTHERN DRIVE NORTHERN FREEWAY (MA), LEO BOYD HIGHWAY, LEFT INTO AND ALONG (M41 NORTH) (PHOENIX) H102 LEFT INTO AND ALONG NORTHERN DRIVE 3) FROM MANSFIELD ROAD BUS RANK, WARWICK AVENUE, MANSFIELD ROAD, CENTENARY ROAD, CARLISE STREET, GREY STREET, BEATRICE STREET, UMGENI ROAD, CROSSING CONNOUGHT BRIDGE, NORTH COAST ROAD, RIGHT INTO OLD NORTH COAST ROAD (GLEN ANIL) LEFT INTO R102, RIGHT INTO SLIPWAY, KWA MASHU HIGHWAY (M25) INDUSTRIAL PARK ROAD, PHOENIX HIGHWAY, NORTHERN DRIVE, LENHAM DRIVE INTERSECTION OF LENHAM DRIVE, WESTHAM DRIVE. ALTERNATIVELY PHOENIX HIGHWAY, LENHAM DRIVE, NORTHCRAFT DRIVE, LER: HAM DRIVE, TO THE INTERSECTION OF LENHAM DRIVE AND WESTHAM DRIVE ROUTE 72 PERSONS AND THEIR PERSONAL EFFECTS FROM PHOENIX TOWNSHIP 15 / 21 TO DURBAN MANSFIELD ROAD AND SOLDIERS WAY BUS TERMINUS AND RETURN. I INWARDS FROM THE INTERSECTION OF HANNAFORD DRIVE AND FORRESTHAVEN DRIVE, INTO AND ALONG HANNAFORD DRIVE, RIGHT INTO AND ALONG CANEHAVE DRIVE, FORESTHAVEN DURING AND FORMESTHAVEN DRIVE, INTO AND ALONG HANNAFORD DRIVE, INTO AND ALONG HANNAFORD DRIVE, INTO AND ALONG HANNAFORD DRIVE, INTO AND ALONG SUNFORD DRIVE, INTO AND ALONG CANENAL SUNFORMATION AND ALONG SUNFORD DRIVE, INTO AND ALONG CANENAL SUNFORMATION AND ALONG SUNFORD DRIVE, INTO AND ALONG SUNFORD DRIVE, INTO AND ALONG CANENAL SUNFORMATION AND ALONG SUNFORD DRIVE, INTO AND ALONG CANENAL SUNFORMATION AND ALONG SUNFORD DRIVE, INTO AND ALONG CANENAL SUNFORMATION AND ALONG SUNFORD DRIVE, INTO AND ALONG CANENAL SUNFORMATION AND ALONG SUNFORD DRIVE, INTO AND ALONG CANENAL SUNFORMATION AND ALONG SUNFORD DRIVE, INTO AND ALONG CANENAL SUNFORMATION AND ALONG SUNFORD DRIVE, INTO AND ALONG CANENAL SUNFORMATION AND ALONG S UMGENI ROAD CROSSING ALICE STREET, INTO SOLDIERS WAY BUS RANK, VICTORIA STREET, QUEEN STREET, GREY STREET, COMMERCIAL ROAD, FIELD STREET, LEOPOLD STREET, CROSSING MARKET ROAD, WARWICK AVENUE, CENTENARY ROAD, MANSFIELD ROAD, INTO MANSFIELD ROAD BUS RANK AND RETURN. 3) ALTERNATIVELY 9) DETUNDED TO A DETUNDED TO A DETUNDED TO AND ALONG (R102) (M41 DURBAN) (M4) LEO BOYD HIGHWAY, NORTHERN FREEWAY, STANGER STREET, PRINCE ALFRED STREET, ORDINANCE ROAD, LEFT INTO SOLDIERS WAY, INTO SOLDIERS WAY BUS RANK. 1) OUTWARDS ALTERNATIVELY FROM MANSFIELD ROAD BUS RANK, WARWICK AVENUE, MANSFIELD ROAD, CENTENARY ROAD, ALICE STREET, GREY STREET COMMERCIAL ROAD, FIELD STREET, QUEEN STREET, GREY STREET, PINE STREET INTO AND ALONG WESTERN FREEWAY (N3 NATIONAL ROAD) (N2 NORTH) LEFT INTO KWA MASHU HIGHWAY (M25). 2) SOLDIERS WAY BUS RANK INTO VICTORIA STREET, QUEEN STREET, RUSSELL STREET, ALICE STREET, OLD FORT ROAD, STANGER STREET, NORTHERN FREEWAY (M4) LEO BOYD HIGHWAY, LEFT INTO AND ALONG (M41 NORTH) (PHOENIX) R102 LEFT INTO AND ALONG NORTHERN DRIVE INTO PHOENIX HIGHWAY. 3) FROM MANSFIELD ROAD BUS RANK, WARWICK AVENUE, MANSFIELD ROAD, CENTENARY ROAD, CARLISE STREET, GREY STREET, BEATRICE STREET, UMGENI ROAD, CROSSING CONNOUGHT BRIDGE, NORTH COAST ROAD, RIGHT INTO OLD NORTH COAST ROAD (GLEN ANIL) LEFT INTO R102, RIGHT INTO SLIPWAY, KWA MASHU HIGHWAY (M25) INDUSTRIAL PARK ROAD, PHOENIX HIGHWAY, CHARTFORD DRIVE, SUNFORD DRIVE, LEFT INTO AND ALONG FORESTHAVEN DRIVE, LEFT INTO AND ALONG FORESTHAVEN DRIVE, LEFT INTO AND ALONG CANEHAVEN DRIVE, LEFT INTO AND ALONG HANNAFORD DRIVE TO THE INTERSECTION OF HANNAFORD AND FORESTHAVEN DRIVE. BOUTE 73 PERSONS AND THEIR PERSONAL EFFECTS: FROM PHOENIX TOWNSHIP 17 / 18 TO DURBAN MANSFIELD ROAD AND SOLDIERS WAY BUS TERMINUS AND RETURN. 1) INWARDS FROM THE INTERSECTION OF STERNGROVE AND GROVE END DRIVE, PROCEED ALONG GROVE END DRIVE, RIGHT INTO AND ALONG STANMORE



		transport		
2		Transport Province of KwaZulu-Natal		LGKZNG38-2019-DEC REGION: ALL
	Application Num	nber: APP0119195		Gazette Number: LGKZNG38-2019-DEC
	Applicant: MM Z ID NO. 39071902	UMA	2) 4)	Applicant Address: PO BOX 11972 MERRIVALE, HOWICK KWA ZULU NATAL 3291
	Existing Licence ID NO. NOT APP	B Holder: NOT APPLICABLE LICABLE	6)	Existing Licence Holder Address: NOT APPLICABLE
9)	Type of applicat Vehicle Type: M Region: UMGUN		8) 10)	Operating Licence Number: LGKZN0403001030 1 X 9-16 (SEATED) + 0 (STANDING)
12.1	22068T22068T00	053561 - DINDI TO PIETERMARITZBURG		
	ROUTE: D1126, M OUTBOUND: FRO ROUTE: MASUKN	DM EAST STREET CLINIC RANK – EAST OFF BOOM (K WANA (EAST), BOON, PINE, MOSES MABHIDA (EDENE	E (LONGMARKE (PC0084) TO DI	T), RETIEF, HOOSEN HAFFEJEË (BERG), MASUKWANA (EAST). NDI TERMINUS – (KPV0068)
	ALTERNATIVE R	OUTINGS		
	NONE			
	NONE			
	SPECIAL CONDI	TIONS		
	NONE			
	DISPUTES AGAI	NST MAFUNZE, MPUMUZA, INADI, INCWADI TAXI ASS	OCIATION	
	NONE.			
12.2	22068T22068T00	053563 - ELANDSKOP TO PIETERMARITZBURG		
	ROUTE: D1122, M	MR7, MOSES MABHIDA (EDENDALE), LANGALIBALELE	E (LONGMARKE	
		N HAFFEJEE (BERG), MASUKWANA (EAST), BÒOM, PI		SKOP – ZONDI STORE TAXI TERMINUS MR &/D1122(KPV0023). PINE, MOSES MABHIDA (EDENDALE), MR7, D1122.
	RESTRICTION. NONE. SPECIAL CONDI NONE	TIONS		
	DISPUTES AGAI	NST MAFUNZE, MPUMUZA, INADI, INCWADI TAXI ASS	OCIATION.	
12.3	INBOUND: FROM	053559 - MAGWAGWA TO PIETERMARITZBURG 1 MAGWAGWA TERMINUS - P390 (KPV0016).		
	OUTBOUND: FRO	0, P399, MR7, EDENDALE, LONGMARKET, RETIEF, BE DM EAST STREET CLINIC RANK- EAST OFF BOOM (KI T, BOOM, PINE, KEATE, EDENDALE, MR7, P390, P399	PC0084)	
12.4	_	053560 - TAFULENI TO PIETERMARITZBURG	TO MAGWAGV	VA TERIMINOS - F390 (KF V0010).
		1 TAFULENI TERMINUS – D1128 (KPV0062) 28, MR7, EDENDALE, LONGMARKET, RETIEF, BERG, E	AST TO EAST	STREET CLINIC RANK – EAST OF BOOM (KPC0084).
		M EAST STREET CLINIC RANK- EAST OFF BOOM (KP T, BOOM, PINE, KEATE, EDENDALE, MR7, D1128 TO T		IINUS – D1128 (KPV0062).
12.5		053564 - 9. DEEPDALE TO PIETERMARITZBURG		· · · ·
	INBOUND FROM	I: DEEPDALE TO BERG STREET RANK NO9.5 – BELO	W EAST (KPCC	028).
	ROUTE: P124, M	R7, MOSES MABHIDA (EDENDALE), LANGALIBALELE	(LONGMARKET), RETIEF, HOOSEN HAFFEJEE (BERG).
	OUTBOUND FRO	DM: BERG STREET RANK NO.5 – BELOW EAST (KPC0	028) TO DEEPE	DALE.
	ROUTE: HOOSE	N HAFFEJEE (BERG), MASUKWANA (EAST), PIETERN	IARITZ, PINE, N	IOSES MABHIDA(EDENDALE), MR7, P124.
	ALTERNATIVE F	ROUTINGS		
	RESTRICTION NONE			
	SPECIAL COND NONE DISPUTES AGAI NONE.	ITIONS NST MAFUNZE, MPUMUZA, INADI, INCWADI TAXI ASS	SOCIATION	

	De Tra	ransport epartment: ansport ovince of KwaZulu-Natal		GAZETTE LGKZNG38-2019-DEC REGION: ALL			
12.6	22068T22068T000535	65 - 10. NCWADI TO PIETERMARITZBURG					
	INBOUND FROM: NC	WADI TO BERG STREET RANK NO.5 – BELOW	EAST (KPC0028).				
	ROUTE: P121, MR7, N	IOSES MABHIDA (EDENDALE), LANGALIBALEI	E (LONGMARKET), RETIEF, HOOSEN	HAFFEJEE (BERG).			
	OUTBOUND FROM: E	BERG STREET RANK NO.5 – BELOW EAST (KF	C0028) TO NCWADI.				
	ROUTE: HOOSEN HA	FFEJEE (BERG), MASUKWANA (EAST), PIETE	RMARITZ, PINE, MOSES MABHIDA (ED	ENDALE), MR7, P121.			
	DISPUTES AGAINST NONE	MAFUNZE, MPUMUZA, INADI, INCWADI TAXI A	SSOCIATION				
12.7	22068T22068T000535	66 - 11. QANDA TO PIETERMARITZBURG					
		NDA TERMINUS – D1127 (KPV0065) TO EAST S MOSES MABHIDA (EDENDALE), LANGALIBAL					
		OUTBOUND FROM: EAST STREET CLINIC RANK – EAST OFF BOOM (KPC0084) TO QANDA TERMINUS – D1127 (KPV0065). ROUTE: MASUKWANA (EAST), BOOM, PINE, MOSES MABHIDA (EDENDALE) MR7, D1127.					
	ALTERNATIVE ROUTI NONE RESTRICTION NONE SPECIAL CONDITION NONE DISPUTES AGAINST NONE.		SSOCIATION				
12.8	22068T22068T000535	55 - 1. MAFUNZE TO PIETERMARITZBURG					
	OUTBOUND.		GMARKET, RETIEF, BERG TO BERG S	STREET RANK NO. 5 – BELOW EAST (KPC0028).			
		" RANK NO. 5 - BELOW EAST (KPC0028)" AST, PIETERMARITZ, PINE, KEATE, EDENDALE	, MR 7, D1124, D1123 TO MAFUNZE – I	D1123(KPV0036).			
12.9	INBOUND FROM: GIB: ROUTE: VIA UNNAME TO BERG STREET RA OUTBOUND FROM: B ROUTE VIA BERG, EA	56 - 2. GIBSON GATE TO PITERMARITZBURG SON GATE TERMINUS – SEVONTEIN PRISON D ROAD, D1124, MR7, EDENDALE, LONGMAR INK NO.5 – BELOW EAST (KPC0028). ERG STREET RANK, NO. 5 BELOW EAST (KPC IST, PIETERMARITZ, PINE, KEATE, EDENDALE	ХЕТ, RETÍEF, BERG 10028).				
12.10		RMINUS – SEVONTEIN PRISON (KPV0032). 57 - 3. ZONDI STORE TO PIETERMARITZBURG	· · · · · · · · · · · · · · · · · · ·				
	INBOUND FROM: MAR	FAKATHINI – ZONDI STORE – D1122/P 402 (KP R7, EDENDALE, LONGMARKET, RETIEF, BERC	V0012).	DW EAST (KPC0028).			
		ERG STREET RANK NO.5 BELOW EAST (KPC0 AST, PIETERMARITZ, PINE, KEATE, EDENDAL		DI STORE – D1122/P402 (KPV0012).			
12.11	22068T22068T000535	58 - 4. MASWAZINI TO PIETERMARITZBURG					
		SWAZINI TERMINUS – D1139 (KPV0084). 402, MR7, EDENDALE, LONGMARKET, RETIEF,	BERG TO BERG STREET RANK NO.5	– BELOW EAST (KPC0028).			
		ERG STREET RANK NO.5 BELOW EAST (KPC0 AST, PIETERMARITZ, PINE, KEATE, EDENDAL		INUS – D1139 (KPV0084).			

	transport Department: Transport Province of KwaZulu-Natal		GAZETTE LGKZNG38-2019-DEC REGION: ALL				
1)	Application Number: APP0119355	2)	Gazette Number: LGKZNG38-2019-DEC				
3)	Applicant: MS MJWARA ID NO. 6102015701087 Association: ZAKHELE TAXI OWNERS ASSOCIATION	4)	Applicant Address: P.O BOX 679 UMKOMAAS 4170				
5)	Existing Licence Holder: NOT APPLICABLE ID NO. NOT APPLICABLE	6)	Existing Licence Holder Address: NOT APPLICABLE				
7)	Type of application: NEW OPERATING LICENCE	8)	Operating Licence Number: NOTAVAILABLE				
9)	Vehicle Type: MINIBUS	10)	1 X 13 (SEATED) + 0 (STANDING)				
11)	Region: UGU-OGWINI						
12.1	20018A22067A00053170 - KENTERTON TO HIGHFLATS						
FROM APPROVED TAXI RANK IN KENTERTON, RIGHT INTO AND ALONG R612, TO HIGHFLATS TAXI RANK AND RETURN ALONG THE IN REVERSE			GHFLATS TAXI RANK AND RETURN ALONG THE FORWARD ROUTE				
	FROM APPROVED TAXI RANK AT KENTERTON ALONG D180, PASS TH THROUGH ENDLINI EBOVU AND ETIYENI (PICK UP AND SETTING DOWN IS SUBJECT TO CONDITION 5), PROCEED AL RANK, OFF LOAD, LOAD, AND RETURN ALONG THE FORWARD ROUTE	ONG D336, TU	, , ,				
12.3	22067A22067A00053166 - KENTERTON TO UMZINTO						
	FROM APPROVED TAXI RANK AT KENTERTON ALONG D595, INTO P72 R612 TO UMZINTO TAXI RANK.	29, PASSING TH	FROM APPROVED TAXI RANK AT KENTERTON ALONG D595, INTO P729, PASSING THROUGH BHOBHOBAO, MPONDO AND SIJAHILI, INTO AND ALONG R612 TO UMZINTO TAXI RANK.				
	FROM UMZINTO TAXI RANK RETURN TO R612, RIGHT INTO R612, AND REVERSE	RETURN TO P	ENTERTON TAXI RANK ALONG THE FORWARD ROUTE IN				
	REVERSE FROM APPROVED TAXI RANK IN KENTERTON D971, RIGHT INTO R612	TO UMZINTO	TAXI RANK AND RETURN ALONG THE FORWARD, ROUTE IN				
	REVERSE FROM APPROVED TAXI RANK IN KENTERTON D971, RIGHT INTO R612 REVERSE FROM APPROVED TAXI RANK AT KENTERTON ALONG D691, INTO R61 REVERSE FROM APPROVED TAXI RANK AT KENTERTON ALONG D307, INTO R61 REVERSE	2 TO UMZINTO	TAXI RANK AND RETURN ALONG THE FORWARD, ROUTE IN				
12.4	REVERSE FROM APPROVED TAXI RANK IN KENTERTON D971, RIGHT INTO R612 REVERSE FROM APPROVED TAXI RANK AT KENTERTON ALONG D691, INTO R61 REVERSE FROM APPROVED TAXI RANK AT KENTERTON ALONG D307, INTO R61	2 TO UMZINTO	TAXI RANK AND RETURN ALONG THE FORWARD, ROUTE IN				

		transport Department: Transport Province of KwaZulu-Natal		GAZETTE LGKZNG38-2019-DEC REGION: ALL
1)	Application Nun	nber: APP0119390	2)	Gazette Number: LGKZNG38-2019-DEC
3)	Applicant: Y MA ID NO. 68060900 Association: BC		4)	Applicant Address: 143 BLOCK C SYDENHAM COURT DURBAN 4091
5)	Existing Licence ID NO. 86021650	e Holder: MR DIPLOCK)73086	6)	Existing Licence Holder Address: 7E SNAPPER PLACE NEWLANDS EAST 4037
7)	Type of applicat	tion: NORMAL TRANSFER	8)	Operating Licence Number: LGKZN1303000307
9)	Vehicle Type: M	INIBUS	10)	1 X 14 (SEATED) + 0 (STANDING)
11)	Region: DURBA	N CENTRAL		
12.1) 141400 - CHARTER SERVICE		CKING UP OR SETTING DOWN OF PASSENGERS EN ROUTE
12.2	BONELLA TO RA FROM AN APPRI BUCKINGHAM R INTO BLINKBON ESKOTENE GRC AND TURN RIGH CANDELLA ROA ROAD, RIGHT INTO SOI ROUTCH RC RIGHT INTO SOI ROUTCH RANKA RIGHT INTO ING (LEOPOLD STRE FELIX DLAMINIF GALWAY ROAD, ALONG JAN SMII BLINKBONNIE R ME: ALL COMMI	IOAD, PROCEED ALONG BUCKINGHAM ROAD RIGHT INT NIE ROAD, RIGHT INTO BONELA ROAD, PROCEED ALON VVE ACROSS TO CANDELLA ROAD INTO WESTMEATH A 1T INTO WESTMEATH AVENUE, PROCEED ALONG WEST D TURN LEFT INTO WIGGINS ROAD, PROCEED ALONG WEST D TURN LEFT INTO FELIX DLAMINI ROAD (BRICKF WAY, PROCEED ALONG NS FREEWAY, EXIT AT RIDGE R OATH, PROCEED ALONG NS FREEWAY, EXIT AT RIDGE R OAD) PROCEED ALONG NS FREEWAY, EXIT AT RIDGE R OAD) PROCEED ALONG DEREA ROAD NORTH INTO C DAD) PROCEED ALONG DEREAR ROAD NORTH INTO C DIERS WAY, PROCEED ALONG SOLDIERS WAY, RIGHH 6 DENNIS HURLEY STREET (QUEEN STREET), DURBAN ICUCE STREET (ALBERT STREET), PROCEED ALONG IN EET), PROCEED ALONG DAVID WEBSTER STREET (LEO GOAD (BRICKFIELD ROAD) OFF RAMP PROCEED ALONG PROCEED ALONG GALWAY ROAD, LEFT TURN INTO JA	SUPERMARI TO BARNSLE VG BONELA VENUE, RIG IMEATH AVE WIGGINS RO/ IETURN LEF IELD ROAD, STREET), PI STREET), PI STREET), PI STREET, PI STREET, PI STREET, PI STREET, PI STREE STRELX DLAM NGCUCE STR POLD STREE S FELIX DLAM NSMUTS HII LONG BELAI THE DESIGN	

		transport Department: Transport Province of KwaZulu-Natal		GAZETTE LGKZNG38-2019-DEC REGION: ALL
1)	Application Nun	nber: APP0119883	2)	Gazette Number: LGKZNG38-2019-DEC
3)	Applicant: KE W ID NO. 63093051 Association: SY		4)	Applicant Address: 1381 ANDES ROAD BERGBRON JOHANNESBURG 1709
5)	Existing Licence ID NO. NOT APF	e Holder: NOT APPLICABLE LICABLE	6)	Existing Licence Holder Address: NOT APPLICABLE
7)	Type of applicat	ion: NEW OPERATING LICENCE	8)	Operating Licence Number: LGKZN1303000469
9)	Vehicle Type: M	INIBUS TAXI	10)	1 X 9-16 (SEATED) + 0 (STANDING)
11)	Region: DURBA	N CENTRAL		
12.1	FROM DURBAN FROM TAXI RAN STREET, INTO M FREEWAY (N3), FOXGLOVE PLA STANLEY COPLI DAHLA ROAD, T AVENUE, THEN ALPINE ROAD P EASTBOUND, AL ORDINANCE RO NB: PASSENGET	IARKET ROAD, RIGHT INTO SMITH STREET, RIGHT INT WESTBOUND, ALONG N3, LEFT INTO AN OFF-RAMP T CE, TURNING AROUND GOING UP DAHLIA ROAD, TUR EY DRIVE, LEFT INTO LUPIN ROAD AROUND THE TRAI 'URNING RIGHT INTO LARKSPUR ROAD, THEN TURNI LEFT INTO ILALA ROAD, INTO SUPPLY ROAD, LEFT IN ROCEED INTO BRICKFIELD ROAD, TURNING RIGHT IN .ONG THE N3, TURNING RIGHT INTO BROAD STREET, AD, LEFT INTO SOLDIERS WAY AND PROCEED TO TH	TO WARWICK A TO BRICKFIELD INING RIGHT IN FFIC CIRCLE, II NG LEFT INTO . TO ELECTRON ITO RANDLES I THEN LEFT IN IE END POINT (STOPS PROV	E STREET, RIGHT INTO RUSSELL STREET, LEFT INTO LEOPOLD AVENUE, LEFT INTO CANONGATE ROAD, INTO THE WESTERN ROAD, ALONG BRICKFIELD ROAD, INTO ALPINE ROAD, LEFT INTO ITO MUSCARI ROAD, LEFT INTO NERINA ROAD, LEFT INTO NTO TULIP ROAD, AROUND THE CIRCLE INTO CROCUS ROAD, INTO ALPINE ROAD, PROCEED ALONG ALPINE ROAD INTO INTERSITE ROAD, INTO ROYAL PALM, RIGHT INTO INTERSITE AVENUE, INTO ROAD, LEFT INTO AN OFF-RAMP TO THE WESTERN FREEWAY (N3), TO WEST STREET, LEFT INTO ALWAL STREET, LEFT INTO 2N SOLDIERS WAY, 53A. IDED AND AUTHORISED BY THE MUNICIPALITY. RESTRICTED

		transport Department: Transport Province of KwaZulu-Natal		GAZETTE LGKZNG38-2019-DEC REGION: ALL
1)	Application Nur	nber: APP0120234	2)	Gazette Number: LGKZNG38-2019-DEC
3)	Applicant: JV G ID NO. 59051000 Association: NT		4)	Applicant Address: 147 AVOCA HILLS DRIVE DURBAN 4051
5)	Existing Licenc ID NO. NOT APP	e Holder: NOT APPLICABLE PLICABLE	6)	Existing Licence Holder Address: NOT APPLICABLE
7)	Type of application	tion: NEW OPERATING LICENCE	8)	Operating Licence Number: NOTAVAILABLE
9)	Vehicle Type: N	IINIBUS	10)	1 X 15 (SEATED) + 0 (STANDING)
11)	Region: GREAT	ER NORTH		
12.1	KZN601NS11805	55 - NTUZUMA TO DURBAN		
	TO INGCEBO DF (PICK AND DRO PASSENGERS), TO XAMU (PICK GARAGE WITH I RETURN WITH I BHEKUZULU DF NTUZUMA TAXI DINUZULU DRIV UNNAMED ROA	RIVE PICK AND DROP, RIGHT TO MTHELEKISI (PICK AND DR P), LEFT TO INGCEBO DRIVE (PICK AND DROP), RIGHT TO N RIGHT TO INTSISHO PASS NTUZUMA POLICE STATION LEF UP), LEFT TO LHOBHE PICK AND DROP PASSENGERS), LEF ITHENDELE DRIVE (PICK AND DROP) LEFT TO IVONDX UHLE BODWA WALK (PICK AND DROP) LEFT TO IVONDXE (RIVE (PICK AND DROP), RETURN AND WHEN REACHING SAN RANK, LEFT TO KING DINUZULU DRIVE (PICK AND DROP), A C (PICK AND DROP), LEFT TO XOLANI NGCOBO WALK (PICK	op), Rig Diyazan To UNI To Ith Ve (Pick Pick An Dlwana ND Turi And Dr Ad- Pick	INAMED ROAD RIGHT TO LBHUCE (PICK UP PASSENGERS) RIGHT 'HENDELE DRIVE (PICK AND DROP) AND TURN BACK TO ENGEN K AND DROP), RIGHT TO BUHLE BODWA WALK (PICK AND DROP), ND DROP) LEFT TO ITHENDELE DRIVE (PICK AND DROP) LEFT TO A DRIVE, LEFT TO ITHENDELE DRIVE (PICK AND DROP) PASS IN BACK TO SINAMUVA DRIVE (PICK AND DROP), RETURN TO KING ROP) RIGHT TO SIQUBUQUBU ROAD (PICK AND DROP), RIGHT TO C AND DROP) TURN RIGHT THEN IMMEDIATE LEFT TO ITHENDELE
	ALTERNATIVE C	DNE		
		A ACCESS (NHLUNGWANE) TURN RIGHT TO M25, RIGHT TO ND PROCEED TO CENTENARY ROAD TAXI RANK AND RETU		T TO INANDA ROAD (M21), INTO SEA COW LAKE, RIGHT TO NORTH ITUZUMA ON THE SAME ROUTE.
	ALTERNATIVE T	WO:		
		A ACCESS, TURN RIGHT TO M25, INTO N2, LEFT TO INANDA ENTENARY ROAD TAXI RANK AND RETURN TO NTUZUMA O		
	ALTERNATIVE T	'HREE:		
		A ACCESS TURN RIGHT TO M25, RIGHT TO N2, LEFT TO N3 I TO SOLDIERS WAY TAXI RANK AND RETURN TO NTUZUMA		D DUTCH ROAD, INTO ALICE STREET, RIGHT TO SOLDIERS WAY SAME ROUTE.
	ALTERNATIVE F	OUR:		
	RIGHT TO BRIC WAY, RIGHT TO	KFIELD, INTO POINT ROAD, RIGHT TO BAY TERRACE, RIGHT QUEEN STREET, RIGHT TO FIELD STREET AND PROCEED T	TO STA) NORTH COAST ROAD, TO UMNGENI LEFT TO ARGYLE ROAD, ANGER STREET, LEFT TO ORDINANCE ROAD, LEFT TO SOLDIERS DIERS WAY TAXI RANK AND RETURN ON THE SAME ROUTE.
12.2	KZN601NS11810	04 - NTUZUMA TO CROSSROAD		
	INGCEBO DRIVE AND DROP), LEI RIGHT TO INTSI), LEFT TO LHOI ITHENDELE DRI BUHLE BODWA DRIVE (PICK AN RANK, LEFT TO AND DROP), LEI AND DROP), RIC DROP), THEN LI	E PICK AND DROP, RIGHT TO MTHELEKISI (PICK AND DROP) FT TO INGCEBO DRIVE (PICK AND DROP), RIGHT TO NDIYAZ SHO PASS NTUZUMA POLICE STATION LEFT TO UNNAMED I BHE PICK AND DROP PASSENGERS), LEFT TO ITHENDELE D VE (PICK UP PASSENGERS) LEFT TO IVONDWE (PICK AND WALK (PICK AND DROP) LEFT TO IVONDWE (PICK AND DRO DD DROP), RETURN AND WHEN REACHING SANDLWANA DRI KING DINUZULU DRIVE (PICK AND DROP), AND TURN TO SI SHT TO NCATHAZO ROAD (NEW ROAD- PICK AND DROP), TU	RIGHT ANA (PIC ROAD RI RIVE(PIC PROP), R P) LEFT VE, LEFT VE, LEFT VE, LEFT VE, LEFT NAMUVA SIQUBUC RN RIGH TO M25 (RIGHT TO BUHLE BODWA WALK (PICK AND DROP), RETURN WITH 'TO ITHENDELE DRIVE (PICK AND DROP) LEFT TO BHEKUZULU T O ITHENDELE DRIVE (PICK AND DROP) PASS NTUZUMA TAXI A DRIVE (PICK AND DROP), RETURN TO KING DINUZULU DRIVE (PICK QUBU ROAD (PICK AND DROP), RIGHT TO UNNAMED ROAD (PICK HT THEN IMMEDIATE LEFT TO ITHENDELE DRIVE (PICK UP AND OFF RAMP ON CURNICK NDLOVU WAY, DROP OFF PASSENGERS
12.3	KZN601NS11815	53 - NTUZUMA TO INDUSTRIAL PARK		
	INGCEBO DRIVE AND DROP), LEI AND DROP), LEI TIGHT TO INTSI ITHENDELE DRI BUHLE BODWA DRIVE (PICK AN RANK, LEFT TO AND DROP), LEI AND DROP), THEN LE	E PICK AND DROP, RIGHT TO MTHELEKISI (PICK AND DROP) FT TO INGCEBO DRIVE (PICK AND DROP), RIGHT TO NDIYAZ SHO PASS NTUZUMA POLICE STATION LEFT TO UNNAMED I SHE PICK AND DROP PASSENGERS), LEFT TO ITHENDELE DI VE (PICK UP PASSENGERS) LEFT TO IVONDWE (PICK AND WALK (PICK AND DROP) LEFT TO IVONDWE (PICK AND DRO DD DROP), RETURN AND WHEN REACHING SANDLWANA DRI KING DINUZULU DRIVE (PICK AND DROP), AND TURN TO SI ST TO XOLANI NGCOBO WALK (PICK AND DROP) RIGHT TO SI SHT TO NKATHAZO ROAD (NEW ROAD- PICK AND DROP), TI	, RIGHT ANA (PIC ROAD RI RIVE (PIC PROP), R P) LEFT VE, LEFT IAMUVA SIQUBUC JRN RIGI	PASSENGERS), LEFT TO IBHUCE DRIVE PICK AND DROP, RIGHT TO TO MADAMFANA (PICK AND DROP), RIGHT TO IBHUCE DRIVE (PICK CK AND DROP), LEFT TO INGCEBO DRIVE (PICK UP PASSENGERS), IGHT TO IBHUCE (PICK UP PASSENGERS), RIGHT TO XAMU (PICK UP CK AND DROP) AND TURN BACK TO ENGEN GARAGE WITH "RIGHT TO BUHLE BODWA WALK (PICK AND DROP), RETURN WITH "TO ITHENDELE DRIVE (PICK AND DROP) LEFT TO BHEKUZULU T TO ITHENDELE DRIVE (PICK AND DROP) LEFT TO BHEKUZULU T TO ITHENDELE DRIVE (PICK AND DROP) PASS NTUZUMA TAXI A DRIVE (PICK AND DROP), RIGHT TO UNNAMED ROAD (PICK UBU ROAD (PICK AND DROP), RIGHT TO UNNAMED ROAD (PICK HT THEN IMMEDIATE LEFT TO ITHENDELE DRIVE (PICK UP AND TO M25, TO HUNSLET ROAD AND RIGHT TO ABERDINE ROAD, PICK

		transport Department: Transport Province of KwaZulu-Natal	GAZETTE LGKZNG38-2019-DEC REGION: ALL
12.4	KZN601NS11820	2 - NTUZUMA TO KWAMASHU	
	INGCEBO DRIVE AND DROP), LEF RIGHT TO INTSIS), LEFT TO IHOB ITHENDELE DRII BUHLE BODWA DRIVE (PICK AND RANK, LEFT TO (PICK AND DROP DROP), THEN LE DROPPING OF F	E PICK AND DROP, RIGHT TO MTHELEK FT TO INGCEBO DRIVE (PICK AND DROJ SHO PASS NTUZUMA POLICE STATION HE PICK AND DROP PASSENGERS, LEF VE (PICK UP PASSENGERS) LEFT TO IV WALK (PICK AND DROP) LEFT TO IVON D DROP), RETURN AND WHEN REACHI KING DINUZULU DRIVE (PICK AND DRC P), LEFT TO XOLANI NGCOBO WALK (PI), RIGHT TO NKATHAZO ROAD (NEW R- TT TO NTUZUMA ACCESS (NHLUNGWA	MBALANE ROAD (PICK UP PASSENGERS), LEFT TO IBHUCE DRIVE PICK AND DROP, RIGHT TO SI (PICK AND DROP), RIGHT TO MADAMFANA (PICK AND DROP), RIGHT TO IBHUCE DRIVE (PICK), RIGHT TO NDIVAZANA (PICK AND DROP), LEFT TO INGCEBO DRIVE (PICK UP PASSENGERS), EFT TO UNNAMED ROAD RIGHT TO IBHUCE (PICK UP PASSENGERS), RIGHT TO XAMU (PICK UP TO ITHENDELE DRIVE (PICK AND DROP) AND TURN BACK TO ENGEN GARAGE WITH NDWE (PICK AND DROP), RIGHT TO BUHLE BODWA WALK (PICK AND DROP), RETURN WITH WE (PICK AND DROP), LEFT TO ITHENDELE DRIVE (PICK AND DROP) LEFT TO BHEKUZULU IG SANDLWANA DRIVE, LEFT TO ITHENDELE DRIVE (PICK AND DROP) PASS NTUZUMA TAXI P), AND TURN BACK TO SINAMUVA DRIVE (PICK AND DROP), RETURN TO KING DINUZULU DRIVE XC AND DROP), RIGHT TO SIQUBUQUBU ROAD (PICK AND DROP), RETURN TO UNNAMED ROAD (IAD-PICK AND DROP), TURN RIGHT THEN IMMEDIATE LEFT TO ITHENDELE DRIVE (PICK WD DROP), RIGHT TO UNNAMED ROAD (IAD-PICK AND DROP), TURN RIGHT THEN IMMEDIATE LEFT TO ITHENDELE DRIVE (PICK UP AND NE) PICK AND DROP, INTO ITHENDELE DRIVE , JOIN LINDA ROAD (NO PICKING UP AND NE) PICK AND DROP, INTO ITHENDELE DRIVE (PICK AND AROD, NO PICKING UP AND D (NO PICKING AND DROPPING) LEFT TO LINDA NZAMA ROAD , INTO KWAMASHU TAXI RANK
12.5	KZN601NS11825	1 - NTUZUMA TO UMHLANGA ROCKS	
	INGCEBO DRIVE AND DROP), LEF RIGHT TO INTSIS DRIVE (PICK UP BODWA WALK (f (PICK AND DROU LEFT TO KING D AND DROP), LEF AND DROP), LEF AND DROP), THEN LE RAMP TO M12, L	E PICK AND DROP, RIGHT TO MTHELEK T TO INGCEBO DRIVE (PICK AND DROJ SHO PASS NTUZUMA POLICE STATION HE PICK AND DROP PASSENGERS), LE PASSENGERS) LEFT TO IVONDWE (PIC PICK AND DROP) LEFT TO IVONDWE (PP P), RETURN AND WHEN REACHING SAN INUZULU DRIVE (PICK AND DROP), ANI TT TO XOLANI NGCOBO WALK (PICK AN HT TO NKATHAZO ROAD (NEW ROAD- ET TO NTUZUMA ACCESS (NHLUNGW)	MBALANE ROAD (PICK UP PASSENGERS), LEFT TO IBHUCE DRIVE PICK AND DROP, RIGHT TO SI (PICK AND DROP), RIGHT TO MADAMFANA (PICK AND DROP), RIGHT TO IBHUCE DRIVE (PICK), RIGHT TO NDIYAZANA (PICK AND DROP), LEFT TO INGCEBO DRIVE (PICK UP PASSENGERS), .EFT TO UNNAMED ROAD RIGHT TO IBHUCE (PICK UP PASSENGERS) RIGHT TO XAMU (PICK UP TO UTHENDELE DRIVE (PICK AND DROP) AND TURN TO ENGEN GARAGE WITH ITHENDELE K AND DROP), RIGHT TO BIHLE BODWA WALK (PICK AND DROP), RETURN WITH BUHLE SK AND DROP), RIGHT TO BHUE BODWA WALK (PICK AND DROP), RETURN WITH BUHLE SK AND DROP), RIGHT TO THENDELE DRIVE (PICK AND DROP) LEFT TO BHEKUZULU DRIVE DLWANA DRIVE, LEFT TO ITHENDELE DRIVE (PICK AND DROP) PASS NTUZUMA TAXI RANK, TURN BACK TO SINAMUVA DRIVE (PICK AND DROP), RETURN TO KING DINUZULU DRIVE (PICK AND DROP), TURN RIGHT THEN IMMEDIATE LEFT TO ITHENDELE DRIVE (PICK UP AND PICK AND DROP), TURN RIGHT THEN IMMEDIATE LEFT TO ITHENDELE DRIVE (PICK UP AND NE) PICK AND DROP, RIGHT TO M25, LEFT TO N2, LEFT TO M41, RIGHT WITH M41 AND OFF RIGHT TO UMHLANGA ROCKS DRIVE LEFT TO TANAGER WAY INTO UMHLANGA TAXI RANK
	RETURN 2		
		GA TAXI RANK RIGHT TO CHATWEL , RI DFF RAMP, RIGHT TO M25.	GHT TO UMHLANGA ROCKS DRIVE , BECOMES LIGHTHOUSE STREET , LEFT TO M12 , RIGHT TO
12.6	KZN601NS11844	7 - NTUZUMA TO VERULAM.	
	INGCEBO DRIVE AND DROP), LEF RIGHT TO INTSI), LEFT TO IHOB ITHENDELE DRIV BUHLE BODWA DRIVE (PICK ANI RANK, LEFT TO AND DROP), LEF AND DROP), RIG DROP), THEN LE OTTAWA (DROP	E PICK AND DROP, RIGHT TO MTHELEK TTO INGCEBO DRIVE (PICK ANDDROF SHO PASS NTUZUMA POLICE STATION HE PICK AND DROP PASSENGERS), LE VE (PICK UP PASSENGERS) LETT TO IV WALK (PICK AND DROP) LEFT TO IVON D DROP), RETURN AND WHEN REACHI KING DINUZULU DRIVE (PICK AND DRO TT TO XOLANI NGCOBO WALK (PICK AN HT TO NKATHAZO ROAD (NEW ROAD- ISTT TO NTUZUMA ACCESS (NHLUNGW/ OFF ONLY), LEFT TO M27 INTO IRELA	MBALANE ROAD (PICK UP PASSENGERS), LEFT TO IBHUCE DRIVE PICK AND DROP, RIGHT TO SI (PICK AND DROP), RIGHT TO MADAMFANA (PICK AND DROP), RIGHT TO IBHUCE DRIVE (PICK , RIGHT TO NDIYAZANA (PICK AND DROP), LEFT TO INGCEBO DRIVE (PICK UP PASSENGERS), LEFT TO UNNAMED ROAD RIGHT TO IBHUCE (PICK UP PASSENGERS) RIGHT TO XAMU (PICK UP TO TI HENDELE DRIVE (PICK AND DROP) AND TURN BACK TO ENGEN GARAGE WITH NDWE (PICK AND DROP), RIGHT TO BUHLE BODWA WALK (PICK AND DROP), RETURN WITH WE (PICK AND DROP), RIGHT TO BUHLE BODWA WALK (PICK AND DROP), RETURN WITH WE (PICK AND DROP), LEFT TO ITHENDELE DRIVE (PICK AND DROP) LEFT TO BHEKUZULU IG SANDLWANA DRIVE, LEFT TO ITHENDELE DRIVE (PICK AND DROP) PASS NTUZURNATAXI) AND TURN TO SINAMUVA DRIVE (PICK AND DROP), RETURN TO KING DINUZULU DRIVE (PICK) DROP) RIGHT TO SIQUBUQUBU ROAD (PICK AND DROP), RIGHT TO UNNAMED ROAD (PICK ICK ANDDROP), TURN RIGHT THEN IMMEDIATE LEFT TO ITHENDELE DRIVE (PICK UP AND NE) PICK AND DROP, RIGHT TO M25 OFF RAMP AND TURN TO RI02 (MT. EDGE COME) PASS ID STREET TO IRLEAND STREET TAXI RANK AND RETURN ON THE SAME ROUTE.
12.7	KZN601NS11849	6 - NTUZUMA TO PINETOWN	
	INGCEBO DRIVE AND DROP), LEF RIGHT TO INTSI:), LEFT TO IHOB DRIVE (PICK UP BODWA WALK (F AND DROP), RE' KING DINUZULU LEFT TO XOLAN RIGHT TO NKAT LEFT TO NTUZU	E PICK AND DROP, RIGHT TO MTHELEK FT TO INGCEBO DRIVE (PICK AND DROI SHO PASS NTUZUMA POLICE STATION HE (PICK AND DROP PASSENGERS), LE PASSENGERS) LEFT TO IVONDWE (PIC PICK AND DROP) LEFT TO IVONDWE (PIC TURN AND WHEN REACHING SANDLW DRIVE (PICK AND DROP) AND TURN TO INGCOBO WALK (PICK AND DROP) RIG HAZO ROAD (NEW ROAD-PICK AND MA ACCESS (NHLUNGWANE) PICK AND	MBALANE ROAD (PICK UP PASSENGERS), LEFT TO IBHUCE DRIVE PICK AND DROP, RIGHT TO SI (PICK AND DROP), RIGHT TO MADAMFANA (PICK AND DROP), RIGHT TO IBHUCE DRIVE (PICK), RIGHT TO NDIYAZANA (PICK AND DROP), LEFT TO INGCEBO DRIVE (PICK UP PASSENGERS), LEFT TO UNNAMED ROAD RIGHT TO IBHUCE (PICK UP PASSENGERS) RIGHT TO XAMU (PICK UP FT TO ITHENDELE DRIVE (PICK AND DROP) AND TURN TO ENGEN GARAGE WITH ITHENDELE K AND DROP), RIGHT TO BUHLE BODWA WALK (PICK AND DROP), RETURN WITH BUHLE CX AND DROP), LEFT TO ITHENDELE DRIVE (PICK AND DROP), LEFT TO BHEKUZULU DRIVE (PICK NA DRIVE, LEFT TO ITHENDELE DRIVE (PICK AND DROP), DRSS NTUZUMA TAXI RANK, LEFT TO SINAMUVA DRIVE (PICK AND DROP), RETURN TO KING DINUZULU DRIVE (PICK AND DROP), TT TO SIQUBUQUBU ROAD (PICK AND DROP), RIGHT TO UNNAMED ROAD (PICK AND DROP), TT TO SIQUBUQUBU ROAD (PICK AND DROP), RIGHT TO UNNAMED ROAD (PICK AND DROP), P), TURN RIGHT THEN IMMEDIATE LEFT TO ITHENDELE DRIVE (PICK UP AND DROP), THEN GIGHT TO M25, RIGHT TO N2, OFF RAMP TO M19, INTO ST. JOHNS AVENUE RIGHT TO HT TO HILL STREET , INTO HILL STREET TAXI RANK AND RETURN ON THE SAME ROUTE.
	RETURN.		
	N2, OFF RAMP T		EET, RIGHT TO JOSIAH GUMEDE STREET, LEFT TO BERMS ROAD, RIGHT TO M19, OFF RAMP TO CK AND DROP, RIGHT TO ITHENDELE DRIVE , PICK AND DROP PASS NKATHAZO ROAD, PICK & NTUZUMA TAXI RANK.

		transport Department: Transport Province of KwaZulu-Natal		GAZETTE LGKZNG38-2019-DEC REGION: ALL	
1)	Application Nu	mber: APP0120235	2)	Gazette Number: LGKZNG38-2019-DEC	
3)	Applicant: JV G ID NO. 5905100 Association: N		4)	Applicant Address: 147 AVOCA HILLS DRIVE DURBAN 4051	
5)	Existing Licenc ID NO. NOT API	e Holder: NOT APPLICABLE PLICABLE	6)	Existing Licence Holder Address: NOT APPLICABLE	
7)	Type of applica	tion: NEW OPERATING LICENCE	8)	Operating Licence Number: NOTAVAILABLE	
9)	Vehicle Type: N		10)	1 X 15 (SEATED) + 0 (STANDING)	
11)	Region: GREAT				
12.1	2206MY2206RK	00049296 - NTUZUMA TO PINETOWN			
	WITHIN NTUZUI INTO THE N2 AL MAIN ROAD LEF AND	VA TOWNSHIP ALONG ITHENDELE DRIVE LEFT IN .ONG THE N2 LEFT INTO INANDA ROAD (M21) OFI FT INTO MOODIE STREET RIGHT INTO HILL STREI	ITO NTUZUMA ACCE F RAMP RIGHT INTO ET AND PROCEED T		
		RTING POINT ABOVE ALONG THE ROUTES INDIC. ROAD RIGHT INTO MOODIE STREET RIGHT INTO		I INTO THE N2 ALONG THE N2 INTO THE N3 INTO THE M13 RIGHT PROCEED TO THE END POINT ON HILL STREET.	
	FROM THE STA VOLEK ROAD LI ESCOM ROAD F LEFT INTO MAL	EFT INTO SHEPSTONE ROAD LEFT INTO REGENT RIGHT INTO OLD MAIN ROAD RIGHT INTO TRAFFC	STREET RIGHT INT ORD ROAD LEFT INT DALEXANDER ROAL	FINTO UMGENI ROAD (M19) ALONG THE M19 RIGHT INTO OTTO TO CHELSEA AVENUE LEFT INTO CHELSEA AVENUE LEFT INTO O HILLCLIMB ROAD LEFT INTO KYALAMI ROAD INTO CIRCUIT ROAD D LEFT INTO OLD MAIN ROAD RIGHT INTO MOODIE STREET RIGHT	
12.2	2206MY2206U20	00049297 - NTUZUMA TO VERULAM			
	WITHIN NTUZUI M25 LEFT INTO	MA TOWNSHIP ALONG ITHENDELE DRIVE LEFT IN	ITO NTUZUMA ACCE	OPPING CENTRE ALONG ANY OF THE INNER CIRCLE ROUTES ESS ROAD RIGHT INTO KWAMASHU HIGHWAY (M25) ALONG THE NTO WICK STREET LEFT INTO IRELAND STREET AND PROCEED TO	
			D INTO INDUSTRIAL	PARK ROAD LEFT INTO PHOENIX HIGHWAY LEFT INTO R102 AND	
		NO PICKING UP OF PASSENGERS ON PHOENIX H	IIGHWAY.		
12.3	KZN601NS1180	55 - NTUZUMA TO DURBAN			
	FROM NTUZUMA TAXI RANK TO LHOBHE ROAD LEFT TO MBALANE ROAD (PICK UP PASSENGERS), LEFT TO LBHUCE DRIVE PICK AND DROP, RIGHT TO MTHELEKISI (PICK AND DROP), RIGHT TO MADAMFANA (PICK AND DROP), RIGHT TO LBHUCE DRIVE (PICK AND DROP), RIGHT TO MTHELEKISI (PICK AND DROP), RIGHT TO MADAMFANA (PICK AND DROP), RIGHT TO LBHUCE DRIVE (PICK AND DROP), RIGHT TO INTSISHO PASS NTUZUMA POLICE STATION LEFT TO UNNAMED ROAD RIGHT TO LBHUCE (PICK UP PASSENGERS), RIGHT TO XAMU (PICK UP), LEFT TO LHOBHE PICK AND DROP PASSENGERS), LEFT TO UNNAMED ROAD RIGHT TO LBHUCE (PICK UP PASSENGERS), RIGHT TO XAMU (PICK UP), LEFT TO LHOBHE PICK AND DROP PASSENGERS), LEFT TO INHENDELE DRIVE (PICK AND DROP) AND TURN BACK TO ENGEN (PICK AND DROP PASSENGERS), LEFT TO INHENDELE DRIVE (PICK AND DROP), AND TURN BACK TO ENGEN (PICK AND DROP), LEFT TO LHOBHE PICK AND DROP), LEFT TO IVONDWE (PICK AND DROP), INTO TO UNNAMED ROAD RIGHT TO BHUCE (PICK AND DROP), LEFT TO IVONDWE (PICK AND DROP), LEFT TO ITHENDELE DRIVE (PICK AND DROP), LEFT TO IVONDWE (PICK AND DROP), LEFT TO ITHENDELE DRIVE (PICK AND DROP), LEFT TO BHEKUZULU DRIVE (PICK AND DROP), RETURN AND WHEN REACHING SANDLWANA DRIVE, LEFT TO ITHENDELE DRIVE (PICK AND DROP), LEFT TO IVONDWE (PICK AND DROP), LEFT TO ITHENDELE DRIVE (PICK AND DROP), RETURN AND WHEN REACHING SANDLWANA DRIVE, LEFT TO ITHENDELE DRIVE (PICK AND DROP), RETURN AND WHEN REACHING SANDLWANA DRIVE, LEFT TO ITHENDELE DRIVE (PICK AND DROP), RETURN TO KING DINUZULU DRIVE (PICK AND DROP), RETURN TO KING DINUZULU DRIVE (PICK AND DROP), LEFT TO XOLANI NGCOBO WALK (PICK AND DROP) TON NAMUVA DRIVE (PICK AND DROP), RIGHT TO UNNAMED RIVE (PICK AND DROP), RETURN TO KING DINUZULU DRIVE (PICK AND DROP), RIGHT TO NIKATHAZO ROAD (NEW ROAD- PICK AND DROP) TURN RIGHT THEN IMMEDIATE LEFT TO ITHENDELE DRIVE (PICK AND DROP), RIGHT TO UNNAMED ROAD (PICK AND DROP), RIGHT TO NIKATHAZO ROAD (NEW ROAD- PICK AND DROP)				
	ALTERNATIVE O	DNE			
		A ACCESS (NHLUNGWANE) TURN RIGHT TO M25, IND PROCEED TO CENTENARY ROAD TAXI RANK		T TO INANDA ROAD (M21), INTO SEA COW LAKE, RIGHT TO NORTH TUZUMA ON THE SAME ROUTE.	
	ALTERNATIVE 1	TWO:			
		A ACCESS, TURN RIGHT TO M25, INTO N2, LEFT T ENTENARY ROAD TAXI RANK AND RETURN TO N		M21) OFF RAMP AND LEFT TO UMNGENI ROAD (M19), AND AME ROUTE.	
	ALTERNATIVE 1	THREE:			
		A ACCESS TURN RIGHT TO M25, RIGHT TO N2, LE TO SOLDIERS WAY TAXI RANK AND RETURN TO		DUTCH ROAD, INTO ALICE STREET, RIGHT TO SOLDIERS WAY SAME ROUTE.	
	ALTERNATIVE F	FOUR:			
	RIGHT TO BRIC	KFIELD, INTO POINT ROAD, RIGHT TO BAY TERRA	ACE, RIGHT TO STA	NORTH COAST ROAD, TO UMNGENI LEFT TO ARGYLE ROAD, NGER STREET, LEFT TO ORDINANCE ROAD, LEFT TO SOLDIERS IERS WAY TAXI RANK AND RETURN ON THE SAME ROUTE.	

2	Department: Transport	GAZETTE LGKZNG38-2019-DEC
	Province of KwaZulu-Natal	REGION: ALL
12.4	KZN601NS118104 - NTUZUMA TO CROSSROAD	
	FROM NTUZUMA TAXI RANK TO LHOBHE ROAD LEFT TO MBALANE ROAD (PICK UP F INGCEBO DRIVE PICK AND DROP, RIGHT TO MTHELEKISI (PICK AND DROP), RIGHT T AND DROP), LEFT TO INGCEBO DRIVE (PICK AND DROP), RIGHT TO NDIYAZANA (PIC RIGHT TO LHOBHE PICK AND DROP PASSENGERS), LEFT TO UNNAMED ROAD RIG), LEFT TO LHOBHE PICK AND DROP PASSENGERS), LEFT TO ITHENDELE DRIVE(PIC ITHENDELE DRIVE (PICK UP PASSENGERS), LEFT TO IVONDWE (PICK AND DROP), RI BUHLE BODWA WALK (PICK AND DROP) LEFT TO IVONDWE (PICK AND DROP), LEFT DRIVE (PICK AND DROP), RETURN AND WHEN REACHING SANDLWANA DRIVE, LEFT RANK, LEFT TO KING DINUZULU DRIVE (PICK AND DROP), AND TURN TO SINAMUVA AND DROP), LEFT TO XULANI NGCOBO WALK (PICK AND DROP), RIGHT TO SIQUBUQ AND DROP), LEFT TO NTUZUMA (NHLLUNGWANE) PICK AND DROP, RIGHT TO MALANDELA ROAD INTO CROSSROAD TAXI RANK AND RETURN ON THE S	TO MADAMFAÑA (PICK AND DROP), RIGHT TO IBHUCE DRIVE (PICK K AND DROP), LEFT TO INGCEBO DRIVE (PICK UP PASSENGERS), GHT TO IBHUCE (PICK UP PASSENGERS) RIGHT TO XAMU (PICK UP K AND DROP) AND TURN BACK TO ENGEN GARAGE WITH GHT TO BUHLE BODWA WALK (PICK AND DROP), RETURN WITH TO ITHENDELE DRIVE (PICK AND DROP) LEFT TO BHEKUZULU TO ITHENDELE DRIVE (PICK AND DROP) PASS NTUZUMA TAXI DRIVE (PICK AND DROP), RETURN TO KING DINUZULU DRIVE (PICK UBU ROAD (PICK AND DROP), RETURN TO KING DINUZULU DRIVE (PICK UBU ROAD (PICK AND DROP), RETURN TO KING DINUZULU DRIVE (PICK UBU ROAD (PICK AND DROP), RETURN TO KING DINUZULU DRIVE (PICK UBU ROAD (PICK AND DROP), RETURN TO KING DINUZULU DRIVE (PICK UBU ROAD (PICK AND DROP), RIGHT TO UNNAMED ROAD (PICK T THEN IMMEDIATE LEFT TO ITHENDELE DRIVE (PICK UP AND DFF RAMP ON CURNICK NDLOVU WAY, DROP OFF PASENGERS
12.5	KZN601NS118153 - NTUZUMA TO INDUSTRIAL PARK	
	FROM NTUZUMA TAXI RANK TO IHOBHE ROAD LEFT TO MBALANE ROAD (PICK UP P. INGCEBO DRIVE PICK AND DROP, RIGHT TO MTHELEKISI (PICK AND DROP), RIGHT TO AND DROP), LEFT TO INGCEBO DRIVE (PICK AND DROP), RIGHT TO NDIYAZANA (PIC RIGHT TO INTSISHO PASS NTUZUMA POLICE STATION LEFT TO UNNAMED ROAD RIK), LEFT TO IHOBHE PICK AND DROP PASSENGERS), LEFT TO ITHENDELE DRIVE (PICK ITHENDELE DRIVE (PICK UP PASSENGERS), LEFT TO ITHENDELE DRIVE (PICK BUHLE BODWA WALK (PICK AND DROP) LEFT TO IVONDWE (PICK AND DROP), RIGH TO RIVE (PICK AND DROP), LEFT TO IVONDWE (PICK AND DROP), EFT DRIVE (PICK AND DROP), RETURN AND WHEN REACHING SANDLWANA DRIVE, LEFT TO KING DINUZULU DRIVE (PICK AND DROP), AND TURN TO SINAMUVA AND DROP), LIEFT TO XOLANI NGCOBO WALK (PICK AND DROP), RIGHT TO SIQUBUQ AND DROP), RIGHT TO NKATHAZO ROAD (NEW ROAD-PICK AND DROP), TURN RIGH DROP), TO NTUZUMA ACCESS (NHLUNGWANE) PICK AND DROP, RIGHT TO AND DROP AND RETURN TO NTUZUMA ON THE SAME ROUTE.	TO MADAMFANA (PICK AND DROP), RIGHT TO IBHUCE DRIVE (PICK K AND DROP), LEFT TO INGCEBO DRIVE (PICK UP PASSENGERS), GHT TO IBHUCE (PICK UP PASSENGERS), RIGHT TO XAMU (PICK UP K AND DROP) AND TURN BACK TO ENGEN GARAGE WITH GHT TO BUHLE BODWA WALK (PICK AND DROP), RETURN WITH TO ITHENDELE DRIVE (PICK AND DROP) LEFT TO BHEKUZULU TO ITHENDELE DRIVE (PICK AND DROP) PASS NTUZUMA TAXI DRIVE (PICK AND DROP), RETURN TO KING DINUZULU DRIVE (PICK UBU ROAD (PICK AND DROP), RIGHT TO UNNAMED ROAD (PICK IT THEN IMMEDIATE LEFT TO ITHENDELE DRIVE (PICK UP AND
12.6	KZN601NS118202 - NTUZUMA TO KWAMASHU	
	FROM NTUZUMA TAXI RANK TO IHOBHE ROAD LEFT TO MBALANE ROAD (PICK UP P INGCEBO DRIVE PICK AND DROP, RIGHT TO MTHELEKISI (PICK AND DROP), RIGHT TAND DROP), LEFT TO INGCEBO DRIVE (PICK AND DROP), RIGHT TO NDIYAZANA (PIC RIGHT TO INTSISHO PASS NTUZUMA POLICE STATION LEFT TO UNDNAMED ROAD RIV), LEFT TO IHOBHE PICK AND DROP PASSENGERS, LEFT TO ITHENDELE DRIVE (PICI ITHENDELE DRIVE (PICK UP PASSENGERS) LEFT TO INVONDWE (PICK AND DROP), RI BUHLE BODWA WALK (PICK AND DROP) LEFT TO IVONDWE (PICK AND DROP), RI DRIVE (PICK AND DROP), RETURN AND WHEN REACHING SANDLWANA DRIVE, LEFT RANK, LEFT TO KING DINUZULU DRIVE (PICK AND DROP), AND TURN BACK TO SINAI (PICK AND DROP), RETT TO XOLANI NGCOBO WALK (PICK AND DROP) RIGHT TO SIQ PICK AND DROP), RIGHT TO NKATHAZO ROAD (NEW ROAD-PICK AND DROP), INTO ITI DROPPING OF PASSENGERS) RIGHT TO BHEJANE ROAD (NO PICKING AND DROP), INTO ITI DROPPING OF PASSENGERS) RIGHT TO BHEJANE ROAD (NO PICKING AND DROP) AND RETURN TO NTUZUMA ON THE SAME ROUTE.	TO MADAMFANA (PICK AND DROP), RIGHT TO IBHUCE DRIVE (PICK K AND DROP), LEFT TO INGCEBO DRIVE (PICK UP PASSENGERS), GHT TO IBHUCE (PICK UP PASSENGERS) RIGHT TO XAMU (PICK UP K AND DROP) AND TURN BACK TO ENGEN GARAGE WITH GITT TO BUHLE BODWA WALK (PICK AND DROP), RETURN WITH TO ITHENDELE DRIVE (PICK AND DROP) LEFT TO BHEKUZULU TO ITHENDELE DRIVE (PICK AND DROP) PASS NTUZUMA TAXI WUVA DRIVE (PICK AND DROP), RETURN TO KING DINUZULU DRIVE UBUQUBU ROAD (PICK AND DROP), RIGHT TO UNNAMED ROAD (RIGHT THEN IMMEDIATE LEFT TO ITHENDELE DRIVE (PICK UP AND HENDELE DRIVE, JOIN LINDA ROAD (NO PICKING UP AND
12.7	KZN601NS118251 - NTUZUMA TO UMHLANGA ROCKS	
	FROM NTUZUMA TAXI RANK TO IHOBHE ROAD LEFT TO MBALANE ROAD (PICK UP P INGCEBO DRIVE PICK AND DROP, RIGHT TO MTHELEKISI (PICK AND DROP), RIGHT T AND DROP), LEFT TO INGCEBO DRIVE (PICK AND DROP), RIGHT TO NDIYAZANA (PIC RIGHT TO INTSISHO PASS NTUZUMA POLICE STATION LEFT TO UNNAMED ROAD RIU), LEFT TO IHOBHE PICK AND DROP PASSENGERS), LEFT TO ITHENDELE DRIVE (PIC DRIVE (PICK UP PASSENGERS) LEFT TO IVONDWE (PICK AND DROP), RIGHT TO BUH BODWA WALK (PICK AND DROP) LEFT TO INONDWE (PICK AND DROP), RETUR NAND WHEN REACHING SANDLWANA DRIVE, LEFT TO ITH LEFT TO KING DINUZULU DRIVE (PICK AND DROP), AND TURN BACK TO SINAMUVAL AND DROP), LEFT TO NOLANI NGCOBO WALK (PICK AND DROP) RIGHT TO SIQUBUQ AND DROP), RIGHT TO NKATHAZO ROAD (NEW ROAD- PICK AND DROP), TURN RIGH DROP), THEN LEFT TO INTUZUMA ACCESS (NHLUNGWANE) PICK AND DROP, RIGHT RAMP TO NTUZUMA ON THE SAME ROUTE.	TO MADAMFANA (PICK AND DROP), RIGHT TO IBHUCE DRIVE (PICK KAND DROP), LEFT TO INGCEBO DRIVE (PICK UP PASSENGERS), GHT TO IBHUCE (PICK UP PASSENGERS) RIGHT TO XAMU (PICK UP KAND DROP) AND TURN TO ENGEN GARAGE WITH ITHENDELE ILE BODWA WALK (PICK AND DROP), RETURN WITH BUHLE ENDELE DRIVE (PICK AND DROP), LEFT TO BHEKUZULU DRIVE (ENDELE DRIVE (PICK AND DROP) PASS NTUZUMA TAXI RANK, DRIVE (PICK AND DROP), RETURN TO KING DINUZULU DRIVE (PICK UBU ROAD (PICK AND DROP), RETURN TO KING DINUZULU DRIVE (PICK UBU ROAD (PICK AND DROP), RIGHT TO UNNAMED ROAD (PICK T THEN IMMEDIATE LEFT TO ITHENDELE DRIVE (PICK UP AND TO M25, LEFT TO N2, LEFT TO M41, RIGHT WITH M41 AND OFF
	RETURN 2	
	FROM UMHLANGA TAXI RANK RIGHT TO CHATWEL , RIGHT TO UMHLANGA ROCKS I M41 , INTO N2 , OFF RAMP, RIGHT TO M25.	DRIVE , BECOMES LIGHTHOUSE STREET , LEFT TO M12 , RIGHT TO
12.8	KZN601NS118447 - NTUZUMA TO VERULAM.	
	FROM NTUZUMA TAXI RANK TO IHOBHE ROAD LEFT TO MBALANE ROAD (PICK UP P INGCEBO DRIVE PICK AND DROP, RIGHT TO MTHELEKISI (PICK AND DROP), RIGHT T AND DROP), LEFT TO INGCEBO DRIVE (PICK ANDDROP), RIGHT TO NDIYAZANA (PIC RIGHT TO INTSISHO PASS NTUZUMA POLICE STATION LEFT TO UNNAMED ROAD RIU), LEFT TO IHOBHE PICK AND DROP PASSENGERS), LEFT TO ITHENDELE DRIVE (PICK ITHENDELE DRIVE (PICK UP PASSENGERS), LEFT TO IVONDWE (PICK AND DROP), RI BUHLE BODWA WALK (PICK AND DROP) LEFT TO IVONDWE (PICK AND DROP), LEFT DRIVE (PICK AND DROP), RETURN AND WHEN REACHING SANDLWANA DRIVE, LEFT RANK, LEFT TO KING DINUZULU DRIVE (PICK AND DROP) AND TURN TO SINAMUVA AND DROP), LEFT TO NOLANI NGCOBO WALK (PICK AND DROP), RIGHT TO SIQUBUQ AND DROP), RIGHT TO NKATHAZO ROAD (NEW ROAD-PICK ANDDROP), RIGHT DRIVE, NEFT TO INTO HELAND STREI DTTAWA (DROP OF ONLY), LEFT TO NOLANI NGCOBO WALK (PICK AND DROP), RIGHT TO RIGHT	TO MADAMFAÏNA (PICK AND DROP), RIGHT TO IBHUCE DRIVE (PICK K AND DROP), LEFT TO INGCEBO DRIVE (PICK UP PASSENGERS), GHT TO IBHUCE (PICK UP PASSENGERS) RIGHT TO XAMU (PICK UP K AND DROP) AND TURN BACK TO ENGEN GARAGE WITH GITT OB UNLE BODWA WALK (PICK AND DROP), RETURN WITH TO ITHENDELE DRIVE (PICK AND DROP) LEFT TO BHEKUZULU TO ITHENDELE DRIVE (PICK AND DROP) PASS NTUZURNATAXI DRIVE (PICK AND DROP), RETURN TO KING DINUZULU DRIVE (PICK UBU ROAD (PICK AND DROP), RETURN TO KING DINUZULU DRIVE (PICK UBU ROAD (PICK AND DROP), RETURN TO KING DINUZULU DRIVE (PICK "THEN IMMEDIATE LEFT TO ITHENDELE DRIVE (PICK UP AND TO M25 OFF RAMP AND TURN TO R102 (MT. EDGE COME) PASS



Department: Transport **Province of KwaZulu-Natal**



REGION: ALL

12.9 KZN601NS118496 - NTUZUMA TO PINETOWN

FROM NTUZUMA TAXI RANK TO IHOBHE ROAD LEFT TO MBALANE ROAD (PICK UP PASSENGERS), LEFT TO IBHUCE DRIVE PICK AND DROP, RIGHT TO INGCEBO DRIVE PICK AND DROP, RIGHT TO MTHELEKISI (PICK AND DROP), RIGHT TO MADAMFANA (PICK AND DROP), RIGHT TO IBHUCE DRIVE (PICK AND DROP), LEFT TO INGCEBO DRIVE (PICK AND DROP), RIGHT TO NDIYAZANA (PICK AND DROP), LEFT TO INGCEBO DRIVE (PICK UP PASSENGERS), RIGHT TO NDIYAZANA (PICK AND DROP), LEFT TO INGCEBO DRIVE (PICK UP PASSENGERS), RIGHT TO NDIYAZANA (PICK AND DROP), LEFT TO INGCEBO DRIVE (PICK UP PASSENGERS), RIGHT TO NDIYAZANA (PICK AND DROP), LEFT TO INGCEBO DRIVE (PICK UP PASSENGERS), LEFT TO INHOBELE (PICK AND DROP PASSENGERS), LEFT TO INHOBEL (PICK AND DROP PASSENGERS), LEFT TO INHOBELE DRIVE (PICK AND DROP) AND PASSENGERS), LEFT TO INHOBELE (PICK AND DROP) AND TURN TO ENGEN GARAGE WITH THENDELE DRIVE (PICK AND DROP) PASSENGERS), LEFT TO INHOBELE (PICK AND DROP), RETURN WITH BUHLE BOWA WALK (PICK AND DROP), LEFT TO INHOBELE (PICK AND DROP), RETURN AND HNEN REACHING SANDLWANA DRIVE, LEFT TO ITHENDELE DRIVE (PICK AND DROP) LEFT TO BHEKUZULU DRIVE (PICK AND DROP), RETURN AND WHEN REACHING SANDLWANA DRIVE, LEFT TO ITHENDELE DRIVE (PICK AND DROP), ASS NTUZUMA TAXI RANK, LEFT TO INHENDELE DRIVE (PICK AND DROP), ASS NTUZUMA TAXI RANK, LEFT TO TO INHOBLE DRIVE (PICK AND DROP), ASS NTUZUMA TAXI RANK, LEFT TO TO ITHENDELE DRIVE (PICK AND DROP), ASS NTUZUMA TAXI RANK, LEFT TO TO THENDELE DRIVE (PICK AND DROP), RESURNA TAXI RANK, LEFT TO TO THENDELE DRIVE (PICK AND DROP), ASS NTUZUMA TAXI RANK, LEFT TO NOTAVILU DRIVE (PICK AND DROP), ASS NTUZUMA TAXI RANK, LEFT TO NOTABLE DRIVE (PICK AND DROP), RESURNA TAXI RANK, LEFT TO NOTAVILU DRIVE (PICK AND DROP), RESURNA AND RESURNA DRIVE, LEFT TO THENDELE DRIVE (PICK AND DROP), AND TURN TO SIQUBUQUBU ROAD (PICK AND DROP), RESURNA TO UNAMED ROAD (PICK AND DROP), NIGHT TO NAMED ROAD (PICK AND DROP), NIGHT TO NAMED ROAD (PICK AND DROP), NIGHT TO NTUZUMA ACCESS (NHLUNGWANE) PICK AND DROP), TIGHT TO M25, RIGHT TO N2, OFF RAMP TO M19, INTO ST. JOHNS AVE

RETURN.

FROM HILL STREET TAXI RANK, LEFT TO MOODIE STREET, RIGHT TO JOSIAH GUMEDE STREET, LEFT TO BERMS ROAD, RIGHT TO M19, OFF RAMP TO N2, OFF RAMP TO M25, LEFT TO NTUZUMA ACCESS, PICK AND DROP, RIGHT TO ITHENDELE DRIVE, PICK AND DROP PASS NKATHAZO ROAD, PICK AND DROP AROUND NTUZUMA UNITS UNTLL REACHING NTUZUMA TAXI RANK.

*	transport		~ A 7FTTF		
2	Department:		GAZETTE		
2	Transport		LGKZNG38-2019-DEC		
	Province of KwaZulu-Natal		REGION: ALL		
1)	Application Number: APP0120237	2)	Gazette Number: LGKZNG38-2019-DEC		
3)	Applicant: JV GUMEDE ID NO. 5905100679088 Association: NTUZUMA TAXI ASSOCIATION	4)	Applicant Address: 147 AVOCA HILLS DRIVE DURBAN 4051		
5)	Existing Licence Holder: NOT APPLICABLE ID NO. NOT APPLICABLE	6)	Existing Licence Holder Address: NOT APPLICABLE		
7)	Type of application: NEW OPERATING LICENCE	8)	Operating Licence Number: NOTAVAILABLE		
9) 11)	Vehicle Type: MINIBUS Region: GREATER NORTH	10)	1 X 15 (SEATED) + 0 (STANDING)		
12.1	KZN601NS118055 - NTUZUMA TO DURBAN				
	FROM NTUZUMA TAXI RANK TO LHOBHE ROAD LEFT TO MBALANE ROAD (PICK UP PASSENGERS), LEFT TO LBHUCE DRIVE PICK AND DROP, RIGH TO INGCEBO DRIVE PICK AND DROP, RIGHT TO MTHELEKISI (PICK AND DROP), RIGHT TO MADAMFANA (PICK AND DROP), RIGHT TO LBHUCE DRIV (PICK AND DROP), LEFT TO INGCEBO DRIVE (PICK AND DROP), RIGHT TO NDIYAZANA (PICK AND DROP), LEFT TO INGCEBO DRIVE (PICK AND DROP), RIGHT TO UNNAMED ROAD RIGHT TO LBHUCE (PICK UP PASSENGERS), RIGH TO XAMU (PICK UP), LEFT TO LHOBHE PICK AND DROP PASSENGERS), LEFT TO UNNAMED ROAD RIGHT TO LBHUCE (PICK UP PASSENGERS) RIGH TO XAMU (PICK UP), LEFT TO LHOBHE PICK AND DROP PASSENGERS), LEFT TO ITHENDELE DRIVE (PICK AND DROP) AND TURN BACK TO ENGEN GARAGE WITH THENDELE DRIVE (PICK UP PASSENGERS), LEFT TO IVONDWE (PICK AND DROP), RIGHT TO BHLE BODWA WALK (PICK AND DROP) RETURN WITH BUHLE BODWA WALK (PICK AND DROP) LEFT TO IVONDWE (PICK AND DROP), RIGHT TO BHLE BORWE (PICK AND DROP) RETURN WITH BUHLE BODWA WALK (PICK AND DROP) LEFT TO IVONDWE (PICK AND DROP), LEFT TO ITHENDELE DRIVE (PICK AND DROP) LEFT TO BHEKUZULU DRIVE (PICK AND DROP), RETURN AND WHEN REACHING SANDLWANA DRIVE, LEFT TO ITHENDELE DRIVE (PICK AND DROP) PASS NTUZUMA TAXI RANK, LEFT TO KING BIULZULU DRIVE (PICK AND DROP), AND TURN BACK TO SINAMUVA DRIVE (PICK AND DROP), RETURN TO KI DINUZULU DRIVE (PICK AND DROP), LEFT TO XOLANI NGCOBO WALK (PICK AND DROP) RIGHT TO SIQUBUQUBU ROAD (PICK AND DROP), RIGHT TO UNNAMED ROAD (PICK AND DROP), REIGHT TO NATHAZO ROAD (WEW ROAD- PICK AND DROP) TURN RIGHT THEN IMMEDIATE LEFT TO ITHENDEL DRIVE (PICK AND DROP), THEN LEFT TO NICATHAZO ROAD (NEW ROAD- PICK AND DROP) TURN RIGHT THEN IMMEDIATE LEFT TO ITHENDEL DRIVE (PICK UP AND DROP), THEN LEFT TO NICATHAZO ROAD (NEW ROAD- PICK AND DROP) TURN RIGHT THEN IMMEDIATE LEFT TO ITHENDEL DRIVE (PICK UP AND DROP), THEN LEFT TO NICATHAZO ROAD (NEW ROAD- PICK AND DROP). TO RIGHT THEN IMMEDIATE LEFT TO ITHENDEL DRIVE (PICK UP AND DROP), THEN LEFT TO NICATHAZO ROAD (NEW ROAD- PICK AND DROP).				
	ALTERNATIVE ONE				
	FROM NTUZUMA ACCESS (NHLUNGWANE) TURN RIGHT TO M25, RIGI COAST ROAD AND PROCEED TO CENTENARY ROAD TAXI RANK AND				
	ALTERNATIVE TWO:				
	FROM NTUZUMA ACCESS, TURN RIGHT TO M25, INTO N2, LEFT TO IN PROCEED TO CENTENARY ROAD TAXI RANK AND RETURN TO NTUZ				
	ALTERNATIVE THREE:				
	FROM NTUZUMA ACCESS TURN RIGHT TO M25, RIGHT TO N2, LEFT T AND PROCCED TO SOLDIERS WAY TAXI RANK AND RETURN TO NTUZ				
	ALTERNATIVE FOUR:				
	FROM NTUZUMA ACCESS (NHLUNGWANE), RIGHT TO M25, RIGHT TO RIGHT TO BRICKFIELD, INTO POINT ROAD, RIGHT TO BAY TERRACE, WAY, RIGHT TO QUEEN STREET, RIGHT TO FIELD STREET AND PROC	RIGHT TO STA	NGER STREET, LEFT TO ORDINANCE ROAD, LEFT TO SOLDIERS		
12.2	KZN601NS118104 - NTUZUMA TO CROSSROAD				
	FROM NTUZUMA TAXI RANK TO LHOBHE ROAD LEFT TO MBALANE RI INGCEBO DRIVE PICK AND DROP, RIGHT TO MTHELEKISI (PICK AND I AND DROP), LEFT TO INGCEBO DRIVE (PICK AND DROP), RIGHT TO N RIGHT TO INTSISHO PASS NTUZUMA POLICE STATION LEFT TO UNNA), LEFT TO LHOBHE PICK AND DROP PASSENGERS), LEFT TO UNNA ITHENDELE DRIVE (PICK AND DROP PASSENGERS), LEFT TO INONDWE (PICK BUHLE BODWA WALK (PICK AND DROP) LEFT TO IVONDWE (PICK BUHLE BODWA WALK (PICK AND DROP) LEFT TO IVONDWE (PICK BUHLE BODWA WALK (PICK AND DROP), LEFT TO IVONDWE (PICK BUHLE BODWA WALK (PICK AND DROP), LEFT TO INONDWE (PICK BUHLE BODWA WALK (PICK AND DROP), LEFT TO NONDWE (PICK BUHLE BODWA WALK (PICK AND DROP), LEFT TO NUONDWE (PICK BUHLE BODWA WALK (PICK AND DROP), LEFT TO NUONDWE (PICK BUHLE BODWA WALK (PICK AND DROP), RIGH AND DROP), LEFT TO NUCULU DRIVE (PICK AND DROP), RIGH AND DROP), RIGHT TO NKATHAZO ROAD (NEW ROAD- PICK AND DROP, RIGHT TO MALANDELA ROAD INTO CROSSROAD TAXI RANK AND RET	DROP), RIGHT IDIYAZANA (PIG AMED ROAD RI DELE DRIVE(PIG AND DROP), R D DROP) LEFT INA DRIVE, LEFT TO SINAMUVA IT TO SIQUBUG DP), TURN RIGH RIGHT TO M25	TO MADAMFAÑA (PICK AND DROP), RIGHT TO IBHUCE DRIVE (PICK X AND DROP), LEFT TO INGCEBO DRIVE (PICK UP PASSENGERS), GHT TO IBHUCE (PICK UP PASSENGERS) RIGHT TO XAMU (PICK UP X AND DROP) AND TURN BACK TO ENGEN GARAGE WITH IGHT TO BUHLE BODWA WALK (PICK AND DROP), RETURN WITH TO ITHENDELE DRIVE (PICK AND DROP) LEFT TO BHEKUZULU TO ITHENDELE DRIVE (PICK AND DROP) PASS NTUZUMA TAXI DRIVE (PICK AND DROP), RETURN TO KING DINUZULU DRIVE (PICK UBU ROAD (PICK AND DROP), RETURN TO KING DINUZULU DRIVE (PICK UBU ROAD (PICK AND DROP), RETURN TO KING DINUZULU DRIVE (PICK UBU ROAD (PICK AND DROP), REGHT O UNNAMED ROAD (PICK 0FF RAMP ON CURNICK NDLOVU WAY, DROP OFF PASSENGERS		
12.3	KZN601NS118153 - NTUZUMA TO INDUSTRIAL PARK				
	FROM NTUZUMA TAXI RANK TO IHOBHE ROAD LEFT TO MBALANE RC INGCEBO DRIVE PICK AND DROP, RIGHT TO MTHELEKISI (PICK AND D AND DROP), LEFT TO INGCEBO DRIVE (PICK AND DROP), RIGHT TO N RIGHT TO INTSISHO PASS NTUZUMA POLICE STATION LEFT TO UNOW), LEFT TO IHOBHE PICK AND DROP PASSENGERS), LEFT TO ITHEND ITHENDELE DRIVE (PICK AND DROP) LEFT TO IVONDWE (PICK BUHLE BODWA WALK (PICK AND DROP) LEFT TO IVONDWE (PICK AND DROP), RETURN AND WHEN REACHING SANDLWAN RANK, LEFT TO KING DINUZULU DRIVE (PICK AND DROP), AND TURN AND DROP), LEFT TO XOLANI NGCOBO WALK (PICK AND DROP) RIGH AND DROP), RIGHT TO NKATHAZO ROAD (NEW ROAD-PICK AND DROP),THEN LEFT TO NTUZUMA ACCESS (NHLUNGWANE) PICK AND AND DROP AND RETURN TO NTUZUMA ON THE SAME ROUTE.	DROP), RIGHT IDIYAZANA (PIG AMED ROAD RI ELE DRIVE (PIG AND DROP), R D DROP) LEFT IA DRIVE, LEFT TO SINAMUVA IT TO SIQUBUC OP), TURN RIGI	TO MADAMFANA (PICK AND DROP), RIGHT TO IBHUCE DRIVE (PICK XK AND DROP), LEFT TO INGCEBO DRIVE (PICK UP PASSENGERS), GHT TO IBHUCE (PICK UP PASSENGERS) RIGHT TO XAMU (PICK UP XK AND DROP) AND TURN BACK TO ENGEN GARAGE WITH IGHT TO BUHLE BODWA WALK (PICK AND DROP), RETURN WITH TO ITHENDELE DRIVE (PICK AND DROP) LEFT TO BHEKUZULU TO ITHENDELE DRIVE (PICK AND DROP) PASS NTUZUMA TAXI DRIVE (PICK AND DROP), RETURN TO KING DINUZULU DRIVE (PICK NUBU ROAD (PICK AND DROP), RIGHT TO UNNAMED ROAD (PICK WIT THEN IMMEDIATE LEFT TO ITHENDELE DRIVE (PICK UP AND		

		transport		CAZETTE
2		Department:		GAZETTE
24		Transport		LGKZNG38-2019-DEC
	Annual State	Province of KwaZulu-Natal		REGION: ALL
12.4	KZN601NS11820	02 - NTUZUMA TO KWAMASHU		
	INGCEBO DRIVE AND DROP), LEI RIGHT TO INTSI), LEFT TO IHOB ITHENDELE DRI BUHLE BODWA DRIVE (PICK AND RANK, LEFT TO (PICK AND DRO PICK AND DRO DROP), THEN LE DROPPING OF F AND RETURN T	E PICK AND DROP, RIGHT TO MTHELEKISI (FT TO INGCEBO DRIVE (PICK AND DROP), F ISHO PASS NTUZUMA POLICE STATION LEF HE PICK AND DROP PASSENGERS, LEFT T IVE (PICK UP PASSENGERS) LEFT TO IVONO WALK (PICK AND DROP) LEFT TO IVONOW WALK (PICK AND DROP) LEFT TO IVONOW ID DROP), RETURN AND WHEN REACHING KING DINUZULU DRIVE (PICK AND DROP), P), LEFT TO XOLANI NGCOBO WALK (PICK C), RIGHT TO NKATHAZO ROAD (NEW ROAD IFT TO NTUZUMA ACCESS (NHLUNGWANE) PASSENGERS) RIGHT TO BHEJANE ROAD (O NTUZUMA ON THE SAME ROUTE.	PICK AND DROP), RIGHT TO MADAMFANA (PIC NIGHT TO NDIYAZANA (PICK AND DROP), LEFT TT O UNNAMED ROAD RIGHT TO IBHUCE (PIC O ITHENDELE DRIVE (PICK AND DROP) AND T DWE (PICK AND DROP), RIGHT TO BUHLE BOC E (PICK AND DROP) LEFT TO ITHENDELE DRIV SANDLWANA DRIVE, LEFT TO ITHENDELE DRI AND TURN BACK TO SINAMUVA DRIVE (PICK <i>I</i> AND DROP) RIGHT TO SIQUBUQUBU ROAD (P	WA WALK (PICK AND DROP), RETURN WITH E (PICK AND DROP) LEFT TO BHEKUZULU VE (PICK AND DROP) PASS NTUZUMA TAXI ND DROP), RETURN TO KING DINUZULU DRIVE PICK AND DROP), RIGHT TO UNNAMED ROAD (IATE LEFT TO ITHENDELE DRIVE (PICK UP AND IN LINDA ROAD (NO PICKING UP AND
12.5	KZN601NS11825	51 - NTUZUMA TO UMHLANGA ROCKS		
	INGCEBO DRIVE AND DROP), LEI RIGHT TO INTSI DRIVE (PICK UP BODWA WALK ((PICK AND DRO LEFT TO KING L AND DROP), LEI AND DROP), LEI AND DROP), LEI RAMP TO M12, L AND RETURN T	E PICK AND DROP, RIGHT TO MTHELEKISI (FT TO INGCEBO DRIVE (PICK AND DROP), F ISHO PASS NTUZUMA POLICE STATION LEF HE PICK AND DROP PASSENGERS), LEFT T PASSENGERS) LEFT TO IVONDWE (PICK P), RETURN AND WHEN REACHING SANDL DINUZULU DRIVE (PICK AND DROP), AND T FT TO XOLANI NGCOBO WALK (PICK AND D GHT TO NKATHAZO ROAD (NEW ROAD- PIC EFT TO NTUZUMA ACCESS (NHUNGWANE	PICK AND DROP), RIGHT TO MADAMFANA (PIC IIGHT TO NDIYAZANA (PICK AND DROP), LEFT TT O UNNAMED ROAD RIGHT TO IBHUCE (PIC TO ITHENDELE DRIVE (PICK AND DROP) AND 1 IND DROP), RIGHT TO BUHLE BODWA WALK (F AND DROP), LEFT TO ITHENDELE DRIVE (PICK WANA DRIVE, LEFT TO ITHENDELE DRIVE (PICK NAN DRIVE, LEFT TO ITHENDELE DRIVE (PICK NAN DRIVE, LEFT TO ITHENDELE DRIVE (PICK MANA DRIVE, LEFT TO ITHENDELE DRIVE (PICK AND DROP), DISINAMUVA DRIVE (PICK AND DR	PICK AND DROP), RETURN WITH BUHLE (AND DROP) LEFT TO BHEKUZULU DRIVE (X AND DROP) PASS NTUZUMA TAXI RANK, IOP), RETURN TO KING DINUZULU DRIVE (PICK ND DROP), RIGHT TO UNNAMED ROAD (PICK LEFT TO ITHENDELE DRIVE (PICK UP AND 2, LEFT TO M41, RIGHT WITH M41 AND OFF
	RETURN 2			
		GA TAXI RANK RIGHT TO CHATWEL , RIGH" OFF RAMP, RIGHT TO M25.	TO UMHLANGA ROCKS DRIVE , BECOMES LI	IGHTHOUSE STREET , LEFT TO M12 , RIGHT TO
12.6	KZN601NS11844	47 - NTUZUMA TO VERULAM.		
	INGCEBO DRIVE AND DROP), LEI RIGHT TO INTSI), LEFT TO IHOB BUHLE BODWA DRIVE (PICK AN DRIVE (PICK AN AND DROP), LEI AND DROP), LEI AND DROP), LEI OTTAWA (DROF	E PICK AND DROP, RIGHT TO MTHELEKISI (FT TO INGCEBO DRIVE (PICK ANDDROP), R ISHO PASS NTUZUMA POLICE STATION LEF HE PICK AND DROP PASSENGERS), LEFT IVE (PICK UP PASSENGERS), LEFT TO IVON WALK (PICK AND DROP) LEFT TO IVONDW ID DROP), RETURN AND WHEN REACHING KING DINUZULU DRIVE (PICK AND DROP), FT TO XOLANI NGCOBO WALK (PICK AND D SHT TO NKATHAZO ROAD (NEW ROAD-PIC) EFT TO NICZUMA ACCESS (NHLUNGWANE P OFF ONLY), LEFT TO M27 INTO IRELAND	PICK AND DROP), RIGHT TO MADAMFANA (PIC IGHT TO NDIYAZANA (PICK AND DROP), LEFT TT O UNNAMED ROAD RIGHT TO IBHUCE (PIC TO ITHENDELE DRIVE (PICK AND DROP) AND 1 DWE (PICK AND DROP), RIGHT TO BUHLE BOC E (PICK AND DROP) LEFT TO ITHENDELE DRIV SANDLWANA DRIVE, LEFT TO ITHENDELE DRI NDT TURN TO SINAMUVA DRIVE (PICK AND DI	WA WALK (PICK AND DROP), RETURN WITH 'E (PICK AND DROP) LEFT TO BHEKUZULU VE (PICK AND DROP) PASS NTUZURNATAXI ROP), RETURN TO KING DINUZULU DRIVE (PICK ND DROP), RIGHT TO UNNAMED ROAD (PICK LEFT TO ITHENDELE DRIVE (PICK UP AND AND TURN TO R102 (MT. EDGE COME) PASS
12.7		96 - NTUZUMA TO PINETOWN		
	INGCEBO DRIVE AND DROP), LEI RIGHT TO INTSI), LEFT TO IHOB DRIVE (PICK UP BODWA WALK (AND DROP), RE KING DINUZULL LEFT TO XOLAM RIGHT TO NKAT LEFT TO NTUZL	E PICK AND DROP, RIGHT TO MTHELEKISI (FT TO INGCEBO DRIVE (PICK AND DROP), F ISHO PASS NTUZUMA POLICE STATION LEF HE (PICK AND DROP PASSENGERS), LEFT PASSENGERS) LEFT TO IVONDWE (PICK PICK AND DROP) LEFT TO IVONDWE (PICK TURN AND WHEN REACHING SANDLWANA J DRIVE (PICK AND DROP) AND TURN TO SI II NGCOBO WALK (PICK AND DROP) MAD TURN TO SI HAZO ROAD (NEW ROAD-PICK AND DROP) MA ACCESS (NHLUNGWANE) PICK AND D	PICK AND DROP), RIGHT TO MADAMFANA (PIC RIGHT TO NDIYAZANA (PICK AND DROP),L EFT TT O UNNAMED ROAD RIGHT TO IBHUCE (PIC TO ITHENDELE DRIVE (PICK AND DROP) AND IND DROP), RIGHT TO BUHLE BODWA WALK (F AND DROP) JEFT TO ITHENDELE DRIVE (PICK DRIVE, LEFT TO ITHENDELE DRIVE (PICK ANE NAMUVA DRIVE (PICK AND DROP), RETURN TI TO SIQUBUQUBU ROAD (PICK AND DROP), RET TURN RIGHT THEN IMMEDIATE LEFT TO ITHE	PICK AND DROP), RETURN WITH BUHLE (AND DROP) LEPT TO BHEKUZULU DRIVE (PICK) DROP) PASS NTUZUMM TAXI RANK, LEFT TO O KING DINUZULU DRIVE (PICK AND DROP), GHT TO UNNAMED ROAD (PICK AND DROP), ENDELE DRIVE (PICK UP AND DROP),THEN TO M19, INTO ST. JOHNS AVENUE RIGHT TO
		EET TAXI RANK , LEFT TO MOODIE STREF	, RIGHT TO JOSIAH GUMEDE STREET. LEFT T	O BERMS ROAD, RIGHT TO M19, OFF RAMP TO
	N2, OFF RAMP 1		AND DROP, RIGHT TO ITHENDELE DRIVE , PIC	

		transport Department: Transport Province of KwaZulu-Natal		GAZETTE LGKZNG38-2019-DEC REGION: ALL
1)	Application Num	nber: APP0120319	2)	Gazette Number: LGKZNG38-2019-DEC
3)	Applicant: ISIQA ID NO. 2012/212 Association: NC		4)	Applicant Address: 124 LOCUSTRICH ROAD NEWLANDS WEST KWAZULU-NATAL 4037
5)	Existing Licence ID NO. NOT APP	e Holder: NOT APPLICABLE LICABLE	6)	Existing Licence Holder Address: NOT APPLICABLE
7)	Type of applicat	ion: NEW OPERATING LICENCE	8)	Operating Licence Number: NOTAVAILABLE
9)	Vehicle Type: O	THER	10)	1 X 0 (SEATED)
11)	Region: DURBA	N CENTRAL		
12.1	KZPRERC281212 RETURN.	22 - FROM 124 LOCUSTRICH ROAD TO PRE-ARRANGED F	PICK UP PO	INTS WITHIN THE PROVINCE OF KWAZULU-NATAL DIRECT AND

		transport Department: Transport Province of KwaZulu-Natal		GAZETTE LGKZNG38-2019-DEC REGION: ALL
1)	Application Nun	nber: APP0120351	2)	Gazette Number: LGKZNG38-2019-DEC
3)	Applicant: BN L ID NO. 55020707 Association: NC	745088	4)	Applicant Address: E531 WOODYGLEN MPUMALANGA TSHIP 3699
5)	Existing Licence ID NO. NOT APF	e Holder : NOT APPLICABLE 'LICABLE	6)	Existing Licence Holder Address: NOT APPLICABLE
7)	Type of applicat	ion: NEW OPERATING LICENCE	8)	Operating Licence Number: NOTAVAILABLE
9)	Vehicle Type: O	THER	10)	1 X 0 (SEATED)
11)	Region: DURBA	N CENTRAL		
12.1	KZPRERC2812318 - SCHOLARS AND THEIR PERSONAL EFFECTS: NO. 531 WOODYGLEN TO VUKUZIPHATHE SCHOOL STARTING TIME IS 06H00 FROM HOUSE NO. 531 WOODYGLEN, MPUMALANGA TURN LEFT TO JOIN 510 STREET AND PICK-UP 6 KIDS AT HOUSE NO. E 333, E 16, E 1370, E 485 AND NO. E 114. SECOND ROUTE: FROM 510, I TURN RIGHT TO JOIN MPONGO ROAD AND PICK-UP 3 KIDS AT HOUSE NO: E 531, E 1089 AND E 244. THIRD ROUTE: FROM MPONGO ROAD, I TURN RIGHT TO JOIN SAGANGA ROAD AND PICK-UP 4 KIDS AT HOUSE NO. C 1808 (2 KIDS), C 1869 AND D 17. FOURTH ROUTE: FROM SAGANGA ROAD, I TURN RIGHT TO JOIN MBUTHWENI ROAD AND PICK-UP 1 KID AT HOUSE NO. C 1808 (2 KIDS), C 1869 AND D 17. FOURTH ROUTE: FROM SAGANGA ROAD, I TURN LEFT TO JOIN MBUTHWENI ROAD AND PICK-UP 1 KID AT HOUSE NO. D 21. ONCE I HAVE FINISHED ALL THE PICK-UPS, I TURN RIGHT TO JOIN NDABEZITHA ROAD THAT TAKES US TO VUKUZIPHATHE SCHOOL, I DROP-OFF COMMUTERS BY THE GATE AND PARK THE VEHICLE TILL 14H30, THEN I TAKE THE COMMUTERS BACK TO THEIR HOMESTEAD USING THE SAME ROUTE. I PARK THE VEHICLE HOME AT 16H30.			

		transport Department: Transport Province of KwaZulu-Natal		GAZETTE LGKZNG38-2019-DEC REGION: ALL
1)	Application Nur	nber: APP0120355	2)	Gazette Number: LGKZNG38-2019-DEC
3)	Applicant: L MIN ID NO. 80041155	ΎΑ	4)	Applicant Address: 1 FISKAAL PLACE WOODHAVEN DURBAN 4004
5)	Existing Licence ID NO. NOT APP	e Holder: NOT APPLICABLE PLICABLE	6)	Existing Licence Holder Address: NOT APPLICABLE
7)	Type of applicat	tion: NEW OPERATING LICENCE	8)	Operating Licence Number: NOTAVAILABLE
9)	Vehicle Type: M		10)	1 X 13 (SEATED) + 0 (STANDING)
11)	Region: DURBA		10)	
12.1	FROM RANK (1 STREET PICK U SIMELANE PICK PICK UP AND DF TRIP FROM BEF PIXLEY KASEME AVENUE, LEFT I	P DROP, LEFT INTO BOSCOMBE PLACE AND ONTO MONTY UP AND DROP OFF, ONTO DAVID WEBSTER, INTO STEVE I GOP OFF, LEFT INTO KING DINIZULU ROAD PICK UP AND DI IEA ROAD TO RANK 112 A ADDINGTON HOSPITAL FROM BE S STREET, RIGHT INTO MAHATMA GHANDI ROAD, LEFT INT NTO ERSKINE TERRACE INTO RANK 112A AT ADDINGTON	NTO RUT NAICKEF BIKO ROA ROP OFF REA ROA D BELL S HOSPITA	
12.2	2206LS2206LS00	0142039 - BLUE LAGOON 112C TO BEREA ROAD THROUGH	ST ANDF	REWS.
	INTO ARGYLE, L SOMTSEU ROAI PLAYFAIR, RIGH INTO ST ANDRE RANK 112B. PIC	LEFT INTO PLAYFAIR ROAD, RIGHT INTO SANDOWN ROAD, D, RIGHT INTO PLAYFAIR LEFT INTO K E MASINGA ROAD, R IT INTO DR. PRIXLEY KASEME ROAD, LEFT INTO MAHATMA W?S STREET, STOP AT THE DESIGNATED STOP AREA, THE KING UP AND DROPPING OFF ALONG THE WAY ON DESIGN	PICK UP IGHT INT GHANDI EN LEFT I IATED AF	
	RIGHT INTO PAR STOP FOR PICK WAY, LEFT INTO SOMTSEU ROAD INTO SNELL PAR	RK STREET PICK UP AND DRÒP OFF, RIGHT INTO ALEXAND UP?S AND DROP OFF?S, LEFT INTO JOSEPH NDULI STREE) GILLESPIE STREET, RIGHT INTO BOSCOMBE PLACE, LEFT), RIGHT INTO SOL HARRIS CRESCENT, RIGHT INTO SANDO	er stre T, right Into K. Dwn ro/	DROP OFF, RIGHT INTO PARK STREET PICK UP AND DROP OFF, EET, LEFT INTO ST ANDREWS STREET, STOP AT THE DESIGNATED I NITO DR PIXLEY KASEME DROP OFF AND PICK UP ALONG THE E MASINGA ROAD, RIGHT INTO PLAYFAIR ROAD, LEFT INTO AD, LEFT INTO PLAYFAIR ROAD, RIGHT INTO ARGYLE ROAD, LEFT N RIGHT INTO SNELL PARADE, LEFT INTO RANK 112C. PICKING UP
	CASINO THE DE SANDOWN ROA MASINGA ROAD RIGHT INTO JUL	JE LAGOON THROUGH PINE STREET TO BEREA ROAD (KIN SIGNATED STOP, PICK UP AND DROP OFF, LEFT INTO SNE D, PICK UP AND DROP OFF, LEFT INTO SOL HARRIS CRESC , RIGHT INTO BOSCOMBE, ONTO MONTY NAICKER STREET	LL PARA ENT, LE	ILU)FROM RANK 112C ON SNELL PARADE, INTO SUN COAST DE, RIGHT INTO ARGYLE, LEFT INTO PLAYFAIR ROAD, RIGHT INTO FT INTO SOMTSEU ROAD, RIGHT INTO PLAYFAIR, LEFT INTO K.E INTO JOSEPH NDULI STREET, LEFT INTO DAVID WEBSTER STREET, VE BIKO ROAD, LEFT INTO BOTANIC GARDENS ROAD, LEFT INTO
				Y KASEME, LEFT INTO GILLESPIE STREET, RIGHT INTO BOSCOMBE A ROAD, RIGHT INTO PLAYFAIR ROAD, LEFT INTO SOMTSEU, RIGHT
12.3	2206LS2206LS00	0142041 - RANK 112B BEREA ROAD TO 112A ADDINGTON H	OSPITAL	
	ALEXANDER ST STREET, RIGHT LEFT INTO PRIN	REET, LEFT INTO ST ANDREWS STREET, STOP AT THE DES INTO DR. PIXLEY KASEME DROP OFF AND PICK UP ALONG	IGNATE	HT INTO PARK STREET PICK UP AND DROP OFF, RIGHT INTO D STOP FOR PICK UPS AND DROP OFFS, LEFT INTO JOSEPH NDULI Y, RIGHT INTO MAHATMA GHANDI ROAD, THEN LEFT BELL STREET NE TERRACE, ONTO RANK 112A ADDINGTON HOSPITAL. PICK UP
	STREET PICK A AVENUE, PICK U	ND DROP, LEFT INTO DR. PIXLEY KASEME, LEFT INTO MAH	ÁTMA G⊦ VE BIKO,	ITO RUTHERFORD STREET PICK AND DROP, RIGHT INTO GILLESPIE IANDI, RIGHT INTO ANTON LEMBEDE, RIGHT INTO JULIUS NYERERE LEFT INTO BOTANIC GARDENS ROAD PICK UP AND DROP OFF, RE ON BEREA ROAD (KING DINIZULU ROAD).
12.4	FROM RANK 112 ALEXANDER ST RIGHT INTO DR K.E MASINGA R LEFT INTO PLAY	REET, LEFT INTO ST ANDREWS STOP AT THE DESIGNATEL PIXLEY KASEME DROP OFF AND PICK UP ALONG THE WAY OAD, RIGHT INTO PLAYFAIR ROAD, LEFT INTO SOMTSEU R	ROP OFF STOP F , LEFT IN OAD, RIG	, RIGHT INTO PARK STREET PICK UP AND DROP OFF, RIGHT INTO OR PICK UPS AND DROP OFFS, LEFT INTO JOSEPH NDULI STREET, ITO GILLESPIE STREET, RIGHT INTO BOSCOMBE PLACE, LEFT INTO IHT INTO SOL HARRIS CRESCENT, RIGHT INTO SANDOWN ROAD, E, RIGHT INTO DESIGNATED STOP AT SUNCOAST CASINO, THEN
	INTO ARGYLE, L SOMTSEU ROAL PLAYFAIR RIGH INTO ST ANDRE	.EFT INTO PLAYFAIR ROAD, RIGHT INTO SANDOWN ROAD, D, RIGHT INTO PLAYFAIR, LEFT INTO K.E MASINGA ROAD, F T INTO DR. PIXLEY KASEME ROAD, LEFT INTO MAHATMA G	PICK UP NGHT INT HANDI, F FT INTO	STOP, PICK UP AND DROP OFF, LEFT INTO SNELL PARADE, RIGHT AND DROP OFF, LEFT INTO SOL HARRIS CRESCENT LEFT INTO TO BOSCOMBE, LEFT INTO GILLESPIE STREET, RIGHT INTO NIGHT INTO ANTON LEMBEDE, LEFT INTO BROAD STREET, RIGHT JOSEPH NDULI, LEFT INTO ANTON LEMBEDE STREET, RIGHT INTO 112B.

~		transport		GAZETTE
2		Department:		
2		Transport Province of KwaZulu-Natal		REGION: ALL
-	And Contraction of the second			
1) 3)	Application Nur Applicant: L MI	nber: APP0120357 /A	2) 4)	Gazette Number: LGKZNG38-2019-DEC Applicant Address:
5)	ID NO. 8004115		4)	I FISKAAL PLACE WOODHAVEN DURBAN 4004
5)	Existing Licenc ID NO. NOT APP	e Holder: NOT APPLICABLE PLICABLE	6)	Existing Licence Holder Address: NOT APPLICABLE
7)	Type of application	tion: NEW OPERATING LICENCE	8)	Operating Licence Number: NOTAVAILABLE
9)	Vehicle Type: M		10)	1 X 13 (SEATED) + 0 (STANDING)
11)	Region: DURBA			
12.1	FROM RANK (1 STREET PICK U SIMELANE PICK U PICK UP AND DI TRIP FROM BEF PIXLEY KASEME AVENUE, LEFT I	P DROP, LEFT INTO BOSCOMBE PLACE AND ONTO MONT UP AND DROP OFF, ONTO DAVID WEBSTER, INTO STEVE ROP OFF, LEFT INTO KING DINIZULU ROAD PICK UP AND I IEA ROAD TO RANK 112 A ADDINGTON HOSPITAL FROM E STREET, RIGHT INTO MAHATMA GHANDI ROAD, LEFT IN NTO ERSKINE TERRACE INTO RANK 112A AT ADDINGTOI	INTO RUT Y NAICKEF BIKO ROA DROP OFF BEREA ROA TO BELL S N HOSPITA	
12.2	2206LS2206LS0	0142039 - BLUE LAGOON 112C TO BEREA ROAD THROUG	H ST ANDF	REWS.
	INTO ARGYLE, L SOMTSEU ROAI PLAYFAIR, RIGH INTO ST ANDRE	.EFT INTO PLAYFAIR ROAD, RIGHT INTO SANDOWN ROAD D, RIGHT INTO PLAYFAIR LEFT INTO K E MASINGA ROAD, IT INTO DR. PRIXLEY KASEME ROAD, LEFT INTO MAHATM), PICK UP / RIGHT INT(IA GHANDI, HEN LEFT I	STOP, PICK UP AND DROP OFF, LEFT INTO SNELL PARADE, RIGHT AND DROP OFF, LEFT INTO SOL HARRIS CRESCENT, LEFT INTO D BOSCOMBE, LEFT INTO GILLESPIE STREET, RIGHT INTO RIGHT INTO ANTON LEMBEDE, LEFT INTO BROAD STREET, RIGHT NTO JOSEPH NDULI, LEFT INTO ANTO LEMBEDE STREET, ONTO IEAS.
	RIGHT INTO PAI STOP FOR PICK WAY, LEFT INTO SOMTSEU ROAI INTO SNELL PAI	RK STREET PICK UP AND DRÖP OFF, RIGHT INTO ALEXAN UP?S AND DROP OFF?S, LEFT INTO JOSEPH NDULI STRE) GILLESPIE STREET, RIGHT INTO BOSCOMBE PLACE, LEI), RIGHT INTO SOL HARRIS CRESCENT, RIGHT INTO SANI	IDER STRE EET, RIGHT FT INTO K.E DOWN ROA	IROP OFF, RIGHT INTO PARK STREET PICK UP AND DROP OFF, ET, LEFT INTO ST ANDREWS STREET, STOP AT THE DESIGNATED INTO DR PIXLEY KASEME DROP OFF AND PICK UP ALONG THE E MASINGA ROAD, RIGHT INTO PLAYFAIR ROAD, LEFT INTO ID, LEFT INTO PLAYFAIR ROAD, RIGHT INTO ARGYLE ROAD, LEFT INTO SNELL PARADE, LEFT INTO RANK 112C. PICKING UP
	CASINO THE DE SANDOWN ROA MASINGA ROAD RIGHT INTO JUL	JE LAGOON THROUGH PINE STREET TO BEREA ROAD (KI SIGNATED STOP, PICK UP AND DROP OFF, LEFT INTO SN D, PICK UP AND DROP OFF, LEFT INTO SOL HARRIS CRES , RIGHT INTO BOSCOMBE, ONTO MONTY NAICKER STREE	IELL PARAI SCENT, LEF ET, RIGHT I	LU)FROM RANK 112C ON SNELL PARADE, INTO SUN COAST DE, RIGHT INTO ARGYLE, LEFT INTO PLAYFAIR ROAD, RIGHT INTO FT INTO SOMTSEU ROAD, RIGHT INTO PLAYFAIR, LEFT INTO K.E NTO JOSEPH NDULI STREET, LEFT INTO DAVID WEBSTER STREET, YE BIKO ROAD, LEFT INTO BOTANIC GARDENS ROAD, LEFT INTO
				Y KASEME, LEFT INTO GILLESPIE STREET, RIGHT INTO BOSCOMBE A ROAD, RIGHT INTO PLAYFAIR ROAD, LEFT INTO SOMTSEU, RIGHT
12.3	2206LS2206LS0	0142041 - RANK 112B BEREA ROAD TO 112A ADDINGTON	HOSPITAL	
	ALEXANDER ST STREET, RIGHT LEFT INTO PRIN	REET, LEFT INTO ST ANDREWS STREET, STOP AT THE DE INTO DR. PIXLEY KASEME DROP OFF AND PICK UP ALON	ESIGNATED	IT INTO PARK STREET PICK UP AND DROP OFF, RIGHT INTO) STOP FOR PICK UPS AND DROP OFFS, LEFT INTO JOSEPH NDULI Y, RIGHT INTO MAHATMA GHANDI ROAD, THEN LEFT BELL STREET NE TERRACE, ONTO RANK 112A ADDINGTON HOSPITAL. PICK UP
	STREET PICK A AVENUE, PICK U	ND DROP, LEFT INTO DR. PIXLEY KASEME, LEFT INTO MA	HÁTMA GH EVE BIKO,	TO RUTHERFORD STREET PICK AND DROP, RIGHT INTO GILLESPIE ANDI, RIGHT INTO ANTON LEMBEDE, RIGHT INTO JULIUS NYERERE LEFT INTO BOTANIC GARDENS ROAD PICK UP AND DROP OFF, IE ON BEREA ROAD (KING DINIZULU ROAD).
12.4	FROM RANK 112 ALEXANDER ST RIGHT INTO DR K.E MASINGA R LEFT INTO PLAY	REET, LEFT INTO ST ANDREWS STOP AT THE DESIGNATE PIXLEY KASEME DROP OFF AND PICK UP ALONG THE WA OAD, RIGHT INTO PLAYFAIR ROAD, LEFT INTO SOMTSEU	DROP OFF ED STOP FO AY, LEFT IN ROAD, RIG	, RIGHT INTO PARK STREET PICK UP AND DROP OFF, RIGHT INTO DR PICK UPS AND DROP OFFS, LEFT INTO JOSEPH NDULI STREET, TO GILLESPIE STREET, RIGHT INTO BOSCOMBE PLACE, LEFT INTO HT INTO SOL HARRIS CRESCENT, RIGHT INTO SANDOWN ROAD, , RIGHT INTO DESIGNATED STOP AT SUNCOAST CASINO, THEN
	INTO ARGYLE, L SOMTSEU ROAI PLAYFAIR RIGH INTO ST ANDRI	.EFT INTO PLAYFAIR ROAD, RIGHT INTO SANDOWN ROAD D, RIGHT INTO PLAYFAIR, LEFT INTO K.E MASINGA ROAD, T INTO DR. PIXLEY KASEME ROAD, LEFT INTO MAHATMA), PICK UP RIGHT INT GHANDI, R EFT INTO	STOP, PICK UP AND DROP OFF, LEFT INTO SNELL PARADE, RIGHT AND DROP OFF, LEFT INTO SOL HARRIS CRESCENT LEFT INTO O BOSCOMBE, LEFT INTO GILLESPIE STREET, RIGHT INTO IGHT INTO ANTON LEMBEDE, LEFT INTO BROAD STREET, RIGHT IOSEPH NDULI, LEFT INTO ANTON LEMBEDE STREET, RIGHT INTO 112B.

		transport Department: Transport Province of KwaZulu-Natal		GAZETTE LGKZNG38-2019-DEC REGION: ALL
1)	Application Nur	nber: APP0120362	2)	Gazette Number: LGKZNG38-2019-DEC
3)	Applicant: L MI ID NO. 80041155 Association: SC ASSOCIATION		4)	Applicant Address: 1 FISKAAL PLACE WOODHAVEN DURBAN 4004
5)	Existing Licenc ID NO. NOT APP	e Holder: NOT APPLICABLE PLICABLE	6)	Existing Licence Holder Address: NOT APPLICABLE
7)	Type of applicat	tion: NEW OPERATING LICENCE	8)	Operating Licence Number: NOTAVAILABLE
9)	Vehicle Type: M		0) 10)	1 X 15 (SEATED) + 0 (STANDING)
11)	Region: DURBA		10)	
12.1	FROM RANK (1 STREET PICK U SIMELANE PICK U PICK UP AND DI TRIP FROM BEF PIXLEY KASEME AVENUE, LEFT I	P DROP, LEFT INTO BOSCOMBE PLACE AND ONTO MONTY UP AND DROP OFF, ONTO DAVID WEBSTER, INTO STEVE E ROP OFF, LEFT INTO KING DINIZULU ROAD PICK UP AND DF IEA ROAD TO RANK 112 A ADDINGTON HOSPITAL FROM BE S STREET, RIGHT INTO MAHATMA GHANDI ROAD, LEFT INTO NTO ERSKINE TERRACE INTO RANK 112A AT ADDINGTON	NTO RUT NAICKEF BIKO ROA ROP OFF REA ROA D BELL S HOSPITA	
12.2	2206LS2206LS0	0142039 - BLUE LAGOON 112C TO BEREA ROAD THROUGH	ST ANDF	REWS.
	INTO ARGYLE, L SOMTSEU ROAI PLAYFAIR, RIGH INTO ST ANDRE RANK 112B. PIC	LEFT INTO PLAYFAIR ROAD, RIGHT INTO SANDOWN ROAD, D, RIGHT INTO PLAYFAIR LEFT INTO K E MASINGA ROAD, RI IT INTO DR. PRIXLEY KASEME ROAD, LEFT INTO MAHATMA W?S STREET, STOP AT THE DESIGNATED STOP AREA, THE KING UP AND DROPPING OFF ALONG THE WAY ON DESIGN	PICK UP IGHT INT GHANDI EN LEFT I IATED AF	, RIGHT INTO ÁNTON LEMBEDE, LEFT INTO BROAD STREET, RIGHT NTO JOSEPH NDULI, LEFT INTO ANTO LEMBEDE STREET, ONTO REAS.
	RIGHT INTO PAI STOP FOR PICK WAY, LEFT INTO SOMTSEU ROAI INTO SNELL PAI	RK STREET PICK UP AND DROP OFF, RIGHT INTO ALEXAND UP?S AND DROP OFF?S, LEFT INTO JOSEPH NDULI STREE) GILLESPIE STREET, RIGHT INTO BOSCOMBE PLACE, LEFT), RIGHT INTO SOL HARRIS CRESCENT, RIGHT INTO SANDO	er stre T, right Into K. Dwn ro/	DROP OFF, RIGHT INTO PARK STREET PICK UP AND DROP OFF, EET, LEFT INTO ST ANDREWS STREET, STOP AT THE DESIGNATED I NITO DR PIXLEY KASEME DROP OFF AND PICK UP ALONG THE E MASINGA ROAD, RIGHT INTO PLAYFAIR ROAD, LEFT INTO AD, LEFT INTO PLAYFAIR ROAD, RIGHT INTO ARGYLE ROAD, LEFT N RIGHT INTO SNELL PARADE, LEFT INTO RANK 112C. PICKING UP
	CASINO THE DE SANDOWN ROA MASINGA ROAD RIGHT INTO JUL	JE LAGOON THROUGH PINE STREET TO BEREA ROAD (KIN SIGNATED STOP, PICK UP AND DROP OFF, LEFT INTO SNE D, PICK UP AND DROP OFF, LEFT INTO SOL HARRIS CRESC , RIGHT INTO BOSCOMBE, ONTO MONTY NAICKER STREET	LL PARA ENT, LE	ILU)FROM RANK 112C ON SNELL PARADE, INTO SUN COAST DE, RIGHT INTO ARGYLE, LEFT INTO PLAYFAIR ROAD, RIGHT INTO FT INTO SOMTSEU ROAD, RIGHT INTO PLAYFAIR, LEFT INTO K.E INTO JOSEPH NDULI STREET, LEFT INTO DAVID WEBSTER STREET, VE BIKO ROAD, LEFT INTO BOTANIC GARDENS ROAD, LEFT INTO
				Y KASEME, LEFT INTO GILLESPIE STREET, RIGHT INTO BOSCOMBE A ROAD, RIGHT INTO PLAYFAIR ROAD, LEFT INTO SOMTSEU, RIGHT
12.3	2206LS2206LS0	0142041 - RANK 112B BEREA ROAD TO 112A ADDINGTON H	OSPITAL	
	ALEXANDER ST STREET, RIGHT LEFT INTO PRIN	REET, LEFT INTO ST ANDREWS STREET, STOP AT THE DES INTO DR. PIXLEY KASEME DROP OFF AND PICK UP ALONG	IGNATE	HT INTO PARK STREET PICK UP AND DROP OFF, RIGHT INTO D STOP FOR PICK UPS AND DROP OFFS, LEFT INTO JOSEPH NDULI Y, RIGHT INTO MAHATMA GHANDI ROAD, THEN LEFT BELL STREET NE TERRACE, ONTO RANK 112A ADDINGTON HOSPITAL. PICK UP
	STREET PICK A AVENUE, PICK U LEFT INTO KING	ND DROP, LEFT INTO DR. PIXLEY KASEME, LEFT INTO MAH. JP AND DROP OFF, LEFT INTO M.L SULTAN, LEFT INTO STE I DINIZULU ROAD PICK UP AND DROP OFF OPPOSITE BERE	ATMA GH VE BIKO, A CENTF	ITO RUTHERFORD STREET PICK AND DROP, RIGHT INTO GILLESPIE IANDI, RIGHT INTO ANTON LEMBEDE, RIGHT INTO JULIUS NYERERE LEFT INTO BOTANIC GARDENS ROAD PICK UP AND DROP OFF, IE ON BEREA ROAD (KING DINIZULU ROAD).
12.4	FROM RANK 112 ALEXANDER ST RIGHT INTO DR K.E MASINGA R LEFT INTO PLA	REET, LEFT INTO ST ANDREWS STOP AT THE DESIGNATEL PIXLEY KASEME DROP OFF AND PICK UP ALONG THE WAY OAD, RIGHT INTO PLAYFAIR ROAD, LEFT INTO SOMTSEU R	ROP OFF STOP F , LEFT IN OAD, RIG	, RIGHT INTO PARK STREET PICK UP AND DROP OFF, RIGHT INTO OR PICK UPS AND DROP OFFS, LEFT INTO JOSEPH NDULI STREET, ITO GILLESPIE STREET, RIGHT INTO BOSCOMBE PLACE, LEFT INTO IHT INTO SOL HARRIS CRESCENT, RIGHT INTO SANDOWN ROAD, E, RIGHT INTO DESIGNATED STOP AT SUNCOAST CASINO, THEN
	INTO ARGYLE, L SOMTSEU ROAI PLAYFAIR RIGH INTO ST ANDRE	.EFT INTO PLAYFAIR ROAD, RIGHT INTO SANDOWN ROAD, D, RIGHT INTO PLAYFAIR, LEFT INTO K.E MASINGA ROAD, F T INTO DR. PIXLEY KASEME ROAD, LEFT INTO MAHATMA G	PICK UP NGHT INT HANDI, F FT INTO	STOP, PICK UP AND DROP OFF, LEFT INTO SNELL PARADE, RIGHT AND DROP OFF, LEFT INTO SOL HARRIS CRESCENT LEFT INTO TO BOSCOMBE, LEFT INTO GILLESPIE STREET, RIGHT INTO NIGHT INTO ANTON LEMBEDE, LEFT INTO BROAD STREET, RIGHT JOSEPH NDULI, LEFT INTO ANTON LEMBEDE STREET, RIGHT INTO 112B.

		transport Department: Transport Province of KwaZulu-Natal		GAZETTE LGKZNG38-2019-DEC REGION: ALL
1)	Application Nun	nber: APP0120364	2)	Gazette Number: LGKZNG38-2019-DEC
3)	Applicant: D RA ID NO. 80032150 Association: CH		4)	Applicant Address: 361 ROAD 701 CHATSWORTH 4092
5)	Existing Licence ID NO. 55100151	e Holder: I RAMLAKAN 186086	6)	Existing Licence Holder Address: 361 ROAD 701 MONTPORD CHATSWORTH 4092
7)	Type of applicat	ion: NORMAL TRANSFER	8)	Operating Licence Number: LGKZN1203000100
9)	Vehicle Type: M	INIBUS	10)	1 X 15 (SEATED) + 0 (STANDING)
11)	Region: NINGIZ	MU 2		
12.1	22064X21004R00050287 - CHECKERS CENTRE IN JOYHURST STREET IN CHATSWORTH, TO DURBAN: FROM CHECKERS CENTRE IN JOYHURST STREET, CHATSWORTH, RIGHT INTO MAIN STREET, LEFT INTO CHATSDENE STREET, RIGHT INTO FLORENCE NIGHTINGALE DRIVE, LEFT INTO HIGGINSON HIGHWAY, RIGHT INTO CROSSMOOR DRIVE, LEFT INTO MOORCROSS DRIVE, LEFT INTO ROAD 1124 UP UNTIL THE CORNER WITH KLAARWATER DRIVE, AND RETURN ALONG ROAD 1124, LEFT INTO MOORCROSS DRIVE, INTO ARENA PARK DRIVE, RIGHT INTO MOORTON DRIVE, LEFT INTO ROAD 751, LEFT INTO ROAD 701, RIGHT INTO ROAD 502, LEFT INTO ROAD 501, RIGHT INTO ARENA PARK DRIVE, LEFT INTO CHATSWORTH CIRCLE, RIGHT INTO MAIN STREET, INTO ROAD 301, RIGHT INTO WOODHURST DRIVE, INTO COLLIER AVENUE, RIGHT INTO CHATSWORTH MAIN ROAD, INTO PELICAN DRIVE, LEFT INTO HAVENSIDE DRIVE, RIGHT INTO IMPALA DRIVE, RIGHT INTO HIGGINSON HIGHWAY, INTO GRIMBYS ROAD, LEFT INTO SOUTH COAST ROAD, RIGHT INTO PREWAY, LEFT INTO MOORE ROAD, RIGHT INTO WARWICK AVENUE, RIGHT INTO ALICE STREET, RIGHT INTO SOUTHERN FREEWAY, LEFT INTO MOORE ROAD, RIGHT INTO VARWICK AVENUE, RIGHT INTO ALICE STREET, RIGHT INTO SOUTHERN FREEWAY, LEFT INTO MOORE ROAD, RIGHT INTO ALBERT STREET, THEN LEFT INTO PRINCE EDWARD STREET INTO RANK 116 AND RETURN ALONG PRINCE ALFRED, INTO SMITH STREET, INTO SOUTHERN FREEWAY AND RETURN ALONG THE FORWARD ROUTE IN REVERSE.			

		transport Department: Transport Province of KwaZulu-Natal		GAZETTE LGKZNG38-2019-DEC REGION: ALL		
1)	Application Nur	nber: APP0120379	2)	Gazette Number: LGKZNG38-2019-DEC		
3)	Applicant: KJ N ID NO. 6212315	ZAMA	4)	Applicant Address: L 255 UMLAZI T/SHIP P O UMLAZI KWA-ZULU NATAL 4240		
5)	Existing Licenc ID NO. NOT APP	e Holder: NOT APPLICABLE PLICABLE	6)	Existing Licence Holder Address: NOT APPLICABLE		
7)	Type of applica	tion: NEW OPERATING LICENCE	8)	Operating Licence Number: NOTAVAILABLE		
9)	Vehicle Type: M	IINIBUS	10)	1 X 15 (SEATED) + 0 (STANDING)		
11)	Region: UGU-O	GWINI				
12.1	2100HE11008Z1	0054980 - 4. PORT SHEPSTONE TO JOHANNESBURG.				
				URN WINKELSPRUIT TO UMBUMBULU TO PIETERMARITZBURG TO TO WANDERERS STREET TAXI RANK JOHANNESBURG AND		
12.2	2100HE21004R1	0054976 - PORT SHEPSTONE TO DURBAN				
	ROAD TO OFF L	NE ALONG RYDER STREET JOINING R102 TO HIBBERDENE OAD ISIPHINGO, REUNION, WEMA TO BROOK STREET 61, A STONE TAXI RANK RYDER STREET.	LOAD H	BBERDENE, FAFA, UMKOMAAS, AMANZIMTOTI JOINING JOURNEY JRN TO PORT SHEPSTONE OFFLOAD, UMTHWALUME, HIBBERDENE		
12.3	2100HE3202US1	0054979 - PORT SHEPSTONE TO MTATA				
	UMTATA TO MA	PORT SHEPSTONE TAXI RANK TO MANDELA DRIVE ALONG N2 IZINGOLWENI- HARDING- KOKSTAD OFF LOAD MT AYLIFF, QUMBU, TSOLO, MT FREE TO UMTATA TO MADERIA STREET, AND RETURN TO PORT SHEPSTONE. OFF LOAD PADDOCK, MURCHISON, BOBOYI, MARBURG BATES DIRECT TO PORT SHEPSTONE TAXI RANK.				
12.4	22067A22066O1	22067A22066O10054977 - 2. PORT SHEPSTONE TO UMZINTO				
	PORT SHEPSTO	PORT SHEPSTONE TAXI RANK ALONG RYDER STREET JOINING R102 TO HIBBERDEN JOINING SEZELA ROAD TO UMZINTO TAXI RANK RETURN TO PORT SHEPSTONE TAXI RANK OFF LOAD FAFA, HIBBERDENE DIRECT TO PORT SHEPSTONE TAXI RANK.				
12.5		22067A22067A00054982 - FROM ZAMOKUHLE TAXI RANK TO POINT WITHIN THE PROVINCE OF KZN ONLY. NO PICKING UP OR SETTING DOWN OF PASSENGERS EN ROUTE.				
12.6	TURN RIGHT IN HOSPITAL, DRC FROM APPROVI	TO N2 AND PROCEED ALONG NO PICKING UP PASSENGER: POFF AT RIETFLEGH PROCEED TO APPROVED TAXI RANK ED TAXI RANK UMZIMKHULU TUM INTO R56 PROCEED ALON	s, turn Umzimk Ng R56 t Dtum Le	HULU AND LOAD OFF. URN. LEFT INTO N2 PROCEED PASS HARDING PROCEED DROP FT INTO NELSON MANDELA DRIVE TURN LEFT INTO RYDER		
12.7	LEFT INTO CON RIGHT INTO R33 DROP OFF PAS APPROVED TAX INBOUND ROUT FROM APPROV LEFT INTO R39 AT VILLA MOYA BAZLEY STREE CONNOR STREI APPROVED TAX	KZPRERC2710202 - FROM APPROVED TAXI RANK IN PORT SHEPSTONE ALONG RYDER STREET TURN RIGHT INTO DENIS SHEPSTONE STREET TURN LEFT INTO CONNER STREET AND RIGHT INTO BAZLEY STREET TURN RIGHT INTO N2 PROCEED AND TURN LEFT INTO R620, PROCEED AND TURN RIGHT INTO R39 DROP OFF AND PICK UP AT SOUTH COAST MALL AT SHELLY BEACH RETURN ALONG R39 AND TURN RIGHT INTO R620 PROCEED DROP OFF PASSENGERS AT SHELLY BEACH, UVONGO, MANABA, NKONGWENI PROCEED STRAIGHT ALONG R620 PROCEED AND TURN LEFT INTO APPROVED TAXI RANK IN MARGATE AND OFF LOAD. INBOUND ROUTE FROM APPROVED TAXI RANK MARGATE TURN RIGHT INTO R620 PROCEED ALONG AND DROP OFF AT MANABA, UVONGO, SHELLY BEACH AND TURN LEFT INTO R39 DROP OFF AND PICK UP AT SOUTH COAST MALL, RETURN ALONG R39 AND LEFT INTO R620 PROCEED AND DROP OFF AND DICK UP AT VILLA MOYA PROCEED AND DROP OFF A SAVIDI FET COLLEGE PROCEED PROCEED AND DROP OFF PROCEED TURN RIGHT INTO R1040 PROCE BAZLEY STREET, DROP OFF AT PORT SHEPSTONE DISTRICT HOSPITAL PROCEED AND DROP OFF AT PORT SHEPSTONE LIBRARY, TURN RIGHT INTO CONNOR STREET AND LEFT INTO WOOLY STREET LEFT INTO DENIS SHEPSTONE STREET AND TURN INTO RYDER STREET PROCEED INTO APPROVED TAXI RANK KIN PORT SHEPSTONE.				
12.8	PROCEED AND LEFT INTO R102 PROCEED STRA	TURN RIGHT INTO WOOLY STREET AND TURN LEFT INTO C PROCEED TURN RIGHT INTO N2 NORTH PROCEED AND TU AIGHT TURN RIGHT INTO APPROVED TAXI RANT AT UMZINT	ONOR S	G RYDER STREET TURN LEFT INTO DENIS SHEPSTONE STREET TREET AND TURN RIGHT INTO AIKEN STREET, PROCEED TURN ISEZELA ROAD PROCEED ALONG OFF LOAD EMALANGENI		
	INBOUND ROUT	Έ:				
	PROCEED AND CONOR STREET STRAIGHT INTO	DROP OFF EFAFA, MTHWALUME, HIBBERDENE PROCEED A T AND TURN RIGHT INTO WOOLY STREET, AND LEFT INTO D APPROVED TAXI RANK IN PORT SHEPSTONE AND OFF LO	ALONG R DENIS SH AD.			
12.9		TO N2 NO PICK UP ON N2 PROCEED AND TURN RIGHT INTO		TREET TURN RIGHT INTO NELSON MANDELA DRIVE PROCEED, E STREET (R56) PROCEED TUM RIGHT INTO APPROVED TAXI RANK		
	INBOUND ROUT	E:				
	FROM APPROVED TAXI RANK KOKSTAD TURN LEFT INTO HLOPHE STREET NO PICK UP ON THE ROAD TURN LEFT INTO N2, PROCEED DROP OFF AT MURCHISON, BHOBHOYI, MARBURG TURN LEFT INTO NELSON MANDELA DRIVE TURN LEFT INTO RYDER STREET AND INTO APPROVED TAXI RANK PORT SHEPSTONE AND OFF LOAD.					

	transport Department: Transport Province of KwaZulu-Natal		GAZETTE LGKZNG38-2019-DEC REGION: ALL		
1)	Application Number: APP0120388	2)	Gazette Number: LGKZNG38-2019-DEC		
3)	Applicant: BP NTULI ID NO. 7403120551089 Association: BHEKISIZWE TAXI ASSOCIATION	4)	Applicant Address: P O BOX 140 KRANSKOP		
5)	Existing Licence Holder: NOT APPLICABLE ID NO. NOT APPLICABLE	6)	3268 Existing Licence Holder Address: NOT APPLICABLE		
7)	Type of application: NEW OPERATING LICENCE	8)	Operating Licence Number: NOTAVAILABLE		
9)	Vehicle Type: MINIBUS	10)	1 X 15 (SEATED) + 0 (STANDING)		
11)	Region: UTHUNGULU				
12.1	.1 2207EP1205GJ10121271 - NKANDLA TO JOHANNESBURG CBD FROM DOLWANE (NKANDLA) TAXI RANK TAKE P16/2 & P16/3 ROAD, TO R55, TURN LEFT TO R48, THEN LEFT TO R68 IN NQUTHU TO BLOOD RIVER STREET, INTO R34, UTRECHT CONTINUE TO STOP STREET, TURN RIGHT INTO R23 VOLKSRUST ROAD, INTO LAINGREK STREET, TURN LEFT INTO JOUBERT STREET, RIGHT AGAIN INTO PIENAAR STREET IN VOLKSRUST, CONTINUE ALONG R23, INTO BOTHA STREET, RIGHT ON LOMBARD STREET, LEFT TO R23, PASS ON KROGH STREET, IN STANDERTON, CONTINUE ON R23, PASS GREYLINGSTAD, BALFOUR, TURNING RIGHT INTO N3, CONTINUE LEFT TO R23, PASS ON KROGH STREET, IN STANDERTON, CONTINUE ON R23, PASS GREYLINGSTAD, BALFOUR, TURNING RIGHT INTO N3, CONTINUE LEFT TO R23, PASS ON KROGH STREET, IN STANDERTON, CONTINUE ON R23, PASS GREYLINGSTAD, BALFOUR, TURNING RIGHT INTO N3, CONTINUE LEFT INTO M2 WEST, SET DOWN PASSENGERS, RIGHT INTO MAIN REEF ROAD, TURNING LEFT ON THE SAME STREET, JOIN JOHN PAGE ROAD, INTO JEPPE STATION, TURN LEFT INTO COMMISSIONER STREET SET DOWN PASSENGERS, CONTINUE TURN RIGHT INTO VON WIELLIGH, SET DOWN PASSENGERS, CONTINUE TURN LEFT INTO PLEIN STREET, SET DOWN PASSENGERS, CONTINUE TURN RIGHT INTO RISSIK STREET, SET DOWN PASSENGERS, CONTINUE TURN LIGHT INTO DE VILIERS STREET, SET DOWN PASSENGERS, CONTINUE INTO PARK CITY IN THE MUNICIPALITY OF JOHANNESBURG				
	FROM PARK CITY ON THE DE VILLIERS, TURN LEFT INTO HARRISON S INTO JOHN PAGE INTO MAIN REEF TURN INTO M2, CONTINUE LEFT IN	STREET, CONT	INUE TURN LEFT INTO MARKET STREET, CONTINUE TURN RIGHT , CONTINUE SAME ROUTE AS ON THE FORWARD JOURNEY.		
12.2	2207EP22068T10121256 - DOLWANE TO PIETERMARITZBURG FROM (NKANDLA) DOLWANE TAXI RANK, TURN RIGHT ON P16/2, PICK STOP SIGN, TURN RIGHT SET DOWN TO JOIN R74, GO (RESTRICTED GREYTOWN, TURN LEFT TO JOIN R33, GO AHEAD TO PASS MISAPH, A ROAD, JUST BEFORE ENTERING THE TOWN (PIETERMARITZBURG), T	FROM PICKING	G UP AND SETTING DOWN) PASS KRANSKOP, BEFORE SIGN TURN LEFT TO JOIN R33 AND GREYTOWN ROAD, BHAMBATHA		
12.3	2207EP2206LS10121257 - DOLWANE TO DURBAN FROM (NKANDLA) DOLWANE TAXI RANK, TURN RIGHT O JOIN R16/2, DOWN TO JOHNSON'S DRIFT UP TO KRANSKOP, ON THE STOP SIGN TURN RIGHT TO JOIN R74, PASS KRANSKOP, DOWN TO STANGER, PASS STANGER AND KEEP LEFT TO JOIN N2 TO DURBAN, TURN LEFT TO JOIN VICTORY STREET, TURN LEFT TO JOIN MARKET STREET, TURN LEFT TO MARKET TAXI RANK AND RETURN				
12.4	2207EP2206Y410121267 - DOLWANE TO MELMOTH FROM DOLWANE TAXI RANK, TURN LEFT TO JOIN P16/2, PICK UP AND SET DOWN PASSENGERS, GO AHEAD TILL Y-JUNCTION, WRITTEN QUDENI AND NQUTU, PICK UP AND SET DOWN PASSENGERS, TAKE THE RIGHT HAND TO JOIN P90, GO DOWN AND CROSS NSUZE BRIDGE, PICK UP AND SET DOWN PASSENGERS, GO AND PASS VULEKA, GO AHEAD AGAIN TILL STOP SIGN, TURN LEFT TO JOIN R68, GO ON AND CROSS MHLATHUZE BRIDGE, SET DOWN PASSENGERS, GO PASS KTAZA, STRAIGHT ON TILL STOP SIGN, TURN RIGHT TO JOIN R34, FROM ULUNDI, SET DOWN PASSENGERS, GO STRAIGHT TILL PASS GARAGE, TURN LEFT ON VICTORIA STREET, TURN LEFT AGAIN INTO MELMOTH TAXI RANK.				
12.5	2207EP2206YH10121270 - 8.DOLWANE TO ULUNDI.				
	FROM (NKANDLA) DOLWANE TAXI RANK, TURN LEFT TO JOIN P16/2, PICK UP AND SET DOWN PASSENGERS, GO ON TILL Y-JUNCTION WRITTEN QUDENI AND NQUTU, PICK UP AND SET DOWN PASSENGERS, TAKE THE RIGHT HAND TO JOIN P90, PICK UP AND SET DOWN PASSENGERS, GO DOWN TILL NSUZE BRIDGE, GO ON AND PASS VULEKA TILL STOP SIGN, SET DOWN PASSENGERS ONLY, TURN LEFT TO JOIN P50/3, DRIVE 1KM, TURN RIGHT TO JOIN R68, GO ON AND CROSS MHLATHUZE BRIDGE, SET DOWN PASS KATAZA, JUST AFTER KATAZA, TURN LEFT, GO STRAIGHT PASS MTHONJANENI LODGE TILL STOP SIGN, TURN LEFT TO JOIN R66, GO DOWN TURN RIGHT TILL UNDER RAILWAY BRIDGE, TURN RIGHT TO ULUNDI TAXI RANK AND NO RETURN TRIPS.				
12.6	2207EP22071T10121260 - DOLWANE TO ESHOWE FROM (NKANDLA) DOLWANE TAXI RANK, TURN RIGHT TO JOIN P16/3, TURN LEFT TO JOIN P15, PICK UP AND SET DOWN PASSENGERS, GO TO LINDELA, AT THE STOP SIGN, SET DOWN PASSENGERS ONLY, RIG PASS GEORGE HOTEL AT ESHOWE, TAKE LEFT TO ESHOWE TAXI RAI	AHEAD TILL N GHT ON P15, G	SUZE BRIDGE, PICK AND SET DOWN PASSENGERS, CROSS IT UP O AHEAD TILL STOP SIGN P50/2, TURN RIGHT, GO STRAIGHT AND		
12.7	2207EP207EP00121259 - DOLWANE TO NKANDLA FROM (NKANDLA) DOLWANE TAXI RANK, TURN LEFT TO JOIN PICK UP AND SET DOWN PASSENGERS P16/2, GO AHEAD TILL Y-JUNCTION, WRITTEN QUDENI AND NQUTU, TAKE THE RIGHT HAND, JOIN P90, PICK UP AND SET DOWN PASSENGERS, GO ON TILL NSUZE BRIDGE, NO PICK UP AND SET DOWN, CROSS IT GO ON AND PASS VULEKA ON THE TARRED ROAD TILL STOP SIGN, TURN RIGHT TO JOIN P50/3, GO STRAIGHT TO TOWN PASS POLICE STATION, TURN RIGHT TO NKANDLA TAXI RANK AND RETURN				
12.8	2207EP2207GY10121268 - DOLWANE TO NQUTU FROM (NKANDLA) DOLWANE TAXI RANK, TURN LEFT TO JOIN P16/2, P TAKE THE LEFT HAND TO JOIN P16/3, PICK UP AND SET DOWN PASSE QUDENI TAXI RANK, PASS MACHUWNINI CLINIC, UP TO SLUTSHANA P R68, SET DOWN PASSENGERS AND GO STRAIGHT TO NQUTU, AT THE TAXI RANK AND RETURN THE SAME AS ABOVE.	ENGERS, DRIV	E ON TO PASS EKOMBE POLICE STATION AND HOSPITAL, PASS ET DOWN PASSENGERS, ON THE STOP SIGN TURN LEFT TO JOIN		
12.9	2207EP2207KA10121258 - DOLWANE TO KRANSKOP FROM (NKANDLA) DOLWANE TAXI RANK, TURN RIGHT TO JOIN R16/2, DOWN PASSENGERS, CROSS THE TUGELA BRIDGE, GO UP AND PASS THE STOP SIGN TURN RIGHT TO KRANSKOP TAXI RANK AND RETURN	S GCOTHOYI, F	SET DOWN PASSENGERS TO JOHNSONS DRIFT, PICK UP AND SET PICK UP AND SET DOWN PASSENGERS, TILL TO KRANSKOP, AT		

		transport Department: Transport Province of KwaZulu-Natal		GAZETTE LGKZNG38-2019-DEC REGION: ALL
1)	Application Nun	nber: APP0120389	2)	Gazette Number: LGKZNG38-2019-DEC
3)	Applicant: SC Y ID NO. 75012553 Association: MA		4)	Applicant Address: 29 PEGASUS ROAD MARRIANN RIDGE PINETOWN KWA-ZULU NATAL 3610
5)	Existing Licence ID NO. 52060751	e Holder: GJ SKEEF 52080	6)	Existing Licence Holder Address: 27 HYDRA PLACE MARIANRIDGE PINETOWN KWA-ZULU NATAL 3610
7)	Type of applicat	ion: NORMAL TRANSFER	8)	Operating Licence Number: LGKZN1503001215
9)	Vehicle Type: M	INIBUS	10)	1 X 15 (SEATED) + 0 (STANDING)
11)	Region: DURBA	N WEST		
12.1	FROM MARIANR DUTCH ROAD, A PICK UP FROM 3 FACING WESTEI RICHMOND ROA MARIANRIDGE N 1(A) ALTERNATE FROM MARIANR ALONG KYALAM LANE AND PROC	LICE STREET, RIGHT INTO SOLDIERS WAY AND DRC SOLDIERS WAY TAXI RANK, GO DOWN SOLDIERS WA ALY DIRECTION ON N3, PROCEED UNTIL YOU REACH D, PASS N.P.A, TURN RIGHT INTO MILKY WAY AND P IEW TOWNSHIP AND PROCEED TO TAXI RANK. FOUTE TO DURBAN IDGE TAXI RANK ALONG MILKY WAY, LEFT INTO M1, I ROAD, HILLCLIMB ROAD, TRAFFORD ROAD, LEFT IN ZEED TO OLD MAIN ROAD TO COWIES HILL, M13, PR	DP OFF PASSEN Y, TURN RIGHT MARIANHILL/R ROCEED STRAI PROCEED TO F NTO RICHMOND DCEED TO R613	E TO RICHMOND ROAD RIGHT INTO N3, BEREA ROAD NORTH, OLD GERS AT SOLDIERS WAY TAXI RANK AND RETURN AS FOLLOWS: INTO PINE STREET, CARRY ON UNTIL YOU JOIN N3 FREEWAY ICHMOND ROAD OFFRAMP, TURN LEFT INTO AND ALONG GHT TO NEPTUNE DRIVE, MARIANRIDGE, TO CENTRAL DRIVE INCHMOND ROAD, LEFT INTO WESTMEAD INDUSTRIAL AREA, ROAD, RIGHT INTO ANDERSON ROAD, LEFT INTO STANSFIELD PASS WESTVILLE CENTRE, TO 45TH CUTTING, TO SHERWOOD RANK AND RETURN SUBSTANTIALLY ALONG THE SAME ROUTE.
12.2	FROM MARIANR ROAD, TURN LE FROM THE TAX	FT INTO STANSFIELD LANE, THEN STOP AT STANFIE I RANK TURN RIGHT TO ANDERSON ROAD, ON THE F	LD TAXI RANK A	IOND ROAD INTO OLD MAIN ROAD, TURN RIGHT TO ANDERSON ND OFF LOAD PASSENGERS AND RETURN AS FOLLOWS:- OBOTS, TURN LEFT INTO OLD MIAN ROAD, PROCEED TO JOIN RAL DRIVE, AND PROCEED TO MARIANRIDGE TAXI RANK.

3) 1 5) 1 7) 7	Applicant: IN MA ID NO. 52110107 Association: M.N Existing Licence ID NO. NOT APP	29083 N.R. (UMLAZI WEST) TAXI ASSOCIATION Holder: NOT APPLICABLE	2) 4)	Gazette Number: LGKZNG38-2019-DEC Applicant Address: 111 ETTRIDE RD	
5) 7) -	D NO. 52110107 Association: M.N Existing Licence D NO. NOT APP	29083 N.R. (UMLAZI WEST) TAXI ASSOCIATION Holder: NOT APPLICABLE	4)	111 ETTRIDE RD	
7) ⁻	I D NO. NOT APP			BLUFFK	
· ·		LICABLE	6)	4052 Existing Licence Holder Address: NOT APPLICABLE	
· ·	Type of applicati	on: NEW OPERATING LICENCE	8)	Operating Licence Number: NOTAVAILABLE	
	Vehicle Type: M		0) 10)	1 X 13 (SEATED) + 0 (STANDING)	
- /	Region: NINGIZM		10,		
, 12.1	220BG921004R00) 192410 - CORNER OF NQWELE ROAD AND UKHOZI R	OAD UMLAZI S	TATION - DURBAN (PINE STREET TAXI BANK).	
	JOSIAH DLAMINI INTO SIQANDU F ROAD 1103 RIGH	ROAD RIGHT INTO MPEVU ROAD LEFT INTO ROAD N OAD AND RETURN ALONG SINQANDU INTO SOQALAI	IO 108075 AND BA AVENUE RIG	IG UKHOZI ROAD RIGHT INTO MANGOSUTHU HIGHWAY LEFT INTO RETURN LEFT TO MPEVU ROAD LEFT INTO SOQALABA AVENUE GHT INTO MPEVU ROAD RIGHT INTO ROAD NO 1002 LEFT INTO OFF LOAD AND LOAD TURN INTO THE M4 RIGHT INTO WEST	
12.2	220BG921004R00	192411 - CORNER OF NGQWELE ROAD AND UKHOZI	ROAD UMLAZI	STATION - DURBAN (UNIVERSITY AVENUE TAXI RANK)	
	EZINDONGENI O	NER OF NGWELE ROAD AND UKHOZI ROAD (UMLAZI S FFLOAD AND LOAD TURN INTO M4 LEFT INTO MOORE L ROAD, LOPOLD ROAD, MARKET, SERVICE ROAD, UI	E ROAD WARW	NG NGQWELE ROAD LEFT INTO ROAD NO 1204 AND PROCEED TO ICK AVENUE, ALICE STREET RIGHT INTO GREY STREET, PINE ENUE TAXI RANK.	
12.3	220BG92202JB00	192419 - CORNER OF NQWELE ROAD AND UKHOZI RO	OAD UMLAZI S	TATION – JACOBS.	
	FROM THE CORNER OF NGWELE ROAD AND UKHOZI ROAD (UMLAZI STATION) ALONG NGQWELE ROAD LEFT INTO ROAD NO 804, INTO ZIHLAHLA ROAD, RIGHT INTO UKHOZI ROAD, LEFT INTO MANGOSUTHU HIGHWAY AND PROCEED TO CORNER OF ROAD NO 1202 AND MANGOSUTHU HIGHWAY (EZINDONGENI) OFFLOAD AND LOAD, INTO MANGOSUTHU HIGHWAY, M4(SOUTHERN FREEWAY), HIMALAYAS ROAD OFF RAMP, RIGHT INTO DURANTA ROAD, LEFT INTO LANSDOWNE ROAD, RIGHT INTO LERWICK ROAD, LEFT INTO CHAMBERLAIN ROAD, LEFT INTO BLUFF ROAD, LEFT INTO SOUTH COAST ROAD AND RETURN ALONG THE SAME ROUTE. 11.B. JACOBS VIA WEMA: MANGOSUTHU HIGHWAY, SOUTH COASTS ROAD, RIGHT INTO HIMALAYAS ROAD AND CONTINUE AS PER ROUTE (A) ABOVE.				
12.4	220BG92202JH00	192415 - CORNER OF NQWELE ROAD AND UKHOZI R	OAD UMLAZI S	TATION - CLAIRWOOD.	
	FROM THE CORNER OF NGWELE ROAD AND UKHOZI ROAD (UMLAZI STATION) ALONG NGQWELE ROAD INTO ROAD 1103, RIGHT INTO SIMELANE ROAD INTO MUGABE ROAD, RIGHT INTO SOUTH SPINAL ROAD PROCEED TO UMLAZI CC. RETURN ALONG SOUTH SPINAL ROAD, LEFT INTO MUGABE ROAD INTO SIMELANE ROAD, RIGHT INTO ROAD NO 1103, LEFT INTO ROAD NO 1103, LEFT INTO ROAD 1204 AND PROCEED TO EZINDONGENI OFF LOAD AND LOAD. INTO MANGOSUTHU HIGHWAY, LEFT INTO OLD SOUTH COAST ROAD, LEFT INTO PENDLEBURY ROAD, RIGHT INTO LEICHESTER ROAD, LEFT INTO KENYON HOWDEN ROAD, RIGHT IONTO MONCLAIR ROAD, RIGHT INTO WOOD				
	ROAD, INTO ROL	AND CHAMPAN DRIVE, RETURN IN REVERSE.		,,,	
12.5	FROM THE COR		STATION) ALON	NG NGQWELE ROAD, RIGHT INTO MANGOSUTHU HIGHWAY, LEFT	
	OFFLOAD AND L AREA, DROPPIN SEACOW LAKE T UMLAZI ALONG T CONDITIONS: NO	OAD PROCEED FROM MANGOSUTHU HIGHWAY INTO 3 OFF PASSENGERS AND PICKING UP AT DESIGNATE 10 INANDA ROAD (M21) AT ROCHDALE PARK INTERSE 1HE SAME ROUTE IN REVERSE. 1) PASSENGER MAY BE PICKED UP AT SPRINGFIELD F	ANS ALONG N ED TAXI STOPS ECTION TURN F	AANGOSUTHU HIGHWAY AND PROCEED TO EZINDONGENI, I2, RIGHT INTO INANDA ROAD (M21) TO SPRINGFIELD INDUSTERIAL S AND TURN LEFT INTO SEACOW LAKE ROAD AND RETURN ALONG RIGHT INTO INANDA ROAD, LEFT ONTO N2 AND RETURN TO G INANDA ROAD AND SEACOW LAKE ROAD OTHER THAN THOSE	
12.6	DESTINED FOR U				
12.0	FROM THE CORI INTO ROAD 1403 HIGHWAY INTO I	, INTO ROAD 1203, RIGHT INTO ROAD NO 1204 AND P	STATION) ALON PROCEED TO E RIGHT INTO B	IG NGQWELE ROAD LEFT INTO MANGOSUTHU HIGHWAY RIGHTR ZINDONGENI OFF LOAD AND LOAD LEFT INTO MANGOSUTHU AY TERRACE, RIGHT INTO SHEPTONE STREET, LEFT INTO PINE	
12.7		192423 - CORNER OF NGQWELE ROAD AND UKHOZI			
	PROCEED TO EZ ROAD, RIGHT IN ROAD, INTO OLD	'INDONGENI OFFLOAD AND LOAD. N2 FREEWAY, N3 (' TO ALBERT ROAD, LEFT INTO ALEXANDRA ROAD, LEF	WESTERN FRE	IG NGQWELE ROAD INTO ROAD 1103, LEFT INTO ROAD 1024 AND EWAY), RIGHT INTO RICHMOND ROAD, LEFT INTO WESTMEAD ORD ROAD, RIGHT INTO GILLITS ROAD, LEFT INTO RICHMOND IREET AND PROCEED TO TAXI RANK AND PROCEED TO TAXI RANK	
12.8	220BG92206RK0	0192420 - CORNER OF NQWELE ROAD AND UKHOZI R	ROAD UMLAZI S	TATION – PINETOWN	
	PROCEED TO CO N3 (WESTERN FI	DRNER OF ROAD 1202 AND MANGOSUTHU HÌGHWAY(REEWAY), M13, LEFT INTO EDEN ROAD OFF RAMP, RI D SHEPSTONE ROAD, RIGHT INTO CROMPTON ROAD	(EZINDONGENI IGHT INTO STA	IG UKHOZI ROAD, LEFT INTO MAGOSUTHU HIGHWAY AND) OFF LOAD AND LOAD, MANGOSUTHU HIGHWAY, N2 FREEWAY, PLETON ROAD, LEFT INTO OLD MAIN ROAD, RIGHT INTO ESCOM IILL STREET AND PROCEED TO TAXI RANK AND RETURN ALONG	
12.9	220BG92206RK0	0192422 - CORNER OF NGQWELE ROAD AND UKHOZI	ROAD UMLAZI	STATION - ALTERNATIVE PINETOWN.	
	JASIAH DLAMINI INTO SINQANDU INTO ROAD 1103 FREEWAY), M13,	ROAD, RIGHT INTO MPEVU ROAD , LEFT INTO ROAD ROAD AND RETURN ALONG ISINQANDU ROAD INTO , RIGHT INTO MANGOSUTHU HIGHWAY AND PROCEE	108075 AND RE SOQALABA AV D TO EZINDON ON ROAD, LEFT	KHOZI ROADRIGHT INTO MANGOSUTHU HIGHWAY, LEFT INTO TURN, LEFT INTO MPEVU ROAD, LEFT INTO SOQALABA AVENUE ENUE, RIGHT INTO MPEVU ROAD, RIGHT INTO ROAD 1002, LEFT IGENI, OFFLOAD AND LOAD, N2 FREEWAY, N3(WESTERN F INTO OLD MAIN ROAD, LEFT INTO CROMPTON STREET, RIGHT WE ROUTE IN REVERSE.	

		transport Department: Transport Province of KwaZulu-Natal	GAZETTE LGKZNG38-2019-DEC REGION: ALL
12.10	220BG9220BG50	0192407 - CORNER OF NGQWELE ROAD AND U	IKHOZI ROAD UMLAZI STATION - EMAWELENI.
	RIGHT INTO UKH	IOZI ROAD LEFT INTO MANGOSUTHU HIGHWA OFF LOAD AND LOAD TURN LEFT INTO ROAD I	AZI STATION) ALONG NGQWELE ROAD LEFT INTO ROAD 804 INTO ZIHLAHLA ROAD Y AND PROCEED TO CORNER OF ROAD 1202 AND MANGOSUTHU HIGHWAY NO 2003 AND PROCEED TO EMAWELENI AND RETURN TO UMLAZI STATION ALONG OF
12.11	220BG9220BG60	0192409 - CORNER OF NGQWELE ROAD AND L	IKHOZI ROAD UMLAZI STATION - EZIMBUZINI.
	INTO JOSAIH DL OFF LOAD AND	AMINI ROAD, INTO ROAD NO 1102 LEFT INTÒ F LOAD TURN RIGHT INTO VENI YENI ROAD INTO	MLAZI STATION) ALONG NGQWELE ROAD RIGHT INTO MANGOSUTHU HIGHWAY LEFT IOAD NO 1103 RIGHT INTO MANGOSUTHU HIGHWAY AND PROCEED TO EZINDONGENI I ROAD NO 12 INTO OLD SOUTH COAST ROAD TO REUNION STATION TO DROP OFF INTO ROAD NO 12 AND PROCEED TO EZIMBUZINI TAXI RANK.
12.12	220BG9220BGA0	0192408 - CORNER OF NQWELE ROAD AND UK	HOZI ROAD UMLAZI STATION - EMSHIYENI HOSPITAL.
	PROCEED TO CO	ORNER OF ROAD NO 1202 AND MANGOSUTHU	VILAZI STATION) ALONG UKHOZI ROAD TURN LEFT INTO MANGOSUTHU HIGHWAY AND HIGHWAY (EZINDONGENI) OFF LOAD AND LOADTURN LEFT INTO THE ROAD LEADING SENGERS AND RETURN TO UMLAZI STATION ALONG ANY OF THE ROUTE BELOW.
12.13	220BG9220BGB0	0192413 - CORNER OF NQWELE ROAD AND UK	HOZI ROAD UMLAZI STATION - DALTON ROAD TAXI RANK.
	INOT ROAD 1204 TO EZINDONGEI INTO SOUTH CC ROAD TO DALTO	I, LEFT INTO ROAD 1203, INTO ROAD 1403, LÈF NI OFF LOAD AND LOAD, LEFT INTO MANGOSU AST ROAD INTO EDWIN SWALES VC DRIVE, IN	MLAZI STATION) ALONG NGQWELE ROAD LEFT INTO MANGOSUTHU HIGHWAY, RIGHT T INTO PHILA NDWANDWE ROAD, LEFT INTO MANGOSUTHU HIGHWAY AND PROCEED THU HIGHWAY INTO M4(SOUTHERN FREEWAY) LEFT INTO EDWIN SWALES OFF RAMP, TO UMBILO ROAD, GALE STREET, MOORE ROAD, RIGHT INTO SYNEY ROAD/WILLIAMS ROAD, WISLEY ROAD, MAYDON ROAD, LEFT INTO MOORE ROAD INTO WILLIAMS RN IN REVERSE.
12.14	220BG9220BGC0	0192418 - CORNER OF NGQWELE ROAD AND U	JKHOZI ROAD UMLAZI STATION - BLUFF.
	INTO ROAD NO 4 HIGHWAY M4(SC INN ROAD AND F PROCEED TO SC	103 RIGHT INTO VENI YENI ROAD, RIGHT INTO JUTHERN FREEWAY), HIMALAYS OFF RAMP IN PROCEED RIGHT INTO TARA ROAD INTO WESL JUTH COAST ROAD, LEFT INTO SOUTH COAST	MLAZI STATION) ALONG NGQWELE ROAD LEFT INTO MANGOSUTHU HIGHWAY,LEFT SOLOMON MAHLANGU ROAD, LEFT INTO MANGOSUTHU HIGHWAY, MANGOSUTHU TO SERVICES ROAD RIGHT INTO DURANTA ROAD, LEFT INTO TARA ROAD, INTO GRAY'S EY ROAD, LEFT INTO LIGHT HOUSE ROAD, LEFT INTO BLUFF ROAD (M16), AND ROAD RIGHT INTO MANGOSUTHU HIGHWAY AND PROCEED TO THE STARING POINT AS UP OF PASSENGERS ALONG THE ROUTE OTHER THEN THOSE DESTINED FOR UMLAZI.
12.15	220BG9239BJZ0	0192416 - CORNER OF NQWELE ROAD AND UK	HOZI ROAD UMLAZI STATION - SOUTH COAST ROAD
	ROAD, LEFT INT INTO MAPHUTH AND PROCEED	O MQANGALA ROAD, RIGHT INTO MAPHUTHÀ I A ROAD AND RETURN ALONG NAPHUTHA ROA FO EZINDONGENI OFFLOAD AND LOAD INTO M	VILAZI STATION) ALONG NGQWELE ROAD INTO ROAD 1103,RIGHT INTO MABHUDA ROAD AND RETURN ALONG MAPHUTHA ROAD, LEFT INTO MQANGALA ROAD, RIGHT D, RIGHT INTO MABHUDA ROAD, RIGHT INTO ROAD NO 1103, LEFT INTO ROAD NO 1204 ANGOSUTHU HIGHWAY, OLD SOUTH COAST ROAD, SOUTH COAST ROAD, RIGHT INTO IHT INTO MANGOSUTHU HIGHWAY TO UMLAZI,RETURN IN REVERSE.
	RESTRICTION: N COAST ROAD.	IO PICKING UP OF PASSENGERS WITHIN THE N	MONTCLAIR AREA FROM ENTERING PENDLEBURY ROAD UNTIL REACHING SOUTH

2	Image: style="text-align: center;">transport Department: Transport Province of KwaZulu-Natal		GAZETTE LGKZNG38-2019-DEC REGION: ALL		
1)	Application Number: APP0120399	2)	Gazette Number: LGKZNG38-2019-DEC		
3)	Applicant: BE NGCOBO ID NO. 7510245445086 Association: KWAMNYANDU TAXI OWNERS ASSOCIATION	4)	Applicant Address: W 547 UMLAZI T/SHIP UMLAZI , DURBAN KWAZULU-NATAL		
5)	Existing Licence Holder: NOT APPLICABLE ID NO. NOT APPLICABLE	6)	4066 Existing Licence Holder Address: NOT APPLICABLE		
7)	Type of application: NEW OPERATING LICENCE	8)	Operating Licence Number: NOTAVAILABLE		
9)	Vehicle Type: MINIBUS	10)	1 X 15 (SEATED) + 0 (STANDING)		
11)	Region: NINGIZMU 2				
12.1	22060B21004R00049765 - UMLAZI SECTION Z TO DURBAN METRO FROM Z RANK, JOIN SPINAL ROAD, TURN RIGHT INTO SIMELNANE ROAD, TURN RIGHT INTO DINIZULU GROVE, TURN RIGHT INTO BHUBESI PLACE AA TURN RIGHT INTO NGWENYA GROVE, TURN RIGHT INTO BOYI SIMELANE AVENUE, LEFT INTO MUGABE ROAD, LEFT INTO SOUTH SPINAL ROAD AND PROCEED AS PER ROUTE 5.				
12.2	2206QB21004R00049766 - UMLAZI SECTION Z TO DURBAN METRO FROM Z RANK, JOIN SOUTH SPINAL ROAD, TURN RIGHT INTO CHICAGO CRESCENT AA AND RETURN RIGHT INTO SOUTH SPINAL ROAD TO CC SECTION, SOUTH SPINAL ROAD, TURN INTO BHAMBATHA STREET, TURN INTO SHAKA CIRCLE (BB). TURN RIGHT INTO BHAMBATHA STREET, TURN LEFT INTO JEQE LN, TURN RIGHT INTO MAFUKUZELA STREET, TURN LEFT INTO MSOHOBOZA CRESCENT, TURN LEFT INTO MNYANDU ROAD, TURN RIGHT INTO NANDI ROAD, LEFT INTO MAFUKUZELA STREET, RIGHT INTO JEQE LN, LEFT INTO SOUTH SPINAL ROAD AND PROCEED AND PROCEED A PER ROUTE 5.				
12.3	2206QB21004R00049767 - UMLAZI SECTION Z TO DURBAN METRO				
	FROM Z RANK JOIN ROAD 2403 TO PHASE 4.5.6.7.8, LEFT INTO ROAD 2 RIGHT INTO 107159, RIGHT INTO SOUTH SPINAL ROAD, TURN INTO (MI LEFT INTO MR60, RIGHT INTO ROAD 2103 U SECTION, TURN LEFT INTO CRESCENT, JOIN MAYIBUYE DRIVE AND PROCEED AS PER ROUTE 5.	R60), UMBUM	BULU ROAD TO Y SECTION PHILANI AREA AND RETURN, TURN		
12.4	2206QB21004R00049768 - UMLAZI SECTION Z TO DURBAN METRO				
	FROM Z RANK JOIN MKHIWANE STREET, LEFT INTO MAYIBUYE DRIVE, BANANA ROAD, LEFT JOIN UMDLEBE ROAD, RIGHT INTO ROAD 1603 IN PROCEED AS PER ROUTE 5.	TURN RIGHT	INTO ROAD 1603, TURN RIGHT INTO UMDLEBE ROAD, RIGHT INTO 33, 1702, UNIT 17, TURN RIGHT, JOIN MANGOSUTHU HIGHWAY AND		
12.5	2206QB21004R00049769 - UMLAZI SECTION Z TO DURBAN METRO				
	5.1. FROM Z RANK, JOIN SOUTH SPINAL ROAD, LEFT INTO ROAD 2631 ROAD, TURN RIGHT INTO ROAD 2403, INTO MAYIBUYE STREET, TURN. TURN LEFT INTO ROAD 421 AND JOIN MANGOSUTHU HIGHWAY, V ROE JOIN M4 FREEWAY TO DURBAN INTO WEST STREET TO POINT ROAD, KINGSGATE TO MARKET, TO RANK 101/50 AND RETURN ALONG THE S	LEFT INTO PI 3OT, PASS EZ TURN LEFT I	1AMBILI ROAD, P SECTION, TURN RIGHT INTO MAYIBUYE DRIVE, IMBUZINI, PASS MSHIYENI HOSPITAL, PASS REUNION, JOIN M30, NTO FIELD STREET, TURN LEFT INTO PINE STREET, ALONG		
	5.2. FROM Z RANK JOIN MKHIWANE STREET, LEFT INTOMAYIBUYE DRI ROAD. RIGHT INTOMANGOSUTHU HIGHWAY TO SOUTH COAST ROAD	PASS WEMA,	MOBENI, CLAIRWOOD, LEFT INTO EDWIN SWALES VCDRIVE RIGHT		
	INTO SARNIA ROAD, INTO UMBILO ROAD, RIGHTINTO BEREA ROAD, LE ROAD AND PROCEED TO MARKET RANK 101/50, AND RETURN.	EFT INTO WAI	WICK AVENUE, RIGHT INTO ALICE STREET, RIGHT INTO MARKET		
	INTO SARNIA ROAD, INTO UMBILO ROAD, RIGHTINTO BEREA ROAD, LE	OCEED TURN	IING LEFT INTO EZIMBUZINI TAXI RANK OR PROCEED JOINING OLD		
	INTO SARNIA ROAD, INTO UMBILO ROAD, RIGHTINTO BEREA ROAD, LE ROAD AND PROCEED TO MARKET RANK 101/50, AND RETURN. 5.3. FROM MANGOSUTHU HIGHWAY, RIGHT INTO ROAD NO.12 AND PR	OCEED TURN D JOIN M4 INN ISHIYENI HOS DSI ALBERT LI	IING LEFT INTO EZIMBUZINI TAXI RANK OR PROCEED JOINING OLD OSI ALBERTLUTHULI FREEWAY AND PROCEED TO RANK 101/50. SPITAL AND TURNING LEFT INTO AN ONRAMP TO MANGOSUTHU JTHULI FREEWAY). LEFT INTO MOORE ROAD OFF RAMP INTO		
	INTO SARNIA ROAD, INTO UMBILO ROAD, RIGHTINTO BEREA ROAD, LE ROAD AND PROCEED TO MARKET RANK 101/50, AND RETURN. 5.3. FROM MANGOSUTHU HIGHWAY, RIGHT INTO ROAD NO.12 AND PR SOUTH COAST ROAD, RIGHT INTO SOUTH COAST ROAD, PROCEED TO 5.4. FROM MANGOSUTHU HIGHWAY TURN LEFT INTO OFF RAMP "TO M HIGHWAY INTO SOUTH COAST ROAD AND PROCEED TO THE M4 (INKC	OCEED TURN D JOIN M4 INN ISHIYENI HOS DSI ALBERT LI	IING LEFT INTO EZIMBUZINI TAXI RANK OR PROCEED JOINING OLD OSI ALBERTLUTHULI FREEWAY AND PROCEED TO RANK 101/50. SPITAL AND TURNING LEFT INTO AN ONRAMP TO MANGOSUTHU JTHULI FREEWAY). LEFT INTO MOORE ROAD OFF RAMP INTO		
	INTO SARNIA ROAD, INTO UMBILO ROAD, RIGHTINTO BEREA ROAD, LE ROAD AND PROCEED TO MARKET RANK 101/50, AND RETURN. 5.3. FROM MANGOSUTHU HIGHWAY, RIGHT INTO ROAD NO.12 AND PR SOUTH COAST ROAD, RIGHT INTO SOUTH COAST ROAD, PROCEED TO 5.4. FROM MANGOSUTHU HIGHWAY TURN LEFT INTO OFF RAMP "TO M HIGHWAY INTO SOUTH COAST ROAD AND PROCEED TO THE M4 (INKC WARWICK AVENUE, RIGHT INTO ALICE STREET, RIGHT INTO MARKET	OCEED TURN) JOIN M4 INM ISHIYENI HO3 ISI ALBERT L ROAD AND P ITO BAY TER ALICE STREE	IING LEFT INTO EZIMBUZINI TAXI RANK OR PROCEED JOINING OLD IOSI ALBERTLUTHULI FREEWAY AND PROCEED TO RANK 101/50. SPITAL AND TURNING LEFT INTO AN ONRAMP TO MANGOSUTHU JTHULI FREEWAY). LEFT INTO MOORE ROAD OFF RAMP INTO ROCEED TO RANK 101/50 ON MARKET ROAD. RACE, RIGHT INTO STANGER STREET, LEFT INTO ORDNANCE T, RIGHT INTO MARKET ROAD AND PROCEED TO RANK 101/50 ON		

2	transport Department: Transport Province of KwaZulu-Natal		GAZETTE LGKZNG38-2019-DEC REGION: ALL		
)	Application Number: APP0120400	2)	Gazette Number: LGKZNG38-2019-DEC		
5)	Applicant: BE NGCOBO ID NO. 7510245445086 Association: KWAMNYANDU TAXI OWNERS ASSOCIATION	4)	Applicant Address: W 547 UMLAZI T/SHIP UMLAZI , DURBAN KWAZULU-NATAL		
5)	Existing Licence Holder: NOT APPLICABLE ID NO. NOT APPLICABLE	6)	4066 Existing Licence Holder Address: NOT APPLICABLE		
7)	Type of application: NEW OPERATING LICENCE	8)	Operating Licence Number: NOTAVAILABLE		
))	Vehicle Type: MINIBUS	10)	1 X 13 (SEATED) + 0 (STANDING)		
11)	Region: NINGIZMU 2	-			
12.1		IE ROAD, TURN RIG	3HT INTO DINIZULU GROVE, TURN RIGHT INTO BHUBESI PLACE AA LEFT INTO MUGABE ROAD, LEFT INTO SOUTH SPINAL ROAD AND		
12.2	2206QB21004R00049766 - UMLAZI SECTION Z TO DURBAN METRO FROM Z RANK, JOIN SOUTH SPINAL ROAD, TURN RIGHT INTO CHICAGO CRESCENT AA AND RETURN RIGHT INTO SOUTH SPINAL ROAD TO CC SECTION, SOUTH SPINAL ROAD, TURN INTO BHAMBATHA STREET, TURN INTO SHAKA CIRCLE (BB). TURN RIGHT INTO BHAMBATHA STREET, TURN LEFT INTO JEQE LN, TURN RIGHT INTO MAFUKUZELA STREET, TURN LEFT INTO MSQHOBOZA CRESCENT, TURN LEFT INTO MNYANDU ROAD, TURN RIGHT INTO NANDI ROAD, LEFT INTO MAFUKUZELA STREET, RIGHT INTO JEQE LN, LEFT INTO SOUTH SPINAL ROAD AND PROCEED AND PROCEED A PER ROUTE 5.				
2.3	2206QB21004R00049767 - UMLAZI SECTION Z TO DURBAN METRO)			
2.3	2206QB21004R00049767 - UMLAZI SECTION Z TO DURBAN METRO	OAD 2456 INTO RC FO (MR60), UMBUM T INTO ROAD 2108	NAD 2474 AND RETURN ALONG ROAD 2456, RIGHT INTO ROAD 2403 IBULU ROAD TO Y SECTION PHILANI AREA AND RETURN, TURN		
	2206QB21004R00049767 - UMLAZI SECTION Z TO DURBAN METRO FROM Z RANK JOIN ROAD 2403 TO PHASE 4.5.6.7.8, LEFT INTO R RIGHT INTO 107159, RIGHT INTO SOUTH SPINAL ROAD, TURN IN LEFT INTO MR80, RIGHT INTO ROAD 2103 U SECTION, TURN LEF	OAD 2456 INTO RC FO (MR60), UMBUN T INTO ROAD 2108 TE 5.	NAD 2474 AND RETURN ALONG ROAD 2456, RIGHT INTO ROAD 2403 IBULU ROAD TO Y SECTION PHILANI AREA AND RETURN, TURN		
	2206QB21004R00049767 - UMLAZI SECTION Z TO DURBAN METRO FROM Z RANK JOIN ROAD 2403 TO PHASE 4.5.6.7.8, LEFT INTO R RIGHT INTO 107159, RIGHT INTO SOUTH SPINAL ROAD, TURN INT LEFT INTO MR60, RIGHT INTO ROAD 2103 U SECTION, TURN LEF CRESCENT, JOIN MAYIBUYE DRIVE AND PROCEED AS PER ROU 2206QB21004R00049768 - UMLAZI SECTION Z TO DURBAN METRO FROM Z RANK JOIN MKHIWANE STREET, LEFT INTO MAYIBUYE D	OAD 2456 INTO RC TO (MR60), UMBUM T INTO ROAD 2108 TE 5. D DRIVE, TURN RIGH	NAD 2474 AND RETURN ALONG ROAD 2456, RIGHT INTO ROAD 2403 IBULU ROAD TO Y SECTION PHILANI AREA AND RETURN, TURN		
2.4	2206QB21004R00049767 - UMLAZI SECTION Z TO DURBAN METRO FROM Z RANK JOIN ROAD 2403 TO PHASE 4.5.6.7.8, LEFT INTO R RIGHT INTO 107159, RIGHT INTO SOUTH SPINAL ROAD, TURN IN LEFT INTO MR60, RIGHT INTO ROAD 2103 U SECTION, TURN LEF CRESCENT, JOIN MAYIBUYE DRIVE AND PROCEED AS PER ROU 2206QB21004R00049768 - UMLAZI SECTION Z TO DURBAN METRO FROM Z RANK JOIN MKHIWANE STREET, LEFT INTO MAYIBUYE D BANANA ROAD, LEFT JOIN UMDLEBE ROAD, RIGHT INTO ROAD 1	OAD 2456 INTO RC TO (MR60), UMBUN T INTO ROAD 2108 TE 5. D RIVE, TURN RIGH 603 INTO ROAD 17	DAD 2474 AND RETURN ALONG ROAD 2456, RIGHT INTO ROAD 2403 IBULU ROAD TO Y SECTION PHILANI AREA AND RETURN, TURN , RIGHT INTO MAYIBUYE DRIVE, TURN LEFT INTO GUM TREE		
2.4	2206QB21004R00049767 - UMLAZI SECTION Z TO DURBAN METRO FROM Z RANK JOIN ROAD 2403 TO PHASE 4.5.6.7.8, LEFT INTO R RIGHT INTO 107159, RIGHT INTO SOUTH SPINAL ROAD, TURN INT LEFT INTO MR60, RIGHT INTO ROAD 2103 U SECTION, TURN LEF CRESCENT, JOIN MAYIBUYE DRIVE AND PROCEED AS PER ROU 2206QB21004R00049768 - UMLAZI SECTION Z TO DURBAN METRO FROM Z RANK JOIN MKHIWANE STREET, LEFT INTO MAYIBUYE D BANANA ROAD, LEFT JOIN UMDLEBE ROAD, RIGHT INTO ROAD 1 PROCEED AS PER ROUTE 5. 2206QB21004R00049769 - UMLAZI SECTION Z TO DURBAN METRO 5.1. FROM Z RANK, JOIN SOUTH SPINAL ROAD, LEFT INTO ROAD ROAD, TURN RIGHT INTO ROAD 2403, INTO MAYIBUYE STREET,	OAD 2456 INTO RC TO (MR60), UMBUM T INTO ROAD 2108 TE 5. D RIVE, TURN RIGH 603 INTO ROAD 17 D 2631 INTO KING S TURN LEFT INTO P V ROBOT, PASS EI OAD, TURN LEFT	AD 2474 AND RETURN ALONG ROAD 2456, RIGHT INTO ROAD 2403 IBULU ROAD TO Y SECTION PHILANI AREA AND RETURN, TURN , RIGHT INTO MAYIBUYE DRIVE, TURN LEFT INTO GUM TREE T INTO ROAD 1603, TURN RIGHT INTO UMDLEBE ROAD, RIGHT INTO 03, 1702, UNIT 17, TURN RIGHT, JOIN MANGOSUTHU HIGHWAY AN ENZANGAKHONA CLOSE AND RETURN RIGHT INTO SOUTH SPINAI HAMBILI ROAD, P SECTION, TURN RIGHT INTO MAYIBUYE DRIVE, ZIMBUZINI, PASS MSHIYENI HOSPITAL, PASS REUNION, JOIN M30, INTO FIELD STREET, TURN LEFT INTO PINE STREET, ALONG		
2.4	2206QB21004R00049767 - UMLAZI SECTION Z TO DURBAN METRO FROM Z RANK JOIN ROAD 2403 TO PHASE 4.5.6.7.8, LEFT INTO R RIGHT INTO 107159, RIGHT INTO SOUTH SPINAL ROAD, TURN IN LEFT INTO MR60, RIGHT INTO ROAD 2103 U SECTION, TURN LEF CRESCENT, JOIN MAYIBUYE DRIVE AND PROCEED AS PER ROU 2206QB21004R00049768 - UMLAZI SECTION Z TO DURBAN METRO FROM Z RANK JOIN MKHIWANE STREET, LEFT INTO MAYIBUYE D BANANA ROAD, LEFT JOIN UMDLEBE ROAD, RIGHT INTO ROAD 1 PROCEED AS PER ROUTE 5. 2206QB21004R00049769 - UMLAZI SECTION Z TO DURBAN METRO 5.1. FROM Z RANK, JOIN SOUTH SPINAL ROAD, LEFT INTO ROAD 1 PROCEED AS PER ROUTE 5. 2206QB21004R00049769 - UMLAZI SECTION Z TO DURBAN METRO 5.1. FROM Z RANK, JOIN SOUTH SPINAL ROAD, LEFT INTO ROAD ROAD, TURN RIGHT INTO ROAD 2403, INTO MAYIBUYE STREET, TURN LEFT INTO ROAD 421 AND JOIN MANGOSUTHU HIGHWAY, JOIN MA FREEWAY TO DURBAN INTO WEST STREET TO POINT F KINGSGATE TO MARKET, TO RANK 101/50 AND RETURN ALONG 3 5.2. FROM Z RANK JOIN MKHIWANE STREET, LEFT INTOMAYIBUYE ROAD, RIGHT INTOMANGOSUTHU HIGHWAY TO SOUTH COAST F	OAD 2456 INTO RC TO (MR60), UMBUM T INTO ROAD 2108 TE 5. D INIVE, TURN RIGH' 603 INTO ROAD 17 C 2631 INTO KING S V ROBOT, PASS E ROAD, TURN LEFT THE SAME ROUTE 'E DRIVE, TURN RI OAD PASS WEMA	DAD 2474 AND RETURN ALONG ROAD 2456, RIGHT INTO ROAD 2403 IBULU ROAD TO Y SECTION PHILANI AREA AND RETURN, TURN , RIGHT INTO MAYIBUYE DRIVE, TURN LEFT INTO GUM TREE T INTO ROAD 1603, TURN RIGHT INTO UMDLEBE ROAD, RIGHT INT 03, 1702, UNIT 17, TURN RIGHT, JOIN MANGOSUTHU HIGHWAY AN ENZANGAKHONA CLOSE AND RETURN RIGHT INTO SOUTH SPINAI HAMBILI ROAD, P SECTION, TURN RIGHT INTO MAYIBUYE DRIVE, ZIMBUZINI, PASS MSHIYENI HOSPITAL, PASS REUNION, JOIN M30, INTO FIELD STREET, TURN LEFT INTO PINE STREET, ALONG IN REVERSE. GHT INTO ROAD 1603, INTOEPHRAIM MDALA INTO MAPHUMULO , MOBENI, CLAIRWOOD, LEFT INTO EDWIN SWALES VCDRIVE RIGH		
2.4	 22060B21004R00049767 - UMLAZI SECTION Z TO DURBAN METRO FROM Z RANK JOIN ROAD 2403 TO PHASE 4.5.6.7.8, LEFT INTO R RIGHT INTO 107159, RIGHT INTO SOUTH SPINAL ROAD, TURN INT LEFT INTO MR60, RIGHT INTO ROAD 2103 U SECTION, TURN LEF CRESCENT, JOIN MAYIBUYE DRIVE AND PROCEED AS PER ROUT 2206QB21004R00049768 - UMLAZI SECTION Z TO DURBAN METRO FROM Z RANK JOIN MKHIWANE STREET, LEFT INTO MAYIBUYE D BANANA ROAD, LEFT JOIN UMDLEBE ROAD, RIGHT INTO ROAD 1 PROCEED AS PER ROUTE 5. 2206QB21004R00049769 - UMLAZI SECTION Z TO DURBAN METRO 5.1. FROM Z RANK, JOIN SOUTH SPINAL ROAD, LEFT INTO ROAD NOAD, TURN RIGHT INTO ROAD 2403, INTO MAYIBUYE STREET, TURN LEFT INTO ROAD 421 AND JOIN MANGOSUTHU HIGHWAY, JOIN M4 FREEWAY TO DURBAN INTO WEST STREET TO POINT F KINGSGATE TO MARKET, TO RANK 101/50 AND RETURN ALONG 5.2. FROM Z RANK, JOIN MKHIWANE STREET, LEFT INTOMAYIBUY ROAD, RIGHT INTOMANGOSUTHU HIGHWAY TO SOUTH COAST F INTO SARNIA ROAD, INTO MARKET RANK 101/50, AND RETURN. 5.3. FROM MANGOSUTHU HIGHWAY, RIGHT INTO ROAD ROAD ROAD AND PROCEED TO MARKET RANK 101/50, AND RETURN. 	OAD 2456 INTO RC TO (MR60), UMBUM T INTO ROAD 2108 TE 5. DRIVE, TURN RIGH 603 INTO ROAD 17 D 2631 INTO KING S TURN LEFT INTO P 2631 INTO KING S TURN LEFT INTO KING S ADAD, TURN LEFT THE SAME ROUTE THE SAME ROUTE THE SAME ROUTE TE DRIVE, TURN RI AOAD PASS WEMA AD, LEFT INTO WA	DAD 2474 AND RETURN ALONG ROAD 2456, RIGHT INTO ROAD 2403 IBULU ROAD TO Y SECTION PHILANI AREA AND RETURN, TURN , RIGHT INTO MAYIBUYE DRIVE, TURN LEFT INTO GUM TREE T INTO ROAD 1603, TURN RIGHT INTO UMDLEBE ROAD, RIGHT INT 03, 1702, UNIT 17, TURN RIGHT, JOIN MANGOSUTHU HIGHWAY AN ENZANGAKHONA CLOSE AND RETURN RIGHT INTO SOUTH SPINAI HAMBILI ROAD, P SECTION, TURN RIGHT INTO MAYIBUYE DRIVE, ZIMBUZINI, PASS MSHIYENI HOSPITAL, PASS REUNION, JOIN M30, INTO FIELD STREET, TURN LEFT INTO PINE STREET, ALONG IN REVERSE. GHT INTO ROAD 1603, INTOEPHRAIM MDALA INTO MAPHUMULO , MOBENI, CLAIRWOOD, LEFT INTO EDWIN SWALES VCDRIVE RIG RWICK AVENUE, RIGHT INTO ALICE STREET, RIGHT INTO MARKET		
2.4	 22060B21004R00049767 - UMLAZI SECTION Z TO DURBAN METRO FROM Z RANK JOIN ROAD 2403 TO PHASE 4.5.6.7.8, LEFT INTO R RIGHT INTO 107159, RIGHT INTO SOUTH SPINAL ROAD, TURN IN'LEFT INTO MR60, RIGHT INTO ROAD 2103 U SECTION, TURN LEF CRESCENT, JOIN MAYIBUYE DRIVE AND PROCEED AS PER ROUT 2206QB21004R00049768 - UMLAZI SECTION Z TO DURBAN METRO FROM Z RANK JOIN MKHIWANE STREET, LEFT INTO MAYIBUYE D BANANA ROAD, LEFT JOIN UMDLEBE ROAD, RIGHT INTO ROAD 1 PROCEED AS PER ROUTE 5. 2206QB21004R00049769 - UMLAZI SECTION Z TO DURBAN METRO 5.1. FROM Z RANK, JOIN SOUTH SPINAL ROAD, LEFT INTO ROAD ROAD, TURN RIGHT INTO ROAD 2403, INTO MAYIBUYE STREET, TURN LEFT INTO ROAD 421 ANJ JOIN MANGSUTHU HIGHWAY, JOIN M4 FREEWAY TO DURBAN INTO WEST STREET TO POINT F KINGSGATE TO MARKET, TO RANK 101/50 AND RETURN ALONG 5.2. FROM Z RANK JOIN MKHIWANE STRET, LEFT INTOMAYIBUY S.2. FROM Z RANK, JOIN MKHIWANE STRET, LEFT INTOMAYIBUY ROAD, RIGHT INTO MANGSUTHU HIGHWAY TO SOUTH COAST F INTO SARNIA ROAD, INTO UMBLO ROAD, RIGHTINTO BEREA RO ROAD AND PROCEED TO MARKET RANK 101/50, AND RETURN. S.3. FROM MANGOSUTHU HIGHWAY, RIGHT INTO ROAD NO.12 AN SOUTH COAST ROAD, RIGHT INTO SOUTH COAST ROAD, PROCE 	OAD 2456 INTO RC TO (MR60), UMBUM T INTO ROAD 2108 TE 5. D DRIVE, TURN RIGH 603 INTO ROAD 17 D 2631 INTO KING S TURN LEFT INTO PO V ROBOT, PASS E 700AD PASS WEMA AD, LEFT INTO WA ND PROCEED TURI ED TO JOIN WA INI "TO MSHIYENI HO (INKOSI ALBERT L	AAD 2474 AND RETURN ALONG ROAD 2456, RIGHT INTO ROAD 2403 IBULU ROAD TO Y SECTION PHILANI AREA AND RETURN, TURN , RIGHT INTO MAYIBUYE DRIVE, TURN LEFT INTO GUM TREE T INTO ROAD 1603, TURN RIGHT INTO UMDLEBE ROAD, RIGHT INTO 103, 1702, UNIT 17, TURN RIGHT, JOIN MANGOSUTHU HIGHWAY AN ENZANGAKHONA CLOSE AND RETURN RIGHT INTO SOUTH SPINAL HAMBILI ROAD, P SECTION, TURN RIGHT INTO MAYIBUYE DRIVE, ZIMBUZINI, PASS MSHIYENI HOSPITAL, PASS REUNION, JOIN M30, INTO FIELD STREET, TURN LEFT INTO PINE STREET, ALONG IN REVERSE. GHT INTO ROAD 1603, INTOEPHRAIM MDALA INTO MAPHUMULO , MOBENI, CLAIRWOOD, LEFT INTO EDWIN SWALES VCDRIVE RIGH RWICK AVENUE, RIGHT INTO ALICE STREET, RIGHT INTO MARKET NING LEFT INTO EZIMBUZINI TAXI RANK OR PROCEED JOINING OL KOSI ALBERTLUTHULI FREEWAY AND PROCEED TO RANK 101/50. SPITAL AND TURNING LEFT INTO AN ONRAMP TO MANGOSUTHU UTHULI FREEWAY). LEFT INTO AN ONRAMP TO MANGOSUTHU		
2.4	 22060B21004R00049767 - UMLAZI SECTION Z TO DURBAN METRIC FROM Z RANK JOIN ROAD 2403 TO PHASE 4.5.6.7.8, LEFT INTO R RIGHT INTO 107159, RIGHT INTO ROAD 2103 U SECTION, TURN IN LEFT INTO MR60, RIGHT INTO ROAD 2103 U SECTION, TURN IN LEFT INTO MR60, RIGHT INTO ROAD 2103 U SECTION, TURN LEF CRESCENT, JOIN MAYIBUYE DRIVE AND PROCEED AS PER ROUT 22060B21004R00049768 - UMLAZI SECTION Z TO DURBAN METRIC BANANA ROAD, LEFT JOIN UMDLEBE ROAD, RIGHT INTO ROAD 1 PROCEED AS PER ROUTE 5. 22060B21004R00049769 - UMLAZI SECTION Z TO DURBAN METRIC 5.1. FROM Z RANK, JOIN SOUTH SPINAL ROAD, LEFT INTO ROAD 1 PROCEED AS PER ROUTE 5. 22060B21004R00049769 - UMLAZI SECTION Z TO DURBAN METRIC 5.1. FROM Z RANK, JOIN SOUTH SPINAL ROAD, LEFT INTO ROAD ROAD, TURN RIGHT INTO ROAD 2403, INTO MAYIBUYE STREET, TURN LEFT INTO ROAD 421 AND JOIN MANGOSUTHU HIGHWAY, JOIN MA FREEWAY TO DURBAN INTO WEST STREET TO POINT F KINGSGATE TO MARKET, TO RANK 101/50 AND RETURN ALONG 3 5.2. FROM Z RANK JOIN MKHIWANE STREET, LEFT INTOMAYIBUYE ROAD, RIGHT INTOMANGOSUTHU HIGHWAY TO SOUTH COAST INTO SARNIA ROAD, INTO UMBILO ROAD, RIGHTINTO BEREA RO ROAD AND PROCEED TO MARKET RANK 101/50, AND RETURN. 5.3. FROM MANGOSUTHU HIGHWAY, RIGHT INTO ROAD NO.12 AI SOUTH COAST ROAD, RIGHT INTO SOUTH COAST ROAD, PROCE 5.4. FROM MANGOSUTHU HIGHWAY TURN LEFT INTO OFF RAMP HIGHWAY INTO SOUTH COAST ROAD AND PROCEED TO THE MA 	OAD 2456 INTO RC TO (MR60), UMBUM T INTO ROAD 2108 TE 5. D DRIVE, TURN RIGH 603 INTO ROAD 17 D 2631 INTO KING S TURN LEFT INTO PO V ROBOT, PASS E 700AD PASS WEMA AD, LEFT INTO WA ND PROCEED TURI ED TO JOIN WA INI "TO MSHIYENI HO (INKOSI ALBERT L	DAD 2474 AND RETURN ALONG ROAD 2456, RIGHT INTO ROAD 2403 IBULU ROAD TO Y SECTION PHILANI AREA AND RETURN, TURN , RIGHT INTO MAYIBUYE DRIVE, TURN LEFT INTO GUM TREE T INTO ROAD 1603, TURN RIGHT INTO UMDLEBE ROAD, RIGHT INT 03, 1702, UNIT 17, TURN RIGHT INTO UMDLEBE ROAD, RIGHT INT 03, 1702, UNIT 17, TURN RIGHT, JOIN MANGOSUTHU HIGHWAY AN ENZANGAKHONA CLOSE AND RETURN RIGHT INTO SOUTH SPINAI HAMBILI ROAD, P SECTION, TURN RIGHT INTO MAYIBUYE DRIVE, ZIMBUZINI, PASS MSHIYENI HOSPITAL, PASS REUNION, JOIN M30, INTO FIELD STREET, TURN LEFT INTO PINE STREET, ALONG IN REVERSE. GHT INTO ROAD 1603, INTOEPHRAIM MDALA INTO MAPHUMULO , MOBENI, CLAIRWOOD, LEFT INTO EDWIN SWALES VCDRIVE RIGH RWICK AVENUE, RIGHT INTO ALICE STREET, RIGHT INTO MARKET NING LEFT INTO EZIMBUZINI TAXI RANK OR PROCEED JOINING OL KOSI ALBERTLUTHULI FREEWAY AND PROCEED TO RANK 101/50. SPITAL AND TURNING LEFT INTO AN ONRAMP TO MANGOSUTHU UTHULI FREEWAY). LEFT INTO MORE ROAD OFF RAMP INTO		
12.3	 2206QB21004R00049767 - UMLAZI SECTION Z TO DURBAN METROMINAL REPORT AND ALL AND AND AND AND AND AND AND AND AND AND	OAD 2456 INTO RC TO (MR60), UMBUM T INTO ROAD 2108 TE 5. D RIVE, TURN RIGH 603 INTO ROAD 17 D 2631 INTO KING S TURN LEFT INTO ROAD 17 D 2631 INTO KING S TURN LEFT INTO RASS E ROAD PASS WEMA AD, LEFT INTO WA ND PROCEED TURI ROAD PASS WEMA AD, LEFT INTO WA ND PROCEED TURI TO MSHIYENI NU WA PROCEED TURI TO MSHIYENI NU WA PROCEED TURI RKET ROAD AND P INTO ALICE STRE	AD 2474 AND RETURN ALONG ROAD 2456, RIGHT INTO ROAD 2403 IBULU ROAD TO Y SECTION PHILANI AREA AND RETURN, TURN , RIGHT INTO MAYIBUYE DRIVE, TURN LEFT INTO GUM TREE T INTO ROAD 1603, TURN RIGHT INTO UMDLEBE ROAD, RIGHT INTO 03, 1702, UNIT 17, TURN RIGHT, JOIN MANGOSUTHU HIGHWAY AN ENZANGAKHONA CLOSE AND RETURN RIGHT INTO SOUTH SPINAI HAMBILI ROAD, P SECTION, TURN RIGHT INTO MAYIBUYE DRIVE, ZIMBUZINI, PASS MSHIYENI HOSPITAL, PASS REUNION, JOIN M30, INTO FIELD STREET, TURN LEFT INTO PINE STREET, ALONG IN REVERSE. GHT INTO ROAD 1603, INTOEPHRAIM MDALA INTO MAPHUMULO , MOBENI, CLAIRWOOD, LEFT INTO EDWIN SWALES VCDRIVE RIGH RWICK AVENUE, RIGHT INTO ALICE STREET, RIGHT INTO MARKET NING LEFT INTO EZIMBUZINI TAXI RANK OR PROCEED JOINING OL KOSI ALBERTLUTHULI FREEWAY AND PROCEED TO RANK 101/50. SPITAL AND TURNING LEFT INTO AN ONRAMP TO MANGOSUTHU JUTHULI FREEWAY). LEFT INTO AN ORRAMP TO MANGOSUTHU JUTHULI FREEWAY). LEFT INTO AND ARKET ROAD.		

2	Image: style="text-align: center;">transport Department: Transport Province of KwaZulu-Natal		GAZETTE LGKZNG38-2019-DEC REGION: ALL		
1)	Application Number: APP0120401	2)	Gazette Number: LGKZNG38-2019-DEC		
3)	Applicant: BE NGCOBO ID NO. 7510245445086 Association: KWAMNYANDU TAXI OWNERS ASSOCIATION	4)	Applicant Address: W 547 UMLAZI T/SHIP UMLAZI , DURBAN KWAZULU-NATAL		
5)	Existing Licence Holder: NOT APPLICABLE ID NO. NOT APPLICABLE	6)	4066 Existing Licence Holder Address: NOT APPLICABLE		
7)	Type of application: NEW OPERATING LICENCE	8)	Operating Licence Number: NOTAVAILABLE		
9)	Vehicle Type: MINIBUS	10)	1 X 13 (SEATED) + 0 (STANDING)		
11)	Region: NINGIZMU 2				
12.1	2206QB21004R00049765 - UMLAZI SECTION Z TO DURBAN METRO FROM Z RANK, JOIN SPINAL ROAD, TURN RIGHT INTO SIMELNANE F TURN RIGHT INTO NGWENYA GROVE, TURN RIGHT INTO BOYI SIME PROCEED AS PER ROUTE 5.				
12.2	2206QB21004R00049766 - UMLAZI SECTION Z TO DURBAN METRO FROM Z RANK, JOIN SOUTH SPINAL ROAD, TURN RIGHT INTO CHICAGO CRESCENT AA AND RETURN RIGHT INTO SOUTH SPINAL ROAD TO CC SECTION, SOUTH SPINAL ROAD, TURN INTO BHAMBATHA STREET, TURN INTO SHAKA CIRCLE (BB). TURN RIGHT INTO BHAMBATHA STREET, TURN LEFT INTO JEOE LN, TURN RIGHT INTO MAFUKUZELA STREET, TURN LEFT INTO MSQHOBOZA CRESCENT, TURN LEFT INTO MNYANDU ROAD, TURN RIGHT INTO NANDI ROAD, LEFT INTO MAFUKUZELA STREET, RIGHT INTO JEQE LN, LEFT INTO SOUTH SPINAL ROAD AND PROCEED AND PROCEED AS PER ROUTE 5.				
12.3	2206QB21004R00049767 - UMLAZI SECTION Z TO DURBAN METRO				
	FROM Z RANK JOIN ROAD 2403 TO PHASE 4.5.6.7.8, LEFT INTO ROAD 2456 INTO ROAD 2474 AND RETURN ALONG ROAD 2456, RIGHT INTO ROAD 2403, RIGHT INTO 107159, RIGHT INTO SOUTH SPINAL ROAD, TURN INTO (MR60), UMBUMBULU ROAD TO Y SECTION PHILANI AREA AND RETURN, TURN LEFT INTO MR60, RIGHT INTO ROAD 2103 U SECTION, TURN LEFT INTO ROAD 2108, RIGHT INTO MAYIBUYE DRIVE, TURN LEFT INTO GUM TREE CRESCENT, JOIN MAYIBUYE DRIVE AND PROCEED AS PER ROUTE 5.				
12.4	2206QB21004R00049768 - UMLAZI SECTION Z TO DURBAN METRO				
	FROM Z RANK JOIN MKHIWANE STREET, LEFT INTO MAYIBUYE DRIV BANANA ROAD, LEFT JOIN UMDLEBE ROAD, RIGHT INTO ROAD 1603 PROCEED AS PER ROUTE 5.				
12.5	2206QB21004R00049769 - UMLAZI SECTION Z TO DURBAN METRO				
	5.1. FROM Z RANK, JOIN SOUTH SPINAL ROAD, LEFT INTO ROAD 266 ROAD, TURN RIGHT INTO ROAD 2403, INTO MAYIBUYE STREET, TUF TURN LEFT INTO ROAD 421 AND JOIN MANGOSUTHU HIGHWAY, V R JOIN M4 FREEWAY TO DURBAN INTO WEST STREET TO POINT ROA KINGSGATE TO MARKET, TO RANK 101/50 AND RETURN ALONG THE	RN LEFT INTO PI OBOT, PASS EZ AD, TURN LEFT I	1AMBILI ROAD, P SECTION, TURN RIGHT INTO MAYIBUYE DRIVE, IMBUZINI, PASS MSHIYENI HOSPITAL, PASS REUNION, JOIN M30, NTO FIELD STREET, TURN LEFT INTO PINE STREET, ALONG		
	5.2. FROM Z RANK JOIN MKHIWANE STREET, LEFT INTOMAYIBUYE L ROAD, RIGHT INTOMANGOSUTHU HIGHWAY TO SOUTH COAST ROA INTO SARNIA ROAD, INTO UMBILO ROAD, RIGHTINTO BEREA ROAD,	D PASS WEMA,	MOBENI, CLAIRWOOD, LEFT INTO EDWIN SWALES VCDRIVE RIGHT		
	ROAD AND PROCEED TO MARKET RANK 101/50, AND RETURN.				
	ROAD AND PROCEED TO MARKET RANK 101/50, AND RETURN. 5.3. FROM MANGOSUTHU HIGHWAY, RIGHT INTO ROAD NO.12 AND I SOUTH COAST ROAD, RIGHT INTO SOUTH COAST ROAD, PROCEED				
	5.3. FROM MANGOSUTHU HIGHWAY, RIGHT INTO ROAD NO.12 AND	TO JOIN M4 INH O MSHIYENI HOS KOSI ALBERT LI	OSI ALBERTLUTHULI FREEWAY AND PROCEED TO RANK 101/50. SPITAL AND TURNING LEFT INTO AN ONRAMP TO MANGOSUTHU JTHULI FREEWAY), LEFT INTO MOORE ROAD OFF RAMP INTO		
	5.3. FROM MANGOSUTHU HIGHWAY, RIGHT INTO ROAD NO.12 AND 1 SOUTH COAST ROAD, RIGHT INTO SOUTH COAST ROAD, PROCEED 5.4. FROM MANGOSUTHU HIGHWAY TURN LEFT INTO OFF RAMP "TO HIGHWAY INTO SOUTH COAST ROAD AND PROCEED TO THE M4 (IN	TO JOIN M4 INH O MSHIYENI HOS KOSI ALBERT LI	OSI ALBERTLUTHULI FREEWAY AND PROCEED TO RANK 101/50. SPITAL AND TURNING LEFT INTO AN ONRAMP TO MANGOSUTHU JTHULI FREEWAY), LEFT INTO MOORE ROAD OFF RAMP INTO		
	5.3. FROM MANGOSUTHU HIGHWAY, RIGHT INTO ROAD NO.12 AND I SOUTH COAST ROAD, RIGHT INTO SOUTH COAST ROAD, PROCEED 5.4. FROM MANGOSUTHU HIGHWAY TURN LEFT INTO OFF RAMP "TO HIGHWAY INTO SOUTH COAST ROAD AND PROCEED TO THE M4 (IN WARWICK AVENUE, RIGHT INTO ALICE STREET, RIGHT INTO MARKE	TO JOIN M4 INM D MSHIYENI HO3 KOSI ALBERT L ET ROAD AND P "INTO BAY TER TO ALICE STREE	OSI ALBERTLUTHULI FREEWAY AND PROCEED TO RANK 101/50. SPITAL AND TURNING LEFT INTO AN ONRAMP TO MANGOSUTHU JTHULI FREEWAY). LEFT INTO MOORE ROAD OFF RAMP INTO ROCEED TO RANK 101/50 ON MARKET ROAD. RACE, RIGHT INTO STANGER STREET, LEFT INTO ORDNANCE T, RIGHT INTO MARKET ROAD AND PROCEED TO RANK 101/50 ON		

×.			
3	transport		GAZETTE
- 9	Department:		LGKZNG38-2019-DEC
4	Transport Province of KwaZulu-Natal		REGION: ALL
1)	Application Number: APP0120405	2)	Gazette Number: LGKZNG38-2019-DEC
3)	Applicant: SS ZWANE ID NO. 5711285840085 Association: KWA-MASHU TAXI OWNERS ASSOCIATION	4)	Applicant Address: J 1369 NTSHINTSHI ROAD KWAMASHU KWAZULU NATAL
5)	Existing Licence Holder: NOT APPLICABLE ID NO. NOT APPLICABLE	6)	4360 Existing Licence Holder Address: NOT APPLICABLE
7)	Type of application: NEW OPERATING LICENCE	8)	Operating Licence Number: LGKZN1403000645
9)	Vehicle Type: MINIBUS TAXI	10)	1 X 9-16 (SEATED) + 0 (STANDING)
11)	Region: GREATER NORTH		
12.1	2206UB21004R00048164 - FROM KWAMASHU SECTIONS C,D,& B,K	& J AND L & M TO	DURBAN
	2.1 C, D & B:		
	UBUBANE ROAD, RIGHT INTO ISIGWEGWE ROAD, INTO ISIPINGO F ROAD, INTO INANDA HIGHWAY, RIGHT INTO N2, INTO WESTERN F DUTCH ROAD, ALICE STREET, RIGHT INTO GREY STREET, LEFT IN	REEWAY (N3) ALC	AMANZIMTOTI ROAD, LEFT INTO MALANDELA ROAD, INTO INANDA ING WESTERN FREEWAY (N3), LEFT TO BEREA ROAD NORTH, OLD , LEFT INTO FIELD TO SOLDIER'S WAY TAXI RANK.
	ALTERNATIVELY.		
	FROM COMMERCIAL ROAD, RIGHT GARDNER STREET, RIGHT INTO	O PINE STREET IN	ITO WESTERN FREEWAY.
	ALTERNATIVELY.		
	MALANDELA ROAD, M25, N2, INTO WESTERN FREEWAY (N3).		
	2.2 K & J		
	NKONJANE ROAD, LEFT INTO SIGWACA ROAD, RIGHT INTO PHOTI MKHIWANE ROAD, RIGHT INTO NYALA ROAD, INTO UNDLONDLO P RIGHT INTO N2 INTO WESTERN FREEWAY (N3) EAST BOUND, ALO ROAD, ALICE STREET, RIGHT INTO GREY STREET, LEFT INTO COM	ROAD, RIGHT INTO	MALANDELA ROAD, INANDA ROAD, INTO INDANDA HIGHWAY, FREEWAY (N3), LEFT TO BEREA ROAD NORTH,INTO OLD DUTCH
	ALTERNATIVELY		
	FROM COMMERCIAL ROAD, RIGHT INTO GARDNER STREET, RIGH	T INTO PINE STR	EET TO WESTERN FREEWAY.
	ALTERNATIVELY.		
	MALANDELA ROAD, M25, N2, INTO WESTERN FREEWAY (N3).		
	2.3. L & M:		
	BHEJANE ROAD, RIGHT INTO HLOBANE ROAD, LEFT INTO LUTHUL MALANDELA ROAD, INTO INANDA ROAD, INTO INANDA HIGHWAY, FREEWAY (N3), LEFT TO BEREA ROAD, INTO OLD DUTCH ROAD, A FIELD STREET, TO SOLDIER'S WAY TAXI RANK.	RIGHT INTO N2 W	ESTERN FREEWAY (N3) EAST BOUND, ALONG TO WESTERN
	ALTERNATIVELY.		
	FROM COMMERCIAL ROAD, RIGHT INTO GARDNER STREET, RIGH	IT INTO PINE STR	EET TO WESTERN FREEWAY.
	ALTERNATIVELY.		
	MALANDELA ROAD, M25, N2, INTO WESTERN FREEWAY (N3).		
	ALTERNATIVELY.		
	NYALA ROAD, LEFT INTO PHITHI, INTO MDONI ROAD, NYALA, INTO MAKHATHINI ROAD, LEFT INTO MLANGENI ROAD, LEFT INTO NTON WESTERN FREEWAY (N3) EAST BOUND, ALONG TO WESTERN FRI RIGHT INTO GREY STREET, LEFT INTO COMMERCIAL, LEFT INTO F	MBELA ROAD INTO EEWAY (N3), LEFT	D INANDA ROAD, INTOINANDA HIGHWAY, RIGHT INTO N2 INTO TO BEREA ROAD NORTH, INTO OLD DUTCH ROAD, ALICE STREET,
	ALTERNATIVELY.		
	FROM COMMERCIAL ROAD, RIGHT INTO GARDNER STREET, RIGH	IT INTO PINE STR	EET TO WESTERN FREEWAY.
	ALTERNATIVELY.		
	MALANDELA ROAD, M25, N2 INTO WESTERN FREEWAY (N3).		
12.2	2206UW21004R00048158 - KWA-MASHU TOWNSHIP TO DURBAN		
	FROM KWA-MASHU TAXI RANK, INTO MALANDELA ROAD, INTO INA ALONG THE WESTERN FREEWAY (N3), LEFT INTO BEREA ROAD N INTO COMMERCIAL, LEFT INTO FIELD STREET TO SOLDIER'S WAY	ORTH, INTO OLD	INANDA HIGHWAY, RIGHT INTO N2, INTO WESTERN FREEWAY (N3) DUTCH ROAD, ALICE STREET, RIGHT INTO GREY STREET, LEFT
	FROM COMMERCIAL ROAD, TURN RIGHT INTO GARDNER STREET	, RIGHT INTO PIN	E STREET TO WESTERN FREEWAY.
	FROM SOLDIER'S WAY TAXI RANK, TO FIELD STREET, LEFT INTO N2, INANDA ROAD OFF-RAMP, INANDA HIGHWAY, MALANDELA RO		T, TO CANNONGATE ROAD, INTO WESTERN FREEWAY (N3), INTO

		transport Department: Transport Province of KwaZulu-Natal	GAZETTE LGKZNG38-2019-DEC REGION: ALL
12.3	2206UW2206UW	00048169 - KWA-MASHU TO STANGER	
	ALONG MALAND		AXI RANK IN STANGER TO VERULAM 2, ALONG THE N2 LEFT INTO M41, ALONG THE M41 RIGHT INTO WICK STREET, LEFT 0 R102, PROCEED ALONG R102, PROCEED ALONG R102 TO STANGER DIRECT AND
12.4	2206UW2206M10	00048173 - KWA-MASHU TO POINT	
		I KWA-MASHU TAXI RANK INTO MALANDELA R TO BRICKHILL ROAD, INTO POINT ROAD, DIRE)AD, INTO M25 INTO NORTH COAST ROAD, INTO UMGENI ROAD, LEFT INTO ARGYLE)T AND RETURN.
		OM POINT ROAD, RIGHT INTO BAY TERRACE R MALANDELA ROAD, INTO KWA-MASHU TAXI RA	OAD, RIGHT INTO STANGER STREET, INTO ARGYLE ROAD, INTO UMGENI ROAD, INTO NK.
12.5	2206UW2206RK0	0048168 - KWA-MASHU TO PINETOWN	
	MALANDELA RO		ED TAXI RANK IN PINETOWN VIA BESTER, CROSSROADS DIRECT AND RETURN.ALONG NE ROAD, LEFT INTO SIBISI ROAD, RIGHT INTO NYALA ROAD, RIGHT INTO BHUNGEZI MP AND PROCEED TO BESTER'S TAXI RANK.
		ELA ROAD, LEFT INTO BHEJANE ROAD, RIGHT ROSSROADS TAXI RANK.	INTO ZULU ROAD, LEFT INTO NTOMBELA ROAD, LEFT INTO MALANDELA ROAD AND
	INTO THE N2, RI		E ROUTES ABOVE INTO AND ALONG MALANDELA ROAD, INTO INANDA ROAD, RIGHT I AVENUE, RIGHT INTO OLD MAIN ROAD (M31), LEFT INTO CROMPTON ROAD, RIGHT

		transport		GAZETTE	
2		Department:		LGKZNG38-2019-DEC	
4		Transport Province of KwaZulu-Natal		REGION: ALL	
	antime. Space				
1)		nber: APP0120406	2)	Gazette Number: LGKZNG38-2019-DEC	
3)	Applicant: LM N ID NO. 6303315 Association: G/		4)	Applicant Address: MTHINI OWOMILE GAMALAKHE 4249	
5)	Existing Licenc ID NO. NOT APP	e Holder: NOT APPLICABLE PLICABLE	6)	Existing Licence Holder Address: NOT APPLICABLE	
7)	Type of applica	tion: NEW OPERATING LICENCE	8)	Operating Licence Number: NOTAVAILABLE	
9)	Vehicle Type: N	IINIBUS	10)	1 X 15 (SEATED) + 0 (STANDING)	
11)	Region: UGU-O	GWINI			
12.1	22067A22067A0	0055117 - CHARTER SERVICE			
	FROM GAMALA	KHE TAXI RANK TO POINTS WITHIN THE PROVINCE OF K	WAZULU-NA	TAL ONLY.	
	NO PICKING UP	OR SETTING DOWN OF PASSENGERS ALONG THE ROU	TE.		
12.2	2206EX22067A0	0055114 - GAMALAKHE TO PORT SHEPSTONE VIA SHELL	Y BEACH R	OUTE DESRIPTION:	
	FROM GAMALAKHE TOWNSHIP, OUR TAXIS PROCEED STRAIGHT TO ST MICHAELS USING KNOX GORE ROAD, TURN LEFT ONTO MARINE DRIVE, PROCEED TO R620, TURN RIGHT ONTO R012, TURN LEFT ONTO BAZLEY STREET, TURN RIGHT ONTO REYNOLD STREET, TURN LEFT ONTO DENNI: SHEPSTONE STREET AND BACK, TURN LEFT ONTO RYDER STREET, TURN LEFT ONTO BAZLEY STREET, TURN LEFT ONTO REYNOLD STREET, TURN LEFT ONTO MBANGO VALLEY AND BACK, TURN LEFT ONTO ALBERVILLE ROAD, TURN LEFT ONTO UMZIMKHULU SUGAR MILL ROAD /OLD DURBAN ROAD,TURN RIGHT ONTO N2 AND BACK TO R102, TURN LEFT ONTO MAIN HARDING THROUGH ESCOMBE STREET, TURN RIGHT ONTO REYNOLD STREET OR STRAIGHT TO AIKEN STREET, TURN RIGHT ONTO R102/ N2,TURN LEFT ONTO R620 BACK TO GAMALAKHE USING THE ROUTE MENTION ABOVE.				
	STOPPING POI	NTS.			
	FROM GAMALAKHE TOWNSHIP, INKULU, EMQOLOMBENI, QINABOUT, ESIGEDLENI, KWAXABA AND THEMBELIHLE PICKING AND DROPPING OFF PASSENGERS IN THE FOLLOWING AREA: ST MICHAELS, SURF BAY, MYOLA, BEAXH TERMINUS, DAWN VIEW, OLD MAC DONALD, SHELLY BEACH DRIVE IN NASH SERVICE STATION, ESAVIDI TECHNICAL COLLEGE, ZEBRA-MBANGO VALLEY, OGWINI REGIONAL OFFICE, PICKS PAY, PORT SHEPSTONE PROVINCIAL HOSPITAL, PORT SHEPSTONE POST OFFICE SHOPRITE CHECKERS, O.K. FURNITURE STORE, PORT SHEPSTONE HIGH SCHOOL, PORT SHEPSTONE JUNIOR PRIMARY, PORT SHEPSTONE SENIOR PRIMARY, SUID-NATAL HOERSKOOL, SUID-NATAL PRIMERE SKOOL, SHEPSTONE PRIMARY, PORT SHEPSTONE SECONDARY SCHOOL, JAI HINDU PRIMARY, R.A. ENGAR PRIMARY, MARBURG PRIMARY, MERLEWOOD PRIMARY, MERLEWOOD SECONDARY, MARBURG SECONDARY, MERLEWOOD PRIMARY AND MERLEWOOD PRE-PRIMARY SCHOOL. DECISION: APPROVED.				
12.3	2206EX22067A0	0056412 - GAMALAKHE TO PORT SHEPSTONE ROUTE DE	ESCRIPTION	:	
	FROM GAMALAKHE TOWNSHIP, TURN LEFT ONTO IZOTSHA/ OLD MAIN BUSHVALE ROAD, TURN RIGHT ONTO R102, TURN LEFT ONTO MAIN HARDING ROAD TO ESCOMBE STREET, TURN LEFT ONTO AIKEN STREET, TURN LEFT ONTO REYNOLD STREET, TURN LEFT ONTO BAZLEY STREET, TURN RIGHT ONTO N2/R102, TURN LEFT ONTO R620, TURN LEFT ONTO MAINE DRIVE, TURN LEFT TO MARGATE TOWN, TURN RIGHT ONTO BAZLEY STREET, TURN RIGHT ONTO N2/R102, TURN LEFT ONTO R620, TURN LEFT ONTO MARINE DRIVE, TURN LEFT TO MARGATE TOWN, TURN RIGHT ONTO ERASMUS ROAD, PROCEED ONTO WARTSKI DRIVE, PROCEED TO BOOSEVELDT ROAD, TURN LEFT ONTO BEDDER ROAD AND BACK, TURN LEFT ONTO BUSHVAI ROAD, TURN ONTO LOUIS BOTH AVENUE, TURN LEFT ONTO LINKS ROAD, PROCEED TO BOBBY LOCK ROAD, AND TURN RIGHT ONTO BUSHVAI ROAD OR FROM BOBBY LOCK ROAD TURN RIGHT ONTO BUSHVAI ROAD OR FROM BOBBY LOCK ROAD TURN RIGHT TO LINKS ROAD, TURN LEFT TO TEDDER ROAD, PROCEED TO ALEXANDER ROAD, TURN LEFT ONT BUSHVALE ROAD TO GAMALAKHE OR BACK TO PORT SHEPSTONE. STOPPING POINTS: PICK UP AND DROP OF PASSENGES FROM THE FOLLOWING AREAS: GAMALAKHE TOWNSHIP, INKULU, QINABOUT, ESIGEDLENI, KWAXABA, EMOOLOMBENI, MARBURG, PORT SHEPSTONE HOWN, ZEBRA / MBANGO VALLEY, OGWINI REGIONAL OFFICE, NASH SERVICE STATION, PORT SHEPSTONE / ESAVIDI TECHNICAL COLLEGE, PORT SHEPSTONE HOSPITAL, PICK 'N PAY, PORT SHEPSTONE FOST OFFICE, O.K. FURNITURE, SHOPRITE CHECKERS, OLD MAC DONALD, DAWN VIEW, BEACH TERMINUS, MYOLA, SURF BAY, ST MICHAEL'S SHELLY BEACH, ESKOM, IVUNGU, IKOMITI EZINYONINI, MANABA FEDERATED TIMBERS, BP GARAGE, ENGONGWENI, MARGATE PROSENT, CHECKERS, SHOPRITE TOWN, CHECKERS, SHOPRITE CHECKERS, SHOPRITE CHECKERS, MARGATE PONIN, CHECKERS, SHOPRITE CHECKERS, MARGATE PROVINCIAL HOSPITAL, MARGATE PROLOGE STATION, PICK 'N PAY, VILLAGE OF HAPPINESS, MARGATE SPORTS SCHOOL, MARGATE PROVINCIAL HOSPITAL, MARGATE PROJECE STATION, PICK 'N PAY, VILLAGE OF HAPPINESS, MARGATE SPORTS SCHOOL, MARGATE PROVINCIAL HOSPITAL, MARGATE PRIMARY, MARGATE PRIMARY, MARGATE PROVINCIAL HOSPITAL, MARGATE PRIMARY, MARGATE PROVINCIAL HOSPITAL, MARGATE PRIMARY, MARGATE P				
12.4	2206EX22067A0	0056413 - GAMALAKHE TO PORT SHEPSTONE VIA IZOTS	HA		
	HARDING ROAL MBANGO VALLE SHEPSTONE ST ONTO R102, TU STOPPING POIN IMKULU, QINAB FOLLOWING AR MARBURG SEC PRIMARY, POR SUID-NATAL HC	V/ N2 AND BACK, TURN LEFT ONTO UMZIMKHULU SUGAR EY ROAD AND BACK, TURN RIGHT ONTO ALBERSVILLE R REET, PROCEED TO MARINE DRIVE AND BACK, TURN R RN LEFT ONTO R102, TURN LEFT ONTO AIKEN STREET A ITS: GAMALAKHE - MARGATE TAXI OWNERS ASSOCIATII OUT, ESIGEDLENI, EMQOLOMBENIAND THEMBALIHLE F IEA:- IZOTSHA, EMNOAMULEZWENI, SKOGHEIM, MARBUI ONDARY, MELERWOOD SECONDARY, MERLEYWOOD PF I SHEPSTONE PRIMARY, JAI HINDU PRIMARY, PORT SHE	MILL ROAD OAD, PROCI IGHT ONTO AND TURN LI ON'S TAXIS JLL OF PASS RG BATES A MARY, MER PSTONE SE PORT SHEPS	BUSHVALE ROAD, PROCEED TO MARBURG, TURN LEFT ONTO , TURN RIGHT ONTO ALBERSVILLE ROAD, TURN RIGHT ONTO EED ONTO REYNOLD STREET, TURN RIGHT ONTO DENNIS PORT REYNOLD STREET, TURN LEFT ONTO BAZLEY STREET, TURN LEFT EFT ONTO ESCOMBE STREET AND BACK TO GAMALAKHE. TRANSPORT PASSENGERS FROM GAMALAKHE TOWNSHIP, SENGERS PICKING AND DROPPING OF PASSENGERS IN THE ND PORT SHEPSTONE TOWN, PICK AND DROP OFF LEARNERS AT ALEWOOD PRE-PRIMARY. MARBURG PRIMARY, R.A ENGAR SCONDARY, PORT SHEPSTONE JUNIOR AND SENIOR PRIMARY, STONE HIGH SCHOOL, PICK 'N PAY, PORT SHEPSTONE POST SHIP	

		transport	GAZETTE
Q.		Department:	LGKZNG38-2019-DEC
		Transport	REGION: ALL
	ASSAULTE SAUL	Province of KwaZulu-Natal	REGION: ALL
12.5	2206EX22067A0	0056418 - GAMALAKHE VIA MARGATE TO PC	RT SHEPSTONE ROUTE DESCRIPTION
	MARGATE USIN ALEXANDER RO ROAD, PROCEE LEFT ONTO BAZ STREET, AND B, STREET, TURN I ROAD, TURN RIG PASSENGERS F CHECKERS, MA MARGATE AIRPI EZINYOWINI, KC SERVICE STATI N'PAY, PORT SI- SENIOR PRIMAR	G MARINE DRIVE, TURN RIGHT ONTO ERAM AD, TURN RIGHT ONTO TEDDER STREET, P D TO ROSEVELDT STREET, WARSTKI DRIV LEY STREET, TURN RIGHT ONTO CONNER : ACK TO RYDER STREET, TURN RIGHT ONTO LEFT ONTO MBANUO VALLEY ROAD AND BA GHT ONTO N2 AND BACK. TURN LEFT ONTO TE AS MENTIONED ABOVE. STOPPING POIN ROM THE FOLLOWING AREAS: CHECKERS, RGATE SPORTS SCHOOL, MARGATE PRE - I ORT, EZIMSIMBINI, /LUSTRE PLATINU, KWAN MITI, ST MICHAEL'S, SURF BAY, ESKOM, SH DN, PORT SHEPSTONE/ESYIDI TECHNICAL (IEPSTONE HIGH SCHOOL, PORT SHEPSTON Y, SUID NATAL HOER SKOOL, PORT SHEPSTON	S FROM THEIR PICK UP POINT IN MARGATE TOWN PICK UP PASSENGERS FROM US ROAD, PROCEED TO WARSTKI DRIVE, ROOSEVELDT STREET, TURN RIGHT ONTO ROCEED TO LOUIS BOTHA AVENUE, LINKS ROAD, BOBBY LOCK AND BACK TO PETER E, TURN LEFT ONTO R620, PROCEED TO MARINE DRIVE, TURN RIGHT ONTO R102, TURN STREET, TURN LEFT ONTO REYNOLD STREET, TURN LEFT ONTO DENNIS SHEPSTONE ESCOMBE STREET, TURN LEFT ONTO ROBINSON STREET, TURN LEFT ONTO REYNOLD CK, TURN LEFT ONTO ALBERSVILLE ROAD, TURN LEFT ONTO UMZIMKHULU/OLD DURBAN MAIN HARDING ROAD, PROCEED TO ESCOMBE STREET, RETURN TO MARGATE USING TS: OUR TAXIS FROM OUR PICK UP POINTS IN MARGATE PICK UP AND DROP OFF PRIDE AND PRIDE, MARGATE TOWN, MARGATE PRIVATE HOSPITAL, EXTENSION 387, IALANDELA, KWAGXAGXA, SOUTH COAST ACADEMY, ENKONGWENI, MANABA, ELLY BEACH, MYOLA, BEACH TERMINUS, DRIVE INN, DAWN VIEWOLD MAC DONALD, NASH COLLEGE, DUWINI REGIONAL OFFICE, OSLO BEACH, /ZEBRA/ UMBAUGO VALLEY, PICK E PROVINCIAL HOSPITAL, PORT SHEPSTONE PRIMARY, PORT SHEPSTONE TONE SENIOR PRIMARY, PORT SHEPSTONE PRIMARY, PORT SHEPSTONE SECONDARY, IERLEWOOD PRE/PRIMARY, MERLEWOOD SECONDARY, MARBURG SECONDARY, AND . DECISION: APPROVED.
12.6	2206EX2206EZ0	0055111 - GAMALAKHE TO MARGATE.	
	TURN LEFT ONT PASS SEASLOP MARINE DRIVE, SHEPSTONE ST ONTO MBANGO	O LOUIS BOTHA AVENUE, TURN RIGHT INT ES, PROCEED TO WARTSKI DRIVE, THROUG TURN RIGHT ONTO R102, TURN LEFT ONTO REET AND BACK, TURN LEFT ONTO RYDER VALLEY ROAD AND BACK TO ALBERSVILLE	LE ROAD, TURN LEFT INTO BOBBY LOCK, TURN RIGHT INTO TEDDER ROAD AND BACK, D BOBBY LOCK, TURN, RIGHT ONTO LINKS ROAD, TURN RIGHT ONTO ROOSEVELDT ROAD, H ERASMUS ROAD, TURN RIGHT ONTO MARINE DRIVE, PROCEED TO R620 THROUGH TO BAZLEY STREET, TURN LEFT ONTO REYNOLD STREET, TURN LEFT ONTO DENNIS STREET, TURN RIGHT ONTO ESCOMBE STREET, TURN LEFT ONTO REYNOLD, TURN LEFT ROAD, TURN LEFT ONTO UMZIMKHULU SUGAR MILL ROAD PROCEED TO MARBURG, TURN DING ROAD OR PROCEED TO R102 AND BACK TO PORT SHEPSTONE.
	STOPPING POIN	ITS.	
	UP AND DROPP HOSPITAL MARC STATION, VILLA EZINYONINI, IVL SERVICE STATIC PAY, PORT SHE SHEPSTONE HI SHEPSTONE PR	ING OFF PASSENGERS IN THE FOLLÓWING SATE SPORT SCHOOL, MARGATE PRE-PRIM GE OF HAPPINESS, CHECKERS, PICK N PAY JINGU, IKOMITI ST MICHAEL'S SURF BAY, SH DN, PORT SHEPSTONE / ESAVIDI TECHNICA PSTONE PROVINCIAL HOSPITAL, PORT SHE BH SCHOOL, PORT SHEPSTONE JUNIOR PR IMARY SCHOOL, PORT SHEPSTONE SECON OL, R.A ENGAR PRIMARY SCHOOL, MERLEY	DLENI, EMQOLOMBENI, ESIKHALENI, THEMBALIHLE AND KWAXABA TO MARGATE, PICKING AREA: MARGATE EXTENSION 3&7, EZINSIMBI/ LUSTRE PLATING, MARGATE PRIVATE ARY SCHOOL, MARGATE PRIMARY SCHOOL, SOUTH COAST ACADEMY, MARGATE POLICE SHOPRITE CHECKERS, KWAMALANDELA, KWAGXAGXA, ENKONGWENI, MANABA, ELLY BEACH, MYOLA BEACH TERMINUS, OLD MAC DONALD, DRIVE-IN, DAWN VIEW, NASH L COLLEGE, OGWINI REGIONAL OFFICE, OSLO BEACH, ZEBRA/MBANGO VALLEY, PICK 'N PSTONE POST OFFICE, SHOPRITE CHECKERS IN PORT SHEPSTONE TOWN, PORT MARY SCHOOL, JOHN SHEPSTONE SENIOR PRIMARY, SUID-NATAL HOERSKOOL, PORT DARY SCHOOL, JAHINDU PRIMARY SCHOLL, MARBURG SECONDARY SCHOOL, MARBURG /OOD SECONDARY SCHOOL, MERLEWOOD PRIMARY SCHOOL AND SUID-NATAL PRIMERE
12.7	2206EX2206EZ0	0056417 - GAMALAKHE VIA MARGATE VIA IV	JNGU/ST MICHAEL/SHELLY BEACH/IZOTSHA ROUTE DESCRIPTION:
	ESKOM, SHELLY TO WARSTKI DF LOCK AND BACH ASSOCIATION'S QIMAABOUT, ES HAPPINESS, MA	Y BEACH AND BACK STILL USING MARINE DI IVVE ONTO ROOSEVELDT STREET PICKING I (, USING THE SAME ROUTE AS MENTIONED TAXIS PICK UP AND DROP OFF PASSENGE IGEDLENI, KWAXABA, ST MICHAELS, SHELL RGATE PRIVATE HOSPITAL, MARGATE SPO U, LUSTRE PLATING OR VIA ZOTSHA USING	LAMALIA STRAIGHT TO ST MICHAEL'S, TURN LEFT ONTO MARINE DRIVE, PAST SURF BAY, RIVE, TURN LEFT INTO MARGATE TOWN, TURN RIGHT ONTO ERASMUS ROAD, PROCEED JP AND DROPPING OF PASSENGERS, PROCEED ONTO TEDDER STREET, ACROSS BOBBY - ABOVE BACK TO GAMALAKHE TOWNSHIP.STOOPING POINTS: MARGATE - GAMALKHE RS FROM GAMALAKHE TOWNSHIP, INKULU, THEMBALIHLE, EMOOLOMBENI, ENSAMUWINI, Y BEACH, IVUNGU EZINYONINI, MANABA, ENKONGWENI, MARGATEIN TOWN, VILLAGE OF RT SCHOOL, MARGATE PRE-PRIMARY, MARGATE PRIMARY, SOUTH COAST ACADEMY, BUSHYVALE ROAD ZOTSHA, TURN RIGHT ONTO R39, IE SHELLY BEACH, JOIN MARINE

	transport Department: Transport Province of KwaZulu-Natal		GAZETTE LGKZNG38-2019-DEC REGION: ALL		
1)	Application Number: APP0120408	2)	Gazette Number: LGKZNG38-2019-DEC		
3)	Applicant: MN MABIZELA ID NO. 9002165190080 Association: INNERCITY CIRCLE MINIBUS ASSOCIATI	4)	Applicant Address: P.O. BOX 571 DURBAN 4000		
5)	Existing Licence Holder: P DHAWCHARN ID NO. 6304225149087	6)	Existing Licence Holder Address: 93 CHESTERFIELD ROAD EARLSFIELD NEWLANDS WEST		
-	Type of application: NORMAL TRANSFER	0)	4037 Operating Licence Number: LGKZN1303000499		
7) 9)	Vehicle Type: MINIBUS	8) 10)	1 X 13 (SEATED) + 0 (STANDING)		
11)	Region: DURBAN CENTRAL	10)			
12.1	2206LS2206LS00053080 - DURBAN ALICE STREET AND MAF FROM RANK NO. 44B, SOUTH SIDE OF ALICE STREET AND RANK 44C INTO POINT ROAD AT SOUTHAMPTON STREET.		POINT ROAD TO RANK NO. 44D IN POINT ROAD AT FISHER STREET OR TO		
		T INTO BRICKHILL ROAD,	GER STREET, RIGHT INTO SOMTSEU ROAD, RIGHT INTO BRICKHILL INTO POINT ROAD, INTO RANK 44D ON POINT ROAD AT FISHER ET.		
	FROM RANK 44A, SOUTH SIDE OF LEOPOLD STREET BEFC INTO POINT ROAD AT SOUTHAMPTON STREET.	RE MARKET ROAD TO R	ANK 44D INTO POINT ROAD AT FISHER STREET OR TO RANK 44C		
	44C INTO POINT ROAD AT SOUTHAMPTON STREET.	o point road into rai	IK 44D ON POINT ROAD AT FISHER STREET OR PROCEED TO RANK		
	OR INTO MARKET ROAD, LEFT INTO WEST STREET, LEFT INTO ROAD/PLAYFAIR ROAD, RIGHT INTO OLD FORT ROAD, LEF STREET OR PROCEED TO RANK 44C INTO POINT ROAD AT	T INTO BRICKHILL ROAD,	CKHILL ROAD, RIGHT INTO SOMTSEU ROAD, RIGHT INTO BRICKHILL INTO POINT ROAD, INTO RANK 44D ON POINT ROAD AT FISHER		
12.2					
	OR				
	INTO CANONGATE ROAD, RIGHT INTO WARWICK AVENUE, SOUTH EAST CORNER OF ALICE STREET AND MARKET RC OR		, INTO MARKET ROAD, LEFT INTO ALICE STREET, TO RANK 44B ON		
	INTO ORDINANCE ROAD INTO LEOPOLD STREET TO RANK	OMTSEU ROAD, LEFT INT 44A ON LEOPOLD STREE	O – STANGER STREET, INTO PRINCE ALFRED STREET, RIGHT T.		
	OR FROM SOMTSUE ROAD LEFT INTO NMR AVENUE INTO WAI LEOPOLD STREET NEAR BEREA STATION	LNUT ROAD RIGHT INTO	ORDINANCE ROAD – INTO LEOPOLD STREET – TO RANK 44A ON		
	OR				
	LEOPOLD STREET, RIGHT INTO WARWICK AVENUE, INTO (INTO MARKET ROAD, LEFT INTO ALICE STREET, TO RANK		JRN BEFORE SYDENHAM ROAD BACK INTO CENTENARY ROAD, RNER OF ALICE STREET AND MARKET ROAD.		
	STREET - INTO FAREWELL STREET, RIGHT INTO SMITH ST	ITO BELL STREET, LEFT I	NTO PRINCE STREET, INTO GILLESPIE STREET, LEFT INTO WEST		
	OR RIGHT INTO POINT ROAD, INTO BRICKHILL ROAD, LEFT IN	TO SOMTSEU ROAD, LEF	I INTO - STANGER STREET, INTO PRINCE ALFRED STREET.		
	OR				
	NMR AVENUE INTO WALNUT ROAD – RIGHT INTO ORDINA! STATION.	NCE ROAD, INTO LEOPOL	D STREET – TO RANK 44A ON LEOPOLD STREET NEAR BEREA		
	OR RIGHT INTO WARWICK AVENUE, INTO CENTENARY ROAD, ROAD, LEFT INTO ALICE STREET, TO RANK 44B ON SOUTH		DENHAM ROAD BACK INTO CENTENARY ROAD, INTO MARKET STREET AND MARKET ROAD.		
	OR				
	ALONG POINT ROAD, INTO SHEPSTONE STREET INTO MAZ RIGHT INTO RUSSELL STREET, LEFT INTO LEOPOLD STRE OR		NDER STREET, LEFT INTO POINT ROAD, LEFT INTO PINE STREET, POLD STREET NEAR BEREA STATION -		
		CORNER OF ALICE STRE			

		transport Department:		GAZETTE LGKZNG38-2019-DEC
4		Transport Province of KwaZulu-Natal		REGION: ALL
1)	Application Nun	nber: APP0120411	2)	Gazette Number: LGKZNG38-2019-DEC
3)	Applicant: SI MA ID NO. 56042654 Association: MA		4)	Applicant Address: P.O. BOX 4419 SUNDUMBILI
5)	Existing Licence ID NO. NOT APP	Holder: NOT APPLICABLE	6)	4491 Existing Licence Holder Address: NOT APPLICABLE
7)	Type of applicat	ion: NEW OPERATING LICENCE	8)	Operating Licence Number: NOTAVAILABLE
9)	Vehicle Type: M	IDIBUS	10)	1 X 16 (SEATED) + 0 (STANDING)
11)	Region: ILEMBE			
12.1	FROM MANDENI LEFT TO P459 AI NOTE: TO ALL R	ND THEN TURN RIGHT AND IMMEDIATE LEFT TO M.	ANDENI TAXI RAN	IL REACHING KHENANA, AND RETURN ON THE UNNAMED ROAD, IK. N, THERE IS PICKING AND SETTING DOWN OF PASSENGERS
12.2	2 196RCN8500T516 - MANDINI TO VUTHA FROM MANDENI TAXI RANK LEFT TO P 459, LEFT TO UNNAMED ROAD AND RETURN ON AN UNNAMED ROAD, TURN RIGHT TO P459 PASS ISITHEE CLINIC. PASS NYONI UNTIL REACHING VUTHA AND RETURN BACK WITH P459 TO MANDENI TAXI RANK. NOTE: TO ALL ROADS THAT HAVE BEEN MENTIONED ABOVE ARE LOCAL OPERATION, THERE IS PICKING AND SETTING DOWN OF PASSENGERS UNTIL REACHING MANDENI TAXI RANK.			
12.3	ONTIC REACHING MANDENT FAX HAINS. 196RCN8500T532 - MANDENT TAXI HAINS. FROM MANDENT TAXI RANK RIGHT TO P459, AND RIGHT TO ROAD 258, RIGHT TO UNNAMED ROAD AND REACH INDIAN VILLAGE, RETURN TO UNNAMED ROAD LEFT TO P458 LEFT TO P569 AND RETURN TO MANDENI TAXI RANK ON THE SAME ROUTE. NOTE: TO ALL ROADS THATHAVE BEEN MENTIONED ABOVE ARE LOCAL OPERATION, THERE IS PICKING AND SETTING DOWN OF PASSENGERS UNTIL REACHING MANDENITAXI RANK.			
12.4	FROM MANDENI RANK. NOTE: TO ALL R			IULELE STORE RIGHT TO P459 AND RIGHT TO MANDENI TAXI N, THERE IS PICKING AND SETTING DOWN OF PASSENGERS
12.5	UNTIL REACHING MANDENI TAX HANN. 196RCN8500T564 - MANDINI TO WHITE CITY FROM MANDENI TAXI RANK LEFTTO P459 LEFTTO LNKONJANE ROAD, RIGHTTO MAFUNDA ROAD, LEFT TO NEMBE ROAD, RIGHT TO PHUMULA ROAD, RIGHT TO MALANDELA ROAD INTO P459 AND TURN RIGHT TO MANDENI TAXI RANK. NOTE: TO'ALL ROADS THAT HAVE BEEN MENTIONED ABOVE ARE IOCAL OPERATION, THERE IS PICKING AND SETTING DOWN OF PASSENGERS UNTIL REACHING MANDENITAXI RANK.			
12.6	FROM MANDENI ROAD LEFT TO F LEFT TO ROAD S NOTE: TO ALL R	ROAD R116, LEFT TO, GCUMASHE ROAD, RIGHT TO 2, RIGHT TO EKUTHULENI ROAD. LEFT TO MASAKI) INTSHE ROAD, F HANE ROAD, LNT(NFUNDA ROAD, LEFT TO NEMBE ROAD, LEFT TO MASAKHANE NGHT TO MABHENGWANE ROAD, LEFT TO MASAKHANE ROAD, D P459 AND RIGHT TO MANDENI TAXI RANK N, THERE IS PICKING AND SETTING DOWN OF PASSENGERS UNTIL
12.7	FROM MANDENI SALVESH ROAD ROAD 61, LEFT 1 NOTE: TO ALL R	, IEFT TO UMVEMVE, RIGHT TO IMBILA ROAD , LEF TO PHUMULA ROAD AND RETURN ON THE SAME R	T TO SIYAKHULA I OUTE TO MANDEI	MAFUNDA STREET, LEFT TO BAMBANANI STREET, RIGHT TO ROAD RIGHT TO ROAD 67, RIGHT TO NDUMO ROAD, LEFT TO NI TAXI RANK. N, THERE IS PICKING AND SETTING DOWN OF PASSENGERS
12.8		0047523 - MANDINI TO STANGER		
	BLYTHEDALE BE			TE 1 ABOVE THEN AT AN INTERSECTION OF R102 AND IN JOINING BALCOMB STREET THEN LEFT INTO STANGER TAXI
12.9	FROM MANDINI	0047487 - MANDINI TAXI RANK TO MELMOTH TAXI TAXI RANK USE THE OUTWARD ROUTES AS STATE IGHT INTO VICTORIA STREET AND THEN TURN LEI	ED IN ROUTE 2 AB	OVE THEN ALONG R66/ R34 MELMOTH BECOMING PIET RETIEF H TAXI RANK.
		H TAXI RANK TURN RIGHT INTO VICTORIA STREET) THE STARTING POINT USING THE SAME FORWAF		IET RETIEF STREET BECOMING R66 PROCEED ALONG
12.10	2206WA2202H11	0047518 - MANDINI TO EMPANGENI		
	NO.P459 BECOM BECOMES GRAM	IING WHITE STREET AT ISITHEBE AND PROCEED A	LONG AS DETAIL	NO.258 TOWARDS R102 NORTHWARDS OR DRIVE ALONG ROAD ED ABOVE IN ROUTE 2 TOWARDS R102,AT EMPANGENI R102 IRCLE THEN LEFT AND DRIVE ALONG TANNER ROAD THEN RIGHT INTO A LONG DISTANCE TAXI RANK.
	REVERSE ROUT	Ε.		
		ENI TAXI RANK JOIN TANNER ROAD THEN TURN LE VARD ROUTE TO DRIVE BACK TO THE STARTING F		TO FOURTH AVENUE CIRCLE AND PROCEED ALONG R102, USE

		transport	CAZETTE
1		transport	GAZETTE
Sh		Department: Transport	LGKZNG38-2019-DEC
\leq	ALL	Province of KwaZulu-Natal	REGION: ALL
12.11	FROM MANDINI TURN LEFT INTO BLYTHEDALE BE LEFT INTO M4, ROAD. PROCEE SMITH STREET	D ROAD NO.258 THEN PROCEED ONTO AN ON F FACH DRIVE ALONG R74 AND THEN JOIN INTO N THEN PROCEED TOWARDS THE CITY CENTRE / D ALONG AND TURN RIGHT INTO LEOPOLD STF	I RANK AD FROM THE RANK THEN TURN RIGHT INTO ROAD NO.P459, DRIVE ALONG THEN AMP TO R102, TURN LEFT SOUTHWARDS ALONG R102.AT STANGER TURN LEFT INTO IZ FREEWAY, PROCEED ALONG NZ FREEWAY AND TURN LEFT AT UMHLANGA INTO M41 ALONG M4 AND TURN RIGHT INTO M17W ARGYLE ROAD THEN LEFT INTO R102 UMGENI IEET THEN LEFT MARKET ROAD AND THEN JOIN WILLIAMS ROAD. TURN RIGHT INTO TO ALICE STREET AND THEN LEFT INTO ALBERT STREET AND PARK ON THE RIGHT
	CLOETE JUNCTI PROCEED ALON AND PROCEED	TAXI RANK PROCEED AS STATED ABOVE IN RC ION TURN LEFT INTO N3 TOWARDS EAST THEN IG AND DROP OFF PASSENGERS AT BEREA ST, AS STATED ABOVE TO THE FINAL DESTINATION	UTE 1.ALONG ROAD NO.258 TURN RIGHT INTO N2 FREEWAY DRIVE ALONG AND AT E.B. JOIN OLD DUTCH ROAD BECOMING ALICE STREET THEN RIGHT INTO MARKET ROAD ATION THEN PROCEED ALONG WILLIAMS ROAD AND TURN RIGHT INTO SMIT STREET
	PROCEED STRA	R'S CENTRE TAXI RANK EITHER RIGHT INTO UM	GENI ROAD TURN RIGHT INTO LEOPOLD STREET AND JOIN CANONGATE ROAD THEN DS USING THE SAME FORWARD ROUTE AS STATED ABOVE OR DRIVE ALONG UMGENI BOVE.
12.12	FROM MANDINI ALONG N2 FREE	EWAY. DRIVE ALONG N2 AND AFTER PASSING I T INTO RIVERVIEW ROAD AND THEN RIGHT INT	TAXI RANK ONED IN ROUTE 2 ABOVE THEN ALONG ROAD NO. 258 TURN LEFT AND PROCEED WAMSANE TOWNSHIP TURN RIGHT INTO ROAD NO.P237/ R618 PROCEED ALONG O INYATHI ROAD RIGHT AGAIN INTO INKOSI MTUBATUBA ROAD THEN PROCEED
	RETURN ROUTE FROM MTUBATU	JBA TAXI RANK DRIVE ALONG INKOSI MTUBATU	BA ROAD THE TURN LEFT INTO INYATHI ROAD AND THEN DRIVE BACKWARDS USING
12.13		00047517 - MANDINI TAXI RANK TO NONGOMA	
	BECOMING KING	TAXI RANK USE THE OUTWARDS ROUTES AS S G DINIZULU HIGHWAY IN ULUNDI WHICH CHANG DMA STILL ALONG THE SAME ROUTE TURN LEF	ES BACK TO R66 AFTER PASSING ULUNDI,
	REVERSE ROUT	Ē.	
12.14		IA TAXI RANK TURN RIGHT INTO R66 THEN PRO 0047514 - MANDINI TO ESHOWE	CEED STRAIGHT TO THE STARTING POINT USING THE SAME FORWARD ROUTE.
12.14	FROM MANDINI ALSO CHANGES PROCEED ALON	TAXI RANK TURN LEFT INTO ROAD NO.P459 BE INTO ROAD NO.P265, PROCEED ALONG AND T IG R66, TURN LEFT INTO ROAD NO.P323 BECON O AND INTO A ROAD WHICH LEADS TO ESHOWE	URN LEFT AND JOIN R102.TURN LEFT AND IING JOHN ROSS HIGHWAY THEN RIGHT INTO
		IOUTE: TAXI RANK TURN RIGHT INTO ROAD NO.459 TU TURN LEFT INTO R102 THEN DRIVE ALONG AS	
	AND PROCEED	f: IOAD NO.258 AND TURN LEFT INTO N2 FREE WA ALONG R66 THEN LEFT TURN INTO KANGELA R VE AND LEFT INTO OSBORNE ROAD THEN RIGH	OAD AND LEFT TURN IN TO MANGOSUTHU
	BACKWARDS US	TAXI RANK TURN LEFT INTO MAIN ROAD THEN SING THE SAME FORWARD ROUTE OR FROM JO	RIGHT INTO JOHN ROSS HIGHWAY BECOMING ROAD NO.P323 AND THEN DRIVE HIN ROSS HIGHWAY PROCEED INTO OSBORNE ROAD, THEN RIGHT INTO OAD THEN RIGHT INTO R66 AND DRIVE BACKWARDS USING THE SAME FORWARD
12.15	FROM MANDINI	0047527 - MANDINI TAXI RANK TO MKUZE TAXI I TAXI RANK MAKE USE OF OUTWARDS ROUTES TE 14 ABOVE AND ARRIVE AT MKUZE TAXI RAN	AS DETAILED IN ROUTES 8 & 9 ABOVE, THEN ALONG R102 PROCEED ALONG AS
12.16	FROM MANDINI		RANK ATED IN ROUTE 2 ABOVE THEN ALONG R66/ R34 BECOMING R66 WHICH CHANGES RINCESS MAGOGO STREET THEN LEFT INTO ULUNDI TAXI RANK.
			GO STREET THEN LEFT INTO KING DINIZULU HIGHWAY BECOMING R66 THEN DRIVE
12.17	KZNNRCBC601N	IS110596 - MANDENI TO REDHILL	
			E ROAD, RIGHT TO MAFUNDA ROAD, LEFT TO BAMBANANI ROAD, LEFT TO INSIMBA EMBE ROAD, INTO P459, RIGHT TO MANDENI TAXI RANK.

		transport		GAZETTE
2		Department:		LGKZNG38-2019-DEC
Ę		Transport Province of KwaZulu-Natal		REGION: ALL
1)	Application Nun	nber: APP0120413	2)	Gazette Number: LGKZNG38-2019-DEC
3)	Applicant: NE V ID NO. 86011854 Association: MA		4)	Applicant Address: PO BOX 12677 MANDENI 440
5)	Existing Licence ID NO. NOT APP	B Holder: NOT APPLICABLE LICABLE	6)	Existing Licence Holder Address: NOT APPLICABLE
7)	Type of applicat	ion: NEW OPERATING LICENCE	8)	Operating Licence Number: NOTAVAILABLE
9)	Vehicle Type: M	INIBUS	10)	1 X 14 (SEATED) + 0 (STANDING)
11)	Region: ILEMBE			
12.1	FROM MANDENI LEFT TO P459 AI NOTE: TO ALL R	ND THEN TURN RIGHT AND IMMEDIATE LEFT TO MANE	DENI TAXI RAN	TIL REACHING KHENANA, AND RETURN ON THE UNNAMED ROAD, NK. IN, THERE IS PICKING AND SETTING DOWN OF PASSENGERS
12.2	FROM MANDENI CLINIC .PASS NY NOTE: TO ALL R	ONI UNTIL REACHING VUTHA AND RETURN BACK WIT	TH P459 TO MA	I ON AN UNNAMED ROAD, TURN RIGHT TO P459 PASS ISITHEBE ANDENI TAXI RANK. IN, THERE IS PICKING AND SETTING DOWN OF PASSENGERS
12.3	FROM MANDENI UNNAMED ROAD) LEFT TO P458 LEFT TO P569 AND RETURN TO MAND OADS THATHAVE BEEN MENTIONED ABOVE ARE LOC/	ENI TAXI RANI	NAMED ROAD AND REACH INDIAN VILLAGE, RETURN TO K ON THE SAME ROUTE. N, THERE IS PICKING AND SETTING DOWN OF PASSENGERS UNTIL
12.4	FROM MANDENI RANK. NOTE: TO ALL R			HULELE STORE RIGHT TO P459 AND RIGHT TO MANDENI TAXI ON, THERE IS PICKING AND SETTING DOWN OF PASSENGERS
12.5	FROM MANDENI RIGHT TO MALA	NDELA ROAD INTO P459 AND TURN RIGHT TO MANDE DADS THAT HAVE BEEN MENTIONED ABOVE ARE IOC/	NI TAXI RANK.	FUNDA ROAD, LEFT TO NEMBE ROAD, RIGHT TO PHUMULA ROAD, , N, THERE IS PICKING AND SETTING DOWN OF PASSENGERS UNTIL
12.6	FROM MANDENI ROAD LEFT TO F LEFT TO ROAD S	ROAD R116, LEFT TO, GCUMASHE ROAD, RIGHT TO IN 22, RIGHT TO EKUTHULENI ROAD. LEFT TO MASAKHAN OADS THAT HAVEBEEN MENTIONED ABOVE ARE LOC/	TSHE ROAD, F	AFUNDA ROAD, LEFT TO NEMBE ROAD, LEFT TO MASAKHANE RIGHT TO MABHENGWANE ROAD, LEFT TO MASAKHANE ROAD, O P459 AND RIGHT TO MANDENI TAXI RANK N, THERE IS PICKING AND SETTING DOWN OF PASSENGERS UNTIL
12.7	FROM MANDENI SALVESH ROAD ROAD 61, LEFT 1 NOTE: TO ALL R	, IEFT TO UMVEMVE, RIGHT TO IMBILA ROAD , LEFT TO PHUMULA ROAD AND RETURN ON THE SAME ROUT	SIYAKHULA	VAFUNDA STREET, LEFT TO BAMBANANI STREET, RIGHT TO ROAD RIGHT TO ROAD 67, RIGHT TO NDUMO ROAD, LEFT TO NI TAXI RANK. NI, THERE IS PICKING AND SETTING DOWN OF PASSENGERS
12.8	2206WA1205GJ1	0047523 - MANDINI TO STANGER		
	BLYTHEDALE BE			TE 1 ABOVE THEN AT AN INTERSECTION OF R102 AND AIN JOINING BALCOMB STREET THEN LEFT INTO STANGER TAXI
12.9	FROM MANDINI	0047487 - MANDINI TAXI RANK TO MELMOTH TAXI RAN TAXI RANK USE THE OUTWARD ROUTES AS STATED IN IGHT INTO VICTORIA STREET AND THEN TURN LEFT I	N ROUTE 2 AB	30VE THEN ALONG R66/ R34 MELMOTH BECOMING PIET RETIEF H TAXI RANK.
		H TAXI RANK TURN RIGHT INTO VICTORIA STREET AND THE STARTING POINT USING THE SAME FORWARD F		PIET RETIEF STREET BECOMING R66 PROCEED ALONG
12.10	2206WA2202H11	0047518 - MANDINI TO EMPANGENI		
	NO.P459 BECON BECOMES GRAM	IING WHITE STREET AT ISITHEBE AND PROCEED ALO!	NG AS DETAIL TH AVENUE C	NO.258 TOWARDS R102 NORTHWARDS OR DRIVE ALONG ROAD .ED ABOVE IN ROUTE 2 TOWARDS R102,AT EMPANGENI R102 SIRCLE THEN LEFT AND DRIVE ALONG TANNER ROAD THEN RIGHT INTO A LONG DISTANCE TAXI RANK.
	REVERSE ROUT	E.		
		ENI TAXI RANK JOIN TANNER ROAD THEN TURN LEFT A VARD ROUTE TO DRIVE BACK TO THE STARTING POIN		TO FOURTH AVENUE CIRCLE AND PROCEED ALONG R102, USE

		transport Department: Transport Province of KwaZulu-Nata	al	GAZETTE LGKZNG38-2019-DEC REGION: ALL
12.11	FROM MANDINI TURN LEFT INTO BLYTHEDALE BE LEFT INTO M4, ROAD. PROCEE SMITH STREET	D ROAD NO.258 THEN PROCEED ONT EACH DRIVE ALONG R74 AND THEN JO THEN PROCEED TOWARDS THE CITY D ALONG AND TURN RIGHT INTO LEO	RBAN TAXI RANK IWARD ROAD FROM THE RANK THEN TURN RIGH O AN ON RAMP TO R102, TURN LEFT SOUTHWARI OIN INTO N2 FREEWAY. PROCEED ALONG N2 FRE CENTRE ALONG M4 AND TURN RIGHT INTO M17V IPOLD STREET THEN LEFT MARKET ROAD AND TI E. RIGHT INTO ALICE STREET AND THEN LEFT INT	DS ALONG R102.AT STÄNGER TURN LEFT INTO EEWAY AND TURN LEFT AT UMHLANGA INTO M41 W ARGYLE ROAD THEN LEFT INTO R102 UMGENI HEN JOIN WILLIAMS ROAD. TURN RIGHT INTO
	CLOETE JUNCTI PROCEED ALON	TAXI RANK PROCEED AS STATED AB	OVE IN ROUTE 1.ALONG ROAD NO.258 TURN RIGI AST THEN JOIN OLD DUTCH ROAD BECOMING AL BEREA STATION THEN PROCEED ALONG WILLIAM STINATION.	ICE STREET THEN RIGHT INTO MARKET ROAD
	PROCEED STRA	S CENTRE TAXI RANK EITHER RIGH	T INTO UMGENI ROAD TURN RIGHT INTO LEOPOL BACKWARDS USING THE SAME FORWARD ROUTI 9 ROUTE ABOVE.	
12.12	FROM MANDINI ALONG N2 FREE	E WAY. DRIVE ALONG N2 AND AFTER T INTO RIVERVIEW ROAD AND THEN	TUBATUBA TAXI RANK TES MENTIONED IN ROUTE 2 ABOVE THEN ALONG PASSING KWAMSANE TOWNSHIP TURN RIGHT IN RIGHT INTO INYATHI ROAD RIGHT AGAIN INTO IN	TO ROAD NO.P237/ R618 PROCEED ALONG
	RETURN ROUTE FROM MTUBATU THE SAME FOR	JBA TAXI RANK DRIVE ALONG INKOSI	MTUBATUBA ROAD THE TURN LEFT INTO INYATH	HI ROAD AND THEN DRIVE BACKWARDS USING
12.13	2206WA2206W9	00047517 - MANDINI TAXI RANK TO NO	DNGOMA	
	BECOMING KING	G DINIZULU HIGHWAY IN ULUNDI WHI	JTES AS STATED IN ROUTE 2 ABOVE THEN ALON CH CHANGES BACK TO R66 AFTER PASSING ULU TURN LEFT INTO NONGOMA TAXI RANK.	
	REVERSE ROUT	E.		
			THEN PROCEED STRAIGHT TO THE STARTING PC	DINT USING THE SAME FORWARD ROUTE.
12.14		0047514 - MANDINI TO ESHOWE		
	ALSO CHANGES PROCEED ALON	INTO ROAD NO.P265, PROCEED ALO	0.P459 BECOMING WHITE STREET AT ISITHEBE W ING AND TURN LEFT AND JOIN R102.TURN LEFT A 323 BECOMING JOHN ROSS HIGHWAY THEN RIGH D ESHOWE TAXI RANK.	AND
		TAXI RANK TURN RIGHT INTO ROAD	NO.459 TURN LEFT INTO ROAD NO. 258 PROCEED LONG AS STATED ABOVE TO THE FINAL DESTINA	
	AND PROCEED	OAD NO.258 AND TURN LEFT INTO N2 ALONG R66 THEN LEFT TURN INTO K/	2 FREE WAY THEN LEFT INTO R66 ESHOWE DIREG ANGELA ROAD AND LEFT TURN IN TO MANGOSUT THEN RIGHT INTO A ROAD WHICH LEADS TO ESHO	THU
	BACKWARDS US	TAXI RANK TURN LEFT INTO MAIN RO SING THE SAME FORWARD ROUTE OF	DAD THEN RIGHT INTO JOHN ROSS HIGHWAY BEO R FROM JOHN ROSS HIGHWAY PROCEED INTO O ANGELA ROAD THEN RIGHT INTO R66 AND DRIVE	SBORNE ROAD, THEN RIGHT INTO
12.15	FROM MANDINI	0047527 - MANDINI TAXI RANK TO MK TAXI RANK MAKE USE OF OUTWARDS TE 14 ABOVE AND ARRIVE AT MKUZE	S ROUTES AS DETAILED IN ROUTES 8 & 9 ABOVE,	, THEN ALONG R102 PROCEED ALONG AS
12.16	FROM MANDINI	ZULU HIGHWAY IN ULUNDI TURN RIGH	INDI TAXI RANK TES AS STATED IN ROUTE 2 ABOVE THEN ALONG HT INTO PRINCESS MAGOGO STREET THEN LEFT	
	BACKWARDS AL	AXI RANK TURN RIGHT INTO PRINCES ONG THE SAME FORWARD ROUTE.	SS MAGOGO STREET THEN LEFT INTO KING DINI	ZULU HIGHWAY BECOMING R66 THEN DRIVE
12.17	FROM MANDINI ROAD TO EMPA	NGENI TAXI RANK DROP OFF AND PIC	PANGENI TAXI RANK IK, TURN RIGHT FROM MANDINI ROBOT, TURN LE IX UP AT THE RANK, BACK TO MANDINI USING TH	
12.18	KZNNRCBC601N	IS110596 - MANDENI TO REDHILL		
			NKONJANE ROAD, RIGHT TO MAFUNDA ROAD, LE LEFT TO NEMBE ROAD, INTO P459, RIGHT TO MAN	

		transport		GAZETTE
Q		Department:		LGKZNG38-2019-DEC
4		Transport Province of KwaZulu-Natal		REGION: ALL
1)	Application Nun	nber: APP0120415	2)	Gazette Number: LGKZNG38-2019-DEC
3)	Applicant: MS M ID NO. 75122256 Association: MA		4)	Applicant Address: NOYAKA AREA MANDENI 4490
5)	Existing Licence ID NO. NOT APP	Binder: NOT APPLICABLE LICABLE	6)	Existing Licence Holder Address: NOT APPLICABLE
7)	Type of applicat	ion: NEW OPERATING LICENCE	8)	Operating Licence Number: NOTAVAILABLE
9)	Vehicle Type: M	INIBUS	10)	1 X 15 (SEATED) + 0 (STANDING)
11)	Region: ILEMBE			
12.1	FROM MANDENI LEFT TO P459 AI NOTE: TO ALL R	ND THEN TURN RIGHT AND IMMEDIATE LEFT TO MANDEN	TAXI RAI	TIL REACHING KHENANA, AND RETURN ON THE UNNAMED ROAD, VK. IN, THERE IS PICKING AND SETTING DOWN OF PASSENGERS
12.2	FROM MANDENI CLINIC .PASS N NOTE: TO ALL R	ONI UNTIL REACHING VUTHA AND RETURN BACK WITH P	459 TO M	I ON AN UNNAMED ROAD, TURN RIGHT TO P459 PASS ISITHEBE ANDENI TAXI RANK. IN, THERE IS PICKING AND SETTING DOWN OF PASSENGERS
12.3	FROM MANDENI UNNAMED ROAD		TAXI RAN	
12.4	FROM MANDENI RANK. NOTE: TO ALL R			HULELE STORE RIGHT TO P459 AND RIGHT TO MANDENI TAXI ON, THERE IS PICKING AND SETTING DOWN OF PASSENGERS
12.5	196RCN8500T56 FROM MANDENI RIGHT TO MALA	4 - MANDINI TO WHITE CITY TAXI RANK LEFTTO P459 LEFTTO LNKONJANE ROAD, RIG NDELA ROAD INTO P459 AND TURN RIGHT TO MANDENI T. JADS THAT HAVE BEEN MENTIONED ABOVE ARE IOCAL C	AXI RANK	FUNDA ROAD, LEFT TO NEMBE ROAD, RIGHT TO PHUMULA ROAD, , N, THERE IS PICKING AND SETTING DOWN OF PASSENGERS UNTIL
12.6	FROM MANDENI ROAD LEFT TO F LEFT TO ROAD S	ROAD R116, LEFT TO, GCUMASHE ROAD, RIGHT TO INTSH 12, RIGHT TO EKUTHULENI ROAD. LEFT TO MASAKHANE R OADS THAT HAVEBEEN MENTIONED ABOVE ARE LOCAL C	e road, i oad, lnt	AFUNDA ROAD, LEFT TO NEMBE ROAD, LEFT TO MASAKHANE RIGHT TO MABHENGWANE ROAD, LEFT TO MASAKHANE ROAD, O P459 AND RIGHT TO MANDENI TAXI RANK N, THERE IS PICKING AND SETTING DOWN OF PASSENGERS UNTIL
12.7	FROM MANDENI SALVESH ROAD ROAD 61, LEFT 1 NOTE: TO ALL R	, IEFT TO UMVEMVE, RIGHT TO IMBILA ROAD , LEFT TO SI ^Y TO PHUMULA ROAD AND RETURN ON THE SAME ROUTE T	YAKHULA O MANDE	VAFUNDA STREET, LEFT TO BAMBANANI STREET, RIGHT TO ROAD RIGHT TO ROAD 67, RIGHT TO NDUMO ROAD, LEFT TO NI TAXI RANK. N, THERE IS PICKING AND SETTING DOWN OF PASSENGERS
12.8	2206WA1205GJ1	0047523 - MANDINI TO STANGER		
	BLYTHEDALE BE	TAXI RANK MAKE USE OF OUTWARD ROUTES AS DETAILE EACH IN STANGER TURN RIGHT INTO LINK STREET AND F USING THE SAME ROUTE		TE 1 ABOVE THEN AT AN INTERSECTION OF R102 AND AIN JOINING BALCOMB STREET THEN LEFT INTO STANGER TAXI
12.9	FROM MANDINI	0047487 - MANDINI TAXI RANK TO MELMOTH TAXI RANK TAXI RANK USE THE OUTWARD ROUTES AS STATED IN R IGHT INTO VICTORIA STREET AND THEN TURN LEFT INTO	DUTE 2 AE MELMOT	30VE THEN ALONG R66/ R34 MELMOTH BECOMING PIET RETIEF H TAXI RANK.
		HTAXI RANK TURN RIGHT INTO VICTORIA STREET AND LE		PIET RETIEF STREET BECOMING R66 PROCEED ALONG
12.10		0047518 - MANDINI TO EMPANGENI		
	NO.P459 BECOM BECOMES GRAM	ING WHITE STREET AT ISITHEBE AND PROCEED ALONG A	AS DETAIL	NO.258 TOWARDS R102 NORTHWARDS OR DRIVE ALONG ROAD LED ABOVE IN ROUTE 2 TOWARDS R102,AT EMPANGENI R102 CIRCLE THEN LEFT AND DRIVE ALONG TANNER ROAD THEN RIGHT INTO A LONG DISTANCE TAXI RANK.
	REVERSE ROUT	Ε.		
		ENI TAXI RANK JOIN TANNER ROAD THEN TURN LEFT AND VARD ROUTE TO DRIVE BACK TO THE STARTING POINT.	DRIVE IN	TO FOURTH AVENUE CIRCLE AND PROCEED ALONG R102, USE

		transport Department: Transport Province of KwaZulu-Nata	al	GAZETTE LGKZNG38-2019-DEC REGION: ALL
12.11	FROM MANDINI TURN LEFT INTO BLYTHEDALE BE LEFT INTO M4, ROAD. PROCEE SMITH STREET	D ROAD NO.258 THEN PROCEED ONT EACH DRIVE ALONG R74 AND THEN JO THEN PROCEED TOWARDS THE CITY D ALONG AND TURN RIGHT INTO LEO	RBAN TAXI RANK IWARD ROAD FROM THE RANK THEN TURN RIGH O AN ON RAMP TO R102, TURN LEFT SOUTHWARI OIN INTO N2 FREEWAY. PROCEED ALONG N2 FRE CENTRE ALONG M4 AND TURN RIGHT INTO M17V IPOLD STREET THEN LEFT MARKET ROAD AND TI E. RIGHT INTO ALICE STREET AND THEN LEFT INT	DS ALONG R102.AT STÄNGER TURN LEFT INTO EEWAY AND TURN LEFT AT UMHLANGA INTO M41 W ARGYLE ROAD THEN LEFT INTO R102 UMGENI HEN JOIN WILLIAMS ROAD. TURN RIGHT INTO
	CLOETE JUNCTI PROCEED ALON	TAXI RANK PROCEED AS STATED ABO	OVE IN ROUTE 1.ALONG ROAD NO.258 TURN RIGI AST THEN JOIN OLD DUTCH ROAD BECOMING AL BEREA STATION THEN PROCEED ALONG WILLIAM STINATION.	ICE STREET THEN RIGHT INTO MARKET ROAD
	PROCEED STRA	S CENTRE TAXI RANK EITHER RIGH	T INTO UMGENI ROAD TURN RIGHT INTO LEOPOL BACKWARDS USING THE SAME FORWARD ROUTI 9 ROUTE ABOVE.	
12.12	FROM MANDINI ALONG N2 FREE	E WAY. DRIVE ALONG N2 AND AFTER T INTO RIVERVIEW ROAD AND THEN	TUBATUBA TAXI RANK TES MENTIONED IN ROUTE 2 ABOVE THEN ALONG PASSING KWAMSANE TOWNSHIP TURN RIGHT IN RIGHT INTO INYATHI ROAD RIGHT AGAIN INTO IN	TO ROAD NO.P237/ R618 PROCEED ALONG
	RETURN ROUTE FROM MTUBATU THE SAME FOR	JBA TAXI RANK DRIVE ALONG INKOSI	MTUBATUBA ROAD THE TURN LEFT INTO INYATH	HI ROAD AND THEN DRIVE BACKWARDS USING
12.13	2206WA2206W9	00047517 - MANDINI TAXI RANK TO NO	DNGOMA	
	BECOMING KING	G DINIZULU HIGHWAY IN ULUNDI WHI	JTES AS STATED IN ROUTE 2 ABOVE THEN ALON CH CHANGES BACK TO R66 AFTER PASSING ULU TURN LEFT INTO NONGOMA TAXI RANK.	
	REVERSE ROUT	E.		
			THEN PROCEED STRAIGHT TO THE STARTING PC	DINT USING THE SAME FORWARD ROUTE.
12.14		0047514 - MANDINI TO ESHOWE		
	ALSO CHANGES PROCEED ALON	INTO ROAD NO.P265, PROCEED ALO	0.P459 BECOMING WHITE STREET AT ISITHEBE W ING AND TURN LEFT AND JOIN R102.TURN LEFT A 323 BECOMING JOHN ROSS HIGHWAY THEN RIGH D ESHOWE TAXI RANK.	AND
		TAXI RANK TURN RIGHT INTO ROAD	NO.459 TURN LEFT INTO ROAD NO. 258 PROCEED LONG AS STATED ABOVE TO THE FINAL DESTINA	
	AND PROCEED	OAD NO.258 AND TURN LEFT INTO N2 ALONG R66 THEN LEFT TURN INTO K/	2 FREE WAY THEN LEFT INTO R66 ESHOWE DIREG ANGELA ROAD AND LEFT TURN IN TO MANGOSUT THEN RIGHT INTO A ROAD WHICH LEADS TO ESHO	THU
	BACKWARDS US	TAXI RANK TURN LEFT INTO MAIN RO SING THE SAME FORWARD ROUTE OF	DAD THEN RIGHT INTO JOHN ROSS HIGHWAY BEO R FROM JOHN ROSS HIGHWAY PROCEED INTO O ANGELA ROAD THEN RIGHT INTO R66 AND DRIVE	SBORNE ROAD, THEN RIGHT INTO
12.15	FROM MANDINI	0047527 - MANDINI TAXI RANK TO MK TAXI RANK MAKE USE OF OUTWARDS TE 14 ABOVE AND ARRIVE AT MKUZE	S ROUTES AS DETAILED IN ROUTES 8 & 9 ABOVE,	, THEN ALONG R102 PROCEED ALONG AS
12.16	FROM MANDINI	ZULU HIGHWAY IN ULUNDI TURN RIGH	INDI TAXI RANK TES AS STATED IN ROUTE 2 ABOVE THEN ALONG HT INTO PRINCESS MAGOGO STREET THEN LEFT	
	BACKWARDS AL	AXI RANK TURN RIGHT INTO PRINCES ONG THE SAME FORWARD ROUTE.	SS MAGOGO STREET THEN LEFT INTO KING DINI	ZULU HIGHWAY BECOMING R66 THEN DRIVE
12.17	FROM MANDINI ROAD TO EMPA	NGENI TAXI RANK DROP OFF AND PIC	PANGENI TAXI RANK IK, TURN RIGHT FROM MANDINI ROBOT, TURN LE IX UP AT THE RANK, BACK TO MANDINI USING TH	
12.18	KZNNRCBC601N	IS110596 - MANDENI TO REDHILL		
			NKONJANE ROAD, RIGHT TO MAFUNDA ROAD, LE LEFT TO NEMBE ROAD, INTO P459, RIGHT TO MAN	

K		trancnart		0 A 7 E T T E
2		transport Department:		GAZETTE
2		Transport		LGKZNG38-2019-DEC
	Allowing State	Province of KwaZulu-Natal		REGION: ALL
1)	Application Nun	iber: APP0120416	2)	Gazette Number: LGKZNG38-2019-DEC
3)	Applicant: BB M ID NO. 65080855 Association: MA		4)	Applicant Address: P O BOX 31 MANDENI
5)	Existing Licence ID NO. NOT APP	• Holder: NOT APPLICABLE LICABLE	6)	4490 Existing Licence Holder Address: NOT APPLICABLE
7)	Type of applicat	ion: NEW OPERATING LICENCE	8)	Operating Licence Number: NOTAVAILABLE
9)	Vehicle Type: M Region: ILEMBE		10)	1 X 13 (SEATED) + 0 (STANDING)
11) 12.1		8 - MANDINI TO OTHINI		
12.1	FROM MANDENI LEFT TO P459 AI NOTE: TO ALL R	TAXI RANK TURNS LEFT TO P 459, RIGHT TO UNNA ND THEN TURN RIGHT AND IMMEDIATE LEFT TO MA	ANDENI TAXI RAN	TIL REACHING KHENANA, AND RETURN ON THE UNNAMED ROAD, NK. IN, THERE IS PICKING AND SETTING DOWN OF PASSENGERS
12.2	FROM MANDENI CLINIC .PASS NY NOTE: TO ALL R	ONI UNTIL REACHING VUTHA AND RETURN BACK	NITH P459 TO M	ON AN UNNAMED ROAD, TURN RIGHT TO P459 PASS ISITHEBE ANDENI TAXI RANK. IN, THERE IS PICKING AND SETTING DOWN OF PASSENGERS
12.3	FROM MANDENI) LEFT TO P458 LEFT TO P569 AND RETURN TO MA OADS THATHAVE BEEN MENTIONED ABOVE ARE L(NDENI TAXI RAN	INAMED ROAD AND REACH INDIAN VILLAGE, RETURN TO K ON THE SAME ROUTE. N, THERE IS PICKING AND SETTING DOWN OF PASSENGERS UNTIL
12.4	FROM MANDENI RANK. NOTE: TO ALL R			HULELE STORE RIGHT TO P459 AND RIGHT TO MANDENI TAXI
12.5	0111L REACHING MANDENT FAX FAMA. 196RCN8500T564 - MANDINI TO WHITE CITY FROM MANDENI TAXI RANK LEFTTO P459 LEFTTO LNKONJANE ROAD, RIGHTTO MAFUNDA ROAD, LEFT TO NEMBE ROAD, RIGHT TO PHUMULA ROAD, RIGHT TO MALANDELA ROAD INTO P459 AND TURN RIGHT TO MANDENI TAXI RANK. NOTE: TO'ALL ROADS THAT HAVE BEEN MENTIONED ABOVE ARE IOCAL OPERATION, THERE IS PICKING AND SETTING DOWN OF PASSENGERS UNTIL REACHING MANDENITAXI RANK.			
12.6	196RCN8500T572 - MANDINI TO CHAPPIES FROM MANDENI TAXI RANK LEFT TO P459, LEFT TO NKONJANE ROAD, RIGHT TO MAFUNDA ROAD, LEFT TO NEMBE ROAD, LEFT TO MASAKHANE ROAD LEFT TO ROAD R116, LEFT TO, GCUMASHE ROAD, RIGHT TO INTSHE ROAD, RIGHT TO MABHENGWANE ROAD, LEFT TO MASAKHANE ROAD, LEFT TO ROAD 92, RIGHT TO EKUTHULENI ROAD. LEFT TO MASAKHANE ROAD, LNTO P459 AND RIGHT TO MANDENI TAXI RANK NOTE: TO ALL ROADS THAT HAVEBEEN MENTIONED ABOVE ARE LOCAL OPERATION, THERE IS PICKING AND SETTING DOWN OF PASSENGERS UNTIL REACHING MANDENITAXI RANK.			
12.7	FROM MANDENI SALVESH ROAD ROAD 61, LEFT 1 NOTE: TO ALL R	, IEFT TO UMVEMVE, RIGHT TO IMBILA ROAD , LEFT TO PHUMULA ROAD AND RETURN ON THE SAME RO	TO SIYAKHULA	MAFUNDA STREET, LEFT TO BAMBANANI STREET, RIGHT TO ROAD RIGHT TO ROAD 67, RIGHT TO NDUMO ROAD, LEFT TO NI TAXI RANK. IN, THERE IS PICKING AND SETTING DOWN OF PASSENGERS
12.8		0047523 - MANDINI TO STANGER		
	BLYTHEDALE BE			TE 1 ABOVE THEN AT AN INTERSECTION OF R102 AND IN JOINING BALCOMB STREET THEN LEFT INTO STANGER TAXI
12.9	FROM MANDINI	0047487 - MANDINI TAXI RANK TO MELMOTH TAXI F TAXI RANK USE THE OUTWARD ROUTES AS STATE IGHT INTO VICTORIA STREET AND THEN TURN LEF	D IN ROUTE 2 AE	OVE THEN ALONG R66/ R34 MELMOTH BECOMING PIET RETIEF H TAXI RANK.
		I TAXI RANK TURN RIGHT INTO VICTORIA STREET /		PIET RETIEF STREET BECOMING R66 PROCEED ALONG
12.10		0047518 - MANDINI TO EMPANGENI		
	NO.P459 BECON BECOMES GRAM	ING WHITE STREET AT ISITHEBE AND PROCEED A	LONG AS DETAIL URTH AVENUE C	NO.258 TOWARDS R102 NORTHWARDS OR DRIVE ALONG ROAD ED ABOVE IN ROUTE 2 TOWARDS R102,AT EMPANGENI R102 IRCLE THEN LEFT AND DRIVE ALONG TANNER ROAD THEN RIGHT INTO A LONG DISTANCE TAXI RANK.
	REVERSE ROUT	Ε.		
		ENI TAXI RANK JOIN TANNER ROAD THEN TURN LEI VARD ROUTE TO DRIVE BACK TO THE STARTING P		TO FOURTH AVENUE CIRCLE AND PROCEED ALONG R102, USE

		transport		GAZETTE
		Transport		REGION: ALL
	ASSAULTINE SAME	Province of KwaZulu-Nat	al	REGION. ALL
12.11	FROM MANDINI TURN LEFT INTO BLYTHEDALE BE LEFT INTO M4, ROAD. PROCEE SMITH STREET	D ROAD NO.258 THEN PROCEED ONT EACH DRIVE ALONG R74 AND THEN J THEN PROCEED TOWARDS THE CITY D ALONG AND TURN RIGHT INTO LEG	URBAN TAXI RANK ITWARD ROAD FROM THE RANK THEN TURN RIGH TO AN ON RAMP TO R102, TURN LEFT SOUTHWAR JOIN INTO N2 FREEWAY. PROCEED ALONG N2 FRI Y CENTRE ALONG M4 AND TURN RIGHT INTO M17 OPOLD STREET THEN LEFT MARKET ROAD AND T E. RIGHT INTO ALICE STREET AND THEN LEFT INT	IDS ALONG R102.AT STANGER TURN LEFT INTO EEWAY AND TURN LEFT AT UMHLANGA INTO M41 W ARGYLE ROAD THEN LEFT INTO R102 UMGENI HEN JOIN WILLIAMS ROAD. TURN RIGHT INTO
	CLOETE JUNCTI PROCEED ALON AND PROCEED	TAXI RANK PROCEED AS STATED AE ION TURN LEFT INTO N3 TOWARDS E IG AND DROP OFF PASSENGERS AT AS STATED ABOVE TO THE FINAL DE	BOVE IN ROUTE 1. ALONG ROAD NO.258 TURN RIG EAST THEN JOIN OLD DUTCH ROAD BECOMING AL BEREA STATION THEN PROCEED ALONG WILLIAM ESTINATION.	LICE STREET THEN RIGHT INTO MARKET ROAD
	PROCEED STRA	R'S CENTRE TAXI RANK EITHER RIGH	IT INTO UMGENI ROAD TURN RIGHT INTO LEOPOL BACKWARDS USING THE SAME FORWARD ROUT D ROUTE ABOVE.	
12.12	FROM MANDINI ALONG N2 FREE	E WAY. DRIVE ALONG N2 AND AFTER T INTO RIVERVIEW ROAD AND THEN	ITUBATUBA TAXI RANK JTES MENTIONED IN ROUTE 2 ABOVE THEN ALON I PASSING KWAMSANE TOWNSHIP TURN RIGHT IN I RIGHT INTO INYATHI ROAD RIGHT AGAIN INTO IN	TO ROAD NO.P237/ R618 PROCEED ALONG
	RETURN ROUTE FROM MTUBATU THE SAME FOR	JBA TAXI RANK DRIVE ALONG INKOS	SI MTUBATUBA ROAD THE TURN LEFT INTO INYATI	HI ROAD AND THEN DRIVE BACKWARDS USING
12.13	2206WA2206W9	00047517 - MANDINI TAXI RANK TO N	ONGOMA	
	BECOMING KING	G DINIZULU HIGHWAY IN ULUNDI WH	DUTES AS STATED IN ROUTE 2 ABOVE THEN ALON ICH CHANGES BACK TO R66 AFTER PASSING ULU TURN LEFT INTO NONGOMA TAXI RANK.	
	REVERSE ROUT	E.		
			THEN PROCEED STRAIGHT TO THE STARTING PO	DINT USING THE SAME FORWARD ROUTE.
12.14		0047514 - MANDINI TO ESHOWE		
	ALSO CHANGES PROCEED ALON	INTO ROAD NO.P265, PROCEED ALC	10.P459 BECOMING WHITE STREET AT ISITHEBE U ONG AND TURN LEFT AND JOIN R102.TURN LEFT / Y323 BECOMING JOHN ROSS HIGHWAY THEN RIGH O ESHOWE TAXI RANK.	AND
		TAXI RANK TURN RIGHT INTO ROAD	NO.459 TURN LEFT INTO ROAD NO. 258 PROCEEL ALONG AS STATED ABOVE TO THE FINAL DESTIN	
	AND PROCEED	OAD NO.258 AND TURN LEFT INTO N ALONG R66 THEN LEFT TURN INTO K	12 FREE WAY THEN LEFT INTO R66 ESHOWE DIRE (ANGELA ROAD AND LEFT TURN IN TO MANGOSU THEN RIGHT INTO A ROAD WHICH LEADS TO ESH	THU
	BACKWARDS US	TAXI RANK TURN LEFT INTO MAIN R SING THE SAME FORWARD ROUTE O	COAD THEN RIGHT INTO JOHN ROSS HIGHWAY BE DR FROM JOHN ROSS HIGHWAY PROCEED INTO C KANGELA ROAD THEN RIGHT INTO R66 AND DRIVE	SBORNE ROAD, THEN RIGHT INTO
12.15	FROM MANDINI	0047527 - MANDINI TAXI RANK TO M TAXI RANK MAKE USE OF OUTWARD TE 14 ABOVE AND ARRIVE AT MKUZI	OS ROUTES AS DETAILED IN ROUTES 8 & 9 ABOVE	, THEN ALONG R102 PROCEED ALONG AS
12.16	FROM MANDINI	ZULU HIGHWAY IN ULUNDI TURN RIG	UNDI TAXI RANK ITES AS STATED IN ROUTE 2 ABOVE THEN ALONG IHT INTO PRINCESS MAGOGO STREET THEN LEFT	
	BACKWARDS AL	AXI RANK TURN RIGHT INTO PRINCE ONG THE SAME FORWARD ROUTE.	ESS MAGOGO STREET THEN LEFT INTO KING DINI	ZULU HIGHWAY BECOMING R66 THEN DRIVE
12.17	FROM MANDINI ROAD TO EMPA	NGENI TAXI RANK DROP OFF AND PI	MPANGENI TAXI RANK NK, TURN RIGHT FROM MANDINI ROBOT, TURN LE ICK UP AT THE RANK, BACK TO MANDINI USING TH	
12.18		IS110596 - MANDENI TO REDHILL		
			D NKONJANE ROAD, RIGHT TO MAFUNDA ROAD, L LEFT TO NEMBE ROAD, INTO P459, RIGHT TO MAN	

1		transport		CAZETTE
2		transport Department:		GAZETTE
		Transport		LGKZNG38-2019-DEC
	Allowing Suff	Province of KwaZulu-Natal		REGION: ALL
1)	Application Nun	nber: APP0120418	2)	Gazette Number: LGKZNG38-2019-DEC
3)	Applicant: BB M ID NO. 65080855 Association: MA		4)	Applicant Address: P O BOX 31 MANDENI
5)	Existing Licence ID NO. NOT APP	• Holder: NOT APPLICABLE LICABLE	6)	4490 Existing Licence Holder Address: NOT APPLICABLE
7)	Type of applicat	ion: NEW OPERATING LICENCE	8)	Operating Licence Number: NOTAVAILABLE
9)	Vehicle Type: M	INIBUS	10)	1 X 15 (SEATED) + 0 (STANDING)
11)	Region: ILEMBE			
12.1	FROM MANDENI LEFT TO P459 A NOTE: TO ALL R	ND THEN TURN RIGHT AND IMMEDIATE LEFT TO MAN	DENI TAXI RAN	IL REACHING KHENANA, AND RETURN ON THE UNNAMED ROAD, IK. IN, THERE IS PICKING AND SETTING DOWN OF PASSENGERS
12.2	FROM MANDENI CLINIC .PASS N NOTE: TO ALL R	ONI UNTIL REACHING VUTHA AND RETURN BACK W	ITH P459 TO M	ON AN UNNAMED ROAD, TURN RIGHT TO P459 PASS ISITHEBE ANDENI TAXI RANK. IN, THERE IS PICKING AND SETTING DOWN OF PASSENGERS
12.3	FROM MANDENI UNNAMED ROAD NOTE: TO ALL R	D LEFT TO P458 LEFT TO P569 AND RETURN TO MAN	DENI TAXI RAN	INAMED ROAD AND REACH INDIAN VILLAGE, RETURN TO K ON THE SAME ROUTE. N, THERE IS PICKING AND SETTING DOWN OF PASSENGERS UNTIL
12.4	FROM MANDENI RANK. NOTE: TO ALL R			HULELE STORE RIGHT TO P459 AND RIGHT TO MANDENI TAXI
12.5	196RCN8500T564 - MANDINI TO WHITE CITY FROM MANDENI TAXI RANK LEFTTO P459 LEFTTO LNKONJANE ROAD, RIGHTTO MAFUNDA ROAD, LEFT TO NEMBE ROAD, RIGHT TO PHUMULA ROAD, RIGHT TO MALANDELA ROAD INTO P459 AND TURN RIGHT TO MANDENI TAXI RANK. NOTE: TO'ALL ROADS THAT HAVE BEEN MENTIONED ABOVE ARE IOCAL OPERATION, THERE IS PICKING AND SETTING DOWN OF PASSENGERS UNTIL REACHING MANDENITAXI RANK.			
12.6	FROM MANDENI ROAD LEFT TO R LEFT TO ROAD S	ROAD R116, LEFT TO, GCUMASHE ROAD, RIGHT TO II 02, RIGHT TO EKUTHULENI ROAD. LEFT TO MASAKHA OADS THAT HAVEBEEN MENTIONED ABOVE ARE LOO	NTSHE ROAD, F	AFUNDA ROAD, LEFT TO NEMBE ROAD, LEFT TO MASAKHANE RIGHT TO MABHENGWANE ROAD, LEFT TO MASAKHANE ROAD, O P459 AND RIGHT TO MANDENI TAXI RANK N, THERE IS PICKING AND SETTING DOWN OF PASSENGERS UNTIL
12.7	FROM MANDENI SALVESH ROAD ROAD 61, LEFT NOTE: TO ALL R	, IEFT TO UMVEMVE, RIGHT TO IMBILA ROAD , LEFT T TO PHUMULA ROAD AND RETURN ON THE SAME ROU	TO SIYAKHULA	MAFUNDA STREET, LEFT TO BAMBANANI STREET, RIGHT TO ROAD RIGHT TO ROAD 67, RIGHT TO NDUMO ROAD, LEFT TO NI TAXI RANK. IN, THERE IS PICKING AND SETTING DOWN OF PASSENGERS
12.8		0047523 - MANDINI TO STANGER		
	BLYTHEDALE BE			TE 1 ABOVE THEN AT AN INTERSECTION OF R102 AND IN JOINING BALCOMB STREET THEN LEFT INTO STANGER TAXI
12.9	FROM MANDINI	0047487 - MANDINI TAXI RANK TO MELMOTH TAXI RA TAXI RANK USE THE OUTWARD ROUTES AS STATED IGHT INTO VICTORIA STREET AND THEN TURN LEFT	IN ROUTE 2 AE	OVE THEN ALONG R66/ R34 MELMOTH BECOMING PIET RETIEF H TAXI RANK.
		H TAXI RANK TURN RIGHT INTO VICTORIA STREET AN THE STARTING POINT USING THE SAME FORWARD		PIET RETIEF STREET BECOMING R66 PROCEED ALONG
12.10		0047518 - MANDINI TO EMPANGENI		
	NO.P459 BECOM BECOMES GRAM	ING WHITE STREET AT ISITHEBE AND PROCEED ALC	ONG AS DETAIL RTH AVENUE C	NO.258 TOWARDS R102 NORTHWARDS OR DRIVE ALONG ROAD ED ABOVE IN ROUTE 2 TOWARDS R102,AT EMPANGENI R102 IRCLE THEN LEFT AND DRIVE ALONG TANNER ROAD THEN RIGHT INTO A LONG DISTANCE TAXI RANK.
	REVERSE ROUT	E.		
		ENI TAXI RANK JOIN TANNER ROAD THEN TURN LEFT WARD ROUTE TO DRIVE BACK TO THE STARTING PO		TO FOURTH AVENUE CIRCLE AND PROCEED ALONG R102, USE

1	1		
		transport	GAZETTE
Q.		Department:	LGKZNG38-2019-DEC
		Transport Province of KwaZulu-Natal	REGION: ALL
12.11	FROM MANDINI TURN LEFT INTO BLYTHEDALE BE LEFT INTO M4, ROAD. PROCEEL SMITH STREET) ROAD NO.258 THEN PROCEED ONTO AN O ACH DRIVE ALONG R74 AND THEN JOIN INT THEN PROCEED TOWARDS THE CITY CENTF) ALONG AND TURN RIGHT INTO LEOPOLD S	AXI RANK ROAD FROM THE RANK THEN TURN RIGHT INTO ROAD NO.P459, DRIVE ALONG THEN N RAMP TO R102, TURN LEFT SOUTHWARDS ALONG R102.AT STANGER TURN LEFT INTO O N2 FREEWAY. PROCEED ALONG N2 FREEWAY AND TURN LEFT AT UMHLANGA INTO M41 E ALONG M4 AND TURN RIGHT INTO M17W ARGYLE ROAD THEN LEFT INTO R102 UMGENI ITREET THEN LEFT MARKET ROAD AND THEN JOIN WILLIAMS ROAD. TURN RIGHT INTO INTO ALICE STREET AND THEN LEFT INTO ALBERT STREET AND PARK ON THE RIGHT
	CLOETE JUNCTI PROCEED ALON	TAXI RANK PROCEED AS STATED ABOVE IN ON TURN LEFT INTO N3 TOWARDS EAST TH	ROUTE 1.ALONG ROAD NO.258 TURN RIGHT INTO N2 FREEWAY DRIVE ALONG AND AT E.B. EN JOIN OLD DUTCH ROAD BECOMING ALICE STREET THEN RIGHT INTO MARKET ROAD STATION THEN PROCEED ALONG WILLIAMS ROAD AND TURN RIGHT INTO SMIT STREET ON.
	PROCEED STRA	'S CENTRE TAXI RANK EITHER RIGHT INTO	JMGENI ROAD TURN RIGHT INTO LEOPOLD STREET AND JOIN CANONGATE ROAD THEN ARDS USING THE SAME FORWARD ROUTE AS STATED ABOVE OR DRIVE ALONG UMGENI E ABOVE.
12.12	FROM MANDINI ALONG N2 FREE	WAY. DRIVE ALONG N2 AND AFTER PASSIN T INTO RIVERVIEW ROAD AND THEN RIGHT	BA TAXI RANK NTIONED IN ROUTE 2 ABOVE THEN ALONG ROAD NO. 258 TURN LEFT AND PROCEED G KWAMSANE TOWNSHIP TURN RIGHT INTO ROAD NO.P237/ R618 PROCEED ALONG INTO INYATHI ROAD RIGHT AGAIN INTO INKOSI MTUBATUBA ROAD THEN PROCEED
	RETURN ROUTE FROM MTUBATU THE SAME FORM	IBA TAXI RANK DRIVE ALONG INKOSI MTUBA	TUBA ROAD THE TURN LEFT INTO INYATHI ROAD AND THEN DRIVE BACKWARDS USING
12.13	2206WA2206W90	00047517 - MANDINI TAXI RANK TO NONGOM	A.
	BECOMING KING		S STATED IN ROUTE 2 ABOVE THEN ALONG R66 NGES BACK TO R66 AFTER PASSING ULUNDI, EFT INTO NONGOMA TAXI RANK.
	REVERSE ROUT	E.	
	FROM NONGOM	A TAXI RANK TURN RIGHT INTO R66 THEN P	ROCEED STRAIGHT TO THE STARTING POINT USING THE SAME FORWARD ROUTE.
12.14	2206WA22071T1	0047514 - MANDINI TO ESHOWE	
	ALSO CHANGES PROCEED ALON	INTO ROAD NO.P265, PROCEED ALONG ANI	BECOMING WHITE STREET AT ISITHEBE WHICH O TURN LEFT AND JOIN R102.TURN LEFT AND OMING JOHN ROSS HIGHWAY THEN RIGHT INTO WE TAXI RANK.
		TAXI RANK TURN RIGHT INTO ROAD NO.459	TURN LEFT INTO ROAD NO. 258 PROCEED IS STATED ABOVE TO THE FINAL DESTINATION.
	AND PROCEED	OAD NO.258 AND TURN LEFT INTO N2 FREE ALONG R66 THEN LEFT TURN INTO KANGEL/	WAY THEN LEFT INTO R66 ESHOWE DIRECTION ROAD AND LEFT TURN IN TO MANGOSUTHU GHT INTO A ROAD WHICH LEADS TO ESHOWE
	BACKWARDS US	TAXI RANK TURN LEFT INTO MAIN ROAD TH SING THE SAME FORWARD ROUTE OR FROM	EN RIGHT INTO JOHN ROSS HIGHWAY BECOMING ROAD NO.P323 AND THEN DRIVE JOHN ROSS HIGHWAY PROCEED INTO OSBORNE ROAD, THEN RIGHT INTO A ROAD THEN RIGHT INTO R66 AND DRIVE BACKWARDS USING THE SAME FORWARD
12.15	FROM MANDINI	0047527 - MANDINI TAXI RANK TO MKUZE TA TAXI RANK MAKE USE OF OUTWARDS ROUT TE 14 ABOVE AND ARRIVE AT MKUZE TAXI R	ES AS DETAILED IN ROUTES 8 & 9 ABOVE, THEN ALONG R102 PROCEED ALONG AS
12.16	FROM MANDINI		KI RANK STATED IN ROUTE 2 ABOVE THEN ALONG R66/ R34 BECOMING R66 WHICH CHANGES PRINCESS MAGOGO STREET THEN LEFT INTO ULUNDI TAXI RANK.
	BACKWARDS AL	AXI RANK TURN RIGHT INTO PRINCESS MAG ONG THE SAME FORWARD ROUTE.	OGO STREET THEN LEFT INTO KING DINIZULU HIGHWAY BECOMING R66 THEN DRIVE
12.17	FROM MANDINI ROAD TO EMPA	NGENI TAXI RANK DROP OFF AND PICK UP A	NI TAXI RANK N RIGHT FROM MANDINI ROBOT, TURN LEFT INTO R102 (N2), TURN RIGHT USING TANNER T THE RANK, BACK TO MANDINI USING THE SAME ROUTE
12.18	KZNNRCBC601N	S110596 - MANDENI TO REDHILL	
			ANE ROAD, RIGHT TO MAFUNDA ROAD, LEFT TO BAMBANANI ROAD, LEFT TO INSIMBA NEMBE ROAD, INTO P459, RIGHT TO MANDENI TAXI RANK.

Y	Image: style="text-align: center;">transport Department: Transport Province of KwaZulu-Natal		GAZETTE LGKZNG38-2019-DEC REGION: ALL
1)	Application Number: APP0120420	2)	Gazette Number: LGKZNG38-2019-DEC
3)	Applicant: Z BLAYI ID NO. 5406065941084 Association: KWAMNYANDU TAXI OWNERS ASSOCIATION	4)	Applicant Address: Q34 MANGO CLOSE UMLAZI DURBAN
5)	Existing Licence Holder: NOT APPLICABLE ID NO. NOT APPLICABLE	6)	4066 Existing Licence Holder Address: NOT APPLICABLE
7)	Type of application: NEW OPERATING LICENCE	8)	Operating Licence Number: NOTAVAILABLE
9)	Vehicle Type: MINIBUS	10)	1 X 15 (SEATED) + 0 (STANDING)
11)	Region: NINGIZMU 2		
12.1	2206QB21004R00049765 - UMLAZI SECTION Z TO DURBAN METRO FROM Z RANK, JOIN SPINAL ROAD, TURN RIGHT INTO SIMELNANE ROA TURN RIGHT INTO NGWENYA GROVE, TURN RIGHT INTO BOYI SIMELAN PROCEED AS PER ROUTE 5.	D, TURN RIG NE AVENUE,	HT INTO DINIZULU GROVE, TURN RIGHT INTO BHUBESI PLACE AA, LEFT INTO MUGABE ROAD, LEFT INTO SOUTH SPINAL ROAD AND
12.2	2206QB21004R00049766 - UMLAZI SECTION Z TO DURBAN METRO FROM Z RANK, JOIN SOUTH SPINAL ROAD, TURN RIGHT INTO CHICAGC SECTION, SOUTH SPINAL ROAD, TURN INTO BHAMBATHA STREET, TUF LEFT INTO JEQE LN, TURN RIGHT INTO MAFUKUZELA STREET, TURN LI RIGHT INTO NANDI ROAD, LEFT INTO MAFUKUZELA STREET, RIGHT INT PER ROUTE 5.	RN INTO SHA EFT INTO MS	KA CIRCLE (BB). TURN RIGHT INTO BHAMBATHA STREET, TURN QHOBOZA CRESCENT, TURN LEFT INTO MNYANDU ROAD, TURN
12.3	2206QB21004R00049767 - UMLAZI SECTION Z TO DURBAN METRO		
	FROM Z RANK JOIN ROAD 2403 TO PHASE 4.5.6.7.8, LEFT INTO ROAD 24 RIGHT INTO 107159, RIGHT INTO SOUTH SPINAL ROAD, TURN INTO (MR LEFT INTO MR60, RIGHT INTO ROAD 2103 U SECTION, TURN LEFT INTO CRESCENT, JOIN MAYIBUYE DRIVE AND PROCEED AS PER ROUTE 5.	60), UMBUM	BULU ROAD TO Y SECTION PHILANI AREA AND RETURN, TURN
12.4	2206QB21004R00049768 - UMLAZI SECTION Z TO DURBAN METRO		
	FROM Z RANK JOIN MKHIWANE STREET, LEFT INTO MAYIBUYE DRIVE, BANANA ROAD, LEFT JOIN UMDLEBE ROAD, RIGHT INTO ROAD 1603 IN PROCEED AS PER ROUTE 5.	TURN RIGHT TO ROAD 170	INTO ROAD 1603, TURN RIGHT INTO UMDLEBE ROAD, RIGHT INTO 33, 1702, UNIT 17, TURN RIGHT, JOIN MANGOSUTHU HIGHWAY AND
12.5	2206QB21004R00049769 - UMLAZI SECTION Z TO DURBAN METRO		
	5.1. FROM Z RANK, JOIN SOUTH SPINAL ROAD, LEFT INTO ROAD 2631 II ROAD, TURN RIGHT INTO ROAD 2403, INTO MAYIBUYE STREET, TURN L TURN LEFT INTO ROAD 421 AND JOIN MANGOSUTHU HIGHWAY, V ROB JOIN M4 FREEWAY TO DURBAN INTO WEST STREET TO POINT ROAD,	EFT INTO PH OT, PASS EZ	IAMBILI ROAD, P SECTION, TURN RIGHT INTO MAYIBUYE DRIVE, IMBUZINI, PASS MSHIYENI HOSPITAL, PASS REUNION, JOIN M30,
	KINGSGATE TO MARKET, TO RANK 101/50 AND RETURN ALONG THE SA		
	KINGSGATE TO MARKET, TO RANK 101/50 AND RETURN ALONG THE SA 5.2. FROM Z RANK JOIN MKHIWANE STREET, LEFT INTOMAYIBUYE DRI/ ROAD, RIGHT INTOMANGOSUTHU HIGHWAY TO SOUTH COAST ROAD F INTO SARNIA ROAD, INTO UMBILO ROAD, RIGHTINTO BEREA ROAD, LE ROAD AND PROCEED TO MARKET RANK 101/50, AND RETURN.	ME ROUTE /E, TURN RIC PASS WEMA,	N REVERSE. 3HT INTO ROAD 1603, INTOEPHRAIM MDALA INTO MAPHUMULO MOBENI, CLAIRWOOD, LEFT INTO EDWIN SWALES VCDRIVE RIGHT
	5.2. FROM Z RANK JOIN MKHIWANE STREET, LEFT INTOMAYIBUYE DRIN ROAD, RIGHT INTOMANGOSUTHU HIGHWAY TO SOUTH COAST ROAD F INTO SARNIA ROAD, INTO UMBILO ROAD, RIGHTINTO BEREA ROAD, LE	ME ROUTE /E, TURN RIC PASS WEMA, FT INTO WAF	N REVERSE. GHT INTO ROAD 1603, INTOEPHRAIM MDALA INTO MAPHUMULO MOBENI, CLAIRWOOD, LEFT INTO EDWIN SWALES VCDRIVE RIGHT WICK AVENUE, RIGHT INTO ALICE STREET, RIGHT INTO MARKET ING LEFT INTO EZIMBUZINI TAXI RANK OR PROCEED JOINING OLD
	5.2. FROM Z RANK JOIN MKHIWANE STREET, LEFT INTOMAYIBUYE DRIN ROAD, RIGHT INTOMANGOSUTHU HIGHWAY TO SOUTH COAST ROAD F INTO SARNIA ROAD, INTO UMBILO ROAD, RIGHTINTO BEREA ROAD, LE ROAD AND PROCEED TO MARKET RANK 101/50, AND RETURN. 5.3. FROM MANGOSUTHU HIGHWAY, RIGHT INTO ROAD NO.12 AND PRO	IME ROUTE I VE, TURN RIC VASS WEMA, FT INTO WAR OCEED TURN JOIN M4 INK SHIYENI HOS SI ALBERT LI	N REVERSE. SHT INTO ROAD 1603, INTOEPHRAIM MDALA INTO MAPHUMULO MOBENI, CLAIRWOOD, LEFT INTO EDWIN SWALES VCDRIVE RIGHT RWICK AVENUE, RIGHT INTO ALICE STREET, RIGHT INTO MARKET ING LEFT INTO EZIMBUZINI TAXI RANK OR PROCEED JOINING OLD OSI ALBERTLUTHULI FREEWAY AND PROCEED TO RANK 101/50. SPITAL AND TURNING LEFT INTO AN ONRAMP TO MANGOSUTHU JTHULI FREEWAY). LEFT INTO AN ONRAMP TO MANGOSUTHU JTHULI FREEWAY). LEFT INTO MOORE ROAD OFF RAMP INTO
	 5.2. FROM Z RANK JOIN MKHIWANE STREET, LEFT INTOMAYIBUYE DRIV ROAD, RIGHT INTOMANGOSUTHU HIGHWAY TO SOUTH COAST ROAD F INTO SARNIA ROAD, INTO UMBILO ROAD, RIGHTINTO BEREA ROAD, LEI ROAD AND PROCEED TO MARKET RANK 101/50, AND RETURN. 5.3. FROM MANGOSUTHU HIGHWAY, RIGHT INTO ROAD NO. 12 AND PRO SOUTH COAST ROAD, RIGHT INTO SOUTH COAST ROAD, PROCEED TO S.4. FROM MANGOSUTHU HIGHWAY TURN LEFT INTO OFF RAMP "TO M HIGHWAY INTO SOUTH COAST ROAD AND PROCEED TO THE M4 (INKO) 	IME ROUTE I VE, TURN RIC VASS WEMA, FT INTO WAR OCEED TURN JOIN M4 INK SHIYENI HOS SI ALBERT LI	N REVERSE. SHT INTO ROAD 1603, INTOEPHRAIM MDALA INTO MAPHUMULO MOBENI, CLAIRWOOD, LEFT INTO EDWIN SWALES VCDRIVE RIGHT RWICK AVENUE, RIGHT INTO ALICE STREET, RIGHT INTO MARKET ING LEFT INTO EZIMBUZINI TAXI RANK OR PROCEED JOINING OLD OSI ALBERTLUTHULI FREEWAY AND PROCEED TO RANK 101/50. SPITAL AND TURNING LEFT INTO AN ONRAMP TO MANGOSUTHU JTHULI FREEWAY). LEFT INTO AN ONRAMP TO MANGOSUTHU JTHULI FREEWAY). LEFT INTO MOORE ROAD OFF RAMP INTO
	 5.2. FROM Z RANK JOIN MKHIWANE STREET, LEFT INTOMAYIBUYE DRIN ROAD, RIGHT INTOMANGOSUTHU HIGHWAY TO SOUTH COAST ROAD F INTO SARNIA ROAD, INTO UMBILO ROAD, RIGHTINTO BEREA ROAD, LE ROAD AND PROCEED TO MARKET RANK 101/50, AND RETURN. 5.3. FROM MANGOSUTHU HIGHWAY, RIGHT INTO ROAD NO.12 AND PRO SOUTH COAST ROAD, RIGHT INTO SOUTH COAST ROAD, PROCEED TO 5.4. FROM MANGOSUTHU HIGHWAY TURN LEFT INTO OFF RAMP "TO M HIGHWAY INTO SOUTH COAST ROAD AND PROCEED TO THE M4 (INKO) WARWICK AVENUE, RIGHT INTO ALICE STREET, RIGHT INTO MARKET F 	IME ROUTE I VE, TURN RIC ASS WEMA, FT INTO WAP DOCEED TURN JOIN M4 INK SHIYENI HOS SI ALBERT LI ROAD AND PI TO BAY TER ALICE STREE	N REVERSE. SHT INTO ROAD 1603, INTOEPHRAIM MDALA INTO MAPHUMULO MOBENI, CLAIRWOOD, LEFT INTO EDWIN SWALES VCDRIVE RIGHT SWICK AVENUE, RIGHT INTO ALICE STREET, RIGHT INTO MARKET ING LEFT INTO EZIMBUZINI TAXI RANK OR PROCEED JOINING OLD OSI ALBERTLUTHULI FREEWAY AND PROCEED TO RANK 101/50. SPITAL AND TURNING LEFT INTO AN ONRAMP TO MANGOSUTHU JTHULI FREEWAY). LEFT INTO MOORE ROAD OFF RAMP INTO ROCEED TO RANK 101/50 ON MARKET ROAD. RACE, RIGHT INTO STANGER STREET, LEFT INTO ORDNANCE T, RIGHT INTO MARKET ROAD AND PROCEED TO RANK 101/50 ON

	transport Department: Transport Province of KwaZulu-Natal		GAZETTE LGKZNG38-2019-DEC REGION: ALL
1)	Application Number: APP0120431	2)	Gazette Number: LGKZNG38-2019-DEC
3)	Applicant: SN THABETHE ID NO. 8701125812086 Association: UMGAI TAXI OWNERS ASSOCIATION	4)	Applicant Address: E703 UMLAZI TOWNSHIP
5)	Existing Licence Holder: NOT APPLICABLE ID NO. NOT APPLICABLE	6)	4066 Existing Licence Holder Address: NOT APPLICABLE
7)	Type of application: NEW OPERATING LICENCE	8)	Operating Licence Number: NOTAVAILABLE
9) 11)	Vehicle Type: MINIBUS Region: UGU-OGWINI	10)	1 X 15 (SEATED) + 0 (STANDING)
12.1	2206LS22067A10053230 - UMGAI TO PORT SHEPSTONE		
	UMGAI TAXI RANK INTO ROAD D492, JOIN D492, JOIN R102 DROP OFF OFFLOAD AND RETURN ALONG FORWARD ROUTE IN REVERSE.	ONLY, JOIN R	YDEA THEN PROCEED TO PORT SHEPSTONE TAXI RANK.
12.2	2206LS2206LS00053227 - UMGAI TO UMZINTO		
	FROM UMGAI RANK, INTO ROAD D492, INTO ROAD P245, INTO ROAD F FORWARD ROUTE IN REVERSE.	P 197, THEN PI	ROCEED TO UMZINTO TAXI RANK. OFFLOAD AND RETURN ALONG
12.3	2206LS2206LS00053228 - UMGAI TO DURBAN (WARWICK AVENUE)		
	FROM UMGAI TAXI RANK INTO D492, JOIN ROAD P197, DROP OFF ONI ONLY, PROCEED ALONG M4 TO WARWICK AVENUE IN DURBAN TAXI I		
12.4	2206LS2206LS00053229 - UMGAI TO HIGHFLATS		
	UMGAI TAXI RANK INTO D492, JOIN ROAD P245, INTO R612, DROP OFI OFFLOAD, LOAD AND RETURN ALONG FORWARD ROUTE IN REVERSI		049, DROP ONLY AND PROCEED TO HIGHFLATS TAXI RANK.

		transport Department: Transport Province of KwaZulu-Na	atal		GAZETTE LGKZNG38-2019-DEC REGION: ALL
1)	Application Nur	nber: APP0120435		2)	Gazette Number: LGKZNG38-2019-DEC
3)	Applicant: JDP ID NO. 8904306	NZABANTERURA		4)	Applicant Address: 31 PRINCE STREET 706 PENZANCE DURBAN 4001
5)	Existing Licenc ID NO. 3603155	e Holder: SHAIK H 109083		6)	Existing Licence Holder Address: 12 A RIDGE ROAD DURBAN 4091
7)	Type of application	tion: NORMAL TRANSFER		8)	Operating Licence Number: LGKZN1303001280
9)	Vehicle Type: M	IINIBUS		10)	1 X 9 (SEATED) + 0 (STANDING)
11)	Region: DURBA			10,	
<u> </u>					
12.1	FROM RANK NO	0053080 - DURBAN ALICE STREET A D. 44B, SOUTH SIDE OF ALICE STR POINT ROAD AT SOUTHAMPTON S	EET AND MARKET ROAD CO		POINT ROAD TO RANK NO. 44D IN POINT ROAD AT FISHER STREET OR TO
	ROAD/PLAYFAIF		DAD, LEFT INTO BRICKHILL	ROAD,	GER STREET, RIGHT INTO SOMTSEU ROAD, RIGHT INTO BRICKHILL INTO POINT ROAD, INTO RANK 44D ON POINT ROAD AT FISHER ET.
		A, SOUTH SIDE OF LEOPOLD STRE AD AT SOUTHAMPTON STREET.	ET BEFORE MARKET ROAD	TO RA	ANK 44D INTO POINT ROAD AT FISHER STREET OR TO RANK 44C
	44C INTO POINT	OAD, LEFT INTO WEST STREET, R ROAD AT SOUTHAMPTON STREE		fo ran	IK 44D ON POINT ROAD AT FISHER STREET OR PROCEED TO RANK
	OR				
	ROAD/PLAYFAIF	ROAD, LEFT INTO WEST STREET, L R ROAD, RIGHT INTO OLD FORT RO DCEED TO RANK 44C INTO POINT I	DAD, LEFT INTO BRICKHILL	ROAD,	XHILL ROAD, RIGHT INTO SOMTSEU ROAD, RIGHT INTO BRICKHILL INTO POINT ROAD, INTO RANK 44D ON POINT ROAD AT FISHER
12.2	FROM RANK 44	0053081 - DURBAN RANK 44D POIN D IN POINT ROAD AT FISHER STRE NTO LEOPOLD STREET, [TO RANK	ET TO RANKS 44A AND 44B	, ALON	& 44B IG POINT ROAD, LEFT INTO PINE STREET, RIGHT INTO RUSSELL
	OR				
		TE ROAD, RIGHT INTO WARWICK / DRNER OF ALICE STREET AND MA		ROAD,	, INTO MARKET ROAD, LEFT INTO ALICE STREET, TO RANK 44B ON
	INTO ORDINANO	IOAD, INTO BRICKHILL ROAD, LEFT DE ROAD INTO LEOPOLD STREET			O – STANGER STREET, INTO PRINCE ALFRED STREET, RIGHT T.
	OR				
		E ROAD LEFT INTO NMR AVENUE I ET NEAR BEREA STATION	INTO WALNUT ROAD RIGHT	INTO C	ORDINANCE ROAD – INTO LEOPOLD STREET – TO RANK 44A ON
	LEOPOLD STRE				JRN BEFORE SYDENHAM ROAD BACK INTO CENTENARY ROAD, RNER OF ALICE STREET AND MARKET ROAD.
	ALONG POINT F	C IN POINT ROAD AT SOUTHAMPT OAD, INTO SHEPSTONE STREET, FAREWELL STREET, RIGHT INTO S	RIGHT INTO BELL STREET,	LEFT IN	NTO PRINCE STREET, INTO GILLESPIE STREET, LEFT INTO WEST
	OR				
	RIGHT INTO PO	INT ROAD, INTO BRICKHILL ROAD,	LEFT INTO SOMTSEU ROAD	D, LEFT	INTO - STANGER STREET, INTO PRINCE ALFRED STREET.
	OR				
	NMR AVENUE IN STATION.	ito Walnut Road - Right into	ORDINANCE ROAD, INTO LE	EOPOLE	D STREET – TO RANK 44A ON LEOPOLD STREET NEAR BEREA
	OR				
		RWICK AVENUE, INTO CENTENAR O ALICE STREET, TO RANK 44B OI			DENHAM ROAD BACK INTO CENTENARY ROAD, INTO MARKET STREET AND MARKET ROAD.
1	OR				
					NDER STREET, LEFT INTO POINT ROAD, LEFT INTO PINE STREET, POLD STREET NEAR BEREA STATION -
	OR				
	LEFT INTO ALIC	RWICK AVENUE, INTO CENTENAR' E STREET, TO RANK 44B ON SOUT RS TO BE PICKED UP/DROPPED OI	H EAST CORNER OF ALICE	STREE	





		transport Department: Transport Province of KwaZulu-Nata l			GAZETTE LGKZNG38-2019-DEC REGION: ALL
1)	Application Nu	nber: APP0120441	2)	Gaze	tte Number: LGKZNG38-2019-DEC
3)	Applicant: MN N ID NO. 9002165	MABIZELA	4)	Appl	icant Address: BOX 571 BAN
5)	Existing Licenc ID NO. 3603155	e Holder: SHAIK H 109083	6)	Exis	i ng Licence Holder Address: RIDGE ROAD
7)	Type of applica	tion: NORMAL TRANSFER	8)		ating Licence Number: LGKZN1303001281
9)	Vehicle Type: N	IINIBUS	10)	1 X 1	4 (SEATED) + 0 (STANDING)
11)	Region: DURBA	N CENTRAL			
12.1	FROM RANK NO	0053080 - DURBAN ALICE STREET AND MA D. 44B, SOUTH SIDE OF ALICE STREET AN POINT ROAD AT SOUTHAMPTON STREET	D MARKET ROAD CORNE		ROAD NK NO. 44D IN POINT ROAD AT FISHER STREET OR TO
	ROAD/PLAYFAI		FT INTO BRICKHILL ROAI), INTO P	REET, RIGHT INTO SOMTSEU ROAD, RIGHT INTO BRICKHILL OINT ROAD, INTO RANK 44D ON POINT ROAD AT FISHER
		A, SOUTH SIDE OF LEOPOLD STREET BEF AD AT SOUTHAMPTON STREET.	ORE MARKET ROAD TO F	RANK 44E	INTO POINT ROAD AT FISHER STREET OR TO RANK 44C
		ROAD, LEFT INTO WEST STREET, RIGHT IN FROAD AT SOUTHAMPTON STREET.	ITO POINT ROAD INTO R/	ANK 44D	ON POINT ROAD AT FISHER STREET OR PROCEED TO RANK
	ROAD/PLAYFAI		FT INTO BRICKHILL ROAI), INTO P	ROAD, RIGHT INTO SOMTSEU ROAD, RIGHT INTO BRICKHILL OINT ROAD, INTO RANK 44D ON POINT ROAD AT FISHER
12.2	FROM RANK 44	0053081 - DURBAN RANK 44D POINT ROAD D IN POINT ROAD AT FISHER STREET TO F NTO LEOPOLD STREET, [TO RANK 44A ON	RANKS 44A AND 44B, ALC		T ROAD, LEFT INTO PINE STREET, RIGHT INTO RUSSELL
		ITE ROAD, RIGHT INTO WARWICK AVENUE ORNER OF ALICE STREET AND MARKET R		d, into i	MARKET ROAD, LEFT INTO ALICE STREET, TO RANK 44B ON
	INTO ORDINANO	ROAD, INTO BRICKHILL ROAD, LEFT INTO S CE ROAD INTO LEOPOLD STREET TO RANI			NGER STREET, INTO PRINCE ALFRED STREET, RIGHT
		E ROAD LEFT INTO NMR AVENUE INTO WA ET NEAR BEREA STATION	ALNUT ROAD RIGHT INTO	ORDINA	NCE ROAD – INTO LEOPOLD STREET – TO RANK 44A ON
		ET, RIGHT INTO WARWICK AVENUE, INTO ROAD, LEFT INTO ALICE STREET, TO RANK			FORE SYDENHAM ROAD BACK INTO CENTENARY ROAD, F ALICE STREET AND MARKET ROAD.
	ALONG POINT F	C IN POINT ROAD AT SOUTHAMPTON STRI IOAD, INTO SHEPSTONE STREET, RIGHT II FAREWELL STREET, RIGHT INTO SMITH S'	NTO BELL STREET, LEFT	INTO PR	INCE STREET, INTO GILLESPIE STREET, LEFT INTO WEST ENUE.
	RIGHT INTO PO	INT ROAD, INTO BRICKHILL ROAD, LEFT IN	NTO SOMTSEU ROAD, LE	-T INTO -	STANGER STREET, INTO PRINCE ALFRED STREET.
		ITO WALNUT ROAD – RIGHT INTO ORDINA	ANCE ROAD, INTO LEOPC	LD STRE	ET – TO RANK 44A ON LEOPOLD STREET NEAR BEREA
	OR				
		RWICK AVENUE, INTO CENTENARY ROAD TO ALICE STREET, TO RANK 44B ON SOUT			M ROAD BACK INTO CENTENARY ROAD, INTO MARKET
	RIGHT INTO RU	ROAD, INTO SHEPSTONE STREET INTO MA SSELL STREET, LEFT INTO LEOPOLD STRI			TREET, LEFT INTO POINT ROAD, LEFT INTO PINE STREET, TREET NEAR BEREA STATION -
	LEFT INTO ALIC	RWICK AVENUE, INTO CENTENARY ROAD E STREET, TO RANK 44B ON SOUTH EAST RS TO BE PICKED UP/DROPPED OFF ALON	CORNER OF ALICE STR	EET AND	





		transport Department: Transport Province of KwaZulu-Natal		GAZETTE LGKZNG38-2019-DEC REGION: ALL
1)	Application Nur	nber: APP0120444	2)	Gazette Number: LGKZNG38-2019-DEC
3)	Applicant: ZJ D ID NO. 7808085 Association: LII		4)	Applicant Address: 147 BLAIR ATHOL ROAD WESTVILLE DURBAN 4001
5)	Existing Licenc ID NO. NOT APP	e Holder: NOT APPLICABLE PLICABLE	6)	Existing Licence Holder Address: NOT APPLICABLE
7) 9)	Type of applica Vehicle Type: M Region: GREAT		8) 10)	Operating Licence Number: NOTAVAILABLE 1 X 15 (SEATED) + 0 (STANDING)
11)				
12.1	FORWARD ROU FROM AN INFOI INTO STREET N NO.106583, RIG INTO NEWLAND ROAD (M21). 1.2 FROM AN IN INTO AN UNNAN RETURN ALONG TURN RIGHT IN	AMAL RANK (KWANDLANZI) ON NEW ROAD, AL 0.106004), RIGHT INTO STREET NO.106487, AL 17 INTO INGCEBO DRIVE, LEFT INTO NEWLAN S EXPRESS WAY, LEFT INTO CASTLEHILL DR FORMAL RANK (KWANDLANZI) LINDELANI ON AED ROAD TO THE QUARRY, ALONG THIS ROA 3 THE SAME ROUTE TO NEWLANDS EXPRESS 10 NEWLANDS EXPRESS WAY, LEFT INTO KH/	ONG STREET NÓ. 1064 DS EXPRESS WAY, RIG IVE, LEFT INTO HILLDA NEW ROAD, ALONG NI D PASSING THE ROAD WAY, TURN RIGHT INT NAGELA STREET, ALO	INTO VXAMU AVENUE, OR, (RIGHT INTO DUKUZA STREET, LEFT 87, TURN RIGHT INTO STREET NO. 106585, INTO STREET SHT INTO KHANGELA STREET, ALONG KHANGELA STREET, RIGHT LE DRIVE, RIGHT INTO BRIARDALE DRIVE, RIGHT INTO INANDA EW ROAD, LEFT INTO NEWLANDS EXPRESS WAY, TURN RIGHT ITO EMOLWENI CEMETERY, CONTINUE UNTIL THE QUARRY AND O NEWLANDS EXPRESS WAY, TURN RIGHT INTO DUKUZA ROAD, NG KHANGELA STREET, RIGHT INTO NEWLANDS EXPRESS WAY,
	1.3 FORWARD F STREET, INTO V 106583, RIGHT I INTO NEWLAND ROAD (21).	/XAMU AVENUE, RIGHT INTO STREET NO 1064 NTO INGCEBO DRIVE, LEFT INTO NEWLANDS	ZA STREET LINDELANI 87, ALONG STREET NC EXPRESS WAY, RIGHT VE, LEFT INTO HILLDA	DRIVE, RIGHT INTO INANDA ROAD (M21). NEAR NEWLANDS EXPRESS WAY (DIRT ROAD), ALONG DUKUZA) 106487, TURN RIGHT INTO STREET NO 106585, INTO STREET NO INTO KHANGELA STREET, ALONG KHANGELA STREET, RIGHT LE DRIVE, RIGHT INTO BRIADALE DRIVE, RIGHT INTO INANDA
	UMGENI ROAD	ROUTE M21), INTO INANDA HIGHWAY, BACK INTO INAI	ELD STREET, LÉFT INT	SEA COWALAKE ROAD, RIGHT INTO NORTH COAST ROAD, INTO O LEOPOLD STREET, RIGHT INTO WARWICK AVENUE, LEFT INTO
	(M19), ALONG N EASTBOUND, A	M21), INTO INANDA HIGHWAY, BACK INTO INAI 19, RIGHT INTO ALPINE ROAD (M10), INTO BRI LONG THE N3, INTO COMMERCIAL RAO, LEFT	CKFIELD RÒAD, RIGHT INTO FIELD STREET, A	IT INTO AN ON RAMP TO THE N2, LEFT INTO NEW UMGENI ROAD INTO RANDLES ROAD, LEFT INTO AN ON RAMP TO THE N3, ND PROCEED TO SOLDIERS WAY TAXI RANK, OR ALONG FIELD ETNA AND PROCEED TO WARWICK AVENUE/CANONGATE ROAD
	OFF-RAMP, ALC INTO LEOPOLD RANK.	21), INTO INANDA HIGHWAY, BACK INTO INANI NG THE N3, INTO COMMERCIAL ROAD, LEFT I	NTO FIELÒ STREET AN T INTO ETNA LANE AN	INTO THE ON RAMP TO THE N2, ALONG THE N2, LEFT INTO N3 ID PROCEED TO SOLDIERS WAY, OR ALONG FIELD STREET, LEFT D PROCEED TO WARWICK AVENUE/CANONGATE ROAD TAXI . A, B OR C.
	UMGENI ROAD,	M21), INTO INANDA HIGHWAY, BACK INTO INAI INTO SOLDIERS WAY, RIGHT INTO FIELD STRI ET, RIGHT INTO WARWICK AVENUE, LEFT INTO	EET AND PROCEED TO	SEA COW LAKE ROAD, RIGHT INTO NORTH COAST ROAD, INTO SOLDIERS WAY TAXI RANK, OR ALONG FIELD STREET, LEFT INTO DING TO WARWICK AVENUE/CANONGATE ROAD TAXI RANK. A, B
	INANDA ROAD ((M19), ALONG M EASTBOUND, A STREET, LEFT I ROAD TAXI RAN FORWARD ROU INANDA ROAD (M21) INTO INANDA HIGHWAY, BACK INTO INAN 19, RIGHT INTO ALPINE ROAD (M10), INTO BR ONG THE N5, INTO COMMERCIAL ROAD, LEF' NTO LEOPOLD STREET, RIGHT INTO WARWIC K. TE 1C M21) INTO INANDA HIGHWAY, BACK INTO INAN M21) INTO INANDA HIGHWAY, BACK INTO INAN	ICKFIELAD ROAD, RIGI FINTO FIELD STREET / K AVENUE, LEFT INTO IDA ROAD (M21), RIGH	T INTO AN ON-RAMP TO THE N2, LEFT INTO NEW UMGENI ROAD HT INTO RANDLES ROAD, LEFT INTO AN ON-RAMPT O THE N3, NDD PROCEED TO SOLDIERS WAY TAXI RANK, OR ALONG FIELD ETNA LANE PROCEEDING TO WARWICK AVENUE/CANONGATE T INTO AN ON-RAMP TO THE N2, ALONG THE N2, LEFT INTO THE
				AND PROCEED TO SOLDIERS WAY, OR. ALONG FIELD STREET, IE AND PROCEED TO WARWICK AVENUE/ CANONGATE ROAD TAXI
12.2		00049179 - LINDELANI TO POINT		
	INTO UMGENI R STREET, LEFT I SOLDIERS WAY	OAD, LEFT INTO ARGYLE ROAD, RIGHT INTO E NTO ORDINANCE ROAD, LEFT INTO SOLDIERS	BRICKHILL ROAD, INTO WAY, RIGHT INTO QU), INTO SEA COW LAKE ROAD, RIGHT ITNO NORTH COAST ROAD, POINT ROAD, RIGHT INTO BAY TERRACE, RIGHT INTO STANGER EEN STREET, RIGHT INTO FIELD STREET, AND PROCEED TO IX AVENUE, LEFT INTO ETNA LANE AND PROCEED TO WARWICK
12.3	INANDA ROAD (UMGENI ROAD(INTO STANGER PROCEED TO S	R102), LEFT INTO ARGYLE ROAD, RIGHT INTO STREET, LEFT INTO ORDNANCE ROAD, LEFT	BRICKHILL ROAD, INTO INTO SOLDIERS WAY, I	SEA COW LAKE ROAD, RIGHT INTO NORTH COAST ROAD, INTO D POINT, INTO POINT ROAD, RIGHT INTO BAY TERRACE, RIGHT RIGHT INTO QUEEN STREET, RIGHT INTO FIELD STREET, AND NTO WARWICK AVENUE, LEFT INTO ETNA LANE AND PROCEED TO

		transport	GAZETTE
Q		Department:	LGKZNG38-2019-DEC
		Transport	REGION: ALL
	ALL SALES	Province of KwaZulu-Natal	REGION: ALL
12.4	2206MK2206MK	00049172 - LINDELANI TO KWAMASHU STATIC	N – TOWN CENTRE.
	MPANGELE RO		ABOVE WITHIN LINDELANI AREA, INTO NEWLANDS EXPRESS WAY, LEFT INTO EED ALONG MALANDELA ROAD TO KWAMASHU MAIN / MALANDELA ROAD TAXI RANK AT ROUTE IN REVERSE.
12.5	2206MK2206RK	00049180 - LINDELANI TO PINETOWN.	
	ROAD (M19), AL ESCOM ROAD, I TO THE END PC	ONG M19,, TURN RIGHT INTO BLAIR ATHOLL I RIGHT INTO ST. JOHN'S AVENUE, RIGHT INTO INT DIRECT AND RETURN.	NTO INANDA ROAD (M21), RIGHT INTO THE ON-RAMP TO THE N2, RIGHT INTO UMGENI ROAD (M32), INTO SHEPSTONE ROAD (M32), OR LEFT INTO CHELSEA AVENUE. LEFT INTO OLD MAIN ROAD, LEFT INTO CROMPTON ROAD, RIGHT INTO HILL STREET AND PROCEED
	INTO MALCOLM) RICHMOND ROAD, RIGHT INTO ALEXANDER ROAD, LEFT INTO ALBERT STREET, RIGHT LAMI ROAD, RIGHT INTO HILLCLIMB ROAD, LEFT INTO TRAFFORD ROAD, RIGHT INTO D DIRECT AND RETURN.
12.6	2206MK2206S90	00049181 - LINDELANI TO KWAMASHU STATIO	N -TOWN CENTRE.
	INTO MALANDE	DUTES DETAILED ABOVE WITHIN LINDELANI A LA ROAD AND PROCEED ALONG MALANDELA TURN ALONG THE SAME ROUTE IN REVERSE	REA (A, B OR C), INTO NEWLANDS EXPRESS WAY, LEFT INTO MPANGELE ROAD, LEFT ROAD TO KWAMASHU MAIN / MALANDELA ROAD TAXI RANK AT THE TOWN CENTRE E.
12.7	2206MK2206U80	00049183 - LINDELANI TO UMHLANGA ROCKS	
	LEFT INTO MAL	ANDELA ROAD, ALONG MALANDELA ROAD, R) NEWLANDE EXPRESS WAY, LEFT INTO MPANGELE ROAD, ALONG MPANGELE ROAD, IGHT INTO THE ON-RAMP TO KWAMASHU HIGHWAY (M25), ALONG M25 INTO R102, LEFT M12), INTO LIGHTHOUSE ROAD TO AN APPROVED TAXI RANK ON TANAGER WAY.
	ALTERNATIVE F	ROUTE.	
	RIGHT ITNO M4 ROCKS DRIVE,	1, ALONG M41, LEFT INTO UMHLANGA ROCKS	P TO THE NATIONAL ROUTE (N2), ALONG THE N2, LEFT INTO THE OFF-RAMP TO M41, I DRIVE OFF-RAMP, TURN LEFT INTO UMHLANGA ROCKS DRIVE, ALONG UMHLANGA INTO TANAGER WAY AND PROCEED TO THE END POINT ON TANAGER WAY DIRECT AND
12.8	2206MK2206U80	00049193 - LINDELANI TO UMHLANGA ROCKS	
	MPANGELE RO/ INTO R102, LEF	AD, LEFT INTO MALANDELA ROAD, ALONG MA T INTO RINALDO ROAD, LEFT INTO UMHLANG	ED IN ABOVE, INTO NEWLANDS EXPRESS WAY, LEFT INTO MPANGELE ROAD, ALONG LANDELA ROAD, RIGHT INTO THE ON-RAMP TO KWAMASHU HIGHWAY (M25), ALONG M25 A ROCKS DRIVE, ALONG UMHLANGA ROCKS DRIVE (M12), INTO LIGHTHOUSE ROAD, LEFT RANK ON TANAGER WAY DIRECT AND RETURN ALONG THE SAME ROUTE IN REVERSE
	KWAMASHU HIC INTO M41, ALON DRIVE, TURN R	NG M41, LEFT INTO UMHLANGA ROCKS DRIVE	HE NATIONAL ROUTE (N2), ALONG THE N2, LEFT INTO THE OFF-RAMP TO M41, RIGHT OFF-RAMP, TURN LEFT INTO UMHLANGA ROCKS DRIVE, ALONG UMHLANGA ROCKS NAGER WAY AND PROCEED TO THE APPROVED TAXI RANK ON TANAGER WAY DIRECT
12.9	2206MK2209WC	00049194 - LINDELANI TO ISIPINGO	
	HIGHWAY, INTC RAMP, TURN RI) INANDA ROAD, TURN RIGHT INTO THE N2 OF GHT INTO PROSPECTON ROAD (R102), ALON	NDELANI AS PER 3,4 AND 5 DESCRIBED ABOVE, INTO INANDA ROAD (M21), INTO INANDA +RAMP, INTO THE N2, ALONG THE N2, TURN LEFT INTO PROSPECTON/SIPINGO OFF- 3 PROSPECTON ROAD, TURN LEFT INTO OLD SOUTH COAST ROAD AND PROCEED TO DISTRICT DIRECT AND RETURN ALONG THE SAME ROUTE IN REVERSE.

	transport Department: Transport Province of KwaZulu-Natal		GAZETTE LGKZNG38-2019-DEC REGION: ALL
1) 3)	Application Number: APP0120446 Applicant: ZJ DUBE ID NO. 7808085570082 Association: LINDELANI TAXI ASSOCIATION	2) 4)	Gazette Number: LGKZNG38-2019-DEC Applicant Address: 147 BLAIR ATHOL ROAD WESTVILLE DURBAN 4001
5)	Existing Licence Holder: NOT APPLICABLE ID NO. NOT APPLICABLE	6)	Existing Licence Holder Address: NOT APPLICABLE
7) 9) 11)	Type of application: NEW OPERATING LICENCE Vehicle Type: MINIBUS Region: GREATER NORTH	8) 10)	Operating Licence Number: NOTAVAILABLE 1 X 15 (SEATED) + 0 (STANDING)
12.1	2206MK21004R00049182 - LINDELANI TO DURBAN FORWARD ROUTE A FROM AN INFORMAL RANK (KWANDLANZI) ON NEW ROAD, ALONG NEW I INTO STREET NO.106604), RIGHT INTO STREET NO.106487, ALONG STRE NO.106583, RIGHT INTO INGCEBO DRIVE, LEFT INTO NEWLANDS EXPRES INTO NEWLANDS EXPRESS WAY, LEFT INTO CASTLEHILL DRIVE, LEFT IN ROAD (M21).	ET NO.1064 SS WAY, RI	187, TURN RIGHT INTO STREET NO.106585, INTO STREET GHT INTO KHANGELA STREET, ALONG KHANGELA STREET, RIGHT
	1.2 FROM AN INFORMAL RANK (KWANDLANZI) LINDELANI ON NEW ROAD INTO AN UNNAMED ROAD TO THE QUARRY, ALONG THIS ROAD PASSING RETURN ALONG THE SAME ROUTE TO NEWLANDS EXPRESS WAY, TURN TURN RIGHT INTO NEWLANDS EXPRESS WAY, LEFT INTO KHANGELA ST LEFT INTO CASTLEHILL DRIVE, LEFT INTO HILLDALE DRIVE, RIGHT INTO	THE ROAL N RIGHT IN REET, ALO	D TO EMOLWENI CEMETERY, CONTINUE UNTIL THE QUARRY AND FO NEWLANDS EXPRESS WAY, TURN RIGHT INTO DUKUZA ROAD, NG KHANGELA STREET, RIGHT INTO NEWLANDS EXPRESS WAY,
	1.3 FORWARD ROUTE FROM INFORMAL TAXI RANK ON DUKUZA STREET STREET, INTO VXAMU AVENUE, RIGHT INTO STREET NO 106487, ALONG 106583, RIGHT INTO INGCEBO DRIVE, LEFT INTO NEWLANDS EXPRESS V INTO NEWLANDS EXPRESS WAY, LEFT INTO CASTLEHILL DRIVE, LEFT IN ROAD (21). NB ALL THE ROUTES BELOW ORIGINATE FROM THE ABOVE STARTING P	STREET NO VAY, RIGHT ITO HILLD	D 106487, TURN RIGHT INTO STREET NO 106585, INTO STREET NO INTO KHANGELA STREET, ALONG KHANGELA STREET, RIGHT
	ALTERNATE ROUTE: 1.4. FORWARD ROUTE INANDA ROAD (M21), INTO INANDA HIGHWAY, BACK INTO INANDA ROAD UMGENI ROAD (R102), INTO SOLDIERS WAY TAXIRANK, OR FIELD STREE ETNA LANE PROCEEDING TO WARWICK AVENUE/CANONGATE ROAD TAX	T, LEFT IN	
	1.5 FORWARD ROUTE INANDA ROAD (M21), INTO INANDA HIGHWAY, BACK INTO INANDA ROAD (M19), ALONG M19, RIGHT INTO ALPINE ROAD (M10), INTO BRICKFIELD RI EASTBOUND, ALONG THE N3, INTO COMMERCIAL RAO, LEFT INTO FIELD STREET, LEFT INTO LEOPOLD STREET, RIGHT INTO WARWICK AVENUE, TAXI RANK.	OAD, RIGH STREET, A	T INTO RANDLES ROAD, LEFT INTO AN ON RAMP TO THE N3, IND PROCEED TO SOLDIERS WAY TAXI RANK, OR ALONG FIELD
	1.6 FORWARD ROUTE INANDA ROAD (21), INTO INANDA HIGHWAY, BACK INTO INANDA ROAD (N OFF-RAMP, ALONG THE N3, INTO COMMERCIAL ROAD, LEFT INTO FIELD INTO LEOPOLD STREET, RIGHT INTO WARWICK AVENUE, LEFT INTO ETN RANK. N.B. ALL THE ROUTES BELOW (ROUTES 1-7) ORIGINATE FROM THE ABO)	STREET AN	ID PROCEED TO SOLDIERS WAY, OR ALONG FIELD STREET, LEFT ID PROCEED TO WARWICK AVENUE/CANONGATE ROAD TAXI
	FORWARD ROUTE 1A INANDA ROAD (M21), INTO INANDA HIGHWAY, BACK INTO INANDA ROAD UMGENI ROAD, INTO SOLDIERS WAY, RIGHT INTO FIELD STREET AND PF LEOPOLD STREET, RIGHT INTO WARWICK AVENUE, LEFT INTO ETNA LAN OR C. FORWARD ROUTE 1B	(M21) INTO ROCEED TO	SEA COW LAKE ROAD, RIGHT INTO NORTH COAST ROAD, INTO D SOLDIERS WAY TAXI RANK, OR ALONG FIELD STREET, LEFT INTO
	INANDA ROAD (M21) INTO INANDA HIGHWAY, BACK INTO INANDA ROAD ((M19), ALONG M19, RIGHT INTO ALPINE ROAD (M10), INTO BRICKFIELAD EASTBOUND, ALONG THE NS, INTO COMMERCIAL ROAD, LEFT INTO FIEL STREET, LEFT INTO LEOPOLD STREET, RIGHT INTO WARWICK AVENUE, ROAD TAXI RANK. FORWARD ROUTE 1C	ROAD, RIG D STREET LEFT INTC	HT INTO RANDLES ROAD, LEFT INTO AN ON-RAMPT O THE N3, AND PROCEED TO SOLDIERS WAY TAXI RANK, OR ALONG FIELD ETNA LANE PROCEEDING TO WARWICK AVENUE/CANONGATE
	INANDA ROAD (M21) INTO INANDA HIGHWAY, BACK INTO INANDA ROAD (N3 OFF-RAMP, ALONG THE N3, INTO COMMERCIAL ROAD, LEFT INTO FIE LEFT INTO LEOPOLD STREET, RIGHT INTO WARWICK AVENUE, LEFT INTO RANK	LD STREET	AND PROCEED TO SOLDIERS WAY, OR. ALONG FIELD STREET,
12.2	2206MK2206M100049179 - LINDELANI TO POINT		
	FROM INANDA ROAD (M21), INTO INANDA HIGHWAY, BACK INTO INANDA INTO UMGENI ROAD, LEFT INTO ARGYLE ROAD, RIGHT INTO BRICKHILL F STREET, LEFT INTO ORDINANCE ROAD, LEFT INTO SOLDIERS WAY, RIGH SOLDIERS WAY TAXI RANK, OR, LEFT INTO LEOPOLD STREET, RIGHT INT AVENUE/CANONGATE TAXI RANK.	ROAD, ÌNTO HT INTO QU	D POINT ROAD, RIGHT INTO BAY TERRACE, RIGHT INTO STANGER IEEN STREET, RIGHT INTO FIELD STREET, AND PROCEED TO
12.3	2206MK2206M100049191 - LINDELANI TO POINT INANDA ROAD (M21), INTO INANDA HIGHWAY, BACK INTO INANDA ROAD UMGENI ROAD(R102), LEFT INTO ARGYLE ROAD, RIGHT INTO BRICKHILL INTO STANGER STREET, LEFT INTO ORDNANCE ROAD, LEFT INTO SOLD PROCEED TO SOLDIERS WAY TAXI RANK, OR LEFT INTO LEOPOLD STRE WARWICK AVENUE/CANONGATE ROAD TAXI RANK.	ROAD, INT IERS WAY,	O POINT, INTO POINT ROAD, RIGHT INTO BAY TERRACE, RIGHT RIGHT INTO QUEEN STREET, RIGHT INTO FIELD STREET, AND

		transport	GAZETTE
24		Transport	LGKZNG38-2019-DEC
4		Province of KwaZulu-Natal	REGION: ALL
12.4	2206MK2206MK	00049172 - LINDELANI TO KWAMASHU STATION	I – TOWN CENTRE.
	MPANGELE RO		ABOVE WITHIN LINDELANI AREA, INTO NEWLANDS EXPRESS WAY, LEFT INTO ED ALONG MALANDELA ROAD TO KWAMASHU MAIN / MALANDELA ROAD TAXI RANK AT ROUTE IN REVERSE.
12.5	2206MK2206RK	0049180 - LINDELANI TO PINETOWN.	
	ROAD (M19), AL ESCOM ROAD, I TO THE END PC 2.2 ALONG THE	ONG M19,, ŤURN RIGHT INTO BLAIR ÁTHOLL R RIGHT INTO ST. JOHN'S AVENUE, RIGHT INTO (INT DIRECT AND RETURN. ABOVE ROUTES, INTO OLD MAIN ROAD, INTO	ITO INANDA ROAD (M21), RIGHT INTO THE ON-RAMP TO THE N2, RIGHT INTO UMGENI OAD (M32), INTO SHEPSTONE ROAD (M32), OR LEFT INTO CHELSEA AVENUE. LEFT INTO DLD MAIN ROAD, LEFT INTO CROMPTON ROAD, RIGHT INTO HILL STREET AND PROCEED RICHMOND ROAD, RIGHT INTO ALEXANDER ROAD, LEFT INTO ALBERT STREET, RIGHT AMI ROAD, RIGHT INTO HILLCLIMB ROAD, LEFT INTO TRAFFORD ROAD, RIGHT INTO
	ALEXANDER RC	AD, TO THE END POINT ON ALEXANDER ROAD	DIRECT AND RETURN.
12.6	2206MK2206S90	0049181 - LINDELANI TO KWAMASHU STATION	-TOWN CENTRE.
	INTO MALANDE		REA (A, B OR C), INTO NEWLANDS EXPRESS WAY, LEFT INTO MPANGELE ROAD, LEFT ROAD TO KWAMASHU MAIN / MALANDELA ROAD TAXI RANK AT THE TOWN CENTRE
12.7	2206MK2206U80	0049183 - LINDELANI TO UMHLANGA ROCKS	
	LEFT INTO MAL	ANDELA ROAD, ALONG MALANDELA ROAD, RIG	NEWLANDE EXPRESS WAY, LEFT INTO MPANGELE ROAD, ALONG MPANGELE ROAD, GHT INTO THE ON-RAMP TO KWAMASHU HIGHWAY (M25), ALONG M25 INTO R102, LEFT 112), INTO LIGHTHOUSE ROAD TO AN APPROVED TAXI RANK ON TANAGER WAY.
	ALTERNATIVE F	OUTE.	
	RIGHT ITNO M4 ROCKS DRIVE,	I, ALONG M41, LEFT INTO UMHLANGA ROCKS	TO THE NATIONAL ROUTE (N2), ALONG THE N2, LEFT INTO THE OFF-RAMP TO M41, DRIVE OFF-RAMP, TURN LEFT INTO UMHLANGA ROCKS DRIVE, ALONG UMHLANGA NTO TANAGER WAY AND PROCEED TO THE END POINT ON TANAGER WAY DIRECT AND
12.8	2206MK2206U80	0049193 - LINDELANI TO UMHLANGA ROCKS	
	MPANGELE RO/ INTO R102, LEF INTO TANAGER ALTERNATE	AD, LEFT INTÓ MALANDELA ROAD, ALONG MAL I INTO RINALDO ROAD, LEFT INTO UMHLANGA WAY AND PROCEED TO AN APPROVED TAXI F	D IN ABOVE, INTO NEWLANDS EXPRESS WAY, LEFT INTO MPANGELE ROAD, ALONG ANDELA ROAD, RIGHT INTO THE ON-RAMP TO KWAMASHU HIGHWAY (M25), ALONG M25 ROCKS DRIVE, ALONG UMHLANGA ROCKS DRIVE (M12), INTO LIGHTHOUSE ROAD, LEFT ANK ON TANAGER WAY DIRECT AND RETURN ALONG THE SAME ROUTE IN REVERSE
	INTO M41, ALON DRIVE, TURN R	IG M41, LEFT INTO UMHLANGA ROCKS DRIVE	E NATIONAL ROUTE (N2), ALONG THE N2, LEFT INTO THE OFF-RAMP TO M41, RIGHT OFF-RAMP, TURN LEFT INTO UMHLANGA ROCKS DRIVE, ALONG UMHLANGA ROCKS IAGER WAY AND PROCEED TO THE APPROVED TAXI RANK ON TANAGER WAY DIRECT
12.9	2206MK2209WC	00049194 - LINDELANI TO ISIPINGO	
	HIGHWAY, INTC RAMP, TURN RI	INANDA ROAD, TURN RIGHT INTO THE N2 ON GHT INTO PROSPECTON ROAD (R102), ALONG	IDELANI AS PER 3,4 AND 5 DESCRIBED ABOVE, INTO INANDA ROAD (M21), INTO INANDA RAMP, INTO THE N2, ALONG THE N2, TURN LEFT INTO PROSPECTON/SIPINGO OFF- PROSPECTON ROAD, TURN LEFT INTO OLD SOUTH COAST ROAD AND PROCEED TO DISTRICT DIRECT AND RETURN ALONG THE SAME ROUTE IN REVERSE.

		transport Department: Transport Province of KwaZulu-Natal			GAZETTE LGKZNG38-2019-DEC REGION: ALL
1)	Application Nu	nber: APP0120450	2)	Gazette	Number: LGKZNG38-2019-DEC
3)	Applicant: SP M ID NO. 8503225 Association: LI		4)	2806 DI NEWLA	nt Address: RUMCASTLE NDS WEST, DURBAN JLU NATAL
5)	Existing Licence ID NO. NOT API	e Holder: NOT APPLICABLE PLICABLE	6)		J Licence Holder Address: PLICABLE
7) 9) 11)	Type of applica Vehicle Type: M Region: GREAT		8) 10)	•	ng Licence Number: NOTAVAILABLE SEATED) + 0 (STANDING)
12.1	FORWARD ROL FROM AN INFO INTO STREET N NO.106583, RIG INTO NEWLAND ROAD (M21).	3MAL RANK (KWANDLANZI) ON NEW ROAD O.106604), RIGHT INTO STREET NO.1064 TI INTO INGCEBO DRIVE, LEFT INTO NEW S EXPRESS WAY, LEFT INTO CASTLEHILI	7, ALONG STREET NO.10 LANDS EXPRESS WAY, F DRIVE, LEFT INTO HILLI	6487, TURN RIGHT INTO DALE DRIVE	MU AVENUE, OR, (RIGHT INTO DUKUZA STREET, LEFT RIGHT INTO STREET NO. 106585, INTO STREET KHANGELA STREET, ALONG KHANGELA STREET, RIGHT RIGHT INTO BRIARDALE DRIVE, RIGHT INTO INANDA
	INTO AN UNNAM RETURN ALONO TURN RIGHT IN	MED ROAD TO THE QUARRY, ALONG THIS IS THE SAME ROUTE TO NEWLANDS EXPR	ROAD PASSING THE RO. ESS WAY, TURN RIGHT II KHANGELA STREET, AL	AD TO EMOL NTO NEWLA ONG KHAN	LEFT INTO NEWLANDS EXPRESS WAY, TURN RIGHT WENI CEMETERY, CONTINUE UNTIL THE QUARRY AND NDS EXPRESS WAY, TURN RIGHT INTO DUKUZA ROAD, GELA STREET, RIGHT INTO NEWLANDS EXPRESS WAY, IHT INTO INANDA ROAD (M21).
	STREET, INTO N 106583, RIGHT I INTO NEWLAND ROAD (21).	/XAMU AVENUE, RIGHT INTO STREET NO NTO INGCEBO DRIVE, LEFT INTO NEWLAN	106487, ALONG STREET NDS EXPRESS WAY, RIGH DRIVE, LEFT INTO HILLI	NO 106487, ⁻ IT INTO KH	VLANDS EXPRESS WAY (DIRT ROAD), ALONG DUKUZA 'URN RIGHT INTO STREET NO 106585, INTO STREET NO INGELA STREET, ALONG KHANGELA STREET, RIGHT RIGHT INTO BRIADALE DRIVE, RIGHT INTO INANDA
	UMGENI ROAD	ROUTE M21), INTO INANDA HIGHWAY, BACK INTO	R FIELD STREET, LEFT II		ALAKE ROAD, RIGHT INTO NORTH COAST ROAD, INTO .D STREET, RIGHT INTO WARWICK AVENUE, LEFT INTO
	(M19), ALONG M EASTBOUND, A	M21), INTO INANDA HIGHWAY, BACK INTO I19, RIGHT INTO ALPINE ROAD (M10), INTC LONG THE N3, INTO COMMERCIAL RAO, LI	BRICKFIELD ROAD, RIG	HT INTO RAI	I ON RAMP TO THE N2, LEFT INTO NEW UMGENI ROAD IDLES ROAD, LEFT INTO AN ON RAMP TO THE N3, EED TO SOLDIERS WAY TAXI RANK, OR ALONG FIELD O PROCEED TO WARWICK AVENUE/CANONGATE ROAD
	OFF-RAMP, ALC INTO LEOPOLD RANK.	21), INTO INANDA HIGHWAY, BACK INTO II NG THE N3, INTO COMMERCIAL ROAD, LE	EFT INTO FIELD STREET	AND PROCE	ON RAMP TO THE N2, ALONG THE N2, LEFT INTO N3 ED TO SOLDIERS WAY, OR ALONG FIELD STREET, LEFT ED TO WARWICK AVENUE/CANONGATE ROAD TAXI
	FORWARD ROU INANDA ROAD (UMGENI ROAD,	TE 1A M21), INTO INANDA HIGHWAY, BACK INTO INTO SOLDIERS WAY, RIGHT INTO FIELD ET, RIGHT INTO WARWICK AVENUE, LEFT	INANDA ROAD (M21) INT STREET AND PROCEED	O SEA COW	
	INANDA ROAD ((M19), ALONG M EASTBOUND, A STREET, LEFT I ROAD TAXI RAN FORWARD ROU	M21) INTO INANDA HIGHWAY, BACK INTO 119, RIGHT INTO ALPINE ROAD (M10), INT(LONG THE N5, INTO COMMERCIAL ROAD, NTO LEOPOLD STREET, RIGHT INTO WAF IK. TE 1C	D BRICKFIELAD ROÁD, R LEFT INTO FIELD STREE WICK AVENUE, LEFT INT	ght into f t and proc to etna lan	ON-RAMP TO THE N2, LEFT INTO NEW UMGENI ROAD ANDLES ROAD, LEFT INTO AN ON-RAMPT O THE N3, IEED TO SOLDIERS WAY TAXI RANK, OR ALONG FIELD IE PROCEEDING TO WARWICK AVENUE/CANONGATE
	N3 OFF-RAMP,	ALONG THE N3, INTO COMMERCIAL ROAD	, LEFT INTO FIELD STREE	ET AND PRO	ON-RAMP TO THE N2, ALONG THE N2, LEFT INTO THE CEED TO SOLDIERS WAY, OR. ALONG FIELD STREET, OCEED TO WARWICK AVENUE/ CANONGATE ROAD TAXI
12.2	2206MK2206M1	00049179 - LINDELANI TO POINT			
	INTO UMGENI F STREET, LEFT I SOLDIERS WAY	OAD, LEFT INTO ARGYLE ROAD, RIGHT IN NTO ORDINANCE ROAD, LEFT INTO SOLD	ITO BRICKHILL ROAD, ÌN IERS WAY, RIGHT INTO G	O POINT ROUEEN STRE	A COW LAKE ROAD, RIGHT ITNO NORTH COAST ROAD, JAD, RIGHT INTO BAY TERRACE, RIGHT INTO STANGER ET, RIGHT INTO FIELD STREET, AND PROCEED TO E, LEFT INTO ETNA LANE AND PROCEED TO WARWICK
12.3	INANDA ROAD (UMGENI ROAD(INTO STANGER PROCEED TO S	R102), LEFT INTO ARGYLE ROAD, RIGHT II STREET, LEFT INTO ORDNANCE ROAD, LI	NTO BRICKHILL ROAD, IN EFT INTO SOLDIERS WAY	to point, i ′, right int	/ LAKE ROAD, RIGHT INTO NORTH COAST ROAD, INTO NTO POINT ROAD, RIGHT INTO BAY TERRACE, RIGHT O QUEEN STREET, RIGHT INTO FIELD STREET, AND WICK AVENUE, LEFT INTO ETNA LANE AND PROCEED TO

		transport	GAZETTE
Q		Department:	LGKZNG38-2019-DEC
		Transport	REGION: ALL
	ALL SALES	Province of KwaZulu-Natal	REGION: ALL
12.4	2206MK2206MK	00049172 - LINDELANI TO KWAMASHU STATIC	N – TOWN CENTRE.
	MPANGELE RO		ABOVE WITHIN LINDELANI AREA, INTO NEWLANDS EXPRESS WAY, LEFT INTO EED ALONG MALANDELA ROAD TO KWAMASHU MAIN / MALANDELA ROAD TAXI RANK AT ROUTE IN REVERSE.
12.5	2206MK2206RK	00049180 - LINDELANI TO PINETOWN.	
	ROAD (M19), AL ESCOM ROAD, I TO THE END PC	ONG M19,, TURN RIGHT INTO BLAIR ATHOLL I RIGHT INTO ST. JOHN'S AVENUE, RIGHT INTO INT DIRECT AND RETURN.	NTO INANDA ROAD (M21), RIGHT INTO THE ON-RAMP TO THE N2, RIGHT INTO UMGENI ROAD (M32), INTO SHEPSTONE ROAD (M32), OR LEFT INTO CHELSEA AVENUE. LEFT INTO OLD MAIN ROAD, LEFT INTO CROMPTON ROAD, RIGHT INTO HILL STREET AND PROCEED
	INTO MALCOLM) RICHMOND ROAD, RIGHT INTO ALEXANDER ROAD, LEFT INTO ALBERT STREET, RIGHT LAMI ROAD, RIGHT INTO HILLCLIMB ROAD, LEFT INTO TRAFFORD ROAD, RIGHT INTO D DIRECT AND RETURN.
12.6	2206MK2206S90	00049181 - LINDELANI TO KWAMASHU STATIO	N -TOWN CENTRE.
	INTO MALANDE	DUTES DETAILED ABOVE WITHIN LINDELANI A LA ROAD AND PROCEED ALONG MALANDELA TURN ALONG THE SAME ROUTE IN REVERSE	REA (A, B OR C), INTO NEWLANDS EXPRESS WAY, LEFT INTO MPANGELE ROAD, LEFT ROAD TO KWAMASHU MAIN / MALANDELA ROAD TAXI RANK AT THE TOWN CENTRE E.
12.7	2206MK2206U80	00049183 - LINDELANI TO UMHLANGA ROCKS	
	LEFT INTO MAL	ANDELA ROAD, ALONG MALANDELA ROAD, R) NEWLANDE EXPRESS WAY, LEFT INTO MPANGELE ROAD, ALONG MPANGELE ROAD, IGHT INTO THE ON-RAMP TO KWAMASHU HIGHWAY (M25), ALONG M25 INTO R102, LEFT M12), INTO LIGHTHOUSE ROAD TO AN APPROVED TAXI RANK ON TANAGER WAY.
	ALTERNATIVE F	ROUTE.	
	RIGHT ITNO M4 ROCKS DRIVE,	1, ALONG M41, LEFT INTO UMHLANGA ROCKS	P TO THE NATIONAL ROUTE (N2), ALONG THE N2, LEFT INTO THE OFF-RAMP TO M41, I DRIVE OFF-RAMP, TURN LEFT INTO UMHLANGA ROCKS DRIVE, ALONG UMHLANGA INTO TANAGER WAY AND PROCEED TO THE END POINT ON TANAGER WAY DIRECT AND
12.8	2206MK2206U80	00049193 - LINDELANI TO UMHLANGA ROCKS	
	MPANGELE RO/ INTO R102, LEF	AD, LEFT INTO MALANDELA ROAD, ALONG MA T INTO RINALDO ROAD, LEFT INTO UMHLANG	ED IN ABOVE, INTO NEWLANDS EXPRESS WAY, LEFT INTO MPANGELE ROAD, ALONG LANDELA ROAD, RIGHT INTO THE ON-RAMP TO KWAMASHU HIGHWAY (M25), ALONG M25 A ROCKS DRIVE, ALONG UMHLANGA ROCKS DRIVE (M12), INTO LIGHTHOUSE ROAD, LEFT RANK ON TANAGER WAY DIRECT AND RETURN ALONG THE SAME ROUTE IN REVERSE
	KWAMASHU HIC INTO M41, ALON DRIVE, TURN R	NG M41, LEFT INTO UMHLANGA ROCKS DRIVE	HE NATIONAL ROUTE (N2), ALONG THE N2, LEFT INTO THE OFF-RAMP TO M41, RIGHT OFF-RAMP, TURN LEFT INTO UMHLANGA ROCKS DRIVE, ALONG UMHLANGA ROCKS NAGER WAY AND PROCEED TO THE APPROVED TAXI RANK ON TANAGER WAY DIRECT
12.9	2206MK2209WC	00049194 - LINDELANI TO ISIPINGO	
	HIGHWAY, INTC RAMP, TURN RI) INANDA ROAD, TURN RIGHT INTO THE N2 OF GHT INTO PROSPECTON ROAD (R102), ALON	NDELANI AS PER 3,4 AND 5 DESCRIBED ABOVE, INTO INANDA ROAD (M21), INTO INANDA +RAMP, INTO THE N2, ALONG THE N2, TURN LEFT INTO PROSPECTON/SIPINGO OFF- 3 PROSPECTON ROAD, TURN LEFT INTO OLD SOUTH COAST ROAD AND PROCEED TO DISTRICT DIRECT AND RETURN ALONG THE SAME ROUTE IN REVERSE.

		transport Department: Transport Province of KwaZulu-Natal		LGKZ	ZETTE NG38-2019-DEC DN: ALL
1)	Application Nu	nber: APP0120451	2)	Gazette Number: LGKZNO	338-2019-DEC
3)	Applicant: SP M ID NO. 8503225	IKIZE	4)	Applicant Address: 2806 DRUMCASTLE NEWLANDS WEST, DURE KWA ZULU NATAL 4037	
5)	Existing Licence ID NO. NOT API	e Holder: NOT APPLICABLE PLICABLE	6)	Existing Licence Holder A NOT APPLICABLE	Address:
7) 9) 11)	Type of applica Vehicle Type: M Region: GREAT		8) 10)	Operating Licence Numb 1 X 13 (SEATED) + 0 (STA	
12.1	FORWARD ROL FROM AN INFO INTO STREET N NO.106583, RIG INTO NEWLAND ROAD (M21).	RMAL RANK (KWANDLANZI) ON NEW ROAL O.10604), RIGHT INTO STREET NO.10648 HT INTO INGCEBO DRIVE, LEFT INTO NEW S EXPRESS WAY, LEFT INTO CASTLEHILI	7, ALONG STREET NÓ.106 /LANDS EXPRESS WAY, F L DRIVE, LEFT INTO HILLE	6487, TURN RIGHT INTO STREËT RIGHT INTO KHANGELA STREET DALE DRIVE, RIGHT INTO BRIARI	NO.106585, INTO STREET , ALONG KHANGELA STREET, RIGHT DALE DRIVE, RIGHT INTO INANDA
	INTO AN UNNAM RETURN ALONO TURN RIGHT IN	FORMAL RANK (KWANDLANZI) LINDELAN IÆD ROAD TO THE QUARRY, ALONG THIS 3 THE SAME ROUTE TO NEWLANDS EXPR TO NEWLANDS EXPRESS WAY, LEFT INTO TLEHILL DRIVE, LEFT INTO HILLDALE DRIV	ROAD PASSING THE ROA ESS WAY, TURN RIGHT IN KHANGELA STREET, ALC	AD TO EMOLWENI CEMETERY, (NTO NEWLANDS EXPRESS WAY ONG KHANGELA STREET, RIGH	CONTINUE UNTIL THE QUARRY AND , TURN RIGHT INTO DUKUZA ROAD, T INTO NEWLANDS EXPRESS WAY,
	STREET, INTO N 106583, RIGHT I INTO NEWLAND ROAD (21).	NOUTE FROM INFORMAL TAXI RANK ON D /XAMU AVENUE, RIGHT INTO STREET NO NTO INGCEBO DRIVE, LEFT INTO NEWLAN IS EXPRESS WAY, LEFT INTO CASTLEHILL UTES BELOW ORIGINATE FROM THE ABO	106487, ALONG STREET N NDS EXPRESS WAY, RIGH DRIVE, LEFT INTO HILLE	NO 106487, TURN RIGHT INTO S IT INTO KHANGELA STREET, AL	TREET NO 106585, INTO STREET NO ONG KHANGELA STREET, RIGHT
	UMGENI ROAD		OR FIELD STREET, LEFT IN		
	(M19), ALONG M EASTBOUND, A	ROUTE M21), INTO INANDA HIGHWAY, BACK INTO (119, RIGHT INTO ALPINE ROAD (M10), INTO LONG THE N3, INTO COMMERCIAL RAO, L NTO LEOPOLD STREET, RIGHT INTO WAR	BRICKFIELD ROAD, RIGI EFT INTO FIELD STREET,	HT INTO RANDLES ROAD, LEFT AND PROCEED TO SOLDIERS V	INTO AN ON RAMP TO THE N3, VAY TAXI RANK, OR ALONG FIELD
	OFF-RAMP, ALC INTO LEOPOLD RANK.	ROUTE 21), INTO INANDA HIGHWAY, BACK INTO II NG THE N3, INTO COMMERCIAL ROAD, LE STREET, RIGHT INTO WARWICK AVENUE, DUTES BELOW (ROUTES 1-7) ORIGINATE F	EFT INTO FIELD STREET A	AND PROCEED TO SOLDIERS W/ ND PROCEED TO WARWICK AVI	AY, OR ALONG FIELD STREET, LEFT
	FORWARD ROU INANDA ROAD (UMGENI ROAD,	ITE 1A M21), INTO INANDA HIGHWAY, BACK INTO INTO SOLDIERS WAY, RIGHT INTO FIELD ET, RIGHT INTO WARWICK AVENUE, LEFT	INANDA ROAD (M21) INT STREET AND PROCEED T	O SEA COW LAKE ROAD, RIGHT TO SOLDIERS WAY TAXI RANK, C	OR ALONG FIELD STREET, LEFT INTO
	INANDA ROAD ((M19), ALONG M EASTBOUND, A STREET, LEFT I ROAD TAXI RAN FORWARD ROU	M21) INTO INANDA HIGHWAY, BACK INTO 119, RIGHT INTO ALPINE ROAD (M10), INT LONG THE NS, INTO COMMERCIAL ROAD, NTO LEOPOLD STREET, RIGHT INTO WAF IK. TE 1C	D BRICKFIELAD ROÁD, RI LEFT INTO FIELD STREET RWICK AVENUE, LEFT INT	GHT INTO RANDLES ROAD, LEF T AND PROCEED TO SOLDIERS TO ETNA LANE PROCEEDING TO	T ÍNTO AN ON-RAMPT Ó THE N3, WAY TAXI RANK, OR ALONG FIELD WARWICK AVENUE/CANONGATE
	N3 OFF-RAMP,	M21) INTO INANDA HIGHWAY, BACK INTO ALONG THE N3, INTO COMMERCIAL ROAD POLD STREET, RIGHT INTO WARWICK AVI	, LEFT INTO FIELD STREE	ET AND PROCEED TO SOLDIERS	WAY, OR. ALONG FIELD STREET,
12.2	2206MK2206M1	00049179 - LINDELANI TO POINT			
	INTO UMGENI F STREET, LEFT I SOLDIERS WAY	ROAD (M21), INTO INANDA HIGHWAY, BAC IOAD, LEFT INTO ARGYLE ROAD, RIGHT IN NTO ORDINANCE ROAD, LEFT INTO SOLD TAXI RANK, OR, LEFT INTO LEOPOLD STF NGATE TAXI RANK.	ITO BRICKHILL ROAD, INT IERS WAY, RIGHT INTO Q	TO POINT ROAD, RIGHT INTO BA	Y TERRACE, RIGHT INTO STANGER
12.3	INANDA ROAD (UMGENI ROAD(INTO STANGER PROCEED TO S	00049191 - LINDELANI TO POINT M21), INTO INANDA HIGHWAY, BACK INTO R102), LEFT INTO ARGYLE ROAD, RIGHT II STREET, LEFT INTO ORDNANCE ROAD, L OLDIERS WAY TAXI RANK, OR LEFT INTO NUE/CANONGATE ROAD TAXI RANK.	NTO BRICKHILL ROAD, IN EFT INTO SOLDIERS WAY	TO POINT, INTO POINT ROAD, R /, RIGHT INTO QUEEN STREET, F	IGHT INTO BAY TERRACE, RIGHT RIGHT INTO FIELD STREET, AND

		transport	GAZETTE
4		Department:	LGKZNG38-2019-DEC
		Transport	REGION: ALL
	SAME SAME	Province of KwaZulu-Natal	MEGION. ALL
12.4	2206MK2206MK	00049172 - LINDELANI TO KWAMASHU STATIO	N – TOWN CENTRE.
	MPANGELE ROA) ABOVE WITHIN LINDELANI AREA, INTO NEWLANDS EXPRESS WAY, LEFT INTO EED ALONG MALANDELA ROAD TO KWAMASHU MAIN / MALANDELA ROAD TAXI RANK AT E ROUTE IN REVERSE.
12.5	2206MK2206RK	00049180 - LINDELANI TO PINETOWN.	
	ROAD (M19), AL ESCOM ROAD, I TO THE END PC	ONG M19,, TURN RIGHT INTO BLAIR ATHOLL RIGHT INTO ST. JOHN'S AVENUE, RIGHT INTO INT DIRECT AND RETURN.	NTO INANDA ROAD (M21), RIGHT INTO THE ON-RAMP TO THE N2, RIGHT INTO UMGENI ROAD (M32), INTO SHEPSTONE ROAD (M32), OR LEFT INTO CHELSEA AVENUE. LEFT INTO OLD MAIN ROAD, LEFT INTO CROMPTON ROAD, RIGHT INTO HILL STREET AND PROCEED
	INTO MALCOLM) RICHMOND ROAD, RIGHT INTO ALEXANDER ROAD, LEFT INTO ALBERT STREET, RIGHT ALAMI ROAD, RIGHT INTO HILLCLIMB ROAD, LEFT INTO TRAFFORD ROAD, RIGHT INTO D DIRECT AND RETURN.
12.6	2206MK2206S90	00049181 - LINDELANI TO KWAMASHU STATIO	N -TOWN CENTRE.
	INTO MALANDE		REA (A, B OR C), INTO NEWLANDS EXPRESS WAY, LEFT INTO MPANGELE ROAD, LEFT ROAD TO KWAMASHU MAIN / MALANDELA ROAD TAXI RANK AT THE TOWN CENTRE E.
12.7	2206MK2206U80	00049183 - LINDELANI TO UMHLANGA ROCKS	
	LEFT INTO MAL	ANDELA ROAD, ALONG MALANDELA ROAD, F	D NEWLANDE EXPRESS WAY, LEFT INTO MPANGELE ROAD, ALONG MPANGELE ROAD, IGHT INTO THE ON-RAMP TO KWAMASHU HIGHWAY (M25), ALONG M25 INTO R102, LEFT (M12), INTO LIGHTHOUSE ROAD TO AN APPROVED TAXI RANK ON TANAGER WAY.
	ALTERNATIVE F	ROUTE.	
	RIGHT ITNO M4 ROCKS DRIVE,	1, ALONG M41, LEFT INTO UMHLANGA ROCKS	P TO THE NATIONAL ROUTE (N2), ALONG THE N2, LEFT INTO THE OFF-RAMP TO M41, 3 DRIVE OFF-RAMP, TURN LEFT INTO UMHLANGA ROCKS DRIVE, ALONG UMHLANGA INTO TANAGER WAY AND PROCEED TO THE END POINT ON TANAGER WAY DIRECT AND
12.8	2206MK2206U80	00049193 - LINDELANI TO UMHLANGA ROCKS	
	MPANGELE ROA INTO R102, LEF	AD, LEFT INTO MALANDELA ROAD, ALONG MA T INTO RINALDO ROAD, LEFT INTO UMHLANG	ED IN ABOVE, INTO NEWLANDS EXPRESS WAY, LEFT INTO MPANGELE ROAD, ALONG ALANDELA ROAD, RIGHT INTO THE ON-RAMP TO KWAMASHU HIGHWAY (M25), ALONG M25 IA ROCKS DRIVE, ALONG UMHLANGA ROCKS DRIVE (M12), INTO LIGHTHOUSE ROAD, LEFT RANK ON TANAGER WAY DIRECT AND RETURN ALONG THE SAME ROUTE IN REVERSE
	KWAMASHU HIC INTO M41, ALON DRIVE, TURN R	NG M41, LEFT INTO UMHLANGA ROCKS DRIVE	HE NATIONAL ROUTE (N2), ALONG THE N2, LEFT INTO THE OFF-RAMP TO M41, RIGHT : OFF-RAMP, TURN LEFT INTO UMHLANGA ROCKS DRIVE, ALONG UMHLANGA ROCKS INAGER WAY AND PROCEED TO THE APPROVED TAXI RANK ON TANAGER WAY DIRECT
12.9	2206MK2209WC	00049194 - LINDELANI TO ISIPINGO	
	HIGHWAY, INTC RAMP, TURN RI) INANDA ROAD, TURN RIGHT INTO THE N2 O GHT INTO PROSPECTON ROAD (R102), ALON	INDELANI AS PER 3,4 AND 5 DESCRIBED ABOVE, INTO INANDA ROAD (M21), INTO INANDA N-RAMP, INTO THE N2, ALONG THE N2, TURN LEFT INTO PROSPECTON/ISIPINGO OFF- G PROSPECTON ROAD, TURN LEFT INTO OLD SOUTH COAST ROAD AND PROCEED TO 5 DISTRICT DIRECT AND RETURN ALONG THE SAME ROUTE IN REVERSE.

	transport Department: Transport Province of M	Ort KwaZulu-Natal		GAZETTE LGKZNG38-2019-DEC REGION: ALL
1)	Application Number: APP0120459)	2)	Gazette Number: LGKZNG38-2019-DEC
3)	Applicant: MP NDLOVU ID NO. 6011015800080 Association: UNIVERSITY PARK I	ONG DISTANCE TAXI ASS.	4)	Applicant Address: P.O BOX 1037 NQUTHU
5)	Existing Licence Holder: NOT API ID NO. NOT APPLICABLE	PLICABLE	6)	3135 Existing Licence Holder Address: NOT APPLICABLE
7)	Type of application: NEW OPERA	TING LICENCE	8)	Operating Licence Number: NOTAVAILABLE
9)	Vehicle Type: MINIBUS		10)	1 X 15 (SEATED) + 0 (STANDING)
11)	Region: DURBAN CENTRAL			
12.1	CANNONGATE ROAD, RIGHT N3, RIG PROCEED STRAIGHT TO NKANDLA OUTBOUND RETURN TO DURBAN, PASS MELMC DROPPING OFF PASSENGERS, BAC THROUGH M4 TO STANGER STREE	K NO. 233 IN DURBAN, TURN RIG GHT TO N2 STANGER, OFF RAMP ON R226, TURN LEFT TO P50/3 T()TH, ESHOWE, PROCEED ON R66 IK TO R66,TURN RIGHT TO N2, TL I INTO PRINCE ALFRED STREET, /ICE ROAD BEHIND ENGLISH MAI	TO DOKODWE O NKANDLA TA TOWARDS DO JRN LEFT P445, TURN RIGHT T	DAD, TURN LEFT TO WARWICK AVENUE, TURN LEFT TO NI ON R66, TURN LEFT TO MELMOTH ON R34, TURN TO R68 AND KI RANK KODWENI, TURN RIGHT TO R102, PASS MANDENI, STANGER, RIGHT TO M4, PASS BALLITO TOWARDS DURBAN NORTH, GO O ORDINANCE ROAD, PROCEED TO LEOPOLD STREET, LEFT TO GAIN INTO SERVICE ROAD, INTO UNIVERSITY AVENUE, TURN
12.2	2206LS2202EN10053386 - DURBAN 1	O ESTCOURT		
	GATE ROAD, PROCEED TO N3, TOW	/ARDS PIETERMARITZBURG, PAS ND NO. 168, TURN RIGHT PASS M	SS MOOI RIVER	DAD, TURN LEFT TO WARWICK AVENUE, TURN LEFT TO CANNON TOLL PLAZA, PROCEED TO ESTCOURT ON N3, TURN LEFT ON R103 TO LORNE STREET, HARDING STREET, TURN LEFT TO TURN TO DURBAN.
	PASS ENGEN GARAGE, OFFLOAD P AIRODROME, TURN RIGHT ON R103 ESTCOURT TAXI RANK AND RETUR	ASSENGERS AT MOOI-RIVER, PR TO ESTCOURT, LORNE STREET,	ROCEED ON OLI	GATE, TURN LEFT AND TURN RIGHT TOWARDS MOOI RIVER R103, D MAIN ROAD TO ESTCOURT, PASS WILLOWGRANGE, PASS EET, TURN LEFT TO ALEXANDER STREET, TURN LEFT TO
		ED ON R103. TURN LEFT AT MIDV	VAY ON N3. TO	NTO HARDING STREET, TURN LEFT INTO ALBERT STREET, TURN WARDS DURBAN, PASS HOWICK, DROPPING CAN BE DONE, LEFT PROCEED ON TO DURBAN
12.3	2206LS2202ER10053388 - DURBAN T FROM UNIVERSITY PARK, LEFT WA STREET AND BERGVILLE TAXI RAN	RWICK AVENUE JOIN N3, PASS L	JLTRA CITY, TU	RN LEFT R74 PASS WINTERTON STRAIGHT TO BERGVILLE, WEST
12.4	2206LS2207BP10053389 - DURBAN T FROM UNIVERSITY PARK TAXI RAN WASBANK TAXI RANK AND RETURN	K, WARWICK AVENUE, JOIN N3 TI	URN R103, JOIN	PIETER ROAD, HELPMEKAAR, THROUGH UITVAL AND ENTER
12.5	CANNONGATE ROAD, RIGHT N3, RIG TO BABANANGO, PROCEED TO NQU	K NO. 233 IN DURBAN, TURN RIGI GHT TO N2 STANGER, OFF RAMP	TO DOKODWE	DAD, TURN LEFT TO WARWICK AVENUE, TURN LEFT TO NI ON R66, TURN LEFT TO MELMOTH ON R34, TURN LEFT TO R68 IRN TO
	R102, PASS MANDENI, STANGER, M BALLITO TOWARDS DURBAN NORT	AY DROP OFF PASSENGERS, BA H, GO THROUGH M4 TO STANGEI JRN LEFT TO MARKET ROAD, RIG	CK TO R66, TUP R STREET INTO GHT INTO A SEP	IS, PROCEED ON R66 TOWARDS DOKODWENI, TURN RIGHT TO NN RIGHT TO N2, PROCEED AND TURN LEFT P445, RIGHT M4, PASS I PRINCE ALFRED STREET, TURN RIGHT TO ORDINANCE ROAD, VIICE ROAD, BEHIND ENGLISH MARKET, RIGHT AGAIN INTO A AXI RANK IN DURBAN

		transport Department: Transport Province of KwaZulu-Natal		GAZETTE LGKZNG38-2019-DEC REGION: ALL
1)		nber: APP0120460	2)	Gazette Number: LGKZNG38-2019-DEC
3)	Applicant: MP N ID NO. 60110158 Association: UN		4)	Applicant Address: 16 GILLIT RD WESTRIDGE PARK MAYVILLE 4091
5)	Existing Licenc ID NO. NOT APP	e Holder: NOT APPLICABLE PLICABLE	6)	Existing Licence Holder Address: NOT APPLICABLE
7)	Type of application	tion: NEW OPERATING LICENCE	8)	Operating Licence Number: NOTAVAILABLE
9)	Vehicle Type: N	IINIBUS	10)	1 X 15 (SEATED) + 0 (STANDING)
11)	Region: DURBA	N CENTRAL		
12.1	1 21004R2207EP10053384 - DURBAN TO NKANDLA FROM UNIVERSITY PARK TAXI RANK NO. 233 IN DURBAN, TURN RIGHT TO WILLS ROAD, TURN LEFT TO WARWICK AVENUE, TURN LEFT TO CANNONGATE ROAD, RIGHT N3, RIGHT TO N2 STANGER, OFF RAMP TO DOKODWENI ON R66, TURN LEFT TO MELMOTH ON R34, TURN TO R68 AND PROCEED STRAIGHT TO NKANDLA ON R226, TURN LEFT TO P50/3 TO NKANDLA TAXI RANK OUTBOUND RETURN TO DURBAN, PASS MELMOTH, ESHOWE, PROCEED ON R66 TOWARDS DOKODWENI, TURN RIGHT TO R102, PASS MANDENI, STANGER, DROPPING OFF PASSENGERS, BACK TO R66, TURN RIGHT TO N2, TURN LEFT P445, RIGHT TO M4, PASS BALLITO TOWARDS DURBAN NORTH, GO THROUGH M4 TO STANGER STREET INTO PRINCE ALFRED STREET, TURN RIGHT TO ORDINANCE ROAD, PROCEED TO LEOPOLD STREET, LEFT TO MARKET ROAD, RIGHT INTO A SERVICE ROAD BEHIND ENGLISH MARKET, RIGHT AGAIN INTO SERVICE ROAD, INTO UNIVERSITY AVENUE, TURN RIGHT INTO UNIVERSITY PARK TAXI RANK IN DURBAN			
12.2	2206LS2202EN1	0053386 - DURBAN TO ESTCOURT		
	GATE ROAD, PF ESTCOURT OFF	ROCEED TO N3, TOWARDS PIETERMARITZBURG, PASS MO	oi river Y rti on	DAD, TURN LEFT TO WARWICK AVENUE, TURN LEFT TO CANNON TOLL PLAZA, PROCEED TO ESTCOURT ON N3, TURN LEFT ON R103 TO LORNE STREET, HARDING STREET, TURN LEFT TO TURN TO DURBAN.
	PASS ENGEN G AIRODROME, TU		D ON OL	GATE, TURN LEFT AND TURN RIGHT TOWARDS MOOI RIVER R103, D MAIN ROAD TO ESTCOURT, PASS WILLOWGRANGE, PASS EET, TURN LEFT TO ALEXANDER STREET, TURN LEFT TO
	LEFT INTO LORI	RT TAXI RANK, TURN RIGHT TO ALEXANDER STREET, TUR NE STREET, PROCEED ON R103, TURN LEFT AT MIDWAY O AIN ROAD, PROCEED TO PINETOWN AND OFFLOAD PASSE	N N3, TO	NTO HARDING STREET, TURN LEFT INTO ALBERT STREET, TURN WARDS DURBAN, PASS HOWICK, DROPPING CAN BE DONE, LEFT PROCEED ON TO DURBAN
12.3	FROM UNIVERS	0053388 - DURBAN TO BERGVILLE. ITY PARK, LEFT WARWICK AVENUE JOIN N3, PASS ULTRA ERGVILLE TAXI RANK.	CITY, TU	RN LEFT R74 PASS WINTERTON STRAIGHT TO BERGVILLE, WEST
12.4	FROM UNIVERS WASBANK TAXI	RANK AND RETURN.	103, JOIN	I PIETER ROAD, HELPMEKAAR, THROUGH UITVAL AND ENTER
12.5	FROM UNIVERS	0053385 - DURBAN TO NOUTU ITY PARK TAXI RANK NO. 233 IN DURBAN, TURN RIGHT TO ROAD, RIGHT N3, RIGHT TO N2 STANGER, OFF RAMP TO D), PROCEED TO NQUTU, OFFLOAD AT NQUTU TAXI RANK A	OKODWE	NI ON R66, TURN LEFT TO MELMOTH ON R34, TURN LEFT TO R68
	R102, PASS MAI BALLITO TOWAI PROCEED TO LI	NDENÍ, STANGER, MAY DROP OFF PASSENGERS, BACK TO RDS DURBAN NORTH, GO THROUGH M4 TO STANGER STR	R66, TUF EET INTC	RS, PROCEED ON R66 TOWARDS DOKODWENI, TURN RIGHT TO AN RIGHT TO N2, PROCEED AND TURN LEFT P445, RIGHT M4, PASS PRINCE ALFRED STREET, TURN RIGHT TO ORDINANCE ROAD, RVICE ROAD, BEHIND ENGLISH MARKET, RIGHT AGAIN INTO A AXI RANK IN DURBAN

		transport Department: Transport Province of KwaZulu-Natal		GAZETTE LGKZNG38-2019-DEC REGION: ALL
1)	Application Num	nber: APP0120463	2)	Gazette Number: LGKZNG38-2019-DEC
3)	Applicant: NG M		4)	Applicant Address:
	ID NO. 63091708 Association: UN	121085 ILAZI NORTH TAXI OWNERS ASSOCIATION		211 CPA PLACE 19 LOVEDAY STREET MARSHALLTOWN JHB 2001
5)	Existing Licence ID NO. NOT APP	• Holder: NOT APPLICABLE LICABLE	6)	Existing Licence Holder Address: NOT APPLICABLE
7)	Type of applicat	ion: NEW OPERATING LICENCE	8)	Operating Licence Number: NOTAVAILABLE
9)	Vehicle Type: M	INIBUS	10)	1 X 14 (SEATED) + 0 (STANDING)
11)	Region: NINGIZ	MU 2		
12.1	FROM APPROVE MDAKANE ROAD LEFT TO APPRO	BECOMING ROAD R1902, PICK AND 'DROP, TURN LEFT IN	TO PRIN H LANE,	E ROAD, TURN LEFT INTO KING DINGANE LEFT INTO SIBUSISO CE MCWAYIZENI AND TURN LEFT INTO ISIPINGO OLD MAIN ROAD TURN RIGHT INTO NWABI ROAD BACK TO ISIPINGO OLD MAIN E.
12.2	2 2202IR2202IR20048886 - CONDITIONS 1. ALL PASSENGERS WILL BE PICKED UP AND DROPPED OFF IN AREAS DESIGNATED BY THE MUNICIPALITY FOR SUCH PURPOSES2. NO PICK UP OF PASSENGERS WILL BE EFFECTED IN AREAS WHICH DO NOT FALL UNDER THE JURISDICTION OF THE ASSOCIATION SAVE PASSENGERS WHO ARE BEING CONVEYED DIRECTLY TO THE STARTING POINTS. ENTRY OR RANKING ON PRIVATE PROPERTY IS NOT PERMITTED WITHOUT THE WRITTEN PERMISSION OF THE LANDLORD, A COPY OF WHICH MUST BE SUPPLIED TO THE BOARD.4. WITHOUT HAVING ENTERED INTO AN AGREEMENT WITH OTHER OPERATORS ON A COMMON ROUTE AS CONTEMPLATED SECTION 88(2)(B) OF ACT 22 OF 2000, THE PICKING UP OR SETTING DOWN OF PASSENGERS ON SUCH ROUTE IS NOT PERMITTED. A COPY OF SUCH AGREEMENT MUST BE SUPPLIED TO THE BOARD.5. AT RANKS, WHETHER ON STREET OR OFF STREET, ONLY THE TAXIS THAT CAN BE ACCOMMODATED IN THE DEMARCATED AREA MAY OCCUPY THE RANK. EXCESS VEHICLES MUST HOLD ELSEWHERE.6. NO PICKING UP OR SETTING DOWN OF PASSENGERS PERMITTED ON ROUTE 5 ALONG THE WESTEN FREEWAY (N3) AND THE MIS EITHER WAY.			
12.3	FROM APPROVE DINGANE LEFT S MSHIYENI MEMO TURN LEFT INTO	SIBUSISO MDAKANE ROAD BECOMING ROAD R1902 PICK 'I DRIAL HOSPITAL TURN LEFT TO R102 UMBILO ROAD, BERE 0 M13 AND TURN LEFT INTO RICHMOND ROAD, TURN RIGH IA ROAD TO APPROVED TAXI STOP IN SWANFIELD ROAD, '	n drop t A road It into a	LEFT KING DINGANE BORABORA TURN AROUND BACK TO KING 'URN LEFT MANGOSUTHU HIGHWAY PICK 'N DROP PRINCE AND PROCEED INTO AND ALONG THE WESTERN FREEWAY (N3) LEXANDRA ROAD, CLARK ROAD RIGHT INTO MOSS ROAD RIGHT D, AND RETURN ALONG THE SAME ROUTE TO UMLAZI NORTH TAXI
12.4	FROM APPROVE BACK INTO KING TURN LEFT INTO	DINGANE LEFT INTO SIBUSISO MDAKANE ROAD BECOMI	ie road Ng road D, turn	TURN LEFT KING DINGANE, BORABORA ROAD TURN AROUND) R1902 PICK 'N DROP, TURN LEFT INTO PRINCE MCWAHYENZI AND RIGHT INTO R102 TURN LEFT INTO PROSPECTION INDUSTRIAL
12.5	2202IR239IVY000	048878 - UMLAZI TO QUEEN STREET		
	KING DINGANE, MSHIYENI MEMO WARWICK AVEN STREET, RIGHT	LEFT INTO SIBUSISO MDAKANE ROAD R1902 PICK N' DRO DRIAL HOSPITAL, BACK TO MANGOSUTHU HIGHWAY, LEFT UE, TURN RIGHT TO WEST STREET DROP PASSENGERS A	P LEFT IN INTO R1 LONG W	NOAD LEFT INTO KING DINGANE BORABORA TURN AROUND TO NTO MANGOSUTHU HIGH WAY PICK 'N DROP LEFT INTO PRINCE 02, RIGHT INTO M4, LEFT INTO MOORE ROAD RIGHT INTO EST STREET RIGHT INTO POINT ROAD RIGHT INTO FISHER FIELD STREET, LEFT INTO QUEEN STREET TAXI RANK AND
	OR			
		TREET, RIGHT INTO RUSSELL STREET, LEFT INTO LEOPOL ARKET, AND PROCEED TO THE TAXI RANK.	.D STREE	T, LEFT INTO MARKET ROAD, INTO THE SERVICE ROAD BEHIND
	RETURN			
				OLD STREET, LEFT INTO MARKET ROAD, INTO WILLIAMS ROAD, CEED TO UMLAZI ALONG THE FORWARD ROUTE IN REVERSE.
	LUTHULI FREEW		D ROUTE	AMS ROAD, LEFT INTO MOORE ROAD, INTO INKOSI ALBERT IN REVERSE NB:NO PICKING UP OF PASSENGERS IN THE CBD ON
12.6	FROM APPROVE INTO SIBUSISO I SARNIA ROAD P. STOP IN DALTON RETURN. FROM DALTON F	VIDAKANE ROAD BECOMING ROAD R1902, PICK 'N DROP, J ASS ROSSBURGH, RIGHT TURN UMBILO ROAD RIGHT TUR N ROAD. ROAD, TURN RIGHT INTO WILLIAMS ROAD, INTO SYDNEY F	OINING S	LEFT INTO KING DINGANE, BORABORA TURN TO KING DINGANE SOUTH COAST ROAD, EDWIN SWALES VC DRIVE, M7 RIGHT INTO STREET TURN RIGHT INTO DALTON ROAD TO APPROVED TAXI
		JTH COAST ROAD, INTO MANGOSUTHU HIGHWAY (M30), R TE IN REVERSE TO UMLAZI TAXI RANK AT UMLAZI STATION		O ROAD 1902 INTO SIBUSISO MDAKANE AND PROCEED AS PER SIDE.

	transport Department: Transport Province of KwaZulu-Natal		GAZETTE LGKZNG38-2019-DEC REGION: ALL			
1)	Application Number: APP0120470	2)	Gazette Number: LGKZNG38-2019-DEC			
3)	Applicant: BN MZILA ID NO. 5409120271083 Association: MAFAKATHINI HAZA MGWAGWA TAXI ASSOC.	4)	Applicant Address: 411389 ZONDI STORE LOCATION KRANSKOP 3201			
5)	Existing Licence Holder: NOT APPLICABLE ID NO. NOT APPLICABLE	6)	Existing Licence Holder Address: NOT APPLICABLE			
7) 9) 11)	Type of application: NEW OPERATING LICENCE Vehicle Type: MINIBUS Region: UMGUNGUNDLOVU	8) 10)	Operating Licence Number: NOTAVAILABLE 1 X 15 (SEATED) + 0 (STANDING)			
12.1	22068A21004R10053261 - HOWICK TO DURBAN.					
	INBOUND.					
	FROM SOMME STREET RANK- BEII TO HAVARD (KPH0003) TO DURBAN SOMMEBELL, MAIN ZEEBERBERG N3. OUTBOUND.	۱.				
	FROM DURBAN TO SOMME STREET RANK BELL TO HAWARD (KPH000	3).				
	DISPUTES AGAINST MAKATHINI RANK ASSOCIATION NONE.	- /				
12.2	22068A22068A00053262 - MAFAKATHINI TO HOWICK					
	INBOUND: FROM MAFAKATHINI - MKHIZE - D1122/D1133 (KPV0005) TO	SOMME STRE	TT RANKBELL TO HARVARD (KPH 0003).			
12.3	22068A22068A00053263 - MGWAGWA TO HOWICK INBOUND: FROM MGWAGWA-SILINTO P390-P402(KPV0014)TO (DESTIN P390,D1129(TO DULELA-KPV0021),RETURN D1129,P390, KWASHIFU (KN OUTBOUND FROM: SOMME STREET RANK-BELL TO HARVARD (KPH00 MAIN,R103,MR135,CHRIS HANI, P390, KWASHIFU(KPH0069), P390, D112	PH0069),P390 003)TO MGWA	CHRIS HANI,MR135, R103MAIN, MORLING, SOMME. GWA-SILINTO P390-P402 (KPV0014)ROUTE SOMME .BELL			
12.4	22068A22068T10053264 - MGWAGWA TO PIETERMARITZBURG					
	INBOUND: FROM (ORIGINAL): MGWAGWA SILINTO P390- P402 (KPV001 JAMES (KPC0026) ROUTE: P390,D1129 (TO DULELA KPV0021), RETURN ZEEDERBER, N3, TOWN BUSH, CHATTERTON BOSHOFF, LANGALIBALI HAFFEJJEE (BERG) STR RANK NO.3-PATON TO JAMES (KPC0026) TO (HAFFEJJEE (BERG) STR MASUKWANA (EAST), CHURCH, GREYTOWN. D1129 (TO DULELA-KPV0021), RETURN D1129, P390 ALTERATE ROUTIN	I D1129 P390, ELE, RITIEF, H DESTINATION N3, ZEEDERB	KWASHIFU (KPH0069), P390, CHRIS HANI, MR135, R103, IOSSEN HAFFEJEE (BERG)OUTBOUND: FROM (ORIGINAL): HOSSEN): MGWAGWA-SILINTO P390-P402(KPV0014)ROUTE : HOSSEN ERG, R103, MR135, CHRIS HANI, KP390 KWASHIFU (KPH0069), P390,			
	RETURN D1139, P390 KWASHIFU (KPH0069), P390, CHRIS HANI, MR139 INTERCHANGE, N3, TOWN BUSH, CHATTERTON, BOSHOFF, LANGALIBA					
12.5	22068A22068T10053265 - 5. MAFAKATHINI TO PIETERMARITZBURG INBOUND: FROM MAFAKATINI - MKHIZE - D0033 (KPV0005) HOSSEN HA EMALANGENI-KPV0076), P402, D1140 (TO KHOBONGO-KPV0010).	AFEEJJEE (BE	RG) STR RANK NO.3 PATON TO (KPC0026) ROUTE :D1133, P402 (TO			
	RETURN.					
	D11339 VIA PHENDUKA (D1133, UNNAMED RD MR135, MR135, ZEEDER HOOSEN HAFFEJJEE.	BERG, N3, TC	WN BUSH CHATTERTON BOSHOFF, LANGALIBALELE, RITIEF,			
	OUTBOUND.					
	FROM HOOSEN HAFFEJJEE MASUKWANA (EAST) CHURCH, GREYTOW DULELA KPV0021).	/N, N3, ZEEDE	RBERG, R103 MR135, UNNAMED RD OUTBOUND A D1129 (TO			
	RETURN.					
	D1129 P390 ROUTE : D1133, (TO EMALANGENI-KPV0076).					
	RETURN.					
	P402, D1140, (TO KHOBONGO- KPV0010) RETURN D1140, D1133 (VIA PHENDUKA- KPV008) D1133, UNNAMED RD MR135, R103 MAIN MORLING, SOMME.					
	OUTBOUND.					
	FROM SOMME STR RANK-BELL TO HARVARD (KPV0003) TO MAFAKAT	'HINI - MKHIZE	E - D11333 (KPV0005).			
	ALTERNATE ROUTINGS INBOUND.					
	A. D1133, P403, (TO EMALANGENI-KPV0076) RETURN P403 (TO KHOBO	NGO-KPV001	0), RETURN D1140,D1133, MAIN, MORLING, SOMME.			
L	RESTRICTION SPECIAL CONDITION DISPUTES AGAINST MAFAKATHINI TAXI ASSOCIATION.					

		transport Department: Transport Province of KwaZulu-Natal		GAZETTE LGKZNG38-2019-DEC REGION: ALL
1)	Application Nun	nber: APP0120473	2)	Gazette Number: LGKZNG38-2019-DEC
3)	Applicant: NI KH ID NO. 78071156 Association: NC	88088	4)	Applicant Address: PO BOX 10543 VRYHEID 3100
5)	Existing Licence ID NO. NOT APF	e Holder: NOT APPLICABLE LICABLE	6)	Existing Licence Holder Address: NOT APPLICABLE
7)	Type of applicat	ion: NEW OPERATING LICENCE	8)	Operating Licence Number: NOTAVAILABLE
9)	Vehicle Type: O	THER	10)	1 X 0 (SEATED)
11)	Region: UTHUK	ELA		
12.1	NO.289 THWALA KWAKHUMALO, UP ONE CHILD F PROCEED STRA AND PROCEED GHETTO THEN (TAKE A RIGHT, - STREET, ATHO STREET, AND P) PROCEED TOJC CRESCENT AND OFF CHILDREN.	ROM HOUSE NO.5, THEN PROCEED TO TURN LEFT TO IGHT THEN TURN LEFT THEN TURN RIGHT AGAIN, ANI TO 3404 SAME STREET AND PICK UP 2 CHILDREN. THE CROSS OVER TO THE OLD LOCATION, TURN LEFT ON I THEN ANOTHER RIGHT TO STHENJWA STREET AT HOU JSE NO.765 PICK UP ONE CHILD THEN TURN LEFT ANI CK UP 3 CHILDREN. THEN PROCEED TO JOIN HLABAN IN STRETCH CRESCENT TURN LEFT AND DROP OFF C PROCEED TO LAKESIDE PRIMARY SCHOOL AND DRO	D MAHLASE ST D GO STRAIGH EN TURN LEFT MZIMELA STRI USE NO.699 AN D THEN RIGHT IGANE STREE CHILDREN AT / OP OFF CHILDE	EN, THEN PROCEED TO TURN LEFT AND JOIN 1ST AVENUE PICK TREET HOUSE NO.192 AND 175 PICK-UP 2 CHILDREN. THEN IT AND TURN LEFT TO 3245 NEW STAND AND PICK UP ONE CHILD AT THE CORNER, PROCCED STRAIGHT TAKE A RIGHT AGAIN TO EET HOUSE NO.638 AND PICK UP ONE CHILD, THEN PROCEED AND NO PICK UP 1 CHILD. THEN PROCEED TO TURN LEFT ON GAMA , THEN LEFT AGAIN PROCEED STRAIGHT TO JOIN MBOMA TO BHEKUZULU PRIMARY SCHOOL. JOROP OF CHILDREN THEN MAKHWATHA PRIMARY SCHOOL. THEN JOIN STRETCH EN AND THEN TURN LEFT TO HARPO PRIMARY SCHOOL AND DROP FROM SCHOOL AND DROP THEM OFF AT THEIR HOMES.

X	transport		0 A 7FTTF		
2	Department:		GAZETTE		
2	Transport		LGKZNG38-2019-DEC		
	Province of KwaZulu-Natal		REGION: ALL		
1)	Application Number: APP0120476	2)	Gazette Number: LGKZNG38-2019-DEC		
3)	Applicant: SI MLOZINI ID NO. 5709145667086 Association: NTUZUMA TAXI ASSOCIATION	4)	Applicant Address: A444 THULANE NEWTOWN INANDA 4309		
5)	Existing Licence Holder: NOT APPLICABLE ID NO. NOT APPLICABLE	6)	Existing Licence Holder Address: NOT APPLICABLE		
7)	Type of application: NEW OPERATING LICENCE	8)	Operating Licence Number: NOTAVAILABLE		
9) 11)	Vehicle Type: MINIBUS Region: GREATER NORTH	10)	1 X 15 (SEATED) + 0 (STANDING)		
12.1	KZN601NS118055 - NTUZUMA TO DURBAN				
	FROM NTUZUMA TAXI RANK TO LHOBHE ROAD LEFT TO MBALANE R TO INGCEBO DRIVE PICK AND DROP, RIGHT TO MTHELEKISI (PICK A (PICK AND DROP), LEFT TO INTGISHO PASS NTUZUMA POLICE STATIC TO XAMU (PICK UP), LEFT TO INTGISHO PASS NTUZUMA POLICE STATIC TO XAMU (PICK UP), LEFT TO LHOBHE PICK AND DROP PASSENGER GARAGE WITH ITHENDELE DRIVE (PICK AND DROP) LEFT TO I BETURN WITH BUHLE BODWA WALK (PICK AND DROP) LEFT TO I BHEKUZULU DRIVE (PICK AND DROP), RETURN AND WHEN REACHIN NTUZUMA TAXI RANK, LEFT TO KING DINUZULU DRIVE (PICK AND DROP) DINUZULU DRIVE (PICK AND DROP), LEFT TO VOLANI NGCOBO WALI UNNAMED ROAD (PICK AND DROP), NEGHT TO NKATHAZO ROAD (NE DRIVE (PICK UP AND DROP), THEN LEFT TO NTUZUMA ACCESS (NHL	AND DROP), RIG TT TO NDIYAZAN DN LEFT TO UNI RS), LEFT TO ITI IVONDWE (PICK NDWE (PICK AN NG SANDLWANA ROP), AND TURI K (PICK AND DR EW ROAD- PICK	IHT TO MADAMFANA (PICK AND DROP), RIGHT TO LBHUCE DRIVE VA (PICK AND DROP), LEFT TO INGCEBO DRIVE (PICK UP VAMED ROAD RIGHT TO LBHUCE (PICK UP PASSENGERS) RIGHT IENDELE DRIVE (PICK AND DROP) AND TURN BACK TO ENGEN (AND DROP), RIGHT TO BUHLE BODWA WALK (PICK AND DROP), D DROP) LEFT TO ITHENDELE DRIVE (PICKAND DROP) LEFT TO NRIVE, LEFT TO ITHENDELE DRIVE (PICK AND DROP) PASS N BACK TO SINAMUVA DRIVE (PICK AND DROP), RETURN TO KING (OP) RIGHT TO SIQUBUQBU ROAD (PICK AND DROP), RIGHT TO AND DROP) TURN RIGHT THEN IMMEDIATE LEFT TO ITHENDELE		
	ALTERNATIVE ONE				
	FROM NTUZUMA ACCESS (NHLUNGWANE) TURN RIGHT TO M25, RIG COAST ROAD AND PROCEED TO CENTENARY ROAD TAXI RANK AND				
	ALTERNATIVE TWO:				
	FROM NTUZUMA ACCESS, TURN RIGHT TO M25, INTO N2, LEFT TO IN PROCEED TO CENTENARY ROAD TAXI RANK AND RETURN TO NTUZ				
	ALTERNATIVE THREE:				
	FROM NTUZUMA ACCESS TURN RIGHT TO M25, RIGHT TO N2, LEFT AND PROCCED TO SOLDIERS WAY TAXI RANK AND RETURN TO NTU				
	ALTERNATIVE FOUR:				
	FROM NTUZUMA ACCESS (NHLUNGWANE), RIGHT TO M25, RIGHT TO RIGHT TO BRICKFIELD, INTO POINT ROAD, RIGHT TO BAY TERRACE, WAY, RIGHT TO QUEEN STREET, RIGHT TO FIELD STREET AND PRO	, RIGHT TO STA	NGER STREET, LEFT TO ORDINANCE ROAD, LEFT TO SOLDIERS		
12.2	KZN601NS118104 - NTUZUMA TO CROSSROAD				
	FROM NTUZUMA TAXI RANK TO LHOBHE ROAD LEFT TO MBALANE ROAD (PICK UP PASSENGERS), LEFT TO IBHUCE DRIVE PICK AND DROP, RIGHT TO MTHELKISI (PICK AND DROP), RIGHT TO MADAMFANA (PICK AND DROP), RIGHT TO IBHUCE DRIVE (PICK AND DROP), LEFT TO INGCEBO DRIVE (PICK AND DROP), RIGHT TO NDIYAZANA (PICK AND DROP), LEFT TO INGCEBO DRIVE (PICK UP PASSENGERS), RIGHT TO INTSISHO PASS NTUZUMA POLICE STATION LEFT TO UNNAMED ROAD RIGHT TO IBHUCE (PICK UP PASSENGERS) RIGHT TO XAMU (PICK U)), LEFT TO LHOBHE PICK AND DROP PASSENGERS), LEFT TO ITHENDELE DRIVE(PICK AND DROP), NDT TURN BACK TO ENGEN GARAGE WITH ITHENDELE DRIVE (PICK UP PASSENGERS), LEFT TO IVONDWE (PICK AND DROP), RIGHT TO BUHLE BODWA WALK (PICK AND DROP), RETURN WITH BUHLE BODWA WALK (PICK AND DROP PASSENGERS), LEFT TO IVONDWE (PICK AND DROP), RIGHT TO BUHLE BODWA WALK (PICK AND DROP), RETURN WITH BUHLE BODWA WALK (PICK AND DROP) LEFT TO IVONDWE (PICK AND DROP) LEFT TO ITHENDELE DRIVE (PICK AND DROP), RETURN WITH BUHLE BODWA WALK (PICK AND DROP), RETURN AND WHEN REACHING SANDLWANA DRIVE, LEFT TO ITHENDELE DRIVE (PICK AND DROP) PASS NTUZUMA TAXI RANK, LEFT TO KING DINUZULU DRIVE (PICK AND DROP), AND TURN TO SINAMUVA DRIVE (PICK AND DROP), RETURN TO KING DINUZULU DRIVE (PICK AND DROP), RETURN NORALK (PICK AND DROP), AND TURN TO SINAMUVA DRIVE (PICK AND DROP), RETURN TO NING DBNUZULU DRIVE (PICK AND DROP), RETURN NGCOBO WALK (PICK AND DROP), AND TURN TO SINAMUVA DRIVE (PICK AND DROP), RETURN TO KING DINUZULU DRIVE (PICK AND DROP), RETURN TO KING DINUZULU DRIVE (PICK AND DROP), RETURN TO NOMALK (PICK AND DROP), RETURN TO NOMALK (PICK AND DROP), RETURN TO SINAMUVA DRIVE (PICK AND DROP), RETURN TO NING DBNUZULU DRIVE (PICK AND DROP), RETURN TO NOMALK (PICK AND DROP), RIGHT TO NOMANE ROAD (PICK AND DROP), LEFT TO XOLANI NGCOBO WALK (PICK AND DROP), RIGHT TO SINAMUVA DRIVE (PICK AND DROP), RIGHT TO NUNAMED ROAD (PICK AND DROP), RIGHT TO NKATHAZO ROAD (NEW ROAD- PICK AND DROP), TURN RIGHT THEN IMMEDIATE LEFT TO ITHENDELE DRIVE (PICK UP AND DROP), THEN LEFT TO NTUZUMA NALK) PIC				
12.3	KZN601NS118153 - NTUZUMA TO INDUSTRIAL PARK				
	FROM NTUZUMA TAXI RANK TO IHOBHE ROAD LEFT TO MBALANE RI INGCEBO DRIVE PICK AND DROP, RIGHT TO MTHELEKISI (PICK AND AND DROP), LEFT TO INGCEBO DRIVE (PICK AND DROP), RIGHT TO IN RIGHT TO INTSISHO PASS NTUZUMA POLICE STATION LEFT TO UNN), LEFT TO IHOBHE PICK AND DROP PASSENGERS), LEFT TO ITHONE ITHENDELE DRIVE (PICK UP PASSENGERS), LEFT TO IVONDWE (PICK BUHLE BODWA WALK (PICK AND DROP) LEFT TO IVONDWE (PICK BUHLE BODWA WALK (PICK AND DROP) LEFT TO IVONDWE (PICK AND DRIVE (PICK AND DROP), RETURN AND WHEN REACHING SANDLWAN RANK, LEFT TO KING DINUZULU DRIVE (PICK AND DROP), AND TURN AND DROP), LEFT TO XOLANI NGCOBO WALK (PICK AND DROP) RIGH AND DROP), RIGHT TO NKATHAZO ROAD (NEW ROAD- PICK AND DROP),THEN LEFT TO NTUZUMA ACCESS (NHLUNGWANE) PICK AND AND DROP AND RETURN TO NTUZUMA ON THE SAME ROUTE.	DROP), RIGHT NDIYAZANA (PIG IAMED ROAD RI DELE DRIVE (PIG (AND DROP), R ND DROP) LEFT NA DRIVE, LEFT I TO SINAMUVA HT TO SIQUBUG ROP), TURN RIGI	TO MADAMFANA (PICK AND DROP), RIGHT TO IBHUCE DRIVE (PICK XK AND DROP), LEFT TO INGCEBO DRIVE (PICK UP PASSENGERS), GHT TO IBHUCE (PICK UP PASSENGERS) RIGHT TO XAMU (PICK UP XK AND DROP) AND TURN BACK TO ENGEN GARAGE WITH IGHT TO BUHLE BODWA WALK (PICK AND DROP), RETURN WITH TO ITHENDELE DRIVE (PICK AND DROP) LEFT TO BHEKUZULU TO ITHENDELE DRIVE (PICK AND DROP) PASS NTUZUMA TAXI DRIVE (PICK AND DROP), RETURN TO KING DINUZULU DRIVE (PICK NUBU ROAD (PICK AND DROP), RIGHT TO UNNAMED ROAD (PICK WIT THEN IMMEDIATE LEFT TO ITHENDELE DRIVE (PICK UP AND		

		transport		GAZETTE
2		Department:		LGKZNG38-2019-DEC
		Transport		
	Anexane Sure	Province of KwaZulu-Natal		REGION: ALL
12.4	KZN601NS11820	02 - NTUZUMA TO KWAMASHU		
	INGCEBO DRIVE AND DROP). LE RIGHT TO INTSI), LEFT TO IHOG ITHENDELE DRI BUHLE BODWA DRIVE (PICK AN RANK, LEFT TO (PICK AND DRO PICK AND DRO DROP), THEN LE DROPPING OF F	E PICK AND DROP, RIGHT TO MTHELEKIS FT TO INGCEBO DRIVE (PICK AND DROP) ISHO PASS NTUZUMA POLICE STATION L HE PICK AND DROP PASSENGERS, LEFT VE (PICK AND DROP) LEFT TO IVOND' WALK (PICK AND DROP) LEFT TO IVOND' ID DROP), RETURN AND WHEN REACHIN KING DINUZULU DRIVE (PICK AND DROP P), LEFT TO XOLANI NGCOBO WALK (PIC), RIGHT TO NKATHAZO ROAD (NEW RO.), ET TO NTUZUMA ACCESS (NHLUNGWAN	, RIGHT TO NDIYAŻANA (PICK AND DROP), LÉTT EFT TO UNNAMED ROAD RIGHT TO IBHUCE (PIC TO ITHENDELE DRIVE (PICK AND DROP) AND T NDWE (PICK AND DROP), RIGHT TO BUHLE BOI WE (PICK AND DROP), LEFT TO ITHENDELE DRIV & SANDLWANA DRIVE, LEFT TO ITHENDELE DRI MAND TURN BACK TO SINAMUVA DRIVE (PICK / A NAD DROP) RIGHT TO SIQUBUQUBU ROAD (F	CK AND DROP), RIGHT TO IBHUGE DRIVE (PICK TO INGCEBO DRIVE (PICK UP PASSENGERS), CK UP PASSENGERS), RIGHT TO XAMU (PICK UP URN BACK TO ENGEN GARAGE WITH DWA WALK (PICK AND DROP), RETURN WITH /E (PICK AND DROP) LEFT TO BHEKUZULU VIC (PICK AND DROP) PASS NTUZUMA TAXI AND DROP), RETURN TO KING DINUZULU DRIVE PICK AND DROP), RIGHT TO UNNAMED ROAD (JIATE LEFT TO ITHENDELE DRIVE (PICK UP AND DIN LINDA ROAD (NO PICKING UP AND
12.5	KZN601NS11825	51 - NTUZUMA TO UMHLANGA ROCKS		
	INGCEBO DRIVI AND DROP), LEI RIGHT TO INTSI), LEFT TO IHOE DRIVE (PICK UF BODWA WALK (AND DROP), RE KING DINUZULL DROP), LEFT TO DROP), LEFT TO THEN LEFT WITH M12, LEFT WITH	E PICK AND DROP, RIGHT TO MTHELEKIS FT TO INGCEBO DRIVE (PICK AND DROP) SHO PASS NTUZUMA POLICE STATION L HE PICK AND DROP PASSENGERS), LEF PASSENGERS) LEFT TO IVONDWE (PIC PICK AND DROP) LEFT TO IVONDWE (PIC TURN AND WHEN REACHING SANDLWAN J DRIVE (PICK AND DROP), AND TURN BA D XOLANI NGCOBO WALK (PICK AND DRO TO NKATHAZO ROAD (NEW ROAD- PICK A TUZUMA ACCESS (NHLUNGWANE) PICI	. FIGHT TO NDIYAŻANA (PICK AND DROP), LÉTI EFT TO UNNAMED ROAD RIGHT TO IBHUCE (PIC TO ITHENDELE DRIVE (PICK AND DROP) AND AND DROP), RIGHT TO BUHLE BODWA WALK (K AND DROP), LEFT TO ITHENDELE DRIVE (PIC A DRIVE, LEFT TO ITHENDELE DRIVE (PICK A DRIVE, LEFT TO ITHENDELE DRIVE (PICK X TO SINAMUVA DRIVE (PICK AND DROP), RET P) RIGHT TO SIQUBUQUBU ROAD (PICK AND DND DROP), TURN RIGHT THEN IMMEDIATE LEF (AND DROP, RIGHT TO M25, LEFT TO N2, LEFT	CK AND DROP), RIGHT TO IBHUCE DRIVE (PICK I TO INGCEBO DRIVE (PICK UP PASSENGERS), CK UP PASSENGERS) RIGHT TO XAMU (PICK UP TURN TO ENGEN GARAGE WITH ITHENDELE PICK AND DROP), RETURN WITH BUHLE K AND DROP) LEFT TO BHEKUZULU DRIVE (PICK D DROP) PASS NTUZUMA TAXI RANK, LEFT TO TURN TO KING DINUZULU DRIVE (PICK AND ROP), RIGHT TO UNNAMED ROAD (PICK AND TO ITHENDELE DRIVE (PICK UP AND DROP),
	RETURN 2			
		GA TAXI RANK RIGHT TO CHATWEL , RIG OFF RAMP, RIGHT TO M25.	HT TO UMHLANGA ROCKS DRIVE , BECOMES L	IGHTHOUSE STREET , LEFT TO M12 , RIGHT TO
12.6	KZN601NS11844	47 - NTUZUMA TO VERULAM.		
	INGCEBO DRIVI AND DROP), LEI RIGHT TO INTSI J, LEFT TO IHOB BUHLE BODWA DRIVE (PICK AN RANK, LEFT TO AND DROP, LEI AND DROP, LEI DROP), THEN LI OTTAWA (DROP	E PICK AND DROP, RIGHT TO MTHELEKIS FT TO INGCEBO DRIVE (PICK ANDDROP), SHO PASS NTUZUMA POLICE STATION L HE PICK AND DROP PASSENGERS), LEF VE (PICK UP PASSENGERS) LEFT TO IVOND DWALK (PICK AND DROP) LEFT TO IVOND D DROP), RETURN AND WHEN REACHIN KING DINUZULU DRIVE (PICK AND DROP FT TO XOLANI NGCOBO WALK (PICK AND BHT TO NKATHAZO ROAD (NEW ROAD- EFT TO NTUZUMA ACCESS (NHLUNGWAN P OFF ONLY), LEFT TO M27 INTO IRELANI	RIGHT TO NDIYAŻANA (PICK AND DROP), LETT EFT TO UNNAMED ROAD RIGHT TO IBHUCE (PIC TO ITHENDELE DRIVE (PICK AND DROP) AND NDWE (PICK AND DROP), RIGHT TO BUHLE BOI WE (PICK AND DROP) LEFT TO ITHENDELE DRI 3 SANDLWANA DRIVE, LEFT TO ITHENDELE DRI	CK AND DROP), RIGHT TO IBHUCE DRIVE (PICK TO INGCEBO DRIVE (PICK UP PASSENGERS), SK UP PASSENGERS), RIGHT TO XAMU (PICK UP TURN BACK TO ENGEN GARAGE WITH JWA WALK (PICK AND DROP), RETURN WITH /E (PICK AND DROP) LEFT TO BHEKUZULU VE (PICK AND DROP) PASS NTUZURNATAXI ROP), RETURN TO KING DINUZULU DRIVE (PICK ND DROP), RIGHT TO UNNAMED ROAD (PICK LEFT TO ITHENDELE DRIVE (PICK UP AND AND TURN TO R102 (MT. EDGE COME) PASS
12.7	KZN601NS11849	96 - NTUZUMA TO PINETOWN		
	INGCEBO DRIVI AND DROP), LEI RIGHT TO INTSI), LEFT TO IHOE DRIVE (PICK UP BODWA WALK (AND DROP), RE KING DINUZULL LEFT TO XOLAN RIGHT TO NKAT LEFT TO NTUZU JOSIAH GUMED	E PICK AND DROP, RIGHT TO MTHELEKIS FT TO INGCEBO DRIVE (PICK AND DROP) SHO PASS NTUZUMA POLICE STATION L HIE (PICK AND DROP PASSENGERS), LEF PASSENGERS) LEFT TO IVONDWE (PIC PICK AND DROP) LEFT TO IVONDWE (PIC TURN AND WHEN REACHING SANDLWAN D RIVE (PICK AND DROP) AND TURN TO II NGCOBO WALK (PICK AND DROP) RIGH HAZO ROAD (NEW ROAD-PICK AND DRO MA ACCESS (NHLUNGWANE) PICK AND I	RIGHT TO NDIYAŻANA (PICK AND DROP),L ÉFT EFT TO UNNAMED ROAD RIGHT TO IBHUCE (PIC T TO ITHENDELE DRIVE (PICK AND DROP) AND AND DROP) ,RIGHT TO BUHLE BODWA WALK (I	CK AND DROP), RIGHT TO IBHUGE DRIVE (PICK TO INGCEBO DRIVE (PICK UP PASSENGERS), CK UP PASSENGERS) (RIGHT TO XAMU (PICK UP TURN TO ENGEN GARAGE WITH ITHENDELE PICK AND DROP), RETURN WITH BUHLE (AND DROP) LEFT TO BHEKUZULU DRIVE (PICK D DROP) PASS NTUZUMA TAXI RANK, LEFT TO O KING DINUZULU DRIVE (PICK AND DROP), IGHT TO UNNAMED ROAD (PICK AND DROP), ENDELE DRIVE (PICK UP AND DROP), THEN P TO M19, INTO ST. JOHNS AVENUE RIGHT TO
	RETURN.			
	N2, OFF RAMP		K AND DROP, RIGHT TO ITHENDELE DRIVE , PI	TO BERMS ROAD, RIGHT TO M19, OFF RAMP TO CK AND DROP PASS NKATHAZO ROAD, PICK

×.		transport		0 A 35775	
2		transport Department:		GAZETTE	
2		Transport		LGKZNG38-2019-DEC	
	ADDREAM SALE	Province of KwaZulu-Natal		REGION: ALL	
1)	Application Nur	mber: APP0120493	2)	Gazette Number: LGKZNG38-2019-DEC	
3)	Applicant: MS (ID NO. 6212315		4)	Applicant Address: P.O. BOX 262	
		IUTHUKANI TAXI ASSOCIATION (HARDING)		DURBAN KWAZULU NATAL	
				4072	
5)	Existing Licenc	e Holder: NOT APPLICABLE	6)	Existing Licence Holder Address:	
	ID NO. NOT APP	PLICABLE		NOT APPLICABLE	
7)	Type of applica	tion: NEW OPERATING LICENCE	8)	Operating Licence Number: LGKZN1003000159	
9)	Vehicle Type: N		10)	1 X 15 (SEATED) + 0 (STANDING)	
11)	Region: UGU-O	GWINI			
12.1	22026D22026D00052013 - HARDING TAXI RANK TO WEZA SAWMILL.				
	STREET UNTIL	YOU APPROACH THE LIVINGSTONE / HAWKINS STREET INT NG N2 AND TURN LEFT (WEZA ROAD) INTO APPROVED TAX	ERSECT	ACHING THE INTERSECTION, TURN LEFT INTO LIVINGSTONE ION; TURN RIGHT INTO HAWKINS STREET LEADING TO N2. I SAWMILL. OFFLOAD, LOAD AND RETURN ALONG THE FORWARD	
12.2	22026D21004R1	0052004 - HARDING TAXI RANK TO DURBAN.			
	UNTIL APPROAG AND TURN TO T ROAD, TURN RI (OFFLOAD & LO YOU JOIN SMIT	CHING LIVINGSTONE / HAWKINS STREET INTERSECTION, T 'HE RIGHT (EAST) PROCEED AND TURN LEFT INTO JOYNEF GHT TO OLD MAIN ROAD (TE HUIS), TURN RIGHT TO MOBEI ADJ. (SWINTON ROAD), PROCEED TO N2 UNTIL YOU JOIN S	URN RIG ROAD, ⁻ NI ROAD MITH ST	IG THE INTERSECTION, TURN LEFT INTO LIVINGSTONE STREET HT INTO HAWKINS STREET LEADING TO N2. PROCEED ALONG N2 FURN LEFT INTO PROSPECTON ROAD, TURN RIGHT TO WILCOX JOIN HIMALAYAS ROAD (PENDLEBURY ROAD), TO RANK 59A REET, WARWICK AVENUE, OLD DUTCH ROAD, CENTENARY UNTIL TIL YOU REACH RANK B. OFFLOAD, LOAD AND RETURN ALONG THE	
12.3	22026D22026D0	0052007 - HARDING TAXI RANK TO IZINGOLWENI.			
	STREET UNTIL	YOU APPROACH THE LIVINGSTONE / HAWKINS STREET INT	ERSECT	REACHING THE INTERSECTION YOU TURN LEFT INTO LIVINGSTONE ION; TURN RIGHT INTO HAWKINS STREET LEADING TO N2. TO THE RIGHT INTO APPROVED TAXI RANK IN IZINGOLWENI.	
12.4	22026D22068T1	0052008 - HARDING TAXI RANK TO PIETERMARITZBURG.			
	APPROACHING LEFT (WEST) PF PIETERMARITZ	THE LIVINGSTONE / HAWKINS STREET INTERSECTION AND ROCEED UNTIL TURNING RIGHT TO R56. PROCEED ALONG) TURN F R56 AND EFT INT(O COMMERCIAL ROAD UNTIL JOINING LONGMARKET STREET INTO	
		F AT MZIMKHULU, IXOPO AND RICHMOND.			
12.5		0052009 - HARDING TAXI RANK TO KOKSTAD.			
	STREET UNTIL	YOU APPROACH THE LIVINGSTONE / HAWKINS STREET INT	ERSECT	EACHING THE INTERSECTION, TURN LEFT INTO LIVINGSTONE ION TURN RIGHT INTO HAWKINS STREET LEADING TO N2. OVED TAXI RANK IN KOKSTAD TAXI RANK OFFLOAD, LOAD AND	
12.6	22026D22026D0	0052010 - HARDING TAXI RANK TO EGUGWINI.			
	STREET UNTIL	APPROACHING THE LIVINGSTONE / HAWKINS STREET INTE	RSECTIO	E LEFT TO UMZIMKULU ROAD AND PROCEED INTO APPROVED	
12.7	22026D22026D0	0052014 - HARDING TAXI RANK TO KWA MBOTHO.			
	STREET UNTIL	APPROACHING THE LIVINGSTONE / HAWKINS STREET INTE TURN RIGHT (EAST), PROCEED INTO APPROVED TAXI RAN	RSECTIO	ACHING THE INTERSECTION TURN LEFT INTO LIVINGSTONE DN, TURN RIGHT INTO HAWKINS STREET LEADING TO N2. PROCEED AMBOTHO. OFFLOAD, LOAD AND RETURN ALONG THE FORWARD	
12.8	22026D22026D0	0052016 - HARDING TAXI RANK TO NYUSWA.			
	FROM APPROVED TAXI RANK IN HARDING TURN LEFT TO FIELD STREET UPON REACHING THE INTERSECTION, YOU TURN LEFT INTO LIVINGSTONE STREET UNTIL YOU APPROACH THE LIVINGSTONE / HAWKINS STREET INTERSECTION; TURN RIGHT INTO HAWKINS STREET LEADING TO N2. PROCEED ALONG N2 AND TURN RIGHT (EAST), PROCEED INTO APPROVED TAXI RANK IN NYUSWA. OFFLOAD, LOAD AND RETURN ALONG THE FORWARD ROUTE IN REVERSE.				
12.9	22026D22026D0	0052021 - HARDING TO UMZIMKHULU.			
		ED TAXI RANK IN HARDING PROCEED ALONG HAWKINS STI D AND RETURN ALONG THE FORWARD ROUTE IN REVERSE		O N2, JOIN R56 TO APPROVED TAXI RANK UMZIMKHULU.	
12.10	22026D22026D0	0052022 - HARDING TO BIZANA.			
		PROVED TAXI RANK IN BIZANA IN THE EASTERN CAPE. OF		N2, PROCEED UNTIL YOU JOIN GUNDRIFT/BIZANA, AND TURN LEFT .OAD AND RETURN ALONG THE FORWARD ROUTE FORWARD	

transport Department:

Province of KwaZulu-Natal

Transport



LGKZNG38-2019-DEC REGION: ALL

22026D22026D00052025 - FROM APPROVED TAXI RANK IN HARDING PROCEED ALONG HAWKINS STREET INTO N2, PROCEED AND PASS KOKSTAD AND TURN LEFT TOWARDS UMTATA AND TURN LEFT INTO R61 (PHAKADE) PROCEDD AND TURN RIGHT AT MAGUSHENI AND PROCEED TO FLAGSTAFF (DROP OFF), PROCEED ALONG R61 TO LUSIKISKI TAXIK, OFFLOAD, LOAD AND RETURN ALONG THE FORWARD ROUTE IN REVERSE. ALTERNATIVELY TURN AT MAGUSHENI (R61) TOWARDS BIZANA, TURN LEFT AND JOIN HARDING ROAD AT THE NOMLACU TURN OFF AND PROCEED 12.11 TO HARDING. 12.12 22026D22067A10052006 - HARDING TO PORT SHEPSTONE UPON LEAVING HARDING TAXI RANK, TURN LEFT TO FIELD STREET UPON REACHING THE INTERSECTION, TURN LEFT INTO LIVINGSTONE STREET UNTIL APPROACHING THE LIVINGSTONE / HAWKINS STREET INTERSECTION, AND TURN RIGHT INTO HAWKINS STREET LEADING TO N2. PROCEED ALONG N2, TURN TO THE RIGHT (EAST) AND PROCEED TO APPROVED TAXI RANK IN PORT SHEPSTONE. OFFLOAD, LOAD AND RETURN ALONG THE EDWINDE NOTITE IN DEVERSE FORWARD ROUTE IN REVERSE. 22026D22026D00052012 - HARDING TO EKHWEZI 12.13 FROM APPROVED TAXI BANK IN HARDING TURN LEFT TO FIELD STREET UPON BEACHING THE INTERSECTION, YOU TURN LEFT INTO LIVINGSTONE A DIAL ADDRA THE LIVING TO ME A DIAL ADDRA TO THE LIVING STREET INTERSECTION; TURN RIGHT INTO HAWKINS STREET LEADING TO N2. PROCEED ALONG N2 AND TURN LEFT (WEST) PROCEEDS INTO APPROVED TAXI RANK IN IKHWEZI (WEZA ROAD). OFFLOAD, LOAD AND RETURN ALONG THE FORWARD ROUTE IN REVERSE. 12.14 22026D22026D00052015 - HARDING TO SANTOMBE FROM APPROVED TAXI RANK IN HARDING TURN LEFT TO FIELD STREET UPON REACHING THE INTERSECTION, TURN LEFT INTO LIVINGSTONE STREET UNTIL APPROACHING LIVINGSTONE / HAWKINS STREET INTERSECTION, TURN RIGHT INTO HAWKINS STREET LEADING TO N2. PROCEED ALONG N2 AND TURN RIGHT (EAST), PROCEED INTO APPROVED TAXI RANK IN SANTOMBE. OFFLOAD, LOAD AND RETURN ALONG THE FORWARD ROUTE IN REVERSE 12.15 22026D22026D00052017 - HARDING TO BIETVLEI FROM APPROVED TAXI RANK IN HARDING TURN LEFT TO FIELD STREET UPON REACHING THE INTERSECTION, TURN LEFT INTO LIVINGSTONE STREET UNTIL APPROACHING THE LIVINGSTONE/HAWKINS STREET INTERSECTION; TURN RIGHT INTO HAWKINS STREET LEADING TO N2. PROCEED ALONG N2 AND TURN LEFT (WEZA) PROCEED UNTIL YOU JOIN R56 (MANUBER) AND TURN RIGHT AND PROCEED INTO APPROVED TAXI RANK IN RIETVLEI. OFFLOAD, LOAD AND RETURN ALONG THE FORWARD ROUTE IN REVERSE. 12.16 22026D22026D00052018 - HARDING TO NGUNJIN FROM APPROVED TAXI RANK IN HARDING TURN LEFT TO FIELD STREET UPON REACHING THE INTERSECTION, YOU TURN LEFT INTO LIVINGSTONE STREET UNTIL YOU APPROACH THE LIVINGSTONE / HAWKINS STREET INTERSECTION; TURN RIGHT INTO HAWKINS STREET LEADING TO N2. PROCEED ALONG N2 AND TURN LEFT AND PROCEED UNTIL YOU TURN TO THE RIGHT AT SINGISI ROAD AND PROCEED INTO APPROVED TAXI RANK IN NGUNGINI. OFFLOAD, LOAD AND RETURN ALONG THE FORWARD ROUTE IN REVERSE 12.17 22026D22026D00052019 - HARDING TO KWA-GQIGQA FROM APPROVED TAXI RANK IN HARDING TURN LEFT TO FIELD STREET UPON REACHING THE INTERSECTION, LEFT INTO LIVINGSTONE STREET UNTIL APPROACHING THE LIVINGSTONE / HAWKINS STREET INTERSECTION, TURN RIGHT INTO HAWKINS STREET LEADING TO N2. AT HAWKINS STREET TURN LEFT AND PROCEED ALONG BIZANA ROAD UNTIL YOU TURN TO THE LEFT TO KWA-GQIGQA ROAD P327 AND PROCEED INTO APPROVED TAXI RANK. OFFLOAD, LOAD AND RETURN ALONG THE FORWARD ROUTE IN REVERSE. 12.18 22026D22026D00052020 - HARDING TO KWAMACHI FROM APPROVED TAXI RANK IN HARDING TURN TO FIELD STREET UPON REACHING THE LIVINGSTONE / FIELD STREET INTERSECTION, YOU TURN LEFT INTO LIVINGSTONE STREET UNTIL YOU APPROACH THE LIVINGSTONE / HAWKINS STREET YOU TURN TO THE LEFT AND PROCEED WITH BIZANA ROAD UNTIL YOU TURN TO THE LEFT TO KWAMACHI ROAD P58 AND PROCEED INTO APPROVED TAXI RANK. OFFLOAD, LOAD AND RETURN ALONG THE FORWARD ROUTE IN REVERSE. 12.19 22026D22026D00052024 - FROM APPROVED TAXI RANK IN HARDING PROCEED ALONG HAWKINS STREET INTO N2. PROCEED TOWARDS KOKSTAD THEN TURN LEFT INTO N2 TOWARDS UMTATA, TURN LEFT INTO R61 (PHAKADE) PROCEED INTO APPROVED TAXI RANK IN FLAGSTAFF OFFLOAD, LOAD AND RETURN ALONG THE FORWARD ROUTE IN REVERSE. ALTERNATIVELY: TURN AT MAGUSHENI (R61) TOWARDS BIZANA. TURN LEFT AND JOIN HARDING ROAD AT THE NOMLACU TURN OFF PROCEED TO HARDING 12.20 22026D11008Z10052026 - HARDING TO JOHANNESBURG 21. FROM APPROVED TAXI RANK HARDING PROCEED ALONG HAWKINS STREET INTO N2, JOIN R56, PASS UMZIMKHULU, RICHMOND, THORNVILLE, AND JOIN ALEXANDRA ROAD INTO COMMERCIAL STREET IN PIETERMARITZBURG, JOIN N3 AND PASS HOWICK, MOOI RIVER, HARRISMITH, WARDEN, VILLIERS, HEIDELBERG, BOKSBURG, SPRUIT, ALBERTON AND JOINING M2 TO RISSIK STREET AND TURN RIGHT INTO DE VILLIERS IN JOHANNESBURG PARK CITY TAXI RANK AND PROCEED INTO APPROVED TAXI RANK IN JOHANNESBURG. OFFLOAD, LOAD AND RETURN ALONG THE FORWARD ROUTE IN REVERSE 12.21 22026D22026D00052011 - HARDING TO KWA-JALI FROM APPROVED TAXI RANK IN HARDING TURN LEFT TO FIELD STREET UPON REACHING THE INTERSECTION, TURN LEFT INTO LIVINGSTONE STREET UNTIL APPROACHING THE LIVINGSTONE / HAWKINS STREET INTERSECTION; AND TURN RIGHT INTO HAWKINS STREET LEADING TO N2. PROCEED ALONG N2 AND TURN LEFT (WEST), PROCEED UNTIL TURNING TO THE LEFT (WEZA ROAD), PROCEED AGAIN INTO APPROVED TAXI RANK IN KWA-JALI (D862). OFFLOAD, LOAD AND RETURN ALONG THE FORWARD ROUTE IN REVERSE. 12.22 22026D7204W610052027 - HARDING TO WELKOM FROM APPROVED TAXI RANK IN HARDING PROCEED ALONG HAWKINS STREET INTO N2, JOIN R56, PASS UMZIMKHULU, RICHMOND, THORNVILLE, AND JOIN ALEXANDRA ROAD INTO COMMERCIAL STREET IN PIETERMARITZBURG, JOIN N3 AND PASS HOWICK, MOOI RIVER, HARRISMITH, JOIN N5 AND PASS BETHLEHEM, SENEKAL, WINBURG, JOIN R73 TO VIRGINIA INTO WELKOM TAXI RANK. OFFLOAD, LOAD AND RETURN ALONG THE FORWARD ROUTE IN REVERSE.

		transport Department: Transport Province of KwaZulu-Natal		GAZETTE LGKZNG38-2019-DEC REGION: ALL
1)	Application Nun	nber: APP0120494	2)	Gazette Number: LGKZNG38-2019-DEC
3)	Applicant: FV No ID NO. 48022303 Association: MF		4)	Applicant Address: P.O. BOX 75096 PIETERMARITZBURG KWAZULU-NATAL
				3201
5)	Existing Licence ID NO. NOT APP	B Holder: NOT APPLICABLE LICABLE	6)	Existing Licence Holder Address: NOT APPLICABLE
7)	Type of applicat	ion: NEW OPERATING LICENCE	8)	Operating Licence Number: LGKZN0403000529
9)	Vehicle Type: M	INIBUS	10)	1 X 15 (SEATED) + 0 (STANDING)
11)	Region: UMGUN	IGUNDLOVU		
12.1	I 22068C2100H300049328 - MPUMUZA TO PIETERMARITZBURG FROM LADUMA TERMINUS ON DISTRICT ROAD D1131 INTO CALUZA ROAD, LEFT INTO ROAD MR & INTO EDENDALE ROAD, RIGHT INTO LONGMARKET STREET, LEFT INTO RETIEF STREET RIGHT INTO PIETERMARITZ STREET TO SELGRO TERMINUS AT CORNER PIETERMARITZ STREET AND BOSHOFF STREET. FROM SELGRO TERMINUS INTO PIETERMARITZ STREET LEFT TO TERMINUS AT CNR WEST AN PIETERMARITZ STREETS INTO WEST STREET, RIGHT INTO LOOP STREET LEFT INTO EDENDALE ROAD INTO MR7 ROAD RIGHT INTO CALUZA ROAD INTO DISTRICT ROAD D 1131 TO LADUMA TERMINUS.			
12.2	2206972100H300	049329 - MVUBUKAZI / PAYIPHINI TO PIETERMARIT	TZBURG	
	INBOUND ROUTE. FROM MVUBUKAZI / PAYIPHINI TERMINUS INTO DISTRICT ROAD D 1135 INTO MORCOM ROAD INTO LAFFAN ROAD LEFT INTO NEVILLE ROAD RIGHT INTO MAYOR'S WALK, INTO BERG STREET TO TERMINUS AT CNR OF RETIEF AND BERG STREETS. OUTBOUND ROUTE. FROM BERG STREET TERMINUS INTO RETIEF STREET INTO PIETERMARITZ STREET RIGHT INTO PINE STREET RIGHT INTO MAYOR'S WALK, LEFT INTO NEVILLE ROAD, RIGHT INTO LAFFAN ROAD INTO MORCOM ROAD INTO DISTRICT ROAD D 1135 TO TERMINUS AT MVUBUKAZI / PAYIPHINI.			

		transport Department: Transport Province of KwaZulu-Natal		GAZETTE LGKZNG38-2019-DEC REGION: ALL
1)	Application Nun	1ber: APP0120496	2)	Gazette Number: LGKZNG38-2019-DEC
3)	Applicant: FD N ID NO. 58071759 Association: FR		4)	Applicant Address: P.O. BOX 16 FREDVILLE
5)	Existing Licence ID NO. NOT APF	e Holder: NOT APPLICABLE LICABLE	6)	3670 Existing Licence Holder Address: NOT APPLICABLE
7)	Type of applicat	ion: NEW OPERATING LICENCE	8)	Operating Licence Number: NOTAVAILABLE
9)	Vehicle Type: M	INIBUS	10)	1 X 15 (SEATED) + 0 (STANDING)
11)	Region: DURBA	N WEST	.,	
	MARIANHILL TO RIGHT INTO SEF AT APPROVED F	LL PLAZA, LEFT INTO BEREA ROAD NÓRTH, DROPPIN AVICE ROAD BEHIND ENGLISH MARKET, JOIN UNIVER AANKS FOR WHICH RANK PERMITS HAVE BEEN ISSUE	G PASSENGEF SITY AVENUE, ED (500/289, 60	INTO N3 AND PROCEED ALONG N3 TOWARDS DURBAN, PASS IS, BECOMING OLD DUTCH ROAD, RIGHT INTO MARKET ROAD RIGHT INTO LANCERS ROAD, LEFT INTO WILLS ROAD AND RANK 0/609) AND RETURN FROM WILLS ROAD, LEFT INTO LANCERS IN N3 AND DRIVE BACK AS PER THE FORWARD ROUTE IN
12.2	FROM FREDVILL			RIGHT INTO P385, PROCEED ALONG P385 TOWARDS RETURN ALONG THE SAME ROUTE TO FREDVILLE IN REVERSE.
12.3	22068T22068T00 FROM FREDVILL AT THE ABATTO	049313 - FREDVILLE INCHANGA TO CATO RIDGE ABA E TAXI RANK TURN RIGHT INTO P1-3/ R103 TURN RIG	TTOIR	EDDIE HAGAN DRIVE TOWARD CATO RIDGE ABATTOIR AND RANK
12.4		049314 - FREDVILLE INCHANGA TO PIETERMARITZBU	IRG	
	FROM FREDVILLE TAXI RANK, TURN RIGHT INTO P1-3 / R103 PASS RADNOR CALTEX FILLING STATION, CATO RIDGE DROPPING PASSENGERS, RIGHT INTO N3, RIGHT INTO P418, RIGHT INTO P1-3, TURN AROUND AT CAMPERDOWN MAGISTRATE COURT PROCEED ALONG P1, REJOIN N3 AT UMLAAS ROAD TOWARDS PIETERMARITZBURG, FROM THE N3 TURN LEFT INTO OLD GREYTOWN ROAD/ CHURCH STREET, RIGHT INTO EAST STREET, LEFT INTO PIETERMARITZ STREET, RIGHT INTO PINE STREET, RIGHT INTO BERG STREET AND PROCEED TO THE TAXI RANK AT CORNER OF BERG AND RETIEF STREET AND RETURN INTO AND ALONG BERG STREET, RIGHT INTO EAST STREET, LEFT INTO OLD GREYTOWN ROAD, RIGHT INTO ON RAMP INTO AND ALONG THE N3 TOWARDS CAMPERDOWN AND FOLLOW THE FORWARD ROUTE IN REVERSE TO FREDVILLE.			
12.5	4.1.FROM FRED PASSENGERS, F RETURN ALONG 4.2 FROM FRED	RIGHT INTO OLD MAIN ROAD (R103) TOWARDS HILLCF THE SAME ROUTE TO FREDVILLE IN REVERSE. /ILLE TAXI RANK, TURN LEFT INTO P1-3 PROCEED AL	REST, LEFT INT ONG P1-3/ R10.	NTO N3, LEFT INTO M13, LEFT INTO KASSIER ROAD DROPPING 'O INANDA ROAD (M33), RIGHT INTO HILLCREST TAXI RANK AND I3 TOWARDS HILLCREST PASS DRUMMOND, BOTHA'S HILL ANK AND RETURN ALONG THE SAME ROUTE TO FREDVILLE IN
12.6	FROM FREDVILL STORES, KLOOF		TO P245, LEFT NTO OLD MAIN	INTO N3, LEFT INTO M13, PASS EMBERTON GILLITS, MAYTIME ROAD, RIGHT INTO ANDERSON ROAD INTO ANDERSON ROAD TAXI

		transport		GAZETTE
2		Transport Province of KwaZulu-Natal		LGKZNG38-2019-DEC REGION: ALL
	SYRE SYRE	Province of Kwazulu-Natal		
1)	Application Nur	nber: APP0120500	2)	Gazette Number: LGKZNG38-2019-DEC
3)	Applicant: PB N ID NO. 90052654 Association: ST		4)	Applicant Address: P.O BOX 543 NAGINA 3604
5)	Existing Licenc ID NO. 5708170	e Holder: THANDIWE EDISTA NENE 598083	6)	Existing Licence Holder Address: 16666 MANGO DRIVE LUYANDA.
				MARIANHILL 3 3610
7)	Type of application	tion: NORMAL TRANSFER	8)	Operating Licence Number: LGKZN1503000945
9)	Vehicle Type: N		10)	1 X 15 (SEATED) + 0 (STANDING)
11)	Region: DURBA			
12.1	FROM APPROVI HOSPITAL ROAI LEFT INTO M1 (RIGHT INTO ALE INTO ANDERSO FROM ST WENE ROAD), TURN LI HOSPITAL ROAI INTO CIRCUIT R MAIN ROAD, TU WENDOLINS TA FROM ST WENE INTO M1 (RICHN RANK AND BAC	D, LEFT INTO MARIANHILL HOSPITAL TAXI RANK AND BACK RICHMOND ROAD) TURN LEFT INTO WESTMEAD ROAD, TUF SXANDER ROAD, TURN LEFT INTO M1 (RICHMOND ROAD) BI N TAXI RANK AND BACK TO ST WENDOLINS TAXI RANK. DOLINS TAXI RANK ALONG KLAARWATER ROAD TO KLAARW EFT INTO ABBOT FRANCIS ROAD, TURN RIGHT INTO HOSPI D, TURN RIGHT INTO ABBOT FRANCIS ROAD, TURN LEFT INTI OAD, TURN RIGHT INTO CLARK ROAD, TURN RIGHT INTO A RN RIGHT INTO ANDERSON ROAD STRAIGHT INTO ANDERS XI RANK. DOLINS TAXI RANK INTO KLAARWATER ROAD, RIGHT INTO D (NOND ROAD), TURN LEFT INTO ABBOT FRANCIS ROAD, TURN KINTO HOSPITAL ROAD, TURN LEFT INTO ABBOT FRANCIS ROAD, TURN	INTO HO RN RIGHT ECOMING (ATER, T TAL ROA O M1 (RIG LEXANDI GON TAXI DERMAT N RIGHT ROAD, T	ROAD TO LUGANDA, TURN LEFT INTO INTAKE ROAD, TURN LEFT INTO HOSPITAL ROAD, LEFT INTO MARIANHILL HOSPITAL TAXI
12.2	 (RICHMOND ROAD) BECOMING OLD MAIN ROAD, TURN RIGHT INTO ANDERSON ROAD STRAIGHT INTO ANDERSON TAXI RANK AND BACK INTO LUGAND TAXI RANK KLAARWATER TAXI RANK AND ST WENDOLINS TAXI RANK. FROM ST WENDOLINS TAXI RANK TO WELDEDATCH WEST INTO DERMAT ROAD TURN RIGHT TO THORNTREE AVENUE JOINING SAVANNA DRIVE, TURN LEFT INTO MI (RICHMOND ROAD) TURN LEET INTO ABBOT FRANCIS ROAD, TURN RIGHT INTO HOSPITAL ROAD, LEFT INTO MARIANHILL HOSPITAL TAXI RANK AND BACK INTO HOSPITAL ROAD, TURN LEFT INTO MARIANHILL HOSPITAL TAXI RANK AND BACK INTO HOSPITAL ROAD, TURN LEFT INTO ABBOT FRANCIS ROAD, TURN RIGHT INTO AND BACK INTO HOSPITAL ROAD, TURN LEFT INTO ABBOT FRANCIS ROAD, TURN LEFT INTO MI (RICHMOND ROAD) TURN LEFT INTO WESTMEAD ROAD, TURN RIGHT INTO CIRCUIT ROAD, TURN RIGHT INTO CLARK ROAD, TURN RIGHT INTO ALEXANDER ROAD, TURN LEFT INTO MI (RICHMOND ROAD) TURN LEFT INTO MI (RICHMOND ROAD) TURN LEFT INTO MI (RICHMOND ROAD). 2 2206R621004R00048151 - ST WENDOLINS - DURBAN VIA JACOBS FROM ST WENDOLINS TAXI RANK TO WELBEDATCH WEST INTO DERMAR ROAD TURN RIGHT INTO THORNTREE AVENUE JOINING SAVANNA DRIVE, TURN RIGHT INTO MI (RIGGINSON HIGHWAY), TURN LEFT INTO SOUTH COAST ROAD (R102) TURN LEFT INTO BARRIER LANE, TURN LEFT INTO DIRMAR ROAD TURN RIGHT INTO THORNTREE AVENUE JOINING SAVANNA DRIVE, TURN RIGHT INTO MICHMAY), TURN LEFT INTO SOUTH COAST ROAD (R102) TURN LEFT INTO BARRIER LANE, TURN LEFT INTO SOUTH COAST ROAD (R102) TURN LEFT INTO BARRIER LANE, TURN LEFT INTO MICHTINTO MICHTINTO MICHTINTO THORNTREE AVENUE JOINING SAVANNA DRIVE, TURN RIGHT INTO MICHMAY), TURN LEFT INTO SOUTH COAST ROAD (R102) TURN LEFT INTO BARRIER LANE, TURN LEFT INTO MICHTINTO MIC			
	QUALITY STREE STREET, TURN	ET, TURN LEFT INTO BALFOUR ROAD INTO JACOBS ROAD, T RIGHT INTO WARWICK AVENUE TAXI RANK NO.107 WARWIC	CURN RIG	GHT INTO M4 PROCEED TO DURBAN, TURN LEFT INTO SMITH UE AND RETURN TO ST WENDOLINS TAXI RANK.
12.3	2206R621004R0	0048150 - ST WENDOLINS TO DURBAN		
				ND ROAD) TURN RIGHT INTO N3 TURN LEFT INTO OLD DUCHT LISH MARKET, RIGHT INTO WARWICK AVENUE RANK NO.107 AND
	TURN LEFT INT STREET, TURN	O OLD DUTCH ROAD, JOINING ALICE STREET TURN RIGHT I	NTO SOL SERVICE	R, TURN LEFT INTO M1 (RICHMOND ROAD) TURN RIGHT INTO N3 DIERS WAY, RIGHT INTO PINE STREET, TURN RIGHT INTO RUSSEL ROAD TO ENGLISH MARKET, RIGHT INTO WARWICK AVENUE
	RIGHT INTO N3,		, RIGHT	TO LUGANDA, TURN LEFT INTO INTAKE ROAD, TURN LEFT M1 TURN SERVICE ROAD BEHIND ENGLISH MARKET, TURN LEFT INTO 'WENDOLINS TAXI RANK.
	SAVANNA DRIVI TURN RIGHT IN	E, TURN RIGHT INTO M1, TURN LEFT INTO HANS DETTMAN TO STAPLETON ROAD, TURN RIGHT M13, TURN LEFT INTO I BEHIND ENGLISH MARKET, RIGHT INTO WARWICK AVENUE	HIGHWA' N3, TURN	TO LUGANDA TURN RIGHT INTO THORNTREE AVENUE JOINING Y (M34) INTO LIMPUS ROAD, LEFT INTO (M5) UNDERWOOD ROAD, I LEFT INTO OLD DUTCH ROAD, RIGHT MARKET ROAD, RIGHT INK NO.107 AND BACK TO WELBEDATCH WEST AND ST

		transport Department:			GAZETTE LGKZNG38-2019-DEC
4	ASTRONAUTE SAME	Transport Province of KwaZulu-Natal			REGION: ALL
1)	Application Nur	nber: APP0120508		2)	Gazette Number: LGKZNG38-2019-DEC
3)	Applicant: DS M ID NO. 56081254 Association: NC			4)	Applicant Address: PO. BOX 1851 NONGOMA 3950
5)	Existing Licence ID NO. 59040752	e Holder: F MFEKA 263085	0	5)	Existing Licence Holder Address: P.O. BOX 1851 NONGOMA KWAZULU-NATAL
7)	Type of applicat	ion: NORMAL TRANSFER	8	3)	3950 Operating Licence Number: LGKZN0803000072
9)	Vehicle Type: M	INIBUS		10)	1 X 14 (SEATED) + 0 (STANDING)
11)	Region: ZULUL/	AND			
12.1	22076l21004R10	050355 - NONGOMA TO DURBAN			
	MELMOTH (NO I ESHOWE TOWN PASS GINGINDL PASS THROUGH TO DURBAN INT REACHING WAF	DROP OR PICK UP WILL BE MADE). PROC TURN LEFT TO TOTAL GARAGE (WHICH OVU (NO DROP OR PICK UP WILL BE MAI 1 UMVOTI PLAZA AND PASS BALLITO AND 0 ORDINANCE ROAD, TURN LEFT INTO S WICK AVENUE, TURN RIGHT AND (DROP	EED INTO R34 AND P/ IS REFRESHMENT AR DE), AND PROCEED TU D TURN INTO RIGHT IN GOLDIERS WAY (DROF CAN BE MADE AT MA	ASS N EA. N D DOM ITO M OFF RKET	D INTO R66, PROCEED ALONG R66 AND PASS ULUNDI AND DUNDULU AND TURN RIGHT INTO R66 AND PASS ESHOWE, FROM O DROP OR PICK UP WILL BE MADE). PROCEED ALONG R66 AND CODWENI N2 ON-RAMP TURN RIGHT AND JOIN N2 TOLL ROAD, 4 (DROP MAY BE MADE, NO PICKUPS), AND PROCEED ALONG M4 AT THE KINGS GATE), TURN RIGHT INTO LEOPOLD ROAD , NO PICK-UPS. PROCEED TO ALBERT ROAD AND TURN RIGHT TO INK. OFF LOAD, LOAD AND RETURN ALONG THE FORWARD ROUTE
	UMVOTI PLAZA	ED TAXI RANK IN NONGOMA FOLLOW RO	LL TO UMNGENI ROAD	D, TUF	IP TO BALLITO, PROCEED ALONG N2 TOLL ROAD THROUGH RN LEFT AND DROP OFF AT THE DURBAN STATION, PROCEED TO ED ABOVE.
	ENGEN GARAGI RANK AT OSBO	ED TAXI RANK IN NONGOMA, PROCEED T E, CROSS OVER TO WARWICK AVENUE, I RNE STREET AND RETURN ALONG ROUT	NTO ALICE ROAD (DR		LEFT INTO N3. PROCEED ALONG N3, EXIT TO M13. DROP-OFF AT ILL BE MADE AT GREY STREET), PROCEED TO AN APPROVED
12.2	22076l2202BQ10	050359 - NONGOMA TO NEWCASTLE			
	TO R33 ALONG CAN BE MADE C	VRYHEID. PROCEED ALONG R33 AND BL	OOD RIVIER T-JUNCT	ION T DENI (IOME (DROP ONLY), AND TURN LEFT INTO R69, AND CROSS OVER URN RIGHT INTO R34 PROCEED ALONG R34 TO UTRECHT (DROP INO DROP ONLY) AND PROCEED TO NEWCASTLE, INTO IUTE IN REVERSE.
12.3	22076l2207J5100	050360 - NONGOMA TO VRYHEID			
					OME (DROP CAN BE MADE ONLY), PROCEED ALONG R618 AND AND RETURN ALONG FORWARD ROUTE IN REVERSE.
12.4	220761220761000	50361 - NONGOMA TO PONGOLA			
	MAGUDU ALON		LONG N2 ROAD, ENTE	RING	ASS MAHLANGASI (DROP CAN BE MADE), AND PROCEED TO TOWN, AND TURN RIGHT TO THE APPROVED TAXI RANK IN
12.5	22076l22077Z10	050362 - NONGOMA TO MKHUZE			
	LEFT ALONG P2	34, AND PASS EKUTHOKOZENI (PICK-UF MKHUZE MAIN ROAD AND TURN LEFT TO	PS IS MADE SUBJECT	TO CO	INCTION AND TAKE RIGHT ALONG R618 AT SIPHAMBANWENI, TURN ONDITION 5 BELOW), PROCEED ALONG P234 TO N2 AND CROSS I MKHUZE. OFFLOAD AND LOAD RETURN ALONG THE FORWARD
12.6	22076l2207XJ10	050363 - NONGOMA TO EMPANGENI			
	(NO PICK AND D MADE, NO PICK	ROP MADE), PROCEED TO MATUBATUBA	A, AT THE N2 JUNCTIO	N, TU	RN RIGHT ALONG R618, AND PASS ALONG BUXEDEN AND HLABISA IRN RIGHT INTO N2 AND PROCEED TO RICHARDS BAY (DROP IS PASSENGERS AT 'B' RANK AND PROCEED TO 'A' RANK. OFF-LOAD,
	WILL BE MADE (EMPANGENI 'A'	A TAXI RANK, TURN RIGHT ALONG R66 A DNLY. PROCEED ALONG R34 TO NDUND RANK AND RETURN ALONG THE FORWA	ULU (DROP ONLY), AN	ID PR	OR DROP) AND PROCEED TO MELMOTH ALONG R66 AND DROP OCEED ALONG R34 TO EMPANGENI. OFFLOAD AND LOAD AT
12.7	220761220761000	50365 - NONGOMA TO UMFOLOZI			
	L428 TO EZIMPIS D1819 TO KWA-I D1818 AND PRO PHANGODE ANI TO R66. PROCE REVERSE.	SINI AREA (DROPPING ONLY) AND RETUP WINYA AREA, INTO R618, TURN RIGHT TO CEED TO KWAMPUNZA AREA AND RETUI D RETURN TO R66. PROCEED ALONG R66 ED ALONG R66 TO KWA-MUSI AREA AND	RN TO R66, PROCEED NONGOMA TOWN 2 I RN TO R66. PROCEED TO MFEMFENI AREA	ING AI NTO F ALON , TURI	NG R66 AND PASS HOLINYOKA (DROPPING ONLY), TURN LEFT TO LONG R66 TO DENGE AREA (DROP ONLY), TURN RIGHT INTO R66 AND PROCEED TO KWA-GOMONDO AREA, TURN LEFT ALONG NG R66 TO ESIGANGENI AREA AND TURN RIGHT INTO D1821 TO N LEFT INTO P703 TO MATHENI AREA AND UKHUKHO AND RETURN AXI RANK AND RETURN ALONG THE FORWARD ROUTE IN
12.8	220761220761000	50366 - NONGOMA TO MAPHOPHOMA			
	LEFT INTO D185 PASS MPUMALA BACK INTO D18	5 TO EKUVUKENI AREA AND RETURN BA NGA AREA AND RETURN BACK INTO D18	CK INTO D1810. PROC 310. PROCEED ALONG ILAMBANYATHI AREA	EED / D181	KHALENI AREAS TURN LEFT INTO D1810 TO MAPHOPHOMA. TURN ALONG D1810 AND TURN RIGHT INTO D1853 TO SHELEZA AND 0 AND TURN LEFT INTO D1903 TO DABHAZI AREA AND RETURN D R618 AND PASS HLABISA AND PROCEED TO MAPHOPHOMA TE IN REVERSE.

		transport Department: Transport Province of KwaZulu-Natal	GAZETTE LGKZNG38-2019-DEC REGION: ALL
12.9	220761220761000	50367 - NONGOMA TO BUXEDEN	
	FROM APPROVED TAXI RANK IN NONGOMA, INTO R618, AT ESIPHAMBANWENI TURN RIGHT INTO D1801 TO ESIKHOKHWANENI, TURN RIGHT INTO R618. AT ODUSHWINI AREA TURN RIGHT INTO D1856 TO ESIDINSINI AND PASS NJAMPELA AREA INTO D1810, TURN RIGHT INTO R66 INTO NONGOMA MAIN ROAD.		
	TO R618 AND PF	D TAXI RANK IN NONGOMA UP TO R618 PROCEED	TO DUSHWINI, TURN LEFT INTO D1857 TO DONGOTHULI AREA, AND RETURN BACK O D2032 TO MTHWADLANA AREA AND RETURN BACK INTO R618 TO BUXEDEN TAXI E IN REVERSE.
12.10	220761220761000	50368 - NONGOMA TO USUTHU	
			AT ESIGANGENI AREA TURN RIGHT TO D1821 TO PHANGODE, TURN RIGHT INTO ETURN ALONG THE FORWARD ROUTE IN REVERSE.

1) Application Number: APP0120511 2) Gazette Number: LGKZNG38-2019-DEC 3) Applicatin: SS MARMWA 4) Applicant Address: PO BOX 16041 3) Applicatin: SS MARMWA 4) Applicant Address: PO BOX 16041 5) Existing Licence Holder: NM SIBISI 6) Existing Licence Holder: Address: P.O BOX 16041 5) Existing Licence Holder: NM SIBISI 6) Existing Licence Holder: Address: P.O BOX 164 9) Vehicle Type: MINIBUS 10) 1 X 15 (SEATED) + 0 (STANDING) 111 Region: UTHUKELA 10) 1 X 15 (SEATED) + 0 (STANDING) 121 220702037B00053165. UTML-POMEROY 10) 1 X 15 (SEATED) + 0 (STANDING) 122 220702037B00053165. UTML-POMEROY 10) 1 X 15 (SEATED) + 0 (STANDING) 124 220702037B00053165. UTML-POMEROY 100 1 X 15 (SEATED) + 0 (STANDING) 122 220702037B00053165. UTML-POMEROY 100 1 X 15 (SEATED) + 0 (STANDING) 122 220702037B00053165. UTML-POMEROY 100 1 X 15 (SEATED) + 0 (STANDING) 123 2207042037B00053165. UTML-POMEROY 100 1 X 15 (SEATED) + 0 (STANDING) 124 2207042037B000053165. UTMAL PET INTO HELPMEKAR ROAD,			transport Department: Transport Province of KwaZulu-Natal		GAZETTE LGKZNG38-2019-DEC REGION: ALL
 Applicant: SS MARWA Applicant: SS MARWA Applicant: Address: PO BCX 156041 ASSociation: COMPLEX OF LIMEHILL TAXI ASSOCIATION Existing Licence Holder: NM SIBISI Existing Licence Holder: NM SIBISI Existing Licence Holder: NM SIBISI DNO. 6805110695083 Existing Licence Holder: NM SIBISI Type of application: NORMAL TRANSFER Operating Licence Number: LGKZN0303000243 Vehicle Type: MINIBUS 10) Region: UTH/UKELA Terror MINIBUS 111 Region: UTH/UKELA Terror MINIBUS 10) 12.1 Z2078P203PR00053165. UTVAL: POMERCY TROM UTVAL TAXI RANK TURN FIGHT AND TURN LEFT INTO HELPMEKAAR ROAD, INTO MAZANE, TURN RIGHT INTO POMEROY ROAD, TURN LEFT INTO HELPMEKAAR ROAD, TURN RIGHT INTO LADYSMITH ROAD, TURN LEFT INTO ENTROPHY ROAD, TURN LEFT INTO CLOYSMITH ROAD, TURN RIGHT INTO ALLARCH TURN RIGHT INTO ALLARCH TURN ROAD, TURN LEFT INTO CLOYSMITH ROAD, TURN RIGHT INTO ALLARCH TURN ROAD, TURN LEFT INTO CLOYSMITH ROAD, TURN LEFT INTO CLOYSMITH ROAD, TURN LEFT INTO CLOYSMITH ROAD, TURN RIGHT INTO CLOYDRA ALLARCH DEFT INTO LADYSMITH ROAD, TURN RIGHT INTO CLOYDRA, TURN LEFT INTO CLOYDRA ALLARCH DEFT INTO LADYSMITH ROAD, TURN RIGHT INTO CLOYDRA, TURN LEFT INTO CLOYDRA ALLARCH DATES AND ALTER MARK TAXI RANK, AND RETURN. ALTERNATIVE ROUTE RFOM SCRUCKENT O LAZARETH INTO VALKOP TURN LEFT INTO LADYSMITH ROAD, INTO NKUZI, TURN RIGHT INTO DUNDEE ROAD, TURN LEFT INTO LADYSMITH ROAD, INTO NKUZI, TURN RIGHT INTO NILEFT INTO		Share Share			
ID NO. 8804305382083 PO BOX 16041 Association: COMPLEX OF LIMEHILL TAXI ASSOCIATION WASBANK 2920 Existing Licence Holder: NM SIBISI B) DNO. 6805110695083 PO BOX 184 Yupe of application: NORMAL TRANSFER B) Operating Licence Number: LGKZN0303000243 9) Vehicle Type: MINIBUS 10) 1 X 15 (SEATED) + 0 (STANDING) 11 Region: UTHUKELA 10) 1 X 15 (SEATED) + 0 (STANDING) 12.1 22078P22078P00053195 - UTVAL - POMEROY FROM SOMSHOEK INTO NAZARETH, TURN LEFT INTO HELPMEKAAR ROAD, INTO MAZANE, TURN RIGHT INTO POMEROY ROAD, TURN LEFT INTO SPANDIKRON INTO VALKOP, TURN RIGHT INTO LOYSMITH ROAD, TURN LEFT INTO RAVEN, FROM ENANT TURN RIGHT INTO LOYSMITH ROAD, TURN LEFT INTO SPANDIKRON INTO VALKOP, TURN RIGHT INTO LOYSMITH ROAD, TURN LEFT INTO BENDIKRON INTO VALKOP, TURN RIGHT INTO LOYSMITH ROAD, TURN LEFT INTO GLENCOL 12.2 20278P22078P00053195 - UTVAL ZATERET, TURN LEFT INTO SPANDIKRON INTO VALKOP, TURN RIGHT INTO LOYSMITH ROAD, TURN LEFT INTO GLENCOL 12.4 20278P2078P00053195 - SOMSHOEK TO DUNDEE 12.7 20278P20278P00053195 - WASBANK ROAD TRUN LEFT INTO DADYSMITH ROAD TURN LEFT INTO CUNDEE KINTO MAZARETH INTO VALKOP, TURN LEFT INTO DUNDEE ROAD, TURN RIGHT INTO MASBANK TURN RIGHT INTO VALKOP, TURN LEFT INTO DUNDEE ROAD, TURN LEFT INTO MASBANK AND RETURN. 12.8	1)			2)	
 ID NO. 5805110695083 P.O. DÓX 184 WASBANK 2920 Type of application: NORMAL TRANSFER Operating Licence Number: LGKZN0303000243 Vehicle Type: MINIBUS 10) 1 X 15 (SEATED) + 0 (STANDING) Region: UTHUKELA 22078922078P00053195 - UTVAL - POMEROY READ THAK TURN RIGHT AND TURN LEFT INTO HELPMEKAAR ROAD, INTO MAZANE, TURN RIGHT INTO POMEROY ROAD, TURN LEFT INTO TAXI RANK AND RETURN. 22078922078P00053196 - SOMSHOEK TO DUNDEE FROM SOMSHOEK INTO MAZARETH INTO HELPMEKAAR ROAD, INTO MAZANE, TURN RIGHT INTO POMEROY ROAD, TURN LEFT INTO MASBANK ROAD, FROM WASBANK LEFT INTO GUNDABE ROAD, TURN LEFT INTO MASBANK ROAD, FROM RAKK LEFT INTO GUNDEE ROAD, TURN LEFT INTO MASBANK ROAD, FROM RAKK LEFT INTO RUNKERNI, FROM EKUVUKENI, TURN RIGHT INTO VALLKOP, TURN RIGHT INTO DUNDEE ROAD, TURN ROAD FROM WASBANK TURN RIGHT INTO DUNDEE ROAD, INTO VICTORIA, TURN LEFT INTO MASBANK ROAD, TURN LEFT INTO MASBANK TURN RIGHT INTO MASBANK AND RETURN. 22078P22078P00053197 - WASBANK TO LADYSMITH PROM WASBANK TAXI RANK, TURN LEFT INTO MASBANK ROAD, TURN RIGHT INTO DUNDEE ROAD, INTO NKUZI, TURN RIGHT INTO MASBANK ROAD, TURN LEFT INTO MASBANK AND RETURN. 22078P22078P00053201 - WASBANK TO LADYSMITH PROM WASBANK TAXI RANK, TURN RIGHT INTO LASBANK ROAD, TURN RIGHT INTO MASBANK AND RETURN. 22078P22078P00053201 - WASBANK T	3)	ID NO. 88043053	392083	4)	PO BOX 16041 WASBANK
 9. Vehicle Type: MINIBUS 10) 1 X 15 (SEATED) + 0 (STANDING) 11. Region: UTHUKELA 12.1 2070F22070F00053195 - UITVAL - POMEROY 12.2 FROM SOMSHOEK INTO NAZARETH, TURN LIGHT AND TURN LEFT INTO HELPMEKAAR ROAD, INTO MAZANE, TURN RIGHT INTO POMEROY ROAD, TURN LEFT INTO TAXI RANK AND RETURN. 12.2 2070F22070F00053196 - SOMSHOEK TO DUNDEE 12.2 FROM SOMSHOEK INTO NAZARETH, TURN LEFT INTO SPANDIKRON INTO VALLKOP, TURN RIGHT INTO LADYSMITH ROAD, TURN LEFT INTO SPANDIKRON INTO VALLKOP, TURN RIGHT INTO LADYSMITH ROAD, TURN LEFT INTO GLENCOL 12.2 2070F22077B00053196 - SOMSHOEK TO DUNDEE 12.3 2070F22077B00053197 - WASBANK TO LADYSMITH O HELPMEKAAR ROAD, TURN LEFT INTO DUNDEE ROAD, TURN RIGHT INTO VALKOP, TURN RIGHT INTO VALKOP, TURN RIGHT INTO LADYSMITH ROAD, TURN RIGHT INTO KARALLAND 12.3 2070F22077B00053197 - WASBANK TO LADYSMITH 12.4 2070F22078P00053197 - WASBANK TO LADYSMITH 12.4 2207BP22078P00053197 - WASBANK TO LADYSMITH 12.5 2207BP22078P00053197 - WASBANK TO LADYSMITH 12.6 2207BP22078P00053197 - WASBANK TO LADYSMITH 12.6 2207BP22078P00053193 - NKUZI TO WASBANK ROAD, TURN LEFT INTO BLADYSMITH ROAD, INTO NKUZI, TURN LEFT INTO MUNDEE 12.6 2207BP2207BP00053193 - NKUZI TO WASBANK ROAD, TURN RIGHT INTO WASBANK AND PROCEED TO WASBANK TAXI RANK AND RETURN. 12.6 2207BP2207BP00053193 - WASBANK TO DUNDEE 12.7 207BP2207BP00053193 - NKUZI TO WASBANK ROAD, TURN RIGHT INTO WASBANK AND RETURN. 12.6 2207BP2207BP00053193 - NKUZI TO WASBANK ROAD INTO HLATHI ROAD AND PROCEED TO DUGLAS TAXI RANK AND RETURN. 12.6 2207BP2207BP00053193 - NKUZI TO WASBANK ROAD, TURN RIGHT INTO WASBANK ROAD, TURN RIGHT I	5)			6)	P.O BOX 184 WASBANK
 11) Region: UTHUKELA 12.1 FROM ENDINE OF THE ADVECTORY OF THE ADV	7)	Type of applicat	ion: NORMAL TRANSFER	8)	Operating Licence Number: LGKZN0303000243
 12.1 2207BP2207BP00053195 - UITVAL - POMEROY FROM UITVAL TAXI RANK TURN RIGHT AND TURN LEFT INTO HELPMEKAAR ROAD, INTO MAZANE, TURN RIGHT INTO POMEROY ROAD, TURN LEFT INTO TAXI RANK AND RETURN. 12.2 2207BP2207BP00053196 - SOMSHOEK TO DUNDEE FROM SOMSHOEK INTO NAZARETH, TURN LEFT INTO SPANDIKRON INTO VALLKOP, TURN RIGHT INTO LADYSMITH ROAD, TURN LEFT INTO EKUVUKEN, FROM EKUVUKEN INTO NAZARETH, TURN LEFT INTO PANDIKRON INTO VALLKOP, TURN RIGHT INTO LADYSMITH ROAD, TURN LEFT INTO GLENCOL ROAD, TURN LEFT INTO UITHOR KISTREET, TURN LEFT INTO PANNK, FROM FANK TURN LEFT INTO DUNDEE ROAD, TURN RIGHT INTO KARALLAND STREET, TURN LEFT INTO VICTORIA TURN LEFT INTO DUNDEE RANK AND RETURN. ALTERNATIVE ROUTE FROM SOMSHOEK INTO NAZARETH INTO VALLKOP, TURN LEFT INTO LADYSMITH ROAD, TURN LEFT INTO VICTORIA, TURN LEFT INTO DUNDEE RANK. 12.3 2207BP2207BP00053197 - WASBANK TO LADYSMITH FROM WASBANK TAXI RANK, TURN LEFT INTO GLENCOE ROAD, TURN LEFT INTO LADYSMITH ROAD, INTO NKUZI, TURN LEFT INTO N11 INTO NEWCASTLE ROAD TINTO LYELL STREET, TURN LEFT INTO DUAZA TAXI RANK AND RETURN. 12.4 2207BP2207BP00053199 - NKUZI TO WASBANK NKUZI TAXI RANK (LOCATION) TURN RIGHT INTO WASBANK ROAD, TURN LEFT INTO LADYSMITH ROAD, INTO NKUZI, TURN LEFT INTO N11 INTO NEWCASTLE ROAD INTO LYELL STREET, TURN LEFT INTO PLAZA TAXI RANK AND RETURN. 12.6 2207BP2207BP00053199 - NKUZI TO WASBANK NKUZI TAXI RANK (LOCATION) TURN RIGHT INTO WASBANK ROAD, TURN RIGHT INTO WASBANK AND PROCEED TO WASBANK TAXI RANK AND RETURN. 12.6 2207BP2207BP00053193 - UITVAL TO DUUGLAS FROM UITVAL TAXI RANK, UNTO NIGHT INTO DIVAL ROAD, INTO LIMEHILL, INTO THOLENI, TURN LEFT INTO MASBANK ROAD, TURN RIGHT INTO DUNDEE ROAD, INTO LYELL STREET, TURN LEFT INTO DUNDEE TAXI RANK AND RETURN. 12.6 2207BP2207BP00053193 - DUUGLAS TO DUNDEE FROM DUUGLAS INTO HLATHI, TURN LEFT INTO DIVAL FROM DIVAL TURN LEFT INTO WASBANK ROAD, TURN RIGHT INTO DUNDEE ROAD, INTO NUCTORIA STREET, TURN LEFT INTO DUNDEE TAXI RANK AND RETURN. <	9)	Vehicle Type: M	INIBUS	10)	1 X 15 (SEATED) + 0 (STANDING)
 FROM UITVAL TAXI RANK TURN RIGHT AND TURN LEFT INTO HELPMEKAAR ROAD, INTO MAZANE, TURN RIGHT INTO POMEROY ROAD, TURN LEFT INTO TAXI RANK AND RETURN. 2207BP2207BP00053196 - SOMSHOEK TO DUNDEE FROM SOMSHOEK INTO NAZARETH, TURN LEFT INTO SPANDIKRON INTO VALLKOP, TURN RIGHT INTO LADYSMITH ROAD, TURN LEFT INTO EXUVUKENI, FROM EKUVUKENI TURN RIGHT INTO HELPMEKAAR ROAD, TURN LEFT INTO WASBANK ROAD, FROM WASBANK LEFT INTO GLENCO ROAD, TURN LEFT INTO UITHOR STREET, TURN LEFT INTO PANK, FROM HANK TURN LEFT INTO DUNDEE ROAD, TURN RIGHT INTO KARALLAND STREET, TURN LEFT INTO VICTORIA TURN LEFT INTO DUNDEE RANK AND RETURN. ALTERNATIVE ROUTE FROM SOMSHOEK INTO NAZARETH INTO VALLKOP, TURN LEFT INTO LADYSMITH ROAD TURN LEFT INTO EKVVUKENI, FROM EKVVUKENI TURN RIGHT INTO DUNDEE ROAD, INTO VICTORIA, TURN LEFT INTO DUNDEE RANK. 2207BP207BP00053197 - WASBANK TO LADYSMITH FROM WASBANK TAXI RANK, TURN LEFT INTO GLENCOE ROAD. TURN LEFT INTO LADYSMITH ROAD, INTO NKUZI, TURN LEFT INTO N11 INTO NEWCASTLE ROAD INTO LYELL STREET, TURN LEFT INTO PLAZA TAXI RANK AND RETURN. 2207BP2207BP00053199 - NKUZI TO WASBANK NKUZI TAXI RANK (LOCATION) TURN RIGHT INTO WASBANK ROAD, TURN LEFT INTO LADYSMITH ROAD, INTO NKUZI, TURN LEFT INTO N11 INTO NEWCASTLE ROAD INTO LYELL STREET, TURN LEFT INTO PLAZA TAXI RANK AND RETURN. 2207BP2207BP00053199 - INKUZI TO WASBANK NKUZI TAXI RANK (LOCATION) TURN RIGHT INTO WASBANK ROAD, TURN RIGHT INTO WASBANK AND PROCEED TO WASBANK TAXI RANK AND RETURN. 2207BP2207BP00053199 - INKUZI TO WASBANK NKUZI TAXI RANK, (LOCATION) TURN RIGHT INTO HLATHI ROAD AND PROCEED TO DOUGLAS TAXI RANK AND RETURN. 2207BP2207BP00053193 - DUGLAS TO DUNDEE FROM DUVICLAS INTO HLATHI, TURN LEFT INTO DIVAL ROAD, INTO LIMEHILL, INTO THOLENI, TURN LEFT INTO WASBANK ROAD, TURN RIGHT INTO DUNDEE ROAD, INTO NICTORIA STREET, TURN LEFT INTO DUNDEE TAXI RANK AND RETURN. 2207BP2207BP00053193 - DUGLAS TO DUNDEE FROM DUVICLAS INTO HLATHI, TURN	11)	Region: UTHUK	ELA		
 FROM SOMSHOEK INTO NAZARETH, TURN LEFT INTO SPANDIKRON INTO VALLKOP, TURN RIGHT INTO LADYSMITH ROAD, TURN LEFT INTO EKUVUKENI, FROM EKUVUKENI TURN RIGHT INTO HELPMEKAAR ROAD. TURN LEFT INTO WASBANK ROAD, FROM WASBANK LEFT INTO GLENCOL ROAD, TURN LEFT INTO UITHOEK STREET, TURN LEFT INTO DANK, FROM RANK TURN LEFT INTO DUNDEE ROAD, TURN RIGHT INTO KARALLAND STREET, TURN LEFT INTO VICTORIA TURN LEFT INTO DUNDEE RANK AND RETURN. ALTERNATIVE ROUTE FROM SOMSHOEK INTO NAZARETH INTO VALLKOP, TURN LEFT INTO LADYSMITH ROAD TURN LEFT INTO EKUVUKENI, FROM EKUVUKENI TURN R HELPMEKAAR ROAD, TURN LEFT WASBANK ROAD FROM WASBANK TURN RIGHT INTO DUNDEE ROAD, INTO VICTORIA, TURN LEFT INTO DUNDEE RANK. 2207BP2207BP00053197 - WASBANK TO LADYSMITH FROM WASBANK TXXI RANK, TURN LEFT INTO GLENCOE ROAD, TURN LEFT INTO LADYSMITH ROAD, INTO NKUZI, TURN LEFT INTO N11 INTO NEWCASTLE ROAD INTO LYELL STREET, TURN LEFT INTO GLENCOE ROAD, TURN LEFT INTO LADYSMITH ROAD, INTO NKUZI, TURN LEFT INTO N11 INTO NEWCASTLE ROAD INTO LYELL STREET, TURN LEFT INTO GLENCOE ROAD, TURN RIGHT INTO WASBANK AND PROCEED TO WASBANK TAXI RANK AND RETURN. 2207BP2207BP00053190 - NKUZI TO WASBANK NKUZI TAXI RANK (LOCATION) TURN RIGHT INTO WASBANK ROAD, TURN RIGHT INTO WASBANK AND PROCEED TO WASBANK TAXI RANK AND RETURN. 2207BP2207BP00053200 - UITVAL TO DUUGLAS FROM UITVAL TAXI RANK, TUR UITVAL ROAD INTO HLATHI ROAD AND PROCEED TO DUUGLAS TAXI RANK AND RETURN. 2207BP2207BP00053201 - WASBANK TO DUNDEE WASBANK TAXI RANK, TURN RIGHT INTO DY3.1 INTO P33.2 AND TO DUNDEE TAXI RANK AND RETURN. 2207BP2207BP00053319 - DUUGLAS TO DUNDEE FROM DUUGLAS TO VICTORIA STREET, TURN LEFT INTO LIMEHILL, INTO THOLENI, TURN LEFT INTO WASBANK ROAD, TURN RIGHT INTO DUNDEE ROAD, INTO VICTORIA STREET, TURN LEFT INTO DUNDEE TAXI RANK AND RETURN. 2207BP2207BP00053319 - UITVAL TO DUUGLAS TREET, TURN LEFT I	12.1	FROM UITVAL T	AXI RANK TURN RIGHT AND TURN LEFT INTO HELPM	EKAAR ROAD, I	NTO MAZANE, TURN RIGHT INTO POMEROY ROAD, TURN LEFT
 FROM WASBANK TAXI RANK, TURN LEFT INTO GLENCOE ROAD, TURN LEFT INTO LADYSMITH ROAD, INTO NKUZI, TURN LEFT INTO N11 INTO NEWCASTLE ROAD INTO LYELL STREET, TURN LEFT INTO PLAZA TAXI RANK AND RETURN. 12.4 2207BP2207BP00053199 - NKUZI TO WASBANK NOAD, TURN RIGHT INTO WASBANK AND PROCEED TO WASBANK TAXI RANK AND RETURN. 12.5 2207BP2207BP00053200 - UITVAL TO DOUGLAS FROM UITVAL TAXI RANK, INTO UITVAL ROAD INTO HLATHI ROAD AND PROCEED TO DOUGLAS TAXI RANK AND RETURN. 12.6 2207BP2207BP00053201 - WASBANK TO DUNDEE WASBANK TAXI RANK, TURN RIGHT INTO P33 - 1 INTO P33 2 AND TO DUNDEE TAXI RANK AND RETURN. 12.7 2207BP207BP00053193 - DOUGLAS TO DUNDEE TAXI RANK AND RETURN. 12.8 2207BP2207BP00053193 - DOUGLAS TO DUNDEE TAXI RANK AND RETURN. 12.8 207BP2207BP00053194 - UITVAL TO DUNDEE TAXI RANK AND RETURN. 12.8 207BP2207BP00053194 - UITVAL TO DUNDEE: FROM DUGLAS INTO HLATHI, TURN LEFT INTO UITVAL ROAD, INTO LIMEHILL, INTO THOLENI, TURN LEFT INTO WASBANK ROAD, TURN RIGHT INTO DUNDEE TAXI RANK AND RETURN. 12.8 207BP2207BP00053194 - UITVAL TO DUNDEE: FROM DIVAL TURN LEFT INTO DIVAL FROM DIVAL TURN LEFT INTO UINDEE ROAD, INTO VICTORIA STREET, TURN RIGHT INTO DIVAL FROM DIVAL TURN LEFT INTO UINDEE. ROAD, TURN RIGHT INTO DUNDEE ROAD, INTO VICTORIA STREET, TURN RIGHT INTO DIVAL FROM DIVAL TURN LEFT INTO DUNDEE ROAD, TURN RIGHT I	12.2	FROM SOMSHO EKUVUKENI, FR ROAD, TURN LE STREET, TURN ALTERNATIVE F FROM SOMSHO HELPMEKAAR F	EK INTO NAZARETH, TURN LEFT INTO SPANDIKRON I OM EKUVUKENI TURN RIGHT INTO HELPMEKAAR RO FT INTO UITHOEK STREET, TURN LEFT INTO RANK, F LEFT INTO VICTORIA TURN LEFT INTO DUNDEE RANK OUTE EK INTO NAZARETH INTO VALLKOP, TURN LEFT INTO EK INTO NAZARETH INTO VALLKOP, TURN LEFT INTO	AD, TURN LEFT FROM RANK TUR (AND RETURN)	INTO WASBANK ROAD, FROM WASBANK LEFT INTO GLENCOE IN LEFT INTO DUNDEE ROAD, TURN RIGHT INTO KARALLAND DAD TURN LEFT INTO EKUVUKENI, FROM EKUVUKENI TURN RIGHT
 NKUZI TAXI RANK (LOCATION) TURN RIGHT INTO WASBANK ROAD, TURN RIGHT INTO WASBANK AND PROCEED TO WASBANK TAXI RANK AND RETURN. 12.5 2207BP2207BP00053200 - UITVAL TO DOUGLAS FARM AND PROCEED TO DOUGLAS TAXI RANK AND RETURN. 12.6 2207BP2207BP00053201 - WASBANK TO DUNDEE WASBANK TAXI RANK, TURN RIGHT INTO P33-1 INTO P33 2 AND TO DUNDEE TAXI RANK AND RETURN. 12.7 2207BP2207BP00053193 - DOUGLAS TO DUNDEE FROM DUOGLAS INTO HLATHI, TURN LEFT INTO UITVAL ROAD, INTO LIMEHILL, INTO THOLENI, TURN LEFT INTO WASBANK ROAD, TURN RIGHT IN DUNDEE ROAD, INTO VICTORIA STREET, TURN LEFT INTO DUNDEE TAXI RANK AND RETURN. 12.8 2207BP2207BP00053194 - UITVAL TO DUNDEE: THO DUNDEE TAXI RANK AND RETURN. 12.8 2207BP2207BP00053194 - UITVAL TO DUNDEE: THO DUNDEE TAXI RANK AND RETURN. 12.8 2207BP2207BP00053194 - UITVAL TO DUNDEE: THE ROAD, INTO VICTORIA STREET, TURN RIGHT INTO DIVAL FROM DIVAL TURN LEFT INTO UITVAL ROAD, INTO VICTORIA STREET. TURN LEFT INTO WASBANK AND RETURN. 12.8 2207BP2207BP00053194 - UITVAL TO DUNDEE: FORM DIVAL TURN LEFT INTO DUNDEE ROAD, TURN RIGHT INTO DUNDEE ROAD, TURN RIGHT INTO DIVAL FROM DIVAL TURN LEFT INTO DUNDEE ROAD, TURN RIGHT INTO WASBANK ROAD, TURN RIGHT INTO VICTORIA STREET, TURN LEFT INTO DUNDEE RANK AND RETURN. 12.8 2207BP2207BP00053194 - UITVAL TO LADYSMITH ROAD, TURN RIGHT INTO STANFORD ROAD, TURN RIGHT INTO DUNDEE ROAD, TURN RIGHT INTO MASBANK ROAD, TURN RIGHT INTO MASBANK ROAD, TURN RIGHT INTO MASBANK ROAD, TURN RIGHT INTO DUNDEE TAXI RANK AND RETURN. 12.9 2202DH2202DH00053205 - FROM COMPLEX TAXI RANK TO POINT WITHIN THE PROVINCE OF KZN ONLY. 	12.3	FROM WASBAN	K TAXI RANK, TURN LEFT INTO GLENCOE ROAD, TUR		
 FROM UITVAL TAXI RANK, INTO UITVAL ROAD INTO HLATHI ROAD AND PROCEED TO DOUGLAS TAXI RANK AND RETURN. 12.6 2207BP2207BP00053201 - WASBANK TO DUNDEE WASBANK TAXI RANK, TURN RIGHT INTO P33-1 INTO P33 2 AND TO DUNDEE TAXI RANK AND RETURN. 12.7 2207BP2207BP00053193 - DOUGLAS TO DUNDEE FROM DOUGLAS INTO HLATHI, TURN LEFT INTO UITVAL ROAD, INTO LIMEHILL, INTO THOLENI, TURN LEFT INTO WASBANK ROAD, TURN RIGHT INT DUNDEE ROAD, INTO VICTORIA STREET, TURN LEFT INTO DUNDEE TAXI RANK AND RETURN. 12.8 2207BP2207BP00053194 - UITVAL TO DUNDEE: FROM UITVAL TAXI RANK TURN LEFT, TURN NEFT INTO DIVAL FROM DIVAL TURN LEFT INTO LIMEHILL, INTO THOLENI, TURN LEFT INTO WASBANK ROAD, TURN RIGHT INTO DUNDEE: FROM UITVAL TAXI RANK TURN LEFT, TURN RIGHT INTO DIVAL FROM DIVAL TURN LEFT INTO LIMEHILL, INTO THOLENI, TURN LEFT INTO WASBANK ROAD, TURN RIGHT INTO DUNDEE ROAD, INTO VICTORIA STREET, TURN LEFT INTO DUNDEE RANK AND RETURN. ALTERNATIVE ROUTE FROM UITVAL TAXI RANK, TURN RIGHT INTO LADYSMITH ROAD, TURN RIGHT INTO STANFORD ROAD, TURN RIGHT INTO STANFORD ROAD, TURN RIGHT INTO STANFORD ROAD, TURN RIGHT INTO DUNDEE TAXI RANK AND RETURN. 12.9 2202DH2202DH00053205 - FROM COMPLEX TAXI RANK TO POINT WITHIN THE PROVINCE OF KZN ONLY. 	12.4	NKUZI TAXI RAN		URN RIGHT INT	O WASBANK AND PROCEED TO WASBANK TAXI RANK AND
 WASBANK TAXI RANK, TURN RIGHT INTO P33-1 INTO P33 2 AND TO DUNDEE TAXI RANK AND RETURN. 12.7 2207BP2207BP00053193 - DOUGLAS TO DUNDEE FROM DOUGLAS INTO HLATHI, TURN LEFT INTO UITVAL ROAD, INTO LIMEHILL, INTO THOLENI, TURN LEFT INTO WASBANK ROAD, TURN RIGHT IN DUNDEE ROAD, INTO VICTORIA STREET, TURN LEFT INTO DUNDEE TAXI RANK AND RETURN. 12.8 2207BP2207BP00053194 - UITVAL TO DUNDEE: FROM UITVAL TAXI RANK TURN LEFT, TURN RIGHT INTO DIVAL FROM DIVAL TURN LEFT INTO LIMEHILL, INTO THOLENI, TURN LEFT INTO WASBANK ROAD, TURN RIGHT INTO DUNDEE ROAD, INTO VICTORIA STREET, TURN LEFT INTO DUNDEE RANK AND RETURN. 12.8 1207BP2207BP00053194 - UITVAL TO DUNDEE: FROM UITVAL TAXI RANK TURN LEFT, TURN RIGHT INTO DIVAL FROM DIVAL TURN LEFT INTO LIMEHILL, INTO THOLENI, TURN LEFT INTO WASBAN ROAD, TURN RIGHT INTO DUNDEE ROAD, INTO VICTORIA STREET, TURN LEFT INTO DUNDEE RANK AND RETURN. ALTERNATIVE ROUTE FROM UITVAL TAXI RANK, TURN RIGHT INTO LADYSMITH ROAD, TURN RIGHT INTO STANFORD ROAD, TURN RIGHT INTO STANFORD ROAD, TURN RIGHT INTO DUNDEE TAXI RANK AND RETURN. 12.9 2202DH2202DH00053205 - FROM COMPLEX TAXI RANK TO POINT WITHIN THE PROVINCE OF KZN ONLY. 	12.5			D PROCEED TO	DOUGLAS TAXI RANK AND RETURN.
 12.7 2207BP2207BP00053193 - DOUGLAS TO DUNDEE FROM DOUGLAS INTO HLATHI, TURN LEFT INTO UITVAL ROAD, INTO LIMEHILL, INTO THOLENI, TURN LEFT INTO WASBANK ROAD, TURN RIGHT IN DUNDEE ROAD, INTO VICTORIA STREET, TURN LEFT INTO DUNDEE TAXI RANK AND RETURN. 12.8 2207BP2207BP00053194 - UITVAL TO DUNDEE: FROM UITVAL TAXI RANK TURN LEFT, TURN RIGHT INTO DIVAL FROM DIVAL TURN LEFT INTO LIMEHILL, INTO THOLENI, TURN HEFT INTO WASBANK ROAD, TURN RIGHT INTO DUNDEE ROAD, INTO VICTORIA STREET, TURN LEFT INTO DUNDEE RANK AND RETURN. ALTERNATIVE ROUTE FROM UITVAL TAXI RANK, TURN RIGHT INTO LADYSMITH ROAD, TURN RIGHT INTO STANFORD ROAD, TURN RIGHT INTO STANFORD ROAD, TURN RIGHT INTO STANFORD ROAD, TURN RIGHT INTO DUNDEE TAXI ROAD, TURN RIGHT INTO MASBANK ROAD, TURN RIGHT INTO STANFORD ROAD, TURN RIGHT INTO STANFORD ROAD, TURN RIGHT INTO STANFORD ROAD, TURN RIGHT INTO DUNDEE TAXI RANK AND RETURN. 12.9 2202DH2202DH00053205 - FROM COMPLEX TAXI RANK TO POINT WITHIN THE PROVINCE OF KZN ONLY. 	12.6	2207BP2207BP0	0053201 - WASBANK TO DUNDEE		
 FROM DOUGLAS INTO HLATHI, TURN LEFT INTO UITVAL ROAD, INTO LIMEHILL, INTO THOLENI, TURN LEFT INTO WASBANK ROAD, TURN RIGHT INTO DUNDEE ROAD, INTO VICTORIA STREET, TURN LEFT INTO DUNDEE TAXI RANK AND RETURN. 12.8 2207BP2207BP00053194 - UITVAL TO DUNDEE: FROM UITVAL TAXI RANK TURN LEFT, TURN RIGHT INTO DIVAL FROM DIVAL TURN LEFT INTO LIMEHILL, INTO THOLENI, TURN LEFT INTO WASBANK ROAD, TURN RIGHT INTO DUNDEE ROAD, INTO VICTORIA STREET, TURN LEFT INTO DUNDEE RANK AND RETURN. ALTERNATIVE ROUTE FROM UITVAL TAXI RANK, TURN RIGHT INTO LADYSMITH ROAD, TURN RIGHT INTO STANFORD ROAD, TURN RIGHT INTO STANFORD ROAD, TURN INTO THOLENI ROAD, TURN RIGHT INTO LADYSMITH ROAD, TURN RIGHT INTO STANFORD ROAD, TURN RIGHT INTO STANFORD ROAD, TURN INTO THOLENI ROAD, TURN LEFT INTO WASBANK ROAD, TURN RIGHT INTO DUNDEE ROAD INTO VICTORIA STREET, TURN LEFT INTO DUNDEE TA RANK AND RETURN. 12.9 2202DH2202DH00053205 - FROM COMPLEX TAXI RANK TO POINT WITHIN THE PROVINCE OF KZN ONLY. 		WASBANK TAXI	RANK, TURN RIGHT INTO P33-1 INTO P33 2 AND TO D	UNDEE TAXI R	ANK AND RETURN.
FROM UITVAL TAXI RANK TURN LEFT, TURN RIGHT INTO DIVAL FROM DIVAL TURN LEFT INTO LIMEHILL, INTO THOLENI, TURN LEFT INTO WASBAN ROAD, TURN RIGHT INTO DUNDEE ROAD, INTO VICTORIA STREET, TURN LEFT INTO DUNDEE RANK AND RETURN. ALTERNATIVE ROUTE FROM UITVAL TAXI RANK, TURN RIGHT INTO LADYSMITH ROAD, TURN RIGHT INTO STANFORD ROAD, TURN RIGHT INTO STANFORD ROAD, TURN INTO THOLENI ROAD, TURN LEFT INTO WASBANK ROAD, TURN RIGHT INTO DUNDEE ROAD INTO VICTORIA STREET, TURN LEFT INTO DUNDEE TA RANK AND RETURN. 12.9 2202DH2202DH00053205 - FROM COMPLEX TAXI RANK TO POINT WITHIN THE PROVINCE OF KZN ONLY.	12.7	FROM DOUGLAS	S INTO HLATHI, TURN LEFT INTO UITVAL ROAD, INTO		
	12.8	FROM UITVAL T ROAD, TURN RIG ALTERNATIVE F FROM UITVAL T INTO THOLENI F	AXI RANK TURN LEFT, TURN RIGHT INTO DIVAL FROM 3HT INTO DUNDEE ROAD, INTO VICTORIA STREET, T IOUTE AXI RANK, TURN RIGHT INTO LADYSMITH ROAD, TUR NOAD, TURN LEFT INTO WASBANK ROAD, TURN RIGH	URN LEFT INTO) DUNDEE RANK AND RETURN. STANFORD ROAD, TURN RIGHT INTO STANFORD ROAD, TURN LEFT
NO PICKING UP OR SETTING DOWN OF PASSENGERS EN ROUTE.	12.9	2202DH2202DH0	0053205 - FROM COMPLEX TAXI RANK TO POINT WIT	HIN THE PROV	NCE OF KZN ONLY.
		NO PICKING UP	OR SETTING DOWN OF PASSENGERS EN ROUTE.		

		transport Department: Transport Province of KwaZulu-Natal		GAZETTE LGKZNG38-2019-DEC REGION: ALL
1)	Application Nur	nber: APP0120514	2)	Gazette Number: LGKZNG38-2019-DEC
3)	Applicant: SE N ID NO. 6204210	GUBANE	4)	Applicant Address: PO BOX 5276 NEWCASTLE 2940
5)	Existing Licenc ID NO. 6210165	e Holder: SMI NGUBANE 087080	6)	Existing Licence Holder Address: PO BOX 5276 NEWCASTLE KWAZULU-NATAL 2940
7) 9)	Vehicle Type: M		8) 10)	Operating Licence Number: LGKZN0103000418 1 X 14 (SEATED) + 0 (STANDING)
11)	Region: AMAJU	BA		
12.1	FROM KWAHOF RIVERSIDE HOU SECTION 1 RAN PROCEED STRA STATION MADA NEW TOWNSHII AND TURN RIGH LEFT AT KIRKLA SAME ROUTE T TEXTILE INDUS RIGHT AT ROBC PROCEED STRA STREET, TURN I RETURN WITH S	JSING AT FOUR WAY STOP PROCEED STRAIGHT VIA M K PROCEED STRAIGHT TURN LEFT AT KWAMAVUSO C NIGHT TURN RIGHT AT EMBONGOLWENI CHURCH,VIA E DENI AT ROBOT TURN RIGHT TO INGAGANE INTERSEC P AT KEYWAY MOTORS (MASTUKUSA) ROBOT PROCEE HT INTO ALLEN STREET TO NEWCASTLE, VIA ARBOR PA ND STREET,TURN RIGHT AT VOORTREKKER STREET I O MADADENI TOWNSHIP.TURN RIGHT AT KEYWAY MO' TRIES AND HEAVY ENGINEERING INDUSTRY),PROCEEI DT VIA KARDBRO TESTING STATION,TURN RIGHT ENTE NIGHT INTO VOORTRKKER STREET PROCEED STRAIGH SAME ROUTE TO MADADENI TOWNSHIP.	D THE RIVERS ETHODIST CH ORNER HOUS 3P GARAGE V CTION,TURN R ED STRAIGHT ARK TOWN HC PROCEED STI TORS ROBOT D STRAIGHT E ER HARDWICK URTHERS,INT	SIDE PROCEED STRAIGHT ON ROAD BETWEEN SECTION 3 AND IURCH VIA SECTION 1 CLINIC AND TAXI RANK, TURN RIGHT AT SE PROCEED STRAIGHT TURN LEFT AT LUTHERAN CHURCH IA AMAJUBA DISTRICT OFFICE IKHWEZI SECTION AND VIA SAPS IGHT AT THE ROBOT CROSSING INGAGANE RIVER VIA MATUKUSA VIA RAILWAY STATION KARBOCHEM, TURN LEFT ENTER ROAD N11 103ES, PROCEED ON ALLEN STREET ENTER NEWCASTLE, TURN RAIGHT ACROSS TERMINUS STREET TAXI RANK RETURN WITH INTO ALBERT WESSWLS ROAD VIA EMABHODINI(NEWCASLE SIGEN GARAGE VIA FOUR WAY STOP PROCEED STRAIGHT, TURN STREET, TURN LEFT AT KINGS HOTEL INTO HARDING STREET O ALLEN STREET PROCEED STRAIGHT, TURN LEFT AT KIRKLANDS ERMINUS STREET ENTER NEWCASTLE APPROVED TAXI RANK
12.2	FROM KWABES AND 5), VIA WAI MAGISTRATES RAILWAY STATI STATION/NEWC STREET ENTER (ISCOR PTY LIT TURN RIGHT AT RIGHT PROCEE TURN RIGHT TAT URN LEFT ENT ENTER NEWCA:	LI TO WALL SHOP, VIA SURGERY, VIA EZINCWADINI, VI OFFICE, VIA POLICE STATION, TURN RIGHT AT INGAGA ON, VIA KARBOCHEM, TURN LEFT OR ENTER N11 ROA ASTLE HIGH SCHOOL, TURN LEFT AT KIRKLAND STREI APPROVED NEWCASTLE TAXI RANK. RETURN WITH S.)), TURN OFF. TURN LEFT AT EMATSHENI AMHLOPHE F T-JUNCTION, TURN LEFT AT ROBOT BEER WHOLESAL D ON ROAD, VIA SECTION 5, AMAJUBA COLLEGE, MAG) INGAGANE INTERSECTION. AT KEWWAY MOTORS (M/ ER ROAD 11 AND TURN RIGHT INTO ALLEN STREET TO	IA MAZIBUYE NNE INTERSEC D, TURN RIGH ET, TURN RIG AME ROUTE T PROCEED STF LE, ENTER RO ISTRATES OF ATUKUSA) RO D NEWCASTLE AT VOORTREI	HT AT VOORTREKKER STREET PROCEED ACROSS TERMINUS O MADADENI TOWNSHIP OR FROM BESTER STOP T-DISJUNCTION HAIGHT VIA OLD KZT DEPOT, VIA WORLD OF PRAISE CHURCH, AD BETWEEN SECTION 2 EAST AND SECTION 5 WEST, TURN FICE AND POLICE STATION PROCEED TO INGAGANE T-JUNCTION, BOT PROCEED STRAIGHT VIA RAILWAY STATION KARBOCHEM, E.VI PROCEED STRAIGHT VIA RAILWAY STATION KARBOCHEM, KKER STREET PROCEED ACROSS TERMINUS STREET ENTER
12.3	FROM N SECTIO CLINIC OR RIGH MUZIKAYISE JU BREWERY VIA VI CENTRE. AT RO INGAGANE ROE ROAD. VIA LIGH LEFT AT KIRKLA RANK. RETURN	IT. TURN RIGHT ENTER M SECTION. TURN RIGHT AT R NIOR PRIMARY, TURN RIGHT ENTER L SECTION STRAI ITRGINIA SUPERMARKET, VIA MADADENI LIGHT INDUST BOT TURN RIGHT ENTER MAIN ROAD P483 FROM NEW OT CROSS-OVER INGAGANE RIVER TURN LEFT AT KE' T AND TEXTILE INDUSTRIES EMABHODINI TO NEWCAS IND STREET, TURN RIGHT AT VOORTREKKER STREET WITH SAME ROUTE TO MADADAENI TOWNSHIP.	OAD INTERSE GHT TURN LE TRIES, VIA BIN /CASTLE TO C YWAY MOTOF STLE VIA PRO	ROAD FROM P1 STOP, VIA POST BOX, TURN LEFT AT STAFFORD CTION VIA DEDANGIFUNDE HIGH SCHOOL, TURN LEFT FT ON ROAD BETWEEN SECTION 7 AND SECTION 6 TO MADADENI IDA HARDWARE MOYOMUHLE TAXI RANK AND COMMUNITY SIZWENI, BUFFALO FLATS AND UTRECHT TO NEWCASTLE AT IS ROBOT INTO ASIPHEPHE ROAD ENTER ALBERT WESSELS TECTION SERVICE TURN RIGHT ALLEN STREET PROCEED TURN ROSS TERMINUS STREET, ENTER APPROVED NEWCASTLE TAXI
12.4	FROM R-SECTIC VIA ZENZELE SI AMAJUBA TECH SERVICE, TURM ASIPHEPHE RO ALTERNATIVE F FROM EGESINI SCHOOL, TURN SUPERMARKET AMAJUBA TECH STRAIGHT, VIA PROTECTION S	HOPPING COMPLEX, VIA MADADENI HOSPITAL, TURN F INOLOGY CENTRE, TURN LEFT ENTER SECTION 2, VIA LEFT AT INGAGANE INTERSECTION ROBOT ROAD 483 AD, PROCEED STRAIGHT ENTER ALBERT WESSELS RC IOUTE SECTION 7 R VIA KHULAKAHLE CRÈCHE, VIA MCEBOW LEFT AT L POST OFFICE BOX, TURN LEFT AT HOUSE L , VIA MADADENI HOSPITAL, TURN RIGHT AT ROAD INTE INOLOGY, TURN LEFT, ENTER SECTION 2 ROAD, VIA A IKHWEZI STATION, TURN RIGHT AT ASIPHEPHE ROAD, ERVICES, TURN RIGHT, ENTER ALLEN STREET, PROCE STREET, PROCEED ACROSS TERMINAL STREET, ENT	RIGHT AT INTE AMAJUBA CO 8, VIA MATUKL DAD, VIA EMAI (OLWAZI PRIM (597, TURN RI) ERSECTION, MAJUBA COLL ENTER ALBE (ED STRAIGH)	ARY SCHOOL, TURN RIGHT AT MCEBOWOLWAZI PRIMARY GHT AT MAZULU HIGH SCHOOL, TURN LEFT AT ZENZELE //A CRIPPLE CENTRE, VIA EDUCATION CIRCUIT OFFICE, VIA EGE, VIA MAGISTRATES OFFICE AND SAPS STATION, PROCEED RT WESSELS ROAD, VIA AMABHODINI PROCEED STRAIGHT, VIA
12.5	LISTER FARM/S THEKU RIVER/E AT MKHULUKHU TURN LEFT AT I ENTERPRISE, T MATERIAL SUPP NEWCASTLE TO ALBERT WESSE RIGHT INTO ALL ACROSS STREE	UTHELEZI SHOP 1087, VIA HLONIPHANI REST ON THE I JLU STORE, TURN RIGHT AT KUSAKUSA/SOMETHING X OKOTHWAYO BRICK BLOCKS, TURR RIGHT AT EKHAM URN RIGHT AT MADADENI BREWERY VIA VIRGINIA SUF 2LY STORE, STRAIGHT MOYOMUHLE TAXI RANK VIA CC) OSIZWENI UTRECHT- STRAIGHT ACROSS INGAGANE LS DRIVE OR STRAIGHT, VIA RAILWAY STATION KARB	RIGHT, ENTEF M SECTION, \ IDUZE LIQUOF PERMARKET, OMMUNITY CE RIVER ROBO OCHEM OFF-F	FAMILY PACK STORE, TURN RIGHT STRAIGHT, ACROSS THE R P 1 SECTION (MTN ARIAL) BUHLEBOMSHADO SHOP, TURN LEFT I/A EYAKHO COMPLEX GO STRAIGHT VIA EKUPHAKAMENI STORE, R STORE L SECTION, VIA MADODA BUTCHERY AND CAFÉ VIA MADADENI LIGHT TEXTILE INDUSTRIES, VIA BINDA BUILDING INTRE. AT ROBOT TURN RIGHT ENTER MAIN ROAD FROM I TO THE NEXT ROBOT VIA KEYWAY MOTORS, RETURN RIGHT TO TAMP, TURN LEFT ENTER N11 ABOUT 1 KILOMETER DRIVE TURN ET) TURN LEFT AT KIRKLAND STREET, TURN RIGHT AND DRIVE
	FROM MADADE		ITHIN MADAD	ENI TOWNSHIP. PICK AND DROP TO AND FROM AND TURN TO

transport GAZETTE Department: LGKZNG38-2019-DEC Transport **REGION: ALL** Province of KwaZulu-Natal 2202BQ2100F500057632 - NEWCASTLE TAXI RANK TO NEWCASTLE TOWNLANDS FROM TAXI RANK INTO TERMINUS STREET TURN LEFT AT VOORTREKKER STREET TURN LEFT INTO KIRKLAND STREET, TURN LEFT INTO ALLEN STREET, PROCEED STRAIGHT TURN RIGHT AT DRAKENSBURG DRIVE PROCEED STRAIGHT, VIA MONTE VISTA, TURN LEFT INTO AQUAMARINE DRIVE, TURN RIGHT INTO AMETHYST ROAD PROCEED STRAIGHT TURN RIGHT AT DRAKENSBURG DRIVE, TURN LEFT INTO VICTORIA ROAD PROCEED STRAIGHT VIA AMAJUBA LODGE, CHECKERS SHOPPING CENTRE, TURN RIGHT AT ROBOT INTO ALLEN STREET PICK AND DROP TO AND FROM. RETURN WITH SAME ROUTE TO NEWCASTLE TAXI RANK. 12.7 2100F582026010057648 - NEWCASTLE TO ERMELO 12.8 FROM NEWCASTLE TAXI RANK EXIT WITH VOLKTREKKER STREET AND TURN LEFT TO 34 KIRKLAND STREET AND TURN LEFT TO 31 ALLEN STREET AND TURN LEFT TO JOIN N11 ROAD TO VOLKRUST ENTER TO VOLKRUST WITH LAINGSNEK STREET AREMESFORT ENTER WITH N11 ROAD TO ERMELO WITH KIRK STREET AND TURN RIGHT TO JOUBERT STREET AND TURN LEFT TO ENNIS STREET AND TURN RIGHT TO NAUDE STREET TO APPROVED ERMELO TAXI RANK AND RETURN USING THE SAME ROUTE. 12.9 2100E582011410057649 - NEWCASTLE TO PIET BETIET FROM NEWCASTLE TAXI RANK EXIT WITH VOLKTREKKER STREET AND TURN LEFT TO R34 KIRKLAND STREET AND TURN LEFT TO 31 ALLEN STREET AND TURN LEFT VOLKRUST ROAD N11 ROAD TO VOLKRUST WITH LAINGSNEK STREET AND TURN RIGHT TO ROAD R543 TO WAKKERSTROOM TO AMABOLA ENTER WITH R543 TO PIET RETIEF ENTER WITH KRUGER STREET AND TURN WITH WEST END STREET AND TURN LEFT WITH BRAND STREET AND TURN LEFT WITH MARK STREET ENTER INTO APPROVED TAXI RANK IN PIET RETIEF AND RETURN USING THE SAME ROUTE 2100F57100LX10057655 - NEWCASTLE TO VREDE 12.10 FROM NEWCASTLE TAXI RANK EXIT WITH VOLLATREKKER STREET TURN LEFT TO 34 KIRKLAND STREET TURN LEFT TO 31 ALLEN STREET AND TURN LEFT TO VREDE AND TURN RIGHT TO R543 TURN LEFT WITH KERK STREET AND TURN RIGHT WITH CILLERS STREET TO APPROVED VREDE TAXI RANK AND RETURN USING THE SAME ROUTE. 12.11 2100F571005B10057656 - NEWCASTLE TO FRANKFORT FROM NEWCASTLE TAXI RANK EXIT WITH VOORTREKKER STREET AND TURN LEFT TO 34 KIRKLAND STREET AND TURN LEFT TO 31 ALLEN STREET AND TURN LEFT TO ROAD R34 TURN RIGHT TO R103 AND TURN LEFT TO R34 ENTER WITH BACK STREET FRANKFORT WITH RIGHT AND TURN RIGHT NAMAHADI STREET ENTER INTO APPROVED TAXI RANK IN FRANKFORT AND RETURN USING THE SAME ROUTE. 12.12 2100F58207B610057659 - NEWCASTLE TO AMERSFOORT FROM NEWCASTLE TAXI RANK EXIT WITH TERMINUS STREET TURN LEFT WITH 34 KIRKLAND STREET AND TURN LEFT TO 31 ALLEN STREET AND JOIN N11 ROAD TO VOLKRUST ENTER VOLKRUST WITH LAINGSNEK STREET N11 AMERSFOORT ENTER WITH SCHEDING STREET INTO APPROVED TAXI RANK AND RETURN. 12.13 2100F52202BQ00057662 - NEWCASTLE TO NORMANDEEN FROM NEWCASTLE TAXI RANK EXIT WITH TERMINUS STREET TURN LEFT WITH SUTHERLAND STREET TURN RIGHT WITH SCOTT STREET TO LENNOXTON WITH ROAD P39 TO NORMANDIEN PICK AND DROP RETURNING USING SAME ROUTE. 2202BR2100F500057612 - MADADENI (LIBRARY) TO NEWCASTLE 2202BR2100F500057612 - MADADENI (LIBRARY) TO NEWCASTLE FROM MADADENI LIBRARY AND COMMUNITY HALL, TURN LEFT INTO BEER WHOLESALE, TURN RIGHT AT ROBOT, AND PROCEED TO AMAJUBA COLLEGE, MAGISTRATE OFFICE. OR FROM MADADENI LIBRARY, TURN RIGHT TO ROAD INTERSECTION BETWEEN SECTION 2 AND 3, TURN LEFT TO KWASBALI TAVERN (BETWEEN 2 AND 3), TURN LEFT METHODIST CHURCH, PROCEED TO SECTION 1 CLINIC, KHUZANI SHOPPING CENTRE, PROCEED STRAIGHT TO BP GARAGE, AMAJUBA DISTRICT MUNICIPALITY OFFICE, IKHWEZI SECTION/POLICE STATION, TURN RIGHT AT ROBOT, TURN RIGHT TO INGAGANE ROAD INTERSECTION. TURN RIGHT AT THE ROBOT CROSSING INGAGANE RIVER TO MATUKUSA NEW TOWNSHIP AT KEYWAY MOTORS (MATUKUSA) ROBOT PROCEED STRAIGHT TO RAILWAY STATION KARBOCHEM. TURN LEFT ENTER NADA DN 11 AND RIGHT INTO ALLEN STREET TO NEWCASTLE INTO ARBOR PARK TOWN HOUSES, PROCEED ON ALLEN STREET ENTER NEWCASTLE. TURN LEFT AT KIRKLAND STREET, TURN RIGHT AT VOORTREKKER STREET PROCEED ACROSS TERMINUS STREET ENTER APPROVED NEWCASTLE TAXI RANK. RETURN WITH THE SAME ROUTE TO MADADENI TOWNSHIP 12.14 MADADENI TOWNSHI 12.15 2202BR2100F500057613 - MADADENI (HIGH SCHOOL) TO NEWCASTLE 2202BR2100F500057613 - MADADENI (HIGH SCHOOL) TO NEWCASTLE FROM MADADENI HIGH SCHOOL, TURN RIGHT AT EMATSHENI AMHLOPHE TO ENYOKENI SECTION 3, TURN LEFT VODACOM CONTAINERS TO BHEKUKUPHIWA RESTAURANT, LEFT AT EHASHINI STOP TO ST JOHN CHURCH, TURN RIGHT TOWARDS SHOPRITE CENTRE, RIGHT AT CLINIC NO.7, TO KWASBALI TAVERN, TURN LEFT AT METHODIST CHURCH, TO CLINIC NO.1 AT SECTION 1 TO SECTION1, TURN LEFT AT BP GARAGE, TO AMAJUBA MUNICIPALITY OFFICE, INTO IKHWEZI SECTION, TO MADADENI POLICE STATION, TURN RIGHT AT ROBOT, RIGHT AT INGAGANE INTERSECTION ROBOT, ENTER ROAD 0483 FROM UTRECHT, OSIZWENI TO NEWCASTLE, TURN RIGHT AT KEYWAY MOTORS TO EMABHODI, PROTECTION SERVICE TURN ENTER RIGHT ALLEN STREET AT KEYWAY MOTORS PROCEED STRAIGHT, INTO RAILWAY STATION, KARBOCHEM OFF-RAMP TURN LEFT ENTER N11, TURN RIGHT AT LLEN STREET TO NEWCASTLE, PROCEED ON ALLEN STREET, TURN LEFT AT KIRKLAND STREET, TURN LEFT AT VOORTREKKER STREET, PROCEED ACROSS TERMINUS STREET ENTER APPROVED NEWCASTLE TAXI RANK. RETURN WITH SAME ROUTE TO MADADADENI HUR MADADENI TOWNSHI ALTERNATE: BOUTE STARTING POINT SAME AS ABOVE BUT AT KEYWAY MOTORS PROCEED STRAIGHT, TO RAILWAY STATION, TO KARBOCHEM OFF-RAMP, TURN LEFT ENTER N11, TURN RIGHT AT ALLEN STREET TO NEWCASTLE, PROCEED STRAIGHT INTO ARBOR PARK SUBURBS PROCEED ALONG TERMINUS STREET ENTER NEWCASTLE APPROVED TAXI RANK. RETURN SAME ROUTE TO MADADENI TOWNSHIP. 2202BR2100F500057615 - MADADENI TO NEWCASTLE (TEXTILE INDUSTRY) FROM ZENZELE SHOPPING CENTRE, TURN RIGHT AT MADADENI HOSPITAL, TURN LEFT AT THOKOZA SHOPPING CENTRE, TURN RIGHT AT SCHOOL FOR DEAF, TURN LEFT CLINIC NO.5, SECTIONS, VIA NTOBEKO L. P. SCHOOL, TURN LEFT AT THOKOZA SHOPPING CENTRE, TURN RIGHT AT SCHOOL FOR DEAF, TURN LEFT CLINIC NO.5, SECTIONS, VIA NTOBEKO L. P. SCHOOL, TURN LEFT OR RIGHT AMAJUBA COLLEGE, VIA MAGISTRATE OFFICE, VIA POLICE STATION, TURN RIGHT TO INGAGANE INTERSECTION, TURN RIGHT AT THE ROBOT CROSSING INGAGANE RIVER, VIA MATUKUSA NEW TOWNSHIP. AT KEWAY MOTORS (MATUKUSA) ROBOT TURN RIGHT AT INTERSECTION BETWEEN 5 AND 2 TOWARDS BEER WHOLESALE, TURN LEFT AT ROBOT, PROCEED. TURN LEFT AT CLINIC 3 SECTION 3 VIA KWASIBALI TAVERN, TURN LEFT AT METHODIST, VIA SECTION I, VIA AMAJUBA DISTRICT OFFICE, VIA KHUZANI SHOPPING CENTER, LEFT AT BF GARAGE, VIA MAGISTRATE VIA AMAJUBA DISTRICT. VIA IKHWEZI SECTION, TURN RIGHT AT MADADENI POLICE STATION ROBOT, PROCEED STRAIGHT TURN RIGHT INTO P483 ROAD TO MATUKUSA NEW SETTLEMENT (PICK AND DROP) DROCEED CTAVENT UND AT EVIDANT (PICK AND DROCTED DE DAD DROCTED OTAMOL TENTED TO MATUKUSA DISTRICT OFTAKE VIE TURN AT CHANAVACODE INTO A COLUMNER TO DAD DROCTER ONDATION TO PERSTAND TO TAVENT. (PICK AND DROCTED DROCTED ADDITE TO THE NEW AND DROCTED ADDITED TO DE DAD DROCTER ONDATION TO ANTICKUSA NEW SETTLEMENT (PICK AND DROCT 12.16 MADADENI POLICE STATION ROBOT, PROCEED STATION AND THANKING THAN TO AN ADDRACT TO MATCHARA NEW SETTLEMENT (FICK AND DRACT) PROCEED STRAIGHT, TURN AT KEWAY MOTORS INTO ASIPHEPHE ROAD PROCEED STRAIGHT ENTER ALBERT WESSELS DRIVE TO NEWCASTLE TEXTILE INDUSTRIES OFFLOAD AND LOAD ALL AROUND TEXTILE INDUSTRIES OR RETURN WITH SAME ROUTE TO MADADENI APPROVED TAXI RANK. PROCEED TURN LEFT AT CLINICS SECTIONS VIA KWASBALI TAVERN, LEFT AT METHODIST, VIA SECTION 1, VIA AWAIUBA DISTRICT OFFICE, VIA KHUZANI SHOPPING CENTER, LEFT AT BP GARAGE VIA MAGISTRATES OFFICE VIA AMAJUBA DISTRICT VIA IKHWEZI SECTION, RIGHT AT MADADENI POLICE STATION ROBOT, PROCEED TO NEWCASTLE OR RETURN WITH SAME ROUTE TO APPROVED CHECKERS TAXI RANK. 2020BR2100F500057616 - MADADENI (KWAMSIMANGO) TO NEWCASTLE FROM BREWERY (SORGHUM BEER) TOWN MILES TAVERN (KWAMSIMANGO), TURN LEFT AT BREWERY, VIA ITHALA INDUSTRIAL SITE AT SECTION 6, TURN RIGHT ACROSS ROAD MOYOMUHLE TAXI RANK, TURN RIGHT AT KWADLAMINI CORNER HOUSE BETWEEN HOSPITAL AND SECTION 6, PROCEED STRAIGHT, TURN LEFT ZENZELE SHOPPING CENTER AT SECTION 5, PROCEED BETWEEN SECTION5 AND MADADENI HOSPITAL AND SECTION 6, PROCEED STRAIGHT, TURN LEFT ZENZELE SHOPPING CENTER AT SECTION 5, PROCEED BETWEEN SECTION5 AND MADADENI HOSPITAL AND SECTION 6, ON THERSECTION SHORT HOMES. VIA CRIPPLE CENTRE VIA EDUCATION (OFFICE CIRCUIT OFFICE) ROAD BETWEEN SECTION 5 OPENING VELD, VIA AMAJUBA TECHNOLOGY CENTRE, LEFT ENTER ROAD FROM OLD KZT DEPOT, BEER WHOLESALER, VIA AMAJUBA COLLEGE, VIA MAGISTRATE OFFICE PROCEED STRAIGHT TO INGAGANE RIVER, VIA MATUKUSA NEW TOWNSHIP. AT KEWAY MOTORS (MATUKUSA) ROBOT PROCEED STRAIGHT VIA RAILWAY STATION, KARBOCHEM, TURN LEFT ENTER ROAD N11 AND RETURN RIGHT INTO ALLEN STREET TO NEWCASTLE, VIA ARBOR PARK TOWN HOUSES, PROCEED ON ALLEN STREET ENTER NEWCASTLE, TURN LEFT AT KIRKLAND STREET, TURN RIGHT AT VOORTREKKER STREET, PROCEED ACROSS TERMINUS ENTER APPROVED NEWCASTLE, TURN UTH SAME ROUTE TO MADADENI TOWNSHIP. 12.17 PROCEED ACROSS TERMINUS ENTER APPROVED NEWCASTLE TAXI RANK. RETURN WITH SAME ROUTE TO MADADENI TOWNSHIP

		transport		GAZETTE
Q.		Department:		LGKZNG38-2019-DEC
		Transport Province of KwaZulu-Natal		REGION: ALL
12.18				
12.10	FROM KWADAN PRIMARY SCHO VIA ISCOR HOS PROCEED STRA MASONDEZA. A CLINIC, TURN R SECTION 1 TAX	OL, PROCEED ACROSS THEKU RIVIA N TEL (INGQAYI HOSTEL) PROCEED STR. IGHT TURN LEFT SHOPRITE CHECKEF LTERNAIVE ROUTE FROM KWAMDLALC IGHT AT ROAD INTERSECTION PROCE RANK VIA EKHUZANI, VIA EMBONGOL' CCEED STRAIGHT ENTER MAGISTRATE	N ROAD D1335, VIA ZUKA TRUST FARM, TURN LEI Maskraal Proceed Straight, Enter Section Aight Turn Left at Ematsheni Amhlophe, Ti Is Enter Checkers Approved Taxi Rank off Se Corner House Proceed Straight Via Ci ED Straight Via Kwasibali Turn Left at Met WENI, Via BP Garage, Via Ikhwezi Section, Vi. AND WELFARE OFFICE PARKING AND LOAD / OF	N MADADENI, TURN RIGHT AT ISCOR HOSTEL, JRN RIGHT AT CORNER HOUSE KWAMDLALOSE -LOAD AND RETURN WITH SAME ROUTE TO HECKERS SHOPPING CENTER, VIA SECTION 3 'HODIST CHURCH PROCEED STRAIGHT VIA A MADADENI POLICE STATION AT THE ROBOT
12.19		0057621 - MADADENI TO MADADENI (S	,	
		STLE TAXI RANK, TURN LEFT INTO TER IT AT ALLEN STREET.	MINUS STREET, TURN RIGHT AT VOORTREKKER	STREET, TURN LEFT AT KIRKLAND STREET,
	ALTERNATIVE.			
	HOSPITAL NEW VILLAGE RETUR INGAGANE ROA PROCEED STRA	CASTLE PRISON TURN RIGHT INTO ALI RN SAME ROUTE ACROSS N11, LEFT IN D, TURN LEFT TO KILBARCHEN GOLF (IINUS STREET, TURN LEFT AT SUTHERLAND STR LEN STREET, PROCEED TURN RIGHT INTON11 LA TO KILBARCHEN VILLAGE, TURN LEFT AT 4TH AV LUB RETURN SAME ROUTE TURN LEFT, AT BUT N LEFT INTO INGAGANE CLUB INTO 3RD AVENUE	ADYSMITH ROAD, TURN RIGHT TO INDIAN /ENUE RETURN SAME ROUTE TURN LEFT INTO HELEZI STREET VIA OLD POWERSTATION.
	ALTERNATIVE.			
	STREET, PROCI HOSPITAL STRE ROAD TO MADA PROCEED STRA	EED STRAIGHT TURN LEFT AT SUTHER EET PROCEED STRAIGHT TURN RIGHT DENI, OSIZWENI AND UTRECHT, TURN IGHT ENTER VEZIBUHLE SETTLEMENT	NOSS TERMINUS STREET, TURN LEFT AT VOORTI LAND STREET VIA PICK N PAY SHOPPING CENTE ALLEN STREET VIA ARBOR PARK SUBURB, TURN RIGHT KARBOCHEM VIA KARBOCHEM PROCEED (KNOWN AS EMPONGPONGWENI) RETURN WITI IRN RIGHT TO BALLANGEIGCH AND RETURN AND	ER VIA TECHNIKON SA. TURN LEFT AT I LEFT ENTER N11 TURN RIGHT INTO P483 O STRAIGHT VIA ROY POINT CEMETERY, H THE SAME ROUTE TO NEWCASTLE
12.20	FROM MADADE MUNICIPALITY (METHODIST CH AT KWAMABOY, CLINIC, AND PA ZENZELE SHOP LEFT AT AMAZU ENTERPRISE, T UTRECHT VIA N STRAIGHT VIA (RESTAURANT A POST OFFICE ((VIA LONG HOMI DEPOT. ON THE VILAKAZI CORN KAKALASPAN A	DFFICES. TURN RIGHT AT BP GARAGE URCH. SECTIONS 1 PROCEED STRAIGI A. VIA EHASHINI STOP. VIA ST HOHN C OCEED VIA MADADENI LIBRARY, VIA B PING CENTER, TURN RIGHT AND TURN LU HIGH SCHOOL, TURN RIGHT AT RO URN RIGHT AT MADADENI BREWERY V INE MILE STOP, VIA BLAAUBOSCH ARE DHUBIMFUNDO S. P. SCHOOL AND VIA ND HLANGANANI SHOPPING CENTRE, DIUBIMFUNDO S. P. S. STATION, TURI ES HOUSING, TURN RIGHT AT MATSHE THIRD ROAD FROM KHUZANI SHOPPI THIRD ROAD FROM KHUZANI SHOPPI RE HOUSE, VIA 5 STAR CENTRE AND F REA (RURAL AREA) VIA MILLENNIUM C.	SISTRATE OFFICE, MADADENI TOWNSHIP, TURN PROCEED STRAIGHT VIA IMBONGOLWENI CHURK TAT FOUR WAY STOP ON ROAD BETWEEN RIVE JURCH, TURN RIGHT AT CHECKERS SHOPPING (EER WHOLESALE DEPORT, VIA MAZIBUYE TESTII I LEFT VIA MADADENI HOSPITAL ROAD BETWEEN AD INTERSECTION (ROAD BETWEEN SECTION 6. IA MOYOMUHLE TAXI RANK, TURN LEFT AT THE I A, TURN RIGHT AT EMPANGENI, TURN LEFT ENT KOLANI HIGH SCHOOL. TURN RIGHT AT KWAMAS PROCEED STRAIGHT, TURN RIGHT AT KWAMAS PROCEED STRAIGHT, TURN RIGHT AT KWAMAS VEFTSHENI SECTION, VIA KWA BOB SHOPPING CE VG CENTRE, TURN RIGHT VIA KWAMAKIANYA SY IEE STATION OSIZWENI, AND TURN RIGHT AT T. ASH STORE. EMPOMPINI RETURN SAME ROUTE	CH, VIA KHUZANI SHOPPING CENTRE VIA ERSIDE HOUSES AND SECTION 3 TURN RIGHT SENTER VIA CLINIC SECTION 3, TURN LEFT AT NG STATION. PROCEED STRAIGHT, AT 4 SECTION 6 AND MADADENI HOSPITAL, TURN AND SECTION7), VIA MADDDA SHOPPING ROBOT ENTER ROAD TO OSIZWENI AND ER OSIZWENI TOWNSHIP (SOUTH), PROCEED SHU STOP. TURN LEFT AT MPHAZIMA ERSECTION VIA OSIZWENI BUSINESS ARE, VIA V LEFT KWAMBHOKO (SAND SUPPLY DEPORT) ENTRE, AND MASKOPHASINI, TURN LEFT AT HOPPING CENTER, TURN RIGHT AT KWA 4. LIQUOR STORE. PROCEED STRAIGHT VIA
12.21	2100F52202BQ0	0057623 - NEWCASTLE TO NEWCASTLE	E (IMPONDO/BAHLOKAZI)	
	STREET, VIA PIO PROCEED VIA C CHEMSFORD R CHEMPSFORD I SAME ROAD R6	CK N PAY SHOPPING CENTRE, PROCES ALTEX GARAGE (PETROL), VIA RICHVI DAD, VIA FARMERS ASSOCIATION AUC GOAD, PROCEED STRAIGHT. AT CHEMI 21 FROM HAIGH SCHOOL VIA CHEMSFI	HT AT TERMINUS STREET, TURN LEFT AT GURTH ED STRAIGHT VIA CAPRICORNA HOTEL, ENTER B EW CIVIC HALL, VIA BABS SCRAP YARD, VIA NCA TION SALE, TURN RIGHT TO ROAD D502 TO EKUS PSFORD DAM, TURN RIGHT INTO ROAD R621 TO I ORD WATER WORKS. RETURN WITH THE SAME F IE ROUTE TO NEWCASTLE APPROVED TAXI RAN	OUNDARY STREET AT LENOXTON TOWNSHIP, NDU COMBINED SCHOOL, TURN LEFT AT SENI YOUTH DEVELOPMENT CENTRE, ENTER BAHLOKAZI HIGH SCHOOL. RETURN WITH THE ROUTE FROM GIJIMA SCHOOL R621, TURN
12.22	2202BR2100F50	0057624 - MADADENI TO NEWCASTLE		
	RIGHT ENGULU LEFT AT LOKOT INTERSECTION, AT EVETHU MOO CENTRE ENTEF CRIPPLE CENTT MAGISTRATES MATUKUSA NEV EMABHODINI PF VIA KADBRO VE PROCEED STRA TURN LEFT AT I RANK. RETURN	BENI OR KUSAKUSA ENTER M-SECTION HWAYO BRICK & TILE SUPPLY, TURN F ENTER ROAD BETWEEN SECTION 7 (L TORS SPARES. PROCEED STRAIGHT O ROAD BETWEEN SECTION 5 MADADE E, VIA CIRCUIT OFFICE, VIA AMAJUBA DFFICE, VIA MADADENI POLICE STATIO V SETTLEMENT, TURN RIGHT KEYWAY OCCED STRAIGHT VIA ENGINE GARAC HICLE TESTING ENTER HARDWICK ST NGHT, TURN LEFT KINGS HOTEL ENTE (IRRLAND STREET, TURN RIGHT AT VC SAME ROUTE TO P1 SECTION7.	MAKHULUKHULU SUPERMARKET, TURN LEFT AT v 7, VIA EYAKHO SHOPPING COMPLEX PROCEEL IGHT AT EKHAMDUZELIQUOR STORE ENTER L S 0 AND SECTION 6, TURN LEFT PROCEED STRAIG N ROAD BETWEEN MADADENI HOSPITAL AND SE UHOSPITAL, PROCEED STRAIGHT TURN RIGHT TECHNOLOGY CENTRE PROCEED STRAIGHT TUR N ROCCED STRAIGHT ACROSS ROBOT, TURN F ROBOT ENTER ASIPHEPHE ROAD PROCEED ST SE, PROCEED STRAIGHT ACROSS 4 WAY STOP T TECT, TURN OR PROCEED STRAIGHT, TUR N R HARDING STREET PROCEED STRAIGHT, TURN R HARDING STREET PROCEED STRAIGHT TEM	D STRAIGHT VIA EKHAMDUZE STORE, TURN IECTION PROCEED, STRAIGHT TURN RIGHT, AT IHT, VIA AMAZULU HIGH SCHOOL, TURN LEFT ICTION 6, TURN LEFT AT ZENZELE SHOPPING ENTER ROAD SECTION 5 AND OPEN VELD, VIA RN LEFT, VIA AMAJUBA COLLEGE, VIA RIGHT ON P483 ROAD, TO NEWCASTLE, VIA RAIGHT ENTER ALBERT WESSELS DRIVE, VIA TURN RIGHT AT ROBOT INTO FARADAY STREET, CRESCENT TURN RIGHT AT HARDWICK STREET LEFT. ALLEN STREET PROCEED STRAIGHT,
12.23	FROM APPROVI KIRKLAND STRE INTO P483 ROAI BLOOD RIVER F STRAIGHT ON T	ET, TURN RIGHT AT ALLEN STREET PI D VIA OSIZWENI TO UTRECHT, TURN R ROCEED STRAIGHT ACROSS R33 ROA HAT ROAD ENTER MONDLO. TURN LEF	ED STRAIGHT ACROSS TERMINUS STREET INTO \ ROCEED STRAIGHT, VIA ARBOR PARK SUBURB. T IGHT AT UTRECHT ROAD INTERSECTION ENTER D ENTER P54 ROAD TO NQUTHU, TURN LEFT AT T TO MONDLO TAXI RANK. RETURN SAME ROUT	TURN LEFT ENTER N11 ROAD, TURN RIGHT ROAD R34 ROAD. PROCEED STRAIGHT AT KWAGRACE SHOPPING CENTRE PROCEED
12.24	FROM NEWCAS ENTER TO VOLM TO MARGEZON SCHWEPING ST	RUST WITH LAINGSNEK TO AMEEFOO ENTER WITH R39 TURN RIGHT TO R17	R STREET AND TURN LEFT TO R34 KIRKLAND ST RT N11 ENTER WITH SCHEPING STREET, TURN L , TURN RIGHT TO R39 TO BETHAL TURN LEFT N1 T TURN LEFT AND TURN RIGHT TO CLER STREET	EFT TO SYBRANDS VAN NIE KERK STREET R39 7 ERMELO ROAD ENTER TO BETHAL

	transport transport	GAZETTE
46	Department:	LGKZNG38-2019-DEC
	Transport	REGION: ALL
	Province of KwaZulu-Natal	REGION. ALL
2.25	2100F57207DR10057654 - NEWCASTLE TO MEMELSDORP FROM NEWCASTLE TAXI RANK EXIT VOLTREKKER STREET TURN LEFT TO 34 K ROAD R34 TO MEMEL TURN RIGHT WITH EELIFEES STREET TO APPROVED ME	IRK STREET TURN LEFT TO31 ALLEN STREET AND TURN LEFT TO MELSDORP TAXI RANK AND RETURN USING THE SAME ROUTE.
12.26	2202BR1205D010057666 - MADADENI TO GERMISTON FROM MADADENI CHECKERS LEFT TO BEER WHOLESALE, TURN RIGHT BETWI PASS MAGISTRATE OFFICE PROCEED TO TURN RIGHT AT INGAGANE RIVER PA STATION KARBOCHEM, TURN LEFT ENTER ROAD N11 AND TURN RIGHT INTO A M2 NORTH LEFT TO RAILWAY STREET GERMISTON TAXI RANK AND RETURN.	ROCEED TO MATUKUZA ROBOT PROCEED STRAIGHT TO RAILWAY
12.27	2202BQ2100HB10057641 - NEWCASTLE TO PONGOLA FROM NEWCASTLE TAXI RANK PROCEED STRAIGHT ACROSS TERMINUS STRE (MAIN STREET) PROCEED STRAIGHT TO ARBOR PARK SUBURB TURN LEFT EN OSIZWENI, UTRECHT TURN RIGHT AT UTRECHT ROAD INTERSECTION ENTER I INTERSECTION ENTER R33 AND R34 PROCEED STRAIGHT TO STILWATER BP G PROCEED ON R34 TO BHEKZULU TOWNSHIP ENTER R69 ROAD TO LOUWSBUF TURN LEFT ENTER N2 ROAD PROCEED STRAIGHT ENTER PONGOLA TAXI RAN	TER N11 ROAD, PROCEED STRAIGHT TURN RIGHT INTO R483 TO 334 ROAD PROCEED STRAIGHT TURN LEFT AT BLOODRIVER ROAD IARAGE TURN RIGHT AT CROSS ROAD BEFORE REACHING VRYHEID GG TURN LEFT AT ROAD INTERSECTION ENTER R66 ROAD TO MAGUDI
12.28	2202BQ2202BQ00057642 - NEWCASTLE TO DANNHAUSER FROM NEWCASTLE TAXI RANK ENTER TERMINUS STREET, TURN LEFT AT VOO ALLEN STREET PROCEED STRAIGHT TO ARBOR PARK SUBURB, TURN RIGHT I R621 ROAD TO SKOBARIN SETTLEMENT PROCEED STRAIGHT TURN RIGHT EN TAXI RANK, RETURN WITH SAME ROUTE TO NEWCASTLE.	NTO N11 ROAD PROCEED STRAIGHT TO BALLENGICH TURN LEFT INT
12.29	2100F58202BV10057643 - NEWCASTLE TO VOLKSRUST FROM NEWCASTLE TAXI RANK EXIT WITH VOLTREKER STREET, TURN LEFT TO LEFT TO N11 ROAD VOLKRUST ENTER TO VOLKRUST WITH LAINGNEK STREET APPROVED VOLKSRUST TAXI RANK AND RETURN RIGHT WITH LOUWES STREE ROUTE.	, TURN LEFT TO SAREL CILLIERS STREET AND TURN RIGHT INTO
12.30	2202BQ8100JS10057644 - NEWCASTLE TO STANDERTON FROM NEWCASTLE TAXI RANK EXIT WITH VOLKTREKER STREET TURN LEFT TI TO JOIN ROAD N11 TO VOLKRUST TO ENTER VOLKRUST WITH LAINGSNEK STF STREET ROAD R23ENTER STANDERTON WITH BOTHA STREET TURN RIGHT TO WITH ANDRIES PRETORIUS STREET AND RETURN USING THE SAME ROUTE.	REET AND TURN LEFT TO JOUBERT AND TURN RIGHT TO DANPIENAAR
12.31	2202BQ8203FF10189337 - NEWCASTLE TO WITBANK	
	FROM NEWCASTLE TAXI RANK EXIT WITH VOLTREKKER STREET AND TURN LE ENTER VOLKRUST WITH LAINGSNEK STREET TO AMESFOORT N11 ENTER WITI R39 TO MARGEZON ENTER WITH R39 TURN RIGHT TO R17 TURN LEFT TO R39	H SCHEOING STREET TURN LEFT TO SYBRAND VAN NIE KERK STREE
2.32	2202BR2100F500057611 - MADADENI TO NEWCASTLE	
	FROM KWAHOFINA ECANAN SECTION NEW SETTLEMENT HOUSING AND THE F RIVERSIDE HOUSING AT FOUR WAY STOP PROCEED STRAIGHT VIA METHODIS SECTION 1 RANK PROCEED STRAIGHT, TURN LEFT AT KWAMAVUSO CORNER I PROCEED STRAIGHT, TURN RIGHT MENONGOLWENI CHURCH, VIA BP GARAGE STATION MADADENI AT ROBOT, TURN RIGHT TO INGAGANE INTERSECTION, T STATION MATUKUSA NEW TOWNSHIP AT KEYWAY MOTORS (MATUKUSA) ROBU LEFT ENTER ROAD N11 AND TURN RIGHT INTO ALLEN STREET TO NEWCASTLE ENTER NEWCASTLE, TURN LEFT AT KIRKLAND STREET, TURN RIGHT AT VOOR TAXI RANK. RETURN WITH THE SAME ROUTE TO MADADENI TOWNSHIP.	T CHURCH VIA SECTION 1 CLINIC AND TAXI RANK, TURN RIGHT AT HOUSE PROCEED STRAIGHT, TURN LEFT AT LUTHERAN CHURCH , VIA AMAJUBA DISTRICT OFFICE IKHWEZI SECTION AND VIA SAPS JRN RIGHT AT THE ROBOT CROSSING INGAGANE RIVER VIA RAILWAY DT PROCEED STRAIGHT VIA RAILWAY STATION KARBOCHEM, TURN , VIA ARBOR PARK TOWN HOUSES, PROCEED ON ALLEN STREET
	OR	
	TURN RIGHT AT KEYWAY MOTORS ROBOT INTO ALBERT WESSELS ROAD VIA E ENGINEERING INDUSTRY. PROCEED STRAIGHT VIA ENGINE GARAGE. VIA FOU KARDBRO TESTING STATION, TURN RIGHT ENTER HARDWICK STREET, TURN I TURN RIGHT AT BP GARAGE AND BRAD LOWS FURNISHERS, INTO ALLEN STRE RIGHT INTO VOORTREKKER STREET PROCEED STRAIGHT ACROSS TERMINUS SAME ROUTE TO MADADENI TOWNSHIP.	R WAY STOP PROCEED STRAIGHT, TURN RIGHT AT ROBOT VIA LEFT AT KINGS HOTEL INTO HARDING STREET PROCEED STRAIGHT, ET PROCEED STRAIGHT, TURN LEFT AT KIRKLAND STREET, TURN

		transport		GAZETTE
2		Department:		
4		Transport Province of KwaZulu-Natal		REGION: ALL
1)	Application Nur	nber: APP0120521	2)	Gazette Number: LGKZNG38-2019-DEC
3)	Applicant: S NE ID NO. 74020653 Association: SC ASSOCIATION		4)	Applicant Address: 31 STEPPING STONE KITEFISH ROAD RICHARDS BAY 3201
5)	Existing Licence ID NO. NOT APP	e Holder: NOT APPLICABLE PLICABLE	6)	Existing Licence Holder Address: NOT APPLICABLE
7)	Type of applicat	tion: NEW OPERATING LICENCE	8)	Operating Licence Number: NOTAVAILABLE
9)	Vehicle Type: M	INIBUS	10)	1 X 15 (SEATED) + 0 (STANDING)
11)	Region: DURBA	N CENTRAL		
12.1	FROM RANK (1 STREET PICK U SIMELANE PICK U PICK UP AND DF TRIP FROM BEF PIXLEY KASEME AVENUE, LEFT I	P DROP, LEFT INTO BOSCOMBE PLACE AND ONTO MONTY UP AND DROP OFF, ONTO DAVID WEBSTER, INTO STEVE B OP OFF, LEFT INTO KING DINIZULU ROAD PICK UP AND DF IEA ROAD TO RANK 112 A ADDINGTON HOSPITAL FROM BEI S STREET, RIGHT INTO MAHATMA GHANDI ROAD, LEFT INTO NTO ERSKINE TERRACE INTO RANK 112A AT ADDINGTON I	NTO RUT NAICKEF BIKO ROA OP OFF REA ROA D BELL S HOSPITA	
12.2	2206LS2206LS00	0142039 - BLUE LAGOON 112C TO BEREA ROAD THROUGH	ST ANDF	REWS.
	INTO ARGYLE, L SOMTSEU ROAI PLAYFAIR, RIGH INTO ST ANDRE RANK 112B. PIC	LEFT INTO PLAYFAIR ROAD, RIGHT INTO SANDOWN ROAD, F), RIGHT INTO PLAYFAIR LEFT INTO K E MASINGA ROAD, RI IT INTO DR. PRIXLEY KASEME ROAD, LEFT INTO MAHATMA W?S STREET, STOP AT THE DESIGNATED STOP AREA, THE KING UP AND DROPPING OFF ALONG THE WAY ON DESIGN	PICK UP GHT INT GHANDI N LEFT I ATED AF	, RIGHT INTO ÀNTON LEMBEDE, LEFT INTO BROAD STREET, RIGHT INTO JOSEPH NDULI, LEFT INTO ANTO LEMBEDE STREET, ONTO REAS.
	RIGHT INTO PAR STOP FOR PICK WAY, LEFT INTO SOMTSEU ROAL INTO SNELL PAR	RK STREET PICK UP AND DROP OFF, RIGHT INTO ALEXAND UP?S AND DROP OFF?S, LEFT INTO JOSEPH NDULI STREE) GILLESPIE STREET, RIGHT INTO BOSCOMBE PLACE, LEFT), RIGHT INTO SOL HARRIS CRESCENT, RIGHT INTO SANDC	er stre T, right Into K. Wn ro/	DROP OFF, RIGHT INTO PARK STREET PICK UP AND DROP OFF, EET, LEFT INTO ST ANDREWS STREET, STOP AT THE DESIGNATED I INTO DR PIXLEY KASEME DROP OFF AND PICK UP ALONG THE E MASINGA ROAD, RIGHT INTO PLAYFAIR ROAD, LEFT INTO AD, LEFT INTO PLAYFAIR ROAD, RIGHT INTO ARGYLE ROAD, LEFT N RIGHT INTO SNELL PARADE, LEFT INTO RANK 112C. PICKING UP
	CASINO THE DE SANDOWN ROA MASINGA ROAD RIGHT INTO JUL	JE LAGOON THROUGH PINE STREET TO BEREA ROAD (KIN SIGNATED STOP, PICK UP AND DROP OFF, LEFT INTO SNEI D, PICK UP AND DROP OFF, LEFT INTO SOL HARRIS CRESC , RIGHT INTO BOSCOMBE, ONTO MONTY NAICKER STREET	LL PARA ENT, LE , RIGHT	JLU)FROM RANK 112C ON SNELL PARADE, INTO SUN COAST DE, RIGHT INTO ARGYLE, LEFT INTO PLAYFAIR ROAD, RIGHT INTO FT INTO SOMTSEU ROAD, RIGHT INTO PLAYFAIR, LEFT INTO K.E INTO JOSEPH NDULI STREET, LEFT INTO DAVID WEBSTER STREET, VE BIKO ROAD, LEFT INTO BOTANIC GARDENS ROAD, LEFT INTO
				Y KASEME, LEFT INTO GILLESPIE STREET, RIGHT INTO BOSCOMBE A ROAD, RIGHT INTO PLAYFAIR ROAD, LEFT INTO SOMTSEU, RIGHT
12.3	2206LS2206LS00	0142041 - RANK 112B BEREA ROAD TO 112A ADDINGTON He	OSPITAL	
	ALEXANDER ST STREET, RIGHT LEFT INTO PRIN	REET, LEFT INTO ST ANDREWS STREET, STOP AT THE DES INTO DR. PIXLEY KASEME DROP OFF AND PICK UP ALONG	IGNATE	HT INTO PARK STREET PICK UP AND DROP OFF, RIGHT INTO D STOP FOR PICK UPS AND DROP OFFS, LEFT INTO JOSEPH NDULI Y, RIGHT INTO MAHATMA GHANDI ROAD, THEN LEFT BELL STREET INE TERRACE, ONTO RANK 112A ADDINGTON HOSPITAL. PICK UP
	STREET PICK A AVENUE, PICK U LEFT INTO KING	ND DROP, LEFT INTO DR. PIXLEY KASEME, LEFT INTO MAH /P AND DROP OFF, LEFT INTO M.L SULTAN, LEFT INTO STEV DINIZULU ROAD PICK UP AND DROP OFF OPPOSITE BERE	ATMA GH VE BIKO, A CENTF	ITO RUTHERFORD STREET PICK AND DROP, RIGHT INTO GILLESPIE IANDI, RIGHT INTO ANTON LEMBEDE, RIGHT INTO JULIUS NYERERE LEFT INTO BOTANIC GARDENS ROAD PICK UP AND DROP OFF, RE ON BEREA ROAD (KING DINIZULU ROAD).
12.4	FROM RANK 112 ALEXANDER ST RIGHT INTO DR K.E MASINGA R LEFT INTO PLAY	REET, LEFT INTO ST ANDREWS STOP AT THE DESIGNATED PIXLEY KASEME DROP OFF AND PICK UP ALONG THE WAY OAD, RIGHT INTO PLAYFAIR ROAD, LEFT INTO SOMTSEU RO	ROP OFF STOP F , LEFT IN DAD, RIG	F, RIGHT INTO PARK STREET PICK UP AND DROP OFF, RIGHT INTO OR PICK UPS AND DROP OFFS, LEFT INTO JOSEPH NDULI STREET, ITO GILLESPIE STREET, RIGHT INTO BOSCOMBE PLACE, LEFT INTO SHT INTO SOL HARRIS CRESCENT, RIGHT INTO SANDOWN ROAD, E, RIGHT INTO DESIGNATED STOP AT SUNCOAST CASINO, THEN
	INTO ARGYLE, L SOMTSEU ROAL PLAYFAIR RIGH INTO ST ANDRE	EFT INTO PLAYFAIR ROAD, RIGHT INTO SANDOWN ROAD, F D, RIGHT INTO PLAYFAIR, LEFT INTO K.E MASINGA ROAD, R T INTO DR. PIXLEY KASEME ROAD, LEFT INTO MAHATMA GI	Pick UP Ight Int Handi, F Ft Into	STOP, PICK UP AND DROP OFF, LEFT INTO SNELL PARADE, RIGHT AND DROP OFF, LEFT INTO SOL HARRIS CRESCENT LEFT INTO TO BOSCOMBE, LEFT INTO GILLESPIE STREET, RIGHT INTO NIGHT INTO ANTON LEMBEDE, LEFT INTO BROAD STREET, RIGHT JOSSEPH NDULI, LEFT INTO ANTON LEMBEDE STREET, RIGHT INTO 112B.

		transport Department: Transport Province of KwaZulu-Natal		GAZETTE LGKZNG38-2019-DEC REGION: ALL
1)	Application Nur	nber: APP0120522	2)	Gazette Number: LGKZNG38-2019-DEC
1) 3)	Applicant: SJ M ID NO. 64010756	ADIYA	2) 4)	Applicant Address: PO BOX 323 HARDING KWA ZULU NATAL
5)	Existing Licenc ID NO. NOT APP	e Holder: NOT APPLICABLE PLICABLE	6)	4680 Existing Licence Holder Address: NOT APPLICABLE
7)	Type of applicat	tion: NEW OPERATING LICENCE	8)	Operating Licence Number: NOTAVAILABLE
9)	Vehicle Type: M	INIBUS	10)	1 X 14 (SEATED) + 0 (STANDING)
11)	Region: UGU-O	GWINI		
12.1	2100HE32019O1	0150038 - HARDING TO MATATIELE		
	LIVINGSTONE S AT N2 TURN TO	TREET UNTIL YOU APPROACH LIVINGSTONE HAW	KINS STREET INTE	ET, UPON REACHING THE INTERSECTION TURN LEFT INTO ERSECTION, TURN RIGHT INTO HAWKINS STREET LEADING TO N2, FF – LOAD) PROCEED UNTIL YOU REACH MATATIELE TAXI RANK
12.2	2100HE61002P1	0150056 - HARDING TO CARLETONVILLE (NW)		
	LIVINGSTONE S AT N2 JOIN R56	TREET UNTIL YOU APPROACH LIVINGSTONE /HAW	KINS STREET INT	UPON REACHING THE INTERSECTION TURN LEFT INTO ERSECTION, TURN RIGHT INTO HAWKINS STREET LEADING TO N2 LERS, VEREENINING (DROP & PASS), JOIN M2 TO CARTONVILLE THE SAME ROUTE.
12.3	2100HE6100G71	0150059 - HARDING TO ORKNEY		
	LIVINGSTONE S N2, AT N2 JOIN	TREET UNTIL YOU APPROACH LIVINGSTONE / HAW R56 PASS UMZIMKULU, IXOPO, RICHMOND, PIETER JRN TOWARDS BETLEHEM, PASS BETLEHEM, LAND	KINS STREET INT	UPON REACHING THE INTERSECTION TURN LEFT INTO TERSECTION, TURN RIGHT INTO HAWKINS STREET LEADING TO ROP AND PASS), JOIN THE N3 PASS HOWICK, MOOI RIVER, D AND STRAIGHT TO THE TAXI RANK IN ORKNEY AND USE THE
12.4	2100HE6100IN10	0150055 - HARDING TO RUSTENBURG		
	LIVINGSTONE S N2 JOIN R56, PA N1 NORTH GOIN	TREET UNTIL YOU APPROACH LIVINGSTONE / HAW SS UMZIMKULU, IXOPO, RICHMOND, PIETERMARIT	VKINS STREET INT ZBURG (DROP AN	UPON REACHING THE INTERSECTION TURN LEFT INTO TERSECTION, TURN RIGHT INTO HAWKINS STREET LEADING N2 AT ID PASS), JOIN N3 TO JOHANNESBURG PROCEED UNTIL YOU JOIN EED UNTIL JOINING R511 PROCEED TO N4 TO RUSTENBURG TAXI
12.5	22026D11008Z10	0052026 - HARDING TO JOHANNESBURG		
	AND JOIN ALEX	ANDRA ROAD INTO COMMERCIAL STREET IN PIETE ELBERG, BOKSBURG, SPRUIT, ALBERTON AND JOIN	RMARITZBURG, J NING M2 TO RISSI	O N2, JOIN R56, PASS UMZIMKHULU, RICHMOND, THORNVILLE, OIN N3 AND PASS HOWICK, MOOI RIVER, HARRISMITH, WARDEN, K STREET AND TURN RIGHT INTO DE VILLIERS IN JOHANNESBURG RG. OFFLOAD, LOAD AND RETURN ALONG THE FORWARD ROUTE
12.6		0052004 - HARDING TAXI RANK TO DURBAN.		
	UNTIL APPROAC AND TURN TO T ROAD, TURN RIG (OFFLOAD & LO YOU JOIN SMITH	CHING LIVINGSTONE / HAWKINS STREET INTERSEC HE RIGHT (EAST) PROCEED AND TURN LEFT INTO GHT TO OLD MAIN ROAD (TE HUIS), TURN RIGHT TO AD), (SWINTON ROAD), PROCEED TO N2 UNTIL YO	CTION, TURN RIGH JOYNER ROAD, T O MOBENI ROAD J U JOIN SMITH STI	A THE INTERSECTION, TURN LEFT INTO LIVINGSTONE STREET IT INTO HAWKINS STREET LEADING TO N2. PROCEED ALONG N2 URN LEFT INTO PROSPECTON ROAD, TURN RIGHT TO WILCOX IOIN HIMALAYAS ROAD (PENDLEBURY ROAD), TO RANK 59A REET, WARWICK AVENUE, OLD DUTCH ROAD, CENTENARY UNTIL IL YOU REACH RANK B. OFFLOAD, LOAD AND RETURN ALONG THE
12.7	22026D22024E1	0052009 - HARDING TAXI RANK TO KOKSTAD.		
	STREET UNTIL Y	YOU APPROACH THE LIVINGSTONE / HAWKINS STR	REET INTERSECTION	ACHING THE INTERSECTION, TURN LEFT INTO LIVINGSTONE ON TURN RIGHT INTO HAWKINS STREET LEADING TO N2. VED TAXI RANK IN KOKSTAD TAXI RANK OFFLOAD, LOAD AND
12.8		0052007 - HARDING TAXI RANK TO IZINGOLWENI.		
	STREET UNTIL Y PROCEED ALON	YOU APPROACH THE LIVINGSTONE / HAWKINS STR	REET INTERSECTION	EACHING THE INTERSECTION YOU TURN LEFT INTO LIVINGSTONE DN; TURN RIGHT INTO HAWKINS STREET LEADING TO N2. TO THE RIGHT INTO APPROVED TAXI RANK IN IZINGOLWENI.
12.9	22026D22026D0	0052010 - HARDING TAXI RANK TO EGUGWINI.		
	STREET UNTIL A	APPROACHING THE LIVINGSTONE / HAWKINS STRE	EET INTERSECTIO	CHING THE INTERSECTION, TURN LEFT INTO LIVINGSTONE N; TURN RIGHT INTO HAWKINS STREET LEADING TO N2. E LEFT TO UMZIMKULU ROAD AND PROCEED INTO APPROVED TE IN REVERSE.
12.10	22026D22026D0	0052011 - HARDING TO KWA-JALI		
	STREET UNTIL A	APPROACHING THE LIVINGSTONE / HAWKINS STRE	ET INTERSECTIO	CHING THE INTERSECTION, TURN LEFT INTO LIVINGSTONE N; AND TURN RIGHT INTO HAWKINS STREET LEADING TO N2. FFT (WEZA ROAD), PROCEED AGAIN INTO APPROVED TAXI RANK I REVERSE.

CONTINUES ON PAGE 130 - PART 2

This gazette is also available free online at www.gpwonline.co.za



KwaZulu-Natal Province KwaZulu-Natal Provinsie

ISIFUNDAZWE SAKWAZULU-NATALI

Provincial Gazette • Provinsiale Koerant • Igazethi Yesifundazwe


(Registered at the post office as a newspaper) • (As 'n nuusblad by die poskantoor geregistreer) (Irejistiwee njengephephandaba eposihhovisi)

PIETERMARITZBURG

Vol. 14

30 JANUARY 2020 30 JANUARIE 2020 30 KUMASINGANA 2020 No. 2161

PART2 OF 2



transport GAZETTE Department: LGKZNG38-2019-DEC Transport **REGION: ALL** Province of KwaZulu-Natal 12.11 22026D22026D00052012 - HARDING TO EKHWEZI FROM APPROVED TAXI RANK IN HARDING TURN LEFT TO FIELD STREET UPON REACHING THE INTERSECTION, YOU TURN LEFT INTO LIVINGSTONE STREET UNTIL APPROACHING THE LIVINGSTONE / HAWKINS STREET INTERSECTION; TURN RIGHT INTO HAWKINS STREET LEADING TO N2. PROCEED ALONG N2 AND TURN LEFT (WEST) PROCEEDS INTO APPROVED TAXI RANK IN IKHWEZI (WEZA ROAD). OFFLOAD, LOAD AND RETURN ALONG THE FORWARD ROUTE IN REVERSE. 22026D22026D00052013 - HARDING TAXI RANK TO WEZA SAWMILL. 12.12 FROM APPROVED TAXI RANK IN HARDING TURN LEFT TO FIELD STREET UPON REACHING THE INTERSECTION, TURN LEFT INTO LIVINGSTONE STREET UNTIL YOU APPROACH THE LIVINGSTONE / HAWKINS STREET INTERSECTION; TURN RIGHT INTO HAWKINS STREET LEADING TO N2. PROCEED ALONG N2 AND TURN LEFT (WEZA ROAD) INTO APPROVED TAXI RANK IN SAWMILL. OFFLOAD, LOAD AND RETURN ALONG THE FORWARD DOLITE IN DEVERSE ROUTE IN REVERSE. 12.13 22026D22026D00052014 - HARDING TAXI RANK TO KWA MBOTHO FROM APPROVED TAXI RANK IN HARDING TURN LEFT TO FIELD STREET UPON REACHING THE INTERSECTION TURN LEFT INTO LIVINGSTONE STREET UNTIL APPROACHING THE LIVINGSTONE / HAWKINS STREET INTERSECTION, TURN RIGHT INTO HAWKINS STREET LEADING TO N2. PROCEED ALONG N2 AND TURN RIGHT (EAST), PROCEED INTO APPROVED TAXI RANK IN KWAMBOTHO. OFFLOAD, LOAD AND RETURN ALONG THE FORWARD ROUTE IN REVERSE 12.14 22026D22026D00052015 - HARDING TO SANTOMBE FROM APPROVED TAXI RANK IN HARDING TURN LEFT TO FIELD STREET UPON REACHING THE INTERSECTION, TURN LEFT INTO LIVINGSTONE STREET UNTIL APPROACHING LIVINGSTONE / HAWKINS STREET INTERSECTION, TURN RIGHT INTO HAWKINS STREET LEADING TO N2. PROCEED ALONG N2 AND TURN RIGHT (EAST), PROCEED INTO APPROVED TAXI RANK IN SANTOMBE. OFFLOAD, LOAD AND RETURN ALONG THE FORWARD ROUTE IN REVERSE. 12.15 22026D22026D00052016 - HARDING TAXI RANK TO NYUSWA. FROM APPROVED TAXI RANK IN HARDING TURN LEFT TO FIELD STREET UPON REACHING THE INTERSECTION, YOU TURN LEFT INTO LIVINGSTONE STREET UNTIL YOU APPROACH THE LIVINGSTONE / HAWKINS STREET INTERSECTION; TURN RIGHT INTO HAWKINS STREET LEADING TO N2. PROCEED ALONG N2 AND TURN RIGHT (EAST), PROCEED INTO APPROVED TAXI RANK IN NYUSWA. OFFLOAD, LOAD AND RETURN ALONG THE FORWARD ROUTE IN REVERSE. 12.16 22026D22026D00052017 - HARDING TO RIETVLEI FROM APPROVED TAXI RANK IN HARDING TURN LEFT TO FIELD STREET UPON REACHING THE INTERSECTION, TURN LEFT INTO LIVINGSTONE STREET UNTIL APPROACHING THE LIVINGSTONE/HAWKINS STREET INTERSECTION; TURN RIGHT INTO HAWKINS STREET LEADING TO N2. PROCEED ALONG N2 AND TURN LEFT (WEZA) PROCEED UNTIL YOU JOIN RSG (MANUBER) AND TURN RIGHT AND PROCEED INTO APPROVED TAXI RANK IN RIETVLEI. OFFLOAD, LOAD AND RETURN ALONG THE FORWARD ROUTE IN REVERSE. 12.17 22026D22026D00052018 - HARDING TO NGUNJIN FROM APPROVED TAXI RANK IN HARDING TURN LEFT TO FIELD STREET UPON REACHING THE INTERSECTION, YOU TURN LEFT INTO LIVINGSTONE STREET UNTIL YOU APPROACH THE LIVINGSTONE / HAWKINS STREET INTERSECTION; TURN RIGHT INTO HAWKINS STREET LEADING TO N2. PROCEED ALONG N2 AND TURN LEFT AND PROCEED UNTIL YOU TURN TO THE RIGHT AT SINGISI ROAD AND PROCEED INTO APPROVED TAXI RANK IN NGUNGINI. OFFLOAD, LOAD AND RETURN ALONG THE FORWARD ROUTE IN REVERSE. 12.18 22026D22026D00052019 - HARDING TO KWA-GQIGQA FROM APPROVED TAXI RANK IN HARDING TURN LEFT TO FIELD STREET UPON REACHING THE INTERSECTION, LEFT INTO LIVINGSTONE STREET UNTIL APPROACHING THE LIVINGSTONE / HAWKINS STREET INTERSECTION, TURN RIGHT INTO HAWKINS STREET LEADING TO N2. AT HAWKINS STREET TURN LEFT AND PROCEED ALONG BIZANA ROAD UNTIL YOU TURN TO THE LEFT TO KWA-GQIGQA ROAD P327 AND PROCEED INTO APPROVED TAXI RANK. OFFLOAD, LOAD AND RETURN ALONG THE FORWARD ROUTE IN REVERSE. 12.19 22026D22026D00052020 - HARDING TO KWAMACHI FROM APPROVED TAXI RANK IN HARDING TURN TO FIELD STREET UPON REACHING THE LIVINGSTONE / FIELD STREET INTERSECTION, YOU TURN LEFT INTO LIVINGSTONE STREET UNTIL YOU APPROACH THE LIVINGSTONE / HAWKINS STREET YOU TURN TO THE LEFT AND PROCEED WITH BIZANA THE FORWARD ROUTE IN REVERSE. 12.20 22026D22026D00052021 - HARDING TO UMZIMKHULU FROM APPROVED TAXI RANK IN HARDING PROCEED ALONG HAWKINS STREET INTO N2, JOIN R56 TO APPROVED TAXI RANK UMZIMKHULU. OFFLOAD, LOAD AND RETURN ALONG THE FORWARD ROUTE IN REVERSE. 12.21 22026D22026D00052022 - HARDING TO BIZANA. FROM APPROVED TAXI RANK HARDING PROCEED ALONG HAWKINS STREET INTO N2, PROCEED UNTIL YOU JOIN GUNDRIFT/BIZANA, AND TURN LEFT INTO R56 TO APPROVED TAXI RANK IN BIZANA IN THE EASTERN CAPE. OFFLOAD, LOAD AND RETURN ALONG THE FORWARD ROUTE FORWARD ROUTE IN REVERSE. 12.22 22026D22026D00052024 - FROM APPROVED TAXI RANK IN HARDING PROCEED ALONG HAWKINS STREET INTO N2, PROCEED TOWARDS KOKSTAD THEN TURN LEFT INTO N2 TOWARDS UMTATA, TURN LEFT INTO R61 (PHAKADE) PROCEED INTO APPROVED TAXI RANK IN FLAGSTAFF OFFLOAD, LOAD AND RETURN ALONG THE FORWARD ROUTE IN REVERSE. ALTERNATIVELY: TURN AT MAGUSHENI (R61) TOWARDS BIZANA, TURN LEFT AND JOIN HARDING ROAD AT THE NOMLACU TURN OFF PROCEED TO HARDING. 22026D22026D00052025 - FROM APPROVED TAXI RANK IN HARDING PROCEED ALONG HAWKINS STREET INTO N2, PROCEED AND PASS KOKSTAD AND TURN LEFT TOWARDS UMTATA AND TURN LEFT INTO R61 (PHAKADE) PROCEDD AND TURN RIGHT AT MAGUSHENI AND PROCEED TO FLAGSTAFF (DROP OFF), PROCEED ALONG R61 TO LUSIKISIKI TAXI RANK. OFFLOAD, LOAD AND RETURN ALONG THE FORWARD ROUTE IN REVERSE. 12.23 ALTERNATIVELY TURN AT MAGUSHENI (R61) TOWARDS BIZANA, TURN LEFT AND JOÍN HARDING ROAD AT THE NOMLACU TURN OFF AND PROCEED 22026D22067A10052006 - HARDING TO PORT SHEPSTONE 12.24 UPON LEAVING HARDING TAXI RANK, TURN LEFT TO FIELD STREET UPON REACHING THE INTERSECTION, TURN LEFT INTO LIVINGSTONE STREET UNTIL APPROACHING THE LIVINGSTONE / HAWKINS STREET INTERSECTION, AND TURN RIGHT INTO HAWKINS STREET LEADING TO N2. PROCEED ALONG N2, TURN TO THE RIGHT (EAST) AND PROCEED TO APPROVED TAXI RANK IN PORT SHEPSTONE. OFFLOAD, LOAD AND RETURN ALONG THE FORMARD POLITE IN DEFERSE FORWARD ROUTE IN REVERSE

	transport Department: Transport Province of KwaZulu-Natal	GAZETTE LGKZNG38-2019-DEC REGION: ALL
12.25	22026D22068T10052008 - HARDING TAXI RANK TO PIETERMARITZBURG.	
	FROM HARDING TAXI RANK, TURN LEFT TO FIELD STREET, UPON REACHING T APPROACHING THE LIVINGSTONE / HAWKINS STREET INTERSECTION AND TUI LEFT (WEST) PROCEED UNTIL TURNING RIGHT TO R56. PROCEED ALONG R56 PIETERMARITZBURG EITHER TURN LEFT INTO COLLEGE ROAD OR TURN LEFT APPROVED TAXI RANK IN PIETERMARITZBURG. OFFLOAD, LOAD AND RETURN ONLY DROP OFF AT MZIMKHULU, IXOPO AND RICHMOND.	RN RIGHT INTO HAWKINS STREET LEADING TO N2. AT N2, TURN TO THE AND PASS UMZIMKULU, IXOPO, RICHMOND, AND AT INTO COMMERCIAL ROAD UNTIL JOINING LONGMARKET STREET INTO
12.26	22026D7204W610052027 - HARDING TO WELKOM	
	FROM APPROVED TAXI RANK IN HARDING PROCEED ALONG HAWKINS STREET AND JOIN ALEXANDRA ROAD INTO COMMERCIAL STREET IN PIETERMARITZBU AND PASS BETHLEHM, SENEKAL, WINBURG, JOIN R73 TO VIRGINIA INTO WEL ROUTE IN REVERSE.	RG, JOIN N3 AND PASS HOWICK, MOOI RIVER, HARRISMITH, JOIN N5

		transport Department: Transport Province of KwaZulu-Natal		GAZETTE LGKZNG38-2019-DEC REGION: ALL	
1)	Application Nur	nber: APP0120524	2)	Gazette Number: LGKZNG38-2019-DEC	
3)	Applicant: PT S ID NO. 69041503 Association: UN		4)	Applicant Address: N101 UMLAZI TOWNSHIP 4031	
5)	Existing Licenc ID NO. 61100456	e Holder: JCT KHOZA 629087	6)	Existing Licence Holder Address: G1178 UMLAZI T/SHIP PO UMLAZI 4031	
7)	Type of application	tion: NORMAL TRANSFER	8)	Operating Licence Number: LGKZN1203001362	
9)	Vehicle Type: M	IINIBUS	10)	1 X 13 (SEATED) + 0 (STANDING)	
11)	Region: NINGIZ		- /	,	
12.1	FROM APPROVI MDAKANE ROAL LEFT TO APPRO	D BECOMING ROAD R1902, PICK AND 'DROP, TURN LEFT IN	NTO PRINO CH LANE, 1	ROAD, TURN LEFT INTO KING DINGANE LEFT INTO SIBUSISO SE MCWAYIZENI AND TURN LEFT INTO ISIPINGO OLD MAIN ROAD TURN RIGHT INTO NWABI ROAD BACK TO ISIPINGO OLD MAIN E.	
12.2	2202IR2202IR00048886 - CONDITIONS 1. ALL PASSENGERS WILL BE PICKED UP AND DROPPED OFF IN AREAS DESIGNATED BY THE MUNICIPALITY FOR SUCH PURPOSES2. NO PICK UP OF PASSENGERS WILL BE EFFECTED IN AREAS WHICH DO NOT FALL UNDER THE JURISDICTION OF THE ASSOCIATION SAVE PASSENGERS WHO ARE BEING CONVEYED DIRECTLY TO THE STARTING POINT3. ENTRY OR RANKING ON PRIVATE PROPERTY IS NOT PERMITTED WITHOUT THE WRITTEN PERMISSION OF THE LANDLORD, A COPY OF WHICH MUST BE SUPPLIED TO THE BOARD.4. WITHOUT HAVING ENTERED INTO AN AGREEMENT WITH OTHER OPERATORS ON A COMMON ROUTE AS CONTEMPLATED SECTION 88(2)(B) OF ACT 22 OF 2000, THE PICKING UP OR SETTING DOWN OF PASSENGERS ON SUCH ROUTE IS NOT PERMITTED. A COPY OF SUCH AGREEMENT MUST BE SUPPLIED TO THE BOARD.5. AT RANKS, WHETHER ON STREET OR OFF STREET, ONLY THE TAXIS THAT CAN BE ACCOMMODATED IN THE DEMARCATED AREA MAY OCCUPY THE RANK. EXCESS VEHICLES MUST HOLD ELSEWHERE.6. NO PICKING UP OR SETTING DOWN OF PASSENGERS PERMITTED ON ROUTE 5 ALONG THE WESTERN FREEWAY (N3) AND THE M12 ETHER WAY.				
12.3	2202IR239IVY00	048878 - UMLAZI TO QUEEN STREET			
	KING DINGANE, MSHIYENI MEM WARWICK AVEN STREET, RIGHT	LEFT INTO SIBUSISO MDAKANE ROAD R1902 PICK N' DRO DRIAL HOSPITAL, BACK TO MANGOSUTHU HIGHWAY, LEF IUE, TURN RIGHT TO WEST STREET DROP PASSENGERS	DP LEFT IN T INTO R10 ALONG WI	OAD LEFT INTO KING DINGANE BORABORA TURN AROUND TO ITO MANGOSUTHU HIGH WAY PICK 'N DROP LEFT INTO PRINCE 22, RIGHT INTO M4, LEFT INTO MOORE ROAD RIGHT INTO EST STREET RIGHT INTO POINT ROAD RIGHT INTO FISHER IELD STREET, LEFT INTO QUEEN STREET TAXI RANK AND	
	OR				
		TREET, RIGHT INTO RUSSELL STREET, LEFT INTO LEOPO IARKET, AND PROCEED TO THE TAXI RANK.	LD STREE	T, LEFT INTO MARKET ROAD, INTO THE SERVICE ROAD BEHIND	
	RETURN				
				OLD STREET, LEFT INTO MARKET ROAD, INTO WILLIAMS ROAD, SEED TO UMLAZI ALONG THE FORWARD ROUTE IN REVERSE.	
	LUTHULI FREEV		RD ROUTE	AMS ROAD, LEFT INTO MOORE ROAD, INTO INKOSI ALBERT IN REVERSE NB:NO PICKING UP OF PASSENGERS IN THE CBD ON	
12.4	2202IR239QA300048879 - UMLAZI- DALTON ROAD (INANDA FROM APPROVED TAXI RANK UMLAZI- STATION NORTH SIDE SOKESIMBONE ROAD, LEFT INTO KING DINGANE, BORABORA TURN TO KING DINGANE INTO SIBUSISO MDAKANE ROAD BECOMING ROAD R1902, PICK 'N DROP, JOINING SOUTH COAST ROAD, EDWIN SWALES VC DRIVE, M7 RIGHT INTO SARNIA ROAD PASS ROSSBURGH, RIGHT TURN UMBILO ROAD RIGHT TURN GALE STREET TURN RIGHT INTO DALTON ROAD TO APPROVED TAXI STOP IN DALTON ROAD. RETURN. FROM DALTON ROAD, TURN RIGHT INTO WILLIAMS ROAD, INTO SYDNEY ROAD, INTO SARNIA, UMBILO ROAD, INTO EDWIN SWALES VC DRIVE (M7),				
		UTH COAST ROAD, INTO MANGOSUTHU HIGHWAY (M30), F TE IN REVERSE TO UMLAZI TAXI RANK AT UMLAZI STATIO		D ROAD 1902 INTO SIBUSISO MDAKANE AND PROCEED AS PER SIDE.	
12.5	2202IR239BKG0 FROM APPROVI BACK INTO KING TURN LEFT INTO	0048881 - UMLAZI - R102 DURBAN INT. M30 UMLAZI OFF RA ED TAXI RANK UMLAZI STATION NORTH SIDE SOKESIMBO G DINGANE LEFT INTO SIBUSISO MDAKANE ROAD BECOM	AMP (MERE NE ROAD ING ROAD AD, TURN F	EWENT) TURN LEFT KING DINGANE, BORABORA ROAD TURN AROUND R1902 PICK 'N DROP, TURN LEFT INTO PRINCE MCWAHYENZI AND RIGHT INTO R102 TURN LEFT INTO PROSPECTION INDUSTRIAL	
12.6	FROM APPROVI DINGANE LEFT MSHIYENI MEM TURN LEFT INT	SIBUSISO MDAKANE ROAD BECOMING ROAD R1902 PICK DRIAL HOSPITAL TURN LEFT TO R102 UMBILO ROAD, BER 0 M13 AND TURN LEFT INTO RICHMOND ROAD, TURN RIGI RA ROAD TO APPROVED TAXI STOP IN SWANFIELD ROAD,	'N DROP T EA ROAD / HT INTO AI	LEFT KING DINGANE BORABORA TURN AROUND BACK TO KING URN LEFT MANGOSUTHU HIGHWAY PICK 'N DROP PRINCE AND PROCEED INTO AND ALONG THE WESTERN FREEWAY (N3) LEXANDRA ROAD, CLARK ROAD RIGHT INTO MOSS ROAD RIGHT D, AND RETURN ALONG THE SAME ROUTE TO UMLAZI NORTH TAXI	

2		transport Department: Transport Province of KwaZulu-Natal		GAZETTE LGKZNG38-2019-DEC REGION: ALL
1)	Application Nur	nber: APP0120525	2)	Gazette Number: LGKZNG38-2019-DEC
3)	Applicant: L MK ID NO. 84122568 Association: VU		4)	Applicant Address: P.O BOX592 CATORIDGE 3680
5)	Existing Licence ID NO. 62031604	e Holder: BP MNGUNI 146088	6)	Existing Licence Holder Address: PO BOX1210 UMKOMAAS KWA ZULU NATAL 4170
7)	Type of applicat	ion: NORMAL TRANSFER	8)	Operating Licence Number: LGKZN1003000746
9)	Vehicle Type: M	INIBUS	10)	1 X 10 (SEATED) + 0 (STANDING)
11)	Region: UGU-O	GWINI		
	STATED ABOVE ALTERNATIVELY FROM AMANDAY FREEWAY NOR ALTERNATIVELY DROM AMANDA AND TURN RIGH	IN ROUTE 1. (: WE JUNCTION TAXI RANK PROCEED ALONG ROAD N IT AND THEN PROCEED AS STATED IN ROUTE 1. (: WE JUNCTION TAXI RANK PROCEED ALONG ROAD N IT AND JOIN N2 FREEWAY NORTH.	UMBER P197 / 3	NTO N2 FREEWAY TOWARDS NORTH AND DRIVE ALONG AS 3 TURN RIGHT INTO ROAD NUMBER P78 THEN LEFT INTO N2 2 DRIVE STRAIGHT AND AFTER PASSING SAPPI THEN MAGABHENI
12.2	FROM AMANDA PROCEED ALON ALTERNATIVEL FROM AMANDA STATED ABOVE STREET, TURN ALONG AND FO REVERSE ROUT TAKE AN OFF R	IG R102 PASSING IIFRACOMBE THEN DRIVE TO THE /. WE JUCTION TAXI RANK PROCEED ALONG P197/ 3 TU IN ROUTE 1 CARRY ON WITH P78 BECOMING MACLE LEFT INTO MOODIE STREET THE RIGHT INTO R102 F LLOW THE SAME FORWARD ROUTE IN 1 ABOVE. E FROM RANK NUMBER 68A IN DURBAN FOLLOW TH	DESTINATION F JRN RIGHT INT AN STREET TH ROM SCOTTBU IE REVERSE RO KWARDS USING	COTTSBURGH DIRECTION TURN LEFT INTO R102 UMKOMAAS POINTS USING THE SAME FORWARD ROUTE IN 1 ABOVE. D P78 THEN LEFT INTO N2 FREEWAY NORTH AND DRIVE ALONG AS IEN TURN RIGHT INTO PATTERSON STREET BECOMING HARVEY RGH. AFTER PASSING IIFRACOMBE THEN UMGABABA CONTINUED DUTE AS STATED IN 1 ABOVE THEN ALONG N2 FREEWAY EITHER B THE SAME FORWARD ROUTE IN REVERSE TO THE STARTING BACK TO THE STARTING POINT.
12.3	2206SH2209WC	10055319 - SCOTTBURGH TO ISIPINGO		
	UMKOMAAS THI RYNE TURN LEF AMAHLONGWA DIRECTION AS I INTO PROSPEC	EN IIFRACOMBE AND CONTINUED ALONG R102 USIN T INTO R102 SCOTTBURGH BECOMING P188 DRIVE : AREA THEN TURN RIGHT INTO P78 AND LEFT INTO N N ROUTE 1 ABOVE. ALONG N2 FREEWAY TURN LEFT	G THE SAME FO STRAIGHT AND 2 FREEWAY NO 1 INTO JOYNER	HT INTO R102 FROM PARK RYNE CONTINUE ALONG PASSING DRWARD ROUTE IN 1 OR ALTERNATIVELY, ALONG ON R102 PARK TURN RIGHT INTO ROAD NUMBER P197/3 PASSING DRTH TOWARDS AMANZIMTOTI THEN FOLLOW THE SAME ROAD (PROSPECTON WEST) RIGHT INTO WILCOX ROAD M35 LEFT O ALEXANDER ROAD THEN PROCEED STRAIGHT TO THE TAXI
		TAXI RANK PROCEED ONTO ALEXANDER AVENUE A		THOMAS AVENUE THEN RIGHT INTO INWABI ROAD AND TURN LEFT IK TO THE STARTING POINT USING THE SAME FORWARD ROUTE IN

		transport Department: Transport Province of KwaZulu-Natal	GAZETTE LGKZNG38-2019-DEC REGION: ALL
12.4	2206SW21004R0	00055270 - UMKOMAAS TO DURBAN	
	CONTINUE AND	RANK IN UMKOMAAS DRIVE ALONG PATTERSON STREET BECC TURN RIGHT INTO R102 FROM SCOTTBURGH, AND PROCEED S D P491 WHICH LEADS TO N2 FREEWAY TOWARDS NORTH.	DMING HARVEY ROAD TURN LEFT INTO MOODIE STREET THEN TRAIGHT ALONG R102 NORTH PASSING IIFRACOMBE, AND EITHER
	ALTERNATIVEL	Υ.	
	RIGHT INTO N2 (PASSENGERS A	ON RAMP PROCEED ALONG N2 FREEWAY THEN LEFT INTO SEA IT A DESIGNATED AREA DRIVE BACK TO N2 FREEWAY NORTHW FT AGAIN INTO ADAMS ROAD IN AMANZIMTOTI. TURN RIGHT INT	ALONG R102. TURN LEFT INTO R603 (KINGSWAY/WINKLESPRUIT) AND JOONE ROAD DOONSIDE OFF RAMP AFTER SETTING DOWN (ADS. TURN LEFT INTO ADAMS ROAD OFF RAMP AND LEFT INTO LEWIS FO KINGSWAY R102 AND LEFT INTO ADAMS ROAD AND THEN DRIVE
	ALTERNATIVELY	<i>ι</i> ,	
	HEATHER ROAD FREEWAY. ON A) AND LEFT AGAIN INTÓ DICKENS ROAD THEN RIGHT INTO N2 F NRRIVAL AT PROSPECTON TURN LEFT INTO JOYNER ROAD BEC 1/35 AND THEN TURN RIGHT INTO PROSPECTON ROAD THEN LE	I PROCEED ALONG R102 PASSING KINGSWAY HISPITAL. LEFT INTO REEWAY NORTHWARDS AND CONTINUED DRIVING ALONG THE OMING JEFFELS ROAD AND PROCEED ALONG THEN TURN RIGHT INTO FT INTO N2 FREEWAY NORTHWARDS AND PROCEED ALONG
	ALTERNATIVEL	Υ.	
		D PROSPECTON ROAD AND RIGHT INTO OLD MAIN ROAD AND F I'H COAST ROAD TOWARDS MEREBANK THEN DURBAN.	IIGHT INTO PRINCE MCWAYIZENI DRIVE. TURN RIGHT INTO M30 THEN
	ALTERNATEVEL	_Y,	
	JOIN M4 INKOSI	ALBERT LUTHULI AND CONTINUE DRIVING ALONG M4, OR TURI	N THEN LEFT INTO R102 TOWARDS DURBAN. PROCEED ALONG AND N LEFT INTO AN OFF RAMP NEAR CLAIRWOOD HORSE RACE COURSE I COAST ROAD THEN CARRY ON ALONG R102 SOUTH COAST ROAD.
	ALTERNATIVELY	1,	
	INTO BALFOR R R102 EITHER. (A) TURN LEFT II AND FINALLY TU (B) PROCEED A	OAD BECOMING JACOBS ROAD THEN RIGHT INTO M4 ON RAMP NTO M7 / EDWIN SWALES DRIVE THEN RIGHT INTO R102 UMBILI JRN RIGHT INTO BEREA AND JOIN WEST STREET ND JOIN WISLEY ROAD TOWARDS MAYDON WARF THEN JOIN M 7 RIGHT ON M5 TOWARDS UMBILO DIRECTION AGAIN INTO UMB	
12.5	2206SW2209WC	00055311 - UMKOMAAS TO UMGABABA.	
		RANK IN UMKOMAAS DRIVE ALONG PATTERSON STREET BECC 22 FROM SCOTTBURGH, CONTINUED ALONG PASSING IIFRACO	DMING HARVEY STREET THEN TURN LEFT INTO MOODIE STREET AND MBE THEN ARRIVE AT UMGABABA.
	REVERSE ROUT FROM A TAXI RA	'E: NNK IN UMGABABA JOIN R102 THEN DRIVE ALONG BACK TO THI	E STARTING POINT.

2		transport Department:		GAZETTE LGKZNG38-2019-DEC	
Ę		Transport Province of KwaZulu-Natal		REGION: ALL	
1)	Application Nur	nber: APP0120527	2)	Gazette Number: LGKZNG38-2019-DEC	
3)	Applicant: GI SH ID NO. 80110452 Association: M/		4)	Applicant Address: P O BOX 8547 MERRIVALE HOWICK KWA-ZULU NATAL 3291	
5)	Existing Licence ID NO. NOT APP	e Holder: NOT APPLICABLE PLICABLE	6)	Existing Licence Holder Address: NOT APPLICABLE	
7) 9) 11)	Type of applicat Vehicle Type: M Region: UMGUN		8) 10)	Operating Licence Number: NOTAVAILABLE 1 X 15 (SEATED) + 0 (STANDING)	
12.1	22068A21004R10	0053261 - HOWICK TO DURBAN.			
	INBOUND.				
		STREET RANK- BEII TO HAVARD (KPH0003) TO DURBAN. AIN ZEEBERBERG N3.			
	FROM DUBBAN	TO SOMME STREET RANK BELL TO HAWARD (KPH0003)		
		NST MAKATHINI RANK ASSOCIATION NONE.			
12.2		0053262 - MAFAKATHINI TO HOWICK			
	INBOUND: FROM	/ MAFAKATHINI - MKHIZE - D1122/D1133 (KPV0005) TO S	OMME STRE	TT RANKBELL TO HARVARD (KPH 0003).	
12.3					
	P390,D1129(TO OUTBOUND FR	/I MGWAGWA-SILINTO P390-P402(KPV0014)TO (DESTINA DULELA-KPV0021),RETURN D1129,P390, KWASHIFU (KP OM: SOMME STREET RANK-BELL TO HARVARD (KPH000 35,CHRIS HANI, P390, KWASHIFU(KPH0069), P390, D1122	H0069),P390, 03)TO MGWA	CHRIS HANI,MR135, R103MAIN, MORLING, SOMME. GWA-SILINTO P390-P402 (KPV0014)ROUTE SOMME .BELL	
12.4	22068A22068T10	0053264 - MGWAGWA TO PIETERMARITZBURG			
	JAMES (KPC002 ZEEDERBER, N3 HAFFEJJEE (BE HAFFEJJEE (BE	6) ROUTE: P390,D1129 (TO DULELA KPV0021), RETURN 8, TOWN BUSH, CHATTERTON BOSHOFF, LANGALIBALE RG) STR RANK NO.3-PATON TO JAMES (KPC0026) TO (D	D1129 P390,I LE, RITIEF, H ESTINATION I3, ZEEDERB	IOSSEN HAFFEJEE (BERG)OUTBOUND: FROM (ORIGINAL): HOSSEN): MGWAGWA-SILINTO P390-P402(KPV0014)ROUTE : HOSSEN ERG, R103, MR135, CHRIS HANI, KP390 KWASHIFU (KPH0069), P390,	
	INTERCHANGE,	N3, TOWN BUSH, CHATTERTON, BOSHOFF, LANGALIBA		ERBERG, N3, CEDARA INTERCHANGE, N3, HILTON COLLEGE , HOSSEN HAFFEJJEE (BERG)	
12.5		0053265 - 5. MAFAKATHINI TO PIETERMARITZBURG			
	EMALANGENI-K	/I MAFAKATINI - MKHIZE - D0033 (KPV0005) HOSSEN HAF PV0076), P402, D1140 (TO KHOBONGO-KPV0010).	FEEJJEE (BE	RG) STR RANK NO.3 PATON TO (KPC0026) ROUTE :D1133, P402 (TO	
	RETURN.				
	HOOSEN HAFFE		BERG, N3, TO	WN BUSH CHATTERTON BOSHOFF, LANGALIBALELE, RITIEF,	
	OUTBOUND.				
	FROM HOOSEN DULELA KPV002		N, N3, ZEEDE	RBERG, R103 MR135, UNNAMED RD OUTBOUND A D1129 (TO	
	RETURN.				
	D1129 P390 ROU	JTE : D1133, (TO EMALANGENI-KPV0076).			
	RETURN.				
	P402, D1140, (T0	D KHOBONGO- KPV0010) RETURN D1140, D1133 (VIA PH	ENDUKA- KP	V008) D1133, UNNAMED RD MR135, R103 MAIN MORLING, SOMME.	
	OUTBOUND.				
	FROM SOMME	STR RANK-BELL TO HARVARD (KPV0003) TO MAFAKATH	HNI - MKHIZE	- D11333 (KPV0005).	
	ALTERNATE RO	UTINGS INBOUND.			
	A. D1133, P403,	(TO EMALANGENI-KPV0076) RETURN P403 (TO KHOBON	GO-KPV001), RETURN D1140,D1133, MAIN, MORLING, SOMME.	
	RESTRICTION SPECIAL CONDITION DISPUTES AGAINST MAFAKATHINI TAXI ASSOCIATION.				

		transport		GAZETTE
9		Department: Transport		LGKZNG38-2019-DEC
-	Alandang Share	Province of KwaZulu-Natal		REGION: ALL
1)	Application Nur	nber: APP0120529	2)	Gazette Number: LGKZNG38-2019-DEC
3)	Applicant: S NE ID NO. 74020653 Association: SC ASSOCIATION		4)	Applicant Address: 31 STEPPING STONE KITEFISH ROAD KWA-ZULU NATAL 3900
5)	Existing Licence ID NO. NOT APP	e Holder: NOT APPLICABLE PLICABLE	6)	Existing Licence Holder Address: NOT APPLICABLE
7)	Type of applicat	tion: NEW OPERATING LICENCE	8)	Operating Licence Number: NOTAVAILABLE
9)	Vehicle Type: M	INIBUS	10)	1 X 0 (SEATED) + 0 (STANDING)
11)	Region: DURBA	N CENTRAL		
12.1	FROM RANK (1 STREET PICK U SIMELANE PICK U PICK UP AND DI TRIP FROM BER PIXLEY KASEME AVENUE, LEFT I	P DROP, LEFT INTO BOSCOMBE PLACE AND ONTO MONTY UP AND DROP OFF, ONTO DAVID WEBSTER, INTO STEVE E 80P OFF, LEFT INTO KING DINIZULU ROAD PICK UP AND DF IEA ROAD TO RANK 112 A ADDINGTON HOSPITAL FROM BE 5 STREET, RIGHT INTO MAHATMA GHANDI ROAD, LEFT INTO NTO ERSKINE TERRACE INTO RANK 112A AT ADDINGTON I	NTO RUT NAICKEF BIKO ROA OP OFF REA ROA D BELL S HOSPITA	
12.2	2206LS2206LS00	0142039 - BLUE LAGOON 112C TO BEREA ROAD THROUGH	ST ANDF	REWS.
	INTO ARGYLE, L SOMTSEU ROAL PLAYFAIR, RIGH INTO ST ANDRE	.EFT INTO PLAYFAIR ROAD, RIGHT INTO SANDOWN ROAD, I D, RIGHT INTO PLAYFAIR LEFT INTO K E MASINGA ROAD, RI IT INTO DR. PRIXLEY KASEME ROAD, LEFT INTO MAHATMA	PICK UP GHT INT GHANDI N LEFT	, RIGHT INTO ANTON LEMBEDE, LEFT INTO BROAD STREET, RIGHT INTO JOSEPH NDULI, LEFT INTO ANTO LEMBEDE STREET, ONTO
	RIGHT INTO PAR STOP FOR PICK WAY, LEFT INTO SOMTSEU ROAL INTO SNELL PAR	RK STREET PICK UP AND DROP OFF, RIGHT INTO ALEXAND UP?S AND DROP OFF?S, LEFT INTO JOSEPH NDULI STREE) GILLESPIE STREET, RIGHT INTO BOSCOMBE PLACE, LEFT), RIGHT INTO SOL HARRIS CRESCENT, RIGHT INTO SANDC	er stre T, right Into K. Dwn ro/	DROP OFF, RIGHT INTO PARK STREET PICK UP AND DROP OFF, EET, LEFT INTO ST ANDREWS STREET, STOP AT THE DESIGNATED I INTO DR PIXLEY KASEME DROP OFF AND PICK UP ALONG THE E MASINGA ROAD, RIGHT INTO PLAYFAIR ROAD, LEFT INTO AD, LEFT INTO PLAYFAIR ROAD, RIGHT INTO ARGYLE ROAD, LEFT N RIGHT INTO SNELL PARADE, LEFT INTO RANK 112C. PICKING UP
	CASINO THE DE SANDOWN ROA MASINGA ROAD RIGHT INTO JUL	JE LAGOON THROUGH PINE STREET TO BEREA ROAD (KIN SIGNATED STOP, PICK UP AND DROP OFF, LEFT INTO SNEI D, PICK UP AND DROP OFF, LEFT INTO SOL HARRIS CRESC , RIGHT INTO BOSCOMBE, ONTO MONTY NAICKER STREET	LL PARA ENT, LE	JLU)FROM RANK 112C ON SNELL PARADE, INTO SUN COAST DE, RIGHT INTO ARGYLE, LEFT INTO PLAYFAIR ROAD, RIGHT INTO FT INTO SOMTSEU ROAD, RIGHT INTO PLAYFAIR, LEFT INTO K.E INTO JOSEPH NDULI STREET, LEFT INTO DAVID WEBSTER STREET, VE BIKO ROAD, LEFT INTO BOTANIC GARDENS ROAD, LEFT INTO
				Y KASEME, LEFT INTO GILLESPIE STREET, RIGHT INTO BOSCOMBE A ROAD, RIGHT INTO PLAYFAIR ROAD, LEFT INTO SOMTSEU, RIGHT
12.3	2206LS2206LS00	0142041 - RANK 112B BEREA ROAD TO 112A ADDINGTON H	OSPITAL	
	ALEXANDER ST STREET, RIGHT LEFT INTO PRIN	REET, LEFT INTO ST ANDREWS STREET, STOP AT THE DES INTO DR. PIXLEY KASEME DROP OFF AND PICK UP ALONG	IGNATE	HT INTO PARK STREET PICK UP AND DROP OFF, RIGHT INTO D STOP FOR PICK UPS AND DROP OFFS, LEFT INTO JOSEPH NDULI Y, RIGHT INTO MAHATMA GHANDI ROAD, THEN LEFT BELL STREET INE TERRACE, ONTO RANK 112A ADDINGTON HOSPITAL. PICK UP
	STREET PICK A AVENUE, PICK U LEFT INTO KING	ND DROP, LEFT INTO DR. PIXLEY KASEME, LEFT INTO MAH/ JP AND DROP OFF, LEFT INTO M.L SULTAN, LEFT INTO STE' I DINIZULU ROAD PICK UP AND DROP OFF OPPOSITE BERE	ATMA GH VE BIKO, A CENTF	ITO RUTHERFORD STREET PICK AND DROP, RIGHT INTO GILLESPIE IANDI, RIGHT INTO ANTON LEMBEDE, RIGHT INTO JULIUS NYERERE LEFT INTO BOTANIC GARDENS ROAD PICK UP AND DROP OFF, RE ON BEREA ROAD (KING DINIZULU ROAD).
12.4	FROM RANK 112 ALEXANDER ST RIGHT INTO DR K.E MASINGA R LEFT INTO PLAY	REET, LEFT INTO ST ANDREWS STOP AT THE DESIGNATED PIXLEY KASEME DROP OFF AND PICK UP ALONG THE WAY OAD, RIGHT INTO PLAYFAIR ROAD, LEFT INTO SOMTSEU RO	ROP OFF STOP F , LEFT IN DAD, RIG	, RIGHT INTO PARK STREET PICK UP AND DROP OFF, RIGHT INTO OR PICK UPS AND DROP OFFS, LEFT INTO JOSEPH NDULI STREET, ITO GILLESPIE STREET, RIGHT INTO BOSCOMBE PLACE, LEFT INTO SHT INTO SOL HARRIS CRESCENT, RIGHT INTO SANDOWN ROAD, E, RIGHT INTO DESIGNATED STOP AT SUNCOAST CASINO, THEN
	INTO ARGYLE, L SOMTSEU ROAL PLAYFAIR RIGH INTO ST ANDRE	EFT INTO PLAYFAIR ROAD, RIGHT INTO SANDOWN ROAD, I D, RIGHT INTO PLAYFAIR, LEFT INTO K.E MASINGA ROAD, R T INTO DR. PIXLEY KASEME ROAD, LEFT INTO MAHATMA GI	PICK UP IGHT INT HANDI, F FT INTO	STOP, PICK UP AND DROP OFF, LEFT INTO SNELL PARADE, RIGHT AND DROP OFF, LEFT INTO SOL HARRIS CRESCENT LEFT INTO FO BOSCOMBE, LEFT INTO GILLESPIE STREET, RIGHT INTO RIGHT INTO ANTON LEMBEDE, LEFT INTO BROAD STREET, RIGHT JOSEPH NDULI, LEFT INTO ANTON LEMBEDE STREET, RIGHT INTO 112B.

		transport Department: Transport Province of KwaZulu-Natal		GAZETTE LGKZNG38-2019-DEC REGION: ALL
1)	Application Nun	nber: APP0120532	2)	Gazette Number: LGKZNG38-2019-DEC
3)	Applicant: DT M ID NO. 52052559 Association: KC		4)	Applicant Address: P.O BOX 1458 KOKSTAD KWAZULU-NATAL
5)	Existing Licence ID NO. NOT APF	B Holder: NOT APPLICABLE	6)	4700 Existing Licence Holder Address: NOT APPLICABLE
7)	Type of applicat	ion: NEW OPERATING LICENCE	8)	Operating Licence Number: NOTAVAILABLE
7) 9)	Vehicle Type: M		8 <i>)</i> 10)	1 X 13 (SEATED) + 0 (STANDING)
11)	Region: SISON		10)	
12.1	FROM DOWER S UMZIMKULU, IXO STREET INTO B INTO N3 AND US	DPO, RICHMOND AND THORNVILLE JOIN UMLAAS F EREA TAXI RANK IN DURBAN. ON RETURN FROM B E THE FORWARD ROUTE TO KOKSTAD IN REVERS	ROAD TO N3 TO G EREA TAXI RANK	STREET, AND JOIN HOPE STREET, JOIN R56 DROP AND PASS IREY/ BROAD STREET TO SMITH STREET TO M4 TO BROOK TO THEATRE LANE, JOIN WEST STREET INTO RUSSEL STREET
12.2	FROM DOWER S R56 TO UMZIMK HOWICK, MOOI BREE STREET T	RIVER, HARRISMITH, WARDEN, VILLERS, HIELDELB	RA ROAD TO COM BERG, BOKSBURG	, HOPE STREET, IMERCIAL ROAD IN PIETERMARITZBURG, JOIN N3 DROP AND PASS 3, SPRUIT AND ALBERTON STREET JOIN M2 TO RISSIK STREET TO 1 JOIN WOLMARANS STREET TO M2 HIGHWAY AND JOIN N3 AND
12.3	22024E11008Z10052953 - KOKSTAD TO JOHANNESBURG FROM DOWER STREET (KOKSTAD TAXI RANK) INTO MAIN STREET JOIN R394 TO FRANKLIN, TO SWARTBERG, DROP AND PASS UNDERBURG, BULWER, BOSTON, MPOPHOMENI, JOIN N3 AT HOWICK THEN DROP AND PASS MOOIRIVER, ESTCOURT, JOIN N11 TO LADYSMITH THROUGH MAIN STREET REJOIN THE N11 THEN DROP AND PASS LADYSMITH, DANHAUSER, NEWCASTLE, VOLKRUST, JOIN R23 TO STANDERTON ALONG R23/ R546/R547/R50 AND ALONG R546 DROP AND PASS EMBALENHLE SECUNDA TO LEANDRA,JOIN N17 DROP AND PASS DEVON, SPRINGS, BRAKPAN, GERMISTON TO M2 TO RISSIK STREET TO BREE STREET TO WANDERERS STREET TO PARK STATION TAXI RANK IN JOHANNESBURG AND ON RETURN JOIN WOLMARANS STREET TO M2 HIGHWAY TO N3 AND VIA THE SAME ROUTE TO KOKSTAD IN REVERSE.			
12.4	FROM DOWER S BOSTON, MPOP ALBERTON, JOI	HOMENI, JOIN N3 AT HOWICK DROP AND PASS MO	OI RIVER, HARRI TO JOHANNESB	RANKLIN, SWARTBERG AND JOIN R617 TO UNDERBERG, BULWER, SMITH, WARDEN, VILLERS, HEILDBERG, BOKSBURG, SPRUIT, URG TAXI RANK AT PARK STATION IN GAUTENG, AND ON RETURN STAD IN REVERSE.
12.5	FROM DOWER S BULWER,BOSTO DEVON,SPRING JOHANNESBURG		PASSENGERS AI TO BREE STREE DALE TO CARLTC	ND PASS MOOI RIVER,ESTCOURT,PASS T TO WANDERERS STREET TO PARK STATION TAXI RANK IN NVILLE TAXI RANK AND BACK THE SAME ROUTE TO
12.6	22024E21009Z00 FROM KOKSTAD	052941 - KOKSTAD TO LUSIKISIKI • TAXI RANK IN DOWER STREET JOIN MAIN STREET	T, JOIN HOPE STF	REET REJOIN R56 TO N2 DROP AND PASS PAKADE R61 TO D PORT ST JOHNS AND ON RETURN SAME ROUTE TO KOKSTAD IN
12.7	REVERSE. 22024E2100H310052944 - KOKSTAD TO PIETERMARITZBURG. FROM DOWER STREET (KOKSTAD TAXI RANK) JOIN MAIN STREET, GROOM STREET JOIN HOPE STREET REJOIN R56 DROP AND PASS UMZIMKULU, IXOPO, RICHMOND, THORNVILLE, JOIN ALEXANDRA STREET / ROAD TO FRENCH ROAD TO EDENDALE ROAD/R103/M70 TO STATION ROAD			
12.8		ETERMARITZBURG AND ON RETURN SAME ROUTE 0052945 - KOKSTAD TO PIETERMARITZBURG.	TO KOKSTAD IN	REVERSE.
12.0	FROM DOWER S AND PASS UNDE JOIN M70/ EDEN			DP AND PASS R617 FRANKLIN TO SWARTBERG JOIN R617 DROP RG AND ON
12.9	FROM DOWER S	22024E22019O10052934 - 1.KOKSTAD TO UMTATA FROM DOWER STREET (KOKSTAD TAXI RANK), JOIN MAIN STREET, TURN TO GROOM STREET JOIN HOPE STREET, REJOIN R56 TO N2 DROP AND PASS PAKADE STATION N2 TURN OFF TO NTSIZWE ROAD IN MOUNT AYLIFF TAXI RANK, JOIN R56 TO MOUNT FRERE TAXI RANK AT MAIN ROAD, N2 TO QUMBU, N2 TO TSOLO N2 UMTATA THROUGH MADERIA STREET TO YOLK STREET TO MAIN RANK IN UMTATA AND RETURN ALONG THE SAME ROUTE		
12.10	FROM DOWER S	0052935 - KOKSTAD TO MATATIELE ITREET (KOKSTAD TAXI RANK) JOIN MAIN STREET, 6 TO MAIN STREET TAXI RANK IN MATATIELE AND		TREET, JOIN HOPE STREET TURN TO R56 DROP AND PASS NG THE SAME ROUTE TO KOKSTAD IN REVERSE.
12.11	22024E2024E00052943 - KOKSTAD TO TABANKULU FROM KOKSTAD TAXI RANK DOWER STREET JOIN MAIN STREET, TURN TO GROOM STREET JOIN HOPE STREET R56 REJOIN R56 TO N2 DROP AND PASS PAKADE STATION TURN OFF TO NTSIZWA STREET DROP AT TAXI RANK JOIN R56 TURN OFF PUTHI TO TABANKULU TAXI RANK AT MAIN STREET AND ON RETURN SAME ROUTE TO KOKSTAD IN REVERSE.			
12.12	22024E22024E00	052947 - 9.KOKSTAD TO MOUNT AYLIFF		
				STREET, AND JOIN HOPE STREET, JOIN R56, INTO N2 (DROP OF TAXI RANK AND RETURN SAME ROUTE TO KOKSTAD.

2		transport Department: Transport	GAZETTE LGKZNG38-2019-DEC			
4	Annual Sure	Province of KwaZulu-Natal	REGION: ALL			
2.13	22024E22024E0	0052949 - 11.FROM KOKSTAD TO OTHER PROVINCES:	FREESTATE, GAUTENG, CAPE, ETC.			
	FROM DOWER STREET (KOKSTAD TAXI RANK) REJOIN MAIN STREET, JOIN HOPE STREET, REJOIN R56 TO UMZIMKULU DROP AND PASS IXOPO, RICHMOND, THORNVILLE JOIN ALEXANDRA ROAD TO COMMERCIAL ROAD IN PIETERMARITZBURG, JOIN N3 DROP AND PASS HOWICK, HARRISMITH WARDEN TO R103 TO R546 VREDE, PERDEKOP TO STANDERTON THROUGH R50/R546/R547/R25 AND ALONG R547 TO EMBALENHLE TAXI RANK IN MPUMALANGA AND ON RETURN BY THE SAME ROUTE TO KOKSTAD.					
2.14	FROM DOWER		AE ROAD, INTO STEMERE STREET, INTO MATHE STREET, INTO MASINYANE TO NKOYNA ROAD, INTO GCADINJA ROAD AND RETURN.			
2.15	FROM (KOKSTA RETURN ALONO		HOPE STREET, JOIN R56 TO PAKADE STATION, JOIN R61 TO FORT DONALD AND XI RANK DOWER STREET, JOIN MAIN STREET, JOIN R394 TO FRANKLIN R617			
2.16			R56 PASS THE MAXIMUM PRISION TO GOGELA TAXI RANK AND ON RETURN			
		D TAXI RANK DOWER STREET JOIN MAIN STREET TO I STAD - NTSIKENI.	HOPE STREET TO R56 TO PAKKIES TAXI RANK AND ON RETURN SAME ROUTE TO			
	FROM KOKSTAL KOKSTAD.	D TAXI RANK DOWER STREET JOIN HOPE STREET TO I	R56 TO NTSIKENI TAXI RANK AND RETURN ALONG THE SAME ROUTE TO			
2.17		0052958 - KOKSTAD TO PAKKIES D TAXI RANK DOWER STREET JOIN MAIN STREET TO H	IOPE STREET TO R56 TO PAKKIES TAXI RANK AND ON RETURN SAME ROUTE TO			
2.18		0052960 - KOKSTAD TO UMZIMKULU D TAXI RANK DOWER STREET JOIN HOPE STREET TO I	R56 TO NTSIKENI TAXI RANK RETURN ALONG THE SAME ROUTE TO KOKSTAD.			
2.19			STREET HOPE STREET JOIN R56 TO UMZIMKULU TAXI RANK AND BACK SAME			
2.20		0052963 - CHARTER SERVICE D TAXI RANK TO POINT WITHIN THE PROVINCE OF KZN	I ONLY. NO PICKING UP OR SETTING DOWN OF PASSENGERS EN ROUTE.			
2.21	22024E22024E00127316 - KOKSTAD TO MOUNT FLETCHER FROM DOWER STREET, MAIN STREET, JOIN BARKER STREET, JOIN HOPE STREET, TURN TO R56, DROP OFF PASSWNGERS AND PASS CERDAVILLE R56 TO MAIN STREET, DROP OFF PASSENGERS AND PASS STATION ROAD IN MATATIELE, JOIN MAIN STREET TO R56 TO MAIN STREET IN MOUNT FLETCHER AND BACK SAME ROUTE TO KOKSTAD.					
2.22	22024E22024E00127317 - KOKSTAD TO CEDARVILLE FROM DOWER STREET, JOIN MAIN STREET, JOIN BARKER STREET, JOIN HOPE STREET, TURN TO R56 TO CEDARVILLE R56 TO MAIN STREET TAXI AND BACK SAME ROUTE TO KOKSTAD.					
2.23	22024E22024E00127322 - KOKSTAD TO MT FRERE FROM DOWER STREET, MAIN STREET, TURN TO GROOM STREET, JOIN HOPE STREET.REJOIN R56 TO N2, DROP PASSENGERS AND PASS PAKADE STATION N2 TO MT AYLIFF, JOIN R56 TO MT FRERE TAXI RANK AND BACK SAME ROUTE TO KOKSTAD.					
2.24	22024E22024E00127427 - KOKSTAD TO SWARTBERG FROM DOWER STREET, MAIN STREET, JOIN R394, DROP OFF PASSENGERS AND PASS R617, DROP OFF PASSENGERS AND PASS FRANKLIN TO SWARTBERG TAXI RANK AND BACK SAME ROUTE TO KOKSTAD.					
2.25	5 22024E22024E00127428 - KOKSTAD TO TIGER HOEK FROM DOWER STREET, MAIN STREET JOIN GROOM STREET, JOIN HOPE STREET TO R56 TURN LEFT TO SINGISI ROAD, DROP OFF PASSENGERS PASS NGWINJINI TO TIGERHOEK TAXI RANK AND BACK SAME ROUTE TO KOKSTAD.					
2.26			, TURN LEFT TO SINGISI ROAD TO NGWINJINI TAXI RANK AND BACK SAME			
2.27		0127323 - 26. KOKSTAD TO HARDING				
2.28	RANK IN MAIN S	STREET, MAIN STREET, TORN TO GROOM STREET, JO STREET AND ON RETURN SAME ROUTE TO KOKSTAD. 0052946 - 8.KOKSTAD TO HAMMERSDALE.	IN HOPE STREET, REJOIN R56 PASS STAFFORD'S POST, JOIN N2 TO HARDING			
2.20	FROM DOWERS HOPE STREET UMLAAS ROAD	STREET (KOKSTAD TAXI RANK) ALONG MAIN STREET (REJOIN R56 TO UMZIMKULU DROP AND PASS IXOPO, F TO N3 JOIN R103 TO NTSIMBINI ROAD TO GEORGEDAL /I RANK IN MPUMALANGA IN HAMMARSDALE AND ON F	RICHMOND, THORNVILLE, JOIN .E/ OLD MAIN ROAD MEYIWA			
2.29	22024E22067A10127324 - KOKSTAD TO PORT SHEPSTONE FROM DOWER STREET, MAIN STREET, TURN TO GROOM STREET, JOIN HOPE STREET, REJOIN R56, PASS STAFFORD'S POST, JOIN N2, DROP OFF PASSENGERS AND PASS HARDING, PASS IZINGOLWENI TO MARBURG TO POST SHEPSTONE AND BACK SAME ROUTE TO KOKSTAD.					
2.30	22024E31001F10052940 - 3.KOKSTAD TO BIZANA FROM DOWER STREET (KOKSTAD TAXI RANK) JOIN MAIN STREET, TURN TO GROOM STREET, JOIN HOPE STREET, REJOIN R56 TO N2 DROP AND PASS R61 PAKADE STATION TURN MAGUSHENI R61 TO BIZANA TAXI RANK IN MAIN STREET AND ON RETURN SAME ROUTE TO KOKSTAD.					
2.31	FROM DOWER S	127314 - KOKSTAD TO FLAGSTAFF STREET, MAIN STREET,TO GROOM STREET JOIN HOP R61, PASS MAGUSHENI TO FLAGSTAFF TAXI RANK AND	E STREET, REJOIN R56 TO N2, DROP OFF PASSENGERS AND PASS R61 PAKADE D BACK SAME ROUTE TO KOKSTAD.			
12.32	FROM DOWER S UNDERBURG, B BETHLEHEM,SE	BULWER, BISTON, MPOPHOMENI JOIN N3 AT HOWICK D	IN R394 DROP AND PASS FRANKLIN TO SWARTBURG, JOIN R617 VIA IROP AND MOOI RIVER, ESTCOURT TO HARRISMITH JOIN N5 DROP AND PASS JEMMAN TO THABONG MOTHUSI TAXI RANK IN WELKOM IN THE FREE STATE TEVERSE.			

transport GAZETTE Department: LGKZNG38-2019-DEC Transport **REGION: ALL** Province of KwaZulu-Natal 2206WA2206WA00053271 - THEMBENI TO ISITHEBE FROM THEMBENI TAXI RANK PICK UP PASSENGERS AND PROCEED TO GRAVEL ROAD PICKING UP AND DROPPING PASSENGERS AT NGUBANDE, NSIMBINI, TSHENI, SINETHEMBA, MAPHATHA STORE, EZIHLABATHINI, MBOKAZI AND EPOSINI, TURN LEFT INTO NEMBE ROAD AND KWA-MANQELE AND FOLLOW THE SAME AS ON ROUTE NO.3, DROP-OFF PASSENGERS AT ISITHEBE DIRECT AND RETURN, ALTERNATIVELY, PICK UP PASSENGERS AT NSIMBINI, NGUBANDE, CORNER HOUSE, THEMBENI, MAGWAZA AND TURN RIGHT TO NDULINDE GRAVEL ROAD AND RIGHT ON MAIN ROAD P459 DROP-OFF AND PICK-UP PASSENGERS AT ISITHEBE DIRECT AND RETURN 12.33 KZPRERC2770668 - KOKSTAD TO EXTENSION 7 FROM KOKSTAD TAXI RANK IN DOWER STREET, TURN LEFT INTO MAIN STREET, LEFT INTO BARKER STREET, TURN RIGHT INTO HOPE STREET, TURN LEFT INTO WYLDE ROAD INTO ELLIOT STREET TO THE HOSPITAL, TURN LEFT TO R56 TOWARDS BONGWENI CMAX PRISON, BACK IN TO R56 TURN LEFT INTO ELLIOT STREET JOIN STRECHT, THEN TURN LEFT TO JOIN HOPE STREET, TURN LEFT TO EXTENSION 7 AND JOIN MT CURRIE LEFT INTO ELLIOT STREET JOIN STRECHT, THEN TURN LEFT TO JOIN HOPE STREET, TURN LEFT TO EXTENSION 7 AND JOIN MT CURRIE 12.34 DRIVE AND RETURN TO KOKSTAD TAXI RANK. KZPRERC2770717 - KOKSTAD TO SHAYAMOYA FROM KOKSTAD TAXI RANK IN DOWER STREET, TURN LEFT INTO MAIN STREET TURN LEFT TO BARKER STREET, JOIN HOPE STREET, TURN LEFT INTO AVENUE STREET TURN LEFT TO MURRAY STREET INTO MT CURRIE ROAD TURN LEFT TO NKOSI ALBERT LUTHUL ROAD JOIN JOE SLOVO, TURN RIGHT TO ROBERT SOBUKVE ROAD TURN RIGHT TO SOLOMON MAHLANGU ROAD TURN LEFT TO STEVE BIKO ROAD, TURN RIGHT TO CHNIS HANI JOIN THABO MBEKI ROAD, TURN RIGHT JOIN CHRIS HANI STREET AND TURN LEFT JOIN R617, JOIN HOPE STREET BACK TO KOKSTAD TAXI RANK. 12.35 12.36 KZPRERC2770766 - KOKSTAD TO KRANSDRAAI RECHEINER DE AUX NOVER STREET, MAIN STREET, JOIN HOPE STREET, R617 PROCEED AND TURN RIGHT INTO D609, TURN LEFT INTO D631, TURN RIGHT INTO D644 (KRANSDRAAI) AND RETURN TO KOKSTAD TAXI RANK. 12.37 KZPRERC2770815 - KOKSTAD TO WYNSBURG THENE TO THE ADDALE TO WHEN STREET, MAIN STREET, JOIN HOPE STREET, R617 PROCEED AND TURN RIGHT TO D609 TURN RIGHT INTO D662 TO WYNSBURG AND RETURN TO KOKSTAD TAXI RANK. 12.38 KZPRERC2770864 - KOKSTAD TO MAKHOBA REFUNCTION TO THE REPORT OF TH 12.39 KZPRERC2770913 - KOKSTAD TO MARAISKOP RETURN TO KOKSTAD TAXI RANK IN DOWER STREET, MAIN STREET JOIN HOPE STREET, R617 PROCEED AND TURN LEFT INTO P604 TO MARIASKOP AND RETURN TO KOKSTAD TAXI RANK. KZPRERC2770962 - KOKSTAD TO HORSE-SHOE LOCATION 12.40 FROM DOWER TAXI RANK, TURN RIGHT INTO NQUBELA ROAD AND PROCEED TO HORSE-SHOE TAXI RANK AND RETURN

A CONTRACTOR		transport Department: Transport Province of KwaZulu-Natal		GAZETTE LGKZNG38-2019-DEC REGION: ALL
1)	Application Nun	iber: APP0120535	2)	Gazette Number: LGKZNG38-2019-DEC
3)	Applicant: GI SHELEMBE ID NO. 8011045216081 Association: MAFAKATHINI HAZA MGWAGWA TAXI ASSOC.		4)	Applicant Address: HOUSE NO 930954 HHAZA LOCAION (INADI AREA) 3291
5)	Existing Licence Holder: NOT APPLICABLE ID NO. NOT APPLICABLE		6)	Existing Licence Holder Address: NOT APPLICABLE
7)	Type of applicat	ion: NEW OPERATING LICENCE	8)	Operating Licence Number: LGKZN0403002428
9)	Vehicle Type: M	INIBUS	10)	1 X 15 (SEATED) + 0 (STANDING)
11)	Region: UMGUN	IGUNDLOVU		
12.1	22068A22068T10053264 - MGWAGWA TO PIETERMARITZBURG INBOUND: FROM (ORIGINAL): MGWAGWA SILINTO P390- P402 (KPV0014) TO (DESTINATION): HOSSEN HAFFEJJE (BERG) STRRANK NO.3 PATON TP JAMES (KPC0026) ROUTE: P390,D1129 (TO DULELA KPV0021), RETURN D1129 P390,KWASHIFU (KPH0069), P390, CHRIS HANI, MR135, R103, ZEEDERBER, N3, TOWN BUSH, CHATTERTON BOSHOFF, LANGALIBALELE, RITIEF, HOSSEN HAFFEJEE (BERG) OUTBOUND: FROM (ORIGINAL): HOSSEN HAFFEJJEE (BERG) STR RANK NO.3-PATON TO JAMES (KPC0026) TO (DESTINATION): MGWAGWA-SILINTO P390-P402(KPV0014)ROUTE : HOSSEN HAFFEJJEE (BERG) STR MASUKWANA (EAST), CHURCH, GREYTOWN. N3, ZEEDERBERG, R103, MR135, CHRIS HANI, KP390 KWASHIFU (KPH0069), P390, D1129 (TO DULELA-KPV0021), RETURN D1129, P390 ALTERATE ROUTINGS INBOUND: A: P390,D1129 (TO DULELA-KPV0021), RETURN D1139, P390 KWASHIFU (KPH0069), P390, CHRIS HANI, MR139, R103, ZEEDERBERG, N3, CEDARA INTERCHANGE, N3, HILTON COLLEGE INTERCHANGE, N3,TOWN BUSH, CHATTERTON, BOSHOFF, LANGALIBALELE, RITIEF, HOSSEN HAFFEJJEE (BERG)			

		transport Department: Transport Province of KwaZulu-Na			GAZETTE LGKZNG38-2019-DEC REGION: ALL			
	Application Num	nber: APP0120536		•	Gazette Number: LGKZNG38-2019-DEC			
1) 3)	Applicant: TE M ID NO. 82081257	NTAMBO		2) 4)	Applicant Address: PO BOX 50137 OSIZWENI 2952			
5)	Existing Licence ID NO. 72030155	e Holder: JW MNTAMBO 520086		6)	Existing Licence Holder Address: P. O. BOX 50137 OSIZWENI KWAZULU-NATAL 2952			
7)	Type of applicat	tion: NORMAL TRANSFER	:	B)	Operating Licence Number: LGKZN0103001088			
9)	Vehicle Type: M	IDIBUS		10)	1 X 22 (SEATED) + 0 (STANDING)			
11)	Region: AMAJU	BA						
12.1	2100F52100F500	0047405 - NEWCASTLE (TERMINUS	STREET) TO NEWCASTLE (A	ALLEN	STREET TAXI RANK)			
	TUGELA STREE		VAN ECK STREET, LEFT IN	to ac	LEFT INTO ALLEN STREET, RIGHT INTO DRAKENSBERG, LEFT INTO JUAMARINE STREET, RIGHT AMETHYST STREET, RIGHT AXI RANK			
12.2	2100F62100F500	0047392 - OSIZWENI POST OFFICE	TO NEWCASTLE (TERMINUS	STRE	EET TAXI RANK)			
	LEFT INTO MR48	II POST OFFICE OSIZ3 STREET, TU 83, TURN LEFT INTO N11 ROAD, RIG STREET TAXI RANK NEWCASTLE AN	GHT INTO ALLEN STREET, L	EET, T EFT IN	URN RIGHT INTO OB 2 STREET, TURN LEFT OSIZ 1 STREET, TURN ITO KIRKLAND STREET, TURN RIGHT INTO VOORTREKKER STREET			
12.3	2100F521005B10	0047394 - NEWCASTLE TO NONGOM	МА					
		TLE TAXI RANK, LEFT KIRKLAND, R I RANK AND RETURN.	IGHT ALLEN STREET, LEFT	N11, F	RIGHT MR483, RIGHT R34 LEFT R33 ONTO R69 RIGHT INTO R618 TO			
12.4	2100F52100NE1	0047395 - NEWCASTLE TO EMPANO	3ENI					
					NTO ALLEN STREET, TURN LEFT INTO N11, TURN RIGHT INTO			
12.5		MR483, TURN RIGHT INTO R34, INTO THE TAXI RANK IN EMPANGENI AND RETURN. 2100F52100GN10047396 - NEWCASTLE TO NQUTHU						
	FROM NEWCAS		GHT ALLEN STREET LEFT N	11 RIG	GHT MR483 RIGHT R34 ONTO NKANDE ROAD TO NQUTHU TAXI			
12.6	2100F52100M110047397 - NEWCASTLE TO DUMBE							
	PAULPIETERSB	URG AND RETURN.		MR48	3 RIGHT R34 LEFT R33 RIGHT DUMBE TAXI RANK IN			
12.7		0047398 - NEWCASTLE TO VRYHEII TI E TAXI BANK I EET INTO KIBKI A		FFT M	IR483 RIGHT R34 LEFT R33 LEFT TO R33 VRYHEID TAXI RANK AND			
	RETURN.							
12.8	2100F52100H310047399 - NEWCASTLE TO DURBAN							
		TLE TAXI RANK, LEFT KIRKLAND, R ENI ROAD DURBAN TAXI RANK AND		T N11,	LEFT N3, LEFT INTO ALICE STREET LEFT INTO ALBERT STREET			
12.9	2100F521003Q10	0047401 - NEWCASTLE TO DUNDEE						
12.10	FROM NEWCASTLE TAXI RANK, LEFT KIRKLAND RIGHT ALLEN STREET RIGHT N11 LEFT R621 LEFT R68 TO DUNDEE TAXI RANK AND RETURN. 2100F521003Q10047402 - UTRECHT TO NEWCASTLE			EFT R621 LEFT R68 TO DUNDEE TAXI RANK AND RETURN.				
	FROM UTRECHT RANK IN NEWCA		3, INTO N11, INTO ALLEN ST	REET,	RIGHT INTO VOORTREKKER STREET TO TERMINAS STREET TAXI			
12.11	2100F52100F500	0047404 - NEWCASTLE TO NEWCAS	TLE (TERMINUS STREET TA	XI RA	NK)			
	FROM NEWCASTLE TAXI RANK, RIGHT INTO SUTHERLAND STREET, RIGHT INTO KIRKLAND STREET, ONTO HATHORN STREET, LEFT PANORAMA DRIVE, LEFT BOUNDRY ROAD (LENNOXTON), RIGHT INTO LINK STREET, INTO HOSPITAL STREET, LEFT INTO SUTHERLAND STREET, RIGHT INTO TERMINUS STREET TAXI RANK NEWCASTLE AND RETURN.							
12.12		0047414 - DICKS FARM (MR483) TO		REET	TAXI RANK)			
	FROM DICKS FARM IN OSIZWENI ALONG MR483, TURN RIGHT INTO ALBERT WESSELS STREET, TURN RIGHT INTO HARDWICK STREET, TURN LEFT INTO HARDING STREET, RIGHT INTO ALLEN STREET, LEFT INTO KIRKLAND STREET, RIGHT INTO VOORTREKKER STREET, RIGHT INTO TERMINUS STREET TAXI RANK NEWCASTLE AND RETURN				LS STREET, TURN RIGHT INTO HARDWICK STREET, TURN LEFT , RIGHT INTO VOORTREKKER STREET, RIGHT INTO TERMINUS			
12.13	2202BS2100F600	2202BS2100F600047418 - OSIZWENI TOP RANK P209 TO KWA-MDAKANE TAXI RANK						
	FROM OSIZWEN	II TOP RANK P209 ROAD TO KWA-M	IDAKANE TAXI RANK AND R	ETUR	Ν.			
12.14	2100F57100LX10	0047419 - OSIZWENI TO MADADENI						
	FROM OSIZWEN	II TOWNSHIP ALL UNITS TO MADAE	ENI TOWNSHIP ALL SECTIO	NS A	ND RETURN.			
12.15	2100F521004P10	0047400 - NEWCASTLE TO PIETERN	IARITZBURG					
		TLE TAXI RANK, LEFT KIRKLAND, R BURG TAXI RANK AND RETURN.	IGHT ALLEN STREET, RIGH	T N11,	LEFT INTO N3 RIGHT INTO CHURCH STREET TO			

		transport Department: Transport Province of KwaZulu-Natal		GAZETTE LGKZNG38-2019-DEC REGION: ALL			
1)	••	nber: APP0120539	2)	Gazette Number: LGKZNG38-2019-DEC			
3)	Applicant: JD G ID NO. 6804105 Association: ZA		4)	Applicant Address: PO BOX 46595 HIBBERDEN KWAZULU-NATAL			
5)	Existing Licenc ID NO. NOT APP	e Holder: NOT APPLICABLE PLICABLE	6)	4265 Existing Licence Holder Address: NOT APPLICABLE			
7)	Type of applica	tion: NEW OPERATING LICENCE	8)	Operating Licence Number: NOTAVAILABLE			
9)	Vehicle Type: M		10)	1 X 15 (SEATED) + 0 (STANDING)			
11)	Region: UGU-O	GWINI					
12.1	2100HE11008Z1	0054980 - 4. PORT SHEPSTONE TO JOHANNESBURG.					
				URN WINKELSPRUIT TO UMBUMBULU TO PIETERMARITZBURG TO TO WANDERERS STREET TAXI RANK JOHANNESBURG AND			
12.2	2100HE21004R1	0054976 - PORT SHEPSTONE TO DURBAN					
	ROAD TO OFF L			BBERDENE, FAFA, UMKOMAAS, AMANZIMTOTI JOINING JOURNEY IRN TO PORT SHEPSTONE OFFLOAD, UMTHWALUME, HIBBERDENE			
12.3	2100HE3202US1	0054979 - PORT SHEPSTONE TO MTATA					
	UMTATA TO MA	PORT SHEPSTONE TAXI RANK TO MANDELA DRIVE ALONG N2 IZINGOLWENI- HARDING- KOKSTAD OFF LOAD MT AYLIFF, QUMBU, TSOLO, MT FREE TO UMTATA TO MADERIA STREET, AND RETURN TO PORT SHEPSTONE. OFF LOAD PADDOCK, MURCHISON, BOBOYI, MARBURG BATES DIRECT TO PORT ISHEPSTONE TAXI RANK.					
12.4	22067A22066O1	22067A22066O10054977 - 2. PORT SHEPSTONE TO UMZINTO					
	PORT SHEPSTO	PORT SHEPSTONE TAXI RANK ALONG RYDER STREET JOINING R102 TO HIBBERDEN JOINING SEZELA ROAD TO UMZINTO TAXI RANK RETURN TO PORT SHEPSTONE TAXI RANK OFF LOAD FAFA, HIBBERDENE DIRECT TO PORT SHEPSTONE TAXI RANK.					
12.5	22067A22067A0 PASSENGERS E		I THE PRC	VINCE OF KZN ONLY. NO PICKING UP OR SETTING DOWN OF			
12.6	TURN RIGHT IN HOSPITAL, DRC FROM APPROVI OFF AT IZINGOI STREET AND IN	KZPRERC2710153 - FROM APPROVED TAXI RANK PORT SHEPSTONE INTO RYDER STREET TUM RIGHT INTO NELSON MANDELA DRIVE PROCEED TURN RIGHT INTO N2 AND PROCEED ALONG NO PICKING UP PASSENGERS, TURN RIGHT INTO R56 PROCEED AND DROP OFF AT MBIZWENI HOSPITAL, DROP OFF AT RIETFLEGH PROCEED TO APPROVED TAXI RANK UMZIMKHULU AND LOAD OFF. FROM APPROVED TAXI RANK UMZIMKHULU TUM INTO R56 PROCEED ALONG R56 TURN. LEFT INTO N2 PROCEED PASS HARDING PROCEED DROP OFF AT IZINGOLWENI, MURCHISON, BHOBHOYI, MARBURG, PROCEED ALONG R56 TURN. LEFT INTO N2 PROCEED PASS HARDING PROCEED DROP STREET AND INTO APPROVED TAXI RANK PORT SHEPSTONE NO PICKING UP OF PASSENGERS ON THE ROUTE TO PORT SHEPSTONE.					
12.7	KZPRERC2710202 - FROM APPROVED TAXI RANK IN PORT SHEPSTONE ALONG RYDER STREET TURN RIGHT INTO DENIS SHEPSTONE STREET TURN LEFT INTO CONNER STREET AND RIGHT INTO BAZLEY STREET TURN RIGHT INTO N2 PROCEED AND TURN LEFT INTO R620, PROCEED AND TURN RIGHT INTO R39 DROP OFF AND PICK UP AT SOUTH COAST MALL AT SHELLY BEACH RETURN ALONG R39 AND TURN RIGHT INTO R620 PROCEED DROP OFF PASSENGERS AT SHELLY BEACH, UVONGO, MANABA, NKONGWENI PROCEED STRAIGHT ALONG R620 PROCEED AND TURN LEFT INTO APPROVED TAXI RANK IN MARGATE AND OFF LOAD. INBOUND ROUTE FROM APPROVED TAXI RANK MARGATE TURN RIGHT INTO R620 PROCEED ALONG AND DROP OFF AT MANABA, UVONGO, SHELLY BEACH AND TURN LEFT INTO R39 DROP OFF AND PICK UP AT SOUTH COAST MALL, RETURN ALONG R39 AND LEFT INTO R620 PROCEED AND DROP OFF AND PICK UP AT VILLA MOYA PROCEED AND DROP OFF AT SOUTH COAST MALL, RETURN ALONG R39 AND LEFT INTO R620 PROCEED AND DROP OFF AND PICK UP AT VILLA MOYA PROCEED AND DROP OFF AT SOUTH COAST MALL, RETURN ALONG R39 AND LEFT INTO R620 PROCEED AND DROP OFF AND PICK UP AT VILLA MOYA PROCEED AND DROP OFF AT SOUTH COAST MALL, RETURN ALONG R39 AND LEFT INTO R620 PROCEED AND DROP OFF AND PICK UP AT VILLA MOYA PROCEED AND DROP OFF AT SOUTH COAST MALL, RETURN ALONG R39 AND LEFT INTO R620 PROCEED AND DROP OFF AND PICK UP AT VILLA MOYA PROCEED AND DROP OFF AT SOUTH COAST MALL, RETURN ALONG R59 AND LEFT INTO R620 PROCEED AND DROP OFF AND PICK UP AT VILLA MOYA PROCEED AND DROP OFF AT SOUTH COAST MALL, RETURN ALONG R59 AND DROP OFF AT PORT SHEPSTONE LIBRARY, TURN RIGHT INTO BAZLEY STREET, DROP OFF AT PORT SHEPSTONE DISTRICT HOSPITAL PROCEED AND DROP OFF AT PORT SHEPSTONE LIBRARY, TURN RIGHT INTO CONNOR STREET AND LEFT INTO WOOLY STREET LEFT INTO DENIS SHEPSTONE STREET AND TURN INTO RYDER STREET PROCEED INTO APPROVED TAXI RANK IN PORT SHEPSTONE.						
12.8	3 KZPRERC2710251 - FROM APPROVED RANK IN PORT SHEPSTONE PROCEED ALONG RYDER STREET TURN LEFT INTO DENIS SHEPSTONE STRE PROCEED AND TURN RIGHT INTO WOOLY STREET AND TURN LEFT INTO CONOR STREET AND TURN RIGHT INTO AIKEN STREET, PROCEED TUF LEFT INTO R102 PROCEED TURN RIGHT INTO N2 NORTH PROCEED AND TUM LEFT ISEZELA ROAD PROCEED ALONG OFF LOAD EMALANGENI PROCEED STRAIGHT TURN RIGHT INTO APPROVED TAXI RANT AT UMZINTO.						
INBOUND ROUTE: FROM APPROVED TAXI RANK IN UMZINTO TURN LEFT INTO UMZINTO MAIN ROAD PROCEED ALONG INTO SEZELA ROAD TU PROCEED AND DROP OFF EFAFA, MTHWALUME, HIBBERDENE PROCEED ALONG R102 TURN RIGHT INTO AIKEN STREET AN CONOR STREET AND TURN RIGHT INTO WOOLY STREET, AND LEFT INTO DENIS SHEPSTONE STREET AND TUM RIGHT INT STRAIGHT INTO APPROVED TAXI RANK IN PORT SHEPSTONE AND OFF LOAD.							
				102 TURN RIGHT INTO AIKEN STREET AND TURN LEFT INTO			
12.9		TO N2 NO PICK UP ON N2 PROCEED AND TURN RIGHT INTO		TREET TURN RIGHT INTO NELSON MANDELA DRIVE PROCEED, STREET (R56) PROCEED TUM RIGHT INTO APPROVED TAXI RANK			
	INBOUND ROUT	E:					
	MURCHISON, B			UP ON THE ROAD TURN LEFT INTO N2, PROCEED DROP OFF AT RN LEFT INTO RYDER STREET AND INTO APPROVED TAXI RANK			

		transport Department: Transport Province of KwaZulu-Natal		GAZETTE LGKZNG38-2019-DEC REGION: ALL			
1)	Application Nur	nber: APP0120541	2)	Gazette Number: LGKZNG38-2019-DEC			
3)	Applicant: TE M ID NO. 82081253 Association: OS		4)	Applicant Address: PO BOX 50137 OSIZWENI 2952			
5)	Existing Licence Holder: CP HLATSHWAYO ID NO. 5407140417082		6)	Existing Licence Holder Address: P.O. BOX 50700 OSIZWENI NEWCASTLE KWA-ZULU NATAL 2952			
7)	Type of applicat	tion: NORMAL TRANSFER	8)	Operating Licence Number: LGKZN0103000251			
9)	Vehicle Type: M		10)	1 X 15 (SEATED) + 0 (STANDING)			
11)	Region: AMAJU						
12.1	2100F521005B10	0047394 - NEWCASTLE TO NONGOMA					
		TLE TAXI RANK, LEFT KIRKLAND, RIGHT ALLEN : I RANK AND RETURN.	STREET, LEFT N11, I	RIGHT MR483, RIGHT R34 LEFT R33 ONTO R69 RIGHT INTO R618 TO			
12.2		0047395 - NEWCASTLE TO EMPANGENI					
		TLE TAXI RANK TURN LEFT INTO KIRKLAND STF IGHT INTO R34, INTO THE TAXI RANK IN EMPAN		NTO ALLEN STREET, TURN LEFT INTO N11, TURN RIGHT INTO			
12.3	2100F52100GN1	0047396 - NEWCASTLE TO NQUTHU					
	FROM NEWCAS RANK AND RET		TREET LEFT N11 RIC	GHT MR483 RIGHT R34 ONTO NKANDE ROAD TO NQUTHU TAXI			
12.4	2100F52100M11	0047397 - NEWCASTLE TO DUMBE					
	FROM NEWCASTLE TAXI RANK, LEFT KIRKLAND RIGHT ALLEN LEFT N11 LEFT MR483 RIGHT R34 LEFT R33 RIGHT DUMBE TAXI RANK IN PAULPIETERSBURG AND RETURN.						
2.5	2100F521004R10	0047398 - NEWCASTLE TO VRYHEID					
	FROM NEWCASTLE TAXI RANK, LEFT INTO KIRKLAND RIGHT ALLEN STREET LEFT MR483 RIGHT R34 LEFT R33 LEFT TO R33 VRYHEID TAXI RANK ANI RETURN.						
12.6	2100F52100H310	2100F52100H310047399 - NEWCASTLE TO DURBAN					
	FROM NEWCASTLE TAXI RANK, LEFT KIRKLAND, RIGHT ALLEN STREET, RIGHT N11, LEFT N3, LEFT INTO ALICE STREET LEFT INTO ALBERT STREET RIGHT TO UMGENI ROAD DURBAN TAXI RANK AND RETURN.						
12.7	2202BQ2207BP1	0189241 - NEWCASTLE TO DUNDEE					
			STREET, RIGHT N11	, LEFT R621 LEFT R68 TO DUNDEE TAXI RANK AND RETURN			
12.8	2100F521003Q10	0047401 - NEWCASTLE TO DUNDEE					
		,	STREET RIGHT N11 L	LEFT R621 LEFT R68 TO DUNDEE TAXI RANK AND RETURN.			
12.9	2100F521003Q10047402 - UTRECHT TO NEWCASTLE						
	FROM UTRECHT RANK IN NEWC		NTO ALLEN STREET	RIGHT INTO VOORTREKKER STREET TO TERMINAS STREET TAXI			
12.10	-	0047408 - OSIZWENI TAXI RANK TO UTRECHT TA	AXI RANK				
	FROM OSIZWEN	II TAXI RANK, RIGHT INTO MR483, LEFT R34, RIG	GHT TO UTRECHT TA	XI RANK AND RETURN.			
12.11	2100F62100F500047411 - MEMEZANI STORE TO NEWCASTLE (TERMINUS STREET TAXI RANK)						
	STREET, LEFT II			HT INTO ALBERT WESSELS STREET, RIGHT INTO HARDWICK KLAND STREET, RIGHT INTO VOORTREKKER STREET, RIGHT INTO			
12.12		EET TAXI KANK NEWCASTLE AND RETURN. 0047418 - OSIZWENI TOP RANK P209 TO KWA-MI	DAKANE TAXI RANK				
		II TOP RANK P209 ROAD TO KWA-MDAKANE TA					
12.13		0047419 - OSIZWENI TO MADADENI					
	FROM OSIZWENI TOWNSHIP ALL UNITS TO MADADENI TOWNSHIP ALL SECTIONS AND RETURN.			ND RETURN.			
12.14	2202BQ2206LS10189243 - NEWCASTLE TO DURBAN						
	LEFT INTO N3 T	HEN TURNS LEFT INTO ALICE STREET THEN TU	EN TURNS RIGHT INT IRNS LEFT INTO ALB	TO ALLEN STREET THEN TURNS RIGHT INTO N11 THEN TURNS ERT STREET THEN TURNS RIGHT INTO UMGENI ROAD DURBAN			
12.15		TAXI RANK AND RETURN. 2202BQ22076I10189247 - NEWCASTLE TO NONGOMA					
	RIGHT INTO MR	483 THEN TURNS RIGHT INTO R34 THEN TURNS		TO ALLEN STREET THEN TURNS LEFT INTO N11 THEN TURNS EN ONTO R69 THEN TURNS RIGHT INTO R618 TO NONGOMA TAXI			
12.16	2202BQ2207.I810	JRN. 0189248 - NEWCASTLE TO PAULPIETERSBURG					
12.10				TO ALLEN THEN TURNS LEFT INTO N11 THEN TURN LEFT INTO			
	I FROM NEWCAS	THE TAXI BANK TURN LEFT INTO KIRKLAND THE	-N THRMS RIGHT INT	ILLALLEN THEN THRNSTEEL NUCLNIT THEN THRN LEFT INTO			

		transport Department: Transport Province of KwaZulu-Nat	GAZETTE LGKZNG38-2019-DEC REGION: ALL			
12.17	17 2202BQ2202BQ00189240 - UTRECHT TO NEWCASTLE					
FROM UTRECHT TAXI RANK INTO R34 THEN INTO MR483 THEN INTO N11 THEN INTO ALLEN STREET THEN RIGHT TO TERMINAS STREET TAXI RANK IN NEWCASTLE.			1483 THEN INTO N11 THEN INTO ALLEN STREET THEN RIGHT INTO VOORTREKKER STREET THEN			
12.18	2202BQ2207GY10189245 - NEWCASTLE TO NQUTHU					
	FROM NEWCASTLE TAXI RANK TURN LEFT INTO KIRKLAND THEN TURNS RIGHT INTO ALLEN STREET THEN TURNS LEFT INTO N11 THEN TURNS RIGHT INTO R34 ONTO NKANDE ROAD TO NQUTHU TAXI RANK AND RETURN.					
12.19	2202BQ2207XJ10189246 - NEWCASTLE TO EMPANGENI					
FROM NEWCASTLE TAXI RANK, TURN LEFT INTO KIRKLAND STREET THEN TURN RIGHT IN RIGHT INTO MR483 THEN TURN RIGHT INTO R34 THEN TO THE TAXI RANK IN EMPANGENI			KLAND STREET THEN TURN RIGHT INTO ALLEN STREET THEN TURN LEFT INTO N11 THEN TURN IN TO THE TAXI RANK IN EMPANGENI AND RETURN.			
12.20	2100F521004P10047400 - NEWCASTLE TO PIETERMARITZBURG					
		ILE TAXI RANK, LEFT KIRKLAND, RIG SURG TAXI RANK AND RETURN.	HT ALLEN STREET, RIGHT N11, LEFT INTO N3 RIGHT INTO CHURCH STREET TO			

	transport Department: Transport Province of KwaZulu-Natal		GAZETTE LGKZNG38-2019-DEC REGION: ALL	
1)	Application Number: APP0120548	2)	Gazette Number: LGKZNG38-2019-DEC	
3)	Applicant: ZEPHANIA SIPHO NKOSI ID NO. 8203055660080 Association: ZAMOKUHLE TAXI ASSOCIATION (PAULPIETERS)	4)	Applicant Address: P.O BOX 620 PAULPIETERSBURG 3180	
5)	Existing Licence Holder: ZS MAHLANGU ID NO. 5202105400086	6)	Existing Licence Holder Address: P O BOX 85 PAULPIETERSBURG KWA ZULU NATAL	
7)	Type of application: NORMAL TRANSFER	8)	3180 Operating Licence Number: LGKZN0303001429	
9)	Vehicle Type: MINIBUS	c, 10)	1 X 15 (SEATED) + 0 (STANDING)	
9) 11)	Region: UTHUKELA	10)		
, 12.1	2207J82100GN00052995 - LUNERBURG TO PAULPIETERSBURG FROM APPROVED TAXI RANK AT LUNERBURG TO APPROVED TAXI IN TO MIDDLE STREET, TURN LEFT STRAIGHT TO KRUGER STREET, STR			
12.2	2207J82100GN00052998 - LUTHILUNYE TO PAULPIETERSBURG FROM APPROVED TAXI RANK AT LUNTHILUNYE TO APPROVED TAXI F RIGHT TO MIDDLE STREET, TURN LEFT STRAIGHT TO KRUGER STREET			
12.3	2100GN2100F510052999 - FROM PAULPIETTERSBURG TO NEWCASTLE FROM PAULPIETTERSBURG TAXI RANK AT KRUGER STREET, TURN R STREET, JOIN R33, STRAIGHT ON WITH R33, TURN RIGHT TO R34, PAS PASSENGERS, STRAIGHT WITH VOORTREKKER STREET, TURN LEFT NEWCASTLE TAXI RANK, DROP AND PICK PASSENGERS.	IGHT TO JOUE SS OSIZWENI,	AND DROP PASSENGERS, PASS MADADENI AND DROP	
12.4	2207J92207J900052976 - APPROVED TAXI RANK AT LUJOJWANA TO AF	PROVED TAX	I RANK IN PAULPIETTERSBURG.	
	FROM LUJOJWANA, PIENSRAND ROAD P271, TURN LEFT TO JOIN R33, STRAIGHT INTO MARK STREET, TURN LEFT INTO JOUBERT STREET, TURN RIGHT INTO THE TAXI RANK, DROP AND PICK PASSENGERS.			
12.5	2207J92207J900052969 - BHADENI TO PAULPIETERSBURG FROM PIENSRAND ROAD P271, TURN LEFT INTO HIGH STREET, TURN PASSENGERS.	LEFT INTO K	RUGER STREET INTO THE TAXI RANK, PICK AND DROP	
	FROM PIENSRAND ROAD P271, TURN LEFT TO JOIN R33, STRAIGHT TO STREET, TURN RIGHT INTO THE TAXI RANK AT KRUGER STREET, DRO			
12.6	2207J92207J900052970 - MDWADLAZA TO PAULPIETERSBURG FROM MDWADLAZA INTO PIENSRAND P271, TURN LEFT TO JOIN R33, 3	STRAIGHT INT	O MARK STREET TURN INTO JOUBERT	
12.7	2207J92207J900052974 - NKEMBENI TO PAULPIETERSBURG FROM APPROVED TAXI RANK AT NKEMBENI TO APPROVED TAXI RANK IN PAULPIETTERSBURG FROM PIENSRAND ROAD P271 TURN LEFT TO JOIN PAULPIETERSBURG FROM THOLAKELE JOIN PIENSRAND ROAD P271, TURN LEFT TO JOIN R33, STRAIGHT INTO MARK STREET, TURN INTO HIGH STREET, TURN LEFT INTO KRUGER STREET, RIGHT INTO THE TAXI RANK, DROP AND PICK PASSENGERS			
	FROM PIENSRAND ROAD P271, TURN LEFT TO JOIN R33, STRAIGHT TO STREET, TURN RIGHT INTO THE TAXI RANK, PICK AND DROP PASSEN		ET, TURN INTO JOUBERT STREET, TURN RIGHT INTO KERK	
12.8	2207J92207J900052975 - LONGRIDGE TO PAULPIETERSBURG FROM APPROVED TAXI RANK AT LONGRIDGE TURN LEFT TO JOIN R3: RIGHT INTO KRUGER STREET, STRAIGHT INTO THE RANK, DROP AND			
12.9	2207J92207J900052977 - MANGOSUTHU TO PAULPIETERSBURG FROM MANGOSUTHU INTO PIENSRANS ROAD P271, TURN LEFT TO R: INTO TAXI RANK, DROP AND PICK PASSENGERS	33, STRAIGHT	INTO MARK STREET, TURN INTO JOUBERT STREET, TURN RIGHT	
12.10	2207J92207J900052978 - OPHUZANE TO PAULPIETERSBURG FROM OPHUZANE, JOIN PIENSRAND ROAD P271, TURN LEFT TO JOIN INTO KERK STREET, TURN RIGHT INTO THE TAXI RANK, DROP AND PI			
12.11	2207J92207J900052979 - THOLAKELE TO PAULPIETERSBURG FROM APPROVED TAXI RANK IN THOLAKELE, JOIN PIENSRAND ROAD HIGH STREET, TURN LEFT INTO KRUGER STREET, INTO THE RANK, P			
12.12	2207J92207J900052980 - UBIVANYANA TO PAULPIETERSBURG FROM UBIVANYANA TURN LEFT TO JOIN R33, STRAIGHT TO PAULPIET STRAIGHT INTO THE RANK, PICK AND DROP PASSENGERS	ITERSBURG, ⁻	IURN LEFT TO HIGH STREET, TURN RIGHT INTO KRUGER STREET,	
12.13	2207J92207J900052981 - KLEMPSLUST TO PAULPIETERSBURG FROM APPROVED TAXI RANK KLEMPSLUST TURN LEFT TO JOIN R33, INTO KRUGER STREET, STRAIGHT INTO THE RANK, DROP AND PICK F			
12.14	2100GN2207J510055221 - PAULPIETERSBURG TO VRYHEID			
	FROM TAXI RANK PAULPIETERSBURG TO VRYHEID, STRAIGHT TO NATAL SPAR, TURN RIGHT INTO R33, RIGHT INTO TAXI RANK IN VRYHEID.			



GAZETTE LGKZNG38-2019-DEC **REGION: ALL**

12.15

2100GN2100GN00053004 - CONDITIONS/RESTRICTIONS 1.PASSENGERS MAY BE PICKED UP AND/OR SET DOWN ONLY AT DESIGNATED TAXI RANK OR TAXI STOP, WHICH SHALL EXCLUDE BUS STOPS. 2.ENTRY OR RANKING ON PRIVATE PROPERTY IS NOT PERMITTED WITHOUT PERMISSION OF THE LANDLORD, A COPY OF WHICH MUST BE SUPPLIED TO THE BOARD BEFORE ISSUE OPERATING LICENSE. 3.WITHOUT HAVING ENTERED INTO AN AGREEMENT WITH OTHER OPERATORS ON A COMMON ROUTE, AS CONTEMPLATED BY SECTION 88 (2) (B) OF ACT 22 OF 2000, THE PICKING UP OR SETTING DOWN OF PASSENGERS ON SUCH ROUTE IS NOT PERMITTED. A COPY OF SUCH AGREEMENT MUST BE SUPPLIED TO THE BOARD. 4.AT RANKS, WHETHER ON -STREET OR OFF-STREET, ONLY THE TAXIS THAT CAN BE ACCOMMODATED IN THE DEMARCATED AREA MAY OCCUPY THE RANK, EXCESS VEHICLES MUST HOLD ELSEWHERE AT DESIGNATED HOLDING AREAS. 5.RANK PERMITS OR LEITERS OF AUTHORITY MUST BE PRODUCED IN RESPECT OF ALL RANKS IN MUNICIPAL ARREARS, IN PARTICULAR MAJOR TOWNS AND CITIES. 5.HAIN PERMITS OF LETTERS OF AUTHORITY MUST BE PHODUCED IN RESPECT OF ALL RAINS IN MUNICIPAL ARREARS, IN PARTICULAR MAJOR TOWNS AND CITIES. 6.THE ALLOCATION OF ANY ROUTE OR PORTION OF A ROUTE IS SUBJECT TO THE CONDITION THAT IT HAS BEEN APPROVED AND ALLOCATED IN GOOD FAITH AND THAT SUCH ROUTE WILL BE INVALID SHOULD IT TRANSPIRE THAT THE ROUTE OR PORTION THEREOF WILL, OR HAS CAUSED CONFLICT DUE TO IT HAVING BEEN APPROVED BASED ON INCORRECT OR FALSE INFORMATION SUPPLIED TO THE BOARD OR AS A RESULT OF AN ERROR. IN SUCH INSTANCE THE OPERATING LICENSE MUST BE RETURNED TO THE BOARD FOR CORRECTION. 7.THE VEHICLE MUST BE COVERED BY MOTOR VEHICLE INSURANCE AS WELL AS PERSONAL LIABILITY INSURANCE

		transport Department: Transport Province of KwaZulu-Natal		GAZETTE LGKZNG38-2019-DEC REGION: ALL
1)	Application Nu	nber: APP0120550	2)	Gazette Number: LGKZNG38-2019-DEC
3)	Applicant: A TH ID NO. 6011075 Association: AU		4)	Applicant Address: P.O. BOX 37 BLUFF 4052
5)	Existing Licenc ID NO. NOT APP	e Holder: NOT APPLICABLE PLICABLE	6)	Existing Licence Holder Address: NOT APPLICABLE
7)	Type of applica	tion: NEW OPERATING LICENCE	8)	Operating Licence Number: NOTAVAILABLE
9)	Vehicle Type: N	IINIBUS	10)	1 X 15 (SEATED) + 0 (STANDING)
11)	Region: DURBA	N CENTRAL		
12.1	2202JE21004R0	0053150 - WENTWORTH TO DURBAN METRO		
	FORWARD JOURNEY - WENTWORTH TO CITY FROM WENTWORTH STARTING POINT TO RANK 53B IN DURBAN INTO ST. GERAN GROVE, RIGHT INTO TREASURE BEACH ROAD, LEFT INTO IP, AVENUE, LEFT INTO OCEANDALE ROAD, RIGHT INTO TREASURE BEACH ROAD, RIGHT INTO MARINE DRIVE, LEFT INTO NERISSA ROAD, LEFT INTO HIGHBURY ROAD, INTO QUALITY STREET, LEFT INTO OGLE ROAD, RIGHT INTO RETREAT STREET, LEFT INTO ALABAMA ROAD, RIGHT INTO TA ROAD, RIGHT INTO AMOORA ROAD, RIGHT INTO CYCAS ROAD, RIGHT INTO WHITEHEAD ROAD, LEFT INTO MUEST ROAD, LEFT INTO CROTON F RIGHT INTO AMOORA ROAD, RIGHT INTO CYCAS ROAD, RIGHT INTO WHITEHEAD ROAD, LEFT INTO WIEST ROAD, LEFT INTO CROTON F RIGHT INTO AMOORA ROAD, INTO OLIVE GROVE, RIGHT INTO IXORA ROAD, RIGHT INTO ARALIA CRESCENT, INTO VICTOR LAWLER ROAD, LEFT AUSTERVILLE DRIVE, INTO CHAMBERLAIN ROAD, LEFT INTO BLUFF ROAD, LEFT INTO SAGE ROAD, LEFT INTO MILNER STREET, LEFT INTO BA ROAD, NITO JACOBS ROAD, INTO BLAMEY ROAD, RIGHT INTO THE ON-RAMP TO THE SOUTHERN FREEWAY (M4), ALONG THE SOUTHERN FRE LEFT INTO THE OFF-RAMP TO MOORE ROAD, ALONG MOORE ROAD, RIGHT INTO WARWICK AVENUE - INTO RANK 53B IN WARWICK AVENUE. OR			HT INTO MARINE DRIVE, LEFT INTO NERISSA ROAD, LEFT INTO REAT STREET, LEFT INTO ALABAMA ROAD, RIGHT INTO TARA IEAD ROAD, LEFT INTO WIEST ROAD, LEFT INTO CROTON ROAD, INTO ARALIA CRESCENT, INTO VICTOR LAWLER ROAD, LEFT INTO 'O SAGE ROAD, LEFT INTO MILNER STREET, LEFT INTO BALFOUR E SOUTHERN FREEWAY (M4), ALONG THE SOUTHERN FREEWAY, ARWICK AVENUE - INTO RANK 53B IN WARWICK AVENUE.
12.2		INTO SOLDIERS WAY AND PROCEED TO RANK 0053153 - CITY TO WENTWORTH	53B IN SOLDIERS-W	ΑΥ.
12.2	RETURN JOURN 2.1 RETURN RO	NEY FROM EACH RANK - CITY TO WENTWORTH UTE NO.1.	IG SOLDIERS WAY. IN	ITO GARDINER STREET, RIGHT INTO VICTORIA EMBANKMENT,
	INTO THE ON-R STREET, RIGHT GROVE, INTO A INTO AMOORA QUALITY STREE	AMP TO THE SOUTHERN FREEWAY (M4), ALON INTO AUSTERVILLE DRIVE, LEFT INTO VICTOR MOORA ROAD, LEFT INTO CROTON ROAD, RIGH ROAD, LEFT INTO TARA ROAD, LEFT INTO ALAB ET, INTO HIGHBURY ROAD, RIGHT INTO NERRIS	G THE SOUTHERN FF LAWLER ROAD, INTO HT INTO WIEST ROAD AMA ROAD, RIGHT IN A ROAD, RIGHT INTO	EEWAY, LEFT INTO JACOBS OFF-RAMP, LEFT INTO OUALITY ARALIA CRESCENT, LEFT INTO IXORA ROAD, LEFT INTO OUALITY NIGHT INTO WHITEHEAD ROAD, LEFT INTO CYCAS ROAD, LEFT ITO RETREAT STREET, LEFT INTO OGLE ROAD, RIGHT INTO MARINE DRIVE, LEFT INTO TREASURE BEACH ROAD, LEFT INTO ROAD, LEFT INTO ST. GERAN GROVE, TO THE END POINT AT
	RETURN ROUTE	E NO.2.		
	MOORE ROAD, RAMP, ALONG J INTO QUALITY S INTO OLIVE GRI ROAD, LEFT INT INTO QUALITY S	INTO THE ON-RAMP TO THE SOUTHERN FREEW JACOBS ROAD, INTO BALFOUR ROAD, LEFT INT STREET, RIGHT INTO AUSTERVILLE DRIVE, LEF OVE, INTO AMOORA ROAD, LEFT INTO CROTON TO AMOORA ROAD, LEFT INTO TARA ROAD, LEG STREET, INTO HIGHBURY ROAD, RIGHT INTO NE	VAY (M4), ALONG THE O PHILLIP FRAME STI I INTO VICTOR LAWL I ROAD, RIGHT INTO N T INTO ALABAMA RO ERRISA ROAD, RIGHT	AD, RIGHT INTO MARKET ROAD, INTO WILLIAMS ROAD, LEFT INTO SOUTHERN FREEWAY, LEFT INTO CLAIRWOOD/JACOBS OFF- REET, INTO HIME STREET, LEFT INTO LAWLEY STREET, RIGHT ER ROAD, INTO ARALIA CRESCENT, LEFT INTO IXORA ROAD, LEFT WIEST ROAD, RIGHT INTO WHITEHEAD ROAD, LEFT INTO CYCAS AD, RIGHT INTO RETREAT STREET, LEFT INTO OGLE ROAD, RIGHT INTO MARINE DRIVE, LEFT INTO TREASURE BEACH ROAD, LEFT EACH ROAD, LEFT INTO ST. GERAN GROVE, TO THE END POINT AT
12.3	FROM RANK NO WEST STREET, LEFT INTO ERS	RIGHT INTO POINT ROAD, LEFT INTO SOUTH BI KINE TERRACE, ALONG ERSKINE TERRACE, LEI	SPITAL AND RETURN EACH AVENUE/BELL S FT INTO RUTHERFOF	ITAL AND RETURN INTO MARKET LINK ROAD, RIGHT INTO MARKET ROAD, LEFT INTO STREET - LEFT INTO PRINCE STREET, INTO GILLESPIE STREET D STREET, RIGHT INTO GILLESPIE STREET - LEFT INTO WEST VARWICK AVENUE, INTO RANK 53B IN WARWICK AVENUE.
12.4	FROM WENTWO INTO TREASUR MARINE DRIVE, STREET, LEFT I ROAD, LEFT INT ARALIA CRESCI PICK UP AT PIC OFF AND PICK I PASSENGERS A	E BEACH ROAD, LEFT INTO IPANEMA AVENUE, LEFT INTO NERISSA ROAD, LEFT INTO HIGHBU NTO ALABAMA ROAD, RIGHT INTO TARA ROAD, O WEIST ROAD, LEFT INTO CROTON ROAD, RIC ENT INTO VICTOR LAWLER ROAD, RICHT INTO A K 'N PAY CENTRE, ACROSS GREY SI INN ROAD, JP PASSENGERS, CONTINUE ON TARA ROAD TI IT BLUFF MEAT SUPPLY DIRECT AND RETURN.	LEFT INTO OCEANDA RY ROAD, INTO QUA RIGHT INTO AMOOR BHT INTO AMOORA R AUSTERVILLE, RIGHT RIGHT INTO TARA RO	TRE AND BLUFF MEAT SUPPLY INTO ST. GERAN GROVE, RIGHT LE ROAD, RIGHT INTO TREASURE BEACH ROAD RIGHT INTO LITY STREET, LEFT INTO OGLE ROAD, RIGHT INTO RETREAT A ROAD, RIGHT INTO CYCAS ROAD, RIGHT INTO WHITEHEAD OAD, INTO OLIVE GROVE, RIGHT INTO IXORA ROAD, RIGHT INTO INTO QUALITY STREET, LEFT INTO TARA ROAD, AND OFF AND DAD, AT THE CORNER OF TARA ROAD AND GREYS INN ROAD DROP JAGER ROAD INTO BEACH ROAD AND DROP OFF AND PICK UP
12.5	FROM WENTWO ROAD, DROP OI STRAIGHT AND	FF AND PICK UP PASSENGERS, TURN BACK INT TURN LEFT INTO BEACON STREET TO WENTW	O RICHARD CARTE F	EET AND PROCEED STRAIGHT, TURN RIGHT INTO RICHARD CARTE ROAD, THEN TURN LEFT INTO QUALITY STREET AND PROCEED
12.6	INTO ST. GERAI BEACH ROAD R ROAD INTO WE PASSENGERS,	IGHT INTO MARINE DRIVE, LEFT INTO NERISSA NTWORTH HOSPITAL, RIGHT INTO QUALITY ST	ROAD, LEFT INTO HI	A AVENUE, LEFT INTO OCEANDALE ROAD, RIGHT INTO TREASURE GHBURY ROAD, INTO QUALITY STREET RIGHT INTO BOSTON STRAIGHT INTO RICHARD CARTE ROAD, DROP OFF AND PICK UP JALITY STREET AND PROCEED STRAIGHT AND TURN INTO

		transport		GAZETTE
5		Department: Transport		LGKZNG38-2019-DEC
4	AND	Province of KwaZulu-Natal		REGION: ALL
1)	Application Nur	nber: APP0120551	2)	Gazette Number: LGKZNG38-2019-DEC
3)	Applicant: WR 0 ID NO. 74061850 Association: AU		4)	Applicant Address: 873 MARINE DRIVE BLUFF, DURBAN KWAZULU-NATAL
5)	Existing Licenc ID NO. NOT APP	e Holder: NOT APPLICABLE PLICABLE	6)	4052 Existing Licence Holder Address: NOT APPLICABLE
7)	Type of application	tion: NEW OPERATING LICENCE	8)	Operating Licence Number: NOTAVAILABLE
9)	Vehicle Type: N	IINIBUS	10)	1 X 15 (SEATED) + 0 (STANDING)
11)	Region: DURBA	N CENTRAL		
12.1	2202JE21004R0	0053150 - WENTWORTH TO DURBAN METRO		
	FROM WENTWC AVENUE, LEFT I HIGHBURY ROA ROAD, RIGHT IN RIGHT INTO AM AUSTERVILLE D ROAD, INTO JAC LEFT INTO THE OR	NTO OCEANDALE ROAD, RIGHT INTO TREASURE BEACH D, INTO QUALITY STREET, LEFT INTO OGLE ROAD, RIGH ITO AMOORA ROAD, RIGHT INTO CYCAS ROAD, RIGHT IN OORA ROAD, INTO OLIVE GROVE, RIGHT INTO IXORA RO RIVE, INTO CHAMBERLAIN ROAD, LEFT INTO BLUFF ROA COBS ROAD, INTO BLAMEY ROAD, RIGHT INTO THE ON-R, OFF-RAMP TO MOORE ROAD, ALONG MOORE ROAD, RIG	ROAD, RIG T INTO RET ITO WHITEH AD, RIGHT D, LEFT INT AMP TO TH GHT INTO W	ROVE, RIGHT INTO TREASURE BEACH ROAD, LEFT INTO IPANEMA HT INTO MARINE DRIVE, LEFT INTO NERISSA ROAD, LEFT INTO REAT STREET, LEFT INTO ALABAMA ROAD, RIGHT INTO TARA EAD ROAD, LEFT INTO WIEST ROAD, LEFT INTO CROTON ROAD, NTO ARALIA CRESCENT, INTO VICTOR LAWLER ROAD, LEFT INTO O SAGE ROAD, LEFT INTO MILNER STREET, LEFT INTO BALFOUR E SOUTHERN FREEWAY (M4), ALONG THE SOUTHERN FREEWAY, ARWICK AVENUE - INTO RANK 53B IN WARWICK AVENUE.
		ALICE STREET, RIGHT INTO GREY STREET, LEFT INTO C INTO SOLDIERS WAY AND PROCEED TO RANK 53B IN SC		L ROAD, LEFT INTO FIELD STREET, RIGHT INTO PRINCE EDWARD
12.2	2202JE21004R0	0053153 - CITY TO WENTWORTH		
	2.1 RETURN RO			TO GARDINER STREET, RIGHT INTO VICTORIA EMBANKMENT,
	INTO THE ON-R. STREET, RIGHT GROVE, INTO A INTO AMOORA I QUALITY STREE	AMP TO THE SOUTHERN FREEWAY (M4), ALONG THE SO INTO AUSTERVILLE DRIVE, LEFT INTO VICTOR LAWLER MOORA ROAD, LEFT INTO CROTON ROAD, RIGHT INTO W ROAD, LEFT INTO TARA ROAD, LEFT INTO ALABAMA ROA, FT, INTO HIGHBURY ROAD, RIGHT INTO NERRISA ROAD,	UTHERN FF ROAD, INTC /IEST ROAD D, RIGHT IN RIGHT INTO	EEWAY, LEFT INTO JACOBS OFF-RAMP, LEFT INTO QUALITY ARALIA CRESCENT, LEFT INTO IXORA ROAD, LEFT INTO OLIVE , RIGHT INTO WHITEHEAD ROAD, LEFT INTO CYCAS ROAD, LEFT TO RETREAT STREET, LEFT INTO OGLE ROAD, RIGHT INTO MARINE DRIVE, LEFT INTO TREASURE BEACH ROAD, LEFT INTO ROAD, LEFT INTO ST. GERAN GROVE, TO THE END POINT AT
	RETURN ROUTE	E NO.2.		
	MOORE ROAD, RAMP, ALONG J INTO QUALITY S INTO OLIVE GRO ROAD, LEFT INT INTO QUALITY S	INTO THE ON-RAMP TO THE SOUTHERN FREEWAY (M4), , ACOBS ROAD, INTO BALFOUR ROAD, LEFT INTO PHILLIP STREET, RIGHT INTO AUSTERVILLE DRIVE, LEFT INTO VIC DVE, INTO AMOORA ROAD, LEFT INTO CROTON ROAD, RI O AMOORA ROAD, LEFT INTO TARA ROAD, LEFT INTO AL STREET, INTO HIGHBURY ROAD, RIGHT INTO NERRISA RO	ALONG THE FRAME ST CTOR LAWL IGHT INTO V ABAMA RO DAD, RIGHT	AD, RIGHT INTO MARKET ROAD, INTO WILLIAMS ROAD, LEFT INTO SOUTHERN FREEWAY, LEFT INTO CLAIRWOOD/JACOBS OFF- REET, INTO HIME STREET, LEFT INTO LAWLEY STREET, RIGHT ER ROAD, INTO ARALIA CRESCENT, LEFT INTO IXORA ROAD, LEFT VIEST ROAD, RIGHT INTO WHITEHEAD ROAD, LEFT INTO CYCAS AD, RIGHT INTO RETREAT STREET, LEFT INTO OGLE ROAD, RIGHT INTO MARINE DRIVE, LEFT INTO TREASURE BEACH ROAD, LEFT EACH ROAD, LEFT INTO ST. GERAN GROVE, TO THE END POINT AT
12.3	FROM RANK NC WEST STREET, LEFT INTO ERSI	RIGHT INTO POINT ROAD, LEFT INTO SOUTH BEACH AVE KINE TERRACE, ALONG ERSKINE TERRACE, LEFT INTO R	ND RETURN ENUE/BELL S UTHERFOF	ITAL AND RETURN INTO MARKET LINK ROAD, RIGHT INTO MARKET ROAD, LEFT INTO STREET - LEFT INTO PRINCE STREET, INTO GILLESPIE STREET D STREET, RIGHT INTO GILLESPIE STREET - LEFT INTO WEST (ARWICK AVENUE, INTO RANK 53B IN WARWICK AVENUE.
12.4	FROM WENTWO INTO TREASURI MARINE DRIVE, STREET, LEFT I ROAD, LEFT INT ARALIA CRESCI PICK UP AT PIC OFF AND PICK U	E BEACH ROAD, LEFT INTO IPANEMA AVENUE, LEFT INTO LEFT INTO NERISSA ROAD, LEFT INTO HIGHBURY ROAD, NTO ALABAMA ROAD, RIGHT INTO TARA ROAD, RIGHT IN O WEIST ROAD, LEFT INTO CROTON ROAD, RIGHT INTO ENT INTO VICTOR LAWLER ROAD, RIGHT INTO AUSTERVI K N PAY CENTRE, ACROSS GREY'S INN ROAD, RIGHT INT) OCEANDA , INTO QUAI TO AMOOR AMOORA R ILLE, RIGHT TO TARA RC	RE AND BLUFF MEAT SUPPLY INTO ST. GERAN GROVE, RIGHT LE ROAD, RIGHT INTO TREASURE BEACH ROAD RIGHT INTO JITY STREET, LEFT INTO OGLE ROAD, RIGHT INTO RETREAT A ROAD, RIGHT INTO CYCAS ROAD, RIGHT INTO WHITEHEAD OAD, INTO OLIVE GROVE, RIGHT INTO INTO ROAD, RIGHT INTO INTO QUALITY STREET, LEFT INTO TARA ROAD, RIGHT INTO INTO QUALITY STREET, LEFT INTO TARA ROAD, ROAD OFF AND DAD, AT THE CORNER OF TARA ROAD AND GREYS INN ROAD DROP JAGER ROAD INTO BEACH ROAD AND DROP OFF AND PICK UP
12.5	FROM WENTWO ROAD, DROP OF		RD CARTE F	ET AND PROCEED STRAIGHT, TURN RIGHT INTO RICHARD CARTE IOAD, THEN TURN LEFT INTO QUALITY STREET AND PROCEED
12.6	INTO ST. GERAN BEACH ROAD R ROAD INTO WEI PASSENGERS,	IGHT INTO MARINE DRIVE, LEFT INTO NERISSA ROAD, LE NTWORTH HOSPITAL, RIGHT INTO QUALITY STREET AND	EFT INTO HI PROCEED	A AVENUE, LEFT INTO OCEANDALE ROAD, RIGHT INTO TREASURE GHBURY ROAD, INTO QUALITY STREET RIGHT INTO BOSTON STRAIGHT INTO RICHARD CARTE ROAD, DROP OFF AND PICK UP JALITY STREET AND PROCEED STRAIGHT AND TURN INTO

		transport Department: Transport Province of KwaZulu-Natal		GAZETTE LGKZNG38-2019-DEC REGION: ALL
1)	Application Nun	iber: APP0120554	2)	Gazette Number: LGKZNG38-2019-DEC
3)	Applicant: CN M ID NO. 62121005 Association: ES		4)	Applicant Address: P.O. BOX 317 COLENSO KWA-ZULU NATAL 3360
5)	Existing Licence ID NO. NOT APP	e Holder: NOT APPLICABLE LICABLE	6)	Existing Licence Holder Address: NOT APPLICABLE
7)	Type of applicat	ion: NEW OPERATING LICENCE	8)	Operating Licence Number: NOTAVAILABLE
9)	Vehicle Type: M	INIBUS	10)	1 X 13 (SEATED) + 0 (STANDING)
11)	Region: UTHUK	ELA		
12.1	FROM APPROVE COLENSO ALON	G R103, PASS ROOSBOM, STRAIGHT TO LADYSMITH II	NTO QUEEN S	EET, INTO R103 (FRERE ROAD), RIGHT TO CHIEVELY AND PASS TREET, INTO LVELL STREET, INTO ALFRED STREET INTO TAXI ADING AND RETURN ALONG FORWARD ROUTE IN REVERSE.
12.2	2202EN2207XJ10	0050190 - ESCOURT TO EMPANGENI.		
	INTO DRUMMON BYPASS KRANSI MANDINI, GINGII AND TURN INTO	ID ROAD, LEFT INTO R103 AND LEFT INTO R622, PROC KOP, BYPASS SIZABANTU MAPHUMULO, PASSING THF NDLOVU AND TURN RIGHT INTO R66, TO EMPANGENI,	EED TOWARD ROUGH STANC	TO HARDING STREET, LEFT INTO ALBERT STREET, TURN RIGHT MOOIRIVER, TURN LEFT INTO R74, PASS THROUGH GREYTOWN, SER DIRECT AND TURN LEFT INTO R102, BYPASSING UTHUKELA, JRNER ROAD, INTO EMPANGENI RAIL TAXI RANK, OFFLOADING D MAIN ROAD, INTO EMPANGENI TAXI RANK ON MAIN ROAD AND
12.3	2202EN2209R310	0050192 - ESCOURT TO VRYHEID.		
	THROUGH LADY			, INTO R74 TO COLENSO, INTO R103, INTO N11 PASSING R33, TO VRYHEID TAXI RANK DIRECT, OFFLOADING, AND
12.4	FROM APPROVE		T INTO NEWCA	FT INTO R103, TURN RIGHT TO PIETER'S ROAD, AND PROCEED ASTLE ROAD, INTO LYELL STREET INTO THE APPROVED TAXI ARD ROUTE IN REVERSE.

		transport		GAZETTE
9		Department:		LGKZNG38-2019-DEC
Ę	STATE STATE	Transport Province of KwaZulu-Natal		REGION: ALL
1)	Application Nur	nber: APP0120555	2)	Gazette Number: LGKZNG38-2019-DEC
3)	Applicant: MJ C ID NO. 6612145	APTUIEX	4)	Applicant Address: 9 REIGER ROAD WENTWORTH 4052
5)	Existing Licenc ID NO. NOT APP	e Holder: NOT APPLICABLE ² LICABLE	6)	Existing Licence Holder Address: NOT APPLICABLE
7)	Type of application	tion: NEW OPERATING LICENCE	8)	Operating Licence Number: NOTAVAILABLE
9)	Vehicle Type: N		10)	1 X 315 (SEATED) + 0 (STANDING)
11)	Region: DURBA			
12.1		0053150 - WENTWORTH TO DURBAN METRO		
	FORWARD JOURNEY - WENTWORTH TO CITY FROM WENTWORTH STARTING POINT TO RANK 53B IN DURBAN INTO ST. GERAN GROVE, RIGHT INTO TREASURE BEACH ROAD, LEFT INTO IPANEM, AVENUE, LEFT INTO OCEANDALE ROAD, RIGHT INTO TREASURE BEACH ROAD, RIGHT INTO MARINE DRIVE, LEFT INTO NERISSA ROAD, LEFT INTO HIGHBURY ROAD, INTO QUALITY STREET, LEFT INTO OGLE ROAD, RIGHT INTO RETREAT STREET, LEFT INTO ALABAMA ROAD, RIGHT INTO TARA ROAD, RIGHT INTO AMOORA ROAD, RIGHT INTO CYCAS ROAD, RIGHT INTO WHITEHEAD ROAD, LEFT INTO WIEST ROAD, LEFT INTO RIGHT INTO AMOORA ROAD, NIGHT INTO CYCAS ROAD, RIGHT INTO WHITEHEAD ROAD, LEFT INTO WIEST ROAD, LEFT INTO CROTOR ROAD, RIGHT INTO AMOORA ROAD, INTO OLIVE GROVE, RIGHT INTO IXORA ROAD, RIGHT INTO AALIA CRESCENT, INTO VICTOR LAWLER ROAD, LEFT INTO AUSTERVILLE DRIVE, INTO CHAMBERLAIN ROAD, LEFT INTO BLUFF ROAD, LEFT INTO SAGE ROAD, LEFT INTO MILTENER STREET, LEFT INTO BADT ROAD, INTO JACOBS ROAD, INTO BLAMEY ROAD, RIGHT INTO THE ON-RAMP TO THE SOUTHERN FREEWAY (M4), ALONG THE SOUTHERN FREEWAY LEFT INTO THE OFF-RAMP TO MOORE ROAD, ALONG MOORE ROAD, RIGHT INTO WARWICK AVENUE - INTO RANK 53B IN WARWICK AVENUE. OR			
		ALICE STREET, RIGHT INTO GREY STREET, LEFT INTO INTO SOLDIERS WAY AND PROCEED TO RANK 53B IN S		L ROAD, LEFT INTO FIELD STREET, RIGHT INTO PRINCE EDWARD
12.2	2202JE21004R0	0053153 - CITY TO WENTWORTH		
	2.1 RETURN RO	0.53B IN SOLDIERS WAY TO WENTWORTH ALONG SOLDI		TO GARDINER STREET, RIGHT INTO VICTORIA EMBANKMENT,
	STREET, RIGHT GROVE, INTO A INTO AMOORA I QUALITY STREE	INTO AUSTERVILLE DRIVE, LEFT INTO VICTOR LAWLER MOORA ROAD, LEFT INTO CROTON ROAD, RIGHT INTO \ ROAD, LEFT INTO TARA ROAD, LEFT INTO ALABAMA ROA T, INTO HIGHBURY ROAD, RIGHT INTO NERRISA ROAD,	ROAD, INTO WIEST ROAD AD, RIGHT IN RIGHT INTO	EEWAY, LEFT INTO JACOBS OFF-RAMP, LEFT INTO QUALITY ARALIA CRESCENT, LEFT INTO IXORA ROAD, LEFT INTO OLIVE , RIGHT INTO WHITEHEAD ROAD, LEFT INTO CYCAS ROAD, LEFT TO RETREAT STREET, LEFT INTO OGLE ROAD, RIGHT INTO MARINE DRIVE, LEFT INTO TREASURE BEACH ROAD, LEFT INTO ROAD, LEFT INTO ST. GERAN GROVE, TO THE END POINT AT
	RETURN ROUTE	E NO.2.		
	MOORE ROAD, RAMP, ALONG J INTO QUALITY S INTO OLIVE GRO ROAD, LEFT INT INTO QUALITY S	INTO THE ON-RAMP TO THE SOUTHERN FREEWAY (M4), IACOBS ROAD, INTO BALFOUR ROAD, LEFT INTO PHILLI STREET, RIGHT INTO AUSTERVILLE DRIVE, LEFT INTO V DVE, INTO AMOORA ROAD, LEFT INTO CROTON ROAD, R O AMOORA ROAD, LEFT INTO TARA ROAD, LEFT INTO A STREET, INTO HIGHBURY ROAD, RIGHT INTO NERRISA R	, ALONG THE P FRAME STR ICTOR LAWLI RIGHT INTO V LABAMA RO. ROAD, RIGHT	AD, RIGHT INTO MARKET ROAD, INTO WILLIAMS ROAD, LEFT INTO SOUTHERN FREEWAY, LEFT INTO CLAIRWOOD/JACOBS OFF- REET, INTO HIME STREET, LEFT INTO LAWLEY STREET, RIGHT ER ROAD, INTO ARALIA CRESCENT, LEFT INTO IXORA ROAD, LEFT VIEST ROAD, RIGHT INTO WHITEHEAD ROAD, LEFT INTO CYCAS AD, RIGHT INTO RETREAT STREET, LEFT INTO OGLE ROAD, RIGHT INTO MARINE DRIVE, LEFT INTO TREASURE BEACH ROAD, LEFT EACH ROAD, LEFT INTO ST. GERAN GROVE, TO THE END POINT AT
12.3	FROM RANK NC WEST STREET, LEFT INTO ERSI	RIGHT INTO POINT ROAD, LEFT INTO SOUTH BEACH AV KINE TERRACE, ALONG ERSKINE TERRACE, LEFT INTO I	ND RETURN ENUE/BELL S RUTHERFOR	ITAL AND RETURN INTO MARKET LINK ROAD, RIGHT INTO MARKET ROAD, LEFT INTO STREET - LEFT INTO PRINCE STREET, INTO GILLESPIE STREET D STREET, RIGHT INTO GILLESPIE STREET - LEFT INTO WEST /ARWICK AVENUE, INTO RANK 53B IN WARWICK AVENUE.
12.4	FROM WENTWO INTO TREASURI MARINE DRIVE, STREET, LEFT IN ROAD, LEFT INT ARALIA CRESCE PICK UP AT PICK OFF AND PICK (E BEACH ROAD, LEFT INTO IPANEMA AVENUE, LEFT INT LEFT INTO NERISSA ROAD, LEFT INTO HIGHBURY ROAD NTO ALABAMA ROAD, RIGHT INTO TARA ROAD, RIGHT IN O WEIST ROAD, LEFT INTO CROTON ROAD, RIGHT INTO ENT INTO VICTOR LAWLER ROAD, RIGHT INTO AUSTERV K 'N PAY CENTRE, ACROSS GREY'S INN ROAD, RIGHT IN	O OCEANDA D, INTO QUAL NTO AMOORA O AMOORA R /ILLE, RIGHT ITO TARA RC	RE AND BLUFF MEAT SUPPLY INTO ST. GERAN GROVE, RIGHT LE ROAD, RIGHT INTO TREASURE BEACH ROAD RIGHT INTO JTY STREET, LEFT INTO OGLE ROAD, RIGHT INTO RETREAT A ROAD, RIGHT INTO CYCAS ROAD, RIGHT INTO WHITEHEAD OAD, INTO OLIVE GROVE, RIGHT INTO INTAR ROAD, RIGHT INTO INTO QUALITY STREET, LEFT INTO TARA ROAD, DROP OFF AND DAD, AT THE CORNER OF TARA ROAD AND GREYS INN ROAD DROP JAGER ROAD INTO BEACH ROAD AND DROP OFF AND PICK UP
12.5	FROM WENTWO ROAD, DROP OI STRAIGHT AND	FF AND PICK UP PASSENGERS, TURN BACK INTO RICHA TURN LEFT INTO BEACON STREET TO WENTWORTH HC	RD CARTE F	ET AND PROCEED STRAIGHT, TURN RIGHT INTO RICHARD CARTE IOAD, THEN TURN LEFT INTO QUALITY STREET AND PROCEED
12.6	INTO ST. GERAN BEACH ROAD R ROAD INTO WEI PASSENGERS,	IGHT INTO MARINE DRIVE, LEFT INTO NERISSA ROAD, L NTWORTH HOSPITAL, RIGHT INTO QUALITY STREET ANI	EFT INTO HI	A AVENUE, LEFT INTO OCEANDALE ROAD, RIGHT INTO TREASURE GHBURY ROAD, INTO QUALITY STREET RIGHT INTO BOSTON STRAIGHT INTO RICHARD CARTE ROAD, DROP OFF AND PICK UP JALITY STREET AND PROCEED STRAIGHT AND TURN INTO

	transport Department: Transport Province of KwaZulu-Natal		GAZETTE LGKZNG38-2019-DEC REGION: ALL
1)	Application Number: APP0120559	2)	Gazette Number: LGKZNG38-2019-DEC
3)	Applicant: MZIBENI NCANANA ID NO. 6606255485086 Association: MAHLABATHINI-ULUNDI TRANS. ASSOCIATION	4)	Applicant Address: PO BOX 13013 ULUNDU 3838
5)	Existing Licence Holder: NOT APPLICABLE ID NO. NOT APPLICABLE	6)	Existing Licence Holder Address: NOT APPLICABLE
7)	Type of application: NEW OPERATING LICENCE	8)	Operating Licence Number: NOTAVAILABLE
9)	Vehicle Type: MINIBUS	10)	1 X 15 (SEATED) + 0 (STANDING)
11)	Region: ZULULAND		
12.1	2206YH11008Z10051912 - ULUNDI TO JOHANNESBURG		
	FROM ULUNDI PLAZA TAXI RANK JOIN PRINCESS MAGOGO ROAD A PASSING VOLKRUST AND JOIN N3 NORTH AND TURN LEFT INTO VC EAST TURNING INTO RISSIK STREET PROCEED AND TURN RIGHT I TAXI RANK, OFF-LOAD AND LOAD. RETURN TO ULUNDI PLAZA TAXI	SLOORUS TAXI	RANK, OFFLOAD AND REJOIN N3 NORTH. JOIN M1 NORTH INTO M2 S STREET AND TURN LEFT INTO WANDERERS STREET, PARK CITY
12.2	2206YH21004R10051909 - ULUNDI TO DURBAN		
	FROM ULUNDI PLAZA TAXI RANK JOIN PRINCESS MAGOGO ROAD A STRAIGHT INTO N3. PROCEED ALONG N3 UNTIL DURBAN, TURN LEI TURN RIGHT INTO OSBORNE TAXI RANK (DURBAN STATION) OFF-LU ARGYLE STREET (M4) NORTH COAST, TURI LEFT INTO UMILANGA BALLITO JUNCTION. RETURN TO ULUNDI PLAZA TAXI RANK USING T	FT INTO ALICE S OAD AND LOAD, RIDGE INTO N2	TREET AND OFF-LOAD, TURN RIGHT UMNGENI ROAD (R102) AND PROCEED WITH STAMFORT HILL ROAD AND TURN RIGHT INTO NORTH OR PROCEED WITH MA NORTH AND JOIN N2 NORTH AT
12.3	2206YH2206Y410051906 - ULUNDI TO MELMOTH		
	FROM ULUNDI PLAZA TAXI RANK JOIN PRINCESS MAGOGO ROAD A MELMOTH, TURN LEFT INTO VICTORIA STREET INTO MELMOTH TAX	ND PROCEED T	O KIND DINIZULU HIGHWAY (R66) AND JOIN R34, TURN LEFT TO RN TO ULUNDI PLAZA TAXI RANK USING THE SAME ROUTE.
12.4	2206YH2206YH00051915 - ULUNDI TO NQUTHU VIA BABANANGO		
	FROM ULUNDI PLAZA TAXI RANK JOIN PRINCESS MAGOGO ROAD A TAXI RANK. PROCEED ALONG R68 TO NQUTHU TAXI RANK, OFF-LO ROUTE.		
12.5	2206YH22076I10051908 - ULUNDI TO NONGOMA		
	FROM ULUNDI PLAZA TAXI RANK JOIN PRINCESS MAGOGO ROAD A TO NONGOMA, OFF-LOAD AND LOAD. RETURN TO ULUNDI PLAZA T		
12.6	2206YH2207EP10051913 - ULUNDI TO NKANDLA		
	FROM ULUNDI PLAZA TAXI RANK JOIN PRINCESS MAGOGO ROAD A PROCEED TO NKANDLA TAXI RANK, OFF-LOAD AND LOAD. RETURM	ND JOIN R66 SC N TO ULUNDI PL	OUTH AND JOIN R68 NORTH. TURN LEFT INTO NKANDLA ROAD AND AZA TAXI RANK USING THE SAME ROUTE.
12.7	2206YH2207J510051907 - ULUNDI TO VRYHEID		
	FROM ULUNDI PLAZA TAXI RANK JOIN PRINCESS MAGOGO ROAD A PROCEED ALONG THE ROAD INTO VRYHEID AND JOIN CHURCH STI STRETCH CRESCENT STREET DIRECT TO THE RAILWAY STATION T	REET INTO VRYI	HEID PLAZA TAXI RANK, OFF-LOAD AND LOAD. PROCEED TO
12.8	2206YH2207XJ10051905 - ULUNDI TO EMPANGENI		
	FROM ULUNDI PLAZA TAXI RANK JOIN PRINCESS MAGOGO ROAD A BIYELA STREET TO OK TAXI RANK, OFFLOADING AND LOADING , RE PLAZA TAXI RANK USING THE SAME ROUTE.		
12.9	2206YH2209QU10051910 - ULUNDI TO MANDINI		
	FROM ULUNDI PLAZA TAXI RANK JOIN PRINCESS MAGOGO ROAD A GINGINDLOVU, TURN RIGHT INTO MANDINI ROAD AND PROCEED TO SAME ROUTE.	ND JOIN R66, PF O MANDINI PLAZ	ROCEED UNTIL JOINING R102 AND TURN RIGHT PASSING A TAXI RANK. RETURN TO ULUNDI PLAZA TAXI RANK USING THE

		sport		GAZETTE
Q	Departn			LGKZNG38-2019-DEC
4	Transpo Provinc	rt e of KwaZulu-Natal		REGION: ALL
1)	Application Number: APP0	120560	2)	Gazette Number: LGKZNG38-2019-DEC
3)	Applicant: IM GASA ID NO. 7807025331084 Association: MAHLABATHI	NI-ULUNDI TRANS. ASSOCIATION	4)	Applicant Address: PO. BOX 11705 ULUNDI 3838
5)	Existing Licence Holder: N ID NO. NOT APPLICABLE	OT APPLICABLE	6)	Existing Licence Holder Address: NOT APPLICABLE
7)	Type of application: NEW (PERATING LICENCE	8)	Operating Licence Number: NOTAVAILABLE
9)	Vehicle Type: MINIBUS		10)	1 X 13 (SEATED) + 0 (STANDING)
11)	Region: ZULULAND			
12.1	2206YH11008Z10051912 - UL	JNDI TO JOHANNESBURG		
	PASSING VOLKRUST AND JO EAST TURNING INTO RISSIN	IN N3 NORTH AND TURN LEFT INTO VO	DSLOORUS TAXI	UTH, PROCEED AND JOIN R34 NORTH, JOIN N11 NORTH TO R23 RANK, OFFLOAD AND REJOIN N3 NORTH. JOIN M1 NORTH INTO M2 S STREET AND TURN LEFT INTO WANDERERS STREET, PARK CITY HE SAME ROUTE.
12.2	2206YH21004R10051909 - UL	UNDI TO DURBAN		
	STRAIGHT INTO N3. PROCEE TURN RIGHT INTO OSBORNE ARGYLE STREET (M4) NORT	ED ALONG N3 UNTIL DURBAN, TURN LE E TAXI RANK (DURBAN STATION) OFF-L	FT INTO ALICE S OAD AND LOAD, RIDGE INTO N2	ROCEED LEFT ALONG R66 UNTIL JOINING DOKODWENI RAM PLAZA TREET AND OFF-LOAD, TURN RIGHT UMNGENI ROAD (R102) AND PROCEED WITH STAMFORT HILL ROAD AND TURN RIGHT INTO NORTH OR PROCEED WITH M4 NORTH AND JOIN N2 NORTH AT E.
12.3	2206YH2206Y410051906 - UL	UNDI TO MELMOTH		
	FROM ULUNDI PLAZA TAXI F MELMOTH, TURN LEFT INTO	ANK JOIN PRINCESS MAGOGO ROAD A VICTORIA STREET INTO MELMOTH TA	AND PROCEED T XI RANK. RETUF	O KIND DINIZULU HIGHWAY (R66) AND JOIN R34, TURN LEFT TO IN TO ULUNDI PLAZA TAXI RANK USING THE SAME ROUTE.
12.4	2206YH2206YH00051915 - UL	UNDI TO NQUTHU VIA BABANANGO		
	FROM ULUNDI PLAZA TAXI F TAXI RANK. PROCEED ALON ROUTE.	ANK JOIN PRINCESS MAGOGO ROAD A IG R68 TO NQUTHU TAXI RANK, OFF-LO	AND JOIN R66 SC DAD AND LOAD.	UTH AND JOIN R68 TO BABANANGO, OFF-LOAD AT BABANANGO RETURN BACK TO ULUNDI PLAZA TAXI RANK USING THE SAME
12.5	2206YH22076I10051908 - ULL	INDI TO NONGOMA		
		ANK JOIN PRINCESS MAGOGO ROAD A		O KIND DINIZULU HIGHWAY, TURN RIGHT INTO R66 AND PROCEED 3 THE SAME ROUTE.
12.6	2206YH2207EP10051913 - UL	UNDI TO NKANDLA		
				UTH AND JOIN R68 NORTH. TURN LEFT INTO NKANDLA ROAD AND AZA TAXI RANK USING THE SAME ROUTE.
12.7	2206YH2207J510051907 - UL	JNDI TO VRYHEID		
	PROCEED ALONG THE ROAI	INTO VRYHEID AND JOIN CHURCH ST	REET INTO VRY	O KIND DINIZULU HIGHWAY (R66). TURN LEFT INTO R34 AND HEID PLAZA TAXI RANK, OFF-LOAD AND LOAD. PROCEED TO URN TO ULUNDI PLAZA TAXI RANK USING THE SAME ROUTE.
12.8	2206YH2207XJ10051905 - UL	JNDI TO EMPANGENI		
		RANK, OFFLOADING AND LOADING , RI		O KIND DINIZULU HIGHWAY (R66) AND JOIN R34 AND TURN INTO AXWELL OLD TAXI RANK LOAD AND OFF-LOAD. RETURN TO ULUNDI
12.9	2206YH2209QU10051910 - UL	UNDI TO MANDINI		
				ROCEED UNTIL JOINING R102 AND TURN RIGHT PASSING A TAXI RANK. RETURN TO ULUNDI PLAZA TAXI RANK USING THE

	transport Department: Transport Province of KwaZulu-Natal		GAZETTE LGKZNG38-2019-DEC REGION: ALL
1)	Application Number: APP0120564	2)	Gazette Number: LGKZNG38-2019-DEC
3)	Applicant: TR LANGA ID NO. 5705095733084 Association: MAHLABATHINI-ULUNDI TRANS. ASSOCIATION	4)	Applicant Address: PO. BOX 1099 ULUNDI 3838
5)	Existing Licence Holder: NOT APPLICABLE ID NO. NOT APPLICABLE	6)	Existing Licence Holder Address: NOT APPLICABLE
7)	Type of application: NEW OPERATING LICENCE	8)	Operating Licence Number: NOTAVAILABLE
9)	Vehicle Type: MINIBUS	10)	1 X 13 (SEATED) + 0 (STANDING)
11)	Region: ZULULAND		
12.1	2206YH11008Z10051912 - ULUNDI TO JOHANNESBURG		
	FROM ULUNDI PLAZA TAXI RANK JOIN PRINCESS MAGOGO ROAD AND J PASSING VOLKRUST AND JOIN N3 NORTH AND TURN LEFT INTO VOSLO EAST TURNING INTO RISSIK STREET PROCEED AND TURN RIGHT INTO TAXI RANK, OFF-LOAD AND LOAD. RETURN TO ULUNDI PLAZA TAXI RAN	ORUS TAXI DEVILLIER	RANK, OFFLOAD AND REJOIN N3 NORTH. JOIN M1 NORTH INTO M2 S STREET AND TURN LEFT INTO WANDERERS STREET, PARK CITY
12.2	2206YH21004R10051909 - ULUNDI TO DURBAN		
	FROM ULUNDI PLAZA TAXI RANK JOIN PRINCESS MAGOGO ROAD AND J STRAIGHT INTO N3. PROCEED ALONG N3 UNTIL DURBAN, TURN LEFT IN TURN RIGHT INTO OSBORNE TAXI RANK (DURBAN STATION) OFF-LOAD ARGYLE STREET (M4) NORTH COAST, TURN LEFT INTO UMHLANGA RIDU BALLITO JUNCTION. RETURN TO ULUNDI PLAZA TAXI RANK USING THE S	TO ALICE S AND LOAD, GE INTO N2	TREET AND OFF-LOAD, TURN RIGHT UMNGENI ROAD (R102) AND PROCEED WITH STAMFORT HILL ROAD AND TURN RIGHT INTO NORTH OR PROCEED WITH M4 NORTH AND JOIN N2 NORTH AT
12.3	2206YH2206Y410051906 - ULUNDI TO MELMOTH		
	FROM ULUNDI PLAZA TAXI RANK JOIN PRINCESS MAGOGO ROAD AND F MELMOTH, TURN LEFT INTO VICTORIA STREET INTO MELMOTH TAXI RA		
12.4	2206YH2206YH00051915 - ULUNDI TO NQUTHU VIA BABANANGO		
	FROM ULUNDI PLAZA TAXI RANK JOIN PRINCESS MAGOGO ROAD AND J TAXI RANK. PROCEED ALONG R68 TO NQUTHU TAXI RANK, OFF-LOAD A ROUTE.		
12.5	2206YH22076I10051908 - ULUNDI TO NONGOMA		
	FROM ULUNDI PLAZA TAXI RANK JOIN PRINCESS MAGOGO ROAD AND F TO NONGOMA, OFF-LOAD AND LOAD. RETURN TO ULUNDI PLAZA TAXI F		
12.6	2206YH2207EP10051913 - ULUNDI TO NKANDLA		
	FROM ULUNDI PLAZA TAXI RANK JOIN PRINCESS MAGOGO ROAD AND J PROCEED TO NKANDLA TAXI RANK, OFF-LOAD AND LOAD. RETURN TO	OIN R66 SC ULUNDI PL	OUTH AND JOIN R68 NORTH. TURN LEFT INTO NKANDLA ROAD AND AZA TAXI RANK USING THE SAME ROUTE.
12.7	2206YH2207J510051907 - ULUNDI TO VRYHEID		
	FROM ULUNDI PLAZA TAXI RANK JOIN PRINCESS MAGOGO ROAD AND F PROCEED ALONG THE ROAD INTO VRYHEID AND JOIN CHURCH STREET STRETCH CRESCENT STREET DIRECT TO THE RAILWAY STATION TAXI I	INTO VRY	HEID PLAZA TAXI RANK, OFF-LOAD AND LOAD. PROCEED TO
12.8	2206YH2207XJ10051905 - ULUNDI TO EMPANGENI		
	FROM ULUNDI PLAZA TAXI RANK JOIN PRINCESS MAGOGO ROAD AND F BIYELA STREET TO OK TAXI RANK, OFFLOADING AND LOADING , REJOIN PLAZA TAXI RANK USING THE SAME ROUTE.		
12.9	2206YH2209QU10051910 - ULUNDI TO MANDINI		
	FROM ULUNDI PLAZA TAXI RANK JOIN PRINCESS MAGOGO ROAD AND J GINGINDLOVU, TURN RIGHT INTO MANDINI ROAD AND PROCEED TO MA SAME ROUTE.		

	trans			GAZETTE
Q	Departme	nt:		LGKZNG38-2019-DEC
4	Transport Province of	of KwaZulu-Natal		REGION: ALL
1)	Application Number: APP0120	567	2)	Gazette Number: LGKZNG38-2019-DEC
3)	Applicant: TD MASONDO ID NO. 7307195217080 Association: MAHLABATHINI-	JLUNDI TRANS. ASSOCIATION	4)	Applicant Address: P.O. BOX 976 ULUNDI 3838
5)	Existing Licence Holder: NOT ID NO. NOT APPLICABLE	APPLICABLE	6)	Existing Licence Holder Address: NOT APPLICABLE
7)	Type of application: NEW OPE	RATING LICENCE	8)	Operating Licence Number: NOTAVAILABLE
9)	Vehicle Type: MINIBUS		10)	1 X 15 (SEATED) + 0 (STANDING)
11)	Region: ZULULAND			
12.1	2206YH11008Z10051912 - ULUN	DI TO JOHANNESBURG		
	PASSING VOLKRUST AND JOIN EAST TURNING INTO RISSIK ST	N3 NORTH AND TURN LEFT INTO VO	SLOORUS TAXI	OUTH, PROCEED AND JOIN R34 NORTH, JOIN N11 NORTH TO R23 RANK, OFFLOAD AND REJOIN N3 NORTH. JOIN M1 NORTH INTO M2 S STREET AND TURN LEFT INTO WANDERERS STREET, PARK CITY HE SAME ROUTE.
12.2	2206YH21004R10051909 - ULUN	DI TO DURBAN		
	STRAIGHT INTO N3. PROCEED A TURN RIGHT INTO OSBORNE TA ARGYLE STREET (M4) NORTH C	LONG N3 UNTIL DURBAN, TURN LEF XI RANK (DURBAN STATION) OFF-LO	T INTO ALICE S DAD AND LOAD, RIDGE INTO N2	ROCEED LEFT ALONG R66 UNTIL JOINING DOKODWENI RAM PLAZA STREET AND OFF-LOAD, TURN RIGHT UMNGENI ROAD (R102) AND PROCEED WITH STAMFORT HILL ROAD AND TURN RIGHT INTO NORTH OR PROCEED WITH M4 NORTH AND JOIN N2 NORTH AT IE.
12.3	2206YH2206Y410051906 - ULUN	DI TO MELMOTH		
	FROM ULUNDI PLAZA TAXI RAN MELMOTH, TURN LEFT INTO VIO	K JOIN PRINCESS MAGOGO ROAD A TORIA STREET INTO MELMOTH TAX	ND PROCEED T (I RANK. RETUF	O KIND DINIZULU HIGHWAY (R66) AND JOIN R34, TURN LEFT TO RN TO ULUNDI PLAZA TAXI RANK USING THE SAME ROUTE.
12.4	2206YH2206YH00051915 - ULUN	DI TO NQUTHU VIA BABANANGO		
	FROM ULUNDI PLAZA TAXI RAN TAXI RANK. PROCEED ALONG I ROUTE.	K JOIN PRINCESS MAGOGO ROAD A 168 TO NQUTHU TAXI RANK, OFF-LO	ND JOIN R66 SC AD AND LOAD.	OUTH AND JOIN R68 TO BABANANGO, OFF-LOAD AT BABANANGO RETURN BACK TO ULUNDI PLAZA TAXI RANK USING THE SAME
12.5	2206YH22076I10051908 - ULUND	I TO NONGOMA		
		K JOIN PRINCESS MAGOGO ROAD A LOAD. RETURN TO ULUNDI PLAZA T		O KIND DINIZULU HIGHWAY, TURN RIGHT INTO R66 AND PROCEED G THE SAME ROUTE.
12.6	2206YH2207EP10051913 - ULUN	DI TO NKANDLA		
				OUTH AND JOIN R68 NORTH. TURN LEFT INTO NKANDLA ROAD AND AZA TAXI RANK USING THE SAME ROUTE.
12.7	2206YH2207J510051907 - ULUNI	DI TO VRYHEID		
	PROCEED ALONG THE ROAD IN	TO VRYHEID AND JOIN CHURCH STR	REET INTO VRY	O KIND DINIZULU HIGHWAY (R66). TURN LEFT INTO R34 AND HEID PLAZA TAXI RANK, OFF-LOAD AND LOAD. PROCEED TO URN TO ULUNDI PLAZA TAXI RANK USING THE SAME ROUTE.
12.8	2206YH2207XJ10051905 - ULUNI	DI TO EMPANGENI		
		NK, OFFLOADING AND LOADING , RE		O KIND DINIZULU HIGHWAY (R66) AND JOIN R34 AND TURN INTO AXWELL OLD TAXI RANK LOAD AND OFF-LOAD. RETURN TO ULUND
12.9	2206YH2209QU10051910 - ULUN	DI TO MANDINI		
				ROCEED UNTIL JOINING R102 AND TURN RIGHT PASSING (A TAXI RANK. RETURN TO ULUNDI PLAZA TAXI RANK USING THE

	transport Department: Transport Province of KwaZulu-Natal		GAZETTE LGKZNG38-2019-DEC REGION: ALL
1)	Application Number: APP0120568	2)	Gazette Number: LGKZNG38-2019-DEC
3)	Applicant: MT ZUMA ID NO. 7008235520083 Association: MAHLABATHINI-ULUNDI TRANS. ASSOCIATION	4)	Applicant Address: PO. BOX 9602 ULUNDI 3838
5)	Existing Licence Holder: NOT APPLICABLE ID NO. NOT APPLICABLE	6)	Existing Licence Holder Address: NOT APPLICABLE
7)	Type of application: NEW OPERATING LICENCE	8)	Operating Licence Number: NOTAVAILABLE
9)	Vehicle Type: MINIBUS	10)	1 X 15 (SEATED) + 0 (STANDING)
11)	Region: ZULULAND		
12.1	2206YH11008Z10051912 - ULUNDI TO JOHANNESBURG		
	FROM ULUNDI PLAZA TAXI RANK JOIN PRINCESS MAGOGO ROAD AND J PASSING VOLKRUST AND JOIN N3 NORTH AND TURN LEFT INTO VOSLO EAST TURNING INTO RISSIK STREET PROCEED AND TURN RIGHT INTO TAXI RANK, OFF-LOAD AND LOAD. RETURN TO ULUNDI PLAZA TAXI RAN	ORUS TAXI	RANK, OFFLOAD AND REJOIN N3 NORTH. JOIN M1 NORTH INTO M2 S STREET AND TURN LEFT INTO WANDERERS STREET, PARK CITY
12.2	2206YH21004R10051909 - ULUNDI TO DURBAN		
	FROM ULUNDI PLAZA TAXI RANK JOIN PRINCESS MAGOGO ROAD AND J STRAIGHT INTO N3. PROCEED ALONG N3 UNTIL DURBAN, TURN LEFT IN TURN RIGHT INTO OSBORNE TAXI RANK (DURBAN STATION) OFF-LOAD ARGYLE STREET (M4) NORTH COAST, TURN LEFT INTO UMHLANGA RID BALLITO JUNCTION. RETURN TO ULUNDI PLAZA TAXI RANK USING THE S	ITO ALICE S AND LOAD, GE INTO N2	STREET AND OFF-LOAD, TURN RIGHT UMNGENI ROAD (R102) AND PROCEED WITH STAMFORT HILL ROAD AND TURN RIGHT INTO NORTH OR PROCEED WITH M4 NORTH AND JOIN N2 NORTH AT
12.3	2206YH2206Y410051906 - ULUNDI TO MELMOTH		
	FROM ULUNDI PLAZA TAXI RANK JOIN PRINCESS MAGOGO ROAD AND F MELMOTH, TURN LEFT INTO VICTORIA STREET INTO MELMOTH TAXI RA		
12.4	2206YH2206YH00051915 - ULUNDI TO NQUTHU VIA BABANANGO FROM ULUNDI PLAZA TAXI RANK JOIN PRINCESS MAGOGO ROAD AND J	IOIN R66 SC	OUTH AND JOIN R68 TO BABANANGO, OFF-LOAD AT BABANANGO
	TAXI RANK. PROCEED ALONG R68 TO NQUTHU TAXI RANK, OFF-LOAD A ROUTE.	AND LOAD.	RETURN BACK TO ULUNDI PLAZA TAXI RANK USING THE SAME
12.5	2206YH22076I10051908 - ULUNDI TO NONGOMA		
	FROM ULUNDI PLAZA TAXI RANK JOIN PRINCESS MAGOGO ROAD AND F TO NONGOMA, OFF-LOAD AND LOAD. RETURN TO ULUNDI PLAZA TAXI I	PROCEED T RANK USIN	O KIND DINIZULU HIGHWAY, TURN RIGHT INTO R66 AND PROCEED G THE SAME ROUTE.
12.6	2206YH2207EP10051913 - ULUNDI TO NKANDLA		
	FROM ULUNDI PLAZA TAXI RANK JOIN PRINCESS MAGOGO ROAD AND J PROCEED TO NKANDLA TAXI RANK, OFF-LOAD AND LOAD. RETURN TO		
12.7	2206YH2207J510051907 - ULUNDI TO VRYHEID		
	FROM ULUNDI PLAZA TAXI RANK JOIN PRINCESS MAGOGO ROAD AND F PROCEED ALONG THE ROAD INTO VRYHEID AND JOIN CHURCH STREET STRETCH CRESCENT STREET DIRECT TO THE RAILWAY STATION TAXI	INTO VRY	HEID PLAZA TAXI RANK, OFF-LOAD AND LOAD. PROCEED TO
12.8	2206YH2207XJ10051905 - ULUNDI TO EMPANGENI		
	FROM ULUNDI PLAZA TAXI RANK JOIN PRINCESS MAGOGO ROAD AND F BIYELA STREET TO OK TAXI RANK, OFFLOADING AND LOADING , REJOIN PLAZA TAXI RANK USING THE SAME ROUTE.		
12.9	2206YH2209QU10051910 - ULUNDI TO MANDINI		
	FROM ULUNDI PLAZA TAXI RANK JOIN PRINCESS MAGOGO ROAD AND J GINGINDLOVU, TURN RIGHT INTO MANDINI ROAD AND PROCEED TO MA SAME ROUTE.	ioin R66, Pi Indini Plaz	ROCEED UNTIL JOINING R102 AND TURN RIGHT PASSING A TAXI RANK. RETURN TO ULUNDI PLAZA TAXI RANK USING THE

		transport		GAZETTE
9		Department:		LGKZNG38-2019-DEC
4	Allowing Barry	Transport Province of KwaZulu-Natal		REGION: ALL
1)	Application Nur	nber: APP0120573	2)	Gazette Number: LGKZNG38-2019-DEC
3)	Applicant: LM K ID NO. 65022254 Association: OS		4)	Applicant Address: P O BOX 81023 OSIZWENI KWA-ZULU NATAL 2952
5)	Existing Licenc ID NO. NOT APP	e Holder: NOT APPLICABLE PLICABLE	6)	Existing Licence Holder Address: NOT APPLICABLE
7)	Type of application	tion: NEW OPERATING LICENCE	8)	Operating Licence Number: NOTAVAILABLE
9)	Vehicle Type: N		10)	1 X 15 (SEATED) + 0 (STANDING)
11) 12.1	Region: AMAJU	BA D151428 - NEWCASTLE TO BENONI		
	FROM TERMINUS TURN LEFT TO VOORTREKKER STREET AND TURN LEFT TO KIRKLAND STREET AND PROCEED TILL INTERSECTION AND TUR TO ALLEN STREET, PROCEED TILL OFF- RAMP TO VOLKSRUST AND JOIN N11 NATIONAL ROAD PROCEED TILL LANGSNEK STREET IN VOLKSR PROCEED TILL JOUBERT STREET AND TURN LEFT TO DAN PIENAAR STREET AND TURN RIGHT TO R23 TO STANDERTON PROCEED TILL BOTH STREET IN STANDERTON, PROCEED TILL HANDER STREET AND PUENAAR STREET AND TURN RIGHT TO R23 TO STANDERTON PROCEED TILL BOTH STREET IN STANDERTON, PROCEED TILL HANDER STREET AND PUENAR STREET AND TURN RIGHT TO R23 TO STANDERTON PROCEED TILL BOTH STREET IN STANDERTON, PROCEED TILL HANDER STREET AND TURN LEFT TO R50 TO LEANDRA. PROCEED AND TURN LEFT TO R23 TO HEILDBERG TU KOC STREET AND TURN LEFT TO BOUMANN STREET AND TURN LEFT TO R50 TO LEANDRA. PROCEED AND TURN LEFT TO N17 AND TURN LEFT P29 TO SPRINGS AND TURN LEFT TO ERMELO ROAD, PROCEED TILL SECOND AVENUE AND TURN RIGHT TO TAXI ? RANK FROM THERE TURN TO FIRST STREET AND TURN RIGHT TO SECOND STREET AND TURN LEFT TO FOURTH AVENUE. PROCEED TILL R29 AND PROCEED TILL R51 T BENONI AND TURN RIGHT TO PAUL KRUGER AND TURN LEFT TO MAIN REEF ROAD AND TURN LEFT TO HARPUREVA STREET AND TURN RIGHT TO BENONI RANK NEAR THE STATION FROM BENONI TURN RIGHT TO LITON ROAD AND TURN RIGHT LIVERPOOL ROAD AND TURN RIGHT TO BENONI RANK NEAR THE STATION FROM BENONI TURN RIGHT TO LINCOLN STREET TUR TO COMMISSIONER STREET, TURN LEFT VAN DYK, TURN RIGHT TO BARRY MARIAS ROAD AND TURN RIGHT TO R23 TO HEILDBERG PROCEED R51 TO FRANKFORD PROCEED AND TURN RIGHT TO NA TO BARY MARIAS ROAD AND TURN RIGHT TO R23 ND TURN RIGHT TO AND TURN TO R31 TOP VERDE TURN RIGHT TO R34 TO NEWCASTLE ON INTERSECTION TURN RIGHT TO ALLEN STREET TURN RIGHT TO KIRKLAND ROAT TURN RIGHT TO VOORTREKKER STREET AND TURB RIGHT TO NEWCASTLE TERMINUS.			INAL ROAD PROCEED TILL LANGSNEK STREET IN VOLKSRUST, URN RIGHT TO R23 TO STANDERTON PROCEED TILL BOTHA MBARD STREET AND TURN LEFT TO R23 TO HEILDBERG TURN TO ANDRA. PROCEED AND TURN LEFT TO N17 AND TURN LEFT TO IUE AND TURN RIGHT TO TAXI ? RANK FROM THERE TURN RIGHT TITH AVENUE. PROCEED TILL R29 AND PROCEED TILL R51 TO AND TURN LFT TO WILSTAERD AVENUE TURN LEFT TO M BENONI TURN RIGHT TO LITON ROAD AND TURN RIGHT TO GHAM ROAD AND TURN RIGHT TOO LINCOLN STREET TURN LEFT ROAD AND TURN RIGHT TO R23 TO HEILDBERG PROCEED TILL EN TURN RIGHT TO R13 AND TURN RIGHT RIGHT TO ALLEN STREET TURN RIGHT TO KIRKLAND ROAD AND
12.2	2100F52100F500	0047716 - OSIZWENI TO NEWCASTLE		
	 (A) OSIZWENI TAXI ASSOCIATION ROUTES TO NEWCASTLE STARTING POINTS (A) OSIZWENI AXI ASSOCIATION ROUTES TO NEWCASTLE STARTING POINTS 1. FROM SECTION C OSIZWENI (BOB'S SHOPPING COMPLEX). (A) TURN LEFT TO KHUZANI SHOPPING COMPLEX ON THE INTERSECTIONTURN LEFT TO MSOMI, PROCEED AND TURN RIGHT TO MAKHANYA ROAD,PROCEED TILL INTERSECTION AND TURN RIGHT FIVE STAR SHOPPINGCENTRE, TURN LEFT TO XOLANI HIGH SCHOOL ROAD, PROCEED TILLINTERSECTION AND TURN RIGHT TO EMPOMPINI CENTRE THEN TURNLEFT TO (R34) NEWCASTLE ROAD. (B) TURN RIGHT TO LONG HOMES AREA, PROCEED AND TURN LEFT TO TOPRANK, PROCEED UNTIL VALLEY CAFE INTERSECTION AND TURN RIG POLICE STATION ROAD AND ON THE INTERSECTION TURN LEFT TO(R34)NEWCASTLE ROAD. (C) PROCEED AND TURN LEFT TO EMPOMPINI, TURN LEFT TO(R34)NEWCASTLE ROAD. (C) PROCEED TO OSIZWENI HIGH SCHOOL TURN LEFT AND TURN RIGHT TOTOP RANK, PROCEED TILL VALLEY CAFE INTERSECTION, PROCEED EGAGASINI GENERAL DEALER, PHUMLA MQASHI GENERAL DEALER,MAKHASANA GENERAL DEALER PROCEED AND TURN LEFT TO EMPOMPINI/ AND TURN LEFT TO (R34)NEWCASTLE ROAD. 			RE, TURN LEFT TO XOLANI HIGH SCHOOL ROAD, PROCEED (R34) NEWCASTLE ROAD. ROCEED UNTIL VALLEY CAFE INTERSECTION AND TURN RIGHTTO AZAMA, PROCEED TILL MAKHASANA INTERSECTION ANDTURN ROAD. NK, PROCEED TILL VALLEY CAFE INTERSECTION, PROCEEDTILL
	TO NEWCASTLE	E		
	 (A) PROCEED FROM MATHUKUSA INTERSECTION WITH (R34) NEWCASTLEROAD TILL N11 (NATIONAL ROAD)TURN TO LEFT TO N11 THEN TURNRIG TO LADYSMITH ROAD, ALLEN STREET AND TURN LEFT TOKIRKLAND STREET TURN RIGHT TO VOORTREKKER AND TO TONEWCASTLE TERMINUS RETURN. (B) PROCEED FROM MATHUKUSA INTERSECTION WITH (R34) NEWCASTLEROAD TILL INTERSECTION TURN RIGHT TO N11 (NATIONAL ROAD) ANDPROCEED FILL THE LEFT OFF-RAMP TO ALBERT WESSEL DRIVE ANDPROCEED TO THE THIRD INTERSECTION AND TURN RIGHT TOLADYSMITI ROAD, ALLEN STREET AND TURN LEFT TO EITHERMURCHISON OR KIRKLAND STREET TURN RIGHT TO VOORTREKKER ROADTO NEWCASTLE TERMINUS AND RETURN ALONG THE RESERVE ROUTE TOOSIZWENI. (CONDITIONS: NO PICKING UP OR DROPPING OFF ON THE N34 AND N11. 			RIGHT TO VOORTREKKER AND TO TONEWCASTLE TERMINUS AND L INTERSECTION TURN RIGHT TO N11 (NATIONAL ROAD) TO THE THIRD INTERSECTION AND TURN RIGHT TOLADYSMITH
12.3	2100F52100F500	0047717 - NEWCASTLE SUBURBS (EMAKHISINI) TO NEW	/CASTLE	
	POINT NEWCAS DRAKENSBERG TO VON ECK ST INTERSECTION	ITLE TERMINUS FROM TERMINUS TURN LEFT TO VOOF ROAD INTERSECTION AND TURN RIGHT TO DRAKENS REET, TURN LEFT TO AQUA-MARINE STREET AND TUF	RTREKKER RC BERG ROAD, N RIGHT TO A STREET INTE	DED AND OFF-LOADED ANYWHERE AT THEIR REQUEST.STARTING IAD AND TURN LEFT TO ALLEN STREET, PROCEED UNTIL PROCEED AND TURN LEFT TO TUGELA DRIVE AND TURN RIGHT METHYS STREET TURN RIGHT TO DRAKENSBERG ROAD, ON THE RSECTION AND TURN RIGHT TO MURCHISON ON THE SECOND LE TERMINUS.
12.4	FROM SIZWE TA ALONG LADYSM ALONG KERK S TARIFF : AS PE AND NEWCASTI	IITH ROAD,LEFT INTO R23 RIGHT INTO UTRECHT ROAD TREET TO THE STATION TAXI RANK IN VRYHEID AND R R AGREEMENT RESTRICTION : BETWEEN NEWCASTLE .E.	RIGHT INTO	IURCHISON STREET RIGHT INTO ALLEN STREET CONTINUE R34 LEFT AT BLOOD RIVER TO R34 INTO VRYHEID CONTINUE THE SAME ROUTE.TIME TABLE : AS AND WHEN REQUIRED D NO PERSONS WILL BEPICKED UP AND ALSO BETWEEN VRYHEID
12.5		0047718 - OSIZWENI TO KWAMDAKANE		
	MOVE BETWEEL CROSS MBABAN	N MAFAHLAWANE AND (42) OR INVERNESS AREA. PRO NE RIVER NEAR SPOOKMILL FARM AND PROCEED TILL	CEED TILL SK SPRINGBOKI	U CROSS THE BRIDGE OF NTENDEKA RIVER. CONTINUE AND RAAM AREA NEAR RAMLAN STORE AND PROCEED TILL YOU AAGTE, PROCEED TILL BLACKBANK PRIMARY SCHOOL, INIEVALE AREA TILL MDAKANE TERMINUS AND BACK TO

		transport Department: Transport Province of KwaZulu-Nata	I	GAZETTE LGKZNG38-2019-DEC REGION: ALL
12.6	2202BQ2100F50	0189159 - NEWCASTLE TO NEWCASTL	E SUBURBS (EMAKHISINI)	
	NEWCASTLE SU	JBURBS (EMAKHISINI) ROUTES		
	CONDITIONS: F	ASSENGERS ARE LOADED AND OFF-L	OADED ANYWHERE AT THEIR REQUEST.	
	STARTING POIN	IT		
	NEWCASTLE TE	RMINUS		
	AND TURN RIGH AQUA-MARINE S ROAD, PROCEE	IT TO DRAKENSBERG ROAD, PROCEE STREET AND TURN RIGHT TO AMETHY	D AND TURN LEFT TO TUGELA DRIVE AND TUF S STREET TURN RIGHT TO DRAKENSBERG RC FION AND TURN RIGHT TO MURCHISON ON TH	ED UNTIL DRAKENSBERG ROAD INTERSECTION RN RIGHT TO VON ECK STREET, TURN LEFT TO DAD, ON THE INTERSECTION TURN TO VICTORIA E SECOND INTERSECTION TURN RIGHT TO
12.7	2202BS2100F50	0050319 - OSIZWENI TO NEWCASTLE		
	FROM SECTION	C OSIZWENI (BOB?S SHOPPING COM	PLEX).	
	ROUTES			
	PROCEED TILL INTERSECTION (B) TURN RIGHT TO POLICE STA TURN RIGHT, PI (C) PROCEED T EGAGASINI GEN	INTERSECTION AND TURN RIGHT TO F AND TURN RIGHT TO EMPOMPINI CEN TO LONG HOMES AREA, PROCEED A TION ROAD AND ON THE INTERSECTI ROCEED AND TURN LEFT TO EMPOMF O OSIZWENI HIGH SCHOOL TURN LEF	IVE STAR SHOPPING CENTRE, TURN LEFT TO ITRE THEN TURN LEFT TO (R34) NEWCASTLE F ND TURN LEFT TO TOP RANK, PROCEED UNTIL NN TURN LEFT TO WARD SIX, ZAMAZAMA, PRO INI, TURN LEFT TO (R34) NEWCASTLE ROAD.	ROAD. . VALLEY CAFÉ INTERSECTION AND TURN RIGHT DCEED TILL MAKHASANA INTERSECTION AND TILL VALLEY CAFÉ INTERSECTION, PROCEED TILL
	TO NEWCASTLE	<u>.</u>		
	TO LADYSMITH AND RETURN. B) PROCEED FF PROCEED TILL ROAD, ALLEN S TERMINUS AND	ROAD, ALLEN STREET AND TURN LEF ROM MATHUKUSA INTERSECTION WITI THE LEFT OFF-RAMP TO ALBERT WES	T TO KIRKLAND STREET TURN RIGHT TO VOO 4 (R34) NEWCASTLE ROAD TILL INTERSECTION SEL DRIVE AND PROCEED TO THE THIRD INTE JRCHISON OR KIRKLAND STREET, TURN RIGHT E TO OSIZWENI.	RSECTION AND TURN RIGHT TO LADYSMITH
12.8	2202BS2202BQ0	00151425 - OSIZWENI TO KWA MADAKA	NE TERMINUS.	
	MAFAHLAWANE TO MOVE BETW	AND KWA MHLABA AREA AND PROCE	GTE PROCEED TILL BLACKBANL SCHOOL ARE	XA RIVER PROCEED TO MOVE BETWEEN LL YOU CROSS MBABANE RIVER AND PROCEED EA, FAIRBREEZE EMFUNDWENI AREA PROCEED
12.9	2202BS2202BR0	0151426 - OSIZWENI TO MADADENI.		
10.10	MSOMI PROCEE HIGH SCHOOL, STRAIGHT TO S PROCEED TILL INTERSECTION AND TURN LEFT SHOPPING COM AREA AND PRO MAGISTRATE R (B). ON MADADD INTERSECTION INTERSECTION PROCEED VIA M INTERSECTION PROCEED VIA M INTERSECTION BETWEEN SECT RETURN TO OS	ED AND TURN RIGHT TO KWA ? MAKH/ PROCEED TILL INTERSECTIO AND TU EVENTIEN, THEKU NINE MILES AND PI INDUSTRIAL AREA SECTION AND PRO AND TURN LEFT TO SECTION 6 BOUN TO AMAZULU HIGH SCHOOL ROAD A IPLEX ON THE INTERSECTION AND CEED TILL CLINIC INTERSECTION AND CAD AND PROCEED TILL MAGISTRATT SI ISNDUSTRIAL AREA INTERSECTION AND TURN LEFT TO MADADENI HOS AND TURN LEFT TO CHECKERS ROAD TOM AND TURN LEFT TO MAGISTRATT NTERSECTION TURN RIGHT TO BLAAW TURN LEFT TO SECTION 7 ROAD PRO MADDA SHOPPING COMPLEX AND TU TURN RIGHT AND PROCEED AND TUF TURN RIGHT AND PROCEED TILL INT IZN AND A ROAD PROCEED TILL INT IZNENI.	INYA ROAD PROCEED AND TURN RIGHT TO FIN RN RIGHT TO EMPOMPINI CENTRE THEN TURN ROCEED TILL ON THE INTERSECTION TURN RI CEED BETWEEN SECTION 6 AND INDUSTRIAL J. DARY ROAD BETWEEN SECTION 6 AND SECTION ND ON THE INTERSECTION TURN RIGHT AND FI IGHT AND PROCEED TILL INTERSECTION TURN LEFT BETWEEN SECTION 2 AND 3 ROAI AREA AND RETURN TO OSIZWENI 1 TURN LEFT TO MADADENI BOUNDARY ROAD PITAL AND PROCEED TILL ZENZELE COMPLEX AND PROCEED TILL ZENZELE COMPLEX AND PROCEED TILL ZENZELE COMPLEX AND PROCEED TILL ZENZELE COMPLEX AND PROCEED TILL ZENZELE COMPLEX INFORMENT TO OSIZWENI. BOSCH AREA AND PROED BETWEEN BLAAW CEED TILL SECTION 6 AND SEVEN INTERSECT RN LEFT TO AMA-ZULU HIGH SCHOOL ROAD AN N LEFT TO CHECKERS ROAD AND PROCEED T ERSECTION AND TURN LEFT TO MAGISTRATE	D TILL INTERSECTION AND TURN LEFT TO AND PROCEED TILL MADADENI HOSPITAL INTERSECTION AND PROCEED TILL ND TURN LEFT BETWEEN SECTION 2 AND 3 ROAD VBOSCH AND SECTION 7 ROAD ON THE ION ON AND TURN RIGHT TO BOUNDARY ROAD IND ON INTERSECTION TURN RIGHT TILL
12.10		0151427 - OSIZWENI TO KWA MHLABA		
	INTERSECTION BETWEEN SECT	AND TUN TO TOP RANK AND PROCEE FION E AND D PROCEED VIA CJB SHOP	PING COMPLEX PROCEED AND TURN RIGHT	TION AND PROCEED TILL VALLEY CAFÉ IGHOMES TO OSIZWENI HIGH SCHOOL PROCEED TO FULATHELA AREA PROCEED VIA INVERNESS KWA ? MHLABA AREA AND RETURN TO OSIZWENI.

		transport		GAZETTE		
Q		Department:		LGKZNG38-2019-DEC		
4		Transport Province of KwaZulu-Natal		REGION: ALL		
1)	Application Nu	mber: APP0120574	2)	Gazette Number: LGKZNG38-2019-DEC		
3)	Applicant: L MA ID NO. 7205075 Association: MA		4)	Applicant Address: P O BOX 395 MAHLABATHINI 3865		
5)	Existing Licence ID NO. NOT API	e Holder: NOT APPLICABLE PLICABLE	6)	Existing Licence Holder Address: NOT APPLICABLE		
7)	Type of applica	tion: NEW OPERATING LICENCE	8)	Operating Licence Number: NOTAVAILABLE		
9)	Vehicle Type: N	IINIBUS	10)	1 X 14 (SEATED) + 0 (STANDING)		
11)	Region: ZULUL	AND				
12.1	2206YH11008Z1	0051912 - ULUNDI TO JOHANNESBURG				
	PASSING VOLK EAST TURNING	RUST AND JOIN N3 NORTH AND TURN LEFT INTO VOSI	OORUS TAXI	OUTH, PROCEED AND JOIN R34 NORTH, JOIN N11 NORTH TO R23 RANK, OFFLOAD AND REJOIN N3 NORTH. JOIN M1 NORTH INTO M2 S STREET AND TURN LEFT INTO WANDERERS STREET, PARK CITY HE SAME ROUTE.		
12.2	2206YH21004R1	0051909 - ULUNDI TO DURBAN				
	STRAIGHT INTO TURN RIGHT IN ARGYLE STREE) N3. PROCEED ALONG N3 UNTIL DURBAN, TURN LEFT TO OSBORNE TAXI RANK (DURBAN STATION) OFF-LOA	INTO ALICE S D AND LOAD, IDGE INTO N2	ROCEED LEFT ALONG R66 UNTIL JOINING DOKODWENI RAM PLAZA STREET AND OFF-LOAD, TURN RIGHT UMNGENI ROAD (R102) AND PROCEED WITH STAMFORT HILL ROAD AND TURN RIGHT INTO NORTH OR PROCEED WITH M4 NORTH AND JOIN N2 NORTH AT IE.		
12.3	2206YH2206Y410051906 - ULUNDI TO MELMOTH					
	FROM ULUNDI F MELMOTH, TUR	PLAZA TAXI RANK JOIN PRINCESS MAGOGO ROAD ANI N LEFT INTO VICTORIA STREET INTO MELMOTH TAXI I) PROCEED T RANK. RETUR	O KIND DINIZULU HIGHWAY (R66) AND JOIN R34, TURN LEFT TO RN TO ULUNDI PLAZA TAXI RANK USING THE SAME ROUTE.		
12.4	2206YH2206YH0	00051915 - ULUNDI TO NQUTHU VIA BABANANGO				
	FROM ULUNDI F TAXI RANK. PR ROUTE.	PLAZA TAXI RANK JOIN PRINCESS MAGOGO ROAD ANI OCEED ALONG R68 TO NQUTHU TAXI RANK, OFF-LOAI) Join R66 SC D And Load.	OUTH AND JOIN R68 TO BABANANGO, OFF-LOAD AT BABANANGO RETURN BACK TO ULUNDI PLAZA TAXI RANK USING THE SAME		
12.5	2206YH22076I10	0051908 - ULUNDI TO NONGOMA				
		PLAZA TAXI RANK JOIN PRINCESS MAGOGO ROAD ANI OFF-LOAD AND LOAD. RETURN TO ULUNDI PLAZA TAX		O KIND DINIZULU HIGHWAY, TURN RIGHT INTO R66 AND PROCEED G THE SAME ROUTE.		
12.6	2206YH2207EP1	10051913 - ULUNDI TO NKANDLA				
		PLAZA TAXI RANK JOIN PRINCESS MAGOGO ROAD ANI IKANDLA TAXI RANK, OFF-LOAD AND LOAD. RETURN T		OUTH AND JOIN R68 NORTH. TURN LEFT INTO NKANDLA ROAD AND AZA TAXI RANK USING THE SAME ROUTE.		
12.7	2206YH2207J51	0051907 - ULUNDI TO VRYHEID				
	PROCEED ALO	NG THE ROAD INTO VRYHEID AND JOIN CHURCH STRE	ET INTO VRY	O KIND DINIZULU HIGHWAY (R66). TURN LEFT INTO R34 AND HEID PLAZA TAXI RANK, OFF-LOAD AND LOAD. PROCEED TO URN TO ULUNDI PLAZA TAXI RANK USING THE SAME ROUTE.		
12.8	2206YH2207XJ1	2206YH2207XJ10051905 - ULUNDI TO EMPANGENI				
	BIYELA STREET			O KIND DINIZULU HIGHWAY (R66) AND JOIN R34 AND TURN INTO AXWELL OLD TAXI RANK LOAD AND OFF-LOAD. RETURN TO ULUNDI		
12.9	2206YH2209QU	10051910 - ULUNDI TO MANDINI				
				ROCEED UNTIL JOINING R102 AND TURN RIGHT PASSING A TAXI RANK. RETURN TO ULUNDI PLAZA TAXI RANK USING THE		

	transport Department: Transport Province of KwaZulu-Natal		GAZETTE LGKZNG38-2019-DEC REGION: ALL		
	Application Number: APP0120577	0)	Gazette Number: LGKZNG38-2019-DEC		
1) 3)	Application Number: APP0120577 Applicant: L MAGUDULELA ID NO. 7205075496081 Association: MAHLABATHINI-ULUNDI TRANS. ASSOCIATION	2) 4)	Applicant Address: P O BOX 395 MAHLABATHINI 3865		
5)	Existing Licence Holder: NOT APPLICABLE ID NO. NOT APPLICABLE	6)	Existing Licence Holder Address: NOT APPLICABLE		
7)	Type of application: NEW OPERATING LICENCE	8)	Operating Licence Number: NOTAVAILABLE		
9)	Vehicle Type: MINIBUS	10)	1 X 15 (SEATED) + 0 (STANDING)		
11)	Region: ZULULAND				
12.1	FROM ULUNDI PLAZA TAXI RANK JOIN PRINCESS MAGOGO ROAD AN PASSING VOLKRUST AND JOIN N3 NORTH AND TURN LEFT INTO VOS EAST TURNING INTO RISSIK STREET PROCEED AND TURN RIGHT IN TAXI RANK, OFF-LOAD AND LOAD. RETURN TO ULUNDI PLAZA TAXI	2206YH11008Z10051912 - ULUNDI TO JOHANNESBURG FROM ULUNDI PLAZA TAXI RANK JOIN PRINCESS MAGOGO ROAD AND JOIN R66 SOUTH, PROCEED AND JOIN R34 NORTH, JOIN N11 NORTH TO R23 PASSING VOLKRUST AND JOIN N3 NORTH AND TURN LEFT INTO VOSLOORUS TAXI RANK, OFFLOAD AND REJOIN N3 NORTH. JOIN M1 NORTH INTO M2 EAST TURNING INTO RISSIK STREET PROCEED AND TURN RIGHT INTO VOSLOORUS TAXI RANK, OFFLOAD AND REJOIN N3 NORTH. JOIN M1 NORTH INTO M2 TAXI RANK, OFF-LOAD AND LOAD. RETURN TO ULUNDI PLAZA TAXI RANK USING THE SAME ROUTE.			
12.2	2206YH21004R10051909 - ULUNDI TO DURBAN FROM ULUNDI PLAZA TAXI RANK JOIN PRINCESS MAGOGO ROAD AN STRAIGHT INTO N3. PROCEED ALONG N3 UNTIL DURBAN, TURN LEF TURN RIGHT INTO OSBORNE TAXI RANK (DURBAN STATION) OFF-LC ARGYLE STREET (M4) NORTH COAST, TURN LEFT INTO UMHLANGA I BALLITO JUNCTION. RETURN TO ULUNDI PLAZA TAXI RANK USING T	T INTO ALICE S AD AND LOAD, RIDGE INTO N2	TREET AND OFF-LOAD, TURN RIGHT UMNGENI ROAD (R102) AND PROCEED WITH STAMFORT HILL ROAD AND TURN RIGHT INTO NORTH OR PROCEED WITH MA NORTH AND JOIN N2 NORTH AT		
12.3	2206YH2206Y410051906 - ULUNDI TO MELMOTH FROM ULUNDI PLAZA TAXI RANK JOIN PRINCESS MAGOGO ROAD AND PROCEED TO KIND DINIZULU HIGHWAY (R66) AND JOIN R34, TURN LEFT TO MELMOTH, TURN LEFT INTO VICTORIA STREET INTO MELMOTH TAXI RANK. RETURN TO ULUNDI PLAZA TAXI RANK USING THE SAME ROUTE.				
12.4	2206YH2206YH00051915 - ULUNDI TO NQUTHU VIA BABANANGO FROM ULUNDI PLAZA TAXI RANK JOIN PRINCESS MAGOGO ROAD AND JOIN R66 SOUTH AND JOIN R68 TO BABANANGO, OFF-LOAD AT BABANANGO TAXI RANK. PROCEED ALONG R68 TO NQUTHU TAXI RANK, OFF-LOAD AND LOAD. RETURN BACK TO ULUNDI PLAZA TAXI RANK USING THE SAME ROUTE.				
12.5	2206YH22076I10051908 - ULUNDI TO NONGOMA FROM ULUNDI PLAZA TAXI RANK JOIN PRINCESS MAGOGO ROAD AN TO NONGOMA OFEL OAD AND LOAD. BETLIBN TO ULUNDI PLAZA TA				
12.6	TO NONGOMA, OFF-LOAD AND LOAD. RETURN TO ULUNDI PLAZA TAXI RANK USING THE SAME ROUTE. 2206YH2207EP10051913 - ULUNDI TO NKANDLA FROM ULUNDI PLAZA TAXI RANK JOIN PRINCESS MAGOGO ROAD AND JOIN R66 SOUTH AND JOIN R68 NORTH. TURN LEFT INTO NKANDLA ROAD AND PROCEED TO NKANDLA TAXI RANK, OFF-LOAD AND LOAD. RETURN TO ULUNDI PLAZA TAXI RANK USING THE SAME ROUTE.				
12.7	2206YH2207J510051907 - ULUNDI TO VRYHEID FROM ULUNDI PLAZA TAXI RANK JOIN PRINCESS MAGOGO ROAD AND PROCEED TO KIND DINIZULU HIGHWAY (R66). TURN LEFT INTO R34 AND PROCEED ALONG THE ROAD INTO VRYHEID AND JOIN CHURCH STREET INTO VRYHEID PLAZA TAXI RANK, OFF-LOAD AND LOAD. PROCEED TO STRETCH CRESCENT STREET DIRECT TO THE RAILWAY STATION TAXI RANK. RETURN TO ULUNDI PLAZA TAXI RANK USING THE SAME ROUTE.				
12.8	2206YH2207XJ10051905 - ULUNDI TO EMPANGENI FROM ULUNDI PLAZA TAXI RANK JOIN PRINCESS MAGOGO ROAD AN	2206YH2207XJ10051905 - ULUNDI TO EMPANGENI FROM ULUNDI PLAZA TAXI RANK JOIN PRINCESS MAGOGO ROAD AND PROCEED TO KIND DINIZULU HIGHWAY (R66) AND JOIN R34 AND TURN INTO BIYELA STREET TO OK TAXI RANK, OFFLOADING AND LOADING , REJOIN R34 TO MAXWELL OLD TAXI RANK LOAD AND OFF-LOAD. RETURN TO ULUNDI			
12.9	2206YH2209QU10051910 - ULUNDI TO MANDINI FROM ULUNDI PLAZA TAXI RANK JOIN PRINCESS MAGOGO ROAD AND JOIN R66, PROCEED UNTIL JOINING R102 AND TURN RIGHT PASSING GINGINDLOVU, TURN RIGHT INTO MANDINI ROAD AND PROCEED TO MANDINI PLAZA TAXI RANK. RETURN TO ULUNDI PLAZA TAXI RANK USING THE SAME ROUTE.				

		transport Department: Transport Province of KwaZulu-Natal		GAZETTE LGKZNG38-2019-DEC REGION: ALL	
1)	Application Nur	nber: APP0120580	2)	Gazette Number: LGKZNG38-2019-DEC	
3)	Applicant: CC N ID NO. 72070204 Association: MA		4)	Applicant Address: P O BOX 365 MAHLABATHINI	
5)	Existing Licence ID NO. NOT APP	e Holder: NOT APPLICABLE PLICABLE	6)	3865 Existing Licence Holder Address: NOT APPLICABLE	
7)	Type of applicat	tion: NEW OPERATING LICENCE	8)	Operating Licence Number: NOTAVAILABLE	
9)	Vehicle Type: M		10)	1 X 15 (SEATED) + 0 (STANDING)	
11)	Region: ZULUL/				
12.1	FROM ULUNDI F PASSING VOLKE EAST TURNING	RUST AND JOIN N3 NORTH AND TURN LEFT INTO VOSLOOR	US TAXI	DUTH, PROCEED AND JOIN R34 NORTH, JOIN N11 NORTH TO R23 RANK, OFFLOAD AND REJOIN N3 NORTH. JOIN M1 NORTH INTO M2 S STREET AND TURN LEFT INTO WANDERERS STREET, PARK CITY HE SAME ROUTE.	
12.2	2206YH21004R10051909 - ULUNDI TO DURBAN FROM ULUNDI PLAZA TAXI RANK JOIN PRINCESS MAGOGO ROAD AND JOIN R66, PROCEED LEFT ALONG R66 UNTIL JOINING DOKODWENI RAM PLAZA STRAIGHT INTO N3. PROCEED ALONG N3 UNTIL DURBAN, TURN LEFT INTO ALICE STREET AND OFF-LOAD, TURN RIGHT UMNGENI ROAD (R102) AND TURN RIGHT INTO OSBORNE TAXI RANK (DURBAN STATION) OFF-LOAD AND LOAD, PROCEED WITH STAMFORT HILL ROAD AND TURN RIGHT INTO ARGYLE STREET (M4) NORTH COAST, TURN LEFT INTO UMHLANGA RIDGE INTO N2 NORTH OR PROCEED WITH M4 NORTH AND JOIN N2 NORTH AT BALLITO JUNCTION. RETURN TO ULUNDI PLAZA TAXI RANK USING THE SAME ROUTE.				
12.3	FROM ULUNDI F	2206YH2206Y410051906 - ULUNDI TO MELMOTH FROM ULUNDI PLAZA TAXI RANK JOIN PRINCESS MAGOGO ROAD AND PROCEED TO KIND DINIZULU HIGHWAY (R66) AND JOIN R34, TURN LEFT TO MELMOTH, TURN LEFT INTO VICTORIA STREET INTO MELMOTH TAXI RANK. RETURN TO ULUNDI PLAZA TAXI RANK USING THE SAME ROUTE.			
12.4	2206YH2206YH00051915 - ULUNDI TO NQUTHU VIA BABANANGO FROM ULUNDI PLAZA TAXI RANK JOIN PRINCESS MAGOGO ROAD AND JOIN R66 SOUTH AND JOIN R68 TO BABANANGO, OFF-LOAD AT BABANANGO TAXI RANK. PROCEED ALONG R68 TO NQUTHU TAXI RANK, OFF-LOAD AND LOAD. RETURN BACK TO ULUNDI PLAZA TAXI RANK USING THE SAME ROUTE.				
12.5	22067H22076I10051908 - ULUNDI TO NONGOMA FROM ULUNDI PLAZA TAXI RANK JOIN PRINCESS MAGOGO ROAD AND PROCEED TO KIND DINIZULU HIGHWAY, TURN RIGHT INTO R66 AND PROCEED TO NONGOMA, OFF-LOAD AND LOAD. RETURN TO ULUNDI PLAZA TAXI RANK USING THE SAME ROUTE.				
12.6	2206YH2207EP1	0051913 - ULUNDI TO NKANDLA			
		YLAZA TAXI RANK JOIN PRINCESS MAGOGO ROAD AND JOIN KANDLA TAXI RANK, OFF-LOAD AND LOAD. RETURN TO UL		OUTH AND JOIN R68 NORTH. TURN LEFT INTO NKANDLA ROAD AND AZA TAXI RANK USING THE SAME ROUTE.	
12.7	2206YH2207J510	0051907 - ULUNDI TO VRYHEID			
	PROCEED ALON	IG THE ROAD INTO VRYHEID AND JOIN CHURCH STREET IN	ITO VRY	O KIND DINIZULU HIGHWAY (R66). TURN LEFT INTO R34 AND HEID PLAZA TAXI RANK, OFF-LOAD AND LOAD. PROCEED TO URN TO ULUNDI PLAZA TAXI RANK USING THE SAME ROUTE.	
12.8	2206YH2207XJ1	0051905 - ULUNDI TO EMPANGENI			
	BIYELA STREET	FROM ULUNDI PLAZA TAXI RANK JOIN PRINCESS MAGOGO ROAD AND PROCEED TO KIND DINIZULU HIGHWAY (R66) AND JOIN R34 AND TURN INTO BIYELA STREET TO OK TAXI RANK, OFFLOADING AND LOADING , REJOIN R34 TO MAXWELL OLD TAXI RANK LOAD AND OFF-LOAD. RETURN TO ULUNDI PLAZA TAXI RANK USING THE SAME ROUTE.			
12.9	2206YH2209QU1	0051910 - ULUNDI TO MANDINI			
	FROM ULUNDI PLAZA TAXI RANK JOIN PRINCESS MAGOGO ROAD AND JOIN R66, PROCEED UNTIL JOINING R102 AND TURN RIGHT PASSING GINGINDLOVU, TURN RIGHT INTO MANDINI ROAD AND PROCEED TO MANDINI PLAZA TAXI RANK. RETURN TO ULUNDI PLAZA TAXI RANK USING THE SAME ROUTE.				

	transport Department: Transport Province of KwaZulu-Natal		GAZETTE LGKZNG38-2019-DEC REGION: ALL			
1)	Application Number: APP0120581	2)	Gazette Number: LGKZNG38-2019-DEC			
3)	Applicant: E MADONDO ID NO. 5703075361083 Association: MAHLABATHINI-ULUNDI TRANS. ASSOCIA	4) ATION	Applicant Address: P O BOX 13 ULUNDI 3865			
5)	Existing Licence Holder: NOT APPLICABLE ID NO. NOT APPLICABLE	6)	Existing Licence Holder Address: NOT APPLICABLE			
7)	Type of application: NEW OPERATING LICENCE	8)	Operating Licence Number: NOTAVAILABLE			
9)	Vehicle Type: MINIBUS	10)	1 X 13 (SEATED) + 0 (STANDING)			
11)	Region: ZULULAND					
12.1	2206YH11008Z10051912 - ULUNDI TO JOHANNESBURG					
	PASSING VOLKRUST AND JOIN N3 NORTH AND TURN LEFT	INTO VOSLOORUS TAXI RIGHT INTO DEVILLIER	DUTH, PROCEED AND JOIN R34 NORTH, JOIN N11 NORTH TO R23 RANK, OFFLOAD AND REJOIN N3 NORTH. JOIN M1 NORTH INTO M2 S STREET AND TURN LEFT INTO WANDERERS STREET, PARK CITY HE SAME ROUTE.			
12.2	2206YH21004R10051909 - ULUNDI TO DURBAN					
	STRAIGHT INTO N3. PROCEED ALONG N3 UNTIL DURBAN, T TURN RIGHT INTO OSBORNE TAXI RANK (DURBAN STATION	URN LEFT INTO ALICE S) OFF-LOAD AND LOAD, HLANGA RIDGE INTO N2	ROCEED LEFT ALONG R66 UNTIL JOINING DOKODWENI RAM PLAZA TREET AND OFF-LOAD, TURN RIGHT UMNGENI ROAD (R102) AND PROCEED WITH STAMFORT HILL ROAD AND TURN RIGHT INTO NORTH OR PROCEED WITH M4 NORTH AND JOIN N2 NORTH AT TE.			
12.3	2206YH2206Y410051906 - ULUNDI TO MELMOTH					
	FROM ULUNDI PLAZA TAXI RANK JOIN PRINCESS MAGOGO MELMOTH, TURN LEFT INTO VICTORIA STREET INTO MELMO	ROAD AND PROCEED T OTH TAXI RANK. RETUR	O KIND DINIZULU HIGHWAY (R66) AND JOIN R34, TURN LEFT TO IN TO ULUNDI PLAZA TAXI RANK USING THE SAME ROUTE.			
12.4	2206YH2206YH00051915 - ULUNDI TO NQUTHU VIA BABANANGO					
			OUTH AND JOIN R68 TO BABANANGO, OFF-LOAD AT BABANANGO RETURN BACK TO ULUNDI PLAZA TAXI RANK USING THE SAME			
12.5	2206YH22076I10051908 - ULUNDI TO NONGOMA					
	FROM ULUNDI PLAZA TAXI RANK JOIN PRINCESS MAGOGO TO NONGOMA, OFF-LOAD AND LOAD. RETURN TO ULUNDI		O KIND DINIZULU HIGHWAY, TURN RIGHT INTO R66 AND PROCEED G THE SAME ROUTE.			
12.6	2206YH2207EP10051913 - ULUNDI TO NKANDLA					
	FROM ULUNDI PLAZA TAXI RANK JOIN PRINCESS MAGOGO PROCEED TO NKANDLA TAXI RANK, OFF-LOAD AND LOAD.		OUTH AND JOIN R68 NORTH. TURN LEFT INTO NKANDLA ROAD AND AZA TAXI RANK USING THE SAME ROUTE.			
12.7	2206YH2207J510051907 - ULUNDI TO VRYHEID					
	PROCEED ALONG THE ROAD INTO VRYHEID AND JOIN CHU	RCH STREET INTO VRY	O KIND DINIZULU HIGHWAY (R66). TURN LEFT INTO R34 AND HEID PLAZA TAXI RANK, OFF-LOAD AND LOAD. PROCEED TO URN TO ULUNDI PLAZA TAXI RANK USING THE SAME ROUTE.			
12.8	2206YH2207XJ10051905 - ULUNDI TO EMPANGENI					
	FROM ULUNDI PLAZA TAXI RANK JOIN PRINCESS MAGOGO BIYELA STREET TO OK TAXI RANK, OFFLOADING AND LOAD PLAZA TAXI RANK USING THE SAME ROUTE.	ROAD AND PROCEED T ING , REJOIN R34 TO M	O KIND DINIZULU HIGHWAY (R66) AND JOIN R34 AND TURN INTO AXWELL OLD TAXI RANK LOAD AND OFF-LOAD. RETURN TO ULUNDI			
12.9	2206YH2209QU10051910 - ULUNDI TO MANDINI					
	FROM ULUNDI PLAZA TAXI RANK JOIN PRINCESS MAGOGO GINGINDLOVU, TURN RIGHT INTO MANDINI ROAD AND PRO SAME ROUTE.	ROAD AND JOIN R66, PI CEED TO MANDINI PLAZ	ROCEED UNTIL JOINING R102 AND TURN RIGHT PASSING A TAXI RANK. RETURN TO ULUNDI PLAZA TAXI RANK USING THE			

		transport Department: Transport Province of KwaZulu-Natal		GAZETTE LGKZNG38-2019-DEC REGION: ALL
1)	Application Nur	nber: APP0120582	2)	Gazette Number: LGKZNG38-2019-DEC
3)	Applicant: JN M ID NO. 66032255 Association: MA		4)	Applicant Address: P.O. BOX 193 MAHLABATHINI
5)	Existing Licence ID NO. NOT APP	e Holder: NOT APPLICABLE PLICABLE	6)	3865 Existing Licence Holder Address: NOT APPLICABLE
7)	Type of applicat	tion: NEW OPERATING LICENCE	8)	Operating Licence Number: NOTAVAILABLE
9)	Vehicle Type: M		10)	1 X 15 (SEATED) + 0 (STANDING)
11)	Region: ZULUL/			
12.1	2206YH11008Z10051912 - ULUNDI TO JOHANNESBURG FROM ULUNDI PLAZA TAXI RANK JOIN PRINCESS MAGOGO ROAD AND JOIN R66 SOUTH, PROCEED AND JOIN R34 NORTH, JOIN N11 NORTH TO R23 PASSING VOLKRUST AND JOIN N3 NORTH AND TURN LEFT INTO VOSLOORUS TAXI RANK, OFFLOAD AND REJOIN N3 NORTH. JOIN M1 NORTH INTO M2 EAST TURNING INTO RISSIK STREET PROCEED AND TURN RIGHT INTO DEVILLIERS STREET AND TURN LEFT INTO WANDERERS STREET, PARK CITY TAXI RANK, OFF-LOAD AND LOAD. RETURN TO ULUNDI PLAZA TAXI RANK USING THE SAME ROUTE.			
12.2	2206YH21004R1	0051909 - ULUNDI TO DURBAN		
	FROM ULUNDI PLAZA TAXI RANK JOIN PRINCESS MAGOGO ROAD AND JOIN R66, PROCEED LEFT ALONG R66 UNTIL JOINING DOKODWENI RAM PLAZA STRAIGHT INTO N3. PROCEED ALONG N3 UNTIL DURBAN, TURN LEFT INTO ALICE STREET AND OFF-LOAD, TURN RIGHT UMNGENI ROAD (R102) AND TURN RIGHT INTO OSBORNE TAXI RANK (DURBAN STATION) OFF-LOAD AND LOAD, PROCEED WITH STAMFORT HILL ROAD AND TURN RIGHT INTO ARGYLE STREET (M4) NORTH COAST, TURN LEFT INTO UMHLANGA RIDGE INTO N2 NORTH OR PROCEED WITH M4 NORTH AND JOIN N2 NORTH AT BALLITO JUNCTION. RETURN TO ULUNDI PLAZA TAXI RANK USING THE SAME ROUTE.			
12.3		0051906 - ULUNDI TO MELMOTH		
	FROM ULUNDI PLAZA TAXI RANK JOIN PRINCESS MAGOGO ROAD AND PROCEED TO KIND DINIZULU HIGHWAY (R66) AND JOIN R34, TURN LEFT TO MELMOTH, TURN LEFT INTO VICTORIA STREET INTO MELMOTH TAXI RANK. RETURN TO ULUNDI PLAZA TAXI RANK USING THE SAME ROUTE.			
12.4	2206YH2206YH00051915 - ULUNDI TO NQUTHU VIA BABANANGO			
	FROM ULUNDI PLAZA TAXI RANK JOIN PRINCESS MAGOGO ROAD AND JOIN R66 SOUTH AND JOIN R68 TO BABANANGO, OFF-LOAD AT BABANANGO TAXI RANK. PROCEED ALONG R68 TO NQUTHU TAXI RANK, OFF-LOAD AND LOAD. RETURN BACK TO ULUNDI PLAZA TAXI RANK USING THE SAME ROUTE.			
12.5	2206YH22076I10	051908 - ULUNDI TO NONGOMA		
	TO NONGOMA,	OFF-LOAD AND LOAD. RETURN TO ULUNDI PLAZA TAXI RA		O KIND DINIZULU HIGHWAY, TURN RIGHT INTO R66 AND PROCEED G THE SAME ROUTE.
12.6	2206YH2207EP1	0051913 - ULUNDI TO NKANDLA		
	FROM ULUNDI F PROCEED TO N	PLAZA TAXI RANK JOIN PRINCESS MAGOGO ROAD AND JOII KANDLA TAXI RANK, OFF-LOAD AND LOAD. RETURN TO UL	N R66 SC UNDI PL	OUTH AND JOIN R68 NORTH. TURN LEFT INTO NKANDLA ROAD AND AZA TAXI RANK USING THE SAME ROUTE.
12.7	2206YH2207J510	0051907 - ULUNDI TO VRYHEID		
	PROCEED ALON	IG THE ROAD INTO VRYHEID AND JOIN CHURCH STREET IN	ITO VRY	O KIND DINIZULU HIGHWAY (R66). TURN LEFT INTO R34 AND HEID PLAZA TAXI RANK, OFF-LOAD AND LOAD. PROCEED TO URN TO ULUNDI PLAZA TAXI RANK USING THE SAME ROUTE.
12.8	2206YH2207XJ1	0051905 - ULUNDI TO EMPANGENI		
	FROM ULUNDI PLAZA TAXI RANK JOIN PRINCESS MAGOGO ROAD AND PROCEED TO KIND DINIZULU HIGHWAY (R66) AND JOIN R34 AND TURN INTO BIYELA STREET TO OK TAXI RANK, OFFLOADING AND LOADING , REJOIN R34 TO MAXWELL OLD TAXI RANK LOAD AND OFF-LOAD. RETURN TO ULUNDI PLAZA TAXI RANK USING THE SAME ROUTE.			
12.9	2206YH2209QU1	10051910 - ULUNDI TO MANDINI		
	FROM ULUNDI PLAZA TAXI RANK JOIN PRINCESS MAGOGO ROAD AND JOIN R66, PROCEED UNTIL JOINING R102 AND TURN RIGHT PASSING GINGINDLOVU, TURN RIGHT INTO MANDINI ROAD AND PROCEED TO MANDINI PLAZA TAXI RANK. RETURN TO ULUNDI PLAZA TAXI RANK USING THE SAME ROUTE.			

	transport Department: Transport Province of KwaZulu-Natal		GAZETTE LGKZNG38-2019-DEC REGION: ALL			
1)	Application Number: APP0120584	2)	Gazette Number: LGKZNG38-2019-DEC			
3)	Applicant: TD MASONDO ID NO. 7307195217080 Association: MAHLABATHINI-ULUNDI TRANS. ASSOCIATION	4)	Applicant Address: P.O. BOX 976 ULUNDI 3838			
5)	Existing Licence Holder: NOT APPLICABLE ID NO. NOT APPLICABLE	6)	Existing Licence Holder Address: NOT APPLICABLE			
7)	Type of application: NEW OPERATING LICENCE	8)	Operating Licence Number: NOTAVAILABLE			
9)	Vehicle Type: MINIBUS	10)	1 X 15 (SEATED) + 0 (STANDING)			
11)	Region: ZULULAND					
12.1	2206YH11008Z10051912 - ULUNDI TO JOHANNESBURG					
	FROM ULUNDI PLAZA TAXI RANK JOIN PRINCESS MAGOGO ROAD AND JOIN R66 SOUTH, PROCEED AND JOIN R34 NORTH, JOIN N11 NORTH TO R23 PASSING VOLKRUST AND JOIN N3 NORTH AND TURN LEFT INTO VOSLOORUS TAXI RANK, OFFLOAD AND REJOIN N3 NORTH. JOIN M1 NORTH INTO M2 EAST TURNING INTO RISSIK STREET PROCEED AND TURN RIGHT INTO DEVILLIERS STREET AND TURN LEFT INTO WANDERERS STREET, PARK CITY TAXI RANK, OFF-LOAD AND LOAD. RETURN TO ULUNDI PLAZA TAXI RANK USING THE SAME ROUTE.					
12.2	2206YH21004R10051909 - ULUNDI TO DURBAN					
	FROM ULUNDI PLAZA TAXI RANK JOIN PRINCESS MAGOGO ROAD AN STRAIGHT INTO N3. PROCEED ALONG N3 UNTIL DURBAN, TURN LEFT TURN RIGHT INTO OSBORNE TAXI RANK (DURBAN STATION) OFF-LO. ARGYLE STREET (M4) NORTI COAST, TURN LEFT INTO UMHLANGA F BALLITO JUNCTION. RETURN TO ULUNDI PLAZA TAXI RANK USING TH	r into alice s ad and load, Ridge into n2	STREET AND OFF-LOAD, TURN RIGHT UMNGENI ROAD (R102) AND PROCEED WITH STAMFORT HILL ROAD AND TURN RIGHT INTO NORTH OR PROCEED WITH M4 NORTH AND JOIN N2 NORTH AT			
12.3	2206YH2206Y410051906 - ULUNDI TO MELMOTH					
	FROM ULUNDI PLAZA TAXI RANK JOIN PRINCESS MAGOGO ROAD AN MELMOTH, TURN LEFT INTO VICTORIA STREET INTO MELMOTH TAXI					
12.4	2206YH2206YH00051915 - ULUNDI TO NQUTHU VIA BABANANGO					
	FROM ULUNDI PLAZA TAXI RANK JOIN PRINCESS MAGOGO ROAD AN TAXI RANK. PROCEED ALONG R68 TO NQUTHU TAXI RANK, OFF-LOA ROUTE.	id Join R66 SC .D and Load.	OUTH AND JOIN R68 TO BABANANGO, OFF-LOAD AT BABANANGO RETURN BACK TO ULUNDI PLAZA TAXI RANK USING THE SAME			
12.5	2206YH22076I10051908 - ULUNDI TO NONGOMA					
	FROM ULUNDI PLAZA TAXI RANK JOIN PRINCESS MAGOGO ROAD AN TO NONGOMA, OFF-LOAD AND LOAD. RETURN TO ULUNDI PLAZA TA	ID PROCEED T XI RANK USIN	O KIND DINIZULU HIGHWAY, TURN RIGHT INTO R66 AND PROCEED G THE SAME ROUTE.			
12.6	2206YH2207EP10051913 - ULUNDI TO NKANDLA					
	FROM ULUNDI PLAZA TAXI RANK JOIN PRINCESS MAGOGO ROAD AN PROCEED TO NKANDLA TAXI RANK, OFF-LOAD AND LOAD. RETURN					
12.7	2206YH2207J510051907 - ULUNDI TO VRYHEID					
	FROM ULUNDI PLAZA TAXI RANK JOIN PRINCESS MAGOGO ROAD AND PROCEED TO KIND DINIZULU HIGHWAY (R66). TURN LEFT INTO R34 AND PROCEED ALONG THE ROAD INTO VRYHEID AND JOIN CHURCH STREET INTO VRYHEID PLAZA TAXI RANK, OFF-LOAD AND LOAD. PROCEED TO STRETCH CRESCENT STREET DIRECT TO THE RAILWAY STATION TAXI RANK. RETURN TO ULUNDI PLAZA TAXI RANK USING THE SAME ROUTE.					
12.8	2206YH2207XJ10051905 - ULUNDI TO EMPANGENI					
	FROM ULUNDI PLAZA TAXI RANK JOIN PRINCESS MAGOGO ROAD AN BIYELA STREET TO OK TAXI RANK, OFFLOADING AND LOADING , REJ PLAZA TAXI RANK USING THE SAME ROUTE.					
12.9	2206YH2209QU10051910 - ULUNDI TO MANDINI					
	FROM ULUNDI PLAZA TAXI RANK JOIN PRINCESS MAGOGO ROAD AN GINGINDLOVU, TURN RIGHT INTO MANDINI ROAD AND PROCEED TO SAME ROUTE:	id Join R66, Pi Mandini Plaz	ROCEED UNTIL JOINING R102 AND TURN RIGHT PASSING 24 TAXI RANK. RETURN TO ULUNDI PLAZA TAXI RANK USING THE			

2		transport Department: Transport		GAZETTE LGKZNG38-2019-DEC			
~	ALTERNAL STREET	Province of KwaZulu-Natal		REGION: ALL			
1)	Application Nun	nber: APP0120586	2)	Gazette Number: LGKZNG38-2019-DEC			
3)	Applicant: MN B ID NO. 71070407 Association: VR		4)	Applicant Address: PO BOX675 VRYHEID KWAZULU-NATAL 3100			
5)	Existing Licence ID NO. NOT APP	e Holder: NOT APPLICABLE PLICABLE	6)	Existing Licence Holder Address: NOT APPLICABLE			
7)	Type of applicat	tion: NEW OPERATING LICENCE	8)	Operating Licence Number: NOTAVAILABLE			
9)	Vehicle Type: M	INIBUS	10)	1 X 15 (SEATED) + 0 (STANDING)			
11)	Region: ZULULA	AND					
12.1	2100M11000FT10	0047692 - VRYHEID TO WANDERERS & WOLM	MARANS (WANDERERS	& WOLMARANS)			
	STREET, LEFT IN PASSING GREYL	NTO JOUBERT STREET, THEN RIGHT AGAIN LINGSTAD THEN RIGHT TO R51 PASSING BAI	INTO PIENAAR STREET, LFOUR TO JOIN N3 PAS	REET, INTO R34 AND TURN RIGHT INTO N11 INTO LAINGSNEK IN VOLKRUST, THEN CONTINUE WITH R23 PAST STANDERTON, SING HEIDELBERG TURN LEFT TO M2 WEST, TURN INTO RISSIK JRG, AND RETURN USING THE SAME ROUTE			
12.2	2100M121004P10	0047700 - VRYHEID PLAZA TAXI RANK TO DU	JNDEE.				
	ALONG R33, TUP	RN RIGHT INTO DUNDEE TAXI RANK AND RE		ALONG CHURCH STREET, JOIN R34 BECOMING R33, INTO AND			
12.3							
12.3	2100M121005B10047696 - VRYHEID PLAZA TAXI RANK TO EMPANGENI FROM VRYHEID PLAZA TAXI RANK IN VRYHEID INTO STRETCH CRESCENT, TURN LEFT INTO EAST STREET INTO R34 AND CONTINUE WITH THE SAME ROAD, PASS MELMOTH TURN LEFT TO NKWALINI, CONTINUE THE SAME ROAD AND TURN RIGHT INTO EMPANGENI TAXI RANK AND RETURN.						
12.4		RETURN JOURNEY: SAME AS FORWARD JOURNEY. 2100M12100F510047694 - VRYHEID PLAZA TAXI RANK TO NEWCASTLE.					
		TAXI RANK INTO CHURCH STREET,INTO R33 JING ALLEN STREET, PROCEED INTO NEWC/		D RIVER, PASS UTRCHT, THEN TURN LEFT INTO R23 THEN TUR! RETURN.			
	RETURN JOURN	IEY: SAME AS FORWARD JOURNEY.					
12.5	2100M12100HB10047698 - VRYHEID PLAZA TO PONGOLA FROM VRYHEID PLAZA TAXI RANK INTO STRETCH CRESCENT, TURN LEFT INTO R69, CONTINUE ALONG R69, PASS LOUWSBURG, CONTINUE ALONG R69 THEN TURN LEFT INTO N2 AND PROCEED UNTIL REACHING PONGOLA TAXI RANK, AND RETURN.						
	R69 THEN TURN LEFT INTO N2 AND PROCEED UNTIL REACHING PONGOLA TAXI RANK, AND RETURN. RETURN JOURNEY: SAME AS FORWARD.						
12.6	2100M12100M100047987 - VRYHEID PLAZA TO SKOLBERG						
		PLAZA TAXI RANK INTO CHURCH STREET, T LBERG TAXI RANK AND RETURN.	furn right into emme	T STREET, JOIN R33, CONTINUE WITH THE SAME ROAD AND TU			
12.7	2100M12206KG10047701 - VRYHEID PLAZA TAXI RANK TO MSAHWENI TAXI RANK						
		CONTINUE AND TURN RIGHT INTO P274, CC		A TAXI RANK IN VRYHEID INTO STRETCH CRESCENT ROAD, TUF (ATHI POST OFFICE AND CONTINUE TO MSAHWENI STORE TAXI			
12.8	2100M12206LS10	0047697 - VRYHEID PLAZA TAXI RANK TO DU	IRBAN				
	FROM VRYHEID PLAZA TAXI RANK LEFT INTO EAST STREET INTO R34 AND CONTINUE ALONG R34, PASS MELMOTH JOINING R66, PASS ESHOWE, PASS GINGINDLOVU TILL JOIN N2 PROCEED ALONG N2, PASS BALLITO THEN CONTINUE ALONG THE COAST THEN TURN LEFT INTO UMGENI ROAD AND TURN RIGHT INTO LEOPARD STREET THEN JOIN BEREA ROAD, CONTINUE INTO NEW MARKET TURN INTO OLD FORT ROAD THEN TURN LEFT INTO UMGENI ROAD AGAIN INTO NEW DURBAN STATION TAXI RANK AND RETURN. RETURN JOURNEY: SAME AS FORWARD JOURNEY						
12.9	2100M12206YW1	10047695 - VRYHEID PLAZA TAXI RANK TO M	AHLABATHINI				
		XI RANK INTO CHURCH STREET, INTO R34 C TO MAHLABATHINI THEN PROCEED TO MASH		ME ROAD TURN LEFT INTO R66 AND CONTINUE WITH R66, THE! ETURN USING THE SAME ROUTE			
12.10	_	0047986 - VRYHEID PLAZA TO DANNY DALTO					
10	DALTON AND RE	ETURN ALONG THE SAME ROUTE.		ME ROAD, JOIN R34, CONTINUE WITH THE SAME ROAD, TO DAN			
12.11	FROM VRYHEID	2100M12207J810047699 - VRYHEID PLAZA TO PAULPIETTERSBURG. FROM VRYHEID PLAZA TAXI RANK INTO STRETCH CRESCENT ROAD, TURN LEFT INTO R69, TURN LEFT INTO P34/4, CONTINUE WITH THE SAME ROAD AND TURN RIGHT INTO PAULPIETTERSBURG TAXI RANK.					
	RETURN.						

transport GAZETTE Department: LGKZNG38-2019-DEC Transport **REGION: ALL** Province of KwaZulu-Natal 12.12 2207J51205GJ10176473 - VRYHEID TO JOHANNESBURG FROM VRYHEID PLAZA TAXI RANK INTO STREET CRESCENT ROAD TURN LEFT IN R69 TURN LEFT INTO P34/4 CONTINUE WITH PAULPIETERSBURG PROCEED WITH R33 AND TURN LEFT INTO N2 CONTINUE WITH N2 INTO PIET RETIEF CONTINUE WITH N2 INTO EMELO, CONTINUE WITH N2 PASS BETHAL AND JOIN N17, CONTINUE AND PASS LEANDRA, PROCEED WITH N17, PASS SPRINGS PASS TOLL GATE AND JOIN N3 PROCEED WITH N3 JOIN M2 WEST TURN INTO RISSIK STREET, INTO DE VILLIERS INTO WANDERERS STREET TAXI RANK IN JOHANNESBURG RETURN JOURNEY SAME AS FORWARD JOURNEY 2207J52100FK10047693 - VRYHEID PLAZA TAXI RANK TO NONGOMA 12.13 FROM VRYHEID PLAZA TAXI BANK INTO STRETCH CRESCENT BOAD, TURN LEFT INTO B66, CONTINUE WITH THE SAME BOAD, TURN BIGHT INTO R618, PASS NGOME POLICE STATION THEN TURN RIGHT INTO R66, PROCEED ALONG R66 INTO NONGOMA TAXI RANK AND RETURN USING THE SAME ROUTE 12.14 2207.152100M100047988 - VBYHEID PLAZA TO HLOBANE FROM VRYHEID PLAZA TAXI RANK INTO STRETCH CRESCENT ROAD, TURN LEFT INTO R69 AND TURN RIGHT INTO P49 AND PROCEED TO HLOBANE TAXI RANK 12.15 2207J52202DH10121011 - VRYHEID TO LADYSMITH FROM VRYHEID PLAZA TAXI RANK INTO CHURCH STREET AND JOIN R34 WITH BECOME R33 CONTINUE WITH SAME ROAD PASS DUNDEE JOIN R602 PASS GLENCOE, CONTINUE WITH THE SAME ROAD AND JOIN N11 AND CONTINUE WITH THE SAME ROAD UNTIL REACHING LADYSMITH TAXI RANK, AND RETURN USING THE SAME ROUTE 2207J52207EP10121012 - VRYHEID TO NKANDLA. 12.16 FROM VRYHEID PLAZA TAXI RANK INTO CHURCH STREET, AND JOIN R34, CONTINUE WITH THE SAME ROAD AND TURN LEFT INTO P54 AT BLOODRIVER, CONTINUE WITH THE SAME ROAD PASS NQUTHU CONTINUE WITH THE SAME ROAD AND TURN RIGHT INTO FORT LUWIS, CONTINUE WITH THE SAME ROAD UNTIL NKANDLA TAXI RANK. RETURN JOURNEY: SAME AS FORWARD JOURNEY. 12.17 2207J52207GY10121010 - VRYHEID TO NQUTHU FROM VRYHEID TAXI RANK INTO CHURCH STREET AND JOIN R34, CONTINUE WITH THE SAME ROAD AND TURN LEFT AT BLOOD RIVER INTO P54, CONTINUE WITH THE SAME ROAD AND TURN LEFT INTO NOUTHU TAXI RANK. RETURN JOURNEY' SAME AS FORWARD JOURNEY FROM VRYHEID PLAZA TAXI RANK INTO CHURCH STREET THEN TURN LEFT INTO EAST STREET AND JOIN R34 CONTINUE WITH THE SAME ROAD AND TURN RIGHT INTO P463 CONTINUE WITH THE SAME ROAD INTO EMONDLO AND CONTINUE PASS MONDLO AND TURN LEFT INTO P54 CONTINUE WITH THE SAME ROAD AND TURN LEFT INTO NOUTHU TAXI RANK. RETURN JOURNEY SAME AS FORWARD JOURNEY. 12.18 2207J52207I800191940 - VRYHEID PLAZA TAXI RANK TO LAKE SIDE. FROM VRYHEID PLAZA TAXI RANK TURN RIGHT INTO CHURCH STREET CONTINUE WITH THE SAME ROAD TURN LEFT INTO WEST STREET, CONTINUE WITH THE SAME ROAD AND TURN INTO SOUTH STREET, CONTINUE WITH THE SAME ROAD TURN RIGHT INTO EAST STREET, CONTINUE AND JOIN R34 TURN RIGHT INTO LAKE SIDE PARK TURN LEFT INTO SECOND STREET AND COME BACK TO R43 AND TURN RIGHT INTO STRECT CRESCENT CONTINUE WITH THE SAME ROAD AND TURN RIGHT INTO VRYHEID PALZA. 2207J52207J500047993 - VRYHEID TO SKHWEBEZI 12.19 FROM VRYHEID PLAZA TAXI RANK INTO CRESCENT ROAD TURN LEFT INTO R69 CONTINUE WITH THE SAME ROAD THEN TURN RIGHT INTO R618 THEN TURN RIGHT INTO SKHWEBEZI TAXI RANK DIRECT AND RETURN. 12.20 2207.152209B300047990 - VBYHEID PLAZA TO ZUNGWINI FROM VRYHEID PLAZA TAXI RANK, INTO UTRECHT STREET, CONTINUE WITH THE SAME ROAD AND JOIN P34/4 CONTINUE WITH THE SAME ROAD AND TURN LEFT INTO D349 TO ZUNGWINI TAXI RANK AND RETURN. CONDITION PICKING UP OR SETTING DOWN OF PASSENGERS ONLY PERMITTED AT RANKS AND AUTHORISED TAXI STOPS. 12.21 2207J62207J500047989 - BHEKUZULU TO VRYHEID FROM BHEKUZULU TAXI RANK TO VRYHEID PLAZAFROM BHEKUZULU TAXI RANK INTO R69, TURN RIGHT INTO STRETCH CRESCENT , CONTINUE WITH THE SAME ROAD AND JOIN CHURCH STREET, CONTINUE WITH SAME ROAD AND TURN LEFT INTO WEST STREET, CONTINUE WITH THE SAME ROAD AND TURN LEFT INTO SOUTH STREET, CONTINUE WITH THE SAME ROAD AND TURN RIGHT INTO STRETCH CRESCENT AND TURN LEFT INTO BHEKUZULU TAXI RANK 12.22 2207J62207J500192577 - BHEKUZULU TAXI RANK TO VRYHEID FROM BHEKUZULU TAXI RANK INTO R69 AND TURN RIGHT INTO STRETCH CRESCENT CONTINUE WITH THE SAME ROAD AND JOIN CHURCH STREET, AND TURN RIGHT INTO VRYHEID PLAZA TAXI RANK DIRECT AND RETURN, TURN RIGHT INTO CHURCH STREET, CONTINUE WITH THE SAME ROAD TURN LEFT INTO WEST STREET, CONTINUE WITH THE SAME ROAD AND TURN LEFT INTO SOUTH STREET, CONTINUE WITH THE SAME ROAD AND TURN RIGHT INTO STRETCH CRESCENT AND TURN INTO BHEKUZULU TAXI RANK DIRECT AND RETURN. 12.23 KZN601NS10160 - VRYHEID TO ERMELO FROM VRYHEID TAXI RANK INTO STRECH CRESCENT ROAD, TURN LEFT INTO R69, TURN LEFT INTO P34/4 CONTINUE WITH PAULPIETERSBURGH PROCEED WITH R33 AND TURN LEFT INTO N2,CONTINUE WITH N2 INTO PIET RETIEF, CONTINUE WITH N2 INTO ERMELO, VOORTREKKER (N2) AND TURN LEFT TO BORDER STREET AND STRAIGHT TO THE END OF THAT STREET AND TURN RIGHT, THEN TURN LEFT WITH SLUITER STREET, THEN NET OF THE OF THE OF THE ADD STRAIGHT TO THE END OF THAT STREET AND TURN RIGHT, THEN TURN LEFT WITH SLUITER STREET, THEN INTO ERMELO TAXI RANK AND RETURN. KZPRERC2723138 - FROM VRYHEID PLAZA TAXI RANK TURN LEFT TO KERK STREET, KERK BECOMES STRETCH CRESCENT, LEFT TO R 69, LEFT TO P 34/4 BECOMES MARSHALK STREET, BECOMES HOOG STREET, TURN RIGHT TO R 33, PASS PAUL PIETERSBURG, AND CONTINUE ALONG R 33, TURN LEFT TO N 2, BECOMES CHURCH STREET WHEN ENTERING PIET RETIEF, OFF RAMP AND TURN LEFT TO BRAND STREET AND TURN RIGHT TO PIET 12.24 RETIEF TAXI RANK AND RETURN ON THE SAME ROUTE AI TERNATIVE BOUTE FROM VRYHEID TAXI RANK TURN RIGHT TO KERK STREET, RIGHT TO EMMETT STREET, BECOMES R 33, LEFT TO MARSHALK STREET, BECOMES HOOG STREET, RIGHT TO R 33, PASS PAUL PIETERSBURG, LEFT TO N 2, BECOMES CHURCH STREET WHEN ENTERING PIET RETIEF, OFF RAMP AND TURN LEFT TO BRAND STREET, AND TURN RIGHT TO PIET RETIEF TAXI RANK AND RETURN ON THE SAME ROUTE.



transport



REGION: ALL

KZPRERC2788749 - VRYHEID PLAZA TAXI RANK TO DUDUSINI FROM VRYHEID PLAZA TAXI RANK TURN RIGHT INTO CHURCH STREET BECOMING R33 AND TURN RIGHT INTO D427 PROCEED UP TO LANDBOU SCHOOL TO DROP AND PICK PASSENGERS AND RETURN BACK USING D427 TURN RIGHT TO JOIN R33 AND TURN RIGHT INTO D236 PROCEED TO DUDUSINI DROP AND PICK PASSENGERS TO VRYHEID PLAZA TAXI RANK USING THE SAME ROUTE. 12.25

	transport Department: Transport Province of KwaZulu-Natal		GAZETTE LGKZNG38-2019-DEC REGION: ALL			
1)	Application Number: APP0120592	2)	Gazette Number: LGKZNG38-2019-DEC			
3)	Applicant: PV KHUMALO ID NO. 5803025891088 Association: MONDLO & DISTRICT TAXI OWNERS ASSOCIATION	4)	Applicant Address: PO BOX 1542 EMONDLO KWAZULU-NATAL 3105			
5)	Existing Licence Holder: NOT APPLICABLE ID NO. NOT APPLICABLE	6)	Existing Licence Holder Address: NOT APPLICABLE			
7)	Type of application: NEW OPERATING LICENCE	8)	Operating Licence Number: LGKZN0803000254			
9)	Vehicle Type: MINIBUS	10)	1 X 15 (SEATED) + 0 (STANDING)			
11)	Region: ZULULAND					
12.1	2207I02207BP10052178 - MONDLO TO DUNDEE					
	FROM MONDLO TAXI RANK, LEFT TO 3RD AVENUE TO GOBINSIMBI, PIC GRACE, RIGHT TURN TO P54 TO BLOOD RIVER, TURN LEFT TO R33 TO BACK THE SAME ROUTE WITH PASSENGERS.					
12.2	2207l02206LS10052177 - MONDLO TO DURBAN					
	STARTING POINT: MONDLO TAXI RANK, RIGHT TO 3RD AVENUE, PICKII GLUCKSTADT TO MELMOTH, JOINING R68 TO NDUNDULU TO NKWALIN ULTRA CITY STOP FOR REFRESHMENTS, START BACK TO N2, PASS S ARGYLE, LEFT TO UNNGENI ROAD, OFFLOAD PASSENGERS AT DURB, MAIN ROAD TO HILL STREET PINETOWN TAXI RANK, AND BACK TO EM	II TO ESHOW TANGER, LEF AN STATION,	E, TO GINGINDLOVU, RIGHT TO DOKODWENI TO N2, MANDINI TO T TO BALLITO, RIGHT TO M4, PASS UMHLANGA ROCKS, RIGHT TO PROCEED AND TURN RIGHT TO BEREA ROAD TO N3, RIGHT OLD			
12.3	2207l02207J500052179 - MONDLO TO VRYHEID	2207I02207J500052179 - MONDLO TO VRYHEID				
	STARTING POINT: MONDLO TAXI RANK, TURN RIGHT TO 3RD AVENUE, PROCEED TO P463, PICK UP PASSENGERS ON ALL WARDS, TURN LEFT TO R3 TURN RIGHT TO CRESCENT STREET, PASS MPOFINI SECONDARY SCHOOL, PASS VRYHEID STATION, PROCEED TO CHURCH STREET, DELIVERING PASSENGERS TO MASONS STREET, EAST STREET, HIGH STREET, PRESIDENT STREET, LANDROS STREET, DEPUTASIE STREET, WEST STREET, EMNET STREET, PARK STREET, EOWARD STREET, BACK TO CHURCH STREET AND CROSS UTRECHT STREET, TURN RIGHT TO SHOPRITE TAXI RAN SECOND ROUTE ENTERING VRYHEID, FROM R34, PASS LAKE SIDE, PROCEEDED TO EAST CROSS SOUTH STREET, UITLANDER, HEREN, AFRIKANER BOREN, MARKET STREET, UTRECHT TO VRYHEID HOSPITAL AND PRISON, BACK TO CHUNC HAST STREET, TURN RIGHT TO HUDANE STREET, SMALL STREET, LANDROS STREET, LEFT TO UTRECHT STREET, RIGHT SHOPRITE TAXI RANK, BACK TO MONLO ALONG THE SAME ROUTE.					
12.4	2207I02202BQ10052180 - MONDLO TO NEWCASTLE					
	MONDLO TAXI RANK, LEFT TO 3RD AVENUE, RIGHT TO GOBINSIMBI ST RIVER STORE, CROSS R33 TO R34, TURN LEFT TO R37, PASS NINE MIL RIGHT TO NEWCASTLE TAXI RANK AND RETURN WITH PASSENGERS 1	MONDLO TAXI RANK, LEFT TO 3RD AVENUE, RIGHT TO GOBINSIMBI STREET, PASS POLICE STATION, PROCEED TO P411, RIGHT TO P54, PASS BLOOD RIVER STORE, CROSS R33 TO R34, TURN LEFT TO R37, PASS NINE MILE, LEFT TO N11, TURN TO ALLEN STREET AT THE LAST ROBOT, TURN LEFT AND RIGHT TO NEWCASTI F TAXI RANK AND RETURN WITH PASSENGERS THE SAME BOUTE				
12.5	22071022071000052182 - MONDLO TO NCOME PRISON					
	FROM MONDLO TAXI RANK, PICK UP PASSENGERS, TURN RIGHT TO 3 TO P258, RIGHT P54, RIGHT TO D1311, OFF LOAD AND LOAD PASSENG PASSENGERS, RIGHT TO R34, JOIN CHURCH STREET, LEFT TO LANDR LOAD PASSENGERS, RETURN TO MONDLO TAXI RANK, THE SAME ROU	ERS, BACK T	O P54 TO BLOOD RIVER STORE, OFF LOAD AND LOAD			
12.6	2207I02207J500052184 - MONDLO TO MHLONGO FARM					
	FROM MONDLO TAXI RANK, PICK UP PASSENGERS, TURN RIGHT TO 3 D238, CONTINUE TO MHLONGO FARM TAXI RANK, OFF LOAD AND LOA	RD AVENUE, D PASSENGE	LEFT TO GOBINSIMBI STREET, JOIN P258, LEFT D1360, LEFT TO ERS, RETURN TO MONDLO THE SAME ROUTES.			
12.7	2207I02207I000052186 - MONDLO TO MVUNYANE					
	FROM MONDLO TAXI RANK, LOAD PASSENGERS, RIGHT TO 3RD AVEN D1303, TURN RIGHT TO D1309, LEFT A3470 TO MVUNYANE, OFF LOAD ROUTES.					
12.8	2207I02206YH10052187 - MONDLO TO ULUNDI					
	MONDLO TAXI RANK, RIGHT TO 3RD AVENUE, PROCEED TO P463, RIGI RETURN.	HT TO R34, L	EFT TO R68 TO ULUNDI TAXI RANK, OFF LOAD PASSENGERS AND			
12.9	2207I02207GY10052181 - MONDLO TO NQUTU					
	STARTING POINT: MONDLO TAXI RANK, LEFT TO 3RD AVENUE TO GOE NTABABOMVU, TURN LEFT TO P54, PROCEED TO NQUTU, TURN LEFT "					

		transport Department: Transport Province of KwaZulu-Natal		GAZETTE LGKZNG38-2019-DEC REGION: ALL
1)	Application Nun	ber: APP0120597	2)	Gazette Number: LGKZNG38-2019-DEC
3)	Applicant: DD G ID NO. 71052405 Association: MA		4)	Applicant Address: H 339 UMLAZI 60 SENZANGAKHONA RD UMLAZI 4066
5)	Existing Licence ID NO. NOT APP	e Holder: NOT APPLICABLE LICABLE	6)	Existing Licence Holder Address: NOT APPLICABLE
7)	Type of applicat	ion: NEW OPERATING LICENCE	8)	Operating Licence Number: NOTAVAILABLE
9)	Vehicle Type: M	INIBUS	10)	1 X 12 (SEATED) + 0 (STANDING)
11)	Region: NINGIZI	MU 2		
12.1	FROM PHILANI V WITH PROSPEC LEFT INTO FIELD	TON ROAD AND TURN RIGHT INTO N2, AND PROCE) STREET, INTO QUEEN STREET AND PROCEED TO STREET, LEFT INTO MARKET ROAD, DIRECT INTO T	ED LEFT INTO M4 RANK 104. FROM	LCOX ROAD, TURN RIGHT INTO PROSPECTON ROAD, CONTINUE (INKOSI ALBERT LUTHULI), TURN RIGHT INTO WEST STREET, I QUEEN STREET TAXI RANK, RIGHT INTO ALBERT STREET, LEFT IRN TO PHILANI VALLEY ALONG THE REMAINDER OF THE
12.2	NEAR THE INTER ALEXANDRA AVI	RSECTION WITH ROADS 6,5,4,3 AND 2 AND PROCEE	ED ALONG POSTU	ROADS, ALONG POSTUM ROAD, PICKING UP AT THE TAXI STOPS M ROAD, RIGHT INTO M35 LEFT INTO OLD MAIN ROAD, LEFT INTO ICK UP PASSENGERS AND RETURN TO MALUKAZI TAXI RANK
12.3	FROM THE TAXI STOPS, PROCEE PROCEED TO PI PASSING 2475 A ROAD 2448 AND GARAGE) AND P AT SECOND ROB	ED ALONG 2456, PASSING ROADS 2464, 2462, EMAF CK NEAR ROAD 2430, TURN LEFT INTO ROAD 2455, ND CONTINUE ALONG 2474 TO SOUTH SPINAL ROA M35. TURN LEFT INTO M35 AND PICK UP AT TAXI S ROCEED PASSING ROAD 108042, PASSING THE PC	EYZINI PRIMARY , RIGHT INTO 2472 AD. TURN RIGHT II STOP ON M 35 ANE OWER STATION, LI	S 2456, LEFT INTO ROAD 2462, PICKING UP AT DESIGNATED TAXI SCHOOL, 2456 AND 2403. TURN RIGHT INTO ROAD 2403 AND 2 AND PROCEED PASSING ROADS 2403 INTO 2472 INTO 2474 NTO SOUTH SPINAL ROAD, LEFT INTO MR 80, PICKING UP NEAR O PROCEED ALONG M35, PICK UP NEAR ROAD 2103 (NEAR SHELL EFT AT THE FIRST ROBOT INTO OLD MAIN ROAD (ISIPINGO), LEFT AVENUE TO RANK C IN ISIPINGO (NEAR REDBRO CENTRE). AND

This gazette is also available free online at www.gpwonline.co.za

Printed by and obtainable from the Government Printer, Bosman Street, Private Bag X85, Pretoria, 0001. Contact Centre Tel: 012-748 6200. eMail: info.egazette@gpw.gov.za Publications: Tel: (012) 748 6053, 748 6061, 748 6065