

KwaZulu-Natal Province KwaZulu-Natal Provinsie

ISIFUNDAZWE SAKWAZULU-NATALI

## Provincial Gazette • Provinsiale Koerant • Igazethi Yesifundazwe


(Registered at the post office as a newspaper) • (As 'n nuusblad by die poskantoor geregistreer) (Irejistiwee njengephephandaba eposihhovisi)

### PIETERMARITZBURG

Vol. 14

13 FEBRUARY 2020 13 FEBRUARIE 2020 13 KUNHLOLANJA 2020 No. 2165

PART1 OF 2



### IMPORTANT NOTICE OF OFFICE RELOCATION



government printing Department: Government Printing Works REPUBLIC OF SOUTH AFRICA

Private Bag X85, PRETORIA, 0001 149 Bosman Street, PRETORIA Tel: 012 748 6197, Website: www.gpwonline.co.za

# URGENT NOTICE TO OUR VALUED CUSTOMERS: PUBLICATIONS OFFICE'S RELOCATION HAS BEEN TEMPORARILY SUSPENDED.

Please be advised that the GPW Publications office will no longer move to 88 Visagie Street as indicated in the previous notices.

The move has been suspended due to the fact that the new building in 88 Visagie Street is not ready for occupation yet.

We will later on issue another notice informing you of the new date of relocation.

We are doing everything possible to ensure that our service to you is not disrupted.

As things stand, we will continue providing you with our normal service from the current location at 196 Paul Kruger Street, Masada building.

Customers who seek further information and or have any questions or concerns are free to contact us through telephone 012 748 6066 or email Ms Maureen Toka at <u>Maureen.Toka@gpw.gov.za</u> or cell phone at 082 859 4910.

Please note that you will still be able to download gazettes free of charge from our website <u>www.gpwonline.co.za</u>.

We apologies for any inconvenience this might have caused.

Issued by GPW Communications

## **IMPORTANT NOTICE:**

THE GOVERNMENT PRINTING WORKS WILL NOT BE HELD RESPONSIBLE FOR ANY ERRORS THAT MIGHT OCCUR DUE TO THE SUBMISSION OF INCOMPLETE / INCORRECT / ILLEGIBLE COPY.

NO FUTURE QUERIES WILL BE HANDLED IN CONNECTION WITH THE ABOVE.

#### CONTENTS

		Gazette No.	Page No.
	GENERAL NOTICES • ALGEMENE KENNISGEWINGS		
4	Promotion of Administrative Justice Act, 2000 (Act No.3 of 2000): Notice of application received for relocation of Primary Betting Business to Other Premises Promotion of Administrative Justice Act, 2000 (Act No.3 of 2000): Kennisgewing van aansoek ontvang vir	2165	14
	verwydering van Primêre Weddery Besigheid na Ander Persele	2165	16
	<b>PROVINCIAL NOTICES • PROVINSIALE KENNISGEWINGS</b>		
17	KwaZulu-Natal Land Administration and Immovable Asset Management Act (2/2014): Erf 81, Padfield Park (Pinetown), FT; and Erf 82, Padfield Park (Pinetown), FT	2165	20
18	KZN Land Administration and Immovable Asset Management Act (Act No. 02 of 2014): Erf 231, Ulundi B, Ulundi, Registration Division GU	2165	21
19	KwaZulu-Natal Land Administration and Immovable Asset Management Act, 2014 (Act No. 2 of 2014):		
20	Portion 3 (of 1) of the Farm Dale Spruit No. 13624, Registration Division FT Impendle Local Municipality: Property Rates By-laws, Tariffs of charges for 2018/19 Financial year and	2165	22
21	Credit Control and Debt Collection By-laws Local Government: Municipal Structures Act, 1998 (Act No. 117 of 1998): By-election in Ward 10 of the	2165	23
	Mtubatuba Municipality	2165	62
21	Wet op Plaaslike Regering: Munisipale Strukture, 1998 (Wet No. 117 van 1998): Tussenverkiesing in Wyk 10 van die Mtubatuba Munisipaliteit	2165	62
22	Local Government: Municipal Structures Act, 1998 (Act No. 117 of 1998): By-election in Ward 25 of the Msunduzi Municipality	2165	63
22	Wet op Plaaslike Regering: Munisipale Strukture, 1998 (Wet No. 117 van 1998): Tussenverkiesing in Wyk 25		
5	van die Msunduzi Munisipaliteit Road Carrier Permits: KwaZulu-Natal	2165 2165	63 64



## HIGH ALERT: SCAM WARNING!!!

#### TO ALL SUPPLIERS AND SERVICE PROVIDERS OF THE GOVERNMENT PRINTING WORKS

It has come to the attention of the GOVERNMENT PRINTING WORKS that there are certain unscrupulous companies and individuals who are defrauding unsuspecting businesses disguised as representatives of the Government Printing Works (GPW).

The scam involves the fraudsters using the letterhead of *GPW* to send out fake tender bids to companies and requests to supply equipment and goods.

Although the contact person's name on the letter may be of an existing official, the contact details on the letter are not the same as the *Government Printing Works*'. When searching on the Internet for the address of the company that has sent the fake tender document, the address does not exist.

The banking details are in a private name and not company name. Government will never ask you to deposit any funds for any business transaction. *GPW* has alerted the relevant law enforcement authorities to investigate this scam to protect legitimate businesses as well as the name of the organisation.

Example of e-mails these fraudsters are using:

#### PROCUREMENT@GPW-GOV.ORG

Should you suspect that you are a victim of a scam, you must urgently contact the police and inform the *GPW*.

GPW has an official email with the domain as @gpw.gov.za

Government e-mails DO NOT have org in their e-mail addresses. All of these fraudsters also use the same or very similar telephone numbers. Although such number with an area code 012 looks like a landline, it is not fixed to any property.

*GPW* will never send you an e-mail asking you to supply equipment and goods without a purchase/order number. *GPW* does not procure goods for another level of Government. The organisation will not be liable for actions that result in companies or individuals being resultant victims of such a scam.

*Government Printing Works* gives businesses the opportunity to supply goods and services through RFQ / Tendering process. In order to be eligible to bid to provide goods and services, suppliers must be registered on the National Treasury's Central Supplier Database (CSD). To be registered, they must meet all current legislative requirements (e.g. have a valid tax clearance certificate and be in good standing with the South African Revenue Services - SARS).

The tender process is managed through the Supply Chain Management (SCM) system of the department. SCM is highly regulated to minimise the risk of fraud, and to meet objectives which include value for money, open and effective competition, equitability, accountability, fair dealing, transparency and an ethical approach. Relevant legislation, regulations, policies, guidelines and instructions can be found on the tender's website.

#### **Fake Tenders**

National Treasury's CSD has launched the Government Order Scam campaign to combat fraudulent requests for quotes (RFQs). Such fraudulent requests have resulted in innocent companies losing money. We work hard at preventing and fighting fraud, but criminal activity is always a risk.

#### How tender scams work

There are many types of tender scams. Here are some of the more frequent scenarios:

Fraudsters use what appears to be government department stationery with fictitious logos and contact details to send a fake RFQ to a company to invite it to urgently supply goods. Shortly after the company has submitted its quote, it receives notification that it has won the tender. The company delivers the goods to someone who poses as an official or at a fake site. The Department has no idea of this transaction made in its name. The company is then never paid and suffers a loss.

#### OR

Fraudsters use what appears to be government department stationery with fictitious logos and contact details to send a fake RFQ to Company A to invite it to urgently supply goods. Typically, the tender specification is so unique that only Company B (a fictitious company created by the fraudster) can supply the goods in question.

Shortly after Company A has submitted its quote it receives notification that it has won the tender. Company A orders the goods and pays a deposit to the fictitious Company B. Once Company B receives the money, it disappears. Company A's money is stolen in the process.

Protect yourself from being scammed

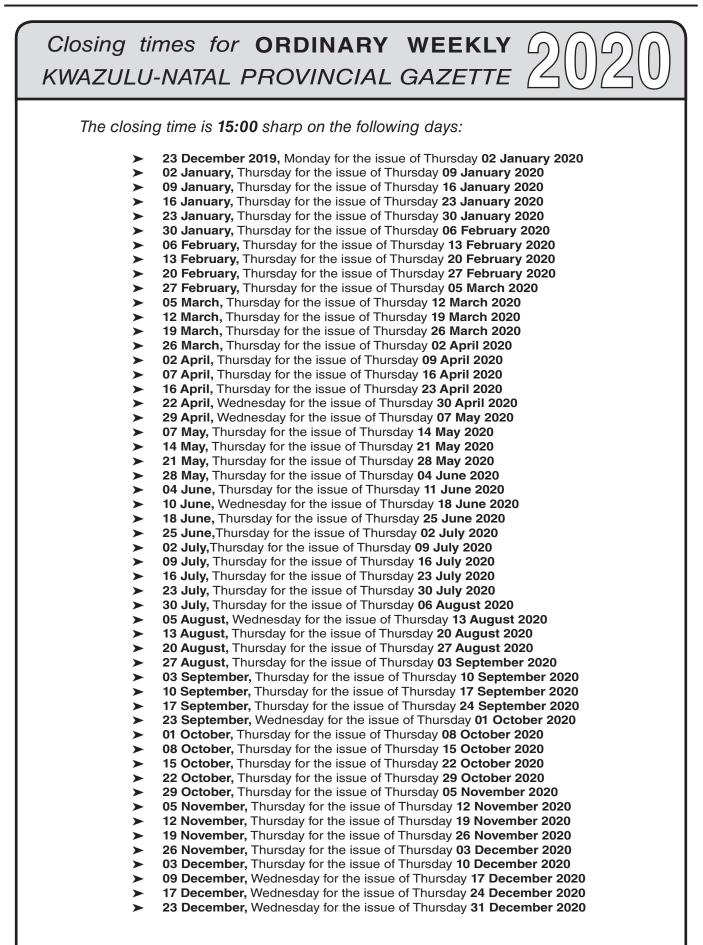
- If you are registered on the supplier databases and you receive a request to tender or quote that seems to be from a government department, contact the department to confirm that the request is legitimate. Do not use the contact details on the tender document as these might be fraudulent.
- Compare tender details with those that appear in the Tender Bulletin, available online at <u>www.gpwonline.co.za</u>
- Make sure you familiarise yourself with how government procures goods and services. Visit the tender website for more information on how to tender.
- If you are uncomfortable about the request received, consider visiting the government department and/or the place of delivery and/or the service provider from whom you will be sourcing the goods.
- In the unlikely event that you are asked for a deposit to make a bid, contact the SCM unit of the department in question to ask whether this is in fact correct.

Any incidents of corruption, fraud, theft and misuse of government property in the *Government Printing Works* can be reported to:

Supply Chain Management: Ms. Anna Marie Du Toit, Tel. (012) 748 6292. Email: <u>Annamarie.DuToit@gpw.gov.za</u>

Marketing and Stakeholder Relations: Ms Bonakele Mbhele, at Tel. (012) 748 6193. Email: Bonakele.Mbhele@gpw.gov.za

Security Services: Mr Daniel Legoabe, at tel. (012) 748 6176. Email: Daniel.Legoabe@gpw.gov.za



## **LIST OF TARIFF RATES** FOR PUBLICATION OF NOTICES

## **COMMENCEMENT: 1 APRIL 2018**

#### NATIONAL AND PROVINCIAL

Notice sizes for National, Provincial & Tender gazettes 1/4, 2/4, 3/4, 4/4 per page. Notices submitted will be charged at R1008.80 per full page, pro-rated based on the above categories.

Pricing for National, Prov	Pricing for National, Provincial - Variable Priced Notices		
Notice Type	Page Space	New Price (R)	
Ordinary National, Provincial	1/4 - Quarter Page	252.20	
Ordinary National, Provincial	2/4 - Half Page	504.40	
Ordinary National, Provincial	3/4 - Three Quarter Page	756.60	
Ordinary National, Provincial	4/4 - Full Page	1008.80	

#### **EXTRA-ORDINARY**

All Extra-ordinary National and Provincial gazette notices are non-standard notices and attract a variable price based on the number of pages submitted.

The pricing structure for National and Provincial notices which are submitted as **Extra ordinary submissions** will be charged at R3026.32 per page.

The **Government Printing Works** (**GPW**) has established rules for submitting notices in line with its electronic notice processing system, which requires the use of electronic *Adobe* Forms. Please ensure that you adhere to these guidelines when completing and submitting your notice submission.

#### **CLOSING TIMES FOR ACCEPTANCE OF NOTICES**

- 1. The *Government Gazette* and *Government Tender Bulletin* are weekly publications that are published on Fridays and the closing time for the acceptance of notices is strictly applied according to the scheduled time for each gazette.
- 2. Please refer to the Submission Notice Deadline schedule in the table below. This schedule is also published online on the Government Printing works website <u>www.gpwonline.co.za</u>

All re-submissions will be subject to the standard cut-off times. All notices received after the closing time will be rejected.

Government Gazette Type	Publication Frequency	Publication Date	Submission Deadline	Cancellations Deadline
National Gazette	Weekly	Friday	Friday 15h00 for next Friday	Tuesday, 15h00 - 3 working days prior to publication
Regulation Gazette	Weekly	Friday	Friday 15h00 for next Friday	Tuesday, 15h00 - 3 working days prior to publication
Petrol Price Gazette	Monthly	Tuesday before 1st Wednesday of the month	One day before publication	1 working day prior to publication
Road Carrier Permits	Weekly	Friday	Thursday 15h00 for next Friday	3 working days prior to publication
Unclaimed Monies (Justice, Labour or Lawyers)	January / September 2 per year	Last Friday	One week before publication	3 working days prior to publication
Parliament (Acts, White Paper, Green Paper)	As required	Any day of the week	None	3 working days prior to publication
Manuals	Bi- Monthly	2nd and last Thursday of the month	One week before publication	3 working days prior to publication
State of Budget (National Treasury)	Monthly	30th or last Friday of the month	One week before publication	3 working days prior to publication
Extraordinary Gazettes	As required	Any day of the week	Before 10h00 on publication date	Before 10h00 on publication date
Legal Gazettes A, B and C	Weekly	Friday	One week before publication	Tuesday, 15h00 - 3 working days prior to publication
Tender Bulletin	Weekly	Friday	Friday 15h00 for next Friday	Tuesday, 15h00 - 3 working days prior to publication
Gauteng	Weekly	Wednesday	Two weeks before publication	3 days <b>after</b> submission deadline
Eastern Cape	Weekly	Monday	One week before publication	3 working days prior to publication
Northern Cape	Weekly	Monday	One week before publication	3 working days prior to publication
North West	Weekly	Tuesday	One week before publication	3 working days prior to publication
KwaZulu-Natal	Weekly	Thursday	One week before publication	3 working days prior to publication
Limpopo	Weekly	Friday	One week before publication	3 working days prior to publication
Mpumalanga	Weekly	Friday	One week before publication	3 working days prior to publication

Government Gazette Type	Publication Frequency	Publication Date	Submission Deadline	Cancellations Deadline
Gauteng Liquor License Gazette	Monthly	Wednesday before the First Friday of the month	Two weeks before publication	3 working days <b>after</b> submission deadline
Northern Cape Liquor License Gazette	Monthly	First Friday of the month	Two weeks before publication	3 working days <b>after</b> submission deadline
National Liquor License Gazette	Monthly	First Friday of the month	Two weeks before publication	3 working days <b>after</b> submission deadline
Mpumalanga Liquor License Gazette	Bi-Monthly	Second & Fourth Friday	One week before publication	3 working days prior to publication

#### EXTRAORDINARY GAZETTES

3. *Extraordinary Gazettes* can have only one publication date. If multiple publications of an *Extraordinary Gazette* are required, a separate Z95/Z95Prov *Adobe* Forms for each publication date must be submitted.

#### NOTICE SUBMISSION PROCESS

- 4. Download the latest *Adobe* form, for the relevant notice to be placed, from the **Government Printing Works** website <u>www.gpwonline.co.za</u>.
- 5. The *Adobe* form needs to be completed electronically using *Adobe Acrobat / Acrobat Reader*. Only electronically completed *Adobe* forms will be accepted. No printed, handwritten and/or scanned *Adobe* forms will be accepted.
- 6. The completed electronic *Adobe* form has to be submitted via email to <u>submit.egazette@gpw.gov.za</u>. The form needs to be submitted in its original electronic *Adobe* format to enable the system to extract the completed information from the form for placement in the publication.
- 7. Every notice submitted **must** be accompanied by an official **GPW** quotation. This must be obtained from the *eGazette* Contact Centre.
- 8. Each notice submission should be sent as a single email. The email **must** contain **all documentation relating to a particular notice submission**.
  - 8.1. Each of the following documents must be attached to the email as a separate attachment:
    - 8.1.1. An electronically completed *Adobe* form, specific to the type of notice that is to be placed.
      - 8.1.1.1. For National *Government Gazette* or *Provincial Gazette* notices, the notices must be accompanied by an electronic Z95 or Z95Prov *Adobe* form
      - 8.1.1.2. The notice content (body copy) **MUST** be a separate attachment.
    - 8.1.2. A copy of the official **Government Printing Works** quotation you received for your notice. (*Please see Quotation section below for further details*)
    - 8.1.3. A valid and legible Proof of Payment / Purchase Order: **Government Printing Works** account customer must include a copy of their Purchase Order. **Non-Government Printing Works** account customer needs to submit the proof of payment for the notice
    - 8.1.4. Where separate notice content is applicable (Z95, Z95 Prov and TForm 3, it should **also** be attached as a separate attachment. (*Please see the Copy Section below, for the specifications*).
    - 8.1.5. Any additional notice information if applicable.

- 9. The electronic *Adobe* form will be taken as the primary source for the notice information to be published. Instructions that are on the email body or covering letter that contradicts the notice form content will not be considered. The information submitted on the electronic *Adobe* form will be published as-is.
- 10. To avoid duplicated publication of the same notice and double billing, Please submit your notice **ONLY ONCE.**
- 11. Notices brought to **GPW** by "walk-in" customers on electronic media can only be submitted in *Adobe* electronic form format. All "walk-in" customers with notices that are not on electronic *Adobe* forms will be routed to the Contact Centre where they will be assisted to complete the forms in the required format.
- 12. Should a customer submit a bulk submission of hard copy notices delivered by a messenger on behalf of any organisation e.g. newspaper publisher, the messenger will be referred back to the sender as the submission does not adhere to the submission rules.

#### QUOTATIONS

- 13. Quotations are valid until the next tariff change.
  - 13.1. Take note: GPW's annual tariff increase takes place on 1 April therefore any quotations issued, accepted and submitted for publication up to 31 March will keep the old tariff. For notices to be published from 1 April, a quotation must be obtained from GPW with the new tariffs. Where a tariff increase is implemented during the year, GPW endeavours to provide customers with 30 days' notice of such changes.
- 14. Each quotation has a unique number.
- 15. Form Content notices must be emailed to the eGazette Contact Centre for a quotation.
  - 15.1. The *Adobe* form supplied is uploaded by the Contact Centre Agent and the system automatically calculates the cost of your notice based on the layout/format of the content supplied.
  - 15.2. It is critical that these *Adobe* Forms are completed correctly and adhere to the guidelines as stipulated by **GPW**.

#### 16. APPLICABLE ONLY TO GPW ACCOUNT HOLDERS:

- 16.1. GPW Account Customers must provide a valid GPW account number to obtain a quotation.
- 16.2. Accounts for **GPW** account customers **must** be active with sufficient credit to transact with **GPW** to submit notices.
  - 16.2.1. If you are unsure about or need to resolve the status of your account, please contact the GPW Finance Department prior to submitting your notices. (If the account status is not resolved prior to submission of your notice, the notice will be failed during the process).

#### 17. APPLICABLE ONLY TO CASH CUSTOMERS:

- 17.1. Cash customers doing **bulk payments** must use a **single email address** in order to use the **same proof of payment** for submitting multiple notices.
- 18. The responsibility lies with you, the customer, to ensure that the payment made for your notice(s) to be published is sufficient to cover the cost of the notice(s).
- 19. Each quotation will be associated with one proof of payment / purchase order / cash receipt.

19.1. This means that the quotation number can only be used once to make a payment.

#### COPY (SEPARATE NOTICE CONTENT DOCUMENT)

- 20. Where the copy is part of a separate attachment document for Z95, Z95Prov and TForm03
  - 20.1. Copy of notices must be supplied in a separate document and may not constitute part of any covering letter, purchase order, proof of payment or other attached documents.

The content document should contain only one notice. (You may include the different translations of the same notice in the same document).

20.2. The notice should be set on an A4 page, with margins and fonts set as follows:

Page size = A4 Portrait with page margins: Top = 40mm, LH/RH = 16mm, Bottom = 40mm; Use font size: Arial or Helvetica 10pt with 11pt line spacing;

Page size = A4 Landscape with page margins: Top = 16mm, LH/RH = 40mm, Bottom = 16mm; Use font size: Arial or Helvetica 10pt with 11pt line spacing;

#### CANCELLATIONS

- 21. Cancellation of notice submissions are accepted by GPW according to the deadlines stated in the table above in point 2. Non-compliance to these deadlines will result in your request being failed. Please pay special attention to the different deadlines for each gazette. Please note that any notices cancelled after the cancellation deadline will be published and charged at full cost.
- 22. Requests for cancellation must be sent by the original sender of the notice and must accompanied by the relevant notice reference number (N-) in the email body.

#### **A**MENDMENTS TO NOTICES

23. With effect from 01 October 2015, **GPW** will not longer accept amendments to notices. The cancellation process will need to be followed according to the deadline and a new notice submitted thereafter for the next available publication date.

#### REJECTIONS

- 24. All notices not meeting the submission rules will be rejected to the customer to be corrected and resubmitted. Assistance will be available through the Contact Centre should help be required when completing the forms. (012-748 6200 or email info.egazette@gpw.gov.za). Reasons for rejections include the following:
  - 24.1. Incorrectly completed forms and notices submitted in the wrong format, will be rejected.
  - 24.2. Any notice submissions not on the correct Adobe electronic form, will be rejected.
  - 24.3. Any notice submissions not accompanied by the proof of payment / purchase order will be rejected and the notice will not be processed.
  - 24.4. Any submissions or re-submissions that miss the submission cut-off times will be rejected to the customer. The Notice needs to be re-submitted with a new publication date.

#### **A**PPROVAL OF NOTICES

- 25. Any notices other than legal notices are subject to the approval of the Government Printer, who may refuse acceptance or further publication of any notice.
- 26. No amendments will be accepted in respect to separate notice content that was sent with a Z95 or Z95Prov notice submissions. The copy of notice in layout format (previously known as proof-out) is only provided where requested, for Advertiser to see the notice in final Gazette layout. Should they find that the information submitted was incorrect, they should request for a notice cancellation and resubmit the corrected notice, subject to standard submission deadlines. The cancellation is also subject to the stages in the publishing process, i.e. If cancellation is received when production (printing process) has commenced, then the notice cannot be cancelled.

#### **GOVERNMENT PRINTER INDEMNIFIED AGAINST LIABILITY**

- 27. The Government Printer will assume no liability in respect of-
  - 27.1. any delay in the publication of a notice or publication of such notice on any date other than that stipulated by the advertiser;
  - 27.2. erroneous classification of a notice, or the placement of such notice in any section or under any heading other than the section or heading stipulated by the advertiser;
  - 27.3. any editing, revision, omission, typographical errors or errors resulting from faint or indistinct copy.

#### LIABILITY OF ADVERTISER

28. Advertisers will be held liable for any compensation and costs arising from any action which may be instituted against the Government Printer in consequence of the publication of any notice.

#### **C**USTOMER INQUIRIES

Many of our customers request immediate feedback/confirmation of notice placement in the gazette from our Contact Centre once they have submitted their notice – While **GPW** deems it one of their highest priorities and responsibilities to provide customers with this requested feedback and the best service at all times, we are only able to do so once we have started processing your notice submission.

**GPW** has a 2-working day turnaround time for processing notices received according to the business rules and deadline submissions.

Please keep this in mind when making inquiries about your notice submission at the Contact Centre.

- 29. Requests for information, quotations and inquiries must be sent to the Contact Centre ONLY.
- 30. Requests for Quotations (RFQs) should be received by the Contact Centre at least **2 working days** before the submission deadline for that specific publication.

#### **PAYMENT OF COST**

- 31. The Request for Quotation for placement of the notice should be sent to the Gazette Contact Centre as indicated above, prior to submission of notice for advertising.
- 32. Payment should then be made, or Purchase Order prepared based on the received quotation, prior to the submission of the notice for advertising as these documents i.e. proof of payment or Purchase order will be required as part of the notice submission, as indicated earlier.
- 33. Every proof of payment must have a valid **GPW** quotation number as a reference on the proof of payment document.
- 34. Where there is any doubt about the cost of publication of a notice, and in the case of copy, an enquiry, accompanied by the relevant copy, should be addressed to the Gazette Contact Centre, **Government Printing Works**, Private Bag X85, Pretoria, 0001 email: <u>info.egazette@gpw.gov.za</u> before publication.
- 35. Overpayment resulting from miscalculation on the part of the advertiser of the cost of publication of a notice will not be refunded, unless the advertiser furnishes adequate reasons why such miscalculation occurred. In the event of underpayments, the difference will be recovered from the advertiser, and future notice(s) will not be published until such time as the full cost of such publication has been duly paid in cash or electronic funds transfer into the **Government Printing Works** banking account.
- 36. In the event of a notice being cancelled, a refund will be made only if no cost regarding the placing of the notice has been incurred by the **Government Printing Works**.
- 37. The **Government Printing Works** reserves the right to levy an additional charge in cases where notices, the cost of which has been calculated in accordance with the List of Fixed Tariff Rates, are subsequently found to be excessively lengthy or to contain overmuch or complicated tabulation.

#### **PROOF OF PUBLICATION**

- 38. Copies of any of the *Government Gazette* or *Provincial Gazette* can be downloaded from the **Government Printing Works** website <u>www.gpwonline.co.za</u> free of charge, should a proof of publication be required.
- 39. Printed copies may be ordered from the Publications department at the ruling price. The **Government Printing Works** will assume no liability for any failure to post or for any delay in despatching of such *Government Gazette*(s)

#### **GOVERNMENT PRINTING WORKS CONTACT INFORMATION**

Physical Address:	Postal Address:	GPW Banking Details:
Government Printing Works	Private Bag X85	Bank: ABSA Bosman Street
149 Bosman Street	Pretoria	Account No.: 405 7114 016
Pretoria	0001	Branch Code: 632-005
For Gazette and Notice submiss	ions: Gazette Submissions:	E-mail: submit.egazette@gpw.gov.za
For queries and quotations, con	tact: Gazette Contact Centre:	E-mail: info.egazette@gpw.gov.za
		Tel: 012-748 6200
Contact person for subscribers:	Mrs M. Toka:	E-mail: subscriptions@gpw.gov.za
		Tel: 012-748-6066 / 6060 / 6058
		Fax: 012-323-9574

### GENERAL NOTICES • ALGEMENE KENNISGEWINGS

#### **NOTICE 4 OF 2020**



#### KWAZULU-NATAL GAMING AND BETTING BOARD

#### NOTICE OF APPLICATION RECEIVED FOR RELOCATION OF PRIMARY BETTING BUSINESS TO OTHER PREMISES

In terms of sections 4 (1) (b) and 4 (3), read with section 4 (4) of the Promotion of Administrative Justice Act, 2000 (Act No.3 of 2000) as amended, notice is hereby given of application in terms of Sections 44 (1) read with section 120 (1) of the KwaZulu-Natal Gaming and Betting Act, 2010 (Act No.8 of 2010) for relocation of the below mentioned primary betting business, the full particulars of applicants are set out in the table below:

APPLICANT AND TYPE OF LICENCE	CURRENT LOCATION OF PREMISES	PROPOSED LOCATION OF PREMISES
Faldozest (Pty) Ltd -	Shop 13, Umlazi Megacity, 50	Savera Hotel, 17 Oak Avenue,
Bookmaker	Mangosuthu Highway, Umlazi	Chatsworth

#### 1. Public inspection of application

The above mentioned application will be subjected to any ruling by the Board to the contrary in accordance with the provisions of section 34 (2) to (3) of the KwaZulu-Natal Gaming and Betting Act No. 08 of 2010, be open for public inspection at the offices of the Board at either of the addresses mentioned below for the period from **13 February 2020 to 27 February 2020**.

KwaZulu-Natal Gaming & Betting Board 1 George MacFarlane Drive Redlands Estate Wembley Pietermaritzburg 3201

Or

KwaZulu-Natal Gaming & Betting Board 22 Dorothy Nyembe Road 18<sup>th</sup> Floor Marine Building Durban 4000

#### 2. Invitation to lodge representations

Interested persons are hereby invited to lodge any representations in respect of this application by no later than **16:00** on the **27<sup>th</sup> February 2020**. Representations should be in writing and must contain at least the following information:

- (a) The name of the applicant to whom the representations relate.
- (b) The ground(s) on which representations are made.
- (c) The name, address telephone number of the person submitting the representations.
- (d) An indication as to whether or not the person making the representations wishes to make oral representations should the Board later decide to hold a public hearing into the application.

Any representations that do not contain all of the information referred to in paragraph 3 above, will be deemed not to have been lodged with the Board and will not be considered by the Board.

Representations should be addressed to:

KwaZulu-Natal Gaming & Betting Board 1 George MacFarlane Drive Redlands Estate Wembley Pietermaritzburg 3201

Or faxed to: (033) 342 7853.

**KENNISGEWING 4 VAN 2020** 



#### KWAZULU-NATAL DOBBELARY EN WEDDERY RAAD

#### KENNISGEWING VAN AANSOEK ONTVANG VIR VERWYDERING VAN PRIMÊRE WEDDERY BESIGHEID NA ANDER PERSELE

Ingevolge van artikel 4 (1) (b) en 4 (3), saamgelees met artikel 4 (4) van die Promotion of Administrative Justice Act, 2000 (Act No.3 of 2000) soos gewysig, kennisgewing word hiermee gegee van die aansoek ontvang ingevolge artikels 44 (1) en 120 (1) van die KwaZulu-Natal Dobbelary en Weddery Wet, 2010 (Wet No 8 van 2010) vir die hervestiging van die onderstaande primêre weddery besigheid, die volledige besonderhede van die aansoeker word in die tabel hieronder uiteengesit:

APPLICANT EN SOORT LISENSIE	HUIDIGE ADRES	VOORGESTELDE ADRES
Faldozest (Pty) Ltd -	Shop 13, Umlazi Megacity, 50	Savera Hotel, 17 Oak Avenue,
Bookmaker	Mangosuthu Highway, Umlazi	Chatsworth

#### 1. Openbare inspeksie van aansoek

Die aansoek lê, behoudens enige teenstrydige reëling deur die raad in ooreenstemming met die bepalings van artikel 34(2) om (3) van die KwaZulu-Natal Dobbelary en Weddery Wet, 2010 (Wet No. 08 van 2010), vir openbare inspeksie ter insae by die kantoor van die Raad by die ondergemelde adres vir die tydperk van **13** Februarie 2020 om 27 Februarie 2020.

KwaZulu-Natal Gaming & Betting Board 1 George MacFarlane Drive Redlands Estate Wembley Pietermaritzburg 3201

Or

KwaZulu-Natal Gaming & Betting Board 22 Dorothy Nyembe Street 18<sup>th</sup> Floor, Marine Building DURBAN, 4001

#### 3. Uitnodiging om vertoë te rig

Belanghebbende persone word hierby uitgenooi om enige vertoë ten opsigte van die aansoeker te rig teen nie later as **16:00** op **27 Februarie 2020**. Vertoë moet skriftelik geskied en moet minstens die volgende inligting bevat:

- (a) Die name van die aansoeker waarop die vertoë betrekking het;
- (b) Die grond(e) waarop die vertoë berus;
- (c) Die naam, adres en telefoonnommer van die persoon wat die vertoë rig en
- (d) 'n Aanduiding of die persoon wat die vertoë rig ook mondelikse vertoë wil rig, aldan nie, wanneer die raad die aansoek aanhoor.

Enige vertoë wat nie al die besonderhede bevat wat in paragraaf 3 vermeld word nie, sal geag word nie by die raad ingedien te wees nie en sal nie deur die raad oorweeg word nie..

Vertoë moet gerig word aan:

Die Hoof- Uitvoerende Beampte KwaZulu-Natal Dobbelary en Weddery Raad 1 George MacFarlane Drive Redlands Estate Wembley Pietermaritzburg 3201

Of per faks gestuur word na: (033) 342-7853



#### IBHODI YEZOKUGEMBULA YAKWAZULU-NATALI

#### ISAZISO NGESICELO ESAMUKELIWE SOKUSHINTSHWA KWENDAWO YOKUSEBENZELA

Ngokwesigaba 4 (1)(b) no 4 (3), sifundwa nesigaba 4 (4) ngaphansi koMthetho okhuthaza ukwaziswa koMphakathi (uMthetho No. 3 ka 2000), nangokwe sigaba 44 (1) kanye nesigaba 120 (1) ngaphansi koMthetho wezokuGembula waKwaZulu-Natali, (uMthetho No. 08 ka 2010), ngalokhu lapha kunikezwa isaziso ngezicelo sokushintshwa kwezindawo zokugembula. Ngenzansi igama lezinkampani ezifake izicelo kanye namakheli azo:

UMFAKISICELO NOHLOBO LWELAYISENSE	INDAWO YOKUSEBENZELA YAMANJE	INDAWO OKUZOTHUTHELWA KUYONA
Faldozest (Pty) Ltd -	Shop 13, Umlazi Megacity, 50	Savera Hotel, 17 Oak Avenue,
Bookmaker	Mangosuthu Highway, Umlazi	Chatsworth

#### 1. Ukuhlolwa kwesicelo ngumphakathi

Lesi sicelo ezibalulwe ngenhla, kuye ngokuhambisana nanoma yisiphi isinqumo seBhodi esiphikisayo ngokwezinhlinzeko zesigaba 34 (2) kuya ku (3) soMthetho wezokuGembula waKwaZulu-Natali ka 2010 (uMthetho No. 08 ka 2010), zizovuleleka ukubonwa ngumphakathi emahhovisi eBhodi kuleli kheli elibhalwe ngezansi kusukela ngomhlaka **13 Masingana 2020** kuya kumhlaka **27 kuNhlolanja 2020**:

KwaZulu-Natal Gaming & Betting Board 1 George MacFarlane Drive Redlands Estate Wembley Pietermaritzburg 3201

Or

KwaZulu-Natal Gaming & Betting Board 22 Dorothy Nyembe Street 18<sup>th</sup> Floor, Marine Building Durban 4001

#### 2. Isimemo sokwenza izethulo

Abantu abanentshisekelo bayamenywa ukuba benze izethulo ungakadluli umhlaka **27 kuNhlolanja** ngaphambi **kwehora lesine ntambama**. Izethulo kufanele zibhalwe futhi zibe nalemininingwane elandelayo:

- (a) Igama lomfakisicelo izethulo eziqondene naye;
- (b) Izizathu izethulo ezenziwa ngaphansi kwazo;
- (c) Igama, ikheli kanye nenombolo yocingo yomuntu oletha izethulo; kanye;
- (d) Nokubalula ukuthi umuntu owenza izethulo uyafisa ukwenza izethulo ngomlomo uma iBhodi lingase licabange ukuvula isigcawu somphakathi sokulalelwa kwalesisicelo.

Noma iziphi izethulo ezingaluqukethe lonke lolu lwazi olubalulwe endimeni 3 ngenhla zizothathwa ngokuthi azikaze zethulwe kwiBhodi futhi iBhodi angeke izicubungule.

#### Izethulo kufanele zithunyelwe ku:

KwaZulu-Natal Gaming & Betting Board 1 George MacFarlane Drive Redlands Estate Wembley Pietermaritzburg 3201

Noma zithunyelwe ngesikhahlamezi kule nombolo: (033) 342 7853

KWAZULU-NATAL LAND ADMINISTRATION AND IMMOVABLE ASSET MANAGEMENT ACT, 2014 (ACT NO. 2 OF 2014) NOTICE IN TERMS OF SECTION 5(3) OF THE KWAZULU-NATAL LAND ADMINISTRATION AND IMMOVABLE ASSET MANAGEMENT ACT, 2014 (ACT NO 2 OF 2014). In terms of Section 5 of KwaZulu-Natal Land Administration and Immovable Asset Management Act, 2014 (Act no.2 of 2014), Member of the Executive Council for Human Settlements and Public Works of the KwaZulu-Natal Provincial Government hereby give notice that it intends disposing the below mentioned properties by way of donation to the Operation Restoration South Africa for Community Developmental Centre purposes:

	No.   Property Description   Street Address	Street Address	Extent	Title Deed No. Applicable Current	Applicable	Current	Magisterial Current	Current	Improvements	
					Rights	Zoning	District	Usage		
					Over					
					Property					
	Erf 81 Padfield Park, 1 Padfield Road, 1,549H	1 Padfield Road,	1,549H	T11083/2014	None	Education	eThekwini	Vacant	Vacant Land	
	(Pinetown), FT	Pinetown						Land		
	Erf 82 Padfield Park, 1517 Padfield		3,3140H	3,3140H T2791/2012 None	None	Education	Education eThekwini	Vacant	Vacant Land	-
_	(Pinetown), FT Road, Pinetown	Road, Pinetown						Land		
tte	Vritten representations in regard to the proposed disposal of a right can be made, within thirty (30) days of the publication of this notice to the Head: Public	ard to the proposed di	sposal of a rig	ght can be made, v	within thirty (3	(0) days of the	publication of	this notice to t	he Head: Public	1
rks	Norks (KwaZulu-Natal) at the address hereunder for my consideration.	e address hereunder fo	or my conside	ration.						

Head: Public Works KZN 191 Prince Alfred Street Physical Address: Private Bag X9041 Pietermaritzburg Pietermaritzburg Postal Address: Contact Details 3200 3200 Attention: Mr A.I Cassim

Enquiries person: Mr A.I Cassim Tel No: (033) 260 4204 Fax No: (033) 260 4191

## **PROVINCIAL NOTICES • PROVINSIALE KENNISGEWINGS**

**PROVINCIAL NOTICE 17 OF 2020** 

#### **PROVINCIAL NOTICE 18 OF 2020**

#### **KWAZULU-NATAL DEPARTMENT OF PUBLIC WORKS**

#### KWAZULU-NATAL LAND ADMINISTRATION AND IMMOVABLE ASSET MANAGEMENT ACT NO. 02 OF 2014 NOTICE IN TERMS OF SECTION 5 (2) (3) OF THE KWAZULU-NATAL LAND ADMINISTRATION ACT, (ACT NO. 2 OF 2014)

In terms of Section 5 (2) (3) of the KZN Land Administration and Immovable Asset Management Act, Act No. 02 of 2014, I, Member of the Executive Council for Human Settlement and Public Works of the KwaZulu-Natal Provincial Government hereby give notice that I intend letting the under mentioned State Property, for a further period of Two (2) years, with an option to renew, to the Ingonyama Trust Board for the purposes of Office Accommodation.

Property Description	:	Erf 231 Ulundi B, Ulundi, Registration Division GU
Building name	:	L A Complex
Physical Address	:	King Dinizulu Highway, Unit B, Ulundi
Extent	:	178m2
Title deed	:	T19088/2013
Magisterial District	:	Zululand District Municipality
Current zoning	:	Public Administration
Current use of the property	:	Office Accommodation
Improvements	:	Office Building
Applicable rights over the pro	perty :	None
Contact details		
Head: Public Works KZN	Telephon	ic Enquiries: Mrs. C. van Wyk
PHYSICAL ADDRESS 191 Prince Alfred Street Pietermaritzburg	•	033) 355 5631 (033) 355 5655
<u>POSTAL ADDRESS</u> Private Bag X9041 PIETERMARITZBURG		

PIETERMARITZBURG

Attention: Mr. AI Cassim/ Director: Disposals (033) 260 4204

#### **PROVINCIAL NOTICE 19 OF 2020**

#### KWAZULU-NATAL LAND ADMINISTRATION ACT, 2014 (ACT No. 2 OF 2014)

## NOTICE IN TERMS OF SECTION 5(3) OF THE KWAZULU-NATAL LAND ADMINISTRATION AND IMMOVABLE ASSET MANAGEMENT ACT, 2014 (ACT NO. 2 OF 2014)

In terms of Section 5 of the KwaZulu-Natal Land Administration and Immovable Asset Management Act, 2014 (Act No. 2 of 2014), I, Member of the Executive Council for Human Settlements and Public Works of the KwaZulu-Natal Provincial Government hereby give notice that I intend disposing a portion of the under mentioned Provincial property by way of servitude to the Ethekwini Municipality for the construction of a waterpipeline servitude:-

1. Property description:	Portion 3 (of 1) of the Farm Dale Spruit No. 13624 Registration Division: FT
2. Street Address:	Station Road, Hammarsdale
3. Extent required for Servitude:	43m²
4. Title Deed:	T31884/2012
5. Applicable rights over property:	None
6. Current Zoning:	Road
7. Current usage:	None
8. Improvements:	None
9. Magisterial District:	Ethekwini Metropolitan

Written representations in regard to the proposed disposal can be made, within thirty (30) days of the publication of this notice to the Head: Public Works at the address hereunder for my consideration.

Contact details Head: Public Works

#### PHYSICAL ADDRESS:

191 Prince Alfred Street O.R.Tambo Building Telephonic Enquiries: Mrs. C. van Wyk Tel No.: (033) 355 5631 Fax No.: (033) 355 5655

#### POSTAL ADDRESS:

Private Bag X9041 PIETERMARITZBURG 3200

Attention: Mr. AI Cassim: Director: Disposal

PROVINCIAL NOTICE 20 OF 2020



## IMPENDLE LOCAL MUNICIPALITY BYLAWS

### IMPENDLE LOCAL MUNICIPALITY PROPERTY RATES BY LAWS

The Impendle Municipality, acting in terms of section 156 of the Constitution of the Republic of South Africa, Act 108 of 1996 read with section 3 of the Local Government: Municipal Property Rates Act 6 of 2004, has made the following bylaws.

#### TABLE OF CONTENTS

- 1. Definitions
- 2. Levying of Rates
- 3. Differential Rates
- 4. Impermissible Differentiation
- 5. Properties used for multiple purposes
- 6. Levying of property rates on sectional title schemes
- 7. Amount due for rates
- 8. Period for which rates may be levied
- 9. Commencement of rates
- 10. Promulgation of resolutions levying rates
- 11. Exemptions, Reductions and Rebates
- 12. Categories of Properties
- 13. Impermissible Rates
- 14. Primary Rebates per Category of Property
- 15. Rebates per Category of Owner
- 16. Additional Rates for Special Rating Areas
- 17. Register of properties
- 18. Property Rates payable by Owner
- 19. Method and Time of Payment
- 20. Accounts to be Furnished
- 21. Recovery of Arrear Rates
- 22. Interest and Collection Charges
- 23. Restraint on the Transfer of Property and Revenue Clearance Certificates
- 24. Supplementary Valuations and Interim Rates Adjustments
- 25. Enforcement of Other Legislation
- 26. Repeal of previous bylaws
- 27. Application of the Municipal Property Rates Act 6 of 2004 and the Municipal Property Rates Amendment Act 29 of 2014

#### 1. **DEFINITIONS:**

In these bylaws, and in addition to the definitions in the Act, unless the context indicates otherwise -

"the Act" means the Local Government: Municipal Property Rates Act, 2004 (Act No. 6 of 2004).

- 1.1. *"agricultural property"* means a property that is used for gain and also for agricultural purposes, including but not limited to the cultivation of soils, forestry, the rearing of livestock and game, the breeding of fish and other animals but excludes a property used for the purpose of eco-tourism, the trading in or hunting of game, the hospitality of guests for gain, provided that in respect of any property on which game is reared, traded or hunted, any portion that is used for the hospitality of guests for gain shall not be regarded as an agricultural property;
- **1.2** *"business" or "commercial property"* means any property used for the buying, selling or trading in commodities, goods or services and includes any office, accommodation or facility on the same property, the use of which is incidental to such activity or property;

#### "category" -

- 1.3.1. in relation to property, means a category of properties determined in terms of section 8 of the Act; and
- 1.3.2. In relation to owners of properties, means a category of owners determined in terms of section 15(2) of the Act;
- *1.4 "child headed household"* means a household where both parents are deceased and where all occupants of the property are children of the deceased and are all under the legal age to contract for services and are considered as minors in law by the state
- **1.5** *"developer"* means an owner who purchases raw land and installs the necessary Infrastructure for the purposes of providing services for development of the land for residential, industrial or commercial purposes;
- *1.6 "dwelling, shops, flats"* (DSF) means any property where a commercial component exists together with a block of residential units provided that two thirds or more of the total floor area of all buildings is used for residential purposes;

#### 1.7. "effective date"

- 1.7.1. in relation to a valuation roll, means the date on which the valuation roll takes effect in terms of section 32(1) of the Municipal Property Rates Act.
- 1.7.2. in relation to a supplementary valuation roll, means the date on which a supplementary valuation roll takes effect in terms of section 78(2)(b) of the Municipal Property Rates Act;
- 1.8. *"financial year"* means the period starting from 1 July in a particular year to 30 June the next year;
- 1.9. *"impermissible rates properties"* means all properties contained in the valuation roll that are not permitted to be rated in terms of Section 17 of the Municipal Property Rates Act;
- 1.10. *"industrial property"* means property used for the trading in, the manufacturing and production of goods and products or the assembly or processing of finished products and goods from raw

materials or fabricated parts in respect of which capital and labour are utilized, and includes any office, accommodation or other facility on the same property, the use of which is incidental to such industrial activity;

- 1.11. "land reform beneficiary", in relation to a property, means a person who-
  - 1.11.1. Acquired the property through-
    - 1.11.1.1. The Provision of Land and Assistance Act, 1993 (Act 126 of 1993); or
    - 1.11.1.2. The Restitution of Land Rights Act, 1994 (Act No. 22 of 1994)
  - 1.11.2. Holds the property subject to the Communal Property Associations Act, 1996 (Act. No. 28 of 1996); or
  - 1.11.3. Holds or acquires the property in terms of such other land tenure reform legislation as may pursuant to section 25(6) and (7) of the Constitution be enacted after the Act has taken effect;
- 1.12. *"market value"* in relation to a property, means the value of such property determined in accordance with section 46 of the Municipal Property Rates Act;
- 1.13. "Minister" means the Cabinet member responsible for local government;
- 1.14. *"multiple purposes"* means a property used for more than one purpose.
- 1.15. *"municipal property"* means a property registered in the name of and occupied by the Impendle Municipality.
- 1.16. *"newly rateable property"* means any rateable property on which property rates were not levied before the end of the financial year preceding the date on which this Act took effect, excluding-
  - 1.16.1. A property which was incorrectly omitted from a valuation roll and for that reason was not rated before that date; and
  - 1.16.2. A property identified by the Minister by notice in the Gazette where the phasing in of a rate is not justified;
- 1.17. *"mining property"* means a property used for mining operations as defined in the Minerals and Petroleum Resources Development Act, 2002 (Act No. 28 of 2002)
- 1.18. *"occupier"* means any person who occupies any property or part thereof, without regard to the title under which he/she occupies the property.
- 1.19. **"other property**" means all properties that are not allocated as yet to the rates property categories in respect of section 14.1 14.15 of the Impendle Municipality Rates Policy
- 1.20. "owner"-
  - 1.20.1. in relation to a property referred to in bylaw 1.24. 1, means a person in whose name ownership of the property is registered;
  - 1.20.2. in relation to a right referred to in bylaw 1.24.2, means a person in whose name the right is registered;
  - 1.20.3. In relation to a land tenure right referred to in bylaw 1.24.3, means a person in whose name the right is registered or to whom it was granted in terms of legislation; or
  - 1.20.4. In relation to public service infrastructure referred to in bylaw
  - 1.20.4, means the organ of state which owns or controls that public service infrastructure

as envisaged in the definition

of "publicly controlled" provided for in the Act, provided that a person mentioned below may for the purposes of this Act be regarded by the municipality as the owner of a property in the following cases:

- 1.20.4.1. a trustee, in the case of a property in a trust excluding state trust land;
- 1.20.4.2 an executor or administrator, in the case of a property in a deceased estate;
- 1.20.4.3. a trustee or liquidator, in the case of a property in an insolvent estate or in liquidation,

1.20.4.4. a judicial manager, in the case of a property in the estate of a person under judicial management

- 1.20.4.5. a curator, in the case of a property in the estate of a person under curatorship,
- 1.20.4.6. a person in whose name a usufruct or other personal servitude is registered, in the case of a property that is subject to a usufruct or other personal servitude;
- 1.20.4.7. a lessee, in the case of a property that is registered in the name of a municipality and is leased by it; or
- 1.20.4.8. a buyer, in the case of a property that was sold by a municipality and of which possession was given to the buyer pending registration of ownership in the name of the buyer;
- 1.20.4.9. a lessee, in the case of property to which a land tenure right as defined in the Act applies and which is leased to the holder of such right.
- 1.21. *"permitted use"* in relation to a property, means the limited purposes for which the property may be used in terms of -
  - 1.21.1. Any restrictions imposed by-
  - 1.21.1.1. A condition of title;
  - 1.21.1.2. A provision of a town planning or land use scheme; or
  - 1.21.1.3. Any legislation applicable to any specific property or properties; or
  - 1.21.2. Any alleviation of any such restrictions;
- 1.22. "**person**" includes any organ of state
- 1.23. **"place of worship"** means a property registered in the name of and used primarily as a place of public worship by a religious community, including one official residence registered in the name of that community which is occupied by an office bearer of that community who officiates at services at such a place of worship,
- 1.24. "property" means-
  - 1.24.1. Immovable property registered in the name of a person, including, in the case of a sectional title scheme, a sectional title unit registered in the name of a person;
  - 1.24.2. a right registered against immovable property in the name of a person, excluding a mortgage bond registered against the property;
  - 1.24.3. a land tenure right registered in the name of a person or granted to a person in terms of legislation; or
  - 1.24.4. public service infrastructure;

- 1.25. *"protected area"* means an area that is or has to be listed in the register referred to in 10 of the National Environmental Management; Protected Areas Act, 2003.
- 1.26 *"public benefit organization property"* means any property owned by a public benefit organization and used for any specified public benefit activity listed in part 1 of the ninth Schedule to the Income Tax Act excluding Item 3 and 5 being land and housing, places of worship already where rebates, reductions and exemptions have already been considered under impermissible rates.
- 1.27. *"public service infrastructure"* means publicly controlled infrastructure of the following kinds:
  - 1.27.1. National, provincial or other public roads on which goods, services or labor move across a municipal boundary;

1.27.2. Water or sewer pipes, ducts or other conduits, dams, water supply reservoirs, water treatment plants or water pumps forming part of a water or sewer scheme serving the public

- 1.27.3. power stations, power substations or power lines forming part of an electricity scheme serving the public;
- 1.27.4. gas or liquid fuel plants or refineries or pipelines for gas or liquid fuels, forming part of a scheme for transporting such fuels;
- 1.27.5. railway lines forming part of a national railway system;
- 1.27.6. communication towers, masts, exchanges or lines forming part of a communications system serving the public;
- 1.27.7. runways or aprons at national or provincial airports;
- 1.27.8. any other publicly controlled infrastructure as may be prescribed; or
- 1.27.9. a right registered against immovable property in connection with infrastructure mentioned in bylaws 1.27.1 to 1.27.8;
- 1.28. *"rate randage"* means the randages determined in terms of bylaw 8.2;
- 1.29. *"residential property"* means a property included in the valuation roll as residential;
- 1.30. *"rural communal property"* means any agricultural or township property where there is a single cadastral holding developed predominantly for residential purposes and/or traditional rural homesteads, and which may also have a variety of non-residential structures which collectively constitute the minority in terms of measured building area, including property belonging to the Ingonyama Trust Board and property belonging to a land reform beneficiary, where the dominant use is residential rather than commercial agricultural.
- 1.31. *"sectional title garages"* means any garage within a residential sectional title scheme that has been registered as a separate sectional title unit.
- 1.32. *"small home business"* means a property previously categorized as residential, being utilized for financial gain to conduct business operations in terms an approved Planning scheme consent, provided that such use of the property is in accordance with conditions imposed under such consent; where any consent has been obtained in terms of the Town Planning scheme to run this business on the premises. All conditions in respect of the Special Consent will apply.

1.34. *"unauthorized use property"* means any property or part thereof used in conflict with the permitted use of such property as provided for in any applicable Town Planning Scheme or other relevant legislation and any property or part thereof developed or improved contrary to the provisions of National Building Regulations and Building Standards Act 103 of 1977, the Planning and Development Act (KwaZulu Natal) 6 of 2008 or any other relevant legislation

1.35. "vacant land" means any undeveloped property as listed in the valuation roll (Developed)

#### PART 2: LEVYING OF RATES

#### 2. LEVYING OF RATES

- 2.1. The Municipality shall levy rates on all rateable property within its area, provided that it may, by resolution, grant exemptions from, rebates on or reductions in, rates levied in terms of this bylaw or in terms of a national framework prescribed under the Act.
- 2.2. In levying rates on property, the Municipality shall not be obliged to levy rates on properties of which it is the owner, or public service infrastructure, or on properties in respect of which it is impossible or unreasonably difficult to establish a market value because of legally insecure tenure resulting from past racially discriminatory laws or practices.

#### **3. DIFFERENTIAL RATES**

- 3.1. The Municipality shall be entitled to levy different rates for different categories of properties in accordance with the criteria set out in the bylaw below.
- 3.2. The criteria for levying different rates for different categories of properties are as follows:
  - 3.2.1. the use of the property, and
  - 3.2.2. the permitted use of the property.

#### 4. IMPERMISSIBLE DIFFERENTIATION

- 4.1. The Municipality shall not levy -
  - 4.1.1. different rates on residential properties, except as provided for in the Act;
  - 4.1.2. a rate on a category of non-residential properties that exceeds a prescribed ratio to the rate on residential properties determined in terms of section 11(1) (a) of the Act: Provided that different ratios may be set in respect of different categories of non-residential properties;
  - 4.1.3. rates which unreasonably discriminate between categories of non-residential properties;
  - 4.1.4. additional rates except as provided for in section 22 [Special Rating Areas] of the Act.
- 4.2. The ratio referred to in bylaw 4.1.2 may only be prescribed with the concurrence of the Minister of Finance.

#### 5. PROPERTIES USED FOR MULTIPLE PURPOSES

A property used for multiple purposes must, for rating purposes, be assigned to a category determined by the Municipality in accordance with s9 of the Act.

#### 6. LEVYING OF PROPERTY RATES ON SECTIONAL TITLE SCHEMES

6.1. A rate on property which is subject to a sectional title scheme shall be levied on the individual sectional title units in the scheme and not on the property.

#### 7. AMOUNT DUE FOR RATES

7.1. The rate levied by the Municipality shall be an amount in the Rand on the market value of the property or as otherwise provided by the Act.

#### 8. PERIOD FOR WHICH RATES MAY BE LEVIED

8.1. The Municipality shall levy (Tariffs) rates for one financial year at a time. At the end of each financial year the rate levied for that financial year shall lapse.

- 8.2. The Municipality shall, annually, at the time of its budget, set the amount in the Rand payable for Rates.
- 8.3. The levying of rates shall form part of the Municipality's annual budget process as set out in Chapter 4 of the Local Government: Municipal Finance Management Act, (Act No. 56 of 2003).

#### 9. COMMENCEMENT OF RATES

9.1. Rates levied by the Municipality shall become due and payable as from the start of the financial year.

#### 10. PROMULGATION OF RESOLUTIONS LEVYING RATES

- 10.1. A rate is levied by the municipality by resolution passed by the municipal council with a supporting vote of a majority of its members.
  - (ii) differentiate between categories of properties, and
  - (iii) reflect the cent amount in the Rand rate for each category of property
  - (iv) differentiate between categories of properties, and
  - (v) reflect the cent amount in the Rand rate for each category of property
- 10.3. Whenever the municipality passes a resolution in terms of subsection (1), the municipal manager must, without delay-
  - (a) conspicuously display the resolution for a period of at least 30 days-
    - (i) at the municipality's head and satellite offices and libraries; and
    - (ii) If the municipality has an official web site or a website available to it as envisaged in section 21B of the Municipal Systems Act, on that website; and
  - (b) advertise in the media a notice stating that-
  - (c) a resolution levying a rate on property has been passed by the council; and

A resolution levying rates in the Municipality must be annually promulgated, within 60 days of the date of the resolution, by publishing the resolution in the Provincial Gazette

The resolution must-

- (i) contain the date on which the resolution levying rates was passed by the council; and
  - (ii) the resolution is available at the municipality's head and satellite offices and libraries for public inspection during office hours and, if the municipality has an official website or a website available to it, that the resolution is also available on that website.

#### 11. EXEMPTIONS, REDUCTIONS AND REBATES

- 11.1. The Municipality shall not grant relief in respect of the payment of rates other than by way of exemption, rebate or reduction, nor shall it grant such relief to the owner of a property on an individual basis.
- 11.2. The municipal manager must annually table in the council of the municipality a-
  - (a) list of all exemptions, rebates and reductions granted by the municipality in terms of subsection during the previous financial year; and
  - (b) statement reflecting the income for the municipality foregone during the previous financial year by way of-

- (i) such exemptions, rebates and reductions;
- (ii) exclusions referred to in section 17(1)(a), (e), (g), (h) and (i) of the Act; and
- (iii) The phasing in discount granted in terms of section 21 of the Act.
- 11.3. The Council shall identify, and provide reasons for, exemptions, rebates and reductions when the annual budget is tabled in terms of section 16(2) of the Local Government: Municipal Finance Management Act, 2003.

#### **12.** CATEGORIES OF PROPERTIES

- 12.1. The Municipality may, by resolution, grant exemptions, reductions and rebates in respect of the following categories of properties:
  - 12.1.1. agricultural properties;
  - 12.1.2. commercial properties
  - 12.1.3. impermissible rates property;
  - 12.1.4. industrial properties
  - 12.1.5. mining property;
  - 12.1.6. public benefit organization property;
  - 12.1.7. public service infrastructure;
  - 12.1.8 PSP property
  - 12.1.9. residential property;
  - 12.1.10. rural communal property;
  - 12.1.13. unauthorized use property;
  - 12.1.14. vacant land;

#### **PART 3: LIMITATIONS OF LEVYING OF RATES**

#### **13. IMPERMISSIBLE RATES**

- 13.1. The Municipality shall not levy rates on property in a way that would materially and unreasonably prejudice national economic policies, economic activities across its boundary or the national mobility of goods, services, capital or labour as provided for in section 229(2)(a) of the Constitution.
- 13.2. Other impermissible rates-
  - 13.2.1. The municipality may not levy a rate-
  - (a) On the first 30% of the market value of public service infrastructure

(b) On those parts of a special nature reserve, national park or nature reserve within the meaning of the National Environmental Management: Protected Areas Act, 2003 (Act No, 57 of 2003), or of a national botanical garden within the meaning of the National Environmental

Management: Biodiversity Act, 2004 (Act No. 10 of 2004), which are not developed or used for commercial, business, agricultural or residential purposes;

- (c) On mineral rights within the meaning of paragraph (b) of the definition of "property" in section 1 of the Act;
- (d) on a property belonging to a land reform beneficiary or his or her heirs, provided that this exclusion lapses ten years from the date on which such beneficiary's title was registered in the office of the Registrar of Deeds;
- (e) on the first R15 000 of the market value of a property assigned in the valuation roll or supplementary valuation roll of a municipality to a category determined by the municipality-
  - (i) for residential properties; or
  - (ii) for properties used for multiple purposes, provided one or more components of the property are used for residential purposes; or

- (b) If the exclusion from rates of a property used as such an official residence lapses, the religious community owning the property becomes liable to the municipality concerned for any rates that, had it not been for subsection bylaw 13.2.1 (f) would have been payable on the property during the period of one year preceding the date on which the exclusion lapsed.
  - (c) The amount for which the religious community becomes liable in terms of bylaw 13.2.5 (b) must be regarded as rates in arrears, and the applicable interest on that amount is payable to the municipality.

#### 14. PRIMARY REBATES PER CATEGORY OF PROPERTY

14.1. The Municipality may by resolution grant a rebate on the rate payable on the following categories of rateable properties -

#### a) Agricultural property

- b) Commercial property
- c) Dwelling, shops and flats (DSF) Properties
- d) Industrial Properties
- e) Public benefits Organization property
- f) Public Service infrastructure
- g) **R**esidential properties

Rural Communal properties 14.2. The Municipality shall in each financial year determine the amount of the rebate to be granted to each of the categories specified in bylaw 14.1.

#### **15. REBATES PER CATEGORY OF OWNER**

- 15.1. The Municipality may grant a rebate on a property owned and occupied by the Impendle Municipality.
- 15.2. The Municipality may grant a rebate on a property whose owner is in receipt of an old age pension or disability grant, provided that the applicant satisfies all the criteria for such rebate.
- 15.3. The Municipality may grant a rebate to child headed households provided that all the criteria for a rebate are met.
- 15.4. The Municipality may grant a rebate on a rateable property which has been listed in terms of clause 7.2 of the Impendle Town Planning Scheme, or any other property which it considers having sufficient historic or architectural interest or merit to justify the preservation thereof, provided that the owner of such property qualifies in terms of the criteria for this rebate.
- 15.5. The Municipality may grant a rebate to developers who own property and install the necessary infrastructure for the development of the raw land and which results in an enhanced market value of the land, provided that the owner of such property satisfies the criteria for such rebate.
- 15.6. A rebate granted on the rate payable on any property referred to in bylaw 15.2 to bylaw 15.5, inclusive, is conditional upon there being no outstanding rates or service charges owing and payable on such property except to an owner who is in receipt of an old age pension, disability grant or child headed household, provided that an arrangement in terms of the credit control policy for any arrears is in place, and is being maintained.
- 15.7. No rebate will be granted to any developer as envisaged in 15.5 above, who has previously received a business concession or development incentive from Municipality for any part of the development.

#### **PART 4: ADDITIONAL RATES**

#### 16. ADDITIONAL RATES FOR SPECIAL RATING AREAS

- 16.1. The Municipal Council may by resolution of its council -
  - 16.1.1. determine an area within the Municipality as a special rating area;
  - 16.1.2. levy an additional rate on the property in that area for the purpose of raising funds for improving or upgrading that area; and
  - 16.1.3. Differentiate between categories of properties when levying an additional rate referred to in bylaw 16.1.2
- 16.2. Before determining a special rating area the Municipality must -
  - 16.2.1. Consult the affected community on the proposed boundaries on the following

matters

- 16.2.1.1. The proposed boundaries of the area; and
- 16.2.1.2. The proposed improvement or upgrading of the area; and
- 16.2.2. Obtain the consent of the majority of the members of the affected community in the proposed special rating area who will be liable for paying the additional rate.
- 16.3. When a municipality determines a special rating area, the Municipality -
  - 16.3.1. must determine the boundaries of the area;
  - 16.3.2. must indicate how the area is to be improved or upgraded by funds derived from the additional rate;
  - 16.3.3. must establish separate accounting and other record- keeping systems regarding -

16.3.3.1. the revenue generated by the additional rate; and

16.3.3.2. the improvement and upgrading of the area; and

This section may not be used to reinforce existing inequities in the development of a municipality, and any determination of a special rating area must be consistent with the objectives of the municipality's integrated development plan

This section must be read with section 85 of the Municipal Systems Act if this section is applied to provide funding for an internal municipal services district established in terms of that section of the Municipal Systems Act.

The municipality may enact by-laws to further regulate special rating areas. In the event of any conflict between bylaw 16 and any other bylaws, bylaw 16 shall prevail to the extent necessary.

#### **REGISTER OF PROPERTIES**

17.1. A municipality must draw up and maintain a register in respect of properties situated within that municipality, consisting of a Part A and a Part B.

17.1.1. Part A of the register consists of the current valuation roll of the municipality, including supplementary valuation rolls of the municipality prepared in terms of section 78.

- 17.1.2. Part B of the register must specify which properties on the valuation roll or any supplementary valuation rolls are subject to-
  - (g) an exemption from the rate in terms of section 15 of the Act;
  - (h) a rebate on or a reduction in the rate in terms of section 15 of the Act;
  - (i) a phasing-in of the rate in terms of section 21 of the Act; or
  - (j) an exclusion referred to in section 17(1)(a), (e), (g), (h) and (i) of the Act.
- 17.1.3. The register must be open for inspection by the public during office hours. If the municipality has an official website or another website available to it, the register must be displayed on that website.
- 17.1.4. A municipality must at regular intervals, but at least annually, update Part B of the register. Part A of the register must be updated in accordance with the provisions of this Act relating to the updating and supplementing of valuation rolls.

#### PART 5: LIABILITY FOR RATES

#### 18. PROPERTY RATES PAYABLE BY OWNERS

- 181 A rate levied on a property shall be paid by the owner of that property.
- 18.2 Where a property is owned jointly the owners shall be jointly and severally liable for the payment of the rates on such property.
- 183 In respect of agricultural property that is owned by more than one owner in undivided shares where the holding of such undivided shares was allowed before the commencement of the Subdivision of Agricultural Land Act, 1970, the Municipality shall hold owners jointly and severally liable for all rates levied in respect of the property concerned.
- 18.4. Properties owned by the Municipality and occupied by persons other than the Municipality shall be shown separately in the valuation roll and valued at market value.
- 18.5. In respect of a Municipal property where multiple tenancies occur, the entire building shall be valued at market value, and the rates will be based on a pro rata portion of the market value, calculated by lettable area and the rates levied shall be included in the rentals.
- 18.6. Alternatively where bylaw 18.5 is not possible, the lettable areas will be valued as units of the building calculated by the lettable area, and shown separately in the roll and rated separately in addition to the rentals.

#### 19. METHOD AND TIME OF PAYMENT

- 19.1. The Municipality shall recover rates respect of a financial year in twelve equal monthly instalments payable.
- 19.2. Rates shall be paid in each month on or before a date determined by the Municipality.
- 19.3. The final date for the payment of rates, as determined by the Municipality in terms of bylaw 19.2 above, shall not be affected by reason of any objection in terms of section 52, or an appeal in terms of section 55, of the Act.
- 19.4. If the result of any objection or appeal is that the valuation is -
  - 19.4.1. unchanged, the Municipality may collect any penalty that may have accrued
  - 19.4.2. adjusted downwards, the Municipality shall only collect such penalties on the rates due on such reduced valuation and any over-payment that may have been made shall be refunded
- 19.5. Any adjustments or additions made to a valuation roll in terms of section 51 c, 52 (3), or 69 of the Act, take effect on the effective date of the valuation
- 19.6. If an adjustment in the valuation of a property affects the amount due for rates payable on that property, the Municipal Manager must-

  - (a) the amount actually paid on the property; and(b) the amount payable in terms of the adjustment on the property since the effective date; and

(c) Recover from or repay to, the person liable for the payment of the rate the difference determined in paragraph a, plus interest at a prescribed rate roll.

19.7. When an addition has been made to a valuation roll as envisaged above the Municipal Manager must recover from the person liable for the payment of the rate the amount due for rates payable plus interest and a prescribed rate.

## **20.** ACCOUNTS TO BE FURNISHED

- 20.1. The Municipality shall furnish each person liable for payment of a rate with a written account which shall contain the following information -
  - 20.1.1. the amount due for rates payable;
  - 20.1.2. the date on or before which the amount is payable;
  - 20.1.3. how the amount was calculated;
  - 20.1.4. the market value of the property;
  - 20.1.5. if the property is subject to any compulsory phasing-in discount in terms of section 21 of the Act, the amount of the discount;
  - 20.1.6. if the property is subject to any additional rate in terms of section 22 of the Act, the amount due for additional rates.
- 20.2. A person is liable for payment of a rate whether or not that person has received a written account in terms of bylaw 20.1. If a person has not received a written account, that person must make the necessary enquiries from the municipality.
- 20.3. The furnishing of accounts for rates in terms of this section is subject to section 102 of the Municipal Systems Act.

20.4.

20.5.

Any person liable for the payment of a rate in respect of rateable property shall notify the municipality of any address within the Republic to which notices in respect of such property shall be sent.

Any notice which the municipality is required to give in terms of section 20.1 of these bylaws shall be deemed to have been properly given -

- 20.5.1. if it has been sent by pre-paid post -
  - 20.5.1.1. to an address notified in terms of subsection 20.4 of these bylaws;
  - 20.5.1.2. if bylaw 20.5.1.1 does not apply and the property is not vacant land, to the address of the property shown in the valuation roll; or

20.5.1.3. to an address which appears to be the residential or business address of the person liable for the payment of the rate, according to the records of the municipality, which method of posting shall be utilized if subparagraphs 20.5.1.1 and 20.5.1.2 of these bylaws do not apply or if any notice posted in terms of the said subparagraphs has been returned as undelivered;

20.5.2 if it has in fact come to the notice of the person to whom it is required to be given;

20.5.3. if bylaws 20.5.1. and 20.5.2. of these bylaws do not apply, by fixing on the notice board of the municipality for a period of at least thirty days, a schedule containing the name of the person who is liable for the payment of the rate as shown in the valuation roll and the particulars required by section 28(1) of the Act;

- 20.6. Where a property in respect of which a rate is payable, is owned by more than one person and either or both of whom are liable for the payment of a rate on such property, the notices required to be given in terms of this section shall be deemed to have been properly given if posted or delivered to the address of one of such persons; provided that such persons may agree amongst themselves to which address such notices shall be posted or delivered and may notify the municipality accordingly in the manner provided for in bylaw 21.3.
- 20.7. Any person who is liable for payment of a rate but who has not received an account shall not be absolved from paying the amount owing by due date and any amount outstanding after such date shall attract penalty charges as provided for in the rates policy;
  - 20.7.1. If any person who is liable for payment of a rate does not receive an account, such person shall obtain a copy of such account from the offices of the Municipality, before the due date for payment of the account.
  - 20.7.2. If any person who is liable for the payment of a rate shall notify the Municipality of any change of address including any e-mail address or other contact details;

- 20.7.3. A change of address referred to in bylaw 20.7.2. above shall take effect on receipt thereof by the Municipality;
- 20.7.4. If any person who is liable for the payment of a rate does not receive an account as a result of such person's failure to notify the municipality of a change of address, such person shall nevertheless be required to pay the amount owing by due date.

## 21. RECOVERY OF ARREAR RATES

- 21.1. The Municipality shall take all necessary measures to recover all rates due and payable to the municipality as provided for in the Local Government: Municipal Finance Management Act, 56 of 2003 and the Local Government: Municipal Systems Act, 32 of 2000.
- 21.2. A letter of demand shall be sent to the owner if the account is 60 days or more in arrears
- 21.3. The municipality shall terminate the services to the property if the owner fails to respond to the letter of demand, regardless of whether the owner is the occupier on the property.
- 21.4. The municipality may publish in a local newspaper, a list of all rates defaulters, who have failed to pay within 60 days after the final instalment of the rates assessment, calling on the ratepayer to settle the arrears within a specified time frame, failing which, Council's credit control and debt collection procedures will be followed and an application will be made to a court of competent jurisdiction for an order for the sale of the property by public auction.
- 21.5. If the rates remain unpaid in terms of bylaw 21.4 above, the municipality may make application to a court of competent jurisdiction showing the amount of rates, penalties and surcharges then in arrear, and that all notices have been given and requesting the court to order any such rateable property be sold by public auction and the proceeds thereof to be paid in to court, and to direct payment to the Municipality of all rates and penalties accrued in respect of the date of such sale together with the costs of obtaining the said order.

- 21.6. If before the sale of any rateable property in terms of an order made under bylaw 21.5 there is produced to the Deputy Sheriff or other person charged with the sale thereof, a certificate by the Municipality that all amounts owing in terms of outstanding and arrear rates and penalty charges have been paid, the said property shall be withdrawn from the sale.
- 21.7. Notwithstanding that all outstanding and arrear rates penalty charges may have been paid before the said sale, the Municipality shall not be liable to any person for any loss or damage suffered by such person by reason of the sale of any such property in respect of which no such certificate has been produced to the said Deputy Sheriff or other person.

#### 22. INTEREST AND COLLECTION CHARGES

- 22.1. Interest will be charged on all rates arrears in terms of the Municipal Finance Management Act and the Municipal Systems Act as prescribed in terms of the Municipal Finance Management Act, 56 of 2003.
- 22.2. In addition to interest charged in respect of any property, collection charges shall accrue as follows:
  - 22.2.1. As from the last working day referred to in bylaw 19.2, an amount representing ten per cent
    - (10%) of the capital amount of the rates then in arrears;
  - 22.2.2. On the granting of a court order in terms of bylaw 21.5 of these bylaws, a further amount representing ten per cent (10%) of the capital amount of the rates then in arrears.
- 22.3. The said charges shall be payable to the Municipality and the said amounts or such of them as may be applicable may be recovered by it in any proceedings for the recovery of rates.

## 23. RESTRAINT ON THE TRANSFER OF PROPERTY AND REVENUE CLEARANCE CERTIFICATES

23.1. Section 118 of the Local Government: Municipal Systems Act, 2000 (Act No. 32 of 2000) provides as follows:

"118(1) A registrar of deeds may not register the transfer of property except on production of a prescribed certificate-

- (a) issued by the municipality or municipalities in which that property is situated; and
- (b) which certifies that all amounts that became due in connection with that property for municipal service fees, surcharges on fees, property rates and other municipal taxes, levies and duties during the two years preceding the date of application for the certificate have been fully paid.
  - (1A A prescribed certificate issued by a municipality in terms of subsection (1)
     ) is valid for a period of 60 days from the date it has been issued.
  - In the case of the transfer of property by a trustee of an insolvent estate, the provisions of this section are subject to section 89 of the Insolvency Act, 1936 (Act No. 24 of 1936).

- 23.2. The provisions of section 118 of the Systems Act shall be strictly adhered to at all times.
- 23.3. Only applications completed in full on the prescribed form, and accompanied by the prescribed fee as recorded in the tariff register will be processed.
  - (a) national government, a provincial government or a municipality; and
  - (b) the vesting of ownership as a result of a conversion of land tenure rights into ownership in terms of Chapter 1 of the Upgrading of Land Tenure Rights Act, 1991 (Act No. 112 of 1991);

Provided that nothing in this subsection precludes the subsequent collection by a municipality of any amounts owed to it in respect of such a property at the time of such transfer or conversion.

- (5) Subsection (3) does not apply to any amount referred to in that subsection that became due before a transfer of a residential property or a conversion of land tenure rights into ownership contemplated in subsection (4) took place."
- 23.4. Where the monthly consumption of services to a property has been estimated for a period of more than 60 days and a clearance certificate is required in terms of section 118 of the Systems Act, the owner, shall supply readings of the relevant meters as required by the Municipality so as to ensure that all amounts due in terms of section 118 are paid.
- 23.5. Where any amendments to the value or use on the property are awaiting adjustments in an open supplementary roll any rates due must be paid for clearance purposes in terms of the defective dates prescribed in section 78 of the Rates Act

- *(3)* Supplementary valuations must reflect the market value of properties determined in accordance with-
  - (a) market conditions that applied as at the date of valuation determined for purposes of the municipality's last general valuation; and
  - *(b) any other applicable provisions of this Act.*
- (4) Rates on a property based on the valuation of that property in a supplementary valuation roll become payable with effect from -
  - (a) the effective date of the supplementary roll, in the case of a property referred to in subsection (1) (a), (e) or (f);
  - (b) the date on which the property was included in the municipality, in the case of a property referred to in subsection (1) (h);
  - (c) the date on which the subdivision or consolidation of the property was registered in the Deeds Office, in the case of a property referred to in subsection (1)(c);
  - (d) the date on which the event referred to in subsection (1)(d) has occurred or
  - (e) the date on which the change of category referred to in subsection (1)(g) occurred.

- (3) Supplementary valuations must reflect the market value of properties determined in accordance with-
  - (a) market conditions that applied as at the date of valuation determined for purposes of the municipality's last general valuation; and
  - *(b) any other applicable provisions of this Act.*
- (4) Rates on a property based on the valuation of that property in a supplementary valuation roll become payable with effect from -
  - (a) the effective date of the supplementary roll, in the case of a property referred to in subsection (1) (a), (e) or (f);
  - (b) the date on which the property was included in the municipality, in the case of a property referred to in subsection (1) (h);
  - (c) the date on which the subdivision or consolidation of the property was registered in the Deeds Office, in the case of a property referred to in subsection (1)(c);
  - (d) the date on which the event referred to in subsection (1)(d) has occurred or
  - (e) the date on which the change of category referred to in subsection (1)(g) occurred.

## 24. SUPPLEMENTARY VALUATIONS AND INTERIM RATES ADJUSTMENTS

- 24.1. In terms of Section 78 of the Act;
  - (1) A municipality must, whenever necessary, cause a supplementary valuation to be made in respect of any rateable property- (a) incorrectly omitted from the valuation roll;
    - *(b) included in a municipality after the last general valuation;*
    - *(c) subdivided or consolidated after the last general valuation;*
    - (d) of which the market value has substantially increased or decreased for any reason after the last general valuation;
    - *(e) substantially incorrectly valued during the last general valuation;*
    - *(f) that must be revalued for any other exceptional reason or*
    - (g) of which the category has changed.
  - (2) For the purposes of subsection (1), the provisions of Part 2 of Chapter 4 and, Chapters 5, 6 and 7, read with the necessary changes as the context may require, are applicable, except that-
    - (a) a municipal valuer who prepared the valuation roll may be designated for the preparation and completion of the supplementary valuation roll; and
    - (b) the supplementary valuation roll takes effect on the first day of the month following the completion of the public inspection period required for the supplementary valuation roll in terms of section 49 (as read with this section), and remains valid for the duration of the municipality's current valuation roll.

19

- *(3) Supplementary valuations must reflect the market value of properties determined in accordance with-*
  - (a) market conditions that applied as at the date of valuation determined for purposes of the municipality's last general valuation; and
  - (b) any other applicable provisions of this Act.
- (4) Rates on a property based on the valuation of that property in a supplementary valuation roll become payable with effect from -
  - (a) the effective date of the supplementary roll, in the case of a property referred to in subsection (1) (a), (e) or (f);
  - (b) the date on which the property was included in the municipality, in the case of a property referred to in subsection (1) (h);
  - (c) the date on which the subdivision or consolidation of the property was registered in the Deeds Office, in the case of a property referred to in subsection (1)(c);
  - (d) the date on which the event referred to in subsection (1)(d) has occurred or
  - (e) the date on which the change of category referred to in subsection (1)(g) occurred.

## 25. ENFORCEMENT OF OTHER LEGISLATION

In addition to the provisions contained in these by-laws relating thereto, the Council may enforce any other rights or exercise any power conferred upon it by the Municipal Systems Act, 2000 (No. 32 of 2000), the Property Rates Act, 2004 (Act No. 6 of 2004) and the Municipal Finance Management Act, 2003 (Act No. 56 of 2003) and any other applicable legislation.

#### 26. REPEAL OF PREVIOUS BYLAWS

- 26.1. The Rates Bylaws published under Notice No. 97 on 25 June 2009 are hereby repealed.
- 27. APPLICATION OF THE MUNICIPAL PROPERTY RATES ACT 6 OF 2004 AND THE MUNICIPAL PROPERTY RATES AMENDMENT ACT 29 OF 2014
- 28. 27.1. Nothing herein shall be interpreted to detract from the provisions of the Municipal Property Rates Act, 6 of 2004, and any amendments thereto.
- 27.2. The Municipality shall, with effect from 1 July 2015 comply with and apply the provisions of the Municipal Property Rates Amendment Act, 29 of 2014, which, among others, include the provisions referred to in bylaws 27.3 bylaw 27.6.

27.3. Sections 17 to 20 of the Municipal Property Rates Act, 6 of 2004, will read as follows with effect from 1

July 2015:

#### 17. Other impermissible rates (1) A municipality may not levy a rate-

(a) subject to paragraph (aA) on the first 30% of the market value of public service infrastructure;

(aA) on any property referred to in paragraphs (a), (b), (e), (g) and (h) of the definition of "public

service infrastructure;

- (b) on any part of the seashore as defined in the National Environmental Management: Integrated Coastal Management Act, 2007 (Act No. 24 of 2008);
- (c) on any part of the territorial waters of the Republic as determined in terms of the Maritime Zones Act, 1994 (Act No. 15 of 1994);
- (d) on any islands of which the state is the owner, including the Prince Edward Islands referred to in the Prince Edward Islands Act, 1948 (Act No. 43 of 1948);
- (e) on those parts of a special nature reserve, national park or nature reserve within the meaning of the National Environmental Management: Protected Areas Act, 2003 (Act No. 57 of 2003), or of a national botanical garden within the meaning of the National Environmental Biodiversity Act, 2004 (Act No. 10 of 2004), which are not developed or used for commercial, business, agricultural or residential purposes;
- (f) on mining rights or a mining permit within the meaning of the Mineral and Petroleum Resources Development Act, 2002 (Act No. 28 of 2002), excluding any building, other immovable structures and infrastructure above the surfa**28** of the mining property required for purposes of mining;
- (g) on a property belonging to a land reform beneficiary or his or her heirs, dependants or spouse provided that this exclusion lapses-

#### UMKHANDLU WASEKHAYA IMPENDLE

Private Bag X 512		Tel: 033/9960771 Fax: 033/9960852
Impendle	CONTENTION INSTANDLEM ZEVINO	
3227	IMPENDLE LOCAL MUNICIPALITY	

.

## PUBLIC NOTICE

Notice is hereby given in terms of Section 14 (1) and (2) of the Local Government Municipal Property Rates Act No.4 of 2000, that the Council resolved by way of Council Resolution Number to levy rates on property reflected in the schedule below with effect from 01 July 2018.

## TARIFFS OF CHARGES FOR 2018/19 FINANCIAL YEAR

## RATES TARIFFS (Cents in Rand) – 2018/19

		2018/19	2019/20	2020/21
Rates-Residential Property		R0.01195	R0.01267	R0.01343
Rates-Agricultural Property	u	R0.00299	R0.00317	R0.00336
Rates-Industrial Property		R0.01195	R0.01267	R0.01343
Rates-Business & Commercial	Conto in Dond	R0.01195	R0.01267	R0.01343
Rates-Multipurpose Property	Cents in Rand	R0.01195	R0.01267	R0.01343
Rates-State Owned Property		R0.01195	R0.01267	R0.01343
Rates-PSI Properties		R0.00299	R0.00317	R0.00356
Rates-Communal (ITB)	8	R0.00012	R0.00013	R0.00014

The Municipal Rates Policy is available on the municipal website <u>www.impendle.gov.za</u> and at the following venues: Impendle Thusong Centre, Impendle Reception (Main Office) and at the Municipal Library.

## Mr. OV Kunene Municipal Manager

	UMKHANDLU WASEKHAYA IMPEN	DLE
Private Bag X 512 Impendle		Tel: 033/9960771 Fax: 033/9960852
3227	IMPENDLE LOCAL MUNICIPALITY	
	PUBLIC NOTICE	

Notice is hereby given in terms of Section 14 (1) and (2) of the Local Government Municipal Property Rates Act No.4 of 2000, that the Council resolved by the way of **Council Resolution** No: **7.12/2019/05/30** to levy rates on property reflected in the schedule below with effect from 01 July 2019.

**TARIFFS 2019/20** 

## RATES TARIFFS (Cents in Rand) - 2019/20

Property Rates	201/9/20	2020/21	2021/22
Agriculture Agriculture Smallholding Business and Commercial Communal Land Industrial Municipal Public Benefit Organisation Public Service Infrastructure Residential Property State Owned Place of Worship	R0.00317 R0.00317 R0.01267 R0.00013 R0.01267 R0.00000 R0.00000 R0.00317 R0.01267 R0.01267 R0.01673 R0.01673 R0.00000	R0.00356 R0.00356 R0.01343 R0.00014 R0.01343 R0.00000 R0.00000 R0.00000 R0.00356 R0.01343 R0.01343 R0.01773 R0.00000	R0.00356 R0.00356 R0.01423 R0.00014 R0.01423 R0.00000 R0.00000 R0.00356 R0.01423 R0.00000 R0.00000 R0.00000

Members of the community are hereby invited to view the 2019/20 approved tariffs on the municipal website <u>www.impendle.gov.za</u> and at the following venues: Impendle Thusong Centre, Impendle Reception (Main Office) and at the Municipal Library. Comments can be directed to the attention of the Municipal Manager, Impendle Municipality, Private Bag X512, IMPENDLE, 3227 or hand deliver to 21 Mafahleni Street, IMPENDLE.

Z.C. Tshabalala(Mr.)

**Municipal Manager** 

6 No. 1410

PROVINCIAL GAZETTE, EXTRAORDINARY, 17 JULY 2015

## 

#### **PROVINCIAL NOTICE 59 OF 2015**

UMKHANDLU WASEKHAYA IMPENDLE

Private Bag X 512 Impendle 3227



Tel: 033/9960771 Fax: 033/9960852 www.impendle.gov.za

PUBLIC NOTICE

## BUDGET 2015/16

Notice is hereby given in terms of Section14 (1) and(2) of the Municipal Property Rates Policy Act No.4 of 2000, that the Council resolved by the way of Council Resolution Number :7.2.2015/05/28 to levy the rates on property reflected in the schedule below with effect from 01 July 2015

TARIFFS OF CHARGES FOR 2015/16 FINANCIAL YEAR

RATES TARIFFS (Cents in Rand) - 2015/16

×		2015/16	2016/17	2017/18
Rates-Residential		R0.010033	R0.010635	R0.011273
Rates-Farmland		R0.002508	R0.002659	R0.002818
Rates-Small Holdings		R0.002508	R0.002659	R0.002818
Rates-Industrial		R0.010033	R0.010635	R0.011273
Rates-Commercial	Cents	R0.010033	R0.010635	R0.011273
Rates-Multipurpose		R0.010033	R0.010635	R0.011273
Rates-State Owned		R0.010033	R0.010635	R0.011273
Rates-PSI Properties		R0.002508	R0.002659	R0.002818
Rates-Communal (ITB)		R0.000101	R0.000107	R0.000113

SERVICE CHARGES (REFUSE) - 2015/16

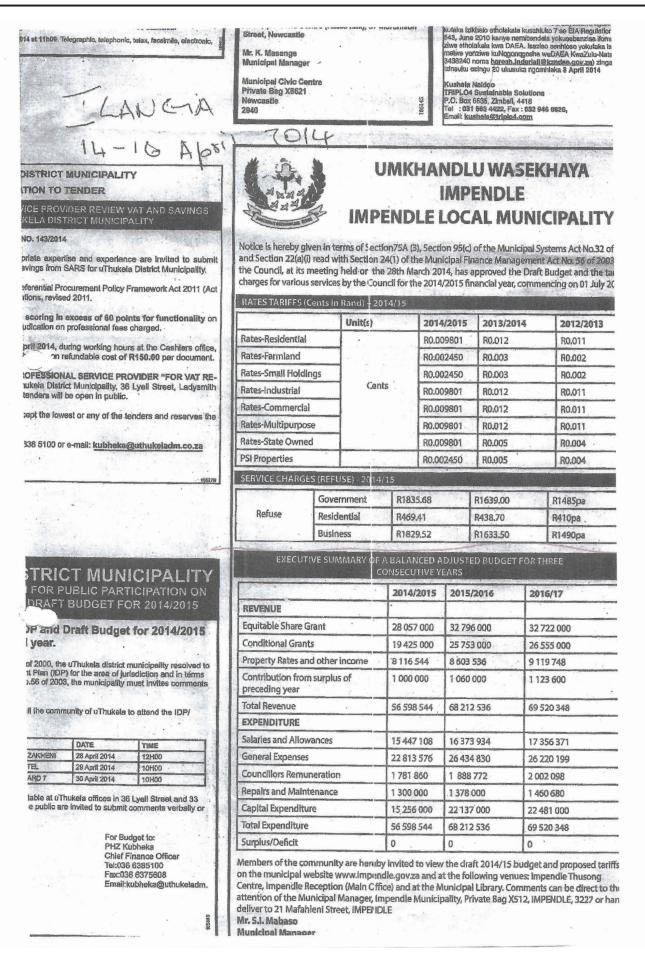
		2015/16	2016/17	2017/18
Refuse	Government (pa)	R1949.00	R2065.94	R2189.90
	Residential (pa)	R497.57	R527.43	R559.07
	Business (pa)	R1939.29	R2055.65	R2178.99

Members of the community are hereby invited to view the 2015/16 approved budget and tariff charges on the municipal website <u>www.impendle.gov.za</u> and at the following venues: Impendle Thusong Centre, Impendle Reception (Main Office) 21 Mafahleni Street and at the Municipal Library.

Mr. S.I. Mabaso Municipal Manager

This gazette is also available free online at www.gpwonline.co.za

#### PROVINCIAL GAZETTE, 13 FEBRUARY 2020



CREDIT CONTROL AND DEBT COLLECTION BY-LAWS

This gazette is also available free online at www.gpwonline.co.za



UMKHANDLU WASEKHAYA IMPENDLE

## **CREDIT CONTROL AND DEBT COLLECTION BY-LAWS**

Impendle Municipality acting in terms of section 98 of the Local Government: Municipal Systems Act, 2000 (Act No. 32 of 2000), read with section 13 of the said Act, hereby publishes the By-laws set forth hereafter, as made by the Municipality, which By-laws shall come into effect on the date of publication thereof.

#### **INDEX**

Section	Details
1	Definitions
2	Area of Application
3	Application for Services and Service Agreements
4	Deposits and Guarantees
5	Accounts, Billing and Payment
6	Interest on Arrears and Other Penalty Charges
7	Agreement and Arrangements for Payment of Arrear Accounts
8	Allocation of Payments and Part Payments
9	Queries in Respect of Accounts
10	Procedure for Debt Collection
11	Recovery of Overdue Rates

- 12 Enforcement of other Legislation
- 13 Repeals

## **1. DEFINITIONS**

In these Bylaws, unless the context indicates otherwise, the word or expression has the following meaning:

1.1 "Accounting Officer" means the Municipal Manager appointed in terms of Section 82(1)(a) or (b) of the Municipal Structures Act, 1998 (Act No. 117 of 1998); of the Impendle Municipality.

- 1.2. **"Account Holder"** includes a customer/consumer and refers to any occupier of any premises to which Council has agreed to supply or is actually, supplying services, or if there is no occupier, then the owner of the premises and includes any debtor of the municipality.
- 1.3. "Actual consumption" means the measured consumption of a consumer of a municipal service during a specified period.
- 1.4. **"Advance Warning"** means a warning communicated by the consumer to the Chief Financial Officer in the form of an e-mail, fax or telephone call and advising the Chief Financial Officer of the consumers inability to provide a reading at least ten (10) working days before the seventh (7) day of the month following the most recent month during which services were rendered to the consumer, provided that the Chief Financial Officer may, on written motivation by the consumer exempt the consumer from failing to give such advance warning where the consumer submits evidence of exceptional circumstances that prevented the consumer from having communicated such advance warning timeously to the Chief Financial Officer.
- 1.5. **"Arrangements"** means a formal written agreement entered between the Council and a debtor where specific repayment parameter are agreed to.
- 1.6. "Arrears" means any amount due, owing and payable by a customer in respect of a municipal account not paid on the due date.
- 1.7. **"Average consumption"** means the deemed consumption of a customer of a municipal service during a specific period, which consumption is calculated by adding the recorded monthly average consumption and the current actual consumption and dividing the total by 2.

- 1.8. **"Bank guarantee"** refers to an undertaking by a registered financial institution whereby it guarantees a specified maximum amount to be paid if the principal debtor ("the consumer") fails to pay.
- 1.9. **"Calculated amounts"** refers to the amounts calculated by the Chief Financial Officer, in consultation with the relevant technical departments, to be due to the Council by a consumer in respect of the supply of the applicable municipal services for any period during which the exact quantity of the supply cannot be determined accurately for reasons beyond the control of the Chief Financial Officer. This shall normally be based on the average consumption figures, if available, for the service rendered to the customer or, failing the availability of such data, on the average consumption figures applicable to one or more properties of similar size and nature in the area in which the customer resides or carries on business.
- 1.10. **"Chief Financial Officer"** refers to the person so designated in terms of Section 80 (2)(a) of the Municipal Finance Management Act, 2003 (Act No. 56 of 2003) or any person duly authorized to act on behalf of such person.

"**Consolidated account**" refers to one combined account for all municipal services, housing rents and installments, rates and basic charges payable, and "consolidated bill" has a corresponding meaning.

- 1.12. **"C D U"** shall mean the central distribution unit that distributes electricity from a central point to an account holder.
- 1.13. **"Consumption"** means the ordinary use of municipal services, including water, sanitation, refuse removal, and electricity services for all categories of consumers.
- 1.14. **"Credit Control and Debt Collection Policy** shall mean the policy adopted by the Municipality in accordance with the provisions of S 96 Local Government Municipal Systems Act 32 of 2000.
- 1.15. **"Electricity and water meters"** mean electricity and/or water meters, (including prepaid meters), which are used to determine the supply of electricity and water and which are normally read on a monthly or other basis.
- 1.16. **"Electricity Supply Bylaws"** shall mean the Electricity Supply Bylaws to be promulgated in 2014, provided that if such bylaws have not been promulgated at the time of promulgation of these bylaws, the Electricity Supply Bylaws that are in existence at the time of promulgation of these bylaws.
- 1.17. **"Council"** refers to the Impendle Municipality and its successors in law and includes the Council of the municipality or any other body acting by virtue of any power delegated to it in terms of legislation, as well as any

official to whom Council has delegated any powers and duties with regards to these bylaws.

- 1.18. "Councilor" refers to any member of a Municipal Council.
- 1.19. **"Deposit"** refers to a minimum sum of money specified by the Chief Financial Officer and payable by the consumer to the Municipality prior to occupation of the property or prior to the date on which services to the property are required.
- 1.20. **"Final date"** in the absence of any express agreement in relation thereto between the Council and the customer, refers to the date stipulated on the account and determined from time to time as the last date on which the account must be paid.
- 1.21. **"Final Demand"** means a notice sent to an account holder calling for settlement of any municipal debt that has not been paid by due date and where legal action may be taken after giving due consideration to the notice period specified in the notice.
- 1.22. **"Estimated consumption"** arises when no actual reading can be taken and is equivalent to the average consumption providing that this is done in accordance with the relevant provisions of the water and electricity bylaws.
- 1.23. **"Financial year"** refers to the period starting from 1 July in a year to 30 June the next year.

1.24. **"Interest"** is a charge levied on arrears, and calculated by the Chief Financial Officer in accordance with relevant legislation.

- 1.25. "MCB" means Mini Circuit Breaker.
- 1.26. **"Meter audits"** refers to a verification by the municipality of the correctness of the consumption and supply of electricity and water.
- 1.27. **"Municipality"** shall mean the Impendle Municipality established in terms of the provisions of S 12 of the Local Government Municipal Structures Act No 117 of 1998.
- 1.28. "Municipal Manager" shall mean the Accounting Officer.
- 1.29. **Municipal Offices** shall mean municipal offices located within the area of jurisdiction of the Municipality.
- 1.30. **"Municipal services"** means a municipal service as defined in section 1 of the Local Government Municipal Systems Act No. 32 of 2000.
- 1.31. **"New Service Connection"** means an installation of service connections to a property in respect of which municipal services have never been provided before.

- 1.32. **"Official",** in relation to the Impendle municipality, and for the purposes of these bylaws, means,
  - (a) An employee of the Impendle Municipality;
  - (b) A person seconded to the Impendle municipality to work as a member of the staff of the Impendle Municipality or;
  - (c) A person contracted by the Impendle Municipality to work as a member of the staff of The Impendle Municipality otherwise than as an employee.
- 1.33. **"Occupier"** in relation to a property, means a person in actual occupation of a property, whether that person has a right to occupy the property.
- 1.34. **"Owner"** means;
  - a) In relation to property referred to in paragraph (a) of the definition of "property, means a person in whose name ownership of the property is registered;
  - b) In relation to a right referred to in paragraph (b) of the definition of "property" means a person in whose name the right is registered;
  - c) In relation to a land tenure right referred to in paragraph (c) of the definition of "property", means a person in whose name the right is registered or to whom it was granted in terms of legislation or;
  - d) In relation to public service infrastructure referred to in paragraph (d) of the definition of "property", means the organ of state which owns or controls that public service infrastructure as envisaged in the definition of "publicly controlled", provided that a person mentioned below may for the purposes of this Act be regarded by a municipality as the owner of a property in the following cases:

A trustee in the case of a property in a trust excluding state trust land;

- (ii) An executor or administrator, in the case of a property in a deceased estate;
- (iii) A trustee or liquidator, in the case of a property in an insolvent estate or in liquidation;
- (iv) A judicial manager, in the case of a property in the estate of a person under judicial management;
- (v) A curator, in the case of a property in the estate of a person under curatorship;
- (vi) A person in whose name a usufruct or other personal servitude is registered, in the case of a property that is subject to a usufruct or other personal servitude;

- (vii) A lessee, in the case of a property that is registered in the name of a municipality and is leased by it; or
- (viii) A buyer, in the case of a property that was sold by a municipality and of which possession was given to the buyer pending registration of ownership in the name of the buyer;
- (ix) Legal occupiers of State Trust Land.

#### 1.35. "Property" means-

- a) Immovable property registered in the name of a person, including, in the case of a sectional title scheme, a sectional title unit registered in the name of a person;
- b) A right registered against immovable property in the name of a person, excluding a mortgage bond registered against a property;
- c) A land tenure right registered in the name of a person or granted to a person in terms of legislation; or
- d) Public service infrastructure.
- 1.36. **"Rate"** means a municipal rate on property envisaged in section 229 (1)(a) of the Constitution.
- 1.37. **"Service agreement"** refers to a written agreement for the consumption of electricity and/or water and other services.
- 1.38. **"Technical department"** shall mean any department located within the Impendle Municipality which renders a municipal service.
- 1.39. **"Variable flow-restricting device"** refers to a device that restricts or closes water supply to the account holder.
- 1.40. **"Visitation fee"** refers to the fee charged for attendance and/or disconnection/reconnection of an electricity/water supply when the supply is been disconnected/reconnected due to non-payment and/or tampering, or where access to disconnect/restrict has not been gained, which fee shall be determined from time to time by the Council.
- 1.40. **"Garnishee order/emoluments order"** refers to a court order for the deduction of an amount of money from the salary or other income of an account holder.
- 1.41. **"Municipal Pay-Point"** shall mean all Municipal Cash Offices and third party vendors who are authorized to collect monies on behalf of Municipality.

#### 2. AREA OF APPLICATION

2.1. These Bylaws shall apply through the entire area of jurisdiction of the Impendle Municipality and to account holders residing outside the jurisdiction of the Impendle Municipality

## 3. APPLICATION FOR SERVICES AND SERVICE AGREEMENTS

3.1. Only the owner shall enter into a service agreement for the provision of services, provided that the Chief Financial Officer may accept the power of attorney where the owner is not resident within the jurisdictional area of the Impendle Municipality provided further that the purchaser of an immovable property in whose name registration of ownership has not yet taken place and in respect of which the necessary documents for the transfer of the property in question to the purchaser have been lodged in the Deeds Office, shall for the purpose of this bylaw be authorized to apply for services and be empowered to conclude such a service agreement.

- 3.2. Directors of companies, members of Close Corporations and Trustees of Trusts shall sign personal deeds of surety with the Municipality when opening services accounts.
- 3.3. A new Service Agreement shall only be entered into in respect of a property, once all outstanding amounts owed in respect of the property are settled in full.

3.4 The owner of the property shall be responsible for the payment of rates and all charges applicable to the property notwithstanding the owner not having concluded a service agreement with the Impendle Municipality.

- 3.5. The Municipality shall make application forms available for the rendering of services at its municipal offices and such completed application forms shall be submitted to the Municipality at least 10 days prior to the intended occupation of the property failing which the applicant for services shall not be entitled to supply and provided further that this bylaw shall not be interpreted to apply for new service connections.
- 3.6. The Municipality shall render the first account after the first meter reading cycle the date of signing the service agreement or as soon as is reasonably possible.
- 3.7. Any occupier who illegally consumes services without a valid service agreement shall be subject to disconnection and/or removal of the service and may be prosecuted in terms of these Bylaws or any other relevant legislation.
- 3.8. The service agreement shall set out the conditions under which the services are provided and shall require the signatories thereto to agree to abide by the provisions of the Municipalities Credit Control Policy and these Bylaws.

3.9. The owner of the property shall be jointly and severally liable with the consumer in respect of all amounts due for the municipal services provided to the property notwithstanding any other provisions of these Bylaws

## 4. DEPOSITS AND GUARANTEES

- 4.1. Deposits shall be payable on all new applications for municipal services at the time of application and prior to the rendering any services.
- 4.2. No interest shall accrue to the benefit of the applicant on any deposit.
- 4.3. The Council shall, subject to the provisions of the Promotion of Administrative Justice Act No 3 of 2000, have the power to increase the deposit payable by the account holder based on the consumption and payment patterns of the account holder and in the event of any contraventions of these Bylaws, including but not limited to the theft, tampering or interference with any services.

## 5. ACCOUNTS, BILLING AND PAYMENT

The

- 5.1 Council shall provide the account holder with a consolidated monthly bill for rates and service charges.
- 5.2 The Municipality shall furnish the consolidated account to the consumer address, in South Africa, as specified by each consumer in the services agreement. Non-receipt of an account shall not negate the responsibility of the customer to pay the amount owing by final date nor prevent interest charges and debt collection procedures. In the event of non-receipt of an account, the onus shall be on the account holder to obtain a free copy of the most recent account, before the final date.
- 5.3 The account holder shall notify the Municipality in writing of any change of address, including an e-mail address and contact details.
- 5.4 Accounts must be paid in full on or the final date as indicated on the account, failure to comply with this section shall result in credit control measures being instituted against the account holder. Interest on capital arrears will accrue after the final date if the account remains unpaid.
- 5.5 The Chief Financial Officer shall determine the manner and place of payment of any accounts, provided that only bank guaranteed, or attorneys' trust cheques shall be acceptable and be paid at 21 Mafahleni Street, Impendle, and provided further that where payment is made through or at third party agencies payment by cheque shall not be accepted.

## 6. INTEREST ON ARREARS AND OTHER PENALTY CHARGES

- 6.1 Interest shall be charged on all arrear capital amounts for full month irrespective of when payment is made.
- 6.2 The Municipality shall be entitled to raise the following charges in addition to the interest charge contemplated in Bylaw 7.1
- 6.3 A collection charge equal to 2% shall be raised thirty (30) days after the date of the final installment on the capital rates amount in arrears.
- 6.4 Surcharges and charges for contraventions of these bylaws, the Water Services bylaws and Electricity Bylaws including but not limited to illegal connections and tampering.
- 6.5 Penalty charges for dishonored cheques.

# 7. AGREEMENTS AND ARRANGEMENTS FOR PAYMENT OF ARREAR ACCOUNTS

- 7.1 The Municipality may enter into agreements with account holders in arrears and to grant account holders extensions of time for settlement of any amount due in accordance with its Credit Control and Debt Collection policy any. Any breach of the aforesaid agreement shall be dealt with in accordance with the aforesaid policy.
- 7.2 Any arrangement entered between the account holder and municipality as contemplated above shall have no force and effect unless the owner of the property consents to such arrangement in writing. In such instances, the owner shall acknowledge that the municipality does not waive its rights as contemplated in Section 118 (i) of the Local Government: Municipal Systems Act (Act 32 of 2000).
- 7.3 Where consumers using prepaid meters have arrear amounts in respect of other rates and/or services rendered by the municipality the Council shall be entitled to allocate an amount up to a maximum of 40% of every purchase of prepaid electricity to arrear amounts until such time as the arrears have been brought up to date.

## 8. ALLOCATION OF PAYMENTS AND PART-PAYMENTS

8.1 Where an account holder pays only part of any amount due, the Municipality shall allocate such payment in the order as provided for in the Credit Control and Debt Collection Policy of the Impendle Municipality:

## 9. QUERIES IN RESPECT OF ACCOUNTS

9.1 An account holder who has lodged an enquiry on an account is not relieved of the

responsibility to maintain regular payment on the account. Where an account holder provides reasonable grounds as a basis for a query on any item or items on the monthly municipal account, no action shall be taken against the account holder provided the account holder has paid, by due date, an amount equal to the monthly average of the three most recent undisputed accounts in respect of the service in dispute, as well as all undisputed balances on such account. When an enquiry has been investigated and finalized, the amount due determined by the Chief Financial Officer shall immediately become payable in full.

## **10. PROCEDURES FOR DEBT COLLECTION**

10.1 Where accounts are in arrears, the municipality may institute any action available in law for the purposes of recovering such debt in accordance with the procedure outlined in the Credit Control and Debt Collection Policy.

## **10.2 RECOVERY OF OVERDUE RATES**

10.1 Where accounts are in arrears, the municipality may institute any action available in law for the purposes of recovering such debt in accordance with the procedure outlined in the Credit Control and Debt Collection Policy.

## **11. ENFORCEMENT OF OTHER LEGISLATION**

- 12.1 These bylaws shall not detract from the provisions of any other relevant legislation.
- 12.2 The provisions of these bylaws shall prevail in the event of any conflict between these bylaws and other bylaws of the Municipality.

## **12. REPEALS**

13.1 All Credit Control and Debt Collection Bylaws previously published in terms of Section 98 of the Local Government Municipal Systems Act No 32 of 2000, are hereby repealed.

#### **PROVINCIAL NOTICE 21 OF 2020**

#### DEPARTMENT OF COOPERATIVE GOVERNANCE AND TRADITIONAL AFFAIRS

## NOTICE IN TERMS OF SECTION 25(4) OF THE LOCAL GOVERNMENT: MUNICIPAL STRUCTURES ACT, 1998: BY-ELECTION IN WARD 10 OF THE MTUBATUBA MUNICIPALITY

I, Sipho Emmanuel Hlomuka, Member of the KwaZulu-Natal Executive Council responsible for Local Government and Traditional Affairs, and after consultation with the Electoral Commission, hereby give notice under powers vested in me by section 25(4) of the Local Government: Municipal Structures Act, 1998 (Act No. 117 of 1998), that I have called a by-election in Ward 10 of the Mtubatuba Municipality as a result of the vacancy that has occurred in the said Ward, and that I have set 18 March 2020 as the date for the said by-election.

Given under my hand at Pietermaritzburg this 17<sup>th</sup> day of January Two thousand and Twenty.

#### MR S.E. HLOMUKA, MPL

Member of the Executive Council of the Province of KwaZulu-Natal responsible for local government

#### **PROVINSIALE KENNISGEWING 21 VAN 2020**

#### DEPARTEMENT VAN SAMEWERKENDE REGERING EN TRADISIONELE SAKE

#### KENNISGEWING INGEVOLGE ARTIKEL 25(4) VAN DIE WET OP PLAASLIKE REGERING: MUNISIPALE STRUKTURE, 1998: TUSSENVERKIESING IN WYK 10 VAN DIE MTUBATUBA MUNISIPALITEIT

Ek, Sipho Emmanuel Hlomuka, Lid van die Uitvoerende Raad van KwaZulu-Natal verantwoordelik vir Plaaslike Regering en Tradisionele Sake, na oorlegpleging met die Verkiesingskommissie, gee hiermee kragtens die bevoegdheid aan my verleen deur artikel 25(4) van die Wet op Plaaslike Regering: Munisipale Strukture, 1998 (Wet No. 117 van 1998), kennis dat ek 'n tussenverkiesing geroep het in Wyk 10 van die Mtubatuba Munisipaliteit na aanleiding van die vakature wat in die vermelde wyk ontstaan het, en dat ek 18 Maart 2020 as die datum vir die vermelde tussenverkiesing vasgestel het.

Gegee onder my Hand te Pietermaritzburg op hierdie 17de dag van Januarie, Tweeduisend-en-twintig.

#### MNR S.E. HLOMUKA, LUR

Lid van die Uitvoerende Raad van die Provinsie van KwaZulu-Natal verantwoordelik vir Plaaslike Regering

#### UMNYANGO WEZOKUBUSA NGOKUBAMBISANA NEZOMDABU

#### ISAZISO NGOKWESIGABA 25(4) SOMTHETHO WEZINHLAKA ZOMASIPALA WOHULUMENI BASEKHAYA, 1998: UKHETHO LOKUCHIBIYELA KUWADI 10 KUMASIPALA WASEMTUBATUBA

Mina, Sipho Emmanuel Hlomuka, iLungu loMkhandlu oPhethe KwaZulu-Natali elibhekele ezoHulumeni baseKhaya nezoMdabu, ngemuva kokubonisana neKhomishana yoKhetho, ngalokhu ngikhipha isaziso ngokwamandla engiwanikezwe yisigaba 25(4) soMthetho weziNhlaka zoMasipala woHulumeni baseKhaya, 1998 (uMthetho No. 117 ka 1998), sokuthi kuzoba nokhetho lokuchibiyela kuWadi 10 kuMasipala waseMtubatuba ngenxa yokuvela kwesikhala kule Wadi, futhi nginquma umhla zi-18 kuNdasa 2020 njengosuku okuyobanjwa ngalo lolu khetho lokuchibiyela.

Sikhishwe ngaphansi kweSandla sami eMgungundlovu ngalolu suku lomhla zi-17 kuMasingana, oNyakeni weziNkulungwane eziMbili namaShumi amaBili.

#### MNU. S.E. HLOMUKA

iLungu loMkhandlu oPhethe esiFundazweni saKwaZulu-Natali elibhekele ezoHulumeni baseKhaya

#### **PROVINCIAL NOTICE 22 OF 2020**

#### DEPARTMENT OF COOPERATIVE GOVERNANCE AND TRADITIONAL AFFAIRS

## NOTICE IN TERMS OF SECTION 25(4) OF THE LOCAL GOVERNMENT: MUNICIPAL STRUCTURES ACT, 1998: BY-ELECTION IN WARD 25 OF THE MSUNDUZI MUNICIPALITY

I, Sipho Emmanuel Hlomuka, Member of the KwaZulu-Natal Executive Council responsible for Local Government and Traditional Affairs, and after consultation with the Electoral Commission, hereby give notice under powers vested in me by section 25(4) of the Local Government: Municipal Structures Act, 1998 (Act No. 117 of 1998), that I have called a by-election in Ward 25 of the Msunduzi Municipality as a result of the vacancy that has occurred in the said Ward, and that I have set 18 March 2020 as the date for the said by-election.

Given under my hand at Pietermaritzburg this 17<sup>th</sup> day of January Two thousand and Twenty.

#### MR S.E. HLOMUKA, MPL

Member of the Executive Council of the Province of KwaZulu-Natal responsible for local government

#### **PROVINSIALE KENNISGEWING 22 VAN 2020**

#### DEPARTEMENT VAN SAMEWERKENDE REGERING EN TRADISIONELE SAKE

#### KENNISGEWING INGEVOLGE ARTIKEL 25(4) VAN DIE WET OP PLAASLIKE REGERING: MUNISIPALE STRUKTURE, 1998: TUSSENVERKIESING IN WYK 25 VAN DIE MSUNDUZI MUNISIPALITEIT

Ek, Sipho Emmanuel Hlomuka, Lid van die Uitvoerende Raad van KwaZulu-Natal verantwoordelik vir Plaaslike Regering en Tradisionele Sake, na oorlegpleging met die Verkiesingskommissie, gee hiermee kragtens die bevoegdheid aan my verleen deur artikel 25(4) van die Wet op Plaaslike Regering: Munisipale Strukture, 1998 (Wet No. 117 van 1998), kennis dat ek 'n tussenverkiesing geroep het in Wyk 25 van die Msunduzi Munisipaliteit na aanleiding van die vakature wat in die vermelde wyk ontstaan het, en dat ek 18 Maart 2020 as die datum vir die vermelde tussenverkiesing vasgestel het.

Gegee onder my Hand te Pietermaritzburg op hierdie 17de dag van Januarie, Tweeduisend-en-twintig.

#### MNR S.E. HLOMUKA, LUR

Lid van die Uitvoerende Raad van die Provinsie van KwaZulu-Natal verantwoordelik vir Plaaslike Regering

#### UMNYANGO WEZOKUBUSA NGOKUBAMBISANA NEZOMDABU

#### ISAZISO NGOKWESIGABA 25(4) SOMTHETHO WEZINHLAKA ZOMASIPALA WOHULUMENI BASEKHAYA, 1998: UKHETHO LOKUCHIBIYELA KUWADI 25 KUMASIPALA WASEMSUNDUZI

Mina, Sipho Emmanuel Hlomuka, iLungu loMkhandlu oPhethe KwaZulu-Natali elibhekele ezoHulumeni baseKhaya nezoMdabu, ngemuva kokubonisana neKhomishana yoKhetho, ngalokhu ngikhipha isaziso ngokwamandla engiwanikezwe yisigaba 25(4) soMthetho weziNhlaka zoMasipala woHulumeni baseKhaya, 1998 (uMthetho No. 117 ka 1998), sokuthi kuzoba nokhetho lokuchibiyela kuWadi 25 kuMasipala waseMsunduzi ngenxa yokuvela kwesikhala kule Wadi, futhi nginquma umhla zi-18 kuNdasa 2020 njengosuku okuyobanjwa ngalo lolu khetho lokuchibiyela.

Sikhishwe ngaphansi kweSandla sami eMgungundlovu ngalolu suku lomhla zi-17 kuMasingana, oNyakeni weziNkulungwane eziMbili namaShumi amaBili.

#### MNU. S.E. HLOMUKA

iLungu loMkhandlu oPhethe esiFundazweni saKwaZulu-Natali elibhekele ezoHulumeni baseKhaya

2		<b>transport</b> Department: Transport <b>Province of KwaZulu-Natal</b>		GAZETTE LGKZNG40-2020-JAN REGION: ALL
1)	Application Nur	nber: APP0097916	2)	Gazette Number: LGKZNG40-2020-JAN
3)	Applicant: AM N ID NO. 6604065 Association: GL		4)	Applicant Address: P O BOX 2155 VRYHEID KWAZULU NATAL 3100
5)	Existing Licence ID NO. NOT APP	e Holder: NOT APPLICABLE PLICABLE	6)	Existing Licence Holder Address: NOT APPLICABLE
7)	Type of applicat	tion: ADD AUTHORISATIONS/ROUTES	8)	Operating Licence Number: LGKZN0803000999
9)	Vehicle Type: M	IINIBUS	10)	1 X 15 (SEATED) + 0 (STANDING)
11)	Region: ZULUL	AND		
12.1	FROM SANIBON	80 - SANIBONANI TO GLUCKSTAD ANI STAND NO 241, TURN RIGHT AT UTRECHT STREET P219 ALONG AN UNNAMED TO GLUCKSTAD TAXI RANK	, TURN LEFT K AND RETUR	TO JOIN R34 PASS LENJANE AND SHOBA, PASS GLUCKSTAD IN ALONG THE SAME ROUTE TO SANIBONANI.
12.2	FROM SANIBON	LUCKSTAD STORE, TURN LEFT TO JOIN P219, PASS SW		TO JOIN EAST STREET PROCEED TO JOIN R34 PASS LENJANE AND DZI, TURN RIGHT TO P487 TO DUVELA AND RETURN WITH THE
12.3	FROM SANIBON AND SHOBA TU		P704, PROCE	TO JOIN EAST STREET, PROCEED TO JOIN R34 PASS LENJANE ED TO EHLABATHINI, MSHAYAZAFE, STETEMA, THOLWETHU TO D
12.4	FROM SANIBON SHOBA, TURN L		04, PROCEED	O JOIN EAST STREET, PROCEED TO JOIN R34 PASS LENJANE AND D TURN LEFT TO D1719, PROCEED TO ESITASHINI SAKWA NDLOVU, ANIBONANI.
12.5	FROM SANIBON AND SHOBA , ES STORE, TWASA	SILWENI, VILLAGE, HHENI, ZULU ROCK, TURN RIGHT TO NA SCHOOL , BHETHIWELI, EQWASHA, ETIYENI, MHLAF	JOIN P553 PA	TO JOIN EAST STREET, PROCEED TO JOIN R34 PASS LENJANE ISS NHLAZATSHE STAR 8, TURN RIGHT TO JOIN P244 NHLAZATSHE JUKA, BHAQA SCHOOL, KWA NQWANE, TURN RIGHT TO JOIN P704, IENI AND RETURN WITH THE SAME ROUTE TO SANIBONANI.
12.6	FROM SANIBON AND SHOBA, ES STRAIGHT TURI ENSETHENI, ES TO JOIN D 1719,	SILWENI,VILLAGE, HHENI, ZULU ROCK, TURN RIGHT TO N LEFT TO JOIN D2359, PASS MISSION, ESAYINI, MASHU IGCAWINI, EDLEBE BOTTLE STORE PROCEED STRAIGH PROCEED STRAIGHT PASS EPIKININI, EHLABATHINI, E	JOIN P553 PA JDU, KWA- NE IT TO PASS E NYATHINI, ET	TO JOIN EAST STREET, PROCEED TO JOIN R34 PASS LENJANE ASS NHLAZATSHE STAR, TURN RIGHT TO JOIN P244, PROCEED DWANDWE, ESANGWENI, TURN LEFT TO JOIN P704, PASS EDELI, MWELASE SCHOOL, EDWALENI, KWA NDLOVU TURN LEFT THAKA EKUDUBEKENI, KWA NHLATHU, KWA MSHAYAZAFE, WA PHOQUMLUNGU AND RETURN WITH THE SAME ROUTE TO
12.7	FROM SANIBON WITH THE SAME JOIN JOHN ROS	ROAD PASS MELMOTH, PROCEED WITH THE SAME RO	OAD AND TUP	TO JOIN EAST STREET, PROCEED TO JOIN R34 AND CONTINUE RN LEFT AT ENKWALINI CONTINUE WITH R34 PASS EMPANGENI RD PROCEED AND JOIN KRUGER RAND STREET AND TURN LEFT TO SANIBONANI IN VRYHEID.

	transport Department: Transport Province of KwaZulu-Natal		GAZETTE LGKZNG40-2020-JAN REGION: ALL
1)	Application Number: APP0097932	2)	Gazette Number: LGKZNG40-2020-JAN
3)	Applicant: ML MASONDO ID NO. 4607295428088 Association: GLUCKSTADT TAXI OWNERS ASSOCIATION	4)	Applicant Address: PO BOX 1951 VRYHEID KWA-ZULU NATAL 3100
5)	Existing Licence Holder: NOT APPLICABLE ID NO. NOT APPLICABLE	6)	Existing Licence Holder Address: NOT APPLICABLE
7)	Type of application: ADD AUTHORISATIONS/ROUTES	8)	Operating Licence Number: LGKZN0803000486
9)	Vehicle Type: MINIBUS	10)	1 X 15 (SEATED) + 0 (STANDING)
11)	Region: ZULULAND		
12.1	KZPRERC2814180 - SANIBONANI TO GLUCKSTAD FROM SANIBONANI STAND NO 241, TURN RIGHT AT UTRECHT STREET STORE TO JOIN P219 ALONG AN UNNAMED TO GLUCKSTAD TAXI RANK		
12.2	KZPRERC2814229 - SANIBONANI TO DUVELA FROM SANIBONANI STAND NO 241, TURN RIGHT AT UTRECHT STREET SHOBA PASS GLUCKSTAD STORE, TURN LEFT TO JOIN P219, PASS SW SAME ROUTE TO SANIBONANI.	, TURN LEFT /ART UMFOL	TO JOIN EAST STREET PROCEED TO JOIN R34 PASS LENJANE AND DZI, TURN RIGHT TO P487 TO DUVELA AND RETURN WITH THE
12.3	KZPRERC2814278 - SANIBONANI TO OGEDLENI FROM SANIBONANI STAND NO 241, TURN RIGHT AT UTRECHT STREET AND SHOBA TURN LEFT TO PASS TWASANA SCHOOL, JOIN P244/1 TO I 1719 ALONG OGEDLENI AND RETURN WITH THE SAME ROUTE TO SAN	P704, PROCE	
12.4	KZPRERC2814327 - SANIBONANI TO ETHAKA FROM SANIBONANI STAND NO241. TURN RIGHT AT UTRECHT STREET, SHOBA, TURN LEFT TO PASS TWAASANS SCHOOL, JOIN P244/1 TO P.7 EHLABATHINI, EKUDUBEKENI, ETHAKA AND RETURN WITH THE SAME F	04, PROCEED	TURN LEFT TO D1719, PROCEED TO ESITASHINI SAKWA NDLOVU,
12.5	KZPRERC2814376 - SANIBONANI TO NGENETSHENI FROM SANIBONANI STAND NO 241, TURN RIGHT AT UTRECHT STREET AND SHOBA, ESILWENI,VILLAGE,HHENI, ZULU ROCK, TURN RIGHT TO STORE, TWASANA SCHOOL, BHETHIWELI, EQWASHA, ETIYENI, MHLAH KWA MAHLEZA TURN RIGHT TO JOIN D2044, WHITE SEAT, EGOQO, KW.	JOIN P553 PA ILANE, KWA-V	ASS NHLAZATSHE STAR 8, TURN RIGHT TO JOIN P244 NHLAZATSHE VUKA, BHAQA SCHOOL, KWA NQWANE, TURN RIGHT TO JOIN P704,
12.6	KZPRERC2814425 - SANIBONANI TO PHOQUMLUNGU FROM SANIBONANI STAND NO 241, TURN RIGHT AT UTRECHT STREET AND SHOBA, ESILWENI,VILLAGE, HHENI, ZULU ROCK, TURN RIGHT TO STRAIGHT TURN LEFT TO JOIN D2359, PASS MISSION, ESAYINI, MASHL ENSETHENI, ESIGCAWINI, EDLEBE BOTTLE STORE PROCEED STRAIGH TO JOIN D 1719, PROCEED STRAIGHT PASS EPIKININI, EHLABATHINI, E STEDHAM CLINIC TURN LEFT TO JOIN L 431, PASS ESICHOLWENI, OTH SANIBONANI.	JOIN P553 P. JDU, KWA- NI IT TO PASS E NYATHINI, ET	ASS NHLAZATSHE STAR, TURN RIGHT TO JOIN P244, PROCEED JWANDWE, ESANGWENI, TURN LEFT TO JOIN P704, PASS DELI, MWELASE SCHOOL, EDWALENI, KWA NDLOVU TURN LEFT THAKA EKUDUBEKENI, KWA NHLATHU, KWA MSHAYAZAFE,
12.7	KZPRERC2814474 - SANIBONANI TO RICHARDSBAY FROM SANIBONANI STAND NO 241, TURN RIGHT AT UTRECHT STREET WITH THE SAME ROAD PASS MELMOTH, PROCEED WITH THE SAME RC JOIN JOHN ROSS HIGHWAY PROCEED AND TURN LEFT TO JOIN BULLIO TO RICHARDSBAY TAXI RANK. DROP PASSENGERS AND PICK PASSEN	DAD AND TUP ON BOULEVA	RN LEFT AT ENKWALINI CONTINUE WITH R34 PASS EMPANGENI RD PROCEED AND JOIN KRUGER RAND STREET AND TURN LEFT

		<b>transport</b> Department: Transport Province of KwaZulu-Natal		GAZETTE LGKZNG40-2020-JAN REGION: ALL
1)	Application Nur	nber: APP0101562	2)	Gazette Number: LGKZNG40-2020-JAN
3)	Applicant: RN D ID NO. 64071654 Association: VF		4)	Applicant Address: P.O. BOX 1450 VRYHEID KWAZULU NATAL
5)	Existing Licenc ID NO. NOT APF	e Holder: NOT APPLICABLE PLICABLE	6)	3100 Existing Licence Holder Address: NOT APPLICABLE
7)	Type of applica	tion: ADD AUTHORISATIONS/ROUTES	8)	Operating Licence Number: LGKZN0803000678
9)	Vehicle Type: N		10)	1 X 13 (SEATED) + 0 (STANDING)
11)	Region: ZULUL/	AND		
12.1	2207J52207GY1	0121010 - VRYHEID TO NQUTHU.		
		TAXI RANK INTO CHURCH STREET AND JOIN R34,CONTIN WITH THE SAME ROAD AND TURN LEFT INTO NQUTHU TA		THE SAME ROAD AND TURN LEFT AT BLOOD RIVER INTO
	RETURN JOURN	NEY: SAME AS FORWARD JOURNEY.		
	TURN RIGHT IN THE SAME ROA	TO P463 CONTINUE WITH THE SAME ROAD INTO EMONDL D AND TURN LEFT INTO NQUTHU TAXI RANK.	EFT INTO E	AST STREET AND JOIN R34 CONTINUE WITH THE SAME ROAD AND NTINUE PASS MONDLO AND TURN LEFT INTO P54 CONTINUE WITH
12.2		NEY SAME AS FORWARD JOURNEY. 0121011 - VRYHEID TO LADYSMITH		
	FROM VRYHEID PASS GLENCOE	PLAZA TAXI RANK INTO CHURCH STREET AND JOIN R34		OME R33 CONTINUE WITH SAME ROAD PASS DUNDEE JOIN R602 VITH THE SAME ROAD UNTIL REACHING LADYSMITH TAXI RANK,
12.3	2207J52207EP10	0121012 - VRYHEID TO NKANDLA.		
	BLOODRIVER,C	PLAZA TAXI RANK INTO CHURCH STREET,AND JOIN R34, ONTINUE WITH THE SAME ROAD PASS NQUTHU CONTINU E ROAD UNTIL NKANDLA TAXI RANK.	CONTINUE	WITH THE SAME ROAD AND TURN LEFT INTO P54 AT IE SAME ROAD AND TURN RIGHT INTO FORT LUWIS,CONTINUE
		NEY: SAME AS FORWARD JOURNEY.		
12.4		191940 - VRYHEID PLAZA TAXI RANK TO LAKE SIDE.		
	WITH THE SAME TURN RIGHT IN	E ROAD AND TURN INTO SOUTH STREET, CONTINUE WITH	H THE SAM	WITH THE SAME ROAD TURN LEFT INTO WEST STREET, CONTINUE E ROAD TURN RIGHT INTO EAST STREET, CONTINUE AND JOIN R34 BACK TO R43 AND TURN RIGHT INTO STRECT CRESCENT
12.5	KZN601NS10160	) - VRYHEID TO ERMELO		
	PROCEED WITH TURN LEFT TO	I R33 AND TURN LEFT INTO N2,CONTINUE WITH N2 INTO F	PIET RETIE	TURN LEFT INTO P34/4 CONTINUE WITH PAULPIETERSBURGH F, CONTINUE WITH N2 INTO ERMELO, VOORTREKKER (N2) AND D TURN RIGHT, THEN TURN LEFT WITH SLUITER STREET, THEN
12.6		JLPIETERSBURG PROCEED WITH R33, TURN LEFT INTO N		OAD TURN LEFT INTO R69 LEFT INTO P34/4 CONTINUE WITH THE JE WITH N2 TURN LEFT INTO PIET RITIEF TURN TAXI RANK AND
12.7	FROM VRYHEID RIGHT INTO AN		OCEED WIT	ND TURN LEFT INTO AN UNNAMED TARRED ROAD AND TURN TH THE GRAVEL ROAD UNTIL THE END OF THE HOUSES DROPPING
12.8	FROM VRYHEID OLD PAULPETE RIGHT TO JOIN	RSBURG ROAD, TURN LEFT TO R 69 PROCEED AND TURN	LEFT TO	ID TURN RIGHT USING AN UNNAMED TARRED ROAD, TAKE THE SIKHAME USING AN UNNAMED TARRED ROAD THEN YIELD TO THE CK PASSENGERS AND RETURN TO VRYHEID PLAZA TAXI RANK

		<b>transport</b> Department: Transport Province of KwaZulu-Natal		GAZETTE LGKZNG40-2020-JAN REGION: ALL
1)	Application Nun	nber: APP0105710	2)	Gazette Number: LGKZNG40-2020-JAN
3)	Applicant: RN D ID NO. 64071654 Association: VR		4)	Applicant Address: P.O. BOX 1450 VRYHEID KWAZULU NATAL
5)	Existing Licence ID NO. NOT APF	e Holder: NOT APPLICABLE PLICABLE	6)	3100 Existing Licence Holder Address: NOT APPLICABLE
7)	Type of applicat	tion: ADD AUTHORISATIONS/ROUTES	8)	Operating Licence Number: LGKZN0803000677
9)	Vehicle Type: M	IINIBUS	, 10)	1 X 15 (SEATED) + 0 (STANDING)
11)	Region: ZULULA	AND	•	
12.1	2207J52207I8007	191940 - VRYHEID PLAZA TAXI RANK TO LAKE SIDE.		
	WITH THE SAME TURN RIGHT IN		HE SAM	WITH THE SAME ROAD TURN LEFT INTO WEST STREET, CONTINUE E ROAD TURN RIGHT INTO EAST STREET, CONTINUE AND JOIN R34 BACK TO R43 AND TURN RIGHT INTO STRECT CRESCENT
12.2	KZN601NS10160	) - VRYHEID TO ERMELO		
	PROCEED WITH TURN LEFT TO E	I R33 AND TURN LEFT INTO N2,CONTINUE WITH N2 INTO PIE	T RETIE	TURN LEFT INTO P34/4 CONTINUE WITH PAULPIETERSBURGH F, CONTINUE WITH N2 INTO ERMELO, VOORTREKKER (N2) AND D TURN RIGHT, THEN TURN LEFT WITH SLUITER STREET, THEN
12.3	2207J52207GY10	0121010 - VRYHEID TO NQUTHU.		
		TAXI RANK INTO CHURCH STREET AND JOIN R34,CONTINU WITH THE SAME ROAD AND TURN LEFT INTO NQUTHU TAXI		THE SAME ROAD AND TURN LEFT AT BLOOD RIVER INTO
	RETURN JOURN	IEY: SAME AS FORWARD JOURNEY.		
	TURN RIGHT IN	PLAZA TAXI RANK INTO CHURCH STREET THEN TURN LEFT TO P463 CONTINUE WITH THE SAME ROAD INTO EMONDLO , D AND TURN LEFT INTO NQUTHU TAXI RANK.	INTO E AND CO	AST STREET AND JOIN R34 CONTINUE WITH THE SAME ROAD AND NTINUE PASS MONDLO AND TURN LEFT INTO P54 CONTINUE WITH
	RETURN JOURN	IEY SAME AS FORWARD JOURNEY.		
12.4	2207J52202DH10	0121011 - VRYHEID TO LADYSMITH		
	PASS GLENCOE			OME R33 CONTINUE WITH SAME ROAD PASS DUNDEE JOIN R602 WITH THE SAME ROAD UNTIL REACHING LADYSMITH TAXI RANK,
12.5	2207J52207EP10	0121012 - VRYHEID TO NKANDLA.		
	BLOODRIVER,C	PLAZA TAXI RANK INTO CHURCH STREET,AND JOIN R34,CC ONTINUE WITH THE SAME ROAD PASS NQUTHU CONTINUE E ROAD UNTIL NKANDLA TAXI RANK.		WITH THE SAME ROAD AND TURN LEFT INTO P54 AT HE SAME ROAD AND TURN RIGHT INTO FORT LUWIS,CONTINUE
		NEY: SAME AS FORWARD JOURNEY.		
12.6		JLPIETERSBURG PROCEED WITH R33, TURN LEFT INTO N2 (		OAD TURN LEFT INTO R69 LEFT INTO P34/4 CONTINUE WITH THE JE WITH N2 TURN LEFT INTO PIET RITIEF TURN TAXI RANK AND
12.7	FROM VRYHEID RIGHT INTO AN AND PICKING PA	UNNAMED GRAVEL ROAD LEADING TO SASKO AREA, PROC ASSENGERS AND RETURN TO VRYHEID PLAZA TAXI RANK.		ND TURN LEFT INTO AN UNNAMED TARRED ROAD AND TURN TH THE GRAVEL ROAD UNTIL THE END OF THE HOUSES DROPPING
12.8	FROM VRYHEID OLD PAULPETEI RIGHT TO JOIN	RSBURG ROAD, TURN LEFT TO R 69 PROCEED AND TURN L	EFT TO	ND TURN RIGHT USING AN UNNAMED TARRED ROAD, TAKE THE SIKHAME USING AN UNNAMED TARRED ROAD THEN YIELD TO THE CK PASSENGERS AND RETURN TO VRYHEID PLAZA TAXI RANK

	<b>transport</b> Department:         Transport         Province of KwaZulu-Natal		GAZETTE LGKZNG40-2020-JAN REGION: ALL
1)	Application Number: APP0106686	2)	Gazette Number: LGKZNG40-2020-JAN
3)	Applicant: VA NZIMANDE ID NO. 5904185331087 Association: IKHWEZI LOCAL AND LONG DISTANCE TA	4)	Applicant Address: PO BOX 1462 PONGOLA
5)	Existing Licence Holder: NOT APPLICABLE ID NO. NOT APPLICABLE	6)	3170 Existing Licence Holder Address: NOT APPLICABLE
7)	Type of application: ADD AUTHORISATIONS/ROUTES	8)	Operating Licence Number: LGKZN0803000632
9) 11)	Vehicle Type: MINIBUS Region: ZULULAND	10)	1 X 15 (SEATED) + 0 (STANDING)
12.1	KZPRERC2796981 - PONGOLA TO NTUMBANE (KWAMASHAYA TAXI R FROM PONGOLA TAXI RANK, TURN RIGHT INTO N2 AND PROCEED TI KWALUBISI PICK UP AND DROP PASSENGERS, PROCEED WITH N2 T ITSHELEJUBA PICK UP AND DROP PASSENGERS CONTINUE WITH N2 PASSENGERS, CONTINUE WITH D1867 TO KHIPHUNYAWO PICK UP A PASSENGERS, PROCEED AND TURN RIGHT TO KWAMASHAYA TAXI ROUTE AND PICKING AND DROPPING PASSENGERS ALONG THE RO	o mádanyini p o godlwayo f 2, leave n2 an ND drop pass Rank drop an	PICK UP AND DROP PASSENGERS, PROCEED WITH N2 TO D TURN LEFT TO D1867 TO BELGRADE PICK UP AND DROP SENGERS, LEAVE D1867 AND TURN LEFT TO D1869 PICK AND DROP

	<b>transport</b> Department:         Transport         Province of KwaZulu-Natal		GAZETTE LGKZNG40-2020-JAN REGION: ALL
1)	Application Number: APP0106717	2)	Gazette Number: LGKZNG40-2020-JAN
3)	Applicant: SA KHUMALO ID NO. 7203055892080 Association: IKHWEZI LOCAL AND LONG DISTANCE TA	4)	Applicant Address: P.O. BOX 3616 PONGOLA 3170
5)	Existing Licence Holder: NOT APPLICABLE ID NO. NOT APPLICABLE	6)	Existing Licence Holder Address: NOT APPLICABLE
7)	Type of application: ADD AUTHORISATIONS/ROUTES	8)	Operating Licence Number: LGKZN0803001384
9)	Vehicle Type: NOT AVAILABLE	10)	1 X 15 (SEATED) + 0 (STANDING)
11)	Region: ZULULAND		
12.1	KZPRERC2796981 - PONGOLA TO NTUMBANE (KWAMASHAYA TAXI RANK) FROM PONGOLA TAXI RANK, TURN RIGHT INTO N2 AND PROCEED TO MADAVINI PICK UP AND DROP PASSENGERS, PROCEED WITH N2 TO KWALUBISI PICK UP AND DROP PASSENGERS, PROCEED WITH N2 TO GODLWAYO PICK UP AND DROP PASSENGERS, PROCEED WITH N2 TO ITSHELEJUBA PICK UP AND DROP PASSENGERS CONTINUE WITH N2, LEAVE N2 AND TURN LEFT TO D1867 TO BELGRADE PICK UP AND DROP PASSENGERS, CONTINUE WITH D1867 TO KHIPHUNYAWO PICK UP AND DROP PASSENGERS, LEAVE D1867 AND TURN LEFT TO D1869 PICK AND DROP PASSENGERS, PROCEED AND TURN RIGHT TO KWAMASHAYA TAXI RANK DROP AND PICK PASSENGERS RETURN TO PONGOLA USING THE SAME ROUTE AND PICKING AND DROPPING PASSENGERS ALONG THE ROUTE.		

	transport Department: Transport Province of KwaZulu-Natal		GAZETTE LGKZNG40-2020-JAN REGION: ALL
1)	Application Number: APP0107387	2)	Gazette Number: LGKZNG40-2020-JAN
3)	Applicant: ES NDLANGAMANDLA ID NO. 5609235679084 Association: IKHWEZI LOCAL AND LONG DISTANCE TA	4)	Applicant Address: PO BOX 520 PONGOLA KWA ZULU-NATAL 3170
5)	Existing Licence Holder: NOT APPLICABLE ID NO. NOT APPLICABLE	6)	Existing Licence Holder Address: NOT APPLICABLE
7)	Type of application: ADD AUTHORISATIONS/ROUTES	8)	Operating Licence Number: LGKZN0803000178
9) 11)	Vehicle Type: MINIBUS Region: ZULULAND	10)	1 X 15 (SEATED) + 0 (STANDING)
12.1	KZPRERC2796981 - PONGOLA TO NTUMBANE (KWAMASHAYA TAXI RANK) FROM PONGOLA TAXI RANK, TURN RIGHT INTO N2 AND PROCEED TO MADANYINI PICK UP AND DROP PASSENGERS, PROCEED WITH N2 TO KWALUBISI PICK UP AND DROP PASSENGERS, PROCEED WITH N2 TO GODLWAYO PICK UP AND DROP PASSENGERS, PROCEED WITH N2 TO ITSHELEJUBA PICK UP AND DROP PASSENGERS CONTINUE WITH N2, LEAVE N2 AND TURN LEFT TO D1867 TO BELGRADE PICK UP AND DROP PASSENGERS, CONTINUE WITH D1867 TO KHIPHUNYAWO PICK UP AND DROP PASSENGERS, LEAVE D1867 AND TURN LEFT TO D1869 PICK AND DROP PASSENGERS, DROCEED AND TURN RIGHT TO KWAMASHAYA TAXI RANK DROP AND PICK PASSENGERS RETURN TO PONGOLA USING THE SAME ROUTE AND PICKING AND DROPPING PASSENGERS ALONG THE ROUTE.		

		<b>transport</b> Department: Transport Province of KwaZulu-Natal		GAZETTE LGKZNG40-2020-JAN REGION: ALL	
1)	Application Nu	mber: APP0115427	2)	Gazette Number: LGKZNG40-2020-JAN	
3)	Applicant: ZS M ID NO. 7210295	ІХНОКОΖО	4)	Applicant Address: PO BOX 323 HARDING	
5)	Existing Licenc ID NO. NOT API	e Holder: NOT APPLICABLE PLICABLE	6)	4080 Existing Licence Holder Address: NOT APPLICABLE	
7)	Type of applica	tion: NEW OPERATING LICENCE	8)	Operating Licence Number: NOTAVAILABLE	
9)	Vehicle Type: M		c, 10)	1 X 15 (SEATED) + 0 (STANDING)	
11)	Region: UGU-O		,		
12.1		0150038 - HARDING TO MATATIELE	0		
	FROM AN APPR LIVINGSTONE S AT N2 TURN TO AND USE THE S	FROM AN APPROVED TAXI RANK IN HARDING TO MATATIELE FROM AN APPROVED TAXI RANK IN HARDING EXIT AND TURN LEFT TO FIELD STREET, UPON REACHING THE INTERSECTION TURN LEFT INTO LIVINGSTONE STREET UNTIL YOU APPROACH LIVINGSTONE HAWKINS STREET INTERSECTION, TURN RIGHT INTO HAWKINS STREET LEADING TO N2, AT N2 TURN TO LEFT (WEST), PROCEED VIA KOKSTAD (OFF LOAD), CEDARVILLE (OFF – LOAD) PROCEED UNTIL YOU REACH MATATIELE TAXI RANK AND USE THE SAME ROUTE ON RETURN.			
12.2	FROM APPROV LIVINGSTONE S AT N2 JOIN R56 TAXI RANK (DR	2100HE61002P10150056 - HARDING TO CARLETONVILLE (NW) FROM APPROVED TAXI RANK IN HARDING EXIT AND TURN LEFT TO FIELD STREET, UPON REACHING THE INTERSECTION TURN LEFT INTO LIVINGSTONE STREET UNTIL YOU APPROACH LIVINGSTONE /HAWKINS STREET INTERSECTION, TURN RIGHT INTO HAWKINS STREET LEADING TO N2 AT N2 JOIN R56, PASS UMZIMKULU, IXOPO, MOOI RIVER, HARRISMITH, WARDEN VILLERS, VEREENINING (DROP & PASS), JOIN M2 TO CARTONVILLE TAXI RANK (DROP & PASS) JOIN M2 TO CARLETON TAXI RANK AND ON RETURN USE THE SAME ROUTE.			
12.3	2100HE6100G71	10150059 - HARDING TO ORKNEY			
	LIVINGSTONE S N2, AT N2 JOIN	TREET UNTIL YOU APPROACH LIVINGSTONE / HAWKII R56 PASS UMZIMKULU, IXOPO, RICHMOND, PIETERMA URN TOWARDS BETLEHEM, PASS BETLEHEM, LANDR\	NS STREET INT RITZBURG (DF	UPON REACHING THE INTERSECTION TURN LEFT INTO TERSECTION, TURN RIGHT INTO HAWKINS STREET LEADING TO XOP AND PASS), JOIN THE N3 PASS HOWICK, MOOI RIVER, D AND STRAIGHT TO THE TAXI RANK IN ORKNEY AND USE THE	
12.4	2100HE6100IN1	0150055 - HARDING TO RUSTENBURG			
	LIVINGSTONE S N2 JOIN R56, PA N1 NORTH GOI	STREET UNTIL YOU APPROACH LIVINGSTONE / HAWKII ASS UMZIMKULU, IXOPO, RICHMOND, PIETERMARITZB	NS STREET INT URG (DROP AN	UPON REACHING THE INTERSECTION TURN LEFT INTO ERSECTION, TURN RIGHT INTO HAWKINS STREET LEADING N2 AT ID PASS), JOIN N3 TO JOHANNESBURG PROCEED UNTIL YOU JOIN EED UNTIL JOINING R511 PROCEED TO N4 TO RUSTENBURG TAXI	
12.5	22026D11008Z1	0052026 - HARDING TO JOHANNESBURG			
	AND JOIN ALEX VILLIERS, HEID	21. FROM APPROVED TAXI RANK HARDING PROCEED ALONG HAWKINS STREET INTO N2, JOIN R56, PASS UMZIMKHULU, RICHMOND, THORNVILLE, AND JOIN ALEXANDRA ROAD INTO COMMERCIAL STREET IN PIETERMARITZBURG, JOIN N3 AND PASS HOWICK, MOOI RIVER, HARRISMITH, WARDEN, VILLIERS, HEIDELBERG, BOKSBURG, SPRUIT, ALBERTON AND JOINING M2 TO RISSIK STREET AND TURN RIGHT INTO DE VILLIERS IN JOHANNESBURG PARK CITY TAXI RANK AND PROCEED INTO APPROVED TAXI RANK IN JOHANNESBURG. OFFLOAD, LOAD AND RETURN ALONG THE FORWARD ROUTE IN REVERSE.			
12.6	22026D21004R1	0052004 - HARDING TAXI RANK TO DURBAN.			
	UNTIL APPROA AND TURN TO T ROAD, TURN RI (OFFLOAD & LO YOU JOIN SMIT	CHING LIVINGSTONE / HAWKINS STREET INTERSECTION (HE RIGHT (EAST) PROCEED AND TURN LEFT INTO JO GHT TO OLD MAIN ROAD (TE HUIS), TURN RIGHT TO M (AD), (SWINTON ROAD), PROCEED TO N2 UNTIL YOU J	on, turn Righ Yner Road, t Iobeni Road J Ioin Smith Sti	G THE INTERSECTION, TURN LEFT INTO LIVINGSTONE STREET IT INTO HAWKINS STREET LEADING TO N2. PROCEED ALONG N2 URN LEFT INTO PROSPECTON ROAD, TURN RIGHT TO WILCOX IOIN HIMALAYAS ROAD (PENDLEBURY ROAD), TO RANK 59A REET, WARWICK AVENUE, OLD DUTCH ROAD, CENTENARY UNTIL IL YOU REACH RANK B. OFFLOAD, LOAD AND RETURN ALONG THE	
12.7	22026D22024E1	0052009 - HARDING TAXI RANK TO KOKSTAD.			
	STREET UNTIL PROCEED ALO	YOU APPROACH THE LIVINGSTONE / HAWKINS STREE	T INTERSECTI	EACHING THE INTERSECTION, TURN LEFT INTO LIVINGSTONE ON TURN RIGHT INTO HAWKINS STREET LEADING TO N2. IVED TAXI RANK IN KOKSTAD TAXI RANK OFFLOAD, LOAD AND	
12.8	22026D22026D0	0052007 - HARDING TAXI RANK TO IZINGOLWENI.			
	STREET UNTIL PROCEED ALO	YOU APPROACH THE LIVINGSTONE / HAWKINS STREE	T INTERSECTI	EACHING THE INTERSECTION YOU TURN LEFT INTO LIVINGSTONE DN; TURN RIGHT INTO HAWKINS STREET LEADING TO N2. TO THE RIGHT INTO APPROVED TAXI RANK IN IZINGOLWENI.	
12.9	22026D22026D0	0052010 - HARDING TAXI RANK TO EGUGWINI.			
	STREET UNTIL PROCEED ALOI TAXI RANK IN G	APPROACHING THE LIVINGSTONE / HAWKINS STREET NG N2 AND TURN TO THE RIGHT, PROCEED UNTIL YOU UGWINI. OFFLOAD, LOAD AND RETURN ALONG THE F	INTERSECTIO	CHING THE INTERSECTION, TURN LEFT INTO LIVINGSTONE N; TURN RIGHT INTO HAWKINS STREET LEADING TO N2. E LEFT TO UMZIMKULU ROAD AND PROCEED INTO APPROVED TE IN REVERSE.	
12.10	22026D22026D0	0052011 - HARDING TO KWA-JALI			
	STREET UNTIL	APPROACHING THE LIVINGSTONE / HAWKINS STREET	INTERSECTIO	CHING THE INTERSECTION, TURN LEFT INTO LIVINGSTONE N; AND TURN RIGHT INTO HAWKINS STREET LEADING TO N2. EFT (WEZA ROAD), PROCEED AGAIN INTO APPROVED TAXI RANK I REVERSE.	

	transport	GAZETTE		
ł	Department: Transport Province of KwaZulu-Natal	LGKZNG40-2020-JAN REGION: ALL		
12.11	22026D22026D00052012 - HARDING TO EKHWEZI FROM APPROVED TAXI RANK IN HARDING TURN LEFT TO FIELD STREET UPON RE STREET UNTIL APPROACHING THE LIVINGSTONE / HAWKINS STREET INTERSECT ALONG N2 AND TURN LEFT (WEST) PROCEEDS INTO APPROVED TAXI RANK IN IK FORWARD ROUTE IN REVERSE.	ON; TURN RIGHT INTO HAWKINS STREET LEADING TO N2. PROCEED		
12.12	22026D22026D00052013 - HARDING TAXI RANK TO WEZA SAWMILL. FROM APPROVED TAXI RANK IN HARDING TURN LEFT TO FIELD STREET UPON REACHING THE INTERSECTION, TURN LEFT INTO LIVINGSTONE STREET UNTIL YOU APPROACH THE LIVINGSTONE / HAWKINS STREET INTERSECTION; TURN RIGHT INTO HAWKINS STREET LEADING TO N2. PROCEED ALONG N2 AND TURN LEFT (WEZA ROAD) INTO APPROVED TAXI RANK IN SAWMILL. OFFLOAD, LOAD AND RETURN ALONG THE FORWARD ROUTE IN REVERSE.			
12.13	22026D22026D00052014 - HARDING TAXI RANK TO KWA MBOTHO. FROM APPROVED TAXI RANK IN HARDING TURN LEFT TO FIELD STREET UPON REACHING THE INTERSECTION TURN LEFT INTO LIVINGSTONE STREET UNTIL APPROACHING THE LIVINGSTONE / HAWKINS STREET INTERSECTION, TURN RIGHT INTO HAWKINS STREET LEADING TO N2. PROCEEL ALONG N2 AND TURN RIGHT (EAST), PROCEED INTO APPROVED TAXI RANK IN KWAMBOTHO. OFFLOAD, LOAD AND RETURN ALONG THE FORWARD			
12.14	ROUTE IN REVERSE. 22026D22026D00052015 - HARDING TO SANTOMBE FROM APPROVED TAXI RANK IN HARDING TURN LEFT TO FIELD STREET UPON RE STREET UNTIL APPROACHING LIVINGSTONE / HAWKINS STREET INTERSECTION, ALONG N2 AND TURN RIGHT (EAST), PROCEED INTO APPROVED TAXI RANK IN SA ROUTE IN REVERSE.	TURN RIGHT INTO HAWKINS STREET LEADING TO N2. PROCEED		
12.15	22026D22026D00052016 - HARDING TAXI RANK TO NYUSWA. FROM APPROVED TAXI RANK IN HARDING TURN LEFT TO FIELD STREET UPON RE STREET UNTIL YOU APPROACH THE LIVINGSTONE / HAWKINS STREET INTERSEC PROCEED ALONG N2 AND TURN RIGHT (EAST), PROCEED INTO APPROVED TAXI F FORWARD ROUTE IN REVERSE.	TION; TURN RIGHT INTO HAWKINS STREET LEADING TO N2.		
12.16	22026D22026D00052017 - HARDING TO RIETVLEI FROM APPROVED TAXI RANK IN HARDING TURN LEFT TO FIELD STREET UPON RE STREET UNTIL APPROACHING THE LIVINGSTONE/HAWKINS STREET INTERSECTIC ALONG N2 AND TURN LEFT (WEZA) PROCEED UNTIL YOU JOIN R56 (MANUBER) AN RIETVLEI. OFFLOAD, LOAD AND RETURN ALONG THE FORWARD ROUTE IN REVEF	DN; TURN RIGHT INTO HAWKINS STREET LEADING TO N2. PROCEED ID TURN RIGHT AND PROCEED INTO APPROVED TAXI RANK IN		
12.17	22026D22026D00052018 - HARDING TO NGUNJINI FROM APPROVED TAXI RANK IN HARDING TURN LEFT TO FIELD STREET UPON RE STREET UNTIL YOU APPROACH THE LIVINGSTONE / HAWKINS STREET INTERSEC PROCEED ALONG N2 AND TURN LEFT AND PROCEED UNTIL YOU TURN TO THE RI IN NGUNGINI. OFFLOAD, LOAD AND RETURN ALONG THE FORWARD ROUTE IN RE	TION; TURN RIGHT INTO HAWKINS STREET LEADING TO N2. GHT AT SINGISI ROAD AND PROCEED INTO APPROVED TAXI RANK		
12.18	22026D22026D00052019 - HARDING TO KWA-GQIGQA FROM APPROVED TAXI RANK IN HARDING TURN LEFT TO FIELD STREET UPON RE UNTIL APPROACHING THE LIVINGSTONE / HAWKINS STREET INTERSECTION, TUR STREET TURN LEFT AND PROCEED ALONG BIZANA ROAD UNTIL YOU TURN TO TI APPROVED TAXI RANK. OFFLOAD, LOAD AND RETURN ALONG THE FORWARD RO	N RIGHT INTO HAWKINS STREET LEADING TO N2. AT HAWKINS HE LEFT TO KWA-GQIGQA ROAD P327 AND PROCEED INTO		
12.19	22026D22026D00052020 - HARDING TO KWAMACHI FROM APPROVED TAXI RANK IN HARDING TURN TO FIELD STREET UPON REACHI LEFT INTO LIVINGSTONE STREET UNTIL YOU APPROACH THE LIVINGSTONE / HAV ROAD UNTIL YOU TURN TO THE LEFT TO KWAMACHI ROAD P58 AND PROCEED IN THE FORWARD ROUTE IN REVERSE.	KINS STREET YOU TURN TO THE LEFT AND PROCEED WITH BIZANA		
12.20	22026D22026D00052021 - HARDING TO UMZIMKHULU. FROM APPROVED TAXI RANK IN HARDING PROCEED ALONG HAWKINS STREET IN OFFLOAD, LOAD AND RETURN ALONG THE FORWARD ROUTE IN REVERSE.	TO N2, JOIN R56 TO APPROVED TAXI RANK UMZIMKHULU.		
12.21	22026D22026D00052022 - HARDING TO BIZANA. FROM APPROVED TAXI RANK HARDING PROCEED ALONG HAWKINS STREET INTO INTO R56 TO APPROVED TAXI RANK IN BIZANA IN THE EASTERN CAPE. OFFLOAD, ROUTE IN REVERSE.			
12.22	22026D22026D00052024 - FROM APPROVED TAXI RANK IN HARDING PROCEED ALC THEN TURN LEFT INTO N2 TOWARDS UMTATA, TURN LEFT INTO R61 (PHAKADE) F OFFLOAD, LOAD AND RETURN ALONG THE FORWARD ROUTE IN REVERSE. ALTERNATIVELY: TURN AT MAGUSHENI (R61) TOWARDS BIZANA, TURN LEFT AND	ROCEED INTO APPROVED TAXI RANK IN FLAGSTAFF.		
12.23	HARDING. 22026D22026D00052025 - FROM APPROVED TAXI RANK IN HARDING PROCEED ALC AND TURN LEFT TOWARDS UMTATA AND TURN LEFT INTO R61 (PHAKADE) PROCE FLAGSTAFF (DROP OFF), PROCEED ALONG R61 TO LUSIKISIKI TAXI RANK. OFFLO. ALTERNATIVELY TURN AT MAGUSHENI (R61) TOWARDS BIZANA, TURN LEFT AND TO HARDING.	EDD AND TURN RIGHT AT MAGUSHENI AND PROCEED TO AD, LOAD AND RETURN ALONG THE FORWARD ROUTE IN REVERSE.		
12.24	22026D22026D00052029 - FROM THUTHUKANI (HARDING) TAXI RANK TO POINTS W DOWN OF PASSENGERS EN ROUTE.			
12.25	22026D22067A10052006 - HARDING TO PORT SHEPSTONE UPON LEAVING HARDING TAXI RANK, TURN LEFT TO FIELD STREET UPON REACH UNTIL APPROACHING THE LIVINGSTONE / HAWKINS STREET INTERSECTION, AND ALONG N2, TURN TO THE RIGHT (EAST) AND PROCEED TO APPROVED TAXI RANK FORWARD ROUTE IN REVERSE.	TURN RIGHT INTO HAWKINS STREET LEADING TO N2. PROCEED		

		<b>transport</b> Department: Transport Province of KwaZulu-Natal	<b>GAZETTE</b> LGKZNG40-2020-JAN REGION: ALL		
12.26	2.26 22026D22068T10052008 - HARDING TAXI RANK TO PIETERMARITZBURG.				
	APPROACHING LEFT (WEST) PR PIETERMARITZE APPROVED TAX	THE LIVINGSTONE / HAWKINS STREET INTE OCEED UNTIL TURNING RIGHT TO R56. PR SURG EITHER TURN LEFT INTO COLLEGE R	UPON REACHING THE INTERSECTION, TURN LEFT INTO LIVINGSTONE STREET UNTIL RSECTION AND TURN RIGHT INTO HAWKINS STREET LEADING TO N2. AT N2, TURN TO THE OCEED ALONG R56 AND PASS UMZIMKULU, IXOPO, RICHMOND, AND AT OAD OR TURN LEFT INTO COMMERCIAL ROAD UNTIL JOINING LONGMARKET STREET INTO LOAD AND RETURN ALONG THE FORWARD ROUTE IN REVERSE.		
12.27		0052027 - HARDING TO WELKOM			
	AND JOIN ALEXA	ANDRA ROAD INTO COMMERCIAL STREET I ILEHEM, SENEKAL, WINBURG, JOIN R73 TO	G HAWKINS STREET INTO N2, JOIN R56, PASS UMZIMKHULU, RICHMOND, THORNVILLE, N PIETERMARITZBURG, JOIN N3 AND PASS HOWICK, MOOI RIVER, HARRISMITH, JOIN N5 VIRGINIA INTO WELKOM TAXI RANK. OFFLOAD, LOAD AND RETURN ALONG THE FORWARD		

		<b>transport</b> Department: Transport Province of KwaZulu-Natal		GAZETTE LGKZNG40-2020-JAN REGION: ALL
1)	Application Nur	nber: APP0115889	2)	Gazette Number: LGKZNG40-2020-JAN
3)	Applicant: AMP ID NO. 70061454 Association: MO		4)	Applicant Address: P.O BOX 1564 EMONDLO 3105
5)	Existing Licence ID NO. NOT APP	e Holder: NOT APPLICABLE PLICABLE	6)	Existing Licence Holder Address: NOT APPLICABLE
7)	Type of applicat	tion: ADD AUTHORISATIONS/ROUTES	8)	Operating Licence Number: LGKZN0803000686
9)	Vehicle Type: M	IINIBUS	10)	1 X 15 (SEATED) + 0 (STANDING)
11)	Region: ZULUL/	AND		
12.1	2207I02206LS10	052177 - MONDLO TO DURBAN		
	GLUCKSTADT T ULTRA CITY STO ARGYLE, LEFT 1	OP FOR REFRESHMENTS, START BACK TO N2, PASS STAND	ESHOW BER, LEF TATION,	E, TO GINGINDLOVU, RIGHT TO DOKODWENI TO N2, MANDINI TO T TO BALLITO, RIGHT TO M4, PASS UMHLANGA ROCKS, RIGHT TO PROCEED AND TURN RIGHT TO BEREA ROAD TO N3, RIGHT OLD
12.2	2207I02202BQ10	052180 - MONDLO TO NEWCASTLE		
	RIVER STORE.	XANK, LEFT TO 3RD AVENUE, RIGHT TO GOBINSIMBI STREE CROSS R33 TO R34, TURN LEFT TO R37, PASS NINE MILE, LE CASTLE TAXI RANK AND RETURN WITH PASSENGERS THE S	EFT TO N	POLICE STATION, PROCEED TO P411, RIGHT TO P54, PASS BLOOD I11, TURN TO ALLEN STREET AT THE LAST ROBOT, TURN LEFT AND DUTE.
12.3	220710220710000	52182 - MONDLO TO NCOME PRISON		
	TO P258, RIGHT PASSENGERS, I	P54, RIGHT TO D1311, OFF LOAD AND LOAD PASSENGERS.	, BACK T	RIGHT TO GOBINSIMBI STREET, PASS MONDLO POLICE STATION O P54 TO BLOOD RIVER STORE, OFF LOAD AND LOAD RIGHT TO SHOPRITE TAXI RANK, OFF LOAD PASSENGERS AND
12.4	2207102207J5000	052184 - MONDLO TO MHLONGO FARM		
	D238, CONTINU	E TO MHLONGO FARM TAXI RANK, OFF LOAD AND LOAD PA		LEFT TO GOBINSIMBI STREET, JOIN P258, LEFT D1360, LEFT TO RS, RETURN TO MONDLO THE SAME ROUTES.
12.5	2207102207J5000	052179 - MONDLO TO VRYHEID		
	STARTING POINT: MONDLO TAXI RANK, TURN RIGHT TO 3RD AVENUE, PROCEED TO P463, PICK UP PASSENGERS ON ALL WARDS, TURN LEFT TO R34, TURN RIGHT TO CRESCENT STREET, PASS MPOFINI SECONDARY SCHOOL, PASS VRYHEID STATION, PROCEED TO CHURCH STREET, DELIVERING PASSENGERS TO MASONS STREET, EAST STREET, HIGH STREET, PRESIDENT STREET, LANDROS STREET, DET DASIE STREET, VERST STREET, EMNET STREET, PARK STREET, EDWARD STREET, BACK TO CHURCH STREET AND CROSS UTRECHT STREET, TURN RIGHT TO SHOPRITE TAXI RANK, SECOND ROUTE ENTERING VRYHEID, FROM R34, PASS LAKE SIDE, PROCEEDED TO EAST CROSS SOUTH STREET, UITLANDER, HEREN, AFRIKANER, BOREN, MARKET STREET, UTRECHT TO VRYHEID HOSPITAL AND PRISON, BACK TO EAST STREET, TURN RIGHT TO HLOBANE STREET, SMALL STREET, LANDROS STREET, LEFT TO UTRECHT STREET, RIGHT SHOPRITE TAXI RANK, BACK TO MONDLO ALONG THE SAME ROUTE.			
12.6	2207102207J5000	052183 - MVUZINI TO VRYHEID		
	FROM MVUZINI TAXI RANK, TURN LEFT TO UNNAMED DIRT ROAD, PASS EMADRESINI, PASS KWA MCHINSWAQNE CEMETRY, PROCEED TO 3RD AVENUE TO P463, PICKING UP PASSENGERS ON ALL MONDLO WARDS, LEFT TO R34, RIGHT TO CRESCENT STREET, PASS MPOFINI SECONDARY SCHOOL, PASS VRYHEID STATION, PROCEED TO CHURCH STREET, RIGHT TO LANDROS STREET, RIGHT TO SHOPRITE TAXI RANK, BACK TO MVUZINI TAXI RANK THE SAME ROUTES.			
12.7	FROM MONDLO TO GRACE, TUR NATIONAL ROAL BALFOUR TO HE	N RIGHT TO P54 TO BLOOD RIVER, R34, PASS UTRECHT RI D TO CHARLESTOWN, VOLKSRUST, RIGHT TO R23 TO PERE	GHT, TU KOP, PA	REET, PASS MONDLO POLICE STATION, PROCEED TO P411 ROAD RN RIGHT TO N11, PROCEED TO MAJUBA PASS, ALONG THE SAME SS PLATRAND TO STANDERTON, TO R23 GREYLING STAD TO SSIONER STREET, JEPPE STREET, RISSIK STREET, TO ELOFF TO ERS AND RETURN ALONG THE SAME ROUTE.

1)       Application Number: APP0117629       2)       Gazette Number: LGKZNG4         3)       Applicant: TA MBUTHO ID NO. 8210095275084       4)       Applicant Address: P.O BOX43	
	ldress:
Association: NYANDEZULU TAXI ASSOCIATION IZOTSHA 4242	ldress:
5) Existing Licence Holder: FP MBUTHO ID NO. 5305185352083 IZOTSHA KWA-ZULU NATAL 4242	
7) Type of application: DECEASED TRANSFER AND NEW OPERATING 8) Operating Licence Number LICENCE	: LKNKZN0116606
9)         Vehicle Type: MINIBUS TAXI         10)         1 X 9-16 (SEATED) + 0 (STA           11)         Region: UGU-OGWINI         10)         1 X 9-16 (SEATED) + 0 (STA	NDING)
12.1 2206LS22067A10054998 - GUGULETHU TO PORT SHEPSTONE	
1. GUGULETHU D916, OKHALWENI, MADLALA, RAILWAY TRACKING, TURN RIGHT TO P55 NORTON FARM. NYANDEZI CHURCH, FAITH CHURCH, KWATATA, NQOKO BOTTLE STORE, MDLUNGWANA, SANGWENI RANK, BETENIA, SPORT SETTLEMENT STORE, TURN LEFT IZOTSHA ROBOTS, ZEST, APOSTODEN, MEMEZI, NORWEGIAN CHURCH, KZT, JOIN MANDELA DRIVE GATES, PORT NATAL, TAJ HOTEL, TURN LEFT ROBOTS AND RIGHT INTO PORT SHEPSTONE RANK	GROUND, FLUSNER FARM N N2 MARBURG AND TURN RIGHT
(THESE ARE PICKING AND DROPPINGS).	
ALTERNATIVE 1.	
GUGULETHU D916 OKHALWENI, MADLALA, RAILWAY TRACKING, TURN LEFT ON P55 PADDOCK ROAD, TURN LEFT A MADLALA, MANSFIELD FARM, LAYNETTE ROAD, D178 MCHUNU STORE, MBUMBAZI, TURN OFF NORTON FARM, NYAI WITH PICKUPS AND DROPS ON PARAGRAPH 01 TURN LEFT AT ROBOT T O RIDER STREET TO PORT SHEPSTONE TA	NDEZULU TAXI RANK, PROCEED
ALTERNATIVE 2.	
GUGULETHU D916 OKHALWENI SPORT GROUNDS, COMMUNITY HALL ESIKHALENI, MZINDLE, KWA MAFU, NO1. THIN MZINDLE, KWA MAFU, NO. 1 THINGWANA BRIDGE, MADWALENI, KWAMAFU NO.2, RAILWAY TRACKING TURN RIGHT I PARAGRAPH 02.	
ALTERNATIVE 3.	
GUGULETHU D916 OKHALWENI, MADLALA, NSANGWINI, MADLALA TURN RIGHT TO P55 NYANDEZULU, KWANTAKA, E OF GOD, SANGWENI, BUYANI, CROSS IZOTSHA ROBOTS P55, FOSI, TURN LEFT MYOLA, DRIVE INN, MC DONALD FAF OSLO BEACH 01, OLSO BEACH 02, DAWN VIEW, SHIP WRECK, HOSPITAL, CORNER STREET, MCARTHUR STREET RE SHEPSTONE STREET, QUARRY ROAD CROSS ROBOT AT NELSON MANDELA DRIVE INTO RIDER STREET INTO PORT AND RETURN.	RM, NASH GARAGE, BOBOYI RIVER, EYNOLD STREET, DENNIS
12.2 22067A22067A00054999 - NYANDEZULU TO PORT SHEPSTONE	
NYANDEZULU TAXI RANK, MBUTHWENI, SHABENI, THINGWANA RIVER, DAFELENI STORE ROAD A442, MAPHUMULO, NDUMENI FARM TURN OFF DIP TANK, WESELI, BHULUNGA, THAFENI KWAHLONGWA, BHEQU, BRIDGE, INSINGIZI SC PROCEED TO PORT SHEPSTONE USING PARAGRAPH 01 DIRECT AND RETURN NYANDEZULU P55 PROCEED TO POR KWAMAMTOLO STORE ROAD A2408, SHIBE TO MASELE, MBELE MKHIZE, MATOTO TURN AROUND PROCEED AND JC RANK.	HOOL D1055 BACK TO P55 RT SHEPSTONE TURN RIGHT TO
12.3 2206F42206EZ00055000 - NYANDEZULU TO MARGATE	
FROM OHLANGENI (BOUNDARIES), EZIMANGWENI, MAVUNDLA SCHOOL TURN SHELEMBE FLUSNERS FARM, STAND TAXI RANK, BETHANI SPORT GROUND, BUYANI, CROSS ROBOTS P55, FOSI, SHELLY BEACH BUS STOP, TURN RIGHT UNION MOTORS, ST MIKES DROP OFF R620, UVONGO BUS STOP, DOUGLAS MITCHEL BIRD PARK DROP OFF, FEDEF LOMAN, MIDAS, INTO MARINE DRIVE, ROAD, INTO R620, TO MARGATE TAXI.	T AND JOIN R620. PICK & PAY,
12.4 2206EZ2206EZ00055001 - SANGWENI TO MARGATE	
FROM SANGWENI TAXI RANK TURN LEFT TO ROAD D1014, MZOTHO PICK UP, ZULU GUMBI, MTOLO PICK UP, NKOSI BOUNDARY TURN AROUND TO P55 TOWARDS, MARGATE DIRECT AND RETURN.	NDWALANE, IZOTSHA RIVER
12.5 22067A22067A00055002 - ESIGQONGWENI TO PORT SHEPSTONE	
ESIGQOKWENI CRĖCHE, MACHI, TURN RIGHT INTO P55 INYANDEZULU KWANTAKA, BOMELA CHURCH, FAITH MISSIC STORE, MDLUNGWANA, SANGWENI, RANK, BETINIA, SPORT GROUND, KLUSNER FARM SETTLEMENT STORE, TURN APOSTOLIDEN, MEMEZI, NORWEGIAN CHURCH, KZT JOIN N2 MARBURG AND TURN RIGHT INTO MANDELA DRIVE, BJ RANK DIRECT AND RETURN.	LEFT IZOTSHA ROBOTS, ZEST,
12.6 22067A2206EZ00055003 - ESIGQONGWENI TO MARGATE	
FROM ESIGQOKWENI CRÈCHE MACHU TURN RIGHT INTO P55 INYANDEZULU KWANTAKA, BOMELA CHURCH, FAITH BOTTLE STORE, MDLUNGWANA, SANGWENI RANK, BETINA SPORT GROUND, KLUSNER FARM SETTLEMENT STORE, KWAFOSI, SOUTH COAST MALL, JOIN R620. SHELLY BEACH BUS STOP, UNION MOTORS, ST MITCHEL, UVONGO BUS PARK DROP OFF, FEDERATED TIMBERS, MANABA, LUCKY LOMATI, MIDAS, TURN LEFT AT ROBOT INTO MARINE DRI SANDS, TURN RIGHT INTO UPLAND ROAD AND TURN RIGHT INTO ERASMUS ROAD, SAPS, AND TURN LEFT INTO R63 DIRECT AND RETURN USING THE SAME ROUTE.	, GO THROUGH IZOTSHA ROBOTS, S STOP, DOUGLAS MITCHEL, BIRD VE, MARGATE HOTEL, MARGATE

X		transport		CAZETTE	
23		transport Department:		GAZETTE	
1		Transport		LGKZNG40-2020-JAN	
	STATISTICAL STATIS	Province of KwaZulu-Natal		REGION: ALL	
1)	Application Nur	nber: APP0117756	2)	Gazette Number: LGKZNG40-2020-JAN	
3)	Applicant: M KH		4)	Applicant Address: 90 MULBERRY ROAD	
		JLAMEHLO TAXI OWNERS ASSOCIATION		QUEENBURG KWAZULU NATAL	
				4095	
5)	ID NO. NOT APP	e Holder: NOT APPLICABLE PLICABLE	6)	Existing Licence Holder Address: NOT APPLICABLE	
7)		tion: NEW OPERATING LICENCE	8)	Operating Licence Number: NOTAVAILABLE	
9)	Vehicle Type: M Region: UGU-O		10)	1 X 15 (SEATED) + 0 (STANDING)	
11) 12.1	- <u>-</u>	10055314 - UMZINTO TO UMKOMAAS			
12.1			107/ 3 PASS AMANE	AWE JUNCTION AND PROCEED ONTO AMAHLONGWA AREA STILL	
	TRAVELLING AL	ONG THE SAME ROAD, TURN RIGHT INTO ROAD	NUMBER P78. CON T INTO ROBINSON	TINUE ALONG AND PASS CRAIGEBURN AND ON ARRIVAL AT STREET AND THEN LEFT INTO BISSET STREET AND PARK IN THE	
	BACKWARDS T	K IN UMKOMAAS PROCEED ALONG PATTERSON O THE STARTING POINT USING THE SAME FORW/		G MACLEAN STREET THEN JOIN ROAD NUMBER P78 AND DRIVE	
12.2	22067421004R1	0055280 - MKHUNYA TO DURBAN			
	FROM PICK-UP SUCH AS D965, POINT.	POINTS IN SETTLEMENTS SUCH AS VISHAVISHA, D970, D1101, ETC PROCEED ALONG INTO RAD NU	MOSHANA, CHIBIN JMBER P77 THEN D	I TAXI RANK ETC., DRIVE ALONG MARKED AND UNMARKED ROADS RIVE ALONG AS STATED IN ROUTE 2 ABOVE TO THE DESTINATION	
			TATED IN THE REVE	ERSE ROUTE2 ABOVE THEN PROCEED BACK TO THE DIFFERENT	
12.3	22067422066O0	0055312 - MKHUNYA TO UMZINTO			
		-UP POINTS ALONG ALL MARKED AND UNMARKE P188 THEN PROCEED ALONG P197/ 3 UNTIL ARR		ED ALONG P197/ 3 TURN BACK AT AMANDAWE JUCTION CORNER ATION POINT.	
	REVERSE ROUT	IE: I RANK IN UMZINTO DRIVE BACKWARDS THEN PR	ROCEED ALONG TO	ALL THE PICK-UP POINTS.	
12.4	22067422066O0	0055313 - JONNY TO UMZINTO			
	FROM ALL PICK POINTS.	-UP POINTS ALONG ALL MARKED AND UNMARKE	D ROADS PROCEE	D ALONG P197/ 3 THEN FOLLOW THE ROUTE TO THE DESTINATION	
	REVERSE ROUT	IE REVERSE ROUTE THEN PROCEED ALONG TO AL	L THE PICK-UP POI	NTS.	
12.5	22067422066V10	0055288 - TSHEKOMBE TO UMZINTO			
	UNMARKED RO RANK THEN DR PF P197/3 AND	ADS SUCH AS D1109, D1068, D1069, ETC, PROCEE IVE ALONG ROAD NUMBER P77/0 AND JOIN ROAD	ED ALONG ROAD N NUMBER P197/3 V RTING TO UMZINTO	IDLAKAPHELI, ETC, THEN TRAVEL ALONG MARKED AND UMBER P77 AND PICK-UP PASSENGERS AT EMSAHWENI TAXI /HICH LEADS TO AMANDAWE JUCTION TAXI RANK AT THE CORNER . DRIVE ALONG P197 /3 BECOMING MAIN ROAD IN UMZINTO AND IEN RIGHT INTO THE TAXI RANK IN UMZINTO.	
	REVERSE ROUT	ſE.			
	FROM UMZINTO ROUTE.	) TAXI RANK TURN RIGHT INTO MAIN ROAD BECO	MING ROAD NUMB	ER P197 /3 THEN DRIVE BACKWARDS USING THE SAME FORWARD	
12.6		0055286 - JONNY RURAL TO DURBAN			
		POINTS IN MARKED AND UNMARKED ROADS SUC ALONG AS STATED IN ROUTE 2 ABOVE TO THE D		WO STICKS ROAD, ETC. AND PROCEED ALONG ROAD NUMBER IS.	
			STATED IN THE RE	EVERSE ROUTE 2 ABOVE THEN FOLLOW THE DIRECTION AS GIVEN	
12.7	2206742206SW1	0055290 - VULINDLELA RURAL AREA TO UMKOMA	AS		
	D736, ETC THEN EMSAHWENI TA /3 THEN LEFT II	FROM PICK-UP POINTS IN ALL SETTLEMENTS IN VULINDLELA AREA AND TRAVEL ALONG MARKED AND UNMARKED ROADS SUCH AS D963, D152, D736, ETC THEN PROCEED ALONG CROWDER MAIN ROAD AND / OR D1112 TOWARDS DUDUDU PICK-UP PASSENGERS AT TSHENKOMBE AREA AND EMSAHWENI TAXI RANK THEN DRIVE BACKWARDS ALONG THE SAME ROADS. FROM CROWDER MAIN ROAD TURN RIGHT INTO ROAD NUMBER P197 /3 THEN LEFT INTO ROAD NUMBERP78 AND PROCEED STRAIGHT THEN RIGHT INTO ROBINSON STREET AND LEFT INTO BISSET STREET THEN PARK AT ORNER OF PATTERSON STREET AND BISSET STREEET IN UMKOAAS TAXI RANK.			
	EITHER TURN F	AS TAXI RANK JOIN PATTERSON STREET BECOM		REET AND THEN PROCEED ALONG JOINING ROAD NUMBER P78 MBER P78 AND TURN RIGHT INTO P197/ 3 THEN JOIN CROWDER	
12.8	2206LS2206LS0 ROUTE.	0055321 - FROM VULAMEHLO TAXI RANK TO POIN	IT WITHIN THE KZN	ONLY. NO PICKING UP OR SETTING DOWN OF PASSENGERS EN	

		4		
M		transport	G	<b>AZETTE</b>
- Ch		Department:	LG	KZNG40-2020-JAN
		Transport	PE	GION: ALL
	SAME	Province of KwaZulu-Natal	NE	
12.9	2206SH2209WC1	0055319 - SCOTTBURGH TO ISIPINGO		
	UMKOMAAS THE RYNE TURN LEF AMAHLONGWA DIRECTION AS II	EN IIFRACOMBE AND CONTINUED ALONG R10: T INTO R102 SCOTTBURGH BECOMING P188 I AREA THEN TURN RIGHT INTO P78 AND LEFT N ROUTE 1 ABOVE. ALONG N2 FREEWAY TUR TON ROAD AND LEFT AGAIN INTO OLD MAIN R	EET THEN TURN RIGHT INTO R102 FROM PARI USING THE SAME FORWARD ROUTE IN 1 0R RIVE STRAIGHT AND TURN RIGHT INTO ROAD NTO N2 FREEWAY NORTH TOWARDS AMANZIN V LEFT INTO JOYNER ROAD (PROSPECTON WE DAD THEN RIGHT INTO ALEXANDER ROAD THE	ALTERNATIVELY, ALONG ON R102 PARK NUMBER P197/ 3 PASSING MTOTI THEN FOLLOW THE SAME ST) RIGHT INTO WILCOX ROAD M35 LEFT
	REVERSE ROUT	E.		
			NUE AND LEFT INTO THOMAS AVENUE THEN R ROAD AND DRIVE BACK TO THE STARTING POIL	
12.10	2206SL2206LS10	0055295 - AMANDAWE TO DURBAN		
	FROM AMANDAN STATED ABOVE		2 / P188 TURN LEFT INTO N2 FREEWAY TOWA	RDS NORTH AND DRIVE ALONG AS
	FREEWAY NORT ALTERNATIVELY DROM AMANDAY	VE JUNCTION TAXI RANK PROCEED ALONG R TH AND THEN PROCEED AS STATED IN ROUTE T:	DAD NUMBER P197 / 3 TURN RIGHT INTO ROAD 1. DAD NUMBER P197/ 3 DRIVE STRAIGHT AND AF	
12.11	2206SL2206LS10	0055308 - AMANDAWE TO DURBAN		
			8 BECOMING R102 SCOTTSBURGH DIRECTION THE DESTINATION POINTS USING THE SAME	
	ALTERNATIVELY	·		
	STATED ABOVE STREET, TURN I ALONG AND FOI REVERSE ROUT TAKE AN OFF RA	IN ROUTE 1 CARRY ON WITH P78 BECOMING LEFT INTO MOODIE STREET THE RIGHT INTO LOW THE SAME FORWARD ROUTE IN 1 ABOV E FROM RANK NUMBER 68A IN DURBAN FOLL AMP AT UMKOMAAS AND JOIN P78 THEN DRIV	7/3 TURN RIGHT INTO P78 THEN LEFT INTO N2 MACLEAN STREET THEN TURN RIGHT INTO PA 4102 FROM SCOTTBURGH. AFTER PASSING IIF E. DW THE REVERSE ROUTE AS STATED IN 1 ABC B BACKWARDS USING THE SAME FORWARD R NTO P188 AND DRIVE BACK TO THE STARTING	TTERSON STREET BECOMING HARVEY RACOMBE THEN UMGABABA CONTINUED DVE THEN ALONG N2 FREEWAY EITHER OUTE IN REVERSE TO THE STARTING
12.12	2206SL2206SH00	0055297 - AMANDAWE TO SCOTTBURGH		
	THEN PARK IN T REVERSE ROUT FOR PURPOSE ( STREET TRAFFI FORWARS ROU PARK RYNE, PR	HE TAXI RANK IN SCOTTBURGH. E: DF SETTING DOWN PASSENGERS WHOSE DE C CIRCLE THEN DRIVE BACK INTO AIRTH STR TE IN REVERSE, AS STATED ABOVE IN 12. THE	2/ P188 TURN RIGHT INTO R102 SCOTTBURGH STINATION POINTS IS PARK RYNE, PROCEED A EET AND DRIVE STRAIGHT THEN TURN LEFT IN DIRECTION WILL LEAD BACK TO THE STARTIN HT INTO PARK RYNE TAXI RANK ON THE LEFT IT.	LONG AIRTH STREET TOWARDS SCOTT ITO R102 AND FOLLOW THE SAME IG POINT IN AMANDAWE JUNCTION. TO
12.13	2206SP2206SH1	0055299 - AMAHLONGWA TO SCOTTBURGH		
	LEFT INTO ROAL DESTINATION P REVERSE ROUT SAME AS THE R	) NUMBER P188 BECOMING R102 SCOTTBUR( DINTS E: EVERSE ROUTE IN 12 ABOVE, THEN ALONG R	ALL UNMARKED ROADS WHICH LEAD TO THE H DIRECTION THEN FOLLOW THR ROUTE AS S DAD NUMBER P197/ 3 DRIVE BACK TO ALL PICK	STATED IN ROUTE 12 ABOVE TO BOTH
L	ROUTES WHICJ	WERE USE IN 12 ABOVE.		

		transport		GAZETTE
2002		Department:		-
A		Transport		LGKZNG40-2020-JAN
	SURURE SAME	Province of KwaZulu-Nata	l	REGION: ALL
12.14	2206SW21004R0	0055270 - UMKOMAAS TO DURBAN		
	CONTINUE AND	RANK IN UMKOMAAS DRIVE ALONG P TURN RIGHT INTO R102 FROM SCOTT ) P491 WHICH LEADS TO N2 FREEWAY	ATTERSON STREET BECOMING HARVEY ROAD TU BURGH, AND PROCEED STRAIGHT ALONG R102 N TOWARDS NORTH.	JRN LEFT INTO MOODIE STREET THEN IORTH PASSING IIFRACOMBE, AND EITHER
	ALTERNATIVEL	Υ.		
	RIGHT INTO N2 C PASSENGERS A	ON RAMP PROCEED ALONG N2 FREEV T A DESIGNATED AREA DRIVE BACK T FT AGAIN INTO ADAMS ROAD IN AMAN	S EN ROUTE CONTINUE ALONG R102. TURN LEFT VAY THEN LEFT INTO SEADOONE ROAD DOONSID O N2 FREEWAY NORTHWADS. TURN LEFT INTO A ZIMTOTI. TURN RIGHT INTO KINGSWAY R102 AND	E OFF RAMP AFTER SETTING DOWN DAMS ROAD OFF RAMP AND LEFT INTO LEWIS
	ALTERNATIVELY	, ,		
	HEATHER ROAD FREEWAY. ON A	AND LEFT AGAIN INTO DICKENS ROA RRIVAL AT PROSPECTON TURN LEFT 135 AND THEN TURN RIGHT INTO PRO	102 KINGSWAY AND THEN PROCEED ALONG R102 D THEN RIGHT INTO N2 FREEWAY NORTHWARDS INTO JOYNER ROAD BECOMING JEFFELS ROAD A SPECTON ROAD THEN LEFT INTO N2 FREEWAY N	AND CONTINUED DRIVING ALONG THE AND PROCEED ALONG THEN TURN RIGHT INTO
	ALTERNATIVEL	Υ.		
		) PROSPECTON ROAD AND RIGHT INT TH COAST ROAD TOWARDS MEREBAN	O OLD MAIN ROAD AND RIGHT INTO PRINCE MCW K THEN DURBAN.	AYIZENI DRIVE. TURN RIGHT INTO M30 THEN
	ALTERNATEVEL	-Y,		
	JOIN M4 INKOSI	ALBERT LUTHULI AND CONTINUE DRI	T INTO RANA ROAD THEN THEN LEFT INTO R102 /ING ALONG M4, OR TURN LEFT INTO AN OFF RAI RIGHT INTO R102 SOUTH COAST ROAD THEN CA	MP NEAR CLAIRWOOD HORSE RACE COURSE
	ALTERNATIVELY	<b>′</b> ,		
	INTO BALFOR RO R102 EITHER.	OAD BECOMING JACOBS ROAD THEN	R TURN LEFT INTO M4 INKOSI ALBERT OR PRECE RIGHT INTO M4 ON RAMP AND DRIVE ALONG TOW	ARDS DURBAN. ALONG SOUTH COAST ROAD
		NTO M7 / EDWIN SWALES DRIVE THEN JRN RIGHT INTO BEREA AND JOIN WE	RIGHT INTO R102 UMBILO DIRECTION AND PROC ST STREET	EED ALONG R102N BECOMING UMBILO ROAD
		7 RIGHT ON M5 TOWARDS UMBILO DIF	YDON WARF THEN JOIN MYDON ROAD AND TURN ECTION AGAIN INTO UMBILO ROAD BECOMING TI	
12.15	2206SW2206LS0	0055277 - DUDUDU TO DURBAN		
	NUMBER P77 BE		OM ALL MAIN SUCH AS D1112 AND OTHER UNMAF 7/3 TURN RIGHT INTO ROAD NUMBER P78 THEN L	
	ALTERNATIVELY ALONG P197/3 T		O N2 FREEWAY NORTH AND PROCEED AS STATE	ED IN ROUTE 1 ABOUVE.
	NUMBER P188 O	68A IN DURBAN DRIVE BACKWARDS A	S STATED ABOVE ROUTE 1 THEN ALONG N2 FREI AND JOIN ROAD NUMBER P78 TOWARDS THE LE	
12.16	2206SW2209WC0	00055311 - UMKOMAAS TO UMGABABA	· · · · · · · · · · · · · · · · · · ·	
			ATTERSON STREET BECOMING HARVEY STREET LONG PASSING IIFRACOMBE THEN ARRIVE AT UN	
	REVERSE ROUT FROM A TAXI RA		RIVE ALONG BACK TO THE STARTING POINT.	

	transport Department: Transport Province of KwaZulu-Natal		GAZETTE LGKZNG40-2020-JAN REGION: ALL
1)	Application Number: APP0118196	2)	Gazette Number: LGKZNG40-2020-JAN
3)	Applicant: EMONDHLO BUS SERVICE (PTY) LTD ID NO. 2001/023141/07 Association: NOT AVAILABLE	4)	Applicant Address: P O BOX 1878 VRYHEID 3100
5)	Existing Licence Holder: NOT APPLICABLE ID NO. NOT APPLICABLE	6)	Existing Licence Holder Address: NOT APPLICABLE
7)	Type of application: NEW OPERATING LICENCE	8)	Operating Licence Number: NOTAVAILABLE
9)	Vehicle Type: BUS	10)	1 X 36+ (SEATED) + 0 (STANDING)
11)	Region: UTHUKELA		
12.1	KZPRERC2801293 - VARIOUS BUS ROUTES – EMONDHLO BUS SERVICES FROM POINTS SITUATED WITHIN THE BOUNDARIES OF KWAZULU-NATAL FROM POINTS SITUATED WITHIN THE BOUNDARIES OF SOUTH AFRICA T EXCLUSIVE MUTUAL PURPOSE TO ATTEND ONE OR MORE OF THE FOLL 1)WEDDING 2)FUNERAL 3)RELEGIOUS GATHERINGS 4)SPORT MEETINGS 5)PICNICS OR ANY OTHER SIMILAR FORMS OF AMUSEMENT OR RECREA 6)RALLIES AND OR MEETING	L TO POINT TO POINT SI OWING	

		<b>transport</b> Department: Transport Province of KwaZulu-Natal		GAZETTE LGKZNG40-2020-JAN REGION: ALL
1)	Application Nun	nber: APP0118199	2)	Gazette Number: LGKZNG40-2020-JAN
3)	Applicant: TANS ID NO. 2001/011 Association: NC		4)	Applicant Address: PRIVATE BAG X 6628 NEWCASTLE 2940
5)	Existing Licence ID NO. NOT APP	e Holder: NOT APPLICABLE LICABLE	6)	Existing Licence Holder Address: NOT APPLICABLE
7)	Type of applicat	ion: NEW OPERATING LICENCE	8)	Operating Licence Number: NOTAVAILABLE
9)	Vehicle Type: B	R	10)	1 X 36+ (SEATED) + 0 (STANDING)
11)	Region: UTHUK	ELA		
12.1	KZPRERC2794482 - FROM NO.05 GUTENBERG ROAD, NEWCASTLE TO PRE-ARRANGED PICK UP POINTS WITHIN THE PROVINCE OF KWAZULU/NATAL AND FROM SUCH POINT TO POINTS WITHIN THE REPUBLIC OF SOUTH AFRICA AND RETURN.			

		<b>transport</b> Department: Transport Province of KwaZulu-Natal		GAZETTE LGKZNG40-2020-JAN REGION: ALL
1)	Application Nun	nber: APP0118203	2)	Gazette Number: LGKZNG40-2020-JAN
3)	Applicant: TANS ID NO. 2001/011 Association: NC		4)	Applicant Address: PRIVATE BAG X 6628 NEWCASTLE 2940
5)	Existing Licence ID NO. NOT APP	e Holder: NOT APPLICABLE LICABLE	6)	Existing Licence Holder Address: NOT APPLICABLE
7)	Type of applicat	ion: NEW OPERATING LICENCE	8)	Operating Licence Number: NOTAVAILABLE
9)	Vehicle Type: B	R	10)	1 X 36+ (SEATED) + 0 (STANDING)
11)	Region: UTHUK	ELA		
12.1		32 - FROM NO.05 GUTENBERG ROAD, NEWCASTLE H POINT TO POINTS WITHIN THE REPUBLIC OF SC		ED PICK UP POINTS WITHIN THE PROVINCE OF KWAZULU/NATAL RETURN.

	bepartment: Transport Province of Kwa			GAZETTE LGKZNG40-2020-JAN REGION: ALL
1)	Application Number: APP0118209	2)	)	Gazette Number: LGKZNG40-2020-JAN
3)	Applicant: TANSNAT COACHLINES (P ID NO. 2001/011994/07 Association: NOT AVAILABLE	PTY) LTD 4)	)	Applicant Address: PRIVATE BAG X 6628 NEWCASTLE 2940
5)	Existing Licence Holder: NOT APPLIC ID NO. NOT APPLICABLE	CABLE 6)	)	Existing Licence Holder Address: NOT APPLICABLE
7)	Type of application: NEW OPERATING	G LICENCE 8)	)	Operating Licence Number: NOTAVAILABLE
9)	Vehicle Type: BUS	10	D)	1 X 36+ (SEATED) + 0 (STANDING)
11)	Region: UTHUKELA			
12.1	KZPRERC2794482 - FROM NO.05 GUTEN AND FROM SUCH POINT TO POINTS WIT			ED PICK UP POINTS WITHIN THE PROVINCE OF KWAZULU/NATAL RETURN.

		<b>transport</b> Department: Transport Province of KwaZulu-Natal		GAZETTE LGKZNG40-2020-JAN REGION: ALL
1)	Application Nun	nber: APP0118244	2)	Gazette Number: LGKZNG40-2020-JAN
3)	Applicant: TANS ID NO. 2001/011 Association: NC		4)	Applicant Address: PRIVATE BAG X 6628 NEWCASTLE 2940
5)	Existing Licence ID NO. NOT APP	e Holder: NOT APPLICABLE LICABLE	6)	Existing Licence Holder Address: NOT APPLICABLE
7)	Type of applicat	ion: NEW OPERATING LICENCE	8)	Operating Licence Number: NOTAVAILABLE
9)	Vehicle Type: B	a	10)	1 X 36+ (SEATED) + 0 (STANDING)
11)	Region: UTHUK	ELA		
12.1		32 - FROM NO.05 GUTENBERG ROAD, NEWCASTLE H POINT TO POINTS WITHIN THE REPUBLIC OF SC		ED PICK UP POINTS WITHIN THE PROVINCE OF KWAZULU/NATAL RETURN.

	transport Department: Transport Province of KwaZulu-Nat	- tal	GAZETTE LGKZNG40-2020-JAN REGION: ALL
1)	Application Number: APP0118245	2)	Gazette Number: LGKZNG40-2020-JAN
3)	Applicant: EMONDHLO BUS SERVICE (PTY) LTE ID NO. 2001/023141/07 Association: NOT AVAILABLE	D 4)	Applicant Address: P O BOX 1878 VRYHEID 3100
5)	Existing Licence Holder: NOT APPLICABLE ID NO. NOT APPLICABLE	6)	Existing Licence Holder Address: NOT APPLICABLE
7)	Type of application: NEW OPERATING LICENCE	8)	Operating Licence Number: NOTAVAILABLE
9)	Vehicle Type: BUS	10)	1 X 36+ (SEATED) + 0 (STANDING)
11)	Region: UTHUKELA		
12.1		s of Kwazulu-Natal to Point: s of South Africa to Point Si r More of the Following	S WITHIN THE REPUBLIC OF SOUTH AFRICA AND RETURNING ITUATED WITHIN THE BOUNDARIES OF KWAZULU-NATAL FOR THE

		<b>transport</b> Department: Transport Province of KwaZulu-Natal		GAZETTE LGKZNG40-2020-JAN REGION: ALL
1)	Application Nur	nber: APP0118364	2)	Gazette Number: LGKZNG40-2020-JAN
3)	Applicant: MA H ID NO. 61050753 Association: MH		4)	Applicant Address: P.O. BOX 898 LADYSMITH
5)	Existing Licence ID NO. NOT APF	e Holder: NOT APPLICABLE PLICABLE	6)	3370 Existing Licence Holder Address: NOT APPLICABLE
7)	Type of applicat	ion: NEW OPERATING LICENCE	8)	Operating Licence Number: NOTAVAILABLE
9)	Vehicle Type: M	INIBUS	10)	1 X 15 (SEATED) + 0 (STANDING)
11)	Region: UTHUK	ELA		
12.1	FROM MHLUMA HLONYANA, STF SCHOOL, LADYS NHLALAKAHLE 1 ROAD, TURN LE STREET, INTO G CONVENT STRE	AIGHT TO WEENEN TAXI RANK (ONLY DROPPING ( SMITH ROAD, TURN LEFT EZINKANTOLO, KWA SHEZ MISSION, BACK TO LADYSMITH ROAD, TURN RIGH FT TO HELPMEKAAR ROAD, TURN LEFT TO N11 TO SROUP, BACK TO HYDE STREET AND FAIRDOUGH S ET (DROP OFF), TURN RIGHT TO MURCHISON STRI	IE, MANGWENI, M OF PASSENGERS ZI RESIDENTS, FR IT MAHLABATHINI SHEPSTONE RO/ STREET, TURN LE EET, TURN LEFT	MHLONGAMVULA, LUDIMBI PRIMARY SCHOOL, TURN LEFT ALLOWED ) KWAMANKANDANE, TO NTOKOZWENI PRIMARY OM EZINKANTOLO BACK TO LADYSMITH ROAD, TURN RIGHT RESIDENTS NEAR HADEBE RESIDENTS, BACK TO LADYSMITH AD, TURN LEFT TO FAIRDOUGH STREET TURN RIGHT TO HYDE FT TO EGERTON DRIVE, TURN RIGHT TO DIAMANA STREET, TO ALEXANDRA STREET, TURN RIGHT TO LYLLE STREET, TO D INTO ILLING ROAD TAXI RANK AND RETURN ALONG THE SAME

		<b>transport</b> Department: Transport Province of KwaZulu-Natal		GAZETTE LGKZNG40-2020-JAN REGION: ALL
1)	Application Nun	nber: APP0118369	2)	Gazette Number: LGKZNG40-2020-JAN
3)	Applicant: EMO ID NO. 2001/023 Association: NC		4)	Applicant Address: P O BOX 1878 NEWCASTLE 2940
5)	Existing Licence ID NO. NOT APF	e Holder: NOT APPLICABLE PLICABLE	6)	Existing Licence Holder Address: NOT APPLICABLE
7)	Type of applicat	ion: NEW OPERATING LICENCE	8)	Operating Licence Number: NOTAVAILABLE
9)	Vehicle Type: B	US	10)	1 X 36+ (SEATED) + 0 (STANDING)
11)	Region: UTHUK	ELA		
12.1	FROM POINTS S FROM POINTS S EXCLUSIVE MUT 1)WEDDING 2)FUNERAL 3)RELEGIOUS G 4)SPORT MEETI	ITUATED WITHIN THE BOUNDARIES OF SOUTH A TUAL PURPOSE TO ATTEND ONE OR MORE OF TH ATHERINGS NGS NY OTHER SIMILAR FORMS OF AMUSEMENT OR F	J-NATAL TO POINTS FRICA TO POINT SI IE FOLLOWING	S WITHIN THE REPUBLIC OF SOUTH AFRICA AND RETURNING TUATED WITHIN THE BOUNDARIES OF KWAZULU-NATAL FOR THE

		<b>transport</b> Department: Transport <b>Province of KwaZulu-Natal</b>		GAZETTE LGKZNG40-2020-JAN REGION: ALL
1)	Application Nun	nber: APP0118371	2)	Gazette Number: LGKZNG40-2020-JAN
3)	Applicant: EMO ID NO. 2001/023 Association: NC		4)	Applicant Address: P O BOX 1878 NEWCASTLE 3100
5)	Existing Licence ID NO. NOT APF	• Holder: NOT APPLICABLE ·LICABLE	6)	Existing Licence Holder Address: NOT APPLICABLE
7)	Type of applicat	ion: NEW OPERATING LICENCE	8)	Operating Licence Number: NOTAVAILABLE
9)	Vehicle Type: B	ar	10)	1 X 36+ (SEATED) + 0 (STANDING)
11)	Region: UTHUK	ELA		
12.1	FROM POINTS S FROM POINTS S EXCLUSIVE MUT 1)WEDDING 2)FUNERAL 3)RELEGIOUS G 4)SPORT MEETI	ITUATED WITHIN THE BOUNDARIES OF SOUTH AFR "UAL PURPOSE TO ATTEND ONE OR MORE OF THE ATHERINGS NGS NY OTHER SIMILAR FORMS OF AMUSEMENT OR RE	NATAL TO POINT RICA TO POINT S FOLLOWING	S WITHIN THE REPUBLIC OF SOUTH AFRICA AND RETURNING TUATED WITHIN THE BOUNDARIES OF KWAZULU-NATAL FOR THE

	transport Department: Transport Province of KwaZulu-Natal		GAZETTE LGKZNG40-2020-JAN REGION: ALL
1)	Application Number: APP0118375	2)	Gazette Number: LGKZNG40-2020-JAN
3)	Applicant: EMONDHLO BUS SERVICE (PTY) LTD ID NO. 2001/023141/07 Association: NOT AVAILABLE	4)	Applicant Address: P O BOX 1878 VRYHEID 2940
5)	Existing Licence Holder: NOT APPLICABLE ID NO. NOT APPLICABLE	6)	Existing Licence Holder Address: NOT APPLICABLE
7)	Type of application: NEW OPERATING LICENCE	8)	Operating Licence Number: NOTAVAILABLE
9)	Vehicle Type: BUS	10)	1 X 36+ (SEATED) + 0 (STANDING)
11)	Region: UTHUKELA		
12.1	KZPRERC2801293 - VARIOUS BUS ROUTES – EMONDHLO BUS SERV FROM POINTS SITUATED WITHIN THE BOUNDARIES OF KWAZULU-N FROM POINTS SITUATED WITHIN THE BOUNDARIES OF SOUTH AFR EXCLUSIVE MUTUAL PURPOSE TO ATTEND ONE OR MORE OF THE 1)WEDDING 2)FUNERAL 3)RELEGIOUS GATHERINGS 4)SPORT MEETINGS 5)PICNICS OR ANY OTHER SIMILAR FORMS OF AMUSEMENT OR RE 6)RALLIES AND OR MEETING	VATAL TO POINTS RICA TO POINT SI FOLLOWING	

		<b>transport</b> Department: Transport Province of KwaZulu-Natal		GAZETTE LGKZNG40-2020-JAN REGION: ALL
1)	Application Nun	nber: APP0118411	2)	Gazette Number: LGKZNG40-2020-JAN
3)	Applicant: EMO ID NO. 2001/023 Association: NC		4)	Applicant Address: P O BOX 1878 VRYHEID 3100
5)	Existing Licence ID NO. NOT APF	e Holder: NOT APPLICABLE LICABLE	6)	Existing Licence Holder Address: NOT APPLICABLE
7)	Type of applicat	ion: NEW OPERATING LICENCE	8)	Operating Licence Number: NOTAVAILABLE
9)	Vehicle Type: B	R	10)	1 X 36+ (SEATED) + 0 (STANDING)
11)	Region: UTHUK	ELA		
12.1	FROM POINTS S FROM POINTS S EXCLUSIVE MUT 1)WEDDING 2)FUNERAL 3)RELEGIOUS G 4)SPORT MEETI	ITUATED WITHIN THE BOUNDARIES OF SOUTH AFRI UAL PURPOSE TO ATTEND ONE OR MORE OF THE F ATHERINGS NGS NY OTHER SIMILAR FORMS OF AMUSEMENT OR REC	ATAL TO POINT ICA TO POINT SI FOLLOWING	S WITHIN THE REPUBLIC OF SOUTH AFRICA AND RETURNING TUATED WITHIN THE BOUNDARIES OF KWAZULU-NATAL FOR THE

	transport Department: Transport Province of KwaZulu-Natal		GAZETTE LGKZNG40-2020-JAN REGION: ALL
1)	Application Number: APP0118412	2)	Gazette Number: LGKZNG40-2020-JAN
3)	Applicant: EMONDHLO BUS SERVICE (PTY) LTD ID NO. 2001/023141/07 Association: NOT AVAILABLE	4)	Applicant Address: P O BOX 1878 VRYHEID 2940
5)	Existing Licence Holder: NOT APPLICABLE ID NO. NOT APPLICABLE	6)	Existing Licence Holder Address: NOT APPLICABLE
7)	Type of application: NEW OPERATING LICENCE	8)	Operating Licence Number: NOTAVAILABLE
9)	Vehicle Type: BUS	10)	1 X 36+ (SEATED) + 0 (STANDING)
11)	Region: UTHUKELA		
12.1	KZPRERC2801293 - VARIOUS BUS ROUTES – EMONDHLO BUS SERVICE FROM POINTS SITUATED WITHIN THE BOUNDARIES OF KWAZULU-NAT FROM POINTS SITUATED WITHIN THE BOUNDARIES OF SOUTH AFRICA EXCLUSIVE MUTUAL PURPOSE TO ATTEND ONE OR MORE OF THE FOI 1)WEDDING 2)FUNERAL 3)RELEGIOUS GATHERINGS 4)SPORT MEETINGS 5)PICNICS OR ANY OTHER SIMILAR FORMS OF AMUSEMENT OR RECRI 6)RALLIES AND OR MEETING	AL TO POINT A TO POINT S LLOWING	

		<b>transport</b> Department: Transport Province of KwaZulu-Natal		GAZETTE LGKZNG40-2020-JAN REGION: ALL
1)	Application Nun	nber: APP0118413	2)	Gazette Number: LGKZNG40-2020-JAN
3)	Applicant: EMO ID NO. 2001/023 Association: NC		4)	Applicant Address: P O BOX 1878 VRYHEID 3100
5)	Existing Licence ID NO. NOT APF	e Holder: NOT APPLICABLE LICABLE	6)	Existing Licence Holder Address: NOT APPLICABLE
7)	Type of applicat	ion: NEW OPERATING LICENCE	8)	Operating Licence Number: NOTAVAILABLE
9)	Vehicle Type: B	ar	10)	1 X 36+ (SEATED) + 0 (STANDING)
11)	Region: UTHUK	ELA		
12.1	FROM POINTS S FROM POINTS S EXCLUSIVE MUT 1)WEDDING 2)FUNERAL 3)RELEGIOUS G 4)SPORT MEETI	ITUATED WITHIN THE BOUNDARIES OF SOUTH AFRI UAL PURPOSE TO ATTEND ONE OR MORE OF THE F ATHERINGS NGS NY OTHER SIMILAR FORMS OF AMUSEMENT OR REC	ATAL TO POINT ICA TO POINT SI FOLLOWING	S WITHIN THE REPUBLIC OF SOUTH AFRICA AND RETURNING TUATED WITHIN THE BOUNDARIES OF KWAZULU-NATAL FOR THE

		<b>transport</b> Department: Transport Province of KwaZulu-Natal		GAZETTE LGKZNG40-2020-JAN REGION: ALL
1)	Application Nun	nber: APP0118442	2)	Gazette Number: LGKZNG40-2020-JAN
3)	Applicant: SC M ID NO. 61101354 Association: BE		4)	Applicant Address: P.O. BOX 397 BERGVILLE KWAZULU NATAL
5)	Existing Licence ID NO. NOT APF	Holder: NOT APPLICABLE	6)	3350 Existing Licence Holder Address: NOT APPLICABLE
7)	Type of applicat	ion: NEW OPERATING LICENCE	8)	Operating Licence Number: NOTAVAILABLE
9)	Vehicle Type: M	INIBUS	10)	1 X 13 (SEATED) + 0 (STANDING)
11)	Region: UTHUK	ELA		
12.1	FROM ACTON H	047645 - ACTON HOMES TO BERGVILLE OMES TAXI RANK STRAIGHT WITH P30, TURN RIG BERGVILLE TAXI RANK AND RETURN TO THE SAM		, TURN RIGHT TO TATHAM ROAD, TURN LEFT TO WEST STREET,

		<b>transport</b> Department: Transport Province of KwaZulu-Natal		<b>GAZETTE</b> LGKZNG40-2020-JAN REGION: ALL
1)	Application Nun	nber: APP0118451	2)	Gazette Number: LGKZNG40-2020-JAN
3)	Applicant: MM F ID NO. 80030254 Association: BE		4)	Applicant Address: P.O BOX 424 BERGVILLE 3350
5)	Existing Licence ID NO. NOT APP	Benoten Holder: NOT APPLICABLE	6)	Existing Licence Holder Address: NOT APPLICABLE
7)	Type of applicat	ion: NEW OPERATING LICENCE	8)	Operating Licence Number: NOTAVAILABLE
9)	Vehicle Type: M	INIBUS	10)	1 X 15 (SEATED) + 0 (STANDING)
11)	Region: UTHUK	ELA		
12.1	FROM ZWELISH			SERVE B AND RETURN, JOIN D1378, TURN RIGHT TO D1379 AND AM, TURN LEFT TO WEST STREET, LEFT TO BERGVILLE TAXI RANK,

		<b>transport</b> Department: Transport Province of KwaZulu-Natal		GAZETTE LGKZNG40-2020-JAN REGION: ALL
1)	Application Num	nber: APP0118457	2)	Gazette Number: LGKZNG40-2020-JAN
3)	Applicant: BM Z ID NO. 73111256 Association: BE		4)	Applicant Address: P O BOX 397 BERGVILLE KWAZULU NATAL
5)	Existing Licence ID NO. NOT APF	e Holder: NOT APPLICABLE PLICABLE	6)	3350 Existing Licence Holder Address: NOT APPLICABLE
7)	Type of applicat	ion: NEW OPERATING LICENCE	8)	Operating Licence Number: NOTAVAILABLE
9)	Vehicle Type: M	INIBUS	10)	1 X 15 (SEATED) + 0 (STANDING)
11)	Region: UTHUK	ELA		
12.1	FROM MAZIZINI SCHOOL, ON TH		TO KINGSWAY, T	N TO P304, TURN RIGHT TO P288, RETURN AT NTSHUKANGIHLALE URN RIGHT TO TATHAM ROAD, TURN LEFT INTO WEST STREET,
12.2	FROM ACTON H	1047645 - ACTON HOMES TO BERGVILLE OMES TAXI RANK STRAIGHT WITH P30, TURN RIGHT BERGVILLE TAXI RANK AND RETURN TO THE SAME F		TURN RIGHT TO TATHAM ROAD, TURN LEFT TO WEST STREET,
12.3	FROM DUKUZA	047607 - DUKUZA TO BERGVILLE TAXI RANK, TURN LEFT TO D1377, TURN RIGHT TO P TATHAM ROAD, LEFT TO WEST STREET, LEFT TO B		TO D1375, TURN RIGHT TO P304, TURN LEFT TO KINGSWAY, AND RANK AND RETURN.

	<b>transport</b> Department:         Transport         Province of KwaZulu-Natal		GAZETTE LGKZNG40-2020-JAN REGION: ALL
1)	Application Number: APP0118475	2)	Gazette Number: LGKZNG40-2020-JAN
3)	Applicant: MC SITHOLE ID NO. 5906265711088 Association: MHLUMAYO TAXI ASSOCIATION	4)	Applicant Address: P.O BOX 39 LADYSMITH 3370
5)	Existing Licence Holder: NOT APPLICABLE ID NO. NOT APPLICABLE	6)	Existing Licence Holder Address: NOT APPLICABLE
7)	Type of application: NEW OPERATING LICENCE	8)	Operating Licence Number: NOTAVAILABLE
9)	Vehicle Type: MINIBUS	10)	1 X 11 (SEATED) + 0 (STANDING)
11)	Region: UTHUKELA		
12.1	2202DH2202DH00054592 - MHLUMAYO TAXI RANK TO KWA THUSHANE FROM MHLUMAYO TAXI RANK TO KWA THUSHANE, KWANOGEJANE, MANGWENI, MHLONGAMVULA, LUDIMBI PRIMARY SCHOOL, TURN LEFT HLONYANA, STRAIGHT TO WEENEN TAXI RANK (ONLY DROPPING OF PASSENGERS ALLOWED) KWAMANKANDANE, TO NTOKOZWENI PRIMARY SCHOOL, LADYSMITH ROAD, TURN LEFT EZINKANTOLO, KWA SHEZI RESIDENTS, FROM EZINKANTOLO BACK TO LADYSMITH ROAD, TURN RIGHT NHLALAKAHLE MISSION, BACK TO LADYSMITH ROAD, TURN RIGHT MAHLABATHINI RESIDENTS NEAR HADEBE RESIDENTS, BACK TO LADYSMITH ROAD, TURN LEFT TO HELPMEKAAR ROAD, TURN LEFT TO N11 TO SHEPSTONE ROAD, TURN LEFT TO FAIRDOUGH STREET TURN RIGHT TO HYDE STREET, INTO GROUP, BACK TO HYDE STREET AND FAIRDOUGH STREET, TURN LEFT TO EGERTON DRIVE, TURN RIGHT TO DIAMANA STREET, CONVENT STREET (DROP OFF), TURN RIGHT TO MURCHISON STREET, TURN LEFT TO ALEXANDRA STREET, TURN RIGHT TO LYLLE STREET, TO QUEEN STREET, NO POORT ROAD, TURN LEFT BATTERY STREET TO HOSPITAL AND INTO ILLING ROAD TAXI RANK AND RETURN ALONG THE SAME ROUTE.		

		<b>transport</b> Department: Transport Province of KwaZulu-Natal		<b>GAZETTE</b> LGKZNG40-2020-JAN REGION: ALL
1)	Application Nun	nber: APP0118486	2)	Gazette Number: LGKZNG40-2020-JAN
3)	Applicant: BB S ID NO. 67040405 Association: MH		4)	Applicant Address: 3261 HARRY GWALA STREET STEADVILLE 3373
5)	Existing Licence ID NO. NOT APF	e Holder: NOT APPLICABLE PLICABLE	6)	Existing Licence Holder Address: NOT APPLICABLE
7)	Type of applicat	ion: NEW OPERATING LICENCE	8)	Operating Licence Number: NOTAVAILABLE
9)	Vehicle Type: M	INIBUS	10)	1 X 15 (SEATED) + 0 (STANDING)
11)	Region: UTHUK	ELA		
12.1	FROM MHLUMA HLONYANA, STF SCHOOL, LADYS NHLALAKAHLE N ROAD, TURN LE STREET, INTO G CONVENT STRE	RAIGHT TO WEENEN TAXI RANK (ONLY DROPPIN MITH ROAD, TURN LEFT EZINKANTOLO, KWA SH MISSION, BACK TO LADYSMITH ROAD, TURN RIC FT TO HELPMEKAAR ROAD, TURN LEFT TO N11 T ROUP, BACK TO HYDE STREET AND FAIRDOUGH ET (DROP OFF), TURN RIGHT TO MURCHISON ST	ANE , MANGWENI , I G OF PASSENGERS IEZI RESIDENTS, FF GHT MAHLABATHIN FO SHEPSTONE RO H STREET, TURN LE FREET, TURN LEFT	MILONGAMVULA, LUDIMBI PRIMARY SCHOOL, TURN LEFT ALLOWED ) KWAMANKANDANE, TO NTOKOZWENI PRIMARY ROM EZINKANTOLO BACK TO LADYSMITH ROAD, TURN RIGHT I RESIDENTS NEAR HADEBE RESIDENTS, BACK TO LADYSMITH AD, TURN LEFT TO FAIRDOUGH STREET TURN RIGHT TO HYDE FFT TO EGERTON DRIVE, TURN RIGHT TO DIAMANA STREET, TO ALEXANDRA STREET, TURN RIGHT TO LYLLE STREET, TO D INTO ILLING ROAD TAXI RANK AND RETURN ALONG THE SAME

		<b>transport</b> Department: Transport Province of KwaZulu-Natal		<b>GAZETTE</b> LGKZNG40-2020-JAN REGION: ALL
1)	Application Nun	nber: APP0118537	2)	Gazette Number: LGKZNG40-2020-JAN
3)	Applicant: PM N ID NO. 75022860 Association: BE		4)	Applicant Address: P O BOX 397 BERGVILLE 3350
5)	Existing Licence ID NO. NOT APP	Holder: NOT APPLICABLE LICABLE	6)	Existing Licence Holder Address: NOT APPLICABLE
7)	Type of applicat	ion: NEW OPERATING LICENCE	8)	Operating Licence Number: NOTAVAILABLE
9)	Vehicle Type: M	INIBUS	10)	1 X 15 (SEATED) + 0 (STANDING)
11)	Region: UTHUK	ELA		
12.1	2203BJ2202ER00047603 - MOYENI TO BERGVILLE FROM MOYENI TAXI RANK, STRAIGHT WITH P288, TURN RIGHT TO KINGSWAY, TURN RIGHT TO TATHAM ROAD, TURN LEFT TO BERGVILLE TAXI RANK AND RETURN ON THE SAME ROUTE.			

		<b>transport</b> Department: Transport <b>Province of KwaZulu-Natal</b>		GAZETTE LGKZNG40-2020-JAN REGION: ALL
1)	Application Nun	nber: APP0118562	2)	Gazette Number: LGKZNG40-2020-JAN
3)	Applicant: MD X ID NO. 70041954 Association: OL		4)	Applicant Address: P O BOX 7020 EMPANGENI RAIL 3910
5)	Existing Licence ID NO. 65052302	e Holder: LF JIYANE 286082	6)	Existing Licence Holder Address: P O BOX 7095 EMPANGENI RAIL 3910
7)	Type of applicat	tion: NORMAL TRANSFER	8)	Operating Licence Number: LGKZN0703001152
9)	Vehicle Type: M	INIBUS	10)	1 X 15 (SEATED) + 0 (STANDING)
11)	Region: UTHUN	GULU		
12.1	FROM OLD ESH	1051587 - OLD ESHOWE TO EMPANGENIE (EKUPHUM) OWE,PICK AND DROPS EMHLALINI, ENKWALINI, KW. IA DROP PASSENGERS TO BOXER RANK RETURN DC	AQHAMUKA, MS	
12.2	22071T2207XJ10	051588 - OLD ESHOWE (MEVAMHLOPHE) TO EMPAN	GENI	
	BINGOMA, ESIPI RETURN DOING	HETHWINI, ENQATHAYI,KWAMSWELI, KHELI,QHUBAN PICK AND DROPS TO BOXER RANK EMPANGENI.	IDABA, MANKWA	NYANENI, DIPHINI, SUNDWINI, MEVAMHLOPHE DIRECT AND
12.3	22071T2207XJ10	051590 - OLD ESHOWE (NQOLENI) TO EMPANGENI		
	BHOFANISI, DLANGUBO, FASIMBA, KWAMTHEMBU, MNQADAYI, NOMNYAKA, OYEMENI, NGODINI, MAKHEHLE, NTSHELUNTSHELU, MNGAMPONDO TO BOXER RANK, EMPANGENI DIRECT AND RETURN AND DROP DOING THE SAME.			
	ALTERNATIVE R	OUTE TO EMPANGENI.		
	TURN LEFT WEI	GHTMON, STRAIGHT ALONG BIYELA STREET, TURN	RIGHT BRYNE S	TREET, DROP OFF PASSENGERS, BACK TO THE RANK.

		<b>transport</b> Department: Transport Province of KwaZulu-Natal		GAZETTE LGKZNG40-2020-JAN REGION: ALL
1)	Application Nun	nber: APP0118570	2)	Gazette Number: LGKZNG40-2020-JAN
3)	Applicant: PS D ID NO. 69020854 Association: BE		4)	Applicant Address: P O BOX 397 BERGVILLE KWAZULU-NATAL
5)	Existing Licence ID NO. NOT APP	Holder: NOT APPLICABLE LICABLE	6)	3350 Existing Licence Holder Address: NOT APPLICABLE
7)	Type of applicat	ion: NEW OPERATING LICENCE	8)	Operating Licence Number: NOTAVAILABLE
9)	Vehicle Type: M	INIBUS	10)	1 X 15 (SEATED) + 0 (STANDING)
11)	Region: UTHUK	ELA		
12.1	2100192202DH10047634 - BERGVILLE TO LADYSMITH FROM BERGVILLE STREET TAXI RANK, STRAIGHT WITH HIGH STREET, TURN LEFT INTO SHARRAT STREET, TURN RIGHT INTO TATHAM ROAD, TURN RIGHT INTO KINGSWAY, TURN RIGHT INTO P340, TURN INTO P30 TURN LEFT INTO P110, TURN RIGHT INTO N11-1, TURN LEFT INTO MURCHISON STREET, TURN RIGHT INTO KING STREET, TURN LEFT TO INTO LYLLEL STREET, TURN RIGHT INTO LADYSMITH TAXI RANK.			
12.2	FROM ROCKDAL	047613 - ROCKDALE TO BERGVILLE E TAXI RANK, STRAIGHT WITH P722, TURN LEFT TO TURN LEFT TO WEST STREET, TURN LEFT TO BERG		N RIGHT TO P304, TURN RIGHT TO KINGSWAY, TURN RIGHT TO K AND RETURN.

		<b>transport</b> Department: Transport Province of KwaZulu-Natal		GAZETTE LGKZNG40-2020-JAN REGION: ALL	
1)	Application Nun	nber: APP0041086	2)	Gazette Number: LGKZNG40-2020-JAN	
3)	Applicant: MP M ID NO. 65080355 Association: TH		4)	Applicant Address: P.O. BOX 1169 VERULAM 4340	
5)	Existing Licence ID NO. NOT APF	Beneficial Holder: NOT APPLICABLE	6)	Existing Licence Holder Address: NOT APPLICABLE	
7)	Type of applicat	ion: ADD AUTHORISATIONS/ROUTES	8)	Operating Licence Number: LGKZN1403001111	
9)	Vehicle Type: M	INIBUS	10)	1 X 15 (SEATED) + 0 (STANDING)	
11)	Region: GREAT	ER NORTH			
12.1	K2NPR32000882	OL98105 - VERULAM TO VUSI OAKFORD			
	FROM IRELAND STREET TAXI RANK (VERULAM), RIGHT INTO TODD STREET, BECOMING OAKFORD ROAD, RIGHT TO ROAD 610270, LEFT TO ROAD 610267 AND RETURN ON ROAD 610267 AND LEFT TO ROAD 610270, LEFT TO ROAD 610280, LEFT TO P98 (M28) BECOMING TODD STREET, LEFT TO IRELAND STREET INTO IRELAND TAXI RANK.				
	ALTERNATIVE.				
	PASSENGERS, L ROAD 610280 PI	EFT TO UNNAMED ROAD, PICK UP AND SET DOWN PA	SSENGERS, L	IING OAKFORD ROAD, RIGHT TO P521 PICK UP AND SET DOWN LEFT TO ROAD 610270, LEFT TO ROAD 610280 AND RETURN ON ROAD, RIGHT TO P521, PICK UP AND SET DOW PASSENGERS, ET INTO IRELAND TAXI RANK.	

	<b>transport</b> Department: Transport Province of KwaZulu-Natal		GAZETTE LGKZNG40-2020-JAN REGION: ALL	
Application Nur	nber: APP0041083	2)	Gazette Number: LGKZNG40-2020-JAN	
ID NO. 65080355	550082	4)	Applicant Address: P.O. BOX 1169 VERULAM 4340	
		6)	Existing Licence Holder Address: NOT APPLICABLE	
Type of applicat	ion: ADD AUTHORISATIONS/ROUTES	8)	Operating Licence Number: LGKZN1403001010	
Vehicle Type: N	OT AVAILABLE	10)	1 X 15 (SEATED) + 0 (STANDING)	
Region: GREAT	ER NORTH			
K2NPR32000882	OL98105 - VERULAM TO VUSI OAKFORD			
FROM IRELAND STREET TAXI RANK (VERULAM), RIGHT INTO TODD STREET, BECOMING OAKFORD ROAD, RIGHT TO ROAD 610270, LEFT TO ROAD 610267 AND RETURN ON ROAD 610267 AND LEFT TO ROAD 610270, LEFT TO ROAD 610280, LEFT TO P98 (M28) BECOMING TODD STREET, LEFT TO IRELAND STREET INTO IRELAND TAXI RANK.				
ALTERNATIVE.				
FROM IRELAND STREET TAXI RANK (VERULAM), RIGHT INTO TODD STREET, BECOMING OAKFORD ROAD, RIGHT TO P521 PICK UP AND SET DOWN PASSENGERS, LEFT TO UNNAMED ROAD, PICK UP AND SET DOWN PASSENGERS, LEFT TO ROAD 610270, LEFT TO ROAD 610280 AND RETURN ON ROAD 610280 PICK UP PASSENGERS, RIGHT TO ROAD 610270, RIGHT TO UNNAMED ROAD, RIGHT TO P521, PICK UP AND SET DOW PASSENGERS, LEFT TO P98 (OAKFORD ROAD), BECOMING TODD STREET, LEFT TO IRELAND STREET INTO IRELAND TAXI RANK.				
	Applicant: MP M ID NO. 65080355 Association: TH Existing Licence ID NO. NOT APF Type of applicat Vehicle Type: N Region: GREAT K2NPR32000882 FROM IRELAND 610267 AND RET IRELAND STREE ALTERNATIVE. FROM IRELAND PASSENGERS, I ROAD 610280 PI	Department: Transport Province of KwaZulu-Natal         Application Number: APP0041083         Application: MP MATHUNJWA ID NO. 6508035550082         Association: THUTHUKANI TAXI OWNERS ASSOCIATION         Existing Licence Holder: NOT APPLICABLE ID NO. NOT APPLICABLE         Ype of application: ADD AUTHORISATIONS/ROUTES         Vehicle Type: NOT AVAILABLE         Region: GREATER NORTH         K2NPR320008820L98105 - VERULAM TO VUSI OAKFORD         FROM IRELAND STREET TAXI RANK (VERULAM), RIGHT INTO TODD ST 610267 AND RETURN ON ROAD 610267 AND LEFT TO ROAD 610270, LE IRELAND STREET INTO IRELAND TAXI RANK.         ALTERNATIVE.         FROM IRELAND STREET TAXI RANK (VERULAM), RIGHT INTO TODD ST PASSENGERS, LEFT TO UNNAMED ROAD, PICK UP AND SET DOWN PA ROAD 610280 PICK UP PASSENGERS, RIGHT TO ROAD 610270, RIGHT	Department: Transport Province of KwaZulu-Natal         Application Number: APP0041083       2)         Association: MP MATHUNJWA       4)         ID NO. 6508035550082       4)         Association: THUTHUKANI TAXI OWNERS ASSOCIATION       6)         Existing Licence Holder: NOT APPLICABLE       6)         ID NO. NOT APPLICABLE       6)         Vehicle Type: NOT AVAILABLE       10)         Region: GREATER NORTH       10)         Region: GREATER NORTH       10)         K2NPR320008820L98105 - VERULAM TO VUSI OAKFORD       FROM IRELAND STREET TAXI RANK (VERULAM), RIGHT INTO TODD STREET, BECOM 610267 AND RETURN ON ROAD 610267 AND LEFT TO ROAD 610270, LEFT TO ROAD 610270, LEFT TO ROAD 610270, LEFT TO ROAD 610270, LEFT TO UNNAMED ROAD, PICK UP AND SET DOWN PASSENGERS, I         ROAD 610280 PICK UP PASSENGERS, RIGHT TO ROAD 610270, RIGHT TO UNNAMED	

		<b>transport</b> Department: Transport Province of KwaZulu-Natal		GAZETTE LGKZNG40-2020-JAN REGION: ALL
1)	Application Nun	nber: APP0118597	2)	Gazette Number: LGKZNG40-2020-JAN
3)	Applicant: TV No ID NO. 63011003 Association: BE		4)	Applicant Address: PO BOX 397 BERGVILLE 3350
5)	Existing Licence ID NO. NOT APP	e Holder: NOT APPLICABLE LICABLE	6)	Existing Licence Holder Address: NOT APPLICABLE
7)	Type of applicat	ion: NEW OPERATING LICENCE	8)	Operating Licence Number: NOTAVAILABLE
9)	Vehicle Type: M	INIBUS	10)	1 X 15 (SEATED) + 0 (STANDING)
11)	Region: UTHUK	ELA		
12.1	EMMAUSE TO B	047611 - EMMAUSE- BERGVILLE ERGVILLE, STRAIGHT WITH P394, TURN LEF RANK AND RETURN TO THE SAME ROUTE.	T TO P10-2, TURN LEFT	TO P11-1, TURN RIGHT TO WEST STREET, TURN LEFT TO

		<b>transport</b> Department: Transport Province of KwaZulu-Natal		GAZETTE LGKZNG40-2020-JAN REGION: ALL
1)	Application Nun	nber: APP0118601	2)	Gazette Number: LGKZNG40-2020-JAN
3)	Applicant: BP H ID NO. 66020554 Association: BE		4)	Applicant Address: PO BOX 397 BERGVILLE KWAZULU-NATAL
5)		Holder: NOT APPLICABLE	6)	3350 Existing Licence Holder Address:
	ID NO. NOT APF	LICABLE		NOT APPLICABLE
7)	Type of applicat	ion: NEW OPERATING LICENCE	8)	Operating Licence Number: NOTAVAILABLE
9)	Vehicle Type: M	INIBUS	10)	1 X 15 (SEATED) + 0 (STANDING)
11)	Region: UTHUK	ELA		
12.1		047618 - SANDLWANA - BERGVILLE NNA TAXI RANK, STRAIGHT WITH P1359 TO BERG	VILLE, RETURN ON	I THE SAME ROUTE.

	transp Department Transport Province of			GAZETTE LGKZNG40-2020-JAN REGION: ALL
1)	Application Number: APP01186	03	2)	Gazette Number: LGKZNG40-2020-JAN
3)	Applicant: TA HLONGWANE ID NO. 6002205823081 Association: BERGVILLE TAXI A	SSOCIATION	4)	Applicant Address: P.O BOX 397 BERGVILLE 3380
5)	Existing Licence Holder: NOT A ID NO. NOT APPLICABLE	PPLICABLE	6)	Existing Licence Holder Address: NOT APPLICABLE
7)	Type of application: NEW OPER	ATING LICENCE	8)	Operating Licence Number: NOTAVAILABLE
9)	Vehicle Type: MINIBUS		10)	1 X 15 (SEATED) + 0 (STANDING)
11)	Region: UTHUKELA			
12.1	2202F721001900047618 - SANDLW FROM SANDLWANA TAXI RANK, S		/ILLE, RETURN ON	THE SAME ROUTE.

		<b>transport</b> Department: Transport Province of KwaZulu-Natal		GAZETTE LGKZNG40-2020-JAN REGION: ALL
1)	Application Nun	nber: APP0118606	2)	Gazette Number: LGKZNG40-2020-JAN
3)	Applicant: SW N ID NO. 72010854 Association: BE		4)	Applicant Address: P.O. BOX 397 BERGVILLE KWAZULU NATAL 3350
5)	Existing Licence ID NO. NOT APF	e Holder: NOT APPLICABLE PLICABLE	6)	Existing Licence Holder Address: NOT APPLICABLE
7)	Type of applicat	ion: NEW OPERATING LICENCE	8)	Operating Licence Number: NOTAVAILABLE
9)	Vehicle Type: M	INIBUS	10)	1 X 15 (SEATED) + 0 (STANDING)
11)	Region: UTHUK	ELA		
12.1		047618 - SANDLWANA - BERGVILLE ANA TAXI RANK, STRAIGHT WITH P1359 TO BERG	VILLE, RETURN ON	I THE SAME ROUTE.

	trans	ent:		GAZETTE LGKZNG40-2020-JAN REGION: ALL
1)	Application Number: APP011	8607	2)	Gazette Number: LGKZNG40-2020-JAN
3)	Applicant: TA HLONGWANE ID NO. 6002205823081 Association: BERGVILLE TA	KI ASSOCIATION	4)	Applicant Address: P.O BOX 397 BERGVILLE 3380
5)	Existing Licence Holder: NO ID NO. NOT APPLICABLE	T APPLICABLE	6)	Existing Licence Holder Address: NOT APPLICABLE
7)	Type of application: NEW OF	ERATING LICENCE	8)	Operating Licence Number: NOTAVAILABLE
9)	Vehicle Type: MINIBUS		10)	1 X 15 (SEATED) + 0 (STANDING)
11)	Region: UTHUKELA			
12.1	2202F721001900047618 - SAND FROM SANDLWANA TAXI RAN	LWANA - BERGVILLE (, STRAIGHT WITH P1359 TO BERG\	/ILLE, RETURN ON	THE SAME ROUTE.

		<b>transport</b> Department: Transport <b>Province of KwaZulu-Natal</b>		GAZETTE LGKZNG40-2020-JAN REGION: ALL
1)	Application Num	ber: APP0118631	2)	Gazette Number: LGKZNG40-2020-JAN
3)	Applicant: M.A S ID NO. 68062255 Association: BEI		4)	Applicant Address: P O BOX 397 BERGVILLE KWAZULU-NATAL
5)	Existing Licence ID NO. NOT APP	Holder: NOT APPLICABLE LICABLE	6)	3350 Existing Licence Holder Address: NOT APPLICABLE
7)	Type of applicati	on: NEW OPERATING LICENCE	8)	Operating Licence Number: NOTAVAILABLE
9)	Vehicle Type: MI	NIBUS	10)	1 X 15 (SEATED) + 0 (STANDING)
11)	Region: UTHUKE	LA		
12.1	FROM DUKUZA T	47607 - DUKUZA TO BERGVILLE AXI RANK, TURN LEFT TO D1377, TURN RIGHT TO TATHAM ROAD, LEFT TO WEST STREET, LEFT TO		T TO D1375, TURN RIGHT TO P304, TURN LEFT TO KINGSWAY, AND RANK AND RETURN.

	transport Department: Transport Province of KwaZulu-Natal		GAZETTE LGKZNG40-2020-JAN REGION: ALL	
1)	Application Number: APP0118685	2)	Gazette Number: LGKZNG40-2020-JAN	
3)	Applicant: VM MEMELA ID NO. 5404185426086 Association: BERGVILLE TAXI ASSOCIATION	4)	Applicant Address: PO BOX 397 BERGVILLE KWAZULU-NATAL	
5)	Existing Licence Holder: NOT APPLICABLE ID NO. NOT APPLICABLE	6)	3350 Existing Licence Holder Address: NOT APPLICABLE	
7)	Type of application: NEW OPERATING LICENCE	8)	Operating Licence Number: NOTAVAILABLE	
9)	Vehicle Type: MINIBUS	10)	1 X 15 (SEATED) + 0 (STANDING)	
11)	Region: UTHUKELA			
12.1	2203BS21001900047647 - BETHANY TO BERGVILLE FROM BETHANY TAXI RANK, STRAIGHT WITH P341, TURN TO A1468, TURN BACK TO P341, TURN TO A1335, TURN INTO D443, RETURN TO P341, TURN TO P30, TURN LEFT TO P340, RIGHT TO KINGSWAY, RIGHT TO TATHAM ROAD, LEFT TO WEST STREET, LEFT TO BERGVILLE TAXI RANK AND RETURN ON THE SAME ROUTE.			

		<b>transport</b> Department: Transport Province of KwaZulu-Natal		GAZETTE LGKZNG40-2020-JAN REGION: ALL
1)	Application Nun	<b>iber:</b> APP0118840	2)	Gazette Number: LGKZNG40-2020-JAN
3)	Applicant: HLEZ ID NO. 51072002 Association: BE		4)	Applicant Address: P.O BOX 397 BERVILLE 3350
5)	Existing Licence ID NO. NOT APP	Holder: NOT APPLICABLE LICABLE	6)	Existing Licence Holder Address: NOT APPLICABLE
7)	Type of applicat	ion: NEW OPERATING LICENCE	8)	Operating Licence Number: NOTAVAILABLE
9)	Vehicle Type: M	NIBUS	10)	1 X 15 (SEATED) + 0 (STANDING)
11)	Region: UTHUK	ELA		
12.1	EMMAUSE TO B	047611 - EMMAUSE- BERGVILLE ERGVILLE, STRAIGHT WITH P394, TURN LEFT TO RANK AND RETURN TO THE SAME ROUTE.	P10-2, TURN LEFT	TO P11-1, TURN RIGHT TO WEST STREET, TURN LEFT TO

		<b>transport</b> Department: Transport Province of KwaZulu-Natal		GAZETTE LGKZNG40-2020-JAN REGION: ALL
1)	Application Nun	nber: APP0118891	2)	Gazette Number: LGKZNG40-2020-JAN
3)	Applicant: DA M ID NO. 48031055 Association: M⊦		4)	Applicant Address: PO BOX 2981 LADYSMITH KWA-ZULU NATAL 3370
5)	Existing Licence ID NO. NOT APP	e Holder: NOT APPLICABLE LICABLE	6)	Existing Licence Holder Address: NOT APPLICABLE
7)	Type of applicat	ion: NEW OPERATING LICENCE	8)	Operating Licence Number: NOTAVAILABLE
9)	Vehicle Type: M	INIBUS	10)	1 X 15 (SEATED) + 0 (STANDING)
11)	Region: UTHUK	ELA		
12.1	FROM MHLUMA HLONYANA, STF SCHOOL, LADYS NHLALAKAHLE N ROAD, TURN LE STREET, INTO CONVENT STRE	AIGHT TO WEENEN TAXI RANK (ONLY DROPPING SMITH ROAD, TURN LEFT EZINKANTOLO, KWA SHE AISSION, BACK TO LADYSMITH ROAD, TURN RIGH FT TO HELPMEKAAR ROAD, TURN LEFT TO N11 TO ROUP, BACK TO HYDE STREET AND FAIRDOUGH ET (DROP OFF), TURN RIGHT TO MURCHISON STR	IE, MANGWENI, I OF PASSENGERS ZI RESIDENTS, FF IT MAHLABATHIN O SHEPSTONE RO STREET, TURN LE IEET, TURN LEFT	MHLONGAMVULA, LUDIMBI PRIMARY SCHOOL, TURN LEFT ALLOWED ) KWAMANKANDANE, TO NTOKOZWENI PRIMARY ROM EZINKANTOLO BACK TO LADYSMITH ROAD, TURN RIGHT I RESIDENTS NEAR HADEBE RESIDENTS, BACK TO LADYSMITH AD, TURN LEFT TO FAIRDOUGH STREET TURN RIGHT TO HYDE EFT TO EGERTON DRIVE, TURN RIGHT TO DIAMANA STREET, TO ALEXANDRA STREET, TURN RIGHT TO LYLLE STREET, TO D INTO ILLING ROAD TAXI RANK AND RETURN ALONG THE SAME

		<b>transport</b> Department: Transport Province of KwaZulu-Natal		GAZETTE LGKZNG40-2020-JAN REGION: ALL
1)	Application Num	nber: APP0118902	2)	Gazette Number: LGKZNG40-2020-JAN
3)	Applicant: MR H ID NO. 86121061 Association: BE		4)	Applicant Address: PO BOX 397 BERGVILLE 3350
5)	Existing Licence ID NO. NOT APP	Holder: NOT APPLICABLE	6)	Existing Licence Holder Address: NOT APPLICABLE
7)	Type of applicat	ion: NEW OPERATING LICENCE	8)	Operating Licence Number: NOTAVAILABLE
9)	Vehicle Type: M	NIBUS	10)	1 X 15 (SEATED) + 0 (STANDING)
11)	Region: UTHUK	ELA		
12.1		047618 - SANDLWANA - BERGVILLE NA TAXI RANK, STRAIGHT WITH P1359 TO BERG\	/ILLE, RETURN ON	N THE SAME ROUTE.

		<b>transport</b> Department: Transport Province of KwaZulu-Natal		GAZETTE LGKZNG40-2020-JAN REGION: ALL
1)	Application Nun	nber: APP0118944	2)	Gazette Number: LGKZNG40-2020-JAN
3)	Applicant: BA N ID NO. 55060252 Association: BE		4)	Applicant Address: P.O. BOX 397 BERGVILLE KWA-ZULU NATAL 3350
5)	Existing Licence ID NO. NOT APP	e Holder: NOT APPLICABLE PLICABLE	6)	Existing Licence Holder Address: NOT APPLICABLE
7)	Type of applicat	ion: NEW OPERATING LICENCE	8)	Operating Licence Number: NOTAVAILABLE
9)	Vehicle Type: M	INIBUS	10)	1 X 15 (SEATED) + 0 (STANDING)
11)	Region: UTHUK	ELA		
12.1	FROM ZWELISH			SERVE B AND RETURN, JOIN D1378, TURN RIGHT TO D1379 AND AM, TURN LEFT TO WEST STREET, LEFT TO BERGVILLE TAXI RANK,

		<b>transport</b> Department: Transport Province of KwaZulu-Natal		GAZETTE LGKZNG40-2020-JAN REGION: ALL
1)	Application Nun	nber: APP0118968	2)	Gazette Number: LGKZNG40-2020-JAN
3)	Applicant: TANS ID NO. 2001/011 Association: NC		4)	Applicant Address: PRIVATE BAG X 6628 NEWCASTLE 2940
5)	Existing Licence ID NO. NOT APP	e Holder: NOT APPLICABLE LICABLE	6)	Existing Licence Holder Address: NOT APPLICABLE
7)	Type of applicat	ion: NEW OPERATING LICENCE	8)	Operating Licence Number: NOTAVAILABLE
9)	Vehicle Type: B	SL	10)	1 X 36+ (SEATED) + 0 (STANDING)
11)	Region: UTHUK	ELA		
12.1		32 - FROM NO.05 GUTENBERG ROAD, NEWCASTLE H POINT TO POINTS WITHIN THE REPUBLIC OF SC		SED PICK UP POINTS WITHIN THE PROVINCE OF KWAZULU/NATAL RETURN.

		<b>transport</b> Department: Transport Province of KwaZulu-Natal		GAZETTE LGKZNG40-2020-JAN REGION: ALL
1)	Application Nun	nber: APP0118969	2)	Gazette Number: LGKZNG40-2020-JAN
3)	Applicant: TANS ID NO. 2001/011 Association: NC		4)	Applicant Address: PRIVATE BAG X 6628 NEWCASTLE 2940
5)	Existing Licence ID NO. NOT APF	e Holder: NOT APPLICABLE LICABLE	6)	Existing Licence Holder Address: NOT APPLICABLE
7)	Type of applicat	ion: NEW OPERATING LICENCE	8)	Operating Licence Number: NOTAVAILABLE
9)	Vehicle Type: B	SL	10)	1 X 36+ (SEATED) + 0 (STANDING)
11)	Region: UTHUK	ELA		
12.1		32 - FROM NO.05 GUTENBERG ROAD, NEWCASTLI H POINT TO POINTS WITHIN THE REPUBLIC OF SO		BED PICK UP POINTS WITHIN THE PROVINCE OF KWAZULU/NATAL RETURN.

		<b>transport</b> Department: Transport <b>Province of KwaZulu-Natal</b>		GAZETTE LGKZNG40-2020-JAN REGION: ALL
1)	Application Num	ber: APP0118994	2)	Gazette Number: LGKZNG40-2020-JAN
3)	Applicant: MJ NK ID NO. 48072256 Association: BEF		4)	Applicant Address: PO BOX 397 BERGVILLE 3350
5)	Existing Licence ID NO. NOT APPI	Holder: NOT APPLICABLE ICABLE	6)	Existing Licence Holder Address: NOT APPLICABLE
7)	Type of applicati	on: NEW OPERATING LICENCE	8)	Operating Licence Number: NOTAVAILABLE
9)	Vehicle Type: MI	NIBUS	10)	1 X 15 (SEATED) + 0 (STANDING)
11)	Region: UTHUKE	LA		
12.1	FROM MAZIZINI T SCHOOL, ON THE		FT TO KINGSWAY, 1	N TO P304, TURN RIGHT TO P288, RETURN AT NTSHUKANGIHLALE TURN RIGHT TO TATHAM ROAD, TURN LEFT INTO WEST STREET,

	<b>transport</b> Department:         Transport         Province of KwaZulu-Natal		GAZETTE LGKZNG40-2020-JAN REGION: ALL
1)	Application Number: APP0119020	2)	Gazette Number: LGKZNG40-2020-JAN
3)	Applicant: EMONDHLO BUS SERVICE (PTY) LTD ID NO. 2001/023141/07 Association: NOT AVAILABLE	4)	Applicant Address: P O BOX 1878 VRYHEID 3100
5)	Existing Licence Holder: NOT APPLICABLE ID NO. NOT APPLICABLE	6)	Existing Licence Holder Address: NOT APPLICABLE
7)	Type of application: NEW OPERATING LICENCE	8)	Operating Licence Number: NOTAVAILABLE
9)	Vehicle Type: BUS	10)	1 X 36+ (SEATED) + 0 (STANDING)
11)	Region: UTHUKELA		
12.1	KZPRERC2801293 - VARIOUS BUS ROUTES – EMONDHLO BUS SE FROM POINTS SITUATED WITHIN THE BOUNDARIES OF KWAZULL FROM POINTS SITUATED WITHIN THE BOUNDARIES OF SOUTH A EXCLUSIVE MUTUAL PURPOSE TO ATTEND ONE OR MORE OF TH 1)WEDDING 2)FUNERAL 3)RELEGIOUS GATHERINGS 4)SPORT MEETINGS 5)PICNICS OR ANY OTHER SIMILAR FORMS OF AMUSEMENT OR F 6)RALLIES AND OR MEETING	J-NATAL TO POINTS FRICA TO POINT SI IE FOLLOWING	S WITHIN THE REPUBLIC OF SOUTH AFRICA AND RETURNING ITUATED WITHIN THE BOUNDARIES OF KWAZULU-NATAL FOR THE

	transport Department: Transport Province of KwaZulu-N	latal	GAZETTE LGKZNG40-2020-JAN REGION: ALL
1)	Application Number: APP0119025	2)	Gazette Number: LGKZNG40-2020-JAN
3)	Applicant: DC MABASO ID NO. 6807255573083 Association: BERGVILLE TAXI ASSOCIATION	4)	Applicant Address: P O BOX 397 BERGVILLE KWA-ZULU NATAL 3350
5)	Existing Licence Holder: NOT APPLICABLE ID NO. NOT APPLICABLE	6)	Existing Licence Holder Address: NOT APPLICABLE
7)	Type of application: NEW OPERATING LICEN	CE 8)	Operating Licence Number: NOTAVAILABLE
9)	Vehicle Type: MINIBUS	10)	1 X 15 (SEATED) + 0 (STANDING)
11)	Region: UTHUKELA		
12.1	2202F721001900047611 - EMMAUSE- BERGVILLE EMMAUSE TO BERGVILLE, STRAIGHT WITH P394 BERVILLE TAXI RANK AND RETURN TO THE SAM		TO P11-1, TURN RIGHT TO WEST STREET, TURN LEFT TO

	<b>transport</b> Department: Transport Province of KwaZulu-Natal		GAZETTE LGKZNG40-2020-JAN REGION: ALL
1)	Application Number: APP0119036	2)	Gazette Number: LGKZNG40-2020-JAN
3)	Applicant: EMONDHLO BUS SERVICE (PTY) LTD ID NO. 2001/023141/07 Association: NOT AVAILABLE	4)	Applicant Address: P O BOX 1878 VRYHEID 3100
5)	Existing Licence Holder: NOT APPLICABLE ID NO. NOT APPLICABLE	6)	Existing Licence Holder Address: NOT APPLICABLE
7)	Type of application: NEW OPERATING LICENCE	8)	Operating Licence Number: NOTAVAILABLE
9)	Vehicle Type: BUS	10)	1 X 36+ (SEATED) + 0 (STANDING)
11)	Region: UTHUKELA		
12.1	KZPRERC2801293 - VARIOUS BUS ROUTES – EMONDHLO BUS SERV FROM POINTS SITUATED WITHIN THE BOUNDARIES OF KWAZULU- FROM POINTS SITUATED WITHIN THE BOUNDARIES OF SOUTH AFF EXCLUSIVE MUTUAL PURPOSE TO ATTEND ONE OR MORE OF THE 1)WEDDING 2)FUNERAL 3)RELEGIOUS GATHERINGS 4)SPORT MEETINGS 5)PICNICS OR ANY OTHER SIMILAR FORMS OF AMUSEMENT OR RE 6)RALLIES AND OR MEETING	VATAL TO POINTS RICA TO POINT SI FOLLOWING	

		<b>transport</b> Department: Transport <b>Province of KwaZulu-Natal</b>		GAZETTE LGKZNG40-2020-JAN REGION: ALL
1)	Application Nun	nber: APP0119096	2)	Gazette Number: LGKZNG40-2020-JAN
3)	Applicant: EMO ID NO. 2001/023 Association: NC		4)	Applicant Address: P O BOX 1878 VRYHEID 3100
5)	Existing Licence ID NO. NOT APF	e Holder: NOT APPLICABLE LICABLE	6)	Existing Licence Holder Address: NOT APPLICABLE
7)	Type of applicat	ion: NEW OPERATING LICENCE	8)	Operating Licence Number: NOTAVAILABLE
9)	Vehicle Type: B	US	10)	1 X 36+ (SEATED) + 0 (STANDING)
11)	Region: UTHUK	ELA		
12.1	FROM POINTS S FROM POINTS S EXCLUSIVE MUT 1)WEDDING 2)FUNERAL 3)RELEGIOUS G 4)SPORT MEETI	ITUATED WITHIN THE BOUNDARIES OF SOUTH AFRI IUAL PURPOSE TO ATTEND ONE OR MORE OF THE I ATHERINGS NGS NY OTHER SIMILAR FORMS OF AMUSEMENT OR RE(	ATAL TO POINTS ICA TO POINT SI FOLLOWING	S WITHIN THE REPUBLIC OF SOUTH AFRICA AND RETURNING TUATED WITHIN THE BOUNDARIES OF KWAZULU-NATAL FOR THE

		<b>transport</b> Department: Transport Province of KwaZulu-Natal		GAZETTE LGKZNG40-2020-JAN REGION: ALL
1)	Application Nun	nber: APP0119097	2)	Gazette Number: LGKZNG40-2020-JAN
3)	Applicant: TANS ID NO. 2001/011 Association: NC		4)	Applicant Address: PRIVATE BAG X 6628 NEWCASTLE 2940
5)	Existing Licence ID NO. NOT APP	e Holder: NOT APPLICABLE LICABLE	6)	Existing Licence Holder Address: NOT APPLICABLE
7)	Type of applicat	ion: NEW OPERATING LICENCE	8)	Operating Licence Number: NOTAVAILABLE
9)	Vehicle Type: B	SL	10)	1 X 36+ (SEATED) + 0 (STANDING)
11)	Region: UTHUK	ELA		
12.1		32 - FROM NO.05 GUTENBERG ROAD, NEWCASTLI H POINT TO POINTS WITHIN THE REPUBLIC OF SO		ED PICK UP POINTS WITHIN THE PROVINCE OF KWAZULU/NATAL RETURN.

	Depa Trans	nsport rtment: port nce of KwaZulu-Natal		GAZETTE LGKZNG40-2020-JAN REGION: ALL
1)	Application Number: AF	P0119098	2)	Gazette Number: LGKZNG40-2020-JAN
3)	Applicant: EMONDHLO ID NO. 2001/023141/07 Association: NOT AVAIL	BUS SERVICE (PTY) LTD ABLE	4)	Applicant Address: P O BOX 1878 VRYHEID 3100
5)	Existing Licence Holder ID NO. NOT APPLICABL		6)	Existing Licence Holder Address: NOT APPLICABLE
7)	Type of application: NE	W OPERATING LICENCE	8)	Operating Licence Number: NOTAVAILABLE
9)	Vehicle Type: BUS		10)	1 X 36+ (SEATED) + 0 (STANDING)
11)	Region: UTHUKELA			
12.1	FROM POINTS SITUATED FROM POINTS SITUATED EXCLUSIVE MUTUAL PUF 1)WEDDING 2)FUNERAL 3)RELEGIOUS GATHERIN 4)SPORT MEETINGS	WITHIN THE BOUNDARIES OF SOUTH AFRIC POSE TO ATTEND ONE OR MORE OF THE F GS R SIMILAR FORMS OF AMUSEMENT OR REC	ATAL TO POINTS CA TO POINT SI OLLOWING	S WITHIN THE REPUBLIC OF SOUTH AFRICA AND RETURNING TUATED WITHIN THE BOUNDARIES OF KWAZULU-NATAL FOR THE

	<b>transport</b> Department: Transport Province of KwaZulu-Natal		GAZETTE LGKZNG40-2020-JAN REGION: ALL
1)	Application Number: APP0119102	2)	Gazette Number: LGKZNG40-2020-JAN
3)	Applicant: EMONDHLO BUS SERVICE (PTY) LTD ID NO. 2001/023141/07 Association: NOT AVAILABLE	4)	Applicant Address: P O BOX 1878 VRYHEID 3100
5)	Existing Licence Holder: NOT APPLICABLE ID NO. NOT APPLICABLE	6)	Existing Licence Holder Address: NOT APPLICABLE
7)	Type of application: NEW OPERATING LICENCE	8)	Operating Licence Number: NOTAVAILABLE
9)	Vehicle Type: BUS	10)	1 X 36+ (SEATED) + 0 (STANDING)
11)	Region: UTHUKELA		
12.1	KZPRERC2801293 - VARIOUS BUS ROUTES – EMONDHLO BUS SE FROM POINTS SITUATED WITHIN THE BOUNDARIES OF KWAZUL FROM POINTS SITUATED WITHIN THE BOUNDARIES OF SOUTH A EXCLUSIVE MUTUAL PURPOSE TO ATTEND ONE OR MORE OF TI 1)WEDDING 2)FUNERAL 3)RELEGIOUS GATHERINGS 4)SPORT MEETINGS 5)PICNICS OR ANY OTHER SIMILAR FORMS OF AMUSEMENT OR 6)RALLIES AND OR MEETING	U-NATAL TO POINTS SFRICA TO POINT SI HE FOLLOWING	S WITHIN THE REPUBLIC OF SOUTH AFRICA AND RETURNING ITUATED WITHIN THE BOUNDARIES OF KWAZULU-NATAL FOR THE

		<b>transport</b> Department: Transport Province of KwaZulu-Natal		GAZETTE LGKZNG40-2020-JAN REGION: ALL
1)	Application Nun	nber: APP0119105	2)	Gazette Number: LGKZNG40-2020-JAN
3)	Applicant: EMO ID NO. 2001/023 Association: NC		4)	Applicant Address: P O BOX 1878 VRYHEID 3100
5)	Existing Licence ID NO. NOT APF	e Holder: NOT APPLICABLE PLICABLE	6)	Existing Licence Holder Address: NOT APPLICABLE
7)	Type of applicat	ion: NEW OPERATING LICENCE	8)	Operating Licence Number: NOTAVAILABLE
9)	Vehicle Type: B	US	10)	1 X 36+ (SEATED) + 0 (STANDING)
11)	Region: UTHUK	ELA		
12.1	FROM POINTS S FROM POINTS S EXCLUSIVE MUT 1)WEDDING 2)FUNERAL 3)RELEGIOUS G 4)SPORT MEETI	ITUATED WITHIN THE BOUNDARIES OF SOUTH AFRI IUAL PURPOSE TO ATTEND ONE OR MORE OF THE F ATHERINGS NGS NY OTHER SIMILAR FORMS OF AMUSEMENT OR REC	ATAL TO POINTS ICA TO POINT SI FOLLOWING	S WITHIN THE REPUBLIC OF SOUTH AFRICA AND RETURNING TUATED WITHIN THE BOUNDARIES OF KWAZULU-NATAL FOR THE

	transport Department: Transport Province of KwaZulu-Natal		GAZETTE LGKZNG40-2020-JAN REGION: ALL
1)	Application Number: APP0119111	2)	Gazette Number: LGKZNG40-2020-JAN
3)	Applicant: EMONDHLO BUS SERVICE (PTY) LTD ID NO. 2001/023141/07 Association: NOT AVAILABLE	4)	Applicant Address: P O BOX 1878 VRYHEID 3100
5)	Existing Licence Holder: NOT APPLICABLE ID NO. NOT APPLICABLE	6)	Existing Licence Holder Address: NOT APPLICABLE
7)	Type of application: NEW OPERATING LICENCE	8)	Operating Licence Number: NOTAVAILABLE
9)	Vehicle Type: BUS	10)	1 X 36+ (SEATED) + 0 (STANDING)
11)	Region: UTHUKELA		
12.1	KZPRERC2801293 - VARIOUS BUS ROUTES – EMONDHLO BUS SERVIC FROM POINTS SITUATED WITHIN THE BOUNDARIES OF KWAZULU-NA FROM POINTS SITUATED WITHIN THE BOUNDARIES OF SOUTH AFRIC EXCLUSIVE MUTUAL PURPOSE TO ATTEND ONE OR MORE OF THE FO 1)WEDDING 2)FUNERAL 3)RELEGIOUS GATHERINGS 4)SPORT MEETINGS 5)PICNICS OR ANY OTHER SIMILAR FORMS OF AMUSEMENT OR RECH 6)RALLIES AND OR MEETING	TAL TO POINTS CA TO POINT SI OLLOWING	

	<b>transport</b> Department:         Transport         Province of KwaZulu-Natal		GAZETTE LGKZNG40-2020-JAN REGION: ALL
1)	Application Number: APP0119116	2)	Gazette Number: LGKZNG40-2020-JAN
3)	Applicant: EMONDHLO BUS SERVICE (PTY) LTD ID NO. 2001/023141/07 Association: NOT AVAILABLE	4)	Applicant Address: P O BOX 1878 VRYHEID 3100
5)	Existing Licence Holder: NOT APPLICABLE ID NO. NOT APPLICABLE	6)	Existing Licence Holder Address: NOT APPLICABLE
7)	Type of application: NEW OPERATING LICENCE	8)	Operating Licence Number: NOTAVAILABLE
9)	Vehicle Type: BUS	10)	1 X 36+ (SEATED) + 0 (STANDING)
11)	Region: UTHUKELA		
12.1	KZPRERC2801293 - VARIOUS BUS ROUTES – EMONDHLO BUS SERVICES FROM POINTS SITUATED WITHIN THE BOUNDARIES OF KWAZULU-NATA FROM POINTS SITUATED WITHIN THE BOUNDARIES OF SOUTH AFRICA EXCLUSIVE MUTUAL PURPOSE TO ATTEND ONE OR MORE OF THE FOLI 1)WEDDING 2)FUNERAL 3)RELEGIOUS GATHERINGS 4)SPORT MEETINGS 5)PICNICS OR ANY OTHER SIMILAR FORMS OF AMUSEMENT OR RECRE 6)RALLIES AND OR MEETING	IL TO POINT TO POINT S LOWING	

		<b>transport</b> Department: Transport Province of KwaZulu-Natal		GAZETTE LGKZNG40-2020-JAN REGION: ALL
1) 3)	Applicant: BA D ID NO. 55020256		2) 4)	Gazette Number: LGKZNG40-2020-JAN Applicant Address: P.O BOX 1663 MANABA BEACH 4276
5)	Existing Licence ID NO. NOT APP	e Holder: NOT APPLICABLE PLICABLE	6)	Existing Licence Holder Address: NOT APPLICABLE
7)	Type of applicat	tion: NEW OPERATING LICENCE	8)	Operating Licence Number: NOTAVAILABLE
9)	Vehicle Type: M		10)	1 X 22 (SEATED) + 0 (STANDING)
11)	Region: UGU-O			
12.1	2100HE11008Z10	0054980 - 4. PORT SHEPSTONE TO JOHANNESBURG.		
				URN WINKELSPRUIT TO UMBUMBULU TO PIETERMARITZBURG TO TO WANDERERS STREET TAXI RANK JOHANNESBURG AND
12.2	2100HE21004R1	0054976 - PORT SHEPSTONE TO DURBAN		
	ROAD TO OFF L	NE ALONG RYDER STREET JOINING R102 TO HIBBERDEN OAD ISIPHINGO, REUNION, WEMA TO BROOK STREET 61, STONE TAXI RANK RYDER STREET.	E LOAD H AND RETI	BBERDENE, FAFA, UMKOMAAS, AMANZIMTOTI JOINING JOURNEY JRN TO PORT SHEPSTONE OFFLOAD, UMTHWALUME, HIBBERDENE
12.3	2100HE3202US1	0054979 - PORT SHEPSTONE TO MTATA		
	PORT SHEPSTONE TAXI RANK TO MANDELA DRIVE ALONG N2 IZINGOLWENI- HARDING- KOKSTAD OFF LOAD MT AYLIFF, QUMBU, TSOLO, MT FREE TO UMTATA TO MADERIA STREET, AND RETURN TO PORT SHEPSTONE. OFF LOAD PADDOCK, MURCHISON, BOBOYI, MARBURG BATES DIRECT TO PORT SHEPSTONE TAXI RANK.			
12.4	22067A22066O1	0054977 - 2. PORT SHEPSTONE TO UMZINTO		
	PORT SHEPSTO	NE TAXI RANK OFF LOAD FAFA, HIBBERDENE DIRECT TO	PORT SH	
12.5	PASSENGERS E		THE PRO	VINCE OF KZN ONLY. NO PICKING UP OR SETTING DOWN OF
12.6	TURN RIGHT IN HOSPITAL, DRO FROM APPROVE OFF AT IZINGOL	TO N2 AND PROCEED ALONG NO PICKING UP PASSENGER P OFF AT RIETFLEGH PROCEED TO APPROVED TAXI RANI ED TAXI RANK UMZIMKHULU TUM INTO R56 PROCEED ALO	RS, TURN K UMZIMK NG R56 T D TUM LE	HULU AND LOAD OFF. URN. LEFT INTO N2 PROCEED PASS HARDING PROCEED DROP FT INTO NELSON MANDELA DRIVE TURN LEFT INTO RYDER
12.7	LEFT INTO CON RIGHT INTO R39 DROP OFF PASS APPROVED TAX INBOUND ROUT	NER STREET AND RIGHT INTO BAZLEY STREET TURN RIG ) DROP OFF AND PICK UP AT SOUTH COAST MALL AT SHE SENGERS AT SHELLY BEACH, UVONGO, MANABA, NKONG' I RANK IN MARGATE AND OFF LOAD. E	HT INTO N LLY BEAC WENI PRC	DER STREET TURN RIGHT INTO DENIS SHEPSTONE STREET TURN 12 PROCEED AND TURN LEFT INTO R620, PROCEED AND TURN H RETURN ALONG R39 AND TURN RIGHT INTO R620 PROCEED ICCEED STRAIGHT ALONG R620 PROCEED AND TURN LEFT INTO AND DROP OFF AT MANABA, UVONGO, SHELLY BEACH AND TURN
	LEFT INTO R39 DROP OFF AND PICK UP AT SOUTH COAST MALL, RETURN ALONG R39 AND LEFT INTO R620 PROCEED AND DROP OFF AND PICK UP AT VILLA MOYA PROCEED AND DROP OFF AT SAYIDI FET COLLEGE PROCEED AND DROP OFF PROCEED TURN RIGHT INTO N2 TURN LEFT INTO BAZLEY STREET, DROP OFF AT PORT SHEPSTONE DISTRICT HOSPITAL PROCEED AND DROP OFF AT PORT SHEPSTONE LIBRARY, TURN RIGHT INTO CONNOR STREET AND LEFT INTO WOLLY STREET LEFT INTO DENIS SHEPSTONE STREET AND TURN INTO RYDER STREET PROCEED INTO APPROVED TAXI RANK IN PORT SHEPSTONE.			
12.8	PROCEED AND LEFT INTO R102	TURN RIGHT INTO WOOLY STREET AND TURN LEFT INTO	CONOR S	3 RYDER STREET TURN LEFT INTO DENIS SHEPSTONE STREET TREET AND TURN RIGHT INTO AIKEN STREET, PROCEED TURN ISEZELA ROAD PROCEED ALONG OFF LOAD EMALANGENI
	INBOUND ROUT	E:		
	PROCEED AND CONOR STREET		ALONG R DENIS SH	ROCEED ALONG INTO SEZELA ROAD TURN RIGHT INTO N2 SOUTH 102 TURN RIGHT INTO AIKEN STREET AND TURN LEFT INTO IEPSTONE STREET AND TUM RIGHT INTO RYDER STREET
12.9		TO N2 NO PICK UP ON N2 PROCEED AND TURN RIGHT INTO		TREET TURN RIGHT INTO NELSON MANDELA DRIVE PROCEED, STREET (R56) PROCEED TUM RIGHT INTO APPROVED TAXI RANK
	INBOUND ROUT	E:		
	MURCHISON, BH			CUP ON THE ROAD TURN LEFT INTO N2, PROCEED DROP OFF AT RN LEFT INTO RYDER STREET AND INTO APPROVED TAXI RANK

		<b>transport</b> Department: Transport Province of KwaZulu-Natal		GAZETTE LGKZNG40-2020-JAN REGION: ALL
1)	Application Nur	nber: APP0119172	2)	Gazette Number: LGKZNG40-2020-JAN
3)	Applicant: SN T ID NO. 87011258 Association: UN		4)	Applicant Address: E703 UMLAZI TOWNSHIP
5)	Existing Licence ID NO. NOT APF	e Holder: NOT APPLICABLE LICABLE	6)	4066 Existing Licence Holder Address: NOT APPLICABLE
7)	Type of applicat	tion: NEW OPERATING LICENCE	8)	Operating Licence Number: NOTAVAILABLE
9) 11)	Vehicle Type: M Region: UGU-O		10)	1 X 15 (SEATED) + 0 (STANDING)
12.1	UMGAI TAXI RAI	053230 - UMGAI TO PORT SHEPSTONE NK INTO ROAD D492, JOIN D492, JOIN R102 DROP O LETURN ALONG FORWARD ROUTE IN REVERSE.	OFF ONLY, JOIN R	YDEA THEN PROCEED TO PORT SHEPSTONE TAXI RANK.
12.2			D P 197, THEN PF	ROCEED TO UMZINTO TAXI RANK. OFFLOAD AND RETURN ALONG
12.3	FROM UMGAI TA			ROAD THEN PROCEED TO SCOTTSBURGH TAXI RANK DROP OFF
12.4	UMGAI TAXI RAI	0053229 - UMGAI TO HIGHFLATS NK INTO D492, JOIN ROAD P245, INTO R612, DROP ( ) AND RETURN ALONG FORWARD ROUTE IN REVEF		049, DROP ONLY AND PROCEED TO HIGHFLATS TAXI RANK.

## **CONTINUES ON PAGE 130 - PART 2**

This gazette is also available free online at www.gpwonline.co.za



KwaZulu-Natal Province KwaZulu-Natal Provinsie

ISIFUNDAZWE SAKWAZULU-NATALI

## Provincial Gazette • Provinsiale Koerant • Igazethi Yesifundazwe


(Registered at the post office as a newspaper) • (As 'n nuusblad by die poskantoor geregistreer) (Irejistiwee njengephephandaba eposihhovisi)

## PIETERMARITZBURG

Vol. 14

13 FEBRUARY 2020 13 FEBRUARIE 2020 13 KUNHLOLANJA 2020 No. 2165

PART2 OF 2



	<b>transport</b> Department:         Transport         Province of KwaZulu-Natal		GAZETTE LGKZNG40-2020-JAN REGION: ALL
1)	Application Number: APP0119175	2)	Gazette Number: LGKZNG40-2020-JAN
3)	Applicant: KR HLATSHWAYO ID NO. 7007106325085 Association: BERGVILLE TAXI ASSOCIATION	4)	Applicant Address: P.O BOX 397 BERGVILLE 3350
5)	Existing Licence Holder: NOT APPLICABLE ID NO. NOT APPLICABLE	6)	Existing Licence Holder Address: NOT APPLICABLE
7)	Type of application: NEW OPERATING LICENCE	8)	Operating Licence Number: NOTAVAILABLE
9)	Vehicle Type: MINIBUS	10)	1 X 12 (SEATED) + 0 (STANDING)
11)	Region: UTHUKELA		
12.1	2202EU2202ER00047625 - HAMBROOK TO BERGVILLE FROM HAMBROOK TAXI RANK, STRAIGHT WITH D564, TUR TO WEST STREET, TURN LEFT TO BERGVILLE TAXI RANK		ET TO KINGSWAY, TURN RIGHT INTO TATHAM ROAD, TURN LEFT ME ROUTE.

Sec. 1		<b>transport</b> Department: Transport Province of KwaZulu-Natal		GAZETTE LGKZNG40-2020-JAN REGION: ALL
1)	Application Nun	nber: APP0119333	2)	Gazette Number: LGKZNG40-2020-JAN
3)	Applicant: MA H ID NO. 60011062 Association: BE		4)	Applicant Address: PO BOX 397 BERGVILLE 3350
5)	Existing Licence ID NO. NOT APF	Beneficial Holder: NOT APPLICABLE	6)	Existing Licence Holder Address: NOT APPLICABLE
7)	Type of applicat	ion: NEW OPERATING LICENCE	8)	Operating Licence Number: NOTAVAILABLE
9)	Vehicle Type: M	INIBUS	10)	1 X 15 (SEATED) + 0 (STANDING)
11)	Region: UTHUK	ELA		
12.1	FROM MAMFEM	0047776 - MAMFEMFETHENI TO BERGVILLE FETHENI TAXI RANK STRAIGHT WITH P394, TURI JRN ON THE SAME ROUTE.	N RIGHT TO P11-1, 1	URN RIGHT TO WEST STREET, TURN LEFT TO BERGVILLE TAXI

		<b>transport</b> Department: Fransport Province of KwaZulu-Natal		GAZETTE LGKZNG40-2020-JAN REGION: ALL
1)	Application Numb	er: APP0119339	2)	Gazette Number: LGKZNG40-2020-JAN
3)	Applicant: LA HLC ID NO. 581103064 Association: BER		4)	Applicant Address: PO BOX 397 BERGVILLE KWAZULU-NATAL 3350
5)	Existing Licence H ID NO. NOT APPLI	Holder: NOT APPLICABLE CABLE	6)	Existing Licence Holder Address: NOT APPLICABLE
7)	Type of applicatio	n: NEW OPERATING LICENCE	8)	Operating Licence Number: NOTAVAILABLE
9)	Vehicle Type: MIN	IBUS	10)	1 X 13 (SEATED) + 0 (STANDING)
11)	Region: UTHUKEL	A		
12.1	FROM STULWANE	47773 - STULWANE - BERGVILLE TAXI RANK STRAIGHT WITH D1355, TURN RIGH RGVILLE TAXI RANK AND RETURN ON THE SAM		EFT TO P10-2, TURN TO P11-1, TURN RIGHT TO WEST STREET,

		<b>transport</b> Department: Transport Province of KwaZulu-Natal		GAZETTE LGKZNG40-2020-JAN REGION: ALL
1)	Application Num	nber: APP0119461	2)	Gazette Number: LGKZNG40-2020-JAN
3)	Applicant: SSM ID NO. 66031656 Association: MA		4)	Applicant Address: HOUSE NO:4376 SECTION 3,MADADENI KWAZULU NATAL 2951
5)	Existing Licence ID NO. NOT APP	e Holder: NOT APPLICABLE PLICABLE	6)	Existing Licence Holder Address: NOT APPLICABLE
7)	Type of applicat	tion: ADD AUTHORISATIONS/ROUTES	8)	Operating Licence Number: LGKZN0103001151
9)	Vehicle Type: M	INIBUS	10)	1 X 15 (SEATED) + 0 (STANDING)
11)	Region: AMAJU	BA		
12.1	FROM NEWCAS			ENTER VOORTREKKER STREET TURN LEFT AT KIRKLAND STREET, T, TURN LEFT ENTER LADYSMITH APPROVED TAXI RANK RETURN
12.2	FROM NEWCAS STREET, TURN INDUSTRIAL, TU	RIGHT ENTER ALLEN STREET, TURN LEFT TO N11, TUR	N LEFT TO H	ENTER VOORTREKKER STREET, TURN LEFT TO KIRKLAND ELPMEKKAR ROAD, TURN RIGHT TO PETERS ROAD THROUGH CHURCH STREET, TURN LEFT TO EAST STREET ENTER VEWCASTLE.
12.3	FROM NEWCAS KIRKLAND STRE PETERS ROAD,	ET, TURN RIGHT ENTER ALLEN STREET PROCEED STF TURN RIGHT TO COLENSO ROAD, TURN LEFT TO R103 GHT TO MNGENI ROAD ENTER APPROVED DURBAN TA	RAIGHT, TURI , TURN LEFT	, TURN RIGHT AT VOORTREKKER STREET, TURN LEFT INTO N RIGHT TO N11, TURN LEFT TO HELPMEKKAR, TURN RIGHT TO TO N3, TURN LEFT TO ALICE STREET, TURN LEFT TO ALBERT INER OF UMNGENI ROAD AND OSBORN ROAD. RETURN WITH THE

		transport		GAZETTE
2		Department: Transport		LGKZNG40-2020-JAN
	SAME SAME	Province of KwaZulu-Natal		REGION: ALL
1)	Application Nur	nber: APP0119500	2)	Gazette Number: LGKZNG40-2020-JAN
3)	Applicant: SS Z ID NO. 6711275 Association: HL		4)	Applicant Address: P.O. BOX 599 HLUHLUWE
5)	Existing Licenc ID NO. NOT APP	e Holder: NOT APPLICABLE PLICABLE	6)	3960 <b>Existing Licence Holder Address:</b> NOT APPLICABLE
-	Type of emplies	tion: NEW OPERATING LICENCE	•	Operating Licence Number: NOTAVAILABLE
7) 9)	Vehicle Type: N		8) 10)	1 X 21 (SEATED) + 0 (STANDING)
3) 11)	Region: UMKHA		10)	
12.1	FROM HLUHLUN ROAD, PASS EN PLAZA, PROCE	IELO, BETHAL, KINROSS, LEANDRA, TURN LEFT ONTO	D R29 ROAD, TU D, TURN LEFT	AD, PASS MKUZE, PONGOLA, PIET RETIEF, PROCEED ONTO R29 JRN RIGHT ONTO N17 ROAD, PASS SPRINGS, BRAKPAN TOLL ONTO N17 ROAD PASS CLEVELAND, TURN LEFT ONTO RISSIK T, ENTERING PARK CITY RANK AND RETURN.
12.2	2207TM1205GJ1	0146453 - HLUHLUWE TO GAUTENG		
	ROAD, PASS EN PLAZA, PROCE	IELO, BETHAL, KINROSS, LEANDRA, TURN LEFT ONTO	D R29 ROAD, TU D, TURN LEFT	AD, PASS MKUZE, PONGOLA, PIET RETIEF, PROCEED ONTO R29 JRN RIGHT ONTO N17 ROAD, PASS SPRINGS, BRAKPAN TOLL ONTO N17 ROAD PASS CLEVELAND, TURN LEFT ONTO RISSIK T, ENTERING PARK CITY RANK AND RETURN
12.3	2207TM21007X1	0146456 - HLUHLUWE TAXI RANK TO HLABISA.		
	AND TURN RIGH	IT ONTO P475 ROAD PASS ZIEUNDENI SCHOOL NGOO	DDINI AREA, EZ ESIMBONE STO	IGE FARM AND CROSS N2 ROAD PASS TREE LODGE KWASIMOLO IBAYENI TRIBAL, PASS KWESAMATHONGA, KWATEBA AND TURN DRE CROSS WELA RIVER AND INZIMANENI RIVER PROCEED PASS
12.4	FROM HLUHLUN TURN LEFT ON ONTO 258 ROAL	TO R66 ROAD, GINGINDLOVU PROCEED TO DOKODWE	ENI, TURN RIGH	EMPANGENI RAIL, DLANGEZWA, ON R102 ROAD PASS MTHUNZINI IT ONTO N2 ROAD, TURN LEFT TO TUGELA PLAZA AND RIGHT , TURN RIGHT ONTO D233 ROAD, PROCEED ONTO R102 ROAD, DAD, PASS M43 ROAD TONGAAT.
12.5	2207TM2206LS1	0146451 - HLUHLUWE TO DURBAN		
	TURN LEFT ON ONTO 258 ROAD PASS ESHAKA	TO R66 ROAD, GINGINDLOVU PROCEED TO DOKODWI D MADADENI, PROCEED TO N2 ROAD, TURN RIGHT ON	ENI, TURN RIGH NTO R74 ROAD ED ONTO N2 R	EMPANGENI RAIL, DLANGEZWA, ON R102 ROAD PASS MTHUNZINI IT ONTO N2 ROAD, TURN LEFT TO TUGELA PLAZA AND RIGHT , TURN RIGHT ONTO D233 ROAD, PROCEED ONTO R102 ROAD, DAD, PASS M43 ROAD TONGAAT, TURN LEFT ONTO M41 ROAD,
12.6	2207TM2207441	0051954 - HLUHLUWE TO MTUBATUBA		
				N LEFT ONTO N2 ROAD, PASS BUSHLANDS AREA, MFEKAYI, BA TOWN TAXI RANK AND RETURN USING THE SAME ROUTE.
12.7	2207TM2207441	0146449 - HLUHLUWE TO MTUBATUBA.		
				N LEFT ONTO N2 ROAD, PASS BUSHLANDS AREA, MFEKAYI, BA TOWN TAXI RANK AND RETURN USING THE SAME ROUTE.
12.8	_	146457 - HLUHLUWE TAXI RANK TO NONGOMA TAXI F		
	ZIFUNDENI NGO		EVUKANE ARE	ROAD PASS TREE LODGE TURN RIGHT ONTO P475 ROAD PASS A CROSS IWELA RIVER AND PROCEED TURN RIGHT ONTO R618 RANK AND RETURN TO THE SAME ROUTE.
12.9	2207TM22077Z1	0146452 - HLUHLUWE TO MKUZE		
		VE TOWN, TURN ONTO R22 ROAD, TURN LEFT ONTO XI RANK AND BACK	N2 ROAD, PASS	S NGWENI, MHLOSINGA, BAYALA, TURN RIGHT ONTO ROAD
12.10	2207TM22077Z1	0146461 - HLUHLUWE TO MBAZWANA		
				YAY TURN RIGHT & PROCEED ONTO R22 ROAD. PASS FALSE BAY, D R22 ROAD TO MBAZWANE TAXI RANK AND RETURN TO THE
12.11			N2 ROAD, PASS	S NGWENI, MHLOSINGA, BAYALA, TURN RIGHT ONTO TO MKHUZE
12.12	2207TM2207TM	00051960 - CHARTER SERVICE		
12.42			ZN ONLY. NO F	PICKING UP OR SETTING DOWN OF PASSENGERS EN ROUTE.
12.13		00146454 - NHLWATHI TO HLUHLUWE TAXI RANK.		
40.65	AND PASS ZIFU N2 ROAD PROC	NDENI MACABUZELA AND TURN LÉFT AT NGANWINI ( EED AND PASS MKONGE FARM TO HLUHLUWE TAXI	NTO R22 ROAI	HONGA TURN ONTO P475 PASS ZIBAYENI TRIBAL, NGODINI AREA D PASS SIMOLO AREA TREE LODGE UMZINENE RIVER AND CROSS 'URN.
12.14				
		0KAZI INTO R22 ROAD PASS KWAGIBA SCHOOL, EMAE AS FARM, FALSE BAY TO HLUHLUWE TOWN AND RETU		IDUKU AREA, MAKHASA TRIBAL, PROCEED AND PASS ISIBHIAYI ME ROUTE.

			0 A 7 F 7 F	
		transport	GAZETTE	
Sh		Department: Transport	LGKZNG40-2020-JAN	
	SISTIRUME SAUL	Province of KwaZulu-Natal	REGION: ALL	
12.15	2207TM2207TM0	00146463 - NOMPONDO TO HLUHLUWE TAXI RANK.		
			O R22 ROAD PROCEED AND PASS MAZINYWENI, KWABHEJANE, MGANWINI ID CROSS N2 ROAD MKONGE FARM TO HLUHLUWE AND RETURN TO THE S	
12.16	2207TM2207XJ1	0051955 - HLUHLUWE TO EMPANGENI		
	MBONAMBI ARE		ARM, TURN LEFT ONTO N2 ROAD PROCEED TO MTUBA, KWAMSANE, MFOL EED ONTO D342 ROAD, RICHARDSBAY, TURN RIGHT ONTO N2 ROAD, PASS D BACK.	
12.17	2207TM2207XJ1	0146450 - HLUHLUWE TO EMPANGENI.		
	MBONAMBI ARE		ARM, TURN LEFT ONTO N2 ROAD PROCEED TO MTUBA, KWAMSANE, MFOL EED ONTO D342 ROAD, RICHARDSBAY, TURN RIGHT ONTO N2 ROAD, PASS D BACK.	
12.18	KZNNRCBC601N	IS114874 - HLUHLUWE TO MAKHOWE		
	RIGHT INTO P47 ZINTAMBENE SC	'0 PAS ECHIBINI CHURCH, PASS HLUHLUWE PRIMA	IKHONGO FARM CROSS N2 PASS THREE LODGE, PASS MZINENE RIVER, TU RY SCHOOL PICK AND DROP, TURN RIGHT INTO D1917 GO STRAIGHT PASS NT P470 AGAIN TURN LEFT INTO MAKHOWE PICK AND DROP AND RETURN	5
12.19	KZNNRCBC601N	IS114905 - HLUHLUWE TO NIBELA		
	RIGHT AND PRC	VE TAXI RANK TURN LEFT INTO MAIN ROAD AND TU DCEED WITH R22, PASS RAILWAY LINE, PASS UMZIN FO D675 PASS MDUKU CLINIC STRAIGHT PICK AND	IRN LEFT INTO R22 TURN LEFT ON THE CIRCLE PASS BUILD IT SHOP THEN IENE RIVER GO STRAIGHT PICK AND DROP PASS KASI FARM, PASS BHICA' DROP AND RETURN USING THE SAME ROUTE.	TURN YI RIVER,
12.20	KZNNRCBC601N	IS114936 - HLUHLUWE TO GABADELA		
	TURN RIGHT ON SCHOOL, PASS	I TOP 470 ROAD PICK UP AND DROP PASSENGERS	IRN RIGHT INTO R22 PASS MKONGE FARM CROSS N2 ROAD, TREE LODGE PASS ECHIBINI CHURCH PROCEED PASS UMZINENE RIVER, HLUHLUWE PI DROP PROCEED TO GABADELA PRIMARY SCHOOL AND RETURN TO THE S	RIMARY
12.21	KZNNRCBC601N	IS114967 - HLUHLUWE TO KWAMTHOLE		
	INTO PASS MAC P451 ROAD PICK	ABUZELA RIVER, EZIFUNDENI SCHOOL PICK AND I	INTO R22 PASS MKONGE FARM, CROSS N2ROAD PASS TREE LODGE, TURI ROP PASSENGERS, PROCEED TO NGODINI, EZIBAYENI TRIBAL TURN LEFT E, PASS OPHINDISWENI AREA, MANSIYA SCHOOL TO EMPANZAKAZI AREA	Γ ΙΝΤΟ
12.22	KZNNRCBC601N	IS114998 - HLUHLUWE TO EMPANZAKAZI		
	RIGHT INTO P74 TRIBAL TURN LE	5 ROAD PASS MACABUXELA RIVER, EZIFUNDENI S	INTO R22 ROAD PASS MKONGE FARM, CROSS N2 ROAD, PASS TREE LODG CHOOL, PICK UP AND DROP PASSENGERS, PROCEED TO NGODINI, EZIBAY ERS PASS KWALANGA STORE, PASS OPHINDISWENI AREA, MANSIYA SCHO USING THE SAME ROUTE.	'ENI
12.23	KZNNRCBC601N	IS115029 - HLUHLUWE TO KWAJOBE		
	ROAD, KWAKAA PICK AND DROP	S FARM ISIBHAYI RIVER, PASS MDUKU TRIBAL, MN	ITO R22 ROAD PASS RAILWAY STATION TURN RIGHT ON TO R22 PASS FAL QOBOKAZI TRIBAL, CROSS LOWER MKHUZE RIVER, TURN LEFT ON TO DG2 AREA TO KWAJOBE AREA PICK UP AND DROP PASSENGERS AND RETURN	20 ROAD
12.24	KZNNRCBC601N	IS115060 - HLUHLUWE TO NKUNDUSI		
	AZULU LODGE O MAKE A U-TURN	CROSS HLUHLUWE RIVER PROCEED TO EQAKWINI I ON TO P495 ROAD, TURN LEFT ONTO N2 ROAD, TI	ITO R22 ROAD AND TURN RIGHT ONTO P27 PASS BONAMANZI LODGE, PAS SCHOOL ONTO D1922 ROAD PICK AND DROP PASSENGERS TO NKUNDUSI JRN LEFT INTO D1 23 ROAD PASS KWAMSHENGU FARM PICK AND DROP JSING THE SAME ROUTE TO HLUHLUWE TAXI RANK.	

X		transport		CAZETTE
2		transport Department:		
		Transport		LGKZNG40-2020-JAN
	ANALY SALE	Province of KwaZulu-Natal		REGION: ALL
1)	Application Nur	nber: APP0119545	2)	Gazette Number: LGKZNG40-2020-JAN
3)	Applicant: AR D ID NO. 55051403		4)	Applicant Address: PO BOX 6948
	Association: MA	ADADENI TAXI OWNERS ASSOCIATION		MADADENI KWAZULU-NATAL
	Estation Linear			2951
5)	ID NO. NOT APP	e Holder: NOT APPLICABLE PLICABLE	6)	Existing Licence Holder Address: NOT APPLICABLE
7)			8)	Operating Licence Number: LGKZN0103000460
9) 11)	Vehicle Type: M Region: AMAJU		10)	1 X 15 (SEATED) + 0 (STANDING)
12.1		0189337 - NEWCASTLE TO WITBANK		
	ENTER VOLKRU		NTER WITH SC	O 34 KIRKLAND STREET AND TURN LEFT INTO 31 ALLENSTREET HEOING STREET TURN LEFT TO SYBRAND VAN NIE KERK STREET ETHAL ENTER WITH R545.
12.2	2100F58203DW1	0057647 - NEWCASTLE TO SECUNDA		
	FROM NEWCAS	TLE TAXI RANK EXIT WITH VOLTREK STREET AND TU IOIN N11 ROAD TO VOLKRUST ENTER TO VOLKRUST	IRN LEFT TO R	34 KIRKLAND STREET AND TURN LEFT TO 31 ALLEN STREET AND IEK STREET AND TURN LEFT TO JOUBERT STREET AND TURN
	RIGHT TO DANF	PIENAAR STREET ROAD R23 ENTER TO STANDERTON	WITH BOTHAS	STREET AND TURN RIGHT TO LOMBATH STREET AND TURN LEFT LUTHULI STREET AND TURN LEFT TO SEOKODIBENG ENTER TO
	APPROVED SEC	UNDA TAXI RANK WITH PAUL KRUGER STREET EXIT		
12.3	FROM NEWCAS			4 KIRKLAND STREET AND TURN LEFT 31 ALLEN STREET AND TURN AND TURN LEFT TO JOUBERT AND TURN RIGHT TO DANPIENAAR
	STREET ROAD F		RIGHT TO VR	STREET ENTER TO APPROVED STRANDERTON TAXI RANK EXIT
12.4		0057648 - NEWCASTLE TO ERMELO		
				TO 34 KIRKLAND STREET AND TURN LEFT TO 31 ALLEN STREET NGSNEK STREET AREMESFORT ENTER WITH N11 ROAD TO
	ERMELO WITH P		AND TURN LE	FT TO ENNIS STREET AND TURN RIGHT TO NAUDE STREET TO
12.5		057649 - NEWCASTLE TO PIET RETIET		
				TO R34 KIRKLAND STREET AND TURN LEFT TO 31 ALLEN STREET EET AND TURN RIGHT TO ROAD R543 TO WAKKERSTROOM TO
	AMABOLA ENTE	R WITH R543 TO PIET RETIEF ENTER WITH KRUGER	STREET AND T	URN WITH WEST END STREET AND TURN LEFT WITH BRAND N PIET RETIEF AND RETURN USING THE SAME ROUTE.
12.6		057634 - NEWCASTLE TO PIET RETIEF		REKKER STREET, TURN LEFT INTO ALLEN STREET PROCEED
	STRAIGHT. TUR	N LEFT AT KIRKLAND STREET, TURN LEFT INTO ALLE	EN STREET PRO	DEED STRAIGHT, TURN LEFT NEAR RTI OFFICE ROAD PROCEED STRAIGHT, TURN RIGHT AT DE KOCK STREET INTO R543,
	PROCEED STRA		R543 ENTER V	AN REBECK STREET AT WAKKERSTROOM, TURN LEFT AT KRUGER
12.7		0057657 - NEWCASTLE TO VEREENIGING	-	
				TO 34 KIRKLAND STREET AND TURN LEFT TO 31 ALLEN STREET 'URN RIGHT TO ROAD N3 AND TURN LEFT R54 TO VEREENIGING
	ENTER THE GEI		AND TURN LEFT	TO UNION STREET AND TURN LEFT TO BEACON FIELD ENTER TO
12.8	2100F58207B610	0057659 - NEWCASTLE TO AMERSFOORT		
				KIRKLAND STREET AND TURN LEFT TO 31 ALLEN STREET AND JOIN FOORT ENTER WITH SCHEDING STREET INTO APPROVED TAXI
12.9	RANK AND RET	JRN.		
12.9	FROM NEWCAS			O R34 KIRKLAND STREET AND TURN LEFT TO 31 ALLEN STREET NG STREET, TURN LEFT TO SYBRANDS VAN NIE KERK STREET R39
	TO MARGEZON	ENTER WITH R39 TURN RIGHT TO R17, TURN RIGHT	TO R39 TO BET	THAL TURN LEFT NT7 ERMELO ROAD ENTER TO BETHAL TT TO CLER STREET TO APPROVED TAXI RANK TO BETHAL AND
	RETURN USING	THE SAME ROUTE.		
12.10	FROM NEWCAS			STREET TURN LEFT TO31 ALLEN STREET AND TURN LEFT TO SDORP TAXI RANK AND RETURN USING THE SAME ROUTE.
12.11		0057656 - NEWCASTLE TO FRANKFORT		
	AND TURN LEFT		T TO R34 ENTE	TO 34 KIRKLAND STREET AND TURN LEFT TO 31 ALLEN STREET R WITH BACK STREET FRANKFORT WITH RIGHT AND TURN RIGHT N USING THE SAME ROUTE.
12.12	FROM MADADE			SECTION 5 AND SECTION 2 TURN RIGHT TO MAJUBA COLLEGE
	PASS MAGISTRA STATION KARBO	ATE OFFICE PROCEED TO TURN RIGHT AT INGAGANI DCHEM, TURN LEFT ENTER ROAD N11 AND TURN RIG	E RIVER PROCE	EED TO MATUKUZA ROBOT PROCEED STRAIGHT TO RAILWAY I STREET TO NEWCASTLE LEFT R34 RIGHT R103 RIGHT N3 RIGHT
	M2 NORTH LEFT	TO RAILWAY STREET GERMISTON TAXI RANK AND I	RETURN.	

		<b>transport</b> Department: Transport Province of KwaZulu-Natal		GAZETTE LGKZNG40-2020-JAN REGION: ALL	
1)	Application Nun	nber: APP0119547	2)	Gazette Number: LGKZNG40-2020-JAN	
3)	Applicant: H SU ID NO. 80042605 Association: OL		4)	Applicant Address: P O BOX 60905 EMPANGENI 3880	
5)	Existing Licence ID NO. 69040706	e Holder: ED ZULU 817086	6)	Existing Licence Holder Address: P.O. BOX 7095 EMPANGENI RAIL	
				3910	
7)		tion: NORMAL TRANSFER	8)	Operating Licence Number: LGKZN0703001271	
9)	Vehicle Type: M		10)	1 X 15 (SEATED) + 0 (STANDING)	
11)	Region: UTHUN	GULU			
12.1	FROM OLD ESH	1051587 - OLD ESHOWE TO EMPANGENIE (EKUPHUML OWE,PICK AND DROPS EMHLALINI, ENKWALINI, KWA IA DROP PASSENGERS TO BOXER RANK RETURN DO	AQHAMUKA, MS		
12.2	22071T2207XJ10051588 - OLD ESHOWE (MEVAMHLOPHE) TO EMPANGENI BINGOMA, ESIPHETHWINI, ENQATHAYI,KWAMSWELI, KHELI,QHUBANDABA, MANKWANYANENI, DIPHINI, SUNDWINI, MEVAMHLOPHE DIRECT AND RETURN DQING PICK AND DROPS TO BOXER RANK EMPANGENI.				
12.3	22071T2207XJ10051590 - OLD ESHOWE (NQOLENI) TO EMPANGENI BHOFANISI, DLANGUBO, FASIMBA, KWAMTHEMBU, MNQADAYI, NOMNYAKA, OYEMENI, NGODINI, MAKHEHLE, NTSHELUNTSHELU, MNGAMPONDO TO BOXER RANK, EMPANGENI DIRECT AND RETURN AND DROP DOING THE SAME. ALTERNATIVE ROUTE TO EMPANGENI. TURN LEFT WEIGHTMON, STRAIGHT ALONG BIYELA STREET, TURN RIGHT BRYNE STREET, DROP OFF PASSENGERS, BACK TO THE RANK.				

	transport Department: Transport Province of KwaZulu-Na	atal	GAZETTE LGKZNG40-2020-JAN REGION: ALL		
1)	Application Number: APP0119612	2)	Gazette Number: LGKZNG40-2020-JAN		
3)	Applicant: ME MDLULI ID NO. 7412035775089 Association: BERGVILLE TAXI ASSOCIATION	4)	Applicant Address: P O BOX 397 BERGVILLE KWA-ZULU NATAL 3350		
5)	Existing Licence Holder: NOT APPLICABLE ID NO. NOT APPLICABLE	6)	Existing Licence Holder Address: NOT APPLICABLE		
7)	Type of application: NEW OPERATING LICENC	E 8)	Operating Licence Number: NOTAVAILABLE		
9)	Vehicle Type: MINIBUS	10)	1 X 15 (SEATED) + 0 (STANDING)		
11)	Region: UTHUKELA				
12.1	2203AW21001900047648 - MHLWAZINI TO BERGVILLE FROM MHLAWAZINI TAXI RANK STRAIGHT WITH P394, TURN LEFT TO P10-2, TURN LEFT TO P11-1, TURN RIGHT TO WEST STREET, TURN LEFT TO BERGVILLE TAXI RANK AND RETURN TO THE SAME ROUTE.				

		<b>transport</b> Department: Transport Province of KwaZulu-Natal		GAZETTE LGKZNG40-2020-JAN REGION: ALL	
1)	Application Nun	nber: APP0119739	2)	Gazette Number: LGKZNG40-2020-JAN	
3)	Applicant: TANSNAT COACHLINES (PTY) LTD ID NO. 2001/011994/07 Association: NOT AVAILABLE		4)	Applicant Address: PRIVATE BAG X 6628 NEWCASTLE 2940	
5)	Existing Licence Holder: NOT APPLICABLE ID NO. NOT APPLICABLE		6)	Existing Licence Holder Address: NOT APPLICABLE	
7)	Type of applicat	ion: NEW OPERATING LICENCE	8)	Operating Licence Number: NOTAVAILABLE	
9)	Vehicle Type: B	US	10)	1 X 36+ (SEATED) + 0 (STANDING)	
11)	Region: UTHUK	ELA			
12.1	KZPRERC2794482 - FROM NO.05 GUTENBERG ROAD, NEWCASTLE TO PRE-ARRANGED PICK UP POINTS WITHIN THE PROVINCE OF KWAZULU/NATAL AND FROM SUCH POINT TO POINTS WITHIN THE REPUBLIC OF SOUTH AFRICA AND RETURN.				

		<b>transport</b> Department: Transport Province of KwaZulu-Natal		GAZETTE LGKZNG40-2020-JAN REGION: ALL	
1)	Application Num	nber: APP0119740	2)	Gazette Number: LGKZNG40-2020-JAN	
3)	Applicant: TANS ID NO. 2001/0119 Association: NC		4)	Applicant Address: PRIVATE BAG X 6628 NEWCASTLE 2940	
5)	Existing Licence Holder: NOT APPLICABLE ID NO. NOT APPLICABLE		6)	Existing Licence Holder Address: NOT APPLICABLE	
7)	Type of applicat	ion: NEW OPERATING LICENCE	8)	Operating Licence Number: NOTAVAILABLE	
9)	Vehicle Type: Bl	a	10)	1 X 36+ (SEATED) + 0 (STANDING)	
11)	Region: UTHUK	ELA			
12.1	KZPRERC2794482 - FROM NO.05 GUTENBERG ROAD, NEWCASTLE TO PRE-ARRANGED PICK UP POINTS WITHIN THE PROVINCE OF KWAZULU/NATAL AND FROM SUCH POINT TO POINTS WITHIN THE REPUBLIC OF SOUTH AFRICA AND RETURN.				

		<b>transport</b> Department: Transport Province of KwaZulu-Natal		GAZETTE LGKZNG40-2020-JAN REGION: ALL
1)	Application Num	nber: APP0119742	2)	Gazette Number: LGKZNG40-2020-JAN
3)	Applicant: TANSNAT COACHLINES (PTY) LTD ID NO. 2001/011994/07 Association: NOT AVAILABLE		4)	Applicant Address: PRIVATE BAG X 6628 NEWCASTLE 2940
5)	Existing Licence Holder: NOT APPLICABLE ID NO. NOT APPLICABLE		6)	Existing Licence Holder Address: NOT APPLICABLE
7)	Type of applicat	ion: NEW OPERATING LICENCE	8)	Operating Licence Number: NOTAVAILABLE
9)	Vehicle Type: Bl	s	10)	1 X 36+ (SEATED) + 0 (STANDING)
11)	Region: UTHUK	ELA		
12.1		82 - FROM NO.05 GUTENBERG ROAD, NEWCASTL H POINT TO POINTS WITHIN THE REPUBLIC OF SO		ED PICK UP POINTS WITHIN THE PROVINCE OF KWAZULU/NATAL RETURN.

		<b>transport</b> Department: Transport Province of KwaZulu-Natal		GAZETTE LGKZNG40-2020-JAN REGION: ALL	
1)	Application Nun	nber: APP0119743	2)	Gazette Number: LGKZNG40-2020-JAN	
3)	Applicant: TANSNAT COACHLINES (PTY) LTD ID NO. 2001/011994/07 Association: NOT AVAILABLE		4)	Applicant Address: PRIVATE BAG X 6628 NEWCASTLE 2940	
5)	Existing Licence Holder: NOT APPLICABLE ID NO. NOT APPLICABLE		6)	Existing Licence Holder Address: NOT APPLICABLE	
7)	Type of applicat	ion: NEW OPERATING LICENCE	8)	Operating Licence Number: NOTAVAILABLE	
9)	Vehicle Type: B	SL	10)	1 X 36+ (SEATED) + 0 (STANDING)	
11)	Region: UTHUK	ELA			
12.1	KZPRERC2794482 - FROM NO.05 GUTENBERG ROAD, NEWCASTLE TO PRE-ARRANGED PICK UP POINTS WITHIN THE PROVINCE OF KWAZULU/NATAL AND FROM SUCH POINT TO POINTS WITHIN THE REPUBLIC OF SOUTH AFRICA AND RETURN.				

		<b>transport</b> Department: Transport Province of KwaZulu-Natal		GAZETTE LGKZNG40-2020-JAN REGION: ALL	
1)	Application Nun	nber: APP0119747	2)	Gazette Number: LGKZNG40-2020-JAN	
3)	Applicant: TANSNAT COACHLINES (PTY) LTD ID NO. 2001/011994/07 Association: NOT AVAILABLE		4)	Applicant Address: PRIVATE BAG X 6628 NEWCASTLE 2940	
5)	Existing Licence Holder: NOT APPLICABLE ID NO. NOT APPLICABLE		6)	Existing Licence Holder Address: NOT APPLICABLE	
7)	Type of application: NEW OPERATING LICENCE		8)	Operating Licence Number: NOTAVAILABLE	
9)	Vehicle Type: B	a	10)	1 X 36+ (SEATED) + 0 (STANDING)	
11)	Region: UTHUK	ELA			
12.1	KZPRERC2794482 - FROM NO.05 GUTENBERG ROAD, NEWCASTLE TO PRE-ARRANGED PICK UP POINTS WITHIN THE PROVINCE OF KWAZULU/NATAL AND FROM SUCH POINT TO POINTS WITHIN THE REPUBLIC OF SOUTH AFRICA AND RETURN.				

		<b>transport</b> Department: Transport Province of KwaZulu-Natal		GAZETTE LGKZNG40-2020-JAN REGION: ALL	
1)	Application Num	nber: APP0119748	2)	Gazette Number: LGKZNG40-2020-JAN	
3)	Applicant: TANSNAT COACHLINES (PTY) LTD ID NO. 2001/011994/07 Association: NOT AVAILABLE		4)	Applicant Address: PRIVATE BAG X 6628 NEWCASTLE 2940	
5)	Existing Licence Holder: NOT APPLICABLE ID NO. NOT APPLICABLE		6)	Existing Licence Holder Address: NOT APPLICABLE	
7)	Type of applicat	ion: NEW OPERATING LICENCE	8)	Operating Licence Number: NOTAVAILABLE	
9)	Vehicle Type: Bl	SL	10)	1 X 36+ (SEATED) + 0 (STANDING)	
11)	Region: UTHUK	ELA			
12.1	KZPRERC2794482 - FROM NO.05 GUTENBERG ROAD, NEWCASTLE TO PRE-ARRANGED PICK UP POINTS WITHIN THE PROVINCE OF KWAZULU/NATAL AND FROM SUCH POINT TO POINTS WITHIN THE REPUBLIC OF SOUTH AFRICA AND RETURN.				

		<b>transport</b> Department: Transport Province of KwaZulu-Natal		GAZETTE LGKZNG40-2020-JAN REGION: ALL
1)	Application Nun	nber: APP0119750	2)	Gazette Number: LGKZNG40-2020-JAN
3)	Applicant: TANS ID NO. 2001/011 Association: NC		4)	Applicant Address: PRIVATE BAG X 6628 NEWCASTLE 2940
5)	Existing Licence ID NO. NOT APP	• Holder: NOT APPLICABLE LICABLE	6)	Existing Licence Holder Address: NOT APPLICABLE
7)	Type of applicat	ion: NEW OPERATING LICENCE	8)	Operating Licence Number: NOTAVAILABLE
9)	Vehicle Type: B	s	10)	1 X 36+ (SEATED) + 0 (STANDING)
11)	Region: UTHUK	ELA		
12.1		2 - FROM NO.05 GUTENBERG ROAD, NEWCASTLE H POINT TO POINTS WITHIN THE REPUBLIC OF SC		BED PICK UP POINTS WITHIN THE PROVINCE OF KWAZULU/NATAL RETURN.

		<b>transport</b> Department: Transport Province of KwaZulu-Natal		GAZETTE LGKZNG40-2020-JAN REGION: ALL
1)	Application Nun	nber: APP0119754	2)	Gazette Number: LGKZNG40-2020-JAN
3)	Applicant: TANS ID NO. 2001/011 Association: NC		4)	Applicant Address: PRIVATE BAG X 6628 NEWCASTLE 2940
5)	Existing Licence ID NO. NOT APP	• Holder: NOT APPLICABLE LICABLE	6)	Existing Licence Holder Address: NOT APPLICABLE
7)	Type of applicat	ion: NEW OPERATING LICENCE	8)	Operating Licence Number: NOTAVAILABLE
9)	Vehicle Type: B	a	10)	1 X 36+ (SEATED) + 0 (STANDING)
11)	Region: UTHUK	ELA		
12.1	KZPRERC2794482 - FROM NO.05 GUTENBERG ROAD, NEWCASTLE TO PRE-ARRANGED PICK UP POINTS WITHIN THE PROVINCE OF KWAZULU/NATAL AND FROM SUCH POINT TO POINTS WITHIN THE REPUBLIC OF SOUTH AFRICA AND RETURN.			

		<b>transport</b> Department: Transport Province of KwaZulu-Natal		GAZETTE LGKZNG40-2020-JAN REGION: ALL
1)	Application Nun	nber: APP0119756	2)	Gazette Number: LGKZNG40-2020-JAN
3)	Applicant: TANS ID NO. 2001/011 Association: NC		4)	Applicant Address: PRIVATE BAG X 6628 NEWCASTLE 2940
5)	Existing Licence ID NO. NOT APP	• Holder: NOT APPLICABLE LICABLE	6)	Existing Licence Holder Address: NOT APPLICABLE
7)	Type of applicat	ion: NEW OPERATING LICENCE	8)	Operating Licence Number: NOTAVAILABLE
9)	Vehicle Type: B	s	10)	1 X 36+ (SEATED) + 0 (STANDING)
11)	Region: UTHUK	ELA		
12.1		82 - FROM NO.05 GUTENBERG ROAD, NEWCASTL H POINT TO POINTS WITHIN THE REPUBLIC OF S		BED PICK UP POINTS WITHIN THE PROVINCE OF KWAZULU/NATAL RETURN.

		<b>transport</b> Department: Transport Province of KwaZulu-Natal		GAZETTE LGKZNG40-2020-JAN REGION: ALL
1)	Application Nun	nber: APP0119758	2)	Gazette Number: LGKZNG40-2020-JAN
3)	Applicant: TANS ID NO. 2001/011 Association: NC		4)	Applicant Address: PRIVATE BAG X 6628 NEWCASTLE 2940
5)	Existing Licence ID NO. NOT APP	• Holder: NOT APPLICABLE LICABLE	6)	Existing Licence Holder Address: NOT APPLICABLE
7)	Type of applicat	ion: NEW OPERATING LICENCE	8)	Operating Licence Number: NOTAVAILABLE
9)	Vehicle Type: B	a	10)	1 X 36+ (SEATED) + 0 (STANDING)
11)	Region: UTHUK	ELA		
12.1		2 - FROM NO.05 GUTENBERG ROAD, NEWCASTLI H POINT TO POINTS WITHIN THE REPUBLIC OF SO		ED PICK UP POINTS WITHIN THE PROVINCE OF KWAZULU/NATAL RETURN.

		<b>transport</b> Department: Transport Province of KwaZulu-Natal		GAZETTE LGKZNG40-2020-JAN REGION: ALL
1)	Application Num	<b>ber:</b> APP0119769	2)	Gazette Number: LGKZNG40-2020-JAN
3)	Applicant: B MV ID NO. 63100752 Association: MH		4)	Applicant Address: PO BOX 4245 LADYSMITH 3370
5)	Existing Licence ID NO. NOT APP	Holder: NOT APPLICABLE LICABLE	6)	Existing Licence Holder Address: NOT APPLICABLE
7)	Type of applicat	ion: NEW OPERATING LICENCE	8)	Operating Licence Number: NOTAVAILABLE
9)	Vehicle Type: M	NIBUS	10)	1 X 15 (SEATED) + 0 (STANDING)
11)	Region: UTHUK	ELA		
12.1	1 2202DH2202DH00054592 - MHLUMAYO TAXI RANK TO KWA THUSHANE FROM MHLUMAYO TAXI RANK TO KWA THUSHANE, KWANOGEJANE, MANGWENI , MHLONGAMVULA, LUDIMBI PRIMARY SCHOOL, TURN LEFT HLONYANA, STRAIGHT TO WEENEN TAXI RANK (ONLY DROPPING OF PASSENGERS ALLOWED ) KWAMANKANDANE, TO NTOKOZWENI PRIMARY SCHOOL, LADYSMITH ROAD, TURN LEFT EZINKANTOLO, KWA SHEZI RESIDENTS, FROM EZINKANTOLO BACK TO LADYSMITH ROAD, TURN RIGHT NHLALAKAHLE MISSION , BACK TO LADYSMITH ROAD , TURN RIGHT MAHLABATHINI RESIDENTS NEAR HADEBE RESIDENTS, BACK TO LADYSMITH ROAD, TURN LEFT TO HELPMEKAAR ROAD, TURN LEFT TO N11 TO SHEPSTONE ROAD, TURN LEFT TO FAIRDOUGH STREET TURN RIGHT TO HYDE STREET, INTO GROUP, BACK TO HYDE STREET AND FAIRDOUGH STREET, TURN LEFT TO EGERTON DRIVE, TURN RIGHT TO LYLLE STREET, TO QUEEN STREET , TO POORT ROAD, TURN LEFT BATTERY STREET TO HOSPITAL AND INTO ILLING ROAD TAXI RANK AND RETURN ALONG THE SAME ROUTE.			

		<b>transport</b> Department: Transport Province of KwaZulu-Natal		GAZETTE LGKZNG40-2020-JAN REGION: ALL
1)	Application Nun	nber: APP0119889	2)	Gazette Number: LGKZNG40-2020-JAN
3)	Applicant: TANS ID NO. 2001/011 Association: NC		4)	Applicant Address: PRIVATE BAG X 6628 NEWCASTLE 2940
5)	Existing Licence ID NO. NOT APF	e Holder: NOT APPLICABLE LICABLE	6)	Existing Licence Holder Address: NOT APPLICABLE
7)	Type of applicat	ion: NEW OPERATING LICENCE	8)	Operating Licence Number: NOTAVAILABLE
9)	Vehicle Type: B	SL	10)	1 X 36+ (SEATED) + 0 (STANDING)
11)	Region: UTHUK	ELA		
12.1		32 - FROM NO.05 GUTENBERG ROAD, NEWCASTLI H POINT TO POINTS WITHIN THE REPUBLIC OF SO		ED PICK UP POINTS WITHIN THE PROVINCE OF KWAZULU/NATAL RETURN.

		<b>transport</b> Department: Transport Province of KwaZulu-Natal		GAZETTE LGKZNG40-2020-JAN REGION: ALL
1)	Application Nun	nber: APP0119895	2)	Gazette Number: LGKZNG40-2020-JAN
3)	Applicant: TANS ID NO. 2001/011 Association: NC		4)	Applicant Address: PRIVATE BAG X 6628 NEWCASTLE 2940
5)	Existing Licence ID NO. NOT APF	• Holder: NOT APPLICABLE ·LICABLE	6)	Existing Licence Holder Address: NOT APPLICABLE
7)	Type of applicat	ion: NEW OPERATING LICENCE	8)	Operating Licence Number: NOTAVAILABLE
9)	Vehicle Type: B	a	10)	1 X 36+ (SEATED) + 0 (STANDING)
11)	Region: UTHUK	ELA		
12.1		82 - FROM NO.05 GUTENBERG ROAD, NEWCASTLI H POINT TO POINTS WITHIN THE REPUBLIC OF SC		SED PICK UP POINTS WITHIN THE PROVINCE OF KWAZULU/NATAL RETURN.

		<b>transport</b> Department: Transport Province of KwaZulu-Natal		GAZETTE LGKZNG40-2020-JAN REGION: ALL
1)	Application Nun	nber: APP0119898	2)	Gazette Number: LGKZNG40-2020-JAN
3)	Applicant: TANS ID NO. 2001/011 Association: NC		4)	Applicant Address: PRIVATE BAG X 6628 NEWCASTLE 2940
5)	Existing Licence ID NO. NOT APF	e Holder: NOT APPLICABLE LICABLE	6)	Existing Licence Holder Address: NOT APPLICABLE
7)	Type of applicat	ion: NEW OPERATING LICENCE	8)	Operating Licence Number: NOTAVAILABLE
9)	Vehicle Type: B	SL	10)	1 X 36+ (SEATED) + 0 (STANDING)
11)	Region: UTHUK	ELA		
12.1		32 - FROM NO.05 GUTENBERG ROAD, NEWCASTLI H POINT TO POINTS WITHIN THE REPUBLIC OF SO		ED PICK UP POINTS WITHIN THE PROVINCE OF KWAZULU/NATAL RETURN.

		<b>transport</b> Department: Transport Province of KwaZulu-Natal		GAZETTE LGKZNG40-2020-JAN REGION: ALL
1)	Application Nun	nber: APP0119934	2)	Gazette Number: LGKZNG40-2020-JAN
3)	Applicant: TANS ID NO. 2001/011 Association: NC		4)	Applicant Address: PRIVATE BAG X 6628 NEWCASTLE 2940
5)	Existing Licence ID NO. NOT APP	e Holder: NOT APPLICABLE PLICABLE	6)	Existing Licence Holder Address: NOT APPLICABLE
7)	Type of applicat	ion: NEW OPERATING LICENCE	8)	Operating Licence Number: NOTAVAILABLE
9)	Vehicle Type: B	US	10)	1 X 36+ (SEATED) + 0 (STANDING)
11)	Region: UTHUK	ELA		
12.1		32 - FROM NO.05 GUTENBERG ROAD, NEWCASTLE H POINT TO POINTS WITHIN THE REPUBLIC OF SC		ED PICK UP POINTS WITHIN THE PROVINCE OF KWAZULU/NATAL RETURN.

		<b>transport</b> Department: Transport Province of KwaZulu-Natal		GAZETTE LGKZNG40-2020-JAN REGION: ALL
1)	Application Num	nber: APP0119937	2)	Gazette Number: LGKZNG40-2020-JAN
3)	Applicant: TANS ID NO. 2001/0119 Association: NC		4)	Applicant Address: PRIVATE BAG X 6628 NEWCASTLE 2940
5)	Existing Licence ID NO. NOT APP	Holder: NOT APPLICABLE LICABLE	6)	Existing Licence Holder Address: NOT APPLICABLE
7)	Type of applicat	ion: NEW OPERATING LICENCE	8)	Operating Licence Number: NOTAVAILABLE
9)	Vehicle Type: Bl	a	10)	1 X 36+ (SEATED) + 0 (STANDING)
11)	Region: UTHUK	ELA		
12.1	KZPRERC2794482 - FROM NO.05 GUTENBERG ROAD, NEWCASTLE TO PRE-ARRANGED PICK UP POINTS WITHIN THE PROVINCE OF KWAZULU/NATAL AND FROM SUCH POINT TO POINTS WITHIN THE REPUBLIC OF SOUTH AFRICA AND RETURN.			

	transpo Department: Transport Province of K			GAZETTE LGKZNG40-2020-JAN REGION: ALL	
1)	Application Number: APP0120092		2)	Gazette Number: LGKZNG40-2020-JAN	
3)	Applicant: □ INGCEBO YAMAMBA (PTY) LTD ID NO. 2019/131527/07 Association: BHUKHANANA TAXI /		4)	Applicant Address: PO BOX 8362 EMPANGENI 3880	
5)	Existing Licence Holder: MN MBAT ID NO. 5704255239081	ГНА	6)	Existing Licence Holder Address: PO BOX 8362 EMPANGENI RAIL	
7)	Type of application: RENEWAL AN	D NORMAL TRANSFER	8)	3910 Operating Licence Number: LGKZN0703000332	
7) 9)	Vehicle Type: MINIBUS		8) 10)	1 X 15 (SEATED) + 0 (STANDING)	
11)	Region: UTHUNGULU		10)		
12.1	2207XJ2207XJ00135096 - MANCENCE TO EMPANGENI. START AT MANCENCE P235 TURN LEFT AT ESIHLAHLENI THE FOLLOW THE CIRCLE WHICH TAKES YOU BACK TO P253, THEN YOU TURN RIGHT AT LUWANDA AND TAKE A U- TURN RIGHT AT KHEYIZANA STOP AND GO BACK TO P253 TEN TURN LEFT TO D312 WHICH IS ALSO A CIRCLE AND COME				
	BACK TO P253. FROM P253 THEN TURN LEFT TO JOIN UP R34 WHERE THEY ONLY DROP OFF. THERE IS NO LOADING DROP QALAKABUSHA, THEN STRAIGHT ALONG R34 ROAD, TURN LEFT INTO BIYELA, OFF LOAD AND TURN RIGHT TO BURNE STREET RIGHT DOWN TO MAXWELL, THEN TURN LEFT TO R34 RIGHT DOWN TO OLD MAIN ROAD, TO INYANGA MOTORS TURN RIGHT AND PROCEED TO TANNER ROAD, THEN GANS MOTORS SPARES, TURN LEFT TO ZULMENT CENTRE THEY DROP-OFF, NOT LOADING AND TURN BACK TO EMPANGENI A - RANK OFFLOAD AND BACK SAME ROUTE. IN TERMS OF 0235 THE ROAD, ITS WHERE THEY PICK AND DROP AT ALL STOPS AS WELL LUWAMBA, ESIHLAHLENI, EMONDINI, KWAMAJOMELA				
	ETC, AND AT D312 OF WHICH ALL OF		STOPSAS	WELL LUWAMBA, ESIHLAHLENI, EMONDINI, KWAMAJOMELA	

		<b>transport</b> Department: Transport Province of KwaZulu-Natal		GAZETTE LGKZNG40-2020-JAN REGION: ALL
	Anniestien Nu			Constant Number LOKZNIC 40 2020 JAN
1) 3)	Applicant: VF M ID NO. 7310085		2) 4)	Gazette Number: LGKZNG40-2020-JAN Applicant Address: P O BOX 1006 MERRIVALE 3291
5)	Existing Licenc ID NO. 5308160	e Holder: NN MSHENGU 377083	6)	Existing Licence Holder Address: PO BOX 10006 HOWICK KWA ZULU NATAL
				3291
7)			8)	Operating Licence Number: LGKZN0403002459
9)	Vehicle Type: M Region: UMGUN		10)	1 X 14 (SEATED) + 0 (STANDING)
11) 12.1		0051236 - HOWICK TO MPOPHOMENI		
12.1				
	PASS THE FOLL ROAD, TURN RI STORES, TUMB CHRIS HANI HIG PASS MPOPHO	.OWING LOCATIONS SARMCOL, MIDLANDS HOSPITAL (ENK GHT AT TRAFFIC LIGHTS AT MERRIVALE SHELL SERVICE S LE ROAD, EMAKANINI, N.P.B. AND THEN TURN RIGHT INTO SHWAY THEN TURN LEFT INTO MHLONGO ROAD AT ST. ANN	(AMBINI), TATION, MANDEL/ NE TRANS ASS TRA	ARD STREET, TURN RIGHT INTO R103 MAIN STREET AND THEN GREENFIELD, ESOKENI AND THEN PROCEED INTO ZEEDERBERG TURN RIGHT INTO R617 BOSTON ROAD AND THEN PASS SATAN A HIGHWAY, TURN RIGHT INTO TAMBO ROAD, TURN LEFT INTO SITS TAXI RANK, TURN RIGHT INTO MANDELA HIGHWAY THEN NSITS TAXI RANK AT ANGLICAN CHURCH THEN PROCEED TO
	RANK AND EMH THEN TURN LEF STREET AND TH LEFT INTO GRE INTO MARE STF TURN INTO SOM	ILANGENI THEN TURN RIGHT INTO (R617) BOSTON ROAD AI TT INTO MORLING STREET, TURN RIGHT INTO SOMME STRI HEN TURN LEFT INTO MAIN STREET PASS HALFWAY TOYOT ENDALE SHOPPING CENTRE AND THEN RETURN ALONG M REET, TURN RIGHT INTO KARKLOOF ROAD AND PROCEED MME STREET TAXI RANK.	ND THEN EET TAXI FA, MINI M AIN STRE	PERATE ALONG MANDELA HIGHWAY TILL PASS MPOPHOMENI TAXI FOLLOW FORWARD ROUTE TILL CROSS UMNGENI BRIDGE AND RANK THEN PROCEED STRAIGHT CROSS HARVARD STREET, BELL JARKET, ROMAN CATHOLIC CHURCH, SUNFIELD AND THEN TURN TET TILL TURN LEFT INTO GUSH AVE AT MINI MARKET, TURN RIGHT O MAIN STREET AND TURN RIGHT INTO MORLING STREET AND
12.2	22068322068T10	0051237 - MPOPHOMENI TO PIETERMARITZBURG		
	FROM MPOPHO RIGHT TO JOIN	MENI TAXI RANK PROCEED INTO MANDELA HIGHWAY, TUR (N3) FREEWAY (EAST BOUND) AND THEN OPERATE AS PEP	RN RIGHT R ROUTE	INTO (R617) BOSTON ROAD AND THEN PROCEED TILL TURN (2) TO MASUKWANE TAXI RANK IN PIETERMARITZBURG.
	TILL HOWICK AI			FT TO JOIN (N3) FREEWAY (WEST BOUND) AND THEN PROCEED 6617) BOSTON ROAD AND THEN OPERATE AS PER FORWARD
	BOSHOFF STRE		GERS ON	N ROAD AND CHURCH STREET, BUT AT SELGRO CENTRE ALONG LY AND CONVEY THEM TO MASUKWANE TAXI RANK FREE OF HE TAXI STOPS DESIGNATED BY THE MUNICIPALITY.
12.3	22068A22068T1	0051238 - HOWICK TO HILTON COLLEGE		
	ROUTE (2) TILL			Γ, TURN RIGHT INTO (R103) MAIN STREET AND THEN OPERATE AS AND TURN LEFT INTO (M80) HILTON AVENUE PASS HILTON
	LEFT TO JOIN (I ZEERDERBERG	N3) FREEWAY (WEST BOUND) AND THE PROCEED TILL HOV	VICK ANI L CROSS	E TILL TURN RIGHT INTO (R103) OLD HOWICK ROAD AND TURN ) UNDERBERG OFF RAMP AT THE STOP SIGN TURN RIGHT INTO UMNGENI BRIDGE AND TURN LEFT INTO MORLING STREET, TURN JTE OF (1.1) TO THE AFFECTED AREAS
12.4	22068A22068A0	0051961 - CONDITIONS/RESTRICTIONS		
	1. PASSENGER	S MAY BE PICKED UP AND/OR SET DOWN ONLY AT DESIGN	ATED TA	XI RANK OR TAXI STOP, WHICH SHALL EXCLUDE BUS STOPS.
		ANKING ON PRIVATE PROPERTY IS NOT PERMITTED WITHO THE BOARD BEFORE ISSUE OPERATING LICENCE.	OUT PER	MISSION OF THE LANDLORD, A COPY OF WHICH MUST BE
	OF ACT 22 OF			N A COMMON ROUTE, AS CONTEMPLATED BY SECTION 88 (2) (B) JCH ROUTE IS NOT PERMITTED. A COPY OF SUCH AGREEMENT
		HETHER ON -STREET OR OFF-STREET, ONLY THE TAXIS SESS VEHICLES MUST HOLD ELSEWHERE AT DESIGNATED		NEE ACCOMMODATED IN THE DEMARCATED AREA MAY OCCUPY G AREAS.
	5. RANK PERMI TOWNS AND CI		RESPECT	OF ALL RANKS IN MUNICIPAL ARREARS, IN PARTICULAR MAJOR
	GOOD FAITH AN CONFLICT DUE	ND THAT SUCH ROUTE WILL BE INVALID SHOULD IT TRAN	SPIRE TH	E CONDITION THAT IT HAS BEEN APPROVED AND ALLOCATED IN IAT THE ROUTE OR PORTION THEREOF WILL, OR HAS CAUSED INFORMATION SUPPLIED TO THE BOARD OR AS A RESULT OF AN IE BOARD FOR CORRECTION.
	7. THE VEHICLE	MUST BE COVERED BY MOTOR VEHICLE INSURANCE AS	WELL AS	PERSONAL LIABILITY INSURANCE.

		<b>transport</b> Department: Transport Province of KwaZulu-Natal		GAZETTE LGKZNG40-2020-JAN REGION: ALL
1)	Application Num	nber: APP0120169	2)	Gazette Number: LGKZNG40-2020-JAN
3)	Applicant: VF M ID NO. 73100855	SHENGU	4)	Applicant Address: P O BOX 1006 MERRIVALE 3291
5)	Existing Licence ID NO. 53081603	<b>9 Holder:</b> NN MSHENGU 377083	6)	Existing Licence Holder Address: PO BOX 10006 HOWICK KWA ZULU NATAL
				3291
7)	Type of applicat	ion: DECEASED TRANSFER	8)	Operating Licence Number: LGKZN0403000993
9)	Vehicle Type: M	INIBUS	10)	1 X 13 (SEATED) + 0 (STANDING)
11)	Region: UMGUN	IGUNDLOVU		
	FROM APPROVED TAXI RANK IN HOWICK, SOMME STREET TURN RIGHT INTO HARVARD STREET, TURN RIGHT INTO R103 MAIN STREET AND THEN PASS THE FOLLOWING LOCATIONS SARMCOL, MIDLANDS HOSPITAL (ENKAMBINI), GREENFIELD, ESOKENI AND THEN PROCEED INTO ZEEDERBERG ROAD, TURN RIGHT AT TRAFFIC LIGHTS AT MERRIVALE SHELL SERVICE STATION, TURN RIGHT INTO R617 BOSTON ROAD AND THEN PASS SATAN STORES, TUMBLE ROAD, EMAKANINI, N.P.B. AND THEN TURN RIGHT INTO MANDELA HIGHWAY, TURN RIGHT INTO TAMBO ROAD, TURN LEFT INTO CHRIS HANI HIGHWAY THEN TURN LEFT INTO MHLONGO ROAD AT ST. ANNE TRANSITS TAXI RANK, TURN RIGHT INTO MANDELA HIGHWAY THEN PASS MPOPHOMENI TAXI RANK PROCEED ALONG THE SAME ROAD TILL PASS TRANSITS TAXI RANK, TURN RIGHT INTO MANDELA HIGHWAY THEN PASS MPOPHOMENI TAXI RANK PROCEED ALONG THE SAME ROAD TILL PASS TRANSITS TAXI RANK AT ANGLICAN CHURCH THEN PROCEED TO EBUMNANDINI, MPOPHOMENI CEMENTARY AND WARD 8 (EMASHINGENI). FROM WARD 8 (EMASHINGENI), MPOPHOMENI CEMENTARY AND EBUMNANDINI OPERATE ALONG MANDELA HIGHWAY TILL PASS MPOPHOMENI TAX RANK AND EMHLANGENI THEN TURN RIGHT INTO (R617) BOSTON ROAD AND THEN FOLLOW FORWARD ROUTE TILL CROSS UMNGENI BRIDGE AND THEN TURN LEFT INTO MOLING STREET, TURN RIGHT INTO SOMME STREET TAXI RANK THEN PROCEED STRAIGHT CROSS HARVARD STREET, BEL STREET AND THEN TURN LEFT INTO MAIN STREET PASS HALFWAY TOYOTA, MINI MARKET, ROMAN CATHOLIC CHURCH, SUNFIELD AND THEN TURN LEFT INTO GREENDALE SHOPPING CENTRE AND THEN RETURN ALONG MAIN STREET TILL TURN LEFT INTO GUSH AVE AT MINI MARKET, TURN RIGHT INTO KARKLOF ROAD AND PROCEED LEFT INTO GUSH AVE AT MINI MARKET, TURN RIGHT INTO MARE STREET, TURN RIGHT INTO KARKLOOF ROAD AND PROCEED LEFT INTO MAIN STREET AND TURN LEFT INTO GUSH AVE AT MINI MARKET, TURN RIGHT INTO MARE STREET, TURN RIGHT INTO KARKLOOF ROAD AND PROCEED LEFT INTO MAIN STREET AND TURN RIGHT INTO MORLING STREET AND TURN INTO SOMME STREET TAXI RANK.			
12.2	FROM MPOPHOMENI TAXI RANK PROCEED INTO MANDELA HIGHWAY, TURN RIGHT INTO (R617) BOSTON ROAD AND THEN PROCEED TILL TURN RIGHT TO JOIN (N3) FREEWAY (EAST BOUND) AND THEN OPERATE AS PER ROUTE (2) TO MASUKWANE TAXI RANK IN PIETERMARITZBURG. FROM MASUKWANE TAXI RANK, TURN LEFT INTO (M70) CHURCH STREET, TURN LEFT TO JOIN (N3) FREEWAY (WEST BOUND) AND THEN PROCEED TILL HOWICK AND UNDERBERG OFF RAMP, AT THE STOP SIGN, TURN LEFT INTO (R617) BOSTON ROAD AND THEN OPERATE AS PER FORWARD ROUTE BACK TO MPOPHOMENI. NB: RESTRICTED FROM PICKING UP ON FORWARD ROUTE BETWEEN CHATTERTON ROAD AND CHURCH STREET, BUT AT SELGRO CENTRE ALONG BOSHOFF STREET, ONLY PICK UP MPOPHOMENI AND INTENDED PASSENGERS ONLY AND CONVEY THEM TO MASUKWANE TAXI RANK FREE OF			
12.3	CHARGE, BUT PASSENGERS TO BE DROPPED OFF ALONG THE ROUTE, ONLY AT THE TAXI STOPS DESIGNATED BY THE MUNICIPALITY. 22068A22068T10051238 - HOWICK TO HILTON COLLEGE FROM SOMME STREET TAXI RANK IN HOWICK TURN RIGHT INTO HARVARD STREET, TURN RIGHT INTO (R103) MAIN STREET AND THEN OPERATE AS ROUTE (2) TILL CEDARA INTERCHANGE AND TURN INTO (R103) OLD HOWICK ROAD AND TURN LEFT INTO (M80) HILTON AVENUE PASS HILTON CENTRE AND PROCEED TILL HILTON COLLEGE MAIN ENTRANCE. FROM HILTON COLLEGE (MAIN ENTRANCE) PROCEED ALONG (M80) HILTON AVENUE TILL TURN RIGHT INTO (R103) OLD HOWICK ROAD AND TURN LEFT TO JOIN (N3) FREEWAY (WEST BOUND) AND THE PROCEED TILL HOWICK AND UNDERBERG OFF RAMP AT THE STOP SIGN TURN RIGHT INTO ZEERDERBERG ROAD AND THEN OPERATE AS PER FORWARD ROUTE TILL CROSS UMNGENI BRIDGE AND TURN LEFT INTO MORLING STREET, TURN RIGHT INTO SOMME STREET TAXI RANK AND THEN OPERATE AS PER RETURN ROUTE (1.1) TO THE AFFECTED AREAS			

ð		transport Department:		GAZETTE
Z		Transport Province of KwaZulu-Natal		REGION: ALL
1)	Application Num	nber: APP0120271	2)	Gazette Number: LGKZNG40-2020-JAN
3)	Applicant: C MH ID NO. 60050567 Association: UN		4)	Applicant Address: B1519 UMLAZI TOWNSHIP DURBAN 4066
5)	Existing Licence ID NO. NOT APP	e Holder: NOT APPLICABLE PLICABLE	6)	Existing Licence Holder Address: NOT APPLICABLE
7)	Type of applicat	tion: NEW OPERATING LICENCE	8)	Operating Licence Number: LGKZN1203000258
9)	Vehicle Type: M		10)	1 X 13 (SEATED) + 0 (STANDING)
11)	Region: NINGIZ	MU 2		
12.1	FROM APPROVE MDAKANE ROAD LEFT TO APPRO	D BECOMING ROAD R1902, PICK AND 'DROP, TURN LEFT IN	TO PRINO H LANE, <sup>-</sup>	ROAD, TURN LEFT INTO KING DINGANE LEFT INTO SIBUSISO DE MCWAYIZENI AND TURN LEFT INTO ISIPINGO OLD MAIN ROAD TURN RIGHT INTO NWABI ROAD BACK TO ISIPINGO OLD MAIN E.
12.2	12.2 2202IR2202IR00048886 - CONDITIONS 1. ALL PASSENGERS WILL BE PICKED UP AND DROPPED OFF IN AREAS DESIGNATED BY THE MUNICIPALITY SUCH PURPOSES2. NO PICK UP OF PASSENGERS WILL BE EFFECTED IN AREAS WHICH DO NOT FALL UNDER THE JURISDICTION OF THE ASSOCIATION SAVE PASSENGERS WHO ARE BEING CONVEYED DIRECTLY TO THE STARTING POINT3. ENTRY OR RANKING ON PRIVATE PROPER NOT PERMITTED WITHOUT THE WRITTEN PERMISSION OF THE LANDLORD, A COPY OF WHICH MUST BE SUPPLIED TO THE BOARD.4. WITHOUT HAVING ENTERED INTO AN AGREEMENT WITH OTHER OPERATORS ON A COMMON ROUTE AS CONTEMPLATED SECTION 88(2)(B) OF ACT 22 OF 7 THE PICKING UP OR SETTING DOWN OF PASSENGERS ON SUCH ROUTE IS NOT PERMITTED. A COPY OF SUCH AGREEMENT MUST BE SUPPLIED THE BOARD.5. AT RANKS, WHETHER ON STREET OR OFF STREET, ONLY THE TAXIS THAT CAN BE ACCOMMODATED IN THE DEMARCATED AREA OCCUPY THE RANK. EXCESS VEHICLES MUST HOLD ELSEWHERE.6. NO PICKING UP OR SETTING DOWN OF PASSENGERS PERMITTED ON ROUTE 5 ALONG THE WESTERN FREEWAY (N3) AND THE M13 EITHER WAY.			
12.3	2202IR239IVY00	048878 - UMLAZI TO QUEEN STREET		
	FROM APPROVED TAXI RANK UMLAZI STATION NORTH SIDE INTO SOKESIMBONE ROAD LEFT INTO KING DINGANE BORABORA TURN AROUND TO KING DINGANE, LEFT INTO SIBUSISO MDAKANE ROAD R1902 PICK N' DROP LEFT INTO MANGOSUTHU HIGH WAY PICK 'N DROP LEFT INTO PRINCE MSHIYENI MEMORIAL HOSPITAL, BACK TO MANGOSUTHU HIGHWAY, LEFT INTO R102, RIGHT INTO M4, LEFT INTO MOORE ROAD RIGHT INTO WARWICK AVENUE, TURN RIGHT TO WEST STREET DROP PASSENGERS ALONG WEST STREET RIGHT INTO POINT ROAD RIGHT INTO FISHER STREET, RIGHT INTO SHEPSTONE STREET, LEFT INTO PINE STREET, RIGHT INTO FIELD STREET, LEFT INTO QUEEN STREET TAXI RANK AND PROCEED TO QUEEN STREET RANK.			ITO MANGOSUTHU HIGH WAY PICK 'N DROP LEFT INTO PRINCE 52, RIGHT INTO M4, LEFT INTO MOORE ROAD RIGHT INTO EST STREET RIGHT INTO POINT ROAD RIGHT INTO FISHER
	OR			
		TREET, RIGHT INTO RUSSELL STREET, LEFT INTO LEOPOL ARKET, AND PROCEED TO THE TAXI RANK.	D STREE	T, LEFT INTO MARKET ROAD, INTO THE SERVICE ROAD BEHIND
	RETURN			
	LEFT INTO MOO	RE ROAD, INTO INKOSI ALBERT LUTHULI FREEWAY (M4), A	ND PROG	OLD STREET, LEFT INTO MARKET ROAD, INTO WILLIAMS ROAD, CEED TO UMLAZI ALONG THE FORWARD ROUTE IN REVERSE.
	LUTHULI FREEW		O ROUTE	AMS ROAD, LEFT INTO MOORE ROAD, INTO INKOSI ALBERT IN REVERSE NB:NO PICKING UP OF PASSENGERS IN THE CBD ON
12.4	2202IR239QA300	0048879 - UMLAZI- DALTON ROAD (INANDA NU).		
	INTO SIBUSISO SARNIA ROAD P STOP IN DALTO RETURN.	MDAKANE ROAD BECOMING ROAD R1902, PICK 'N DROP, J0 'ASS ROSSBURGH, RIGHT TURN UMBILO ROAD RIGHT TUR N ROAD.	OINING S N GALE S	LEFT INTO KING DINGANE, BORABORA TURN TO KING DINGANE OUTH COAST ROAD, EDWIN SWALES VC DRIVE, M7 RIGHT INTO STREET TURN RIGHT INTO DALTON ROAD TO APPROVED TAXI
	RIGHT INTO SOU FORWARD ROU	UTH COAST ROAD, INTO MANGOSUTHU HÍGHWAY (M30), RI TE IN REVERSE TO UMLAZI TAXI RANK AT UMLAZI STATION	GHT INT	
12.5	FROM APPROVE BACK INTO KING TURN LEFT INTO	G DINGANE LEFT INTO SIBUSISO MDAKANE ROAD BECOMIN	E RÒAD NG ROAD D, TURN I	TURN LÉFT KING DINGANE, BORABORA ROAD TURN AROUND R1902 PICK 'N DROP, TURN LEFT INTO PRINCE MCWAHYENZI AND RIGHT INTO R102 TURN LEFT INTO PROSPECTION INDUSTRIAL
12.6	2202IR2395FB00	048882 - UMLAZI - SWANFIELD ROAD (ASHLEY).		
	DINGANE LEFT MSHIYENI MEMO TURN LEFT INTO	SIBUSISO MDAKANE ROAD BECOMING ROAD R1902 PICK 'N DRIAL HOSPITAL TURN LEFT TO R102 UMBILO ROAD, BERE D M13 AND TURN LEFT INTO RICHMOND ROAD, TURN RIGH RA ROAD TO APPROVED TAXI STOP IN SWANFIELD ROAD, V	i drop t A road T into a	LEFT KING DINGANE BORABORA TURN AROUND BACK TO KING URN LEFT MANGOSUTHU HIGHWAY PICK 'N DROP PRINCE AND PROCEED INTO AND ALONG THE WESTERN FREEWAY (N3) LEXANDRA ROAD, CLARK ROAD RIGHT INTO MOSS ROAD RIGHT D, AND RETURN ALONG THE SAME ROUTE TO UMLAZI NORTH TAXI

		<b>transport</b> Department: Transport Province of KwaZulu-Natal		GAZETTE LGKZNG40-2020-JAN REGION: ALL
1)	Application Num	iber: APP0120372	2)	Gazette Number: LGKZNG40-2020-JAN
3)	Applicant: VE KI ID NO. 52051557 Association: KLI		4)	Applicant Address: P.O BOX 496 LADYSMITH 3370
5)	Existing Licence ID NO. NOT APP	• Holder: NOT APPLICABLE LICABLE	6)	Existing Licence Holder Address: NOT APPLICABLE
7)	Type of applicat	ion: NEW OPERATING LICENCE	8)	Operating Licence Number: NOTAVAILABLE
9)	Vehicle Type: M	INIBUS	10)	1 X 15 (SEATED) + 0 (STANDING)
11)	Region: UTHUK	ELA		
12.1	A INBOUND: FRC INTO HELPMEKA ROAD, TURN LEF LEFT INTO CRAW INTO MURCHISC LYELL STREET T B. OUTBOUND: I CRASHSHAW RC HELPMEKAAR R ROUTE TWO A. INBOUND : FR INDUSTRIAL ARE	AR ROAD LOAD AND OFFLOAD INTO DANSKRAAL LOA T INTO THOMPSON ROAD INTO ILLING ROAD LOAD AN VSHAW ROAD INTO LYEEL STREET, TURNRIGHT INTO I IN STREET OFFLOAD ALONG MURCHISON TURN LEFT AXI RANK. FROM LYELL STREET TAXI RANK TURN LEFT INTO QUI DAD ALONG CRAWSHAW ROAD INTO NEWCASTLE ROA OAD TURN RIGHT INTO P323 ROAD ALONG P325 ROAD OM EZAKHENI D SECTION BUS TERMINUS STIMELA RO	HAKA STREET ID AND OFFLO ID OFFLOAD A LYELL STREET INTO KING ST EEN STREET,T AD ALONG NEV ) TURN RIGHT	TURN INTO P325 LOAD AND OFFLOAD,ALONG P325 TURN LEFT AD,ALONG HELPMEKAAR ROAD TURN LEFT INTO NEWCASTLE LONG ILLING ROAD TURN RIGHT INTO ALFRED STREET TURN "TAXI RANK.OR PROCEED ALONG ALFRED STREET,TURN LEFT REET TURN LEFT INTO LYELL STREET AND TURN RIGHT INTO "URN RIGHT INTO LYELL STREET ALONG LYEEL STREET INTO WCASTLE ROAD TURN RIGHT INTO HELPMEKAAR ROAD ALONG

		<b>transport</b> Department: Transport			GAZETTE LGKZNG40-2020-JAN	
	ANALYSIA ALLE SALVA	Province of KwaZulu	u-Natal		REGION: ALL	
1)	Application Num	ber: APP0120488		2)	Gazette Number: LGKZNG40-2020-JAN	
3)	Applicant: SA M ID NO. 58080155 Association: MA		SSOCIATION	4)	Applicant Address: P.O BOX 2306 NEWCASTLE 2940	
5)	Existing Licence ID NO. NOT APP	Holder: NOT APPLICABLE LICABLE	=	6)	Existing Licence Holder Address: NOT APPLICABLE	
7)	Type of applicat	on: ADD AUTHORISATION	IS/ROUTES	8)	Operating Licence Number: LGKZN0103001196	
9)	Vehicle Type: M			10)	1 X 15 (SEATED) + 0 (STANDING)	
11)	Region: AMAJUE					
12.1		189337 - NEWCASTLE TO WIT				
	ENTER VOLKRUS R39 TO MARGEZ	ST WITH LAINGSNEK STREET ON ENTER WITH R39 TURN R	TO AMESFOORT N11 ENTER N IGHT TO R17 TURN LEFT TO R	WITH SCH	O 34 KIRKLAND STREET AND TURN LEFT INTO 31 ALLE HEOING STREET TURN LEFT TO SYBRAND VAN NIE KE ETHAL ENTER WITH R545.	
12.2	2100F58203DW10	0057647 - NEWCASTLE TO SE	CUNDA			
	TURN LEFT TO J RIGHT TO DANPI TO BOUMANN ST	OIN N11 ROAD TO VOLKRUST ENAAR STREET ROAD R23 EI TREET R50 AND TURN RIGHT	ENTER TO VOLKRUST WITH I NTER TO STANDERTON WITH TO ROAD R546 AND TURN RIG	LAINGSNI BOTHA S GHT TO A	34 KIRKLAND STREET AND TURN LEFT TO 31 ALLEN ST VEK STREET AND TURN LEFT TO JOUBERT STREET AND STREET AND TURN RIGHT TO LOMBATH STREET AND T A LUTHULI STREET AND TURN LEFT TO SEOKODIBENG E ROSSEAU RETURNING THE SAME ROUTE.	D TURN FURN LEFT
12.3	FROM NEWCAST TO JOIN ROAD N STREET ROAD R	11 TO VOLKRUST TO ENTER 23ENTER STANDERTON WITH	LKTREKER STREET TURN LEF VOLKRUST WITH LAINGSNEK	STREET A	4 KIRKLAND STREET AND TURN LEFT 31 ALLEN STREE AND TURN LEFT TO JOUBERT AND TURN RIGHT TO D/ Y STREET ENTER TO APPROVED STRANDERTON TAXI	ANPIENAAR
12.4	2100F582026010	057648 - NEWCASTLE TO ERM	1ELO			
	AND TURN LEFT ERMELO WITH K	TO JOIN N11 ROAD TO VOLK	RUST ENTER TO VOLKRUST W T TO JOUBERT STREET AND T	/ITH LAIN	TO 34 KIRKLAND STREET AND TURN LEFT TO 31 ALLEI NGSNEK STREET AREMESFORT ENTER WITH N11 ROA FT TO ENNIS STREET AND TURN RIGHT TO NAUDE STF	D TO
12.5	2100F58201I4100	57649 - NEWCASTLE TO PIET	RETIET			
	AND TURN LEFT AMABOLA ENTER	VOLKRUST ROAD N11 ROAD R WITH R543 TO PIET RETIEF	TO VOLKRUST WITH LAINGSN ENTER WITH KRUGER STREE	IEK STRE T AND TL	TO R34 KIRKLAND STREET AND TURN LEFT TO 31 ALLI EET AND TURN RIGHT TO ROAD R543 TO WAKKERSTR. URN WITH WEST END STREET AND TURN LEFT WITH B IN PIET RETIEF AND RETURN USING THE SAME ROUTE	OOM TO RAND
12.6	FROM NEWCAST STRAIGHT. TURN STRAIGHT TO CH PROCEED STRAI	I LEFT AT KIRKLAND STREET HARLESTOWN ENTER LANGS IGHT TO VUKUZAKHE TOWN S	NUS STREET, TURN RIGHT AT , TURN LEFT INTO ALLEN STR NEL STREET AT VOLKRUST P SHIP PROCEED ALONG R543 E	EET PRO ROCEED	REKKER STREET, TURN LEFT INTO ALLEN STREET PRO DCEED STRAIGHT, TURN LEFT NEAR RTI OFFICE ROAD D STRAIGHT, TURN RIGHT AT DE KOCK STREET INTO R AN REBECK STREET AT WAKKERSTROOM, TURN LEFT STRAIGHT VIA DUIKERS DORP (MABLOLA)	PROCEED 543,
12.7	2100F51205S210	057657 - NEWCASTLE TO VEF	REENIGING			
	AND TURN LEFT ENTER THE GEN	TO ROAD R34 TURN RIGHT T GHERTZOG STREET TURN R	O R103 AND TURN LEFT TO R	51 AND TI IRN LEFT	TO 34 KIRKLAND STREET AND TURN LEFT TO 31 ALLER TURN RIGHT TO ROAD N3 AND TURN LEFT R54 TO VER T TO UNION STREET AND TURN LEFT TO BEACON FIEL	EENIGING
12.8	2100F58207B610	057659 - NEWCASTLE TO AM	ERSFOORT			
		LKRUST ENTER VOLKRUST			KIRKLAND STREET AND TURN LEFT TO 31 ALLEN STRE FOORT ENTER WITH SCHEDING STREET INTO APPROV	
12.9	FROM NEWCAST ENTER TO VOLK TO MARGEZON SCHWEPING STR	RUST WITH LAINGSNEK TO A ENTER WITH R39 TURN RIGH	LTREKKER STREET AND TURN MEEFOORT N11 ENTER WITH T TO R17, TURN RIGHT TO R39	SCHEPIN 9 TO BET	O R34 KIRKLAND STREET AND TURN LEFT TO 31 ALLEI NG STREET, TURN LEFT TO SYBRANDS VAN NIE KERK THAL TURN LEFT N17 ERMELO ROAD ENTER TO BETHA HT TO CLER STREET TO APPROVED TAXI RANK TO BET	STREET R39
12.10	FROM NEWCAST		KER STREET TURN LEFT TO 3		STREET TURN LEFT TO31 ALLEN STREET AND TURN LE SDORP TAXI RANK AND RETURN USING THE SAME ROI	
12.11	2100F571005R10	057656 - NEWCASTLE TO FRA	ANKFORT			
	AND TURN LEFT NAMAHADI STRE	TO ROAD R34 TURN RIGHT T ET ENTER INTO APPROVED	O R103 AND TURN LEFT TO R TAXI RANK IN FRANKFORT AN	34 ENTER	TO 34 KIRKLAND STREET AND TURN LEFT TO 31 ALLE R WITH BACK STREET FRANKFORT WITH RIGHT AND T RN USING THE SAME ROUTE.	
12.12	FROM MADADEN PASS MAGISTRA STATION KARBO	TE OFFICE PROCEED TO TUP CHEM, TURN LEFT ENTER RO	WHOLESALE, TURN RIGHT BE RN RIGHT AT INGAGANE RIVER	R PROCE	SECTION 5 AND SECTION 2 TURN RIGHT TO MAJUBA C EED TO MATUKUZA ROBOT PROCEED STRAIGHT TO R N STREET TO NEWCASTLE LEFT R34 RIGHT R103 RIGH	AILWAY

		<b>transport</b> Department: Transport Province of KwaZulu-Natal		GAZETTE LGKZNG40-2020-JAN REGION: ALL
1)	Application Nun	nber: APP0120587	2)	Gazette Number: LGKZNG40-2020-JAN
3)	Applicant: AS M ID NO. 44041701 Association: MA		4)	Applicant Address: PO BOX 51075 OSIZWENI 2951
5)	Existing Licence ID NO. 56022655	e Holder: SL MAZIBUKO 518082	6)	Existing Licence Holder Address: 345A MTHETHWA STREET MOFOLO NORTH SOWETO GAUTENG 1800
7)	Type of applicat	ion: DECEASED TRANSFER AND NEW OPERATING	8)	Operating Licence Number: LKNKZN0117492
9)	Vehicle Type: M	INIBUS	10)	1 X 14 (SEATED) + 0 (STANDING)
11)	Region: AMAJU	ВА		
12.1	FROM MDAKANE NTENDEKA, HAA		WAMAT	, SHARPSTONE LAKE, KALVLAKTE, MBABANE, EMOYENI, HUKUZA JOIN N11 VIA EMMASOTSHENI ENTER ALLEN ST, TURN T ENTER APPROVED NEWCASTLE TAXI RANK AND RETURN.
12.2	FROM MDAKANE FARM, KWARAM JOIN P483, CAV/ ALBERT STREE	ILAN, MAFAHLAWANE, UBUHLEBOMZINYATHI, TOP RANK P2 AN FARM PICK AND DROP PROCEED TO KWAMATHUKUZA 1 F, TURN LEFT KIRKLAND STREET, TURN RIGHT VOORTREKI	296, 42 C URN RIG KER ST,	MFUNDWENI, FAIBREEZE JOIN P296 JOKIS, SPRINGBOK, NAAS OMPLEX OFFLOADING AND LOADING AT ALL POINTS, NINE MILES 3HT ASIPHEPHE DRIVE. ENTER INDUSTRIAL AREA PASS N11 JOIN TURN LEFT TERMINUS ST ENTER TAXI RANK AND RETURN TO STREET. RESCTRICTIONS ? NO RESTRICTION TO AND FROM.
12.3	FROM OSIZWEN	0055826 - OSIZWENI TO KWA-MDAKANE. II (TOP - RANK) P296 ROAD PASS UBUHLEBOMZINYATHI,MA 'UNDWENI,KILKEEL TO APPROVED MDAKANE TAXI RANK.D		/ANE,KWARMLAN,NAAS FARM,SPRINGBOK,JKIS JOIN P38 ROAD ND RETURN.

ð	transport		GAZETTE LGKZNG40-2020-JAN
Z	Transport Province of KwaZulu-Natal		REGION: ALL
1)	Application Number: APP0120602	2)	Gazette Number: LGKZNG40-2020-JAN
3)	Applicant: MJ MTHEMBU ID NO. 5508205530089 Association: CATOR-MANOR TAXI ASSOCIATION	4)	Applicant Address: 2028 FAST TREK EAST MAYVILLE 4091
5)	Existing Licence Holder: NOT APPLICABLE ID NO. NOT APPLICABLE	6)	Existing Licence Holder Address: NOT APPLICABLE
7)	Type of application: NEW OPERATING LICENCE	8)	Operating Licence Number: NOTAVAILABLE
9)	Vehicle Type: MINIBUS	10)	1 X 15 (SEATED) + 0 (STANDING)
11)	Region: DURBAN CENTRAL		
12.1	21004R21004R00047727 - CATO MANOR TO DURBAN		
	ROUTE 2		
	INWARD JOURNEY		
	FROM RANK NO. 70 (DURBAR ROAD) CATO MANOR TO DURBAN (VICTO	RIA STREET	TAXI STOP)
	FROM RANK NO.70 ON DURBAR ROAD, ALONG DUNBAR ROAD, RIGHT IN HIGHWAY, LEFT INTO BRICKFIELD ROAD, LEFT INTO RANDLES ROAD, LI THE N3, LEFT INTO AN OFF-RAMP T BEREA ROAD NORTH, RIGHT INTO E ROAD, INTO WEST STREET LEFT INTO FIELD STREET LEFT INTO QUEEN STREET OPPOSITE SOLDIERS 'WAY BUS RANK.	EFT INTO AN BOTANIC GA	N ONRAMP TO THE WESTERN FREEWAY (N3), EASTBOUND, ALONG ARDENS ROAD, LEFT INTO BEREA ROAD SOUTH, INTO BEREA
	ALTERNATIVE - ROUTE FROM RANK NO.70 ON DUNBAR ROAD ALONG DUNBAR ROAD, LEFT INT BEREA ROAD INTO WEST STREET OR INTO GALE STREET, RIGHT INTO LEFT INTO CANONGATE ROAD AND PROCEED TO CANONGATE SOUTH INTO QUEEN STREET, RIGHT INTO VICTORIA STREET TO THE END POIN	MOORE RO. TAXI RANK}	AD, LEFT INTO WARWICK AVENUE {ALONG WARWICK AVENUE, OR {RIGHT INTO WEST STREET}] - LEFT INTO FIELD STREET, LEFT
	RESTRICTED FROM PICKING UP ALONG BEREA ROAD SOUTH AND WES	ST STREET	
12.2	21004R21004R00047783 - DURBAN METRO TO DURBAN METRO		
	INWARD JOURNEY		
	FROM RANK NO.70 (DUNBAR ROAD) CATO MANOR TO DURBAN (CANON		,
	FROM RANK NO.70 ON DUNBAR ROAD, ALONG DUNBAR ROAD, RIGHT II HIGHWAY, LEFT INTO BRICKFIELD ROAD, LEFT INTO RANDLES ROAD, L ALONG THE N3, LEFT INTO AN OFF-RAMP TO BEREA ROAD NORTH, ALC ROAD, RIGHT INTO LEOPOLD STREET, INTO CANONGATE ROAD AND PF	EFT INTO AN NG BEREA	N ON-RAMP TO THE WESTERN FREEWAY, (N3), EASTBOUND, (N3), ROAD NORTH, INTO OLD DUTCH ROAD, RIGHT INTO MARKET
	RETURN JOURNEY FROM CANONGATE ROAD SOUTH TAXI RANK (DURBAN) TO STARTING F		
	INTO CANONGATE ROAD, INTO WESTERN FREEWAY (N3), WESTBOUND ROAD, RIGHT INTO JAN SMUTS HIGHWAY, LEFT INTO BELLAIR ROAD, R AND PROCEED TO RANK NO:70 ON DUNBAR ROAD.		
	RETURN JOURNEY FROM VICTORIA STREET TAXI STOP TO STARTING POINT: RANK NO:70	(DUNBAR R	DAD) CATO MANOR.
	FROM PICK UP POINT ON VICTORIA STREET, RIGHT INTO QUEEN STREI CANONGATE ROAD, INTO THE WESTERN FREEWAY (N3) WESTBOUND, RIGHT INTO JAN SMUTS HIGHWAY, LEFT INTO BELLAIR ROAD, RIGHT IN PROCEED TO RANK NO:70 ON DUNBAR ROAD.	LEFT INTO A	AN OFF-RAMP TO BRICKFIELD ROAD, LEFT INTO BRICKFIELD ROAD,
12.3	21004R21004R00047785 - CATO MANOR (DUNBAR ROAD) TO DURBAN (C FROM RANK NO.70 DUNBAR ROAD, ALONG DUNBAR ROAD, CROSS OVE LEFT INTO UMKUBAAN DRIVE, RETURN ALONG UMKUBAAN DRIVE, RIG ROAD, AND PROCEED ALONG BELLAIR ROAD TO THE RANK ON BELLAIF HIGHWAY, LEFT INTO BRICKFIELD ROAD, LEFT INTO RANDLES ROAD, LI ALONG THE N3, LEFT INTO AN OFF-RAMP TO BEREA ROAD NORTH INTO STREET, INTO CANONGATE SOUTH TAXI RANK.	ER BOOTH R HT INTO RID R ROAD, AN EFT INTO AN	OAD, INTÓ RIDGE VIEW ROAD, LEFT INTO SUNDERLAND ROAD, GE VIEW ROAD, RIGHT INTO BOOTH ROAD, LEFT INTO BELLAIR D PROCEED ALONG BELLAIR ROAD, RIGHT INTO JAN SMUTS N ON-RAMP TO THE WESTERN FREEWAY (N3), EASTBOUND,
	ALTERNATIVE RIGHT INTO BOTANIC GARDENS ROAD, LEFT INTO BEREA ROAD SOUTH INTO QUEEN STREET, RIGHT INTO VICTORIA STREET TO THE END POIN AS PER 4.2 OR 4.4		
	RETURN FROM VICTORIA STREET TAXI STOP TO STARTING POINT: RANK NO: 70 FROM PICK UP POINT ON VICTORIA STREET, RIGHT INTO QUEEN STREI CANONGATE ROAD INTO THE WESTERN FREEWAY (N3), WESTBOUND, RIGHT INTO JAN SMUTS HIGHWAY, LEFT INTO BELLAIR ROAD, RIGHT IN PROCEED TO RANK NO: 70 DUNBAR.	ET, RIGHT IN LEFT INTO A	NTO RUSSEL STREET, LEFT INTO LEOPOLD STREET, INTO AN OFF-RAMP TO BRICKFIELD ROAD, LEFT INTO BRICKFIELD,
	INTO GALE STREET, RIGHT INTO MOORE ROAD, LEFT INTO WARWICK A PROCEED TO CANONGATE SOUTH TAXI RANK] AND RETURN AS PER 4.3		ONG WARWICK AVENUE, LEFT INTO CANONGATE ROAD AND
	FROM CANONGATE SOUTH TAXI RANK, INTO CANONGATE ROAD, INTO AN OFF-RAMP TO BRICKFIELD ROAD, RIGHT INTO JAN SMUTS HIGHWAY RIDGE VIEW ROAD, LEFT INTO SUNDERLAND ROAD, LEFT INTO UMKUB, ROAD, ACROSS BOOTH ROAD INTO DUNBAR ROAD AND PROCEED TO F	Y, LEFT INTO AAN DRIVE,	D BELLAIR ROAD PROCEED LEFT INTO BOOTH ROAD, LEFT INTO RETURN ALONG UMKUBAAN DRIVE, RIGHT INTO RIDGE VIEW

×.	1/2/4		
		transport	GAZETTE
- Ch		Department:	LGKZNG40-2020-JAN
		Transport	REGION: ALL
	SASIR SASIR	Province of KwaZulu-Natal	REGION. ALL
12.4	21004R21004R0	0049190 - DURBAN METRO TO DURBAN MET	20
	INTO THE N3, W	S WAY TAXI RANK, RIGHT INTO FIELD STREE	T, LEFT INTO LEOPOLD STREET, ALONG LEOPOLD STREET, INTO CANNONGATE ROAD, AMP TO THE N2, ALONG THE N2, LEFT INTO INANDA ROAD OFF RAMP, LEFT INTO INANDA R ANY OF THE ABOVE ROUTES.
12.5	239GUT2001840	0047779 - PUTNEY PLACE (ENSIMBINI) TO DU	RBAN TAXI RANK
	ENSIMBINI (PUT	NEY PLACE) TO DURBAN (VICTORIA STREET	TAXI STOP).
	INTO BOROUGH INTO BRICKFIEL INTO AN OFF-RA	I ROAD, LEFT INTO DUNBAR ROAD, RIGHT IN D ROAD, LEFT INTO RANDLES ROAD, LEFT I MP TO BEREA ROAD NORTH, RIGHT INTO B VITO FIELD STREET, LEFT INTO QUEENS STF	IAN AVENUE AND PUTNEY PLACE/STAFFORD CRESCENT, ALONG NUBIAN AVENUE, LEFT TO WIGGINS ROAD, LEFT INTO BELLAIR ROAD, RIGHT INTO JAN SMUTS HIGHWAY LEFT VTO AN ON-RAMP TO THE WESTERN FREEWAY (N3)EASTBOUND, ALONG THE N3, LEFT DTANIC GARDENS ROAD, LEFT INTO BEREA ROAD SOUTH, INTO BEREA ROAD INTO WEST EET, RIGHT INTO VICTORIA STREET TO THE END POINT OF VICTORIA STREET OPPOSITE
	ALTERNATIVE		
	INTO BOROUGH ROAD INTO WES CANONGATE RC STREET, RIGHT ENSIMBINI (PUT AND PUTNEY PL ROAD, LEFT INT INTO OLD DUTC	I ROAD, RIGHT INTO DUNBAR ROAD, LEFT IN ST STREET OR INTO GALE STREET, RIGHT IN JAD AND PROCEED TO CANONGATE SOUTH INTO VICTORIA STREET TO THE END POINT NEY PLACE) TO DURBAN (CANONGATE SOU ACE/STAFFORD CRESCENT, ALONG NUBIA O AN ON-RAMP TO THE WESTERN FREEWA'	SIAN AVENUE AND PUTNEY PLACE/STAFFORD CRESCENT, ALONG NUBIAN AVENUE, RIGHT TO BOOTH ROAD, INTO FRANCOIS ROAD, LEFT INTO UMBILO ROAD (RIGHT INTO BEREA TO MOORE ROAD, LEFT INTO WARWICK AVENUE {ALONG WARWICK AVENUE, LEFT INTO TAXI RANK) OR RIGHT INTO WEST STREET] LEFT INTO FIELD STREET, LEFT INTO ON VICTORIA STREET OPPOSITE SOLDIER'S WAY BUS RANK. INWARD JOURNEY - FROM TH TAXI RANK/FROM THE STARTING POINT AT THE INTERSECTION OF NUBIAN AVENUE & AVENUE, LEFT INTO BOROUGH ROAD, LEFT INTO DUNBAR ROAD, RIGHT INTO WIGGINS (N3), EASTBOUND, ALONG THE N3, LEFT INTO AN OFF-RAMP TO BEREA ROAD NORTH, INTO LEOPOLD STREET, INTO CANONGATE ROAD AND PROCEED TO THE END POINT AT
	RESTRICTED FF	ROM PICKING UP ALONG BEREA ROAD SOUT	H AND WEST STREET.
	RETURN		
	WESTBOUND LE ROAD, RIGHT IN END POINT AT T	EFT INTO AN OFF-RAMP TO BRICKFIELD ROA ITO WIGGINS ROAD, LEFT INTO DUNBAR RO	BINI (PUTNEY PL.) INTO CANONGATE ROAD, INTO THE WESTERN FREEWAY, (N3), D, LEFT INTO BRICKFIELD ROAD, RIGHT INTO JAN SMUTS HIGHWAY, LEFT INTO BELLAIR ND, RIGHT INTO BOROUGH ROAD, RIGHT INTO NUBIAN AVENUE AND PROCEED TO THE PUTNEY PLACE AND STAFFORD CRESCENT. STARTING POINT: ENSIMB.
12.6	KZPRERC27162	78 - CATO MANOR TO ALBERT LUTHULI HOS	PITAL
	CRESCENT, LEF ZWELABASHA R UMKHUMBANE I MNGOMEZULU, ROAD, RIGHT TO CRESCENT, RIG	T TO REDMOR ROAD, RIGHT TO BOWOOD C (OAD AND RETURN ON ZWELABASHA ROAD, DRIVE AND RETURN ON UMKHUBANE DRIVE LEFT TO RIDGEVIEW ROAD, LEFT TO BOTHI O SUNDERLAND ROAD, RIGHT TO BRAMCOT HIT TO GRANBY PLACE, RETURN ON THE CII	DERLAND ROAD, RIGHT TO HOPEWELL ROAD, RIGHT TO LEY ROAD, LEFT TO BOWOOD RESCENT, LEFT TO UPHILL ROAD, LEFT TO UMKHUMBANE DRIVE, RIGHT TO RIGHT TO UMKHUMBANE DRIVE, RIGHT TO TUTU MNGADI CIRCLE, RIGHT TO LEFT TO RIDGEVIEW ROAD, RIGHT TO RUSSEL MNGOMEZULU AND RETURN ON RUSSEL DLADLA ROAD, RETURN ON THE CIRCLE OF BOTHI DLADLA ROAD, LEFT TO RIDGEVIEW E ROAD, RIGHT TO SUNDERLAND ROAD, LEFT TO AUM ROAD, RIGHT TO BOWOOD RCLE OF GRANBY CRESCENT, LEFT TO BOWOOD ROAD, LEFT TO AUM ROAD, LEFT TO ROAD, LEFT TO NIGELA ROAD TO ALBERT LUTHULI TAXI RANK AND RETURN ON THE
12.7	KZPRERC27163	27 - CATO MANOR TO PINETOWN	
			D WIGGENS ROAD, LEFT TO BELLAIR ROAD, LEFT TO JAN SMUTHS AVENUE, LEFT TO ST SENGERS, LEFT TO MOODIE STREET, RIGHT TO HILL STREET TAXI RANK.
	RETURN ROUTE	<u>-</u>	
			LEFT TO CHAPEL STREET, RIGHT TO CROMPTON ROAD INTO M13, OFF-RAMP TO M13, EFT TO DUNBAR ROAD AND PROCEED TO RANK NO. 70 IN CATO MANOR.

		transport Department:		GAZETTE
4		Transport <b>Province of KwaZulu-Natal</b>		REGION: ALL
1)	Application Num	per: APP0120629	2)	Gazette Number: LGKZNG40-2020-JAN
3)	Applicant: SL MIN ID NO. 720915577 Association: CAT		4)	Applicant Address: P.O BOX 525 BERGVILLE 3350
5)	Existing Licence ID NO. NOT APPL	Holder: NOT APPLICABLE ICABLE	6)	Existing Licence Holder Address: NOT APPLICABLE
7)	Type of application	on: NEW OPERATING LICENCE	8)	Operating Licence Number: NOTAVAILABLE
9)	Vehicle Type: MI		0) 10)	1 X 15 (SEATED) + 0 (STANDING)
11)	Region: DURBAN		,	
12.1	21004R21004R000	47727 - CATO MANOR TO DURBAN		
	ROUTE 2			
	INWARD JOURNE	Y		
		70 (DURBAR ROAD) CATO MANOR TO DURBAN (VICTOR	RIA STREET	TAXI STOP)
	HIGHWAY, LEFT I THE N3, LEFT INT ROAD, INTO WES	NTO BRICKFIELD ROAD, LEFT INTO RANDLES ROAD, LE O AN OFF-RAMP T BEREA ROAD NORTH, RIGHT INTO B	EFT INTO AN OTANIC GA	S ROAD, LEFT INTO BELLAIR ROAD, RIGHT INTO JAN SMUTS I ONRAMP TO THE WESTERN FREEWAY (N3), EASTBOUND, ALONG RDENS ROAD, LEFT INTO BEREA ROAD SOUTH, INTO BEREA RIGHT INTO VICTORIA STREET TO THE END OF POINT ON VICTORIA
	BEREA ROAD INT	0 ON DUNBAR ROAD ALONG DUNBAR ROAD, LEFT INT( O WEST STREET OR INTO GALE STREET, RIGHT INTO N	VOORE RO	OAD INTO FRANCOIS ROAD, LEFT INTO UMBILO ROAD [RIGHT INTO AD, LEFT INTO WARWICK AVENUE (ALONG WARWICK AVENUE, OR (RIGHT INTO WEST STREET)) - LEFT INTO FIELD STREET, LEFT IRIA STREET OPPOSITE SOLDIERS WAY BUS RANK.
	RESTRICTED FRO	M PICKING UP ALONG BEREA ROAD SOUTH AND WES	T STREET	
12.2	21004R21004R000	47783 - DURBAN METRO TO DURBAN METRO		
	INWARD JOURNE FROM RANK NO.7	Y 0 (DUNBAR ROAD) CATO MANOR TO DURBAN (CANONG	GATE SOUT	H TAXI RANK)
	HIGHWAY, LEFT I ALONG THE N3, L	NTO BRICKFIELD ROAD, LEFT INTO RANDLES ROAD, LE	EFT INTO AN NG BEREA	S ROAD, LEFT INTO BELLAIR ROAD, RIGHT INTO JAN SMUTS I ON-RAMP TO THE WESTERN FREEWAY, (N3), EASTBOUND, (N3), ROAD NORTH, INTO OLD DUTCH ROAD, RIGHT INTO MARKET THE END POINT AT CANONGATE SOUTH TAXI RANK.
	RETURN JOURNE FROM CANONGA	Y FE ROAD SOUTH TAXI RANK (DURBAN) TO STARTING P	OINT: RANK	( NO:70 (DURBAR ROAD) CATO MANOR.
	ROAD, RIGHT INT			AN OFF-RAMP TO BRICKFIELD ROAD, LEFT INTO BRICKFIELD /IGGINS ROAD, LEFT INTO DUNBAR ROAD, ALONG DUNBAR ROAD
	RETURN JOURNE FROM VICTORIA	Y STREET TAXI STOP TO STARTING POINT: RANK NO:70 (	DUNBAR RO	DAD) CATO MANOR.
	CANONGATE ROA RIGHT INTO JAN S	AD, INTO THE WESTERN FREEWAY (N3) WESTBOUND, L	EFT INTO A	ITO RUSSEL STREET, LEFT INTO LEOPOLD STREET, INTO N OFF-RAMP TO BRICKFIELD ROAD, LEFT INTO BRICKFIELD ROAD, S ROAD, LEFT INTO DUNBAR ROAD, ALONG DUNBAR ROAD AND
12.3	FROM RANK NO.7 LEFT INTO UMKU ROAD, AND PROO HIGHWAY, LEFT I ALONG THE N3, L	BAAN DRIVE, RETURN ALONG UMKUBAAN DRIVE, RIGH EED ALONG BELLAIR ROAD TO THE RANK ON BELLAIR NTO BRICKFIELD ROAD, LEFT INTO RANDLES ROAD, LE	R BOOTH R IT INTO RID R ROAD, ANI EFT INTO AN	TE SOUTH) OAD, INTO RIDGE VIEW ROAD, LEFT INTO SUNDERLAND ROAD, GE VIEW ROAD, RIGHT INTO BOOTH ROAD, LEFT INTO BELLAIR D PROCEED ALONG BELLAIR ROAD, RIGHT INTO JAN SMUTS I ON-RAMP TO THE WESTERN FREEWAY (N3), EASTBOUND, H ROAD, RIGHT INTO MARKET STREET, RIGHT INTO LEOPOLD
		EET, RIGHT INTO VICTORIA STREET TO THE END POIN		EA ROAD, INTO WEST STREET, LEFT INTO FIELD STREET, LEFT RIA STREET OPPOSITE SOLDIERS WAY BUS RANK AND RETURN
	FROM PICK UP PO CANONGATE ROA RIGHT INTO JAN S	AD INTO THE WESTERN FREEWAY (N3), WESTBOUND, L	T, RIGHT IN EFT INTO A	OAD) CATO MANORS. ITO RUSSEL STREET, LEFT INTO LEOPOLD STREET, INTO IN OFF-RAMP TO BRICKFIELD ROAD, LEFT INTO BRICKFIELD, S ROAD, LEFT INTO DUNBAR ROAD, ALONG DUNBAR ROAD AND
		ET, RIGHT INTO MOORE ROAD, LEFT INTO WARWICK AN NONGATE SOUTH TAXI RANK] AND RETURN AS PER 4.2		ONG WARWICK AVENUE, LEFT INTO CANONGATE ROAD AND
	AN OFF-RAMP TO RIDGE VIEW ROA	BRICKFIELD ROAD, RIGHT INTO JAN SMUTS HIGHWAY	, LEFT INTO AN DRIVE,	REEWAY N3, WESTBOUND, LEFT INTO CANONGATE ROAD, INTO BELLAIR ROAD PROCEED LEFT INTO BOOTH ROAD, LEFT INTO RETURN ALONG UMKUBAAN DRIVE, RIGHT INTO RIDGE VIEW ON DUNBAR ROAD.

		transport	
240		transport	GAZETTE
Sh		Department: Transport	LGKZNG40-2020-JAN
		Province of KwaZulu-Natal	REGION: ALL
12.4	21004R21004R0	0049190 - DURBAN METRO TO DURBAN METRO	
	INTO THE N3, W	S WAY TAXI RANK, RIGHT INTO FIELD STREET, LE	EFT INTO LEOPOLD STREET, ALONG LEOPOLD STREET, INTO CANNONGATE ROAD, TO THE N2, ALONG THE N2, LEFT INTO INANDA ROAD OFF RAMP, LEFT INTO INANDA Y OF THE ABOVE ROUTES.
12.5	239GUT2001840	0047779 - PUTNEY PLACE (ENSIMBINI) TO DURBA	N TAXI RANK
	ENSIMBINI (PUT	NEY PLACE) TO DURBAN (VICTORIA STREET TAX	I STOP).
	INTO BOROUGH INTO BRICKFIEL INTO AN OFF-RA	I ROAD, LEFT INTO DUNBAR ROAD, RIGHT INTO W D ROAD, LEFT INTO RANDLES ROAD, LEFT INTO MMP TO BEREA ROAD NORTH, RIGHT INTO BOTAN YTO FIELD STREET, LEFT INTO QUEENS STREET,	AVENUE AND PUTNEY PLACE/STAFFORD CRESCENT, ALONG NUBIAN AVENUE, LEFT /IGGINS ROAD, LEFT INTO BELLAIR ROAD, RIGHT INTO JAN SMUTS HIGHWAY LEFT AN ON-RAMP TO THE WESTERN FREEWAY (N3)EASTBOUND, ALONG THE N3, LEFT IIC GARDENS ROAD, LEFT INTO BEREA ROAD SOUTH, INTO BEREA ROAD INTO WEST RIGHT INTO VICTORIA STREET TO THE END POINT OF VICTORIA STREET OPPOSITE
	ALTERNATIVE		
	INTO BOROUGH ROAD INTO WES CANONGATE RC STREET, RIGHT ENSIMBINI (PUT AND PUTNEY PL ROAD, LEFT INT INTO OLD DUTC	I ROAD, RIGHT INTO DUNBAR ROAD, LEFT INTO B ST STREET OR INTO GALE STREET, RIGHT INTO N JAD AND PROCEED TO CANONGATE SOUTH TAX. INTO VICTORIA STREET TO THE END POINT ON V NEY PLACE) TO DURBAN (CANONGATE SOUTH T. ACE/STAFFORD CRESCENT, ALONG NUBIAN AV/ O AN ON-RAMP TO THE WESTERN FREEWAY(N3)	AVENUE AND PUTNEY PLACE/STAFFORD CRESCENT, ALONG NUBIAN AVENUE, RIGHT OOTH ROAD, INTO FRANCOIS ROAD, LEFT INTO UMBILO ROAD (RIGHT INTO BEREA /OORE ROAD, LEFT INTO WARWICK AVENUE (ALONG WARWICK AVENUE, LEFT INTO RANK) OR RIGHT INTO WEST STREET) LEFT INTO FIELD STREET, LEFT INTO QUEEN /ICTORIA STREET OPPOSITE SOLDIER'S WAY BUS RANK. INWARD JOURNEY - FROM AXI RANK)FROM THE STARTING POINT AT THE INTERSECTION OF RUBIAN AVENUE ENUE, LEFT INTO BOROUGH ROAD, LEFT INTO DUNBAR ROAD, RIGHT INTO WIGGINS , EASTBOUND, ALONG THE N3, LEFT INTO AN OFF-RAMP TO BEREA ROAD NORTH, D LEOPOLD STREET, INTO CANONGATE ROAD AND PROCEED TO THE END POINT AT
	RESTRICTED FF	ROM PICKING UP ALONG BEREA ROAD SOUTH AN	ID WEST STREET.
	RETURN		
	WESTBOUND LE ROAD, RIGHT IN END POINT AT T	EFT INTO AN OFF-RAMP TO BRICKFIELD ROAD, LE	
12.6	KZPRERC27162	78 - CATO MANOR TO ALBERT LUTHULI HOSPITAL	-
	CRESCENT, LEF ZWELABASHA R UMKHUMBANE I MNGOMEZULU, ROAD, RIGHT TO CRESCENT, RIG	T TO REDMOR ROAD, RIGHT TO BOWOOD CRESS OAD AND RETURN ON ZWELABASHA ROAD, RIGI DRIVE AND RETURN ON UMKHUBANE DRIVE, LEF LEFT TO RIDGEVIEW ROAD, LEFT TO BOTHI DLAI O SUNDERLAND ROAD, RIGHT TO BRAMCOTE RO INT TO GRANBY PLACE, RETURN ON THE CIRCLE	LAND ROAD, RIGHT TO HOPEWELL ROAD, RIGHT TO LEY ROAD, LEFT TO BOWOOD CENT, LEFT TO UPHILL ROAD, LEFT TO UMKHUMBANE DRIVE, RIGHT TO TT O UMKHUMBANE DRIVE, RIGHT TO TUTU MNGADI CIRCLE, RIGHT TO TO RIDGEVIEW ROAD, RIGHT TO RUSSEL MNGOMEZULU AND RETURN ON RUSSEL DLA ROAD, RETURN ON THE CIRCLE OF BOTHI DLADLA ROAD, LEFT TO RIDGEVIEW AD, RIGHT TO SUNDERLAND ROAD, LEFT TO AUM ROAD, RIGHT TO BOWOOD OF GRANBY CRESCENT, LEFT TO BOWOOD ROAD, LEFT TO AUM ROAD, LEFT TO D, LEFT TO NIGELA ROAD TO ALBERT LUTHULI TAXI RANK AND RETURN ON THE
12.7	KZPRERC27163	27 - CATO MANOR TO PINETOWN	
			GGENS ROAD, LEFT TO BELLAIR ROAD, LEFT TO JAN SMUTHS AVENUE, LEFT TO ST GERS, LEFT TO MOODIE STREET, RIGHT TO HILL STREET TAXI RANK.
	RETURN ROUTE	1	
			T TO CHAPEL STREET, RIGHT TO CROMPTON ROAD INTO M13, OFF-RAMP TO M13, TO DUNBAR ROAD AND PROCEED TO RANK NO. 70 IN CATO MANOR.

		transport		CAZETTE
2		Department:		GAZETTE
24		Transport		LGKZNG40-2020-JAN
~	Statisticane State	Province of KwaZulu-Natal		REGION: ALL
1)	Application Num	ber: APP0120663	2)	Gazette Number: LGKZNG40-2020-JAN
3)	Applicant: EB M		4)	Applicant Address:
	ID NO. 66071756 Association: CA	91084 TOR-MANOR TAXI ASSOCIATION		Q1224 UMLAZI TOWNSHIP
				P.O. UMLAZI 4031
5)	Existing Licence ID NO. NOT APP	Holder: NOT APPLICABLE LICABLE	6)	Existing Licence Holder Address: NOT APPLICABLE
7)	Type of applicat	on: NEW OPERATING LICENCE	8)	Operating Licence Number: NOTAVAILABLE
9)	Vehicle Type: M		10)	1 X 15 (SEATED) + 0 (STANDING)
11)	Region: DURBAI		,	
12.1	21004R21004R00	047727 - CATO MANOR TO DURBAN		
	ROUTE 2			
	INWARD JOURNI			
		70 (DURBAR ROAD) CATO MANOR TO DURBAN	(VICTORIA STREET	TAXI STOP)
	HIGHWAY, LEFT THE N3, LEFT IN ROAD, INTO WES	INTO BRICKFIELD ROAD, LEFT INTO RANDLES R TO AN OFF-RAMP T BEREA ROAD NORTH, RIGHT	ROAD, LEFT INTO AI T INTO BOTANIC GA	IS ROAD, LEFT INTO BELLAIR ROAD, RIGHT INTO JAN SMUTS N ONRAMP TO THE WESTERN FREEWAY (N3), EASTBOUND, ALONG IRDENS ROAD, LEFT INTO BEREA ROAD SOUTH, INTO BEREA RIGHT INTO VICTORIA STREET TO THE END OF POINT ON VICTORIA
	BEREA ROAD IN	70 ON DUNBAR ROAD ALONG DUNBAR ROAD, LI TO WEST STREET OR INTO GALE STREET, RIGH INGATE ROAD AND PROCEED TO CANONGATE \$	T INTO MOORE RO SOUTH TAXI RANK	OAD INTO FRANCOIS ROAD, LEFT INTO UMBILO ROAD [RIGHT INTO AD, LEFT INTO WARWICK AVENUE {ALONG WARWICK AVENUE, OR {RIGHT INTO WEST STREET]} - LEFT INTO FIELD STREET, LEFT IRIA STREET OPPOSITE SOLDIERS WAY BUS RANK.
	RESTRICTED FR	OM PICKING UP ALONG BEREA ROAD SOUTH AN	ND WEST STREET	
12.2	21004R21004R00	047783 - DURBAN METRO TO DURBAN METRO		
	INWARD JOURNI FROM RANK NO	EY 70 (DUNBAR ROAD) CATO MANOR TO DURBAN (	CANONGATE SOUT	H TAXI RANK)
	HIGHWAY, LEFT ALONG THE N3,	INTO BRICKFIELD ROAD, LEFT INTO RANDLES R LEFT INTO AN OFF-RAMP TO BEREA ROAD NOR	ROAD, LEFT INTO AI TH, ALONG BEREA	IS ROAD, LEFT INTO BELLAIR ROAD, RIGHT INTO JAN SMUTS N ON-RAMP TO THE WESTERN FREEWAY, (N3), EASTBOUND, (N3), ROAD NORTH, INTO OLD DUTCH ROAD, RIGHT INTO MARKET THE END POINT AT CANONGATE SOUTH TAXI RANK.
	RETURN JOURN FROM CANONG	EY TE ROAD SOUTH TAXI RANK (DURBAN) TO STAI	RTING POINT: RANI	( NO:70 (DURBAR ROAD) CATO MANOR.
	ROAD, RIGHT IN			AN OFF-RAMP TO BRICKFIELD ROAD, LEFT INTO BRICKFIELD VIGGINS ROAD, LEFT INTO DUNBAR ROAD, ALONG DUNBAR ROAD
	RETURN JOURN FROM VICTORIA	EY STREET TAXI STOP TO STARTING POINT: RANK	NO:70 (DUNBAR R	DAD) CATO MANOR.
	CANONGATE RC RIGHT INTO JAN	AD, INTO THE WESTERN FREEWAY (N3) WESTB	OUND, LEFT INTO A	NTO RUSSEL STREET, LEFT INTO LEOPOLD STREET, INTO NN OFF-RAMP TO BRICKFIELD ROAD, LEFT INTO BRICKFIELD ROAD, S ROAD, LEFT INTO DUNBAR ROAD, ALONG DUNBAR ROAD AND
12.3	FROM RANK NO. LEFT INTO UMKU ROAD, AND PRO HIGHWAY, LEFT ALONG THE N3,	IBAAN DRIVE, RETURN ALONG UMKUBAAN DRIV CEED ALONG BELLAIR ROAD TO THE RANK ON I INTO BRICKFIELD ROAD, LEFT INTO RANDLES R	SS OVER BOOTH R /E, RIGHT INTO RID BELLAIR ROAD, AN ROAD, LEFT INTO AI	TE SOUTH) OAD, INTO RIDGE VIEW ROAD, LEFT INTO SUNDERLAND ROAD, GE VIEW ROAD, RIGHT INTO BOOTH ROAD, LEFT INTO BELLAIR D PROCEED ALONG BELLAIR ROAD, RIGHT INTO JAN SMUTS V ON-RAMP TO THE WESTERN FREEWAY (N3), EASTBOUND, H ROAD, RIGHT INTO MARKET STREET, RIGHT INTO LEOPOLD
		REET, RIGHT INTO VICTORIA STREET TO THE EN		EA ROAD, INTO WEST STREET, LEFT INTO FIELD STREET, LEFT RIA STREET OPPOSITE SOLDIERS WAY BUS RANK AND RETURN
	FROM PICK UP F CANONGATE RC RIGHT INTO JAN	AD INTO THE WESTERN FREEWAY (N3), WESTB	N STREET, RIGHT II OUND, LEFT INTO /	OAD) CATO MANORS. ITO RUSSEL STREET, LEFT INTO LEOPOLD STREET, INTO IN OFF-RAMP TO BRICKFIELD ROAD, LEFT INTO BRICKFIELD, S ROAD, LEFT INTO DUNBAR ROAD, ALONG DUNBAR ROAD AND
		ET, RIGHT INTO MOORE ROAD, LEFT INTO WAR NONGATE SOUTH TAXI RANKJ AND RETURN AS		ONG WARWICK AVENUE, LEFT INTO CANONGATE ROAD AND
	AN OFF-RAMP TO RIDGE VIEW ROA	D BRICKFIELD ROAD, RIGHT INTO JAN SMUTS HI	IGHWAY, LEFT INTO UMKUBAAN DRIVE,	REEWAY N3, WESTBOUND, LEFT INTO CANONGATE ROAD, INTO ) BELLAIR ROAD PROCEED LEFT INTO BOOTH ROAD, LEFT INTO RETURN ALONG UMKUBAAN DRIVE, RIGHT INTO RIDGE VIEW ) ON DUNBAR ROAD.

×.	1/2/4		
		transport	GAZETTE
- QL		Department:	LGKZNG40-2020-JAN
		Transport	REGION: ALL
	SASHE SASHE	Province of KwaZulu-Natal	REGION. ALL
12.4	21004R21004R0	0049190 - DURBAN METRO TO DURBAN MET	RO
	INTO THE N3, W	S WAY TAXI RANK, RIGHT INTO FIELD STRE	ET, LEFT INTO LEOPOLD STREET, ALONG LEOPOLD STREET, INTO CANNONGATE ROAD, RAMP TO THE N2, ALONG THE N2, LEFT INTO INANDA ROAD OFF RAMP, LEFT INTO INANDA R ANY OF THE ABOVE ROUTES.
12.5	239GUT2001840	0047779 - PUTNEY PLACE (ENSIMBINI) TO DI	JRBAN TAXI RANK
	ENSIMBINI (PUT	NEY PLACE) TO DURBAN (VICTORIA STREE	TAXI STOP).
	INTO BOROUGH INTO BRICKFIEL INTO AN OFF-RA	I ROAD, LEFT INTO DUNBAR ROAD, RIGHT IN D ROAD, LEFT INTO RANDLES ROAD, LEFT I MP TO BEREA ROAD NORTH, RIGHT INTO E VTO FIELD STREET, LEFT INTO QUEENS STF	BIAN AVENUE AND PUTNEY PLACE/STAFFORD CRESCENT, ALONG NUBIAN AVENUE, LEFT ITO WIGGINS ROAD, LEFT INTO BELLAIR ROAD, RIGHT INTO JAN SMUTS HIGHWAY LEFT NTO AN ON-RAMP TO THE WESTERN FREEWAY (N3)EASTBOUND, ALONG THE N3, LEFT OTANIC GARDENS ROAD, LEFT INTO BEREA ROAD SOUTH, INTO BEREA ROAD INTO WEST REET, RIGHT INTO VICTORIA STREET TO THE END POINT OF VICTORIA STREET OPPOSITE
	ALTERNATIVE		
	INTO BOROUGH ROAD INTO WES CANONGATE RC STREET, RIGHT ENSIMBINI (PUT AND PUTNEY PI ROAD, LEFT INT INTO OLD DUTC	I ROAD, RIGHT INTO DUNBAR ROAD, LEFT IN ST STREET OR INTO GALE STREET, RIGHT II JAD AND PROCEED TO CANONGATE SOUTH INTO VICTORIA STREET TO THE END POINT NEY PLACE) TO DURBAN (CANONGATE SOL ACE/STAFFORD CRESCENT, ALONG NUBIA O AN ON-RAMP TO THE WESTERN FREEWA	BIAN AVENUE AND PUTNEY PLACE/STAFFORD CRESCENT, ALONG NUBIAN AVENUE, RIGHT ITO BOOTH ROAD, INTO FRANCOIS ROAD, LEFT INTO UMBILO ROAD (RIGHT INTO BEREA ITO MOORE ROAD, LEFT INTO WARWICK AVENUE (ALONG WARWICK AVENUE, LEFT INTO TAXI RANK) OR RIGHT INTO WEST STREETJ, LEFT INTO FIELD STREET, LEFT INTO QUEEN ON VICTORIA STREET OPPOSITE SOLDIER'S WAY BUS RANK. INWARD JOURNEY - FROM TH TAXI RANK/FROM THE STARTING POINT AT THE INTERSECTION OF NUBIAN AVENUE N AVENUE, LEFT INTO BOROUGH ROAD, LEFT INTO DUNBAR ROAD, RIGHT INTO WIGGINS Y(N3), EASTBOUND, ALONG THE N3, LEFT INTO AN OFF-RAMP TO BEREA ROAD NORTH, INTO LEOPOLD STREET, INTO CANONGATE ROAD AND PROCEED TO THE END POINT AT
	RESTRICTED FF	ROM PICKING UP ALONG BEREA ROAD SOUT	H AND WEST STREET.
	RETURN		
	WESTBOUND LE ROAD, RIGHT IN END POINT AT 1	EFT INTO AN OFF-RAMP TO BRICKFIELD ROA ITO WIGGINS ROAD. LEFT INTO DUNBAR RO	IBINI (PUTNEY PL.) INTO CANONGATE ROAD, INTO THE WESTERN FREEWAY, (N3), D, LEFT INTO BRICKFIELD ROAD, RIGHT INTO JAN SMUTS HIGHWAY, LEFT INTO BELLAIR AD, RIGHT INTO BOROUGH ROAD, RIGHT INTO NUBIAN AVENUE AND PROCEED TO THE D PUTNEY PLACE AND STAFFORD CRESCENT. D STARTING POINT: ENSIMB.
12.6	KZPRERC27162	78 - CATO MANOR TO ALBERT LUTHULI HOS	PITAL
	CRESCENT, LEF ZWELABASHA R UMKHUMBANE I MNGOMEZULU, ROAD, RIGHT T CRESCENT, RIG SUNDERLAND, I SAME ROUTE.	T TO REDMOR ROAD, RIGHT TO BOWOOD ( OAD AND RETURN ON ZWELABASHA ROAD DRIVE AND RETURN ON UMKHUBANE DRIVE LEFT TO RIDGEVIEW ROAD, LEFT TO BOTHI D SUNDERLAND ROAD, RIGHT TO BRAMCOT IHT TO GRANBY PLACE, RETURN ON THE CI RIGHT TO BOOTH ROAD, RIGHT TO BELLAIR	NDERLAND ROAD, RIGHT TO HOPEWELL ROAD, RIGHT TO LEY ROAD, LEFT TO BOWOOD RESCENT, LEFT TO UPHILL ROAD, LEFT TO UMKHUMBANE DRIVE, RIGHT TO RIGHT TO UMKHUMBANE DRIVE, RIGHT TO TUTU MNGADI CIRCLE, RIGHT TO , LEFT TO RIDGEVIEW ROAD, RIGHT TO RUSSEL MNGOMEZULU AND RETURN ON RUSSEL DLADLA ROAD, RETURN ON THE CIRCLE OF BOTHI DLADLA ROAD, LEFT TO RIDGEVIEW E ROAD, RIGHT TO SUNDERLAND ROAD, LEFT TO AUM ROAD, RIGHT TO BOWOOD RCLE OF GRANBY CRESCENT, LEFT TO BOWOOD ROAD, LEFT TO AUM ROAD, LEFT TO ROAD, LEFT TO NIGELA ROAD TO ALBERT LUTHULI TAXI RANK AND RETURN ON THE
12.7	KZPRERC27163	27 - CATO MANOR TO PINETOWN	
			O WIGGENS ROAD, LEFT TO BELLAIR ROAD, LEFT TO JAN SMUTHS AVENUE, LEFT TO ST SENGERS, LEFT TO MOODIE STREET, RIGHT TO HILL STREET TAXI RANK.
	RETURN ROUTE	E	
			LEFT TO CHAPEL STREET, RIGHT TO CROMPTON ROAD INTO M13, OFF-RAMP TO M13, LEFT TO DUNBAR ROAD AND PROCEED TO RANK NO. 70 IN CATO MANOR.

		<b>transport</b> Department: Transport Province of KwaZulu-Natal		GAZETTE LGKZNG40-2020-JAN REGION: ALL
1)	Application Nun	nber: APP0120692	2)	Gazette Number: LGKZNG40-2020-JAN
3)	Applicant: SS BI ID NO. 59021152	UTHELEZI	4)	Applicant Address: P.O.BOX 3737 EMONDLO VRYHEID KWAZULU-NATAL
5)	Existing Licence ID NO. NOT APP	e Holder: NOT APPLICABLE PLICABLE	6)	3105 Existing Licence Holder Address: NOT APPLICABLE
7)	Type of applicat	ion: NEW OPERATING LICENCE	8)	Operating Licence Number: 1269157
9)	Vehicle Type: M	INIBUS TAXI	10)	1 X 9-16 (SEATED) + 0 (STANDING)
11)	Region: ZULULA	AND	-	
12.1	2207W31205GJ1	0054643 - MVUNYANE TO JOHANNESBURG		
	TAKE R34, PASS STANDERTON, T	UTRECHT, UNTIL YOU REACH N11, TURN RIGHT TO VOLKS	RUST, L OSLOO	NQUTU, BLOODRIVER ROAD, TURN RIGHT AND PASS BLOODRIVER SING R23, CONTINUE ON P4/6, THAT BECOMES P4/5, CONTINUE RUS TAXI RANK, OFF LOAD PASSENGERS AND PROCEED ALONG ETURN ALONG THE SAME ROUTE.
12.2	2207XJ2202BQ10	0054640 - MVUNYANE TO NEWCASTLE		
	R34, AND PASS		RN LEFT	HE INTERSECTION OF NQUTU TO BLOOD RIVER, PROCEED ALONG INTO N11 TURN LEFT SHORTLY AND TURN RIGHT INTO R84 INTO AME ROUTE.
12.3	2207XJ2206LS10	0054644 - MVUNYANE TO DURBAN		
	VRYHEID INTO F R23 INTO STANC		MOTH I	NTO R32 AND PASS ESHOWE INTO R20, PASS GINGINDLOVU INTO NTO UMGENI ROAD, PASS DURBAN STATION INTO SOLDIERS WAY,
12.4	2207XJ2207BP10	0054641 - MVUNYANE TO DUNDEE		
	PASS GRACE IN			258, TURN RIGHT MONDLO, AND PROCEED AND PASS NKANDE EE TAXI RANK AND PROCEED TO, TURN TO THE RANK, OFF LOAD
12.5	2207XJ2207GY10	0054642 - MVUNYANE TO NQUTU		
	OFF LOAD AND	PICK UP PASSENGERS AND RETURN ALONG THE SAME ROU		P258 INTO R9, TURN LEFT AND PROCEED TO NQUTU TAXI RANK,
12.6	2207XJ2207J510	054638 - MVUNYANE TO VRYHEID		
	REACH EMONDL		ROAD, T	ET P258 WHICH IS MONDLO, NQUTU ROAD, TURN RIGHT UNTIL YOU JRN LEFT R14 TO VRYHEID INTO VRYHEID ROAD, INTO R34, TURN UP AND RETURN,

		transport			GAZETTE
27		Department:			LGKZNG40-2020-JAN
R	TOTOLOGIE SUIT	Transport Province of KwaZulu-N	atal		REGION: ALL
1)	Application Nur	nber: APP0120737		2)	Gazette Number: LGKZNG40-2020-JAN
3)	Applicant: SP D ID NO. 8103035	UBE		-, 4)	Applicant Address: A1288 NEWTOWN AREA INANDA 4309
	Existing Licenc ID NO. NOT APF	e Holder: NOT APPLICABLE PLICABLE		6)	Existing Licence Holder Address: NOT APPLICABLE
7)	Type of applica	tion: NEW OPERATING LICENC	E	8)	Operating Licence Number: NOTAVAILABLE
	Vehicle Type: M	INIBUS		10)	1 X 15 (SEATED) + 0 (STANDING)
11)	Region: GREAT	ER NORTH			
12.1	2206LS2206LS0	0054209 - UMDLOTI TO DURBAN			
	ON-RAMP M4 SO ON-RAMP M4 SO GREY STREET, WAY IN THE RE	DUTH TO DURBAN, RIGHT ORDINA PRINCE EDWARD STREET TAXI R4 VERSE DIRECTION.	A ROCKS DRIVE, LIGHTHOUS NCE ROAD, BECOMING LEO ANK AND RETURN, LEFT FIE	SE ROA	TO AN AD, LEFT TANNAGER WAY, LAGOON DRIVE, LIGHTHOUSE ROAD STREET, RIGHT WARWICK AVENUE, RIGHT ALICE STREET, RIGHT REET, RIGHT OLD FORT ROAD, LEFT M4, HENCE ALONG THE SAME
12.2	2206LS2206LS0	0054210 - WATERLOO TO DURBAN			
	TO ROAD M27, I ALICE STREET,	//24 OFF RAMP SOUTH ALONG M4, RIGHT INTO GREY STREET, LEFT	INTO STANGER STREET, RI INTO PRINCE EDWARD STRI	GHT IN EET TA	
		MON ROAD 2028, CROCODILE ROA			LOVISA ROAD, ROAD 20214, STIFANOT ROAD, ROAD 20114, LILLY TO M4 OFF – RAMP SOUTH ALONG M4 TO -
	UMHLANGA RO ROAD M4 SOUT		ROCKS DRIVE, BECOMING L	GHTH	OUSE ROAD, TANNAGER WAY, LAGOON DRIVE, LIGHTHOUSE
	SECOND ALTER	NATIVE.			
	AVENUE, RIGHT	LINK ROAD, RIGHT RODGE ROAD	TO M4 ON-RAMP ALONG M4	INTO	IE, AND TURN AROUND AT THE TAXI RANK ON ARMSTRONG STANGER STREET, RIGHT ORDINANCE ROAD, INTO LEOPOLD ET, LEFT INTO PRINCE ALFRED STREET TAXI RANK.
	RETURN ROUTE	E.			
12.3	ALONG THE ALT	DWARD STREET, LEFT INTO FIELI ERNATIVES SET OUT ABOVE IN R 0054211 - WATERLOO TO VERULAI	EVERSE.	FORT	ROAD, LEFT INTO STANGER STREET INTO M4 AND PROCEED
12.5				DECK	ER ROAD, STIFANAT ROAD 20214, PYTHON ROAD, WOODPECKER
	ROAD TO M27 A (B). FROM APPF	LONG M27 TO THE TAXI RANK IN I	RELAND STREET AND RETU ), CROCODILE ROAD, TO RC	RN AL AD 202	ONG THE SAME ROUTE. 250, ROAD 2026, LOVISA ROAD, 2028, CROCODILE ROAD, PLUM
	FIRST ALTERNA	TIVE			
		HE ROUTES AS SET OUT IN PARA RELAND STREET TAXI RANK AND I			TO LOTUS ROAD, TEMPLE VALLEY, GARLAND STREET, MOSS
	SECOND ALTER	NATIVE			
12.4		ANK PROCEED TO SOUTH RIDGE, 0054212 - WATERLOO TO PHOENIX		GE, M2	27 TO WATERLOO.
12.4					ER ROAD, STIFANAT ROAD 20214, PYTHON ROAD, WOODPECKER
	RÓAD TO M27 T				R ROAD, STIFANAT ROAD 20214, PTTHON ROAD, WOODPECKER Y, PROCEED ALONG PHOENIX HIGHWAY TO PHOENIX PLAZA TAXI
	20113, LEMON F PROCEED ALON	COAD 2028, CROCODILE ROAD, PLI IG PHOENIX P1929 TAXI RANK ANI	UM STREET ON M27 TO M4 ( D RETURN ALONG THE SAM	ON RAI	6, LOVISA ROAD 20214, STIFANAT ROAD, ROAD 20114, LILLY ROAD MP SOUTH TO R79, OTTAWA R102 TO PHOENIX HIGHWAY, TE.
12.5		0054213 - PIESANG TO KWAMASHU			
		ROAD 108466 (NEW ROAD) LEFT I AD TO RANK AND RETURN ALONG		) NYAI	LA ROAD, LEFT INTO SIBISI ROAD, RIGHT BHEJANE ROAD, RIGHT
12.6	2206LS2206LS0	0054214 - PIESANG TO DURBAN			
	TO SOLDIERS V	AY TAXI RANK, RIGHT INTO FIELD	STREET, LEFT INTO LEOPC	LD ST	ESS ROAD BECOMING ROAD 102 UMNGENI ROAD, SOLDIERS WAY REET TO CENTENARY ROAD RANK.
	OFF RAMP WITH	I INANDA RÒAD, LEFT M21 INANDA	A ROAD THROUGH SPRINGF	IELD P	ESS ROAD RIGHT BECOMING R102, M25, RIGHT ALONG N2 TO N2 ARK, RIGHT NORTH COAST ROAD, BECOMING UMNGENI ROAD, D PICKING UP OF PASSENGERS ALONG UMNGENI ROAD).
	OFF RAMPWITH	M21 AND UMNGENI LEFT M19, INT LEFT INTO LEOPOLD STREET, WA	FO UMNGENI M19 CONNAUG	HT BR	ESS ROAD BECOMING ROAD 102 M25, RIGHT N2 ALONG N2 TO ITS IDGE, UMNGENI ROAD SOLDIERS WAY TAXI RANK, RIGHT INTO OAD TAXI RANK.(NO PICKING UP OF PASSENGERS ALONG

	transport Department: Transport Province of KwaZulu-Natal		GAZETTE LGKZNG40-2020-JAN REGION: ALL
1)	Application Number: APP0120751	2)	Gazette Number: LGKZNG40-2020-JAN
3)	Applicant: BT KHULU ID NO. 6201195677081 Association: MAHLABATHINI-ULUNDI TRANS. ASSO	4) CIATION	Applicant Address: P.O BOX 814 ULUNDI 3838
5)	Existing Licence Holder: NOT APPLICABLE ID NO. NOT APPLICABLE	6)	Existing Licence Holder Address: NOT APPLICABLE
7)	Type of application: NEW OPERATING LICENCE	8)	Operating Licence Number: NOTAVAILABLE
9)	Vehicle Type: MINIBUS	10)	1 X 15 (SEATED) + 0 (STANDING)
11)	Region: ZULULAND		
12.1	2206YH11008Z10051912 - ULUNDI TO JOHANNESBURG		
	PASSING VOLKRUST AND JOIN N3 NORTH AND TURN LEF	T INTO VOSLOORUS TAXI	UTH, PROCEED AND JOIN R34 NORTH, JOIN N11 NORTH TO R23 RANK, OFFLOAD AND REJOIN N3 NORTH. JOIN M1 NORTH INTO M2 5 STREET AND TURN LEFT INTO WANDERERS STREET, PARK CITY IE SAME ROUTE.
12.2	2206YH21004R10051909 - ULUNDI TO DURBAN		
	STRAIGHT INTO N3. PROCEED ALONG N3 UNTIL DURBAN TURN RIGHT INTO OSBORNE TAXI RANK (DURBAN STATI	, TURN LEFT INTO ALICE S ON) OFF-LOAD AND LOAD, IMHLANGA RIDGE INTO N2	ROCEED LEFT ALONG R66 UNTIL JOINING DOKODWENI RAM PLAZA TREET AND OFF-LOAD, TURN RIGHT UMNGENI ROAD (R102) AND PROCEED WITH STAMFORT HILL ROAD AND TURN RIGHT INTO NORTH OR PROCEED WITH M4 NORTH AND JOIN N2 NORTH AT E.
12.3	2206YH2206Y410051906 - ULUNDI TO MELMOTH		
	MELMOTH, TURN LEFT INTO VICTORIA STREET INTO MEL	MOTH TAXI RANK. RETUR	O KIND DINIZULU HIGHWAY (R66) AND JOIN R34, TURN LEFT TO IN TO ULUNDI PLAZA TAXI RANK USING THE SAME ROUTE.
12.4	2206YH2206YH00051915 - ULUNDI TO NQUTHU VIA BABAN	IANGO	
			UTH AND JOIN R68 TO BABANANGO, OFF-LOAD AT BABANANGO RETURN BACK TO ULUNDI PLAZA TAXI RANK USING THE SAME
12.5	2206YH22076I10051908 - ULUNDI TO NONGOMA		
	TO NONGOMA, OFF-LOAD AND LOAD. RETURN TO ULUN		O KIND DINIZULU HIGHWAY, TURN RIGHT INTO R66 AND PROCEED 3 THE SAME ROUTE.
12.6	2206YH2207EP10051913 - ULUNDI TO NKANDLA		
	FROM ULUNDI PLAZA TAXI RANK JOIN PRINCESS MAGOO PROCEED TO NKANDLA TAXI RANK, OFF-LOAD AND LOAI	GO ROAD AND JOIN R66 SC D. RETURN TO ULUNDI PL	UTH AND JOIN R68 NORTH. TURN LEFT INTO NKANDLA ROAD AND AZA TAXI RANK USING THE SAME ROUTE.
12.7	2206YH2207J510051907 - ULUNDI TO VRYHEID		
	PROCEED ALONG THE ROAD INTO VRYHEID AND JOIN CI	HURCH STREET INTO VRY	O KIND DINIZULU HIGHWAY (R66). TURN LEFT INTO R34 AND HEID PLAZA TAXI RANK, OFF-LOAD AND LOAD. PROCEED TO URN TO ULUNDI PLAZA TAXI RANK USING THE SAME ROUTE.
12.8	2206YH2207XJ10051905 - ULUNDI TO EMPANGENI		
	FROM ULUNDI PLAZA TAXI RANK JOIN PRINCESS MAGOO BIYELA STREET TO OK TAXI RANK, OFFLOADING AND LO PLAZA TAXI RANK USING THE SAME ROUTE.	GO ROAD AND PROCEED T ADING , REJOIN R34 TO M/	O KIND DINIZULU HIGHWAY (R66) AND JOIN R34 AND TURN INTO AXWELL OLD TAXI RANK LOAD AND OFF-LOAD. RETURN TO ULUNDI
12.9	2206YH2209QU10051910 - ULUNDI TO MANDINI		
	FROM ULUNDI PLAZA TAXI RANK JOIN PRINCESS MAGOO GINGINDLOVU, TURN RIGHT INTO MANDINI ROAD AND PE SAME ROUTE.		ROCEED UNTIL JOINING R102 AND TURN RIGHT PASSING A TAXI RANK. RETURN TO ULUNDI PLAZA TAXI RANK USING THE

×.	1000			
		transport		GAZETTE
- 4		Department:		LGKZNG40-2020-JAN
		Transport		REGION: ALL
	SAME SAME	Province of KwaZulu-Natal		REGION. ALL
1)	••	nber: APP0120753	2)	Gazette Number: LGKZNG40-2020-JAN
3)	Applicant: EP M ID NO. 70092358		4)	Applicant Address: PO BOX 939
		HLABATHINI-ULUNDI TRANS. ASSOCIATION		MAHLABATHINI 3865
5)	Existing Licence ID NO. NOT APP	e Holder: NOT APPLICABLE PLICABLE	6)	Existing Licence Holder Address: NOT APPLICABLE
7)	Type of applicat	ion: NEW OPERATING LICENCE	8)	Operating Licence Number: NOTAVAILABLE
9)	Vehicle Type: M		10)	1 X 15 (SEATED) + 0 (STANDING)
11)	Region: ZULULA			
12.1	2206YH11008Z10	0051912 - ULUNDI TO JOHANNESBURG		
	PASSING VOLKF EAST TURNING	RUST AND JOIN N3 NORTH AND TURN LEFT INTO VOSLOORI	JS TAXI VILLIER	DUTH, PROCEED AND JOIN R34 NORTH, JOIN N11 NORTH TO R23 RANK, OFFLOAD AND REJOIN N3 NORTH. JOIN M1 NORTH INTO M2 5 STREET AND TURN LEFT INTO WANDERERS STREET, PARK CITY HE SAME ROUTE.
12.2	2206YH21004R1	0051909 - ULUNDI TO DURBAN		
	STRAIGHT INTO TURN RIGHT INT ARGYLE STREE	N3. PROCEED ALONG N3 UNTIL DURBAN, TURN LEFT INTO TO OSBORNE TAXI RANK (DURBAN STATION) OFF-LOAD ANI	ALICE S D LOAD, NTO N2	ROCEED LEFT ALONG R66 UNTIL JOINING DOKODWENI RAM PLAZA TREET AND OFF-LOAD, TURN RIGHT UMNGENI ROAD (R102) AND PROCEED WITH STAMFORT HILL ROAD AND TURN RIGHT INTO NORTH OR PROCEED WITH M4 NORTH AND JOIN N2 NORTH AT IE.
12.3	2206YH2206Y410	0051906 - ULUNDI TO MELMOTH		
	FROM ULUNDI P MELMOTH, TURI	LAZA TAXI RANK JOIN PRINCESS MAGOGO ROAD AND PRO N LEFT INTO VICTORIA STREET INTO MELMOTH TAXI RANK.	CEED T RETUF	O KIND DINIZULU HIGHWAY (R66) AND JOIN R34, TURN LEFT TO RN TO ULUNDI PLAZA TAXI RANK USING THE SAME ROUTE.
12.4	2206YH2206YH0	0051915 - ULUNDI TO NQUTHU VIA BABANANGO		
	FROM ULUNDI P TAXI RANK. PRO ROUTE.	LAZA TAXI RANK JOIN PRINCESS MAGOGO ROAD AND JOIN DCEED ALONG R68 TO NQUTHU TAXI RANK, OFF-LOAD AND	I R66 SC LOAD.	OUTH AND JOIN R68 TO BABANANGO, OFF-LOAD AT BABANANGO RETURN BACK TO ULUNDI PLAZA TAXI RANK USING THE SAME
12.5	2206YH22076I10	051908 - ULUNDI TO NONGOMA		
		'LAZA TAXI RANK JOIN PRINCESS MAGOGO ROAD AND PRO DFF-LOAD AND LOAD. RETURN TO ULUNDI PLAZA TAXI RAN		O KIND DINIZULU HIGHWAY, TURN RIGHT INTO R66 AND PROCEED G THE SAME ROUTE.
12.6	2206YH2207EP1	0051913 - ULUNDI TO NKANDLA		
		LAZA TAXI RANK JOIN PRINCESS MAGOGO ROAD AND JOIN KANDLA TAXI RANK, OFF-LOAD AND LOAD. RETURN TO ULU		OUTH AND JOIN R68 NORTH. TURN LEFT INTO NKANDLA ROAD AND AZA TAXI RANK USING THE SAME ROUTE.
12.7	2206YH2207J510	0051907 - ULUNDI TO VRYHEID		
	PROCEED ALON	IG THE ROAD INTO VRYHEID AND JOIN CHURCH STREET IN	TO VRY	O KIND DINIZULU HIGHWAY (R66). TURN LEFT INTO R34 AND HEID PLAZA TAXI RANK, OFF-LOAD AND LOAD. PROCEED TO URN TO ULUNDI PLAZA TAXI RANK USING THE SAME ROUTE.
12.8	2206YH2207XJ10	0051905 - ULUNDI TO EMPANGENI		
	<b>BIYELA STREET</b>			O KIND DINIZULU HIGHWAY (R66) AND JOIN R34 AND TURN INTO AXWELL OLD TAXI RANK LOAD AND OFF-LOAD. RETURN TO ULUNDI
12.9	2206YH2209QU1	0051910 - ULUNDI TO MANDINI		
		LAZA TAXI RANK JOIN PRINCESS MAGOGO ROAD AND JOIN TURN RIGHT INTO MANDINI ROAD AND PROCEED TO MAND		ROCEED UNTIL JOINING R102 AND TURN RIGHT PASSING A TAXI RANK. RETURN TO ULUNDI PLAZA TAXI RANK USING THE

K		transport		
2		transport Department:		GAZETTE
2		Transport		LGKZNG40-2020-JAN
	ANSIGURANE SAULE	Province of KwaZulu-Natal		REGION: ALL
1)	Application Num	nber: APP0120754	2)	Gazette Number: LGKZNG40-2020-JAN
3)	Applicant: SE N ID NO. 66072752 Association: MA		4)	Applicant Address: PO BOX 8692 ULUNDI
5)	Existing Licence ID NO. NOT APF	e Holder: NOT APPLICABLE LICABLE	6)	3838 Existing Licence Holder Address: NOT APPLICABLE
7)	Type of applicat	tion: NEW OPERATING LICENCE	8)	Operating Licence Number: NOTAVAILABLE
9)	Vehicle Type: M	IINIBUS	-, 10)	1 X 15 (SEATED) + 0 (STANDING)
11)	Region: ZULULA	AND		
12.1	2206YH11008Z10	0051912 - ULUNDI TO JOHANNESBURG		
	PASSING VOLKE EAST TURNING	RUST AND JOIN N3 NORTH AND TURN LEFT INTO VOSLOOF	RUS TAXI	UTH, PROCEED AND JOIN R34 NORTH, JOIN N11 NORTH TO R23 RANK, OFFLOAD AND REJOIN N3 NORTH. JOIN M1 NORTH INTO M2 S STREET AND TURN LEFT INTO WANDERERS STREET, PARK CITY HE SAME ROUTE.
12.2	2206YH21004R1	0051909 - ULUNDI TO DURBAN		
	STRAIGHT INTO TURN RIGHT INT ARGYLE STREE	N3. PROCEED ALONG N3 UNTIL DURBAN, TURN LEFT INTO TO OSBORNE TAXI RANK (DURBAN STATION) OFF-LOAD AN	ALICE S ID LOAD, INTO N2	ROCEED LEFT ALONG R66 UNTIL JOINING DOKODWENI RAM PLAZA TREET AND OFF-LOAD, TURN RIGHT UMNGENI ROAD (R102) AND PROCEED WITH STAMFORT HILL ROAD AND TURN RIGHT INTO NORTH OR PROCEED WITH M4 NORTH AND JOIN N2 NORTH AT E.
12.3	2206YH2206Y41	0051906 - ULUNDI TO MELMOTH		
		PLAZA TAXI RANK JOIN PRINCESS MAGOGO ROAD AND PRONT INTO VICTORIA STREET INTO MELMOTH TAXI RANK		O KIND DINIZULU HIGHWAY (R66) AND JOIN R34, TURN LEFT TO IN TO ULUNDI PLAZA TAXI RANK USING THE SAME ROUTE.
12.4	2206YH2206YH0	0051915 - ULUNDI TO NQUTHU VIA BABANANGO		
	FROM ULUNDI F TAXI RANK. PRO ROUTE.	YLAZA TAXI RANK JOIN PRINCESS MAGOGO ROAD AND JOI OCEED ALONG R68 TO NQUTHU TAXI RANK, OFF-LOAD ANI	N R66 SO D LOAD.	UTH AND JOIN R68 TO BABANANGO, OFF-LOAD AT BABANANGO RETURN BACK TO ULUNDI PLAZA TAXI RANK USING THE SAME
12.5	2206YH2206YH0	0051917 - CHARTER SERVICE		
	FROM MAHLABA	ATHINI ULUNDI TAXI RANK TO POINTS WITHIN KZN PROVING	CE ONLY.	NO PICKING UP OR SETTING DOWN OF PASSENGERS.
12.6	2206YH22076I10	051908 - ULUNDI TO NONGOMA		
		PLAZA TAXI RANK JOIN PRINCESS MAGOGO ROAD AND PRO OFF-LOAD AND LOAD. RETURN TO ULUNDI PLAZA TAXI RA		O KIND DINIZULU HIGHWAY, TURN RIGHT INTO R66 AND PROCEED G THE SAME ROUTE.
12.7	2206YH2207EP1	0051913 - ULUNDI TO NKANDLA		
		PLAZA TAXI RANK JOIN PRINCESS MAGOGO ROAD AND JOI KANDLA TAXI RANK, OFF-LOAD AND LOAD. RETURN TO UL		UTH AND JOIN R68 NORTH. TURN LEFT INTO NKANDLA ROAD AND AZA TAXI RANK USING THE SAME ROUTE.
12.8	2206YH2207J510	0051907 - ULUNDI TO VRYHEID		
	PROCEED ALON	IG THE ROAD INTO VRYHEID AND JOIN CHURCH STREET IN	ITO VRYI	O KIND DINIZULU HIGHWAY (R66). TURN LEFT INTO R34 AND HEID PLAZA TAXI RANK, OFF-LOAD AND LOAD. PROCEED TO URN TO ULUNDI PLAZA TAXI RANK USING THE SAME ROUTE.
12.9	2206YH2207XJ1	0051905 - ULUNDI TO EMPANGENI		
	BIYELA STREET			O KIND DINIZULU HIGHWAY (R66) AND JOIN R34 AND TURN INTO AXWELL OLD TAXI RANK LOAD AND OFF-LOAD. RETURN TO ULUNDI
12.10	2206YH2209QU1	0051910 - ULUNDI TO MANDINI		
		PLAZA TAXI RANK JOIN PRINCESS MAGOGO ROAD AND JOI TURN RIGHT INTO MANDINI ROAD AND PROCEED TO MAND		ROCEED UNTIL JOINING R102 AND TURN RIGHT PASSING A TAXI RANK. RETURN TO ULUNDI PLAZA TAXI RANK USING THE
12.11	MALENGE SAW UMZIMKULU BR AND PASS TREA	MILL PROCEED AND CROSS NGWANGWANE BRIDGE PROC IDGE PROCEED AND PASS MONDI PROCEED AND PASS CF	CEED AND REIGHTON VER SA P	MZIMKULU RIVERS TAXI RANK JOIN T8 ROAD PROCEED AND PASS O PASS SONYONGWANA HIGH SCHOOL PROCEED AND CROSS N PROCEED AND PASS MEALIES FACTORY JOIN R612 PROCEED ROCEED AND TURN RIGHT JOIN MARGARET ROAD AND TURN K-UPS AND DROP-OFFS ALONG THE WAY.

		<b>transport</b> Department: Transport <b>Province of KwaZulu-Natal</b>		GAZETTE LGKZNG40-2020-JAN REGION: ALL
- /	••	nber: APP0120759	2)	Gazette Number: LGKZNG40-2020-JAN
<b>,</b>	Applicant: KM N ID NO. 80091658 Association: MA		4)	Applicant Address: P O BOX 84 MAHLABATHINI KWA-ZULU NATAL 3865
	Existing Licence ID NO. NOT APP	Holder: NOT APPLICABLE LICABLE	6)	Existing Licence Holder Address: NOT APPLICABLE
7)	Type of applicat	ion: NEW OPERATING LICENCE	8)	Operating Licence Number: NOTAVAILABLE
9)	Vehicle Type: M	INIBUS	10)	1 X 15 (SEATED) + 0 (STANDING)
11)	Region: ZULULA	ND		
12.1	FROM ULUNDI P PASSING VOLKR EAST TURNING TAXI RANK, OFF	RUST AND JOIN N3 NORTH AND TURN LEFT INTO VOSLOOR INTO RISSIK STREET PROCEED AND TURN RIGHT INTO DE -LOAD AND LOAD. RETURN TO ULUNDI PLAZA TAXI RANK I	US TAXI	UTH, PROCEED AND JOIN R34 NORTH, JOIN N11 NORTH TO R23 RANK, OFFLOAD AND REJOIN N3 NORTH. JOIN M1 NORTH INTO M2 3 STREET AND TURN LEFT INTO WANDERERS STREET, PARK CITY HE SAME ROUTE.
12.2	2206YH21004R10	0051909 - ULUNDI TO DURBAN		
	STRAIGHT INTO TURN RIGHT INT ARGYLE STREE	N3. PROCEED ALONG N3 UNTIL DURBAN, TURN LEFT INTO O OSBORNE TAXI RANK (DURBAN STATION) OFF-LOAD AN	ALICE S D LOAD, INTO N2	ROCEED LEFT ALONG R66 UNTIL JOINING DOKODWENI RAM PLAZA TREET AND OFF-LOAD, TURN RIGHT UMNGENI ROAD (R102) AND PROCEED WITH STAMFORT HILL ROAD AND TURN RIGHT INTO NORTH OR PROCEED WITH M4 NORTH AND JOIN N2 NORTH AT E.
12.3	2206YH2206Y410	0051906 - ULUNDI TO MELMOTH		
	MELMOTH, TURN	N LEFT INTO VICTORIA STREET INTO MELMOTH TAXI RANK		O KIND DINIZULU HIGHWAY (R66) AND JOIN R34, TURN LEFT TO N TO ULUNDI PLAZA TAXI RANK USING THE SAME ROUTE.
12.4	2206YH2206YH0	0051915 - ULUNDI TO NQUTHU VIA BABANANGO		
				UTH AND JOIN R68 TO BABANANGO, OFF-LOAD AT BABANANGO RETURN BACK TO ULUNDI PLAZA TAXI RANK USING THE SAME
12.5	2206YH22076I10	051908 - ULUNDI TO NONGOMA		
	TO NONGOMA, C	DFF-LOAD AND LOAD. RETURN TO ULUNDI PLAZA TAXI RAI		O KIND DINIZULU HIGHWAY, TURN RIGHT INTO R66 AND PROCEED 3 THE SAME ROUTE.
12.6		0051913 - ULUNDI TO NKANDLA		
		LAZA TAXI RANK JOIN PRINCESS MAGOGO ROAD AND JOIN KANDLA TAXI RANK, OFF-LOAD AND LOAD. RETURN TO UL		UTH AND JOIN R68 NORTH. TURN LEFT INTO NKANDLA ROAD AND AZA TAXI RANK USING THE SAME ROUTE.
12.7	2206YH2207J510	051907 - ULUNDI TO VRYHEID		
	PROCEED ALON	G THE ROAD INTO VRYHEID AND JOIN CHURCH STREET IN	ITO VRYI	O KIND DINIZULU HIGHWAY (R66). TURN LEFT INTO R34 AND HEID PLAZA TAXI RANK, OFF-LOAD AND LOAD. PROCEED TO URN TO ULUNDI PLAZA TAXI RANK USING THE SAME ROUTE.
12.8	2206YH2207XJ10	0051905 - ULUNDI TO EMPANGENI		
	<b>BIYELA STREET</b>			O KIND DINIZULU HIGHWAY (R66) AND JOIN R34 AND TURN INTO XWELL OLD TAXI RANK LOAD AND OFF-LOAD. RETURN TO ULUNDI
12.9	2206YH2209QU1	0051910 - ULUNDI TO MANDINI		
		LAZA TAXI RANK JOIN PRINCESS MAGOGO ROAD AND JOIN FURN RIGHT INTO MANDINI ROAD AND PROCEED TO MAND		ROCEED UNTIL JOINING R102 AND TURN RIGHT PASSING A TAXI RANK. RETURN TO ULUNDI PLAZA TAXI RANK USING THE

		transport		GAZETTE
2		Department:		LGKZNG40-2020-JAN
4		Transport <b>Province of KwaZulu-Natal</b>		REGION: ALL
1)	Application Nur	mber: APP0120761	2)	Gazette Number: LGKZNG40-2020-JAN
3)	Applicant: B KH ID NO. 5203025 Association: M/		4)	Applicant Address: P.O. BOX 10034 ULUNDI
5)	Existing Licenc ID NO. NOT APP	e Holder: NOT APPLICABLE PLICABLE	6)	3838 Existing Licence Holder Address: NOT APPLICABLE
7)	Type of applica	tion: NEW OPERATING LICENCE	8)	Operating Licence Number: NOTAVAILABLE
9)	Vehicle Type: N	IINIBUS	10)	1 X 14 (SEATED) + 0 (STANDING)
11)	Region: ZULUL			
12.1	2206YH11008Z1	0051912 - ULUNDI TO JOHANNESBURG		
	PASSING VOLK	RUST AND JOIN N3 NORTH AND TURN LEFT INTO VOSLOORI	JS TAXI	UTH, PROCEED AND JOIN R34 NORTH, JOIN N11 NORTH TO R23 RANK, OFFLOAD AND REJOIN N3 NORTH. JOIN M1 NORTH INTO M2 5 STREET AND TURN LEFT INTO WANDERERS STREET, PARK CITY IE SAME ROUTE.
12.2	2206YH21004R10051909 - ULUNDI TO DURBAN			
	STRAIGHT INTO TURN RIGHT IN ARGYLE STREE	) N3. PROCEED ALONG N3 UNTIL DURBAN, TURN LEFT INTO TO OSBORNE TAXI RANK (DURBAN STATION) OFF-LOAD ANI	ALICE S D LOAD, NTO N2	ROCEED LEFT ALONG R66 UNTIL JOINING DOKODWENI RAM PLAZA TREET AND OFF-LOAD, TURN RIGHT UMNGENI ROAD (R102) AND PROCEED WITH STAMFORT HILL ROAD AND TURN RIGHT INTO NORTH OR PROCEED WITH M4 NORTH AND JOIN N2 NORTH AT E.
12.3	2206YH2206Y41	0051906 - ULUNDI TO MELMOTH		
		PLAZA TAXI RANK JOIN PRINCESS MAGOGO ROAD AND PRO IN LEFT INTO VICTORIA STREET INTO MELMOTH TAXI RANK.		O KIND DINIZULU HIGHWAY (R66) AND JOIN R34, TURN LEFT TO IN TO ULUNDI PLAZA TAXI RANK USING THE SAME ROUTE.
12.4	2206YH2206YH0	00051915 - ULUNDI TO NQUTHU VIA BABANANGO		
				UTH AND JOIN R68 TO BABANANGO, OFF-LOAD AT BABANANGO RETURN BACK TO ULUNDI PLAZA TAXI RANK USING THE SAME
12.5	2206YH22076I10	0051908 - ULUNDI TO NONGOMA		
	FROM ULUNDI F TO NONGOMA,	PLAZA TAXI RANK JOIN PRINCESS MAGOGO ROAD AND PRO OFF-LOAD AND LOAD. RETURN TO ULUNDI PLAZA TAXI RAN	CEED T	O KIND DINIZULU HIGHWAY, TURN RIGHT INTO R66 AND PROCEED 3 THE SAME ROUTE.
12.6	2206YH2207EP1	10051913 - ULUNDI TO NKANDLA		
	FROM ULUNDI F PROCEED TO N	PLAZA TAXI RANK JOIN PRINCESS MAGOGO ROAD AND JOIN IKANDLA TAXI RANK, OFF-LOAD AND LOAD. RETURN TO ULU	I R66 SC JNDI PL	DUTH AND JOIN R68 NORTH. TURN LEFT INTO NKANDLA ROAD AND AZA TAXI RANK USING THE SAME ROUTE.
12.7	2206YH2207J51	0051907 - ULUNDI TO VRYHEID		
	PROCEED ALON	NG THE ROAD INTO VRYHEID AND JOIN CHURCH STREET IN	TO VRY	O KIND DINIZULU HIGHWAY (R66). TURN LEFT INTO R34 AND HEID PLAZA TAXI RANK, OFF-LOAD AND LOAD. PROCEED TO URN TO ULUNDI PLAZA TAXI RANK USING THE SAME ROUTE.
12.8	2206YH2207XJ1	0051905 - ULUNDI TO EMPANGENI		
	BIYELA STREET	PLAZA TAXI RANK JOIN PRINCESS MAGOGO ROAD AND PRO TO OK TAXI RANK, OFFLOADING AND LOADING , REJOIN R NK USING THE SAME ROUTE.	CEED T 84 TO M/	O KIND DINIZULU HIGHWAY (R66) AND JOIN R34 AND TURN INTO AXWELL OLD TAXI RANK LOAD AND OFF-LOAD. RETURN TO ULUNDI
12.9		10051910 - ULUNDI TO MANDINI		
		PLAZA TAXI RANK JOIN PRINCESS MAGOGO ROAD AND JOIN TURN RIGHT INTO MANDINI ROAD AND PROCEED TO MANDI		ROCEED UNTIL JOINING R102 AND TURN RIGHT PASSING A TAXI RANK. RETURN TO ULUNDI PLAZA TAXI RANK USING THE

		transport Department:		GAZETTE LGKZNG40-2020-JAN
4		Transport Province of KwaZulu-Natal		REGION: ALL
1)	Application Num	nber: APP0120765	2)	Gazette Number: LGKZNG40-2020-JAN
-,	Applicant: SG SI ID NO. 57102307 Association: MA		4)	Applicant Address: P O BOX 913 ULUNDI 3838
	Existing Licence ID NO. NOT APP	9 Holder: NOT APPLICABLE LICABLE	6)	Existing Licence Holder Address: NOT APPLICABLE
7)	Type of applicat	ion: NEW OPERATING LICENCE	8)	Operating Licence Number: NOTAVAILABLE
9)	Vehicle Type: M	INIBUS	10)	1 X 13 (SEATED) + 0 (STANDING)
11)	Region: ZULULA	ND	_	
12.1	2206YH11008Z10	0051912 - ULUNDI TO JOHANNESBURG		
	PASSING VOLKR EAST TURNING	RUST AND JOIN N3 NORTH AND TURN LEFT INTO VOSLOORU	JS TAXI	UTH, PROCEED AND JOIN R34 NORTH, JOIN N11 NORTH TO R23 RANK, OFFLOAD AND REJOIN N3 NORTH. JOIN M1 NORTH INTO M2 \$ STREET AND TURN LEFT INTO WANDERERS STREET, PARK CITY IE SAME ROUTE.
12.2	2206YH21004R10	0051909 - ULUNDI TO DURBAN		
	STRAIGHT INTO TURN RIGHT INT ARGYLE STREET	N3. PROCEED ALONG N3 UNTIL DURBAN, TURN LEFT INTO A O OSBORNE TAXI RANK (DURBAN STATION) OFF-LOAD AND	ALICE S LOAD, NTO N2	ROCEED LEFT ALONG R66 UNTIL JOINING DOKODWENI RAM PLAZA TREET AND OFF-LOAD, TURN RIGHT UMNGENI ROAD (R102) AND PROCEED WITH STAMFORT HILL ROAD AND TURN RIGHT INTO NORTH OR PROCEED WITH M4 NORTH AND JOIN N2 NORTH AT E.
12.3	2206YH2206Y410	0051906 - ULUNDI TO MELMOTH		
	FROM ULUNDI PLAZA TAXI RANK JOIN PRINCESS MAGOGO ROAD AND PROCEED TO KIND DINIZULU HIGHWAY (R66) AND JOIN R34, TURN LEFT TO MELMOTH, TURN LEFT INTO VICTORIA STREET INTO MELMOTH TAXI RANK. RETURN TO ULUNDI PLAZA TAXI RANK USING THE SAME ROUTE.			
12.4	2206YH2206YH00	0051915 - ULUNDI TO NQUTHU VIA BABANANGO		
	FROM ULUNDI P TAXI RANK. PRO ROUTE.	LAZA TAXI RANK JOIN PRINCESS MAGOGO ROAD AND JOIN DCEED ALONG R68 TO NQUTHU TAXI RANK, OFF-LOAD AND	R66 SC LOAD.	UTH AND JOIN R68 TO BABANANGO, OFF-LOAD AT BABANANGO RETURN BACK TO ULUNDI PLAZA TAXI RANK USING THE SAME
12.5	2206YH22076I10	051908 - ULUNDI TO NONGOMA		
	TO NONGOMA, C	DFF-LOAD AND LOAD. RETURN TO ULUNDI PLAZA TAXI RAN		O KIND DINIZULU HIGHWAY, TURN RIGHT INTO R66 AND PROCEED ∃ THE SAME ROUTE.
12.6	2206YH2207EP10	0051913 - ULUNDI TO NKANDLA		
		LAZA TAXI RANK JOIN PRINCESS MAGOGO ROAD AND JOIN KANDLA TAXI RANK, OFF-LOAD AND LOAD. RETURN TO ULU		UTH AND JOIN R68 NORTH. TURN LEFT INTO NKANDLA ROAD AND AZA TAXI RANK USING THE SAME ROUTE.
12.7	2206YH2207J510	051907 - ULUNDI TO VRYHEID		
	PROCEED ALON	IG THE ROAD INTO VRYHEID AND JOIN CHURCH STREET INT	O VRY	O KIND DINIZULU HIGHWAY (R66). TURN LEFT INTO R34 AND HEID PLAZA TAXI RANK, OFF-LOAD AND LOAD. PROCEED TO URN TO ULUNDI PLAZA TAXI RANK USING THE SAME ROUTE.
12.8	2206YH2207XJ10	0051905 - ULUNDI TO EMPANGENI		
	<b>BIYELA STREET</b>	LAZA TAXI RANK JOIN PRINCESS MAGOGO ROAD AND PROU TO OK TAXI RANK, OFFLOADING AND LOADING , REJOIN R3 IK USING THE SAME ROUTE.	CEED T 4 TO M/	O KIND DINIZULU HIGHWAY (R66) AND JOIN R34 AND TURN INTO AXWELL OLD TAXI RANK LOAD AND OFF-LOAD. RETURN TO ULUNDI
12.9	2206YH2209QU1	0051910 - ULUNDI TO MANDINI		
	FROM ULUNDI P GINGINDLOVU, 1 SAME ROUTE.	LAZA TAXI RANK JOIN PRINCESS MAGOGO ROAD AND JOIN FURN RIGHT INTO MANDINI ROAD AND PROCEED TO MANDII	R66, Pf NI PLAZ	ROCEED UNTIL JOINING R102 AND TURN RIGHT PASSING A TAXI RANK. RETURN TO ULUNDI PLAZA TAXI RANK USING THE

		<b>transport</b> Department: Transport Province of KwaZulu-Natal		GAZETTE LGKZNG40-2020-JAN REGION: ALL
1)	Application Nur	nber: APP0120768	2)	Gazette Number: LGKZNG40-2020-JAN
3)	Applicant: MN H ID NO. 64101254	ILELA	4)	Applicant Address: PO BOX 11 MAHLABATHINI 3865
5)	Existing Licence ID NO. NOT APP	e Holder: NOT APPLICABLE PLICABLE	6)	Existing Licence Holder Address: NOT APPLICABLE
7)	Type of applicat	tion: NEW OPERATING LICENCE	8)	Operating Licence Number: NOTAVAILABLE
9)	Vehicle Type: M	IINIBUS	10)	1 X 15 (SEATED) + 0 (STANDING)
11)	Region: ZULUL/	AND		
12.1	2206YH11008Z1	0051912 - ULUNDI TO JOHANNESBURG		
	PASSING VOLKE EAST TURNING	RUST AND JOIN N3 NORTH AND TURN LEFT INTO VOSLOOR	US TAXI	DUTH, PROCEED AND JOIN R34 NORTH, JOIN N11 NORTH TO R23 RANK, OFFLOAD AND REJOIN N3 NORTH. JOIN M1 NORTH INTO M2 S STREET AND TURN LEFT INTO WANDERERS STREET, PARK CITY HE SAME ROUTE.
12.2	2 2206YH21004R10051909 - ULUNDI TO DURBAN			
	STRAIGHT INTO TURN RIGHT IN ARGYLE STREE	N3. PROCEED ALONG N3 UNTIL DURBAN, TURN LEFT INTO TO OSBORNE TAXI RANK (DURBAN STATION) OFF-LOAD AN	ALICE S D LOAD, INTO N2	ROCEED LEFT ALONG R66 UNTIL JOINING DOKODWENI RAM PLAZA TREET AND OFF-LOAD, TURN RIGHT UMNGENI ROAD (R102) AND PROCEED WITH STAMFORT HILL ROAD AND TURN RIGHT INTO NORTH OR PROCEED WITH M4 NORTH AND JOIN N2 NORTH AT FE.
12.3	2206YH2206Y41	0051906 - ULUNDI TO MELMOTH		
	FROM ULUNDI F MELMOTH, TUR	PLAZA TAXI RANK JOIN PRINCESS MAGOGO ROAD AND PRO N LEFT INTO VICTORIA STREET INTO MELMOTH TAXI RANK	CEED T . RETUF	O KIND DINIZULU HIGHWAY (R66) AND JOIN R34, TURN LEFT TO RN TO ULUNDI PLAZA TAXI RANK USING THE SAME ROUTE.
12.4	2206YH2206YH0	00051915 - ULUNDI TO NQUTHU VIA BABANANGO		
				OUTH AND JOIN R68 TO BABANANGO, OFF-LOAD AT BABANANGO RETURN BACK TO ULUNDI PLAZA TAXI RANK USING THE SAME
12.5	2206YH22076I10	051908 - ULUNDI TO NONGOMA		
	FROM ULUNDI F TO NONGOMA, (	PLAZA TAXI RANK JOIN PRINCESS MAGOGO ROAD AND PRO OFF-LOAD AND LOAD. RETURN TO ULUNDI PLAZA TAXI RAM	OCEED T	O KIND DINIZULU HIGHWAY, TURN RIGHT INTO R66 AND PROCEED G THE SAME ROUTE.
12.6	2206YH2207EP1	0051913 - ULUNDI TO NKANDLA		
		PLAZA TAXI RANK JOIN PRINCESS MAGOGO ROAD AND JOIN KANDLA TAXI RANK, OFF-LOAD AND LOAD. RETURN TO ULI		OUTH AND JOIN R68 NORTH. TURN LEFT INTO NKANDLA ROAD AND AZA TAXI RANK USING THE SAME ROUTE.
12.7	2206YH2207J510	0051907 - ULUNDI TO VRYHEID		
	PROCEED ALON	IG THE ROAD INTO VRYHEID AND JOIN CHURCH STREET IN	ITO VRY	O KIND DINIZULU HIGHWAY (R66). TURN LEFT INTO R34 AND HEID PLAZA TAXI RANK, OFF-LOAD AND LOAD. PROCEED TO URN TO ULUNDI PLAZA TAXI RANK USING THE SAME ROUTE.
12.8	2206YH2207XJ1	0051905 - ULUNDI TO EMPANGENI		
	BIYELA STREET	PLAZA TAXI RANK JOIN PRINCESS MAGOGO ROAD AND PRC TO OK TAXI RANK, OFFLOADING AND LOADING , REJOIN R NK USING THE SAME ROUTE.	OCEED T 34 TO M	O KIND DINIZULU HIGHWAY (R66) AND JOIN R34 AND TURN INTO AXWELL OLD TAXI RANK LOAD AND OFF-LOAD. RETURN TO ULUNDI
12.9		10051910 - ULUNDI TO MANDINI		
		PLAZA TAXI RANK JOIN PRINCESS MAGOGO ROAD AND JOIN TURN RIGHT INTO MANDINI ROAD AND PROCEED TO MAND		ROCEED UNTIL JOINING R102 AND TURN RIGHT PASSING A TAXI RANK. RETURN TO ULUNDI PLAZA TAXI RANK USING THE

		<b>transport</b> Department: Transport		GAZETTE LGKZNG40-2020-JAN REGION: ALL	
	SASHKAME SASH	Province of KwaZulu-Natal			
3)	Applicant: NA S ID NO. 38080202		2) 4)	Gazette Number: LGKZNG40-2020-JAN Applicant Address: L 17 UMLAZI T/SHIP P O UMLAZI DRUBAN KWA-ZULU NATAL 4066	
	Existing Licence ID NO. 45040252	e Holder: R NGEMA 271088	6)	Existing Licence Holder Address: N469 UMLAZI UMLAZI, DURBAN KWAZULU-NATAL KWA-ZULU NATAL 4066	
7)	Type of applicat	tion: NORMAL TRANSFER	8)	Operating Licence Number: LGKZN1203000124	
	Vehicle Type: M		10)	1 X 15 (SEATED) + 0 (STANDING)	
11) 12.1	Region: NINGIZ	MU 2 049126 - FROM THE CORNER OF NGQWELE ROAD AND UKH			
	NO.1103, LEFT II	NTO ROAD NO.1204 AND PROCEED TO EZINDONGENI.			
12.2	MANGOSUTHU I	049128 - FROM CORNER OF NGQWELE ROAD AND UKHOZI F HIGHWAY, RIGHT INTO ROAD NO.1204, LEFT INTO ROAD NO HIGHWAY AND PROCEED TO EZINDONGENI.	ROAD (U .1203, IN	MLAZI STATION), ALONG NGQWELE ROAD, LEFT INTO ITO ROAD NO.1403, LEFT INTOPHILA NDWANDWE ROAD, LEFT INTO	
12.3	NO.1103, RIGHT INTO MQANGAL	INTO MABHUDU ROAD, LEFT INTO MQANGALA ROAD, RIGH	T INTO N G MAPH	D (UMLAZI STATION), ALONG NGQWELE ROAD, INTO ROAD IAPHUTHA ROAD, AND RETURN ALONG MAPHITHA ROAD, LEFT UTHA ROAD, LEFT INTO MQANGALA ROAD, RIGHT INTO MABHUDA INDONGENI.	
12.4	2202IR2202IR00049518 - CHARTER SERVICE FROM APPROVED TAXI RANK IN UMLAZI (M.N.R. UMLAZI WEST) TO POINTS WITHIN THE PROVINCE OF KWAZULU-NATAL ONLY. NO PICKING UP OR SETTING DOWN OF PASSENGERS EN ROUTE.				
12.5		049123 - 2. FROM CORNER NGQWELE ROAD AND UKHOZI RO PROCEED TO CORNER OF ROAD 1202 AND MANGOSUTHU I		ILAZI STATION), ALONG UKHOZI ROAD, LEFT INTO MANGOSUTHU Y (EZINDONGENI).	
12.6	MANGOSUTHU I			D (UMLAZI STATION), ALONG NGQWELE ROAD, RIGHT INTO EFT INTO ROAD NO.1103, RIGHT INTO MANGOSUTHU HIGHWAY	
12.7	MANGOSUTHU I ROAD, LEFT INT		PEVU R	D (UMLAZI STATION), ALONG UKHOZI ROAD, RIGHT INTO OAD, LEFT INTOROAD NO.108075 AND RETURN, LEFT INTO MPEVU D NO.1002, LEFT INTO ROAD NO.1103, RIGHT INTO MANGOSUTHU	
12.8		049127 - FROM THE CORNER OF NGQWELE ROAD AND UKH HIGHWAY, RIGHT INTO ROAD NO.1403, INTO ROAD NO.1203,			
12.9		049130 - FROM CORNER OF NGQWELE ROAD AND UKHOZI F HIGHWAY, LEFT INTO ROAD NO. 403, RIGHT INTO VENI YENI HIGHWAY.			
12.10	2202IR2202IR000 (A) EMAWELENI	049131 - FROM ALL THE ROUTES (1-) ABOVE INTO MANGOSI	JTHU HI	GHWAY THEN:	
		D NO. 2003 AND PROCEED TO EMALWENI AND RETURN TO I	JMLAZI	STATION ALONG ANY OF THE ROUTES ABOVE.	
	(B) UMSHIYENI H LEFT INTO ROAI OF THE ROUTES	D LEADING TO EMSHIYENI HOSPITAL DROPPING OFF AND F	ICKING	UP PASSENGERS AND RETURN TO UMLAZI STATION ALONG ANY	
				O REUNION STATION TO DROP OFF PASSENGERS AND RETURN I TAXI RANK.	
		INI TAXI RANK, INTO ROAD NO 12 INTO VENI YENI, MANGOS	ИТНИ НІ	GHWAY AND PROCEED ALONG ANY ROUTES (1-9) ABOVE.	
12.11		0049134 - UMLAZI TO PINETOWN.			
	11.1- VIA NEW G				
		ROAD, RIGHT INTO ESKIM ROAD, LEFT INTO SHEPSTONE R		EDEN ROAD, OFF-RAMP RIGHT INTO STAPLETON ROAD, LEFT GHT INTO CROMPTON STREET, RIGHT INTO HILL STREET AND	
	11.2- OLD MAIN	ROAD.			
		HIGHWAY, N2 FREEWAY, N3 WESTERN FREEWAY, M13 LEFT ), LEFT INTO CROMPTON STREET, RIGHT INTO HILL STREET		DEN ROAD, OFF-RAMP RIGHT INTO STAPLETON ROAD, LEFT INTO ROCEED TO TAXI RANK.	
	11.3- WESTMEA	D.			
	ROAD, LEFT INT		NTO GIL	MOND ROAD, LEFT INTO WESTMEAD ROAD, RIGHT INTO ALBERT LITS ROAD, LEFT INTO RICHMOND ROAD, INTO OLD MAIN ROAD, TAXI RANK.	



## GAZETTE LGKZNG40-2020-JAN

**REGION: ALL** 

12.12 2202IR2202IR00049122 - M.N.R. UMLAZI WEST TAXI ASSOCIATION.

DURBAN METRO-DURBAN METRO.

FROM THE CORNER OF NQEWELE ROAD AND UKHOZI ROAD (UMLAZI STATION) ALONG NGQWELE ROAD, LEFT INTO ROAD NO 804, INTO ZIHLAHLA ROAD, RIGHT INTO UKHOZI ROAD, LEFT INTO MANGOSUTHU HIGHWAY AND PROCEED TO CNR RD 1202 AND MANGOSUTHU HIGHWAY (EZINDONGENI).

2	<b>transport</b> Department:         Transport         Province of KwaZulu-Natal		GAZETTE LGKZNG40-2020-JAN REGION: ALL				
)	Application Number: APP0120855	2)	Gazette Number: LGKZNG40-2020-JAN				
)	Applicant: SV MSWELI ID NO. 8007115808088 Association: INGWAVUMA TAXI ASSOCIATION	4)	Applicant Address: PO BOX 376 INGWAVUMA 3968				
i)	Existing Licence Holder: D MSWELI ID NO. 4412050367088	6)	Existing Licence Holder Address: PO BOX 376 INGWAVUMA				
') ))	Type of application: RENEWAL AND NORMAL TRANSFER Vehicle Type: MINIBUS	8) 10)	3968 <b>Operating Licence Number:</b> LGKZN0603000164 1 X 13 (SEATED) + 0 (STANDING)				
1) 2.1	Region: UMKHANYAKUDE KZPRERC2722844 - BHAMBANANA TO JOHANNESBURG						
	FROM BHAMBANANA TAXI RANK TO JOHANNESBURG TURN LEFT RETIEF, TURN RIGHT INTO N17 PASS ERMELO VIA TRICHARD VIA TURN LEFT TO RISSIK TURN RIGHT DE VILLIERS TO PARK CITY IN LEFT TO HARRISON TO DE VILLIERS TO PARK CITY IN JOHANNES RETURN BACK SAME ROUTE.	BETHAL N17 VIA N JOHANNESBURG BURG.	KINROSS ALENDRA AND SPRINGS. S OR TURN TO JOE SLOVO TURN LEFT TO WOLMARANS AND TUR				
2.2	KZPRERC2722697 - FROM BHAMBANANA TAXI RANK TURN LEFT PASS MTUBATUBA AND TURN LEFT TO R618 SUNROSH ROAD WI PASSENGERS.	TO P522/1 PASS J TH	OZINI, PASS NKONKONI TURN LEFT INTO N2 PASS HLUHLUWE				
2.3	KZPRERC2722305 - BHAMBANANA TO INGWAVUMA FROM BHAMBANANA TAXI RANK TURN RIGHT INTO P522/1, TURN	LEFT P443 STRAI	GHT PASS INGWAVUMA BRIDGE NTAMBAYENGWE, PASS QHATH				
2.4	PICK AND DROP UP TO INGWAVUMA TAXI RANK. KZPRERC2722942 - BHAMBANANA TO JOZINI MALL						
	FROM BHAMBANANA TAXI RANK TURN LEFT INTO P522/1 PASS JOZINI, TURN LEFT INTO P449 UP TO JOZINI MALL TAXI RANK AND RETURN BACK USING THE SAME ROUTE WITH PASSENGERS PICK AND DROP.						
2.5	KZPRERC2722207 - BHAMBANANA TO MANYISENI						
	FROM BHAMBANANA TAXI RANK TO MKUZE TURN LEFT INTO P52 LEFT INTO N2 AND TURN LEFT TO MKUZE TAXI RANK RETURNING THIS IS THE NEW ROUTE, THE DISTANCE FROM BHAMBANANI IS ROUTE TO MANYISE BUT THEY ARE STARTING AT MKUZE TAXI R	BACK USING THI ABOUT THIRTY FI	E SAME ROUTE WITH PASSENGERS.				
2.6	KZPRERC2722648 - BHAMBANANA TO DURBAN						
	FROM BHAMBANANI TAXI RANK TURN LEFT TO P22/1 PASS JOZIN EMPANGENI, PASS TONGAAT, PASS BALLITO, THEN LEFT TO R10 WITH PASSENGERS.						
2.7	KZPRERC2722256 - BHAMBANANA TO JOZINI FROM BHAMBANANA TAXI RANK TURN LEFT INTO P522/1 STRAIG	HT AT MABHANOY	'INI PICK AND DROP, MSIYANE PICK AND DROP TURN RIGHT UP 1				
2.8	JOZINI TAXI RANK AND RETURN BACK USING THE SAME ROUTE	WITH PASSENGER	۶.				
2.0	FROM BHAMBANANA TAXI RANK TURN RIGHT INTO P522/1, TURN MAKHASINI PICK AND DROP STRAIGHT UP TO NDUMO TAXI RANK		/2 PASS MAKWAKWA PICK AND DROP TURN LEFT INTO P435				
2.9	KZPRERC2722501 - BHAMBANANA TO MSIYANE						
	FROM BHAMBANANA TAXI RANK TURN RIGHT INTO P522/1, TURN AND DROP PASS NYAMANE, PASS THEMBELIHLE PICK AND DROP PASSENGER USING THE SAME ROUTE.						
2.10	KZPRERC2722403 - BHAMBANANA TO KWANGWANASE						
	FROM BHAMBANANA TAXI RANK TURN RIGHT INTO P522/1, TURN AND DROP, PASS PHELANDABA PICK AND DROP,EZAMGOMENI R RETURN BACK WITH PASSENGERS USING THE SAME ROUTE.	RIGHT INTO P522 OAD PASS CIRCLI	/2 PASS MAKWAKWA PICK AND DROP, PASS SKHEMELELE PICK E JOIN R22 STRAIGHT UP TO KWANGWANASE TAXI RANK AND				
2.11	KZPRERC2722746 - BHAMBANANA TO EMPANGENI						
	FROM BHAMBANANA TAXI RANK TURN LEFT TO P522/1 PASS JOZ TURN LEFT TO R102 TURN RIGHT TO EMPANGENI TAXI RANK (BC						
2.12	KZPRERC2722893 - BHAMBANANA TO EKUHLEHLENI						
2.12	FROM BHAMBANANA TAXI RANK TURN RIGHT INTO P522/1, TURN NONJINJIKAZI PICK AND DROP PASS MBANDLENI PICK AND DROI AND PICK UP AND RETURN BACK WITH PASSENGERS USING THE	P, MANYISENI D18					
	FROM BHAMBANANA TAXI RANK TURN LEFT INTO P522/ THEN TU						
12.12	PICK AND DROP, PASS MZIYENI STRAIGHT UP TO SHEMULA TAXI						



	STRAIGHT TO GWALIWENI TAXI RANK AND RETURN BACK USING THE SAME ROUTE.
12.16	KZPRERC2722795 - BHAMBANANA TO PONGOLA
	FROM BHAMBANANA TAXI RANK TURN LEFT TO P522/1 PASS JOZINI, PASS NKONKONI TURN RIGHT TO PONGOLA AND RETURN BACK USING THE SAME ROUTE WITH PASSENGERS.
12.17	KZPRERC2722158 - FROM BHAMBANANA TAXI RANK TO MKUZE TURN LEFT INTO P522/1 MABHONOYINI PICK AND DROP TO JOZINI PICK AND DROP, NKONKONI TURN LEFT INTO N2 AND TURNS LEFT TO MKUZE TAXI RANK RETURNING BACK USING THE SAME ROUTE WITH PASSENGERS

1		transport		CAZETTE
2		Department:		GAZETTE
		Transport		
	ANALYSIA MARE SAUL	Province of KwaZulu-Natal		REGION: ALL
1)	Application Num	nber: APP0120870	2)	Gazette Number: LGKZNG40-2020-JAN
3)	Applicant: S ND ID NO. 76010460 Association: ST		4)	Applicant Address: 3162 BEND STREET CLERMONT 3610
5)	Existing Licence ID NO. NOT APP	Holder: NOT APPLICABLE	6)	Existing Licence Holder Address: NOT APPLICABLE
7)	Type of applicat	ion: NEW OPERATING LICENCE	8)	Operating Licence Number: NOTAVAILABLE
9)	Vehicle Type: M	INIBUS	10)	1 X 14 (SEATED) + 0 (STANDING)
11)	Region: DURBA			
12.1		0048150 - ST WENDOLINS TO DURBAN		
				IND ROAD) TURN RIGHT INTO N3 TURN LEFT INTO OLD DUCHT LISH MARKET, RIGHT INTO WARWICK AVENUE RANK NO.107 AND
	TURN LEFT INTO STREET, TURN L	OLD DUTCH ROAD, JOINING ALICE STREET TURN RIGHT IN	ITO SOL	R, TURN LEFT INTO M1 (RICHMOND ROAD) TURN RIGHT INTO N3 DIERS WAY, RIGHT INTO PINE STREET, TURN RIGHT INTO RUSSEL ROAD TO ENGLISH MARKET, RIGHT INTO WARWICK AVENUE
	RIGHT INTO N3,		RIGHT	TO LUGANDA, TURN LEFT INTO INTAKE ROAD, TURN LEFT M1 TURN SERVICE ROAD BEHIND ENGLISH MARKET, TURN LEFT INTO WENDOLINS TAXI RANK.
	SAVANNA DRIVE TURN RIGHT INT	E, TURN RIGHT INTO M1, TURN LEFT INTO HANS DETTMAN H O STAPLETON ROAD, TURN RIGHT M13, TURN LEFT INTO N BEHIND ENGLISH MARKET, RIGHT INTO WARWICK AVENUE	IIGHWA` 3, TURN	TO LUGANDA TURN RIGHT INTO THORNTREE AVENUE JOINING Y (M34) INTO LIMPUS ROAD, LEFT INTO (M5) UNDERWOOD ROAD, I LEFT INTO OLD DUTCH ROAD, RIGHT MARKET ROAD, RIGHT INK NO.107 AND BACK TO WELBEDATCH WEST AND ST
12.2	2206R621004R00	0048151 - ST WENDOLINS - DURBAN VIA JACOBS		
	TURN RIGHT INT QUALITY STREE	O M1 (HIGGINSON HIGHWAY), TURN LEFT INTO SOUTH COA	AST ROA	RN RIGHT INTO THORNTREE AVENUE JOINING SAVANNA DRIVE, D (R102) TURN LEFT INTO BARRIER LANE, TURN LEFT INTO HIT INTO M4 PROCEED TO DURBAN, TURN LEFT INTO SMITH JE AND RETURN TO ST WENDOLINS TAXI RANK.
12.3	2206R62206RK00	0051171 - ST WENDOLINS TO PINETOWN		
	HOSPITAL ROAD LEFT INTO M1 (F RIGHT INTO ALE	D, LEFT INTO MARIANHILL HOSPITAL TAXI RANK AND BACK II RICHMOND ROAD) TURN LEFT INTO WESTMEAD ROAD, TURI	NTO HO N RIGHT	ROAD) TURN LEFT INTO ABBOT FRANCIS ROAD, TURN RIGHT INTO SPITAL ROAD, TURN LEFT INTO ABBOT FRANCIS ROAD, TURN INTO CIRCUIT ROAD, TURN RIGHT INTO CLARK ROAD, TURN OLD MAIN ROAD, TURN RIGHT INTO ANDERSON ROAD STRAIGHT
	ROAD), TURN LE HOSPITAL ROAD INTO CIRCUIT RO	EFT INTO ABBOT FRANCIS ROAD, TURN RIGHT INTO HOSPIT, , TURN LEFT INTO ABBOT FRANCIS ROAD, TURN LEFT INTO OAD, TURN RIGHT INTO CLARK ROAD, TURN RIGHT INTO AL RN RIGHT INTO ANDERSON ROAD STRAIGHT INTO ANDERSO	AL RÓAI M1 (RIC EXANDE	URN RIGHT INTO INTAKE ROAD, TURN LEFT INTO M1 (RICHMOND D, LEFT INTO MARIANHILL HOSPITAL TAXI RANK AND BACK INTO CHMOND ROAD) TURN LEFT INTO WESTMEAD ROAD, TURN RIGHT ER ROAD, TURN LEFT INTO M1 (RICHMOND ROAD) BECOMING OLD RANK AND BACK TO KLAARWATER TAXI RANK AND ST
	INTO M1 (RICHM RANK AND BACK WESTMEAD ROA (RICHMOND ROA	IOND ROAD), TURN LEFT INTO ABBOT FRANCIS ROAD, TURN ( INTO HOSPITAL ROAD, TURN LEFT INTO ABBOT FRANCIS F	N RIGHT ROAD, T ARK RO SON RO/	AD, TURN RIGHT INTO ALEXANDER ROAD, TURN LEFT INTO M1
	TURN LEFT INTO HOSPITAL TAXI I INTO WESTMEA	) M1 (RICHMOND ROAD) TURN LEFT INTO ABBOT FRANCIS F RANK AND BACK INTO HOSPITAL ROAD, TURN LEFT INTO AE	ROAD, T BBOT FF	RN RIGHT TO THORNTREE AVENUE JOINING SAVANNA DRIVE, URN RIGHT INTO HOSPITAL ROAD, LEFT INTO MARIANHILL RANCIS ROAD, TURN LEFT INTO M1 (RICHMOND ROAD) TURN LEFT IK ROAD, TURN RIGHT INTO ALEXANDER ROAD, TURN LEFT INTO
12.4	2206R62209WC0	0048152 - ST WENDOLINS TO ISIPINGO		
	TURN RIGHT INT		AST ROA	RN RIGHT INTO THORNTREE AVENUE JOINING SAVANNA DRIVE, D (R102) TURN LEFT INTO PRINCE MCWAYIZENI DRIVE, LEFT INTO WELBEDATCH WEST AND ST WENDOLINS TAXI RANK.

	trans	sport		GAZETTE
2	Departm			
	Transpor	t		
	Province	e of KwaZulu-Natal		REGION: ALL
1)	Application Number: APP01	20888	2)	Gazette Number: LGKZNG40-2020-JAN
3)	Applicant: MP NDLELA ID NO. 7709175323087 Association: NONGOMA TA	XI ASSOCIATION	4)	Applicant Address: P O BOX 1851 NONGOMA 3950
5)	Existing Licence Holder: NC ID NO. NOT APPLICABLE	OT APPLICABLE	6)	Existing Licence Holder Address: NOT APPLICABLE
7)	Type of application: NEW O	PERATING LICENCE	8)	Operating Licence Number: NOTAVAILABLE
9)	Vehicle Type: MINIBUS		10)	1 X 15 (SEATED) + 0 (STANDING)
11)	Region: ZULULAND			
12.1	22076I11008Z10050364 - NON0			
	AND PASS VRYHEID AND CRO PICK UP OR DROP WILL BE M PICK), TURN LEFT INTO R23 A INTO N3 SUBWAY AND TURN AND TURN LEFT INTO M2. PR	DSS OVER INTO R33; AT BLOOD RIVIER ADE). AT NEWCASTLE TURN RIGHT INT ND PROCEED TO STANDERTON, HEIDE RIGHT INTO N3. PROCEED ALONG N3 OCEED ALONG M2 AND TURN LEFT INT	T JUNCTION TU O N11. PROCEE LBERG AND BA O JOHANNESBL O RISSIK STREE	ITO R618, PROCEED ALONG R618 INTO R69. PROCEED ALONG R69 JRN RIGHT INTO R34, AND PASS UTRECHT AND NEWCASTLE (NO ED ALONG N11 TO VOLKRUST (REFRESHMENT POINT) (NO PICK UP ALFOUR (DROP CAN BE MADE, NO PICKS UPS), AND PROCEED JRG, AND PASS BOKSBURG, VOSLOORUS (NO PICK OR DROP) ET, INTO WOLMARANS STREET, TURN RIGHT INTO WANDERERS N RETURN ALONG THE FORWARD ROUTE IN REVERSE.
12.2	22076I1205CN10151387 - NON	IGOMA TO VOSLOORUS.		
	VRYHEID TURN LEFT INTO RC TURN RIGHT INTO ROAD R34 JUNCTION TURN RIGHT ALON PROCEED TO ROBOTS TURN PICK UPS) ON PROCEEDING BE DROPPED OFF, TURN RIG	DAD R69 AND CROSS OVER R34 REACH PROCEED STRAIGHT ALONG THE MAIN IG N11 PROCEED STRAIGHT TO VOLKR LEFT ALONG ROAD R23 TO HEIDELBUF JUST BEFORE HEIDELBURG CROSS OV HT AND ENTER N3 HIGHWAY TO JOHAN	IING T JUNCTION NOAD PASS UT UST AS OUR RE RG PROCEED ST ER N3 SUBWAY INESBURG. AT E	ED STRAIGHT ALONG THE MAIN ROAD PASS NGOME BEFORE N TAKE LEFT ALONG ROAD R33 TO DUNDEE AT BLOOD RIVER TRECHT (NO PICK UP OR DROP) AND PROCEED TO NEWCASTLE T EFREHMENT POINT (NO PASSENGERS WILL BE PICKED UP) AND TRAIGHT TO BELFOUR (DROP CAN BE MADE AT BELFOUR, NO ', DROP CAN BE MADE AT HEILDELBURG IF NO PASSENGERS TO BOKSBURG VOLKRUST TURN LEFT ALONG BARRY MARIAN IN WITH A LOAD ALONG THE SAME ROUTE (NO PICK UPS TO BE
12.3	22076I1205GJ10151381 - NON	GOMA TO JOHANNESBURG		
	VRYHIED TURN LEFT INTO RC RIGHT TO ROAD R34 PROCEE TURN RIGHT ALONG N11 PRO THE ROBOTS TURN LEFT ALC BELFOUR NO PICK UPS) AND JOHANNESBURG PROCEED S LEFT ROAD M2 TO THE CITY, WANDERERS STREET AND TI ROUTE, NO DROP WILL BE M	DAD R69 AND CROSS OVER R34 AND RE ED STRAIGHT ALONG THE MAIN ROAD F DOCEED STRAIGHT TO VOLKRUST AS OU NG ROAD R23 TO HEILDELBERG PROC PROCEED BEFORE REACHING HEILDE STRAIGHT ALONG THE MAIN ROAD PAS WHEN IN TOWN LEFT FROM M2 AND T. JRN LEFT TURN LEFT TO THE TAXI CIT ADE UNTIL REACHING NONGOMA MAGI	EACH T JUNCTIC PASS UTRECHT IR REFRESTMEN EED STRAIGHT ELBERG CROSS S BOKSBURG RI S BOKSBURG RI AKE RISSIK STR Y AS OUR DEST	ED STRAIGHT ALONG THE MAIN ROAD PASS NGOME BEFORE ON TAK LEFT ON ROAD R33 TO DUNDEE. AT BLOOD RIVER TURN (NO PICK OR DROP) AND PROCEED TO NEWCASTLE T JUNCTION NT POINT (NO PASSENGERS TO BE PICKED UP) AND PROCEED TO 'ALONG THE MAIN ROAD PAST BELFOUR (DROP CAN BE MADE AT OVER N3 SUBWAY AND TURN RIGHT ENTERING N3 HIGHWAY TO 'EACHING VOSLOORUS (NO PICK OR DROP IS MADE) AND EXIT XEET AND TURN RIGHT AT THE ROBOTS TURN RIGHT ALONG TINATION, LOAD WILL BE TAKEN AND RETURN ALONG THE SAME ICT.
12.4	22076I21004R10050355 - NON	GOMA TO DURBAN		
	MELMOTH (NO DROP OR PICI ESHOWE TOWN TURN LEFT T PASS GINGINDLOVU (NO DRC PASS THROUGH UMVOTI PLA TO DURBAN INTO ORDINANC REACHING WARWICK AVENU	K UP WILL BE MADE). PROCEED INTO R: O TOTAL GARAGE (WHICH IS REFRESH) POR PICK UP WILL BE MADE), AND PR ZA AND PASS BALLITO AND TURN INTO E ROAD, TURN LEFT INTO SOLDIERS W. E, TURN RIGHT AND (DROP CAN BE MA	34 AND PASS NI IMENT AREA. NO OCEED TO DOK RIGHT INTO M4 AY (DROP OFF / DE AT MARKET,	D INTO R66, PROCEED ALONG R66 AND PASS ULUNDI AND DUNDULU AND TURN RIGHT INTO R66 AND PASS ESHOWE. FROM O DROP OR PICK UP WILL BE MADE). PROCEED ALONG R66 AND (ODWENI N2 ON-RAMP TURN RIGHT AND JOIN N2 TOLL ROAD, 4 (DROP MAY BE MADE, NO PICKUPS), AND PROCEED ALONG M4 AT THE KINGS GATE), TURN RIGHT INTO LEOPOLD ROAD , NO PICK-UPS. PROCEED TO ALBERT ROAD AND TURN RIGHT TO NK. OFF LOAD, LOAD AND RETURN ALONG THE FORWARD ROUTE
	UMVOTI PLAZA AND EXIT TO		SENI ROAD, TUR	P TO BALLITO, PROCEED ALONG N2 TOLL ROAD THROUGH NI LEFT AND DROP OFF AT THE DURBAN STATION, PROCEED TO ED ABOVE.
	ENGEN GARAGE, CROSS OVE		ROAD (DROP WI	LEFT INTO N3. PROCEED ALONG N3, EXIT TO M13. DROP-OFF AT ILL BE MADE AT GREY STREET), PROCEED TO AN APPROVED
12.5	22076l21007X10151382 - NON	GOMA TO HLABISA		
	FROM NONGOMA TAXI RANK DROPS SHOULD BE MANDE A		ALONG (R618)	VIA BUXEDEN TO APPROVED TAXI RANK IN HLABISA (NO PICK OR
12.6	22076l2202BQ10050359 - NON	,		
	TO R33 ALONG VRYHEID. PR CAN BE MADE ONLY). PROCE NEWCASTLE TAXI RANK. OFF	OCEED ALONG R33 AND BLOOD RIVIER ED ALONG R34 AND PASS OSIZWENI AN LOAD, LOAD AND RETURN ALONG THE	R T-JUNCTION TU ND MADADENI (I FORWARD RO	OME (DROP ONLY), AND TURN LEFT INTO R69, AND CROSS OVER URN RIGHT INTO R34 PROCEED ALONG R34 TO UTRECHT (DROP NO DROP ONLY) AND PROCEED TO NEWCASTLE, INTO UTE IN REVERSE.
12.7		M NONGOMA TO MANDINI AND RETURN	N	
12.8		M NONGOMA TO ULUNDI AND RETURN		
12.9		RIGHT TO THE MAIN ROAD AND JOIN R		ED TO ULUNDI, AT THE SECOND ROBOT, TURN LEFT INTO D UP AT THE RANK IN RETURN (DROP AND PICK UP WILL BE MADE

		4	
A.		transport	GAZETTE
Sh		Department: Transport	LGKZNG40-2020-JAN
	BUIKUNE SAME	Province of KwaZulu-Natal	REGION: ALL
12.10	000761000744400	050371 - FROM NONGOMA TO MTUBATI	
12.10		151388 - NONGOMA TO MTUBATUBA:	JDA AND RETURN
			ND AND TURN RIGHT ALONG R618 VIA HLABISA, DROP IS MADE (NO PICK-UPS) AND PROCEED
		618, CROSS OVER N2 TO MTUBATUBA	TAXI RANK WHERE OFF-LOADING AND LOADING IS DONE ON RÈTURN. (NO PIĆK-UPS SHALL BE
12.12	220761220761000	50361 - NONGOMA TO PONGOLA	
	MAGUDU ALONO	A TAXI RANK, TURN RIGHT INTO R66, F 3 R66, AT THE T JUNCTION TURN LEFT LOAD, LOAD AND RETURN ALONG FOF	PROCEED ALONG R66 AND PASS MAHLANGASI (DROP CAN BE MADE), AND PROCEED TO ALONG N2 ROAD, ENTERING TOWN, AND TURN RIGHT TO THE APPROVED TAXI RANK IN RWARD ROUTE IN REVERSE.
12.13	220761220761000	50365 - NONGOMA TO UMFOLOZI	
	L428 TO EZIMPIS D1819 TO KWA-I D1818 AND PRO PHANGODE AND	SINI AREA (DROPPING ONLY) AND RET MINYA AREA, INTO R618, TURN RIGHT CEED TO KWAMPUNZA AREA AND RET D RETURN TO R66. PROCEED ALONG R	HT INTO R66, PROCEED ALONG R66 AND PASS HOLINYOKA (DROPPING ONLY), TURN LEFT TO URN TO R66, PROCEEDING ALONG R66 TO DENGE AREA (DROP ONLY), TURN RIGHT INTO TO NONGOMA TOWN 2 INTO R66 AND PROCEED TO KWA-GOMONDO AREA, TURN LEFT ALONG URN TO R66. PROCEED ALONG R66 TO ESIGANGENI AREA AND TURN RIGHT INTO D1821 TO 66 TO MFEMFENI AREA, TURN LEFT INTO P703 TO MATHENI AREA AND UKHUKHO AND RETURN D TO MFOLOZI APPROVED TAXI RANK AND RETURN ALONG THE FORWARD ROUTE IN
12.14	220761220761000	50366 - NONGOMA TO MAPHOPHOMA	
	LEFT INTO D185 PASS MPUMALA BACK INTO D18	5 TO EKUVUKENI AREA AND RETURN E NGA AREA AND RETURN BACK INTO D 10. PROCEED ALONG D1810 AND PASS	T INTO MAIN ROAD, INTO ESIKHALENI AREAS TURN LEFT INTO D1810 TO MAPHOPHOMA. TURN SACK INTO D1810. PROCEED ALONG D1810 AND TURN RIGHT INTO D1853 TO SHELEZA AND 1810. PROCEED ALONG D1810 AND TURN LEFT INTO D1903 TO DABHAZI AREA AND RETURN 5 HLAMBANYATHI AREA , INTO R618 AND PASS HLABISA AND PROCEED TO MAPHOPHOMA ALONG THE FORWARD ROUTE IN REVERSE.
12.15	220761220761000	50367 - NONGOMA TO BUXEDEN	
			8, AT ESIPHAMBANWENI TURN RIGHT INTO D1801 TO ESIKHOKHWANENI, TURN RIGHT INTO O ESIDINSINI AND PASS NJAMPELA AREA INTO D1810, TURN RIGHT INTO R66 INTO NONGOMA
	TO R618 AND PF	ED TAXI RANK IN NONGOMA UP TO R61	8 PROCEED TO DUSHWINI, TURN LEFT INTO D1857 TO DONGOTHULI AREA, AND RETURN BACK RN LEFT INTO D2032 TO MTHWADLANA AREA AND RETURN BACK INTO R618 TO BUXEDEN TAXI WARD ROUTE IN REVERSE.
12.16	220761220761000	50368 - NONGOMA TO USUTHU	
	D1820 TO USUT	HU APPROVED TAXI RANK. OFFLOAD, L	T INTO R66, AT ESIGANGENI AREA TURN RIGHT TO D1821 TO PHANGODE, TURN RIGHT INTO .OAD AND RETURN ALONG THE FORWARD ROUTE IN REVERSE.
12.17		50373 - CONDITIONS/RESTRICTIONS	
			/N ONLY AT DESIGNATED TAXI RANK OR TAXI STOP, WHICH SHALL EXCLUDE BUS STOPS.
			IEWCASTLE, LADYSMITH, EMPANGENI, MANDINI AND ULUNDI, NO PASSENGERS MAY BE PICKED NONGOMA UNTIL REACHING THE DESTINATION RANK.
	3. ON THE RETU	IRN TRIP TO NONGOMA, NO PASSENGE	ERS MAY BE SET DOWN UNTIL REACHING THE MAGISTERIAL DISTRICT OF NONGOMA.
		NKING ON PRIVATE PROPERTY IS NOT HE BOARD BEFORE ISSUE OPERATING	FPERMITTED WITHOUT PERMISSION OF THE LANDLORD, A COPY OF WHICH MUST BE LICENCE.
		THE PICKING UP OR SETTING DOWN (	WITH OTHER OPERATORS ON A COMMON ROUTE, AS CONTEMPLATED BY SECTION 88 (2) (B) OF OF PASSENGERS ON SUCH ROUTE IS NOT PERMITTED. A COPY OF SUCH AGREEMENT MUST
		HETHER ON -STREET OR OFF-STREET, ESS VEHICLES MUST HOLD ELSEWHEF	, ONLY THE TAXIS THAT CAN BE ACCOMMODATED IN THE DEMARCATED AREA MAY OCCUPY RE AT DESIGNATED HOLDING AREAS.
	7. RANK PERMIT TOWNS AND CIT		BE PRODUCED IN RESPECT OF ALL RANKS IN MUNICIPAL ARREARS, IN PARTICULAR MAJOR
	GOOD FAITH AN	ID THAT SUCH ROUTE WILL BE INVALIE TO IT HAVING BEEN APPROVED BASEE	A ROUTE IS SUBJECT TO THE CONDITION THAT IT HAS BEEN APPROVED AND ALLOCATED IN D SHOULD IT TRANSPIRE THAT THE ROUTE OR PORTION THEREOF WILL, OR HAS CAUSED D ON INCORRECT OR FALSE INFORMATION SUPPLIED TO THE BOARD OR AS A RESULT OF AN E MUST BE RETURNED TO THE BOARD FOR CORRECTION.
			LE INSURANCE AS WELL AS PERSONAL LIABILITY INSURANCE.
12.18		51383 - NONGOMA TO MAHHASHINI	
	(R) ALONG ROA R618 AND PROC	D R66. AT MSHANELO AREA TÙRN (L) C CEED TO MAHHASHINI AREA TÙRN (L) A	AIN ROAD AND TAKE (L) ALONG ROAD R618 TO NGOMI AREA, AT NHLOPHENKULU AREA TURN ON ROAD D1817 TO ESIQOKOLWENI AREA AND RETURN ALONG THE SAME ROUTE TO ROAD TO LONG ROAD D1820 WHERE COMMUNITY RANK IS PASSENGERS WILL BE OFF-LOADED AND UTE (PICK AND DROP IS MADE ALL THE WAY).

		transport	GAZETT	E
- Ch		Department:	LGKZNG40-2020-	JAN
		Transport Province of KwaZulu-Natal	REGION: ALL	
	SAULT SAULT	Province of Kwazulu-Natai		
12.19	220761220761001	51385 - NONGOMA TO NJOKWE		
		NG D 1860 TO MADUMA AREA AND REACH ROAD D1859 T	ESIPHAMBANWENI, TURN LEFT ALONG ROAD P234. AT N URN LEFT VIA KWA-VILANE RETURNING BACK TO ROAD	
			N RIGHT ALONG ROAD D1813 TO ESIBONELO AREA, AND DKWE COMMUNITY TAXI STOP AND RETURN ALONG THE	
		TURN RIGHT ALONG ROAD D1814 VIA SINQANDA, ESHES	CEED TO NJOKWE AREA WHERE THE TAXI STOP IS. ON HI AND JOIN ROAD D1815 FROM SOVANE AREA AND JO	
		Y, ALONG THE ROAD P234AT KWA-NYAWO AREA, TURN L Y WILL BE MADE ALL THE WAY).	EFT ALONG ROAD D1815 TO SOVANE AND RETURN ALO	ING THE SAME ROAD.
12.20	22076122077Z100	50362 - NONGOMA TO MKHUZE		
	LEFT ALONG P23	34, AND PASS EKUTHOKOZENI (PICK-UPS IS MADE SUB MKHUZE MAIN ROAD AND TURN LEFT TO APPROVED TA	TO THE JUNCTION AND TAKE RIGHT ALONG R618 AT SIF IECT TO CONDITION 5 BELOW), PROCEED ALONG P234 1 KI RANK AT MKHUZE. OFFLOAD AND LOAD RETURN ALO	TO N2 AND CROSS
12.21	22076I2207J5100	50360 - NONGOMA TO VRYHEID		
			618 TO NGOME (DROP CAN BE MADE ONLY), PROCEED AD, LOAD AND RETURN ALONG FORWARD ROUTE IN RE	
12.22	22076I2207SN100	050372 - NONGOMA TO HLABISA		
	FROM NONGOM	A TO HLABISA AND RETURN		
12.23	22076I2207XJ100	50363 - NONGOMA TO EMPANGENI		
	(NO PICK AND DI MADE, NO PICK	ROP MADE), PROCEED TO MATUBATUBA, AT THE N2 JUN	ICTION TURN RIGHT ALONG R618, AND PASS ALONG BU CTION, TURN RIGHT INTO N2 AND PROCEED TO RICHAF DFF ONLY PASSENGERS AT 'B' RANK AND PROCEED TO	RDS BAY (DROP IS
	WILL BE MADE C	A TAXI RANK, TURN RIGHT ALONG R66 AND PASS ULUNI	I (NO PICK OR DROP) AND PROCEED TO MELMOTH ALO '), AND PROCEED ALONG R34 TO EMPANGENI. OFFLOAE VERSE.	
12.24	22076I2209QU10	151384 - NONGOMA TO MANDENI		
	MELMOTH (DROI BECOME R66 AN TURN (R) TO RO	CAN BE MADE, NO PICK-UP) AND PROCEED ALONG TH D REACH ESHOWE, (DROP OFF IS MADE NO PICK-UP) AI	PICK-UP. PROCEED TO THE JUNCTION, TURN (L) AND PI E SAME ROAD BUT RETURN TO BE R34 TO NDUNDULE W ID PROCEED TO GINGINDLOVU AND TURN (R) ALONG RI ROCEED TO ISITHEBE ON THE SAME ROAD, OFF LOADIN ID UP IN RETURN TRIP.	VHERE THE ROAD D R102 TO DARNAL.

		<b>transport</b> Department: Transport Province of KwaZulu-Natal		GAZETTE LGKZNG40-2020-JAN REGION: ALL
1)	Application Nun	nber: APP0120889	2)	Gazette Number: LGKZNG40-2020-JAN
3)	Applicant: DD M ID NO. 40071003 Association: AM		4)	Applicant Address: PO BOX 1845 ESTCOURT KWAZULU-NATAL 3310
5)	Existing Licence ID NO. NOT APP	e Holder: NOT APPLICABLE PLICABLE	6)	Existing Licence Holder Address: NOT APPLICABLE
7)	Type of applicat	ion: NEW OPERATING LICENCE	8)	Operating Licence Number: LGKZN0303000252
9)	Vehicle Type: M	INIBUS	10)	1 X 15 (SEATED) + 0 (STANDING)
11)	Region: UTHUK	ELA		
12.1	FROM AMANGW 2202EN2202EN0 FROM AMANGW TO EMMAUS HO	0053909 - LOSKOP TO EMMAUS E TRIBAL COURT (TAXI RANK), TAKE LEFT TO P10, LOA	ADING AND OI TAXI RANK, (	PICKING UP OR SETTING DOWN OF PASSENGERS EN ROUTE. FFLOADING PASSENGERS, PROCEED STRAIGHT UNTIL TAKE LEFT DFFLOADING, LOADING PASSENGERS AND RETURN, FROM IT TAXI RANK.
12.3	FROM AMANGW PASSENGERS, S RESTRICTION.	STRAIGHT TO BERGVILLE TAXI RANK, OFFLOADING PA	SSENGERS	TURN RIGHT TO R600, STRAIGHT PASS WINTERTON, NO LOADING ERTON, BACK TO R600, TURN LEFT TO P10 BACK TO AMANGWE
12.4	FROM WHITE M	RIGHT TO P10 TENSION, MORLEGH, JOIN BROOM CLIF	ENGERS THEF	RE, DRIVE THROUGH BHEKUZULU AREA, PASS TATAZELA HIGH LEXANDRA STREET, TOWARDS TAXI RANK, LOADING
12.5	2001A12202EN1 FROM DLANGAL LOADING, BATA LEFT JOIN BROO	0053927 - LOSKOP TO ESTCOURT ALA STORE LOSKOP MDUTSHINI JOIN D214 MJWAYEL SHOE CO. KWAMDAKANE, LOSKOP POLICE STATION, DMCLIFF ROAD, TONGAAT, MASONITE TURN RIGHT JO	LINDOKUHLE IN ALEXANDR	CHOOL BHENGU STORE. SAVE MOR STORE, CLINIC JOIN P10 DRYCOTT STORE OFF – LOADING TENISIN MOONILIEGH TURN A STREET TURN RIGHT COME TO ESTCOURT. LOSKOP ROAD P10 TO AMANGWE TAXI RANK AND RETURN.

	<b>transport</b> Department:         Transport         Province of KwaZulu-Natal		GAZETTE LGKZNG40-2020-JAN REGION: ALL	
1)	Application Number: APP0120894	2)	Gazette Number: LGKZNG40-2020-JAN	
3)	Applicant: SP MTHIYANE ID NO. 5009270709088 Association: PMBURG LONG DISTANCE TAXI ASSOCIATION	4)	Applicant Address: P.O. BOX 3082 PIETERMARITZBURG 3200	
5)	Existing Licence Holder: DM MTHIYANE ID NO. 5105055310082	6)	Existing Licence Holder Address: 38 ERNEST TOOTH RD SCOTTSVILLE PIETERMARITZBURG 3201	
7)	Type of application: DECEASED TRANSFER	8)	Operating Licence Number: LGKZN0403000250	
9)	Vehicle Type: MINIBUS	10)	1 X 15 (SEATED) + 0 (STANDING)	
11)	Region: UMGUNGUNDLOVU			
12.1	2100GG2207XJ10049536 - PIETERMARITZBURG - EMPANGENI (ASS	OCIATION RESTR	ICTION: MAXIMUM 6 VEHICLES PER DAY)	
	OUTBOUND ROUTE: FROM CHURCH ST RANK NO. 3 INTO OLD MAF ALBERT LUTHULI ST, INTO ALAN PATON ST ONTO N3, ONTO N2 TA EMPANGENI.			
	INBOUND ROUTE: FROM APPROVED TAXI RANK AT EMPANGENI DI RD (OLD GREYTOWN RD), INTO CHURCH ST, RIGHT INTO EAST ST RIGHT INTO OTTO ST, LEFT INTO PIETERMARITZ ST, LEFT INTO PII INTO OLD MARKET TO CHURCH ST RANK NO 3.	, LEFT INTO PIETE	AIN RD (R34) ONTO N2 ONTO N3 TAKE OFF RAMP AT BHAMBATHA RMARITZ ST LEFT INTO BOSHOFF ST RIGHT INTO CHURCH ST, CHURCH ST, RIGHT INTO WEST ST, LEFT INTO LANGALIBALELE ST,	
12.2	2100GG2100HE10049538 - PIETERMARITZBURG - PORT SHEPSTON	E (ASSOCIATION	LIMIT: MAXIMUM 8 VEHICLES PER DAY)	
	N3, TAKE OFF RAMP AT BHAMBATHA RD (OLD GREYTOWN RD), IN BOSHOFF ST RIGHT INTO CHURCH ST, RIGHT INTO OTTO ST, LEFT WEST ST, LEFT INTO LANGALIBALELE ST, INTO OLD MARKET TO C	FF RAMP AT ORIB EMPTY. DNE NO PICK UP ( TO CHURCH ST, F T INTO PIETERMA CHURCH ST RANK	I TOLL PLAZA ONTO MAIN RD TO APPROVED TAXI RANK IN PORT ONTO MAIN RD TO N2 NORTH BOUND AT ORIBI TOLL PLAZA, ONTO RIGHT INTO EAST ST, LEFT INTO PIETERMARITZ ST LEFT INTO RITZ ST, LEFT INTO PINE ST, LEFT INTO CHURCH ST, RIGHT INTO NO 3.	
12.3	2100GG2209WC10049539 - PIETERMARITZBURG - ISIPINGO (ASSOC	CIATION LIMIT: MA	XIMUM 10 VEHICLE PER DAY)	
	OUTBOUND ROUTE: FROM CHURCH ST RANK NO. 3 INTO OLD MARKET ST, INTO HENRIETTA ST, RIGHT INTO JABU NDLOVU ST, LEFT INTO CHIEF ALBERT LUTHULI ST, INTO ALAN PATON ST ONTO N3, ONTO N2 SOUTH BOUND, TAKE OFF AMP AT R102 PROSPECTON RD, TO APPROVED TAXI RANK AT ISIPINGO. INBOUND ROUTE: FROM APPROVED TAXI RANK AT ISIPINGO ONTO PROSPECTON ROAD ONTO N2 NORTH BOUND, ONTO N3, TAKE OFF RAMP AT BHAMBATHA RD (OLD GREYTOWN RD), INTO CHURCH ST, RIGHT INTO EAST ST, LEFT INTO PIETERMARITZ ST INTO LEFT INTO BOSHOFF ST RIGHT INTO CHURCH ST, RIGHT INTO OTTO ST, LEFT INTO PIETERMARITZ ST, LEFT INTO PINE ST, LEFT INTO CHURCH ST, RIGHT INTO WEST ST, LEFT INTO LANGALIBALELE ST, INTO OLD MARKET TO CHURCH ST RANK NO 3.			
12.4	2100GG21009Z10049540 - PIETERMARITZBURG - KOKSTAD (ASSOC	CIATION LIMIT: MA	XIMUM 15 VEHICLES PER DAY)	
	OUTBOUND ROUTE: FROM CHURCH ST RANK NO. 3 INTO OLD MAF ALBERT LUTHULI ST, INTO ALAN PATON ST, LEFT INTO ALEXANDR RANK IN KOKSTAD. INBOUND ROUTE: FROM APPROVED TAXI RANK IN KOKSTAD ONTO INTO CAMPS DRIFT RD, RIGHT ONTO EDENDALE RD, RIGHT INTO C RETIEF ST, LEFT INTO CHURCH ST TO CHURCH ST RANK NO 3.	A RD, ONTO RICH O N2 NORTH BOU	IMOND RD ONTO R56, N2 SOUTH BOUND, TO APPROVED TAXI ND, ONTO R 56 ONTO RICHMOND RD, INTO ALEXANDRA RD, LEFT	
12.5	2100GG3100LL10049541 - PIETERMARITZBURG - UMZIMKHULU (AS	SOCIATION LIMIT:	MAXIMUM 8 VEHICLES PER DAY)	
	OUTBOUND ROUTE: FROM CHURCH ST RANK NO. 3 INTO OLD MARKET ST, INTO HENRI INTO ALAN PATON ST, LEFT INTO ALEXANDRA RD, ONTO RICHMOI INBOUND ROUTE: FROM APPROVED TAXI RANK AT UMZIMKHULU ( RD, RIGHT ONTO EDENDALE RD, RIGHT INTO CHURCH ST, RIGHT I CHURCH ST TO CHURCH ST RANK NO 3.	IETTA ST, RIGHT I ND RD ONTO R56, ONTO R 56 ONTO	NTO JABU NDLOVU ST, LEFT INTO CHIEF ALBERT LUTHULI ST, TO APPROVED TAXI RANK AT UMZIMKHULU. RICHMOND RD, INTO ALEXANDRA RD, LEFT INTO CAMPS DRIFT	
12.6	2100GG2100F510049544 - PIETERMARITZBURG - NEWCASTLE (ASS FROM CHURCH ST RANK NO 1. ONTO CHURCH ST, RIGHT INTO WE RD ONTO N3 NORTH BOUND ONTO N11 TO APPROVED TAXI RANK INBOUND ROUTE: FROM APPROVED TAXI RANK AT NEWCASTLE O (GREYTOWN RD), INTO CHURCH ST, RIGHT INTO OTTO ST, LEFT IN	EST ST, RIGHT IN1 AT NEWCASTLE. NTO N11, ONTO N	O VICTORIA RD, LEFT INTO CHATTERTON RD, INTO TOWN BUSH N3 SOUTH BOUND INTO OFF RAMP AT BHAMBATHA RD	
12.7	2100GG2100BF10049545 - PIETERMARITZBURG - LADYSMITH (ASS	OCIATION LIMIT: 1	5 VEHICLES PER DAY)	
	OUTBOUND ROUTE: FROM CHURCH ST RANK NO 1. ONTO CHURCI INTO TOWN BUSH RD ONTO N3 NORTH BOUND ONTO N11 TO APP INBOUND ROUTE: FROM APPROVED TAXI RANK AT LADYSMITH ON (GREYTOWN RD), INTO CHURCH ST, RIGHT INTO OTTO ST, LEFT IN	ROVED TAXI RAN	SOUTH BOUND, ONTO OFF RAMP AT BHAMBATHA RD	
12.8	2100GG2100BF10049546 - PIETERMARITZBURG - ESTCOURT (ASSC	OCIATION LIMIT: 1	1 VEHICLES PER DAY)	
	INTO TOWN BUSH RD ONTO N3 NORTH BOUND, OFF RAMP AT EST	COURT SOUTH, C		
	INBOUND ROUTE: FROM APPROVED TAXI RANK AT ESTCOURT ON AT BHAMBATHA RD (GREYTOWN RD), INTO CHURCH ST, RIGHT IN 1.		IS SOUTH BOUND AT ESCOURT SOUTH ON RAMP, ONTO OFF RAMP I INTO PIETERMARITZ ST, INTO PINE ST TO CHURCH ST RANK NO	

		transport		~ A 7FTTF
230		transport		GAZETTE
S.		Transport		LGKZNG40-2020-JAN
	SISTINUME SAULE	Province of KwaZulu-Natal	I	REGION: ALL
12.9	2100GG2100191	.0049547 - PIETERMARITZBURG - BERG	VILLE (ASSOCIATION LIMIT: MAXIMUM 6 VEHICLE	ES PER DAY)
		SH RD ONTO N3 NORTH BOUND, ONTO	NTO CHURCH ST, RIGHT INTO WEST ST, RIGHT I R74 TO APPROVED TAXI RANK AT BERGVILLE, N	
12.10	(GREYTOWN RE	D), INTO CHURCH ST, RIGHT INTO OTTO	RGVILLE NO PICK UP ONTO R74 ONTO N3 SOUT D ST, LEFT INTO PIETERMARITZ ST, INTO PINE S RBERG VIA BULWER (ASSOCIATION LIMIT: MAXI	T TO CHURCH ST RANK NO 1.
12.10			1 ONTO CHURCH ST, LEFT ONTO KEAT ST, INTO	,
	DROP OFF AT A	PPROVED TAXI RANK IN BULWER CON	ITINUE ON R617 TO APPROVED TAXI RANK IN UN	IDERBURG.
	BULWER TAXI R PIETERMARITZ	RANK, PROCEED ALONG R 617, LEFT IN ST, LEFT INTO PINE ST TO CHURCH ST		CH ST, LEFT INTO EAST ST, LEFT INTO
12.11			TIELE (ASSOCIATION LIMIT: MAXIMUM 20 VEHICI	LES PER DAY)
	RD, INTO RICHN INBOUND ROUT CAMPS DRIFT F	I ST RANK NO. 2 ONTO CHURCH ST, LEF MOND RD, INTO R 56 INTO N2 BACK ONT FE: FROM APPROVED TAXI RANK AT MA RD, RIGHT INTO EDENDALE RD, RIGHT I	FT INTO KEAT ST, INTO EDENDALE RD, LEFT INT TO R 56 TO APPROVED TAXI RANK AT MATATIEL ITATIELE ONTO R 56 ONTO N2 ONTOR 56 INTO R INTO CHURCH ST, RIGHT INTO WEST ST, LEFT IN ITO PIETERMARITZ ST, LEFT INTO PINE ST, TO C	E. IICHMOND RD, INTO ALEXANDRA RD, LEFT INTO ITO LANGILEBALELE LEFT INTO OLD MARKET
12.12	2100GG22068T0	0049557 - PIETERMARITZBURG - NEW P	HANOVER (ASSOCIATION LIMIT: MAXIMUM 10 VE	HICLES PER DAY)
			IA RD ONTO R33 TO APPROVED TAXI RANK AT N	EW HANOVER, NO PICK UP OF PASSENGERS
			W HANOVER NO PICK UP PASSENGERS ONTO R EFT INTO EAST ST, RIGHT INTO CHURCH ST, INTO	
12.13	2100GG2100E71	10049559 - PIETERMARITZBURG - MOOI	RIVER (ASSOCIATION LIMIT: MAXIMUM 10 VEHIC	CLES PER DAY)
	OUTBOUND RO	UTE: FROM DORPSRUIT TAXI TERMINA	L ONTO BHAMBATHA RD ONTO N3 NORTHBOUN	D TO APPROVED TAXI RANK AT MOOI RIVER.
	LEFT INTO PIET		DOI RIVER ONTO N3 SOUTHBOUND TO BHAMBAT T INTO CHURCH ST, RIGHT INTO WEST ST, LEFT NAL.	
12.14	2100GG3100LI10	0049560 - PIETERMARITZBURG –UMTAT	ГА	
	OUTBOUND RO	UTE:		
	INTO ALAN PAT	ON ST, LEFT INTO ALEXANDRA RD, ON	INTO HENRIETTA ST, RIGHT INTO JABU NDLOVU TO RICHMOND RD ONTO R56, N2 SOUTH BOUND	
	INBOUND ROUT			
	RD, RIGHT ONT CHURCH ST TO	O EDENDALE RD, RIGHT INTO CHURCH CHURCH ST RANK NO 3.	DRTH BOUND, ONTO R56 ONTO RICHMOND RD, I I ST, RIGHT INTO WEST ST, LEFT INTO LANGALIE	
12.15		00049562 - PIETERMARITZBURG – HAR	RISMITH	
	RD ONTO N3 NO			EFT INTO CHATTERTON RD, INTO TOWN BUSH
		ED TAXI RANK AT HARRISMITH (NO PIC	K UP OF PASSENGERS) ONTO N3 SOUTH BOUN O ST, LEFT INTO PIETERMARITZ ST, INTO PINE S	
12.16	2100GG11008Z1	10049563 - PIETERMARITZBURG- JOHAN	NNESBURG	
	RD ONTO N3 NO	ST RANK NO 2 ONTO CHURCH ST, RIG	HT INTO WEST ST, RIGHT INTO VICTORIA RD, LE LEFT INTO JEPPE ST, RIGHT INTO SAUER ST, RIG RG.	
			NTO N3 INTO BHAMBATHA RD INTO CHURCH ST, T RANK NO 2	RIGHT INTO OTTO ST, LEFT INTO
12.17	22068T22068T00	0049533 - PIETERMARITZBURG TO DUR	RBAN	
	INTO ALAN PAT ALTERNATIVE C INTO CHIEF ALE RANK ON OLD M INBOUND ROUT ST, RIGHT INTO	ON ST ONTO N3, INTO OLD DUTCH RD, DUTBOUND ROUTE: FROM CHURCH ST BERT LUTHULI ST, INTO ALAN PATON S' MAIN RD IN PINETOWN, NO PICKING UP TE: FROM ALICE STREET RANK DURBAN I EAST ST, LEFT INTO PIETERMARITZ S'	RANK NO. 3 INTO OLD MARKET ST, INTO HENRIE T ONTO N3, ONTO M13, INTO OLD MAIN RD PINE P, FOLLOW OLD MAIN RD ONTO N3, INTO OLD DU	ETTA ST, RIGHT INTO JABU NDLOVU ST, LEFT TOWN, DROP OFF PASSENGERS AT APPROVED TCH RD INTO ALICE STREET RANK DURBAN. BATHA RD (OLD GREYTOWN RD), INTO CHURCH ST, RIGHT INTO OTTO ST, LEFT INTO

		<b>transport</b> Department: Transport Province of KwaZulu-Natal	GAZETTE LGKZNG40-2020-JAN REGION: ALL
12.18		·	ASSOCIATION LIMIT: MAXIMUM 20 VEHICLES PER DAY)
	INTO ALAN PATO INBOUND ROUTI RIGHT ONTO ED	ST RANK NO. 3 INTO OLD MARKET ST, IN DN ST, LEFT INTO ALEXANDRA RD, ONTO E: FROM APPROVED TAXI RANK AT IXOP	TO HENRIETTA ST, RIGHT INTO JABU NDLOVU ST, LEFT INTO CHIEF ALBERT LUTHULI ST, RICHMOND RD ONTO R56, TO APPROVED TAXI RANK AT IXOPO. O ONTO R 56 ONTO RICHMOND RD, INTO ALEXANDRA RD, LEFT INTO CAMPS DRIFT RD, GHT INTO WEST ST, LEFT INTO LANGALIBALELE ST, LEFT INTO RETIEF ST LEFT INTO
12.19	2100GG2100I910	049543 - PIETERMARITZBURG - RICHMON	ND (ASSOCIATION LIMIT: MAXIMUM 18 VEHICLES PER DAY)
	INTO ALAN PATO INBOUND ROUTI RIGHT ONTO ED	ST RANK NO. 3 INTO OLD MARKET ST, IN DN ST, LEFT INTO ALEXANDRA RD, ONTO E: FROM APPROVED TAXI RANK AT RICH	TO HENRIETTA ST, RIGHT INTO JABU NDLOVU ST, LEFT INTO CHIEF ALBERT LUTHULI ST, RICHMOND RD ONTO R56, TO APPROVED TAXI RANK AT RICHMOND. MOND ONTO R 56 ONTO RICHMOND RD, INTO ALEXANDRA RD, LEFT INTO CAMPS DRIFT RD, GHT INTO WEST ST, LEFT INTO LANGALIBALELE ST, LEFT INTO RETIEF ST LEFT INTO
12.20	2100GG21006S1	0049552 - PIETERMARITZBURG - GREYTC	WN (ASSOCIATION LIMIT: 25 VEHICLES PER DAY)
	OUTBOUND ROL	JTE: FROM DORPSPRUIT TAXI TERMINAL	ONTO BHAMBATHA RD ONTO R33 TO APPROVED TAXI RANK IN GREYTOWN.
			TOWN ONTO R33 ONTO BHAMBATHA RD INTO CHURCH ST, LEFT INTO WEST ST LEFT INTO JURCH ST, INTO BHAMBATHA RD TO DORPSPRUIT TAXI TERMINAL.
12.21	2100GG2207KA1	0049555 - PIETERMARITZBURG - KRANSK	(OP (ASSOCIATION LIMIT: MAXIMUM 10 VEHICLES PER DAY)
	OUTBOUND ROL	JTE: FROM DORPSPRUIT TAXI TERMINAL	ONTO BHAMBATHA RD ONTO R33 ONTO R74 TO APPROVED TAXI RANK IN KRANSKOP.
			SKOP ONTO R74 ONTO R33 ONTO BHAMBATHA RD INTO CHURCH ST, LEFT INTO WEST ST IT INTO CHURCH ST, INTO BHAMBATHA RD TO DORPSPRUIT TAXI TERMINAL.

This gazette is also available free online at www.gpwonline.co.za

		<b>transport</b> Department: Transport Province of KwaZulu-Natal		GAZETTE LGKZNG40-2020-JAN REGION: ALL
1)	Application Nur	nber: APP0120898	2)	Gazette Number: LGKZNG40-2020-JAN
3)	Applicant: EZN ID NO. 61070658 Association: ISI		4)	Applicant Address: 31 DICKS AVENUE SEAVIEW DURBAN KWA-ZULU NATAL
				4001
5)	Existing Licence ID NO. NOT APP	e Holder: NOT APPLICABLE PLICABLE	6)	Existing Licence Holder Address: NOT APPLICABLE
7)	Type of applicat	ion: NEW OPERATING LICENCE	8)	Operating Licence Number: LGKZN1103000250
9)	Vehicle Type: M	INIBUS	10)	1 X 15 (SEATED) + 0 (STANDING)
11)	Region: NINGIZ	MU 1		
12.1	FROM ISIPINGO LANE, LEFT INTO SYDNEY ROAD, FIELD STREET, PROCEED TO M MARKET ROAD, AVENUE, LEFT I ALTERNATE: FF TOYOTA MAIN G DRIVE, TURN AF PROSPECTON F	D OLD MAIN ROAD, RIGHT INTO PROSPECTION ROAD INTO WARWICK AVENUE, RIGHT WEST STREET TO T RIGHT INTO COMMERCIAL ROAD. LEFT INTO ALIWAL ARKET ROAD: RANK 49- OFFLOAD.1.1. RETURN ROUT PROCEED TO JOIN M4, LEFT N2, RIGHT INTO PROSP NTO ISIPINGO TAXI RANK.1.2. ROM ISIPINGO TAXI RANK, ALEXANDRA AVENUE PRO GATE, PROCEED ON PROSPECTON ROAD, LEFT INTO ROUND AT SAPREF REFINERY GATES, AND PROCEEL	) (R102). LEFT IN HEATRE LANE T STREET, LEFT IEDURBAN TO I ECTON ROAD (I CEED AS PER F JOYNER ROAD ) ON REFINERY	R AVENUE TURN LEFT INTO THOMAS LANE. RIGHT INTO CHURCH NTO N2, LEFT INTO M4, LEFT INTO MOORE ROAD, RIGHT INTO TAXI RANK (Z) OR PROCEED ALONG WEST STREET, LEFT INTO INTO ORDINANCE ROAD, STRAIGHT INTO LEOPOLD STREET, SIPINGO FROM RANK 49 ON MARKET ROAD PROCEED ON R102), LEFT INTO OLD MAIN ROAD, RIGHT INTO ALEXANDRA ROUTE ONE TO TAXI RANK ON PROSPECTON ROAD OUTSIDE , LEFT INTO THE EAST AVENUE ROAD. RIGHT INTO REFINERY DRIVE. RIGHT INTO THE EAST AVENUE ROAD. RIGHT INTO AND RETURN ALONG THE SAME ROUTE TO ISIPINGO TAXI
		E DURBAN TO ISIPINGO: FROM TAXI RANK ON THEAT ET, LEFT INTO MARKET ROAD, JOIN M4, AND PROCEI		INTO WEST STREET, LEFT INTO FIELD STREET, LEFT INTO O ISIPINGO TAXI RANK.

		transport		GAZETTE	
- 9		Department: Transport		LGKZNG40-2020-JAN	
4	ALANSIAN E SAME	Province of KwaZulu-Natal		REGION: ALL	
1)	Application Nur	nber: APP0120900	2)	Gazette Number: LGKZNG40-2020-JAN	
3)	Applicant: MH N ID NO. 77032052 Association: ST		4)	Applicant Address: PO BOX758 NEW GERMANY 3620	
5)	Existing Licence ID NO. NOT APF	Holder: NOT APPLICABLE	6)	Existing Licence Holder Address: NOT APPLICABLE	
7)	Type of applicat	ion: NEW OPERATING LICENCE	8)	Operating Licence Number: NOTAVAILABLE	
9)	Vehicle Type: M	INIBUS	10)	1 X 15 (SEATED) + 0 (STANDING)	
11)	Region: DURBA				
12.1		0048150 - ST WENDOLINS TO DURBAN			
				OND ROAD) TURN RIGHT INTO N3 TURN LEFT INTO OLD DUCHT LISH MARKET, RIGHT INTO WARWICK AVENUE RANK NO.107 AND	
	TURN LEFT INTO STREET, TURN	OLD DUTCH ROAD, JOINING ALICE STREET TURN RIGHT	INTO SOI SERVICE	R, TURN LEFT INTO M1 (RICHMOND ROAD) TURN RIGHT INTO N3 .DIERS WAY, RIGHT INTO PINE STREET, TURN RIGHT INTO RUSSEL E ROAD TO ENGLISH MARKET, RIGHT INTO WARWICK AVENUE	
	2.3 FROM ST WENDOLINS TAXI RANK ALONG KLAARWATER ROAD, DERMAT ROAD TO LUGANDA, TURN LEFT INTO INTAKE ROAD, TURN LEFT M1 TURN RIGHT INTO N3, TURN LEFT INTO OLD DUTCH ROAD, RIGHT MARKET ROAD, RIGHT SERVICE ROAD BEHIND ENGLISH MARKET, TURN LEFT INTO WARWICK PLACE PROCEED TO TAXI RANK NO.107 AND BACK TO LUGANDA AND ST WENDOLINS TAXI RANK.				
	SAVANNA DRIVE	E, TURN RIGHT INTO M1, TURN LEFT INTO HANS DETTMAN O STAPLETON ROAD, TURN RIGHT M13, TURN LEFT INTO BEHIND ENGLISH MARKET, RIGHT INTO WARWICK AVENUI	HIGHWA N3, TURN	TO LUGANDA TURN RIGHT INTO THORNTREE AVENUE JOINING Y (M34) INTO LIMPUS ROAD, LEFT INTO (M5) UNDERWOOD ROAD, I LEFT INTO OLD DUTCH ROAD, RIGHT MARKET ROAD, RIGHT INK NO.107 AND BACK TO WELBEDATCH WEST AND ST	
12.2	2206R621004R0	0048151 - ST WENDOLINS - DURBAN VIA JACOBS			
	TURN RIGHT IN QUALITY STREE	O M1 (HIGGINSON HIGHWAY), TURN LEFT INTO SOUTH CO	DAST ROA	RN RIGHT INTO THORNTREE AVENUE JOINING SAVANNA DRIVE, D (R102) TURN LEFT INTO BARRIER LANE, TURN LEFT INTO SHT INTO M4 PROCEED TO DURBAN, TURN LEFT INTO SMITH UE AND RETURN TO ST WENDOLINS TAXI RANK.	
12.3	2206R62206RK0	0051171 - ST WENDOLINS TO PINETOWN			
	HOSPITAL ROAD	), LEFT INTO MARIANHILL HOSPITAL TAXI RANK AND BACK RICHMOND ROAD) TURN LEFT INTO WESTMEAD ROAD, TUR	INTO HC	ROAD) TURN LEFT INTO ABBOT FRANCIS ROAD, TURN RIGHT INTO SPITAL ROAD, TURN LEFT INTO ABBOT FRANCIS ROAD, TURN INTO CIRCUIT ROAD, TURN RIGHT INTO CLARK ROAD, TURN G OLD MAIN ROAD, TURN RIGHT INTO ANDERSON ROAD STRAIGHT	
	FROM ST WENDOLINS TAXI RANK ALONG KLAARWATER ROAD TO KLAARWATER, TURN RIGHT INTO INTAKE ROAD, TURN LEFT INTO M1 (RICHMOND ROAD), TURN LEFT INTO ABBOT FRANCIS ROAD, TURN RIGHT INTO HOSPITAL ROAD, LEFT INTO MARIANHILL HOSPITAL TAXI RANK AND BACK INTO HOSPITAL ROAD, TURN LEFT INTO ABBOT FRANCIS ROAD, TURN LEFT INTO M1 (RICHMOND ROAD) TURN LEFT INTO WESTMEAD ROAD, TURN RIGHT INTO CIRCUIT ROAD, TURN RIGHT INTO CLARK ROAD, TURN RIGHT INTO ALEXANDER ROAD, TURN LEFT INTO M1 (RICHMOND ROAD) MAIN ROAD, TURN RIGHT INTO ANDERSON ROAD STRAIGHT INTO ANDERSON TAXI RANK AND BACK TO KLAARWATER TAXI RANK AND ST WENDOLINS TAXI RANK.				
	INTO M1 (RICHM RANK AND BACI WESTMEAD RO (RICHMOND RO	IOND ROAD), TURN LEFT INTO ABBOT FRANCIS ROAD, TUF K INTO HOSPITAL ROAD, TURN LEFT INTO ABBOT FRANCIS AD, TURN RIGHT INTO CIRCUIT ROAD, TURN RIGHT INTO C	RN RIGHT ROAD, T LARK RO RSON RO	ROAD TO LUGANDA, TURN LEFT INTO INTAKE ROAD, TURN LEFT INTO HOSPITAL ROAD, LEFT INTO MARIANHILL HOSPITAL TAXI URN LEFT INTO M1 (RICHMOND ROAD) TURN LEFT INTO AD, TURN RIGHT INTO ALEXANDER ROAD, TURN LEFT INTO M1 AD STRAIGHT INTO ANDERSON TAXI RANK AND BACK INTO	
	TURN LEFT INTO HOSPITAL TAXI INTO WESTMEA	) M1 (RICHMOND ROAD) TURN LEFT INTO ABBOT FRANCIS RANK AND BACK INTO HOSPITAL ROAD, TURN LEFT INTO /	ROAD, T ABBOT FR	RN RIGHT TO THORNTREE AVENUE JOINING SAVANNA DRIVE, URN RIGHT INTO HOSPITAL ROAD, LEFT INTO MARIANHILL RANCIS ROAD, TURN LEFT INTO M1 (RICHMOND ROAD) TURN LEFT IX ROAD, TURN RIGHT INTO ALEXANDER ROAD, TURN LEFT INTO	
12.4	2206R62209WC0	0048152 - ST WENDOLINS TO ISIPINGO			
	TURN RIGHT IN		DAST ROA	RN RIGHT INTO THORNTREE AVENUE JOINING SAVANNA DRIVE, AD (R102) TURN LEFT INTO PRINCE MCWAYIZENI DRIVE, LEFT INTO WELBEDATCH WEST AND ST WENDOLINS TAXI RANK.	

		transport		GAZETTE
2		Department:		
		Transport		REGION: ALL
	MANSHIKUNE SAUK	Province of KwaZulu-Natal		REGION: ALL
1)		nber: APP0120901	2)	Gazette Number: LGKZNG40-2020-JAN
3)	Applicant: MH N ID NO. 77032052 Association: ST		4)	Applicant Address: PO BOX758 NEW GERMANY 3620
5)	Existing Licence ID NO. NOT APF	e Holder: NOT APPLICABLE PLICABLE	6)	Existing Licence Holder Address: NOT APPLICABLE
7)	Type of applicat	tion: NEW OPERATING LICENCE	8)	Operating Licence Number: NOTAVAILABLE
9)	Vehicle Type: M	INIBUS	10)	1 X 15 (SEATED) + 0 (STANDING)
11)	Region: DURBA	N WEST		
12.1	2206R621004R00	0048150 - ST WENDOLINS TO DURBAN		
				ND ROAD) TURN RIGHT INTO N3 TURN LEFT INTO OLD DUCHT LISH MARKET, RIGHT INTO WARWICK AVENUE RANK NO.107 AND
	TURN LEFT INTO STREET, TURN I	O OLD DUTCH ROAD, JOINING ALICE STREET TURN RIGHT IN	NTO SOL	R, TURN LEFT INTO M1 (RICHMOND ROAD) TURN RIGHT INTO N3 DIERS WAY, RIGHT INTO PINE STREET, TURN RIGHT INTO RUSSEL ROAD TO ENGLISH MARKET, RIGHT INTO WARWICK AVENUE
	RIGHT INTO N3,		, RIGHT	TO LUGANDA, TURN LEFT INTO INTAKE ROAD, TURN LEFT M1 TURN SERVICE ROAD BEHIND ENGLISH MARKET, TURN LEFT INTO ' WENDOLINS TAXI RANK.
	SAVANNA DRIVE	E, TURN RIGHT INTO M1, TURN LEFT INTO HANS DETTMAN H FO STAPLETON ROAD, TURN RIGHT M13, TURN LEFT INTO N BEHIND ENGLISH MARKET, RIGHT INTO WARWICK AVENUE	HIGHWA` 13, TURN	TO LUGANDA TURN RIGHT INTO THORNTREE AVENUE JOINING Y (M34) INTO LIMPUS ROAD, LEFT INTO (M5) UNDERWOOD ROAD, I LEFT INTO OLD DUTCH ROAD, RIGHT MARKET ROAD, RIGHT INK NO.107 AND BACK TO WELBEDATCH WEST AND ST
12.2	2206R621004R00	0048151 - ST WENDOLINS - DURBAN VIA JACOBS		
	TURN RIGHT INT QUALITY STREE	FO M1 (HIGGINSON HIGHWAY), TURN LEFT INTO SOUTH COA	AST ROA URN RIG	RN RIGHT INTO THORNTREE AVENUE JOINING SAVANNA DRIVE, D (R102) TURN LEFT INTO BARRIER LANE, TURN LEFT INTO SHI INTO M4 PROCEED TO DURBAN, TURN LEFT INTO SMITH JE AND RETURN TO ST WENDOLINS TAXI RANK.
12.3	2206R62206RK0	0051171 - ST WENDOLINS TO PINETOWN		
	HOSPITAL ROAD LEFT INTO M1 (F RIGHT INTO ALE	), LEFT INTO MARIANHILL HOSPITAL TAXI RANK AND BACK I RICHMOND ROAD) TURN LEFT INTO WESTMEAD ROAD, TUR	NTO HO N RIGHT	ROAD) TURN LEFT INTO ABBOT FRANCIS ROAD, TURN RIGHT INTO SPITAL ROAD, TURN LEFT INTO ABBOT FRANCIS ROAD, TURN INTO CIRCUIT ROAD, TURN RIGHT INTO CLARK ROAD, TURN GOLD MAIN ROAD, TURN RIGHT INTO ANDERSON ROAD STRAIGHT
	ROAD), TURN LE HOSPITAL ROAD INTO CIRCUIT R	EFT INTO ABBOT FRANCIS ROAD, TURN RIGHT INTO HOSPIT ), TURN LEFT INTO ABBOT FRANCIS ROAD, TURN LEFT INTO OAD, TURN RIGHT INTO CLARK ROAD, TURN RIGHT INTO AL RN RIGHT INTO ANDERSON ROAD STRAIGHT INTO ANDERSI	AL RÓAI M1 (RIC EXANDE	URN RIGHT INTO INTAKE ROAD, TURN LEFT INTO M1 (RICHMOND D, LEFT INTO MARIANHILL HOSPITAL TAXI RANK AND BACK INTO CHMOND ROAD) TURN LEFT INTO WESTMEAD ROAD, TURN RIGHT ER ROAD, TURN LEFT INTO M1 (RICHMOND ROAD) BECOMING OLD RANK AND BACK TO KLAARWATER TAXI RANK AND ST
	INTO M1 (RICHM RANK AND BACH WESTMEAD ROA (RICHMOND ROA	IOND ROAD), TURN LEFT INTO ABBOT FRANCIS ROAD, TURI K INTO HOSPITAL ROAD, TURN LEFT INTO ABBOT FRANCIS I	n Right Road, T Ark Ro Son Ro/	AD, TURN RIGHT INTO ALEXANDER RÓAD, TURN LEFT INTO M1
	TURN LEFT INTO HOSPITAL TAXI INTO WESTMEA	D M1 (RICHMOND ROAD) TURN LEFT INTO ABBOT FRANCIS F RANK AND BACK INTO HOSPITAL ROAD, TURN LEFT INTO AI	ROAD, T BBOT FF	RN RIGHT TO THORNTREE AVENUE JOINING SAVANNA DRIVE, URN RIGHT INTO HOSPITAL ROAD, LEFT INTO MARIANHILL RANCIS ROAD, TURN LEFT INTO M1 (RICHMOND ROAD) TURN LEFT IK ROAD, TURN RIGHT INTO ALEXANDER ROAD, TURN LEFT INTO
12.4	2206R62209WC0	00048152 - ST WENDOLINS TO ISIPINGO		
	TURN RIGHT INT		AST ROA	RN RIGHT INTO THORNTREE AVENUE JOINING SAVANNA DRIVE, AD (R102) TURN LEFT INTO PRINCE MCWAYIZENI DRIVE, LEFT INTO WELBEDATCH WEST AND ST WENDOLINS TAXI RANK.

		<b>transport</b> Department: Transport Province of KwaZulu-Natal		GAZETTE LGKZNG40-2020-JAN REGION: ALL
1)	Application Nun	nber: APP0120917	2)	Gazette Number: LGKZNG40-2020-JAN
3)	Applicant: R ND ID NO. 73080553 Association: IMI		4)	Applicant Address: 120710 MPANDE LOCATION 3201
5)	Existing Licence ID NO. NOT APP	e Holder: NOT APPLICABLE LICABLE	6)	Existing Licence Holder Address: NOT APPLICABLE
7)	Type of applicat	tion: NEW OPERATING LICENCE	8)	Operating Licence Number: LGKZN0403000573
9)	Vehicle Type: M	INIBUS TAXI	10)	1 X 9-16 (SEATED) + 0 (STANDING)
11)	Region: UMGUN	IGUNDLOVU		
	(R617) BULWER LEADING TO KW ROAD, THEN PR RETURN. FROM BULWER AND IMPENDLE (RESTRICTED FI RETURN ROUTE BE DROPPED OF	ROAD AT NEW FOUR CENT, PASS NCWADI TURN OFF, KWA /A-HLANGANANI CLINIC, DROP OFF ONLY PASSENGERS, RE :OCEED TURN LEFT INTO BULWER TAXI RANK. TAXI RANK, TURN RIGHT INTO (R617) BULWER ROAD AND T TAXI RANK. ROM PICKING UP BETWEEN (R617) BULWER ROAD, NCWAD : PICK UP ALL COMMUTERS INTENDED TO BE CONVEYED T FF ALONG THE ROUTE, ONLY AT THE TAXI STOPS DESIGNA	HEN OP TURN A I TURN C O IMPEN TED BY	LONG THE SAME ROUTE, TURN LEFT TO REJOIN (R617) BULWER ERATE AS PER FORWARD ROUTE, BACK TO IMPENDLE DISTRICTS OFF AND BULWER TAXI RANK, ON FORWARD ROUTE, BUT ON THE IDLE TAXI RANK AND IMPENDLE DISTRICTS. BUT PASSENGERS TO
12.2	22068T22068T00051027 - IMPENDLE AND DISTRICT TO BULWER (VIA SOLOKOHLO) FROM IMPENDLE TAXI RANK, TURN RIGHT INTO MAFAHLENI STREET, TURN RIGHT INTO (P130), TURN RIGHT INTO (P127), PROCEED, THEN OPERATE AS PER ROUTE (29), CROSS INZINGA BRIDGE, TURN LEFT AND PROCEED ALONG (P127), TILL PASS UMKHOMAZI LOCATION, CROSS UMKHOMAZI BRIDGE, TURN LEFT INTO (P128), LEADING TO INGWE MUNICIPALITY (BULWER), PICK UP AT LOWER MAKHUZENI, THEN RETURN ALONG THE SAME ROAD TILL TURN LEFT INTO (P127), PROCEED TO PICK UP AT HALFDEAL, UPPER – MAKHUZENI, BROTHENI, TURN LEFT INTO (P247) CROSS UMKHOMAZANE RIVER, PASS D1356, THEN TURN RIGHT TO REJOIN (P128), PROCEED TO PICK UP AT SOLOKOHLO LOCATION, ALONG THE ROUTE, TURN LEFT INTO (R617) BULWER ROAD AND PROCEED, TURN RIGHT INTO UNNAMED ROAD LEADING TO KWAHLANGANANI CLINIC, DROP OFF PASSENGERS ONLY, RETURN ALONG THE SAME ROAD, TURN LEFT INTO (R617) BULWER ROAD, PROCEED, TURN LEFT INTO BULWER TAXI RANK. RETURN ROUTE: FROM BULWER TAXI RANK, TURN RIGHT INTO (R617) BULWER ROAD, OPERATE AS PER FORWARD BACK TO IMPENDLE DISTRICT AND IMPENDLE TAXI RANK. (RESTRICTED FROM PICKING UP BETWEEN (P128) AND (R617) BULWER ROAD).			
12.3	22068T22068T00	051038 - STOFFELTON TO IMPENDLE.		
	TURN LEFT INTO STRAIGHT TO H. TURN LEFT INTO BRIDGE THEN O STREET, TURN F	) 903630, LEADING TO MHOTLOUNG, PICK UP AND DROP O ALFDEAL, ) (P127), PROCEED TILL COSS UMKHOMAZI BRIDGE, PASS (	FF PASS JMKHON ROUTE	DLLOWING LOCATIONS: CLARENCE, SIMINZA TRIBAL COURT THEN ENGERS, RETURN ALONG THE SAME ROUTE AND PROCEED IAZI LOCATION, NTHEBANE, TURN RIGHT AND CROSS INZINGA FROM IMPENDLE TAXI RANK, TURN RIGHT INTO MAFAHLENI IR FORWARD ROUTE BACK TO STOFFELTON

No. 2165 193

		transport	GAZETTE
235		Department:	
		Transport	
	ANSWALLINE SAULE	Province of KwaZulu-Natal	REGION: ALL
12.4	22068T2100H300	0051024 - 1. INGUGA TO PIETERMARITZBU	RG
	FORWARD ROU	TE.	
	PRIMARY SCHO PASS EQUTSHIN EQUTSHINI BRIE	OL, OKHALWENI THEN PROCEED TO EBH II LOCATION CROSS KWA-NGIVI RIVER AN DGE THEN PROCEED INTO INTERSECTION	A1884) UP TO KWAXABA STORE FROM THERE PROCEED INTO (D1227) PASS INGUGA ALEKISI FROM OKHALWENI TURN RIGHT INTO (A1881) CROSS EQUTSHINI RIVER AND THEN ID THEN PASS KWA-K.ZULU THEN TURN LEFT INTO (D1226) THEN PROCEED TILL CROSS OF (D1226) AND (D1227) AT EBHALEKISI AND THEN PROCEED PASS KWAMHLAKUVANA TU AND SENZO STORE TO PICK UP AND SETTING DOWN.
	RETURN.		
	LEADING TO SH. PROCEED UNTIL LOCATIONS: EP. BRIDGE, ENTOK	ALLFISH TO PICK UP AND SETTING DOWN _ TURN LEFT INTO (P127) AT THE INTERSI AYIPINI AND (D1234),EMBALIYEZWE STOR	28) AND (D1226) THEN TURN LEFT TO REJOIN (D1226) AND THEN PROCEED INTO (A1880) I AND THEN RETURN ALONG THE SAME ROAD TILL TURN LEFT TO REJOIN (D1226) THEN ICTION OF (D1226) AND (P127) THEN PROCEED TILL PASS THE FOLLOWING DISTRICTS OR E, KWA-BHENCE, KWAQWEBEDE, BRINGTON, STHUNJWANA, MQABULAGUDU, KWA-KHETHA NTO (P130) AND TURN LEFT INTO MAFAHLENI STREET AND THEN LEFT INTO IMPENDLE TAXI
	ALTERNATIVE.		
	AND (P127), THE ROAD, TURN LE GEBHASI STORE FOLLOWING LOO EDENDALE ROA HAVELOCK TAXI TAXI RANK TOD DROP OFF PASS	IN PROCEED STRAIGHT INTO (P127), PAS: FT INTO (R617) BULWER ROAD, THEN PRO E, BOSTON FARMERS EXCHANGE AND BC CATIONS: KWASANTI CLINIC, ELANDSKOF D, DAMBUZA, EDENDALE HOSPITAL, PLES RANK TO DROP OFF AND THEN PROCEE ROP OFF AND THEN TURN RIGHT INTO H SENGERS ALONG THE ROUTE, TURN RIGH	INI STREET, THEN TURN RIGHT INTO (P130), PROCEED TILL THE INTERSECTION OF (P130) 5 KWA-GOMANE, (D14), PROCEED TILL THE INTERSECTION OF (P127) AND (R617) BULWER DCEED PASS THE FOLLOWING LOCATIONS: BOSTON CALTEX SERVICE STATION, KWA- STON POLICE STATION, TURN RIGHT INTO (P7), ELANDSKOP, ELANDSKOP ROAD, PASS THE , TAYLORS HALL, KWA-GEZUBUSO, KWA-VULISAKA, HENLY DAM, PROCEEED INTO (M70), SISLAER AND PLESSIBLAER INDUSTRIAL, MASONS MILL, CAMPS DRIFT, TURN INTO D INTO PINE STREET, TURN LEFT INTO HAVELOCK STREET, TURN LEFT INTO HAVELOCK AVELOCK STREET, TURN RIGHT INTO PINE STREET, TURN LEFT INTO CHURCH STREET, TO IT INTO CHAPEL STREET, LEFT INTO (M70) LONGMARKET STREET, PROCEED TILL TURN ITZ STREET, PROCEED INTO HAVELOCK STREET, TURN LEFT INTO HAVELOCK TAXI RANK TO
	RETURN ROUTE	<u>.</u>	
			HAVELOCK STREET, TURN LEFT INTO BAVERSTOCK STREET, TURN LEFT ITO RAILWAY N OPERATE AS PER FORWARD ROUTE ALL THE WAY BACK TO IMPENDLE TAXI RANK.
12.5		051036 - 13. GOMANE TO IMPENDLE.	
	FORWARD ROU	TE.	
	PROCEED TILL 1		1), TILL PROCEED INTO (A1852), THEN CROSS THE RIVER, TURN LEFT INTO (D1224), IGHT INTO (P130), TURN LEFT INTO MAFAHLENI STREET, TURN ELFT INTO IMPENDLE TAXI
	RETURN ROUTE		
		E TAXI RANK, URN RIGHT INTO MAFAHLEI TE BACK TO NHLABAMKHOSI – GOMANE .	NI STREET, PROCEED STRAIGHT AND CROSS (P130) INTO (D1351) THEN OPERATE AS PER
		ON ON FORWARD ROUTE).	
12.6		0051025 - GOMANE TO PIETERMARITZBUR	G
	PROCEED TILL T TAXI RANK TO P	IKHOSI – GOMANE OPERATE ALONG (D13 FURN RIGHT INTO (P127), THEN PROCEED	51), TILL PROCEED INTO (A1852), THEN CROSS THE RIVER, TURN LEFT INTO (D1224), STRAIGHT INTO (P130), TURN LEFT INTO MAFAHLENI STREET, TURN LEFT INTO IMPENDLE MAFAHLENI STREET, TURN RIGHT INTO (P130), THEN PROCEED INTO (P127), THEN 3.
	RETURN ROUTE		
		CK TAXI RANK OPERATE AS PER ROUTE (* TE ALL THE WAY BACK TO NHLABAMKHO	) ALL THE WAY BACK TO IMPENDLE TAXI RANK AND FROM IMPENDLE TAXI RANK FOLLOW SI – GOMANE
12.7	22068T21004R10	051026 - INGUGA TO DURBAN.	
	FROM (M70) EDE INTO MARKET R CAMPERDOWN, KLOOF, DROP O CROMPTON STF PAVILLION, SHE ROAD, OFFLOAE SYDNEY ROAD,	ENDALE ROAD, THE PROCEED INTO RING OAD, PROCEED INTO (N3) FREEWAY (EAS CATO-RIDGE, PEACE VALLEY, TURN LEF FF PASSENGERS ONLY, TURN LEFT INTO REET, TURN LEFT TO REJOIN (M13) FREEM RWOOD, TURN LEFT INTO (M13) BEREA R	ROUTE (1) ALL THE WAY TO PIETERMARITZBURG, TURN RIGHT INTO (M50), NEWPORT DRIVE ROAD, PROCEED TO MURRAY ROAD, TURN LEFT INTO CB DOWNES ROAD, TURN RIGHT IT BOUND) AND PASS THE FOLLOWING LOCATIONS: ASHBURTON, UMLAAS ROAD, TINTO (M13) FREEWAY, PROCEED TILL PASS POLO PONY, HILLCREST TURN OFF, GILLITS, (M31) OLD MAIN ROAD IN PINETOWN, DROP OFF PASSENGERS ONLY, TURN RIGHT INTO VAY TOWARDS EAST THEN PROCEED LEFT INTO (N3) DURBAN, PROCEED, PASS WESTVILLE, OAD NORTH TO OFF-LOAD ONLY ALONG THE ROUTE, PROCEED INTO (M13), OLD DUTCH 10N, TURN RIGHT INTO MARKET ROAD, TURN RIGHT INTO SMITH STREET, LEFT INTO FT INTO RANK (59B), IN DURBAN.
	RETURN.		
	AND PROCEED I	NTO WARWICK AVENUE, PASS MARKET A	OAD, TURN RIGHT INTO WILLIAMS ROAD, TURN RIGHT INTO MOORE ROAD, TURN RIGHT ND TURN LEFT INTO CANNONGATE ROAD, PROCEED INTO (N3) FREEWAY (WEST BOUND), UTE ALL THE WAY BACK TO IMPENDLE TAXI RANK TO INGUGA LOCATION.

		transport	GAZETTE
22		Department:	LGKZNG40-2020-JAN
		Transport	
	ASSEMANCE	Province of KwaZulu-Natal	REGION: ALL
12.8	22068T22068T00	051029 - IMPENDLE AND DISTRICTS TO UNDERB	ERG
	FORWARD ROUT	TE.	
	ROUTE (29), TILL MKHOMAZANA, 1	_ CROSS INZINGA BRIDGE, TURN RIGHT AND OP TURN RIGHT INTO (P252), TURN LEFT INTO (P27)	REET, TURN RIGHT INTO (R130), TURN RIGHT INTO (P127), THE OPERATE AS PER ERATE AS PER ROUTE (31) TILL PASS (P247), BROTENI STORE, BUSHSIDE, NGQIYA, , THEN PROCEED INTO (P126) SANI ROAD, PASS HIMEVILLE, TURN LEFT INTO (R617), ROAD, TURN RIGHT INTO OLD MAIN ROAD TAXI RANK IN UNDERBERG.
	ALTERNATIVE R	OUTE.	
			225), LEADING TO (IMBALIYEZWEIN), TURN LEFT INTO (D1234), LEADING TO SWAMP, I LEFT TO REJOIN (P127), THEN OPERATE AS PER ROUTE (33) ALL THE WAY TO
10.0	P126 SANI ROAD	ERG TAXI RANK SITUATED IN OLD MAIN ROAD, TI D, PROCEED AS PER FORWARD ROUTE ALL THE	URN LEFT INTO OLD MAIN ROAD, PROCEED STRAIGHT INTO (R617), TURN RIGHT INTO WAY BACK TO IMPENDLE DISTRICTS AND IMPENDLE TAXI RANK.
12.9		051030 - INGUGA TO IMPENDLE	
	PRIMARY SCHOO QUTSHINI LOCAT BRIDGE, PROCE D1228, LEADING LEFT TO REJOIN LEFT TO REJOIN THE FOLLOWING S'THUNJWANA, N	OL, OKHALWENI, PROCEED TO EBHALEKISI OR F TION, CROSS KWA-NGCIVI RIVER, PASS KWA K. ED INTO INTERSECTION OF (D1226 AND D1227). TO NTSHIYABANTU (SENZO STORE), THEN RET I D1226, PROCEED INTO A1880, LEADING TO SHA I (D1226), THEN PROCEED, TURN LEFT INTO (P12 3 DISTRICTS OR LOCATIONS: EPAYIPINI AND D12	) UP TO KWA XABA STORE, FROM THERE PROCEED INTO (D1227), PASS INGUGA FROM OKHALWENI TURN RIGHT INTO (A1881), CROSS QUTSHINI RIVER, PASS ZUMA, THEN TURN LEFT INTO (D1226), THEN PROCEED TILL CROSS QUTSHINI AT EBHALEKISI (KWA-MHLAKUVANA), THEN CROSS THE RIVER, TURN LEFT INTO URN ALOOMG THE SAME ROAD TILL THE INTERSECTION OF (D1228) AND D1226, TURN ALLFISH TO PICK UP AND DROP OFF, THEN RETURN ALONG THE SAME ROAD, TURN 27), AT THE INTERSECTION OF (D1226), AND (P127), THEN PROCEED TILL PASSING 234, EMBALIYEZWE STORE, KWA – BHENC-BHENCE, KWA-QWBEDE, BRINGTON, DZWENI, WILLOW, TURN LEFT INTO (P130), TURN LEFT INTO MAFAHLENI STREET,
			REET, TURN RIGHT INTO (P130), TURN RIGHT INTO (P127), THEN OPERATE AS PER
12.10		1051032 - SWAMP TO IMPENDLE	ER FORWARD ROUTE BACK TO INGUGA LOCATION
	FROM SWAMP O RIGHT INTO (P12	DPERATE ALONG (A1869), TURN LEFT INTO (D123	14), THEN PROCEED STRAIGHT ALONG THIS ROAD, TURN RIGHT INTO (P127), OR TURN EMBALIYEZWE – IN), TURN RIGHT INTO (P127), THEN OPERATE AS PER ROUTE (34)
		E TAXI RANK, TURN RIGHT INTO MAFAHLENI STF TE BACK TO SWAMP	REET, TURN RIGHT INTO (P130), TURN RIGHT INTO (P127), THEN OPERATE AS PER
12.11		051033 - EKUKHANYENI TO IMPENDLE	
	FROM EKUKHAN	IYENI MISSION, OPERATE ALONG (D1221), TURN	RIGHT (P127), THEN OPERATE AS PER ROUTE (34) TO IMPENDLE TAXI RANK
			REET, TURN RIGHT INTO (P130), TURN RIGHT INTO (P127), THEN OPERATE AS PER
12.12		TE BACK TO EKUKHANYENI 1051034 - COME & SEE TO IMPENDLE	
	FROM COME & S	SEE LOCATION, OPERATE ALONG (D1350), TURN	RIGHT INTO (P127), THEN OPERATE AS PER ROUTE (34) TO IMPENDLE TAXI RANK.
	RETURN ROUTE		
	FROM IMPENDLE	E TAXI RANK, TURN RIGHT INTO MAFAHLENI STF	REET, TURN RIGHT INTO (P130), TURN RIGHT INTO (P127), THEN OPERATE AS PER
42.42	1	TE BACK TO COME AND SEE. (NO RESTRICTION	ON FORWARD AND RETURN ROUTE).
12.13	FORWARD ROUT	1051035 - SMILO-BAR TO IMPENDLE	
	FROM SMILO – B	3AR OPERATE ALONG (D14), TURN RIGHT INTO (A OF (D14) AND (A1886), TURN RIGHT INTO (D14), L	A1886), LEADING TO KWA-PHINDANGENE, RETURN ALONG THE SAME ROAD TILL THE EADING TO S'THUNJWANA, TURN RIGHT INTO (P127), OR AT THE INTERSECTION OF R KWA-KHETHA BRIDGE, OPERATE AS PER ROUTE (34) TO IMPENDLE TAXI RANK.
	RETURN ROUTE	<u>.</u>	
	FORWARD ROUT	TE BACK TO SMILO - BAR (NO RESTRICTION ON	REET, TURN RIGHT INTO (P130), TURN RIGHT INTO (P127), THEN OPERATE AS PER FORWARD AND RETURN ROUTE)
12.14		051037 - NOVUKA TO IMPENDLE	
		LOCATION OPERATE ALONG (P131), TURN RIGH RANK TO PICK UP AND DROP OFF PASSENGERS	T INTO (P130), PROCEED TILL TURN RIGHT INTO MAFAHLENI STREET, TURN LEFT INTO S
	FROM IMPENDLE NOVUKA LOCATI		EET, TURN LEFT INTO (P130), THEN OPERATE AS PER FORWARD ROUTE BACK TO
12.15	22068T22068T00	051031 - INZINGA TO IMPENDLE	
	TURN RIGHT INT PROCEED STRAI THE FOLLOWING STRAIGHT ALON	TO (P129), AT THE INTERSECTION OF (A1891) ANI IGHT INTO (A1887), LEADING TO PANINKUKHU A G LOCATIONS: EMAROMENI, NXAMALALA TRIBAL	TURN LEFT INTO (A1897), TURN RIGHT INTO (P129) AT THE INTERSECTION OF (A1897, D (P129), THEN PROCEED, TURN LEFT INTO (A1890), LEADING THE ESKHALENI, ND KWA-NZAMA STORE, PROCEED TILL TURN RIGHT TO REJOIN (P129), THEN PASS . COURT, NXAMALALA CLINIC AND LAGAJU SECONDARY SCHOOL, THE PROCEED D (P127), PRIOR TO CROSS INZINGA BRIDGE, THEN PROCEED STRAIGHT INTO (P127) NK
		E TAXI RANK, TURN RIGHT INTO MAFAHLENI STF TE BACK TO IZINGA LOCATION.	REET, TURN RIGHT INTO (P130), TURN RIGHT INTO (P127), THEN OPERATE AS PER



transport Department: Transport Province of KwaZulu-Natal



		transport		GAZETTE
9		Department: Transport		LGKZNG40-2020-JAN
-	SAUSTRALIE SAUST	Province of KwaZulu-Natal		REGION: ALL
1)	Application Nur	mber: APP0120921	2)	Gazette Number: LGKZNG40-2020-JAN
3)	Applicant: SC C ID NO. 63030363 Association: M		4)	Applicant Address: PO BOX 45194 HIBBERDENE
5)	Existing Licenc ID NO. NOT APP	e Holder: NOT APPLICABLE PLICABLE	6)	4220 Existing Licence Holder Address: NOT APPLICABLE
7)	Type of applica	tion: NEW OPERATING LICENCE	8)	Operating Licence Number: NOTAVAILABLE
9)	Vehicle Type: N		10)	1 X 15 (SEATED) + 0 (STANDING)
11)	Region: UGU-O			
12.1		0049099 - MTWALUME TO DURBAN METRO		
	MOORE ROAD (	IME TAXI RANK, TURTON, ALONG ISIPOFU ROAD UF DFF-RAMP, RIGHT INTO WARWICK AVENUE, LEFT IN OAD AND WARWICK AVENUE AND RETURN AS PER	NTO ETNA LANE A	NG THE N2, INTO M4 (ALBERT LUTHULI FREEWAY), LEFT INTO IND PROCEED TO AN APPROVED TAXI RANK AT THE CORNER OF
	STREET, RIGHT			NGATE ROAD, LEFT INTO WARWICK AVENUE, RIGHT INTO ALICE UTHULI FREEWAY) ALONG THE M4, INTO THE M2 AND PROCEED
12.2	22064C2100HE0	00049100 - MTWALUME TO PORT SHEPSTONE		
	FROM MTWALUME TAXI RANK, ALONG ISIPOFU ROAD TO OLD MAIN ROAD (PORT SHEPSTONE AND HIBBERDENE) LEFT INTO HIBBERDENE SPAR TAXI RANK (DROP AND PICK UP) LEFT INTO PORT SHEPSTONE OLD MAIN ROAD, TURN RIGHT INTO BAISLY STREET, RIGHT INTO CONNOR STREET, LEFT INTO REYNOLD STREET, LEFT INTO NELSON MANDELA AVENUE, RIGHT INTO PORT SHEPSTONE TAXI RANK. OR			
	ALONG MAIN RO			NDELA AVENUE, RIGHT INTO PORT SHEPSTONE TAXI RANK. NTO PORT SHEPSTONE TAXI RANK ALONG THE SAME ROUTE.
				EN STREET LEFT INTO DURBAN OLD MAIN ROAD TO HIBBERDENE AT TURTON INTO MTWALUME TAXI RANK.
		OFU ROAD TO MABHELENI SHAYA MOYA TAXI RANI	K, DROP AND PICI	K UP, AND RETURN TO MTWALUME TAXI RANK.
	FROM MTWALU	F, LEFT INTO CONNOR STREET ALONG RIGHT INTO		GHT INTO PORT SHEPSTONE OLD MAIN ROAD, RIGHT INTO ET INTO PORT SHEPSTONE TAXI RANK AND RETURN ALONG SAME
12.3	22064C22063U0	0047688 - 1.7 FROM MTWALUME TAXI RANK TO UM2	ZUMBE	
	STORE PICK AN			T TURN MSWILILI D946, ALONG RETURN FROM KWAHLONGWA INTO ETSHENI D950 PICK AND DROP ALONG KWAHLONGWA
	ALONG KWAHL	ONGWA TRIBAL AUTHORITY ROAD RIGHT TURN INT O CONNOR STREET ALONG RIGHT TURN TO REYNO		ONE OLD MAIN ROAD RIGHT TURN INTO BAISLY STREET ALONG NG LEFT TURN TO PORT SHEPSTONE TAXI RANK.
	RETURN JOURN USE THE SAME	NEY ROUTES AS ABOVE. ALL LOCAL ROUTES DROP AN	ID PICK UPS.	
12.4	22064C22063V0	0047687 - MTWALUME TO HIBBERDENE		
		UME TAXI RANK TO HIBBERDENE LEFT TURN INTO VAY ALONG LEFT TURN INTO HIBBERDENE SPAR T/		AIN ROAD, RIGHT TURN INTO MTWALUME STATION 79 RIGHT TURN
12.5	22064C22066V1	0049101 - MTWALUME TO UMZINTO		
	INTO IFAFA BEA		N2 FREEWAY, AL	T INTO MTWALUME STATION, NO 79, LEFT INTO N2 FREEWAY, LEFT ONG N2, LEFT INTO PARK RYNIE AND PROCEED TO UMZINTO
	UMZINTO MAIN OR	ROAD AND PROCEED RIGHT INTO UMZINTO TAXI R	RANK.	EFT INTO ESPERANZA MAIN ROAD TO UMZINTO, RIGHT INTO
	PROCEED ALON	NG THE SAME ROUTE TO UMZINTO.	I IBURGH HOSPIT	FAL, RIGHT TURN INTO SCOTTBURGH TAXI RANK, DROP OFF, AND
	INTO N2 FREEW	OAD, R104 FROM UMZINTO, LEFT INTO PARK RYNIE	WALUME WEST S	TO N2 FREEWAY, LEFT INTO IFAFA BEACH, R84 DROP AND RETURN IDE OF MTWALUME R79 LEFT INTO PORT SHESPTONE OLD MAIN
		) TAXI RANK ALONG MAIN ROAD RIGHT TURN INTO	HIBBERDENE OL	D MAIN RIGHT INTO MTWALUME TAXI RANK.

		transport Department: Transport Province of KwaZulu-Nata	1	GAZETTE LGKZNG40-2020-JAN REGION: ALL
12.6	2206LS22066V10	0047685 - MTWALUME TO UMZINTO		
	IFAFA BEACH N		RIGHT TURN INTO MTWALUME STATION NO.79,LE FREEWAY ALONG LEFT TURN INTO PARK RYNIE I FURN INTO UMZINTO TAXI RANK.	
	-OR-			
	RIGHT INTO UM SCOTTBURGH H	ZINTO MAIN ROAD ALONG RIGHT TUP	NTO OLD MAIN ROAD ALONG LEFT TURN INTO ES RN INTO UMZINTO TAXI RANK OR RIGHT TURN INT URGH HOSPITAL RIGHT TURN INTO SCOTTBURGH TO UMZINTO TAXI RANK.	O PARK RYNIE OLD MAIN ROAD ALONG
	BACK INTO N2 F	DAD UMZINTO LEFT TURN INTO PARK	RYNIE ROAD RIGHT TURN INTO N2 FREEWAY ALC RIGHT TURN ALONG MTWALUME 79 LEFT TURN I	
	-OR-			
	RETURN FROM RANK.	UMZINTO TAXI RANK ALONG MAIN RO	DAD RIGHT TURN INTO HIBBERDENE OLD MAIN RC	DAD ALONG RIGHT TURNS MTWALUME TAXI
12.7	2206LS22067A10	0047684 - MTWALUME TO PORT SHEP	STONE	
	DROP AND PICK	UP THEN TURN LEFT INTO PORT SH LEFT TURN INTO REYNOLD STREET	ROAD PORT SHEPSTONE AND HIBBERDENE TURN EPSTONE OLD MAIN ROAD ALONG RIGHT TURN IN ALONG LEFT TURN INTO NELSON MANDELA AVEN	ITO BAISLY STREET RIGHT TURN INTO CONNOR
	-OR-			
			N CHURCH ROAD ALONG LEFT TURN INTO NELSC H ROAD INTO FACTORIES DROP AND PICK BACK I	

		<b>transport</b> Department: Transport Province of KwaZulu-Natal		GAZETTE LGKZNG40-2020-JAN REGION: ALL
1)	Application Nun	nber: APP0120929	2)	Gazette Number: LGKZNG40-2020-JAN
3)	Applicant: TA KI ID NO. 65073055 Association: HL		4)	Applicant Address: P.O BOX 713 NQUTU 3135
5)	Existing Licence ID NO. NOT APP	• Holder: NOT APPLICABLE ·LICABLE	6)	Existing Licence Holder Address: NOT APPLICABLE
7)	Type of applicat	ion: NEW OPERATING LICENCE	8)	Operating Licence Number: NOTAVAILABLE
9)	Vehicle Type: M	INIBUS	10)	1 X 15 (SEATED) + 0 (STANDING)
11)	Region: ZULULA	ND		
12.2	TAKE R34, PASS STANDERTON, T N3 AND PROCES 2207XJ2202BQ10	UTRECHT, UNTIL YOU REACH N11, TURN RIGHT TO URN RIGHT USING P4/4 TO N3 TO HEIDELBERG, TU ED TO JOHANNESBURG TAXI RANK, OFF LOAD AND 2054640 - MVUNYANE TO NEWCASTLE	) VOLKSRUST, U RN TO VOSLOO PICK UP AND RE	
	R34, AND PASS		DAD, TURN LEFT	HE INTERSECTION OF NQUTU TO BLOOD RIVER, PROCEED ALONG INTO N11 TURN LEFT SHORTLY AND TURN RIGHT INTO R84 INTO AME ROUTE.
12.3	2207XJ2206LS10	054644 - MVUNYANE TO DURBAN		
	VRYHEID INTO F R23 INTO STAN	34 AND PASS MELMOTH, TURN RIGHT INTO R34, PA	ASS MELMOTH II RAMP BALLITO, I	258 AND PASS MONDLO, TURN RIGHT INTO R14 AND PASS NTO R32 AND PASS ESHOWE INTO R20, PASS GINGINDLOVU INTO NTO UMGENI ROAD, PASS DURBAN STATION INTO SOLDIERS WAY, N ALONG THE SAME ROUTE.
12.4	2207XJ2207BP10	0054641 - MVUNYANE TO DUNDEE		
	PASS GRACE IN			258, TURN RIGHT MONDLO, AND PROCEED AND PASS NKANDE EE TAXI RANK AND PROCEED TO, TURN TO THE RANK, OFF LOAD
12.5	2207XJ2207GY10	0054642 - MVUNYANE TO NQUTU		
		NE TAXI RANK JOIN P199, AT THE INTERSECTION, THE INTERSECTION, THE SAME AND RETURN ALONG THE SAME SAME AND RETURN ALONG THE SA		P258 INTO R9, TURN LEFT AND PROCEED TO NQUTU TAXI RANK,
12.6	FROM MVUHYAN REACH EMONDL		NSIMBI ROAD, T	ET P258 WHICH IS MONDLO, NQUTU ROAD, TURN RIGHT UNTIL YOU JRN LEFT R14 TO VRYHEID INTO VRYHEID ROAD, INTO R34, TURN UP AND RETURN,

		<b>transport</b> Department: Transport Province of KwaZulu-Natal		GAZETTE LGKZNG40-2020-JAN REGION: ALL	
1)	Application Nur	nber: APP0120935	2)	Gazette Number: LGKZNG40-2020-JAN	
3)	Applicant: JM № ID NO. 61072455 Association: TH		4)	Applicant Address: P O BOX 610 HARDING	
5)	Existing Licence ID NO. NOT APP	e Holder: NOT APPLICABLE PLICABLE	6)	4680 Existing Licence Holder Address: NOT APPLICABLE	
7)	Type of applicat	tion: NEW OPERATING LICENCE	8)	Operating Licence Number: LGKZN1003000249	
9)	Vehicle Type: M	IINIBUS TAXI	10)	1 X 9-16 (SEATED) + 0 (STANDING)	
11)	Region: UGU-O	GWINI			
12.1	22026D22026D0	0052013 - HARDING TAXI RANK TO WEZA SAWMILL.			
	STREET UNTIL	YOU APPROACH THE LIVINGSTONE / HAWKINS STREET INT NG N2 AND TURN LEFT (WEZA ROAD) INTO APPROVED TAXI	ERSECT	CHING THE INTERSECTION, TURN LEFT INTO LIVINGSTONE ON; TURN RIGHT INTO HAWKINS STREET LEADING TO N2. I SAWMILL. OFFLOAD, LOAD AND RETURN ALONG THE FORWARD	
12.2	22026D21004R10052004 - HARDING TAXI RANK TO DURBAN. APPROVED TAXI RANK IN HARDING, TURN LEFT TO FIELD STREET UPON REACHING THE INTERSECTION, TURN LEFT INTO LIVINGSTONE STREET UNTIL APPROACHING LIVINGSTONE / HAWKINS STREET INTERSECTION, TURN RIGHT INTO HAWKINS STREET LEADING TO N2. PROCEED ALONG N2 AND TURN TO THE RIGHT (EAST) PROCEED AND TURN LEFT INTO JOYNER ROAD, TURN LEFT INTO PROSPECTON ROAD, TURN RIGHT TO WILCOX ROAD, TURN RIGHT TO OLD MAIN ROAD (TE HUIS), TURN RIGHT TO MOBENI ROAD JOIN HIMALAYAS ROAD (PENDLEBURY ROAD), TO RANK 59A (OFFLOAD & LOAD), (SWINTON ROAD), PROCEED TO N2 UNTIL YOU JOIN SMITH STREET, WARWICK AVENUE, OLD DUTCH ROAD, CENTENARY UNTIL YOU JOIN SMITH STREET, WARWICK AVENUE, OLD DUTCH ROAD, CENTENARY UNTIL YOU REACH RANK B. OFFLOAD, LOAD AND RETURN ALONG THE FORWARD ROUTE IN REVERSE.				
12.3	22026D22026D0	0052007 - HARDING TAXI RANK TO IZINGOLWENI.			
	FROM APPROVED TAXI RANK IN HARDING, TURN LEFT INTO FIELD STREET UPON REACHING THE INTERSECTION YOU TURN LEFT INTO LIVINGSTONE STREET UNTIL YOU APPROACH THE LIVINGSTONE / HAWKINS STREET INTERSECTION; TURN RIGHT INTO HAWKINS STREET LEADING TO N2. PROCEED ALONG N2AND TURN TO THE RIGHT (EAST) PROCEED UNTIL YOU TURN TO THE RIGHT INTO APPROVED TAXI RANK IN IZINGOLWENI. OFFLOAD, LOAD AND RETURN ALONG THE FORWARD ROUTE IN REVERSE.				
12.4	22026D22068T10	0052008 - HARDING TAXI RANK TO PIETERMARITZBURG.			
	FROM HARDING TAXI RANK, TURN LEFT TO FIELD STREET, UPON REACHING THE INTERSECTION, TURN LEFT INTO LIVINGSTONE STREET UNTIL APPROACHING THE LIVINGSTONE / HAWKINS STREET INTERSECTION AND TURN RIGHT INTO HAWKINS STREET LEADING TO N2. AT N2, TURN TO THE LEFT (WEST) PROCEED UNTIL TURNING RIGHT TO R56. PROCED ALONG R56 AND PASS UMZIMKULU, IXOPO, RICHMOND, AND AT PIETERMARITZBURG EITHER TURN LEFT INTO COLLEGE ROAD OR TURN LEFT INTO COMMERCIAL ROAD UNTIL JOINING LONGMARKET STREET INTO APPROVED TAXI RANK IN PIETERMARITZBURG. OFFLOAD, LOAD AND RETURN ALONG THE FORWARD ROUTE IN REVERSE.				
	ONLY DROP OF	F AT MZIMKHULU, IXOPO AND RICHMOND.			
12.5	22026D22024E10052009 - HARDING TAXI RANK TO KOKSTAD.				
	STREET UNTIL Y	YOU APPROACH THE LIVINGSTONE / HAWKINS STREET INT	ERSECT	EACHING THE INTERSECTION, TURN LEFT INTO LIVINGSTONE ION TURN RIGHT INTO HAWKINS STREET LEADING TO N2. DVED TAXI RANK IN KOKSTAD TAXI RANK OFFLOAD, LOAD AND	
12.6	22026D22026D0	0052010 - HARDING TAXI RANK TO EGUGWINI.			
	STREET UNTIL / PROCEED ALON	APPROACHING THE LIVINGSTONE / HAWKINS STREET INTE	RSECTIC N TO TH	E LEFT TO UMZIMKULU ROAD AND PROCEED INTO APPROVED	
12.7	22026D22026D0	0052014 - HARDING TAXI RANK TO KWA MBOTHO.			
	STREET UNTIL	APPROACHING THE LIVINGSTONE / HAWKINS STREET INTE TURN RIGHT (EAST), PROCEED INTO APPROVED TAXI RAN	RSECTIC	ACHING THE INTERSECTION TURN LEFT INTO LIVINGSTONE IN, TURN RIGHT INTO HAWKINS STREET LEADING TO N2. PROCEED IMBOTHO. OFFLOAD, LOAD AND RETURN ALONG THE FORWARD	
12.8	22026D22026D0	0052016 - HARDING TAXI RANK TO NYUSWA.			
	STREET UNTIL PROCEED ALON FORWARD ROU	YOU APPROACH THE LIVINGSTONE / HAWKINS STREET INT IG N2 AND TURN RIGHT (EAST), PROCEED INTO APPROVED TE IN REVERSE.	ERSECT	ACHING THE INTERSECTION, YOU TURN LEFT INTO LIVINGSTONE ON; TURN RIGHT INTO HAWKINS STREET LEADING TO N2. ANK IN NYUSWA. OFFLOAD, LOAD AND RETURN ALONG THE	
12.9	22026D22067A1	0052006 - HARDING TO PORT SHEPSTONE			
	UNTIL APPROAC ALONG N2, TUR	CHING THE LIVINGSTONE / HAWKINS STREET INTERSECTIO	N, AND	NG THE INTERSECTION, TURN LEFT INTO LIVINGSTONE STREET FURN RIGHT INTO HAWKINS STREET LEADING TO N2. PROCEED N PORT SHEPSTONE. OFFLOAD, LOAD AND RETURN ALONG THE	
12.10	FROM APPROVE STREET UNTIL A ALONG N2 AND	APPROACHING THE LIVINGSTONE / HAWKINS STREET INTE	RSECTIC	CHING THE INTERSECTION, YOU TURN LEFT INTO LIVINGSTONE N; TURN RIGHT INTO HAWKINS STREET LEADING TO N2. PROCEED WEZI (WEZA ROAD). OFFLOAD, LOAD AND RETURN ALONG THE	

		<b>transport</b> Department: Transport <b>Province of KwaZulu-Natal</b>	GAZETTE LGKZNG40-2020-JAN REGION: ALL	
12.11	1 22026D22026D00052015 - HARDING TO SANTOMBE FROM APPROVED TAXI RANK IN HARDING TURN LEFT TO FIELD STREET UPON REACHING THE INTERSECTION, TURN LEFT INTO LIVINGSTONE STREET UNTIL APPROACHING LIVINGSTONE / HAWKINS STREET INTERSECTION, TURN RIGHT INTO HAWKINS STREET LEADING TO N2. PROCEED ALONG N2 AND TURN RIGHT (EAST), PROCEED INTO APPROVED TAXI RANK IN SANTOMBE. OFFLOAD, LOAD AND RETURN ALONG THE FORWARD ROUTE IN REVERSE.			
12.12	2 22026D22026D00052017 - HARDING TO RIETVLEI FROM APPROVED TAXI RANK IN HARDING TURN LEFT TO FIELD STREET UPON REACHING THE INTERSECTION, TURN LEFT INTO LIVINGSTONE STREET UNTIL APPROACHING THE LIVINGSTONE/HAWKINS STREET INTERSECTION; TURN RIGHT INTO HAWKINS STREET LEADING TO N2. PROCEED ALONG N2 AND TURN LEFT (WEZA) PROCEED UNTIL YOU JOIN R56 (MANUBER) AND TURN RIGHT AND PROCEED INTO APPROVED TAXI RANK IN RIETVLEI. OFFLOAD. LOAD AND RETURN ALONG THE FORWARD ROUTE IN REVERSE.			
12.13				
12.14				
12.15	FROM APPROVE LEFT INTO LIVIN ROAD UNTIL YO	IGSTONE STREET UNTIL YOU APPROACH T	STREET UPON REACHING THE LIVINGSTONE / FIELD STREET INTERSECTION, YOU TURN HE LIVINGSTONE / HAWKINS STREET YOU TURN TO THE LEFT AND PROCEED WITH BIZANA P58 AND PROCEED INTO APPROVED TAXI RANK. OFFLOAD, LOAD AND RETURN ALONG	
12.16	FROM APPROVE STREET UNTIL A PROCEED ALON	APPROACHING THE LIVINGSTONE / HAWKIN	FIELD STREET UPON REACHING THE INTERSECTION, TURN LEFT INTO LIVINGSTONE IS STREET INTERSECTION; AND TURN RIGHT INTO HAWKINS STREET LEADING TO N2. INTIL TURNING TO THE LEFT (WEZA ROAD), PROCEED AGAIN INTO APPROVED TAXI RANK THE FORWARD ROUTE IN REVERSE.	

1	× 14			
		transport		GAZETTE
Sh		Department: Transport		LGKZNG40-2020-JAN
~	SANSTRANE SANT	Province of KwaZulu-Natal		REGION: ALL
1)	Application Num	nber: APP0120939	2)	Gazette Number: LGKZNG40-2020-JAN
3)	Applicant: Z MV ID NO. 53100156		4)	Applicant Address: P O BOX 35343
		WALUME TAXI ASSOCIATION		HEBBERDEN KWAZULU-NATAL
	Evicting Licence		0	4220
5)	ID NO. NOT APP	∋ Holder: NOT APPLICABLE LICABLE	6)	Existing Licence Holder Address: NOT APPLICABLE
7) 9)	Type of applicat Vehicle Type: M	ion: NEW OPERATING LICENCE	8) 10)	Operating Licence Number: NOTAVAILABLE 1 X 14 (SEATED) + 0 (STANDING)
9) 11)	Region: UGU-O		10)	
12.1	22064C21004R10	0049099 - MTWALUME TO DURBAN METRO		
	FROM MTWALUN	ME TAXI RANK, TURTON, ALONG ISIPOFU ROAD UP TO THE		NG THE N2, INTO M4 (ALBERT LUTHULI FREEWAY), LEFT INTO ND PROCEED TO AN APPROVED TAXI RANK AT THE CORNER OF
		DAD AND WARWICK AVENUE AND RETURN AS PER 1.1.	A LAINE A	IND FROCEED TO AN AFFROVED TAXI RAINE AT THE CORNER OF
				NGATE ROAD, LEFT INTO WARWICK AVENUE, RIGHT INTO ALICE UTHULI FREEWAY) ALONG THE M4, INTO THE M2 AND PROCEED
12.2	AS DESCRIBED	IN 1, TO THE MTWALUME TAXI RANK. 0049100 - MTWALUME TO PORT SHEPSTONE		
12.2				HEPSTONE AND HIBBERDENE) LEFT INTO HIBBERDENE SPAR TAXI
	RANK (DROP AN		TURN F	RIGHT INTO BAISLY STREET, RIGHT INTO CONNOR STREET, LEFT
		DAD, RIGHT INTO ANGLICAN CHURCH ROAD, LEFT INTO NEL	SON MA	NDELA AVENUE, RIGHT INTO PORT SHEPSTONE TAXI RANK.
	OR ALONG MARBUF	RGH ROAD INTO INDUSTRIAL AREA, DROP AND PICK AND R	ETURN I	NTO PORT SHEPSTONE TAXI RANK ALONG THE SAME ROUTE.
	AND INTO ISIPO			EN STREET LEFT INTO DURBAN OLD MAIN ROAD TO HIBBERDENE AT TURTON INTO MTWALUME TAXI RANK.
		FU ROAD TO MABHELENI SHAYA MOYA TAXI RANK, DROP	AND PIC	K UP, AND RETURN TO MTWALUME TAXI RANK.
		, LEFT INTO CONNOR STREET ALONG RIGHT INTO REYNOL		GHT INTO PORT SHEPSTONE OLD MAIN ROAD, RIGHT INTO TINTO PORT SHEPSTONE TAXI RANK AND RETURN ALONG SAME
12.3		0047688 - 1.7 FROM MTWALUME TAXI RANK TO UMZUMBE		
	STORE PICK ANI TRIBAL AUTHOR	ROAD P73 ALONG LEFT TURN INTO PEAKSTONE D895, ALC D DROP BACK TO MORRISONS CLINIC TAXI RANK D949 LEF ITY TO HIBBERDENE.	NG LEF T TURN	T TURN MSWILILI D946, ALONG RETURN FROM KWAHLONGWA INTO ETSHENI D950 PICK AND DROP ALONG KWAHLONGWA
		ONGWA TRIBAL AUTHORITY ROAD RIGHT TURN INTO PORT O CONNOR STREET ALONG RIGHT TURN TO REYNOLD STRI		ONE OLD MAIN ROAD RIGHT TURN INTO BAISLY STREET ALONG NG LEFT TURN TO PORT SHEPSTONE TAXI RANK.
	RETURN JOURN	EY ROUTES AS ABOVE. ALL LOCAL ROUTES DROP AND PICK U	PS.	
12.4	22064C22063V00	0047687 - MTWALUME TO HIBBERDENE		
		JME TAXI RANK TO HIBBERDENE LEFT TURN INTO UMZINTO AY ALONG LEFT TURN INTO HIBBERDENE SPAR TAXI RANK		AIN ROAD, RIGHT TURN INTO MTWALUME STATION 79 RIGHT TURN
12.5	22064C22066V10	0049101 - MTWALUME TO UMZINTO		
	INTO IFAFA BEA		EWAY, A	T INTO MTWALUME STATION, NO 79, LEFT INTO N2 FREEWAY, LEFT ONG N2, LEFT INTO PARK RYNIE AND PROCEED TO UMZINTO
	FROM MTWALUN	ME TAXI RANK LEFT INTO AND ALONG UMZINTO OLD MAIN I ROAD AND PROCEED RIGHT INTO UMZINTO TAXI RANK.	ROAD, LI	EFT INTO ESPERANZA MAIN ROAD TO UMZINTO, RIGHT INTO
	RIGHT INTO PAR PROCEED ALON	IG THE SAME ROUTE TO UMZINTO.	HOSPI	FAL, RIGHT TURN INTO SCOTTBURGH TAXI RANK, DROP OFF, AND
	INTO N2 FREEW	AD, R104 FROM UMZINTO, LEFT INTO PARK RYNIE ROAD R		TO N2 FREEWAY, LEFT INTO IFAFA BEACH, R84 DROP AND RETURN IDE OF MTWALUME R79 LEFT INTO PORT SHESPTONE OLD MAIN
		TAXI RANK ALONG MAIN ROAD RIGHT TURN INTO HIBBERE	DENE OL	D MAIN RIGHT INTO MTWALUME TAXI RANK.

		<b>transport</b> Department: Transport Province of KwaZulu-Natal		GAZETTE LGKZNG40-2020-JAN REGION: ALL
12.6	2206LS22066V10	047685 - MTWALUME TO UMZINTO		
	IFAFA BEACH NO	ME ALONG OLD MAIN ROAD UMZINTO RIGHT TURN D.84 DROP AND PICK UP BACK TO N2 FREEWAY AL T TURN INTO UMZINTO ALONG LEFT TURN INTO UI	ONG LEFT TURN INTO PARK RYNIE U	
	-OR-			
	FROM MTWALUME TAXI RANK LEFT TURN INTO UMZINTO OLD MAIN ROAD ALONG LEFT TURN INTO ESPERANZA MAIN ROAD TO UMZINTO ALONG RIGHT INTO UMZINTO MAIN ROAD ALONG RIGHT TURN INTO UMZINTO TAXI RANK OR RIGHT TURN INTO PARK RYNIE OLD MAIN ROAD ALONG SCOTTBURGH HOSPITAL RIGHT TURN INTO SCOTTBURGH HOSPITAL RIGHT TURN INTO SCOTTBURGH TAXI RANK DROP OFF OR ALONG PENNINGTON DROP OFF RENISHAW STATION BACK TO UMZINTO TAXI RANK.			PARK RYNIE OLD MAIN ROAD ALONG
	RETURN JOURNEY ALONG MAIN ROAD UMZINTO LEFT TURN INTO PARK RYNIE ROAD RIGHT TURN INTO N2 FREEWAY ALONG LEFT TURN INTO IFAFA BEACH 84 DROP BACK INTO N2 FREEWAY LEFT TURN INTO UMZUMBE RIGHT TURN ALONG MTWALUME 79 LEFT TURN INTO PORT SHEPSTONE OLD MAIN ROAD ALONG RIGHT TURN INTO MTWALUME TAXI RANK.			
	-OR-			
	RETURN FROM RANK.	UMZINTO TAXI RANK ALONG MAIN ROAD RIGHT TU	RN INTO HIBBERDENE OLD MAIN ROA	AD ALONG RIGHT TURNS MTWALUME TAXI
12.7	2206LS22067A10	047684 - MTWALUME TO PORT SHEPSTONE		
	DROP AND PICK	LUME TAXI RANK, ALONG OLD MAIN ROAD PORT 5 UP THEN TURN LEFT INTO PORT SHEPSTONE OLI LEFT TURN INTO REYNOLD STREET ALONG LEFT XI RANK.	D MAIN ROAD ALONG RIGHT TURN INT	TO BAISLY STREET RIGHT TURN INTO CONNOR
	-OR-			
		N ROAD, RIGHT TURN INTO ANGLICAN CHURCH R NE TAXI RANK OR ALONG MARBURGH ROAD INTO		

		<b>transport</b> Department: Transport Province of KwaZulu-Natal		GAZETTE LGKZNG40-2020-JAN REGION: ALL
1)	Application Nun	nber: APP0120944	2)	Gazette Number: LGKZNG40-2020-JAN
3)	Applicant: TG M ID NO. 53030952 Association: NE ASSOCIATION		4)	Applicant Address: P O BOX 187 MANDENI KWAZULU NATAL 4490
5)	Existing Licence ID NO. NOT APF	e Holder: NOT APPLICABLE PLICABLE	6)	Existing Licence Holder Address: NOT APPLICABLE
7)	Type of applicat	ion: NEW OPERATING LICENCE	8)	Operating Licence Number: NOTAVAILABLE
9)	Vehicle Type: M	INIBUS	10)	1 X 12 (SEATED) + 0 (STANDING)
11)	Region: ILEMBE			
12.1	I 2206WA2206WA00053272 - MACAMBINI TO MANDENI (RENCKENS) FROM MACAMBINI RANK ENTER ROAD P709, PICK AND DROP PASSENGERS AT WANGUM KWAMHLONGO AND NYATHINI, TURN LEFT ONTO R102 ROAD, PICK AND DROP PASSENGERS AT ZAMOKUHLE STORE AND ESILENGENI, TURN RIGHT ONTO M415 ROAD AND PICK-UP AND DROP-OFF PASSENGERS AT TOTAL GARAGE, TURN RIGHT AT SAPPI ROBOTS ONTO ROAD P459 AND LEFT TO TAXI RANK DIRECT AND RETURN.			
12.2	FROM APPROVE	00053275 - MACAMBINI TO ISITHEBE VIA NYONI ED TAXI RANK PROCEED ON P709, DROP-OFF AND PICK-U 2-OFF ONLY AT NYONI VIA P459 ROAD, DROP-OFF AND PI		IGERS AT THENGELA STORE, LAMBOTHI, KWAJALI STORE AND SSENGERS AT ISITHEBE DIRECT AND RETURN
		AD, JOIN R102 ROAD, DROP-OFF AND PICK-UP PASSENGE PICK AND DROP PASSENGERS AT ISITHEBE DIRCT AND		QOFELA, SLENGENI, TUGELA BEACH AND TOTAL GARAGE VIA M415

	<b>transport</b> Department:         Transport         Province of KwaZulu-Natal		GAZETTE LGKZNG40-2020-JAN REGION: ALL
1)	Application Number: APP0120945	2)	Gazette Number: LGKZNG40-2020-JAN
3)	Applicant: MJ MPANZA ID NO. 4903015770085 Association: NEMBEMACIMBINI MANGETHEGUDWINI TAXI ASSOCIATION	4)	Applicant Address: PO BOX 52 NYONI KWAZULU-NATAL KWA-ZULU NATAL 3802
5)	Existing Licence Holder: NOT APPLICABLE ID NO. NOT APPLICABLE	6)	Existing Licence Holder Address: NOT APPLICABLE
7)	Type of application: NEW OPERATING LICENCE	8)	Operating Licence Number: LKNKZN0143513
9)	Vehicle Type: MINIBUS	10)	1 X 13 (SEATED) + 0 (STANDING)
11)	Region: ILEMBE		
12.1	2206WA2206WA00053272 - MACAMBINI TO MANDENI (RENCKENS) FROM MACAMBINI RANK ENTER ROAD P709, PICK AND DROP PASSI ROAD, PICK AND DROP PASSENGERS AT ZAMOKUHLE STORE AND PASSENGERS AT TOTAL GARAGE, TURN RIGHT AT SAPPI ROBOTS (	ESILENGENI, TU	IRN RIGHT ONTO M415 ROAD AND PICK-UP AND DROP-OFF
12.2	2206WA2206WA00053275 - MACAMBINI TO ISITHEBE VIA NYONI FROM APPROVED TAXI RANK PROCEED ON P709, DROP-OFF AND P NYATHINI, DROP-OFF ONLY AT NYONI VIA P459 ROAD, DROP-OFF AI FROM P709 ROAD, JOIN R102 ROAD, DROP-OFF AND PICK-UP PASSI TO P459 ROAD, PICK AND DROP PASSENGERS AT ISITHEBE DIRCT	ND PICK-UP PAS	SENGERS AT ISITHEBE DIRECT AND RETURN

		<b>transport</b> Department: Transport Province of KwaZulu-Natal		GAZETTE LGKZNG40-2020-JAN REGION: ALL
1) 3)	Applicant: SD M ID NO. 66071408		2) 4)	Gazette Number: LGKZNG40-2020-JAN Applicant Address: PO BOX 14781 MADADENI 2951
5)	Existing Licence ID NO. 41101503	e Holder: MN MBONANE 324088	6)	Existing Licence Holder Address: P.O BOX 14781 MADADENI KWAZULU-NATAL 2951
7)	Type of applicat	tion: NORMAL TRANSFER	8)	Operating Licence Number: LGKZN0103000550
9)	Vehicle Type: M	INIBUS	10)	1 X 15 (SEATED) + 0 (STANDING)
11)	Region: AMAJU	BA		
12.1	FROM KWABES AND 5), VIA WAL MAGISTRATES ( RAILWAY STATI STATION/NEWC STREET ENTER (ISCOR PTY LTI TURN RIGHT AT RIGHT PROCEE TURN RIGHT TO TURN LEFT ENT ENTER NEWCAS APPROVED NEW	L TO WALL SHOP, VIA SURGERY, VIA EZINCWAL DFFICE, VIA POLICE STATION, TURN RIGHT AT IN ON, VIA KARBOCHEM, TURN LEFT OR ENTER MI ASTLE HIGH SCHOOL, TURN LEFT AT KIRKLAND APPROVED NEWCASTLE TAXI RANK, RETURN V I), TURN OFF. TURN LEFT AT EMATSHENI AMHLO T-JUNCTION, TURN LEFT AT ROBOT BEER WHO O N ROAD, VIA SECTION 5, AMAJUBA COLLEGE INGAGANE INTERSECTION. AT KEWWAY MOTO ER ROAD 11 AND TURN RIGHT INTO ALLEN STR STLE, TURN LEFT AT KIRKLAND STREET, TURN F VCASTLE TAXI RANK. RETURN WITH SAME ROU	ESINI, RIGHT AT ROA DINI, VIA MAZIBUYE T NGAGANE INTERSEC 11 ROAD, TURN RIGH WITH SAME ROUTE T OPHE PROCEED STR DLESALE, ENTER ROA E, MAGISTRATES OFF RS (MATUKUSA) ROB EET TO NEWCASTLE RIGHT AT VOORTREK TE TO MADADENI TO	IT AT VOORTREKKER STREET PROCEED ACROSS TERMINUS O MADADENI TOWNSHIP OR FROM BESTER STOP T-DISJUNCTION AIGHT VIA OLD KZT DEPOT, VIA WORLD OF PRAISE CHURCH, D BETWEEN SECTION 2 EAST AND SECTION 5 WEST, TURN FICE AND POLICE STATION PROCEED TO INGAGANE T-JUNCTION, 30T PROCEED STRAIGHT VIA RAILWAY STATION KARBOCHEM, J VIA ARBOR PARK TOWN HOUSES, PROCEED ON ALLEN STREET IKER STREET PROCEED ACROSS TERMINUS STREET ENTER
12.2	FROM N SECTIO CLINIC OR RIGH MUZIKAYISE JU BREWERY VIA V CENTRE. AT RO INGAGANE ROB ROAD. VIA LIGH LEFT AT KIRKLA	IT. TURN RIGHT ENTER M SECTION. TURN RIGH NIOR PRIMARY, TURN RIGHT ENTER L SECTION IRGINIA SUPERMARKET, VIA MADADENI LIGHT I BOT TURN RIGHT ENTER MAIN ROAD P483 FROI OT CROSS-OVER INGAGANE RIVER TURN LEFT T AND TEXTILE INDUSTRIES EMABHODINI TO NE	R P SECTION ENTER T AT ROAD INTERSE( STRAIGHT TURN LEF INDUSTRIES, VIA BINI M NEWCASTLE TO O: AT KEYWAY MOTOR: EWCASTLE VIA PROT TREET PROCEED ACI	ROAD FROM P1 STOP, VIA POST BOX, TURN LEFT AT STAFFORD DTION VIA DEDANGIFUNDE HIGH SCHOOL, TURN LEFT T ON ROAD BETWEEN SECTION 7 AND SECTION 6 TO MADADENI DA HARDWARE MOYOMUHLE TAXI RANK AND COMMUNITY SIZWENI, BUFFALO FLATS AND UTRECHT TO NEWCASTLE AT S ROBOT INTO ASIPHEPHE ROAD ENTER ALBERT WESSELS ECTION SERVICE TURN RIGHT ALLEN STREET PROCEED TURN ROSS TERMINUS STREET, ENTER APPROVED NEWCASTLE TAXI
12.3	FROM R-SECTIC VIA ZENZELE SI AMAJUBA TECH SERVICE, TURN ASIPHEPHE RO, ALTERNATIVE R FROM EGESINI SCHOOL, TURN SUPERMARKET AMAJUBA TECH STRAIGHT, VIA PROTECTION SI	10PPING COMPLEX, VIA MADADENI HOSPITAL, T NOLOGY CENTRE, TURN LEFT ENTER SECTION LEFT AT INGAGANE INTERSECTION ROBOT RO AD, PROCEED STRAIGHT ENTER ALBERT WESSI JOUTE SECTION 7 R VIA KHULAKAHLE CRÈCHE, VIA MC LEFT AT L POST OFFICE BOX, TURN LEFT AT H VIA MADADENI HOSPITAL, TURN RIGHT AT RO/ NOLOGY, TURN LEFT, ENTER SECTION 2 ROAD, KHWEZI STATION, TURN RIGHT AT ASIPHEPHE ERVICES, TURN RIGHT, ENTER ALLEN STREET, J STREET, PROCEED ACROSS TERMINAL STREE	TURN RIGHT AT INTE 2, VIA AMAJUBA COL AD 483, VIA MATUKU: ELS ROAD, VIA EMAB CEBOWOLWAZI PRIM/ DUSE L597, TURN RIG AD INTERSECTION, V , VIA AMAJUBA COLLI ROAD, ENTER ALBEF PROCEED STRAIGHT	DN AND SECTION 6, TURN LEFT RASTA PAZZA SHOP, STRAIGHT, RSECTION, VIA CRIPPLE CENTRE AND VIA CIRCUIT OFFICE, VIA LEGE, VIA MAGISTRATES OFFICES AND MADADENI POLICE SA NEW SETTLEMENT, AT AMATUKUSA ROBOT, TURN RIGHT INTO HODINI TEXTILE AND LIGHT INDUSTRIES. ARY SCHOOL, TURN RIGHT AT MCEBOWOLWAZI PRIMARY SHT AT MAZULU HIGH SCHOOL, TURN LEFT AT ZENZELE IA CRIPPLE CENTRE, VIA EDUCATION CIRCUIT OFFICE, VIA EGE, VIA MAGISTRATES OFFICE AND SAPS STATION, PROCEED IT WESSELS ROAD, VIA AMABHODINI PROCEED STRAIGHT, VIA , TURN LEFT AT KIRKLAND STREET, TURN RIGHT AT LE APPROVED TAXI RANK AND RETURN WITH SAME ROUTE TO
12.4	2202BR2100F50 LISTER FARM/S THEKU RIVER/B AT MKHULUKHL TURN LEFT AT L ENTERPRISE, T MATERIAL SUPP NEWCASTLE TO ALBERT WESSE RIGHT INTO ALL	2057619 - MADADENI (LISTER FARM) TO NEWCA ZANANI SCHOOL GRAVEL ROAD, VIA SIZAMOKU UTHELEZI SHOP 1087, VIA HLONIPHANI REST OI ILU STORE, TURN RIGHT AT KUSAKUSA/SOMETI OKOTHWAYO BRICK BLOCKS, TURN RIGHT AT I URN RIGHT AT MADADENI BREWERY VIA VIRGIN 'LY STORE, STRAIGHT MOYOMUHLE TAXI RANK O SOIZWENI UTRECHT- STRAIGHT ACROSS INGA LS DRIVE OR STRAIGHT, VIA RAILWAY STATION	JHLE PRIMARY, VIA F N THE RIGHT, ENTER HING XM SECTION, V EKHAMDUZE LIQUOR VIA SUPERMARKET, V VIA COMMUNITY CE GANE RIVER ROBOT I KARBOCHEM OFF-R	AMILY PACK STORE, TURN RIGHT STRAIGHT, ACROSS THE P 1 SECTION (MTN ARIAL) BUHLEBOMSHADO SHOP, TURN LEFT IA EYAKHO COMPLEX GO STRAIGHT VIA EKUPHAKAMENI STORE, STORE L SECTION, VIA MADODA BUTCHERY AND CAFÉ (IA MADADENI LIGHT TEXTILE INDUSTRIES, VIA BINDA BUILDING NTRE. AT ROBOT TURN RIGHT ENTER MAIN ROAD FROM TO THE NEXT ROBOT VIA KEYWAY MOTORS, RETURN RIGHT TO AMP, TURN LEFT ENTER N11 ABOUT 1 KILOMETER DRIVE TURN T) TURN LEFT AT KIRKLAND STREET, TURN RIGHT AND DRIVE
12.5	FROM NEWCAS ACROSS TERMI PROCEED STRA TURN LEFT AT (	NUS STREET, INTO VOORTREKKER STREET, TU NGHT VIA ARBOR PARK SUBURBS, TURN LEFT E	6 TO VRYHEID FROM IRN LEFT AT KIRKLAN ENTER N11 ROAD PRO RETURN THE SAME	I NEWCASTLE TAXI RANK IN NEWCASTLE PROCEED STRAIGHT ID STREET, TURN RIGHT AT ALLAN STREET (MAIN STREET) OCEED STRAIGHT, TURN RIGHT INTO P483 PROCEED STRAIGHT ROAD TO CAVERN ROBOT, TURN LEFT AT ROBOT, ENTER P483 I ENTER R34 ROAD PROCEED.
12.6	FROM NEWCAS	N11, TURN LEFT TO HELPMEKKAR, TURN TO PE	ETERS ROAD, TURN I	EFT TO KIRKLAND STREET, TURN RIGHT ENTER ALLEN STREET, RIGHT TO COLENSE ROAD, TURN LEFT TO R103, ENTER RT TAXI RANK. RETURN WITH THE SAME ROUTE TO NEWCASTLE.
12.7	FROM NEWCAS TURN RIGHT EN			NTER VOORTREKKER STREET TURN LEFT AT KIRKLAND STREET, , TURN LEFT ENTER LADYSMITH APPROVED TAXI RANK RETURN
12.8	2100F522068T10 FROM NEWCAS STREET, TURN INDUSTRIAL, TU	057628 - NEWCASTLE TO PITERMARITZBURG. TLE APPROVED TAXI RANK PROCEED ACROSS RIGHT ENTER ALLEN STREET, TURN LEFT TO N	11, TURN LEFT TO HE DN3, TURN LEFT TO C	ENTER VOORTREKKER STREET, TURN LEFT TO KIRKLAND ELPMEKKAR ROAD, TURN RIGHT TO PETERS ROAD THROUGH HURCH STREET, TURN LEFT TO EAST STREET ENTER EWCASTLE.

		transport		~ A 7FTTF
23		transport Department:		GAZETTE
		Transport		LGKZNG40-2020-JAN
	ASSERTATE STATE	Province of KwaZulu-Nata	al	REGION: ALL
12.9	FROM NEWCAS KIRKLAND STRE PETERS ROAD,	ET, TURN RIGHT ENTER ALLEN STRE TURN RIGHT TO COLENSO ROAD, TU GHT TO MNGENI ROAD ENTER APPRO	D ACROSS TERMINUS STREET, TURN RIGHT AT EET PROCEED STRAIGHT, TURN RIGHT TO N11, T IRN LEFT TO R103, TURN LEFT TO N3, TURN LEFT DVED DURBAN TAXI RANK CORNER OF UMNGEN	URN LEFT TO HELPMEKKAR, TURN RIGHT TO TO ALICE STREET, TURN LEFT TO ALBERT
12.10	FROM MADADE	0057631 - MADADENI TO ALL SECTIOI NI SHOPRITE SHOPPING CENTRE TO PRITE SHOPPING CENTRE.	NS ALL SECTIONS WITHIN MADADENI TOWNSHIP. PI	ICK AND DROP TO AND FROM AND TURN TO
12.11	FROM TAXI RAN STREET, PROCE TURN RIGHT IN STRAIGHT VIA A	EED STRAIGHT TURN RIGHT AT DRAK FO AMETHYST ROAD PROCEED STRA	ET AT VOORTREKKER STREET TURN LEFT INTO KENSBURG DRIVE PROCEED STRAIGHT, VIA MON AIGHT TURN RIGHT AT DRAKENSBURG DRIVE, TU ING CENTRE, TURN RIGHT AT ROBOT INTO ALLE	TE VISTA, TURN LEFT INTO AQUAMARINE DRIVE, IRN LEFT INTO VICTORIA ROAD PROCEED
12.12	FROM MADADE VOORTREKKER LEFT INTO N11 INTERSECTION BP GARAGE ON STRAIGHT VIA M	STREET, TURN LEFT AT KIRKLAND S ROAD PROCEED STRAIGHT TURN RIG ENTER R34 ROAD PROCEED STRAIG ROAD TO VRYHEID, TURN RIGHT AT IELMOTH, TURN LEFT AT ENKWALINI	RANK. FROM NEWCASTLE TAXI RANK PROCEED TREET, TURN RIGHT AT ALLEN STREET PROCEE GHT TO P483 ROAD VIA BLAAUBOSCH OSIZWENI	D STRAIGHT VIA ARBOR PARK SUBURB, TURN TO UTRECHT, TURN RIGHT AT UTRECHT ROAD D AND R34 PROCEED STRAIGHT VIA STILWATER OCEED ON R34 ROAD VIA VRYHEID PROCEED ENTER EMPANGENI MAIN ROAD TURN RIGHT AT
12.13		0057656 - NEWCASTLE TO FRANKFOR		
	AND TURN LEFT	TO ROAD R34 TURN RIGHT TO R103	KKER STREET AND TURN LEFT TO 34 KIRKLAND AND TURN LEFT TO R34 ENTER WITH BACK STR NK IN FRANKFORT AND RETURN USING THE SAI	EET FRANKFORT WITH RIGHT AND TURN RIGHT
12.14		0057662 - NEWCASTLE TO NORMAND		
			S STREET TURN LEFT WITH SUTHERLAND STREE AND DROP RETURNING USING SAME ROUTE.	T TURN RIGHT WITH SCOTT STREET TO
12.15	2202BQ2207B50	0057663 - NEWCASTLE TO UTRECHT		
	FROM NEWCAS LEFT TO JOIN N SAME ROUTE.	TLE TAXI RANK WITH VOORTREKKER 11 ROAD TURN RIGHT TO UTRECHT F	R STREET TURN LEFT TO 34 KIRKLAND STREET A ROAD AND TURN LEFT TO UTRECHT INTO APPRO	ND TURN LEFT TO 31 ALLEN STREET AND TURN IVED TAXI RANK AND RETURN BACK USING THE
12.16	FROM MADADEL COLLEGE, MAG KWASBALI TAVE STRAIGHT TO B INGAGANE ROA (MATUKUSA) RC NEWCASTLE IN	ISTRATE OFFICE. OR FROM MADADEL ERN (BETWEEN 2 AND 3), TURN LEFT P GARAGE, AMAJUBA DISTRICT MUN D INTERSECTION. TURN RIGHT AT TH BOT PROCEED STRAIGHT TO RAILW TO ARBOR PARK TOWN HOUSES, PRO ER STREET PROCEED ACROSS TERM	EWCASTLE TURN LEFT INTO BEER WHOLESALE, TURN RIGHT IN LIBRARY, TURN RIGHT TO ROAD INTERSECTIO METHODIST CHURCH, PROCEED TO SECTION 1 NICIPALITY OFFICE, IKHWEZI SECTION/POLICE ST 4 ROBOT CROSSING INGAGANE RIVER TO MATT YAY STATION KARBOCHEM. TURN LEFT ENTER R OCEED ON ALLEN STREET ENTER NEWCASTLE. MINUS STREET ENTER APPROVED NEWCASTLE.	IN BETWEEN SECTION 2 AND 3, TURN LEFT TO CLINIC, KHUZANI SHOPPING CENTRE, PROCEED ATION, TURN RIGHT AT ROBOT, TURN RIGHT TO JKUSA NEW TOWNSHIP AT KEYWAY MOTORS DAD N11 AND RIGHT INTO ALLEN STREET TO TURN LEFT AT KIRKLAND STREET, TURN RIGHT
12.17	FROM MADADE BHEKUKUPHIW/ TO KWASBALI T MUNICIPALITY ( ROBOT, ENTER TURN ENTER RI N11, TURN RIGH	A RESTAURANT, LEFT AT EHASHINI S AVERN, TURN LEFT AT METHODIST C PFICE, INTO IKHWEZI SECTION, TO N ROAD 0483 FROM UTRECHT, OSIZWE GHT ALLEN STREET AT KEYWAY MO' IT AT ALLEN STREET TO NEWCASTLE STREET, PROCEED ACROSS TERMIN	IATSHENI AMHLOPHE TO ENYOKENI SECTION 3, TOP TO ST JOHN CHURCH, TURN RIGHT TOWAR CHURCH, TO CLINIC NO.1 AT SECTION 1 TO SECT MADADENI POLICE STATION, TURN RIGHT AT RO ENI TO NEWCASTLE, TURN RIGHT AT KEYWAY MC	DS SHOPRITE CENTRE, RIGHT AT CLINIC NO.7, ION1, TURN LEFT AT BP GARAGE, TO AMAJUBA 30T, RIGHT AT INGAGANE INTERSECTION DTORS TO EMABHODI, PROTECTION SERVICE ION, KARBOCHEM OFF-RAMP TURN LEFT ENTER IRKLAND STREET, TURN RIGHT AT
	ENTER N11, TUP	T SAME AS ABOVE BUT AT KEYWAY I RN RIGHT AT ALLEN STREET TO NEW	MOTORS PROCEED STRAIGHT, TO RAILWAY STA (CASTLE, PROCEED STRAIGHT INTO ARBOR PAR . RETURN SAME ROUTE TO MADADENI TOWNSHI	K SUBURBS PROCEED ALONG TERMINUS
12.18	FROM ZENZELE FOR DEAF, TUR POLICE STATIO TOWNSHIP. AT I AT ROBOT, PRC OFFICE, VIA KHI MADADENI POL PROCEED STRA TEXTILE INDUS PROCEED TURN KHUZANI SHOPI	N LEFT CLINIC NO.5, SECTION5, VIA N N, TURN RIGHT TO INGAGANE INTER: KEWAY MOTORS (MATUKUSA) ROBO ICEED. TURN LEFT AT CLINIC 3 SECTI JZANI SHOPPING CENTER, LEFT AT E ICE STATION ROBOT, PROCEED STR IGHT, TURN AT KEWAY MOTORS INT IRIES OFFLOAD AND LOAD ALL AROU I LEFT AT CLINIC 3 SECTION 3 VIA KW JING CENTER, LEFT AT BP GARAGE N	T MADADENI HOSPITÁL, TURN LEFT AT THOKOZA VTOBEKO L. P. SCHOOL, TURN LEFT OR RIGHT AI SECTION, TURN RIGHT AT THE ROBOT CROSSINI T TURN RIGHT AT INTERSECTION BETWEEN 5 AN	WAJUBA COLLEGE, VIA MAGISTRATE OFFICE, VIA G INGAGANE RIVER, VIA MATUKUSA NEW ID 2 TOWARDS BEER WHOLESALE, TURN LEFT THODIST, VIA SECTION I, VIA AMAJUBA DISTRICT RICT, VIA IKHWEZI SECTION, TURN RIGHT AT ISA NEW SETTLEMENT (PICK AND DROP) R ALBERT WESSELS DRIVE TO NEWCASTLE IE ROUTE TO MADADENI APPROVED TAXI RANK. FION 1, VIA AMAJUBA DISTRICT OFFICE, VIA T VIA IKHWEZI SECTION, RIGHT AT MADADENI
12.19	FROM BREWER TURN RIGHT AC STRAIGHT, TUR ROAD INTERSEI VIA AMAJUBA TI OFFICE PROCEI VIA RAILWAY ST TOWN HOUSES	ROSS ROAD MOYOMUHLE TAXI RANI N LEFT ZENZELE SHOPPING CENTER CTION SHORT HOMES. VIA CRIPPLE ( ECHNOLOGY CENTRE, LEFT ENTER F ED STRAIGHT TO INGAGANE RIVER, \ 'ATION, KARBOCHEM, TURN LEFT EN PROCEED ON ALLEN STREET ENTEF	VERN (KWAMSIMANGO), TURN LEFT AT BREWER	EBETWEEN HOSPITAL AND SECTION 6, PROCEED AND MADADENI HOSPITAL. TURN RIGHT AT E) ROAD BETWEEN SECTION 5 OPENING VELD, R, VIA AMAJUBA COLLEGE, VIA MAGISTRATE ORS (MATUKUSA) ROBOT PROCEED STRAIGHT STREET TO NEWCASTLE, VIA ARBOR PARK T, TURN RIGHT AT VOORTREKKER STREET,

No. 2165 207

		transport	GAZETTE
2		Department:	
		Transport	REGION: ALL
	SAUR	Province of KwaZulu-Natal	
12.20		0057620 - MADADENI (JOBSTOWN / EMAS	
	PRIMARY SCHO VIA ISCOR HOST PROCEED STRA MASONDEZA. AI CLINIC, TURN RI SECTION 1 TAXI	OL, PROCEED ACROSS THEKU RIVIA MAS TEL (INGQAYI HOSTEL) PROCEED STRAIG IGHT TURN LEFT SHOPRITE CHECKERS E LTERNAIVE ROUTE FROM KWAMDLALOSE IGHT AT ROAD INTERSECTION PROCEED RANK VIA EKHUZANI, VIA EMBONGOLWE ICEED STRAIGHT ENTER MAGISTRATE AN	DAD D1335, VIA ZUKA TRUST FARM, TURN LEFT JOBSTOWN SCHOOL AND ISIKHALISEZWE S. KRAAL PROCEED STRAIGHT, ENTER SECTION MADADENI, TURN RIGHT AT ISCOR HOSTEL, IT TURN LEFT AT EMATSHENI AMHLOPHE, TURN RIGHT AT CORNER HOUSE KWAMDLALOSE NTER CHECKERS APPROVED TAXI RANK OFF-LOAD AND RETURN WITH SAME ROUTE TO CORNER HOUSE PROCEED STRAIGHT VIA CHECKERS SHOPPING CENTER, VIA SECTION 3 STRAIGHT VIA KWASIBALI TURN LEFT AT METHODIST CHURCH PROCEED STRAIGHT VIA NI, VIA BP GARAGE, VIA IKHWEZI SECTION, VIA MADADENI POLICE STATION AT THE ROBOT D WELFARE OFFICE PARKING AND LOAD / OFFLOAD. RETURN THE SAME ROUTE TO
12.21	2202BR2202BR0	0057621 - MADADENI TO MADADENI (SIBH	ASHA KILBARCHAN)
		TLE TAXI RANK, TURN LEFT INTO TERMIN IT AT ALLEN STREET.	US STREET, TURN RIGHT AT VOORTREKKER STREET, TURN LEFT AT KIRKLAND STREET,
	ALTERNATIVE.		
	HOSPITAL NEW VILLAGE RETUR INGAGANE ROA PROCEED STRA	CASTLE PRISON TURN RIGHT INTO ALLEN RN SAME ROUTE ACROSS N11, LEFT INTO D, TURN LEFT TO KILBARCHEN GOLF CLU	IS STREET, TURN LEFT AT SUTHERLAND STREET, TURN LEFT AT HOSPITAL VIA PROVINCIAL STREET, PROCEED TURN RIGHT INTON11 LADYSMITH ROAD, TURN RIGHT TO INDIAN KILBARCHEN VILLAGE, TURN LEFT AT 4TH AVENUE RETURN SAME ROUTE TURN LEFT INTO B RETURN SAME ROUTE TURN LEFT, AT BUTHELEZI STREET VIA OLD POWERSTATION. EFT INTO INGAGANE CLUB INTO 3RD AVENUE AT INGAGANE TOWNSHIP OFFICE RETURN
	ALTERNATIVE.		
	STREET, PROCE HOSPITAL STRE ROAD TO MADA PROCEED STRA	EED STRAIGHT TURN LEFT AT SUTHERLAI EET PROCEED STRAIGHT TURN RIGHT ALL DENI, OSIZWENI AND UTRECHT, TURN RIG IGHT ENTER VEZIBUHLE SETTLEMENT (K	S TERMINUS STREET, TURN LEFT AT VOORTREKKER STREET, TURN RIGHT AT KIRKLAND ID STREET VIA PICK N PAY SHOPPING CENTER VIA TECHNIKON SA. TURN LEFT AT EN STREET VIA ARBOR PARK SUBURB, TURN LEFT ENTER N11 TURN RIGHT INTO P483 SHT KARBOCHEM VIA KARBOCHEM PROCEED STRAIGHT VIA ROY POINT CEMETERY, NOWN AS EMPONGPONGWENI) RETURN WITH THE SAME ROUTE O NEWCASTLE RIGHT TO BALLANGEIGCH AND RETURN AND TURN LEFT TO VEZIBUHLE.
12.22	FROM MADADE! MUNICIPALITY C METHODIST CHI AT KWAMABOY/ CLINIC, AND PRI ZENZELE SHOPI LEFT AT AMAZU ENTERPRISE, TI UTRECHT VIA N STRAIGHT VIA C RESTAURANT A POST OFFICE (C VIA LONG HOME DEPOT. ON THE VILAKAZI CORNI	DFFICES. TURN RIGHT AT BP GARAGE PR. URCH. SECTIONS 1 PROCEED STRAIGHT J. VIA EHASHINI STOP. VIA ST HOHN CHUF OCEED VIA MADADENI LIBRARY, VIA BEEF PING CENTER, TURN RIGHT AND TURN LE LU HIGH SCHOOL, TURN RIGHT AT ROAD URN RIGHT AT MADADENI BREWERY VIA I INE MILE STOP, VIA B LAAUBOSCH AREA, DHUBIMFUNDO S. P. SCHOOL AND VIA XOI ND HLANGANANI SHOPPING CENTRE, PR SIZWENIJ AND S.A.P.S. STATION, TURN LI SHOUSING, TURN RIGHT AT MATSHEKET THIRD ROAD FROM KHUZANI SHOPPING ER HOUSE, VIA 5 STAR CENTRE AND FIRE	RATE OFFICE, MADADENI TOWNSHIP, TURN LEFT ENTER ROAD BETWEEN SECTION 2 AND DCEED STRAIGHT VIA IMBONGOLWENI CHURCH, VIA KHUZANI SHOPPING CENTRE VIA AT FOUR WAY STOP ON ROAD BETWEEN RIVERSIDE HOUSES AND SECTION 3 TURN RIGHT RCH, TURN RIGHT AT CHECKERS SHOPPING CENTRE VIA CLINIC SECTION 3, TURN RIGHT WHOLESALE DEPORT, VIA MAZIBUYE TESTING STATION. PROCEED STRAIGHT, AT FT VIA MADADENI HOSPITAL ROAD BETWEEN SECTION 6 AND MADADENI HOSPITAL, TURN INTERSECTION (ROAD BETWEEN SECTION 6 AND MADADENI HOSPITAL, TURN NITERSECTION (ROAD BETWEEN SECTION 6 AND MADADENI HOSPITAL, TURN NITERSECTION (ROAD BETWEEN SECTION 6 AND SECTION?), VIA MADODA SHOPPING MOYOMUHLE TAXI RANK, TURN LEFT AT THE ROBOT ENTER ROAD TO OSIZWENI AND URN RIGHT AT EMPANGENI, TURN LEFT ENTER OSIZWENI TOWNSHIP (SOUTH), PROCEED ANI HIGH SCHOOL. TURN RIGHT AT KWAMASHU STOP. TURN LEFT AT MPHAZIMA DCEED STRAIGHT, TURN RIGHT AT ROAD INTERSECTION VIA OSIZWENI BUSINESS ARE, VIA EFT PROCEED STRAIGHT TO TOP TANK, TURN LEFT KWAMBHOKO (SAND SUPPLY DEPORT) SHENI SECTION, VIA KWA BOB SHOPPING CENTRE, AND MASKOPHASINI, TURN LEFT AT CENTRE, TURN RIGHT VIA KWAMAKHANYA SHOPPING CENTER, TURN RIGHT AT KWA STATION OSIZWENI, AND TURN RIGHT AT T.V. LIQUOR STORE. PROCEED AT KWA STATION OSIZWENI, AND TURN RIGHT AT T.V.
12.23	2100F52202BQ0	0057623 - NEWCASTLE TO NEWCASTLE (IN	IPONDO/BAHLOKAZI)
	STREET, VIA PIC PROCEED VIA C CHEMSFORD R CHEMPSFORD F SAME ROAD R62 RIGHT AT CHELI	CK N PAY SHOPPING CENTRE, PROCEED S ALTEX GARAGE (PETROL), VIA RICHVIEW DAD, VIA FARMERS ASSOCIATION AUCTIO ROAD, PROCEED STRAIGHT. AT CHEMPSF 21 FROM HAIGH SCHOOL VIA CHEMSFORI MSFORD DAM. RETURN WITH THE SAME F	AT TERMINUS STREET, TURN LEFT AT GURTHERLAND STREET, TURN RIGHT AT SCOTTS STRAIGHT VIA CAPRICORNA HOTEL, ENTER BOUNDARY STREET AT LENOXTON TOWNSHIP, CIVIC HALL, VIA BABS SCRAP YARD, VIA NCANDU COMBINED SCHOOL, TURN LEFT AT N SALE, TURN RIGHT TO ROAD D502 TO EKUSENI YOUTH DEVELOPMENT CENTRE, ENTER ORD DAM, TURN RIGHT INTO ROAD R621 TO BAHLOKAZI HIGH SCHOOL. RETURN WITH THE O WATER WORKS. RETURN WITH THE SAME ROUTE FROM GIJIMA SCHOOL R621, TURN ROUTE TO NEWCASTLE APPROVED TAXI RANK.
12.24		0057624 - MADADENI TO NEWCASTLE	
	RIGHT ENGULUI LEFT AT LOKOT INTERSECTION, AT EYETHU MO' CENTRE ENTER CRIPPLE CENTF MAGISTRATES ( MATUKUSA NEV EMABHODINI PF VIA KADBRO VE PROCEED STRA TURN LEFT AT K	BENI OR KUSAKUSA ENTER M-SECTION 7, HWAYO BRICK & TILE SUPPLY, TURN RIG ENTER ROAD BETWEEN SECTION 7 (LO A TORS SPARES. PROCEED STRAIGHT ON F ROAD BETWEEN SECTION 5 MADADENI F ROAD BETWEEN SECTION 5 MADADENI F VIA CIRCUIT OFFICE, VIA AMAJUBA TE OFFICE, VIA MADADENI POLICE STATION F V SETTLEMENT, TURN RIGHT KEYWAY RO ROCEED STRAIGHT VIA ENGINE GARAGE, HICLE TESTING ENTER HARDWICK STREE IGCHT, TURN LEFT KINGS HOTEL ENTER H	HULUKHULU SUPERMARKET, TURN LEFT AT THE CORNER PROCEED STRAIGHT, TURN VIA EYAKHO SHOPPING COMPLEX PROCEED STRAIGHT VIA EKHAMDUZE STORE, TURN IT AT EKHAMDUZELIQUOR STORE ENTER L SECTION PROCEED, STRAIGHT TURN RIGHT, AT ND SECTION 6, TURN LEFT PROCEED STRAIGHT, VIA AMAZULU HIGH SCHOOL, TURN LEFT OAD BETWEEN MADADENI HOSPITAL AND SECTION 6, TURN LEFT AT ZENZELE SHOPPING OSPITAL, PROCEED STRAIGHT TURN RIGHT ENTER ROAD SECTION 5 AND OPEN VELD, VIA CHNOLOGY CENTRE PROCEED STRAIGHT TURN LEFT, VIA AMAJUBA COLLEGE, VIA PROCEED STRAIGHT ACROSS ROBOT, TURN RIGHT ON P483 ROAD, TO NEWCASTLE, VIA ROCEED STRAIGHT ACROSS ROBOT, TURN RIGHT ENTER ALBERT WESSELS DRIVE, VIA PROCEED STRAIGHT ACROSS 4 WAY STOP TURN RIGHT AT ROBOT INTO FARADAY STREET, T, TURN OR PROCEED STRAIGHT, VIA VLAM CRESCENT TURN RIGHT AT HARDWICK STREET ARDING STREET PROCEED STRAIGHT, TURN LEFT. ALLEN STREET PROCEED STRAIGHT, TREKKER STREET PROCEED STRAIGHT TERMINUS ENTRE APPROVED NEWCASTLE TAXI
12.25	FROM APPROVE KIRKLAND STRE INTO P483 ROAL BLOOD RIVER P	ET, TURN RIGHT AT ALLEN STREET PROC D VIA OSIZWENI TO UTRECHT, TURN RIGH ROCEED STRAIGHT ACROSS R33 ROAD E	TRAIGHT ACROSS TERMINUS STREET INTO VOORTREKKER STREET, TURN LEFT AT IEED STRAIGHT, VIA ARBOR PARK SUBURB. TURN LEFT ENTER N11 ROAD, TURN RIGHT T AT UTRECHT ROAD INTERSECTION ENTER ROAD R34 ROAD. PROCEED STRAIGHT AT NTER P54 ROAD TO NQUTHU, TURN LEFT AT KWAGRACE SHOPPING CENTRE PROCEED O MONDLO TAXI RANK. RETURN SAME ROUTE TO NEWCASTLE.
12.26	2100F52207GY10 FROM APPROVE KIRKLAND STRE RIGHT INTO P48	0057636 - NEWCASTLE TO NQUTU ES TAXI RANK IN NEWCASTLE PROCEED S EET, TURN RIGHT AT ALLEN STREET PROC 33 ROAD VIA OSIZWENI ROAD TO UTRECH R CROSSROAD PROCEED ACROSS R33 R	TRAIGHT ACROSS TERMINUS STREET INTO VOORTREKKER STREET, TURN LEFT AT EED STRAIGHT, VIA ARBOR PARK SUBURB, TURN LEFT ENTER NIT ROAD THEN TURN T, TURN RIGHT AT UTRECHT ROAD INTERSECTION ENTER R34 ROAD. PROCEED STRAIGHT DAD ENTER P54 ROAD TO NQUTHU APPROVED TAXI RANK DESTINATION, RETURN SAME

		<b>transport</b> Department: Transport Province of KwaZulu-Natal	GAZETTE LGKZNG40-2020-JAN REGION: ALL
12.27	FROM NEWCAS KIRKLAND STRE STRAIGHT, TUR STRAIGHT, TUR PROCEED STRA	EET, TURN RIGHT AT ALLEN STREET PROCEED STRAI IN RIGHT INTO P483 VIA OSIZWENI TO UTRECHT, TUR IN LEFT AT BLOOD RIVER ENTER R33 ROAD AND R34	NUS STREET INTO VOORTREKKER STREET PROCEED STRAIGHT, TURN LEFT AT GHT VIA ARBOR PARK SUBURB, TURN LEFT ENTER N11 ROAD PROCEED N RIGHT AT UTRECHT ROAD INTERSECTION ENTER R34 ROAD PROCEED PROCEED STRAIGHT TO VRYHEID, TURN LEFT AT STILWATER BP GARAGE N RIGHT AT KRUGER STREET PROCEED STRAIGHT ENTER PAULPIETERSBURG
12.28	8 2202BQ2100HB10057641 - NEWCASTLE TO PONGOLA FROM NEWCASTLE TAXI RANK PROCEED STRAIGHT ACROSS TERMINUS STREET TURN LEFT AT KIRKLAND STREET TURN RIGHT AT ALLEN STREET (MAIN STREET) PROCEED STRAIGHT TO ARBOR PARK SUBURB TURN LEFT ENTER N11 ROAD, PROCEED STRAIGHT TURN RIGHT AT ALLEN STREET (MAIN STREET) PROCEED STRAIGHT AT UTRECHT ROAD INTERSECTION ENTER R34 ROAD PROCEED STRAIGHT TURN LEFT AT BLOODRIVER ROAD INTERSECTION ENTER R33 AND R34 PROCEED STRAIGHT TO STILWATER BP GARAGE TURN RIGHT AT CROSS ROAD BEFORE REACHING VRYHEID PROCEED ON R34 TO BHEKZULU TOWNSHIP ENTER R69 ROAD TO LOUWSBURG TURN LEFT AT ROAD INTERSECTION ENTER R26 ROAD TO MAGUDU, TURN LEFT ENTER N2 ROAD PROCEED STRAIGHT ENTER PONGOLA TAXI RANK RETURN SAME ROUTE TO NEWCASTLE.		
12.29	FROM NEWCAS ALLEN STREET R621 ROAD TO	PROCEED STRAIGHT TO ARBOR PARK SUBURB, TUF	T AT VOORTREKKER STREET TURN LEFT KIRKLAND STREET, TURN RIGHT INTO N RIGHT INTO N11 ROAD PROCEED STRAIGHT TO BALLENGICH TURN LEFT INTO RIGHT ENTER DANNHAUSER TOWN TURN LEFT TO DANNHAUSER APPROVED
12.30	FROM KWAHOF RIVERSIDE HOL SECTION 1 RAN PROCEED STRA STATION MADA STATION MATUI LEFT ENTER RC ENTER NEWCAS	JSING AT FOUR WAY STOP PROCEED STRAIGHT VIA I K PROCEED STRAIGHT, TURN LEFT AT KWAMAVUSO NGHT, TURN RIGHT EMBONGOLWENI CHURCH, VIA BI DENI AT ROBOT, TURN RIGHT TO INGAGANE INTERSE KUSA NEW TOWNSHIP AT KEYWAY MOTORS (MATUKI JAD N11 AND TURN RIGHT INTO ALLEN STREET TO NE	IND THE RIVERSIDE PROCEED STRAIGHT ON ROAD BETWEEN SECTION 3 AND METHODIST CHURCH VIA SECTION 1 CLINIC AND TAXI RANK, TURN RIGHT AT CORNER HOUSE PROCEED STRAIGHT, TURN LEFT AT LUTHERAN CHURCH P GARAGE, VIA AMAJUBA DISTRICT OFFICE IKHWEZI SECTION AND VIA SAPS ICTION, TURN RIGHT AT THE ROBOT CROSSING INGAGANE RIVER VIA RAILWAY JSA) ROBOT PROCEED STRAIGHT VIA RAILWAY STATION KARBOCHEM, TURN WCASTLE, VIA ARBOR PARK TOWN HOUSES, PROCEED ON ALLEN STREET AT VOORTREKKER STREET PROCEED STRAIGHT ACROSS TERMINUS STREET IP.
	ENGINEERING I KARDBRO TEST	NDUSTRY. PROCEED STRAIGHT VIA ENGINE GARAGE ING STATION, TURN RIGHT ENTER HARDWICK STREE	OAD VIA EMABHODINI NEWCASTLE TEXTILE INDUSTRIES AND HEAVY VIA FOUR WAY STOP PROCEED STRAIGHT, TURN RIGHT AT ROBOT VIA ET, TURN LEFT AT KINGS HOTEL INTO HARDING STREET PROCEED STRAIGHT, LEN STREET PROCEED STRAIGHT. TURN LEFT AT KIRKLAND STREET. TURN

1		transport		CA7ETTE
23		Department:		GAZETTE
		Transport		LGKZNG40-2020-JAN
	AANSUMUNE SAUN	Province of KwaZulu-Natal		REGION: ALL
1)	Application Nu	nber: APP0120951	2)	Gazette Number: LGKZNG40-2020-JAN
3)	Applicant: L ZW		4)	Applicant Address: P.O BOX 50130
		SIZWENI TAXI ASSOCIATION		OSIZWENI KWAZULU-NATAL
5)		e Holder: NOT APPLICABLE	6)	2952 Existing Licence Holder Address:
	ID NO. NOT API	LICABLE		NOT APPLICABLE
7)	Type of applica	tion: NEW OPERATING LICENCE	8)	Operating Licence Number: NOTAVAILABLE
9)	Vehicle Type: N	IINIBUS	10)	1 X 15 (SEATED) + 0 (STANDING)
11)	Region: AMAJU			
12.1	2100F51205LC1	0151428 - NEWCASTLE TO BENONI		
	TO ALLEN STRE PROCEED TILL STREET IN STA KOC STREET AI R29 TO SPRING TO FIRST STRE BENONI AND TI HARPUREVA ST LIVERPOL RO TO COMMISSIO R51 TO FRANKI TO R31 TOP VE TURN RIGHT TO	EET, PROCEED TILL OFF- RAMP TO VOLKSRUST AND JOIN JOUBERT STREET AND TURN LEFT TO DAN PIENAAR STR NDERTON, PROCEED TILL HANDER STREET AND PROCEE ND TURN LEFT TO BOUMANN STREET AND TURN LEFT TO S AND TURN LEFT TO ERMELO ROAD, PROCEED TILL SEC ET AND TURN RIGHT TO SECOND STREET AND TURN LEF JRN RIGHT TO PAUL KRUGER AND TURN LEFT TO MAIN RI RREET AND TURN RIGHT TO BENONI RANK NEAR THE STA AD AND TURN LEFT TO LANCHESTER ROAD, TURN RIGHT NER STREET, TURN LEFT VAN DYK, TURN RIGHT TO BAR FORD PROCEED AND TURN RIGHT TO NS TO WARDEN. FR RDE TURN RIGHT TO R34 TO NEWCASTLE ON INTERSECT D VOORTREKKER STREET AND TURB RIGHT TO NEWCAST	N11 NATIO EET AND T D TILL LO R50 TO LI COND AVE T TO FOUI EEF ROAD TION FRO TO BIRMII RY MARIAS OM WARD	M BENONI TURN RIGHT TO LITON ROAD AND TURN RIGHT TO NGHAM ROAD AND TURN RIGHT TOO LINCOLN STREET TURN LEFT S ROAD AND TURN RIGHT TO R23 TO HEILDBERG PROCEED TILL EN TURN RIGHT TO R103 AND TURN RIGHT R103 AND TURN RIGHT RIGHT TO ALLEN STREET TURN RIGHT TO KIRKLAND ROAD AND
12.2	2100F52100F50	0047716 - OSIZWENI TO NEWCASTLE		
	1. FROM SECTI (A) TURN LEFT ROAD, PROCEE TILLINTERSECT (B) TURN RIGHT POLICE STATIO RIGHT, PROCEE (C) PROCEED T EGAGASINI GET AND TURN LEFT	D TILL INTERSECTION AND TURN RIGHT FIVE STAR SHOP ION AND TURN RIGHT TO EMPOMPINI CENTRE THEN TUR TO LONG HOMES AREA, PROCEED AND TURN LEFT TO T N ROAD AND ON THE INTERSECTION TURN LEFT TOWARI D AND TURN LEFT TO EMPOMPINI, TURN LEFT TO(R34)NE O OSIZWENI HIGH SCHOOL TURN LEFT AND TURN RIGHT NERAL DEALER, PHUMLA MQASHI GENERAL DEALER,MAK I TO (R34)NEWCASTLE ROAD.	NTURN LEF PINGCENT NLEFT TO OPRANK,F D SIX, ZAM WCASTLE TOTOP RA	PROCEED UNTIL VALLEY CAFE INTERSECTION AND TURN RIGHTTO IAZAMA, PROCEED TILL MAKHASANA INTERSECTION ANDTURN
	(A) PROCEED F TO LADYSMITH	ROM MATHUKUSA INTERSECTION WITH (R34) NEWCASTL	EROAD TII EET TURN	L N11 (NATIONAL ROAD)TURN TO LEFT TO N11 THEN TURNRIGHT I RIGHT TO VOORTREKKER AND TO TONEWCASTLE TERMINUS AND
	ANDPROCEED ROAD,ALLEN S TERMINUS AND		PROCEEL	LI INTERSECTION TURN RIGHT TO N11 (NATIONAL ROAD) ) TO THE THIRD INTERSECTION AND TURN RIGHT TOLADYSMITH ET TURN RIGHT TO VOORTREKKER ROADTO NEWCASTLE
12.3	2100F52100F50	0047717 - NEWCASTLE SUBURBS (EMAKHISINI) TO NEWCA	STLE	
	POINT NEWCAS DRAKENSBERG TO VON ECK ST INTERSECTION	TLE TERMINUS FROM TERMINUS TURN LEFT TO VOORTR ROAD INTERSECTION AND TURN RIGHT TO DRAKENSBE REET, TURN LEFT TO AQUA-MARINE STREET AND TURN I	REKKER RO RG ROAD, RIGHT TO REET INTE	ADED AND OFF-LOADED ANYWHERE AT THEIR REQUEST.STARTING DAD AND TURN LEFT TO ALLEN STREET, PROCEED UNTIL PROCEED AND TURN LEFT TO TUGELA DRIVE AND TURN RIGHT AMETHYS STREET TURN RIGHT TO DRAKENSBERG ROAD, ON THE RSECTION AND TURN RIGHT TO MURCHISON ON THE SECOND FLE TERMINUS.
12.4	2100F52100F50	0047719 - OSIZWENI TO NEWCASTLE		
	RÓAD TILL ALB TURN LEFT TO WESSEL DRIVE NEAR CEMETEI MURCHISON ST VOORTREKKEF (B) (I)PROCEED TO LADYSMITH AND RETURN. (II)PROCEED FF PROCEED FILL ROAD, ALLEN S TERMINUS AND	ERT WESSEL DRIVE ON THE THIRD INTERSECTION TURN STEPHENSON STREET, PROCEED TILL INTERSECTION AN INTERSECTION, THEN TURN RIGHT TO FARADAY STREET RY AND TURN LEFT TO VAN DER BIJLROAD AND TURN RIG REET ON SECOND INTERSECTION TURN RIGHT TO ALLEP ROAD AND PROCEED TILL NEWCASTLE TERMINUS AND I FROM MATHUKUSA INTERSECTION WITH (R34) NEWCAST ROAD, ALLEN STREET AND TURN LEFT TOKIRKLAND STR ROAD, ALLEN STREET AND TURN LEFT TOKIRKLAND STR THE LEFT OFF-RAMP TO ALBERT WESSEL DRIVE AND PRO TREET AND TURN LEFT TO EITHER MURCHISON OR KIRK RETURN.	RIGHT TO ID TURN LI AND TURI SHT TO HA N STREET RETURN T ILEROAD EET TURN ROAD TIL DCEED TO	SHT TO NEWCASTLE INDUSTRIAL, PROCEED WITH ASIPHEPHE DIESEL STREET AND TURN RIGHT TO GUTENBERG ROAD AND EFT TO MARCONI DRIVE, PROCEED AND TURN RIGHT TO ALBERT N RIGHT TO INDUSTRIA STREET, PROCEED TILL INTERSECTION RDWICK STREET TURN LEFT TO EITHER HARDING STREET OR AND TURN LEFT TO KIRKLAND STREET AND TURN RIGHT TO O OSIZWENI. TILL N11 (NATIONAL ROAD) TURN LEFT TO N11 THEN TURNRIGHT I RIGHT TO VOORTREKKER ROAD AND TO NEWCASTLE TERMINUS LL INTERSECTION TURN RIGHT TO N11 (NATIONAL ROAD) AND THE THIRD INTERSECTION AND TURN RIGHT TO LADYSMITH REET, TURN RIGHT TO VOORTREKKER ROAD TO NEWCASTLE
12.5	FROM SIZWE TA ALONG LADYSM ALONG KERK S	/ITH ROAD,LEFT INTO R23 RIGHT INTO UTRECHT ROAD RI TREET TO THE STATION TAXI RANK IN VRYHEID AND RET R AGREEMENT RESTRICTION : BETWEEN NEWCASTLE AN	IGHT INTO URN OVEF	MURCHISON STREET RIGHT INTO ALLEN STREET CONTINUE R34 LEFT AT BLOOD RIVER TO R34 INTO VRYHEID CONTINUE R THE SAME ROUTE.TIME TABLE : AS AND WHEN REQUIRED ID NO PERSONS WILL BEPICKED UP AND ALSO BETWEEN VRYHEID

		transport	GAZETTE			
2		Department:				
		Transport	LGKZNG40-2020-JAN			
	SAUE SAUE	Province of KwaZulu-Natal	REGION: ALL			
12.6	2100F52100F600	0047718 - OSIZWENI TO KWAMDAKANE				
	MOVE BETWEED CROSS MBABAN	N MAFAHLAWANE AND (42) OR INVERNESS AREA NE RIVER NEAR SPOOKMILL FARM AND PROCEE	ATER AREA TILL YOU CROSS THE BRIDGE OF NTENDEKA RIVER. CONTINUE AND PROCEED TILL SKRAAM AREA NEAR RAMLAN STORE AND PROCEED TILL YOU D TILL SPRINGBOKLAAGTE, PROCEED TILL BLACKBANK PRIMARY SCHOOL, PROCEED TILL ANNIEVALE AREA TILL MDAKANE TERMINUS AND BACK TO			
12.7	2100F52207J510	189161 - NEWCASTLE TO VRYHEID				
	ALONG LADYSM ALONG KERK S TIME TABLE : AS TARIFF : AS PEF	1ITH ROAD, LEFT INTO R23 RIGHT INTO UTRECH TREET TO THE STATION TAXI RANK IN VRYHEID . S AND WHEN REQUIRED R AGREEMENT	TREET LEFT INTO MURCHISON STREET RIGHT INTO ALLEN STREET CONTINUE ROAD RIGHT INTO R34 LEFT AT BLOOD RIVER TO R34 INTO VRYHEID CONTINUE AND RETURN OVER THE SAME ROUTE.			
12.8		0189156 - NEWCASTLE TO BENONI				
	LONG DISTANC	E NEWCASTLE TO BENONI AND BACK STARTING	POINT			
	LEFT TO ALLEN VOLKRUST). FR AND TURN RIGH PROCEED TILL I IN HEIDELBERG ERMELO ROAD. TURN RIGHT TC R51 TO BENONI TO HARPUR EV! RIGHT TO LIVEF LEFT TO COMM HEIDELBERG, R	STREET. PROCEED TILL OFF-RAMP AND TURN L OM N11 PROCEED TILL LANGSNEK STREET, VOL 1T TO R23 TO STANDERTON (NO PICKING UP OR HANDEL STREET AND PROCEED TILL LOMBARD )), R42 PAST NIGEL, R51 TO SPRINGS, PROCEED PROCEED TILL SECOND AVENUE TURN RIGHT TO FIRST STREET AND TURN RIGHT TO SECOND S AND TURN RIGHT TO PAUL KRUGER AND TURN E STREET AND TURN RIGHT TO BENONI STATION PROOL ROAD AND TURNLEFT TO LANCASTER RC ISSIONER STREET AND TURN LEFT TO VAN DYK IETURN VIA SAME ROADS AS FORWARD JOURNE	N LEFT TO VOORTREKKER STREET AND TURN LEFT TO KIRKLAND STREET AND TURN EFT TO N11 (NATIONAL ROAD) TO VOLKSRUST (NO PICKING UP OR DROPPING OFF IN KSRUST. PROCEED TILL JOUBERT STREET AND TURN LEFT TO DAN PIENAAR STREET DROPPING OFF IN STANDERTON). PROCEED TILL BOTHA STREET, STANDERTON. STREET AND TURN LEFT TO R23 TO HEIDELBERG (NO PICKING UP OR DROPPING OFF AND TURN LEFT TO N17 AND TURN LEFT TO 720 TO SPRINGS AND TURN LEFT TO O SPRINGS TAXI RANK (DROP OFF ON FORWARD JOURNEY ONLY). FROM THERE TREET AND TURN LEFT TO FOURTH AVENUE AND PROCEED TILL R29. PROCEED TILL LEFT TO MAIN REEFT ROAD AND TURN LEFT TO WILSTEARD AVENUE AND TURN LEFT I TAXI RANK. FROM BENONI STATION TAXI RANK TURN TO LUTON ROAD AND TURN AD, TURN RIGHT TO BIRMINGHAM ROAD TURN RIGHT TO LINCOLN STREET TURN ROAD. TURN RIGHT TO BARRY MARAIS ROAD AND TURN RIGHT TO R23 TO Y VIA HEIDELBERG, STANDERTON, VOLKSRUST.			
12.9	2202BQ2100F50	0189159 - NEWCASTLE TO NEWCASTLE SUBURB	S (EMAKHISINI)			
	NEWCASTLE SL	JBURBS (EMAKHISINI) ROUTES				
	CONDITIONS: P	ASSENGERS ARE LOADED AND OFF-LOADED AN	YWHERE AT THEIR REQUEST.			
	STARTING POIN	STARTING POINT				
	NEWCASTLE TE	RMINUS				
	AND TURN RIGH AQUA-MARINE S ROAD, PROCEE VOORTREKKER	IT TO DRAKENSBERG ROAD, PROCEED AND TUP STREET AND TURN RIGHT TO AMETHYS STREET D TILL HARDWICK STREET INTERSECTION AND STREET, PROCEED TILL NEWCASTLE TERMINUS	RN LEFT TO ALLEN STREET, PROCEED UNTIL DRAKENSBERG ROAD INTERSECTION IN LEFT TO TUGELA DRIVE AND TURN RIGHT TO VON ECK STREET, TURN LEFT TO TURN RIGHT TO DRAKENSBERG ROAD, ON THE INTERSECTION TURN TO VICTORIA URN RIGHT TO MURCHISON ON THE SECOND INTERSECTION TURN RIGHT TO S			
12.10	FROM TERMINU OFF-RAMP AND LANGSNEK STR STANDERTON (I AND PROCEED NIGEL, R51 TO S SECOND AVENU, AND TURN RIGH RIGHT TO PAUL AND TURN RIGH AND TURN RIGH STREET AND TU	TURN LEFT TO N11 (NATIONAL ROAD) TO VOLKS IEET, VOLKSRUST. PROCEED TILL JOUBERT STR NO PICKING UP OR DROPPING OFF IN STANDER TILL LOMBARD STREET AND TURN LEFT TO R17 ANI JE TURN RIGHT TO SPRINGS TAXI RANK (DROP C IT TO SECOND STREET AND TURN LEFT TO FOU KRUGER AND TURN LEFT TO MAIN REEF ROAD IT TO BENONI STATION TAXI RANK. FROM BENO TO LANCASTER ROAD, TURN RIGHT TO BIRMIN	URN LEFT TO KIRKLAND STREET AND TURN LEFT TO ALLEN STREET. PROCEED TILL IRUST (NO PICKING UP OR DROPPING OFF IN VOLKRUST). FROM N11 PROCEED TILL EET AND TURN LEFT TO DAN PIENAAR STREET AND TURN RIGHT TO R23 TO TON). PROCEED TILL BOTHA STREET, STANDERTON. PROCED TILL HANDEL STREET TO HEIDELBERG (NO PICKING UP OR DROPPING OFF IN HEIDELBERG), R42 PAST D TURN LEFT TO R29 TO SPRINGS AND TURN LEFT TO ERMELO ROAD. PROCEED TILL OFF ON FORWARD JOURNEY ONLY). FROM THERE TURN RIGHT TO FIRST STREET RTH AVENUE AND PROCEED TILL R29. PROCEED TILL R51 TO BENONI AND TURN AND TURN LEFT TO WILSTEARD AVENUE AND TURN LEFT TO HARPUR EVE STREET NI STATION TAXI RANK TURN TO LUTON ROAD AND TURN RIGHT TO LIVERPOOL ROAD GHAM ROAD TURN RIGHT TO LINCOLN STREET TURN LEFT TO COMMISSIONER ARRY MARAIS ROAD AND TURN RIGHT TO R23 TO HEIDELBERG, RETURN VIA SAME N, VOLKSRUST.			
12.11	2202BS2100F50	0050319 - OSIZWENI TO NEWCASTLE				
	FROM SECTION	C OSIZWENI (BOB?S SHOPPING COMPLEX).				
	ROUTES					
	PROCEED TILL INTERSECTION (B) TURN RIGHT TO POLICE STA TURN RIGHT, PF (C) PROCEED TI EGAGASINI GEN	INTERSECTION AND TURN RIGHT TO FIVE STAR AND TURN RIGHT TO EMPOMPINI CENTRE THEN TO LONG HOMES AREA, PROCEED AND TURN L TION ROAD AND ON THE INTERSECTION TURN L ROCEED AND TURN LEFT TO EMPOMPINI, TURN I O OSIZWENI HIGH SCHOOL TURN LEFT AND TUR	EFT TO TOP RANK, PROCEED UNTIL VALLEY CAFÉ INTERSECTION AND TURN RIGHT EFT TO WARD SIX, ZAMAZAMA, PROCEED TILL MAKHASANA INTERSECTION AND			
	TO NEWCASTLE	£.				
			VCASTLE ROAD TILL N11 (NATIONAL ROAD) TURN TO LEFT TO N11 THEN TURN RIGHT AND STREET TURN RIGHT TO VOORTREKKER ROAD AND TO NEWCASTLE TERMINUS			
	B) PROCEED FR PROCEED TILL ALLEN STREET AND RETURN A	THE LEFT OFF-RAMP TO ALBERT WESSEL DRIVE	VCASTLE ROAD TILL INTERSECTION TURN RIGHT TO N11 (NATIONAL ROAD) AND AND PROCEED TO THE THIRD INTERSECTION AND TURN RIGHT TO LADYSMITH ROAD KLAND STREET, TURN RIGHT TO VOORTREKKER ROAD TO NEWCASTLE TERMINUS ND N11			



		<b>transport</b> Department: Transport Province of KwaZulu-Natal		GAZETTE LGKZNG40-2020-JAN REGION: ALL
1)	Application Num	iber: APP0120952	2)	Gazette Number: LGKZNG40-2020-JAN
3)	Applicant: JS DU ID NO. 69022255 Association: NO	26087	4)	Applicant Address: P.O. BOX 28 BULWER 3244
5)	Existing Licence ID NO. NOT APP	Holder: NOT APPLICABLE LICABLE	6)	Existing Licence Holder Address: NOT APPLICABLE
7)	Type of applicat	ion: NEW OPERATING LICENCE	8)	Operating Licence Number: NOTAVAILABLE
9)	Vehicle Type: O	THER	10)	1 X 0 (SEATED)
11)	Region: UMGUN	GUNDLOVU		
12.1				

		ansport partment:		GAZETTE
ž	Trai	nsport vince of KwaZulu-Natal		LGKZNG40-2020-JAN REGION: ALL
1)	Application Number:	APP0120959	2)	Gazette Number: LGKZNG40-2020-JAN
3)	Applicant: ZF NKAND ID NO. 6610095317087		4)	Applicant Address: P. O BOX 40831 ELANDSKOP KWAZULU-NATAL
5)	Existing Licence Hold ID NO. NOT APPLICAE		6)	3226 Existing Licence Holder Address: NOT APPLICABLE
7)	Type of application: N	EW OPERATING LICENCE	8)	Operating Licence Number: NOTAVAILABLE
9) 11)	Vehicle Type: MINIBU Region: UMGUNGUNI		10)	1 X 22 (SEATED) + 0 (STANDING)
12.1		5 - 1. MAFUNZE TO PIETERMARITZBURG		
	INBOUND.			
	FROM: MAFUNZE ROU	TE VIA D1123, D1124, MR 7, EDENDALE, LONGMA	RKET, RETIE	F, BERG TO BERG STREET RANK NO. 5 – BELOW EAST (KPC0028).
	FROM BERG STREET F	RANK NO. 5 - BELOW EAST (KPC0028)" T, PIETERMARITZ, PINE, KEATE, EDENDALE, MR	7. D1124. D1	123 TO MAFUNZE – D1123(KPV0036).
12.2		- 2. GIBSON GATE TO PITERMARITZBURG	, ,	
	ROUTE: VIA UNNAMED	DN GATE TERMINUS – SEVONTEIN PRISON (KPV ROAD, D1124, MR7, EDENDALE, LONGMARKET, IK NO.5 – BELOW EAST (KPC0028).		G
	ROUTE VIA BERG, EAS	RG STREET RANK, NO. 5 BELOW EAST (KPC0028 T, PIETERMARITZ, PINE, KEATE, EDENDALE, MR MINUS – SEVONTEIN PRISON (KPV0032).	8). 7, D1124, UN	NAMED ROAD
12.3	22068T22068T00053557	7 - 3. ZONDI STORE TO PIETERMARITZBURG .		
	ROUTE VIA D1122, MR	KATHINI – ZONDI STORE – D1122/P 402 (KPV001 7, EDENDALE, LONGMARKET, RETIEF, BERG TO		T RANK NO.5 – BELOW EAST (KPC0028).
		RG STREET RANK NO.5 BELOW EAST (KPC0028). T, PIETERMARITZ, PINE, KEATE, EDENDALE, MF	R7, D112 TO N	IAFAKATHINI – ZONDI STORE – D1122/P402 (KPV0012).
12.4		3 - 4. MASWAZINI TO PIETERMARITZBURG		
	ROUTE VIA D1139, P40	VAZINI TERMINUS – D1139 (KPV0084). 2, MR7, EDENDALE, LONGMARKET, RETIEF, BER		STREET RANK NO.5 – BELOW EAST (KPC0028).
	"ROUTE VIA BERG, EA	RG STREET RANK NO.5 BELOW EAST (KPC0028) ST, PIETERMARITZ, PINE, KEATE, EDENDALE, M		) MASWAZINI TERMINUS – D1139 (KPV0084).
12.5		9 - MAGWAGWA TO PIETERMARITZBURG NAGWA TERMINUS – P390 (KPV0016).		
			G TO EAST ST	REET CLINIC RANK – EAST OF BOOM (KPC0084).
		ST STREET CLINIC RANK- EAST OFF BOOM (KPC DM, PINE, KEATE, EDENDALE, MR7, P390, P399 T		/A TERMINUS – P390 (KPV0016).
12.6	22068T22068T00053560	) - TAFULENI TO PIETERMARITZBURG		
		LENI TERMINUS – D1128 (KPV0062) 7. EDENDALE, LONGMARKET, RETIEF, BERG, EA	ST TO EAST S	STREET CLINIC RANK – EAST OF BOOM (KPC0084).
		ST STREET CLINIC RANK- EAST OFF BOOM (KPC) M, PINE, KEATE, EDENDALE, MR7, D1128 TO TAF		INUS - D1128 (KP)/0062)
12.7		- DINDI TO PIETERMARITZBURG		100 D1120 ((( 10002).
		TERMINUS – D1126 (KPV0068) TO EAST STREET OSES MABHIDA (EDENDALE), LANGALIBALELE (I		K – EAST OFF BOOM (KPC0084). T), RETIEF, HOOSEN HAFFEJEE (BERG), MASUKWANA (EAST).
		ST STREET CLINIC RANK – EAST OFF BOOM (KP (EAST), BOON, PINE, MOSES MABHIDA (EDENDA		
	ALTERNATIVE ROUTIN	GS		
	NONE			
	RESTRICTION			
	NONE			
	SPECIAL CONDITIONS			
	NONE	AFUNZE, MPUMUZA, INADI, INCWADI TAXI ASSO(		
	NONE.	STEE, WE OWNER, WADI, WOWADI TAXI ASSOC		
L	<b>I</b>			

		<b>transport</b> Department: Transport Province of KwaZulu-Natal		GAZETTE LGKZNG40-2020-JAN REGION: ALL
12.8	INBOUND: FROM ROUTE: D1122, I OUTBOUND: FROM		JS MR7/ D1123 (KPV0023) TO BERG STREE IBALELE (LONGMARKET), RETIEF, HOOSE (KPC0028) TO ELANDSKOP – ZONDI STOR	N HAFFEJEE (BERG). EE TAXI TERMINUS MR &/D1122(KPV0023).
12.9	NONE DISPUTES AGAI	NST MAFUNZE, MPUMUZA, INADI, INCWADI T 0053564 - 9. DEEPDALE TO PIETERMARITZBU		
12.10	ROUTE: P124, M OUTBOUND FRI ROUTE: HOOSE ALTERNATIVE F NONE RESTRICTION NONE SPECIAL COND NONE DISPUTES AGA NONE. 22068T22068T00		BALELE (LONGMARKET), RETIEF, HOOSEN IT (KPC0028) TO DEEPDALE. PIETERMARITZ, PINE, MOSES MABHIDA(ED FAXI ASSOCIATION	
	OUTBOUND FRO ROUTE: HOOSE	IR7, MOSES MABHIDA (EDENDALE), LANGALII OM: BERG STREET RANK NO.5 – BELOW EAS EN HAFFEJEE (BERG), MASUKWANA (EAST), F INST MAFUNZE, MPUMUZA, INADI, INCWADI 1	T (KPC0028) TO NCWADI. PIETERMARITZ, PINE, MOSES MABHIDA (EE	
12.11	22068T22068T00 INBOUND FROM ROUTE: D1127, OUTBOUND FRO ROUTE: MASUK ALTERNATIVE R NONE RESTRICTION NONE SPECIAL COND NONE		AST STREET CLINIC RANK – EAST OFF BOO LIBALELE (LONGMARKET), RETIEF, HOOSE BOOM (KPC0084) TO QANDA TERMINUS – E A (EDENDALE) MR7, D1127.	N HÀFFEJEE (BERG), MASUKWANA (EAST).

		<b>transport</b> Department: Transport <b>Province of KwaZulu-Natal</b>			GAZETTE LGKZNG40-2020-JAN REGION: ALL
1)	Application Nur	nber: APP0120961	2)	(	Gazette Number: LGKZNG40-2020-JAN
3)	Applicant: LL M ID NO. 5511180 Association: VF		4)	F	Applicant Address: PO BOX 2194 /RYHEID 3100
5)	Existing Licenc ID NO. 55060203	<b>e Holder:</b> BG DLAMINI 336088	6)	E F	Existing Licence Holder Address: O BOX 794 /RYHEID 3100
7)	Type of application	tion: NORMAL TRANSFER	8)	(	Operating Licence Number: LGKZN0803001124
9)	Vehicle Type: N	IINIBUS	10)	1	1 X 15 (SEATED) + 0 (STANDING)
11)	Region: ZULUL/	AND			
12.1	FROM VRYHEID		ENT ROAD, TURN LEFT I		R66, CONTINUE WITH THE SAME ROAD, TURN RIGHT INTO R66 INTO NONGOMA TAXI RANK AND RETURN USING THE SAME
12.2	FROM PLAZA TA	10047695 - VRYHEID PLAZA TAXI RANK TO I AXI RANK INTO CHURCH STREET, INTO R34 TO MAHLABATHINI THEN PROCEED TO MAS	CONTINUE WITH THE S		ROAD TURN LEFT INTO R66 AND CONTINUE WITH R66, THEN URN USING THE SAME ROUTE
12.3	FROM VRYHEID ROAD, PASS ME		TCH CRESCENT, TURN		INTO EAST STREET INTO R34 AND CONTINUE WITH THE SAME JRN RIGHT INTO EMPANGENI TAXI RANK AND RETURN.
12.4	2100M12206LS1	0047697 - VRYHEID PLAZA TAXI RANK TO D	URBAN		
	FROM VRYHEID PLAZA TAXI RANK LEFT INTO EAST STREET INTO R34 AND CONTINUE ALONG R34, PASS MELMOTH JOINING R66, PASS ESHOWE, PASS GINGINDLOVU TILL JOIN N2 PROCEED ALONG N2, PASS BALLITO THEN CONTINUE ALONG THE COAST THEN TURN LEFT INTO UMGENI ROAD AND TURN RIGHT INTO LEOPARD STREET THEN JOIN BEREA ROAD, CONTINUE INTO NEW MARKET TURN INTO OLD FORT ROAD THEN TURN LEFT INTO UMGENI ROAD AGAIN INTO NEW DURBAN STATION TAXI RANK AND RETURN. RETURN JOURNEY: SAME AS FORWARD JOURNEY				
12.5	2100M12100HB10047698 - VRYHEID PLAZA TO PONGOLA				
	FROM VRYHEID PLAZA TAXI RANK INTO STRETCH CRESCENT, TURN LEFT INTO R69, CONTINUE ALONG R69, PASS LOUWSBURG, CONTINUE ALONG R69 THEN TURN LEFT INTO N2 AND PROCEED UNTIL REACHING PONGOLA TAXI RANK, AND RETURN. RETURN JOURNEY: SAME AS FORWARD.				
12.6		0047699 - VRYHEID PLAZA TO PAULPIETTER	RSBURG.		
	FROM VRYHEID PLAZA TAXI RANK INTO STRETCH CRESCENT ROAD, TURN LEFT INTO R69, TURN LEFT INTO P34/4, CONTINUE WITH THE SAME ROAD AND TURN RIGHT INTO PAULPIETTERSBURG TAXI RANK.				
	RETURN.				
	TURN RIGHT IN	PLAZA TAXI RANK, INTO CHURCH STREET TO PAULPIETTERSBURG TAXI RANK AND F IEY: SAME AS FORWARD JOURNEY.		MET	STREET, JOIN R33, CONTINUE WITH THE SAME ROAD AND
12.7	2100M121004P1	0047700 - VRYHEID PLAZA TAXI RANK TO I	DUNDEE.		
		PLAZA TAXI RANK, TURN RIGHT INTO CHU RN RIGHT INTO DUNDEE TAXI RANK AND R		JE AL	ONG CHURCH STREET, JOIN R34 BECOMING R33, INTO AND
		NEY: SAME AS FORWARD JOURNEY.			
12.8	2100M12100F51	0047694 - VRYHEID PLAZA TAXI RANK TO N	IEWCASTLE.		
	FROM VRYHEID TAXI RANK INTO CHURCH STREET,INTO R33 TURN RIGHT AT BLOOD RIVER, PASS UTRCHT, THEN TURN LEFT INTO R23 THEN TURN RIGHT AND JOINING ALLEN STREET, PROCEED INTO NEWCASTLE TAXI RANK AND RETURN.				
12.9	_	048193 - CONDITIONS:			
	1. PASSENGERS 2.ON THE IN BO STATION TAXI F	S MAY BE PICKED UP AND / OR SET DOWN UND TRIP DURBAN, NO PASSENGERS MAY 2ANK.	BE PICKED UP EN ROU	JTE F	RANK OR TAXI STOP, WHICH SHALL EXCLUDE BUS STOPS. ROM LEAVING VRYHEID, UNTIL REACHING THE DURBAN
	4.ENTRY OR RA SUPPLIED TO T	HE BOARD.	RMITTED WITHOUT WRI	TTEN	N PERMISSION OF THE LANDLORD, A COPY OF WHICH MUST BE
	ACT 22 OF 2000 BE SUPPLIED T	, THE PICKING UP OR SETTING DOWN OF F O THE BOARD.	PASSENGERS ON SUCH	ROU	OMMON ROUTE, AS CONTEMPLATED BY SECTION 88 (2)(B) OF ITE IS NOT PERMITTED. A COPY OF SUCH AGREEMENT MUST
	<ol> <li>6. RANK PERMITS ARE REQUIRED FOR ALL RANKS, IN PARTICULAR FOR: DURBAN, JOHANNESBURG, EMPANGENI, NEWCASTLE AND PONGOLA.</li> <li>7. PICKING UP OR SETTING DOWN OF PASSENGERS ONLY PERMITTED AT RANKS AND AUTHORISED TAXI STOPS.</li> <li>8. CHARTER SERVICE TO BE ALLOCATED ONLY TO INDEFINITE OPERATING LICENCES.</li> </ol>				

	transport Department: Transport		GAZETTE LGKZNG40-2020-JAN		
4	Province of KwaZulu-Natal		REGION: ALL		
1)	Application Number: APP0120963	2)	Gazette Number: LGKZNG40-2020-JAN		
3)	Applicant: SM NDLOVU ID NO. 6701285258080 Association: INANDA TAXI OWNERS ASSOCIATION	4)	<b>Applicant Address:</b> E1468 NTUZUMA MTHIYANE RD NTUZUMA DURBAN KWA ZULU NATAL		
5)	Existing Licence Holder: NOT APPLICABLE ID NO. NOT APPLICABLE	6)	4359 Existing Licence Holder Address: NOT APPLICABLE		
7)	Type of application: NEW OPERATING LICENCE	8)	Operating Licence Number: NOTAVAILABLE		
9)	Vehicle Type: MINIBUS	10)	1 X 14 (SEATED) + 0 (STANDING)		
11)	Region: GREATER NORTH				
12.1	2206LS2206OA00049231 - RETURN ROUTES: DURBAN TO INANDA (EMTS)	HEBHENI T	AXI RANK)		
	3.1. FROM SOLDIERS WAY TAXI RANK, RIGHT INTO FIELD STREET, INTO INTO KWAMASHU HIGHWAY (M25), INTO MR93 AND PROCEED TO EMTSH THE FORWARD JOURNEY. OR				
	3.2. RIGHT INTO FIELD STREET, LEFT INTO LEOPOLD STREET, INTO CAN ALONG THE N2, LEFT INTO KWAMASHU HIGHWAY (M25), ALONG THE M2				
12.2	2206LS2206OA00049232 - FROM CENTENARY ROAD TAXI RANK.				
	RIGHT INTO MARKET ROAD, LEFT INTO ALICE STREET, LEFT INTO ALBEF HIGHWAY (M25) INTO M93, PROCEED TO EMTSHEBHENI TAXI RANK AND IN REVERSE.				
	OR				
	RIGHT INTO MARKET ROAD, ALONG MARKET ROAD, RIGHT INTO LEOPC BOUND), INTO THE N2 ALONG THE N2, LEFT INTO KWAMASHU HIGHWAY STARTING.				
12.3	2206052206L500049239 - CENTENARY TO SOLDIERS WAY FROM ANY OF THE ABOVE STARTING POINTS TO DURBAN: VIA NORTH COAST ROAD:INTO MR93,ALONG THE MR93, INTO KWAMASUH HIGHWAY (M25) ALONG M25,INTO NORTH COAST ROAD, INTO UMGENI ROAD AND CONTINUE AS PER (1.4)OR(1.5).				
12.4	2206OA21004R00049208 - 1. MTSEBHENI TO DURBAN VIA EKUKHANYENI.				
	1.1 EKUKHANYENI TO DURBAN FROM EMTSHEBHENI TAXI RANK(DESPATCHING POINT)ONM25/MR93, ALONG MR93, AROUND THA CIRCLE, PROCEED AND TURNING RIGHT INTO M27, ALONG M27 AND PROCEED INTO EKUKHANYENI, RETURN ALONG M27, TURNING LEFT INTO MR93, ALONG MR93, INTO KWAMASHU HIGHWAY(M25), ALONG M25, RIGHT INTO N2, ALONG THE N2, TURNING LEFT AT THE OFF-RAMP TO M21(INANDA ROAD), LEFT INTO INANDA ROAD, INTO SEA COW LAKE ROAD, RIGHT INTO NORTH COAST ROAD, INTO UMGENI ROAD AND CONTINUE AS PER(1.4) OR (1.5)BELOW, PICKING UP AND DROPPING OFF EN ROUTE.				
12.5	2206OA21004R00049210 - NYONI THWELENYE TO DURBAN				
	FROM EMTSHEBHENI TAXI RANK ON MR25/MR93, AROUND THE CIRCLE, TURNING RIGHT INTO M27, ALONG M27, PASSING HLOLOHOLO AND PROCEED ALONG ALONG ROAD TO NYONI THWELENYE, AND RETURN TO M27, ALONG M27, LEFT INTO MR93, ALONG MR93, INTO MR936, INTO KWAMASHU HIGHWAY(M25), ALONG M25, RIGHT INTO THE N2, LEFT INTO INANDA ROAD(M21) OFF-RAMP, LEFT INTO INANDA ROAD, ALONG INANDA ROAD, INTO SEA COW LAKE ROAD, RIGHT INTO NORTH COAST ROAD, INTO UMGENI ROAD AND CONTINUE AS PER (1.4) OR (1.5) BELOW.				
12.6	2206OA21004R00049213 - EMSTHEBHENI TO DURBAN VIA EMACHOBENI	(INANDA) /	GWALA'S HOUSE		
	FROM THE STARTING POINT AT EMSTHABHENI TAXI RANK ON M25/MR93, ALONG MR93,AROUND THE CIRCLE, PROCEED STRAIGHT PASSING INANDA POLICE STATION, ALONG NEWLANDS EXPRESS WAY(D138), ALONG NEWLANDS EXPRESS WAY, TURNING LEFT INTO DALMENY ROAD, CONTINUE PASSING (ETHEMBENI) STORE TO EMEPHENI.				
	RETURN.				
	ALONG DALMENNY ROAD, TURNING LEFT INTO NEWLANDS EXPRESS W RETURN ALONG NEWLANDS EXPRESS WAY, INTO MR93, ALONG MR93, I N2,LEFT INTO M25 OFF-RAMP, (LEFT INTO M21 (INANDA ROAD), ALONG M INTO NORTH COAST ROAD OR PROCEED ALONG THE OFF-RAMP, TURN ROAD, AND CONTINUE AS PER (1.4) OR (1.5).	NTO KWAN M21, INTO S	IASHU HIGHWAY (M25), ALONG M25, RIGHT INTO N2, ALONG SEA COW LAKE ROAD, RIGHT INTO NORTH COAST ROAD, RIGHT		
12.7	2206OA21004R00049214 - NGONGWENI TO DURBAN				
	FROM THE TAXI RANK AT EMSTHEBHENI ON M25/MR93, ALONG MR93 PA P138, TURING RIGHT AFTER PASSING EMASTEBHENI, CONTINUE ALONG CONTINUE ALONG THE ROAD TURNING RIGHT INTO OLD MACHOBENI RI OFFICE BUILDING AND CONTINUE PASSING ZIMELENI STORE CONTINUE AND PROCEED UNTIL THE T-JUNCTION WITH M27 AND PROCEED TO EM	3 THE ROAL OAD, ALON E PASSING	)P138, TURNING RIGHT AFTER PASSING EMASTEBHÌSINI, G OLD MACHOBENI ROAD, TURN LEFT NEAR THE OLD POST VUSUKUKHANYA PRIMARY SCHOOL. AT THE T-JUNCTION WITH M27		
12.8	22060A21004R00049215 - EMTSHEBHENI TO DURBAN VIA NAMIBIA (INAN NAMIBIA TO DURBAN FROM THE STARTING POINT AT EMTSHEBHENI TAXI RANK ON M25/MR93 POLICE STATION, ALONG NEWLANDS EXPRESS WAY, TURNING INTO F1 ROAD TO NAMIBIA, CONTINUE ALONG AN UN-NAMED ROAD, TURN RIGH NEWLANDS EXPRESS WAY, INTO MR93, ALONG MR93, INTO KWAMASHU M21 OFF-RAMP, CONTINUE ALONG THE OFF-RAMP TO THE INTERSECTIO ALONG UMGENI ROAD AND CONTINUE AS PER (1.4) OR (1.5) ABOVE.	3, ALONG M 6 TREE RO T INTO F16 I HIGHWAY	AD, ALONG F16 TREE ROAD, TURNING LEFT INTO AN UN-NAMED TREE ROAD, RIGHT INTO NEWLANDS EXPRESS WAY, ALONG (M25), ALONG M25, TURN RIGHT INTO N2, ALONG N2, LEFT INTO		

×.	× 100 100			
		transport		GAZETTE
Sh		Department:		LGKZNG40-2020-JAN
	AND SALE SALE	Transport Province of KwaZulu-Natal		REGION: ALL
12.9	INANDA GLEBE/ TRAFFIC CIRCLI DRIVE, ALONG INTO ITHENDE I	E, INTO NEWLANDS EXPRESS WAY (P13 BHEKUZULU DRIVE, TURN LEFT INTO A DRIVE PASSING THE FIRST LEFT, TURNII		AASTEBHISINI OR TURN LEFT INTO BHEKUZULU NING TO BHEKUZULU DRIVE OR TURNING LEFT 7, ALONG THIS ROAD UNTIL THE T-JUNCTION
12.10	FROM EMTSHEE	OFF-RAMP TO THE M41, RIGHT INTO THE		
12.11	FROM ANY OF T INTO MR93, ALC ALONG THE N3, RIGHT INTO SOI RETURN ROUTE	INTO OLD DUTCH ROAD ? (LEFT INTO C LDIERS WAY AND PROCEED TO SOLDIEI ES:	M25), ALONG M25 TURN RIGHT INTO THE N2, AI ENTENARY ROAD AND PROCEED TO CENTENA RS WAY TAXI RANK AND RETURN AS FOLLOWS	RY ROAD TAXI RANK) OR (INTO ALICE STREET, :
	REVERSE.		VESTERN FREEWAY, M3 AND RETURN TO STAR	
	IN 4.1			(N3) AND RETURN TO THE STARTING POINT AS
	INTO MR93, ALC PER(1.4) OR (1.5	5) ABOVE.	RBAN : VIA NORTH COAST ROAD: VAY (M25), ALONG M25, INTO NORTH COAST RC	DAD, INTO UMGENI ROAD AND CONTINUE AS
12.12	FROM EMTSHEE LEFT INTO AN C UMHLANGA ROO RETURN ROUTE	OFF-RAMP TO THE M41, RIGHT INTO THE CKS DRIVE, INTO LIGHTHOUSE ROAD, LI	MR93, INTO KWAMASHU HIGHWAY (M25), ALON M41, ALONG THE M41, LEFT INTO AN OFF-RAM EFT INTO TANAGER WAY TO THE APPROVED T/	
	UMHLANGA ROO ALTERNATE 1	CKS DRIVE,	DNG TANAGER WAY, RIGHT INTO LAGOON DRIV	
	(M25), RIGHT IN ALTERNATE 2	TO KWAMASHU HIGHWAY, ALONG M25,	11, LEFT INTO THE N2, ALONG THE N2, LEFT INT INTO MR93, AND PROCEED TO EMTSHEBHENI 1	FAXI RANK ON M25/MR93.
	INTO MR93 AND RESTRICTION	PROCEED TO EMTSHEBHENI TAXI RAN	JAD, RIGHT INTO NORTH COAST ROAD, INTO KV K ON M25/MR93. OCKS DRIVE AND BLACKBURN ROAD ON RETU	
12.13		00049220 - PUTCO DEPORT TO DURBAN '	VIA MSHAYAZAFE.	
		G RIGHT BEFORE DEPART, PROCEED AL	M25, TURN RIGHT INTO KWAMSHAYAZAFE (OL ONG THE NARROW ROAD AND RETURN TURNI	
12.14	PUTCO DEPORT MEMEORIAL/KW JUST AFTER TH	VAMAWULA, TURN LEFT INTO A ROAD OI IE SPORTS GROUND, CONTINEU PASSIN	SHEBHENI TAXI RANK ON M25/MR93, ALONG M2 PPOSITE THE ROAD LEADING TO THE OLD PUT IG KWASAWOTI, AT THE T-JUNCTION TURN RIG ING THE SPORTS GROUND, TURN LEFT INTO M	CO DEPORT, ALONG THIS ROAD TURNING LEFT HT PROCEEDING UNTIL THE T-JUNCTION
12.15	2206OA2206LS0	0049211 - 1.4 MTSHEBHENI TO DURBAN	VIA NGOQOKAZI.	
	M27, LEFT INTO ROAD)OFF-RAM	RTING POINT AT EMTSHEBHENI TAXI RA MR93/M25, ALONG M25, INTO KWA-MAS IP, LEFT INTO M21, INTO SEA COW LAKE	NK ON MR25/MR93,ALONG MR93 AROUND THE HU HIGHWAY(M25), TURN RIGHT INTO N2, ALON ROAD, RIGHT INTO NORTH COAST ROAD, INTO SHT INTO WARWICK AVENUE, INTO CENTENAR	NG THE N2, TURN LEFT INTO THE M21 (INANDA ) SOLDIER'S WAY AND PROCEED TO SOLDIER'S
12.16	CONGO TO DUR FROM THE STAR TURNING RIGHT TURN LEFT INTO AND PROCEED	RTING POINT AT EMSTHEBHENI TAXI RA T INTO UN-NAMED ROAD AND PROCEED O MR93, ALONG MR93, INTO KWAMASHL TO SOLDIER'S WAY TAXI RANK), OR (RIC ENTENARY ROAD TAXI RANK).	NK ON M25/MR93, ALONG MR93 AROUND THE O TO CONGO AND RETURN ALONG THE SAME RO	(12), INTO UMGENI ROAD,-(INTO SOLDIER'S WAY
	UMGENI ROAD, STREET, LEFT II SOLDIER'S WAY WARWICK AVEN RUSSEL STREE	-(LEFT INTO ARGYLE ROAD, RIGHT INTO NTO ORDNANCE ROAD, LEFT INTO SOLI 7 TAXI RANK).SOLDIER'S WAY, RIGHT IN NUE, INTO CENTENARY ROAD AND PRO T, LEFT INTO LEOPOLD SREET, RIGHT IN ITO LEOPOLD STREET, RIGHT INTO WAF	BRICKHILL ROAD, INTO POINT ROAD, RIGHT IN DIER'S WAY, RIGHT INTO QUEEN STREET, RIGH TO QUEEN STREET, INTO RUSSEL STREET, LEF CEED TO CENTENARY ROAD TAXI RANK. SOLDI ITO WARWICK AVENUE, INTO CENTENARY ROA RWICK AVENUE, RIGHT INTO ALICE STREET, RIC	T INTO FIELD STREET AND PROCEED TO T INTO LEOPOLD STREET, RIGHT INTO ER'S WAY, RIGHT INTO PINE STREET, INTO D AND PROCEED TO CENTENARY ROAD TAXI
12.17	FROM EMTSHEE AMATIKWE(SS), ALONG N2, LEF	AND RETURN ALONG M27, TURN LEFT I	G MR93, AROUND THE CIRCLE, PROCEED TURN NTO MR93, ALONG MR93, INTO KWAMASHU HIG LEFT INT INTO INANDA ROAD, ALONG INANDA R	SHWAY(M25), ALONG M25, RIGHT INTO N2,

		<b>transport</b> Department: Transport Province of KwaZulu-Natal	<b>GAZETTE</b> LGKZNG40-2020-JAN REGION: ALL	
12.18	KZPRERC27168	66 - EMTSHEBHENI/BHAMBAYI TO PINETOWN		
	PASSENGERS, F RIGHT TO MADA RIGHT TO UNNA LEFT TO MACHV TO UNNAMED R TO JOSIAH GUM	RIGHT TO JABU BLOSE, RIGHT TO PAT MARSHA LA NJIYELA ROAD, RIGHT TO WHITE CITY, PAS MED ROAD AGAIN, RETURN BACK ON UNNAME VANE MZIMELA ROAD, RIGHT TO SIPHO DUBE I OAD, LEFT TO UNNAMED ROAD AGAIN, LEFT T	IGERS, LEFT TO ANATORIA, PICK UP PASSENGERS, RIGHT TO XOLANI MNGADI, F LL, AND RETURN BACK ON PAT MARSHALL, LEFT TO MACHWANE MZIMELA ROAD, S RAMA TUCK SHOP, LEFT TO MACHWANE MZIMELA ROAD, RIGHT TO UNNAMED ED ROAD IN WHITE CITY, LEFT TO UNNAMED ROAD, LEFT TO BEN MGOBHOZI CLC ROAD, LEFT TO MBUSO SHANGASE ROAD, RIGHT TO GUGU NGUBANE STREET, L 0 M25, RIGHT TO M5, LEFT TO SHEPSTONE ROAD, RIGHT TO CROMPTON ROAD, J JES RICHMOND ROAD, LEFT TO ANDERSON, RIGHT TO KINGS ROAD, INTO RANK THE SAME ROUTE.	D, PROAD, DSE, EFT RIGHT
	ALTERNATIVE R	OUTE TO PINETOWN		
	PASSENGERS, F RIGHT TO MADA RIGHT TO UNNA LEFT TO MACHV TO UNNAMED R JOHNS AVENUE PENNINGTON R	RIGHT TO JABU BLOSE, RIGHT TO PAT MARSHA LA NJIYELA ROAD, RIGHT TO WHITE CITY, PAS MED ROAD AGAIN, RETURN BACK ON UNNAME VANE MZIMELA ROAD, RIGHT TO SIPHO DUBE I OAD, LEFT TO UNNAMED ROAD AGAIN, LEFT TO , RIGHT TO JOSIAH GUMEDE, RIGHT TO ALEXA	IGERS, LEFT TO ANATORIA, PICK UP PASSENGERS, RIGHT TO XOLANI MNGADI, F ILL, AND RETURN BACK ON PAT MARSHALL, LEFT TO MACHWANE MZIMELA ROAL S RAMA TUCK SHOP, LEFT TO MACHWANE MZIMELA ROAD, RIGHT TO UNNAMED D ROAD IN WHITE CITY, LEFT TO UNNAMED ROAD, LEFT TO BEN MGOBHOZI CLC ROAD, LEFT TO MBUSO SHANGASE ROAD, RIGHT TO GUGU NGUBANE STREET, L D M25, PICK UP PASSENGERS, RIGHT TO JOIN N2, OFFRAMP TO M19, OFFRAMP D NDRA ROAD, SET DOWN PASSENGERS, RIGHT TO TRAFFORD ROAD, INTO HENR IDERSON, RIGHT TO KINGS ROAD, INTO RANK NO. 149 IN PINETOWN NEXT TO CH	D, PROAD, DSE, EFT FO ST. Y
	NOTE: ON RETU	IRN TRIP THE VEHICLE SETS DOWN PASSENG	ERS FROM M25 AND AROUND INANDA AREA.	
12.19	KZPRERC27169	15 - EMTSHEBHENI/ MVABA, OGODWENI TO DU	RBAN	
	RIGHT TO UNNA LEFT TO M25, PI WAY AND PROC	MED ROAD TO OGODWENI, RETURN BACK ON CK UP PASSENGERS, RIGHT TO N2, LEFT TO IN	RIGHT TO MVABA ROAD, RIGHT TO JOHN NXUMALO ROAD, LEFT TO UNNAMED R UNNAMED ROAD, RIGHT TO JOHN NXUMALO ROAD, RIGHT TO MAFUKUZELA HIG JANDA ROAD, INTO SEA COW LAKE ROAD, RIGHT NORTH COAST ROAD, INTO SO TO LEOPOLD STREET, RIGHT TO WARWICK AVENUE, INTO CENTENENTARY ROA	HWAY
12.20	KZPRERC271696	64 - EMTSHEBHENI/ ETAFULENI TO DURBAN		
	AGAIN, RIGHT T ROAD, PICK UP MPUMALANGA 2 ROAD, (M21), OF	O UNNAMED ROAD AGAIN, LEFT TO UNNAMED PASSENGERS, RETURN BACK ON UNNAMED R PICK UP PASSENGERS, LEFT TO M27, PICK UF	NGERS, RIGHT TO UNNAMED ROAD, PICK UP PASSENGERS, RIGHT TO UNNAMED ROAD, PICK UP PASSENGERS, RETURN BACK ON UNNAMED ROAD, LEFT TO UNI OAD TO THE AREA CALLED MPUMALANGA 1 PICK UP PASSENGERS, INTO PASSENGERS, LEFT TO M25, PICK UP PASSENGERS, RIGHT TO N2, LEFT TO IM4 W LAKE ROAD, RIGHT TO NORTH COAST ROAD, INTO UMGENI ROAD, INTO SOLDI	

		<b>transport</b> Department: Transport Province of KwaZulu-Natal		GAZETTE LGKZNG40-2020-JAN REGION: ALL
1)	Application Nun	nber: APP0120971	2)	Gazette Number: LGKZNG40-2020-JAN
3)	Applicant: SA W ID NO. 94050263 Association: MA		4)	Applicant Address: PO BOX1135 AMANZIMTOTI 4126
5)	Existing Licence ID NO. 72122153	e Holder: MM WANDA 146085	6)	Existing Licence Holder Address: WARD 95 55172 MKHAZINI RD ISIPINGO 4110
7)	Type of applicat	ion: NORMAL TRANSFER	8)	Operating Licence Number: LGKZN1203000228
9)	Vehicle Type: M	INIBUS	10)	1 X 15 (SEATED) + 0 (STANDING)
11)	Region: NINGIZ	MU 2		
12.1	FROM THE TAXI WITH ROADS 6,5	5,4,3 AND 2 AND PROCEED ALONG POSTUM ROA	D, RIGHT INTO M35	ROAD, PICKING UP AT THE TAXI STOPS NEAR THE INTERSECTION LEFT INTO OLD MAIN ROAD, LEFT INTO ALEXANDRA AVENUE, AND RETURN TO MALUKAZI TAXI RANK ALONG THE SAME ROUTE
12.2	FROM THE TAXI STOPS, PROCEE PROCEED TO P PASSING 2475 A ROAD 2448 AND GARAGE) AND F AT SECOND RO	ED ALONG 2456, PASSING ROADS 2464, 2462, EM. CK NEAR ROAD 2430, TURN LEFT INTO ROAD 244 ND CONTINUE ALONG 2474 TO SOUTH SPINAL R M35. TURN LEFT INTO M35 AND PICK UP AT TAX ROCEED PASSING ROAD 108042, PASSING THE I	AFEYZINI PRIMARY 55, RIGHT INTO 247 OAD. TURN RIGHT I STOP ON M 35 AN POWER STATION, L	DS 2456, LEFT INTO ROAD 2462, PICKING UP AT DESIGNATED TAXI SCHOOL, 2456 AND 2403, TURN RIGHT INTO ROAD 2403 AND 2 AND PROCEED PASSING ROADS 2403 INTO 2472 INTO 2474 NTO SOUTH SPINAL ROAD, LEFT INTO MR 80, PICKING UP NEAR D PROCEED ALONG M35, PICK UP NEAR ROAD 2103 (NEAR SHELL EFT AT THE FIRST ROBOT INTO OLD MAIN ROAD (ISIPINGO), LEFT AVENUE TO RANK C IN ISIPINGO (NEAR REDBRO CENTRE). AND
12.3	FROM PHILANI \ WITH PROSPEC LEFT INTO FIELD	TON ROAD AND TURN RIGHT INTO N2, AND PRO( ) STREET, INTO QUEEN STREET AND PROCEED STREET, LEFT INTO MARKET ROAD, DIRECT INTO	CEED LEFT INTO M4 TO RANK 104. FROI	LCOX ROAD, TURN RIGHT INTO PROSPECTON ROAD, CONTINUE ( (INKOSI ALBERT LUTHULI), TURN RIGHT INTO WEST STREET, M QUEEN STREET TAXI RANK, RIGHT INTO ALBERT STREET, LEFT JRN TO PHILANI VALLEY ALONG THE REMAINDER OF THE

		transport		GAZETTE
Q		Department:		LGKZNG40-2020-JAN
4	ALL SALE	Transport Province of KwaZulu-Natal		REGION: ALL
1)	Application Nur	nber: APP0120973	2)	Gazette Number: LGKZNG40-2020-JAN
1) 3)	Applicant: TM N		2) 4)	Applicant Address:
3)	ID NO. 59020407	791081	-,	PO BOX866 PIETERMARITZBURG
	Association: Gr	RANGE AND WESTGATE TAXI ASSOCIATION		3200
5)	Existing Licence ID NO. 58051853	e Holder: MN NGCOBO 392088	6)	Existing Licence Holder Address: P. O BOX 2388 ELANDSKOP KWAZULU-NATAL
				3200
7)	Type of applicat	tion: DECEASED TRANSFER	8)	Operating Licence Number: LGKZN0403000707
9)	Vehicle Type: M	IINIBUS	10)	1 X 13 (SEATED) + 0 (STANDING)
11)	Region: UMGUN	NGUNDLOVU		
12.1	22069M22068T0	0049291 - GRANGE / WESTGATE TO CITY TERMINAL - PMB		
	JEFFRIES ROAD	), LEFT INTO WHITE ROAD, RIGHT INTO TRELAWNEY ROAD	, LEFT IN	IGHT INTO JORDAN ROAD, RIGHT INTO CORBETT, LEFT INTO TO RICHMOND ROAD, INTO ALEXANDRA ROAD, LEFT INTO FO RETIEF STREET, LEFT INTO CHURCH STREET, LEFT INTO OLD
		MINUS INTO CEMMERICIAL ROAD, RIGHT INTO LOOP STRE CHMOND ROAD, RIGHT INTO TRELAWNEY ROAD, RIGHT INT		INTO WEST STREET, INTO COLLEGE, RIGHT INTO ALEXANDRA ROAD TO GRANGE TERMINUS.
12.2	22069M22068T0	0049293 - GRANGE TERMINUS TO CITY TERMINUS (PMB) VI	A CAMPS	DRIFT
	INTO PENTRITC	H ROAD, LEFT INTO CAMPS DRIFT ROAD, LEFT INTO BARN	SLEY RE	LEFT INTO HARTFORD ROAD, RIGHT INTO SLANGSPRUIT ROAD, FURN TO CAMPS DRIFT, RIGHT INTO EDENDALE ROAD, RIGHT INTO T, LEFT INTO BOSHOFF STREET, RIGHT INTO CHURCH STREET,
	BARNSLEY ROA ROAD TO TERM TO WHITE ROAL BARNSLEY RET	N, RETURN TO CAMPS DRIFT ROAD, RIGHT INTO PENTRIT( INUS AT WHITE / TURNBULL ROAD. D, LEFT INTO HARTFORD ROAD, RIGHT INTO SLANGSPRUIT	CH ROAD <sup>-</sup> ROAD, I HT INTO I	INTO EDENDALE, LEFT INTO CAMPS DRIFT ROAD, RIGHT INTO INTO SLANGSPRUIT, LEFT INTO HARTFORD, RIGHT INTO WHITE NTO PENTRITCH ROAD, LEFT INTO CAMPS DRIFT ROAD, LEFT INTO ONGMARKET STREET, LEFT TO RITIEF STREET, LEFT INTO ET, LEFT INTO OLD MARKET ROAD TO CITY TERMINUS.
	BARNSLEY ROA			INTO EDENDALE, LEFT INTO CAMPS DRIFT ROAD, RIGHT INTO INTO SLANGSPRUIT, LEFT INTO HARTFORD, RIGHT INTO WHITE
12.3	22068O22068T0	0049294 - NAPIERVILLE TO CITY TERMINUS PMB (VIA EDEN	DALE RO	AD)
	ARUM ROAD, RI	GHT INTO ROY CAMPBELL DR, RIGHT INTO EUGENE MARA NDALE ROAD, RIGHT INTO LONGMARKET STREET, LEFT IN	IS ROAD	DY CAMPBELL DR, LEFT INTO LANGENHOVEN ROAD, RIGHT INTO RIGHT INTO SHERWOOD ROAD, RIGHT INTO DEVONSHIRE ROAD, F STREET, LEFT INTO CHURCH STREET, LEFT INTO OLD MARKET
	MARAIS TO TER	MINUS AT NEW PRISON PMB.		INTO EDENDALE ROAD, RIGHT INTO DEVONSHIRE, INTO EUGENE
12.4		00052173 - NAPIERVILLE TO CITY TERMINUS (VIA MAYOR'S )		
	ROAD, RIGHT IN LEFT INTO GAR	ITO ARUM ROAD LEFT INTO ROY CAMPBELL DR, LEFT INTO DENS ROAD, RIGHT INTO BEVERLEY ROAD, RIGHT INTO LA RIGHT INTO RETIEF STREET, RIGHT INTO PIETERMARITZ S	NEVILLE	OAD, LEFT INTO ROY CAMPBELL DR, LEFT INTO LANGENHOVEN E ROAD, RIGHT INTO NIENABER ROAD, LEFT INTO NEVILLE ROAD, JAD, LEFT INTO NEVILLE ROAD, RIGHT INTO MAYOR'S WALK, INTO EFT INTO BOSHOFF, RIGHT INTO CHURCH STREET, LEFT INTO
	OUTBOUND RO	UTE:		
		MINUS INTO COMMERCIAL ROAD, RIGHT INTO LOOP STRE S ROAD TO TERMINUS AT NEW PRISON PMB.	ET LEFT	INTO EDENDALE ROAD, RIGHT INTO DEVONSHIRE ROAD, INTO
12.5	22069M22069M0	00052174 - 5. SLANGSPRUIT TO CITY TERMINUS (PMB).		
	ROAD, INTO WH	IITE ROAD, TO GRANGE SCHOOL, RETURN TO TURNBULL F	ROAD, RIG DALE, RIG	NGSPRUIT ROAD, INTO BAKEWELL ROAD, LEFT INTO TURNBULL GHT INTO BAKEWELL ROAD, RIGHT INTO SLANGSPRUIT ROAD, GHT INTO LONGMARKET STREET, LEFT INTO RETIEF STREET, LEFT
	DRIFT ROAD, RI	UTE: FROM CITY TERMINUS INTO COMMERCIAL ROAD, RIG GHT INTO PENTRICH ROAD, INTO SLANGSPRUIT ROAD, LE OL RETURN TO TURNBULL ROAD, INTO BAKEWELL INTO SL	FT INTO	
12.6	22069M22069M0	00052175 - 6. RICHMOND CREST TO CITY TERMINUS (PMB).		
		E: FROM SOUTHGATE SHOPPING CENTRE / RICHMOND RC INTO LONGMARKET STREET, LEFT AT RETIEF STREET, LE		ALEXANDRA ROAD, LEFT INTO COLLEGE ROAD, INTO WEST CHURCH STREET, LEFT INTO OLD MARKET ROAD TO CITY
		EXANDRA ROAD, INTO RICHMOND ROAD TO CORNER MURI		LOOP STREET LEFT INTO WEST STREET, INTO COLLEGE ROAD, D AND RETURN TO SOUTHGATE SHOPPING CENTRE / RICHMOND

		<b>transport</b> Department: Transport Province of KwaZulu-Natal		GAZETTE LGKZNG40-2020-JAN REGION: ALL
1)	Application Nur	nber: APP0120978	2)	Gazette Number: LGKZNG40-2020-JAN
	Applicant: TM N ID NO. 59020403 Association: GF		4)	Applicant Address: PO BOX866 PIETERMARITZBURG 3200
5)	Existing Licence ID NO. 58051853	e Holder: MN NGCOBO 392088	6)	Existing Licence Holder Address: P. O BOX 2388 ELANDSKOP KWAZULU-NATAL
				3200
7)	Type of applicat	tion: DECEASED TRANSFER	8)	Operating Licence Number: LGKZN0403000823
9)	Vehicle Type: M	IINIBUS	10)	1 X 15 (SEATED) + 0 (STANDING)
11)	Region: UMGUN	NGUNDLOVU		
12.1	22069M22068T0	0049291 - GRANGE / WESTGATE TO CITY TERMINAL - PMB		
	JEFFRIES ROAD COLLEGE ROAD MARKET STREE	D, LEFT INTO WHITE ROAD, RIGHT INTO TRELAWNEY ROAD, , INTO WEST STREET, RIGHT INTO LONGMARKET STREET, ET TO CITY TERMINUS.	LEFT IN LEFT IN	RIGHT INTO JORDAN ROAD, RIGHT INTO CORBETT, LEFT INTO NTO RICHMOND ROAD, INTO ALEXANDRA ROAD, LEFT INTO ITO RETIEF STREET, LEFT INTO CHURCH STREET, LEFT INTO OLD T INTO WEST STREET, INTO COLLEGE, RIGHT INTO ALEXANDRA
		CHMOND ROAD, RIGHT INTO TRELAWNEY ROAD, RIGHT INTO		
12.2	22069M22068T0	0049293 - GRANGE TERMINUS TO CITY TERMINUS (PMB) VIA	CAMPS	S DRIFT
	INTO PENTRITC	H ROAD, LEFT INTO CAMPS DRIFT ROAD, LEFT INTO BARNS	LEY RE	, LEFT INTO HARTFORD ROAD, RIGHT INTO SLANGSPRUIT ROAD, ETURN TO CAMPS DRIFT, RIGHT INTO EDENDALE ROAD, RIGHT INTO ET, LEFT INTO BOSHOFF STREET, RIGHT INTO CHURCH STREET,
	BARNSLEY ROA ROAD TO TERM TO WHITE ROAL BARNSLEY RET	ND, RETURN TO CAMPS DRIFT ROAD, RIGHT INTO PENTRITC IINUS AT WHITE / TURNBULL ROAD. D, LEFT INTO HARTFORD ROAD, RIGHT INTO SLANGSPRUIT	h road Road, I T into I	T INTO EDENDALE, LEFT INTO CAMPS DRIFT ROAD, RIGHT INTO D INTO SLANGSPRUIT, LEFT INTO HARTFORD, RIGHT INTO WHITE INTO PENTRITCH ROAD, LEFT INTO CAMPS DRIFT ROAD, LEFT INTO LONGMARKET STREET, LEFT TO RITIEF STREET, LEFT INTO EET, LEFT INTO OLD MARKET ROAD TO CITY TERMINUS.
	BARNSLEY ROA			T INTO EDENDALE, LEFT INTO CAMPS DRIFT ROAD, RIGHT INTO D INTO SLANGSPRUIT, LEFT INTO HARTFORD, RIGHT INTO WHITE
12.3	22068O22068T0	0049294 - NAPIERVILLE TO CITY TERMINUS PMB (VIA EDEND	ALE RO	DAD)
	ARUM ROAD, RI	IGHT INTO ROY CAMPBELL DR, RIGHT INTO EUGENE MARAI NDALE ROAD, RIGHT INTO LONGMARKET STREET, LEFT INT	S ROAD	ROY CAMPBELL DR, LEFT INTO LANGENHOVEN ROAD, RIGHT INTO D, RIGHT INTO SHERWOOD ROAD, RIGHT INTO DEVONSHIRE ROAD, EF STREET, LEFT INTO CHURCH STREET, LEFT INTO OLD MARKET
		RMINUS INTO COMMERCIAL ROAD, RIGHT INTO LOOP STREE RMINUS AT NEW PRISON PMB.	T, LEFT	T INTO EDENDALE ROAD, RIGHT INTO DEVONSHIRE, INTO EUGENE
12.4	22069M22069M0	00052173 - NAPIERVILLE TO CITY TERMINUS (VIA MAYOR'S W	/ALK).	
	ROAD, RIGHT IN LEFT INTO GAR BERG STREET, MARKET TO CIT	ITO ARUM ROAD LEFT INTO ROY CAMPBELL DR, LEFT INTO DENS ROAD, RIGHT INTO BEVERLEY ROAD, RIGHT INTO LAF RIGHT INTO RETIEF STREET, RIGHT INTO PIETERMARITZ ST Y TERMINUS.	NEVILLE FAN RO	ROAD, LEFT INTO ROY CAMPBELL DR, LEFT INTO LANGENHOVEN E ROAD, RIGHT INTO NIENABER ROAD, LEFT INTO NEVILLE ROAD, OAD, LEFT INTO NEVILLE ROAD, RIGHT INTO MAYOR'S WALK, INTO LEFT INTO BOSHOFF, RIGHT INTO CHURCH STREET, LEFT INTO
		RMINUS INTO COMMERCIAL ROAD, RIGHT INTO LOOP STREE	T LEFT	INTO EDENDALE ROAD, RIGHT INTO DEVONSHIRE ROAD, INTO
12.5				
12.5		00052174 - 5. SLANGSPRUIT TO CITY TERMINUS (PMB).		
	ROAD, INTO WH	ITE ROAD, TO GRANGE SCHOOL, RETURN TO TURNBULL R	DAD, RIO ALE, RIO	NGSPRUIT ROAD, INTO BAKEWELL ROAD, LEFT INTO TURNBULL GHT INTO BAKEWELL ROAD, RIGHT INTO SLANGSPRUIT ROAD, GHT INTO LONGMARKET STREET, LEFT INTO RETIEF STREET, LEFT
	DRIFT ROAD, RI	UTE: FROM CITY TERMINUS INTO COMMERCIAL ROAD, RIGH IGHT INTO PENTRICH ROAD, INTO SLANGSPRUIT ROAD, LEF OL RETURN TO TURNBULL ROAD, INTO BAKEWELL INTO SLA	T INTO	
12.6	22069M22069M0	00052175 - 6. RICHMOND CREST TO CITY TERMINUS (PMB).		
		E: FROM SOUTHGATE SHOPPING CENTRE / RICHMOND RO/ INTO LONGMARKET STREET, LEFT AT RETIEF STREET, LEF		O ALEXANDRA ROAD, LEFT INTO COLLEGE ROAD, INTO WEST CHURCH STREET, LEFT INTO OLD MARKET ROAD TO CITY
		EXANDRA ROAD, INTO RICHMOND ROAD TO CORNER MURR		D LOOP STREET LEFT INTO WEST STREET, INTO COLLEGE ROAD, AD AND RETURN TO SOUTHGATE SHOPPING CENTRE / RICHMOND

		transport		GAZETTE
2		Department:		LGKZNG40-2020-JAN
		Transport		REGION: ALL
	SAUR SAUR	Province of KwaZulu-Natal		
1)		nber: APP0120980	2)	Gazette Number: LGKZNG40-2020-JAN
3)	Applicant: TM N ID NO. 5902040		4)	Applicant Address: PO BOX866
	Association: GF	RANGE AND WESTGATE TAXI ASSOCIATION		PIETEMARITZBURG 3200
5)	Existing Licenc ID NO. 58051853	e Holder: MN NGCOBO 392088	6)	Existing Licence Holder Address: P. O BOX 2388 ELANDSKOP KWAZULU-NATAL
-	Type of emplication	tion: DECEASED TRANSFER	•	3200 Operating Licence Number: LGKZN0403000820
7) 9)	Vehicle Type: N		8) 10)	1 X 13 (SEATED) + 0 (STANDING)
3) 11)	Region: UMGUN		10)	
12.1		0049291 - GRANGE / WESTGATE TO CITY TERMINAL - PMB		
	FROM GRANGE	TERMINUS OFF WHITE AND TURNBULL ROAD INTO WHITE	ROAD. R	IGHT INTO JORDAN ROAD, RIGHT INTO CORBETT, LEFT INTO
	JEFFRIES ROAD	), LEFT INTO WHITE ROAD, RIGHT INTO TRELAWNEY ROAD	), LEFT IN	TO RICHMOND ROAD, INTO ALEXANDRA ROAD, LEFT INTO TO RETIEF STREET, LEFT INTO CHURCH STREET, LEFT INTO OLD
	FROM CITY TER ROAD, INTO RIC	MINUS INTO CEMMERICIAL ROAD, RIGHT INTO LOOP STRE HMOND ROAD, RIGHT INTO TRELAWNEY ROAD, RIGHT IN	EET, LEFT TO WHITE	INTO WEST STREET, INTO COLLEGE, RIGHT INTO ALEXANDRA ROAD TO GRANGE TERMINUS.
12.2	22069M22068T0	0049293 - GRANGE TERMINUS TO CITY TERMINUS (PMB) V	IA CAMPS	DRIFT
	INTO PENTRITO	H ROAD, LEFT INTO CAMPS DRIFT ROAD, LEFT INTO BARN	ISLEY RE	LEFT INTO HARTFORD ROAD, RIGHT INTO SLANGSPRUIT ROAD, IURN TO CAMPS DRIFT, RIGHT INTO EDENDALE ROAD, RIGHT INTO T, LEFT INTO BOSHOFF STREET, RIGHT INTO CHURCH STREET,
	BARNSLEY ROA ROAD TO TERM TO WHITE ROAL BARNSLEY RET	N, RETURN TO CAMPS DRIFT ROAD, RIGHT INTO PENTRIT INUS AT WHITE / TURNBULL ROAD. D, LEFT INTO HARTFORD ROAD, RIGHT INTO SLANGSPRUI	CH ROAD T ROAD, I HT INTO I	INTO EDENDALE, LEFT INTO CAMPS DRIFT ROAD, RIGHT INTO INTO SLANGSPRUIT, LEFT INTO HARTFORD, RIGHT INTO WHITE NTO PENTRITCH ROAD, LEFT INTO CAMPS DRIFT ROAD, LEFT INTO ONGMARKET STREET, LEFT TO RITIEF STREET, LEFT INTO ET, LEFT INTO OLD MARKET ROAD TO CITY TERMINUS.
	BARNSLEY ROA	MINUS INTO COMMERCIAL ROAD, RIGHT INTO LOOP STRE D, RETURN TO CAMPS DRIFT ROAD, RIGHT INTO PENTRIT INUS AT WHITE / TURNBULL ROAD.	EET, LEFT CH ROAD	INTO EDENDALE, LEFT INTO CAMPS DRIFT ROAD, RIGHT INTO INTO SLANGSPRUIT, LEFT INTO HARTFORD, RIGHT INTO WHITE
12.3	22068O22068T0	0049294 - NAPIERVILLE TO CITY TERMINUS PMB (VIA EDEN	IDALE RO	AD)
	ARUM ROAD, RI	GHT INTO ROY CAMPBELL DR, RIGHT INTO EUGENE MARA NDALE ROAD, RIGHT INTO LONGMARKET STREET, LEFT IN	AIS ROAD	DY CAMPBELL DR, LEFT INTO LANGENHOVEN ROAD, RIGHT INTO RIGHT INTO SHERWOOD ROAD, RIGHT INTO DEVONSHIRE ROAD, F STREET, LEFT INTO CHURCH STREET, LEFT INTO OLD MARKET
	MARAIS TO TER	MINUS AT NEW PRISON PMB.		INTO EDENDALE ROAD, RIGHT INTO DEVONSHIRE, INTO EUGENE
12.4		00052173 - NAPIERVILLE TO CITY TERMINUS (VIA MAYOR'S		
	ROAD, RIGHT IN LEFT INTO GAR	ITO ARUM ROAD LEFT INTO ROY CAMPBELL DR, LEFT INTO DENS ROAD, RIGHT INTO BEVERLEY ROAD, RIGHT INTO LA RIGHT INTO RETIEF STREET, RIGHT INTO PIETERMARITZ S	O NEVILLE AFFAN RO	DAD, LEFT INTO ROY CAMPBELL DR, LEFT INTO LANGENHOVEN E ROAD, RIGHT INTO NIENABER ROAD, LEFT INTO NEVILLE ROAD, JAD, LEFT INTO NEVILLE ROAD, RIGHT INTO MAYOR'S WALK, INTO EFT INTO BOSHOFF, RIGHT INTO CHURCH STREET, LEFT INTO
	OUTBOUND RO	JTE:		
		MINUS INTO COMMERCIAL ROAD, RIGHT INTO LOOP STRE S ROAD TO TERMINUS AT NEW PRISON PMB.	ET LEFT	INTO EDENDALE ROAD, RIGHT INTO DEVONSHIRE ROAD, INTO
12.5	22069M22069M0	0052174 - 5. SLANGSPRUIT TO CITY TERMINUS (PMB).		
	ROAD, INTO WH	IITE ROAD, TO GRANGE SCHOOL, RETURN TO TURNBULL I	ROAD, RIO DALE, RIO	NGSPRUIT ROAD, INTO BAKEWELL ROAD, LEFT INTO TURNBULL GHT INTO BAKEWELL ROAD, RIGHT INTO SLANGSPRUIT ROAD, GHT INTO LONGMARKET STREET, LEFT INTO RETIEF STREET, LEFT
	DRIFT ROAD, RI		EFT INTO	LOOP STREET, LEFT INTO EDENDALE ROAD, LEFT INTO CAMPS BAKEWELL, INTO TURNBULL ROAD, INTO WHITE ROAD, TO UIT ROAD TO TERMINUS AT MATHUNGA ROAD.
12.6	22069M22069M0	00052175 - 6. RICHMOND CREST TO CITY TERMINUS (PMB).		
		E: FROM SOUTHGATE SHOPPING CENTRE / RICHMOND R INTO LONGMARKET STREET, LEFT AT RETIEF STREET, LE		) ALEXANDRA ROAD, LEFT INTO COLLEGE ROAD, INTO WEST CHURCH STREET, LEFT INTO OLD MARKET ROAD TO CITY
		EXANDRA ROAD, INTO RICHMOND ROAD TO CORNER MUR		LOOP STREET LEFT INTO WEST STREET, INTO COLLEGE ROAD, D AND RETURN TO SOUTHGATE SHOPPING CENTRE / RICHMOND



		transport		GAZETTE
2		Department:		
		Transport Province of KwaZulu-Natal		REGION: ALL
	SAMO			
1) 3)	Application Nun Applicant: ES LI	nber: APP0120986 INDA	2) 4)	Gazette Number: LGKZNG40-2020-JAN Applicant Address:
	ID NO. 58012108		-)	PO BOX 436 NQUTHU 3135
5)	Existing Licence ID NO. 54021753	e Holder: SJ LINDA 390080	6)	Existing Licence Holder Address: P O BOX 533 NQUTHU 3135
7)	Type of applicat	tion: DECEASED TRANSFER AND NEW OPERATING	8)	Operating Licence Number: LGKZN0203000269
9) 11)	Vehicle Type: M Region: UMZINY		10)	1 X 14 (SEATED) + 0 (STANDING)
12.1	1. PASSENGERS 2. ON THE INBOI PASSENGERS M 3. ON THE RETU 4. ENTRY OR RA MUST BE SUPPL 5. WITHOUT HAN (B) OF ACT 22 O BE SUPPLIED TC 6. AT RANK, SX THE RANK, EXC 7. RANK PERMIT PARTICULAR M/ 8. THE VEHICLE 9. THE ALLOCAT GOOD FAITH AN DUE TO IT HAVII SUCH INSTANCE	UND TRIP TO DURBAN, PIETERMARITZBURG, EMPANGEN IAY BE PICKED UP ON ROUTE FROM LEAVING THE MAGIS IRN TRIP TO NQUTHU, NO PASSENGERS MAY BE SET DO NKING ON PRIVATE PROPERTY IS NOT PERMITTED WITH JED TO THE BOARD BEFORE UPLIFTING THE OPERATING ING ENTERED INTO AN AGREEMENT WITH THE OTHER O F 2000, PICKING UP OR SETTING DOWN OF PASSENGERS O THE BOARD. HETHER ON-STREET OR OFF-STREET, ONLY THE TAXIS T ESS VEHICLES MUST HOLD ELSEWHERE AT DESIGNATED SO R LETTERS OF AUTHORITY MUST BE PRODUCED WH AJOR TOWNS AND CITIES AND IN PARTICULAR IN RESPEC MUST BE COVERED BY MOTOR VEHICLE INSURANCE AS ION OF ANY ROUTE OR PORTION OF HE ROUTE IS SUBJI D SUCH ROUTE WILL BE INVALID SHOULD IT TRANSPIRE NG BEEN APPROVED BASED ON INCORRECT OR FALSE IN E THE OPERATING LICENCE MUST BE RETURNED TO THE	I, NEWCAS TERIAL O WN UNTIL OUT THE LICENCE PERATOR ON SUCH THAT CAN HOLDING EN UPLIFI TOF INTE WELL AS ECT TO TH THAT THE IFORMATI	REACHING THE MAGISTERIAL DISTRICT OF NQUTHU. WRITTENPERMISSION OF THE LANDLORD, A COPY OF WHICH IS ON A COMMON ROUTE, AS CONTEMPLATED BY SECTION 88 (2) I ROUTE IS NOT PERMITTED. A COPY OF SUCH AGREEMENT MUST BE ACCOMMODATED IN THE DEMARCATED AREA MAY OCCUPY SARREARS. ING, IN RESPECT OF ALL RANKS IN MUNICIPAL ARREARS, IN IR-PROVINCIAL DESTINATIONS. PERSONAL LIABILITY INSURANCE. E CONDITION THAT HAS BEEN APPROVED AND ALLOCATED IN IR ONTE OR PORTION THEREOF WILL, OR HAS CAUSED CONFLICT ON SUPPLIED TO THE BOARD, OR AS A RESULT OF AN ERROR. IN
12.2		0050412 - GRACE SUB TO NZIMANDE UB RANK, INTO AND ALONG P54, INTO R34, RIGHT INTO P	251 AND F	ROCEED TO NZIMANDE MINE AND RETURN.
12.3		10050413 - GRACE SUB TO NZIMANDE UB RANK, INTO AND ALONG P54, INTO R34, RIGHT INTO P	251 AND F	ROCEED TO NZIMANDE MINE AND RETURN.
12.4	FROM NQUTHU THROUGH ESHO STANGER AND T STATION AND P SMITH STREET,	DWE, PROCEED ALONG R66,RIGHT INTO R102 TO NGINGIN TO N2,RIGHT INTO R1020/N2 AND PROCEED DIRECT TO D ROCEED ALONG UMNGENI ROAD INTO SOLDIERS WAY, R	NDLOVU A URBAN IN IGHT INTC JE TAXI RA	, PASSING THROUGH MELMOTH, RIGHT INTO R66 PASSING ND PROCEED TO STANGER ALONG R102, PASSING THROUGH TO R102 INTO UMNGENI ROAD (R102) SETTING DOWN AT DURBAN D LEOPOLD STREET, LEFT INTO MARKET STREET, RIGHT INTO NKK AND RETURN ALONG WARWICK AVENUE, RIGHT INTO ALICE D NQUTHU ALONG THE FORWARD ROUTE IN REVERSE.
12.5	FROM NQUTHU	TO ALLEN STREET AT THE LAST ROBOT TURN LEFT AND F		R,INTO R34(P41),INTO R37,LEFT INTO N11 AND PROCEED TO NEWCASTLE TAXI RANK RETURN TO NQUTHU ALONG THE
12.6	FROM NQUTHU	0047669 - NQUTHU TO EMONDLO TO EMONDLO TAXI RANK ALONG P54,TURN OFF AT MASC TURN ALONG THE FORWARD ROUTE IN REVERSE.	NDO CRO	SSING WHICH BECOMES R9 PICKING UP AND DROPPING OFF EN
12.7	2207GY2207J510	0047671 - NQUTHU TO VRYHEID		
	BECOMES R14 A	AND PROCEED TO JUNCTION OF VRYHEID AND MELMOTH	ROADS V	BECOMES R9, PROCEED ALONG MONDLO/GOBINSIMBI WHICH /HICH BECOMES R43 AND PROCEED TO UTRECHT STREET IN K AND RETURN ALONG THE FORWARD ROUTE IN REVERSE.
12.8		0047677 - NQUTHU TO NKANDLA		
	THE FORWARD	ROUTE IN REVERSE.	NU ALONG	5 P50-3 STRAIGHT TO NKANDLA TAXI RANK AND RETURN ALONG
12.9	FROM NQUTHU LANDMAN, JOIN DAN PIENAAR S KROG STREET I VOSLOORUS TA AND ALONG N12	ING R68, RIGHT INTO AND LONG N11, BY PASS NEWCAST TREET (R543) INTO AND ALONG R23 TO STANDERTON,PA NTO R23 BY PASSING GREYLINGSTAD AND BALFOUR TO XI RANK AND PROCEED INTO AND ALONG N17 TO GERMI 2, PEASE ROAD INTO BARA CITY TAXI RANK AND RETURN	LE AND PI SSING TH WARDS HE STON TAX	R33/R68 BYPASS DUNDEE ALONG VICTORIA STREET, INTO KAREL ROCEEDING THROUGH VOLKRUST ALONG JOUBERT STREET INTO ROUGH STANDERTON, ALONG BOTHA STREET, LOMBARD STREET, EIDELBERG, TURN RIGHT INTO N3, PROCEED DIRECT INTO I RANK, OFF LOADING ONLY AND PROCEED DIRECT TO M2 INTO JTHU ALONG THE FORWARD ROUTE IN REVERSE.
12.10		0047655 - NQUTU TO JOHANNESBURG CBD AXI RANK INTO R34 TO BLOODRIVER, BYPASSING UTREC	HT,RIGHT	INTO N11 AND PROCEED AS IN ROUTE (JOHANNESBURG)
12.11	FROM NQUTHU	0047657 - NQUTU TO EMPANGENI TAXI RANK ALONG THE SAME ROUTE AS IN 3ABOVE,UP T OMES MAIN ROAD AND PROCEED DIRECT TO EMPANGEN		
12.12		0047658 - NQUTHU TO DUNDEE		
40.65	RETURN TO NO	UTHU ALONG THE FORWARD ROUTE IN REVERSE.	CTORIA ST	REET, RIGHT INTO SMITH STREET INTO DUNDEE TAXI RANK AND
12.13	FROM NQUTHU	0047659 - NQUTU TO NONDWENI TAXI RANK TO NONDWENI TAXI RANK ALONG MAIN ROAE G DOWN PASSENGERS EN ROUTE.	) (P36-2 AN	ID RETURN ALONG THE FORWARD ROUTE IN REVERSE.(PICKING

		transport	GAZETTE
2315		Department:	
		Transport	LGKZNG40-2020-JAN
	ANALALANE SAANE	Province of KwaZulu-Natal	REGION: ALL
12.14	FROM NONDWE R34 AND PROCE	047660 - NONDWENI TO VRYHEID INI INTO ALONG P63-2,LEFT INTO R48(P59-4) AN EED INTO AND ALONG EAST STREET,LEFT INTO TE IN RESERVE.	D PROCEED TO MONDLO - VRYHEID ROAD CROSSING WHICH IS R17, TURN LEFT INTO CHURCH STREET AND TURN LEFT INTO VRYHEID TAXI RANK AND RETURN ALONG
12.15	2207GY2206YH1	0047661 - NQUTHU TO ULUNDI	
	T-JUNCTION FR		LONG R68 TO BABANANGO ALONG R68, TURN LEFT TO GRAVEL ROAD P432 DOWN TO A ND R34, LEFT INTO AND ALONG R66 INTO ULUNDI TAXI RANK AND RETURN WITH SOME
12.16	2207GY2202DH1	0047662 - NQUTHU TO LADYSMITH	
	KAREL LANDMA	N STREET, JOINING R68 AND PROCEED ALONG	INTO R33 TO DUNDEE, PASSING THROUGH DUNDEE ALONG VICTORIA STREET, INTO R68, BYPASSING GLENCOE, LEFT INTO ALONG N11-2 TO LADYSMITH. AT THE FIRST ING ROAD TAXI RANK AND RETURN ALONG THE FORWARDS ROUTE IN REVERSE
12.17	2207GY22068T1	0047663 - NQUTHU TO PIETERMARITZBURG	
	BECOMES R33/F BYPASSING COL OFF-RAMP, RIG	R68 VIA GLENCOE R1YSMITH TURN LEFT AT TH LENSO INTO N3 AND PROCEED DIRECT TO PIE	DYSMITH. UPON ENTERING LAD TO PIETERMARITZBURG VIA DUNDEE VIA WHICH E FIRST TRAFFIC LIGHT INTO AND ALONG R44 INTO P325 BECOMING P544,INTO R103 FERMARITZBURG. ENTERING PIETERMARITZBURG LEFT INTO THE CHURCH STREET O THE APPROVED TAXI RANK OFF CHURCH STREET AND RETURN ALONG THE
12.18	FROM NQUTHU	00047664 - NQUTU TO QHUDENI TAXI RANK INTO AND ALONG R68 AND AND TU WARD ROUTE IN REVERSE.	RN RIGHT INTO P16/3 TO P32 KWABALOYI QHUDENI AND RETURN TO NQUTHU WITH
12.19		0047665 - SIBONGILE TO NQUTU LE ALONG L1993 INTO R68 AND PROCEED INTO	NQUTHU TAXI RANK AND RETURN.
12.20		) 0047666 - MABULULWANE TO NQUTU LWANE SUB TAXI RANK INTO AND ALONG D129	7 INTO R68 AND PROCEED TO NOUTHU TAXI RANK AND RETURN.
12.21	2207GY2207GY0 FROM KWAMBA	00047672 - ZICOLE TO NQUTU	RIGHT INTO P54 AND PROCEED TO NQUTHU TAXI RANK AND RETURN ALONG THE
12.22			NTO R68 AND PROCEED TO NQUTHU TAXI RANK AND RETURN ALONG THE FORWARD
12.23		00047674 - SILUTSHANA TO NQUTU ANA SUB RANK INTO AND ALONG R68 TO NQUT	HU TAXI RANK AND RETURN ALONG THE FORWARD ROUTE IN RESERVE
12.24		)0047675 - HLATHI DAM TO NQUTU AM SUB RANK INTO AND ALONG R68 TO NQUT	HU TAXI RANK AND RETURN ALONG THE FORWARD ROUTE IN RESERVE.
12.25	FROM ISANDLW	00047676 - ISANDLWANA TO NQUTHU YANA SUB RANK INTO AND ALONG P58,TURN LE TE IN REVERSE.	FT INTO R68 AND PROCEED TO NQUTHU TAXI RANK AND RETURN ALONG THE
12.26			NTO R68 AND PROCEED TO NQUTHU TAXI RANK AND RETURN ALONG THE FORWARD
12.27		0050375 - MABULULWANE TO NQUTU LWANE SUB TAXI RANK INTO AND ALONG D129	7 INTO R68 AND PROCEED TO NQUTHU TAXI RANK AND RETURN.
12.28		)0050409 - HLAZAKAZI TO NQUTHO ZI SUB TAXI RANK INTO AND ALONG D1362, INT	O R68 AND PROCEED TO NQUTHU TAXI RANK AND RETURN.
12.29		0050410 - MBOKODWENI TO NQUTU WE TO NQUTHU INTO AND ALONG L1992, INTO	R68 PROCEED TO NQUTHU TAXI RANK AND RETURN.
12.30		00050411 - GRACE SUB TO NQUTU UB RANK INTO AND ALONG P53 TO NQUTHU TA	XI RANK AND RETURN.
12.31	2207GY2207GY0	00050414 - GRACE SUB TO MONDLO UB RANK TO MONDLO ALONG P411 AND RETUI	
12.32	2207GY2207GY0 FROM GRACE S	00050415 - GRACE SUB TO DUNDEE	EFT INTO AND ALONG P34-2, INTO P33 INTO VICTORIA STREET, RIGHT INTO SMITH
12.33		00050416 - GRACE SUB TO VRYHEID UB RANK TO VRYHEID, INTO AND ALONG P54, I JRN,	RIGHT INTO AND ALONG P34-2, INTO KERK –CHURCH STREET, TO THE VRYHEID TAXI
12.34	FROM GRACE S	00050417 - GRACE SUB TO KINGSLEY UB RANK TO KINGSLEY, INTO AND ALONG P54 I RANK AND RETURN.	TO BLOODRIVER, LEFT INTO P34-2, INTO P33, LEFT INTO KINGSLEY, INTO AN
12.35		00050418 - GRACE SUB TO UTRECHT UB TAXI RANK, INTO AND ALONG P54, INTO R34	(P41), AND PROCEED TO UTRECHT, LEFT INTO UTRECHT TAXI RANK AND RETURN.

		transport		GAZETTE
2		Department:		
-		Transport		REGION: ALL
	SAUR SAUR	Province of KwaZulu-Natal		
1)	••	nber: APP0120987	2)	Gazette Number: LGKZNG40-2020-JAN
3)	Applicant: TM N ID NO. 5902040		4)	Applicant Address: PO BOX866
	Association: GF	RANGE AND WESTGATE TAXI ASSOCIATION		PIETEMARITZBURG 3200
5)	Existing Licenc ID NO. 58051853	e Holder: MN NGCOBO 392088	6)	Existing Licence Holder Address: P. O BOX 2388 ELANDSKOP KWAZULU-NATAL
7)	Type of applica	tion: DECEASED TRANSFER	8)	3200 Operating Licence Number: LGKZN0403000670
7) 9)	Vehicle Type: N		o) 10)	1 X 15 (SEATED) + 0 (STANDING)
11)	Region: UMGUN		10)	
, 12.1	22069M22068T0	0049291 - GRANGE / WESTGATE TO CITY TERMINAL - PMB		
	FROM GRANGE	TERMINUS OFF WHITE AND TURNBULL ROAD INTO WHITE	ROAD, R	IGHT INTO JORDAN ROAD, RIGHT INTO CORBETT, LEFT INTO
	JEFFRIES ROAD	), LEFT INTO WHITE ROAD, RIGHT INTO TRELAWNEY ROAD	, LEFT IN	TO RICHMOND ROAD, INTO ALEXANDRA ROAD, LEFT INTO TO RETIEF STREET, LEFT INTO CHURCH STREET, LEFT INTO OLD
	FROM CITY TER ROAD, INTO RIC	MINUS INTO CEMMERICIAL ROAD, RIGHT INTO LOOP STRI HMOND ROAD, RIGHT INTO TRELAWNEY ROAD, RIGHT IN	EET, LEFT FO WHITE	INTO WEST STREET, INTO COLLEGE, RIGHT INTO ALEXANDRA ROAD TO GRANGE TERMINUS.
12.2	22069M22068T0	0049293 - GRANGE TERMINUS TO CITY TERMINUS (PMB) V	IA CAMPS	DRIFT
	INTO PENTRITO	H ROAD, LEFT INTO CAMPS DRIFT ROAD, LEFT INTO BARN	ISLEY RE	LEFT INTO HARTFORD ROAD, RIGHT INTO SLANGSPRUIT ROAD, TURN TO CAMPS DRIFT, RIGHT INTO EDENDALE ROAD, RIGHT INTO T, LEFT INTO BOSHOFF STREET, RIGHT INTO CHURCH STREET,
	BARNSLEY ROA ROAD TO TERM TO WHITE ROAL BARNSLEY RET	N, RETURN TO CAMPS DRIFT ROAD, RIGHT INTO PENTRIT INUS AT WHITE / TURNBULL ROAD. D, LEFT INTO HARTFORD ROAD, RIGHT INTO SLANGSPRUI	CH ROAD F ROAD, II HT INTO I	INTO EDENDALE, LEFT INTO CAMPS DRIFT ROAD, RIGHT INTO INTO SLANGSPRUIT, LEFT INTO HARTFORD, RIGHT INTO WHITE NTO PENTRITCH ROAD, LEFT INTO CAMPS DRIFT ROAD, LEFT INTO ONGMARKET STREET, LEFT TO RITIEF STREET, LEFT INTO ET, LEFT INTO OLD MARKET ROAD TO CITY TERMINUS.
	BARNSLEY ROA	MINUS INTO COMMERCIAL ROAD, RIGHT INTO LOOP STRE D, RETURN TO CAMPS DRIFT ROAD, RIGHT INTO PENTRIT INUS AT WHITE / TURNBULL ROAD.	ET, LEFT CH ROAD	INTO EDENDALE, LEFT INTO CAMPS DRIFT ROAD, RIGHT INTO INTO SLANGSPRUIT, LEFT INTO HARTFORD, RIGHT INTO WHITE
12.3	22068O22068T0	0049294 - NAPIERVILLE TO CITY TERMINUS PMB (VIA EDEN	IDALE RO	AD)
	ARUM ROAD, RI	GHT INTO ROY CAMPBELL DR, RIGHT INTO EUGENE MARA NDALE ROAD, RIGHT INTO LONGMARKET STREET, LEFT IN	IS ROAD	DY CAMPBELL DR, LEFT INTO LANGENHOVEN ROAD, RIGHT INTO RIGHT INTO SHERWOOD ROAD, RIGHT INTO DEVONSHIRE ROAD, F STREET, LEFT INTO CHURCH STREET, LEFT INTO OLD MARKET
	MARAIS TO TER	MINUS AT NEW PRISON PMB.		INTO EDENDALE ROAD, RIGHT INTO DEVONSHIRE, INTO EUGENE
12.4		00052173 - NAPIERVILLE TO CITY TERMINUS (VIA MAYOR'S		
	ROAD, RIGHT IN LEFT INTO GAR	ITO ARUM ROAD LEFT INTO ROY CAMPBELL DR, LEFT INTO DENS ROAD, RIGHT INTO BEVERLEY ROAD, RIGHT INTO LA RIGHT INTO RETIEF STREET, RIGHT INTO PIETERMARITZ S	) NEVILLE AFFAN RO	OAD, LEFT INTO ROY CAMPBELL DR, LEFT INTO LANGENHOVEN E ROAD, RIGHT INTO NIENABER ROAD, LEFT INTO NEVILLE ROAD, JAD, LEFT INTO NEVILLE ROAD, RIGHT INTO MAYOR'S WALK, INTO LEFT INTO BOSHOFF, RIGHT INTO CHURCH STREET, LEFT INTO
	OUTBOUND RO			
		MINUS INTO COMMERCIAL ROAD, RIGHT INTO LOOP STRE S ROAD TO TERMINUS AT NEW PRISON PMB.	ET LEFT	INTO EDENDALE ROAD, RIGHT INTO DEVONSHIRE ROAD, INTO
12.5	22069M22069M0	0052174 - 5. SLANGSPRUIT TO CITY TERMINUS (PMB).		
	ROAD, INTO WH	IITE ROAD, TO GRANGE SCHOOL, RETURN TO TURNBULL I	ROAD, RIO DALE, RIO	NGSPRUIT ROAD, INTO BAKEWELL ROAD, LEFT INTO TURNBULL GHT INTO BAKEWELL ROAD, RIGHT INTO SLANGSPRUIT ROAD, GHT INTO LONGMARKET STREET, LEFT INTO RETIEF STREET, LEFT
	DRIFT ROAD, RI		FT INTO	LOOP STREET, LEFT INTO EDENDALE ROAD, LEFT INTO CAMPS BAKEWELL, INTO TURNBULL ROAD, INTO WHITE ROAD, TO UIT ROAD TO TERMINUS AT MATHUNGA ROAD.
12.6	22069M22069M0	00052175 - 6. RICHMOND CREST TO CITY TERMINUS (PMB).		
		E: FROM SOUTHGATE SHOPPING CENTRE / RICHMOND R INTO LONGMARKET STREET, LEFT AT RETIEF STREET, LE		) ALEXANDRA ROAD, LEFT INTO COLLEGE ROAD, INTO WEST CHURCH STREET, LEFT INTO OLD MARKET ROAD TO CITY
		EXANDRA ROAD, INTO RICHMOND ROAD TO CORNER MUR		LOOP STREET LEFT INTO WEST STREET, INTO COLLEGE ROAD, D AND RETURN TO SOUTHGATE SHOPPING CENTRE / RICHMOND



	<b>transport</b> Department:         Transport         Province of KwaZulu-Natal		GAZETTE LGKZNG40-2020-JAN REGION: ALL
1)	Application Number: APP0120990	2)	Gazette Number: LGKZNG40-2020-JAN
3)	Applicant: BE NGOBO ID NO. 6010075761083 Association: OSIZWENI UTRECHT B.TAXI ASSOCIATION	4)	Applicant Address: PO BOX 50487 OSIZWENI 2952
5)	Existing Licence Holder: TM NGCOBO ID NO. 2910240142081	6)	Existing Licence Holder Address: P.O. BOX 50487 OSIZWENI KWA-ZULU NATAL 2952
7)	Type of application: NORMAL TRANSFER	8)	Operating Licence Number: LGKZN0103000504
9)	Vehicle Type: MINIBUS	10)	1 X 13 (SEATED) + 0 (STANDING)
11)	Region: AMAJUBA		
12.1	2100F52100F500047405 - NEWCASTLE (TERMINUS STREET) TO NEWC	CASTLE (ALLEN	STREET TAXI RANK)
	FROM NEWCASTLE TAXI RANK, TERMINUS STREET, LEFT INTO KIRK TUGELA STREET (INCANDU PARK), RIGHT INTO HJ VAN ECK STREET DRAKENSBERG STREET, LEFT INTO VICTORIA ROAD, RIGHT INTO AL	, LEFT INTO AG	UAMARINE STREET, RIGHT AMETHYST STREET, RIGHT
12.2	2100F62100F500047390 - KHUZANI TAXI RANK TO NEWCASTLE (TERM	INUS STREET	TAXI RANK) ALTERNATIVE
	FROM KHUZANI TAXI RANK IN OSIZWENI OSIZ 7 STREET, TURN RIGH STREET, TURN LEFT INTO P296 STREET, TURN LEFT INTO MR483, TI KIRKLAND STREET, RIGHT INTO VOORTREKKER STREET, RIGHT INT	URN LEFT INTO	N11 ROAD, TURN RIGHT INTO ALLEN STREET, TURN LEFT INTO
12.3	2100F62100F500047391 - ENHLOKWENI SCHOOL TO NEWCASTLE (TE	RMINUS STREE	T TAXI RANK)
	FROM ENHLOKWENI SCHOOL OA 1 STREET, TURN LEFT INTO OA 23 LEFT INTO MR483, TURN RIGHT INTO ALBERT WESSELS STREET, RIG STREET, LEFT INTO KIRKLAND STREET, TURN RIGHT INTO VOORTRI	GHT INTO HARE	WICK STREET, LEFT INTO HARDING STREET, RIGHT INTO ALLEN
12.4	2100F62100F500047392 - OSIZWENI POST OFFICE TO NEWCASTLE (T	ERMINUS STRE	ET TAXI RANK)
	FROM OSIZWENI POST OFFICE OSIZ3 STREET, TURN RIGHT INTO OS LEFT INTO MR483, TURN LEFT INTO N11 ROAD, RIGHT INTO ALLEN S TO TERMINUS STREET TAXI RANK NEWCASTLE AND RETURN		
12.5	2202BQ2207BP10189241 - NEWCASTLE TO DUNDEE		
	FROM NEWCASTLE TAXI RANK, LEFT KIRKLAND, RIGHT ALLEN STRE	ET, RIGHT N11,	LEFT R621 LEFT R68 TO DUNDEE TAXI RANK AND RETURN
12.6	2100F52100F500047403 - NEWCASTLE (TERMINUS STREET TAXI RAN FROM NEWCASTLE TAXI RANK TERMINUS STREET, LEFT KIRKLAND WESSELS, RIGHT HARDWICK, LEFT ALLEN, LEFT KIRKLAND TO TAXI	STREET, RIGHT	, ,
12.7	2100F52100F500047404 - NEWCASTLE TO NEWCASTLE (TERMINUS S	TREET TAXI RA	NK)
	FROM NEWCASTLE TAXI RANK, RIGHT INTO SUTHERLAND STREET, LEFT BOUNDRY ROAD (LENNOXTON), RIGHT INTO LINK STREET, INT STREET TAXI RANK NEWCASTLE AND RETURN.	RIGHT INTO KIR O HOSPITAL ST	KLAND STREET, ONTO HATHORN STREET, LEFT PANORAMA DRIVE REET, LEFT INTO SUTHERLAND STREET, RIGHT INTO TERMINUS
12.8	2100F62100F500047417 - GROOTGELUK SCHOOL TO NEWCASTLE (TE	ERMINUS STRE	ET TAXI RANK)
	FROM GROOTGELUK SCHOOL, TURN LEFT ONTO P209 ROAD, ONTO STREET, LEFT INTO KIRKLAND STREET, RIGHT INTO VOORTREKKER		
12.9	2100F62100F500047406 - MANZANA SCHOOL TO NEWCASTLE (TERMI	NUS STREET T	AXI RANK)
	FROM MANZANA SCHOOL ONTO OSIZ 5, LEFT INTO MR483, RIGHT IN STREET, RIGHT INTO VOORTREKKER STREET TO TERMINUS STREE	t taxi rank ne	EWCASTLE AND RETURN.
12.10	2100F62100F500047407 - KOBANE SCHOOL TO NEWCASTLE (TERMIN		
40.44	FROM KABANE SCHOOL, BLAAUBOSCH ONTO P209, LEFT INTO P296 RIGHT INTO VOORTREKKER STREET TO TERMINUS STREET TAXI RA 2000DS24005600042400, COLUMENT TAXI DANK TO LITECTUT TAXID	NK NEWCASTL	
12.11	2202BS2100F600047408 - OSIZWENI TAXI RANK TO UTRECHT TAXI R/ FROM OSIZWENI TAXI RANK, RIGHT INTO MR483, LEFT R34, RIGHT T		XI RANK AND RETURN.
12.12	2100F62100F500047410 - DLANGALALA SHOPPING CENTRE TO NEWC		
	FROM DLANGALALA SHOPPING CENTRE, INVERNESS FARM, ONTO C TURN RIGHT INTO OSIZ2 STREET, TURN LEFT INTO P296 STREET, TU HARDWICK STREET, LEFT INTO HARDING STREET, RIGHT INTO ALLE TO TERMINUS STREET TAXI RANK NEWCASTLE AND RETURN.	)SIZ9 STREET, JRN LEFT INTO	TURN LEFT INTO OD38 STREET, TURN LEFT INTO OSIZ5 STREET, MR483, RIGHT INTO ALBERT WESSELS STREET, TURN RIGHT INTO
12.13	2100F62100F500047411 - MEMEZANI STORE TO NEWCASTLE (TERMIN	NUS STREET TA	XI RANK)
	FROM MEMEZANI STORE, JOHNSTONE FARM, TURN RIGHT INTO MR STREET, LEFT INTO HARDING STREET, RIGHT INTO ALLEN STREET, TERMINUS STREET TAXI RANK NEWCASTLE AND RETURN.	LEFT INTO KIRP	KLAND STREET, RIGHT INTO VOORTREKKER STREET, RIGHT INTO
12.14	2100F62100F500047412 - JAKALASPAN TO NEWCASTLE (TERMINUS S	STREET TAXI RA	NK)
	FROM JAKALASPAN, ENYONINI CHURCH ALONG MR483, LEFT INTO N VOORTREKKER STREET, RIGHT INTO TERMINUS STREET TAXI RANK		



transport

Province of KwaZulu-Natal

Department:

Transport

## GAZETTE

**REGION: ALL** 

2202BS2100F500047413 - OSIZWENI POST OFFICE TO NEWCASTLE (TERMINUS STREET TAXI RANK) 12.15 FROM OSIZWENI POST OFFICE ALONG OSIZ3 STREET, TURN LEFT INTO OB77 STREET, TURN RIGHT INTO OB2 STREET, TURN LEFT INTO OSIZ1 STREET, TURN LEFT INTO OSIZ1 STREET, TURN LEFT INTO MR483, LEFT INTO N11, TURN RIGHT INTO ALLEN STREET, LEFT INTO KIRKLAND STREET, RIGHT INTO VOORTREKKER STREET TO TERMINUS STREET TAXI RANK NEWCASTLE AND RETURN. 2100F62100F500047414 - DICKS FARM (MR483) TO NEWCASTLE (TERMINUS STREET TAXI RANK) 12.16 FROM DICKS FARM IN OSIZWENI ALONG MR483, TURN RIGHT INTO ALBERT WESSELS STREET, TURN RIGHT INTO HARDWICK STREET, TURN LEFT INTO HARDING STREET, RIGHT INTO ALLEN STREET, LEFT INTO KIRKLAND STREET, RIGHT INTO VOORTREKKER STREET, RIGHT INTO TERMINUS STREET TAXI RANK NEWCASTLE AND RETURN 12.17 2100F62100F500047415 - UMNDOZO VILLAGE (MR483) TO NEWCASTLE (TERMINUS STREET TAXI RANK) FROM UMNDOZO VILLAGE MR483, TURN LEFT INTO N11 ROAD RIGHT INTO ALLEN STREET, LEFT INTO KIRKLAND STREET, RIGHT INTO VOORTREKKER STREET, RIGHT INTO TERMINUS STREET TAXI RANK NEWCASTLE AND RETURN. 12.18 2202BS2100F600047418 - OSIZWENI TOP RANK P209 TO KWA-MDAKANE TAXI RANK FROM OSIZWENI TOP RANK P209 ROAD TO KWA-MDAKANE TAXI RANK AND RETURN. 2100F57100LX10047419 - OSIZWENI TO MADADENI 12.19 FROM OSIZWENI TOWNSHIP ALL UNITS TO MADADENI TOWNSHIP ALL SECTIONS AND RETURN. 12.20 2202BS2100F500047420 - OSIZWENI TOP RANK P209 TO NEWCASTLE (TERMINUS STREET TAXI RANK) FROM OSIZWENI TOP RANK P209, ONTO P296 STREET, TURN LEFT INTO MR483, LEFT INTO N11 ROAD, RIGHT INTO ALLEN STREET, INTO KIRKLAND STREET, RIGHT INTO VOORTREKKER STREET, RIGHT TO TERMINUS STREET TAXI RANK NEWCASTLE AND RETURN. 12.21 2202BS2100F500047421 - OSIZWENI HIGH SCHOOL OE27 TO NEWCASTLE (TERMINUS STREET TAXI RANK) FROM OSIZWENI HIGH SCHOOL OE27 STREET, TURN RIGHT INTO P209 ROAD, ONTO P296, TURN LEFT INTO MR483, TURN RIGHT INTO ALBERT WESSELS STREET, TURN RIGHT INTO HARDWICK STREET, LEFT INTO MURCHISON STREET, RIGHT INTO VOORTREKKER STREET TO TERMINUS STREET TAXI RANK NEWCASTLE AND RETURN. 12.22 2202BS2100F500047422 - OSIZWENI HIGH SCHOOL OE27 TO NEWCASTLE (TERMINUS STREET TAXI RANK) FROM OSIZWENI HIGH SCHOOL OE27 STREET, TURN RIGHT OE1 STREET, LEFT OSIZ5 STREET, TURN RIGHT INTO P209 ROAD, ONTO P296 STREET, TURN LEFT INTO MR483, RIGHT INTO ALBERT WESSELS STREET, TURN RIGHT INTO ALLEN STREET, LEFT INTO KIRKLAND STREET, RIGHT INTO VOORTREKKER STREET, RIGHT TO TERMINUS STREET TAXI RANK NEWCASTLE AND RETURN. 12.23 2202BS2202BQ00047423 - BOB SHOPPING CENTRE OSIZ8 TO NEWCASTLE (TERMINUS STREET TAXI RANK) FROM BOB SHOPPING CENTRE OSIZ8 STREET, TURN RIGHT OD17 STREET, TURN LEFT OSIZ9 STREET, LEFT INTO OD38 STREET, RIGHT INTO OSIZ8 STREET, LEFT OSIZ7 STREET, TURN RIGHT OSIZ5 STREET, TURN LEFT INTO MR483, LEFT INTO N11 ROAD, TURN RIGHT INTO ALLEN STREET, KIRKLAND STREET, RIGHT INTO VOORTREKKER STREET, TURN RIGHT TO TERMINUS STREET TAXI RANK NEWCASTLE AND RETURN. 12.24 2100F62100F500047424 - MAKHANYA TAXI RANK OA75 TO NEWCASTLE (TERMINUS STREET) FROM MAKHANYA TAXI RANK IN OSIZWENI ALONG OA75. TURN RIGHT INTO OSIZ3 STREET. TURN LEFT OSIZ1. TURN LEFT INTO MR483. TURN RIGHT NITO ALBERT WESSELS STREET, TURN RIGHT INTO HARDWICK STREET, LEFT INTO HARDING STREET, RIGHT INTO ALLEN STREET, LEFT INTO KIRKLAND STREET, RIGHT INTO VOORTREKKER STREET TO TERMINUS STREET TAXI RANK NEWCASTLE AND RETURN. 12.25 2202BS2100F500047416 - OSIZWENI TAXI RANK OB1 TO NEWCASTLE (TERMINUS STREET TAXI RANK) FROM OSIZWENI TAXI RANK OB1 STREET, TURN LEFT INTO MR483, RIGHT INTO ALBERT WESSELS STREET, RIGHT INTO HARDWICK, LEFT INTO HARDING STREET, RIGHT INTO ALLEN STREET, LEFT INTO KIRKLAND STREET, RIGHT INTO VOORTREKKER STREET, RIGHT INTO TERMINUS STREET TAXI RANK NEWCASTLE AND RETURN. 12.26 2100F62100F500047452 - MAKHANYA TAXI RANK TO NEWCASTLE (TERMINUS STREET TAXI RANK) FROM MAKHANYA TAXI RANK IN OSIZWENI ALONG OA75 STREET, TURN RIGHT INTO OA23 STREET, TURN RIGHT INTO OA1 STREET, TURN LEFT OSIZ3 STREET, TURN RIGHT INTO OB77 STREET, TURN RIGHT INTO OB2 STREET, TURN LEFT INTO OSIZ1 STREET, TURN LEFT INTO MR483, TURN RIGHT INTO ALBERT WESSELS STREET, TURN RIGHT INTO HARDWICK STREET, TURN LEFT INTO HARDING STREET, RIGHT INTO ALLEN STREET, LEFT INTO KIRKLAND STREET, RIGHT INTO VOORTREKKER STREET TO TERMINUS STREET TAXI RANK NEWCASTLE AND RETURN. 2100F62100F500047385 - RAMLAAN STORE TO NEWCASTLE (TERMINUS STREET TAXI RANK) 12.27 FROM RAMLAAN STORE, MAFAHLAWANA VILLAGE ALONG P209 ROAD, ONTO P296 STREET, TURN LEFT INTO MR483, TURN RIGHT INTO ALBERT WESSELS STREET, RIGHT INTO HARDWICK STREET, LEFT INTO HARDING STREET, RIGHT INTO ALLEN STREET, LEFT INTO KIRKLAND STREET, RIGHT INTO VOORTREKKER STREET TO TERMINUS STREET TAXI RANK NEWCASTLE AND RETURN 12.28 2100F62100F500047386 - BOB SHOPPING CENTRE TO NEWCASTLE (TERMINUS STREET TAXI RANK) FROM BOB SHOPPING CENTRE IN OSIZWENI ALONG OSIZ8 STREET, INTO OSIZ10 STREET, TURN LEFT OSIZ9 STREET, ONTO OSIZ7 STREET, TURN RIGHT OSIZ5 STREET, TURN LEFT INTO MR483, TURN RIGHT INTO N11 STREET, TURN LEFT INTO ALBERT WESSELS STREET, RIGHT INTO ALLEN STREET, LEFT INTO KIRKLAND STREET, RIGHT INTO VOORTREKKER STREET, RIGHT INTO TERMINUS STREET TAXI RANK NEWCASTLE AND RETURN 12.29 2100F62100F500047387 - GOODHOPE SUPERMARKET TO NEWCASTLE (TERMINUS STREET TAXI RANK) FROM GOOD HOPE SUPERMARKET, BLAAUBOSCH BRS, TURN INTO BR1, TURN RIGHT INTO MR483, RIGHT INTO ALBERT WESSELS, TURN RIGHT INTO HARDWICK STREET, LEFT INTO HARDING STREET, INTO ALLEN STREET, INTO KIRKLAND, RIGHT INTO VOORTREKKER STREET, RIGHT TO TERMINUS STREET TAXI RANK NEWCASTLE AND RETURN 12.30 2100F62100F500047388 - BOB SHOPPING CENTRE TO NEWCASTLE (TERMINUS STREET TAXI RANK) FROM BOB SHOPPING CENTRE IN OSIZWENI OSIZ 8 STREET, TURN LEFT OC1 STREET, TURN RIGHT OSIZ 5 STREET, TURN LEFT INTO MR483, LEFT INTO N11 ROAD, TURN RIGHT INTO ALLEN STREET, TURN LEFT INTO KIRKLAND STREET, RIGHT INTO VOORTREKKER STREET, RIGHT INTO TERMINUS STREET TAXI RANK NEWCASTLE AND RETURN. 2100F62100F500047389 - KHIZANI TAXI RANK TO NEWCASTLE (TERMINUS STREET TAXI RANK) 12.31 FROM KHIZANI TAXI RANK IN OSIZWENI OSIZ 5 STREET, TURN RIGHT INTO A 075 STREET, TURN RIGHT INTO OSIZ 3 STREET, TURN LEFT OSIZ 1 STREET, TURN LEFT INTO MR483, TURN RIGHT INTO ALBERT WESSELS STREET, TURN RIGHT INTO HARDWICK STREET, LEFT INTO HARDING STREET, RIGHT INTO ALLEN STREET, TURN LEFT INTO KIRKLAND STREET, INTO VOORTREKKER STREET, RIGHT TO TERMINUS STREET TAXI RANK NEWCASTLE AND RETURN

		<b>transport</b> Department: Transport Province of KwaZulu-Natal	GAZETTE LGKZNG40-2020-JAN REGION: ALL
12.32	2202BQ2206LS1	0189243 - NEWCASTLE TO DURBAN	
		HEN TURNS LEFT INTO ALICE STREET THEN TURNS LEFT INT	HT INTO ALLEN STREET THEN TURNS RIGHT INTO N11 THEN TURNS O ALBERT STREET THEN TURNS RIGHT INTO UMGENI ROAD DURBAN
12.33	2202BQ22076I10	189247 - NEWCASTLE TO NONGOMA	
		483 THEN TURNS RIGHT INTO R34 THEN TURNS LEFT INTO R	HT INTO ALLEN STREET THEN TURNS LEFT INTO N11 THEN TURNS 33 THEN ONTO R69 THEN TURNS RIGHT INTO R618 TO NONGOMA TAXI
12.34	2202BQ2207J810	0189248 - NEWCASTLE TO PAULPIETERSBURG	
			HT INTO ALLEN THEN TURNS LEFT INTO N11 THEN TURN LEFT INTO RIGHT INTO DUMBE TAXI RANK IN PAUL PIETERSBURG AND RETURN.
12.35	2202BQ2202BQ0	00189240 - UTRECHT TO NEWCASTLE	
		T TAXI RANK INTO R34 THEN INTO MR483 THEN INTO N11 THE TREET TAXI RANK IN NEWCASTLE.	N INTO ALLEN STREET THEN RIGHT INTO VOORTREKKER STREET THEN
12.36	2202BQ2207GY1	0189245 - NEWCASTLE TO NQUTHU	
		TLE TAXI RANK TURN LEFT INTO KIRKLAND THEN TURNS RIG 483 THEN TURNS RIGHT INTO R34 ONTO NKANDE ROAD TO N	HT INTO ALLEN STREET THEN TURNS LEFT INTO N11 THEN TURNS IQUTHU TAXI RANK AND RETURN.
12.37	2202BQ2207XJ1	0189246 - NEWCASTLE TO EMPANGENI	
		TLE TAXI RANK, TURN LEFT INTO KIRKLAND STREET THEN TU 483 THEN TURN RIGHT INTO R34 THEN TO THE TAXI RANK IN	JRN RIGHT INTO ALLEN STREET THEN TURN LEFT INTO N11 THEN TURN EMPANGENI AND RETURN.
12.38	2100F521004P10	0047400 - NEWCASTLE TO PIETERMARITZBURG	
		TLE TAXI RANK, LEFT KIRKLAND, RIGHT ALLEN STREET, RIGH 3URG TAXI RANK AND RETURN.	IT N11, LEFT INTO N3 RIGHT INTO CHURCH STREET TO

~	<b>transport</b> Department:         Transport         Province of KwaZulu-Natal		GAZETTE LGKZNG40-2020-JAN REGION: ALL
1)	Application Number: APP0120991	2)	Gazette Number: LGKZNG40-2020-JAN
3)	Applicant: BE NGCOBO ID NO. 6010075761083 Association: OSIZWENI UTRECHT B.TAXI ASSOCIATION	4)	Applicant Address: PO BOX 50487 OSIZWENI 2952
5)	Existing Licence Holder: TM NGCOBO ID NO. 2910240142081	6)	Existing Licence Holder Address: P.O. BOX 50487 OSIZWENI KWA-ZULU NATAL 2952
7)	Type of application: NORMAL TRANSFER	8)	Operating Licence Number: LGKZN0103000388
9)	Vehicle Type: MINIBUS	0, 10)	1 X 15 (SEATED) + 0 (STANDING)
11)	Region: AMAJUBA	10)	
12.1	2100F52100NE10047395 - NEWCASTLE TO EMPANGENI		
	FROM NEWCASTLE TAXI RANK TURN LEFT INTO KIRKLAND STREE MR483, TURN RIGHT INTO R34, INTO THE TAXI RANK IN EMPANGEN		NTO ALLEN STREET, TURN LEFT INTO N11, TURN RIGHT INTO
12.2	2100F52100GN10047396 - NEWCASTLE TO NQUTHU		
	FROM NEWCASTLE TAXI RANK LEFT KIRKLAND RIGHT ALLEN STRE RANK AND RETURN.	ET LEFT N11 RI	GHT MR483 RIGHT R34 ONTO NKANDE ROAD TO NQUTHU TAXI
12.3	2100F52100M110047397 - NEWCASTLE TO DUMBE FROM NEWCASTLE TAXI RANK, LEFT KIRKLAND RIGHT ALLEN LEFT	N11 LEFT MR48	3 RIGHT R34 LEFT R33 RIGHT DUMBE TAXI RANK IN
12.4	PAULPIETERSBURG AND RETURN. 2100F521004R10047398 - NEWCASTLE TO VRYHEID		
	FROM NEWCASTLE TAXI RANK, LEFT INTO KIRKLAND RIGHT ALLEN	I STREET LEFT N	IR483 RIGHT R34 LEFT R33 LEFT TO R33 VRYHEID TAXI RANK AND
12.5	2100F52100H310047399 - NEWCASTLE TO DURBAN		
	FROM NEWCASTLE TAXI RANK, LEFT KIRKLAND, RIGHT ALLEN STF RIGHT TO UMGENI ROAD DURBAN TAXI RANK AND RETURN.	EET, RIGHT N11	LEFT N3, LEFT INTO ALICE STREET LEFT INTO ALBERT STREET
12.6	2202BQ2207BP10189241 - NEWCASTLE TO DUNDEE		
	FROM NEWCASTLE TAXI RANK, LEFT KIRKLAND, RIGHT ALLEN STR	EET, RIGHT N11	LEFT R621 LEFT R68 TO DUNDEE TAXI RANK AND RETURN
12.7	2100F521003Q10047401 - NEWCASTLE TO DUNDEE		
12.1			
12.7	FROM NEWCASTLE TAXI RANK, LEFT KIRKLAND RIGHT ALLEN STR	EET RIGHT N11 L	EFT R621 LEFT R68 TO DUNDEE TAXI RANK AND RETURN.
	FROM NEWCASTLE TAXI RANK, LEFT KIRKLAND RIGHT ALLEN STR           2100F521003Q10047402 - UTRECHT TO NEWCASTLE	EET RIGHT N11 I	EFT R621 LEFT R68 TO DUNDEE TAXI RANK AND RETURN.
12.8	2100F521003Q10047402 - UTRECHT TO NEWCASTLE FROM UTRECHT TAXI RANK INTO R34, INTO MR483, INTO N11, INTO	ALLEN STREET	
12.8	2100F521003Q10047402 - UTRECHT TO NEWCASTLE FROM UTRECHT TAXI RANK INTO R34, INTO MR483, INTO N11, INTO RANK IN NEWCASTLE.	) ALLEN STREET RANK	RIGHT INTO VOORTREKKER STREET TO TERMINAS STREET TAXI
12.8 12.9	2100F521003Q10047402 - UTRECHT TO NEWCASTLE FROM UTRECHT TAXI RANK INTO R34, INTO MR483, INTO N11, INTO RANK IN NEWCASTLE. 2202BS2100F600047408 - OSIZWENI TAXI RANK TO UTRECHT TAXI I	) ALLEN STREET RANK TO UTRECHT TA	RIGHT INTO VOORTREKKER STREET TO TERMINAS STREET TAXI XI RANK AND RETURN.
12.8 12.9	2100F521003Q10047402 - UTRECHT TO NEWCASTLE FROM UTRECHT TAXI RANK INTO R34, INTO MR483, INTO N11, INTO RANK IN NEWCASTLE. 2202BS2100F600047408 - OSIZWENI TAXI RANK TO UTRECHT TAXI I FROM OSIZWENI TAXI RANK, RIGHT INTO MR483, LEFT R34, RIGHT	) ALLEN STREET RANK TO UTRECHT TA (TERMINUS STR INTO OB77 STRE LEFT INTO N11,	RIGHT INTO VOORTREKKER STREET TO TERMINAS STREET TAXI XI RANK AND RETURN. EET TAXI RANK) EET, TURN RIGHT INTO OB2 STREET, TURN LEFT INTO OSIZ1 TURN RIGHT INTO ALLEN STREET, LEFT INTO KIRKLAND STREET,
12.8 12.9 12.10	2100F521003Q10047402 - UTRECHT TO NEWCASTLE FROM UTRECHT TAXI RANK INTO R34, INTO MR483, INTO N11, INTO RANK IN NEWCASTLE. 2202BS2100F600047408 - OSIZWENI TAXI RANK TO UTRECHT TAXI I FROM OSIZWENI TAXI RANK, RIGHT INTO MR483, LEFT R34, RIGHT 2202BS2100F500047413 - OSIZWENI POST OFFICE TO NEWCASTLE FROM OSIZWENI POST OFFICE ALONG OSIZ3 STREET, TURN LEFT STREET, TURN LEFT INTO OSIZ1 STREET, TURN LEFT INTO MR483,	) ALLEN STREET RANK TO UTRECHT TA (TERMINUS STR INTO OB77 STRR LEFT INTO N11, RANK NEWCASTI	RIGHT INTO VOORTREKKER STREET TO TERMINAS STREET TAXI XI RANK AND RETURN. EET TAXI RANK) EET, TURN RIGHT INTO OB2 STREET, TURN LEFT INTO OSIZ1 TURN RIGHT INTO ALLEN STREET, LEFT INTO KIRKLAND STREET,
12.8 12.9 12.10	2100F521003Q10047402 - UTRECHT TO NEWCASTLE FROM UTRECHT TAXI RANK INTO R34, INTO MR483, INTO N11, INTO RANK IN NEWCASTLE. 2202BS2100F600047408 - OSIZWENI TAXI RANK TO UTRECHT TAXI I FROM OSIZWENI TAXI RANK, RIGHT INTO MR483, LEFT R34, RIGHT 2202BS2100F500047413 - OSIZWENI POST OFFICE TO NEWCASTLE FROM OSIZWENI POST OFFICE ALONG OSIZ3 STREET, TURN LEFT STREET, TURN LEFT INTO OSIZ1 STREET, TURN LEFT INTO MR483, RIGHT INTO VOORTREKKER STREET TO TERMINUS STREET TAXI F	ALLEN STREET RANK TO UTRECHT TA (TERMINUS STR INTO OB77 STRE LEFT INTO N11, RANK NEWCASTI ANE TAXI RANK	RIGHT INTO VOORTREKKER STREET TO TERMINAS STREET TAXI XI RANK AND RETURN. EET TAXI RANK) EET, TURN RIGHT INTO OB2 STREET, TURN LEFT INTO OSIZ1 TURN RIGHT INTO ALLEN STREET, LEFT INTO KIRKLAND STREET, E AND RETURN.
12.8 12.9 12.10 12.11	2100F521003Q10047402 - UTRECHT TO NEWCASTLE FROM UTRECHT TAXI RANK INTO R34, INTO MR483, INTO N11, INTO RANK IN NEWCASTLE. 2202BS2100F600047408 - OSIZWENI TAXI RANK TO UTRECHT TAXI I FROM OSIZWENI TAXI RANK, RIGHT INTO MR483, LEFT R34, RIGHT 2202BS2100F500047413 - OSIZWENI POST OFFICE TO NEWCASTLE FROM OSIZWENI POST OFFICE ALONG OSIZ3 STREET, TURN LEFT STREET, TURN LEFT INTO OSIZ1 STREET, TURN LEFT INTO VOORTREKKER STREET TO TERMINUS STREET TAXI F 2202BS2100F600047418 - OSIZWENI TOP RANK P209 TO KWA-MDAK	ALLEN STREET RANK TO UTRECHT TA (TERMINUS STR INTO OB77 STRE LEFT INTO N11, RANK NEWCASTI ANE TAXI RANK	RIGHT INTO VOORTREKKER STREET TO TERMINAS STREET TAXI XI RANK AND RETURN. EET TAXI RANK) EET, TURN RIGHT INTO OB2 STREET, TURN LEFT INTO OSIZ1 TURN RIGHT INTO ALLEN STREET, LEFT INTO KIRKLAND STREET, E AND RETURN.
12.8 12.9 12.10 12.11	2100F521003Q10047402 - UTRECHT TO NEWCASTLE FROM UTRECHT TAXI RANK INTO R34, INTO MR483, INTO N11, INTO RANK IN NEWCASTLE. 2202BS2100F600047408 - OSIZWENI TAXI RANK TO UTRECHT TAXI I FROM OSIZWENI TAXI RANK, RIGHT INTO MR483, LEFT R34, RIGHT 2202BS2100F500047413 - OSIZWENI POST OFFICE TO NEWCASTLE FROM OSIZWENI POST OFFICE ALONG OSIZ3 STREET, TURN LEFT STREET, TURN LEFT INTO OSIZ1 STREET, TURN LEFT INTO MR483, RIGHT INTO VOORTREKKER STREET TO TERMINUS STREET TAXI F 2202BS2100F600047418 - OSIZWENI TOP RANK P209 TO KWA-MDAK FROM OSIZWENI TOP RANK P209 ROAD TO KWA-MDAKANE TAXI R	ALLEN STREET RANK TO UTRECHT TA (TERMINUS STR INTO 0B77 STRR LEFT INTO N11, ANK NEWCASTI ANE TAXI RANK ANK AND RETUR	,RIGHT INTO VOORTREKKER STREET TO TERMINAS STREET TAXI XI RANK AND RETURN. EET TAXI RANK) EET, TURN RIGHT INTO OB2 STREET, TURN LEFT INTO OSIZ1 TURN RIGHT INTO ALLEN STREET, LEFT INTO KIRKLAND STREET, E AND RETURN. N.
12.8 12.9 12.10 12.11 12.12	2100F521003Q10047402 - UTRECHT TO NEWCASTLE FROM UTRECHT TAXI RANK INTO R34, INTO MR483, INTO N11, INTO RANK IN NEWCASTLE. 2202BS2100F600047408 - OSIZWENI TAXI RANK TO UTRECHT TAXI I FROM OSIZWENI TAXI RANK, RIGHT INTO MR483, LEFT R34, RIGHT 2202BS2100F500047413 - OSIZWENI POST OFFICE TO NEWCASTLE FROM OSIZWENI POST OFFICE ALONG OSIZ3 STREET, TURN LEFT STREET, TURN LEFT INTO OSIZ1 STREET, TURN LEFT STREET, TURN LEFT INTO OSIZ1 STREET, TURN LEFT 2202BS2100F600047418 - OSIZWENI TOP RANK P209 TO KWA-MDAK FROM OSIZWENI TOP RANK P209 ROAD TO KWA-MDAKANE TAXI R 2100F57100LX10047419 - OSIZWENI TO MADADENI	ALLEN STREET RANK TO UTRECHT TA (TERMINUS STR INTO OB77 STRI LEFT INTO N11, ANK NEWCASTI ANK AND RETUR ANK AND RETUR	,RIGHT INTO VOORTREKKER STREET TO TERMINAS STREET TAXI XI RANK AND RETURN. EET TAXI RANK) EET, TURN RIGHT INTO OB2 STREET, TURN LEFT INTO OSIZ1 TURN RIGHT INTO ALLEN STREET, LEFT INTO KIRKLAND STREET, E AND RETURN. N. ND RETURN.
12.8 12.9 12.10 12.11 12.12	2100F521003Q10047402 - UTRECHT TO NEWCASTLE         FROM UTRECHT TAXI RANK INTO R34, INTO MR483, INTO N11, INTO         RANK IN NEWCASTLE.         2202BS2100F600047408 - OSIZWENI TAXI RANK TO UTRECHT TAXI I         FROM OSIZWENI TAXI RANK, RIGHT INTO MR483, LEFT R34, RIGHT         2202BS2100F600047408 - OSIZWENI TOST OFFICE TO NEWCASTLE         FROM OSIZWENI TAXI RANK, RIGHT INTO MR483, LEFT R34, RIGHT         2202BS2100F500047413 - OSIZWENI POST OFFICE TO NEWCASTLE         FROM OSIZWENI POST OFFICE ALONG OSIZ3 STREET, TURN LEFT         STREET, TURN LEFT INTO OSIZ1 STREET, TURN LEFT         STREET, TURN LEFT INTO OSIZ1 STREET, TURN LEFT         STREET, TURN LEFT INTO OSIZI STREET TAXI,         2202BS2100F600047418 - OSIZWENI TOP RANK P209 TO KWA-MDAK         FROM OSIZWENI TOP RANK P209 ROAD TO KWA-MDAKANE TAXI R         2100F57100LX10047419 - OSIZWENI TO MADADENI         FROM OSIZWENI TOWNSHIP ALL UNITS TO MADADENI TOWNSHIP	ALLEN STREET RANK TO UTRECHT TA (TERMINUS STR INTO OB77 STRE LEFT INTO N11, RANK NEWCASTI ANE TAXI RANK ANK AND RETUR ALL SECTIONS A TLE (TERMINUS BHT INTO OSIZ3 REET, LEFT INTO	RIGHT INTO VOORTREKKER STREET TO TERMINAS STREET TAXI XI RANK AND RETURN. EET TAXI RANK) EET, TURN RIGHT INTO OB2 STREET, TURN LEFT INTO OSIZ1 TURN RIGHT INTO ALLEN STREET, LEFT INTO KIRKLAND STREET, E AND RETURN. N. N. ND RETURN. STREET) STREET, TURN LEFT OSIZ1, TURN LEFT INTO MR483, TURN RIGHT D HARDING STREET, RIGHT INTO ALLEN STREET, LEFT INTO
12.8 12.9 12.10 12.11 12.12 12.13	2100F521003Q10047402 - UTRECHT TO NEWCASTLE FROM UTRECHT TAXI RANK INTO R34, INTO MR483, INTO N11, INTO RANK IN NEWCASTLE. 2202BS2100F600047408 - OSIZWENI TAXI RANK TO UTRECHT TAXI I FROM OSIZWENI TAXI RANK, RIGHT INTO MR483, LEFT R34, RIGHT 2202BS2100F500047413 - OSIZWENI POST OFFICE TO NEWCASTLE FROM OSIZWENI POST OFFICE ALONG OSIZ3 STREET, TURN LEFT STREET, TURN LEFT INTO OSIZ1 STREET, TURN LEFT STREET, TURN LEFT INTO OSIZ1 STREET, TURN LEFT 2202BS2100F600047418 - OSIZWENI TOP RANK P209 TO KWA-MDAK FROM OSIZWENI TOP RANK P209 ROAD TO KWA-MDAKANE TAXI R 2100F57100LX10047419 - OSIZWENI TO MADADENI FROM OSIZWENI TOWNSHIP ALL UNITS TO MADADENI TOWNSHIP 2100F62100F500047424 - MAKHANYA TAXI RANK OA75 TO NEWCAS FROM MAKHANYA TAXI RANK IN OSIZWENI ALONG OA75, TURN RIG INTO ALBERT WESSELS STREET, TURN RIGHT INTO HARDWICK ST	ALLEN STREET RANK TO UTRECHT TA (TERMINUS STR LEFT INTO N11, RANK NEWCASTI ANE TAXI RANK ANK AND RETUR ALL SECTIONS A TLE (TERMINUS SHT INTO OSIZ3 REET, LEFT INTO INUS STREET TA	RIGHT INTO VOORTREKKER STREET TO TERMINAS STREET TAXI XI RANK AND RETURN. EET TAXI RANK) EET, TURN RIGHT INTO OB2 STREET, TURN LEFT INTO OSIZ1 TURN RIGHT INTO ALLEN STREET, LEFT INTO KIRKLAND STREET, E AND RETURN. N. N. N. N. N. STREET) STREET, TURN LEFT OSIZ1, TURN LEFT INTO MR483, TURN RIGHT D HARDING STREET, RIGHT INTO ALLEN STREET, LEFT INTO XI RANK NEWCASTLE AND RETURN.
12.8 12.9 12.10 12.11 12.12	2100F521003Q10047402 - UTRECHT TO NEWCASTLE FROM UTRECHT TAXI RANK INTO R34, INTO MR483, INTO N11, INTO RANK IN NEWCASTLE. 2202BS2100F600047408 - OSIZWENI TAXI RANK TO UTRECHT TAXI I FROM OSIZWENI TAXI RANK, RIGHT INTO MR483, LEFT R34, RIGHT 2202BS2100F500047413 - OSIZWENI POST OFFICE TO NEWCASTLE FROM OSIZWENI POST OFFICE ALONG OSIZ3 STREET, TURN LEFT STREET, TURN LEFT INTO OSIZ1 STREET, TURN LEFT INTO MR483, RIGHT INTO VOORTREKKER STREET TO TERMINUS STREET TAXI F 2202BS2100F600047418 - OSIZWENI TOP RANK P209 TO KWA-MDAK FROM OSIZWENI TOP RANK P209 ROAD TO KWA-MDAKANE TAXI R 2100F57100LX10047419 - OSIZWENI TO MADADENI FROM OSIZWENI TOWNSHIP ALL UNITS TO MADADENI FROM OSIZWENI TOWNSHIP ALL UNITS TO MADADENI TOWNSHIP. 2100F62100F500047424 - MAKHANYA TAXI RANK OA75 TO NEWCAS FROM MAKHANYA TAXI RANK IN OSIZWENI ALONG OA75, TURN RIC INTO ALBERT WESSELS STREET, TURN RIGHT INTO HARDWICK ST KIRKLAND STREET, RIGHT INTO VOORTREKKER STREET TO TERM	ALLEN STREET RANK TO UTRECHT TA (TERMINUS STR INTO OB77 STR ILEFT INTO N11, XANK NEWCASTI ANE TAXI RANK ANK AND RETUR ALL SECTIONS A TLE (TERMINUS SHT INTO OSIZ3 REET, LEFT INT INUS STREET TA ERMINUS STREET STREET, TURN I STREET, TURN LEF	RIGHT INTO VOORTREKKER STREET TO TERMINAS STREET TAXI XI RANK AND RETURN. EET TAXI RANK) EET TAXI RANK) EET, TURN RIGHT INTO OB2 STREET, TURN LEFT INTO OSIZ1 TURN RIGHT INTO ALLEN STREET, LEFT INTO KIRKLAND STREET, E AND RETURN. N. N. N. ND RETURN. STREET, TURN LEFT OSIZ1, TURN LEFT INTO MR483, TURN RIGHT D HARDING STREET, RIGHT INTO ALLEN STREET, LEFT INTO XI RANK NEWCASTLE AND RETURN. ET TAXI RANK) O OA23 STREET, TURN RIGHT INTO OA1 STREET, TURN LEFT OSIZ2 LEFT INTO OSIZ1 STREET, TURN LEFT INTO MR483, TURN RIGHT T INTO HARDING STREET, TURN LEFT INTO MR483, TURN RIGHT T INTO HARDING STREET, TURN LEFT INTO MR483, TURN RIGHT
12.8 12.9 12.10 12.11 12.12	2100F521003Q10047402 - UTRECHT TO NEWCASTLE FROM UTRECHT TAXI RANK INTO R34, INTO MR483, INTO N11, INTO RANK IN NEWCASTLE. 2202BS2100F600047408 - OSIZWENI TAXI RANK TO UTRECHT TAXI I FROM OSIZWENI TAXI RANK, RIGHT INTO MR483, LEFT R34, RIGHT 2202BS2100F500047413 - OSIZWENI POST OFFICE TO NEWCASTLE FROM OSIZWENI POST OFFICE ALONG OSIZ3 STREET, TURN LEFT STREET, TURN LEFT INTO OSIZ1 STREET, TURN LEFT INTO MR483, RIGHT INTO VOORTREKKER STREET TO TERMINUS STREET TAXI R 2202BS2100F600047418 - OSIZWENI TOP RANK P209 TO KWA-MDAK FROM OSIZWENI TOP RANK P209 ROAD TO KWA-MDAKANE TAXI R 2100F57100LX10047419 - OSIZWENI TO MADADENI FROM OSIZWENI TOP RANK P209 ROAD TO KWA-MDAKANE TAXI R 2100F62100F500047424 - MAKHANYA TAXI RANK OA75 TO NEWCAS FROM MAKHANYA TAXI RANK IN OSIZWENI ALONG OA75, TURN RIG INTO ALBERT WESSELS STREET, TURN RIGHT INTO HARDWICK ST KIRKLAND STREET, RIGHT INTO VOORTREKKER STREET TO TERM 2100F62100F500047452 - MAKHANYA TAXI RANK TO NEWCASTLE ( FROM MAKHANYA TAXI RANK IN OSIZWENI ALONG OA75 STREET, STREET, TURN RIGHT INTO OB77 STREET, TURN RIGHT INTO HARDWICK ST KIRKLAND A TAXI RANK IN OSIZWENI ALONG OA75 STREET, STREET, TURN RIGHT INTO OB77 STREET, TURN RIGHT INTO OB2 INTO ALBERT WESSELS STREET, TURN RIGHT INTO HARDWICK ST COM MAKHANYA TAXI RANK IN OSIZWENI ALONG OA75 STREET, STREET, TURN RIGHT INTO OB7 STREET, TURN RIGHT INTO OB77 STREET, TURN RIGHT INTO OB2 INTO ALBERT WESSELS STREET, TURN RIGHT INTO HARDWICK ST	ALLEN STREET RANK TO UTRECHT TA (TERMINUS STR INTO OB77 STR ILEFT INTO N11, XANK NEWCASTI ANE TAXI RANK ANK AND RETUR ALL SECTIONS A TLE (TERMINUS SHT INTO OSIZ3 REET, LEFT INT INUS STREET TA ERMINUS STREET STREET, TURN I STREET, TURN LEF	RIGHT INTO VOORTREKKER STREET TO TERMINAS STREET TAXI XI RANK AND RETURN. EET TAXI RANK) EET TAXI RANK) EET, TURN RIGHT INTO OB2 STREET, TURN LEFT INTO OSIZ1 TURN RIGHT INTO ALLEN STREET, LEFT INTO KIRKLAND STREET, E AND RETURN. N. N. N. N. N. N. N. N. N. N. N. N. N

		transport Department:		GAZETTE LGKZNG40-2020-JAN	
4	ALGORITUDE SALIS	Transport <b>Province of KwaZulu-Natal</b>		REGION: ALL	
1)	Application Nun	nber: APP0120999	2)	Gazette Number: LGKZNG40-2020-JAN	
3)	Applicant: MT MTHETHWA ID NO. 6807075844086 Association: ST WENDOLINS KLAARWATER TAXI OWNERS ASS.		4)	Applicant Address: 33 INTAKE ROAD MAGINA MARIANHILL	
5)	Existing Licence ID NO. NOT APF	e Holder: NOT APPLICABLE PLICABLE	6)	3610 Existing Licence Holder Address: NOT APPLICABLE	
7)	Type of applicat	tion: NEW OPERATING LICENCE	8)	Operating Licence Number: LGKZN1503000207	
9)	Vehicle Type: M	INIBUS TAXI	10)	1 X 9-16 (SEATED) + 0 (STANDING)	
11)	Region: DURBA	Region: DURBAN WEST			
12.1	2206R62206RK0	2206R62206RK00051171 - ST WENDOLINS TO PINETOWN			
	FROM APPROVED TAXI RANK IN ST WENDOLINS TURN RIGHT INTO M1 (RICHMOND ROAD) TURN LEFT INTO ABBOT FRANCIS ROAD, TURN RIGHT INTO HOSPITAL ROAD, LEFT INTO MARIANHILL HOSPITAL TAXI RANK AND BACK INTO HOSPITAL ROAD, TURN LEFT INTO ABBOT FRANCIS ROAD, TURN LEFT INTO M1 (RICHMOND ROAD) TURN LEFT INTO WESTMEAD ROAD, TURN RIGHT INTO CIRCUIT ROAD, TURN RIGHT INTO CLARK ROAD, TURN RIGHT INTO ALEXANDER ROAD, TURN LEFT INTO M1 (RICHMOND ROAD) BECOMING OLD MAIN ROAD, TURN RIGHT INTO ANDERSON ROAD STRAIGHT INTO ANDERSON TAXI RANK AND BACK TO ST WENDOLINS TAXI RANK. FROM ST WENDOLINS TAXI RANK ALONG KLAARWATER ROAD TO KLAARWATER, TURN RIGHT INTO INTAKE ROAD, TURN LEFT INTO M1 (RICHMOND				
	ROAD), TURN LE HOSPITAL ROAD INTO CIRCUIT R MAIN ROAD, TUI	ROAD, TURN LEFT INTO ABBOT FRANCIS ROAD, TURN RIGHT INTO HOSPITAL ROAD, LEFT INTO MARIANHILL HOSPITAL ROAD, TURN LEFT INTO ABBOT FRANCIS ROAD, TURN LEFT INTO MARIANHILL HOSPITAL ROAD, TURN KAND BACK INTO HOSPITAL ROAD, TURN LEFT INTO ABBOT FRANCIS ROAD, TURN LEFT INTO MARIANHILL HOSPITAL ROAD, TURN RIGHT INTO CIRCUIT ROAD, TURN LEFT INTO MARIANHILL HOSPITAL ROAD, TURN RIGHT INTO CIRCUIT ROAD, TURN RIGHT INTO CLARK ROAD, TURN RIGHT INTO ALEXANDER ROAD, TURN LEFT INTO MI (RICHMOND ROAD) BECOMING OLD MAIN ROAD, TURN RIGHT INTO ANDERSON ROAD STRAIGHT INTO ANDERSON TAXI RANK AND BACK TO KLAARWATER TAXI RANK AND ST WENDOLINS TAXI RANK.			
	FROM ST WENDOLINS TAXI RANK INTO KLAARWATER ROAD, RIGHT INTO DERMAT ROAD TO LUGANDA, TURN LEFT INTO INTAKE ROAD, TURN LEFT INTO M1 (RICHMOND ROAD), TURN LEFT INTO ABBOT FRANCIS ROAD, TURN RIGHT INTO HOSPITAL ROAD, LEFT INTO MARIANHILL HOSPITAL TAXI RANK AND BACK INTO HOSPITAL ROAD, TURN LEFT INTO ABBOT FRANCIS ROAD, TURN LEFT INTO M1 (RICHMOND ROAD) TURN LEFT INTO WESTMEAD ROAD, TURN RIGHT INTO CIRCUIT ROAD, TURN RIGHT INTO CLARK ROAD, TURN RIGHT INTO ALEXANDER ROAD, TURN LEFT INTO M1 (RICHMOND ROAD) BECOMING OLD MAIN ROAD, TURN RIGHT INTO ANDERSON ROAD STRAIGHT INTO ANDERSON TAXI RANK AND BACK INTO LUGAND TAXI RANK KLAARWATER TAXI RANK AND ST WENDOLINS TAXI RANK.				
	TURN LEFT INTO HOSPITAL TAXI INTO WESTMEA M1 (RICHMOND	FROM ST WENDOLINS TAXI RANK TO WELDEDATCH WEST INTO DERMAT ROAD TURN RIGHT TO THORNTREE AVENUE JOINING SAVANNA DRIVE, TURN LEFT INTO M1 (RICHMOND ROAD) TURN LEFT INTO ABBOT FRANCIS ROAD, TURN RIGHT INTO HOSPITAL ROAD, LEFT INTO MARIANHILL HOSPITAL TAXI RANK AND BACK INTO HOSPITAL ROAD, TURN LEFT INTO ABBOT FRANCIS ROAD, TURN LEFT INTO MI (RICHMOND ROAD) TURN LEFT INTO WESTMEAD ROAD, TURN RIGHT INTO CIRCUIT ROAD, TURN RIGHT INTO CLARK ROAD, TURN RIGHT INTO ALEXANDER ROAD, TURN LEFT INTO M1 (RICHMOND ROAD) BECOMING OLD MAIN ROAD.			
12.2	2206R621004R00048151 - ST WENDOLINS - DURBAN VIA JACOBS				
	FROM ST WENDOLINS TAXI RANK TO WELBEDATCH WEST INTO DERMAR ROAD TURN RIGHT INTO THORNTREE AVENUE JOINING SAVANNA DRIVE, TURN RIGHT INTO M1 (HIGGINSON HIGHWAY), TURN LEFT INTO SOUTH COAST ROAD (R102) TURN LEFT INTO BARRIER LANE, TURN LEFT INTO QUALITY STREET, TURN LEFT INTO BALFOUR ROAD INTO JACOBS ROAD, TURN RIGHT INTO M4 PROCEED TO DURBAN, TURN LEFT INTO SMITH STREET, TURN RIGHT INTO WARWICK AVENUE TAXI RANK NO.107 WARWICK AVENUE AND RETURN TO ST WENDOLINS TAXI RANK.				
12.3	2206R621004R00	2206R621004R00048150 - ST WENDOLINS TO DURBAN			
		2.1 FROM APPROVED TAXI RANK IN ST WENDOLINS, TURN RIGHT INTO M1 (RICHMOND ROAD) TURN RIGHT INTO N3 TURN LEFT INTO OLD DUCHT ROAD, TURN RIGHT INTO MARKET ROAD, RIGHT INTO SERVICE ROAD BEHIND ENGLISH MARKET, RIGHT INTO WARWICK AVENUE RANK NO.107 AND RETURN.			
	TURN LEFT INTO STREET, TURN I	2.2 FROM ST WENDOLINS TAXI RANK ALONG KLAARWATER ROAD TO KLAARWATER, TURN LEFT INTO M1 (RICHMOND ROAD) TURN RIGHT INTO N3 TURN LEFT INTO OLD DUTCH ROAD, JOINING ALICE STREET TURN RIGHT INTO SOLDIERS WAY, RIGHT INTO PINE STREET, TURN RIGHT INTO RUSSE STREET, TURN LEFT INTO LEOPOLD STREET, LEFT MARKET ROAD, RIGHT SERVICE ROAD TO ENGLISH MARKET, RIGHT INTO WARWICK AVENUE RANK NO.107 AND BACK TO KLAARWATER AND ST WENDOLINS TAXI RANK.			
	RIGHT INTO N3,	2.3 FROM ST WENDOLINS TAXI RANK ALONG KLAARWATER ROAD, DERMAT ROAD TO LUGANDA, TURN LEFT INTO INTAKE ROAD, TURN LEFT M1 TURN RIGHT INTO N3, TURN LEFT INTO OLD DUTCH ROAD, RIGHT MARKET ROAD, RIGHT SERVICE ROAD BEHIND ENGLISH MARKET, TURN LEFT INTO WARWICK PLACE PROCEED TO TAXI RANK NO.107 AND BACK TO LUGANDA AND ST WENDOLINS TAXI RANK.			
	SAVANNA DRIVE TURN RIGHT IN SERVICE ROAD	2.4 FROM ST WENDOLINS TAXI RANK TO WELBEDATCH WEST INTO DERMAT ROAD TO LUGANDA TURN RIGHT INTO THORNTREE AVENUE JOINING SAVANNA DRIVE, TURN RIGHT INTO M1, TURN LEFT INTO HANS DETTMAN HIGHWAY (M34) INTO LIMPUS ROAD, LEFT INTO (M5) UNDERWOOD ROAD, TURN RIGHT INTO STAPLETON ROAD, TURN RIGHT M13, TURN LEFT INTO N3, TURN LEFT INTO OLD DUTCH ROAD, RIGHT MARKET ROAD, RIGHT SERVICE ROAD BEHIND ENGLISH MARKET, RIGHT INTO WARWICK AVENUE TAXI RANK NO.107 AND BACK TO WELBEDATCH WEST AND ST WENDOLINS TAXI RANK.			

This gazette is also available free online at www.gpwonline.co.za

Printed by and obtainable from the Government Printer, Bosman Street, Private Bag X85, Pretoria, 0001. Contact Centre Tel: 012-748 6200. eMail: info.egazette@gpw.gov.za Publications: Tel: (012) 748 6053, 748 6061, 748 6065