

KwaZulu-Natal Province KwaZulu-Natal Provinsie

Isifundazwe saKwaZulu-Natali

Provincial Gazette • Provinsiale Koerant • Igazethi Yesifundazwe


(Registered at the post office as a newspaper) • (As 'n nuusblad by die poskantoor geregistreer) (Irejistiwee njengephephandaba eposihhovisi)

PIETERMARITZBURG

Vol. 14

20 FEBRUARY 2020 20 FEBRUARIE 2020 20 KUNHLOLANJA 2020 No. 2166

Part 1 of 4



IMPORTANT NOTICE OF OFFICE RELOCATION



government printing Department: Government Printing Works REPUBLIC OF SOUTH AFRICA

Private Bag X85, PRETORIA, 0001 149 Bosman Street, PRETORIA Tel: 012 748 6197, Website: www.gpwonline.co.za

URGENT NOTICE TO OUR VALUED CUSTOMERS: PUBLICATIONS OFFICE'S RELOCATION HAS BEEN TEMPORARILY SUSPENDED.

Please be advised that the GPW Publications office will no longer move to 88 Visagie Street as indicated in the previous notices.

The move has been suspended due to the fact that the new building in 88 Visagie Street is not ready for occupation yet.

We will later on issue another notice informing you of the new date of relocation.

We are doing everything possible to ensure that our service to you is not disrupted.

As things stand, we will continue providing you with our normal service from the current location at 196 Paul Kruger Street, Masada building.

Customers who seek further information and or have any questions or concerns are free to contact us through telephone 012 748 6066 or email Ms Maureen Toka at <u>Maureen.Toka@gpw.gov.za</u> or cell phone at 082 859 4910.

Please note that you will still be able to download gazettes free of charge from our website <u>www.gpwonline.co.za</u>.

We apologies for any inconvenience this might have caused.

Issued by GPW Communications

IMPORTANT NOTICE:

THE GOVERNMENT PRINTING WORKS WILL NOT BE HELD RESPONSIBLE FOR ANY ERRORS THAT MIGHT OCCUR DUE TO THE SUBMISSION OF INCOMPLETE / INCORRECT / ILLEGIBLE COPY.

NO FUTURE QUERIES WILL BE HANDLED IN CONNECTION WITH THE ABOVE.

CONTENTS

		Gazette No.	Page No.
		110.	110.
	PROVINCIAL NOTICES • PROVINSIALE KENNISGEWINGS		
23	KwaZulu-Natal Gaming and Betting Regulations, 2012: Determination in terms of regulation 171 of the Regulations, that the result of various lotteries operated in various foreign states are an "other event or		
	contingency" upon which bets may be struck in KwaZulu-Natal	2166	14
24	Erratum/Correction Notice: RE: KZN Learner Transport Policy 2020	2166	15
25	Zululand District Municipality: Approved Municipal Health Services By-Law	2166	16
6	Road Carrier Permits: KwaZulu-Natal	2166	214
	MUNICIPAL NOTICES • MUNISIPALE KENNISGEWINGS		
3	Local Government: Municipal Property Rates Act, 2004 (Act No. 6 of 2004): uMlalazi: Notice is hereby given		
	in terms of section 49 (1)(a)(i) of the Act	2166	476
4	Local Government: Municipal Property Rates Act (6/2004), as amended: Public notice calling for inspection		
5	of valuation roll and lodging of objections Local Government: Municipal Property Rates Act (6/2004, as amended): Edumbe Municipality: Public notice	2166	477
-	calling for inspection of valuation roll and lodging of objections	2166	478



Department: Government Printing Works REPUBLIC OF SOUTH AFRICA

HIGH ALERT: SCAM WARNING!!!

TO ALL SUPPLIERS AND SERVICE PROVIDERS OF THE **GOVERNMENT PRINTING WORKS**

It has come to the attention of the GOVERNMENT PRINTING WORKS that there are certain unscrupulous companies and individuals who are defrauding unsuspecting businesses disguised as representatives of the Government Printing Works (GPW).

The scam involves the fraudsters using the letterhead of GPW to send out fake tender bids to companies and requests to supply equipment and goods.

Although the contact person's name on the letter may be of an existing official, the contact details on the letter are not the same as the Government Printing Works'. When searching on the Internet for the address of the company that has sent the fake tender document, the address does not exist.

The banking details are in a private name and not company name. Government will never ask you to deposit any funds for any business transaction. GPW has alerted the relevant law enforcement authorities to investigate this scam to protect legitimate businesses as well as the name of the organisation.

Example of e-mails these fraudsters are using:

PROCUREMENT@GPW-GOV.ORG

Should you suspect that you are a victim of a scam, you must urgently contact the police and inform the GPW.

GPW has an official email with the domain as @gpw.gov.za

Government e-mails DO NOT have org in their e-mail addresses. All of these fraudsters also use the same or very similar telephone numbers. Although such number with an area code 012 looks like a landline, it is not fixed to any property.

GPW will never send you an e-mail asking you to supply equipment and goods without a purchase/order number. GPW does not procure goods for another level of Government. The organisation will not be liable for actions that result in companies or individuals being resultant victims of such a scam.

Government Printing Works gives businesses the opportunity to supply goods and services through RFQ / Tendering process. In order to be eligible to bid to provide goods and services, suppliers must be registered on the National Treasury's Central Supplier Database (CSD). To be registered, they must meet all current legislative requirements (e.g. have a valid tax clearance certificate and be in good standing with the South African Revenue Services - SARS).

The tender process is managed through the Supply Chain Management (SCM) system of the department. SCM is highly regulated to minimise the risk of fraud, and to meet objectives which include value for money, open and effective competition, equitability, accountability, fair dealing, transparency and an ethical approach. Relevant legislation, regulations, policies, guidelines and instructions can be found on the tender's website.

No. 2166 5

Fake Tenders

National Treasury's CSD has launched the Government Order Scam campaign to combat fraudulent requests for quotes (RFQs). Such fraudulent requests have resulted in innocent companies losing money. We work hard at preventing and fighting fraud, but criminal activity is always a risk.

How tender scams work

There are many types of tender scams. Here are some of the more frequent scenarios:

Fraudsters use what appears to be government department stationery with fictitious logos and contact details to send a fake RFQ to a company to invite it to urgently supply goods. Shortly after the company has submitted its quote, it receives notification that it has won the tender. The company delivers the goods to someone who poses as an official or at a fake site. The Department has no idea of this transaction made in its name. The company is then never paid and suffers a loss.

OR

Fraudsters use what appears to be government department stationery with fictitious logos and contact details to send a fake RFQ to Company A to invite it to urgently supply goods. Typically, the tender specification is so unique that only Company B (a fictitious company created by the fraudster) can supply the goods in question.

Shortly after Company A has submitted its quote it receives notification that it has won the tender. Company A orders the goods and pays a deposit to the fictitious Company B. Once Company B receives the money, it disappears. Company A's money is stolen in the process.

Protect yourself from being scammed

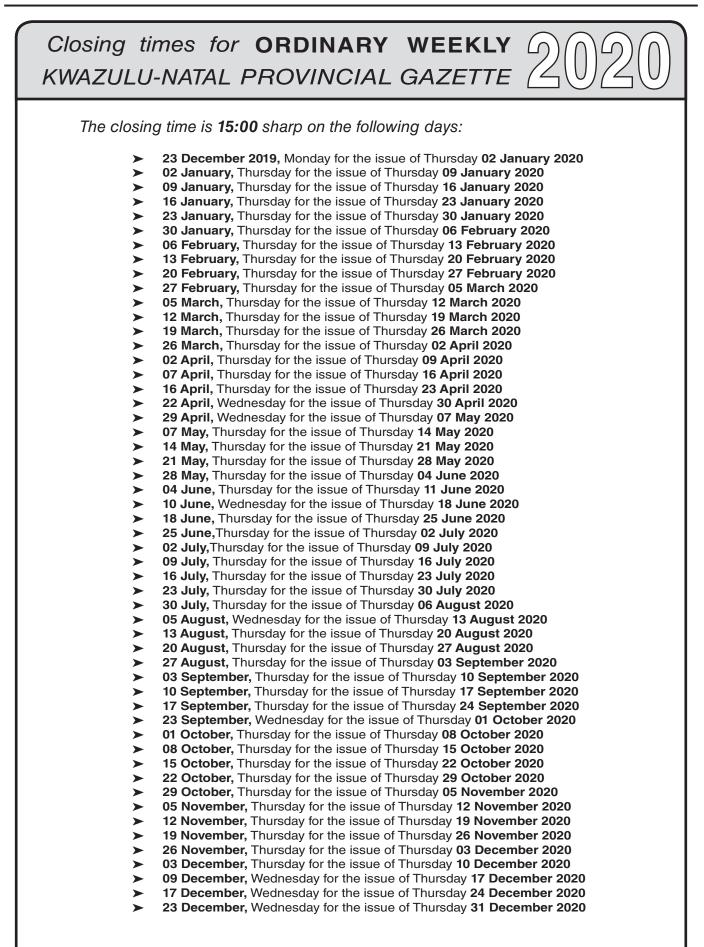
- If you are registered on the supplier databases and you receive a request to tender or quote that seems to be from a government department, contact the department to confirm that the request is legitimate. Do not use the contact details on the tender document as these might be fraudulent.
- Compare tender details with those that appear in the Tender Bulletin, available online at <u>www.gpwonline.co.za</u>
- Make sure you familiarise yourself with how government procures goods and services. Visit the tender website for more information on how to tender.
- If you are uncomfortable about the request received, consider visiting the government department and/or the place of delivery and/or the service provider from whom you will be sourcing the goods.
- In the unlikely event that you are asked for a deposit to make a bid, contact the SCM unit of the department in question to ask whether this is in fact correct.

Any incidents of corruption, fraud, theft and misuse of government property in the *Government Printing Works* can be reported to:

Supply Chain Management: Ms. Anna Marie Du Toit, Tel. (012) 748 6292. Email: <u>Annamarie.DuToit@gpw.gov.za</u>

Marketing and Stakeholder Relations: Ms Bonakele Mbhele, at Tel. (012) 748 6193. Email: Bonakele.Mbhele@gpw.gov.za

Security Services: Mr Daniel Legoabe, at tel. (012) 748 6176. Email: Daniel.Legoabe@gpw.gov.za



LIST OF TARIFF RATES FOR PUBLICATION OF NOTICES

COMMENCEMENT: 1 APRIL 2018

NATIONAL AND PROVINCIAL

Notice sizes for National, Provincial & Tender gazettes 1/4, 2/4, 3/4, 4/4 per page. Notices submitted will be charged at R1008.80 per full page, pro-rated based on the above categories.

Pricing for National, Provincial - Variable Priced Notices			
Notice Type	Page Space	New Price (R)	
Ordinary National, Provincial	1/4 - Quarter Page	252.20	
Ordinary National, Provincial	2/4 - Half Page	504.40	
Ordinary National, Provincial	3/4 - Three Quarter Page	756.60	
Ordinary National, Provincial	4/4 - Full Page	1008.80	

EXTRA-ORDINARY

All Extra-ordinary National and Provincial gazette notices are non-standard notices and attract a variable price based on the number of pages submitted.

The pricing structure for National and Provincial notices which are submitted as **Extra ordinary submissions** will be charged at R3026.32 per page.

The **Government Printing Works** (**GPW**) has established rules for submitting notices in line with its electronic notice processing system, which requires the use of electronic *Adobe* Forms. Please ensure that you adhere to these guidelines when completing and submitting your notice submission.

CLOSING TIMES FOR ACCEPTANCE OF NOTICES

- 1. The *Government Gazette* and *Government Tender Bulletin* are weekly publications that are published on Fridays and the closing time for the acceptance of notices is strictly applied according to the scheduled time for each gazette.
- 2. Please refer to the Submission Notice Deadline schedule in the table below. This schedule is also published online on the Government Printing works website <u>www.gpwonline.co.za</u>

All re-submissions will be subject to the standard cut-off times. All notices received after the closing time will be rejected.

Government Gazette Type	Publication Frequency	Publication Date	Submission Deadline	Cancellations Deadline
National Gazette	Weekly	Friday	Friday 15h00 for next Friday	Tuesday, 15h00 - 3 working days prior to publication
Regulation Gazette	Weekly	Friday	Friday 15h00 for next Friday	Tuesday, 15h00 - 3 working days prior to publication
Petrol Price Gazette	Monthly	Tuesday before 1st Wednesday of the month	One day before publication	1 working day prior to publication
Road Carrier Permits	Weekly	Friday	Thursday 15h00 for next Friday	3 working days prior to publication
Unclaimed Monies (Justice, Labour or Lawyers)	January / September 2 per year	Last Friday	One week before publication	3 working days prior to publication
Parliament (Acts, White Paper, Green Paper)	As required	Any day of the week	None	3 working days prior to publication
Manuals	Bi- Monthly	2nd and last Thursday of the month	One week before publication	3 working days prior to publication
State of Budget (National Treasury)	Monthly	30th or last Friday of the month	One week before publication	3 working days prior to publication
Extraordinary Gazettes	As required	Any day of the week	Before 10h00 on publication date	Before 10h00 on publication date
Legal Gazettes A, B and C	Weekly	Friday	One week before publication	Tuesday, 15h00 - 3 working days prior to publication
Tender Bulletin	Weekly	Friday	Friday 15h00 for next Friday	Tuesday, 15h00 - 3 working days prior to publication
Gauteng	Weekly	Wednesday	Two weeks before publication	3 days after submission deadline
Eastern Cape	Weekly	Monday	One week before publication	3 working days prior to publication
Northern Cape	Weekly	Monday	One week before publication	3 working days prior to publication
North West	Weekly	Tuesday	One week before publication	3 working days prior to publication
KwaZulu-Natal	Weekly	Thursday	One week before publication	3 working days prior to publication
Limpopo	Weekly	Friday	One week before publication	3 working days prior to publication
Mpumalanga	Weekly	Friday	One week before publication	3 working days prior to publication

Government Gazette Type	Publication Frequency	Publication Date	Submission Deadline	Cancellations Deadline
Gauteng Liquor License Gazette	Monthly	Wednesday before the First Friday of the month	Two weeks before publication	3 working days after submission deadline
Northern Cape Liquor License Gazette	Monthly	First Friday of the month	Two weeks before publication	3 working days after submission deadline
National Liquor License Gazette	Monthly	First Friday of the month	Two weeks before publication	3 working days after submission deadline
Mpumalanga Liquor License Gazette	Bi-Monthly	Second & Fourth Friday	One week before publication	3 working days prior to publication

EXTRAORDINARY GAZETTES

3. *Extraordinary Gazettes* can have only one publication date. If multiple publications of an *Extraordinary Gazette* are required, a separate Z95/Z95Prov *Adobe* Forms for each publication date must be submitted.

NOTICE SUBMISSION PROCESS

- 4. Download the latest *Adobe* form, for the relevant notice to be placed, from the **Government Printing Works** website <u>www.gpwonline.co.za</u>.
- 5. The *Adobe* form needs to be completed electronically using *Adobe Acrobat / Acrobat Reader*. Only electronically completed *Adobe* forms will be accepted. No printed, handwritten and/or scanned *Adobe* forms will be accepted.
- 6. The completed electronic *Adobe* form has to be submitted via email to <u>submit.egazette@gpw.gov.za</u>. The form needs to be submitted in its original electronic *Adobe* format to enable the system to extract the completed information from the form for placement in the publication.
- 7. Every notice submitted **must** be accompanied by an official **GPW** quotation. This must be obtained from the *eGazette* Contact Centre.
- 8. Each notice submission should be sent as a single email. The email **must** contain **all documentation relating to a particular notice submission**.
 - 8.1. Each of the following documents must be attached to the email as a separate attachment:
 - 8.1.1. An electronically completed *Adobe* form, specific to the type of notice that is to be placed.
 - 8.1.1.1. For National *Government Gazette* or *Provincial Gazette* notices, the notices must be accompanied by an electronic Z95 or Z95Prov *Adobe* form
 - 8.1.1.2. The notice content (body copy) **MUST** be a separate attachment.
 - 8.1.2. A copy of the official **Government Printing Works** quotation you received for your notice. (*Please see Quotation section below for further details*)
 - 8.1.3. A valid and legible Proof of Payment / Purchase Order: **Government Printing Works** account customer must include a copy of their Purchase Order. **Non-Government Printing Works** account customer needs to submit the proof of payment for the notice
 - 8.1.4. Where separate notice content is applicable (Z95, Z95 Prov and TForm 3, it should **also** be attached as a separate attachment. (*Please see the Copy Section below, for the specifications*).
 - 8.1.5. Any additional notice information if applicable.

- 9. The electronic *Adobe* form will be taken as the primary source for the notice information to be published. Instructions that are on the email body or covering letter that contradicts the notice form content will not be considered. The information submitted on the electronic *Adobe* form will be published as-is.
- 10. To avoid duplicated publication of the same notice and double billing, Please submit your notice ONLY ONCE.
- 11. Notices brought to **GPW** by "walk-in" customers on electronic media can only be submitted in *Adobe* electronic form format. All "walk-in" customers with notices that are not on electronic *Adobe* forms will be routed to the Contact Centre where they will be assisted to complete the forms in the required format.
- 12. Should a customer submit a bulk submission of hard copy notices delivered by a messenger on behalf of any organisation e.g. newspaper publisher, the messenger will be referred back to the sender as the submission does not adhere to the submission rules.

QUOTATIONS

- 13. Quotations are valid until the next tariff change.
 - 13.1. Take note: GPW's annual tariff increase takes place on 1 April therefore any quotations issued, accepted and submitted for publication up to 31 March will keep the old tariff. For notices to be published from 1 April, a quotation must be obtained from GPW with the new tariffs. Where a tariff increase is implemented during the year, GPW endeavours to provide customers with 30 days' notice of such changes.
- 14. Each quotation has a unique number.
- 15. Form Content notices must be emailed to the eGazette Contact Centre for a quotation.
 - 15.1. The *Adobe* form supplied is uploaded by the Contact Centre Agent and the system automatically calculates the cost of your notice based on the layout/format of the content supplied.
 - 15.2. It is critical that these *Adobe* Forms are completed correctly and adhere to the guidelines as stipulated by **GPW**.

16. APPLICABLE ONLY TO GPW ACCOUNT HOLDERS:

- 16.1. GPW Account Customers must provide a valid GPW account number to obtain a quotation.
- 16.2. Accounts for **GPW** account customers **must** be active with sufficient credit to transact with **GPW** to submit notices.
 - 16.2.1. If you are unsure about or need to resolve the status of your account, please contact the GPW Finance Department prior to submitting your notices. (If the account status is not resolved prior to submission of your notice, the notice will be failed during the process).

17. APPLICABLE ONLY TO CASH CUSTOMERS:

- 17.1. Cash customers doing **bulk payments** must use a **single email address** in order to use the **same proof of payment** for submitting multiple notices.
- 18. The responsibility lies with you, the customer, to ensure that the payment made for your notice(s) to be published is sufficient to cover the cost of the notice(s).
- 19. Each quotation will be associated with one proof of payment / purchase order / cash receipt.

19.1. This means that the quotation number can only be used once to make a payment.

COPY (SEPARATE NOTICE CONTENT DOCUMENT)

- 20. Where the copy is part of a separate attachment document for Z95, Z95Prov and TForm03
 - 20.1. Copy of notices must be supplied in a separate document and may not constitute part of any covering letter, purchase order, proof of payment or other attached documents.

The content document should contain only one notice. (You may include the different translations of the same notice in the same document).

20.2. The notice should be set on an A4 page, with margins and fonts set as follows:

Page size = A4 Portrait with page margins: Top = 40mm, LH/RH = 16mm, Bottom = 40mm; Use font size: Arial or Helvetica 10pt with 11pt line spacing;

Page size = A4 Landscape with page margins: Top = 16mm, LH/RH = 40mm, Bottom = 16mm; Use font size: Arial or Helvetica 10pt with 11pt line spacing;

CANCELLATIONS

- 21. Cancellation of notice submissions are accepted by GPW according to the deadlines stated in the table above in point 2. Non-compliance to these deadlines will result in your request being failed. Please pay special attention to the different deadlines for each gazette. Please note that any notices cancelled after the cancellation deadline will be published and charged at full cost.
- 22. Requests for cancellation must be sent by the original sender of the notice and must accompanied by the relevant notice reference number (N-) in the email body.

AMENDMENTS TO NOTICES

23. With effect from 01 October 2015, **GPW** will not longer accept amendments to notices. The cancellation process will need to be followed according to the deadline and a new notice submitted thereafter for the next available publication date.

REJECTIONS

- 24. All notices not meeting the submission rules will be rejected to the customer to be corrected and resubmitted. Assistance will be available through the Contact Centre should help be required when completing the forms. (012-748 6200 or email info.egazette@gpw.gov.za). Reasons for rejections include the following:
 - 24.1. Incorrectly completed forms and notices submitted in the wrong format, will be rejected.
 - 24.2. Any notice submissions not on the correct Adobe electronic form, will be rejected.
 - 24.3. Any notice submissions not accompanied by the proof of payment / purchase order will be rejected and the notice will not be processed.
 - 24.4. Any submissions or re-submissions that miss the submission cut-off times will be rejected to the customer. The Notice needs to be re-submitted with a new publication date.

APPROVAL OF NOTICES

- 25. Any notices other than legal notices are subject to the approval of the Government Printer, who may refuse acceptance or further publication of any notice.
- 26. No amendments will be accepted in respect to separate notice content that was sent with a Z95 or Z95Prov notice submissions. The copy of notice in layout format (previously known as proof-out) is only provided where requested, for Advertiser to see the notice in final Gazette layout. Should they find that the information submitted was incorrect, they should request for a notice cancellation and resubmit the corrected notice, subject to standard submission deadlines. The cancellation is also subject to the stages in the publishing process, i.e. If cancellation is received when production (printing process) has commenced, then the notice cannot be cancelled.

GOVERNMENT PRINTER INDEMNIFIED AGAINST LIABILITY

- 27. The Government Printer will assume no liability in respect of-
 - 27.1. any delay in the publication of a notice or publication of such notice on any date other than that stipulated by the advertiser;
 - 27.2. erroneous classification of a notice, or the placement of such notice in any section or under any heading other than the section or heading stipulated by the advertiser;
 - 27.3. any editing, revision, omission, typographical errors or errors resulting from faint or indistinct copy.

LIABILITY OF ADVERTISER

28. Advertisers will be held liable for any compensation and costs arising from any action which may be instituted against the Government Printer in consequence of the publication of any notice.

CUSTOMER INQUIRIES

Many of our customers request immediate feedback/confirmation of notice placement in the gazette from our Contact Centre once they have submitted their notice – While **GPW** deems it one of their highest priorities and responsibilities to provide customers with this requested feedback and the best service at all times, we are only able to do so once we have started processing your notice submission.

GPW has a 2-working day turnaround time for processing notices received according to the business rules and deadline submissions.

Please keep this in mind when making inquiries about your notice submission at the Contact Centre.

- 29. Requests for information, quotations and inquiries must be sent to the Contact Centre ONLY.
- 30. Requests for Quotations (RFQs) should be received by the Contact Centre at least **2 working days** before the submission deadline for that specific publication.

PAYMENT OF COST

- 31. The Request for Quotation for placement of the notice should be sent to the Gazette Contact Centre as indicated above, prior to submission of notice for advertising.
- 32. Payment should then be made, or Purchase Order prepared based on the received quotation, prior to the submission of the notice for advertising as these documents i.e. proof of payment or Purchase order will be required as part of the notice submission, as indicated earlier.
- 33. Every proof of payment must have a valid **GPW** quotation number as a reference on the proof of payment document.
- 34. Where there is any doubt about the cost of publication of a notice, and in the case of copy, an enquiry, accompanied by the relevant copy, should be addressed to the Gazette Contact Centre, **Government Printing Works**, Private Bag X85, Pretoria, 0001 email: <u>info.egazette@gpw.gov.za</u> before publication.
- 35. Overpayment resulting from miscalculation on the part of the advertiser of the cost of publication of a notice will not be refunded, unless the advertiser furnishes adequate reasons why such miscalculation occurred. In the event of underpayments, the difference will be recovered from the advertiser, and future notice(s) will not be published until such time as the full cost of such publication has been duly paid in cash or electronic funds transfer into the **Government Printing Works** banking account.
- 36. In the event of a notice being cancelled, a refund will be made only if no cost regarding the placing of the notice has been incurred by the **Government Printing Works**.
- 37. The **Government Printing Works** reserves the right to levy an additional charge in cases where notices, the cost of which has been calculated in accordance with the List of Fixed Tariff Rates, are subsequently found to be excessively lengthy or to contain overmuch or complicated tabulation.

PROOF OF PUBLICATION

- 38. Copies of any of the *Government Gazette* or *Provincial Gazette* can be downloaded from the **Government Printing Works** website <u>www.gpwonline.co.za</u> free of charge, should a proof of publication be required.
- 39. Printed copies may be ordered from the Publications department at the ruling price. The **Government Printing Works** will assume no liability for any failure to post or for any delay in despatching of such *Government Gazette*(s)

GOVERNMENT PRINTING WORKS CONTACT INFORMATION

Physical Address:	Postal Address:	GPW Banking Details:
Government Printing Works	Private Bag X85	Bank: ABSA Bosman Street
149 Bosman Street	Pretoria	Account No.: 405 7114 016
Pretoria	0001	Branch Code: 632-005
For Gazette and Notice submiss	ions: Gazette Submissions:	E-mail: submit.egazette@gpw.gov.za
For queries and quotations, contact: Gazette Contact Centre:		E-mail: info.egazette@gpw.gov.za
		Tel: 012-748 6200
Contact person for subscribers: Mrs M. Toka:		E-mail: subscriptions@gpw.gov.za
		Tel: 012-748-6066 / 6060 / 6058
		Fax: 012-323-9574

PROVINCIAL NOTICES • PROVINSIALE KENNISGEWINGS

PROVINCIAL NOTICE 23 OF 2020

DEPARTMENT OF ECONOMIC DEVELOPMENT, TOURISM AND ENVIRONMENTAL AFFAIRS: KWAZULU-NATAL

NOTICE

DETERMINATION, IN TERMS OF REGULATION 171 OF THE KWAZULU-NATAL GAMING AND BETTING REGULATIONS, 2012, THAT THE RESULT OF VARIOUS LOTTERIES OPERATED IN VARIOUS FOREIGN STATES ARE AN "OTHER EVENT OR CONTINGENCY" UPON WHICH BETS MAY BE STRUCK IN KWAZULU-NATAL

In terms of Regulation 171 of the KwaZulu-Natal Gaming and Betting Regulations, 2012, I hereby determine:-

Big 20 Live Lottery Draw

to be other event or contingency upon which bets may be struck in KwaZulu-Natal.

Given under my Hand at Pietermaritzburg this 4th day of February, Two thousand and Twenty.

MS NOMUSA DUBE-NCUBE, MPL

Member of the Executive Council of the Province of KwaZulu-Natal responsible for gaming and betting

UMNYANGO WEZOKUTHUTHUKISWA KOMNOTHO, EZOKUVAKASHA KANYE NEZEMVELO WAKWAZULU-NATALI

ISAZISO

ISINQUMO NGOKOMTHETHONQUBO 171 WEMITHETHONQUBO YEMIDLALO YEMALI NOKUBHEJA YAKWAZULU-NATALI, 2012 SOKUTHI IMIPHUMELA EYEHLUKENE YELOTHO EDLALWA EMAZWENI ANGAPHANDLE EHLUKAHLUKENE "INGEMINYE IMICIMBI ENGABHEJELWA" KWAZULU-NATALI

NgokoMthethonqubo 171 weMithethonqubo yemiDlalo yeMali nokuBheja yaKwaZulu-Natali, 2012, ngalokhu nginquma ukuthi –

i-Big 20 Live Lottery Draw

izoba "ngomunye umcimbi ongabhejelwa" KwaZulu-Natali.

Sikhishwe ngaphansi kweSandla sami eMgungundlovu ngalolu suku mhla zi-4 kuNhlolanja, ngoNyaka weziNkulungwane eziMbili namaShumi amaBili.

NKK. NOMUSA DUBE-NCUBE, ILUNGU LESISHAYAMTHETHO SESIFUNDAZWE iLungu loMkhandlu oPhethe esiFundazweni saKwaZulu-Natali elibhekele ezemidlalo yemali nokubheja

PROVINCIAL NOTICE 24 OF 2020

ERRATUM/ CORRECTION NOTICE

RE: KZN LEARNER TRANSPORT POLICY 2020

Please note the above policy document was advertised and appeared in the KZN Provincial Gazette on Thursday 06 February 2020, (Gazette No. 2163), Provincial Notice 15 of 2020. Please be informed this policy document has hereby been withdrawn.

PROVINCIAL NOTICE 25 OF 2020

ZULULAND DISTRICT MUNICIPALITY APPROVED MUNICIPAL HEALTH SERVICES BY-LAW

APPROVED MUNICIPAL HEALTH SERVICES BY-LAW, 2017

[MUNICIPALITY RESOLUTION: **ZDMC:17/127** [Date of Commencement: **30 May 2019**]

The objective of the bylaws is to enable Zululand District Municipality to promote and protect the health and well-being of all people within the municipal area by providing an effective legal and administrative framework, in conjunction with any other applicable laws, within which the municipality can develop and manage its municipal health service obligations.

BE IT ENACTED by the Council of **ZULULAND DISTRICT MUNICIPALITY**, as follows: **TABLE OF CONTENTS**

CHAPTER 1

INTERPRETATION AND FUNDAMENTAL PRINCIPLES

- 1. Definitions and interpretation
- 2. Purpose

CHAPTER 2

PUBLIC HEALTH

Part 1: Public health principles

- 3. Principles
- 4. Application of Principles

Part 2: Public health hazards and public health nuisances

- 5. Prohibition on causing public health hazards
- 6. Duty to report public health hazards
- 7. Prohibition on causing public health nuisances

POTENTIALLY HAZARDOUS USES OF PREMISES AND ENFORCEMENT Part 1: Potentially hazardous uses

- 8. Definitions
- 9. Duty to list potentially hazardous uses
- 10. Scheduled uses
- 11. Exemption certificates
- 12. Public health permits
- 13. Approval of measures, objects and materials
- 14. Application procedure
- 15. General terms applicable to certificates and permits
- 16. Suspension, cancellation and amendment of exemption certificates and permits

CHAPTER 4

SANITARY SERVICES

- 17. Compulsory connection to municipal sewage system
- 18. Prohibition against obstruction of sanitary services
- 19. Requirements in respect of toilet facilities
- 20. Toilets for workers
- 21. Prohibition against use of a bucket toilet under the same roof as a dwelling
- 22. Conditions of toilets, urinals, backyards and refuse areas
- 23. Separate storage of urine
- 24. Provision of tank for waste liquids in areas without sewers
- 25. Pumping of contents of underground tank to surface tank
- 26. Blocked or defective outlet pipes
- 27. Prohibition against urine in slops tanks

CHAPTER 5

PRIVATE SEWAGE WORKS

- 28. Permit for provision of service for the removal of human excrement or urine
- 29. Permit for installation of sewage works
- 30. Maintenance of sewage works
- 31. Disposal of sewage, sewage effluent and wastewater without causing a public health nuisance and/or hazard
- 32. Compulsory use of Municipality's sewage removal service

CHAPTER 6 WATER

- 33. Definitions
- 34. Pollution of sources of water supply
- 35. Dangerous wells, boreholes and excavations
- 36. Provision of adequate water supply
- 37. Use of water from sources other than the municipal supply
- 38. Furnishing of particulars of the source of water
- 39. Notice of the sinking or digging of a boreholes or wells
- 40. Storm water runoff from premises which may impact on public health
- 41. Containment of waste water

CHAPTER 7

FOOD CONTROL

- 42. Definitions
- 43. Requirements for food caterers premises
- 44. Requirements for food premises
- 45. Prohibition on the handling and transportation of food
- 46. Standards and requirements for food premises
- 47. Standards and requirements for facilities on food premises
- 48. Standards and requirements for food containers
- 49. Standards and requirements for displays, storage and temperature of food
- 50. Standards and requirements for protective clothing
- 51. Duties of a person in charge of food premises
- 52. Duties of a food handler: personal hygiene
- 53. Standards and requirements for the handling of meat (butchery)
- 54. Requirements for meat handling
- 55. Street trading requirements
- 56. Standards and requirements for the transportation of food
- 57. General requirements for vending carts
- 58. Sale of food through a food vending machine
- 59. Procedure for application of sale of food from vending machines
- 60. Prohibition on the production of milk except in an approved milking shed
- 61. Standards and requirements

- 62. Milk containers and milking machine
- 63. Handling of milk
- 64. Personal hygiene milkers and handlers of milk
- 65. Standards and requirements for transport of milk
- 66. Offences and penalties

ENVIRONMENTAL POLLUTION

- 67. Noise pollution
- 68. Land pollution control
- 69. Water pollution control

CHAPTER 9

AIR POLLUTION

Part 1: Interpretation and fundamental principles

71. Definitions

Part 2: Duty of care

- 72. Persons causing air pollution
- 73. Designation or appointment of the Air Quality Officer and Environmental Management Inspectors
- 74. Establishment of Atmospheric Emissions Licensing system
- 75. Licensing Authority

Part 3: Smoke emission from premises other than dwellings

- 76. Application
- 77. Prohibition
- 78. Installation of fuel burning equipment
- 79. Transitional arrangement in respect of authorized fuel burning equipment
- 80. Operation of fuel burning equipment
- 81. Presumption
- 82. Installation and operation of obscuration measuring equipment
- 83. Monitoring and sampling
- 84. Exemption

Part 4: Smoke emissions from dwellings

85. Restriction to emission of dark smoke

	Part 5: Emissions from compressed ignition powered vehicles
86.	Prohibition
87.	Stopping of vehicles for inspection and testing
88.	Testing procedures
89.	Repair notice
	Part 6: Emissions caused by open burning
90.	Open burning of material on any land
91.	Emission caused by tyre burning and burning of rubber and other material for the recovery
	of metal
	Part 7: Pesticides and crop spraying
92.	Spraying of a pesticide, herbicide or other related material
	Part 8: Spray painting emissions
93.	Control of spray painting emissions
	Part 9: Offensive odours
94.	Control of offensive orders
	Part 10: Fume nuisance
95.	Control of fumes
	Part 11: Sand blasting emissions
96.	Control of sand blasting emissions PART 12
	Part 12: Dust nuisance
97.	Control of dust nuisance
	Part 13: Emissions that cause a nuisance
98.	Prohibition
99.	Abatement nuisance
100.	Steps to abate nuisance
	Part 14
101.	Appeals
	Part 15
102.	General provisions
	Part 16
103.	Offences and penalties
	Part 17

104. Exemptions

Part 18 105.

Savings

CHAPTER 10

HEALTH CARE RISK WASTE

- 106. Definitions
- 107. Separation at source and marking
- 108. Duties of transporter
- 109. Disposal of health care risk waste
- 110. Duty of register
- 111. Powers of Environmental Health Practitioner 112. Offences

CHAPTER 11

HAZARDOUS WASTE

- 113. Applicable legislation
- 114. Storage of hazardous waste

CHAPTER 12

OFFENSIVE TRADES

- 115. Definitions
- 116. Permit requirement
- 117. Requirement for premises
- 118. Duties of offensive traders
- 119. Liquid refuse from bone and tripe boiling
- 120. Liquids, tanks and tubs in leather making
- 121. Storage of rags, bones and waste

CHAPTER 13 SECOND-HAND GOODS

- 122. Definitions
- 123. Requirements for premises
- 124. Duties of second-hand goods traders-

CHAPTER 14

HAIRDRESSING, BEAUTY AND COSMETOLOGY SERVICES

- 125. Definitions
- 126. Permit requirement
- 127. Requirement for premises
- 128. Duties of salon operators

- 129. Required minimum health standards for the operation of a salon
- 130. Prohibition against the use of salon premises for other purposes

DRY-CLEANING AND LAUNDRY ESTABLISHMENTS

- 131. Definitions
- 132. Premises for dry-cleaning or laundry businesses
- 133. Premises for dry-cleaning or laundry receiving depots
- 134. Premises for coin operated laundries
- 135. General requirements for dry-cleaning and laundry businesses

CHAPTER 16

SWIMMING POOLS AND SPAR-BATHS

- 136. Definitions
- 137. Requirements for premises
- 138. Duties of spa-bath keepers
- 139. Duties of swimming pool keepers
- 140. Water supply
- 141. Safety of water
- 142. Order and behavior

CHAPTER 17

ACCOMMODATION ESTABLISHMENTS

- 143. Definitions
- 144. Permit requirement
- 145. Requirement for premises of accommodation establishments
- 146. Duties of operators of accommodation establishments CHAPTER 18

CHILD CARE SERVICES

- 147. Definitions
- 148. Application of Guidelines
- 149. Health Certificate
- 150. Requirements of premises for Accommodation of Children between three and seven years
- 151. Requirements of premises for children under two years
- 152. After-school care facilities
- 153. General duties and liabilities for compliance with regulations
- 154. Resting and Play Equipment

- 155. Medical care for Children
- 156. Safety Measures
- 157. Application for Admission
- 158. Registers
- 159. Medical Report
- 160. Food Preparation
- 161. Right of entry and inspection of premises and records
- 162. Journal
- 163. Suspension or termination of operations
- 164. Offences
- 165. Withdrawal of health certificate

NURSING HOMES

166. Requirements

CHAPTER 20

CARAVAN PARKS AND CAMPING GROUNDS

- 167. Definitions
- 168. Camping permit
- 169. Requirements for premises
- 170. Sanitary facilities

CHAPTER 21

KEEPING OF ANIMALS

171. Definitions

Part 1: General provisions relating to the keeping of animals 172.

Application of Chapter Part 2: Keeping of cattle, horses, mules and donkeys

- 173. Requirements for premises
- 174. Duties of keeper of cattle, horse, mules and donkeys

Part 3: Keeping of goats and sheep

- 175. Application
- 176. Requirements for premises
- 177. Duties of keeper of goats and sheep

Part 4: Keeping of poultry

178. Application

179.	Permit requirement
180.	Requirement for premises
181.	Duties of keepers of poultry
	Part 5: Keeping of rabbits
182.	Application
183.	Permit requirement
184.	Requirement for the premises
185.	Duties of keepers of rabbits
	Part 6: Keeping of birds other than poultry
186.	Requirement for the premises
187.	Duties of keepers of aviaries
	Part 7: Kennels and catteries
188.	Requirements for premises
189.	Food preparation areas
190.	Duties of keepers of kennels or catteries
	Part 8: Pet shops and pet parlous
191.	Requirements for premises
192.	Duties of pet shop or pet parlour keepers
	Part 9: Keeping of wild animals
193.	Requirements for the premises
194.	Duties of keepers of wild animals
	Part 10: Keeping of Pigs
195.	Requirements for premises
196.	Duties of keepers of pigs
107	Part 11: Keeping of pets
197.	Duties of keepers of pets
100	Part 12: General provisions
198.	Drainage
199.	Requirements for keeping of bees
200.	Illness attributable to animals, poultry or birds
	CHAPTER 22
	RITUAL SLAUGHTER

201. Requirements

OPERATION AND MANAGEMENT OF INITIATION SCHOOLS

- 202. Definitions
- 203. Reporting and registration of an initiation school
- 204. Permission to conduct an initiation school
- 205. Admission to an initiation school
- 206. Closure of an initiation school
- 207. Establishment of an initiation school advisory committee
- 208. Duties of a traditional surgeon at an initiation school
- 209. Duration of an initiation school
- 210. Treatment of initiates
- 211. Cultural ethics and inspection of an initiation school

CHAPTER 24

DISPOSAL OF THE DEAD

212. Definitions

Part 1: Funeral undertakers' premises and mortuaries

- 213. Application
- 214. Exemption

Part 2: Certificate of competence

- 215. Issue of a certificate of competence
- 216. Application for the issue or transfer of a certificate of competence
- 217. Issue or transfer of certificate of competence
- 218. Validity and transfer of certificate of competence
- 219. Issue of provisional certificate of competence
- 220. Duties of holder
- 221. Suspension or revocation of a certificate of competence or provisional certificate of competence
- 222. Requirements relating to funeral undertakers and mortuary premises
- 223. Hygiene requirements for funeral undertaker's mortuary premises

Part 3: Handling and disposal of mortal remains

BURIAL IN EXCAVATED LAND GRAVES

- 224. Burial sites and burials
- 225. Disposal of mortal remains by cremation

- 226. Issue of a cremation permit
- 227. Minimum requirements for a cremation facility
- 228. Register for cremation
- 229. Application to exhume a body, body ashes and reburial of human remains

Part 4: Exhumation and reburials of human remains

- 230. Authorization for exhumation of human remains
- 231. Exhumation requirements
- 232. Reburial of human remains

Part 5: Conveyance (transportation, importation and exportation) of mortal remains

- 233. Conveyance of mortal remains
- 234. Conveyance of remains on public transportation

Part 6: Handling of radioactive corpses

- 235. Storage
- 236. Embalming
- 237. Cremation
- 238. Burial

Part 7: General provisions

- 239. Appeals
- 240. Offences

CHAPTER 25

DISEASE SURVEILLANCE

- 241. Definitions
- 242. Infectious diseases and quarantine
- 243. Children suffering from diseases restricted as regards attending schools
- 244. Unburied bodies
- 245. Persons dying from infectious diseases
- 246. By-laws as to disposal of body
- 247. Vehicles
- 248. Disinfection of vehicles
- 249. Transportation of body through the municipal area
- 250. Driver or owner of vehicle to be notified
- 251. Knowingly letting infected house
- 252. Entry by health practitioner on suspected premises

- 253. Relating to typhus
- 254. Offences and penalties

MISCELLANEOUS

- 255. Duties of Municipality
- 256. Appointment and identification of Environmental Health Practitioner
- 257. General powers of an Environmental Health practitioner
- 258. Compliance notice
- 259. Prohibition notice
- 260. Withdrawal of prohibition notice
- 261. Service of notices or other documents
- 262. Demolition orders municipal remedial work
- 263. Municipal remedial work
- 264. Cost orders
- 265. Appeals
- 266. Offences

SCHEDULE 1

PUBLIC HEALTH NUISANCES

- 1. General nuisances
- 2. Pest control
- 3. Air pollution
- 4. Fouling and littering on public places and open spaces

SCHEDULE 2

SCHEDULED USES

Part A: Activities for which a permit is required.

Part B: Scheduled uses

APPLICATION TO THE STATE REPEAL SHORT TITTLE

INTERPRETATION AND FUNDAMENTAL PRINCIPLES

Definitions and interpretation

1. (1) In these By-laws, unless the context otherwise indicates -

"**adequate**" when used to describe a standard or manner in which anything required by these By- laws must be done, means the standard or manner that, in the opinion of an Environmental Health Practitioner, is sufficient to safeguard public health, and to achieve the purpose and apply the principles of these By- laws and "adequately" has a corresponding meaning:

"**approved**" when used to describe a particular object, measure or material, means an object, measures or material which has been approved in terms of section 13 as being adequate in specified circumstances to prevent, or reduce to a level acceptable to the Municipality, the risk of any public health hazard or public health nuisance occurring, continuing or recurring:

"**authorised official**" means any official of the Municipality who has been authorised by the Municipality to administer, implement and enforce the provisions of these Bylaws

"**communicable diseases**" means any disease which can be communicated directly or indirectly from any animal or through any agent to any person or from any person suffering there from or who is a carrier thereof, to any other person;

"Municipality" means – Zululand District Municipality

- (a) Zululand District Municipality established in terms Chapter 2 of the Local Government Municipal Structures Act No. 117 of 1998 exercising its legislative and executive authority through its Municipality: or
- (b) its successor in title; or
- (c) a structure or person exercising a delegated power or carrying out an instruction, where any power in these By-laws has been delegated or sub- delegated, or an instruction given, as contemplated in section 59 of the Local Government: Municipal System Act, 2000 (Act No. 32 of 2000); or
- (d) a service provider fulfilling a responsibility under these By-laws, assigned to it in terms of section 81 (2) of the Local Government: Municipal System Act, or any other law, as the case may be;

"dwelling" means any house, room, shed, hut, tent, cave, container, shelter, vehicle boat or any other structure or place whatsoever, any part of which is used or appears intended for use by any human being for sleeping or in which any human being dwells or sleeps and "room" has a corresponding meaning;

"**environmental health**" means those aspects of human health, including quality of life, that are determined by physical, chemical, biological, social and psychosocial factors in the environment. It also refers to the theory and practice of assessing, correcting, controlling and preventing those factors in the environment that can potentially adversely affect the health of present and future generations. "Environmental Health Practitioner" means an official appointed by the Municipality in terms of The National Health Act, 2003 (Act 61 of 2003) as amended

and who is duly registered as an Environmental Health Practitioner with the Health Professions Council of South Africa in terms of section 34 of the Health Professions Act, 1974 (Act No. 56 of 1974) as amended

"exemption certificate" means a certificate issued in terms of section 11

"hot water" means water which has a minimum temperature of 55°C at the point of discharge;

"**municipal area**" means the area under the jurisdiction of Zululand District Municipality;

"**municipal manager**" means a person appointed as such by the Municipality in terms of section 82 of the Local Government: Municipal Structure Act, 1998 (Act No. 117 of 1998);

"National Building Regulations and Building Standards Act" means the National Building Regulations and Building Standards Act, 1977 (Act No. 103 of 1977) as amended;

"occupier", in relation to any premises, means any person –

- (a) occupying the premises;
- (b) leasing the premises;
- (c) who is not occupying the premises but is entitled to do so; or
- (d) who manages the premises or a business on the premises on behalf of a person referred to in paragraph (a), (b) or (c);

"organ of state" means an organ of state as defined in section 239 of the Constitution of the Republic of South Africa Act, 1996 (Act No. 108 of 1996)

"owner", in relation to any premises, means -

- (a) the person in whose name the title to the premises is registered, and includes the holder of a stand or
- (b) if the person referred to in paragraph (a) is dead, insolvent, mentally ill, a minor or under any legal disability, the executor, guardian or other person who is legally responsible for administering that person's estate;

"**permit**" means a public health permit issued by the Municipality in terms of the section 12;

"person" means a natural person or a juristic person, and includes an organ of state;

"**pest**" means any animal, reptile, insect or mammal, which may create a public health hazard or public health nuisance if it is present in significant numbers and including but not limited to rats, mice, flies, mosquitoes, bed bugs, fleas, lice, termites and cockroaches;

'potable water" means water that complies with the requirements set out in SANS 241-

1: Water for Domestic Suppliers;

"premises" means –

- (a) any land without any buildings or other structure on it;
- (b) any building or other structure and the land on which is situated;
- (c) any land which adjoins land referred to in paragraph (a) or (b) and any building or other structure on the adjoining land, if that land, building or structure is occupied or used in connection with any activity carried out on the premises referred to in paragraph (a) or (b); or
- (d) any land on which a caravan park or camping ground situated; or
- (e) any vessel, vehicles or movable structure which is used for a scheduled use;

"**prescribed fee**" means a fee determined by the Municipality by resolution in terms of section 75A of the Local Government: Municipal System Act, 2000 (Act 32 of 2000) as amended;

"**public health**" means the art and science which aims at preventing disease, prolonging life and promoting health through the organized efforts of society and includes the mental and physical health and well-being of people in the municipal area:

"**public health hazard**" means any actual threat to public health, and without limitation, includes –

(a) the circumstances referred to in section 5(3)

- (b) unsanitary conditions
- (c) circumstance which make it easier for a communicable disease to break out or spread;
- (d) circumstances which make food or drinks, including water for domestic consumption, unhygienic or unsafe to eat or drink; and
- (e) circumstances which allows pests to infest any place that may affect public health;

"**public health nuisance**" means the use of any premises or place in a manner which creates conditions that significantly increase the risk of a public health hazard occurring or which compromises any aspect of public health to an extent that is more than trivial or insignificant, and without limitation, includes those circumstances in which a public health nuisance is considered to exist in terms of Schedule 1;

"**public place**" means any road, street, thoroughfare, bridge, overhead bridge, subway, foot pavement, footpath, sidewalk, lane, square, open space, garden park, path, bus or taxi rank, servitude or enclosed space vested in the Municipality and includes any road, place or thoroughfare which is in the undisturbed use of the public or which the public have the right to use, and includes a public place as defined in the Tobacco Control Amendment Act 12 of 1999.

"scheduled use" means a use listed in Schedule 2.

- (2) Unless the context otherwise indicates, any word or expression which is defined in any Chapter, has the same meaning wherever it is used in these By- laws.
- (3) If any provision in these By-laws vests or imposes any power, function or duty of the Municipality in or on an employee of the Municipality and such power, function or duty has in terms of section 81 (2) of the Local Government: Municipal System Act, 2000, or any other law, been assigned to a service provider, the reference to such employee must be read as a reference to the service provider or, where applicable, an employee of the service provider authorized by it.

Purpose

2. The Municipality being aware of the constitutional rights of every person to an environment that is not harmful to his or her health or well – being, and the principles that underlines the National Health Act, 2003 (Act 61 of 2003) as amended and the National Environmental Management Act, 1998 (Act 107 of 1998) as amended, adopts this By-laws with the purpose that these By-laws will enable the Municipality to set minimum environmental health standards to prevent

diseases, prolong life, protect and promote the long term health and well- being of people in the Municipal area by:

- (a) providing, in conjunction with other applicable laws, an effective legal and administrative framework within which the municipality can develop and manage its Municipal Health Services obligations by:
 - (i) managing and regulating activities that have the potential to impact adversely on public health; and
 - (ii) requiring premises to be properly maintained and managed ; and
- (b) defining the rights and obligations of the Municipality and the public in relation to this purpose.

CHAPTER 2

PUBLIC HEALTH

Part 1: Public health principles

Principles

- 3. (1) Every person has a constitutional right to an environment that is not harmful to his or her health or well-being and to have access to sufficient water and the municipality has a constitutional duty to strive, within its financial and administrative capamunicipal, to promote a safe and healthy environment as per Section 24 and 27 of the Republic of South Africa Constitution 1996 (Act 108 of 1996)
 - (2) The risk of a public health hazard occurring, continuing or recurring must be eliminated wherever reasonably possible, and if it is not reasonably possible to do so, it must be reduced to a level acceptable to the Municipality.
 - (3) Any person who owns or occupies premises in the municipal area must ensure that it is used for and maintained in a manner that ensures that no public health hazard or public health nuisance occurs on the premises.
 - (4) Any person who wishes to undertake an activity which creates a risk to public health that is more than trivial or insignificant must -
 - (a) take all reasonable measures to eliminate that risk, and if that is not reasonably possible, to reduce the risk to a level acceptable to the Municipality; and
 - (b) bear the costs of taking those measures and of any reasonable costs incurred by the Municipality in ensuring that the risk is eliminated or reduced to an acceptable level.

- (5) The Municipality must regulate all activities and administer all matters for which it is legally responsible in a manner that -
 - (a) avoids creating a public health hazard or a public health nuisance;
 - (b) does not make it easier for any human or animal disease to spread;
 - (c) does not give rise to unsanitary or unhygienic conditions;
 - (d) prevents unsafe food or drink from being consumed ;
 - (e) avoids creating conditions favourable for infestation by pests; or
 - (f) wherever reasonably possible, improves public health in the municipal area.
- (6) In dealing with matters affecting public health the Municipality must -
 - (a) adopt a cautious and risk averse approach;
 - (b) prioritise the collective interest of the people of the municipal area, and of South Africa, over the interests of any interest group or sector of society;
 - (c) take account of historic inequalities in the management and regulation of activities that may have an adverse impact on public health and redress these inequalities in an equitable and non-discriminatory manner;
 - (d) adopt a long-term perspective that takes account of the interests of future generations; and
 - (e) take account of, and wherever possible without compromising public health, minimize any adverse effects on other living organisms and ecosystems.
 Application of principles
- 4. The public health principles set out in section 3 must be considered and applied by any person
 - (a) exercising a power or function or performing a duty under these By-laws;
 - (b) formulating or implementing any policy that is likely to have a significant effect on, or which concerns the carrying on of activities likely to impact on, public health in the municipality area; or
 - (c) exercising a public power or function or performing a public duty in the municipal area which is likely to have a significant effect on public health in that area.

Part 2: Public health hazard and public health nuisances

Prohibition on causing public health hazards

- 5. (1) No person may create a public health hazard anywhere in the municipal area.
 - (2) Every owner or occupier of premises must ensure that a public health hazard does not occur on those premises.

- (3) An owner or occupier of premises creates a public health hazard if:
 - (a) the premises are infested with pests;
 - (b) there are conditions on the premises which are conducive to the spread of a communicable disease or which may cause a non-communicable disease;
 - (c) there is any unsanitary condition in any part of the premises; or
 - (d) any water supply for domestic consumption on the premises is unsafe for human consumption.

Duty to report public health hazards

- 6. The owner or occupier of premises who knows of a public health hazard on those premises, must within 24 hours of becoming aware of its existence -
 - (a) eliminate the public health hazard; or
 - (b) if the owner or occupier is unable to comply with paragraph (a), take reasonable steps to reduce the risk to public health and forthwith report the existence of the public health hazard to the Environmental Health Department of the municipality in writing.

Prohibition on causing a public health nuisance

- 7. (1) No person may cause a public health nuisance anywhere in the municipal area.
 - (2) Every owner or occupier of premises must ensure that a public health nuisance does not arise on those premises.

CHAPTER 3

POTENTIALLY HAZARDOUS USES OF PREMISES AND ENFORCEMENT

Definitions

8. "vicinity" the area as seen in the context of the problem which could range from adjacent premises up to an entire neighbourhood.

Part 1: Potentially hazardous uses

Duty to list potentially hazardous uses

9. If the Municipality reasonably believes that any premises have been, or are likely to be, used for a purpose or in a manner that has caused, or is likely to cause, a public health hazard or to create a public health nuisance unless reasonable measures are taken to avoid the risk or to reduce it to an acceptable level, the Municipality must list the activity concerned in Schedule 2 and must prescribe measures that must be taken to avoid the risk or reduce it to a level acceptable to the Municipality.

No. 2166 37

Scheduled uses

- 10. (1) Any person who uses premises in a manner or for a purpose listed in Schedule 2 must comply with every provision specified in the Chapter of these By-laws relating to that use, unless that person has been granted an exemption in terms of section 11 from complying with any such provision.
 - (2) Any person who uses premises in a manner or for a purpose that is listed in Part A of Schedule 2, must obtain a permit in terms of section 12 before commencing that use and must comply with the terms and conditions of that permit. Exemption Certificates
- (1) Any person who wants to undertake a scheduled use on any premises but wishes to be exempted from complying with any requirement of these By-laws relating to the use concerned, may apply to the Municipality in accordance with section 14 for an exemption certificate.
 - (2) The Municipality may grant an exemption certificate, subject to such condition as it may impose, if an Environmental Health Practitioner is satisfied that -
 - (a) the measures taken to avoid or reduce the risk to public health arising from the scheduled use are equivalent to or better than the measures required by the relevant requirement of these By-laws; and
 - (b) the scheduled use in respect of which the exemption is required, is not likely to cause a public health hazard or a public health nuisance. **Public health permits**
- 12. (1) Any person who wants to undertake a scheduled use that is listed in Part A of Schedule2, must apply to the Municipality's Department responsible for Environmental Health in accordance with section 14 for a public health permit.
 - (2) The Municipality may issue a public health permit to the owner or occupier of any premises, if an Environmental Health Practitioner is satisfied that the use for which the permit is required is not likely to cause a public health hazard or a public health nuisance.
 - (3) A public health permit -
 - (a) must be issued subject to conditions aimed at reducing the risk to public health created by the scheduled use, to a level acceptable to the Municipality
 - (b) may exempt the permit holder from complying with any relevant provision of these By-laws, if the Municipality reasonably believes that the permit requires the permit holder to take measures to avoid or reduce the risk to public health arising from the activity that are equivalent to, or better than, the measures required by the relevant provision of these By-laws; and

- (c) may approve any measure or material in connection with the activity authorized by the permit that must be approved in terms of these By-laws. Approval of measures, object and materials
- 13. (1) The Municipality may approve, provided that the said approval is not in conflict with any other legal requirement, any object or material used, or any measure taken, in specified circumstances as being adequate to eliminate the risk of any public health hazard or public health nuisance occurring, continuing or recurring, or to reduce that risk to a level acceptable to the Municipality.
 - (2) An object, material or measure referred to in subsection (1) may be approved by the Municipality in -
 - (a) a public health permit; or
 - (b) guidelines prescribed by the Municipality in terms of subsection (3)
 - (3) The municipality may publish guidelines in the Provincial Gazette which describe -
 - (a) appropriate measures that can be taken and objects and materials that can be used, to eliminate the risk of any public health hazard or public health nuisance occurring, continuing or recurring, or to reduce that risk to a level acceptable to the Municipality; and
 - (b) the circumstances in which taking these measure or using these objects or materials are acceptable to the Municipality.

Application procedure

- 14. (1) Any person who wants to obtain an exemption certificated or a permit must apply to the Municipality's Department responsible for Environmental Health in writing in a form attached as Annexure 1, prior to undertaking the schedule use concerned.
 - (2) When the Municipality receives an application contemplated in subsection (1), it must ensure that the relevant premises concerned are inspected by an Environmental Health Practitioner within 14 days.
 - (3) Before deciding whether or not to approve an application contemplated in subsection(1), the Municipality -
 - (a) must ensure that any persons in the vicinity of the premises whose health or well-being may be affected if the premises are used for the scheduled use concerned, have been consulted and have had an opportunity to make representation; and

- (b) may require the applicant to provide any further information which the Municipality considers relevant to enable it to make an informed decision.
- (4) In deciding whether or not to issue an exemption certificate or a permit, and what terms and conditions, if any, to include in it, the Municipality must apply the public health principles set out in section 3.

General terms applicable to certificates and permits

- **15.** (1) An exemption certificate or a permit -
 - (a) is not transferable from one person to another; and
 - (b) applies only to the premises specified in that certificate or permit.
 - (2) Every exemption certificate or permit must -
 - (a) specify the address and other relevant details regarding the location of the premises concerned;
 - (b) describe the premises concerned;
 - (c) describe the activity concerned;
 - (d) specify terms and conditions imposed, if any, and
 - (e) indicate the expiry date
 - (3) An applicant must pay a prescribed fee, if determined by the Municipality, in respect of an application for a permit or exemption certificate and such fee must accompany the application.
 - (4) The Municipality may refuse to consider an application until it has been provided with the information that it reasonably requires to make an informed decision and until the prescribe fees has been paid.

Suspension, cancellation and amendment of exemption certificates and permits

- 16. (1) An Environmental Health Practitioner may by written notice to the holder of an exemption certificate or permit, suspend, amend or cancel that certificate or permit, after having informed such holder of the reasons for such an exemption certificate or permit being cancelled or suspended.
 - (2) An Environmental Health Practitioner may suspend or cancel an exemption certificate or permit with immediate effect -
 - (a) If the Environmental Health Practitioner reasonably believes that it is urgently necessary to do so to eliminate or to reduce a significant risk to public health posed by a public health hazard or a public health nuisance, or

- (b) If the holder of such certificate or permit fails to comply with a compliance or prohibition notice as contemplated in these bylaws which is stated that such certificate or permit may be suspended or cancelled without further notice if the holder fails to comply with that notice, and
- (c) in terms of The Municipal Systems Act (Act 32 of 2000), Chapter 3, 8(2) of this Act
- (3) An Environmental Health Practitioner may suspend or cancel an exemption certificate or permit after having given the holder thereof a reasonable opportunity of making representations as to why the permit or exemption certificate should not be suspended or cancelled if -
 - (a) The Environmental Health Practitioner reasonably believes that it is desirable to do so to eliminate or reduce the risk to public health posed by a public health hazard or a public health nuisance; or
 - (b) The holder of such certificate or permit contravenes or fails to comply with any relevant provision of these By-laws.
- (4) An Environmental Health Practitioner may amend an exemption certificate or permit by endorsing such certificate or permit or by written notice to the holder thereof, if the Environmental Health Practitioner reasonably believes that it is necessary to do so to protect public health or to take account of changed circumstances since the exemption certificate or permit concerned was issued.

CHAPTER 4

SANITARY SERVICES

Compulsory connection to municipal sewage system

17. Every owner of premises to which a municipal sewage service is available, must ensure that all waste drainage pipes from any bath, wash hand basin, toilet, shower, kitchen sink, washing machines and dish washers are connected to the municipality sewer in an approved manner.

Prohibition against obstruction of sanitary service

18. No person may prevent, obstruct or interfere with any sanitary service provided by the Municipality.

Requirements in respect of toilet facilities

19. Every owner of premises must ensure that the number of toilets provided on those premises comply with the provisions of the National Building Regulations and Building Standard Act or any other applicable legislation.

Toilets for workers

- 20. (1) Every contractor must provide his or her workers with toilet facilities as prescribed by the National Building Regulations and Building Standards Act or any other applicable legislation
 - (2) No temporary toilet may be erected or placed on any pavement or other public place without the written approval of Municipality.

Prohibition against use of a bucket toilet under the same roof as a dwelling

No person may provide, erect, retain or use any bucket toilet inside, or under the same roof, as a dwelling.

Condition of toilets, urinals, backyards and refuse areas

22. Every owner or occupier of any premises must keep every backyard; refuse area, toilet, and urinal in a sanitary condition and good state of repair.

Separate storage of urine

23. (1) Any owner or occupier required by the Municipality to provide for the separate storage of urine, due to the size, extent of occupation or use of any premises, must comply with

any notice issued by the Municipality calling on him or her to provide an adequate urine tank or an adequate number of urine buckets on the premises.

(2) Every owner or occupier referred to in subsection (1) must use the urine tank or urine bucket exclusively for the reception of urine.

Provision of tank for waste liquids in areas without sewers

- 24. (1) Any owner of premises not connected to a public sewer or not provided with other adequate measures for the disposal of waste liquid, must provide the premises with a tank big enough to contain the slops, bath water or other waste water produced on the premises during a period of 48 hours.
 - (2) Subject to the provisions of subsection (3), premises referred to in subsection (1), must be equipped either with -
 - (a) an overhead tank placed in a way that its contents can be gravity fed into the Municipality's or other approved waste removal vehicle, or
 - (b) an adequate filter, pump and indicator, with outlet pipes constructed and placed in a way that the tank may be easy emptied and cleansed.
 - (3) The provisions of subsection (2) do not apply if -
 - (a) adequate arrangements have been made for dispersing waste water produced on the premises, other than urine, over land associated with the premises concerned; and

(b) the waste water is dispersed in a way that will not create a public health nuisance.

Pumping of contents of underground tank to surface tank

25. Any occupier of premises on which both underground and overhead tanks are provided for the storage of waste water, must pump the contents of the underground tank to the overhead tank immediately prior to the overhead tank being emptied by the Municipality.

Blocked or defective outlet pipes

26. Every owner or occupier of premises must keep any drainage system free from obstruction and in a good state of repair.

Prohibition against urine in slops tanks

27. No person may discharge or allow any urine or excrement to be discharged into a slops tank situated on any premises.

CHAPTER 5

PRIVATE SEWAGE WORKS

Permit for provision of service for the removal of human excrement or urine

28. No person may provide any service for the removal or disposal of human excrement and urine on any premises except in terms of a permit authorizing that service.

Permit for installation of sewage works

29. No person may, on any private premises, install, alter, re-site, operate or maintain any septic tank, filter installation or other works for the disposal of sewage, except in terms of a permit authorizing that activity.

Maintenance of sewage works

30. Any person operating a sewage works must ensure that it is maintained in a sanitary condition and good state of repair at all times.

Disposal of sewage, sewage effluent and wastewater without causing a public health nuisance and/or hazard

- 31. No person may dispose of sewage or waste water from any bath, wash hand basin, toilet, shower, kitchen sink, swimming pool, washing machines, dish washers and refuse receptacles in a way or in a location that may-
 - (a) cause dampness in or on any premises;
 - (b) endanger the quality of any water supply, surface water, stream or river, or (c) create a public health nuisance and/or hazard.

Compulsory use of Municipality's sewage removal service

 Every occupier of premises must use the sewage removal service prescribed by the Municipality for those premises.

CHAPTER 6

WATER

Definitions

33. In this Chapter, unless the context otherwise indicates -

"domestic consumption" in relation to water, means the use of water for -

- (a) human consumption
- (b) preparing or manufacturing food or drink for human consumption;
- (c) cleaning vessels or utensils used in the preparation or manufacture of food or drink for human consumption; or
- (d) any other domestic purpose.

"effluent" means any waste water which may be generated as a result of undertaking any scheduled use or any activity which is likely to cause a public health nuisance.

Pollution of sources of water supply

34. No person may pollute or contaminate any catchment area, river, canal, well, reservoir, filter bed, water purification or pumping works, tank, cistern or other source of water supply or storage in a way that creates a public health nuisance or a public health hazard.

Dangerous wells, boreholes and excavations

- **35.** Every owner or occupier of premises must ensure that any well, borehole or other excavation located on his or her premises -
 - (a) is fenced, filled in or covered over in a way that adequately safeguards it from creating a public health nuisance or public health hazard; and
 - (b) is not filled in a way, or with material, that may cause any adjacent well, borehole or underground water source to be polluted or contaminated to an extent that may create a public health nuisance or a public health hazard.

Provision of adequate water supply

36. Every owner of premises must provide every resident on the premises with an adequate and readily available potable water supply at all times.

Use of water from source other than the municipal supply

37. No person may use, or permit to be used; any water obtained from a source other than the municipal water supply for domestic consumption, unless the water concerned has been approved for that purpose and complies with standards of potable water.

Furnishing of particulars of the source of water

- 38. (1) Any owner or occupier of premises on which well, borehole, spring, dam, river or other water source is located, the water of which is used for domestic consumption, must within 14 days of receiving a notice from the Municipality calling on him or her to do so, provided the Municipality with all particulars of the water source reasonably available to the owner or occupier.
 - (2) An owner or occupier of premises contemplated in subsection (1), must, if requested to do so by the Municipality, and at his or her own cost, furnish to the Municipality a certificate of chemical analysis and bacteriological investigation issued by an analyst, as defined in the Foodstuffs, Cosmetics and Disinfectants Act, 1972 (Act No. 54 of 1972), in respect of any water supply on that premises used for domestic consumption.
 - (3) If water from a borehole is used for domestic consumption, a certificate of analysis as contemplated in subsection (2) must be submitted to the Municipality annually or at any time on request of an Environmental Health Practitioner.

Notice of the sinking or digging of boreholes or wells

- 39. (1) No person may sink or dig, or cause or permit to be sunk or dug, a well or borehole, to obtain water, unless -
 - (a) it is done so in accordance with any relevant law; and
 - (b) her or she has given the Municipality at least 14 days' written notice of his or her intention to do so.
 - (2) The notice referred to in subsection (1)(b), must state the proposed location and the purpose for which the water is to be used.

Storm water runoff from premises which may impact on public health

- **40.** (1) Every owner or occupier of premises must erect adequately designed, constructed and maintained hydraulic and hydrological structures on those premises -
 - (a) to divert the maximum storm water runoff, which could be expected within a period of 24 hours with an average frequency of recurrence of once in 100 years, from any part of the premises on which any waste, likely to create a public health nuisance, is or was handled, produce, stored, dumped or spilled

- (b) to collect all polluted runoff water from any part of the premises on which waste, likely to create a public health nuisance is or was handled, produced, stored, dumped or spilled, for reuse, treatment or purification;
- (c) to separate all effluent from storm water systems;
- (d) to prevent the erosion or leaching of material from any slimes dam, ash dam and any dump or stock-pile on the premises, and to contain any eroded or leached material in the area where it originated;
- (e) to prevent any waste or waste water from entering any borehole, well, spring, vlei or water course; and
- (f) to prevent any adverse impact on the quality of surface and ground water occurring
 , due to the location of any dump, stock-pile, dam, drain, canal, conduit, sewer or
 any other structure on the premises.
- (2) An owner or occupier of premises -
 - (a) must keep all water passages open and free of obstruction from matter which may impede the flow of water or effluent;
 - (b) may not locate any dump within the one hundred year flood line of any water resource;
 - (c) may not use coal, coal discard, carbonaceous material or any other material for the construction of any slurry, evaporation, or catchment dam, or any embankment, road or railway in a way likely to create a public health nuisance;
 - (d) must construct bund walls around any tank, or group of tanks, containing any substance that can create a public health nuisance, of a size that is capable of containing the volume of the largest tank plus an additional 10% in the event of any unlawful or accidental discharge from the tank or group of tanks; and
 - (e) must clean any industrial surface area so as to prevent the pollution of storm water which may result in adverse impact on the quality of any surface or ground water.

Containment of waste water

41. Any dam, conduit or channel used for the containment of waste water must have a free board of at least 0.5 metres above the highest level of precipitation which could be expected within a period of 24 hours with an average frequency of recurrence of one in 100 years.

CHAPTER 7 FOOD CONTROL

Definitions:

42. In this chapter, unless the context otherwise indicated:

"adequately ventilated and lighted" means ventilated and illuminated by means of windows with an uninterrupted transparent area equal to at least 10 percent of the floor area and with an area which can be opened equal to at least 5 percent of the floor area, and so placed that cross ventilation is facilitated;

"animal" means a creature or living thing other than a human, any member of the animal kingdom;

"approved milking shed" means a milking shed in respect of which a certificate of acceptability has been issued and is enforced;

"**baker**" shall mean any person who carries on the business of manufacturing any bakery products;

"**bakery**" shall mean the premises or any part thereof on or in which the business of a baker is carried on;

"**bakery product**" shall include bread, rolls, pies, biscuits, cakes, tarts, confectionery, sweet meats and similar products;

"**best before**" means, with respect to food, the date indicating the end of the period under any stated storage conditions specified on the label by the manufacturer during which the product will remain fully marketable, edible and safe and will retain any specific qualities for which tacit or express claims are or have been made;

"**butcher**" shall mean a person carrying on the business of selling meat in wholesale quantities, offering or exposing meat for sale by retail in a shop or fixed place, or by offering meat for sale or delivery from some other place;

"butchery" shall mean any premises used for the purpose of such business;

"**certificate of acceptability**" means a certificate of acceptability referred to in Regulation 3 of R962, framed under the Foodstuffs Cosmetics and Disinfectants Act, Act 54 of 1972 as amended;

"**clean**" means free of any dirt, impurity, objectionable matter or contamination to the extent that acceptable states of hygiene is attained, and keep clean has a similar meaning;

"**colourant**" means any substance referred to in the By-laws on food colourants, published under the Foodstuffs Cosmetics and Disinfectants Act, Act 54 of 1972;

"**dairy**" means any premises occupied and used by a dairyman, for the production and sale or supply of dairy product ;

"**dairy product**" means milk or a product obtained or manufactured exclusively or mainly from milk and to which no unpermitted substances or another foodstuff of which the solids are not meant to substitute any part of the milk solids, are added and it also includes a product of which a maximum of 50 percent of the fat content, protein content and carbohydrate content respectively, are obtained from a source other than milk;

"**dairyman**" means any person who produces, supplies, or keeps for sale, or sells milk obtained from his own herd, and who is registered as such;

"dairy stock" means cows, she-goats, ewes, and mares used in the production of milk for human consumption;

"**disinfection**" means the reduction, without adversely affecting the food by means of hygienically satisfactory chemical agents or physical methods, of the number of microorganisms to a level that will not lead to harmful contamination of food;

"**expiry date**" means, with respect to food, the date indicating the end of the period under which the product will remain fully marketable, edible and safe and must thereafter be sold or disposed of;

"**facility**" means any apparatus, appliance, equipment, implement, storage space, working surface or object used in connection with the handling of food;

"**food**" means a foodstuff intended for human consumption, as defined in section 1 of the Foodstuffs, Cosmetics and Disinfectants Act (Act 54 of 1972), excluding food referred to in regulation 14;

"**food handler**" means a person who in the course of his or her normal routine work on food premises comes into contact with food not intended for his or her personal use;

"**food premises**" means a building, structure, stall, or other similar structure, and includes a caravan, vehicle, stand or place used for or in connection with the handling of food;

"**food vending machine**" means any mechanical device, whether attended or not, by means of which foodstuffs are sold;

"**foodstuff**" means any article or substance, including natural mineral water or bottled water, but excluding medicine, ordinarily eaten or drunk by humans or purporting to be suitable, or manufactured or sold, for human consumption and includes any part or ingredient of any article or substance or any substances used, intended or destined to be used as a part of any article or substance; "food additive" means any substance not normally consumed as a foodstuff by itself, and not normally used as a typical ingredient of the foodstuff, whether or not such substance has nutritive value;

"good manufacturing practice" means a method of manufacture or handling or a procedure employed, taking into account the principles of hygiene, so that food cannot be contaminated or spoiled during the manufacturing process;

"handle" includes process, produce, manufacture, packaging, storing, preparation, display, transport, sale or serving of foodstuffs;

"hands" includes the forearm or part of the arm extending from the wrist to the elbow; "health hazard" includes any condition, act or omission that may contaminate or spoil food so that consumption of such food is likely to be dangerous or detrimental to health;

"**inspector**" means a person authorized as such, under section 10 of the Foodstuffs Cosmetics and Disinfectants Act, 54 of 1972 or an "Environmental Health Practitioner (EHP)" shall mean a person registered as such in terms of section 34 of The Health Professions Act, 1974 (Act 56 of 1974) and who performs functions as listed in the Schedule of the Scope of Professions of Environmental Health, Government Gazette No. R698 dated 26 June 2009.

"manufacture" includes production, or preparation, processing, preservation or other manufacturing process;

"**meat**" means the clean, sound and wholesome skeletal musculature and fatty tissue of any animal species, including game or bird species, used as a foodstuff, together with any connective tissue, bone, fat and cartilage that occurs naturally in the skeletal musculature of the dressed carcass and head, excluding the musculature of the lips, snout, scalp and ears;

"**milk**" means the mammary secretion of dairy stock, obtained from one or more milking for consumption as liquid milk or for further processing;

"**milk dealer**" means any person, other than a dairyman, who receives, collects, treats, prepares for sale, or sells milk at or from a milk depot, and who is registered as such;

"milking parlour" means that area of the milking shed in which dairy stock are milked;

"milk tanker" means a vehicle for the transportation of milk in bulk;

"**milk vessel**" means and includes every receptacle, can, vessel, utensil, bottle, appliance, or any other thing, which is used by a dairyman, milk dealer or milk purveyor, for the production, collection, keeping, storage, preparation, treatment, measurement, conveyance, delivery or distribution of milk; "**perishable food**" means any foodstuff which on account of its composition, ingredients, moisture content and/or pH value and of its lack of preservatives and suitable packaging is susceptible to an uninhibited increase in microbes therein or thereon, if the foodstuff is kept within the temperature spectrum of 5°C to 63°C, and includes the perishable foodstuffs listed in Government Notice No. R1183 of 1 June 1990 as amended;

"**person in charge**" means a natural person who is responsible for the food premises and/or the owner of such food premises, as the case may be;

"**poultry**" means any chicken, duck, goose, guinea-fowl, ostrich, partridge, pheasant, pigeon, quail, turkey and chicks thereof;

"**pre-packed food**" means food which, before it is presented for sale or for serving, has been packed;

"**protective clothing**" means overall of a light colour and head gear that completely covers the head;

"pure water" means clean and clear water that does not contain Escherichia Coli;

"rodent-proof" means ensuring that an area is free of all rodents, vermin, insects, disease carriers or other pests;

"**sell**" includes to offer, advertise, keep, display, transmit, convey or deliver for sale, or to exchange, or to dispose of to any person in any manner whether for a consideration or otherwise; and sold, selling and sale have corresponding meanings;

"**sell by**" means, with respect to food, the last date of offer for sale, as specified on the label by the manufacturer, to the consumer after which there remains a reasonable storage period in the home and after which the product is still safe and edible;

"**unsound food**" means unwholesome sick, polluted, infected, contaminated, decaying or spoiled, or unfit for human consumption for any reason whatsoever;

"vehicle" means a train, trolley, wagon, cart, bicycle, truck, boat, and includes any other craft, vehicle or conveyance used in the handling or transport of food; and

"water" means, for domestic consumption, pure water which complies with SANS 241-2001 and any standards set in terms of national and provincial legislation.

Requirements for food caterer premises:

- **43.** Caterer to have a certificate of acceptability issued by the Municipality.
 - (a) All food areas must have adequate ventilation and lighting (visual).
 - (b) All working surfaces and equipment such as tongs, must be in a good state of repair and capable of being easily cleaned.

- (c) Provision must be made for a wash hand basin or any other similar utensil for washing of hands.
- (d) Provision must be made for soap, nail brush, and disposable paper toweling at the aforementioned wash hand basin or utensil.
- (e) Provision must be made for a sink or any other similar utensil, for washing of food and equipment.
- (f) Suitable provision must be made for a constant supply of hot and cold water.
- (g) All waste water emanating from the property of food caterer must be suitably disposed of, as per requirements of the Environmental Health Practitioner.
- (h) Adequate measures must be taken to prevent contamination of food by flies, chemicals, rodents and other vermin, and pathogens.
- Suitable refrigeration facilities must be provided, with proper holding temperatures, namely foodstuffs to be stored at or below 5°Celsius or at or above 63°Celsius
- (j) Raw and cooked foods must be kept separately during all stages of catering process.
- (k) Refuse Control: the premises must have an adequate number of bins with tight fitting lids and bins must be regularly cleaned.
- All staff must be provided with personal protective clothing namely footwear, overalls of a light colour and head covering that completely covers the hair of the head.
- (m) All staff must maintain a good sense of hygiene, and be free of any open cuts and wounds.
- (n) Proper quality control must be implemented, namely "first in first out" policy.

Requirements for food premises

44. (1) Certificate of acceptability

No person shall handle food or permit food to be handled -

- (a) on food premises in respect of which a valid certificate of acceptability has not been issued or is not in force
- (b) in contravention of any restriction or condition or stipulation contained in such certificate of acceptability.
- (2) The provisions of sub-section (1) shall come into effect in the case of food premises existing at the time of publication of these by-laws.
- (3) The person in charge of any food premises, including a food vending vehicle, wishing to obtain a certificate of acceptability in respect of such food premises shall apply in writing to the municipality in whose area of jurisdiction the food premises are situated on an

No. 2166 51

application form containing the particulars that are the same as those contained in the form in **Annexure 6** of these by-laws.

- (4) Upon receipt of an application referred to in section 44(3), the municipality shall without delay refer the application to an inspector for consideration.
- (5) An inspector may, in considering such an application, request such further information as he or she may deem necessary or expedient from the applicant or from any other person.
- (6) If an inspector, after having carried out an inspection, is satisfied that the food premises concerned, having due regard to existing conditions of the adjacent land and facilities, subject to the provisions of section 45(2) and section 58 of these by-laws.
 - (a) do in all respects comply with the provisions of section 46 and section 47, the Municipality shall issue a certificate of acceptability in the name of the person in charge on the form in Annexure 6 of these By-laws,
 - (b) do not in all respects comply with the provisions of section 46 and section 47 the municipality may, subject to the provisions of section 45(2), grant an extension for a maximum period of six months to enable the person in charge so to change or equip the food premises that they comply with the provisions in question: Provided that during the said period of extension, the provisions of sub-section (1) shall not apply to the person concerned.
- (7) A certificate of acceptability shall be displayed in a conspicuous place for the information of the public on the food premises in respect of which it was issued or a copy thereof shall immediately be made available on request where the display thereof is impractical.
- (8) If the person in charge of food premises is replaced by another person, such person shall inform the municipality in writing of such replacement within 30 days after the date hereof and the local authority shall subject to the provisions of section 45(2), issue a new certificate of acceptability in the name of the new person in charge.
- (9) A certificate of acceptability
 - (a) shall not be transferable from one person to another person and from one food premises to another food premises;
 - (b) shall be valid only in respect of the nature of handling set out in the application for a certificate of acceptability;
 - (c) may at any time be endorsed by a municipality by -
 - (i) the addition of any further restriction that may be necessary to prevent a health hazard; and

- (ii) the removal of any restriction with regard to the category or type of food or the method of handling;
- (d) shall expire temporarily for the period during which a prohibition under section 45(2) is in effect
- (e) shall expire permanently if a prohibition referred to in section 45(2) is not removed within a stipulated period which shall not exceed six months from the date on which a notice was issued in terms of section 45(2);
- (f) shall expire permanently if the provisions of section 49 are not complied with.
- (10) No person may make any unauthorised changes or additions to or forge a certificate of acceptability.

Prohibition on the handling and transportation of food

- **45.** (1) No person shall handle food in a manner contrary to the provisions of these by-laws.
 - (2) If an inspector following an inspection of food premises or a facility is of the opinion (a) that such food premises or facility -
 - (i) are or is in such a condition or used in such a manner; or
 - (ii) do or does not comply with these by-laws to the extent;
 - (b) that a particular activity with regard to the handling of food takes place in such a manner; or
 - (c) that such circumstances exist with regard to the food premises or facility or any other activity, that they or it constitute a health hazard and that the continued use of the food premises or facility or the activity should be prohibited, the municipality may summarily prohibit the use of the food premises or facility for the handling of food or any of the activities that relate to the handling of food, by serving a written order on the person in charge or, if he or she is not available, his or her representative informing such person of the prohibition.
 - (3) A notice referred to in sub-section (2) shall contain at least the following particulars:
 - (a) The reason(s) for the prohibition;
 - (b) a statement that the prohibition will in writing be removed by a municipality as soon as the reason(s) for the prohibition has (have) been removed and provided the inspector is satisfied that the reason(s) for the prohibition is (are) not likely to recur.
 - (4) (a) A prohibition shall come into operation from the time at and the date on which a notice is served under sub-section (2).
 - (b) No person shall perform any act that is contrary to such prohibition.

- (5) An inspector shall, within 72 working hours of receiving a request for the removal of a prohibition, carry out an investigation of the food premises, facility, activity or circumstance which gave rise to the prohibition and the municipality shall upon completion of such investigation in writing inform the person on whom the prohibition notices was served or, if he or she is not available, any other person representing such person that the prohibition has been removed or remains, as the case may be.
- (6) The municipality may levy an inspection fee equivalent to the expenses incurred by the local authority for carrying out the inspection on the person in charge for each investigation carried out by an inspector in terms of sub-section (5).

Standards and requirements for food premises

- **46.** (1) Subject to section 58 no person shall handle food elsewhere than on food premises that meet the requirements of this By-laws and section 47.
 - (2) Food premises shall be of such location, design, construction and finish and shall be so equipped, in such condition and so appointed that they can be used at all times for the purpose for which they were designed, equipped and appointed -
 - (a) without creating a health hazard; and
 - (b) in such manner that food -
 - (i) can be handled hygienically on the food premises or with the equipment thereon;
 - (ii) Can be effectively protected by the best available method against contamination or spoilage by poisonous or offensive gases, vapours, odours, smoke, soot deposits, dust, moisture, insects or other vectors, or by any other physical, chemical or biological contamination or pollution or by any other agent whatsoever.
 - (3) For the purposes of sub-section (2), food premises shall meet the following requirements;
 - (a) All interior surfaces of walls, sides or ceilings, or of roofs without ceilings, and the surfaces of floors, or any other similar horizontal or vertical surfaces that form part of or enclose the food-handling area shall-
 - (i) have no open joints or open seams and shall be made of smooth, rust-free, non- toxic, cleanable and non-absorbent material that is dust-proof and waterresistant: Provided that in a food-serving or storage area must -
 - (aa) be face brick;

- (bb) have similar walls the joints of which are formed properly or are so formed and finished that they are easy to clean; or
- (cc) the decorative wall or ceiling finishes must be easy to clean;
- (ii) be of such a nature that they cannot contaminate or contribute to the contamination of food.
- (b) Each room of food premises shall be -
 - (i) ventilated effectively by means of -
 - (aa) natural ventilation through openings or openable sections which are directly connected to the outside air and so positioned in the external walls and/or roof that effective cross-ventilation is possible: Provided that such openings shall have a surface area equal to at least 5% of the floor area of the room concerned; or
 - (bb) artificial ventilation that complies with the requirements of the National Building By-laws and Building Standards Act, 1977 (Act No. 103 of 1977), whichever of the two methods will facilitate the addition of adequate fresh air to and the effective removal of polluted or stale air from the food-handling area to the extent that air contaminants that could contaminate food, and that gas, vapours, steam and warm air that may arise during the handling of food are effectively removed, and that the emergence of any unhygienic or unhealthy condition in the foodhandling area is prevented; (ii) illuminated by means of -
 - (aa) unobstructed transparent surfaces in the external walls and/or roof which admit daylight, with an area equal to at least 10% of the floor area in the room concerned; or
 - (bb)artificial illumination which complies with the requirements of the National Building By-laws and the Building Standards Act, 1977, and which permits an illumination strength equal to at least 200 lux to fall on all food-handling surfaces in the room concerned. (c) Food premises shall -
 - (i) have a wash-up facility with hot and cold water for the cleaning of facilities;
 - (ii) be rodent proof in accordance with the best available method, namely the external doors are to be constructed of acceptable rodent-proof material.
 - (iii) be provided with effective means of preventing the access of flies or other insects to an area where food is handled;

This gazette is also available free online at www.gpwonline.co.za

- (iv) have a waste-water disposal system approved by the municipality.
- (v) be provide, immediately over the cooking area, an extractor hood and canopy, of adequate size, having a flue of at least 300mm in diameter.
- (vi) The floor area of the kitchen, scullery and preparation area, shall not be less than 14sq metres
- (d) The following shall be available in respect of food premises:
 - (i) The number of latrines, urinal stalls and hand washbasins as specified in the National Building Regulations 103/1977 for the use of workers on the food premises and for use by persons to whom food is served for consumption on the food premises: Provided that separate sanitary facilities for workers and clients shall not be required: Provided further that where persons of only one sex or no more than ten persons work on food premises, separate sanitary facilities shall not be required for workers of different sexes;
 - (ii) hand-washing facilities which shall be provided with cold and/or hot water for the washing of hands by workers on the food premises and by persons to whom food is served for consumption on the food premises, together with a supply of soap (or other cleaning agents) and clean disposable hand-drying material or other hand-cleaning facilities or hand-drying equipment for the cleansing and drying of hands by such workers and persons;
 - (iii) liquid proof, easy-to-clean refuse containers with close-fitting lids suitable for the hygienic storage of refuse pending its removal from the food-handling area;
 - (iv) storage space for the hygienic storage of food, facilities and equipment and a suitable separate area for the hygienic storage of refuse containers on the food premises;
 - (v) a separate changing area with storage facilities for clothes; (vi) an adequate supply of water.
- (e) No room in which food is handled shall have a direct connection with any area -
 - (i) in which gas, fumes, dust, soot deposits, offensive odours or any other impurity is present or may arise in such a manner that food in the foodhandling room could be contaminated or spoilt;
 - (ii) in which an act is performed in any manner or where any condition exists that could contaminate or spoil food in the food handling area;

- (4) A room in which food is handled may be connected to a room in which a latrine or urinal is situated –
 - (i) only via a properly ventilated lobby: Provided that all relevant interconnecting doors shall cover the whole area of their apertures: Provided further that they shall be equipped with;
 - (ii) durable self-closing devices; or
 - (iii) without such a lobby between them: Provided that the connecting aperture shall have a self-closing door as contemplated in item (ii): Provided further that the latrine or urinal room shall be equipped with effective mechanical extraction ventilation to the outside air to render the atmosphere inside such room under a negative pressure in relation to the atmosphere in the food-handling room.
- (5) No person must be allowed to sleep in any room where food is handled.

Standards and requirements for facilities on food premises

- **47.** (1) The surface of any table, counter or working surface on which unwrapped food is handled and any equipment, utensil or basin or any other surface which comes into direct contact with food shall be made of smooth, rust-proof, non-toxic and non-absorbent material that is free of open joints or seams: Provided that wooden chopping blocks, cutting boards and utensils shall not be prohibited providing such items are kept in such a condition that dirt does not accumulate thereon or therein.
 - (2) No surface referred to in sub-section (1) and no crockery, cutlery, utensils, basins or any other such facilities shall be used for the handling of food if they are not clean or if they are chipped, split or cracked.
 - (3) Any utensil or item which is suitable for single use only (a) shall be stored in a dust-free container until used; and (b) shall not be used more than once.
 - (4) A surface referred to in sub-section (1) and a facility referred to in sub-section (1) shall be -
 - (a) cleaned and washed before food come into direct contact with it for the first time during each work shift; and
 - (b) cleaned and washed, as and when necessary, during and/or immediately after the handling of food, so that contamination of the food that comes into contact with any such surface or facility is prevented, and any such surface or facility shall, before food comes into direct contact therewith, contain -

- (i) no more than 100 viable micro-organisms per cm2 upon analysis, conducted in accordance with acknowledged scientific microbiological methods of investigation, of a sample taken in accordance with the swab technique prescribed by SABS Standard Test Method 763: Efficacy of Cleaning Plant, Equipment and Utensils: Swab Technique;
- (ii) no remains of cleaning materials or disinfectants which may pollute the food.
- (5) (a) Every chilling and freezer facility used for the storage, display or transport of perishable food shall be provided with a thermometer which at all times shall reflect the degree of chilling of the refrigeration area of such facility and which shall be in such a condition and positioned so that an accurate reading may be taken unhampered.
 - (b) Every heating apparatus or facility used for the storage, display or transport or heated perishable food shall be provided with a thermometer which at all times shall reflect the degree of heating of the heating area concerned and which shall be in such a condition and positioned so that an accurate reading may be taken unhampered.

Standards and requirements for food containers

- 48. (1) No person shall sell canned or hermetically sealed food in a container which -
 - (a) bulges at the flat or round sides or ends or one side of which bulges when the other side is pressed;
 - (b) is in any way blown or from which gas escapes when it is opened or punctured, unless
 - (i) the container contains an aerated drink; or
 - (ii) gas has been used as a preservative;
 - (c) is so rusted or damaged that it is liable to contaminate food or that it leaks or has become unsealed;
 - (d) had a leak which was resealed.
 - (2) A container shall be clean and free from any toxic substance, ingredient or any other substance liable to contaminate or spoil the food in the container.
 - (3) Repacked food, depending on the type of food, shall be packed in a dustproof and liquid proof container that protects the product therein against contamination under normal handling conditions and shall be so packed or sealed that the food cannot be removed from its container without the stopper or lid or similar seal being removed or without the wrapping, container or seal being damaged.

49.

(4) Perishable food, excluding the products referred to in section 57 and products that are not pre-packed, except food for consumption as meals on food premises, shall, when served to the consumer, be packed in a container that protects the food therein against contamination.

Standards and requirements for the display, storage and temperature of food

- (1) Food that is displayed or stored shall not be in direct contact with a floor or any ground surface.
 - (2) Any shelf or display case used for displaying or storing food or any container shall be kept clean and free from dust or any other impurity.
 - (3) Non-pre-packed, ready-to-consume food, including food served as meals and displayed in an open container, shall be protected in accordance with the best available method against droplet contamination or contamination by insects or dust.

Standards and requirements for protective clothing

- **50.** (1) No person shall be allowed to handle food without wearing suitable protective clothing as specified in subsection (2) below.
 - (2) The protective clothing, including head covering and footwear, of any person handling food that is not packed so that the food cannot be contaminated shall
 - (a) be clean and neat when such person begins to handle the food;
 - (b) at all times during the handling of the food be in such a clean condition and of such design and material that it cannot contaminate the food;
 - (c) be so designed that the food cannot come into direct contact with any part of the body, excluding the hands.
 - (d) be provided with overalls of a light colour and head gear that completely covers the head.

Duties of a person in charge of food premises

- **51.** (1) A person in charge of food premises shall ensure that
 - (a) effective measures are taken to eliminate flies, other insects, rodents or vermin on the food premises;
 - (b) any person working on the food premises is adequately trained in food hygiene by an inspector or any other suitable person:
 - (c) refuse is removed from the food premises or from any room or area in which food is handled as often as is necessary and whenever an inspector requires it to be done;

- (d) waste is stored in a proper waste bin area, constructed as per the specifications of the Environmental Health Practitioner, and disposed of in such a manner that it does not create a nuisance; (e) waste bins are -
 - (i) cleaned regularly; and
 - (ii) disinfected whenever necessary and whenever an inspector requires it to be done;
- (f) waste water on the food premises is disposed of to the satisfaction of the municipality;
- (g) the food premises and any land used in connection with the handling of food and all facilities, freight compartments of vehicles and containers are kept clean and free from any unnecessary materials, goods or items that do not form an integral part of the operation and that have a negative effect on the general hygiene of the food premises;
- (h) no person handling non-pre-packed food wears any jewellery or adornment that may come into contact with the food, unless it is suitably covered;
- (i) no animal, subject to the provisions of any law, is kept or permitted in any room or area where food is handled, except that –
- (j) a guide dog accompanying a blind person may be permitted in the sales or serving area of the food premises;
- (k) no condition, act or omission that may contaminate any food arises or is performed or permitted on the food premises;
- (1) the provisions of these By-laws are complied with;
- (m) all persons under his or her control who handle food at all times meet the standards and requirements and execute the duties prescribed by sections 50 and 52, respectively;
- (n) a room or area in which food is handled shall not be used for -
 - (i) sleeping purposes;
 - (ii) washing, cleaning or ironing of clothing or similar laundry;
 - (iii) any other purpose or in any manner that may contaminate the food therein or thereon;
- (o) no food handler touches ready-to-consume non-pre-packed food with his or her bare hands, unless it is unavoidable for preparation purposes, in which case such food shall be handled in accordance with good manufacturing practice.

Duties of a food handler: Personal Hygiene

- **52.** (1) Food, a facility or a container shall not be handled by any person -
 - (a) whose fingernails, hands or clothes are not clean;
 - (b) who has not washed his or her hands thoroughly with soap and water or cleaned them in another effective manner -
 - (i) immediately prior to the commencement of each work shift;
 - (ii) at the beginning of the day's work or after a rest period;
 - (iii) after every visit to a latrine or urinal;
 - (iv) every time he or she has blown his or her nose or after his or her hands have been in contact with perspiration or with his or her hair, nose or mouth;
 - (v) after handling a handkerchief, money or a refuse container or refuse;
 - (vi) after handling raw vegetables, fruit, eggs, meat or fish and before handling ready-to-use food;
 - (vii) after he or she has smoked or on return to the food premises; or
 - (viii) after his or her hands have, or may have become contaminated for any other reason.
 - (2) Food, a facility or a container shall not be handled by any person -
 - (a) who has on his or her body a suppurating abscess or a sore or a cut or abrasion, unless such abscess, sore, cut or abrasion is covered with a moisture proof dressing which is firmly secured to prevent contamination of the food;
 - (b) who is or who is suspected of suffering from or being a carrier of a disease or condition in its contagious stage that can be transmitted by food, unless any such person immediately reports the disease or condition to the person in charge and a certificate by a medical practitioner stating that such person is fit to handle food is submitted;
 - (c) whose hands or clothing are not clean.
 - (3) No person shall -
 - (a) spit in an area where food is handled or on any facility;
 - (b) smoke or use tobacco in any other manner while he or she is handling nonprepacked food or while he or she is in an area where such food is handled;
 - (c) handle non-pre-packed food in a manner that brings it into contact with any exposed part of his or her body, excluding his or her hands;
 - (d) lick his or her fingers when he or she is handling non-pre-packed food or material for the wrapping of food;

- (e) cough or sneeze over non-pre-packed food or food containers or facilities;
- (f) spit on whetstones or bring meat skewers, labels, equipment, or any other object used in the handling of food or any part of his or her hands into contact with his or her mouth, or inflate sausage casings, bags or other wrappings by mouth or in any other manner that may contaminate the food;
- (g) walk, stand, sit or lie on food or on non-hermetically sealed containers containing food or on containers or on food-processing surfaces or other facilities;
- (h) use a hand washbasin for the cleaning of his or her hands and simultaneously for the cleaning of facilities; or
- while he or she is handling food, perform any act other than those referred to above which could contaminate or spoil food.

Standards and requirements for the handling of meat (Butchery)

- 53. (1) (a) No person shall on food premises handle meat derived from an animal slaughtered in contravention of the Meat Safety Act, 2000 (Act No.40 of 2000).
 - (b) No person shall on food premises handle the meat of an animal exempted from the provisions of the Meat Safety Act, 2000 (Act No.40 of 2000), unless a notice that is clearly visible and legible and that contains the following information or information to that effect, in letters at least 18 mm high, is displayed at the food premises: "The meat sold on these premises has been exempted from inspection in terms of Meat Safety Act, 2000 (Act No.40 of 2000).
 - (2) Meat on a carcass shall not be handled on food premises, unless -
 - (a) the carcass has been properly bled;
 - (b) Un-skinned carcasses shall not be so handled that the skin thereof comes into contact with other food on food premises or that the meat of such carcasses is contaminated or spoiled.
 - (3) Subject to Meat Safety Act, 2000 (Act No.40 of 2000) no animal shall be killed, bled, eviscerated, skinned or dressed on food premises other than in a room used specifically and exclusively for that purpose in accordance with good manufacturing practice, provided that no further handling or processing of any such carcass shall take place in that room.
 - (4) No person shall be permitted to operate butchery or conduct the business of a butcher, unless:
 - (i) The butchery area is physically separated from the food preparation area, by means of a solid wall, dry partitioning is not permitted.

Requirements for meat handling

- **54.** (a) All meat that is sold for human consumption must be from an abattoir approved by the relevant authority
 - (b) Correct temperature control must be maintained at all times; (c)
 - Offal requirements
 - (i) No person may handle dirty offal unless there is a separate room with washing facilities provided for cleaning the offal and all equipment used for such;
 - (ii) Offal must be prepared and stored separately from all other meat;
 - (iii) Offal may not be sold in a manner that creates or is likely to create a nuisance or pose risk to any person; (d) Game meat requirements
 - (i) The operator of the premises must be in possession of a valid permit from the veterinary office;
 - (ii) No person may handle game meat in any butchery or other premises without prior approval from the Environmental Health Practitioner;
 - (iii) Separate preparation room and storage facilities of game meat must be provided;
 - (iv) Game meat must be clearly marked when sold in the butchery or other premises;

Street trading requirements

55. (i) No person shall trade with any food on the street unless in possession of a written approval from the Municipality;

 (ii) No person may prepare or sell food on the street unless in possession of a valid health certificate issued by the Environmental Health Practitioner;

Standards and requirements for the transportation of food

56. (1) No person shall transport food on or in any part of a vehicle -(a) unless that part is clean and has been cleaned to such an extent that chemical, physical

or microbiological contamination of the food is prevented; (b) together with -

- (i) contaminated food or waste food;
- (ii) poison or any harmful substance;
- (iii) a live animal; or
- (iv) any object that may contaminate or spoil the food.
- (2) Subject to subsections (1) and (4), the freight compartment of a vehicle that is used for the transportation of food that is not packed or wrapped in liquid-proof and dustproof sealed containers -

- (a) shall have an interior surface made of an easy-to-clean and smooth, Rust free, nontoxic and non-absorbent material without open joints or seams and,
- (b) shall be dustproof;
- (c) shall not be used simultaneously for the transport of any person or any other item that may contaminate the food.
- (3) Notwithstanding any provisions to the contrary contained in this by-law, no nonprepacked food shall be -
 - (a) transported in such a manner that it comes into contact with the floor of a vehicle or the floor covering thereof or a surface thereof that can be walked on or with anything else that could pollute the food; or
 - (b) transported or carried in such a manner that the food could be spoiled or contaminated in any way.

General requirements for vending carts

- 57. (1) Anyone operating a food vending cart, shall ensure that the cart:
 - (a) Has an interior surface made of an easy-to-clean, rust free, non-toxic and nonabsorbent material, without open joints or seams.
 - (b) Has an adequate supply of potable water.
 - (c) Has suitable facilities for the disposal of waste water generated from the cart.
 - (d) Is consistent in size, compatible with the activities being undertaken.
 - (e) Is provided with at least one (1) waste receptacle, with a tight fitting lid
 - (f) Has the name and address of the owner inscribed conspicuously on the sides of the cart.
 - (g) Is not used for any other purpose, than the purpose for which it is designed.
 - (h) Provides effective protection from contamination by dust, flies or other causes.
 - (2) All persons engaged in the handling of food, must be provided with protective clothing, namely overalls of a light colour and head gear that completely covers the head.

Sale of food through a food vending machine

- 58. A person may not sell food through a food vending machine unless
 - (a) the food vending machine is of a type approved by the relevant municipality and
 - (i) is constructed of non-absorbent material;
 - (ii) is designed to be easily cleaned at all times;
 - (iii) has a refrigeration or heating unit capable of maintaining the core temperature required by the relevant municipality; and

- (iv) is inscribed with an identifying serial number;
- (b) written authority for the installation and use of the food vending machine has been obtained in terms of section 59(6); and
- (c) the person responsible for the food vending machine complies with any condition or restriction imposed by the relevant municipality.

Procedure for application of sale of food from vending machines

- **59.** (1) A person who contemplates distributing or selling food through a food vending machine must apply in writing to the relevant municipality in the area of jurisdiction in which the food vending machine is contemplated.
 - (2) The application for a food vending machine must be in the form prescribed by the relevant municipality.
 - (3) On receipt of an application contemplated in subsection (2), the application must be referred within 14 days to an Environmental Health Practitioner, acting for and on behalf of the relevant municipality, for investigation.
 - (4) An Environmental Health Practitioner, acting for and on behalf of a municipality, may, in investigating an application contemplated in subsection (2), request further information from the applicant.
 - (5) An Environmental Health Practitioner, acting for and on behalf of the relevant municipality, may –
 - (a) grant an application contemplated in subsection (2) for a specified period for a food vending machine, unconditionally or with conditions, if, based on the Environmental Health Practitioner's investigation, he or she is satisfied that the food vending machine concerned complies in all respects with the provisions of these by-laws; or
 - (b) refuse an application contemplated in subsection (2) where the food vending machine concerned does not comply with these by-laws.
 - (6) An Environmental Health Practitioner, acting for and on behalf of the relevant municipality, granting an application in terms of subsection (5) (a) must give the applicant a written permit stating the –
 - (a) name and address of the applicant;
 - (b) address of the premises at which the food vending machine is to be installed;
 - (c) address of the premises at which perishable food to be stored in and sold through the food vending machine is to be prepared;

- (d) That the permit holder shall not sell/supply any other category of food other than that which is specified on the permit.
- (e) conditions, if any, imposed on the installation, operation and use of the food vending machine; and
- (f) Date of expiry of the permit.
- (7) The owner of the food vending machine must display the information contained in the permit issued in terms of subsection (6) in a conspicuous place on the food vending machine.
- (8) A permit issued in terms of subsection (6) is not transferable from one person to another and from one food vending machine to another.
- (9) A permit issued in terms of subsection (6) may at any time be endorsed by an Environmental Health Practitioner, acting for and on behalf of the relevant municipality, by the
 - (a) Addition of any further restriction that may be necessary to prevent a health hazard; or
 - (b) Removal of any restriction with regard to the category or type of food or the method of handling the food.

Prohibition on the production of milk except in an approved milking shed

- **60.** (1) No person shall use a milking shed for the purpose of milking dairy stock in order to produce milk for human consumption, unless the milking shed in which the dairy stock are milked is an approved milking shed and such milking shed is used in accordance with the provisions of these By-laws and the conditions of the certificate of acceptability issued in respect of that milking shed.
 - (2) The provisions of sub section (1) shall not be applicable to a milking shed in which milk is produced solely for own use.
 - (3) If a local authority is of the opinion that a milking shed is being used in a way which, constitutes a health hazard or that a situation has developed in the milking shed constituting such hazard, the local authority may, order in writing the owner or possessor of an existing milking shed not to remove any milk for human consumption from the milking shed until the hazard or situation has been rectified to the satisfaction of the local authority.

Standards and requirements

61. Milking sheds

- (1) An approved milking shed shall consist of at least (a)
 - (i) A milking parlour referred to in paragraph (2);
 - (ii) a milking room referred to in paragraph (3) where milk shall be received from the milking parlour, and such milk shall be stored and where it may be treated, processed and packed provided that where due to the design and construction of a milking shed all the requirements included under paragraph (3) cannot be situated within the milking room, it should be otherwise provided on the premises;
 - (iii) a change room
 - (iv) a scullery for the washing, cleaning, disinfection and sterilisation of milk containers and other unfixed apparatus and equipment used in the handling of milk.
 - (b) (i) The facilities referred to in paragraph (a) shall, subject to the provisions of subparagraph (ii), be erected as separate rooms in one building complex or as separate detached buildings
 - (ii) A scullery referred to in paragraph (a) (iv), may be erected as an integral part of a milk room or as a separate room.
- (2) In the case of a milking parlour-
 - (a) there shall be no direct connection with a latrine or with a room where gases, smoke, vapours, dust or soot deposit are present or may originate owing to the nature of the activities in such room;
 - (b) which, provides standing-room of more than one row of dairy stock parallel with one another, there shall be a dividing corridor of at least one-meter-wide between the rows.
 - (c) the partitions, if any, that separate dairy stock from each other when they are being milked, shall be of smoothly finished, non-absorbing and corrosion resistant material, free of any open seams and cracks;
 - (d) mangers shall be arranged so that fodder which accumulates behind the mangers can be removed and be disposed of appropriately; (e) where walls are provided, the exterior walls (i) shall be at least 2, 4 metres high on the inside;
 - (ii) shall, at places where dairy stock is milked, extend to at least 2, 1 metres above the level on which the dairy stand;

- (f) the interior surfaces of the walls, if provided shall be made of impervious materials with no toxic effect in intended use;
- (g) the ceilings, if provided or overhead structures and fixtures shall be constructed and finished to minimize the build-up of dirt and condensation, and the shedding of particles;
- (h) the floors shall be constructed to allow adequate drainage and cleaning;
- (i) such parlour shall be adequately ventilated and illuminated;
- (j) such parlour shall be provided with at least one water tap with running water to which a flexible pipe may be connected for washing purposes; and
- (k) the entrances and exists for dairy stock shall have a floor covering with an impenetrable surface connected to a disposal system, and such floor covering shall be installed in such a way that any milk animal entering or leaving the milking parlour shall walk on it for a distance of at least 4 metres.
- (3) In the case of a milking room -
 - (a) such milking room shall comply mutatis mutandis with the provisions of sub section
 (2 (e) (i), (f), (g), (h) and (i);
 - (b) where the scullery forms an integral part of the milking room as referred to in subsection (1) (b) (ii) there shall be sufficient space to allow for the cleaning and disinfections of all milk containers, and the storage of milk;
 - such milking room shall be provided with at least one sink, with hot and cold water (or temperature controlled water), and running water with the run-off connected to a disposal system;
 - (d) such milking room shall be erected so that a milk tanker can be connected to a bulk farm tank through a suitable opening and the distance between the two connection points shall not exceed 6 metres;
 - (e) such milking room shall be rodent-proof;
 - (f) the doors should have smooth, non-absorbent surfaces, and be easy to clean and, where necessary disinfect;
 - (g) windows should be easy to clean, be constructed to minimize the build-up of dirt and where necessary, be fitted with removable and cleanable insect-proof screens.
 Where necessary windows should be fixed;
 - (h) such milking room may be equipped with a farm tank referred to in section 63 for the storage of milk.

- (4) A change room shall -
 - (a) comply mutatis mutandis with sub-regulation (2) (e) (i), (f), (g), (h) and (i);
 - (b) have at least one hand-basin and shower provided with hot and cold running water, soap, disinfectant and disposable towels, and the used water from such hand washbasin and shower shall adequately drain into a disposal system.
 - (c) be within easy reach of the milking parlour and milking room
- (5) Any effluent originating from a milking shed shall -
 - (a) not be stored, treated or dumped in any place except in or on a suitable disposal system;
 - (b) not be conveyed to or dumped in or on a suitable disposal system in any other way than by means of a pipeline, or cement ditches or in a container; (c) not be dumped so that a water source is or may be polluted by it;
 - (d) not constitute a nuisance or cause a condition that is a health hazard.
- (6) A holder shall ensure that -
 - (a) in or at a milking shed -
 - (i) a nuisance or a condition that is a health hazard is not caused or does not arise;
 - (ii) no poisonous or hazardous substances or gases are stored;
 - (iii) no activity is carried on which can pollute or harm or contaminate or spoil the milk;
 - (iv) appropriate storage conditions to avoid feed contamination.
 - (b) rodents and flies, cockroaches and other insects on the premises of the milking shed are controlled.
 - (c) (c) raw milk destined for human consumption or raw milk intended for further processing shall comply with the By-laws relating to Milk and Dairy Products, R. 1555 of 21 November 1997, published under the Act.
- (7) A milking shed shall not be used for any other purpose except the production and handling of milk.
- (8) Unfixed milk containers and other apparatus and equipment used in the handling of milk shall not be washed, cleaned, disinfected or sterilised in a place other than the scullery referred to in sub-section (1) (a)(iv).
- (9) No person shall smoke, use or handle tobacco in any form or eat in a milking shed except in the designated area of a milking shed;

(10) As soon as milk animal have left a milking shed, all manure shall be removed from the milking shed and from the floor, and all entrances and exits of the milking shed shall be cleaned.

Milk containers and milking machine

- 62. (1) A milk container shall-
 - (a) be designed and constructed in such a way that it has smooth finish, free from open seams, cracks and rust stains to ensure that, where necessary, they can be adequately cleaned, disinfected and maintained to avoid the contamination of milk;
 - (b) not be made wholly or partly of copper, or any copper alloy or any toxic material;
 - (c) be constructed in such a way that any surface that comes into contact with milk is accessible for the purpose of washing and disinfection; and
 - (d) not be used for any other purpose except the handling of milk.
 - (2) A milking machine shall-
 - (a) be designed, constructed or manufactured in such a way that-
 - (i) the vacuum pipe of the machine can be drained to remove all the moisture;
 - (ii) be adequately cleaned, disinfected and maintained to avoid the contamination of milk;
 - (iii) is equipped with a device rendering visible the milk flow from each milk animal and;
 - (iv) comply with sub-section (1) (a), (b), (c) and (d);
 - (b) be durable and movable or capable of being disassembled to allow for maintenance, cleaning, disinfection, monitoring and, to facilitate inspection.
 - (3) A bulk farm tank shall -
 - (a) be designed, constructed or manufactured in such a way that it-
 - (i) has a drainage incline leading directly to the outlet point;
 - (ii) is fitted with an outlet pipe made or manufactured and fitted in a way that all liquid can drain out of such tank, and the end of such outlet pipe shall be screw-threaded and fitted with a screw-on cap permitting such end to be shut off;
 - (iii) is fitted with an automatic operated stirring mechanism capable, within five minutes of being put into operation, of mixing the milk in such a tank;
 - (iv) is fitted with a thermometer capable of measuring the temperature of the milk in such tank accurately to the nearest 2⁰ Celsius;

- (v) (v)is equipped to cool the milk in such tank to 5⁰ Celsius or lower temperature within three hours, and, capable of keeping such cooled milk at a required temperature of between one and five degrees Celsius effectively;
- (vi) is installed at a minimum distance of 0, 5 metres from any roof, ceiling or wall to effectively keep the milk cool;
- (vii) (vii)is insulated in such a way that when no cooling takes place, the temperature of the milk in such tank shall not increase by more than 3^oC in 12 hours if the surrounding temperature is 32 ^oCelsius;
 - (b) comply mutatis mutandis with the provisions of subsections (1) (a),(b), (c) and (d);
 - (c) be able to allow for maintenance, cleaning, disinfection, monitoring, and, to facilitate inspection.
- (4) The tank of a milk tanker shall -
 - (a) be designed, constructed and installed in such a way that:
 - (i) it has an incline leading to the outlet pipe so that the total contents of such tank can drain out of the tank through the outlet pipe while the vehicle itself is in a horizontal position;
 - (ii) is insulated in such a way that the temperature of the milk in such tank shall not increase by more than 2 ° Celsius every 48 hours;
 - (iii) it has at least one opening fitted with dust-proof lid through which the inside of such tank can be inspected and shall be equipped so that all surfaces that come into contact with milk can be adequately cleaned, disinfected as prescribed in sub-regulation (5);
 - (b) comply mutatis mutandis with the provisions of subsections (1) (a), (b), (c), (d) and (3)(c).
- (5) Milk containers, and other fixed and unfixed apparatus and equipment shall be so washed and disinfected after use that they are clean, that fats and milk residues are dissolved and removed and that the bacteriological count on surfaces coming into contact with milk does not exceed 10 bacteria per 100 square millimetres of such surfaces after disinfection. The swabbing of the contact surfaces shall be conducted according to SABS Standard Test Method 763: Efficacy of Cleaning Plant, Equipment and Utensils: Swab Technique.

No. 2166 71

Handling of milk

- **63.** (1) The first/fore milk from every teat shall be taken as a sample to be tested for visual examination and shall be disposed of after testing in such a manner as to prevent contamination of the area.
 - (2) If such testing reveals any signs of abnormality in the milk, the milk of the animal concerned shall be kept separate and shall not be mixed with other milk or used for human consumption.
 - (3) Milk obtained from dairy stock following a minimum of four days after parturition (postpartum) shall not be added to milk destined for human consumption.
 - (4) Milk shall not be transferred from one container to another by means of a third container.
 - (5) Milk shall be protected from direct sunlight.
 - (6) Milk shall be transferred to the milking room immediately after the stock has been milked.
 - (7) Except when milk is being pasteurized or undergoing some other heat treatment process, the milk shall be cooled to a temperature of 5° C or lower, but above freezing point and kept at that temperature until it is removed from the milking area.

Health status of dairy stock:

- (8) Every milk animal shall be marked with a distinguishing and indelible mark, which, such could identify the animal.
- (9) A register shall be kept of each separate milk animal's diseases, each withdrawal from the dairy herd and, each return to the dairy herd for milking purposes and all veterinary examinations and treatment records with the name of the veterinarian, if involved in such examinations or treatments.
- (10) Each individual milk animal shall be examined by a veterinarian at a minimum of at least once in every two-year cycle, provided that milk animals are further examined as required; and a report shall be obtained from the veterinarian after each examination.
- (11) The milk of any milk animal that is or appears to be ill shall not be made available for human consumption until such time as the holder has made sure that the animal is not suffering from a disease mentioned in sub-section (5).
- (12) The milk of dairy stock that suffer from mastitis, indurations of the udder, a secretion of bloody or ropy milk or milk otherwise abnormal, tuberculosis, salmonellosis, acute fever (with the inclusion of anthrax, anaplasmosis, red water, ephemeral fever and lumpy skin disease, septic mastitis, septic multiple mange, serious tick infection or brucellosis, or that have any open or septic wounds which may contaminate milk, milk containers, or

apparatus or equipment or people who work with the milk animals, shall not be made available or used for human consumption unless steps have been taken to the satisfaction of the local authority to eliminate such health hazard.

(13) Substances and materials used in the milking process or on dairy stock shall be kept in containers that are free of foreign or toxic matter and dirt, and such containers, when not in use, shall be covered with tight-fitting lids.

Where applicable, such substances and materials shall be approved in terms of the Fertilizers, Farm Feeds, Agricultural Remedies and Stock Remedies Act, 1947 (Act 36 of 1947).

(14) All flanks, udders, bellies and tails of visibly dirty milk animals shall before the milking process be cleaned, and if necessary dried with disposable or clean towel.

Personal hygiene – Milker's and Handlers of Milk

64. (1) Hygiene facilities for personnel shall be made available to ensure that an appropriate degree of personal hygiene can be maintained and to avoid contaminating milk, where appropriate facilities shall include-

- (a) adequate means of hygienically washing and drying hands, including hand wash basins and a supply of hot and/or cold water and soap and disinfectant;
- (b) toilets of appropriate hygienic design; and
- (c) adequate changing facilities for personnel;
- (2) Such facilities shall be suitably located and designed.
- (3) The hands and fingernails of every milker or handler of milk shall be washed thoroughly with soap and water, and there shall be no accumulation of grime under the nails when milk is handled.
- (4) Each person handling milk, shall daily before commencement of activities or work put on clean and undamaged over-clothes and gumboots and wear them continuously while he is handling milk in the interests of milk safety and suitability for use.
- (5) Milk shall not be handled by any person -
 - (a) who has on his or her body a suppurating abscess or a sore or a cut or abrasion, unless such abscess, sore, cut or abrasion is covered with a moisture proof dressing which is firmly secured to prevent contamination of the milk;
 - (b) who is or who is suspected of suffering from or being a carrier of a disease or condition in its contagious stage that can be transmitted by food or animals, unless any such person immediately reports the disease or condition to the person in charge

and a certificate by a medical practitioner stating that such person is fit to handle food is submitted;

- (c) whose hands or clothing are not clean.
- (6) All employees shall be subjected to personal and food hygiene training relevant to the production and handling of milk and in the case of new employees prior to the commencement of handling milk. Records of such training must be made available to an Environmental Health Practitioner on request.
- (7) The holder of a certificate of acceptability for a milking shed shall undergo training on food safety and hygiene aspects of the production & handling of milk by an accredited service provider.

Standards and requirements for transport of milk

- 65. Duties of the driver of a vehicle-
 - (1) If milk that is not already packed in its final retail packaging is loaded on a vehicle at a milking shed for transportation to a further distribution point, the driver of such vehicle shall-
 - (a) before any milk is loaded on such vehicle:
 - (i) carry out an alizarin test (68 percent alcohol) on a sample of the milk to be loaded, which sample shall be taken by himself or under his/her direct supervision from the container from which such milk will be loaded; and
 - (ii) take the temperature of the milk in the tank, if the alizarin test is positive, or if the temperature from such milk in the tank exceeds 5° Celsius, which indicate inappropriate handling and the temperature under which the milk was stored, not accept such milk for transportation;
 - (b) ensure that a milk tanker or milk container is cleaned and disinfected as soon as all the milk has been unloaded there from.
 - Samples taken in terms of subsection (1) (a), shall comply with the relevant provisions of ISO 707/IDF 50:2008, Milk and milk products-guidance on sampling.
 - (3) The bacteriological count on the surfaces coming into contact with milk shall not exceed 10 bacteria per 100 square millimetres of such surfaces after appropriate cleaning and disinfection has been done.
 - (4) The swabbing of the contact surfaces shall be conducted according to SABS Standard Test Method 763: Efficacy of Cleaning Plant, Equipment and Utensils: Swab Technique.

Offences and Penalties

- **66.** Offences: Foodstuff By-law
 - (1) Any person who contravenes a provision of this by-law and allows such a contravention to take place, shall be guilty of an offence in terms of Section 16, By-laws Governing the General Hygiene requirements for food premises (R 962 of 23rd November 2012), framed under the Foodstuffs, Cosmetics and Disinfectants Act, no 54 of 1972
- BUSINESS ACT No. 71 of 1991 As

amended

- (2) Schedule 1
- Item 1 Sale or supply of meals or perishable foodstuffs no licence R300.00

(3) Schedule 1

- Item 2 Provision of certain types of health facilities or entertainment R300.00
 - (4) Schedule 1
- Item 3 Hawking in meals or perishable foodstuffs R300.00

ISSUING OF CERTIFICATES OF REGISTRATION

(5) Person fails to be in possession of certificate of registration R 2 500.00

HEALTH CERTIFICATES

- (6) Related health certificate not displayed on premises R500.00
- (7) Health certificate not clearly visible R500.00
- (8) Not in possession of a certificate of acceptability R1000.00
- (9) Denies/cause/permit another person to deny an official entry to the premises R1000.00
- (10) Obstruct/hinders/cause/permit another person to obstruct/hinder an official to perform his/her duties R1000.00
- (11) Fail/refuse/cause/permit another person not to give the official lawfully required information R1000.00
- (12) Knowingly/cause/permit another person to give the official false/misleading
- (13) Information R1000.00
- (14) Contravenes or fails to comply with any provision of these by-laws R300.00

CHAPTER 8

ENVIRONMENTAL POLLUTION CONTROL

67. Noise pollution control

(1) Prohibition of Disturbing Noise

No person may make, produce or cause a disturbing noise, or allow it to be made, produced or caused by any person, animal, machine, device or apparatus or any combination thereof.

- (a) Any person intending to host an event shall consult with neighbours who are likely to be affected by an event to seek their consent in writing before any event is staged, such written consent shall detail the time, date and type of event; the application can be in the format attached in Annexure 6;
- (b) Application for traditional and religious ceremonies, promotions and marketing events shall be submitted to the Municipality 14 days before the event takes place, such an application must be accompanied by the written consent as outlined above in subsection 1(a);
- (c) Any person producing noise that is 7 decibels as measured against an approved standard above the norm shall be guilty of an offence and shall be on conviction liable to a fine as determined by the magistrate;
- (2) General powers of the municipality The municipality may –
 - (a) for the purpose of applying these regulations, at any reasonable time enter a premises
 - to conduct any examination, inquiry or inspection thereon as it may deem expedient; and
 - (ii) to take any steps it may deem necessary;
 - (b) if a noise emanating from a building premises, vehicle, recreational vehicle, animal or street is a disturbing noise or noise nuisance, instruct in writing the person causing such noise or who is responsible therefore, or the owner or occupant of such building, premises, vehicle, recreational vehicle or street, or all such persons, to discontinue or cause to be discontinued such noise or to take steps to lower the level of such noise to a level conforming to the requirements of these regulations within the period stipulated in the instruction: Provided that the provisions of the paragraph shall not apply in respect of a disturbing noise or noise nuisance caused by rail vehicles, air traffic or by vehicles that are not used as recreational vehicles on a public road;
 - (c) if the owner or person in charge of an animal fails to comply with an instruction referred to in subsection (b), subject to the applicable provisions of any other law, impound or cause to be impounded such animal;
 - (d) impose such conditions as it deems fit when granting any permission or exemption in terms of these regulations, including the specification of times and days when activities that may cause noise are permitted or prohibited;

- (e) subject to the applicable provisions of any other law, place or cause to be placed measuring instruments or similar devices, road traffic signs or notices at any place within its area of jurisdiction for the enforcement of the provisions of these regulations: Provided that road traffic signs and notices shall be placed on private property only with the permission of the owner.
- (3) Exemptions

The provision of these regulations shall not apply, if -

- (a) the emission of sound is necessary for the purpose of warning people of a dangerous situation; or
- (b) the emission of sound takes place during an emergency.
- (4) Motor Vehicles
 - No person may drive a vehicle, or allow it to be driven, on a public road, if the sound level at the measuring point measured in accordance with the procedure prescribed in SANS 10181 exceeds:
 - (a) in the case of a non-exempted vehicle, the sound level specified in Table 1 of SANS
 10281 for that type of vehicle; or
 - (b) in the case of an exempted vehicle, the applicable sound level indicated in the tables of Annexure A to SANS 10281, for that type of vehicle by more than 5 dBA;
 - (2) The municipality may
 - (a) in order to determine whether a vehicle being used on any road in the area of jurisdiction of that municipality, including a private, provincial or national road crossing its area of jurisdiction, complies with the provisions of these regulations, instruct the owner or person in control of the vehicle –
 - to have an inspection or test conducted on the vehicle as the municipality may deem necessary, on a date and at a time and place determined by the municipality in writing; and
 - (ii) to stop the vehicle or cause it to be stopped;
 - (b) subject to the provisions of subsections (3) and (4) and the applicable provisions of any other law, attach a vehicle if the sound level of such vehicle exceeds the sound level referred to in subsection (1) by more than 5 dBA.
 - (3) A vehicle attached under subsection (2) (b) must be kept in safe custody by a municipality;
 - (4) The municipality may lift the attachment contemplated in subsection (2) (b) if the owner or person in control of the vehicle concerned has been instructed in writing by such authority –

- No. 2166 77
- (a) to repair or to modify the vehicle concerned or to cause it to be repaired or to be modified; and
- (b) to have any inspection or test, as the municipality may deem necessary, conducted on the vehicle on a date and a time and place mentioned in the instruction. (5) General prohibition

No person may -

- (a) fail to comply with a written condition, instruction, notice, requirement or demand issued by a municipality in terms of these regulations;
- (b) tamper with, remove, put out of action, damage or impair the functioning of a noise monitoring system, noise limiter, noise measuring instrument, acoustic device, road traffic sign or notice placed in a position by or on behalf of a municipality;
- (c) for the purposes of these regulations, in respect of a duly authorized employee of a municipality –
 - (i) fail or refuse to grant admission to such employee to enter and to inspect a premises;
 - (ii) fail or refuse to give information which may lawfully be required of him or her to such employee;
 - (iii) hinder or obstruct such employee in the execution of his or her duties; or
 - (iv) give false or misleading information to such employee knowing that it is false or misleading.

68. Land and soil pollution control

- (a) No person is allowed to dispose of any chemical toilets contents, pesticide contents and containers or any other waste in any area unless permitted by the municipality;
- (b) No person may dispose of oil or any hazardous waste on any soil;
- (c) No person is allowed to dump any building rubble in any area unless permitted by the municipality;
- (d) No person may litter or dump any waste.

69. Water pollution control

- (a) No person may pollute any water source;
- (b) No person is allowed to dispose of any chemical toilets contents or pesticides contents and containers or any waste into water sources;

CHAPTER 9

AIR POLLUTION CONTROL

Part I: Interpretation and fundamental principles

Definitions

70. In this chapter, unless the context indicates otherwise-

"**adverse effect**" means any actual or potential impact on the environment that impairs, or would impair the environment or any aspect of it to an extent that is more than trivial or insignificant, or that is harmful to human health or well-being.

"**air pollutant**" means any substance (including but not limited to dust, smoke, fumes and gas) that causes or may cause air pollution;

"**air pollution**" means any change in the composition of the air cause by smoke, soot, dust (including fly ash), cinders, solid particles of any kind, gases, fumes, aerosols, and odours substances.

"Air Quality Act" means the National Environmental Management: Air Quality Act, 2004 (Act no. 39 of 2004)

"Air quality management plan" means the air quality management plan referred to in section 15 of the Air Quality Act

"Air Quality Officer" means the Air Quality Officer designated as such in terms of the Air Quality Act

"Ambient Air" means air that is not enclosed by a building, machine, chimney or other such structure;

"Atmospheric emissions or emissions" means any emissions or entrainments processes emanating from a point, non-point or mobile source that results in the air pollution

"authorized person" means any person authorized by the Municipality to implement any provision of this bylaws including but not limited to-

- (a) Peace officers as contemplated in section 334 of the Criminal Procedures Act, 1977 (Act no. 51 of 1977)
- (b) Municipal or Metro police officers as contemplated in the South African Police Services Act 1995 (Act no. 68 of 1995): and
- (c) Such employees, agents, delegated nominees, representatives and service providers of the Municipality as are specifically authorized by the Municipality in this regard: Provide that for the purposes of search and seizure, where such person is not a peace officer, such person must be accompanied by a peace officer.

"**best practicable**" means the most effective measures that can reasonably be taken to prevent, reduce or minimize air pollution, having regard to all relevant factors including, among others, local conditions and circumstances, the likelihood of adverse effects, the current state of technical knowledge and financial implications relative to the degree of environmental protection expected to be achieved by application or adoption of the measures;

"**chimney**" means any structure or opening of any kind from or through which air pollutants may be emitted;

"**Combustible liquid**" means a liquid which has a close-cap flash point of 38°C or above "**compressed ignition powered vehicle**" means a vehicle powered by an internal combustion, compression ignition, diesel or similar fuel engine;

"**Constitution**" means the Constitution of the Republic of South Africa, 1996 (108 of 1996) **Control measures**" means a technique, practice or procedure used to prevent or minimise the generation, emission, suspension, or air borne transport of fugitive, dust, pesticides or sand blasting activities.

"dark smoke" means:

- (a) in respect of Part 4 and 5 of this chapter, smoke which when measured using, a light absorption meter or obscuration measuring equipment has an obscuration of 20% or greater,
- (b) in respect of Part 5 of this chapter
 - smoke which has a density of 60 Hartridge smoke units or more, provided that in relation to emissions form turbocharge compressed ignition powered engines, it means a density of 66 Hartridge smoke units or more, or
 - (ii) smoke which has a light absorption coefficient of more than 2.125m⁻¹, provided that in relation to emissions from turbocharge compressed ignition powered engines, it means a light absorption coefficient of more than 2.5 1m⁻¹.

"**dust**" means any solid matter in a fine or disintegrated stage from which is capable of being dispersed or suspended in the atmosphere;

"**dwelling**" means any building or other structure, or part of a building or structure, used as a dwelling, and any outbuildings ancillary to it, but excludes shacks and informal settlements:

"environment" means the surroundings within which humans exist and that are made up of -

- (a) the land, water and atmosphere of the earth,
- (b) microorganisms, plant and animal life,

- (c) any part of combination of (a) and (b) and the interrelationships among and between them; and
- (d) the physical, chemical, aesthetic and cultural properties and conditions of the foregoing that influence human health and well-being;

"Environmental Management Inspector" means an Environmental Management Inspector appointed in terms of 31 C of the National Environmental Management Act 1998 (Act 107 of 1998) as amended

"free acceleration test" means the method described in section 87 (2) employed to determine whether vehicles are being driven or used in contravention of section 85 (a);

"**fuel- burning equipment**" means any furnace, boiler, incinerator, or other fuel burning equipment, including a chimney:

- (a) designated to burn or capable of burning liquid, gas or solid fuel;
- (b) used to dispose of any material waste by burning; or
- (c) used to subject liquid, gas, or solid fuel to a process involving the application of heat;

"**Fumes**" means any pungent or toxic vapour, gas, or smoke including but not limited to diesel fumes, spray painting fumes and exhaust fumes.

"**licensing authority**" means an authority referred to in section 36(1), responsible for implementing the licensing system set out in Chapter 5 of the Air Quality Act;

"**light absorption meter**" means a measuring device that uses a light-sensitive cell or detector to determine the amount of light absorbed by an air pollutant;

"**living organism**" means any biological entity capable of transferring or replicating genetic material, including sterile organisms and viruses'

"NEMA" means National Environmental Management Act 1998 (107 of 1998) as amended.

"**Non-point source**" means as source of atmospheric emissions which cannot be identified as having emanated from a single identifiable source of fixed location, and includes veld, forests and open fires, mining activities, agricultural activities and stockpiles.

"**nuisance**" means an unreasonable interference or likely interference caused by air pollution with:

- (a) the health or well-being of any person or living organism; or
- (b) health or wellbeing or the environment
- (c) the use and enjoyment by an owner or occupier of his or her property or environment:
 "obscuration" means the ratio of visible light attenuated by air pollutants suspended in the effluent streams to incident visible light, expressed as a percentage;

"Offensive odour" means any smell which is considered to be malodorous or a nuisance to a reasonable person

"**open burning**" means the combustion of material by burning without a chimney to vent the emitted products of combustion to the atmosphere, and "burning in the open" has a corresponding meaning;

"operator" means a person who owns or manages an undertaking, or who controls an operation or process, which emits air pollutants;

"person" means a natural person or a juristic person;

"**proclaimed township**" means any land unit zoned and utilized for residential purposes; "**premises**" means any building or other structure together with the land on which it is situated and any adjoining land occupied or used in connection with any activities carried on in that building or structure, and includes any land without any buildings or other structure and any locomotive, which operates or is present within the area under the jurisdiction of the Municipality.

"public road" means a road which the public has the right to use;

"**smoke**" means the gases, particulate matter and product of combustion emitted into the atmosphere when material is burned or subjected to heat and includes the soot, grit and gritty particles emitted in smoke;

"vehicle" means any motor car, motor carriage, motor cycle, bus, motor lorry or other conveyance propelled wholly or partly by any volatile spirit, steam, gas or oil, or by any means other than human or animal power.

Part 2: Duty of care

- 71. Person causing air pollution
 - any person who is wholly or partially responsible for causing air pollution or creating a risk of air pollution occurring must take all reasonable measures:
 - (a) to prevent any potential air pollution from occurring; and
 - (b) to mitigate and, as far as reasonably possible, to remedy any air pollution that has occurred.
 - (2) The Municipality may direct any person who fails to take measures required under subsection (1):
 - (a) to investigate, evaluate and assess the impact of specific activities and report thereon;
 - (b) to commence taking specific reasonable measures before a given date;

- (c) to diligently continue with those measures;
- (d) to complete them before a specified reasonable date; and
- (e) Prior to making such decision, the Municipality must give affected person adequate opportunity to inform them of their relevant interests and to consult with any other organ of state.
- (3) Should a person fail to comply, or inadequately comply, with a directive under subsection(2), the Municipality may take reasonable measures to remedy the situation referred to in the directive.
- (4) Provided that if such person fails to take the measures required of him or her under subsection (1), the Municipality may recover all reasonable costs incurred as a result of it acting under subsection (3) from any or all of the following person
 - (a) any person who is or was responsible for, or who directly or indirectly contributed to, the air pollution or the potential air pollution;
 - (b) the owner of the land at the time when the air pollution or the potential for air pollution occurred, or that owner's successor in title;
 - (c) the person in control of the land or any person who has or had a right to use the land at the time when the activity or the process in question is or was performed or undertaken; or
 - (d) any person who negligently failed to prevent the activity or the process being performed or undertaken, or;
- (5) If more than one person is liable under subsection (4), the liability may be apportioned among the persons concerned according to the degree to which each was responsible for the harm to the environment resulting from their respective failures to take the measures required under subsection (1) and (2).

72. Designation or appointment of the air quality officer and environmental management inspectors

(1) The Municipal Manager must, in consultation with the Head of Environmental Health must designate or appoint a qualified employee of the Municipality as the Air Quality Officer to be responsible for co-ordinating matters pertaining to air quality management in the Municipality. The Mayor in consultation with the Municipal Manager may request the MEC responsible for the Environment in the Province to appoint qualified Environmental Management Inspectors in terms of Part 2, section 31C of the NEMA. (Act 107 of 1998 as amended),

73. Establishment of Atmospheric Emission Licensing System

 The Municipality hereby establishes an Atmospheric Emission Licensing System as contemplated in Chapter 5 of the Air Quality Act (Act no. 39 of 2004).

74. Licensing Authority

(2)

- (1) The municipality is responsible for performing the functions of the licensing authority by implementing and maintaining an atmospheric emission licensing system, referred to in section 22 as set out in Chapter 5 of the Air Quality Act (Act no. 39 of 2004) together with all other provisions of the Air Quality Act (Act no. 39 of 2004).
- (2) No person may without a provisional atmospheric emission license or an atmospheric emission license, authorised by the municipality, conduct any activity listed in the Government Notice No. 893 dated 22 November 2013 in terms of The Air Quality Act 2004 (Act No. 39 of 2004) within the jurisdiction area of the municipality.
- (3) Any person who contravenes subsection (2) commits and offence.

Part 3: Smoke emissions from premises other than dwellings

75. Application

(1) For the purpose of this Part, "premises" does not include dwellings.

76. Prohibition

- Subject to subsection (2), dark smoke shall not be emitted from any premises for an aggregated period exceeding three minutes during any continuous period of thirty minutes.
- (2) This section does not apply to dark smoke which is emitted from fuel-burning equipment which occurs while the equipment is being started or while the equipment is being overhauled or repaired, or awaiting overhaul or repair, unless such emission could have been prevented using the best practicable means available.
- (3) If dark smoke is emitted in contravention of subsection (1) the owner, operator and/or the occupier of the premises shall be guilty of an offence.

77. Installation of fuel-burning equipment

No person shall install, alter, extend or replace any fuel-burning equipment which is above
 10 MW heat input on any premises without the prior written authorization of the

Municipality, which may only be given after consideration of the relevant plans and specifications.

- (2) Application for an authorization to operate fuel-burning equipment shall be made on a form prescribed by the municipality.
- (3) An application for installation of fuel burning equipment must be accompanied by:
 - (a) the prescribed processing fee; and
 - (b) such documentation and information as may be required by the municipality;
- (4) After considering the application submitted in terms of subsection (1), the municipality must either:
 - (a) grant an application and issue an authorization, subject to any conditions that may be imposed; or
 - (b) refuse an application with reasons.
- (5) An authorization granted will be valid for a period of five (5) years from the date of issue following which a renewal application together with a prescribed processing fee and supporting documentation must be lodged with the municipality; (6) The authorization issued in terms of subsection (1) must specify:
 - (a) the product name and model of the small boiler;
 - (b) the premises in respect of which it is issued;
 - (c) the person to whom it is issued;
 - (d) the period for which the authorization is issued;
 - (e) the name of the municipality;
 - (f) the periods at which the authorization may be reviewed;
 - (g) the fuel type and quality;
 - (h) the maximum allowed amount, volume, emission rate or concentration of pollutants that may be discharged in the atmosphere;
 - (i) any other operating requirements relating to atmospheric discharges and reporting requirements; and
 - (j) any other matters which are necessary for the protection or enforcement of air quality.
- (7) The municipality must review the authorization issued in terms of this section at intervals specified in the authorization, or when circumstances demand that a review is necessary.
- (8) Where fuel-burning equipment has been installed, altered, extended or replaced on premises in contravention of subsection (1):

- (9) Any fuel-burning equipment installed, altered, extended or replaced on premises in accordance with plans and specifications submitted to and approved, for the purpose of this section, by the Municipality shall be presumed until the contrary is proved to comply with the provisions of subsection (1)
- (10) Where fuel-burning equipment has been installed, altered, extended or replace on premises in contravention of subsection (1):
 - (a) the owner and occupier of the premises and the installer of the fuel-burning equipment shall be guilty of an offence;
 - (b) the Municipality may, on written notice to the owner and occupier of the premises, order the removal of the fuel-burning equipment from the premises at the expense of the owner and operator and within the period stated in the notice.

78. Transitional arrangements in respect of authorised fuel-burning equipment.

- (a) Any fuel-burning equipment that was authorised to operate in terms of any by-law of the municipality continues to be authorised to operate subject to section 78 (c).
- (b) During the period for which the authorised fuel-burning equipment continues to operate, the provisions of this by-law, read with the necessary changes as the context may require, apply in respect of:
 - (i) the holder of an existing authorization as if that person is the holder of the
 - (ii) authorization issued in terms of subsection (i); and
 - (iii) the existing authorization as if the authorization was issued in terms of (iv) subsection (i).
- (c) The holder of an existing authorization must apply for an authorization in terms of subsection (i), when required to do so by the municipality, in writing, and within the period stipulated by the municipality

79. Operation of fuel-burning equipment

- (1) No person shall use or operate any fuel-burning equipment on any premises contrary to the authorization referred to in section 77(1).
- (2) Where fuel-burning equipment has been used or operated on the premises in contravention of subsection (1)
 - (a) the owner and occupier of the premises and operator of the fuel-burning equipment shall each be guilty of an offence:
 - (b) The Municipality may on written notice to the owner and occupier of the premises:
 - i. revoke its authorization under section 77(1); and

ii. order the removal of the fuel-burning equipment from the premises at the expense of the owner and operator and within the period stated in the notice.

80. Presumption

(1) In any prosecution for an offence under section 76 dark smoke shall be presumed to have been emitted from premises if it is shown that any fuel or material was burned on the premises and the circumstances were such that the burning would be reasonably likely to give rise to the emission of dark smoke, unless the owner, occupier or operator, as the case may be, shows that no dark smoke was emitted.

81. Installation and operating of obscuration measuring equipment

- (1) An authorize person may give notice to any operator of fuel-burning equipment or the owner or occupier of premises on which fuel-burning equipment is used or operated, or intended to be used or operated, to install, maintain and operate obscuration measuring at his or her own cost, if:
 - (a) unauthorized and unlawful emissions of dark smoke from the relevant premises have occurred consistently and regularly over a period of at least two days;
 - (b) unauthorized and unlawful emissions of dark smoke from the relevant premises have occurred intermittently over a period of at least fourteen days;
 - (c) fuel-burning equipment has been or is intended to be installed on the relevant premise which is reasonably likely in the opinion of an authorized person to emit dark smoke;
 - (d) the person on whom the notice is served has been convicted more than once under this Part and has not taken adequate measures to prevent further contravention of the provisions of this Part ; or
 - (e) the authorized person considers that the nature of the air pollutants emitted from the relevant premises is reasonably likely to create a hazard to human health or the environment.
- (2) A notice referred to in subsection (1) must inform the person to who it is addressed of:
 - (a) that person's right to make written representations and to appear in person to present and dispute information and arguments regarding the notice, and must stipulate a reasonable period within which such must be done;
 - (b) that person's right of appeal under section 100;
 - (c) that person's right to request written reasons for issuing of the notice; and

(d) the measures that must be taken and the potential consequences if the notice is not complied with.

82. Monitoring and sampling

- An occupier or owner of premises, and the operator of any fuel-burning, equipment, who is required to install obscuration measuring equipment in terms of section 81 must;
 - (a) record all monitoring and sampling results and maintain a copy of this record for at least five years after obtaining the results;
 - (b) if requested to do so by an authorized person, produce the record of the monitoring and sampling results for inspection, and
 - (c) if requested to do so by an unauthorized person, provide a written report (in a form and by a date specified by the authorized person) of part or all of the information in the record of the monitoring and sampling results.
 - (d) ensure that the air pollution measuring equipment is calibrated at least once per year or at intervals as specified by the manufacturer of the equipment and provide records of such calibration on request by the authorised person.

83. Exemption

- (1) Subject to section 103 and on application in writing by the owner or occupier of premises or the operator of fuel-burning equipment, the Municipality may grant a temporary exemption in writing from one or all the provisions of this Part.
- (2) Any exemption granted under subsection (1) must state at least the following:
 - (a) a description of the fuel-burning equipment and the premises on which it is used or operated;
 - (b) the reason for granting the exemption;
 - (c) the conditions attached to the exemption, if any;
 - (d) the period for which the exemption has been granted; and (e) any other relevant information.

Part 4: Smoke emissions from dwellings

84. **Restriction to emission of dark smoke**

- (a) Subject to section 76 (1), no person shall emit or permit the emission of dark smoke from any dwelling for an aggregate period exceeding three minutes during any continuous period of thirty minutes.
- (b) Any person who emits or permits the emission of dark smoke in contravention of subsection (1) commits an offence.

Upon application in writing by the owner or occupier of any dwelling, the Municipality may grant a temporary exemption in writing from one or all of the provisions of this Part.
 Part 5: Emission from compressed ignition powered vehicles

85. Prohibition

- (a) No person may on a public road drive or use, or cause to be driven or used, a compressed ignition powered vehicle that emits dark smoke.
- (b) If dark smoke is emitted in contravention of subsection (1) the owner and the driver of the vehicle shall each be guilty of an offence.
- (c) For purposes of this section the registered owner of the vehicle shall be presumed to be the driver unless the contrary is proven.

86. Stopping of vehicles for inspection and testing

- (a) In order to enable an authorized person to enforce the provisions of this Part, the driver of vehicle must comply with any reasonable direction given by an authorized person: i. to stop the vehicle; and
 - ii. to facilitate the inspection or testing of vehicle.
- (b) Failure to comply with a direction given under subsection (a) is an offence.
- (c) When a vehicle has stopped in compliance with a direction given under subsection (a), the authorized person may:
 - (aa) inspect and test the vehicle at the roadside, in which case inspection and testing must be carried out:
 - i. at or as near as practicable to the place where the direction to stop the vehicle is given; and
 - ii. as soon as practicable, and in any case within one hour, after the vehicle is stopped in accordance with the direction; or
 - (bb) conduct a visual inspection of the vehicle and, if the authorized person reasonably believes that an offence has been committed under section 86(a), instruct the driver of the vehicle, who is presumed to be the owner of the vehicles unless her or she produces evidence to the contrary, in writing to take the vehicle to a testing station, within a specified period of time, for inspection and testing in accordance with section 87.

87. Testing procedure

- An authorized person must use the free acceleration test method in order to determine whether a compressed ignition powered vehicle is being driven or used in contravention of section 85(a).
- (2) The following procedure must be adhered to in order to conduct a free acceleration test:

(a) when instructed to do so by the authorized person, the driver must start the vehicle, place it in neutral gear and engage the clutch;

- (b) while the vehicle is idling, the authorized person must conduct a visual inspection of the emission system of the vehicle;
- (c) when instructed to do so by the authorized person, the driver of the vehicle must in less than one second smoothly and completely depress the accelerator throttle pedal of the vehicle, provided that the authorized person may do so himself or herself if the driver fails or refuses to comply with the authorized person's reasonable instructions;
- (d) while the throttle pedal is depressed, the authorized person must measure the smoke emitted from the vehicle's emission system in order to determine whether or not it is darks smoke;
- (e) the driver of the vehicle may only release the throttle pedal of the vehicles when the engine reaches cut-off speed, or when directed to do so by the authorized person.
- (3) if, having conducted the free acceleration test, the authorized person is satisfied that the vehicle:
 - (a) is not emitting dark smoke, then the authorized person must furnish the driver of the vehicle with a certificate indicating that the vehicles is not being driven or used in contravention of section 85(1); or
 - (b) is emitting dark smoke, the authorized person must issue the driver of the vehicle with a repair notice in accordance with section 88.

88. Repair notice

- (1) A repair notice must direct the owner of the vehicle to repair the vehicle within a specified period of time, and to take the vehicle to a place identified in the notice for retesting before the expiry of that period.
- (2) The repair notice must contain inter alia the following information:
 - (a) the make, model and registration number of the vehicle;

- (b) the name, address and identity number of the driver of the vehicle; and (c) if the driver is not the owner, the name and address of the vehicle owner.
- (3) A person commits an offence under this Section if that person fails: (a) to comply with the notice referred to in subsection (1) (b) the retest referred to in subsection (1).
- (4) It shall not be a defect in proceedings under subsection (3) to aver that the driver of the vehicle failed to bring the repair notice to the attention of the owner of that vehicle.

Part 6: Emissions caused by open burning

89. Open burning of material on any land

- (1) Subject to subsection 4, any person who carries out open burning of any material on any land or premises is guilty of an offence, unless the prior written authorization of the Municipality, which may include the imposition of further conditions with the person requesting authorization must comply, has been obtained.
- (2) The Municipality may not authorize open burning under subsection (1) unless it is satisfied that the following requirements have been adequately address or fulfilled:
 - (a) the material will be open burned on the land from which it originated;
 - (b) that person has investigated and assessed every reasonable alternative for reducing, reusing or recycling the material in order to minimize the amount of material to be open burned, to satisfaction of the Municipality;
 - (c) that person has investigated and assessed every reasonable alternative for removing the material for the land or premises, to the satisfaction of the Municipality;
 - (d) that person has investigated and assessed the impact that the open burning will have on the environment, to the satisfaction of the Municipality;
 - (e) a warning under section 10 of the National Veld and Forest Fire Act, 1998 (Act 101 of 1998) has not been published for the region,
 - (f) the land on which that person intends to open burn the material is State land, a farm or smallholding, or land within a proclaimed township that is not utilized for residential purposes;
 - (g) the open burning is conducted at least 100 metres from any buildings or structure;
 - (h) the open burning will not pose a potential hazard to human health or safety, private property or the environment.
 - (i) That person has notified in writing the owners and occupiers of all adjacent properties of:

This gazette is also available free online at www.gpwonline.co.za

- i. all known details of the proposed open burning; and
- the right of owner and occupiers of adjacent properties to lodge written objections to the proposed open burning with the Municipality within 7 days of being notified; and
- (j) the prescribed fee has been paid to the Municipality.
- (3) Any person who undertakes or permits to be undertaken open burning in contravention of subsection (1) commits an offence.
- (4) The provisions of this section shall not apply to:
 - (a) recreational outdoor barbecue or braai activities on private premises;
 - (b) small controlled fires in informal settlements for the purposes of cooking, heating water and other domestic purposes; or
 - (c) any other defined area or defined activity to which the Municipality has declared this section not to apply.

90. Emissions Caused by Tyre Burning and Burning of Rubber and Other Material for the Recovery of Metal

- (1) No person may without authorization in writing from the Municipality
 - (a) carry out or permit the burning of any tyres, or rubber or other synthetically coated, covered or insulated products and electronic or other equipment on any land or premises;
 - (b) carry out or permit the burning of any tyres, rubber products, cables or any other products, on any land or premises for the purpose or recovering the scrap metal or fibre reinforcements, or of disposing of tyres, or the rubber products or cables as waste; or
 - (c) possess, store, transport or trade in any burnt metal or fibre reinforcements referred to in paragraph (a) and (b).
- (2) The Municipality may—
 - (a) take whatever steps it considers necessary in order to remedy the harm caused by the burning referred to in paragraphs (a)and (b) and the possession referred to in paragraph (c), and prevent any occurrence of it, and
 - (b) recover the reasonable costs incurred from the person responsible for causing such harm.
- (3) The Municipality may, for the purposes of gathering evidence, confiscate any burnt metal or metal reasonably suspected of being recovered, possessed, stored, transported or traded

from burning referred to in subsection (1) where authorization has not been obtained or cannot be provided.

Part 7: Pesticide and crop spraying

91. Spraying of a pesticide, herbicide or other related material

- (1) No person may carry out or permit the spraying of a pesticide, herbicide or other related material unless such pesticide, herbicide or material and the pest control operator is registered in terms of section 3 of the Fertilizers, Farm Feeds, Agricultural Remedies and Stock Remedies Act, 1947 (Act No. 36 of 1947).
- (2) Any person who contravenes subsection (1) of this By-law is guilty of an offence as set out in section 18(1)(c) of the Fertilizers, Farm Feeds, Agricultural Remedies and Stock Remedies Act, 1947 (Act No. 36 of 1947).
- (3) A person who carries out or permits the spraying of pesticides, herbicides or other materials referred to in subsection (1), within the area of jurisdiction of the Municipality, must comply with the following controlled measures:
 - (a) obtain prior written authorization of the Municipality which may be granted with conditions, including —
 - i. the area of land on which the pesticide, herbicide or other material may be applied; and
 - ii. the period of time in which the pesticide, herbicide or other material may be applied;
- (4) notify in writing the owners and occupiers of all adjacent properties within 150 metres of the proposed area of land, of
 - i. the details of such land;
 - ii. the reason for use of pesticide, herbicide or other material;
 - iii. the active ingredient of pesticide, herbicide or other material;
 - iv. the date and approximate time of the use of pesticide, herbicide or other material;
 - v. in the event of inclement weather conditions, an alternative date or dates on which the use of pesticide, herbicide or other material may occur;
 - vi. the time, if any, indicated on the product label specifying when the area can safely be re-entered after application of the pesticide, herbicide or other material;
 - vii. the right of owners and occupiers of adjacent properties to lodge written objections to the proposed spraying of pesticides with the Municipality within seven days of being notified; and
 - viii. the prescribed fee has been paid to the Municipality.
- (5) Any person who contravenes subsection (3) is guilty of an offence.

- (6) A person may apply to the Municipality for an exemption if
 - (a) the spraying of the pesticide is for the management of pests that transmit human diseases or adversely impact agriculture or forestry;
 - (b) the spraying of the pesticide is for the management of pests that threaten the integrity of sensitive ecosystems; or
 - (c) the need for the use of the pesticide is urgent.
- (7) The provisions of this section are not applicable to
 - (a) residential areas of farms;
 - (b) buildings or inside of buildings; or
 - (c) any other defined area or defined activity to which the Municipality has declared this section not to apply.

Part 8: Spray painting emissions

92. Control of spray painting emissions

- (1) No person shall, within the municipality's jurisdiction, spray, coat, plate, or epoxy-coat any vehicle, article, object or allow them to be sprayed, coated, plated, or epoxy-coated with any substance outside an approved spray painting room or booth without the necessary authorization.
- (2) No person may spray, coat, plate, or epoxy-coat any vehicle, article, object, or building or part thereof or allow them to be sprayed, coated, plated or epoxy-coated with any substance unless:
 - (a) that person is in possession of a spraying authorization contemplated in
 - (b) subsection (1);
 - (c) the spraying, coating, plating or epoxy-coating as the case may be is conducted in a spraying room approved by the designated fire officer, in consultation with the air quality officer, on premises registered for that purpose.
- (3) A person that contravenes subsections (1) and (2) commits an offence.
- (4) Any person who wishes to obtain a spraying authorization must complete and submit to the designated fire officer an application form for such permit in the form and manner as prescribed.
- (5) The designated fire officer, in consultation with the air quality officer, may grant or refuse a spraying authorization contemplated in subsection (1) based on the information submitted.

- (6) A spray room or booth or area designated for the application of a substance must be constructed and equipped according to the requirements prescribed by the designated fire officer.
- (7) The designated fire officer may cancel the spraying authorization if there is reason to believe that the holder of the spraying authorization contravenes or fails to comply with any provision of this by-law.
- (8) Subject to subsection (9), before the designated fire officer cancels the spraying authorization as contemplated in subsection (7), that officer must
 - (a) give the holder of the spraying authorization written notice of the intention to cancel the spraying authorization and the reasons for such cancellation;
 - (b) give the holder a period of at least 30 days to make written representations regarding the matter to the municipality.
- (9) If the designated fire officer has reason to believe that the failure to cancel the spraying authorization may endanger any person, that officer may cancel the spraying authorization without prior notice to the holder as contemplated in subsection (7).

Part 9: Offensive odours

93. Control of offensive odours

- (1) The occupier or owner of any premises must take all reasonable steps to prevent the emission of any offensive odour caused by any activity on such premises.
- (2) Any person who emits or permits the emission of any offensive odour in contravention of subsection (1) commits an offence.

Part 10: Fume nuisance

94. Control of fumes

- The occupier or owner of any premises must take all reasonable steps to prevent the nuisance by fumes caused by any activity on such premises.
- (2) Any person who emits or permits the emission of fumes in contravention of subsection(1) commits an offence.

Part 11: Sand blasting operations

95. Control of sand blasting operations

(1) Any person conducting sand blasting activities which customarily produce emissions of dust that may be harmful to public health, well-being and/or cause a nuisance shall take control measures to prevent emissions into the atmosphere.

- (2) Any person who undertakes any sand blasting activity that causes dust emissions must implement the following control measure:
 - (a) dust extraction control measure; or
 - (b) any alternative dust control measure approved in writing by the Air Quality Officer.
- (3) A person that contravenes subsections (1) and (2) commits an offence.

Part 12: Dust nuisance

96. Control of dust

- The occupier or owner of any premises must take control measures to prevent the nuisance by dust caused by any activity on such premises.
- (2) Any person who undertakes any activity that causes dust emissions must implement one or more of the following control measures:
 - (i) pave;
 - (ii) use dust palliatives or suppressants;
 - (iii) uniformly apply and maintain any surface gravel;
 - (iv) erect physical barriers and signs to prohibit access to the disturbed areas;
 - (v) use ground covers;
 - (vi) re-vegetation which is similar to adjacent undisturbed native conditions; or (vii) any alternative control measure approved in writing by the air quality officer.
- (3) The control measures must be consistent with the provisions of any applicable legislation.
- (4) Any person who emits or permits the emission of dust in contravention of subsection (1) commits an offence.

Part 13: Emissions that cause a nuisance

97. Prohibition

Any occupier or owner of premises from which a nuisance emanates, or where a nuisance exists, is guilty of an offence.

98. Abatement notice

- An authorized person may serve abatement notice on any person whom the authorized person reasonably believes is likely to commit or has committed an offence under section 100, calling upon that person:
 - (a) to abate the nuisance within a period specified in the notice;
 - (b) to take all necessary steps to prevent a recurrence of the nuisance; and (c) to comply with any other conditions contained in the notice.

- (2) For the purpose of subsection (1), an authorized person may from a reasonable belief based on his or her own experience that an air pollutant was emitted from premises occupied or owned by the person on whom the abatement notice is to be served.
- (3) An abatement notice under subsection (1) may be served:
 - (a) upon the owner of any premises, by:
 - i. delivering it to the owner or if the owner cannot be traced or is living abroad that person's agent; or
 - ii. transmitting it by registered post to the owner's last known address, or the last known address of the agent; or
 - iii. delivering it to the address where the premises are situated, if the owner's address and the address of the agent are unknown; (b) upon the occupier of the premises, by:
 - i. delivering it to the occupier;
 - ii. transmitting it by registered post to the occupier at the address at which the premises are situated.
- (4) Any person who fails to comply with an abatement notice served on that person in terms of subsection (1) is guilty of an offence.
- (5) In addition to any other penalty that may be imposed, a court may order a person convicted of an offence under subsection (4) to take steps the court considers necessary with a period determined by the court in order to prevent a recurrence of the nuisance.

99. Steps to abate nuisance

At any time, the Municipality may at its own cost take whatever steps it considers necessary in order to remedy the harm caused by the nuisance and prevent a recurrence of it, and may recover the reasonable costs so incurred from the person responsible for causing the nuisance.

Part 14

100. Appeals

- (1) A person whose rights are affected by a decision delegated by the municipality may appeal against that decision by giving written notice of the appeal and the reasons therefore in terms of section 62 of the Local Government: Municipal Systems Act (Act 32 of 2000) to the municipal manager within 21 days of the date of the notification of the decision.
- (2) Pending confirmation, variation of revocation of decision in terms of subsection (4), any person appealing a decision in terms of subsection (1), unless the Municipality provides otherwise:

- (a) must nonetheless substantively comply with any obligations that may have been imposed as a result of the decision that is the subject of the appeal; and
- (b) may not exercise any rights that may have accrued as a result of the decision that is the subject of the appeal application, provided that no other person may exercise any right that may accrue either.
- (3) Within 14 days of receipt of the notice of appeal, the municipal manager must:
 - (a) submit the appeal to the appropriate appeal authority mentioned in subsection (5);
 - (b) take all reasonable measures to ensure that all persons whose rights may be significantly detrimentally affected by the granting of the appeal application, including any persons registered as interested and affected parties, are notified in writing of the appeal application and advised of their right to:
 - i. obtain a copy of the appeal application;
 - submit written objections to the application to the municipal manager within 30 days of date of notification.
- (4) After the expiry of the 30-day period referred to in subsection (3)(b)(ii), the appeal authority must consider the appeal and any objections raised to it, and confirm, vary or revoke the decision.
- (5) When the appeal is against a decision taken by
 - (a) an authorized person other than the Municipal Manager, then the Municipal Manager is the appeal authority or
 - (b) the Municipal Manager, then the Municipality or such committee as it may delegate is the appeal authority.
- (6) An appeal authority must commence with an appeal within 60 days of receiving notification and must decide the appeal within a reasonable period.

Part 15

101. General provisions

- In the event of a conflict within any other bylaw which directly or indirectly regulates air pollution, the provisions of this bylaw shall prevail.
- (2) In the event of a conflict with the National Environment Management Air Quality Act, 2004 (Act 39 of 2004) the provisions of that Act will prevail within the area jurisdiction of the Municipality.

Part 16

102. Offences and penalties

- (1) Any person who contravenes sections 84(a), 89(3), 85(2) or 96 (3) of this bylaw shall be liable of conviction to imprisonment not exceeding 30 days or to a fine or both a fine and imprisonment.
- (2) Any person who contravenes sections 77, 80(2), 88(3)(a) ;88(3)(b) or 93(2) of this bylaw shall be liable of conviction to imprisonment not exceeding two (2) years or a fine or both a fine and imprisonment.
- (3) any person who contravenes section 97 of this bylaw shall be liable on conviction to imprisonment not exceeding one (1) year or a fine or both a fine and imprisonment.
- (4) It is an offence to:
 - (a) supply false information to an authorized person in respect of any issue pertaining to this bylaw, or;
 - (b) refuse to cooperate with the request of an authorized person made in terms of this bylaw
 - (c) and any person convicted of such offence shall be liable to imprisonment not exceeding 30 days or a fine or both a fine or imprisonment.
- (5) Where no specific penalty is provided, any person committing an offence in terms of this bylaw is liable on conviction to imprisonment for a period not exceeding one (1) year or to a fine or both imprisonment and fine.
- (6) Failure to comply with a notice, direction or instruction referred to in this bylaw constitutes a continuing offence.
- (7) Any person who commits a continuing offences shall be guilty of a separate offence for each day during which that person fails to comply with a notice, direction or instruction referred to in this bylaw.
- (8) In addition to imposing a fine and/or imprisonment, a court may order any person convicted of an offence under this bylaw:
 - (a) to remedy the harm caused;
 - (b) to pay damages for harm caused to another person or property, which order shall have the force and effect of a civil judgment; and
 - (c) to install and operate at person's own expense obscuration reading equipment in accordance with the provisions of section 81.

Part 17

103. Exemptions

- The Municipality may grant a temporary exemption in writing from one or all of the provisions of Part 3, 4 and 5, provided that the Municipality:
 - (a) is satisfied that granting the exemption will not significantly prejudice the purpose referred to in section 76(1); and
 - (b) grants any exemption subject to conditions that promote the attainment of the purpose referred to in section 76(1)
- (2) The Municipality may not grant an exemption under subsection (1) until the Municipality has:
 - (a) taken reasonable measures to ensure that all persons whose rights may be significantly detrimentally effected by the granting of the exemption, including but not limited to adjacent land owners or occupiers, are aware of the application for exemption and how to obtain a copy of it;
 - (b) provide such person with a reasonable opportunity to object to the application, and
 - (c) duly considered and taken into account any objections raised.

Part 18

104. Savings

(1) Anything done or deemed to have been done under any other law remains valid to the extent that it is consistent with this by-law or until anything done under this by-law overrides it.

CHAPTER 10

HEALTH CARE WASTE

105. Definitions

In this Chapter, unless the context otherwise indicates -

"generator" means any person or institution which generates health care waste;

"**genotoxic waste**" means highly toxic waste that may have mutagenic, teratogenic or carcinogenic properties and includes certain cytostatic drugs as well as vomit, urine or faeces from patients treated with cystotatic drugs, chemicals and radioactive material;

"hazardous waste" means waste that has the potential, even in low concentrations, to have a significant adverse effect on public health and the environment because of its inherent toxicological, chemical and physical characteristics.

"health care waste" means waste generated at a health establishment and includes both health care general waste and health care risk waste

"health care general waste" means that portion of health care waste which is not hazardous "health care risk waste"; means that portion of health care waste which is hazardous and includes infections waste, pathological waste, genotoxic waste, chemical waste, waste containing heavy metals, radioactive waste, and any other waste which is considered hazardous in terms of the Waste Management Series: Document 1: Minimum Requirements for the handling, classification and disposal of Hazardous Waste, 2nd Edition as published by the Department of Water Affairs and Forestry.

"waste containing heavy metals" means waste which includes, but is not limited to, mercury waste from thermometers, blood pressure gauges, residues from density, cadmium from batteries, reinforced wood panels used in radiation proofing and drugs containing arsenic:

106. Separation at source and marking:

- (1) Health care waste generators, transporters, treaters and disposers have a general duty of care in terms of these By-laws and any other relevant provincial and national legislation, to separate all health care risk waste at source and to handle, package, store and dispose of health care risk waste in a safe manner that poses no threat to human health or to the environment.
- (2) Without limiting the generality of the duty in subsection (1), generators must:
 - (a) ensure that the generation of health care risk waste is minimized as far as possible at source
 - (b) separate health care waste into health care risk waste and health care general waste at point at which it is generated:
 - (c) store health care risk waste in purpose manufactured, leak-proof, sealable containers and must ensure that such containers used to store sharps, razors, blades, needles and any other instrument which can cause cuts, punctures or injections, are rigid and puncture resistant;
 - (d) ensure that the radioactive waste for which he/she is responsible, treated in accordance with the Hazardous Substances Act, 1973, (Act No. 15 of 1973) as amended;
 - (e) ensure that health care waste is properly labelled to identify point of origin;
 - (f) ensure that all the employees in their employ are adequately trained in the identification, collection, separation, handling, storing of health care risk waste;

- (g) take appropriate steps to ensure the health and safety of all the employees in their employ in terms of the Occupational Health & Safety Act, (Act 85 of 1993) as amended;
- (h) label all health care risk waste containers clearly in large, legible lettering with indelible ink with the following information:
- (i) the name, address and contact telephone number of the generator
 - (ii) the words: DANGER HEALTH CARE RISK WASTE; GEVAAR GESONDHEIDSAFVAL, and INGOZI: INKUNKUMA YEZAMAYEZA and the international bio-hazard logo, and
 - (iii) the date on which the health care risk waste is removed from the premises of the generator.
- (i) Prevent public access to health care risk waste containers which are in use;
- (j) Store full health care risk waste containers in controlled, secure areas which are reserved for the storage of health care risk waste;
- (k) Make arrangements for the removal of health care risk waste from their premises and for the transportation of health care risk waste by a person who is registered in terms of Section 109 (2) of these By-laws as a transporter of health care risk waste;
- Make arrangements for the disposal of the health care risk waste by a person/institution permitted to dispose of health care risk waste in terms of these By-laws of the Municipality or any other applicable legislation.
- (3) Generators may apply to the Municipality for permission to handle, store and otherwise deal with health care risk waste in a manner which does not comply with the requirements as set out in subsection (2) above
- (4) The Municipality may in writing grant the permission referred to in subsection (3) subject to certain conditions.
- (5) Generators may transport dispose of health care risk waste generated on their premises, provide they do so in terms of this By-law;
- (6) Generators must:
 - (a) Maintain an up-to-date written record of all health care risk waste generated and removed from their premises in a format from time to time prescribed by Municipality;
 - (b) Obtain written notification from the disposer of the health care risk waste that the health care risk has been dispose of and upon receiving such notification; indicate

in their written record that the health care risk waste has been disposed of by mentioning the name of the disposer and the date of disposal:

(c) Provide copies of the record referred to in (a) and the information in (b) to Municipality on a six-monthly basis or at any other frequency as may from time to be prescribed by Municipality.

107. Duty of transporters

- (1) Transporters must remove health care risk waste from the premise of the generator, transport, store and deliver such health care risk waste to a site at which it will be disposed of in manner which poses no threat to human health or the environment.
- (2) Without limiting the generality of the duty referred to in subsection (1), transporters must:
 - (a) not remove the health care risk waste from the containers in which the generator placed it;
 - (b) transport and store the health care risk waste in such way that no member of the public can gain access to the health care risk waste or the containers in which it is stored;
 - (c) transport the health care risk waste in vehicles which:
 - (i) comply with all applicable legislation as from time to time promulgated by National and Provincial Government or in the absence of such legislation
 - (ii) are capable of containing the health care risk waste;
 - (iii) are designed to prevent spillage;
 - (iv) are constructed of materials which are easy to clean and to disinfect;
 - (v) are capable of being secured in order to prevent unauthorized access.
 - (d) deliver health care risk waste only to a person and site permitted to dispose of health care risk waste in terms of section 108
- (3) Transporters may apply to the Municipality for permission to remove, transport, store and deliver health care risk waste in a manner which does not comply with the requirements as set out in subsection (2) above
- (4) The Municipality may in writing grant the permission referred to in subsection (3) subject to certain conditions.
- (5) Transporters may dispose of health care risk waste provided they do so in terms of these By-laws
- (6) Transporters must maintain a written record in respect of each collection and delivery of health care risk waste, which they must update simultaneously with each collection and

delivery. The record must be in the format as prescribed from time to time by the Municipality and must be kept for a period of three years' form date on which the heath care risk waste is delivered to the disposal site. Transporters must keep a copy of the said record in the vehicle used for the transportation of the health care risk waste.

108.

Disposal of Health Care Risk Waste

- (1) Health care risk waste may only be disposed of by a person
 - (a) Who holds a permit to operate a hazardous waste site in terms of section 20 of the Environmental Conversation Act, 73 of 1989,
 - (b) Who compiles to all the terms and conditions attached to such a permit.
- (2) A person permitted in terms of subsection (1) to dispose of health care risk waste must do so at the site at which the permit permits him or her to dispose of health care risk waste and may not dispose of health care risk waste at any other place.
- (3) Persons who dispose of health care risk waste must:
- (a) maintain an up to date written record as required in terms of the National Waste Information System and any additional information as may from time to time be required by the Municipality of all health care risk waste received and disposed of at the site;
- (b) keep such records for a period of three years or for such a period as may be prescribed in terms of the guidelines provided for compliance to the National Waste Information System, whichever the shortest.

109. Duty to register

- Every generator must register with the Municipality within 6 months of the coming into effect of these By-laws by completing and submitting a written notification to Municipality in the format prescribed from time to time.
- (2) Every transporter must register with the Municipality within 6 months of the coming into effect of these By-laws by completing and submitting a written notification to the Municipality in the format prescribed from time to time.
- (3) Generators and transporters must notify the Municipality of any changes to the information provided in terms of subsection (1) and (2) as soon as such changes take place.

110. Power of Environmental Health Practitioners

(1) Any Environmental Health Practitioner in the employ of the Municipality may:

- (a) Enter sites and premises on which health care waste is being generated, handled, treated, stored or disposed of, or on which he or she suspects health care waste is being generated, handled, stored or disposed of,
- (b) Gain access to vehicles on which health care waste is being contained or transported, or on which her or she suspects health care waste is being contained or transported.
- (2) Where an Environmental Health Practitioner enters premises or a site or gain access to a vehicle in terms of subsection (1), he or she may, for the purpose of administering these By-laws, undertake any inspection or enquiry, including but not limited to:
 - (a) inspecting premises, site or vehicle for the presence of health care risk waste;
 - (b) inspecting the manner in which health care risk waste is being, handled, stored, transported, treated or disposed of;
 - (c) requesting information regarding the health care risk waste from the person who is in charge of the health care risk waste or form the person in charge of the health care risk waste or form the person in charge of the premises, site or vehicle;
 - (d) examine extract or make copies of any health care risk waste records and request an explanation from the person in charge of the record, or from the person in charge of the site, premise or vehicle.

111. Offences:

Any person who contravenes any provision of the chapter or fails to comply with any notice given in relation hereto in terms of these By-laws, commits an offence.

CHAPTER 11

HAZARDOUS WASTE

112. Applicable legislation

The municipality, taking cognizance of the provisions of the Environment Conservation Act, 1989 (Act No. 73 of 1989) as amended the Hazardous Substances Act, 1973 (Act 15 of 1973) as amended, the National Health Act, 61 of 2003, and the regulations made under these Acts, adopts the provisions in this Chapter. **113. Storage of hazardous waste**

- No. 2166 105
- An empty container in which hazardous waste such as, but not limited to, pesticides was stored is to be treated as hazardous waste, and – (a) must be stored in such a manner that
 - (i) no pollution of the environment occurs at any time;
 - (ii) no health nuisance is created at any time;
 - (b) while being stored on site, must be clearly marked or labelled with the words "Hazardous Waste";
 - (c) the owner or occupier of the land must fence off the storage area to prevent unauthorised access; and
 - (d) shall be dealt with as Class 6 waste as described in the Minimum Requirements for the Handling, Classification and Disposal of Hazardous Waste (Second Edition, 1998) as published by the Department of Water Affairs and Forestry and as amended from time to time.
- (2) A person who contravenes a provision of subsection (1)(a) to (d) commits an offence.

CHAPTER 12 OFFENSIVE TRADES 114.

Definitions

In this Chapter, unless the context otherwise indicates -

"effluent" means any waste water which may be generated as a result of undertaking any scheduled use or an activity which is likely to cause a public health nuisance;

"offensive trade" means of any business listed below or business which involves an activity listed below:

- (a) Panel beating or spray painting ;
- (b) operating a hazardous waste recycling plant including oil and petroleum product recycling;
- (c) scrap yard or scrap metal dealing;
- (d) blood boiling, bone boiling, tallow melting, fat melting or fat extracting, soap boiling, tripe boiling or cleaning, skin storing, bone storing, hide boiling, skin curing, blood drying, gut scraping, leather dressing, tanning or glue or size making,
- (e) charcoal burning, brick burning, lime burning;
- (f) manure making or storing or compost making;
- (g) parchment making;
- (h) manufacturing malt or yeast;

- (i) cement works, coke-ovens or salt glazing works;
- (j) sintering of sulphurous materials;
- (k) viscose works;
 - (i) ore or mineral smelting, calcining, pudding or rolling of iron or other metal, conversion of pig iron into cast iron, reheating, tempering, hardening, forging, conversion or compounding of carbon with iron or other metal
- (l) Work of a knacker
- (m) Slaughtering of animals (n) Fish mongering and fish frying (o) Manufacture of flock and rags.
- (p) Animal bristle and hair storing and sterilizing.
- (q) Manufacture of chemicals.
- (r) Fell-mongering
- (s) Storage of rags.
- (t) Wood saw-dust.
- (u) Iodoform.
- (v) works for the production of carbon bisulfide, cellulose, lacquer, cyan or its compounds, hot pitch or bitumen, pulverized fuel, pyridine, liquid or gaseous sulphur chlorides;
- (w) works for the production of amly acetate, aromatic ethers, butyric acid, caramel, enamelled wire, compounds, sulphurous paints, ultramarine, zinc chloride or zinc oxide; or
- (x) the refining or processing of petrol, oil or their products;
- (y) Any other work or trade of an offensive nature which, with the sanction of the Municipality may add to the list.

"offensive trader" means any person who owns, conducts or carries on an offensive trade.

115. Permit requirement

No person may conduct an offensive trade in or any premises, except in terms of a permit authorizing such trade.

116. Requirements for premises

No person may conduct an offensive trade in or on any premises unless -

- (a) the floors of the premises are constructed of cement concrete or a similar impervious material, brought to a smooth finish;
- (b) the floors of the premises are adequately graded and drained for the disposal of effluent to an approved disposal system;

- (c) the inside walls, except where glazed or glass brick or glazed tiles are used, are plastered, brought to a smooth finish and painted with a light coloured, washable paint;
- (d) the surface of any backyard or open space is paved with concrete or similar impervious material, brought to a smooth finish:
- (e) the premises are provided with adequate light and ventilation as prescribed in the National Building Regulations and Building Standards Act;
- (f) an adequate supply of running potable water is provided;
- (g) an adequate number of portable containers constructed of iron or another non-absorbent material, equipped with closely fitting lids, are provided for the removal of all waste and waste water from the premises;
- (h) adequate means are provided for the disposal of all effluent arising from the manufacturing or other process performed on the premises;
- (i) adequate accommodation is provided for the storage of all finished products, articles or materials which are used in the manufacturing or other process and which may – (i) discharge offensive or injurious effluent or liquid, or
 - (ii) decompose in the course of the work or trade;
- (j) adequate means are provided to control the discharge in the open air of any noxious, injurious or offensive gas, fume, vapour or dust produced during any handling, preparation, drying, melting, rendering, boiling, roasting, grilling, sandblasting or grinding process or storage of material,
- (k) adequate sanitary fixtures are provided as prescribed in the National Building Regulation and Building Standards Act;
- a perimeter wall made of brick or some other impervious material, with a minimum height of 2 metres, is constructed around the premises.
- (m) all gates to the premises are of solid construction with a minimum height of 2 metres;
- (n) all perimeter walls and gates adequately screen activities on the premises from public view;
- (o) all materials are stacked or stored on the premises below the height of the perimeter screening;
- (p) adequate separate change-rooms for male and female employees must be provided containing -
 - (i) an adequate metal locker for every employee;

- (ii) a wash hand basin provided with a supply of running hot and cold potable water; and
- (iii) an adequate supply of soap and disposable towels at every wash- hand basin;
- (q) if no change-room has been provided in terms of paragraph (p)
 - (i) a wash hand basin with a supply of running hot and cold potable water, must be provided in an accessible position, and
 - (ii) an adequate metal locker must be provided for every employee in the work area.
- (r) An approved wash bay must be provided for the washing of vehicles and containers if required by the Environmental Health Practitioner

117. Duties of offensive traders

Every offensive trader must -

- (a) maintain the premises in a clean, hygienic and good condition at all times;
- (b) maintain all walls and floors of the premises in a manner and condition that prevents the absorption of any waste or waste water;'
- (c) maintain all machinery, plant, apparatus, furniture, fitting, tools, implements, vessels, containers, receptacles and vehicles in a clean, hygienic and good condition at all times;
- (d) prevent any waste accumulating on the premises and provide proof when required of safe disposal of recycled or hazardous related waste materials,
- (e) prevent the emission of noxious, injurious or offensive gases, fumes, vapours or dust generated during any handling, preparation, drying,
- (f) melting, rendering, boiling or grinding process or storage of any material on the premises; and
- (g) provide and maintain effective measures to preclude the open attraction of pest and to prevent the breeding thereof.

118. Liquid refuse from bone and tripe boiling

- Every bone boiler and every tripe boiler must adequate cool all waste water before it is discharge into any sewer or other receptacle.
- (2) The cooling process referred to in subsection (1), must take place in a manner that prevents the generations of any noxious and injurious effluent.

119. Liquids, tanks and tubs in leather making

Every fell-monger, leather dresser or tanner must -

- (a) renew and dispose of the liquid from every tank or other receptacle used on the premises to wash or soak any skin or hide, other than a lime pit, at adequate intervals and in and adequate manner,
- (b) clean the entire tank or other receptacle every time it is emptied;
- (c) clean every tub or other receptacle used to contain a solution of the material known as "puer"

120. Storage or rags, bones and waste

No trader in rags, bones or waste may place or store, or cause or permit to be stored, rags, bones or waste in any part of the premises concerned which is -

- (a) inhabited by people; or
- (b) not adequately ventilated.

CHAPTER 13

SECOND-HAND GOODS

121. Definitions

In this Chapter, unless context otherwise indicates -

"second-hand goods business" means any business in which used goods and materials are sold, including, without limitation –

clothing, furniture, scrapped motor vehicles, footwear, timber, building bricks or blocks, building material or fittings, machinery, drums, tins, bottles, packing cases, boxes, crates or other containers, metal, rags, plastic bags, paper or any other material, which has previously been used; and bones or tallow.

122. Requirements for premises

No person may operate a second-hand goods business in or on any premises which do not comply with the following requirements:

- (a) any section of the premises where second-hand goods are stored and handled must be enclosed by walls constructed of brick, rock or concrete, with a minimum height of two metres;
- (b) all gates to the premises must be of solid construction with a minimum height of two metres;
- (c) all materials must be stacked or stored below the height of the perimeter screening;
- (d) adequate lighting and ventilation, as prescribed in the National Building Regulations and Building Standards Act must be provided;

- (e) all storage areas must be paved with cement, concrete or other approved impervious material;
- (f) all backyard surface and open spaces of the premises must be graded and drained to allow for the effective run-off of all precipitation;
- (g) adequate sanitary fixtures for both sexes employed on the premises must be provide, as prescribed in the National Building Regulations and Building Standard Act; (h) an adequate number of refuse containers must be provided.
- (i) adequate separate change-rooms for males and females, where five or more persons of the same sex are employed, must be provided containing -
 - (i) an adequate metal locker for every employee;
 - (ii) a wash-hand basin provided with a supply of running hot and cold potable water; and
 - (iii) an adequate supply of soap and disposable towels at every wash-hand basin; (j)
 if no change-rooms has been provided in terms of paragraph (i)
 - (i) a wash hand basin with a supply of running hot and cold potable water, must be provided in accessible position; and
 - (ii) an adequate metal locker must be provided for every employee in the work area.

123. Duties of second-hand goods traders

Any person who conducts a second-hand goods business must -

- (a) store second-hand goods in a backyard, building or open space that is constructed of an approved material in such a manner as to prevent the harbourage of rodents or other vermin and pests;
- (b) ensure that no water accumulates in any article stored on the premises;
- (c) ensure that goods are stored in such a manner as to prevent the pollution of the surrounding environment which includes but is not limited to air, water or soil.
- (d) keep the premises in a clean, neat and sanitary condition at all times;
- (e) immediately on receipt, disinfect all furniture, soft furnishings, clothing, bedding or other fabrics in an adequate manner;
- (f) keep any other articles separate from articles which have been disinfected; and
- (g) label all articles which have been disinfected in a conspicuous place on each article.

CHAPTER 14

HAIRDRESSING, BEAUTY AND COSMETOLOGY SERVICE

124. Definitions

In this Chapter, unless the context otherwise indicates -

"**body piercing**" means the piercing of the skin for the purpose of inserting any foreign object; "**cosmetology or beauty service**" includes, but is not limited to anyone or more of the following services:

- Manicure, pedicure, nail technology, or the application of false or artificial nails or nail extensions, whatever the substance used;
- (b) eyebrow shaping and plucking including the application of false or artificial eyebrows or eyelashes and tinting of eyelashes
- (c) cosmetic and camouflage make-up of the face and its features, whether by permanent, semi-permanent or temporary means;
- (d) facial skin care;
- (e) removal of unwanted or superfluous hair from any part of the body by any means, other than shaving, including by means of waxing, chemical depilatories., electrical or mechanical means, whether or not any apparatus, appliance, heat, preparation or substance is used in any of these operations;
- (f) body piercing and tattooing for cosmetic purposes;
- (g) massaging;
- (h) body bronzing by means of ultraviolet radiation or any similar method, or
- (i) body contouring including all forms of slimming;

'hairdressing" includes, but is not limited to, any one or more of the following services:

- (a) Shampooing and cleansing, conditioning and treating hair;
- (b) chemical reformation of the hair including permanent waving, relaxing and straightening of the hair;
- (c) hair colouring, including tinting, dyeing and colouring by means of permanent, semipermanent or temporary means, including the use of colour rinses, shampoos, gels or mousses and lightening by means of tints, bleaches, highlights or high lifting tints or tones;
- (d) hair cutting and shaping
- (e) barbering services including shaving and singeing of hair; or

- (f) the adding to hair of natural and artificial hair and hair extensions, board work, pastiche, wig-making or the performing of any operation specified in paragraphs (a) to (e) on a wig or hairpiece to be worn by any person; or
- (g) trichology and trichological treatment of the hair including the treatment of abnormalities and disorders of the hair;

"salon" means any place where any or more of the following services are performed for gain:

- (a) hairdressing service;
- (b) cosmetology on beauty services;
- (c) body piercing and tattooing; or
- (d) massaging services;

"**salon service**" means any one or more or a combination of the practices or services generally and usually performed by a person rendering service in the hairdressing, cosmetology or beauty service industry including any message, body piercing and tattooing service

125. Permit requirement

No person may operate a salon except in terms of permit authorizing that activity

126. Requirement for premises

No person may operate a salon on any premises which do not comply with the following requirements:

- (a) adequate lighting and ventilation, as prescribed in the National Building Regulations and Buildings Standards Act, must be provided;
- (b) all shelves, fixtures and table tops on which instruments are placed must be constructed of an approved material that is durable, non-absorbent, and easy to clean;
- (c) water and toilet facilities must be provided as prescribed in the National Building Regulations and Building Standards Act;
- (d) adequate, separate facilities, with a supply of running potable water, must be available for the washing of hair and hands;
- (e) an approved system for the disposal of waste water must be provided;
- (f) adequate storage facilities must be provided;
- (g) the walls and floors must be constructed of a material that is easy to clean and which prevents cut hair from being dispersed, and
- (h) the premises may not be used for the storage and preparation of food or for sleeping unless any area for that purpose is clearly separated by an impervious wall.

- (i) adequate separate change-rooms for males and females, where five or more persons of the same sex are employed, must be provided containing –
 - (i) an adequate metal locker for every employee;
 - (ii) a wash-hand basin provided with a supply of running hot and cold potable water; and
 - (iii) an adequate supply of soap and disposable towels at every wash-hand basin; (j) if no change-rooms has been provided in terms of paragraph (i) –
 - (i) a wash hand basin with a supply of running hot and cold potable water, must be provided in an accessible position; and
 - (ii) an adequate metal locker must be provided for every employee in the work area.

127. Duties of salon operators

Any person operating a salon must -

- (a) maintain the premises, tools, equipment and clothing in a hygienic and good condition at all times;
- (b) equip the premises with an adequate means to disinfect and sterilize instruments and equipment that may come into direct contact with any customer's hair or skin;
- (c) provide employees on the premises with approved protective clothing and equipment;
- (d) collect all hair clippings and other waste in an approved container after every service;
- (e) store or dispose of waste in an approve manner;
- (f) adequately train any person working on the premises on health and hygiene matters;
- (g) not permit any animal on the premises unless it is guide dog accompanying a blind person, and
- (h) ensure that any employee working with the public with an open wound on their hands or with a communicable skin condition to take the necessary precautions.
- (i) ensure that every person working in the salon complies with the requirements of this section and section 128 and 129.

128. Required minimum health standards for the operation of a salon

Any person operating or employed in, a salon must take the following measures:

- (a) adequately disinfect all the instrument after each use;
- (b) adequately sterilize the following instruments after each use;
 - (i) any instrument used for body piercing or tattooing
 - (ii) any instrument which has come in contact with blood or any other body fluid;
- (c) wash and clean all plastic and cloth towels after each use;

- (d) dispose of all disposable gloves or other disposable material after each use;
- (e) wash all aprons and caps daily;
- (f) wash his or her hands with soap and water or disinfectant before and after rendering each service to a client;
- (g) wear disposable gloves when providing one of the following salon services:
 - (i) any chemical services;
 - (ii) any hair implant;
 - (iii) body piercing; and
 - (iv) tattooing;
- (h) wash all walls, floors, chairs and other surfaces in the premises at least once a day with a disinfectant or household detergent;
- (i) dispose of all waste water, sharp instruments, bloodied and otherwise contaminated towels and towelling paper in an approved manner;
- (j) store razors, blades, needles and other sharp instruments separately in a 'sharp instrument' container;
- (k) adequately treat any injury or wound which may occur on the premises
- (l) clean and disinfect all surface that have been contaminated by blood after each service;
- (m) keep an approved first aid kit on the premises at all times as prescribed by the
 Occupational Health and Safety Act 1993 (Act No. 85 of 1993);
- (n) All tubes and needles must be stored in single service, sterile, sealed autoclave bags that must be opened in the present of the client.

Only professional tattooing and body piercing machines designed and assembled in a manner which prevents contamination of sterilized needle sets may be used for applying permanent tattoo's or body piercing

129. Prohibition against the use of salon premises for other purposes

- (1) Any person operating a salon must ensure that the premises are used exclusively for that purpose.
- (2) Any person who wants to prepare any beverage for customers on the premises of a salon, must provide a separate area, equipped with a facility for cleaning crockery and utensils, for that purpose.

CHAPTER 15

DRY-CLEANING AND LAUNDRY ESTABLISHMENTS

130. Definitions

In this Chapter, unless the context otherwise indicates -

"**dry-cleaning or laundry business**" means any business in which clothes or other fabrics are cleaned with water or other solvents, or clothes or fabrics are ironed,

"**dry-cleaning or laundry receiving depot**" means premises used for the receipt, storage and dispatch of clothes or other fabrics in connection with a dry cleaning or laundry business.

131. Premises for dry-cleaning or laundry business

No person may conduct a dry-cleaning or laundry business on premises which do not comply with the following requirements:

- (a) work-room or area used for housing dry-cleaning machines, washing- machines, ironing boards, presses and other fixed or movable equipment, with a minimum unobstructed floor area of 2,5 m² per person employed on the premises, must be provided;
- (b) adequate separate areas for marking clean and dirty articles must be provided with:
 - (i) tables with an impervious surface;
 - (ii) adequate washable containers for dirty articles; and
 - (iii) hanging rails and shelves constructed of an impervious material in the area for

marking clean articles;

- (c) a separate room or area with separate designated counters, with impervious surface, must be provided for the receipt and dispatch of articles; and
 - a store-room or facility for the storage of packing material and other articles must be provided and equipped with adequate packing shelves of which the lowest shelf must be at least 250 mm above floor level; adequate separate change rooms for males and females, where five or more persons of the same sex are employed, must be provided containing –an adequate metal locker for every employee;
 - (ii) a wash hand basin provided with a supply of running hot and cold potable water, and
 - (iii) an adequate supply of soap and disposable towels at every wash hand basin,
- (d) if no change rooms has been provided in terms of paragraph (e) -
 - (i) a wash hand basin with a supply of running hot and cold potable water, must

be provided in an accessible position; and

- (ii) an adequate metal locker must be provided for every employee in the work area;
- (e) a tea kitchen with a single-basin stainless steel sink, with a supply of running hot and cold potable water, must be provided;
- (f) separate toilets for males and females must be provided which comply with the provisions of the National Building Regulations and Building Standards Act;
- (g) every toilet and change-room must be clearly gender designated;
- (h) all internal walls must be constructed of an impervious material, brought to a smooth finish and painted with a light-coloured washable paint;
- (i) all ceilings must be dust-proof, smoothly finished, and painted with a light- coloured washable paint;
- (j) all floor surfaces must be constructed of cement or some other adequate impervious material, brought to a smooth finish and property drained;
- (k) the minimum height from floor to ceiling of any room or area must be 2,4 metres;
- adequate lighting and ventilation, as prescribed by the National Building Regulations and Building Standards Act must be provided;
- (m) all machinery and equipment must be equipped with adequate suction fans to remove any noxious gas, steam and hot air from any room and to release it in he open air in an adequate manner;
- (n) all machinery and equipment must be placed so that there is free access to all areas around and underneath each machine or item of equipment, to enable those areas to be adequately cleansed; and
- (o) a separate pre-rinsing area must be provided on any premises where nappies are laundered.

132. Premises for dry-cleaning or laundry receiving depots

No person may operate a dry-cleaning or laundry receiving deport on premises which do not comply with the following requirements:

- (a) A separate room or area with a minimum width of two metres must be provided for the receipt and dispatch of articles;
- (b) fifty percent of the floor space of the room referred to in paragraph (a) must be unobstructed;
- (c) a wash-hand basin with a supply of running potable water must be provided;

- (d) an adequate supply of soap and disposable towels must be provided at every wash-hand basin;
- (e) all internal wall and ceiling surface must be constructed of an impervious material, brought to a smooth finish and painted with a light coloured washable paint;
- (f) all floor surfaces must be constructed of cement or other impervious material, brought to a smooth finish;
- (g) lighting and cross-ventilation, as prescribed by the National Building Regulations and Building Standards Act, must be provided;
- (h) adequate washable containers for storing dirty articles must be provided;
- (i) adequate quantities of hanging rails or impervious shelves for the storage of clean articles must be provided;
- (j) adequate designated counters, with impervious surfaces, must be provided separately for the receipt and dispatch of dirty and clean articles; and
- (k) an adequate metal locker must be provided for every person employed in the receiving depot.

133. Premises for coin-operated laundries

No person may operate a coin-operated laundry on premises which do not comply with the following requirements:

- (a) separate toilet and hand washing facilities for the different sexes, as prescribed in the National Building Regulations and Building Standards Act, must be provided;
- (b) an adequate area must be provided where ironing is done on the premises; and
- (c) any machine on the premises must be installed in accordance with any applicable law.

134. General requirements for dry-cleaning and laundry business

Any person conducting a dry-cleaning or laundry business or in charge of premises on which dry-cleaning, laundry or receiving depot exists, must -

- (a) keep the premises, all fittings, equipment, appliances, machinery, containers and business vehicles in a clean, hygienic and good condition at all times;
- (b) separate dirty articles from clean articles at all time, including when in transit;
- (c) use a change room solely for changing;
- (d) ensure that every person who handles clean or dirty articles wears adequate protective clothing at all times
- (e) keep protective clothing in a clean and sound condition at all times;

- (f) store protective clothing in a locker when it is not being worn;
- (g) affix the name and business address, in clear lettering, to the outside of any business vehicles;
- (h) ensure that the premises are not directly connected to any food premises, new clothing shop, hairdresser or any other area from which contamination might occur; (i) comply with the requirements of the following legislation at all times:
- (i) the Occupational Health and Safety Act, 1993 (Act No. 85 of 1993) as amended; (ii) the National Environmental Management: Air Quality Act, 2004 (Act 39 of 2004)as amended;
- (j) place all piping in the building, not chased into the walls, at least 100 mm away from all walls or floors and comply with the provisions of the National Building Regulation and Building Standards Act;
- (k) insulate all steam piping with an adequate material, and (l) dispose of all waste water in an approve manner.

CHAPTER 16 SWIMMING POOLS AND SPA-BATHS

135. Definitions

In this Chapter, unless the context otherwise indicates -

"**spa-bath**" means a structure constructed of an approved material, provided with a controlled circulating water supply and used for bathing, excluding a spa bath situated at a private home which is not used for commercial purpose;

"spa-bath keeper" means any person who owns or controls the operation of a spa- bath;

"**swimming pool**" means a structure with a controlled water supply used for swimming or bathing, including a children's swimming and paddling pool, but excluding a swimming pool at a private home which is not used for commercial purposes;

"**swimming pool keeper**" means any person who owns or controls the operation of a swimming pool.

136. Requirements for premises

No person may operate a swimming pool or spa bath in or on any premises which do not comply with the following requirements:

 (a) readily accessible change-rooms, showers and toilet facilities must be provided separate for each sex in compliance with the National Building Regulations and Building Standards Act;

- (b) every swimming-pool must be surrounded by a wall or fence as prescribed by the National Building Regulations and Building Standards Act or be covered with a SABS approved pool net;
- (c) the surface of the floor area surrounding any spa-bath or swimming -pool must be constructed of an impervious, non-slip material;
- (d) an approved chemical gas mask must be provided at the chlorinator installation;
- (e) if so instructed in writing by an Environmental Health Practitioner, an oxygen or air breathing apparatus must be provided, and
- (f) an adequate number of refuse receptacles must be provided on the premises.

137. Duties of spa-bath keepers

Every spa-bath keeper must -

- (a) keep the premises in a safe, clean and sanitary condition and in good repair at all times;
- (b) provide a properly maintained approved first-aid kit in a prominent, easily accessible and protected position;
- (c) purify, treat and maintain the spa-bath water to an adequate quality level at all times;
- (d) provide and maintain, in good working order, equipment for testing the quality of the spabath water
- (e) be capable of undertaking routine tests on the water quality in the spa-bath and interpreting the test results; and
- (f) maintain a daily record of the spa-bath water quality.

138. Duties of swimming pool keepers

Every swimming pool keeper must -

- (a) keep the premises in a safe, clean and sanitary condition at all times;
- (b) provide a property maintained approved first-aid kit in a prominent, easily accessible and protected position;
- (c) be qualified and proficient in life saving, rendering first aid, use of a resuscitation appliance, the operation of the swimming pool and testing and maintaining the safety of swimming pool water;
- (d) ensure that the swimming pool water is purified, treated and maintained to an adequate quality at all times:
- (e) provide and maintain, in proper working order, equipment for testing the quality of the swimming pool water;

- (f) be capable of undertaking routine tests on the water quality in the swimming pool and interpreting the tests results, and
- (g) maintain a daily record of the swimming pool water quality.

139. Water supply

- (1) Unless the prior written approval of an Environmental Health Practitioner has been obtained, no person operating a spa-bath or swimming pool may use water from a source other than a municipal supply to clean, fill or maintain the water level in a swimming pool or spa-bath.
- (2) An Environmental Health Practitioner must -
 - (a) take samples of a swimming pool or spa-bath water, at intervals which he or she considers appropriate for the purpose of a chemical analysis or bacteriological examination of that water;
 - (b) submit the samples to an analyst authorized in terms of section 12 of the Foodstuffs, Cosmetics and Disinfectants Act, Act 54 of 1972 to conduct an analysis.

140. Safety of water

Every spa-bath keeper and swimming pool keeper must ensure that the water in the spa-bath or swimming pool complies with the following requirements:

- (a) it must be free from floating, suspended or settled debris or swimming organisms and the walls, floor, access ladders or steps and gutters must be free from slime and algae;
- (b) the pH value of the water must be not less than 7 and not greater than 8;
- (c) where chlorine based disinfectants are used, a minimum free available chlorine residual of 0,5 mg/l, with a maximum free available chlorine residual of 3 mg/l, must be maintained,
- (d) if a disinfectant other than chlorine is used, the residual level must be equivalent in effect to the requirements of paragraph (c);
- (e) the total viable bacteriological count of any sample submitted for analysis, must not exceed 100 organisms per ml of water; and
- (f) Escherichia coli type 1 bacteria must not be present in any 100 ml of water.

141. Order and behaviour

No person may -

 (a) interfere with a spa-bath keeper or swimming pool keeper in the execution of his or her duties;

- (b) allow any dog or other pet belonging to him or her or under his or her care to enter or to remain within the premises of a spa-bath or swimming pool, unless it is a guide dog accompanying a blind person;
- (c) enter or remain in any premises of a spa-bath or swimming pool if he or she knows or suspects that he or she may be suffering from any communicable or contagious disease; and

urinate, defecate, spit or blow his or her nose in a spa-bath or swimming pool.

CHAPTER 17 ACCOMMODATION ESTABLISHMENTS

142. Definitions

In this Chapter, unless the context otherwise indicates -

"**accommodation establishment**" means any place in which accommodation is provided for gain to four or more people, with or without meals;

"**dormitory**" means a sleeping room in which sleeping accommodation is provided for four or more persons.

"dwelling house" means a single building designed for use as a residence for a single family.

"**dwelling unit**" means an inter-connected suite of rooms which include kitchen or scullery, designed for occupation by a single family other than a dwelling house, irrespective of whether such unit is a single building or forms part of a building containing two or more such units.

"family" means a man or women or both or one of both partners, of a same sex relationship, with or without their parents and with or without the children of one or the other or both of them, living together as one household

143. Permit requirement

No person may operate an accommodation establishment except in terms of a permit authorizing that activity.

144. Requirements for premises of accommodation establishments

No person may operate accommodation establishments on premises which do not comply with the following requirements:

- (a) No room wholly or partly used by persons for sleeping in may be occupied by a greater number of persons that will allow-
 - (i) less than 11,3m³ of free air space and 3,7 m² of floor space for each person over

the age of 10 years; and

(ii) less than 5,7m³ of free air space and 1,9 m² of floor space for each person under

the age of 10 years;

- (b) No latrine, passage, staircase, landing, bathroom, cupboard, out building, garage, stable, tent, storeroom, lean-to, shed, kitchen, dining room, food preparation area, cellar or loft may be used as sleeping accommodation;
- (c) If a dormitory is provided on the premises
 - (i) a single bed, manufactured of metal or some other durable material and equipped with a mattress, must be provided for every person housed in the dormitory;
 - (ii) a separate locker must be provided for every person making use of the dormitory for safeguarding the person's clothing and other possessions;
 - (iii) every bed in a dormitory must be so placed that its sides are at least one meter away from any part of any other bed;

(d) An accommodation establishment must be provided with -

- (i) an area of the preparation and cooking of food, adequate for the use of and easily accessible to any occupier residing in the accommodation establishments;
- (ii) adequate separate wash-up facilities; and
- (iii) where meals are provided to persons housed in the accommodation establishment, a dining-room or adequate dining area with tables and chairs or benches and unobstructed floor area, including the area occupied by tables, chairs and benches, of at least 1,2 m² for every seat provided for dining purposes;
 (Such establishment to comply with the provisions of R918 of the National Building Regulations and Building Standards Act.).
- (iv) an accommodation establishment must be provided with one or more showers, each suitably placed in a separate compartment, easily accessible to every occupier, and fitted with waste pipes which comply with the provisions of the National Building Regulations and Building Standards Act.
- (e) A bath fitted with a waste pipe may be substituted for each shower referred to in subparagraph (i) the facilities referred to in subparagraphs (i) and (ii) must be designated for the different sexes;

- (f) An accommodation establishment must be provided with sanitary fixtures as prescribed in the National Building Regulations and Building Standards Act and such fixtures must be designated for the different sexes;
- (g) An accommodation establishment must be provided with an adequate supply of hot and cold running potable water;
- (h) All rooms and passages must be provided with adequate ventilation and lighting as prescribed in the National Building Regulations and Building Standards Act;
- (i) Openings such as doors, windows or fanlights may not be obstructed in a manner that interferes with the lighting or cross ventilation they provide;
- (j) A separate room with approved containers must be provided for the storage of dirty articles used in connection with an accommodation establishment, pending removal to be laundered; and
- (k) If articles used in connection with an accommodation establishment are laundered on the premises, a separate approved washing, drying and ironing areas equipped with the necessary facilities for this purpose must be provided.
- A store-room for the storage of furniture and equipment and a separate linen room with cupboards or shelves for the storage of clean bed and other linen, towels, blankets, pillows and other articles used in connection with an accommodation establishment, must be provided;
- (m) All walls and ceilings must have a smooth finish and be painted with a light coloured washable paint, or have some other approved finish;
- (n) The floor surface of every kitchen, scullery, laundry, bathroom, shower, ablution room, toilet and sluice room must be constructed or concrete or some other durable, impervious material brought to a smooth finish;
- (o) The floor surface of every habitable room must be constructed of an approved material;
- (p) The following facilities must be provided for people who are employed and also reside on the premises:
 - (i) Sleeping quarters equipped with a bed, mattress and locker which comply with the provisions of paragraphs (a), (b) and (c) for each employee; and
 - (ii) if employees are not provided with meals in the accommodation establishment, food preparation and dining facilities that comply with the provisions of paragraph (d).
- (q) adequate changing facilities must be provided for nonresident employees;

- (r) adequate ablution and sanitary facilities, which comply with the provisions of paragraphs(e) and (f), must be provided for resident and non-resident employees;
- (s) an adequate refuse holding area must be provided and an approved refuse removal system must be maintained,
- (t) all walls, floors and roofs must be constructed in a manner which prevents wind or rain entering an accommodation establishment or dampness entering the interior surfaces of any wall or floor;
- (u) all accesses to an accommodation establishment must have a door which when closed, prevents the wind or rain entering the premises; and
- (v) all windows must be constructed in a manner that prevents rain entering the accommodation establishment when the windows are closed.

145. Duties of operators of accommodation establishments

Every person who conducts an accommodations establishment must -

- (a) keep the premises and all furniture, fittings, appliances, equipment, containers, curtains, covers, hanging and other soft furnishings, table linen, bed linen, and other bedding, towels and cloths of whatever nature used in connection with the accommodation establishment, in a clean, hygienic and good condition at all times;
- (b) clean and wash any bed linen, towel, bath mat or face cloth after each use by a different person;
- (c) take adequate measures to eradicate pests on the premises;
- (d) provide a container made of a durable and impervious material, equipped with a close-fitting lid, in every toilet used by females;
- (e) provide towel rails or hooks in every bathroom and in every room in which there is a wash hand basin or shower;
- (f) store all dirty linen, blankets, clothing, curtains and other articles used in connection with an accommodation establishments in the manner provided in section 144(j);
- (g) store all clean linen, towels, blankets, pillows and other articles used in connection with the accommodation establishment in the manner provided in section 144(l);
- (h) keep all sanitary, ablution and water supply fittings in good working order;
- (i) keep every wall, surface and ceiling, unless constructed of materials not intended to be painted, painted at the intervals to ensure that the area painted, remains clean and in a good state of repair; and
- (j) handle refuse in the manner provided in section 144(s).

- No. 2166 125
- (k) must ensure compliance with R918 of the National Building Regulations and Building Standards Act if food is provided to the occupants.

CHAPTER 18 CHILD-CARE SERVICE 146.

Definitions

In this Chapter, unless the context otherwise indicates -

"adequate" and "suitable" means adequate or suitable as the case may be, in the opinion of the Head of Health or an Environmental Health Practitioner.

"approved" means approved by the Head of Municipal Health Services in a municipality or an Environmental Health Practitioner, regard being had to the reasonable public health requirements of the particular case, or to the physical and mental health of the children, as the case may be.

"best available method" means the method available that will best prevent disease.

"child" means a child admitted to a pre-school institution in terms of these Guidelines.

"domestic staff" or "general worker" means staff employed in a pre-school institution for cleaning, cooking and other related work.

"head of municipal health services" means the person appointed by the municipality as such **"health certificate"** means a health certificate issued in terms of these By-laws

"health certificate holder" means a natural person or a partnership, or an association of person, to whom a health certificate has been issued in terms of section 148 of these By-Laws.

"municipal health service" means services as defined in section of the National- Health Act. 61 of 2003

"municipality or municipality" means a Metropolitan Municipality, District Municipality, Local Municipality as defined in section 155 of the Constitution of RSA, Act 108 of 1996, or as defined in Municipal Structures Act, No. 117 of 1998.

"pre-school institution" means any undertaking or institution involving the custody, care or tuition or any combination of these functions, during the whole or part of the day on all or any of the days of the week of children under the age of seven years, or the building or the premises maintained or used for the purpose of conducting such undertaking

"registered Body" means the National Department or Municipality authorized to issue a registration certificate

"registration certificate" means a certificate issued by the authorized National Department.

147. Application of Guidelines

These guidelines shall apply to all pre-school institutions. The Head of Municipal Health Services or an Environmental Health Practitioner when implementing these guidelines shall apply the principle of best available method.

148. Health Certificate

- (a) No person or body of persons shall conduct a pre-school institution unless such person or body of persons is in possession of a health certificate to the effect that the premises, general health facilities and services to which such health certificate relates, comply with these By-laws, such certificate shall state:
 - (i) the number and both minimum and the maximum age of the children permitted to be kept on such premises.
 - (ii) the hours during which such pre-school institution may operate.
- (b) The head of municipal Health Services shall issue the Health certificate contemplated in paragraph (a) if he/she is satisfied that these by-laws are complied with.
- (c) A health certificate issued is not transferable.

149. Requirements of Premises for Accommodation of Children between three and seven years

- (1) General
 - (a) (i) A room adequate in size to be used for the purpose of isolating a sick child must be provided.
 - (ii) Such room must have a minimum area of 6m² and where more than 50 children are cared for this room must be a minimum of 12m² to be used as an office as well.
 - (iii) Such room be provided with a wash hand basin and at least one 25 litre closed container with potable water.
 - (iv) An approved first aid kit must be provided
 - (v) A bed or stretcher or other approved sleeping equipment must be provided.
 - (b) Adequate storage facilities for food, stretches, sleeping mats, bedding, linen, indoor and outdoor play equipment must be provided.
 - (c) Separate storage facilities for the personal belongings of each child and staff member must be provided.
 - (d) Sanitary and ablution facilities for children shall have:-
 - (i) Ready access between the outdoor play area and the toilet facilities.

- (ii) There must be one toilet pan or bucket for every twenty children which must be provided with a lid to be kept closed at all times except for the time it is being used.
- (iii) Each toilet pan or bucket must be emptied and sanitized after each use thereof
- (iv) The toilet pan or bucket must be emptied into an approved toilet which is either a pit latrine or other approved closet.
- (v) There must be hand washing facilities with water next to the toilets pans or bucket.
- (vi) There must be one wash hand basin for every 20 (twenty) children
- (vii) The wash hand basin and buckets for the toilets must be of a suitable size and height for the children.
- (viii) The toilet pan/bucket must be placed in such a way as to be enclosed and screened from the public.
- (ix) An adequate number of bins with self-closing lids for disposal of paper, towels, tissues and other waste articles must be provided.
- (x) A minimum of one towel for each child's individual use must be provided unless the Environmental Health Practitioner permits the use of disposable paper towels.
- (xi) Individuals pegs or nodes for each child's towel which shall be placed 225 mm apart and within child's reach and marked in such a manner as to be easily recognized by each child must be provided.
- (xii) A reasonable supply of toilet paper, tissue and soap available to the children must be provided.
- (xiii) There must be a supply of about 25 liters of potable water in the toilet and at wash hand basins.
- (e) Sanitary and ablution facilities for staff:
 - Shall have one toilet and one wash hand basin for every 15 persons or part thereof.
 - (ii) Shall have 25 liters of water supply soap, toilet paper and clean towel.
 - (iii) Shall have a bin with self-closing lid or other approved disposal unit installed in each water closet intended to be used by females.
- (f) Separate approved laundry facilities on the premises; unless laundering is done on other approved premises must be provided.

CONTINUES ON PAGE 130 - PART 2



KwaZulu-Natal Province KwaZulu-Natal Provinsie

ISIFUNDAZWE SAKWAZULU-NATALI

Provincial Gazette • Provinsiale Koerant • Igazethi Yesifundazwe


(Registered at the post office as a newspaper) • (As 'n nuusblad by die poskantoor geregistreer) (Irejistiwee njengephephandaba eposihhovisi)

PIETERMARITZBURG

Vol. 14

20 FEBRUARY 2020 20 FEBRUARIE 2020 20 KUNHLOLANJA 2020 No. 2166

PART 2 OF 4



(g) Indoor Play Area

Child care premises on which children under school going age are cared for, must be provide with an indoor play area as follows:-

- (i) The building or structure may be of wood and iron and be constructed to be securely placed and be able to provide protection from the weather such as strong winds, rain and other conditions.
- (ii) The interior walls must be brought to a smooth finish and insulated with approved material.
- (iii) No plastic or cardboard may be used in the construction of the structure.
- (iv) The floor surface must be constructed of an impervious material such as concrete and brought to a smooth finish.
- (v) The structure must be rodent proof.
- (vi) The windows and doors must be positioned to be able to provide cross ventilation and natural lighting.
- (vii) The windows of all playrooms and isolation areas shall be so designed and installed as not more than 750 mm from the ground.
- (viii) The indoor play area shall provide at least 1,5m² of free floor space per child.
 (ix) separate indoor play areas shall be provided for the following age groups: under 3 years, 3-7 years and after school children.
- (x) The interior part of the roof must be provided with insulating material.
- (h) Outdoor Play Area
 - An outdoor play area which is free of any excavations, projection, levels or any surface which is dangerous or may constitute a safety hazard shall be provided.
 - (ii) A minimum outdoor play area of $2m^2$ per child shall be provided.
 - (iii) If no outdoor area is available an approve additional indoor area of 1,5m² per child shall be provided
 - (iv) The premises shall have an approved fence and lockable gets to prevent a child leaving the premises on its own and to prevent the entrance or animals or unauthorized person.
 - (v) Separate outdoor play area should be provided for the following different age groups: Under 3 years, 3-7 years and after school children.

150. Requirements of premises for Children under two years

- (a) Indoor area
 - (i) A nursery for playing eating and sleeping purposes where a minimum indoor area of 1,5m² per child is provided.
 - (ii) Cots shall be arranged so that there shall be a minimum space of 500 mm between cots
 - (iii) Adequate heating facilities to be provide in the indoor area.
 - (iv) If children aged two years and over are accommodated a separate indoor area must be provided for this group that is able to provide 1,5m² per child of available floor space.
 - (b) Outdoor area
 - (i) The outdoor area for children under two years must be a minimum of 2m² per child for the use of perambulators play pens and outdoor activities.
 - (ii) In high density areas where the pre-school is situated in a building, the outdoor area of 1,5m² per child must be provided.
 - (iii) If a nursery school which has been registered is conducted on the same premises as a pre-school institution for ages 3-7 years, the nursery and the pre-school institution must be separated.
 - (iv) An after school care centre shall not be permitted on the same premises as a pre-school institution, unless in completely separate facilities or unless conducted at different times.
 - (c) Kitchen
 - (i) In addition to the requirement for the kitchen referred to in R962 of the Food, Drug and Disinfectant of 23 July 2012, if bottles and teats are used for feeding of children the kitchen shall be increased in size, if in the opinion of the Environmental Health Practitioner it is necessary to have a separate area for milk kitchen purpose.
 - (ii) The milk kitchen shall have the following:
 - a) Approved containers for washing bottles and the other for rinsing with adequate, potable water.

- b) A separate cooling facility for the storage of milk and milk bottles.
- (iii) There must be adequate storage facilities for food line perambulators and other equipment
- (iv) Separate storage facilities for the personal belongings of each child and staff members.
- (v) Sanitary ablution facilities for children under two years shall have the following:
 - a) Ready access to the Nursery school or indoor play area of the nursery.
 - A separate sluice area with a minimum size of 3m² and which shall have a container with a tight fitting lid for soiled nappies.
- (vi) The sluice area must have a hand washing facility provided with water in a 251 container
- (vii) Approved chamber pots which can be emptied in an approved toilet must be provided which are accessible and suitable for use by children.
- (viii) There must be one chamber pot for every five (1:5) children.
- (ix) Disposable and approved material for cleaning of children wearing nappies must be provided.
- (x) A minimum of one towel and one face cloth for each child's use must be provided.
- (xi) Individual pegs or hooks placed at 225 mm apart individually marked must be provided for each child.
- (xii) There must be an adequate number of bins with self-closing lids for disposal of paper, paper towels, tissues and other waste.

151. After school care facilities

An after school care centre shall not be permitted on the same premises as a pre- school institutions, unless in completely separate facilities or unless conducted at different times.

152. General duties and liabilities for compliance with regulations

The health certificate holder shall ensure that the children are at all times properly cared for and supervised and shall:

- (a) Maintain every part of the child care service, including any outdoor area and all structure and equipment in good repair and in a clean and hygienic condition at all times.
- (b) Ensure that all persons on or in the premises are clean in person and clothing and are in good state of health.
- (c) Ensure that no person shall smoke or use any tobacco product in the presence of children.
- (d) Ensure toys, books and other indoor play materials intended for day to day use are available in the indoor play areas and suitably stored so as to be within easy reach of the children.
- (e) Ensure that the children are at all times under the direct supervision of the specified number of adults in the following ratio:
 - (i) One adult supervisor for every 6 babies between 0-18 months.
 - (ii) One adult supervisor for every 12 children between 18 months and 3 years
 - (iii) One adult supervisor for every 20 children between 3 and 5 years
 - (iv) One adult supervisor for every 30 children between 5 and 6 years
 - (v) One adult supervisor for every 35 children of school going age
- (f) If transport to or from a child care service is provided shall ensure that:
 - (i) The children are supervised by at least one adult apart from the driver during transport.
 - (ii) The doors of the vehicle are lockable and cannot be opened from the inside by the children
 - (iii) No children are transported in the front seat of the vehicle
 - (iv) No babies are placed under the seat of a vehicle
 - (v) The vehicle is not overloaded in terms of any applicable law.
 - (vi) The transport of children are not allowed in the boot of any vehicle
 - (vii) The driver of the vehicle is licensed to transport passengers as stipulated in the National Road Traffic Act, No 93 of 1996
 - (viii) The vehicle is licensed and is in a road worthy condition
 - (ix) That when children are transported in the back of an enclosed light commercial vehicle, care shall be taken to ensure that no exhaust fumes enter the enclosed are, and that the said enclosed area is sufficiently ventilated.
 - (x) If meals are provided an approved two weekly menu is displayed at place visible to the parents.

- (xi) Meals provided shall be nutritionally balanced and of adequate volume to satisfy the energy needs of the children in each age group.
- (xii) Ensure that all perishable foodstuffs, other than unfrozen fruit and vegetables are stored in cooing facilities able to maintain 0°C or 7°C for milk.

153. Resting and Play Equipment

Suitable juvenile seating accommodation and tables shall be provided for each child:

- (i) adequate and approved individual resting or sleeping equipment shall be provided for the separate use of each child
- (ii) An approved blanket for the individual use of each child shall be provided.
- (iii) Adequate, approved and safe indoor and outdoor play equipment shall be provided for the children's use.

154. Medical care for Children

- The parent or guardian of the child who becomes ill or has suffered an injury requiring medical attention shall be notified as soon as possible.
- (2) Whenever a child becomes ill or has suffered an injury requiring medical attention, medical assistance shall be summoned for which purpose a telephone shall be easily available.
- (3) Any child who falls ill or has suffered any injury shall receive the necessary care and treatment in the sick bay area, so designated.
- (4) In the event of a communicable diseases, the municipality shall be notified immediately.
- (5) The child-care provider shall ensure that all children have completed basic immunization schedules as deemed necessary.
- (6) The provisions of the Regulations R2438 of 20 October 1987 as amended by R.485 of 23/4/1999, promulgated under the Health Act, 63 of 1977 as amended, regarding communicable diseases and notification of notifiable medical conditions shall apply to child care services.
- (7) All child-care service providers shall be trained in basic first aid.

155. Safety Measures

The following measures shall be taken on premises on which child-care services are conducted

(a) Children shall be adequate protected against fires, hot water installations electrical fitting and appliances, heating appliances and any other article or substances which may be dangerous or cause harm to any child.

- (b) Any slats or rails forming part of an enclosure, security gate, play pen, bed, cot or any other object or structure whatsoever, shall not be more than 75 mm apart and shall be suitably installed and maintained in a good state of repair and if painted only non-toxic paint shall be used.
- (c) All medicines, pesticides, detergents and other harmful substances shall be stored so as not to be accessible to any child and be under lock and key at all times.
- (d) No noxious or poisonous or dangerous plant or shrub shall be permitted on the premises and no animals or birds be kept on the premises without the approval of the Environmental Health Practitioner.
- (e) No person known or suspected to be suffering from infections or contagious disease and no person so suffering, shall be allowed on the premises while in the opinion of the Environmental Health Practitioner or medically trained person, such person is capable of communicating such infections or contagious disease.
- (f) No padding pool, swimming pool or other structure shall be permitted in any child-care service without an approved fencing and safety net.
- (g) The sandpit shall be covered with an approved covering material when not in use.
- (h) The provisions of the Regulation regarding the exclusion of children from day- care services on account of infectious diseases made in terms of the National Health Act, Act 61 of 2003 as amended shall apply to all child-care services.
- (i) Any other reasonable measures that may in the opinion of the Environmental Health Practitioner be necessary to protect the children from any physical danger shall be taken by the child-care service on instruction of the Environmental Health Practitioner.
- (j) The premises must comply with fire regulations by providing at least two doors on opposite sides.

156. Application for admission

- (1) The health certificate holder shall ensure that an application form containing the following information is completed by the parent or guardian of a child on admission to child care service.
 - (a) The child's name and date of birth
 - (b) Name, address and telephone number of the parent or guardian
 - (c) Place of employment and telephone number of the parent or guardian
 - (d) Name address and telephone number of a responsible person other than the parent or guardian who may be consulted in emergencies

- (e) Name, address and telephone number of the child referred to, in such form, shall be entered thereon.
- (2) The relevant date of admission and discharge of the child's doctor and permission to consult him.
- (3) All application forms shall be retained for a minimum of 3 years.

157. Registers

- An admission and discharge register of all children admitted to and discharged from the child care service shall be kept
- (2) A register of attendance shall be kept in which the presence or absence of children shall be noted daily
- (3) Such attendance register shall include the children's respective dates of birth

158. Medical Report

A report containing the following health data shall be obtained from the parent or guardian in respect of each child admitted and cared for:

- (a) Information concerning the child's general state of health and physical condition.
- (b) Operations, illness and any communicable disease which the child has suffered and the relevant dates.
- (c) Details of required immunizations
- (d) Details of allergies and any medical treatment such child may be undergoing.

159. Food Preparation

- An area adequate in size and separate from indoor play area where food is to be handled, prepared, stored or provided to children or for any other purpose shall be provided.
- (2) Such area shall comply with the provisions of Regulations R962 promulgated in terms of the Foodstuffs, Cosmetics and Disinfectants Act, 1972 (Act 54 of 1972) and be provided.

160. Right of entry and inspection of premises and records

Any duly authorized officer of the municipality may for any purpose connected with the application of these by-laws at all reasonable times and without notice, enter any premises upon which a pre-school institutions is conducted or upon which such officer has reasonable grounds for suspecting the existence of such pre-school and make such examination, enquiry and inspection thereon as he may deem necessary.

161. Journal

Any person who provides a child-care service must keep a journal, in which any important or outstanding event, including any accident on the premises or during transportation of children, and any explanations is recorded.

162. Suspension or termination of operations

The health certificate holder shall notify the municipality of the suspension or termination of the operations of the pre-school institution to which such health certificates relates or in the event of any occurrence as specified in section 3(2).

163. Offences

- (1) Any person who fails to give, or refuses access to any official of the municipality duly authorized by these by-laws or by the municipality to enter upon and inspect any premises, if the official requests entrance to such premises, or obstructs or hinders such official in the execution of his/her duties in terms of this by-laws, or who fails or refuses to give information that he/she may lawfully be required to give to such official, or who gives to such official false or misleading information, knowing it to be false or misleading, or who unlawfully prevents any other person from entering upon such premises, shall be guilty of an offence.
- (2) Any person who
 - (a) fails or refuses to comply with any provision of these by-laws or any conditions imposed by the Head of Health Services in terms of sub-section 2; (b) being a health certificate holder, allows
 - a greater number of children than the number stated on the health certificate to be enrolled or to be present in the pre- school institution to which the health certificate relates;
 - (ii) any child whose age is more or less than the maximum or minimum ages of the children who may be kept on the premises concerned, in terms of the health certificate, to be enrolled at or to be present in such pre-school institution; or
 - (iii) such pre-school institution to be operated during hours not stated on such health certificate, shall be guilty of an offence and liable, on conviction, to a fine not exceeding R500 or imprisonment for a period not exceeding 12 months, or both, and in the event of a continuing offence shall be guilty of a

separate offence and liable as aforesaid for every day or part of a day during which the offence continues.

(3) Presumptions

If at any prosecution in terms of these by-laws, it is alleged –

- (a) that the owner, lessee or occupier of the premises conducts a pre- school institution at such premises, he/she shall prima facie be deemed to have conducted a preschool institution at the said premises, unless the contrary is proved, or
- (b) that any child was of a certain age, such child shall be deemed, prima facie, to have been that age, unless the contrary is proved

164. Withdrawal of health certificate

The Municipality may at its discretion withdraw a health certificate issued in terms of these by-laws, should such health certificate holder be convicted of a breach of the provisions of the by-laws.

CHAPTER 19 NURSING HOMES/OLD AGE HOME

165. Requirements

No person may be allowed to operate a nursing home or an Old age home without a valid health certificate issued by an Environmental Health Practitioner;

- (a) The nursing home may either be used for maternity purposes or general practice;
- (b) General requirements for premises apply to these premises as referred to in the National Building Regulations and Building Standards Act (Act No.103 of 1977) as amended
- (c) Separate facilities for patients and staff must be provided;
- (d) Adequate storage facilities must be provided;
- (e) Provision for the handling of the dead must be made;
- (f) The operator must enter into a contract with an approved service provider for the removal of all health care risk waste;
- (g) Provision must be made for electrimunicipal supply in case of an emergency;
- (h) Adequate equipment for sterilisation or preparation of instruments, dressings and other equipment must be made;
- (i) Milk kitchen must be provided;
- (j) Adequate sluice room must be provided;
- (k) 8.5 square metre must be provided for each bed;
- (l) Ward labels must be provided;
- (m) adequate laundry facilities must be provided;

(n) The operator must provide staff accommodation;

CHAPTER 20

CARAVAN PARKS AND CAMPING GROUNDS

166. Definitions

For the purposes of this chapter, unless the context otherwise indicates

"**approved**" means approved by the Municipality, regard being had to the reasonable public health requirements of the particular case:

"**camp**" or "camping" means the erection or use of a temporary or movable structure for the purpose of human occupation, including tents but excluding non-folding caravans;

"**camping ground**" means an area of land on which accommodation is provided for camping purposes, whether or not a charge is made for such accommodation;

"**camp site**" means an area or plot of ground within a camping ground for the accommodation of camper's party:

"camper's party" means a party of not more than six persons;

"**caravan**" means a vehicle, with or without means of self-propulsion, designed and permanently constructed for sleeping or dwelling purpose, or both, intended for travel, recreation and vocational purposes and having no foundation other than wheels which may be supplemented by stabilizing jacks.

"**caravan park**" means an area of land on which accommodation is provided for three or more caravans, whether or not a charge is made for such accommodation:

"**caravan site**" means an area or plot of ground within a caravan park for the accommodation of a caravan and its towing vehicle, if any;

"Park Home" means a movable structure designed and manufactured for habitation purposes.

167. Camping Permit

No person shall without the written permission of the municipality, occupy or permit to be occupied for human habitation, a caravan, camp, park home or other shelter of any description on unserviced land except on an authorized camping or caravan site.

168. Requirements for Premises

- For each caravan or camp site there shall be provide a clearly demarcated and numbered level area of not less than 120 m² with a minimum width of 10m.
- (2) In addition to the area required in terms of sub-section (1), there shall be provided, for recreational purposes, an area equal to at least 25% of the gross usable area of the caravan park or camping ground.

- (3) Roadways not less than 5m in width, with a hardened surface, shall be provided so as to afford vehicle adequate access to all caravan or camp sites under all weather conditions, and such roads shall afford free access to a public road.
- (4) The caravan park or camping ground shall be properly and attractively laid out and landscaped, and it shall be a condition that the plan as approved by the Municipality shall be adhered to in every detail by the licensee.
- (5) Approved direction signs, indicating the water closets, urinals, ablution and other facilities required in the caravan park or camping ground in terms of these by-laws, shall be placed at approved points.
- (6) A fence not less than 2m high and meeting with the approval of the Municipality shall be provided to enclose the entire area of the caravan park or camping ground.
- (7) The entrance to the caravan park or camping ground, roadways, paths, water closets, urinals, ablution and other facilities, and firefighting and first aid points, shall be adequately illuminated during the hours of darkness.
- (8) An adequate and constant supply of potable water, shall be available and one permanent stand pipe shall be provided in a convenient position for every four caravan or camp sites, and under every stand pipe tap there shall be a gully trap set in a dished and properly rendered surround and connected to an approved drainage system.
- (9) All bath, showers and wash hand basins shall be provided with an adequate and constant supply of hot and cold running water and shall be fitted with waste pipes suitably trapped and discharging over and into an external gully connected to an approved drainage system.
- (10) Every bathroom or shower cubicle shall have a door which is lockable from the inside and shall be provided with a built-in soap dish. In addition, every bathroom shall be provided with a seat and a wall hook or towel rail of at least 600 mm and every shower cubicle with a disrobing area suitably screened from the shower, a seat and a wall hook or towel rail of at least 600 mm.

169. Sanitary Facilities

The following separate water closet and urinal accommodation shall be provided.

(1) Males: A minimum of one water closet and 750 mm of urinal space for every eight caravan or camp sites or part thereof. The bucket and channel of the urinal shall be of stainless steel or other approved material.

- (2) Females: A minimum of two water closets and thereafter an additional water closet for every six caravan or camp sites or part thereof in excess of twelve sites. A bin with a self-closing lid shall be provided in each water closet.
- (3) he internal wall surface of all bathrooms, shower cubicles and water closets shall be painted with a light coloured oil paint or shall be provided with a wall covering of an approved material.
- (4) All water closets, urinals, ablution and other facilities shall be suitably designated and the entrances in the water closets, urinals and ablution facilities shall be screened from public view.
- (5) An approved slop sink unit with an adequate and constant supply of cold running water shall be provided for caravanners and campers where chemical toilets receptacles shall be emptied and cleaned. The unit shall be installed within a separate compartment adjacent to an ablution block with access thereto for both sexes. The floor of such compartment shall be graded and drained to an approved drainage system.
- (6) For every twenty caravan or camp sites or part thereof for the uses of caravanners or campers, a screened or enclosed drying yard and a laundry room equipped with a double bowl stainless steel laundry trough and an ironing board or table shall be provided. The laundry trough shall be provided with an adequate and constant supply of hot and cold running water and fitted with waste pipes suitably trapped and discharging over and into an external gully connected in an approved drainage system. An earthed 15 ampere socked outlet for a three-pin plug shall be fitted in the laundry room.
- (7) For every twenty caravan sites or part thereof and for every ten camp sites or part thereof, there shall be provided under a roofed area, on an approved impervious floor, which shall be graded and drained to an approved drainage system, a double compartment wash-up sink unit for the washing of caravanners or camper's culinary utensils. Any person who contravenes any provisions of section 168 and 169 or any conditions imposed by the municipality is deemed to have committed an offence.

CHAPTER 21

KEEPING OF ANIMALS 170.

Definitions

In this Chapter, unless the context otherwise indicates -

"**agricultural holding**" means the same as defined in the applicable Town Planning Scheme; "**animal**" means any cattle, sheep, goat, horse, mule, donkey, pig, rabbit, reptile, insects and wild animal; "aviary" means an enclosure used for the keeping of birds, other than poultry but does not include a portable cage;

"**battery system**" means the method of keeping poultry or rabbits in cages in either single rows or tier formation within a building or structure;

"cattery" means premises in or upon which -

- (a) boarding facilities for cats are provided ; or
- (b) cats are bred for commercial purposes;

"enclosure" in relation to an animal, means any kraal, pen, paddock, cage or other fenced or enclosed area erected to confine an animal from escaping of roaming freely on the remainder of the premises;

"keeper" means -

- (a) in relation to any animal, the owner of the animal or any other person responsible for feeding and caring for the animal;
- (b) in relation to a battery system cattery, kennels, pet parlour or pet shop means the person who owns the business of which if it forms part of and the person in charge of the premise in which the animals are kept;

"kennels" means premises in or upon which -

- (a) boarding facilities for dogs are provided;
- (b) dogs are bred for commercial purposes;
- (c) dogs are kept for the purposes of being trained or hired out with or without handlers; or
 - (d) dogs are kept for commercial security purpose;

"livestock" means horse, cattle, sheep, goats, pigs, mules, donkeys and poultry.

"pet" means a domestic animal, reptile, insect, bird or poultry kept in a household for companionship or amusement:

"**pet parlour**" means any premises where beauty treatment is given to pets by washing, drying, brushing, clipping, trimming or by attending to their nails or teeth;

"**pet shop**" means the premises on which the business of keeping and selling of pets is carried out;

"**portable cage**" means a cage that can be carried around by hand or a cage mounted on wheels used for the keeping of one or more birds.

"**poultry**" means fowls, ducks, Muscovy ducks, geese, turkeys, pigeons, peacocks and domestic guinea-fowls;

"**poultry house**" means an roofed-over building or structure in which poultry is kept, other than one in which a battery system is operated;

"**poultry run**" means any unroofed wire mesh or other enclosure in which poultry is kept, whether or not it is attached to a poultry house;

"**proclaimed township**" means an approved township as contemplated in the Town Planning scheme of the Municipality or a Township approved relating to any prior law relating to townships

"**rabbit hutch**" means any roofed-over building or structure in which rabbits are kept, other than one in which a battery system is operated;

"**rabbit run**" means any unroofed wire mesh or other enclosure in which rabbits are kept, whether or not it is attached to a rabbit hutch;

"**stable**" means any building or structure used to accommodate livestock other than poultry; "**wild animal**" means an animal of a species that is not generally domesticated and without limitation includes all animals indigenous to South Africa other than domesticated guineafowls.

Part 1: General provisions relating to the keeping of animals

171. Application of chapter

- Subject to the provisions of subsection (2), the provisions of this Part do not apply to -
 - (a) any agricultural show where animal are kept on a temporary basis; and (b) any laboratory where animals are kept for research purposes.
- (2) The provisions of section 171 apply to the keeping of animals at any agricultural show and at research laboratory.
- (3) No person may, subject to the provision of section 196, keep or allow to be kept, any animal other than an approved pet on an erf in a proclaimed township, provided the keeping of such pet does not create or constitute a nuisance
- (4) If at any time it appears to an authorized official that the keeping of poultry or rabbits on an erf or agricultural holding, in respect of which a permit has been granted, is likely to constitute a nuisance or danger to the public health, that official may -
 - (a) cancel the permit; or
 - (b) prohibit the keeping of such poultry or rabbits.
- (5) An authorized official must serve a notice on the permit holder or the owner of the erf or agricultural holding concerned, informing him or her of a decision in terms of

subsection (1) and instruct the owner to comply with the requirements within the period stated in such notice, which must be at least 48 hours.

- (6) An authorized official must as soon as a permit has been cancelled, notify the permit holder of that fact in writing.
- (7) An authorized official may, subject to the foregoing provisions of this section, issue a new permit if he is satisfied that the reason for the cancellation no longer exists or that there is no reason why a new permit should not be issued.

Part 2: Keeping of cattle, horses, mules and donkeys

172. Requirements for premises

- No person may keep any cattle, horse, mule or donkey in a stable or enclosure that does not comply with the following requirements:
 - (a) Every wall and partition of the stable must be constructed of brick, stone, concrete or other durable material;
 - (b) the internal wall surfaces of the stable must be constructed of smooth brick or other durable surface brought to a smooth finish;
 - (c) the height of the walls to the wall plates of the stable must
 - (i) if the roof is a pitched roof be 2,4 metres;
 - (ii) if the roof is a flat roof be 2,7 metres;
 - (iii) if the roof is a lean to roof be a mean height of 3 metres with a minimum of 2,4 metres on the lowest side;
 - (iv) in the case of a stable which has an opening along the entire length of one of its long sides be not less than 2 metres;
 - (d) the stable must have a floor area of at least 9m² for each head of cattle, horse, mule or donkey accommodated in it;
 - (e) lighting and ventilation must be provided by openings or glazed opening windows or louvers totaling at least 0,3 m² for each animal to be accommodated in it except in the case of a stable open along the entire length of one of its long sides;
 - (f) the lowest point of every opening , window or louvers must be at least 1,8 metres, above floor level;
 - (g) the floor of the stable must be constructed of concrete or other durable and impervious material brought to a smooth finish graded to a channel and drained in terms of section 197;

- (h) an enclosure must have an area of at least 10m² for each head of cattle, horse, mule or donkey accommodated in it and the fencing must be strong enough to prevent the animals from breaking out;
- (i) no enclosure or stable may be situated within
 - (i) 15 metres of the boundary of any land, property, dwelling or other structure used for human habitation; or
 - (ii) 50 metres of any water resource or water supply intended or used for human consumption; and
 - (iii) there must be a water supply adequate for drinking and cleaning purposes next to every stable or enclosure.

173. Duties of keeper of cattle, horses, mules and or donkeys must –

Any person who keeps any cattle, horse, mule or donkey must -

- (a) maintain the premises, and any equipment, apparatus, container or receptacle used in connection with keeping the animal, in a clean and sanitary condition and in good repair,
- (b) provide portable manure storage receptacles of an impervious material and with close fitting lids;
- (c) keep every manure storage receptacle on a platform constructed of concrete or other durable and impervious material near the stable or enclosure;
- (d) if these is so much manure and bedding that storage receptacles are impractical, provide a manure container or area complying with the following requirements:
 - (i) The manure container or area must be roofed and enclosed by three walls constructed of brick, concrete or other durable material plastered to a smooth finish, and
 - (ii) the floor must be of smoothly finished concrete that is inclined so that it drains to a water channel along the full length of the open side, which is at least 150 mm in a diameter and is kept filled with water
- (e) remove all the manure from the stable and enclosure at least once every 24 hours and place it in the manure storage receptacles or manure container or area until it is removed from the premises;
- (f) remove the contents of the manure storage receptacles or manure container or area from the premises at least one every second day and dispose of the manure in a way which will not create a public health nuisance;

- (g) remove all bedding from the stable at least once a week and store it in the manure receptacles or manure container or area until it is removed from the premises;
- (h) store all saddles, bridles, harnesses and other equipment or articles use in connection with the keeping of the animals, in a storeroom or other adequate storage facility;
- store all feed in a rodent-proof storeroom and all loose feed in rodent-proof receptacles with close fitting lids; and
- (j) Take adequate measures to keep the premises free of pests and to prevent offensive odours arising from the keeping of cattle, horses, mules and donkeys.

Part 3: Keeping of goats and sheep

174. Application

The provision of section 174 and 175 also apply to the temporary keeping of a goat on any premises for the provision of milk for medical reasons

175. Requirements for premises

- (1) No person may keep goats or sheep in
 - (a) an enclosure which does not comply with the following requirements:
 - (i) the minimum overall floor area must be 30m²; and
 - (ii) at least 1,5 m² of floor space must be provided for every goat or sheep accommodated in it, or
 - (b) a stable which does not comply with the following requirements:
 - every wall must be constructed of brick, stone, concrete or other durable material;
 - (ii) every wall must be at least 2 metres in height and have a smooth internal finish;
 - (iii) the floor must be constructed of concrete or other durable and impervious material brought to a smooth finish and graded to a channel drained in terms of section 197;
 - (iv) at least 1,5 m² of floor space must be provided for every goat or sheep accommodated in it with an overall minimum floor area of 6 m²; and
 - (v) lighting and ventilation opening totaling at least 0.15 m² per goat or sheep must be provided.
- (2) No person may keep goats or sheep in an enclose or stable within -
 - (a) 15 metres of any boundary of any land, dwelling, building or other structure used for human habitation; or

- (b) 50 metres of any water resources or water supply intended or used for human consumption.
- (3) Every person must provide a water supply adequate for dinking and cleaning purposes situated next to or in every enclosure or stable used to accommodate goats or sheep.

176. Duties of keeper of goats and sheep

Any person who keeps goats or sheep must -

- (a) maintain the premises and any equipment, apparatus, container or receptacle used in connection with keeping the animal in a clean and sanitary condition and in good repair;
- (b) provide portable manure storage receptacles of an impervious material and with close fitting lids;
- (c) keep every manure storage receptacle on a platform that enables the surface underneath the receptacle to be cleaned;
- (d) remove all manure from the enclosure or stable at least once every seven days and place it in the manure storage receptacles;
- (e) remove the contents of the manure storage receptacles from the premises at least once every seven days and dispose of the manure in a way that will not create a public health nuisance; and
- (f) store all feed in a rodent-proof storeroom and all loose feed in rodent-proof receptacles with close fitting lids in the storeroom.
- (g) Take adequate measures to keep the premises free of pests and to prevent offensive odours arising from the keeping of goats and sheep.

Part 4: Keeping of poultry

177. Application

The provisions of sections 179(d), (f), (g) and (e), do not apply to any person keeping ten or less poultry.

178. Permit requirement

No person may keep more than 10 poultry on an erf in a proclaimed township or 100 poultry on premises zoned for agricultural purposes except in terms of a permit authorizing that activity.

179. Requirement for premises

No person may keep poultry in premises which do not comply with the following requirements:

(a) In relation to a poultry house -

- every wall must be constructed of brick, stone, concrete or other impervious material and must have a smooth internal surface;
- (ii) the floor must be constructed of concrete or other impervious material brought to a smooth finish;
- (iii) the upper floor of a two or more story structure must be constructed of an impervious and easily cleanable material; (iv) the minimum floor area must be -
 - (aa) $0,20 \text{ m}^2$ for each grown fowl, duck, muscovite duck or guinea fowl;
 - (bb) $0,5 \text{ m}^2$ for each grown goose, turkey or peacock; and
 - (cc) $0,14 \text{ m}^2$ for each grown pigeon; and
- (v) the minimum aggregate floor area must be $4m^2$;
- (b) a poultry run, if provided, must be enclosed with wire mesh or other durable material;
- (c) in relation to a building or structure housing a battery system
 - every wall, if provided, must be at least 2,4m high, must be constructed of concrete, stone, brick or other impervious material and must have a smooth internal surface;
 - (ii) If walls are provided, the building must be ventilated and lighted by means of mechanical ventilation and artificial lighting or by obtaining natural ventilation and light through openings or opening windows of an area not less than 15% of the floor area of the building or structure;
 - (iii) the floor must be constructed of concrete or other impervious material brought to a smooth finish and if required by an Environmental Health Practitioner, the floor surface must be graded and drained by means of a channel drained in terms of section 197;
 - (iv) if no walls are provided, or the walls are made of metal, the floor must be provided with a curb at least 150 mm high around its edges;
 - (v) the cages of the battery system must be made of an impervious material; and
 - (vi) if required by an Environmental Health Practitioner, a tray of an impervious material must be fitted under every cage for the collection of manure;
- (d) a water supply adequate for drinking and cleaning must be provided in or next to every poultry house and poultry run and in or next to a building or structure housing a battery system;
- (e) no poultry house, poultry run, or building or structure housing a battery system, may be constructed within 3 metres of –
 - (i) any dwelling or other building or structure used for human habitation; and

- (ii) any place where foodstuffs are stored or prepared for human consumption; or
- (iii) the nearest boundary of any land;
- (f) feed must be stored in an adequate rodent-proof storeroom,
- (g) adequate washing facilities must be provided for the cleaning of the cages;
- (h) If required by an Environmental Health Practitioner, due to the amount of manure stored on the premises awaiting removal, a storage area complying with the following requirements must be provided:
- (i) A roofed platform constructed of concrete or other impervious material;
 - (ii) the platform's outside edges must have a minimum curb of 100 mm high;
 - (iii) the platform must be graded and drained in terms of section 197 and
 - (iv) the roof of the platform must extend a minimum of 1 meter beyond the edges of the base of the platform.

180. Duties of keeper of poultry

Any person who keeps poultry must-

- (a) ensure that all poultry is kept within a poultry run or building or structure housing a battery system;
- (b) maintain the premises and any equipment, apparatus, container or receptacle used in connection will keeping the poultry, in a clean, sanitary condition and in good repair;
- (c) maintain the premises and every poultry house, poultry run or building or structure housing a battery system and all cages clean and free from pests;
- (d) ensure that the poultry do not disturb or hinder the comfort, convenience, peace or quiet of the public;
- (e) provide portable manure storage receptacles of an impervious material and with close fitting lids and keep the manure storage receptacles on a platform;
- (f) remove all manure and other waste from a poultry house and poultry run at least once every 48 hours and once every four days form a building or structure housing a battery system;
- (g) place the manure and other waste matter in manure storage receptacles;
- (h) remove the contents of the manure storage receptacles from the premises at least once every seven days and dispose of the manure in a way which will not create a public health nuisance; and
- take adequate measure to keep the premises free of flies, cockroaches and rodents and to prevent offensive odours arising from the keeping of poultry on the premises.

Part 5: Keeping of rabbits

181. Application

The provisions of section 183(b), (c), (d), (f) and (g), do not apply to any person keeping ten or less rabbits.

182. Permit requirement

No person may keep more than 5 adult rabbits on an erf in a proclaimed township or more than 20 adult rabbits on premises zoned for agricultural purposes, except in terms of a permit authorizing that activity.

183. Requirements for the premises

No person may keep rabbits in premises which do not comply with the following requirements:

- (a) In relation to a rabbit hutch -
 - (i) every wall must be constructed of brick, stone, concrete or other impervious material and must have a smooth internal surface; (ii) the floor surface must be
 - (aa) constructed of concrete or other impervious material brought to a smooth finish;
 - (bb) situated at least 150 mm above ground level, and
 - (cc) graded to a channel drained in terms of section 197, if required by an Environmental Health Practitioner,
 - (iii) adequate ventilation must be provided; and
 - (iv) the rabbit hutch must be adequate in size to allow free unobstructed movement of animals kept therein.
- (b) any rabbit run must be enclosed with wire mesh or other durable material and constructed in a way that prevents the escape of rabbits from the run;
- (c) in relation to a building or structure housing a battery system (i) every wall must
 - (aa) be at least 2,4 metres high;
 - (bb) be constructed of concrete, stone, brick or other durable material; and
 - (cc) must have a smooth internal surface;
 - (ii) if walls are provided, the building or structure must be ventilated and lighted by means of natural openings or windows of an area not less than 15% of the floor area of the building or structure;
 - (iii) the floor must be constructed of concrete or other impervious material brought to a smooth finish, and if required by an Environmental Health Practitioner, the floor surface must be graded to a channel drained in terms of section 197;

- (iv) if no walls are provided, or walls are made of metal, the floor must be provided with curb at least 150 mm high around its outside edges; and
- (v) every cage must be constructed of an impervious material and fitted with trays of an impervious material for the reception of manure;
- (d) a water supply adequate for drinking and cleaning purposes must be provided in or next to every rabbit hutch or building or structure housing battery system;
- (e) no person may erect a rabbit hutch, rabbit run or building or structure housing a battery system within five metres of -
 - (i) any dwelling, building or other structure used for human habitation;
 - (ii) any place where foodstuffs are stored or prepared for human consumption; or
 - (iii) the nearest boundary of any land;
- (f) an adequate rodent-proof storeroom must be provided for the storage of feed, and (g) adequate washing facilities must be provided for the cleaning of cages.

184. Duties of keepers of rabbits

Any person who keeps rabbits must -

- (a) keep all rabbits within the rabbit hutch, rabbit run or building or structure housing a battery system;
- (b) maintain the premises and any equipment, apparatus, containers or receptacles used in connection with keeping rabbits, in a clean, sanitary condition and in good repair;
- (c) maintain the premises free from offensive odours and every rabbit hutch, rabbit run or building or structure housing a battery system and all cages clean and free form pests,
- (d) provide portable manure storage receptacles of an impervious material with close-fitting lids which receptacles must be kept on a platform;
- (e) remove all manure and any other waste matter form the rabbit hutch, rabbit run or building or structure housing a battery system, at least once every 48 hours;
- (f) keep the manure and waste in manure storage receptacles until it is removed from the premise; and
- (g) remove the contents of the manure storage receptacles from the premises at least once every seven days and dispose of the contents in a way which will not create public health nuisance.
- (h) take adequate measures to keep the premises free of pests.

Part 6: Keeping of birds other than poultry

185. Requirements for the premises

No person may keep any bird, other than poultry, in an aviary which does not comply with the following requirement:

- (a) the aviary must be constructed of durable rodent-proof material;
- (b) adequate access must be provided for cleaning purpose;
- (c) if the aviary is constructed above ground level, its base must be constructed of an impervious and durable material and must be situated a minimum of 300 mm above ground level;
- (d) the aviary may not be situated within three metres of any building or structure, boundary fence or boundary wall; and
- (e) a water supply adequate for drinking and cleaning purposes must be situated in or next to every aviary.

186. Duties of keepers of aviaries

Any person who keeps birds in an aviary must -

- (a) ensure that the aviary and the premises are kept in a clean condition and free from pests;
- (b) provide and use rodent-proof facilities for the storage of bird food; and
- (c) ensure that the birds do not disturb the comfort, convenience, peace or quiet of the public.

Part 7: Kennels and catteries

187. Requirements for premises

No person may use premises as kennels or cattery except in terms of a permit authorizing that activity and unless the premises comply with the following requirements:

- (a) every dog or cat must be kept in an enclosure which complies with the following requirements:
 - (i) the enclosure must be constructed of impervious materials and must provide adequate access for cleaning purposes;
 - (ii) the floor must be constructed of concrete or other impervious material brought to a smooth finish and graded to a channel 100 mm wide, extending the full width of the floor, which channel must be graded and drained into a gully connected to the Municipality's sewer by means of a pipe 100 mm in diameter; and
 - (iii) a curb 150 mm high must be provided along the edge of the channel, referred to in subparagraph (ii), to prevent any storm water runoff entering the channel; and
 - (iv) the enclosure must be adequate in size to allow free unobstructed movement of animals kept therein.

- (b) subject to the provisions of paragraph (c) every enclosure referred to in paragraph (a), must be provided with an adequate roofed shelter that complies with the following requirements:
 - (i) every wall must be made of brick, stone, concrete or other impervious material;
 - (ii) every wall must have a smooth internal surface;
 - (iii) the floor must be made of concrete or other impervious material brought to a smooth finish; and
 - (iv) every shelter must have adequate access for cleaning and eliminating pests;
- (c) a dog kennel which complies with the following requirements may be provided instead of the shelter contemplated in paragraph (b):
 - (i) the kennel must be constructed of an approved weatherproof and insulating material or other similar material;
 - (ii) the kennel must be movable;
 - (iii) the kennel must be placed on a base constructed of concrete or other impervious material with an easily cleanable finish; and
 - (iv) a sleeping board, which will enable the dog to keep dry, must be provided in any kennel that does not have a waterproof base;
- (d) a concrete apron extending at least one metre wide around the edges of the enclosure must be provided;
- (e) the apron must be graded and drained in a way that drains storm water away for the enclosure;
- (f) a water supply, adequate for drinking and cleaning purposes, must be provided in or adjacent to the enclosure;
- (g) any cage in which cats are kept must be constructed of durable impervious material and in a manner that it may be easily cleaned; and
- (h) no shelter, enclosure or kennel may be situated within five metres of any -
- (i) dwelling or other building or structure used for human habitation;
 - (ii) place where food is stored and prepared for human consumption; or
 - (iii) the boundary of the premises.

188. Food preparation areas

Any keeper of kennels or cattery who is so instructed by an Environmental Health Practitioner must provide a separate room or roofed area for the preparation of food which complies with the following requirements:

- (a) The floor of the room or roofed area must be constructed of concrete or other impervious material brought to a smooth finish;
- (b) the internal wall surfaces of the room or roofed area must be smooth and easily cleanable;
- (c) adequate washing facilities for food bowls and utensils must be provided; and (d) a rodent-proof storeroom must be provided for the storage of food.

189. Duties of a keepers of kennels or catteries

Any person operating kennels or a cattery must -

- (a) maintain the premises, equipment and every vessel, receptacle or container and sleeping board used in connection with the kennels or cattery in a clean, sanitary condition and in good repair;
- (b) provide portable storage receptacles, of an impervious material with close fitting lids, for the storage of dog and cat faeces;
- (c) remove all faeces and other waste matter from the enclosure and shelter at least once every24 hours and place it in the receptacles referred to in paragraph (b);
- (d) remove the contents of the storage receptacles from the premises at least twice every seven days and dispose of it in a manner that will not create a public health nuisance;
- (e) store all loose food in receptacles, with close fitting lids, in the food store;
- (f) provide adequate refrigeration facilities to store perishable foods on the premises;
- (g) provide adequate separate refuse receptacles, with close fitting lids, on the premises for refuse other than faeces;
- (h) keep any sick dog or cat isolated from any other animals; and
- (i) maintain the premises free from offensive odours and every enclosure, shelter, kennel, cage or food store clean and free from pests.
- (j) ensure that no dog or cat disturbs the comfort, convenience, peace and quiet of the public.

Part 8: Pet shops and pet parlours

190. Requirements for premises

No person may operate a pet shop or pet parlour in or on any premises which do not comply with the following requirements:

- (a) Any wall and partition must -
 - (i) be constructed of brick, concrete or other impervious material;
 - (ii) have a smooth and easily cleanable internal surface; and
 - (iii) be painted with a washable paint or other adequate finish:

- (b) all floors surface must be constructed of concrete or other impervious material brought to a smooth finish;
- (c) all ceilings must be dust proof and easily cleanable;
- (d) at least one wash hand basin, with a supply of running hot and cold potable water must be provided for employees and the ratio of wash hand basins to persons employed on the premises must not be less than 1:15
- (e) the wash hand basins, referred to in subparagraph (d), must be drained in terms of section 197;
- (f) adequate storage facilities must be provided;
- (g) facilities for the washing of cages, trays and other equipment must be provided in the form of ether
 - a curbed and roofed over platform with a minimum surface area 1,5m², raised at least 100 mm above the floor and constructed of concrete or other impervious material brought to a smooth finish, which platform must be provided with a supply of running potable water; or
 - (ii) a stainless steel sink or trough of adequate size with a drainage board and provided with a supply of running potable water;
- (h) the platform, sink or trough referred to in paragraph (g) must be drained in terms of section
 1987
- (i) any wall surface within 0,5 metres of the platform, sink or trough referred to in paragraph
 (g), must be permanently covered with waterproof material to minimum height of 1,4 metres above the floor;
- (j) a clearly designated change room must be provided if more than six persons are employed on the premises and every change room must –
 - (i) have a floor area providing at least $0.5m^2$ for each employee;
 - (ii) have a minimum overall floor area of 6m² and width of two metres; and
 - (iii) be equipped with an adequate metal locker for each employee;
- (k) if no change room is required in terms of paragraph (j) each employee must be provided with an adequate metal locker;
- (l) for the purposes of washing, clipping or grooming of pets
 - (i) a bathroom fitted with a bath, or similar fitting, and a wash hand basin supplied with running potable water must be provided;

- (ii) a clipping and grooming room fitted with impervious topped tables and an adequate number of portable storage receptacles of an impervious durable material with close fitting lids, for the storage of cut hair pending removal, must be provided;
- (iii) at least 50 % of the floor area of the rooms referred to in subparagraphs (i) and (ii), must be unobstructed; and
- (iv) the floors of the rooms referred to in subparagraphs (i) and (ii), must be graded to a channel drained in terms of section 197;
- (m) all buildings, including storage areas, must be rodent-proof; and
- (n) the premises may not have direct internal access with any room or place
 - (i) used for human habitation;
 - (ii) where clothing is stored or sold; or
 - (iii) where food is prepared, stored or sold for human consumption

191. Duties of pet shop or pet parlour keepers

Any keeper of a pet shop or pet parlour must -

- (a) provide cages for housing the pets which comply with the following requirements:
 - (i) the cages must be constructed of metal or other impervious material and fitted with a removable metal floor-tray to facilitate cleaning;
 - (ii) the exterior cavity of any tubular or hollow material used to construct a cage must be sealed;
 - (iii) the cages must be able to be moved easily;
 - (iv) where rabbits are kept in a cage, the metal floor –tray referred to in subparagraph(i), must be drained to a removable receptacle;
 - (v) the cages must be fitted with a drinking vessel filled with water;
 - (vi) the distance from any cage to the nearest wall must be a minimum of 150 mm;
 - (vii) the cages must be kept a minimum of 450 mm above floor level, and

(viii) the space below every cage must be unobstructed;

- (b) provide rodent-proof receptacles, of an impervious material and with close fitting lids, for the storage of all loose pet food in the storage facilities required in terms of section 189
 (d)
- (c) provide adequate refrigeration facilities to store all perishable pet food on the premises;
- (d) ensure that in any room in which the pets are kept
 - (i) 50% of the floor space is unobstructed; and
 - (ii) the cages are placed a minimum of 800 mm from one another;

- (e) maintain the premises and every cage, tray, container, receptacle, basket and all apparatus, equipment or appliances used in connection with the pet shop or pet parlour, in a clean and sanitary condition, free from pests and in good repair;
- (f) provide overalls or other protective clothing for employees and ensure that the employees wear them when on duty;
- (g) provide isolation facilities in which every pet which is, or appears to be, sick must be kept while on the premises;
- (h) provide an adequate supply of potable water for drinking and cleaning purposes;
- (i) provide adequate ventilation to ensure the comfort and survival of the pets; and
- (j) ensure that the number of pets contained in each cage does not impede their free movement.

Part 9: Keeping of wild animals

192. Requirements for the premises

No person may, without the approval of the relevant nature conservation authorities, keep wild animals on premises which do not comply with the following requirements:

- (a) Every wild animal must be kept in an enclosure and/or housing constructed and equipped as follows:
 - the enclosure and/or housing must satisfy the needs of the specific animal as specified by the relevant nature conservation authorities;
 - (ii) the enclosure and/or housing may not be situated within 50 metres of -
 - (aa) any boundary of the premises;
 - (bb) any dwelling, building or structure used for human habitation;
 - (cc) any dwelling, building or structure where food is stored, handled or prepared for human consumption; or
 - (dd) any water resource intended for domestic consumption;
 - (iii) an adequate supply of potable water for drinking and cleaning purposes must be provided; and
 - (iv) the enclosure and/or housing must be graded and drained in a way that does not pollute any water resource or create a public health nuisance,
- (b) a separate room, equipped with a preparation table and wash-up sink, supplied with running potable water and drained in accordance with section 197, must be provided for the preparation of food;

- (c) adequate facilities must be provided for washing any cages, trays, crate, refuse receptacles and food containers in the form of either
 - (i) a curbed platform constructed of concrete or other impervious material brought to a smooth finish; or
 - (ii) a stainless steel sink or trough adequate in size to accommodate the equipment to be washed;
- (d) both facilities referred to in paragraph (c) must be provided with a supply of running water adequate for drinking and cleaning and be drained in accordance with section 197;
- (e) any area and room in which fodder and food are stored must be rodent-proof; and
- (f) the enclosure and/or housing must be adequate in size to allow free unobstructed movement of animals kept therein.

193. Duties of keepers of wild animals

Any person who keeps wild animals must -

- (a) maintain the premises in a clean and sanitary condition at all times;
- (b) clean all manure and food scraps from any enclosure and/or housing at adequate intervals;
- (c) prevent the soil beneath or around any enclosure and/or housing from becoming saturated with urine or polluted by any other matter or liquid; and
- (d) remove all bedding from any housing at least once every seven days and store it in a manure receptacle or manure container or area, until is removed from the premises.

Part 10: Keeping of pigs

194. Requirements for premises

No person may keep pigs on premises which do not comply with the following requirements

- (a) Every wall must
 - (i) be constructed of brick, stone, concrete or other durable material;
 - (ii) have a minimum height of 1,5 metres; and
 - (iii) have a smooth, impervious internal surface;
- (b) the floor area must provide at least 3m² for each pig accommodated in the pigsty, with an overall minimum floor area of 6m²;
- (c) the roof over any portion of a pigsty must have a minimum height of 1,5 metres;
- (d) except in the case of a roofed structure having one of its long sides completely open, the lighting and ventilation openings must –

- (i) be situated opposite one another in the external walls, and
- (ii) provide a minimum of $0,15 \text{ m}^2$ for each pig;
- (e) the floor must be
 - (i) at least 150 mm above the surrounding ground level;
 - (ii) constructed of concrete or other durable and impervious material brought to a smooth finish; and
 - (iii) graded for the run-off liquids into an open channel outside the pigsty;
- (f) the open channel referred to in paragraph (e)(iii) must -
 - (i) be constructed of concrete or other durable and impervious material;
 - (ii) be a minimum of 100 mm in diameter; and
 - (iii) be drained in terms of section 197;
- (g) the pigsty must be strong enough to prevent the pigs breaking out, (h) the pigsty may not be situated within 100 metres of
 - (i) the boundary of the premises;
 - (ii) any dwelling, building or structure used for human habitation;
 - (iii) any place where foodstuffs are stored or prepared for human consumption; or
 - (iv) any water resource intended for domestic consumption;
- (i) a roofed over concrete platform must be provided for -
 - (i) the storage of all swill in containers; and
 - (ii) the preparation of pig feed;
- (j) the platform referred to in paragraph (i) must comply with the provisions of paragraph (e) and in addition, must have a curbing of a minimum height of 100 mm on each edge; and
- (k) a water supply, adequate for drinking and cleaning purpose, must be provided in or adjacent to the pigsty.

195. Duties of keepers of pigs

Every person keeping pigs must -

- (a) ensure that every pig is kept within a pigsty;
- (b) maintain the premises and any equipment, apparatus, containers and receptacles concerned in a clean and sanitary condition and in good repair;
- (c) provide portable storage receptacles, of impervious material and with close fitting lids, to store manure;
- (d) keep all manure storage receptacles on a platform that compiles with the provisions of section 194 (j);

- (e) remove all manure from the pigsty at least once every 24 hours and place it in the manure storage receptacles;
- (f) remove the contents of the manure storage receptacles from the premises at least once every second day and dispose of the manure in a manner that will not create a public health nuisance;
- (g) provide a rodent-proof store-room of adequate size in which all feed, other than swill, must be stored; and
- (h) provide rodent-proof receptacles, with close fitting lids, in which to store all loose feed.

Part 11: Keeping of pets

196. Duties of keepers of pets

Any person who keeps pets must -

- (a) maintain the premises in a clean and sanitary condition at all times;
- (b) clean all manure and food scraps from any premises at adequate intervals;
- (c) prevent the soil beneath or around any premises form becoming saturated with urine or polluted by any other matter or liquid

Part 12: General provisions

197. Drainage

Any person keeping animals must ensure that all sinks, wash hand basins, baths, shower-baths, troughs, floor surfaces, channels and washing platforms required to be drained in terms of this Chapter, are drained in accordance with the provisions of the National Building Regulations and Building Standards

198. Requirements for keeping of bees

- (1) No person may keep bees on any premises unless
 - (a) that person is the holder of a permit authorizing that activity; and
 - (b) every bee hive is situated
 - (i) a minimum of five metres from any boundary of the premises; and
 - (ii) a minimum of twenty metres from any public place or building used for human habitation or from any place used for the keeping of animals, poultry and birds;
 - (c) the bees are kept in an approved bee hive, and (d) the bee hive is
 - (i) kept in an area inaccessible to children and animals;
 - (ii) kept in the shade at all times; and
 - (iii) supplied with a source of drinking water within five metres of the hive.

- No. 2166 161
- (2) No person may dump or deposit any garbage, compost, grass cuttings or manure within five metres of any bee hive.
- 199. Illness attributable to animal, poultry or birds
 - (1) he illness of any person, which may be attributed to any animal, poultry or bird kept or handled by that person, must be report to an Environmental Health Practitioner within 24 hours of diagnosis, by the person making the diagnosis.
 - (2) An Environmental Health Practitioner may order the removal of an animal, poultry or bird from premises if he or she reasonably believes that the animal poses a public health nuisance or public health hazard.

CHAPTER 22

RITUAL SLAUGHTER

Keeping of and slaughtering animals for religious and ceremonial purposes 200.

Requirements

- (1) A person intending to slaughter an animal in any place other than in recognizes abattoir must
 - (a) notify the Municipality in writing, fourteen days prior to the event; and funerals are excluded from the minimum of 14 days notification period, a reasonable prior notification must be submitted to the municipality and;
 - (b) submit prior written permission from the owner, tenant or person in control of the land where such a slaughtering will occur if the person who performs the slaughtering is not the owner, tenant or person in control of the relevant land; if the applicant is the owner, proof of ownership must be submitted with the application.
 - (c) obtain prior written permission from Municipality to conduct such a slaughtering.
 - (d) slaughter the animal in a position where the slaughtering cannot be observed by any person on neighbouring premises or any member of the public;
 - (e) use the meat derived from the slaughtered animal solely for the purpose of the religious or ceremonial feast;
 - (f) handle the meat in a hygienic manner at all times;
 - (g) dispose of any portions, faecal deposits and blood of the animal which are not used or consumed, in a manner which will not become a public health hazard or public health nuisance; and
 - (h) not keep such animal on the premises prior to slaughtering for a period in excess of 24 hours;

- (i) ensure that the animal does not cause a noise nuisance or disturbing noise whilst being kept for slaughter or being slaughtered.
- (j) take care not to soil the carcass with the bowl contents. Any part of the carcass soiled in this way may have to be discarded.
- (k) Ensure an animal to be slaughtered must be securely held or tied up properly so that the slaughtering can be done quickly and without subjecting the animal to excessive pain and suffering.
- Ensure that the knife used for the slaughter should be sharp and clean and hot water provided for washing it.
- (m) Ensure that the slaughtered animal should be hung by its hind legs to drain of all the blood and the offal intestines, head, trotters, lungs, heart, tripe as well as other internal organs should be removed.
- (n) Be informed that keeping of privately slaughtered meat in a butchery or any food establishment without the permission of the Environmental Health Practitioner concerned is not allowed.
- (o) Ensure that if the carcass/offal or part thereof is found to be diseased or soiled it must be disposed of in a manner agreed to by the Environmental Practitioner concerned.
- (2) A person intending to slaughter an animal for religious and/or ceremonial purposes may require the service of an Environmental Health Practitioner for post-mortem examination of the slaughtered animal at a cost determined by Municipality from time to time.
- (3) The permission of the local Police Authority may be required if it is the intention to use a firearm or similar devise for slaughtering the animal.
- (4) An application to conduct ritual slaughter must be made in terms of Regulation R677 of the Abattoir Hygiene Act 1992 (Act no.121 of 1992) as amended– relating to exemptions of persons who slaughter animals under the exemption of Section 3(1) of the Act . A permit must be issued by the Municipality prior to the slaughtering on the premises. (Annexure 5 and 5B).

CHAPTER 23

OPERATION AND MANAGEMENT OF INITIATION SCHOOLS

201. Definitions

- "Abduction or kidnap" means taking a person forcefully without his consent or in the case of a minor without the consent or permission from parents or guardian.
- (2) "**Circumcision**" means the surgical removal of the foreskin including any external genitalia by traditional practitioner, medical practitioner or any person registered as such.
- (3) "**Culture**" means a traditional way of doing things and shall include habits, norms, mores, ethics and values.
- (4) "Health Officer" means a person who holds such qualifications which entitles him/her to be registered as a medical practitioner, or Environmental Health Practitioner or nursing personnel and appointed to exercise the provision of these guidelines according to their professional practices.
- (5) "Initiate" means a person who has been admitted in the circumcision or initiation school for the purpose of being circumcised.
- (6) "Initiation Schools" means a cultural institution or place where circumcision is carried out and registered in terms of this document and circumcision school shall have the corresponding meaning.
- (7) "Police Officer" means any person appointed by the South African Police Service or the Municipality as a police or peace officer.
- (8) "Overseer" means a person who looks after initiates.
- (9) "**Traditional Surgeon**" means a traditional healer who performs the circumcision and includes any person who has been trained to do so and complies with the necessary requirements.

202. Reporting and registration of an Initiation school

- (1) An accredited person who intends opening an Initiation School for the purpose of circumcision, shall submit a written application to the Municipality accompanied by a Certificate of Compliance completed by an Environmental Health Practitioner employed by Municipality.
- (2) The Municipality shall upon receipt of such a letter of intention to operate an Initiation School, issue the prescribed consent form as reflected in Annexure 2 and Annexure 3.
- (3) Such consent form shall be completed and submitted to the Municipality within a reasonable period not exceeding thirty days prior the commencement of an Initiation

School. No Initiation School will commence before due process to inform the municipality have been acknowledging by the Municipality.

- (4) The Environmental Health Practitioner in the employment of the Municipality shall issue the applicant with a list of requirements which must be complied with before a registration certificate can be issued Annexure **3B**.
- (5) The Environmental Health Practitioner shall after conducting an inspection of the proposed Initiation School, grant a registration certificate conditionally or unconditionally.
- (6) A registration certificate shall be issued if minimum requirements pertaining to water, shelter and sanitation have been complied with.
- (7) No person shall open, operate or conduct any activity pertaining to the operation and management of an Initiation School without being registered with the Municipality.

203. Permission to conduct an Initiation school

Any medical practitioner, or traditional health practitioner and/or any person or traditional surgeon authorized in writing as competent by the Municipality may conduct male circumcision.

204. Admission to an Initiation School.

- (1) Any male person who is eighteen (18) years of age or above may be admitted to an initiation School.
- (2) The parent or guardian of any male initiate who is below the age of eighteen (18) years must give a written consent before the male initiate being admitted to an Initiation School (Annexure 2)...
- (3) Any male person below the age 18 years, who submits himself to an Initiation school without the parent's consent, shall be detained temporally before being admitted to an Initiation School.
- (4) The Municipality shall be informed accordingly and shall in turn receive the consent of the parents or guardians.
- (5) No person may abduct or kidnap any person to an Initiation School.
- (6) Any person who abduct or kidnaps any person to an Initiation School, shall be charge by the police officers for criminal acts.

205. Closure of an Initiation School

The Municipality may close any Initiation School which has been operating without being registered with the Municipality.

No. 2166 165

206. Establishment of an Initiation School advisory committee

- (1) The Municipality shall establish an Initiation School Advisory Committee within its area of jurisdiction which shall receive all appeals and ensure the smooth management of the initiation schools.
- (2) The advisory committee may advise the Municipality to close any Initiation School if in its opinion the initiates' health is at risk.
- (3) Each of the following affected stakeholders shall have at least one representative on the initiation advisory committee:-
 - (a) Medical, nursing, environmental health and emergency medical services.
 - (b) The South African Police or Metro Police.
 - (c) The Traditional Healers Association.
 - (d) The Department of Education.
 - (e) The civic association.
 - (f) The association for the Initiation School fraternity.
 - (g) The local hospital.

207. Duties of a traditional surgeon at an Initiation School

- (1) The traditional surgeon shall ensure that the initiates submit a premedical examination certificate prior to being admitted to an Initiation School. Annexure 4. The certificate shall state clearly that the initiate is free from any medical condition which may cause unnecessary complications after the circumcision.
- (2) Any authorized traditional surgeon may conduct an Initiation School and shall immediately after that take the necessary measures to stop bleeding.
- (3) The traditional surgeon shall thereafter treat the initiates with medicines as recommended by the medical practitioner to stop unnecessary bleeding and to prevent any possible sepsis.
- (4) The removed body parts (e.g. foreskins) shall be disposed of as approved by an Environmental Health Practitioner.
- (5) The instruments used for circumcising must be used once per initiate unless sterilized accordingly.

208. Duration of an Initiation School.

(1) An Initiation School shall be conducted for a period of three to four months to allow healing.

(2) A school calendar of the Department of Education shall be followed in the event that school going initiates under the age of eighteen are admitted in an Initiation School and shall be conducted during the school holidays unless initiates are not in attendance of any formal education.

209. Treatment of initiates

- (1) No initiate shall be subjected to any unnecessary suffering or punishment of any nature.
- (2) An initiation School teacher or any person are free to teach the initiates the cultural language, idioms and poems without any form of intimidation or interrogation.
- (3) No initiate shall be refused any water or food to the extent that it may result in starvation or dehydration.
- (4) Adequate sanitary facilities shall be provided for the initiates.
- (5) Initiates must be protected against extreme temperatures especially cold during winter.
- (6) Initiates who appear to be developing septic wounds shall be referred to the medical practitioner for further treatment.
- (7) An Initiation School shall identify at least one medical practitioner of their choice who shall assist them for referral purposes and in case of an emergency.

210. Cultural ethics and inspection of an Initiation School

- (1) The Municipality, South African Police Service, and where necessary the Department of Education shall identify one or more persons with a medical, nursing or environmental health, background who are well conversant with the proceedings at an initiation School to conduct regular visits to an Initiation School.
- (2) The environmental health practitioner, medical officer or nurse shall during their visits take into consideration the environmental hygiene, medical and nursing aspects of an Initiation School and general health conditions of the initiates.
- (3) Such officers shall at all times keep themselves well informed or up to date with proceedings of an Initiation School to avoid any conflict which may arise.
- (4) Any matter which in the discretion of the said officers contravenes these By-laws shall be reported to the relevant authority.
- (5) No circumcision on females of any description shall be performed within the area of jurisdiction of the Municipality.

No. 2166 167

CHAPTER 24

DISPOSAL OF THE DEAD

211. Definitions:

In these By Laws -

"**the Act**" shall mean the National Health Act 2003, (Act 61 of 2003) as amended, and any expression to which a meaning has been assigned in the Act shall have such meaning and, unless the context otherwise indicates-

"**adequately ventilated and illuminated**" means adequately ventilated and illuminated as laid down in the Standard Building Regulations enacted in section 14(b) of the Standards Act, 1962 (Act 33 of 1962), or the health regulations applicable within the area of jurisdiction of the local authority concerned;

"approved" means approved by the local authority concerned;

"approved container" means a coffin or other approved containers;

"**cadaver**" refers to a corpse or a dead body (mortal remains and human remains/human waste shall have a corresponding meaning);

"**certificate of competence**" means a document contemplated in section 214 (a) of this By Law; "**certificate holder**" means the person in whose name a certificate of competence has been issued;

"crematorium" means a place used for the purpose of burning or cremating a corpse and includes every part of those premises;

"corpse" means a dead human body or its remains whether decomposed or otherwise;

"embalming" means the treatment of human remains in order to prevent decay;

"environmental authorization" means an authorization as defined in the National Environmental Management Act 1998, (Act 107 of 1998)

"Environmental Health Practitioner" shall mean a person registered as such in terms of the Health Professions Act, 1974 (Act 56 of 1974) and who performs functions as listed in the Scope of Professions of Environmental Health (Govt. Notice No. R698, 26 June 2009);

"**funeral undertaker's premises**" shall mean premises that are used or intended to be used for the preparation and storage of corpses and may undertake funeral and burial services;

"embalmer" means a person who embalms corpses; something which preserves and prevents decay

"**import permit**" means the permit issued by the Director-General or delegated Provincial Head of the Department authorizing the importation of mortal remains into South Africa; "mortal/human remains" means the remains of a dead person in any form (corpse has a corresponding meaning);

"**municipality**" means a relevant municipality as established under section 155 of The Constitution, Act, 1996 (Act No. 108 of 1996) as amended;

"**preparation**" means any action aimed at the preparation of a corpse for a funeral or for cremation, export or other disposal and shall include the embalming of such corpse for the said purposes, and "**prepare**" and any word derived there from shall have a corresponding meaning; "**potable water**" means water which complies with the SANS 241 of 2011 with regards to its chemical, microbiological and physical quality or any subsequent amendments, Pure water has a corresponding meaning;

"**rodent proof**" means rodent-proof as laid down in the regulations 2(a) and (b) promulgated by Government Notice R.1411 of 23 September 1966 and any subsequent amendments;

Part 1: Funeral undertaker's premises and mortuaries

212. Application

These By Laws shall apply to-

- (a) Any private or public mortuaries including those in the police services and hospitals under the control of the State or any department in any sphere of Government;
- (b) Any natural person who is not in the service of a funeral undertaker and who does not, either directly or indirectly, undertake or arrange funerals but only prepares corpses. The preparation of such corpses shall only take place on fixed premises and must be used specifically for such purpose.

213. Exemption

Exemptions to these By Laws are-

- (a) A municipality may, in writing exempt any person from compliance with all or any of these By Laws where, in the opinion of the municipality, non-compliance does not or will not create a nuisance; and that
- (b) Such exemptions shall be subject to such conditions and valid for such a period as the municipality may, stipulate in the certificate of exemption.

Part 2: Certificate of competence

214. Issue of a certificate of competence

(a) No person shall prepare any corpse except on funeral undertaker's premises or mortuary in respect of which a certificate of competence has been issued by the Environmental

Health Practitioner and is in effect, this condition shall also apply to sub -section (b) below.

(b) A municipality may, if it is satisfied that nuisance exist on funeral undertaker's premises or mortuary situated in its area of jurisdiction, issue a written notice to the enterprise in question to stop all activities connected with the preparation of corpses until the nuisance referred to in the notice has been eliminated.

215. Application for the issue or transfer of a certificate of competence

- (1) Any person wishing to apply for a certificate of competence in respect of new funeral undertaker's premises shall, not less than 21 days before submitting his application to the municipality concerned, cause a notice to be published in one of the official languages in a newspaper that appears mainly in that language, and in the other official language in a newspaper that appears mainly in the latter, where each of the said newspapers circulates in the area in which such premises are situated, or shall, where separate newspapers in each of the official languages do not so circulate, cause such notice to be published in both official languages in a newspaper that so circulates.
- (2) Such notice shall contain information to the effect that an application for the issue of a certificate of competence in terms of these By Laws is to be submitted to the municipality mentioned in the notice and that any person who will be affected by the use of such funeral undertaker's premises or mortuary and wishes to object to such use shall lodge his/her objection, together with substantiated representations, with the municipality concerned in writing within 21 days of the date of publication of such notice.
- (3) An application for the issue or transfer of a certificate of competence shall be made in writing by the applicant or his authorized representative to the municipality in whose area of jurisdiction funeral undertaker's premises fall on such form as the municipality may require.
- (4) An application for the issue of a certificate of competence shall be accompanied by-
 - (i) a description of the premises and the location thereof;
 - (ii) a complete ground plan of the proposed construction or of existing buildings on a scale of 1:100;
 - (iii) a block plan of the premises on which north is shown indicating which adjacent premises are already occupied by the applicant or other persons and for what purpose such premises are being utilized or are to be utilized; and

- Particulars of any person other than the holder or any of his employees who prepares or will prepare corpses on the premises.
- (5) A municipality, when considering issuing or transferring a certificate of competence, may request from the applicant or any other person any such further information as to enable it to properly consider the application concerned.
- (6) No municipality shall consider any application for the issue or transfer of a certificate of competence unless a complete inspection of the premises concerned has been carried out by an Environmental Health Practitioner employed by the relevant municipality and his/her report including recommendation on such inspection, is available to the municipality.

216. Issue or transfer of certificate of competence

Where a municipality, after consideration of an application for the issue or transfer of a certificate of competence, the report concerned by an Environmental Health Practitioner, including his/her recommendation, and any objections to the use of funeral undertaker's premises or mortuary, is satisfied that the premises or mortuary concerned-

- (a) comply with all requirements laid down in these By Laws;
- (b) are in all respect suitable for the preparation of corpses; and
- (c) will not be offensive to any occupant of premises in the immediate vicinity of such premises,

it shall, issue a certificate of competence in the name of the holder in such form as it may determine or shall by endorsement transfer an existing certificate of competence to a new holder subject to conditions as may be necessary, as the case may be.

217. Validity and transfer of certificate of competence

A certificate of competence, excluding a provisional certificate of competence shall on endorsement by the issuing authority, be transferable from one holder to a new holder and such certificate shall be valid from the date on which it was issued until it is revoked or suspended.

218. Issue of provisional certificate of competence

- If the municipality is not satisfied as contemplated in section 217, read with sub- section
 2 and 3 below, with regard to funeral undertaker's premises in respect of which a certificate of competence has been applied for, a municipality -
 - (a) shall, in the case of existing funeral undertaker's premises; and
 - (b) may, in all other cases, subject to such conditions as such municipality may determine in general or in each specific case, issue a provisional certificate of

competence in respect of such premises for a maximum period of only 6 months to enable the applicant to alter such premises to comply with the provisions of these By Laws provided that the use of such funeral undertaker's premises or mortuary does not and will not create a nuisance.

- (2) Provisional certificate may not be extended unless the concerned municipality is satisfied that the owner or representative thereof is in the process of making the necessary changes as prescribed in sub-section (1) above.
- (3) Any such extension in sub-section 2 above will be granted for a period of not more than 12 months.

219. Duties of holder

- (1) The certificate holder shall immediately inform the issuing authority in writing, if there are any changes in the particulars supplied to the issuing authority in the application for the certificate of competence concerned.
- (2) Failure by the holder or a person in charge/authorized person to comply with this By Law shall constitute an offence.

220. Suspension or revocation of a certificate of competence or provisional certificate of competence

- (1) If a municipality in whose area of jurisdiction funeral undertaker's premises or a mortuary are used by virtue of a certificate of competence or a provisional certificate of competence is of the opinion of an Environmental Health Practitioner that there are reasonable grounds to suspect that-
 - (a) such premises are being used in a way that is hazardous to health, or that conditions entailing a hazard to health have been or are being created on such premises; or
 - (b) such premises are being used in contravention of the provisions of these bylaws and National and Provincial legislation or the conditions to which such certificate of competence or provisional certificate of competence is subject, such municipality may, serve a written notice on the holder or the person in charge of such premises in which the holder is instructed to remove such health hazard from the premises, to ease the use of the premises in contradiction with the certificate of competence or provisional certificate of competence and or to also furnish reasons, at a place and a time specified in such notice, why such certificate should not be dealt with
- (2) A municipality may suspend a certificate of competence or provisional certificate of competence immediately on the strength of a report by an Environmental Health

Practitioner in the service of the municipality concerned, stating that the hazard referred to in sub-section (1)(a) is a nuisance and a health risk and recommending such suspension.

- (3) A notice referred to in sub-section (1) shall set out such particulars are adequate to inform the holder concerned why the withdrawal of the certificate is contemplated and shall be served by the municipality concerned not less than 21 days prior to the date specified in such notice.
- (4) Any funeral undertaker who fails to comply with the notice served on him/her in terms of these bylaws is guilty of an offence.
- (5) Any funeral undertaker who feels his rights are affected by a decision delegated by the municipality may appeal against the decision by giving written notice of the appeal and the reasons therefore in terms of Section 62 of the Local Government: Municipal Systems Act (Act 32 of 2000) to the Municipal Manager within 21 days of the date of the decision.

221. Requirements relating to funeral undertaker's and mortuary premises

- Provision for at least the following shall be made on funeral undertaker's and mortuary premises:
 - (a) A preparation room for the preparation of corpses.
 - (b) Change-rooms, separate for each sex, for the use of the employees employed at such premises.
 - (c) Refrigeration facilities for the refrigeration of corpses.
 - (d) Facilities for the washing and cleansing of utensils and equipment inside the building.
 - (e) Facilities for the cleansing of vehicles on such premises.
 - (f) Facilities for the loading and unloading of corpses as contemplated in sub-section7.
- (2) No room on funeral undertaker's premises or mortuary shall be used for any purpose other than the purpose for which it is intended and no act other than an act related to the said purpose shall occur in such room. (3) Such preparation room-
 - (a) shall be so designed as to-
 - be separated from all other rooms on the premises and as not to communicate directly with any office or salesroom: Provided that, where a preparation room on existing funeral undertaker's premises so communicates, the entrance thereto shall be so concealed that the interior

thereof is completely out of the sight of any person in such office or salesroom;

- (ii) enable obnoxious odours and vapours to be adequately treated; and
- (iii) be sufficiently ventilated and lighted; (b) shall have a floor-
- (i) covering an area of not less than $16m^2$ for the first table of the kind referred to in paragraph (e) and $8m^2$ for each additional such table;
- (ii) constructed of concrete or similar waterproof material with a smooth non slippery surface that is easy to clean, and sloped at an angle to ensure that any run-off will drain into an approved disposal system; and
- (iii) which, if it is replaced or laid after the date of commencement of these ByLaws, shall be provided with half-round filling where it meets the walls;
- (c) shall have walls the inner surfaces of which have a smooth finish and are covered with a light-coloured washable paint or other approved, suitable and waterproof paints;
- (d) shall be provided with a ceiling not less than 2,4 m above the floor level, which ceiling shall be dust-proof and painted with a light-coloured washable paint;
- (e) shall contain not less than one table of stainless steel or glazed earthenware or other approved material, equipped with a raised rim on the outside, a tap with cold running water to which a flexible pipe can be connected and a drainage opening connected to an approved disposal system;
- (f) shall contain not less than one wash-basin for each such table, made of stainless steel or other approved material, with a working surface of the same material, taps with hot and cold running water and a drainage opening permanently connected to an approved disposal system, and provided with disposable towels, a nailbrush and soap;
- (g) shall have not less than one tap with running water to which a flexible pipe, long enough to reach all corners of such room, can be connected for cleaning the interior surfaces;
- (h) shall have door openings that are not less than 0,82m in width and 2,00m in height so that corpses can be taken into and out of such room without any difficulty.
- (4) Each such change-room shall contain at least the following:
 - (a) One hand-basin with hot and cold running potable water for every six employees or part thereof;

- (b) disposable towels, soap, nailbrushes and disinfectants; and
- (c) not less than one latrine for every 15 male employees or part thereof and not less than one latrine for every 15 female employees or part of this number employed at the funeral undertaker's premises concerned: Provided that, where a separate urinal for men forms part of such facilities, one latrine plus one separate urinal shall be permissible for every 30 men or part thereof.
- (5) Refrigeration facilities such as refrigerators or cold chambers shall be installed in or within easy reach of such preparation room for the keeping of corpses, and-
 - (a) where refrigerators are provided, they shall be made of a material that does not absorb moisture and shall be provided with removable trays and shall be so designed as to drain properly and be easy to clean;
 - (b) the surface temperature of any corpse shall be no higher than 5^oC within three hours of its being received on the premises and no higher than 15^oC during preparation; and
 - (c) Where cold chambers are provided, they shall comply with sub-section (3)(a)(ii),
 (b)(ii), (c), (d) and (h) and shall be provided with shelves manufactured from a material that does not absorb moisture and that is easy to clean.
- (6) Such cleansing and loading and unloading facilities shall consist of a paved area, screened from public view, with a drainage system into a gulley connected to an approved disposal system.
- (7) The loading and unloading of corpses and the cleansing of vehicles shall not take place anywhere except in the area contemplated in sub-section (6).
- (8) The funeral undertaker's premises shall be rodent-proof.

222. Hygiene requirements for funeral undertaker's and mortuary premises

- (1) All solid refuse on the premises of a funeral undertaking or mortuary shall be kept in corrosion-resistant containers with tight-fitting lids and shall be dealt with in accordance with the solid waste management requirements of the municipality concerned.
- (2) Every holder of a certificate of competence or provisional certificate of competence for funeral undertaker's premises or mortuary shall ensure that -
 - (a) Employees and all other persons involved in handling of corpses are provided clean protective over-clothes consisting of surgical gloves, gumboots, plastic aprons so designed that the front hangs over the top of the gumboots, face masks and linen

No. 2166 175

overcoats, and each such employee or other person shall, at all times when so involved, wear such clothing;

- (b) Premises are kept free of insects, offensive odours, gases and fumes;
- (c) All working areas or surfaces at such premises where corpses are prepared are cleaned and disinfected immediately after the preparation of any corpse;
- (d) cause all equipment used for the preparation of corpses to be washed and disinfected immediately after use;
- (e) cause all used protective over-clothes to be washed, cleansed and disinfected daily on the premises; and
- (f) if a corpse has been transported without a moisture-proof covering, cause the loading space of the vehicle concerned to be washed and disinfected after such corpse has been removed.
- (3) Every certificate holder shall ensure that the following hygiene measures are maintained when handling mortal remains on the premises;-
 - (a) workers shall wear adequate and appropriate protective clothing when handling mortal remains;
 - (b) all waste generated in the preparation room shall be deemed to be health risk waste and should be collected, handled and disposed of as such;
 - (c) non disposable gloves shall be cleaned and disinfected after each use;
 - (d) disposable gloves shall be discarded after each use;
 - (e) all workers responsible for handling mortal remains in the preparation room shall be vaccinated against Hepatitis B.

Part 3: Handling and disposal of mortal remains

Burial in excavated land graves

223. Burial sites and burials

- (1) No land or site shall be identified and used for the purpose of a burial site, unless a land survey has been conducted by a municipality and approval granted, such approval must be in writing and should contain such conditions for use as the availability of waste management and ablution facilities which shall include access to potable water and sanitation facilities.
- (2) All burial sites must comply with the following environmental requirements-Burial sites;
 - (a) shall conform to the requirements of the National Environmental Management Regulations, 2010 as amended with regards to Environmental Authorization;

- (b) shall be located outside 100 year floodplain;
- (c) shall be located at least 350 m from ground water sources used for drinking purposes and at least 500 m from the nearest habitable building;
- (d) for a preferred burial site with a soil of sand-clay mix of low porosity and a small and fine-grain texture, the water table should be at least 2.5m deep in order to allow for traditional grave depth of six feet (1.8 metres).
- (e) for areas with higher water tables, the local authority may determine a reasonable depth with additional walling recommendations to protect underground water;
- (f) the covering soil shall not be less than 1 m, should two bodies be buried in the same grave, 300mm of soil shall be maintained between the coffins;
- (3) All burials must be registered with the municipality in accordance with such municipality By-Laws; the relevant authority shall thereupon enter such burial in the register of burials of such municipality.

224. Disposal of mortal remains by cremation

- (a) Mortal remains shall only be cremated in a crematorium
- (b) A crematorium shall be authorized in terms of the National Environmental Management Regulations, 2010 as amended with regards to environmental authorization;

225. Issue of a cremation permit

- All cremations shall be permitted by the relevant municipality in terms of such municipality's By-Laws; or other relevant legislation concerning Cemeteries and Crematoria
- (2) A municipality may not issue a cremation permit; unless the application is accompanied by a declaration by the medical officer who declared the deceased dead, (and if applicable, who also performed post mortem examination of the deceased) whom cremation is intended, indicating causes of death whether is natural or from any dreadful communicable disease, and that the remains of the deceased may be disposed.

226. Minimum requirements for a cremation facility

- (1) All cremation facilities must comply to the following-
 - (a) site must be located at least 500m downwind of any habitable dwelling;
 - (b) the chimney must have a height of not less than 3 metres above the roof;
 - (c) no cremation shall take place until the minimum combustion temperatures of the urn has been reached,
 - (d) the premises shall be kept in a clean, sanitary and in good repair.
 - (e) the facility shall be adequately ventilated and illuminated.

- (f) the facility shall be operated and managed in such a manner as to prevent the dispersion of ash into the atmosphere.
- (g) emissions from a crematorium shall conform to the National Ambient Air Quality and Emission Standards in terms of the National Environmental Management;: Air Quality Act 2004 (Act no 39 of 2004).

227. Register for cremations

- Every crematorium shall keep a register for each cremation and such register shall contain the following-
 - (a) The date of each cremation;
 - (b) The name, identity number, address, occupation, age, sex, and marital status of each deceased person cremated therein;
 - (c) The date of death of each deceased person;
 - (d) The name, identity number and address of the person in whose name the crematorium is registered in;
 - (e) The name, designation and address of the person issuing the certificate of the cause of death of each person to be cremated;
 - (f) The cause of death and the registration number of the death certificate of each person to be cremated; and
 - (g) The manner in which the ashes of the person were disposed.

228. Application to exhume a body, body ashes and reburial of human remains

Any person who intends to exhume a body or body ashes and reburial of human remains shall comply with the Municipality Bylaws for Cemetery and Crematoria or any other relevant legislation.

Part 4: Exhumation and reburials of human remains

229. Authorization for exhumation of human remains

- All exhumations reburials of human remains or body ashes to be conducted shall be authorized by the municipality or the authorized official subject to compliance of these bylaws or:
 - (a) A court order and shall be permitted by the Municipality
- (2) Exhumation approval shall not be issued without the reburial permit issued by the municipality, or without a cremation permit.
- (3) No person shall exhume any mortal remains, except for the following:-
 - (a) Removal from the original grave to a new grave acquired in the same cemetery;
 - (b) Removal for burial in another cemetery;

- (c) Removal for cremation;
- (d) Removal for forensic examination of the deceased;
- (e) Transfer from a public grave to a private grave; (f) For legal reasons, such as crime related investigations; (g) For archeological reasons.
- (4) The municipality shall grant a permit for an exhumation on condition that the exhumation of the mortal remains shall only be done by a registered undertaker, such undertaker shall be based in the jurisdiction of the municipality issuing the exhumation permit referred to in sub-section (1).

230. Exhumation requirements

- (1) The following are the exhumation requirements:
 - (a) whenever an exhumation is to take place, the officer-in-charge must inform the Provincial Commissioner of the South African Police Services.
 - (b) a member of the South African Police Services must always be present when an exhumation is being conducted.
 - (c) an exhumation must not take place when the cemetery is open to the public and must take place under the supervision of the officer-in-charge.
 - (d) the exhumation of mortal remains shall be carried out under the supervision of an Environmental Health Practitioner of the relevant municipality;
 - (e) only persons with direct involvement may be present at the disinterment or removal of mortal remains and no dogs or other animals maybe allowed at the grave site;
 - (f) the Environmental Health Practitioner shall ensure or cause the following measures are in place, and cause to be provided, at the exhumation site:
 - (i) on his/her authority that the grave and the mortal remains are treated with a disinfectant after exhumation and any other protective measures as he/she may deem necessary;
 - (ii) an adequate supply of water, soap and disinfectants for cleansing shall be available at the grave for cleansing of persons handling the mortal remains;
 - (iii) the correct grave is re-opened;
 - (iv) mortal remains are placed in a non-transparent and closely sealed container immediately after it has been disinterred and be handled in a way that no nuisance or health hazard is caused;

- A new container is supplied or the existing container is secured in a suitable leak proof container that has been approved by an Environmental Health Practitioner;
- (vi) human remains exhumed and all pieces of the original coffin are placed in the new coffin;
- (vii) a new coffin is properly sealed and identified;
- (viii) the health and safety of the workers is maintained by use of protective equipment;
- (ix) during the exhumation of mortal remains the grave shall not be left unguarded and immediately after the remains have been removed such grave shall be sealed.
- (x) All used disposable protecting clothing to be placed into refuse bags and the disposal of such must be done in an approved manner.

231. Reburial of human remains

- All reburials shall be registered with the relevant municipality in accordance with the municipality By-Laws; such municipality shall thereupon enter such reburial in the register of reburials of such municipality
- (2) For mortal remains of a person whose cause of death was small pox, anthrax or viral hemorrhagic fever, the body shall not be embalmed, but strict guidelines on management of communicable diseases as published by the National Department of Health and or the World Health Organization shall be followed.

Part 5: Conveyance (transportation, importation and exportation) of mortal remains

232. Conveyance of mortal remains

- (1) The mortal remains of a person who suffered from anthrax, cholera, a haemorrhagic fever of Africa, hepatitis B, rabies, meningococcemia, plague, poliomyelitis or typhoid fever or Acquired Immune Deficiency Syndrome at the time of his or her death will not be conveyed in public in any way unless-
 - (a) Such remains are sealed in an airtight container, placed in a strong non-transparent sealed coffin, embalmed and the total surface of the body is covered with a 5 cm layer of wood sawdust or other absorbent material which is treated with a disinfectant and a medical officer of health, district surgeon an Environmental Health Practitioner in the employ of the municipality concerned, or any medical practitioner specifically so authorized by the municipality concerned declares in

writing that in his or her opinion the conveyance of the mortal remains will not create a health hazard; and

- (b) Such declaration must accompany the mortal remains at all times during the conveyance and up to the burial.
- (2) The declaration referred to in sub-section (1) shall be shown to an officer on demand by the person responsible for the conveyance of the mortal remains.
- (3) No person shall damage or open a container referred to in sub-section (1), or remove the mortal remains from the container or come into direct contact with the mortal remains without prior approval from an officer referred to in sub-section(1) after it has been sealed.

233. Conveyance of remains on public transportation

- No person shall convey any mortal remains in any manner other than the manner prescribed in section 232
 - (a) On public transport unless, the mortal remains have been sealed in an airtight container and placed in a non-transparent, sturdy, sealed coffin; or
 - (b) In any other way in public unless the mortal remains have been placed at least in an approved container
- (2) No coffin or container in which the mortal remains have been placed may be conveyed unless
 - (a) the outer surface of such coffin or container is free from any leakages or any other secretion matter emanating from such mortal remains; and (b) Offensive odours are absent.
- (3) Should any leakages, secretions or odours emanating from the container of the mortal remain conveyed, such coffin or container is to be taken forthwith to the nearest mortuary or undertaker's premises, by the person responsible for the conveyance of mortal remains where the necessary measures shall be taken to eliminate the conditions.

Part 6: Handling of radioactive corpses

234. Storage

- (1) Precautions to be taken in handling radioactive corpses depend on the nature and quantity of the radionuclide present and on the type of handling intended (e.g. autopsy or embalming prior to burial).
- (2) Persons handling radioactive cadavers shall ensure they wear appropriate protective clothing.

(3) The cadaver shall be stored in an adequately refrigerated compartment until the exposure dose rate at one meter from it is less than 2.5 mR/hr. The storage area must be labeled restricted area.

235. Embalming

- (1) The embalming of radioactive cadavers constitutes an undesirable hazard and should be avoided if possible. If the body is not autopsied due to high radiation levels, embalming shall be done through injection method.
- (2) All embalmers should wear disposable gloves, protective clothing and face protectors.
- (3) Embalmers should be supervised by a radiologist or expect to observe proper radiation protection measures.
- (4) All cadavers in this category shall have a label attached, identifying the radionuclide and its activity at the time of death.

236. Cremation

Cadavers containing levels higher than 15 mCi shall be stored until the limits of 15 mCi are reached; a radiologist shall be consulted before such cadaver is released for cremation.

- 237. Burial
 - (a) The amount of incorporated radioactivity allowed for the burial of radioactive cadaver shall depend on regional and environmental conditions, climate, distance to cemetery, type of transport, and availability of low-temperature refrigerators.
 - (b) All objects, clothes, and other material that might have been in contact with the deceased must be tested for contamination.
 - (c) The body of a radioactive cadaver shall be marked with a radiation symbol. Part 7: General provisions

238. Appeals

- (1) a person affected by a decision taken in terms of these By Laws who wishes to appeal against the decision, must lodge an appeal with the Municipal Manager or delegated official of the Municipality within 30 days after that person has been notified of the decision.
- (2) The Municipal Manager or the delegated official, in writing, on good cause extend the period within which an appeal must be submitted.
- (3) The Municipal Manager or the delegated official may after considering all relevant information make a decision and inform the appellant.
- (4) Reasons for the decision must on written request be given to the appellant in writing.

239. Offences

Any person who contravenes a provision of these By Laws or allows such a contravention to take place shall be guilty of an offence and liable to an imprisonment not exceeding six years or an equivalent fine or both such a fine and imprisonment.

CHAPTER 25

DISEASE SURVEILLANCE

240. Definitions

In this chapter, unless the context otherwise indicated

"**Communicable disease**" means a disease resulting from an infection due to pathogenic agents or toxins generated by the infection, following the direct or indirect transmission of the agents from the source to the host;

"Health Officer" means any person appointed as a health officer under section 80 of the National Health Amendment Act, Act No.12 of 2013 or designated as such in terms of that section;

"Environmental Health Practitioner (EHP)" means a person registered as such in terms of section 34 of the Health Professions Act 56/1974 and who performs functions as listed in the Schedule of the Scope of Professions of Environmental Health, Government Notice R.698 dated 26 June 2009.

241. Infectious diseases and quarantine.

- (1) If any person: -
 - (a) While suffering from any infectious disease wilfully exposes himself without proper precautions against spreading the said disease in any street, public place, shop, store, hotel, boarding or lodging house, place of refreshment, entertainment, or assembly, or any place used in common by any person other than members of the family or household to which such infected person belongs; or
 - (b) Being in charge of a person suffering from any infectious disease, wilfully exposes such sufferer without proper precautions against spreading the said disease in any street, public place, shop, store, hotel, boarding or lodging house, place of refreshment, entertainment, or assembly, or any place used in common by any person other than members of the family or household to which such infected person belongs; or
 - (c) Knowingly gives, lends, sells, pawns, transmits, removes, or exposes any bedding, clothing, or other articles which have been exposed to infection from any infectious

disease without previous disinfection to the satisfaction of the Environmental Health Practitioner

- (d) Permits any person to assemble or congregate in any house, room, or place over which he has control in which there shall be the body of any person who has died of any infectious disease;
- (e) After receiving a written or printed notice to this effect, deposits, or causes or permits to be deposited any filth, rubbish, or matter has been exposed to infection, without previous disinfection, in any sewer or drain, or any receptacle or elsewhere than in a receptacle specially provided by the Environmental Health Practitioner or other person employed under him, to receive and contain such filth, rubbish, or matter; He shall be liable to a penalty for a breach of these By-laws: Provided, however, that any person transmitting with proper precautions any bedding, clothing, or other articles for the purpose of having the same disinfected shall not be liable to any penalty hereunder.

(2) Every parent or person having care or charge of a child who is or has been suffering from any infectious disease, or resides in a house where such disease exists, or has existed within a period of three months, who shall knowingly or negligently permit such child to attend school without procuring and producing to the teacher or other person in charge of such school a certificate from the Environmental Health Practitioner, which he shall grant free of charge, that such child has become free from disease and infection, and that the house and everything therein exposed to infection has been disinfected to the satisfaction of the Environmental Health Practitioner, shall be deemed to have contravened this By-law.

242. Unburied bodies.

No person shall, without the sanction of the Environmental Health Practitioner, in writing, .retain unburied elsewhere than in a public mortuary, for more than twenty-four hours the body of any person who has died from any infectious disease.

243. Persons dying from infectious disease.

If any person dies from any infectious disease in a hospital or place of temporary accommodation for the sick the dead body shall not be removed from such hospital or place except for the purpose of being forthwith buried, and it shall not be lawful for any person to remove such body except for that purpose; and the body when taken out of such hospital or place shall be forthwith taken direct to the place of burial and there buried. Nothing in this section shall prevent the removal of a dead body from a hospital or place of temporary accommodation to a public mortuary, and such mortuary shall for the purpose of this By-law be deemed part of such hospital or place as aforesaid

244. By-laws as to disposal of body.

If the dead body of any person who has died from an infectious disease is retained or kept in any house, building, or other place so as to be, in the opinion of the Environmental Health Practitioner, dangerous to health, he may order that the body shall be removed, or he may order that such body shall be removed to a burial place and there buried within a time to be specified in such order, and in the event of such order not being complied with in all respects, the Environmental Health Practitioner may cause the body to be removed and buried, and any person who shall retain or keep any such dead body in any house, building, or other place contrary to any order as aforesaid, served on or received by him shall be liable to be prosecuted for contravening this By-law.

245. Vehicles.

If any owner or person in charge of a public vehicle knowingly convey therein, or any other person knowingly place therein, a person suffering from any infectious disease, or if a person suffering from any such disease enter any public vehicle, he shall be deemed to have contravened this By-law.

246. Disinfection of vehicles.

The owner or person in charge of any public vehicle in which a person suffering from any infectious disease has been conveyed, or been placed, or has entered shall forthwith inform the Environmental Health Practitioner and shall send such vehicle to such place as the Environmental Health Practitioner shall then appoint to be disinfected by such practitioner and any owner or person as aforesaid failing to comply with the provisions hereof shall be deemed to have contravened this By-law.

247. Transportation of body through the municipal area

Any person who shall transport through the municipality the body of any person who has died from any infectious disease unless and until the Environmental Health Practitioner shall be satisfied that every precaution necessary for the public safety has been taken shall be deemed to have contravened this By-law.

248. Driver or owner of vehicle to be notified.

Any person who hires or uses a public vehicle other than a hearse for the conveyance of the body of a person who has died from any infectious disease, without previously notifying to the owner or driver of such public vehicle that the person whose body is intended to be conveyed has died from such disease, and any owner or driver or puller of a public vehicle, other than a hearse, which had to the knowledge of such owner or driver has been used for conveying the

body of a person who has died from any infectious disease, who shall not immediately provide for the disinfection of such vehicle, shall be deemed to have contravened this By-law.

249. Knowingly letting infected house.

Any person who knowingly lets for hire any house, or part of a house, in which any person has been suffering from any infectious disease without having such house, or part of a house, and all articles therein liable to retain infection disinfected to the satisfaction of the Environmental Health Practitioner, shall be deemed to have contravened this By-law.

250. Entry by Environmental Health Practitioner on suspected premises.

- (1) The Environmental Health Practitioner, or any official specially authorised by him in writing, may enter upon any premises in which infectious disease has been reported or is suspected to exist, and may make such inquiries and inspections of premises as may be necessary, and the Environmental Health Practitioner may further, for the purpose of discovering infectious disease, inspect such persons as he may deem it necessary to inspect, and any person who directly or indirectly wilfully hinders, obstructs, or resists such entry, enquiry, or inspection, or refuses to answer or knowingly makes false answers to any such inquiry, shall be deemed to have contravened this By-law.
- (2) Any person:
 - (a) Who, having been ordered to remain in quarantine, shall escape from quarantine, or who shall depart there from without being released from the operation of such quarantine by authority in writing of the Environmental Health Practitioner, or
 - (b) Who shall disobey or disregard any proper instruction or order given by an official, agent, or servant appointed for the establishing or carrying out of quarantine, shall be guilty of an offence.

251. Relating to typhus

(1) If it shall appear to the Environmental Health Practitioner that any premises are, owing to their condition or that of the neighbourhood, or to the condition of their occupation, or for any other reasons, likely to be a source of danger to the public health or to favour the spread of Typhus, it shall be lawful for the Environmental Health Practitioner, on the authority of the Manager of Environmental Health, to order that any house or building on such premises shall be closed and the inmates removed there from until such time as the Environmental Health Practitioner shall advise that such house or building may with safety be reoccupied. If such order be not complied with within the time specified by the Environmental Health Practitioner he may instruct any person to remove the inmates there from and close up such premises, and any person neglecting to comply with the provisions hereof shall be deemed to have contravened this By-law.

(2) Any employer or medical practitioner as hereinbefore mentioned who shall fail to comply with any of the provisions herein contained shall be deemed to have contravened this Bylaw.

252. Offences and penalties

Section (1) - Contravenes or fails to comply with any provision of these by-laws R2000.00

Section (2) - Denies/cause/permit another person to deny an official entry to the premises R1000.00

Section (3) - Obstruct/hinders/cause/permit another person to obstruct/hinder an official to perform his/her duties R1000.00

Section (4) - Fail/refuse/cause/permit another person not to give the official lawfully required information R1000.00

Section (5) - Knowingly/cause/permit another person to give the official false/misleading Information R1000.00

CHAPTER 26 MISCELLANEOUS

253. Duties of Municipality:

- In addition to any other duty of Municipality in terms of this By-law or any other applicable legislation, the Municipality must within its area of jurisdiction:
 - (a) enforce the relevant portions of this By-law
 - (b) carry out water quality monitoring at all potable, industrial and commercial water sources:
 - (c) perform food control inspections, enquiries, monitoring and observation;
 - (d) monitor waste management;
 - (e) undertake health surveillance of properties
 - (f) undertake surveillance and prevention of communicable diseases, excluding immunizations;
 - (g) undertake effective vector control measures:
 - (h) prevent environmental pollution;
 - (i) monitor activities related to the disposal of the dead, and
 - (j) ensure chemical safety,

254. Appointment and identification of Environmental Health Practitioner

The mayor of the Municipality may appoint any person in the employ of the municipality in terms of 80(1) of the National Health Act 2003 (Act no. 61 of 2003) as amended as a health officer for the municipality to exercise the provision of these by laws according to their professional practice and qualification as stipulated in 83 (5) of the National Health Amendment Act, 2013 (Act No. 12 of 2013).

- The Municipality must issue an identity card to each Environmental Health Practitioner in terms of Section 80(3) of the National Health Act 2003 (Act 61 of 2003) as amended.
- (2) The identity card must -
 - (a) contain a recent photograph of the Environmental Health Practitioner;
 - (b) be signed by the Environmental Health Practitioner; and
 - (c) identify the person as an Environmental Health Practitioner.
- (3) The Environmental Health Practitioner must display his or her identity card so that it is clearly visible or produce it at the request of any person in relation to whom the Environmental Health Practitioner is exercising a power under these by-laws. a) In the event of a conflict within any other By - Law which directly or indirectly regulates Municipal Health Services the provisions of this By - Law shall prevail.
 - b) This law is binding on the State and the Municipality.

255. General powers of an Environmental Health Practitioner

- An Environmental Health Practitioner may, for the purposes of implementing or administering any power or duty under these by-laws -
 - (a) exercise any power afforded to such officer in terms of these by-laws or any other applicable legislation;
 - (b) issue a compliance notice in terms of section 257 requiring any person to comply with the provisions of these by-laws;
 - (c) issue a prohibition notice in terms of 258 prohibiting any person from conducting an activity;
 - (d) undertake measures in terms of section 262 to remove, reduce and/or minimise any public health nuisance;
 - (e) cancel ,suspend or amend any permit or exemption certificate in terms of chapter 3, section 16 or
 - (f) enter and inspect premises and for this purpose may-
 - (i) question any person on the premises;

- (ii) take any sample that the Environmental Health Practitioner considers necessary for examination or analysis;
- (iii) monitor and take readings or make measurements; and
- (iv) take photos or make audio-visual recordings of anything or any person, process, action or condition on or regarding any premises.
- (2) An Environmental Health Practitioner who removes anything from any premises being inspected must -
 - (a) issue a receipt for it to the owner, occupier or person apparently in control of the premises; and
 - (b) return it as soon as practicable after achieving the purpose for which it was removed.

256. Compliance Notices

- (1) If an Environmental Health Practitioner, after inspecting premises, reasonably believes that a public health hazard or public health nuisance exists on the premises or that the premises are being used in a manner or for a purpose listed in the Schedule to these by-laws without a permit, the Environmental Health Practitioner may serve a compliance notice on one or more of the following persons:
 - (a) the owner of the premises;
 - (b) the occupier of the premises; or
 - (c) any person apparently in charge of the premises.
- (2) A compliance notice must state -
 - (a) why the Environmental Health Practitioner believes that these bylaws is being contravened;
 - (b) the measures that must be taken -
 - (i) to ensure compliance with these by-laws or;
 - (ii) to eliminate or minimize any public health nuisance
 - (c) the time period within which the measures must be taken
 - (d) the possible consequences of failing to comply with the notice; and (e) how to appeal against the notice.
- (3) If a person fails to comply with a compliance notice that requires a particular action be taken, the Municipality may,--
 - (a) take the required action specified in the compliance notice; and

(b) recover, as a debt, from the person to whom the notice was given, the costs and expenses reasonably incurred in taking the required action.

257. Prohibition notice

- (1) An Environmental Health Practitioner may, after inspecting premises, serve a prohibition notice prohibiting the premises from being used for specified purposes and requiring measures to be taken to ensure that this occurs, on one or more of the following persons: (a) the owner of the premises;
 - (b) the occupier of the premises; or
 - (c) any person apparently in charge of the premises.

If the Environmental Health Practitioner reasonably believes that that person has not complied with the terms of a compliance notice

- (2) The Environmental Health Practitioner must give the person on whom he or she intends serving a prohibition notice a reasonable opportunity to make representations before serving the notice unless the Environmental Health Practitioner reasonably believes that the delay in doing so would significantly compromise public health, in which case the person on whom a prohibition notice is served must be given reasonable opportunity to make representations why it should be withdrawn.
- (3) A prohibition notice must state -
 - (a) the reasons for serving the notice;
 - (b) whether or not the Municipality will withdraw the notice if certain measures are taken, and if so, the measures that must be taken; (c) the possible consequences of failing to comply with the notice; and (d) how to appeal against the notice.
- (4) The Environmental Health Practitioner must as soon as possible affix a copy of the notice in a conspicuous position on the premises.
- (5) No defect in the notice shall invalidate any action taken by virtue of such notice or order, or found any legal proceedings following upon such notice or order, if such notice or order substantially sets out the requirements thereof

258. Withdrawal of prohibition notice

 An Environmental Health Practitioner must, within 48 hours of receiving a written request for the withdrawal of a prohibition contained in a prohibition notice, carry out an investigation of the premises.

- (2) After completing the investigation the Environmental Health Practitioner must inform the person on whom the prohibition notice was served or that person's agent in writing, whether or not the prohibition has been removed or the prohibition order withdrawn.
- (3) The Municipality may charge the owner or occupier of any premises where an investigation is carried out in terms of section 262, a prescribed fee for undertaking the investigation.

259. Service of notices or other documents:

- Service of Compliance notices, Prohibition Notices, Withdrawal of Prohibition Notices or any other documents by the Municipality, Authorised Official or Municipal Manager is served
 - (a) on any person, it shall be deemed to be duly and sufficiently served if it is sent by registered post to that person at his last known address or it is left with him personally or with some adult inmate thereof
 - (b) on an owner or occupier of any land or premises and the address of such owner or occupier of such land is unknown, it shall be deemed to be duly and sufficiently served if it is posted in some conspicuous place on such land or premises
- (2) It shall not be necessary in any notice in subsection 1 above to an owner or occupier of land or premises to name him, it the notice describes him as the owner or the occupier of the land or premises in question
- (3) A notice in terms of section 260 may be served (c) upon the owner of any premises, by
 - (i) delivering it to the owner, or if the owner cannot be traced or is living abroad to his/her agent
 - (ii) transmitting it by post to the owners last known address, or the last known address of the agent
 - (iii) delivering it to the address where the premises are situated, if the owners address and his agent's address are both unknown (d) upon the occupier of the premises by
 - (i) delivering it to the occupier
 - (ii) transmitting it by registered post to the occupier at the

address at which the premises are situated

260. Demolition orders

- (1) If the Municipality believes that a public health hazard would be eliminated or a public health nuisance would be significantly reduced by demolishing a building or other structure, it may, subject to the provisions of any other law, apply to any court having jurisdiction for an order directing any person to demolish the building or structure or authorizing the Municipality to do so and to recover the costs of doing so from the owner or the occupier of the premises concerned, or from both.
- (2) The Municipality may not apply to court in terms of subsection (1) unless it has given the owner and the occupier of the premises not less than 14 days' notice in writing of its intention to make the application and has considered any representations made within that period.

261. Municipal remedial work

- The Municipality may enter any premises and do anything on the premises that it reasonably considers necessary -
 - (a) to ensure compliance with these by-laws or with any compliance notice or prohibition notice;
 - (b) to reduce, remove or minimise any public health nuisance; or
 - (c) to reduce, remove or minimise any significant public health hazard.
 - (d) Any expenses borne in providing such services shall be recovered from the owner of the premises.

262. Cost orders

- (1) The Municipality may recover any costs reasonably incurred by it in taking measures contemplated in section 261 from any person who was under a legal obligation to take those measures, including -
 - (a) a person on whom a compliance notice referred to in section 256 that required those steps to be taken, was served;
 - (b) the owner or occupier of the premises concerned; or
 - (c) any person responsible for creating a public health hazard or a public health nuisance.
- (2) The municipal manager or delegated official may issue a cost order requiring a person who is liable to pay costs incurred by the Municipality in terms of subsection (1), to pay those costs by a date specified in the order and such order constitutes prima facie evidence of the amount due.

263. Appeals

- (1) A person whose rights are affected by a decision taken by any authorised official under these by-laws, may appeal against the decision by giving written notice of the appeal and reasons to the Municipal Manager within 21 days of the date of the notification of the decision.
- (2) The Municipal Manager must promptly submit the appeal to the appropriate appeal authority as stipulated in this section of the By-law.
- (3) The appeal authority must consider the appeal, and confirm, vary or revoke the decision, but no such variation or revocation of a decision may detract from any rights that may have accrued as a result of the decision.
- (4) When the appeal is against a decision taken by -
 - (a) a staff member other than the Municipal Manager, the Municipal Manager is the appeal authority; or
 - (b) the Municipal Manager, the Executive Mayor is the appeal authority.
- (5) An appeal authority must commence with an appeal within six weeks and decide the appeal within a reasonable period.

264. Offences

- (1) Any person who -
 - (a) contravenes or fails to comply with any provisions of these by-laws; or
 - (b) fails to comply with any notice issued in terms of or for the purpose of these bylaws;
 or
 - (c) fails to comply with any lawful instruction given in terms of or for the purpose of these by-laws; or
 - (d) obstructs or hinders any authorized official in the execution of his or her duties under these by-laws -

shall be guilty of an offence and shall be liable on conviction to a fine not exceeding R15 000 or imprisonment for a period not exceeding twenty four (24) months or both.

SCHEDULE 1 PUBLIC HEALTH NUISANCE

General nuisance

- 1. An owner or occupier of premises creates a public health nuisance if he or she causes or allows-
 - (a) any premises or part thereof to be of such a construction or in such a state as to be offensive, injurious or dangerous to health;
 - (b) any street, stream, pool, lagoon, ditch, gutter, watercourse, sink, cistern, water-closet, earth close, pail closet, urinal, cesspool, cesspit, drain, sewer, dung pit, slop tank, ash heap or dung heap to be so foul or in such a state or so situated or constructed as to be offensive or to be injurious or dangerous to health;
 - (c) any stable, kraal, shed, run or premises used for the keeping of animals or birds and which is so constructed, situated, used or kept as to be offensive or to be injurious or dangerous to health;
 - (d) any accumulation of refuse, offal, manure or other matter which is offensive or is injurious or dangerous to health;
 - (e) any public building to be so situated, constructed, used or kept as to be unsafe or to be injurious or dangerous to health;
 - (f) any dwelling to be occupied without proper and sufficient supply of potable water within a reasonable distance;
 - (g) any factory or industrial or business premises not to be kept in a clean state and free from offensive smells arising from any drain, water closet, earth-close, urinal or any other source, or not ventilated so as to destroy or render harmless and inoffensive as far as practicable any gas, vapour, dust or other impurity generated, or so overcrowded or so badly lighted or ventilated, as to be injurious or dangerous to the health of those employed therein or thereon;
 - (h) any factory or industrial or business premises to cause or give rise to any smell or effluvium which is offensive or injurious or dangerous to health;
 - (i) any building, room or structure to be used wholly or partly by a greater number of persons than will allow less than 11,3m³ of free air space and 3,7 m² of floor space for each person aged 10 years or more and 5,7 m³ of free air space and 1,9 m² of floor space for each person less than 10 years of age' or
 - (j) the accumulation of filth, debris rubbish, glass, paper, rags, tins, lumber, disused motor vehicles and parts and the growing or presence of weeds, long grass or undergrowth

which is unsightly or is likely to become a nuisance or injurious to health or cause an annoyance to the inhabitants of the neighbourhood,

- (k) any other activity, condition or thing declared to be a nuisance by the Minister in terms of the National Health Act, 2003 (Act 61 of 2003) or any other relevant legislation.
- (l) Any other condition at or on a place or premises whatever, which in the opinion of Municipality is or can be detrimental, dangerous, inconvenient, offensive, injurious or dangerous to health, or which may in any other way cause a risk of disease, death or injuries.

Pest control

- 2. (1) An owner or occupier of premises creates a public health nuisance if -
 - (a) the premises are maintained in a manner that attracts or harbours rodents or other pests, or is conducive to the breeding thereof;
 - (b) flies are being attracted to, or can breed on, the premises, in significant numbers because –
 - (i) insufficiently rotted manure or any other organic material is being kept or used; or
 - (ii) any other substance that attracts flies is used or kept other than for the purposes of trapping or killing flies
 - (c) mosquitoes can breed in significant number on the premises because -
 - (i) containers in which mosquitoes can breed, such as tyres, bottles, crockery, and tins, have been left or are kept on the premises;
 - (ii) tanks, barrels and similar containers in which mosquitoes can breed are not fitted with mosquito-proof covers or mosquito gauze screens in a manner that prevents mosquitoes gaining access to water contained in them;
 - gutters and down pipes are sagging or clogged so that stagnant water can accumulate in them; or
 - (2) approved measures have not been taken to prevent mosquitoes breeding in ponds, excavations, wells, swimming pools or any other stagnant water source on the premises.
 - (3) The following measures are approved measures for the purposes of subsection (1)(c)(iii)
 - (a) draining accumulated water at least once every seven days;
 - (b) covering accumulated water with a larvicide at least once every seven days; and (c) in the case of well, providing a mosquito-proof cover and a pump.

This gazette is also available free online at www.gpwonline.co.za

No. 2166 195

Air Pollution

- 3. An owner or occupier of premises creates health nuisance if -
 - (a) any waste on the premises is burned outside except in an approved appliance;
 - (b) ash, grit, soot or smoke is emitted from any chimney or appliance or form any other means on the premises in a manner or quantity that is sufficient to have an adverse impact on public health;
 - (c) the erection or destruction of a building or structure causes dust to be discharged into the surrounding atmosphere in a manner or quantity that is sufficient to have an adverse impact on public health; or
 - (d) Any dust is generated on, and emitted from the premises due to any activity or process and discharged into the surrounding atmosphere in a manner or quantity that is sufficient to have an adverse impact on public health.

Fouling and littering of public place and open spaces

- 4. (1) A person creates a public health nuisance if he or she throws, dumps, stores, Keeps or drops refuse, rubbish, glass, tins, paper, car wrecks or parts of motor vehicles, dead animals, waste water of flushing water or other litter or waste, whether liquid or solid, on or in a street, road, bridge, through fare, open space, vacant stand, public place or erf, spruit or watercourse, or cause or permit it to be thrown, dumped or dropped there, or cause or permit any such liquid to flow into such place.
 - (2) The person who has contravened sub item (1), must remedy, to the satisfaction of the Environmental Health Practitioner, any damage to the environment which resulted from such contravention.

APPLICATION TO THE STATE

These bylaws bind the State, including the municipality.

REPEAL

the bylaws listed in Schedule are hereby repealed.

SHORT TITLE

SCHEDULE 2

SCHEDULED USES

The activities and uses of premises listed in this Schedule are considered to pose an unacceptable risk to public health unless the measures specified in the relevant Chapter of these By-laws and where required, in a permit, are taken to avoid the risk or to reduce it to a level acceptable to the Municipality.

Section	Activity
28	Provision of service to remove human excrement or urine
29	Installations of sewage works
116	Offensive trades
125	Hairdressing, beauty and cosmetology services
144	Accommodation Establishments
149	Child care services
179	Keeping of poultry
183	Keeping of rabbits
188	Dog kennels and catteries
199	Keeping of bees

Part B: Scheduled Uses

uicu Uscs	
Chapter	Scheduled Uses
4	Sanitary services
5	Private Sewage Works
6	Water
12	Offensive Trades
13	Second- Hand Goods
14	Hairdressing, Beauty and Cosmetology Services

15	Dry Cleaning and Laundry Establishments
16	Swimming Pools and Spa- Baths
18	Child- care Services
21	Keeping of Animals
23	Operating and Managing an Initiation School for Boys

APPLICATION FOR A PERMIT

NAME OF APPLICANT:	
PHYSICAL ADDRESS:	
POSTAL ADDRESS:	
PERMIT APPLIED FOR:	
SIGNATURE:	
DATE:	

APPLICATION AND CONSENT FORM BY PARENT/GUARDIAN

I,	_ ID NO	hereby
give consent and permit		
be circumcised and attend an Initiation School	ol for the duration of the pres	scribed period of the
school.		
I further declare that I am the parent/guardian	of the said applicant and I r	eside at the following
address:		
	-	
	_	
	_	
I can be contacted at the following telephone	numbers in case of any eme	ergency:
Work Tel No:		
Cell No:		
SIGNATURE:	DATE:	

APPLICATION FORM FOR A PERMIT TO OPERATE AN INITIATION SCHOOL

Α	NAME AND SURNA	AME OF APPLI	CANT		
			·		
	DOB/ID				
В	PHYSICAL ADDRE	CSS:			
	POSTAL ADDRESS	:			
С	PARTICULARS OF	AN INITIATIO	ON SCHOOL		
	PHYSICAL ADDRE	CSS:			
	NUMBER OF INIT	ATES INTAKE	:		
	PERIOD OF OPER	ATION:	MONTH TO	М	ONTH
	SANITARY FACIL	TIES:			
	METHOD OF DISP	OSAL OF BOD	Y PARTS:		
	Note: This document	t has to be compl	leted by the applica	nt and returned	d with the attached Form
	Annexure 3B (Certif	_			
	Environmental Heal	th Practitioner in	n the employ of the	Municipality.	

ANNEXURE 3B

CERTIFICATE BY ENVIRONMENTAL HEALTH PRACTITIONER

I the u	undersigned:		confirm	as follows:
1.	I am presently emp	ployed by the	Municipa	lity as an Environmental
	Health Practitione	r;		
2.	On	I in	spected a certain terrain	which was pointed out to
	me by the applican	nt as a proposed Initia	ation School. The addre	ss of the site is:
3.	I confirm that the	terrain complies with	the minimum requirem	ents as contained in these
	By-laws.			
Signe	ed at	at this the	day of	20
Full N	Names:			

Designation: Environmental Health Practitioner

Practice number:

ANNEXURE 4

STANDARD PRE-CIRCUMCISION MEDICAL EXAMINATION PATIENT'S PARTICULARS

NAME:	
SURNAME:	
DOB/ID:	
RESIDENTIAL ADDRESS:	
1. EXAMINATION	
GENERAL – ANY ALLERGIES? ANY BLEEDING TENDENCIES: ANAEMIA: JAUNDICE: LYMPHADENOPATHY: HEART: LUNGS: ABDOMEN: PSYCHIATRIC DISORDER: UROGENITAL: OTHER: I,	
being a registered medical practitione is fit to be circumcised.	er, certify that <u>is a male person of years and</u>
Date:	
Signature:	
Qualifications:	

ANNEXURE 5: RITUAL SLAUGHTER

APPLICATION FOR RITUAL SLAUGHTER PERMIT

Date of Application	
Name of Applicant	
Postal Address	
Telephone Number (Residential)	
Cellular Phone Number	

I, ______would like to seek permission to conduct Ritual Slaughter

in terms of Regulation R. 677 of the Abattoir Hygiene Act 1992 (Act No. 121 of 1992) -

Relating to Exemption of Certain Categories of Persons from Section 3(1) of the said Act.

The ritual slaughter will take place at the following physical address:

On the (date)

Date	Type of Animal	Number to be slaughtered

Signature of Applicant: _____

RITUAL SLAUGHTER PERMIT (ANNEXURE: 5 B)

Name and Address of Applicant

Date:

Dear Sir/Madam,

PERMIT TO CONDUCT RITUAL SLAUGHTER ON PREMISES:

Your	application	for	а	Ritual	Slaughter	Permit	dated
refers:							

In reply thereto, you are advised that in terms of Regulation R.677 of the Abattoir Hygiene Act

1992 (Act No. 121 of 1992) – Relating to Exemption of Certain Categories of Persons from Section 3(1) of the Act, this department raises no objection to your request to slaughter as per detailed below:

Date	Type of Animal	Number to be slaughtered

This exemption is valid for _____ (date/s) only.

Furthermore this approval is granted subject to:

- 1. The conditions as listed in the attached bylaws being adhered to, paying particular attention to Chapter 22, Section 126(h) which states that animals shall not be brought onto the premises more than 24 hours prior to the event;
- 2. The animals being kept so as not to give rise to any nuisance to any persons residing on the above premises or the surrounding neighborhood in terms of Section 126 (i) of the bylaws.

Your attention is drawn to Section 3(b) of the abovementioned regulation which states that a person who slaughters animals under this exemption shall obtain prior permission thereto from the owner, tenant or person in control of the land where such slaughtering occurs if the person who performs the slaughtering is not the owner, tenant or person in control of the relevant land.

ENVIRONMENTAL HEALTH PRACTITIONER

APPLICATION FORM FOR A CERTIFICATE OF ACCEPTABILITY FOR FOOD PREMISES

PARTICULARS OF APPLICANT

FULL NAME	:
Capamunicipal	: (e.g. : Owner, Managing Director, Secretary, Manager, Agent, Attorney)
Postal Address :	
Email Address	:
TELEPHONE NO.	: Date :

FOR ATTENTION : ENVIRONMENTAL HEALTH SECTION

OWNER'S FULL NAME IN WHOSE NAME THE CERTIFICATE OF ACCEPTABILITY MUST BE ISSUED:-	I.D. NUMBER:-

Application is hereby made in terms of Section 3(3) of Regulation R962 - Regulations Governing General Hygiene Requirements for food premises and the transport of food to the Municipality for a Certificate of Acceptability and in support of the application hereby provide the following particulars:-

A. OWNER OF BUSINESS

Postal Address :		
RESIDENTIAL ADDRESS		
	Business :	Residential :
TELEPHONE NUMBERS :		

B. PARTICULARS OF FOOD PREMISES

TRADE NAME OF FOOD	
PREMISES : (IF ANY)	
Address :	
TYPE OF FOOD PREMISES	
(E.G. BUILDING, VEHICLE,	
STALL)	

ADDRESS WHERE THE FOOD PREMISES IS SITUATED:-


.....

If the following are not situated on the food premises, note the address or describe the location thereof:-

	ADDRESS
A) SANITARY (LATRINE) FACILITIES	
B) CLEANING FACILITIES (WASH-BASINS FOR EQUIPMENT)	
C) HAND-WASHING FACILITIES	
D) STORAGE FACILITIES FOR FOOD / FACILITIES	
E) PREPARATION PREMISES	

C. FOOD CATEGORY

List and describe the food items or the nature of type of food involved:-



D. NATURE OF HANDLING

List and describe what your activities will entail (e.g. preparation or packing and processing):-

E. STAFF

NUMBER PERSONS EMPLOYED OR TO BE EMPLOYED

Men	
-----	--

Women

F. PARTICULARS OF EXEMPTION BEING APPLIED FOR - [Regulation 152 (1)]

WNER'S SIGNATURE:

COMMENTS:-

ENVIRONMENTAL HEALTH PRACTITIONER

.....

Name :	Date :

SENIOR ENVIRONMENTAL HEALTH PRACTITIONER

ENVIRONMENTAL MANAGER

Name :	Date :

For office use

File:

Municipality Resolution:

Provincial Gazette Number

Local Authority Notice Number

ADMISSION OF GUILTY IN TERMS OF CRIMINAL PROCEDURE ACT (ACT NO. 51 OF 1977) AS AMANDED

REGULATIONS UNDER THE HEALTH ACT, 1977 (ACT NO. 63 OF 1977) GOVERNMENT NOTICE R918 OF 1999

Certificate of Acceptability

3 (i)	handling food on food premises in respect of which no of acceptability R200-00	valid certificate
3 (i) (b)	contravening restriction contained in the certificate of	acceptability R150-00
7.	Failure to display certificate of acceptability for the info public.	ormation of the R150-00
8.	Failure within 30 days, to inform Zululand District Mun persons in charge of food premises has been replaced	icipality, that R200-00
9(a)	transferring certificate of acceptability from one person person	n to another R200-00
9(b)	handling food in a nature not set out in the application certificate of acceptability	for the R200-00
10.	Making unauthorized changes on the certificate of acce	eptability
		R100-00

STANDARD AND REQUIREMENTS FOR FOOD PREMISES

5(i) handling food on food premises that do not meet the requirements of regulation 6 of the regulations under the Health Act, 1977 (Act No. 63 of 1977) R200-00

5(2) (a)		premises are of such location, design and construc e health hazard	tion that R150-00
5(2) (b)		premises are in such a manner that food cannot be nically	e handled R200-00
5(3) (a)	of flo	or surfaces of walls or ceiling, or roofs without ceili ors have open joints, are rusted, toxic, not cleanabl bent material and not dust proof	-
5(3) (b) (i) (a	aa)	room of food premises not ventilated by means of ventilation	f natural R200-00
5(3) (b) (ii) (aa)	unobstructed transparent surface in the external v admits daylight has an area less than 10% of the fl room R100	oor area of the
5(3) (e) (i)		no wash up facility with hot or warm and cold wa cleansing of facilities	ater for the R200-00
5(3) (c) (ii)		food premises not rodent proof	R100-00
5(3) (c) (iii)		food premises not provided with means of preven flies	ting access of R100-00
5(3) (e) (iv)		waste-water disposal system not approved by Zule Municipality	uland District R150-00
5(3) (d) (i)		failure to provide the number of sanitary facilities annexure "C" of the regulation under the Health A of 1977) dated 30 July 1999	-
5(3) (d) (ii)		failure to provide hand-washing facilities and hot a water, together with soap and disposable hand dr	
			R150-00
5 (3) (d) (iii)		failure to provide refuse containers with close fitti	ing lids
			R200-00

212 No. 2166	PROVINCIAL GAZETTE, 20 FEBRUARY 2020	
5(3) (d) (v)	failure to provide changing area for the clothes	R100-00
5(3) (d) (vi)	failure to provide adequate supply of water on foc	od premises
		R150-00
5(3) (e)	for allowing direct communication with food hand room in which gas, fumes, dust, offensive odors is	-
		R200-00
5(3) (f)	allowing direct communication between food han a room in which a latrine or urinal is situated	dling room and R200-00
6(i)	handling unwrapped food on a surface of a table, basin which is not rust-proof, toxic and absorbent has open joints R200	material, that
6(2)	using surface of a table, counter, crockery, cutlery food handling which are not clean	and basins for R100-00
6(3) (a)	failure to store item or utensils which are for singl dust-free container	e use only in a R150-00
6(3) (b)	using utensils or items which are for single use, me	ore than once
		R150-00
6(4) (a)	allowing the surface of an unclean table, counter of come into contact with food for the first time duri shift	
6(4) (b)	failure to wash and clean surface of a table, count and when necessary, during and immediately afte R150	r handling food
6(5) (a)	failure to provide chilling and freezer facility used displaying perishable food	for storing and R200-00

6(5) (b) failure to provide heating apparatus used for storing, displaying or transporting heated perishable food a thermometer reflecting the degree of heating R200-00

STANDARD AND REQUIREMENTS FOR FOOD CONTAINERS

7(i) (a)	selling canned food in a container which bulges wh side is pressed	en the other R200-00
7(i) (b)	selling canned food in a container which is blown	R200-00
7(i) (c)	selling canned food in a container which is rusted of that leaks or has become unsealed	or damaged or R200-00
7(2)	selling food in a container which is unclean, has to or any other substance liable to contaminate or sp R200-00	
7 (3)	packing, pre-packed food in a container which is no and liquid proof	ot dustproof R200-00
7 (4)	failure to pack perishable food to be consumed aw premises in a container that protects it against con	-

R100-00

STANDARDS AND REQUIREMENTS FOR THE DISPLAY, STORAGE AND TEMPERATURE OF FOOD

- 8(i) displaying or storing food in direct contact with the floor or ground surface R100-00
- 8(2) keeping shelf or display case used for storing food unclean and not free from dust R100-00

No.	transport Department: Transport Province of KwaZulu-Natal		GAZETTE LGKZNG41-2020-JAN REGION: ALL
1)	Application Number: APP0084337	2)	Gazette Number: LGKZNG41-2020-JAN
3)	Applicant: SL DLAMINI ID NO. 8607305661088 Association: NOT AVAILABLE	4)	Applicant Address: P O BOX 50142 OSIZWENI KWAZULU-NATAL 2952
5)	Existing Licence Holder: NOT APPLICABLE ID NO. NOT APPLICABLE	6)	Existing Licence Holder Address: NOT APPLICABLE
7)	Type of application: NEW OPERATING LICENCE	8)	Operating Licence Number: NOTAVAILABLE
9)	Vehicle Type: METERED TAXI	10)	1 X 0-8 (SEATED) + 0 (STANDING)
11)	Region: AMAJUBA		
12.1	KZPRERC2705302 - derpart from a1452 to arranged pickup po	oint within a 50 kilometer radi	us and return.

2		transport Department: Transport Province of KwaZulu-Natal		GAZETTE LGKZNG41-2020-JAN REGION: ALL
1)	Application Nun	nber: APP0084345	2)	Gazette Number: LGKZNG41-2020-JAN
3)	Applicant: AP Bl ID NO. 63022755 Association: NC	90085	4)	Applicant Address: P O BOX 52124 KWA-ZULU NATAL 2952
5)	Existing Licence ID NO. NOT APP	• Holder: NOT APPLICABLE LICABLE	6)	Existing Licence Holder Address: NOT APPLICABLE
7)	Type of applicat	ion: NEW OPERATING LICENCE	8)	Operating Licence Number: NOTAVAILABLE
9)	Vehicle Type: M	ETERED TAXI	10)	1 X 0-8 (SEATED) + 0 (STANDING)
11)	Region: AMAJUI	ЗА		
12.1	KZPRERC270564	5 - depart from a2537 to arranged pickup point within a	a 50 kilometer radiu	s and return.

No.		transport Department: Transport Province of KwaZulu-Natal		GAZETTE LGKZNG41-2020-JAN REGION: ALL	
1)	Application Nun	nber: APP0091795	2)	Gazette Number: LGKZNG41-2020-JAN	
3)	Application Number: APP0091795 Applicant: GM ZIKHALI ID NO. 6610145340089 Association: INGWAVUMA TAXI ASSOCIATION		4)	Applicant Address: P O BOX 2210 INGWAVUMA 3968	
5)	Existing Licence ID NO. NOT APP	Holder: NOT APPLICABLE	6)	Existing Licence Holder Address: NOT APPLICABLE	
7)	Type of applicat	ion: NEW OPERATING LICENCE	8)	Operating Licence Number: NOTAVAILABLE	
9)	Vehicle Type: M	INIBUS	10)	1 X 13 (SEATED) + 0 (STANDING)	
11)	Region: UMKHA	NYAKUDE			
12.1	KZPRERC272284	44 - BHAMBANANA TO JOHANNESBURG			
12.2	RETIEF, TURN R TURN LEFT TO F LEFT TO HARRIS RETURN BACK S	IGHT INTO N17 PASS ERMELO VIA TRICHARD RISSIK TURN RIGHT DE VILLIERS TO PARK CIT SON TO DE VILLIERS TO PARK CITY IN JOHANN SAME ROUTE.	VIA BETHAL N17 VIA K Y IN JOHANNESBURG NESBURG.	S NKONKONI TURN RIGHT TO N2, PASS PONGOLA PASS PIET SINROSS ALENDRA AND SPRINGS. OR TURN TO JOE SLOVO TURN LEFT TO WOLMARANS AND TURN	
	PASS MTUBATU PASSENGERS.	BA AND TURN LEFT TO R618 SUNROSH ROAD	WITH		
12.3	KZPRERC272230	05 - BHAMBANANA TO INGWAVUMA			
		IANA TAXI RANK TURN RIGHT INTO P522/1, TU UP TO INGWAVUMA TAXI RANK.	IRN LEFT P443 STRAIO	GHT PASS INGWAVUMA BRIDGE NTAMBAYENGWE, PASS QHATHA	
12.4	KZPRERC272294	42 - BHAMBANANA TO JOZINI MALL			
		IANA TAXI RANK TURN LEFT INTO P522/1 PAS E ROUTE WITH PASSENGERS PICK AND DROF		NTO P449 UP TO JOZINI MALL TAXI RANK AND RETURN BACK	
12.5		07 - BHAMBANANA TO MANYISENI			
	LEFT INTO N2 AI THIS IS THE NEV	ND TURN LEFT TO MKUZE TAXI RANK RETURN	ING BACK USING THE	PICK AND DROP TO JOZINI PICK AND DROP, NKONKONI TURN SAME ROUTE WITH PASSENGERS. Æ KILOMETERS TO MANYISENI. MASIBAMBISANE HAS GOT THE	
12.6	KZPRERC272264	18 - BHAMBANANA TO DURBAN			
		SS TONGAAT, PASS BALLITO, THEN LEFT TO F		I TURN TO N2 PASS HLUHLUWE, PASS MTUBATUBA PASS YMCA TAXI RANK AND RETURN BACK USING THE SAME ROUTE	
12.7		56 - BHAMBANANA TO JOZINI			
		IANA TAXI RANK TURN LEFT INTO P522/1 STR/ IK AND RETURN BACK USING THE SAME ROUT		INI PICK AND DROP, MSIYANE PICK AND DROP TURN RIGHT UP TO S.	
12.8	KZPRERC2722354 - BHAMBANANA TO NDUMO				
		IANA TAXI RANK TURN RIGHT INTO P522/1, TU (AND DROP STRAIGHT UP TO NDUMO TAXI R/		2 PASS MAKWAKWA PICK AND DROP TURN LEFT INTO P435	
12.9		01 - BHAMBANANA TO MSIYANE			
	FROM BHAMBANANA TAXI RANK TURN RIGHT INTO P522/1, TURN LEFT INTO P443 PASS INGWAVUMA BRIDGE, TURN LEFT INTO D850 NYAMANE PICK AND DROP PASS NYAMANE, PASS THEMBELIHLE PICK AND DROP PROCEED STRAIGHT UP TO MSIYANE TAXI RANK AND RETURN BACK WITH PASSENGER USING THE SAME ROUTE.				
12.10	KZPRERC2722403 - BHAMBANANA TO KWANGWANASE				
	AND DROP, PAS		NI ROAD PASS CIRCLE	2 PASS MAKWAKWA PICK AND DROP, PASS SKHEMELELE PICK 5 JOIN R22 STRAIGHT UP TO KWANGWANASE TAXI RANK AND	
12.11	KZPRERC272274	46 - BHAMBANANA TO EMPANGENI			
				NI TURN LEFT TO N2 PASS HLUHLUWE, PASS MTUBATUBA AND ND RETURN BACK USING THE SAME ROUTE WITH PASSENGERS.	
12.12		33 - BHAMBANANA TO EKUHLEHLENI	. ,		
	NONJINJIKAZI P	IANA TAXI RANK TURN RIGHT INTO P522/1, TU CK AND DROP PASS MBANDLENI PICK AND DI ID RETURN BACK WITH PASSENGERS USING	ROP, MANYISENI D184	ASS BRIDGE PICK AND DROP TURN RIGHT INTO D1840 22 TURN RIGHT INTO D1884 PROCEED TO EKUHLEHLENI DROP OFF	
12.13	KZPRERC27225	99 - BHAMBANANA TO SHEMULA			
				37 PICK AND DROP TURN RIGHT INTO D1836 PASS KWAMBUZI RN WITH PASSENGERS USING THE SAME ROUTE	
12.14	KZPRERC27225	50 - BHAMBANANA TO KWASHUKELA			



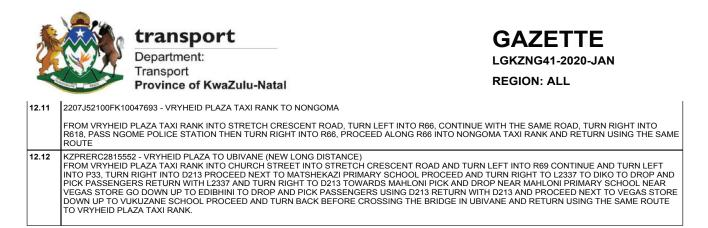
transport
Department: Transport

GAZETTE LGKZNG41-2020-JAN **REGION: ALL**

12.15 KZPRERC2722452 - BHAMBANANA TO GWALIWENI

		FROM BHAMBANANA TAXI RANK TURN RIGHT INTO P522/1, TURN LEFT INTO P443 PICK AND DROP TURN LEFT INTO D1837 PICK AND DROP PROCEED STRAIGHT TO GWALIWENI TAXI RANK AND RETURN BACK USING THE SAME ROUTE.
1	2.16	KZPRERC2722795 - BHAMBANANA TO PONGOLA
		FROM BHAMBANANA TAXI RANK TURN LEFT TO P522/1 PASS JOZINI, PASS NKONKONI TURN RIGHT TO PONGOLA AND RETURN BACK USING THE SAME ROUTE WITH PASSENGERS.
1		KZPRERC2722158 - FROM BHAMBANANA TAXI RANK TO MKUZE TURN LEFT INTO P522/1 MABHONOYINI PICK AND DROP TO JOZINI PICK AND DROP, NKONKONI TURN LEFT INTO N2 AND TURNS LEFT TO MKUZE TAXI RANK RETURNING BACK USING THE SAME ROUTE WITH PASSENGERS

	transport Department: Transport Province of KwaZulu-Natal		GAZETTE LGKZNG41-2020-JAN REGION: ALL		
1)	Application Number: APP0103440	2)	Gazette Number: LGKZNG41-2020-JAN		
3)	Applicant: LM NKOSI ID NO. 5602155543083 Association: VRYHEID TAXI ASSOCIATION	4)	Applicant Address: P O BOX 1548 VRYHEID KWAZULU NATAL		
5)	Existing Licence Holder: NOT APPLICABLE ID NO. NOT APPLICABLE	6)	3100 Existing Licence Holder Address: NOT APPLICABLE		
7) 9) 11)	Type of application: ADD AUTHORISATIONS/ROUTES Vehicle Type: MINIBUS Region: ZULULAND	8) 10)	Operating Licence Number: LGKZN0803001171 1 X 13 (SEATED) + 0 (STANDING)		
12.1	2100M12206LS10047697 - VRYHEID PLAZA TAXI RANK TO DURBAN				
	FROM VRYHEID PLAZA TAXI RANK LEFT INTO EAST STREET INTO R34 AI PASS GINGINDLOVU TILL JOIN N2 PROCEED ALONG N2, PASS BALLITO T AND TURN RIGHT INTO LEOPARD STREET THEN JOIN BEREA ROAD, COI INTO UMGENI ROAD AGAIN INTO NEW DURBAN STATION TAXI RANK AND RETURN JOURNEY: SAME AS FORWARD JOURNEY	THEN CONT	INUE ALONG THE COAST THEN TURN LEFT INTO UMGENI ROAD		
12.2	2100M12100HB10047698 - VRYHEID PLAZA TO PONGOLA				
	FROM VRYHEID PLAZA TAXI RANK INTO STRETCH CRESCENT, TURN LEI R69 THEN TURN LEFT INTO N2 AND PROCEED UNTIL REACHING PONGO RETURN JOURNEY: SAME AS FORWARD.	FT INTO R6 ILA TAXI RA	9, CONTINUE ALONG R69, PASS LOUWSBURG, CONTINUE ALONG NK, AND RETURN.		
12.3	2100M12206YW10047695 - VRYHEID PLAZA TAXI RANK TO MAHLABATHIN	11			
	FROM PLAZA TAXI RANK INTO CHURCH STREET, INTO R34 CONTINUE W TURN RIGHT INTO MAHLABATHINI THEN PROCEED TO MASHONA TAXI R				
12.4	2100M12100F510047694 - VRYHEID PLAZA TAXI RANK TO NEWCASTLE.				
	FROM VRYHEID TAXI RANK INTO CHURCH STREET, INTO R33 TURN RIGH RIGHT AND JOINING ALLEN STREET, PROCEED INTO NEWCASTLE TAXI I				
12.5	RETURN JOURNEY: SAME AS FORWARD JOURNEY. 2100M121005B10047696 - VRYHEID PLAZA TAXI RANK TO EMPANGENI				
12.5	FROM VRYHEID PLAZA TAXI RANK IN VRYHEID INTO STRETCH CRESCEN ROAD, PASS MELMOTH TURN LEFT TO NKWALINI, CONTINUE THE SAME RETURN JOURNEY: SAME AS FORWARD JOURNEY.				
12.6	2207J52207GY10121010 - VRYHEID TO NQUTHU.				
	FROM VRYHEID TAXI RANK INTO CHURCH STREET AND JOIN R34,CONTI P54,CONTINUE WITH THE SAME ROAD AND TURN LEFT INTO NOUTHU TA		THE SAME ROAD AND TURN LEFT AT BLOOD RIVER INTO		
	RETURN JOURNEY: SAME AS FORWARD JOURNEY.				
	FROM VRYHEID PLAZA TAXI RANK INTO CHURCH STREET THEN TURN L TURN RIGHT INTO P463 CONTINUE WITH THE SAME ROAD INTO EMONDI THE SAME ROAD AND TURN LEFT INTO NQUTHU TAXI RANK.				
40.7	RETURN JOURNEY SAME AS FORWARD JOURNEY.				
12.7	2207J52202DH10121011 - VRYHEID TO LADYSMITH FROM VRYHEID PLAZA TAXI RANK INTO CHURCH STREET AND JOIN R34				
	PASS GLENCOE, CONTINUE WITH THE SAME ROAD AND JOIN N11 AND C AND RETURN USING THE SAME ROUTE		WITH THE SAME ROAD UNTIL REACHING LADYSMITH TAXI RANK,		
12.8	2207J52207EP10121012 - VRYHEID TO NKANDLA.				
	FROM VRYHEID PLAZA TAXI RANK INTO CHURCH STREET, AND JOIN R34, CONTINUE WITH THE SAME ROAD AND TURN LEFT INTO P54 AT BLOODRIVER, CONTINUE WITH THE SAME ROAD PASS NQUTHU CONTINUE WITH THE SAME ROAD AND TURN RIGHT INTO FORT LUWIS, CONTINUE WITH THE SAME ROAD UNTIL NKANDLA TAXI RANK.				
12.9	RETURN JOURNEY: SAME AS FORWARD JOURNEY. 2100M12207J810047699 - VRYHEID PLAZA TO PAULPIETTERSBURG.				
12.9	FROM VRYHEID PLAZA TAXI RANK INTO STRETCH CRESCENT ROAD, TU AND TURN RIGHT INTO PAULPIETTERSBURG TAXI RANK.	IRN LEFT IN	TO R69, TURN LEFT INTO P34/4, CONTINUE WITH THE SAME ROAD		
	RETURN.				
	FROM VRYHEID PLAZA TAXI RANK, INTO CHURCH STREET, TURN RIGHT INTO EMMET STREET, JOIN R33, CONTINUE WITH THE SAME ROAD AND TURN RIGHT INTO PAULPIETTERSBURG TAXI RANK AND RETURN. RETURN JOURNEY: SAME AS FORWARD JOURNEY.				
12.10	2207J52209R300047990 - VRYHEID PLAZA TO ZUNGWINI				
	FROM VRYHEID PLAZA TAXI RANK, INTO UTRECHT STREET, CONTINUE V TURN LEFT INTO D349 TO ZUNGWINI TAXI RANK AND RETURN. CONDITION:				
	PICKING UP OR SETTING DOWN OF PASSENGERS ONLY PERMITTED AT RANKS AND AUTHORISED TAXI STOPS.				



-

2		transport Department:		GAZETTE LGKZNG41-2020-JAN
4		Transport Province of KwaZulu-Natal		REGION: ALL
1)	Application Num	iber: APP0104491	2)	Gazette Number: LGKZNG41-2020-JAN
3)	Applicant: MA K ID NO. 53062855 Association: OS		4)	Applicant Address: P.O. BOX 51961 OSIZWENI
5)	Existing Licence ID NO. NOT APP	Holder: NOT APPLICABLE LICABLE	6)	2952 Existing Licence Holder Address: NOT APPLICABLE
7)	Type of applicat	ion: ADD AUTHORISATIONS/ROUTES	8)	Operating Licence Number: LGKZN0103000247
9)	Vehicle Type: M	NIBUS	10)	1 X 13 (SEATED) + 0 (STANDING)
11)	Region: AMAJUE	3A		
12.1	FROM NEWCAST	9 - NEWCASTLE TAXI RANK TO VEREENIGING TAXI RAN 'LE TAXI RANK IN TERMINUS STREET PROCEED STRAIG 'EET TURN LEFT INTO R34 TURN LEFT INTO GENERAL H RANGE VAAL) TAXI RANK AND RETURN.	SHŤ INTO VC	ORTREKKER STREET TURN LEFT INTO KIRKLAND TURN RIGHT
12.2	FROM NEWCAST INTO ALLEN STR N11 ROAD TO EF	EET TURN LEFT ONTO N11 ROAD TO JOIN VOLKRUST E	GHT INTO VÓ ENTER TO VO	OORTREKKER STREET TURN LEFT INTO KIRKLAND TURN RIGHT DLKRUST WITH LAINGSNEK STREET AMERSFOORT ENTER WITH ET TURN LEFT INTO ENNIS STREET TURN RIGHT INTO NAUDE
12.3	FROM NEWCAST INTO ALLEN STR TOWNSHIP INTO	EET TURN LEFT TO N11 PASS CHARLESTOWN INTO LAI VAN RIEBIEK STREET AT WAKKERSTROOM TURN LEFT	GHT INTO VC NGSNEK STI I TO KRUGE	46) DORTREKKER STREET TURN LEFT INTO KIRKLAND TURN RIGHT REET AT VOLKRUST, TURN RIGHT INTO R543 PASS VUKUZAKHE R STREET INTO R543 PASS DURKES DROP (MAPOLA) INTO KERK END STREET INTO POET RETIEF TAXI RANK AND RETURN.
12.4	FROM NEWCAST	FON PROCEED STRAIGHT TURN LEFT R23 RIGHT INTO F	TREET TURI	N LEFT ALLEN STREET LEFT JOINING N11 PROCEED STRAIGHT RIGHT TO A LUTHULI STREET SOEKODIBENG STREET TO SECUNDA
12.5	FROM NEWCAST WITH LAINGSNE MARGEZON, EN STREET, TURN L	K STREET TO AMERSFOORT N11, ENTER WITH SCHOEN FER WITH R39, TURN RIGHT TO R17, TURN LEFT TO R39	NING STREE TO BETHAL WITBANK EN	KIRKLAND, TURN LEFT INTO ALLEN STREET, ENTER VOLKRUST T, TURN LEFT TO SYBRAND VAN NIEKERK STREET R39 TO , ENTER WITH R545 CHURCH STREET TURN RIGHT WITH CLER ITER PROVINCIAL STREET, TURN RIGHT TO VOORTREKKER RETURN.
12.6	FROM NEWCAST		SHT INTO VO	ORTREKKER STREET TURN LEFT INTO KIRKLAND TURN RIGHT ET TURN LEFT INTO ALEXANDRA STREET TURN RIGHT INTO

		transport Department: Transport Province of KwaZulu-Natal		GAZETTE LGKZNG41-2020-JAN REGION: ALL
1)	Application Num	nber: APP0104499	2)	Gazette Number: LGKZNG41-2020-JAN
3)	Applicant: MS N ID NO. 74071253 Association: OS		4)	Applicant Address: P.O BOX 1193 NEWCASTLE KWAZULU-NATAL 2940
5)	Existing Licence ID NO. NOT APP	• Holder: NOT APPLICABLE LICABLE	6)	Existing Licence Holder Address: NOT APPLICABLE
7)	Type of applicat	ion: ADD AUTHORISATIONS/ROUTES	8)	Operating Licence Number: LGKZN0103000371
9)	Vehicle Type: M	INIBUS	, 10)	1 X 15 (SEATED) + 0 (STANDING)
11)	Region: AMAJUE	3A	,	
12.1	 KZPRERC2794629 - NEWCASTLE TAXI RANK TO VEREENIGING TAXI RANK (ROUTE NO 44) FROM NEWCASTLE TAXI RANK IN TERMINUS STREET PROCEED STRAIGHT INTO VOORTREKKER STREET TURN LEFT INTO KIRKLAND TURN RIGHT INTO ALLEN STREET TURN LEFT INTO R34 TURN LEFT INTO GENERAL HERTZOG ROAD TURN LEFT INTO UNION STREET TURN LEFT INTO VEREENIGING (ORANGE VAAL) TAXI RANK AND RETURN. 			ORTREKKER STREET TURN LEFT INTO KIRKLAND TURN RIGHT
12.2	FROM NEWCAST INTO ALLEN STR N11 ROAD TO EF	REET TURN LEFT ONTO N11 ROAD TO JOIN VOLKRUST	GHT INTO VÓ ENTER TO VC	ORTREKKER STREET TURN LEFT INTO KIRKLAND TURN RIGHT DLKRUST WITH LAINGSNEK STREET AMERSFOORT ENTER WITH ET TURN LEFT INTO ENNIS STREET TURN RIGHT INTO NAUDE
12.3	FROM NEWCAST INTO ALLEN STR TOWNSHIP INTO	REET TURN LEFT TO N11 PASS CHARLESTOWN INTO LA VAN RIEBIEK STREET AT WAKKERSTROOM TURN LEF	GHT INTO VO NGSNEK STF T TO KRUGEI	46) ORTREKKER STREET TURN LEFT INTO KIRKLAND TURN RIGHT REET AT VOLKRUST, TURN RIGHT INTO R543 PASS VUKUZAKHE R STREET INTO R543 PASS DURKES DROP (MAPOLA) INTO KERK END STREET INTO POET RETIEF TAXI RANK AND RETURN.
12.4	FROM NEWCAST	TON PROCEED STRAIGHT TURN LEFT R23 RIGHT INTO	STREET TURN	N LEFT ALLEN STREET LEFT JOINING N11 PROCEED STRAIGHT RIGHT TO A LUTHULI STREET SOEKODIBENG STREET TO SECUNDA
12.5	FROM NEWCAST		GHT INTO VO SHOW STREE	ORTREKKER STREET TURN LEFT INTO KIRKLAND TURN RIGHT T TURN LEFT INTO ALEXANDRA STREET TURN RIGHT INTO
12.6	FROM NEWCAST WITH LAINGSNE MARGEZON, EN STREET, TURN L	K STREET TO AMERSFOORT N11, ENTER WITH SCHOE TER WITH R39, TURN RIGHT TO R17, TURN LEFT TO R3	NING STREET 9 TO BETHAL WITBANK EN	KIRKLAND, TURN LEFT INTO ALLEN STREET, ENTER VOLKRUST T, TURN LEFT TO SYBRAND VAN NIEKERK STREET R39 TO , ENTER WITH R545 CHURCH STREET TURN RIGHT WITH CLER TER PROVINCIAL STREET, TURN RIGHT TO VOORTREKKER RETURN.

		transport Department: Transport Province of KwaZulu-Natal		GAZETTE LGKZNG41-2020-JAN REGION: ALL
1)	Application Num	iber: APP0104503	2)	Gazette Number: LGKZNG41-2020-JAN
3)	Applicant: ME K ID NO. 54091455 Association: OS		4)	Applicant Address: PO BOX 10233 NEWCASTLE 2940
5)	Existing Licence ID NO. NOT APP	Holder: NOT APPLICABLE LICABLE	6)	Existing Licence Holder Address: NOT APPLICABLE
7)	Type of applicat	ion: ADD AUTHORISATIONS/ROUTES	8)	Operating Licence Number: LGKZN0103000332
9)	Vehicle Type: M	INIBUS	10)	1 X 14 (SEATED) + 0 (STANDING)
11)	Region: AMAJUE	3A		
12.1	FROM NEWCAST		IGHŤ INTO VC	O 44) ORTREKKER STREET TURN LEFT INTO KIRKLAND TURN RIGHT DAD TURN LEFT INTO UNION STREET TURN LEFT INTO
12.2	FROM NEWCAST INTO ALLEN STR N11 ROAD TO EF	EET TURN LEFT ONTO N11 ROAD TO JOIN VOLKRUST	IGHT INTO VÓ ENTER TO VO	ORTREKKER STREET TURN LEFT INTO KIRKLAND TURN RIGHT DLKRUST WITH LAINGSNEK STREET AMERSFOORT ENTER WITH ET TURN LEFT INTO ENNIS STREET TURN RIGHT INTO NAUDE
12.3	FROM NEWCAST INTO ALLEN STR TOWNSHIP INTO	EET TURN LEFT TO N11 PASS CHARLESTOWN INTO L VAN RIEBIEK STREET AT WAKKERSTROOM TURN LEI	IGHT INTO VO ANGSNEK STI FT TO KRUGE	46) ORTREKKER STREET TURN LEFT INTO KIRKLAND TURN RIGHT REET AT VOLKRUST, TURN RIGHT INTO R543 PASS VUKUZAKHE R STREET INTO R543 PASS DURKES DROP (MAPOLA) INTO KERK END STREET INTO POET RETIEF TAXI RANK AND RETURN.
12.4	FROM NEWCAST	TON PROCEED STRAIGHT TURN LEFT R23 RIGHT INTO	STREET TURI	N LEFT ALLEN STREET LEFT JOINING N11 PROCEED STRAIGHT RIGHT TO A LUTHULI STREET SOEKODIBENG STREET TO SECUNDA
12.5	FROM NEWCAST		JIGHT INTO VC	ORTREKKER STREET TURN LEFT INTO KIRKLAND TURN RIGHT T TURN LEFT INTO ALEXANDRA STREET TURN RIGHT INTO
12.6	FROM NEWCAST WITH LAINGSNE MARGEZON, EN STREET, TURN L	K STREET TO AMERSFOORT N11, ENTER WITH SCHOB TER WITH R39, TURN RIGHT TO R17, TURN LEFT TO R3	ENING STREE ⁻ 39 TO BETHAL) WITBANK EN	KIRKLAND, TURN LEFT INTO ALLEN STREET, ENTER VOLKRUST T, TURN LEFT TO SYBRAND VAN NIEKERK STREET R39 TO T, ENTER WITH R545 CHURCH STREET TURN RIGHT WITH CLER TER PROVINCIAL STREET, TURN RIGHT TO VOORTREKKER RETURN.

		transport Department: Transport Province of KwaZulu-Natal		GAZETTE LGKZNG41-2020-JAN REGION: ALL
1)	Application Nun	nber: APP0104506	2)	Gazette Number: LGKZNG41-2020-JAN
3)	Applicant: DB N ID NO. 57041802 Association: OS		4)	Applicant Address: POBOX 81131 OSIZWENI KWA-ZULU NATAL 2952
5)	Existing Licence ID NO. NOT APF	e Holder: NOT APPLICABLE PLICABLE	6)	Existing Licence Holder Address: NOT APPLICABLE
7)	Type of applicat	tion: ADD AUTHORISATIONS/ROUTES	8)	Operating Licence Number: LGKZN0103000704
9)	Vehicle Type: M	INIBUS	10)	1 X 15 (SEATED) + 0 (STANDING)
11)	Region: AMAJU	BA		
12.1	FROM NEWCAS	29 - NEWCASTLE TAXI RANK TO VEREENIGING TAXI RAI TLE TAXI RANK IN TERMINUS STREET PROCEED STRAI REET TURN LEFT INTO R34 TURN LEFT INTO GENERAL I DRANGE VAAL) TAXI RANK AND RETURN.	GHŤ INTO VC	ORTREKKER STREET TURN LEFT INTO KIRKLAND TURN RIGHT
12.2	FROM NEWCAS INTO ALLEN STE N11 ROAD TO E	REET TURN LEFT ONTO N11 ROAD TO JOIN VOLKRUST	GHT INTO VĆ ENTER TO V(OORTREKKER STREET TURN LEFT INTO KIRKLAND TURN RIGHT OLKRUST WITH LAINGSNEK STREET AMERSFOORT ENTER WITH ET TURN LEFT INTO ENNIS STREET TURN RIGHT INTO NAUDE
12.3	FROM NEWCAS INTO ALLEN STR TOWNSHIP INTO	REET TURN LEFT TO N11 PASS CHARLESTOWN INTO LA O VAN RIEBIEK STREET AT WAKKERSTROOM TURN LEF	GHT INTO VO NGSNEK ST T TO KRUGE	46) DORTREKKER STREET TURN LEFT INTO KIRKLAND TURN RIGHT REET AT VOLKRUST, TURN RIGHT INTO R543 PASS VUKUZAKHE R STREET INTO R543 PASS DURKES DROP (MAPOLA) INTO KERK END STREET INTO POET RETIEF TAXI RANK AND RETURN.
12.4	4 KZPRERC2794776 - NEWCASTLE TAXI RANK TO SECUNDA (ROUTE NO 49) FROM NEWCASTLE TAXI RANK IN TERMINUS STREET LEFT KIRKLAND STREET TURN LEFT ALLEN STREET LEFT JOINING N11 PROCEED STRAIGHT PASS STANDERTON PROCEED STRAIGHT TURN LEFT R23 RIGHT INTO R546 TURN RIGHT TO A LUTHULI STREET SOEKODIBENG STREET TO SECUND. TAXI RANK AND RETURN.			
12.5	FROM NEWCAS WITH LAINGSNE MARGEZON, EN STREET, TURN I	K STREET TO AMERSFOORT N11, ENTER WITH SCHOE TER WITH R39, TURN RIGHT TO R17, TURN LEFT TO R39	NING STREE 9 TO BETHAL WITBANK EN	KIRKLAND, TURN LEFT INTO ALLEN STREET, ENTER VOLKRUST T, TURN LEFT TO SYBRAND VAN NIEKERK STREET R39 TO ., ENTER WITH R545 CHURCH STREET TURN RIGHT WITH CLER ITER PROVINCIAL STREET, TURN RIGHT TO VOORTREKKER PRETURN.
12.6	FROM NEWCAS		GHT INTO VO SHOW STREE	OORTREKKER STREET TURN LEFT INTO KIRKLAND TURN RIGHT ET TURN LEFT INTO ALEXANDRA STREET TURN RIGHT INTO

		transport Department: Transport Province of KwaZulu-Natal		GAZETTE LGKZNG41-2020-JAN REGION: ALL
1)	Application Num	iber: APP0104510	2)	Gazette Number: LGKZNG41-2020-JAN
3)	Applicant: NA KI ID NO. 54082353 Association: OS		4)	Applicant Address: P O BOX 77162 OSIZWENI KWAZULU-NATAL 2952
5)	Existing Licence ID NO. NOT APP	Holder: NOT APPLICABLE LICABLE	6)	Existing Licence Holder Address: NOT APPLICABLE
7)	Type of applicat	ion: ADD AUTHORISATIONS/ROUTES	8)	Operating Licence Number: LGKZN0103000260
9)	Vehicle Type: M	INIBUS	10)	1 X 15 (SEATED) + 0 (STANDING)
11)	Region: AMAJUE	3A		
12.1	FROM NEWCAST	29 - NEWCASTLE TAXI RANK TO VEREENIGING TAXI RANI TLE TAXI RANK IN TERMINUS STREET PROCEED STRAIG EET TURN LEFT INTO R34 TURN LEFT INTO GENERAL HI ORANGE VAAL) TAXI RANK AND RETURN.	HŤ INTO VC	ORTREKKER STREET TURN LEFT INTO KIRKLAND TURN RIGHT
12.2	FROM NEWCAST INTO ALLEN STR N11 ROAD TO EF	EET TURN LEFT ONTO N11 ROAD TO JOIN VOLKRUST E	HT INTO VÓ NTER TO V	DORTREKKER STREET TURN LEFT INTO KIRKLAND TURN RIGHT DLKRUST WITH LAINGSNEK STREET AMERSFOORT ENTER WITH ET TURN LEFT INTO ENNIS STREET TURN RIGHT INTO NAUDE
12.3	FROM NEWCAST INTO ALLEN STR TOWNSHIP INTO	EET TURN LEFT TO N11 PASS CHARLESTOWN INTO LAN VAN RIEBIEK STREET AT WAKKERSTROOM TURN LEFT	HT INTO VO IGSNEK ST TO KRUGE	46) JORTREKKER STREET TURN LEFT INTO KIRKLAND TURN RIGHT REET AT VOLKRUST, TURN RIGHT INTO R543 PASS VUKUZAKHE R STREET INTO R543 PASS DURKES DROP (MAPOLA) INTO KERK END STREET INTO POET RETIEF TAXI RANK AND RETURN.
12.4	FROM NEWCAST	TON PROCEED STRAIGHT TURN LEFT R23 RIGHT INTO R	ÍREET TUR	N LEFT ALLEN STREET LEFT JOINING N11 PROCEED STRAIGHT RIGHT TO A LUTHULI STREET SOEKODIBENG STREET TO SECUNDA
12.5	FROM NEWCAST WITH LAINGSNE MARGEZON, EN STREET, TURN L	K STREET TO AMERSFOORT N11, ENTER WITH SCHOEN TER WITH R39, TURN RIGHT TO R17, TURN LEFT TO R39	ING STREE TO BETHAL VITBANK EN	KIRKLAND, TURN LEFT INTO ALLEN STREET, ENTER VOLKRUST T, TURN LEFT TO SYBRAND VAN NIEKERK STREET R39 TO ., ENTER WITH R545 CHURCH STREET TURN RIGHT WITH CLER ITER PROVINCIAL STREET, TURN RIGHT TO VOORTREKKER PRETURN.
12.6	FROM NEWCAST		HT INTO VO HOW STREE	OORTREKKER STREET TURN LEFT INTO KIRKLAND TURN RIGHT ET TURN LEFT INTO ALEXANDRA STREET TURN RIGHT INTO

		transport Department: Transport Province of KwaZulu-Natal		GAZETTE LGKZNG41-2020-JAN REGION: ALL
1)	Application Nun	iber: APP0104513	2)	Gazette Number: LGKZNG41-2020-JAN
3)	Applicant: SP M ID NO. 70052355 Association: OS		4)	Applicant Address: P.O BOX 4209 OSIZWENI NEWCASTLE KWAZULU- NATAL 2952
5)	Existing Licence ID NO. NOT APP	• Holder: NOT APPLICABLE LICABLE	6)	Existing Licence Holder Address: NOT APPLICABLE
7)	Type of applicat	ion: ADD AUTHORISATIONS/ROUTES	8)	Operating Licence Number: LGKZN0103000382
9)	Vehicle Type: M	INIBUS	10)	1 X 15 (SEATED) + 0 (STANDING)
11)	Region: AMAJUI	ЗА		
12.1	FROM NEWCAS	29 - NEWCASTLE TAXI RANK TO VEREENIGING TAXI RANH TLE TAXI RANK IN TERMINUS STREET PROCEED STRAIGI REET TURN LEFT INTO R34 TURN LEFT INTO GENERAL HE DRANGE VAAL) TAXI RANK AND RETURN.	HÌ INTO VO	DORTREKKER STREET TURN LEFT INTO KIRKLAND TURN RIGHT
12.2	FROM NEWCAS ¹ INTO ALLEN STR N11 ROAD TO ER	REET TURN LEFT ONTO N11 ROAD TO JOIN VOLKRUST EN	HT INTO VÓ NTER TO V	OORTREKKER STREET TURN LEFT INTO KIRKLAND TURN RIGHT OLKRUST WITH LAINGSNEK STREET AMERSFOORT ENTER WITH ET TURN LEFT INTO ENNIS STREET TURN RIGHT INTO NAUDE
12.3	FROM NEWCAS	REET TURN LEFT TO N11 PASS CHARLESTOWN INTO LAN VAN RIEBIEK STREET AT WAKKERSTROOM TURN LEFT	HT INTO VO GSNEK ST TO KRUGE	946) DORTREKKER STREET TURN LEFT INTO KIRKLAND TURN RIGHT REET AT VOLKRUST, TURN RIGHT INTO R543 PASS VUKUZAKHE R STREET INTO R543 PASS DURKES DROP (MAPOLA) INTO KERK END STREET INTO POET RETIEF TAXI RANK AND RETURN.
12.4	KZPRERC2794776 - NEWCASTLE TAXI RANK TO SECUNDA (ROUTE NO 49) FROM NEWCASTLE TAXI RANK IN TERMINUS STREET LEFT KIRKLAND STREET TURN LEFT ALLEN STREET LEFT JOINING N11 PROCEED STRAIGHT PASS STANDERTON PROCEED STRAIGHT TURN LEFT R23 RIGHT INTO R546 TURN RIGHT TO A LUTHULI STREET SOEKODIBENG STREET TO SECUNDA TAXI RANK AND RETURN.			
12.5	FROM NEWCAS WITH LAINGSNE MARGEZON, EN STREET, TURN I	K STREET TO AMERSFOORT N11, ENTER WITH SCHOEN TER WITH R39, TURN RIGHT TO R17, TURN LEFT TO R39	NG STREE TO BETHAL /ITBANK EN	KIRKLAND, TURN LEFT INTO ALLEN STREET, ENTER VOLKRUST T, TURN LEFT TO SYBRAND VAN NIEKERK STREET R39 TO ., ENTER WITH R545 CHURCH STREET TURN RIGHT WITH CLER ITER PROVINCIAL STREET, TURN RIGHT TO VOORTREKKER PRETURN.
12.6	FROM NEWCAS		HT INTO VO	DOÁTREKKER STREET TURN LEFT INTO KIRKLAND TURN RIGHT ET TURN LEFT INTO ALEXANDRA STREET TURN RIGHT INTO

		transport Department: Transport Province of KwaZulu-Natal		GAZETTE LGKZNG41-2020-JAN REGION: ALL
1)	Application Num	iber: APP0104519	2)	Gazette Number: LGKZNG41-2020-JAN
3)	Applicant: JB GU ID NO. 58060671 Association: OS		4)	Applicant Address: P O BOX 51654 OSIZWENI KWAZULU-NATAL 2952
5)	Existing Licence ID NO. NOT APP	Holder: NOT APPLICABLE LICABLE	6)	Existing Licence Holder Address: NOT APPLICABLE
7)	Type of applicat	ion: ADD AUTHORISATIONS/ROUTES	8)	Operating Licence Number: LGKZN0103000238
9)	Vehicle Type: MI	NIBUS	10)	1 X 14 (SEATED) + 0 (STANDING)
11)	Region: AMAJUE	3A		
12.1	FROM NEWCAST	9 - NEWCASTLE TAXI RANK TO VEREENIGING TAXI RAN 'LE TAXI RANK IN TERMINUS STREET PROCEED STRAIC 'EET TURN LEFT INTO R34 TURN LEFT INTO GENERAL H RANGE VAAL) TAXI RANK AND RETURN.	SHŤ INTO VC	ORTREKKER STREET TURN LEFT INTO KIRKLAND TURN RIGHT
12.2	FROM NEWCAST INTO ALLEN STR N11 ROAD TO EF	EET TURN LEFT ONTO N11 ROAD TO JOIN VOLKRUST E	GHT INTO VÓ	DORTREKKER STREET TURN LEFT INTO KIRKLAND TURN RIGHT DLKRUST WITH LAINGSNEK STREET AMERSFOORT ENTER WITH ET TURN LEFT INTO ENNIS STREET TURN RIGHT INTO NAUDE
12.3	FROM NEWCAST INTO ALLEN STR TOWNSHIP INTO	EET TURN LEFT TO N11 PASS CHARLESTOWN INTO LA VAN RIEBIEK STREET AT WAKKERSTROOM TURN LEFT	GHT INTO VC NGSNEK STI T TO KRUGE	46) JORTREKKER STREET TURN LEFT INTO KIRKLAND TURN RIGHT REET AT VOLKRUST, TURN RIGHT INTO R543 PASS VUKUZAKHE R STREET INTO R543 PASS DURKES DROP (MAPOLA) INTO KERK END STREET INTO POET RETIEF TAXI RANK AND RETURN.
12.4	FROM NEWCAST	FON PROCEED STRAIGHT TURN LEFT R23 RIGHT INTO F	TREET TURI	N LEFT ALLEN STREET LEFT JOINING N11 PROCEED STRAIGHT RIGHT TO A LUTHULI STREET SOEKODIBENG STREET TO SECUNDA
12.5	FROM NEWCAST WITH LAINGSNE MARGEZON, EN STREET, TURN L	K STREET TO AMERSFOORT N11, ENTER WITH SCHOEN FER WITH R39, TURN RIGHT TO R17, TURN LEFT TO R39	NING STREE TO BETHAL WITBANK EN	KIRKLAND, TURN LEFT INTO ALLEN STREET, ENTER VOLKRUST T, TURN LEFT TO SYBRAND VAN NIEKERK STREET R39 TO ., ENTER WITH R545 CHURCH STREET TURN RIGHT WITH CLER ITER PROVINCIAL STREET, TURN RIGHT TO VOORTREKKER RETURN.
12.6	FROM NEWCAST		HT INTO VO	OORTREKKER STREET TURN LEFT INTO KIRKLAND TURN RIGHT ET TURN LEFT INTO ALEXANDRA STREET TURN RIGHT INTO

		transport Department: Transport Province of KwaZulu-Natal		GAZETTE LGKZNG41-2020-JAN REGION: ALL
1)	Application Nun	nber: APP0104521	2)	Gazette Number: LGKZNG41-2020-JAN
3)	Applicant: T.D K ID NO. 73091954 Association: OS		4)	Applicant Address: P.O. BOX 1840 MADADENI NEWCASTLE KWA-ZULU NATAL 2951
5)	Existing Licence ID NO. NOT APF	e Holder: NOT APPLICABLE PLICABLE	6)	Existing Licence Holder Address: NOT APPLICABLE
7)	Type of applicat	ion: ADD AUTHORISATIONS/ROUTES	8)	Operating Licence Number: LGKZN0103000265
9)	Vehicle Type: M		10)	1 X 15 (SEATED) + 0 (STANDING)
11)	Region: AMAJU			
12.1	FROM NEWCAS	29 - NEWCASTLE TAXI RANK TO VEREENIGING TAXI RAN TLE TAXI RANK IN TERMINUS STREET PROCEED STRAIG REET TURN LEFT INTO R34 TURN LEFT INTO GENERAL H ORANGE VAAL) TAXI RANK AND RETURN.	HT INTO VO	ORTREKKER STREET TURN LEFT INTO KIRKLAND TURN RIGHT
12.2	FROM NEWCAS INTO ALLEN STE N11 ROAD TO E	REET TURN LEFT ONTO N11 ROAD TO JOIN VOLKRUST E	HT INTO VO	OORTREKKER STREET TURN LEFT INTO KIRKLAND TURN RIGHT OLKRUST WITH LAINGSNEK STREET AMERSFOORT ENTER WITH ET TURN LEFT INTO ENNIS STREET TURN RIGHT INTO NAUDE
12.3	FROM NEWCAS INTO ALLEN STR TOWNSHIP INTO	REET TURN LEFT TO N11 PASS CHARLESTOWN INTO LAN VAN RIEBIEK STREET AT WAKKERSTROOM TURN LEFT	HT INTO VO NGSNEK ST TO KRUGE	46) JORTREKKER STREET TURN LEFT INTO KIRKLAND TURN RIGHT REET AT VOLKRUST, TURN RIGHT INTO R543 PASS VUKUZAKHE R STREET INTO R543 PASS DURKES DROP (MAPOLA) INTO KERK END STREET INTO POET RETIEF TAXI RANK AND RETURN.
12.4	KZPRERC2794776 - NEWCASTLE TAXI RANK TO SECUNDA (ROUTE NO 49) FROM NEWCASTLE TAXI RANK IN TERMINUS STREET LEFT KIRKLAND STREET TURN LEFT ALLEN STREET LEFT JOINING N11 PROCEED STRAIGHT PASS STANDERTON PROCEED STRAIGHT TURN LEFT R23 RIGHT INTO R546 TURN RIGHT TO A LUTHULI STREET SOEKODIBENG STREET TO SECUNDA TAXI RANK AND RETURN.			
12.5	FROM NEWCAS WITH LAINGSNE MARGEZON, EN STREET, TURN I	K STREET TO AMERSFOORT N11, ENTER WITH SCHOEN TER WITH R39, TURN RIGHT TO R17, TURN LEFT TO R39	ING STREE TO BETHAL VITBANK EN	KIRKLAND, TURN LEFT INTO ALLEN STREET, ENTER VOLKRUST T, TURN LEFT TO SYBRAND VAN NIEKERK STREET R39 TO , ENTER WITH R545 CHURCH STREET TURN RIGHT WITH CLER ITER PROVINCIAL STREET, TURN RIGHT TO VOORTREKKER RETURN.
12.6	FROM NEWCAS		HT INTO VO	OORTREKKER STREET TURN LEFT INTO KIRKLAND TURN RIGHT ET TURN LEFT INTO ALEXANDRA STREET TURN RIGHT INTO

		transport Department: Transport Province of KwaZulu-Natal		GAZETTE LGKZNG41-2020-JAN REGION: ALL
1)	Application Nun	nber: APP0104526	2)	Gazette Number: LGKZNG41-2020-JAN
3)	Applicant: MO M ID NO. 74091859 Association: OS		4)	Applicant Address: P O BOX 50116 OSIZWENI NEWCASTLE KWAZULU NATAL
5)	Existing Licence ID NO. NOT APP	Holder: NOT APPLICABLE	6)	2952 Existing Licence Holder Address: NOT APPLICABLE
7)	Type of applicat	ion: ADD AUTHORISATIONS/ROUTES	8)	Operating Licence Number: LGKZN0103000790
9)	Vehicle Type: M	INIBUS	10)	1 X 15 (SEATED) + 0 (STANDING)
11)	Region: AMAJU	ЗА		
12.1	FROM NEWCAS	29 - NEWCASTLE TAXI RANK TO VEREENIGING TAXI RANK FLE TAXI RANK IN TERMINUS STREET PROCEED STRAIGH REET TURN LEFT INTO R34 TURN LEFT INTO GENERAL HEI DRANGE VAAL) TAXI RANK AND RETURN.	IÌ INTO VO	OORTREKKER STREET TURN LEFT INTO KIRKLAND TURN RIGHT
12.2	FROM NEWCAS INTO ALLEN STR N11 ROAD TO EI	REET TURN LEFT ONTO N11 ROAD TO JOIN VOLKRUST EN	IT INTO VO	OORTREKKER STREET TURN LEFT INTO KIRKLAND TURN RIGHT DLKRUST WITH LAINGSNEK STREET AMERSFOORT ENTER WITH ET TURN LEFT INTO ENNIS STREET TURN RIGHT INTO NAUDE
12.3	FROM NEWCAS	REET TURN LEFT TO N11 PASS CHARLESTOWN INTO LANC VAN RIEBIEK STREET AT WAKKERSTROOM TURN LEFT T	IT INTO VO GSNEK ST FO KRUGE	946) DORTREKKER STREET TURN LEFT INTO KIRKLAND TURN RIGHT REET AT VOLKRUST, TURN RIGHT INTO R543 PASS VUKUZAKHE R STREET INTO R543 PASS DURKES DROP (MAPOLA) INTO KERK END STREET INTO POET RETIEF TAXI RANK AND RETURN.
12.4	.4 KZPRERC2794776 - NEWCASTLE TAXI RANK TO SECUNDA (ROUTE NO 49) FROM NEWCASTLE TAXI RANK IN TERMINUS STREET LEFT KIRKLAND STREET TURN LEFT ALLEN STREET LEFT JOINING N11 PROCEED STRAIGHT PASS STANDERTON PROCEED STRAIGHT TURN LEFT R23 RIGHT INTO R546 TURN RIGHT TO A LUTHULI STREET SOEKODIBENG STREET TO SECUNDA TAXI RANK AND RETURN.			
12.5	FROM NEWCAS WITH LAINGSNE MARGEZON, EN STREET, TURN I	K STREET TO AMERSFOORT N11, ENTER WITH SCHOENIN TER WITH R39, TURN RIGHT TO R17, TURN LEFT TO R39 T	NG STREE O BETHAL TBANK EN	KIRKLAND, TURN LEFT INTO ALLEN STREET, ENTER VOLKRUST T, TURN LEFT TO SYBRAND VAN NIEKERK STREET R39 TO ., ENTER WITH R545 CHURCH STREET TURN RIGHT WITH CLER ITER PROVINCIAL STREET, TURN RIGHT TO VOORTREKKER PRETURN.
12.6	FROM NEWCAS		IT INTO VO	OORTREKKER STREET TURN LEFT INTO KIRKLAND TURN RIGHT ET TURN LEFT INTO ALEXANDRA STREET TURN RIGHT INTO

	transport Department: Transport Province of KwaZulu-Natal		GAZETTE LGKZNG41-2020-JAN REGION: ALL
1)	Application Number: APP0104527	2)	Gazette Number: LGKZNG41-2020-JAN
3)	Applicant: MO MBONANE ID NO. 7409185943087 Association: OSIZWENI UTRECHT B.TAXI ASSOCIAT	4) ON	Applicant Address: P O BOX 50116 OSIZWENI NEWCASTLE KWAZULU NATAL
5)	Existing Licence Holder: NOT APPLICABLE ID NO. NOT APPLICABLE	6)	2952 Existing Licence Holder Address: NOT APPLICABLE
7)	Type of application: ADD AUTHORISATIONS/ROUTES	8)	Operating Licence Number: LGKZN0103001007
9)	Vehicle Type: MINIBUS	10)	1 X 15 (SEATED) + 0 (STANDING)
11)	Region: AMAJUBA		
12.1	KZPRERC2794629 - NEWCASTLE TAXI RANK TO VEREENI FROM NEWCASTLE TAXI RANK IN TERMINUS STREET PR INTO ALLEN STREET TURN LEFT INTO R34 TURN LEFT IN VEREENIGING (ORANGE VAAL) TAXI RANK AND RETURN.	DCEED STRAIGHT INTO VO	OORTREKKER STREET TURN LEFT INTO KIRKLAND TURN RIGHT
12.2	FROM NEWCASTLE TAXI RANK IN TERMINUS STREET PRO INTO ALLEN STREET TURN LEFT ONTO N11 ROAD TO JOI	DCEED STRAIGHT INTO VO N VOLKRUST ENTER TO V GHT INTO JOUBERT STRE	OORTREKKER STREET TURN LEFT INTO KIRKLAND TURN RIGHT OLKRUST WITH LAINGSNEK STREET AMERSFOORT ENTER WITH ET TURN LEFT INTO ENNIS STREET TURN RIGHT INTO NAUDE
12.3	FROM NEWCASTLE TAXI RANK IN TERMINUS STREET PR INTO ALLEN STREET TURN LEFT TO N11 PASS CHARLES TOWNSHIP INTO VAN RIEBIEK STREET AT WAKKERSTRO	DCEED STRAIGHT INTO VO OWN INTO LANGSNEK ST DM TURN LEFT TO KRUGE	46) JORTREKKER STREET TURN LEFT INTO KIRKLAND TURN RIGHT REET AT VOLKRUST, TURN RIGHT INTO R543 PASS VUKUZAKHE R STREET INTO R543 PASS DURKES DROP (MAPOLA) INTO KERK END STREET INTO POET RETIEF TAXI RANK AND RETURN.
12.4		T KIRKLAND STREET TUR	N LEFT ALLEN STREET LEFT JOINING N11 PROCEED STRAIGHT RIGHT TO A LUTHULI STREET SOEKODIBENG STREET TO SECUNDA
12.5	FROM NEWCASTLE TAXI RANK EXIT WITH VOORTREKKEF WITH LAINGSNEK STREET TO AMERSFOORT N11, ENTER MARGEZON, ENTER WITH R39, TURN RIGHT TO R17, TUR	WITH SCHOENING STREE N LEFT TO R39 TO BETHAL IAL ROAD TO WITBANK EN	KIRKLAND, TURN LEFT INTO ALLEN STREET, ENTER VOLKRUST T, TURN LEFT TO SYBRAND VAN NIEKERK STREET R39 TO , ENTER WITH R545 CHURCH STREET TURN RIGHT WITH CLER ITER PROVINCIAL STREET, TURN RIGHT TO VOORTREKKER PRETURN.
12.6	FROM NEWCASTLE TAXI RANK IN TERMINUS STREET PRI	DCEED STRAIGHT INTO VO	OORTREKKER STREET TURN LEFT INTO KIRKLAND TURN RIGHT ET TURN LEFT INTO ALEXANDRA STREET TURN RIGHT INTO

		transport Department: Transport Province of KwaZulu-Natal		GAZETTE LGKZNG41-2020-JAN REGION: ALL
1)	Application Num	nber: APP0104534	2)	Gazette Number: LGKZNG41-2020-JAN
3)	Applicant: JI ML ID NO. 63020954 Association: OS		4)	Applicant Address: P.O BOX 50632 OSIZWENI 2952
5)	Existing Licence ID NO. NOT APP	• Holder: NOT APPLICABLE LICABLE	6)	Existing Licence Holder Address: NOT APPLICABLE
7)	Type of applicat	ion: ADD AUTHORISATIONS/ROUTES	8)	Operating Licence Number: LGKZN0103000411
9)	Vehicle Type: M	INIBUS	10)	1 X 15 (SEATED) + 0 (STANDING)
11)	Region: AMAJUE	3A		
12.1	FROM NEWCAST		RAIGHŤ INTO VC	O 44) ORTREKKER STREET TURN LEFT INTO KIRKLAND TURN RIGHT JAD TURN LEFT INTO UNION STREET TURN LEFT INTO
12.2	FROM NEWCAST INTO ALLEN STR N11 ROAD TO ER	REET TURN LEFT ONTO N11 ROAD TO JOIN VOLKRUS	AIGHT INTO VO	ORTREKKER STREET TURN LEFT INTO KIRKLAND TURN RIGHT DLKRUST WITH LAINGSNEK STREET AMERSFOORT ENTER WITH ET TURN LEFT INTO ENNIS STREET TURN RIGHT INTO NAUDE
12.3	FROM NEWCAST INTO ALLEN STR TOWNSHIP INTO	REET TURN LEFT TO N11 PASS CHARLESTOWN INTO VAN RIEBIEK STREET AT WAKKERSTROOM TURN L	AIGHT INTO VC LANGSNEK STE EFT TO KRUGE	46) ORTREKKER STREET TURN LEFT INTO KIRKLAND TURN RIGHT REET AT VOLKRUST, TURN RIGHT INTO R543 PASS VUKUZAKHE R STREET INTO R543 PASS DURKES DROP (MAPOLA) INTO KERK END STREET INTO POET RETIEF TAXI RANK AND RETURN.
12.4	FROM NEWCAST	TON PROCEED STRAIGHT TURN LEFT R23 RIGHT IN1	D STREET TURI	N LEFT ALLEN STREET LEFT JOINING N11 PROCEED STRAIGHT RIGHT TO A LUTHULI STREET SOEKODIBENG STREET TO SECUNDA
12.5	FROM NEWCAST WITH LAINGSNE MARGEZON, EN STREET, TURN L	K STREET TO AMERSFOORT N11, ENTER WITH SCHO TER WITH R39, TURN RIGHT TO R17, TURN LEFT TO	DENING STREE R39 TO BETHAL FO WITBANK EN	KIRKLAND, TURN LEFT INTO ALLEN STREET, ENTER VOLKRUST T, TURN LEFT TO SYBRAND VAN NIEKERK STREET R39 TO , ENTER WITH R545 CHURCH STREET TURN RIGHT WITH CLER TER PROVINCIAL STREET, TURN RIGHT TO VOORTREKKER RETURN.
12.6	FROM NEWCAST		AIGHT INTO VO	ORTREKKER STREET TURN LEFT INTO KIRKLAND TURN RIGHT

		transport Department: Transport Province of KwaZulu-Natal		GAZETTE LGKZNG41-2020-JAN REGION: ALL
1)	Application Nun	nber: APP0104538	2)	Gazette Number: LGKZNG41-2020-JAN
3)	Applicant: MO M ID NO. 74091859 Association: OS		4)	Applicant Address: P O BOX 50116 OSIZWENI NEWCASTLE KWAZULU NATAL
5)	Existing Licence ID NO. NOT APP	e Holder: NOT APPLICABLE PLICABLE	6)	2952 Existing Licence Holder Address: NOT APPLICABLE
7)	Type of applicat	tion: ADD AUTHORISATIONS/ROUTES	8)	Operating Licence Number: LGKZN0103001010
9)	Vehicle Type: M	INIBUS	10)	1 X 15 (SEATED) + 0 (STANDING)
11)	Region: AMAJU	BA		
12.1	FROM NEWCAS	29 - NEWCASTLE TAXI RANK TO VEREENIGING TAXI RANK TLE TAXI RANK IN TERMINUS STREET PROCEED STRAIGH REET TURN LEFT INTO R34 TURN LEFT INTO GENERAL HEI DRANGE VAAL) TAXI RANK AND RETURN.	ΙΤ΄ ΙΝΤΟ VO	DORTREKKER STREET TURN LEFT INTO KIRKLAND TURN RIGHT
12.2	FROM NEWCAS ^T INTO ALLEN STF N11 ROAD TO EI	REET TURN LEFT ONTO N11 ROAD TO JOIN VOLKRUST EN	IT INTO VO TER TO V	DORTREKKER STREET TURN LEFT INTO KIRKLAND TURN RIGHT OLKRUST WITH LAINGSNEK STREET AMERSFOORT ENTER WITH ET TURN LEFT INTO ENNIS STREET TURN RIGHT INTO NAUDE
12.3	FROM NEWCAS	REET TURN LEFT TO N11 PASS CHARLESTOWN INTO LANC) VAN RIEBIEK STREET AT WAKKERSTROOM TURN LEFT T	IT INTO VO GSNEK ST FO KRUGE	0 46) DORTREKKER STREET TURN LEFT INTO KIRKLAND TURN RIGHT REET AT VOLKRUST, TURN RIGHT INTO R543 PASS VUKUZAKHE IR STREET INTO R543 PASS DURKES DROP (MAPOLA) INTO KERK END STREET INTO POET RETIEF TAXI RANK AND RETURN.
12.4	FROM NEWCAS	TON PROCEED STRAIGHT TURN LEFT R23 RIGHT INTO R5	REET TUR	N LEFT ALLEN STREET LEFT JOINING N11 PROCEED STRAIGHT RIGHT TO A LUTHULI STREET SOEKODIBENG STREET TO SECUNDA
12.5	FROM NEWCAS WITH LAINGSNE MARGEZON, EN STREET, TURN I	K STREET TO AMERSFOORT N11, ENTER WITH SCHOENIN TER WITH R39, TURN RIGHT TO R17, TURN LEFT TO R39 T	NG STREE O BETHAI ITBANK EN	KIRKLAND, TURN LEFT INTO ALLEN STREET, ENTER VOLKRUST T, TURN LEFT TO SYBRAND VAN NIEKERK STREET R39 TO ., ENTER WITH R545 CHURCH STREET TURN RIGHT WITH CLER JTER PROVINCIAL STREET, TURN RIGHT TO VOORTREKKER D RETURN.
12.6	FROM NEWCAS		IT INTO VO OW STRE	DORTREKKER STREET TURN LEFT INTO KIRKLAND TURN RIGHT ET TURN LEFT INTO ALEXANDRA STREET TURN RIGHT INTO

		transport Department: Transport Province of KwaZulu-Natal		GAZETTE LGKZNG41-2020-JAN REGION: ALL
1)	Application Num	nber: APP0104541	2)	Gazette Number: LGKZNG41-2020-JAN
3)	Applicant: MO M ID NO. 74091859 Association: OS		4)	Applicant Address: P O BOX 50116 OSIZWENI NEWCASTLE KWAZULU NATAL
5)	Existing Licence ID NO. NOT APP	Holder: NOT APPLICABLE	6)	2952 Existing Licence Holder Address: NOT APPLICABLE
7)	Type of applicat	ion: ADD AUTHORISATIONS/ROUTES	8)	Operating Licence Number: LGKZN0103000789
9)	Vehicle Type: M	INIBUS	10)	1 X 15 (SEATED) + 0 (STANDING)
11)	Region: AMAJUE	ЗА		
12.1	FROM NEWCAST	29 - NEWCASTLE TAXI RANK TO VEREENIGING TAXI RANK FLE TAXI RANK IN TERMINUS STREET PROCEED STRAIGH REET TURN LEFT INTO R34 TURN LEFT INTO GENERAL HEI DRANGE VAAL) TAXI RANK AND RETURN.	T INTO VO	OORTREKKER STREET TURN LEFT INTO KIRKLAND TURN RIGHT
12.2	FROM NEWCAST INTO ALLEN STR N11 ROAD TO ER	REET TURN LEFT ONTO N11 ROAD TO JOIN VOLKRUST EN	T INTO VO	OORTREKKER STREET TURN LEFT INTO KIRKLAND TURN RIGHT OLKRUST WITH LAINGSNEK STREET AMERSFOORT ENTER WITH ET TURN LEFT INTO ENNIS STREET TURN RIGHT INTO NAUDE
12.3	FROM NEWCAST INTO ALLEN STR TOWNSHIP INTO	REET TURN LEFT TO N11 PASS CHARLESTOWN INTO LANC VAN RIEBIEK STREET AT WAKKERSTROOM TURN LEFT T	T INTO VO SSNEK ST O KRUGE	946) DORTREKKER STREET TURN LEFT INTO KIRKLAND TURN RIGHT REET AT VOLKRUST, TURN RIGHT INTO R543 PASS VUKUZAKHE R STREET INTO R543 PASS DURKES DROP (MAPOLA) INTO KERK END STREET INTO POET RETIEF TAXI RANK AND RETURN.
12.4	FROM NEWCAST	TON PROCEED STRAIGHT TURN LEFT R23 RIGHT INTO R5	REET TUR	N LEFT ALLEN STREET LEFT JOINING N11 PROCEED STRAIGHT RIGHT TO A LUTHULI STREET SOEKODIBENG STREET TO SECUNDA
12.5	FROM NEWCAST WITH LAINGSNE MARGEZON, EN STREET, TURN L	K STREET TO AMERSFOORT N11, ENTER WITH SCHOENIN TER WITH R39, TURN RIGHT TO R17, TURN LEFT TO R39 T	NG STREE O BETHAL TBANK EN	KIRKLAND, TURN LEFT INTO ALLEN STREET, ENTER VOLKRUST T, TURN LEFT TO SYBRAND VAN NIEKERK STREET R39 TO ., ENTER WITH R545 CHURCH STREET TURN RIGHT WITH CLER ITER PROVINCIAL STREET, TURN RIGHT TO VOORTREKKER PRETURN.
12.6	FROM NEWCAST		T INTO VO	OORTREKKER STREET TURN LEFT INTO KIRKLAND TURN RIGHT ET TURN LEFT INTO ALEXANDRA STREET TURN RIGHT INTO

		transport Department: Transport Province of KwaZulu-Natal		GAZETTE LGKZNG41-2020-JAN REGION: ALL
1)	Application Nun	nber: APP0104544	2)	Gazette Number: LGKZNG41-2020-JAN
3)	Applicant: JI ML ID NO. 63020954 Association: OS		4)	Applicant Address: P.O BOX 50632 OSIZWENI 2952
5)	Existing Licence ID NO. NOT APP	e Holder: NOT APPLICABLE LICABLE	6)	Existing Licence Holder Address: NOT APPLICABLE
7)	Type of applicat	ion: ADD AUTHORISATIONS/ROUTES	8)	Operating Licence Number: LGKZN0103000660
9)	Vehicle Type: M	INIBUS	10)	1 X 15 (SEATED) + 0 (STANDING)
11)	Region: AMAJUI	ЗА		
12.1	FROM NEWCAS		AIGHT INTO VC	IO 44) ORTREKKER STREET TURN LEFT INTO KIRKLAND TURN RIGHT DAD TURN LEFT INTO UNION STREET TURN LEFT INTO
12.2	FROM NEWCAS ¹ INTO ALLEN STR N11 ROAD TO ER	REET TURN LEFT ONTO N11 ROAD TO JOIN VOLKRUS	AIGHT INTO VÓ T ENTER TO V	DORTREKKER STREET TURN LEFT INTO KIRKLAND TURN RIGHT DLKRUST WITH LAINGSNEK STREET AMERSFOORT ENTER WITH ET TURN LEFT INTO ENNIS STREET TURN RIGHT INTO NAUDE
12.3	FROM NEWCAS [®] INTO ALLEN STR TOWNSHIP INTO	REET TURN LEFT TO N11 PASS CHARLESTOWN INTO I VAN RIEBIEK STREET AT WAKKERSTROOM TURN LE	AIGHT INTO VO LANGSNEK ST EFT TO KRUGE	46) JORTREKKER STREET TURN LEFT INTO KIRKLAND TURN RIGHT REET AT VOLKRUST, TURN RIGHT INTO R543 PASS VUKUZAKHE R STREET INTO R543 PASS DURKES DROP (MAPOLA) INTO KERK END STREET INTO POET RETIEF TAXI RANK AND RETURN.
12.4	FROM NEWCAS	TON PROCEED STRAIGHT TURN LEFT R23 RIGHT INT	STREET TUR	N LEFT ALLEN STREET LEFT JOINING N11 PROCEED STRAIGHT RIGHT TO A LUTHULI STREET SOEKODIBENG STREET TO SECUNDA
12.5	FROM NEWCAS WITH LAINGSNE MARGEZON, EN STREET, TURN I	K STREET TO AMERSFOORT N11, ENTER WITH SCHO TER WITH R39, TURN RIGHT TO R17, TURN LEFT TO R	ENING STREE 39 TO BETHAL O WITBANK EN	KIRKLAND, TURN LEFT INTO ALLEN STREET, ENTER VOLKRUST T, TURN LEFT TO SYBRAND VAN NIEKERK STREET R39 TO , ENTER WITH R545 CHURCH STREET TURN RIGHT WITH CLER ITER PROVINCIAL STREET, TURN RIGHT TO VOORTREKKER RETURN.
12.6	FROM NEWCAS		AIGHT INTO VO NSHOW STREE	OORTREKKER STREET TURN LEFT INTO KIRKLAND TURN RIGHT ET TURN LEFT INTO ALEXANDRA STREET TURN RIGHT INTO

-

2		transport Department: Transport Province of KwaZulu-Natal		GAZETTE LGKZNG41-2020-JAN REGION: ALL
1)	Application Num	iber: APP0104546	2)	Gazette Number: LGKZNG41-2020-JAN
3)	Applicant: MA K ID NO. 53062855 Association: OS		4)	Applicant Address: P.O. BOX 51961 OSIZWENI
5)	Existing Licence ID NO. NOT APP	Holder: NOT APPLICABLE	6)	2952 Existing Licence Holder Address: NOT APPLICABLE
7)	Type of applicat	ion: ADD AUTHORISATIONS/ROUTES	8)	Operating Licence Number: LGKZN0103000249
9)	Vehicle Type: M	NIBUS	10)	1 X 14 (SEATED) + 0 (STANDING)
11)	Region: AMAJUE	3A		
12.1	FROM NEWCAST		AIGHŤ INTO VC	IO 44) ORTREKKER STREET TURN LEFT INTO KIRKLAND TURN RIGHT DAD TURN LEFT INTO UNION STREET TURN LEFT INTO
12.2	FROM NEWCAST INTO ALLEN STR N11 ROAD TO ER	EET TURN LEFT ONTO N11 ROAD TO JOIN VOLKRUST	AIGHT INTO VĆ FENTER TO VO	OORTREKKER STREET TURN LEFT INTO KIRKLAND TURN RIGHT OLKRUST WITH LAINGSNEK STREET AMERSFOORT ENTER WITH ET TURN LEFT INTO ENNIS STREET TURN RIGHT INTO NAUDE
12.3	FROM NEWCAST INTO ALLEN STR TOWNSHIP INTO	EET TURN LEFT TO N11 PASS CHARLESTOWN INTO L VAN RIEBIEK STREET AT WAKKERSTROOM TURN LE	AIGHT INTO VC ANGSNEK STI FT TO KRUGE	46) DORTREKKER STREET TURN LEFT INTO KIRKLAND TURN RIGHT REET AT VOLKRUST, TURN RIGHT INTO R543 PASS VUKUZAKHE R STREET INTO R543 PASS DURKES DROP (MAPOLA) INTO KERK END STREET INTO POET RETIEF TAXI RANK AND RETURN.
12.4	FROM NEWCAS	FON PROCEED STRAIGHT TURN LEFT R23 RIGHT INTO	STREET TURI	N LEFT ALLEN STREET LEFT JOINING N11 PROCEED STRAIGHT RIGHT TO A LUTHULI STREET SOEKODIBENG STREET TO SECUNDA
12.5	FROM NEWCAST WITH LAINGSNE MARGEZON, EN STREET, TURN L	K STREET TO AMERSFOORT N11, ENTER WITH SCHO FER WITH R39, TURN RIGHT TO R17, TURN LEFT TO R	ENING STREE 39 TO BETHAL O WITBANK EN	KIRKLAND, TURN LEFT INTO ALLEN STREET, ENTER VOLKRUST T, TURN LEFT TO SYBRAND VAN NIEKERK STREET R39 TO ., ENTER WITH R545 CHURCH STREET TURN RIGHT WITH CLER ITER PROVINCIAL STREET, TURN RIGHT TO VOORTREKKER PRETURN.
12.6	FROM NEWCAST		AIGHT INTO VO VSHOW STREE	OORTREKKER STREET TURN LEFT INTO KIRKLAND TURN RIGHT ET TURN LEFT INTO ALEXANDRA STREET TURN RIGHT INTO

		transport Department: Transport Province of KwaZulu-Natal		GAZETTE LGKZNG41-2020-JAN REGION: ALL
1)	Application Nun	nber: APP0104548	2)	Gazette Number: LGKZNG41-2020-JAN
3)	Applicant: TU TI ID NO. 64062356 Association: OS		4)	Applicant Address: P O BOX 16331 NEWCASTLE KWAZULU-NATAL
5)	Existing Licence ID NO. NOT APF	e Holder: NOT APPLICABLE PLICABLE	6)	2940 Existing Licence Holder Address: NOT APPLICABLE
7)	Type of applicat	ion: ADD AUTHORISATIONS/ROUTES	8)	Operating Licence Number: LGKZN0103000643
9)	Vehicle Type: M	INIBUS	10)	1 X 15 (SEATED) + 0 (STANDING)
11)	Region: AMAJU	ВА		
12.1	FROM NEWCAS	29 - NEWCASTLE TAXI RANK TO VEREENIGING TAXI RAN TLE TAXI RANK IN TERMINUS STREET PROCEED STRAIG REET TURN LEFT INTO R34 TURN LEFT INTO GENERAL H DRANGE VAAL) TAXI RANK AND RETURN.	GHÌ INTO VO	ORTREKKER STREET TURN LEFT INTO KIRKLAND TURN RIGHT
12.2	FROM NEWCAS INTO ALLEN STE N11 ROAD TO E	REET TURN LEFT ONTO N11 ROAD TO JOIN VOLKRUST E	HT INTO VO	OORTREKKER STREET TURN LEFT INTO KIRKLAND TURN RIGHT OLKRUST WITH LAINGSNEK STREET AMERSFOORT ENTER WITH ET TURN LEFT INTO ENNIS STREET TURN RIGHT INTO NAUDE
12.3	FROM NEWCAS INTO ALLEN STR TOWNSHIP INTO	REET TURN LEFT TO N11 PASS CHARLESTOWN INTO LA VAN RIEBIEK STREET AT WAKKERSTROOM TURN LEFT	HT INTO VC NGSNEK ST TO KRUGE	46) DORTREKKER STREET TURN LEFT INTO KIRKLAND TURN RIGHT REET AT VOLKRUST, TURN RIGHT INTO R543 PASS VUKUZAKHE R STREET INTO R543 PASS DURKES DROP (MAPOLA) INTO KERK END STREET INTO POET RETIEF TAXI RANK AND RETURN.
12.4	FROM NEWCAS	TON PROCEED STRAIGHT TURN LEFT R23 RIGHT INTO F	TREET TUR	N LEFT ALLEN STREET LEFT JOINING N11 PROCEED STRAIGHT RIGHT TO A LUTHULI STREET SOEKODIBENG STREET TO SECUNDA
12.5	FROM NEWCAS WITH LAINGSNE MARGEZON, EN STREET, TURN I	K STREET TO AMERSFOORT N11, ENTER WITH SCHOEN TER WITH R39, TURN RIGHT TO R17, TURN LEFT TO R39	IING STREE TO BETHAL VITBANK EN	KIRKLAND, TURN LEFT INTO ALLEN STREET, ENTER VOLKRUST T, TURN LEFT TO SYBRAND VAN NIEKERK STREET R39 TO , ENTER WITH R545 CHURCH STREET TURN RIGHT WITH CLER ITER PROVINCIAL STREET, TURN RIGHT TO VOORTREKKER RETURN.
12.6	FROM NEWCAS		HT INTO VO	OORTREKKER STREET TURN LEFT INTO KIRKLAND TURN RIGHT ET TURN LEFT INTO ALEXANDRA STREET TURN RIGHT INTO

	bepartment: Transport Province of KwaZulu	u-Natal		GAZETTE LGKZNG41-2020-JAN REGION: ALL
1)	Application Number: APP0104553		2)	Gazette Number: LGKZNG41-2020-JAN
3)	Applicant: TU THWALA ID NO. 6406235611087 Association: OSIZWENI UTRECHT B.TAXI	ASSOCIATION	4)	Applicant Address: P O BOX 16331 NEWCASTLE KWAZULU-NATAL
5)	Existing Licence Holder: NOT APPLICABLE ID NO. NOT APPLICABLE	E	6)	2940 Existing Licence Holder Address: NOT APPLICABLE
7)	Type of application: ADD AUTHORISATION	NS/ROUTES	8)	Operating Licence Number: LGKZN0103000626
9)	Vehicle Type: MINIBUS		10)	1 X 15 (SEATED) + 0 (STANDING)
11)	Region: AMAJUBA			
12.1		STREET PROCEED STRAIGH	Ì INTO VC	O 44) ORTREKKER STREET TURN LEFT INTO KIRKLAND TURN RIGHT DAD TURN LEFT INTO UNION STREET TURN LEFT INTO
12.2	INTO ALLEN STREET TURN LEFT ONTO N11 R	STREET PROCEED STRÀIGH ROAD TO JOIN VOLKRUST EN EET TURN RIGHT INTO JOUBE	T INTO VĆ TER TO V(ORTREKKER STREET TURN LEFT INTO KIRKLAND TURN RIGHT OLKRUST WITH LAINGSNEK STREET AMERSFOORT ENTER WITH ET TURN LEFT INTO ENNIS STREET TURN RIGHT INTO NAUDE
12.3	INTO ALLEN STREET TURN LEFT TO N11 PAS TOWNSHIP INTO VAN RIEBIEK STREET AT WA	STREET PROCEED STRAIGH S CHARLESTOWN INTO LANG AKKERSTROOM TURN LEFT T	T INTO VC SSNEK STI O KRUGE	46) ORTREKKER STREET TURN LEFT INTO KIRKLAND TURN RIGHT REET AT VOLKRUST, TURN RIGHT INTO R543 PASS VUKUZAKHE R STREET INTO R543 PASS DURKES DROP (MAPOLA) INTO KERK END STREET INTO POET RETIEF TAXI RANK AND RETURN.
12.4		STREET LEFT KIRKLAND STF		N LEFT ALLEN STREET LEFT JOINING N11 PROCEED STRAIGHT RIGHT TO A LUTHULI STREET SOEKODIBENG STREET TO SECUNDA
12.5	WITH LAINGSNEK STREET TO AMERSFOORT MARGEZON, ENTER WITH R39, TURN RIGHT 1	ORTREKKER STREET, TURN N11, ENTER WITH SCHOENIN TO R17, TURN LEFT TO R39 TO TO PROVINCIAL ROAD TO WI	IG STREE O BETHAL TBANK EN	KIRKLAND, TURN LEFT INTO ALLEN STREET, ENTER VOLKRUST T, TURN LEFT TO SYBRAND VAN NIEKERK STREET R39 TO , ENTER WITH R545 CHURCH STREET TURN RIGHT WITH CLER TER PROVINCIAL STREET, TURN RIGHT TO VOORTREKKER RETURN.
12.6	KZPRERC2794825 - NEWCASTLE TAXI RANK T FROM NEWCASTLE TAXI RANK IN TERMINUS INTO ALLEN STREET TURN RIGHT INTO N11 T FORBES STREET TURN RIGHT INTO QUEEN S	STREET PROCEED STRAIGH	T INTO VC	ORTREKKER STREET TURN LEFT INTO KIRKLAND TURN RIGHT TTURN LEFT INTO ALEXANDRA STREET TURN RIGHT INTO

		transport Department: Transport Province of KwaZulu-Natal		GAZETTE LGKZNG41-2020-JAN REGION: ALL
1)	Application Nun	nber: APP0104555	2)	Gazette Number: LGKZNG41-2020-JAN
3)	Applicant: TU TI ID NO. 64062356 Association: OS		4)	Applicant Address: P O BOX 16331 NEWCASTLE KWAZULU-NATAL
5)	Existing Licence ID NO. NOT APF	Holder: NOT APPLICABLE	6)	2940 Existing Licence Holder Address: NOT APPLICABLE
7)	Type of applicat	ion: ADD AUTHORISATIONS/ROUTES	8)	Operating Licence Number: LGKZN0103000661
9)	Vehicle Type: M	INIBUS	10)	1 X 15 (SEATED) + 0 (STANDING)
11)	Region: AMAJU	ЗА		
12.1	FROM NEWCAS	29 - NEWCASTLE TAXI RANK TO VEREENIGING TAXI RAN TLE TAXI RANK IN TERMINUS STREET PROCEED STRAIG REET TURN LEFT INTO R34 TURN LEFT INTO GENERAL H DRANGE VAAL) TAXI RANK AND RETURN.	SHÌ INTO VO	OORTREKKER STREET TURN LEFT INTO KIRKLAND TURN RIGHT
12.2	FROM NEWCAS INTO ALLEN STE N11 ROAD TO E	REET TURN LEFT ONTO N11 ROAD TO JOIN VOLKRUST E	ONTER TO VO	OORTREKKER STREET TURN LEFT INTO KIRKLAND TURN RIGHT OLKRUST WITH LAINGSNEK STREET AMERSFOORT ENTER WITH ET TURN LEFT INTO ENNIS STREET TURN RIGHT INTO NAUDE
12.3	FROM NEWCAS INTO ALLEN STR TOWNSHIP INTO	REET TURN LEFT TO N11 PASS CHARLESTOWN INTO LAI) VAN RIEBIEK STREET AT WAKKERSTROOM TURN LEFT	GHT INTO VO NGSNEK ST I TO KRUGE	46) JORTREKKER STREET TURN LEFT INTO KIRKLAND TURN RIGHT REET AT VOLKRUST, TURN RIGHT INTO R543 PASS VUKUZAKHE R STREET INTO R543 PASS DURKES DROP (MAPOLA) INTO KERK END STREET INTO POET RETIEF TAXI RANK AND RETURN.
12.4	FROM NEWCAS	TON PROCEED STRAIGHT TURN LEFT R23 RIGHT INTO F	TREET TUR	N LEFT ALLEN STREET LEFT JOINING N11 PROCEED STRAIGHT RIGHT TO A LUTHULI STREET SOEKODIBENG STREET TO SECUNDA
12.5	FROM NEWCAS WITH LAINGSNE MARGEZON, EN STREET, TURN I	K STREET TO AMERSFOORT N11, ENTER WITH SCHOEN TER WITH R39, TURN RIGHT TO R17, TURN LEFT TO R39	NING STREE TO BETHAL WITBANK EN	KIRKLAND, TURN LEFT INTO ALLEN STREET, ENTER VOLKRUST T, TURN LEFT TO SYBRAND VAN NIEKERK STREET R39 TO , ENTER WITH R545 CHURCH STREET TURN RIGHT WITH CLER ITER PROVINCIAL STREET, TURN RIGHT TO VOORTREKKER PRETURN.
12.6	FROM NEWCAS		HT INTO VO	OORTREKKER STREET TURN LEFT INTO KIRKLAND TURN RIGHT ET TURN LEFT INTO ALEXANDRA STREET TURN RIGHT INTO

		transport Department: Transport Province of KwaZulu-Natal		GAZETTE LGKZNG41-2020-JAN REGION: ALL
1)	Application Num	iber: APP0104556	2)	Gazette Number: LGKZNG41-2020-JAN
3)	Applicant: TU TH ID NO. 64062356 Association: OS		4)	Applicant Address: P O BOX 16331 NEWCASTLE KWAZULU-NATAL
5)	Existing Licence ID NO. NOT APP	B Holder: NOT APPLICABLE	6)	2940 Existing Licence Holder Address: NOT APPLICABLE
7)	Type of applicat	ion: ADD AUTHORISATIONS/ROUTES	8)	Operating Licence Number: LGKZN0103000831
9)	Vehicle Type: M	INIBUS	10)	1 X 15 (SEATED) + 0 (STANDING)
11)	Region: AMAJUE	ЗА		
12.1	FROM NEWCAST	29 - NEWCASTLE TAXI RANK TO VEREENIGING TAXI RANK TLE TAXI RANK IN TERMINUS STREET PROCEED STRAIGH REET TURN LEFT INTO R34 TURN LEFT INTO GENERAL HE DRANGE VAAL) TAXI RANK AND RETURN.	HÌ INTO VO	ORTREKKER STREET TURN LEFT INTO KIRKLAND TURN RIGHT
12.2	FROM NEWCAST INTO ALLEN STR N11 ROAD TO ER	REET TURN LEFT ONTO N11 ROAD TO JOIN VOLKRUST EN	HT INTO VÓ NTER TO V	OORTREKKER STREET TURN LEFT INTO KIRKLAND TURN RIGHT OLKRUST WITH LAINGSNEK STREET AMERSFOORT ENTER WITH ET TURN LEFT INTO ENNIS STREET TURN RIGHT INTO NAUDE
12.3	FROM NEWCAST INTO ALLEN STR TOWNSHIP INTO	REET TURN LEFT TO N11 PASS CHARLESTOWN INTO LAN VAN RIEBIEK STREET AT WAKKERSTROOM TURN LEFT	HT INTO VO GSNEK ST TO KRUGE	46) ORTREKKER STREET TURN LEFT INTO KIRKLAND TURN RIGHT REET AT VOLKRUST, TURN RIGHT INTO R543 PASS VUKUZAKHE R STREET INTO R543 PASS DURKES DROP (MAPOLA) INTO KERK END STREET INTO POET RETIEF TAXI RANK AND RETURN.
12.4	FROM NEWCAST	TON PROCEED STRAIGHT TURN LEFT R23 RIGHT INTO R	REET TUR	N LEFT ALLEN STREET LEFT JOINING N11 PROCEED STRAIGHT RIGHT TO A LUTHULI STREET SOEKODIBENG STREET TO SECUNDA
12.5	FROM NEWCAST WITH LAINGSNE MARGEZON, EN STREET, TURN L	K STREET TO AMERSFOORT N11, ENTER WITH SCHOENI TER WITH R39, TURN RIGHT TO R17, TURN LEFT TO R39 T	NG STREE TO BETHAL 'ITBANK EN	KIRKLAND, TURN LEFT INTO ALLEN STREET, ENTER VOLKRUST T, TURN LEFT TO SYBRAND VAN NIEKERK STREET R39 TO , ENTER WITH R545 CHURCH STREET TURN RIGHT WITH CLER ITER PROVINCIAL STREET, TURN RIGHT TO VOORTREKKER RETURN.
12.6	FROM NEWCAST	25 - NEWCASTLE TAXI RANK TO LADYSMITH TAXI RANK (F TLE TAXI RANK IN TERMINUS STREET PROCEED STRAIGH REET TURN RIGHT INTO N11 TURN RIGHT ONTO CROWSH T TURN RIGHT INTO QUEEN STREET INTO APPROVED TA	HT INTO VO	ORTREKKER STREET TURN LEFT INTO KIRKLAND TURN RIGHT ET TURN LEFT INTO ALEXANDRA STREET TURN RIGHT INTO

		transport Department: Transport Province of KwaZulu-Natal		GAZETTE LGKZNG41-2020-JAN REGION: ALL
1)	Application Nun	nber: APP0104690	2)	Gazette Number: LGKZNG41-2020-JAN
3)	Applicant: JJ NH ID NO. 58032053 Association: OS		4)	Applicant Address: P.O BOX 50332 OSIZWENI 2952
5)	Existing Licence ID NO. NOT APP	• Holder: NOT APPLICABLE LICABLE	6)	Existing Licence Holder Address: NOT APPLICABLE
7)	Type of applicat	ion: ADD AUTHORISATIONS/ROUTES	8)	Operating Licence Number: LGKZN0103000422
9)	Vehicle Type: M	INIBUS	10)	1 X 15 (SEATED) + 0 (STANDING)
11)	Region: AMAJUI	ЗА		
12.1	FROM NEWCAS		AIGHT INTO VC	IO 44) JORTREKKER STREET TURN LEFT INTO KIRKLAND TURN RIGHT JAD TURN LEFT INTO UNION STREET TURN LEFT INTO
12.2	FROM NEWCAS ¹ INTO ALLEN STR N11 ROAD TO ER	REET TURN LEFT ONTO N11 ROAD TO JOIN VOLKRUS	AIGHT INTO VO	DORTREKKER STREET TURN LEFT INTO KIRKLAND TURN RIGHT DLKRUST WITH LAINGSNEK STREET AMERSFOORT ENTER WITH ET TURN LEFT INTO ENNIS STREET TURN RIGHT INTO NAUDE
12.3	FROM NEWCAS	REET TURN LEFT TO N11 PASS CHARLESTOWN INTO) VAN RIEBIEK STREET AT WAKKERSTROOM TURN L	AIGHT INTO VO LANGSNEK STI EFT TO KRUGE	46) DORTREKKER STREET TURN LEFT INTO KIRKLAND TURN RIGHT REET AT VOLKRUST, TURN RIGHT INTO R543 PASS VUKUZAKHE R STREET INTO R543 PASS DURKES DROP (MAPOLA) INTO KERK END STREET INTO POET RETIEF TAXI RANK AND RETURN.
12.4	FROM NEWCAS	TON PROCEED STRAIGHT TURN LEFT R23 RIGHT INT	D STREET TURI	N LEFT ALLEN STREET LEFT JOINING N11 PROCEED STRAIGHT RIGHT TO A LUTHULI STREET SOEKODIBENG STREET TO SECUNDA
12.5	FROM NEWCAS WITH LAINGSNE MARGEZON, EN STREET, TURN I	K STREET TO AMERSFOORT N11, ENTER WITH SCHO TER WITH R39, TURN RIGHT TO R17, TURN LEFT TO I	DENING STREE R39 TO BETHAL O WITBANK EN	KIRKLAND, TURN LEFT INTO ALLEN STREET, ENTER VOLKRUST T, TURN LEFT TO SYBRAND VAN NIEKERK STREET R39 TO , ENTER WITH R545 CHURCH STREET TURN RIGHT WITH CLER ITER PROVINCIAL STREET, TURN RIGHT TO VOORTREKKER RETURN.
12.6	FROM NEWCAS		AIGHT INTO VO	OORTREKKER STREET TURN LEFT INTO KIRKLAND TURN RIGHT ET TURN LEFT INTO ALEXANDRA STREET TURN RIGHT INTO

2		transport Department: Transport Province of KwaZulu-Natal		GAZETTE LGKZNG41-2020-JAN REGION: ALL
1)	Application Num	nber: APP0105258	2)	Gazette Number: LGKZNG41-2020-JAN
3)	Applicant: PL N ID NO. 72040606 Association: OS		4)	Applicant Address: P O BOX 50227 OSIZWENI NEWCASTLE
5)	Existing Licence ID NO. NOT APP	Holder: NOT APPLICABLE	6)	2952 Existing Licence Holder Address: NOT APPLICABLE
7)	Type of applicat	ion: ADD AUTHORISATIONS/ROUTES	8)	Operating Licence Number: LGKZN0103000196
9)	Vehicle Type: M		10)	1 X 15 (SEATED) + 0 (STANDING)
11)	Region: AMAJUE	ЗА		
12.1	2100F62100F500	047414 - DICKS FARM (MR483) TO NEWCASTLE (TEF	RMINUS STREET	TAXI RANK)
	INTO HARDING S	RM IN OSIZWENI ALONG MR483, TURN RIGHT INTO . STREET, RIGHT INTO ALLEN STREET, LEFT INTO KIF NK NEWCASTLE AND RETURN	ALBERT WESSE KLAND STREET	LS STREET, TURN RIGHT INTO HARDWICK STREET, TURN LEFT , RIGHT INTO VOORTREKKER STREET, RIGHT INTO TERMINUS
12.2	2100F52100F500	047404 - NEWCASTLE TO NEWCASTLE (TERMINUS \$	STREET TAXI RA	NK)
	DRIVE, LEFT BO			RKLAND STREET, ONTO HATHORN STREET, LEFT PANORAMA PITAL STREET, LEFT INTO SUTHERLAND STREET, RIGHT INTO
12.3	2100F52100F500	047403 - NEWCASTLE (TERMINUS STREET TAXI RAM	NK) TO NEWCAS	TLE (KIRKLAND STREET)
		TLE TAXI RANK TERMINUS STREET, LEFT KIRKLAND T HARDWICK, LEFT ALLEN, LEFT KIRKLAND TO TAX		T ALLEN STREET, LEFT OAK STREET (ARBOR PARK), LEFT ALBERT
12.4		0047401 - NEWCASTLE TO DUNDEE		
	FROM NEWCAS	TLE TAXI RANK, LEFT KIRKLAND RIGHT ALLEN STRE	ET RIGHT N11 L	EFT R621 LEFT R68 TO DUNDEE TAXI RANK AND RETURN.
12.5	2100F521004P10	047400 - NEWCASTLE TO PIETERMARITZBURG		
		TLE TAXI RANK, LEFT KIRKLAND, RIGHT ALLEN STRI SURG TAXI RANK AND RETURN.	EET, RIGHT N11	LEFT INTO N3 RIGHT INTO CHURCH STREET TO
12.6		0047398 - NEWCASTLE TO VRYHEID		
		TLE TAXI RANK, LEFT INTO KIRKLAND RIGHT ALLEN	STREET LEFT N	IR483 RIGHT R34 LEFT R33 LEFT TO R33 VRYHEID TAXI RANK AND
12.7	RETURN. 2100F52100M110	0047397 - NEWCASTLE TO DUMBE		
	FROM NEWCAST	TLE TAXI RANK, LEFT KIRKLAND RIGHT ALLEN LEFT	N11 LEFT MR48	3 RIGHT R34 LEFT R33 RIGHT DUMBE TAXI RANK IN
12.8		JRG AND RETURN. 0047396 - NEWCASTLE TO NQUTHU		
12.0				GHT MR483 RIGHT R34 ONTO NKANDE ROAD TO NQUTHU TAXI
	RANK AND RETU	JRN.		
12.9		0047395 - NEWCASTLE TO EMPANGENI		
		TLE TAXI RANK TURN LEFT INTO KIRKLAND STREET GHT INTO R34, INTO THE TAXI RANK IN EMPANGEN		NTO ALLEN STREET, TURN LEFT INTO N11, TURN RIGHT INTO
12.10	2100F521005B10	047394 - Newcastle to Nongoma		
		ILE TAXI RANK, LEFT KIRKLAND, RIGHT ALLEN STRI RANK AND RETURN.	EET, LEFT N11, I	RIGHT MR483, RIGHT R34 LEFT R33 ONTO R69 RIGHT INTO R618 TO
12.11		047405 - NEWCASTLE (TERMINUS STREET) TO NEW	CASTLE (ALLEN	I STREET TAXI RANK)
	TUGELA STREET		T, LEFT INTO AC	LEFT INTO ALLEN STREET, RIGHT INTO DRAKENSBERG, LEFT INTO QUAMARINE STREET, RIGHT AMETHYST STREET, RIGHT AXI RANK
12.12	_	0189241 - NEWCASTLE TO DUNDEE		
		, , , , , ,	EET, RIGHT N11	LEFT R621 LEFT R68 TO DUNDEE TAXI RANK AND RETURN
12.13	FROM NEWCAST			O ALLEN STREET THEN TURNS RIGHT INTO N11 THEN TURNS ERT STREET THEN TURNS RIGHT INTO UMGENI ROAD DURBAN
40.41	TAXI RANK AND	RETURN.		
12.14	FROM NEWCAST		RAIGHT INTO VO	NO 44) DORTREKKER STREET TURN LEFT INTO KIRKLAND TURN RIGHT DAD TURN LEFT INTO UNION STREET TURN LEFT INTO
12.15	FROM NEWCAST	REET TURN LEFT ONTO N11 ROAD TO JOIN VOLKRU	RAIGHT INTO VO ST ENTER TO V) DORTREKKER STREET TURN LEFT INTO KIRKLAND TURN RIGHT OLKRUST WITH LAINGSNEK STREET AMERSFOORT ENTER WITH ET TURN LEFT INTO ENNIS STREET TURN RIGHT INTO NAUDE



transport Department: Transport

GAZETTE LGKZNG41-2020-JAN

REGION: ALL

12.16	KZPRERC2794727 - NEWCASTLE TAXI RANK TO PIET RETIEF TAXI RANK (ROUTE NO 46) FROM NEWCASTLE TAXI RANK IN TERMINUS STREET PROCEED STRAIGHT INTO VOORTREKKER STREET TURN LEFT INTO KIRKLAND TURN RIGHT INTO ALLEN STREET TURN LEFT TO N11 PASS CHARLESTOWN INTO LANGSNEK STREET AT VOLKRUST, TURN RIGHT INTO R543 PASS VUKUZAKHE TOWNSHIP INTO VAN RIEBIEK STREET AT WAKKERSTROOM TURN LEFT TO KRUGER STREET INTO R543 PASS DURKES DROP (MAPOLA) INTO KERK STREET AT PIET RETIEF TURN RIGHT TO ZUIDEND STREET TURN LEFT INTO WEST END STREET INTO POET RETIEF TAXI RANK AND RETURN.
12.17	KZPRERC2794776 - NEWCASTLE TAXI RANK TO SECUNDA (ROUTE NO 49) FROM NEWCASTLE TAXI RANK IN TERMINUS STREET LEFT KIRKLAND STREET TURN LEFT ALLEN STREET LEFT JOINING N11 PROCEED STRAIGHT PASS STANDERTON PROCEED STRAIGHT TURN LEFT R23 RIGHT INTO R546 TURN RIGHT TO A LUTHULI STREET SOEKODIBENG STREET TO SECUNDA TAXI RANK AND RETURN.
12.18	KZPRERC2814964 - NEWCASTLE TAXI RANK TO WITBANK FROM NEWCASTLE TAXI RANK EXIT WITH VOORTREKKER STREET, TURN LEFT TO KIRKLAND, TURN LEFT INTO ALLEN STREET, ENTER VOLKRUST WITH LAINGSNEK STREET TO AMERSFOORT N11, ENTER WITH SCHOENING STREET, TURN LEFT TO SYBRAND VAN NIEKERK STREET R39 TO MARGEZON, ENTER WITH R39, TURN RIGHT TO R17, TURN LEFT TO R39 TO BETHAL, ENTER WITH R545 CHURCH STREET TURN RIGHT WITH CLER STREET, TURN LEFT WITH R545, TURN LEFT TO PROVINCIAL ROAD TO WITBANK ENTER POVINCIAL STREET, TURN RIGHT TO VOORTREKKER STREET, LEFT EADIE STREET IN WITBANK TO APPROVED WITBANK TAXI RANK AND RETURN.
12.19	KZPRERC2794825 - NEWCASTLE TAXI RANK TO LADYSMITH TAXI RANK (ROUTE NO 56) FROM NEWCASTLE TAXI RANK IN TERMINUS STREET PROCEED STRAIGHT INTO VOORTREKKER STREET TURN LEFT INTO KIRKLAND TURN RIGHT INTO ALLEN STREET TURN RIGHT INTO N11 TURN RIGHT ONTO CROWSHOW STREET TURN LEFT INTO ALEXANDRA STREET TURN RIGHT INTO FORBES STREET TURN RIGHT INTO QUEEN STREET INTO APPROVED TAXI RANK IN LADYSMITH AND RETURN.

		transport Department: Transport Province of KwaZulu-Natal		GAZETTE LGKZNG41-2020-JAN REGION: ALL
1)	Application Num	nber: APP0106557	2)	Gazette Number: LGKZNG41-2020-JAN
3)	Applicant: ST NI ID NO. 53061806 Association: OS		4)	Applicant Address: P O BOX 621 OSIZWENI KWAZULU NATAL
5)	Existing Licence ID NO. NOT APP	Holder: NOT APPLICABLE	6)	2940 Existing Licence Holder Address: NOT APPLICABLE
7)	Type of applicat	ion: ADD AUTHORISATIONS/ROUTES	8)	Operating Licence Number: LGKZN0103000035
9)	Vehicle Type: M	INIBUS	10)	1 X 15 (SEATED) + 0 (STANDING)
11)	Region: AMAJUE	ЗА		
12.1	FROM NEWCAST	29 - NEWCASTLE TAXI RANK TO VEREENIGING TAXI RAN FLE TAXI RANK IN TERMINUS STREET PROCEED STRAIG REET TURN LEFT INTO R34 TURN LEFT INTO GENERAL H DRANGE VAAL) TAXI RANK AND RETURN.	SHT INTO VC	ORTREKKER STREET TURN LEFT INTO KIRKLAND TURN RIGHT
12.2	KZPRERC2794678 - NEWCASTLE TAXI RANK TO ERMELO TAXI RANK (ROUTE NO 45) FROM NEWCASTLE TAXI RANK IN TERMINUS STREET PROCEED STRAIGHT INTO VOORTREKKER STREET TURN LEFT INTO KIRKLAND TURN RIGHT INTO ALLEN STREET TURN LEFT ONTO N11 ROAD TO JOIN VOLKRUST ENTER TO VOLKRUST WITH LAINGSNEK STREET AMERSFOORT ENTER WITH N11 ROAD TO ERMELO WITH KIRKLAND STREET TURN RIGHT INTO JOUBERT STREET TURN LEFT INTO ENNIS STREET TURN RIGHT INTO NAUDE STREET INTO APPROVED TAXI RANK IN ERMELO AND RETURN.			
12.3	FROM NEWCAST INTO ALLEN STR TOWNSHIP INTO	REET TURN LEFT TO N11 PASS CHARLESTOWN INTO LAI VAN RIEBIEK STREET AT WAKKERSTROOM TURN LEFT	SHT INTO VC NGSNEK STI TO KRUGE	46) ORTREKKER STREET TURN LEFT INTO KIRKLAND TURN RIGHT REET AT VOLKRUST, TURN RIGHT INTO R543 PASS VUKUZAKHE R STREET INTO R543 PASS DURKES DROP (MAPOLA) INTO KERK END STREET INTO POET RETIEF TAXI RANK AND RETURN.
12.4	FROM NEWCAS	TON PROCEED STRAIGHT TURN LEFT R23 RIGHT INTO F	TREET TURI	N LEFT ALLEN STREET LEFT JOINING N11 PROCEED STRAIGHT RIGHT TO A LUTHULI STREET SOEKODIBENG STREET TO SECUNDA
12.5	FROM NEWCAST WITH LAINGSNE MARGEZON, EN STREET, TURN L	K STREET TO AMERSFOORT N11, ENTER WITH SCHOEN TER WITH R39, TURN RIGHT TO R17, TURN LEFT TO R39	IING STREE TO BETHAL WITBANK EN	KIRKLAND, TURN LEFT INTO ALLEN STREET, ENTER VOLKRUST T, TURN LEFT TO SYBRAND VAN NIEKERK STREET R39 TO , ENTER WITH R545 CHURCH STREET TURN RIGHT WITH CLER TER PROVINCIAL STREET, TURN RIGHT TO VOORTREKKER RETURN.
12.6	FROM NEWCAST		HT INTO VC	ORTREKKER STREET TURN LEFT INTO KIRKLAND TURN RIGHT TTURN LEFT INTO ALEXANDRA STREET TURN RIGHT INTO

No.		transport Department: Transport Province of KwaZulu-Natal		GAZETTE LGKZNG41-2020-JAN REGION: ALL
1)	Application Num	1ber: APP0108860	2)	Gazette Number: LGKZNG41-2020-JAN
3)	Applicant: MR K ID NO. 55031056 Association: OS		4)	Applicant Address: P O BOX 51244 OSIZWENI NEWCASTLE
5)	Existing Licence ID NO. NOT APP	Holder: NOT APPLICABLE	6)	2952 Existing Licence Holder Address: NOT APPLICABLE
7)	Type of applicat	ion: ADD AUTHORISATIONS/ROUTES	8)	Operating Licence Number: LGKZN0103000354
9)	Vehicle Type: M	INIBUS	10)	1 X 15 (SEATED) + 0 (STANDING)
11)	Region: AMAJUE	ЗА		
12.1	FROM NEWCAST	29 - NEWCASTLE TAXI RANK TO VEREENIGING TAXI RANK (TLE TAXI RANK IN TERMINUS STREET PROCEED STRAIGHT REET TURN LEFT INTO R34 TURN LEFT INTO GENERAL HER DRANGE VAAL) TAXI RANK AND RETURN.	INTO VO	OORTREKKER STREET TURN LEFT INTO KIRKLAND TURN RIGHT
12.2	FROM NEWCAST INTO ALLEN STR N11 ROAD TO ER	REET TURN LEFT ONTO N11 ROAD TO JOIN VOLKRUST ENT	INTO VO	OORTREKKER STREET TURN LEFT INTO KIRKLAND TURN RIGHT OLKRUST WITH LAINGSNEK STREET AMERSFOORT ENTER WITH ET TURN LEFT INTO ENNIS STREET TURN RIGHT INTO NAUDE
12.3	FROM NEWCAST INTO ALLEN STR TOWNSHIP INTO	REET TURN LEFT TO N11 PASS CHARLESTOWN INTO LANG VAN RIEBIEK STREET AT WAKKERSTROOM TURN LEFT TO	TINTO VO SNEK ST DKRUGE	0 46) DORTREKKER STREET TURN LEFT INTO KIRKLAND TURN RIGHT REET AT VOLKRUST, TURN RIGHT INTO R543 PASS VUKUZAKHE R STREET INTO R543 PASS DURKES DROP (MAPOLA) INTO KERK END STREET INTO POET RETIEF TAXI RANK AND RETURN.
12.4	FROM NEWCAS	TON PROCEED STRAIGHT TURN LEFT R23 RIGHT INTO R54		N LEFT ALLEN STREET LEFT JOINING N11 PROCEED STRAIGHT RIGHT TO A LUTHULI STREET SOEKODIBENG STREET TO SECUNDA
12.5	FROM NEWCAS WITH LAINGSNE MARGEZON, EN STREET, TURN L	K STREET TO AMERSFOORT N11, ENTER WITH SCHOENIN TER WITH R39, TURN RIGHT TO R17, TURN LEFT TO R39 TO	G STREE) BETHAL 'BANK EN	KIRKLAND, TURN LEFT INTO ALLEN STREET, ENTER VOLKRUST T, TURN LEFT TO SYBRAND VAN NIEKERK STREET R39 TO ., ENTER WITH R545 CHURCH STREET TURN RIGHT WITH CLER ITER PROVINCIAL STREET, TURN RIGHT TO VOORTREKKER) RETURN.
12.6	FROM NEWCAST		INTO VO	DORTREKKER STREET TURN LEFT INTO KIRKLAND TURN RIGHT ET TURN LEFT INTO ALEXANDRA STREET TURN RIGHT INTO

	transport Department: Transport Province of KwaZulu-Natal		GAZETTE LGKZNG41-2020-JAN REGION: ALL		
1)	Application Number: APP0108866	2)	Gazette Number: LGKZNG41-2020-JAN		
3)	Applicant: MR KUBHEKA ID NO. 5503105636086 Association: OSIZWENI UTRECHT B.TAXI ASSOCIATION	4)	Applicant Address: P O BOX 51244 OSIZWENI NEWCASTLE		
5)	Existing Licence Holder: NOT APPLICABLE ID NO. NOT APPLICABLE	6)	2952 Existing Licence Holder Address: NOT APPLICABLE		
7)	Type of application: ADD AUTHORISATIONS/ROUTES	8)	Operating Licence Number: LGKZN0103000353		
9)	Vehicle Type: MINIBUS	10)	1 X 15 (SEATED) + 0 (STANDING)		
11)	Region: AMAJUBA				
12.1	KZPRERC2794629 - NEWCASTLE TAXI RANK TO VEREENIGING TAXI RANK FROM NEWCASTLE TAXI RANK IN TERMINUS STREET PROCEED STRAIG INTO ALLEN STREET TURN LEFT INTO R34 TURN LEFT INTO GENERAL HE VEREENIGING (ORANGE VAAL) TAXI RANK AND RETURN.	IT INTO VO	DORTREKKER STREET TURN LEFT INTO KIRKLAND TURN RIGHT		
12.2	KZPRERC2794678 - NEWCASTLE TAXI RANK TO ERMELO TAXI RANK (ROL FROM NEWCASTLE TAXI RANK IN TERMINUS STREET PROCEED STRAIGH INTO ALLEN STREET TURN LEFT ONTO N11 ROAD TO JOIN VOLKRUST EN N11 ROAD TO ERMELO WITH KIRKLAND STREET TURN RIGHT INTO JOUB STREET INTO APPROVED TAXI RANK IN ERMELO AND RETURN.	IT INTO VO	OORTREKKER STREET TURN LEFT INTO KIRKLAND TURN RIGHT OLKRUST WITH LAINGSNEK STREET AMERSFOORT ENTER WITH		
12.3	KZPRERC2794727 - NEWCASTLE TAXI RANK TO PIET RETIEF TAXI RANK (FROM NEWCASTLE TAXI RANK IN TERMINUS STREET PROCEED STRAIGH INTO ALLEN STREET TURN LEFT TO N11 PASS CHARLESTOWN INTO LAN TOWNSHIP INTO VAN RIEBIEK STREET AT WAKKERSTROOM TURN LEFT IN STREET AT PIET RETIEF TURN RIGHT TO ZUIDEND STREET TURN LEFT IN	IT INTO VO GSNEK ST TO KRUGE	DORTREKKER STREET TURN LEFT INTO KIRKLAND TURN RIGHT REET AT VOLKRUST, TURN RIGHT INTO R543 PASS VUKUZAKHE IR STREET INTO R543 PASS DURKES DROP (MAPOLA) INTO KERK		
12.4	KZPRERC2794776 - NEWCASTLE TAXI RANK TO SECUNDA (ROUTE NO 49) FROM NEWCASTLE TAXI RANK IN TERMINUS STREET LEFT KIRKLAND STREET TURN LEFT ALLEN STREET LEFT JOINING N11 PROCEED STRAIGHT PASS STANDERTON PROCEED STRAIGHT TURN LEFT R23 RIGHT INTO R546 TURN RIGHT TO A LUTHULI STREET SOEKODIBENG STREET TO SECUNDA TAXI RANK AND RETURN.				
12.5	KZPRERC2814964 - NEWCASTLE TAXI RANK TO WITBANK FROM NEWCASTLE TAXI RANK EXIT WITH VOORTREKKER STREET, TURN WITH LAINGSNEK STREET TO AMERSFOORT N11, ENTER WITH SCHOENI MARGEZON, ENTER WITH R39, TURN RIGHT TO R17, TURN LEFT TO R39 STREET, TURN LEFT WITH R545, TURN LEFT TO PROVINCIAL ROAD TO W STREET, LEFT EADIE STREET IN WITBANK TO APPROVED WITBANK TAXI	NG STREE TO BETHAI ITBANK EN	T, TURN LEFT TO SYBRAND VAN NIEKERK STREET R39 TO ., ENTER WITH R545 CHURCH STREET TURN RIGHT WITH CLER ITER PROVINCIAL STREET, TURN RIGHT TO VOORTREKKER		
12.6	KZPRERC2794825 - NEWCASTLE TAXI RANK TO LADYSMITH TAXI RANK (F FROM NEWCASTLE TAXI RANK IN TERMINUS STREET PROCEED STRAIGH INTO ALLEN STREET TURN RIGHT INTO N11 TURN RIGHT ONTO CROWSH FORBES STREET TURN RIGHT INTO QUEEN STREET INTO APPROVED TA	IT INTO VO	OORTREKKER STREET TURN LEFT INTO KIRKLAND TURN RIGHT ET TURN LEFT INTO ALEXANDRA STREET TURN RIGHT INTO		

		transport Department: Transport Province of KwaZulu-Natal		GAZETTE LGKZNG41-2020-JAN REGION: ALL
1)	Application Nun	nber: APP0109761	2)	Gazette Number: LGKZNG41-2020-JAN
3)	Applicant: JM B ID NO. 61021154 Association: NG		4)	Applicant Address: P.O. BOX170 NQUTHU KWAZULU-NATAL
5)	Existing Licence ID NO. NOT APF	e Holder: NOT APPLICABLE PLICABLE	6)	3135 Existing Licence Holder Address: NOT APPLICABLE
7)	Type of applicat	tion: ADD AUTHORISATIONS/ROUTES	8)	Operating Licence Number: LGKZN0203000616
9)	Vehicle Type: M	INIBUS	10)	1 X 15 (SEATED) + 0 (STANDING)
11)	Region: UMZIN	/ATHI		
12.1	FROM NQUTHU LANDMAN, JOIN DAN PIENAAR S KROG STREET I VOSLOORUS TA	ING R68, RIGHT INTO AND LONG N11, BY PASS NEWCA TREET (R543) INTO AND ALONG R23 TO STANDERTON NTO R23 BY PASSING GREYLINGSTAD AND BALFOUR	STLE AND PF PASSING THI TOWARDS HE MISTON TAX	R33/R68 BYPASS DUNDEE ALONG VICTORIA STREET, INTO KAREL ROCEEDING THROUGH VOLKRUST ALONG JOUBERT STREET INTO ROUGH STANDERTON, ALONG BOTHA STREET, LOMBARD STREET, EIDELBERG, TURN RIGHT INTO N3, PROCEED DIRECT INTO I RANK, OFF LOADING ONLY AND PROCEED DIRECT TO M2 INTO ITHU ALONG THE FORWARD ROUTE IN REVERSE.
12.2		0047655 - NQUTU TO JOHANNESBURG CBD AXI RANK INTO R34 TO BLOODRIVER, BYPASSING UTR	ECHT,RIGHT	INTO N11 AND PROCEED AS IN ROUTE (JOHANNESBURG)
12.3	FROM NQUTHU THROUGH ESHO STANGER AND STATION AND P SMITH STREET,	DWE, PROCEED ALONG R66,RIGHT INTO R102 TO NGIN TO N2,RIGHT INTO R1020/N2 AND PROCEED DIRECT TO ROCEED ALONG UMNGENI ROAD INTO SOLDIERS WAY RIGHT INTO WARWICK AVENUE, INTO UNIVERSITY AVE	GINDLOVU A DURBAN IN , RIGHT INTC NUE TAXI RA	,PASSING THROUGH MELMOTH, RIGHT INTO R66 PASSING ND PROCEED TO STANGER ALONG R102,PASSING THROUGH FO R102 INTO UMNGENI ROAD (R102) SETTING DOWN AT DURBAN LEOPOLD STREET, LEFT INTO MARKET STREET,RIGHT INTO NK AND RETURN ALONG WARWICK AVENUE, RIGHT INTO ALICE NQUTHU ALONG THE FORWARD ROUTE IN REVERSE.
12.4	FROM NQUTHU)0047657 - NQUTU TO EMPANGENI TAXI RANK ALONG THE SAME ROUTE AS IN 3ABOVE,U :OMES MAIN ROAD AND PROCEED DIRECT TO EMPANO		NI ALONG R66 AT KWALINI TURN LEFT INTO AND ALONG NK AND RETURN THE FORWARD ROUTE IN REVERSE.
12.5	2207GY2207BP1	0047658 - NQUTHU TO DUNDEE		
		TAXI RANK, INTO P36/2 INTO R68, LEFT INTO R33 INTO UTHU ALONG THE FORWARD ROUTE IN REVERSE.	VICTORIA ST	REET, RIGHT INTO SMITH STREET INTO DUNDEE TAXI RANK AND
12.6	FROM NQUTHU)047659 - NQUTU TO NONDWENI TAXI RANK TO NONDWENI TAXI RANK ALONG MAIN RC G DOWN PASSENGERS EN ROUTE.)AD (P36-2 AN	ID RETURN ALONG THE FORWARD ROUTE IN REVERSE.(PICKING
12.7	2207GY2206YH1	0047661 - NQUTHU TO ULUNDI		
	T-JUNCTION FR			ANGO ALONG R68, TURN LEFT TO GRAVEL ROAD P432 DOWN TO A ND ALONG R66 INTO ULUNDI TAXI RANK AND RETURN WITH SOME
12.8	2207GY2202DH1	0047662 - NQUTHU TO LADYSMITH		
	KAREL LANDMA	N STREET, JOINING R68 AND PROCEED ALONG R68, B	YPASSING GL	EE, PASSING THROUGH DUNDEE ALONG VICTORIA STREET, INTO .ENCOE, LEFT INTO ALONG N11-2 TO LADYSMITH. AT THE FIRST K AND RETURN ALONG THE FORWARDS ROUTE IN REVERSE
12.9		0047663 - NQUTHU TO PIETERMARITZBURG		
	BECOMES R33/F BYPASSING COL OFF-RAMP, RIG FORWARD ROU	R68 VIA GLENCOE R1YSMITH TURN LEFT AT THE FIRST LENSO INTO N3 AND PROCEED DIRECT TO PIETERMAP HT INTO CHURCH STREET AND PROCEEDS INTO THE A TE IN REVERSE.	TRAFFIC LIG	ERING LAD TO PIETERMARITZBURG VIA DUNDEE VIA WHICH HT INTO AND ALONG R44 INTO P325 BECOMING P544,INTO R103 ITERING PIETERMARITZBURG LEFT INTO THE CHURCH STREET AXI RANK OFF CHURCH STREET AND RETURN ALONG THE
12.10	FROM NQUTHU	TO ALLEN STREET AT THE LAST ROBOT TURN LEFT AN		R,INTO R34(P41),INTO R37,LEFT INTO N11 AND PROCEED TO NEWCASTLE TAXI RANK RETURN TO NQUTHU ALONG THE
12.11	2207GY2207J510	0047671 - NQUTHU TO VRYHEID		
	BECOMES R14		TH ROADS W	BECOMES R9, PROCEED ALONG MONDLO/GOBINSIMBI WHICH /HICH BECOMES R43 AND PROCEED TO UTRECHT STREET IN

-

		transport Department: Transport Province of KwaZulu-Natal		GAZETTE LGKZNG41-2020-JAN REGION: ALL
1)	Application Nun	nber: APP0111784	2)	Gazette Number: LGKZNG41-2020-JAN
3)	Applicant: NB K ID NO. 64071706 Association: OS		4)	Applicant Address: PO BOX 51434 OSIZWENI KWAZULU-NATAL
5)	Existing Licence ID NO. NOT APF	Holder: NOT APPLICABLE	6)	2952 Existing Licence Holder Address: NOT APPLICABLE
7)	Type of applicat	ion: ADD AUTHORISATIONS/ROUTES	8)	Operating Licence Number: LGKZN0103000009
9)	Vehicle Type: M	INIBUS	10)	1 X 15 (SEATED) + 0 (STANDING)
11)	Region: AMAJU	3A	-,	
12.1	FROM NEWCAS	29 - NEWCASTLE TAXI RANK TO VEREENIGING TAXI RANK TLE TAXI RANK IN TERMINUS STREET PROCEED STRAIGI REET TURN LEFT INTO R34 TURN LEFT INTO GENERAL HE DRANGE VAAL) TAXI RANK AND RETURN.	HŤ INTO VO	DORTREKKER STREET TURN LEFT INTO KIRKLAND TURN RIGHT
12.2	FROM NEWCAS INTO ALLEN STE N11 ROAD TO E	REET TURN LEFT ONTO N11 ROAD TO JOIN VOLKRUST EN	HT INTO VO) DORTREKKER STREET TURN LEFT INTO KIRKLAND TURN RIGHT OLKRUST WITH LAINGSNEK STREET AMERSFOORT ENTER WITH ET TURN LEFT INTO ENNIS STREET TURN RIGHT INTO NAUDE
12.3	FROM NEWCAS INTO ALLEN STR TOWNSHIP INTO	REET TURN LEFT TO N11 PASS CHARLESTOWN INTO LAN VAN RIEBIEK STREET AT WAKKERSTROOM TURN LEFT	HT INTO VO IGSNEK ST TO KRUGE) 46) DORTREKKER STREET TURN LEFT INTO KIRKLAND TURN RIGHT REET AT VOLKRUST, TURN RIGHT INTO R543 PASS VUKUZAKHE IR STREET INTO R543 PASS DURKES DROP (MAPOLA) INTO KERK END STREET INTO POET RETIEF TAXI RANK AND RETURN.
12.4	FROM NEWCAS	TON PROCEED STRAIGHT TURN LEFT R23 RIGHT INTO R	REET TUR	N LEFT ALLEN STREET LEFT JOINING N11 PROCEED STRAIGHT RIGHT TO A LUTHULI STREET SOEKODIBENG STREET TO SECUNDA
12.5	KZPRERC2814964 - NEWCASTLE TAXI RANK TO WITBANK FROM NEWCASTLE TAXI RANK EXIT WITH VOORTREKKER STREET, TURN LEFT TO KIRKLAND, TURN LEFT INTO ALLEN STREET, ENTER VOLKRUST WITH LAINGSNEK STREET TO AMERSFOORT N11, ENTER WITH SCHOENING STREET, TURN LEFT TO SYBRAND VAN NIEKERK STREET R39 TO MARGEZON, ENTER WITH R39, TURN RIGHT TO R17, TURN LEFT TO R39 TO BETHAL, ENTER WITH R545 CHURCH STREET TURN RIGHT WITH CLER STREET, TURN LEFT WITH R545, TURN LEFT TO PROVINCIAL ROAD TO WITBANK ENTER PROVINCIAL STREET, TURN RIGHT TO VOORTREKKER STREET, LEFT EADIE STREET IN WITBANK TO APPROVED WITBANK TAXI RANK AND RETURN.			
12.6	FROM NEWCAS	25 - NEWCASTLE TAXI RANK TO LADYSMITH TAXI RANK (F ILE TAXI RANK IN TERMINUS STREET PROCEED STRAIG REET TURN RIGHT INTO N11 TURN RIGHT ONTO CROWSH T TURN RIGHT INTO QUEEN STREET INTO APPROVED TA	HT INTO VO	DORTREKKER STREET TURN LEFT INTO KIRKLAND TURN RIGHT ET TURN LEFT INTO ALEXANDRA STREET TURN RIGHT INTO
12.7	FROM UTRECHT TURN LEFT TO J	OHANNESBURG INTO M2 WEST OFF RAMP LEFT HARRO	ÈT LEFT V W ROAD LI	IO 57) DOR STREET RIGHT R84 MEMEL ROAD PROCEED AND JOIN N3 EFT MOSLEY STREET 6 RIGHT END STREET LEFT JOBBE STREET REET LEFT WANDERER LEFT TO PARK CITY TAXI RANK AND
12.8	FROM UTRECHT TURN RIGHT R3		STREET T T R54 TO V	URN LEFT VOOR STREET TURN RIGHT TO R34 TURN RIGHT TO N11 /EREENIGING INTO GENERAL HERTZOG STREET TURN LEFT TO
12.9	FROM UTRECHT		STREET T	URN LEFT VOOR STREET TURN RIGHT TO R34 TURN RIGHT TO N11 EFT INTO M2 WEST TURN LEFT INTO M1 SOUTH ONTO VAN DER
12.10	FROM UTRECHT AMERSFOORT S TO BETHEL R54	CHOENING STREET TURN LEFT TO SYBRAND VAN NIEKE	STREEŤ T ERK STREE RN R545 TU	URN LEFT VOOR STREET TURN RIGHT TO R34 TURN RIGHT TO N11 ET R39 TO MARGEZON R39 TURN RIGHT TO R17 TURN LEFT TO R39 JRN LEFT TO PROVINCIAL ROAD TURN RIGHT TO VOORTREKKER
12.11	UTRECHT TAXI I	R103 TURN LEFT INTO R34 WITH BACK STREET IN FRAN	EET TURN	3) LEFT VOOR STREET TURN RIGHT R34 TURN LEFT N11 RIGHT R34 RN RIGHT INTO NAMAHADI STREET INTO APPROVED TAXI RANK IN
12.12	FROM NEWCAS		ÈT INTO VO I LEFT INTO	0 58) DORTREKKER STREET TURN LEFT INTO KIRKLAND TURN RIGHT D R34 ENTER WITH BACK STREET IN FRANKFORT TURN RIGHT INTO

	transport Department: Transport Province of KwaZulu-Natal		GAZETTE LGKZNG41-2020-JAN REGION: ALL		
1)	Application Number: APP0111985	2)	Gazette Number: LGKZNG41-2020-JAN		
3)	Applicant: TR NDAWONDE ID NO. 8301115608089 Association: PMBURG LONG DISTANCE TAXI ASSOCIATION	4)	Applicant Address: 211 PARK AVENUE 5 ALEZAXANDRA ROAD PIETERMARTZBURG KWA-ZULU NATAL 3201		
5)	Existing Licence Holder: NOT APPLICABLE ID NO. NOT APPLICABLE	6)	Existing Licence Holder Address: NOT APPLICABLE		
7)	Type of application: ADD AUTHORISATIONS/ROUTES	8)	Operating Licence Number: LGKZN0403002208		
9)	Vehicle Type: MINIBUS	10)	1 X 15 (SEATED) + 0 (STANDING)		
11)	Region: UMGUNGUNDLOVU				
12.1	 2100GG11008Z10049563 - PIETERMARITZBURG- JOHANNESBURG OUTBOUND ROUTE: FROM CHURCH ST RANK NO 2 ONTO CHURCH ST, RIGHT INTO WEST ST, RIGHT INTO VICTORIA RD, LEFT INTO CHATTERTON RD, INTO TOWN BUSH RD ONTO N3 NORTH BOUND INTO M2 INTO RISSIK ST LEFT INTO JEPPE ST, RIGHT INTO SAUER ST, RIGHT INTO BREE ST, LEFT INTO WANDERERS ST TO WANDERERS STREET TAXI RANK IN JOHANNESBURG. INBOUND ROUTE: FROM WANDERERS TAXI RANK IN JOHANNESBURG ONTO N3 INTO BHAMBATHA RD INTO CHURCH ST, RIGHT INTO OTTO ST, LEFT INTO PIETERMARITZ ST. LEFT INTO PINE ST. TO CHURCH ST RANK NO 2 				
12.2	2100GG3100LI10049560 - PIETERMARITZBURG –UMTATA OUTBOUND ROUTE: FROM CHURCH ST RANK NO. 3 INTO OLD MARKET ST, INTO HENRIETTA ST, RIGHT INTO JABU NDLOVU ST, LEFT INTO CHIEF ALBERT LUTHULI ST, INTO ALAN PATON ST, LEFT INTO ALEXANDRA RD, ONTO RICHMOND RD ONTO R56, N2 SOUTH BOUND, TO APPROVED TAXI RANK AT UMTATA. INBOUND ROUTE: FROM APPROVED TAXI RANK AT UMTATA ONTO N2 NORTH BOUND, ONTO R56 ONTO RICHMOND RD, INTO ALEXANDRA RD, LEFT INTO CAMPS DRIFT RD, RIGHT ONTO EDENDALE RD, RIGHT INTO CHURCH ST, RIGHT INTO WEST ST, LEFT INTO LANGALIBALELE ST, LEFT INTO RETIEF ST LEFT INTO CHURCH ST TO CHURCH ST RANK NO 3.				
12.3	2100GG2100GG00049562 - PIETERMARITZBURG – HARRISMITH OUTBOUND ROUTE: FROM CHURCH ST RANK NO 1. ONTO CHURCH ST, RIGHT INTO WEST S RD ONTO N3 NORTH BOUND, TO APPROVED TAXI RANK AT HARRISMIT NO PICK UP OF PASSENGERS AND RETURN TO PIETERMARITZBURG E INBOUND ROUTE: FROM APPROVED TAXI RANK AT HARRISMITH (NO PICK UP OF PASSEN (GREYTOWN RD), INTO CHURCH ST, RIGHT INTO OTTO ST, LEFT INTO F	H, MPTY. IGERS) ONT	O N3 SOUTH BOUND ONTO OFF RAMP AT BHAMBATHA RD		

		transport Department: Transport Province of KwaZulu-Natal		GAZETTE LGKZNG41-2020-JAN REGION: ALL	
1)	Application Num	iber: APP0111986	2)	Gazette Number: LGKZNG41-2020-JAN	
3)	Applicant: TR NI ID NO. 83011156 Association: PM		4)	Applicant Address: 211 PARK AVENUE 5 ALEZAXANDRA ROAD PIETERMARTZBURG KWA-ZULU NATAL 3201	
5)	Existing Licence ID NO. NOT APP	Holder: NOT APPLICABLE LICABLE	6)	Existing Licence Holder Address: NOT APPLICABLE	
7)	Type of applicat	ion: ADD AUTHORISATIONS/ROUTES	8)	Operating Licence Number: LGKZN0403002210	
9)	Vehicle Type: M	INIBUS	10)	1 X 15 (SEATED) + 0 (STANDING)	
11)	Region: UMGUN	GUNDLOVU			
12.1	2100GG11008Z10049563 - PIETERMARITZBURG- JOHANNESBURG OUTBOUND ROUTE: FROM CHURCH ST RANK NO 2 ONTO CHURCH ST, RIGHT INTO WEST ST, RIGHT INTO VICTORIA RD, LEFT INTO CHATTERTON RD, INTO TOWN BUSH RD ONTO N3 NORTH BOUND INTO M2 INTO RISSIK ST LEFT INTO JEPPE ST, RIGHT INTO SAUER ST, RIGHT INTO BREE ST, LEFT INTO WANDERERS S TO WANDERERS STREET TAXI RANK IN JOHANNESBURG. INBOUND ROUTE: FROM WANDERERS TAXI RANK IN JOHANNESBURG ONTO N3 INTO BHAMBATHA RD INTO CHURCH ST, RIGHT INTO OTTO ST, LEFT INTO PIETERMARITZ ST, LEFT INTO PINE ST, TO CHURCH ST RANK NO 2				
12.2	2100GG3100LI10049560 - PIETERMARITZBURG –UMTATA OUTBOUND ROUTE: FROM CHURCH ST RANK NO. 3 INTO OLD MARKET ST, INTO HENRIETTA ST, RIGHT INTO JABU NDLOVU ST, LEFT INTO CHIEF ALBERT LUTHULI ST, INTO ALAN PATON ST, LEFT INTO ALEXANDRA RD, ONTO RICHMOND RD ONTO R56, N2 SOUTH BOUND, TO APPROVED TAXI RANK AT UMTATA. INBOUND ROUTE: FROM APPROVED TAXI RANK AT UMTATA ONTO N2 NORTH BOUND, ONTO R56 ONTO RICHMOND RD, INTO ALEXANDRA RD, LEFT INTO CAMPS DRIFT RD, RIGHT ONTO EDENDALE RD, RIGHT INTO CHURCH ST, RIGHT INTO WEST ST, LEFT INTO LANGALIBALELE ST, LEFT INTO RETIEF ST LEFT INTO CHURCH ST TO CHURCH ST RANK NO 3.				
12.3	OUTBOUND ROU FROM CHURCH RD ONTO N3 NO NO PICK UP OF I INBOUND ROUTI FROM APPROVE	ST RANK NO 1. ONTO CHURCH ST, RIGHT INTO WEST S RTH BOUND, TO APPROVED TAXI RANK AT HARRISMIT PASSENGERS AND RETURN TO PIETERMARITZBURG E E:	H, MPTY. IGERS) ONT	TO VICTORIA RD, LEFT INTO CHATTERTON RD, INTO TOWN BUSH O N3 SOUTH BOUND ONTO OFF RAMP AT BHAMBATHA RD IZ ST, INTO PINE ST TO CHURCH ST RANK NO 1.	

		transport Department: Transport Province of KwaZulu-Natal		GAZETTE LGKZNG41-2020-JAN REGION: ALL
1)	Application Nun	nber: APP0112194	2)	Gazette Number: LGKZNG41-2020-JAN
3)	Applicant: SP M ID NO. 67012753 Association: OS		4)	Applicant Address: P.O BOX 25453 NEWCASTLE 2940
5)	Existing Licence ID NO. NOT APP	e Holder: NOT APPLICABLE LICABLE	6)	Existing Licence Holder Address: NOT APPLICABLE
7)	Type of applicat	ion: ADD AUTHORISATIONS/ROUTES	8)	Operating Licence Number: LGKZN0103001080
9)	Vehicle Type: M	INIBUS	10)	1 X 15 (SEATED) + 0 (STANDING)
11)	Region: AMAJUI	ЗА		
12.1	FROM NEWCAS		RAIGHŤ INTO VC	O 44) ORTREKKER STREET TURN LEFT INTO KIRKLAND TURN RIGHT DAD TURN LEFT INTO UNION STREET TURN LEFT INTO
12.2	FROM NEWCAS [®] INTO ALLEN STF N11 ROAD TO E	REET TURN LEFT ONTO N11 ROAD TO JOIN VOLKRUS	RÀIGHT INTO VỚ ST ENTER TO VƠ	ORTREKKER STREET TURN LEFT INTO KIRKLAND TURN RIGHT DLKRUST WITH LAINGSNEK STREET AMERSFOORT ENTER WITH ET TURN LEFT INTO ENNIS STREET TURN RIGHT INTO NAUDE
12.3	FROM NEWCAS INTO ALLEN STR TOWNSHIP INTO	REET TURN LEFT TO N11 PASS CHARLESTOWN INTO VAN RIEBIEK STREET AT WAKKERSTROOM TURN L	RAIGHT INTO VC LANGSNEK STI LEFT TO KRUGE	46) ORTREKKER STREET TURN LEFT INTO KIRKLAND TURN RIGHT REET AT VOLKRUST, TURN RIGHT INTO R543 PASS VUKUZAKHE R STREET INTO R543 PASS DURKES DROP (MAPOLA) INTO KERK END STREET INTO POET RETIEF TAXI RANK AND RETURN.
12.4	FROM NEWCAS	TON PROCEED STRAIGHT TURN LEFT R23 RIGHT IN	ID STREET TURI	N LEFT ALLEN STREET LEFT JOINING N11 PROCEED STRAIGHT RIGHT TO A LUTHULI STREET SOEKODIBENG STREET TO SECUNDA
12.5	FROM NEWCAS WITH LAINGSNE MARGEZON, EN STREET, TURN I	K STREET TO AMERSFOORT N11, ENTER WITH SCH TER WITH R39, TURN RIGHT TO R17, TURN LEFT TO	OENING STREE R39 TO BETHAL TO WITBANK EN	KIRKLAND, TURN LEFT INTO ALLEN STREET, ENTER VOLKRUST T, TURN LEFT TO SYBRAND VAN NIEKERK STREET R39 TO , ENTER WITH R545 CHURCH STREET TURN RIGHT WITH CLER TER PROVINCIAL STREET, TURN RIGHT TO VOORTREKKER RETURN.
12.6	FROM NEWCAS		RAIGHT INTO VC	ORTREKKER STREET TURN LEFT INTO KIRKLAND TURN RIGHT T TURN LEFT INTO ALEXANDRA STREET TURN RIGHT INTO

		transport		GAZETTE
9		Department:		LGKZNG41-2020-JAN
4		Transport Province of KwaZulu-Natal		REGION: ALL
1)	Application Num	nber: APP0113301	2)	Gazette Number: LGKZNG41-2020-JAN
3)	Applicant: DE N ID NO. 65121855 Association: OS		4)	Applicant Address: P O BOX 80176 NEWCASTLE KWAZULU-NATAL 2952
5)	Existing Licence ID NO. NOT APP	e Holder: NOT APPLICABLE PLICABLE	6)	Existing Licence Holder Address: NOT APPLICABLE
7)	Type of applicat	tion: ADD AUTHORISATIONS/ROUTES	8)	Operating Licence Number: LGKZN0103000352
9)	Vehicle Type: M	IIDIBUS	10)	1 X 21 (SEATED) + 0 (STANDING)
11)	Region: AMAJU	BA		
12.1	FROM NEWCAS	29 - NEWCASTLE TAXI RANK TO VEREENIGING TAXI RA TLE TAXI RANK IN TERMINUS STREET PROCEED STRA REET TURN LEFT INTO R34 TURN LEFT INTO GENERAL ORANGE VAAL) TAXI RANK AND RETURN.	AIGHT INTO VO	ORTREKKER STREET TURN LEFT INTO KIRKLAND TURN RIGHT
12.2	FROM NEWCAS INTO ALLEN STE N11 ROAD TO E	REET TURN LEFT ONTO N11 ROAD TO JOIN VOLKRUST	AIGHT INTO VO FENTER TO VO	ORTREKKER STREET TURN LEFT INTO KIRKLAND TURN RIGHT OLKRUST WITH LAINGSNEK STREET AMERSFOORT ENTER WITH IT TURN LEFT INTO ENNIS STREET TURN RIGHT INTO NAUDE
12.3	FROM NEWCAS INTO ALLEN STE TOWNSHIP INTO	REET TURN LEFT TO N11 PASS CHARLESTOWN INTO L) VAN RIEBIEK STREET AT WAKKERSTROOM TURN LE	AIGHT INTO VO ANGSNEK STF FT TO KRUGEF	46) ORTREKKER STREET TURN LEFT INTO KIRKLAND TURN RIGHT REET AT VOLKRUST, TURN RIGHT INTO R543 PASS VUKUZAKHE R STREET INTO R543 PASS DURKES DROP (MAPOLA) INTO KERK END STREET INTO POET RETIEF TAXI RANK AND RETURN.
12.4	FROM NEWCAS	TON PROCEED STRAIGHT TURN LEFT R23 RIGHT INTO	STREET TURN	N LEFT ALLEN STREET LEFT JOINING N11 PROCEED STRAIGHT JIGHT TO A LUTHULI STREET SOEKODIBENG STREET TO SECUNDA
12.5	KZPRERC2814964 - NEWCASTLE TAXI RANK TO WITBANK FROM NEWCASTLE TAXI RANK EXIT WITH VOORTREKKER STREET, TURN LEFT TO KIRKLAND, TURN LEFT INTO ALLEN STREET, ENTER VOLKRUST WITH LAINGSNEK STREET TO AMERSFOORT N11, ENTER WITH SCHOENING STREET, TURN LEFT TO SYBRAND VAN NIEKERK STREET R39 TO MARGEZON, ENTER WITH R39, TURN RIGHT TO R17, TURN LEFT TO R39 TO BETHAL, ENTER WITH R545 CHURCH STREET TURN RIGHT WITH CLER STREET, TURN LEFT WITH R545, TURN LEFT TO PROVINCIAL ROAD TO WITBANK ENTER PROVINCIAL STREET, TURN RIGHT TO VOORTREKKER STREET, LEFT EADIE STREET IN WITBANK TO APPROVED WITBANK TAXI RANK AND RETURN.			
12.6	FROM NEWCAS	25 - NEWCASTLE TAXI RANK TO LADYSMITH TAXI RAN TLE TAXI RANK IN TERMINUS STREET PROCEED STR& REET TURN RIGHT INTO N11 TURN RIGHT ONTO CROW T TURN RIGHT INTO QUEEN STREET INTO APPROVED	AIGHT INTO VO VSHOW STREE	ORTREKKER STREET TURN LEFT INTO KIRKLAND TURN RIGHT T TURN LEFT INTO ALEXANDRA STREET TURN RIGHT INTO
12.7	FROM UTRECHT	JOHANNESBURG INTO M2 WEST OFF RAMP LEFT HAR	REET LEFT VO ROW ROAD LE	D 57) OR STREET RIGHT R84 MEMEL ROAD PROCEED AND JOIN N3 FT MOSLEY STREET 6 RIGHT END STREET LEFT JOBBE STREET EET LEFT WANDERER LEFT TO PARK CITY TAXI RANK AND
12.8	FROM UTRECHT TURN RIGHT R3	19 - UTRECHT TAXI RANK TO VEREENIGING TAXI RANK TAXI RANK HOOK STREET TURN RIGHT TO VAN ROY 4 RIGHT R103 TURN R51 TURN RIGHT INTO N3 TURN L TURN LEFT TO VEREENIGING (ORANGE VAAL TAXI RA	EN STREET TU EFT R54 TO VE	IRN LEFT VOOR STREET TURN RIGHT TO R34 TURN RIGHT TO N11 EREENIGING INTO GENERAL HERTZOG STREET TURN LEFT TO
12.9	FROM UTRECHT		EN STREET TU	IRN LEFT VOOR STREET TURN RIGHT TO R34 TURN RIGHT TO N11 FT INTO M2 WEST TURN LEFT INTO M1 SOUTH ONTO VAN DER
12.10	FROM UTRECHT AMERSFOORT S TO BETHEL R54	SCHOENING STREET TURN LEFT TO SYBRAND VAN NI	EN STREET TU EKERK STREE TURN R545 TU	IRN LEFT VOOR STREET TURN RIGHT TO R34 TURN RIGHT TO N11 T R39 TO MARGEZON R39 TURN RIGHT TO R17 TURN LEFT TO R39 RN LEFT TO PROVINCIAL ROAD TURN RIGHT TO VOORTREKKER
12.11	UTRECHT TAXI TURN RIGHT TO FRANKFORT AN) R103 TURN LEFT INTO R34 WITH BACK STREET IN FR ID RETURN.	TREET TURN L	EFT VOOR STREET TURN RIGHT R34 TURN LEFT N11 RIGHT R34 IN RIGHT INTO NAMAHADI STREET INTO APPROVED TAXI RANK IN
12.12	FROM NEWCAS		AIGHT INTO VO IRN LEFT INTO	58) ORTREKKER STREET TURN LEFT INTO KIRKLAND TURN RIGHT R34 ENTER WITH BACK STREET IN FRANKFORT TURN RIGHT INTO

2		transport Department: Transport		GAZETTE LGKZNG41-2020-JAN
~	States and a state	Province of KwaZulu-Natal		REGION: ALL
1) 3)	Applicant: MP N ID NO. 4407055		2) 4)	Gazette Number: LGKZNG41-2020-JAN Applicant Address: P O BOX 14855 MADADENI KWA-ZULU NATAL
5)	Existing Licenc ID NO. NOT APP	e Holder: NOT APPLICABLE PLICABLE	6)	2951 Existing Licence Holder Address: NOT APPLICABLE
7) 9) 11)	Type of applica Vehicle Type: M Region: AMAJU		8) 10)	Operating Licence Number: LGKZN0103000122 1 X 13 (SEATED) + 0 (STANDING)
12.1	2202BQ2100HB ² FROM NEWCAS (MAIN STREET) OSIZWENI, UTR INTERSECTION PROCEED ON F	0057641 - NEWCASTLE TO PONGOLA TLE TAXI RANK PROCEED STRAIGHT ACROSS T PROCEED STRAIGHT TO ARBOR PARK SUBURB ECHT TURN RIGHT AT UTRECHT ROAD INTERSE ENTER R33 AND R34 PROCEED STRAIGHT TO S	TURN LEFT ENTER CTION ENTER R34 I TILWATER BP GARA TO LOUWSBURG T	URN LEFT AT KIRKLAND STREET TURN RIGHT AT ALLEN STREET N11 ROAD, PROCEED STRAIGHT TURN RIGHT INTO R483 TO ROAD PROCEED STRAIGHT TURN LEFT AT BLOODRIVER ROAD GE TURN RIGHT AT CROSS ROAD BEFORE REACHING VRYHEID JURN LEFT AT ROAD INTERSECTION ENTER R66 ROAD TO MAGUDU, TURN SAME ROUTE TO NEWCASTLE.
12.2	FROM NEWCAS	N11, TURN LEFT TO HELPMEKKAR, TURN TO PE	ETERS ROAD, TURN	LEFT TO KIRKLAND STREET, TURN RIGHT ENTER ALLEN STREET, RIGHT TO COLENSE ROAD, TURN LEFT TO R103, ENTER RT TAXI RANK. RETURN WITH THE SAME ROUTE TO NEWCASTLE.
12.3	FROM NEWCAS			ENTER VOORTREKKER STREET TURN LEFT AT KIRKLAND STREET, T, TURN LEFT ENTER LADYSMITH APPROVED TAXI RANK RETURN
12.4	FROM NEWCAS STREET, TURN INDUSTRIAL, TU	RIGHT ENTER ALLEN STREET, TURN LEFT TO N1	11, TURN LEFT TO H	ENTER VOORTREKKER STREET, TURN LEFT TO KIRKLAND ELPMEKKAR ROAD, TURN RIGHT TO PETERS ROAD THROUGH CHURCH STREET, TURN LEFT TO EAST STREET ENTER VEWCASTLE.
12.5	FROM NEWCAS KIRKLAND STRE PETERS ROAD,	ET, TURN RIGHT ENTER ALLEN STREET PROCE TURN RIGHT TO COLENSO ROAD, TURN LEFT TO GHT TO MNGENI ROAD ENTER APPROVED DURE	ED STRAIGHT, TUR O R103, TURN LEFT	, TURN RIGHT AT VOORTREKKER STREET, TURN LEFT INTO N RIGHT TO N11, TURN LEFT TO HELPMEKKAR, TURN RIGHT TO TO N3, TURN LEFT TO ALICE STREET, TURN LEFT TO ALBERT RNER OF UMNGENI ROAD AND OSBORN ROAD. RETURN WITH THE
12.6	FROM MADADE VOORTREKKER LEFT INTO N11 INTERSECTION BP GARAGE ON STRAIGHT VIA	STREET, TURN LEFT AT KIRKLAND STREET, TU ROAD PROCEED STRAIGHT TURN RIGHT TO P48 ENTER R34 ROAD PROCEED STRAIGHT TURN LI ROAD TO VRYHEID, TURN RIGHT AT CROSS RO	RN RIGHT AT ALLEN 13 ROAD VIA BLAAU 14 BLOODRIVE 14 BLOODRIVE 14 AREA PROCEED S	II RANK PROCEED ACROSS TERMINUS STREET INTO I STREET PROCEED STRAIGHT VIA ARBOR PARK SUBURB, TURN 30SCH OSIZWENI TO UTRECHT, TURN RIGHT AT UTRECHT ROAD R ENTER R33 ROAD AND R34 PROCEED STRAIGHT VIA STILWATER RING VRYHEID PROCEED ON R34 ROAD VIA VRYHEID PROCEED TRAIGHT ON R34 ENTER EMPANGENI MAIN ROAD TURN RIGHT AT UTE TO MADADENI SECTION 6 NEWCASTLE.
12.7	FROM APPROVI KIRKLAND STRE RIGHT INTO P48	ET, TURN RIGHT AT ALLEN STREET PROCEED S 13 ROAD VIA OSIZWENI ROAD TO UTRECHT, TUR R CROSSROAD PROCEED ACROSS R33 ROAD E	STRAIGHT, VIA ARBO	NUS STREET INTO VOORTREKKER STREET, TURN LEFT AT DR PARK SUBURB, TURN LEFT ENTER N11 ROAD THEN TURN HT ROAD INTERSECTION ENTER R34 ROAD. PROCEED STRAIGHT NQUTHU APPROVED TAXI RANK DESTINATION, RETURN SAME
12.8	FROM NEWCAS KIRKLAND STRI STRAIGHT, TUR STRAIGHT, TUR PROCEED STRA	ET, TURN RIGHT AT ALLEN STREET PROCEED S N RIGHT INTO P483 VIA OSIZWENI TO UTRECHT N LEFT AT BLOOD RIVER ENTER R33 ROAD AND	STRAIGHT VIA ARBC , TURN RIGHT AT UT 9 R34 PROCEED STF	NTO VOORTREKKER STREET PROCEED STRAIGHT, TURN LEFT AT R PARK SUBURB, TURN LEFT ENTER N11 ROAD PROCEED RECHT ROAD INTERSECTION ENTER R34 ROAD PROCEED AIGHT TO VRYHEID, TURN LEFT AT STILWATER BP GARAGE UGER STREET PROCEED STRAIGHT ENTER PAULPIETERSBURG
12.9	2100F521004P1	0057664 - NEWCASTLE TO DUNDEE.		
	STREET, TURN	RIGHT ENTER ALLEN STREET, PROCEED TURN I IUTTERNSPRUT TURN LEFT TO DUNDEE ENTER	LEFT TO N11 PROCE	ENTER VOORTREKKER STREET TURN LEFT TO KIRKLAND EED STRAIGHT TURN LEFT TO R621 VIA NDH ENTER PROCEED TURN LEFT ENTER DUNDEE APPROVED TAXI RANK RETURN WITH
12.10	FROM NEWCAS ALLEN STREET R621 ROAD TO	PROCEED STRAIGHT TO ARBOR PARK SUBURB	3, TURN RIGHT INTO	EKKER STREET TURN LEFT KIRKLAND STREET, TURN RIGHT INTO N11 ROAD PROCEED STRAIGHT TO BALLENGICH TURN LEFT INTO DANNHAUSER TOWN TURN LEFT TO DANNHAUSER APPROVED
12.11		0057662 - NEWCASTLE TO NORMANDEEN		
		TLE TAXI RANK EXIT WITH TERMINUS STREET T TH ROAD P39 TO NORMANDIEN PICK AND DROF		THERLAND STREET TURN RIGHT WITH SCOTT STREET TO SAME ROUTE.
12.12	FROM TAXI RAI STREET, PROCI TURN RIGHT IN STRAIGHT VIA A	EED STRAIGHT TURN RIGHT AT DRAKENSBURG FO AMETHYST ROAD PROCEED STRAIGHT TURN	RTREKKER STREET DRIVE PROCEED S NRIGHT AT DRAKEN	TURN LEFT INTO KIRKLAND STREET, TURN LEFT INTO ALLEN IRAIGHT, VIA MONTE VISTA, TURN LEFT INTO AQUAMARINE DRIVE, ISBURG DRIVE, TURN LEFT INTO VICTORIA ROAD PROCEED ROBOT INTO ALLEN STREET PICK AND DROP TO AND FROM.

2		transport	GAZETTE
Sh		Department:	LGKZNG41-2020-JAN
4		Transport Province of KwaZulu-Natal	REGION: ALL
	SALINE SALIN	Province of Kwazulu-Natal	
12.13	FROM MADADEN MUNICIPALITY C METHODIST CHI AT KWAMABOYA CLINIC, AND PRO ZENZELE SHOPPI LEFT AT AMAZU ENTERPRISE, TI UTRECHT VIA NI STRAIGHT VIA C RESTAURANT A POST OFFICE (C VIA LONG HOME DEPOT. ON THE VILAKAZI CORNI	IFFICES. TURN RIGHT AT BP GARAGE PROCEED ST JRCH. SECTIONS 1 PROCEED STRAIGHT AT FOUR W . VIA EHASHINI STOP. VIA ST HOHN CHURCH, TURN DCEED VIA MADADENI LIBRARY, VIA BEER WHOLES. PING CENTER, TURN RIGHT AND TURN LEFT VIA MAI LU HIGH SCHOOL, TURN RIGHT AT ROAD INTERSEC JRN RIGHT AT MADADENI BREWERY VIA MOYOMUH NE MILE STOP, VIA BLAAUBOSCH AREA, TURN RIGH HUBIMFUNDO S. P. SCHOOL AND VIA XOLANI HIGH IND HLANGANANI SHOPPING CENTRE, PROCEED STI SIZWENI) AND S.A.P.S. STATION, TURN LEFT PROCE S HOUSING, TURN RIGHT AT MATSHEKETSHENI SEI THIRD ROAD FROM KHUZANI SHOPPING CENTRE, T I ROCENTRE, PROCENTRE, THIRD ROBENTRE, THIRD ROAD FROM KHUZANI SHOPPING CENTRE, T SIZWENI) AND S.A.P.S. STATION, TURN LEFT PROCE S HOUSING, TURN RIGHT AT MATSHEKETSHENI SEI THIRD ROAD FROM KHUZANI SHOPPING CENTRE, T	FICE, MADADENI TOWNSHIP, TURN LEFT ENTER ROAD BETWEEN SECTION 2 AND RAIGHT VIA IMBONGOLWENI CHURCH, VIA KHUZANI SHOPPING CENTRE VIA VAY STOP ON ROAD BETWEEN RIVERSIDE HOUSES AND SECTION 3 TURN RIGHT I RIGHT AT CHECKERS SHOPPING CENTER VIA CLINIC SECTION 3 TURN LEFT AT ALE DEPORT, VIA MAZIBUYE TESTING STATION. PROCEED STRAIGHT, AT DADENI HOSPITAL ROAD BETWEEN SECTION 6 AND MADADENI HOSPITAL, TURN TION (ROAD BETWEEN SECTION 6 AND SECTION7), VIA MADODA SHOPPING LE TAXI RANK, TURN LEFT AT THE ROBOT ENTER ROAD TO OSIZWENI AND IT AT EMPANGENI, TURN LEFT ENTER OSIZWENI TOWNSHIP (SOUTH), PROCEED SCHOOL. TURN RIGHT AT KWAMASHU STOP. TURN LEFT AT MPHAZIMA RAIGHT, TURN RIGHT AT ROAD INTERSECTION VIA OSIZWENI BUSINESS ARE, VIA EED STRAIGHT TO TOP TANK, TURN LEFT KWAMBOHOKO (SAND SUPPLY DEPORT) CTION, VIA KWA BOB SHOPPING CENTRE, AND MASKOPHASINI, TURN LEFT AT TURN RIGHT VIA KWAMAKHANYA SHOPPING CENTRE, TURN RIGHT AT KWA OSIZWENI, AND TURN RIGHT AT T.V. LIQUOR STORE. PROCEED STRAIGHT YO USIZWENI, AND TURN RIGHT AT T.V.
2.14	FROM APPROVE KIRKLAND STRE INTO P483 ROAL BLOOD RIVER P	ET, TURN RIGHT AT ALLEN STREET PROCEED STRA VIA OSIZWENI TO UTRECHT, TURN RIGHT AT UTRE ROCEED STRAIGHT ACROSS R33 ROAD ENTER P54	ACROSS TERMINUS STREET INTO VOORTREKKER STREET, TURN LEFT AT AIGHT, VIA ARBOR PARK SUBURB. TURN LEFT ENTER N11 ROAD, TURN RIGHT ECHT ROAD INTERSECTION ENTER ROAD R34 ROAD. PROCEED STRAIGHT AT ROAD TO NQUTHU, TURN LEFT AT KWAGRACE SHOPPING CENTRE PROCEED O TAXI RANK. RETURN SAME ROUTE TO NEWCASTLE.
2.15	MADADENI TO S FROM MADADEN UTRECHT, TURN RIVER ENTER R STRAIGHT VIA B ENTER R618 RO	I RIGHT AT UTRECHT ROAD INTERSECTION ENTER I 33 AND R34 TO VRYHEID PROCEED STRAIGHT AT CI HEKUZULU TOWNSHIP ENTER R69 ROAD LOUWSBU	ROBOT, TURN LEFT ROAD INTERSECTION ENTER P483 ROAD, VIA OSIZWENI TO R34 ROAD PROCEED STRAIGHT VIA NHLAZADELO SCHOOL, TURN LEFT AT BLOOD ROSS ROADS BEFORE REACHING VRYHEID ON REACHING R34 ROAD PROCEED IRG, PROCEED STRAIGHT VIA DRIEFONTEIN, VIA CORONATION, TURN RIGHT TO NONGOMA TOWN PROCEED STRAIGHT ENTER NONGOMA TAXI RANK, RETURN
2.16	2202BQ2207B50	0057663 - NEWCASTLE TO UTRECHT	
			LEFT TO 34 KIRKLAND STREET AND TURN LEFT TO 31 ALLEN STREET AND TURN N LEFT TO UTRECHT INTO APPROVED TAXI RANK AND RETURN BACK USING THE
2.17	2100F52202BQ00	0057623 - NEWCASTLE TO NEWCASTLE (IMPONDO/B	AHLOKAZI)
	STREET, VIA PIC PROCEED VIA C CHEMSFORD R CHEMPSFORD F SAME ROAD R62	K N PAY SHOPPING CENTRE, PROCEED STRAIGHT ALTEX GARAGE (PETROL), VIA RICHVIEW CIVIC HAL DAD, VIA FARMERS ASSOCIATION AUCTION SALE, TU OAD, PROCEED STRAIGHT. AT CHEMPSFORD DAM,	NUS STREET, TURN LEFT AT GURTHERLAND STREET, TURN RIGHT AT SCOTTS VIA CAPRICORNA HOTEL, ENTER BOUNDARY STREET AT LENOXTON TOWNSHIP, L, VIA BABS SCRAP YARD, VIA NCANDU COMBINED SCHOOL, TURN LEFT AT JURN RIGHT TO ROAD D502 TO EKUSENI YOUTH DEVELOPMENT CENTRE, ENTER TURN RIGHT INTO ROAD R621 TO BAHLOKAZI HIGH SCHOOL. RETURN WITH THE YORKS. RETURN WITH THE SAME ROUTE FROM GIJIMA SCHOOL R621, TURN NEWCASTLE APPROVED TAXI RANK.
12.18	FROM NEWCAS TO 31 ALLEN ST LEFT TO ADELAI RIGHT JOINING JACK STREET AI ROUTE. ALTERNATIVE R FROM NEWCAS TO 31 ALLEN ST TURN LEFT TO F STRAIGHT AND	REET, PROCEED STRAIGHT AND TURN LEFT OR OF DE TAMBO STREET PROCEED STRAIGHT, TURN RIG 33, PROCEED STRAIGHT, OFF RAMP JOINING N2 HIG ND TURN RIGHT TO HIGH ROAD, LEFT TO PLANTATI OUTE I'LE TAXI RANK EXIT WITH VOORTREKKER STREET, REET PROCEED STRAIGHT AND TURN LEFT TO R34, 260 PROCEED STRAIGHT AND TURN RIGHT JOINING	PROCEED STRAIGHT AND TURN LEFT TO 34 KIRKLAND STREET AND TURN LEFT F RAMP LEFT JOINING N11, PROCEED STRAIGHT AND JOIN MANDELA DRIVE, TURN GHT TO JOIN GOVAN MBEKI DRIVE (R23) HEIDELBURG PROCEED STRAIGHT, TURN GHWAY PROCEED STRAIGHT AND JOIN REFINERY ROAD, PROCEED STRAIGHT TO ON STREET, PROCEED STRAIGHT TO GERMISTON TAXI RANK AND RETURN SAME PROCEED STRAIGHT AND TURN LEFT TO 34 KIRKLAND STREET AND TURN LEFT , AT T-JUNCTION TURN RIGHT TO R103 AND PROCEED STRAIGHT, AT 4 WAY STOP N3 PROCEED STRAIGHT AND OFF RAMP LEFT JOINING N2 HIGHWAY, PROCEED STRAIGHT TO HIGH ROAD, TURN LEFT TO PLANTATION STREET, E ROUTE.
12.19	FROM NEWCAS [®] ACROSS TERMII PROCEED STRA TURN LEFT AT C	NUS STREET, INTO VOORTREKKER STREET, TURN L IGHT VIA ARBOR PARK SUBURBS, TURN LEFT ENTE	D VRYHEID FROM NEWCASTLE TAXI RANK IN NEWCASTLE PROCEED STRAIGHT LEFT AT KIRKLAND STREET, TURN RIGHT AT ALLAN STREET (MAIN STREET) R N11 ROAD PROCEED STRAIGHT, TURN RIGHT INTO P483 PROCEED STRAIGHT URN THE SAME ROAD TO CAVERN ROBOT, TURN LEFT AT ROBOT, ENTER P483 DINTERSECTION FUTER R34 ROAD PROCEED

		transport Department: Transport Province of KwaZulu-Natal		GAZETTE LGKZNG41-2020-JAN REGION: ALL
1) 3)	Applicant: MI NI ID NO. 65011052		2) 4)	Gazette Number: LGKZNG41-2020-JAN Applicant Address: P O BOX 1217 NEWCASTLE 2940
5)	Existing Licence ID NO. NOT APF	Holder: NOT APPLICABLE	6)	Existing Licence Holder Address: NOT APPLICABLE
7)	Type of applicat	ion: ADD AUTHORISATIONS/ROUTES	8)	Operating Licence Number: LGKZN0103000814
9)	Vehicle Type: M		10)	1 X 21 (SEATED) + 0 (STANDING)
11)	Region: AMAJU		,	
12.1	FROM NEWCAS	29 - NEWCASTLE TAXI RANK TO VEREENIGING TAXI RANK TLE TAXI RANK IN TERMINUS STREET PROCEED STRAIGH REET TURN LEFT INTO R34 TURN LEFT INTO GENERAL HE DRANGE VAAL) TAXI RANK AND RETURN.	Τ̀ INTO VO	ORTREKKER STREET TURN LEFT INTO KIRKLAND TURN RIGHT
12.2	FROM NEWCAS INTO ALLEN STE N11 ROAD TO E	REET TURN LEFT ONTO N11 ROAD TO JOIN VOLKRUST EN	T INTO VÓ TER TO V	DORTREKKER STREET TURN LEFT INTO KIRKLAND TURN RIGHT DLKRUST WITH LAINGSNEK STREET AMERSFOORT ENTER WITH ET TURN LEFT INTO ENNIS STREET TURN RIGHT INTO NAUDE
12.3	FROM NEWCAS INTO ALLEN STR TOWNSHIP INTO	REET TURN LEFT TO N11 PASS CHARLESTOWN INTO LANO VAN RIEBIEK STREET AT WAKKERSTROOM TURN LEFT T	T INTO VO SSNEK ST O KRUGE	46) JORTREKKER STREET TURN LEFT INTO KIRKLAND TURN RIGHT REET AT VOLKRUST, TURN RIGHT INTO R543 PASS VUKUZAKHE R STREET INTO R543 PASS DURKES DROP (MAPOLA) INTO KERK END STREET INTO POET RETIEF TAXI RANK AND RETURN.
12.4	KZPRERC2794776 - NEWCASTLE TAXI RANK TO SECUNDA (ROUTE NO 49) FROM NEWCASTLE TAXI RANK IN TERMINUS STREET LEFT KIRKLAND STREET TURN LEFT ALLEN STREET LEFT JOINING N11 PROCEED STRAIGHT PASS STANDERTON PROCEED STRAIGHT TURN LEFT R23 RIGHT INTO R546 TURN RIGHT TO A LUTHULI STREET SOEKODIBENG STREET TO SECUNDA TAXI RANK AND RETURN.			
12.5	KZPRERC2814964 - NEWCASTLE TAXI RANK TO WITBANK FROM NEWCASTLE TAXI RANK EXIT WITH VOORTREKKER STREET, TURN LEFT TO KIRKLAND, TURN LEFT INTO ALLEN STREET, ENTER VOLKRUST WITH LAINGSNEK STREET TO AMERSFOORT N11, ENTER WITH SCHOENING STREET, TURN LEFT TO SYBRAND VAN NIEKERK STREET R39 TO MARGEZON, ENTER WITH R39, TURN RIGHT TO R17, TURN LEFT TO R39 TO BETHAL, ENTER WITH R545 CHURCH STREET TURN RIGHT WITH CLER STREET, TURN LEFT WITH R545, TURN LEFT TO PROVINCIAL ROAD TO WITBANK ENTER PROVINCIAL STREET, TURN RIGHT TO VOORTREKKER STREET, LEFT EADIE STREET IN WITBANK TO APPROVED WITBANK TAXI RANK AND RETURN.			
12.6	FROM NEWCAS		T INTO VO OW STREI	OORTREKKER STREET TURN LEFT INTO KIRKLAND TURN RIGHT ET TURN LEFT INTO ALEXANDRA STREET TURN RIGHT INTO
12.7	2100F62100F500	047424 - MAKHANYA TAXI RANK OA75 TO NEWCASTLE (TE	RMINUS	STREET)
12.8	INTO ALBERT W KIRKLAND STRE		LEFT INTO	STREET, TURN LEFT OSIZ1, TURN LEFT INTO MR483, TURN RIGHT HARDING STREET, RIGHT INTO ALLEN STREET, LEFT INTO XI RANK NEWCASTLE AND RETURN.
	FROM OSIZWEN	I TOP RANK P209 ROAD TO KWA-MDAKANE TAXI RANK AN	ID RETUR	Ν.
12.9		0047413 - OSIZWENI POST OFFICE TO NEWCASTLE (TERM		
	STREET, TURN I		NTO N11,	ET, TURN RIGHT INTO OB2 STREET, TURN LEFT INTO OSIZ1 TURN RIGHT INTO ALLEN STREET, LEFT INTO KIRKLAND STREET, E AND RETURN.
12.10	2100F62100F500	047414 - DICKS FARM (MR483) TO NEWCASTLE (TERMINU	S STREET	TAXI RANK)
	INTO HARDING			LS STREET, TURN RIGHT INTO HARDWICK STREET, TURN LEFT , RIGHT INTO VOORTREKKER STREET, RIGHT INTO TERMINUS
12.11	2100F57100LX10	047419 - OSIZWENI TO MADADENI		
		I TOWNSHIP ALL UNITS TO MADADENI TOWNSHIP ALL SE		
12.12	2100F52100F500	047405 - NEWCASTLE (TERMINUS STREET) TO NEWCASTI	E (ALLEN	STREET TAXI RANK)
	TUGELA STREE DRAKENSBERG	Γ (INCANDU PARK), RIGHT INTO HJ VAN ECK STREET, LEF STREET, LEFT INTO VICTORIA ROAD, RIGHT INTO ALLEN	T INTO AG STREET T	AXI RANK
12.13	2100F52100F500	047404 - NEWCASTLE TO NEWCASTLE (TERMINUS STREE	T TAXI RA	NK)
	DRIVE, LEFT BO TERMINUS STRE	UNDRY ROAD (LENNOXTON), RIGHT INTO LINK STREET, II EET TAXI RANK NEWCASTLE AND RETURN.	NTO HOSF	KLAND STREET, ONTO HATHORN STREET, LEFT PANORAMA ITAL STREET, LEFT INTO SUTHERLAND STREET, RIGHT INTO
12.14	2100F52100F500	047403 - NEWCASTLE (TERMINUS STREET TAXI RANK) TO	NEWCAS	TLE (KIRKLAND STREET)
12.15	WESSELS, RIGH	TLE TAXI RANK TERMINUS STREET, LEFT KIRKLAND STRE T HARDWICK, LEFT ALLEN, LEFT KIRKLAND TO TAXI RANK 0047401 - NEWCASTLE TO DUNDEE		ALLEN STREET, LEFT OAK STREET (ARBOR PARK), LEFT ALBERT
12.15				EFT R621 LEFT R68 TO DUNDEE TAXI RANK AND RETURN.
	FROM NEWCAS	ILE IAALRAIN, LEFT NIKKLAND KIGHT ALLEN STREET RIC	JELINTE	LI I NUZI LEFT RUO TO DUNDEE TAXI KAINK AND KETUKN.



2		transport Department: Transport Province of KwaZulu-Natal		GAZETTE LGKZNG41-2020-JAN REGION: ALL
1)	Application Nun	nber: APP0114670	2)	Gazette Number: LGKZNG41-2020-JAN
3)	Applicant: MI NE ID NO. 65011052 Association: OS		4)	Applicant Address: P O BOX 1217 NEWCASTLE 2940
5)	Existing Licence ID NO. NOT APP	e Holder: NOT APPLICABLE LICABLE	6)	Existing Licence Holder Address: NOT APPLICABLE
7)	Type of applicat	ion: ADD AUTHORISATIONS/ROUTES	8)	Operating Licence Number: LGKZN0103000300
9)	Vehicle Type: M	INIBUS	10)	1 X 15 (SEATED) + 0 (STANDING)
11)	Region: AMAJUI	ЗА		
12.1	FROM NEWCAS		AIGHŤ INTO VC	IO 44) ORTREKKER STREET TURN LEFT INTO KIRKLAND TURN RIGHT DAD TURN LEFT INTO UNION STREET TURN LEFT INTO
12.2	FROM NEWCAS ¹ INTO ALLEN STR N11 ROAD TO ER	REET TURN LEFT ONTO N11 ROAD TO JOIN VOLKRUS	AIGHT INTO VO	DORTREKKER STREET TURN LEFT INTO KIRKLAND TURN RIGHT DLKRUST WITH LAINGSNEK STREET AMERSFOORT ENTER WITH ET TURN LEFT INTO ENNIS STREET TURN RIGHT INTO NAUDE
12.3	FROM NEWCAS	REET TURN LEFT TO N11 PASS CHARLESTOWN INTO) VAN RIEBIEK STREET AT WAKKERSTROOM TURN LI	AIGHT INTO VC LANGSNEK STI EFT TO KRUGE	46) JORTREKKER STREET TURN LEFT INTO KIRKLAND TURN RIGHT REET AT VOLKRUST, TURN RIGHT INTO R543 PASS VUKUZAKHE R STREET INTO R543 PASS DURKES DROP (MAPOLA) INTO KERK END STREET INTO POET RETIEF TAXI RANK AND RETURN.
12.4	FROM NEWCAS	TON PROCEED STRAIGHT TURN LEFT R23 RIGHT INT	D STREET TURI	N LEFT ALLEN STREET LEFT JOINING N11 PROCEED STRAIGHT RIGHT TO A LUTHULI STREET SOEKODIBENG STREET TO SECUNDA
12.5	FROM NEWCAS WITH LAINGSNE MARGEZON, EN STREET, TURN I	K STREET TO AMERSFOORT N11, ENTER WITH SCHO TER WITH R39, TURN RIGHT TO R17, TURN LEFT TO F	DENING STREE R39 TO BETHAL O WITBANK EN	KIRKLAND, TURN LEFT INTO ALLEN STREET, ENTER VOLKRUST T, TURN LEFT TO SYBRAND VAN NIEKERK STREET R39 TO , ENTER WITH R545 CHURCH STREET TURN RIGHT WITH CLER ITER PROVINCIAL STREET, TURN RIGHT TO VOORTREKKER RETURN.
12.6	FROM NEWCAS		AIGHT INTO VO WSHOW STREE	OORTREKKER STREET TURN LEFT INTO KIRKLAND TURN RIGHT ET TURN LEFT INTO ALEXANDRA STREET TURN RIGHT INTO

CONTINUES ON PAGE 258 - PART 3

256 No. 2166



KwaZulu-Natal Province KwaZulu-Natal Provinsie

Isifundazwe saKwaZulu-Natali

Provincial Gazette • Provinsiale Koerant • Igazethi Yesifundazwe


(Registered at the post office as a newspaper) • (As 'n nuusblad by die poskantoor geregistreer) (Irejistiwee njengephephandaba eposihhovisi)

PIETERMARITZBURG

Vol. 14

20 FEBRUARY 2020 20 FEBRUARIE 2020 20 KUNHLOLANJA 2020 No. 2166

Part 3 of 4



		transport Department: Transport Province of KwaZulu-Natal		GAZETTE LGKZNG41-2020-JAN REGION: ALL
1)	Application Nun	nber: APP0115447	2)	Gazette Number: LGKZNG41-2020-JAN
3)		157089 IDADENI TAXI OWNERS ASSOCIATION	4)	Applicant Address: PO BOX 14879 SECTION 4 MADADENI KWA-ZULU NATAL 2951
5)	ID NO. NOT APF	a Holder: NOT APPLICABLE PLICABLE	6)	Existing Licence Holder Address: NOT APPLICABLE
7)	Type of applicat	ion: ADD AUTHORISATIONS/ROUTES	8)	Operating Licence Number: LGKZN0103000489
9)	Vehicle Type: M	INIBUS	10)	1 X 14 (SEATED) + 0 (STANDING)
11)	Region: AMAJU	ВА		
12.1	1 2202BQ2100HB10057641 - NEWCASTLE TO PONGOLA FROM NEWCASTLE TAXI RANK PROCEED STRAIGHT ACROSS TERMINUS STREET TURN LEFT AT KIRKLAND STREET TURN RIGHT AT ALLEN STREET (MAIN STREET) PROCEED STRAIGHT TO ARBOR PARK SUBURB TURN LEFT ENTER N11 ROAD, PROCEED STRAIGHT TURN RIGHT AT ALLEN STREET OSIZWENI, UTRECHT TURN RIGHT AT UTRECHT ROAD INTERSECTION ENTER R34 ROAD PROCEED STRAIGHT TURN LEFT AT BLOODRIVER ROAD INTERSECTION ENTER R33 AND R34 PROCEED STRAIGHT TO STILWATER BP GARAGE TURN RIGHT AT CROSS ROAD BEFORE REACHING VRYHEID PROCEED ON R34 TO BHEKZULU TOWNSHIP ENTER R69 ROAD TO LOUWSBURG TURN LEFT AT ROAD INTERSECTION ENTER R66 ROAD TO MAGUDU TURN LEFT ENTER N2 ROAD PROCEED STRAIGHT ENTER PONGOLA TAXI RANK RETURN SAME ROUTE TO NEWCASTLE.			
12.2	2202BQ8203FF1	0189337 - NEWCASTLE TO WITBANK		
	FROM NEWCASTLE TAXI RANK EXIT WITH VOLTREKKER STREET AND TURN LEFT TO 34 KIRKLAND STREET AND TURN LEFT INTO 31 ALLENSTREET ENTER VOLKRUST WITH LAINGSNEK STREET TO AMESFOORT N11 ENTER WITH SCHEOING STREET TURN LEFT TO SYBRAND VAN NIE KERK STREET R39 TO MARGEZON ENTER WITH R39 TURN RIGHT TO R17 TURN LEFT TO R39 TO BETHAL ENTER WITH R545.			
12.3	FROM NEWCAS STREET, TURN I INDUSTRIAL, TU	RIGHT ENTER ALLEN STREET, TURN LEFT TO N11, T	URN LEFT TO HE TURN LEFT TO C	ENTER VOORTREKKER STREET, TURN LEFT TO KIRKLAND ELPMEKKAR ROAD, TURN RIGHT TO PETERS ROAD THROUGH HURCH STREET, TURN LEFT TO EAST STREET ENTER IEWCASTLE.
12.4	FROM NEWCAS KIRKLAND STRE PETERS ROAD,	ET, TURN RIGHT ENTER ALLEN STREET PROCEED S TURN RIGHT TO COLENSO ROAD, TURN LEFT TO R1 GHT TO MNGENI ROAD ENTER APPROVED DURBAN	STRAIGHT, TURN 03, TURN LEFT 1	TURN RIGHT AT VOORTREKKER STREET, TURN LEFT INTO I RIGHT TO N11, TURN LEFT TO HELPMEKKAR, TURN RIGHT TO TO N3, TURN LEFT TO ALICE STREET, TURN LEFT TO ALBERT NER OF UMNGENI ROAD AND OSBORN ROAD. RETURN WITH THE
12.5	FROM MADADEN VOORTREKKER LEFT INTO N11 F INTERSECTION BP GARAGE ON STRAIGHT VIA M	ROAD PROCEED STRAIGHT TURN RIGHT TO P483 RC ENTER R34 ROAD PROCEED STRAIGHT TURN LEFT / ROAD TO VRYHEID, TURN RIGHT AT CROSS ROADS	RIGHT AT ALLEN DAD VIA BLAAUB AT BLOODRIVER BEFORE ENTER EA PROCEED S	STREET PROCEED STRAIGHT VIA ARBOR PARK SUBURB, TURN OSCH OSIZWENI TO UTRECHT, TURN RIGHT AT UTRECHT ROAD & ENTER R33 ROAD AND R34 PROCEED STRAIGHT VIA STILWATER RING VRYHEID PROCEED ON R34 ROAD VIA VRYHEID PROCEED TRAIGHT ON R34 ENTER EMPANGENI MAIN ROAD TURN RIGHT AT
12.6	FROM APPROVE KIRKLAND STRE RIGHT INTO P48	ET, TURN RIGHT AT ALLEN STREET PROCEED STRA 3 ROAD VIA OSIZWENI ROAD TO UTRECHT, TURN RI R CROSSROAD PROCEED ACROSS R33 ROAD ENTE	GHT, VIA ARBO	NUS STREET INTO VOORTREKKER STREET, TURN LEFT AT RP PARK SUBURB, TURN LEFT ENTER N11 ROAD THEN TURN IT ROAD INTERSECTION ENTER R34 ROAD. PROCEED STRAIGHT NQUTHU APPROVED TAXI RANK DESTINATION, RETURN SAME
12.7	2100F51205S210	0057657 - NEWCASTLE TO VEREENIGING		
	AND TURN LEFT ENTER THE GEN APPROVED VER	TO ROAD R34 TURN RIGHT TO R103 AND TURN LEF IGHERTZOG STREET TURN RIGHT WITH STADICITY / EENIGING TAXI RANK AND RETURN USING THE SAM	T TO R51 AND T AND TURN LEFT	TO 34 KIRKLAND STREET AND TURN LEFT TO 31 ALLEN STREET URN RIGHT TO ROAD N3 AND TURN LEFT R54 TO VEREENIGING TO UNION STREET AND TURN LEFT TO BEACON FIELD ENTER TO
12.8	FROM MADADEN PASS MAGISTRA STATION KARBO M2 NORTH LEFT	ATE OFFICE PROCEED TO TURN RIGHT AT INGAGAN OCHEM, TURN LEFT ENTER ROAD N11 AND TURN RIC TO RAILWAY STREET GERMISTON TAXI RANK AND	E RIVER PROCE	SECTION 5 AND SECTION 2 TURN RIGHT TO MAJUBA COLLEGE ED TO MATUKUZA ROBOT PROCEED STRAIGHT TO RAILWAY I STREET TO NEWCASTLE LEFT R34 RIGHT R103 RIGHT N3 RIGHT
12.9	FROM NEWCAS ACROSS TERMII PROCEED STRA TURN LEFT AT C	NUS STREET, INTO VOORTREKKER STREET, TURN L IGHT VIA ARBOR PARK SUBURBS, TURN LEFT ENTE	EFT AT KIRKLAN R N11 ROAD PRO URN THE SAME	M NEWCASTLE TAXI RANK IN NEWCASTLE PROCEED STRAIGHT ND STREET, TURN RIGHT AT ALLAN STREET (MAIN STREET) OCEED STRAIGHT, TURN RIGHT INTO P483 PROCEED STRAIGHT ROAD TO CAVERN ROBOT, TURN LEFT AT ROBOT, ENTER P483 N ENTER R34 ROAD PROCEED.

	transport Department: Transport Province of KwaZulu-Natal		GAZETTE LGKZNG41-2020-JAN REGION: ALL
1) 3)	Application Number: APP0115450 Applicant: MC NTULI ID NO. 5104035599088 Association: MADADENI TAXI OWNERS ASSOCIATION	2) 4)	Gazette Number: LGKZNG41-2020-JAN Applicant Address: P O BOX 60390 INQAYIZIVELE NEWCASTLE
5)	Existing Licence Holder: NOT APPLICABLE ID NO. NOT APPLICABLE	6)	2951 Existing Licence Holder Address: NOT APPLICABLE
7) 9) 11)	Type of application: ADD AUTHORISATIONS/ROUTES Vehicle Type: MINIBUS Region: AMAJUBA	8) 10)	Operating Licence Number: LGKZN0103000864 1 X 15 (SEATED) + 0 (STANDING)
12.1	2202BQ8203FF10189337 - NEWCASTLE TO WITBANK FROM NEWCASTLE TAXI RANK EXIT WITH VOLTREKKER STREET AND TU ENTER VOLKRUST WITH LAINGSNEK STREET TO AMESFOORT N11 ENTER R39 TO MARGEZON ENTER WITH R39 TURN RIGHT TO R17 TURN LEFT TO	R WITH SC	HEOING STREET TURN LEFT TO SYBRAND VAN NIE KERK STREET
12.2	2100F58203DW10057647 - NEWCASTLE TO SECUNDA FROM NEWCASTLE TAXI RANK EXIT WITH VOLTREK STREET AND TURN L TURN LEFT TO JOIN N11 ROAD TO VOLKRUST ENTER TO VOLKRUST WITI RIGHT TO DANPIENAAR STREET ROAD R23 ENTER TO STANDERTON WIT TO BOUMANN STREET R50 AND TURN RIGHT TO ROAD R546 AND TURN F APPROVED SECUNDA TAXI RANK WITH PAUL KRUGER STREET EXIT WITI	H LAINGSN H BOTHA S RIGHT TO A	IEK STREET AND TURN LEFT TO JOUBERT STREET AND TURN STREET AND TURN RIGHT TO LOMBATH STREET AND TURN LEFT A LUTHULI STREET AND TURN LEFT TO SEOKODIBENG ENTER TO
12.3	2202BQ8100JS10057644 - NEWCASTLE TO STANDERTON FROM NEWCASTLE TAXI RANK EXIT WITH VOLKTREKER STREET TURN LI TO JOIN ROAD N11 TO VOLKRUST TO ENTER VOLKRUST WITH LAINGSNE STREET ROAD R32ENTER STANDERTON WITH BOTHA STREET TURN RIG WITH ANDRIES PRETORIUS STREET AND RETURN USING THE SAME ROU	K STREET	AND TURN LEFT TO JOUBERT AND TURN RIGHT TO DANPIENAAR
12.4	2100F582026010057648 - NEWCASTLE TO ERMELO FROM NEWCASTLE TAXI RANK EXIT WITH VOLKTREKKER STREET AND TI AND TURN LEFT TO JOIN N11 ROAD TO VOLKRUST ENTER TO VOLKRUST ERMELO WITH KIRK STREET AND TURN RIGHT TO JOUBERT STREET AND APPROVED ERMELO TAXI RANK AND RETURN USING THE SAME ROUTE.	WITH LAI	IGSNEK STREET AREMESFORT ENTER WITH N11 ROAD TO
12.5	2100F51205S210057657 - NEWCASTLE TO VEREENIGING FROM NEWCASTLE TAXI RANK EXIT WITH VOLKTREKKER STREET AND TI AND TURN LEFT TO ROAD R34 TURN RIGHT TO R103 AND TURN LEFT TO ENTER THE GENGHERTZOG STREET TURN RIGHT WITH STADICITY AND APPROVED VEREENIGING TAXI RANK AND RETURN USING THE SAME RO	R51 AND 1 TURN LEF	URN RIGHT TO ROAD N3 AND TURN LEFT R54 TO VEREENIGING
12.6	2100F57207DR10057654 - NEWCASTLE TO MEMELSDORP FROM NEWCASTLE TAXI RANK EXIT VOLTREKKER STREET TURN LEFT TO ROAD R34 TO MEMEL TURN RIGHT WITH EELIFEES STREET TO APPROVE		
12.7	2100F571005R10057656 - NEWCASTLE TO FRANKFORT FROM NEWCASTLE TAXI RANK EXIT WITH VOORTREKKER STREET AND T AND TURN LEFT TO ROAD R34 TURN RIGHT TO R103 AND TURN LEFT TO NAMAHADI STREET ENTER INTO APPROVED TAXI RANK IN FRANKFORT A	R34 ENTE	R WITH BACK STREET FRANKFORT WITH RIGHT AND TURN RIGHT
12.8	2202BR1205D010057666 - MADADENI TO GERMISTON FROM MADADENI CHECKERS LEFT TO BEER WHOLESALE, TURN RIGHT E PASS MAGISTRATE OFFICE PROCEED TO TURN RIGHT AT INGAGANE RIV STATION KARBOCHEM, TURN LEFT ENTER ROAD N11 AND TURN RIGHT II M2 NORTH LEFT TO RAILWAY STREET GERMISTON TAXI RANK AND RETU	ER PROCE	ED TO MATUKUZA ROBOT PROCEED STRAIGHT TO RAILWAY
12.9	2100F582011410057649 - NEWCASTLE TO PIET RETIET FROM NEWCASTLE TAXI RANK EXIT WITH VOLKTREKKER STREET AND TI AND TURN LEFT VOLKRUST ROAD N11 ROAD TO VOLKRUST WITH LAING AMABOLA ENTER WITH R543 TO PIET RETIEF ENTER WITH KRUGER STRE STREET AND TURN LEFT WITH MARK STREET ENTER INTO APPROVED TI	SNEK STRI EET AND T	EET AND TURN RIGHT TO ROAD R543 TO WAKKERSTROOM TO URN WITH WEST END STREET AND TURN LEFT WITH BRAND
12.10	2100F582011410057634 - NEWCASTLE TO PIET RETIEF FROM NEWCASTLE TAXI RANK ENTER TERMINUS STREET, TURN RIGHT A STRAIGHT. TURN LEFT AT KIRKLAND STREET, TURN LEFT INTO ALLEN ST STRAIGHT TO CHARLESTOWN ENTER LANGS NEL STREET AT VOLKRUST PROCEED STRAIGHT TO VUKUZAKHE TOWN SHIP PROCEED ALONG R54' STREET PROCEED STRAIGHT THROUGH WAKKERSTROOM ENTER R54 P	REET PRO PROCEEL BENTER V)CEED STRAIGHT, TURN LEFT NEAR RTI OFFICE ROAD PROCEED) STRAIGHT, TURN RIGHT AT DE KOCK STREET INTO R543, AN REBECK STREET AT WAKKERSTROOM, TURN LEFT AT KRUGER
12.11	2100F582025L10057652 - NEWCASTLE TO BETHAL FROM NEWCASTLE TAXI RANK EXIT WITH VOLTREKKER STREET AND TU ENTER TO VOLKRUST WITH LAINGSNEK TO AMEEFOORT N11 ENTER WIT TO MARGEZON ENTER WITH R39 TURN RIGHT TO R17, TURN RIGHT TO F SCHWEPING STREET, TURN LEFT TO CHURCH STREET TURN LEFT AND T RETURN USING THE SAME ROUTE.	H SCHEPII	NG STREET, TURN LEFT TO SYBRANDS VAN NIE KERK STREET R39 THAL TURN LEFT N17 ERMELO ROAD ENTER TO BETHAL
12.12	2100F58202BV10057643 - NEWCASTLE TO VOLKSRUST FROM NEWCASTLE TAXI RANK EXIT WITH VOLTREKER STREET, TURN LE LEFT TO N11 ROAD VOLKRUST ENTER TO VOLKRUST WITH LAINGNEK ST APPROVED VOLKSRUST TAXI RANK AND RETURN RIGHT WITH LOUWES S ROUTE.	REET, TUP	RN LEFT TO SAREL CILLIERS STREET AND TURN RIGHT INTO

2	De 🚺	partment:		GAZETTE LGKZNG41-2020-JAN
		ovince of KwaZulu-Natal		REGION: ALL
1)	Application Number:	APP0115457	2)	Gazette Number: LGKZNG41-2020-JAN
3)	Applicant: H MHLUNG ID NO. 601020583408 Association: MADAD		4)	Applicant Address: P.O BOX 3214 MADADENI NEWCASTLE 2951
5)	Existing Licence Hole ID NO. NOT APPLICA	der: NOT APPLICABLE BLE	6)	Existing Licence Holder Address: NOT APPLICABLE
7)	Type of application:	ADD AUTHORISATIONS/ROUTES	8)	Operating Licence Number: LGKZN0103000476
9)	Vehicle Type: MINIBL	IS	10)	1 X 15 (SEATED) + 0 (STANDING)
11)	Region: AMAJUBA			
12.1	2202BQ8203FF101893	37 - NEWCASTLE TO WITBANK		
	ENTER VOLKRUST WI R39 TO MARGEZON E	TH LAINGSNEK STREET TO AMESFOORT N NTER WITH R39 TURN RIGHT TO R17 TURN	11 ENTER WITH SC	O 34 KIRKLAND STREET AND TURN LEFT INTO 31 ALLENSTREET HEOING STREET TURN LEFT TO SYBRAND VAN NIE KERK STREET ETHAL ENTER WITH R545.
12.2		47 - NEWCASTLE TO SECUNDA		
	TURN LEFT TO JOIN N RIGHT TO DANPIENAA TO BOUMANN STREE	I11 ROAD TO VOLKRUST ENTER TO VOLKRU AR STREET ROAD R23 ENTER TO STANDER	UST WITH LAINGSN TON WITH BOTHA S D TURN RIGHT TO A	34 KIRKLAND STREET AND TURN LEFT TO 31 ALLEN STREET AND IEK STREET AND TURN LEFT TO JOUBERT STREET AND TURN STREET AND TURN RIGHT TO LOMBATH STREET AND TURN LEFT A LUTHULI STREET AND TURN LEFT TO SEOKODIBENG ENTER TO ROSSEAU RETURNING THE SAME ROUTE.
12.3	FROM NEWCASTLE TA TO JOIN ROAD N11 TO STREET ROAD R23EN) VOLKRUST TO ENTER VOLKRUST WITH LA	AINGSNEK STREET URN RIGHT TO VR	4 KIRKLAND STREET AND TURN LEFT 31 ALLEN STREET AND TURN AND TURN LEFT TO JOUBERT AND TURN RIGHT TO DANPIENAAR Y STREET ENTER TO APPROVED STRANDERTON TAXI RANK EXIT
12.4	2100F58202601005764	8 - NEWCASTLE TO ERMELO		
	AND TURN LEFT TO J	DIN N11 ROAD TO VOLKRUST ENTER TO VO	DLKRUST WITH LAII REET AND TURN LE	TO 34 KIRKLAND STREET AND TURN LEFT TO 31 ALLEN STREET NGSNEK STREET AREMESFORT ENTER WITH N11 ROAD TO FT TO ENNIS STREET AND TURN RIGHT TO NAUDE STREET TO
12.5	2100F58201l41005764	9 - NEWCASTLE TO PIET RETIET		
	AND TURN LEFT VOL AMABOLA ENTER WIT STREET AND TURN LE	KRUST ROAD N11 ROAD TO VOLKRUST WIT H R543 TO PIET RETIEF ENTER WITH KRUG FT WITH MARK STREET ENTER INTO APPR	H LAINGSNEK STR	TO R34 KIRKLAND STREET AND TURN LEFT TO 31 ALLEN STREET EET AND TURN RIGHT TO ROAD R543 TO WAKKERSTROOM TO URN WITH WEST END STREET AND TURN LEFT WITH BRAND N PIET RETIEF AND RETURN USING THE SAME ROUTE.
12.6	FROM NEWCASTLE T. STRAIGHT. TURN LEF STRAIGHT TO CHARL PROCEED STRAIGHT	T AT KIRKLAND STREET, TURN LEFT INTO A ESTOWN ENTER LANGS NEL STREET AT VC	ALLEN STREET PRO DLKRUST PROCEEI DNG R543 ENTER V	REKKER STREET, TURN LEFT INTO ALLEN STREET PROCEED OCEED STRAIGHT, TURN LEFT NEAR RTI OFFICE ROAD PROCEED O STRAIGHT, TURN RIGHT AT DE KOCK STREET INTO R543, AN REBECK STREET AT WAKKERSTROOM, TURN LEFT AT KRUGER ITRAIGHT VIA DUIKERS DORP (MABLOLA)
12.7	2100F51205S21005765	7 - NEWCASTLE TO VEREENIGING		
	AND TURN LEFT TO R ENTER THE GENGHEI	OAD R34 TURN RIGHT TO R103 AND TURN I	LEFT TO R51 AND 1 TY AND TURN LEF	TO 34 KIRKLAND STREET AND TURN LEFT TO 31 ALLEN STREET FURN RIGHT TO ROAD N3 AND TURN LEFT R54 TO VEREENIGING I TO UNION STREET AND TURN LEFT TO BEACON FIELD ENTER TO
12.8	FROM NEWCASTLE T. ENTER TO VOLKRUST TO MARGEZON ENTE SCHWEPING STREET RETURN USING THE S	WITH LAINGSNEK TO AMEEFOORT N11 EN R WITH R39 TURN RIGHT TO R17, TURN RIG TURN LEFT TO CHURCH STREET TURN LE SAME ROUTE.	ITER WITH SCHEPI GHT TO R39 TO BE	O R34 KIRKLAND STREET AND TURN LEFT TO 31 ALLEN STREET NG STREET, TURN LEFT TO SYBRANDS VAN NIE KERK STREET R39 THAL TURN LEFT N17 ERMELO ROAD ENTER TO BETHAL IT TO CLER STREET TO APPROVED TAXI RANK TO BETHAL AND
12.9	FROM NEWCASTLE T			STREET TURN LEFT TO31 ALLEN STREET AND TURN LEFT TO SDORP TAXI RANK AND RETURN USING THE SAME ROUTE.
12.10	2100F571005R1005765	6 - NEWCASTLE TO FRANKFORT		
45.6	AND TURN LEFT TO R NAMAHADI STREET E	OAD R34 TURN RIGHT TO R103 AND TURN I NTER INTO APPROVED TAXI RANK IN FRAN	LEFT TO R34 ENTE	TO 34 KIRKLAND STREET AND TURN LEFT TO 31 ALLEN STREET R WITH BACK STREET FRANKFORT WITH RIGHT AND TURN RIGHT RN USING THE SAME ROUTE.
12.11	FROM MADADENI CHI PASS MAGISTRATE O STATION KARBOCHEI M2 NORTH LEFT TO R	FFICE PROCEED TO TURN RIGHT AT INGAG M, TURN LEFT ENTER ROAD N11 AND TURN AILWAY STREET GERMISTON TAXI RANK A	GANE RIVER PROCI	SECTION 5 AND SECTION 2 TURN RIGHT TO MAJUBA COLLEGE EED TO MATUKUZA ROBOT PROCEED STRAIGHT TO RAILWAY N STREET TO NEWCASTLE LEFT R34 RIGHT R103 RIGHT N3 RIGHT
12.12	FROM NEWCASTLE TA	OLKRUST ENTER TO VOLKRUST WITH LAIN	GNEK STREET, TUI	KIRKLAND STREET AND TURN LEFT TO 31 ALLEN STREET, TURN RN LEFT TO SAREL CILLIERS STREET AND TURN RIGHT INTO URN RIGHT TO LAINGSNEK STREET RETURNING USING THE SAME

		transport Department: Transport Province of KwaZulu-Natal		GAZETTE LGKZNG41-2020-JAN REGION: ALL
	HALING BALIN			
1) 3)	Applicant: JE M ID NO. 4002155		2) 4)	Gazette Number: LGKZNG41-2020-JAN Applicant Address: P O BOX 14304 MADADENI KWAZULU-NATAL 2951
5)	Existing Licenc ID NO. NOT APP	e Holder: NOT APPLICABLE PLICABLE	6)	Existing Licence Holder Address: NOT APPLICABLE
7) 9) 11)	Vehicle Type: N Region: AMAJU	ВА	8) 10)	Operating Licence Number: LGKZN0103000595 1 X 15 (SEATED) + 0 (STANDING)
12.1	FROM NEWCAS		WITH SC	TO 34 KIRKLAND STREET AND TURN LEFT INTO 31 ALLENSTREET CHEOING STREET TURN LEFT TO SYBRAND VAN NIE KERK STREET BETHAL ENTER WITH R545.
12.2	FROM NEWCAS TURN LEFT TO RIGHT TO DANF TO BOUMANN S	JOIN N11 ROAD TO VOLKRUST ENTER TO VOLKRUST WITH PIENAAR STREET ROAD R23 ENTER TO STANDERTON WITH	LAINGSI I BOTHA GHT TO /	R34 KIRKLAND STREET AND TURN LEFT TO 31 ALLEN STREET AND NEK STREET AND TURN LEFT TO JOUBERT STREET AND TURN STREET AND TURN RIGHT TO LOMBATH STREET AND TURN LEFT A LUTHULI STREET AND TURN LEFT TO SEOKODIBENG ENTER TO E ROSSEAU RETURNING THE SAME ROUTE.
12.3	FROM NEWCAS TO JOIN ROAD I STREET ROAD I	N11 TO VOLKRUST TO ENTER VOLKRUST WITH LAINGSNEK	STREET	34 KIRKLAND STREET AND TURN LEFT 31 ALLEN STREET AND TURN T AND TURN LEFT TO JOUBERT AND TURN RIGHT TO DANPIENAAR RY STREET ENTER TO APPROVED STRANDERTON TAXI RANK EXIT
12.4	FROM NEWCAS AND TURN LEFT ERMELO WITH H	TO JOIN N11 ROAD TO VOLKRUST ENTER TO VOLKRUST	NITH LAI	T TO 34 KIRKLAND STREET AND TURN LEFT TO 31 ALLEN STREET INGSNEK STREET AREMESFORT ENTER WITH N11 ROAD TO EFT TO ENNIS STREET AND TURN RIGHT TO NAUDE STREET TO
12.5	FROM NEWCAS			T TO R34 KIRKLAND STREET AND TURN LEFT TO 31 ALLEN STREET REET AND TURN RIGHT TO ROAD R543 TO WAKKERSTROOM TO
	AMABOLA ENTE	R WITH R543 TO PIET RETIEF ENTER WITH KRUGER STREI JRN LEFT WITH MARK STREET ENTER INTO APPROVED TA	ET AND T	TURN WITH WEST END STREET AND TURN LEFT WITH BRAND
12.6	2100F58201I410057634 - NEWCASTLE TO PIET RETIEF FROM NEWCASTLE TAXI RANK ENTER TERMINUS STREET, TURN RIGHT AT VOORTREKKER STREET, TURN LEFT INTO ALLEN STREET PROCEED STRAIGHT. TURN LEFT AT KIRKLAND STREET, TURN LEFT INTO ALLEN STREET PROCEED STRAIGHT, TURN LEFT NEAR RTI OFFICE ROAD PROCEED STRAIGHT TO CHARLESTOWN ENTER LANGS NEL STREET AT VOLKRUST PROCEED STRAIGHT, TURN RIGHT AT DE KOCK STREET INTO R543, PROCEED STRAIGHT TO VUKUZAKHE TOWN SHIP PROCEED ALONG R543 ENTER VAN REBECK STREET AT WAKKERSTROOM, TURN LEFT AT KRUGEF STREET PROCEED STRAIGHT THROUGH WAKKERSTROOM ENTER R54 PROCEED STRAIGHT VIA DUIKERS DORP (MABLOLA)			
12.7		0057657 - NEWCASTLE TO VEREENIGING		
	AND TURN LEFT ENTER THE GEI	TO ROAD R34 TURN RIGHT TO R103 AND TURN LEFT TO F	R51 AND	T TO 34 KIRKLAND STREET AND TURN LEFT TO 31 ALLEN STREET TURN RIGHT TO ROAD N3 AND TURN LEFT R54 TO VEREENIGING FT TO UNION STREET AND TURN LEFT TO BEACON FIELD ENTER TO
12.8	2100F582025L10057652 - NEWCASTLE TO BETHAL FROM NEWCASTLE TAXI RANK EXIT WITH VOLTREKKER STREET AND TURN LEFT TO R34 KIRKLAND STREET AND TURN LEFT TO 31 ALLEN STREET ENTER TO VOLKRUST WITH LAINGSNEK TO AMEEFOORT N11 ENTER WITH SCHEPING STREET, TURN LEFT TO SYBRANDS VAN NIE KERK STREET R36 TO MARGEZON ENTER WITH R39 TURN RIGHT TO R17, TURN RIGHT TO R39 TO BETHAL TURN LEFT N17 ERMELO ROAD ENTER TO BETHAL SCHWEPING STREET, TURN LEFT TO CHURCH STREET TURN LEFT AND TURN RIGHT TO CLER STREET TO APPROVED TAXI RANK TO BETHAL AND RETURN USING THE SAME ROUTE.			
12.9	FROM NEWCAS ROAD R34 TO N	EMEL TURN RIGHT WITH EELIFEES STREET TO APPROVED		STREET TURN LEFT TO31 ALLEN STREET AND TURN LEFT TO SDORP TAXI RANK AND RETURN USING THE SAME ROUTE.
12.10	FROM MADADE PASS MAGISTR STATION KARBO M2 NORTH LEF	ATE OFFICE PROCEED TO TURN RIGHT AT INGAGANE RIVE DCHEM, TURN LEFT ENTER ROAD N11 AND TURN RIGHT IN T TO RAILWAY STREET GERMISTON TAXI RANK AND RETUR	ER PROC	I SECTION 5 AND SECTION 2 TURN RIGHT TO MAJUBA COLLEGE SEED TO MATUKUZA ROBOT PROCEED STRAIGHT TO RAILWAY IN STREET TO NEWCASTLE LEFT R34 RIGHT R103 RIGHT N3 RIGHT
12.11	FROM NEWCAS	OAD VOLKRUST ENTER TO VOLKRUST WITH LAINGNEK STF	REET, TU	4 KIRKLAND STREET AND TURN LEFT TO 31 ALLEN STREET, TURN JRN LEFT TO SAREL CILLIERS STREET AND TURN RIGHT INTO TURN RIGHT TO LAINGSNEK STREET RETURNING USING THE SAME

-		transport		GAZETTE
9		Department: Transport		LGKZNG41-2020-JAN
-		Province of KwaZulu-Natal		REGION: ALL
1)	Application Nur	nber: APP0115659	2)	Gazette Number: LGKZNG41-2020-JAN
3)	Applicant: JP S ID NO. 5709215		4)	Applicant Address: P O BOX 2277
		ADADENI TAXI OWNERS ASSOCIATION		NEWCASTLE KWAZULU-NATAL 2940
5)	Existing Licenc ID NO. NOT APP	e Holder: NOT APPLICABLE PLICABLE	6)	Existing Licence Holder Address: NOT APPLICABLE
7)		tion: ADD AUTHORISATIONS/ROUTES	8)	Operating Licence Number: LGKZN0103000838
9) 11)	Vehicle Type: M Region: AMAJU		10)	1 X 15 (SEATED) + 0 (STANDING)
12.1		0189337 - NEWCASTLE TO WITBANK		
	ENTER VOLKRU		NTER WITH SC	O 34 KIRKLAND STREET AND TURN LEFT INTO 31 ALLENSTREET HEOING STREET TURN LEFT TO SYBRAND VAN NIE KERK STREET ETHAL ENTER WITH R545.
12.2	2100F58203DW ²	10057647 - NEWCASTLE TO SECUNDA		
	TURN LEFT TO RIGHT TO DANE TO BOUMANN S	JOIN N11 ROAD TO VOLKRUST ENTER TO VOLKRUST PIENAAR STREET ROAD R23 ENTER TO STANDERTON	WITH LAINGSN WITH BOTHA S RN RIGHT TO A	4 KIRKLAND STREET AND TURN LEFT TO 31 ALLEN STREET AND EK STREET AND TURN LEFT TO JOUBERT STREET AND TURN STREET AND TURN RIGHT TO LOMBATH STREET AND TURN LEFT LUTHULI STREET AND TURN LEFT TO SEOKODIBENG ENTER TO ROSSEAU RETURNING THE SAME ROUTE.
12.3	2202B08100JS10057644 - NEWCASTLE TO STANDERTON FROM NEWCASTLE TAXI RANK EXIT WITH VOLKTREKER STREET TURN LEFT TO R34 KIRKLAND STREET AND TURN LEFT 31 ALLEN STREET AND TURN TO JOIN ROAD N11 TO VOLKRUST TO ENTER VOLKRUST WITH LAINGSNEK STREET AND TURN LEFT TO JOUBERT AND TURN RIGHT TO DANPIENAAR STREET ROAD R32ENTER STANDERTON WITH BOTHA STREET TURN RIGHT TO VRY STREET ENTER TO APPROVED STRANDERTON TAXI RANK EXIT WITH ANDRIES PRETORIUS STREET AND RETURN USING THE SAME ROUTE.			
12.4	2100F582026010	0057648 - NEWCASTLE TO ERMELO		
	AND TURN LEF	F TO JOIN N11 ROAD TO VOLKRUST ENTER TO VOLKR	UST WITH LAIN AND TURN LEI	TO 34 KIRKLAND STREET AND TURN LEFT TO 31 ALLEN STREET IGSNEK STREET AREMESFORT ENTER WITH N11 ROAD TO FT TO ENNIS STREET AND TURN RIGHT TO NAUDE STREET TO
12.5	2100F58201I410	057649 - NEWCASTLE TO PIET RETIET		
	AND TURN LEF	F VOLKRUST ROAD N11 ROAD TO VOLKRUST WITH LA R WITH R543 TO PIET RETIEF ENTER WITH KRUGER \$	INGSNEK STRE STREET AND T	TO R34 KIRKLAND STREET AND TURN LEFT TO 31 ALLEN STREET EET AND TURN RIGHT TO ROAD R543 TO WAKKERSTROOM TO JRN WITH WEST END STREET AND TURN LEFT WITH BRAND N PIET RETIEF AND RETURN USING THE SAME ROUTE.
12.6	2100F51205S210057657 - NEWCASTLE TO VEREENIGING			
	FROM NEWCASTLE TAXI RANK EXIT WITH VOLKTREKKER STREET AND TURN LEFT TO 34 KIRKLAND STREET AND TURN LEFT TO 31 ALLEN STREET AND TURN LEFT TO ROAD R34 TURN RIGHT TO R103 AND TURN LEFT TO R51 AND TURN RIGHT TO ROAD N3 AND TURN LEFT R54 TO VEREENIGING ENTER THE GENGHERTZOG STREET TURN RIGHT WITH STADICITY AND TURN LEFT TO UNION STREET AND TURN LEFT TO BEACON FIELD ENTER TO APPROVED VEREENIGING TAXI RANK AND RETURN USING THE SAME ROUTE.			
12.7	2100F582025L10057652 - NEWCASTLE TO BETHAL FROM NEWCASTLE TAXI RANK EXIT WITH VOLTREKKER STREET AND TURN LEFT TO R34 KIRKLAND STREET AND TURN LEFT TO 31 ALLEN STREET ENTER TO VOLKRUST WITH LAINGSNEK TO AMEEFOORT N11 ENTER WITH SCHEPING STREET, TURN LEFT TO SYBRANDS VAN NIE KERK STREET R39 TO MARGEZON ENTER WITH R39 TURN RIGHT TO R17, TURN RIGHT TO R39 TO BETHAL TURN LEFT N17 ERMELO ROAD ENTER TO BETHAL SCHWEPING STREET, TURN LEFT TO CHURCH STREET TURN LEFT AND TURN RIGHT TO CLER STREET TO APPROVED TAXI RANK TO BETHAL AND RETURN USING THE SAME ROUTE.			
12.8	FROM NEWCAS			STREET TURN LEFT TO31 ALLEN STREET AND TURN LEFT TO SDORP TAXI RANK AND RETURN USING THE SAME ROUTE.
12.9	2100F571005R1	0057656 - NEWCASTLE TO FRANKFORT		
	AND TURN LEF	F TO ROAD R34 TURN RIGHT TO R103 AND TURN LEFT EET ENTER INTO APPROVED TAXI RANK IN FRANKFO	TO R34 ENTER	TO 34 KIRKLAND STREET AND TURN LEFT TO 31 ALLEN STREET R WITH BACK STREET FRANKFORT WITH RIGHT AND TURN RIGHT N USING THE SAME ROUTE.
12.10	FROM MADADE PASS MAGISTR STATION KARB	ATE OFFICE PROCEED TO TURN RIGHT AT INGAGANE	RIVER PROCE	SECTION 5 AND SECTION 2 TURN RIGHT TO MAJUBA COLLEGE EED TO MATUKUZA ROBOT PROCEED STRAIGHT TO RAILWAY I STREET TO NEWCASTLE LEFT R34 RIGHT R103 RIGHT N3 RIGHT
12.11	FROM NEWCAS	DAD VOLKRUST ENTER TO VOLKRUST WITH LAINGNE	K STREET, TUP	KIRKLAND STREET AND TURN LEFT TO 31 ALLEN STREET, TURN RI LEFT TO SAREL CILLIERS STREET AND TURN RIGHT INTO URN RIGHT TO LAINGSNEK STREET RETURNING USING THE SAME

No.	transport Department: Transport Province of KwaZulu-Natal		GAZETTE LGKZNG41-2020-JAN REGION: ALL
1)	Application Number: APP0116412	2)	Gazette Number: LGKZNG41-2020-JAN
3)	Applicant: BM DLODLO ID NO. 8112305760089 Association: NOT AVAILABLE	4)	Applicant Address: P.O BOX 1756 EMONDLO 3105
5)	Existing Licence Holder: NOT APPLICABLE ID NO. NOT APPLICABLE	6)	Existing Licence Holder Address: NOT APPLICABLE
7)	Type of application: NEW OPERATING LICENCE	8)	Operating Licence Number: NOTAVAILABLE
9)	Vehicle Type: OTHER	10)	1 X 0 (SEATED)
11)	Region: UTHUKELA		
12.1	KZPRERC2815307 - SCHOLARS AND THEIR PERSONAL EFFECTS: C19 NKOMAZI ROAD, MONDLO TO NARDINI SCHOOL HOUSE NO.C19, NKOMAZI ROAD, MONDLO THEN PROCEED TO TURN LI NGWENYA STREET AND PICK UP 3 CHILDREN AT HOUSE NO.8706 THEN TO JOIN MAVIS ROAD, THEN PICK UP 2 CHILDREN AT HOUSE NO.8520 A TURN LEFT TO JOIN GOBINSIMBI STREET, THEN DRIVE STRAIGHT TO T STREET AT HOUSE NO.4250, DRIVE STRAIGHT AND TURN LEFT AND PIC TO JOIN R62, THEN TURN RIGHT TO JOIN R34 THEN TURN LEFT TO LAK SCHOOL THEN TURN AROUND AND RE-JOIN R34, THEN PROCEED TO DRC IN THE AFTERNOON USE THE SAME ROUTES WHEN THE LEARNERS AF	N PROCEED S AND THEN TU URN LEFT TO CK 3 CHILDR ESIDE PARK URN LEFT O OP OFF CHIL	STRAIGHT LOT B712 AND PICK UP 2 CHILDREN THEN TURN RIGHT IRN LEFT TO JOIN SOLOMUZI ROAD, DRIVE STRAIGHT AND THEN O JOIN R462, DRIVE STRAIGHT AND PICK UP 3 CHILDREN ON DUMA EN ON NGWANE STREET HOUSE NO.4320, THEN TURN AROUND , AND PROCEED TO DROP OFF CHILDREN AT LAKESIDE PRIMARY N SOUTH STREET, AND THEN RIGHT ON LANDROST STREET, AND DREN AT NARDINI SCHOOL.

-

		transport Department: Transport Province of KwaZulu-Natal		GAZETTE LGKZNG41-2020-JAN REGION: ALL
1)	Application Num	nber: APP0116808	2)	Gazette Number: LGKZNG41-2020-JAN
3)	Applicant: CV TI ID NO. 65072857 Association: OS		4)	Applicant Address: PO BOX 7785 NEWCASTLE KWA-ZULU NATAL 2940
5)	Existing Licence ID NO. NOT APP	• Holder: NOT APPLICABLE LICABLE	6)	Existing Licence Holder Address: NOT APPLICABLE
7)	Type of applicat	ion: ADD AUTHORISATIONS/ROUTES	8)	Operating Licence Number: LGKZN0103000605
9)	Vehicle Type: M	INIBUS	10)	1 X 15 (SEATED) + 0 (STANDING)
11)	Region: AMAJUE	3A		
12.1	12.1 KZPRERC2794629 - NEWCASTLE TAXI RANK TO VEREENIGING TAXI RANK (ROUTE NO 44) FROM NEWCASTLE TAXI RANK IN TERMINUS STREET PROCEED STRAIGHT INTO VOORTREKKER STREET TURN LEFT INTO KIRKLAND TURN RIGHT INTO ALLEN STREET TURN LEFT INTO R34 TURN LEFT INTO GENERAL HERTZOG ROAD TURN LEFT INTO UNION STREET TURN LEFT INTO VEREENIGING (ORANGE VAAL) TAXI RANK AND RETURN.			
12.2	FROM NEWCAST INTO ALLEN STR N11 ROAD TO ER	REET TURN LEFT ONTO N11 ROAD TO JOIN VOLKRUST	IGHT INTO VÓ ENTER TO VO	ORTREKKER STREET TURN LEFT INTO KIRKLAND TURN RIGHT DLKRUST WITH LAINGSNEK STREET AMERSFOORT ENTER WITH ET TURN LEFT INTO ENNIS STREET TURN RIGHT INTO NAUDE
12.3	FROM NEWCAST INTO ALLEN STR TOWNSHIP INTO	REET TURN LEFT TO N11 PASS CHARLESTOWN INTO L VAN RIEBIEK STREET AT WAKKERSTROOM TURN LEI	IGHT INTO VO ANGSNEK STF FT TO KRUGEI	46) ORTREKKER STREET TURN LEFT INTO KIRKLAND TURN RIGHT REET AT VOLKRUST, TURN RIGHT INTO R543 PASS VUKUZAKHE R STREET INTO R543 PASS DURKES DROP (MAPOLA) INTO KERK END STREET INTO POET RETIEF TAXI RANK AND RETURN.
12.4	FROM NEWCAST	TON PROCEED STRAIGHT TURN LEFT R23 RIGHT INTO	STREET TURN	N LEFT ALLEN STREET LEFT JOINING N11 PROCEED STRAIGHT RIGHT TO A LUTHULI STREET SOEKODIBENG STREET TO SECUNDA
12.5	FROM NEWCAST WITH LAINGSNE MARGEZON, EN STREET, TURN L	K STREET TO AMERSFOORT N11, ENTER WITH SCHOP TER WITH R39, TURN RIGHT TO R17, TURN LEFT TO R3	ENING STREE 39 TO BETHAL) WITBANK EN	KIRKLAND, TURN LEFT INTO ALLEN STREET, ENTER VOLKRUST T, TURN LEFT TO SYBRAND VAN NIEKERK STREET R39 TO , ENTER WITH R545 CHURCH STREET TURN RIGHT WITH CLER TER PROVINCIAL STREET, TURN RIGHT TO VOORTREKKER RETURN.
12.6	FROM NEWCAST		IGHT INTO VO	ORTREKKER STREET TURN LEFT INTO KIRKLAND TURN RIGHT TTURN LEFT INTO ALEXANDRA STREET TURN RIGHT INTO

		transport Department: Transport Province of KwaZulu-Natal		GAZETTE LGKZNG41-2020-JAN REGION: ALL
1)	Application Nun	nber: APP0116810	2)	Gazette Number: LGKZNG41-2020-JAN
3)	Applicant: CV T ID NO. 65072857 Association: OS		4)	Applicant Address: PO BOX 7785 NEWCASTLE KWA-ZULU NATAL 2940
5)	Existing Licence ID NO. NOT APF	e Holder: NOT APPLICABLE PLICABLE	6)	Existing Licence Holder Address: NOT APPLICABLE
7)	Type of applicat	tion: ADD AUTHORISATIONS/ROUTES	8)	Operating Licence Number: LGKZN0103000470
9)	Vehicle Type: M	INIBUS	10)	1 X 15 (SEATED) + 0 (STANDING)
11)	Region: AMAJU	BA		
12.1	12.1 KZPRERC2794629 - NEWCASTLE TAXI RANK TO VEREENIGING TAXI RANK (ROUTE NO 44) FROM NEWCASTLE TAXI RANK IN TERMINUS STREET PROCEED STRAIGHT INTO VOORTREKKER STREET TURN LEFT INTO KIRKLAND TURN RIGHT INTO ALLEN STREET TURN LEFT INTO R34 TURN LEFT INTO GENERAL HERTZOG ROAD TURN LEFT INTO UNION STREET TURN LEFT INTO VEREENIGING (ORANGE VAAL) TAXI RANK AND RETURN.			
12.2	FROM NEWCAS INTO ALLEN STE N11 ROAD TO E	REET TURN LEFT ONTO N11 ROAD TO JOIN VOLKRUST	GHT INTO VĆ ENTER TO V(OORTREKKER STREET TURN LEFT INTO KIRKLAND TURN RIGHT OLKRUST WITH LAINGSNEK STREET AMERSFOORT ENTER WITH ET TURN LEFT INTO ENNIS STREET TURN RIGHT INTO NAUDE
12.3	FROM NEWCAS INTO ALLEN STR TOWNSHIP INTO	REET TURN LEFT TO N11 PASS CHARLESTOWN INTO LA O VAN RIEBIEK STREET AT WAKKERSTROOM TURN LEF	GHT INTO VO NGSNEK STI T TO KRUGE	46) JORTREKKER STREET TURN LEFT INTO KIRKLAND TURN RIGHT REET AT VOLKRUST, TURN RIGHT INTO R543 PASS VUKUZAKHE R STREET INTO R543 PASS DURKES DROP (MAPOLA) INTO KERK END STREET INTO POET RETIEF TAXI RANK AND RETURN.
12.4	KZPRERC2794776 - NEWCASTLE TAXI RANK TO SECUNDA (ROUTE NO 49) FROM NEWCASTLE TAXI RANK IN TERMINUS STREET LEFT KIRKLAND STREET TURN LEFT ALLEN STREET LEFT JOINING N11 PROCEED STRAIGHT PASS STANDERTON PROCEED STRAIGHT TURN LEFT R23 RIGHT INTO R546 TURN RIGHT TO A LUTHULI STREET SOEKODIBENG STREET TO SECUNDA TAXI RANK AND RETURN.			
12.5	FROM NEWCAS WITH LAINGSNE MARGEZON, EN STREET, TURN I	K STREET TO AMERSFOORT N11, ENTER WITH SCHOE TER WITH R39, TURN RIGHT TO R17, TURN LEFT TO R39	NING STREE 9 TO BETHAL WITBANK EN	KIRKLAND, TURN LEFT INTO ALLEN STREET, ENTER VOLKRUST T, TURN LEFT TO SYBRAND VAN NIEKERK STREET R39 TO , ENTER WITH R545 CHURCH STREET TURN RIGHT WITH CLER ITER PROVINCIAL STREET, TURN RIGHT TO VOORTREKKER RETURN.
12.6	FROM NEWCAS		GHT INTO VC SHOW STREE	ORTREKKER STREET TURN LEFT INTO KIRKLAND TURN RIGHT ET TURN LEFT INTO ALEXANDRA STREET TURN RIGHT INTO

	transport Department: Transport Province of Kwaz			GAZETTE LGKZNG41-2020-JAN REGION: ALL
		-uiu-ivatai		
1) 3)	Application Number: APP0116815 Applicant: CV THWALA ID NO. 6507285703086 Association: OSIZWENI UTRECHT B.T.	AXI ASSOCIATION	2) 4)	Gazette Number: LGKZNG41-2020-JAN Applicant Address: PO BOX 7785 NEWCASTLE KWA-ZULU NATAL 2940
5)	Existing Licence Holder: NOT APPLICA ID NO. NOT APPLICABLE	ABLE	6)	Existing Licence Holder Address: NOT APPLICABLE
7) 9)	Type of application: ADD AUTHORISAT	TIONS/ROUTES	8) 10)	Operating Licence Number: LGKZN0103000227 1 X 15 (SEATED) + 0 (STANDING)
11)	Region: AMAJUBA			
12.1		NUS STREET PROCEED STRAIGHT I 4 TURN LEFT INTO GENERAL HERT	NTO VO	O 44) ORTREKKER STREET TURN LEFT INTO KIRKLAND TURN RIGHT JAD TURN LEFT INTO UNION STREET TURN LEFT INTO
12.2	INTO ALLEN STREET TURN LEFT ONTO N	NUS STREET PROCEED STRAIGHT I 11 ROAD TO JOIN VOLKRUST ENTE STREET TURN RIGHT INTO JOUBER	NTO VÓ R TO VC	ORTREKKER STREET TURN LEFT INTO KIRKLAND TURN RIGHT OLKRUST WITH LAINGSNEK STREET AMERSFOORT ENTER WITH ET TURN LEFT INTO ENNIS STREET TURN RIGHT INTO NAUDE
12.3	INTO ALLEN STREET TURN LEFT TO N11 TOWNSHIP INTO VAN RIEBIEK STREET A	NUS STREET PROCEED STRAIGHT I PASS CHARLESTOWN INTO LANGSI I WAKKERSTROOM TURN LEFT TO	NTO VO NEK STF KRUGEF	46) ORTREKKER STREET TURN LEFT INTO KIRKLAND TURN RIGHT REET AT VOLKRUST, TURN RIGHT INTO R543 PASS VUKUZAKHE R STREET INTO R543 PASS DURKES DROP (MAPOLA) INTO KERK END STREET INTO POET RETIEF TAXI RANK AND RETURN.
12.4		NUS STREET LEFT KIRKLAND STREI		N LEFT ALLEN STREET LEFT JOINING N11 PROCEED STRAIGHT NGHT TO A LUTHULI STREET SOEKODIBENG STREET TO SECUNDA
12.5	WITH LAINGSNEK STREET TO AMERSFOO MARGEZON, ENTER WITH R39, TURN RIG	I VOORTREKKER STREET, TURN LE DRT N11, ENTER WITH SCHOENING HT TO R17, TURN LEFT TO R39 TO I EFT TO PROVINCIAL ROAD TO WITB	STREET BETHAL	KIRKLAND, TURN LEFT INTO ALLEN STREET, ENTER VOLKRUST F, TURN LEFT TO SYBRAND VAN NIEKERK STREET R39 TO , ENTER WITH R545 CHURCH STREET TURN RIGHT WITH CLER TER PROVINCIAL STREET, TURN RIGHT TO VOORTREKKER RETURN.
12.6		NUS STREET PROCEED STRAIGHT I 111 TURN RIGHT ONTO CROWSHOW	NTO VO / STREE	ORTREKKER STREET TURN LEFT INTO KIRKLAND TURN RIGHT T TURN LEFT INTO ALEXANDRA STREET TURN RIGHT INTO
12.7		NUS STREET PROCEED STRAIGHT I 4 TURN RIGHT INTO R103 TURN LEI	NTO VO T INTO	58) ORTREKKER STREET TURN LEFT INTO KIRKLAND TURN RIGHT R34 ENTER WITH BACK STREET IN FRANKFORT TURN RIGHT INTO
12.8	TURN LEFT TO JOHANNESBURG INTO M2	REET RIGHT VAN ROYEN STREET L WEST OFF RAMP LEFT HARROW R	EFT VO	D 57) OR STREET RIGHT R84 MEMEL ROAD PROCEED AND JOIN N3 FT MOSLEY STREET 6 RIGHT END STREET LEFT JOBBE STREET EET LEFT WANDERER LEFT TO PARK CITY TAXI RANK AND
12.9		ET TURN RIGHT TO VAN ROYEN STE FURN RIGHT INTO N3 TURN LEFT R	REET TU 54 TO VE	IRN LEFT VOOR STREET TURN RIGHT TO R34 TURN RIGHT TO N11 EREENIGING INTO GENERAL HERTZOG STREET TURN LEFT TO
12.10		ET TURN RIGHT TO VAN ROYEN STE TAMBO TURN RIGHT R33 LEFT ONT	REET TU O N3 LE	IRN LEFT VOOR STREET TURN RIGHT TO R34 TURN RIGHT TO N11 FT INTO M2 WEST TURN LEFT INTO M1 SOUTH ONTO VAN DER
12.11	AMERSFOORT SCHOENING STREET TUR TO BETHEL R545 CHURCH STREET TURN STREET TURN LEFT TO EADIE STREET TO	ET TURN RIGHT TO VAN ROYEN STA N LEFT TO SYBRAND VAN NIEKERK RIGHT WITH CLER STREET TURN A D WITBANK TAXI RANK AND RETUR	REET TU STREE R545 TU N.	IRN LEFT VOOR STREET TURN RIGHT TO R34 TURN RIGHT TO N11 T R39 TO MARGEZON R39 TURN RIGHT TO R17 TURN LEFT TO R39 RN LEFT TO PROVINCIAL ROAD TURN RIGHT TO VOORTREKKER
12.12	UTRECHT TAXI RANK HOOG STREET TUR	RN RIGHT TO VAN ROOYEN STREET	TURN L) EFT VOOR STREET TURN RIGHT R34 TURN LEFT N11 RIGHT R34 N RIGHT INTO NAMAHADI STREET INTO APPROVED TAXI RANK IN
12.13	2100F62100F500047390 - KHUZANI TAXI R	ANK TO NEWCASTLE (TERMINUS S	TREET T	AXI RANK) ALTERNATIVE
	STREET, TURN LEFT INTO P296 STREET, KIRKLAND STREET, RIGHT INTO VOORTR	TURN LEFT INTO MR483, TURN LEF EKKER STREET, RIGHT INTO TERM	T INTO	STREET, TURN LEFT INTO OSIZ5 STREET, TURN RIGHT INTO OSIZ 2 N11 ROAD, TURN RIGHT INTO ALLEN STREET, TURN LEFT INTO REET TAXI RANK NEWCASTLE AND RETURN.
12.14	2100F62100F500047391 - ENHLOKWENI S0	CHOOL TO NEWCASTLE (TERMINUS	STREE	T TAXI RANK)
	LEFT INTO MR483, TURN RIGHT INTO ALB	ERT WESSELS STREET, RIGHT INT	O HARD	RIGHT INTO OSIZ 2 STREET, TURN LEFT INTO P296 STREET, TURN WICK STREET, LEFT INTO HARDING STREET, RIGHT INTO ALLEN TO TERMINUS STREET TAXI RANK NEWCASTLE AND RETURN.



transport Department: Transport Province of KwaZulu-Natal



REGION: ALL

12.15 2100F52100F500047405 - NEWCASTLE (TERMINUS STREET) TO NEWCASTLE (ALLEN STREET TAXI RANK)

FROM NEWCASTLE TAXI RANK, TERMINUS STREET, LEFT INTO KIRKLAND STREET, LEFT INTO ALLEN STREET, RIGHT INTO DRAKENSBERG, LEFT INTO TUGELA STREET (INCANDU PARK), RIGHT INTO HJ VAN ECK STREET, LEFT INTO AQUAMARINE STREET, RIGHT AMETHYST STREET, RIGHT DRAKENSBERG STREET, LEFT INTO VICTORIA ROAD, RIGHT INTO ALLEN STREET TAXI RANK

	transport Department: Transport Province of KwaZulu-Natal		GAZETTE LGKZNG41-2020-JAN REGION: ALL
1)	Application Number: APP0116865	2)	Gazette Number: LGKZNG41-2020-JAN
3)	Applicant: VL MABASO ID NO. 6912065564080 Association: ESTCOURT DISTRICT TAXI ASSOCIATION	4)	Applicant Address: P.O. BOX 51613 ESTCOURT KWAZULU-NATAL
5)	Existing Licence Holder: NOT APPLICABLE ID NO. NOT APPLICABLE	6)	3310 Existing Licence Holder Address: NOT APPLICABLE
7)	Type of application: ADD AUTHORISATIONS/ROUTES	8)	Operating Licence Number: LGKZN0303000707
9)	Vehicle Type: MINIBUS	10)	1 X 15 (SEATED) + 0 (STANDING)
11)	Region: UTHUKELA		
12.1	KZPRERC2813690 - ESTCOURT TO MOOI RIVER FROM APPROVED TAXI RANK IN ESTCOURT WITH PASSENGERS, TUP LORNE STREET CROSSING BRIDGE INTO R103 STRAIGHT THEN, TUR (MABHALONINI, WILLOW GRANGER) INTO THE CIRCLE, THEN OUT INT MOOI RIVER TAXI RANK, ALLOCATED BAY DROPPING OFF PASSENGE RANK. ALTERNATIVE ROUTE FROM APPROVED TAXI RANK IN ESTCOURT WITH PASSENGERS, TUP STREET CROSSING BRIDGE INTO R103 STRAIGHT ALONG INTO LEFT TERRACE, LEFT TURN IN MARKET STREET, THEN RIGHT TURN INTO BAY DROPPING OFF AND PICKING UP PASSENGERS IN REVERSE RO	RN LEFT P1/8 DF TO LEFT LAWRI ERS AND PICKI RN RIGHT INTO JOINING N3, PI LAWRENCE RO	ROP / PICK PASSENGERS ALONG, PROCEED ALONG THE ROAD ENCE ROAD, STRAIGHT ACROSS ROBOT INTO RIGHT PKX0064 NG UP PASSENGERS IN REVERSE ROUTE TO ESTCOURT TAXI ALEXANDRA STREET, TURN RIGHT HARDING BECOMES LORNE ROCEED ALONG THEN LEFT TREVERTON PLAZZA INTO CLAUGHTO AD, INTO RIGHT PKX0064 MOOI RIVER TAXI RANK, ALLOCATED

2	transport Department: Transport Province of KwaZulu-Natal		GAZETTE LGKZNG41-2020-JAN REGION: ALL
1)	Application Number: APP0116870	2)	Gazette Number: LGKZNG41-2020-JAN
3)	Applicant: VL MABASO ID NO. 6912065564080 Association: ESTCOURT DISTRICT TAXI ASSOCIATION	4)	Applicant Address: P.O. BOX 51613 ESTCOURT KWAZULU-NATAL
5)	Existing Licence Holder: NOT APPLICABLE ID NO. NOT APPLICABLE	6)	3310 Existing Licence Holder Address: NOT APPLICABLE
7)	Type of application: ADD AUTHORISATIONS/ROUTES	8)	Operating Licence Number: LGKZN0303001318
9)	Vehicle Type: MINIBUS	10)	1 X 13 (SEATED) + 0 (STANDING)
11)	Region: UTHUKELA		
12.1	KZPRERC2813690 - ESTCOURT TO MOOI RIVER FROM APPROVED TAXI RANK IN ESTCOURT WITH PASSENGERS, TUF LORNE STREET CROSSING BRIDGE INTO R103 STRAIGHT THEN, TUR (MABHALONINI, WILLOW GRANGER) INTO THE CIRCLE, THEN OUT INT MOOI RIVER TAXI RANK, ALLOCATED BAY DROPPING OFF PASSENGE RANK. ALTERNATIVE ROUTE FROM APPROVED TAXI RANK IN ESTCOURT WITH PASSENGERS, TUF STREET CROSSING BRIDGE INTO R103 STRAIGHT ALONG INTO LEFT TERRACE, LEFT TURN IN MARKET STREET, THEN RIGHT TURN INTO I BAY DROPPING OFF AND PICKING UP PASSENGERS IN REVERSE RO	IN LEFT P1/8 DI TO LEFT LAWR ERS AND PICKI RN RIGHT INTO JOINING N3, P LAWRENCE RC	ROP / PICK PASSENGERS ALONG, PROCEED ALONG THE ROAD ENCE ROAD, STRAIGHT ACROSS ROBOT INTO RIGHT PKX0064 NG UP PASSENGERS IN REVERSE ROUTE TO ESTCOURT TAXI ALEXANDRA STREET, TURN RIGHT HARDING BECOMES LORNE ROCEED ALONG THEN LEFT TREVERTON PLAZZA INTO CLAUGHTO JAD, INTO RIGHT PKX0064 MOOI RIVER TAXI RANK, ALLOCATED

		transport Department: Transport Province of KwaZulu-Natal		GAZETTE LGKZNG41-2020-JAN REGION: ALL
1)	Application Num	ber: APP0116963	2)	Gazette Number: LGKZNG41-2020-JAN
3)	Applicant: IL MB ID NO. 71021555 Association: VR		4)	Applicant Address: P.O BOX 1603 VRYHEID
5)	Existing Licence ID NO. NOT APP	Holder: NOT APPLICABLE LICABLE	6)	3100 Existing Licence Holder Address: NOT APPLICABLE
7)	Type of applicat	ion: ADD AUTHORISATIONS/ROUTES	8)	Operating Licence Number: LGKZN0803001125
9)	Vehicle Type: M	NIBUS	10)	1 X 15 (SEATED) + 0 (STANDING)
11)	Region: ZULULA	ND		
12.1	FROM VRYHEID SCHOOL TO DRO		IG D427 TURN	R33 AND TURN RIGHT INTO D427 PROCEED UP TO LANDBOU RIGHT TO JOIN R33 AND TURN RIGHT INTO D236 PROCEED TO E SAME ROUTE.
12.2	2207J52100M100	047988 - VRYHEID PLAZA TO HLOBANE.		
	FROM VRYHEID TAXI RANK.	PLAZA TAXI RANK INTO STRETCH CRESCENT ROAD,	TURN LEFT IN	TO R69 AND TURN RIGHT INTO P49 AND PROCEED TO HLOBANE
12.3	2207J62207J5000	947989 - BHEKUZULU TO VRYHEID		
	FROM BHEKUZULU TAXI RANK TO VRYHEID PLAZAFROM BHEKUZULU TAXI RANK INTO R69, TURN RIGHT INTO STRETCH CRESCENT, CONTINUE WITH THE SAME ROAD AND JOIN CHURCH STREET, CONTINUE WITH SAME ROAD AND TURN LEFT INTO WEST STREET, CONTINUE WITH THE SAME ROAD AND TURN LEFT INTO SOUTH STREET, CONTINUE WITH THE SAME ROAD AND TURN RIGHT INTO STRETCH CRESCENT AND TURN LEFT INTO BHEKUZULU TAXI RANK.			
12.4	FROM VRYHEID RIGHT INTO AN I		PROCEED WIT	ND TURN LEFT INTO AN UNNAMED TARRED ROAD AND TURN IH THE GRAVEL ROAD UNTIL THE END OF THE HOUSES DROPPING
12.5	FROM VRYHEID OLD PAULPETER RIGHT TO JOIN A	RSBURG ROAD, TURN LEFT TO R 69 PROCEED AND T	URN LEFT TO	ID TURN RIGHT USING AN UNNAMED TARRED ROAD, TAKE THE SIKHAME USING AN UNNAMED TARRED ROAD THEN YIELD TO THE CK PASSENGERS AND RETURN TO VRYHEID PLAZA TAXI RANK

		transport Department: Transport Province of KwaZulu-Natal		GAZETTE LGKZNG41-2020-JAN REGION: ALL
1)	Application Nun	nber: APP0117141	2)	Gazette Number: LGKZNG41-2020-JAN
3)	Applicant: LS M ID NO. 95090164 Association: NC	30085	4)	Applicant Address: PO BOX 6043 NONGOMA 3950
5)	Existing Licence ID NO. NOT APP	• Holder: NOT APPLICABLE LICABLE	6)	Existing Licence Holder Address: NOT APPLICABLE
7)	Type of applicat	ion: NEW OPERATING LICENCE	8)	Operating Licence Number: NOTAVAILABLE
9)	Vehicle Type: O	THER	10)	1 X 0 (SEATED)
11)	Region: ZULULA	ND		
12.1	KZPRERC281476 RETURN.	88 - FROM ENYK67H42 MHAMBUMA AREA AT NONC	GOMA TO DIFFERE	ENT DESTINATION WITHIN KWAZULU-NATAL PROVINCE AND

No.		transport Department: Transport Province of KwaZulu-Natal		GAZETTE LGKZNG41-2020-JAN REGION: ALL
1)	Application Nun	nber: APP0117144	2)	Gazette Number: LGKZNG41-2020-JAN
3)	Applicant: LS M ID NO. 95090164 Association: NC	130085	4)	Applicant Address: PO BOX 6043 NONGOMA 3950
5)	Existing Licence ID NO. NOT APP	e Holder: NOT APPLICABLE PLICABLE	6)	Existing Licence Holder Address: NOT APPLICABLE
7)	Type of applicat	ion: NEW OPERATING LICENCE	8)	Operating Licence Number: NOTAVAILABLE
9)	Vehicle Type: O	THER	10)	1 X 0 (SEATED)
11)	Region: ZULULA	ND		
12.1	KZPRERC281476 RETURN.	68 - FROM ENYK67H42 MHAMBUMA AREA AT NON	GOMA TO DIFFERI	ENT DESTINATION WITHIN KWAZULU-NATAL PROVINCE AND

2	transport Department: Transport Province of KwaZulu-Natal		GAZETTE LGKZNG41-2020-JAN REGION: ALL
1)	Application Number: APP0117796	2)	Gazette Number: LGKZNG41-2020-JAN
3)	Applicant: M MTSHALI ID NO. 5202075459088 Association: GLUCKSTADT TAXI OWNERS ASSOCIATION	4)	Applicant Address: P O BOX 9338 VRYHEID 3100
5)	Existing Licence Holder: NOT APPLICABLE ID NO. NOT APPLICABLE	6)	Existing Licence Holder Address: NOT APPLICABLE
7)	Type of application: ADD AUTHORISATIONS/ROUTES	8)	Operating Licence Number: LGKZN0803000282
9)	Vehicle Type: MINIBUS	10)	1 X 15 (SEATED) + 0 (STANDING)
11)	Region: ZULULAND		
12.1	220B7U1205C410176901 - GLUCKSTADT TO GERMINSTON		
	FROM GLUCKSTADT TAXI RANK P219 PASS TO JOIN R34 AND TURN RI BLOOD RIVER R34 PAS UTRECHT,TURN RIGHT TO N11,PROCEED TO N VOLKRUST,TURN RIGHT TO R23 TO PA2S TO PAREKOP,PASS PLAT RAN TO BALFOUR TO HEIDELBURG,TURN RIHGT TO N3 AND TURN LEFT TO LEFT JOIN M2 TURN TO REFINERY BOARD TURN LEFT TO JACK STREE RANK AND RETURN TO GLUCKSTADT TAXI RANK.	AJUBA AND F D TO STANDE M43 BARRY	PASS ALONG THE SAME NATIONAL ROAD TO CHARLESTOWN ERTON STOP FOR REFRESHMWNTS STAND R23,GRAYLING STAND MARIOUS ROAD VOLSLOORUS TAXI RANK TURN TO N3 AND TURN

		transport		GAZETTE
9		Department:		LGKZNG41-2020-JAN
-		Transport Province of KwaZulu-Natal		REGION: ALL
1)	Application Nur	nber: APP0118233	2)	Gazette Number: LGKZNG41-2020-JAN
3)	Applicant: BM Z ID NO. 82091562 Association: MC		4)	Applicant Address: A 262 NGWANE ROAD MPUMALANGA KWA-ZULU NATAL
5)	Existing Licenc ID NO. NOT APF	e Holder: NOT APPLICABLE PLICABLE	6)	3699 Existing Licence Holder Address: NOT APPLICABLE
7)	Type of applicat	tion: NEW OPERATING LICENCE	8)	Operating Licence Number: NOTAVAILABLE
9)	Vehicle Type: M	IINIBUS	10)	1 X 15 (SEATED) + 0 (STANDING)
11)	Region: DURBA			
12.1	2100H322068T00	0050937 - ESTON RANK (P21) TO MOPHELA.		
	OUTBOUND: FR TAXI RANK (P43		HT INTO (D72)	MOPHELA ROAD, VIA NJOBOKAZI DRIVE, PROCEED TO MOPHELA
	ALTERNATIVEL	Y, TURN RIGHT TO MEYIWA ROAD TO MCOYI AT MPU	MALANGA TAX	I RANK, DIRECT AND RETURN.
	ESTON (P21).		PHELA ROAD	VIA NJOBOKAZI, INTO P489, PROCEED TOWARDS TAXI RANK AT
12.2	FROM APPROVE HAMMARSDALE TOLLGATE INTO PASSENGERS A	INDUSTRIAL AREA PROCEED AND TURN RIGHT TO N TOLLGATE ROAD. AFTER TOLLGATE ROAD AT THE B	3 STRAIGHT TO SUS STOP, DRO	N RIGHT TO HAMMARSDALE MAIN ROAD (M50N) PASS O DURBAN, DROP PASSENGERS AT BRICKFIELD, PROCEED TO OP PASSENGERS THEN TURN RIGHT TO CENTENARY ROAD DROP FT TO WEST STRAAT TO THEATRE LANK (STAND NO 137)
12.3	22065H2206RK0	0165794 - MOPHELA TO PINETOWN		
	GEORGEDALE F		MP TO PINETC	N RIGHT TO HAMMARSDALE MAIN ROAD (M50N) AND PASS WN TURN LEFT TO OLD MAIN ROAD, CROSS THE ROBOT THEN THE TURN BACK TO MOPHELA TAXI RANK.
12.4	22068T2100H300	0050934 - MOPHELA TO RICHMOND		
	ROAD, TURN LE		O CHILLY STR	CHMOND, TURN RIGHT TO R56 RICHMOND AND IXOPO MAIN EET, RIGHT INTO NELSON STREET TO APPROVED TAXI RANK IN JRN.
	INTO SHEPSTOI DIRECT AND RE	NE STREET, RIGHT INTO R56 RICHMOND AND IXOPO N TURN.	T AND NELSO MAIN ROAD, IN	N STREET), INTO NELSON STREET, INTO CHILLY STREET, LEFT TO P24, PROCEED TO APPROVED TAXI RANK IN ESTON (P21),
12.5	22068T2100H300	0050936 - MOPHELA TO PIETERMARITZBURG.		
		A TO APPROVED TAXI RANK IN BERG STREET RANK N		
	P430, INTO P385 PASSENGERS), CHURCH STREE	5, WHICH BECOMES UITKOMST STREET, CROSS OVEF BACK ONTO R103 TOWARDS UMLAAS ROAD, TURN R	R TO VAN DE P IGHT INTO R60 EAST STREET,	F MEYIWA ROAD AND SANKOTSHE AND MOPHELA ROAD, INTO LANK SQUARE (PICK UP PASSENGERS ONLY, NO OFF LOADING 3), TOWARDS UMLAAS ROAD AND JOIN N3, TURN LEFT INTO TURN LEFT INTO PIETERMARITZ STREET, TURN RIGHT INTO PINE EF AND BERG STREET, DIRECT AND RETURN.
	FROM APPROVE	ED TAXI RANK IN BERG STREET (RANK NO.2) TO APPF	ROVED TAXI RA	ANK IN MOPHELA.
	N3, INTO P385 A	REET RANK (NO. 2), RIGHT INTO EAST STREET, WHICI ND INTO P430 AND PROCEED TO APPROVED TAXI RA D), DIRECT AND RETURN.	H BECOMES E NK IN MOPHEI	CHO ROAD, INTO AND ALONG ORTHMANN ROAD, INTO AND ALONG LA (AT THE CORNER OF MEYIWA ROAD AND SANKONTSHE AND
12.6	22068T22068T00	0050938 - ESTON TO MID ILLOVO.		
		ED TAXI RANK IN ESTON (P21), TURN INTO R603, MID I II STORE, DIRECT AND RETURN	LLOVO, PROC	EED TO TAXI RANK AT SPAR, PASS ISMONT JABULA STORE AND
			OWARDS APPI	ROVED TAXI RANK IN ESTON (P21), DIRECT AND RETURN
12.7		10050935 - ESTON TAXI RANK (P21) TO ISIPINGO		
	INBOUND.			
				IN LEFT AT FOLWENI OFF-RAMP AND INTO ISIPINGO, AT PPOSITE ISIPINGO RAILWAY STATION, DIRECT AND RETURN
	OUTBOUND.			
40.0	TOWARDS UMB	UMBULU ROAD (R603) AND PROCEED TO APPROVED		, TURN RIGHT INTO ISIPINGO INTERSECTION AND PROCEED ESTON (P21), DIRECT AND RETURN.
12.8				
	VANDER PLANK ROAD AND JOIN (EMATSHENI) PI	SQUARE PROCEED TO CAMPERDOWN TAXI RANK PI	CK UP AND DF WN ROAD R33	TO D103 OLD MAIN ROAD CAMPERDOWN, CROSS OVER TO ROP OFF PASSENGERS, BACK ONTO R103 TOWARDS UMLAAS TURN RIGHT INTO EAST STREET, RETIEF AND BERG STREET NK IN MOPHELA.
			-	



transport Department:

GAZETTE LGKZNG41-2020-JAN

REGION: ALL

12.9 220B582206LS00165804 - ESTON TO DURBAN

Transport

FROM APPROVED TAXI RANK AT ESTON TURN RIGHT TO D72 AND TURN LEFT TO MR430 PASS MOPHELA, SANKONTSHE, GEORGEDALE AND HAMMERSDALE (M50N) INDUSTRIAL AREA STRAIGHT TO N3 DRIVE TO OFF LOADING AT BRICKFIELD BUS STOP, PROCEED TO TOLL GATE AND THEN CROSS TILL GATE ROAD AND DROP PASSENGERSK, THEN TURN LEFT TO SYDNEY ROAD, TURN LEFT TO WEST STREET, TURN LEFT TO BROOK STREET, THEN RIGHT TO THEATRE LANE (STAND NO 137) MOPHELA ESTON RANK OFF LOAD AND LOAD PASSENGERS, THEN TURN BACK AND JOIN WEST STREET, TURN LEFT TO RUSSEL STREET THEN BACK TO ESTON TAXI RANK. 12.10 220B582206RK00165797 - ESTON TO PINETOWN FROM APPROVED TAXI RANK AT ESTON TURN RIGHT TO D72 THEN TURN LEFT TO MR430 PASS MOPHELA, SANKONTSHE, TURN RIGHT TO HAMMERSDALE MAIN ROAD (M50N) PASS GEORGEDALE, HAMMERDALE INDUSTRIAL AREA, STRAIGHT TO N3, TURN RIGHT TO DURBAN, TURN LEFT TO M13 OLD MAIN ROAD PINETOWN AND CROSS ANDERSON ROAD AFTER ROBOT AT THE BUS STOP OPPOSITE MIDAS AT (NORTHLANE BUILDING) DROP PASSENGERS THEN TURN BACK AT ESTON TAXI RANK.

12.11 220B58220B5900165789 - ESTON TAXI RANK TO CAMPERDOWN

FROM APPROVED TAXI RANK AT ESTON CORNER OF D72 AND R603 TURN RIGHT AT R603, PICK UP PASSENGERS AT 1 THALA TREVERTON FARM, INGOMANKULU, KILLARNEY AND THEN TURN RIGHT TO D103 OLD MAIN ROAD TO CAMPERDOWN CROSS OVER TO VANDER PLAK SQUARE PROCEED TO CAMPERDOWN TAXI RANK, DROP OFF AND PICK UP PASSENGERS TO ESTON TAXI RANK.

		transport Department: Transport Province of KwaZulu-Natal		GAZETTE LGKZNG41-2020-JAN REGION: ALL
1)	Application Nun	nber: APP0118941	2)	Gazette Number: LGKZNG41-2020-JAN
	Applicant: SS M ID NO. 63032855	ILAMBO	4)	Applicant Address: P.O. BOX 207 MBAZWANA KWAZULU-NATAL
5)	Existing Licence ID NO. NOT APF	e Holder: NOT APPLICABLE PLICABLE	6)	3974 Existing Licence Holder Address: NOT APPLICABLE
7)	Type of applicat	tion: NEW OPERATING LICENCE	8)	Operating Licence Number: NOTAVAILABLE
9)	Vehicle Type: M	IINIBUS	10)	1 X 22 (SEATED) + 0 (STANDING)
11)	Region: UMKHA	NYAKUDE		
12.1	22079A11008Z10	151378 - MBAZWANA TO JOHANNESBURG		
	FROM MBAZWA N2 NORTH VIA F TRICHARDT VIA	PHONGOLA VIA TSHELEJUBA HOSPITAL, VIA MAHAMBA A	ND THE EN	STRAIGHT ONTO R522/58 VIA NKONKONI AND TURN RIGHT ONTO D OF N2/START N17 VIA EMELO PROCEED TO N17 BETHAL VIA N, TAKE COMMERCIAL STREET STRAIGHT AND RIGHT TO NO 1 AND RETURN THE SAME WAY.
12.2	22079A2100DX1	0053141 - MBAZWANA TO UMKUZE		
	FROM MBAZWA	NA TAXI RANK TO MKHUZE TAXI RANK, TURN RIGHT AND	TURN LEF	T TO D234 ALONG TO MKHUZE.
12.3	22079A2201EM0	0053138 - MBAZWANA TO MANGUZI		
	FROM MBAZWA	NA TAXI RANK TO MANGUZI TAXI RANK, TURN RIGHT TO	R22 ALONG	G TO MANGUZI TAXI RANK AND RETURN TO THE SAME ROUTE.
12.4	22079A2201EM0	0053145 - MBAZWANA TO SODWANA BAY		
		NA TAXI RANK, TURN LEFT TO AN UNNUMBERED ROAD T	O SODWAN	A
12.5		0053130 - MBAZWANA TAXI RANK TO DURBAN		
		IK TURN LEFT TO R22 ALONG N2 DIRECT TO TURN LEFT R102 DROP THE PASSENGER AT YMCA	TO M41 ALC	DNG TURN LEFT TO M4 ALONG TURN RIGHT TO M17 W GRAY ROAD
12.6	22079A2206YH1 PASSENGERS E		N THE PRO	VINCE OF KZN ONLY.NO PICKING UP OR SETTIGN DOWN OF
12.7	22079A22074410	0053136 - MBAZWANA TO MTUBATUBA		
	FROM MBAZWA TAXI RANK.	NA TAXI RANK TO MTUBATUBA TAXI RANK, TURN LEFT T	O R22 ALO	NG TO R543 TURN LEFT TO N2 AND LEFT TO SOMKHELE ROAD TO
12.8	22079A22079A00	0053134 - MBAZWANA TO MSELENI HOSPITAL		
	FROM MBAZWA		22 ALONG	TURN RIGHT TO D 1885 TO MSELENI HOSPITAL AND RETURN TO
12.9	22079A2207TM1	0053140 - MBAZWANA TO HLUHLUWE		
	FROM MBAZWA	NA TAXI RANK TO HLUHLUWE TAXI RANK : TURN LEFT IN	TO R22 AL	DNG HLUHLUWE TAXI RANK.
12.10	22079A2207XJ10	0053132 - 2. FROM MBAZWANA TAXI RANK EMPANGENI T	AXI RANK.	
	TURN LEFT INTO R22, THEN LEFT INTO N2 PROCEED ALONG N2, TURN RIGHT INTO R102, THEN LEFT INTO TANNER ROAD AND TURN RIGHT AND ALONG MORRIS ROAD AND TURN LEFT INTO EMPANGENI TAXI RANK.			

	transport Department: Transport Province of KwaZulu-Natal		GAZETTE LGKZNG41-2020-JAN REGION: ALL		
1)	Application Number: APP0118950	2)	Gazette Number: LGKZNG41-2020-JAN		
3)	Applicant: S GUMEDE ID NO. 6301025820081 Association: MBAZWANA TAXI ASSOCIATION	4)	Applicant Address: P.O. BOX 207 MBAZWANA		
5)	Existing Licence Holder: NOT APPLICABLE ID NO. NOT APPLICABLE	6)	3974 Existing Licence Holder Address: NOT APPLICABLE		
7)	Type of application: NEW OPERATING LICENCE	8)	Operating Licence Number: NOTAVAILABLE		
9)	Vehicle Type: MINIBUS	3) 10)	1 X 14 (SEATED) + 0 (STANDING)		
11)	Region: UMKHANYAKUDE	10)			
12.1	22079A11008Z10151378 - MBAZWANA TO JOHANNESBURG				
	MBAZWANA TAXI ASSOCIATION TO GP RANK, GAUTENG. FROM MBAZWANA TAXI ASSOCIATION TURN LEFT D447 INTO JOZINI, WE PROCEED STRAIGHT ONTO R522/58 VIA NKONKONI AND TURN RIGHT ONTO N2 NORTH VIA PHONGOLA VIA TSHELEJUBA HOSPITAL, VIA MAHAMBA AND THE END OF N2/START N17 VIA EMELO PROCEED TO N17 BETHAL VIA TRICHARDT VIA KING ROASE VIA LESLEY, VIA SPRINGS VIA BENONI VIA GERMISTON, TAKE COMMERCIAL STREET STRAIGHT AND RIGHT TO WALMARUS STREET AND TURN TO WANDERERS STREET TO THE PARK CITY RANK NO 1 AND RETURN THE SAME WAY.				
12.2	22079A2100DX10053141 - MBAZWANA TO UMKUZE				
	FROM MBAZWANA TAXI RANK TO MKHUZE TAXI RANK, TURN RIGHT	AND TURN LEF	T TO D234 ALONG TO MKHUZE.		
12.3	22079A2201EM00053138 - MBAZWANA TO MANGUZI				
	FROM MBAZWANA TAXI RANK TO MANGUZI TAXI RANK, TURN RIGH	T TO R22 ALONG	TO MANGUZI TAXI RANK AND RETURN TO THE SAME ROUTE.		
12.4	22079A2201EM00053145 - MBAZWANA TO SODWANA BAY				
	FROM MBAZWANA TAXI RANK, TURN LEFT TO AN UNNUMBERED RO.	AD TO SODWAN	A		
12.5	22079A2206LS10053130 - MBAZWANA TAXI RANK TO DURBAN				
	FROM TAXI RANK TURN LEFT TO R22 ALONG N2 DIRECT TO TURN L TURN LEFT TO R102 DROP THE PASSENGER AT YMCA	EFT TO M41 ALC	ONG TURN LEFT TO M4 ALONG TURN RIGHT TO M17 W GRAY ROAD		
12.6	22079A2206YH10053147 - FROM MBAZWANA TAXI RANK TO POINT W PASSENGERS EN ROUTE.	ITHIN THE PRO	VINCE OF KZN ONLY.NO PICKING UP OR SETTIGN DOWN OF		
12.7	22079A22074410053136 - MBAZWANA TO MTUBATUBA				
	FROM MBAZWANA TAXI RANK TO MTUBATUBA TAXI RANK, TURN LE TAXI RANK.	FT TO R22 ALO	NG TO R543 TURN LEFT TO N2 AND LEFT TO SOMKHELE ROAD TO		
12.8	22079A22079A00053134 - MBAZWANA TO MSELENI HOSPITAL				
	FROM MBAZWANA TAXI RANK TO MSELENI HOSPITAL, TURN RIGHT THE SAME ROUTE	TO R22 ALONG ⁻	TURN RIGHT TO D 1885 TO MSELENI HOSPITAL AND RETURN TO		
12.9	22079A2207TM10053140 - MBAZWANA TO HLUHLUWE				
	FROM MBAZWANA TAXI RANK TO HLUHLUWE TAXI RANK : TURN LEI	FT INTO R22 ALC	DNG HLUHLUWE TAXI RANK.		
12.10	22079A2207XJ10053132 - 2. FROM MBAZWANA TAXI RANK EMPANGE	NI TAXI RANK.			
	TURN LEFT INTO R22, THEN LEFT INTO N2 PROCEED ALONG N2, TU ALONG MORRIS ROAD AND TURN LEFT INTO EMPANGENI TAXI RAN		R102, THEN LEFT INTO TANNER ROAD AND TURN RIGHT AND		

2	transport Department: Transport Province of KwaZulu-Natal		GAZETTE LGKZNG41-2020-JAN REGION: ALL
1)	Application Number: APP0119173	2)	Gazette Number: LGKZNG41-2020-JAN
3)	Applicant: BM ZULU ID NO. 3601015276084 Association: VRYHEID TAXI ASSOCIATION	4)	Applicant Address: P O BOX 714 VRYHEID KWAZULU NATAL
5)	Existing Licence Holder: NOT APPLICABLE ID NO. NOT APPLICABLE	6)	3100 Existing Licence Holder Address: NOT APPLICABLE
7)	Type of application: ADD AUTHORISATIONS/ROUTES	8)	Operating Licence Number: LGKZN0803001341
9)	Vehicle Type: MINIBUS	10)	1 X 15 (SEATED) + 0 (STANDING)
11)	Region: ZULULAND	- 1	
12.1	KZN601NS10160 - VRYHEID TO ERMELO		
	FROM VRYHEID TAXI RANK INTO STRECH CRESCENT ROAD, TURN LE PROCEED WITH R33 AND TURN LEFT INTO N2,CONTINUE WITH N2 INT TURN LEFT TO BORDER STREET AND STRAIGHT TO THE END OF THA INTO ERMELO TAXI RANK AND RETURN.	O PIET RETIE	F, CONTINUE WITH N2 INTO ERMELO, VOORTREKKER (N2) AND
12.2	2207J52207GY10121010 - VRYHEID TO NQUTHU.		
	FROM VRYHEID TAXI RANK INTO CHURCH STREET AND JOIN R34,CON P54,CONTINUE WITH THE SAME ROAD AND TURN LEFT INTO NQUTHU		THE SAME ROAD AND TURN LEFT AT BLOOD RIVER INTO
	RETURN JOURNEY: SAME AS FORWARD JOURNEY.		
	FROM VRYHEID PLAZA TAXI RANK INTO CHURCH STREET THEN TURN TURN RIGHT INTO P463 CONTINUE WITH THE SAME ROAD INTO EMON THE SAME ROAD AND TURN LEFT INTO NQUTHU TAXI RANK.		
	RETURN JOURNEY SAME AS FORWARD JOURNEY.		
12.3	2207J52202DH10121011 - VRYHEID TO LADYSMITH		
	FROM VRYHEID PLAZA TAXI RANK INTO CHURCH STREET AND JOIN R PASS GLENCOE, CONTINUE WITH THE SAME ROAD AND JOIN N11 ANI AND RETURN USING THE SAME ROUTE		
12.4	2207J52207EP10121012 - VRYHEID TO NKANDLA.		
	FROM VRYHEID PLAZA TAXI RANK INTO CHURCH STREET, AND JOIN R BLOODRIVER, CONTINUE WITH THE SAME ROAD PASS NQUTHU CONT WITH THE SAME ROAD UNTIL NKANDLA TAXI RANK.		
	RETURN JOURNEY: SAME AS FORWARD JOURNEY.		
12.5	KZPRERC2719169 - FROM VRYHEID PLAZA TAXI RANK INTO STRETCH ROAD INTO PAULPIETERSBURG PROCEED WITH R33, TURN LEFT INTO RETURN AS FORWARD.		

1		transport Department: Transport Province of KwaZulu-Natal		GAZETTE LGKZNG41-2020-JAN REGION: ALL
1)	Application Nun	nber: APP0119329	2)	Gazette Number: LGKZNG41-2020-JAN
3)	Applicant: ALEX ID NO. 82111452 Association: CI		4)	Applicant Address: 16 ECHO ROAD, MANOR, PIETERMARITZBURG 3201
5)	Existing Licence ID NO. 41090552	e Holder: BI DLAMINI 52089	6)	Existing Licence Holder Address: 16 ECHO ROAD, MANOR, PIETERMARITZBURG 3201
7)	Type of applicat	ion: DECEASED TRANSFER AND NEW OPERATING ONVERSION	8)	Operating Licence Number: 254197
9)	Vehicle Type: M	INIBUS TAXI	10)	1 X 9-16 (SEATED) + 0 (STANDING)
11)	Region: UMGUN	IGUNDLOVU		
12.1	VIA: RETIEF, PR	INCE, GEORGE, GARFIEL, CHÙRCH, RETIEF, PRINCE ALÉRE	D, ECHC	REET RANK NO.3-CHURCH STREET TO PIETERMARITZ (KPC0038) 0, OHRTMANN, N3 TO (DESTINATION): DURBAN OUTBOUND ETIRF STREET RANK NO.3-CHURCH TO PIETERMARITZ (KPX0038)
12.2	INBOUND (FORV GARRIEL, CHUR OUTBOUND	CH, RÉTIEF, PRINCE ÁLFRED, ECHO, OHRTMANN, N3 TO (D	ESTINAT	T TO PIETERMARITZ (KPC0038)VIA: RETIEF, PRINCE, GEORGE, ION)DURBAN TIEF STREET RANK NO.3-CHURCH TO PIETERMARITZ (KPX0038).
12.3	FROM CITY TAX	053100 - CHARTER SERVICE I ASSOCIATION TO POINTS WITHIN THE PROVINCE OF KWA OR SETTING DOWN OF PASSENGERS EN ROUTE.	ZULU-NA	ATAL ONLY.

		transport Department: Transport Province of KwaZulu-Natal		GAZETTE LGKZNG41-2020-JAN REGION: ALL
1)	Application Nun	nber: APP0119365	2)	Gazette Number: LGKZNG41-2020-JAN
3)	Applicant: BJ M ID NO. 62051755	BAMALI	4)	Applicant Address: PO BOX 41 INGWAVUMA KWAZULU NATAL
5)	Existing Licence ID NO. NOT APF	e Holder: NOT APPLICABLE PLICABLE	6)	3968 Existing Licence Holder Address: NOT APPLICABLE
7)	Type of applicat	tion: NEW OPERATING LICENCE	8)	Operating Licence Number: NOTAVAILABLE
9)	Vehicle Type: M	IINIBUS	10)	1 X 14 (SEATED) + 0 (STANDING)
11)	Region: UMKHA			
12.1		97 - FROM BHAMBANANA TAXI RANK TURN LEF BA AND TURN LEFT TO R618 SUNROSH ROAD W		DZINI, PASS NKONKONI TURN LEFT INTO N2 PASS HLUHLUWE
12.2	2100DX22080T00	0053707 - INGWAVUMA TO NDUMO		
	FROM INGWAVL		MBATHA PASS MAKW	VAKWA TURN LEFT AND PASS MKHASINI TO NDUMO RETURN BACK
12.3	22079O11008Z10	0135124 - BHAMBANANA TO JOHANNESBURG		
	VIA TURN RIGHT		L N17 VIA KINROSS	URN RIGHT TO N2 VIA PONGOLA PAST PONGALA VIA PIET RETIEF TURN LEFT N17 TO JOHANNESBURG TURN LEFT TO N12 4 WAY LEFT TO GREATER WESTERN.
12.4		0135133 - BHAMBANANA TO DURBAN.		
				URN LEFT N2 TURN LEFT 4 KM HLUHLUWE VIA RETURN SAME TURN LEFT TO R102 YMCA RANK RETURN BACK USING SAME
12.5	22079O2100DX0	0053706 - INGWAVUMA TO MKUZE		
				GHT INTO P522 PASS JOZINI AND PASS NKONKONI TURN LEFT
12.6		LEFT INTO MKUZE PROCEED TO TAXI RANK ANE 0135123 - BHAMBANANA TO PONGOLA	D RETURN BACK USI	NG THE SAME ROUTE.
	FROM BHAMBAN ROUTE.	NANA TAXI RANK TO PONGOLA TURN LEFT P522	PAST NKONKONI TU	JRN RIGHT N2 TURN LEFT TO PONGOLA VIA RETURN SAME
12.7		0135140 - BHAMBANANA TO MTUBATUBA) P522 PAST NKONK	ONI TURN LEFT TO N2 LEFT AKM ROAD TO HLUHLUWE VIA
	RETURN SAME	ROUTE TO N2VIA MTUBATUBA TURN LEFT RETU		
12.8		0053708 - INGWAVUMA TO NGWANASE		
	FROM INGWAVL	JMA TAXI RANK TURN LEFT TO P443 PASS BHAM GWANASE TAXI RANK RETURN BACK USING THI	1BATHA, SIKHEMELE E SAME ROUTE.	LE, HELANDABA, EZANGOMENI ROAD ALONG P443 TO AND
12.9	22079O22079O0	0053710 - CHARTER SERVICE		
		JMA TAXI ASSOCIATION WITHIN THE PROVINCE OR SETTING DOWN OF PASSENGERS EN ROUT		
12.10		0056494 - INGWAVUMA TO GWALWENI		
	FROM INGWAV	UMA TO GWALWENI TURN RIGHT INTO D138 PAS	SS MTSHAKELA AND	RETURN USING THE ROUTE.
12.11	22079O22079O0	0135130 - INGWAVUMA TO MSIYANE		
	FROM INGWAVL BACK USING SA		T D851 VIA NYAMAN	E VIA KWAJONA TO MSIYANE ENTER P522 TO JOZINI RETURN
12.12		0254601 - INGWAVUMA TO GWALWENI		
	FROM INGWAVL	JMA TO GWALWENI TURN RIGHT INTO D138 PAS	S MTSHAKELA AND	RETURN USING THE ROUTE.
12.13	22079O2207A600	0135129 - INGWAVUMA TO NGONYAMENI		
	RIGHT TO D1911	TO BOVINI RETURN BACK USING ROUTE.	F BRIDGE TURN LEF	T TOP D1842 VIA NYANTHINI VIA OSHABENI VIA DEDEFANE TURN
12.14		0135134 - BHAMBANANA TO EMPANGENI		
		NANA TAXI RANK TO EMPANGENI TURN LEFT TO O N2 TO MTUBATUBA TURN LEFT RETURN TO N		KONI TURN LEFT TO N2 TURN 4KM ROAD HLUHLUWE VIA RETURN ETURN BACK USING SAME ROUTE.
12.15	22079O22080700	0135126 - INGWAVUMA TO EKUHLEHLENI		
				T TO D1840 VIA NONJINJIKAZI VIA MANISENI SAME ROAD D1840 TURN LEFT TO D1840 TO MANYISENI RETURN BACK MUSING
12.16	22079O22080700	0254602 - INGWAVUMA TO EKUHLEHLENI		
				T TO D1840 VIA NONJINJIKAZI VIA MANISENI SAME ROAD D1840 TURN LEFT TO D1840 TO MANYISENI RETURN BACK USING SAME

No. 2166 281



transport

Department: Transport Province of KwaZulu-Natal

GAZETTE LGKZNG41-2020-JAN

REGION: ALL

KZPRERC2722158 - FROM BHAMBANANA TAXI RANK TO MKUZE TURN LEFT INTO P522/1 MABHONOYINI PICK AND DROP TO JOZINI PICK AND DROP, NKONKONI TURN LEFT INTO N2 AND TURNS LEFT TO MKUZE TAXI RANK RETURNING BACK USING THE SAME ROUTE WITH PASSENGERS 12.17 12.18 KZPRERC2722207 - BHAMBANANA TO MANYISENI FROM BHAMBANANA TAXI RANK TO MKUZE TURN LEFT INTO P522/1 MABHONOYINI PICK AND DROP TO JOZINI PICK AND DROP, NKONKONI TURN LEFT INTO N2 AND TURN LEFT TO MKUZE TAXI RANK RETURNING BACK USING THE SAME ROUTE WITH PASSENGERS. THIS IS THE NEW ROUTE, THE DISTANCE FROM BHAMBANANI IS ABOUT THIRTY FIVE KILOMETERS TO MANYISENI. MASIBAMBISANE HAS GOT THE ROUTE TO MANYISE BUT THEY ARE STARTING AT MKUZE TAXI RANK. 12.19 KZPRERC2722256 - BHAMBANANA TO JOZINI FROM BHAMBANANA TAXI RANK TURN LEFT INTO P522/1 STRAIGHT AT MABHANOYINI PICK AND DROP, MSIYANE PICK AND DROP TURN RIGHT UP TO JOZINI TAXI RANK AND RETURN BACK USING THE SAME ROUTE WITH PASSENGERS. KZPRERC2722305 - BHAMBANANA TO INGWAVUMA 12.20 FROM BHAMBANANA TAXI RANK TURN RIGHT INTO P522/1, TURN LEFT P443 STRAIGHT PASS INGWAVUMA BRIDGE NTAMBAYENGWE, PASS QHATHA PICK AND DROP UP TO INGWAVUMA TAXI RANK 12.21 KZPRERC2722354 - BHAMBANANA TO NDUMC FROM BHAMBANANA TAXI RANK TURN RIGHT INTO P522/1, TURN RIGHT INTO P522/2 PASS MAKWAKWA PICK AND DROP TURN LEFT INTO P435 MAKHASINI PICK AND DROP STRAIGHT UP TO NDUMO TAXI RANK 12.22 KZPRERC2722403 - BHAMBANANA TO KWANGWANASE FROM BHAMBANANA TAXI RANK TURN RIGHT INTO P522/1, TURN RIGHT INTO P522/2 PASS MAKWAKWA PICK AND DROP, PASS SKHEMELELE PICK AND DROP, PASS PHELANDABA PICK AND DROP,EZAMGOMENI ROAD PASS CIRCLE JOIN R22 STRAIGHT UP TO KWANGWANASE TAXI RANK AND RETURN BACK WITH PASSENGERS USING THE SAME ROUTE. KZPRERC2722452 - BHAMBANANA TO GWALIWEN 12.23 FROM BHAMBANANA TAXI RANK TURN RIGHT INTO P522/1, TURN LEFT INTO P443 PICK AND DROP TURN LEFT INTO D1837 PICK AND DROP PROCEED STRAIGHT TO GWALIWENI TAXI RANK AND RETURN BACK USING THE SAME ROUTE. 12.24 KZPRERC2722501 - BHAMBANANA TO MSIYANE FROM BHAMBANANA TAXI RANK TURN RIGHT INTO P522/1, TURN LEFT INTO P443 PASS INGWAVUMA BRIDGE, TURN LEFT INTO D850 NYAMANE PICK AND DROP PASS NYAMANE, PASS THEMBELIHLE PICK AND DROP PROCEED STRAIGHT UP TO MSIYANE TAXI RANK AND RETURN BACK WITH PASSENGER USING THE SAME ROUTE. 12.25 KZPRERC2722550 - BHAMBANANA TO KWASHUKELA FROM BHAMBANANA TAXI RANK TURN LEFT INTO D2038 PROCEED STRAIGHT UP TO SHUKELA TAXI RANK PICK AND DROP AND RETURN BACK USING THE SAME ROUTE WITH PASSENGERS. FROM BHAMBANANA TAXI RANK TURN LEFT INTO P522/ THEN TURN LEFT INTO D2037 PICK AND DROP TURN RIGHT INTO D1836 PASS KWAMBUZI PICK AND DROP, PASS MZIYENI STRAIGHT UP TO SHEMULA TAXI RANK AND RETURN WITH PASSENGERS USING THE SAME ROUTE 12.26 KZPRERC2722599 - BHAMBANANA TO SHEMULA FROM BHAMBANANA TAXI RANK TURN LEFT INTO P522/ THEN TURN LEFT INTO D2037 PICK AND DROP TURN RIGHT INTO D1836 PASS KWAMBUZI PICK AND DROP, PASS MZIYENI STRAIGHT UP TO SHEMULA TAXI RANK AND RETURN WITH PASSENGERS USING THE SAME ROUTE 12.27 KZPRERC2722648 - BHAMBANANA TO DURBAN FROM BHAMBANANI TAXI RANK TURN LEFT TO P22/1 PASS JOZINI, PASS NKONKONI TURN TO N2 PASS HLUHLUWE, PASS MTUBATUBA PASS EMPANGENI, PASS TONGAAT, PASS BALLITO, THEN LEFT TO R102 STRAIGHT INTO YMCA TAXI RANK AND RETURN BACK USING THE SAME ROUTE WITH PASSENGERS. 12.28 KZPRERC2722746 - BHAMBANANA TO EMPANGENI FROM BHAMBANANA TAXI RANK TURN LEFT TO P522/1 PASS JOZINI, PASS NKONKONI TURN LEFT TO N2 PASS HLUHLUWE, PASS MTUBATUBA AND TURN LEFT TO R102 TURN RIGHT TO EMPANGENI TAXI RANK (BOXER) DROP OFF AND RETURN BACK USING THE SAME ROUTE WITH PASSENGERS. 12.29 KZPRERC2722795 - BHAMBANANA TO PONGOLA FROM BHAMBANANA TAXI RANK TURN LEFT TO P522/1 PASS JOZINI, PASS NKONKONI TURN RIGHT TO PONGOLA AND RETURN BACK USING THE SAME ROUTE WITH PASSENGERS KZPRERC2722844 - BHAMBANANA TO JOHANNESBURG 12.30 FROM BHAMBANANA TAXI RANK TO JOHANNESBURG TURN LEFT INTO P522/1 PASS NKONKONI TURN RIGHT TO N2, PASS PONGOLA PASS PIET RETIEF, TURN RIGHT INTO N17 PASS ERMELO VIA TRICHARD VIA BETHAL N17 VIA KINROSS ALENDRA AND SPRINGS. TURN LEFT TO RISSIK TURN RIGHT DE VILLIERS TO PARK CITY IN JOHANNESBURG OR TURN TO JOE SLOVO TURN LEFT TO WOLMARANS AND TURN LEFT TO HARRISON TO DE VILLIERS TO PARK CITY IN JOHANNESBURG. RETURN BACK SAME ROUTE. 12.31 KZPRERC2722893 - BHAMBANANA TO EKUHLEHLENI FROM BHAMBANANA TAXI RANK TURN RIGHT INTO P522/1, TURN LEFT INTO P443 PASS BRIDGE PICK AND DROP TURN RIGHT INTO D1840 NONJINJIKAZI PICK AND DROP PASS MBANDLENI PICK AND DROP, MANYISENI D1842 TURN RIGHT INTO D1884 PROCEED TO EKUHLEHLENI DROP OFF AND PICK UP AND RETURN BACK WITH PASSENGERS USING THE SAME ROUTE. 12.32 KZPRERC2722942 - BHAMBANANA TO JOZINI MALL FROM BHAMBANANA TAXI RANK TURN LEFT INTO P522/1 PASS JOZINI, TURN LEFT INTO P449 UP TO JOZINI MALL TAXI RANK AND RETURN BACK USING THE SAME ROUTE WITH PASSENGERS PICK AND DROP.

2	transport Department: Transport Province of KwaZulu-Natal		GAZETTE LGKZNG41-2020-JAN REGION: ALL
1)	Application Number: APP0119369	2)	Gazette Number: LGKZNG41-2020-JAN
3)	Applicant: ALEX DLAMINI ID NO. 8211145203084 Association: CITY TAXI OWNERS ASSOCIATION	4)	Applicant Address: 16 ECHO ROAD MANOR PIETERMARITZBURG 3201
5)	Existing Licence Holder: BI DLAMINI ID NO. 4109055252089	6)	Existing Licence Holder Address: 16 ECHO ROAD MANOR PIETERMARITZBURG 3201
7)	Type of application: DECEASED TRANSFER AND NEW OPERATING LICENCE AND CONVERSION	8)	Operating Licence Number: 256611
9)	Vehicle Type: MINIBUS TAXI	10)	1 X 9-16 (SEATED) + 0 (STANDING)
11)	Region: UMGUNGUNDLOVU		
12.1	2001A721004R10047275 - DURBAN INBOUND (FORWARD) FROM (ORIGIN): VIA: RETIEF, PRINCE, GEORGE, GARFIEL, CHURCH, RETIEF, PRINCE ALFR (RETURN) FROM (ORIGIN): DURBAN VIA: N3, CHURCH, RETIEF TO (DESTIN	RED, ECHC	, OHRTMANN, N3 TO (DESTINATION): DURBAN OUTBOUND
12.2	2001A721004R10047276 - RETIEF STREET TAXI RANK – DURBAN METRO INBOUND (FORWARD) FROM (ORIGIN): RETIEF STREET RANK NO.3-CHURG GARRIEL, CHURCH, RETIEF, PRINCE ALFRED, ECHO, OHRTMANN, N3 TO (OUTBOUND (RETURN)FROM (ORIGIN): DURBAN VIA N3, CHURCH, RETIEF TO (DESTINA	DESTINAT	ION)DURBAN

		transport Department: Transport Province of KwaZulu-Natal		GAZETTE LGKZNG41-2020-JAN REGION: ALL
1)	Application Nun	ber: APP0119374	2)	Gazette Number: LGKZNG41-2020-JAN
3)	Applicant: ALEX ID NO. 82111452 Association: CIT		4)	Applicant Address: 16 ECHO ROAD MANOR PIETERMARITZBURG 3201
5)	Existing Licence ID NO. 41090552	9 Holder: BI DLAMINI 252089	6)	Existing Licence Holder Address: 16 ECHO ROAD MANOR PIETERMARITZBURG 3201
7)	Type of applicat	ion: DECEASED TRANSFER AND NEW OPERAT	TING 8)	Operating Licence Number: 256607
9)	Vehicle Type: M	INIBUS TAXI	10)	1 X 9-16 (SEATED) + 0 (STANDING)
11)	Region: UMGUN	IGUNDLOVU		
12.1	VIA: RETIEF, PR	NCE, GEORGE, GARFIEL, CHURCH, RETIEF, PRINCE	ALÉRED, ECHO	REET RANK NO.3-CHURCH STREET TO PIETERMARITZ (KPC0038)), OHRTMANN, N3 TO (DESTINATION): DURBAN OUTBOUND ETIRF STREET RANK NO.3-CHURCH TO PIETERMARITZ (KPX0038)
12.2	2001A721004R10047276 - RETIEF STREET TAXI RANK – DURBAN METRO INBOUND (FORWARD) FROM (ORIGIN): RETIEF STREET RANK NO.3-CHURCH STREET TO PIETERMARITZ (KPC0038)VIA: RETIEF, PRINCE, GEORGE, GARRIEL, CHURCH, RETIEF, PRINCE ALFRED, ECHO, OHRTMANN, N3 TO (DESTINATION)DURBAN OUTBOUND (RETURN)FROM (ORIGIN): DURBAN VIA N3, CHURCH, RETIEF TO (DESTINATION): RETIEF STREET RANK NO.3-CHURCH TO PIETERMARITZ (KPX0038).			
12.3	FROM CITY TAX	053100 - CHARTER SERVICE ASSOCIATION TO POINTS WITHIN THE PROVINCE O OR SETTING DOWN OF PASSENGERS EN ROUTE.	IF KWAZULU-NA	TAL ONLY.
12.4	SQUARE TAKE T	014002 - FROM HOWICK TAKE THE N3 SOUTH TO PIET HE N3 SOUTH TO DURBAN TURN LEFT INTO THE N2 ILL BE OPERATED ON THE RETURN TRIP		RG CENTRE DURBAN. COLLECT PASSENGERS FROM MARKET A TURN LEFT INTO R618 NONGOMA.

2	transport Department: Transport Province of KwaZulu-Natal		GAZETTE LGKZNG41-2020-JAN REGION: ALL
1)	Application Number: APP0119379	2)	Gazette Number: LGKZNG41-2020-JAN
3)	Applicant: ALEX DLAMINI ID NO. 8211145203084 Association: CITY TAXI OWNERS ASSOCIATION	4)	Applicant Address: 16 ECHO ROAD MANOR PIETERMARITZBURG 3201
5)	Existing Licence Holder: BI DLAMINI ID NO. 4109055252089	6)	Existing Licence Holder Address: 16 ECHO ROAD MANOR PIETERMARITZBURG 3201
7)	Type of application: DECEASED TRANSFER AND NEW OPERATING LICENCE AND CONVERSION	8)	Operating Licence Number: 252410
9)	Vehicle Type: MINIBUS TAXI	10)	1 X 9-16 (SEATED) + 0 (STANDING)
11)	Region: UMGUNGUNDLOVU		
12.1	2001A721004R10047275 - DURBAN INBOUND (FORWARD) FROM (ORIGIN): RETIEF STREET RANK NO.3-CHURCH STREET TO PIETERMARITZ (KPC0038) VIA: RETIEF, PRINCE, GEORGE, GARFIEL, CHURCH, RETIEF, PRINCE ALFRED, ECHO, OHRTMANN, N3 TO (DESTINATION): DURBAN OUTBOUND (RETURN) FROM (ORIGIN): DURBAN VIA: N3, CHURCH, RETIEF TO (DESTINATION): RETIRF STREET RANK NO.3-CHURCH TO PIETERMARITZ (KPX0038)		
12.2	2001A721004R10047276 - RETIEF STREET TAXI RANK – DURBAN METRO INBOUND (FORWARD) FROM (ORIGIN): RETIEF STREET RANK NO.3-CHURCH STREET TO PIETERMARITZ (KPC0038)VIA: RETIEF, PRINCE, GEORGE, GARRIEL, CHURCH, RETIEF, PRINCE ALFRED, ECHO, OHRTMANN, N3 TO (DESTINATION)DURBAN OUTBOUND (RETURN)FROM (ORIGIN): DURBAN VIA N3, CHURCH, RETIEF TO (DESTINATION): RETIEF STREET RANK NO.3-CHURCH TO PIETERMARITZ (KPX0038).		

	transport Department: Transport Province of KwaZulu-Natal		GAZETTE LGKZNG41-2020-JAN REGION: ALL
1)	Application Number: APP0119536	2)	Gazette Number: LGKZNG41-2020-JAN
3)	Applicant: IL MBATHA ID NO. 7102155507087 Association: VRYHEID TAXI ASSOCIATION	4)	Applicant Address: P.O BOX 1603 VRYHEID
5)	Existing Licence Holder: NOT APPLICABLE ID NO. NOT APPLICABLE	6)	3100 Existing Licence Holder Address: NOT APPLICABLE
7)	Type of application: ADD AUTHORISATIONS/ROUTES	8)	Operating Licence Number: LGKZN0803000545
9)	Vehicle Type: MINIBUS	10)	1 X 15 (SEATED) + 0 (STANDING)
11)	Region: ZULULAND		
12.1	2207J62207J500047989 - BHEKUZULU TO VRYHEID FROM BHEKUZULU TAXI RANK TO VRYHEID PLAZAFROM BHEKUZULU T THE SAME ROAD AND JOIN CHURCH STREET, CONTINUE WITH SAME R AND TURN LEFT INTO SOUTH STREET, CONTINUE WITH THE SAME ROA BHEKUZULU TAXI RANK.	OAD AND TU	RN LEFT INTO WEST STREET, CONTINUE WITH THE SAME ROAD
12.2	2207J52100M100047988 - VRYHEID PLAZA TO HLOBANE. FROM VRYHEID PLAZA TAXI RANK INTO STRETCH CRESCENT ROAD, TURN LEFT INTO R69 AND TURN RIGHT INTO P49 AND PROCEED TO HLOBANE TAXI RANK.		
12.3	KZPRERC2788749 - VRYHEID PLAZA TAXI RANK TO DUDUSINI FROM VRYHEID PLAZA TAXI RANK TURN RIGHT INTO CHURCH STREET BECOMING R33 AND TURN RIGHT INTO D427 PROCEED UP TO LANDBOU SCHOOL TO DROP AND PICK PASSENGERS AND RETURN BACK USING D427 TURN RIGHT TO JOIN R33 AND TURN RIGHT INTO D236 PROCEED TO DUDUSINI DROP AND PICK PASSENGERS TO VRYHEID PLAZA TAXI RANK USING THE SAME ROUTE.		
12.4	2207J52207I800191940 - VRYHEID PLAZA TAXI RANK TO LAKE SIDE. FROM VRYHEID PLAZA TAXI RANK TURN RIGHT INTO CHURCH STREET CONTINUE WITH THE SAME ROAD TURN LEFT INTO WEST STREET, CONTINUE WITH THE SAME ROAD AND TURN INTO SOUTH STREET, CONTINUE WITH THE SAME ROAD TURN RIGHT INTO EAST STREET, CONTINUE AND JOIN R34 TURN RIGHT INTO LAKE SIDE PARK TURN LEFT INTO SECOND STREET AND COME BACK TO R43 AND TURN RIGHT INTO STRECT CRESCENT CONTINUE WITH THE SAME ROAD AND TURN RIGHT INTO VRYHEID PALZA.		
12.5	KZPRERC2814082 - VRYHEID TO SASKO AREA FROM VRYHEID PLAZA TAXI RANK TURN RIGHT INTO UTRECHT ROAD, PROCEED AND TURN LEFT INTO AN UNNAMED TARRED ROAD AND TURN RIGHT INTO AN UNNAMED GRAVEL ROAD LEADING TO SASKO AREA, PROCEED WITH THE GRAVEL ROAD UNTIL THE END OF THE HOUSES DROPPING AND PICKING PASSENGERS AND RETURN TO VRYHEID PLAZA TAXI RANK.		
12.6	KZPRERC2814131 - VRYHEID TO SIKHAME FROM VRYHEID PLAZA TAXI RANK TURN RIGHT INTO UTRECHT ROAD F OLD PAULPETERSBURG ROAD, TURN LEFT TO R 69 PROCEED AND TUF RIGHT TO JOIN AN UNNAMED GRAVEL ROAD UP TO A JOJO TANK TO D WHILE PICKING AND DROPPING PASSENGERS ALONG THE ROUTE.	RN LEFT TO	SIKHAME USING AN UNNAMED TARRED ROAD THEN YIELD TO THE
12.7	KZPRERC2815503 - VRYHEID PLAZA TO MADRESSA (NEW LOCAL ROUT FROM VRYHEID PLAZA TAXI RANK TURN RIGHT INTO CHURCH STREET TURN INTO D34, PROCEED UP TO THE BRIDGE NEXT TO THE RAILWAY DROPPING AND PICKING PASSENGERS AIONG THE GRAVEL ROAD AND IEFT INTO AN UNNAMED GRAVEL ROAD INTO MADRESSA PICK AND DR INTO R34 PROCEED AND TURN LEFT INTO P485 PROCEED FOR ABOUT PASSENGERS AND TURN BACK USING THE SAME GRAVEL ROAD TURN RIGHT INTO CHURCH STREET AND TURN LEFT INTO VRYHEID PLAZA T THERE ARE PICK AND DROP AREAS ALONG THE LOCAL ROUTE.	, LEFT INTO LINE, TURN D REJOIN D 3 OP PASSEN A KILOMETE I RIGHT TO F	RIGHT INTO AN UNNAMED GRAVEL ROAD INTO MADRESSA 14 AND TURN LEFT INTO R34 PROCEED FOR ABOUT 2KM AND TURN GERS AND TURN BACK USING THE SAME ROAD AND TURN RIGHT IR AND TURN LEFT INTO MADRESSA PICK AND DROP

		transport Department: Transport Province of KwaZulu-Natal		GAZETTE LGKZNG41-2020-JAN REGION: ALL
1)	Application Nur	nber: APP0119786	2)	Gazette Number: LGKZNG41-2020-JAN
3)	Applicant: CS N ID NO. 52090953 Association: DA		4)	Applicant Address: 595 MILKWAY ROAD PINETOWN 3610
5)	Existing Licence ID NO. NOT APP	e Holder: NOT APPLICABLE PLICABLE	6)	Existing Licence Holder Address: NOT APPLICABLE
7)	Type of applicat	tion: NEW OPERATING LICENCE	8)	Operating Licence Number: LKNKZN015157
9)	Vehicle Type: M	IINIBUS	10)	1 X 15 (SEATED) + 0 (STANDING)
11)	Region: DURBA	N WEST		
12.1	FROM DASSENF RICHMOND ROA SHEPSTONE RO RETURN: FROM NEW GEF SHEPSTONE RO RANK IN PINETO	DAD, RIGHT INTO ESCOMBE ROAD AND LEFT INTO CHELSEA RMANY DROP OFF/PICK UP POINT TURN RIGHT INTO CHELAS DAD AND RIGHT INTO CROMPTON PROCEED AND TURN RIG DWN, TURN LEFT INTO OLD MAIN ROAD WHICH BECOME RIG	NTO LAU AVENUI SEA AVE IT INTO	ITH AND THEN LEFT INTO CROMPTON STREET, TURN LEFT INTO E AND LEFT INTO NEW GERMANY SHOPPING CENTRE.
12.2	FROM DASSEN RICHMOND ROA STREET THEN F FROM RANK NO PROCEED ONTO	RIGHT INTO MARKET ROAD AND RIGHT AGAIN INTO SERVICE	OURBAN ROAD AND RI AND TU	I, PROCEED ALONG OLD DUTCH ROAD WHICH BECOMES ALICE THEN PROCEED TO UNIVERSITY AVENUE RANK NO.98 GHT INTO ALIWAL ROAD THEN INTO CANON GATE ROAD AND RN LEFT INTO RICHMOND ROAD M1 WHICH BECOMES OLD
12.3	2206NB2206R40	0047940 - DASSENHOEK TO WESTMEAD VIA MARIANRIDGE,	KTT, NP	A AND SURPRISE FARM.
	SWANFIELD RO RETURN. FROM: WESTM	NHOEK TAXI RANK PROCEED ALONG MULKY AND TURN LEF AD, LEFT INTO AUBREY ROAD THEN LEFT INTO GILITS ROAD IEAD TAXI STOP TURN RIGHT INTO SWANFIELD ROAD, RIGH EED TO DASSENHOEK.) and le	
12.4	1. PASSENGERS 2. ON INBOUND TAXI RANK. 3. ON THE RETU 4. ENTRY OR RA MUST BE SUPPI 5. WITHOUT HAY ACT 22 OF 2000 BE SUPPLIED TO 6. AT RANKS, W	IRN TRIP TO DASSENHOEK, NO PASSENGERS MAY BE SET D INKING ON PRIVATE PROPERTY IS NOT PERMITTED WITHOU LIED TO THE BOARD. VING ENTERED INTO AN AGREEMENT WITH OTHER OPERAT THE PICKING UP OR SETTING DOWN OF PASSENGERS ON D THE BOARD.	D ROUT DOWN U JT THE V ORS ON SUCH R	E FROM ENTERING N3, UNTIL REACHING UNIVERSITY AVENUE

2	Contemport		GAZETTE LGKZNG41-2020-JAN REGION: ALL			
1)	Application Number: APP0119968	2)	Gazette Number: LGKZNG41-2020-JAN			
3)	Applicant: DT FAKUDE ID NO. 6510175302084 Association: MASIBAMBISANE TAXI OWNERS ASSOCIATION	4)	Applicant Address: P O BOX54 MKUZE KWAZULU-NATAL 3965			
5)	Existing Licence Holder: NOT APPLICABLE ID NO. NOT APPLICABLE	6)	Existing Licence Holder Address: NOT APPLICABLE			
7)	Type of application: NEW OPERATING LICENCE	8)	Operating Licence Number: NOTAVAILABLE			
Э)	Vehicle Type: MINIBUS	10)	1 X 0 (SEATED) + 0 (STANDING)			
11)	Region: UMKHANYAKUDE					
12.1	2100DX11008Z10129551 - MKUZE TO ULUNDI FROM MKUZE TAXI RANK TO ULUNDI TURN LEFT TO KLEBE ROAD, TURN RIGHT TO R66 TO ULUNDI, PICK AND DROP AND RETURN TO	TURN RIGHT TO THE SAME ROU	EAGLE AVE, TURN RIGHT TO KINGFISHER CROSS N2 TO R618 ITE.			
12.2	2100DX11008Z10129553 - MKUZE TO HLABISA					
	FROM MKUZE TAXI RANK TO HLABISA TAXI RANK TURN LEFT KLEB LEFT TO N2 TURN RIGHT TO P450 TURN LEFT TO P470 TURN LEFT THE SAME ROUTE.					
12.3	2100DX11008Z10140246 - NDUMO TO JOHANNESBURG					
	TURN LEFT TO P443, TURN RIGHT TO D 1841 MANYISENI STRAIGHT NKONKONI, TURN RIGHT TO N2 PONGOLA, PIET EMELO TURN RIGH BETHAL, TRICHARD, KINROSE DEVON SPRINGS, TURN RIGHT R51, I LEFT TO R21 TO BOKSBURG TURN RIGHT TO R29, OR N17 TO GERI TURN LEFT RISSIK AND TURN RIGHT TO DEVILLIERS TO PARK CITY TO HARRISON TURN LEFT TO DEVILLIERS TO PARK CITY AND RET	IT TO R23, TURN PAUL KRUGER H MANY TAXI RANN AND RETURN,C	I RIGHT TO R23, TURN LEFT TO MURRAY STREET, R29 TO IOOFWEG, TURN LEFT TO VOORTREKKER TO BENONI RANK, TURN X, TURN TO LEFT PLANTATION STREET M2 TO JOHANNESBURG.			
2.4	2100DX1205D010140236 - MKUZE TO GERMISTON					
	FROM MKUZE TAXI RANK, TURN LEFT KLEBE ROAD, TURN RIGHT E RETIEF, ERMELO TURN RIGHT R23, TURN LEFT MURRAY STREET F TURN LEFT TO VOORTREKKER, TO BENONI RANK TURN LEFT TO R	29 TO BETHAL,	TRICHARD, KINROSS, LEANDRA R51 PAUL KRUGER, HOUFWEG			
12.5	2100DX21004R10129555 - MKUZE TO MASHAVANE FROM MKUZE TAXI RANK TO MASHAVANE TURN LEFT TO KLEBE R TURN RIGHT TO P522 TURN LEFT TO P522 TURN LEFT TO P443 TUF	OAD TURN RIGH RN RIGHT D 1842	IT TO EAGLE AVE TURN RIGHT TO KINGFISHER TURN RIGHT TO N2 PICK AND DROP AND RETURN TO THE SAME ROUTE.			
12.6	2100DX21004R10140243 - MKUZE TO DURBAN					
	FROM MKUZE TAXI RANK TURN RIGHT EAGLE ROAD, TURN LEFT N SHAKASKRAAL, TONGAAT, VERULAM, MOUNT EDGECOMBE, AVOC					
12.7	2100DX2100DX00050601 - MKUZE TO MBAZWANE					
	FROM MKUZE TAXI RANK INTO P2-8 TURN RIGHT P236 TURN RIGHT	P444 TURN RIG	CHT TO P444 TO MBAZWANE AND RETURN BACK PICK AND DROP			
12.8	ON THE SAME ROUTES. 2100DX2100DX00140224 - MKUZE TO BIVA					
	FROM MKUZE TAXI RANK TO BIVA TURN LEFT KLEBE ROAD TURN RIGHT EAGLE AVE TURN RIGHT KINGFISHER TURN RIGHT N2 TURN RIGHT P522					
12.9	TURN P522 TURN P449 TURN LEFT D9 TURN RIGHT D21 STRAIGHT 2100DX2100DX00140225 - MKUZE TO GOLELA	TO BIVA PICK &	DROP AND RETURN ON THE SAME ROUTE.			
	FROM MKUZE TAXI RANK TO GOLELA TURN LEFT KLEBE ROAD, TU TURN RIGHT TO GOLELA PICK AND DROP OFF AND RETURN ON TH					
12.10			•			
	FROM MKUZE TAXI RANK, TURN LEFT KLEBE ROAD, TURN RIGHT E		N, RIGHT KINGFISHER TURN RIGHT, N2 TURN RIGHT P522, TURN			
12.11	LEFT P443 TO MABUYAKHULU AND RETURN ON THE SAME ROUTE. 2100DX2100DX00140229 - MKUZE TO MABIBI					
	FROM MKUZE TAXI RANK, TURN LEFT KLEBE ROAD TURN RIGHT EA P444 TURN LEFT TO R22 TURN RIGHT TO D1850 TO MABIBI PICK AN					
12.12	2100DX2100DX00140230 - MKUZE TO EBUHLENI FROM MKUZE TAXI RANK TO EBUHLENI TURN LEFT KLEBE ROAD T D180 TURN RIGHT TOD240 TURN RIGHT D1812 PICK AND DROP ANI					
12.13		AGLE AVE, TURI				
12.14						
	FROM MKUZE TAXI RANK TO EMKHONJENI, TURN LEFT KLEBE ROA RIGHT P522, TURN RIGHT P449, 7KM PICK AND DROP AND RETURN					
12.15	2100DX2100DX00140234 - MKUZE TO EKUKHANYENI					
	FROM MKUZE TAXI RANK, TURN LEFT KLEBE ROAD, TURN RIGHT E LEFT P443 TO BHAMBANANA, TURN RIGHT P443D1842, PICK AND D					
	2100DX2100DX00140237 - MKUZE TO NQUTSHINI					
12.16						

2		Department: Transport Province of KwaZulu-Natal	LGKZNG41-2020-JAN REGION: ALL			
2.17	FROM MKUZE TA	0140242 - MKUZE TO EKUHLEHLENI AXI RANK TO EKUHLEHLENI MKUZE N2, TURN	RIGHT P522, BHAMBANANA TURN P443 TO D1841 TURN LEFT TO D1911, EKUHLEHLENI			
2.18	2100DX2100JU10 FROM MKUZE TA		AD TURN RIGHT EAGLE AVE TURN RIGHT KINGFISHER TURN LEFT N2 TURN RIGHT R102			
2.19	2100DX2100M110 FROM MKUZE TA	0140238 - MKUZE TO VRYHEID AXI RANK, TURN LEFT KLEBE ROAD, TURN EA	ENI TO STANGER TAXI RANK AND RETURN ON THE SAME ROUTE. GLE AVE, TURN RIGHT N2, TURN LEFT R69, TURN LEFT R66,TURN RIGHT TO TAXI RANK			
2.20		N THE SAME ROUTE. 0129557 - MKUZE TO MANGQUNGUBEZANA				
	FROM MKUZE TA		T KLEBE ROAD EAGLE AVE TURN LEFT TO KINGFISHER ROAD TURN LEFT TO P/8 TURN ROUTE.			
12.21	FROM MKUZE TA RIGHT BETHAL F VANDEEJJL, TUF KLEBE ROAD, TU	R545 TURN LEFT N4 TURN RIGHT N1 TURN LE RN RIGHT TO THABAZIMBI TAXI RANK AND RE	D, TURN RIGHT EAGLE AVE, TURN RIGHT KINGFISHER, TURN RIGHT N2. JOIN N17 TURN FT N4 TURNRIGHT R511 TURN R510 TURN RIGHT ELAND STREET, TURN LEFT TO TURN ON THE SAME ROUTE FROM MKUZE TAXI TO PRETORIA TAXI RANK, TURN LEFT HER, TURN RIGHT N2 JOIN N17 R545, TURN LEFT N4 JOIN M2 TURN RIGHT VENDEN AND RETURN ON THE SAME ROUTE			
12.22	2100DX61009S10 FROM MKUZE TA) 129556 - MKUZE TO NDONSA AXI RANK TO NDONSA TURN LEFT TO KLEBE	ROAD TURN RIGHT TO EAGLE AVE TURN RIGHT TO KINGFISHER ROAD TURN RIGHT TO			
12.23	N2 TURN RIGHT TO P522 TURN RIGHT TO P449 PICK AND DROP AND RETURN TO THE SAE ROUTE. 2100DX61009S10140245 - MKUZE RURAL TO KLERKSDORP FROM APPRPOVED TAXI RANK IN MKUZE, TURN LEFT KLEBE ROAD, TURN RIGHT EAGLE ROAD, TO RIGHT TO KINGFISHER, TURN RIGHT N2, STRAIGHT TO PONGOLO, PIET-RETIEF, ERMELO TURN RIGHT TO R23, TURN LEFT TO R21, TURN RIGHT TO R11, TURN LEFT TO MURRAY STREET, R29 TO BETHAL, TURN LEFT TO R29, TRIOCHARD, KINROSE ALENDRA TURN LEFT TO R50, TURN RIGHT TO N17, TURN LEFT TO N3, TURN LEFT TO N12, TURN LEFT TO ANDERSON.					
12.24	FROM MKUZE TA	0129538 - MKUZE TO NONGOMA AXI RANK TO NONGOMA TURN LEFT TO KLEB 9 R66 TO NONGOMA PICK AND DROP AND RE	E ROAD TURN RIGHT TO EAGLE AVE TURN RIGHT TO KINGFISHER ROAD CROSS N2 R61 TURN TO THE SAME ROUTE.			
2.25	FROM APPROVE STREET R29, BE		EFT KLEBE ROAD, TURN EAGLE ROAD, TURN RIGHT TO R11, TURN LEFT TO MURRAY N, SPRING N17 TURN LEFT TO N3, TURN LEFT TO N12 CARLTONVILLE, POTCHEFSTROOM			
12.26	FROM MKUZE TU		ROAD TO RIGHT TO KINGFISH ROADTURN RIGHT N2 STRAIGHT TO PONGOLA, PIET			
12.27		054691 - MKUZE TO JOHANNESBURG	NGFISHER TURN RIGHT TO R23 TURN LEFT TO R21.			
	FROM APPROVED TAXI RANK IN MKUZE TURN LEFT KLEBE ROAD TURN RIGHT EAGLE ROAD TURN RIGHT TO KINGFISHER TURN TO N2 STRAIGHT TO PONGOLA, PIET RETIEF, EMELO TURN RIGHT R23 TURN LEFT R21 TURN RIGHT R11 TURN LEFT MURRAY STREET R29 TO BETHAL, TURN LEFT R29 TRIOCHARD KINROS ALENDRA, AND SPRINGS N17 TURN RIGHT VYFDELAAN R29, TURN RIGHT R51 PAUL KRUGER HOOFWEG TURN, LEFT TO BENONI R29 TURN LEFT TO VOORTREKKER STRAIGHT TO BENONI TAXI RANK TURN, TO PIANTATION STREET M2, TURN LEFT TO RISSIK TURN RIGHT DIVILLERS TO PARK CITY IN JOHANNESBURG OR TURN LEFT JEOXLOVO, TURN LEFT TO WOLMARNE AND TURN LEFT HARRISION TO DEVILLERS TO PARK CITY IN JOHANNESBURG AND RETURN.					
12.28			HT P236,TURN RIGHT P444 TO MSELENI D 1885 AND RETURN BACK PICK AND DROP ON			
12.29		050622 - MKUZE TO KWAJOBE				
12.30		AXI RANK INTO P2-8 TURN RIGHT P236 TURN 050646 - MKUZE TO GUNJINI	RIGHT P444 TURN RIGHT D820 TO KWAJOBE AND RETURN BACK AND DROP.			
			F P236 TURN RIGHT A1138 GUJINI AND RETURN PICK AND DROP ON THE SAME ROUTES			
12.31	22077Z22077Z00	050649 - MKUZE TO MHLEKAZI				
0.00			EFT D1887 TO MHLEKAZI AND RETURN BACK TO THE SAME ROUTES PICK AND DROP			
2.32	FROM MKUZE TA	050651 - MKUZE TO VELAKUKHANYA XXI RANK TO VELAKUKHANYA MKUZEN2 TUR AND RETURN PICK AND DROP ON THE SAMI	N LEFT D 464 TURN RIGHT P2-8 TURN LEFT A1160 TURN RIGHT A1153 TO			
2.33		050652 - MKUZE TO TSHANENI				
	FROM MKUZE TA	AXI RANK TO TSHANENI P2-8 TURN LEFT A 11	58 TSHANENI RETURN BACK PICK AND DROP ON THE SAME ROUTES.			
2.34	22077Z2207Z00050653 - MKUZE TO MAVELA FROM MKUZE TAXI RANK TO MAVELA STORE P2-8 TURN RIGHT P 236 TURN LEFT D1823 TO MAVEL AAND RETURN BACK PICK AND DROP ON THE					
0.05	SAME ROUTES.					
2.35						
			DLA TOWN AND RETURN BACK PICK ON THE SAME ROUTES. KHEMELE MKUZE N2 TURN RIGHT P522 TURN RIGHT P449 LEFT D9 TURN D1834 AND GO			
12.36		WASIKHEMELELE AND TURN PICK AND DROP				

)

transport Department:

Transport Province of KwaZulu-Natal

GAZETTE LGKZNG41-2020-JAN

REGION: ALL

12.38	
12.30	
	FROM MKUZE TO MANYISENI CLINIC MKUZE N2 TURN RIGHT BHAMBANANA TURN LEFT P443 TO D1841 TO MANYISENI CLINIC AND RETURN TO THE SAME ROUTES PICK AND DROP
12.39	22077Z22077Z00050666 - MKUZE TO NDUMO
	FROM MKUZE TAXI RANK TO NDUMO TOWN MKUZE N2 RIGHT P522 BHAMBANANA TURN RIGHT P443 TURN LRFT P435 TO NDUMO AND RETURN BACK TO THE SAME ROUTES PICK AND DROP.
12.40	22077Z22077Z00050667 - MKUZE TO HLUHLUWE
	FROM MKUZE TAXI RANK TO HLUHLUWE MKUZE N2 TURN LEFT TO HLUHLUWE AND RETURN PICK AND DROP TO MKUZE TAXI RANK AND SAME ROUTES.
12.41	22077Z22077Z00050668 - MKUZE TO MTUBATUBA FROM MKUZE TAXI RANK TO MTUBATUBA MKUZE TAXI RANK EAGLE TO N2 TURN R102 TO MTUBATUBA AND RETURN PICK AND DROP TO MKUZE TAXI RANK AND SAME ROUTES.
12.42	22077Z22077Z00050669 - MKUZE TO EMPANGENI
	FROM MKUZE TAXI RANK TO EMPANGENI MKUZE TAXI RANK EAGLE TO N2 R34 EMPANGENI STATION AND EMPANGENI TO NKWALINI P393 RETURN PICK AND DROP TO MKUZE TAXI RANK AND SAME ROUTES.
12.43	22077Z22077Z00050670 - MKUZE TO KWANGWANASE
	FROM MKUZE TAXI RANK TO KWANGWANASE, MKUZE N2 TURN RIGHT P522 BHAMBANANA TURN RIGHT TO KWANGWANASE AND RETURN BACK PICK AND DROP ON THE ROUTES.
12.44	22077Z22077Z00050671 - MKUZE TO JOZINI
	FROM MKUZE TAXI RANK TO JOZINI MKUZE P2-8 TURN RIGHT P236 TURN LEFT P449 TURN LEFT P522 TO JOZINI TOWN RETURN BACK PICK AND DROP ON THE SAME ROUTES.
12.45	22077Z22079O00050664 - MKUZE TO INGWAVUMA
	FROM MKUZE TAXI RANK TO INGWAVUMA MKUZE N2 TURN RIGHT P522 BHAMANANA TURN LEFT P443 TO INGWAVUMA AND RETURN BACK PICK AND DROP ON THE SAME ROUTES .MKUZE TO INGWAVUMA MKUZE N2 RIGHT P5232 TURN LEFT D850 P443 TO INGWAVUMA AND RETURN PICK AND DROP ON THE SAME ROUTES.
12.46	22077Z22079O00050665 - MKUZE TO INGWAVUMA
	FROM MKUZE TAXI RANK TO INGWAVUMA MKUZE N2 TURN RIGHT P522 TURN LEFT D 850 TURN LEFT D1837 TO INGWAVUMA AND RETURN PICK AND DROP ON THE SAME ROUTES.
12.47	KZPRERC2762240 - JOZINI TO MBAZWANA
	FROM JOZINI TAXI RANK TO MBAZWANA TURN RIGHT INTO P444, TURN RIGHT INTO P444 TO MBAZWANA AND RETURN, PICK AND DROP USING THE SAME ROUTE.
12.48	KZPRERC2762289 - JOZINI TO MSELENI
	FROM JOZINI TAXI RANK TO MSELENI TURN RIGHT INTO P444 TO MSELENI D1885 PICK AND DROP AND RETURN, PICK AND DROP USING THE SAME ROUTE.
12.49	KZPRERC2762338 - JOZINI TO KWAJOBE
	FROM JOZINI TAXI RANK TO KWAJOBE TURN RIGHT INTO P444 TURN RIGHT INTO D820 TO KWAJOBE PICK AND DROP AND RETURN BACK AND DROP OFF USING THE SAME ROUTE.
12.50	KZPRERC2762387 - JOZINI TO GUJINI
	FROM JOZINI TAXI RANK TO GUJINI TURN RIGHT INTO A1138 GUJINI PICK AND DROP AND RETURN USING THE SAME ROUTE.
12.51	KZPRERC2762436 - JOZINI TO MHLEKAZI
40.70	FROM JOZINI TAXI RANK TO MHLEKAZI MKUZE P-2-8 TURN LEFT INTO D1887 TO MHLEKAZI AND RETURN ON THE SAME ROUTE PICK AND DROP.
12.52	KZPRERC2762485 - JOZINI TO VELAKUKHANYA FROM JOZINI TAXI RANK TO VELAKUKHANYA MKUZE N2 TURN LEFT INTO D464 TURN LEFT INTO D464 TURN RIGHT INTO P2-8 TURN LEFT INTO A1160
12 52	TURN RIGHT INTO A1153 TO VELAKUKHANYA AND RETURN PICK AND DROP ON THE SAME ROUTE.
12.53	KZPRERC2762534 - JOZINI TO TSHANENI FROM JOZINI TAXI RANK TO TSHANENI P2-8 TURN RIGHT INTO P236 TURN LEFT INTO D1823 TO MAVELA PICK AND DROP AND RETURN USING THE
12.54	SAME ROUTE. KZPRERC2762583 - JOZINI TO MAVELA
	FROM JOZINI TAXI RANK TO MAVELA STORE P2-8 TURN RIGHT INTO P236 TURN LEFT INTO K1823 TO MAVELA PICK AND DROP AND RETURN PICK AND
	DROP ON THE SAME ROUTE.
12.55	KZPRERC2762632 - JOZINI TO PONGOLA
	FROM JOZINI TAXI RANK TO PONGOLA TURN LEFT FROM TAXI RANK STRAIGHT AND TURN RIGHT INTO N2 TO PONGOLA TOWN PICK AND DROP AND RETURN USING THE SAME ROUTE.
12.56	KZPRERC2762681 - JOZINI TO KWASIKHEMELELE
	FROM JOZINI TAXI RANK TO KWASIKHEMELELE JOZINI N2 TURN RIGHT P522 TURN RIGHT INTO P449 LEFT D9 TURN D1834 AND GO STRAIGHT TO KWASIKHEMELELE PICK AND DROP AND RETURN USING THE SAME ROUTE.
12.57	KZPRERC2762730 - JOZINI TO EKUHLEHLENI

		transport Department: Transport Province of KwaZulu-Nata	al	GAZETTE LGKZNG41-2020-JAN REGION: ALL	
2.58	KZPRERC276277	79 - JOZINI TO MANYISENI			
		XI RANK TO MANYISENI CLINIC JOZII RETURN USING THE SAME ROUTE.	NI N2 TURN RIGHT AT BHAMBANANA TURN	I LEFT INTO P443 TO D1841 TO MANYISENI CLINIC PICK	
12.59	-	28 - JOZINI TO INGWAVUMA			
		XI RANK TO INGWAVUMA JOZINI N2 SING THE SAME ROUTE.	TURN RIGHT INTO P522 BHAMBANANA TUR	RN LEFT INTO P443 TO INGWAVUMA PICK AND DROP	
	JOZINI TO INGW	AVUMA (ALTERNATIVE)			
		XI RANK TURN RIGHT INTO P522 TUF JRN USING THE SAME ROUTE.	RN RIGHT INTO P522 TURN LEFT INTO D850	D TURN LEFT INTO D1837 TO INGWAVUMA PICK AND	
12.60		77 - JOZINI TO NDUMO XI RANK TURN RIGHT INTO P522 BH/	AMBANANA TURN RIGHT INTO P443 TURN I	LEFT INTO P435 UP TO NDUMO PICK AND DROP AND	
	RETURN WITH P.	ASSENGERS ON THE SAME ROUTE.			
12.61	FROM JOZINI TA		JOZINI ROAD AND ON N2 TURN LEFT STRA	NGHT TO HLUHLUWE TAXI RANK AND RETURN WITH	
12.62		SING THE SAME ROUTE. 75 - JOZINI TO MTUBATUBA			
) MTUBATUBA TAXI RANK USING EAG	GLE TURN LEFT ON N2 TURN LEFT INTO R1	02 TO MTUBATUBA AND RETURN WITH PASSENGER	
12.63		24 - JOZINI TO EMPANGENI			
	P475 STRAIGHT	AND TURN LEFT INTO MAIN ROAD TH	N LEFT INTO N2 STRAIGHT PASS HLUHLUW HEN TURN RIGHT INTO TANNER ROAD UP 1	VE, MTUBATUBA STRAIGHT THEN TURN RIGHT INTO TO B-RANK TAXI RANK AND RETURN WITH	
12.64		SING THE SAME ROUTE. 73 - JOZINI TO MKHUZE			
	FROM JOZINI TA USING THE SAM		NTO KINGFISH LEFT INTO KLEBE UP TO MKI	HUZE TAXI RANK AND RETURN WITH PASSENGERS	
12.65	KZPRERC276312	22 - JOZINI TO KWANGWANASE			
		XI RANK TURN RIGHT INTO P522 IN 1 SING THE SAME ROUTE.	T-JUCTION TURN RIGHT INTO P443 STRAIG	HT TO KWANGWANASE TAXI RANK AND RETURN WITH	
12.66	KZPRERC276317	71 - JOZINI TO CALTONVILLE			
	N17 TURN RIGHT		TO R29 STRAIGHT PASS KLERSDORP THEN	LA STRAIGHT PASS PIET RITIEF PASS ERMELO JOIN I TURN RIGHT INTO R23 UP TO CARLTONVILLE AND	
12.67		20 - JOZINI TO JOHANNESBURG			
	MURRAY STREE VOORTREKKER N3 STRAIGHT, TI	T R29 TO BETHAL, TRICHARD, KINRO TO BENONI RANK, TURN LEFT TO R2 URN RIGHT INTO M2, TURN LEFT INT	DSE DEVON SPRINGS, TURN RIGHT R51, PA 21 TO BOKSBURG TURN RIGHT TO R29, OR	ERMELO JOIN N17 STRAIGHT THEN TURN RIGHT INTO ERS TO PARK CITY AND RETURN OR TURN TO JOE	
	JOZINI TO JOHANNESBURG (ALTERNATIVE)				
	THEN TURN RIG VYFDELAAN R29 RANK TURN TO P	HT R11, TURN LEFT TO MURRAY STF , TURN RIGHT R51PAUL KRUGER HC PIANTATION STREET M2, TURN LEFT EFT TO WOLMARNE AND TURN LEFT	REET R29 TO BETHAL, TRICHARD, KINROSE DOFWEG TURN LEFT TO BENONI R29 TURN F TO RISSIK TURN RIGHT DEVILLIES TO PAF	A, PIET RETIEF TURN RIGHT TO R23, TURN LEFT R21 E ALENDRA AND SPRINGS N17 TURN RIGHT I LEFT TO VOORTREKKER STRAIGHT TO BENONI TAXI RK CITY IN JOHANNESBURG OR TURN LEFT JOE Y IN JOHANNESBURG AND RETURN WITH PASSENGERS	
12.68	KZPRERC276326	69 - JOZINI TO ULUNDI			
	AGAIN IN PRINCE	ESS MAGOGO UP TO ULUNDI TAXI R	N LEFT INTO N2 THEN TURN RIGHT INTO RE ANK DROP OFF AND RETURN WITH PASSE	618, TURN RIGHT INTO R66 STRAIGHT AND TURN RIGHT INGERS USING THE SAME ROUTE.	
12.69		18 - JOZINI TO NONGOMA XI RANK TURN LEFT INTO P522, TUR	RN LEFT ON N2 THEN TURN RIGHT INTO R67	18, TURN RIGHT INTO R66 UP TO NONGOMA TAXI RANK	
12.70	DROP OFF AND	RETURN WITH PASSENGERS USING			
-	FROM JOZINI TA			2450 UP TO HLABISA TAXI RANK DROP OFF AND	
12.71		16 - JOZINI TO GOLELA			
		XI RANK TURN LEFT INTO P522, TUR THE SAME ROUTE.	RN RIGHT INTO N2 AND TURN RIGHT INTO N	NO NAME ROAD GRAVELL ROAD UP TO GOLELA AND	
12.72	KZPRERC276346	65 - JOZINI TO STANGER			
	STANGER UP TO	STANGER TAXI RANK AND RETURN	RN RIGHT INTO N2 STRAIGHT THEN TURN LI I WITH PASSENGERS USING THE SAME RO	EFT INTO NO NAME ROAD AND TURN LEFT INTO UTE.	
12.73	KZPRERC276351	14 - JOZINI TO MABIBI			
		XI RANK TURN RIGHT INTO P532, TU THE SAME ROUTE.	IRN RIGHT INTO P449 AND TURN LEFT INTO	D D9, TURN RIGHT INTO 1850 UP TO MABIBI AND	

transport Department:

Province of KwaZulu-Natal

Transport

GAZETTE LGKZNG41-2020-JAN

REGION: ALL

12.74	KZPRERC2763563 - JOZINI TO EBUHLENI
	FROM JOZINI TAXI RANK TURN LEFT INTO P522 TURN LEFT INTO N2 THEN TURN LEFT INTO R618, TURN LEFT INTO D180, TURN RIGHT INTO D240, TURN RIGHT D1812 PICK AND DROP UP TO EBUHLENI AND RETURN USING THE SAME ROUTE.
12.75	KZPRERC2763612 - JOZINI TO MASHAVANE
	FROM JOZINI TAXI RANK TURN RIGHT INTO P522 GO STRAIGHT UP TO T-JUNCTION THEN TURN LEFT INTO P443, TURN RIGHT INTO P1842 UP TO MASHAVANA PICK AND DROP AND RETURN WITH PASSENGERS USING THE SAME ROUTE.
12.76	KZPRERC2763661 - JOZINI TO MANGQUNGUBEZANA
	FROM JOZINI TAXI RANK TURN LEFT INTO P522, TURN LEFT INTO N2 THEN TURN LEFT INTO KING FISH, TURN RIGHT INTO P2/8 AND THEN TURN LEFT INTO D1887 UP TO MANGQUNGUBEZANA PICK AND DROP AND RETURN USING THE SAME ROUTE WITH PASSENGERS.
12.77	KZPRERC2763710 - JOZINI TO BIVA KLEBE
	FROM JOZINI TAXI RANK TURN RIGHT INTO P522, TURN RIGHT INTO P449 THEN TURN LEFT INTO D9, TURN RIGHT INTO D21 AND GO STRAIGHT UP TO BIZA PICK AND DROP AND RETURN USING THE SAME ROUTE.
12.78	KZPRERC2763759 - JOZINI TO MANABA
	FROM JOZINI TAXI RANK TURN RIGHT INTO P522 TURN RIGHT INTO P449 THEN TURN LEFT INTO D9, TURN RIGHT INTO D1850 TURN RIGHT INTO D1882 UP TO MANABA PICK AND DROP AND RETURN USING THE SAME ROUTE AND RETURN WITH PASSENGERS.
12.79	KZPRERC2763808 - JOZINI TO MKHONJENI
	FROM JOZINI TAXI RANK TURN RIGHT INTO P522, TURN RIGHT INTO P449 THEN TURN LEFT INTO D9 STRAIGHT UP TO MKHONJANENI PICK AND DROP AND RETURN BACK WITH PASSENGERS.
12.80	KZPRERC2763857 - JOZINI TO GERMISTON
	FROM JOZINI TAXI RANK TURN LEFT INTO P522 TURN RIGHT INTO N2 PASS PONGOLA, PIET RETIEF, ERMELO JOIN N17 TURN RIGHT INTO R29 PASS BETHAL TRICHARD, KINROSS, LEANDRA JOIN R51 PAUL KRUGER HOUFWEG, TURN LEFT INTO R21 VOORTREKKER PASS BENONI TURN LEFT INTO R21 UP TO GERMISTONE TAXI RANK AND RETURN USING THE SAME ROUTE WITH PASSENGERS.
12.81	KZPRERC2763906 - JOZINI TO NQUTSHINI
	FROM JOZINI TAXI RANK TURN LEFT INTO P522, TURN RIGHT INTO N2 TURN LEFT INTO ZULUNYANA THEN LEFT INTO R22, TURN RIGHT INTO D675 UP TO NQUTSHINI PICK AND DROP AND RETURN USING THE SAME ROUTE.
12.82	KZPRERC2763955 - JOZINI TO VRYHEID
	FROM JOZINI TAXI RANK TURN LEFT INTO P522, TURN RIGHT INTO N2, TURN LEFT INTO R69, TURN LEFT INTO R66 THEN TURN RIGHT AT TOTAL GARAGE UP TO VRYHEID TAXI RANK DROP OFF AND RETURN BACK WITH PASSENGERS USING THE SAME ROUTE.
12.83	KZPRERC2764004 - JOZINI TO DURBAN
	FROM JOZINI TAXI RANK TURN LEFT INTO P522, TURN LEFT INTO N2 PASS MKHUZE, HLUHLUWE, MTUBATUBA, RICHARDS BAY TURN RIGHT TO EMPANGENI, MTHUNZINI, GINGINDLOVU, STANGER, UMHLALI, SHAKASKRAAL, TONGAAT, VERULAM, MOUNT EDGECOMBE, AVOCA TO DURBAN AND RETURN WITH PASSENGERS USING THE SAME ROUTE.
12.84	KZPRERC2764053 - JOZINI TO KLERKDORP
	FROM JOZINI TAXI RANK TURN LEFT INTO P522, TURN RIGHT INTO N2 STRAIGHT TO PONGOLA, PIET RETIEF, ERMELO TURN RIGHT TO R23, TURN LEFT TO R21, TURN RIGHT TO R11, TURN LEFT TO MURRAY STREET, R29 TO BETHAL TURN LEFT TO R29 TRIOCHARD, KINROSE ALEXANDRA TURN LEFT TO R50, TURN RIGHT TO N17, TURN LEFT N3 TURN LEFT TO N12, TURN LEFT TO UNDERSON DROP OFF AND RETURN WITH PASSENGERS USING THE SAME ROUTE.
12.85	KZPRERC2764102 - JOZINI TO WELKOM
	FROM JOZINI TAXI RANK TURN LEFT INTO P522 TURN RIGHT INTO N2 STRAIGHT INTO PONGOLA, PIET RETIEF TURN RIGHT TO R23, TURN LEFT R21 THEN TURN RIGHT R11, TURN LEFT TO MURRAY STREET R29 TO BETHAL, TRICHARD, KINROSS, ALENDRA, DEVON, SPRING N17 TURN LEFT TO N3 THEN TURN LEFT TO N12 CALTONVILLE, POTCHEFSTROOM TO WELKOM TAXI RANK DROP OFF AND RETURN WITH PASSENGERS USING THE SAME ROUTE.
12.86	KZPRERC2764151 - JOZINI TO NDONSA
	FROM JOZINI TAXI RANK TURN RIGHT INTO P522 TURN RIGHT TO P449 PICK AND DROP AND RETURN USING THE SAME ROUTE PICK AND DROP.
12.87	KZPRERC2764200 - JOZINI TO MABUYAKHULU
12.88	FROM JOZINI TAXI RANK TURN RIGHT INTO P522 TURN LEFT TO P443 TO MABUYAKHULU PICK AND DROP AND RETURN ON THE SAME ROUTE. KZPRERC2764249 - JOZINI TO EKUKHANYENI
12.00	FROM JOZINI TAXI RANK TURN RIGHT INTO P522, TURN LEFT INTO P443 STRAIGHT UP TO BHAMBANANA TURN RIGHT TO D1842 PICK AND DROP AND RETURN ON THE SAME ROUTE.
12.89	KZPRERC2764298 - JOZINI TO EMANYISENI
	FROM JOZINI TAXI RANK TURN RIGHT INTO P522 TURN LEFT INTO P443 TO D1841 MANYISENI CLINIC AND RETURN WITH THE SAME ROUTE PICK AND DROP.
12.90	KZPRERC2764347 - JOZINI TO BHAMBANANI
	FROM JOZINI TAXI RANK TURN RIGHT INTO P522 STRAIGHT TURN LEFT INTO P443 BHAMBANANI THEN RIGHT INTO D2375 UP TO BHAMBANANI PICK AND DROP AND RETURN WITH PASSENGERS USING THE SAME ROUTE.
12.91	KZPRERC2764396 - JOZINI TO JOZINI MALL
	FROM JOZINI TAXI RANK TURN RIGHT INTO P522 THEN TURN RIGHT ON THE T-JUNCTION STRAIGHT UP TO JOZINI MALL TAXI RANK PICK AND DROP AND RETURN USING THE SAME ROUTE.
12.92	KZPRERC2764445 - JOZINI TO MBOZA
	FROM JOZINI TAXI RANK TURN RIGHT INTO P522 TURN RIGHT INTO JOZINI MALL ROAD PASS MALL, TURN LEFT INTO P1834 STRAIGHT PASS MJINDI FARM GO STRAIGHT UP TO MBOZA PICK AND DROP AND RETURN USING THE SAME ROUTE.



GAZETTE LGKZNG41-2020-JAN REGION: ALL

12.93 KZPRERC2764494 - JOZINI TO MSIYANE

FROM JOZINI TAXI RANK TURN RIGHT INTO P522 STRAIGHT THEN TURN LEFT INTO D850 UP TO MSIYANE PICK AND DROP AND RETURN WITH PASSENGERS USING THE SAME ROUTE.

		transport Department: Transport Province of KwaZulu-Natal		GAZETTE LGKZNG41-2020-JAN REGION: ALL
1)	Application Nun	nber: APP0120241	2)	Gazette Number: LGKZNG41-2020-JAN
3)	Applicant: MP G ID NO. 87031854 Association: KL		4)	Applicant Address: P.O BOX 2082 LADYSMITH KWAZULU- NATAL 3370
5)	Existing Licence ID NO. NOT APP	• Holder: NOT APPLICABLE LICABLE	6)	Existing Licence Holder Address: NOT APPLICABLE
7)	Type of applicat	ion: NEW OPERATING LICENCE	8)	Operating Licence Number: NOTAVAILABLE
9)	Vehicle Type: M	INIBUS	10)	1 X 15 (SEATED) + 0 (STANDING)
11)	Region: UTHUK	ELA		
12.1	2202DH2202DH0	0051139 - LYELL STREET TO PROVINCIAL HOSPITAL.		
	INBOUND.			
	STREET, TURN I	EFT INTO QUEEN STREET, TURN LEFT INTO QUEEN ST	REET, TURN	O KEATE STREET, TURN RIGHT INTO PORT ROAD, OR FROM LYELL I LEFT INTO LYELL STREET, TURN RIGHT INTO KING STREET INTO \D, TURN LEFT INTO PROVINCIAL HOSPITAL TAXI RANK.
	OR			
	FROM PORT RO. TAXI RANK.	AD INTO HARRISMITH ROAD, TURN LEFT INTO HOSPITA	L ROAD TUP	RN LEFT INTO MALCOLM ROAD, RIGHT INTO PROVINCIAL HOSPITAL
	OUTBOUND.			
	HOSPITAL TAXI		AL RÓAD, TL	RIGHT INTO CARBINEER ROAD, INTO PORT ROAD, OR PROVINCIAL RN RIGHT INTO HARRISMITH INTO PORT ROAD INTO KING ANK IN LADYSMITH.
12.2	2202DI2202DH00	0051075 - STEADVILLE TO LADYSMITH / LYELL STREET T	AXI RANK	
	INBOUND.			
	FROM STEADVIL	LE TAXI RANK AT MADIBA STREET, JOIN CEMETRY ROA F, TURN LEFT TO CRAWSHAW ROAD, JOIN LYELL STREE	AD, TURN LE ET, TURN LE	FT TO ILIING ROAD, OFF AND LOAD PASSENGERS, TURN RIGHT TO FT TO LYELL STREET TAXI RANK.
	OUTBOUND.			
	FROM LYELL ST STREET, TURN I TAXI RANK.	REET TAXI RANK, TURN LEFT TO QUEEN STREET, TURN .EFT TO ILLING ROAD, OFF LOAD AND LOAD PASSENGE	N RIGHT TO I ERS, TURN R	YELL STREET, JOIN CRAWSHAW ROAD, TURN RIGHT TO ALFRED IGHT TO CEMETERY ROAD, JOIN MADIBA ROAD AT STEADVILLE
12.3	2202DI2202DH00	0051076 - STEADVILLE TO PIETERS INDUSTRIAL AREA.		
		LE TAXI RANK, JOIN MADIBA ROAD, TURN LEFT TO TSA EA. RETURN USING THE SAME ROUTE	KANE ROAD	, TURN RIGHT TO PIETERS ROAD, AND PROCEED TO PIETERS

2		transport Department: Transport Province of KwaZulu-Natal		GAZETTE LGKZNG41-2020-JAN REGION: ALL
1)	Application Nun	nber: APP0120266	2)	Gazette Number: LGKZNG41-2020-JAN
3)	Applicant: BG D ID NO. 55060203 Association: VR		4)	Applicant Address: PO BOX 794 VRYHEID 3100
5)	Existing Licence ID NO. NOT APF	Benote Holder: NOT APPLICABLE	6)	Existing Licence Holder Address: NOT APPLICABLE
7)	Type of applicat	ion: ADD AUTHORISATIONS/ROUTES	8)	Operating Licence Number: LGKZN0803001123
9)	Vehicle Type: M	INIBUS	10)	1 X 15 (SEATED) + 0 (STANDING)
11)	Region: ZULULA	ND		
12.2	PROCEED WITH TURN LEFT TO E INTO ERMELO T 2207J52207GY10 FROM VRYHEID P54,CONTINUE V RETURN JOURN FROM VRYHEID TURN RIGHT INT THE SAME ROAD RETURN JOURN	R33 AND TURN LEFT INTO N2,CONTINUE WITH N2 INT 30RDER STREET AND STRAIGHT TO THE END OF THA' AXI RANK AND RETURN. 3121010 - VRYHEID TO NQUTHU. TAXI RANK INTO CHURCH STREET AND JOIN R34,CON WITH THE SAME ROAD AND TURN LEFT INTO NQUTHU EY: SAME AS FORWARD JOURNEY. PLAZA TAXI RANK INTO CHURCH STREET THEN TURN TO P463 CONTINUE WITH THE SAME ROAD INTO EMON D AND TURN LEFT INTO NQUTHU TAXI RANK. EY SAME AS FORWARD JOURNEY.	O PIET RETIÉ T STREET AN ITINUE WITH TAXI RANK.	TURN LEFT INTO P34/4 CONTINUE WITH PAULPIETERSBURGH EF, CONTINUE WITH N2 INTO ERMELO, VOORTREKKER (N2) AND ID TURN RIGHT, THEN TURN LEFT WITH SLUITER STREET, THEN THE SAME ROAD AND TURN LEFT AT BLOOD RIVER INTO EAST STREET AND JOIN R34 CONTINUE WITH THE SAME ROAD AND INTINUE PASS MONDLO AND TURN LEFT INTO P54 CONTINUE WITH
12.3	FROM VRYHEID BLOODRIVER,CO WITH THE SAME			E WITH THE SAME ROAD AND TURN LEFT INTO P54 AT HE SAME ROAD AND TURN RIGHT INTO FORT LUWIS,CONTINUE
12.4	FROM VRYHEID PASS GLENCOE AND RETURN US	, CONTINUE WITH THE SAME ROAD AND JOIN N11 ANE SING THE SAME ROUTE	CONTINUE	OME R33 CONTINUE WITH SAME ROAD PASS DUNDEE JOIN R602 WITH THE SAME ROAD UNTIL REACHING LADYSMITH TAXI RANK,
12.5		LPIETERSBURG PROCEED WITH R33, TURN LEFT INTO		ROAD TURN LEFT INTO R69 LEFT INTO P34/4 CONTINUE WITH THE UE WITH N2 TURN LEFT INTO PIET RITIEF TURN TAXI RANK AND

		transport Department: Transport Province of KwaZulu-Natal		GAZETTE LGKZNG41-2020-JAN REGION: ALL
1)	Application Nun	nber: APP0120269	2)	Gazette Number: LGKZNG41-2020-JAN
3)	Applicant: BG D ID NO. 55060203 Association: VR		4)	Applicant Address: PO BOX 794 VRYHEID 3100
5)	Existing Licence ID NO. NOT APP	Beneficial Holder: NOT APPLICABLE	6)	Existing Licence Holder Address: NOT APPLICABLE
7)	Type of applicat	ion: ADD AUTHORISATIONS/ROUTES	8)	Operating Licence Number: LGKZN0803000977
9)	Vehicle Type: M	INIBUS	10)	1 X 15 (SEATED) + 0 (STANDING)
11)	Region: ZULULA	ND		
12.1	FROM BHEKUZU THE SAME ROAI	O AND JOIN CHURCH STREET, CONTINUE WITH SAM	E ROAD AND TU	ITO R69, TURN RIGHT INTO STRETCH CRESCENT , CONTINUE WITH RN LEFT INTO WEST STREET, CONTINUE WITH THE SAME ROAD N RIGHT INTO STRETCH CRESCENT AND TURN LEFT INTO
12.2		1047988 - VRYHEID PLAZA TO HLOBANE. PLAZA TAXI RANK INTO STRETCH CRESCENT ROAD	D, TURN LEFT IN	TO R69 AND TURN RIGHT INTO P49 AND PROCEED TO HLOBANE
12.3	FROM VRYHEID WITH THE SAME TURN RIGHT IN	ROAD AND TURN INTO SOUTH STREET, CONTINUE	EET CONTINUE	WITH THE SAME ROAD TURN LEFT INTO WEST STREET, CONTINUE E ROAD TURN RIGHT INTO EAST STREET, CONTINUE AND JOIN R34 BACK TO R43 AND TURN RIGHT INTO STRECT CRESCENT

2		transport Department: Transport Province of KwaZulu-Natal		GAZETTE LGKZNG41-2020-JAN REGION: ALL
1)	Application Nur	nber: APP0120276	2)	Gazette Number: LGKZNG41-2020-JAN
3)	Applicant: BG D ID NO. 55060203 Association: VF		4)	Applicant Address: PO BOX 794 VRYHEID 3100
5)	Existing Licenc ID NO. NOT APF	e Holder: NOT APPLICABLE PLICABLE	6)	Existing Licence Holder Address: NOT APPLICABLE
7)	Type of applica	tion: ADD AUTHORISATIONS/ROUTES	8)	Operating Licence Number: LGKZN0803000923
9)	Vehicle Type: N	IINIBUS	10)	1 X 15 (SEATED) + 0 (STANDING)
11)	Region: ZULUL/	AND		
12.1	FROM BHEKUZU THE SAME ROA	D AND JOIN CHURCH STREET,CONTINUE WITH SAME I INTO SOUTH STREET, CONTINUE WITH THE SAME R	ROAD AND TU	ITO R69, TURN RIGHT INTO STRETCH CRESCENT , CONTINUE WITH RN LEFT INTO WEST STREET, CONTINUE WITH THE SAME ROAD N RIGHT INTO STRETCH CRESCENT AND TURN LEFT INTO
12.2		0047988 - VRYHEID PLAZA TO HLOBANE. PLAZA TAXI RANK INTO STRETCH CRESCENT ROAD,	, TURN LEFT IN	TO R69 AND TURN RIGHT INTO P49 AND PROCEED TO HLOBANE
12.3	FROM VRYHEID WITH THE SAME TURN RIGHT IN	ROAD AND TURN INTO SOUTH STREET, CONTINUE	WITH THE SAM	WITH THE SAME ROAD TURN LEFT INTO WEST STREET, CONTINUE E ROAD TURN RIGHT INTO EAST STREET, CONTINUE AND JOIN R34 BACK TO R43 AND TURN RIGHT INTO STRECT CRESCENT

		transport Department: Transport Province of KwaZulu-Natal		GAZETTE LGKZNG41-2020-JAN REGION: ALL
1)	Application Nur	nber: APP0120307	2)	Gazette Number: LGKZNG41-2020-JAN
3)	Applicant: MC E ID NO. 7510025 Association: KE		4)	Applicant Address: PO BOX 2568 TUGELA 3010
5)	Existing Licenc ID NO. NOT APP	e Holder: NOT APPLICABLE PLICABLE	6)	Existing Licence Holder Address: NOT APPLICABLE
7)	Type of applica	tion: NEW OPERATING LICENCE	8)	Operating Licence Number: NOTAVAILABLE
9)	Vehicle Type: N	IIDIBUS	10)	1 X 22 (SEATED) + 0 (STANDING)
11)	Region: UMZIN	YATHI		
12.1	FROM KEATS D	0056101 - KEATES DRIFT TO JOHANESSBURG RIFT ON R33 DUNDEE ROAD PASS DUNDEE, NEWCASTLE G TAXI RANK AND RETURN.	, VOLKRUS	ST, STANDERTON, HEIDELBERG AND JOIN N3 TO AND PROCEED TO
12.2	21004S21004R0	0056093 - KEATES DRIFT TO KRANSKOP		
		DRIFT TAXI RANK ON R33 DUNDEE ROAD, ON THE T-JUNC D PROCEED INTO KRANSKOP TAXI RANK AND RETURN BA		ROAD R74 TURN LEFT AND DROP PASSENGERS AT MVOZANA, ATS DRIFT.
12.3	-	0056095 - KEATES DRIFT TO EMABOVINI.		
		RIFT TO TAXI RANK INTO R33 INTO EMABOVINI, AND INTO TO EMABOMVINI TAXI RANK AND RETURN.	D1268 PA	SS LATA, MKHUPHULA KWAMTOLO AND PASS KWA-JELASI STORE
12.4	21004S21004S0	0056096 - KEATES DRIFT TO MUDEN		
		DRIFT TAXI ON R33 TURN RIGHT ON R22 PICK AND DROP TO MUDEN TAXI RANK AND RETURN TO KEATES DRIFT.	UNTIL T- J	UNCTION OF MUDEN INTO GREYTOWN ROAD TURN INTO MUDEN
12.5	21004S21004S0	0056100 - KEATES DRIFT TO TUGELA FERRY		
	HOSPITAL ALON	NG R33 ROAD, AND PROCEED TO TUGELA FERRY TAXI RA	ANK AND F	RY AND PASS FABENI, KOPI, MZISHO, CHURCH OF SCOTLAND ETURN.
12.6	21004S2100H31	0056098 - KEATES DRIFT TO PITERMARITZBURG AND RET	URN	
	ON THE SECON		R, MPOLW	TION OF R33, TURN INTO R74, TURN RIGHT INTO DURBAN ROAD, ENI, DROP PASSENGERS, AND PROCEED TO PIETERMARITZBURG, RANK AND RETURN.
12.7	FROM THE RAN LEFT AND JOIN MAIN ROAD TO	R33 PM BURG ROAD STRAIGHT TO JOIN CHURCH STREE PINETOWN AND DROP OUR PASSENGERS IN ALL THE RA	t, turn le NKS in Pin	
12.8		/N REJOIN N3 TO DURBAN AND DROP OUR PASSENGERS 0056058 - KEATES DRIFT TO GREYTOWN	BACK TO	KEATS DRIFT.
12.0	FROM KEATES KWASHOBENI T OFF LOAD PASS SARGEAUNT ST GREYTOWN. ON	DRIFT TO GREYTOWN AND RETURN FROM THE RANK OF JUNCTION OF ROAD R74 THEN TURN RIGHT JOIN DURBA SENGERS THERE SOME TIMES WE DELIVER PASSENGER	N STREET S AROUND RN TO KE	EE GREYTOWN ROUTE PICK AND DROP EMAWOZENI, INGOME, TURN LEFT TO MAITLAND STREET TO SARGEAUNT STREET ON IN TOWN AND IN HOSPITAL AS WELL AS TO TAXI RANK IN ATES DRIFT AND DOING THE SAMETHING DONE WHEN GOING TO DNGWENI, FABENI, KOPI, EMBONGWENI WE TURN TO
12.9	KZPRERC27041	75 - KEATES DRIFT TO JOHANNESBURG		
	BOKSBURG VOI INTO OFF LOAD REEF ROAD TU VONVILLEGH ST INTO TWIST STI	LSOORUS TAXI RANK PROCEED ALONG BARRY MARIS RC NAND RETURN ALONG FORWARD ROUTE INTO OFF RAMP RN LEFT INTO UNDERSON STREET TURN LEFT AND TURN	DAD R21 M BENROSE I RIGHT IN OFF TURI	NRIGHT INTO SAUER STREET AND DROP OFF BREE TURN LEFT
12.10	KZPRERC27042	73 - KEATES DRIFT TO JOHANNESBURG		
	ROBOT PROCE		LONG COL	T TO JOIN DURBAN STREET PASS FIRST ROBOT AND SECOND LENSO R12-3 CONTINUE TURN RIGHT INTO R103 TO JOIN N3 JOIN NG PASSENGERS AND RETURN WITH SAME ROUTE.

2	transport Department: Transport Province of KwaZulu-Natal		GAZETTE LGKZNG41-2020-JAN REGION: ALL		
1)	Application Number: APP0120324	2)	Gazette Number: LGKZNG41-2020-JAN		
3)	Applicant: N MTOMBENI ID NO. 5307080774080 Association: MASIBAMBISANE TAXI OWNERS ASSOCIATION	4)	Applicant Address: PO BOX 2219 INGWAVUMA 3968		
5)	Existing Licence Holder: SE MTOMBENI ID NO. 5205035363084	6)	Existing Licence Holder Address: PO BOX 229 INGWAVUMA 3968		
7)	Type of application: DECEASED TRANSFER AND NEW OPERATII	NG 8)	Operating Licence Number: LGKZN0603000149		
9)	Vehicle Type: MINIBUS	10)	1 X 13 (SEATED) + 0 (STANDING)		
11)	Region: UMKHANYAKUDE				
12.1	22077Z22077Z00050662 - MKUZE TO EKUHLEHLENI				
	FROM MKUZE TAXI RANK TO EKUHLEHLENI MKUZE N2 TURN RIGHT P5 EKUHLEHLENI CLINIC AND PICK AND DROP ON THE SAME ROUTES.	522 BHAMBAI	NANA TURN LEFT P443 TO D 1841 TURN LEFT TO D1911		
12.2	22077Z22077Z00050663 - MKUZE TO MANYISENI				
	FROM MKUZE TO MANYISENI CLINIC MKUZE N2 TURN RIGHT BHAMBAI SAME ROUTES PICK AND DROP	NANA TURN I	LEFT P443 TO D1841 TO MANYISENI CLINIC AND RETURN TO THE		
12.3	22077Z22079O00050664 - MKUZE TO INGWAVUMA				
	FROM MKUZE TAXI RANK TO INGWAVUMA MKUZE N2 TURN RIGHT P52 DROP ON THE SAME ROUTES .MKUZE TO INGWAVUMA MKUZE N2 RIG ON THE SAME ROUTES.				
12.4	22077Z22079O00050665 - MKUZE TO INGWAVUMA				
	FROM MKUZE TAXI RANK TO INGWAVUMA MKUZE N2 TURN RIGHT P52 DROP ON THE SAME ROUTES.	2 TURN LEF	T D 850 TURN LEFT D1837 TO INGWAVUMA AND RETURN PICK AND		
12.5	22077Z22077Z00050666 - MKUZE TO NDUMO				
	FROM MKUZE TAXI RANK TO NDUMO TOWN MKUZE N2 RIGHT P522 BH TO THE SAME ROUTES PICK AND DROP.	IAMBANANA	TURN RIGHT P443 TURN LRFT P435 TO NDUMO AND RETURN BACK		
12.6	22077Z22077Z00050667 - MKUZE TO HLUHLUWE				
	FROM MKUZE TAXI RANK TO HLUHLUWE MKUZE N2 TURN LEFT TO HL ROUTES.	UHLUWE AN	D RETURN PICK AND DROP TO MKUZE TAXI RANK AND SAME		
12.7	22077Z22077Z00050668 - MKUZE TO MTUBATUBA FROM MKUZE TAXI RANK TO MTUBATUBA MKUZE TAXI RANK EAGLE T RANK AND SAME ROUTES.	O N2 TURN F	R102 TO MTUBATUBA AND RETURN PICK AND DROP TO MKUZE TAX		
12.8	2100DX2100DX00050601 - MKUZE TO MBAZWANE				
	FROM MKUZE TAXI RANK INTO P2-8 TURN RIGHT P236 TURN RIGHT P4 ON THE SAME ROUTES.	44 TURN RIG	GHT TO P444 TO MBAZWANE AND RETURN BACK PICK AND DROP		
12.9	22077Z22077Z00050620 - MKUZE TO MSELENI FROM MKUZE TAXI RANK TO MSELENI MKUZE P2-8 TURN RIGHT P236, THE SAME ROUTES.	TURN RIGHT	P444 TO MSELENI D 1885 AND RETURN BACK PICK AND DROP ON		
12.10	22077Z22077Z00050622 - MKUZE TO KWAJOBE				
	FROM MKUZE TAXI RANK INTO P2-8 TURN RIGHT P236 TURN RIGHT P4	44 TURN RIG	GHT D820 TO KWAJOBE AND RETURN BACK AND DROP.		
12.11					
	FROM MKUZE TAXI RANK TO EMPANGENI MKUZE TAXI RANK EAGLE TO N2 R34 EMPANGENI STATION AND EMPANGENI TO NKWALINI P393 RETURN PICK AND DROP TO MKUZE TAXI RANK AND SAME ROUTES.				
12.12	22077Z22077Z00050670 - MKUZE TO KWANGWANASE				
	FROM MKUZE TAXI RANK TO KWANGWANASE, MKUZE N2 TURN RIGHT P522 BHAMBANANA TURN RIGHT TO KWANGWANASE AND RETURN BACK PICK AND DROP ON THE ROUTES.				
2.13	22077Z22077Z00050671 - MKUZE TO JOZINI				
	FROM MKUZE TAXI RANK TO JOZINI MKUZE P2-8 TURN RIGHT P236 TURN LEFT P449 TURN LEFT P522 TO JOZINI TOWN RETURN BACK PICK AND DROP				
2.14	ON THE SAME ROUTES. 2100DX2206YH10129557 - MKUZE TO MANGQUNGUBEZANA				
	FROM MKUZE TAXI RANK TO MANGQUNGUBEZANA TURN LEFT KLEBE LEFT TO D 1887 PICK AND DROP AND RETURN TO THE SAME ROUTE.	ROAD EAGL	E AVE TURN LEFT TO KINGFISHER ROAD TURN LEFT TO P/8 TURN		
12.15			N LEFT KINGFISHER, TURN LEFT P2-8 TURN TO P236, TURN RIGHT		
12.16					
	FROM MKUZE TAXI RANK TO EMKHONJENI, TURN LEFT KLEBE ROAD, RIGHT P522, TURN RIGHT P449, 7KM PICK AND DROP AND RETURN ON				
			ROUTE.		
12.17	2100DX2100DX00140234 - MKUZE TO EKUKHANYENI FROM MKUZE TAXI RANK, TURN LEFT KLEBE ROAD, TURN RIGHT EAG				

transport
Department:

Province of KwaZulu-Natal

Transport

GAZETTE LGKZNG41-2020-JAN

REGION: ALL

12.18	2100DX2100DX00140237 - MKUZE TO NQUTSHINI
	MKUZE TAXI RANK TO NQUTSHINI TURN LEFT KLEBE, TURN RIGHT EAGLE AVE, TURN RIGHT KINGFISHER, TURN LEFT N2 TURN, R22 TURN RIGHT D675, PICK AND DROP AND RETURN ON THE SAME ROUTE
12.19	2100DX2100M110140238 - MKUZE TO VRYHEID FROM MKUZE TAXI RANK, TURN LEFT KLEBE ROAD, TURN EAGLE AVE, TURN RIGHT N2, TURN LEFT R69, TURN LEFT R66,TURN RIGHT TO TAXI RANK AND RETURN ON THE SAME ROUTE.
12.20	2100DX2100DX00140242 - MKUZE TO EKUHLEHLENI FROM MKUZE TAXI RANK TO EKUHLEHLENI MKUZE N2, TURN RIGHT P522, BHAMBANANA TURN P443 TO D1841 TURN LEFT TO D1911, EKUHLEHLENI CLINIC AND PICK AND DROP OFF ON THE SAME ROUTES.
12.21	2100DX21004R10140243 - MKUZE TO DURBAN
	FROM MKUZE TAXI RANK TURN RIGHT EAGLE ROAD, TURN LEFT N2, TURN RIGHT TO EMPANGENI, MTHUNZINI, GINGINDLOVU, STANGER, UMHLALI, SHAKASKRAAL, TONGAAT, VERULAM, MOUNT EDGECOMBE, AVOCA TO DURBAN AND RETURN
12.22	2100DX7100MF10129538 - MKUZE TO NONGOMA FROM MKUZE TAXI RANK TO NONGOMA TURN LEFT TO KLEBE ROAD TURN RIGHT TO EAGLE AVE TURN RIGHT TO KINGFISHER ROAD CROSS N2 R618 TURN RIGHT TO R66 TO NONGOMA PICK AND DROP AND RETURN TO THE SAME ROUTE.
12.23	2100DX11008Z10129551 - MKUZE TO ULUNDI FROM MKUZE TAXI RANK TO ULUNDI TURN LEFT TO KLEBE ROAD, TURN RIGHT TO EAGLE AVE, TURN RIGHT TO KINGFISHER CROSS N2 TO R618 TURN RIGHT TO R66 TO ULUNDI, PICK AND DROP AND RETURN TO THE SAME ROUTE.
12.24	2100DX11008Z10129553 - MKUZE TO HLABISA
	FROM MKUZE TAXI RANK TO HLABISA TAXI RANK TURN LEFT KLEBE ROAD TURN RIGHT TO EAGLE AVE TURN RIGHT TO KINGFISHER ROAD TURN LEFT TO N2 TURN RIGHT TO P450 TURN LEFT TO P470 TURN LEFT TO P235/2 TURN RIGHT TO HLABISA TAXI RANK PICK AND DROP AND RETURN TO THE SAME ROUTE.
12.25	2100DX21004R10129555 - MKUZE TO MASHAVANE FROM MKUZE TAXI RANK TO MASHAVANE TURN LEFT TO KLEBE ROAD TURN RIGHT TO EAGLE AVE TURN RIGHT TO KINGFISHER TURN RIGHT TO N2 TURN RIGHT TO P522 TURN LEFT TO P522 TURN LEFT TO P443 TURN RIGHT D 1842 PICK AND DROP AND RETURN TO THE SAME ROUTE.
12.26	2100DX61009S10129556 - MKUZE TO NDONSA FROM MKUZE TAXI RANK TO NDONSA TURN LEFT TO KLEBE ROAD TURN RIGHT TO EAGLE AVE TURN RIGHT TO KINGFISHER ROAD TURN RIGHT TO N2 TURN RIGHT TO P522 TURN RIGHT TO P449 PICK AND DROP AND RETURN TO THE SAE ROUTE.
12.27	2100DX2100DX00140224 - MKUZE TO BIVA
	FROM MKUZE TAXI RANK TO BIVA TURN LEFT KLEBE ROAD TURN RIGHT EAGLE AVE TURN RIGHT KINGFISHER TURN RIGHT N2 TURN RIGHT P522 TURN P522 TURN P449 TURN LEFT D9 TURN RIGHT D21 STRAIGHT TO BIVA PICK & DROP AND RETURN ON THE SAME ROUTE.
12.28	2100DX2100DX00140225 - MKUZE TO GOLELA FROM MKUZE TAXI RANK TO GOLELA TURN LEFT KLEBE ROAD, TURN RIGHT TO EAGLE TURN AVE, TURN RIGHT TO KINGFISHER, TURN RIGHT N2, TURN RIGHT TO GOLELA PICK AND DROP OFF AND RETURN ON THE SAME ROUTE.
12.29	2100DX2100JU10140226 - MKUZE TO STANGER FROM MKUZE TAXI RANK TO STANGER TURN LEFT KLEBE ROAD TURN RIGHT EAGLE AVE TURN RIGHT KINGFISHER TURN LEFT N2 TURN RIGHT R102 A EMPANGENI, MTUNZINI, GINGINDLOVU, MANDENI TO MANDENI TO STANGER TAXI RANK AND RETURN ON THE SAME ROUTE.
12.30	2100DX2100DX00140227 - MKUZE TO MABUYAKHULU
	FROM MKUZE TAXI RANK, TURN LEFT KLEBE ROAD, TURN RIGHT EAGLE AVE TURN, RIGHT KINGFISHER TURN RIGHT, N2 TURN RIGHT P522, TURN LEFT P443 TO MABUYAKHULU AND RETURN ON THE SAME ROUTE.
12.31	2100DX2100DX00140229 - MKUZE TO MABIBI
	FROM MKUZE TAXI RANK, TURN LEFT KLEBE ROAD TURN RIGHT EAGLE AVE, TURN LEFT KINGFISHER TO P2-8, TURN RIGHT TO P23 TURN RIGHT TO P444 TURN LEFT TO R22 TURN RIGHT TO D1850 TO MABIBI PICK AND DROP AND RETURN ON THE SAME ROUTE.
12.32	2100DX2100DX00140230 - MKUZE TO EBUHLENI FROM MKUZE TAXI RANK TO EBUHLENI TURN LEFT KLEBE ROAD TURN RIGHT EAGLEAVE TURN RIGHT KINGFISHER CROSS N2 TO R618 TURN LEFT D180 TURN RIGHT TOD240 TURN RIGHT D1812 PICK AND DROP AND RETURN ON THE SAME ROUTE.
12.33	22077Z1205GJ10054691 - MKUZE TO JOHANNESBURG
	FROM APPROVED TAXI RANK IN MKUZE TURN LEFT KLEBE ROAD TURN RIGHT EAGLE ROAD TURN RIGHT TO KINGFISHER TURN TO N2 STRAIGHT TO PONGOLA, PIET RETIEF, EMELO TURN RIGHT R23 TURN LEFT R21 TURN RIGHT R11 TURN LEFT MURRAY STREET R29 TO BETHAL, TURN LEFT R29 TRIOCHARD KINROS ALENDRA, AND SPRINGS N17 TURN RIGHT VYDELAAN R29, TURN RIGHT R51 PAUL KRUGER HOOFWEG TURN, LEFT TO BENONI R29 TURN LEFT TO VOORTREKKER STRAIGHT TO BENONI TAXI RANK TURN, TO PIANTATION STREET M2, TURN LEFT TO RISSIK TURN RIGHT DIVILLERS TO PARK CITY IN JOHANNESBURG OR TURN LEFT JEOXLOVO, TURN LEFT TO WOLMARNE AND TURN LEFT HARRISION TO DEVILLERS TO PARK CITY IN JOHANNESBURG AND RETURN.

		transport Department: Transport Province of KwaZulu-Natal		GAZETTE LGKZNG41-2020-JAN REGION: ALL	
1)	Application Nur	nber: APP0120340	2)	Gazette Number: LGKZNG41-2020-JAN	
3)	Applicant: MC E ID NO. 75100259 Association: KF		4)	Applicant Address: PO BOX 2568 TUGELA 3010	
5)	Existing Licenc ID NO. NOT APP	e Holder: NOT APPLICABLE PLICABLE	6)	Existing Licence Holder Address: NOT APPLICABLE	
7)	Type of application	tion: NEW OPERATING LICENCE	8)	Operating Licence Number: NOTAVAILABLE	
9)	Vehicle Type: N	IINIBUS	10)	1 X 15 (SEATED) + 0 (STANDING)	
11)	Region: UMGUN	IGUNDLOVU			
12.1	2202C722068T1	0054174 - KRANSKOP TO PIETERMARITZBURG AND RETURN	I		
	R33 TO LEFT MI	OP TAXI RANK TURN RIGHT ALWYN STREET AND JOIN MAIN SPAH R33 DELIVER PASSENGERS TO PIETERMARITZBURG BURGIN CHURCH STREET AND DELIVER THE PASSENGERS	ON R33		
12.2	2207KA1205GJ1	0054181 - KRANSKOP TO JOHANNESBURG AND RETURN.			
	WEENEN, JOIN COMMITION INT	R104 TO N11, FROM N11 TO N3 AND M1 IN JOHANNESBURG O WANDERES TAXI AND RETURN.	AIN ROA FROM M	D STRAIGHT TO R74 TURN RIGHT AT R74 PASS GREYTOWN TO I1 JOIN JOE SLOVO STREET TO ANDERSON STREET AND THEN TO	
12.3	2207KA22027Q1	0054167 - KRANSKOP TO STANGER AND RETURN.			
	STANGER AT S			MAIN ROAD TURN LEFT R74 PASS MAPHUMALO STRAIGHT TO FROM LINK ROAD TURN RIGHT TO BALCOMB STREET AND RIGHT	
12.4	MAIN ROAD AND			TURN RIGHT ALWYN STREET, FROM ALWYN STREET TURN RIGHT ET TURN LEFT MAIKLAND STREET AND TURN RIGHT SARGEANT	
12.5	2207KA2206LS1	0054162 - KRANSKOP TO DURBAN AND RETURN:			
	FROM KRANSKOP TAXI RANK TURN RIGHT TO ALWYN STREET, FROM ALWYN TURN RIGHT TO MAIN ROAD, AND THEN TURN LEFT TO R74 DOWN TO STANGER. FROM STANGER JOIN N2 STRAIGHT TO DURBAN FROM N2 TURN LEFT TO M41 AND TURN LEFT TO M4, JOIN M17 FROM M4 TO UMNGENI ROAD AND TURN RIGHT TO LEOPOLD ROAD FROM THERE TO M13 BEREA, TURN RIGHT TO WARWICK AVENUE ROM M13 BEREA AND THEN JOIN M4 NORTH COAST ALICE STREET TO YMCA RANK IN DURBAN AND RETURN.				
12.6	2207KA2206WA	10054166 - FROM KRANSKOP TO MANDINI AND RETURN			
	R102, FROM R10	02 TOP P415 AND TURN RIGHT TO P459 AND LEFT MANDINI	TAXI RA		
12.7	ROAD, FROM M			? TAXI RANK TURN RIGHT ALWYN STREET AND LEFT TO MAIN NE AND NSUZE AREA TO NKANDLA TURN RIGHT HADEBE STREET	
12.8	2207KA2207KA0	0054169 - KRANSKOP TO MAPHUMALO AND RETURN.			
	DROP RIGHT TO) KWAMAPHUMALO. FROM R74 TURN RIGHT D893 TO MAPH		MAIN ROAD TURN LEFT R74 PASS KWAMXHOSA RANK PICK AND FAXI RANK AND RETURN.	
12.9	2207KA2207KA0	0054178 - KRANSKOP TO NTUNJAMBALI AND RETURN.			
	AND DROP AND	RETURN.	, TURN L	EFT TO MAIN ROAD STRAIGHT TO D1338 NTUNJAMBILI RANK PICK	
12.10	2207KA2207KA0	0054180 - KRANSKOP TO NDONDONDWANE AND RETURN			
	NDONDONWAN	DP TAXI RANK TURN RIGHT ALWYN STREET AND THEN TO N E TAXI RANK USING D881 AND RETURN - PICK AND DROP.	/AIN RO	AD , TAKE LEFT FROM ALWYN AND PASS NTUNJAMBILI TO	
12.11	2207KA2207XJ1	0054164 - KRANSKOP TO EMPANGENI AND RETURN			
	FROM KRANSKOP TAXI RANK TO ALWYN STREET TURN RIGHT TO MAN ROAD AND THEN TURN LEFT TO P74, FROM P74 TURN LEFT AT KWAJIM TO P110, TURN LEFT TO R102, FROM P110 STRAIGHT TO GINGINDLOVU AND LEFT R66 TO RIGHT R102 AGAIN STRAIGHT TO EMPANGENI, AT EMPANGENI RAIL TAXI RANK OFF LOAD AND CONTINUE TO EMPANGENI TOP RANK, FROM EMPAMGENI RAIL TAXI RANK TURN RIGHT TO TANNER ROAD TO MAIN ROAD TO MAXWELL STREET AND THEN TURN LEFT TO BYNNE STREET AND TURN RIGHT TO EMPANGENI TOP RANK AND RETURN.				

X	124	two non out		0 A 75775
2		transport		GAZETTE
5		Department: Transport		LGKZNG41-2020-JAN
4	Street and	Province of KwaZulu-Natal		REGION: ALL
1)	Application Nun	nber: APP0120343	2)	Gazette Number: LGKZNG41-2020-JAN
3)	Applicant: MC B		4)	Applicant Address: PO BOX 2568
		ANSKOP TAXI ASSOCIATION		TUGELA 3010
5)	Existing Licence ID NO. NOT APP	e Holder: NOT APPLICABLE PLICABLE	6)	Existing Licence Holder Address: NOT APPLICABLE
7)	Type of applicat	tion: NEW OPERATING LICENCE	8)	Operating Licence Number: NOTAVAILABLE
9)	Vehicle Type: M	IINIBUS	10)	1 X 15 (SEATED) + 0 (STANDING)
11)	Region: UMGUN	IGUNDLOVU		
12.1	2202C722068T10	0054174 - KRANSKOP TO PIETERMARITZBURG ANI	D RETURN	
	R33 TO LEFT MI		RITZBURG ON R33 F	ROM MAIN ROAD TURN RIGHT R74 AND THEN TURN LEFT AHERNS ROAD, PICK AND DROP NEW HANOVER, MPOLWENI UNTIL O MASUKWANA TAXI ASSOCIATION AND RETURN.
12.2	2207KA1205GJ1	0054181 - KRANSKOP TO JOHANNESBURG AND RI	ETURN.	
	WEENEN, JOIN F) STRAIGHT TO R74 TURN RIGHT AT R74 PASS GREYTOWN TO 1 JOIN JOE SLOVO STREET TO ANDERSON STREET AND THEN TO
12.3	2207KA22027Q1	0054167 - KRANSKOP TO STANGER AND RETURN.		
	STANGER AT ST			MAIN ROAD TURN LEFT R74 PASS MAPHUMALO STRAIGHT TO ROM LINK ROAD TURN RIGHT TO BALCOMB STREET AND RIGHT
12.4	MAIN ROAD AND			TURN RIGHT ALWYN STREET, FROM ALWYN STREET TURN RIGHT ET TURN LEFT MAIKLAND STREET AND TURN RIGHT SARGEANT
12.5	2207KA2206LS10	0054162 - KRANSKOP TO DURBAN AND RETURN:		
	STANGER. FROM ROAD AND TUR	M STANGER JOIN N2 STRAIGHT TO DURBAN FROM	VI N2 TURN LEFT TO 3 BEREA, TURN RIO	RIGHT TO MAIN ROAD, AND THEN TURN LEFT TO R74 DOWN TO 0 M41 AND TURN LEFT TO M4, JOIN M17 FROM M4 TO UMNGENI 3HT TO WARWICK AVENUE ROM M13 BEREA AND THEN JOIN M4
12.6	2207KA2206WA1	10054166 - FROM KRANSKOP TO MANDINI AND RE	TURN	
		DP TAXI RANK TO ALWYN STREET FROM ALWYN S D2 TOP P415 AND TURN RIGHT TO P459 AND LEFT		IT TO MAIN TURN ELFT KWAJIM R74 TIO P110 AND TURN LEFT IK AND RETURN.
12.7	ROAD, FROM MA			TAXI RANK TURN RIGHT ALWYN STREET AND LEFT TO MAIN NE AND NSUZE AREA TO NKANDLA TURN RIGHT HADEBE STREET
12.8	2207KA2207KA0	0054169 - KRANSKOP TO MAPHUMALO AND RETU	RN.	
		DP TAXI RANK JOIN ALWYN STREET AND RIGHT M D KWAMAPHUMALO. FROM R74 TURN RIGHT D893		/IAIN ROAD TURN LEFT R74 PASS KWAMXHOSA RANK PICK AND AXI RANK AND RETURN.
12.9	2207KA2207KA0	0054178 - KRANSKOP TO NTUNJAMBALI AND RETU	URN.	
	FROM KRANSKO AND DROP AND		AIN ROAD, TURN LE	EFT TO MAIN ROAD STRAIGHT TO D1338 NTUNJAMBILI RANK PICK
12.10	2207KA2207KA0	0054180 - KRANSKOP TO NDONDONDWANE AND F	RETURN	
		DP TAXI RANK TURN RIGHT ALWYN STREET AND 1 E TAXI RANK USING D881 AND RETURN - PICK AN		AD , TAKE LEFT FROM ALWYN AND PASS NTUNJAMBILI TO
12.11	2207KA2207XJ10	0054164 - KRANSKOP TO EMPANGENI AND RETUR	RN	
	P110, TURN LEF RAIL TAXI RANK	T TO R102, FROM P110 STRAIGHT TO GINGINDLO	VU AND LEFT R66 ⁻ RANK, FROM EMPA	THEN TURN LEFT TO P74, FROM P74 TURN LEFT AT KWAJIM TO TO RIGHT R102 AGAIN STRAIGHT TO EMPANGENI, AT EMPANGENI MGENI RAIL TAXI RANK TURN RIGHT TO TANNER ROAD TO MAIN RIGHT TO EMPANGENI TOP RANK AND RETURN.

		transport Department: Transport Province of KwaZulu-Natal		GAZETTE LGKZNG41-2020-JAN REGION: ALL	
1)	Application Nur	nber: APP0120344	2)	Gazette Number: LGKZNG41-2020-JAN	
3)	Applicant: MC E ID NO. 75100259 Association: KF		4)	Applicant Address: PO BOX 2568 TUGELA 3010	
5)	Existing Licenc ID NO. NOT APP	e Holder: NOT APPLICABLE PLICABLE	6)	Existing Licence Holder Address: NOT APPLICABLE	
7)	Type of applicat	tion: NEW OPERATING LICENCE	8)	Operating Licence Number: NOTAVAILABLE	
9)	Vehicle Type: M	IINIBUS	10)	1 X 15 (SEATED) + 0 (STANDING)	
11)	Region: UMGUN	IGUNDLOVU			
12.1	2202C722068T10	0054174 - KRANSKOP TO PIETERMARITZBURG AND RETURN	I		
	R33 TO LEFT MI	OP TAXI RANK TURN RIGHT ALWYN STREET AND JOIN MAIN SPAH R33 DELIVER PASSENGERS TO PIETERMARITZBURG BURGIN CHURCH STREET AND DELIVER THE PASSENGERS	ON R33		
12.2	2207KA1205GJ1	0054181 - KRANSKOP TO JOHANNESBURG AND RETURN.			
	WEENEN, JOIN	OP TAXI RANK JOIN ALWYN STREET AND TURN RIGHT AT M. R104 TO N11, FROM N11 TO N3 AND M1 IN JOHANNESBURG O WANDERES TAXI AND RETURN.	AIN ROA FROM N	D STRAIGHT TO R74 TURN RIGHT AT R74 PASS GREYTOWN TO I1 JOIN JOE SLOVO STREET TO ANDERSON STREET AND THEN TO	
12.3	2207KA22027Q1	0054167 - KRANSKOP TO STANGER AND RETURN.			
	STANGER AT ST			MAIN ROAD TURN LEFT R74 PASS MAPHUMALO STRAIGHT TO FROM LINK ROAD TURN RIGHT TO BALCOMB STREET AND RIGHT	
12.4	MAIN ROAD AND			TURN RIGHT ALWYN STREET, FROM ALWYN STREET TURN RIGHT ET TURN LEFT MAIKLAND STREET AND TURN RIGHT SARGEANT	
12.5	2207KA2206LS1	0054162 - KRANSKOP TO DURBAN AND RETURN:			
	FROM KRANSKOP TAXI RANK TURN RIGHT TO ALWYN STREET, FROM ALWYN TURN RIGHT TO MAIN ROAD, AND THEN TURN LEFT TO R74 DOWN TO STANGER. FROM STANGER JOIN N2 STRAIGHT TO DURBAN FROM N2 TURN LEFT TO M41 AND TURN LEFT TO M4, JOIN M17 FROM M4 TO UMNGENI ROAD AND TURN RIGHT TO LEOPOLD ROAD FROM THERE TO M13 BEREA, TURN RIGHT TO WARWICK AVENUE ROM M13 BEREA AND THEN JOIN M4 NORTH COAST ALICE STREET TO YMCA RANK IN DURBAN AND RETURN.				
12.6	2207KA2206WA	10054166 - FROM KRANSKOP TO MANDINI AND RETURN			
	R102, FROM R10	02 TOP P415 AND TURN RIGHT TO P459 AND LEFT MANDINI	TAXI RA		
12.7	ROAD, FROM M			2 TAXI RANK TURN RIGHT ALWYN STREET AND LEFT TO MAIN INE AND NSUZE AREA TO NKANDLA TURN RIGHT HADEBE STREET	
12.8	2207KA2207KA0	0054169 - KRANSKOP TO MAPHUMALO AND RETURN.			
	DROP RIGHT TO) KWAMAPHUMALO. FROM R74 TURN RIGHT D893 TO MAPH		MAIN ROAD TURN LEFT R74 PASS KWAMXHOSA RANK PICK AND FAXI RANK AND RETURN.	
12.9	2207KA2207KA0	0054178 - KRANSKOP TO NTUNJAMBALI AND RETURN.			
	AND DROP AND	RETURN.	TURNL	EFT TO MAIN ROAD STRAIGHT TO D1338 NTUNJAMBILI RANK PICK	
12.10	2207KA2207KA0	0054180 - KRANSKOP TO NDONDONDWANE AND RETURN			
	NDONDONWAN	DP TAXI RANK TURN RIGHT ALWYN STREET AND THEN TO N E TAXI RANK USING D881 AND RETURN - PICK AND DROP.	IAIN RO	AD , TAKE LEFT FROM ALWYN AND PASS NTUNJAMBILI TO	
12.11	2207KA2207XJ1	0054164 - KRANSKOP TO EMPANGENI AND RETURN			
	FROM KRANSKOP TAXI RANK TO ALWYN STREET TURN RIGHT TO MAN ROAD AND THEN TURN LEFT TO P74, FROM P74 TURN LEFT AT KWAJIM TO P110, TURN LEFT TO R102, FROM P110 STRAIGHT TO GINGINDLOVU AND LEFT R66 TO RIGHT R102 AGAIN STRAIGHT TO EMPANGENI, AT EMPANGENI RAIL TAXI RANK OFF LOAD AND CONTINUE TO EMPANGENI TOP RANK, FROM EMPAMGENI RAIL TAXI RANK TURN RIGHT TO TANNER ROAD TO MAIN ROAD TO MAXWELL STREET AND THEN TURN LEFT TO BYNNE STREET AND TURN RIGHT TO EMPANGENI TO PRANK AND RETURN.				

2	transport Department:		GAZETTE
2	Transport		LGKZNG41-2020-JAN REGION: ALL
	Province of KwaZulu-Natal		REGION. ALL
1)	Application Number: APP0120347	2)	Gazette Number: LGKZNG41-2020-JAN
3)	Applicant: MM ZUMA ID NO. 3907190278088 Association: MAFUNZE MPUMUZA INADI INCWADI T.O.A	4)	Applicant Address: PO BOX11972 MERRIVALE 3291
5)	Existing Licence Holder: VJ ZUMA ID NO. 3811145249089	6)	Existing Licence Holder Address: P. O BOX 423 PLESSISLAIR KWAZULU-NATAL KWA-ZULU NATAL 3216
7)	Type of application: DECEASED TRANSFER AND NEW OPERATING LICENCE	8)	Operating Licence Number: LKNKZN0114176
9)	Vehicle Type: MINIBUS TAXI	10)	1 X 9-16 (SEATED) + 0 (STANDING)
11)	Region: UMGUNGUNDLOVU		
12.1	22068T22068T00053554 - CHARTER SERVICE FROM MAFUNZE, MPUMUZA, INADI, INCWADI TAXI RANK TO POINTS WITHIN	I THE PF	ROVINCE OF KZN ONLY. NO PICKING UP OR SETTING DOWN OF
12.2	PASSENGERS ON ROUTE. 22068T22068T00053555 - 1. MAFUNZE TO PIETERMARITZBURG		
	INBOUND. FROM: MAFUNZE ROUTE VIA D1123, D1124, MR 7, EDENDALE, LONGMARKE OUTBOUND. FROM BERG STREET RANK NO. 5 - BELOW EAST (KPC0028)" ROUTE VIA BERG, EAST, PIETERMARITZ, PINE, KEATE, EDENDALE, MR 7, D7		
12.3	22068T22068T00053556 - 2. GIBSON GATE TO PITERMARITZBURG		· · ·
	INBOUND FROM: GIBSON GATE TERMINUS – SEVONTEIN PRISON (KPV0032 ROUTE: VIA UNNAMED ROAD, D1124, MR7, EDENDALE, LONGMARKET, RETI TO BERG STREET RANK NO.5 – BELOW EAST (KPC0028).		RG
	OUTBOUND FROM: BERG STREET RANK, NO. 5 BELOW EAST (KPC0028). ROUTE VIA BERG, EAST, PIETERMARITZ, PINE, KEATE, EDENDALE, MR 7, D' TO GIBSON GATE TERMINUS – SEVONTEIN PRISON (KPV0032).	1124, UN	NNAMED ROAD
12.4	22068T22068T00053557 - 3. ZONDI STORE TO PIETERMARITZBURG .		
	INBOUND FROM: MAFAKATHINI – ZONDI STORE – D1122/P 402 (KPV0012). ROUTE VIA D1122, MR7, EDENDALE, LONGMARKET, RETIEF, BERG TO BERG	G STREE	ET RANK NO.5 – BELOW EAST (KPC0028).
	OUTBOUND FROM:BERG STREET RANK NO.5 BELOW EAST (KPC0028). ROUTE VIA BERG, EAST, PIETERMARITZ, PINE, KEATE, EDENDALE, MR7, D7	112 TO I	MAFAKATHINI – ZONDI STORE – D1122/P402 (KPV0012).
2.5	22068T22068T00053558 - 4. MASWAZINI TO PIETERMARITZBURG		
	INBOUND FROM: MASWAZINI TERMINUS – D1139 (KPV0084). ROUTE VIA D1139, P402, MR7, EDENDALE, LONGMARKET, RETIEF, BERG TO	BERG	STREET RANK NO.5 – BELOW EAST (KPC0028).
	OUTBOUND FROM: BERG STREET RANK NO.5 BELOW EAST (KPC0028) "ROUTE VIA BERG, EAST, PIETERMARITZ, PINE, KEATE, EDENDALE, MR7, D	01139 T	O MASWAZINI TERMINUS – D1139 (KPV0084).
	22068T22068T00053559 - MAGWAGWA TO PIETERMARITZBURG		
12.6	INBOUND: FROM MAGWAGWA TERMINUS – P390 (KPV0016).	EAST S	TREET CLINIC RANK – EAST OF BOOM (KPC0084).
12.6	ROUTE: VIA P390, P399, MR7, EDENDALE, LONGMARKET, RETIEF, BERG TO		
12.6	ROUTE: VIA P390, P399, MR7, EDENDALE, LONGMARKET, RETIEF, BERG TO OUTBOUND: FROM EAST STREET CLINIC RANK- EAST OFF BOOM (KPC0084 ROUTE: VIA EAST, BOOM, PINE, KEATE, EDENDALE, MR7, P390, P399 TO MA		NA TERMINUS – P390 (KPV0016).
	OUTBOUND: FROM EAST STREET CLINIC RANK- EAST OFF BOOM (KPC0084		VA TERMINUS – P390 (KPV0016).
12.6	OUTBOUND: FROM EAST STREET CLINIC RANK- EAST OFF BOOM (KPC0084 ROUTE: VIA EAST, BOOM, PINE, KEATE, EDENDALE, MR7, P390, P399 TO MA	GWAGV	

		transport Department: Transport Province of KwaZulu-Nata	I	GAZETTE LGKZNG41-2020-JAN REGION: ALL
12.8	22068T22068T00	0053561 - DINDI TO PIETERMARITZBUR	G	
			TO EAST STREET CLINIC RANK – EAST OFF BOC ANGALIBALELE (LONGMARKET), RETIEF, HOOSE	
		OM EAST STREET CLINIC RANK – EAS WANA (EAST), BOON, PINE, MOSES MA	T OFF BOOM (KPC0084) TO DINDI TERMINUS – (K BHIDA (EDENDALE), MR7, D1126.	KPV0068)
	ALTERNATIVE R	OUTINGS		
	NONE			
	RESTRICTION			
	NONE			
	SPECIAL CONDI	TIONS		
	NONE			
	DISPUTES AGAI	NST MAFUNZE, MPUMUZA, INADI, INCV	VADI TAXI ASSOCIATION	
	NONE.			
12.9	22068T22068T00	0053563 - ELANDSKOP TO PIETERMARI	TZBURG	
			RMINUS MR7/ D1123 (KPV0023) TO BERG STREE ANGALIBALELE (LONGMARKET), RETIEF, HOOSE	
		N HAFFEJEE (BERG), MASUKWANA (EA	V EAST (KPC0028) TO ELANDSKOP – ZONDI STOI AST), BOOM, PIETERMARITZ, PINE, MOSES MABH	
	RESTRICTION. NONE. SPECIAL CONDI NONE DISPUTES AGAI	ITIONS NST MAFUNZE, MPUMUZA, INADI, INCV	VADI TAXI ASSOCIATION.	
12.10		0053564 - 9. DEEPDALE TO PIETERMAR		
	INBOUND FROM	M: DEEPDALE TO BERG STREET RANK	NO9.5 – BELOW EAST (KPC0028).	
	ROUTE: P124, M	IR7, MOSES MABHIDA (EDENDALE), LA	NGALIBALELE (LONGMARKET), RETIEF, HOOSEN	N HAFFEJEE (BERG).
	OUTBOUND FR	OM: BERG STREET RANK NO.5 – BELO	W EAST (KPC0028) TO DEEPDALE.	
	ROUTE: HOOSE	N HAFFEJEE (BERG), MASUKWANA (E	AST), PIETERMARITZ, PINE, MOSES MABHIDA(EI	DENDALE), MR7, P124.
	ALTERNATIVE F	ROUTINGS		
	NONE RESTRICTION			
	NONE SPECIAL COND	ITIONS		
	NONE DISPUTES AGA NONE.	INST MAFUNZE, MPUMUZA, INADI, INC	WADI TAXI ASSOCIATION	
12.11	22068T22068T00	0053565 - 10. NCWADI TO PIETERMARIT	ZBURG	
	INBOUND FROM	M: NCWADI TO BERG STREET RANK NO	0.5 – BELOW EAST (KPC0028).	
	ROUTE: P121, M	R7, MOSES MABHIDA (EDENDALE), LA	NGALIBALELE (LONGMARKET), RETIEF, HOOSEN	N HAFFEJEE (BERG).
	OUTBOUND FR	OM: BERG STREET RANK NO.5 – BELO	W EAST (KPC0028) TO NCWADI.	
	ROUTE: HOOSE	N HAFFEJEE (BERG), MASUKWANA (E	AST), PIETERMARITZ, PINE, MOSES MABHIDA (E	DENDALE), MR7, P121.
	DISPUTES AGA NONE	INST MAFUNZE, MPUMUZA, INADI, INC	WADI TAXI ASSOCIATION	
12.12	22068T22068T00	0053566 - 11. QANDA TO PIETERMARITZ	ZBURG	
) TO EAST STREET CLINIC RANK – EAST OFF BC ANGALIBALELE (LONGMARKET), RETIEF, HOOSI	
		DM: EAST STREET CLINIC RANK – EAS (WANA (EAST), BOOM, PINE, MOSES M	T OFF BOOM (KPC0084) TO QANDA TERMINUS – ABHIDA (EDENDALE) MR7, D1127.	D1127 (KPV0065).
	ALTERNATIVE R NONE RESTRICTION NONE SPECIAL COND NONE DISPUTES AGA NONE.		WADI TAXI ASSOCIATION	

	100				
		transport		GAZETTE	
9		Department:		LGKZNG41-2020-JAN	
4		Transport Province of KwaZulu-Natal		REGION: ALL	
1)	Application Nun	nber: APP0120502	2)	Gazette Number: LGKZNG41-2020-JAN	
' '	Applicant: R ND		2) 4)	Applicant Address:	
1	ID NO. 73080553		-,	120710 NQABENI LOCATION 4052	
	Existing Licence ID NO. NOT APP	Holder: NOT APPLICABLE	6)	Existing Licence Holder Address: NOT APPLICABLE	
7)	Type of applicat	ion: NEW OPERATING LICENCE	8)	Operating Licence Number: NOTAVAILABLE	
1.1	Vehicle Type: M		10)	1 X 15 (SEATED) + 0 (STANDING)	
11) 12.1	Region: UMGUN	0053261 - HOWICK TO DURBAN.			
12.1		JUS3261 - HOWICK TO DURBAN.			
	INBOUND.				
	SOMMEBELL, M	TREET RANK- BEII TO HAVARD (KPH0003) TO DURBAN. AIN ZEEBERBERG N3.			
	OUTBOUND.				
		TO SOMME STREET RANK BELL TO HAWARD (KPH0003).			
12.2		NST MAKATHINI RANK ASSOCIATION NONE. 0053262 - MAFAKATHINI TO HOWICK			
		1 MAFAKATHINI - MKHIZE - D1122/D1133 (KPV0005) TO SOM	MF STRF		
12.3		053263 - MGWAGWA TO HOWICK			
	P390,D1129(TO I OUTBOUND FRO	1 MGWAGWA-SILINTO P390-P402(KPV0014)TO (DESTINATIC) DULELA-KPV0021),RETURN D1129,P390, KWASHIFU (KPH00) DM: SOMME STREET RANK-BELL TO HARVARD (KPH0003)T 35,CHRIS HANI, P390, KWASHIFU(KPH0069), P390, D1129 (T6	69),P390, O MGWA	CHRIS HANI,MR135, R103MAIN, MORLING, SOMME. GWA-SILINTO P390-P402 (KPV0014)ROUTE SOMME .BELL	
12.4	22068A22068T10	053264 - MGWAGWA TO PIETERMARITZBURG			
	INBOUND: FROM (ORIGINAL): MGWAGWA SILINTO P390- P402 (KPV0014) TO (DESTINATION): HOSSEN HAFFEJJE (BERG) STRRANK NO.3 PATON TP JAMES (KPC0026) ROUTE: P390,D1129 (TO DULELA KPV0021), RETURN D1129 P390,KWASHIFU (KPH0069), P390, CHRIS HANI, MR135, R103, ZEEDERBER, N3, TOWN BUSH, CHATTERTON BOSHOFF, LANGALIBALELE, RITIEF, HOSSEN HAFFEJEE (BERG)OUTBOUND: FROM (ORIGINAL): HOSSEN HAFFEJJEE (BERG) STR RANK NO.3-PATON TO JAMES (KPC0026) TO (DESTINATION): MGWAGWA-SILINTO P390-P402(KPV0014)ROUTE : HOSSEN HAFFEJJEE (BERG) STR RANK NO.3-PATON TO JAMES (KPC0026) TO (DESTINATION): MGWAGWA-SILINTO P390-P402(KPV0014)ROUTE : HOSSEN HAFFEJJEE (BERG) STR MASUKWANA (EAST), CHURCH, GREYTOWN. N3, ZEEDERBERG, R103, MR135, CHRIS HANI, KP390 KWASHIFU (KPH0069), P390, D1129 (TO DULELA-KPV0021), RETURN D1129, P390 ALTERATE ROUTINGS INBOUND: A: P390,D1129 (TO DULELA-KPV0021),				
		P390 KWASHIFU (KPH0069), P390, CHRIS HANI, MR139, R10 N3, TOWN BUSH, CHATTERTON, BOSHOFF, LANGALIBALEL		ERBERG, N3, CEDARA INTERCHANGE, N3, HILTON COLLEGE ; HOSSEN HAFFEJJEE (BERG)	
12.5	22068A22068T10	053265 - 5. MAFAKATHINI TO PIETERMARITZBURG			
		1 MAFAKATINI - MKHIZE - D0033 (KPV0005) HOSSEN HAFEE PV0076), P402, D1140 (TO KHOBONGO-KPV0010).	JJEE (BEI	RG) STR RANK NO.3 PATON TO (KPC0026) ROUTE :D1133, P402 (TO	
	RETURN.				
	D11339 VIA PHE HOOSEN HAFFE		G, N3, TO	WN BUSH CHATTERTON BOSHOFF, LANGALIBALELE, RITIEF,	
	OUTBOUND.				
	FROM HOOSEN DULELA KPV002		3, ZEEDE	RBERG, R103 MR135, UNNAMED RD OUTBOUND A D1129 (TO	
	RETURN.				
	D1129 P390 ROL	JTE : D1133, (TO EMALANGENI-KPV0076).			
	RETURN.				
	P402, D1140, (TC) KHOBONGO- KPV0010) RETURN D1140, D1133 (VIA PHENI	OUKA- KP	2V008) D1133, UNNAMED RD MR135, R103 MAIN MORLING, SOMME.	
	OUTBOUND.				
	FROM SOMME	STR RANK-BELL TO HARVARD (KPV0003) TO MAFAKATHINI	- MKHIZE	E - D11333 (KPV0005).	
	ALTERNATE RO	UTINGS INBOUND.			
	A. D1133, P403, (TO EMALANGENI-KPV0076) RETURN P403 (TO KHOBONGO	-KPV0010	0), RETURN D1140,D1133, MAIN, MORLING, SOMME.	
	RESTRICTION SPECIAL CONDITION DISPUTES AGAINST MAFAKATHINI TAXI ASSOCIATION.				

D Tr	ransport epartment: ransport rovince of KwaZulu-Natal		GAZETTE LGKZNG41-2020-JAN REGION: ALL
Application Numbe Applicant: ID NO. 2007/013965 Association: NOT A	E EFFECT 40 CC /23	2) 4)	Gazette Number: LGKZNG41-2020-JAN Applicant Address: PO BOX 31 MKUZE KWAZULU-NATAL
Existing Licence Ho ID NO. NOT APPLIC	Dider: NOT APPLICABLE ABLE	6)	3965 Existing Licence Holder Address: NOT APPLICABLE
Type of application Vehicle Type: BUS Region: UMKHANY/	: NEW OPERATING LICENCE AKUDE	8) 10)	Operating Licence Number: NOTAVAILABLE 1 X 60 (SEATED) + 12 (STANDING)
TERMINUS - CONTIN MKUZE TERMINUS. RETURN IN REVERS ROUTE 1A1 DEPART INGWAVUM TERMINUS - CONTIN MKUZE TERMINUS. RETURN IN REVERS ROUTE 1A4 DEPART MAVELA TE - RIGHT INTO P234 T RETURN IN REVERS ROUTE 1B1 DEPART EMACHOBE RIGHT INTO D851 TC RIGHT INTO D439 TC 234 TO FALCON ST RETURN IN REVERS ROUTE 1B2 DEPART INGWAVUM TO JOZINI TERMINU ON P236 TO P2-9 - L RETURN IN REVERS ROUTE 1C1 DEPART INGWAVUM TO JOZINI TERMINUS RETURN IN REVERS ROUTE 1C2 DEPART INGWAVUM INTO P522-1 TO JOZ RETURN IN REVERS ROUTE 1C2 DEPART INGWAVUM TERMINUS RETURN IN REVERS ROUTE 1C2 DEPART ENGONYAM RETURN IN REVERS ROUTE 2 DEPART ENGONYAM RETURN IN REVERS ROUTE 2 DEPART ESIGAYWE D1884 TO D1842 - TI RETURN IN REVERS ROUTE 5 DEPART ESIGAYWE D1884 TO D1842 - TI RETURN IN REVERS ROUTE 5 DEPART ESIGAYWE D1884 TO D1842 - TI RETURN IN REVERS ROUTE 5 DEPART EKUKHANY ONTO D1836 TO P32 RETURN IN REVERS ROUTE 6A DEPART EAUCHANY	NUE ON P522-1 TO N2 – LEFT INTO N2 TO P234 – LEFT IN SE ORDER. MA TERMINUS ON P443 TO D851 – RIGHT INTO D851 TO VUE ON P522-1 TO N2 – LEFT INTO N2 TO P234 – LEFT IN SE ORDER. ERMINUS ALONG D1823 TO P236 – LEFT ONTO P236 TO TO FALCON STREET – RIGHT INTO FALCON STREET TO SE ORDER. ENI TERMINUS ON D1886 TO P443 – TURN LEFT INTO P4 D D850 – TURN RIGHT INTO P236 TO UBOMBO TERMINU TREET – RIGHT INTO P236 TO UBOMBO TERMINU TREET – RIGHT INTO P36 TO UBOMBO TERMINU TREET – RIGHT INTO FALCON STREET TO MKUZE TERM SE ORDER. MA TERMINUS ON P443 TO D851 – TURN RIGHT INTO D8 IS – RETURN ON P522-1 TO P449 – TURN RIGHT INTO P4 SE ORDER. MA TERMINUS ON D1839 TO D1837 – LEFT INTO D1837 TIMI TERMINUS SE ORDER MA TERMINUS ON D1839 TO D1837 – LEFT INTO D1837 TIMI TERMINUS SE ORDER MA TERMINUS ON D1838 TO D1837 – LEFT INTO D1837 TO P443 – TURN RIGHT INTO P443 TO INGWAVUMA TER NUS. SE ORDER MENI TERMINUS ON UNNAMED ROAD TO D1911 – TURN TO P443 – TURN RIGHT INTO P443 TO INGWAVUMA TER NO D1839 WHICH LEADS INTO P433 TO IMGWAVUMA SE ORDER MI ON D1912 TO D1842 – TURN RIGHT ONTO D1842 TO 1 URN LEFT ONTO D1842 TO D1840 – TURN RIGHT ONTO SE ORDER (NI ON D1912 TO D1842 – TURN RIGHT ONTO D1842 TO 1 22/1 – TURN LEFT ONTO D1842 TO 1 100 D0 1849 WHICH LEADS INTO P433 TO INGWAVUMA SE ORDER (NI ON D1912 TO D1842 – TURN RIGHT ONTO D1842 TO 1 100 D1912 TO D1842 – TURN RIGHT ONTO D1842 TO 1 100 D0 TERMINUS – CONTINUE ON P236 TO P2-9 – EFT TO MKUZE TERMINUS – CONTINUE ON P236 TO P2-9 – EFT TO MKUZE TERMINUS – CONTINUE ON P236 TO P2-9 – EFT TO MKUZE TERMINUS – CONTINUE ON P236 TO P2-9 – D10 – TURN LEFT ONTO D1842 TO TO NUKNOWN ROAD – TUR D10 – TURN LEFT ONTO D9 TO UNKNOWN ROAD – TUR D10 – TURN LEFT ONTO D9 TO UNKNOWN ROAD – TUR D10 O P444 TO P234 – RIGHT INTO P234 TO FALCON STREET – F	NTO P234 D850 - RI UBOMBO MKUZE - MKUZE - (V 0 D850 - MINUS	GWAVUMA TERMINUS – CONTINUE ON P443 TO D851 – TURN P522-1 TO JOZINI TERMINUS – RETURN ON P522-1 TO P449 – TURN INUE ON P236 TO P2-9 – LEFT INTO P2-9 TO P234 – RIGHT INTO 30 – TURN RIGHT INTO D850 TO P522-1 – TURN RIGHT INTO P522-1 36 – TURN RIGHT INTO P236 TO UBOMBO TERMINUS – CONTINUE – RIGHT INTO FALCON STREET TO MKUZE TERMINUS. IA GWALIWENI) TO D850 – RIGHT INTO D850 TO P522-1 – RIGHT RIGHT INTO D850 TO P522-1 – RIGHT INTO P522-1 TO JOZINI 1839 – TURN RIGHT INTO D1839 WHICH LEADS INTO P443 TO TO D1911 TO D1842 – TURN LEFT INTO D1842 TO D1840 – TURN CONTINUE ON P443 WHICH LEADS INTO D1839 TO LINDIZWE JS. URN LEFT INTO D1884 TO EKUHLEHLENI (KWAMBOY)- RETURN ON 1P433 – TURN RIGHT ONTO P433 TO INGWAVUMA TERMINUS. 35 TO P522/2 – TURN RIGHT ONTO P522/2 TO D1836 – TURN LEFT DN P522-1 TO P449 – TURN RIGHT INTO P449 TO P236 – TURN TO P2-9 TO P234 – RIGHT ONTO P234 TO FALCON STREET – RIGHT INTO UNKNOWN ROAD TO D1835 – TURN RIGHT ONTO D1834 TO D21 – TURN NTO UNKNOWN ROAD TO D1835 – TURN RIGHT ONTO D1834 TO D21 – TURN NTO UNKNOWN ROAD TO D1835 – TURN RIGHT ONTO D1835 TO LEFT ONTO P236 TO UBOMBO TERMINUS – CONTINUE ON P236 TO
ROAD – TURN LEFT P444 TO P236 – TUR FALCON STREET – F RETURN IN REVERS ROUTE 7A DEPART MANGUZE NSELENI HOSPITAL	ONTO UNKNOWN ROAD TO D1835 – ŤURN RIGHT ONTO IN LEFT ONTO P236 TO UBOMBO TERMINUS – CONTINU RIGHT INTO FALCON STREET TO MKUZE TERMINUS. SE ORDER TERMINAL TO R22 – TURN RIGHT ONTO R22 TO P522 / 2 – RETURN ON D1185 TO R22 – TURN LEFT ONTO R22 T	0 D1835 T JE ON P23 2 AND CO 0 P444 –	RIGHT ONTO D21 TO D9 – TURN LEFT ONTO D9 TO UNKNOWN O P449 – TURN LEFT ONTO P449 TO P444 – TURN RIGHT ONTO 6 TO P2-9 – LEFT INTO P2-9 TO P234 – RIGHT INTO P234 TO NTINUE LEFT WITH R22 TO D1885 – TURN LEFT ONTO D1885 TO TURN RIGHT ONTO P444 TO P236 – TURN LEFT ONTO P236 TO HT ONTO P234 TO FALCON STREET – RIGHT ONTO FALCON

	Department:	GAZETTE LGKZNG41-2020-JAN
	Transport Province of KwaZulu-Natal	REGION: ALL
RETURN IN ROUTE 7C DEPART IN R22 TO D8 INTERSEC - CONTINU TERMINUS RETURN IN ROUTE 8 DEPART M 9 - LEFT O RETURN IN ROUTE 9A DEPART K P236 TO UI FALCON S	GUTSHANA TERMINAL ON R22 TO D1885 – TURN LEFT ONTO D18 52 – TURN LEFT ONTO D852 TO R22 – TURN LEFT ONTO R22 TO N ITON OF R22 & P447 – TURN RIGHT ONTO P447 TO P444 – TURN I JE ON P236 TO P2-9 – LEFT ONTO P2-9 TO P234 – RIGHT ONTO P2 , REVERSE ORDER ANABA ON D1182 TO P444 – TURN RIGHT ONTO P444 TO P236 - T NTO P2-9 TO P234 – TURN RIGHT ONTO P234 TO FALCON STREE I REVERSE ORDER WA-MAZIBUKO TERMINUS ON D820 TO D1833 – TURN RIGHT ONT	85 TO NSELENI HOSPITAL – RETURN ON D1185 TO R22 – TURN LEFT ONTO IBAZWANA TERMINUS – DEPART MBAZWANA TERMINUS TO THE EFT ONTO P444 TO P236 - TURN LEFT ONTO P236 TO UBOMBO TERMINUS 34 TO FALCON STREET – TURN RIGHT ONTO FALCON STREET TO MKUZE URN LEFT ONTO P236 TO UBOMBO TERMINUS – CONTINUE ON P236 TO P2- T – RIGHT ONTO FALCON STREET TO MKUZE TERMINUS. O D1833 TO P444 - TURN LEFT ONTO P444 TO P236 - TURN LEFT ONTO 2-9 TO P234 – RIGHT ONTO P234 TO FALCON STREET – TURN RIGHT ONTO
P236 - TUR – TURN RIC RETURN IN ROUTE 10 DEPART BI LEFT INTO INTO NAUE	N LEFT ONTO P236 TO UBOMBO TERMINUS – CONTINUE P236 TO GHT ONTO FALCON STREET TO MKUZE TERMINUS. I REVERSE ORDER IVA TERMINUS ON UNNAMED ROAD - RIGHT INTO D1834 TO KWA	88 TO D820 – TURN RIGHT ONTO D820 TO P444 - TURN LEFT ONTO P444 TO 9 P2-9 – LEFT ONTO P2-9 TO P234 – RIGHT ONTO P234 TO FALCON STREET MKHULU (BIVA 2) - RETURN ON D1834 TO D21 – RIGHT INTO D21 TO D9 – 9 JOZINI TERMINUS – CONTINUE ON P522-1 TO N2 – LEFT INTO N2 – RIGHT DLA TERMINUS

5		transport Department:		GAZETTE
Z		Transport Province of KwaZulu-Natal		REGION: ALL
1)	Application Nur	nber: APP0120628	2)	Gazette Number: LGKZNG41-2020-JAN
3)	Applicant: SB M	IBELE	4)	Applicant Address:
	ID NO. 81092456 Association: KV	678082 VAMNYANDU TAXI OWNERS ASSOCIATION	,	Q600 UMLAZI TOWNSHIP UMLAZI 4031
5)	Existing Licence ID NO. 39030153	e Holder: J MBHELE 388087	6)	Existing Licence Holder Address: T315 UMLAZI UMLAZI KWAZULU NATAL KWA-ZULU NATAL 4031
7)	Type of applicat	tion: DECEASED TRANSFER AND NEW OPERATING	8)	Operating Licence Number: LKNKZN0114182
9)	Vehicle Type: M	IINIBUS TAXI	10)	1 X 9-16 (SEATED) + 0 (STANDING)
11)	Region: NINGIZ	MU 2		
12.1	FROM Z RANK, J	TO NGWENYA GROVE, TURN RIGHT INTO BOYI SIMELANE A'	URN RIG VENUE, I	HT INTO DINIZULU GROVE, TURN RIGHT INTO BHUBESI PLACE AA, LEFT INTO MUGABE ROAD, LEFT INTO SOUTH SPINAL ROAD AND
12.2	2206QB21004R0	0049766 - UMLAZI SECTION Z TO DURBAN METRO		
	SECTION, SOUT	E LN, TURN RIGHT INTO MAFUKUZELA STREET, TURN LEFT I	ITO SHA NTO MS	AA AND RETURN RIGHT INTO SOUTH SPINAL ROAD TO CC KA CIRCLE (BB). TURN RIGHT INTO BHAMBATHA STREET, TURN QHOBOZA CRESCENT, TURN LEFT INTO MNYANDU ROAD, TURN LEFT INTO SOUTH SPINAL ROAD AND PROCEED AND PROCEED AS
12.3	2206QB21004R0	0049767 - UMLAZI SECTION Z TO DURBAN METRO		
	RIGHT INTO 107 LEFT INTO MR6		UMBUM	AD 2474 AND RETURN ALONG ROAD 2456, RIGHT INTO ROAD 2403, BULU ROAD TO Y SECTION PHILANI AREA AND RETURN, TURN RIGHT INTO MAYIBUYE DRIVE, TURN LEFT INTO GUM TREE
12.4	2206QB21004R0	0049768 - UMLAZI SECTION Z TO DURBAN METRO		
		LEFT JOIN UMDLEBE ROAD, RIGHT INTO ROAD 1603 INTO R		INTO ROAD 1603, TURN RIGHT INTO UMDLEBE ROAD, RIGHT INTO 03, 1702, UNIT 17, TURN RIGHT, JOIN MANGOSUTHU HIGHWAY AND
12.5	2206QB21004R0	0049769 - UMLAZI SECTION Z TO DURBAN METRO		
	ROAD, TURN RI TURN LEFT INT JOIN M4 FREEW	GHT INTO ROAD 2403, INTO MAYIBUYE STREET, TURN LEFT	INTO PH PASS EZ N LEFT II	
	ROAD, RIGHT IN INTO SARNIA RO	ITOMANGOSUTHU HIGHWAY TO SOUTH COAST ROAD PASS	WEMA,	SHT INTO ROAD 1603, INTOEPHRAIM MDALA INTO MAPHUMULO MOBENI, CLAIRWOOD, LEFT INTO EDWIN SWALES VCDRIVE RIGHT RWICK AVENUE, RIGHT INTO ALICE STREET, RIGHT INTO MARKET
				ING LEFT INTO EZIMBUZINI TAXI RANK OR PROCEED JOINING OLD IOSI ALBERTLUTHULI FREEWAY AND PROCEED TO RANK 101/50.
	HIGHWAY INTO		BERT LI	SPITAL AND TURNING LEFT INTO AN ONRAMP TO MANGOSUTHU JTHULI FREEWAY). LEFT INTO MOORE ROAD OFF RAMP INTO ROCEED TO RANK 101/50 ON MARKET ROAD.
	ALTERNATIVE			
	ROAD, INTO LEO MARKET ROAD	OPARD STREET, INTO WARWICK AVENUE, RIGHT INTO ALICI AND RETURN SUBSTANTIALLY ALONG THE SAME ROUTE IN	E STREE REVER	
				FINTO ALICE STREET, RIGHT INTO GREYSTREET, RIGHT INTO ANK 101 AND RETURN SUBSTANTIALLY ALONG THE SAME ROUTE

		transport		GAZETTE		
2		Department:				
-		Transport		REGION: ALL		
	State	Province of KwaZulu-Natal		REGION. ALL		
1)	Application Nun	nber: APP0120648	2)	Gazette Number: LGKZNG41-2020-JAN		
3)	Applicant: LG B ID NO. 71010553 Association: KR		4)	Applicant Address: P O BOX 104 KRANSKOP 3268		
5)	Existing Licence ID NO. NOT APF	e Holder: NOT APPLICABLE PLICABLE	6)	Existing Licence Holder Address: NOT APPLICABLE		
7)	Type of applicat	tion: NEW OPERATING LICENCE	8)	Operating Licence Number: NOTAVAILABLE		
9)	Vehicle Type: M		10)	1 X 15 (SEATED) + 0 (STANDING)		
11)	Region: UMGUN	IGUNDLOVU				
12.1	2202C722068T10	0054174 - KRANSKOP TO PIETERMARITZBURG AND F	RETURN			
	R33 TO LEFT MI		ZBURG ON R33 F	ROM MAIN ROAD TURN RIGHT R74 AND THEN TURN LEFT AHERNS ROAD, PICK AND DROP NEW HANOVER, MPOLWENI UNTIL D MASUKWANA TAXI ASSOCIATION AND RETURN.		
12.2	2207KA1205GJ1	0054181 - KRANSKOP TO JOHANNESBURG AND RET	URN.			
	WEENEN, JOIN I			D STRAIGHT TO R74 TURN RIGHT AT R74 PASS GREYTOWN TO I JOIN JOE SLOVO STREET TO ANDERSON STREET AND THEN TO		
12.3	2207KA22027Q1	0054167 - KRANSKOP TO STANGER AND RETURN.				
	STANGER AT ST			MAIN ROAD TURN LEFT R74 PASS MAPHUMALO STRAIGHT TO ROM LINK ROAD TURN RIGHT TO BALCOMB STREET AND RIGHT		
12.4	MAIN ROAD AND			TURN RIGHT ALWYN STREET, FROM ALWYN STREET TURN RIGHT T TURN LEFT MAIKLAND STREET AND TURN RIGHT SARGEANT		
12.5	2207KA2206LS1	0054162 - KRANSKOP TO DURBAN AND RETURN:				
	FROM KRANSKOP TAXI RANK TURN RIGHT TO ALWYN STREET, FROM ALWYN TURN RIGHT TO MAIN ROAD, AND THEN TURN LEFT TO R74 DOWN TO STANGER. FROM STANGER JOIN N2 STRAIGHT TO DURBAN FROM N2 TURN LEFT TO M41 AND TURN LEFT TO M4, JOIN M17 FROM M4 TO UMNGENI ROAD AND TURN RIGHT TO LEOPOLD ROAD FROM THERE TO M13 BEREA, TURN RIGHT TO WARWICK AVENUE ROM M13 BEREA AND THEN JOIN M4 NORTH COAST ALICE STREET TO YMCA RANK IN DURBAN AND RETURN.					
12.6	2207KA2206WA1	10054166 - FROM KRANSKOP TO MANDINI AND RETU	RN			
		DP TAXI RANK TO ALWYN STREET FROM ALWYN STF 02 TOP P415 AND TURN RIGHT TO P459 AND LEFT M/		IT TO MAIN TURN ELFT KWAJIM R74 TIO P110 AND TURN LEFT K AND RETURN.		
12.7	ROAD, FROM M	0054176 - KRANSKOP TO NKANDLA AND RETURN. FF AIN ROAD TURN LEFT P162 PICK AND DROP MAKHAE NKANDLA TAXI RANK AND RETURN.	Rom Kranskop Beleni , Dolwai	TAXI RANK TURN RIGHT ALWYN STREET AND LEFT TO MAIN NE AND NSUZE AREA TO NKANDLA TURN RIGHT HADEBE STREET		
12.8	2207KA2207KA0	0054169 - KRANSKOP TO MAPHUMALO AND RETURN	l.			
		DP TAXI RANK JOIN ALWYN STREET AND RIGHT MAIN) KWAMAPHUMALO. FROM R74 TURN RIGHT D893 TC		IAIN ROAD TURN LEFT R74 PASS KWAMXHOSA RANK PICK AND AXI RANK AND RETURN.		
12.9	2207KA2207KA0	0054178 - KRANSKOP TO NTUNJAMBALI AND RETUR	Ν.			
	FROM KRANSKO AND DROP AND		I ROAD, TURN LE	EFT TO MAIN ROAD STRAIGHT TO D1338 NTUNJAMBILI RANK PICK		
12.10	2207KA2207KA0	0054180 - KRANSKOP TO NDONDONDWANE AND RE	TURN			
	NDONDONWAN	E TAXI RANK USING D881 AND RETURN - PICK AND I		D , TAKE LEFT FROM ALWYN AND PASS NTUNJAMBILI TO		
12.11	2207KA2207XJ10	0054164 - KRANSKOP TO EMPANGENI AND RETURN				
	P110, TURN LEF RAIL TAXI RANK	T TO R102, FROM P110 STRAIGHT TO GINGINDLOVU	AND LEFT R66 T NK, FROM EMPA	HEN TURN LEFT TO P74, FROM P74 TURN LEFT AT KWAJIM TO O RIGHT R102 AGAIN STRAIGHT TO EMPANGENI, AT EMPANGENI MGENI RAIL TAXI RANK TURN RIGHT TO TANNER ROAD TO MAIN IGHT TO EMPANGENI TOP RANK AND RETURN.		

S.		transport Department:		GAZETTE LGKZNG41-2020-JAN	
4		Transport Province of KwaZulu-Natal		REGION: ALL	
1)	Application Nun	nber: APP0120656	2)	Gazette Number: LGKZNG41-2020-JAN	
3)	Applicant: LG B ID NO. 71010553 Association: KR		4)	Applicant Address: P O BOX 104 KRANSKOP 3268	
5)	Existing Licence ID NO. NOT APF	e Holder: NOT APPLICABLE PLICABLE	6)	Existing Licence Holder Address: NOT APPLICABLE	
7)	Type of applicat	tion: NEW OPERATING LICENCE	8)	Operating Licence Number: NOTAVAILABLE	
9)	Vehicle Type: M	IINIBUS	10)	1 X 13 (SEATED) + 0 (STANDING)	
11)	Region: UMGUN	IGUNDLOVU			
12.1	2202C722068T10	0054174 - KRANSKOP TO PIETERMARITZBURG AND RETURN			
	R33 TO LEFT MI	OP TAXI RANK TURN RIGHT ALWYN STREET AND JOIN MAIN SPAH R33 DELIVER PASSENGERS TO PIETERMARITZBURG BURGIN CHURCH STREET AND DELIVER THE PASSENGERS	ON R33		
12.2	2207KA1205GJ1	0054181 - KRANSKOP TO JOHANNESBURG AND RETURN.			
	WEENEN, JOIN I COMMITION INT	R104 TO N11, FROM N11 TO N3 AND M1 IN JOHANNESBURG O WANDERES TAXI AND RETURN.		D STRAIGHT TO R74 TURN RIGHT AT R74 PASS GREYTOWN TO 11 JOIN JOE SLOVO STREET TO ANDERSON STREET AND THEN TO	
12.3	2207KA22027Q1	0054167 - KRANSKOP TO STANGER AND RETURN.			
	STANGER AT ST			MAIN ROAD TURN LEFT R74 PASS MAPHUMALO STRAIGHT TO ROM LINK ROAD TURN RIGHT TO BALCOMB STREET AND RIGHT	
12.4	MAIN ROAD AND			TURN RIGHT ALWYN STREET, FROM ALWYN STREET TURN RIGHT ET TURN LEFT MAIKLAND STREET AND TURN RIGHT SARGEANT	
12.5	2207KA2206LS1	0054162 - KRANSKOP TO DURBAN AND RETURN:			
	FROM KRANSKOP TAXI RANK TURN RIGHT TO ALWYN STREET, FROM ALWYN TURN RIGHT TO MAIN ROAD, AND THEN TURN LEFT TO R74 DOWN TO STANGER. FROM STANGER JOIN N2 STRAIGHT TO DURBAN FROM N2 TURN LEFT TO M41 AND TURN LEFT TO M4, JOIN M17 FROM M4 TO UMNGENI ROAD AND TURN RIGHT TO LEOPOLD ROAD FROM THERE TO M13 BEREA, TURN RIGHT TO WARWICK AVENUE ROM M13 BEREA AND THEN JOIN M4 NORTH COAST ALICE STREET TO YMCA RANK IN DURBAN AND RETURN.				
12.6	2207KA2206WA1	10054166 - FROM KRANSKOP TO MANDINI AND RETURN			
	R102, FROM R10	02 TOP P415 AND TURN RIGHT TO P459 AND LEFT MANDINI	TAXI RAI		
12.7	ROAD, FROM M			Y TAXI RANK TURN RIGHT ALWYN STREET AND LEFT TO MAIN NE AND NSUZE AREA TO NKANDLA TURN RIGHT HADEBE STREET	
12.8	2207KA2207KA0	0054169 - KRANSKOP TO MAPHUMALO AND RETURN.			
	DROP RIGHT TO) KWAMAPHUMALO. FROM R74 TURN RIGHT D893 TO MAPHI		VAIN ROAD TURN LEFT R74 PASS KWAMXHOSA RANK PICK AND AXI RANK AND RETURN.	
12.9	2207KA2207KA0	0054178 - KRANSKOP TO NTUNJAMBALI AND RETURN.			
	FROM KRANSKO AND DROP AND		TURN L	EFT TO MAIN ROAD STRAIGHT TO D1338 NTUNJAMBILI RANK PICK	
12.10	2207KA2207KA0	0054180 - KRANSKOP TO NDONDONDWANE AND RETURN			
	NDONDONWAN	DP TAXI RANK TURN RIGHT ALWYN STREET AND THEN TO N E TAXI RANK USING D881 AND RETURN - PICK AND DROP.	IAIN RO	AD , TAKE LEFT FROM ALWYN AND PASS NTUNJAMBILI TO	
12.11	2207KA2207XJ10	0054164 - KRANSKOP TO EMPANGENI AND RETURN			
	FROM KRANSKOP TAXI RANK TO ALWYN STREET TURN RIGHT TO MAN ROAD AND THEN TURN LEFT TO P74, FROM P74 TURN LEFT AT KWAJIM TO P110, TURN LEFT TO R102, FROM P110 STRAIGHT TO GINGINDLOVU AND LEFT R66 TO RIGHT R102 AGAIN STRAIGHT TO EMPANGENI, AT EMPANGENI RAIL TAXI RANK OFF LOAD AND CONTINUE TO EMPANGENI TOP RANK, FROM EMPAMGENI RAIL TAXI RANK TURN RIGHT TO TANNER ROAD TO MAIN ROAD TO MAXWELL STREET AND THEN TURN LEFT TO BYNNE STREET AND TURN RIGHT TO EMPANGENI TOP RANK AND RETURN.				

		transport Department: Transport Province of KwaZulu-Natal		GAZETTE LGKZNG41-2020-JAN REGION: ALL
1)	Application Nun	nber: APP0120831	2)	Gazette Number: LGKZNG41-2020-JAN
3)	Applicant: Complete KH K		4)	Applicant Address: PO BOX 5503 ESHOWE 3815
5)	Existing Licence ID NO. NOT APP	Bit Holder: NOT APPLICABLE	6)	Existing Licence Holder Address: NOT APPLICABLE
7)	Type of applicat	ion: NEW OPERATING LICENCE	8)	Operating Licence Number: NOTAVAILABLE
9)	Vehicle Type: B	SL	10)	1 X 36+ (SEATED) + 0 (STANDING)
11)	Region: UTHUN	GULU		
12.1	KZPRERC281452	23 - FROM NO:1667 BUTCHER STREET ESHOWE TO PRE-ARF	RANGE	PICK-UP POINTS WITHIN THE PROVINCE OF KWAZULU-NATAL.

	transport Department: Transport Province of KwaZulu-Natal		GAZETTE LGKZNG41-2020-JAN REGION: ALL
1)	Application Number: APP0120843	2)	Gazette Number: LGKZNG41-2020-JAN
3)	Applicant: Constant MADLULA TRADING AND PROJECTS (PTY LTD ID NO. 2017/26125/07 Association: NOT AVAILABLE) 4)	Applicant Address: PO BOX 5503 ESHOWE 3815
5)	Existing Licence Holder: NOT APPLICABLE ID NO. NOT APPLICABLE	6)	Existing Licence Holder Address: NOT APPLICABLE
7)	Type of application: NEW OPERATING LICENCE	8)	Operating Licence Number: NOTAVAILABLE
9) 11)	Vehicle Type: BUS Region: UTHUNGULU	10)	1 X 36+ (SEATED) + 0 (STANDING)
12.1	KZPRERC2814523 - FROM NO:1667 BUTCHER STREET ESHOWE TO PRE-	ARRANGE	PICK-UP POINTS WITHIN THE PROVINCE OF KWAZULU-NATAL.

		transport Department: Transport Province of KwaZulu-Natal		GAZETTE LGKZNG41-2020-JAN REGION: ALL
1)	Application Numb	ber: APP0120844	2)	Gazette Number: LGKZNG41-2020-JAN
3)	Applicant: C KHW LTD ID NO. 2017/2601 Association: NOT		4)	Applicant Address: PO BOX 5503 ESHOWE 3815
5)	Existing Licence ID NO. NOT APPL	Holder: NOT APPLICABLE ICABLE	6)	Existing Licence Holder Address: NOT APPLICABLE
7)	Type of application	on: NEW OPERATING LICENCE	8)	Operating Licence Number: NOTAVAILABLE
9)	Vehicle Type: BU	S	10)	1 X 36+ (SEATED) + 0 (STANDING)
11)	Region: UTHUNG	ULU		
12.1	KZPRERC2814523	- FROM NO:1667 BUTCHER STREET ESHOWE TO PRE-AF	RRANGED	PICK-UP POINTS WITHIN THE PROVINCE OF KWAZULU-NATAL.

		transport Department: Transport Province of KwaZulu-Natal		GAZETTE LGKZNG41-2020-JAN REGION: ALL
1)	Application Num	nber: APP0120845	2)	Gazette Number: LGKZNG41-2020-JAN
3)	Applicant: C KH LTD ID NO. 2017/260 Association: NC		4)	Applicant Address: PO BOX 5503 ESHOWE 3815
5)	Existing Licence ID NO. NOT APP	• Holder: NOT APPLICABLE LICABLE	6)	Existing Licence Holder Address: NOT APPLICABLE
7)	Type of applicat	ion: NEW OPERATING LICENCE	8)	Operating Licence Number: NOTAVAILABLE
9)	Vehicle Type: Bl	JS	10)	1 X 36+ (SEATED) + 0 (STANDING)
11)	Region: UTHUN	GULU		
12.1	KZPRERC281452	3 - FROM NO:1667 BUTCHER STREET ESHOWE TO PRE-AF	RRANGED	PICK-UP POINTS WITHIN THE PROVINCE OF KWAZULU-NATAL.

	transport Department: Transport Province of KwaZulu-Natal		GAZETTE LGKZNG41-2020-JAN REGION: ALL
1)	Application Number: APP0120846	2)	Gazette Number: LGKZNG41-2020-JAN
3)	Applicant: C KHWENTA MADLULA TRADING AND PLTD ID NO. 2017/260152/07 Association: NOT AVAILABLE	ROJECTS (PT) 4)	Applicant Address: PO BOX 5503 ESHOWE 3815
5)	Existing Licence Holder: NOT APPLICABLE ID NO. NOT APPLICABLE	6)	Existing Licence Holder Address: NOT APPLICABLE
7)	Type of application: NEW OPERATING LICENCE	8)	Operating Licence Number: NOTAVAILABLE
9)	Vehicle Type: BUS	10)	1 X 36+ (SEATED) + 0 (STANDING)
11)	Region: UTHUNGULU		
12.1	KZPRERC2814523 - FROM NO:1667 BUTCHER STREET E	SHOWE TO PRE-ARRANGED	PICK-UP POINTS WITHIN THE PROVINCE OF KWAZULU-NATAL.

		transport Department: Transport Province of KwaZulu-Natal		GAZETTE LGKZNG41-2020-JAN REGION: ALL
1)	Application Num	nber: APP0120847	2)	Gazette Number: LGKZNG41-2020-JAN
3)	Applicant: C KH LTD ID NO. 2017/260 Association: NC		4)	Applicant Address: PO BOX 5503 ESHOWE 3815
5)	Existing Licence ID NO. NOT APP	• Holder: NOT APPLICABLE LICABLE	6)	Existing Licence Holder Address: NOT APPLICABLE
7)	Type of applicat	ion: NEW OPERATING LICENCE	8)	Operating Licence Number: NOTAVAILABLE
9)	Vehicle Type: Bl	SL	10)	1 X 36+ (SEATED) + 0 (STANDING)
11)	Region: UTHUN	GULU		
12.1	KZPRERC281452	23 - FROM NO:1667 BUTCHER STREET ESHOWE TO PRE-AF	RRANGED	PICK-UP POINTS WITHIN THE PROVINCE OF KWAZULU-NATAL.

Sec.		transport Department: Transport Province of KwaZulu-Natal		GAZETTE LGKZNG41-2020-JAN REGION: ALL
1)	Application Num	nber: APP0120848	2)	Gazette Number: LGKZNG41-2020-JAN
3)	Applicant: CKH LTD ID NO. 2017/260 Association: NO		4)	Applicant Address: PO BOX 5503 ESHOWE 3815
5)	Existing Licence ID NO. NOT APP	• Holder: NOT APPLICABLE LICABLE	6)	Existing Licence Holder Address: NOT APPLICABLE
7)	Type of applicat	ion: NEW OPERATING LICENCE	8)	Operating Licence Number: NOTAVAILABLE
9)	Vehicle Type: Bl	JS	10)	1 X 36+ (SEATED) + 0 (STANDING)
11)	Region: UTHUN	GULU		
12.1	KZPRERC281452	3 - FROM NO:1667 BUTCHER STREET ESHOWE TO PRE-AF	RRANGED	PICK-UP POINTS WITHIN THE PROVINCE OF KWAZULU-NATAL.

		transport Department: Transport Province of KwaZulu-Natal		GAZETTE LGKZNG41-2020-JAN REGION: ALL
1)	Application Num	nber: APP0120850	2)	Gazette Number: LGKZNG41-2020-JAN
3)	Applicant: CKH LTD ID NO. 2017/260 Association: NC		4)	Applicant Address: PO BOX 5503 ESHOWE 3815
5)	Existing Licence ID NO. NOT APP	• Holder: NOT APPLICABLE LICABLE	6)	Existing Licence Holder Address: NOT APPLICABLE
7)	Type of applicat	ion: NEW OPERATING LICENCE	8)	Operating Licence Number: NOTAVAILABLE
9)	Vehicle Type: Bl	SL	10)	1 X 65 (SEATED) + 25 (STANDING)
11)	Region: UTHUN	GULU		
12.1	KZPRERC281452	23 - FROM NO:1667 BUTCHER STREET ESHOWE TO PRE-AF	RRANGE	PICK-UP POINTS WITHIN THE PROVINCE OF KWAZULU-NATAL.

		transport Department: Transport Province of KwaZulu-Natal		GAZETTE LGKZNG41-2020-JAN REGION: ALL
1)	Application Num	nber: APP0120854	2)	Gazette Number: LGKZNG41-2020-JAN
3)	Applicant: CKH LTD ID NO. 2017/260 Association: NC		4)	Applicant Address: PO BOX 5503 ESHOWE 3815
5)	Existing Licence ID NO. NOT APP	• Holder: NOT APPLICABLE LICABLE	6)	Existing Licence Holder Address: NOT APPLICABLE
7)	Type of applicat	ion: NEW OPERATING LICENCE	8)	Operating Licence Number: NOTAVAILABLE
9)	Vehicle Type: Bl	ar	10)	1 X 64 (SEATED) + 30 (STANDING)
11)	Region: UTHUN	GULU		
12.1	KZPRERC281452	23 - FROM NO:1667 BUTCHER STREET ESHOWE TO PRE-AF	RRANGED	PICK-UP POINTS WITHIN THE PROVINCE OF KWAZULU-NATAL.

2		transport Department: Transport Province of KwaZulu-Natal		GAZETTE LGKZNG41-2020-JAN REGION: ALL
1)	Application Num	nber: APP0120856	2)	Gazette Number: LGKZNG41-2020-JAN
3)	Applicant: CHV LTD ID NO. 2017/260 ⁷ Association: NO		4)	Applicant Address: PO BOX 5503 ESHOWE 3815
5)	Existing Licence ID NO. NOT APP	• Holder: NOT APPLICABLE LICABLE	6)	Existing Licence Holder Address: NOT APPLICABLE
7)	Type of applicat	ion: NEW OPERATING LICENCE	8)	Operating Licence Number: NOTAVAILABLE
9)	Vehicle Type: Bl	JS	10)	1 X 65 (SEATED) + 26 (STANDING)
11)	Region: UTHUN	GULU		
12.1	KZPRERC281452	23 - FROM NO:1667 BUTCHER STREET ESHOWE TO PRE-AF	RRANGE	PICK-UP POINTS WITHIN THE PROVINCE OF KWAZULU-NATAL.

	transport Department: Transport Province of KwaZulu-Natal		GAZETTE LGKZNG41-2020-JAN REGION: ALL
1)	Application Number: APP0120857	2)	Gazette Number: LGKZNG41-2020-JAN
3)	Applicant: C KHWENTA MADLULA TRADING AND PROJECTS (P LTD ID NO. 2017/260152/07 Association: NOT AVAILABLE	Г) 4)	Applicant Address: PO BOX 5503 ESHOWE 3815
5)	Existing Licence Holder: NOT APPLICABLE ID NO. NOT APPLICABLE	6)	Existing Licence Holder Address: NOT APPLICABLE
7)	Type of application: NEW OPERATING LICENCE	8)	Operating Licence Number: NOTAVAILABLE
9)	Vehicle Type: BUS	10)	1 X 64 (SEATED) + 26 (STANDING)
11)	Region: UTHUNGULU		
12.1	KZPRERC2814523 - FROM NO:1667 BUTCHER STREET ESHOWE TO PR	RE-ARRANGED	PICK-UP POINTS WITHIN THE PROVINCE OF KWAZULU-NATAL.

2		transport Department: Transport Province of KwaZulu-Natal		GAZETTE LGKZNG41-2020-JAN REGION: ALL
1)	Application Num	nber: APP0120858	2)	Gazette Number: LGKZNG41-2020-JAN
3)	Applicant: C KH LTD ID NO. 2017/260 Association: NC		4)	Applicant Address: PO BOX 5503 ESHOWE 3815
5)	Existing Licence ID NO. NOT APP	e Holder: NOT APPLICABLE LICABLE	6)	Existing Licence Holder Address: NOT APPLICABLE
7)	Type of applicat	ion: NEW OPERATING LICENCE	8)	Operating Licence Number: NOTAVAILABLE
9)	Vehicle Type: Bl	ar	10)	1 X 64 (SEATED) + 19 (STANDING)
11)	Region: UTHUN	GULU		
12.1	KZPRERC281452	23 - FROM NO:1667 BUTCHER STREET ESHOWE TO PRE-AF	RRANGE	PICK-UP POINTS WITHIN THE PROVINCE OF KWAZULU-NATAL.

		transport		GAZETTE				
2		Department: Transport		LGKZNG41-2020-JAN				
	CONTRACT OF CONTRACT	Province of KwaZulu-Natal		REGION: ALL				
1)	Application Nur	nber: APP0120881	2)	Gazette Number: LGKZNG41-2020-JAN				
3)	Applicant: WP S ID NO. 76122655 Association: UN		4)	Applicant Address: 1005 BB UMLAZI T/SHIP P O UMLAZI DURBAN KWA-ZULU NATAL 4031				
5)	Existing Licence ID NO. 48050555	e Holder: SMJ SITHOLE 793085	6)	Existing Licence Holder Address: N469 UMLAZI UMLAZI, DURBAN KWAZULU-NATAL KWA-ZULU NATAL 4066				
7)	Type of applicat	tion: DECEASED TRANSFER	8)	Operating Licence Number: LGKZN1203000475				
9)	Vehicle Type: M		10)	1 X 14 (SEATED) + 0 (STANDING)				
11)	Region: NINGIZ							
12.1	2202IR2001A900048880 - UMLAZI - UMLAZI TAXI RANK FROM APPROVED TAXI RANK UMLAZI STATION NORTH SIDE ALONG SOKESIMBONE ROAD, TURN LEFT INTO KING DINGANE LEFT INTO SIBUSISO MDAKANE ROAD BECOMING ROAD R1902, PICK AND 'DROP, TURN LEFT INTO PRINCE MCWAYIZENI AND TURN LEFT INTO ISIPINGO OLD MAIN ROAD LEFT TO APPROVED TAXI RANK AT ALEXANDRA ROAD, LEFT INTO CHURCH LANE, TURN RIGHT INTO NWABI ROAD BACK TO ISIPINGO OLD MAIN ROAD AND PROCEED TO UMLAZI TAXI RANK ALONG THE SAME ROUTE IN REVERSE.							
12.2	SUCH PURPOSE ASSOCIATION S NOT PERMITTEI HAVING ENTERI THE PICKING UI THE BOARD.5. A OCCUPY THE R ROUTE 5 ALONG	2202IR2202IR00048886 - CONDITIONS 1. ALL PASSENGERS WILL BE PICKED UP AND DROPPED OFF IN AREAS DESIGNATED BY THE MUNICIPALITY FOR SUCH PURPOSES2. NO PICK UP OF PASSENGERS WILL BE EFFECTED IN AREAS WHICH DO NOT FALL UNDER THE JURISDICTION OF THE ASSOCIATION SAVE PASSENGERS WHO ARE BEING CONVEYED DIRECTLY TO THE STARTING POINT3. ENTRY OR RANKING ON PRIVATE PROPERTY IS NOT PERMITTED WITHOUT THE WRITTEN PERMISSION OF THE LANDLORD, A COPY OF WHICH MUST BE SUPPLIED TO THE BOARD.4. WITHOUT HAVING ENTERED INTO AN AGREEMENT WITH OTHER OPERATORS ON A COMMON ROUTE AS CONTEMPLATED SECTION 88(2)(B) OF ACT 22 OF 2000, THE PICKING UP OR SETTING DOWN OF PASSENGERS ON SUCH ROUTE IS NOT PERMITTED. A COPY OF SUCH AGREEMENT MUST BE SUPPLIED TO THE BOARD.5. AT RANKS, WHETHER ON STREET OR OFF STREET, ONLY THE TAXIS THAT CAN BE ACCOMMODATED IN THE DEMARCATED AREA MAY OCCUPY THE RANK. EXCESS VEHICLES MUST HOLD ELSEWHERE.6. NO PICKING UP OR SETTING DOWN OF PASSENGERS PERMITTED ON ROUTE 5 ALONG THE WESTERN FREEWAY (N3) AND THE M13 EITHER WAY.						
12.0	FROM APPROVE KING DINGANE, MSHIYENI MEM WARWICK AVEN STREET, RIGHT	LEFT INTO SIBUSISO MDAKANE ROAD R1902 PICK N DRIAL HOSPITAL, BACK TO MANGOSUTHU HIGHWAY IUE, TURN RIGHT TO WEST STREET DROP PASSENG	N' DROP LEFT IN (, LEFT INTO R10 GERS ALONG WE	OAD LEFT INTO KING DINGANE BORABORA TURN AROUND TO TO MANGOSUTHU HIGH WAY PICK 'N DROP LEFT INTO PRINCE 12, RIGHT INTO M4, LEFT INTO MOORE ROAD RIGHT INTO ST STREET RIGHT INTO POINT ROAD RIGHT INTO FISHER IELD STREET, LEFT INTO QUEEN STREET TAXI RANK AND				
	OR							
	FROM QUEEN STREET, RIGHT INTO RUSSELL STREET, LEFT INTO LEOPOLD STREET, LEFT INTO MARKET ROAD, INTO THE SERVICE ROAD BEHIND THE ENGLISH MARKET, AND PROCEED TO THE TAXI RANK.							
	RETURN	RETURN						
				DLD STREET, LEFT INTO MARKET ROAD, INTO WILLIAMS ROAD, EED TO UMLAZI ALONG THE FORWARD ROUTE IN REVERSE.				
	LUTHULI FREEV		RWARD ROUTE	MS ROAD, LEFT INTO MOORE ROAD, INTO INKOSI ALBERT IN REVERSE NB:NO PICKING UP OF PASSENGERS IN THE CBD ON				
12.4	2202IR239QA300	0048879 - UMLAZI- DALTON ROAD (INANDA NU).						
	INTO SIBUSISO SARNIA ROAD F STOP IN DALTO RETURN.	MDAKANE ROAD BECOMING ROAD R1902, PICK 'N DI ASS ROSSBURGH, RIGHT TURN UMBILO ROAD RIGH N ROAD.	ROP, JOINING Ś IT TURN GALE S	LEFT INTO KING DINGANE, BORABORA TURN TO KING DINGANE OUTH COAST ROAD, EDWIN SWALES VC DRIVE, M7 RIGHT INTO TREET TURN RIGHT INTO DALTON ROAD TO APPROVED TAXI				
	RIGHT INTO SO	JTH COAST ROAD, INTO MANGOSUTHU HIGHWAY (N TE IN REVERSE TO UMLAZI TAXI RANK AT UMLAZI S	130), RIGHT INTO TATION NORTH	0 ROAD 1902 INTO SIBUSISO MDAKANE AND PROCEED AS PER SIDE.				
12.5	FROM APPROVE BACK INTO KING TURN LEFT INTO	2202IR239BKG00048881 - UMLAZI - R102 DURBAN INT. M30 UMLAZI OFF RAMP (MEREWENT) FROM APPROVED TAXI RANK UMLAZI STATION NORTH SIDE SOKESIMBONE ROAD TURN LEFT KING DINGANE, BORABORA ROAD TURN AROUND BACK INTO KING DINGANE LEFT INTO SIBUSISO MDAKANE ROAD BECOMING ROAD R1902 PICK 'N DROP, TURN LEFT INTO PRINCE MCWAHYENZI ANE TURN LEFT INTO ISIPINGO OLD MAIN ROAD, TURN RIGHT INTO RANA ROAD, TURN RIGHT INTO R102 TURN LEFT INTO PROSPECTION INDUSTRIAL AREA, PICK - UP AND SET DOWN AND RETURN TO UMLAZI NORTH TAXI RANK ALONG THE SAME ROUTE IN REVERSE.						
12.6	2202IR2395FB00	048882 - UMLAZI - SWANFIELD ROAD (ASHLEY).						
	DINGANE LEFT MSHIYENI MEMO TURN LEFT INTO INTO ALEXANDE	FROM APPROVED TAXI RANK UMLAZI STATION NORTH SIDE SOKESIMBONE TURN LEFT KING DINGANE BORABORA TURN AROUND BACK TO KING DINGANE LEFT SIBUSISO MDAKANE ROAD BECOMING ROAD R1902 PICK 'N DROP TURN LEFT MANGOSUTHU HIGHWAY PICK 'N DROP PRINCE MSHIYENI MEMORIAL HOSPITAL TURN LEFT TO R102 UMBILO ROAD, BEREA ROAD AND PROCEED INTO AND ALONG THE WESTERN FREEWAY (N3) TURN LEFT INTO M13 AND TURN LEFT INTO RICHMOND ROAD, TURN RIGHT INTO ALEXANDRA ROAD, CLARK ROAD RIGHT INTO MOSS ROAD RIGHT INTO ALEXANDRA ROAD TO APPROVED TAXI STOP IN SWANFIELD ROAD, WESTMED, AND RETURN ALONG THE SAME ROUTE TO UMLAZI NORTH TAXI RANK IN REVERSE.						

		transport Department: Transport Province of KwaZulu-Natal		GAZETTE LGKZNG41-2020-JAN REGION: ALL	
1)	Application Nun	nber: APP0120899	2)	Gazette Number: LGKZNG41-2020-JAN	
3)	Applicant: S MKHWANAZI ID NO. 8605075523082 Association: HLUHLUWE L.AND L.DIST. TAXI OWNERS ASS.		4)	Applicant Address: PO BOX 118 HLUHLUWE 3960	
5)	Existing Licence ID NO. NOT APP	• Holder: NOT APPLICABLE LICABLE	6)	Existing Licence Holder Address: NOT APPLICABLE	
7)	Type of applicat	ion: NEW OPERATING LICENCE	8)	Operating Licence Number: LGKZN0603000785	
9)	Vehicle Type: M	INIBUS	10)	1 X 15 (SEATED) + 0 (STANDING)	
11)	Region: UMKHA	NYAKUDE			
12.1	2207TM22074410051954 - HLUHLUWE TO MTUBATUBA FROM HLUHLUWE TOWN, TURN RIGHT INTO R22 ROAD, PASS MKONGE FARM, TURN LEFT ONTO N2 ROAD, PASS BUSHLANDS AREA, MFEKAYI, CHARTERS CREEK, SHIKISHELA AREA, TURN LEFT ONTO R618 ROAD TO MTUBATUBA TOWN TAXI RANK AND RETURN USING THE SAME ROUTE.				
12.2	2207TM2207XJ10051955 - HLUHLUWE TO EMPANGENI FROM HLUHLUWE TURN RIGHT ONTO R22 ROAD PASS MKONGE FARM, TURN LEFT ONTO N2 ROAD PROCEED TO MTUBA, KWAMSANE, MFOLOZI, MBONAMBI AREA, TURN RIGHT ONTO D249 NSELENI ROAD, PROCEED ONTO D342 ROAD, RICHARDSBAY, TURN RIGHT ONTO N2 ROAD, PASS NSEZI RIVER, TURN RIGHT ONTO R102 ROAD, PASS EMPANGENI RAIL AND BACK.				
12.3	2207TM2206LS10051956 - HLUHLUWE TO DURBAN FROM HLUHLUWE TOWN, USING THE SAME ROUTE AS ABOVE ON N2 ROAD, PASS EMPANGENI RAIL, DLANGEZWA, ON R102 ROAD PASS MTHUNZINI TURN LEFT ONTO R66 ROAD, GINGINDLOVU PROCEED TO DOKODWENI, TURN RIGHT ONTO N2 ROAD, TURN LEFT TO TUGELA PLAZA AND RIGHT ONTO 258 ROAD MADADENI, PROCEED TO N2 ROAD, TURN RIGHT ONTO R74 ROAD, TURN RIGHT ONTO D233 ROAD, PROCEED ONTO R102 ROAD, PASS ESHAKA VILLAGE, PROCEED ONTO M4 ROAD BALLITO, PROCEED ONTO N2 ROAD, PASS M43 ROAD TONGAAT.				
12.4	2207TM2207TM00051957 - HLUHLUWE TO MKUZE FROM HLUHLUWE TOWN, TURN ONTO R22 ROAD, TURN LEFT ONTO N2 ROAD, PASS NGWENI, MHLOSINGA, BAYALA, TURN RIGHT ONTO TO MKHUZE TAXI RANK AND BACK.				

		transport Department: Transport Province of KwaZulu-Natal		GAZETTE LGKZNG41-2020-JAN REGION: ALL	
1)	Application Nur	nber: APP0120909	2)	Gazette Number: LGKZNG41-2020-JAN	
3)	Applicant: NHS ID NO. 70021109 Association: KV		4)	Applicant Address: H 111 SAMBANE ROAD KWA-MASHU DURBAN KWA-ZULU NATAL 4360	
5)	Existing Licence ID NO. NOT APF	e Holder: NOT APPLICABLE PLICABLE	6)	Existing Licence Holder Address: NOT APPLICABLE	
7)	Type of applicat	ion: NEW OPERATING LICENCE	8)	Operating Licence Number: NOTAVAILABLE	
9)	Vehicle Type: M	INIBUS	10)	1 X 14 (SEATED) + 0 (STANDING)	
11)	Region: GREAT	ERNORTH			
12.1	2206LN21004S00	0047566 - KWA-MASHU TO DURBAN			
	ALONG THE WE		INTO OLD D	INANDA HIGHWAY, RIGHT INTO N2, INTO WESTERN FREEWAY (N3) JUTCH ROAD, ALICE STREET, RIGHT INTO GREY STREET, LEFT	
	FROM COMMER	CIAL ROAD RIGHT INTO GARDNER STREET, RIGHT INTO	PINE STRE	ET, TO WESTERN FREEWAY.	
		BACK TO KWAMASHU FROM SOLDIER'S WAY TAXI RANK FREEWAY (N3), INTO N2, INANDA ROAD OFF-RAMP, INAI		STREET, LEFT INTO LEOPOLD STREET, TO CANNONGATE ROAD, AY, MALANDELA ROAD.	
12.2	2206LN22027Q1	0047570 - KWA-MASHU CAMP TO STANGER			
	ALONG MALANE		G THE N2, LI	R VIA VERULAM EFT INTO M41, ALONG THE M41, RIGHT INTO WICK STREET, LEFT ONG R102, PROCEED ALONG R102 TO STANGER DIRECT AND	
12.3	2206LN2206LN0	0047583 - KWA-MASHU CAMP TO C,B & D ROUTES			
	FROM KWAMASHU B RANK TO KWAMASHU TAXI RANK (UMSUNDUZI ROAD) INTO AMANZIMTOTI ROAD, UBUBANE ROAD, LEFT INTO ISIHLABELELO ROAD, LEFT INTO SIKHINDI ROAD, LEFT INTO GIYA ROAD, RIGHT INTO PHEPHELO ROAD, RIGHT INTO MOHINO ROAD, RIGHT INTO THABATHA ROAD, RIGHT INTO SIKHINDI ROAD BACK INTO ISIHLABELELO ROAD, VIA UMBANDO ROAD, INTO SIGWEGWE ROAD, INTO UMSUNDUZI ROAD TO KWAMASHU TAXI RANK (UMSUNDUZI RANK) AND BACK WITH THE SAME ROUTE TO C, B & D.				
12.4	2206LN2206LN00047585 - CROSSROADS TAXI RANK TO KWAMASHU STATION VIA C & D.				
	1. FROM CROSSROADS TAXI RANK TO C & D VIA MALANDELA ROAD, INTO UBUBANE ROAD, RIGHT INTO SIGWEGWE ROAD, LEFT INTO INGOME ROAD, RIGHT INTO AMANZIMTOTI ROAD, RIGHT INTO ISIPINGO ROAD AND RETURN BACK ALONG THE SAME ROUTE.				
	2. FROM CROSSROADS TAXI RANK TO KWAMASHU STATION VIA MALANDELA ROAD, RIGHT INTO NTOMBELA ROAD, RIGHT INTO ZULU ROAD, LEFT INTO LUTHULI ROAD, RIGHT INTO NDLONDLO ROAD, RIGHT INTO HLOBANI ROAD, LEFT INTO BHEJANE ROAD INTO KWAMASHU TAXI RANK (MALANDELA ROAD) AND RETURN ALONG THE SAME ROUTE BACK.				
12.5		0047586 - KWA-MASHU TO KWA-MASHU L AND M SECTIO			
	FROM KWAMASHU TAXI RANK VAIA MALANDELA ROAD, LEFT INTO BHEJANE ROAD, RIGHT INTO NYALA ROAD, LEFT INTO MPUKANE ROAD, RIGHT INTO NYALA ROAD, INTO BUNGEZI RIGHT INTO NTUZUMA ACCESS ROAD, RIGHT INTO M25, INTO BESTER TAXI RANK AND RETURN ALONG THE SAME ROUTE BACK.				
	FROM KWAMASHU TAXI RANK TO BESTER VIA MALANDELA ROAD, INTO BHEJANE ROAD, LEFT INTO SIBISI ROAD, RIGHT INTO NYALA ROAD, RIGHT INTO BUNGEZI ROAD, RIGHT INTO NTUZUMA ACCESS ROAD, TO BESTER RANK AND RETURN SAME ROUTE BACK.				
		HU TAXI RANK VIA MALANDELA ROAD, INTO BHEJANE R D, LEFT INTO INGCEBO DRIVE, LEFT INTO IMBONDWE R		NTO MPUNZI ROAD, RIGHT INTO NYALA ROAD, LEFT INTO NTO PHITHI ROAD, DIRECT RETURN.	
12.6	2206LN2206LN0	0047587 - KWA-MASHU TO K & J			
	INTO PHOTHWE	ROAD, LEFT INTO QOPHAMUTHI ROAD, LEFT INTO SAG D THE RANK.		AD, LEFT INTO MCAKA ROAD, RIGHT INTO MPANGELE ROAD, LEFT D, RIGHT INTO NKONJANE ROAD, LEFT INTO MALANDELA ROAD	
12.7		0047580 - KWA-MASHU CAMP TO POINT			
	FROM KWAMASHU TAXI RANK INTO MALANDELA ROAD, INTO M25 INTO NORTH COAST ROAD, INTO UMGENI ROAD, LEFT INTO ARGYLE ROAD, RIGHT INTO BRICKHILL ROAD, INTO POINT ROAD, DIRECT AND RETURN. OUTWARDS				
		DAD, RIGHT INTO BAYTERRACE ROAD, RIGHT INTO STAN AMASHU TAXI RANK.	IGER STRE	ET, INTO ARGYLE ROAD, INTO UMGENI ROAD, INTO MALANDELA	
12.8	2206LN2206RK0	0047567 - KWA-MASHU CAMP TO PINETOWN			
	FROM ALONG MALANDELA ROAD, LEFT INTO BHEJANE ROAD, ALONG BHEJANE ROAD, LEFT INTO SIBISI ROAD, RIGHT INTO NYALA ROAD, RIGHT INTO BHUNGEZI ROAD, RIGHT INTO NTUZUMA ACCESS, RIGHT INTO M25 ON-RAMP AND PROCEED TO BESTER'S TAXI RANK. * ALONG MALANDELA ROAD, LEFT INTO BHEJANE ROAD, RIGHT INTO ZULU ROAD, LEFT INTO NTOMBELA ROAD, LEFT INTO MALANDELA ROAD AND PROCEED TO CROSSROADS TAXI RANK.				
	INTO N2, RIGHT HILL STREET AN	TINTO M19, ALONG THE M19, INTO ST JOHN AVENUE, RIG ID PROCEED TO THE TAXI RANK.		O AND ALONG MALANDELA ROAD, INTO INANDA ROAD, RIGHT LD MAIN ROAD (M31), LEFT INTO CROMPTON ROAD, RIGHT INTO	
12.9		0047573 - KWA-MASHU CAMP TO PINETOWN			
	MALANDELA ROAD, INANDA ROAD, INANDA HIGHWAY, RIGHT INTO THE M19, ALONG M19, LEFT INTO SHEPSTONE ROAD, INTO BEVISS ROAD, RIGHT INTO OLD MAIN ROAD (M31), LEFT INTO CROMPTON STREET, RIGHT INTO HILL STREET AND PROCEED TO THE TAXI RANK IN HILL STREET.				

		transport	GAZETTE
235		Department:	
SA		Transport	LGKZNG41-2020-JAN
~		Province of KwaZulu-Natal	REGION: ALL
12.10	2206LN2206U200	0047576 - KWA-MASHU CAMP TO VERUL	AM
	INTO R102, ALON INTO R102, ALON	NG R102, RIGHT INTO WICKS STREET, L NG R102, RIGHT INTO NORTHERN DRIVI LEFT INTO BHUNGEZI ROAD, LEFT INTO	NTO HUNSLET ROAD, RIGTHT INTO ABERDARE DRIVE, LEFT INTO PHOENIX HIGHWAY, LEFT EFT INTO IRELAND STREET, RIGHT INTO MOSS STREET, RIGHT INTO WICKS STREET, LEFT E, RIGHT INTO PHOENIX HIGHWAY, RIGHT INTO INDUSTRIAL PARK ROAD, INTO NTUZUMA NYALA, RIGHT INTO BHEJANE ROAD AND PROCEED OT THE RANK ON MALANDELA ROAD AT
12.11	2206LS21004R00	0048153 - KWA-MASHU SECTIONS TO DU	RBAN
	2. FROM KWAMA	ASHU SECTIONS C, D& B, K & J & L & M T	O DURBAN.
	2.1. C, D & B.		
	ROAD INTO INAM	DA HIGHWAY, RIGHT INTO N2, INTO WI	SIPINGO ROAD, LEFT TO UMANZIMTOTI ROAD, LEFT INTO MALANDELA ROAD, INTO INANDA STERN FREEWAY (N3) ALONG WESTERN FREEWAY (N3), LEFT TO BEREA ROAD, OLD DUTCH INTO COMMERCIAL, LEFT INTO FIELD STREET TO SOLDIER'S WAY TAXI RANK.
	ALTERNATIVELY		
	FROM COMMER	CIAL ROAD, RIGHT GARDNER STREET,	RIGHT INTO PINE STREET INTO WESTERN FREEWAY.
	ALTERNATIVELY		
	MALANDELA RO	AD, M25, N2, INTO WESTERN FREEWAY	(N3).
	2.2 K & J		
	MKHIWANE ROA INTO N2 INTO W	D, RIGHT INTO NYALA ROAD, INTO UND ESTERN FREEWAY (N3) EAST BOUND, A	NTO PHOTHWE ROAD, RIGHT INTO MPANGELE ROAD, LEFT INTO MCAKA ROAD, LEFT INTO LONDLO ROAD,RIGHT INTO MALANDELA ROAD, INANDA ROAD, INTO INANDA HIGHWAY,RIGHT LONG TO WESTERN FREEWAY (N3) LEFT TO BEREA ROAD NORTH, INTO OLD DUTCH ROAD, OMMERCIAL,LEFT INTO FIELD STREET, TO SOLDIER'S WAY TAXI RANK.
	ALTERNATIVELY		
	FROM COMMER	CIAL ROAD, RIGHT INTO GARNER STRE	ET, AND RIGHT INTO PINE STREET TO WESTERN FREEWAY.
	ALTERNATIVELY		
	MALANDELA RO	AD, M25, N2 INTO WESTERN FREEWAY	(N3).
	2.3 L & M.		
	NTOMBELA ROA BOUND, ALONG	D, RIGHT INTO MALANDELA ROAD, INTO	O NDLONDLO ROAD, LEFT INTO LUTHULI ROAD, RIGHT INTO ZULU ROAD, LEFT INTO O INANDA ROAD, INTO INANDA HIGHWAY, RIGHT INTO N2 INTO WESTERN FREEWAY (N3) EAST BEREA ROAD NORTH, INTO OLD DUTCH ROAD, ALICE STREET, RIGHT INTO GREY STREET, SOLDIER'S WAY TAXI RANK.
	ALTERNATIVELY		
	FROM COMMER	CIAL ROAD, RIGHT INTO GARDNER STR	EET, RIGHT INTO PINE STREET TO WESTERN FREEWAY.
	ALTERNATIVELY	,	
	MALANDELA RO	AD, M25, N2, INTO WESTERN FREEWAY	(N3).
	ALTERNATIVELY		
	MLANGENI ROAI BOUND, ALONG	D, LEFT INTO NTOMBELA ROAD INTO IN	ALA INTO MBONDWE ROAD, RIGHT INTO SIBISI ROAD, INTO MKHWANAZI ROAD, LEFT INTO ANDA ROAD, INTO INANDA HIGHWAY, RIGHT INTO N2 INTO WESTERN FREEWAY (N3) EAST BEREA ROAD NORTH, INTO OLD DUTCH ROAD, ALICE STREET, RIGHT INTO GREY STREET, SOLDIER'S WAY TAXI RANK.
	ALTERNATIVELY	,	
	FROM COMMER	CIAL ROAD, RIGHT INTO GARDNER STR	EET, RIGHT INTO PINE STREET TO WESTERN FREEWAY.

		transport	
235		transport	GAZETTE
24		Department: Transport	LGKZNG41-2020-JAN
		Province of KwaZulu-Natal	REGION: ALL
12.12	2206UB21004R0	00048164 - FROM KWAMASHU SECTIONS C.D.&	B.K & J AND L & M TO DURBAN
	2.1 C, D & B:		
	UBUBANE ROAD), RIGHT INTO ISIGWEGWE ROAD, INTO ISIPIN	GO ROAD, LEFT INTO AMANZIMTOTI ROAD, LEFT INTO MALANDELA ROAD, INTO INANDA
			IN FREEWAY (N3) ALONG WESTERN FREEWAY (N3), LEFT TO BEREA ROAD NORTH, OLD TINTO COMMERCIAL, LEFT INTO FIELD TO SOLDIER'S WAY TAXI RANK.
	ALTERNATIVEL	Υ.	
	FROM COMMER	CIAL ROAD, RIGHT GARDNER STREET, RIGHT	INTO PINE STREET INTO WESTERN FREEWAY.
	ALTERNATIVEL	Υ.	
	MALANDELA RC	DAD, M25, N2, INTO WESTERN FREEWAY (N3).	
	2.2 K & J		
	MKHIWANE ROA RIGHT INTO N2	AD, RIGHT INTO NYALA ROAD, INTO UNDLONDI INTO WESTERN FREEWAY (N3) EAST BOUND,	HOTHWE ROAD, RIGHT INTO MPANGELE ROAD, LEFT INTO MCAKA ROAD, LEFT INTO LO ROAD, RIGHT INTO MALANDELA ROAD, INANDA ROAD, INTO INDANDA HIGHWAY, ALONG TO WESTERN FREEWAY (N3), LEFT TO BEREA ROAD NORTH,INTO OLD DUTCH COMMERCIAL, LEFT INTO FIELD, TO SOLDIER'S WAY TAXI RANK.
	ALTERNATIVEL	Y	
			IGHT INTO PINE STREET TO WESTERN FREEWAY.
	ALTERNATIVEL		
		DAD, M25, N2, INTO WESTERN FREEWAY (N3).	
	2.3. L & M:		
	MALANDELA RC FREEWAY (N3),	DAD, INTO INANDA ROAD, INTO INANDA HIGHW	HULI ROAD, RIGHT INTO ZULU ROAD, LEFT INTO NTOMBELA ROAD, RIGHT INTO AY, RIGHT INTO N2 WESTERN FREEWAY (N3) EAST BOUND, ALONG TO WESTERN D, ALICE STREET, RIGHT INTO GREY STREET, LEFT INTO COMMERCIAL, LEFT INTO
	ALTERNATIVEL	Υ.	
	FROM COMMER	CIAL ROAD, RIGHT INTO GARDNER STREET, F	IGHT INTO PINE STREET TO WESTERN FREEWAY.
	ALTERNATIVEL	Y.	
	MALANDELA RC	DAD, M25, N2, INTO WESTERN FREEWAY (N3).	
	ALTERNATIVEL	Υ.	
	MAKHATHINI RO WESTERN FREE	DAD, LEFT INTO MLANGENI ROAD, LEFT INTO N EWAY (N3) EAST BOUND, ALONG TO WESTERN	NTO MBONDWE ROAD, RIGHT INTO SIBISI ROAD, INTO MKHWANAZI ROAD, LEFT INTO ITOMBELA ROAD INTO INANDA ROAD, INTOINANDA HIGHWAY, RIGHT INTO N2 INTO FREEWAY (N3), LEFT TO BEREA ROAD NORTH, INTO OLD DUTCH ROAD, ALICE STREET, TO FIELD STREET, TO SOLDIER'S WAY TAXI RANK.
	ALTERNATIVEL	Υ.	
	FROM COMMER	CIAL ROAD, RIGHT INTO GARDNER STREET, F	IGHT INTO PINE STREET TO WESTERN FREEWAY.
	ALTERNATIVEL	Y.	
40.40		DAD, M25, N2 INTO WESTERN FREEWAY (N3).	
12.13	FROM KWA-MAS ALONG THE WE) INANDA ROAD, INTO INANDA HIGHWAY, RIGHT INTO N2, INTO WESTERN FREEWAY (N3) D NORTH, INTO OLD DUTCH ROAD, ALICE STREET, RIGHT INTO GREY STREET, LEFT
	FROM COMMER	CIAL ROAD, TURN RIGHT INTO GARDNER STR	EET, RIGHT INTO PINE STREET TO WESTERN FREEWAY.
		'S WAY TAXI RANK, TO FIELD STREET, LEFT IN AD OFF-RAMP, INANDA HIGHWAY, MALANDELA	NTO LEOPOLD STREET, TO CANNONGATE ROAD, INTO WESTERN FREEWAY (N3), INTO ROAD.
12.14	2206UW2206M1	00048173 - KWA-MASHU TO POINT	
		M KWA-MASHU TAXI RANK INTO MALANDELA R ITO BRICKHILL ROAD, INTO POINT ROAD, DIRE	OAD, INTO M25 INTO NORTH COAST ROAD, INTO UMGENI ROAD, LEFT INTO ARGYLE CT AND RETURN.
12.15	M25, LEFT INTO	ROM POINT ROAD, RIGHT INTO BAY TERRACE F MALANDELA ROAD, INTO KWA-MASHU TAXI R 00048168 - KWA-MASHU TO PINETOWN	ROAD, RIGHT INTO STANGER STREET, INTO ARGYLE ROAD, INTO UMGENI ROAD, INTO ANK.
	3 A. FROM APPE MALANDELA RC	ROVED TAXI RANK IN KWA-MASHU TO APPROV DAD, LEFT INTO BHEJANE ROAD, ALONG BHEJA	YED TAXI RANK IN PINETOWN VIA BESTER, CROSSROADS DIRECT AND RETURN.ALONG ANE ROAD, LEFT INTO SIBISI ROAD, RIGHT INTO NYALA ROAD, RIGHT INTO BHUNGEZI AMP AND PROCEED TO BESTER'S TAXI RANK.
	ALONG MALANE	·	INTO ZULU ROAD, LEFT INTO NTOMBELA ROAD, LEFT INTO MALANDELA ROAD AND
	FROM THE RAN INTO THE N2, R	IK AT KWA-MASHU STATION ALONG ANY OF TH	IE ROUTES ABOVE INTO AND ALONG MALANDELA ROAD, INTO INANDA ROAD, RIGHT N AVENUE, RIGHT INTO OLD MAIN ROAD (M31), LEFT INTO CROMPTON ROAD, RIGHT

	Sector F	Cransport Department: Transport Province of KwaZulu-Natal		GAZETTE LGKZNG41-2020-JAN REGION: ALL
12.16	2206UW2206RK000	48170 - KWA-MASHU TO PINETOWN		
	MALANDELA ROAD	, INANDA ROAD, INANDA HIGHWAY, RIG AD (M31),LEFT INTO CROMPTON STRE	GHT INTO THE M19, ALONG M19,LEFT INTO ET, RIGHT INTO HILL STREET AND PROCEE	SHEPSTONE ROAD, INTO BEVISS ROAD, RIGHT ED TO THE TAXI RANK IN HILL STREET.
12.17	2206UW2206U2000	48172 - KWA-MASHU TO VERULAM		
	R102, ALONG R102 R102, ALONG R102	, RIGHT INTO WICKS STREET, LEFT INT , RIGHT INTO NORTHERN DRIVE, RIGHT	O IRELAND STREET, RIGHT INTO MOSS ST INTO PHOENIX HIGHWAY, RIGHT INTO INE	/E, LEFT INTO PHOENIX HIGHWAY, LEFT INTO REET RIGHT INTO WICKS STREET, LEFT INTO DUSTRIAL PARK ROAD, INTO NTUZUMA ACCESS TO THE RANK ON MALANDELA ROAD AT KWA-
12.18	2206UW2206UD000	48176 - KWA-MASHU TOWNSHIP TO KW	/A-MASHU L & M	
	FROM KWA-MASHL	J TO CROSSROADS.		
			N ROAD, LEFT INTO BHEJANE ROAD, RIGHT D, LEFT INTO NTOMBELA ROAD INTO MALA	[·] INTO HLOBANE ROAD, LEFT INTO NDLONDLO NDELA ROAD (CROSSROAD TAXI RANK).
	10.2 FROM KWA-M	ASHU TO M SECTION (NHLUNGWANE).		
				NROAD LEFT INTO MPUKANE ROAD, RIGHT INTO NTO BESTER TAXI RANK AND RETURN ALONG THE
	10.3 FROM KWA-M	ASHU TO BESTER		
			LA ROAD, INTO BHEJANE ROAD, LEFT INTO D, TO BESTER RANK AND RETURN ALONG	SIBISI ROAD, RIGHT INTO NYALA ROAD, RIGHT THE SAME ROUTE.
	10.4 FROM KWA-M	ASHU TO L SECTION		
		RANK INTO MALANDELA ROAD, INTO BH IMBONDWE ROAD, LEFT INTO PHITHI RU		TO MBONDWE ROAD, RIGHT INTO INGCEBO
	10.5 FROM KWA-M	ASHU TAXI RANK TO N SECTION.		
			NTO BHEJANE ROAD, LEFT INTO NYALA RC TO UMATHINTA DRIVE, LEFT INTO IBOHLOI	DAD, INTO UNDIYAZANA DRIVE, LEFT INTO LOLO DRIVE, AND RETURN ALONG THE SAME
	10.6 KWA-MASHU T	TAXI RANK TO K & J.		
		DAD, LEFT INTO QOPHAMUTHI ROAD, LE		//CAKA ROAD, RIGHT INTO MPANGELE ROAD, LEFT (ONJANE ROAD LEFT INTO MALANDELA ROAD,
12.19	2206UW2206UJ0004	48174 - KWA-MASHU TO KWA-MASHU B	D	
	ROAD, LEFT INTO S PHEPHELO ROAD,	SIKHINDI ROAD, LEFT INTO GIYA ROAD, RIGHT INTO MQHINO ROAD, RIGHT INT NTO SIGWEGWE ROAD, INTO UMSUND	RIGHT INTO O THABATHA ROAD, RIGHT INTO SIKHINDI	AD, UBUBANE ROAD, LEFT INTO ISIHLABELELO ROAD AND BACK TO ISIHLABELELO ROAD, VIA SUNDUZI RANK) AND BACK WITH THE SAME
12.20	2206UW2206UW000	048169 - KWA-MASHU TO STANGER		
	ALONG MALANDEL	A ROAD, RIGHT INTO M25, LEFT INTO T		ONG THE M41 RIGHT INTO WICK STREET, LEFT SEED ALONG R102 TO STANGER DIRECT AND
12.21	2206UW2206UW000	048175 - CROSSROADS TO KWA-MASHL	J	
			A ROAD, INTO UBUBANE ROAD, RIGHT INTO OAD AND RETURN BACK ALONG THE SAME	O SIGWEGWE ROAD, LEFT INTO INGOME ROAD, E ROUTE.
	LUTHULI ROAD, RIG			MBELA ROAD, RIGHT INTO ZULU ROAD, LEFT INTO DAD INTO KWA-MASHU TAXI RANK (MALANDELA
12.22	1. PASSENGERS M 2. ENTRY OR RANK BE SUPPLIED TO T	KING ON PRIVATE PROPERTY IS NOT PE HE BOARD.	ERMITED WITHOUT THE WRITTEN PERMISS	XI STOPS, WHICH SHALL EXCLUDE BUS STOPS. SION OF THE LANDLORD, A COPY OF WHICH MUST JTE AS CONTEMPLATED BY SECTION 88(2)(B)OF
	ACT 22 OF 2000, TH BE SUPPLIED TO T	HE PICKING UP OR SETTING DOWN OF I HE BOARD.	PASSENGERS ON SUCH ROUTE IS NOT PEI	RMITTED. A COPY OF SUCH AGREEMENT MUST
	RANK. EXCESS VE	HICLES MUST HOLD ELSEWHERE.		
	AND CITIES AND IN 6. THE ALLOCATION GOOD FAITH AND CONFLICT DUE TO ERRORS. IN SUCH	I PARTICULAR INTER-PROVINCIAL DEST N OF ANY ROUTE OR PORTION OF A RC THAT SUCH ROUTE WILL BE INVALID SH IT HAVING BEEN APPROVED BASED O' INSTANCE THE OPERATING LICENCE M	FINATIONS. DUTE IS SUBJECT TO THE CONDITION THAT HOULD IT TRANSPIRE THAT THE ROUTE OR	
L	L			



transport Department: Transport Province of KwaZulu-Natal

GAZETTE LGKZNG41-2020-JAN

REGION: ALL

12.23 22085P2206LS00168170 - FROM KWAMASHU HOSTEL TAXI RANK, TURN LEFT INTO MUSA ROAD AND THEN RIGHT INTO MALANDELA ROAD AND THEN RIGHT AND PROCEED ALONG HAYFIELDS ROAD WHICH LEADS TO THE RESIDENTIAL AREA TO PICK UP POINTS IN MOUNT ROYAL AND AT MOUNT ROYAL SET DOWN AND PICK UP UP PASSENGERS AND DRIVE BACK ALONG HAYFIELDS ROAD AND TURN LEFT TO MALANDELA ROAD AND JOIN ON RAMP ONWARDS M25 AND DRIVE ALONG SAME ROUTE AT N2 FREEWAY BRIDGE TAKE RIGHT TURN AND JOIN N2 SOUTH. AT EB CLOETE JUCTION, TURN LEFT AND JOIN N3 FREEWAY EASTWARDS, PASS TOLLGATE AND TURN LEFT INTO RANK NO 253 ALONG WARWICK AVENUE RESERVE ROUTE DRIVE ALONG THE SAME ROUTE AS MENTIONED IN ROUTE NO.1 ABOVE.NB: IN ROUTE NO.4 ABOVE THERE ARE PICK UP POINTS AND DROP OFFS ALONG THE WAY EXCEPT ON N2 AND N3 FREEWAYS ONLY.

Sec. 1	transport Department: Transport Province of KwaZulu-Natal		GAZETTE LGKZNG41-2020-JAN REGION: ALL
1)	Application Number: APP0120911	2)	Gazette Number: LGKZNG41-2020-JAN
3)	Applicant: T PHOSWA ID NO. 5510175312084 Association: NOT AVAILABLE	4)	Applicant Address: PO BOX100 UMZIMKHULU 3297
5)	Existing Licence Holder: NOT APPLICABLE ID NO. NOT APPLICABLE	6)	Existing Licence Holder Address: NOT APPLICABLE
7)	Type of application: NEW OPERATING LICENCE	8)	Operating Licence Number: NOTAVAILABLE
9)	Vehicle Type: BUS	10)	1 X 65 (SEATED) + 0 (STANDING)
11)	Region: UMGUNGUNDLOVU		
12.1	KZPRERC2815111 - VARIOUS BUS ROUTES FROM RIVERSIDE TO RIVERSIDE CLINIC TURN LEFT INTO P602 TO FARE500 MZINTLAI NOZINGILI STRAIGHT TO MATSHITSHI THEREAFTER INTER D240 STRAIGHT TO MOUNTAIN DOVUZA LEFT MANKOFU STRAIGHT T	NGA LEFT TO NYAN 05 MALENGE LEFT T	O EVUKA STRAIGHT TO LOURDES MISSION LEFT EMOUS

		transport Department: Transport Province of KwaZulu-Natal		GAZETTE LGKZNG41-2020-JAN REGION: ALL
1)	Application Nun	nber: APP0120922	2)	Gazette Number: LGKZNG41-2020-JAN
3)	Applicant: CM Z ID NO. 81022854 Association: GA		4)	Applicant Address: LOT 860 GAMALAKHE T/SHIP GAMALAKHE 4249
5)	Existing Licence ID NO. 71013053	e Holder: WB MDABE 351081	6)	Existing Licence Holder Address: P.O BOX 2320 PORT SHEPSTONE KWAZULU-NATAL KWA-ZULU NATAL 4240
7)	Type of applicat	tion: DECEASED TRANSFER AND NEW OPERATING	8)	Operating Licence Number: LKNKZN0126551
9) 11)	Vehicle Type: M Region: UGU-O		10)	1 X 15 (SEATED) + 0 (STANDING)
12.1	2206EX2206EZ0	0055111 - GAMALAKHE TO MARGATE.		
	TURN LEFT ONT PASS SEASLOP MARINE DRIVE, SHEPSTONE ST ONTO MBANGO RIGHT ONTO R1	O LOUIS BOTHA AVENUE, TURN RIGHT INTO BOBBY LOCK, ES, PROCEED TO WARTSKI DRIVE, THROUGH ERASMUS RO TURN RIGHT ONTO R102, TURN LEFT ONTO BAZLEY STREE REET AND BACK, TURN LEFT ONTO RYDER STREET, TURN I VALLEY ROAD AND BACK TO ALBERSVILLE ROAD, TURN LE 02 AND BACK, TURN LEFT ONTO MAIN HARDING ROAD OR F	turn, f ad, tuf t, turn right c ft ont	ONTO ESCOMBE STREET, TURN LEFT ONTO REYNOLD, TURN LEFT O UMZIMKHULU SUGAR MILL ROAD PROCEED TO MARBURG, TURN
	STOPPING POIN	ITS.		
	UP AND DROPPI HOSPITAL MARG STATION, VILLA EZINYONINI, IVU SERVICE STATIO PAY, PORT SHE SHEPSTONE HIG SHEPSTONE PR	ING OFF PASSENGERS IN THE FOLLOWING AREA: MARGATE SATE SPORT SCHOOL, MARGATE PRE-PRIMARY SCHOOL, M GE OF HAPPINESS, CHECKERS, PICK N PAY, SHOPRITE CHE INGU, IKOMITI ST MICHAEL'S SURF BAY, SHELLY BEACH, MY DN, PORT SHEPSTONE / ESAVIDI TECHNICAL COLLEGE, OGI PSTONE PROVINCIAL HOSPITAL, PORT SHEPSTONE POST GH SCHOOL, PORT SHEPSTONE JUNIOR PRIMARY SCHOOL, IMARY SCHOOL, PORT SHEPSTONE SECONDARY SCHOOL, OL, R.A ENGAR PRIMARY SCHOOL, MERLEWOOD SECONDA	E EXTEN IARGAT ECKERS OLA BE WINI RE DFFICE, PORT S JAIHINE	ACH TERMINUS, OLD MAC DONALD, DRIVE-IN, DAWN VIEW, NASH GIONAL OFFICE, OSLO BEACH, ZEBRA/MBANGO VALLEY, PICK 'N
12.2	2206EX22067A00	0055114 - GAMALAKHE TO PORT SHEPSTONE VIA SHELLY B	EACH R	OUTE DESRIPTION:
	PROCEED TO RE SHEPSTONE ST LEFT ONTO MBA ROAD,TURN RIG	620, TURN RIGHT ONTO R012, TURN LEFT ONTO BAZLEY ST REET AND BACK, TURN LEFT ONTO RYDER STREET, TURN I NNGO VALLEY AND BACK, TURN LEFT ONTO ALBERVILLE RC IHT ONTO N2 AND BACK TO R102, TURN LEFT ONTO MAIN H	REET, T LEFT ON DAD, TUI ARDING	USING KNOX GORE ROAD, TURN LEFT ONTO MARINE DRIVE, URN RIGHT ONTO REYNOLD STREET, TURN LEFT ONTO DENNIS ITO BAZLEY STREET, TURN LEFT ONTO REYNOLD STREET, TURN RN LEFT ONTO UMZIMKHULU SUGAR MILL ROAD /OLD DURBAN 5 THROUGH ESCOMBE STREET, TURN RIGHT ONTO REYNOLD ONTO R620 BACK TO GAMALAKHE USING THE ROUTE MENTIONED
	STOPPING POIN	NTS.		
	PASSENGERS IN DRIVE IN NASH PROVINCIAL HO SHEPSTONE JU PRIMARY, PORT	N THE FOLLOWING AREA:- ST MICHAELS, SURF BAY, MYOLA SERVICE STATION, ESAVIDI TECHNICAL COLLEGE, ZEBRA-N ISPITAL, PORT SHEPSTONE POST OFFICE SHOPRITE CHECH NIOR PRIMARY, PORT SHEPSTONE SENIOR PRIMARY, SUID SHEPSTONE SECONDARY SCHOOL, JAI HINDU PRIMARY, F	, BEAXH IBANGC KERS, O -NATAL R.A. ENG	KWAXABA AND THEMBELIHLE PICKING AND DROPPING OFF H TERMINUS, DAWN VIEW, OLD MAC DONALD, SHELLY BEACH, D VALLEY, OGWINI REGIONAL OFFICE, PICKS PAY, PORT SHEPSTONE K.K. FURNITURE STORE, PORT SHEPSTONE HIGH SCHOOL, PORT HOERSKOOL, SUID-NATAL PRIMERE SKOOL, PORT SHEPSTONE AR PRIMARY, MARBURG PRIMARY, MERLEWOOD PRIMARY, MERLEWOOD PRE-PRIMARY SCHOOL. DECISION: APPROVED.
12.3	2206EX22067A00	0056412 - GAMALAKHE TO PORT SHEPSTONE ROUTE DESC	RIPTION	l:
	ROAD TO ESCO RIGHT ONTO N2 ROAD, PROCEE LOCK ROAD, TU ROAD OR FROM BUSHVALE ROA AREAS:- GAMAL MBANGO VALLE HOSPITAL, PICK MYOLA, SURF B GARAGE, SPAR CHECKERS, MAI MARGATE PRE-1	MBE STREET, TURN RIGHT ONTO AIKEN STREET, TURN LEF /R102, TURN LEFT ONTO R620, TURN LEFT ONTO MARINE D D ONTO WARTSKI DRIVE, PROCEED TO ROOSEVELDT ROAL RN ONTO LOUIS BOTH AVENUE, TURN LEFT ONTO LINKS R0 I BOBBY LOCK ROAD TURN RIGHT TO LINKS R0AD, TURN LE D TO GAMALAKHE OR BACK TO PORT SHEPSTONE. STOPPI AKHE TOWNSHIP, INKULU, QINABOUT, ESIGEDLENI, KWAXA Y, OGWINI REGIONAL OFFICE, NASH SERVICE STATION, PO 'N PAY, PORT SHEPSTONE POST OFFICE, O.K. FURNITURE, AY, ST MICHAEL'S SHELLY BEACH, ESKOM, IVUNGU, IKOMIT SUPERMARKET, MANABA, ENKONGWENI, MARGATE TOWN,	T ONTC RIVE, TI D, TURN DAD, PR FT TO NG POII BA, EM RT SHE SHOPF I EZINY CHECK ESS, MA	ROAD, TURN RIGHT ONTO R102, TURN LEFT ONTO MAIN HARDING > REYNOLD STREET, TURN LEFT ONTO BAZLEY STREET, TURN URN LEFT TO MARGATE TOWN, TURN RIGHT ONTO ERASMUS LEFT ONTO TEDDER ROAD AND BACK, TURN LEFT ONTO BOBBY SOCEED TO BOBBY LOCK ROAD, AND TURN RIGHT ONTO BUSHVALE TEDDER ROAD, PROCEED TO ALEXANDER ROAD, TURN LEFT ONTO NTS: PICK UP AND DROP OF PASSENGERS FROM THE FOLLOWING QOLOMBENI, MARBURG, PORT SHEPSTONE TOWN, ZEBRA / PSTONE / ESAVIDI TECHNICAL COLLEGE, PORT SHEPSTONE RITE CHECKERS, OLD MAC DONALD, DAWN VIEW, BEACH TERMINUS ONINI, MANABA FEDERATED TIMBERS, BP GARAGE, ENGINE (ERS, SHOPRITE TOWN, CHECKERS, SHOPRITE CHECKERS, RGATE SPORTS SCHOOL, MARGATE PROVINCIAL HOSPITAL, ACADEMY, KWAGXAGXA, EZINSIMBINI/ LUSTRE PLATING,

		transport Department: Transport Province of KwaZulu-Natal	GAZETTE LGKZNG41-2020-JAN REGION: ALL
12.4	FROM GAMALAH HARDING ROAD MBANGO VALLE SHEPSTONE ST ONTO R102, TUI STOPPING POIN QINABOUT, ESIC AREA:- IZOTSHA SECONDARY, M SHEPSTONE PR HOERSKOOL.PI	/ N2 AND BACK, TURN LEFT ONTO UMŻIMKI Y ROAD AND BACK, TURN RIGHT ONTO ALI REET, PROCEED TO MARINE DRIVE AND B RN LEFT ONTO R102, TURN LEFT ONTO AIK ITS: GAMALAKHE - MARGATE TAXI OWNERS SEDLENI, EMQOLOMBENIAND THEMBALIHL N, EMNQAMULEZWENI, SKOGHEIM, MARBUF ELERWOOD SECONDARY, MERLEYWOOD F IMARY, JAI HINDU PRIMARY, PORT SHEPST	RN LEFT ONTO IZOTSHA/ BUSHVALE ROAD, PROCEED TO MARBURG, TURN LEFT ONTO HULU SUGAR MILL ROAD, TURN RIGHT ONTO ALBERSVILLE ROAD, TURN RIGHT ONTO BERSVILLE ROAD, PROCEED ONTO REYNOLD STREET, TURN RIGHT ONTO DENNIS PORT ACK, TURN RIGHT ONTO REYNOLD STREET, TURN LEFT ONTO BAZLEY STREET, TURN LEFT EN STREET AND TURN LEFT ONTO ESCOMBE STREET AND BACK TO GAMALAKHE. S ASSOCIATION'S TAXIS TRANSPORT PASSENGERS FROM GAMALAKHE TOWNSHIP, IMKULU E FULL OF PASSENGERS PICKING AND DROPPING OF PASSENGERS IN THE FOLLOWING GC BATES AND PORT SHEPSTONE TOWN, PICK AND DROP OFF LEARNERS AT MARBURG PRIMARY, MERLEWOOD PRE-PRIMARY, MARBURG PRIMARY, R.A ENGAR PRIMARY, PORT TONE SECONDARY, PORT SHEPSTONE JUNIOR AND SENIOR PRIMARY, SUID-NATAL 'ORT SHEPSTONE HIGH SCHOOL, PICK 'N PAY, PORT SHEPSTONE POST OFFICE, O.K.
12.5	FROM GAMALAH ESKOM, SHELLY WARSTKI DRIVE LOCK AND BACH ASSOCIATION'S QIMAABOUT, ES HAPPINESS, MA	(HE TOWNSHIP OUR TAXIS PROCEED ONT("DEACH AND BACK STILL USING MARINE D ONTO ROOSEVELDT STREET PICKING UP (, USING THE SAME ROUTE AS MENTIONEE TAXIS PICK UP AND DROP OFF PASSENGE IGEDLENI, KWAXABA, ST MICHAELS, SHELL RGATE PRIVATE HOSPITAL, MARGATE SPO U, LUSTRE PLATING OR VIA ZOTSHA USING	'UNGU/ST MICHAEL/SHELLY BEACH/IZOTSHA ROUTE DESCRIPTION: D LAMALIA STRAIGHT TO ST MICHAEL'S, TURN LEFT ONTO MARINE DRIVE, PAST SURF BAY, RIVE, TURN LEFT INTO MARGATE TOWN, TURN RIGHT ONTO ERASMUS ROAD, PROCEED TC AND DROPPING OF PASSENGERS, PROCEED ONTO TEDDER STREET, ACROSS BOBBY - ABOVE BACK TO GAMALAKHE TOWNSHIP.STOPPING POINTS: MARGATE - GAMALKHE RS FROM GAMALAKHE TOWNSHIP.INKULU, THEMBALIHLE, EMOOLOMBENI, ENSAMUWINI, Y BEACH, IVUNGU EZINYONINI, MANABA, ENKONGWENI, MARGATEIN TOWN, VILLAGE OF DRT SCHOOL, MARGATE PRE-PRIMARY, MARGATE PRIMARY, SOUTH COAST ACADEMY, 5 BUSHYVALE ROAD ZOTSHA, TURN RIGHT ONTO R39, IE SHELLY BEACH, JOIN MARINE
12.6	2206EX22067A01 MARGATE - GAN USING MARINE ROAD, TURN RIG TO ROOSEVELD BAZLEY STREE BACK TO RYDEF BACK TO RYDEF BACK TO RYDEF BACK TO RYDEF BACK TO RYDEF BACK TO RYDEF ROUTE AS MEN FROM THE FOLI MARGATE SPOF EZIMSIMBINI, /LI MICHAEL'S, SUF SHEPSTONE/ES HIGH SCHOOL, 1 HOER SKOOL, P MERLERWOOD	0056418 - GAMALAKHE VIA MARGATE TO PC MALAKHE TAXI OWNERS ASSOCIATION TAX DRIVE, TURN RIGHT ONTO ERAMUS ROAD, 3HT ONTO TEDDER STREET, PROCEED TO IT STREET, WARSTKI DRIVE, TURN LEFT ON 7, TURN RIGHT ONTO CONNER STREET, TU 8 STREET, TURN RIGHT ONTO ESCOMBE S' NUO VALLEY ROAD AND BACK, TURN LEFT AND BACK. TURN LEFT ONTO MAIN HARDI TIONED ABOVE. STOPPING POINTS: OUR TI JOWING AREAS: CHECKERS, PRIDE AND PF RTS SCHOOL, MARGATE PRE - PRIMARY, VI JSTRE PLATINU, KWAMALANDELA, KWAGX, Y BAY, ESKOM, SHELLY BEACH, MYOLA, BI YIDI TECHNICAL COLLEGE, DUWINI REGIOT PORT SHEPSTONE PROVINCIAL HOSPITAL, ORT SHEPSTONE SENIOR PRIMARY, PORT	DRT SHEPSTONE ROUTE DESCRIPTION IS FROM THEIR PICK UP POINT IN MARGATE TOWN PICK UP PASSENGERS FROM MARGATE PROCEED TO WARSTKI DRIVE, ROOSEVELDT STREET, TURN RIGHT ONTO ALEXANDER LOUIS BOTHA AVENUE, LINKS ROAD, BOBBY LOCK AND BACK TO PETER ROAD, PROCEED ITO R620, PROCEED TO MARINE DRIVE, TURN RIGHT ONTO R102, TURN LEFT ONTO RN LEFT ONTO REYNOLD STREET, TURN LEFT ONTO DENNIS SHEPSTONE STREET, AND TREET, TURN LEFT ONTO ROBINSON STREET, TURN LEFT ONTO REYNOLD STREET, TURN I GNTO ALBERSVILLE ROAD, TURN LEFT ONTO UMZIMKHULU/OLD DURBAN ROAD, TURN NG ROAD, PROCEED TO ESCOMBE STREET, RETURN TO MARGATE USING THE SAME AXIS FROM OUR PICK UP POINTS IN MARGATE PICK UP AND DROP OFF PASSENGERS RIDE, MARGATE TOWN, MARGATE POLICE STATION, PICK 'N PAY, SHOPRITE CHECKERS, ILLAGE OF HAPPINESS, MARGATE PRIVATE HOSPITAL, EXTENSION 387, MARGATE AIRPORT AGXA, SOUTH COAST ACADEMY, ENKONGWENI, MANABA, EZINYOWINI, KOMITI, ST FACH TERMINUS, DRIVE INN, DAWN VIEWOLD MAC DONALD, NASH SERVICE STATION, PORT VAL OFFICE, OSLO BEACH, /ZEBRAY UMBALGO VALLEY, PICK N'PAY, PORT SHEPSTONE PORT SHEPSTONE JUNIOR PRIMARY, PORT SHEPSTONE SENIOR PRIMARY, SUID NATAL SHEPSTONE PRIMARY, PORT SHEPSTONE SECONDARY, AND BACK TO MARGATE USING THE

	bepartment: Transport Province of KwaZulu	Natal	GAZETTE LGKZNG41-2020-JAN REGION: ALL			
1)	Application Number: APP0120953	2)	Gazette Number: LGKZNG41-2020-JAN			
3)	Applicant: TB THABETHE ID NO. 5308140680085 Association: MAFUNZE MPUMUZA INADI IN	4)	Applicant Address: MAFUNZE LOCATION MAHAKELENI ELANDSKOP PIETERMARITZBURG KWA-ZULU NATAL 3226			
5)	Existing Licence Holder: NOT APPLICABLE ID NO. NOT APPLICABLE	6)	Existing Licence Holder Address: NOT APPLICABLE			
7)	Type of application: NEW OPERATING LICE	NCE 8)	Operating Licence Number: NOTAVAILABLE			
9)	Vehicle Type: MINIBUS	10)	1 X 15 (SEATED) + 0 (STANDING)			
11)	Region: UMGUNGUNDLOVU					
12.1	22068T22068T00053555 - 1. MAFUNZE TO PIETE	RMARITZBURG				
	INBOUND. FROM: MAFUNZE ROUTE VIA D1123, D1124, MR	7, EDENDALE, LONGMARKET, RETI	EF, BERG TO BERG STREET RANK NO. 5 – BELOW EAST (KPC0028).			
	OUTBOUND. FROM BERG STREET RANK NO. 5 - BELOW EAS ROUTE VIA BERG, EAST, PIETERMARITZ, PINE,		123 TO MAFUNZE – D1123(KPV0036).			
12.2	22068T22068T00053556 - 2. GIBSON GATE TO P	TERMARITZBURG				
	INBOUND FROM: GIBSON GATE TERMINUS – SE ROUTE: VIA UNNAMED ROAD, D1124, MR7, EDE TO BERG STREET RANK NO.5 – BELOW EAST (I	NDALE, LONGMARKET, RETIEF, BEF	2G			
	OUTBOUND FROM: BERG STREET RANK, NO. 5 ROUTE VIA BERG, EAST, PIETERMARITZ, PINE, TO GIBSON GATE TERMINUS – SEVONTEIN PRI	KEATE, EDENDALE, MR 7, D1124, UI	NAMED ROAD			
12.3	22068T22068T00053557 - 3. ZONDI STORE TO P	ETERMARITZBURG .				
	INBOUND FROM: MAFAKATHINI – ZONDI STORE ROUTE VIA D1122, MR7, EDENDALE, LONGMAR	KET, RETIEF, BÈRG TO BÉRG STREI	ET RANK NO.5 – BELOW EAST (KPC0028).			
	OUTBOUND FROM:BERG STREET RANK NO.5 B ROUTE VIA BERG, EAST, PIETERMARITZ, PINE		MAFAKATHINI – ZONDI STORE – D1122/P402 (KPV0012).			
12.4	22068T22068T00053558 - 4. MASWAZINI TO PIET	ERMARITZBURG				
	INBOUND FROM: MASWAZINI TERMINUS – D11 ROUTE VIA D1139, P402, MR7, EDENDALE, LON	GMARKET, RETIEF, BERG TO BERG	STREET RANK NO.5 – BELOW EAST (KPC0028).			
	OUTBOUND FROM: BERG STREET RANK NO.5 BELOW EAST (KPC0028) "ROUTE VIA BERG, EAST, PIETERMARITZ, PINE, KEATE, EDENDALE, MR7, D1139 TO MASWAZINI TERMINUS – D1139 (KPV0084).					
12.5	22068T22068T00053559 - MAGWAGWA TO PIETE	ERMARITZBURG				
		SMÄRKET, RETIEF, BERG TO EAST S	TREET CLINIC RANK – EAST OF BOOM (KPC0084).			
	OUTBOUND: FROM EAST STREET CLINIC RANK ROUTE: VIA EAST, BOOM, PINE, KEATE, EDEND		VA TERMINUS – P390 (KPV0016).			
12.6	22068T22068T00053560 - TAFULENI TO PIETER	IARITZBURG				
	INBOUND: FROM TAFULENI TERMINUS – D1128 ROUTE VIA D1128, MR7, EDENDALE, LONGMAR	8 (KPV0062) KET, RETIEF, BERG, EAST TO EAST	STREET CLINIC RANK – EAST OF BOOM (KPC0084).			
	OUTBOUND:FROM EAST STREET CLINIC RANK ROUTE VIA EAST, BOOM, PINE, KEATE, EDEND		1INUS – D1128 (KPV0062).			
12.7	22068T22068T00053561 - DINDI TO PIETERMARI	TZBURG				
	INBOUND: FROM DINDI TERMINUS – D1126 (KPV0068) TO EAST STREET CLINIC RANK – EAST OFF BOOM (KPC0084). ROUTE: D1126, MR7, MOSES MABHIDA (EDENDALE), LANGALIBALELE (LONGMARKET), RETIEF, HOOSEN HAFFEJEE (BERG), MASUKWANA (EAST).					
	OUTBOUND: FROM EAST STREET CLINIC RANK ROUTE: MASUKWANA (EAST), BOON, PINE, MO					
	ALTERNATIVE ROUTINGS					
	NONE					
	RESTRICTION					
	NONE					
	SPECIAL CONDITIONS					
	NONE					
	DISPUTES AGAINST MAFUNZE, MPUMUZA, INAI	DI, INCWADI TAXI ASSOCIATION				
	NONE.					

		transport Department: Transport	GAZETTE LGKZNG41-2020-JAN
~	Surger State	Province of KwaZulu-Natal	REGION: ALL
12.8	22068T22068T00	0053563 - ELANDSKOP TO PIETERMARIT	ZBURG
			RMINUS MR7/ D1123 (KPV0023) TO BERG STREET RANK – BELOW EAST (KPC0028). NGALIBALELE (LONGMARKET), RETIEF, HOOSEN HAFFEJEE (BERG).
		N HAFFEJEE (BERG), MASUKWANA (EA	EAST (KPC0028) TO ELANDSKOP – ZONDI STORE TAXI TERMINUS MR &/D1122(KPV0023). ST), BOOM, PIETERMARITZ, PINE, MOSES MABHIDA (EDENDALE), MR7, D1122.
	RESTRICTION. NONE. SPECIAL CONDI NONE DISPUTES AGAI	ITIONS INST MAFUNZE, MPUMUZA, INADI, INCW	
12.9		0053564 - 9. DEEPDALE TO PIETERMAR	
	INBOUND FRO	M: DEEPDALE TO BERG STREET RANK	NO9.5 – BELOW EAST (KPC0028).
	ROUTE: P124, M	IR7, MOSES MABHIDA (EDENDALE), LAN	GALIBALELE (LONGMARKET), RETIEF, HOOSEN HAFFEJEE (BERG).
	OUTBOUND FR	OM: BERG STREET RANK NO.5 – BELOV	/ EAST (KPC0028) TO DEEPDALE.
	ROUTE: HOOSE	EN HAFFEJEE (BERG), MASUKWANA (EA	ST), PIETERMARITZ, PINE, MOSES MABHIDA(EDENDALE), MR7, P124.
	ALTERNATIVE F NONE RESTRICTION NONE SPECIAL COND NONE DISPUTES AGA NONE.		ADI TAXI ASSOCIATION
12.10		0053565 - 10. NCWADI TO PIETERMARITZ	BURG
	INBOUND FROM	M: NCWADI TO BERG STREET RANK NO.	5 – BELOW EAST (KPC0028).
	ROUTE: P121, M	IR7, MOSES MABHIDA (EDENDALE), LAN	GALIBALELE (LONGMARKET), RETIEF, HOOSEN HAFFEJEE (BERG).
	OUTBOUND FR	OM: BERG STREET RANK NO.5 – BELOV	/ EAST (KPC0028) TO NCWADI.
	ROUTE: HOOSE	EN HAFFEJEE (BERG), MASUKWANA (EA	ST), PIETERMARITZ, PINE, MOSES MABHIDA (EDENDALE), MR7, P121.
	DISPUTES AGA NONE	INST MAFUNZE, MPUMUZA, INADI, INCV	ADI TAXI ASSOCIATION
12.11	22068T22068T00	0053566 - 11. QANDA TO PIETERMARITZ	BURG
			TO EAST STREET CLINIC RANK – EAST OFF BOOM (KPC0084). NGALIBALELE (LONGMARKET), RETIEF, HOOSEN HAFFEJEE (BERG), MASUKWANA (EAST).
		OM: EAST STREET CLINIC RANK – EAST (WANA (EAST), BOOM, PINE, MOSES MA	OFF BOOM (KPC0084) TO QANDA TERMINUS – D1127 (KPV0065). BHIDA (EDENDALE) MR7, D1127.
	ALTERNATIVE R NONE RESTRICTION NONE SPECIAL COND NONE DISPUTES AGA NONE.		ADI TAXI ASSOCIATION
12.12	FROM KWA-SHA MABHIDA ROAD TO EAST STREE SET DOWN AND OUTBOUND/ RE FROM RETIEF S	I), TURN RIGHT TO LONG MARKET STRE ET, TURN LEFT TO BOOM STREET PROC) PICK UP PASSENGERS. :TURN ROUTE STREET TAXI RANK PROCEED AND TUR!	RG SENGERS TURN LEFT TO P412, TURN LEFT TO MR7 BECOMING EDENDALE ROAD (MOSES ET (LANGALIBALELE STREET), TURN LEFT TO RETIEF STREET, RIGHT TO BERG STREET, LEFT EED TO RETIEF STREET TAXI RANK AT THE CORNER OF BOOM STREET AND RETIEF STREET, I RIGHT TO PIETERMARITZ STREET, TURN LEFT TO PINE STREET BECOMING MOSES MABHIDA RN RIGHT TO JOIN D1138 TO DROP AND PICK PASSENGERS AT KWA-SHANGE.

	transport Department: Transport Province of KwaZulu-Natal		GAZETTE LGKZNG41-2020-JAN REGION: ALL			
4	Application Number: APP0120956	2)	Gazette Number: LGKZNG41-2020-JAN			
1) 3)	Application Number: APP0120556 Applicant: BJ NZUKE ID NO. 5808015604086 Association: MAFUNZE MPUMUZA INADI INCWADI T.O.A	2) 4)	Applicant Address: P O BOX 71840 PIETERMARITZBURG PKWAZULU NATAL			
5)	Existing Licence Holder: NOT APPLICABLE ID NO. NOT APPLICABLE	6)	3200 Existing Licence Holder Address: NOT APPLICABLE			
7)	Type of application: NEW OPERATING LICENCE	8)	Operating Licence Number: NOTAVAILABLE			
9)	Vehicle Type: MINIBUS	10)	1 X 15 (SEATED) + 0 (STANDING)			
11)	Region: UMGUNGUNDLOVU					
12.1	22068T22068T00053555 - 1. MAFUNZE TO PIETERMARITZBURG					
	INBOUND. FROM: MAFUNZE ROUTE VIA D1123, D1124, MR 7, EDENDALE, LON	NGMARKET, RETIE	F, BERG TO BERG STREET RANK NO. 5 – BELOW EAST (KPC0028).			
	OUTBOUND. FROM BERG STREET RANK NO. 5 - BELOW EAST (KPC0028)" ROUTE VIA BERG, EAST, PIETERMARITZ, PINE, KEATE, EDENDALE					
12.2	22068T22068T00053556 - 2. GIBSON GATE TO PITERMARITZBURG	_,, , , , , , , , , , , , , , , ,				
	INBOUND FROM: GIBSON GATE TERMINUS – SEVONTEIN PRISON ROUTE: VIA UNNAMED ROAD, D1124, MR7, EDENDALE, LONGMAR TO BERG STREET RANK NO.5 – BELOW EAST (KPC0028).		G			
	OUTBOUND FROM: BERG STREET RANK, NO. 5 BELOW EAST (KPC ROUTE VIA BERG, EAST, PIETERMARITZ, PINE, KEATE, EDENDALE TO GIBSON GATE TERMINUS – SEVONTEIN PRISON (KPV0032).		NAMED ROAD			
12.3	22068T22068T00053557 - 3. ZONDI STORE TO PIETERMARITZBURG	3.				
	INBOUND FROM: MAFAKATHINI – ZONDI STORE – D1122/P 402 (KP ROUTE VIA D1122, MR7, EDENDALE, LONGMARKET, RETIEF, BERC	G TO BERG STREE	T RANK NO.5 – BELOW EAST (KPC0028).			
	OUTBOUND FROM:BERG STREET RANK NO.5 BELOW EAST (KPC0028). ROUTE VIA BERG, EAST, PIETERMARITZ, PINE, KEATE, EDENDALE, MR7, D112 TO MAFAKATHINI – ZONDI STORE – D1122/P402 (KPV0012).					
12.4	22068T22068T00053558 - 4. MASWAZINI TO PIETERMARITZBURG					
	INBOUND FROM: MASWAZINI TERMINUS – D1139 (KPV0084). ROUTE VIA D1139, P402, MR7, EDENDALE, LONGMARKET, RETIEF, BERG TO BERG STREET RANK NO.5 – BELOW EAST (KPC0028).					
	OUTBOUND FROM: BERG STREET RANK NO.5 BELOW EAST (KPC0028) "ROUTE VIA BERG, EAST, PIETERMARITZ, PINE, KEATE, EDENDALE, MR7, D1139 TO MASWAZINI TERMINUS – D1139 (KPV0084).					
12.5	22068T22068T00053559 - MAGWAGWA TO PIETERMARITZBURG					
	INBOUND: FROM MAGWAGWA TERMINUS – P390 (KPV0016). ROUTE: VIA P390, P399, MR7, EDENDALE, LONGMARKET, RETIEF, BERG TO EAST STREET CLINIC RANK – EAST OF BOOM (KPC0084).					
	OUTBOUND: FROM EAST STREET CLINIC RANK- EAST OFF BOOM ROUTE: VIA EAST, BOOM, PINE, KEATE, EDENDALE, MR7, P390, P3		/A TERMINUS – P390 (KPV0016).			
12.6	22068T22068T00053560 - TAFULENI TO PIETERMARITZBURG					
	INBOUND: FROM TAFULENI TERMINUS – D1128 (KPV0062) ROUTE VIA D1128, MR7, EDENDALE, LONGMARKET, RETIEF, BERC	G, EAST TO EAST S	STREET CLINIC RANK – EAST OF BOOM (KPC0084).			
	OUTBOUND:FROM EAST STREET CLINIC RANK- EAST OFF BOOM ROUTE VIA EAST, BOOM, PINE, KEATE, EDENDALE, MR7, D1128 TC		INUS – D1128 (KPV0062).			
12.7	22068T22068T00053561 - DINDI TO PIETERMARITZBURG					
	INBOUND: FROM DINDI TERMINUS – D1126 (KPV0068) TO EAST STREET CLINIC RANK – EAST OFF BOOM (KPC0084). ROUTE: D1126, MR7, MOSES MABHIDA (EDENDALE), LANGALIBALELE (LONGMARKET), RETIEF, HOOSEN HAFFEJEE (BERG), MASUKWANA (EAST).					
	OUTBOUND: FROM EAST STREET CLINIC RANK – EAST OFF BOOM (KPC0084) TO DINDI TERMINUS – (KPV0068) ROUTE: MASUKWANA (EAST), BOON, PINE, MOSES MABHIDA (EDENDALE), MR7, D1126.					
	ALTERNATIVE ROUTINGS					
	NONE					
	RESTRICTION					
	NONE					
	SPECIAL CONDITIONS					
		SSOCIATION				
	DISPUTES AGAINST MAFUNZE, MPUMUZA, INADI, INCWADI TAXI A	133UUIA HUN				
L	NONE.					

		transport		GAZETTE
Sh		Department: Transport		LGKZNG41-2020-JAN
~	Surger Burger	Province of KwaZulu-Natal		REGION: ALL
12.8		0053563 - ELANDSKOP TO PIETERMARITZ		
			MINUS MR7/ D1123 (KPV0023) TO BERG STREE IGALIBALELE (LONGMARKET), RETIEF, HOOSE	
		N HAFFEJEE (BERG), MASUKWANA (EAS	EAST (KPC0028) TO ELANDSKOP – ZONDI STOI T), BOOM, PIETERMARITZ, PINE, MOSES MABH	
	RESTRICTION. NONE. SPECIAL CONDI NONE	TIONS		
		NST MAFUNZE, MPUMUZA, INADI, INCW/	ADI TAXI ASSOCIATION.	
12.9	22068T22068T00	0053564 - 9. DEEPDALE TO PIETERMARI	TZBURG	
		M: DEEPDALE TO BERG STREET RANK N		
	ROUTE: P124, M	IR7, MOSES MABHIDA (EDENDALE), LAN	GALIBALELE (LONGMARKET), RETIEF, HOOSEN	NHAFFEJEE (BERG).
	OUTBOUND FR	OM: BERG STREET RANK NO.5 – BELOW	EAST (KPC0028) TO DEEPDALE.	
	ROUTE: HOOSE	EN HAFFEJEE (BERG), MASUKWANA (EA	ST), PIETERMARITZ, PINE, MOSES MABHIDA(EE	DENDALE), MR7, P124.
	ALTERNATIVE F NONE RESTRICTION NONE SPECIAL COND NONE DISPUTES AGA NONE.		ADI TAXI ASSOCIATION	
12.10		0053565 - 10. NCWADI TO PIETERMARITZ	BURG	
	INBOUND FROM	I: NCWADI TO BERG STREET RANK NO.	5 – BELOW EAST (KPC0028).	
	ROUTE: P121, M	IR7, MOSES MABHIDA (EDENDALE), LAN	GALIBALELE (LONGMARKET), RETIEF, HOOSEN	NHAFFEJEE (BERG).
	OUTBOUND FR	OM: BERG STREET RANK NO.5 – BELOW	EAST (KPC0028) TO NCWADI.	
	ROUTE: HOOSE	EN HAFFEJEE (BERG), MASUKWANA (EA	ST), PIETERMARITZ, PINE, MOSES MABHIDA (E	DENDALE), MR7, P121.
	DISPUTES AGA NONE	INST MAFUNZE, MPUMUZA, INADI, INCW	ADI TAXI ASSOCIATION	
12.11	22068T22068T00	0053566 - 11. QANDA TO PIETERMARITZE	URG	
			TO EAST STREET CLINIC RANK – EAST OFF BO NGALIBALELE (LONGMARKET), RETIEF, HOOSI	
		DM: EAST STREET CLINIC RANK – EAST WANA (EAST), BOOM, PINE, MOSES MAI	DFF BOOM (KPC0084) TO QANDA TERMINUS – BHIDA (EDENDALE) MR7, D1127.	D1127 (KPV0065).
	ALTERNATIVE R NONE RESTRICTION NONE SPECIAL COND NONE DISPUTES AGA NONE.		ADI TAXI ASSOCIATION	

		transport Department: Transport Province of KwaZulu-Natal		GAZETTE LGKZNG41-2020-JAN REGION: ALL	
1)	Application Nun	nber: APP0120957	2)	Gazette Number: LGKZNG41-2020-JAN	
3)	Applicant: CN C ID NO. 54082608 Association: LIN		4)	Applicant Address: 1226 MKHUHLE ROAD NTUZUMA 4360	
5)	Existing Licence ID NO. 49031651	e Holder: FI CELE 169088	6)	Existing Licence Holder Address: 1226 MKHUHLE ROAD NTUZUMA 4360	
7)	Type of applicat	tion: DECEASED TRANSFER AND NEW OPERATING	8)	Operating Licence Number: 1271965	
9) 11)	Vehicle Type: M Region: GREAT		10)	1 X 9-16 (SEATED) + 0 (STANDING)	
12.1)130649 - FROM APPROVED TAXI RANK IN LINDELANI TO PC SETTING DOWN OF PASSENGERS EN ROUTE.	NTS W	THIN THE PROVINCE OF KWAZULU-NATAL AND RETURN. NO	
12.2	21004R21004R0	0049190 - DURBAN METRO TO DURBAN METRO			
	INTO THE N3, W	S WAY TAXI RANK, RIGHT INTO FIELD STREET, LEFT INTO LI	2, ALON	STREET, ALONG LEOPOLD STREET, INTO CANNONGATE ROAD, G THE N2, LEFT INTO INANDA ROAD OFF RAMP, LEFT INTO INANDA OUTES.	
12.3	21004R2206MK0	0049186 - DURBAN METRO TO LINDELANI			
	7.1. DURBAN TO	LINDELANI FROM CANONGATE ROAD / WARWICK AVENUE	TAXI RA	NK.	
	RIGHT INTO ETNA LANE, LEFT INTO WARWICK AVENUE, RIGHT INTO ALICE STREET, LEFT INTO ALBERT STREET, INTO UMGENI ROAD, ALONG UMGENI ROAD, INTO NORTH COAST ROAD, LEFT INTO SEA COW LAKE ROAD, INTO INANDA ROAD (M21), INTO INANDA HIGHWAY, LEFT INTO NEWLANDS WEST DRIVE, ALONG NEWLANDS WEST DRIVE, RIGHT INTO CASTLEHILL DRIVE, LEFT INTO NEWLANDS EXPRESS WAY AND PROCEED T LINDELANI USING EITHER ROUTE 1.1,1.2,OR 1.3 ABOVE IN REVERSE DIRECTION.				
	7.2 ALTERNATIV	/ELY.			
		M21), LEFT INTO BRIADALE DRIVE, LEFT INTO HILLDALE DR ED TO LINDELANI USING ANY OF ROUTES 1.1, 1.2 OR 1.3 IN		HT INTO CASTLEHILL DRIVE, RIGHT INTO NEWLANDS EXPRESS SE.	
12.4	2206MK21004R0	0049178 - LINDELANI TO DURBAN.			
	1.1 FROM AN INFORMAL RANK (KWANDLANZI), LINDELANI ON NEW ROAD, ALONG NEW ROAD, LEFT INTO VXAMU AVENUE, OR, (RIGHT INTO DUKUZA STREET, LEFT INTO STREET NO.106604), RIGHT INTO STREET NO.106487, ALONG STREET NO.106487, TURN RIGHT INTO STREET NO.106585, INTO STREET NO.106583, RIGHT INTO INGCEBO DRIVE, LEFT INTO NEWLANDS EXPRESS WAY, RIGHT INTO KHANGELA STREET, ALONG KHANGELA STREET, RIGHT INTO NEWLANDS EXPRESS WAY, LEFT INTO CASTLEHILL DRIVE, LEFT INTO HILLDALE DRIVE, RIGHT INTO BRIARDALE DRIVE, RIGHT INTO INANDA ROAD (M21).				
	1.2 FROM AN INFORMAL RANK (KWANDLANZI), LINDELANI ON NEW ROAD, ALONG NEW ROAD, LEFT INTO NEWLANDS EXPRESS WAY, TURN RIGHT INTO AN UNNAMED ROAD TO THE QUARRY, ALONG THIS ROAD PASSING THE ROAD TO EMOLWENI CEMETRY, CONTINUE UNTIL THE QUARRY AND RETURN ALONG THE SAME ROUTE TO NEWLANDS EXPRESS WAY, TURN RIGHT INTO NEWLANDS EXPRESS WAY, TURN RIGHT INTO DUKUZA ROAD, TURN RIGHT INTO NEWLANDS EXPRESS WAY, LEFT INTO KHANGELA STREET, ALONG KHANGELA STREET, RIGHT INTO NEWLANDS EXPRESS WAY, LEFT INTO CASTLEHILL DRIVE, LEFT INTO HILLDALE DRIVE, RIGHT INTO BRIARDALE DRIVE, RIGHT INTO INANDA ROAD (M21).				
	1.3 FROM AN INFORMAL TAXI RANK ON DUKUZA STREET LINDELANI NEAR NEWLANDS EXPRESS WAY (DIRT ROAD), ALONG DUKUZA STREET, INTO VXAMU AVENUE, RIGHT INTO STREET NO.106487. ALONG STREET NO.106487, TURN RIGHT INTO STREET NO.106585, INTO STREET NO.106583, RIGHT INTO INGCEBO DRIVE, LEFT INTO NEWLANDS EXPRESS WAY, RIGHT INTO KHANGELA STREET, ALONG KHANGELA STREET, RIGHT INTO NEWLANDS EXPRESS WAY, LEFT INTO CASTLEHILL DRIVE, LEFT INTO HILLDALE DRIVE, RIGHT INTO BRIARDALE DRIVE, RIGHT INTO INANDA ROAD (M21).				
	N.B. ALL THE R	OUTES BELOW ORIGINATE FROM THE ABOVE STARTING PC	DINTS.		
	RIGHT INTO NOI TO SOLDIERS W		ERS WA	WAY, BACK INTO INANDA ROAD (M21), INTO SEA COW LAKE ROAD, Y, RIGHT INTO PINE STREET INTO FIELD STREET AND PROCEED GHT INTO WARWICK AVENUE, LEFT INTO ETNA LANE	
				M21), RIGHT INTO AN ON-RAMP TO THE N2, LEFT INTO NEW .D ROAD, RIGHT INTO RANDLES ROAD, LEFT INTO AN ON-RAMP.	

×.	194			
*	AAAA ()	transport		GAZETTE
Sh		Department: Transport		LGKZNG41-2020-JAN
-	ALL AND ALL AN	Province of KwaZulu-Natal		REGION: ALL
12.5	2206MK21004R0	0049182 - LINDELANI TO DURBAN		
	INTO STREET NO. 106583, RIGH	RMAL RANK (KWANDLANZI) ON NEW ROA O.106604), RIGHT INTO STREET NO.1064 IT INTO INGCEBO DRIVE, LEFT INTO NEV	ND, ALONG NEW ROAD, LEFT INTO VXAMU AVEI 87, ALONG STREET NO.106487, TURN RIGHT INT WLANDS EXPRESS WAY, RIGHT INTO KHANGEL LL DRIVE, LEFT INTO HILLDALE DRIVE, RIGHT IN	TO STREET NO.106585, INTO STREET LA STREET, ALONG KHANGELA STREET, RIGHT
	INTO AN UNNAM RETURN ALONG TURN RIGHT INT	IED ROAD TO THE QUARRY, ALONG THIS THE SAME ROUTE TO NEWLANDS EXPI TO NEWLANDS EXPRESS WAY, LEFT INT	NI ON NEW ROAD, ALONG NEW ROAD, LEFT INT S ROAD PASSING THE ROAD TO EMOLWENI CEI RESS WAY, TURN RIGHT INTO NEWLANDS EXPI O KHANGELA STREET, ALONG KHANGELA STR IVE, RIGHT INTO BRIADALE DRIVE, RIGHT INTO	METERY, CONTINUE UNTIL THE QUARRY AND RESS WAY, TURN RIGHT INTO DUKUZA ROAD, EET, RIGHT INTO NEWLANDS EXPRESS WAY,
	STREET, INTO V 106583, RIGHT II INTO NEWLAND ROAD (21).	XAMU AVENUE, RIGHT INTO STREET NO NTO INGCEBO DRIVE, LEFT INTO NEWLA	DUKUZA STREET LINDELANI NEAR NEWLANDS E 0 106487, ALONG STREET NO 106487, TURN RIG NDS EXPRESS WAY, RIGHT INTO KHANGELA S L DRIVE, LEFT INTO HILLDALE DRIVE, RIGHT IN OVE STARTING POINTS	HT INTO STREET NO 106585, INTO STREET NO ITREET, ALONG KHANGELA STREET, RIGHT
	ALTERNATE RO			
	UMGENI ROAD (M21), INTO INANDA HIGHWAY, BACK INTO	O INANDA ROAD (M21), INTO SEA COWALAKE R OR FIELD STREET, LEFT INTO LEOPOLD STREE NGATE ROAD TAXI RANK.	
	(M19), ALONG M EASTBOUND, AL	M21), INTO INANDA HIGHWAY, BACK INTO 19, RIGHT INTO ALPINE ROAD (M10), INT LONG THE N3, INTO COMMERCIAL RAO, 1	O INANDA ROAD (M21), RIGHT INTO AN ON RAM O BRICKFIELD ROAD, RIGHT INTO RANDLES RC LEFT INTO FIELD STREET, AND PROCEED TO S RWICK AVENUE, LEFT INTO ETNA AND PROCEE	DAD, LEFT INTO AN ON RAMP TO THE N3, SOLDIERS WAY TAXI RANK, OR ALONG FIELD
	OFF-RAMP, ALO INTO LEOPOLD RANK.	21), INTO INANDA HIGHWAY, BACK INTO NG THE N3, INTO COMMERCIAL ROAD, L	INANDA ROAD (M21), RIGHT INTO THE ON RAME LEFT INTO FIELD STREET AND PROCEED TO SO E, LEFT INTO ETNA LANE AND PROCEED TO WA	LDIERS WAY, OR ALONG FIELD STREET, LEFT
	FORWARD ROU		FROM THE ABOVE ROUTES. A, B OR C.	
	INANDA ROAD (I UMGENI ROAD, LEOPOLD STRE OR C.	V21), INTO INANDA HIGHWAY, BACK INTO INTO SOLDIERS WAY, RIGHT INTO FIELE ET, RIGHT INTO WARWICK AVENUE, LEF	O INANDA ROAD (M21) INTO SEA COW LAKE RO.) STREET AND PROCEED TO SOLDIERS WAY TA T INTO ETNA LANE PROCEEDING TO WARWICK	XI RANK, OR ALONG FIELD STREET, LEFT INTO
	(M19), ALONG M EASTBOUND, AL STREET, LEFT II ROAD TAXI RAN	W21) INTO INANDA HIGHWAY, BACK INTO 19, RIGHT INTO ALPINE ROAD (M10), INT ONG THE N5, INTO COMMERCIAL ROAD NTO LEOPOLD STREET, RIGHT INTO WA K.	D INANDA ROAD (M21), RIGHT INTO AN ON-RAM TO BRICKFIELAD ROAD, RIGHT INTO RANDLES R , LEFT INTO FIELD STREET AND PROCEED TO 3 RWICK AVENUE, LEFT INTO ETNA LANE PROCE	ROAD, LEFT INTO AN ON-RAMPT O THE N3, SOLDIERS WAY TAXI RANK, OR ALONG FIELD
	N3 OFF-RAMP, A	M21) INTO INANDA HIGHWAY, BACK INTO LONG THE N3, INTO COMMERCIAL ROA) INANDA ROAD (M21), RIGHT INTO AN ON-RAMI D, LEFT INTO FIELD STREET AND PROCEED TO /ENUE, LEFT INTO ETNA LANE AND PROCEED T	
12.6		0049185 - LINDELANI TO DURBAN METRO	0	
	N.B. ALL THE RC	OUTES BELOW (ROUTES 1-7) ORIGINATE TE 1A	FROM THE ABOVE ROUTES. A, B OR C.	
	INANDA ROAD (I UMGENI ROAD,	M21), INTO INANDA HIGHWAY, BACK INT INTO SOLDIERS WAY, RIGHT INTO FIELD		XI RANK, OR ALONG FIELD STREET, LEFT INTO
12.7		ET, RIGHT INTO WARWICK AVENUE, LEF 10049179 - LINDELANI TO POINT	T INTO ETNA LANE PROCEEDING TO WARWICK	AVENUE/CANONGATE ROAD TAXI RANK.
	INTO UMGENI R STREET, LEFT II SOLDIERS WAY	OAD, LEFT INTO ARGYLE ROAD, RIGHT I NTO ORDINANCE ROAD, LEFT INTO SOLI	CK INTO INANDA ROAD (M21), INTO SEA COW LA NTO BRICKHILL ROAD, INTO POINT ROAD, RIGH DIERS WAY, RIGHT INTO QUEEN STREET, RIGH TREET, RIGHT INTO WARWICK AVENUE, LEFT IN	IT INTO BAY TERRACE, RIGHT INTO STANGER T INTO FIELD STREET, AND PROCEED TO
12.8	INANDA ROAD (I UMGENI ROAD(F INTO STANGER PROCEED TO SO	R102), LEFT INTO ARGYLE ROAD, RIGHT STREET, LEFT INTO ORDNANCE ROAD,	O INANDA ROAD (M21), INTO SEA COW LAKE RC INTO BRICKHILL ROAD, INTO POINT, INTO POIN LEFT INTO SOLDIERS WAY, RIGHT INTO QUEEN D LEOPOLD STREET, RIGHT INTO WARWICK AVE	T ROAD, RIGHT INTO BAY TERRACE, RIGHT
12.9	2206MK2206MK0	00049172 - LINDELANI TO KWAMASHU ST	ATION – TOWN CENTRE.	
	MPANGELE ROA THE TOWN CEN	ND, LEFT INTO MALANDELA ROAD AND P TRE DIRECT AND RETURN ALONG THE S	NILED ABOVE WITHIN LINDELANI AREA, INTO NE ROCEED ALONG MALANDELA ROAD TO KWAMA SAME ROUTE IN REVERSE.	
12.10		00049195 - DURBAN CBD TO LINDELANI		
		LAKE ROAD, INTO INANDA ROAD (21), AL	REET, INTO ALBERT STREET, INTO UMGENI RO ONG INANDA ROAD, INTO INANDA HIGHWAY AN	AD (R102), INTO NORTH COAST ROAD, LEFT ND CONTINUE AS PER THE RETURN ROUTES IN

		transport		CAZETTE
240				GAZETTE
S.	N.A.	Department: Transport		LGKZNG41-2020-JAN
		Province of KwaZulu-Nat	al	REGION: ALL
12.11	2206MK2206RK0	0049180 - LINDELANI TO PINETOWN.		
	ROAD (M19), ALC ESCOM ROAD, F	ONG M19,, TURN RIGHT INTO BLAIR A	, BACK INTO INANDA ROAD (M21), RIGHT INTO TI ATHOLL ROAD (M32), INTO SHEPSTONE ROAD (M HT INTO OLD MAIN ROAD, LEFT INTO CROMPTOI	HE ON-RAMP TO THE N2, RIGHT INTO UMGENI 132), OR LEFT INTO CHELSEA AVENUE. LEFT INTO N ROAD, RIGHT INTO HILL STREET AND PROCEED
	INTO MALCOLM		AD, INTO RICHMOND ROAD, RIGHT INTO ALEXAN NTO KYALAMI ROAD, RIGHT INTO HILLCLIMB RO/ DER ROAD DIRECT AND RETURN.	
12.12	2206MK2206S90	0049181 - LINDELANI TO KWAMASHU	STATION -TOWN CENTRE.	
	INTO MALANDEL	UTES DETAILED ABOVE WITHIN LINE LA ROAD AND PROCEED ALONG MAL TURN ALONG THE SAME ROUTE IN F	DELANI AREA (A, B OR C), INTO NEWLANDS EXPR ANDELA ROAD TO KWAMASHU MAIN / MALANDE REVERSE.	RESS WAY, LEFT INTO MPANGELE ROAD, LEFT LA ROAD TAXI RANK AT THE TOWN CENTRE
12.13	2206MK2206SA0	0049184 - LINDELANI TO PHOENIX TA	AXI RANK	
	INDUSTRIAL PAI		NTO IHOLBHE DRIVE, RIGHT INTO ITHENDELE DF WAY, RIGHT INTO PARTHENON STREET, LEFT AN E.	
12.14	3. LINDELANI TO FROM LINDELAN ITHENDELE DRI	VE, LEFT INTO NTUZUMA ACCESS RO	LONG DUKUZA STREET, INTO VXAMU DRIVE, RIC DAD, INTO INDUSTRIAL PARK ROAD, LEFT ONTO NK DIRECT AND RETURN ALONG THE SAME ROU	PHOENIX HIGHWAY, RIGHT INTO PARTHENON
12.15	2206MK2206U80	0049183 - LINDELANI TO UMHLANGA	ROCKS	
	LEFT INTO MALA	ANDELA ROAD, ALONG MALANDELA I	IVE, INTO NEWLANDE EXPRESS WAY, LEFT INTO ROAD, RIGHT INTO THE ON-RAMP TO KWAMASHI S DRIVE (M12), INTO LIGHTHOUSE ROAD TO AN A	U HIGHWAY (M25), ALONG M25 INTO R102, LEFT
	ALTERNATIVE R	OUTE.		
	RIGHT ITNO M41 ROCKS DRIVE, 1	I, ALONG M41, LEFT INTO UMHLANG	ON-RAMP TO THE NATIONAL ROUTE (N2), ALONG A ROCKS DRIVE OFF-RAMP, TURN LEFT INTO UM D, LEFT INTO TANAGER WAY AND PROCEED TO	
12.16	2206MK2206U80	0049193 - LINDELANI TO UMHLANGA	ROCKS	
	MPANGELE ROA INTO R102, LEFT	AD, LEFT INTO MALANDELA ROAD, AL Γ INTO RINALDO ROAD, LEFT INTO UI		AMP TO KWAMASHU HIGHWAY (M25), ALONG M25 OCKS DRIVE (M12), INTO LIGHTHOUSE ROAD, LEFT
	INTO M41, ALON DRIVE, TURN RI	IG M41, LEFT INTO UMHLANGA ROCK	MP TO THE NATIONAL ROUTE (N2), ALONG THE N S DRIVE OFF-RAMP, TURN LEFT INTO UMHLANG INTO TANAGER WAY AND PROCEED TO THE API E.	A ROCKS DRIVE, ALONG UMHLANGA ROCKS
12.17	2206MK2209WC	00049194 - LINDELANI TO ISIPINGO		
	HIGHWAY, INTO RAMP, TURN RIG	INANDA ROAD, TURN RIGHT INTO TI GHT INTO PROSPECTON ROAD (R102	VITHIN LINDELANI AS PER 3,4 AND 5 DESCRIBED HE N2 ON-RAMP, INTO THE N2, ALONG THE N2, T C), ALONG PROSPECTON ROAD, TURN LEFT INTC JSINESS DISTRICT DIRECT AND RETURN ALONG	OLD SOUTH COAST ROAD AND PROCEED TO
12.18		0142112 - CHARTER SERVICE CE PARK TAXI RANK TO POINT WITHI	N THE PROVINCE OF KZN ONLY. NO PICKING UP	OR SETTING DOWN OF PASSENGERS EN ROUTE.
12.19	239J2Q2206MK0	0049188 - SOLDIERS WAY (DURBAN	CBD) TO LINDELANI	
		LAKE ROAD, INTO INANDA ROAD (M2	D STREET, INTO ALBERT STREET, INTO UMGENI 1), ALONG INANDA ROAD, INTO INANDA HIGHWA	ROAD (R102), INTO NORTH COAST ROAD, LEFT Y AND CONTINUE AS PER THE RETURN ROUTES
	ALTERNATIVEL	Υ.		
	INTO THE N3, W	ESTBOUND, ALONG THE N3, INTO TH) STREET, LEFT INTO LEOPOLD STREET, ALONG IE ON-RAMP TO THE N2, ALONG THE N2, LEFT IN E AS PER ANY OF THE ABOVE ROUTES.	LEOPOLD STREET, INTO CANONGATE ROAD, TO INANDA ROAD OFF-RAMP, LEFT INTO INANDA
12.20	239J992206MK00	0049187 - WARWICK AVENUE TO LINI	DELANI	
	7.3 FROM CANO	NGATE ROAD / WARWICK AVENUE T	AXI RANK.	
	INTO LEOPOLD	STREET, INTO CANONGATE ROAD, I	UE, RIGHT INTO ALICE STREET, RIGHT INTO ALIC NTO THE WESTERN FREEWAY (N3), INTO THE ON A ROAD (M21, INTO INANDA HIGHWAY, AND PRO	I- RAMP TO THE N2, ALONG THE N2, LEFT INTO

		transport Department: Transport Province of KwaZulu-Natal		GAZETTE LGKZNG41-2020-JAN REGION: ALL
1)	Application Nun	nber: APP0120958	2)	Gazette Number: LGKZNG41-2020-JAN
3)	Applicant: DI M ID NO. 63090961 Association: MA		4)	Applicant Address: P O BOX 3676 PIETERMARITZBURG KWA ZULU NATAL 3201
5)	Existing Licence ID NO. NOT APF	e Holder: NOT APPLICABLE PLICABLE	6)	Existing Licence Holder Address: NOT APPLICABLE
7) 9) 11)	Type of applicat Vehicle Type: M Region: UMGUN		8) 10)	Operating Licence Number: NOTAVAILABLE 1 X 13 (SEATED) + 0 (STANDING)
, 12.1	22068T22068T00	053555 - 1. MAFUNZE TO PIETERMARITZBURG		
	OUTBOUND. FROM BERG ST	E ROUTE VIA D1123, D1124, MR 7, EDENDALE, LONGN REET RANK NO. 5 - BELOW EAST (KPC0028)" G, EAST, PIETERMARITZ, PINE, KEATE, EDENDALE, N		9F, BERG TO BERG STREET RANK NO. 5 – BELOW EAST (KPC0028). 123 TO MAFUNZE – D1123(KPV0036).
12.2	22068T22068T00	053556 - 2. GIBSON GATE TO PITERMARITZBURG		
	INBOUND FROM: GIBSON GATE TERMINUS – SEVONTEIN PRISON (KPV0032). ROUTE: VIA UNNAMED ROAD, D1124, MR7, EDENDALE, LONGMARKET, RETIEF, BERG TO BERG STREET RANK NO.5 – BELOW EAST (KPC0028).			G
	ROUTE VIA BER	DM: BERG STREET RANK, NO. 5 BELOW EAST (KPC00 G, EAST, PIETERMARITZ, PINE, KEATE, EDENDALE, N E TERMINUS – SEVONTEIN PRISON (KPV0032).		NAMED ROAD
12.3	22068T22068T00	053557 - 3. ZONDI STORE TO PIETERMARITZBURG .		
	ROUTE VIA D112	: MAFAKATHINI – ZONDI STORE – D1122/P 402 (KPV0(22, MR7, EDENDALE, LONGMARKET, RETIEF, BERG TO	O BERG STREE	T RANK NO.5 – BELOW EAST (KPC0028).
		DM:BERG STREET RANK NO.5 BELOW EAST (KPC0028 G, EAST, PIETERMARITZ, PINE, KEATE, EDENDALE, N		IAFAKATHINI – ZONDI STORE – D1122/P402 (KPV0012).
12.4	22068T22068T00	053558 - 4. MASWAZINI TO PIETERMARITZBURG		
	ROUTE VIA D113	: MASWAZINI TERMINUS – D1139 (KPV0084). 39, P402, MR7, EDENDALE, LONGMARKET, RETIEF, BE		STREET RANK NO.5 – BELOW EAST (KPC0028).
		DM: BERG STREET RANK NO.5 BELOW EAST (KPC002) RG, EAST, PIETERMARITZ, PINE, KEATE, EDENDALE,		D MASWAZINI TERMINUS – D1139 (KPV0084).
12.5	22068T22068T00	053559 - MAGWAGWA TO PIETERMARITZBURG		
		1 MAGWAGWA TERMINUS – P390 (KPV0016). 0, P399, MR7, EDENDALE, LONGMARKET, RETIEF, BE	RG TO EAST S	TREET CLINIC RANK – EAST OF BOOM (KPC0084).
		OM EAST STREET CLINIC RANK- EAST OFF BOOM (KF ST, BOOM, PINE, KEATE, EDENDALE, MR7, P390, P399		(A TERMINUS - P300 (KP)/0016)
12.6		053560 - TAFULENI TO PIETERMARITZBURG	TO MAGNAGN	A TERMINOU - 1 000 (RI V0010).
		1 TAFULENI TERMINUS – D1128 (KPV0062) 28, MR7, EDENDALE, LONGMARKET, RETIEF, BERG, E	AST TO EAST S	STREET CLINIC RANK – EAST OF BOOM (KPC0084).
	OUTBOUND:FRO	DM EAST STREET CLINIC RANK- EAST OFF BOOM (KP T, BOOM, PINE, KEATE, EDENDALE, MR7, D1128 TO T	C0084) AFULENI TERM	INUS - D1128 (KPV0062)
12.7		053561 - DINDI TO PIETERMARITZBURG		
		I DINDI TERMINUS – D1126 (KPV0068) TO EAST STRE NR7, MOSES MABHIDA (EDENDALE), LANGALIBALELE		K – EAST OFF BOOM (KPC0084). T), RETIEF, HOOSEN HAFFEJEE (BERG), MASUKWANA (EAST).
		OM EAST STREET CLINIC RANK – EAST OFF BOOM (K WANA (EAST), BOON, PINE, MOSES MABHIDA (EDENE		
	ALTERNATIVE R	OUTINGS		
	NONE			
	RESTRICTION			
	NONE			
	SPECIAL CONDI	TIONS		
	NONE			
	DISPUTES AGAI	NST MAFUNZE, MPUMUZA, INADI, INCWADI TAXI ASSI	OCIATION	
	NONE.			

		transport	GAZETTE	
25		Department:		-
20	A A	Transport	LGKZNG41-2020-JA	۸N
	States - States	Province of KwaZulu-Natal	REGION: ALL	
12.8	22068T22068T00	0053563 - ELANDSKOP TO PIETERMARITZI	BURG	
			IINUS MR7/ D1123 (KPV0023) TO BERG STREET RANK – BELOW EAST (KPC GALIBALELE (LONGMARKET), RETIEF, HOOSEN HAFFEJEE (BERG).	;0028).
		N HAFFEJEE (BERG), MASUKWANA (EAST	AST (KPC0028) TO ELANDSKOP – ZONDI STORE TAXI TERMINUS MR &/D112), BOOM, PIETERMARITZ, PINE, MOSES MABHIDA (EDENDALE), MR7, D1122	
	RESTRICTION. NONE. SPECIAL CONDINONE	ITIONS NST MAFUNZE, MPUMUZA, INADI, INCWAI		
12.9		053564 - 9. DEEPDALE TO PIETERMARITZ		
	INBOUND FRO	M: DEEPDALE TO BERG STREET RANK NO	99.5 – BELOW EAST (KPC0028).	
	ROUTE: P124, N	IR7, MOSES MABHIDA (EDENDALE), LANG	ALIBALELE (LONGMARKET), RETIEF, HOOSEN HAFFEJEE (BERG).	
	OUTBOUND FR	OM: BERG STREET RANK NO.5 – BELOW I	EAST (KPC0028) TO DEEPDALE.	
	ROUTE: HOOSE	EN HAFFEJEE (BERG), MASUKWANA (EAS	T), PIETERMARITZ, PINE, MOSES MABHIDA(EDENDALE), MR7, P124.	
	ALTERNATIVE I NONE RESTRICTION NONE SPECIAL COND NONE DISPUTES AGA NONE.		DI TAXI ASSOCIATION	
12.10	22068T22068T00	0053565 - 10. NCWADI TO PIETERMARITZB	URG	
	INBOUND FROM	I: NCWADI TO BERG STREET RANK NO.5	- BELOW EAST (KPC0028).	
	ROUTE: P121, N	IR7, MOSES MABHIDA (EDENDALE), LANG	ALIBALELE (LONGMARKET), RETIEF, HOOSEN HAFFEJEE (BERG).	
	OUTBOUND FR	OM: BERG STREET RANK NO.5 - BELOW	EAST (KPC0028) TO NCWADI.	
	ROUTE: HOOSE	EN HAFFEJEE (BERG), MASUKWANA (EAS	Γ), PIETERMARITZ, PINE, MOSES MABHIDA (EDENDALE), MR7, P121.	
	DISPUTES AGA NONE	INST MAFUNZE, MPUMUZA, INADI, INCWA	DI TAXI ASSOCIATION	
12.11	22068T22068T00	0053566 - 11. QANDA TO PIETERMARITZBL	RG	
	INBOUND FROM ROUTE: D1127,	1: QANDA TERMINUS – D1127 (KPV0065) Te MR7, MOSES MABHIDA (EDENDALE), LAN	D EAST STREET CLINIC RANK – EAST OFF BOOM (KPC0084). GALIBALELE (LONGMARKET), RETIEF, HOOSEN HAFFEJEE (BERG), MASUK	WANA (EAST).
		DM: EAST STREET CLINIC RANK – EAST O (WANA (EAST), BOOM, PINE, MOSES MAB	FF BOOM (KPC0084) TO QANDA TERMINUS – D1127 (KPV0065). HIDA (EDENDALE) MR7, D1127.	
	ALTERNATIVE F NONE RESTRICTION NONE SPECIAL COND NONE DISPUTES AGA NONE.		DI TAXI ASSOCIATION	

1		transport		GAZETTE	
2		Department:			
2		Transport		LGKZNG41-2020-JAN	
	Allowing and Allowing	Province of KwaZulu-Natal		REGION: ALL	
1)	Application Nur	nber: APP0120960	2)	Gazette Number: LGKZNG41-2020-JAN	
3)	Applicant: MM		4)	Applicant Address:	
	ID NO. 78010954 Association: MA	489088 AFUNZE MPUMUZA INADI INCWADI T.O.A		P. O BOX 2388 ELANDSKOP	
				KWAZULU-NATAL	
				3200	
5)	ID NO. NOT APP	e Holder: NOT APPLICABLE PLICABLE	6)	Existing Licence Holder Address: NOT APPLICABLE	
7)	Type of applicat	tion: NEW OPERATING LICENCE	8)	Operating Licence Number: NOTAVAILABLE	
9)	Vehicle Type: M		10)	1 X 15 (SEATED) + 0 (STANDING)	
11)	Region: UMGUN	NGUNDLOVU 20535555 - 1. MAFUNZE TO PIETERMARITZBURG			
12.1	INBOUND.	JUSSSSS - 1. MAFUNZE TO PIETERMARTIZBURG			
		E ROUTE VIA D1123, D1124, MR 7, EDENDALE, LONGM	IARKET, RETIE	F, BERG TO BERG STREET RANK NO. 5 – BELOW EAST (KPC0028).	
	OUTBOUND.	REET RANK NO. 5 - BELOW EAST (KPC0028)"			
	ROUTE VIA BER	RG, EAST, PIETERMARITZ, PINE, KÉATE, EDENDALE, MR	R 7, D1124, D1	123 TO MAFUNZE – D1123(KPV0036).	
12.2		0053556 - 2. GIBSON GATE TO PITERMARITZBURG			
	ROUTE: VIA UNI	1: GIBSON GATE TERMINUS – SEVONTEIN PRISON (KP' NAMED ROAD, D1124, MR7, EDENDALE, LONGMARKET ET RANK NO.5 – BELOW EAST (KPC0028).		G	
	OUTBOUND FROM: BERG STREET RANK, NO. 5 BELOW EAST (KPC0028). ROUTE VIA BERG, EAST, PIETERMARITZ, PINE, KEATE, EDENDALE, MR 7, D1124, UNNAMED ROAD TO GIBSON GATE TERMINUS – SEVONTEIN PRISON (KPV0032).				
12.3	22068T22068T00	0053557 - 3. ZONDI STORE TO PIETERMARITZBURG .			
	INBOUND FROM: MAFAKATHINI – ZONDI STORE – D1122/P 402 (KPV0012). ROUTE VIA D1122, MR7, EDENDALE, LONGMARKET, RETIEF, BERG TO BERG STREET RANK NO.5 – BELOW EAST (KPC0028).				
		OM:BERG STREET RANK NO.5 BELOW EAST (KPC0028) RG, EAST, PIETERMARITZ, PINE, KEATE, EDENDALE, M		IAFAKATHINI – ZONDI STORE – D1122/P402 (KPV0012).	
12.4	22068T22068T00	0053558 - 4. MASWAZINI TO PIETERMARITZBURG			
		1: MASWAZINI TERMINUS – D1139 (KPV0084). 39, P402, MR7, EDENDALE, LONGMARKET, RETIEF, BEI	RG TO BERG S	STREET RANK NO.5 – BELOW EAST (KPC0028).	
		OM: BERG STREET RANK NO.5 BELOW EAST (KPC0028 RG, EAST, PIETERMARITZ, PINE, KEATE, EDENDALE, N) MASWAZINI TERMINUS – D1139 (KPV0084).	
12.5	22068T22068T00	0053559 - MAGWAGWA TO PIETERMARITZBURG			
		VI MAGWAGWA TERMINUS – P390 (KPV0016). 90, P399, MR7, EDENDALE, LONGMARKET, RETIEF, BER	RG TO EAST ST	IREET CLINIC RANK – EAST OF BOOM (KPC0084).	
		OM EAST STREET CLINIC RANK- EAST OFF BOOM (KP ST, BOOM, PINE, KEATE, EDENDALE, MR7, P390, P399 1			
12.6		0053560 - TAFULENI TO PIETERMARITZBURG		A TERMINUS - F350 (RFV0010).	
		M TAFULENI TERMINUS – D1128 (KPV0062) 28, MR7, EDENDALE, LONGMARKET, RETIEF, BERG, EA	AST TO EAST S	STREET CLINIC RANK – EAST OF BOOM (KPC0084).	
		DM EAST STREET CLINIC RANK- EAST OFF BOOM (KPC IT, BOOM, PINE, KEATE, EDENDALE, MR7, D1128 TO TA		INUS - D1128 (KPV0062)	
12.7		0053561 - DINDI TO PIETERMARITZBURG			
		M DINDI TERMINUS – D1126 (KPV0068) TO EAST STREE MR7, MOSES MABHIDA (EDENDALE), LANGALIBALELE		K – EAST OFF BOOM (KPC0084). T), RETIEF, HOOSEN HAFFEJEE (BERG), MASUKWANA (EAST).	
		OM EAST STREET CLINIC RANK – EAST OFF BOOM (KF WANA (EAST), BOON, PINE, MOSES MABHIDA (EDEND)			
	ALTERNATIVE R	OUTINGS			
	NONE				
	RESTRICTION				
	NONE				
	SPECIAL CONDI	TIONS			
	NONE				
	DISPUTES AGAI	NST MAFUNZE, MPUMUZA, INADI, INCWADI TAXI ASSC	CIATION		
	NONE.	NONE.			

		transport		~ A 7FTTF
240		transport		GAZETTE
Sh		Department: Transport		LGKZNG41-2020-JAN
~	BURNEY BUT	Province of KwaZulu-Natal		REGION: ALL
12.8	22068T22068T00	0053563 - ELANDSKOP TO PIETERMARITZE	URG	
			INUS MR7/ D1123 (KPV0023) TO BERG STRE GALIBALELE (LONGMARKET), RETIEF, HOOS	
		N HAFFEJEE (BERG), MASUKWANA (EAST	AST (KPC0028) TO ELANDSKOP – ZONDI STO), BOOM, PIETERMARITZ, PINE, MOSES MAB	
	RESTRICTION. NONE. SPECIAL CONDI NONE			
12.9		NST MAFUNZE, MPUMUZA, INADI, INCWAI)053564 - 9. DEEPDALE TO PIETERMARITZ		
12.0		M: DEEPDALE TO BERG STREET RANK NO		
			ALIBALELE (LONGMARKET), RETIEF, HOOSE	N HAFFEJEE (BERG)
		OM: BERG STREET RANK NO.5 – BELOW E		
), PIETERMARITZ, PINE, MOSES MABHIDA(E	DENDALE), MR7, P124
	ALTERNATIVE F NONE RESTRICTION NONE SPECIAL COND NONE DISPUTES AGA NONE.		DI TAXI ASSOCIATION	
12.10	22068T22068T00	0053565 - 10. NCWADI TO PIETERMARITZB	JRG	
	INBOUND FROM	I: NCWADI TO BERG STREET RANK NO.5	BELOW EAST (KPC0028).	
	ROUTE: P121, M	IR7, MOSES MABHIDA (EDENDALE), LANG	LIBALELE (LONGMARKET), RETIEF, HOOSE	N HAFFEJEE (BERG).
	OUTBOUND FR	OM: BERG STREET RANK NO.5 – BELOW B	AST (KPC0028) TO NCWADI.	
	ROUTE: HOOSE	EN HAFFEJEE (BERG), MASUKWANA (EAS), PIETERMARITZ, PINE, MOSES MABHIDA (E	EDENDALE), MR7, P121.
	DISPUTES AGA NONE	INST MAFUNZE, MPUMUZA, INADI, INCWA	DI TAXI ASSOCIATION	
12.11	22068T22068T00	0053566 - 11. QANDA TO PIETERMARITZBL	RG	
) EAST STREET CLINIC RANK – EAST OFF B GALIBALELE (LONGMARKET), RETIEF, HOOS	OOM (KPC0084). SEN HAFFEJEE (BERG), MASUKWANA (EAST).
		DM: EAST STREET CLINIC RANK – EAST O (WANA (EAST), BOOM, PINE, MOSES MABI	F BOOM (KPC0084) TO QANDA TERMINUS – IIDA (EDENDALE) MR7, D1127.	- D1127 (KPV0065).
	ALTERNATIVE R NONE RESTRICTION NONE SPECIAL COND NONE DISPUTES AGA NONE.		DI TAXI ASSOCIATION	

1		transport Department:		GAZETTE	
2		Transport		LGKZNG41-2020-JAN	
	Address and a state of	Province of KwaZulu-Natal		REGION: ALL	
1)		nber: APP0120962	2)	Gazette Number: LGKZNG41-2020-JAN	
3)	Applicant: ZF N ID NO. 6610095 Association: M/		4)	Applicant Address: P. O BOX 40831 ELANDSKOP KWAZULU-NATAL	
5)	Existing Licenc ID NO. NOT APF	e Holder: NOT APPLICABLE PLICABLE	6)	3226 Existing Licence Holder Address: NOT APPLICABLE	
7)	Type of applica	tion: NEW OPERATING LICENCE	8)	Operating Licence Number: NOTAVAILABLE	
9)	Vehicle Type: N		10)	1 X 15 (SEATED) + 0 (STANDING)	
11) 12.1	Region: UMGUN	0053555 - 1. MAFUNZE TO PIETERMARITZBURG			
12.1	INBOUND.	0000000 - 1. MALONZE TO FIETERMARTZBURG			
		E ROUTE VIA D1123, D1124, MR 7, EDENDALE, LONGM	ARKET, RETIE	F, BERG TO BERG STREET RANK NO. 5 – BELOW EAST (KPC0028).	
		REET RANK NO. 5 - BELOW EAST (KPC0028)" 2G, EAST, PIETERMARITZ, PINE, KEATE, EDENDALE, MI	R 7, D1124, D1	123 TO MAFUNZE – D1123(KPV0036).	
12.2	22068T22068T00	0053556 - 2. GIBSON GATE TO PITERMARITZBURG			
	ROUTE: VIA UNI	1: GIBSON GATE TERMINUS – SEVONTEIN PRISON (KP NAMED ROAD, D1124, MR7, EDENDALE, LONGMARKET ET RANK NO.5 – BELOW EAST (KPC0028).		G	
	OUTBOUND FROM: BERG STREET RANK, NO. 5 BELOW EAST (KPC0028). ROUTE VIA BERG, EAST, PIETERMARITZ, PINE, KEATE, EDENDALE, MR 7, D1124, UNNAMED ROAD TO GIBSON GATE TERMINUS – SEVONTEIN PRISON (KPV0032).				
12.3	22068T22068T00	0053557 - 3. ZONDI STORE TO PIETERMARITZBURG .			
	INBOUND FROM: MAFAKATHINI – ZONDI STORE – D1122/P 402 (KPV0012). ROUTE VIA D1122, MR7, EDENDALE, LONGMARKET, RETIEF, BERG TO BERG STREET RANK NO.5 – BELOW EAST (KPC0028).				
	ROUTE VIA BER			MAFAKATHINI – ZONDI STORE – D1122/P402 (KPV0012).	
12.4		0053558 - 4. MASWAZINI TO PIETERMARITZBURG			
	ROUTE VIA D11	1: MASWAZINI TERMINUS – D1139 (KPV0084). 39, P402, MR7, EDENDALE, LONGMARKET, RETIEF, BEI		STREET RANK NO.5 – BELOW EAST (KPC0028).	
		OM: BERG STREET RANK NO.5 BELOW EAST (KPC0028 RG, EAST, PIETERMARITZ, PINE, KEATE, EDENDALE, N) MASWAZINI TERMINUS – D1139 (KPV0084).	
12.5	22068T22068T00	0053559 - MAGWAGWA TO PIETERMARITZBURG			
		M MAGWAGWA TERMINUS – P390 (KPV0016). 00, P399, MR7, EDENDALE, LONGMARKET, RETIEF, BEF	RG TO EAST ST	TREET CLINIC RANK – EAST OF BOOM (KPC0084).	
		OM EAST STREET CLINIC RANK- EAST OFF BOOM (KP ST, BOOM, PINE, KEATE, EDENDALE, MR7, P390, P399		/A TERMINUS – P390 (KPV0016).	
12.6	22068T22068T00	0053560 - TAFULENI TO PIETERMARITZBURG			
		M TAFULENI TERMINUS – D1128 (KPV0062) 28, MR7, EDENDALE, LONGMARKET, RETIEF, BERG, EA	AST TO EAST S	STREET CLINIC RANK – EAST OF BOOM (KPC0084).	
		DM EAST STREET CLINIC RANK- EAST OFF BOOM (KPC IT, BOOM, PINE, KEATE, EDENDALE, MR7, D1128 TO TA		INUS – D1128 (KPV0062).	
12.7	_	0053561 - DINDI TO PIETERMARITZBURG			
		M DINDI TERMINUS – D1126 (KPV0068) TO EAST STREE MR7, MOSES MABHIDA (EDENDALE), LANGALIBALELE		K – EAST OFF BOOM (KPC0084). T), RETIEF, HOOSEN HAFFEJEE (BERG), MASUKWANA (EAST).	
		OM EAST STREET CLINIC RANK – EAST OFF BOOM (KE WANA (EAST), BOON, PINE, MOSES MABHIDA (EDENDA			
	ALTERNATIVE F	ROUTINGS			
	NONE				
	RESTRICTION				
	NONE				
	SPECIAL COND	ITIONS			
	NONE				
	DISPUTES AGAI	INST MAFUNZE, MPUMUZA, INADI, INCWADI TAXI ASSC	CIATION		
	NONE.	NONE.			

	24	transport		0 A 7ETTE
240		transport		GAZETTE
Sh		Department: Transport		LGKZNG41-2020-JAN
~	Different State	Province of KwaZulu-Natal		REGION: ALL
12.8	22068T22068T00	0053563 - ELANDSKOP TO PIETERMARITZ	ZBURG	
		/I ELANDSKOP – ZONDI STORE TAXI TER MR7, MOSES MABHIDA (EDENDALE), LAN		RG STREET RANK – BELOW EAST (KPC0028). F, HOOSEN HAFFEJEE (BERG).
		N HAFFEJEE (BERG), MASUKWANA (EAS		NDI STORE TAXI TERMINUS MR &/D1122(KPV0023). IES MABHIDA (EDENDALE), MR7, D1122.
	RESTRICTION. NONE. SPECIAL CONDI NONE			
12.9		NST MAFUNZE, MPUMUZA, INADI, INCWA 0053564 - 9. DEEPDALE TO PIETERMARIT		
	INBOUND FROM	M: DEEPDALE TO BERG STREET RANK N	09.5 – BELOW EAST (KPC0028).	
	ROUTE: P124, M	IR7, MOSES MABHIDA (EDENDALE), LANO	GALIBALELE (LONGMARKET), RETIEF,	HOOSEN HAFFEJEE (BERG).
	OUTBOUND FR	OM: BERG STREET RANK NO.5 – BELOW	EAST (KPC0028) TO DEEPDALE.	
	ROUTE: HOOSE	EN HAFFEJEE (BERG), MASUKWANA (EAS	ST), PIETERMARITZ, PINE, MOSES MA	BHIDA(EDENDALE), MR7, P124.
	ALTERNATIVE F NONE RESTRICTION NONE SPECIAL COND NONE DISPUTES AGA NONE.		ADI TAXI ASSOCIATION	
12.10	22068T22068T00	0053565 - 10. NCWADI TO PIETERMARITZ	BURG	
	INBOUND FROM	I: NCWADI TO BERG STREET RANK NO.5	– BELOW EAST (KPC0028).	
	ROUTE: P121, M	IR7, MOSES MABHIDA (EDENDALE), LANG	GALIBALELE (LONGMARKET), RETIEF,	HOOSEN HAFFEJEE (BERG).
	OUTBOUND FR	OM: BERG STREET RANK NO.5 – BELOW	EAST (KPC0028) TO NCWADI.	
	ROUTE: HOOSE	EN HAFFEJEE (BERG), MASUKWANA (EAS	ST), PIETERMARITZ, PINE, MOSES MA	BHIDA (EDENDALE), MR7, P121.
	DISPUTES AGA NONE	INST MAFUNZE, MPUMUZA, INADI, INCW.	ADI TAXI ASSOCIATION	
12.11	22068T22068T00	0053566 - 11. QANDA TO PIETERMARITZB	URG	
		I: QANDA TERMINUS – D1127 (KPV0065) MR7, MOSES MABHIDA (EDENDALE), LAI		T OFF BOOM (KPC0084). F, HOOSEN HAFFEJEE (BERG), MASUKWANA (EAST).
		DM: EAST STREET CLINIC RANK – EAST (WANA (EAST), BOOM, PINE, MOSES MAB		MINUS – D1127 (KPV0065).
	ALTERNATIVE R NONE RESTRICTION NONE SPECIAL COND NONE DISPUTES AGA NONE.		ADI TAXI ASSOCIATION	

2	transport Department:		GAZETTE LGKZNG41-2020-JAN
4	Transport Province of KwaZulu-Natal		REGION: ALL
1)	Application Number: APP0120970	2)	Gazette Number: LGKZNG41-2020-JAN
3)	Applicant: SSN TEMBE ID NO. 6004045798085 Association: MASIBAMBISANE TAXI OWNERS ASSOCIATION	4)	Applicant Address: PO BOX 448 INGWAVUMA KWAZULU-NATAL 3968
5)	Existing Licence Holder: NOT APPLICABLE ID NO. NOT APPLICABLE	6)	Existing Licence Holder Address: NOT APPLICABLE
7)	Type of application: NEW OPERATING LICENCE	8)	Operating Licence Number: NOTAVAILABLE
9)	Vehicle Type: MINIBUS	10)	1 X 13 (SEATED) + 0 (STANDING)
11) 12.1	Region: UMKHANYAKUDE 2100DX11008Z10129551 - MKUZE TO ULUNDI		
	FROM MKUZE TAXI RANK TO ULUNDI TURN LEFT TO KLEBE ROAD, TU TURN RIGHT TO R66 TO ULUNDI, PICK AND DROP AND RETURN TO TH		
12.2	2100DX11008Z10129553 - MKUZE TO HLABISA		
	FROM MKUZE TAXI RANK TO HLABISA TAXI RANK TURN LEFT KLEBE F LEFT TO N2 TURN RIGHT TO P450 TURN LEFT TO P470 TURN LEFT TO THE SAME ROUTE.		
12.3	2100DX11008Z10140246 - NDUMO TO JOHANNESBURG		
	TURN LEFT TO P443, TURN RIGHT TO D 1841 MANYISENI STRAIGHT TI NKONKONI, TURN RIGHT TO N2 PONGOLA, PIET EMELO TURN RIGHT BETHAL, TRICHARD, KINROSE DEVON SPRINGS, TURN RIGHT R51, PAI LEFT TO R21 TO BOKSBURG TURN RIGHT TO R29, OR N17 TO GERMA TURN LEFT RISSIK AND TURN RIGHT TO DEVILLIERS TO PARK CITY AND TO HARRISON TURN LEFT TO DEVILLIERS TO PARK CITY AND RETUR	TO R23, TURN UL KRUGER H NY TAXI RANK ND RETURN,0	RIGHT TO R23, TURN LEFT TO MURRAY STREET, R29 TO OOFWEG, TURN LEFT TO VOORTREKKER TO BENONI RANK, TURN I, TURN TO LEFT PLANTATION STREET M2 TO JOHANNESBURG,
12.4	2100DX1205D010140236 - MKUZE TO GERMISTON		
	FROM MKUZE TAXI RANK, TURN LEFT KLEBE ROAD, TURN RIGHT EAG RETIEF, ERMELO TURN RIGHT R23, TURN LEFT MURRAY STREET R29 TURN LEFT TO VOORTREKKER, TO BENONI RANK TURN LEFT TO R21	TO BETHAL, T	RICHARD, KINROSS, LEANDRA R51 PAUL KRUGER, HOUFWEG
12.5	2100DX21004R10129555 - MKUZE TO MASHAVANE FROM MKUZE TAXI RANK TO MASHAVANE TURN LEFT TO KLEBE ROA TURN RIGHT TO P522 TURN LEFT TO P522 TURN LEFT TO P443 TURN		
12.6	2100DX21004R10140243 - MKUZE TO DURBAN FROM MKUZE TAXI RANK TURN RIGHT EAGLE ROAD, TURN LEFT N2, ⁻¹		O EMDANGENI MTHUNZINI GINGINDI OVI I STANGER LIMHI ALI
12.7	SHAKASKRAAL, TONGAAT, VERULAM, MOUNT EDGECOMBE, AVOCA T 2100DX2100DX00050601 - MKUZE TO MBAZWANE		
12.7	FROM MKUZE TAXI RANK INTO P2-8 TURN RIGHT P236 TURN RIGHT P4 ON THE SAME ROUTES.	444 TURN RIG	HT TO P444 TO MBAZWANE AND RETURN BACK PICK AND DROP
12.8	2100DX2100DX00140224 - MKUZE TO BIVA		
	FROM MKUZE TAXI RANK TO BIVA TURN LEFT KLEBE ROAD TURN RIG TURN P522 TURN P449 TURN LEFT D9 TURN RIGHT D21 STRAIGHT TO		
12.9	2100DX2100DX00140225 - MKUZE TO GOLELA FROM MKUZE TAXI RANK TO GOLELA TURN LEFT KLEBE ROAD, TURN TURN RIGHT TO GOLELA PICK AND DROP OFF AND RETURN ON THE		GLE TURN AVE, TURN RIGHT TO KINGFISHER, TURN RIGHT N2,
12.10	2100DX2100DX00140227 - MKUZE TO MABUYAKHULU		
	FROM MKUZE TAXI RANK, TURN LEFT KLEBE ROAD, TURN RIGHT EAG LEFT P443 TO MABUYAKHULU AND RETURN ON THE SAME ROUTE.	BLE AVE TURN	, RIGHT KINGFISHER TURN RIGHT, N2 TURN RIGHT P522, TURN
12.11	2100DX2100DX00140229 - MKUZE TO MABIBI		
	FROM MKUZE TAXI RANK, TURN LEFT KLEBE ROAD TURN RIGHT EAG P444 TURN LEFT TO R22 TURN RIGHT TO D1850 TO MABIBI PICK AND		
12.12	2100DX2100DX00140230 - MKUZE TO EBUHLENI FROM MKUZE TAXI RANK TO EBUHLENI TURN LEFT KLEBE ROAD TUR D180 TURN RIGHT TOD240 TURN RIGHT D1812 PICK AND DROP AND F		
12.13	2100DX2100DX00140232 - MKUZE TO MANABA FROM MKUZE TAXI RANK, TURN LEFT KLEBE ROAD, TURN RIGHT EAG TO P444, TURN LEFT D1882, PICK AND DROP AND RETURN ON THE SA		LEFT KINGFISHER, TURN LEFT P2-8 TURN TO P236, TURN RIGHT
12.14	2100DX2100DX00140233 - MKUZE TO EMKHONJENI		
40.15	FROM MKUZE TAXI RANK TO EMKHONJENI, TURN LEFT KLEBE ROAD, RIGHT F522, TURN RIGHT P449, 7KM PICK AND DROP AND RETURN OF		
12.15	2100DX2100DX00140234 - MKUZE TO EKUKHANYENI EROM MKUZE TAYI RANK TURN LEET KLERE ROAD, TURN RIGHT FAG		
12.16	FROM MKUZE TAXI RANK, TURN LEFT KLEBE ROAD, TURN RIGHT EAG LEFT P443 TO BHAMBANANA, TURN RIGHT P443D1842, PICK AND DRC 2100DX2100DX00140237 - MKUZE TO NQUTSHINI		
	MKUZE TAXI RANK TO NQUTSHINI TURN LEFT KLEBE, TURN RIGHT EA D675, PICK AND DROP AND RETURN ON THE SAME ROUTE	AGLE AVE, TUF	RN RIGHT KINGFISHER, TURN LEFT N2 TURN, R22 TURN RIGHT

PROVINSIALE KOERANT, 20 FEBRUARIE 2020

派		transport	GAZETTE
Sh		Department:	LGKZNG41-2020-JAN
-	And and a second second	Transport Province of KwaZulu-Natal	REGION: ALL
40.47			
12.17	FROM MKUZE TA	K AND DROP OFF ON THE SAME ROUTES.	IN RIGHT P522, BHAMBANANA TURN P443 TO D1841 TURN LEFT TO D1911, EKUHLEHLENI
12.18	FROM MKUZE TA		ROAD TURN RIGHT EAGLE AVE TURN RIGHT KINGFISHER TURN LEFT N2 TURN RIGHT R102 IDENI TO STANGER TAXI RANK AND RETURN ON THE SAME ROUTE.
12.19	FROM MKUZE TA	0140238 - MKUZE TO VRYHEID AXI RANK, TURN LEFT KLEBE ROAD, TURN E N THE SAME ROUTE.	EAGLE AVE, TURN RIGHT N2, TURN LEFT R69, TURN LEFT R66,TURN RIGHT TO TAXI RANK
12.20		0129557 - MKUZE TO MANGQUNGUBEZANA	
		AXI RANK TO MANGQUNGUBEZANA TURN L PICK AND DROP AND RETURN TO THE SAM	EFT KLEBE ROAD EAGLE AVE TURN LEFT TO KINGFISHER ROAD TURN LEFT TO P/8 TURN E ROUTE.
12.21	FROM MKUZE TA RIGHT BETHAL F VANDEEJJL, TUF KLEBE ROAD, TU	R545 TURN LEFT N4 TURN RIGHT N1 TURN I RN RIGHT TO THABAZIMBI TAXI RANK AND F	DAD, TURN RIGHT EAGLE AVE, TURN RIGHT KINGFISHER, TURN RIGHT N2. JOIN N17 TURN LEFT N4 TURNRIGHT R511 TURN R510 TURN RIGHT ELAND STREET, TURN LEFT TO RETURN ON THE SAME ROUTE FROM MKUZE TAXI TO PRETORIA TAXI RANK, TURN LEFT ISHER, TURN RIGHT N2 JOIN N17 R545, TURN LEFT N4 JOIN M2 TURN RIGHT VENDEN (AND RETURN ON THE SAME ROUTE.
12.22	FROM MKUZE TA	0129556 - MKUZE TO NDONSA AXI RANK TO NDONSA TURN LEFT TO KLEB TO P522 TURN RIGHT TO P449 PICK AND DI	E ROAD TURN RIGHT TO EAGLE AVE TURN RIGHT TO KINGFISHER ROAD TURN RIGHT TO ROAD TURN RIGHT TO ROAD AND RETURN TO THE SAE ROUTE.
12.23	2100DX61009S10 FROM APPRPOV STRAIGHT TO PO	0140245 - MKUZE RURAL TO KLERKSDORP /ED TAXI RANK IN MKUZE, TURN LEFT KLEB ONGOLO, PIET-RETIEF, ERMELO TURN RIG RN LEFT TO R29, TRIOCHARD, KINROSE ALE	E ROAD, TURN RIGHT EAGLE ROAD, TO RIGHT TO KINGFISHER, TURN RIGHT N2, IT TO R23, TURN LEFT TO R21, TURN RIGHT TO R11, TURN LEFT TO MURRAY STREET, R29 INDRA TURN LEFT TO R50, TURN RIGHT TO N17, TURN LEFT TO N3, TURN LEFT TO N12,
12.24	FROM MKUZE TA	0129538 - MKUZE TO NONGOMA AXI RANK TO NONGOMA TURN LEFT TO KLE D R66 TO NONGOMA PICK AND DROP AND R	BE ROAD TURN RIGHT TO EAGLE AVE TURN RIGHT TO KINGFISHER ROAD CROSS N2 R618 ETURN TO THE SAME ROUTE.
12.25	FROM APPROVE STREET R29, BE		LEFT KLEBE ROAD, TURN EAGLE ROAD, TURN RIGHT TO R11, TURN LEFT TO MURRAY DN, SPRING N17 TURN LEFT TO N3, TURN LEFT TO N12 CARLTONVILLE, POTCHEFSTROOM
12.26		0054689 - MKHUZE TO CARLTONVILLE	
			E ROAD TO RIGHT TO KINGFISH ROADTURN RIGHT N2 STRAIGHT TO PONGOLA, PIET (INGFISHER TURN RIGHT TO R23 TURN LEFT TO R21.
12.27	22077Z1205GJ10	0054691 - MKUZE TO JOHANNESBURG	
	PONGOLA, PIET TRIOCHARD KIN R29 TURN LEFT DIVILLERS TO PA	RETIEF, EMELO TURN RIGHT R23 TURN LEI IROS ALENDRA, AND SPRINGS N17 TURN RI TO VOORTREKKER STRAIGHT TO BENONI	ROAD TURN RIGHT EAGLE ROAD TURN RIGHT TO KINGFISHER TURN TO N2 STRAIGHT TO FT R21 TURN RIGHT R11 TURN LEFT MURRAY STREET R29 TO BETHAL, TURN LEFT R29 GHT VYFDELAAN R29, TURN RIGHT R51 PAUL KRUGER HOOFWEG TURN, LEFT TO BENONI FAXI RANK TURN, TO PIANTATION STREET M2, TURN LEFT TO RISSIK TURN RIGHT FT JEOXLOVO, TURN LEFT TO WOLMARNE AND TURN LEFT HARRISION TO DEVILLERS TO
12.28			IGHT P236,TURN RIGHT P444 TO MSELENI D 1885 AND RETURN BACK PICK AND DROP ON
12.29	22077Z22077Z00	0050622 - MKUZE TO KWAJOBE	
	FROM MKUZE T	AXI RANK INTO P2-8 TURN RIGHT P236 TURI	N RIGHT P444 TURN RIGHT D820 TO KWAJOBE AND RETURN BACK AND DROP.
12.30	22077Z22077Z00	0050646 - MKUZE TO GUNJINI	
			HT P236 TURN RIGHT A1138 GUJINI AND RETURN PICK AND DROP ON THE SAME ROUTES
2.31			
12.32		AXI RANK TO MHLEKAZI MKUZE P-2-8 TURN 0050651 - MKUZE TO VELAKUKHANYA	LEFT D1887 TO MHLEKAZI AND RETURN BACK TO THE SAME ROUTES PICK AND DROP
12.32	FROM MKUZE TA		RN LEFT D 464 TURN RIGHT P2-8 TURN LEFT A1160 TURN RIGHT A1153 TO ME ROUTES.
12.33		050652 - MKUZE TO TSHANENI	
	FROM MKUZE T	AXI RANK TO TSHANENI P2-8 TURN LEFT A	158 TSHANENI RETURN BACK PICK AND DROP ON THE SAME ROUTES.
2.34		0050653 - MKUZE TO MAVELA	
	FROM MKUZE TA SAME ROUTES.	AXI RANK TO MAVELA STORE P2-8 TURN RI	GHT P 236 TURN LEFT D1823 TO MAVEL AAND RETURN BACK PICK AND DROP ON THE
12.35	22077Z22077Z00	0050656 - MKUZE TO PONGOLA	
	FROM MKUZE T	AXI RANK TO PONGOLA MKUZE N2 TO PON	GOLA TOWN AND RETURN BACK PICK ON THE SAME ROUTES.
12.36		0050658 - FROM MKUZE TAXI RANK TO KWAS WASIKHEMELELE AND TURN PICK AND DRC	SIKHEMELE MKUZE N2 TURN RIGHT P522 TURN RIGHT P449 LEFT D9 TURN D1834 AND GO P TO MKUZE TAXI RANK SAME ROUTES.
12.37	22077Z22077Z00	0050662 - MKUZE TO EKUHLEHLENI	

12.38 12.39 12.40 12.41	FROM MKUZE TC SAME ROUTES F 22077Z22077Z00 FROM MKUZE T/ TO THE SAME R 22077Z22077Z00 FROM MKUZE T/ ROUTES. 22077Z22077Z00 FROM MKUZE T/	ICK AND DROP 550666 - MKUZE TO NDUMO XI RANK TO NDUMO TOWN MKUZE N2 RIGH DUTES PICK AND DROP. 550667 - MKUZE TO HLUHLUWE XI RANK TO HLUHLUWE MKUZE N2 TURN L	REGION: ALL T BHAMBANANA TURN LEFT P443 TO D1841 TO MANYISENI CLINIC AND RETURN TO THE HT P522 BHAMBANANA TURN RIGHT P443 TURN LRFT P435 TO NDUMO AND RETURN BACK
12.39 12.40 12.41	FROM MKUZE TC SAME ROUTES F 22077Z22077Z00 FROM MKUZE T/ TO THE SAME R 22077Z22077Z00 FROM MKUZE T/ ROUTES. 22077Z22077Z00 FROM MKUZE T/	D MANYISENI CLINIC MKUZE N2 TURN RIGH ICK AND DROP J50666 - MKUZE TO NDUMO XI RANK TO NDUMO TOWN MKUZE N2 RIGH DUTES PICK AND DROP. J50667 - MKUZE TO HLUHLUWE XI RANK TO HLUHLUWE MKUZE N2 TURN L	HT P522 BHAMBANANA TURN RIGHT P443 TURN LRFT P435 TO NDUMO AND RETURN BACK
2.40	SAME ROUTES F 22077222077200 FROM MKUZE TA TO THE SAME R 22077222077200 FROM MKUZE TA ROUTES. 22077222077200 FROM MKUZE TA	ICK AND DROP 550666 - MKUZE TO NDUMO XI RANK TO NDUMO TOWN MKUZE N2 RIGH DUTES PICK AND DROP. 550667 - MKUZE TO HLUHLUWE XI RANK TO HLUHLUWE MKUZE N2 TURN L	HT P522 BHAMBANANA TURN RIGHT P443 TURN LRFT P435 TO NDUMO AND RETURN BACK
2.40 2.41	22077Z22077Z00 FROM MKUZE T/ TO THE SAME R 22077Z22077Z00 FROM MKUZE T/ ROUTES. 22077Z22077Z00 FROM MKUZE T/	D50666 - MKUZE TO NDUMO XI RANK TO NDUMO TOWN MKUZE N2 RIGH DUTES PICK AND DROP. D50667 - MKUZE TO HLUHLUWE XI RANK TO HLUHLUWE MKUZE N2 TURN L	
12.41	TO THE SAME R 22077Z22077Z00 FROM MKUZE TA ROUTES. 22077Z22077Z00 FROM MKUZE TA	DUTES PICK AND DROP. 550667 - MKUZE TO HLUHLUWE XI RANK TO HLUHLUWE MKUZE N2 TURN L	
12.41	22077Z22077Z00 FROM MKUZE TA ROUTES. 22077Z22077Z00 FROM MKUZE TA	050667 - MKUZE TO HLUHLUWE XI RANK TO HLUHLUWE MKUZE N2 TURN L	
	ROUTES. 22077Z22077Z00 FROM MKUZE TA		EET TO ULUUUUUUUU AND DETUDN DIOK AND DOOD TO MIKUTE TAVI DANIK AND OAME
	FROM MKUZE TA		EFT TO HLUHLUWE AND RETURN PICK AND DROP TO MKUZE TAXI RANK AND SAME
12 42	INAMIN AND SAME)50668 - MKUZE TO MTUBATUBA XI RANK TO MTUBATUBA MKUZE TAXI RAN EROUTES.	K EAGLE TO N2 TURN R102 TO MTUBATUBA AND RETURN PICK AND DROP TO MKUZE TAXI
12.72	22077Z22077Z00	050669 - MKUZE TO EMPANGENI	
		XI RANK TO EMPANGENI MKUZE TAXI RAN TO MKUZE TAXI RANK AND SAME ROUTES.	K EAGLE TO N2 R34 EMPANGENI STATION AND EMPANGENI TO NKWALINI P393 RETURN
12.43	22077Z22077Z00	050670 - MKUZE TO KWANGWANASE	
	FROM MKUZE TA AND DROP ON T		JRN RIGHT P522 BHAMBANANA TURN RIGHT TO KWANGWANASE AND RETURN BACK PICK
12.44	22077Z22077Z00	050671 - MKUZE TO JOZINI	
	FROM MKUZE TA ON THE SAME R		IT P236 TURN LEFT P449 TURN LEFT P522 TO JOZINI TOWN RETURN BACK PICK AND DROP
2.45	22077Z22079O00	050664 - MKUZE TO INGWAVUMA	
		AME ROUTES .MKUZE TO INGWAVUMA MKL	RIGHT P522 BHAMANANA TURN LEFT P443 TO INGWAVUMA AND RETURN BACK PICK AND IZE N2 RIGHT P5232 TURN LEFT D850 P443 TO INGWAVUMA AND RETURN PICK AND DROP
12.46	22077Z22079O00	050665 - MKUZE TO INGWAVUMA	
	FROM MKUZE TA DROP ON THE S		RIGHT P522 TURN LEFT D 850 TURN LEFT D1837 TO INGWAVUMA AND RETURN PICK AND
12.47	KZPRERC276224	0 - JOZINI TO MBAZWANA	
	FROM JOZINI TA SAME ROUTE.	XI RANK TO MBAZWANA TURN RIGHT INTO	P444, TURN RIGHT INTO P444 TO MBAZWANA AND RETURN, PICK AND DROP USING THE
12.48	KZPRERC276228	9 - JOZINI TO MSELENI	
	FROM JOZINI TA ROUTE.	XI RANK TO MSELENI TURN RIGHT INTO P4	44 TO MSELENI D1885 PICK AND DROP AND RETURN, PICK AND DROP USING THE SAME
12.49	KZPRERC276233	8 - JOZINI TO KWAJOBE	
	FROM JOZINI TA OFF USING THE		144 TURN RIGHT INTO D820 TO KWAJOBE PICK AND DROP AND RETURN BACK AND DROP
12.50	KZPRERC276238	7 - JOZINI TO GUJINI	
2.51		XI RANK TO GUJINI TURN RIGHT INTO A113 6 - JOZINI TO MHLEKAZI	8 GUJINI PICK AND DROP AND RETURN USING THE SAME ROUTE.
12.51			EFT INTO D1887 TO MHLEKAZI AND RETURN ON THE SAME ROUTE PICK AND DROP.
12.52		5 - JOZINI TO VELAKUKHANYA	
		XI RANK TO VELAKUKHANYA MKUZE N2 TU O A1153 TO VELAKUKHANYA AND RETURN	RN LEFT INTO D464 TURN LEFT INTO D464 TURN RIGHT INTO P2-8 TURN LEFT INTO A1160
2.53		4 - JOZINI TO TSHANENI	
	FROM JOZINI TA SAME ROUTE.	XI RANK TO TSHANENI P2-8 TURN RIGHT IN	TO P236 TURN LEFT INTO D1823 TO MAVELA PICK AND DROP AND RETURN USING THE
12.54		3 - JOZINI TO MAVELA	
	FROM JOZINI TA DROP ON THE S		HT INTO P236 TURN LEFT INTO K1823 TO MAVELA PICK AND DROP AND RETURN PICK AND
12.55		2 - JOZINI TO PONGOLA	
		XI RANK TO PONGOLA TURN LEFT FROM TA	XXI RANK STRAIGHT AND TURN RIGHT INTO N2 TO PONGOLA TOWN PICK AND DROP AND
12.56		1 - JOZINI TO KWASIKHEMELELE	
		XI RANK TO KWASIKHEMELELE JOZINI N2 T LE PICK AND DROP AND RETURN USING TH	URN RIGHT P522 TURN RIGHT INTO P449 LEFT D9 TURN D1834 AND GO STRAIGHT TO HE SAME ROUTE
12.57		0 - JOZINI TO EKUHLEHLENI	

		transport Department: Transport Province of KwaZulu-Natal	GAZETTE LGKZNG41-2020-JAN REGION: ALL
12.58	KZPRERC276277	9 - JOZINI TO MANYISENI	
		XI RANK TO MANYISENI CLINIC JOZINI N RETURN USING THE SAME ROUTE.	2 TURN RIGHT AT BHAMBANANA TURN LEFT INTO P443 TO D1841 TO MANYISENI CLINIC PICK
12.59	FROM JOZINI TA	8 - JOZINI TO INGWAVUMA XI RANK TO INGWAVUMA JOZINI N2 TUR SING THE SAME ROUTE.	N RIGHT INTO P522 BHAMBANANA TURN LEFT INTO P443 TO INGWAVUMA PICK AND DROP
		AVUMA (ALTERNATIVE)	
	DROP AND RETU	JRN USING THE SAME ROUTE.	IGHT INTO P522 TURN LEFT INTO D850 TURN LEFT INTO D1837 TO INGWAVUMA PICK AND
12.60	FROM JOZINI TA	'7 - JOZINI TO NDUMO XI RANK TURN RIGHT INTO P522 BHAMB ASSENGERS ON THE SAME ROUTE.	ANANA TURN RIGHT INTO P443 TURN LEFT INTO P435 UP TO NDUMO PICK AND DROP AND
12.61	FROM JOZINI TA	6 - JOZINI TO HLUHLUWE XI RANK TURN LEFT SRAIGHT WITH JOZ SING THE SAME ROUTE.	INI ROAD AND ON N2 TURN LEFT STRAIGHT TO HLUHLUWE TAXI RANK AND RETURN WITH
12.62	KZPRERC276297 FROM JOZINI TC	5 - JOZINI TO MTUBATUBA MTUBATUBA TAXI RANK USING EAGLE	TURN LEFT ON N2 TURN LEFT INTO R102 TO MTUBATUBA AND RETURN WITH PASSENGER
12.63	FROM JOZINI TA	4 - JOZINI TO EMPANGENI XI RANK TURN LEFT INTO P522 TURN LE	FT INTO N2 STRAIGHT PASS HLUHLUWE, MTUBATUBA STRAIGHT THEN TURN RIGHT INTO TURN RIGHT INTO TANNER ROAD UP TO B-RANK TAXI RANK AND RETURN WITH
12.64	PASSENGERS U	3 - JOZINI TO MKHUZE	TURN RIGHT INTO TANNER ROAD OP TO B-RAINE TAXI RAINE AND RETURN WITH
	FROM JOZINI TA USING THE SAM		KINGFISH LEFT INTO KLEBE UP TO MKHUZE TAXI RANK AND RETURN WITH PASSENGERS
12.65	FROM JOZINI TA		CTION TURN RIGHT INTO P443 STRAIGHT TO KWANGWANASE TAXI RANK AND RETURN WITH
12.66		SING THE SAME ROUTE. 1 - JOZINI TO CALTONVILLE	
	N17 TURN RIGH		GHT INTO N2 STRAIGHT PASS PONGOLA STRAIGHT PASS PIET RITIEF PASS ERMELO JOIN 29 STRAIGHT PASS KLERSDORP THEN TURN RIGHT INTO R23 UP TO CARLTONVILLE AND
12.67	KZPRERC276322	0 - JOZINI TO JOHANNESBURG	
	MURRAY STREE VOORTREKKER N3 STRAIGHT, T	T R29 TO BETHAL, TRICHARD, KINROSE TO BENONI RANK, TURN LEFT TO R21 TO JRN RIGHT INTO M2, TURN LEFT INTO R	GHT INTO N2 STRAIGHT INTO PONGOLA, PIET RETIEF TURN RIGHT TO R23, TURN LEFT TO DEVON SPRINGS, TURN RIGHT R51, PAUL KRUGER HOOFWEG, TURN LEFT TO D BOKSBURG TURN RIGHT TO R29, OR EMLELO JOIN N17 STRAIGHT THEN TURN RIGHT INTO ISSIK AND THEN TURN RIGHT DEVILLIERS TO PARK CITY AND RETURN OR TURN TO JOE SON TURN LEFT DEVILLIERS TO PARK CITY AND RETURN WITH PASSENGERS.
		NNESBURG (ALTERNATIVE)	
	THEN TURN RIG VYFDELAAN R29 RANK TURN TO	HT R11, TURN LEFT TO MURRAY STREE , TURN RIGHT R51PAUL KRUGER HOOF) PIANTATION STREET M2, TURN LEFT TO FFT TO WOLMARNE AND TURN LEFT HAI	GHT INTO N2 STRAIGHT INTO PONGOLA, PIET RETIEF TURN RIGHT TO R23, TURN LEFT R21 I R29 TO BETHAL, TRICHARD, KINROSE ALENDRA AND SPRINGS N17 TURN RIGHT WEG TURN LEFT TO BENONI R29 TURN LEFT TO VOORTREKKER STRAIGHT TO BENONI TAXI RISSIK TURN RIGHT DEVILLIES TO PARK CITY IN JOHANNESBURG OR TURN LEFT JOE RRISSION TO DE VILLIES TO PARK CITY IN JOHANNESBURG AND RETURN WITH PASSENGERS
12.68	FROM JOZINI TA		FT INTO N2 THEN TURN RIGHT INTO R618, TURN RIGHT INTO R66 STRAIGHT AND TURN RIGHT DROP OFF AND RETURN WITH PASSENGERS USING THE SAME ROUTE.
12.69	KZPRERC27633	8 - JOZINI TO NONGOMA	EFT ON N2 THEN TURN RIGHT INTO R618, TURN RIGHT INTO R66 UP TO NONGOMA TAXI RANK
12.70	DROP OFF AND	RETURN WITH PASSENGERS USING THE	
	FROM JOZINI TA		EFT INTO N2 THEN TURN RIGHT INTO P450 UP TO HLABISA TAXI RANK DROP OFF AND
12.71	FROM JOZINI TA		GHT INTO N2 AND TURN RIGHT INTO NO NAME ROAD GRAVELL ROAD UP TO GOLELA AND
12.72	KZPRERC276346	THE SAME ROUTE. 55 - JOZINI TO STANGER	
12.73	STANGER UP TO		GHT INTO N2 STRAIGHT THEN TURN LEFT INTO NO NAME ROAD AND TURN LEFT INTO TH PASSENGERS USING THE SAME ROUTE.
		XI RANK TURN RIGHT INTO P532, TURN THE SAME ROUTE.	RIGHT INTO P449 AND TURN LEFT INTO D9, TURN RIGHT INTO 1850 UP TO MABIBI AND



transport Department:

GAZETTE LGKZNG41-2020-JAN

REGION: ALL

12.74	
	FROM JOZINI TAXI RANK TURN LEFT INTO P522 TURN LEFT INTO N2 THEN TURN LEFT INTO R618, TURN LEFT INTO D180, TURN RIGHT INTO D240, TURN RIGHT D1812 PICK AND DROP UP TO EBUHLENI AND RETURN USING THE SAME ROUTE.
12.75	KZPRERC2763612 - JOZINI TO MASHAVANE
	FROM JOZINI TAXI RANK TURN RIGHT INTO P522 GO STRAIGHT UP TO T-JUNCTION THEN TURN LEFT INTO P443, TURN RIGHT INTO P1842 UP TO MASHAVANA PICK AND DROP AND RETURN WITH PASSENGERS USING THE SAME ROUTE.
2.76	KZPRERC2763661 - JOZINI TO MANGQUNGUBEZANA
	FROM JOZINI TAXI RANK TURN LEFT INTO P522, TURN LEFT INTO N2 THEN TURN LEFT INTO KING FISH, TURN RIGHT INTO P2/8 AND THEN TURN LEFT INTO D1887 UP TO MANGQUNGUBEZANA PICK AND DROP AND RETURN USING THE SAME ROUTE WITH PASSENGERS.
12.77	KZPRERC2763710 - JOZINI TO BIVA KLEBE
	FROM JOZINI TAXI RANK TURN RIGHT INTO P522, TURN RIGHT INTO P449 THEN TURN LEFT INTO D9, TURN RIGHT INTO D21 AND GO STRAIGHT UP T BIZA PICK AND DROP AND RETURN USING THE SAME ROUTE.
2.78	KZPRERC2763759 - JOZINI TO MANABA
	FROM JOZINI TAXI RANK TURN RIGHT INTO P522 TURN RIGHT INTO P449 THEN TURN LEFT INTO D9, TURN RIGHT INTO D1850 TURN RIGHT INTO D18 UP TO MANABA PICK AND DROP AND RETURN USING THE SAME ROUTE AND RETURN WITH PASSENGERS.
2.79	KZPRERC2763808 - JOZINI TO MKHONJENI
	FROM JOZINI TAXI RANK TURN RIGHT INTO P522, TURN RIGHT INTO P449 THEN TURN LEFT INTO D9 STRAIGHT UP TO MKHONJANENI PICK AND DRO AND RETURN BACK WITH PASSENGERS.
2.80	KZPRERC2763857 - JOZINI TO GERMISTON
	FROM JOZINI TAXI RANK TURN LEFT INTO P522 TURN RIGHT INTO N2 PASS PONGOLA, PIET RETIEF, ERMELO JOIN N17 TURN RIGHT INTO R29 PASS BETHAL TRICHARD, KINROSS, LEANDRA JOIN R51 PAUL KRUGER HOUFWEG, TURN LEFT INTO R21 VOORTREKKER PASS BENONI TURN LEFT INTO R21 UP TO GERMISTONE TAXI RANK AND RETURN USING THE SAME ROUTE WITH PASSENGERS.
12.81	KZPRERC2763906 - JOZINI TO NQUTSHINI
	FROM JOZINI TAXI RANK TURN LEFT INTO P522, TURN RIGHT INTO N2 TURN LEFT INTO ZULUNYANA THEN LEFT INTO R22, TURN RIGHT INTO D675 U TO NQUTSHINI PICK AND DROP AND RETURN USING THE SAME ROUTE.
2.82	KZPRERC2763955 - JOZINI TO VRYHEID
	FROM JOZINI TAXI RANK TURN LEFT INTO P522, TURN RIGHT INTO N2, TURN LEFT INTO R69, TURN LEFT INTO R66 THEN TURN RIGHT AT TOTAL GARAGE UP TO VRYHEID TAXI RANK DROP OFF AND RETURN BACK WITH PASSENGERS USING THE SAME ROUTE.
2.83	KZPRERC2764004 - JOZINI TO DURBAN
	FROM JOZINI TAXI RANK TURN LEFT INTO P522, TURN LEFT INTO N2 PASS MKHUZE, HLUHLUWE, MTUBATUBA, RICHARDS BAY TURN RIGHT TO EMPANGENI, MTHUNZINI, GINGINDLOVU, STANGER, UMHLALI, SHAKASKRAAL, TONGAAT, VERULAM, MOUNT EDGECOMBE, AVOCA TO DURBAN AND RETURN WITH PASSENGERS USING THE SAME ROUTE.
12.84	KZPRERC2764053 - JOZINI TO KLERKDORP
	FROM JOZINI TAXI RANK TURN LEFT INTO P522, TURN RIGHT INTO N2 STRAIGHT TO PONGOLA, PIET RETIEF, ERMELO TURN RIGHT TO R23, TURN LEFT TO R21, TURN RIGHT TO R11, TURN LEFT TO MURRAY STREET, R29 TO BETHAL TURN LEFT TO R29 TRIOCHARD, KINROSE ALEXANDRA TURN LEFT TO R50, TURN RIGHT TO N17, TURN LEFT N3 TURN LEFT TO N12, TURN LEFT TO UNDERSON DROP OFF AND RETURN WITH PASSENGERS USIN THE SAME ROUTE.
2.85	KZPRERC2764102 - JOZINI TO WELKOM
	FROM JOZINI TAXI RANK TURN LEFT INTO P522 TURN RIGHT INTO N2 STRAIGHT INTO PONGOLA, PIET RETIEF TURN RIGHT TO R23, TURN LEFT R21 THEN TURN RIGHT R11, TURN LEFT TO MURRAY STREET R29 TO BETHAL, TRICHARD, KINROSS, ALENDRA, DEVON, SPRING N17 TURN LEFT TO N3 THEN TURN LEFT TO N12 CALTONVILLE, POTCHEFSTROOM TO WELKOM TAXI RANK DROP OFF AND RETURN WITH PASSENGERS USING THE SAME ROUTE.
2.86	KZPRERC2764151 - JOZINI TO NDONSA
	FROM JOZINI TAXI RANK TURN RIGHT INTO P522 TURN RIGHT TO P449 PICK AND DROP AND RETURN USING THE SAME ROUTE PICK AND DROP.
2.87	KZPRERC2764200 - JOZINI TO MABUYAKHULU
	FROM JOZINI TAXI RANK TURN RIGHT INTO P522 TURN LEFT TO P443 TO MABUYAKHULU PICK AND DROP AND RETURN ON THE SAME ROUTE.
2.88	KZPRERC2764249 - JOZINI TO EKUKHANYENI
	FROM JOZINI TAXI RANK TURN RIGHT INTO P522, TURN LEFT INTO P443 STRAIGHT UP TO BHAMBANANA TURN RIGHT TO D1842 PICK AND DROP AN RETURN ON THE SAME ROUTE.
2.89	KZPRERC2764298 - JOZINI TO EMANYISENI
	FROM JOZINI TAXI RANK TURN RIGHT INTO P522 TURN LEFT INTO P443 TO D1841 MANYISENI CLINIC AND RETURN WITH THE SAME ROUTE PICK AN DROP.
2.90	KZPRERC2764347 - JOZINI TO BHAMBANANI
	FROM JOZINI TAXI RANK TURN RIGHT INTO P522 STRAIGHT TURN LEFT INTO P443 BHAMBANANI THEN RIGHT INTO D2375 UP TO BHAMBANANI PICK AND DROP AND RETURN WITH PASSENGERS USING THE SAME ROUTE.
2.91	KZPRERC2764396 - JOZINI TO JOZINI MALL
	FROM JOZINI TAXI RANK TURN RIGHT INTO P522 THEN TURN RIGHT ON THE T-JUNCTION STRAIGHT UP TO JOZINI MALL TAXI RANK PICK AND DROP AND RETURN USING THE SAME ROUTE.
12.92	KZPRERC2764445 - JOZINI TO MBOZA
	FROM JOZINI TAXI RANK TURN RIGHT INTO P522 TURN RIGHT INTO JOZINI MALL ROAD PASS MALL, TURN LEFT INTO P1834 STRAIGHT PASS MJINDI FARM GO STRAIGHT UP TO MBOZA PICK AND DROP AND RETURN USING THE SAME ROUTE.



GAZETTE LGKZNG41-2020-JAN REGION: ALL

12.93 KZPRERC2764494 - JOZINI TO MSIYANE

FROM JOZINI TAXI RANK TURN RIGHT INTO P522 STRAIGHT THEN TURN LEFT INTO D850 UP TO MSIYANE PICK AND DROP AND RETURN WITH PASSENGERS USING THE SAME ROUTE.

-	transport		GAZETTE		
2	Department: Transport		LGKZNG41-2020-JAN		
	Province of KwaZulu-Natal		REGION: ALL		
1)	Application Number: APP0120972	2)	Gazette Number: LGKZNG41-2020-JAN		
3)	Applicant: SSN TEMBE ID NO. 6004045798085 Association: MASIBAMBISANE TAXI OWNERS ASSOCIATION	4)	Applicant Address: PO BOX 448 INGWAVUMA KWAZULU-NATAL 3968		
5)	Existing Licence Holder: NOT APPLICABLE ID NO. NOT APPLICABLE	6)	Existing Licence Holder Address: NOT APPLICABLE		
7)	Type of application: NEW OPERATING LICENCE	8)	Operating Licence Number: NOTAVAILABLE		
9)	Vehicle Type: MINIBUS Region: UMKHANYAKUDE	10)	1 X 16 (SEATED) + 0 (STANDING)		
11) 12.1	2100DX11008Z10129551 - MKUZE TO ULUNDI				
	FROM MKUZE TAXI RANK TO ULUNDI TURN LEFT TO KLEBE ROAD, TU TURN RIGHT TO R66 TO ULUNDI, PICK AND DROP AND RETURN TO TH				
12.2	2100DX11008Z10129553 - MKUZE TO HLABISA				
	FROM MKUZE TAXI RANK TO HLABISA TAXI RANK TURN LEFT KLEBE F LEFT TO N2 TURN RIGHT TO P450 TURN LEFT TO P470 TURN LEFT TO THE SAME ROUTE.				
12.3	2100DX11008Z10140246 - NDUMO TO JOHANNESBURG				
	TURN LEFT TO P443, TURN RIGHT TO D 1841 MANYISENI STRAIGHT TU NKONKONI, TURN RIGHT TO N2 PONGOLA, PIET EMELO TURN RIGHT BETHAL, TRICHARD, KINROSE DEVON SPRINGS, TURN RIGHT R51, PAI LEFT TO R21 TO BOKSBURG TURN RIGHT TO R29, OR N17 TO GERMA TURN LEFT RISSIK AND TURN RIGHT TO DEVILLIERS TO PARK CITY AND TO HARRISON TURN LEFT TO DEVILLIERS TO PARK CITY AND RETURI	TO R23, TURN UL KRUGER H NY TAXI RANK ND RETURN,0	RIGHT TO R23, TURN LEFT TO MURRAY STREET, R29 TO OOFWEG, TURN LEFT TO VOORTREKKER TO BENONI RANK, TURN , TURN TO LEFT PLANTATION STREET M2 TO JOHANNESBURG,		
12.4	2100DX1205D010140236 - MKUZE TO GERMISTON				
	FROM MKUZE TAXI RANK, TURN LEFT KLEBE ROAD, TURN RIGHT EAG RETIEF, ERMELO TURN RIGHT R23, TURN LEFT MURRAY STREET R29 TURN LEFT TO VOORTREKKER, TO BENONI RANK TURN LEFT TO R21,	TO BETHAL, 1	RICHARD, KINROSS, LEANDRA R51 PAUL KRUGER, HOUFWEG		
12.5	2100DX21004R10129555 - MKUZE TO MASHAVANE FROM MKUZE TAXI RANK TO MASHAVANE TURN LEFT TO KLEBE ROA TURN RIGHT TO P522 TURN LEFT TO P522 TURN LEFT TO P443 TURN				
12.6	2100DX21004R10140243 - MKUZE TO DURBAN FROM MKUZE TAXI RANK TURN RIGHT EAGLE ROAD, TURN LEFT N2, T SHAKASKRAAL, TONGAAT, VERULAM, MOUNT EDGECOMBE, AVOCA T				
12.7	2100DX2100DX00050601 - MKUZE TO MBAZWANE	O DORDAN A			
	FROM MKUZE TAXI RANK INTO P2-8 TURN RIGHT P236 TURN RIGHT P4 ON THE SAME ROUTES.	444 TURN RIG	HT TO P444 TO MBAZWANE AND RETURN BACK PICK AND DROP		
12.8	2100DX2100DX00140224 - MKUZE TO BIVA FROM MKUZE TAXI RANK TO BIVA TURN LEFT KLEBE ROAD TURN RIG				
12.9	TURN P522 TURN P449 TURN LEFT D9 TURN RIGHT D21 STRAIGHT TO 2100DX2100DX00140225 - MKUZE TO GOLELA FROM MKUZE TAXI RANK TO GOLELA TURN LEFT KLEBE ROAD, TURN				
12.10	TURN RIGHT TO GOLELA PICK AND DROP OFF AND RETURN ON THE 3 2100DX2100DX00140227 - MKUZE TO MABUYAKHULU				
	FROM MKUZE TAXI RANK, TURN LEFT KLEBE ROAD, TURN RIGHT EAG	BLE AVE TURN	, RIGHT KINGFISHER TURN RIGHT, N2 TURN RIGHT P522, TURN		
12.11	LEFT P443 TO MABUYAKHULU AND RETURN ON THE SAME ROUTE. 2100DX2100DX00140229 - MKUZE TO MABIBI				
	FROM MKUZE TAXI RANK, TURN LEFT KLEBE ROAD TURN RIGHT EAG P444 TURN LEFT TO R22 TURN RIGHT TO D1850 TO MABIBI PICK AND				
12.12	2100DX2100DX00140230 - MKUZE TO EBUHLENI FROM MKUZE TAXI RANK TO EBUHLENI TURN LEFT KLEBE ROAD TUR D180 TURN RIGHT TOD240 TURN RIGHT D1812 PICK AND DROP AND R				
12.13	2100DX2100DX00140232 - MKUZE TO MANABA FROM MKUZE TAXI RANK, TURN LEFT KLEBE ROAD, TURN RIGHT EAGLE AVE, TURN LEFT KINGFISHER, TURN LEFT P2-8 TURN TO P236, TURN RIGHT TO P444, TURN LEFT D1882, PICK AND DROP AND RETURN ON THE SAME ROUTE.				
12.14	2100DX2100DX00140233 - MKUZE TO EMKHONJENI				
12.15	FROM MKUZE TAXI RANK TO EMKHONJENI, TURN LEFT KLEBE ROAD, RIGHT P522, TURN RIGHT P449, 7KM PICK AND DROP AND RETURN OI 2100DX2100DX00140234 - MKUZE TO EKUKHANYENI				
12.15	FROM MKUZE TAXI RANK, TURN LEFT KLEBE ROAD, TURN RIGHT EAG LEFT P443 TO BHAMBANANA, TURN RIGHT P443D1842, PICK AND DRO				
12.16	2100DX2100DX00140237 - MKUZE TO NQUTSHINI				
	MKUZE TAXI RANK TO NQUTSHINI TURN LEFT KLEBE, TURN RIGHT EA D675, PICK AND DROP AND RETURN ON THE SAME ROUTE	AGLE AVE, TUP	RN RIGHT KINGFISHER, TURN LEFT N2 TURN, R22 TURN RIGHT		

PROVINSIALE KOERANT, 20 FEBRUARIE 2020

派	A Series	transport	GAZETTE
Sh	1.1	Department:	LGKZNG41-2020-JAN
-	Bullery Hull	Transport Province of KwaZulu-Natal	REGION: ALL
40.47			
12.17	FROM MKUZE TA	0140242 - MKUZE TO EKUHLEHLENI AXI RANK TO EKUHLEHLENI MKUZE N2, TUR K AND DROP OFF ON THE SAME ROUTES.	N RIGHT P522, BHAMBANANA TURN P443 TO D1841 TURN LEFT TO D1911, EKUHLEHLENI
12.18	FROM MKUZE TA		ROAD TURN RIGHT EAGLE AVE TURN RIGHT KINGFISHER TURN LEFT N2 TURN RIGHT R102 IDENI TO STANGER TAXI RANK AND RETURN ON THE SAME ROUTE.
12.19	FROM MKUZE TA	0140238 - MKUZE TO VRYHEID AXI RANK, TURN LEFT KLEBE ROAD, TURN E N THE SAME ROUTE.	EAGLE AVE, TURN RIGHT N2, TURN LEFT R69, TURN LEFT R66,TURN RIGHT TO TAXI RANK
12.20		0129557 - MKUZE TO MANGQUNGUBEZANA	
		AXI RANK TO MANGQUNGUBEZANA TURN L PICK AND DROP AND RETURN TO THE SAM	EFT KLEBE ROAD EAGLE AVE TURN LEFT TO KINGFISHER ROAD TURN LEFT TO P/8 TURN E ROUTE.
12.21	FROM MKUZE TA RIGHT BETHAL F VANDEEJJL, TUF KLEBE ROAD, TU	R545 TURN LEFT N4 TURN RIGHT N1 TURN L RN RIGHT TO THABAZIMBI TAXI RANK AND F	AD, TURN RIGHT EAGLE AVE, TURN RIGHT KINGFISHER, TURN RIGHT N2. JOIN N17 TURN LEFT N4 TURNRIGHT R511 TURN R510 TURN RIGHT ELAND STREET, TURN LEFT TO RETURN ON THE SAME ROUTE FROM MKUZE TAXI TO PRETORIA TAXI RANK, TURN LEFT ISHER, TURN RIGHT N2 JOIN N17 R545, TURN LEFT N4 JOIN M2 TURN RIGHT VENDEN (AND RETURN ON THE SAME ROUTE.
12.22	FROM MKUZE TA	0129556 - MKUZE TO NDONSA AXI RANK TO NDONSA TURN LEFT TO KLEB TO P522 TURN RIGHT TO P449 PICK AND DI	E ROAD TURN RIGHT TO EAGLE AVE TURN RIGHT TO KINGFISHER ROAD TURN RIGHT TO ROAD TURN RIGHT TO ROAD AND RETURN TO THE SAE ROUTE.
12.23	2100DX61009S10 FROM APPRPOV STRAIGHT TO PO	0140245 - MKUZE RURAL TO KLERKSDORP /ED TAXI RANK IN MKUZE, TURN LEFT KLEB ONGOLO, PIET-RETIEF, ERMELO TURN RIGH NI LEFT TO R29, TRIOCHARD, KINROSE ALE	E ROAD, TURN RIGHT EAGLE ROAD, TO RIGHT TO KINGFISHER, TURN RIGHT N2, IT TO R23, TURN LEFT TO R21, TURN RIGHT TO R11, TURN LEFT TO MURRAY STREET, R29 NDRA TURN LEFT TO R50, TURN RIGHT TO N17, TURN LEFT TO N3, TURN LEFT TO N12,
12.24	FROM MKUZE TA	0129538 - MKUZE TO NONGOMA AXI RANK TO NONGOMA TURN LEFT TO KLE) R66 TO NONGOMA PICK AND DROP AND R	BE ROAD TURN RIGHT TO EAGLE AVE TURN RIGHT TO KINGFISHER ROAD CROSS N2 R618 ETURN TO THE SAME ROUTE.
12.25	FROM APPROVE STREET R29, BE		LEFT KLEBE ROAD, TURN EAGLE ROAD, TURN RIGHT TO R11, TURN LEFT TO MURRAY DN, SPRING N17 TURN LEFT TO N3, TURN LEFT TO N12 CARLTONVILLE, POTCHEFSTROOM
12.26		0054689 - MKHUZE TO CARLTONVILLE	ROAD TO RIGHT TO KINGFISH ROADTURN RIGHT N2 STRAIGHT TO PONGOLA, PIET
	RETIEF ERMELC), TURN RIGHT EAGLE ROAD TO RIGHT TO P	INGFISHER TURN RIGHT TO R23 TURN LEFT TO R21.
12.27		0054691 - MKUZE TO JOHANNESBURG	
	PONGOLA, PIET TRIOCHARD KIN R29 TURN LEFT DIVILLERS TO PA	RETIEF, EMELO TURN RIGHT R23 TURN LEI ROS ALENDRA, AND SPRINGS N17 TURN RI TO VOORTREKKER STRAIGHT TO BENONI	ROAD TURN RIGHT EAGLE ROAD TURN RIGHT TO KINGFISHER TURN TO N2 STRAIGHT TO T R21 TURN RIGHT R11 TURN LEFT MURRAY STREET R29 TO BETHAL, TURN LEFT R29 GHT VYFDELAAN R29, TURN RIGHT R51 PAUL KRUGER HOOFWEG TURN, LEFT TO BENONI 'AXI RANK TURN, TO PIANTATION STREET M2, TURN LEFT TO RISSIK TURN RIGHT 'T JEOXLOVO, TURN LEFT TO WOLMARNE AND TURN LEFT HARRISION TO DEVILLERS TO
12.28			GHT P236,TURN RIGHT P444 TO MSELENI D 1885 AND RETURN BACK PICK AND DROP ON
12.29		050622 - MKUZE TO KWAJOBE	
	FROM MKUZE TA	AXI RANK INTO P2-8 TURN RIGHT P236 TURI	N RIGHT P444 TURN RIGHT D820 TO KWAJOBE AND RETURN BACK AND DROP.
12.30	22077Z22077Z00	050646 - MKUZE TO GUNJINI	
			HT P236 TURN RIGHT A1138 GUJINI AND RETURN PICK AND DROP ON THE SAME ROUTES
12.31		050649 - MKUZE TO MHLEKAZI	
10.00			LEFT D1887 TO MHLEKAZI AND RETURN BACK TO THE SAME ROUTES PICK AND DROP
12.32	FROM MKUZE TA	1050651 - MKUZE TO VELAKUKHANYA AXI RANK TO VELAKUKHANYA MKUZEN2 TU A AND RETURN PICK AND DROP ON THE SAI	RN LEFT D 464 TURN RIGHT P2-8 TURN LEFT A1160 TURN RIGHT A1153 TO
12.33		050652 - MKUZE TO TSHANENI	
	FROM MKUZE TA	AXI RANK TO TSHANENI P2-8 TURN LEFT A	158 TSHANENI RETURN BACK PICK AND DROP ON THE SAME ROUTES.
2.34		050653 - MKUZE TO MAVELA	
	FROM MKUZE TA SAME ROUTES.	AXI RANK TO MAVELA STORE P2-8 TURN RIG	GHT P 236 TURN LEFT D1823 TO MAVEL AAND RETURN BACK PICK AND DROP ON THE
2.35	22077Z22077Z00	050656 - MKUZE TO PONGOLA	
	FROM MKUZE T	AXI RANK TO PONGOLA MKUZE N2 TO PONG	GOLA TOWN AND RETURN BACK PICK ON THE SAME ROUTES.
12.36		050658 - FROM MKUZE TAXI RANK TO KWAS WASIKHEMELELE AND TURN PICK AND DRC	SIKHEMELE MKUZE N2 TURN RIGHT P522 TURN RIGHT P449 LEFT D9 TURN D1834 AND GO P TO MKUZE TAXI RANK SAME ROUTES.
12.37	22077Z22077Z00	050662 - MKUZE TO EKUHLEHLENI	

3		transport Department:	GAZETTE LGKZNG41-2020-JAN			
4		Transport Province of KwaZulu-Natal	REGION: ALL			
2.38	22077Z22077Z00	050663 - MKUZE TO MANYISENI				
			HT BHAMBANANA TURN LEFT P443 TO D1841 TO MANYISENI CLINIC AND RETURN TO THE			
12.39		PICK AND DROP 050666 - MKUZE TO NDUMO				
	FROM MKUZE T	AXI RANK TO NDUMO TOWN MKUZE N2 RIG	GHT P522 BHAMBANANA TURN RIGHT P443 TURN LRFT P435 TO NDUMO AND RETURN BACK			
2.40		OUTES PICK AND DROP. 050667 - MKUZE TO HLUHLUWE				
			LEFT TO HLUHLUWE AND RETURN PICK AND DROP TO MKUZE TAXI RANK AND SAME			
12.41		050668 - MKUZE TO MTUBATUBA AXI RANK TO MTUBATUBA MKUZE TAXI RA	NK EAGLE TO N2 TURN R102 TO MTUBATUBA AND RETURN PICK AND DROP TO MKUZE TAXI			
12.42	RANK AND SAM					
12.42	FROM MKUZE T		NK EAGLE TO N2 R34 EMPANGENI STATION AND EMPANGENI TO NKWALINI P393 RETURN S.			
2.43	22077Z22077Z00	050670 - MKUZE TO KWANGWANASE				
	FROM MKUZE TA		TURN RIGHT P522 BHAMBANANA TURN RIGHT TO KWANGWANASE AND RETURN BACK PICK			
12.44	22077Z22077Z00	050671 - MKUZE TO JOZINI				
	FROM MKUZE T		GHT P236 TURN LEFT P449 TURN LEFT P522 TO JOZINI TOWN RETURN BACK PICK AND DROP			
12.45	22077Z22079O0	0050664 - MKUZE TO INGWAVUMA				
		AME ROUTES .MKUZE TO INGWAVUMA MM	N RIGHT P522 BHAMANANA TURN LEFT P443 TO INGWAVUMA AND RETURN BACK PICK AND CUZE N2 RIGHT P5232 TURN LEFT D850 P443 TO INGWAVUMA AND RETURN PICK AND DROP			
2.46	22077Z22079O0	0050665 - MKUZE TO INGWAVUMA				
	FROM MKUZE TAXI RANK TO INGWAVUMA MKUZE N2 TURN RIGHT P522 TURN LEFT D 850 TURN LEFT D1837 TO INGWAVUMA AND RETURN PICK AND DROP ON THE SAME ROUTES.					
2.47	KZPRERC276224	40 - JOZINI TO MBAZWANA				
	FROM JOZINI TA SAME ROUTE.	XI RANK TO MBAZWANA TURN RIGHT INTO	D P444, TURN RIGHT INTO P444 TO MBAZWANA AND RETURN, PICK AND DROP USING THE			
12.48	KZPRERC27622	39 - JOZINI TO MSELENI				
	FROM JOZINI TA ROUTE.	XI RANK TO MSELENI TURN RIGHT INTO P	444 TO MSELENI D1885 PICK AND DROP AND RETURN, PICK AND DROP USING THE SAME			
12.49		38 - JOZINI TO KWAJOBE				
	FROM JOZINI TA		P444 TURN RIGHT INTO D820 TO KWAJOBE PICK AND DROP AND RETURN BACK AND DROP			
12.50		87 - JOZINI TO GUJINI				
			38 GUJINI PICK AND DROP AND RETURN USING THE SAME ROUTE.			
2.51		36 - JOZINI TO MHLEKAZI				
12.52		XI RANK TO MHLEKAZI MKUZE P-2-8 TURN 35 - JOZINI TO VELAKUKHANYA	LEFT INTO D1887 TO MHLEKAZI AND RETURN ON THE SAME ROUTE PICK AND DROP.			
			JRN LEFT INTO D464 TURN LEFT INTO D464 TURN RIGHT INTO P2-8 TURN LEFT INTO A1160			
12.53		TO A1153 TO VELAKUKHANYA AND RETURI 34 - JOZINI TO TSHANENI	N PICK AND DROP ON THE SAME ROUTE.			
			NTO P236 TURN LEFT INTO D1823 TO MAVELA PICK AND DROP AND RETURN USING THE			
2.54	SAME ROUTE.	33 - JOZINI TO MAVELA				
		XI RANK TO MAVELA STORE P2-8 TURN R	GHT INTO P236 TURN LEFT INTO K1823 TO MAVELA PICK AND DROP AND RETURN PICK AND			
12.55	KZPRERC2762632 - JOZINI TO PONGOLA					
	FROM JOZINI TAXI RANK TO PONGOLA TURN LEFT FROM TAXI RANK STRAIGHT AND TURN RIGHT INTO N2 TO PONGOLA TOWN PICK AND DROP AND RETURN USING THE SAME ROUTE.					
12.56		KZPRERC2762681 - JOZINI TO KWASIKHEMELELE				
		XI RANK TO KWASIKHEMELELE JOZINI N2 ELE PICK AND DROP AND RETURN USING 1	TURN RIGHT P522 TURN RIGHT INTO P449 LEFT D9 TURN D1834 AND GO STRAIGHT TO 'HE SAME ROUTE.			
		30 - JOZINI TO EKUHLEHLENI				

		transport Department: Transport Province of KwaZulu-Natal	GAZETTE LGKZNG41-2020-JAN REGION: ALL
12.58		79 - JOZINI TO MANYISENI XXI RANK TO MANYISENI CLINIC JOZINI N2 TU	JRN RIGHT AT BHAMBANANA TURN LEFT INTO P443 TO D1841 TO MANYISENI CLINIC PICK
12.59		RETURN USING THE SAME ROUTE. 28 - JOZINI TO INGWAVUMA	
	AND RETURN U	XI RANK TO INGWAVUMA JOZINI N2 TURN R SING THE SAME ROUTE. AVUMA (ALTERNATIVE)	IGHT INTO P522 BHAMBANANA TURN LEFT INTO P443 TO INGWAVUMA PICK AND DROP
	FROM JOZINI TA		IT INTO P522 TURN LEFT INTO D850 TURN LEFT INTO D1837 TO INGWAVUMA PICK AND
12.60		77 - JOZINI TO NDUMO XI RANK TURN RIGHT INTO P522 BHAMBAN/	ANA TURN RIGHT INTO P443 TURN LEFT INTO P435 UP TO NDUMO PICK AND DROP AND
12.61	RETURN WITH F	2ASSENGERS ON THE SAME ROUTE. 26 - JOZINI TO HLUHLUWE	
	PASSENGERS L	ISING THE SAME ROUTE.	ROAD AND ON N2 TURN LEFT STRAIGHT TO HLUHLUWE TAXI RANK AND RETURN WITH
12.62			RN LEFT ON N2 TURN LEFT INTO R102 TO MTUBATUBA AND RETURN WITH PASSENGER
12.63	KZPRERC27630 FROM JOZINI TA P475 STRAIGHT	24 - JOZINI TO EMPANGENI XI RANK TURN LEFT INTO P522 TURN LEFT AND TURN LEFT INTO MAIN ROAD THEN TU	INTO N2 STRAIGHT PASS HLUHLUWE, MTUBATUBA STRAIGHT THEN TURN RIGHT INTO RN RIGHT INTO TANNER ROAD UP TO B-RANK TAXI RANK AND RETURN WITH
12.64	KZPRERC27630		GFISH LEFT INTO KLEBE UP TO MKHUZE TAXI RANK AND RETURN WITH PASSENGERS
12.65	KZPRERC27631	22 - JOZINI TO KWANGWANASE	ON TURN RIGHT INTO P443 STRAIGHT TO KWANGWANASE TAXI RANK AND RETURN WITH
12.66	KZPRERC27631 FROM JOZINI TA N17 TURN RIGH	71 - JOZINI TO CALTONVILLE XXI RANK TURN LEFT INTO P522, TURN RIGH	T INTO N2 STRAIGHT PASS PONGOLA STRAIGHT PASS PIET RITIEF PASS ERMELO JOIN STRAIGHT PASS KLERSDORP THEN TURN RIGHT INTO R23 UP TO CARLTONVILLE AND
12.67	FROM JOZINI TA MURRAY STREE VOORTREKKER N3 STRAIGHT, T	T R29 TO BETHAL, TRICHARD, KINROSE DE TO BENONI RANK, TURN LEFT TO R21 TO B URN RIGHT INTO M2, TURN LEFT INTO RISS	T INTO N2 STRAIGHT INTO PONGOLA, PIET RETIEF TURN RIGHT TO R23, TURN LEFT TO VON SPRINGS, TURN RIGHT R51, PAUL KRUGER HOOFWEG, TURN LEFT TO OKSBURG TURN RIGHT TO R29, OR ERMELO JOIN N17 STRAIGHT THEN TURN RIGHT INTO IK AND THEN TURN RIGHT DEVILLIERS TO PARK CITY AND RETURN OR TURN TO JOE N TURN LEFT DEVILLIERS TO PARK CITY AND RETURN WITH PASSENGERS.
	FROM JOZINI TA THEN TURN RIG VYFDELAAN R29 RANK TURN TO	HT R11, TURN LEFT TO MURRAY STREET R2 9, TURN RIGHT R51PAUL KRUGER HOOFWEG PIANTATION STREET M2, TURN LEFT TO RIS EFT TO WOLMARNE AND TURN LEFT HARRIS	FINTO N2 STRAIGHT INTO PONGOLA, PIET RETIEF TURN RIGHT TO R23, TURN LEFT R21 29 TO BETHAL, TRICHARD, KINROSE ALENDRA AND SPRINGS N17 TURN RIGHT 3 TURN LEFT TO BENONI R29 TURN LEFT TO VOORTREKKER STRAIGHT TO BENONI TAXI SSIK TURN RIGHT DEVILLIES TO PARK CITY IN JOHANNESBURG OR TURN LEFT JOE SSION TO DE VILLIES TO PARK CITY IN JOHANNESBURG AND RETURN WITH PASSENGERS
12.68	FROM JOZINI TA		INTO N2 THEN TURN RIGHT INTO R618, TURN RIGHT INTO R66 STRAIGHT AND TURN RIGHT
12.69	KZPRERC27633 FROM JOZINI TA	18 - JOZINI TO NONGOMA	OP OFF AND RETURN WITH PASSENGERS USING THE SAME ROUTE.
12.70	KZPRERC27633	67 - JOZINI TO HLABISA XI RANK TURN LEFT INTO P522, TURN LEFT	INTO N2 THEN TURN RIGHT INTO P450 UP TO HLABISA TAXI RANK DROP OFF AND
12.71	KZPRERC27634 FROM JOZINI TA		T INTO N2 AND TURN RIGHT INTO NO NAME ROAD GRAVELL ROAD UP TO GOLELA AND
12.72	KZPRERC27634 FROM JOZINI TA		T INTO N2 STRAIGHT THEN TURN LEFT INTO NO NAME ROAD AND TURN LEFT INTO
12.73	KZPRERC27635	D STANGER TAXI RANK AND RETURN WITH F	PASSENGERS USING THE SAME ROUTE.



transport Department:

GAZETTE LGKZNG41-2020-JAN

REGION: ALL

12.74	
	FROM JOZINI TAXI RANK TURN LEFT INTO P522 TURN LEFT INTO N2 THEN TURN LEFT INTO R618, TURN LEFT INTO D180, TURN RIGHT INTO D240, TURN RIGHT D1812 PICK AND DROP UP TO EBUHLENI AND RETURN USING THE SAME ROUTE.
12.75	KZPRERC2763612 - JOZINI TO MASHAVANE
	FROM JOZINI TAXI RANK TURN RIGHT INTO P522 GO STRAIGHT UP TO T-JUNCTION THEN TURN LEFT INTO P443, TURN RIGHT INTO P1842 UP TO MASHAVANA PICK AND DROP AND RETURN WITH PASSENGERS USING THE SAME ROUTE.
2.76	KZPRERC2763661 - JOZINI TO MANGQUNGUBEZANA
	FROM JOZINI TAXI RANK TURN LEFT INTO P522, TURN LEFT INTO N2 THEN TURN LEFT INTO KING FISH, TURN RIGHT INTO P2/8 AND THEN TURN LEFT INTO D1887 UP TO MANGQUNGUBEZANA PICK AND DROP AND RETURN USING THE SAME ROUTE WITH PASSENGERS.
12.77	KZPRERC2763710 - JOZINI TO BIVA KLEBE
	FROM JOZINI TAXI RANK TURN RIGHT INTO P522, TURN RIGHT INTO P449 THEN TURN LEFT INTO D9, TURN RIGHT INTO D21 AND GO STRAIGHT UP T BIZA PICK AND DROP AND RETURN USING THE SAME ROUTE.
2.78	KZPRERC2763759 - JOZINI TO MANABA
	FROM JOZINI TAXI RANK TURN RIGHT INTO P522 TURN RIGHT INTO P449 THEN TURN LEFT INTO D9, TURN RIGHT INTO D1850 TURN RIGHT INTO D18 UP TO MANABA PICK AND DROP AND RETURN USING THE SAME ROUTE AND RETURN WITH PASSENGERS.
2.79	KZPRERC2763808 - JOZINI TO MKHONJENI
	FROM JOZINI TAXI RANK TURN RIGHT INTO P522, TURN RIGHT INTO P449 THEN TURN LEFT INTO D9 STRAIGHT UP TO MKHONJANENI PICK AND DRO AND RETURN BACK WITH PASSENGERS.
2.80	KZPRERC2763857 - JOZINI TO GERMISTON
	FROM JOZINI TAXI RANK TURN LEFT INTO P522 TURN RIGHT INTO N2 PASS PONGOLA, PIET RETIEF, ERMELO JOIN N17 TURN RIGHT INTO R29 PASS BETHAL TRICHARD, KINROSS, LEANDRA JOIN R51 PAUL KRUGER HOUFWEG, TURN LEFT INTO R21 VOORTREKKER PASS BENONI TURN LEFT INTO R21 UP TO GERMISTONE TAXI RANK AND RETURN USING THE SAME ROUTE WITH PASSENGERS.
12.81	KZPRERC2763906 - JOZINI TO NQUTSHINI
	FROM JOZINI TAXI RANK TURN LEFT INTO P522, TURN RIGHT INTO N2 TURN LEFT INTO ZULUNYANA THEN LEFT INTO R22, TURN RIGHT INTO D675 U TO NQUTSHINI PICK AND DROP AND RETURN USING THE SAME ROUTE.
2.82	KZPRERC2763955 - JOZINI TO VRYHEID
	FROM JOZINI TAXI RANK TURN LEFT INTO P522, TURN RIGHT INTO N2, TURN LEFT INTO R69, TURN LEFT INTO R66 THEN TURN RIGHT AT TOTAL GARAGE UP TO VRYHEID TAXI RANK DROP OFF AND RETURN BACK WITH PASSENGERS USING THE SAME ROUTE.
2.83	KZPRERC2764004 - JOZINI TO DURBAN
	FROM JOZINI TAXI RANK TURN LEFT INTO P522, TURN LEFT INTO N2 PASS MKHUZE, HLUHLUWE, MTUBATUBA, RICHARDS BAY TURN RIGHT TO EMPANGENI, MTHUNZINI, GINGINDLOVU, STANGER, UMHLALI, SHAKASKRAAL, TONGAAT, VERULAM, MOUNT EDGECOMBE, AVOCA TO DURBAN AND RETURN WITH PASSENGERS USING THE SAME ROUTE.
12.84	KZPRERC2764053 - JOZINI TO KLERKDORP
	FROM JOZINI TAXI RANK TURN LEFT INTO P522, TURN RIGHT INTO N2 STRAIGHT TO PONGOLA, PIET RETIEF, ERMELO TURN RIGHT TO R23, TURN LEFT TO R21, TURN RIGHT TO R11, TURN LEFT TO MURRAY STREET, R29 TO BETHAL TURN LEFT TO R29 TRIOCHARD, KINROSE ALEXANDRA TURN LEFT TO R50, TURN RIGHT TO N17, TURN LEFT N3 TURN LEFT TO N12, TURN LEFT TO UNDERSON DROP OFF AND RETURN WITH PASSENGERS USIN THE SAME ROUTE.
2.85	KZPRERC2764102 - JOZINI TO WELKOM
	FROM JOZINI TAXI RANK TURN LEFT INTO P522 TURN RIGHT INTO N2 STRAIGHT INTO PONGOLA, PIET RETIEF TURN RIGHT TO R23, TURN LEFT R21 THEN TURN RIGHT R11, TURN LEFT TO MURRAY STREET R29 TO BETHAL, TRICHARD, KINROSS, ALENDRA, DEVON, SPRING N17 TURN LEFT TO N3 THEN TURN LEFT TO N12 CALTONVILLE, POTCHEFSTROOM TO WELKOM TAXI RANK DROP OFF AND RETURN WITH PASSENGERS USING THE SAME ROUTE.
2.86	KZPRERC2764151 - JOZINI TO NDONSA
	FROM JOZINI TAXI RANK TURN RIGHT INTO P522 TURN RIGHT TO P449 PICK AND DROP AND RETURN USING THE SAME ROUTE PICK AND DROP.
2.87	KZPRERC2764200 - JOZINI TO MABUYAKHULU
	FROM JOZINI TAXI RANK TURN RIGHT INTO P522 TURN LEFT TO P443 TO MABUYAKHULU PICK AND DROP AND RETURN ON THE SAME ROUTE.
2.88	KZPRERC2764249 - JOZINI TO EKUKHANYENI
	FROM JOZINI TAXI RANK TURN RIGHT INTO P522, TURN LEFT INTO P443 STRAIGHT UP TO BHAMBANANA TURN RIGHT TO D1842 PICK AND DROP AN RETURN ON THE SAME ROUTE.
2.89	KZPRERC2764298 - JOZINI TO EMANYISENI
	FROM JOZINI TAXI RANK TURN RIGHT INTO P522 TURN LEFT INTO P443 TO D1841 MANYISENI CLINIC AND RETURN WITH THE SAME ROUTE PICK AN DROP.
2.90	KZPRERC2764347 - JOZINI TO BHAMBANANI
	FROM JOZINI TAXI RANK TURN RIGHT INTO P522 STRAIGHT TURN LEFT INTO P443 BHAMBANANI THEN RIGHT INTO D2375 UP TO BHAMBANANI PICK AND DROP AND RETURN WITH PASSENGERS USING THE SAME ROUTE.
2.91	KZPRERC2764396 - JOZINI TO JOZINI MALL
	FROM JOZINI TAXI RANK TURN RIGHT INTO P522 THEN TURN RIGHT ON THE T-JUNCTION STRAIGHT UP TO JOZINI MALL TAXI RANK PICK AND DROP AND RETURN USING THE SAME ROUTE.
2.92	KZPRERC2764445 - JOZINI TO MBOZA
	FROM JOZINI TAXI RANK TURN RIGHT INTO P522 TURN RIGHT INTO JOZINI MALL ROAD PASS MALL, TURN LEFT INTO P1834 STRAIGHT PASS MJINDI



GAZETTE LGKZNG41-2020-JAN REGION: ALL

12.93 KZPRERC2764494 - JOZINI TO MSIYANE

FROM JOZINI TAXI RANK TURN RIGHT INTO P522 STRAIGHT THEN TURN LEFT INTO D850 UP TO MSIYANE PICK AND DROP AND RETURN WITH PASSENGERS USING THE SAME ROUTE.

2		transport Department:		GAZETTE			
2		Transport Province of KwaZulu-Natal		REGION: ALL			
1)	Application Nur	nber: APP0120974	2)	Gazette Number: LGKZNG41-2020-JAN			
3)	Applicant: D NE ID NO. 45011004 Association: MA		4)	Applicant Address: P. O BOX 42883 ELANDSKOP KWAZULU-NATAL			
5)	Existing Licenc ID NO. NOT APF	e Holder: NOT APPLICABLE PLICABLE	6)	3220 Existing Licence Holder Address: NOT APPLICABLE			
7)		tion: NEW OPERATING LICENCE	8)	Operating Licence Number: NOTAVAILABLE			
9)	Vehicle Type: N		10)	1 X 15 (SEATED) + 0 (STANDING)			
11) 12.1	Region: UMGUN	0053555 - 1. MAFUNZE TO PIETERMARITZBURG					
12.1		JUSSSSS - 1. MAPUNZE TO PIETERMARTIZBURG					
	INBOUND. FROM: MAFUNZ	E ROUTE VIA D1123, D1124, MR 7, EDENDALE, LONGM	IARKET, RETIE	F, BERG TO BERG STREET RANK NO. 5 – BELOW EAST (KPC0028).			
		REET RANK NO. 5 - BELOW EAST (KPC0028)" G, EAST, PIETERMARITZ, PINE, KEATE, EDENDALE, M	IR 7 D1124 D1	123 TO MAELINZE - D1123(KP\/0036)			
12.2		0053556 - 2. GIBSON GATE TO PITERMARITZBURG					
	ROUTE: VIA UNI	I: GIBSON GATE TERMINUS – SEVONTEIN PRISON (KF NAMED ROAD, D1124, MR7, EDENDALE, LONGMARKE ET RANK NO.5 – BELOW EAST (KPC0028).		G			
	ROUTE VIA BER	OM: BERG STREET RANK, NO. 5 BELOW EAST (KPC00) G, EAST, PIETERMARITZ, PINE, KEATE, EDENDALE, M FE TERMINUS – SEVONTEIN PRISON (KPV0032).		NAMED ROAD			
12.3	22068T22068T00	0053557 - 3. ZONDI STORE TO PIETERMARITZBURG .					
	ROUTE VIA D11	INBOUND FROM: MAFAKATHINI – ZONDI STORE – D1122/P 402 (KPV0012). ROUTE VIA D1122, MR7, EDENDALE, LONGMARKET, RETIEF, BERG TO BERG STREET RANK NO.5 – BELOW EAST (KPC0028).					
		DM:BERG STREET RANK NO.5 BELOW EAST (KPC0028 G, EAST, PIETERMARITZ, PINE, KEATE, EDENDALE, N		IAFAKATHINI – ZONDI STORE – D1122/P402 (KPV0012).			
12.4	22068T22068T00	0053558 - 4. MASWAZINI TO PIETERMARITZBURG					
		INBOUND FROM: MASWAZINI TERMINUS – D1139 (KPV0084). ROUTE VIA D1139, P402, MR7, EDENDALE, LONGMARKET, RETIEF, BERG TO BERG STREET RANK NO.5 – BELOW EAST (KPC0028).					
		DM: BERG STREET RANK NO.5 BELOW EAST (KPC002) RG, EAST, PIETERMARITZ, PINE, KEATE, EDENDALE,) MASWAZINI TERMINUS – D1139 (KPV0084).			
12.5	22068T22068T00	0053559 - MAGWAGWA TO PIETERMARITZBURG					
		// MAGWAGWA TERMINUS – P390 (KPV0016). 0, P399, MR7, EDENDALE, LONGMARKET, RETIEF, BEI	RG TO EAST ST	REET CLINIC RANK – EAST OF BOOM (KPC0084).			
		OM EAST STREET CLINIC RANK- EAST OFF BOOM (KF ST, BOOM, PINE, KEATE, EDENDALE, MR7, P390, P399		/A TERMINUS – P390 (KPV0016).			
12.6	22068T22068T00	0053560 - TAFULENI TO PIETERMARITZBURG					
		/I TAFULENI TERMINUS – D1128 (KPV0062) 28, MR7, EDENDALE, LONGMARKET, RETIEF, BERG, E	AST TO EAST S	STREET CLINIC RANK – EAST OF BOOM (KPC0084).			
		DM EAST STREET CLINIC RANK- EAST OFF BOOM (KP T, BOOM, PINE, KEATE, EDENDALE, MR7, D1128 TO T/		INUS – D1128 (KPV0062).			
12.7		0053561 - DINDI TO PIETERMARITZBURG					
		M DINDI TERMINUS – D1126 (KPV0068) TO EAST STREI MR7, MOSES MABHIDA (EDENDALE), LANGALIBALELE		K – EAST OFF BOOM (KPC0084). T), RETIEF, HOOSEN HAFFEJEE (BERG), MASUKWANA (EAST).			
		OM EAST STREET CLINIC RANK – EAST OFF BOOM (K WANA (EAST), BOON, PINE, MOSES MABHIDA (EDEND					
	ALTERNATIVE F	ROUTINGS					
	NONE						
	RESTRICTION						
	NONE						
	SPECIAL COND	TIONS					
	NONE						
	DISPUTES AGAI	NST MAFUNZE, MPUMUZA, INADI, INCWADI TAXI ASSO	OCIATION				
	NONE.						

	24	transport		
200		transport		GAZETTE
Sh		Department: Transport		LGKZNG41-2020-JAN
~	Different State	Province of KwaZulu-Natal		REGION: ALL
12.8	22068T22068T00	0053563 - ELANDSKOP TO PIETERMARITZ	ZBURG	
		/I ELANDSKOP – ZONDI STORE TAXI TER MR7, MOSES MABHIDA (EDENDALE), LAN		RG STREET RANK – BELOW EAST (KPC0028). F, HOOSEN HAFFEJEE (BERG).
		N HAFFEJEE (BERG), MASUKWANA (EAS		ONDI STORE TAXI TERMINUS MR &/D1122(KPV0023). SES MABHIDA (EDENDALE), MR7, D1122.
	RESTRICTION. NONE. SPECIAL CONDI NONE			
12.9		NST MAFUNZE, MPUMUZA, INADI, INCWA 0053564 - 9. DEEPDALE TO PIETERMARI		
	INBOUND FROM	M: DEEPDALE TO BERG STREET RANK N	09.5 – BELOW EAST (KPC0028).	
	ROUTE: P124, M	IR7, MOSES MABHIDA (EDENDALE), LANG	GALIBALELE (LONGMARKET), RETIEF	, HOOSEN HAFFEJEE (BERG).
	OUTBOUND FR	OM: BERG STREET RANK NO.5 – BELOW	EAST (KPC0028) TO DEEPDALE.	
	ROUTE: HOOSE	EN HAFFEJEE (BERG), MASUKWANA (EAS	ST), PIETERMARITZ, PINE, MOSES M	ABHIDA(EDENDALE), MR7, P124.
	ALTERNATIVE F NONE RESTRICTION NONE SPECIAL COND NONE DISPUTES AGA NONE.		ADI TAXI ASSOCIATION	
12.10	22068T22068T00	0053565 - 10. NCWADI TO PIETERMARITZ	BURG	
	INBOUND FROM	I: NCWADI TO BERG STREET RANK NO.5	6 – BELOW EAST (KPC0028).	
	ROUTE: P121, M	IR7, MOSES MABHIDA (EDENDALE), LANG	GALIBALELE (LONGMARKET), RETIEF	F, HOOSEN HAFFEJEE (BERG).
	OUTBOUND FR	OM: BERG STREET RANK NO.5 – BELOW	EAST (KPC0028) TO NCWADI.	
	ROUTE: HOOSE	EN HAFFEJEE (BERG), MASUKWANA (EAS	ST), PIETERMARITZ, PINE, MOSES MA	ABHIDA (EDENDALE), MR7, P121.
	DISPUTES AGA NONE	INST MAFUNZE, MPUMUZA, INADI, INCW	ADI TAXI ASSOCIATION	
12.11	22068T22068T00	0053566 - 11. QANDA TO PIETERMARITZB	URG	
		I: QANDA TERMINUS – D1127 (KPV0065) ⁻ MR7, MOSES MABHIDA (EDENDALE), LA		ST OFF BOOM (KPC0084). EF, HOOSEN HAFFEJEE (BERG), MASUKWANA (EAST).
		DM: EAST STREET CLINIC RANK – EAST (WANA (EAST), BOOM, PINE, MOSES MAB		RMINUS – D1127 (KPV0065).
	ALTERNATIVE R NONE RESTRICTION NONE SPECIAL COND NONE DISPUTES AGA NONE.		ADI TAXI ASSOCIATION	

K		transport		CAZETTE	
2		transport Department:		GAZETTE	
2		Transport		LGKZNG41-2020-JAN	
		Province of KwaZulu-Natal		REGION: ALL	
1)	Application Nur	nber: APP0120975	2)	Gazette Number: LGKZNG41-2020-JAN	
3)	Applicant: TM N ID NO. 59020407		4)	Applicant Address: PO BOX866	
		RANGE AND WESTGATE TAXI ASSOCIATION		PIETERMARITZBURG	
5)	Existing Licenc ID NO. 58051853	e Holder: MN NGCOBO 392088	6)	3200 Existing Licence Holder Address: P. O BOX 2388 ELANDSKOP KWAZULU-NATAL	
				3200	
7)			8)	Operating Licence Number: LGKZN0403000699	
9) 11)	Vehicle Type: M Region: UMGUN		10)	1 X 13 (SEATED) + 0 (STANDING)	
11)		0049291 - GRANGE / WESTGATE TO CITY TERMINAL - PME	3		
				IGHT INTO JORDAN ROAD. RIGHT INTO CORBETT, LEFT INTO	
	JEFFRIES ROAD	, LEFT INTO WHITE ROAD, RIGHT INTO TRELAWNEY ROA	D, LEFT IN	TO RICHMOND ROAD, INTO ALEXANDRA ROAD, LEFT INTO TO RETIEF STREET, LEFT INTO CHURCH STREET, LEFT INTO OLD	
		MINUS INTO CEMMERICIAL ROAD, RIGHT INTO LOOP STE HMOND ROAD, RIGHT INTO TRELAWNEY ROAD, RIGHT IN		INTO WEST STREET, INTO COLLEGE, RIGHT INTO ALEXANDRA ROAD TO GRANGE TERMINUS.	
12.2	22069M22068T0	0049293 - GRANGE TERMINUS TO CITY TERMINUS (PMB)	VIA CAMPS	S DRIFT	
	INTO PENTRITC	H ROAD, LEFT INTO CAMPS DRIFT ROAD, LEFT INTO BAR	NSLEY RE	LEFT INTO HARTFORD ROAD, RIGHT INTO SLANGSPRUIT ROAD, TURN TO CAMPS DRIFT, RIGHT INTO EDENDALE ROAD, RIGHT INTO ET, LEFT INTO BOSHOFF STREET, RIGHT INTO CHURCH STREET,	
	FROM CITY TERMINUS INTO COMMERCIAL ROAD, RIGHT INTO LOOP STREET, LEFT INTO EDENDALE, LEFT INTO CAMPS DRIFT ROAD, RIGHT INTO BARNSLEY ROAD, RETURN TO CAMPS DRIFT ROAD, RIGHT INTO PENTRITCH ROAD INTO SLANGSPRUIT, LEFT INTO HARTFORD, RIGHT INTO WHITE ROAD TO TERMINUS AT WHITE / TURNBULL ROAD. TO WHITE ROAD, LEFT INTO HARTFORD ROAD, RIGHT INTO SLANGSPRUIT ROAD, INTO PENTRITCH ROAD, LEFT INTO CAMPS DRIFT ROAD, LEFT INTO BARNSLEY RETURN TO CAMPS DRIFT, RIGHT INTO EDENDALE ROAD, RIGHT INTO LONGMARKET STREET, LEFT TO RITIEF STREET, LEFT INTO PIETERMARITZ STREET, LEFT INTO BOSHOFF STREET, RIGHT INTO CHURCH STREET, LEFT INTO OLD MARKET ROAD TO CITY TERMINUS.				
	BARNSLEY ROA			INTO EDENDALE, LEFT INTO CAMPS DRIFT ROAD, RIGHT INTO INTO SLANGSPRUIT, LEFT INTO HARTFORD, RIGHT INTO WHITE	
12.3	22068O22068T0	0049294 - NAPIERVILLE TO CITY TERMINUS PMB (VIA EDE	NDALE RO	AD)	
	ARUM ROAD, RI LEFT INTO EDEI	FROM TERMINUS AT NEW PRISON PMB INTO EUGENE MARAIS ROAD, LEFT INTO ROY CAMPBELL DR, LEFT INTO LANGENHOVEN ROAD, RIGHT INTO ARUM ROAD, RIGHT INTO ROY CAMPBELL DR, RIGHT INTO EUGENE MARAIS ROAD, RIGHT INTO SHERWOOD ROAD, RIGHT INTO DEVONSHIRE ROAD, LEFT INTO EDENDALE ROAD, RIGHT INTO LONGMARKET STREET, LEFT INTO RETIEF STREET, LEFT INTO CHURCH STREET, LEFT INTO OLD MARKET TO CITY TERMINUS.			
	MARAIS TO TER	MINUS AT NEW PRISON PMB.		INTO EDENDALE ROAD, RIGHT INTO DEVONSHIRE, INTO EUGENE	
12.4		0052173 - NAPIERVILLE TO CITY TERMINUS (VIA MAYOR'S			
	INBOUND ROUTE: FROM TERMINUS AT NEW PRISON PMB INTO EUGENE MARAIS ROAD, LEFT INTO ROY CAMPBELL DR, LEFT INTO LANGENHOVEN ROAD, RIGHT INTO ARUM ROAD LEFT INTO ROY CAMPBELL DR, LEFT INTO NEVILLE ROAD, RIGHT INTO NIENABER ROAD, LEFT INTO NEVILLE ROAD, LEFT INTO GARDENS ROAD, RIGHT INTO BEVERLEY ROAD, RIGHT INTO LAFFAN ROAD, LEFT INTO NEVILLE ROAD, RIGHT INTO MAYOR'S WALK, INTO BERG STREET, RIGHT INTO RETIEF STREET, RIGHT INTO PIETERMARITZ STREET, LEFT INTO BOSHOFF, RIGHT INTO CHURCH STREET, LEFT INTO MARKET TO CITY TERMINUS.				
	OUTBOUND RO	UTE:			
		MINUS INTO COMMERCIAL ROAD, RIGHT INTO LOOP STR S ROAD TO TERMINUS AT NEW PRISON PMB.	REET LEFT	INTO EDENDALE ROAD, RIGHT INTO DEVONSHIRE ROAD, INTO	
12.5	22069M22069M0	0052174 - 5. SLANGSPRUIT TO CITY TERMINUS (PMB).			
	INBOUND ROUTE:FROM SLANGSPRUIT TERMINUS AT MATHUNGA ROAD, INTO SLANGSPRUIT ROAD, INTO BAKEWELL ROAD, LEFT INTO TURNBULL ROAD, INTO WHITE ROAD, TO GRANGE SCHOOL, RETURN TO TURNBULL ROAD, RIGHT INTO BAKEWELL ROAD, RIGHT INTO SLANGSPRUIT ROAD, INTO PENTRICH ROAD LEFT INTO CAMPS DRIFT ROAD, RIGHT INTO EDENDALE, RIGHT INTO LONGMARKET STREET, LEFT INTO RETIEF STREET, LEFT INTO CHURCH STREET, LEFT INTO OLD MARKET ROAD TO CITY TERMINUS.				
	DRIFT ROAD, RI GRANGE SCHO	GHT INTO PENTRICH ROAD, INTO SLANGSPRUIT ROAD, L DL RETURN TO TURNBULL ROAD, INTO BAKEWELL INTO :	EFT INTO	LOOP STREET, LEFT INTO EDENDALE ROAD, LEFT INTO CAMPS BAKEWELL, INTO TURNBULL ROAD, INTO WHITE ROAD, TO UIT ROAD TO TERMINUS AT MATHUNGA ROAD.	
12.6		0052175 - 6. RICHMOND CREST TO CITY TERMINUS (PMB			
) ALEXANDRA ROAD, LEFT INTO COLLEGE ROAD, INTO WEST CHURCH STREET, LEFT INTO OLD MARKET ROAD TO CITY	
		EXANDRA ROAD, INTO RICHMOND ROAD TO CORNER MU		LOOP STREET LEFT INTO WEST STREET, INTO COLLEGE ROAD, D AND RETURN TO SOUTHGATE SHOPPING CENTRE / RICHMOND	



	Departr Transpo			GAZETTE LGKZNG41-2020-JAN REGION: ALL		
1) 3)	Application Number: APP0 Applicant: BM ZULU ID NO. 3601015276084 Association: VRYHEID TA3		2) 4)	Gazette Number: LGKZNG41-2020-JAN Applicant Address: P O BOX 714 MONDLO KWAZULU NATAL		
5)	Existing Licence Holder: N ID NO. NOT APPLICABLE	OT APPLICABLE	6)	3105 Existing Licence Holder Address: NOT APPLICABLE		
7)	Type of application: NEW	OPERATING LICENCE	8)	Operating Licence Number: NOTAVAILABLE		
9)	Vehicle Type: MINIBUS		, 10)	1 X 15 (SEATED) + 0 (STANDING)		
11)	Region: ZULULAND					
12.1	2100M121004P10047700 - VI	RYHEID PLAZA TAXI RANK TO DUNDE	EE.			
		RANK, TURN RIGHT INTO CHURCH S TO DUNDEE TAXI RANK AND RETUR		ALONG CHURCH STREET, JOIN R34 BECOMING R33, INTO AND		
	RETURN JOURNEY: SAME A					
12.2		RYHEID PLAZA TAXI RANK TO EMPAN	IGENI			
		IN LEFT TO NKWALINI, CONTINUE TH		EFT INTO EAST STREET INTO R34 AND CONTINUE WITH THE SAME) TURN RIGHT INTO EMPANGENI TAXI RANK AND RETURN.		
12.3		RYHEID PLAZA TAXI RANK TO NEWCA	ASTLE.			
		INTO CHURCH STREET,INTO R33 TU STREET, PROCEED INTO NEWCASTI		D RIVER, PASS UTRCHT, THEN TURN LEFT INTO R23 THEN TURN RETURN.		
	RETURN JOURNEY: SAME A					
12.4	2100M12100HB10047698 - VRYHEID PLAZA TO PONGOLA FROM VRYHEID PLAZA TAXI RANK INTO STRETCH CRESCENT, TURN LEFT INTO R69, CONTINUE ALONG R69, PASS LOUWSBURG, CONTINUE ALONG R69 THEN TURN LEFT INTO N2 AND PROCEED UNTIL REACHING PONGOLA TAXI RANK, AND RETURN.					
12.5	RETURN JOURNEY: SAME AS FORWARD. 2100M12100M100047987 - VRYHEID PLAZA TO SKOLBERG					
12.0	FROM VRYHEID PLAZA TAXI RANK INTO CHURCH STREET, TURN RIGHT INTO EMMET STREET, JOIN R33, CONTINUE WITH THE SAME ROAD AND TURN LEFT INTO SKOLBERG TAXI RANK AND RETURN.					
12.6	2100M12206KG10047701 - VRYHEID PLAZA TAXI RANK TO MSAHWENI TAXI RANK					
	FROM VRYHEID PLAZA TAXI RANK TO MSAHWENI TAXI RANK FROM VRYHEID PLAZA TAXI RANK IN VRYHEID INTO STRETCH CRESCENT ROAD, TURN LEFT INTO R69, CONTINUE AND TURN RIGHT INTO P274, CONTINUE AND PASS MNYATHI POST OFFICE AND CONTINUE TO MSAHWENI STORE TAXI RANK AND RETURN.					
12.7	2100M12206LS10047697 - VF	RYHEID PLAZA TAXI RANK TO DURBA	AN			
	FROM VRYHEID PLAZA TAXI RANK LEFT INTO EAST STREET INTO R34 AND CONTINUE ALONG R34, PASS MELMOTH JOINING R66, PASS ESHOWE, PASS GINGINDLOVU TILL JOIN N2 PROCEED ALONG N2, PASS BALLITO THEN CONTINUE ALONG THE COAST THEN TURN LEFT INTO UMGENI ROAD AND TURN RIGHT INTO LEOPARD STREET THEN JOIN BEREA ROAD, CONTINUE INTO NEW MARKET TURN INTO OLD FORT ROAD THEN TURN LEFT INTO UMGENI ROAD AGAIN INTO NEW DURBAN STATION TAXI RANK AND RETURN. RETURN JOURNEY: SAME AS FORWARD JOURNEY					
12.8	2100M12206YW10047695 - V	RYHEID PLAZA TAXI RANK TO MAHL	ABATHINI			
		TO CHURCH STREET, INTO R34 CON ATHINI THEN PROCEED TO MASHON		ME ROAD TURN LEFT INTO R66 AND CONTINUE WITH R66, THEN RETURN USING THE SAME ROUTE		
12.9		YHEID PLAZA TO DANNY DALTON				
	DALTON AND RETURN ALON	FROM VRYHEID PLAZA TAXI RANK INTO CHURCH STREET, CONTINUE WITH THE SAME ROAD, JOIN R34, CONTINUE WITH THE SAME ROAD, TO DANNY DALTON AND RETURN ALONG THE SAME ROUTE.				
12.10	FROM VRYHEID PLAZA TAXI	YHEID PLAZA TO PAULPIETTERSBUF RANK INTO STRETCH CRESCENT R LPIETTERSBURG TAXI RANK.		ITO R69, TURN LEFT INTO P34/4, CONTINUE WITH THE SAME ROAD		
	RETURN.					
	FROM VRYHEID PLAZA TAXI TURN RIGHT INTO PAULPIE	TTERSBURG TAXI RANK AND RETUR		ET STREET, JOIN R33, CONTINUE WITH THE SAME ROAD AND		
12.11	RETURN JOURNEY: SAME A 2207J52100FK10047693 - VR	S FORWARD JOURNEY. YHEID PLAZA TAXI RANK TO NONGO	DMA			
	R618, PASS NGOME POLICE ROUTE	STATION THEN TURN RIGHT INTO R		ITO R66, CONTINUE WITH THE SAME ROAD, TURN RIGHT INTO NG R66 INTO NONGOMA TAXI RANK AND RETURN USING THE SAME		
12.12	2207J52100M100047988 - VR					
	FROM VRYHEID PLAZA TAXI RANK INTO STRETCH CRESCENT ROAD, TURN LEFT INTO R69 AND TURN RIGHT INTO P49 AND PROCEED TO HLOBANE TAXI RANK.					

1	24	4	~
M		transport	GAZETTE
Sh		Department:	LGKZNG41-2020-JAN
-		Transport Province of KwaZulu-Natal	REGION: ALL
1			
12.13		0121011 - VRYHEID TO LADYSMITH	
	PASS GLENCOE		AND JOIN R34 WITH BECOME R33 CONTINUE WITH SAME ROAD PASS DUNDEE JOIN R602 OIN N11 AND CONTINUE WITH THE SAME ROAD UNTIL REACHING LADYSMITH TAXI RANK,
12.14	2207J52207EP10	0121012 - VRYHEID TO NKANDLA.	
	BLOODRIVER,C		AND JOIN R34,CONTINUE WITH THE SAME ROAD AND TURN LEFT INTO P54 AT UTHU CONTINUE WITH THE SAME ROAD AND TURN RIGHT INTO FORT LUWIS,CONTINUE
		NEY: SAME AS FORWARD JOURNEY.	
12.15	2207J52207GY1	0121010 - VRYHEID TO NQUTHU.	
		TAXI RANK INTO CHURCH STREET AND J WITH THE SAME ROAD AND TURN LEFT IN	DIN R34,CONTINUE WITH THE SAME ROAD AND TURN LEFT AT BLOOD RIVER INTO TO NQUTHU TAXI RANK.
	RETURN JOURN	NEY: SAME AS FORWARD JOURNEY.	
	TURN RIGHT IN		THEN TURN LEFT INTO EAST STREET AND JOIN R34 CONTINUE WITH THE SAME ROAD AND INTO EMONDLO AND CONTINUE PASS MONDLO AND TURN LEFT INTO P54 CONTINUE WITH IK.
		NEY SAME AS FORWARD JOURNEY.	
12.16	2207J52207I800	191940 - VRYHEID PLAZA TAXI RANK TO L	AKE SIDE.
	WITH THE SAME TURN RIGHT IN	E ROAD AND TURN INTO SOUTH STREET,	IRCH STREET CONTINUE WITH THE SAME ROAD TURN LEFT INTO WEST STREET, CONTINUE CONTINUE WITH THE SAME ROAD TURN RIGHT INTO EAST STREET, CONTINUE AND JOIN R34 IOND STREET AND COME BACK TO R43 AND TURN RIGHT INTO STRECT CRESCENT VRYHEID PALZA.
12.17	2207J52207J500	047993 - VRYHEID TO SKHWEBEZI	
	THEN TURN RIG	GHT INTO SKHWEBEZI TAXI RANK DIRECT	TURN LEFT INTO R69 CONTINUE WITH THE SAME ROAD THEN TURN RIGHT INTO R618 AND RETURN.
12.18	2207J52209R300	0047990 - VRYHEID PLAZA TO ZUNGWINI	
	TURN LEFT INT CONDITION:	O D349 TO ZUNGWINI TAXI RANK AND RET	
12.19		SETTING DOWN OF PASSENGERS ONLY I 047989 - BHEKUZULU TO VRYHEID	PERMITTED AT RANKS AND AUTHORISED TAXI STOPS.
12.15			
	THE SAME ROA	D AND JOIN CHURCH STREET, CONTINUE T INTO SOUTH STREET, CONTINUE WITH T	SHEKUZULU TAXI RANK INTO R69, TURN RIGHT INTO STRETCH CRESCENT , CONTINUE WITH WITH SAME ROAD AND TURN LEFT INTO WEST STREET, CONTINUE WITH THE SAME ROAD HE SAME ROAD AND TURN RIGHT INTO STRETCH CRESCENT AND TURN LEFT INTO
12.20	2207J62207J500	192577 - BHEKUZULU TAXI RANK TO VRYH	EID.
	AND TURN RIGH	HT INTO VRYHEID PLAZA TAXI RANK DIREC O WEST STREET, CONTINUE WITH THE SA	FINTO STRETCH CRESCENT CONTINUE WITH THE SAME ROAD AND JOIN CHURCH STREET, T AND RETURN, TURN RIGHT INTO CHURCH STREET, CONTINUE WITH THE SAME ROAD ME ROAD AND TURN LEFT INTO SOUTH STREET, CONTINUE WITH THE SAME ROAD AND BHEKUZULU TAXI RANK DIRECT AND RETURN.
12.21	KZN601NS10160) - VRYHEID TO ERMELO	
	PROCEED WITH TURN LEFT TO	R33 AND TURN LEFT INTO N2, CONTINUE	AD, TURN LEFT INTO R69, TURN LEFT INTO P34/4 CONTINUE WITH PAULPIETERSBURGH WITH N2 INTO PIET RETIEF, CONTINUE WITH N2 INTO ERMELO, VOORTREKKER (N2) AND END OF THAT STREET AND TURN RIGHT, THEN TURN LEFT WITH SLUITER STREET, THEN
12.22		JLPIETERSBURG PROCEED WITH R33, TUP	O STRETCH CRESCENT ROAD TURN LEFT INTO R69 LEFT INTO P34/4 CONTINUE WITH THE RN LEFT INTO N2 CONTINUE WITH N2 TURN LEFT INTO PIET RITIEF TURN TAXI RANK AND
12.23	34/4 BECOMES LEFT TO N 2, BE RETIEF TAXI RA ALTERNATIVE F FROM VRYHEID HOOG STREET,	MARSHALK STREET, BECOMES HOOG ST ECOMES CHURCH STREET WHEN ENTERIN INK AND RETURN ON THE SAME ROUTE. OUTE 1 TAXI RANK TURN RIGHT TO KERK STREE RIGHT TO R 33, PASS PAUL PIETERSBUR	RN LEFT TO KERK STREET, KERK BECOMES STRETCH CRESCENT, LEFT TO R 69, LEFT TO P REET, TURN RIGHT TO R 33, PASS PAUL PIETERSBURG, AND CONTINUE ALONG R 33, TURN IG PIET RETIEF, OFF RAMP AND TURN LEFT TO BRAND STREET AND TURN RIGHT TO PIET T, RIGHT TO EMMETT STREET, BECOMES R 33, LEFT TO MARSHALK STREET, BECOMES G, LEFT TO N 2, BECOMES CHURCH STREET WHEN ENTERING PIET RETIEF, OFF RAMP AND F RETIEF TAXI RANK AND RETURN ON THE SAME ROUTE.
12.24	KZPRERC27887 FROM VRYHEID SCHOOL TO DR	49 - VRYHEID PLAZA TAXI RANK TO DUDU PLAZA TAXI RANK TURN RIGHT INTO CHU	SINI RCH STREET BECOMING R33 AND TURN RIGHT INTO D427 PROCEED UP TO LANDBOU BACK USING D427 TURN RIGHT TO JOIN R33 AND TURN RIGHT INTO D236 PROCEED TO

*	transport		CAZETTE				
2	Department:						
2	Transport		LGKZNG41-2020-JAN				
	Province of KwaZulu-Natal		REGION: ALL				
1)	Application Number: APP0121000	2)	Gazette Number: LGKZNG41-2020-JAN				
3)	Applicant: LL MTSHALI ID NO. 5511180730088	4)	Applicant Address: PO BOX 2194				
	Association: VRYHEID TAXI ASSOCIATION		VRYHEID 3100				
5)	Existing Licence Holder: S MTSHALI	6)	Existing Licence Holder Address:				
	ID NO . 4807175592082		P O BOX 1548 VRYHEID				
			KWAZULU NATAL GAUTENG				
			3100				
7)	Type of application: DECEASED TRANSFER Vehicle Type: NOT AVAILABLE	8)	Operating Licence Number: LKNKZN017535 1 X 15 (SEATED) + 0 (STANDING)				
9) 11)	Region: ZULULAND	10)	TX 15 (SEATED) + 0 (STANDING)				
12.1	2207J52100FK10047693 - VRYHEID PLAZA TAXI RANK TO NONGOMA						
	FROM VRYHEID PLAZA TAXI RANK INTO STRETCH CRESCENT ROAD,						
	R618, PASS NGOME POLICE STATION THEN TURN RIGHT INTO R66, PI ROUTE	ROCEED ALON	IG R66 INTO NONGOMA TAXI RANK AND RETURN USING THE SAME				
12.2	2100M12100F510047694 - VRYHEID PLAZA TAXI RANK TO NEWCASTLE						
	FROM VRYHEID TAXI RANK INTO CHURCH STREET, INTO R33 TURN RI RIGHT AND JOINING ALLEN STREET, PROCEED INTO NEWCASTLE TA						
	RETURN JOURNEY: SAME AS FORWARD JOURNEY.						
12.3	2100M12206YW10047695 - VRYHEID PLAZA TAXI RANK TO MAHLABATH	HINI					
	FROM PLAZA TAXI RANK INTO CHURCH STREET, INTO R34 CONTINUE						
12.4	TURN RIGHT INTO MAHLABATHINI THEN PROCEED TO MASHONA TAX 2100M121005B10047696 - VRYHEID PLAZA TAXI RANK TO EMPANGENI		ETURN USING THE SAME ROUTE				
	FROM VRYHEID PLAZA TAXI RANK IN VRYHEID INTO STRETCH CRESCENT, TURN LEFT INTO EAST STREET INTO R34 AND CONTINUE WITH THE SAME						
	ROAD, PASS MELMOTH TURN LEFT TO NKWALINI, CONTINUE THE SAME ROAD AND TURN RIGHT INTO EMPANGENI TAXI RANK AND RETURN. RETURN JOURNEY: SAME AS FORWARD JOURNEY.						
12.5	2100M12206LS10047697 - VRYHEID PLAZA TAXI RANK TO DURBAN						
	FROM VRYHEID PLAZA TAXI RANK LEFT INTO EAST STREET INTO R34 AND CONTINUE ALONG R34, PASS MELMOTH JOINING R66, PASS ESHOWE, PASS GINGINDLOVU TILL JOIN N2 PROCEED ALONG N2, PASS BALLITO THEN CONTINUE ALONG THE COAST THEN TURN LEFT INTO UMGENI ROAD						
	AND TURN RIGHT INTO LEOPARD STREET THEN JOIN BEREA ROAD, CONTINUE INTO NEW MARKET TURN INTO OLD FORT ROAD THEN TURN LEFT INTO UMGENI ROAD AGAIN INTO NEW DURBAN STATION TAXI RANK AND RETURN.						
12.6	RETURN JOURNEY: SAME AS FORWARD JOURNEY 2100M12100HB10047698 - VRYHEID PLAZA TO PONGOLA						
12.0	FROM VRYHEID PLAZA TAXI RANK INTO STRETCH CRESCENT, TURN LEFT INTO R69, CONTINUE ALONG R69, PASS LOUWSBURG, CONTINUE ALONG						
	R69 THEN TURN LEFT INTO N2 AND PROCEED UNTIL REACHING PONGOLA TAXI RANK, AND RETURN.						
40.7	RETURN JOURNEY: SAME AS FORWARD. 2100M12207J810047699 - VRYHEID PLAZA TO PAULPIETTERSBURG.						
12.7							
	FROM VRYHEID PLAZA TAXI RANK INTO STRETCH CRESCENT ROAD, AND TURN RIGHT INTO PAULPIETTERSBURG TAXI RANK.	TURN LEFT IN	TO R09, TURN LEFT INTO F34/4, CONTINUE WITH THE SAME ROAD				
	RETURN.						
	FROM VRYHEID PLAZA TAXI RANK, INTO CHURCH STREET, TURN RIG TURN RIGHT INTO PAULPIETTERSBURG TAXI RANK AND RETURN.	HT INTO EMMI	ET STREET, JOIN R33, CONTINUE WITH THE SAME ROAD AND				
	RETURN JOURNEY: SAME AS FORWARD JOURNEY.	RETURN JOURNEY: SAME AS FORWARD JOURNEY.					
12.8	2100M121004P10047700 - VRYHEID PLAZA TAXI RANK TO DUNDEE.						
	ALONG R33, TURN RIGHT INTO DUNDEE TAXI RANK AND RETURN.	FROM VRYHEID PLAZA TAXI RANK, TURN RIGHT INTO CHURCH STREET, CONTINUE ALONG CHURCH STREET, JOIN R34 BECOMING R33, INTO AND ALONG R33, TURN RIGHT INTO DUNDEE TAXI RANK AND RETURN.					
	RETURN JOURNEY: SAME AS FORWARD JOURNEY.						
12.9	2209R32209R300047992 - CHARTER SERVICE						
12.10	FROM VRYHEID TAXI RANK TO POINTS WITHIN THE PROVINCE OF KW 2207J52207J500048193 - CONDITIONS:	/AZULU-NATAL	. AND RETURN.				
	1. PASSENGERS MAY BE PICKED UP AND / OR SET DOWN ONLY AT DI 2.ON THE IN BOUND TRIP DURBAN, NO PASSENGERS MAY BE PICKED						
	STATION TAXI RANK. 3.ON THE RETURN TRIP TO VRYHEID, NO PASSENGERS MAY BE SET						
	4.ENTRY OR RANKING ON PRIVATE PROPERTY IS NOT PERMITTED W SUPPLIED TO THE BOARD.	ITHOUT WRIT	TEN PERMISSION OF THE LANDLORD, A COPY OF WHICH MUST BE				
	5. WITHOUT HAVING ENTERED INTO AN AGREEMENT WITH OTHER OP ACT 22 OF 2000, THE PICKING UP OR SETTING DOWN OF PASSENGER						
	BE SUPPLIED TO THE BOARD. 6. RANK PERMITS ARE REQUIRED FOR ALL RANKS, IN PARTICULAR F	OR: DURBAN,	JOHANNESBURG, EMPANGENI, NEWCASTLE AND PONGOLA.				
	7.PICKING UP OR SETTING DOWN OF PASSENGERS ONLY PERMITTED AT RANKS AND AUTHORISED TAXI STOPS. 8. CHARTER SERVICE TO BE ALLOCATED ONLY TO INDEFINITE OPERATING LICENCES.						

2		transport Department:		GAZETTE LGKZNG41-2020-JAN
4		Transport Province of KwaZulu-Natal		REGION: ALL
1)	Application Nur	nber: APP0121004	2)	Gazette Number: LGKZNG41-2020-JAN
3)	Applicant: GN N ID NO. 68021103 Association: UN		4)	Applicant Address: 224 MAYIBUYE DRIVE LOT 2729 SECTION Q UMLAZI KWA-ZULU NATAL 4066
5)	Existing Licenc ID NO. 6207095	e Holder: MP MZIZI 560087	6)	Existing Licence Holder Address: Q2729 UMLAZI TOWNSHIP P. O. UMLAZI DURBAN KWA-ZULU NATAL 4066
7)	Type of applica	tion: DECEASED TRANSFER	8)	Operating Licence Number: LGKZN1203000690
9)	Vehicle Type: N	IINIBUS	10)	1 X 15 (SEATED) + 0 (STANDING)
11)	Region: NINGIZ	MU 2		
12.1	FROM APPROVI MDAKANE ROAL	D BECOMING ROAD R1902, PICK AND 'DROP, TURN LE	EFT INTO PRINC HURCH LANE, T	ROAD, TURN LEFT INTO KING DINGANE LEFT INTO SIBUSISO E MCWAYIZENI AND TURN LEFT INTO ISIPINGO OLD MAIN ROAD URN RIGHT INTO NWABI ROAD BACK TO ISIPINGO OLD MAIN
12.2	SUCH PURPOSE ASSOCIATION S NOT PERMITTE HAVING ENTER THE PICKING UI THE BOARD.5. A OCCUPY THE R	552. NO PICK UP OF PASSENGERS WILL BE EFFECTE SAVE PASSENGERS WHO ARE BEING CONVEYED DIR DIVITHOUT THE WRITTEN PERMISSION OF THE LAND ED INTO AN AGREEMENT WITH OTHER OPERATORS P OR SETTING DOWN OF PASSENGERS ON SUCH RO XT RANKS, WHETHER ON STREET OR OFF STREET, O	D IN AREAS WH ECTLY TO THE S JLORD, A COPY ON A COMMON UTE IS NOT PER NLY THE TAXIS NO PICKING UF	DROPPED OFF IN AREAS DESIGNATED BY THE MUNICIPALITY FOR HICH DO NOT FALL UNDER THE JURISDICTION OF THE STARTING POINT3. ENTRY OR RANKING ON PRIVATE PROPERTY IS OF WHICH MUST BE SUPPLIED TO THE BOARD.4. WITHOUT ROUTE AS CONTEMPLATED SECTION 88(2)(B) OF ACT 22 OF 2000, RIITTED. A COPY OF SUCH AGREEMENT MUST BE SUPPLIED TO THAT CAN BE ACCOMMODATED IN THE DEMARCATED AREA MAY P OR SETTING DOWN DOWN OF PASSENGERS PERMITTED ON
12.3	2202IR239IVY00	048878 - UMLAZI TO QUEEN STREET		
	KING DINGANE, MSHIYENI MEM WARWICK AVEN STREET, RIGHT	LEFT INTO SIBUSISO MDAKANE ROAD R1902 PICK N ORIAL HOSPITAL, BACK TO MANGOSUTHU HIGHWAY, NUE, TURN RIGHT TO WEST STREET DROP PASSENG	DROP LEFT IN LEFT INTO R10 ERS ALONG WE	OAD LEFT INTO KING DINGANE BORABORA TURN AROUND TO TO MANGOSUTHU HIGH WAY PICK 'N DROP LEFT INTO PRINCE 12, RIGHT INTO M4, LEFT INTO MOORE ROAD RIGHT INTO STS STREET RIGHT INTO POINT ROAD RIGHT INTO FISHER IELD STREET, LEFT INTO QUEEN STREET TAXI RANK AND
	OR			
		TREET, RIGHT INTO RUSSELL STREET, LEFT INTO LE IARKET, AND PROCEED TO THE TAXI RANK.	OPOLD STREE	T, LEFT INTO MARKET ROAD, INTO THE SERVICE ROAD BEHIND
	RETURN			
				DLD STREET, LEFT INTO MARKET ROAD, INTO WILLIAMS ROAD, EED TO UMLAZI ALONG THE FORWARD ROUTE IN REVERSE.
	LUTHULI FREEV		RWARD ROUTE	IMS ROAD, LEFT INTO MOORE ROAD, INTO INKOSI ALBERT IN REVERSE NB:NO PICKING UP OF PASSENGERS IN THE CBD ON
12.4	2202IR239QA30	0048879 - UMLAZI- DALTON ROAD (INANDA NU).		
	INTO SIBUSISO SARNIA ROAD F STOP IN DALTO RETURN.	MDAKANE ROAD BECOMING ROAD R1902, PICK 'N DF PASS ROSSBURGH, RIGHT TURN UMBILO ROAD RIGH N ROAD.	ROP, JOINING SO T TURN GALE S	LEFT INTO KING DINGANE, BORABORA TURN TO KING DINGANE OUTH COAST ROAD, EDWIN SWALES VC DRIVE, M7 RIGHT INTO TREET TURN RIGHT INTO DALTON ROAD TO APPROVED TAXI
	RIGHT INTO SO		30), RIGHT INTO	o Sarnia, umbilo road, into edwin swales VC Drive (M7),) road 1902 into Sibusiso Mdakane and proceed as per Side.
12.5	FROM APPROVI BACK INTO KING TURN LEFT INTO	G DINGANE LEFT INTO SIBUSISO MDAKANE ROAD BE	MBONE RÒAD T COMING ROAD A ROAD, TURN F	TURN LEFT KING DINGANE, BORABORA ROAD TURN AROUND R1902 PICK 'N DROP, TURN LEFT INTO PRINCE MCWAHYENZI AND RIGHT INTO R102 TURN LEFT INTO PROSPECTION INDUSTRIAL
12.6	2202IR2395FB00	0048882 - UMLAZI - SWANFIELD ROAD (ASHLEY).		
	DINGANE LEFT MSHIYENI MEM TURN LEFT INT	SIBUSISO MDAKANE ROAD BECOMING ROAD R1902 F ORIAL HOSPITAL TURN LEFT TO R102 UMBILO ROAD, 0 M13 AND TURN LEFT INTO RICHMOND ROAD, TURN RA ROAD TO APPROVED TAXI STOP IN SWANFIELD R	PICK 'N DROP TU BEREA ROAD A I RIGHT INTO AL	EFT KING DINGANE BORABORA TURN AROUND BACK TO KING URN LEFT MANGOSUTHU HIGHWAY PICK 'N DROP PRINCE IND PROCEED INTO AND ALONG THE WESTERN FREEWAY (N3) EXANDRA ROAD, CLARK ROAD RIGHT INTO MOSS ROAD RIGHT D, AND RETURN ALONG THE SAME ROUTE TO UMLAZI NORTH TAXI
-				

No.	transport Department: Transport Province of KwaZulu-Natal		GAZETTE LGKZNG41-2020-JAN REGION: ALL			
1)	Application Number: APP0121008	2)	Gazette Number: LGKZNG41-2020-JAN			
3)	Applicant: M NTSHIZA ID NO. 7508185281081 Association: GLENWOOD TAXI ASSOCIATION	Applicant Address: 126 NELSON STREET RICHMOND 3780				
5)	Existing Licence Holder: NOT APPLICABLE ID NO. NOT APPLICABLE	6)	Existing Licence Holder Address: NOT APPLICABLE			
7)	Type of application: NEW OPERATING LICENCE	8)	Operating Licence Number: NOTAVAILABLE			
9)	Vehicle Type: MINIBUS	10)	1 X 15 (SEATED) + 0 (STANDING)			
11)	Region: UMGUNGUNDLOVU					
12.1	22068T22068T00051996 - TAMBOVILLE TERMINUS TO FREEDOM SQUARE TERMINUS NO.2 PMB.					
	INWARD ROUTE.					
	FROM TAMBOVILLE TERMINUS INTO GL11-18,G11-19, INTO GL11-41,G11-35, INTO GL11-39 INTO GL1-31 ONTO BISHOPSTOWE ROAD INTO MANNING AVENUE RIGHT INTO EAST STREET, LEFT INTO CHURCH STREET, TO FREEDOM SQUARE TERMINAS NO.2.					
	OUTWARD ROUTE.					
	FROM FREEWAY SQUARE TERMINUS NO.2 INTO OLD MARKET STREET LEFT INTO LONG MARKET STREET, LEFT INTO MURPHY STREET, RIGHT INTO CHURCH STREET, RIGHT INTO EAST STREET, LEFT INTO MANNING AVENUE INTO BISHOPSTOWE ROAD, INTO GL 11-31,GL11-35,GL11-41,GL11-31,GL11 -19. TO TAMBOVILLE TERMINUS AT GL11-18					
12.2	22068T22068T00051998 - GLENWOOD TERMINUS - LES VAN WYK TO F	REEDOM SQU	JARE NO.2 PMB.			
	INWARD ROUTE.					
	FROM GLENWOOD TERMINUS ON LES VAN WYK INTO BISHOPSTOWE STREET, TO FREEDOM SQUARE TERMINUS NO.2.	ROAD INTO N	IANNING AVENUE RIGHT INTO EAST STREET, LEFT INTO CHURCH			
	OUTWARD ROUTE.					
	FROM FREEDOM SQUARE TERMINUS NO.2 INTO OLD MARKET STREE CHURCH STREET, RIGHT INTO EAST STREET, LEFT INTO MANNING A					

		transport Department: Transport Province of KwaZulu-Natal		GAZETTE LGKZNG41-2020-JAN REGION: ALL
1)	Application Num	iber: APP0121009	2)	Gazette Number: LGKZNG41-2020-JAN
- /	Applicant: IV NT ID NO. 65123154 Association: NTS		4)	Applicant Address: NTSHONGWENI KWAMBIZA 308 3700
5)	Existing Licence ID NO. 64051553	e Holder: M KHOZA 66086	6)	Existing Licence Holder Address: 901 17 ROAD SHONGWENI HAMMERSDALE
				3700
7)	Type of applicati	ion: NORMAL TRANSFER	8)	Operating Licence Number: LGKZN1503000692
9) 11)	Vehicle Type: MI Region: DURBAN		10)	1 X 15 (SEATED) + 0 (STANDING)
12.1		169923 - NTSHONGWENI TO PINETOWN		
12.1	 FROM NTSHONGWENI TAXI RANK LEFT TURN INTO D210 NTSHONGWENI MAIN ROAD PASS MNCADODO BRIDGE, LEFT TURN INTO D359, RIGHT TUI INTO P551 BECOMING KASSIER ROAD.LEFT TURN P9454/J.B.MCINTOSH ROAD SUMMERVELD DROP OFF AND PICK UP AND RETURN BACK INTO KASSIER ROAD, PASS N3 BRIDGE, PASS POLO POLY GARAGE DROP OFF AND PICK UP, PASS M13 BRIDGE DROP OFF AND PICK UP, LEFT TURN INTO FRASER ROAD DROP OFF AND PICK UP AND BACK, PROCEED ALONG KASSIER ROAD PASS ASSAGAY AND HILLCREST RIGHT TURN INTO R103/OL MAIN ROAD, RIGHT TURN INTO ALALIA ROAD AND PASS INTO INANDA ROAD HILLCREST TAXI RANKDROP OFF AND PICK UP PROCEED ALONG R103/OLD MAIN ROAD, LEFT TURN INTO M13 EMBERTON STOP DROP OFF AND PICK UP. AND PROCEED ALONG M13 TO PINETOWN PASS ELVERST STOP DROP OFF AND PICK UP, GILLITTS STOP OFF AND PICK UP, MAYTIME STOP DROP OFF AND PICK UP, KLOOF VILLAGE ROAD OFF RAMP DRC OFF AND PICK UP, FROM M13 LEFT TURN INTO M31/OLD MAIN ROAD, RIGHT TURN INTO ANDERSON ROAD TAXI RANK DROP OFF AND PICK UP AN RETURN BACK SAME ROUTES PICK UP AND DROP OFF. A.2. PASS KASSIER ROAD, RIGHT TURN INTO M13 ON RAMP DROP OFF AND PICK UP, PROCEED STRAIGHT PASS ELVERSTONE DROP OFF AND PICK UP, LEFT TURN INTO VILLAGE ROAD OR PROCEED STRAIGHT RIGHT TITO ON RAMP INTO M13, LEFT TURN INTO M31/OLD MAIN ROAD, RIGHT TURN INTO ANDERSON ROAD AND RIGHT INTO ANDERSON TAXI RANK, PICK UP AND DROP OFF AND PICK UP. A.3.FROM NTSHONGWENI TO PINETOWN AND RETURN TO ALTERNATIVE ROUTES 1.FROM NTSHONGWENI TO ANDRETOWN AND RETURN TO ALTERNATIVE ROUTES 1.FROM NTSHONGWENI TAXI RANK, LEFT INTO D10 NTO NADON PASS MARIANNHILL TOLL PLAZA, LEFT TURN INTO M359, RIGHT INTO PI BECOMING KASSIER ROAD SUMMERVELD, RIGHT TURN INTO N3 ON RAMP, PASS MARIANNHILL TOLL PLAZA, LEFT TURN INTO M10LD RICHMOND ROAD, PASS WEASTMEAD ROAD AND RETURN OAD, PASS MALCOLM ROAD, PASS MARIANNHILL TOLL PLAZA, LEFT TURN INTO M359, RIGHT INTO PI BECOMING KASSIER ROAD SUMMERVELD, RIGHT TURN INTO N3 ON RAMP, PASS MARIANNHILL TOLL PLAZA, LEFT TURN INTO M101/D RICHMOND			
12.2	22085V2206RK00169924 - BUX FARM TO PINETOWN FROM BUX FARM TAXI RANK,RIGHT TURN INTO D755,RIGHT INTO CLIFFDALE ROAD,P504 PASS PEACEVALLE,LEFT TURN INTO KASSIER ROAD, RIG INTO R103 DROP OFF AND PICK UPAT HILLCREST INANDA ROAD TAX RANK,LEFT INTO M13 OFF RAMP DROP OFF AND PICK UP AND PROCEED TO PINETOWN VIA ALL MENTIONED ROUTES PICK UP AND DROP OFF GILLITTS SPOT,EVERSTONE STOP,MAYTIME STOP,KLOOF VILLAGE ROAD OFF RAMP,PIONEER ROAD OFF RAMP AND PROCEED ALONG M13,LEFT INTO M1 OLD MAIN ROAD RIGHT INTOANDERSON ROAD PINETOWN TAX RANK DROP OFF AND PICK UP AND RETURNED THE SAME ROUTES TO BUX FARM VIA SUMMERELD. FROM BUX FARM TAXI RANK,RIGHT TURN INTO D775,PROCEED INTO P504 CLIFFDALE ROAD,NTO PEACEVALE UNDER THE N3 BRIDGE LEFT TURN INTO P385,PASS CALTEX FILLING STATION LEF INTO UNDERSON ROAD,RIGHT TURN INTO VAN ECK ROAD,PICK UPAND DROP OFF TO ALL ABOVE MENTIONED ROUTES TO ALL ABOVE MENTIONE ROUTES TO AND RETURN BACK TO KELLY ROAD TAXI RANK.			
12.3	2202L622065P00169925 - NTSHONGWENI TO HAMMARSDALE FROM NTSHONGWENI TAXI RANK,RIGHT TURN INTO D210 NTSHONGWENI MAIN ROAD,PASS MATHE STORE,LUTHULI STORE,KWASHENGU,EKWANDENI,PASS EMALANGENI CEMETERY,PASS ERASTENI WHERE NTSHONGWENI AREA ENDS AND NTSHONGWENI MAIN ROAD ENDS,BECOMING SIBISI ROAD,PROCEED PASS UNIT 6 AS IT BEGINS,NO PICKING UP OF PASSENGERS DROP OFF ONLY,PASS FIRST TRAFFI CIRCLE,PASS MAGISTRATE COURT,TURN RIGHT INTO BUTHELEZI ROAD,RIGHT TURN INTO HAMMERSDALE OLD MAIN ROAD,RIGHT TURN INTO KE ROAD TAXI RANK,AND RETURN TO NTSHONGWENI. ALTERNATIVE 1 AE.2. ALONG NTSHONGWENI MAIN ROAD,PASS MATHE STORE,LUTHULI STORE,KWABHENGU,EMALANGENI,RIGHT TURN INTO UNNAMED ROAD BECOMING BUCKAM ROAD,PASS LUBEX FACTORY,RIGHT TURN INTO HAMMERSDALE MAIN ROAD,LEFT INTO RAINBOW CHICKEN FACTORY,RETUR BACK TO HAMMERSDALE MAIN ROAD,RIGHT TURN INTO KELLY ROAD TAXI RANK,DROP OFF PICK UP TO ALL ABOVEMENTIONED ROUTES AND RETURNED SAME ROUTES.			
12.4	RETURNED SAME ROUTES. 2202L62206LS00169926 - NTSHONGWENI TO DURBAN FROM NTSHONGWENI TAXI RANK,LEFT TURN INTO D210 NTSHONGWENI MAIN ROAD,PASS MNCADODO BRIDGE,PASS D359 BECOMING P551,INTO KASSIER ROAD,PASS P454 SUMMERVELD,RIGHT TURN INTO M13 OLD MAIN ROAD PASS ELVERSTONE,GILLITTS,MAYTIME STORE,KLOOF VILLAGE ROAD,PROCEED INTO M13,LEFT TURN INTO BEREA ROAD NORTH,PASS MUSGRAVE ROAD,PROCEED TO BEREA ROAD RIGHT TURN INTO UNUVERSITY AVENUE TAXI RANK (RANK 142)DROP OFF ONLY THE ROUTE.NO PICKING UP PASSENGERS. ALTERNATIVE G.2.FROM NTSHONGWENI TO DURBAN AND RETURN: LEFT TURN INTO D210/NTSHONGWENI MAIN ROAD,PASS MNCADODO BRIDGE,RIGHT TURN INTO P551,BECOMING KASSIER ROAD,PASS SUMMERVELD,RIGHT TURN INTO N3 ON RAMP,PASS MARRIANHILL TOLL PLAZA,NO PICKING UP OR DROP OFF ALONG N3,RIGHT TURN INTO SPINE ROAD DROP OFF AT PAVILION CENTRE AND RETURN TO DURBAN N3 LEFT TURN INTO BEREA ROAD,PASS MUSGRAVE ROAD,RIGHT TURN INTO UNIVERSITY AVENUE TAXI RANK AND RETURN TO DURBAN N3 LEFT TURN INTO BEREA ROAD,PASS MUSGRAVE ROAD,RIGHT TURN INTO			

	transport Department: Transport Province of KwaZulu-Natal		GAZETTE LGKZNG41-2020-JAN REGION: ALL			
1)	Application Number: APP0121010	2)	Gazette Number: LGKZNG41-2020-JAN			
3)	Applicant: JS ZUMA ID NO. 6705295416083 Association: RICHMOND TAXI OWNERS ASSOCIATIONS	4)	Applicant Address: P O BOX 457 RICHMOND KWAZULU-NATAL			
5)	Existing Licence Holder: NOT APPLICABLE ID NO. NOT APPLICABLE	6)	3780 Existing Licence Holder Address: NOT APPLICABLE			
7)	Type of application: NEW OPERATING LICENCE	8)	Operating Licence Number: NOTAVAILABLE			
9)	Vehicle Type: MINIBUS	10)	1 X 15 (SEATED) + 0 (STANDING)			
11)	Region: UMGUNGUNDLOVU					
12.1	2100I921004R10051082 - RICHMOND TO DURBAN					
	INBOUND: FROM RICHMOND RANK NO. 2, NELSON STREET (KPX0023),CHILLEY ST	REET, DURE	AN ROAD, MR5, P338,N3			
	ALTERNATIVE ROUTE: NELSON STREET, CHILLEY STREET, SHEPTSON	E STREET, N	IR5, P338, M13,OLD MIAN ROAD, CROMPTON ROAD, M13, N3.			
	: DURBAN TO RICHMOND OUTBOUND: FROM DURBAN, N3, P338 ,MR5 ,DU	JRBAN ROAI	D, CHILLEY STREET, NELSON STREET.			
	RESTRICTIONS: ONLY DROPPING-OFF OF PASSENGERS IS PERMITTED	IN PINETOV	VN, PICKING-UP OF PASSENGERS IS NOT PERMITTED.			
12.2	2206A021008Q10144132 - RICHMOND TO IXOPO.					
	FROM RICHMOND RANK NO2-NELSON (KPX0023) ROUTEVIA NELSON, C					
12.3	OUTBOUND:FROM IXOPO ROUTE VIA MR5, SHEPSTONE, CHILLEY, NE 2206A02100H310051081 - RICHMOND TO PIETERMARITZBURG	LSON TO RI	CHMOND RANK NO.NELSON (KPX0023).			
	FROM RICHMOND RANK NO.2 NELSON STREET(KPX0023), CHILLEY STREET, DURBAN ROAD, MR5, REGGIE HADEBE(RICHMOND)ROAD, ALEXANDRA ROAD, COLLEGE ROAD, WEST STREET, LANGALIBALELE (LONGMARKET) STREET, CHURCH STREET, BOSHOFF STREET TO PROFESSOR NYEMBEZI (SYMMONS) CENTRE TAX TERMIANL (KPC0093) I-ROM:PROFESSOR NYEMBEZI (SYMMONS)CENTRE TAXI TERMINAL(KPC0093),PIETERMARITZ, CHIEF ALBERT LUTHULI (COMMERCIAL) STREET, ALEXANDRA ROAD, REGGIE HADEBE (RICHMOND) ROAD, MR5, DURBAN ROAD, CHILLEY STREET, NELSON STREET TO RICHMOND RANK NO.2 ? NELSON (KPX0023).					
12.4	2206A02206A000051079 - RICHMOND TO ESTON					
	INBOUND: FROM RICHMOND RAK NO.2 - NELSON STREET (KPX0023)ROUTE:PASSING NELSON STREET, CHILLEY STREET, SHEPSTONE STREET, MR5, P24,P21 TO ESTON RANK OFF P489 (KPX0022). OUTBOUND:FROM ESTON RANK, OFF P489 (KPX0022)ROUTE - PASSING: P21, P24, MR5, SHEPSTONE STREET, CHILLEY STREET, NELSON STREET TO RICHMOND RANK NO. 2 NELSON STREET (KPX0023).					
12.5	2206A02206A000051080 - MASANGAZANE TO RICHMOND.					
	INBOUND: FROM MASANGAZANE – P121/D388 (KPX0025) ROUTE PASSING, P121, SHEPSTONE TO RICHMOND RANK NO.1-OFF SHEPSTONE STREET (KPX0023).					
	OUTBOUND: FROM RICHMOND RANK NO.1-OFF SHEPSTONE STREET (K (KPX0025).	(PX0023) RO	UTE PASSING SHEPSTONE, P121 TO MASANGAZANE – P121/D388			
12.6	2206A02206A000051083 - GENGESHE TO RICHMOND.					
	INBOUND					
	FROM: GENGESHE ROUTE - PASSING: D684, P121, MR5, SHEPSTONE ST	TREET TO R	ICHMOND RANK NO.1 SHEPSTONE STREET (KPX0024).			
12.7	FROM: RICHMOND RANK NO.1 SHEPSTONE STREET (KPX0024) ROUTE - 2206A02206A000051084 - MAGODA TO RICHMOND.	- PASSING: S	SHEPSTONE STREET, MR5, P121, D684 TO GENGESHE.			
	INBOUND: FROM MAGODA ROUTE - PASSING: D1231, D1229, SHEPSTON	NE STREET T	O RICHMOND RANK NO.1 SHEPSTONE STREET (KPX0024).			
	OUTBOUND: FROM RICHMOND RANK NO.1 SHEPSTONE STREET (KPX00	024) ROUTE	PASSING: SHEPSTONE STREET, D1229, D1231 TO MAGODA.			
12.8	2206A02206A000051085 - NDALENI TO RICHMOND					
	INBOUND FROM: NDALENI ROUTE - PASSING: D1229, SHEPSTONE STRE	EET TO RICH	MOND RANK NO. 1-SHEPSTONE STREET (KPX0024).			
	OUTBOUND					
	FROM: RICHMOND RANK NO. 1-SHEPSTONE STREET (KPX0024) ROUTE TO NDALENI.	- PASSING:	SHEPSTONE STREET, D1229			
12.9	2206A02206A000051086 - PHATHENI TO RICHMOND					
	INBOUND FROM PHATHENI TO RICHMOND RANK NO.2-NELSON STREET STREET.	Г (КРХ0023),	D59, MR5, SHEPSTONE STREET, CHILLEY STREET, NELSON			
	OUTBOUND FROM RICHMOND RANK NO. 2-NELSON STREET (KPX0023),NELSON STREET, CHILLEY STREET, SHEPSTONE STREET, MR5,D59 TO PHATHENI.					

		transport Department: Transport Province of KwaZulu-Natal	GAZETTE LGKZNG41-2020-JAN REGION: ALL
12.10	2206A02206A000	051087 - SIMOZOMENI TO RICHMOND.	
	INBOUND: FROM	I SIMOZOMENI ROUTE - PASSING D1230, D122	9, SHEPSTONE STREET TO RICHMOND RANK NO.1-SHEPSTONE STREET (KPX0024).
	OUTBOUND: FRO SIMOZOMENI.	DM RICHMOND RANK NO.1-SHEPSTONE STRE	ET (KPX0024) ROUTE - PASSING: SHEPSTONE STREET, D1229, D1231, D1230 TO
12.11	2206A02206A000	051088 - NHLAZUKA TO RICHMOND	
			TREET, NELSON STREET TO RICHMOND RANK NO.2-NELSON STREET (KPX0023) IILLEY STREET, SHEPSTONE STREET, MR5, D274 TO NHLAZUKA.

	transport Department: Transport Province of KwaZulu-Natal		GAZETTE LGKZNG41-2020-JAN REGION: ALL		
1) 3)	Application Number: APP0121015 Applicant: NP ZENDA ID NO. 5804125892083 Association: BAMBANANI TAXI ASSOCIATION(KZN)	2) 4)	Gazette Number: LGKZNG41-2020-JAN Applicant Address: P.O. BOX2155 MARGATE MARGATE KWA-ZULU NATAL 4275		
5)	Existing Licence Holder: NOT APPLICABLE ID NO. NOT APPLICABLE	6)	Existing Licence Holder Address: NOT APPLICABLE		
7) 9) 11)	Type of application: NEW OPERATING LICENCE Vehicle Type: MINIBUS TAXI Region: UGU-OGWINI	8) 10)	Operating Licence Number: LKNKZN0154004 1 X 9-16 (SEATED) + 0 (STANDING)		
12.1	220BGG2206FG00194258 - PORT EDWARD / BRAEMAR/IZINGOLWENI/ MA STARTING POINT – BREAMER ROAD, IZINGOLWENI, PORT EDWARD TU IZINGOLWENI, TURN RIGHT- GRAVEL ROAD BREAMER /NZIMAKWE ROA ROAD – ENKONENI TOWARDS NZIMAKWE, PROCEED ALONG, PASS EN PROCEED TO BHAMBULA TAXI RANK, THONGASI ROAD TOWARDS POR BALULA ROAD, TURN RIGHT TOWARDS PORT EDWARD TAXI RANK, SAM	RN LEFT IN D, ENKONE TABENI SCH T EDWARD, //E ROUTINE	TO BREAMER ROAD. PROCEED ALONG BREAMER ROAD TOWARDS NI STORE- DROP OFF AND PICK UP, PROCEED ALONG GRAVEL IOOL, PROCEED SOMPISI STORE, TURN LEFT D861 TO WOZA, PROCEED PASS THONGASI SCHOOL, THONGASI TAXI RANK,		
12.2	2206FG220BGG00194259 - PORT EDWARD TO WOZA / NZIMAKWE ROUTE. FROM PORT EDWARD TAXI RANK TURN RIGHT INTO MAIN ROAD ROADT, PROCEED R61 TOLL TOWARDS MARGATE, PROCEED R61 PALM BEACH, TURN LEFT TOWARDS IZINGOLWENI. NZIMAKWE ROADTARR ROAD, PROCEED TO MUNSTER ROAD ?MUNSTER SHOPPING CENTRE, TURN RIGHT INTO IZINGOLWENI GRAVEL ROAD PASS JERICHO STORE PICK UP AND DROP OFF AT GATE STORE, THONGASI ROAD D1097, TURN RIGHT D0861- WOZA ROAD, PROCEED STRAIGHT ALONG WOZA ROADD, TURN LEFT TO PORT EDWARD TAXI RANK.				
12.3	2206FG220BGG00194260 - PORT EDWARD - XOLO/ GCILIMA ROUTE FROM PORT EDWARD / XOLO/ GCILIMA ROUTEPORT EDWARD TAXI RANK TOWARDS XOLO ROUTE TRIBAL AREA, PORT EDWARD/ IZINGOLWENI TARR ROAD, TURN RIGHT PENDUKA TOWARDS GCILIMA AND MARGATE TAXI RANK, PROCEED WITH GRAVEL ROAD PENDUKA MANZAMHLOPHE GRAVEL ROAD, PROCEED PASS JABULANI STORE D1095 GRAVEL XOLO SERVICE GRAVEL ROAD, PROCEED ALONG TOWARDS GCILIMA, KWA MKHIZE STORE ? DROP OFF AND PICK UP, TURN LEFT TO D1092 NKOTHANENI, TURN AROUND AT NKOTHANENI/THUTHUKA TAXI RANK, TURN RIGHT OKHUSHWINI GRAVEL ROAD, THOKOTHE ROAD SERVICE DELIHLAZO TAXI RANK, TURN AROUND SAME BACK.				
12.4	2206FG22067A00194261 - PORT EDWARD TO PORT SHEPSTONE FROM PORT EDWARD TAXI RANK TURN RIGHT TO THE ROBOT, AT THE ROBOT TURN LEFT TO R61 AND PROCEED WITH R61 TOWARDS MUNSTER PICK UP AND DROP OFF AT MUNSTER, PROCEED TO TRAFALGAR PICK UP AND DROP OFF AND PROCEED TOWARDS SAN LAMEER PICK UP AND DROP OFF MARINA BEACH PROCEED TOWARDS SOUTHBROOM BUS STOP PICK UP AND DROP. PROCEED STRAIGHT WITH R61, TURN LEFT TO ALFOOR ROAD AND TURN RIGHT WITH ALFORD TO R620, PROCEED WITH R620 MARINE DRIVE TO MANABA PICK UP AND DROP OFF AT MANABA BUS STOP, PROCEED WITH MARINE DRIVE UVONGO PICK UP AND DROP OFF UVONGO BUS STOP, PROCEED TO ST MICHAELS PICK UP AND DROP OFF AT ST MICHAELS, PROCEED TO SHELLY BEACH STOP AT ABRI SPIES PICK UP AND DROP OFF, PROCEED WITH MARINE DRIVE TOWARDS MC DONALDS FARM STOP AND DROP OFF PORT SHEPSTONE TECHNIKON PROCEED WITH R1URA RIGHT AT QUARRY ROAD INTERSECTION TURN LEFT IN BAZLEY ROAD TURN LEFT INTO CORNNER ROAD TURN RIGHT IN MC ARTHUR STREET TURN RIGHT IN DENNIS SHEPSTONE TURN LEFT IN RYDER STREET ACROSS NELSON MANDELA INTO PORT SHEPSTONE TAXI RANK SAME ROUTE BACK TO PORT EDWARD. (CHANGE OF STARTING POINT) AS PER THE DECISION OF THE BOARD.				
12.5	2208G2206EZ00194262 - PORT EDWARD TO MARGATE. FROM PORT EDWARD TAXI RANK TURN RIGHT TO THE ROBOT, AT THE ROBOT TURN LEFT TO R61 AND PROCEED WITH R61 TOWARDS MUNSTER PICK UP AND DROP OFF AT MUNSTER, PROCEED TO TRAFALGAR PICK UP AND DROP OFF AND PROCEED TOWARDS SAN LAMEER PICK UP AND DROP OFF MARINA BEACH PROCEED TOWARDS SOUTHBROOM BUS STOP PICK UP AND DROP OFF, PROCEED STRAIGHT WITH R61, TURN LEFT TO ALFORD ROAD AND TURN RIGHT WITH ALFORD TO R620, PROCEED WITH R620 TO EMOYENI TAXI RANK, SAME ROUTE BACK TO THE RANK.				
12.6	2206E02206EZ00194263 - GCILIMA TO MARGATE GCILIMA TAXI RANK. FROM GCILIMA R-D MARGATE, SERVICE TURN LEFT NKAMPINI-MBAMBI HIGH SCHOOL PICK UP DROP OFF MQADI STOPPING ZONE, TURN RIGHT D203- BHOKODISA, STOP AT MHLABULUNGILE SCHOOL, THANDOKUHLE STORE/SHAKA STORE DROP OFF AND PICK UP, PROCEED ALONG D203, TURN LEFT R61 TOWARDS MARGATE, TURN LEFT AT RAMSGATE TURN OFF, TURN RIGHT AT ALFORD AVENUE, TURN LEFT IN MARINE DRIVE, TURN INTO EMOYENI TAXI RANK, RETURN SAME BACK TO GCILIMA.				
12.7	2206EV2206EZ00194264 - MVUTSHINI TO MARGATE. FROM MVUTSHINI STAR POINTS TAXI RANK, PROCEED WITH GRAVEL ROAD TO MANKUNTSHANE PICK UP AT MBHELE BUS STOP, TURN RIGHT TO D1091 AT BANGUNI STORE PICK UP BANGUNI STORE, PROCEED THEN TURN LEFT INTO GRAVEL ROAD OATLANDS TOWARDS GAMALAKHE, TURN RIGHT INTO FASCADALE ROAD TO RAMSGATE PICK UP AND DROP OFF RAMSGATE TURN LEFT WITH R620 TO MARGATE-PROCEED WITH MARINE DRIVE TURN RIGHT TO MARGATE TAXI RANK, SAME ROUTE BACK TO MVUTSHINI.				
12.8	2206EO2206EZ00194265 - 8.GCILIMA ROUTE TO MARGATE. FROM GCILIMA TAXI RANK, GCILIMA ROAD, MARGATE SERVICE TURN I STOPPING ZONE TURN RIGHT D203 BHOKODISA, STOP AT MHLABULUN PROCEED ALONG D203, TURN LEFT AT R61 TOWARDS MARGATE, TURN INTO EMOYENI TAXI RANK, AND RETURN OPPOSITE ROUTE BACK.	GILE SCHO	OL, THANDOKUHLE / SHAKA STORE DROP OFF AND PICK UP,		
12.9	220BGY2206EZ00194266LAMONT ROUTE- MARGATE . FROM MANKUNTSHANE RANK, TURN RIGHT GRAVEL ROAD D1091, STO STOP PICK UP AND DROP OFF, MTHOMBOTHI SCHOOL STOPPING ZONI LAMONT BIG STOP ? DROP OFF AND PICK UP ? DIP TANK, TURN OFF TO THE SAME ROUTE BACK TO MARGATE TAXI RANK AND RETURN.	E, PROCEED	ALONG TO LUDIMALA CLINIC PICK UP AND DROP OFF ZONE,		

PICK UP AND DROP OFF AT MUNSTER, PROCEED TO TRAFALGAR PICK UP AND DROP OFF AND PROCEED TOWARDS DROP OFF MARINA BEACH PROCEED TOWARDS SOUTHBROOM BUS STOP PICK UP AND DROP. PROCEED STRAIGHT ALFORD ROAD AND TURN RIGHT WITH ALFORD TO R620, PROCEED WITH R620 MARINE DRIVE TO MANABA PICK UP A STOP, PROCEED WITH MARINE DRIVE UVONGO PICK UP AND DROP OFF UVONGO BUS STOP, PROCEED TO ST MICH AT ST MICHAELS, PROCEED TO SHELLY BEACH STOP AT ABRI SPIES PICK UP AND DROP OFF, PROCEED WITH MARIN DONALDS FARM STOP AND DROP OFF PORT SHEPSTONE TECHNIKON PROCEED WITH R61TURN RIGHT AT QUARRY F LEFT IN BAZLEY ROAD TURN LEFT INTO CORNNER ROAD TURN RIGHT IN MC ARTHUR STREET TURN RIGHT IN DENNI: RYDER STREET ACROSS NELSON MANDELA INTO PORT SHEPSTONE TAXI RANK SAME ROUTE BACK TO PORT EDWA POINT) AS PER THE DECISION OF THE BOARD.	ETTE 41-2020-JAN ALL				
 Applicant: NP ZENDA Applicant: NP ZENDA Applicant: NP ZENDA Applicant: NP ZENDA Association: BAMBANANI TAXI ASSOCIATION(KZN) Association: BAMBANANI TAXI ASSOCIATION(KZN) ARRGATE MARGATE KWAA-ZULU NATAL 4275 Existing Licence Holder: NOT APPLICABLE Existing Licence Holder: NOT APPLICABLE Type of application: NEW OPERATING LICENCE Vehicle Type: MINIBUS TAXI 10) 1 X 9-16 (SEATED) + 0 (STAN 10) 1 X 9-16 (SEATED) + 0 (STAN 11) Region: UGU-OGWINI 2006FG2208GG00194259 - PORT EDWARD TO WOZA / NZIMAKWE ROUTE. FROM PORT EDWARD TAXI RANK TURN RIGHT INTO MAIN ROAD ROBOT, PROCEED R61 TOLL TOWARDS MARGATE, F TURN LEFT TOWARDS ZINGOLWENI, NZIMAKWE ROADTARR ROAD, PROCEED TO MUNSTER ROAD ?MUNSTER SAH INTO LINGOLWENI GRAVEL ROAD PASS LERCHO STORE PICK UP AND DROP OFF AT GATE STORE, THONGASI ROAD WOZA ROAD, PROCEED STRAIGHT ALONG WOZA ROADD, TURN LEFT TO PORT EDWARD TAXI RANK. 2206FG2208GG00194260 - PORT EDWARD - XOLO/ GCILIMA ROUTE FROM PORT EDWARD / XOLO/ GCILIMA ROUTEPORT EDWARD TAXI RANK, PROCEED ALONG TOWARDS COLO, PROCEED STRAIGHT ALONG WOZA ROADD, TURN LEFT TO PORT EDWARD TAXI RANK. 2206FG2208G00194260 - PORT EDWARD COLOF CONTER DWARD TAXI RANK, TURN AROUND AT NKOTHANENI, TURN RIGHT TO THE ODOS CRAVEL ROAD, PROCEED ALONG TOWARDS DOP OFF AND PICK UP, TURN LEFT TO D1092 NKOTHANENI, TURN AROUND AT NKOTHANENI/THUTHUKA TAXI RANK, GRAVEL ROAD, THOKOTHE ROAD SERVICE DELIHLAZO TAXI RANK, TURN AROUND AT NKOTHANENI/THUTHUKA TAXI RANK, GRAVEL ROAD, THOKOTHE ROAD SERVICE DIOS GRAVEL XOLO SERVICE GRAVEL ROAD, PROCEED ALONG TOWARDS DROP OFF AND PICK UP, TURN LEFT TO D1092 NKOTHANENI, TURN AROUND AT NKOTHANENI/THUTHUKA TAXI RANK GRAVEL ROAD, THOKOTHE ROAD SERVICE DIABED TO TRAFALGAR PICK UP AND DROP OFF AND PROCEED ALONG TOWARDS DROP OFF AND PICK UP, TURN RIGHT TO TH	2020 14 N				
ID NO. NOT APPLICABLE NOT APPLICABLE 7) Type of application: NEW OPERATING LICENCE 8) Operating Licence Number: L 9) Vehicle Type: MINIBUS TAXI 10) 1 X 9-16 (SEATED) + 0 (STAN 11) Region: UGU-OGWINI 12206FG220BGG00194259 - PORT EDWARD TO WOZA / NZIMAKWE ROUTE. FROM PORT EDWARD TAXI RANK TURN RIGHT INTO MAIN ROAD ROBOT, PROCEED TO MUNSTER ROAD 7/MUNSTER SH INTO IZINGOLWENI GRAVEL ROAD PASS JERICHO STORE PICK UP AND DROP OFF AT GATE STORE, THONGASI ROAD WOZA ROAD, PROCEED STRAIGHT ALONG WOZA ROAD, TURN LEFT TO PORT EDWARD TAXI RANK. 12.2 2206FG220BGG00194260 - PORT EDWARD - XOLO/ GCILIMA ROUTE FROM PORT EDWARD / XOLO/ GCILIMA ROUTEPORT EDWARD TAXI RANK TOWARDS XOLO ROUTE TRIBAL AREA, POR ROAD, PROCEED STRAIGHT ALONG WOZA ROADD, TURN LEFT TO PORT EDWARD TAXI RANK. 12.2 2206FG220BGG00194260 - PORT EDWARD - XOLO/ GCILIMA ROUTE FROM PORT EDWARD / XOLO/ GCILIMA ROUTEPORT EDWARD TAXI RANK TOWARDS XOLO ROUTE TRIBAL AREA, POR ROAD, PROCEED PASS JABULANI STORE D1095 GRAVEL XOLO SERVICE GRAVEL ROAD PENE ROAD, PROCEED ALONG TOWARDS GOLIMA AND MARGATE TAXI RANK, PROCEED ALONG TOWARDS DDOP OFF AND PICK UP, TURN LEFT TO D1092 NKOTHANEMI, TURN AROUND AT NKOTHANENI/THUTHUKA TAXI RANK, GRAVEL ROAD, THOKOTHE ROAD SERVICE DELIHLAZO TAXI RANK, TURN AROUND SAME BACK. 12.3 2206FG2206FA00194261 - PORT EDWARD TO PORT SHEPSTONE FROM PORT EDWARD TAXI RANK TURN RIGHT TO THE ROBOT, AT THE ROBOT TURN LEFT TO R61 AND PROCEED TOWARDS SOUTHBROOM BUS STOP PICK UP AND DROP. PROCEED TOWARDS SOUTHBROAD BUS STOP PICK UP AND DROP. PROCEED TOWARDS SOUTHBROOM BUS STOP	2020-JAN				
 9) Vehicle Type: MINIBUS TAXI 10) 1 X 9-16 (SEATED) + 0 (STAN 11) Region: UGU-OGWINI 12.1 2206FG220BG00194259 - PORT EDWARD TO WOZA / NZIMAKWE ROUTE. FROM PORT EDWARD TAXI RANK TURN RIGHT INTO MAIN ROAD ROBOT, PROCEED R61 TOLL TOWARDS MARGATE, F TURN LEFT TOWARDS IZINGOLWENI. NZIMAKWE ROADTARR ROAD, PROCEED TO MUNSTER ROAD ?MUNSTER SH INTO IZINGOLWENI GRAVEL ROAD PASS JERICHO STORE PICK UP AND DROP OFF AT GATE STORE, THONGASI ROAD WOZA ROAD, PROCEED STRAIGHT ALONG WOZA ROADD, TURN LEFT TO PORT EDWARD TAXI RANK. 12.2 2206FG220BG00194260 - PORT EDWARD - XOLO/ GCILIMA ROUTE FROM PORT EDWARD / XOLO/ GCILIMA ROUTEPORT EDWARD TAXI RANK TOWARDS XOLO ROUTE TRIBAL AREA, POR ROAD, TURN RIGHT PENDUKA TOWARDS GCILIMA AND MARGATE TAXI RANK TOWARDS XOLO ROUTE TRIBAL AREA, POR ROAD, TURN RIGHT PENDUKA TOWARDS GCILIMA AND MARGATE TAXI RANK TOWARDS XOLO ROUTE TRIBAL AREA, POR ROAD, TURN RIGHT PENDUKA TOWARDS GCILIMA AND MARGATE TAXI RANK TOWARDS XOLO ROUTE TRIBAL AREA, POR ROAD, TURN RIGHT PENDUKA TOWARDS GCILIMA AND MARGATE TAXI RANK TOWARDS XOLO ROUTE TRIBAL AREA, POR ROAD, TORN RIGHT PENDUKA TOWARDS GCILIMA AND MARGATE TAXI RANK TOWARDS XOLO ROUTE TRIBAL AREA, POR ROAD, TORN RIGHT PENDUKA TOWARDS GCILIMA AND MARGATE TAXI RANK TOWARDS MOLO ROUTE TRIBAL AREA, POR ROAD, TORN RIGHT FOLKUP, TURN LEFT TO D1092 NKOTHANENI, TURN AROUND AT NKOTHANENI/THUTHUKA TAXI RANK, GRAVEL ROAD, THOKOTHE ROAD SERVICE DELIHLAZO TAXI RANK, TURN AROUND AT NKOTHANENI/THUTHUKA TAXI RANK, GRAVEL ROAD, THOKOTHE ROAD SERVICE DELIHLAZO TAXI RANK, TURN AROUND AT NKOTHANENI/THUTHUKA TAXI RANK, GRAVEL ROAD, TURN RIGHT WITH ALFORD TO R620, PROCEED WITH R620 MARINE DRIVE TO MANABA PICK UP AND DROP OFF AND DROP OFF AT MUNSTER, PROCEED TO TAFALGAR PICK UP AND DROP OFF AND PROCEED TOWARDS DROP OFF MARINA BEACH PROCEED TOWARDS SOUTHBROOM BUS STOP PICK UP AND DROP. PROCEED WITH MARINA DONALDS FARM STOP AND DRIVE UVONGO PICK UP AND DROP OFF, NOCCEED WITH MARINA DONALDS FARM STOP AND DRIVE VONGO PICK	ress:				
 9) Vehicle Type: MINIBUS TAXI 10) 1 X 9-16 (SEATED) + 0 (STAN 11) Region: UGU-OGWINI 12.1 2206FG220BGG00194259 - PORT EDWARD TO WOZA / NZIMAKWE ROUTE. FROM PORT EDWARD TAXI RANK TURN RIGHT INTO MAIN ROAD ROBOT, PROCEED R61 TOLL TOWARDS MARGATE, F TURN LEFT TOWARDS IZINGOLWENI. NZIMAKWE ROADTARR ROAD, PROCEED TO MUNSTER ROAD ?MUNSTER SH INTO IZINGOLWENI GRAVEL ROAD PASS JERICHO STORE PICK UP AND DROP OFF AT GATE STORE, THONGASI ROAD WOZA ROAD, PROCEED STRAIGHT ALONG WOZA ROADD, TURN LEFT TO PORT EDWARD TAXI RANK. 12.2 2206FG220BG00194260 - PORT EDWARD - XOLO/ GCILIMA ROUTE FROM PORT EDWARD / XOLO/ GCILIMA ROUTEPORT EDWARD TAXI RANK TOWARDS XOLO ROUTE TRIBAL AREA, POR ROAD, PROCEED PASS JABULANI STORE D1095 GRAVEL XOLO SERVICE GRAVEL ROAD, PROCEED ALONG TOWARDS DROP OFF AND PICK UP, TURN LEFT TO D1092 NKOTHANENI, TURN AROUND AT NKOTHANENI/THUTHUKA TAXI RANK, GRAVEL ROAD, THOKOTHE ROAD SERVICE DELIHLAZO TAXI RANK, TURN AROUND AT NKOTHANENI/THUTHUKA TAXI RANK, GRAVEL ROAD, THOKOTHE ROAD SERVICE DELIHLAZO TAXI RANK, TURN AROUND AT NKOTHANENI/THUTHUKA TAXI RANK, GRAVEL ROAD, THOR CHAD SERVICE DELIHLAZO TAXI RANK, TURN AROUND AT NKOTHANENI/THUTHUKA TAXI RANK, GRAVEL ROAD, THOR CHAD SERVICE DELIHLAZO TAXI RANK, TURN AROUND AT NKOTHANENI/THUTHUKA TAXI RANK, GRAVEL ROAD, THOR DTOP OFF AND PROCEED TOWARDS DROP OFF AND DROP OFF AND PROCEED TOWARDS DROP OFF AND DROP OFF AND PROCEED TOWARDS DROP OFF AND DROP OFF AND PROCEED TOWARDS DROP OFF MARINA BEACH PROCEED TO WARDS SOUTHBROOM BUS STOP PICK UP AND DROP. PROCEED TO STRAIGHT ALFORD TO R620, PROCEED WITH R620 MARINE DRIVE TO MANABA PICK UP AND STOP, PROCEED TO STAIGHT ALFORD TO R620, PROCEED WITH R620 MARINE DRIVE TO MANABA PICK UP AND DROP OFF, PROCEED TO STAIGHT ALFORD TO R620, PROCEED WITH R630 MARINE DRIVE TO MANABA PICK UP AND DROP OFF, PROCEED TO STAIGHT ALFORD TO R620, PROCEED WITH R630 MARINE DRIVE TO MANABA PICK UP AND DROP OFF, PROCEED WITH MARINE DRIVE UVONGO PICK UP AND DROP OFF	_GKZN1003000176				
 FROM PORT EDWARD TAXI RANK TURN RIGHT INTO MAIN ROAD ROBOT, PROCEED R61 TOLL TOWARDS MARGATE, F TURN LEFT TOWARDS IZINGOLWENI. NZIMAKWE ROADTARR ROAD, PROCEED TO MUNSTER ROAD ?MUNSTER SH INTO IZINGOLWENI GRAVEL ROAD PASS JERICHO STORE PICK UP AND DROP OFF AT GATE STORE, THONGASI ROAD WOZA ROAD, PROCEED STRAIGHT ALONG WOZA ROADD, TURN LEFT TO PORT EDWARD TAXI RANK. 2206FG220BGG00194260 - PORT EDWARD - XOLO/ GCILIMA ROUTE FROM PORT EDWARD / XOLO/ GCILIMA ROUTEPORT EDWARD TAXI RANK TOWARDS XOLO ROUTE TRIBAL AREA, POR ROAD, TURN RIGHT PENDUKA TOWARDS GCILIMA AND MARGATE TAXI RANK, PROCEED WITH GRAVEL ROAD PENU ROAD, PROCEED PASS JABULANI STORE D1095 GRAVEL XOLO SERVICE GRAVEL ROAD, PROCEED ALONG TOWARDS DROP OFF AND PICK UP, TURN LEFT TO D1092 NKOTHANENI, TURN AROUND AT NKOTHANENI/THUTHUKA TAXI RANK, GRAVEL ROAD, THOKOTHE ROAD SERVICE DELIHLAZO TAXI RANK, TURN AROUND AT NKOTHANENI/THUTHUKA TAXI RANK, GRAVEL ROAD, THOKOTHE ROAD SERVICE DELIHLAZO TAXI RANK, TURN AROUND SAME BACK. 2206FG22067A00194261 - PORT EDWARD TO PORT SHEPSTONE FROM PORT EDWARD TAXI RANK TURN RIGHT TO THE ROBOT, AT THE ROBOT TURN LEFT TO R61 AND PROCEED TOWARDS DROP OFF MARINA BEACH PROCEED TOWARDS SOUTHBROOM BUS STOP PICK UP AND DROP. PROCEED TOWARDS DROP OFF MARINA BEACH PROCEED TOWARDS SOUTHBROOM BUS STOP PICK UP AND DROP. PROCEED TOWARDS DROP OFF MARINA BEACH PROCEED TOWARDS SOUTHBROOM BUS STOP PICK UP AND DROP. PROCEED STRAIGHT ALFORD ROAD AND TURN RIGHT WITH ALFORD TO R620, PROCEED WITH R620 MARINE DRIVE TO MANABA PICK UP A STOP, PROCEED WITH MARINE DRIVE UVONGO PICK UP AND DROP OFF. PROCEED TOS TMICH ALFORD ROAD AND TURN RIGHT WITH ALFORD TO R620, PROCEED WITH R620 MARINE DRIVE TO MANABA PICK UP A STOP, PROCEED WITH MARINE DRIVE UVONGO PICK UP AND DROP OFF. PROCEED TO ST MICH ALFORD ROAD AND TURN RIGHT WITH ALFORD TO R620, PROCEED WITH R61TURN RIGHT AT QUARRY F LEFT IN BAZLEY ROAD TURN LEFT INTO CORNNER ROAD TURN RIGHT IN MC ARTHUR STREET TURN RIGHT AT QUARRY F LEFT	DING)				
 TURN LEFT TOWARDS IZINGOLWENI. NZIMAKWE ROADTARR ROAD, PROCEED TO MUNSTER ROAD ?MUNSTER SHINTO IZINGOLWENI GRAVEL ROAD PASS JERICHO STORE PICK UP AND DROP OFF AT GATE STORE, THONGASI ROAD WOZA ROAD, PROCEED STRAIGHT ALONG WOZA ROADD, TURN LEFT TO PORT EDWARD TAXI RANK. 2206FG220BGG00194260 - PORT EDWARD - XOLO/ GCILIMA ROUTE FROM PORT EDWARD / XOLO/ GCILIMA ROUTEPORT EDWARD TAXI RANK TOWARDS XOLO ROUTE TRIBAL AREA, POR ROAD, PROCEED PASS JABULANI STORE D1095 GRAVEL XOLO SERVICE GRAVEL ROAD, PROCEED ALONG TOWARDS GCILIMA AND MARGATE TAXI RANK, PROCEED WITH GRAVEL ROAD PENI ROAD, PROCEED PASS JABULANI STORE D1095 GRAVEL XOLO SERVICE GRAVEL ROAD, PROCEED ALONG TOWARDS DROP OFF AND PICK UP, TURN LEFT TO D1092 NKOTHANENI, TURN AROUND AT NKOTHANENI/THUTHUKA TAXI RANK, GRAVEL ROAD, THOKOTHE ROAD SERVICE DELIHLAZO TAXI RANK, TURN AROUND AT NKOTHANENI/THUTHUKA TAXI RANK, GRAVEL ROAD, THOKOTHE ROAD SERVICE DELIHLAZO TAXI RANK, TURN AROUND SAME BACK. 2206FG22067A00194261 - PORT EDWARD TO PORT SHEPSTONE FROM PORT EDWARD TAXI RANK TURN RIGHT TO THE ROBOT, AT THE ROBOT TURN LEFT TO R61 AND PROCEED TOWARDS DROP OFF MARINA BEACH PROCEED TO TRAFALGAR PICK UP AND DROP OFF AND PROCEED TOWARDS DROP OFF MARINA BEACH PROCEED TOWARDS SOUTHBROOM BUS STOP PICK UP AND DROP. PROCEED TOWARDS DROP OFF MARINA BEACH PROCEED TOWARDS SOUTHBROOM BUS STOP PICK UP AND DROP. PROCEED TO STAGIGHT A LFORD TO R620, PROCEED WITH R620 MARINE DRIVE TO MANABA PICK UP A STOP, PROCEED TO SHELLY BEACH STOP AT ABRI SPIES PICK UP AND DROP OFF, PROCEED TO ST MICH AT ST MICHAELS, PROCEED TO SHELLY BEACH STOP AT ABRI SPIES PICK UP AND DROP OFF, PROCEED TO ST MICH AT ST MICHAELS, PROCEED TO SHELPSTONE TECHNIKON PROCEED WITH MARIN DONALDS FARM STOP AND DROP OFF PORT SHEPSTONE TECHNIKON PROCEED WITH RAGITURN RIGHT AT QUARRY FLEFT IN BAZLEY ROAD TURN LEFT INTO CORNNER ROAD TURN RIGHT IN MC ARTHUR STREET TURN RIGHT IN DENNI: RYDER STREET ACROSS NELSON MANDELA INTO PORT SHEPSTONE TAXI RANK SAME RO					
 FROM PORT EDWARD / XOLO/ GCILIMA ROUTEPORT EDWARD TAXI RANK TOWARDS XOLO ROUTE TRIBAL AREA, POR ROAD, TURN RIGHT PENDUKA TOWARDS GCILIMA AND MARGATE TAXI RANK, PROCEED WITH GRAVEL ROAD PENE ROAD, PROCEED PASS JABULANI STORE D1095 GRAVEL XOLO SERVICE GRAVEL ROAD, PROCEED ALONG TOWARDS DROP OFF AND PICK UP, TURN LEFT TO D1092 NKOTHANENI, TURN AROUND AT NKOTHANENI/THUTHUKA TAXI RANK, GRAVEL ROAD, THOKOTHE ROAD SERVICE DELIHLAZO TAXI RANK, TURN AROUND AT NKOTHANENI/THUTHUKA TAXI RANK, GRAVEL ROAD, THOKOTHE ROAD SERVICE DELIHLAZO TAXI RANK, TURN AROUND SAME BACK. 12.3 2206FG22067A00194261 - PORT EDWARD TO PORT SHEPSTONE FROM PORT EDWARD TAXI RANK TURN RIGHT TO THE ROBOT, AT THE ROBOT TURN LEFT TO R61 AND PROCEED WIT PICK UP AND DROP OFF AT MUNSTER, PROCEED TO TRAFALGAR PICK UP AND DROP OFF AND PROCEED TOWARDS DROP OFF MARINA BEACH PROCEED TOWARDS SOUTHBROOM BUS STOP PICK UP AND DROP. PROCEED TOWARDS DROP OFF MARINA BEACH PROCEED TOWARDS SOUTHBROOM BUS STOP PICK UP AND DROP. PROCEED TOWARDS DROP, PROCEED WITH ALFORD TO R620, PROCEED WITH R620 MARINE DRIVE TO MANABA PICK UP A STOP, PROCEED TO SHELLY BEACH STOP AT ABRI SPIES PICK UP AND DROP OFF, PROCEED TO ST MICH AT ST MICHAELS, PROCEED TO SHELLY BEACH STOP AT ABRI SPIES PICK UP AND DROP OFF, PROCEED WITH MARIN DONALDS FARM STOP AND DROP OFF PORT SHEPSTONE TECHNIKON PROCEED WITH R61TURN RIGHT AT QUARRY F LEFT IN BAZLEY ROAD TURN LEFT INTO CORNNER ROAD TURN RIGHT IN MC ARTHUR STREET TURN RIGHT IN DENNI: RYDER STREET ACROSS NELSON MANDELA INTO PORT SHEPSTONE TAXI RANK SAME ROUTE BACK TO PORT EDWA POINT) AS PER THE DECISION OF THE BOARD. 	OPPING CENTRE, TURN RIGHT				
 ROAD, TURN RIGHT PENDUKA TOWARDS GCILIMA AND MARGATE TAXI RANK, PROCEED WITH GRAVEL ROAD PENI ROAD, PROCEED PASS JABULANI STORE D1095 GRAVEL XOLO SERVICE GRAVEL ROAD, PROCEED ALONG TOWARDS DROP OFF AND PICK UP, TURN LEFT TO D1092 NKOTHANENI, TURN AROUND AT NKOTHANENI/THUTHUKA TAXI RANK, GRAVEL ROAD, THOKOTHE ROAD SERVICE DELIHLAZO TAXI RANK, TURN AROUND SAME BACK. 2206FG22067A00194261 - PORT EDWARD TO PORT SHEPSTONE FROM PORT EDWARD TAXI RANK TURN RIGHT TO THE ROBOT, AT THE ROBOT TURN LEFT TO R61 AND PROCEED WIT PICK UP AND DROP OFF AT MUNSTER, PROCEED TO TRAFALGAR PICK UP AND DROP OFF AND PROCEED TOWARDS DROP OFF MARINA BEACH PROCEED TOWARDS SOUTHBROOM BUS STOP PICK UP AND DROP. PROCEED STRAIGHT ALFORD ROAD AND TURN RIGHT WITH ALFORD TO R620, PROCEED WITH R620 MARINE DRIVE TO MANABA PICK UP AN STOP, PROCEED WITH MARINE DRIVE UVONGO PICK UP AND DROP OFF, PROCEED STRAIGHT ALFORD ROAD AND TURN RIGHT WITH ALFORD TO R620, PROCEED WITH R620 MARINE DRIVE TO MANABA PICK UP AN STOP, PROCEED WITH MARINE DRIVE UVONGO PICK UP AND DROP OFF. PROCEED TO ST MICH AT ST MICHAELS, PROCEED TO SHELLY BEACH STOP AT ABRI SPIES PICK UP AND DROP OFF, PROCEED TO ST MICH AT ST MICHAELS, PROCEED TO SHELLY BEACH STOP AT ABRI SPIES PICK UP AND DROP OFF, PROCEED TO ST MICH AT ST MICHAELS, PROCEED TO SHELLY BEACH STOP AT ABRI SPIES PICK UP AND DROP OFF, PROCEED TO ST MICH AT ST MICHAELS, PROCEED TO SHELLY BEACH STOP AT ABRI SPIES PICK UP AND DROP OFF, PROCEED TO ST MICH AT ST MICHAELS, PROCEED TOT SHELPSTONE TECHNIKON PROCEED WITH R61TURN RIGHT AT QUARRY F LEFT IN BAZLEY ROAD DROP OFF PORT SHEPSTONE TECHNIKON PROCEED WITH R61TURN RIGHT IN DENNIS RYDER STREET ACROSS NELSON MANDELA INTO PORT SHEPSTONE TAXI RANK SAME ROUTE BACK TO PORT EDWA POINT) AS PER THE DECISION OF THE BOARD. 					
FROM PORT EDWARD TAXI RANK TURN RIGHT TO THE ROBOT, AT THE ROBOT TURN LEFT TO R61 AND PROCEED WIT PICK UP AND DROP OFF AT MUNSTER, PROCEED TO TRAFALGAR PICK UP AND DROP OFF AND PROCEED TOWARDS DROP OFF MARINA BEACH PROCEED TOWARDS SOUTHBROOM BUS STOP PICK UP AND DROP. PROCEED STRAIGHT ALFORD ROAD AND TURN RIGHT WITH ALFORD TO R620, PROCEED WITH R620 MARINE DRIVE TO MANABA PICK UP A STOP, PROCEED WITH MARINE DRIVE UVONGO PICK UP AND DROP OFF UVONGO BUS STOP, PROCEED TO ST MICH AT ST MICHAELS, PROCEED TO SHELLY BEACH STOP AT ABRI SPIES PICK UP AND DROP OFF, PROCEED WITH MARINE DONALDS FARM STOP AND DROP OFF PORT SHEPSTONE TECHNIKON PROCEED WITH R61TURN RIGHT AT QUARRY F LEFT IN BAZLEY ROAD TURN LEFT INTO CORNNER ROAD TURN RIGHT IN MC ARTHUR STREET TURN RIGHT IN DENNI: RYDER STREET ACROSS NELSON MANDELA INTO PORT SHEPSTONE TAXI RANK SAME ROUTE BACK TO PORT EDWA POINT) AS PER THE DECISION OF THE BOARD.	DUKA MANZAMHLOPHE GRAVEL GCILIMA, KWA MKHIZE STORE ?				
PICK UP AND DROP OFF AT MUNSTER, PROCEED TO TRAFALGAR PICK UP AND DROP OFF AND PROCEED TOWARDS DROP OFF MARINA BEACH PROCEED TOWARDS SOUTHBROOM BUS STOP PICK UP AND DROP. PROCEED STRAIGHT ALFORD ROAD AND TURN RIGHT WITH ALFORD TO R620, PROCEED WITH R620 MARINE DRIVE TO MANABA PICK UP A STOP, PROCEED WITH MARINE DRIVE UVONGO PICK UP AND DROP OFF UVONGO BUS STOP, PROCEED TO ST MICH AT ST MICHAELS, PROCEED TO SHELLY BEACH STOP AT ABRI SPIES PICK UP AND DROP OFF, PROCEED WITH MARIN DONALDS FARM STOP AND DROP OFF PORT SHEPSTONE TECHNIKON PROCEED WITH R61TURN RIGHT AT QUARRY F LEFT IN BAZLEY ROAD TURN LEFT INTO CORNNER ROAD TURN RIGHT IN MC ARTHUR STREET TURN RIGHT IN DENNIX RYDER STREET ACROSS NELSON MANDELA INTO PORT SHEPSTONE TAXI RANK SAME ROUTE BACK TO PORT EDWAL POINT) AS PER THE DECISION OF THE BOARD.					
	FROM PORT EDWARD TAXI RANK TURN RIGHT TO THE ROBOT, AT THE ROBOT TURN LEFT TO R61 AND PROCEED WITH R61 TOWARDS MUNSTER PICK UP AND DROP OFF AT MUNSTER, PROCEED TO TRAFALGAR PICK UP AND DROP OFF AND PROCEED TOWARDS SAN LAMEER PICK UP AND DROP OFF MARINA BEACH PROCEED TOWARDS SOUTHBROOM BUS STOP PICK UP AND DROP. PROCEED STRAIGHT WITH R61, TURN LEFT TO ALFORD ROAD AND TURN RIGHT WITH ALFORD TO R620, PROCEED WITH R620 MARINE DRIVE TO MANABA PICK UP AND DROP OFF AT MANABA BUS STOP, PROCEED WITH MARINE DRIVE UVONGO PICK UP AND DROP OFF UVONGO BUS STOP, PROCEED TO ST MICHAELS PICK UP AND DROP OFF AT ST MICHAELS, PROCEED TO SHELLY BEACH STOP AT ABRI SPIES PICK UP AND DROP OFF, PROCEED WITH MARINE DRIVE TOWARDS MC DONALDS FARM STOP AND DROP OFF PORT SHEPSTONE TECHNIKON PROCEED WITH R61TURN RIGHT IN DENNIS SHEPSTONE TURN LEFT IN RYDER STREET ACROSS NELSON MANDELA INTO PORT SHEPSTONE TAXI RANK SAME ROUTE BACK TO PORT EDWARD.(CHANGE OF STARTING POINT) AS PER THE DECISION OF THE BOADD.				
12.4 2206EV2206EZ00194264 - MVUTSHINI TO MARGATE.					
FROM MVUTSHINI STAR POINTS TAXI RANK, PROCEED WITH GRAVEL ROAD TO MANKUNTSHANE PICK UP AT MBHELE BUS STOP, TURN RIGHT TO D1091 AT BANGUNI STORE PICK UP BANGUNI STORE, PROCEED THEN TURN LEFT INTO GRAVEL ROAD OATLANDS TOWARDS GAMALAKHE, TURN RIGHT INTO FASCADALE ROAD TO RAMSGATE PICK UP AND DROP OFF RAMSGATE TURN LEFT WITH R620 TO MARGATE-PROCEED WITH MARINE DRIVE TURN RIGHT TO MARGATE TAXI RANK, SAME ROUTE BACK TO MVUTSHINI.					
12.5 2206EO2206EZ00194265 - 8.GCILIMA ROUTE TO MARGATE.					
FROM GCILIMA TAXI RANK, GCILIMA ROAD, MARGATE SERVICE TURN LEFT NKAMPINI MBAMBI HIGH SCHOOL PICK UF STOPPING ZONE TURN RIGHT D203 BHOKODISA, STOP AT MHLABULUNGILE SCHOOL, THANDOKUHLE / SHAKA STORE PROCEED ALONG D203, TURN LEFT AT R61 TOWARDS MARGATE, TURN LEFT AT RAMSGATE TURN OFF, TURN LEFT IN INTO EMOYENI TAXI RANK, AND RETURN OPPOSITE ROUTE BACK.	E DROP OFF AND PICK UP,				
12.6 220BGY2206EZ00194266LAMONT ROUTE- MARGATE .					
FROM MANKUNTSHANE RANK, TURN RIGHT GRAVEL ROAD D1091, STOP MLONDE HIGH SCHOOL, PROCEED ALONG D STOP PICK UP AND DROP OFF, MTHOMBOTHI SCHOOL STOPPING ZONE, PROCEED ALONG TO LUDIMALA CLINIC P LAMONT BIG STOP ? DROP OFF AND PICK UP ? DIP TANK, TURN OFF TO SERVICE ROAD NGWEMABALA, TURN TOWAF THE SAME ROUTE BACK TO MARGATE TAXI RANK AND RETURN.	PICK UP AND DROP OFF ZONE,				
12.7 220BGG2206EZ00194262 - PORT EDWARD TO MARGATE.					
FROM PORT EDWARD TAXI RANK TURN RIGHT TO THE ROBOT, AT THE ROBOT TURN LEFT TO R61 AND PROCEED WI PICK UP AND DROP OFF AT MUNSTER, PROCEED TO TRAFALGAR PICK UP AND DROP OFF AND PROCEED TOWARDS DROP OFF MARINA BEACH PROCEED TOWARDS SOUTHBROOM BUS STOP PICK UP AND DROP OFF, PROCEED STRA ALFORD ROAD AND TURN RIGHT WITH ALFORD TO R620, PROCEED WITH R620 TO EMOYENI TAXI RANK, SAME ROUTE	SAN LAMEER PICK UP AND IGHT WITH R61, TURN LEFT TO				
12.8 2206EO2206EZ00194263 - GCILIMA TO MARGATE GCILIMA TAXI RANK.					
FROM GCILIMA R-D MARGATE, SERVICE TURN LEFT NKAMPINI-MBAMBI HIGH SCHOOL PICK UP DROP OFF MQADI STC D203-BHOKODISA, STOP AT MHLABULUNGILE SCHOOL, THANDOKUHLE STORE/SHAKA STORE DROP OFF AND PICK L TURN LEFT R61 TOWARDS MARGATE, TURN LEFT AT RAMSGATE TURN OFF, TURN RIGHT AT ALFORD AVENUE, TURN INTO EMOYENI TAXI RANK, RETURN SAME BACK TO GCILIMA.	JP, PROCEED ALONG D203,				
12.9 220BGG2206FG00194258 - PORT EDWARD / BRAEMAR/IZINGOLWENI/ MARGATE ROUTE					
STARTING POINT – BREAMER ROAD, IZINGOLWENI, PORT EDWARD TURN LEFT INTO BREAMER ROAD. PROCEED ALC IZINGOLWENI, TURN RIGHT- GRAVEL ROAD BREAMER /NZIMAKWE ROAD, ENKONENI STORE- DROP OFF AND PICK UP ROAD – ENKONENI TOWARDS NZIMAKWE, PROCEED ALONG, PASS ENTABENI SCHOOL, PROCEED SOMPISI STORE, PROCEED TO BHAMBULA TAXI RANK, THONGASI ROAD TOWARDS PORT EDWARD, PROCEED PASS THONGASI SCHOO BALULA ROAD, TURN RIGHT TOWARDS PORT EDWARD TAXI RANK, SAME ROUTINE BACK.	, PROCEED ALONG GRAVEL TURN LEFT D861 TO WOZA,				

2	Depar Trans			GAZETTE LGKZNG41-2020-JAN REGION: ALL		
	Provin	ce of KwaZulu-Natal				
1) 3)	Application Number: API Applicant: I NZOYIYA ID NO. 3204100126080 Association: KWA-MASH	D0121025 U TAXI OWNERS ASSOCIATION	2) 4)	Gazette Number: LGKZNG41-2020-JAN Applicant Address: H752 NYALA ROAD KWAMASHU 4359		
5)	Existing Licence Holder: ID NO. 2808015128089	FD NZOYIYA	6)	Existing Licence Holder Address: H752 NYALA ROAD KWA MASHU 4360		
7)	Type of application: DEC	EASED TRANSFER	8)	Operating Licence Number: LGKZN1403001383		
9)	Vehicle Type: MINIBUS		10)	1 X 15 (SEATED) + 0 (STANDING)		
11)	Region: GREATER NORT					
12.1	2206UW2206LS00048191 -					
	FROM KWAMASHU TAXI R EN ROUTE.	ANK TO POINTS WITHIN THE PROVINCE OF KWA	ZULU-NA	TAL ONLY. NO PICKING UP OR SETTING DOWN OF PASSENGERS		
12.2	2206UW21004R00048158 -	KWA-MASHU TOWNSHIP TO DURBAN				
	ALONG THE WESTERN FR		NTO OLD I	INANDA HIGHWAY, RIGHT INTO N2, INTO WESTERN FREEWAY (N3) DUTCH ROAD, ALICE STREET, RIGHT INTO GREY STREET, LEFT		
	FROM COMMERCIAL ROA	D, TURN RIGHT INTO GARDNER STREET, RIGHT	INTO PINE	STREET TO WESTERN FREEWAY.		
			D STREE	F, TO CANNONGATE ROAD, INTO WESTERN FREEWAY (N3), INTO		
12.3		MP, INANDA HIGHWAY, MALANDELA ROAD. KWA-MASHU TOWNSHIP TO KWA-MASHU L & M				
	FROM KWA-MASHU TO CF					
	KWA-MASHU TAXI RANK T	O CROSSROAD VIA MALANDELA ROAD, LEFT IN		NE ROAD, RIGHT INTO HLOBANE ROAD, LEFT INTO NDLONDLO ROAD INTO MALANDELA ROAD (CROSSROAD TAXI RANK).		
	10.2 FROM KWA-MASHU T	O M SECTION (NHLUNGWANE).				
	FROM KWA-MASHU TAXI RANK VIA MALANDELA ROAD LEFT INTO BHEJANE ROAD, LEFT INTO NYALA ROAD LEFT INTO MPUKANE ROAD, RIGHT II NYALA ROAD, LEFT INTO BUNGEZI ROAD, RIGHT INTO NTUZUMA ACCESS ROAD, RIGHT INTO M25, INTO BESTER TAXI RANK AND RETURN ALON SAME ROUTE.					
	10.3 FROM KWA-MASHU TO BESTER					
		RANK TO BESTER VIA MALANDELA ROAD, INTO E HT INTO NTUZUMA ACESS ROAD, TO BESTER R		ROAD, LEFT INTO SIBISI ROAD, RIGHT INTO NYALA ROAD, RIGHT RETURN ALONG THE SAME ROUTE.		
	10.4 FROM KWA-MASHU T	O L SECTION				
		NTO MALANDELA ROAD, INTO BHEJANE ROAD, L DWE ROAD, LEFT INTO PHITHI ROAD,DIRECT AN		NYALA ROAD, INTO MBONDWE ROAD,RIGHT INTO INGCEBO I.		
	10.5 FROM KWA-MASHU T	AXI RANK TO N SECTION.				
				T INTO NYALA ROAD, INTO UNDIYAZANA DRIVE, LEFT INTO FT INTO IBOHLOLOLO DRIVE, AND RETURN ALONG THE SAME		
	10.6 KWA-MASHU TAXI RA	NK TO K & J.				
		FT INTO QOPHAMUTHI ROAD, LEFT INTO SAGW		DAD, LEFT INTO MCAKA ROAD, RIGHT INTO MPANGELE ROAD, LEFT), RIGHT INTO NKONJANE ROAD LEFT INTO MALANDELA ROAD,		
12.4		KWA-MASHU TO KWA-MASHU B D				
	ROAD, LEFT INTO SIKHINE PHEPHELO ROAD, RIGHT UMBANDO ROAD, INTO SI ROUTE TO C,B & D.	DI ROAD, LEFT INTO GIYA ROAD, RIGHT INTO INTO MQHINO ROAD, RIGHT INTO THABATHA RC GWEGWE ROAD, INTO UMSUNDUZI ROAD TO KY	, AD, RIGH	MANZIMTOTI ROAD, UBUBANE ROAD, LEFT INTO ISIHLABELELO T INTO SIKHINDI ROAD AND BACK TO ISIHLABELELO ROAD, VIA I TAXI RANK (UMSUNDUZI RANK) AND BACK WITH THE SAME		
12.5	2. ENTRY OR RANKING ON BE SUPPLIED TO THE BO/ 3. WITHOUT HAVING ENTR ACT 22 OF 2000, THE PICK BE SUPPLIED TO THE BO/ 4. A RANKS, WHETHER O' RANK. EXCESS VEHICLES 5. RANK PERMITS OR LET AND CITIES AND IN PARTI 6. THE ALLOCATION OF AI GOOD FAITH AND THAT S CONFLICT DUE TO IT HAV ERRORS. IN SUCH INSTAM	PICKED UP AND /OR SET DOWN ONLY AT DESIG I PRIVATE PROPERTY IS NOT PERMITED WITHO RD. RED INTO AN AGREEMENT WITH OTHER OPERA ING UP OR SETTING DOWN OF PASSENGERS O RD. I-STREET OR OFF-STREET, ONLY THE TAXIS TH. MUST HOLD ELSEWHERE. TERS OF AUTHORITY MUST BE PRODUCED IN R CULAR INTER-PROVINCIAL DESTINATIONS. NY ROUTE OR PORTION OF A ROUTE IS SUBJEC UCH ROUTE WILL BE INVALID SHOULD IT TRANS	UT THE W NTORS ON N SUCH R AT CAN B ESPECT (T TO THE PIRE THA R FALSE I NED TO T			

No.	transport Department: Transport Province of KwaZulu-Natal		GAZETTE LGKZNG41-2020-JAN REGION: ALL
1)	Application Number: APP0121027	2)	Gazette Number: LGKZNG41-2020-JAN
3)	Applicant: T PHOSWA ID NO. 5510175312084 Association: NOT AVAILABLE	4)	Applicant Address: CLYDESDALE LOCATION UMZIMKHULU KWA-ZULU NATAL 3297
5)	Existing Licence Holder: NOT APPLICABLE ID NO. NOT APPLICABLE	6)	Existing Licence Holder Address: NOT APPLICABLE
7)	Type of application: NEW OPERATING LICENCE	8)	Operating Licence Number: NOTAVAILABLE
9)	Vehicle Type: BUS	10)	1 X 64 (SEATED) + 15 (STANDING)
11)	Region: UMGUNGUNDLOVU		
12.1	KZPRERC2815601 - VARIOUS BUS ROUTE – RIVERSIDE TO UMZIMK AT 06H00AM STARTING POINT ROAD P602 RIVERSIDE-CLINIC TURN KUKHANYENI STEP DOWN TO LAHLE STEP UP TP ANTIOCH SYRIA S D2410 PASS NOMBEWU SCHOOL STRAIGHT BARNABAS MOUNTAIN UMZIMKHULU TOWN.	N LEFT TO L283 T STEP DOWN TO S	SPHAMANDLA CLINIC SHANGE SHABANE MAKHENCENI ROAD

	De Tra	partment: insport ovince of KwaZulu-Natal		GAZETTE LGKZNG41-2020-JAN REGION: ALL
1)	Application Number:	APP0121032	2)	Gazette Number: LGKZNG41-2020-JAN
3)	Applicant: S NUNDKI ID NO. 810501520008 Association: NOT AV	1	4)	Applicant Address: 98 SAGEGROVE PL STANMORE PHOENIX 4068
5)	Existing Licence Holder: NOT APPLICABLE ID NO. NOT APPLICABLE		6)	Existing Licence Holder Address: NOT APPLICABLE
7)	Type of application:	NEW OPERATING LICENCE	8)	Operating Licence Number: LGKZN0404000234
9)	Vehicle Type: MOTORCAR		10)	1 X 4 (SEATED) + 0 (STANDING)
11)	Region: DURBAN CE	NTRAL		
12.1	KZPRERC2783555 - CHARTER SERVICE: FROM CITY LOGDE UMHLANGA RIDGE SITUATED WITHIN A MAGISTERIAL DISTRICT TO POINTS WITHIN A RADIUS OF 50(FIFTY) KILOMETRES THEREFROM AND RETURN. CASUAL TRIPS FROM CITYB LODGE UMHLANGA RIDGE TO POINTS WITHIN THE PROVINCE OF KWAZULU NATAL AND RETURN.			

2		transport Department: Transport Province of KwaZulu-Natal		GAZETTE LGKZNG41-2020-JAN REGION: ALL
1)	Application Nur	nber: APP0121039	2)	Gazette Number: LGKZNG41-2020-JAN
3)	Applicant: NG N ID NO. 62072753 Association: ZA		4)	Applicant Address: P O BOX 23553 POR SHEPSTONE
				4240
5)	Existing Licence ID NO. NOT APF	e Holder: NOT APPLICABLE PLICABLE	6)	Existing Licence Holder Address: NOT APPLICABLE
7)	Type of applicat	tion: NEW OPERATING LICENCE	8)	Operating Licence Number: LGKZN1003000375
9)	Vehicle Type: M	INIBUS	10)	1 X 15 (SEATED) + 0 (STANDING)
11)	Region: UGU-O	GWINI		
12.1	FROM ASSISI TA BOSTON DRIFT BACK.STOPPING FOLLOWING AR ESILENGENI, ME ZIMBALINI, POI LEFT ONTO ST F UMZIMKHULU R PROCEED TOW. BACK.STOPPING THE FOLLOWING ESILENGENI, ME	ROAD CROSS UMZIMKHULU RIVER, TURN LEFT TO 3 POINTS:FROM ASSISI TAXI RANK MGOLOMI TURN EAS: ASSISI, MANGQUZUKA SCHOOL, KWAMAVUNN PONGWANE ZULU, STINI, SHESHISA, MAKHOWENI, RT SHEPSTONE, AN BACK.ALTERNATIVE: ASSISI T AITHS ROAD PROCEED ALONG WITH ST FAITHS R IVER TURN RIGHT TO JOIN UMZIMKHULU SUGAR M ARDS PORT SHEPSTONE, TURN LEFT PASS BYTE (5 POINTS:FROM ASSISI TAXI RANK MGOLOMI TURN 3 AREAS: ASSISI, MANGQUZUKA SCHOOL, KWAMA	b KOIN UMZIMKHU N LEFT ONTO ST F GUZA, CHIEF ROA TURN LEFT MASII AXI RANK TO POF OAD TOWARDS P IILL ROAD TOWARD GARAGE, TAJ HOT N LEFT ONTO ST F VUNGUZA, CHIEF TURN LEFT MASII	FAITHS ROAD TOWARDS PORT SHEPSTONE, TURN RIGHT ONTO ILU SUGAR MILL ROAD TOWARDS PORT SHEPSTONE TAXI AN 'AITHS ROAD, PICKING UP AND DROPPING OF PASSENGERS IN THE D, MPAKAMENI, KWA MCHUNU, VUSHABA, GREENSIDE DAWANE, LOUISIANA, THANELA, EBRIDGINI, ESIBHANANENI, RT SHEPSTONE VIA MARBURGFROM ASSISI TAXI RANK, TURN 'ORT SHEPSTONE, TUN RIGHT ONTO BOSTON DRIFT ACROSS ROS MARBURG, TURN LEFT ONTO N2 MAIN HARING ROAD, TEL, TURN LEFT ONTO PORT SHEPSTONE TAXI RANK AND 'AITHS ROAD, PICKING UP AND DROPPING OF PASSENGERS IN ROAD, MPAKAMENI, KWA MCHUNU, VUSHABA, GREENSIDE DAWANE, LOUISIANA, THANELA, EBRIDGINI, EMSHININI, EMTHINI, EL, PORT SHEPSTONE TAXI RANK AND BACK.

2		transport Department: Transport Province of KwaZulu-Natal		GAZETTE LGKZNG41-2020-JAN REGION: ALL		
1)	Application Nun	nber: APP0121043	2)	Gazette Number: LGKZNG41-2020-JAN		
3)	Applicant: N MT ID NO. 53070807 Association: MA		4) ION	Applicant Address: PO BOX 2219 INGWAVUMA 3968		
5)	Existing Licence ID NO. 52050353	e Holder: SE MTOMBENI 363084	6)	Existing Licence Holder Address: PO BOX 229 INGWAVUMA 3968		
7)	Type of applicat	ion: DECEASED TRANSFER	8)	Operating Licence Number: LGKZN0603000409		
9)	Vehicle Type: M	INIBUS	10)	1 X 15 (SEATED) + 0 (STANDING)		
11)	Region: UMKHA	NYAKUDE				
12.1	22077Z22077Z00	050662 - MKUZE TO EKUHLEHLENI				
				IANA TURN LEFT P443 TO D 1841 TURN LEFT TO D1911		
12.2		CLINIC AND PICK AND DROP ON THE SAME ROU	JIE9.			
. 2. 2				EFT P443 TO D1841 TO MANYISENI CLINIC AND RETURN TO THE		
		O MANYISENI CLINIC MKUZE NZ TURN RIGHT B PICK AND DROP		EFT F443 TO D164T TO MAINTISENI CLINIC AND RETURN TO THE		
12.3	22077Z22079O00	0050664 - MKUZE TO INGWAVUMA				
	FROM MKUZE TAXI RANK TO INGWAVUMA MKUZE N2 TURN RIGHT P522 BHAMANANA TURN LEFT P443 TO INGWAVUMA AND RETURN BACK PICK AND DROP ON THE SAME ROUTES .MKUZE TO INGWAVUMA MKUZE N2 RIGHT P5232 TURN LEFT D850 P443 TO INGWAVUMA AND RETURN PICK AND DROP ON THE SAME ROUTES.					
12.4	22077Z22079O00	0050665 - MKUZE TO INGWAVUMA				
			GHT P522 TURN LEFT	D 850 TURN LEFT D1837 TO INGWAVUMA AND RETURN PICK AND		
12.5	DROP ON THE SAME ROUTES. 5 22077Z22077Z00050666 - MKUZE TO NDUMO					
	FROM MKUZE T	AXI RANK TO NDUMO TOWN MKUZE N2 RIGHT	P522 BHAMBANANA	FURN RIGHT P443 TURN LRFT P435 TO NDUMO AND RETURN BACK		
	FROM MKUZE TAXI RANK TO NDUMO TOWN MKUZE N2 RIGHT P522 BHAMBANANA TURN RIGHT P443 TURN LRFT P435 TO NDUMO AND RETURN B. TO THE SAME ROUTES PICK AND DROP.					
12.6	22077Z22077Z00	0050667 - MKUZE TO HLUHLUWE				
	FROM MKUZE TA ROUTES.	AXI RANK TO HLUHLUWE MKUZE N2 TURN LEF	T TO HLUHLUWE AND) RETURN PICK AND DROP TO MKUZE TAXI RANK AND SAME		
12.7	22077Z22077Z00		EAGLE TO N2 TURN R	102 TO MTUBATUBA AND RETURN PICK AND DROP TO MKUZE TAX		
12.8	2100DX2100DX0	0050601 - MKUZE TO MBAZWANE				
12.9	ON THE SAME R		IGHT P444 TURN RIG	HT TO P444 TO MBAZWANE AND RETURN BACK PICK AND DROP		
	FROM MKUZE T	AXI RANK TO MSELENI MKUZE P2-8 TURN RIGH TES.	IT P236,TURN RIGHT	P444 TO MSELENI D 1885 AND RETURN BACK PICK AND DROP ON		
12.10		0050622 - MKUZE TO KWAJOBE				
12.11		AXI RANK INTO P2-8 TURN RIGHT P236 TURN R 0050669 - MKUZE TO EMPANGENI	IGHT P444 TURN RIG	HT D820 TO KWAJOBE AND RETURN BACK AND DROP.		
12.11	FROM MKUZE T		AGLE TO N2 R34 EM	PANGENI STATION AND EMPANGENI TO NKWALINI P393 RETURN		
12.12	22077Z22077Z00	0050670 - MKUZE TO KWANGWANASE				
			N RIGHT P522 BHAME	BANANA TURN RIGHT TO KWANGWANASE AND RETURN BACK PICK		
12.13	AND DROP ON T	THE ROUTES. 1050671 - MKUZE TO JOZINI				
3						
	ON THE SAME R		P236 IURN LEFT P44	9 TURN LEFT P522 TO JOZINI TOWN RETURN BACK PICK AND DROI		
12.14	2100DX2206YH1	0129557 - MKUZE TO MANGQUNGUBEZANA				
				E AVE TURN LEFT TO KINGFISHER ROAD TURN LEFT TO P/8 TURN		
12.15	2100DX2100DX0 FROM MKUZE T	PICK AND DROP AND RETURN TO THE SAME F 0140232 - MKUZE TO MANABA AXI RANK, TURN LEFT KLEBE ROAD, TURN RIG LEFT D1882, PICK AND DROP AND RETURN ON	HT EAGLE AVE, TURI	N LEFT KINGFISHER, TURN LEFT P2-8 TURN TO P236, TURN RIGHT		
12.16		0140233 - MKUZE TO EMKHONJENI				
-	FROM MKUZE T			EAGLE AVE, TURN RIGHT KINGFISHER, TURN RIGHT N2, TURN ROUTE.		
	2100DX2100DX0					
12.17	21002/121002/10	0140234 - MKUZE TO EKUKHANYENI				

STATISTICS STATIS	

transportDepartment:

GAZETTE LGKZNG41-2020-JAN

JA		T	LGRZNG41-2020-JAN				
		Transport					
	CONTRACTOR - CONTRACTOR	Province of KwaZulu-Natal	REGION: ALL				
12.18	2100DX2100DX00	0140237 - MKUZE TO NQUTSHINI					
	MKUZE TAXI RANK TO NQUTSHINI TURN LEFT KLEBE, TURN RIGHT EAGLE AVE, TURN RIGHT KINGFISHER, TURN LEFT N2 TURN, R22 TURN RIGHT D675, PICK AND DROP AND RETURN ON THE SAME ROUTE						
12.19	FROM MKUZE TA	2100DX2100M110140238 - MKUZE TO VRYHEID FROM MKUZE TAXI RANK, TURN LEFT KLEBE ROAD, TURN EAGLE AVE, TURN RIGHT N2, TURN LEFT R69, TURN LEFT R66,TURN RIGHT TO TAXI RANK AND RETURN ON THE SAME ROUTE.					
12.20	FROM MKUZE TA	0140242 - MKUZE TO EKUHLEHLENI AXI RANK TO EKUHLEHLENI MKUZE N2, TURN RI K AND DROP OFF ON THE SAME ROUTES.	GHT P522, BHAMBANANA TURN P443 TO D1841 TURN LEFT TO D1911, EKUHLEHLENI				
12.21	2100DX21004R10	0140243 - MKUZE TO DURBAN					
		AXI RANK TURN RIGHT EAGLE ROAD, TURN LEFT TONGAAT, VERULAM, MOUNT EDGECOMBE, AV(N2, TURN RIGHT TO EMPANGENI, MTHUNZINI, GINGINDLOVU, STANGER, UMHLALI, DCA TO DURBAN AND RETURN				
12.22	FROM MKUZE TA	0129538 - MKUZE TO NONGOMA AXI RANK TO NONGOMA TURN LEFT TO KLEBE R 9 R66 TO NONGOMA PICK AND DROP AND RETU!	OAD TURN RIGHT TO EAGLE AVE TURN RIGHT TO KINGFISHER ROAD CROSS N2 R618 RN TO THE SAME ROUTE.				
12.23	FROM MKUZE TA)129551 - MKUZE TO ULUNDI AXI RANK TO ULUNDI TURN LEFT TO KLEBE ROA R66 TO ULUNDI, PICK AND DROP AND RETURN	D, TURN RIGHT TO EAGLE AVE, TURN RIGHT TO KINGFISHER CROSS N2 TO R618 TO THE SAME ROUTE.				
12.24	2100DX11008Z10	129553 - MKUZE TO HLABISA					
		N RIGHT TO P450 TURN LEFT TO P470 TURN LEF	EBE ROAD TURN RIGHT TO EAGLE AVE TURN RIGHT TO KINGFISHER ROAD TURN TT TO P235/2 TURN RIGHT TO HLABISA TAXI RANK PICK AND DROP AND RETURN TO				
12.25	2100DX21004R10129555 - MKUZE TO MASHAVANE FROM MKUZE TAXI RANK TO MASHAVANE TURN LEFT TO KLEBE ROAD TURN RIGHT TO EAGLE AVE TURN RIGHT TO KINGFISHER TURN RIGHT TO N2 TURN RIGHT TO P522 TURN LEFT TO P522 TURN LEFT TO P443 TURN RIGHT D 1842 PICK AND DROP AND RETURN TO THE SAME ROUTE.						
12.26	2100DX61009S10129556 - MKUZE TO NDONSA FROM MKUZE TAXI RANK TO NDONSA TURN LEFT TO KLEBE ROAD TURN RIGHT TO EAGLE AVE TURN RIGHT TO KINGFISHER ROAD TURN RIGHT TO N2 TURN RIGHT TO P522 TURN RIGHT TO P449 PICK AND DROP AND RETURN TO THE SAE ROUTE.						
12.27	2100DX2100DX00	0140224 - MKUZE TO BIVA					
			N RIGHT EAGLE AVE TURN RIGHT KINGFISHER TURN RIGHT N2 TURN RIGHT P522 IT TO BIVA PICK & DROP AND RETURN ON THE SAME ROUTE.				
12.28	FROM MKUZE TA	0140225 - MKUZE TO GOLELA AXI RANK TO GOLELA TURN LEFT KLEBE ROAD, GOLELA PICK AND DROP OFF AND RETURN ON	TURN RIGHT TO EAGLE TURN AVE, TURN RIGHT TO KINGFISHER, TURN RIGHT N2, THE SAME ROUTE.				
12.29	FROM MKUZE TA) TURN RIGHT EAGLE AVE TURN RIGHT KINGFISHER TURN LEFT N2 TURN RIGHT R102 I TO STANGER TAXI RANK AND RETURN ON THE SAME ROUTE.				
12.30	2100DX2100DX00	0140227 - MKUZE TO MABUYAKHULU					
		AXI RANK, TURN LEFT KLEBE ROAD, TURN RIGH ABUYAKHULU AND RETURN ON THE SAME ROU	T EAGLE AVE TURN, RIGHT KINGFISHER TURN RIGHT, N2 TURN RIGHT P522, TURN TE.				
12.31	2100DX2100DX00	0140229 - MKUZE TO MABIBI					
			EAGLE AVE, TURN LEFT KINGFISHER TO P2-8, TURN RIGHT TO P23 TURN RIGHT TO AND DROP AND RETURN ON THE SAME ROUTE.				
12.32	FROM MKUZE TA	0140230 - MKUZE TO EBUHLENI AXI RANK TO EBUHLENI TURN LEFT KLEBE ROAL IT TOD240 TURN RIGHT D1812 PICK AND DROP /) TURN RIGHT EAGLEAVE TURN RIGHT KINGFISHER CROSS N2 TO R618 TURN LEFT AND RETURN ON THE SAME ROUTE.				
12.33	22077Z1205GJ10	054691 - MKUZE TO JOHANNESBURG					
	PONGOLA, PIET TRIOCHARD KINI R29 TURN LEFT DIVILLERS TO PA	RETIEF, EMELO TURN RIGHT R23 TURN LEFT R2 ROS ALENDRA, AND SPRINGS N17 TURN RIGHT TO VOORTREKKER STRAIGHT TO BENONI TAXI I	D TURN RIGHT EAGLE ROAD TURN RIGHT TO KINGFISHER TURN TO N2 STRAIGHT TO 21 TURN RIGHT R11 TURN LEFT MURRAY STREET R29 TO BETHAL, TURN LEFT R29 VYFDELAAN R29, TURN RIGHT R51 PAUL KRUGER HOOFWEG TURN, LEFT TO BENONI RANK TURN, TO PIANTATION STREET M2, TURN LEFT TO RISSIK TURN RIGHT OXLOVO, TURN LEFT TO WOLMARNE AND TURN LEFT HARRISION TO DEVILLERS TO				

Department: Transport Province of KwaZulu-Natal LGKZNG41-2020-JAN REGION: ALL 1) Application Number: APP0121045 2) Gazette Number: LGKZNG41-2020-JAN 3) Applicant: I NZOYIYA ID NO. 3204100126080 Association: KWA-MASHU TAXI OWNERS ASSOCIATION 4) Applicant Address: H752 NYALA ROAD KWAMASHU 4360 5) Existing Licence Holder: FD NZOYIYA ID NO. 2808015128089 6) Existing Licence Holder Address: H752 NYALA ROAD KWA MASHU 4360 7) Type of application: DECEASED TRANSFER 8) Operating Licence Number: LGKZN1403001781 9) Vehicle Type: MINIBUS 10) 1 X 15 (SEATED) + 0 (STANDING) 11) Region: GREATER NORTH 2006UW2206LS00048191 - CHARTER SERVICE 12.1 2206UW2206LS00048191 - CHARTER SERVICE FROM KWAMASHU TAXI RANK TO POINTS WITHIN THE PROVINCE OF KWAZULU-NATAL ONLY. NO PICKING UP OR SETTING DOWN OF PASSENGERS	X		transport				
Province of KwaZulu-Natal Region: ALL Region: ALL Region: ALL Region: ALL Region: Region: Region of KwaZulu-Natal Region:	2		transport Department		GAZETTE		
Province of KwaZulu-Natal REGION: ALL 11 Application Number: LORZNA APPOI21045 2) Gazette Number: LORZNA 12020-JAN 11 Mono 3204100120000 Historia Control	2				LGKZNG41-2020-JAN		
 Applicant: I. NZOYTYA Applicant: I. NZOYTYA ID NO. 3204/10126080 Association: KWA-MASHU TAXI OWNERS ASSOCIATION Kisting Lience Holder: FD NZOYTYA Existing Lience Holder: FD NZOYTYA Existing Lience Holder: FD NZOYTYA Existing Lience Holder: FD NZOYTYA Type of application: DECEASED TRANSFER Operating Lience Number: LGKZN1403001781 Vehicle Type: MINIUS Type of application: DECEASED TRANSFER Operating Lience Number: LGKZN1403001781 Vehicle Type: MINIUS Type of application: DECEASED TRANSFER Operating Lience Number: LGKZN1403001781 Yanki K, KWAMASHU TAXI RAW, TO POINTS WITHIN THE PROVINCE OF KWAZULU-MATAL ONLY. NO PICKING UP OR SETTING DOWN OF PASSENGERS ZOBURY20040004914- FROM KWAMASHU SECTIONS C.D. BLX & J AND L & In TO UNBAN LI C. D & B UBJANE ROAD, RIGHT INTO SIGNERWE ROAD, INTO ISIPINGO ROAD, LEFT INTO MAXAMENT TO HOLD TO SOLDER'S WAY TAXI RAWK. ALTERNATIVELY FROM COMMERCIAL ROAD, RIGHT INTO GREY STREET, RIGHT INTO OPHOTIME DEVINCE OF KWAZULU-MATAL ONLY. NO PICKING UP OR SETTING DOWN OF PASSENGERS MUBJANE ROAD, LIETT NO SIGNERWE ROAD, INTO ISIPINGO ROAD, LEFT INTO MAXAMENT TO HOLD TO SOLDER'S WAY TAXI RAWK. ALTERNATIVELY FROM COMMERCIAL ROAD, RIGHT INTO GREY STREET, RIGHT INTO PINE STREET INTO WESTERN FREEWAY. (NO). Z K & J MUALNOEL ROAD, LEFT INTO SIGNERAR ROAD, RIGHT INTO PINE STREET REPREVAY. ALTERNATIVELY FROM COMMERCIAL ROAD, RIGHT INTO SIGNERWAY (NO). Z K & J NKONJANE ROAD, LEFT INTO SIGNERAR ROAD, RIGHT INTO PINE STREET TO WESTERN FREEWAY. ALTERNATIVELY FROM COMMERCIAL ROAD, RIGHT INTO GREY STREET, LEFT INTO COMMERCIAL, LEFT INTO HELD TO SOLDER'S WAY TAXI RAWK. ALTERNATI					REGION: ALL		
ID NO. 320410120800 H752 NYALA ROAD Association: KWA-MASHU TAXI OWNERS ASSOCIATION H300 Steining Licence Holder: FD NZOYYA Steining Licence Holder Address: H722 NYALA ROAD Steining Licence Holder: FD NZOYYA Steining Licence Holder Address: H722 NYALA ROAD Steining Licence Holder: FD NZOYYA Steining Licence Holder Address: H722 NYALA ROAD Steining Licence Holder: FD NZOYYA Steining Licence Holder Address: H722 NYALA ROAD Steining Licence Holder: FD NZOYYA Steining Licence Holder Address: H722 NYALA ROAD Steining Licence Holder: FD NZOYYA Steining Licence Holder Address: H722 NYALA ROAD Steining Licence Holder: FD NZOYYA Steining Licence Holder Address: H722 NYALA ROAD Steining Licence Holder: FD NZOYYA Steining Licence Holder Address: H722 NYALA ROAD Steining Licence Road Road Hold H72 H7	1)	Application Nun	nber: APP0121045	2)	Gazette Number: LGKZNG41-2020-JAN		
ID NO. 2808015128089 H752 NYALA ROAD KWA MASHU 4380 7 Type of application: DECEASED TRANSFER B) Operating Licence Number: LGKZN1403001781 9 Vehicle Type: MINBUS 10) 1 X 15 (SEATED) + 0 (STANDING) 12 2200UV2200L500049191 - CHARTER SERVICE FROM KWAMASHU TAX IRANK TO POINTS WITHIN THE PROVINCE OF KWAZULU-NATAL ONLY. NO PICKING UP OR SETTING DOWN OF PASSENGERS EN NOTE: EN NOT	3)	ID NO. 32041001	26080	4)	H752 NYALA ROAD KWAMASHU		
 1) Vohicle Type: MINIBUS 10) 1 X 15 (SEATED) + 0 (STANDING) 11. Region: GREATER NORTH 12. I 22000220050004919 - CHARTER SERVICE FROM KVAMASHU TAXI RANK TO POINTS WITHIN THE PROVINCE OF KWAZULU-NATAL ONLY. NO PICKING UP OR SETTING DOWN OF PASSENGERS 12. I 2000221004R00049164 - FROM KWAMASHU SECTIONS C.D.& BX & J AND L & M TO DURBAN 2. 1 C. D. & B: 12. UBUBAL ROAD, RIGHT INTO ISIGWEGWE ROAD, INTO ISIPINGO ROAD, LEFT INTO AMAZIMTOTI ROAD, LEFT INTO MALANDELA ROAD, INTO INANDA ROAD, ALCO TREET, RIGHT INTO GREY STREET, LEFT INTO AMAZIMITOTI ROAD, LEFT INTO MALANDELA ROAD, NITH INTO RESTEMP RREEWAY (NS) ALCONG WESTERN FREEWAY (N	5)			6)	H752 NYALA ROAD KWA MASHU		
 Region: GREATER NORTH 2206UW2200L90004191 - CHARTER SERVICE FROM KWAMASHU TAXI RANK TO POINTS WITHIN THE PROVINCE OF KWAZULU-NATAL ONLY. NO PICKING UP OR SETTING DOWN OF PASSENGERS IN ROUTE. 221 C, D & B. UBUBANE ROAD, RIGHT INTO ISIOWEGWE ROAD, INTO ISIPINGO ROAD, LEFT INTO AMANZIMTOTI ROAD, LEFT INTO MALANDELA ROAD, INTO INANDA ROAD, INTO INTO REET. LEFT INTO PHOTINE STREET INTO WESTERN FREEWAY. ALTERNATIVELY. MALANDELA ROAD, MS, NZ, INTO WESTERN FREEWAY (NS). 22 K & J INKONLAWE ROAD, LEFT INTO SIGWACA ROAD, RIGHT INTO PHOTHWE ROAD, RIGHT INTO MPANGELE ROAD. LEFT INTO NICAWA ROAD, LEFT INTO ROAM ROAD, INTO HINTO RUE TO WESTERN FREEWAY. ALTERNATIVELY. ROAD COMMERCIAL ROAD, MG, NGHT INTO GREY STREET, LEFT INTO COMMERCIAL, LEFT INTO PHED, TO SULDER'S WAY TAXI RANK. ALTERNATIVELY. ROAD COMMERCIAL ROAD, RIGHT INTO GRADNER STREET, RIGHT INTO PHOTHWE ROAD, RIGHT INTO MPANGELE ROAD, LEFT INTO NICAWA ROAD LEFT INTO ROAM ROAD. LEFT INTO GUD DUTCH ROAD, RIGHT INTO GUD DUTCH ROAD, RIGHT INTO COMMERCIAL, LEFT INTO ROAD, RIGHT INTO GUD DUTCH ROAD, RIGHT INTO GUD DUTCH ROAD, RIGHT INTO GUD DUTCH ROAD, RIGHT INTO GUD ADDAR ROAD, LEFT INTO GUD DUTCH ROAD, ALCE STREET, RIGHT IN	7)	Type of applicat	ion: DECEASED TRANSFER	8)	Operating Licence Number: LGKZN1403001781		
 2208UW2208L500048191 - CHARTER SERVICE PROM KWAMASHU TAXI RANK TO POINTS WITHIN THE PROVINCE OF KWAZULU-NATAL ONLY. NO PICKING UP OR SETTING DOWN OF PASSENGERS 21 C, D & B: 2208UB21004R50048164 - FROM KWAMASHU SECTIONS C.D.& B,K & J AND L & M TO DURBAN 21 C, D & B: UBUBUANE ROAD, RICHT INTO ISIGWEGWE ROAD. INTO ISIPINGO ROAD, LEFT INTO AMANZIMITOTI ROAD, LEFT INTO MALANDELA ROAD, INTO INANDA ROAD, NATO INANDA HIGHWAY, RIGHT INTO N2, INTO WESTERN FREEWAY (N3) ALCNG WESTERN FREEWAY (N3), LEFT TO BEREA ROAD NORTH, OLD DUTOH ROAD, ALCS STREET, RIGHT INTO GREY STREET, LEFT INTO COMMERCIAL, LEFT INTO FIELD TO SUBJERS WAY TAXI RANK. ALTERNATIVELY. FROM COMMERCIAL ROAD, RIGHT GARDNER STREET, RIGHT INTO PINE STREET INTO WESTERN FREEWAY. ALTERNATIVELY. MCAMARE ROAD, LEFT INTO SIGWACA ROAD, RIGHT INTO PHOTHWE ROAD, RIGHT INTO MANDA ROAD, LEFT INTO MCAKAR ROAD, LEFT INTO MANDA HIGHWAY, RIGHT INTO PHOTHWE ROAD, RIGHT INTO MANDA ROAD, LEFT INTO MCAKAR ROAD, RIGHT INTO MALANDELA ROAD, MONTH, INTO AND AND AND AND AND AND AND AND AND AND	9)	Vehicle Type: M	INIBUS	10)	1 X 15 (SEATED) + 0 (STANDING)		
 FROM KWAMASHU TAXI RANK TO POINTS WITHIN THE PROVINCE OF KWAZULU-NATAL ONLY. NO PICKING UP OR SETTING DOWN OF PASSENGERS IRNOUTE 220200021004700044164 - FROM KWAMASHU SECTIONS C.D.A.B.K.& J AND L.&M TO DURBAN 2.1 C, D.&B.: UBUBANE ROAD, RICH INTO ISIGWEGWE ROAD, INTO ISIPINGO ROAD, LEFT INTO AMAADMITOTI ROAD, LEFT INTO MALANDELA ROAD, INTO INANDA HOHWAY, RICHT INTO N.C. INTO RESTERM FREE/WAY (NS) ALONG WESTERN FREEWAY (NS). LEFT INTO BERRA ROAD NORTH, OLD BUTCH ROAD, SINGHT INTO NO. INTO INSPINGO ROAD, LEFT INTO AMAADMITOTI ROAD, LEFT INTO BERRA ROAD NORTH, OLD BUTCH ROAD, SINGHT INTO NO. INTO INSPINGO ROAD, LEFT INTO AMAADMITOTI ROAD, LEFT INTO BERRA ROAD NORTH, OLD BUTCH ROAD, SINGHT INTO NO. INTO INDONESTERN FREEWAY (NS). ALTERNATIVELY. MALANDELA ROAD, RIGHT GARDNER STREET, RIGHT INTO PIOTHWE ROAD RIGHT INTO MARANGELE ROAD. LEFT INTO MCAKA ROAD, LEFT INTO MCAKA ROAD, INET UNDOXICA ROAD, RIGHT INTO PIOTHWE ROAD RIGHT INTO MALANDELA ROAD, NOT INTO INDOXAN ROAD, INTO INDOXICA ROAD, RIGHT INTO PIOTHWE ROAD RIGHT INTO MALANDELA ROAD, NOT INTO NOAKA ROAD, RIGHT INTO PIOTHWE ROAD RIGHT INTO MALANDELA ROAD, NOT INTO NOAKA ROAD, LEFT INTO MCAKA ROAD, LEFT INTO MCAKA ROAD, LEFT INTO MCAKA ROAD, LEFT INTO MCAKA ROAD, NOT INTO INDOXICA ROAD, INTO INDOXICA ROAD, RIGHT INTO PIOTHWE ROAD RIGHT INTO MALANDELA ROAD, NANDA ROAD, NOT INTO NOAKA ROAD, LEFT INTO MCAKA ROAD, NOT INTO NOAKA ROAD, LEFT INTO MCAKA ROAD, NOT INTO NOAKA ROAD, LEFT INTO MCAKA ROAD, NOT INTO NOAKA ROAD, LIFT INTO MCAKA ROAD, NOT INTO NOAKA ROAD, RIGHT INTO PIOTHWE ROAD RIGHT INTO MALANDELA ROAD, NOT INTO NOAKA ROAD, RIGHT INTO DIMOLAMONTO WESTERN FREEWAY (NS). 2.1 K.B. PHENARE ROAD, RIGHT INTO GARDNER STREET, RIGHT INTO PIOT PIES STREET TO WESTERN FREEWAY. ALTERNATIVELY ROAD COMMERCIAL ROAD, RIGHT INTO GARDNER STREET, RIGHT INTO NO WESTERN FREEWAY. ALTERNATIVELY. ROAD COMMERCIAL ROAD, RIGHT INTO GARDNER STREET, RIGHT INTO NE WESTERN FREEW	11)	Region: GREAT	ER NORTH				
 EN ROUTE. 12.2 2208U82004R00048164 - FROM KWAMASHU SECTIONS C.D.& B,K & J AND L & M TO DURBAN 21.C, D & B: UBURANE ROAD, RIGHT INTO ISIGWEGWE ROAD, INTO ISIPINGO ROAD, LEFT INTO AMANZINTOTI ROAD, LEFT INTO MALANDELA ROAD, INTO INANDA ROAD, INTO INANDA ING/MAY, RIGHT INTO SIZ, MTO WESTER FREEWAY (N3) ALCIG WESTERN FREEWAY (N9), LEFT TO BERER ROAD NOTH, OLD DUTCH ROAD, ALCE STREET, RIGHT INTO GREY STREET, LEFT INTO COMMERCIAL, LEFT INTO PIELD TO SOLDIER'S WAY TAXI RANK. ALTERNATIVELY. RFOM COMMERCIAL ROAD, RIGHT GARDNER STREET, RIGHT INTO PINE STREET INTO WESTERN FREEWAY. ALTERNATIVELY. MALANDELA ROAD, N25, N2, INTO WESTERN FREEWAY (N3). 22 K & J NCOLMARE ROAD, RIGHT INTO SIGWACA ROAD, RIGHT INTO PHOTHWE ROAD, RIGHT INTO MALANDELA ROAD, LEFT INTO MALARDE ROAD, ROAD, INTO INDANDA HIGHHWAY, RIGHT INTO NATION WESTERN FREEWAY (N3). 22 K & J NCOLMARE ROAD, RIGHT INTO SIGWACA ROAD, RIGHT INTO PHOTHWE ROAD, RIGHT INTO MALANDELA ROAD, NANDA ROAD, INTO INDANDA HIGHHWAY, RIGHT INTO NALTON RUSTERN FREEWAY (N3). RIGHT INTO ALL ROAD, RIGHT INTO GREY STREET, LEFT INTO COMMERCIAL, LEFT INTO FIELD, TO SOLDIER'S WAY TAXI RANK. ALTERNATIVELY RIGHT INTO ANTON WESTERN FREEWAY (N3). ALTERNATIVELY RIGHT INTO GREY STREET, RIGHT INTO GREY STREET, RIGHT INTO PINE STREET TO WESTERN FREEWAY. ALTERNATIVELY RIGHT INTO GREY STREET, RIGHT INTO GARDNER STREET, RIGHT INTO PINE STREET TO WESTERN FREEWAY. ALTERNATIVELY. MALANDELA ROAD, NGS, N2, INTO WESTERN FREEWAY (N3). 23. L & M: BHELANE ROAD, RIGHT INTO GARDNER STREET, RIGHT INTO PINE STREET TO WESTERN FREEWAY. ALTERNATIVELY. MALANDELA ROAD, NGS, N2, INTO WADDAH ANDA, HIGHWAY, RIGHT INTO RY WESTERN FREEWAY. ALTERNATIVELY. MALANDELA ROAD, RIGHT INTO GARDNER STREET, RIGHT INTO NEW STREET TO WESTERN FREEWAY. ALTERNATIVELY. MALANDELA ROAD, RI	12.1	2206UW2206LS0	0048191 - CHARTER SERVICE				
2.1 C, D & B :: UBUBANE ROAD, RIGHT INTO ISIGWEGWE ROAD, INTO ISIPINGO ROAD LEFT INTO AMANZIMITOTI ROAD, LEFT INTO MALANDELA ROAD, INTO INANDA ROAD, NITO INANDA HIGHWAY, RIGHT INTO QLE, NITO WESTERN FREEWAY (N3), ALGOR WESTERN FREEWAY (N3), LEFT TO BEREA ROAD NORTH, OLD DUTCH ROAD, ALCE STREET, RIGHT INTO GREY STREET, LEFT INTO COMMERCIAL, LEFT INTO FIELD TO SOLDIER'S WAY TAXI RANK. ALTERNATIVELY. FROM COMMERCIAL ROAD, RIGHT GARDNER STREET, RIGHT INTO PINE STREET INTO WESTERN FREEWAY. ALTERNATIVELY. MALANDELA ROAD, M25, N2, INTO WESTERN FREEWAY (N3). 2.2 K & J NKONMAR EROAD LEFT INTO SIGWACA ROAD, RIGHT INTO PHOTHWE ROAD, RIGHT INTO MPANCELE ROAD, LEFT INTO MCAKA ROAD, LEFT INTO MICHINANE EROAD RIGHT INTO NYALA ROAD, NIGHT INTO DHOTHWE ROAD, RIGHT INTO MPANCELE ROAD, LEFT INTO MCAKA ROAD, LEFT INTO MICHINANE EROAD, RIGHT INTO NYALA ROAD, NIGHT INTO DHOTHWE ROAD, RIGHT INTO MALANDELA ROAD, INTO INDANA HIGHWAY, RIGHT THY ON ZINTO WESTERN FREEWAY (N3). 2.2 K & J NKONMAR EROAD, RIGHT INTO GREY STREET, LEFT INTO COMMERCIAL, LEFT INTO MCAKA ROAD, INTO MACHA ROAD, INTO UNDADA HIGHWAY, RIGHT THY ON ZINTO WESTERN FREEWAY (N3). 4.1 EERNATIVELY FROM COMMERCIAL ROAD, RIGHT INTO GARDNER STREET, RIGHT INTO PINE STREET TO WESTERN FREEWAY (N3). LEFT TO SOLDIERA ROAD NORTH.INTO OLD DUTCH ROAD, ALICE STREET, RIGHT INTO GARDNER STREET, RIGHT INTO PINE STREET TO WESTERN FREEWAY (N3). 2.3 L & M: BHELANE ROAD, RIGHT INTO GARDNER STREET, RIGHT INTO PINE STREET TO WESTERN FREEWAY. ALTERNATIVELY. MALANDELA ROAD, M25, N2, INTO WESTERN FREEWAY (N3). 2.3 L & M: BHELANE ROAD, RIGHT INTO HLOBANE ROAD, LEFT INTO LUTHULI ROAD, RIGHT INTO SUBSTERN FREEWAY. ALTERNATIVELY. MALANDELA ROAD, M25, N2, INTO WESTERN FREEWAY (N3). 4.1 EERNATIVELY. MALANDELA ROAD, RIGHT INTO GARDNER STREET, RIGHT INTO PINE STREET TO WESTERN FREEWAY. ALTERNATIVELY. MALANDELA ROAD, RIGHT INTO GARDNER STREET, RIGHT INTO PINE STREET TO WESTERN FREEWAY. ALTERNATIVELY. MALANDELA ROAD, RIGHT INTO GARDNER STREET, RIGHT INTO PINE STREET TO WESTERN			HU TAXI RANK TO POINTS WITHIN THE PROVINCE OF	KWAZULU-NA	TAL ONLY. NO PICKING UP OR SETTING DOWN OF PASSENGERS		
UBUBANE ROAD, RIGHT INTO ISIGWEGWE ROAD, INTO ISIPINGO ROAD, LEFT INTO AMANZIMTOTI ROAD, LEFT INTO MALANDELA ROAD, INTO INANDA ROAD, INTO INANDA HIGHWAY, RIGHT INTO RE, INTO WESTERN FREEWAY (N3), LEFT INTO REMEWAY (N3), LEFT TO BEREA ROAD NORTH, OLD DUTCH ROAD, ALICE STREET, RIGHT INTO RE, YSTREET, LEFT INTO COMMERCIAL, LEFT INTO PIELD TO BOLDERS WAY TAXI RANK. ALTERNATIVELY. FROM COMMERCIAL ROAD, RIGHT GARDNER STREET, RIGHT INTO PINE STREET INTO WESTERN FREEWAY. ALTERNATIVELY. MALANDELA ROAD, M25, N2, INTO WESTERN FREEWAY (N3). 22 K & J NKONJANE ROAD, LEFT INTO SIGWACA ROAD, RIGHT INTO POOTHWE ROAD, RIGHT INTO MPANGELE ROAD, LEFT INTO MCAKA ROAD, LEFT INTO MICHINAR ROAD, RIGHT INTO SIGWACA ROAD, RIGHT INTO POOTHWE ROAD, RIGHT INTO MPANGELE ROAD, LEFT INTO MCAKA ROAD, LEFT INTO MICHINAR ROAD, RIGHT INTO SIGWACA ROAD, RIGHT INTO POOTHWE ROAD, RIGHT INTO MPANGELE ROAD, LEFT INTO MCAKA ROAD, LEFT INTO MICHINAR ROAD, RIGHT INTO SIGWACA ROAD, RIGHT INTO POOTHWE ROAD, RIGHT INTO MPANGELE ROAD, LEFT INTO MCAKA ROAD, LEFT INTO NICHINAR ROAD, RIGHT INTO SIGWACA ROAD, RIGHT INTO POOTHWE ROAD, RIGHT INTO MALANDELA ROAD, INTO INDANDA HIGHWAY, RIGHT INTO NEJITO WESTERN FREEWAY (N3), EAST BOUND, ALCONG TO WESTERN FREEWAY (N3), LEFT TO BEREA ROAD NORTH, INTO OLD DUTCH ROAD, ALICE STREET, RIGHT INTO GARDNER STREET, RIGHT INTO PINE STREET TO WESTERN FREEWAY. ALTERNATIVELY FROM COMMERCIAL ROAD, RIGHT INTO WESTERN FREEWAY (N3). 2.3.1 & M: BHEJANE ROAD, RIGHT INTO HILDBANE ROAD, LEFT INTO LUTHULI ROAD, RIGHT INTO MESTERN FREEWAY. ALTERNATIVELY. ALTERNATIVELY. FROM COMMERCIAL ROAD, N25, N2, INTO WESTERN FREEWAY (N3). 2.1 & M: BHEJANE ROAD, RIGHT INTO HEADBAR ROAD, LEFT INTO LUTHULI ROAD, RIGHT INTO DRESTERN FREEWAY. ALTERNATIVELY. FROM COMMERCIAL ROAD, RIGHT INTO GARDNER STREET, RIGHT INTO PINE STREET TO WESTERN FREEWAY. ALTERNATIVELY. MALANDELA ROAD, N25, N2, INTO WESTERN FREEWAY (N3). ALTERNATIVELY. MALANDELA ROAD, N25, N2, INTO WESTERN FREEWAY (N3). ALTERNATIVELY. MALANDELA ROAD, RIGHT INTO WESTERN FREEWAY (N3). ALTER	12.2		0048164 - FROM KWAMASHU SECTIONS C,D,& B,K & J	AND L & M TO	DURBAN		
ROAD, INTO INANDA HIGHWAY, RIGHT INTO X2, INTO WESTERN FREEWAY (N3), ALONG WESTERN FREEWAY (N3), LEFT TO BEREA ROAD NORTH, OLD DUTCH ROAD, ALICE STREET, RIGHT INTO GREY STREET, LEFT INTO COMMERCIAL, LEFT INTO FIELD TO SOLDIER'S WAY TAXI RANK. ALTERNATIVELY. FROM COMMERCIAL ROAD, RIGHT GARDNER STREET, RIGHT INTO PINE STREET INTO WESTERN FREEWAY. ALTERNATIVELY. MALANDELA ROAD, N25, N2, INTO WESTERN FREEWAY (N3). 2.2 K & J NKONJANE ROAD, LEFT INTO SIGWAGA ROAD, RIGHT INTO PHOTHWE ROAD, RIGHT INTO MPANGELE ROAD, LEFT INTO MCAKA ROAD, LEFT INTO MKHIWANE ROAD, RIGHT INTO NYALA ROAD, INTO UNDLONDLO ROAD, RIGHT INTO MPANGELE ROAD, LEFT INTO MCAKA ROAD, LEFT INTO MKHIWANE ROAD, RIGHT INTO SIGWAGA ROAD, RIGHT INTO PHOTHWE ROAD, RIGHT INTO MPANGELE ROAD, LEFT INTO MCAKA ROAD, LEFT INTO MKHIWANE ROAD, RIGHT INTO NYALA ROAD, INTO UNDLONDLO ROAD, RIGHT INTO MALANDELA ROAD, INANDA ROAD, INTO INDANDA HIGHWAY, RIGHT INTO NZ INTO WESTERN FREEWAY (N3). ALTERNATIVELY FROM COMMERCIAL ROAD, RIGHT INTO GREY STREET, LEFT INTO COMMERCIAL, LEFT INTO FIELD, TO SOLDIER'S WAY TAXI RANK. ALTERNATIVELY FROM COMMERCIAL ROAD, RIGHT INTO GARDNER STREET, RIGHT INTO PINE STREET TO WESTERN FREEWAY. ALTERNATIVELY MALANDELA ROAD, NGHT INTO WESTERN FREEWAY (N3). 2.3. L & M: BHEJANE ROAD, RIGHT INTO WESTERN FREEWAY (N3). 2.3. L & M: BHEJANE ROAD, RIGHT INTO HOBANE ROAD, LEFT INTO LUTHULI ROAD, RIGHT INTO ZW ESTERN FREEWAY. ALTERNATIVELY. FROM COMMERCIAL ROAD, RIGHT INTO GARDNER STREET, RIGHT INTO DIX WESTERN FREEWAY. ALTERNATIVELY. FROM COMMERCIAL ROAD, RIGHT INTO GARDNER STREET, RIGHT INTO DIX WESTERN FREEWAY. ALTERNATIVELY. FROM COMMERCIAL ROAD, RIGHT INTO GARDNER STREET, RIGHT INTO STREET TO WESTERN FREEWAY. ALTERNATIVELY. FROM COMMERCIAL ROAD, RIGHT INTO GARDNER STREET, RIGHT INTO STREET TO WESTERN FREEWAY. ALTERNATIVELY. FROM COMMERCIAL ROAD, RIGHT INTO GARDNER STREET, RIGHT INTO PINE STREET TO WESTERN FREEWAY. ALTERNATIVELY. MALANDELA ROAD, M25, N2, INTO WESTERN FREEWAY (N3). ALTERNATIVELY. MALANDELA ROAD, M25, N2, INTO WESTERN FREEWAY (N3). ALT		2.1 C, D & B:					
FROM COMMERCIAL ROAD, RIGHT GARDNER STREET, RIGHT INTO PINE STREET INTO WESTERN FREEWAY. ALTERNATIVELY. MALANDELA ROAD, M25, N2, INTO WESTERN FREEWAY (N3). 2 2 K & J NKONJANE ROAD, LEFT INTO SIGWACA ROAD, RIGHT INTO PHOTHWE ROAD, RIGHT INTO MPANGELE ROAD, LEFT INTO MCAKA ROAD, LEFT INTO MKIMANE ROAD, RIGHT INTO NALA ROAD, INTO UNDLONDLO ROAD, RIGHT INTO MALANDELA ROAD, INTO INDANDA HIGHWAY, RIGHT INTO N2 INTO WESTERN FREEWAY (N3) EAST BOUND, ALONG TO WESTERN FREEWAY (N3), LEFT TO BEREA ROAD NORTH, INTO ON DATA ROAD, INTO INDANDA HIGHWAY, RIGHT INTO N2 INTO WESTERN FREEWAY (N3) EAST BOUND, ALONG TO WESTERN FREEWAY (N3), LEFT TO BEREA ROAD NORTH, INTO OLD DUTCH ROAD, ALICE STREET, RIGHT INTO GREY STREET, LEFT INTO COMMERCIAL, LEFT INTO FIELD, TO SOLDIER'S WAY TAXI RANK. ALTERNATIVELY FROM COMMERCIAL ROAD, RIGHT INTO GARDNER STREET, RIGHT INTO PINE STREET TO WESTERN FREEWAY. ALTERNATIVELY. MALANDELA ROAD, M25, N2, INTO WESTERN FREEWAY (N3). 2.3. L & M : BHEJANE ROAD, RIGHT INTO HLOBANE ROAD, LEFT INTO LUTHULI ROAD, RIGHT INTO ZULU ROAD, LEFT INTO NTOMBELA ROAD, RIGHT INTO MALANDELA ROAD, INTO INNDA ROAD, INTO ID DUTCH ROAD, ALICE STREET, RIGHT INTO GREY STREET, LEFT INTO TO MESTERN FREEWAY (N3), LEFT TO BEREA ROAD, NITO ON DUTCH ROAD, ALICE STREET, RIGHT INTO GREY STREET, LEFT INTO COMMERCIAL, LEFT INTO FREEWAY (N3), LEFT TO BEREA ROAD, INTO OLD DUTCH ROAD, ALICE STREET, RIGHT INTO GREY STREET, LEFT INTO COMMERCIAL, LEFT INTO FIELD STREET, TO SOLDIER'S WAY TAXI RANK. ALTERNATIVELY. MALANDELA ROAD, M25, N2, INTO WESTERN FREEWAY (N3). ALTERNATIVELY. MALANDELA ROAD, M25, N2, INTO WESTERN FREEWAY (N3). ALTERNATIVELY. MALANDELA ROAD, M25, N2, INTO WESTERN FREEWAY (N3). ALTERNATIVELY. NALA ROAD, LEFT INTO MENGEN ROAD, LEFT INTO TO MBENDROWE ROAD, RIGHT INTO SIBISI ROAD, INTO MKHWANAZI ROAD, LEFT INTO MK4HWANAZI ROAD, LEFT INTO MEDONI ROAD, NYALA. INTO MBONDWE ROAD, RIGHT INTO SIBISI ROAD, INTO MKHWANAZI ROAD, LEFT INTO MK4HWANZY, RIGHT INTO ALEFT INTO TO MEDONI ROAD, NYALA. INTO MBONDWE ROAD,		UBUBANE ROAD, RIGHT INTO ISIGWEGWE ROAD, INTO ISIPINGO ROAD, LEFT INTO AMANZIMTOTI ROAD, LEFT INTO MALANDELA ROAD, INTO INANDA ROAD, INTO INANDA HIGHWAY, RIGHT INTO N2, INTO WESTERN FREEWAY (N3) ALONG WESTERN FREEWAY (N3), LEFT TO BEREA ROAD NORTH, OLD					
ALTERNATIVELY. MALANDELA ROAD, M25, N2, INTO WESTERN FREEWAY (N3). 22 K & J NKONJANE ROAD, LEFT INTO SIGWACA ROAD, RIGHT INTO PHOTHWE ROAD, RIGHT INTO MPANGELE ROAD, LEFT INTO MCAKA ROAD, LEFT INTO MKINJANE ROAD, RIGHT INTO YALA ROAD, NTO UNDLONDLO ROAD, RIGHT INTO MALANDELA ROAD, INTO INANDA ROAD, INTO INANDA HIGHWAY, RIGHT INTO N2 INTO WESTERN FREEWAY (N3) EAST BOUND, ALONG TO WESTERN FREEWAY (N3), LEFT TO BEREA ROAD NORTH, INTO OLD DUTCH ROAD, ALICE STREET, RIGHT INTO GREY STREET, LEFT INTO FILD TO COMMERCIAL, LEFT INTO FIELD TO SOLDIERS WAY TAXI RANK. ALTERNATIVELY FROM COMMERCIAL ROAD, RIGHT INTO GARDNER STREET, RIGHT INTO PINE STREET TO WESTERN FREEWAY. ALTERNATIVELY. MALANDELA ROAD, N25, N2, INTO WESTERN FREEWAY (N3). 23. L & M : BHEJIANE ROAD, RIGHT INTO HLOBANE ROAD, LEFT INTO LUTHULI ROAD, RIGHT INTO ZULU ROAD, LEFT INTO NTOMBELA ROAD, RIGHT INTO MALANDELA ROAD, N25, N2, INTO WESTERN FREEWAY (N3). 23. L & M : BHEJIANE ROAD, RIGHT INTO HLOBANE ROAD, LEFT INTO LUTHULI ROAD, RIGHT INTO ZULU ROAD, LEFT INTO NTOMBELA ROAD, RIGHT INTO MALANDELA ROAD, N25, N2, INTO WESTERN FREEWAY (N3). ALTERNATIVELY. MALANDELA ROAD, RIGHT INTO GARDANE ROAD, LEFT INTO LUTHULI ROAD, RIGHT INTO ZULU ROAD, LEFT INTO NTOMBELA ROAD, RIGHT INTO MELISTREET, TO SOLDIERS WAY TAXI RANK. ALTERNATIVELY. FROM COMMERCIAL ROAD, RIGHT INTO GARDNER STREET, RIGHT INTO PINE STREET TO WESTERN FREEWAY. ALTERNATIVELY. MALANDELA ROAD, M25, N2, INTO WESTERN FREEWAY (N3). ALTERNATIVELY. MALANDELA ROAD, M25, N2, INTO WESTERN FREEWAY (N3). ALTERNATIVELY. FROM COMMERCIAL ROAD, RIGHT INTO GARDNER STREET, RIGHT INTO DINA DA ROAD, INTO MAHWANAZI ROAD, LEFT INTO MYACHA ROAD, LEFT INTO OHING		ALTERNATIVELY	<i>/</i> .				
MALANDELA ROAD, M25, N2, INTO WESTERN FREEWAY (N3). 2 2 K & J NKONJANE ROAD, LEFT INTO SIGWACA ROAD, RIGHT INTO PHOTHWE ROAD, RIGHT INTO MANAGELE ROAD, LEFT INTO MCAKA ROAD, LEFT INTO MKHIWANE ROAD, RIGHT INTO NIALA ROAD, INTO UNDLONDLO ROAD, RIGHT INTO MALANDELA ROAD, INTO INCAKA ROAD, LEFT INTO MKHIWANE ROAD, RIGHT INTO NIALA ROAD, INTO UNDLONDLO ROAD, RIGHT INTO MALANDELA ROAD, INTO MCAKA ROAD, LEFT INTO MKHIWANE ROAD, RIGHT INTO SIGWACA ROAD, RIGHT INTO UNDLONDLO ROAD, RIGHT INTO MALANDE ROAD, INTO INDANDA HIGHWAY, RIGHT INOTO XINTO WETTERN REEWAY (N5) EBS BOUND, ALONG TO WESTERN FREEWAY (N5), LEFT TO BEREA ROAD, NOTI, INTO OLD DUTCH ROAD, ALICE STREET, RIGHT INTO GARDNER STREET, LEFT INTO COMMERCIAL, LEFT INTO FIELD, TO SOLDIERS WAY TAXI RANK. ALTERNATIVELY FROM COMMERCIAL ROAD, RIGHT INTO GARDNER STREET, RIGHT INTO PINE STREET TO WESTERN FREEWAY. ALTERNATIVELY. MALANDELA ROAD, M25, N2, INTO WESTERN FREEWAY (N3). 2.3. L & M: BHEJANE ROAD, RIGHT INTO HLOBANE ROAD, LEFT INTO LUTHULI ROAD, RIGHT INTO ZULU ROAD, LEFT INTO NTOMBELA ROAD, RIGHT INTO MALANDELA ROAD, NITO INNADA ROAD, INTO INNADA HIGHWAY, RIGHT INTO N2 WESTERN FREEWAY (N3) EAST BOUND, ALONG TO WESTERN FREEWAY (N3), LEFT TO BEREA ROAD, INTO OLD DUTCH ROAD, ALICE STREET, RIGHT INTO GREY STREET, LEFT INTO COMMERCIAL, LEFT INTO FIELD STREET, TO SOLDIERS WAY TAXI RANK. ALTERNATIVELY. FROM COMMERCIAL ROAD, RIGHT INTO GARDNER STREET, RIGHT INTO PINE STREET TO WESTERN FREEWAY. ALTERNATIVELY. MALANDELA ROAD, M25, N2, INTO WESTERN FREEWAY (N3). ALTERNATIVELY. NALANDELA ROAD, M25, N2, INTO WESTERN FREEWAY (N3). ALTERNATIVELY. NALANDELA ROAD, M25, N2, INTO WESTERN FREEWAY (N3). ALTERNATIVELY. NYALA ROAD, LEFT INTO DONI ROAD, NYALA, INTO MBONDWE ROAD, RIGHT INTO SIBISI ROAD, INTO MKHWANAZI ROAD, LEFT INTO MAYAHATHNI ROAD, LEFT INTO MDONI ROAD, NYALA, INTO MBONDWE ROAD, RIGHT INTO SIBISI ROAD, INTO MKHWANAZI ROAD, LEFT INTO MAYAHATHNI ROAD, EAST BOUND, ALONG TO WESTERN FREEWAY (N3). ALTERNATIVELY. RIGHT INTO OPHITHI, INTO MDONI ROAD,		FROM COMMERCIAL ROAD, RIGHT GARDNER STREET, RIGHT INTO PINE STREET INTO WESTERN FREEWAY.					
 22 K & J NKONJANE ROAD, LEFT INTO SIGWACA ROAD, RIGHT INTO PHOTHWE ROAD, RIGHT INTO MANGELE ROAD, LEFT INTO MCAKA ROAD, LEFT INTO MINUANE ROAD, RIGHT INTO MALANDELA ROAD, INTO INDANDA HIGHWAY, RIGHT INTO NZINTO VESTERN FREEWAY (NG). LEFT TO BEREA ROAD NORTH, INTO OLD DUTCH ROAD, ALICE STREET, RIGHT INTO GREY STREET, LEFT INTO COMMERCIAL, LEFT INTO FIELD, TO SOLDIER'S WAY TAXI RANK. ALTERNATIVELY FROM COMMERCIAL ROAD, RIGHT INTO GREDNER STREET, RIGHT INTO PINE STREET TO WESTERN FREEWAY (NG). LEFT TO NORTH, INTO OLD DUTCH ROAD, ALICE STREET, RIGHT INTO GREDNER STREET, RIGHT INTO PINE STREET TO WESTERN FREEWAY. ALTERNATIVELY. MALANDELA ROAD, M25, N2, INTO WESTERN FREEWAY (N3). 2.3. L & M: BHEJANE ROAD, RIGHT INTO HLOBANE ROAD, LEFT INTO LUTHULI ROAD, RIGHT INTO ZULU ROAD, LEFT INTO NTOMBELA ROAD, RIGHT INTO MANDA ROAD, INTO INANDA ROAD, ALICE STREET, RIGHT INTO RESTERN FREEWAY (N3) EAST BOUND, ALONG TO WESTERN FREEWAY (N4) EAST BOUND, ALONG TO WESTERN FREEWAY (N4). ALTERNATIVELY. FROM COMMERCIAL ROAD, RIGHT INTO GRADNER STREET, RIGHT INTO PINE STREET TO WESTERN FREEWAY. ALTERNATIVELY. NYALA ROAD, LEFT INTO MENTING ROAD NYALA INTO MBONDWE ROAD, RIGHT INTO SIBISI ROAD. INTO MKHWANAZI ROAD, LEFT INTO MANA ROAD, LEFT INTO MENDAROAD, ALICE STREET, RIGHT INTO PINE STREET TO WESTERN FREEWAY. ALTERNATIVELY. RROM COMMERCIAL ROAD, RIGH		ALTERNATIVELY.					
NKONJANE ROAD, LEFT INTO SIGWACA ROAD, RIGHT INTO PHOTHWE ROAD, RIGHT INTO MPANGELE ROAD, LEFT INTO MCAKA ROAD, LEFT INTO MKHIWANE ROAD, RIGHT INTO NYALA ROAD, INTO UNDLONDLO ROAD, RIGHT INTO MALANDELA ROAD, INADA ROAD, INTO INDANDA HIGHWAY, RIGHT INTO NZINTO WESTERN FREEWAY (NS) EAST BOUND, ALONG TO WESTERN FREEWAY (NS). LEFT TO BERA ROAD NORTH, INTO OLD DUTCH ROAD, ALICE STREET, RIGHT INTO GREY STREET, LEFT INTO COMMERCIAL, LEFT INTO FIELD, TO SOLDIER'S WAY TAXI RANK. ALTERNATIVELY FROM COMMERCIAL ROAD, RIGHT INTO GARDNER STREET, RIGHT INTO PINE STREET TO WESTERN FREEWAY. ALTERNATIVELY. MALANDELA ROAD, M25, N2, INTO WESTERN FREEWAY (N3). 2.3. L & M: BHEJANE ROAD, RIGHT INTO HLOBANE ROAD, LEFT INTO LUTHULI ROAD, RIGHT INTO ZULU ROAD, LEFT INTO NTOMBELA ROAD, RIGHT INTO MALANDELA ROAD, INTO INANDA ROAD, LITT INTO LUTHULI ROAD, RIGHT INTO ZULU ROAD, LEFT INTO NTOMBELA ROAD, RIGHT INTO MALANDELA ROAD, RIGHT INTO HLOBANE ROAD, LEFT INTO LUTHULI ROAD, RIGHT INTO N2 WESTERN FREEWAY (N3) EAST BOUND, ALONG TO WESTERN FREEWAY (N3), LEFT TO BEREA ROAD, INTO INANDA ROAD, LITTO INANDA HIGHWAY, RIGHT INTO N2 WESTERN FREEWAY (N3) EAST BOUND, ALONG TO WESTERN FREEWAY (N3), LEFT TO BEREA ROAD, INTO INANDA ROAD, LITTO INANDA HIGHWAY, RIGHT INTO PINE STREET TO WESTERN FREEWAY (N3) EAST BOUND, ALONG TO WESTERN FREEWAY (N3), LEFT TO SOLDIER ROAD, INTO INANDA ROAD, LITCH ROAD, ALICE STREET, RIGHT INTO GREY STREET, LEFT INTO COMMERCIAL, LEFT INTO FIELD STREET, TO SOLDIER'S WAY TAXI RANK. ALTERNATIVELY. MALANDELA ROAD, N25, N2, INTO WESTERN FREEWAY (N3). ALTERNATIVELY. NYALA ROAD, LEFT INTO MILANGEN ROAD, NYALA, INTO MBONDWE ROAD, RIGHT INTO SIBISI ROAD, INTO MKHWANAZI ROAD, LEFT INTO MAKHATHINI ROAD, LEFT INTO MLANGEN ROAD, NYALA, INTO MBONDWE ROAD, RIGHT INTO SIBISI ROAD, INTO MKHWANAZI ROAD, LEFT INTO MAKHATHINI ROAD, LEFT INTO MLANGEN ROAD, LEFT INTO NTOMBELA ROAD, NTO INANDA ROAD, INTO MAHANAZI ROAD, LEFT INTO MESTERN FREEWAY (N3), EAST BOUND, ALCONG TO WESTERN FREEWAY (N3), LEFT TO DEERE RA ROAD ROATH, INTO OLD DUTCH ROAD, ALI		MALANDELA ROAD, M25, N2, INTO WESTERN FREEWAY (N3).					
MKHIWANE ROAD, RIGHT INTO NYALA ROAD, INTO UNDLONDLO ROAD, RIGHT INTO MALANDELA ROAD, INANDA ROAD, INTO INDANDA HIGHWAY, RIGHT INTO NZ INTO WESTERN FREEWAY (S) EAST BOUND, ALONG TO WESTERN FREEWAY (N3). LEFT TO BERA ROAD NORTH, INTO OLD DUTCH ROAD, ALICE STREET, RIGHT INTO GREY STREET, LEFT INTO COMMERCIAL, LEFT INTO FIELD, TO SOLDIER'S WAY TAXI RANK. ALTERNATIVELY FROM COMMERCIAL ROAD, RIGHT INTO GARDNER STREET, RIGHT INTO PINE STREET TO WESTERN FREEWAY. ALTERNATIVELY. MALANDELA ROAD, M25, N2, INTO WESTERN FREEWAY (N3). 2.3. L & M: BHEJANE ROAD, RIGHT INTO HLOBANE ROAD, LEFT INTO LUTHULI ROAD, RIGHT INTO ZULU ROAD, LEFT INTO NTOMBELA ROAD, RIGHT INTO MALANDELA ROAD, INTO INANDA ROAD, LEFT INTO LUTHULI ROAD, RIGHT INTO ZULU ROAD, LEFT INTO NTOMBELA ROAD, RIGHT INTO MALANDELA ROAD, INTO INANDA ROAD, INTO INANDA HIGHWAY, RIGHT INTO N2 WESTERN FREEWAY (N3) EAST BOUND, ALONG TO WESTERN FREEWAY (N3), LEFT TO BEREA ROAD, INTO IOLD DUTCH ROAD, ALICE STREET, RIGHT INTO GREY STREET, LEFT INTO COMMERCIAL, LEFT INTO FIELD STREET, TO SOLDIER'S WAY TAXI RANK. ALTERNATIVELY. FROM COMMERCIAL ROAD, RIGHT INTO GARDNER STREET, RIGHT INTO PINE STREET TO WESTERN FREEWAY. ALTERNATIVELY. MALANDELA ROAD, M25, N2, INTO WESTERN FREEWAY (N3). ALTERNATIVELY. MALANDELA ROAD, LEFT INTO MESTERN FREEWAY (N3). ALTERNATIVELY. NYALA ROAD, LEFT INTO MADONI ROAD, NYALA, INTO MBONDWE ROAD, RIGHT INTO SIBISI ROAD, INTO MKHWANAZI ROAD, LEFT INTO MAKHATHINI ROAD, LEFT INTO MLANGEN ROAD, LEFT INTO TO MEBELA ROAD, RIGHT INTO SIBISI ROAD, INTO MKHWANAZI ROAD, LEFT INTO MKHATHINI ROAD, LEFT INTO MLANGEN ROAD, LEFT INTO NTO MBELA ROAD, RIGHT INTO SIBISI ROAD, INTO MKHWANAZI ROAD, LEFT INTO MKHATHINI ROAD, LEFT INTO MLANGEN ROAD, LEFT INTO TO REAR ROAD MAY TAXI RANK. ALTERNATIVELY. FROM COMMERCIAL ROAD, RIGHT INTO GARDNER STREET, RIGHT INTO PINE STREET TO WESTERN FREEWAY. ALTERNATIVELY. FROM COMMERCIAL ROAD, RIGHT INTO GARDNER STREET, RIGHT INTO PINE STREET TO WESTERN FREEWAY. ALTERNATIVELY.		2.2 K & J					
FROM COMMERCIAL ROAD, RIGHT INTO GARDNER STREET, RIGHT INTO PINE STREET TO WESTERN FREEWAY. ALTERNATIVELY. MALANDELA ROAD, M25, N2, INTO WESTERN FREEWAY (N3). 2.3. L & M: BHEJANE ROAD, RIGHT INTO HLOBANE ROAD, LEFT INTO LUTHULI ROAD, RIGHT INTO ZULU ROAD, LEFT INTO NTOMBELA ROAD, RIGHT INTO MALANDELA ROAD, RIGHT INTO HLOBANE ROAD, LEFT INTO LUTHULI ROAD, RIGHT INTO ZULU ROAD, LEFT INTO NTOMBELA ROAD, RIGHT INTO MALANDELA ROAD, NTO INANDA ROAD, INTO INANDA HIGHWAY, RIGHT INTO N2 WESTERN FREEWAY (N3) EAST BOUND, ALONG TO WESTERN FREEWAY (N3), LEFT TO BEREA ROAD, INTO OLD DUTCH ROAD, ALICE STREET, RIGHT INTO GREY STREET, LEFT INTO COMMERCIAL, LEFT INTO FIELD STREET, TO SOLDIER'S WAY TAXI RANK. ALTERNATIVELY. FROM COMMERCIAL ROAD, RIGHT INTO GARDNER STREET, RIGHT INTO PINE STREET TO WESTERN FREEWAY. ALTERNATIVELY. MALANDELA ROAD, M25, N2, INTO WESTERN FREEWAY (N3). ALTERNATIVELY. NYALA ROAD, LEFT INTO PHITHI, INTO MDONI ROAD, NYALA, INTO MBONDWE ROAD, RIGHT INTO SIBISI ROAD, INTO MKHWANAZI ROAD, LEFT INTO MAKHATHINI ROAD, LEFT INTO MLONGI ROAD, LEFT INTO NTOMBELA ROAD INTO INANDA HIGHWAY, RIGHT INTO NZ INTO WESTERN FREEWAY (N3) EAST BOUND, ALONG TO WESTERN REEWAY (N3), LEFT INTO NTOMBELA ROAD INTO INANDA HIGHWAY, RIGHT INTO NZ INTO WESTERN FREEWAY (N3) EAST BOUND, ALONG TO WESTERN REEWAY (N3), LEFT INTO FIELD STREET, TO SOLDIER'S WAY TAXI ROAD, ALICE STREET, RIGHT INTO GREY STREET, LEFT INTO GARDNER STREET, RIGHT INTO FIELD STREET TO WESTERN FREEWAY ALTERNATIVELY. FROM COMMERCIAL ROAD, RIGHT INTO GARDNER STREET, RIGHT INTO PINE STREET TO WESTERN FREEWAY ALTERNATIVELY. FROM COMMERCIAL ROAD, RIGHT INTO GARDNER STREET, RIGHT INTO PINE STREET TO WESTERN FREEWAY. ALTERNATIVELY.		MKHIWANE ROAD, RIGHT INTO NYALA ROAD, INTO UNDLONDLO ROAD, RIGHT INTO MALANDELA ROAD, INANDA ROAD, INTO INDANDA HIGHWAY, RIGHT INTO N2 INTO WESTERN FREEWAY (N3) EAST BOUND, ALONG TO WESTERN FREEWAY (N3), LEFT TO BEREA ROAD NORTH,INTO OLD DUTCH					
ALTERNATIVELY. MALANDELA ROAD, M25, N2, INTO WESTERN FREEWAY (N3). 2.3. L & M: BHEJANE ROAD, RIGHT INTO HLOBANE ROAD, LEFT INTO LUTHULI ROAD, RIGHT INTO ZULU ROAD, LEFT INTO NTOMBELA ROAD, RIGHT INTO MALANDELA ROAD, INTO INANDA ROAD, INTO INANDA HIGHWAY, RIGHT INTO N2 WESTERN FREEWAY (N3) EAST BOUND, ALONG TO WESTERN FREEWAY (N3), LEFT TO BEREA ROAD, INTO OLD DUTCH ROAD, ALICE STREET, RIGHT INTO GREY STREET, LEFT INTO COMMERCIAL, LEFT INTO FIELD STREET, TO SOLDIER'S WAY TAXI RANK. ALTERNATIVELY. FROM COMMERCIAL ROAD, RIGHT INTO GARDNER STREET, RIGHT INTO PINE STREET TO WESTERN FREEWAY. ALTERNATIVELY. MALANDELA ROAD, M25, N2, INTO WESTERN FREEWAY (N3). ALTERNATIVELY. NYALA ROAD, LEFT INTO PHITHI, INTO MDONI ROAD, NYALA, INTO MBONDWE ROAD, RIGHT INTO SIBISI ROAD, INTO MKHWANAZI ROAD, LEFT INTO MAKATHINI ROAD, LEFT INTO PHITHI, INTO MDONI ROAD, LEFT INTO NTOMBELA ROAD INTO INANDA AND, LICE STREET, RIGHT INTO SIBISI ROAD, INTO MKHWANAZI ROAD, LEFT INTO MAKATHINI ROAD, LEFT INTO MLANGENI ROAD, LEFT INTO NTOMBELA ROAD INTO INANDA ROAD, INTOINANDA HIGHWAY, RIGHT INTO NZ INTO WESTERN FREEWAY (N3) EAST BOUND, ALONG TO WESTERN FREEWAY (N3), LEFT TO BEREA ROAD NORTH, INTO OLD DUTCH ROAD, ALICE STREET, RIGHT INTO GREY STREET, LEFT INTO COMMERCIAL, LEFT INTO FIELD STREET, TO SOLDIER'S WAY TAXI RANK. ALTERNATIVELY. FROM COMMERCIAL ROAD, RIGHT INTO GARDNER STREET, RIGHT INTO PINE STREET TO WESTERN FREEWAY. ALTERNATIVELY.		ALTERNATIVELY	1				
MALANDELA ROAD, M25, N2, INTO WESTERN FREEWAY (N3). 2.3. L & M: BHEJANE ROAD, RIGHT INTO HLOBANE ROAD, LEFT INTO LUTHULI ROAD, RIGHT INTO ZULU ROAD, LEFT INTO NTOMBELA ROAD, RIGHT INTO MALANDELA ROAD, INTO INANDA ROAD, INTO INANDA HIGHWAY, RIGHT INTO N2 WESTERN FREEWAY (N3), EAST BOUND, ALONG TO WESTERN FREEWAY (N3), LEFT TO BEREA ROAD, INTO OLD DUTCH ROAD, ALICE STREET, RIGHT INTO GREY STREET, LEFT INTO COMMERCIAL, LEFT INTO FIELD STREET, TO SOLDIER'S WAY TAXI RANK. ALTERNATIVELY. FROM COMMERCIAL ROAD, RIGHT INTO GARDNER STREET, RIGHT INTO PINE STREET TO WESTERN FREEWAY. ALTERNATIVELY. MALANDELA ROAD, M25, N2, INTO WESTERN FREEWAY (N3). ALTERNATIVELY. NYALA ROAD, LEFT INTO PHITHI, INTO MDONI ROAD, NYALA, INTO MBONDWE ROAD, RIGHT INTO SIBISI ROAD, INTO MKHWANAZI ROAD, LEFT INTO MAKATHINI ROAD, LEFT INTO PHITHI, INTO MDONI ROAD, NYALA, INTO MBONDWE ROAD, RIGHT INTO SIBISI ROAD, INTO MKHWANAZI ROAD, LEFT INTO MAKATHINI ROAD, LEFT INTO PHITHI, INTO MDONI ROAD, LEFT INTO NTOMBELA ROAD INTO INANDA HIGHWAY, RIGHT INTO NZ INTO WESTERN FREEWAY (N3) EAST BOUND, ALONG TO WESTERN FREEWAY (N3), LEFT TO BEREA ROAD NORTH, INTO OLD DUTCH ROAD, ALICE STREET, RIGHT INTO GREY STREET, LEFT INTO COMMERCIAL, LEFT INTO FIELD STREET, TO SOLDIER'S WAY TAXI RANK. ALTERNATIVELY. FROM COMMERCIAL ROAD, RIGHT INTO GARDNER STREET, RIGHT INTO PINE STREET TO WESTERN FREEWAY. ALTERNATIVELY. FROM COMMERCIAL ROAD, RIGHT INTO GARDNER STREET, RIGHT INTO PINE STREET TO WESTERN FREEWAY. ALTERNATIVELY.		FROM COMMER	CIAL ROAD, RIGHT INTO GARDNER STREET, RIGHT IN	NTO PINE STRE	ET TO WESTERN FREEWAY.		
 2.3. L & M: BHEJANE ROAD, RIGHT INTO HLOBANE ROAD, LEFT INTO LUTHULI ROAD, RIGHT INTO ZULU ROAD, LEFT INTO NTOMBELA ROAD, RIGHT INTO MALANDELA ROAD, INTO INANDA ROAD, INTO INANDA HIGHWAY, RIGHT INTO N2 WESTERN FREEWAY (N3) EAST BOUND, ALONG TO WESTERN FREEWAY (N3), LEFT TO BEREA ROAD, INTO OLD DUTCH ROAD, ALICE STREET, RIGHT INTO GREY STREET, LEFT INTO COMMERCIAL, LEFT INTO FIELD STREET, TO SOLDIER'S WAY TAXI RANK. ALTERNATIVELY. FROM COMMERCIAL ROAD, RIGHT INTO GARDNER STREET, RIGHT INTO PINE STREET TO WESTERN FREEWAY. ALTERNATIVELY. MALANDELA ROAD, M25, N2, INTO WESTERN FREEWAY (N3). ALTERNATIVELY. NYALA ROAD, LEFT INTO PHITHI, INTO MDONI ROAD, NYALA, INTO MBONDWE ROAD, RIGHT INTO SIBISI ROAD, INTO MKHWANAZI ROAD, LEFT INTO NOMBELA ROAD INTO INANDA ROAD, INTO MKHWANAZI ROAD, LEFT INTO MAKHATHINI ROAD, LEFT INTO NOMBELA ROAD INTO INANDA ROAD, INTO INANDA ROAD, INTO MACHANAY, RIGHT INTO N2 INTO WESTERN FREEWAY (N3), LEFT TO BEREA ROAD NORTH, INTO 0.D DUTCH ROAD, ALICE STREET, RIGHT INTO FIELD STREET, TO SOLDIER'S WAY TAXI RANK. ALTERNATIVELY. NYALA ROAD, LEFT INTO COMMERCIAL, LEFT INTO FIELD STREET TO WESTERN FREEWAY (N3), LEFT INTO MACHANAY, RIGHT INTO N2 INTO WESTERN FREEWAY (N3), LEFT TO BEREA ROAD NORTH, INTO 0.D DUTCH ROAD, ALICE STREET, RIGHT INTO FIELD STREET, TO SOLDIER'S WAY TAXI RANK. ALTERNATIVELY. FROM COMMERCIAL ROAD, RIGHT INTO GARDNER STREET, RIGHT INTO PINE STREET TO WESTERN FREEWAY. ALTERNATIVELY. FROM COMMERCIAL ROAD, RIGHT INTO GARDNER STREET, RIGHT INTO PINE STREET TO WESTERN FREEWAY. ALTERNATIVELY. 		ALTERNATIVELY	<i>.</i>				
 BHEJANE ROAD, RIGHT INTO HLOBANE ROAD, LEFT INTO LUTHULI ROAD, RIGHT INTO ZULU ROAD, LEFT INTO NTOMBELA ROAD, RIGHT INTO MALANDELA ROAD, INTO INANDA ROAD, INTO INANDA HIGHWAY, RIGHT INTO N2 WESTERN FREEWAY (N3) EAST BOUND, ALONG TO WESTERN FREEWAY (N3), LEFT TO BEREA ROAD, INTO OLD DUTCH ROAD, ALICE STREET, RIGHT INTO GREY STREET, LEFT INTO COMMERCIAL, LEFT INTO FIELD STREET, TO SOLDIER'S WAY TAXI RANK. ALTERNATIVELY. FROM COMMERCIAL ROAD, M25, N2, INTO WESTERN FREEWAY (N3). ALTERNATIVELY. MALANDELA ROAD, LEFT INTO MENTERN FREEWAY (N3). ALTERNATIVELY. NYALA ROAD, LEFT INTO PHITHI, INTO MDONI ROAD, NYALA, INTO MBONDWE ROAD, RIGHT INTO SIBISI ROAD, INTO MKHWANAZI ROAD, LEFT INTO NTOMBELA ROAD, LEFT INTO NTOMBELA ROAD, LEFT INTO NTOM ALONG TO WESTERN FREEWAY (N3), LEFT INTO MLANGENI ROAD, LEFT INTO NTOM ALONG TO WESTERN FREEWAY (N3), LEFT INTO MLANGENI ROAD, LEFT INTO NTOMMELA ROAD, LEFT INTO OLD ALONG TO WESTERN FREEWAY (N3), LEFT NO BEREA ROAD NORTH, INTO OLD DUTCH ROAD, ALICE STREET, RIGHT INTO SIBLET TO SUBJENT ON ALONG HIGHWAY, RIGHT INTO N2 INTO WESTERN FREEWAY (N3), LEFT INTO OLD MAKHATHINI ROAD, LEFT INTO OLD ALONG TO WESTERN FREEWAY (N3), LEFT TO BEREA ROAD NORTH, INTO OLD DUTCH ROAD, ALICE STREET, RIGHT INTO GREY STREET, LEFT INTO COMMERCIAL, LEFT INTO FIELD STREET, TO SOLDIER'S WAY TAXI RANK. ALTERNATIVELY. FROM COMMERCIAL ROAD, RIGHT INTO GARDNER STREET, RIGHT INTO PINE STREET TO WESTERN FREEWAY. ALTERNATIVELY. 		MALANDELA RO	AD, M25, N2, INTO WESTERN FREEWAY (N3).				
MALANDELA ROAD, INTO INANDA ROAD, INTO INANDA HIGHWAY, RIGHT INTO N2 WESTERN FREEWAY (N3) EAST BOUND, ALONG TO WESTERN FREEWAY (N3), LEFT TO BEREA ROAD, INTO OLD DUTCH ROAD, ALICE STREET, RIGHT INTO GREY STREET, LEFT INTO COMMERCIAL, LEFT INTO FIELD STREET, TO SOLDIER'S WAY TAXI RANK. ALTERNATIVELY. FROM COMMERCIAL ROAD, RIGHT INTO GARDNER STREET, RIGHT INTO PINE STREET TO WESTERN FREEWAY. ALTERNATIVELY. MALANDELA ROAD, M25, N2, INTO WESTERN FREEWAY (N3). ALTERNATIVELY. NYALA ROAD, LEFT INTO PHITHI, INTO MDONI ROAD, NYALA, INTO MBONDWE ROAD, RIGHT INTO SIBISI ROAD, INTO MKHWANAZI ROAD, LEFT INTO MAKHATHINI ROAD, LEFT INTO PHITHI, INTO MDONI ROAD, NYALA, INTO MBONDWE ROAD, RIGHT INTO SIBISI ROAD, INTO MKHWANAZI ROAD, LEFT INTO MAKHATHINI ROAD, LEFT INTO PHITHI, INTO MDONI ROAD, NYALA, INTO MBONDWE ROAD, RIGHT INTO SIBISI ROAD, INTO MKHWANAZI ROAD, LEFT INTO MAKHATHINI ROAD, LEFT INTO PHITHI, INTO MDONI ROAD, NYALA, INTO MBONDWE ROAD, RIGHT INTO SIBISI ROAD, INTO MKHWANAZI ROAD, LEFT INTO MACHATHINI ROAD, LEFT INTO MLANGENI ROAD, LEFT INTO SIBISI ROAD, INTO MKHWANAZI ROAD, LEFT INTO MACHATHINI ROAD, LEFT INTO MLANGENI ROAD, LEFT INTO SIBISI ROAD NOTH, INTO OLD DUTCH ROAD, ALICE STREET, RIGHT INTO GREY STREET, LEFT INTO COMMERCIAL, LEFT INTO FIELD STREET, TO SOLDIER'S WAY TAXI RANK. ALTERNATIVELY. FROM COMMERCIAL ROAD, RIGHT INTO GARDNER STREET, RIGHT INTO PINE STREET TO WESTERN FREEWAY. ALTERNATIVELY.		2.3. L & M:					
FROM COMMERCIAL ROAD, RIGHT INTO GARDNER STREET, RIGHT INTO PINE STREET TO WESTERN FREEWAY. ALTERNATIVELY. MALANDELA ROAD, M25, N2, INTO WESTERN FREEWAY (N3). ALTERNATIVELY. NYALA ROAD, LEFT INTO PHITHI, INTO MDONI ROAD, NYALA, INTO MBONDWE ROAD, RIGHT INTO SIBISI ROAD, INTO MKHWANAZI ROAD, LEFT INTO MAKHATHINI ROAD, LEFT INTO MLANGENI ROAD, LEFT INTO NTOMBELA ROAD INTO INANDA ROAD, INTO INTO MKHWANAZI ROAD, LEFT INTO WASHATHINI ROAD, LEFT INTO MLANGENI ROAD, LEFT INTO NTOMBELA ROAD INTO INANDA ROAD, INTO INTOMANDA HIGHWAY, RIGHT INTO N2 INTO WESTERN FREEWAY (N3) EAST BOUND, ALONG TO WESTERN FREEWAY (N3), LEFT TO BEREA ROAD NORTH, INTO OLD DUTCH ROAD, ALICE STREET, RIGHT INTO GREY STREET, LEFT INTO COMMERCIAL, LEFT INTO FIELD STREET, TO SOLDIER'S WAY TAXI RANK. ALTERNATIVELY. FROM COMMERCIAL ROAD, RIGHT INTO GARDNER STREET, RIGHT INTO PINE STREET TO WESTERN FREEWAY. ALTERNATIVELY.		MALANDELA RO FREEWAY (N3),	AD, INTO INANDA ROAD, INTO INANDA HIGHWAY, RIG LEFT TO BEREA ROAD, INTO OLD DUTCH ROAD, ALIC	HT INTO N2 W	ESTERN FREEWAY (N3) EAST BOUND, ALONG TO WESTERN		
ALTERNATIVELY. MALANDELA ROAD, M25, N2, INTO WESTERN FREEWAY (N3). ALTERNATIVELY. NYALA ROAD, LEFT INTO PHITHI, INTO MDONI ROAD, NYALA, INTO MBONDWE ROAD, RIGHT INTO SIBISI ROAD, INTO MKHWANAZI ROAD, LEFT INTO MAKHATHINI ROAD, LEFT INTO MLANGENI ROAD, LEFT INTO NTOMBELA ROAD INTO INANDA ROAD, INTOINANDA HIGHWAY, RIGHT INTO N2 INTO WESTERN FREEWAY (N3) EAST BOUND, ALONG TO WESTERN FREEWAY (N3), LEFT TO BEREA ROAD NORTH, INTO OLD DUTCH ROAD, ALICE STREET, RIGHT INTO GREY STREET, LEFT INTO COMMERCIAL, LEFT INTO FIELD STREET, TO SOLDIER'S WAY TAXI RANK. ALTERNATIVELY. FROM COMMERCIAL ROAD, RIGHT INTO GARDNER STREET, RIGHT INTO PINE STREET TO WESTERN FREEWAY. ALTERNATIVELY.		ALTERNATIVELY	1.				
MALANDELA ROAD, M25, N2, INTO WESTERN FREEWAY (N3). ALTERNATIVELY. NYALA ROAD, LEFT INTO PHITHI, INTO MDONI ROAD, NYALA, INTO MBONDWE ROAD, RIGHT INTO SIBISI ROAD, INTO MKHWANAZI ROAD, LEFT INTO MAKHATHINI ROAD, LEFT INTO MLANGENI ROAD, LEFT INTO NTOMBELA ROAD INTO INANDA ROAD, INTOINANDA HIGHWAY, RIGHT INTO N2 INTO WESTERN FREEWAY (N3) EAST BOUND, ALONG TO WESTERN FREEWAY (N3), LEFT TO BEREA ROAD NORTH, INTO OLD DUTCH ROAD, ALICE STREET, RIGHT INTO GREY STREET, LEFT INTO COMMERCIAL, LEFT INTO FIELD STREET, TO SOLDIER'S WAY TAXI RANK. ALTERNATIVELY. FROM COMMERCIAL ROAD, RIGHT INTO GARDNER STREET, RIGHT INTO PINE STREET TO WESTERN FREEWAY. ALTERNATIVELY.		FROM COMMER	CIAL ROAD, RIGHT INTO GARDNER STREET, RIGHT IN	NTO PINE STRE	ET TO WESTERN FREEWAY.		
ALTERNATIVELY. NYALA ROAD, LEFT INTO PHITHI, INTO MDONI ROAD, NYALA, INTO MBONDWE ROAD, RIGHT INTO SIBISI ROAD, INTO MKHWANAZI ROAD, LEFT INTO MAKHATHINI ROAD, LEFT INTO MLANGENI ROAD, LEFT INTO NTOMBELA ROAD INTO INANDA ROAD, INTOINANDA HIGHWAY, RIGHT INTO N2 INTO WESTERN FREEWAY (N3) EAST BOUND, ALONG TO WESTERN FREEWAY (N3), LEFT TO BEREA ROAD NORTH, INTO OLD DUTCH ROAD, ALICE STREET, RIGHT INTO GREY STREET, LEFT INTO COMMERCIAL, LEFT INTO FIELD STREET, TO SOLDIER'S WAY TAXI RANK. ALTERNATIVELY. FROM COMMERCIAL ROAD, RIGHT INTO GARDNER STREET, RIGHT INTO PINE STREET TO WESTERN FREEWAY. ALTERNATIVELY.		ALTERNATIVELY	<i>.</i>				
NYALA ROAD, LEFT INTO PHITHI, INTO MDONI ROAD, NYALA, INTO MBONDWE ROAD, RIGHT INTO SIBISI ROAD, INTO MKHWANAZI ROAD, LEFT INTO MAKHATHINI ROAD, LEFT INTO MLANGENI ROAD, LEFT INTO NTOMBELA ROAD INTO INANDA ROAD, INTOINANDA HIGHWAY, RIGHT INTO N2 INTO WESTERN FREEWAY (N3) EAST BOUND, ALONG TO WESTERN FREEWAY (N3), LEFT TO BEREA ROAD NORTH, INTO OLD DUTCH ROAD, ALICE STREET, RIGHT INTO GREY STREET, LEFT INTO COMMERCIAL, LEFT INTO FIELD STREET, TO SOLDIER'S WAY TAXI RANK. ALTERNATIVELY. FROM COMMERCIAL ROAD, RIGHT INTO GARDNER STREET, RIGHT INTO PINE STREET TO WESTERN FREEWAY. ALTERNATIVELY.		MALANDELA RO	AD, M25, N2, INTO WESTERN FREEWAY (N3).				
MAKHATHINI ROAD, LEFT INTO MLANGENI ROAD, LEFT INTO NTOMBELA ROAD INTO INANDA ROAD, INTOINANDA HIGHWAY, RIGHT INTO N2 INTO WESTERN FREEWAY (N3) EAST BOUND, ALONG TO WESTERN FREEWAY (N3), LEFT TO BEREA ROAD NORTH, INTO OLD DUTCH ROAD, ALICE STREET, RIGHT INTO GREY STREET, LEFT INTO COMMERCIAL, LEFT INTO FIELD STREET, TO SOLDIER'S WAY TAXI RANK. ALTERNATIVELY. FROM COMMERCIAL ROAD, RIGHT INTO GARDNER STREET, RIGHT INTO PINE STREET TO WESTERN FREEWAY. ALTERNATIVELY.		ALTERNATIVELY	<i>.</i>				
FROM COMMERCIAL ROAD, RIGHT INTO GARDNER STREET, RIGHT INTO PINE STREET TO WESTERN FREEWAY. ALTERNATIVELY.		MAKHATHINI RC	AD, LEFT INTO MLANGENI ROAD, LEFT INTO NTOMBE WAY (N3) EAST BOUND, ALONG TO WESTERN FREEV	ELA ROAD INTO VAY (N3), LEFT) INANDA ROAD, INTOINANDA HIGHWAY, RIGHT INTO N2 INTO TO BEREA ROAD NORTH, INTO OLD DUTCH ROAD, ALICE STREET,		
ALTERNATIVELY.		ALTERNATIVELY	<i>.</i>				
		FROM COMMER	CIAL ROAD, RIGHT INTO GARDNER STREET, RIGHT IN	NTO PINE STRE	ET TO WESTERN FREEWAY.		
MALANDELA ROAD, M25, N2 INTO WESTERN FREEWAY (N3).		ALTERNATIVELY	<i>.</i>				
		MALANDELA RO	AD, M25, N2 INTO WESTERN FREEWAY (N3).				



transport Department:

Province of KwaZulu-Natal

GAZETTE LGKZNG41-2020-JAN

REGION: ALL

12.3 2206UW21004R00048158 - KWA-MASHU TOWNSHIP TO DURBAN

Transport

FROM KWA-MASHU TAXI RANK, INTO MALANDELA ROAD, INTO INANDA ROAD, INTO INANDA HIGHWAY, RIGHT INTO N2, INTO WESTERN FREEWAY (N3) ALONG THE WESTERN FREEWAY (N3), LEFT INTO BEREA ROAD NORTH, INTO OLD DUTCH ROAD, ALICE STREET, RIGHT INTO GREY STREET, LEFT INTO COMMERCIAL, LEFT INTO FIELD STREET TO SOLDIER'S WAY TAXI RANK.

FROM COMMERCIAL ROAD, TURN RIGHT INTO GARDNER STREET, RIGHT INTO PINE STREET TO WESTERN FREEWAY

FROM SOLDIER'S WAY TAXI RANK, TO FIELD STREET, LEFT INTO LEOPOLD STREET, TO CANNONGATE ROAD, INTO WESTERN FREEWAY (N3), INTO N2, INANDA ROAD OFF-RAMP, INANDA HIGHWAY, MALANDELA ROAD.

12.4

2206UW2206UW00049427 - CONDITIONS: 1. PASSENGERS MAY BE PICKED UP AND /OR SET DOWN ONLY AT DESIGNATED TAXI RANKS OR TAXI STOPS, WHICH SHALL EXCLUDE BUS STOPS. 2. ENTRY OR RANKING ON PRIVATE PROPERTY IS NOT PERMITED WITHOUT THE WRITTEN PERMISSION OF THE LANDLORD, A COPY OF WHICH MUST BE SUPPLIED TO THE BOARD.

3. WITHOUT HAVING ENTERED INTO AN AGREEMENT WITH OTHER OPERATORS ON A COMMON ROUTE AS CONTEMPLATED BY SECTION 88(2)(B)OF ACT 22 OF 2000, THE PICKING UP OR SETTING DOWN OF PASSENGERS ON SUCH ROUTE IS NOT PERMITTED. A COPY OF SUCH AGREEMENT MUST BE SUPPLIED TO THE BOARD.

A A RANKS, WHETHER ON-STREET OR OFF-STREET, ONLY THE TAXIS THAT CAN BE ACCOMODATED IN THE DEMARCATED AREA MAY OCCUPY THE RANK. EXCESS VEHICLES MUST HOLD ELSEWHERE. 5. RANK PERMITS OR LETTERS OF AUTHORITY MUST BE PRODUCED IN RESPECT OF ALL RANKS IN MUNICIPAL AREA, IN PARTICULAR MAJOR TOWNS

 5. RANK PERMITS OR LETTERS OF AUTHORITY MUST BE PRODUCED IN RESPECT OF ALL RANKS IN MUNICIPAL AREA, IN PARTICULAR MAJOR TOWN AND CITES AND IN PARTICULAR INTER-PROVINCIAL DESTINATIONS.
 6. THE ALLOCATION OF ANY ROUTE OR PORTION OF A ROUTE IS SUBJECT TO THE CONDITION THAT IT HAS BEEN APPROVED AND ALLOCATED IN GOOD FAITH AND THAT SUCH ROUTE WILL BE INVALID SHOULD IT TRANSPIRE THAT THE ROUTE OR PORTION THEREOF WILL, OR HAS CAUSED CONFLICT DUE TO IT HAVING BEEN APPROVED BASED ON INCORRECT OR FALSE INFORMATION SUPPLIED TO THE BOARD OR AS A RESULT OF AN ERRORS. IN SUCH INSTANCE THE OPERATING LICENCE MUST BE RETURNED TO THE BOARD FOR CORRECTION. THE VEHICLE MUST BE COVERED BY MOTOR VEHICLE INSURANCE AS WELL AS PERSONAL LIABILITY INSURANCE

		transport Department: Transport Province of KwaZulu-Nata l		GAZETTE LGKZNG41-2020-JAN REGION: ALL		
1)	Application Nur	nber: APP0121048	2)	Gazette Number: LGKZNG41-2020-JAN		
3)	Applicant: NZ0 ID NO. 3204100	AVIYO	4)	Applicant Address: H752 NYALA ROAD KWAMASHU 4360		
5)	Existing Licenc ID NO. 2808015	e Holder : FD NZOYIYA 128089	6)	Existing Licence Holder Address: H752 NYALA ROAD KWA MASHU 4360		
7)	Type of applica	tion: DECEASED TRANSFER	8)	Operating Licence Number: LGKZN1403001896		
9)	Vehicle Type: N	IINIBUS	10)	1 X 15 (SEATED) + 0 (STANDING)		
11)	Region: GREAT	ER NORTH				
12.1	2206UW2206RK	00048170 - KWA-MASHU TO PINETOWN				
	INTO OLD MAIN	ROAD (M31), LEFT INTO CROMPTON STREET, RIGHT INT	O HILL STRE			
12.2	2206UB21004R0	10048164 - FROM KWAMASHU SECTIONS C,D,& B,K & J AN	ND L & M TO	DURBAN		
	2.1 C, D & B:					
	ROAD, INTO INA		AY (N3) ALO	AMANZIMTOTI ROAD, LEFT INTO MALANDELA ROAD, INTO INANDA NG WESTERN FREEWAY (N3), LEFT TO BEREA ROAD NORTH, OLD , LEFT INTO FIELD TO SOLDIER'S WAY TAXI RANK.		
	ALTERNATIVEL	Υ.				
	FROM COMMERCIAL ROAD, RIGHT GARDNER STREET, RIGHT INTO PINE STREET INTO WESTERN FREEWAY.					
	ALTERNATIVELY.					
	MALANDELA ROAD, M25, N2, INTO WESTERN FREEWAY (N3).					
	2.2 K & J					
	NKONJANE ROAD, LEFT INTO SIGWACA ROAD, RIGHT INTO PHOTHWE ROAD, RIGHT INTO MPANGELE ROAD, LEFT INTO MCAKA ROAD, LEFT INTO MKHIWANE ROAD, RIGHT INTO NYALA ROAD, INTO UNDLONDLO ROAD, RIGHT INTO MALANDELA ROAD, INANDA ROAD, INTO INDANDA HIGHWAY, RIGHT INTO N2 INTO WESTERN FREEWAY (N3) EAST BOUND, ALONG TO WESTERN FREEWAY (N3), LEFT TO BEREA ROAD NORTH,INTO OLD DUTCH ROAD, ALICE STREET, RIGHT INTO GREY STREET, LEFT INTO COMMERCIAL, LEFT INTO FIELD, TO SOLDIER'S WAY TAXI RANK.					
	ALTERNATIVEL	Y				
		CIAL ROAD, RIGHT INTO GARDNER STREET, RIGHT INTO	O PINE STRE	ET TO WESTERN FREEWAY.		
	ALTERNATIVEL	Υ.				
	MALANDELA RO	DAD, M25, N2, INTO WESTERN FREEWAY (N3).				
	2.3. L & M:					
	BHEJANE ROAD, RIGHT INTO HLOBANE ROAD, LEFT INTO LUTHULI ROAD, RIGHT INTO ZULU ROAD, LEFT INTO NTOMBELA ROAD, RIGHT INTO MALANDELA ROAD, INTO INANDA ROAD, INTO INANDA HIGHWAY, RIGHT INTO N2 WESTERN FREEWAY (N3) EAST BOUND, ALONG TO WESTERN FREEWAY (N3), LEFT TO BEREA ROAD, INTO OLD DUTCH ROAD, ALICE STREET, RIGHT INTO GREY STREET, LEFT INTO COMMERCIAL, LEFT INTO FIELD STREET, TO SOLDIER'S WAY TAXI RANK.					
	ALTERNATIVEL	Υ.				
	FROM COMMER	CIAL ROAD, RIGHT INTO GARDNER STREET, RIGHT INTO	O PINE STRE	ET TO WESTERN FREEWAY.		
	ALTERNATIVEL	Y.				
	MALANDELA RO	DAD, M25, N2, INTO WESTERN FREEWAY (N3).				
	ALTERNATIVEL	Y.				
	MAKHATHINI RO WESTERN FREE	DAD, LEFT INTO MLANGENI ROAD, LEFT INTO NTOMBELA	A ROAD INTC Y (N3), LEFT	P, RIGHT INTO SIBISI ROAD, INTO MKHWANAZI ROAD, LEFT INTO INANDA ROAD, INTOINANDA HIGHWAY, RIGHT INTO N2 INTO TO BEREA ROAD NORTH, INTO OLD DUTCH ROAD, ALICE STREET, SOLDIER'S WAY TAXI RANK.		
	ALTERNATIVEL	Υ.				
	FROM COMMER	CIAL ROAD, RIGHT INTO GARDNER STREET, RIGHT INTO	O PINE STRE	ET TO WESTERN FREEWAY.		
	ALTERNATIVEL	Y.				
		DAD, M25, N2 INTO WESTERN FREEWAY (N3).				
L						

Province of KwaZulu-Natai REGUN: ALL 12.3 2208UW2100R00045158 - KWA-MASHU TOWNSHIP TO DURBAN FROM KWA-MASHU TXI RANK, ITO MALANDELA ROAD, INTO INANDA ROAD. INTO INANDA HIGHWAY, RICHT INTO N2, INTO WESTERN FALONO THE WESTERN FREEWAY (NS), LEFT INTO BREA ROAD NORTH, INTO OLD DUTCH ROAD, ALICE STREET, RIGHT INTO GREY STRI NTO COMMERCIAL, LEFT INTO FIELD STREET TO SOLDIERS WAY TAXI RANK. FROM SOLDIERS WAY TAXI RANK, TO FIELD STREET, LEFT INTO LEOPOLD STREET, TO CANNONGATE ROAD, INTO WESTERN FREEWAY. FROM SOLDIERS WAY TAXI RANK, TO FIELD STREET, LEFT INTO LEOPOLD STREET, TO CANNONGATE ROAD, INTO WESTERN FREEWAY. 12.4 2208UW2208UW02048169 - KWA-MASHU TO STANGER MADDA ROAD OFFAMP, INNOD MOSS, LEFT INTO THE N2, ALOND THE N2, ALOND THE N2, ALOND MALANDELA ROAD. 12.5 2208UW2208UW20048169 - KWA-MASHU TO APPROVED TAXI RANK IN STANGER TO VERULAM ALOND STREET, RIGHT INTO WICK STREET, RIGHT INTO RIZ, PROCEED ALONG RIZZ, PROCEED ALONG RIZZ TO STANGER DIR 12.6 2208UW2208UM00048173 - KWA-MASHU TOY INTO NOTH KOAD, DIRECT AND RETURN. 12.7 2208UW2208UM00048173 - KWA-MASHU TOY ONT 12.8 COMTR ROAD, RICHT INTO WALANDELA ROAD, DIRECT AND RETURN 12.8 2208UW2208UM000	ET, LEFT (N3), INTO ET, LEFT CT AND ARGYLE
 FROM KWA-MASHU TAXI RANK, INTO MALANDELA ROAD, INTO INANDA ROAD, INTO INANDA HIGHWAY, RIGHT INTO N2, INTO WESTERN F ALONG THE WESTERN FREEWAY (NS), LEFT INTO BEREA ROAD NORTH, INTO OLD DUTCH ROAD, ALICE STREET, RIGHT INTO GREY STRE INTO COMMERCIAL ROAD, TURN RIGHT INTO GARDNER STREET, RIGHT INTO PINE STREET TO WESTERN FREEWAY. FROM COMMERCIAL ROAD, TURN RIGHT INTO GARDNER STREET, LIFT INTO LEOPOLD STREET, TO CANNONGATE ROAD, INTO WESTERN FREEWAY. FROM SOLDIERS WAY TAXI RANK, TO FIELD STREET, LIFT INTO LEOPOLD STREET, TO CANNONGATE ROAD, INTO WESTERN FREEWAY. 12.4 2208UW200048169 - KWA-MASHU TO STRNEET, LIFT INTO LEOPOLD STREET, TO CANNONGATE ROAD, INTO WESTERN FREEWAY. 12.4 2208UW200049169 - KWA-MASHU TO STANGER FROM APPROVED TAXI RANK IN KWA-MASHU TO APPROVED TAXI RANK IN STANGER TO VERULAM ALONG MALANDELA ROAD, RIGH TINTO MSE, LEFT INTO THE V2, ALONG TH KIZ LEFT INTO M41, ALONG THE M1 RIGHT INTO WICK STREET, RIGHT INTO MSE, LEFT INTO HELA NOAD, THE NA LEFT INTO MA1, ALONG THE M1 RIGHT INTO WICK STREET, RIGHT INTO POINT TO POINT TO PROVED TAXI RANK. 12.5 2208UW2208UM00048173 - KWA-MASHU TO POINT NWARDS: FROM KWA-MASHU TO POINT NWARDS: FROM WAMAMASHU TO POINT ROAD, DIRECT AND RETURN. OUTWARDS: FROM NOMAMASHU TAXI RANK. 12.6 2208UW2208UD00049176 - KWA-MASHU TOWNSHIP TO KWA-MASHU TAXI RANK. 12.6 2208UW2208UD00049176 - KWA-MASHU TOWNSHIP TO KWA-MASHU TAXI RANK. 12.6 2208UW2208UD00049176 - KWA-MASHU TOWNSHIP TO KWA-MASHU LA M FROM KWA-MASHU TA COSSROADS. KWA-MASHU TAXI RANK TO COSSROADS. KWA-MASHU TAXI RANK TO COSSROADS VIA MALANDELA ROAD, LEFT INTO MELANDRAD, ROAD, LEFT INTO MUKANE ROAD, RIGHT INTO MYALA ROAD LEFT INTO MUKANE ROAD, RIGHT INTO MUKANE ROAD, RIGHT INTO MUKANE ROAD, RIGHT INTO MUKANE ROAD, R	ET, LEFT (N3), INTO ET, LEFT CT AND ARGYLE
 FROM SOLDIER'S WAY TAXI RANK, TO FIELD STREET, LEFT INTO LEOPOLD STREET, TO CANNONGATE ROAD, INTO WESTERN FREEWAN N2, INANDA ROAD OFF-RAMP, INANDA HIGHWAY, MALANDELA ROAD. 2206UW2206UW0004819 - KWA-MASHU TO STANGER FROM APPROVED TAXI RANK IN KWA-MASHU TO APPROVED TAXI RANK IN STANGER TO VERULAM ALONG MALANDELA ROAD, RIGHT INTO M25, LEFT INTO THE N2, ALONG THE N2 LEFT INTO TIO M41, ALONG THE M41 RIGHT INTO WICK STREET, INTO INELAND STREET, RIGHT INTO WICK STREET, RIGHT INTO RIQ2, PROCEED ALONG R102, PROCEED ALONG R102, PROCEED ALONG R102 TO STANGER DIRI RETURN. 2260UW2206W100048173 - KWA-MASHU TO POINT INVARDS: FROM KWA-MASHU TAXI RANK INTO MALANDELA ROAD, INTO M25 INTO NORTH COAST ROAD, INTO UMGENI ROAD, LEFT INTO ROAD, RIGHT INTO BRICHILL ROAD, INTO POINT ROAD, DIRECT AND RETURN. OUTWARDS: FROM POINT ROAD, RIGHT INTO BAY TERRACE ROAD, RIGHT INTO STANGER STREET, INTO ARGYLE ROAD, INTO UMGENI F M25, LEFT INTO MALANDELA ROAD, INTO KWA-MASHU TAXI RANK. 2260UW22060U00048176 - KWA-MASHU TO WAN-MASHU TAXI RANK. FROM KWA-MASHU TO CROSSROAD VIA MALANDELA ROAD, LEFT INTO BHEJANE ROAD, RIGHT INTO ARGYLE ROAD, INTO UMGENI F M20, LEFT INTO MALANDELA ROAD, INTO WWA-MASHU TAXI RANK. FROM KWA-MASHU TO CROSSROAD VIA MALANDELA ROAD, LEFT INTO MTOMBELA ROAD, INTO MALANDELA ROAD (CROSSROAD TAXI RA ROAD, LEFT INTO DUTHULI ROAD, RIGHT INTO ZULU ROAD, LEFT INTO NTOMBELA ROAD, INTO MALANDELA ROAD (CROSSROAD TAXI RA 10.2 FROM KWA-MASHU TO N SECTION (NHLUNGWANE). FROM KWA-MASHU TAXI RANK MALANDELA ROAD LEFT INTO NTOMBELA ROAD, LEFT INTO MALANDELA ROAD (CROSSROAD TAXI RA 10.2 FROM KWA-MASHU TAXI RANK MALANDELA ROAD, LEFT INTO NTALA ROAD, LEFT INTO MUKANE ROAD, LEFT INTO MUKANE ROAD, LEFT INTO MUKANE ROAD, LEFT INTO NYALA ROAD (CROSSROAD TAXI RA 10.3 FROM KWA-MASHU TO SECTION (NHLANDELA ROAD, INTO BHEJANE ROAD, LEFT INTO MALANDELA ROAD, RIGHT INTO NYALA ROAD, NIGHT INTO NYALA ROAD, RIGHT INTO NYALA ROAD, RIGHT INTO NYALA R	ET, LEFT CT AND ARGYLE
 N2, INANDA ROAD OFF-RAMP, INANDA HIGHWAY, MALANDELA ROAD. 12.4 2206UW22060UW00048169 - KWA-MASHU TO STANGER RFOM APPROVED TAXI RANK IN KWA-MASHU TO STANGER ALONG MALANDELA ROAD, RIGHT INTO M25, LEFT INTO THE N2, ALONG THE N2 LEFT INTO M41, ALONG THE M41 RIGHT INTO WICK STREET, RIGHT INTO R02, LEFT INTO THE N2, ALONG THE N2 LEFT INTO M41, ALONG THE M41 RIGHT INTO WICK STREET, RIGHT INTO WICK STREET, RIGHT INTO R02, PROCEED ALONG R102, PROCEED ALONG R102 TO STANGER DIRI RETURN. 12.5 2206UW2206M100048173 - KWA-MASHU TOX POINT INWARDS: FROM KWA-MASHU TAXI RANK INTO MALANDELA ROAD, INTO M25 INTO NORTH COAST ROAD, INTO UMGENI ROAD, LEFT INTO ROAD, RIGHT INTO BRICKHILL ROAD, INTO MANASHU TAXI RANK 12.6 2206UW2206U00048176 - KWA-MASHU TOXI RANK VIA RANK 12.6 2206UW2206U00048176 - KWA-MASHU TOWNSHIP TO KWA-MASHU L & M FROM KWA-MASHU TO CROSSROAD VIA MALANDELA ROAD, LEFT INTO BLEANDELA ROAD, RIGHT INTO HLOBANE ROAD, LEFT INTO UMGENI FO KWA-MASHU TAXI RANK 12.6 2206UW2206UD00048176 - KWA-MASHU TOWNSHIP TO KWA-MASHU L & M FROM KWA-MASHU TO CROSSROAD VIA MALANDELA ROAD, LEFT INTO BLEJANE ROAD, RIGHT INTO HLOBANE ROAD, LEFT INTO NUMSHIP TO KWA-MASHU TAXI RANK CO CROSSROAD TAXI RA 10.2 FROM KWA-MASHU TO N SECTION (NHLUNGWANE). FROM KWA-MASHU TAXI RANK VIA MALANDELA ROAD LEFT INTO MTOMBELA ROAD, ILEFT INTO MUKANE ROAD, LEFT INTO MUKANE ROAD, LEFT INTO MUKANE ROAD, LEFT INTO MUKANE ROAD, RIGHT INTO MUKANE ROAD, RIG	ET, LEFT CT AND ARGYLE
 12.4 2206UW2208UW00048169 - KWA-MASHU TO STANGER FROM APPROVED TAXI RANK IN KWA-MASHU TO APPROVED TAXI RANK IN STANGER TO VERULAM ALONG MALANDELA ROAD, RIGHT INTO MSL SEFT INTO THE 2.A LONG THE N2 LEFT INTO M41, ALONG THE M41 RIGHT INTO WICK STRE INTO IRELAND STREET, RIGHT INTO WICK STREET, RIGHT INTO R102, PROCEED ALONG R102, PROCEED ALONG R102 TO STANGER DIRI (INTO IRELAND STREET, RIGHT INTO WICK STREET, RIGHT INTO R102, PROCEED ALONG R102, PROCEED ALONG R102 TO STANGER DIRI (INTO IRELAND STREET, RIGHT INTO WICK STREET, RIGHT INTO R102, PROCEED ALONG R102, PROCEED ALONG R102 TO STANGER DIRI (INTO IRELAND STREET, RIGHT INTO WICK STREET, RIGHT INTO R102, PROCEED ALONG R102, PROCEED ALONG R102 TO STANGER DIRI (INTO IRELAND STREET, RIGHT INTO WICK STREET, RIGHT INTO R102, PROCEED ALONG R102, PROCEED ALONG R102 TO STANGER DIRICHIL (INTO IRELAND, INTO WAAMASHU TAXI RANK INTO MALANDELA ROAD, INTO M25 INTO NORTH COAST ROAD, INTO UMGENI ROAD, LEFT INTO (INTWARDS: FROM POINT ROAD, RIGHT INTO DAY TERRACE ROAD, RIGHT INTO STANGER STREET, INTO ARGYLE ROAD, INTO UMGENI F M25, LEFT INTO MALANDELA ROAD, INTO KWA-MASHU TAXI RANK. 12.6 2206UW2208UD00048176 - KWA-MASHU TOWNSHIP TO KWA-MASHU LAXI RANK. 12.6 2206UW2208UD00048176 - KWA-MASHU TOWNSHIP TO KWA-MASHU LAXI RANK. 12.7 FROM KWA-MASHU TO CROSSROAD VIA MALANDELA ROAD, LEFT INTO BHEJANE ROAD, RIGHT INTO HLOBANE ROAD, LEFT INTO N ROAD, LEFT INTO LUTHULI ROAD, RIGHT INTO ZULU ROAD, LEFT INTO NTOMBELA ROAD INTO MALANDELA ROAD (CROSSROAD TAXI RAX 10.2 FROM KWA-MASHU TAXI RANK VIA MALANDELA ROAD, LEFT INTO BHEJANE ROAD, LEFT INTO MALA ROAD LEFT INTO MUKANE ROAD, RVALA ROAD, LEFT INTO BUNGEZI ROAD, RIGHT INTO NTUZUMA ACCESS ROAD, RIGHT INTO MYALA ROAD LEFT INTO MUKANE ROAD, LEFT INTO MYALA ROAD, LEFT INTO MUKANE ROAD, RIGHT INTO MYALA ROAD, RVAL AROAD, LEFT INTO BESTER ROM KWA-MASHU TAXI RANK TO MALANDELA ROAD, INTO BHEJANE ROAD, LEFT INTO NYALA ROAD, RIGHT INTO MYALA ROAD, RVALARASHU TAXI RANK NO MALANDELA ROAD, INTO BHEJANE ROAD, LEF	CT AND
 ALONG MALANDELA ROAD, RIGHT INTO M25, LEFT INTO THE N2, ALONG THE N2 LEFT INTO M41, ALONG THE M41 RIGHT INTO WICK STREIT, RIGHT INTO WICK STREIT, RIGHT INTO WICK STREIT, RETURN. 12.5 2206UW2206M10048173 - KWA-MASHU TO POINT INWARDS: FROM KWA-MASHU TAXI RANK INTO MALANDELA ROAD, INTO M25 INTO NORTH COAST ROAD, INTO UMGENI ROAD, LEFT INTO ROAD, RIGHT INTO BRICKHILL ROAD, INTO POINT ROAD, DIRECT AND RETURN. OUTWARDS: FROM POINT ROAD, RIGHT INTO BAY TERRACE ROAD, RIGHT INTO STANGER STREET, INTO ARGYLE ROAD, INTO UMGENI ROAD, LEFT INTO MALANDELA ROAD, RIGHT INTO BAY TERRACE ROAD, RIGHT INTO STANGER STREET, INTO ARGYLE ROAD, INTO UMGENI ROAD, LEFT INTO M22, LEFT INTO MALANDELA ROAD, INTO WAMASHU TAXI RANK. 12.6 2206UW2206UD0004176 - KWA-MASHU TOWNSHIP TO KWA-MASHU L & M FROM KWA-MASHU TAXI RANK TO CROSSROADS. KWA-MASHU TAXI RANK TO CROSSROADS. KWA-MASHU TAXI RANK TO CROSSROAD VIA MALANDELA ROAD, LEFT INTO BHEJANE ROAD, RIGHT INTO HLOBANE ROAD, LEFT INTO N ROAD, LEFT INTO NTO MALANDELA ROAD (CROSSROAD TAXI RA 10.2 FROM KWA-MASHU TAXI RANK. 10.2 FROM KWA-MASHU TO M SECTION (NHLUNGWANE). FROM KWA-MASHU TAXI RANK VIA MALANDELA ROAD, LEFT INTO NTOMBELA ROAD, LEFT INTO MPUKANE ROAD, NYALA ROAD, LEFT INTO BUNGEZI ROAD, RIGHT INTO NTUZUMA ACCESS ROAD, RIGHT INTO M24, ROAD LEFT INTO MPUKANE ROAD, RIGHT INTO NTUZUMA ACCESS ROAD, RIGHT INTO M25, INTO BESTER TAXI RANK AND RETUR SAME ROUTE. 10.3 FROM KWA-MASHU TAXI RANK TO BESTER VIA MALANDELA ROAD, INTO BHEJANE ROAD, LEFT INTO SIBISI ROAD, RIGHT INTO NYALA ROAD, RIGHT INTO NYALA ROAD, RIGHT INTO NYALA ROAD, RIGHT INTO NYALA ROAD, INTO MBONDWE ROAD,RIGHT INTO NYALA ROAD, LEFT INTO SIBISI ROAD, RIGHT INTO NYALA ROAD, INTO MBONDWE ROAD,RIGHT INTO NYALA ROAD, LEFT INTO SIBISI ROAD, RIGHT INTO NYALA ROAD, INTO MBONDWE ROAD,RIGHT INTO NYALA ROAD, INTO BUNGEZI ROAD, RIGHT INTO NYALA ROAD, INTO BHEJANE ROAD, LEFT INTO SIBISI ROAD, RIGHT INTO NYAL	CT AND
INWARDS: FROM KWA-MASHU TAXI RANK INTO MALANDELA ROAD, INTO M25 INTO NORTH COAST ROAD, INTO UMGENI ROAD, LEFT INTO ROAD, RIGHT INTO BRICKHILL ROAD, INTO POINT ROAD, DIRECT AND RETURN. OUTWARDS: FROM POINT ROAD, RIGHT INTO BAY TERRACE ROAD, RIGHT INTO STANGER STREET, INTO ARGYLE ROAD, INTO UMGENI F M25, LEFT INTO MALANDELA ROAD, INTO KWA-MASHU TAXI RANK. 12.6 2206UW2206UD00049176 - KWA-MASHU TOWNSHIP TO KWA-MASHU L & M FROM KWA-MASHU TO CROSSROADS. KWA-MASHU TAXI RANK TO CROSSROAD VIA MALANDELA ROAD, LEFT INTO BHEJANE ROAD, RIGHT INTO HLOBANE ROAD, LEFT INTO N ROAD, LEFT INTO LUTHULI ROAD, RIGHT INTO ZULU ROAD, LEFT INTO NTOMBELA ROAD INTO MALANDELA ROAD (CROSSROAD TAXI RA 10.2 FROM KWA-MASHU TO N SECTION (NHLUNGWANE). FROM KWA-MASHU TAXI RANK VIA MALANDELA ROAD LEFT INTO BHEJANE ROAD, LEFT INTO NYALA ROAD LEFT INTO MPUKANE ROAD, NYALA ROAD, LEFT INTO BUNGEZI ROAD, RIGHT INTO NTUZUMA ACCESS ROAD, RIGHT INTO NYALA ROAD LEFT INTO MPUKANE ROAD, NYALA ROAD, DESTER FROM KWA-MASHU TAXI RANK TO BESTER VIA MALANDELA ROAD, INTO BHEJANE ROAD, LEFT INTO SIBISI ROAD, RIGHT INTO NYALA ROAD, RIGHT INTO MALANDELA ROAD, INTO BHEJANE ROAD, LEFT INTO NYALA ROAD, RIGHT INTO IND RIVE, LEFT INTO IMBONDWE ROAD, LEFT INTO PHITHI ROAD, DIRECT AND RETURN. 10.5 FROM KWA-MASHU TAXI RANK NO N SECTION. FROM KWA-MASHU TAXI RANK NO MALANDELA ROAD, INTO BHEJANE ROAD, LEFT INTO NYALA ROAD, INTO UNDIYAZANA DRIVE, LEFT MBONDWE ROAD, LEFT	
 ROAD, RIGHT INTO BRICKHILL ROAD, INTO POINT ROAD, DIRECT AND RETURN. OUTWARDS: FROM POINT ROAD, RIGHT INTO BAY TERRACE ROAD, RIGHT INTO STANGER STREET, INTO ARGYLE ROAD, INTO UMGENI F M25, LEFT INTO MALANDELA ROAD, INTO KWA-MASHU TAXI RANK. 12.6 2206UW2206UD00048176 - KWA-MASHU TOWNSHIP TO KWA-MASHU L & M FROM KWA-MASHU TO CROSSROADS. KWA-MASHU TAXI RANK TO CROSSROAD VIA MALANDELA ROAD, LEFT INTO BHEJANE ROAD, RIGHT INTO HLOBANE ROAD, LEFT INTO N ROAD, LEFT INTO LUTHULI ROAD, RIGHT INTO ZULU ROAD, LEFT INTO NTOMBELA ROAD INTO MALANDELA ROAD (LEFT INTO ARGYLE ROAD, LEFT INTO NOMBELA ROAD, LEFT INTO NYALA ROAD (LEFT INTO MPUKANE ROAD, ROAD, LEFT INTO BUNGEZI ROAD, RIGHT INTO ZULU ROAD, LEFT INTO BHEJANE ROAD, LEFT INTO NYALA ROAD LEFT INTO MPUKANE ROAD, NYALA ROAD, LEFT INTO BUNGEZI ROAD, RIGHT INTO NTUZUMA ACCESS ROAD, RIGHT INTO NYALA ROAD LEFT INTO MPUKANE ROAD, NYALA ROAD, RIGHT INTO NUNGEZI ROAD, RIGHT INTO NTUZUMA ACCESS ROAD, RIGHT INTO M25, INTO BESTER TAXI RANK AND RETUR SAME ROUTE. 10.3 FROM KWA-MASHU TO BESTER FROM KWA-MASHU TAXI RANK TO BESTER VIA MALANDELA ROAD, INTO BHEJANE ROAD, LEFT INTO SIBISI ROAD, RIGHT INTO NYALA ROAD, INTO BUNGEZI ROAD, RIGHT INTO NUZUMA ACCESS ROAD, NO BESTER RANK AND RETURN ALONG THE SAME ROUTE. 10.4 FROM KWA-MASHU TO L SECTION KWA-MASHU TAXI RANK INTO MALANDELA ROAD, INTO BHEJANE ROAD, LEFT INTO NYALA ROAD, INTO MBONDWE ROAD, RIGHT INTO IND DRIVE, LEFT INTO IMBONDWE ROAD, LEFT INTO PHITHI ROAD, DIRECT AND RETURN. 10.5 FROM KWA-MASHU TAXI RANK KINTO MALANDELA ROAD, INTO BHEJANE ROAD, LEFT INTO NYALA ROAD, INTO UNDIYAZANA DRIVE, LEFT MBONDWE ROAD, LEFT INTO QUGWINI STREET, LEFT INTO BHEJANE ROAD, LEFT INTO NYALA ROAD, INTO UNDIYAZANA DRIVE, LEFT MBONDWE ROAD, LEFT INTO ADLANDELA ROAD, NITO BHEJANE ROAD, LEFT INTO NYALA ROAD, INTO UNDIYAZANA DRIVE, LEFT MBONDWE ROAD, LEFT INTO MALANDELA ROAD, NITO BHEJANE ROAD, LEFT INTO NYALA ROAD, INTO UNDIYAZANA DRIVE, LEFT MBONDWE ROAD, LEFT INTO ADL	
 M25, LEFT INTO MALANDELA ROAD, INTO KWA-MASHU TAXI RANK 12.6 2206UV2206UD00048176 - KWA-MASHU TOVINSHIP TO KWA-MASHU L & M FROM KWA-MASHU TO CROSSROADS. KWA-MASHU TAXI RANK TO CROSSROAD VIA MALANDELA ROAD, LEFT INTO BHEJANE ROAD, RIGHT INTO HLOBANE ROAD, LEFT INTO N ROAD, LEFT INTO LUTHULI ROAD, RIGHT INTO ZULU ROAD, LEFT INTO NTOMBELA ROAD INTO MALANDELA ROAD (CROSSROAD TAXI RA 10.2 FROM KWA-MASHU TO M SECTION (NHLUNGWANE). FROM KWA-MASHU TAXI RANK VIA MALANDELA ROAD LEFT INTO BHEJANE ROAD, LEFT INTO NYALA ROAD LEFT INTO MPUKANE ROAD, NYALA ROAD, LEFT INTO BUNGEZI ROAD, RIGHT INTO NTUZUMA ACCESS ROAD, RIGHT INTO M25, INTO BESTER TAXI RANK AND RETURI SAME ROUTE. 10.3 FROM KWA-MASHU TO BESTER FROM KWA-MASHU TAXI RANK TO BESTER VIA MALANDELA ROAD, INTO BHEJANE ROAD, LEFT INTO SIBISI ROAD, RIGHT INTO NYALA ROAD, RIGHT INTO NTUZUMA ACESS ROAD, TO BESTER RANK AND RETURN ALONG THE SAME ROUTE. 10.4 FROM KWA-MASHU TO L SECTION KWA-MASHU TAXI RANK INTO MALANDELA ROAD, INTO BHEJANE ROAD, LEFT INTO NYALA ROAD, RIGHT INTO INTUZUMA ACESS ROAD, TO BESTER RANK AND RETURN ALONG THE SAME ROUTE. 10.4 FROM KWA-MASHU TA LESCTION KWA-MASHU TAXI RANK INTO MALANDELA ROAD, INTO BHEJANE ROAD, LEFT INTO NYALA ROAD, RIGHT INTO INTUDIVA ACESS ROAD, INTO BHEJANE ROAD, LEFT INTO NYALA ROAD, ROAD, RIGHT INTO INTUDIVA ACESS ROAD, TO BESTER RANK AND RETURN ALONG THE SAME ROUTE. 10.4 FROM KWA-MASHU TAXI RANK TO N SECTION. FROM KWA-MASHU TAXI RANK INTO MALANDELA ROAD, INTO BHEJANE ROAD, LEFT INTO NYALA ROAD, INTO MBONDWE ROAD, RIGHT INTO INTO DRIVE, LEFT INTO INBONDWE ROAD, LEFT INTO EGUGWINI STREET, LEFT INTO BHEJANE ROAD, LEFT INTO NYALA ROAD, INTO UNDIYAZANA DRIVE, LEFT MBONDWE ROAD, LEFT INTO EGUGWINI STREET, LEFT INTO UMATHINTA DRIVE, LEFT INTO NYALA ROAD, INTO UNDIYAZANA DRIVE, LEFT MBONDWE ROAD, LEFT INTO EGUGWINI STREET, LEFT INTO UMATHINTA DRIVE, LEFT INTO MCAKA ROAD, RIGHT INTO MALANDELA ROAD, RIGHT INTO MKONJAN	OAD, INTO
 FROM KWA-MASHU TO CROSSROADS. KWA-MASHU TAXI RANK TO CROSSROAD VIA MALANDELA ROAD, LEFT INTO BHEJANE ROAD, RIGHT INTO HLOBANE ROAD, LEFT INTO N ROAD, LEFT INTO LUTHULI ROAD, RIGHT INTO ZULU ROAD, LEFT INTO NTOMBELA ROAD INTO MALANDELA ROAD (CROSSROAD TAXI RA 10.2 FROM KWA-MASHU TO M SECTION (NHLUNGWANE). FROM KWA-MASHU TAXI RANK VIA MALANDELA ROAD LEFT INTO BHEJANE ROAD, LEFT INTO NYALA ROAD LEFT INTO BUNGEZI ROAD, RIGHT INTO NTUZUMA ACCESS ROAD, RIGHT INTO M25, INTO BESTER TAXI RANK AND RETUR SAME ROUTE. 10.3 FROM KWA-MASHU TO BESTER FROM KWA-MASHU TAXI RANK TO BESTER VIA MALANDELA ROAD, INTO BHEJANE ROAD, LEFT INTO SIBISI ROAD, RIGHT INTO NYALA RO INTO BUNGEZI ROAD, RIGHT INTO NTUZUMA ACESS ROAD, TO BESTER RANK AND RETURN ALONG THE SAME ROUTE. 10.4 FROM KWA-MASHU TO L SECTION KWA-MASHU TAXI RANK INTO MALANDELA ROAD, INTO BHEJANE ROAD, LEFT INTO NYALA ROAD, INTO MBONDWE ROAD, RIGHT INTO INTO PHITHI ROAD, DIRECT AND RETURN. 10.5 FROM KWA-MASHU TAXI RANK TO N SECTION. FROM KWA-MASHU TAXI RANK NTO MALANDELA ROAD, INTO BHEJANE ROAD, LEFT INTO INDOHDWE ROAD, RIGHT INTO MILANDELA ROAD, INTO BHEJANE ROAD, LEFT INTO MUNITAR ROAD, INTO MBONDWE ROAD, RIGHT INTO MIL DRIVE, LEFT INTO IMBONDWE ROAD, LEFT INTO PHITHI ROAD, DIRECT AND RETURN. 10.5 FROM KWA-MASHU TAXI RANK TO N SECTION. FROM KWA-MASHU TAXI RANK NTO MALANDELA ROAD, INTO BHEJANE ROAD, LEFT INTO IBOHLOLOLO DRIVE, AND RETURN ALONG TI MONDWE ROAD, LEFT INTO GUGGWINI STREET, LEFT INTO UMATHINTA DRIVE, LEFT INTO IBOHLOLOLO DRIVE, AND RETURN ALONG TI ROUTE. 10.6 KWA-MASHU TAXI RANK NTO MALANDELA ROAD, RIGHT INTO MKHIWANE ROAD, LEFT INTO MCAKA ROAD, RIGHT INTO MPANGEL INTO PHOTHWE ROAD, LEFT INTO QOPHAMUTHI ROAD, LEFT INTO SAGWACA ROAD, RIGHT INTO MCAKA ROAD, RIGHT INTO MPANGEL INTO PHOTINE ROAD, LEFT INTO QOPHAMUTHI ROAD, LEFT INTO SAGWACA ROAD, RIGHT INTO MCAKA ROAD, RIGHT INTO MALANDE AND RETURN TO THE RANK. 	
 KWA-MASHU TAXI RANK TO CROSSROAD VIA MALANDELA ROAD, LEFT INTO BHEJANE ROAD, RIGHT INTO HLOBANE ROAD, LEFT INTO N ROAD, LEFT INTO LUTHULI ROAD, RIGHT INTO ZULU ROAD, LEFT INTO NTOMBELA ROAD INTO MALANDELA ROAD (CROSSROAD TAXI RA 10.2 FROM KWA-MASHU TO M SECTION (NHLUNGWANE). FROM KWA-MASHU TAXI RANK VIA MALANDELA ROAD LEFT INTO BHEJANE ROAD, LEFT INTO NYALA ROAD LEFT INTO MPUKANE ROAD, NYALA ROAD, LEFT INTO BUNGEZI ROAD, RIGHT INTO NTUZUMA ACCESS ROAD, RIGHT INTO NYALA ROAD LEFT INTO MPUKANE ROAD, NYALA ROAD, LEFT INTO BUNGEZI ROAD, RIGHT INTO NTUZUMA ACCESS ROAD, RIGHT INTO M25, INTO BESTER TAXI RANK AND RETURI SAME ROUTE. 10.3 FROM KWA-MASHU TO BESTER FROM KWA-MASHU TAXI RANK TO BESTER VIA MALANDELA ROAD, INTO BHEJANE ROAD, LEFT INTO SIBISI ROAD, RIGHT INTO NYALA RO INTO BUNGEZI ROAD, RIGHT INTO NTUZUMA ACESS ROAD, TO BESTER RANK AND RETURN ALONG THE SAME ROUTE. 10.4 FROM KWA-MASHU TO L SECTION KWA-MASHU TAXI RANK INTO MALANDELA ROAD, INTO BHEJANE ROAD, LEFT INTO NYALA ROAD, INTO MBONDWE ROAD, RIGHT INTO INI DRIVE, LEFT INTO IMBONDWE ROAD, LEFT INTO PHITHI ROAD, DIRECT AND RETURN. 10.5 FROM KWA-MASHU TAXI RANK INTO MALANDELA ROAD, INTO BHEJANE ROAD, LEFT INTO NYALA ROAD, INTO UNDIYAZANA DRIVE, LEFT MBONDWE ROAD, LEFT INTO EGUGWINI STREET, LEFT INTO UMATHINTA DRIVE, LEFT INTO IBOHLOLOLO DRIVE, AND RETURN ALONG TI ROUTE. 10.6 KWA-MASHU TAXI RANK INTO MALANDELA ROAD, RIGHT INTO MKHIWANE ROAD, LEFT INTO MCAKA ROAD, RIGHT INTO MPANGEL INTO PHOTHWE ROAD, LEFT INTO QOPHAMUTHI ROAD, LEFT INTO SAGWACA ROAD, RIGHT INTO MKONJANE ROAD LEFT INTO MCAKA ROAD, RIGHT INTO MALANDE AND RETURN TO THE RANK. 	
 ROAD, LEFT INTO LUTHULI ROAD, RIGHT INTO ZULU ROAD, LEFT INTO NTOMBELA ROAD INTO MALANDELA ROAD (CROSSROAD TAXI RA 10.2 FROM KWA-MASHU TO M SECTION (NHLUNGWANE). FROM KWA-MASHU TAXI RANK VIA MALANDELA ROAD LEFT INTO BHEJANE ROAD, LEFT INTO NYALA ROAD LEFT INTO PUKANE ROAD, NYALA ROAD, LEFT INTO BUNGEZI ROAD, RIGHT INTO NTUZUMA ACCESS ROAD, RIGHT INTO M25, INTO BESTER TAXI RANK AND RETURI SAME ROUTE. 10.3 FROM KWA-MASHU TO BESTER FROM KWA-MASHU TAXI RANK TO BESTER VIA MALANDELA ROAD, INTO BHEJANE ROAD, LEFT INTO SIBISI ROAD, RIGHT INTO NYALA ROAD, INTO BUNGEZI ROAD, RIGHT INTO NTUZUMA ACCESS ROAD, TO BESTER RANK AND RETURN ALONG THE SAME ROUTE. 10.4 FROM KWA-MASHU TO L SECTION KWA-MASHU TAXI RANK INTO MALANDELA ROAD, INTO BHEJANE ROAD, LEFT INTO NYALA ROAD, INTO MBONDWE ROAD, RIGHT INTO INTO DRIVE, LEFT INTO IMBONDWE ROAD, LEFT INTO PHITHI ROAD, DIRECT AND RETURN. 10.5 FROM KWA-MASHU TAXI RANK TO N SECTION. FROM KWA-MASHU TAXI RANK INTO MALANDELA ROAD, INTO BHEJANE ROAD, LEFT INTO NYALA ROAD, INTO UNDIYAZANA DRIVE, LEFT INTO PHITHI ROAD, DIRECT AND RETURN. 10.5 FROM KWA-MASHU TAXI RANK TO N SECTION. FROM KWA-MASHU TAXI RANK INTO MALANDELA ROAD, INTO BHEJANE ROAD, LEFT INTO NYALA ROAD, INTO UNDIYAZANA DRIVE, LEFT INTO PHITHI ROAD, DIRECT AND RETURN. 10.5 FROM KWA-MASHU TAXI RANK TO N SECTION. FROM KWA-MASHU TAXI RANK INTO MALANDELA ROAD, INTO BHEJANE ROAD, LEFT INTO NYALA ROAD, INTO UNDIYAZANA DRIVE, LEFT INTO UNDIYAZANA DRIVE, LEFT INTO EQUGWINI STREET, LEFT INTO UMATHINTA DRIVE, LEFT INTO IBOHLOLOLO DRIVE, AND RETURN ALONG TI ROUTE. 10.6 KWA-MASHU TAXI RANK INTO KA J. FROM KWA-MASHU TAXI RANK TO K & J. FROM KWA-MASHU TAXI RANK INTO MALANDELA ROAD, RIGHT INTO MKHIWANE ROAD, LEFT INTO MCAKA ROAD, RIGHT INTO MALANDE AND RETURN TO THE RANK. 	
 FROM KWA-MASHU TAXI RANK VIA MALANDELA ROAD LEFT INTO BHEJANE ROAD, LEFT INTO NYALA ROAD LEFT INTO MPUKANE ROAD, NYALA ROAD, LEFT INTO BUNGEZI ROAD, RIGHT INTO NTUZUMA ACCESS ROAD, RIGHT INTO M25, INTO BESTER TAXI RANK AND RETURI SAME ROUTE. 10.3 FROM KWA-MASHU TO BESTER FROM KWA-MASHU TAXI RANK TO BESTER VIA MALANDELA ROAD, INTO BHEJANE ROAD, LEFT INTO SIBISI ROAD, RIGHT INTO NYALA ROAD INTO BUNGEZI ROAD, RIGHT INTO NTUZUMA ACESS ROAD, TO BESTER RANK AND RETURN ALONG THE SAME ROUTE. 10.4 FROM KWA-MASHU TO L SECTION KWA-MASHU TAXI RANK INTO MALANDELA ROAD, INTO BHEJANE ROAD, LEFT INTO NYALA ROAD, INTO MBONDWE ROAD, RIGHT INTO INTO DHITHI ROAD, DIRECT AND RETURN. 10.5 FROM KWA-MASHU TAXI RANK TO N SECTION. FROM KWA-MASHU TAXI RANK INTO MALANDELA ROAD, INTO BHEJANE ROAD, LEFT INTO NYALA ROAD, INTO UNDIYAZANA DRIVE, LEFT INTO PHITHI ROAD, DIRECT AND RETURN. 10.5 FROM KWA-MASHU TAXI RANK TO N SECTION. FROM KWA-MASHU TAXI RANK TO N SECTION. ITO DALANDELA ROAD, LEFT INTO OMALANDELA ROAD, INTO BHEJANE ROAD, LEFT INTO NYALA ROAD, INTO UNDIYAZANA DRIVE, LEFT INTO ROAD, LEFT INTO ALANDELA ROAD, INTO BHEJANE ROAD, LEFT INTO NYALA ROAD, INTO UNDIYAZANA DRIVE, LEFT MBONDWE ROAD, LEFT INTO ALANDELA ROAD, INTO BHEJANE ROAD, LEFT INTO IBOHLOLOLO DRIVE, AND RETURN ALONG TH ROUTE. 10.6 KWA-MASHU TAXI RANK NTO MALANDELA ROAD, RIGHT INTO MKHIWANE ROAD, LEFT INTO IBOHLOLOLO DRIVE, AND RETURN ALONG TH ROUTE. 10.6 KWA-MASHU TAXI RANK TO K & J. FROM KWA-MASHU TAXI RANK INTO MALANDELA ROAD, RIGHT INTO MKHIWANE ROAD, LEFT INTO MCAKA ROAD, RIGHT INTO MPANGEL INTO PHOTHWE ROAD, LEFT INTO QOPHAMUTHI ROAD, LEFT INTO SAGWACA ROAD, RIGHT INTO NKONJANE ROAD LEFT INTO MALANDE AND RETURN TO THE RANK. 	
 NYALA ROAD, LEFT INTO BUNGEZI ROAD, RIGHT INTO NTUZUMA ACCESS ROAD, RIGHT INTO M25, INTO BESTER TAXI RANK AND RETURN SAME ROUTE. 10.3 FROM KWA-MASHU TO BESTER FROM KWA-MASHU TAXI RANK TO BESTER VIA MALANDELA ROAD, INTO BHEJANE ROAD, LEFT INTO SIBISI ROAD, RIGHT INTO NYALA ROAD, INTO BUNGEZI ROAD, RIGHT INTO NTUZUMA ACESS ROAD, TO BESTER RANK AND RETURN ALONG THE SAME ROUTE. 10.4 FROM KWA-MASHU TO L SECTION KWA-MASHU TAXI RANK INTO MALANDELA ROAD, INTO BHEJANE ROAD, LEFT INTO NYALA ROAD, INTO MBONDWE ROAD, RIGHT INTO INTO PHITHI ROAD,DIRECT AND RETURN. 10.5 FROM KWA-MASHU TAXI RANK TO N SECTION. FROM KWA-MASHU TAXI RANK INTO MALANDELA ROAD, INTO BHEJANE ROAD, LEFT INTO NYALA ROAD, INTO UNDIYAZANA DRIVE, LEFT INTO MBONDWE ROAD, LEFT INTO PHITHI ROAD,DIRECT AND RETURN. 10.5 FROM KWA-MASHU TAXI RANK TO N SECTION. FROM KWA-MASHU TAXI RANK INTO MALANDELA ROAD, INTO BHEJANE ROAD, LEFT INTO NYALA ROAD, INTO UNDIYAZANA DRIVE, LEFT INTO BONDWE ROAD, LEFT INTO EGUGWINI STREET, LEFT INTO UMATHINTA DRIVE, LEFT INTO IBOHLOLOLO DRIVE, AND RETURN ALONG TI ROUTE. 10.6 KWA-MASHU TAXI RANK TO K & J. FROM KWA-MASHU TAXI RANK INTO MALANDELA ROAD, RIGHT INTO MKHIWANE ROAD, LEFT INTO MCAKA ROAD, RIGHT INTO MPANGEL INTO PHOTHWE ROAD, LEFT INTO QOPHAMUTHI ROAD, LEFT INTO SAGWACA ROAD, RIGHT INTO NKONJANE ROAD LEFT INTO MALANDE AND RETURN TO THE RANK. 	
 FROM KWA-MASHU TAXI RANK TO BESTER VIA MALANDELA ROAD, INTO BHEJANE ROAD, LEFT INTO SIBISI ROAD, RIGHT INTO NYALA ROAD, NO BESTER RANK AND RETURN ALONG THE SAME ROUTE. 10.4 FROM KWA-MASHU TO L SECTION KWA-MASHU TAXI RANK INTO MALANDELA ROAD, INTO BHEJANE ROAD, LEFT INTO NYALA ROAD, INTO MBONDWE ROAD, RIGHT INTO INTO DRIVE, LEFT INTO IMBONDWE ROAD, LEFT INTO PHITHI ROAD,DIRECT AND RETURN. 10.5 FROM KWA-MASHU TAXI RANK INTO MALANDELA ROAD, INTO BHEJANE ROAD, LEFT INTO NYALA ROAD, INTO MBONDWE ROAD,RIGHT INTO INTO DRIVE, LEFT INTO IMBONDWE ROAD, LEFT INTO PHITHI ROAD,DIRECT AND RETURN. 10.5 FROM KWA-MASHU TAXI RANK INTO MALANDELA ROAD, INTO BHEJANE ROAD, LEFT INTO NYALA ROAD, INTO UNDIYAZANA DRIVE, LEFT MBONDWE ROAD, LEFT INTO EGUGWINI STREET, LEFT INTO UMATHINTA DRIVE, LEFT INTO IBOHLOLOLO DRIVE, AND RETURN ALONG TH ROUTE. 10.6 KWA-MASHU TAXI RANK INTO MALANDELA ROAD, RIGHT INTO MKHIWANE ROAD, LEFT INTO MCAKA ROAD, RIGHT INTO MPANGEL INTO PHOTHWE ROAD, LEFT INTO QOPHAMUTHI ROAD, LEFT INTO SAGWACA ROAD, RIGHT INTO NKONJANE ROAD LEFT INTO MALANDE AND RETURN TO THE RANK. 	
INTO BUNGEZI ROAD, RIGHT INTO NTUZUMA ACESS ROAD, TO BESTER RANK AND RETURN ALONG THE SAME ROUTE. 10.4 FROM KWA-MASHU TO L SECTION KWA-MASHU TAXI RANK INTO MALANDELA ROAD, INTO BHEJANE ROAD, LEFT INTO NYALA ROAD, INTO MBONDWE ROAD,RIGHT INTO INTO DRIVE, LEFT INTO IMBONDWE ROAD, LEFT INTO PHITHI ROAD,DIRECT AND RETURN. 10.5 FROM KWA-MASHU TAXI RANK TO N SECTION. FROM KWA-MASHU TAXI RANK INTO MALANDELA ROAD, INTO BHEJANE ROAD, LEFT INTO NYALA ROAD, INTO UNDIYAZANA DRIVE, LEFT MBONDWE ROAD, LEFT INTO EGUGWINI STREET, LEFT INTO UMATHINTA DRIVE, LEFT INTO IBOHLOLOLO DRIVE, AND RETURN ALONG TI ROUTE. 10.6 KWA-MASHU TAXI RANK TO K & J. FROM KWA-MASHU TAXI RANK INTO MALANDELA ROAD, RIGHT INTO MKHIWANE ROAD, LEFT INTO MCAKA ROAD, RIGHT INTO MPANGEL INTO PHOTHWE ROAD, LEFT INTO QOPHAMUTHI ROAD, LEFT INTO SAGWACA ROAD, RIGHT INTO NKONJANE ROAD LEFT INTO MALANDE AND RETURN TO THE RANK.	
 KWA-MASHU TAXI RANK INTO MALANDELA ROAD, INTO BHEJANE ROAD, LEFT INTO NYALA ROAD, INTO MBONDWE ROAD, RIGHT INTO INTO DRIVE, LEFT INTO IMBONDWE ROAD, LEFT INTO PHITHI ROAD, DIRECT AND RETURN. 10.5 FROM KWA-MASHU TAXI RANK TO N SECTION. FROM KWA-MASHU TAXI RANK INTO MALANDELA ROAD, INTO BHEJANE ROAD, LEFT INTO NYALA ROAD, INTO UNDIYAZANA DRIVE, LEFT MBONDWE ROAD, LEFT INTO EGUGWINI STREET, LEFT INTO UMATHINTA DRIVE, LEFT INTO IBOHLOLOLO DRIVE, AND RETURN ALONG TI ROUTE. 10.6 KWA-MASHU TAXI RANK TO K & J. FROM KWA-MASHU TAXI RANK INTO MALANDELA ROAD, RIGHT INTO MKHIWANE ROAD, LEFT INTO MCAKA ROAD, RIGHT INTO MPANGEL INTO PHOTHWE ROAD, LEFT INTO QOPHAMUTHI ROAD, LEFT INTO SAGWACA ROAD, RIGHT INTO NKONJANE ROAD LEFT INTO MALANDE AND RETURN TO THE RANK. 	AD, RIGHT
DRIVE, LEFT INTO IMBONDWE ROAD, LEFT INTO PHITHI ROAD, DIRECT AND RETURN. 10.5 FROM KWA-MASHU TAXI RANK TO N SECTION. FROM KWA-MASHU TAXI RANK INTO MALANDELA ROAD, INTO BHEJANE ROAD, LEFT INTO NYALA ROAD, INTO UNDIYAZANA DRIVE, LEFT MBONDWE ROAD, LEFT INTO EGUGWINI STREET, LEFT INTO UMATHINTA DRIVE, LEFT INTO IBOHLOLOLO DRIVE, AND RETURN ALONG TI ROUTE. 10.6 KWA-MASHU TAXI RANK TO K & J. FROM KWA-MASHU TAXI RANK INTO MALANDELA ROAD, RIGHT INTO MKHIWANE ROAD, LEFT INTO MCAKA ROAD, RIGHT INTO MPANGEL INTO PHOTHWE ROAD, LEFT INTO QOPHAMUTHI ROAD, LEFT INTO SAGWACA ROAD, RIGHT INTO NKONJANE ROAD LEFT INTO MALANDE AND RETURN TO THE RANK.	
FROM KWA-MASHU TAXI RANK INTO MALANDELA ROAD, INTO BHEJANE ROAD, LEFT INTO NYALA ROAD, INTO UNDIYAZANA DRIVE, LEFT MBONDWE ROAD, LEFT INTO EGUGWINI STREET, LEFT INTO UMATHINTA DRIVE, LEFT INTO IBOHLOLOLO DRIVE, AND RETURN ALONG TI ROUTE. 10.6 KWA-MASHU TAXI RANK TO K & J. FROM KWA-MASHU TAXI RANK INTO MALANDELA ROAD, RIGHT INTO MKHIWANE ROAD, LEFT INTO MCAKA ROAD, RIGHT INTO MPANGEL INTO PHOTHWE ROAD, LEFT INTO QOPHAMUTHI ROAD, LEFT INTO SAGWACA ROAD, RIGHT INTO NKONJANE ROAD LEFT INTO MALANDE AND RETURN TO THE RANK.	CEBO
MBONDWE ROAD, LEFT INTO EGUGWINI STREET, LEFT INTO UMATHINTA DRIVE, LEFT INTO IBOHLOLOLO DRIVE, AND RETURN ALONG TI ROUTE. 10.6 KWA-MASHU TAXI RANK TO K & J. FROM KWA-MASHU TAXI RANK INTO MALANDELA ROAD, RIGHT INTO MKHIWANE ROAD, LEFT INTO MCAKA ROAD, RIGHT INTO MPANGEL INTO PHOTHWE ROAD, LEFT INTO QOPHAMUTHI ROAD, LEFT INTO SAGWACA ROAD, RIGHT INTO NKONJANE ROAD LEFT INTO MALANDE AND RETURN TO THE RANK.	
FROM KWA-MASHU TAXI RANK INTO MALANDELA ROAD, RIGHT INTO MKHIWANE ROAD, LEFT INTO MCAKA ROAD, RIGHT INTO MPANGEL INTO PHOTHWE ROAD, LEFT INTO QOPHAMUTHI ROAD, LEFT INTO SAGWACA ROAD, RIGHT INTO NKONJANE ROAD LEFT INTO MALANDE AND RETURN TO THE RANK.	
INTO PHOTHWE ROAD, LEFT INTO QOPHAMUTHI ROAD, LEFT INTO SAGWACA ROAD, RIGHT INTO NKONJANE ROAD LEFT INTO MALANDE AND RETURN TO THE RANK.	
3 A. FROM APPROVED TAXI RANK IN KWA-MASHU TO APPROVED TAXI RANK IN PINETOWN VIA BESTER, CROSSROADS DIRECT AND RET MALANDELA ROAD, LEFT INTO BHEJANE ROAD, ALONG BHEJANE ROAD, LEFT INTO SIBISI ROAD, RIGHT INTO NYALA ROAD, RIGHT INTO ROAD, RIGHT INTO NTUZUMA ACCESS, RIGHT INTO M25 ON- RAMP AND PROCEED TO BESTER'S TAXI RANK.	
ALONG MALANDELA ROAD, LEFT INTO BHEJANE ROAD, RIGHT INTO ZULU ROAD, LEFT INTO NTOMBELA ROAD, LEFT INTO MALANDELA R PROCEED TO CROSSROADS TAXI RANK.	AD AND
FROM THE RANK AT KWA-MASHU STATION ALONG ANY OF THE ROUTES ABOVE INTO AND ALONG MALANDELA ROAD, INTO INANDA ROA INTO THE N2, RIGHT INTO M19, ALONG THE M19, INTO ST.JOHN AVENUE, RIGHT INTO OLD MAIN ROAD (M31), LEFT INTO CROMPTON ROA INTO HILL STREET AND PROCEED TO THE TAXI RANK.	
12.8 2206UW2206U200048172 - KWA-MASHU TO VERULAM	
KWA-MASHU STATION, INTO MALANDELA ROAD, INTO HUNSLET ROAD, RIGHT INTO ABERDARE DRIVE, LEFT INTO PHOENIX HIGHWAY, LI R102, ALONG R102, RIGHT INTO WICKS STREET, LEFT INTO IRELAND STREET, RIGHT INTO MOSS STREET RIGHT INTO WICKS STREET, LI R102, ALONG R102, RIGHT INTO NORTHERN DRIVE, RIGHT INTO PHOENIX HIGHWAY, RIGHT INTO INDUSTRIAL PARK ROAD, INTO NUZUN ROAD, LEFT INTO BHUNGEZI ROAD, LEFT INTO NYALA, RIGHT INTO BHEJANE ROAD AND PROCEED TO THE RANK ON MALANDELA ROAD MASHU STATION.	FT INTO A ACCESS
12.9 2206UW2206UJ00048174 - KWA-MASHU TO KWA-MASHU B D	
FROM KWA-MASHU B RANK TO KWA-MASHU TAXI RANK (UMSUNDUZI ROAD) INTO AMANZIMTOTI ROAD, UBUBANE ROAD, LEFT INTO ISH ROAD, LEFT INTO SIKHINDI ROAD, LEFT INTO GIYA ROAD, RIGHT INTO PHEPHELO ROAD, RIGHT INTO MQHINO ROAD, RIGHT INTO THABATHA ROAD, RIGHT INTO SIKHINDI ROAD AND BACK TO ISIHLABELELO I UMBANDO ROAD, INTO SIGWEGWE ROAD, INTO UMSUNDUZI ROAD TO KWA-MASHU TAXI RANK (UMSUNDUZI RANK) AND BACK WITH THE ROUTE TO C,B & D.	

	transport Department: Transport Province of KwaZulu-Natal	GAZETTE LGKZNG41-2020-JAN REGION: ALL
12.10	2206UW2206UW00048175 - CROSSROADS TO KWA-MASHU	
	FROM CROSSROADS TAXI RANK TO C & D VIA MALANDELA ROAD, INTO UBUI RIGHT INTO AMANZIMTOTI ROAD, RIGHT INTO ISIPINGO ROAD AND RETURN	
	FROM CROSSROADS TAXI RANK TO KWA-MASHU STATION VIA MALANDELA I LUTHULI ROAD, RIGHT INTO NDLONDLO ROAD, RIGHT INTO HLOBANI ROAD, ROAD) AND RETURN ALONG THE SAME ROUTE.	
12.11	2206UW2206UW00049427 - CONDITIONS: 1. PASSENGERS MAY BE PICKED UP AND /OR SET DOWN ONLY AT DESIGNA' 2. ENTRY OR RANKING ON PRIVATE PROPERTY IS NOT PERMITED WITHOUT BE SUPPLIED TO THE BOARD. 3. WITHOUT HAVING ENTERED INTO AN AGREEMENT WITH OTHER OPERATC ACT 22 05 2000, THE PICKING UP OR SETTING DOWN OF PASSENGERS ON S BE SUPPLIED TO THE BOARD. 4. A RANKS, WHETHER ON-STREET OR OFF-STREET, ONLY THE TAXIS THAT RANK. EXCESS VEHICLES MUST HOLD ELSEWHERE. 5. RANK PERMITS OR LETTERS OF AUTHORITY MUST BE PRODUCED IN RESI AND CITIES AND IN PARTICULAR INTER-PROVINCIAL DESTINATIONS. 6. THE ALLOCATION OF ANY ROUTE OR PORTION OF A ROUTE IS SUBJECT T GOOD FAITH AND THAT SUCH ROUTE WILL BE INVALID SHOULD IT TRANSPIF CONFLICT DUE TO IT HAVING BEEN APPROVED BASED ON INCORRECT OR FRRORS. IN SUCH INSTANCE THE OPERATING LICENCE MUST BE RETURNEI 7. THE VEHICLE MUST BE COVERED BY MOTOR VEHICLE INSURANCE AS WE	THE WRITTEN PERMISSION OF THE LANDLORD, A COPY OF WHICH MUST ORS ON A COMMON ROUTE AS CONTEMPLATED BY SECTION 88(2)(B)OF UCH ROUTE IS NOT PERMITTED. A COPY OF SUCH AGREEMENT MUST CAN BE ACCOMODATED IN THE DEMARCATED AREA MAY OCCUPY THE PECT OF ALL RANKS IN MUNICIPAL AREA, IN PARTICULAR MAJOR TOWNS O THE CONDITION THAT IT HAS BEEN APPROVED AND ALLOCATED IN RE THAT THE ROUTE OR PORTION THEREOF WILL, OR HAS CAUSED ALSE INFORMATION SUPPLIED TO THE BOARD OR AS A RESULT OF AN O TO THE BOARD FOR CORRECTION.

×.	24	transport			
2		transport		GAZETTE	
SA		Department:		LGKZNG41-2020-JAN	
4		Transport Province of KwaZulu-Natal		REGION: ALL	
-,	••	nber: APP0121059	2)	Gazette Number: LGKZNG41-2020-JAN	
- /	Applicant: EB KV ID NO. 78031153 Association: LIN		4)	Applicant Address: K 1786 DADA ROAD KWAMASHU DURBAN KWA-ZULU NATAL 4360	
	Existing Licence ID NO. NOT APP	Holder: NOT APPLICABLE LICABLE	6)	Existing Licence Holder Address: NOT APPLICABLE	
7)	Type of applicat	ion: NEW OPERATING LICENCE	8)	Operating Licence Number: LKNKZN0153714	
	Vehicle Type: M		10)	1 X 9-16 (SEATED) + 0 (STANDING)	
,	Region: GREATE				
12.1	2206MK21004R00	0049178 - LINDELANI TO DURBAN.			
	STREET, LEFT IN STREET NO.1065	ITO STREET NO. 106604), RIGHT INTO STREET NO. 106487 583, RIGHT INTO INGCEBO DRIVE, LEFT INTO NEWLANDS INTO NEWLANDS EXPRESS WAY, LEFT INTO CASTLEHILL	, ALONG S EXPRESS	EW ROAD, LEFT INTO VXAMU AVENUE, OR, (RIGHT INTO DUKUZA TREET NO.106487, TURN RIGHT INTO STREET NO.106585, INTO WAY, RIGHT INTO KHANGELA STREET, ALONG KHANGELA FT INTO HILLDALE DRIVE, RIGHT INTO BRIARDALE DRIVE, RIGHT	
	INTO AN UNNAM RETURN ALONG TURN RIGHT INT	ED ROAD TO THE QUARRY, ALONG THIS ROAD PASSING THE SAME ROUTE TO NEWLANDS EXPRESS WAY, TURN	THE ROAD	IEW ROAD, LEFT INTO NEWLANDS EXPRESS WAY, TURN RIGHT) TO EMOLWENI CEMETRY, CONTINUE UNTIL THE QUARRY AND TO NEWLANDS EXPRESS WAY, TURN RIGHT INTO DUKUZA ROAD, NG KHANGELA STREET, RIGHT INTO NEWLANDS EXPRESS WAY, E DRIVE, RIGHT INTO INANDA ROAD (M21).	
	VXAMU AVENUE INTO INGCEBO E	, RIGHT INTO STREET NO.106487. ALONG STREET NO.106 DRIVE, LEFT INTO NEWLANDS EXPRESS WAY, RIGHT INTO	6487, TURN O KHANGE	DS EXPRESS WAY (DIRT ROAD), ALONG DUKUZA STREET, INTO I RIGHT INTO STREET NO.106585, INTO STREET NO.106583, RIGHT LA STREET, ALONG KHANGELA STREET, RIGHT INTO NEWLANDS INTO BRIARDALE DRIVE, RIGHT INTO INANDA ROAD (M21).	
	N.B. ALL THE RO	DUTES BELOW ORIGINATE FROM THE ABOVE STARTING	POINTS.		
	ALTERNATE ROUTE: 1.4 FORWARD ROUTE INANDA ROAD (M21), INTO INANDA HIGHWAY, BACK INTO INANDA ROAD (M21), INTO SEA COW LAK RIGHT INTO NORTH COAST ROAD, INTO UMGENI ROAD (R102), INTO SOLDIERS WAY, RIGHT INTO PINE STREET INTO FIELD STREET AND PRO TO SOLDIERS WAY TAXI RANK, OR FIELD STREET, LEFT INTO LEOPOLD STREET, RIGHT INTO WARWICK AVENUE, LEFT INTO ETNA LANE PROCEEDING TO WARWICK AVENUE/CANONGATE ROAD TAXI RANK.				
				M21), RIGHT INTO AN ON-RAMP TO THE N2, LEFT INTO NEW _D ROAD, RIGHT INTO RANDLES ROAD, LEFT INTO AN ON-RAMP.	
12.2	2206MK2206M10	0049179 - LINDELANI TO POINT			
	INTO UMGENI RO STREET, LEFT IN SOLDIERS WAY	DAD, LEFT INTO ARGYLE ROAD, RIGHT INTO BRICKHILL R ITO ORDINANCE ROAD, LEFT INTO SOLDIERS WAY, RIGH	ROAD, ÎNTC IT INTO QU	I), INTO SEA COW LAKE ROAD, RIGHT ITNO NORTH COAST ROAD, O POINT ROAD, RIGHT INTO BAY TERRACE, RIGHT INTO STANGER IEEN STREET, RIGHT INTO FIELD STREET, AND PROCEED TO XK AVENUE, LEFT INTO ETNA LANE AND PROCEED TO WARWICK	
12.3	2206MK2206RK0	0049180 - LINDELANI TO PINETOWN.			
	ROAD (M19), ALC ESCOM ROAD, R TO THE END POI	DNG M ¹ 9,, TURN RIGHT INTO BLAIR ATHOLL ROAD (M32), IGHT INTO ST. JOHN'S AVENUE, RIGHT INTO OLD MAIN R INT DIRECT AND RETURN.	INTO SĤEI ROAD, LEFT	21), RIGHT INTO THE ON-RAMP TO THE N2, RIGHT INTO UMGENI PSTONE ROAD (M32), OR LEFT INTO CHELSEA AVENUE. LEFT INTO I INTO CROMPTON ROAD, RIGHT INTO HILL STREET AND PROCEED	
	INTO MALCOLM		RIGHT INT	5HT INTO ALEXANDER ROAD, LEFT INTO ALBERT STREET, RIGHT I'O HILLCLIMB ROAD, LEFT INTO TRAFFORD ROAD, RIGHT INTO N.	

CONTINUES ON PAGE 386 - PART 4



KwaZulu-Natal Province KwaZulu-Natal Provinsie

ISIFUNDAZWE SAKWAZULU-NATALI

Provincial Gazette • Provinsiale Koerant • Igazethi Yesifundazwe


(Registered at the post office as a newspaper) • (As 'n nuusblad by die poskantoor geregistreer) (Irejistiwee njengephephandaba eposihhovisi)

PIETERMARITZBURG

Vol. 14

20 FEBRUARY 2020 20 FEBRUARIE 2020 20 KUNHLOLANJA 2020 No. 2166

Part 4 of 4



×.	A.			
3	~~~~ (n	transport		GAZETTE
Sh		Department:		LGKZNG41-2020-JAN
4	Surger Barry	Transport Province of KwaZulu-Natal		REGION: ALL
12.4	2206MK21004R0	0049182 - LINDELANI TO DURBAN		1
12.4	FORWARD ROU FROM AN INFOR INTO STREET N NO.106583, RIGI	TE A RMAL RANK (KWANDLANZI) ON NEW RC 0.106604), RÌGHT INTO STREET NO.106 4T INTO INGCEBO DRIVE, LEFT INTO NE	AD, ALONG NEW ROAD, LEFT INTO VXAMU AVE 487, ALONG STREET NO. 106487, TURN RIGHT IN EWLANDS EXPRESS WAY, RIGHT INTO KHANGEI ILL DRIVE, LEFT INTO HILLDALE DRIVE, RIGHT IN	TO STREET NO.106585, INTO STREET A STREET, ALONG KHANGELA STREET, RIGHT
	INTO AN UNNAM RETURN ALONG TURN RIGHT IN	IED ROAD TO THE QUARRY, ALONG TH THE SAME ROUTE TO NEWLANDS EXF TO NEWLANDS EXPRESS WAY, LEFT IN	ANI ON NEW ROAD, ALONG NEW ROAD, LEFT INT IS ROAD PASSING THE ROAD TO EMOLWENI CE RESS WAY, TURN RIGHT INTO NEWLANDS EXP TO KHANGELA STREET, ALONG KHANGELA STR RIVE, RIGHT INTO BRIADALE DRIVE, RIGHT INTO	METERY, CONTINUE UNTIL THE QUARRY AND RESS WAY, TURN RIGHT INTO DUKUZA ROAD, EET, RIGHT INTO NEWLANDS EXPRESS WAY,
	STREET, INTO V 106583, RIGHT I INTO NEWLAND ROAD (21).	'XAMU AVENUE, RIGHT INTO STREET N NTO INGCEBO DRIVE, LEFT INTO NEWL	DUKUZA STREET LINDELANI NEAR NEWLANDS E O 106487, ALONG STREET NO 106487, TURN RIG ANDS EXPRESS WAY, RIGHT INTO KHANGELA S LL DRIVE, LEFT INTO HILLDALE DRIVE, RIGHT IN 30VE STARTING POINTS.	HT INTO STREET NO 106585, INTO STREET NO TREET, ALONG KHANGELA STREET, RIGHT
	ALTERNATE RO	UTE:		
	UMGENI ROAD	M21), INTO INANDA HIGHWAY, BACK IN	TO INANDA ROAD (M21), INTO SEA COWALAKE R , OR FIELD STREET, LEFT INTO LEOPOLD STREE NIGATE ROAD TAXI RANK.	
	(M19), ALONG M EASTBOUND, AI	M21), INTO INANDA HIGHWAY, BACK IN 19, RIGHT INTO ALPINE ROAD (M10), IN LONG THE N3, INTO COMMERCIAL RAO	TO INANDA ROAD (M21), RIGHT INTO AN ON RAM TO BRICKFIELD ROAD, RIGHT INTO RANDLES RC , LEFT INTO FIELD STREET, AND PROCEED TO S ARWICK AVENUE, LEFT INTO ETNA AND PROCEE	OAD, LEFT INTO AN ON RAMP TO THE N3, SOLDIERS WAY TAXI RANK, OR ALONG FIELD
	OFF-RAMP, ALC INTO LEOPOLD RANK.	21), INTO INANDA HIGHWAY, BACK INTO NG THE N3, INTO COMMERCIAL ROAD, STREET, RIGHT INTO WARWICK AVENL	D INANDA ROAD (M21), RIGHT INTO THE ON RAMI LEFT INTO FIELD STREET AND PROCEED TO SO JE, LEFT INTO ETNA LANE AND PROCEED TO WA E FROM THE ABOVE ROUTES. A, B OR C.	LDIERS WAY, OR ALONG FIELD STREET, LEFT
	UMGENI ROAD,	M21), INTO INANDA HIGHWAY, BACK IN INTO SOLDIERS WAY, RIGHT INTO FIEL ET, RIGHT INTO WARWICK AVENUE, LE	TO INANDA ROAD (M21) INTO SEA COW LAKE RO D STREET AND PROCEED TO SOLDIERS WAY TA FT INTO ETNA LANE PROCEEDING TO WARWICK	XI RANK, OR ALONG FIELD STREET, LEFT INTO
	INANDA ROAD ((M19), ALONG M EASTBOUND, AI	M21) INTO INANDA HIGHWAY, BACK INT 19, RIGHT INTO ALPINE ROAD (M10), IN LONG THE N5, INTO COMMERCIAL ROA NTO LEOPOLD STREET, RIGHT INTO W K.	O INANDA ROAD (M21), RIGHT INTO AN ON-RAMI ITO BRICKFIELAD ROAD, RIGHT INTO RANDLES I D, LEFT INTO FIELD STREET AND PROCEED TO ARWICK AVENUE, LEFT INTO ETNA LANE PROCE	ROAD, LEFT INTO AN ON-RAMPT O THE N3, SOLDIERS WAY TAXI RANK, OR ALONG FIELD
	INANDA ROAD (N3 OFF-RAMP, A	M21) INTO INANDA HIGHWAY, BACK INT ALONG THE N3, INTO COMMERCIAL RO	O INANDA ROAD (M21), RIGHT INTO AN ON-RAMI AD, LEFT INTO FIELD STREET AND PROCEED TO VENUE, LEFT INTO ETNA LANE AND PROCEED T	SOLDIERS WAY, OR. ALONG FIELD STREET,
12.5	2206MK2206U80	0049183 - LINDELANI TO UMHLANGA RO		
	LEFT INTO MAL	ANDELA ROAD, ALONG MALANDELA RO	E, INTO NEWLANDE EXPRESS WAY, LEFT INTO M IAD, RIGHT INTO THE ON-RAMP TO KWAMASHU H RIVE (M12), INTO LIGHTHOUSE ROAD TO AN APP	HIGHWAY (M25), ALONG M25 INTO R102, LEFT
	ALTERNATIVE R	OUTE.		
	RIGHT ITNO M4 ² ROCKS DRIVE, ²	1, ALONG M41, LEFT INTO UMHLANGA F	I-RAMP TO THE NATIONAL ROUTE (N2), ALONG T NOCKS DRIVE OFF-RAMP, TURN LEFT INTO UMHL LEFT INTO TANAGER WAY AND PROCEED TO TI	ANGA ROCKS DRIVE, ALONG UMHLANGA
12.6	2206MK2206SA0	00049184 - LINDELANI TO PHOENIX TAXI	RANK	
	INDUSTRIAL PA		O IHOLBHE DRIVE, RIGHT INTO ITHENDELE DRIV AY, RIGHT INTO PARTHENON STREET, LEFT AND	
12.7		0049185 - LINDELANI TO DURBAN METF		
	FORWARD ROU INANDA ROAD (UMGENI ROAD,	TE 1A M21), INTO INANDA HIGHWAY, BACK IN INTO SOLDIERS WAY, RIGHT INTO FIEL	E FROM THE ABOVE ROUTES. A, B OR C. TO INANDA ROAD (M21) INTO SEA COW LAKE RO D STREET AND PROCEED TO SOLDIERS WAY TA FT INTO ETNA LANE PROCEEDING TO WARWICK	XI RANK, OR ALONG FIELD STREET, LEFT INTO
12.8	3. LINDELANI TO FROM LINDELAN ITHENDELE DRI	VE, LEFT INTO NTUZUMA ACCESS ROA	NG DUKUZA STREET, INTO VXAMU DRIVE, RIGH D, INTO INDUSTRIAL PARK ROAD, LEFT ONTO PH DIRECT AND RETURN ALONG THE SAME ROUTE	IOENIX HIGHWAY, RIGHT INTO PARTHENON



transport Department: Transport Province of KwaZulu-Natal



REGION: ALL

12.9 2206MK2206U800049193 - LINDELANI TO UMHLANGA ROCKS

FROM LINDELANI TAXI RANK, ALONG THE ROUTES DESCRIBED IN ABOVE, INTO NEWLANDS EXPRESS WAY, LEFT INTO MPANGELE ROAD, ALONG MPANGELE ROAD, LEFT INTO MALANDELA ROAD, ALONG MALANDELA ROAD, RIGHT INTO THE ON-RAMP TO KWAMASHU HIGHWAY (M25), ALONG M25 INTO R102, LEFT INTO RINALDO ROAD, LEFT INTO UMHLANGA ROCKS DRIVE, ALONG UMHLANGA ROCKS DRIVE (M12), INTO LIGHTHOUSE ROAD, LEFT INTO TANAGER WAY AND PROCEED TO AN APPROVED TAXI RANK ON TANAGER WAY DIRECT AND RETURN ALONG THE SAME ROUTE IN REVERSE ALTERNATE

KVAMASHU HIGHWAY (M25), LEFT INTO THE ON-RAMP TO THE NATIONAL ROUTE (N2), ALONG THE N2, LEFT INTO THE OFF-RAMP TO M41, RIGHT INTO M41, ALONG M41, LEFT INTO UMHLANGA ROCKS DRIVE OFF-RAMP, TURN LEFT INTO UMHLANGA ROCKS DRIVE, ALONG UMHLANGA ROCKS DRIVE, TURN RIGHT INTO LIGHTHOUSE ROAD, LEFT INTO TANAGER WAY AND PROCEED TO THE APPROVED TAXI RANK ON TANAGER WAY DIRECT AND RETURN ALONG THE SAME ROUTE IN REVERSE.

		transport Department: Transport Province of KwaZulu-Natal		GAZETTE LGKZNG41-2020-JAN REGION: ALL
1)	Application Nun	nber: APP0121064	2)	Gazette Number: LGKZNG41-2020-JAN
3)	Applicant: TE M ID NO. 80080553 Association: NC	330083	4)	Applicant Address: P O BOX 1719 NEWCASTLE KWAZULU-NATAL 2940
5)	Existing Licence ID NO. NOT APP	e Holder: NOT APPLICABLE PLICABLE	6)	Existing Licence Holder Address: NOT APPLICABLE
7)	Type of applicat	ion: NEW OPERATING LICENCE	8)	Operating Licence Number: NOTAVAILABLE
9)	Vehicle Type: M	ETERED TAXI	10)	1 X 0-8 (SEATED) + 0 (STANDING)
11)	Region: UTHUK	ELA		
12.1	KZPRERC2815160 - DEPART FROM E3905 OSIZWENI TO ARRANGED PICK UP POINTS WITHIN A 50 KILOMETRE RADIUS AND RETURN.			

		transport Department: Transport Province of KwaZulu-Natal		GAZETTE LGKZNG41-2020-JAN REGION: ALL
1)		nber: APP0121065	2)	Gazette Number: LGKZNG41-2020-JAN
3)	Applicant: BA NI ID NO. 60012754 Association: CC		4)	Applicant Address: 4 MOONSTONE ROAD COPSVILLE PIETERMARITZBURG
5)	Existing Licence ID NO. NOT APP	e Holder: NOT APPLICABLE LICABLE	6)	3201 Existing Licence Holder Address: NOT APPLICABLE
7)	Type of applicat	ion: NEW OPERATING LICENCE	8)	Operating Licence Number: LGKZN0403000086
9)	Vehicle Type: M	INIBUS TAXI	10)	1 X 9-16 (SEATED) + 0 (STANDING)
11)	Region: UMGUN	IGUNDLOVU		
12.1	2202KO2202KO0135972 - EZAKETHENI INBOUND FROM: EZINKETHENI TERMINUS (KPR0196) TO FREEDOM SQUARE TERMINAL NO2 - OFF CHURCH (KPC001). FROM UNNAMED ROAD, MR6,BHAMBATHA (GREYTOWN),CHURCH OUTBOUND FROM: FREEDOM SQUARE TERMINAL NO2 -OFF CHURCH (KPC0001) TO EZINKETHENI TERMINAL (KPR0196). FROM OLD MARKET,LANGALIBALELE (LONGMARKET),MURPHY,CHURCH,BHAMBATHA (GREYTOWN),MR6,UNNAMED ROAD. ALTERNATIVE ROUTINGS INBOUND: A. UNNAMED ROAD, HANNIVILLE,COPESVILLE,LAZARUS,TRIUMPH,ALABASTER,AMETHYST,SATINSPAR,AMETHYST,COPESVILLE,BHAMBATHA, (GREYTOWN),CHURCH B. UNNAMED ROAD,P25,BAYNES DRIFT (CHIEF MHLABUNZIMA, MANNING,LOOP,RETIEF,CHURCH C. UNNAMED ROAD,P25,BAYNES DRIFT (CHIEF MHLABUNZIMA),MANNING,LOOP,RETIEF,CHURCH D. UNNAMED ROAD,P25,BAYNES DRIFT (CHIEF MHLABUNZIMA),MANNING,LOOP,BOSHOFF,CHURCH OUTBOUND: A. OLD MARKET, LANGALIBALELE(LONGMARKET), MUPHY, CHURCH, BHAMBATHA(GREYTOWN, COPESVILLE, AMETHYST, SATINSPAR, AMETHYST, ALABASTER, TRIUMPH,LAZARUS, COPESVILLE HANNVILLE P25 UNNAMMED ROAD B. OLD MARKET, LANGALIBALELE(LONGMARKET), MUPHY, CHURCH, BHAMBATHA(GREYTOWN, COPESVILLE, AMETHYST, SATINSPAR, AMETHYST, ALABASTER, TRIUMPH,LAZARUS, COPESVILLE HANNVING,BAYNES DRIFT(CHIEF MHLABUNZIMA),P25,UNNAMED ROAD D. OLD MARKET, LANGALIBALELE(LONGMARKET), MUPHY, CHURCH, BAST MANNING,BAYNES DRIFT(CHIEF MHLABUNZIMA),P25,UNNAMED ROAD D. OLD MARKET, LANGALIBALELE(LONGMARKET),MUPHY, CHURCH, BOSHOFF MANNING,BAYNES DRIFT(CHIEF MHLABUNZIMA),P25,UNNAMED ROAD D. OLD MARKET,LANGALIBALELE(LONGMARKET),MURPHY,CHURCH,BOSHOFF MANNING,BAYNES DRIFT(CHIEF MHLABUNZIMA),P25,UNNAMED ROAD C. OLD MARKET LANGALIBALELE(LONGMARKET),MURPHY,CHURCH,BOSHOFF MANNING,BAYNES DRIFT(CHIEF MHLABUNZIMA),P25,UNNAMED ROAD D. OLD MARKET LANGALIBALELE(LONGMARKET),MURPHY,CHURCH,BOSHOFF MANNING,BAYNES DRIFT(CHIEFMHLABUNZIMA),P25,UNNAMED ROAD D. OLD MARKET LANGALIBALELE(LONGMARKET),MURPHY,CHURCH,BOSHOFF MANNING,BAYNES DRIFT(CHIEFMHLABUNZIMA),P25,UNNAMED ROAD D. OLD MARKET LANGALIBALELE(LONGMARKET),MURPHY,CHURCH,BOSHOFF MANNING,BAYNES DRIFT(CHIEFMHLABUNZIMA),P25,UNNAMED			D EZINKETHENI TERMINAL (KPR0196). HA (GREYTOWN),MR6,UNNAMED ROAD. ETHYST,SATINSPAR,AMETHYST,COPESVILLE,BHAMBATHA, URCH ETIEF,CHURCH SHOFF,CHURCH GREYTOWN, COPESVILLE, AMETHYST, SATINSPAR, AED ROAD 3,BAYNES DRIFT(CHIEF MHLABUNZIMA)P25,UNNAMED ROAD FT (CHIEF MHLABUNZIMA)P25,UNNAMED ROAD FT (CHIEF MHLABUNZIMA),P25,UNNAMED ROAD. P25 BETWEEN MANNING AVENUE AND COPESVILLE DRIVE ONLY JTE THE LOADING OF PASSENGERS IS NOT PERMITTED
	2202KO22068T00053119 - COPSVILLE TO CITY SQUARE. FROM COPESVILLE, GREYTOWN, AQUARIUS, BRIXHAM, MANUEL, KHAN ROAD, OLD GREYTOWN, GREYTOWN ROAD, INTO CHURCH, TO CITY SQU RETURN AS ABOVE.			
12.3	22068T22068T00	053118 - HANVILLE TO CITY SQUARE (VIA ORIENT HEIGHT	S)	
	AMETHYST, COF TERMINAL NO.2 OUTBOUND FRC GREYTOWN, KH COPESVILLE, HA ALTERNATIVE R INBOUND FROM COPESVILLE, GF	– OFF CHURCH (KPC0001). DM: FREEDOM SQUARE TERMINAL NO. 2 – OFF CHURCH (K AN, MANUEL, BRIXHAM, AQUARIUS, GREYTOWN, COPESVI NIVILLE TO HANIVILLE TERMINUS (KPR0150). OUTE : HANIVILLE TERMINUS (KPR0150) VIA HANIVILLE, COPESV REYTOWN, AQUARIUS, BRIXHAM, PLYMOUTH, ALLANDALE	IAN, OLD (PC0001) ILLE, AMI (ILLE, LA)	GREYTOWN, GREYTOWN, CHURCH TO FREEDOM SQUARE VIA OLD MARKET, MURPHY, CHURCH, GREYTOWN, OLD ETHYST, SATINSPAR, AMETHYST, ALABASTER, TRIUMPH, LAZARUS,
NO. 2 – OFF CHURCH (KPC0001). OUTBOUND FROM: FREEDOM SQUARE TERMINAL NO.2 – OFF CHURCH (KPC0001) VIA OLD MARKET, LONGMARKET, MURPHY, CHURCH, GF OLD, GREYTOWN, ALLANDALE, PLYMOUTH, BRIXHAM, AQUARIUS, GREYTOWN, COPESVILLE, AMETHYST, SATINSPAR, AMETHYST, ALABAS TRIUMPH, LAZARUS, COPESVILLE, HANIVILLE TO HANIVILLE TERMINUS (KP0150).				

2	transport Department: Transport Province of KwaZulu-Natal		GAZETTE LGKZNG41-2020-JAN REGION: ALL
1)	Application Number: APP0121067	2)	Gazette Number: LGKZNG41-2020-JAN
3)	Applicant: AP BHENGU ID NO. 6302275590085 Association: NOT AVAILABLE	4)	Applicant Address: P O BOX 52124 KWA-ZULU NATAL 2952
5)	Existing Licence Holder: NOT APPLICABLE ID NO. NOT APPLICABLE	6)	Existing Licence Holder Address: NOT APPLICABLE
7)	Type of application: NEW OPERATING LICENCE	8)	Operating Licence Number: NOTAVAILABLE
9)	Vehicle Type: METERED TAXI	10)	1 X 0-8 (SEATED) + 0 (STANDING)
11)	Region: UTHUKELA		
12.1	KZPRERC2815258 - DEPART FROM A2537 OSIZWENI TO AF	RANGED PICK UP POINTS	S WITHIN A 50 KILOMETRE RADIUS AND RETURN.

	transport Department: Transport Province of KwaZulu-Natal		GAZETTE LGKZNG41-2020-JAN REGION: ALL
I)	Application Number: APP0121069	2)	Gazette Number: LGKZNG41-2020-JAN
3)	Applicant: J MOTLOUNG ID NO. 6904255435080 Association: NOT AVAILABLE	4)	Applicant Address: P.O. BOX 1068 OSIZWENI KWAZULU-NATAL
			2952
)	Existing Licence Holder: NOT APPLICABLE ID NO. NOT APPLICABLE	6)	Existing Licence Holder Address: NOT APPLICABLE
)	Type of application: NEW OPERATING LICENCE	8)	Operating Licence Number: NOTAVAILABLE
)	Vehicle Type: METERED TAXI	10)	1 X 0-8 (SEATED) + 0 (STANDING)
1)	Region: UTHUKELA		
2.1	KZPRERC2815209 - DEPART FROM A6492 OSIZWENI TO ARRANGED PICK UP POINTS WITHIN A 50 KILOMETRE RADIUS AND RETURN.		

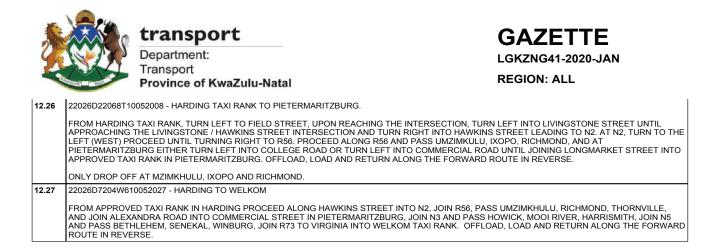
*		transport		CAZETTE	
2		Department:		GAZETTE LGKZNG41-2020-JAN	
2		Transport		REGION: ALL	
	CONCERNE STORE	Province of KwaZulu-Natal		REGION: ALL	
1)		nber: APP0121073	2)	Gazette Number: LGKZNG41-2020-JAN	
3)	Applicant: TJ KH ID NO. 56102303 Association: SIZ		4)	Applicant Address: 621 SECTION 1 MADADENI	
5)	Existing Licence ID NO. 54082354	e Holder: M S KHOZA 11089	6)	2951 Existing Licence Holder Address: PO BOX 1677 NEWCASTLE KWA ZULU NATAL GAUTENG	
7)	Type of applicat	ion: DECEASED TRANSFER AND NEW OPERATING	8)	2940 Operating Licence Number: LKNKZN0125970	
9)	Vehicle Type: M		10)	1 X 15 (SEATED) + 0 (STANDING)	
11) 12.1	Region: AMAJUI	3A 0047491 - OSIZWENI TO NEWCASTLE - MADADENI			
12.1		I TO MADADENI FROM OSIZWENI TOWNSHIP ALL SECTIONS	USING	AUTHORISED PUBLIC ROAD TRANSPORT TO JOIN P483 AT	
	EMPOMPINI TEK	U,KHUZANI THEN TURN RIGHT AT TEKU TO JOIN BR1.			
12.2	ALL SECTION AT MADADENI PASS			POMPINI TEKU,KHUZANI THEN TURN RIGHT TO JOIN BR2 INTO SPORT ROUTE VIA MADADENI SHOPPING CENTER,AMAJUBA	
	FROM OSIZWEN STREET TURN L RETURN: SAME RESTRICTION: N B. FROM OSIZW INTO KIRKLAND RETURN: SAME RESTRICTION: N C. FROM OSIZW RIGHT INTO HAF VOORTREKKER RETURN: SAME RESTRICTION TI D.FROM OSIZWE RIGHT INTO HAF RESTRICTION: N E. FROM MNDOZ STREET, RIGHT RETURN: SAME RESTRICTION: N	EFT INTO KIRKLANDS STREET, TURN INTO VOORTREKKER AS FORWARD ROUTE ENI SECTION C, D & F PASS MAKHANYA EMAFOUR, JAKKAL STREET, TURN RIGHT INTO VOORTREKKER STREET INTO N AS FORWARD ROUTE IO RESTRICTION TO AND FROM. ENI SECTION C, D & F EMATHANGINI, EMAROMENI, ESITOLO DWICK STREET, LEFT INTO HARDING STREET, RIGHT INTO STREET INTO NEWCASTLE TAXI RANK. AS FORWARD ROUTE O AND FROM ENI SECTION C,D &F PASS KHUZANI, MANZANA , AND JOIN F DWICK STREET, LEFT INTO MURCHISON STREET, TURN RIG AS FORWARD ROUTE IO RESTRICTION TO AND FROM 20 VIA DICKS, JOIN P483, TURN RIGHT INTO ASIPHEPHE RO INTO HARDWICK STREET, LEFT INTO MURCHISON STREET, AS FORWARD ROUTE 10 RESTRICTION TO AND FROM 20 VIA DICKS, JOIN P483, TURN RIGHT INTO ASIPHEPHE RO INTO HARDWICK STREET, LEFT INTO MURCHISON STREET, AS FORWARD ROUTE 10 RESTRICTION TO AND FROM	STREET SPAN A IEWCAS D, ESIME ALLEN 483,TUI HT INTO AD, INT	ND JOIN P483 TURN N11, TURN RIGHT INTO ALLEN STREET LEFT STLE TAXI RANK. 30MVINI, XOLANI TOWARDS EMPOMPINI AND JOIN P483, TURN STREET, LEFT INTO SUTHERLAND, TURN RIGHT INTO RN RIGHT INTO ASIPHEPE ROAD,ALBERT WESSELS ROAD,TURN	
12.4	2202BQ2202BQ00047494 - NEWCASTLE TO ERMELO FROM NEWCASTLE TERMINUS TAXI RANK, INTO VOORTREKAAR, TURN LEFT INTO KIRKLAND STREET, TURN LEFT INTO ALLEN STREET, INTO P354T,INTO N11-4, PASS CHARLESTOWN, PASS VOLKRUST, PASS AMERSFORT ENTR WITH N11 ROAD TO ERMELO WITH KERK STREET AND TURN RIGHT INTO ERMELO TAXI RANK				
12.5	2202BQ2202BQ00047495 - NEWCASTLE TO EMPANGENI FROM NEWCASTLE TAXI RANK, INTO VOORTREKKER STREET, TURN LEFT TO KIRKLAND STREET, TURN RIGHT TO ALLEN STREET VIA ARBOR PARK SURBURBS, TURN LEFT INTO N11 ROAD, TURN RIGHT TO P486 VIA BLAUCHBOSCH TO UTRECHT, TURN RIGHT TO UTRECHT ROAD, INTERSECTION ENTER P41(R34), TURN LEFT AT BLOOD RIVER ON P41(R33) AND R34 VIA STILWATER BP GARAGE TO VRYHEID, TURN RIGHT AT CROSS ROADS TO PP523(R34) VAI-VRYHEID, PASS MELMOTH, TURN LEFT TO ENKWALINI NDUNDULU AREA,INTO P47(R34) INTO EMPANGENI MAIN ROAD,TURN RIGHT AT BOXER SHOPPING CENTRE 'A' TAXI RANK EMPANGENI.				
12.6	2202BQ2202BQ00047496 - NEWCASTLE TO PONGOLA FROM NEWCASTLE TAXI RANK, PROCEED STRAIGHT ACROSS TERMINUS STREET, INTO VOORTEKKER STREET, TURN LEFT TO KIRKLAND STREET, TURN RIGHT TO ALLEN STREET, VIA ARBOR PARK SURBURB, TURN LEFT TO N11 TURN RIGHT TO P486, VIA OSIZWENI TO UTRECHT, TURN RIGHT TO UTRECHT ROAD INTERSECTION ENTER P41(R34), TURN LEFT AT BLOOD RIVER INTERSECTION INTO P34-3(R33), VIA STILLWATER BP GARAGE,TURN RIGHT AT CROSS ROAD BEFORE VRYHEID INTO P523(R33) VIA BHEKUZULU TOWNSHIP INTO P46(R69), VIA LOUWSBURG, TURN LEFT AT ROASD INTERSECTION INTO P52-3 (R66), VIA MAGUDU, TURN LEFT TO N2 INTO PONGOLA TAXI RANK.				
12.7	FROM NEWCAS UNTIL PIENAAR PASS GREYLING RIGHT TO DEVIL RETURN JOUNE DEPART FROM	STREET, TURN LEFT TO ALLEN STREET, TURN LEFT TO N1 ⁷ ISTRAD, BALFOUR, TURN RIGHT INTO N3, TURN INTO M2, O LIERS, TURN LEFT INTO WANDERERS, INTO PARK CITY RAI Y	I TO R2: FF TO F NK. N STRE	STREET, TURN LEFT TO ALLEN STREET, TURN LEFT TO N11 TO R23 3 UNTIL PIENAAR STREET IN VOLKRUST TURN LEFT INTO R23, IARROW, INTO ANDERSON, TURN RIGHT TO RISSIK STREET, TURN ET, TURN RIGHT INTO COMMISSIONER STREET, TURN LEFT INTO 'E.	
12.8	2202BQ2202BQ00047498 - NEWCASTLE TO VRYHEID SIZWE TAXI RANK IN NEWCASTLE TO JOIN VOORTRKKER STREET TURN LEFT INTO MARRCHISON STREET, RIGHT INTO ALLEN STREET CONTINUE WITH N11,TURN RIGHT P483 ROAD,TURN RIGHT TO R34 ROAD,TURN LEFT AT BLLOD RIVER TO R34 ROAD INTO VRYHEID JOIN KERK STREET UP TO VRYHEID STATION TAXI RANK AND RETURN OVER THE SAME ROUTE. RESTRICTION: PASSENGER TO BE PICKED AND DROPPED OF AT BLOOD RIVER ONLY.				
12.9	FROM NEWCAS			CHISON STREET RIGHT INTO ALLEN STREET, TURN LEFT INTO N11 TOWARDS STILL WATER, FROM STILL WATER TURN LEFT INTO	

1		transport	GAZETTE
2h		Transport	LGKZNG41-2020-JAN
		Province of KwaZulu-Natal	REGION: ALL
12.10	FROM NEWCAST N11,TURN RIGHT	0047500 - NEWCASTLE TO ULUNDI 'LE TAXI RANK JOIN VOORTREKKER STREET,TL TO JOIN P483,TURN RIGHT R34,TURN LEFT AT	RN LEFT INTO MARCHISON STREET,RIGHT INTO ALLEN STREET,TURN LEFT INTO BLOOD RIVER TO R34 TOWARDS STILL WATER CONTINUE TOWARDS VRYHEID AND OFF PROCEED UNTIL ULUNDI TAXI RANK AND RETURN ALONG THE SAME ROUTE.
12.11	(A) FROM OSIZW TURN OFF MNDC CITY EMDDALEN RETURN AS SAM RESTRICTION: N (B) FROM OSIZW EITHER WHITE C RETURN: SAME . RESTRICTION: N (C) FROM OSIZW TURN OFF MNDC RETURN: SAME . RESTRICTION: N (D)FROM OSIZW AREA,KWACELE RETURN:SAME . RESTRICTION: N	DZO SCHOOL KHUMALO STAND, ESITESHINI, RA I TO UTRECHT TAXI RANK. IE AS FORWARD ROUTE. O RESTRICTION TO AND FROM. ENI SECTION VIA MAKHANYA,EMA FOUR P483 F ITY OR EMADELENI UNTIL UTRECHT TAXI RANK AS FORWARD ROUTE. O RESTRICTION TO AND FROM. ENI C, D & VIA TOP RANK,EMATHANGINI,EMAF DZO BUS STOP TO MADELENI UNTIL UTRECHT T AS FORWARD ROUTE. O RESTRICTION TO AND FROM. ENI SECTION C, D & VIA KHUZANI,MANZANA & . STOP VIA WHITE CITY OR EMADELENI UNTIL UT S INWARD ROUTE. O RESTRICTION TO AND FROM. ENI SECTION C, D & VIA KHUZANI,MANZANA & . S INWARD ROUTE. O RESTRICTION TO AND FROM.	MPOMPINI JOIN P483 ROAD VIA KUBEKA STAND ESHLAHLENI JACKALASPAN, DICKS UTMANS DAIRY STOP, ZIMBUTHU AREA STOP, KWACELE STOP VIA EITHER WHITE COAD VIA ENYONINI STOP,EMASANGWENI STOP DICKS BUS STOP,ZIMBUTB AREA VIA OMENI ESITOLO ESIBOMVU XOLANI TOWARDS EMPOMPINI VIA P483 ROAD TO DICK AXI RANK. OIN MAIN ROAD TO P483 DICKS TURN OFF MNDOZO BUS STOP ZIMBUTHU
12.12	2202BQ2202BQ00047503 - NEWCASTLE TO PIET RETIEF FROM NEWCASTLE TAXI RANK, INTO TERMINUS STREET, TURN RIGHT TO VOORTRKKER STREET, TURN LEFT TO KIRKLAND STREET,TURN LEFT TO ALLEN STREET, TURN LEFT TO N11, PASS CHARLESTORM, INTO LANGSNEK STREET AT VOLKRUST, TURN RIGHT AT DE KOCK STREET INTO R543, PASS VUKUZAKHE TOWNSHIP INTO VAN REBECK STREET AT WAKKERSTROOM, TURN LEFT TO KRUGER STREET INTO R543, PASS DURKERS DORP (MAPOLA) INTO KERK STREET AT PIET RETIEF, TURN RIGHT TO ZUIDEND STREET, TURN LEFT INTO WESTEND STREET, INTO PIET RETIEF TAXI RANK.		LANGSNEK STREET AT VOLKRUST, TURN RIGHT AT DE KOCK STREET INTO R543, AKKERSTROOM, TURN LEFT TO KRUGER STREET INTO R543, PASS DURKERS DORP
12.13	FROM NEWCAST	0047504 - NEWCASTLE TO DURBAN "LE TAXI RANK VOORTREKKER STREET TURN T DIRIVER, PIETERMARITZBURG DROP PASSENGI	D KIRKLAND STREET, TURN TO ALLEN STREET TURN TO N11, BYPASS LADYSMITH, R AT PINETOWN.
12.14	FROM TAXI RAN		N STREET TO N11, BYPASS DANHAUSER TO DUNDEE TAXI RANK AND RETURN. NO P OR DROPPING OFF EN ROUTE ON RETURN JOURNEY.
12.15	FROM TAXI RAN		REET TO N11,TO LADYSMITH TAXI RANK AND RETURN WITH PASSENGER VIA SAME PICKING UP OR DROPING OFF EN ROUTE ON RETURN JOURNEY.
12.16	FROM NEWCAST N3 BYPASS MOC		RKLAND STREET, TURN ALLEN STREET TAKE N11 BYPASS LADYSMITH, ESTCOURT TO ETURN WITH PASSENGERS VIA SAME ROUTE.NO PICKING UP EN ROUTE ON DUTE ON RETURN JOURNEY.
12.17	FROM SIZWE TA VOLKRUS UNTIL SPRINGS INTO S EN ROUTE ON F	PIENAAR STREET, THEN LEFT INTO R23 AGAIN	EET, TURN LEFT INTO KIRKLAND STREET LEFT INTO ALLEN STREET INTO N11 R23 PASSING GREYLINGSTAD, TURN RIGHT INTO R51 PASSING BALFOUR NIGEL UP TO I AT MODEL TRANSFER CENTRE AND RETURN ON THE SAME ROUTE.NO PICKING UP RNEY.

2		transport Department: Transport Province of KwaZulu-Natal		GAZETTE LGKZNG41-2020-JAN REGION: ALL	
1)	Application Num	nber: APP0121075	2)	Gazette Number: LGKZNG41-2020-JAN	
3)	Applicant: SZ M. ID NO. 58031056 Association: HL		4)	Applicant Address: P.O BOX 9429 HLUHLUWE	
				3960	
5)	Existing Licence ID NO. NOT APP	Holder: NOT APPLICABLE	6)	Existing Licence Holder Address: NOT APPLICABLE	
7)	Type of applicat	ion: NEW OPERATING LICENCE	8)	Operating Licence Number: LGKZN0603000163	
9)	Vehicle Type: M	INIBUS	10)	1 X 13 (SEATED) + 0 (STANDING)	
11)	Region: UMKHA	NYAKUDE			
12.1	2207TM22074410051954 - HLUHLUWE TO MTUBATUBA FROM HLUHLUWE TOWN, TURN RIGHT INTO R22 ROAD, PASS MKONGE FARM, TURN LEFT ONTO N2 ROAD, PASS BUSHLANDS AREA, MFEKAYI, CHARTERS CREEK, SHIKISHELA AREA, TURN LEFT ONTO R618 ROAD TO MTUBATUBA TOWN TAXI RANK AND RETURN USING THE SAME ROUTE.				
12.2	2207TM2207XJ10051955 - HLUHLUWE TO EMPANGENI FROM HLUHLUWE TURN RIGHT ONTO R22 ROAD PASS MKONGE FARM, TURN LEFT ONTO N2 ROAD PROCEED TO MTUBA, KWAMSANE, MFOLOZI, MBONAMBI AREA, TURN RIGHT ONTO D249 NSELENI ROAD, PROCEED ONTO D342 ROAD, RICHARDSBAY, TURN RIGHT ONTO N2 ROAD, PASS NSEZI RIVER, TURN RIGHT ONTO R102 ROAD, PASS EMPANGENI RAIL AND BACK.				
12.3	2207TM2206LS10051956 - HLUHLUWE TO DURBAN FROM HLUHLUWE TOWN, USING THE SAME ROUTE AS ABOVE ON N2 ROAD, PASS EMPANGENI RAIL, DLANGEZWA, ON R102 ROAD PASS MTHUNZINI TURN LEFT ONTO R66 ROAD, GINGINDLOVU PROCEED TO DOKODWENI, TURN RIGHT ONTO N2 ROAD, TURN LEFT TO TUGELA PLAZA AND RIGHT ONTO 258 ROAD MADADENI, PROCEED TO N2 ROAD, TURN RIGHT ONTO R74 ROAD, TURN RIGHT ONTO D233 ROAD, PROCEED ONTO R102 ROAD, PASS ESHAKA VILLAGE, PROCEED ONTO M4 ROAD BALLITO, PROCEED ONTO N2 ROAD, PASS M43 ROAD TONGAAT.				
12.4	2207TM2207TM00051957 - HLUHLUWE TO MKUZE FROM HLUHLUWE TOWN, TURN ONTO R22 ROAD, TURN LEFT ONTO N2 ROAD, PASS NGWENI, MHLOSINGA, BAYALA, TURN RIGHT ONTO TO MKHUZE TAXI RANK AND BACK.				
12.5	2207TM1205GJ10051958 - HLUHLUWE TO JOHHANESBURG FROM HLUHLUWE TOWN, TURN RIGHT ONTO R22 ROAD, TURN RIGHT ONTO N2 ROAD, PASS MKUZE, PONGOLA, PIET RETIEF, PROCEED ONTO R29 ROAD, PASS EMELO, BETHAL, KINROSS, LEANDRA, TURN LEFT ONTO R29 ROAD, TURN RIGHT ONTO N17 ROAD, PASS SPRINGS, BRAKPAN TOLL PLAZA, PROCEED AND PASS GERMISTON, TURN LEFT ONTO N3 ROAD, TURN LEFT ONTO N17 ROAD PASS CLEVELAND, TURN LEFT ONTO RISSIK STREET, TURN RIGHT ONTO DEVILLIERS STREET, LEFT ONTO WANDERERS STREET, ENTERING PARK CITY RANK AND RETURN.				

2		transport		GAZETTE
2		Transport Province of KwaZulu-Natal		LGKZNG41-2020-JAN REGION: ALL
1)	Application Nun	nber: APP0121076	2)	Gazette Number: LGKZNG41-2020-JAN
3)	Applicant: ZL No ID NO. 70112855	GUBELANGA	4)	Applicant Address: P.O BOX 157 HARDING
5)	Existing Licence ID NO. NOT APP	e Holder: NOT APPLICABLE LICABLE	6)	4680 Existing Licence Holder Address: NOT APPLICABLE
7)	Type of applicat	ion: NEW OPERATING LICENCE	8)	Operating Licence Number: NOTAVAILABLE
9)	Vehicle Type: M	INIBUS	10)	1 X 15 (SEATED) + 0 (STANDING)
11)	Region: UGU-O	GWINI		
12.1	2100HE32019O1	0150038 - HARDING TO MATATIELE		
	LIVINGSTONE S AT N2 TURN TO AND USE THE S	TREET UNTIL YOU APPROACH LIVINGSTONE HAWK LEFT (WEST), PROCEED VIA KOKSTAD (OFF LOAD), AME ROUTE ON RETURN.	INS STREET INT	ET, UPON REACHING THE INTERSECTION TURN LEFT INTO ERSECTION, TURN RIGHT INTO HAWKINS STREET LEADING TO N2, FF – LOAD) PROCEED UNTIL YOU REACH MATATIELE TAXI RANK
12.2		0150056 - HARDING TO CARLETONVILLE (NW)		
	LIVINGSTONE S AT N2 JOIN R56,	TREET UNTIL YOU APPROACH LIVINGSTONE /HAW	KINS STREET INT TH, WARDEN VIL	UPON REACHING THE INTERSECTION TURN LEFT INTO ERSECTION, TURN RIGHT INTO HAWKINS STREET LEADING TO N2 LERS, VEREENINING (DROP & PASS), JOIN M2 TO CARTONVILLE E THE SAME ROUTE.
12.3	2100HE6100G71	0150059 - HARDING TO ORKNEY		
	LIVINGSTONE S N2, AT N2 JOIN F	TREET UNTIL YOU APPROACH LIVINGSTONE / HAW R56 PASS UMZIMKULU, IXOPO, RICHMOND, PIETERI JRN TOWARDS BETLEHEM, PASS BETLEHEM, LAND	KINS STREET IN MARITZBURG (DI	UPON REACHING THE INTERSECTION TURN LEFT INTO TERSECTION, TURN RIGHT INTO HAWKINS STREET LEADING TO ROP AND PASS), JOIN THE N3 PASS HOWICK, MOOI RIVER, D AND STRAIGHT TO THE TAXI RANK IN ORKNEY AND USE THE
12.4	2100HE6100IN10	150055 - HARDING TO RUSTENBURG		
	LIVINGSTONE S N2 JOIN R56, PA N1 NORTH GOIN	TREET UNTIL YOU APPROACH LIVINGSTONE / HAW SS UMZIMKULU, IXOPO, RICHMOND, PIETERMARITZ	KINS STREET IN ZBURG (DROP AI	UPON REACHING THE INTERSECTION TURN LEFT INTO TERSECTION, TURN RIGHT INTO HAWKINS STREET LEADING N2 AT ND PASS), JOIN N3 TO JOHANNESBURG PROCEED UNTIL YOU JOIN EED UNTIL JOINING R511 PROCEED TO N4 TO RUSTENBURG TAXI
12.5	22026D11008Z10	0052026 - HARDING TO JOHANNESBURG		
	AND JOIN ALEXA	ANDRA ROAD INTO COMMERCIAL STREET IN PIETE ELBERG, BOKSBURG, SPRUIT, ALBERTON AND JOIN	RMARITZBURG, . IING M2 TO RISS	TO N2, JOIN R56, PASS UMZIMKHULU, RICHMOND, THORNVILLE, JOIN N3 AND PASS HOWICK, MOOI RIVER, HARRISMITH, WARDEN, K STREET AND TURN RIGHT INTO DE VILLIERS IN JOHANNESBURG IRG. OFFLOAD, LOAD AND RETURN ALONG THE FORWARD ROUTE
12.6	22026D21004R10	0052004 - HARDING TAXI RANK TO DURBAN.		
	UNTIL APPROAC AND TURN TO T ROAD, TURN RIC (OFFLOAD & LO, YOU JOIN SMITH	CHING LIVINGSTONE / HAWKINS STREET INTERSEC HE RIGHT (EAST) PROCEED AND TURN LEFT INTO J SHT TO OLD MAIN ROAD (TE HUIS), TURN RIGHT TO AD), (SWINTON ROAD), PROCEED TO N2 UNTIL YOU	TION, TURN RIGI JOYNER ROAD, T MOBENI ROAD J JOIN SMITH ST	G THE INTERSECTION, TURN LEFT INTO LIVINGSTONE STREET TT INTO HAWKINS STREET LEADING TO N2. PROCEED ALONG N2 URN LEFT INTO PROSPECTON ROAD, TURN RIGHT TO WILCOX JOIN HIMALAYAS ROAD (PENDLEBURY ROAD), TO RANK 59A REET, WARWICK AVENUE, OLD DUTCH ROAD, CENTENARY UNTIL IL YOU REACH RANK B. OFFLOAD, LOAD AND RETURN ALONG THE
12.7	22026D22024E10	0052009 - HARDING TAXI RANK TO KOKSTAD.		
	STREET UNTIL Y PROCEED ALON	OU APPROACH THE LIVINGSTONE / HAWKINS STRI	EET INTERSECTI	EACHING THE INTERSECTION, TURN LEFT INTO LIVINGSTONE ON TURN RIGHT INTO HAWKINS STREET LEADING TO N2. DVED TAXI RANK IN KOKSTAD TAXI RANK OFFLOAD, LOAD AND
12.8	22026D22026D00	0052007 - HARDING TAXI RANK TO IZINGOLWENI.		
	STREET UNTIL Y PROCEED ALON	OU APPROACH THE LIVINGSTONE / HAWKINS STRI	EET INTERSECTI	EACHING THE INTERSECTION YOU TURN LEFT INTO LIVINGSTONE ON; TURN RIGHT INTO HAWKINS STREET LEADING TO N2. TO THE RIGHT INTO APPROVED TAXI RANK IN IZINGOLWENI.
12.9	22026D22026D00	0052010 - HARDING TAXI RANK TO EGUGWINI.		
	STREET UNTIL A PROCEED ALON TAXI RANK IN G	APPROACHING THE LIVINGSTONE / HAWKINS STREI IG N2 AND TURN TO THE RIGHT, PROCEED UNTIL Y UGWINI. OFFLOAD, LOAD AND RETURN ALONG THE	ET INTERSECTIC	CHING THE INTERSECTION, TURN LEFT INTO LIVINGSTONE IN; TURN RIGHT INTO HAWKINS STREET LEADING TO N2. E LEFT TO UMZIMKULU ROAD AND PROCEED INTO APPROVED TE IN REVERSE.
12.10		0052011 - HARDING TO KWA-JALI		
	STREET UNTIL A	APPROACHING THE LIVINGSTONE / HAWKINS STREI	ET INTERSECTIC RNING TO THE L	CHING THE INTERSECTION, TURN LEFT INTO LIVINGSTONE N; AND TURN RIGHT INTO HAWKINS STREET LEADING TO N2. EFT (WEZA ROAD), PROCEED AGAIN INTO APPROVED TAXI RANK N REVERSE.

		transport		GAZETTE
Q		Department:		LGKZNG41-2020-JAN
4		Transport Province of KwaZulu-Nata	I	REGION: ALL
12.11	FROM APPROV STREET UNTIL ALONG N2 AND	APPROACHING THE LIVINGSTONE / HAY	WKINS STREET INTERSECTION; TURN RIGHT	TERSECTION, YOU TURN LEFT INTO LIVINGSTONE I INTO HAWKINS STREET LEADING TO N2. PROCEED DAD). OFFLOAD, LOAD AND RETURN ALONG THE
12.12	22026D22026D0	00052013 - HARDING TAXI RANK TO WEZ	ZA SAWMILL.	
	STREET UNTIL	YOU APPROACH THE LIVINGSTONE / H. NG N2 AND TURN LEFT (WEZA ROAD) IN	IAWKINS STREET INTERSECTION; TURN RIGH	TERSECTION, TURN LEFT INTO LIVINGSTONE HT INTO HAWKINS STREET LEADING TO N2. FLOAD, LOAD AND RETURN ALONG THE FORWARD
12.13	22026D22026D0	00052014 - HARDING TAXI RANK TO KWA	A MBOTHO.	
	STREET UNTIL	APPROACHING THE LIVINGSTONE / HA		TERSECTION TURN LEFT INTO LIVINGSTONE I INTO HAWKINS STREET LEADING TO N2, PROCEED LOAD, LOAD AND RETURN ALONG THE FORWARD
12.14	22026D22026D0	00052015 - HARDING TO SANTOMBE		
	STREET UNTIL	APPROACHING LIVINGSTONE / HAWKIN TURN RIGHT (EAST), PROCEED INTO A	NS STREET INTERSECTION, TURN RIGHT INT	TERSECTION, TURN LEFT INTO LIVINGSTONE O HAWKINS STREET LEADING TO N2. PROCEED DAD, LOAD AND RETURN ALONG THE FORWARD
12.15	22026D22026D0	00052016 - HARDING TAXI RANK TO NYU	JSWA.	
	STREET UNTIL PROCEED ALO	YOU APPROACH THE LIVINGSTONE / H.	TO FIELD STREET UPON REACHING THE INT IAWKINS STREET INTERSECTION; TURN RIGH EED INTO APPROVED TAXI RANK IN NYUSWA	
12.16	22026D22026D0	00052017 - HARDING TO RIETVLEI		
	STREET UNTIL ALONG N2 AND	APPROACHING THE LIVINGSTONE/HAW	VKINS STREET INTERSECTION; TURN RIGHT (OU JOIN R56 (MANUBER) AND TURN RIGHT #	TERSECTION, TURN LEFT INTO LIVINGSTONE INTO HAWKINS STREET LEADING TO N2. PROCEED AND PROCEED INTO APPROVED TAXI RANK IN
12.17	22026D22026D0	00052018 - HARDING TO NGUNJINI		
	STREET UNTIL PROCEED ALO	YOU APPROACH THE LIVINGSTONE / H.	IAWKINS STREET INTERSECTION; TURN RIGH UNTIL YOU TURN TO THE RIGHT AT SINGISI	TERSECTION, YOU TURN LEFT INTO LIVINGSTONE TT INTO HAWKINS STREET LEADING TO N2. ROAD AND PROCEED INTO APPROVED TAXI RANK
12.18	22026D22026D0	00052019 - HARDING TO KWA-GQIGQA		
	UNTIL APPROA STREET TURN	CHING THE LIVINGSTONE / HAWKINS S LEFT AND PROCEED ALONG BIZANA R		
12.19	22026D22026D0	00052020 - HARDING TO KWAMACHI		
	LEFT INTO LIVI ROAD UNTIL YO	NGSTONE STREET UNTIL YOU APPROA	ACH THE LIVINGSTONE / HAWKINS STREET YO	TONE / FIELD STREET INTERSECTION, YOU TURN OU TURN TO THE LEFT AND PROCEED WITH BIZANA AXI RANK. OFFLOAD, LOAD AND RETURN ALONG
12.20	22026D22026D0	00052021 - HARDING TO UMZIMKHULU.		
		ED TAXI RANK IN HARDING PROCEED A D AND RETURN ALONG THE FORWARD	ALONG HAWKINS STREET INTO N2, JOIN R56 OROUTE IN REVERSE.	TO APPROVED TAXI RANK UMZIMKHULU.
12.21	22026D22026D0	00052022 - HARDING TO BIZANA.		
		PPROVED TAXI RANK IN BIZANA IN THE		INTIL YOU JOIN GUNDRIFT/BIZANA, AND TURN LEFT JRN ALONG THE FORWARD ROUTE FORWARD
12.22	THEN TURN LE		LEFT INTO R61 (PHAKADE) PROCEED INTO A	TREET INTO N2, PROCEED TOWARDS KOKSTAD PPROVED TAXI RANK IN FLAGSTAFF.
	ALTERNATIVEL HARDING.	Y: TURN AT MAGUSHENI (R61) TOWARI	DS BIZANA, TURN LEFT AND JOIN HARDING F	ROAD AT THE NOMLACU TURN OFF PROCEED TO
12.23	22026D22026D0 AND TURN LEF FLAGSTAFF (DI	T TOWARDS UMTATA AND TURN LEFT I ROP OFF), PROCEED ALONG R61 TO LU	INTO R61 (PHAKADE) PROCEDD AND TURN R JSIKISIKI TAXI RANK. OFFLOAD, LOAD AND RI	TREET INTO N2, PROCEED AND PASS KOKSTAD RIGHT AT MAGUSHENI AND PROCEED TO ETURN ALONG THE FORWARD ROUTE IN REVERSE. OAD AT THE NOMLACU TURN OFF AND PROCEED
12.24		00052029 - FROM THUTHUKANI (HARDIN SENGERS EN ROUTE.	NG) TAXI RANK TO POINTS WITHIN THE PROV	INCE OF KZN ONLY. NO PICKING UP OR SETTING
12.25		0052006 - HARDING TO PORT SHEPSTO	ONE	
	UNTIL APPROA ALONG N2, TUF	CHING THE LIVINGSTONE / HAWKINS S	TREET INTERSECTION, AND TURN RIGHT INT	ECTION, TURN LEFT INTO LIVINGSTONE STREET TO HAWKINS STREET LEADING TO N2. PROCEED TONE. OFFLOAD, LOAD AND RETURN ALONG THE



		transport Department: Transport Province of KwaZulu-Natal		GAZETTE LGKZNG41-2020-JAN REGION: ALL
1)	Application Nun	nber: APP0121077	2)	Gazette Number: LGKZNG41-2020-JAN
3)	Applicant: DLAN ID NO. 67011002 Association: IZI		4)	Applicant Address: PO BOX297 IZINGOLWENI 4260
5)	Existing Licence ID NO. NOT APP	e Holder: NOT APPLICABLE PLICABLE	6)	Existing Licence Holder Address: NOT APPLICABLE
7)	Type of applicat	tion: NEW OPERATING LICENCE	8)	Operating Licence Number: LGKZN1003000372
9)	Vehicle Type: M	INIBUS	10)	1 X 15 (SEATED) + 0 (STANDING)
11)	Region: UGU-O	GWINI		
12.1		0050687 - IZINGOLWENI TO EDEN STORE VENI TAXI RANK TAKE P284 TO EDEN STORE APPROV	ED TAXI RANK	. OFFLOAD, LOAD AND RETURN ALONG THE FORWARD ROUTE IN
12.2)050732 - FROM IZINGOLWENI TAXI RANK TAKE P284, " S THE FORWARD ROUTE IN REVERSE.	TURN LEFT TO	P57 ROAD AND INTO BIZANA TAXI RANK. OFFLOAD, LOAD AND
12.3	21008S21008S00	0050736 - IZINGOLWENI TO ORIBI FLATS		
	FROM IZINGOLV	VENI TAXI RANK TURN TO N2-22 ORIBI FLATS AND RET	FURN ALONG	THE SAME ROUTE.
12.4	21008S2100HE10	0050765 - IZINGOLWENI TO PORT SHEPSTONE TAXI R	ANK.	
	FROM IZINGOLW		22 STRAIGHT 1	HROUGH TO PORT SHEPSTONE TAXI RANK AND RETURN ALONG
12.5		0050769 - IZINGOLWENI TO THONJENI / MAHLABATHIN		
			O D860 TO TH	ONJENI / MAHLABATHINI AND RETURN ALONG THE SAME ROUTE.
12.6			D D1084 TO TH	UNGWA TAXI RANK. OFFLOAD, LOAD AND RETURN ALONG THE
12.7		00050609 - IZINGOLWENI TO GCILIMA BAMBULA		
	FROM APPROVE P732 ROAD TO 0	ED TAXI RANK IN IZINGOLWENI, INTO P284. PROCEED GCILIMA TAXI RANK, OFFLOAD, LOAD AND RETURN AL	ALONG P284 I	NTO APPROVED TAXI RANK BAMBULA TAXI RANK, TURN LEFT TO WARD ROUTE IN REVERSE.
12.8	22064C2206LS10	0050681 - IZINGOLWENI TO CHIBINI		
		ED TAXI RANK IN IZINGOLWENI TURN RIGHT INTO P284 B THE FORWARD ROUTE IN REVERSE.	4,INTO N2,TUR	N LEFT INTO P58, TO CHIBINI TAXI RANK. OFF LOAD, LOAD AND
12.9	21008S21004R10	0050684 - IZINGOLWENI TO DURBAN		
		ED TAXI RANK IN IZINGOLWENI, TURN LEFT INTO N2-2:), LOAD AND RETURN ALONG THE FORWARD ROUTE		EFT INTO M4. PROCEED ALONG M4 TO DURBAN APPROVED TAXI
12.10	21008S21008S00	0050709 - IZINGOLWENI RURAL TO HARDING		
	FROM IZINGOLW		IG N2-22 INTO	HARDING TAXI RANK.OFFLOAD, LOAD AND RETURN ALONG THE
12.11	21008S21008S00	0050719 - IZINGOLWENI TO MARGATE		
	FROM IZINGOLV ROUTE.	VENI TAXI RANK TAKE P284 AND TURN LEFT TO P732 /	AND STRAIGH	T TO MARGATE TAXI RANK AND RETURN ALONG THE SAME

		transport Department: Transport Province of KwaZulu-Natal		GAZETTE LGKZNG41-2020-JAN REGION: ALL	
1)	Application Nun	nber: APP0121078	2)	Gazette Number: LGKZNG41-2020-JAN	
3)	Applicant: DLAN ID NO. 67011002 Association: IZI		4)	Applicant Address: PO BOX297 IZINGOLWENI 4260	
5)	Existing Licence ID NO. NOT APP	e Holder: NOT APPLICABLE 2LICABLE	6)	Existing Licence Holder Address: NOT APPLICABLE	
7)	Type of applicat	ion: NEW OPERATING LICENCE	8)	Operating Licence Number: LGKZN1003000124	
9)	Vehicle Type: M	INIBUS	10)	1 X 15 (SEATED) + 0 (STANDING)	
11)	Region: UGU-O	GWINI			
12.1		0050687 - IZINGOLWENI TO EDEN STORE VENI TAXI RANK TAKE P284 TO EDEN STORE APPROVE	D TAXI RANK	. OFFLOAD, LOAD AND RETURN ALONG THE FORWARD ROUTE IN	
12.2	21008S21008S00050732 - FROM IZINGOLWENI TAXI RANK TAKE P284, TURN LEFT TO P57 ROAD AND INTO BIZANA TAXI RANK. OFFLOAD, LOAD AND RETURN ALONG THE FORWARD ROUTE IN REVERSE.				
12.3	21008S21008S00	0050736 - IZINGOLWENI TO ORIBI FLATS			
	FROM IZINGOLW	VENI TAXI RANK TURN TO N2-22 ORIBI FLATS AND RETU	JRN ALONG	THE SAME ROUTE.	
12.4				HROUGH TO PORT SHEPSTONE TAXI RANK AND RETURN ALONG	
12.5		0050769 - IZINGOLWENI TO THONJENI / MAHLABATHINI. VENI TAXI RANK, TURN LEFT TO N2-22, TURN RIGHT TO		ONJENI / MAHLABATHINI AND RETURN ALONG THE SAME ROUTE.	
12.6			D1084 TO TH	UNGWA TAXI RANK. OFFLOAD, LOAD AND RETURN ALONG THE	
12.7	FROM APPROVE	00050609 - IZINGOLWENI TO GCILIMA BAMBULA ED TAXI RANK IN IZINGOLWENI, INTO P284. PROCEED A GCILIMA TAXI RANK, OFFLOAD, LOAD AND RETURN ALC		NTO APPROVED TAXI RANK BAMBULA TAXI RANK, TURN LEFT TO	
12.8	22064C2206LS10 FROM APPROVE	0050681 - IZINGOLWENI TO CHIBINI		N LEFT INTO P58, TO CHIBINI TAXI RANK. OFF LOAD, LOAD AND	
12.9	21008S21004R10	0050684 - IZINGOLWENI TO DURBAN			
		ED TAXI RANK IN IZINGOLWENI, TURN LEFT INTO N2-22, D, LOAD AND RETURN ALONG THE FORWARD ROUTE IN		EFT INTO M4. PROCEED ALONG M4 TO DURBAN APPROVED TAXI	
12.10		0050709 - IZINGOLWENI RURAL TO HARDING			
	FROM IZINGOLV FORWARD ROU		6 N2-22 INTO	HARDING TAXI RANK.OFFLOAD, LOAD AND RETURN ALONG THE	
12.11	21008S21008S00	0050719 - IZINGOLWENI TO MARGATE			
	FROM IZINGOLW ROUTE.	VENI TAXI RANK TAKE P284 AND TURN LEFT TO P732 AI	ND STRAIGH	T TO MARGATE TAXI RANK AND RETURN ALONG THE SAME	

No.		transport Department: Transport Province of KwaZulu-Natal		GAZETTE LGKZNG41-2020-JAN REGION: ALL
1)	Application Nun	nber: APP0121081	2)	Gazette Number: LGKZNG41-2020-JAN
3)	Applicant: BO C ID NO. 65111155 Association: NC	598088	4)	Applicant Address: D58MNGADI ROAD ASHDOWN PIETERMARITZBURG 3201
5)	Existing Licence ID NO. NOT APP	Benoten Holder: NOT APPLICABLE	6)	Existing Licence Holder Address: NOT APPLICABLE
7)	Type of applicat	ion: NEW OPERATING LICENCE	8)	Operating Licence Number: NOTAVAILABLE
9)	Vehicle Type: O	THER	10)	1 X 0 (SEATED)
11)	Region: UMGUN	IGUNDLOVU		
12.1	NO.D58 MNGADI START AT 05H5 MNGADI ROAD T HOUSE NO.N-4 Å AT HOUSE NO.ZI-41 TURN RIGHT TO GATE. THEN TO SCHOOL NORTH	O JOIN LEMBETHE ROAD TO PICK UP 2 CHILDREI ND 2 CHILDREN AT HOUSE NO.N-14, TSHAKA RO. -4, GCALEKA ROAD I PICK UP ONE CHILD AT HOU . ONCE I FINISH ALL MY PICK UP'S I DRIVE TO JO JOIN LANGALIBALELE STREET, AND JOIN CHURC GREYLING STREET AT ALSTON PRIMARY SCHOOL IERN PARK PRIMARY SCHOOL, I DROP OFF ALL TI	N AT HOUSE NO.O AD PICK UP ONE (SE NO.W-28, MPUI DIN THE BRIDGE AH CH STREET TO AMI DL I DROP CHILDR HE CHILDREN AT	KA ROAD TO PICK UP ONE CHILD AT HOUSE NO.T20, BACK TO -12 AND O-16, TURN LEFT TO JOIN NABA ROAD PICK UP 1 CHILD AT CHILD AT HOUSE NO.ZA-9, MAZIBUKO ROAD I PICK UP ONE CHILD MALANGA ROAD I PICK UP 2 CHILDREN AT HOUSE NO.ZI-35 AND ND PASS IT TO JOIN EDENDELE ROAD STRAIGHT TO TOWN WHERE BASSADOR PRIMARY SCHOOL TO DROP ONE CHILD AT SCHOOL EN AT SCHOOL GATE, THEN TO ALLAN HIRST DRIVE OUR LAST THE GATE. I PARK MY VEHICLE UNTIL 12H30PM AND PICK THEM UP DONE IN THE MORNING AND DROP THEM AT THEIR GATES ONE

BY ONE. I FINISH AY 16H30 AND PARK VEHICLE AT MY HOME.

		transport Department: Transport		GAZETTE LGKZNG41-2020-JAN REGION: ALL
	CONCERNE - STAR	Province of KwaZulu-Natal		REGION. ALL
1)		nber: APP0121082	2)	Gazette Number: LGKZNG41-2020-JAN
3)	Applicant: ME K ID NO. 71051753 Association: CL		4)	Applicant Address: 17 UMUNGA ROAD WYBANK
5)	Existing Licence ID NO. NOT APF	e Holder: NOT APPLICABLE PLICABLE	6)	3610 Existing Licence Holder Address: NOT APPLICABLE
7)	Type of applicat	tion: NEW OPERATING LICENCE	8)	Operating Licence Number: NOTAVAILABLE
9)	Vehicle Type: M	INIBUS	10)	1 X 0 (SEATED) + 0 (STANDING)
11)	Region: DURBA	NWEST		
12.1	21004R2206P900	0048120 - CLERMONT TO WESTMEAD		
	TURN RIGHT INT TRAFFORD ROA	FO LAUGHT STREET, TURN LEFT INTO GLENUGIE ROAD, TU	JRN LEFT	JOIN SHEPSTONE ROAD, TURN RIGHT INTO CROMPTON STREET, T INTO OLD MAIN ROAD, JOIN RICHMOND ROAD, TURN RIGHT INTO TO A DESIGNATED TAXI STOP AND RETURN ALONG THE SAME
	STREET, TURN I	RIGHT INTO LAUTH STREET, TURN LEFT INTO GLENUGIE R	OAD, TU	ROAD JOIN SHEPSTONE ROAD, TURN RIGHT INTO CROMPTON JRN RIGHT INTO OLD MAIN ROAD JOIN RICHMOND ROAD, TURN ED TAXI STOP AND RETURN TO CLERMONT TAXI RANK ALONG THE
	TURN RIGHT INT ALEXANDER RO	FO LAUTH STREET, TURN LEFT INTO GLENUGIE ROAD TUR	N RIGHT	ROAD SHEPSTONE ROAD, TURN RIGHT INTO CROMPTON STREET, T INTO OLD MAIN ROAD JOIN RICHMOND ROAD, TURN RIGHT INTO OAD, TURN RIGHT INTO CLARK ROAD, TURN LEFT INTO ALEXANDER CLERMONT TAXI RANK.
12.2	GENERAL CONE 1).PASSENGERS 2) ON THE INBO AVENUE TAXI R. 3) ON THE TRIP 4) ENTRY OR RA MUST BE SUPPI 5) WITHOUT HAN ACT 2000, THE F 6) AT RANKS, W RANK, EXCESS 7)RANK PERMIT TOWNS AND CIT 8) THE ALLOCAT GOOD FAITH AN CONFLICT DUE ERROR.IN SUCF 9) THE VEHICLE	UND TRIP TO DURBAN, NO PASSENGERS MAY BE PICKED I ANK NO.231 TO MOLWENI WYEBANK, NO PASSENGERS MAY BE SET DO UNKING ON PRIVATE PROPERTY IS NOT PERMITTED WITHO LIED TO THE BOARD. VING ENTERED INTO AN AGREEMENT WITH OTHER OPERA PICKING UP OR SETTING OF PASSENGERS ON SUCH AGRE HETHER ON-STREET OR OFF-STREET, ONLY THE TAXIS TH VEHICLES MUST HOLD ELSEWHERE. S OR LETTERS OF AUTHORITY MUST BE PRODUCED IN RE FILES AND IN PARTICULAR INTER-PROVINCIAL DESTINATION TION OF ANY ROUTE OR PORTION OF ROUTE IS SUBJECT T ID THAT SUCH ROUTE WILL BE INVALID SHOULD IT TRANSI TO IT HAVING BEEN APPROVED BASED ON INCORRECT OF I INSTANCE THE OPERATING LICENCE MUST BE RETURNE MUST BE COVERED BY MOTOR VEHICLE INSURANCE AS V	UPEN RC OWN UNT DUT THE TORS ON EMENT N HAT CAN SPECT C NS. TO THE C PIRE THA R FALSE I D TO THE	WRITTEN PERMISSION OF THE LANDLORD, A COPY OF WHICH IN A COMMON ROUTE, AS CONTEMPLATED BY SECTION 88(2) OF MUST BE SUPPLIED TO THE BOARD. IN BE ACCOMADATED IN THE DEMARCATED AREA MAY OCCUPY THE OF ALL RANKS IN MUNICIPAL AREAS, IN PARTICULAR MAJOR CONDITION THAT IT HAS BEEN APPROVED AND ALLOCATED IN IAT THE ROUTE OR PORTION THERE OF WILL, OR HAS CAUSED INFORMATION SUPPLIED TO THE BOARD OR AS RESULT OF AN 4E BOARD FOR CORRECTION.
12.3	FROM CLERMON ROAD, TURN RIG ALIWAL STREET UNIVERSITY AVI	GHT INTO M13 JOIN N3, WESTERN FREE WAY, TURN RIGHT , TURN LEFT INTO PINE STREET, TURN RIGHT INTO RUSSE	TINTO GE ELL STRE AND RET	T ROAD, TURN LEFT INTO OTTO VOLEK ROAD JOIN STAPLETON REY STREET, TURN LEFT INTO WEST STREET, TURN LEFT INTO EET, TURN LEFT INTO LEOPOLD STREET, JOIN MARKET STREET, TURN WITH WARWICK AVENUE, TURN LEFT INTO CANNONGATE
12.4	21004R2206RK0	0048119 - CLERMONT TO PINETOWN		
				ROAD JOIN SHEPSTONE ROAD, TURN RIGHT INTO CROMPTON MOODIE STREET, TURN RIGHT INTO HILL STREET INTO HILL STREET
	RETURN			
				RN RIGHT INTO LAUTH STREET, TURN LEFT INTO CROMPTON INT ROAD TURN RIGHT INTO NORTH ROAD TO CLERMONT TAXI
12.5	2206LS2206P900	0050254 - DURBAN TO WESTVILLE PRISON		
	RAMP TO SPINE LEFT INTO SPIN NO.231 WARWIC	ROAD ALONG SPINE ROAD, RIGHT INTO SPINE ROAD EXT E ROAD, TURN TO N3, JOIN WESTERN FREE WAY, TURN RI EX AVENUE.	. LEADIN	NONGATE ROAD, INTO WESTERN FREEWAY (N3) LEFT INTO OFF- NG TO THE WESTVILLE PRISON. FROM WESTVILLE PRISON TURN MARKET STREET, UNIVERSITY AVENUE TURN RIGHT TO RANK
12.6	2206LS2206RK0	0050252 - DURBAN TO PINETOWN		
				13 TO JOIN UNDERWOOD ROAD TURN INTO CAVERSHAME TURN ET TAXI RANK AND RETURN ALONG THE SAME ROUTE IN REVERSE

	transport	GAZETTE
25	Department:	
1	Transport	LGKZNG41-2020-JAN
	Province of KwaZulu-Natal	REGION: ALL
12.7	2206PB21004R00048115 - CLERMONT TO DURBAN	
	FROM CLERMONT TAXI RANK TURN RIGHT INTO CLERMONT ROAD TURN LEFT INTO O M13 JOIN N3, WESTERN FREE WAY TURN RIGHT INTO GREY STREET TURN LEFT INTO INTO PINE STREET, TURN RIGHT INTO RUSSEL STREET, TURN LEFT INTO LEOPOLD, JU RANK NO, 231 WARWICK AVENUE AND RETURN WITH WARWICK AVENUE TURN LEFT I ROUTE TO CLERMONT TAXI RANK.	WEST STREET TURN LEFT INTO ALIWAL STREET TURN LEFT DIN MARKET STREET, UNIVERSITY AVENUE TURN RIGHT INTO
12.8	2206PB2206R400048117 - CLERMONT TO WESTMEAD	
	FROM CLERMONT TAXI RANK TURN RIGHT INTO CLERMONT ROAD JOIN POSSELT ROA TURN RIGHT INTO LAUGHT STREET TURN LEFT INTO GLENUGIE ROAD, TURN LEFT INT TRAFFORD ROAD JOIN GOODWOOD ROAD, TURN LEFT INTO MAHOGANY ROAD A TO A ROUTE TO CLERMONT TAXI RANK. (II)CLERMONT TO WESTMEAD/ METROFILE AND RE CLERMONT ROAD JOIN POSSELT ROAD JOIN SHEPSTONE ROAD TURN RIGHT INTO CF LEFT INTO GLENUGIE ROAD TURN RIGHT INTO CLD MAIN ROAD JOIN RICHMOND ROAI MONZA ROAD TO A DESIGNATED TAXI STOP AND RETURN TO CLERMONT TAXI RANK / WESTMEAD/BAKERY AND RETURN FROM CLERMONT TAXI RANK TURN RIGHT INTO C TURN RIGHT INTO CROMPTON STREET TURN RIGHT INTO LAUGHT STREET TURN LEF JOIN RICHMOND ROAD TURN RIGHT INTO ALEXANDER ROAD TURN LEFT TO MALCOLM CLARK ROAD TURN LEFT INTO ALEXANDER ROAD TURN LEFT TO MALCOLM	O OLD MAIN ROAD, JÓIN RICHMOND ROAD, TURN RIGHT INTO DESIGNATED TAXI STOP AND RETURN ALONG THE SAME TURN FROM CLERMONT TAXI RANK TURN RIGHT INTO IOMPTON STREET TURN RIGHT INTO LAUGHT STREET TURN D TURN RIGHT INTO TRAFFORD ROAD JOIN HILLCLIMB ROAD TO ALONG THE SAME ROUTE. (III) CLERMONT TO ERMONT ROAD JOIN POSSELT ROAD JOIN SHEPSTONE ROAD I INTO GLENUGIE ROAD TURN RIGHT INTO OLD MAIN ROAD I ROAD TURN RIGHT INTO CIRCUIT ROAD TURN RIGHT INTO
12.9	2206PB2206RK00048116 - CLERMONT TO PINETOWN	
	FROM CLERMONT TAXI RANK TURN RIGHT INTO CLERMONT ROAD JOIN POSSELT ROA STREET, TURN RIGHT INTO UNION LANE, TURN LEFT INTO GLENUGIE ROAD JOIN MOC RANK AND RETURN WITH HILL STREET TURN LEFT INTO MOODIE STREET JOIN GLENU INTO CROMPTON STREET, TURN LEFT INTO SHEPSTONE ROAD JOIN POLSSELT ROAD NORTH TO CLERMONT TAXI RANK.	DIE, TURN RIGHT INTO HILL STREET INTO HILL STREET TAXI IGIE ROAD TURN RIGHT INTO LAUGHT STREET, TURN LEFT
12.10	2206PC21004R00048108 - KWADABEKA TO DURBAN	
	FROM KWADABEKA A TAXI RANK, PASSING KK HOSTEL TURN LEFT INTO NORTH ROAE JOINING OTTO VOLEK ROAD, JOIN STAPLETON ROAD, JOIN M13, JOIN N3 TURN RIGHT TURN LEFT INTO WEST STREET, TURN LEFT INTO ALIWAL STREET, TURN LEFT INTO P INTO LEOPOLD STREET, TO CITY MARKET, UNIVERSITY AVENUE TURN RIGHT INTO RA AVENUE TURN LEFT INTO CANNONGATE ROAD ALONG N3 OFF RAMP AND USING THE KWA-DABEKA "A" TAXI RANK.	INTO WESTERN FREEWAY, TURN RIGHT INTO GREY STREET INE STREET, TURN RIGHT INTO RUSSEL STREET, TURN LEFT NK NO. 231 WARWICK AVENUE AND RETURN WITH WARWICK
12.11	2206PC21004R00048109 - KWADABEKA A TO DURBAN	
	FROM KWADABEKA A TAXI RANK, PASSING KK HOSTEL TURN LEFT INTO NORTH ROAE JOINING OTTO VOLEK ROAD, JOIN STAPLETON ROAD, JOIN M13, JOIN N3 TURN RIGHT TURN LEFT INTO WEST STREET, TURN LEFT INTO ALIWAL STREET, TURN LEFT INTO P INTO LEOPOLD STREET, TO CITY MARKET, UNIVERSITY AVENUE TURN RIGHT INTO RA AVENUE TURN LEFT INTO CANNONGATE ROAD ALONG N3 OFF RAMP AND USING THE KWA-DABEKA "A" TAXI RANK.	INTO WESTERN FREEWAY, TURN RIGHT INTO GREY STREET INE STREET, TURN RIGHT INTO RUSSEL STREET, TURN LEFT NK NO. 231 WARWICK AVENUE AND RETURN WITH WARWICK
12.12	2206PC21004R00048111 - KWADABEKA D TO DURBAN	
	FROM KWA-DABEKA D TAXI RANK, PASSING KWA-DABEKA CLINIC TURN RIGHT INTO N ROAD, JOIN OTTO VOLEK ROAD JOIN STAPLETON ROAD, TURN LEFT TO M13 JOIN WES INTO WEST STREET TURN LEFT INTO ALIWAL STREET TURN LEFT INTO PINE STREET, STREET TURN RIGHT INTO CITY MARKET UNIVERSITY AVENUE TURN RIGHT INTO RAN AVENUE TURN LEFT INTO CANNONGATE ROAD ALONG N3 OFF RAMP AND USING THE KWA-DABEKA "D" TAXI RANK.	STERN FREE WAY, TURN RIGHT INTO GREY STREET TURN LEFT TURN RIGHT INTO RUSSEL STREET TURN LEFT INTO LEOPOLD K NO.231 WARWICK AVENUE AND RETURN WITH WARWICK
12.13	2206PC21004R00048112 - KWADABEKA KK HOSTEL TO DURBAN	
	FROM KK TAXI RANK TURN LEFT INTO NORTH ROAD TURN RIGHT INTO 12TH STREET . ROAD TURN RIGHT INTO M13 JOIN N3 TURN RIGHT INTO WESTERN FREEWAY, TURN R TURN LEFT INTO ALIWAY STREET TURN LEFT INTO PINE STREET, TURN RIGHT INTO R MARKET, UNIVERSITY AVENUE TURN RIGHT INTO RANK NO.231/ WARWICK AVENUE AT LEFT INTO CANNONGATE ROAD ALONG N3 OFF RAMP AND USING THE SAME ROUTE F	IGHT INTO GREY STREET TURN LEFT INTO WEST STREET USSEL STREET, TURN LEFT INTO LEOPOLD STREET, TO CITY ID RETURN AND RETURN WITH WARWICK AVENUE TURNING
12.14	2206PC2206LS00050241 - KWADABEKA D TO DURBAN	
	FROM KWADABEKA D TAXI RANK, PASSING KWADABEKA CLINIC TURN RIGHT INTO NO ROAD, JOIN OTTO VOLEK ROAD, JOIN STAPLETON ROAD, TURN LEFT TO M13, JOIN N3 LEFT INTO WEST STREET, TURN LEFT INTO ALIWAL STREET, TURN LEFT INTO PINE ST LEOPOLD STREET, TURN RIGHT INTO CITY MARKET, UNIVERSITY AVENUE, TURN RIGH WARWICK AVENUE, TURN LEFT INTO CANNONGATE ROAD ALONG N3 OFF RAMP AND PROCEED TO KWADABEKA D TAXI RANK.	WESTERN FREE WAY, TURN RIGHT INTO GREY STREET, TURN REET, TURN RIGHT INTO RUSSEL STREET, TURN LEFT INTO IT INTO RANK NO. 231 WARWICK AVENUE AND RETURN WITH
12.15	2206PC2206LS00050243 - KK HOSTEL TO DURBAN	
	FROM KK TAXI RANK TURN LEFT INTO NORTH ROAD, TURN RIGHT INTO 12TH STREET STAPLETON ROAD, TURN RIGHT INTO M13 JOIN N3, TURN RIGHT INTO WESTERN FREE STREET, TURN LEFT INTO AILWAL STREET, TURN LEFT INTO PINE STREET, TURN RIGH TO CITY MARKET, UNIVERSITY AVENUE, TURN RIGHT INTO RANK NO. 231/ WARWICK A INTO CANNONGATE ROAD ALONG N3 OFF RAMP AND USING THE SAME ROUTE PROCE	WAY, TURN RIGHT INTO GREY STREET, TURN LEFT INTO WEST IT INTO RUSSEL STREET, TURN LEFT INTO LEOPOLD STREET, VENUE AND RETURN WITH WARWICK AVENUE TURNING LEFT
12.16	2206PC2206R400048114 - KWADABEKA KK TO WESTMEAD	
	FROM KK TAXI RANK TURN LEFT INTO NORTH ROAD, TURN RIGHT INTO 12TH STREET, TURN LEFT INTO CROMPTON STREET TURN RIGHT INTO LAUTH STREET TURN LEFT IN RICHMOND ROAD TURN RIGHT INTO TRAFFORD STREET JOIN GOODWOOD ROAD TUF AND RETURN ALONG THE SAME ROUTE TO KK TAXI RANK. (11) KK TO WESTMEAD / ME TURN RIGHT INTO 12TH STREET JOIN DINKELMAN ROAD TURN RIGHT INTO SHEPSTO' INTO LAUGHT STREET TURN LEFT INTO GLENUGE ROAD TURN RIGHT INTO SHEPSTO' WESTMEAD / BAKERYFROM KK TAXI RANK TURN LEFT INTO NORTH ROAD, TURN RIG SHEPSTONE ROAD TURN RIGHT INTO CROMPTON STREET TURN RIGHT INTO LURN RIG SHEPSTONE ROAD TURN RIGHT INTO CROMPTON STREET TURN RIGHT INTO LAUGHT RIGHT INTO LARK ROAD TURN RIGHT INTO ALEXANDE ROAD, TURN LEFT IN NEIGHT INTO CLARK ROAD TURN LEFT INTO ALEXANDER ROAD TO A DESIGNATED TAXI RANK.	ITO GLENUGIE ROAD TURN RIGHT INTO OLD MAIN ROAD, IN LEFT INTO MAHOGANY ROAD TO A DESIGNATED TAXI STOP ITROFILE FROM KK TAXI RANK TURN LEFT INTO NORTH ROAD IE ROAD TURN RIGHT INTO CROMPTON STREET TURN RIGHT ROAD RICHMOND ROAD TURN RIGHT INTO TRAFFORD STREET LONG THE SAME ROUTE TO KK TAXI RANK. (111) KK TO IT INTO 3RD AVENUE JOIN DINKELMAN ROAD TURN RIGHT INTO ROAD, TURN LEFT INTO GLENUGIE ROAD, TURN RIGHT INTO TO MALCOM ROAD TURN RIGHT INTO CIRCUIT ROAD TURN

No. 2166 403

	1000			
A	ATAX O	transport	GAZETTE	
Q		Department:	LGKZNG41-2020-JAN	
	A A	Transport	REGION: ALL	
	SAUGURE SAUG	Province of KwaZulu-Nata	NEGION. ALL	
12.17	2206PC2206RK0	0048107 - KWADABEKA TO PINETOWN		
	TURN RIGHT IN JOINING MOODI STREET JOIN S	TO SHEPSTONE ROAD, TURN RIGHT IN E STREET, TURN LEFT INTO HILL STRE FREET JOIN GLENUGIE ROAD TURN RI	L TURN LEFT INTO NORTH ROAD, TURN LEFT INTO 3RD AVENUE, JOINING DINKELMAN ROAD, TO CROMPTON STREET, TURN RIGHT INTO UNION LANE, TURN LEFT INTO GLENUGIE ROAD :ET, INTO HILL STREET TAXI RANK AND RETURN WITH HILL STREET, TURN LEFT INTO MOODIE GHT INTO LAUTH STREET, TURN LEFT INTO CROMPTON STREET, TURN LEFT INTO SHEPSTON T INTO NORTH ROAD, AND PROCEED TO KWA-DABEKA "A" TAXI RANK.	E IE
12.18	2206PC2206RK0	0048110 - KWADABEKA TO PINETOWN		
	ROAD, TURN RIG JOIN MOODIE S JOIN GLENUGIE	GHT INTO SHEPSTONE ROAD, TURN R TREET, TURN RIGHT INTO HILL STREE ROAD. TURN RIGHT INTO LAUTH STRI	EKA CLINIC TURN RIGHT INTO NORTH ROAD, TURN RIGHT INTO 3RD AVENUE JOIN DINKELMA GHT CROMPTON STREET, TURN RIGHT INTO UNION LANE, TURN LEFT INTO GLENUGIE ROAD T, INTO HILL TAXI RANK AND RETURN WITH HILL STREET, TURN LEFT INTO MOODIE STREET ET, TURN LEFT INTO CROMPTON STREET, TURN LEFT INTO SHEPTONE ROAD, TURN RIGHT E LEFT INTO NORTH ROAD AND PROCEED TO KWA-DABEKA "D" TAXI RANK.	
12.19	2206PC2206RK0	0048113 - KWADABEKA KK HOSTEL TO	PINETOWN	
	RIGHT INTO CRO STREET INTO H LAUTH STREET	OMPTON STREET TURN RIGHT INTO U	RIGHT INTO 12TH STREET JOIN DINKELMAN ROAD TURN RIGHT INTO SHEPSTONE ROAD TUR NION LANE TURN LEFT INTO GLENUGIE ROAD JOIN MOODIE STREET TURN LEFT INTO HILL VITH HILL STREET TURN LEFT INTO MOODIE STREET JOIN GLENUGIE ROAD TURN RIGHT INTO TURN LEFT INTO SHEPSTONE ROAD TURN RIGHT INTO DUNKELMAN ROAD TURN RIGHT INTO GHT INTO AND INTO KK TAXI RANK.	b
12.20	2206PC2206RK0	0050236 - KWADABEKA A TO PINETOW	N	
	TURN RIGHT IN JOINING MOODI STREET JOIN G	FO SHEPSTONE ROAD, TURN RIGHT IN E STREET, TURN LEFT INTO HILL STRE LENUGIE ROAD TURN RIGHT INTO LAU	L TURN LEFT INTO NORTH ROAD, TURN LEFT INTO 3RD AVENUE JOINING DINKELMAN ROAD, TO CROMPTON STREET, TURN RIGHT INTO UNION LANE, TURN LEFT INTO GLENUGIE ROAD EET, INTO HILL STREET TAXI RANK AND RETURN WITH HILL STREET, TURN LEFT INTO MOODIE TH STREET, TURN LEFT INTO CROMPTON STREET, TURN LEFT INTO SHEPSTONE ROAD TURN TH ROAD, AND PROCEED TO KWA-DABEKA A TAXI RANK.	
12.21	2206PC2206RK0	0050238 - KWADABEKA D TO PINETOW	N	
	ROAD, TURN RIG ROAD JOIN MOO STREET JOIN G	GHT INTO SHEPSTONE ROAD, TURN R DDIE STREET, TURN RIGHT INTO HILL S LENUGIE ROAD, TURN RIGHT INTO LAU	BEKA CLINIC TURN RIGHT INTO NORTH ROAD, TURN RIGHT INTO 3RD AVENUE JOIN DINKELM. GHT INTO CROMPTON STREET, TURN RIGHT INTO UNION LANE, TURN LEFT INTO GLENUGIE STREET, INTO HILL TAXI RANK AND RETURN WITH HILL STREET, TURN LEFT INTO MOODIE JTH STREET, TURN LEFT INTO CROMPTON STREET, TURN LEFT INTO SHEPSTONE ROAD, TUR AVENUE, LEFT INTO NORTH ROAD AND PROCEED TO KWA DABEKA "D" TAXI RANK.	
12.22	2206PC2206RK0	0050246 - KK HOSTEL TO PINETOWN		
	TURN RIGHT IN HILL STREET IN INTO LAUTH STI	FO CROMPTON STREET, TURN RIGHT I TO HILL STREET TAXI RANK AND RETU REET, TURN LEFT INTO CROMPTON ST	RIGHT INTO 12TH STREET, JOIN DINKELMAN ROAD, TURN RIGHT INTO SHEPSTONE ROAD, NTO UNION LANE, TURN LEFT INTO GLENUGIE ROAD, JOIN MOODIE STREET, TURN LEFT INTO IRN WITH HILL STREET, TURN LEFT INTO MOODIE STREET, JOIN GLENUGIE ROAD, TURN RIGH REET, TURN LEFT INTO SHEPSTONE ROAD, TURN RIGHT INTO DINKELMAN ROAD, TURN RIGH RN RIGHT INTO AND INTO KK TAXI RANK.	IT
12.23	2206PC2206RK0	0050247 - KK HOSTEL TO WESTMEAD		
	TURN LEFT INTO RICHMOND ROA AND RETURN AI	D CROMPTON STREET, TURN RIGHT IN ID, TURN RIGHT INTO TRAFFORD STRE LONG THE SAME ROUTE TO KK TAXI R		
	ROAD, TURN RIG GLENUGIE ROA ROAD TO A DES	GHT INTO SHEPSTONE ROAD, TURN R D, TURN RIGHT INTO OLD MAIN ROAD, IGNATED TAXI STOP, AND RETURN AL	FURN RIGHT INTO 12TH STREET JOIN DINKELMAN GHT INTO CROMPTON STREET, TURN RIGHT INTO LAUGHT STREET, TURN LEFT INTO RICHMOND ROAD, TURN RIGHT INTO TRAFFORD STREET JOIN HILLCLIMB ROAD, TO MONZA ONG THE SAME ROUTE TO KK TAXI RANK.	
	ROAD, TURN RIG ROAD, TURN RIG INTO CIRCUIT R	GHT INTO SHEPSTONE ROAD, TURN R GHT INTO OLD MAIN ROAD, RICHMONE	FURN RIGHT INTO 3RD AVENUE JOIN DINKELMAN GHT INTO CROMPTON STREET, TURN RIGHT INTO LAUGHT ROAD, TURN LEFT INTO GLENUGI) ROAD, TURN RIGHT INTO ALEXANDER ROAD, TURN LEFT INTO MALCOM ROAD, TURN RIGHT TURN LEFT UNTO ALEXANDER ROAD TO A DESIGNATED TAXI STOP, AND RETURN ALONG TH	

	transport Department: Transport		LG	AZETTE KZNG41-2020-JAN
	Province of KwaZulu-Natal		RE	GION: ALL
1) 3)	Application Number: APP0121091 Applicant: M NGUBELANGA ID NO. 6002225608082 Association: THUTHUKANI TAXI ASSOCIATION (HARD	2) 4) NG)	Gazette Number: LGF Applicant Address: P.O BOX 323 HARDING KWAZULU-NATAL	(ZNG41-2020-JAN
5)	Existing Licence Holder: NOT APPLICABLE ID NO. NOT APPLICABLE	6)	4680 Existing Licence Hol e NOT APPLICABLE	der Address:
7)	Type of application: NEW OPERATING LICENCE	8)	Operating Licence N	umber: LGKZN1003000191
9)	Vehicle Type: MINIBUS	10)	1 X 15 (SEATED) + 0	
11)	Region: UGU-OGWINI			
12.1	22026D22026D00052013 - HARDING TAXI RANK TO WEZA SA	WMILL.		
	FROM APPROVED TAXI RANK IN HARDING TURN LEFT TO F STREET UNTIL YOU APPROACH THE LIVINGSTONE / HAWKI PROCEED ALONG N2 AND TURN LEFT (WEZA ROAD) INTO A ROUTE IN REVERSE.	NS STREET INTERSECT	ION; TURN RIGHT INTO HA	WKINS STREET LEADING TO N2.
12.2	22026D21004R10052004 - HARDING TAXI RANK TO DURBAN			
	APPROVED TAXI RANK IN HARDING, TURN LEFT TO FIELD UNTIL APPROACHING LIVINGSTONE / HAWKINS STREET IN AND TURN TO THE RIGHT (EAST) PROCEED AND TURN LEF ROAD, TURN RIGHT TO OLD MAIN ROAD (TE HUIS), TURN R (OFFLOAD & LOAD), (SWINTON ROAD), PROCEED TO N2 UN YOU JOIN SMITH STREET, WARWICK AVENUE, OLD DUTCH FORWARD ROUTE IN REVERSE.	FERSECTION, TURN RIG T INTO JOYNER ROAD, IGHT TO MOBENI ROAD TIL YOU JOIN SMITH ST	HT INTO HAWKINS STREE TURN LEFT INTO PROSPEC JOIN HIMALAYAS ROAD (F FREET, WARWICK AVENUE	T LEADING TO N2. PROCEED ALONG N2 CTON ROAD, TURN RIGHT TO WILCOX PENDLEBURY ROAD), TO RANK 59A , OLD DUTCH ROAD, CENTENARY UNTIL
12.3	22026D22026D00052007 - HARDING TAXI RANK TO IZINGOL	VENI.		
	FROM APPROVED TAXI RANK IN HARDING, TURN LEFT INTO STREET UNTIL YOU APPROACH THE LIVINGSTONE / HAWKI PROCEED ALONG N2AND TURN TO THE RIGHT (EAST) PRO OFFLOAD, LOAD AND RETURN ALONG THE FORWARD ROU	NS STREET INTERSECT CEED UNTIL YOU TURN	ION; TURN RIGHT INTO HA	WKINS STREET LEADING TO N2.
12.4	22026D22068T10052008 - HARDING TAXI RANK TO PIETERM	ARITZBURG.		
	FROM HARDING TAXI RANK, TURN LEFT TO FIELD STREET, APPROACHING THE LIVINGSTONE / HAWKINS STREET INTE LEFT (WEST) PROCEED UNTIL TURNING RIGHT TO R56. PR PIETERMARITZBURG EITHER TURN LEFT INTO COLLEGE RI APPROVED TAXI RANK IN PIETERMARITZBURG. OFFLOAD,	RSECTION AND TURN F DCEED ALONG R56 AND DAD OR TURN LEFT INT	RIGHT INTO HAWKINS STRI PASS UMZIMKULU, IXOPC O COMMERCIAL ROAD UN	EET LEADING TO N2. AT N2, TURN TO THE D, RICHMOND, AND AT TIL JOINING LONGMARKET STREET INTO
	ONLY DROP OFF AT MZIMKHULU, IXOPO AND RICHMOND.			
12.5	22026D22024E10052009 - HARDING TAXI RANK TO KOKSTAL FROM APPROVED TAXI RANK IN HARDING TURN LEFT INTO STREET UNTIL YOU APPROACH THE LIVINGSTONE / HAWKI PROCEED ALONG N2 AND TURN LEFT (WEST) JOIN R56 ANI RETURN ALONG THE FORWARD ROUTE IN REVERSE.	FIELD STREET UPON R	ION TURN RIGHT INTO HA	WKINS STREET LEADING TO N2.
12.6	22026D22026D00052010 - HARDING TAXI RANK TO EGUGWI	NI.		
	FROM APPROVED TAXI RANK IN HARDING TURN LEFT TO F STREET UNTIL APPROACHING THE LIVINGSTONE / HAWKIN PROCEED ALONG N2 AND TURN TO THE RIGHT, PROCEED TAXI RANK IN GUGWINI. OFFLOAD, LOAD AND RETURN ALC	S STREET INTERSECTION	ON; TURN RIGHT INTO HAV IE LEFT TO UMZIMKULU RO	VKINS STREET LEADING TO N2.
12.7	22026D22026D00052014 - HARDING TAXI RANK TO KWA MB0	DTHO.		
	FROM APPROVED TAXI RANK IN HARDING TURN LEFT TO F STREET UNTIL APPROACHING THE LIVINGSTONE / HAWKIN ALONG N2 AND TURN RIGHT (EAST), PROCEED INTO APPRI ROUTE IN REVERSE.	S STREET INTERSECTION	ON, TURN RIGHT INTO HAV	VKINS STREET LEADING TO N2. PROCEED
12.8	22026D22026D00052016 - HARDING TAXI RANK TO NYUSWA			
	FROM APPROVED TAXI RANK IN HARDING TURN LEFT TO F STREET UNTIL YOU APPROACH THE LIVINGSTONE / HAWKI PROCEED ALONG N2 AND TURN RIGHT (EAST), PROCEED I FORWARD ROUTE IN REVERSE.	NS STREET INTERSECT	ION; TURN RIGHT INTO HA	WKINS STREET LEADING TO N2.
12.9	22026D22026D00052021 - HARDING TO UMZIMKHULU.			
	FROM APPROVED TAXI RANK IN HARDING PROCEED ALON OFFLOAD, LOAD AND RETURN ALONG THE FORWARD ROU		TO N2, JOIN R56 TO APPRO	VED TAXI RANK UMZIMKHULU.
12.10	22026D22026D00052022 - HARDING TO BIZANA.			
	FROM APPROVED TAXI RANK HARDING PROCEED ALONG F INTO R56 TO APPROVED TAXI RANK IN BIZANA IN THE EAS ROUTE IN REVERSE.			

2	
Englisher	E HUIL

transport Department:

Province of KwaZulu-Natal

Transport

GAZETTE

LGKZNG41-2020-JAN

REGION: ALL

22026D22026D00052025 - FROM APPROVED TAXI RANK IN HARDING PROCEED ALONG HAWKINS STREET INTO N2, PROCEED AND PASS KOKSTAD AND TURN LEFT TOWARDS UMTATA AND TURN LEFT INTO R61 (PHAKADE) PROCEDD AND TURN RIGHT AT MAGUSHENI AND PROCEED TO FLAGSTAFF (DROP OFF), PROCEED ALONG R61 TO LUSIKISIKI TAXI RANK. OFFLOAD, LOAD AND RETURN ALONG THE FORWARD ROUTE IN REVERSE. ALTERNATIVELY TURN AT MAGUSHENI (R61) TOWARDS BIZANA, TURN LEFT AND JOIN HARDING ROAD AT THE NOMLACU TURN OFF AND PROCEED TO LUADING 12.11 TO HARDING 22026D22067A10052006 - HARDING TO PORT SHEPSTONE 12.12 UPON LEAVING HARDING TAXI RANK, TURN LEFT TO FIELD STREET UPON REACHING THE INTERSECTION, TURN LEFT INTO LIVINGSTONE STREET UNTIL APPROACHING THE LIVINGSTONE / HAWKINS STREET INTERSECTION, AND TURN RIGHT INTO HAWKINS STREET LEADING TO N2. PROCEED ALONG N2, TURN TO THE RIGHT (EAST) AND PROCEED TO APPROVED TAXI RANK IN PORT SHEPSTONE. OFFLOAD, LOAD AND RETURN ALONG THE FORWARD ROUTE IN REVERSE. 12.13 22026D22026D00052012 - HARDING TO EKHWEZI 22026022026000052072 - HARDING TO EXHWE21 FROM APPROVED TAXI RANK IN HARDING TURN LEFT TO FIELD STREET UPON REACHING THE INTERSECTION, YOU TURN LEFT INTO LIVINGSTONE STREET UNTIL APPROACHING THE LIVINGSTONE / HAWKINS STREET INTERSECTION; TURN RIGHT INTO HAWKINS STREET LEADING TO N2. PROCEED ALONG N2 AND TURN LEFT (WEST) PROCEEDS INTO APPROVED TAXI RANK IN IKHWEZI (WEZA ROAD). OFFLOAD, LOAD AND RETURN ALONG THE FORWARD ROUTE IN REVERSE. 12.14 22026D22026D00052015 - HARDING TO SANTOMBE FROM APPROVED TAXI RANK IN HARDING TURN LEFT TO FIELD STREET UPON REACHING THE INTERSECTION, TURN LEFT INTO LIVINGSTONE STREET UNTIL APPROACHING LIVINGSTONE / HAWKINS STREET INTERSECTION, TURN RIGHT INTO HAWKINS STREET LEADING TO N2. PROCEED ALONG N2 AND TURN RIGHT (EAST), PROCEED INTO APPROVED TAXI RANK IN SANTOMBE. OFFLOAD, LOAD AND RETURN ALONG THE FORWARD ROUTE IN REVERSE 12.15 22026D22026D00052017 - HARDING TO RIETVLEI FROM APPROVED TAXI RANK IN HARDING TURN LEFT TO FIELD STREET UPON REACHING THE INTERSECTION, TURN LEFT INTO LIVINGSTONE STREET UNTIL APPROACHING THE LIVINGSTONE/HAWKINS STREET INTERSECTION; TURN RIGHT INTO HAWKINS STREET LEADING TO N2. PROCEED ALONG N2 AND TURN LEFT (WEZA) PROCEED UNTIL YOU JOIN R56 (MANUBER) AND TURN RIGHT AND PROCEED INTO APPROVED TAXI RANK IN RIETVLEI. OFFLOAD, LOAD AND RETURN ALONG THE FORWARD ROUTE IN REVERSE. 12.16 22026D22026D00052018 - HARDING TO NGUNJINI FROM APPROVED TAXI RANK IN HARDING TURN LEFT TO FIELD STREET UPON REACHING THE INTERSECTION, YOU TURN LEFT INTO LIVINGSTONE STREET UNTIL YOU APPROACH THE LIVINGSTONE / HAWKINS STREET INTERSECTION; TURN RIGHT INTO HAWKINS STREET LEADING TO N2. PROCEED ALONG N2 AND TURN LEFT AND PROCEED UNTIL YOU TURN TO THE RIGHT AT SINGISI ROAD AND PROCEED INTO APPROVED TAXI RANK IN NGUNGINI. OFFLOAD, LOAD AND RETURN ALONG THE FORWARD ROUTE IN REVERSE. 12.17 22026D22026D00052019 - HARDING TO KWA-GQIGQA FROM APPROVED TAXI RANK IN HARDING TURN LEFT TO FIELD STREET UPON REACHING THE INTERSECTION, LEFT INTO LIVINGSTONE STREET UNTIL APPROACHING THE LIVINGSTONE / HAWKINS STREET INTERSECTION, TURN RIGHT INTO HAWKINS STREET LEADING TO N2. AT HAWKINS STREET TURN LEFT AND PROCEED ALONG BIZANA ROAD UNTIL YOU TURN TO THE LEFT TO KWA-GQIGQA ROAD P327 AND PROCEED INTO APPROVED TAXI RANK. OFFLOAD, LOAD AND RETURN ALONG THE FORWARD ROUTE IN REVERSE. 12.18 22026D22026D00052020 - HARDING TO KWAMACHI FROM APPROVED TAXI RANK IN HARDING TURN TO FIELD STREET UPON REACHING THE LIVINGSTONE / FIELD STREET INTERSECTION, YOU TURN LEFT INTO LIVINGSTONE STREET UNTIL YOU APPROACH THE LIVINGSTONE / HAWKINS STREET YOU TURN TO THE LEFT AND PROCEED WITH BIZANA ROAD UNTIL YOU TURN TO THE LEFT TO KWAMACHI ROAD P58 AND PROCEED INTO APPROVED TAXI RANK. OFFLOAD, LOAD AND RETURN ALONG THE FORWARD ROUTE IN REVERSE 12.19 22026D22026D00052024 - FROM APPROVED TAXI RANK IN HARDING PROCEED ALONG HAWKINS STREET INTO N2, PROCEED TOWARDS KOKSTAD THEN TURN LEFT INTO N2 TOWARDS UMTATA, TURN LEFT INTO R61 (PHAKADE) PROCEED INTO APPROVED TAXI RANK IN FLAGSTAFF OFFLOAD, LOAD AND RETURN ALONG THE FORWARD ROUTE IN REVERSE. ALTERNATIVELY: TURN AT MAGUSHENI (R61) TOWARDS BIZANA, TURN LEFT AND JOIN HARDING ROAD AT THE NOMLACU TURN OFF PROCEED TO HARDING 12.20 22026D11008Z10052026 - HARDING TO JOHANNESBURG 21 FROM APPROVED TAXI RANK HARDING PROCEED ALONG HAWKINS STREET INTO N2 JOIN R56 PASS UM7IMKHULU. RICHMOND, THORNVILLE 21. FROM AFRAVED FAVE AND AN RANK INCOMERCIAL STREET IN OF MANY STREET INTO IN 83 ON R36, FASS UNLINNED, ROMINO, HORNVILLE, AND JOIN ALEXANDRA ROAD INTO COMMERCIAL STREET IN PIETERMARITZBURG, JOIN N3 AND PASS HOWICK, MOOI RIVER, HARRISMITH, WARDEN, VILLIERS, HEIDELBERG, BOKSBURG, SPRUIT, ALBERTON AND JOINING M2 TO RISSIK STREET AND TURN RIGHT INTO DE VILLIERS IN JOHANNESBURG PARK CITY TAXI RANK AND PROCEED INTO APPROVED TAXI RANK IN JOHANNESBURG. OFFLOAD, LOAD AND RETURN ALONG THE FORWARD ROUTE IN REVERSE 12.21 22026D22026D00052011 - HARDING TO KWA-JALL FROM APPROVED TAXI RANK IN HARDING TURN LEFT TO FIELD STREET UPON REACHING THE INTERSECTION, TURN LEFT INTO LIVINGSTONE STREET UNTIL APPROACHING THE LIVINGSTONE / HAWKINS STREET INTERSECTION; AND TURN RIGHT INTO HAWKINS STREET LEADING TO N2. PROCEED ALONG N2 AND TURN LEFT (WEST), PROCEED UNTIL TURNING TO THE LEFT (WEZA ROAD), PROCEED AGAIN INTO APPROVED TAXI RANK IN KWA-JALI (D862). OFFLOAD, LOAD AND RETURN ALONG THE FORWARD ROUTE IN REVERSE. 22026D7204W610052027 - HARDING TO WELKOM 12.22 FROM APPROVED TAXI RANK IN HARDING PROCEED ALONG HAWKINS STREET INTO N2, JOIN R56, PASS UMZIMKHULU, RICHMOND, THORNVILLE, AND JOIN ALEXANDRA ROAD INTO COMMERCIAL STREET IN PIETERMARITZBURG, JOIN N3 AND PASS HOWICK, MOOI RIVER, HARRISMITH, JOIN N5 AND PASS BETHLEHEM, SENEKAL, WINBURG, JOIN R73 TO VIRGINIA INTO WELKOM TAXI RANK. OFFLOAD, LOAD AND RETURN ALONG THE FORWARD ROUTE IN REVERSE

2		transport Department:		GAZETTE	
2		Transport		LGKZNG41-2020-JAN	
	A DECEMBER OF STREET	Province of KwaZulu-Natal		REGION: ALL	
1)	Application Nur	nber: APP0121093	2)	Gazette Number: LGKZNG41-2020-JAN	
3)	Applicant: A BE ID NO. 4003145 Association: M/		4)	Applicant Address: P O BOX 77542 TAYLORS HALT 3200	
5)	Existing Licenc ID NO. NOT APP	e Holder: NOT APPLICABLE PLICABLE	6)	Existing Licence Holder Address: NOT APPLICABLE	
7)	Type of applica	tion: NEW OPERATING LICENCE	8)	Operating Licence Number: LGKZN0403000749	
9)	Vehicle Type: N		10)	1 X 9-16 (SEATED) + 0 (STANDING)	
11)	Region: UMGUN				
12.1		0053559 - MAGWAGWA TO PIETERMARITZBURG			
		/I MAGWAGWA TERMINUS – P390 (KPV0016). 0, P399, MR7, EDENDALE, LONGMARKET, RETIEF, BERG	TO EAST ST	REET CLINIC RANK – EAST OF BOOM (KPC0084).	
	OUTBOUND: FR ROUTE: VIA EAS	OM EAST STREET CLINIC RANK- EAST OFF BOOM (KPC0 ST, BOOM, PINE, KEATE, EDENDALE, MR7, P390, P399 TC	0084) D MAGWAGW	/A TERMINUS – P390 (KPV0016).	
12.2	22068T22068T00	0053560 - TAFULENI TO PIETERMARITZBURG			
	INBOUND: FROM ROUTE VIA D11:	/I TAFULENI TERMINUS – D1128 (KPV0062) 28, MR7, EDENDALE, LONGMARKET, RETIEF, BERG, EAS	ST TO EAST S	STREET CLINIC RANK – EAST OF BOOM (KPC0084).	
		DM EAST STREET CLINIC RANK- EAST OFF BOOM (KPC0 T, BOOM, PINE, KEATE, EDENDALE, MR7, D1128 TO TAF		INUS – D1128 (KPV0062).	
12.3	22068T22068T00	0053555 - 1. MAFUNZE TO PIETERMARITZBURG			
	INBOUND. FROM: MAFUNZ	E ROUTE VIA D1123, D1124, MR 7, EDENDALE, LONGMA	RKET, RETIE	F, BERG TO BERG STREET RANK NO. 5 – BELOW EAST (KPC0028).	
	OUTBOUND. FROM BERG ST ROUTE VIA BER	REET RANK NO. 5 - BELOW EAST (KPC0028)" G, EAST, PIETERMARITZ, PINE, KEATE, EDENDALE, MR	7, D1124, D1	123 TO MAFUNZE – D1123(KPV0036).	
12.4	22068T22068T00	0053556 - 2. GIBSON GATE TO PITERMARITZBURG			
	ROUTE: VIA UNI	I: GIBSON GATE TERMINUS – SEVONTEIN PRISON (KPV0 NAMED ROAD, D1124, MR7, EDENDALE, LONGMARKET, F ET RANK NO.5 – BELOW EAST (KPC0028).		G	
	ROUTE VIA BER	DM: BERG STREET RANK, NO. 5 BELOW EAST (KPC0028) G, EAST, PIETERMARITZ, PINE, KEATE, EDENDALE, MR 'E TERMINUS – SEVONTEIN PRISON (KPV0032).		NAMED ROAD	
12.5	22068T22068T00	0053557 - 3. ZONDI STORE TO PIETERMARITZBURG .			
		I: MAFAKATHINI – ZONDI STORE – D1122/P 402 (KPV0012 22, MR7, EDENDALE, LONGMARKET, RETIEF, BERG TO E		T RANK NO.5 – BELOW EAST (KPC0028).	
		OUTBOUND FROM:BERG STREET RANK NO.5 BELOW EAST (KPC0028). ROUTE VIA BERG, EAST, PIETERMARITZ, PINE, KEATE, EDENDALE, MR7, D112 TO MAFAKATHINI – ZONDI STORE – D1122/P402 (KPV0012).			
12.6	22068T22068T00	0053558 - 4. MASWAZINI TO PIETERMARITZBURG			
		I: MASWAZINI TERMINUS – D1139 (KPV0084). 39, P402, MR7, EDENDALE, LONGMARKET, RETIEF, BER(G TO BERG S	STREET RANK NO.5 – BELOW EAST (KPC0028).	
	OUTBOUND FROM: BERG STREET RANK NO.5 BELOW EAST (KPC0028) "ROUTE VIA BERG, EAST, PIETERMARITZ, PINE, KEATE, EDENDALE, MR7, D1139 TO MASWAZINI TERMINUS – D1139 (KPV0084).				

	transport Department: Transport Province of KwaZulu-Natal		GAZETTE LGKZNG41-2020-JAN REGION: ALL
1)	Application Number: APP0121096	2)	Gazette Number: LGKZNG41-2020-JAN
3)	Application Number: AFF0121090 Applicant: ME KHUMALO ID NO. 7105175387083 Association: CLERMONT AND KWADABEKA TAXI OWNERS ASS.	2) 4)	Applicant Address: 17 UMUNGA ROAD WYBANK
	Existing Licence Holder: NOT APPLICABLE ID NO. NOT APPLICABLE	6)	3610 Existing Licence Holder Address: NOT APPLICABLE
7) .	Type of application: NEW OPERATING LICENCE	8)	Operating Licence Number: NOTAVAILABLE
	Vehicle Type: MINIBUS	10)	1 X 15 (SEATED) + 0 (STANDING)
11)	Region: DURBAN WEST		
12.1	21004R2206P900048120 - CLERMONT TO WESTMEAD		
	FROM CLERMONT TAXI RANK TURN INTO CLERMONT ROAD JOIN POS TURN RIGHT INTO LAUGHT STREET, TURN LEFT INTO GLENUGIE ROAD TRAFFORD ROAD JOIN GOODWOOD ROAD, TURN LEFT INTO MAHOGA ROUTE TO CLERMONT TAXI RANK.	D, TURN LEFT	INTO OLD MAIN ROAD, JOIN RICHMOND ROAD, TURN RIGHT INTO
	FROM CLERMONT TAXI RANK TURN RIGHT INTO CLERMONT ROAD JO STREET, TURN RIGHT INTO LAUTH STREET, TURN LEFT INTO GLENUG RIGHT INTO TRAFFORD ROAD JOIN HILLCLIMB ROAD TO MONZA TO A SAME ROUTE.	SIE ROAD, TUP	RN RIGHT INTO OLD MAIN ROAD JOIN RICHMOND ROAD, TURN
	FROM CLERMONT TAXI RANK TURN RIGHT INTO CLERMONT ROAD JO TURN RIGHT INTO LAUTH STREET, TURN LEFT INTO GLENUGIE ROAD ALEXANDER ROAD, TURN LEFT TO MALCOLM ROAD, TURN RIGHT INTO ROAD TO A DESIGNATED TAXI STOP AND RETURN ALONG THE SAME I	TURN RIGHT O CIRCUIT RC	INTO OLD MAIN ROAD JOIN RICHMOND ROAD, TURN RIGHT INTO AD, TURN RIGHT INTO CLARK ROAD, TURN LEFT INTO ALEXANDER
12.2	21004R2206P900048121 - CONDITIONS GENERAL CONDITIONS APPLICABLE TO ALL ROUTES: 1).PASSENGERS MAY BE PICKED UP AND/OR SET DOWN ONLY AT DES 2) ON THE INBOUND TRIP TO DURBAN, NO PASSENGERS MAY BE PICK AVENUE TAXI RANK NO.231 3) ON THE TRIP TO MOLWENI WYEBANK, NO PASSENGERS MAY BE SE 4) ENTRY OR RANKING ON PRIVATE PROPERTY IS NOT PERMITTED W MUST BE SUPPLIED TO THE BOARD. 5) WITHOUT HAVING ENTERED INTO AN AGREEMENT WITH OTHER OP ACT 2000, THE PICKING UP OR SETTING OF PASSENGERS MAY US A 0) AT RANKS, WHETHER ON-STREET OR OFF-STREET, ONLY THE TAXI RANK, EXCESS VEHICLES MUST HOLD ELSEWHERE. 7)RANK PERMITS OR LETTERS OF AUTHORITY MUST BE PRODUCED IN TOWNS AND CITIES AND IN PARTICULAR INTER-PROVINCIAL DESTINA 8) THE ALLOCATION OF ANY ROUTE OR PORTION OF ROUTE IS SUBJE GOOD FAITH AND THAT SUCH ROUTE WILL BE INVALID SHOULD IT TRY. CONFLICT DUE TO IT HAVING BEEN APPROVED BASED ON INCORREC ERROR.IN SUCH INSTANCE THE OPERATING LICENCE MUST BE ERTUI 9) THE VEHICLE MUST BE COVERED BY MOTOR VEHICLE INSURANCE 21004R2206RK00048118 - CLERMONT TO DURBAN	KED UPEN RO T DOWN UNT ITHOUT THE V PERATORS ON GREEMENT M IS THAT CAN I N RESPECT O TIONS. CT TO THE C ANSPIRE THA IT OR FALSE I RNED TO THE	UTE FROM ENTERING THE N3, UNTIL REACHING UNIVERSITY IL REACHING M13. WRITTEN PERMISSION OF THE LANDLORD, A COPY OF WHICH I A COMMON ROUTE, AS CONTEMPLATED BY SECTION 88(2) OF IUST BE SUPPLIED TO THE BOARD. BE ACCOMADATED IN THE DEMARCATED AREA MAY OCCUPY THE F ALL RANKS IN MUNICIPAL AREAS, IN PARTICULAR MAJOR ONDITION THAT IT HAS BEEN APPROVED AND ALLOCATED IN T THE ROUTE OR PORTION THERE OF WILL, OR HAS CAUSED NFORMATION SUPPLIED TO THE BOARD OR AS RESULT OF AN BOARD FOR CORRECTION.
12.3	FROM CLERMONT TAXI RANK TURN RIGHT INTO CLERMONT ROAD, JC ROAD, TURN RIGHT INTO M13 JOIN N3, WESTERN FREE WAY, TURN RI ALIWAL STREET, TURN LEFT INTO PINE STREET, TURN RIGHT INTO RU UNIVERSITY AVENUE TURN RIGHT INTO RANK NO.231 WARWICK AVEN ROAD ONTO N3 OFF RAMP AND USE SAME ROUTE TO CLERMONT TAX	IGHT INTO GR JSSELL STRE NUE AND RET	EY STREET, TURN LEFT INTO WEST STREET, TURN LEFT INTO ET, TURN LEFT INTO LEOPOLD STREET, JOIN MARKET STREET,
12.4	21004R2206RK00048119 - CLERMONT TO PINETOWN		
	FROM CLERMONT TAXI RANK TURN RIGHT INTO CLERMONT ROAD JOI STREET, TURN RIGHT INTO UNION LANE, TURN LEFT INTO GLENUGIE TAXI RANK.		
	RETURN		
	FROM HILL STREET TURN LEFT INTO MOODIE STREET JOIN GLENUGIE STREET, TURN LEFT INTO SHEPSTONE ROAD JOIN POSSELT ROAD JO RANK.		
12.5	2206LS2206P900050254 - DURBAN TO WESTVILLE PRISON		
	FROM UNIVERSITY AVENUE TAXI RANK INTO WARWICK AVENUE, LEFT RAMP TO SPINE ROAD ALONG SPINE ROAD, RIGHT INTO SPINE ROAD LEFT INTO SPINE ROAD, TURN TO N3, JOIN WESTERN FREE WAY, TUR NO.231 WARWICK AVENUE.	EXT. LEADING	G TO THE WESTVILLE PRISON. FROM WESTVILLE PRISON TURN
12.6	2206LS2206RK00050252 - DURBAN TO PINETOWN		
12.7	FROM RANK NO. 231 TAKING CANNONGATE ROAD OFF-RAMP, JOIN N3 LEFT INTO RAILWAY STREET TURN LEFT INTO HILL STREET AND INTO 2206PB21004R00048115 - CLERMONT TO DURBAN		
	FROM CLERMONT TAXI RANK TURN RIGHT INTO CLERMONT ROAD TU M13 JOIN N3, WESTERN FREE WAY TURN RIGHT INTO GREY STREET I INTO PINE STREET, TURN RIGHT INTO RUSSEL STREET, TURN LEFT IN RANK NO. 231 WARWICK AVENUE AND RETURN WITH WARWICK AVEN ROUTE TO CLERMONT TAXI RANK.	FURN LEFT IN NTO LEOPOLD	TO WEST STREET TURN LEFT INTO ALIWAL STREET TURN LEFT D, JOIN MARKET STREET, UNIVERSITY AVENUE TURN RIGHT INTO

		transport	CAZETTE
2		transport Department:	GAZETTE LGKZNG41-2020-JAN
4		Transport	DECION: ALL
	STORE STORE	Province of KwaZulu-Nata	I REGION ALL
12.8		0048117 - CLERMONT TO WESTMEAD	
	TURN RIGHT IN TRAFFORD RO/ ROUTE TO CLE CLERMONT RO, LEFT INTO GLE MONZA ROAD T WESTMEAD/BA TURN RIGHT IN JOIN RIGHT IN JOIN RICHMONI, CLARK ROAD T	TO LAUGHT STREET TURN LEFT INTO AD JOIN GOODWOOD ROAD, TURN LEF RMONT TAXI RANK. (II)CLERMONT TO AD JOIN POSSELT ROAD JOIN SHEPST NUGIE ROAD TURN RIGHT INTO OLD M O A DESIGNATED TAXI STOP AND RET KERY AND RETURN FROM CLERMONT TO CROMPTON STREET TURN RIGHT I D ROAD TURN RIGHT INTO ALEXANDE URN LEFT INTO ALEXANDER ROAD TO	MONT ROAD JOIN POSSELT ROAD SHEPSTONE ROAD, TURN RIGHT INTO CROMPTON STREET GLENUGIE ROAD, TURN LEFT INTO OLD MAIN ROAD, JOIN RICHMOND ROAD, TURN RIGHT INTO T INTO MAHOGANY ROAD A TO A DESIGNATED TAXI STOP AND RETURN ALONG THE SAME WESTMEAD/ METROFILE AND RETURN FROM CLERMONT TAXI RANK TURN RIGHT INTO ONE ROAD TURN RIGHT INTO CROMPTON STREET TURN RIGHT INTO LAUGHT STREET TURN IAIN ROAD JOIN RICHMOND ROAD TURN RIGHT INTO TRAFFORD ROAD JOIN HILLCLIMB ROAD TO TURN TO CLERMONT TAXI RANK ALONG THE SAME ROUTE. (III) CLERMONT TO TAXI RANK TURN RIGHT INTO CLERMONT ROAD JOIN SHEPSTONE ROAD NTO LAUGHT STREET TURN LEFT INTO GLENUGIE ROAD TURN RIGHT INTO OLD MAIN ROAD R ROAD TURN LEFT TO MALCOLM ROAD TURN RIGHT INTO CIRCUIT ROAD TURN RIGHT INTO A DESIGNATED TAXI STOP AND RETURN ALONG THE SAME ROUTE TO CLERMONT TAXI RANK.
12.9		00048116 - CLERMONT TO PINETOWN	
	STREET, TURN RANK AND RET INTO CROMPTO NORTH TO CLE	RIGHT INTO UNION LANE, TURN LEFT URN WITH HILL STREET TURN LEFT IN IN STREET, TURN LEFT INTO SHEPST(RMONT TAXI RANK.	RMONT ROAD JOIN POSSELT ROAD JOIN SHEPSTONE ROAD, TURN RIGHT INTO CROMPTON INTO GLENUGIE ROAD JOIN MOODIE, TURN RIGHT INTO HILL STREET INTO HILL STREET TAXI TO MOODIE STREET JOIN GLENUGIE ROAD TURN RIGHT INTO LAUGHT STREET, TURN LEFT DNE ROAD JOIN POLSSELT ROAD CLERMONT ROAD JOIN CLERMONT ROAD TURN RIGHT INTO
12.10		00048108 - KWADABEKA TO DURBAN	
	JOINING OTTO TURN LEFT INT INTO LEOPOLD	VOLEK ROAD, JOIN STAPLETON ROAD O WEST STREET, TURN LEFT INTO ALI STREET, TO CITY MARKET, UNIVERSI LEFT INTO CANNONGATE ROAD ALON	EL TURN LEFT INTO NORTH ROAD, TURN RIGHT INTO 3RD AVENUE JOIN DINKELMAN ROAD, , JOIN M13, JOIN N3 TURN RIGHT INTO WESTERN FREEWAY, TURN RIGHT INTO GREY STREET WAL STREET, TURN LEFT INTO PINE STREET, TURN RIGHT INTO RUSSEL STREET, TURN LEFT TY AVENUE TURN RIGHT INTO RANK NO. 231 WARWICK AVENUE AND RETURN WITH WARWICK G N3 OFF RAMP AND USING THE SAME ROUTE IN THE OPPOSITE DIRECTION AND PROCEED TO
12.11	2206PC21004R0	00048109 - KWADABEKA A TO DURBAN	
	JOINING OTTO TURN LEFT INT INTO LEOPOLD	VOLEK ROAD, JOIN STAPLETON ROAD O WEST STREET, TURN LEFT INTO ALI STREET, TO CITY MARKET, UNIVERSI LEFT INTO CANNONGATE ROAD ALON	EL TURN LEFT INTO NORTH ROAD, TURN RIGHT INTO 3RD AVENUE JOIN DINKELMAN ROAD, , JOIN M13, JOIN N3 TURN RIGHT INTO WESTERN FREEWAY, TURN RIGHT INTO GREY STREET WAL STREET, TURN LEFT INTO PINE STREET, TURN RIGHT INTO RUSSEL STREET, TURN LEFT IY AVENUE TURN RIGHT INTO RANK NO. 231 WARWICK AVENUE AND RETURN WITH WARWICK G N3 OFF RAMP AND USING THE SAME ROUTE IN THE OPPOSITE DIRECTION AND PROCEED TO
12.12	2206PC21004R0	00048111 - KWADABEKA D TO DURBAN	
	ROAD, JOIN OT INTO WEST STR STREET TURN I	TO VOLEK ROAD JÓIN STAPLETON RO REET TURN LEFT INTO ALIWAL STREEI RIGHT INTO CITY MARKET UNIVERSITY LEFT INTO CANNONGATE ROAD ALON	BEKA CLINIC TURN RIGHT INTO NORTH ROAD TURN RIGHT INTO 3RD AVENUE JOIN DINKELMAN AD, TURN LEFT TO M13 JOIN WESTERN FREE WAY, TURN RIGHT INTO GREY STREET TURN LEFT I TURN LEFT INTO PINE STREET, TURN RIGHT INTO RUSSEL STREET TURN LEFT INTO LEOPOLD ' AVENUE TURN RIGHT INTO RANK NO.231 WARWICK AVENUE AND RETURN WITH WARWICK G N3 OFF RAMP AND USING THE SAME ROUTE IN THE OPPOSITE DIRECTION AND PROCEED TO
12.13	2206PC21004R0	00048112 - KWADABEKA KK HOSTEL TO) DURBAN
	ROAD TURN RIG TURN LEFT INT MARKET, UNIVE	GHT INTO M13 JOIN N3 TURN RIGHT IN O ALIWAY STREET TURN LEFT INTO PI ERSITY AVENUE TURN RIGHT INTO RAI	FURN RIGHT INTO 12TH STREET JOIN DINKELMAN ROAD OTTO VOLEK ROAD JOIN STAPLETON TO WESTERN FREEWAY, TURN RIGHT INTO GREY STREET TURN LEFT INTO WEST STREET NE STREET, TURN RIGHT INTO RUSSEL STREET, TURN LEFT INTO LEOPOLD STREET, TO CITY VK NO.231/ WARWICK AVENUE AND RETURN AND RETURN WITH WARWICK AVENUE TURNING AND USING THE SAME ROUTE PROCEEDING TO KK HOSTEL TAXI RANK.
12.14	2206PC2206LS0	0050241 - KWADABEKA D TO DURBAN	
	ROAD, JOIN OT LEFT INTO WES LEOPOLD STRE WARWICK AVE	TO VOLEK ROAD, JOIN STAPLETON RC ST STREET, TURN LEFT INTO ALIWAL S SET, TURN RIGHT INTO CITY MARKET, I	EXA CLINIC TURN RIGHT INTO NORTH ROAD, TURN RIGHT INTO 3RD AVENUE, JOIN DINKLEMAN DAD, TURN LEFT TO M13, JOIN N3, WESTERN FREE WAY, TURN RIGHT INTO GREY STREET, TURN TREET, TURN LEFT INTO PINE STREET, TURN RIGHT INTO RUSSEL STREET, TURN LEFT INTO JNIVERSITY AVENUE, TURN RIGHT INTO RANK NO. 231 WARWICK AVENUE AND RETURN WITH ROAD ALONG N3 OFF RAMP AND USING THE SAME ROUTE IN THE OPPOSITE DIRECTION AND
12.15	2206PC2206LS0	0050243 - KK HOSTEL TO DURBAN	
	STAPLETON RC STREET, TURN TO CITY MARKE	DAD, TURN RIGHT INTO M13 JOIN N3, T LEFT INTO AILWAL STREET, TURN LEF ET, UNIVERSITY AVENUE, TURN RIGHT	TURN RIGHT INTO 12TH STREET JOIN DINKELMAN ROAD JOIN OTTO VOLEK ROAD, JOIN URN RIGHT INTO WESTERN FREEWAY, TURN RIGHT INTO GREY STREET, TURN LEFT INTO WEST TI NTO PINE STREET, TURN RIGHT INTO RUSSEL STREET, TURN LEFT INTO LEOPOLD STREET, INTO RANK NO. 231/ WARWICK AVENUE AND RETURN WITH WARWICK AVENUE TURNING LEFT USING THE SAME ROUTE PROCEEDING TO KK HOSTEL TAXI RANK.
12.16	2206PC2206R40	00048114 - KWADABEKA KK TO WESTM	EAD
	TURN LEFT INT RICHMOND RO. AND RETURN A TURN RIGHT IN INTO LAUGHT S JOIN HILLCLIME WESTMEAD / B/ SHEPSTONE RC OLD MAIN ROAI	O CROMPTON STREET TURN RIGHT IN AD TURN RIGHT INTO TRAFFORD STRE LONG THE SAME ROUTE TO KK TAXI R TO 12TH STREET JOIN DINKELMAN RC STREET TURN LEFT INTO GLENUGIE RG 3 ROAD TO MONZA ROAD TO A DESIGN AKERYFROM KK TAXI RANK TURN LEF DAD TURN RIGHT INTO CROMPTON ST D RICHMOND ROAD TURN RIGHT INTO	TURN RIGHT INTO 12TH STREET, JOIN DINKELMAN ROAD TURN RIGHT INTO SHEPSTONE ROAD TO LAUTH STREET TURN LEFT INTO GLENUGIE ROAD TURN RIGHT INTO OLD MAIN ROAD, EET JOIN GOODWOOD ROAD TURN LEFT INTO MAHOGANY ROAD TO A DESIGNATED TAXI STOP YANK. (11) KK TO WESTMEAD / METROFILE FROM KK TAXI RANK TURN LEFT INTO NORTH ROAD DAD TURN RIGHT INTO SHEPSTONE ROAD TURN RIGHT INTO CROMPTON STREET TURN RIGHT ADAD TURN RIGHT INTO OLD MAIN ROAD RICHMOND ROAD TURN RIGHT INTO TRAFFORD STREET IATED TAXI STOP AND RETURN ALONG THE SAME ROUTE TO KK TAXI RANK. (111) KK TO T INTO NORTH ROAD, TURN RIGHT INTO STD AVENUE JOIN DINKELMAN ROAD TURN RIGHT INTO REET TURN RIGHT INTO LAUGHT ROAD, TURN LEFT INTO GLENUGIE ROAD, TURN RIGHT INTO ALEXANDE ROAD, TURN LEFT INTO MALCOM ROAD TURN RIGHT INTO CIRCUIT ROAD TURN ER ROAD TO A DESIGNATED TAXI STOP AND RETURN ALONG THE SAME ROUTE TO KK TAXI
12.17	2206PC2206RK	00048107 - KWADABEKA TO PINETOWN	
	TURN RIGHT IN JOINING MOOD STREET JOIN S	TO SHEPSTONE ROAD, TURN RIGHT IN IE STREET, TURN LEFT INTO HILL STR TREET JOIN GLENUGIE ROAD TURN RI	EL TURN LEFT INTO NORTH ROAD, TURN LEFT INTO 3RD AVENUE, JOINING DINKELMAN ROAD, NTO CROMPTON STREET, TURN RIGHT INTO UNION LANE, TURN LEFT INTO GLENUGIE ROAD EET, INTO HILL STREET TAXI RANK AND RETURN WITH HILL STREET, TURN LEFT INTO MOODIE GHT INTO LAUTH STREET, TURN LEFT INTO CROMPTON STREET, TURN LEFT INTO SHEPSTONE FT INTO NORTH ROAD, AND PROCEED TO KWA-DABEKA "A" TAXI RANK.

No. 2166 409

	A.	transport		0 A 7FTTF
MAR		transport		GAZETTE
26		Department:		LGKZNG41-2020-JAN
	A A	Transport		
1	SUL SUL	Province of KwaZulu-Natal		REGION: ALL
12.18	2206PC2206RK0	0048110 - KWADABEKA TO PINETOWN		
	ROAD, TURN RIG JOIN MOODIE ST JOIN GLENUGIE	GHT INTO SHEPSTONE ROAD, TURN RIGH FREET, TURN RIGHT INTO HILL STREET, I ROAD, TURN RIGHT INTO LAUTH STREET	A CLINIC TURN RIGHT INTO NORTH ROAD, TUP IT CROMPTON STREET, TURN RIGHT INTO UNI NTO HILL TAXI RANK AND RETURN WITH HILL 3 , TURN LEFT INTO CROMPTON STREET, TURN EFT INTO NORTH ROAD AND PROCEED TO KW	STREET, TURN LEFT INTO MOODIE STREET I LEFT INTO SHEPTONE ROAD, TURN RIGHT
12.19	2206PC2206RK0	0048113 - KWADABEKA KK HOSTEL TO PI	NETOWN	
	RIGHT INTO CRO STREET INTO HI LAUTH STREET	OMPTON STREET TURN RIGHT INTO UNIC LL STREET TAXI RANK AND RETURN WIT	IN LANE TURN LEFT INTO GLENUGIE ROAD JO H HILL STREET TURN LEFT INTO MOODIE STRI RN LEFT INTO SHEPSTONE ROAD TURN RIGH	EET JOIN GLENUGIE ROAD TURN RIGHT INTO
12.20	2206PC2206RK0	0050236 - KWADABEKA A TO PINETOWN		
	TURN RIGHT INT JOINING MOODI STREET JOIN GI	O SHEPSTONE ROAD, TURN RIGHT INTO E STREET, TURN LEFT INTO HILL STREET LENUGIE ROAD TURN RIGHT INTO LAUTH	URN LEFT INTO NORTH ROAD, TURN LEFT INT CROMPTON STREET, TURN RIGHT INTO UNIO , INTO HILL STREET TAXI RANK AND RETURN STREET, TURN LEFT INTO CROMPTON STREE ROAD, AND PROCEED TO KWA-DABEKA A TAX	N LANE, TURN LEFT INTO GLENUGIE ROAD WITH HILL STREET, TURN LEFT INTO MOODIE T, TURN LEFT INTO SHEPSTONE ROAD TURN
12.21	2206PC2206RK0	0050238 - KWADABEKA D TO PINETOWN		
	ROAD, TURN RIC ROAD JOIN MOO STREET JOIN GL	GHT INTO SHEPSTONE ROAD, TURN RIGH DDIE STREET, TURN RIGHT INTO HILL STF LENUGIE ROAD, TURN RIGHT INTO LAUTH	IT INTO CROMPTON STREET, TURN RIGHT INT REET, INTO HILL TAXI RANK AND RETURN WITH	HILL STREET, TURN LEFT INTO MOODIE ET, TURN LEFT INTO SHEPSTONE ROAD, TURN
12.22	2206PC2206RK0	0050246 - KK HOSTEL TO PINETOWN		
	TURN RIGHT INT HILL STREET IN INTO LAUTH STR	O CROMPTON STREET, TURN RIGHT INT TO HILL STREET TAXI RANK AND RETURN	ET, TURN LEFT INTO SHEPSTONE ROAD, TUR	
12.23	2206PC2206RK0	0050247 - KK HOSTEL TO WESTMEAD		
	TURN LEFT INTO RICHMOND ROA	CROMPTON STREET, TURN RIGHT INTO	LAUTH STREET, TURN LEFT INTO GLENUGIE , JOIN GOODWOOD ROAD, TURN LEFT INTO M	N ROAD, TURN RIGHT INTO SHEPSTONE ROAD, ROAD, TURN RIGHT INTO OLD MAIN ROAD, IAHOGANY ROAD TO A DESIGNATED TAXI STOP
	ROAD, TURN RIG GLENUGIE ROAI	GHT INTO SHEPSTONE ROAD, TURN RIGH	RN RIGHT INTO 12TH STREET JOIN DINKELMAN IT INTO CROMPTON STREET, TURN RIGHT INT CHMOND ROAD, TURN RIGHT INTO TRAFFORD G THE SAME ROUTE TO KK TAXI RANK.	O LAUGHT STREET, TURN LEFT INTO
	ROAD, TURN RIC ROAD, TURN RIC	GHT INTO SHEPSTONE ROAD, TURN RIGH GHT INTO OLD MAIN ROAD, RICHMOND R OAD, TURN RIGHT INTO CLARK ROAD, TU	DAD, TURN RIGHT INTO ALEXANDER ROAD, TU	O LAUGHT ROAD, TURN LEFT INTO GLENUGIE

		transport Department: Transport Province of KwaZulu	ı-Natal		GAZETTE LGKZNG41-2020-JAN REGION: ALL
	Application Num	nber: APP0121099		•	Gazette Number: LGKZNG41-2020-JAN
1) 3)	Applicant: D JA ID NO. 63120550	CHAND	ASSOCIATION	2) 4)	Applicant Address: P.O. BOX 38453 POINT 4069
5)	Existing Licenc ID NO. 5908145	a Holder: B JUGROOP 53085		6)	4090 Existing Licence Holder Address: 46 PROTEA ROAD ASHERVILLE KWAZULU NATAL KWA-ZULU NATAL 4091
7)	Type of applicat	ion: NORMAL TRANSFER		8)	Operating Licence Number: LKNKZN0123953
9)	Vehicle Type: N			10)	1 X 13 (SEATED) + 0 (STANDING)
11)	Region: DURBA				
12.1	FROM RANK NO	0053080 - DURBAN ALICE STRE 0. 44B, SOUTH SIDE OF ALICE POINT ROAD AT SOUTHAMPT	STREET AND MARKET ROA		POINT ROAD TO RANK NO. 44D IN POINT ROAD AT FISHER STREET OR TO
	ROAD/PLAYFAIF		T ROAD, LEFT INTO BRICK	HILL ROAD, I	ER STREET, RIGHT INTO SOMTSEU ROAD, RIGHT INTO BRICKHILL INTO POINT ROAD, INTO RANK 44D ON POINT ROAD AT FISHER T.
	INTO POINT RO	AD AT SOUTHAMPTON STREE	Τ.		NK 44D INTO POINT ROAD AT FISHER STREET OR TO RANK 44C
	44C INTO POINT	OAD, LEFT INTO WEST STREE ROAD AT SOUTHAMPTON ST		D INTO RAN	IK 44D ON POINT ROAD AT FISHER STREET OR PROCEED TO RANK
	OR				
	ROAD/PLAYFAIF STREET OR PRO	R ROAD, RIGHT INTO OLD FOR DCEED TO RANK 44C INTO PO	T ROAD, LEFT INTO BRICK	HILL ROAD, I ON STREET.	
12.2	FROM RANK 44	0053081 - DURBAN RANK 44D F D IN POINT ROAD AT FISHER S NTO LEOPOLD STREET, [TO R/	TREET TO RANKS 44A AND	44B, ALON	: 44B G POINT ROAD, LEFT INTO PINE STREET, RIGHT INTO RUSSELL
	OR				
		TE ROAD, RIGHT INTO WARWI DRNER OF ALICE STREET AND		IARY ROAD,	, INTO MARKET ROAD, LEFT INTO ALICE STREET, TO RANK 44B ON
	INTO ORDINANO	OAD, INTO BRICKHILL ROAD, E ROAD INTO LEOPOLD STRE	LEFT INTO SOMTSEU ROAD EET TO RANK 44A ON LEOP), LEFT INTC OLD STREE	D – STANGER STREET, INTO PRINCE ALFRED STREET, RIGHT T.
	OR				
		E ROAD LEFT INTO NMR AVEN ET NEAR BEREA STATION	UE INTO WALNUT ROAD RI	GHT INTO O	ORDINANCE ROAD – INTO LEOPOLD STREET – TO RANK 44A ON
	LEOPOLD STRE				IRN BEFORE SYDENHAM ROAD BACK INTO CENTENARY ROAD, INER OF ALICE STREET AND MARKET ROAD.
	ALONG POINT R STREET - INTO I	C IN POINT ROAD AT SOUTHAI OAD, INTO SHEPSTONE STRE FAREWELL STREET, RIGHT IN	ET, RIGHT INTO BELL STRE	EET, LEFT IN	TO PRINCE STREET, INTO GILLESPIE STREET, LEFT INTO WEST
	OR RIGHT INTO POI	NT ROAD, INTO BRICKHILL RC	DAD, LEFT INTO SOMTSEU F	ROAD, LEFT	INTO - STANGER STREET, INTO PRINCE ALFRED STREET.
	OR				
	NMR AVENUE IN STATION.	ITO WALNUT ROAD – RIGHT IN	ITO ORDINANCE ROAD, INT	O LEOPOLE	D STREET – TO RANK 44A ON LEOPOLD STREET NEAR BEREA
	OR				
	ROAD, LEFT INT	RWICK AVENUE, INTO CENTEI O ALICE STREET, TO RANK 44	NARY ROAD, TURN RIGHT E B ON SOUTH EAST CORNE	BEFORE SYE R OF ALICE	DENHAM ROAD BACK INTO CENTENARY ROAD, INTO MARKET STREET AND MARKET ROAD.
	OR				
					NDER STREET, LEFT INTO POINT ROAD, LEFT INTO PINE STREET, POLD STREET NEAR BEREA STATION -
	RIGHT INTO WA LEFT INTO ALIC	RWICK AVENUE, INTO CENTEI E STREET, TO RANK 44B ON S RS TO BE PICKED UP/DROPPE	OUTH EAST CORNER OF A	LICE STREE	

-		transport		GAZETTE
9		Department: Transport		LGKZNG41-2020-JAN
~	States - Land	Province of KwaZulu-Natal		REGION: ALL
1)	Application Num	iber: APP0121101	2)	Gazette Number: LGKZNG41-2020-JAN
3)	Applicant: SB M ID NO. 61090601 Association: NA		4)	Applicant Address: P.O. BOX 26 CAVERSHAM GLEN
5)	Existing Licence ID NO. 55072755	e Holder: SMS MYEZA 49086	6)	3616 Existing Licence Holder Address: P O BOX 26 CAVERSHAMGLEN
				3616
7)	•• ••	ion: DECEASED TRANSFER	8)	Operating Licence Number: LGKZN1503000506
9) 11)	Vehicle Type: Mi Region: DURBAI		10)	1 X 15 (SEATED) + 0 (STANDING)
12.1	FROM NAZARET INTO VOORTREP AVENUE, INTO P 2.1 PINETOWN T RETURN ROUTE	(KER STREET, RIGHT INTO MARIANHILL ROAD, RIGHT INT(INETOWN RANK IN THE VICINITY OF MOODIE, HILL AND AN O NAZARETH AND ISLAND VIA ASHLEY 1) FORRE	
	LEFT INTO VOOF RICHMOND ROA RIGHT INTO RUE RETURN ROUTE FROM PINETOW INTO AZALEA RO	RTREKKER STREET, INTO PROMET SCHOOL AND RETURN D (M1), LEFT INTO SEVENTH AVENUE, RIGHT INTO ADAMS JLOFF ROAD, AND PROCEED TO ISLAND. 2 N TAXI RANK, INTO DALES AVENUE, RIGHT INTO CROMPTO JAD, RIGHT INTO JAMES HERBERT ROAD, LEFT INTO MARI	ALONG N ROAD, F ON STRE AN RIDG	EET, RIGHT INTO FORREST ROAD, LEFT INTO MARIANHILL ROAD, VOORTREKKER STREET, LEFT INTO MARIANHILL ROAD, LEFT INTO RIGHT INTO MARIAN RIDGE DRIVE, LEFT INTO HOLZNER ROAD, EET, INTO CAVERSHAM, RIGHT INTO MARIAN RIDGE DRIVE, LEFT GE DRIVE, LEFT INTO HOLZNER ROAD, RIGHT INTO RUDLOFF ROAD,
	ROAD, INTO WIL RETURN ROUTE FROM PINETOW RIGHT INTO MEF PARK, BACK ALC	SON ROAD AND PROCEED TO NAZARETH. 3 N TAXI RANK, INTO DALES AVENUE, RIGHT INTO CROMPT(RRIFIELD ROAD, LEFT INTO JELICO STREET, RIGHT INTO B	ON STRE LENHEIM CO STRE	RIVE, RIGHT INTO JAMES HERBERT DRIVE, RIGHT INTO ACACIA EET, INTO CAVERSHAM, LEFT INTO WINSTON CHURCHILL DRIVE, M ROAD, INTO BRENT ROAD, VIA TRAFALGAR CIRCLE, MOSLEY EET, LEFT INTO MERRIFIELD ROAD, RIGHT INTO COLLINS ROAD, IND PROCEED TO NAZARETH.
12.2	FROM NAZARET AVENUE, RIGHT ALEXANDER RO. INTO LEEUKOP F RICHMOND ROA	INTO RICHMOND ROAD (M1), LEFT INTO WESTMEAD ROAE AD, LEFT INTO TAFFORD ROAD, LEFT INTO HILLCLIMB ROA ROAD, RIGHT INTO GOODWOOD ROAD, INTO HILLCLIMB RO), RIGHT AD, RIGH DAD, INT	DGE DRIVE, RIGHT INTO ADAMS ROAD, LEFT INTO SEVENTH TINTO CIRCUIT ROAD, RIGHT INTO LARK ROAD, LEFT INTO IT INTO MONZA ROAD, RIGHT INTO MONTE CARLO ROAD, RIGHT TO TRAFFORD ROAD, LEFT INTO GILLITS ROAD, RIGHT INTO INTO MARIAN RIDGE DRIVE, INTO ACACIA ROAD, RIGHT INTO
12.3	FROM NAZARET INTO CROMPTOI INTO SHEPSTON ALTERNATIVE: L OLD MAIN ROAD	N STREET - RIGHT INTO OLD MAIN ROAD, LEFT INTO ESCC IE ROAD, RIGHT INTO CROMPTON STREET EFT INTO SHEPSTONE ROAD, RIGHT INTO REGENT STREE	O LESTE M ROAD	RN: (AMENDMENTS) ER ROAD, RIGHT INTO MARITZ ROAD, RIGHT INTO CAVERSHAM, D, RIGHT INTO CHALSEA AVENUE, LEFT INTO REGENT STREET, LEF" IT INTO CHALSEA AVENUE, LEFT INTO ESCOM ROAD, RIGHT INTO WARITZ ROAD, LEFT INTO LESTER ROAD, RIGHT INTO FRARA DRIVE
12.4	2206R72206LS00	047679 - NAZARETH TO DURBAN		
	M13, INTO THE N PINE STREET, AI RETURN ROUTE FROM AN APPRO	I3, ALONG THE N3, LEFT INTO AN OFF-RAMP TO BEREA RC ND PROCEED TO THE TAXI RANK ALLOCATED BY THE MUN : DVED TAXI RANK, ALONG THE N3, INTO THE M13, LEFT INT	OAD NOR NICIPALIT O AN OF	TON CHURCHILL DRIVE, RIGHT INTO CAVERSHAM, RIGHT INTO THE RTH, ALONG SOLDIER'S WAY, RIGHT INTO PINE STREET, ALONG TY. FF-RAMP TO M7, LEFT INTO UNDERWOOD ROAD, LEFT INTO LEFT INTO WILSON DRIVE, AND PROCEED TO NAZARETH.
12.5	2206R72206R300	0047683 - NAZARETH - MARIANHILL (ST. MARY'S HOSPITAL))	
	RIGHT INTO RUE HOSPITAL. RETURN ROUTE	DLOFF ROAD, LEFT INTO HOLZNER ROAD, INTO MARIANHIL :	L ROAD,	ROAD, LEFT INTO JAMES HERBERT ROAD, LEFT TO SAUTER DRIVE,), INTO ABBOT FRANCIS ROAD, AND PROCEED TO ST. MARY'S IT INTO HOLZNER ROAD, RIGHT INTO RUDLOFF ROAD, LEFT INTO
				RIGHT INTO ROLE/NER ROAD, RIGHT INTO ROLEOFF ROAD, LEFT INTO RIGHT INTO WILSON DRIVE, INTO MKHIZE ROAD, AND PROCEED TO

		transport Department: Transport Province of KwaZulu-Natal		GAZETTE LGKZNG41-2020-JAN REGION: ALL
1)	Application Num	nber: APP0121102	2)	Gazette Number: LGKZNG41-2020-JAN
3)	Applicant: SS M ID NO. 61090601 Association: NC	58089	4)	Applicant Address: P.O. BOX 26 CAVERSHAM GLEN 3616
5)	Existing Licence ID NO. 55072755	e Holder: SMS MYEZA 49086	6)	Existing Licence Holder Address: P O BOX 26 CAVERSHAMGLEN
				3616
7)	••••••	ion: DECEASED TRANSFER	8)	Operating Licence Number: LGKZN1505000062
9) 11)	Vehicle Type: M Region: UMGUN		10)	1 X 12 (SEATED) + 0 (STANDING)
	FROM 1 GUMTRI CHILDREN AT L- RIGHT INTO MKH PROCEED TO L7 INTO HLONGWA CAVERSHAM RC ACROSS HENRY MOTALA HEIGHT TRIP 2: YOUNGER CHILI TRIP 2: YOUNGER CHILI TRIP 2: YOUNGER CHILI TRIP 2: YOUNGER CHILI AFTER DROP-O ROAD, TAKE RIG ROAD, RIGHT IN ROAD PICKUP 4 LEFT INTO MKHI CHILDREN. TUR	T- 554 GUMTREE STREET EE STREET TURN LEFT INTO PHILI STREET THEN R 5 NAZARETH DRIVE. PRECEDE TO 44 NAZARETH D 1/2A ROAD THEN LEFT INTO HLONGWA STREET TH 2/1QUBU ROAD AND PICK UP TWO CHILDREN UP TY ROAD PICK UP TWO CHILDREN AT 32 HLONGWA S 1/4D ONTO 5TH AVENUE. THEN RIGHT INTO MAJUBA PENNINGTON ROAD INTO ALEXANDER STREET TH S SCHOOL AND DROP-OFF. DREN FF TAKE LEFT INTO TRAFFORD ROAD THEN RIGHT 1/10 WILSON DRIVE. RIGHT INTO MAJUBA STREET CHILDREN AT 31 ZIQUBU ROAD THEN ONTO 7 ZIQU ZE ROAD. RIGHT INTO SAMA ROAD AND PICKUP O N BACK AND LEFT INTO MKHIZE ROAD LEFT INTO O	RIVE AND PICKL EN RIGHT INTO 3 WO MORE CHILD TREET. THEN LE A STREET AND L IEN LEFT INTO T IEN LEFT INTO T DITO ALEXANDE ET THEN RIGHT T PICKUP TWO C JBU ROAD AND F NE CHILD AT 2 S VAZARETH DRIV	ZE ROAD, RIGHT INTO NAZARETH DRIVE AND PICK UP THREE IP TWO CHILDREN. TURN BACK ONTO NAZARETH DRIVE THEN ZIQUBU ROAD AND PICKUP 3 CHILDREN AT 6 ZIQUBU ROAD. IREN AT 24 ZIQUBU. TAKE RIGHT BACK O3 CHILDREN. TURN LEFT FT INTO WILSON DRIVE, LEFT INTO MARIST ROAD ACROSS EFT INTO 4TH AVENUE THEN LEFT INTO MARIST ROAD ACROSS RAFFORD ROAD, RIGHT INTO MOTILE ROAD THEN STRAIGHT TO RAFFORD ROAD, RIGHT INTO MOTILE ROAD THEN STRAIGHT TO HILDREN AT 12 HLONGWA STREET. THEN LEFT INTO MARITZ HILDREN AT 12 HLONGWA STREET. THEN LEFT INTO HLONGWA THEN AMA ROAD AND THEN AGAIN AT 7 SAMA ROAD PICKUP 2 E THEN LEFT AGAIN INTO DLAMINI ROAD AND PICKUP 2 CHILDREN
	INTO MOTALA R	OAD AND STRAIGHT TO MOTALA HEIGHTS AND DR	OP OFF.	IRY PENNINGTON . ORD, LEFT INTO TRAFFORD ROAD AND RIGHT

		transport Department: Transport Province of KwaZulu-Nata		GAZETTE LGKZNG41-2020-JAN REGION: ALL
1)	Application Num	iber: APP0121103	2)	Gazette Number: LGKZNG41-2020-JAN
3)	Applicant: ZB DI ID NO. 75072052 Association: LIN		4)	Applicant Address: C878 NTUZUMA TOWNSHIP KWAMASHU 4359
5)	Existing Licence ID NO. 76030371	Holder: V MBHELE 00082	6)	Existing Licence Holder Address: 1219 KINGDOM ROAD LOT38 WESTRICH NEWLANDS WEST 4037
7)	Type of applicat	ion: NORMAL TRANSFER	8)	Operating Licence Number: LGKZN1403002415
9)	Vehicle Type: M	NIBUS	10)	1 X 15 (SEATED) + 0 (STANDING)
11)	Region: GREATER NORTH			
12.1	FORWARD INTO DUKUZA S INDUSTRIAL PAR			TO ITHENDELE DRIVE, LEFT INTO NTUZUMA ACCESS ROAD, INTO STREET, LEFT AND PROCEED TO PHOENIX TAXI RANK DIRECT
12.2	2206MK21004R00049185 - LINDELANI TO DURBAN METRO N.B. ALL THE ROUTES BELOW (ROUTES 1-7) ORIGINATE FROM THE ABOVE ROUTES. A, B OR C. FORWARD ROUTE 1A INANDA ROAD (M21), INTO INANDA HIGHWAY, BACK INTO INANDA ROAD (M21) INTO SEA COW LAKE ROAD, RIGHT INTO NORTH COAST ROAD, INTO UMGENI ROAD, INTO SOLDIERS WAY, RIGHT INTO FIELD STREET AND PROCEED TO SOLDIERS WAY TAXI RANK, OR ALONG FIELD STREET, LEFT INTO LEOPOLD STREET, RIGHT INTO WARWICK AVENUE, LEFT INTO ETNA LANE PROCEEDING TO WARWICK AVENUE/CANONGATE ROAD TAXI RANK.			
12.3	21004R21004R00049190 - DURBAN METRO TO DURBAN METRO ALTERNATIVELY FROM SOLDIERS WAY TAXI RANK, RIGHT INTO FIELD STREET, LEFT INTO LEOPOLD STREET, ALONG LEOPOLD STREET, INTO CANNONGATE ROAD, INTO THE N3, WESTBOUND, ALONG THE N3, INTO THE ON- RAMP TO THE N2, ALONG THE N2, LEFT INTO INANDA ROAD OFF RAMP, LEFT INTO INANDA ROAD (M21), INTO INANDA HIGHWAY AND CONTINUE AS PER ANY OF THE ABOVE ROUTES.			
12.4	INANDA ROAD (M UMGENI ROAD(F INTO STANGER PROCEED TO SO	8102), LEFT INTO ARGYLE ROAD, RIGHT INTO BRIC STREET, LEFT INTO ORDNANCE ROAD, LEFT INTO	SOLDIERS WAY,) SEA COW LAKE ROAD, RIGHT INTO NORTH COAST ROAD, INTO O POINT, INTO POINT ROAD, RIGHT INTO BAY TERRACE, RIGHT RIGHT INTO QUEEN STREET, RIGHT INTO FIELD STREET, AND INTO WARWICK AVENUE, LEFT INTO ETNA LANE AND PROCEED TO

		transport		GAZETTE
25	NY NY	Department:		LGKZNG41-2020-JAN
1	A A	Transport		
	And a state of	Province of KwaZulu-Nata	1	REGION: ALL
12.5	2206MK21004R0 FORWARD ROU	0049182 - LINDELANI TO DURBAN TE A		
	FROM AN INFOR INTO STREET NO NO.106583, RIGH	RMAL RANK (KWANDLANZI) ON NEW R O.106604), RIGHT INTO STREET NO.10 HT INTO INGCEBO DRIVE, LEFT INTO N	OAD, ALONG NEW ROAD, LEFT INTO VXAMU AVE 6487, ALONG STREET NO.106487, TURN RIGHT INT IEWLANDS EXPRESS WAY, RIGHT INTO KHANGEI HILL DRIVE, LEFT INTO HILLDALE DRIVE, RIGHT IN	TO STREET NO.106585, INTO STREET LA STREET, ALONG KHANGELA STREET, RIGHT
	INTO AN UNNAM RETURN ALONG TURN RIGHT INT	IED ROAD TO THE QUARRY, ALONG T THE SAME ROUTE TO NEWLANDS EX TO NEWLANDS EXPRESS WAY, LEFT II	ANI ON NEW ROAD, ALONG NEW ROAD, LEFT INT HIS ROAD PASSING THE ROAD TO EMOLWENI CEI (PRESS WAY, TURN RIGHT INTO NEWLANDS EXP NTO KHANGELA STREET, ALONG KHANGELA STR DRIVE, RIGHT INTO BRIADALE DRIVE, RIGHT INTO	METERY, CONTINUE UNTIL THE QUARRY AND RESS WAY, TURN RIGHT INTO DUKUZA ROAD, EET, RIGHT INTO NEWLANDS EXPRESS WAY,
	STREET, INTO V 106583, RIGHT II INTO NEWLAND ROAD (21).	XAMU AVENUE, RIGHT INTO STREET I NTO INGCEBO DRIVE, LEFT INTO NEW S EXPRESS WAY, LEFT INTO CASTLEF	N DUKUZA STREET LINDELANI NEAR NEWLANDS I NO 106487, ALONG STREET NO 106487, TURN RIG ILANDS EXPRESS WAY, RIGHT INTO KHANGELA S HILL DRIVE, LEFT INTO HILLDALE DRIVE, RIGHT IN	HT INTO STREET NO 106585, INTO STREET NO STREET, ALONG KHANGELA STREET, RIGHT
		JTES BELOW ORIGINATE FROM THE A	BOVE STARTING POINTS.	
	UMGENI ROAD (ROUTE M21), INTO INANDA HIGHWAY, BACK IN	NTO INANDA ROAD (M21), INTO SEA COWALAKE R K, OR FIELD STREET, LEFT INTO LEOPOLD STREE IONGATE ROAD TAXI RANK.	
	(M19), ALONG M EASTBOUND, AL	M21), INTO INANDA HIGHWAY, BACK IN 19, RIGHT INTO ALPINE ROAD (M10), II ONG THE N3, INTO COMMERCIAL RAC	NTO INANDA ROAD (M21), RIGHT INTO AN ON RAM NTO BRICKFIELD ROAD, RIGHT INTO RANDLES RC D, LEFT INTO FIELD STREET, AND PROCEED TO S VARWICK AVENUE, LEFT INTO ETNA AND PROCEE	OAD, LEFT INTO AN ON RAMP TO THE N3, SOLDIERS WAY TAXI RANK, OR ALONG FIELD
	OFF-RAMP, ALÒ INTO LEOPOLD RANK.	21), INTO INANDA HIGHWAY, BACK INT NG THE N3, INTO COMMERCIAL ROAD STREET, RIGHT INTO WARWICK AVEN	O INANDA ROAD (M21), RIGHT INTO THE ON RAMI), LEFT INTO FIELD STREET AND PROCEED TO SO IUE, LEFT INTO ETNA LANE AND PROCEED TO WA TE FROM THE ABOVE ROUTES. A, B OR C.	LDIERS WAY, OR ALONG FIELD STREET, LEFT
	UMGENI ROAD, LEOPOLD STRE OR C.	M21), INTO INANDA HIGHWAY, BACK IN INTO SOLDIERS WAY, RIGHT INTO FIE ET, RIGHT INTO WARWICK AVENUE, LI	NTO INANDA ROAD (M21) INTO SEA COW LAKE RO LD STREET AND PROCEED TO SOLDIERS WAY TA EFT INTO ETNA LANE PROCEEDING TO WARWICK	XI RANK, OR ALONG FIELD STREET, LEFT INTO
	(M19), ALONG M EASTBOUND, AL STREET, LEFT IN ROAD TAXI RAN	W21) INTO INANDA HIGHWAY, BACK IN 19, RIGHT INTO ALPINE ROAD (M10), I .ONG THE N5, INTO COMMERCIAL RO/ NTO LEOPOLD STREET, RIGHT INTO V K.	ITO INANDA ROAD (M21), RIGHT INTO AN ON-RAMI INTO BRICKFIELAD ROAD, RIGHT INTO RANDLES B AD, LEFT INTO FIELD STREET AND PROCEED TO WARWICK AVENUE, LEFT INTO ETNA LANE PROCE	ROAD, LEFT INTO AN ON-RAMPT O THE N3, SOLDIERS WAY TAXI RANK, OR ALONG FIELD
	N3 OFF-RAMP, A	M21) INTO INANDA HIGHWAY, BACK IN LONG THE N3, INTO COMMERCIAL RC	ITO INANDA ROAD (M21), RIGHT INTO AN ON-RAMI DAD, LEFT INTO FIELD STREET AND PROCEED TO AVENUE, LEFT INTO ETNA LANE AND PROCEED T	SOLDIERS WAY, OR. ALONG FIELD STREET,
12.6	2206MK2206U80	0049193 - LINDELANI TO UMHLANGA F	ROCKS	
	MPANGELE ROA INTO R102, LEFT	AD, LEFT INTO MALANDELA ROAD, ALC	ESCRIBED IN ABOVE, INTO NEWLANDS EXPRESS ONG MALANDELA ROAD, RIGHT INTO THE ON-RAM HLANGA ROCKS DRIVE, ALONG UMHLANGA ROCH D TAXI RANK ON TANAGER WAY DIRECT AND RET	IP TO KWAMASHU HIGHWAY (M25), ALONG M25 KS DRIVE (M12), INTO LIGHTHOUSE ROAD, LEFT
	KWAMASHU HIG INTO M41, ALON DRIVE, TURN RI	G M41, LEFT INTO UMHLANGA ROCKS	P TO THE NATIONAL ROUTE (N2), ALONG THE N2, 5 DRIVE OFF-RAMP, TURN LEFT INTO UMHLANGA NTO TANAGER WAY AND PROCEED TO THE APPR	ROCKS DRIVE, ALONG UMHLANGA ROCKS
12.7	2206MK2206MK0	00049172 - LINDELANI TO KWAMASHU	STATION – TOWN CENTRE.	
	MPANGELE ROA		TAILED ABOVE WITHIN LINDELANI AREA, INTO NE PROCEED ALONG MALANDELA ROAD TO KWAMA E SAME ROUTE IN REVERSE.	
12.8		0049180 - LINDELANI TO PINETOWN.		
	ROAD (M19), ALC ESCOM ROAD, F	ONG M19,, TURN RIGHT INTO BLAIR AT	BACK INTO INANDA ROAD (M21), RIGHT INTO THE THOLL ROAD (M32), INTO SHEPSTONE ROAD (M32 IT INTO OLD MAIN ROAD, LEFT INTO CROMPTON F), OR LEFT INTO CHELSEA AVENUE. LEFT INTO
10.0	INTO MALCOLM ALEXANDER RO	ROAD, RIGHT INTO CIRCUIT ROAD, IN AD, TO THE END POINT ON ALEXANDE		
12.9		00049195 - DURBAN CBD TO LINDELAN		
		LAKE ROAD, INTO INANDA ROAD (21),	STREET, INTO ALBERT STREET, INTO UMGENI RC ALONG INANDA ROAD, INTO INANDA HIGHWAY AF	

1	24	4		
M	2000 P	transport		GAZETTE
Sh		Department: Transport		LGKZNG41-2020-JAN
	ALL	Province of KwaZulu-Natal		REGION: ALL
12.10	2206MK21004R0	0049178 - LINDELANI TO DURBAN.		
	1.1 FROM AN IN STREET, LEFT II STREET NO.106	FORMAL RANK (KWANDLANZI), LINDEL/ NTO STREET NO.106604), RIGHT INTO S 583, RIGHT INTO INGCEBO DRIVE, LEFT INTO NEWLANDS EXPRESS WAY, LEFT	NI ON NEW ROAD, ALONG NEW ROAD, LEFT INT TREET NO.106487, ALONG STREET NO.106487, T INTO NEWLANDS EXPRESS WAY, RIGHT INTO K INTO CASTLEHILL DRIVE, LEFT INTO HILLDALE I	URN RIGHT INTO STREET NO.106585, INTO HANGELA STREET, ALONG KHANGELA
	INTO AN UNNAM RETURN ALONG TURN RIGHT IN	IED ROAD TO THE QUARRY, ALONG TH THE SAME ROUTE TO NEWLANDS EXP TO NEWLANDS EXPRESS WAY, LEFT IN	ANI ON NEW ROAD, ALONG NEW ROAD, LEFT INT IS ROAD PASSING THE ROAD TO EMOLWENI CEI RESS WAY, TURN RIGHT INTO NEWLANDS EXPP TO KHANGELA STREET, ALONG KHANGELA STR RIVE, RIGHT INTO BRIARDALE DRIVE, RIGHT INTO	METRY, CONTINUE UNTIL THE QUARRY AND RESS WAY, TURN RIGHT INTO DUKUZA ROAD, EET, RIGHT INTO NEWLANDS EXPRESS WAY,
	VXAMU AVENUE INTO INGCEBO	E, RIGHT INTO STREET NO.106487. ALO DRIVE, LEFT INTO NEWLANDS EXPRES	ET LINDELANI NEAR NEWLANDS EXPRESS WAY (NG STREET NO.106487, TURN RIGHT INTO STREE S WAY, RIGHT INTO KHANGELA STREET, ALONG TO HILLDALE DRIVE, RIGHT INTO BRIARDALE DR	T NO.106585, INTO STREET NO.106583, RIGHT KHANGELA STREET, RIGHT INTO NEWLANDS
	N.B. ALL THE R	OUTES BELOW ORIGINATE FROM THE	ABOVE STARTING POINTS.	
	RIGHT INTO NO TO SOLDIERS W	RTH COAST ROAD, INTO UMGENI ROAD	AD (M21), INTO INANDA HIGHWAY, BACK INTO IN. 9 (R102), INTO SOLDIERS WAY, RIGHT INTO PINE T INTO LEOPOLD STREET, RIGHT INTO WARWIC! AD TAXI RANK.	STREET INTO FIELD STREET AND PROCEED
			, BACK INTO INANDA ROAD (M21), RIGHT INTO AI ROAD (M10), INTO BRICKFIELD ROAD, RIGHT INT	
12.11	2206MK2206M10	00049179 - LINDELANI TO POINT		
	INTO UMGENI R STREET, LEFT II SOLDIERS WAY	OAD, LEFT INTO ARGYLE ROAD, RIGHT NTO ORDINANCE ROAD, LEFT INTO SO	ACK INTO INANDA ROAD (M21), INTO SEA COW LA INTO BRICKHILL ROAD, INTO POINT ROAD, RIGH DIERS WAY, RIGHT INTO QUEEN STREET, RIGH TREET, RIGHT INTO WARWICK AVENUE, LEFT IN	IT INTO BAY TERRACE, RIGHT INTO STANGER T INTO FIELD STREET, AND PROCEED TO
12.12	2206MK2206S90	0049181 - LINDELANI TO KWAMASHU S	TATION -TOWN CENTRE.	
	INTO MALANDE		LANI AREA (A, B OR C), INTO NEWLANDS EXPRES IDELA ROAD TO KWAMASHU MAIN / MALANDELA /ERSE.	
12.13	2206MK2206U80	0049183 - LINDELANI TO UMHLANGA RO	DCKS	
	LEFT INTO MAL/	ANDELA ROAD, ALONG MALANDELA RO	E, INTO NEWLANDE EXPRESS WAY, LEFT INTO M AD, RIGHT INTO THE ON-RAMP TO KWAMASHU H RIVE (M12), INTO LIGHTHOUSE ROAD TO AN APP	HIGHWAY (M25), ALONG M25 INTO R102, LEFT
	ALTERNATIVE F	ROUTE.		
	RIGHT ITNO M4 ² ROCKS DRIVE, ²	1, ALONG M41, LEFT INTO UMHLANGA F	-RAMP TO THE NATIONAL ROUTE (N2), ALONG TI OCKS DRIVE OFF-RAMP, TURN LEFT INTO UMHL LEFT INTO TANAGER WAY AND PROCEED TO TH	ANGA ROCKS DRIVE, ALONG UMHLANGA
12.14	3. LINDELANI TO FROM LINDELAN ITHENDELE DRI	VE, LEFT INTO NTUZUMA ACCESS ROA	NG DUKUZA STREET, INTO VXAMU DRIVE, RIGH D, INTO INDUSTRIAL PARK ROAD, LEFT ONTO PH DIRECT AND RETURN ALONG THE SAME ROUTE	IOENIX HIGHWAY, RIGHT INTO PARTHENON
12.15	21004R2206MK0	0049186 - DURBAN METRO TO LINDELA	NI	
	7.1. DURBAN TC	LINDELANI FROM CANONGATE ROAD	WARWICK AVENUE TAXI RANK.	
	UMGENI ROAD, NEWLANDS WE	INTO NORTH COAST ROAD, LEFT INTO	E, RIGHT INTO ALICE STREET, LEFT INTO ALBER' SEA COW LAKE ROAD, INTO INANDA ROAD (M21 RIVE, RIGHT INTO CASTLEHILL DRIVE, LEFT INTO IN REVERSE DIRECTION.), INTO INANDA HIGHWAY, LEFT INTO
	7.2 ALTERNATI	VELY.		
		(M21), LEFT INTO BRIADALE DRIVE, LEF ED TO LINDELANI USING ANY OF ROUT	T INTO HILLDALE DRIVE, RIGHT INTO CASTLEHIL ES 1.1, 1.2 OR 1.3 IN REVERSE.	L DRIVE, RIGHT INTO NEWLANDS EXPRESS
12.16	239J992206MK0	0049187 - WARWICK AVENUE TO LINDE	LANI	
	7.3 FROM CANO	NGATE ROAD / WARWICK AVENUE TAX	I RANK.	
	INTO LEOPOLD THE OFF-RAMP	STREET, INTO CANONGATE ROAD, INT	E, RIGHT INTO ALICE STREET, RIGHT INTO ALICE O THE WESTERN FREEWAY (N3), INTO THE ON- F ROAD (M21, INTO INANDA HIGHWAY, AND PROCE	RAMP TO THE N2, ALONG THE N2, LEFT INTO

-

		transport Department: Transport Province of KwaZulu-Natal	GAZETTE LGKZNG41-2020-JAN REGION: ALL
12.17	239J2Q2206MK0	0049188 - SOLDIERS WAY (DURBAN CBD) T	DLINDELANI
		LAKE ROAD, INTO INANDA ROAD (M21), ALO	ET, INTO ALBERT STREET, INTO UMGENI ROAD (R102), INTO NORTH COAST ROAD, LEFT NG INANDA ROAD, INTO INANDA HIGHWAY AND CONTINUE AS PER THE RETURN ROUTES
	ALTERNATIVELY.		
	INTO THE N3, W		ET, LEFT INTO LEOPOLD STREET, ALONG LEOPOLD STREET, INTO CANONGATE ROAD, RAMP TO THE N2, ALONG THE N2, LEFT INTO INANDA ROAD OFF-RAMP, LEFT INTO INANDA R ANY OF THE ABOVE ROUTES.
12.18	2206MK2209WC	00049194 - LINDELANI TO ISIPINGO	
	HIGHWAY, INTO RAMP, TURN RIG	INANDA ROAD, TURN RIGHT INTO THE N2 C GHT INTO PROSPECTON ROAD (R102), ALON	LINDELANI AS PER 3,4 AND 5 DESCRIBED ABOVE, INTO INANDA ROAD (M21), INTO INANDA IN-RAMP, INTO THE N2, ALONG THE N2, TURN LEFT INTO PROSPECTON/ISIPINGO OFF- ING PROSPECTON ROAD, TURN LEFT INTO OLD SOUTH COAST ROAD AND PROCEED TO S DISTRICT DIRECT AND RETURN ALONG THE SAME ROUTE IN REVERSE.

		transport		GAZETTE
2		Department:		LGKZNG41-2020-JAN
4		Transport Province of KwaZulu-Natal		REGION: ALL
4	Application Nur		2)	Gazette Number: LGKZNG41-2020-JAN
1) 3)	Application Nur	nber: APP0121104 MADUBELA	2) 4)	Applicant Address:
,	ID NO. 8503235		,	49 WANDRES CRESENT GRANGE
	Association. Dr			PIETERMARITZBURG
5)	Existing Licenc ID NO. NOT APP	e Holder: NOT APPLICABLE PLICABLE	6)	3201 Existing Licence Holder Address: NOT APPLICABLE
	Tune of emplice		-	One setting Licenses Numbers NOTAVALLADIE
7) 9)	Vehicle Type: N	tion: NEW OPERATING LICENCE	8) 10)	Operating Licence Number: NOTAVAILABLE 1 X 15 (SEATED) + 15 (STANDING)
11)	Region: UMGUN		10)	
12.1	22068T22068T00	0055653 - DAMBUZA TO PROFESSOR NYEN	IBEZI (SYMONS CENTRE)	TAXI TERMINAL
			PROFESSOR NYEMBEZI (SYMONS CENTRE) TAXI TERMINAL (KPC0093).
				(EDENDALE), LANGALIBALELE (LONGAMARKET), BOSHOFF.
	OUTBOUND: FR	OM PIETERMARTZ, PINE, MOSES MABHIDA	A (EDENDALE), MR7, MAG	CHIBISA, HH2 H1, UNNAMED ROAD, DAMBUZA.
	ALTERNATE RO	UTING		
	inbound: A. Dambuza, UI	NNAMED ROAD, H1, HH2, MACHIBISA, MR7	, MOSES MABHIDA (EDEN	IDALE), LANGALIBALELE (LONGMARKET), RETIEF, CHURCH.
	B. DAMBUZA, UNNAMED ROAD, H1, HH2, MACHIBISA, MR7, MOSES MABHIDA (EDENDALE), LANGALIBALELE (LONGMARKET), RETIEF, PIETER BOURKE, CHURCH.			IDALE), LANGALIBALELE (LONGMARKET), RETIEF, PIETERMARITZ,
		NNAMED ROAD, H1, HH2, MACHIBISA, MR7 SYMONS, CHURCH, BOSHOFF.	, MOSES MABHIDA (EDEN	NDALE), LANGALIBALELE (LONGMARKET), RETIEF, CHURCH,
	OUTBOUND: A. PIETERMARI ^T UNNAMED ROA		ST, JABU NDLOVU (LOOP), MOSES MABHIDA (EDENDALE), MR7, MACHIBISA, HH2, H1,
	B. PIETERMARI ⁻ DAMBUZA.	TZ, WEST STREET BUS/TAXI STATION, WES	ST, BURGER, MOSES MAI	SHIDA (EDENDALE), MR7, MACHIBISA, HH2, H1, UNNAMED ROAD,
	C. PIETERMART UNNAMED ROA		, PRINCE ALFRED, CAMP	SDRIFT, MOSES MABHIDA (EDENDALE), MR7, MACHIBISA, HH2, H1,
				E CALUZA ROAD AND MACHIBISA ROAD INTERSECTIONS THE LOADING OF PASSENGERS IS NOT PERMITTED.
12.2	22068T22068T00	0055654 - DAMBUZA TO PROFESSOR NYEN	IBEZI (SYMONS CENTRE)) TAXI TERMINAL
	ESITEBISINI FROM: DAMBUZ	A-JOBE BUTCHERY (KPE0016) TO PROFES	SOR NYEMBEZI (SYMON	S CENTRE) TAXI TERMINAL (KPC0093).
	INBOUND ROUT	E: DAMBUZA, SITEBHISINI, MR7, MABHIDA	(EDENDALE), LANGALIBA	ALELE (LONGMARKET), BOSHOFF.
	TO (DESTINATIO	DM: PROFESSOR NYEMBEZI (SYMONS CEI DN): DAMBUZA-JOBE BUTCHERY (KPE0016 MARITZ, PINE, MOSES MABHIDA (EDENDA).	
	ALTERNATE RO	UTING		
	INBOUND			
	B. DAMBUZA, SI	TEBHISINI, MR7, MOSES MABHIDA (EDENE TEBHISINI, MR7, MOSES MABHIDA (EDENE TEBHISINI,MR7, MOSES MABHIDA (EDEND	DALE), LANGALIBALELE (L	
	B. PIETERMARI	TZ, WEST STREET BUS/TAXI STATION, WE	T, BURGER, MOSES MABI). MOSES MABHIDA (EDENDALE), MR7, SITEBHISINI, DAMBUZA. HIDA (EDENDALE), MR7, SITEBHISINI, DAMBUZA. IPSDRIFT,MOSES MABHIDA (EDENDALE), MR7, SITEBHISINI,
				D BETWEEN THE CALUZA ROAD AND MACHIBISA ROAD F THE ROUTE THE LOADING OF PASSENGERS IS NOT PERMITTED.

		transport		GAZETTE
2		Department:		LGKZNG41-2020-JAN
4		Transport Province of KwaZulu-Natal		REGION: ALL
1	AND			
12.3		0055648 - DAMBUZA TO PROFESSOR NYI	EMBEZI (SYMONS CENTRE) TAXI TERMINAL	
			6) TO PROFESSOR NYEMBEZI (SYMONS CENTR EDENDALE), LANGALIBALELE (LONGMARKET),	
			NTRE) TAXI TERMINAL (KPC0093) TO DAMBUZA EDENDALE), MR7, MACHIBISA, DAMBUZA.	– JOBE BUTCHERY (KPE0016).
	ALTERNATE RO	UTINGS.		
	B. DAMBUZA, M	ACHIBISA, MR7, MOSES MABHIDA (EDEN IZ, GARFIELD, CHURCH DAMBUZA, MACI	A (EDENDALE), LANGALIBALELE (LONGAMARKE IDALE), LANGALIBALELE (LONGMARKET). HIBISA, MR7, MOSES MABHIDA, (EDENDALE), LA	
		TERMARITZ, WEST STREET BUS/TAXI S	TATION, WEST JABU NDLOVU (LOOP), MOSES N	ABHIDA (EDENDALE), MR7, MACHIBISA,
			EST, BURGER, MOSESE MABHIDA (EDENDALE) EST, PRINCE ALFRED, CAMPSDRIFT, MOSES M	
			PERMITTED BETWEEN THE CALUZA ROAD AN THE ROUTE THE LOADING OF PASSENGERS IS	
12.4	22069C22068T0	0055652 - DAMBUZA TO PROFESSOR NY	EMBEZI (SYMONS CENTRE) TAXI TERMINAL	
	ROUTE: DAMBU		O PROFESSOR NYEMBEZI (SYMONS CENTRE))AD, HH6, HH5, V771, MACHIBISA, HADEBE, LEF ONGMARKET), BOSHOFF.	
	OUTBOUND.			
	ROUTE: PITERM		TERMINAL (KPC0093) TO DAMBUZA-JOBE BUT(DALE) MR7, MACHIBISA, NANTSHI, UNNAMED RC BUZA.	
	ALTERNATE RO	UTINGS		
	INBOUND			
		ACHIBISA, NANTSHI, UNNMAED ROAD, H A (EDENDALE), (LONGMARKET), RIETIEF	H6, HH5, V771, MACHIBISA. HADEBE, LEFT MOU F, CHURCH.	INT PATRIDGE, RIGHT PATA, MACHIBISA, MR7,
			H6, HH5, V771, MACHIBISA, HADEBE, LEFT MOU AMARKET), RETIEF, PIETERMARITZ, SYMONS, C	
	C. DAMBUZA, M. (LONGMARKET)	ACHIBISA, NATSHI, UNNAMED ROAD PAT , RETIEF, PIETERMARITZ, STMONS, CHU	TRIDGE, RIGHT PATA, MACHIBISA, MR7, MOSES RCH, BOSHOFF.	MABHIDA (EDENDALE), LANGALIBALELE
	OUTBOUND.			
			VEST, JABU NDLOVU (LOOP), MOSES MABHIDA (LEFT MOUNT PATRIDGE, RIGHT PATA, MACHIE	
			ET,BURGER, MOSES MABHIDA (EDENDALE), MF 'RIDGE, RIGHT PATA, MACHIBISA, DAMBUZA.	R7, MACHIBISA, NANTSHI, UNNAMED ROAD,
			ET, PRINCE ALFRED, CAMPSDRIFT, MOSES MA LEFT MOUNT PATRIDGE, RIGHT PATA, MACHIE	BHIDA (EDENDALE), MR7, MACHIBISA, NANTSHI, IISA, DAMBUZA.
			PERMITTED BETWEEN THE CALUZA ROAD AND THE ROUTE THE LOADING OF PASSENGERS IS	

		transport Department: Transport Province of KwaZulu-Natal		GAZETTE LGKZNG41-2020-JAN REGION: ALL
1)	Application Nun	nber: APP0121105	2)	Gazette Number: LGKZNG41-2020-JAN
3)	Applicant: M DL ID NO. 48083053 Association: LIN		4)	Applicant Address: A1220 NTUZUMA NTUZUMA 4359
5)	Existing Licence ID NO. NOT APF	e Holder: NOT APPLICABLE PLICABLE	6)	Existing Licence Holder Address: NOT APPLICABLE
7)	Type of applicat	ion: NEW OPERATING LICENCE	8)	Operating Licence Number: NOTAVAILABLE
9)	Vehicle Type: M	INIBUS	10)	1 X 15 (SEATED) + 0 (STANDING)
11)	Region: GREAT	ERNORTH		
12.1	21004R21004R00049190 - DURBAN METRO TO DURBAN METRO ALTERNATIVELY FROM SOLDIERS WAY TAXI RANK, RIGHT INTO FIELD STREET, LEFT INTO LEOPOLD STREET, ALONG LEOPOLD STREET, INTO CANNONGATE ROAD, INTO THE N3, WESTBOUND, ALONG THE N3, INTO THE ON- RAMP TO THE N2, ALONG THE N2, LEFT INTO INANDA ROAD OFF RAMP, LEFT INTO INANDA ROAD (M21), INTO INANDA HIGHWAY AND CONTINUE AS PER ANY OF THE ABOVE ROUTES.			
12.2	21004R2206MK0	0049186 - DURBAN METRO TO LINDELANI		
	7.1. DURBAN TO	LINDELANI FROM CANONGATE ROAD / WARWICK AVEN	UE TAXI RA	NK.
	UMGENI ROAD, NEWLANDS WES	INTO NORTH COAST ROAD, LEFT INTO SEA COW LAKE F	ROAD, INTO CASTLEHIL	, LEFT INTO ALBERT STREET, INTO UMGENI ROAD, ALONG INANDA ROAD (M21), INTO INANDA HIGHWAY, LEFT INTO L DRIVE, LEFT INTO NEWLANDS EXPRESS WAY AND PROCEED TO
	7.2 ALTERNATIN	/ELY.		
		M21), LEFT INTO BRIADALE DRIVE, LEFT INTO HILLDALE ED TO LINDELANI USING ANY OF ROUTES 1.1, 1.2 OR 1.3		HT INTO CASTLEHILL DRIVE, RIGHT INTO NEWLANDS EXPRESS E.
12.3	2206MK21004R0	0049178 - LINDELANI TO DURBAN.		
	STREET, LEFT IN STREET NO.106	NTO STREET NO.106604), RIGHT INTO STREET NO.10648 583, RIGHT INTO INGCEBO DRIVE, LEFT INTO NEWLAND INTO NEWLANDS EXPRESS WAY, LEFT INTO CASTLEHIL	7, ALONG S S EXPRESS	EW ROAD, LEFT INTO VXAMU AVENUE, OR, (RIGHT INTO DUKUZA IREET NO.106487, TURN RIGHT INTO STREET NO.106585, INTO WAY, RIGHT INTO KHANGELA STREET, ALONG KHANGELA FT INTO HILLDALE DRIVE, RIGHT INTO BRIARDALE DRIVE, RIGHT
	INTO AN UNNAM RETURN ALONG TURN RIGHT INT	IED ROAD TO THE QUARRY, ALONG THIS ROAD PASSING THE SAME ROUTE TO NEWLANDS EXPRESS WAY, TURI	G THE ROAD N RIGHT INT FREET, ALO	IEW ROAD, LEFT INTO NEWLANDS EXPRESS WAY, TURN RIGHT O TO EMOLWENI CEMETRY, CONTINUE UNTIL THE QUARRY AND O NEWLANDS EXPRESS WAY, TURN RIGHT INTO DUKUZA ROAD, NG KHANGELA STREET, RIGHT INTO NEWLANDS EXPRESS WAY, E DRIVE, RIGHT INTO INANDA ROAD (M21).
	VXAMU AVENUE	E, RIGHT INTO STREET NO.106487. ALONG STREET NO.10 DRIVE, LEFT INTO NEWLANDS EXPRESS WAY, RIGHT INT	06487, TURN FO KHANGE	DS EXPRESS WAY (DIRT ROAD), ALONG DUKUZA STREET, INTO I RIGHT INTO STREET NO.106585, INTO STREET NO.106583, RIGHT LA STREET, ALONG KHANGELA STREET, RIGHT INTO NEWLANDS NTO BRIARDALE DRIVE, RIGHT INTO INANDA ROAD (M21).
	N.B. ALL THE R	OUTES BELOW ORIGINATE FROM THE ABOVE STARTING	POINTS.	
	RIGHT INTO NOI TO SOLDIERS W		LDIERS WA	WAY, BACK INTO INANDA ROAD (M21), INTO SEA COW LAKE ROAD, /, RIGHT INTO PINE STREET INTO FIELD STREET AND PROCEED GHT INTO WARWICK AVENUE, LEFT INTO ETNA LANE
				M21), RIGHT INTO AN ON-RAMP TO THE N2, LEFT INTO NEW .D ROAD, RIGHT INTO RANDLES ROAD, LEFT INTO AN ON-RAMP.

		transport		GAZETTE
25		Department:		•••
1		Transport		LGKZNG41-2020-JAN
	States - State	Province of KwaZulu-Natal	l .	REGION: ALL
12.4	FORWARD ROU FROM AN INFOF INTO STREET N NO.106583, RIGI	RMAL RANK (KWANDLANZI) ON NEW RC 0.106604), RIGHT INTO STREET NO.106 HT INTO INGCEBO DRIVE, LEFT INTO NI	DAD, ALONG NEW ROAD, LEFT INTO VXAMU AVE 3487, ALONG STREET NO.106487, TURN RIGHT IN EWLANDS EXPRESS WAY, RIGHT INTO KHANGE IILL DRIVE, LEFT INTO HILLDALE DRIVE, RIGHT IN	TO STREET NO.106585, INTO STREET LA STREET, ALONG KHANGELA STREET, RIGHT
	INTO AN UNNAM RETURN ALONG TURN RIGHT IN	IED ROAD TO THE QUARRY, ALONG TH THE SAME ROUTE TO NEWLANDS EXI TO NEWLANDS EXPRESS WAY, LEFT IN	ANI ON NEW ROAD, ALONG NEW ROAD, LEFT INT HIS ROAD PASSING THE ROAD TO EMOLWENI CE PRESS WAY, TURN RIGHT INTO NEWLANDS EXR ITO KHANGELA STREET, ALONG KHANGELA STR RIVE, RIGHT INTO BRIADALE DRIVE, RIGHT INTO	METERY, CONTINUE UNTIL THE QUARRY AND RESS WAY, TURN RIGHT INTO DUKUZA ROAD, REET, RIGHT INTO NEWLANDS EXPRESS WAY,
	STREET, INTO V 106583, RIGHT I INTO NEWLAND ROAD (21).	XAMU AVENUE, RIGHT INTO STREET N NTO INGCEBO DRIVE, LEFT INTO NEWL	I DUKUZA STREET LINDELANI NEAR NEWLANDS IO 106487, ALONG STREET NO 106487, TURN RIG LANDS EXPRESS WAY, RIGHT INTO KHANGELA S ILL DRIVE, LEFT INTO HILLDALE DRIVE, RIGHT IN BOVE STARTING POINTS.	HT INTO STREET NO 106585, INTO STREET NO STREET, ALONG KHANGELA STREET, RIGHT
	ALTERNATE RO			
	1.4. FORWARD F INANDA ROAD (UMGENI ROAD (ROUTE M21), INTO INANDA HIGHWAY, BACK IN	TO INANDA ROAD (M21), INTO SEA COWALAKE R ζ, OR FIELD STREET, LEFT INTO LEOPOLD STRE DNGATE ROAD TAXI RANK.	
	(M19), ALONG M EASTBOUND, AI	M21), INTO INANDA HIGHWAY, BACK IN 19, RIGHT INTO ALPINE ROAD (M10), IN LONG THE N3, INTO COMMERCIAL RAO	TO INANDA ROAD (M21), RIGHT INTO AN ON RAM ITO BRICKFIELD ROAD, RIGHT INTO RANDLES RO), LEFT INTO FIELD STREET, AND PROCEED TO S ARWICK AVENUE, LEFT INTO ETNA AND PROCEI	DAD, LEFT INTO AN ON RAMP TO THE N3, SOLDIERS WAY TAXI RANK, OR ALONG FIELD
	OFF-RAMP, ALC INTO LEOPOLD RANK.	21), INTO INANDA HIGHWAY, BACK INTO NG THE N3, INTO COMMERCIAL ROAD, STREET, RIGHT INTO WARWICK AVENU	O INANDA ROAD (M21), RIGHT INTO THE ON RAM LEFT INTO FIELD STREET AND PROCEED TO SC JE, LEFT INTO ETNA LANE AND PROCEED TO WA TE FROM THE ABOVE ROUTES. A, B OR C.	LDIERS WAY, OR ALONG FIELD STREET, LEFT
	UMGENI ROAD,	M21), INTO INANDA HIGHWAY, BACK IN INTO SOLDIERS WAY, RIGHT INTO FIEL	TO INANDA ROAD (M21) INTO SEA COW LAKE RC .D STREET AND PROCEED TO SOLDIERS WAY T/ .FT INTO ETNA LANE PROCEEDING TO WARWICK	XI RANK, OR ALONG FIELD STREET, LEFT INTO
	(M19), ALONG M EASTBOUND, AI	M21) INTO INANDA HIGHWAY, BACK INT 19, RIGHT INTO ALPINE ROAD (M10), II LONG THE N5, INTO COMMERCIAL ROA NTO LEOPOLD STREET, RIGHT INTO W K.	TO INANDA ROAD (M21), RIGHT INTO AN ON-RAM NTO BRICKFIELAD ROAD, RIGHT INTO RANDLES .D, LEFT INTO FIELD STREET AND PROCEED TO /ARWICK AVENUE, LEFT INTO ETNA LANE PROCE	ROAD, LEFT INTO AN ON-RAMPT O THE N3, SOLDIERS WAY TAXI RANK, OR ALONG FIELD
	INANDA ROAD (N3 OFF-RAMP, A	M21) INTO INANDA HIGHWAY, BACK INT ALONG THE N3, INTO COMMERCIAL RO	TO INANDA ROAD (M21), RIGHT INTO AN ON-RAM AD, LEFT INTO FIELD STREET AND PROCEED TO AVENUE, LEFT INTO ETNA LANE AND PROCEED 1	SOLDIERS WAY, OR. ALONG FIELD STREET,
12.5	2206MK21004R0	0049185 - LINDELANI TO DURBAN METI	RO	
	FORWARD ROU INANDA ROAD (UMGENI ROAD,	TE 1A M21), INTO INANDA HIGHWAY, BACK IN INTO SOLDIERS WAY, RIGHT INTO FIEL	E FROM THE ABOVE ROUTES. A, B OR C. TO INANDA ROAD (M21) INTO SEA COW LAKE RC .D STREET AND PROCEED TO SOLDIERS WAY T/ FT INTO ETNA LANE PROCEEDING TO WARWICK	XI RANK, OR ALONG FIELD STREET, LEFT INTO
12.6	2206MK2206M10	0049179 - LINDELANI TO POINT		
	INTO UMGENI R STREET, LEFT II SOLDIERS WAY	OAD, LEFT INTO ARGYLE ROAD, RIGHT NTO ORDINANCE ROAD, LEFT INTO SO	ACK INTO INANDA ROAD (M21), INTO SEA COW L F INTO BRICKHILL ROAD, INTO POINT ROAD, RIG LDIERS WAY, RIGHT INTO QUEEN STREET, RIGH STREET, RIGHT INTO WARWICK AVENUE, LEFT IN	IT INTO BAY TERRACE, RIGHT INTO STANGER T INTO FIELD STREET, AND PROCEED TO
12.7	INANDA ROAD (UMGENI ROAD(INTO STANGER PROCEED TO S	R102), LEFT INTO ARGYLE ROAD, RIGH STREET, LEFT INTO ORDNANCE ROAD	TO INANDA ROAD (M21), INTO SEA COW LAKE R(T INTO BRICKHILL ROAD, INTO POINT, INTO POIN), LEFT INTO SOLDIERS WAY, RIGHT INTO QUEEN TO LEOPOLD STREET, RIGHT INTO WARWICK AV	IT ROAD, RIGHT INTO BAY TERRACE, RIGHT I STREET, RIGHT INTO FIELD STREET, AND
12.8	2206MK2206MK0	00049172 - LINDELANI TO KWAMASHU S	STATION – TOWN CENTRE.	
12.0	MPANGELE ROA THE TOWN CEN	AD, LEFT INTO MALANDELA ROAD AND TRE DIRECT AND RETURN ALONG THE		
12.9	FROM SOLDIER	LAKE ROAD, INTO INANDA ROAD (21), A	STREET, INTO ALBERT STREET, INTO UMGENI RO ALONG INANDA ROAD, INTO INANDA HIGHWAY AI	

		transport Department: Transport Province of KwaZulu-Natal	GAZETTE LGKZNG41-2020-JAN REGION: ALL	
12.10	2206MK2206RK	00049180 - LINDELANI TO PINETOWN.		
	FROM INANDA ROAD (M19), AL ESCOM ROAD, F	ROAD (M21), INTO INANDA HIGHWAY, BACK INTO ONG M19,, TURN RIGHT INTO BLAIR ATHOLL ROA	INANDA ROAD (M21), RIGHT INTO THE ON-RAMP TO THE N2, RIGHT INTO UMGENI D (M32), INTO SHEPSTONE ROAD (M32), OR LEFT INTO CHELSEA AVENUE. LEFT INTO MAIN ROAD, LEFT INTO CROMPTON ROAD, RIGHT INTO HILL STREET AND PROCEED	
	INTO MALCOLM		HMOND ROAD, RIGHT INTO ALEXANDER ROAD, LEFT INTO ALBERT STREET, RIGHT II ROAD, RIGHT INTO HILLCLIMB ROAD, LEFT INTO TRAFFORD ROAD, RIGHT INTO RECT AND RETURN.	
12.11	2206MK2206S90	0049181 - LINDELANI TO KWAMASHU STATION -TO	DWN CENTRE.	
	INTO MALANDE		(A, B OR C), INTO NEWLANDS EXPRESS WAY, LEFT INTO MPANGELE ROAD, LEFT AD TO KWAMASHU MAIN / MALANDELA ROAD TAXI RANK AT THE TOWN CENTRE	
12.12	2206MK2206SA0	00049184 - LINDELANI TO PHOENIX TAXI RANK		
	INDUSTRIAL PA		E DRIVE, RIGHT INTO ITHENDELE DRIVE, LEFT INTO NTUZUMA ACCESS ROAD, INTO INTO PARTHENON STREET, LEFT AND PROCEED TO PHOENIX TAXI RANK DIRECT	
12.13	2206MK2206SA00049192 - FORWARD ROUTE 3. LINDELANI TO PHOENIX TAXI RANK FROM LINDELANI TAXI RANK ON DUKUZA STREET, ALONG DUKUZA STREET, INTO VXAMU DRIVE, RIGHT INTO IHOLBHE DRIVE, RIGHT INTO ITHENDELE DRIVE, LEFT INTO NTUZUMA ACCESS ROAD, INTO INDUSTRIAL PARK ROAD, LEFT ONTO PHOENIX HIGHWAY, RIGHT INTO PARTHENON STREET, LEFT AND PROCEED TO PHOENIX TAXI RANK DIRECT AND RETURN ALONG THE SAME ROUTE IN REVERSE.			
12.14	2206MK2206U80	00049183 - LINDELANI TO UMHLANGA ROCKS		
	LEFT INTO MAL/	ANDELA ROAD, ALONG MALANDELA ROAD, RIGHT	WLANDE EXPRESS WAY, LEFT INTO MPANGELE ROAD, ALONG MPANGELE ROAD, INTO THE ON-RAMP TO KWAMASHU HIGHWAY (M25), ALONG M25 INTO R102, LEFT), INTO LIGHTHOUSE ROAD TO AN APPROVED TAXI RANK ON TANAGER WAY.	
	ALTERNATIVE R	ROUTE.		
	RIGHT ITNO M4 ² ROCKS DRIVE,	1, ALONG M41, LEFT INTO UMHLANGA ROCKS DRI	THE NATIONAL ROUTE (N2), ALONG THE N2, LEFT INTO THE OFF-RAMP TO M41, VE OFF-RAMP, TURN LEFT INTO UMHLANGA ROCKS DRIVE, ALONG UMHLANGA TANAGER WAY AND PROCEED TO THE END POINT ON TANAGER WAY DIRECT AND	
12.15	2206MK2206U80	00049193 - LINDELANI TO UMHLANGA ROCKS		
	MPANGELE ROA INTO R102, LEF INTO TANAGER ALTERNATE KWAMASHU HIG	AD, LEFT INTO MALANDELA ROAD, ALONG MALAN T INTO RINALDO ROAD, LEFT INTO UMHLANGA R WAY AND PROCEED TO AN APPROVED TAXI RAN GHWAY (M25), LEFT INTO THE ON-RAMP TO THE N	N ABOVE, INTO NEWLANDS EXPRESS WAY, LEFT INTO MPANGELE ROAD, ALONG DELA ROAD, RIGHT INTO THE ON-RAMP TO KWAMASHU HIGHWAY (M25), ALONG M25 DCKS DRIVE, ALONG UMHLANGA ROCKS DRIVE (M12), INTO LIGHTHOUSE ROAD, LEFT K ON TANAGER WAY DIRECT AND RETURN ALONG THE SAME ROUTE IN REVERSE ATIONAL ROUTE (N2), ALONG THE N2, LEFT INTO THE OFF-RAMP TO M41, RIGHT	
	DRIVE, TURN RI		F-RAMP, TURN LEFT INTO UMHLANGA ROCKS DRIVE, ALONG UMHLANGA ROCKS ER WAY AND PROCEED TO THE APPROVED TAXI RANK ON TANAGER WAY DIRECT	
12.16	2206MK2209WC	00049194 - LINDELANI TO ISIPINGO		
	HIGHWAY, INTO RAMP, TURN RI	INANDA ROAD, TURN RIGHT INTO THE N2 ON-RA GHT INTO PROSPECTON ROAD (R102), ALONG PR	LANI AS PER 3,4 AND 5 DESCRIBED ABOVE, INTO INANDA ROAD (M21), INTO INANDA MP, INTO THE N2, ALONG THE N2, TURN LEFT INTO PROSPECTON/SIPINGO OFF- OSPECTON ROAD, TURN LEFT INTO OLD SOUTH COAST ROAD AND PROCEED TO TRICT DIRECT AND RETURN ALONG THE SAME ROUTE IN REVERSE.	

1)	transport Department: Transport Province of KwaZulu-Natal	2)	GAZETTE LGKZNG41-2020-JAN REGION: ALL Gazette Number: LGKZNG41-2020-JAN		
1		,			
3)	Applicant: TW MLAMBO ID NO. 4502260110086 Association: UMZIMKHULU TAXI OWNERS ASSOCIATION	4)	Applicant Address: P O BOX 650 UMZIMKULU		
5)	Existing Licence Holder: NOT APPLICABLE ID NO. NOT APPLICABLE	6)	3297 Existing Licence Holder Address: NOT APPLICABLE		
7)	Type of application: NEW OPERATING LICENCE	8)	Operating Licence Number: NOTAVAILABLE		
9)	Vehicle Type: MINIBUS	10)	1 X 15 (SEATED) + 0 (STANDING)		
11)	Region: SISONKE				
12.1	3100LL21007710047955 - FROM UMZIMKULU TO DESTINATION :HARDING CLYDESDALE PROCEED AND PASS IBISI TOWNSHIP PROCEED AND PA RIGHT TO RIETVLEI TAXI RANK AND HOSPITAL THERE ARE DROP-OFF TURN LEFT AT MAGALELA JOIN N2 DROP -OFF AND PICK-UPS PROCEEI STREET PROCEED AND TURN LEFT JOIN FIELD STREET TO HARDING T	SS RIETVLEI AND PICK-UP D AND TURN	I SECONDARY SENIOR SECONDARY SCHOOL PROCEED AND TURN 'S RETURN BACK AND TURN RIGHT JOIN R56 PROCEED ABND RIGHT JOIN MARCHISON STREET AND CROSS MASGRAVE		
12.2	3100LL21009Z10047953 - UMZIMKULU TO KOKSTAD.				
	FROM UMZIMKULU TAXI RANK TURN RIGHT JOIN R576 PROCEED AND PASS CLYDSDALE J.S.S. PROCEED AND PASS IBISI/SHIP PROCEED PASS RIETVLEI LOCATION PROCEED AND PASS, NGQUMARHENI JUNCTION PROCEED AND TURN RIGHT JOIN R56, PASS WIMPY PROCEED AND JOIN HOP STREET PROCEED TURN RIGHT JOIN DOWER STREET TO KOKSTAD TAXI RANK AND RETURN ON THE SAME ROUTE.				
12.3	3100LL2100D510047050 - UMZIMKULU TO MATATIELE FROM UMZIMKULU TAXI RANK TURN RIGHT JOIN R56 PASS CLYDESDAI TURN RIGHT JOIN R56 PASS WIMPY,PROCEED JOIN HOPE STREET PRO JOIN MARKET STREET TO MATATIELE TAXI RANK AND RETURN ON THE	CEED AND	TURN LEFT JOIN R56 PASS CEDAVILLE PROCEED AND TURN RIGHT		
12.4	3100LL22068T10047952 - UMZIMKULU - PIETERMARITZBURG				
	FROM UMZIMKHULU TAXI RANK TURN LEFT JOIN R56 PASS IXOPO PRO JOIN ALEXANDER PROCEED TURN LEFT JOIN CHIEF ALBERT STREET P JOIN BOSCHOF TURN LEFT TO SHOPRITE PIETERMARITZBURG TAXI R/	ROCEED TU	RN RIGHT JOIN LANGALIBALELE STREET PROCEED TURN LEFT		
12.5	3100LL2206LS10047062 - UMZIMKHULU TO DURBAN UMZIMKHULU TAXI RANK TURN LEFT JOIN R56 PROCEED PASS IXOPO PASS RICHMOND PROCEED AND TURN RIGHT JOIN UMLAAS ROAD AND JO N3 PASS CAMPERDOWN PASS MARIAN HILL TOLL PLAZA PROCEED AND TURN LEFT TO M1 RICHMOND ROAD OFF RAMP TURN LEFT TO RICHMON ROAD PROCEED JOIN M31 OLD MAIN ROAD (DROP OFF) AND PROCEED AND TURN RIGHT TO CROMPTON ROAD TURN LEFT TO M13 PROCEED AN TURN RIGHT TO BEREA ROAD JOIN WEST STREET AND TURN LEFT TO BROOK ROAD AND TURN TO DURBAN THEATRE LANE TAXI RANK.				
	PINETOWN ALTERNATIVE ROUTE:FROM UMZIMKULU TAXI RANK TURN JOIN N3 TAKE M13 OFF RAMP PROCEED ON M13 TURN LEFT TO M31 OL LEFT TO M13 JOIN N3 PROCEED TURN RIGHT TO BEREA ROAD JOIN WE THEATRE LANE TAXI RANK.	D MAIN ROA	D (DROP OFF PROCEED AND TURN RIGHT TO CROMPTON TURN		
	RETURN ROUTE:FROM THEATRE LANE TAXI RANK JOIN WEST STREET MARIAN HILL,PASS CAMPER DOWN TURN LEFT TO UMLAAS ROAD TUR UMZIMKHULU TAXI RANK.				
12.6	3100LL3100LI10047063 - UMZIMKULU - UMTATA				
	FROM UMZIMKULU TAXI RANK TURN RIGHT JOIN R56 PASS CLYDESDAI RIETVLEI LOCATION AND HOSPITAL PROCEED AND TURN LEFT JOIN N2 THERE ARE DROP OFFS PROCEED AND PASS TSOLO BRANCH PROCEE JOIN EAGLE STREET TO UMTATA MAIN TAXI RANK AND RETURN ON TH	2 PASS MT. A ED PASS NOF	YLIFF PASS MT. FRERE. THERE ARE DROP OFFS, PASS QUMBU. RTH CREST CROSS UMTATA BRIDGE PROCEED AND TURN RIGHT.		
12.7	3100LL3100LL00047956 - UMZIMKULU - RIETVLEI				
	FROM UMZIMKHULU TAXI RANK TURN RIGHT JOIN R56 PROCEED AND PASS CLYDESDALE PASS MABHOLIDI BRANCH AND THERE ARE DROP-OFFS & PICK-UPS PASS STRAL HOEK BRANCH (DROP-OFF & PICK-UPS) PROCEED TO ELUTHUMENI THERE ARE (DROP-OFFS & PICK-UPS) PROCESS TO KWAZULU AND SLOVAS (DROP-OFFS & PICK-UPS) PROCESS TO DUZE & S.DAMOYI THERE ARE (DROP-OFFS & PICK-UPS) PROCEED AND CROSS MATUGULU BRIDGE, TO MLOZANA (DROP-OFFS & PICK-UPS) PROCEED AND CROSS BISI LOCATION TO ESIMPINTSHWENI & ESIHLAHLENI (DROP-OFFS & PICK-UPS) PROCEED & CROSS ELUCINGWENI BRIDGE TO KOKSHILL STOP (DROP-OFF & PICKUPS) PROCEED TO KWANKOSI STOP (DROP-OFF & PICKUPS) PROCEED TO KWANKOSI STOP (DROP-OFFS & PICK-UPS) PROCEES & PASS GRAVE YARD TO PHOLAPAKI & MAHOBE BRANCH (DROP-OFFS & PICK-UPS) PROCESS AND PASS KWANOBILA SCHOOL & RIETVLEI J.S.S. PROCEED AND CROSS DONKERHOEK BRIDGE & PASS BRIDGE PASS ERHAWUKA BRANCH TURN RIGHT TAXI RANK AND RETURN ON THE SAME ROUTE.				
12.8	3100LL31000500047954 - FROM UMZIMKHULU TAXI RANK TURN LEFT JC HOPEWELL BRANCH AND TURN LEFT JOIN MARGARET STREET PASS IX TAXI RANK AND RETURN ONTHE ROUTE. N.B:THERE ARE PICK-UPS AND DROP-OFFS ALONG THE WAY.				

~		transport		GAZETTE	
2		Department:		LGKZNG41-2020-JAN	
4		Transport Province of KwaZulu-Natal		REGION: ALL	
1)	Application Num	per: APP0121107	2)	Gazette Number: LGKZNG41-2020-JAN	
3)	Applicant: TW ML ID NO. 450226011	AMBO	4)	Applicant Address: P O BOX 650 UMZIMKULU	
5)	Existing Licence ID NO. NOT APPL	Holder: NOT APPLICABLE ICABLE	6)	3297 Existing Licence Holder Address: NOT APPLICABLE	
7)	Type of application	on: NEW OPERATING LICENCE	8)	Operating Licence Number: NOTAVAILABLE	
9)	Vehicle Type: MIN	NBUS	10)	1 X 14 (SEATED) + 0 (STANDING)	
11)	Region: SISONKE				
12.1	CLYDESDALE PRO RIGHT TO RIETVL TURN LEFT AT MA	3100LL21007710047955 - FROM UMZIMKULU TO DESTINATION :HARDING FROM UMZIMKULU TAXI RANK TURN RIGHT JOIN R56 PROCEED AND PASS CLYDESDALE PROCEED AND PASS IBISI TOWNSHIP PROCEED AND PASS RIETVLEI SECONDARY SENIOR SECONDARY SCHOOL PROCEED AND TUR RIGHT TO RIETVLEI TAXI RANK AND HOSPITAL THERE ARE DROP-OFF AND PICK-UPS RETURN BACK AND TURN RIGHT JOIN R56 PROCEED ABND TURN LEFT AT MAGALELA JOIN N2 DROP -OFF AND PICK-UPS PROCEED AND TURN RIGHT JOIN MARCHISON STREET AND CROSS MASGRAVE STREET PROCEED AND TURN LEFT JOIN FIELD STREET TO HARDING TAXI RANK AND RETURN ON THE SAME ROUTE.			
12.2	PROCEED AND PA		ARHENI JL	DCEED PASS CLYDSDALE J.S.S. PROCEED AND PASS IBISI/ SHIP ICTION PROCEED AND TURN RIGHT JOIN R56, PASS WIMPY ID TAXI RANK AND RETURN ON THE SAME ROUTE.	
12.3	FROM UMZIMKUL TURN RIGHT JOIN	3100LL2100D510047050 - UMZIMKULU TO MATATIELE FROM UMZIMKULU TAXI RANK TURN RIGHT JOIN R56 PASS CLYDESDALE PROCEED AND PASS IBISI TOWNSHIP, RIETVLEI LOCATION PROCEED AND TURN RIGHT JOIN R56 PASS WIMPY, PROCEED JOIN HOPE STREET PROCEED AND TURN LEFT JOIN R56 PASS CEDAVILLE PROCEED AND TURN RIGHT JOIN MARKET STREET TO MATATIELE TAXI RANK AND RETURN ON THE SAME ROUTE.			
12.4	FROM UMZIMKHU JOIN ALEXANDER	3100LL22068T10047952 - UMZIMKULU - PIETERMARITZBURG FROM UMZIMKHULU TAXI RANK TURN LEFT JOIN R56 PASS IXOPO PROCEED AND PASS RICHMOND PROCEED AND PASS THORNVILLE PROCEED AND JOIN ALEXANDER PROCEED TURN LEFT JOIN CHIEF ALBERT STREET PROCEED TURN RIGHT JOIN LANGALIBALELE STREET PROCEED TURN LEFT JOIN BOSCHOF TURN LEFT TO SHOPRITE PIETERMARITZBURG TAXI RANK AND RETURN ON THE SAME ROUTE.			
12.5	UMZIMKHULU TAX N3 PASS CAMPER ROAD PROCEED	3100L12206L510047062 - UMZIMKHULU TO DURBAN UMZIMKHULU TAXI RANK TURN LEFT JOIN R56 PROCEED PASS IXOPO PASS RICHMOND PROCEED AND TURN RIGHT JOIN UMLAAS ROAD AND JOIN N3 PASS CAMPERDOWN PASS MARIAN HILL TOLL PLAZA PROCEED AND TURN LEFT TO M1 RICHMOND ROAD OFF RAMP TURN LEFT TO RICHMOND ROAD PROCEED JOIN M31 OLD MAIN ROAD (DROP OFF) AND PROCEED AND TURN RIGHT TO CROMPTON ROAD TURN LEFT TO M13 PROCEED AND TURN RIGHT TO BEREA ROAD JOIN WEST STREET AND TURN LEFT TO BROOK ROAD AND TURN TO DURBAN THEATRE LANE TAXI RANK.			
	JOIN N3 TAKE M1	3 OFF RAMP PROCEED ON M13 TURN LEFT TO M31 OLD N N3 PROCEED TURN RIGHT TO BEREA ROAD JOIN WES	MAIN ROA	R56 PASS IXOPO,PASS RICHMOND TURN RIGHT TO UMLAAS ROAD AD (DROP OFF PROCEED AND TURN RIGHT TO CROMPTON TURN " AND TURN LEFT TO BROOK ROAD AND TURN RIGHT TO DURBAN	
	RETURN ROUTE: MARIAN HILL, PAS UMZIMKHULU TAX	S CAMPER DOWN TURN LEFT TO UMLAAS ROAD TURN	URN LEFT LEFT TO F	TO RUSSELL STREET TURN LEFT TO PINE STREET JOIN N3 PASS R56 PASS RICHMOND PASS IXOPO PROCEED TURN RIGHT TO	
12.6	3100LL3100LI1004	7063 - UMZIMKULU - UMTATA			
	RIETVLEI LOCATIO	ON AND HOSPITAL PROCEED AND TURN LEFT JOIN N2 F	PASS MT. / PASS NO	N PROCEED AND PASS IBISI LOCATION PROCEED AND PASS AYLIFF PASS MT. FRERE. THERE ARE DROP OFFS, PASS QUMBU. RTH CREST CROSS UMTATA BRIDGE PROCEED AND TURN RIGHT. UTE.	
12.7	3100LL3100LL0004	47956 - UMZIMKULU - RIETVLEI			
	PICK-UPS PASS S KWAZULU AND SL MATUGULU BRIDO & PICK-UPS) PRO PICKUPS) PROCE & PICK-UPS) PRO	TRAL HOEK BRANCH (DROP-OFF & PICK-UPS) PROCEEI OVAS (DROP-OFFS & PICK-UPS) PROCESS TO DUZE & GE,TO MLOZANA (DROP-OFFS &PICK-UPS) PROCEED A ICEED & CROSS ELUCINGWENI BRIDGE TO KOKSHILL S ED TO KWANKOSI STOP (DROP-OFFS & PICK-UPS) PRO	D TO ELUT S.DAMOYI ND CROSS TOP (DRO CESS & PA 5. PROCEE	ESDALE PASS MABHOLIDI BRANCH AND THERE ARE DROP-OFFS & THUMENI THERE ARE (DROP-OFFS & PICK UPS) PROCESS TO THERE ARE (DROP-OFFS & PICK-UPS) PROCEED AND CROSS IBISI LOCATION TO ESIMPINTSHWENI & ESIHLAHLENI (DROP-OFFS P-OFF & PICKUPS) PROCEED TO KWANKOSI STOP (DROP-OFF & ASS GRAVE YARD TO PHOLAPAKI & MAHOBE BRANCH (DROP-OFFS D AND CROSS DONKERHOEK BRIDGE & PASS BRIDGE PASS	
12.8	HOPEWELL BRAN TAXI RANK AND R			CEED AND PASS CARISBROOK STATION PROCEED AND PASS AND SCHOOL PROCEED AND PASS KFC AND TURN RIGHT TO IXOPO	

X	199			
3		transport		GAZETTE
9		Department: Transport		LGKZNG41-2020-JAN
~	And and a second second	Province of KwaZulu-Natal		REGION: ALL
1)	Application Nun	nber: APP0121110	2)	Gazette Number: LGKZNG41-2020-JAN
3)	Applicant: MM M ID NO. 85062258		4)	Applicant Address: B 1028 UMLAZI
		ILAZI A B C AND W TAXI OWNERS ASSOCIATION		222 UMLAZI T/SHIP DURBAN
				KWA-ZULU NATAL
5)		e Holder: EZ NDLELA	6)	4066 Existing Licence Holder Address:
	ID NO. 64041153	397083	,	A731 UMLAI TOWNSHIP P. O. UMLAZI
				DURBAN KWA-ZULU NATAL
				4031
7)			8)	Operating Licence Number: LGKZN1203001287
9) 11)	Vehicle Type: M Region: NINGIZI		10)	1 X 13 (SEATED) + 0 (STANDING)
12.1		049309 - EMAWELENI TO DURBAN METRO		
	HIMALAYAS ROA	AD OFF RAMP, RIGHT INTO HIMALAYAS ROAD, LEFT INTO (CHIEF ALI	HWAY, ALONG MANGOSUTHU HIGHAY, INTO R102, LEFT INTO BERT LUTHULI FREEWAY (M4), RIGHT INTO WEST STREET, RIGHT
	THE RANK IN RU	JSSELL STREET		FT INTO PINE STREET, INTO RUSSELL STREET, AND PROCEED TO
	AND RETURN, T	URNING RIGHT INTO MANGOSUTHU HIGHWAY, LEFT INTO	SIBUSIS	ANGOSUTHU HIGHWAY, LEFT INTO PRINCE MSHIYENI HOSPITAL D MDAKANE ROAD, INTO PRINCE MCWAYIZENI ROAD, PROCEED TO
	DURBAN TO UM		EET, ALC	NG RUSSELL STREET, LEFT INTO LEOPOLD STREET, INTO MARKET
	SOLOMON MAH	LANGU ROAD, AND PROCEED ALONG ANY OF ROUTES IN I	REVERSE	((M30) OFF RAMP, INTO MANGOSUTHU HIGHWAY, RIGHT INTO : TO THE STARTING POINT. SISO MADAKANE ROAD, LEFT INTO MANGOSUTHU HIGHWAY,
	RIGHT INTO SOL	OMON MAHLANGU ROAD, LEFT INTO VENIYENI ROAD AND		
12.2	FROM EMAWEL	0049307 - UMLAZI TO MANGOSUTHU HIGHWAY ENI TAXI RANK (ON ROAD 2003), ALONG ROAD 2003, RIGHT NTO VENIYENI, RIGHT INTO SOLOMON MAHLANGU, LEFT II		ESSING MABASO ROAD, RIGHT INTO ROAD 336, RIGHT INTO ROAD IGOSUTHU HIGHWAY.
12.3	FROM EMAWEL	049308 - EMAWELENI TO MANGOSUTHU HIGHWAY NENI TAXI RANK (ON ROAD 2003) ALONG ROAD 2003, LEFT LANGU, LEFT INTO MANGOSUTHU HIGHWAY.	INTO VE	NIYENI ROAD, RIGHT INTO ROAD NO.403 AND RETURN, RIGHT INTO
12.4		049310 - DURBAN TO UMLAZI (A,B,C & W) RANK ON RUSSELL STREET, ALONG RUSSELL STREET, LE	EFT INTO	LEOPOLD STREET, INTO MARKET ROAD, INTO CHIEF ALBERT
	LUTHULI FREEW	/AY (M4), INTO MANGOSUTHU HIGHWAY (M30) OFF RAMP, ALONG ANY OF ROUTES (1) OR (2) IN REVERSE TO THE ST	INTO MAI	NGOSUTHU HIGHWAY, RIGHT INTO SOLOMON MAHLANGU ROAD, POINT.
	FROM EZIMBUZ			SISO MADAKANE ROAD, LEFT INTO MANGOSUTHU HIGHWAY,
12.5		LOMON MAHLANGU ROAD, LEFT INTO VENIYENI ROAD AND 049311 - CONDITIONS:) PROCE	ED ALONG ROUTES (1) OR (2) TO THE STARTING POINT.
12.0			IATED TA	XI RANK OR TAXI STOP, WHICH SHALL EXCLUDE BUS STOPS.
				DUTE FROM ENTERING (M4) CHIEF ALBERT LUTHULI FREEWAY
		G RUSSELL STREET TAXI RANK		
		IRN TRIP TO UMLAZI, NO PASSENGERS MAY BE SET DOWN		
	4. ENTRY OR RA SUPPLIED TO TH		OUT WRIT	TEN PERMISSION OF THE LANDLORD, A COPY OF WHICH MUST BE
		THE PICKING UP OR SETTING DOWN OF PASSENGERS OF		N A COMMON ROUTE, AS CONTEMPLATED BY SECTION 88(2)(B) OF ROUTE IS NOT PERMITTED. A COPY OF SUCH AGREEMENT MUST
		HETHER ON – STREET OR OFF – STREET, ONLY THE TAXIS ESS VEHICLES MUST HOLD ELSEWHERE AT DESIGNATED		AN BE ACCOMODATED IN THE DEMARCATED AREA MAY OCCUPY S AREAS.
		S OR LETTERS OF AUTHORITY MUST BE PRODUCED IN RI IES AND IN PARTICULAR INTER-PROVINCIAL DESTINATION		OF ALL RANKS IN MUNICIPAL AREAS, IN PARTICULAR MAJOR
	GOOD FAITH AN	D THAT SUCH ROUTE WILL BE INVALID SHOULD IT TRANS	PIRE THA R FALSE	CONDITION THAT IT HAS BEEN APPROVED AND ALLOCATED IN IT THE ROUTE OR PORTION THEREOF WILL, OR HAS CAUSED INFORMATION SUPPLIED TO THE BOARD OR AS A RESULT OF AN E BOARD FOR CORRECTION.
	9. THE VEHICLE	MUST BE COVERED BY MOTOR VEHICLE INSURANCE AS	WELL AS	PERSONAL LIABILITY INSURANCE

1		transport		GAZETTE		
2		Department:				
2		Transport				
	CONTRACT OF CONTRACT	Province of KwaZulu-Natal		REGION: ALL		
1)	Application Nur	nber: APP0121124	2)	Gazette Number: LGKZNG41-2020-JAN		
3)	Applicant: SS M ID NO. 52050452		4)	Applicant Address: P.O. BOX 126		
		VAMNYANDU TAXI OWNERS ASSOCIATION		KWA PET STORE 3520		
5)	Existing Licence ID NO. NOT APP	e Holder: NOT APPLICABLE PLICABLE	6)	Existing Licence Holder Address: NOT APPLICABLE		
7)	Type of applicat	tion: NEW OPERATING LICENCE	8)	Operating Licence Number: NOTAVAILABLE		
9)	Vehicle Type: M	IINIBUS	10)	1 X 9 (SEATED) + 0 (STANDING)		
11)	Region: NINGIZ	MU 2				
12.1	FROM Z RANK, TURN RIGHT IN PROCEED AS P	TO NGWENYA GROVE, TURN RIGHT INTO BOYI SIMELAN ER ROUTE 5.		HT INTO DINIZULU GROVE, TURN RIGHT INTO BHUBESI PLACE AA, LEFT INTO MUGABE ROAD, LEFT INTO SOUTH SPINAL ROAD AND		
12.2	2206QB21004R0	0049766 - UMLAZI SECTION Z TO DURBAN METRO				
	SECTION, SOUT	'H SPINAL ROAD, TURN INTO BHAMBATHA STREET, TUF E LN, TURN RIGHT INTO MAFUKUZELA STREET, TURN LI	RN INTO SHAI EFT INTO MS	AA AND RETURN RIGHT INTO SOUTH SPINAL ROAD TO CC KA CIRCLE (BB). TURN RIGHT INTO BHAMBATHA STREET, TURN QHOBOZA CRESCENT, TURN LEFT INTO MNYANDU ROAD, TURN LEFT INTO SOUTH SPINAL ROAD AND PROCEED AND PROCEED AS		
12.3	2206QB21004R0	0049767 - UMLAZI SECTION Z TO DURBAN METRO				
	FROM Z RANK JOIN ROAD 2403 TO PHASE 4.5.6.7.8, LEFT INTO ROAD 2456 INTO ROAD 2474 AND RETURN ALONG ROAD 2456, RIGHT INTO ROAD 240 RIGHT INTO 107159, RIGHT INTO SOUTH SPINAL ROAD, TURN INTO (MR60), UMBUMBULU ROAD TO Y SECTION PHILANI AREA AND RETURN, TURN LEFT INTO MR60, RIGHT INTO ROAD 2103 U SECTION, TURN LEFT INTO ROAD 2108, RIGHT INTO MAYIBUYE DRIVE, TURN LEFT INTO GUM TREE CRESCENT, JOIN MAYIBUYE DRIVE AND PROCEED AS PER ROUTE 5.					
12.4	2206QB21004R00049768 - UMLAZI SECTION Z TO DURBAN METRO					
		LEFT JOIN UMDLEBE ROAD, RIGHT INTO ROAD 1603 IN		INTO ROAD 1603, TURN RIGHT INTO UMDLEBE ROAD, RIGHT INTO 03, 1702, UNIT 17, TURN RIGHT, JOIN MANGOSUTHU HIGHWAY AND		
12.5	2206QB21004R0	2206QB21004R00049769 - UMLAZI SECTION Z TO DURBAN METRO				
	ROAD, TURN RI TURN LEFT INT JOIN M4 FREEW	GHT INTO ROAD 2403, INTO MAYIBUYE STREET, TURN L O ROAD 421 AND JOIN MANGOSUTHU HIGHWAY, V ROB	LEFT INTO PH OT, PASS EZ TURN LEFT II	ENZANGAKHONA CLOSE AND RETURN RIGHT INTO SOUTH SPINAL HAMBILI ROAD, P SECTION, TURN RIGHT INTO MAYIBUYE DRIVE, IMBUZINI, PASS MSHIYENI HOSPITAL, PASS REUNION, JOIN M30, NTO FIELD STREET, TURN LEFT INTO PINE STREET, ALONG N REVERSE.		
	ROAD, RIGHT IN INTO SARNIA RO	ITOMANGOSUTHU HIGHWAY TO SOUTH COAST ROAD F	PASS WEMA,	SHT INTO ROAD 1603, INTOEPHRAIM MDALA INTO MAPHUMULO MOBENI, CLAIRWOOD, LEFT INTO EDWIN SWALES VCDRIVE RIGHT RWICK AVENUE, RIGHT INTO ALICE STREET, RIGHT INTO MARKET		
				IING LEFT INTO EZIMBUZINI TAXI RANK OR PROCEED JOINING OLD OSI ALBERTLUTHULI FREEWAY AND PROCEED TO RANK 101/50.		
	HIGHWAY INTO		SI ALBERT LU	SPITAL AND TURNING LEFT INTO AN ONRAMP TO MANGOSUTHU JTHULI FREEWAY). LEFT INTO MOORE ROAD OFF RAMP INTO ROCEED TO RANK 101/50 ON MARKET ROAD.		
	ALTERNATIVE					
	ROAD, INTO LEO	5.5. FROM M4 RIGHT INTO WEST STREET INTO POINT ROAD, RIGHT "INTO BAY TERRACE, RIGHT INTO STANGER STREET, LEFT INTO ORDNANCE ROAD, INTO LEOPARD STREET, INTO WARWICK AVENUE, RIGHT INTO ALICE STREET, RIGHT INTO MARKET ROAD AND PROCEED TO RANK 101/50 ON MARKET ROAD AND RETURN SUBSTANTIALLY ALONG THE SAME ROUTE IN REVERSE.				
				INTO ALICE STREET, RIGHT INTO GREYSTREET, RIGHT INTO ANK 101 AND RETURN SUBSTANTIALLY ALONG THE SAME ROUTE		

		transport Department: Transport Province of KwaZulu-Natal		GAZETTE LGKZNG41-2020-JAN REGION: ALL	
1)	Application Nun	nber: APP0121126	2)	Gazette Number: LGKZNG41-2020-JAN	
3)	Applicant: Z NG ID NO. 57090655 Association: ZA		4)	Applicant Address: P.O BOX11837 4001	
5)		Holder: NOT APPLICABLE	6)	Existing Licence Holder Address: NOT APPLICABLE	
7)	Type of applicat	ion: NEW OPERATING LICENCE	8)	Operating Licence Number: NOTAVAILABLE	
9)	Vehicle Type: M	INIBUS	10)	1 X 21 (SEATED) + 0 (STANDING)	
11)	Region: UGU-O	GWINI			
12.1	FROM APPROVE	20018A22067A00053170 - KENTERTON TO HIGHFLATS FROM APPROVED TAXI RANK IN KENTERTON, RIGHT INTO AND ALONG R612, TO HIGHFLATS TAXI RANK AND RETURN ALONG THE FORWARD ROUTE IN REVERSE			
12.2	20018A22067A00053173 - KENTERTON TO IFAFA GATE FROM APPROVED TAXI RANK AT KENTERTON ALONG D180, PASS THROUGH MBIYANE, KWAMVUMBU AND KWA MHLONGO, TURN INTO D336, PASS THROUGH ENDLINI EBOVU AND ETIYENI (PICK UP AND SETTING DOWN IS SUBJECT TO CONDITION 5), PROCEED ALONG D336, TURN LEFT INTO R612, PROCEED TO IFAFA GATEAPPROVED TAXI RANK. OFF LOAD. LOAD. AND RETURN ALONG THE FORWARD ROUTE IN REVERSE				
12.3	22067A22067A00	053166 - KENTERTON TO UMZINTO			
	FROM APPROVE R612 TO UMZIN		29, PASSING TH	IROUGH BHOBHOBAO, MPONDO AND SIJAHILI, INTO AND ALONG	
	FROM UMZINTO REVERSE	TAXI RANK RETURN TO R612, RIGHT INTO R612, AND	O RETURN TO K	KENTERTON TAXI RANK ALONG THE FORWARD ROUTE IN	
	FROM APPROVE REVERSE	D TAXI RANK IN KENTERTON D971, RIGHT INTO R612	2 TO UMZINTO	TAXI RANK AND RETURN ALONG THE FORWARD, ROUTE IN	
	FROM APPROVE REVERSE	ED TAXI RANK AT KENTERTON ALONG D691, INTO R6	12 TO UMZINTO) TAXI RANK AND RETURN ALONG THE, FORWARD ROUTE IN	
	REVERSE	· · · · · · · · · · · · · · · · · · ·	12 TO UMZINTO) TAXI RANK AND RETURN ALONG THE, FORWARD ROUTE IN	
12.4	22067A22067A00	0053169 - KENTERTON TO DURBAN			
	AND RETURN TO ALONG R102, LE MOORE ROAD, F) R612, LEFT INTO THE R102 AND PROCEED TO THE FT INTO D188, RIGHT INTO N2 AND PROCEED DIREC RIGHT INTO WARWICK AVENUE AND PROCEED TO R/	GJ CROOKS HO T TO DURBAN, ANK 292/4 OFF	JP TO THE R612 TO UMZINTO TAXI RANK (DROPPING OFF ONLY) JSPITAL AT SCOTTSBURGH (DROPPING OFF ONLY), PROCEED ALONG THE N2, WHICH BECOMES THE N4 FREEWAY, LEFT INTO WARWICK AVENUE AND RETURN ALONG WARWICK AVENUE, THE M4, RETURN ALONG THE FORWARD ROUTE IN REVERSE.	
12.5		053965 - FROM ZAKHELE TAXI RANK TO POINT WITH OR SETTING DOWN OF PASSENGERS EN ROUTE.	IN THE PROVIN	ICE OF KZN ONLY.	

		transport Department: Transport Province of KwaZulu-Natal		GAZETTE LGKZNG41-2020-JAN REGION: ALL
1)	Application Num	iber: APP0121143	2)	Gazette Number: LGKZNG41-2020-JAN
3)	Applicant: N MZ ID NO. 71022805 Association: ST		4)	Applicant Address: 03 REDWOOD PLACE WASHINGTON HEIGHTS NAGINA 3610
5)	Existing Licence ID NO. NOT APP	• Holder: NOT APPLICABLE LICABLE	6)	Existing Licence Holder Address: NOT APPLICABLE
7)	Type of applicat	ion: NEW OPERATING LICENCE	8)	Operating Licence Number: LGKZN1503000414
9)	Vehicle Type: M	INIBUS	, 10)	1 X 15 (SEATED) + 0 (STANDING)
11)	Region: DURBA	N WEST		
12.1	2206R62206RK00	0051171 - ST WENDOLINS TO PINETOWN		
	HOSPITAL ROAD LEFT INTO M1 (R RIGHT INTO ALE	D, LEFT INTO MARIANHILL HOSPITAL TAXI RANK AND BACK II RICHMOND ROAD) TURN LEFT INTO WESTMEAD ROAD, TURI	NTO HO	ROAD) TURN LEFT INTO ABBOT FRANCIS ROAD, TURN RIGHT INTO SPITAL ROAD, TURN LEFT INTO ABBOT FRANCIS ROAD, TURN INTO CIRCUIT ROAD, TURN RIGHT INTO CLARK ROAD, TURN OLD MAIN ROAD, TURN RIGHT INTO ANDERSON ROAD STRAIGHT
	ROAD), TURN LE HOSPITAL ROAD INTO CIRCUIT RO	FT INTO ABBOT FRANCIS ROAD, TURN RIGHT INTO HOSPIT, , TURN LEFT INTO ABBOT FRANCIS ROAD, TURN LEFT INTO OAD, TURN RIGHT INTO CLARK ROAD, TURN RIGHT INTO AL RN RIGHT INTO ANDERSON ROAD STRAIGHT INTO ANDERSI	AL ROAD M1 (RIC EXANDE	JRN RIGHT INTO INTAKE ROAD, TURN LEFT INTO M1 (RICHMOND), LEFT INTO MARIANHILL HOSPITAL TAXI RANK AND BACK INTO HMOND ROAD) TURN LEFT INTO WESTMEAD ROAD, TURN RIGHT R ROAD, TURN LEFT INTO M1 (RICHMOND ROAD) BECOMING OLD RANK AND BACK TO KLAARWATER TAXI RANK AND ST
	INTO M1 (RICHM RANK AND BACK WESTMEAD ROA (RICHMOND ROA	OND ROAD), TURN LEFT INTO ABBOT FRANCIS ROAD, TURN (INTO HOSPITAL ROAD, TURN LEFT INTO ABBOT FRANCIS F	I RIGHT ROAD, TI ARK ROA	AD, TURN RIGHT INTO ALEXANDER ROAD, TURN LEFT INTO M1
	TURN LEFT INTO HOSPITAL TAXI I INTO WESTMEAU) M1 (RICHMOND ROAD) TURN LEFT INTO ABBOT FRANCIS F RANK AND BACK INTO HOSPITAL ROAD, TURN LEFT INTO AB	ROAD, TU BBOT FR	RN RIGHT TO THORNTREE AVENUE JOINING SAVANNA DRIVE, JRN RIGHT INTO HOSPITAL ROAD, LEFT INTO MARIANHILL ANCIS ROAD, TURN LEFT INTO M1 (RICHMOND ROAD) TURN LEFT K ROAD, TURN RIGHT INTO ALEXANDER ROAD, TURN LEFT INTO
12.2	2206R621004R00	0048151 - ST WENDOLINS - DURBAN VIA JACOBS		
	TURN RIGHT INT QUALITY STREE	O M1 (HIGGINSON HIGHWAY), TURN LEFT INTO SOUTH COA	ST ROA	HT INTO M4 PROCEED TO DURBAN, TURN LEFT INTO SMITH
12.3	2206R62209WC0	0048152 - ST WENDOLINS TO ISIPINGO		
	TURN RIGHT INT OLD MAIN ROAD	O M1 (HIGGINSON HIGHWAY), TURN LEFT INTO SOUTH COA (M35), RIGHT ALEXANDER AVENUE INTO TAXI RANK AND B	ST ROA	IN RIGHT INTO THORNTREE AVENUE JOINING SAVANNA DRIVE, D (R102) TURN LEFT INTO PRINCE MCWAYIZENI DRIVE, LEFT INTO WELBEDATCH WEST AND ST WENDOLINS TAXI RANK.
12.4	2206R621004R00	0048150 - ST WENDOLINS TO DURBAN		
				ND ROAD) TURN RIGHT INTO N3 TURN LEFT INTO OLD DUCHT ISH MARKET, RIGHT INTO WARWICK AVENUE RANK NO.107 AND
	TURN LEFT INTO STREET, TURN L	OLD DUTCH ROAD, JOINING ALICE STREET TURN RIGHT IN	ITO SOL	:, TURN LEFT INTO M1 (RICHMOND ROAD) TURN RIGHT INTO N3 DIERS WAY, RIGHT INTO PINE STREET, TURN RIGHT INTO RUSSEL ROAD TO ENGLISH MARKET, RIGHT INTO WARWICK AVENUE
	RIGHT INTO N3,		RIGHT S	O LUGANDA, TURN LEFT INTO INTAKE ROAD, TURN LEFT M1 TURN SERVICE ROAD BEHIND ENGLISH MARKET, TURN LEFT INTO WENDOLINS TAXI RANK.
	SAVANNA DRIVE	E, TURN RIGHT INTO M1, TURN LEFT INTO HANS DETTMAN H O STAPLETON ROAD, TURN RIGHT M13, TURN LEFT INTO N BEHIND ENGLISH MARKET, RIGHT INTO WARWICK AVENUE	IGHWAY 3, TURN	TO LUGANDA TURN RIGHT INTO THORNTREE AVENUE JOINING (M34) INTO LIMPUS ROAD, LEFT INTO (M5) UNDERWOOD ROAD, LEFT INTO OLD DUTCH ROAD, RIGHT MARKET ROAD, RIGHT NK NO.107 AND BACK TO WELBEDATCH WEST AND ST

2	transport Department: Transport Province of KwaZulu-Natal		GAZETTE LGKZNG41-2020-JAN REGION: ALL
1)	Application Number: APP0121156	2)	Gazette Number: LGKZNG41-2020-JAN
3)	Applicant: □ AFRICUS TRAVELS (PTD) LTD ID NO. 2017/265295/07 Association: NOT AVAILABLE	4)	Applicant Address: 44 ILK CLOSE CROFTDENE CROFDENE CHATSWORTH DURBAN KWAZULU NATAL 4092
5)	Existing Licence Holder: NOT APPLICABLE ID NO. NOT APPLICABLE		Existing Licence Holder Address: NOT APPLICABLE
7)	Type of application: NEW OPERATING LICENCE	8)	Operating Licence Number: NOTAVAILABLE
9)	Vehicle Type: OTHER	10)	1 X 0 (SEATED)
11)	Region: UMGUNGUNDLOVU		
12.1	KZPRERC2788308 - CHARTER SERVICE AND THEIR PERSONAL EFFECTS: FROM 14 CONVERY PLACE PIETERMARITZBURG TO PRE ARREGENGED PICK UP POINTS WITHIN THE PROVINCE OF KWAZULUN-NATAL AND FROM SUCH POINTS TO POINTS WITHIN THE REPLUBLIC OF SOUTH AFRICA AND RETURN.		

No.	E	Cransport Department: Transport Province of KwaZulu-Natal		GAZETTE LGKZNG41-2020-JAN REGION: ALL
1)	Application Numb	er: APP0121157	2)	Gazette Number: LGKZNG41-2020-JAN
3)	Applicant: □ AFRI ID NO. 2017/26529 Association: NOT		4)	Applicant Address: 44 ILK CLOSE CROFTDENE CROFDENE CHATSWORTH DURBAN KWAZULU NATAL 4092
5)	Existing Licence Holder: NOT APPLICABLE ID NO. NOT APPLICABLE		6)	Existing Licence Holder Address: NOT APPLICABLE
7)	Type of application	n: NEW OPERATING LICENCE	8)	Operating Licence Number: NOTAVAILABLE
9)	Vehicle Type: OTH	IER	10)	1 X 0 (SEATED)
11)	Region: UMGUNG	UNDLOVU		
12.1	KZPRERC2788308 - CHARTER SERVICE AND THEIR PERSONAL EFFECTS: FROM 14 CONVERY PLACE PIETERMARITZBURG TO PRE ARREGENGED PICK UP POINTS WITHIN THE PROVINCE OF KWAZULUN-NATAL AND FROM SUCH POINTS TO POINTS WITHIN THE REPLUBLIC OF SOUTH AFRICA AND RETURN.			

~	transport		GAZETTE		
2	Department:		LGKZNG41-2020-JAN		
4	Transport Province of KwaZulu-Natal		REGION: ALL		
1)	Application Number: APP0121165	2)	Gazette Number: LGKZNG41-2020-JAN		
3)	Applicant: S NCAM ID NO. 6903156113085 Association: GAMALAKHE TAXI OWNERS ASSOCIATION	4)	Applicant Address: P.O BOX 794 PORT EDWARD		
			4249		
5)	Existing Licence Holder: NOT APPLICABLE ID NO. NOT APPLICABLE	6)	Existing Licence Holder Address: NOT APPLICABLE		
7)	Type of application: NEW OPERATING LICENCE	8)	Operating Licence Number: NOTAVAILABLE		
9)	Vehicle Type: MINIBUS	10)	1 X 15 (SEATED) + 0 (STANDING)		
11)	Region: UGU-OGWINI				
12.1	2206EX22067A00055114 - GAMALAKHE TO PORT SHEPSTONE V				
	SHEPSTONE STREET AND BACK, TURN LEFT ONTO RYDER STI LEFT ONTO MBANGO VALLEY AND BACK, TURN LEFT ONTO AL ROAD, TURN RIGHT ONTO N2 AND BACK TO R102, TURN LEFT C STREET OR STRAIGHT TO AIKEN STREET, TURN RIGHT ONTO I ABOVE.	D BAZLEY STREET, T REET, TURN LEFT ON BERVILLE ROAD, TU DNTO MAIN HARDING	URN RIGHT ONTO REYNOLD STREET, TURN LEFT ONTO DENNIS ITO BAZLEY STREET, TURN LEFT ONTO REYNOLD STREET, TURN RN LEFT ONTO UMZIMKHULU SUGAR MILL ROAD /OLD DURBAN		
	STOPPING POINTS.				
	PROVINCIAL HOSPITAL, PORT SHEPSTONE POST OFFICE SHO	BAY, MYOLA, BEAX GE, ZEBRA-MBANGC PRITE CHECKERS, O IMARY, SUID-NATAL J PRIMARY, R.A. ENG	I TERMINUS, DAWN VIEW, OLD MAC DONALD, SHELLY BEACH, VALLEY, OGWINI REGIONAL OFFICE, PICKS PAY, PORT SHEPSTONE I.K. FURNITURE STORE, PORT SHEPSTONE HIGH SCHOOL, PORT HOERSKOOL, SUID-NATAL PRIMERE SKOOL, PORT SHEPSTONE AR PRIMARY, MARBURG PRIMARY, MERLEWOOD PRIMARY,		
12.2	2206EX22067A00056412 - GAMALAKHE TO PORT SHEPSTONE R	ROUTE DESCRIPTION	:		
	FROM GAMALAKHE TOWNSHIP, TURN LEFT ONTO IZOTSHA/ OLD MAIN BUSHVALE ROAD, TURN RIGHT ONTO R102, TURN LEFT ONTO MAIN HARDING ROAD TO ESCOMBE STREET, TURN LEFT ONTO AKEN STREET, TURN LEFT ONTO REVNOLD STREET, TURN LEFT ONTO BAZLEY STREET, TURN RIGHT ONTO AZIO, TURN LEFT ONTO REVNOLD STREET, TURN LEFT ONTO BAZLEY STREET, TURN RIGHT ONTO R20, TURN LEFT ONTO REVNOLD STREET, TURN LEFT ONTO BAZLEY STREET, TURN RIGHT ONTO R20, TURN LEFT ONTO RAGON TURN LEFT ONTO REVNOLD STREET, TURN LEFT ONTO BAZLEY STREET, TURN RIGHT ONTO PROCEED TO NOTO RAGON TURN LEFT ONTO BAZLEY STREET, TURN ROAD, PROCEED ONTO WARTSKI DRIVE, PROCEED TO ROOSEVELDT ROAD, TURN LEFT ONTO TEDDER ROAD AND BACK, TURN LEFT ONTO BOBBY LOCK ROAD, TURN ONTO LOUIS BOTH AVENUE, TURN LEFT ONTO LINKS ROAD, PROCEED TO BOBBY LOCK ROAD, AND TURN RIGHT ONTO BUSHVAL ROAD OR FROM BOBBY LOCK ROAD TURN RIGHT TO LINKS ROAD, TURN LEFT ONTO TEDDER ROAD, PROCEED TO A LEXANDER ROAD, TURN LEFT ONTO BUSHVALE GAMALAKHE OR BACK TO PORT SHEPSTONE. STOPPING POINTS: PICK UP AND DROP OF PASSENGERS FROM THE FOLLOWING AREAS: GAMALAKHE TOWNSHIP, INKULU, QINABOUT, ESIGEDLENI, KWAXABA, EMQOLOMBENI, MARBURG, PORT SHEPSTONE TOWN, ZEBRA / MBANGO VALLEY, OGWINI REGIONAL OFFICE, NASH SERVICE STATION, PORT SHEPSTONE / ESAVIDI TECHNICAL COLLEGE, PORT SHEPSTONE HOSPITAL, PICK 'N PAY, PORT SHEPSTONE POST OFFICE, O.K. FURNITURE, SHOPRITE CHECKERS, OLD MAC DONALD, DAWN VIEW, BEACH TERMINUMYOLA, SURF BAY, ST MICHAEL'S SHELLY BEACH, ESKOM, IVUNGU, IKOMITI EZINYONINI, MANABA FEDERATED TIMBERS, BP GARAGE, ENGINE GARAGE, SPAR SUPERMARKET, MANABA, ENKONGWENI, MARGATE TOWN, CHECKERS, SHOPRITE TOWN, CHECKERS, CHECKERS, CHECKERS, MARGATE POLICE STATION, PICK 'N PAY, VILLAGE OF HAPPINESS, MARGATE SPORTS SCHOOL, MARGATE PROVINCIAL HOSPITAL, MARGATE POLICE STATION, PICK 'N PAY, WARGATE AIRPORT, SOUTH COAST ACADEMY, KWAGXAGXA, EZINSIMBINI/ LUSTRE PLATING, KWAMALANDELA, MARGATE ENTION JICK' N PAY.				
12.3	2206EX22067A00056413 - GAMALAKHE TO PORT SHEPSTONE V	IA IZOTSHA			
	FROM GAMALAKHE TOWNSHIP PROCEED TO LAMALIA, TURN LEFT ONTO IZOTSHA/ BUSHVALE ROAD, PROCEED TO MARBURG, TURN LEFT ONTO HARDING ROAD/ N2 AND BACK, TURN LEFT ONTO UMZIMKHULU SUGAR MILL ROAD, TURN RIGHT ONTO ALBERSVILLE ROAD, TURN RIGHT ONTO MBANGO VALLEY ROAD AND BACK, TURN RIGHT ONTO ALBERSVILLE ROAD, PROCEED ONTO REYNOLD STREET, TURN RIGHT ONTO DENNIS PORT SHEPSTONE STREET, PROCEED TO MARINE DRIVE AND BACK, TURN RIGHT ONTO REYNOLD STREET, TURN RIGHT ONTO DENNIS PORT ONTO R102, TURN LEFT ONTO R102, TURN LEFT ONTO AIKEN STREET AND TURN LEFT ONTO BSCOMBE STREET AND BACK TO GAMALAKHE. STOPPING POINTS: GAMALAKHE - MARGATE TAXI OWNERS ASSOCIATION'S TAXIS TRANSPORT PASSENGERS FROM GAMALAKHE TOWNSHIP, IMKUL QINABOUT, ESIGEDLENI, EMQOLOMBENIAND THEMBALIHLE FULL OF PASSENGERS PICKING AND DROPPING OF PASSENGERS IN THE FOLLOWING AREA:- IZOTSHA, EMNQAMULEZWENI, SKOGHEIM, MARBURG BATES AND PORT SHEPSTONE TOWN, PICK AND DROP OFF LEARNERS AT MARBURG SECONDARY, MELERWOOD SECONDARY, MERLEYWOOD PRIMARY, MERLEWOOD PRE-PRIMARY. MARBURG PRIMARY, R.A ENGAR PRIMARY, PORT SHEPSTONE PRIMARY, JAI HINDU PRIMARY, PORT SHEPSTONE SCONDARY, PORT SHEPSTONE JONE JUNIOR AND SENIOR PRIMARY, SUID-NATAL HOERSKOOL. PORT SHEPSTONE PROVINCIAL HOSPITAL, PORT SHEPSTONE HIGH SCHOOL, PICK 'N PAY, PORT SHEPSTONE POST OFFICE, O.K. FURNITURE, SHOPRITE CHECKERS AND BACK TO GAMALAKHE TOWNSHIP				
12.4	2206EX22067A00056418 - GAMALAKHE VIA MARGATE TO PORT				
	USING MARINE DRIVE, TURN RIGHT ONTO ERAMUS ROAD, PRO ROAD, TURN RIGHT ONTO TEDDER STREET, PROCEED TO LOU TO ROOSEVELDT STREET, WARSTKI DRIVE, TURN LEFT ONTO BAZLEY STREET, TURN RIGHT ONTO CONNER STREET, TURN I BACK TO RYDER STREET, TURN RIGHT ONTO CSCOMBE STRE LEFT ONTO MBANUO VALLEY ROAD AND BACK, TURN LEFT ON RIGHT ONTO N2 AND BACK. TURN LEFT ONTO MAIN HARDING I ROUTE AS MENTIONED ABOVE. STOPPING POINTS: OUR TAXIS FROM THE FOLLOWING AREAS: CHECKERS, PRIDE AND PRIDE MARGATE SPORTS SCHOOL, MARGATE PRE - PRIMARY, VILLA EZIMSIMBINI, ILUSTRE PLATINU, KWAMALANDELA, KWAGKAGX MICHAEL'S, SURF BAY, ESKOM, SHELLY BEACH, MYOLA, BEACI SHEPSTONE/ESYIDI TECHNICAL COLLEGE, DUWINI REGIONAL HIGH SCHOOL, PORT SHEPSTONE PROVINCIAL HOSPITAL, POF	DCEED TO WARSTKI JIS BOTHA AVENUE, R620, PROCEED TO LEFT ONTO REYNOLL ET, TURN LEFT ONTO ITO ALBERSVILLE RC ROAD, PROCEED TO 5 FROM OUR PICK UF, MARGATE TOWN, N GE OF HAPPINESS, N (A, SOUTH COAST AC H TERMINUS, DRIVE OFFICE, OSLO BEAC RT SHEPSTONE JUNI EPSTONE PRIMARY,	D STREET, TURN LEFT ONTO DENNIS SHEPSTONE STREET, AND D ROBINSON STREET, TURN LEFT ONTO REYNOLD STREET, TURN AD, TURN LEFT ONTO UMZIMKHULU/OLD DURBAN ROAD, TURN ESCOMBE STREET, RETURN TO MARGATE USING THE SAME POINTS IN MARGATE PICK UP AND DROP OFF PASSENGERS IARGATE POLICE STATION, PICK 'N PAY, SHOPRITE CHECKERS, MARGATE PRIVATE HOSPITAL, EXTENSION 3&7, MARGATE AIRPORT ADEMY, ENKONGWENI, MANABA, EZINYOWINI, KOMITI, ST INN, DAWN VIEWOLD MAC DONALD, NASH SERVICE STATION, PORT H, /ZEBRA/ UMBAUGO VALLEY, PICK N'PAY, PORT SHEPSTONE OR PRIMARY, PORT SHEPSTONE SENIOR PRIMARY, SUID NATAL PORT SHEPSTONE SECONDARY, JAIHINDU, MARBURG PRIMARY,		

1	24	4	•••
20		transport	GAZETTE
Sh		Department: Transport	LGKZNG41-2020-JAN
	and a sure of	Province of KwaZulu-Natal	REGION: ALL
12.5	2206EX2206EZ0	0055111 - GAMALAKHE TO MARGATE.	
	TURN LEFT ONT PASS SEASLOP MARINE DRIVE, SHEPSTONE ST ONTO MBANGO	O LOUIS BOTHA AVENUE, TURN RIGHT ES, PROCEED TO WARTSKI DRIVE, THF TURN RIGHT ONTO R102, TURN LEFT C REET AND BACK, TURN LEFT ONTO RY VALLEY ROAD AND BACK TO ALBERSV 02 AND BACK, TURN LEFT ONTO MAIN	HVALE ROAD, TURN LEFT INTO BOBBY LOCK, TURN RIGHT INTO TEDDER ROAD AND BACK, INTO BOBBY LOCK, TURN, RIGHT ONTO LINKS ROAD, TURN RIGHT ONTO ROOSEVELDT ROAD, OUGH ERASMUS ROAD, TURN RIGHT ONTO MARINE DRIVE, PROCEED TO R620 THROUGH TO INTO BAZLEY STREET, TURN LEFT ONTO REYNOLD STREET, TURN LEFT ONTO DENNIS DER STREET, TURN RIGHT ONTO ESCOMBE STREET, TURN LEFT ONTO REYNOLD, TURN LEFT ILLE ROAD, TURN LEFT ONTO UMZIMKHULU SUGAR MILL ROAD PROCEED TO MARBURG, TURN HARDING ROAD OR PROCEED TO R102 AND BACK TO PORT SHEPSTONE.
			SIGEDLENI, EMQOLOMBENI, ESIKHALENI, THEMBALIHLE AND KWAXABA TO MARGATE, PICKING
	UP AND DROPPI HOSPITAL MARC STATION, VILLA EZINYONINI, IVU SERVICE STATIO PAY, PORT SHE SHEPSTONE HI SHEPSTONE PR	ING OFF PASSENGERS IN THE FOLLOW SATE SPORT SCHOOL, MARGATE PRE- GE OF HAPPINESS, CHECKERS, PICK N INGU, IKOMITI ST MICHAEL'S SURF BAY DN, PORT SHEPSTONE / ESAVIDI TECH PSTONE PROVINCIAL HOSPITAL, PORT GH SCHOOL, PORT SHEPSTONE JUNIOI IMARY SCHOOL, PORT SHEPSTONE SE OL, R.A ENGAR PRIMARY SCHOOL, MEI	ING AREA: MARGATE EXTENSION 3&7, EZINSIMBI/ LUSTRE PLATING, MARGATE PRIVATE PRIMARY SCHOOL, MARGATE PRIMARY SCHOOL, SOUTH COAST ACADEMY, MARGATE POLICE PAY, SHOPRITE CHECKERS, KWAMALANDELA, KWAGXAGXA, ENKONGWENI, MANABA, SHELLY BEACH, MYOLA BEACH TERMINUS, OLD MAC DONALD, DRIVE-IN, DAWN VIEW, NASH NICAL COLLEGE, OGWINI REGIONAL OFFICE, OSLO BEACH, ZEBRA/MBANGO VALLEY, PICK 'N SHEPSTONE POST OFFICE, SHOPRITE CHECKERS IN PORT SHEPSTONE TOWN, PORT R PRIMARY SCHOOL, PORT SHEPSTONE SENIOR PRIMARY, SUID-NATAL HOERSKOOL, PORT CONDARY SCHOOL, JAIHINDU PRIMARY SCHOLL, MARBURG SECONDARY SCHOOL, MARBURG RLEWOOD SECONDARY SCHOOL, MERLEWOOD PRIMARY SCHOOL AND SUID-NATAL PRIMERE
12.6	2206EX2206EZ0	0056417 - GAMALAKHE VIA MARGATE V	IA IVUNGU/ST MICHAEL/SHELLY BEACH/IZOTSHA ROUTE DESCRIPTION:
	ESKOM, SHELLY WARSTKI DRIVE LOCK AND BACH ASSOCIATION'S QIMAABOUT, ES HAPPINESS, MA	Y BEACH AND BACK STILL USING MARIN ONTO ROOSEVELDT STREET PICKING (, USING THE SAME ROUTE AS MENTIO TAXIS PICK UP AND DROP OFF PASSE IGEDLENI, KWAXABA, ST MICHAELS, SI RGATE PRIVATE HOSPITAL, MARGATE U, LUSTRE PLATING OR VIA ZOTSHA US	NTO LAMALIA STRAIGHT TO ST MICHAEL'S, TURN LEFT ONTO MARINE DRIVE, PAST SURF BAY, IE DRIVE, TURN LEFT INTO MARGATE TOWN, TURN RIGHT ONTO ERASMUS ROAD, PROCEED TC UP AND DROPPING OF PASSENGERS, PROCEED ONTO TEDDER STREET, ACROSS BOBBY NED - ABOVE BACK TO GAMALAKHE TOWNSHIP.STOPPING POINTS: MARGATE - GAMALKHE NGERS FROM GAMALAKHE TOWNSHIP, INKULU, THEMBALIHLE, EMQOLOMBENI, ENSAMUWINI, HELLY BEACH, IVUNGU EZINYONINI, MANABA, ENKONGWENI, MARGATEIN TOWN, VILLAGE OF SPORT SCHOOL, MARGATE PRE-PRIMARY, MARGATE PRIMARY, SOUTH COAST ACADEMY, SING BUSHYVALE ROAD ZOTSHA, TURN RIGHT ONTO R39, IE SHELLY BEACH, JOIN MARINE
12.7	KZPRERC272493	3/1 - 1.4 GAMALAKHE TO MARGATE	
	ALTERNATE RO	UTE 2	
	FORWARD JOUF	RNEY	
	ALONG D202, TU 5 / VIENNA DR, E VIENNA DR, E SEASLOPES RD UVONGO – TUF OFF EN ROUTE SEASLOPES RD TURN LEFT INTT INTO AND ALONG COLLINGWODT RETIEF ST 67 – MC CULLUM RD AND ALONG MA ALONG TEDDER DROP OFF NEX PUBLIC LIBRAR" NORTH DR – PI 2 – 82 AND BAC	JRN LEFT INTO AND ALONG HILLSIDE C 30ND AVE / TURN RIGHT INTO AND ALO NR RIGHT INTO AND ALONG WADEBRID RETURN TO UVONGO DR TURN RIGHT , TURN LEFT INTO AND ALONG BAUHAI) AND ALONG AZALEA ST 9, 93, TURN L G WINGATE AVE, TURN LEFT INTO AND 184 44, TURN LEFT INTO AND ALONG RO 29, TURN LEFT INTO AND ALONG RO 29, TURN LEFT INTO AND ALONG RO 29, TURN RIGHT INTO AND ALONG RO UREEN ST, TURN LEFT INTO AND ALONG AD UREEN ST, TURN LEFT INTO AND ALONG AVE / SHEPSTONE AVE 10 – PICK UP T TO MARGATE PRIVATE HOSPITAL TUF (, TURN RIGHT INTO AND ALONG NORT CK UP AND DROP OFF NEXT TO VILLAC K, TURN LEFT INTO AND ALONG NORT ALONG WARTSKI DR— PICK UP AND DI RANK.	I ROUTE AS PER 1.4 ABOVE UP TO R620 AT ST MICHAEL'S — ON — SEA, TURN RIGHT INTO AND RESC., NOLANGENI RD 5 — 84, FAIRWAY 1— 17 TO VENICE DR / BERON DR / GRINDEWALD DR NG MARINE DR, TURN RIGHT INTO AND ALONG OSTEN DR 28, 32 — PICK UP AND DROP OFF AT GE RD, TURN LEFT INTO AND ALONG PIONEER RD /UVONGO DR / D687 — PICK UP AND DROP OFF AT GA AND ALONG R620 PICK UP AND DROP OFF ALONG R620 — TURN RIGHT INTO AND ALONG PIONEER RD /UVONGO DR / D687 — PICK UP AND DROP OFF AT GA AND ALONG R620 PICK UP AND DROP OFF ALONG R620 — TURN RIGHT INTO AND ALONG FLAMBOYANT AVE — PICK UP AND DROP OFF EN ROUTE — DURN LEFT INTO AND ALONG FLAMBOYANT AVE — PICK UP AND DROP OFF EN ROUTE TURN LEFT INTO AND ALONG FLAMBOYANT AVE — PICK UP AND DROP OFF EN ROUTE — DURN RIGHT INTO AND ALONG PICK UP AND DROP OFF EN ROUTE — TURN RIGHT INTO AND ALONG PICK UP AND DROP OFF EN ROUTE — TURN RIGHT INTO AND ALONG PICK UP AND DROP OFF EN ROUTE — TURN RIGHT INTO AND ALONG PICK UP AND DROP OFF EN ROUTE — TURN RIGHT INTO AND ALONG PICK UP AND DROP OFF EN ROUTE — TURN RIGHT INTO AND ALONG PICK UP AND DROP OFF EN ROUTE — TURN RIGHT INTO AND ALONG PICK UP AND DROP OFF EN ROUTE — TURN RIGHT INTO AND ALONG PICK UP AND DROP OFF EN ROUTE — TURN RIGHT INTO AND ALONG PICK UP AND DROP OFF EN ROUTE — TURN RIGHT INTO AND ALONG VAN NIEKERK ST, TURN RIGHT INTO AND ALONG AND DROP OFF AT SEASLOPES TURN RIGHT INTO AND ALONG WARTSKI DR.— PICK UP AND AND DROP OFF AT SEASLOPES TURN RIGHT INTO AND ALONG WARTSKI DR.— PICK UP AND ROP OFF HAT SEASLOPES TURN RIGHT INTO AND ALONG VALONG DE OF HAPPINESS — OR TURN RIGHT INTO AND ALONG JENKINS, PROCEED TO CAMPBELL RD 1 DR 27 -2, PROCEED TO SEAVIEW RD 67 - 24, TURN RIGHT INTO AND ALONG VALLEY RD, TURN ROP OFF NEXT TO SHOPRITE — TURN RIGHT INTO AND ALONG R620, TURN LEFT INTO AND ALONG VALLEY RD, TURN ROP OFF NEXT TO SHOPRITE — TURN RIGHT INTO AND ALONG R620, TURN LEFT INTO
			NG THE FORWARD ROUTE IN REVERSE.
12.8	KZPRERC27405	33 - 1.5 GAMALAKHE TO SOUTH COAST	MALL
	FORWARD ROU	TE	
	ROAD, AT THE T ALONG P200, TU PICK UP AND DF	RAFFIC CIRCLE, YIELD LEFT, PROCEEL IRN RIGHT INTO AND ALONG P55, PROC ROP OFF NEXT TO SOUTH COAST TOYC	EFT INTO AND ALONG RAY NKONYENI ROAD, PROCEED INTO AND ALONG RAY NKONYENI D INTO AND ALONG D2125 WHICH BECOMES P482, PROCEED WITH P482, TURN LEFT INTO AND EED WITH P55, TURN RIGHT ONTO ROUND ABOUT, TURN LEFT TO SOUTH COAST TOYOTA DITA — RETURN AND TURN LEFT ONTO ROUND — ABOUT, TURN RIGHT INTO AND ALONG P55, ROP OFF ZONE — PICK UP AND DROP OFF AT SOUTH COAST MALL.
	RETURN JOURN	EY	
12.0			NG THE FORWARD ROUTE IN REVERSE.
12.9		32 - 1.6 GAMALAKHE TO SHELLY BEACH	
	AT TRAFFIC, CIF ALONG R620 — ZONE.	ED TAXI RANK IN GAMALAKHE TOWNSH RCLE YIELD LEFT, PROCEED TO D2125 PICK UP AND DROP OFF NEXT TO ST M	IP, TURN LEFT INTO AND ALONG RAY NKONYENI ROAD PROCEED WITH RAY NKONYENI ROAD, WHICH BECOMES P482, PROCEED WITH P482, CROSS P200 ONTO D202, TURN LEFT INTO AND ICHAEL'S — ON — SEA, ABRIE SPIES, ESKOM AND AT SHELLY BEACH PICK UP AND DROP OFF
	RETURN JOURN		
	RETURN TO GAI	MALAKHE TOWNSHIP GENERALLY FOLI	OWING THE FORWARD ROUTE IN REVERSE.

		transport	GAZETTE
25		Department:	LGKZNG41-2020-JAN
	A A	Transport	
	SUL .	Province of KwaZulu-Natal	REGION: ALL
12.10	KZPRERC27406	31 - 1.7 GAMALAKHE TO EXT 3, 7 & 8	
	FORWARD JOUR	RNEY	
	TRAFFIC CIRCLI PROCEED WITH LEFT INTO AND AVE, TURN LEFT FLAMBOYANT A	E YIELD LEFT, PROCEED INTO AND ALONG P200, TURN LEFT INTO AND ALONG BOBB ALONG WARTSKI DR / ROOSEVELDT ST INTO AND ALONG ALEXANDER AVENUE, VE, AZALEA ST 9, 93, BAUHANIA AVE 15, TI	INTO AND ALONG RAY NKONYENI ROAD, PROCEED WITH RAY NKONYENI ROAD, AT D2125 WHICH BECOMES P482, PROCEED WITH P482, TURN RIGHT INTO AND ALONG P200, Y LOCK, PROCEED TO SHEPSTONE AVENUE - PICK UP AND DROP OFF EN ROUTE — TURN PICK UP AND DROP OFF EN ROUTE — TURN RIGHT INTO AND ALONG TEDDER / JELLICOE TURN RIGHT INTO AND ALONG WINGATE AVENUE, TURN RIGHT INTO AND ALONG JRN LEFT INTO AND ALONG FIR AVE 10, TURN RIGHT INTO AND ALONG BAUHANIA AVE 45, UP AND DROP OFF EN ROUTE — TURN LEFT TO KWAMASINENGE / EXTENSION 8.
	RETURN ROUTE	1	
	RETURN TO GAI	MALAKHE TOWNSHIP GENERALLY ALONG	THE FORWARD ROUTE IN REVERSE.
12.11	KZPRERC27407	29 - CHARTER SERVICE	
	FROM APPROVE	ED TAXI RANK IN GAMALAKHE TOWNSHIP	TO POINTS WITHIN THE PROVINCE OF KWAZULU — NATAL ONLY.
		SETTING DOWN OF PASSENGERS ALONG	THE ROUTE.
12.12	KZPRERC27407	78 - 1.1 GAMALAKHE TO MARGATE	
	FORWARD ROU	TE	
	THE TRAFFIC CI BUSHYVALE RD ROUTE TURN LE LEFT INTO AND PROCEED WITH	RCLE YIELD LEFT, PROCEED INTO AND AL , TURN LEFT INTO AND ALONG BOBBY LOC EFT INTO AND ALONG LOUIS BOTHA AVE, T ALONG TEDDER AVE, TURN RIGHT INTO A WARTSKI DR PICK UP AND DROP OFF NE?	TURN LEFT INTO AND ALONG RAY NKONYENI RD, PROCEED WITH RAY NKONYENI RD, AT ONG D2125 WHICH BECOMES P482, PROCEED WITH P482, TURN RIGHT INTO AND ALONG X, TURN RIGHT INTO AND ALONG TEDDER AVE AND BACK PICK UP AND DROP OFF EN 'URN RIGHT INTO AND ALONG BOBBY LOCK, TURN RIGHT INTO AND ALONG LINKS RD, TURN ND ALONG ROOSEVELDT ST, PASS SEASLOPE PICK UP AND DROP OFF AT SEASLOPE KT TO MARGATE HOSPITAL AND SHOPRITE CHECKERS - TURN RIGHT INTO AND ALONG < N PAY TURN LEFT INTO MARGATE / EMOYENI TAXI RANK.
	RETURN JOURN	IEY	
	RETURN TO GAI	MALAKHE TOWNSHIP GENERALLY ALONG	THE FORWARD ROUTE IN REVERSE.
12.13	KZPRERC27408	27 - 1.2 GAMALAKHE TO PORT SHEPSTONE	/ SHELLY BEACH
	FORWARD ROU	TE	
	FROM GAMALAKHE TOWNSHIP, PROCEED STRAIGHT TO ST MICHAEL'S USING KNOX GORE RD, TURN LEFT INTO AND ALONG MARINE DR, PROCEE WITH R620 PICK UP AND DROP OFF ALONG R620 TURN RIGHT INTO AND ALONG R102, TURN LEFT INTO AND ALONG BAZLEY ST PICK UP AND DROP OFF NEXT TO PORT SHEPSTONE HIGH SCHOOL, PORT SHEPSTONE HOSPITAL, HIBISCUS HOSPITAL, TURN RIGHT INTO AND ALONG CONNOR ST, TURN LEFT INTO AND ALONG REYNOLDT ST, TURN LEFT INTO AND ALONG DENNIS SHEPSTONE ST PICK UP AND DROP OFF NEXT TO PORT SHEPSTONE JUNIOR / SENIOR PRIMARY, SUID NATAL HIGH SCHOOL RETURN AND TURN LEFT INTO AND ALONG RYDER ST PICK UP AND DROP OF NEXT TO SHOPRITE AND TOTAL GARAGE TURN LEFT INTO AND ALONG ESCOMBE ST / NELSON MANDELA DR, TURN RIGHT INTO PORT SHEPSTON TAXI RANK.		
	RETURN JOURN	IEY	
		MALAKHE TOWNSHIP GENERALLY ALONG	
12.14	KZPRERC27408	76 - 1.3 GAMALAKHE TO PORT SHEPSTONE	
	FORWARD ROU	TE	
	EMQOLOMBENI INTO AND ALON LEFT INTO AND	NSANGWINI, MADLALA, OKHALWENI, THA G L1025 AND BACK TO D916, AT THE TRAF	T INTO AND ALONG RAY NKONYENI RD, (D916) PICK UP AND DROP OFF AT LNKULU, FENI, QINABOUT, MSIKABA, RETURN AND PROCEED INTO AND ALONG D916, TURN LEFT FIC CIRCLE YIELD LEFT, PROCEED INTO AND ALONG D2125, WHICH BECOMES P482, TURN ROUTE TURN RIGHT INTO AND ALONG N2, TURN LEFT INTO AND ALONG MAIN HARDING RD
	RETURN JOURN	IEY	
	RETURN TO GAI	MALAKHE TOWNSHIP GENERALLY ALONG	THE FORWARD ROUTE IN REVERSE.
12.15	KZPRERC27409	25 - 1.4 GAMALAKHE TO PORT SHEPSTONE	
	FORWARD ROU	TE	
	PROCEED TO D ROUTE PROCEE HLANGANANI PF LEFT INTO AND NEXT TO JAI HIM BACK PICK UP A AND ALONG DEI	2125 WHICH BECOMES P482, PROCEED TO ID WITH BUSHYVALE RD, TURN LEFT INTO RIMARY / MERLEWOOD PRE- PRIMARY, MA ALONG UMZIMKHULU SUGAR MILL RD (P40 ID AND PORT SHEPSTONE SECONDARY PI ND DROP OFF NEXT TO PORT SHEPSTON NNIS SHEPSTONE ST - PICK UP AND DROP	INTO AND ALONG RAY NKONYENI RD (D916), AT THE TRAFFIC CIRCLE YIELD LEFT, D LAMALIA, TURN LEFT INTO AND ALONG BUSHYVALE RD PICK UP AND DROP OFF EN AND ALONG N2 AND BACK PICK UP AND DROP OFF NEXT TO MERLEWOOD SECONDARY, RBURG SECONDARY, MARBURG PRIMARY, RA ENGAR PRIMARY, JAI HIND PRIMARY TURN 64), TURN RIGHT INTO AND ALONG PELICAN / ALBERSVILLE RD PICK UP AND DROP OFF ROCEED WITH ALBERSVILLE RD, TURN RIGHT INTO AND ALONG MBANGO VALLEY RD AND E PRIMARY - TURN RIGHT INTO AND ALONG MEMORIAL / REYNOLDT ST, TURN RIGHT INTO OFF NEXT TO PORT SHEPSTONE JUNIOR / SENIOR PRIMARY, SUID - NATAL HIGH SCHOOL – OCEED INTO PORT SHEPSTONE TAXI RANK.
	RETURN JOURN	IEY	
	RETURN TO GAI	MALAKHE TOWNSHIP GENERALLY ALONG	THE FORWARD ROUTE IN REVERSE.

A	transport Department:	GAZETTE
2	Transport	REGION: ALL
	Province of KwaZulu-Natal	REGION. ALL
12.16	KZPRERC2740974 - 1, 5 GAMALAKHE TO MARGATE / IZOTSHA / IVUNGU /ST MICHAELS / SHELLY	Y BEACH
	FORWARD ROUTE	
	FROM APPROVED TAXI RANK IN GAMALAKHE, TURN RIGHT INTO AND ALONG D916 - PICK UP C NSANGWINI, QINABOUT, ESIGEDLENI, KWAXABA, KWAMADLALA USING D916, RETURN AND TUH AT MSIKABA, TURN RIGHT ONTO P55, TURN RIGHT ONTO R620, PROCEED TO MARGATE / EXT 3 ONTO D21251 / P482, TURN LEFT ONTO P200 PICK UP AND DROP OFF EN ROUTE TURN RIGHT 4 ALONG R620 / MARINE DR, OR ALTERNATIVELY FROM LZOTSHA PROCEED WITH P200, TURN R ALONG P196 PICK UP AND DROP OFF EN ROUTE TURN RIGHT ONTO R102, TURN LEFT ONTO R SHELLY BEACH PICK UP AND DROP OFF OPPOSITE ESKOM, SURF BAY, ST MICHAEL'S, LVUNGI CHECKERS, MARGATE PRIVATE HOSPITAL - PROCEED ONTO WARTSKI / LAWENSKI DR - TURN TURN RIGHT ONTO LINKS RD, TURN LEFT ONTO BOBBY LOCKE, TURN LEFT ONTO LOUIS BOTH R620, TURN LEFT INTO MARGATE / EMOYENI TAXI RANK.	RN LEFT INTO AND ALONG L1025 PICK UP COMMUTERS 3, 7 & 8 OR ALTERNATIVELY FROM D916 PROCEED ONTO R39 / P55 / LZOTSHA RD, TURN RIGHT INTO AND RIGHT INTO AND ALONG N2, TURN LEFT INTO AND 620 – PICK UP AND DROP OFF EN ROUTE PROCEED TO U, MANABA TURN LEFT ONTO MARINE DR, TURN RIGHT D PRIDE, MARGATE POLICE STATION, PICK N PAY, LEFT ONTO ROOSEVELDT / TEDDER / JELLICOE AVE,
	RETURN TO GAMALAKHE TOWNSHIP GENERALLY ALONG THE FORWARD ROUTE IN REVERSE D2125 AND D916.	USING MAINLY K620, K102, P196, P200 AND P482 /
12.17	KZPRERC2741366 - 1.1 GAMALAKHE TO PORT SHEPSTONE	
	FORWARD JOURNEY	
	FROM APPROVED TAXI RANK IN GAMALAKHE, TURN LEFT INTO AND ALONG RAY NKONYENI RC TRAFFIC CIRCLE, YIELD LEFT, PROCEED INTO AND ALONG D2125 OR ALTERNATIVELY, FROM A TURN RIGHT INTO AND ALONG RAY NKONYENI ROAD, TURN RIGHT INTO AND ALONG 11025 L 1025, RETURN AND TURN LEFT INTO AND ALONG 02125, WHICH BECOMES P482, PROCEED W UP AND DROP OFF NEXT TO IZOTSHA PRIMARY — PROCEED WITH P200 — PICK UP AND DROP SKOGHEIM — TURN LEFT INTO AND ALONG N2 — PICK UP AND DROP OFF NEXT TO MERLEWO DROP OFF NEXT TO HLANGANANI PRIMARY — RETURN TO N2 AND TURN LEFT INTO AND ALON TURN RIGHT INTO AND ALONG PINE ST — PICK UP AND DROP OFF NEXT TO MERLEWO DROP OFF NEXT TO HLANGANANI PRIMARY — RETURN TO N2 AND TURN LEFT INTO AND ALON TURN RIGHT INTO AND ALONG PINE ST — PICK UP AND DROP OFF NEXT TO MERLEWO MATTLE DR, TURN LEFT INTO AND ALONG PALM DR, N2, PROCEED TO MARBURG — PICK UP A ALONG DEEP VALE RD — PICK UP AND DROP OFF NEXT TO MARBURG SECONDARY — RETURI HARDING RD) — PICK UP AND DROP OFF EN ROUTE — PROCEED WITH P196, TURN LEFT INTO SHEPSTONE TAXI RANK	APPROVED TAXI RANK IN GAMALAKHE TOWNSHIP, PICK UP AND DROP OFF EN ROUTE — PROCEED WITH VITH P482, TURN LEFT INTO AND ALONG P200 — PICK POFF ALONG P200 EG IZOTSHA, EMNQAMULEZWENI, NOD SECONDARY — PROCEED WITH N2 — PICK UP AND NG PALM DR. TURN LEFT INTO AND ALONG WATTLE DR, MARY AND MERLEWOOD PRE-PRIMARY — RETURN TO IND DROP OFF EN ROUTE — TURN LEFT INTO AND N AND TURN LEFT INTO AND ALONG N2, P196 (MAIN
	RETURN JOURNEY	
	FROM APPROVED TAXI RANK IN PORT SHEPSTONE, TURN LEFT INTO AND ALONG SLIPWAY ST RD TURN RIGHT INTO AND ALONG N2 — PICK UP AND DROP OFF NEXT TO MERLEWOOD SECC OFF NEXT TO HLANGANANI PRIMARY — RETURN INTO AND ALONG N2, TURN LEFT INTO AND A ALONG PINE ST— PICK UP AND DROP OFF NEXT TO MERLEWOOD PRIMARY AND MERLEWOOD ALONG WATTLE DR, PALM DR, N2, AT MARBURG TURN RIGHT INTO AND ALONG P200 — PICK U ALONG P200, TURN RIGHT INTO AND ALONG P482, PROCEED TO D2125 / RAY NKONYENI ROAD LL 025 PICK UP AND DROP OFF ALONG 1.41025 — RETURN AND TURN RIGHT INTO AND ALONG AND DROP OFF ALONG DL 089 — RETURN AND TURN LEFT INTO AND ALONG D916, TURN RIGH — PICK UP AND DROP OFF IN ROUTE	NDARY — PROCEED WITH N2 — PICK UP AND DROP ALONG PALM DR, WATTLE OR, TURN RIGHT INTO AND D PRE — PRIMARY, RETURN AND TURN LEFT INTO AND JP AND DROP OFF ALONG P200 — PROCEED INTO AND N, TURN RIGHT INTO AND ALONG LL 025, PROCEED WITH D 9016, TURN LEFT INTO AND ALONG DL 089 — PICK UP
12.18	KZPRERC2741366/1 - 1.1 GAMALAKHE TO PORT SHEPSTONE	
	ALTERNATE ROUTE 1	
	FROM APPROVED TAXI RANK IN GAMALAKHE, FOLLOW ROUTE AS PER 1.1 ABOVE UP TO SKOC CRESTON COLLEGE — PICK UP AND DROP OFF ALONG D440 — TURN LEFT INTO AND ALONG N TURN RIGHT INTO AND ALONG BAZLEY ST — TURN RIGHT INTO AND ALONG CONNOR ST, TURN LE AND ALONG DENNIS SHEPSTONE ST — PICK UP AND DROP OFF ALST TO PORT SHEPSTONE ST SHEPSTONE ST — PICK UP AND ALONG VOORTREKKER ST — PICK UP AND DROP NEXT LEFT INTO AND ALONG DENNIS SHEPSTONE ST. TURN LEFT INTO AND ALONG RYDER ST — PICK UP AND ALONG RYDER ST — PICK UP AND ALONG DENNIS SHEPSTONE ST — PICK UP AND ALONG VOORTREKKER ST — PICK UP AND DROP NEXT LEFT INTO AND ALONG DENNIS SHEPSTONE ST. TURN LEFT INTO AND ALONG RYDER ST — PICG ARAGE, PROCEED INTO PORT SHEPSTONE TAXI RANK.	VARINE DR PICK UP AND DROP OFF ALONG R620 — DROP OFF NEXT TO PORT SHEPSTONE HOSPITAL — EFT INTO AND ALONG REYNOLDT ST, TURN LEFT INTO UNIOR / SENIOR PRIMARY — PROCEED WITH DENNIS TO SUID — NATAL HIGH SCHOOL —RETURN AND TURN
	RETURN JOURNEY	
	RETURN TO GAMALAKHE TOWNSHIP GENERALLY ALONG THE FORWARD ROUTE IN REVERSE.	
12.19	KZPRERC2741366/2 - 1.1 GAMALAKHE TO PORT SHEPSTONE	
	FROM APPROVED TAXI RANK IN GAMALAKHE, FOLLOW ROUTE AS PER 1.1 ABOVE UP TO MARE WHITE CITY — PICK UP AND DROP OFF NEXT TO COVENANT CHURCH — PROCEED INTO AND / EN ROUTE — RETURN TO WHITE CITY, CROSS P464 AND JOIN PELICAN ST, TURN RIGHT ONTO HIND AND PORT SHEPSTONE SECONDARY — PROCEED WITH ALBERSVILLE RD, TURN LEFT IN RIGHT INTO AND ALONG RYDER ST INTO PORT SHEPSTONE TAXI RANK	ALONG STRELITZIARD ST — PICK UP AND DROP OFF ALBERSVILLE RD — PICK UP AND DROP OFF NEXT JAI
	OR	
	ALTERNATIVELY	
	FROM APPROVED TAXI RANK IN GAMALAKHE FOLLOW ROUTE AS PER 1.1 ABOVE UP TO SKOG PICK UP AND DROP OFF EN ROUTE — PROCEED WITH DL 014 AND TURN RIGHT INTO AND ALO LEFT INTO AND ALONG PL 96, TURN LEFT INTO AND ALONG SLIPWAY ST, TURN RIGHT INTO PO	NG N2 PICK UP AND DROP OFF EN ROUTE TURN
	RETURN JOURNEY	
	RETURN TO GAMALAKHE TOWNSHIP GENERALLY ALONG THE FORWARD ROUTE IN REVERSE.	

16	19			
JAN .		transport		GAZETTE
Q		Department:		LGKZNG41-2020-JAN
		Transport		REGION: ALL
	SAULTING SAULT	Province of KwaZulu-Natal		REGION. ALL
12.20	KZPRERC27413	66/3 - 1.1 GAMALAKHE TO PORT SHEPSTON	IE	
	ALTERNATE RO	UTE 3		
	TURN RIGHT IN TO SOUTH COA LEFT INTO AND TURN LEFT IN NEXT TO RADIO	TO AND ALONG P55, TURN RIGHT ONTO RO ST TOYOTA — RETURN ONTO ROUND — A ALONG R620, TURN LEFT INTO AND ALONG TO AND ALONG ENTERPROSE / LALA RD, T SUNNY SOUTH, UGU MUNICIPALITY DISAS ELL DR, PROCEED INTO AND ALONG DENN	BOUT, TURN RÍGHT INTO AND ALONG P55 — 6 UMDONI ST / HAAKON ST / SANDDUNE LN A 1 URN RIGHT INTO AND ALONG RANGE RD, LA	DAST TOYOTA — PICK UP AND DROP OFF NEXT PICK UP AND DROP OFF EN ROUTE — TURN AND BACK PICK UP AND DROP OFFEN ROUTE ALA RD, ALESUND RD PICK UP AND DROP OFF ITH N2, TURN LEFT INTO AND ALONG QUARRY
	OR			
	ALTERNATIVEL	4		
	OFF ALONG LL (N2 — PICK UP A	025 — TURN RIGHT INTO AND ALONG P55, I	PROCEED WITH P55 AND TURN LEFT INTO AI TO AND ALONG MAIN HARDING RD — PICK U	ITO AND ALONG LL 025 — PICK UP AND DROP ND ALONG P200, TURN RIGHT INTO AND ALONG P AND DROP OFF ALONG P 196, TURN LEFT
	RETURN JOURN	IEY		
	FROM APPROVE	ED TAXI RANK IN PORT SHEPSTONE RETUR	RN TO GAMALAKHE TOWNSHIP GENERALLY	ALONG THE FORWARD ROUTE IN REVERSE.
12.21	KZPRERC27413	66/4 - 1.1 GAMALAKHE TO PORT SHEPSTON	ΝE	
	ALTERNATE RO	UTE 4		
	INTO AND ALON AND DROP OFF AND ALONG SE. INTO AND ALON INTO AND ALONG MK AND ALONG MK INTO AND ALONG R102, TURN RIG PICK UP AND DF PICK UP AND DF	IG ROBIN RD / STRELITZIA RD / JACARAND/ ALONG R620 - TURN LEFT INTO AND ALON AWARD LN 57, KING HARON RD 5, R620, R1 IG ABINGDON ST — PICK UP AND DROP OF IG OLD DURBAN RD OR MGAZI AVENUE, PF HUHLWA RD / MDONI RD, TURN RIGHT INTI IG COMMERCIAL RD, PROCEED AND TURN IHT INTO AND ALONG AIKEN ST — PICK UP ROP OFF ALONG P464 — PROCEED WITH P	A RD, PROCEED INTO AND ALONG STOTT ST G LENA RD / HARRISON DR, TURN LEFT INTO 20 — PICK UP AND DROP OFF NEXT TO PORT F NEXT TO SPAR SUPERMARKET AND ALON COCEED TO PARK RD OR TURN LEFT INTO AI D AND ALONG RETHMAN DR, R102 OR FROM LEFT INTO AND ALONG R102 — PICK UP AND AND DROP OFF ALONG AIKEN ST, — TURN R 464, TURN LEFT ONTO PELICAN ST, TURN R	D DROP OFF ALONG R102 — PROCEED WITH RIGHT INTO AND ALONG SHOOTER'S HILL —
	RETURN JOURN	IEY		
			KHE TOWNSHIP GENERALLY ALONG THE FC	DRWARD ROUTE IN REVERSE.
12.22	KZPRERC27413	66/5 - 1.1 GAMALAKHE TO PORT SHEPSTON	IE	
	ALTERNATE RO	UTE 5		
	PROCEED WITH P196, TURN LEF TURN LEFT INTO ALONG CRESCE	I P55, TURN LEFT INTO AND ALONG R61, EX T INTO AND ALONG PROTEA ST, CROSS PA D AND ALONG OCEAN VIEW TO RA ENGAR INT ST, CROSS P464, TURN LEFT INTO ANE	464, PROCEED INTO AND ALONG DAIRY ST, T PRIMARY — PICK UP AND DROP OFF EN ROU ALONG DEEP VALE RD / ANDREASON ST —	O AND ALONG N2, TURN LEFT INTO AND ALONG TURN RIGHT INTO AND ALONG FRIESLAND DR,
	RETURN JOURN			
12.23		MALAKHE TOWNSHIP GENERALLY ALONG 93 - 1.4 GAMALAKHE TO MARGATE	THE FORWARD ROUTE IN REVERSE.	
12.23				
	ALTERNATE RO			
	FORWARD JOUI			
	TURN LEFT INTO KWAMADLALA – INTO AND ALON ALONG R620, TL TO PAVILION A FROM APPROVU BUCKINGHAM R LONG BEACH S' RANK.	D AND ALONG D916 — PICK UP AND DROP – TURN RIGHT INTO AND ALONG A2407, A2 (G L1025 — PICK UP AND DROP OFF EN RO JRN LEFT INTO AND ALONG MARINE DR — IND MARGATE POLICE STATION — TURN LI ED TAXI RANK IN GAMALAKHE, FOLLOW RO ID, TURN LEFT INTO AND ALONG MITCHELL T, TURN RIGHT INTO AND ALONG R620 — P	UTE PROCEED AND TURN RIGHT INTO AND / TURN RIGHT INTO AND ALONG UPLANDS / E EFT INTO AND ALONG R620, TURN LEFT INTC UTE AS PER 1.4 ABOVE UP TO P55 (SOUTH (/ GREY / QUEEN ST, TURN RIGHT INTO AND	INI, ENSANGWINI, EMOOLOMBENI, AND PROCEED INTO AND ALONG D916, TURN LEFT ALONG P55, R620 PICK UP AND DROP OFF RASMUS ST— PICK UP AND DROP OFF NEXT D EMOYENI TAXI RANK OR ALTERNATIVELY COAST MALL), TURN RIGHT INTO AND ALONG
	RETURN JOURN	IEY		
	RETURN TO GA	MALAKHE GENERALLY ALONG THE FORWA	RD ROUTE IN REVERSE.	

1	24	transport		0 A 7FTTF
2		transport		GAZETTE
Sh	1.1	Department: Transport		LGKZNG41-2020-JAN
~		Province of KwaZulu-Natal		REGION: ALL
12.24	KZPRERC27424	93/2 - 1.4 GAMALAKHE TO MARGATE		
	ALTERNATE RO	UTE 3		
	FORWARD JOU	RNEY		
	LEFT INTO AND PICK UP AND DI AND ALONG BO LEFT INTO AND SEASLOPE, MAI AND ALONG HA ALONG STEYNS RIGHT INTO ANI INTO AND ALON TURN LEFT INTO 29, RIDGE RD 9,	ALONG WINGATE AVE, TURN RIGHT INT ROP OFF EN ROUTE — TURN LEFT INTO NZAIER ST 20, TURN RIGHT INTO AND AL ALONG LOUIS BOTHA 8 TO LEONARD RI RGATE SPORT'S SCHOOL TURN LEFT I RCOURT ST, TURN LEFT INTO AND ALON RD, PROCEED TO MOURANTE RD, TURI D ALONG WARTSKI / LAWENSKI DR 63, TI IG TURNBULL RD — PICK UP AND DROP D AND ALONG MARINE DR OR ALTERNAT 1, TURN LEFT INTO AND ALONG CHURC	O AND ALONG ALEXANDER AVE, TURN RIGHT AND ALONG PETER RD, TURN RIGHT INTO AN ONG FREDERICK RD 79, 49, 26, TURN LEFT IN D 53, TURN LEFT INTO AND ALONG SHEPSTON NTO AND ALONG LAWENSKI DR, TURN RIGHT IG KRUGER RD, TURN LEFT INTO AND ALONG N RIGHT INTO AND ALONG HARCOURT ST, TU URN RIGHT INTO AND ALONG WINDSOR AVE ' OFF EN ROUTE — CROSS R620 AND JOIN NAT IVELY TURN LEFT INTO AND ALONG HOMEST	INTO AND ALONG O'RELLY RD, TURN LEFT INTO BROWN'S RD, AND BACK TURN RIGHT INTO AND RN RIGHT INTO AND ALONG O'REILLY RD, TURN 1 TO ELGIN PL. CARILSE CRESC, TURN RIGHT
	RETURN ROUTE	<u>-</u>		
40.05			WARD ROUTE IN REVERSE.	
12.25		93/3 - 1.4 GAMALAKHE TO MARGATE		
	ALTERNATE RO			
	INTO AND ALON PROCEED WITH LOCK, TURN LE ONTO QUARRY R620 — PICK UF UPLANDS / ERA PICK UP AND DI RETURN JOURN	IG P520, TURN RIGHT INTO AND ALONG I IMZOBE RD, TURN LEFT INTO AND ALONG FT ONTO LINKS RD / TEDDER AVE, PROC RD — PICK UP AND DROP OFF AT EXTER 2 AND DROP OFF ALONG R620 - TURN LE SMUS RD — PICK UP AND DROP OFF NE ROP OFF NEXT TO PICK N PAY — TURN I IEY	D337, PROCEED TO MZOBE RD — PICK UP AN IG D337 / P520, TURN RIGHT INTO AND ALONG SEED AND TURN LEFT ONTO ALEXANDER AVE NSION 8 — RETURN AND TURN LEFT INTO AN IFT INTO AND ALONG MARINE DR— PICK UP A XT TO PAVILLION AND MARGATE POLICE STA	3 P200, TURN LEFT INTO AND ALONG BOBBY E, TURN RIGHT ONTO WINGATE AVE, TURN LEFT D ALONG SEASLOPE RD, TURN RIGHT ONTO ND DROP OFF EN ROUTE — TURN RIGHT ONTO NTION — TURN LEFT INTO AND ALONG R620 —
12.26	KZPRERC27424	93/4 - 1.4 GAMALAKHE TO MARGATE		
	ALTERNATE RO	UTE 5		
	FORWARD JOU	RNEY		
	LUSTRE PLATIN PIONEER RD, TU CRANE RD, TUF SETTLERS RD, I TO CHIDDINGST	G, EZINSIMBINÍ, AND CHRISTIAN COLLEC JRN LEFT INTO AND ALONG JULIA RD, TI IN LEFT INTO AND ALONG CAPTAIN DAVI RETURN TO CAPTAIN DAVIES RD, TURN ONE RD, RETURN TO PIONEER RD, TUR	GE TURN LEFT INTO AND ALONG PIONEER RD URN RIGHT INTO AND ALONG CHARLES ADAM IES RD, TURN RIGHT INTO AND ALONG HALST	IS RD, TURN LEFT INTO AND ALONG JOHN 'ERD RD, TURN LEFT INTO AND ALONG CK UP AND DROP OFF EN ROUTE — PROCEED DROP OFF EN ROUTE- PROCEED AND TURN
	RETURN JOURN	IEY		
		MALAKHE GENERALLY ALONG THE FOR		
12.27		91 - 1.2 GAMALAKHE TO PORT SHEPSTO	NE	
	FORWARD JOU			
	ROUTE PROCEL AND ALONG QU AND DROP OFF FREEWAY AT M TURN RIGHT IN ALONG WINGAT AND DROP OFF MIDDLE SCHOO WARTSKI DR — OFF NEXT TO M ROUTE – TURN OFF NEXT TO S — PROCEED WI AND DROP OFF	ED TO MZOBE RD, TURN LEFT INTO AND ARRY RD (EXTENSION 8) — PICK UP AN EN ROUTE — RETURN AND PROCEED W ARBURG, TURN LEFT INTO AND ALONG I TO PORT SHEPSTONE TAXI RANK OR AL E AVENUE, TURN LEFT INTO AND ALOK EN ROUTE — TURN LEFT INTO AND ALOK L — TURN LEFT INTO AND ALONG GAUIS PICK UP AND DROP OFF NEXT TO SEAS ARGATE POLICE STATION AND PAVILLIC I RIGHT INTO AND ALONG R620 — PICK U OUTH COAST TOYOTA — RETURN AND T TH P55, TURN LEFT INTO AND ALONG R6 NEXT TO PICK N PAY — TURN LEFT INTO	ALONG D337, P520, P200, TURN RIGHT INTO A D DROP OFF EN ROUTE — RETURN AND TURI VITH QUARRY RD, TURN LEFT INTO AND ALON N2, P196 — PICK UP AND DROP OFF ALONG P TERNATIVELY FOLLOW ROUTE AS PER 1.2 AB 6 ALEXANDER AVENUE, TURN RIGHT INTO AN NG ROOSEVELDT ST / CHRISTOPHER ST / LIC 8 BOTHA AVENUE, TURN RIGHT INTO AND ALC 10PE, MARGATE HOSPITAL, CHECKERS — PR NN – TURN LEFT INTO AND ALONG UPLANDS F JP AND DROP OFF ALONG R620 — TURN LEFT FURN RIGHT INTO AND ALONG P55 — PICK UP ADD PAND MAD AD OROP OFF ALONG R620 0 AND ALONG AIKEN ST — PICK UP AND DROI	DNG WARTSKI / LAWENSKI DR, PROCEED WITH NOCEED TO ERASMUS ST — PICK UP AND DROP RD, MARINE DR— PICK UP AND DROP OFF EN I INTO AND ALONG P55 — PICK UP AND DROP P AND DROP OFF NEXT TO SOUTH COAST MALL – TURN RIGHT INTO AND ALONG R102 — PICK UP

1		transport	GAZETTE
2	A A	Transport	LGKZNG41-2020-JAN
		Province of KwaZulu-Nata	REGION: ALL
12.28	KZPRERC274268	39 - 1.2 PORT SHEPSTONE TO GAMAL	KHE
	RETURN JOURN	EY	
12.29	SHELLY BEACH, SLIPWAY ST, TU PICK UP AND DF RIGHT INTO AND UP AND DROP C — TURN LEFT IN POLICE STATION ALONG TEDDER LEFT INTO AND OR ALTERNATIV EXT 7, TURN RIC SHEPSTONE OR GAMALAKHE TO	ST MICHAEL'S, UVONGO, MANABA, W RN LEFT INTO AND ALONG NELSON 60P OFF ALONG R102 — TURN LEFT IN 5 ALONG P55 — PICK UP AND DROP C IFF NEXT TO SOUTH COAST MALL — TITO AND ALONG MARINE DR, TURN R N, PAVILLION — PROCEED TO WARTS / JELLICOE AVENUE, TURN LEFT INTO ALONG GUARRY RD PICK UP AND DR YELY FROM P/SHEPSTONE T/RANK TU GHT ONTO SEASLOPES / QUARRY RD, PROCEED INTO AND ALONG P200, TI	CK UP COMMUTERS HEADING TO OSLO BEACH, SOUTH COAST MALL, SOUTH COAST TOYOTA, RGATE, MARGATE EXT 3, 7 & 8 KWANOSITHA AND GAMALAKHE, TURN LEFT INTO AND ALONG ANDELA DR, TURN RIGHT INTO AND ALONG AIKEN ST, TURN RIGHT INTO AND ALONG R102 — TO AND ALONG R620, PROCEED WITH R620 — PICK UP AND DROP OFF ALONG R620 — TURN FF NEXT TO SOUTH COAST TOYOTA — RETURN AND TURN RIGHT INTO AND ALONG P55 PICK JRN RIGHT INTO AND ALONG R620, PROCEED WITH R620 PICK UP AND DROP OFF ALONG R620 — TURN SHT INTO AND ALONG UPLANDS RD / ERASMUS ST PICK UP AND DROP OFF NEXT TO MARGATE I/ LAWENSKI DR, TURN LEFT INTO AND ALONG ROOSEVELDT ST, TURN RIGHT INTO AND AND ALONG ALEXANDER AVENUE, TURN RIGHT INTO AND ALONG WINGATE AVENUE, TURN PO FF NEXT TO EXTENSION 8 RETURN AND TURN RIGHT INTO AND ALONG GWINGATE AVENUE, IN RIGHT ONTO MAIN HARDING RD, TURN LEFT ONTO N2, TURN RIGHT ONTO R61, EXIT R61 AT PICK UP AND DROP OFF, RETURN AND TURN RIGHT ONTO WINGATE RD, RETURN TO PORT RN RIGHT INTO AND ALONG P520 / D337, PROCEED TO MZOBE AND S MAVUNDLA RD INTO ONE
	FORWARD JOUF	RNEY	
	FROM APPROVE PROCEED TO DI AVENUE / QUAR JOIN R61, EXIT F —TURN LEFT IN GAMALAKHE, FC ALONG ALEXAN AVENUE —TURN / WARTSKI DR— DROP OFF NEXI SHOPRITE, PRIC DR — TURN RIG DR — TURN ND TRADE DEPOT, I ALONG P55, TUF RETURN AND TL PROCEED WITH INTO AND ALON BAZLEY ST — PI DENNIS SHEPSI WITH RYDER ST	ED TAXI RANK IN GAMALAKHE, TURN I 2125 WHICH BECOMES P482, PROCEE RY RD — PICK UP AND DROP OFF AT REEWAY AT MARBURG, TURN LEFT I TO AND ALONG SLIPWAY RD TURN R DLLOW ROUTE AS PER 1.3 ABOVE UP DER AVENUE, TURN RIGHT INTO AND N RIGHT INTO AND ALONG LINKS RD, PICK UP AND DROP OFF AT SEASLOI TO MARGATE POLICE STATION / PAY E AND PRIDE — TURN LEFT INTO AND HT INTO AND ALONG R620, PROCEE BIRD PARK, UVONGO, ST MICHAEL - C RN LEFT ONTO ROUND ABOUT, PROC JRN LEFT ONTO ROUND ABOUT, PROC JRN LEFT ONTO ROUND ABOUT, PROC G BAZLEY ST — PICK UP AND DROP C ICK UP AND DROP OFF ALONG RAZLE TONE ST. TURN LEFT INTO AND ALONG RI GNALEY ST — PICK UP AND ADONG RI GNALEY ST — PICK UP AND ADONG RI CONE ST. TURN LEFT INTO AND ALONG RI ONE ST. TURN LEFT INTO AND ALONG INTO PORT SHEPSTONE TAXI RANK.	EFT INTO AND ALONG RAY NKONYENI ROAD, PROCEED TO TRAFFIC CIRCLE, YIELD LEFT, D TO LAMALIA, TURN RIGHT INTO AND ALONG P200, TURN LEFT INTO AND ALONG WINGATE XTENSION 8 — RETURN AND TURN LEFT INTO AND ALONG WINGATE AVENUE / SEASLOPE RD, TO AND ALONG N2, TURN RIGHT INTO AND ALONG P196 — PICK UP AND DROP OFF EN ROUTE SHT INTO PORT SHEPSTONE TAXI RANK OR ALTERNATIVELY FROM APPROVED TAXI RANK IN O QUARRY RD, TURN RIGHT INTO AND ALONG WINGATE AVENUE, TURN LEFT INTO AND ALONG JELLICOE / TEDDER AVENUE — PICK UP AND DROP OFF ALONG JELLICOE / TEDDER URN LEFT INTO AND ALONG BOBBY LOCK, LOUIS BOTHA AVENUE, TURN RIGHT INTO LAWENSKI E / MARGATE HOSPITAL / CHECKERS — PROCEED INTO AND ALONG ERASMUS RD PICK UP AND LION — TURN LEFT INTO AND ALONG UPLANDS RD — PICK UP AND DROP OFF ALONG MARINE WITH R620 PICK UP AND DROP OFF ALONG R620 IE CROSSROADS, SPAR SUPERMARKET, N — SEA, ABRIE SPIES, ESKOM, SHELLY BEACH, PROCEED WITH R620, TURN LEFT INTO AND ED TO SOUTH COAST TOYOTA — PICK UP AND DROP OFF NEXT TO SOUTH COAST TOYOTA — RN RIGHT INTO AND ALONG P55 — PICK UP AND DROP OFF NEXT TO SOUTH COAST TOYOTA — RN RIGHT INTO AND ALONG P56 — TICK UP AND DROP OFF NEXT TO SOUTH COAST TOYOTA — RN RIGHT INTO AND ALONG P56 — TICK UP AND DROP OFF NEXT TO SOUTH COAST TOYOTA — FF NEXT TO PORT SHEPSTONE HOSPITAL — RETURN AND TURN LEFT INTO AND ALONG ST — TURN LEFT INTO AND ALONG CONNOR / MC ARTHUR ST, TURN RIGHT INTO AND ALONG RYDER ST — PICK UP AND DROP OFF NEXT TO SOUTH COAST MALL — 10 — PICK UP AND DROP OFF NEXT TO SOUTH COAST MALL — 10 — PICK UP AND DROP OFF NEXT TO SOUTH COAST MALL — 10 — PICK UP AND DROP OFF NEXT TO SOUTH COAST MALL — 10 — PICK UP AND DROP OFF NEXT TO SOUTH COAST MALL — 10 — PICK UP AND DROP OFF NEXT TO SOUTH COAST MALL — 10 — PICK UP AND DROP OFF NEXT TO SOUTH COAST MALL — 10 — PICK UP AND DROP OFF NEXT TO SOUTH COAST MALL — 10 — PICK UP AND DROP OFF NEXT TO SOUTH COAST MALL — 10 — PICK UP AND DROP OFF NEXT TO SHOPRITE AND TURN LEFT INTO AND ALONG 10 — PICK UP AND DROP OFF NEXT TO SHOPRITE AND TOTAL GARAGE PROCEED
12.30	KZPRERC274278	37 - 1.3 PORT SHEPSTONE TO GAMAL	KHE
	MICHAEL'S — OI THE FORWARD INTO AND ALON UP AND DROP C OFF ALONG R62 TOYOTA — RETI AND ALONG R62 OFF EN ROUTE STATION, PROC INTO AND ALON AVENUE, TURN QUARRY RD, TU	ED TAXI RANK IN PORT SHEPSTONE, F N SEA, UVONGO, MANABA, MARGATE ROUTE IN REVERSE, OR ALTERNATIV G DENNIS SHEPSTONE ST, TURN LEF 19F EN ROUTE TURN RIGHT INTO AND 10 — TURN RIGHT INTO AND ALONG P URN AND TURN RIGHT ONTO P55 — P 20, PROCEED WITH R620 — PICK UP A — TURN RIGHT INTO AND ALONG UP I EED TO WARTSKI / LAWENSKI DR — F G TEDDER / JELLICOE AVENUE, TURN LEFT INTO AND ALONG QUARRY RD – IRN RIGHT INTO AND ALONG WINGATI	CK UP COMMUTERS HEADING TO OSLO BEACH, SOUTH COAST MALI, SHELLY BEACH, ST EXTENSION 3, 7 & 8 / GAMALAKHE, TURN LEFT ONTO SLIPWAY ST, RETURN GENERALLY ALONG ILY TURN LEFT INTO AND ALONG P196, TURN RIGHT INTO AND ALONG RYDER ST, TURN RIGHT INTO AND ALONG MC ARTHUR / CONNOR ST, TURN RIGHT INTO AND ALONG BAZIEY ST — PICK ALONG R102, TURN LEFT INTO AND ALONG R620, PROCEED WITH R620 — PICK UP AND DROP 5 — TURN LEFT ONTO ROUND — ABOUT -PICK UP AND DROP OFF NEXT TO SOUTH COAST CK UP AND DROP OFF NEXT TO SOUTH COAST MALL — PROCEED WITH P55, TURN RIGHT INTO ID DROP OFF ALONG R620 — TURN LEFT INTO AND ALONG MARINE DR - PICK UP AND DROP NDS / ERASMUS RD — PICK UP AND DROP OFF NEXT TO PAVILLION / MARGATE POLICE CK UP AND DROP OFF EN ROUTE TURN LEFT INTO AND ALONG SHEPSTONE AVE, TURN RIGHT LEFT INTO AND ALONG ALEXANDER AVENUE, TURN RIGHT INTO AND ALONG WINGATE PICK UP AND DROP OFF NEXT TO EXTENSION 8— RETURN AND TURN RIGHT INTO AND ALONG AVENUE, RETURN TO PORT SHEPSTONE OR PROCEED TO GAMALAKHE TOWNSHIP - TURN LONG P482, D2125 / D916 TO GAMALAKHE TOWNSHIP.
12.31		86 - 1.4 GAMALAKHE TO MARGATE	
	UP AND DROP C INTO AND ALON ALONG MARINE TO PAVILLION / I TAXI RANK RETURN JOURN	ED TAXI RANK IN GAMALAKHE TURN F OFF EN ROUTE — RETURN AND LEFT I G D202, TURN RIGHT INTO AND ALON DR— PICK UP AND DROP OFF EN RO MARGATE POLICE STATION — -PICK U	GHT INTO AND ALONG RAY NKONYENI RD, L1025 — PICK ITO AND ALONG D2125, TURN LEFT INTO AND ALONG D2125, PROCEED TO P482, PROCEED R620, PROCEED WITH R620 — PICK UP AND DROP OFF ALONG R620 — TURN LEFT INTO AND TE — TURN RIGHT INTO AND ALONG UPLANDS / ERASMUS ST PICK UP AND DROP OFF NEXT P AND DROP OFF NEXT TO PICK N PAY - TURN LEFT INTO AND ALONG R620 INTO MARGATE
	RETURN TO GAN	VIALANHE TOWINGHIP GENERALLY AL	NG THE FORWARD ROUTE IN REVERSE.

	1000		
A	ATA DO	transport	GAZETTE
02		Department:	LGKZNG41-2020-JAN
	A AL	Transport	
	STORE -	Province of KwaZulu-Natal	REGION: ALL
12.32	KZPRERC27429	34 - 1.8 GAMALAKHE TO MARGATE BY WAY O	F PORT SHEPSTONE
	FORWARD JOUR	RNEY	
	P200 — PICK UP ONTO MARINE I P196/ MAIN HAR ONTO RYDER S BAZLEY ST - PIC PICK UP & DROI OPPOSITE ZEBB RIGHT ONTO P5 MOTORS ETC - I SOUTH COAST I & DROP OFF AT ENKONGWENI, - RD, PROCEED C TO ALEX&ER RI COMMUTERS A' AVE 10 — PICK FLAMBOYANT A TURN RIGHT ON PICK UP & DROI	A DROP OFF AT IZOTSHA, EMNQAMULEZWE OR TO PORT SHEPSTONE) SKOGHEIM - TURN DING RD/ NELSON M&ELA DR - PICK UP & DR TREET, TURN RIGHT ONTO DENNIS SHEPSTC K UP & DROP OFF OPPOSITE OGWINI WATEI P OFF OPPOSITE BATTERY CENTRE - RETURI RA, UGU REGIONAL OFFICE, NASH SERVICES 5, TURN LEFT ONTO ROUND - ABOUT, PROCI PICK UP & DROP OFF OPPOSITE SOUTH COA WALL PICK UP & DROP OFF ZONE - PICK UP & SHELLY BEACH, OPPOSITE SKOM, SURF B/ TURN LEFT ONTO MARINE DR PICK UP & DR DNTO WARTSKI/ LAWENSKI DR, TURN LEFT ON 1, TURN RIGHT ONTO WINGATE AVE/ SEASLO 1, KWAMASINENGE SETTLEMENT - RETURN T UP & DROP OFF COMMUTERS EN ROUTE — 1 VE 3, WATTLE RD, FIR AVE, TURN RIGHT ONT POFF OPPOSITE MARGATE MIDDLE SCHOOL	
12.33	KZPRERC27429	83 - 1.8 MARGATE BY WAY OF PORT SHEPST	DNE TO GAMALAKHE
	RETURN JOURN	IEY	
	FROM MARGATI	E TAXI RANK RETURN TO PORT SHEPSTONE	GAMALAKHE GENERALLY ALONG THE FORWARD ROUTE IN REVERSE.
12.34	KZPRERC27430	32 - 1.6 GAMALAKHE TO PORT SHEPSTONE	
	FORWARD JOUR	RNEY	
	FROM MARGATI RIGHT ONTO UF WARTSKI DRIVE AVE, TURN LEF LEFT INTO & ALI QUARRY RD, TL AVE TURN RIGH ALONG TEDDEF SEASLOPES, M/ DR TURN RIGHT DROP NEXT TO CONNOR ST, TL SHEPSTONE JU TURN LEFT INTO	E, MARGATE - GAMALAKHE TAXI ASSOCIATIC ?L&S / ERASMUS RD - PICK UP COMMUTERS (: PICK UP & DROP OFF NEXT TO PICK N PAY F INTO & ALONG ALEX&ER AVE - PICK UP & D DNG QUARRY RD, PROCEED TO EXT & PICK URN RIGHT INTO & ALONG WINGATE AVE, TUR IT INTO & ALONG LOUIS BOTHA AVE, TURN R : AVE, TURN RIGHT INTO & ALONG ROOSEVE ARGATE HOSPITAL, SHOPRITE, PROCEED TO 'INTO & ALONG RE20 - PICK UP & DROP OFF PORT SHEPSTONE HIGH SCHOOL, PORT SHI IRN LEFT INTO & ALONG REYNOLDT ST, TURI NIOR / SENIOR PRIMARY / SUID NATAL HIGH - D & ALONG ESCOMBE ST / NELSON M&ELA D	MALAKHE TAXIS PROCEED TO MARGATE USING ANY APPROVED ROUTE TO MARGATE & N'S TAXIS, PICK UP PASSENGERS FROM MARGATE TOWN USING MARINE DR, TURN OPPOSITE PRICE & PRIDE, SHOPRITE, MARGATE POLICE STATION, PROCEED TO - TURN LEFT ONTO ROOSEVELDT ST, TURN RIGHT INTO & ALONG TEDDER/ JELLICOE ROP OFF EN ROUTE - TURN RIGHT INTO & ALONG SEASLOPES / WINGATE AVE, TURN P & DROP OFF BEYOND / AT OR NEAR THE TESTING GROUND, RETURN STILL USING IN LEFT INTO & ALONG ALEX&ER AVE, TURN RIGHT INTO & ALONG JELLICOE / TEDDER GHT INTO & ALONG BOBBY LOCK, TURN RIGHT ONTO LINKS RD, TURN LEFT INTO & LDT ST, PROCEED INTO & ALONG WARTSKI DR PICK UP & DROP OFF NEXT TO ERASMUS ST, TURN LEFT INTO & ALONG UPL&S RD TURN LEFT INTO & ALONG MARINE ALONG R620 TURN RIGHT ONTO R102, TURN LEFT INTO & ALONG BAZLEY ST PICK UP & PSTONE / HIBISCUS HOSPITAL, UGU WATER SUPPLY - TURN RIGHT INTO & ALONG DENNIS SHEPSTONE ST. TURN DEFO FOR TO SCHOOL RETURN TO DENNIS SHEPSTONE ST., TURN LEFT INTO & ALONG RYDER ST, X, TURN RIGHT INTO PORT SHEPSTONE TAXI RANK.
12.35	KZPRERC27430	81 - 1.6 PORT SHEPSTONE TO GAMALAKHE	
	RETURN JOURN	IEY	
	EXTENSION 3 & ST. TURN LEFT LEFT INTO & AL RIGHT INTO & A RIGHT INTO & A ROBOT PROCEL UPL&S RD PICK UP & DROP OFF AVE / SEASLOPI REVERSE OR PI	7 & / OR GAMALAKHE TOWNSHIP, TURN LEFT INTO & ALONG DENNIS SHEPSTONE ST, TUR DNG BAZLEY ST PICK UP & DROP OFF OPPO LONG R102, TURN LEFT INTO & ALONG R620 LONG SEASLOPES RD, TURN RIGHT INTO & A ED WITH R620 TO MARGATE TOWN / MARGAT UP & DROP OFF NEXT TO MARGATE POLICE EN ROUTE TURN RIGHT INTO & ALONG TEDI SS RD TURN LEFT INTO & ALONG QUARY RD	COMMUTERS HEADING TO OSLO BEACH, SHELLY BEACH, LVUNGU, MANABA, MARGATE, INTO & ALONG ESCOMBE ST/ NELSON M&ELA DR, TURN RIGHT INTO & ALONG RYDER I RIGHT INTO & ALONG REYNOLDT ST, TURN RIGHT INTO & ALONG CONNOR ST, TURN ITE HIBISCUS / PORT SHEPSTONE HOSPITAL / PORT SHEPSTONE HIGH SCHOOL TURN MARINE DR PICK UP & DROP OFF EN - ROUTE - AT THE 1ST MANABA ROBOT, TURN LONG QUARY RD TO EXTENSION & LOCATION OR ALTERNATIVELY FROM 1ST MANABA E EXT 3, 7 & 8 - TURN LEFT INTO & ALONG MARINE DR, TURN RIGHT INTO & ALONG STATION - PROCEED TO WARTSKI DR, TURN LEFT INTO & ALONG ROSEVELDT ST PICK DER AVE, TURN LEFT INTO & ALONG ALEX&ER AVE, TURN RIGHT INTO & ALONG WINGATE PICK UP & DROP OFF AT EXTENSION 8 LOCATION RETURN & TURN FORWARD ROUTE IN INTO & ALONG BUSHYVALE RD / P200, TURN LEFT INTO & ALONG P482, PROCEED TO

	transport Department: Transport		GAZETTE LGKZNG41-2020-JAN
	Province of KwaZulu-Natal		REGION: ALL
1)	Application Number: APP0121171	2)	Gazette Number: LGKZNG41-2020-JAN
3)	Applicant: SL MKHIZE ID NO. 7509085677089 Association: STANGER TAXI OWNERS ASSOCIATION	4)	Applicant Address: P O BOX 4555 KWADUKUZA
5)	Existing Licence Holder: NOT APPLICABLE ID NO. NOT APPLICABLE	6)	4450 Existing Licence Holder Address: NOT APPLICABLE
-	Type of application: NEW OPERATING LICENCE	0)	Operating Licence Number: NOTAVAILABLE
7) 9)	Vehicle Type: MINIBUS	8) 10)	1 X 15 (SEATED) + 0 (STANDING)
11)	Region: ILEMBE	10,	
12.1	22027Q2201EM10191823 - STANGER TO MANGUZI FROM STANGER TAXI RANK AT THE CORNER OF CATO STREET AND BA GLEDOWMILL ROAD, TURN LEFT INTO R102 PASSING MANDINI, GINGIN PASS MTUNZINI, PASS EMPANGENI USING R102 JOIN N2 TO MTUBATUB PROCEED AND TURN RIGHT INTO P55/2 PROCEED TO OPHONDWENI AI MANGUZI THEN TURN RIGHT INTO MANGUZI TAXI RANK (DROP OFF AND	DLOVU AND A PASS HLU ND DROP OF	TURN LEFT INTO R66, TURN RIGHT INTO R102 TO MTHUNZINI, HLUWE, PASS MKHUZE, TURN RIGHT INTO P522/1 PASS JOZINI F PASSENGERS PROCEED AND JOIN R22, PROCEED UNTIL
12.2	22027Q2202HJ00191826 - STANGER TO BALLITO BAY. FROM STANGER TAXI RANK AT THE CORNER OF CATO AND BALCOMB S ROAD, TURN RIGHT INTO R102 PASS NTSHAWINI, MELLVILLE, GROUTVI SHAKASKRAAL RAILWAY STATION (PICK AND DROP) PROCEED AND TI SIZANI SCHOOL, PASS SHELL GARAGE, PASS SALT ROCK HOTEL ,JOIN PROCEED AND TURN RIGHT INTO COMPENSATION BEACH BOULEVARD PICK UP PASSENGERS), RETURN USING COMPENSATION BEACH ROAD CALTEX GARAGE PROCEED TO A TRAFFIC CIRCLE AND TURN LEFT INT TO STANGER TAXI RANK USING BALLITO DRIVE TURN LEFT TO JOIN N2 PASS UMHLALI POLICE STATION, PASS STANGER POLICE STATION JOIN N2 PASS MAGE TAXI RANK (DROP OFF AND PICK UP PASSENGER	LLE START F JRN LEFT IN DOLPHIN CF ROAD PROO , TURN LEF O BALLITO B PROCEED T N ALBERT LL	PICKING UP AND DROPPING OFF AT ETETE PROCEED TO TO SALT ROCK ROAD CROSS N2 FREEWAY PROCEED PASS ESCENT ROAD ,JOIN OCEAN DRIVE, JOIN DOLPHIN CRESCENT CEED AND TURN INTO TAXI STOP NEXT TO SPAR (DROP OFF AND T TO JOIN HAWKINS ROAD, LEFT INTO BALLITO DRIVE PASS USINESS PARK (DROP OFF AND PICK UP PASSENGERS) RETURN URN LEFT TO JOIN SALT ROCK ROAD, TURN RIGHT TO JOIN R102
12.3	22027Q22068T10191820 - STANGER TO PIETERMARITZBURG.		
	FROM STANGER TAXI RANK RIGHT AT THE CORNER OF CATO AND BAL STREET, TURN RIGHT INTO MAHTMA GHANDI STREET WHICH BECOMES AND PROCEED WITH R74 PROCEED AND TURN LEFT INTO R33 PROCEE LEFT TO BHAMBATHA ROAD WHICH BECOMES DR CHOTA MOTALA ROA RANK (DROP OFF AND PICK UP PASSENGERS TO STANGER TAXI RANK	S ALBERT LU D PASSING D BECOMIN	ITHULI STREET, JOIN R74, PASS MAPHUMULO, PASS KRANSKOP SEVEN OAK, PASS NEW HANOVER PROCEED WITH R33 AND TURN G CHURCH STREET TURN LEFT TO PIETERMARITZBURG TAXI
12.4	22027Q2206W100191815 - STANGER TO DARNALL		
	FROM STANGER TAXI RANK AT THE CORNER OF CATO STREET AND BA GLEDOWMILL ROAD, TURN LEFT INTO R102 TURN LEFT INTO D159 CRO RIGHT, CROSS A BRIDGE TOWARDS HULLET SUGARMILL DROP OFF AN IN DARNALL.	SS RAILWAY	BRIDGE (PICK AND DROP PASSENGERS) PROCEED AND TURN
12.5	22027Q2209QU10191818 - STANGER TO MANDENI.		
	FROM STANGER TAXI RANK AT THE CORNER OF CATO AND BALCOMB S ROAD, TURN LEFT TO JOIN R102 PROCEED PASSING NEWGEUDELAN T PROCEED AND TURN RIGHT INTO P459 PROCEED AND TURN LEFT AT DROP OFF PASSENGERS AND PICK UP PASSENGERS TO STANGER TAX	DARNAL, ZI	NKWAZI, FORT PEARSON TUGELA, TURN LEFT TO JOIN D258 ROBOTS, PROCEED AND TURN LEFT INTO MANDENI TAXI RANK,
12.6	22027Q220HJ00197122 - STANGER TO BALLITO BAY.		
	FROM STANGER TAXI RANK AT THE CORNER OF CATO AND BALCOMB S ROAD, TURN RIGHT INTO R102 PASS NTSHAWINI, MELLVILLE, GROUTVI SHAKASKRAAL RAILWAY STATION (PICK AND DROP) PROCEED AND TI SIZANI SCHOOL, PASS SHELL GARAGE, PASS SALT ROCK HOTEL. JOIN PROCEED AND TURN RIGHT INTO COMPENSATION BEACH BOULEVARD PICK UP PASSENGERS), RETURN USING COMPENSATION BEACH ROAD CALTEX GARAGE PROCEED TO A TRAFFIC CIRCLE AND TURN LEFT INT TO STANGER TAXI RANK USING BALLITO DRIVE TURN LEFT TO JOIN N2 PASS UMHLALI POLICE STATION, PASS STANGER POLICE STATION JOIL LEFT INTO STANGER TAXI RANK (DROP OFF AND PICK UP PASSENGER	LLE START F JRN LEFT IN DOLPHIN CF ROAD PRO TURN LEF O BALLITO B PROCEED T N ALBERT LL	PICKING UP AND DROPPING OFF AT ETETE PROCEED TO TO SALT ROCK ROAD CROSS N2 FREEWAY PROCEED PASS ESCENT ROAD ,JOIN OCEAN DRIVE, JOIN DOLPHIN CRESCENT CEED AND TURN INTO TAXI STOP NEXT TO SPAR (DROP OFF AND T TO JOIN HAWKINS ROAD, LEFT INTO BALLITO DRIVE PASS USINESS PARK (DROP OFF AND PICK UP PASSENGERS) RETURN URN LEFT TO JOIN SALT ROCK ROAD, TURN RIGHT TO JOIN R102
12.7	KZNNRCBC601NS112332 - STANGER TO NTSHAWINI FROM STANGER TAXI RANK TURN RIGHT TO BALCOMB STREET TURN L STATION JOIN R102 TURN RIGHT AT GLEDOW CROSSING AND TURN RIG PICK PASSENGERS AND RETURN TO STANGER TAXI RANK ON THE SAM	GHT INTO NT	
12.8	KZNNRCBC601NS112363 - STANGER TO THEMBENI ONE FROM STANGER TAXI RANK TURN LEFT TO BALCOMB STREET TURN RI INTO D226 AT THEMBENI ONE (MJOSTY STOP) TO DROP OFF AND PICK ROUTE.		
12.9	KZNNRCBC601NS112394 - STANGER TO GLEDOW MILL FROM STANGER TAXI RANK TURN LEFT TO BALCOMB STREET TURN RI MILL ROAD PASSING GLEDOW SUGAR MILL DROP OFF PASSENGERS TO PROCEED TO GLEDOW MILL MINI MARKET AND DROP OFF AND PICK UF	O GLEDOW N	/INI MARKET AND DROP OFF AND PICK UP PASSENGERS
12.10	KZNNRCBC601NS112425 - STANGER TO BLYTHEDALE BEACH FROM STANGER TAXI RANK TURN LEFT INTO BALCOMB STREET, RIGHT PROCEED TO BLYTHEDALE BEACH TO DROP OFF AND PICK UP PASSEN		
12.11	KZNNRCBC601NS112487 - STANGER TO SHAKAVILLE FROM STANGER TAXI RANK TURN LEFT TO BALCOMB STREET TURN LE MAHATMA GANDI ROAD TURN RIGHT INTO CATO STREET ALONG SHAK INTO SHAKAVILLE STREET LEFT TO SCHOOL STREET LEFT TO MDIMA F OFF AND PICK UP PASSENGERS AND RETURN TO STANGER TAXI RANK	AVILLE, DRC RIGHT TO MA	P OFF PASSENGER AND PICK UP TURN LEFT TO BAUHINIA RIGHT FAVUKE, RIGHT TO NOBAMBA RIGHT TO MFECANE AND DROP

		transport Department: Transport Province of KwaZulu-Natal	GAZETTE LGKZNG41-2020-JAN REGION: ALL
12.12	FROM STANGER	IS112518 - STANGER TO LINDELANI R TAXI RANK RIGHT INTO BALCOMB STREET LEFT INTC	GLEDMILL ROAD, TURN RIGHT INTO KING SHAKA PROCEED INTO DOESBURG ERS AND RETURN TO STANGER TAXI RANK ON THE SAME ROUTE.
12.13	KZNNRCBC601N FROM STANGER GROUTVILLE CL	IS112580 - STANGER TO CHARLOTEDALE R TAXI RANK, TURN RIGHT INTO GLEDOW MILL ROAD, 1	TURN RIGHT INTO R102 PROCEED ALONG R102,, TURN LEFT AND PASS CHARLOTEDALE RAILWAY STATION, TURN LEFT TO CHARLOTEDALE INFORMAL
12.14	FROM STANGER RIGHT TO R102	PASSING CRANBROOK ROAD PROCEED ALONG CRAN	IEF ALBERT STREET PROCEED PASSING STANGER POLICE STATION, TURN BOOK ROAD AND PASS ZILUNGISELE PRIOMARY SCHOOL AND MGIGIMBE D DROP PASSENGERS AND RETURN TO STANGER TAXI RANK ON THE SAME
12.15	FROM STANGER NOKUKHANYA L	IS112642 - STANGER TO GROUTVILLE R TAXI RANK TURN RIGHT TO BALCOMB STREET AND L UTHULI STREET PASS LUTHULI MUSEUM, TURN LEFT , NGERS AND RETURN TO STANGER TAXI RANK ON THE	EFT TO ALBERT LUTHULI STREET JOIN R102 PROCEED AND TURN RIGHT TO AT THE T JUNCTION PASS THE GRAVE YARD AT MELANDA TO DROP OF AND SAME ROUTE.
12.16	FROM STANGER STRAIGHT UNTI FREEWAY, TUR	L YOU JOIN N2 SOUTH FREEWAY PROCEED AND TURN) GLEDOW MILL ROAD, LEFT TO R102 TURN RIGHT TO JOIN R74 PROCEED I TO THE FIRST LEFT TURN OFF, TURN RIGHT TO D226 AND CROSS OVER N2 TO ETHEMBENI TWO DROP OFF AND PICK UP PASSENGERS AND RETURN TO
12.17	FROM STANGER		INTO CHIEF ALBERT LUTHULI STREET PROCEED PASSING STANGER POLICE PASS UNDERNEATH THE BRIDGE PROCEED STRAIGHT TO TINLEY MANOR STANGER TAXI RANK ON THE SAME ROUTE.
12.18	FROM STANGER JOIN N2 NORTH	FREEWAY PASS MTHUNZINI TOLL PLAZA, PROCEED U	HT INTO GLEDOW MILL ROAD LEFT INTO R102 RIGHT INTO R74 PROCEED TO NTIL TURN RIGHT TO JOIN TO JOIN R618 TURN LEFT TO INYATHI ROAD AND ETURN TO STANGER TAXI RANK ON THE SAME ROUTE.
12.19	FROM STANGER STATION, TURN		O CHIEF ALBERT LUTHULI STREET PROCEED PASSING STANGER POLICE ON COMPENSATION ROAD PROCEED TO DRIEFONTEIN TAXI RANK DROP AND SAME ROUTE.
12.20	FROM STANGER ALONG R102 TU	IRN LEFT SALT ROCK ROAD AND CROSSOVER N2 FREE IRS PASSING CBD TO BP GARAGE TO SHEFIELD BEACH	RIGHT TO GLEDOW MILL ROAD PROCEED AND TURN RIGHT TO JOIN R102 EWAY INTO SHEFIELD BEACH ROAD PROCEED SHEFIELD BEACH ROAD DROP I DROP OFF AND PICK UP PASSENGERS AND RETURN TO STANGER TAXI RANK
12.21	FROM STANGER R74, PROCEED		I LEFT INTO GLEDOW MILL ROUTE, RIGHT INTO KING SHAKA STREET LEFT INTO WN TAXI RANK DROP OFF AND PICK UP PASSENGERS RETURN TO STANGER
12.22	FROM STANGER		T INTO CHIEF ALBERT LUTHULI PROCEED PASSING STANGER POLICE STATION AND PICK UP PASSENGER AND RETURN TO STANGER TAXI RANK ON THE
12.23	FROM STANGER R102 TURN RIG		INTO CHIEF ALBERT STREET PASSING STANGER POLICE STATION TURN INTO EFT PROCEED TO SHOMBELA TOWNSHIP DROP OFF AND PICK UP PASSENGER
12.24	FROM STANGER R102 TURN RIG		INTO CHIEF ALBERT STREET PASSING STANGER POLICE STATION TURN INTO OWNSHIP DROP OFF AND PICK UP PASSENGER AND RETURN TO STQANGER
12.25	FROM STANGER R102 INTO SHAR		INTO CHIEF ALBERT STREET PASSING STANGER POLICE STATION TURN INTO CEED TO NKOBONGO TOWNSHIP DROP OFF AND PICK UP PASSENGER AND
12.26	FROM STANGER TO JOIN R102 P		INTO CHIEF ALBERT STREET PASSING STANGER POLICE STATIONTURN RIGHT OP OFF AND PICK UP PASSENGER AND TURN RIGHT TO D393 AT GROUTVILLE XI RANK ON THE SAME ROUTE.
12.27	FROM STANGER	PROCEED NYATHIKAZI PROCEED TO NYATHIKAZI DRO	IT GELDOW MILL ROAD, TURN LEFT INTO R102, TURN LEFT TO DARNALL ROAD, DP OFF AND PICK UP PASSENGER AND RETURN TO STANGER TAXI RANK ON
12.28	KZNNRCBC601N	IS113479 - STANGER TO HLOMENDLINI.	
		ROAD PASS BP GARAGE PROCEED HLOMENDLINI TOW	I RIGHT INTO GLEDOW MILL ROAD, TURN LEFT INTO R102 PROCEED, TURN INSHIP DROP OF AND PICK UP PASSENGERS AND RETURN TO STANGER TAXI

X		transport				
2		transport Department:		GAZETTE LGKZNG41-2020-JAN		
2		Transport		REGION: ALL		
	STATE STATE	Province of KwaZulu-Natal		REGION: ALL		
1)		nber: APP0121172	2)	Gazette Number: LGKZNG41-2020-JAN		
3)	Applicant: BC M ID NO. 71031650	653085	4)	Applicant Address: 681KOKOTI ROAD		
	Association: 51	ANGER TAXI OWNERS ASSOCIATION		SHAKAVILLE STANGER KWA-ZULU NATAL		
5	Existing Licons	e Holder: NOT APPLICABLE	0	4450 Existing Licence Holder Address:		
5)	ID NO. NOT APP		6)	NOT APPLICABLE		
7)	Type of applica	tion: NEW OPERATING LICENCE	8)	Operating Licence Number: NOTAVAILABLE		
9)	Vehicle Type: N		10)	1 X 15 (SEATED) + 0 (STANDING)		
11)	Region: ILEMBE	1				
12.1	FROM STANGER GLEDOWMILL R PASS MTUNZIN PROCEED AND MANGUZI THEN	OAD, TURN LEFT INTO R102 PASSING MANDINI ,GIN), PASS EMPANGENI USING R102 JOIN N2 TO MTUBA TURN RIGHT INTO P55/2 PROCEED TO OPHONDWE TURN RIGHT INTO MANGUZI TAXI RANK (DROP OFF	IGINDLOVU AND TUBA PASS HLU NI AND DROP OF	EET, TURN LEFT INTO BALCOMB STREET, TURN RIGHT INTO TURN LEFT INTO R66, TURN RIGHT INTO R102 TO MTHUNZINI, HLUWE, PASS MKHUZE, TURN RIGHT INTO P522/1 PASS JOZINI F PASSENGERS PROCEED AND JOIN R22, PROCEED UNTIL SSENGERS AND BACK TO STANGER TAXI RANK)		
12.2	1.2 22027Q2202HJ00191826 - STANGER TO BALLITO BAY. FROM STANGER TAXI RANK AT THE CORNER OF CATO AND BALCOMB STREET, TURN LEFT INTO BALCOMB STREET, TURN RIGHT INTO GLEDOWMI ROAD, TURN RIGHT INTO R102 PASS NTSHAWINI, MELLVILLE, GROUTVILLE START PICKING UP AND DROPPING OFF AT ETETE PROCEED TO SHAKASKRAAL RAILWAY STATION (PICK AND DROP) PROCEED AND TURN LEFT INTO SALT ROCK ROAD CROSS N2 FREEWAY PROCEED PASS SIZANI SCHOOL, PASS SHELL GARAGE, PASS SALT ROCK HOTEL, JOIN DOLPHIN CRESCENT ROAD, JOIN OCEAN DRIVE, JOIN DOLPHIN CRESCENT PROCEED AND TURN RIGHT INTO COMPENSATION BEACH BOULEVARD ROAD PROCEED AND TURN INTO TAXI STOP NEXT TO SPAR (DROP OFF ANI PICK UP PASSENGERS), RETURN USING COMPENSATION BEACH ROAD, TURN LEFT TO JOIN HAWKINS ROAD, LEFT INTO SALT ROCK ROAD, LEFT INTO SALT POCKED TO STANGER TAXI RANK USING BALLITO DRIVE TURN LEFT INTO BALLITO BUSINESS PARK (DROP OFF AND PICK UP PASSENGERS) RETUR TO STANGER TAXI RANK USING BALLITO DRIVE TURN LEFT INTO BALLITO BUSINESS PARK (DROP OFF AND PICK UP PASSENGERS) RETUR PASS UMHLALI POLICE STATION, PASS STANGER POLICE STATION NA BERCH LUTHULI STREET, TURN RIGHT INTO BALCOMB STREET AND TURN LEFT INTO STANGER TAXI RANK (DROP OFF AND PICK UP PASSENGERS).					
12.3	22027Q22068T1	0191820 - STANGER TO PIETERMARITZBURG.				
	STREET, TURN AND PROCEED LEFT TO BHAME	RIGHT INTO MAHTMA GHANDI STREET WHICH BECC WITH R74 PROCEED AND TURN LEFT INTO R33 PRO	MES ALBERT LU CEED PASSING S ROAD BECOMIN	ET, TURN RIGHT INTO BALCOMB STREET, TURN LEFT INTO CATO THULI STREET, JOIN R74, PASS MAPHUMULO, PASS KRANSKOP SEVEN OAK, PASS NEW HANOVER PROCEED WITH R33 AND TURN 3 CHURCH STREET TURN LEFT TO PIETERMARITZBURG TAXI SAME ROUTE).		
12.4	22027Q2206W10	00191815 - STANGER TO DARNALL				
	GLEDOWMILL R	OAD, TURN LEFT INTO R102 TURN LEFT INTO D159 (CROSS RAILWAY	EET, TURN LEFT INTO BALCOMB STREET, TURN RIGHT INTO BRIDGE (PICK AND DROP PASSENGERS) PROCEED AND TURN ASSENGERS AT THE CORNER OF NALLAH AND SAMARDEE ROAD		
12.5	22027Q2209QU1	10191818 - STANGER TO MANDENI.				
	ROAD, TURN LE PROCEED AND	FT TO JOIN R102 PROCEED PASSING NEWGEUDELA	AND, DARNAL, ZII AT THE SET OF F	RN LEFT INTO BALCOMB STREET, TURN RIGHT INTO GLEDOWMILL NKWAZI, FORT PEARSON TUGELA, TURN LEFT TO JOIN D258 YOBOTS, PROCEED AND TURN LEFT INTO MANDENI TAXI RANK, IG THE SAME ROUTE.		
12.6	22027Q220HJ00	197122 - STANGER TO BALLITO BAY.				
	FROM STANGER TAXI RANK AT THE CORNER OF CATO AND BALCOMB STREET, TURN LEFT INTO BALCOMB STREET, TURN RIGHT INTO GLEDOWMILL ROAD, TURN RIGHT INTO R102 PASS NTSHAWINI, MELLVILLE, GROUTVILLE START PICKING UP AND DROPPING OFF AT ETETE PROCEED TO SHAKASKRAAL RAILWAY STATION (PICK AND DROP) PROCEED AND TURN LEFT INTO SALT ROCK ROAD CROSS N2 FREEWAY PROCEED PASS SIZANI SCHOOL, PASS SHELL GARAGE, PASS SALT ROCK HOTEL, JOIN DOLPHIN CRESCENT ROAD, JOIN OCEAN DRIVE, JOIN DOLPHIN CRESCENT PROCEED AND TURN RIGHT INTO COMPENSATION BEACH BOULEVARD ROAD PROCEED AND TURN INTO TAXI STOP NEXT TO SPAR (DROP OFF AND PICK UP PASSENGERS), RETURN USING COMPENSATION BEACH BOULEVARD ROAD PROCEED AND TURN INTO TAXI STOP NEXT TO SPAR (DROP OFF AND PICK UP PASSENGERS), RETURN USING COMPENSATION BEACH ROAD, TURN LEFT TO JOIN HAWKINS ROAD, LEFT INTO BALLITO DRIVE PASS CALTEX GARAGE PROCEED TO A TRAFFIC CIRCLE AND TURN LEFT INTO BALLITO BUSINESS PARK (DROP OFF AND PICK UP PASSENGERS) RETURN TO STANGER TAXI RANK USING BALLITO DRIVE TURN LEFT TO JOIN ALBERT LUTHULI STREET, TURN RIGHT INTO BALCOMB STREET AND TURN LEFT INTO STANGER TAXI RANK USING DRIVE TURN LEFT UP PASSENGERS).					
12.7	FROM STANGER STATION JOIN F		N RIGHT INTO NT	HEF ALBERT STREET PROCEED STANGER PASSING POLICE SHAWINI AREA THEN LEFT AT MAGANGA COTTAGE TO DROP AND		
12.8	FROM STANGER			2, TURN LEFT BEFORE PASSING GROUTVILLE HIGH SCHOOL THEN GERS AND RETURN TO STANGER TAXI RANK ON THE SAME		
12.9	FROM STANGER MILL ROAD PAS	SING GLEDOW SUGAR MILL DROP OFF PASSENGEF	RS TO GLEDOW N	EDOW MILL ROAD CROSS R102 THEN PROCEED ALONG GLEDOW MINI MARKET AND DROP OFF AND PICK UP PASSENGERS RS AND RETURN TO STANGER TAXI RANK IN THE SAME ROUTE.		
12.10	FROM STANGER			OW MILL ROAD TURN LEFT INTO R102 TURN RIGHT INTO R74 RETURN TO STANGER TAXI RANK ON THE SAMEROUTE.		

2	Department: Transport	GAZETTE LGKZNG41-2020-JAN REGION: ALL
2.11	Province of KwaZulu-Natal	
2.11	FROM STANGER TAXI RANK TURN LEFT INTO BALCOMB STREET TURN RIGHT INTO C LEFT BDWOOD ROAD PASS BP GARAGE PROCEED HLOMENDLINI TOWNSHIP DROP (RANK ON THE SAME ROUTE.	
2.12	KZNNRCBC601NS112487 - STANGER TO SHAKAVILLE FROM STANGER TAXI RANK TURN LEFT TO BALCOMB STREET TURN LEFT INTO GLE MAHATMA GANDI ROAD TURN RIGHT INTO CATO STREET ALONG SHAKAVILLE, DROI INTO SHAKAVILLE STREET LEFT TO SCHOOL STREET LEFT TO MDIMA RIGHT TO MAI OFF AND PICK UP PASSENGERS AND RETURN TO STANGER TAXI RANK ON THE SAM	P OFF PASSENGER AND PICK UP TURN LEFT TO BAUHINIA RIGH FAVUKE, RIGHT TO NOBAMBA RIGHT TO MFECANE AND DROP
2.13	KZNNRCBC601NS112518 - STANGER TO LINDELANI FROM STANGER TAXI RANK RIGHT INTO BALCOMB STREET LEFT INTO GLEDMILL RC ROAD, LEFT INTO LINDELANI ROAD DROP OFF AND PICK UP PASSENGERS AND RET	
2.14	KZNNRCBC601NS112580 - STANGER TO CHARLOTEDALE FROM STANGER TAXI RANK, TURN RIGHT INTO GLEDOW MILL ROAD, TURN RIGHT IN GROUTVILLE CLINIC PASS ALDENVILLE PRIMARY SCHOOL PASS THE CHARLOTEDAL SETTELMENT, PICK UP AND DROP PASSENGERS AND RETURN TO STANGER TAXI R	LE RAILWAY STATION, TURN LEFT TO CHARLOTEDALE INFORMAI
2.15	KZNNRCBC601NS112611 - STANGER TO CRANBROOK FROM STANGER TAXI RANK RIGHT TO BALCOMB STREET LEFT TO CHIEF ALBERT ST RIGHT TO R102 PASSING CRANBROOK ROAD PROCEED ALONG CRANBOOK ROAD A PRIMARY SCHOOL BOTH ON THE LEFT AND AT CRANBROOK PICK AND DROP PASSE ROUTE.	ND PASS ZILUNGISELE PRIOMARY SCHOOL AND MGIGIMBE
2.16	KZNNRCBC601NS112642 - STANGER TO GROUTVILLE FROM STANGER TAXI RANK TURN RIGHT TO BALCOMB STREET AND LEFT TO ALBEF NOKUKHANYA LUTHULI STREET PASS LUTHULI MUSEUM, TURN LEFT AT THE T JUNC PICK UP PASSENGERS AND RETURN TO STANGER TAXI RANK ON THE SAME ROUTE	CTION PASS THE GRAVE YARD AT MELANDA TO DROP OF AND
2.17	KZNNRCBC601NS112673 - STANGER TO ETHEMBENI TWO FROM STANGER TAXI RANK TURN LEFT TO BALCOMB TURN, RIGHT TO GLEDOW MIL STRAIGHT UNTIL YOU JOIN N2 SOUTH FREEWAY PROCEED AND TURN TO THE FIRS' FREEWAY, TURN TO THE FIRST RIGHT PALM LAND PASSING B&B TO ETHEMBEN STANGER TAXI RANK ON THE SAME ROUTE	T LEFT TURN OFF, TURN RIGHT TO D226 AND CROSS OVER N2
2.18	KZNNRCBC601NS112704 - STANGER TO TINLEY MANOR FROM STANGER TAXI RANK LEFT INTO BALCOMB STREET TURN LEFT INTO CHIEF AI STATION TURN RIGHT TO JOIN R102 TURN LEFT TINLEY MANOR ROAD PASS UNDER PICK UP AND DROP OFF AND PICK UP PASSENGERS AND RETURN TO STANGER TAX	NEATH THE BRIDGE PROCEED STRAIGHT TO TINLEY MANOR
2.19	KZNNRCBC601NS112797 - STANGER TO MTUBATUBA FROM STANGER TAXI RANK LEFT ONTO BALCOMB STRAET TURN RIGHT INTO GLEDI JOIN N2 NORTH FREEWAY PASS MTHUNZINI TOLL PLAZA, PROCEED UNTIL TURN RIG TURN RIGHT INTO MTUBATUBA TAXI RANK, DROP OFF AND PICK UP RETURN TO STA	GHT TO JOIN TO JOIN R618 TURN LEFT TO INYATHI ROAD AND
2.20	KZNNRCBC601NS112921 - STANGER TO DRIEFONTEIN FROM STANGER TAXI RANK, RIGHT BALCOMBE STREET, TURN LEFT TO CHIEF ALBE STATION, TURN RIGHT TO R102 PROCEED ALONG R102, TURN RIGHT ON COMPENS/ PICK UP PASSENGERS AND RETURN TO STANGER TAXI RANK ON THE SAME ROUTE	ATION ROAD PROCEED TO DRIEFONTEIN TAXI RANK DROP AND
2.21	KZNNRCBC601NS112952 - STANGER TO SHEFIELD FROM STANGER TAXI RANK TURN LEFT TO BALCOMB STREET TURN RIGHT TO GLED ALONG R102 TURN LEFT SALT ROCK ROAD AND CROSSOVER N2 FREEWAY INTO SH OFF PASSENGERS PASSING CBD TO BP GARAGE TO SHEFIELD BEACH DROP OFF AU ON THE SAME ROUTE.	IEFIELD BEACH ROAD PROCEED SHEFIELD BEACH ROAD DROP
2.22	KZNNRCBC601NS112983 - STANGER TO GREYTOWN FROM STANGER TAXI RANK TURN LEFT INTO BELCOMB STREET TURN LEFT INTO GI R74, PROCEED AND TURN LEFT INTO DURBAN STREET INTO GREYTOWN TAXI RANK TAXI RANK ON THE SAME ROUTE.	
2.23	KZNNRCBC601NS113076 - STANGER TO TETE FROM STANGER TAXI RANK TURN INTO BALCOMB STREET TURN LEFT INTO CHIEF / TURN RIGHT R102 PROCEED TUR4 RIGHT TETE TOWNSHIP DROP OFF AND PICK UP SAME ROUTE.	
2.24	KZNNRCBC601NS113138 - STANGER TO SHOMBELA FROM STANGER TAXI RANK TURN INTO BALCOMB STREET TURN LEFT INTO CHIEF A R102 TURN RIGHT TO ZIHLABATHINI PASSING LLOYD SCHOOL TURN LEFT PROCEED AND RETURN TO STANGER TAXI RANK ON THE SAME ROUTE.	
2.25	KZNNRCBC601NS113169 - STANGER TO NKOBONGO FROM STANGER TAXI RANK TURN INTO BALCOMB STREET TURN LEFT INTO CHIEF A R102 TURN RIGHT INTO CEMETERY ROAD PROCEED TO NKOBONGO TOWNSHIP DRO TAXI RANK ON THE SAME ROUTE.	ALBERT STREET PASSING STANGER POLICE STATION TURN INTO OP OFF AND PICK UP PASSENGER AND RETURN TO STQANGER
2.26	KZNNRCBC601NS113200 - STANGER TO SHAKASKRAAL (NKOBONGO) FROM STANGER TAXI RANK TURN INTO BALCOMB STREET TURN LEFT INTO CHIEF A R102 INTO SHAKASKRAAL CBD TURN RIGHT INTO SCHOOL ROAD PROCEED TO NKO RETURN TO STANGER TAXI RANK ON THE SAME ROUTE.	
2.27	KZNNRCBC601NS113231 - STANGER TO GROUTVILLE FROM STANGER TAXI RANK TURN INTO BALCOMB STREET TURN LEFT INTO CHIEF A TO JOIN R102 PASSING NONHLEVU HIGH SCHOOL AT GROUTVILLE DROP OFF AND F DROP OFF AND PICK UP PASSENGERS AND RETURN TO STANGER TAXI RANK ON TH	PICK UP PASSENGER AND TURN RIGHT TO D393 AT GROUTVILLE
2.28	KZNNRCBC601NS113417 - STANGER TO NYATHIKAZI FROM STANGER TAXI RANK TURN INTO BALCOMB STREET TURN RIGHT GELDOW MI TURN LEFT AND PROCEED NYATHIKAZI PROCEED TO NYATHIKAZI DROP OFF AND P THE SAME ROUTE	

-

2		transport Department: Transport			GAZETTE LGKZNG41-2020-JAN
	Contract of the second se	Province of KwaZ	ulu-Natal		REGION: ALL
1)	Application Num	ber: APP0121173		2)	Gazette Number: LGKZNG41-2020-JAN
3)	Applicant: N MN ID NO. 84101064 Association: ST/		ASSOCIATION	4)	Applicant Address: P O BOX 4555 KWADUKUZA 4450
5)	Existing Licence ID NO. NOT APP	Holder: NOT APPLICA LICABLE	BLE	6)	Existing Licence Holder Address: NOT APPLICABLE
7)	Type of applicat	on: NEW OPERATING	LICENCE	8)	Operating Licence Number: NOTAVAILABLE
9)	Vehicle Type: MI Region: ILEMBE	NIBUS		10)	1 X 15 (SEATED) + 0 (STANDING)
11) 12.1		0191823 - STANGER TO M			
	FROM STANGER GLEDOWMILL RO PASS MTUNZINI, PROCEED AND T MANGUZI THEN	TAXI RANK AT THE CORN DAD, TURN LEFT INTO R10 PASS EMPANGENI USING URN RIGHT INTO P55/2 P TURN RIGHT INTO MANGU	IER OF CATO STREET AND BALC(2 PASSING MANDINI ,GINGINDLO 8 R102 JOIN N2 TO MTUBATUBA P ROCEED TO OPHONDWENI AND JZI TAXI RANK (DROP OFF AND PI	OVU AND ASS HLU DROP OF	REET, TURN LEFT INTO BALCOMB STREET, TURN RIGHT INTO TURN LEFT INTO R66, TURN RIGHT INTO R102 TO MTHUNZINI, IHLUWE, PASS MKHUZE, TURN RIGHT INTO P522/1 PASS JOZINI F PASSENGERS PROCEED AND JOIN R22, PROCEED UNTIL ASSENGERS AND BACK TO STANGER TAXI RANK)
12.2	FROM STANGER ROAD, TURN RIG SHAKASKRAAL F SIZANI SCHOOL, PROCEED AND T PICK UP PASSEN CALTEX GARAGI TO STANGER TA PASS UMHLALI F	SHT INTO R102 PASS NTSH XAILWAY STATION (PICK J PASS SHELL GARAGE, P/ URN RIGHT INTO COMPE IGERS), RETURN USING (E PROCEED TO A TRAFFIC XI RANK USING BALLITO I VOLICE STATION, PASS ST	IER OF CATO AND BALCOMB STR 14WINI, MELLVILLE, GROUTVILLE AND DROP) PROCEED AND TURN 3SS SALT ROCK HOTEL, JOIN DOI NSATION BEACH BOULEVARD RC 20MPENSATION BEACH ROAD, T C CIRCLE AND TURN LEFT INTO B 2RIVE TURN LEFT TO JOIN N2 PR	START F N LEFT IN LPHIN CR DAD PROO URN LEF ALLITO B OCEED T	RN LEFT INTO BALCOMB STREET, TURN RIGHT INTO GLEDOWMILL PICKING UP AND DROPPING OFF AT ETETE PROCEED TO ITO SALT ROCK ROAD CROSS N2 FREEWAY PROCEED PASS RESCENT ROAD, JOIN OCEAN DRIVE, JOIN DOLPHIN CRESCENT CEED AND TURN INTO TAXI STOP NEXT TO SPAR (DROP OFF AND T TO JOIN HAWKINS ROAD, LEFT INTO BALLITO DRIVE PASS BUSINESS PARK (DROP OFF AND PICK UP PASSENGERS) RETURN TURN LEFT TO JOIN SALT ROCK ROAD, TURN RIGHT TO JOIN R102 JTHULI STREET, TURN RIGHT INTO BALCOMB STREET AND TURN
12.3	22027Q22068T10	191820 - STANGER TO PIE	TERMARITZBURG.		
	STREET, TURN F AND PROCEED V LEFT TO BHAMB	RIGHT INTO MAHTMA GHA VITH R74 PROCEED AND T ATHA ROAD WHICH BECO	NDI STREET WHICH BECOMES AL FURN LEFT INTO R33 PROCEED P	BERT LU ASSING S BECOMIN	ET, TURN RIGHT INTO BALCOMB STREET, TURN LEFT INTO CATO JTHULI STREET, JOIN R74, PASS MAPHUMULO, PASS KRANSKOP SEVEN OAK, PASS NEW HANOVER PROCEED WITH R33 AND TURN G CHURCH STREET TURN LEFT TO PIETERMARITZBURG TAXI SAME ROUTE).
12.4	22027Q2206W10	0191815 - STANGER TO DA	ARNALL		
	GLEDOWMILL RO	DAD, TURN LEFT INTO R10	2 TURN LEFT INTO D159 CROSS	RAILWAY	REET, TURN LEFT INTO BALCOMB STREET, TURN RIGHT INTO / BRIDGE (PICK AND DROP PASSENGERS) PROCEED AND TURN PASSENGERS AT THE CORNER OF NALLAH AND SAMARDEE ROAD
12.5	22027Q2209QU10	0191818 - STANGER TO M	ANDENI.		
	ROAD, TURN LEF PROCEED AND T	T TO JOIN R102 PROCEE URN RIGHT INTO P459 PF	D PASSING NEWGEUDELAND, DA	RNAL, ZI	RN LEFT INTO BALCOMB STREET, TURN RIGHT INTO GLEDOWMILL NKWAZI, FORT PEARSON TUGELA, TURN LEFT TO JOIN D258 ROBOTS, PROCEED AND TURN LEFT INTO MANDENI TAXI RANK, NG THE SAME ROUTE.
12.6	22027Q220HJ001	97122 - STANGER TO BAL	LITO BAY.		
	ROAD, TURN RIG SHAKASKRAAL F SIZANI SCHOOL, PROCEED AND T PICK UP PASSEN CALTEX GARAGI TO STANGER TA PASS UMHLALI F LEFT INTO STAN	SHT INTO R102 PASS NTSH XAILWAY STATION (PICK J PASS SHELL GARAGE, P/ URN RIGHT INTO COMPE JOERS), RETURN USING E PROCEED TO A TRAFFIC XI RANK USING BALLITO I POLICE STATION, PASS ST GER TAXI RANK (DROP C	HAWINI, MELLVILLE, GROUTVILLE AND DROP) PROCEED AND TURN SS SALT ROCK HOTEL, JOIN DO NSATION BEACH BOULEVARD RC COMPENSATION BEACH ROAD, T C CIRCLE AND TURN LEFT INTO B DRIVE TURN LEFT TO JOIN N2 PR ANGER POLICE STATION JOIN AI IFF AND PICK UP PASSENGERS).	START F N LEFT IN LPHIN CR DAD PROO URN LEF ALLITO B OCEED T	RN LEFT INTO BALCOMB STREET, TURN RIGHT INTO GLEDOWMILL PICKING UP AND DROPPING OFF AT ETETE PROCEED TO ITO SALT ROCK ROAD CROSS N2 FREEWAY PROCEED PASS RESCENT ROAD, JOIN OCEAN DRIVE, JOIN DOLPHIN CRESCENT CEED AND TURN INTO TAXI STOP NEXT TO SPAR (DROP OFF AND T TO JOIN HAWKINS ROAD, LEFT INTO BALLITO DRIVE PASS BUSINESS PARK (DROP OFF AND PICK UP PASSENGERS) RETURN FURN LEFT TO JOIN SALT ROCK ROAD, TURN RIGHT TO JOIN R102 JTHULI STREET, TURN RIGHT INTO BALCOMB STREET AND TURN
12.7	FROM STANGER STATION JOIN R	102 TURN RIGHT AT GLED	TO BALCOMB STREET TURN LEF		HIEF ALBERT STREET PROCEED STANGER PASSING POLICE ISHAWINI AREA THEN LEFT AT MAGANGA COTTAGE TO DROP AND
12.8	FROM STANGER		O BALCOMB STREET TURN RIGH		2, TURN LEFT BEFORE PASSING GROUTVILLE HIGH SCHOOL THEN GERS AND RETURN TO STANGER TAXI RANK ON THE SAME
12.9	FROM STANGER MILL ROAD PASS	SING GLEDOW SUGAR MIL	O BALCOMB STREET TURN RIGH L DROP OFF PASSENGERS TO G	LEDOW N	LEDOW MILL ROAD CROSS R102 THEN PROCEED ALONG GLEDOW MINI MARKET AND DROP OFF AND PICK UP PASSENGERS FRS AND RETURN TO STANGER TAXI RANK IN THE SAME ROUTE.
12.10	FROM STANGER	S112425 - STANGER TO BI TAXI RANK TURN LEFT IN YTHEDALE BEACH TO DR	ITO BALCOMB STREET, RIGHT IN	TO GLED	OW MILL ROAD TURN LEFT INTO R102 TURN RIGHT INTO R74 RETURN TO STANGER TAXI RANK ON THE SAMEROUTE.
12.11	FROM STANGER MAHATMA GAND INTO SHAKAVILL	I ROAD TURN RIGHT INTO E STREET LEFT TO SCHO	O BALCOMB STREET TURN LEFT O CATO STREET ALONG SHAKAVI	lle, dro ht to ma	EDOW MILL RAOD TURN RIGHT INTO KING SHAKA, TURN LEFT INTO)P OFF PASSENGER AND PICK UP TURN LEFT TO BAUHINIA RIGHT \FAVUKE, RIGHT TO NOBAMBA RIGHT TO MFECANE AND DROP ME ROUTE.

		transport	GAZETTE
235		Department:	
25		Transport	LGKZNG41-2020-JAN
~	Annual Contraction	Province of KwaZulu-Natal	REGION: ALL
12.12	FROM STANGEF		EFT INTO GLEDMILL ROAD, TURN RIGHT INTO KING SHAKA PROCEED INTO DOESBURG ASSENGERS AND RETURN TO STANGER TAXI RANK ON THE SAME ROUTE.
12.13	FROM STANGER GROUTVILLE CL	INIC PASS ALDENVILLE PRIMARY SCHOOL PA	ROAD, TURN RIGHT INTO R102 PROCEED ALONG R102,, TURN LEFT AND PASS SS THE CHARLOTEDALE RAILWAY STATION, TURN LEFT TO CHARLOTEDALE INFORMAL N TO STANGER TAXI RANK ON THE SAME ROUTE.
12.14	FROM STANGER RIGHT TO R102	PASSING CRANBROOK ROAD PROCEED ALON	T TO CHIEF ALBERT STREET PROCEED PASSING STANGER POLICE STATION, TURN G CRANBOOK ROAD AND PASS ZILUNGISELE PRIOMARY SCHOOL AND MGIGIMBE ICK AND DROP PASSENGERS AND RETURN TO STANGER TAXI RANK ON THE SAME
12.15	FROM STANGER NOKUKHANYA L		T AND LEFT TO ALBERT LUTHULI STREET JOIN R102 PROCEED AND TURN RIGHT TO N LEFT AT THE T JUNCTION PASS THE GRAVE YARD AT MELANDA TO DROP OF AND ON THE SAME ROUTE.
12.16	FROM STANGER STRAIGHT UNTI FREEWAY, TURI	L YOU JOIN N2 SOUTH FREEWAY PROCEED AN	RIGHT TO GLEDOW MILL ROAD, LEFT TO R102 TURN RIGHT TO JOIN R74 PROCEED ND TURN TO THE FIRST LEFT TURN OFF, TURN RIGHT TO D226 AND CROSS OVER N2 &B TO ETHEMBENI TWO DROP OFF AND PICK UP PASSENGERS AND RETURN TO
12.17	FROM STANGER STATION TURN	RIGHT TO JOIN R102 TURN LEFT TINLEY MANO	RN LEFT INTO CHIEF ALBERT LUTHULI STREET PROCEED PASSING STANGER POLICE R ROAD PASS UNDERNEATH THE BRIDGE PROCEED STRAIGHT TO TINLEY MANOR URN TO STANGER TAXI RANK ON THE SAME ROUTE.
12.18	FROM STANGER	FREEWAY PASS MTHUNZINI TOLL PLAZA, PRO	IRN RIGHT INTO GLEDOW MILL ROAD LEFT INTO R102 RIGHT INTO R74 PROCEED TO DCEED UNTIL TURN RIGHT TO JOIN TO JOIN R618 TURN LEFT TO INYATHI ROAD AND CK UP RETURN TO STANGER TAXI RANK ON THE SAME ROUTE.
12.19	FROM STANGER STATION, TURN		N LEFT TO CHIEF ALBERT LUTHULI STREET PROCEED PASSING STANGER POLICE RIGHT ON COMPENSATION ROAD PROCEED TO DRIEFONTEIN TAXI RANK DROP AND ON THE SAME ROUTE.
12.20	FROM STANGER ALONG R102 TU	RN LEFT SALT ROCK ROAD AND CROSSOVER RS PASSING CBD TO BP GARAGE TO SHEFIEL	TURN RIGHT TO GLEDOW MILL ROAD PROCEED AND TURN RIGHT TO JOIN R102 N2 FREEWAY INTO SHEFIELD BEACH ROAD PROCEED SHEFIELD BEACH ROAD DROP D BEACH DROP OFF AND PICK UP PASSENGERS AND RETURN TO STANGER TAXI RANK
12.21	FROM STANGER R74, PROCEED	IS112983 - STANGER TO GREYTOWN RTAXI RANK TURN LEFT INTO BELCOMB STRE AND TURN LEFT INTO DURBAN STREET INTO HE SAME ROUTE.	ET TURN LEFT INTO GLEDOW MILL ROUTE, RIGHT INTO KING SHAKA STREET LEFT INTO GREYTOWN TAXI RANK DROP OFF AND PICK UP PASSENGERS RETURN TO STANGER
12.22	FROM STANGER	IS113076 - STANGER TO TETE R TAXI RANK TURN INTO BALCOMB STREET TU 02 PROCEED TUR4 RIGHT TETE TOWNSHIP DF	JRN LEFT INTO CHIEF ALBERT LUTHULI PROCEED PASSING STANGER POLICE STATION ROP OFF AND PICK UP PASSENGER AND RETURN TO STANGER TAXI RANK ON THE
12.23	FROM STANGER R102 TURN RIGH	IS113138 - STANGER TO SHOMBELA RTAXI RANK TURN INTO BALCOMB STREET TU IT TO ZIHLABATHINI PASSING LLOYD SCHOOL D STANGER TAXI RANK ON THE SAME ROUTE.	RN LEFT INTO CHIEF ALBERT STREET PASSING STANGER POLICE STATION TURN INTO TURN LEFT PROCEED TO SHOMBELA TOWNSHIP DROP OFF AND PICK UP PASSENGER
12.24	FROM STANGER R102 TURN RIGH		RN LEFT INTO CHIEF ALBERT STREET PASSING STANGER POLICE STATION TURN INTO ONGO TOWNSHIP DROP OFF AND PICK UP PASSENGER AND RETURN TO STQANGER
12.25	FROM STANGER R102 INTO SHAP		ONGO) RN LEFT INTO CHIEF ALBERT STREET PASSING STANGER POLICE STATION TURN INTO AD PROCEED TO NKOBONGO TOWNSHIP DROP OFF AND PICK UP PASSENGER AND
12.26	FROM STANGER TO JOIN R102 P/		RN LEFT INTO CHIEF ALBERT STREET PASSING STANGER POLICE STATIONTURN RIGHT VILLE DROP OFF AND PICK UP PASSENGER AND TURN RIGHT TO D393 AT GROUTVILLE IGER TAXI RANK ON THE SAME ROUTE.
12.27	FROM STANGEF	PROCEED NYATHIKAZI PROCEED TO NYATHI	RN RIGHT GELDOW MILL ROAD, TURN LEFT INTO R102, TURN LEFT TO DARNALL ROAD, (AZI DROP OFF AND PICK UP PASSENGER AND RETURN TO STANGER TAXI RANK ON

	transport Department: Transport		GAZETTE LGKZNG41-2020-JAN
	Province of KwaZulu-Natal		REGION: ALL
1)	Application Number: APP0121174	2)	Gazette Number: LGKZNG41-2020-JAN
3)	Applicant: SL MKHIZE ID NO. 7509085677089 Association: STANGER TAXI OWNERS ASSOCIATION	4)	Applicant Address: P O BOX 4555 KWADUKUZA
5)	Existing Licence Holder: NOT APPLICABLE ID NO. NOT APPLICABLE	6)	4450 Existing Licence Holder Address: NOT APPLICABLE
-	Type of application: NEW OPERATING LICENCE	9)	Operating Licence Number: NOTAVAILABLE
7) 9)	Vehicle Type: MINIBUS	8) 10)	1 X 15 (SEATED) + 0 (STANDING)
11)	Region: ILEMBE	10,	
12.1	22027Q2201EM10191823 - STANGER TO MANGUZI FROM STANGER TAXI RANK AT THE CORNER OF CATO STREET AND BA GLEDOWMILL ROAD, TURN LEFT INTO R102 PASSING MANDINI, GINGIN PASS MTUNZINI, PASS EMPANGENI USING R102 JOIN N2 TO MTUBATUB PROCEED AND TURN RIGHT INTO P55/2 PROCEED TO OPHONDWENI A MANGUZI THEN TURN RIGHT INTO MANGUZI TAXI RANK (DROP OFF AND	DLOVU AND A PASS HLU ND DROP OF	TURN LEFT INTO R66, TURN RIGHT INTO R102 TO MTHUNZINI, HLUWE, PASS MKHUZE, TURN RIGHT INTO P522/1 PASS JOZINI F PASSENGERS PROCEED AND JOIN R22, PROCEED UNTIL
12.2	22027Q2202HJ00191826 - STANGER TO BALLITO BAY. FROM STANGER TAXI RANK AT THE CORNER OF CATO AND BALCOMB : ROAD, TURN RIGHT INTO R102 PASS NTSHAWINI, MELLVILLE, GROUTVI SHAKASKRAAL RAILWAY STATION (PICK AND DROP) PROCEED AND TI SIZANI SCHOOL, PASS SHELL GARAGE, PASS SALT ROCK HOTEL ,JOIN PROCEED AND TURN RIGHT INTO COMPENSATION BEACH BOULEVARD PICK UP PASSENGERS), RETURN USING COMPENSATION BEACH ROAD CALTEX GARAGE PROCEED TO A TRAFFIC CIRCLE AND TURN LEFT INT TO STANGER TAXI RANK USING BALLITO DRIVE TURN LEFT TO JOIN N2 PASS UMHLALI POLICE STATION, PASS STANGER POLICE STATION JOIN N2 PASS UMHLALI POLICE STATION, PASS STANGER POLICE STATION JOIN M2 PASS MAGER TAXI RANK (DROP OFF AND PICK UP PASSENGER	LLE START F URN LEFT IN DOLPHIN CF ROAD PRO , TURN LEF O BALLITO B PROCEED T N ALBERT LL	PICKING UP AND DROPPING OFF AT ETETE PROCEED TO TO SALT ROCK ROAD CROSS N2 FREEWAY PROCEED PASS ESCENT ROAD ,JOIN OCEAN DRIVE, JOIN DOLPHIN CRESCENT CEED AND TURN INTO TAXI STOP NEXT TO SPAR (DROP OFF AND T TO JOIN HAWKINS ROAD, LEFT INTO BALLITO DRIVE PASS USINESS PARK (DROP OFF AND PICK UP PASSENGERS) RETURN URN LEFT TO JOIN SALT ROCK ROAD, TURN RIGHT TO JOIN R102
12.3	22027Q22068T10191820 - STANGER TO PIETERMARITZBURG.		
	FROM STANGER TAXI RANK RIGHT AT THE CORNER OF CATO AND BAL STREET, TURN RIGHT INTO MAHTMA GHANDI STREET WHICH BECOMES AND PROCEED WITH R74 PROCEED AND TURN LEFT INTO R33 PROCEE LEFT TO BHAMBATHA ROAD WHICH BECOMES DR CHOTA MOTALA ROA RANK (DROP OFF AND PICK UP PASSENGERS TO STANGER TAXI RANK	S ALBERT LU D PASSING D BECOMIN	ITHULI STREET, JOIN R74, PASS MAPHUMULO, PASS KRANSKOP SEVEN OAK, PASS NEW HANOVER PROCEED WITH R33 AND TURN G CHURCH STREET TURN LEFT TO PIETERMARITZBURG TAXI
12.4	22027Q2206W100191815 - STANGER TO DARNALL		
	FROM STANGER TAXI RANK AT THE CORNER OF CATO STREET AND BA GLEDOWMILL ROAD, TURN LEFT INTO R102 TURN LEFT INTO D159 CRO RIGHT, CROSS A BRIDGE TOWARDS HULLET SUGARMILL DROP OFF AN IN DARNALL.	SS RAILWAY	BRIDGE (PICK AND DROP PASSENGERS) PROCEED AND TURN
12.5	22027Q2209QU10191818 - STANGER TO MANDENI.		
	FROM STANGER TAXI RANK AT THE CORNER OF CATO AND BALCOMB S ROAD, TURN LEFT TO JOIN R102 PROCEED PASSING NEWGEUDELAND, PROCEED AND TURN RIGHT INTO P459 PROCEED AND TURN LEFT AT DROP OFF PASSENGERS AND PICK UP PASSENGERS TO STANGER TAX	, DARNAL, ZI	NKWAZI, FORT PEARSON TUGELA, TURN LEFT TO JOIN D258 ROBOTS, PROCEED AND TURN LEFT INTO MANDENI TAXI RANK,
12.6	22027Q220HJ00197122 - STANGER TO BALLITO BAY.		
	FROM STANGER TAXI RANK AT THE CORNER OF CATO AND BALCOMB S ROAD, TURN RIGHT INTO R102 PASS NTSHAWINI, MELLVILLE, GROUTVI SHAKASKRAAL RAILWAY STATION (PICK AND DROP) PROCEED AND TI SIZANI SCHOOL, PASS SHELL GARAGE, PASS SALT ROCK HOTEL, JOIN PROCEED AND TURN RIGHT INTO COMPENSATION BEACH BOULEVARD PICK UP PASSENGERS), RETURN USING COMPENSATION BEACH ROAD CALTEX GARAGE PROCEED TO A TRAFFIC CIRCLE AND TURN LEFT TO TO STANGER TAXI RANK USING BALLITO DRIVE TURN LEFT TO JOIN N2 PASS UMHLALI POLICE STATION, PASS STANGER POLICE STATION JOIN LEFT INTO STANGER TAXI RANK (DROP OFF AND PICK UP PASSENGER	LLE START F URN LEFT IN DOLPHIN CF ROAD PRO , TURN LEF O BALLITO B PROCEED T N ALBERT LL	PICKING UP AND DROPPING OFF AT ETETE PROCEED TO TO SALT ROCK ROAD CROSS N2 FREEWAY PROCEED PASS ESCENT ROAD, JOIN OCEAN DRIVE, JOIN DOLPHIN CRESCENT CEED AND TURN INTO TAXI STOP NEXT TO SPAR (DROP OFF AND T TO JOIN HAWKINS ROAD, LEFT INTO BALLITO DRIVE PASS USINESS PARK (DROP OFF AND PICK UP PASSENGERS) RETURN URN LEFT TO JOIN SALT ROCK ROAD, TURN RIGHT TO JOIN R102
12.7	KZNNRCBC601NS112332 - STANGER TO NTSHAWINI FROM STANGER TAXI RANK TURN RIGHT TO BALCOMB STREET TURN L STATION JOIN R102 TURN RIGHT AT GLEDOW CROSSING AND TURN RI PICK PASSENGERS AND RETURN TO STANGER TAXI RANK ON THE SAM	GHT INTO NT	
12.8	KZNNRCBC601NS112363 - STANGER TO THEMBENI ONE FROM STANGER TAXI RANK TURN LEFT TO BALCOMB STREET TURN RI INTO D226 AT THEMBENI ONE (MJOSTY STOP) TO DROP OFF AND PICK ROUTE.		
12.9	KZNNRCBC601NS112394 - STANGER TO GLEDOW MILL FROM STANGER TAXI RANK TURN LEFT TO BALCOMB STREET TURN RI MILL ROAD PASSING GLEDOW SUGAR MILL DROP OFF PASSENGERS TO PROCEED TO GLEDOW MILL MINI MARKET AND DROP OFF AND PICK UP	O GLEDOW N	/INI MARKET AND DROP OFF AND PICK UP PASSENGERS
12.10	KZNNRCBC601NS112425 - STANGER TO BLYTHEDALE BEACH FROM STANGER TAXI RANK TURN LEFT INTO BALCOMB STREET, RIGHT PROCEED TO BLYTHEDALE BEACH TO DROP OFF AND PICK UP PASSEN		
12.11	KZNNRCBC601NS112487 - STANGER TO SHAKAVILLE FROM STANGER TAXI RANK TURN LEFT TO BALCOMB STREET TURN LE MAHATMA GANDI ROAD TURN RIGHT INTO CATO STREET ALONG SHAK INTO SHAKAVILLE STREET LEFT TO SCHOOL STREET LEFT TO MDIMA F OFF AND PICK UP PASSENGERS AND RETURN TO STANGER TAXI RANK	AVILLE, DRC RIGHT TO MA	P OFF PASSENGER AND PICK UP TURN LEFT TO BAUHINIA RIGHT FAVUKE, RIGHT TO NOBAMBA RIGHT TO MFECANE AND DROP

		transport Department: Transport Province of KwaZulu-Natal	GAZETTE LGKZNG41-2020-JAN REGION: ALL
12.12	FROM STANGER	IS112518 - STANGER TO LINDELANI R TAXI RANK RIGHT INTO BALCOMB STREET LEFT INTO O LINDELANI ROAD DROP OFF AND PICK UP PASSENGE	GLEDMILL ROAD, TURN RIGHT INTO KING SHAKA PROCEED INTO DOESBURG ERS AND RETURN TO STANGER TAXI RANK ON THE SAME ROUTE.
12.13	FROM STANGER GROUTVILLE CL		JRN RIGHT INTO R102 PROCEED ALONG R102,, TURN LEFT AND PASS HARLOTEDALE RAILWAY STATION, TURN LEFT TO CHARLOTEDALE INFORMAL NGER TAXI RANK ON THE SAME ROUTE.
12.14	FROM STANGER RIGHT TO R102	PASSING CRANBROOK ROAD PROCEED ALONG CRANB	EF ALBERT STREET PROCEED PASSING STANGER POLICE STATION, TURN OOK ROAD AND PASS ZILUNGISELE PRIOMARY SCHOOL AND MGIGIMBE DROP PASSENGERS AND RETURN TO STANGER TAXI RANK ON THE SAME
12.15	FROM STANGER NOKUKHANYA L	IS112642 - STANGER TO GROUTVILLE R TAXI RANK TURN RIGHT TO BALCOMB STREET AND LE UTHULI STREET PASS LUTHULI MUSEUM, TURN LEFT A NGERS AND RETURN TO STANGER TAXI RANK ON THE	FT TO ALBERT LUTHULI STREET JOIN R102 PROCEED AND TURN RIGHT TO T THE T JUNCTION PASS THE GRAVE YARD AT MELANDA TO DROP OF AND SAME ROUTE.
12.16	FROM STANGER STRAIGHT UNTI FREEWAY, TUR	L YOU JOIN N2 SOUTH FREEWAY PROCEED AND TURN	GLEDOW MILL ROAD, LEFT TO R102 TURN RIGHT TO JOIN R74 PROCEED TO THE FIRST LEFT TURN OFF, TURN RIGHT TO D226 AND CROSS OVER N2 TO ETHEMBENI TWO DROP OFF AND PICK UP PASSENGERS AND RETURN TO
12.17	FROM STANGER		NTO CHIEF ALBERT LUTHULI STREET PROCEED PASSING STANGER POLICE PASS UNDERNEATH THE BRIDGE PROCEED STRAIGHT TO TINLEY MANOR STANGER TAXI RANK ON THE SAME ROUTE.
12.18	FROM STANGER JOIN N2 NORTH		T INTO GLEDOW MILL ROAD LEFT INTO R102 RIGHT INTO R74 PROCEED TO ITIL TURN RIGHT TO JOIN TO JOIN R618 TURN LEFT TO INYATHI ROAD AND TURN TO STANGER TAXI RANK ON THE SAME ROUTE.
12.19	FROM STANGER STATION, TURN		CHIEF ALBERT LUTHULI STREET PROCEED PASSING STANGER POLICE N COMPENSATION ROAD PROCEED TO DRIEFONTEIN TAXI RANK DROP AND SAME ROUTE.
12.20	FROM STANGER ALONG R102 TU	RN LEFT SALT ROCK ROAD AND CROSSOVER N2 FREE RS PASSING CBD TO BP GARAGE TO SHEFIELD BEACH	GHT TO GLEDOW MILL ROAD PROCEED AND TURN RIGHT TO JOIN R102 WAY INTO SHEFIELD BEACH ROAD PROCEED SHEFIELD BEACH ROAD DROP DROP OFF AND PICK UP PASSENGERS AND RETURN TO STANGER TAXI RANK
12.21	FROM STANGER R74, PROCEED		LEFT INTO GLEDOW MILL ROUTE, RIGHT INTO KING SHAKA STREET LEFT INTO VN TAXI RANK DROP OFF AND PICK UP PASSENGERS RETURN TO STANGER
12.22	FROM STANGER		INTO CHIEF ALBERT LUTHULI PROCEED PASSING STANGER POLICE STATION AND PICK UP PASSENGER AND RETURN TO STANGER TAXI RANK ON THE
12.23	FROM STANGER R102 TURN RIGI		INTO CHIEF ALBERT STREET PASSING STANGER POLICE STATION TURN INTO FT PROCEED TO SHOMBELA TOWNSHIP DROP OFF AND PICK UP PASSENGER
12.24	FROM STANGER R102 TURN RIGI		INTO CHIEF ALBERT STREET PASSING STANGER POLICE STATION TURN INTO DWNSHIP DROP OFF AND PICK UP PASSENGER AND RETURN TO STQANGER
12.25	FROM STANGER R102 INTO SHAP		INTO CHIEF ALBERT STREET PASSING STANGER POLICE STATION TURN INTO CEED TO NKOBONGO TOWNSHIP DROP OFF AND PICK UP PASSENGER AND
12.26	FROM STANGER TO JOIN R102 P		INTO CHIEF ALBERT STREET PASSING STANGER POLICE STATIONTURN RIGHT DP OFF AND PICK UP PASSENGER AND TURN RIGHT TO D393 AT GROUTVILLE I RANK ON THE SAME ROUTE.
12.27	FROM STANGER	PROCEED NYATHIKAZI PROCEED TO NYATHIKAZI DRO	T GELDOW MILL ROAD, TURN LEFT INTO R102, TURN LEFT TO DARNALL ROAD, P OFF AND PICK UP PASSENGER AND RETURN TO STANGER TAXI RANK ON
12.28	KZNNRCBC601N	IS113479 - STANGER TO HLOMENDLINI.	
		ROAD PASS BP GARAGE PROCEED HLOMENDLINI TOW	RIGHT INTO GLEDOW MILL ROAD, TURN LEFT INTO R102 PROCEED, TURN NSHIP DROP OF AND PICK UP PASSENGERS AND RETURN TO STANGER TAXI

-

Service and		transport Department: Transport Province of KwaZu	ulu-Natal		GAZETTE LGKZNG41-2020-JAN REGION: ALL
		(a) and added the order instantion was deviced and the state of the			
1) 3)	Applicant: N MN ID NO. 84101064		ASSOCIATION	2) 4)	Gazette Number: LGKZNG41-2020-JAN Applicant Address: P O BOX 4555 KWADUKUZA
5)	Existing Licence ID NO. NOT APP	Holder: NOT APPLICAE LICABLE	3LE	6)	4450 Existing Licence Holder Address: NOT APPLICABLE
7)	Type of applicati	on: NEW OPERATING L	ICENCE	8)	Operating Licence Number: NOTAVAILABLE
9)	Vehicle Type: MI			0) 10)	1 X 15 (SEATED) + 0 (STANDING)
11)	Region: ILEMBE			,	
12.1	FROM STANGER GLEDOWMILL RO PASS MTUNZINI, PROCEED AND T MANGUZI THEN	DAD, TURN LEFT INTO R103 PASS EMPANGENI USING URN RIGHT INTO P55/2 PI TURN RIGHT INTO MANGU	ER OF CATO STREET AND BAL(2 PASSING MANDINI ,GINGINDI R102 JOIN N2 TO MTUBATUBA ROCEED TO OPHONDWENI AND ZI TAXI RANK (DROP OFF AND F	LOVU AND PASS HLUI DROP OF	EET, TURN LEFT INTO BALCOMB STREET, TURN RIGHT INTO TURN LEFT INTO R66, TURN RIGHT INTO R102 TO MTHUNZINI, HILUWE, PASS MKHUZE, TURN RIGHT INTO P522/1 PASS JOZINI FF PASSENGERS PROCEED AND JOIN R22, PROCEED UNTIL ASSENGERS AND BACK TO STANGER TAXI RANK)
12.2	FROM STANGER ROAD, TURN RIG SHAKASKRAAL F SIZANI SCHOOL, PROCEED AND T PICK UP PASSEN CALTEX GARAGI TO STANGER TA PASS UMHLALI F	SHT INTO R102 PASS NTSH XAILWAY STATION (PICK A PASS SHELL GARAGE, PA URN RIGHT INTO COMPEN IGERS), RETURN USING C E PROCEED TO A TRAFFIC XI RANK USING BALLITO D VOLICE STATION, PASS ST.	ER OF CATO AND BALCOMB ST IAWINI, MELLVILLE, GROUTVILL ND DROP) PROCEED AND TUR SS SALT ROCK HOTEL, JOIN DO ISATION BEACH BOULEVARD R OMPENSATION BEACH ROAD, CIRCLE AND TURN LEFT INTO RIVE TURN LEFT TO JOIN N2 PI	E START P RN LEFT IN OLPHIN CR ROAD PROO TURN LEFT BALLITO B ROCEED T ALBERT LU	RN LEFT INTO BALCOMB STREET, TURN RIGHT INTO GLEDOWMILL PICKING UP AND DROPPING OFF AT ETETE PROCEED TO ITO SALT ROCK ROAD CROSS N2 FREEWAY PROCEED PASS RESCENT ROAD, JOIN OCEAN DRIVE, JOIN DOLPHIN CRESCENT CEED AND TURN INTO TAXI STOP NEXT TO SPAR (DROP OFF AND T TO JOIN HAWKINS ROAD, LEFT INTO BALLITO DRIVE PASS BUSINESS PARK (DROP OFF AND PICK UP PASSENGERS) RETURN TURN LEFT TO JOIN SALT ROCK ROAD, TURN RIGHT TO JOIN R102 JTHULI STREET, TURN RIGHT INTO BALCOMB STREET AND TURN
12.3	22027Q22068T10	191820 - STANGER TO PIE	TERMARITZBURG.		
	STREET, TURN F AND PROCEED V LEFT TO BHAMB	RIGHT INTO MAHTMA GHAN VITH R74 PROCEED AND T ATHA ROAD WHICH BECOI	NDI STREET WHICH BECOMES A URN LEFT INTO R33 PROCEED	ALBERT LU PASSING S BECOMING	ET, TURN RIGHT INTO BALCOMB STREET, TURN LEFT INTO CATO JTHULI STREET, JOIN R74, PASS MAPHUMULO, PASS KRANSKOP SEVEN OAK, PASS NEW HANOVER PROCEED WITH R33 AND TURN G CHURCH STREET TURN LEFT TO PIETERMARITZBURG TAXI SAME ROUTE).
12.4	22027Q2206W10	0191815 - STANGER TO DA	RNALL		
	GLEDOWMILL RO	DAD, TURN LEFT INTO R10	2 TURN LEFT INTO D159 CROSS	S RAILWAY	EET, TURN LEFT INTO BALCOMB STREET, TURN RIGHT INTO Y BRIDGE (PICK AND DROP PASSENGERS) PROCEED AND TURN PASSENGERS AT THE CORNER OF NALLAH AND SAMARDEE ROAD
12.5	22027Q2209QU1	0191818 - STANGER TO MA	NDENI.		
	ROAD, TURN LEF PROCEED AND T	T TO JOIN R102 PROCEED URN RIGHT INTO P459 PR	PASSING NEWGEUDELAND, D	ARNAL, ZIN E SET OF R	RN LEFT INTO BALCOMB STREET, TURN RIGHT INTO GLEDOWMILL NKWAZI, FORT PEARSON TUGELA, TURN LEFT TO JOIN D258 ROBOTS, PROCEED AND TURN LEFT INTO MANDENI TAXI RANK, NG THE SAME ROUTE.
12.6	22027Q220HJ001	97122 - STANGER TO BALL	LITO BAY.		
	FROM STANGER TAXI RANK AT THE CORNER OF CATO AND BALCOMB STREET, TURN LEFT INTO BALCOMB STREET, TURN RIGHT INTO GLEDOWMILL ROAD, TURN RIGHT INTO R102 PASS NTSHAWINI, MELLVILLE, GROUTVILLE START PICKING UP AND DROPPING OFF AT ETETE PROCEED TO SHAKASKRAAL RAILWAY STATION (PICK AND DROP) PROCEED AND TURN LEFT INTO SALT ROCK ROAD CROSS N2 FREEWAY PROCEED PASS SIZANI SCHOOL, PASS SHELL GARAGE, PASS SALT ROCK HOTEL, JOIN DOLPHIN CRESCENT ROAD, JOIN OCEAN DRIVE, JOIN DOLPHIN CRESCENT PROCEED AND TURN RIGHT INTO COMPENSATION BEACH BOULEVARD ROAD PROCEED AND TURN INTO TAXI STOP NEXT TO SPAR (DROP OFF AND PICK UP PASSENGERS), RETURN USING COMPENSATION BEACH BOULEVARD ROAD, PROCEED AND TURN INTO TAXI STOP NEXT TO SPAR (DROP OFF AND PICK UP PASSENGERS), RETURN USING COMPENSATION BEACH ROAD, TURN LEFT TO JOIN HAWKINS ROAD, LEFT INTO BALLITO DRIVE PASS CALTEX GARAGE PROCEED TO A TRAFFIC CIRCLE AND TURN LEFT INTO BALLITO BUSINESS PARK (DROP OFF AND PICK UP PASSENGERS), RETURN TO STANGER TAXI RANK USING BALLITO DRIVE TURN LEFT TO JOIN N2 PROCEED TURN LEFT TO JOIN SALT ROCK ROAD, TURN RIGHT TO JOIN R102 PASS UMHLALI POLICE STATION, PASS STANGER POLICE STATION JOIN ALBERT LUTHULI STREET, TURN RIGHT INTO BALCOMB STREET AND TURN LEFT INTO STANGER TAXI RANK (DROP OFF AND PICK UP PASSENGERS).				
12.7	FROM STANGER STATION JOIN R	102 TURN RIGHT AT GLED	O BALCOMB STREET TURN LEF	IT INTO NT	HIEF ALBERT STREET PROCEED STANGER PASSING POLICE SHAWINI AREA THEN LEFT AT MAGANGA COTTAGE TO DROP AND
12.8	FROM STANGER		BALCOMB STREET TURN RIGH		2, TURN LEFT BEFORE PASSING GROUTVILLE HIGH SCHOOL THEN GERS AND RETURN TO STANGER TAXI RANK ON THE SAME
12.9	FROM STANGER MILL ROAD PASS	SING GLEDOW SUGAR MILI) BALCOMB STREET TURN RIGH L DROP OFF PASSENGERS TO (GLEDOW N	LEDOW MILL ROAD CROSS R102 THEN PROCEED ALONG GLEDOW MINI MARKET AND DROP OFF AND PICK UP PASSENGERS ERS AND RETURN TO STANGER TAXI RANK IN THE SAME ROUTE.
12.10	FROM STANGER PROCEED TO BL	YTHEDALE BEACH TO DRO	TO BALCOMB STREET, RIGHT II DP OFF AND PICK UP PASSENG		OW MILL ROAD TURN LEFT INTO R102 TURN RIGHT INTO R74 RETURN TO STANGER TAXI RANK ON THE SAMEROUTE.
12.11	FROM STANGER MAHATMA GAND INTO SHAKAVILL	I ROAD TURN RIGHT INTO E STREET LEFT TO SCHOO	BALCOMB STREET TURN LEFT CATO STREET ALONG SHAKAV	/ILLE, DRO GHT TO MA	EDOW MILL RAOD TURN RIGHT INTO KING SHAKA, TURN LEFT INTO)P OFF PASSENGER AND PICK UP TURN LEFT TO BAUHINIA RIGHT \FAVUKE, RIGHT TO NOBAMBA RIGHT TO MFECANE AND DROP ME ROUTE.

		transport Department: Transport Province of KwaZulu-Natal	GAZETTE LGKZNG41-2020-JAN REGION: ALL
12.12	FROM STANGE) GLEDMILL ROAD, TURN RIGHT INTO KING SHAKA PROCEED INTO DOESBURG SERS AND RETURN TO STANGER TAXI RANK ON THE SAME ROUTE.
12.13	FROM STANGE GROUTVILLE C		TURN RIGHT INTO R102 PROCEED ALONG R102,, TURN LEFT AND PASS CHARLOTEDALE RAILWAY STATION, TURN LEFT TO CHARLOTEDALE INFORMAL ANGER TAXI RANK ON THE SAME ROUTE.
12.14	FROM STANGE RIGHT TO R102	PASSING CRANBROOK ROAD PROCEED ALONG CRAN	IEF ALBERT STREET PROCEED PASSING STANGER POLICE STATION, TURN BOOK ROAD AND PASS ZILUNGISELE PRIOMARY SCHOOL AND MGIGIMBE D DROP PASSENGERS AND RETURN TO STANGER TAXI RANK ON THE SAME
12.15	FROM STANGE NOKUKHANYA I		EFT TO ALBERT LUTHULI STREET JOIN R102 PROCEED AND TURN RIGHT TO AT THE T JUNCTION PASS THE GRAVE YARD AT MELANDA TO DROP OF AND SAME ROUTE.
12.16	FROM STANGE STRAIGHT UNT FREEWAY, TUR	IL YOU JOIN N2 SOUTH FREEWAY PROCEED AND TURN	D GLEDOW MILL ROAD, LEFT TO R102 TURN RIGHT TO JOIN R74 PROCEED I TO THE FIRST LEFT TURN OFF, TURN RIGHT TO D226 AND CROSS OVER N2 TO ETHEMBENI TWO DROP OFF AND PICK UP PASSENGERS AND RETURN TO
12.17	FROM STANGE STATION TURN		INTO CHIEF ALBERT LUTHULI STREET PROCEED PASSING STANGER POLICE PASS UNDERNEATH THE BRIDGE PROCEED STRAIGHT TO TINLEY MANOR STANGER TAXI RANK ON THE SAME ROUTE.
12.18	FROM STANGE JOIN N2 NORTH	I FREEWAY PASS MTHUNZINI TOLL PLAZA, PROCEED L	HT INTO GLEDOW MILL ROAD LEFT INTO R102 RIGHT INTO R74 PROCEED TO INTIL TURN RIGHT TO JOIN TO JOIN R618 TURN LEFT TO INYATHI ROAD AND ETURN TO STANGER TAXI RANK ON THE SAME ROUTE.
12.19	FROM STANGE STATION, TURN		O CHIEF ALBERT LUTHULI STREET PROCEED PASSING STANGER POLICE ON COMPENSATION ROAD PROCEED TO DRIEFONTEIN TAXI RANK DROP AND SAME ROUTE.
12.20	FROM STANGE ALONG R102 TU	JRN LEFT SALT ROCK ROAD AND CROSSOVER N2 FRE ERS PASSING CBD TO BP GARAGE TO SHEFIELD BEAC	RIGHT TO GLEDOW MILL ROAD PROCEED AND TURN RIGHT TO JOIN R102 EWAY INTO SHEFIELD BEACH ROAD PROCEED SHEFIELD BEACH ROAD DROP H DROP OFF AND PICK UP PASSENGERS AND RETURN TO STANGER TAXI RANK
12.21	FROM STANGE R74, PROCEED	NS112983 - STANGER TO GREYTOWN R TAXI RANK TURN LEFT INTO BELCOMB STREET TURI AND TURN LEFT INTO DURBAN STREET INTO GREYTO THE SAME ROUTE.	N LEFT INTO GLEDOW MILL ROUTE, RIGHT INTO KING SHAKA STREET LEFT INTO WIN TAXI RANK DROP OFF AND PICK UP PASSENGERS RETURN TO STANGER
12.22	FROM STANGE		T INTO CHIEF ALBERT LUTHULI PROCEED PASSING STANGER POLICE STATION AND PICK UP PASSENGER AND RETURN TO STANGER TAXI RANK ON THE
12.23	FROM STANGE R102 TURN RIG		I INTO CHIEF ALBERT STREET PASSING STANGER POLICE STATION TURN INTO EFT PROCEED TO SHOMBELA TOWNSHIP DROP OFF AND PICK UP PASSENGER
12.24	FROM STANGE R102 TURN RIG		I INTO CHIEF ALBERT STREET PASSING STANGER POLICE STATION TURN INTO FOWNSHIP DROP OFF AND PICK UP PASSENGER AND RETURN TO STQANGER
12.25	FROM STANGE R102 INTO SHA		I INTO CHIEF ALBERT STREET PASSING STANGER POLICE STATION TURN INTO ICEED TO NKOBONGO TOWNSHIP DROP OFF AND PICK UP PASSENGER AND
12.26	FROM STANGE TO JOIN R102 P		T INTO CHIEF ALBERT STREET PASSING STANGER POLICE STATIONTURN RIGHT IOP OFF AND PICK UP PASSENGER AND TURN RIGHT TO D393 AT GROUTVILLE XI RANK ON THE SAME ROUTE.
12.27	FROM STANGE	PROCEED NYATHIKAZI PROCEED TO NYATHIKAZI DR	TT GELDOW MILL ROAD, TURN LEFT INTO R102, TURN LEFT TO DARNALL ROAD, OP OFF AND PICK UP PASSENGER AND RETURN TO STANGER TAXI RANK ON
12.28	FROM STANGE		N RIGHT INTO GLEDOW MILL ROAD, TURN LEFT INTO R102 PROCEED, TURN VNSHIP DROP OF AND PICK UP PASSENGERS AND RETURN TO STANGER TAXI

1	transport		GAZETTE			
2	Department:					
2	Transport		LGKZNG41-2020-JAN			
	Province of KwaZulu-Natal		REGION: ALL			
1)	Application Number: APP0121176	2)	Gazette Number: LGKZNG41-2020-JAN			
3)	Applicant: SL MKHIZE	4)	Applicant Address:			
	ID NO. 7509085677089 Association: STANGER TAXI OWNERS ASSOCIATION		P O BOX 4555 KWADUKUZA			
5)	Existing Licence Holder: NOT APPLICABLE	6)	4450 Existing Licence Holder Address:			
, , , , , , , , , , , , , , , , , , ,	ID NO. NOT APPLICABLE	•,	NOT APPLICABLE			
7)	Type of application: NEW OPERATING LICENCE	8)	Operating Licence Number: NOTAVAILABLE			
9)	Vehicle Type: MINIBUS	10)	1 X 15 (SEATED) + 0 (STANDING)			
11) 12.1						
	22027Q2201EM10191823 - STANGER TO MANGUZI FROM STANGER TAXI RANK AT THE CORNER OF CATO STREET GLEDOWMILL ROAD, TURN LEFT INTO R102 PASSING MANDINI PASS MTUNZINI, PASS EMPANGENI USING R102 JOIN N2 TO MT PROCEED AND TURN RIGHT INTO P55/2 PROCEED TO OPHONE MANGUZI THEN TURN RIGHT INTO MANGUZI TAXI RANK (DROP	,GINGINDLOVU AND UBATUBA PASS HLU DWENI AND DROP OF	TURN LEFT INTO R66, TURN RIGHT INTO R102 TO MTHUNZINI, HLUWE, PASS MKHUZE, TURN RIGHT INTO P522/1 PASS JOZINI F PASSENGERS PROCEED AND JOIN R22, PROCEED UNTIL			
12.2	22027Q2202HJ00191826 - STANGER TO BALLITO BAY. FROM STANGER TAXI RANK AT THE CORNER OF CATO AND BALCOMB STREET, TURN LEFT INTO BALCOMB STREET, TURN RIGHT INTO GLEDOWMILL ROAD, TURN RIGHT INTO R102 PASS NTSHAWINI, MELLVILLE, GROUTVILLE START PICKING UP AND DROPPING OFF AT ETETE PROCEED TO SHAKASKRAAL RAILWAY STATION (PICK AND DROP) PROCEED AND TURN LEFT INTO SALT ROCK ROAD CROSS N2 FREEWAY PROCEED PASS SIZANI SCHOOL, PASS SHELL GARAGE, PASS SALT ROCK HOTEL ,JOIN DOLPHIN CRESCENT ROAD ,JOIN OCEAN DRIVE, JOIN DOLPHIN CRESCENT PROCEED AND TURN RIGHT INTO COMPENSATION BEACH BOULEVARD ROAD PROCEED AND TURN INTO TAXI STOP NEXT TO SPAR (DROP OFF AND PICK UP PASSENGERS), RETURN USING COMPENSATION BEACH ROAD, TURN LEFT TO JOIN HAWKINS ROAD, LEFT INTO BALLITO DRIVE PASS CALTEX GARAGE PROCEED TO A TRAFFIC CIRCLE AND TURN LEFT INTO BALLITO BUSINESS PARK (DROP OFF AND PICK UP PASSENGERS) RETURN TO STANGER TAXI RANK USING BALLITO DRIVE TURN LEFT TO JOIN N2 PROCEED TURN LEFT TO JOIN SALT ROCK ROAD, TURN RIGHT TO JOIN R102 PASS UMHLALI POLICE STATION, PASS STANGER POLICE STATION JOIN N2 PROCEED TURN LEFT TO JOIN SALT ROCK ROAD, TURN RIGHT TO JOIN R102 PASS UMHLALI POLICE STATION, PASS STANGER POLICE STATION JOIN N2 BROCEED TURN LEFT TO JOIN SALT ROCK ROAD, TURN RIGHT TO JOIN R102 PASS UMHLALI POLICE STATION, PASD STANGER POLICE STATION JOIN N2 BROCEED TURN LEFT TO JOIN SALT ROCK ROAD, TURN RIGHT TO JOIN R102 PASS UMHLALI POLICE STATION, PASD STANGER POLICE STATION JOIN ALBERT LUTHULI STREET , TURN RIGHT INTO BALCOMB STREET AND TURN					
12.3	22027Q22068T10191820 - STANGER TO PIETERMARITZBURG.					
	STREET, TURN RIGHT INTO MAHTMA GHANDI STREET WHICH B	BECOMES ALBERT LU PROCEED PASSING ALA ROAD BECOMIN				
12.4	22027Q2206W100191815 - STANGER TO DARNALL					
	FROM STANGER TAXI RANK AT THE CORNER OF CATO STREET GLEDOWMILL ROAD, TURN LEFT INTO R102 TURN LEFT INTO D RIGHT, CROSS A BRIDGE TOWARDS HULLET SUGARMILL DROP IN DARNALL.	159 CROSS RAILWAY	EET, TURN LEFT INTO BALCOMB STREET, TURN RIGHT INTO ' BRIDGE (PICK AND DROP PASSENGERS) PROCEED AND TURN 'ASSENGERS AT THE CORNER OF NALLAH AND SAMARDEE ROAD			
12.5	22027Q2209QU10191818 - STANGER TO MANDENI.					
	ROAD, TURN LEFT TO JOIN R102 PROCEED PASSING NEWGEUI	DELAND, DARNAL, ZI EFT AT THE SET OF I	ROBOTS, PROCEED AND TURN LEFT INTO MANDENI TAXI RANK,			
12.6	22027Q220HJ00197122 - STANGER TO BALLITO BAY.					
	FROM STANGER TAXI RANK AT THE CORNER OF CATO AND BALCOMB STREET, TURN LEFT INTO BALCOMB STREET, TURN RIGHT INTO GLEDOWMILL ROAD, TURN RIGHT INTO R102 PASS NTSHAWINI, MELLVILLE, GROUTVILLE START PICKING UP AND DROPPING OFF AT ETETE PROCEED TO SHAKASKRAAL RAILWAY STATION (PICK AND DROP) PROCEED AND TURN LEFT INTO SALT ROCK ROAD CROSS N2 FREEWAY PROCEED PASS SIZANI SCHOOL, PASS SHELL GARAGE, PASS SALT ROCK HOTEL, JOIN DOLPHIN CRESCENT ROAD, JOIN OCEAND RDIVE, JOIN DOLPHIN CRESCENT PROCEED AND TURN RIGHT INTO COMPENSATION BEACH BOULEVARD ROAD PROCEED AND TURN INTO TAXI STOP NEXT TO SPAR (DROP OFF AND PICK UP PASSENGERS), RETURN USING COMPENSATION BEACH ROAD, TURN LEFT TO JOIN HAWKINS ROAD, LEFT INTO BALLITO DRIVE PASS CALTEX GARAGE PROCEED TO A TRAFFIC CIRCLE AND TURN LEFT INTO BALLITO BUSINESS PARK (DROP OFF AND PICK UP PASSENGERS) RETURN TO STANGER TAXI RANK USING BALLITO DRIVE TURN LEFT TO JOIN N2 PROCEED TURN LEFT TO JOIN SALT ROCK ROAD, TURN RIGHT TO JOIN R102 PASS UMHLALI POLICE STATION, PASS STANGER POLICE STATION JOIN ALBERT LUTHULI STREET, TURN RIGHT INTO BALCOMB STREET AND TURN LEFT INTO STANGER TAXI RANK (DROP OFF AND PICK UP PASSENGERS).					
12.7	KZNNRCBC601NS112332 - STANGER TO NTSHAWINI FROM STANGER TAXI RANK TURN RIGHT TO BALCOMB STREET STATION JOIN R102 TURN RIGHT AT GLEDOW CROSSING AND T PICK PASSENGERS AND RETURN TO STANGER TAXI RANK ON	TURN RIGHT INTO N	HIEF ALBERT STREET PROCEED STANGER PASSING POLICE ISHAWINI AREA THEN LEFT AT MAGANGA COTTAGE TO DROP AND			
12.8	KZNNRCBC601NS112363 - STANGER TO THEMBENI ONE FROM STANGER TAXI RANK TURN LEFT TO BALCOMB STREET INTO D226 AT THEMBENI ONE (MJOSTY STOP) TO DROP OFF AN ROUTE.		2, TURN LEFT BEFORE PASSING GROUTVILLE HIGH SCHOOL THEN GERS AND RETURN TO STANGER TAXI RANK ON THE SAME			
12.9	MILL ROAD PASSING GLEDOW SUGAR MILL DROP OFF PASSEN PROCEED TO GLEDOW MILL MINI MARKET AND DROP OFF AND	GERS TO GLEDOW	LEDOW MILL ROAD CROSS R102 THEN PROCEED ALONG GLEDOW MINI MARKET AND DROP OFF AND PICK UP PASSENGERS ERS AND RETURN TO STANGER TAXI RANK IN THE SAME ROUTE.			
12.10	KZNNRCBC601NS112425 - STANGER TO BLYTHEDALE BEACH FROM STANGER TAXI RANK TURN LEFT INTO BALCOMB STREE PROCEED TO BLYTHEDALE BEACH TO DROP OFF AND PICK UP					
12.11		NG SHAKAVILLE, DRO MDIMA RIGHT TO MA				

		transport Department: Transport Province of KwaZulu-Natal	GAZETTE LGKZNG41-2020-JAN REGION: ALL
12.12	FROM STANGER	IS112518 - STANGER TO LINDELANI R TAXI RANK RIGHT INTO BALCOMB STREET LEFT INTO	GLEDMILL ROAD, TURN RIGHT INTO KING SHAKA PROCEED INTO DOESBURG
12.13	KZNNRCBC601N FROM STANGEF GROUTVILLE CL	IS112580 - STANGER TO CHARLOTEDALE R TAXI RANK, TURN RIGHT INTO GLEDOW MILL ROAD, T	ERS AND RETURN TO STANGER TAXI RANK ON THE SAME ROUTE. URN RIGHT INTO R102 PROCEED ALONG R102,, TURN LEFT AND PASS HARLOTEDALE RAILWAY STATION, TURN LEFT TO CHARLOTEDALE INFORMAL NGER TAXI RANK ON THE SAME ROLITE
12.14	KZNNRCBC601N FROM STANGEF RIGHT TO R102	IS112611 - STANGER TO CRANBROOK R TAXI RANK RIGHT TO BALCOMB STREET LEFT TO CHI PASSING CRANBROOK ROAD PROCEED ALONG CRANB	EF ALBERT STREET PROCEED PASSING STANGER POLICE STATION, TURN SOOK ROAD AND PASS ZILUNGISELE PRIOMARY SCHOOL AND MGIGIMBE DROP PASSENGERS AND RETURN TO STANGER TAXI RANK ON THE SAME
12.15	FROM STANGER NOKUKHANYA L	IS112642 - STANGER TO GROUTVILLE TAXI RANK TURN RIGHT TO BALCOMB STREET AND LI UTHULI STREET PASS LUTHULI MUSEUM, TURN LEFT A NGERS AND RETURN TO STANGER TAXI RANK ON THE	EFT TO ALBERT LUTHULI STREET JOIN R102 PROCEED AND TURN RIGHT TO IT THE T JUNCTION PASS THE GRAVE YARD AT MELANDA TO DROP OF AND SAME ROUTE.
12.16	FROM STANGER STRAIGHT UNTI FREEWAY, TUR	L YOU JOIN N2 SOUTH FREEWAY PROCEED AND TURN	GLEDOW MILL ROAD, LEFT TO R102 TURN RIGHT TO JOIN R74 PROCEED TO THE FIRST LEFT TURN OFF, TURN RIGHT TO D226 AND CROSS OVER N2 TO ETHEMBENI TWO DROP OFF AND PICK UP PASSENGERS AND RETURN TO
12.17	FROM STANGER		NTO CHIEF ALBERT LUTHULI STREET PROCEED PASSING STANGER POLICE PASS UNDERNEATH THE BRIDGE PROCEED STRAIGHT TO TINLEY MANOR STANGER TAXI RANK ON THE SAME ROUTE.
12.18	FROM STANGER JOIN N2 NORTH		IT INTO GLEDOW MILL ROAD LEFT INTO R102 RIGHT INTO R74 PROCEED TO NTIL TURN RIGHT TO JOIN TO JOIN R618 TURN LEFT TO INYATHI ROAD AND ETURN TO STANGER TAXI RANK ON THE SAME ROUTE.
12.19	FROM STANGER STATION, TURN		D CHIEF ALBERT LUTHULI STREET PROCEED PASSING STANGER POLICE IN COMPENSATION ROAD PROCEED TO DRIEFONTEIN TAXI RANK DROP AND SAME ROUTE.
12.20	FROM STANGER ALONG R102 TU	RN LEFT SALT ROCK ROAD AND CROSSOVER N2 FREE RS PASSING CBD TO BP GARAGE TO SHEFIELD BEACH	IGHT TO GLEDOW MILL ROAD PROCEED AND TURN RIGHT TO JOIN R102 WAY INTO SHEFIELD BEACH ROAD PROCEED SHEFIELD BEACH ROAD DROP DROP OFF AND PICK UP PASSENGERS AND RETURN TO STANGER TAXI RANK
12.21	FROM STANGER R74, PROCEED	IS112983 - STANGER TO GREYTOWN R TAXI RANK TURN LEFT INTO BELCOMB STREET TURN AND TURN LEFT INTO DURBAN STREET INTO GREYTO' HE SAME ROUTE.	LEFT INTO GLEDOW MILL ROUTE, RIGHT INTO KING SHAKA STREET LEFT INTO WN TAXI RANK DROP OFF AND PICK UP PASSENGERS RETURN TO STANGER
12.22	FROM STANGER		INTO CHIEF ALBERT LUTHULI PROCEED PASSING STANGER POLICE STATION AND PICK UP PASSENGER AND RETURN TO STANGER TAXI RANK ON THE
12.23	FROM STANGER R102 TURN RIGI		INTO CHIEF ALBERT STREET PASSING STANGER POLICE STATION TURN INTO EFT PROCEED TO SHOMBELA TOWNSHIP DROP OFF AND PICK UP PASSENGER
12.24	FROM STANGER R102 TURN RIGI		INTO CHIEF ALBERT STREET PASSING STANGER POLICE STATION TURN INTO OWNSHIP DROP OFF AND PICK UP PASSENGER AND RETURN TO STQANGER
12.25	FROM STANGER R102 INTO SHAP		INTO CHIEF ALBERT STREET PASSING STANGER POLICE STATION TURN INTO CEED TO NKOBONGO TOWNSHIP DROP OFF AND PICK UP PASSENGER AND
12.26	FROM STANGER TO JOIN R102 P		INTO CHIEF ALBERT STREET PASSING STANGER POLICE STATIONTURN RIGHT DP OFF AND PICK UP PASSENGER AND TURN RIGHT TO D393 AT GROUTVILLE XI RANK ON THE SAME ROUTE.
12.27	FROM STANGER	PROCEED NYATHIKAZI PROCEED TO NYATHIKAZI DRO	T GELDOW MILL ROAD, TURN LEFT INTO R102, TURN LEFT TO DARNALL ROAD, IP OFF AND PICK UP PASSENGER AND RETURN TO STANGER TAXI RANK ON
12.28	KZNNRCBC601N	IS113479 - STANGER TO HLOMENDLINI.	
		ROAD PASS BP GARAGE PROCEED HLOMENDLINI TOW	RIGHT INTO GLEDOW MILL ROAD, TURN LEFT INTO R102 PROCEED, TURN NSHIP DROP OF AND PICK UP PASSENGERS AND RETURN TO STANGER TAXI

×.	1	two non out		0 A 7FTTF		
2		transport		GAZETTE		
2		Department: Transport		LGKZNG41-2020-JAN		
		Province of KwaZulu-Natal		REGION: ALL		
1)	Application Nur	nber: APP0121177	2)	Gazette Number: LGKZNG41-2020-JAN		
3)	Applicant: BC M ID NO. 71031656 Association: ST		4)	Applicant Address: 681KOKOTI ROAD SHAKAVILLE STANGER KWA-ZULU NATAL 4450		
5)	Existing Licence ID NO. NOT APP	e Holder: NOT APPLICABLE PLICABLE	6)	Existing Licence Holder Address: NOT APPLICABLE		
7)	Type of applicat	tion: NEW OPERATING LICENCE	8)	Operating Licence Number: NOTAVAILABLE		
9)	Vehicle Type: M	INIBUS	10)	1 X 15 (SEATED) + 0 (STANDING)		
11)	Region: ILEMBE					
12.1	FROM STANGER GLEDOWMILL R PASS MTUNZINI PROCEED AND MANGUZI THEN	OAD, TURN LEFT INTO R102 PASSING MANDINI ,GIN , PASS EMPANGENI USING R102 JOIN N2 TO MTUBAT TURN RIGHT INTO P55/2 PROCEED TO OPHONDWEN TURN RIGHT INTO MANGUZI TAXI RANK (DROP OFF.	GINDLOVU AND TUBA PASS HLU II AND DROP OF	EET, TURN LEFT INTO BALCOMB STREET, TURN RIGHT INTO TURN LEFT INTO R66, TURN RIGHT INTO R102 TO MTHUNZINI, HLUWE, PASS MKHUZE, TURN RIGHT INTO P522/1 PASS JOZINI F PASSENGERS PROCEED AND JOIN R22, PROCEED UNTIL ASSENGERS AND BACK TO STANGER TAXI RANK)		
12.2	22027Q2202HJ00191826 - STANGER TO BALLITO BAY, FROM STANGER TAXI RANK AT THE CORNER OF CATO AND BALCOMB STREET, TURN LEFT INTO BALCOMB STREET, TURN RIGHT INTO GLEDOWMILL ROAD, TURN RIGHT INTO R102 PASS NTSHAWINI, MELLVILLE, GROUTVILLE START PICKING UP AND DROPPING OFF AT ETETE PROCEED TO SHAKASKRAAL RAILWAY STATION (PICK AND DROP) PROCEED AND TURN LEFT INTO SALT ROCK ROAD CROSS N2 FREEWAY PROCEED PASS SIZANI SCHOOL, PASS SHELL GARAGE, PASS SALT ROCK HOTEL, JOIN DOLPHIN CRESCENT ROAD, JOIN OCEAN DRIVE, JOIN DOLPHIN CRESCENT PROCEED AND TURN RIGHT INTO COMPENSATION BEACH BOULEVARD ROAD PROCEED AND TURN INTO TAXI STOP NEXT TO SPAR (DROP OFF AND PICK UP PASSENGERS), RETURN USING COMPENSATION BEACH BOULEVARD ROAD PROCEED AND TURN INTO TAXI STOP NEXT TO SPAR (DROP OFF AND PICK UP PASSENGERS), RETURN USING COMPENSATION BEACH BOULEVARD ROAD, TURN LEFT TO JOIN HAWKINS ROAD, LEFT INTO BALLITO DRIVE PASS CALTEX GARAGE PROCEED TO A TRAFFIC CIRCLE AND TURN LEFT INTO BALLITO BUSINESS PARK (DROP OFF AND DICK UP PASSENGERS), RETURN TO STANGER TAXI RANK USING BALLITO DRIVE TURN LEFT TO JOIN N2 PROCEED TURN LEFT TO JOIN SALT ROCK ROAD, TURN RIGHT TO JOIN R102 PASS UMHLALI POLICE STATION, PASS STANGER POLICE STATION JOIN ALBERT LUTHULI STREET, TURN RIGHT INTO BALCOMB STREET AND TURN LEFT INTO STANGER TAXI RANK (DROP OFF AND PICK UP PASSENGERS).					
12.3	22027Q22068T1	0191820 - STANGER TO PIETERMARITZBURG.				
	STREET, TURN AND PROCEED LEFT TO BHAME	RIGHT INTO MAHTMA GHANDI STREET WHICH BECOI WITH R74 PROCEED AND TURN LEFT INTO R33 PROC	MES ALBERT LL CEED PASSING : ROAD BECOMIN	ET, TURN RIGHT INTO BALCOMB STREET, TURN LEFT INTO CATO ITHULI STREET, JOIN R74, PASS MAPHUMULO, PASS KRANSKOP SEVEN OAK, PASS NEW HANOVER PROCEED WITH R33 AND TURN G CHURCH STREET TURN LEFT TO PIETERMARITZBURG TAXI SAME ROUTE).		
12.4	22027Q2206W10	0191815 - STANGER TO DARNALL				
	GLEDOWMILL R	OAD, TURN LEFT INTO R102 TURN LEFT INTO D159 C	ROSS RAILWAY	EET, TURN LEFT INTO BALCOMB STREET, TURN RIGHT INTO BRIDGE (PICK AND DROP PASSENGERS) PROCEED AND TURN ASSENGERS AT THE CORNER OF NALLAH AND SAMARDEE ROAD		
12.5	22027Q2209QU1	0191818 - STANGER TO MANDENI.				
	ROAD, TURN LE PROCEED AND	FROM STANGER TAXI RANK AT THE CORNER OF CATO AND BALCOMB STREET, TURN LEFT INTO BALCOMB STREET, TURN RIGHT INTO GLEDOWMILL ROAD, TURN LEFT TO JOIN R102 PROCEED PASSING NEWGEUDELAND, DARNAL, ZINKWAZI, FORT PEARSON TUGELA, TURN LEFT TO JOIN D258 PROCEED AND TURN RIGHT INTO P459 PROCEED AND TURN LEFT AT THE SET OF ROBOTS, PROCEED AND TURN LEFT INTO MANDENI TAXI RANK, DROP OFF PASSENGERS AND PICK UP PASSENGERS TO STANGER TAXI RANK USING THE SAME ROUTE.				
12.6	22027Q220HJ00	197122 - STANGER TO BALLITO BAY.				
	FROM STANGER TAXI RANK AT THE CORNER OF CATO AND BALCOMB STREET, TURN LEFT INTO BALCOMB STREET, TURN RIGHT INTO GLEDOWMILL ROAD, TURN RIGHT INTO R102 PASS NTSHAWINI, MELLVILLE, GROUTVILLE START PICKING UP AND DROPPING OFF AT ETETE PROCEED TO SHAKASKRAAL RAILWAY STATION (PICK AND DROP) PROCEED AND TURN LEFT INTO SALT ROCK ROAD CROSS N2 FREEWAY PROCEED PASS SIZANI SCHOOL, PASS SHELL GARAGE, PASS SALT ROCK HOTEL, JOIN DOLPHIN CRESCENT ROAD, JOIN OCEAN DRIVE, JOIN DOLPHIN CRESCENT PROCEED AND TURN RIGHT INTO COMPENSATION BEACH BOULEVARD ROAD PROCEED AND TURN INTO TAXI STOP NEXT TO SPAR (DROP OFF AND PICK UP PASSENGERS), RETURN USING COMPENSATION BEACH ROAD, TURN LEFT TO JOIN HAWKINS ROAD, LEFT INTO BALLITO DRIVE PASS CALTEX GARAGE PROCEED TO A TRAFFIC CIRCLE AND TURN LEFT INTO BALLITO BUSINESS PARK (DROP OFF AND PICK UP PASSENGERS) RETURN TO STANGER TAXI RANK USING BALLITO DRIVE TURN LEFT TO JOIN N2 PROCEED TURN LEFT TO JOIN SALT ROCK ROAD, TURN RIGHT TO JOIN R102 PASS UMHLALI POLICE STATION, PASS STANGER POLICE STATION JOIN ALBERT LUTHULI STREET, TURN RIGHT INTO BALCOMB STREET AND TURN LEFT INTO STANGER TAXI RANK (DROP OFF AND PICK UP PASSENGERS).					
12.7	FROM STANGER STATION JOIN F	KZNNRCBC601NS112332 - STANGER TO NTSHAWINI FROM STANGER TAXI RANK TURN RIGHT TO BALCOMB STREET TURN LEFT INTO CHIEF ALBERT STREET PROCEED STANGER PASSING POLICE STATION JOIN R102 TURN RIGHT AT GLEDOW CROSSING AND TURN RIGHT INTO NTSHAWINI AREA THEN LEFT AT MAGANGA COTTAGE TO DROP AND PICK PASSENGERS AND RETURN TO STANGER TAXI RANK ON THE SAME.				
12.8	KZNNRCBC601NS112363 - STANGER TO THEMBENI ONE FROM STANGER TAXI RANK TURN LEFT TO BALCOMB STREET TURN RIGHT TO R102, TURN LEFT BEFORE PASSING GROUTVILLE HIGH SCHOOL THEN INTO D226 AT THEMBENI ONE (MJOSTY STOP) TO DROP OFF AND PICK UP PASSENGERS AND RETURN TO STANGER TAXI RANK ON THE SAME ROUTE.					
12.9	FROM STANGER MILL ROAD PAS	SING GLEDOW SUGAR MILL DROP OFF PASSENGERS	S TO GLEDOW N	LEDOW MILL ROAD CROSS R102 THEN PROCEED ALONG GLEDOW MINI MARKET AND DROP OFF AND PICK UP PASSENGERS RS AND RETURN TO STANGER TAXI RANK IN THE SAME ROUTE.		
12.10	FROM STANGER	KZNNRCBC601NS112425 - STANGER TO BLYTHEDALE BEACH FROM STANGER TAXI RANK TURN LEFT INTO BALCOMB STREET, RIGHT INTO GLEDOW MILL ROAD TURN LEFT INTO R102 TURN RIGHT INTO R74 PROCEED TO BLYTHEDALE BEACH TO DROP OFF AND PICK UP PASSENGERS AND RETURN TO STANGER TAXI RANK ON THE SAMEROUTE.				

2	Department: Transport	GAZETTE LGKZNG41-2020-JAN REGION: ALL
2.11	Province of KwaZulu-Natal	
2.11	FROM STANGER TAXI RANK TURN LEFT INTO BALCOMB STREET TURN RIGHT INTO LEFT BDWOOD ROAD PASS BP GARAGE PROCEED HLOMENDLINI TOWNSHIP DROP RANK ON THE SAME ROUTE.	
2.12	KZNNRCBC601NS112487 - STANGER TO SHAKAVILLE FROM STANGER TAXI RANK TURN LEFT TO BALCOMB STREET TURN LEFT INTO GLI MAHATMA GANDI ROAD TURN RIGHT INTO CATO STREET ALONG SHAKAVILLE, DRC INTO SHAKAVILLE STREET LEFT TO SCHOOL STREET LEFT TO MDIMA RIGHT TO M OFF AND PICK UP PASSENGERS AND RETURN TO STANGER TAXI RANK ON THE SA	OP OFF PASSENGER AND PICK UP TURN LEFT TO BAUHINIA RIGHT AFAVUKE, RIGHT TO NOBAMBA RIGHT TO MFECANE AND DROP
2.13	KZNNRCBC601NS112518 - STANGER TO LINDELANI FROM STANGER TAXI RANK RIGHT INTO BALCOMB STREET LEFT INTO GLEDMILL R ROAD, LEFT INTO LINDELANI ROAD DROP OFF AND PICK UP PASSENGERS AND RE	
2.14	KZNNRCBC601NS112580 - STANGER TO CHARLOTEDALE FROM STANGER TAXI RANK, TURN RIGHT INTO GLEDOW MILL ROAD, TURN RIGHT I GROUTVILLE CLINIC PASS ALDENVILLE PRIMARY SCHOOL PASS THE CHARLOTEDA SETTELMENT, PICK UP AND DROP PASSENGERS AND RETURN TO STANGER TAXI	LE RAILWAY STATION, TURN LEFT TO CHARLOTEDALE INFORMAL
2.15	KZNNRCBC601NS112611 - STANGER TO CRANBROOK FROM STANGER TAXI RANK RIGHT TO BALCOMB STREET LEFT TO CHIEF ALBERT S RIGHT TO R102 PASSING CRANBROOK ROAD PROCEED ALONG CRANBOOK ROAD / PRIMARY SCHOOL BOTH ON THE LEFT AND AT CRANBROOK PICK AND DROP PASS ROUTE.	AND PASS ZILUNGISELE PRIOMARY SCHOOL AND MGIGIMBE
2.16	KZNNRCBC601NS112642 - STANGER TO GROUTVILLE FROM STANGER TAXI RANK TURN RIGHT TO BALCOMB STREET AND LEFT TO ALBE NOKUKHANYA LUTHULI STREET PASS LUTHULI MUSEUM, TURN LEFT AT THE T JUN PICK UP PASSENGERS AND RETURN TO STANGER TAXI RANK ON THE SAME ROUT	CTION PASS THE GRAVE YARD AT MELANDA TO DROP OF AND
2.17	KZNNRCBC601NS112673 - STANGER TO ETHEMBENI TWO FROM STANGER TAXI RANK TURN LEFT TO BALCOMB TURN, RIGHT TO GLEDOW MI STRAIGHT UNTIL YOU JOIN N2 SOUTH FREEWAY PROCEED AND TURN TO THE FIRS FREEWAY, TURN TO THE FIRST RIGHT PALM LAND PASSING B&B TO ETHEMBE STANGER TAXI RANK ON THE SAME ROUTE	ST LEFT TURN OFF, TURN RIGHT TO D226 AND CROSS OVER N2
2.18	KZNNRCBC601NS112704 - STANGER TO TINLEY MANOR FROM STANGER TAXI RANK LEFT INTO BALCOMB STREET TURN LEFT INTO CHIEF / STATION TURN RIGHT TO JOIN R102 TURN LEFT TINLEY MANOR ROAD PASS UNDEI PICK UP AND DROP OFF AND PICK UP PASSENGERS AND RETURN TO STANGER TA	RNEATH THE BRIDGE PROCEED STRAIGHT TO TINLEY MANOR
2.19	KZNNRCBC601NS112797 - STANGER TO MTUBATUBA FROM STANGER TAXI RANK LEFT ONTO BALCOMB STREET TURN RIGHT INTO GLED JOIN N2 NORTH FREEWAY PASS MTHUNZINI TOLL PLAZA, PROCEED UNTIL TURN R TURN RIGHT INTO MTUBATUBA TAXI RANK, DROP OFF AND PICK UP RETURN TO ST	IGHT TO JOIN TO JOIN R618 TURN LEFT TO INYATHI ROAD AND
2.20	KZNNRCBC601NS112921 - STANGER TO DRIEFONTEIN FROM STANGER TAXI RANK, RIGHT BALCOMBE STREET, TURN LEFT TO CHIEF ALBI STATION, TURN RIGHT TO RIO2 PROCEED ALONG R102, TURN RIGHT ON COMPENS PICK UP PASSENGERS AND RETURN TO STANGER TAXI RANK ON THE SAME ROUT	ATION ROAD PROCEED TO DRIEFONTEIN TAXI RANK DROP AND
2.21	KZNNRCBC601NS112952 - STANGER TO SHEFIELD FROM STANGER TAXI RANK TURN LEFT TO BALCOMB STREET TURN RIGHT TO GLE ALONG R102 TURN LEFT SALT ROCK ROAD AND CROSSOVER N2 FREEWAY INTO SI OFF PASSENGERS PASSING CBD TO BP GARAGE TO SHEFIELD BEACH DROP OFF / ON THE SAME ROUTE.	HEFIELD BEACH ROAD PROCEED SHEFIELD BEACH ROAD DROP
2.22	KZNNRCBC601NS112983 - STANGER TO GREYTOWN FROM STANGER TAXI RANK TURN LEFT INTO BELCOMB STREET TURN LEFT INTO C R74, PROCEED AND TURN LEFT INTO DURBAN STREET INTO GREYTOWN TAXI RAN TAXI RANK ON THE SAME ROUTE.	
2.23	KZNNRCBC601NS113076 - STANGER TO TETE FROM STANGER TAXI RANK TURN INTO BALCOMB STREET TURN LEFT INTO CHIEF TURN RIGHT R102 PROCEED TUR4 RIGHT TETE TOWNSHIP DROP OFF AND PICK UF SAME ROUTE.	
2.24	KZNNRCBC601NS113138 - STANGER TO SHOMBELA FROM STANGER TAXI RANK TURN INTO BALCOMB STREET TURN LEFT INTO CHIEF R102 TURN RIGHT TO ZIHLABATHINI PASSING LLOYD SCHOOL TURN LEFT PROCEE AND RETURN TO STANGER TAXI RANK ON THE SAME ROUTE.	
2.25	KZNNRCBC601NS113169 - STANGER TO NKOBONGO FROM STANGER TAXI RANK TURN INTO BALCOMB STREET TURN LEFT INTO CHIEF R102 TURN RIGHT INTO CEMETERY ROAD PROCEED TO NKOBONGO TOWNSHIP DF TAXI RANK ON THE SAME ROUTE.	ALBERT STREET PASSING STANGER POLICE STATION TURN INTO ROP OFF AND PICK UP PASSENGER AND RETURN TO STQANGER
2.26	KZNNRCBC601NS113200 - STANGER TO SHAKASKRAAL (NKOBONGO) FROM STANGER TAXI RANK TURN INTO BALCOMB STREET TURN LEFT INTO CHIEF R102 INTO SHAKASKRAAL CBD TURN RIGHT INTO SCHOOL ROAD PROCEED TO NKO RETURN TO STANGER TAXI RANK ON THE SAME ROUTE.	
2.27	KZNNRCBC601NS113231 - STANGER TO GROUTVILLE FROM STANGER TAXI RANK TURN INTO BALCOMB STREET TURN LEFT INTO CHIEF TO JOIN R102 PASSING NONHLEVU HIGH SCHOOL AT GROUTVILLE DROP OFF AND DROP OFF AND PICK UP PASSENGERS AND RETURN TO STANGER TAXI RANK ON T	PICK UP PASSENGER AND TURN RIGHT TO D393 AT GROUTVILLE
2.28	KZNNRCBC601NS113417 - STANGER TO NYATHIKAZI FROM STANGER TAXI RANK TURN INTO BALCOMB STREET TURN RIGHT GELDOW N TURN LEFT AND PROCEED NYATHIKAZI PROCEED TO NYATHIKAZI DROP OFF AND I THE SAME ROUTE	IILL ROAD, TURN LEFT INTO R102, TURN LEFT TO DARNALL ROAD,

	transport Department: Transport		GAZETTE LGKZNG41-2020-JAN REGION: ALL
	Province of KwaZulu-Natal		REGION. ALL
1)	Application Number: APP0121178	2)	Gazette Number: LGKZNG41-2020-JAN
3)	Applicant: SL MKHIZE ID NO. 7509085677089 Association: STANGER TAXI OWNERS ASSOCIATION	4)	Applicant Address: P O BOX 4555 KWADUKUZA
5)	Existing Licence Holder: NOT APPLICABLE ID NO. NOT APPLICABLE	6)	4450 Existing Licence Holder Address: NOT APPLICABLE
7)	Type of application: NEW OPERATING LICENCE	8)	Operating Licence Number: NOTAVAILABLE
7) 9)	Vehicle Type: MINIBUS	3) 10)	1 X 15 (SEATED) + 0 (STANDING)
11)	Region: ILEMBE	107	
12.1	22027Q2201EM10191823 - STANGER TO MANGUZI FROM STANGER TAXI RANK AT THE CORNER OF CATO STREET AND BAL GLEDOWMILL ROAD, TURN LEFT INTO R102 PASSING MANDINI, GINGINE PASS MTUNZINI, PASS EMPANGENI USING R102 JOIN N2 TO MTUBATUBA PROCEED AND TURN RIGHT INTO P55/2 PROCEED TO OPHONDWENI AN MANGUZI THEN TURN RIGHT INTO MANGUZI TAXI RANK (DROP OFF AND	DLOVU AND A PASS HLU ND DROP OF	TURN LEFT INTO R66, TURN RIGHT INTO R102 TO MTHUNZINI, HLUWE, PASS MKHUZE, TURN RIGHT INTO P522/1 PASS JOZINI F PASSENGERS PROCEED AND JOIN R22, PROCEED UNTIL
12.2	22027Q2202HJ00191826 - STANGER TO BALLITO BAY. FROM STANGER TAXI RANK AT THE CORNER OF CATO AND BALCOMB S ROAD, TURN RIGHT INTO R102 PASS NTSHAWINI, MELLVILLE, GROUTVIL SHAKASKRAAL RAILWAY STATION (PICK AND DROP) PROCEED AND TU SIZANI SCHOOL, PASS SHELL GARAGE, PASS SALT ROCK HOTEL, JOIN E PROCEED AND TURN RIGHT INTO COMPENSATION BEACH BOULEVARD PICK UP PASSENGERS), RETURN USING COMPENSATION BEACH ROAD CALTEX GARAGE PROCEED TO A TRAFFIC CIRCLE AND TURN LEFT INTO TO STANGER TAXI RANK USING BALLITO DRIVE TURN LEFT TO JOIN N2 F PASS UMHLALI POLICE STATION, PASS STANGER POLICE STATION JOIN LEFT INTO STANGER TAXI RANK (DROP OFF AND PICK UP PASSENGERS)	LLE START F JRN LEFT IN DOLPHIN CF ROAD PROO , TURN LEF D BALLITO B PROCEED T I ALBERT LL	PICKING UP AND DROPPING OFF AT ETETE PROCEED TO TO SALT ROCK ROAD CROSS N2 FREEWAY PROCEED PASS ESCENT ROAD ,JOIN OCEAN DRIVE, JOIN DOLPHIN CRESCENT CEED AND TURN INTO TAXI STOP NEXT TO SPAR (DROP OFF AND T TO JOIN HAWKINS ROAD, LEFT INTO BALLITO DRIVE PASS USINESS PARK (DROP OFF AND PICK UP PASSENGERS) RETURN URN LEFT TO JOIN SALT ROCK ROAD, TURN RIGHT TO JOIN R102
12.3	22027Q22068T10191820 - STANGER TO PIETERMARITZBURG.	,	
	FROM STANGER TAXI RANK RIGHT AT THE CORNER OF CATO AND BALC STREET, TURN RIGHT INTO MAHTMA GHANDI STREET WHICH BECOMES AND PROCEED WITH R74 PROCEED AND TURN LEFT INTO R33 PROCEEL LEFT TO BHAMBATHA ROAD WHICH BECOMES DR CHOTA MOTALA ROAT RANK (DROP OFF AND PICK UP PASSENGERS TO STANGER TAXI RANK (ALBERT LU D PASSING S D BECOMIN	ITHULI STREET, JOIN R74, PASS MAPHUMULO, PASS KRANSKOP SEVEN OAK, PASS NEW HANOVER PROCEED WITH R33 AND TURN G CHURCH STREET TURN LEFT TO PIETERMARITZBURG TAXI
12.4	22027Q2206W100191815 - STANGER TO DARNALL		
	FROM STANGER TAXI RANK AT THE CORNER OF CATO STREET AND BAL GLEDOWMILL ROAD, TURN LEFT INTO R102 TURN LEFT INTO D159 CROS RIGHT, CROSS A BRIDGE TOWARDS HULLET SUGARMILL DROP OFF AND IN DARNALL.	SS RAILWAY	BRIDGE (PICK AND DROP PASSENGERS) PROCEED AND TURN
12.5	22027Q2209QU10191818 - STANGER TO MANDENI.		
	FROM STANGER TAXI RANK AT THE CORNER OF CATO AND BALCOMB S ROAD, TURN LEFT TO JOIN R102 PROCEED PASSING NEWGEUDELAND, I PROCEED AND TURN RIGHT INTO P459 PROCEED AND TURN LEFT AT TH DROP OFF PASSENGERS AND PICK UP PASSENGERS TO STANGER TAXI	DARNAL, ZI	NKWAZI, FORT PEARSON TUGELA, TURN LEFT TO JOIN D258 ROBOTS, PROCEED AND TURN LEFT INTO MANDENI TAXI RANK,
12.6	22027Q220HJ00197122 - STANGER TO BALLITO BAY.		
	FROM STANGER TAXI RANK AT THE CORNER OF CATO AND BALCOMB S ROAD, TURN RIGHT INTO R102 PASS NTSHAWINI, MELLVILLE, GROUTVIL SHAKASKRAAL RAILWAY STATION (PICK AND DROP) PROCEED AND TU SIZANI SCHOOL, PASS SHELL GARAGE, PASS SALT ROCK HOTEL, JOIN E PROCEED AND TURN RIGHT INTO COMPENSATION BEACH BOULEVARD PICK UP PASSENGERS), RETURN USING COMPENSATION BEACH ROAD CALTEX GARAGE PROCEED TO A TRAFFIC CIRCLE AND TURN LEFT INTO TO STANGER TAXI RANK USING BALLITO DRIVE TURN LEFT TO JOIN N2 F PASS UMHLALI POLICE STATION, PASS STANGER POLICE STATION JOIN LEFT INTO STANGER TAXI RANK (DROP OFF AND PICK UP PASSENGERS)	LLE START F JRN LEFT IN DOLPHIN CF ROAD PROO , TURN LEF D BALLITO B PROCEED T I ALBERT LL	PICKING UP AND DROPPING OFF AT ETETE PROCEED TO TO SALT ROCK ROAD CROSS N2 FREEWAY PROCEED PASS ESCENT ROAD ,JOIN OCEAN DRIVE, JOIN DOLPHIN CRESCENT CEED AND TURN INTO TAXI STOP NEXT TO SPAR (DROP OFF AND T TO JOIN HAWKINS ROAD, LEFT INTO BALLITO DRIVE PASS USINESS PARK (DROP OFF AND PICK UP PASSENGERS) RETURN URN LEFT TO JOIN SALT ROCK ROAD, TURN RIGHT TO JOIN R102
12.7	KZNNRCBC601NS112332 - STANGER TO NTSHAWINI FROM STANGER TAXI RANK TURN RIGHT TO BALCOMB STREET TURN LE STATION JOIN RIO2 TURN RIGHT AT GLEDOW CROSSING AND TURN RIG PICK PASSENGERS AND RETURN TO STANGER TAXI RANK ON THE SAMI	GHT INTO NT	
12.8	KZNNRCBC601NS112363 - STANGER TO THEMBENI ONE FROM STANGER TAXI RANK TURN LEFT TO BALCOMB STREET TURN RIG INTO D226 AT THEMBENI ONE (MJOSTY STOP) TO DROP OFF AND PICK U ROUTE.		
12.9	KZNNRCBC601NS112394 - STANGER TO GLEDOW MILL FROM STANGER TAXI RANK TURN LEFT TO BALCOMB STREET TURN RIG MILL ROAD PASSING GLEDOW SUGAR MILL DROP OFF PASSENGERS TO PROCEED TO GLEDOW MILL MINI MARKET AND DROP OFF AND PICK UP	GLEDOW N	/INI MARKET AND DROP OFF AND PICK UP PASSENGERS
12.10	KZNNRCBC601NS112425 - STANGER TO BLYTHEDALE BEACH FROM STANGER TAXI RANK TURN LEFT INTO BALCOMB STREET, RIGHT PROCEED TO BLYTHEDALE BEACH TO DROP OFF AND PICK UP PASSEN		
12.11	KZNNRCBC601NS112487 - STANGER TO SHAKAVILLE FROM STANGER TAXI RANK TURN LEFT TO BALCOMB STREET TURN LEF MAHATMA GANDI ROAD TURN RIGHT INTO CATO STREET ALONG SHAKA INTO SHAKAVILLE STREET LEFT TO SCHOOL STREET LEFT TO MDIMA RI OFF AND PICK UP PASSENGERS AND RETURN TO STANGER TAXI RANK	AVILLE, DRC IGHT TO MA	P OFF PASSENGER AND PICK UP TURN LEFT TO BAUHINIA RIGHT FAVUKE, RIGHT TO NOBAMBA RIGHT TO MFECANE AND DROP

		transport Department: Transport Province of KwaZulu-Natal	GAZETTE LGKZNG41-2020-JAN REGION: ALL
12.12	FROM STANGER	IS112518 - STANGER TO LINDELANI R TAXI RANK RIGHT INTO BALCOMB STREET LEFT INTO) GLEDMILL ROAD, TURN RIGHT INTO KING SHAKA PROCEED INTO DOESBURG SERS AND RETURN TO STANGER TAXI RANK ON THE SAME ROUTE.
12.13	KZNNRCBC601N FROM STANGER GROUTVILLE CL	IS112580 - STANGER TO CHARLOTEDALE R TAXI RANK, TURN RIGHT INTO GLEDOW MILL ROAD, I	TURN RIGHT INTO R102 PROCEED ALONG R102,, TURN LEFT AND PASS CHARLOTEDALE RAILWAY STATION, TURN LEFT TO CHARLOTEDALE INFORMAL
12.14	FROM STANGER RIGHT TO R102	PASSING CRANBROOK ROAD PROCEED ALONG CRAN	IEF ALBERT STREET PROCEED PASSING STANGER POLICE STATION, TURN BOOK ROAD AND PASS ZILUNGISELE PRIOMARY SCHOOL AND MGIGIMBE D DROP PASSENGERS AND RETURN TO STANGER TAXI RANK ON THE SAME
12.15	FROM STANGER NOKUKHANYA L	IS112642 - STANGER TO GROUTVILLE R TAXI RANK TURN RIGHT TO BALCOMB STREET AND I UTHULI STREET PASS LUTHULI MUSEUM, TURN LEFT NGERS AND RETURN TO STANGER TAXI RANK ON THE	EFT TO ALBERT LUTHULI STREET JOIN R102 PROCEED AND TURN RIGHT TO AT THE T JUNCTION PASS THE GRAVE YARD AT MELANDA TO DROP OF AND SAME ROUTE.
12.16	FROM STANGER STRAIGHT UNTI FREEWAY, TUR	L YOU JOIN N2 SOUTH FREEWAY PROCEED AND TURN	D GLEDOW MILL ROAD, LEFT TO R102 TURN RIGHT TO JOIN R74 PROCEED I TO THE FIRST LEFT TURN OFF, TURN RIGHT TO D226 AND CROSS OVER N2 TO ETHEMBENI TWO DROP OFF AND PICK UP PASSENGERS AND RETURN TO
12.17	FROM STANGER		INTO CHIEF ALBERT LUTHULI STREET PROCEED PASSING STANGER POLICE PASS UNDERNEATH THE BRIDGE PROCEED STRAIGHT TO TINLEY MANOR STANGER TAXI RANK ON THE SAME ROUTE.
12.18	FROM STANGER JOIN N2 NORTH	FREEWAY PASS MTHUNZINI TOLL PLAZA, PROCEED U	HT INTO GLEDOW MILL ROAD LEFT INTO R102 RIGHT INTO R74 PROCEED TO INTIL TURN RIGHT TO JOIN TO JOIN R618 TURN LEFT TO INYATHI ROAD AND ETURN TO STANGER TAXI RANK ON THE SAME ROUTE.
12.19	FROM STANGER STATION, TURN		O CHIEF ALBERT LUTHULI STREET PROCEED PASSING STANGER POLICE ON COMPENSATION ROAD PROCEED TO DRIEFONTEIN TAXI RANK DROP AND SAME ROUTE.
12.20	FROM STANGER ALONG R102 TU	RN LEFT SALT ROCK ROAD AND CROSSOVER N2 FRE RS PASSING CBD TO BP GARAGE TO SHEFIELD BEAC	RIGHT TO GLEDOW MILL ROAD PROCEED AND TURN RIGHT TO JOIN R102 EWAY INTO SHEFIELD BEACH ROAD PROCEED SHEFIELD BEACH ROAD DROP H DROP OFF AND PICK UP PASSENGERS AND RETURN TO STANGER TAXI RANK
12.21	FROM STANGER R74, PROCEED		I LEFT INTO GLEDOW MILL ROUTE, RIGHT INTO KING SHAKA STREET LEFT INTO WN TAXI RANK DROP OFF AND PICK UP PASSENGERS RETURN TO STANGER
12.22	FROM STANGER		T INTO CHIEF ALBERT LUTHULI PROCEED PASSING STANGER POLICE STATION AND PICK UP PASSENGER AND RETURN TO STANGER TAXI RANK ON THE
12.23	FROM STANGER R102 TURN RIG		I INTO CHIEF ALBERT STREET PASSING STANGER POLICE STATION TURN INTO EFT PROCEED TO SHOMBELA TOWNSHIP DROP OFF AND PICK UP PASSENGER
12.24	FROM STANGER R102 TURN RIG		I INTO CHIEF ALBERT STREET PASSING STANGER POLICE STATION TURN INTO TOWNSHIP DROP OFF AND PICK UP PASSENGER AND RETURN TO STQANGER
12.25	FROM STANGER R102 INTO SHAR		I INTO CHIEF ALBERT STREET PASSING STANGER POLICE STATION TURN INTO CEED TO NKOBONGO TOWNSHIP DROP OFF AND PICK UP PASSENGER AND
12.26	FROM STANGER TO JOIN R102 P		T INTO CHIEF ALBERT STREET PASSING STANGER POLICE STATIONTURN RIGHT OP OFF AND PICK UP PASSENGER AND TURN RIGHT TO D393 AT GROUTVILLE XI RANK ON THE SAME ROUTE.
12.27	FROM STANGER	PROCEED NYATHIKAZI PROCEED TO NYATHIKAZI DR	TT GELDOW MILL ROAD, TURN LEFT INTO R102, TURN LEFT TO DARNALL ROAD, OP OFF AND PICK UP PASSENGER AND RETURN TO STANGER TAXI RANK ON
12.28	KZNNRCBC601N	IS113479 - STANGER TO HLOMENDLINI.	
		ROAD PASS BP GARAGE PROCEED HLOMENDLINI TOV	I RIGHT INTO GLEDOW MILL ROAD, TURN LEFT INTO R102 PROCEED, TURN VNSHIP DROP OF AND PICK UP PASSENGERS AND RETURN TO STANGER TAXI

X		transport				
2		transport Department:		GAZETTE		
2		Transport		LGKZNG41-2020-JAN		
	Statement - State	Province of KwaZulu-Natal		REGION: ALL		
1)	Application Nur	nber: APP0121180	2)	Gazette Number: LGKZNG41-2020-JAN		
3)	Applicant: BC M ID NO. 71031656 Association: ST		4)	Applicant Address: 681KOKOTI ROAD SHAKAVILLE STANGER KWA-ZULU NATAL 4450		
5)	Existing Licence ID NO. NOT APP	e Holder: NOT APPLICABLE PLICABLE	6)	Existing Licence Holder Address: NOT APPLICABLE		
7)	Type of applicat	tion: NEW OPERATING LICENCE	8)	Operating Licence Number: NOTAVAILABLE		
9)	Vehicle Type: M		10)	1 X 15 (SEATED) + 0 (STANDING)		
11)	Region: ILEMBE					
12.1	FROM STANGEF GLEDOWMILL R PASS MTUNZINI PROCEED AND MANGUZI THEN	OAD, TURN LEFT INTO R102 PASSING MANDINI, GIN , PASS EMPANGENI USING R102 JOIN N2 TO MTUBAT TURN RIGHT INTO P55/2 PROCEED TO OPHONDWEN TURN RIGHT INTO MANGUZI TAXI RANK (DROP OFF	GINDLOVU AND TUBA PASS HLU II AND DROP OF	EET, TURN LEFT INTO BALCOMB STREET, TURN RIGHT INTO TURN LEFT INTO R66, TURN RIGHT INTO R102 TO MTHUNZINI, HLUWE, PASS MKHUZE, TURN RIGHT INTO P522/1 PASS JOZINI F PASSENGERS PROCEED AND JOIN R22, PROCEED UNTIL ASSENGERS AND BACK TO STANGER TAXI RANK)		
12.2	22027Q2202HJ00191826 - STANGER TO BALLITO BAY. FROM STANGER TAXI RANK AT THE CORNER OF CATO AND BALCOMB STREET, TURN LEFT INTO BALCOMB STREET, TURN RIGHT INTO GLEDOWMILL ROAD, TURN RIGHT INTO R102 PASS NTSHAWINI, MELLVILLE, GROUTVILLE START PICKING UP AND DROPPING OFF AT ETETE PROCEED TO SHAKASKRAAL RAILWAY STATION (PICK AND DROP) PROCEED AND TURN LEFT INTO SALT ROCK ROAD CROSS N2 FREEWAY PROCEED PASS SIZANI SCHOOL, PASS SHELL GARAGE, PASS SALT ROCK HOTEL, JOIN DOLPHIN CRESCENT ROAD, JOIN OCEAN DRIVE, JOIN DOLPHIN CRESCENT PROCEED AND TURN RIGHT INTO COMPENSATION BEACH BOULEVARD ROAD PROCEED AND TURN INTO TAXI STOP NEXT TO SPAR (DROP OFF AND PICK UP PASSENGERS), RETURN USING COMPENSATION BEACH ROAD, TURN LEFT TO JOIN HAWKINS ROAD, LEFT INTO BALLITO DRIVE PASS CALTEX GARAGE PROCEED TO A TRAFFIC CIRCLE AND TURN LEFT INTO BALLITO BUSINESS PARK (DROP OFF AND PICK UP PASSENGERS), RETURN TO STANGER TAXI RANK USING BALLITO DRIVE TURN LEFT TO JOIN N2 PROCEED TURN LEFT TO JOIN SALT ROCK ROAD, TURN RIGHT TO JOIN R102 PASS UMHLALI POLICE STATION, PASS STANGER POLICE STATION JOIN ALBERT LUTHULI STREET, TURN RIGHT INTO BALCOMB STREET AND TURN LEFT INTO STANGER TAXI RANK (DROP OFF AND PICK UP PASSENGERS).					
12.3	22027Q22068T1	0191820 - STANGER TO PIETERMARITZBURG.				
	STREET, TURN AND PROCEED LEFT TO BHAME	RIGHT INTO MAHTMA GHANDI STREET WHICH BECOI WITH R74 PROCEED AND TURN LEFT INTO R33 PROC	MES ALBERT LU CEED PASSING S ROAD BECOMIN	ET, TURN RIGHT INTO BALCOMB STREET, TURN LEFT INTO CATO ITHULI STREET, JOIN R74, PASS MAPHUMULO, PASS KRANSKOP SEVEN OAK, PASS NEW HANOVER PROCEED WITH R33 AND TURN G CHURCH STREET TURN LEFT TO PIETERMARITZBURG TAXI SAME ROUTE).		
12.4	22027Q2206W10	0191815 - STANGER TO DARNALL				
	GLEDOWMILL R	OAD, TURN LEFT INTO R102 TURN LEFT INTO D159 C	ROSS RAILWAY	EET, TURN LEFT INTO BALCOMB STREET, TURN RIGHT INTO BRIDGE (PICK AND DROP PASSENGERS) PROCEED AND TURN ASSENGERS AT THE CORNER OF NALLAH AND SAMARDEE ROAD		
12.5	22027Q2209QU1	0191818 - STANGER TO MANDENI.				
	ROAD, TURN LE PROCEED AND	FROM STANGER TAXI RANK AT THE CORNER OF CATO AND BALCOMB STREET, TURN LEFT INTO BALCOMB STREET, TURN RIGHT INTO GLEDOWMILL ROAD, TURN LEFT TO JOIN R102 PROCEED PASSING NEWGEUDELAND, DARNAL, ZINKWAZI, FORT PEARSON TUGELA, TURN LEFT TO JOIN D258 PROCEED AND TURN RIGHT INTO P459 PROCEED AND TURN LEFT AT THE SET OF ROBOTS, PROCEED AND TURN LEFT INTO MANDENI TAXI RANK, DROP OFF PASSENGERS AND PICK UP PASSENGERS TO STANGER TAXI RANK USING THE SAME ROUTE.				
12.6	22027Q220HJ00	197122 - STANGER TO BALLITO BAY.				
	FROM STANGER TAXI RANK AT THE CORNER OF CATO AND BALCOMB STREET, TURN LEFT INTO BALCOMB STREET, TURN RIGHT INTO GLEDOWMILL ROAD, TURN RIGHT INTO R102 PASS NTSHAWINI, MELLVILLE, GROUTVILLE START PICKING UP AND DROPPING OFF AT ETETE PROCEED TO SHAKASKRAAL RAILWAY STATION (PICK AND DROP) PROCEED AND TURN LEFT INTO SALT ROCK ROAD CROSS N2 FREEWAY PROCEED PASS SIZANI SCHOOL, PASS SHELL GARAGE, PASS SALT ROCK HOTEL, JOIN DOLPHIN CRESCENT ROAD, JOIN OCEAN DRIVE, JOIN DOLPHIN CRESCENT PROCEED AND TURN RIGHT INTO COMPENSATION BEACH BOULEVARD ROAD PROCEED AND TURN INTO TAXI STOP NEXT TO SPAR (DROP OFF AND PICK UP PASSENGERS), RETURN USING COMPENSATION BEACH ROAD, TURN LEFT INTO JOIN HAWKINS ROAD, LEFT INTO BALLITO DRIVE PASS CALTEX GARAGE PROCEED TO A TRAFFIC CIRCLE AND TURN LEFT INTO BALLITO BUSINESS PARK (DROP OFF AND PICK UP PASSENGERS) RETURN TO STANGER TAXI RANK USING BALLITO DRIVE TURN LEFT TO JOIN N2 PROCEED TURN LEFT TO JOIN SALT ROCK ROAD, TURN RIGHT TO JOIN R102 PASS UMHILALI POLICE STATION, PASS STANGER POLICE STANGERS).					
12.7	FROM STANGER STATION JOIN F	KZNNRCBC601NS112332 - STANGER TO NTSHAWINI FROM STANGER TAXI RANK TURN RIGHT TO BALCOMB STREET TURN LEFT INTO CHIEF ALBERT STREET PROCEED STANGER PASSING POLICE STATION JOIN R102 TURN RIGHT AT GLEDOW CROSSING AND TURN RIGHT INTO NTSHAWINI AREA THEN LEFT AT MAGANGA COTTAGE TO DROP AND PICK PASSENGERS AND RETURN TO STANGER TAXI RANK ON THE SAME.				
12.8	KZNNRCBC601NS112363 - STANGER TO THEMBENI ONE FROM STANGER TAXI RANK TURN LEFT TO BALCOMB STREET TURN RIGHT TO R102, TURN LEFT BEFORE PASSING GROUTVILLE HIGH SCHOOL THEN INTO D226 AT THEMBENI ONE (MJOSTY STOP) TO DROP OFF AND PICK UP PASSENGERS AND RETURN TO STANGER TAXI RANK ON THE SAME ROUTE.					
12.9	FROM STANGER MILL ROAD PAS	SING GLEDOW SUGAR MILL DROP OFF PASSENGER	S TO GLEDOW N	EDOW MILL ROAD CROSS R102 THEN PROCEED ALONG GLEDOW JINI MARKET AND DROP OFF AND PICK UP PASSENGERS RS AND RETURN TO STANGER TAXI RANK IN THE SAME ROUTE.		
12.10	FROM STANGER			OW MILL ROAD TURN LEFT INTO R102 TURN RIGHT INTO R74 RETURN TO STANGER TAXI RANK ON THE SAMEROUTE.		

		transport Department: Transport	GAZETTE LGKZNG41-2020-JAN
	Sulface Sulf	Province of KwaZulu-Natal	REGION: ALL
12.11		IS113479 - STANGER TO HLOMENDLINI.	IGHT INTO GLEDOW MILL ROAD, TURN LEFT INTO R102 PROCEED, TURN
	LEFT BDWOOD RANK ON THE S	ROAD PASS BP GARAGE PROCEED HLOMENDLINI TOWN	SHIP DROP OF AND PICK UP PASSENGERS AND RETURN TO STANGER TAXI
12.12	FROM STANGER MAHATMA GANI INTO SHAKAVIL	DI ROAD TURN RIGHT INTO CATO STREET ALONG SHAKA	TT INTO GLEDOW MILL RAOD TURN RIGHT INTO KING SHAKA, TURN LEFT INTO VILLE, DROP OFF PASSENGER AND PICK UP TURN LEFT TO BAUHINIA RIGHT GHT TO MAFAVUKE, RIGHT TO NOBAMBA RIGHT TO MFECANE AND DROP ON THE SAME ROUTE.
12.13	FROM STANGER		LEDMILL ROAD, TURN RIGHT INTO KING SHAKA PROCEED INTO DOESBURG 35 AND RETURN TO STANGER TAXI RANK ON THE SAME ROUTE.
12.14	FROM STANGER GROUTVILLE CL		RN RIGHT INTO R102 PROCEED ALONG R102,, TURN LEFT AND PASS ARLOTEDALE RAILWAY STATION, TURN LEFT TO CHARLOTEDALE INFORMAL GER TAXI RANK ON THE SAME ROUTE.
12.15	FROM STANGER RIGHT TO R102	PASSING CRANBROOK ROAD PROCEED ALONG CRANBO	ALBERT STREET PROCEED PASSING STANGER POLICE STATION, TURN NOK ROAD AND PASS ZILUNGISELE PRIOMARY SCHOOL AND MGIGIMBE NOP PASSENGERS AND RETURN TO STANGER TAXI RANK ON THE SAME
12.16	FROM STANGER NOKUKHANYA L	IS112642 - STANGER TO GROUTVILLE R TAXI RANK TURN RIGHT TO BALCOMB STREET AND LEI UTHULI STREET PASS LUTHULI MUSEUM, TURN LEFT AT NGERS AND RETURN TO STANGER TAXI RANK ON THE S	T TO ALBERT LUTHULI STREET JOIN R102 PROCEED AND TURN RIGHT TO THE T JUNCTION PASS THE GRAVE YARD AT MELANDA TO DROP OF AND AME ROUTE.
12.17	FROM STANGER STRAIGHT UNTI FREEWAY, TUR	L YOU JOIN N2 SOUTH FREEWAY PROCEED AND TURN T	SLEDOW MILL ROAD, LEFT TO R102 TURN RIGHT TO JOIN R74 PROCEED O THE FIRST LEFT TURN OFF, TURN RIGHT TO D226 AND CROSS OVER N2 D ETHEMBENI TWO DROP OFF AND PICK UP PASSENGERS AND RETURN TO
12.18	FROM STANGER		TO CHIEF ALBERT LUTHULI STREET PROCEED PASSING STANGER POLICE ASS UNDERNEATH THE BRIDGE PROCEED STRAIGHT TO TINLEY MANOR FANGER TAXI RANK ON THE SAME ROUTE.
12.19	FROM STANGER JOIN N2 NORTH		INTO GLEDOW MILL ROAD LEFT INTO R102 RIGHT INTO R74 PROCEED TO TIL TURN RIGHT TO JOIN TO JOIN R618 TURN LEFT TO INYATHI ROAD AND 'URN TO STANGER TAXI RANK ON THE SAME ROUTE.
12.20	FROM STANGER STATION, TURN		CHIEF ALBERT LUTHULI STREET PROCEED PASSING STANGER POLICE I COMPENSATION ROAD PROCEED TO DRIEFONTEIN TAXI RANK DROP AND AME ROUTE.
12.21	FROM STANGER ALONG R102 TU	RN LEFT SALT ROCK ROAD AND CROSSOVER N2 FREEW RS PASSING CBD TO BP GARAGE TO SHEFIELD BEACH I	GHT TO GLEDOW MILL ROAD PROCEED AND TURN RIGHT TO JOIN R102 (AY INTO SHEFIELD BEACH ROAD PROCEED SHEFIELD BEACH ROAD DROP (ROP OFF AND PICK UP PASSENGERS AND RETURN TO STANGER TAXI RANK
12.22	FROM STANGER R74, PROCEED		EFT INTO GLEDOW MILL ROUTE, RIGHT INTO KING SHAKA STREET LEFT INTO N TAXI RANK DROP OFF AND PICK UP PASSENGERS RETURN TO STANGER
12.23	FROM STANGER		NTO CHIEF ALBERT LUTHULI PROCEED PASSING STANGER POLICE STATION ND PICK UP PASSENGER AND RETURN TO STANGER TAXI RANK ON THE
12.24	FROM STANGER R102 TURN RIG		TO CHIEF ALBERT STREET PASSING STANGER POLICE STATION TURN INTO T PROCEED TO SHOMBELA TOWNSHIP DROP OFF AND PICK UP PASSENGER
12.25	FROM STANGER R102 TURN RIG		NTO CHIEF ALBERT STREET PASSING STANGER POLICE STATION TURN INTO WNSHIP DROP OFF AND PICK UP PASSENGER AND RETURN TO STQANGER
12.26	FROM STANGER R102 INTO SHAR		NTO CHIEF ALBERT STREET PASSING STANGER POLICE STATION TURN INTO EED TO NKOBONGO TOWNSHIP DROP OFF AND PICK UP PASSENGER AND
12.27	FROM STANGER TO JOIN R102 P		TTO CHIEF ALBERT STREET PASSING STANGER POLICE STATIONTURN RIGHT P OFF AND PICK UP PASSENGER AND TURN RIGHT TO D393 AT GROUTVILLE RANK ON THE SAME ROUTE.
12.28	FROM STANGER	PROCEED NYATHIKAZI PROCEED TO NYATHIKAZI DROF	GELDOW MILL ROAD, TURN LEFT INTO R102, TURN LEFT TO DARNALL ROAD, OFF AND PICK UP PASSENGER AND RETURN TO STANGER TAXI RANK ON

2		transport Department: Transport Province of KwaZulu-Natal		GAZETTE LGKZNG41-2020-JAN REGION: ALL
1)	Application Nun	nber: APP0121181	2)	Gazette Number: LGKZNG41-2020-JAN
3)	Applicant: MP M ID NO. 78120555 Association: NC	529086	4)	Applicant Address: PO BOX 2330 EMONDLO 3105
5)	Existing Licence ID NO. NOT APP	B Holder: NOT APPLICABLE LICABLE	6)	Existing Licence Holder Address: NOT APPLICABLE
7)	Type of applicat	ion: NEW OPERATING LICENCE	8)	Operating Licence Number: NOTAVAILABLE
9)	Vehicle Type: O	THER	10)	1 X 15 (SEATED) + 0 (STANDING)
11)	Region: UTHUK	ELA		
12.1	NO. 189 MVUZINI STAND NO. 189 N AND PICK UP ON NO. 301 AND PIC LEFT TO ENTER MAKE A U-TURN AND DROP OF C CRESCENT AND DROP OFF CHILL	IE CHILD, THEN MAKE A U-TURN AND HEAD TO M K UP THREE CHILDREN AND THEN HEAD TO STA MVUZINI AREA, STAND NO.113 AND PICK UP TW AND JOIN D2467 AND DRIVE STRAIGHT AND JOI HILDREN AT VRYHEID COMPREHENSIVE AND DF	CENI AREA, PICK O MACHANCA AREA A ND NO.501 AND PIG O CHILDREN, THEN N R462 THEN TURN ROP OFF CHILDREN EN TURN RIGHT ON	NE CHILD AT STAND NO.140, THEN PROCEED TO STAND NO.141 T STAND NO.308 AND PICK UP TWO CHILDREN, THEN AT STAND CK UP TWO CHILDREN, MAKE A U-TURN JOIN D2467 AND TURN I HEAD TO STAND NO.333 AND PICK UP THREE CHILDREN, THEN I LEFT TO JOIN R34, TURN RIGHT AND JOIN STRETCH CRESCENT I AT CARE BEAR PRE SCHOOL AND THEN RE-JOIN STRETCH I REPUBLIC STREET AND THEN RIGHT AND THEN TURN RIGHT AND AND DROPPED OFF AT HOME.

	transport Department: Transport Province of KwaZulu-Natal		GAZETTE LGKZNG41-2020-JAN REGION: ALL		
	Application Number: APP0121184		Gazette Number: LGKZNG41-2020-JAN		
1) 3)	Application Number, APP0121164 Applicant: IN NKOSI ID NO. 6311120242081 Association: OSIZWENI UTRECHT B.TAXI ASSOCIATION	2) 4)	Applicant Address: P O BOX 12003 DICKS HAIULT		
5)	Existing Licence Holder: NOT APPLICABLE ID NO. NOT APPLICABLE	6)	2952 Existing Licence Holder Address: NOT APPLICABLE		
7)	Type of application: NEW OPERATING LICENCE	8)	Operating Licence Number: LGKZN0103000193		
9)	Vehicle Type: MINIBUS	-, 10)	1 X 15 (SEATED) + 0 (STANDING)		
11)	Region: AMAJUBA				
12.1	2100F62100F500047390 - KHUZANI TAXI RANK TO NEWCASTLE (TERMINU	JS STREET	TAXI RANK) ALTERNATIVE		
	FROM KHUZANI TAXI RANK IN OSIZWENI OSIZ 7 STREET, TURN RIGHT IN STREET, TURN LEFT INTO P296 STREET, TURN LEFT INTO MR483, TURN KIRKLAND STREET, RIGHT INTO VOORTREKKER STREET, RIGHT INTO T	I LEFT INTO	N11 ROAD, TURN RIGHT INTO ALLEN STREET, TURN LEFT INTO		
12.2	2100F521005B10047394 - NEWCASTLE TO NONGOMA				
	FROM NEWCASTLE TAXI RANK, LEFT KIRKLAND, RIGHT ALLEN STREET, NONGOMA TAXI RANK AND RETURN.	LEFT N11, I	RIGHT MR483, RIGHT R34 LEFT R33 ONTO R69 RIGHT INTO R618 TO		
12.3	2100F52100M110047397 - NEWCASTLE TO DUMBE				
	FROM NEWCASTLE TAXI RANK, LEFT KIRKLAND RIGHT ALLEN LEFT N11	LEFT MR48	3 RIGHT R34 LEFT R33 RIGHT DUMBE TAXI RANK IN		
12.4	PAULPIETERSBURG AND RETURN. 2100F521004R10047398 - NEWCASTLE TO VRYHEID				
	FROM NEWCASTLE TAXI RANK, LEFT INTO KIRKLAND RIGHT ALLEN STR	EET LEFT N	IR483 RIGHT R34 LEFT R33 LEFT TO R33 VRYHEID TAXI RANK AND		
12.5					
12.5					
	FROM NEWCASTLE TAXI RANK, LEFT KIRKLAND, RIGHT ALLEN STREET, RIGHT N11, LEFT N3, LEFT INTO ALICE STREET LEFT INTO ALBERT STREET RIGHT TO UMGENI ROAD DURBAN TAXI RANK AND RETURN.				
12.6	2202BQ2207BP10189241 - NEWCASTLE TO DUNDEE				
12.7	FROM NEWCASTLE TAXI RANK, LEFT KIRKLAND, RIGHT ALLEN STREET, RIGHT N11, LEFT R621 LEFT R68 TO DUNDEE TAXI RANK AND RETURN 2100F62100F500047417 - GROOTGELUK SCHOOL TO NEWCASTLE (TERMINUS STREET TAXI RANK)				
	FROM GROOTGELUK SCHOOL, TURN LEFT ONTO P209 ROAD, ONTO P29 STREET, LEFT INTO KIRKLAND STREET, RIGHT INTO VOORTREKKER STI	6 STREET;	TURN LEFT INTO MR483, LEFT INTO N11 ROAD, RIGHT INTO ALLEN		
12.8	2100F57100LX10047419 - OSIZWENI TO MADADENI				
	FROM OSIZWENI TOWNSHIP ALL UNITS TO MADADENI TOWNSHIP ALL SI	ECTIONS A	ND RETURN.		
12.9	2202BS2100F500047420 - OSIZWENI TOP RANK P209 TO NEWCASTLE (TE	RMINUS ST	REET TAXI RANK)		
	FROM OSIZWENI TOP RANK P209, ONTO P296 STREET, TURN LEFT INTO STREET, RIGHT INTO VOORTREKKER STREET, RIGHT TO TERMINUS STR	REET TAXI I	RANK NEWCASTLE AND RETURN.		
12.10	2202BS2100F500047421 - OSIZWENI HIGH SCHOOL OE27 TO NEWCASTLE		, ,		
	FROM OSIZWENI HIGH SCHOOL OE27 STREET, TURN RIGHT INTO P209 F WESSELS STREET, TURN RIGHT INTO HARDWICK STREET, LEFT INTO M STREET TAXI RANK NEWCASTLE AND RETURN.				
12.11	2202BQ2206LS10189243 - NEWCASTLE TO DURBAN				
	FROM NEWCASTLE TAXI RANK TURN LEFT INTO KIRKLAND THEN TURNS LEFT INTO N3 THEN TURNS LEFT INTO ALICE STREET THEN TURNS LEFT TAXI RANK AND RETURN.				
12.12	2202BQ22076I10189247 - NEWCASTLE TO NONGOMA				
	FROM NEWCASTLE TAXI RANK TURN LEFT INTO KIRKLAND THEN TURNS RIGHT INTO MR483 THEN TURNS RIGHT INTO R34 THEN TURNS LEFT IN RANK AND RETURN.				
12.13	2202BQ2207J810189248 - NEWCASTLE TO PAULPIETERSBURG				
	FROM NEWCASTLE TAXI RANK TURN LEFT INTO KIRKLAND THEN TURNS MR483 THEN TURN RIGHT INTO R34 THEN TURN LEFT INTO R33 THEN TU				
12.14	2202BQ2207GY10189245 - NEWCASTLE TO NQUTHU				
	FROM NEWCASTLE TAXI RANK TURN LEFT INTO KIRKLAND THEN TURNS RIGHT INTO MR483 THEN TURNS RIGHT INTO R34 ONTO NKANDE ROAD				
12.15	2202BQ2207XJ10189246 - NEWCASTLE TO EMPANGENI	2			
	FROM NEWCASTLE TAXI RANK, TURN LEFT INTO KIRKLAND STREET THE RIGHT INTO MR483 THEN TURN RIGHT INTO R34 THEN TO THE TAXI RAN				
12.16	2100F521004P10047400 - NEWCASTLE TO PIETERMARITZBURG				
	FROM NEWCASTLE TAXI RANK, LEFT KIRKLAND, RIGHT ALLEN STREET, RIGHT N11, LEFT INTO N3 RIGHT INTO CHURCH STREET TO PIETERMARITZBURG TAXI RANK AND RETURN.				

		transport		GAZETTE	
2		Department:			
-		Transport Province of KwaZulu-Natal		REGION: ALL	
	STORE STORE				
1)	••	nber: APP0121189	2)	Gazette Number: LGKZNG41-2020-JAN	
3)	ID NO. 56102954		4)	Applicant Address: P.O BOX 11048	
	Association: MA	ADADENI TAXI OWNERS ASSOCIATION		NEWCASTLE 2940	
5)	Existing Licence ID NO. 76083053	e Holder: SM ZIQUBU 339080	6)	Existing Licence Holder Address: PO BOX 11048	
				NEWCASTLE MADADENI	
				KWA-ZULU NATAL	
7)	Type of applicat	tion: NORMAL TRANSFER	8)	2940 Operating Licence Number: LGKZN0103001173	
9)	Vehicle Type: M	IINIBUS	10)	1 X 13 (SEATED) + 0 (STANDING)	
11)	Region: AMAJU				
12.1	FROM KWAHOF RIVERSIDE HOL SECTION 1 RAN PROCEED STRA STATION MADAI NEW TOWNSHIF AND TURN RIGH LEFT AT KIRKLA SAME ROUTE T TEXTILE INDUS RIGHT AT ROBC PROCEED STRA STREET, TURN H RETURN WITH S	ISING AT FOUR WAY STOP PROCEED STRAIGHT VIA N K PROCEED STRAIGHT TURN LEFT AT KWAMAVUSO (NGHT TURN RIGHT AT EMBONGOLWENI CHURCH, VIA DENI AT ROBOT TURN RIGHT TO INGAGANE INTERSE P AT KEYWAY MOTORS (MASTUKUSA) ROBOT PROCE IT INTO ALLEN STREET TO NEWCASTLE, VIA ARBOR P ND STREET, TURN RIGHT AT VOORTREKKER STREET O MADADENI TOWNSHIP. TURN RIGHT AT KEYWAY MC TRIES AND HEAVY ENGINEERING INDUSTRY), PROCEE DT VIA KARDBRO TESTING STATION, TURN RIGHT ENT NIGHT, TURN RIGHT AT BP GARAGE AND BRADROWS F SIGHT INTO VOORTREKKER STREET PROCEED STRAIG SAME ROUTE TO MADADENI TOWNSHIP.	ID THE RIVERS METHODIST CH CORNER HOUS BP GARAGE VI, CTION, TURN RI ED STRAIGHT \ ARK TOWN HO PROCEED STF TORS ROBOT ED STRAIGHT E ER HARDWICK URTHERS, INT(IDE PROCEED STRAIGHT ON ROAD BETWEEN SECTION 3 AND URCH VIA SECTION 1 CLINIC AND TAXI RANK, TURN RIGHT AT E PROCEED STRAIGHT TURN LEFT AT LUTHERAN CHURCH A AMAJUBA DISTRICT OFFICE IKHWEZI SECTION AND VIA SAPS IGHT AT THE ROBOT CROSSING INGAGANE RIVER VIA MATUKUSA VIA RAILWAY STATION KARBOCHEM, TURN LEFT ENTER ROAD N11 USES, PROCEED ON ALLEN STREET TAXI RANK RETURN WITH INTO ALBERT WESSWLS ROAD VIA EMABHODINI(NEWCASTLE, TURN VAGEN GARAGE VIA FOUR WAY STOP PROCEED STRAIGHT, TURN STREET, TURN LEFT AT KINGS HOTEL INTO HARDING STREET D ALLEN STREET PROCEED STRAIGHT, TURN LEFT AT KIRKLANDS RMINUS STREET ENTER NEWCASTLE APPROVED TAXI RANK	
12.2	2 2202BR2202BQ00057614 - MADADENI (KWABESTER) TO NEWCASTLE FROM KWABESTER (TURN OFF TO ISCOR), VIA HOSTEL, VIA EGESINI, RIGHT AT ROAD INTERSECTION, RIGHT AT ZENZELE T-JUNCTION (BETWEEN 4 AND 5), VIA WALL TO WALL SHOP, VIA SURGERY, VIA EZINCWADINI, VIA MAZIBUYE TESTING STATION, LEFT OF RIGHT VIA AMAJUBA COLLEGE, VIA MAGISTRATES OFFICE, VIA POLICE STATION, TURN RIGHT AT INGAGANE INTERSECTION AND ROBOT. AT KEYWAY MOORS PROCEED STRAIGHT VIA RAILWAY STATION, VIA KARBOCHEM, TURN LEFT OR ENTER N11 ROAD, TURN RIGHT AT ALLEN STREET, VIA ARBOR PARK, POLICE STATION/NEWCASTLE HIGH SCHOOL, TURN LEFT OR ENTER N11 ROAD, TURN RIGHT AT LOORTREKKER STREET PROCEED ACROSS TERMINUS STREET ENTER APPROVED NEWCASTLE TAXI RANK. RETURN WITH SAME ROUTE TO MADADENI TOWNSHIP OR FROM BESTER STOP T-DISJUNCTION (ISCOR PTY LTD), TURN OFF. TURN LEFT AT EMATSHENI AMHLOPHE PROCEED STRAIGHT VIA OLD KZT DEPOT, VIA WORLD OF PRAISE CHURCH, TURN RIGHT AT T-JUNCTION, TURN LEFT AT ROBOT BEER WHOLESALE, ENTER ROAD BETWEEN SECTION 2 EAST AND SECTION 5 WEST, TURN RIGHT PROCEED ON ROAD, VIA SECTION 5, AMAJUBA COLLEGE, MAGISTRATES OFFICE AND POLICE STATION PROCEED TO INGAGANE T.JUNCTION TURN RIGHT TO INGAGANE INTERSECTION. AT KEWWAY MOTORS (MATUKUSA) ROBOT PROCEED STRAIGHT VIA RAILWAY STATION KARBOCHEM, TURN LEFT ENTER ROAD 11 AND TURN RIGHT INTO ALLEN STREET TO NEWCASTLE. VIA ARBOR PARK TOWN HOUSES, PROCEED ON ALLEN STREET ENTER NEWCASTLE, TURN LEFT AT KIRKLAND STREET, TURN RIGHT AT VOORTREKKER STREET PROCEED ACROSS TERMINUS STREET ENTER APPROVED NEWCASTLE TAXI RANK. RETURN WITH SAME ROUTE TO MADADENI TOWNSHIP.				
12.3					
12.4	FROM R-SECTIC VIA ZENZELE SI AMAJUBA TECH SERVICE, TURN ASIPHEPHE RO, ALTERNATIVE R FROM EGESINI SCHOOL, TURN SUPERMARKET AMAJUBA TECH STRAIGHT, VIA PROTECTION SI	HOPPING COMPLEX, VIA MADADENI HOSPITAL, TURN NOLOGY CENTRE, TURN LEFT ENTER SECTION 2, VIA LEFT AT INGAGANE INTERSECTION ROBOT ROAD 48 AD, PROCEED STRAIGHT ENTER ALBERT WESSELS R COUTE SECTION 7 R VIA KHULAKAHLE CRÈCHE, VIA MCEBOV LEFT AT L POST OFFICE BOX, TURN LEFT AT HOUSE , VIA MADADENI HOSPITAL, TURN RIGHT AT ROAD, VIA A NOLOGY, TURN LEFT, ENTER SECTION 2 ROAD, VIA A KHWEZI STATION, TURN RIGHT AT ASIPHEPHE ROAD ERVICES, TURN RIGHT, ENTER ALLEN STREET, PROC	RIGHT AT INTE AMAJUBA COL OAD, VIA EMAB VOLWAZI PRIM/ L597, TURN RIG "ERSECTION, V MAJUBA COLL E ED STRAIGHT	ARY SCHOOL, TURN RIGHT AT MCEBOWOLWAZI PRIMARY SHT AT MAZULU HIGH SCHOOL, TURN LEFT AT ZENZELE IA CRIPPLE CENTRE, VIA EDUCATION CIRCUIT OFFICE, VIA EGE, VIA MAGISTRATES OFFICE AND SAPS STATION, PROCEED T WESSELS ROAD, VIA AMABHODINI PROCEED STRAIGHT, VIA T, TURN LEFT AT KIRKLAND STREET, TURN RIGHT AT	
12.5	MADADENI SEC 2202BR2100F50 LISTER FARM/S THEKU RIVER/B AT MKHULUKHL TURN LEFT AT L ENTERPRISE, T MATERIAL SUPP NEWCASTLE TC	TION. 0057619 - MADADENI (LISTER FARM) TO NEWCASTLE IZANANI SCHOOL GRAVEL ROAD, VIA SIZAMOKUHLE I UTHELEZI SHOP 1087, VIA HLONIPHANI REST ON THE ILU STORE, TURN RIGHT AT KUSAKUSA/SOMETHING I .OKOTHWAYO BRICK BLOCKS, TURN RIGHT AT EKHAI URN RIGHT AT MADADENI BREWERY VIA VIRGINIA SU PLY STORE, STRAIGHT MOYOMUHLE TAXI RANK VIA C O SOIZWENI UTRECHT- STRAIGHT ACROSS INGAGANE	PRIMARY, VIA F RIGHT, ENTER XM SECTION, V MDUZE LIQUOR IPERMARKET, V COMMUNITY CE E RIVER ROBOT	LE APPROVED TAXI RANK AND RETURN WITH SAME ROUTE TO AMILY PACK STORE, TURN RIGHT STRAIGHT, ACROSS THE P 1 SECTION (MTN ARIAL) BUHLEBOMSHADO SHOP, TURN LEFT IA EYAKHO COMPLEX GO STRAIGHT VIA EKUPHAKAMENI STORE, S TORE L SECTION, VIA MADODA BUTCHERY AND CAFÉ VIA MADADENI LIGHT TEXTILE INDUSTRIES, VIA BINDA BUILDING NTRE. AT ROBOT TURN RIGHT ENTER MAIN ROAD FROM 'TO THE NEXT ROBOT VIA KEYWAY MOTORS, RETURN RIGHT TO YAMP, TURN LEFT ENTER N11 ABOUT 1 KILOMETER DRIVE TURN	
	RIGHT INTO ALL			ET) TURN LEFT AT KIRKLAND STREET, TURN RIGHT AND DRIVE	

1	2	transport	
20		transport Department:	GAZETTE
SA		Transport	LGKZNG41-2020-JAN
-		Province of KwaZulu-Nata	I REGION: ALL
12.6	FROM NEWCAS ACROSS TERMI PROCEED STRA TURN LEFT AT C	NUS STREET, INTO VOORTREKKER S IGHT VIA ARBOR PARK SUBURBS, TU CAVERN ROBOT TO (PICK UP POINT) S	TO VRYHEID I SECTION 6 TO VRYHEID FROM NEWCASTLE TAXI RANK IN NEWCASTLE PROCEED STRAIGHT TREET, TURN LEFT AT KIRKLAND STREET, TURN RIGHT AT ALLAN STREET (MAIN STREET) IRN LEFT ENTER N11 ROAD PROCEED STRAIGHT, TURN RIGHT INTO P483 PROCEED STRAIGHT SECTION 6 RETURN THE SAME ROAD TO CAVERN ROBOT, TURN LEFT AT ROBOT, ENTER P483 JTRECHT ROAD INTERSECTION ENTER R34 ROAD PROCEED.
12.7	FROM NEWCAS	N11, TURN LEFT TO HELPMEKKAR, T	SHT AT VOORTREKKER, TURN LEFT TO KIRKLAND STREET, TURN RIGHT ENTER ALLEN STREET, URN TO PETERS ROAD, TURN RIGHT TO COLENSE ROAD, TURN LEFT TO R103, ENTER ET ENTER APPROVED ESTCOURT TAXI RANK. RETURN WITH THE SAME ROUTE TO NEWCASTLE.
12.8	FROM NEWCAS		I. ACROSS TERMINUS STREET ENTER VOORTREKKER STREET TURN LEFT AT KIRKLAND STREET, N11 JOIN CRAWCHAW STREET, TURN LEFT ENTER LADYSMITH APPROVED TAXI RANK RETURN
12.9	FROM NEWCAS STREET, TURN I INDUSTRIAL, TU	RIGHT ENTER ALLEN STREET, TURN L RN RIGHT TO COLENSO ROAD, TURN	TZBURG.) ACROSS TERMINUS STREET, ENTER VOORTREKKER STREET, TURN LEFT TO KIRKLAND LEFT TO N11, TURN LEFT TO HELPMEKKAR ROAD, TURN RIGHT TO PETERS ROAD THROUGH RIGHT TON3, TURN LEFT TO CHURCH STREET, TURN LEFT TO EAST STREET ENTER N WITH THE SAME ROUTE TO NEWCASTLE.
12.10	FROM NEWCAS KIRKLAND STRE PETERS ROAD,	ET, TURN RIGHT ENTER ALLEN STRE TURN RIGHT TO COLENSO ROAD, TU GHT TO MNGENI ROAD ENTER APPRO	D ACROSS TERMINUS STREET, TURN RIGHT AT VOORTREKKER STREET, TURN LEFT INTO ET PROCEED STRAIGHT, TURN RIGHT TO N11, TURN LEFT TO HELPMEKKAR, TURN RIGHT TO RN LEFT TO R103, TURN LEFT TO N3, TURN LEFT TO ALICE STREET, TURN LEFT TO ALBERT OVED DURBAN TAXI RANK CORNER OF UMNGENI ROAD AND OSBORN ROAD. RETURN WITH THE
12.11	FROM MADADE	0057631 - MADADENI TO ALL SECTION NI SHOPRITE SHOPPING CENTRE TO A PRITE SHOPPING CENTRE.	NS ALL SECTIONS WITHIN MADADENI TOWNSHIP. PICK AND DROP TO AND FROM AND TURN TO
12.12	FROM TAXI RAN STREET, PROCE TURN RIGHT INT STRAIGHT VIA A	EED STRAIGHT TURN RIGHT AT DRAK TO AMETHYST ROAD PROCEED STRA	FT AT VOORTREKKER STREET TURN LEFT INTO KIRKLAND STREET, TURN LEFT INTO ALLEN ENSBURG DRIVE PROCEED STRAIGHT, VIA MONTE VISTA, TURN LEFT INTO AQUAMARINE DRIVE, IGHT TURN RIGHT AT DRAKENSBURG DRIVE, TURN LEFT INTO VICTORIA ROAD PROCEED NG CENTRE, TURN RIGHT AT ROBOT INTO ALLEN STREET PICK AND DROP TO AND FROM.
12.13	MADADENI TO S FROM MADADEN UTRECHT, TURN RIVER ENTER R STRAIGHT VIA B ENTER R618 RO	N RIGHT AT UTRECHT ROAD INTERSE 33 AND R34 TO VRYHEID PROCEED S HEKUZULU TOWNSHIP ENTER R69 R0	D CAVAN FARM ROBOT, TURN LEFT ROAD INTERSECTION ENTER P483 ROAD, VIA OSIZWENI TO CTION ENTER R34 ROAD PROCEED STRAIGHT VIA NHLAZADELO SCHOOL, TURN LEFT AT BLOOD TRAIGHT AT CROSS ROADS BEFORE REACHING VRYHEID ON REACHING R34 ROAD PROCEED OAD LOUWSBURG, PROCEED STRAIGHT VIA DRIEFONTEIN, VIA CORONATION, TURN RIGHT CT HOSPITAL TO NONGOMA TOWN PROCEED STRAIGHT ENTER NONGOMA TAXI RANK, RETURN
12.14	FROM MADADER VOORTREKKER LEFT INTO N11 F INTERSECTION BP GARAGE ON STRAIGHT VIA M	STREET, TURN LEFT AT KIRKLAND S ROAD PROCEED STRAIGHT TURN RIG ENTER R34 ROAD PROCEED STRAIGH ROAD TO VRYHEID, TURN RIGHT AT IELMOTH, TURN LEFT AT ENKWALINI	II. RANK. FROM NEWCASTLE TAXI RANK PROCEED ACROSS TERMINUS STREET INTO TREET, TURN RIGHT AT ALLEN STREET PROCEED STRAIGHT VIA ARBOR PARK SUBURB, TURN GHT TO P483 ROAD VIA BLAAUBOSCH OSIZWENI TO UTRECHT, TURN RIGHT AT UTRECHT ROAD HT TURN LEFT AT BLOODRIVER ENTER R33 ROAD AND R34 PROCEED STRAIGHT VIA STILWATER CROSS ROADS BEFORE ENTERING VRYHEID PROCEED ON R34 ROAD VIA VRYHEID PROCEED NDUNDULU AREA PROCEED STRAIGHT ON R34 ENTER EMPANGENI MAIN ROAD TURN RIGHT AT VPANGENI, RETURN SAME ROUTE TO MADADENI SECTION 6 NEWCASTLE.
12.15	2100F582026010	057648 - NEWCASTLE TO ERMELO	
	AND TURN LEFT ERMELO WITH K	TO JOIN N11 ROAD TO VOLKRUST E	KER STREET AND TURN LEFT TO 34 KIRKLAND STREET AND TURN LEFT TO 31 ALLEN STREET NTER TO VOLKRUST WITH LAINGSNEK STREET AREMESFORT ENTER WITH N11 ROAD TO UBERT STREET AND TURN LEFT TO ENNIS STREET AND TURN RIGHT TO NAUDE STREET TO THE SAME ROUTE.
12.16	2100F58201I4100	057649 - NEWCASTLE TO PIET RETIET	
	AND TURN LEFT AMABOLA ENTE	VOLKRUST ROAD N11 ROAD TO VOL R WITH R543 TO PIET RETIEF ENTER	KER STREET AND TURN LEFT TO R34 KIRKLAND STREET AND TURN LEFT TO 31 ALLEN STREET KRUST WITH LAINGSNEK STREET AND TURN RIGHT TO ROAD R543 TO WAKKERSTROOM TO WITH KRUGER STREET AND TURN WITH WEST END STREET AND TURN LEFT WITH BRAND INTO APPROVED TAXI RANK IN PIET RETIEF AND RETURN USING THE SAME ROUTE.
12.17	2100F571005R10	0057656 - NEWCASTLE TO FRANKFOR	Т
	AND TURN LEFT	TO ROAD R34 TURN RIGHT TO R103	KKER STREET AND TURN LEFT TO 34 KIRKLAND STREET AND TURN LEFT TO 31 ALLEN STREET AND TURN LEFT TO R34 ENTER WITH BACK STREET FRANKFORT WITH RIGHT AND TURN RIGHT NK IN FRANKFORT AND RETURN USING THE SAME ROUTE.
12.18		0057657 - NEWCASTLE TO VEREENIGI	
	AND TURN LEFT ENTER THE GEN	TO ROAD R34 TURN RIGHT TO R103	KER STREET AND TURN LEFT TO 34 KIRKLAND STREET AND TURN LEFT TO 31 ALLEN STREET AND TURN LEFT TO R51 AND TURN RIGHT TO ROAD N3 AND TURN LEFT R54 TO VEREENIGING TH STADICITY AND TURN LEFT TO UNION STREET AND TURN LEFT TO BEACON FIELD ENTER TO JSING THE SAME ROUTE.
12.19		0057659 - NEWCASTLE TO AMERSFOO	
		OLKRUST ENTER VOLKRUST WITH LA	STREET TURN LEFT WITH 34 KIRKLAND STREET AND TURN LEFT TO 31 ALLEN STREET AND JOIN INGSNEK STREET N11 AMERSFOORT ENTER WITH SCHEDING STREET INTO APPROVED TAXI
12.20		0057662 - NEWCASTLE TO NORMAND	
			STREET TURN LEFT WITH SUTHERLAND STREET TURN RIGHT WITH SCOTT STREET TO AND DROP RETURNING USING SAME ROUTE.

1		transport	GAZETTE
2		Transport	LGKZNG41-2020-JAN REGION: ALL
	SAUE SAUE	Province of KwaZulu-Nata	REGION. ALL
12.21	2202BQ2207B50	0057663 - NEWCASTLE TO UTRECHT	
			TREET TURN LEFT TO 34 KIRKLAND STREET AND TURN LEFT TO 31 ALLEN STREET AND TURN DAD AND TURN LEFT TO UTRECHT INTO APPROVED TAXI RANK AND RETURN BACK USING THE
12.22	2100F521004P1	0057664 - NEWCASTLE TO DUNDEE.	
	STREET, TURN	RIGHT ENTER ALLEN STREET, PROCEI IUTTERNSPRUT TURN LEFT TO DUNDE	ACROSS TERMINUS STREET, ENTER VOORTREKKER STREET TURN LEFT TO KIRKLAND ID TURN LEFT TO N11 PROCEED STRAIGHT TURN LEFT TO R621 VIA NDH ENTER PROCEED E ENTER LANDMAN STREET TURN LEFT ENTER DUNDEE APPROVED TAXI RANK RETURN WITH
12.23	FROM MADADE COLLEGE, MAG KWASBALI TAVI STRAIGHT TO E INGAGANE ROA (MATUKUSA) RC NEWCASTLE IN	ISTRATE OFFICE. OR FROM MADADEN ERN (BETWEEN 2 AND 3), TURN LEFT M P GARAGE, AMAJUBA DISTRICT MUNI- DI INTERSECTION. TURN RIGHT AT THI DBOT PROCEED STRAIGHT TO RAILWA TO ARBOR PARK TOWN HOUSES, PRO ER STREET PROCEED ACROSS TERM	VCASTLE RN LEFT INTO BEER WHOLESALE, TURN RIGHT AT ROBOT, AND PROCEED TO AMAJUBA LIBRARY, TURN RIGHT TO ROAD INTERSECTION BETWEEN SECTION 2 AND 3, TURN LEFT TO ETHODIST CHURCH, PROCEED TO SECTION 1 CLINIC, KHUZANI SHOPPING CENTRE, PROCEED DALITY OFFICE, IKHWEZI SECTION/POLICE STATION, TURN RIGHT AT ROBOT, TURN RIGHT TO ROBOT CROSSING INGAGANE RIVER TO MATUKUSA NEW TOWNSHIP AT KEYWAY MOTORS Y STATION KARBOCHEM. TURN LEFT ENTER ROAD N11 AND RIGHT INTO ALLEN STREET TO DEED ON ALLEN STREET ENTER NEWCASTLE. TURN LEFT AT KIRKLAND STREET, TURN RIGHT NUS STREET ENTER APPROVED NEWCASTLE TAXI RANK. RETURN WITH THE SAME ROUTE TO
12.24	FROM MADADE BHEKUKUPHIW, TO KWASBALI T MUNICIPALITY (ROBOT, ENTER TURN ENTER R N11, TURN RIGH	A RESTAURANT, LEFT AT EHASHINI ST AVERN, TURN LEFT AT METHODIST CF DFFICE, INTO IKHWEZI SECTION, TO M. ROAD 0483 FROM UTRECHT, OSIZWEM IGHT ALLEN STREET AT KEYWAY MOTI IT AT ALLEN STREET TO NEWCASTLE, STREET, PROCEED ACROSS TERMINU	D NEWCASTLE TSHENI AMHLOPHE TO ENYOKENI SECTION 3, TURN LEFT VODACOM CONTAINERS TO PT OST JOHN CHURCH, TURN RIGHT TOWARDS SHOPRITE CENTRE, RIGHT AT CLINIC NO.7, URCH, TO CLINIC NO.1 AT SECTION 1 TO SECTION1, TURN LEFT AT BP GARAGE, TO AMAJUBA DADENI POLICE STATION, TURN RIGHT AT ROBOT, RIGHT AT INGAGANE INTERSECTION I TO NEWCASTLE, TURN RIGHT AT KEYWAY MOTORS TO EMABHODI, PROTECTION SERVICE DRS PROCEED STRAIGHT, INTO RAILWAY STATION, KARBOCHEM OFF-RAMP TURN LEFT ENTER PROCEED ON ALLEN STREET, TURN LEFT AT KIRKLAND STREET, TURN RIGHT AT S STREET ENTER APPROVED NEWCASTLE TAXI RANK. RETURN WITH SAME ROUTE TO
	ENTER N11, TU	IT SAME AS ABOVE BUT AT KEYWAY M RN RIGHT AT ALLEN STREET TO NEWC	DTORS PROCEED STRAIGHT, TO RAILWAY STATION, TO KARBOCHEM OFF-RAMP, TURN LEFT ASTLE, PROCEED STRAIGHT INTO ARBOR PARK SUBURBS PROCEED ALONG TERMINUS ETURN SAME ROUTE TO MADADENI TOWNSHIP.
12.25	FROM ZENZELE FOR DEAF, TUR POLICE STATIO TOWNSHIP. AT AT ROBOT, PRC OFFICE, VIA KH MADADENI POL PROCEED STR/ TEXTILE INDUS PROCEED TURI KHUZANI SHOP	IN LEFT CLINIC NO.5, SECTION5, VIA N N, TURN RIGHT TO INGAGANE INTERSI KEWAY MOTORS (MATUKUSA) ROBOT DCEED. TURN LEFT AT CLINIC 3 SECTIO UZANI SHOPPING CENTER, LEFT AT BF ICE STATION ROBOT, PROCEED STRAI- NIGHT, TURN AT KEWAY MOTORS INTO TRIES OFFLOAD AND LOAD ALL AROUI V LEFT AT CLINIC 3 SECTION 3 VIA KW/ PING CENTER, LEFT AT BP GARAGE VI	TEXTILE INDUSTRY) IADADENI HOSPITAL, TURN LEFT AT THOKOZA SHOPPING CENTRE, TURN RIGHT AT SCHOOL OBEKO L. P. SCHOOL, TURN LEFT OR RIGHT AMAJUBA COLLEGE, VIA MAGISTRATE OFFICE, VIA ICTION, TURN RIGHT AT THE ROBOT CROSSING INGAGANE RIVER, VIA MATUKUSA NEW IURN RIGHT AT INTERSECTION BETWEEN 5 AND 2 TOWARDS BEER WHOLESALE, TURN LEFT N 3 VIA KWASIBALI TAVERN, TURN LEFT AT METHODIST, VIA SECTION I, VIA AMAJUBA DISTRICT GARAGE, VIA MAGISTRATE VIA AMAJUBA DISTRICT, VIA IKHWEZI SECTION, TURN RIGHT AT GHT TURN RIGHT INTO P483 ROAD TO MATUKUSA NEW SETTLEMENT (PICK AND DROP) ASIPHEPHE ROAD PROCEED STRAIGHT ENTER ALBERT WESSELS DRIVE TO NEWCASTLE D TEXTILE INDUSTRIES OR RETURN WITH SAME ROUTE TO MADADENI APPROVED TAXI RANK. SBALI TAVERN, LEFT AT METHODIST, VIA SECTION 1, VIA AMAJUBA DISTRICT OFFICE, VIA MAGISTRATES OFFICE VIA AMAJUBA DISTRICT VIA IKHWEZI SECTION, RIGHT AT MAGISTRATES OFFICE VIA AMAJUBA DISTRICT VIA IKHWEZI SECTION, RIGHT AT MADADENI IR RETURN WITH SAME ROUTE TO APPROVED CHECKERS TAXI RANK.
12.26	FROM BREWER TURN RIGHT AC STRAIGHT, TUR ROAD INTERSE VIA AMAJUBA T OFFICE PROCE VIA RAILWAY S' TOWN HOUSES PROCEED ACR	CRÖSS ROAD MOYOMUHLE TAXI RANK IN LEFT ZENZELE SHOPPING CENIPPLE (CTION SHORT HOMES. VIA CRIPPLE (ECHNOLOGY CENTRE, LEFT ENTER RO ED STRAIGHT TO INGAGANE RIVER, VI TATION, KARBOCHEM, TURN LEFT ENT , PROCEED ON ALLEN STREET ENTER OSS TERMINUS ENTER APPROVED NE	ERN (KWAMSIMANGO), TURN LEFT AT BREWERY, VIA ITHALA INDUSTRIAL SITE AT SECTION 6, TURN RIGHT AT KWADLAMINI CORNER HOUSE BETWEEN HOSPITAL AND SECTION 6, PROCEED IT SECTION 5, PROCEED BETWEEN SECTION5 AND MADADENI HOSPITAL. TURN RIGHT AT NTRE VIA EDUCATION (OFFICE CIRCUIT OFFICE) ROAD BETWEEN SECTION 5 OPENING VELD, AD FROM OLD KZT DEPOT, BEER WHOLESALER, VIA AMAJUBA COLLEGE, VIA MAGISTRATE MATUKUSA NEW TOWNSHIP. AT KEWAY MOTORS (MATUKUSA) ROBOT PROCEED STRAIGHT ER ROAD N11 AND RETURN RIGHT INTO ALLEN STREET TO NEWCASTLE, VIA ARBOR PARK NEWCASTLE, TURN LEFT AT KIRKLAND STREET, TURN RIGHT AT VOORTREKKER STREET, VCASTLE TAXI RANK. RETURN WITH SAME ROUTE TO MADADENI TOWNSHIP.
12.27	FROM KWADAN PRIMARY SCHO VIA ISCOR HOS PROCEED STRA MASONDEZA. A CLINIC, TURN R SECTION 1 TAX	IOL, PROCEED ACROSS THEKU RIVIA M TEL (INGOAYI HOSTEL) PROCEED STR JIGHT TURN LEFT SHOPRITE CHECKEF LTERNAIVE ROUTE FROM KWAMDLAL(IGHT AT ROAD INTERSECTION PROCE I RANK VIA EKHUZANI, VIA EMBONGOL DCEED STRAIGHT ENTER MAGISTRATE	ASONDEZA) TO MADADENI I ROAD D1335, VIA ZUKA TRUST FARM, TURN LEFT JOBSTOWN SCHOOL AND ISIKHALISEZWE S. ASKRAAL PROCEED STRAIGHT, ENTER SECTION MADADENI, TURN RIGHT AT ISCOR HOSTEL, NGHT TURN LEFT AT EMATSHENI AMHLOPHE, TURN RIGHT AT CORNER HOUSE KWAMDLALOSE S ENTER CHECKERS APPROVED TAXI RANK OFF-LOAD AND RETURN WITH SAME ROUTE TO SIE CORNER HOUSE PROCEED STRAIGHT VIA CHECKERS SHOPPING CENTER, VIA SECTION 3 ED STRAIGHT VIA KWASIBALI TURN LEFT AT METHODIST CHURCH PROCEED STRAIGHT VIA VENI, VIA BP GARAGE, VIA IKHWEZI SECTION, VIA MADADENI POLICE STATION AT THE ROBOT AND WELFARE OFFICE PARKING AND LOAD / OFFLOAD. RETURN THE SAME ROUTE TO

		transport	GAZETTE
2		Department:	
4		Transport Province of KwaZulu-Natal	REGION: ALL
12.28	2202882202880	00057621 - MADADENI TO MADADENI (SIBH	
12.20	FROM NEWCAS	STLE TAXI RANK, TURN LEFT INTO TERMIN	US STREET, TURN RIGHT AT VOORTREKKER STREET, TURN LEFT AT KIRKLAND STREET,
	AND TURN RIGH	IT AT ALLEN STREET.	
	FROM NEWCAS HOSPITAL NEW VILLAGE RETUR	CASTLE PRISON TURN RIGHT INTO ALLEN RN SAME ROUTE ACROSS N11, LEFT INTO	JS STREET, TURN LEFT AT SUTHERLAND STREET, TURN LEFT AT HOSPITAL VIA PROVINCIAL STREET, PROCEED TURN RIGHT INTON11 LADYSMITH ROAD, TURN RIGHT TO INDIAN KILBARCHEN VILLAGE, TURN LEFT AT 4TH AVENUE RETURN SAME ROUTE TURN LEFT INTO B RETURN SAME ROUTE TURN LEFT, AT BUTHELEZI STREET VIA OLD POWERSTATION.
	PROCEED STRA WITH SAME RO		EFT INTO INGAGANE CLUB INTO 3RD AVENUE AT INGAGANE TOWNSHIP OFFICE RETURN
	ALTERNATIVE.	NEWCASTLE TAXI RANK PROCEED ACROS	S TERMINUS STREET, TURN LEFT AT VOORTREKKER STREET, TURN RIGHT AT KIRKLAND
	STREET, PROCI HOSPITAL STRE ROAD TO MADA PROCEED STRA	EED STRAIGHT TURN LEFT AT SUTHERLA EET PROCEED STRAIGHT TURN RIGHT ALL DENI, OSIZWENI AND UTRECHT, TURN RI NIGHT ENTER VEZIBUHLE SETTLEMENT (K	D STREET VIA PICK N PAY SHOPPING CENTER VIA TECHNIKON SA. TURN LEFT AT EN STREET VIA ARBOR PARK SUBURB, TURN LEFT ENTER N11 TURN RIGHT INTO P483 GHT KARBOCHEM VIA KARBOCHEM PROCEED STRAIGHT VIA ROY POINT CEMETERY, NOWN AS EMPONGPONGWENI) RETURN WITH THE SAME ROUTE TO NEWCASTLE RIGHT TO BALLANGEIGCH AND RETURN AND TURN LEFT TO VEZIBUHLE.
12.29		0057623 - NEWCASTLE TO NEWCASTLE (II	
	STREET, VIA PIO PROCEED VIA C CHEMSFORD R CHEMPSFORD I SAME ROAD R6	CK N PAY SHOPPING CENTRE, PROCEED ;ALTEX GARAGE (PETROL), VIA RICHVIEW OAD, VIA FARMERS ASSOCIATION AUCTIO ROAD, PROCEED STRAIGHT. AT CHEMPSI 21 FROM HAIGH SCHOOL VIA CHEMSFOR	AT TERMINUS STREET, TURN LEFT AT GURTHERLAND STREET, TURN RIGHT AT SCOTTS STRAIGHT VIA CAPRICORNA HOTEL, ENTER BOUNDARY STREET AT LENOXTON TOWNSHIP, CIVIC HALL, VIA BABS SCRAP YARD, VIA NCANDU COMBINED SCHOOL, TURN LEFT AT N SALE, TURN RIGHT TO ROAD D502 TO EKUSENI YOUTH DEVELOPMENT CENTRE, ENTER ORD DAM, TURN RIGHT INTO ROAD R621 TO BAHLOKAZI HIGH SCHOOL. RETURN WITH THE O WATER WORKS. RETURN WITH THE SAME ROUTE FROM GIJIMA SCHOOL R621, TURN ROUTE TO NEWCASTLE APPROVED TAXI RANK.
12.30	2202BR2100F50	0057624 - MADADENI TO NEWCASTLE	
	RIGHT ENGULU LEFT AT LOKOT INTERSECTION. AT EVETHU MOO CENTRE ENTEF CRIPPLE CENTT MAGISTRATES. MATUKUSA NEV EMABHODINI PP VIA KADBRO VE PROCEED STRA TURN LEFT AT I RANK. RETURN	BENI OR KUSAKUSA ENTER M-SECTION 7 HWAYO BRICK & TILE SUPPLY, TURN RIG ENTER ROAD BETWEEN SECTION 7 (L0 A TORS SPARES. PROCEED STRAIGHT ON F ROAD BETWEEN SECTION 5 MADADENI F ROAD BETWEEN SECTION 5 MADADENI F C, VIA CIRCUIT OFFICE, VIA AMAJUBA TE OFFICE, VIA MADADENI POLICE STATION I V SETTLEMENT, TURN RIGHT KEYWAY RC ROCEED STRAIGHT VIA ENGINE GARAGE, HICLE TESTING ENTER HARDWICK STREI NIGHT, TURN LEFT KINGS HOTEL ENTER H VIRKLAND STREET, TURN RIGHT AT VOOF SAME ROUTE TO P1 SECTION7.	HULUKHULU SUPERMARKET, TURN LEFT AT THE CORNER PROCEED STRAIGHT, TURN VIA EYAKHO SHOPPING COMPLEX PROCEED STRAIGHT VIA EKHAMDUZE STORE, TURN TAT EKHAMDUZELIQUOR STORE ENTER L SECTION PROCEED, STRAIGHT TURN RIGHT, AT ND SECTION 6, TURN LEFT PROCEED STRAIGHT, VIA AMAZULU HIGH SCHOOL, TURN LEFT OAD BETWEEN MADADENI HOSPITAL AND SECTION 6, TURN LEFT AT ZENZELE SHOPPING IOSPITAL, PROCEED STRAIGHT TURN RIGHT ENTER ROAD SECTION 5 AND OPEN VELD, VIA CHNOLOGY CENTRE PROCEED STRAIGHT TURN LEFT, VIA AMAJUBA COLLEGE, VIA PROCEED STRAIGHT ACROSS ROBOT, TURN RIGHT ON P483 ROAD, TO NEWCASTLE, VIA BOT ENTER ASIPHEPHE ROAD PROCEED STRAIGHT ENTER ALBERT WESSELS DRIVE, VIA PROCEED STRAIGHT ACROSS 4 WAY STOP TURN RIGHT AT ROBOT INTO FARADAY STREET, T, TURN OR PROCEED STRAIGHT, VIA VLAM CRESCENT TURN RIGHT AT HARDWICK STREET ARDING STREET PROCEED STRAIGHT, TURN LEFT ALLEN STREET PROCEED STRAIGHT, TREKKER STREET PROCEED STRAIGHT TERMINUS ENTER APPROVED NEWCASTLE TAXI
12.31	FROM NEWCAS STRAIGHT. TUR STRAIGHT TO C PROCEED STRA	N LEFT AT KIRKLAND STREET, TURN LEF HARLESTOWN ENTER LANGS NEL STREE AIGHT TO VUKUZAKHE TOWN SHIP PROCE	T, TURN RIGHT AT VOORTREKKER STREET, TURN LEFT INTO ALLEN STREET PROCEED INTO ALLEN STREET PROCEED STRAIGHT, TURN LEFT NEAR RTI OFFICE ROAD PROCEED T AT VOLKRUST PROCEED STRAIGHT, TURN RIGHT AT DE KOCK STREET INTO R543, ED ALONG R543 ENTER VAN REBECK STREET AT WAKKERSTROOM, TURN LEFT AT KRUGER M ENTER R54 PROCEED STRAIGHT VIA DUIKERS DORP (MABLOLA)
12.32	FROM APPROVI KIRKLAND STRE INTO P483 ROAI BLOOD RIVER F	EET, TURN RIGHT AT ALLEN STREET PROO D VIA OSIZWENI TO UTRECHT, TURN RIGH PROCEED STRAIGHT ACROSS R33 ROAD E	STRAIGHT ACROSS TERMINUS STREET INTO VOORTREKKER STREET, TURN LEFT AT SEED STRAIGHT, VIA ARBOR PARK SUBURB. TURN LEFT ENTER N11 ROAD, TURN RIGHT T AT UTRECHT ROAD INTERSECTION ENTER ROAD R34 ROAD. PROCEED STRAIGHT AT NTER P54 ROAD TO NQUTHU, TURN LEFT AT KWAGRACE SHOPPING CENTRE PROCEED O MONDLO TAXI RANK. RETURN SAME ROUTE TO NEWCASTLE.
12.33	FROM APPROVI KIRKLAND STRE RIGHT INTO P48	EET, TURN RIGHT AT ALLEN STREET PRO 33 ROAD VIA OSIZWENI ROAD TO UTRECH R CROSSROAD PROCEED ACROSS R33 R	TRAIGHT ACROSS TERMINUS STREET INTO VOORTREKKER STREET, TURN LEFT AT CEED STRAIGHT, VIA ARBOR PARK SUBURB, TURN LEFT ENTER N11 ROAD THEN TURN T, TURN RIGHT AT UTRECHT ROAD INTERSECTION ENTER R34 ROAD. PROCEED STRAIGHT OAD ENTER P54 ROAD TO NQUTHU APPROVED TAXI RANK DESTINATION, RETURN SAME
12.34	FROM NEWCAS KIRKLAND STRE STRAIGHT, TUR STRAIGHT, TUR PROCEED STRA	EET, TURN RIGHT AT ALLEN STREET PRO N RIGHT INTO P483 VIA OSIZWENI TO UTF N LEFT AT BLOOD RIVER ENTER R33 ROA	URG COSS TRAIGHT, TURN LEFT AT SED STRAIGHT VIA ARBOR PARK SUBURB, TURN LEFT ENTER N11 ROAD PROCEED ECHT, TURN RIGHT AT UTRECHT ROAD INTERSECTION ENTER R34 ROAD PROCEED D AND R34 PROCEED STRAIGHT TO VRYHEID, TURN LEFT AT STILWATER BP GARAGE BURG TURN RIGHT AT KRUGER STREET PROCEED STRAIGHT ENTER PAULPIETERSBURG
12.35	STRAIGHT, TUR N11 ROAD PROU ROAD PROCEEI BP GARAGE PR PAULPIETERSB	N LEFT AT KIRKLAND STREET, TURN RIG CEED STRAIGHT, TURN RIGHT INTO P483 O STRAIGHT, TURN LEFT AT BLOOD RIVEF OCEED STRAIGHT ENTER R33 ROAD TO F URG TAXI RANK. RETURN SAME ROUTE T	PROCEED STRAIGHT ACROSS TERMINUS STREET INTO VOORTREKKER STREET PROCEED IT AT ALLEN STREET PROCEED STRAIGHT VIA ARBOR PARK SUBURB, TURN LEFT ENTER VIA OSIZWENI TO UTRECHT, TURN RIGHT AT UTRECHT ROAD INTERSECTION ENTER R34 ENTER R33 ROAD AND R34 PROCEED STRAIGHT TO VRYHEID, TURN LEFT AT STILWATER AULPIETERSBURG TURN RIGHT AT KRUGER STREET PROCEED STRAIGHT ENTER O NEWCASTLE.
12.36	FROM NEWCAS ENTER TO VOLI TO MARGEZON SCHWEPING ST RETURN USING	KRUST WITH LAINGSNEK TO AMEEFOORT LENTER WITH R39 TURN RIGHT TO R17, T REET, TURN LEFT TO CHURCH STREET T THE SAME ROUTE.	STREET AND TURN LEFT TO R34 KIRKLAND STREET AND TURN LEFT TO 31 ALLEN STREET N11 ENTER WITH SCHEPING STREET, TURN LEFT TO SYBRANDS VAN NIE KERK STREET R39 JRN RIGHT TO R39 TO BETHAL TURN LEFT N17 ERMELO ROAD ENTER TO BETHAL JRN LEFT AND TURN RIGHT TO CLER STREET TO APPROVED TAXI RANK TO BETHAL AND
12.37	FROM NEWCAS		T TURN LEFT TO 34 KIRK STREET TURN LEFT TO31 ALLEN STREET AND TURN LEFT TO ET TO APPROVED MEMELSDORP TAXI RANK AND RETURN USING THE SAME ROUTE.

		transport	GAZETTE
0		Department:	LGKZNG41-2020-JAN
24		Transport	EGRENG41-2020-JAN
	States and states	Province of KwaZulu-Nata	I REGION: ALL
12.38	FROM MADADE PASS MAGISTR STATION KARBO	ATE OFFICE PROCEED TO TURN RIGH	ALE, TURN RIGHT BETWEEN SECTION 5 AND SECTION 2 TURN RIGHT TO MAJUBA COLLEGE T AT INGAGANE RIVER PROCEED TO MATUKUZA ROBOT PROCEED STRAIGHT TO RAILWAY AND TURN RIGHT INTO ALLEN STREET TO NEWCASTLE LEFT R34 RIGHT R103 RIGHT N3 RIGHT XI RANK AND RETURN.
12.39	FROM NEWCAS		ER AND TURN LEFT 34 KIRKLAND STREET AND TURN LEFT TO 31 ALLEN STREET AND TURN SRAVEL ROAD R722 AND TURN RIGHT R N5 AND TURN RIGHT TO MAPOI STREET AND LEFT TO ROUTE.
12.40	FROM NEWCAS (MAIN STREET) OSIZWENI, UTR INTERSECTION PROCEED ON R	PROCEED STRAIGHT TO ARBOR PARK ECHT TURN RIGHT AT UTRECHT ROAD ENTER R33 AND R34 PROCEED STRAII 34 TO BHEKZULU TOWNSHIP ENTER R	ACROSS TERMINUS STREET TURN LEFT AT KIRKLAND STREET TURN RIGHT AT ALLEN STREET SUBURB TURN LEFT ENTER N11 ROAD, PROCEED STRAIGHT TURN RIGHT INTO R483 TO DITERSECTION ENTER R34 ROAD PROCEED STRAIGHT TURN LEFT AT BLOODRIVER ROAD GHT TO STILWATER BP GARAGE TURN RIGHT AT CROSS ROAD BEFORE REACHING VRYHEID 169 ROAD TO LOUWSBURG TURN LEFT AT ROAD INTERSECTION ENTER R66 ROAD TO MAGUDU, TER PONGOLA TAXI RANK RETURN SAME ROUTE TO NEWCASTLE.
12.41	FROM NEWCAS ALLEN STREET R621 ROAD TO	PROCEED STRAIGHT TO ARBOR PARK	REET, TURN LEFT AT VOORTREKKER STREET TURN LEFT KIRKLAND STREET, TURN RIGHT INTO K SUBURB, TURN RIGHT INTO N11 ROAD PROCEED STRAIGHT TO BALLENGICH TURN LEFT INTO RAIGHT TURN RIGHT ENTER DANNHAUSER TOWN TURN LEFT TO DANNHAUSER APPROVED
12.42	FROM NEWCAS	DAD VOLKRUST ENTER TO VOLKRUST	r R STREET, TURN LEFT TO R34 KIRKLAND STREET AND TURN LEFT TO 31 ALLEN STREET, TURN WITH LAINGNEK STREET, TURN LEFT TO SAREL CILLIERS STREET AND TURN RIGHT INTO HT WITH LOUWES STREET, TURN RIGHT TO LAINGSNEK STREET RETURNING USING THE SAME
12.43	FROM NEWCAS TO JOIN ROAD STREET ROAD	N11 TO VOLKRUST TO ENTER VOLKRU	ER STREET TURN LEFT TO R34 KIRKLAND STREET AND TURN LEFT 31 ALLEN STREET AND TURN ST WITH LAINGSNEK STREET AND TURN LEFT TO JOUBERT AND TURN RIGHT TO DANPIENAAR STREET TURN RIGHT TO VRY STREET ENTER TO APPROVED STRANDERTON TAXI RANK EXIT
12.44	2100F58203DW1	0057647 - NEWCASTLE TO SECUNDA	
	TURN LEFT TO A RIGHT TO DANF TO BOUMANN S	JOIN N11 ROAD TO VOLKRUST ENTER PIENAAR STREET ROAD R23 ENTER TO TREET R50 AND TURN RIGHT TO ROAL	TREET AND TURN LEFT TO R34 KIRKLAND STREET AND TURN LEFT TO 31 ALLEN STREET AND TO VOLKRUST WITH LAINGSNEK STREET AND TURN LEFT TO JOUBERT STREET AND TURN STANDERTON WITH BOTHA STREET AND TURN RIGHT TO LOMBATH STREET AND TURN LEFT D R546 AND TURN RIGHT TO A LUTHULI STREET AND TURN LEFT TO SEOKODIBENG ENTER TO R STREET EXIT WITH ETTINNE ROSSEAU RETURNING THE SAME ROUTE.
12.45	2202BR2100F50	0057611 - MADADENI TO NEWCASTLE	
	RIVERSIDE HOU SECTION 1 RAN PROCEED STRA STATION MADAI STATION MADUI LEFT ENTER RC ENTER NEWCAS	ISING AT FOUR WAY STOP PROCEED S K PROCEED STRAIGHT, TURN LEFT AT NGHT, TURN RIGHT EMBONGOLWENI (DENI AT ROBOT, TURN RIGHT TO INGA KUSA NEW TOWNSHIP AT KEYWAY MO JAD N11 AND TURN RIGHT INTO ALLEN	ENT HOUSING AND THE RIVERSIDE PROCEED STRAIGHT ON ROAD BETWEEN SECTION 3 AND STRAIGHT VIA METHODIST CHURCH VIA SECTION 1 CLINIC AND TAXI RANK, TURN RIGHT AT FWAMAVUSO CORNER HOUSE PROCEED STRAIGHT, TURN LEFT AT LUTHERAN CHURCH CHURCH, VIA BP GARAGE, VIA AMAJUBA DISTRICT OFFICE IKHWEZI SECTION AND VIA SAPS GANE INTERSECTION, TURN RIGHT AT THE ROBOT CROSSING INGAGANE RIVER VIA RAILWAY DTORS (MATUKUSA) ROBOT PROCEED STRAIGHT VIA RAILWAY STATION KARBOCHEM, TURN I STREET TO NEWCASTLE, VIA ARBOR PARK TOWN HOUSES, PROCEED ON ALLEN STREET T, TURN RIGHT AT VOORTREKKER STREET PROCEED STRAIGHT ACROSS TERMINUS STREET ADENI TOWNSHIP.
	OR		
	ENGINEERING I KARDBRO TEST TURN RIGHT AT RIGHT INTO VO	NDUSTRY. PROCEED STRAIGHT VIA EN ING STATION, TURN RIGHT ENTER HA BP GARAGE AND BRAD LOWS FURNIS	RT WESSELS ROAD VIA EMABHODINI NEWCASTLE TEXTILE INDUSTRIES AND HEAVY NGINE GARAGE. VIA FOUR WAY STOP PROCEED STRAIGHT, TURN RIGHT AT ROBOT VIA RDWICK STREET, TURN LEFT AT KINGS HOTEL INTO HARDING STREET PROCEED STRAIGHT, SHERS, INTO ALLEN STREET PROCEED STRAIGHT, TURN LEFT AT KIRKLAND STREET, TURN IGHT ACROSS TERMINUS STREET ENTER NEWCASTLE APPROVED TAXI RANK. RETURN WITH

	transport Department: Transport Province of KwaZulu-Natal		GAZETTE LGKZNG41-2020-JAN REGION: ALL
1)	Application Number: APP0121200	2)	Gazette Number: LGKZNG41-2020-JAN
3)	Applicant: ME KHUMALO ID NO. 7105175387083 Association: CLERMONT AND KWADABEKA TAXI OWNERS ASS.	2) 4)	Applicant Address: 17 UMUNGA ROAD WYBANK
	Existing Licence Holder: NOT APPLICABLE ID NO. NOT APPLICABLE	6)	3610 Existing Licence Holder Address: NOT APPLICABLE
7)	Type of application: NEW OPERATING LICENCE	8)	Operating Licence Number: NOTAVAILABLE
- /	Vehicle Type: MINIBUS	-, 10)	1 X 15 (SEATED) + 0 (STANDING)
11)	Region: DURBAN WEST		
12.1	21004R2206P900048120 - CLERMONT TO WESTMEAD		
	FROM CLERMONT TAXI RANK TURN INTO CLERMONT ROAD JOIN POSS TURN RIGHT INTO LAUGHT STREET, TURN LEFT INTO GLENUGIE ROAD TRAFFORD ROAD JOIN GOODWOOD ROAD, TURN LEFT INTO MAHOGAN ROUTE TO CLERMONT TAXI RANK.	, TURN LEFT	INTO OLD MAIN ROAD, JOIN RICHMOND ROAD, TURN RIGHT INTO
	FROM CLERMONT TAXI RANK TURN RIGHT INTO CLERMONT ROAD JOII STREET, TURN RIGHT INTO LAUTH STREET, TURN LEFT INTO GLENUGI RIGHT INTO TRAFFORD ROAD JOIN HILLCLIMB ROAD TO MONZA TO A D SAME ROUTE.	E ROAD, TUP	RN RIGHT INTO OLD MAIN ROAD JOIN RICHMOND ROAD, TURN
	FROM CLERMONT TAXI RANK TURN RIGHT INTO CLERMONT ROAD JOI TURN RIGHT INTO LAUTH STREET, TURN LEFT INTO GLENUGIE ROAD T ALEXANDER ROAD, TURN LEFT TO MALCOLM ROAD, TURN RIGHT INTO ROAD TO A DESIGNATED TAXI STOP AND RETURN ALONG THE SAME R	FURN RIGHT	INTO OLD MAIN ROAD JOIN RICHMOND ROAD, TURN RIGHT INTO AD, TURN RIGHT INTO CLARK ROAD, TURN LEFT INTO ALEXANDER
12.2	21004R2206P900048121 - CONDITIONS GENERAL CONDITIONS APPLICABLE TO ALL ROUTES: 1).PASSENGERS MAY BE PICKED UP AND/OR SET DOWN ONLY AT DESI 2) ON THE INBOUND TRIP TO DURBAN, NO PASSENGERS MAY BE PICKI AVENUE TAXI RANK NO.231 3) ON THE TRIP TO MOLWENI WYEBANK, NO PASSENGERS MAY BE SET 4) ENTRY OR RANKING ON PRIVATE PROPERTY IS NOT PERMITTED WI MUST BE SUPPLIED TO THE BOARD. 5) WITHOUT HAVING ENTERED INTO AN AGREEMENT WITH OTHER OPE ACT 2000, THE PICKING UP OR SETTING OF PASSENGERS ON SUCH AC 6) AT RANKS, WHETHER ON-STREET OR OFF-STREET, ONLY THE TAXIS RANK. EXCESS VEHICLES MUST HOLD ELSEWHERE. 7)RANK PERMITS OR LETTERS OF AUTHORITY MUST BE PRODUCED IN TOWNS AND CITIES AND IN PARTICULAR INTER-PROVINCIAL DESTINAT 8) THE ALLOCATION OF ANY ROUTE OR PORTION OF ROUTE IS SUBJEC GOOD FAITH AND THAT SUCH ROUTE WILL BE INVALID SHOULD IT TRA CONFLICT DUE TO IT HAVING BEEN APPROVED BASED ON INCORRECT ERROR.IN SUCH INSTANCE THE OPERATING LICENCE MUST BE RETURE 9) THE VEHICLE MUST BE COVERED BY MOTOR VEHICLE INSURANCE A	ED UPEN RO T DOWN UNT THOUT THE V ERATORS ON SREEMENT N S THAT CAN I I RESPECT O TONS. CT TO THE C NNSPIRE THA I OR FALSE I I NED TO THE	UTE FROM ENTERING THE N3, UNTIL REACHING UNIVERSITY IL REACHING M13. WRITTEN PERMISSION OF THE LANDLORD, A COPY OF WHICH I A COMMON ROUTE, AS CONTEMPLATED BY SECTION 88(2) OF IUST BE SUPPLIED TO THE BOARD. BE ACCOMADATED IN THE DEMARCATED AREA MAY OCCUPY THE F ALL RANKS IN MUNICIPAL AREAS, IN PARTICULAR MAJOR ONDITION THAT IT HAS BEEN APPROVED AND ALLOCATED IN T THE ROUTE OR PORTION THERE OF WILL, OR HAS CAUSED NFORMATION SUPPLIED TO THE BOARD OR AS RESULT OF AN BOARD FOR CORRECTION.
12.3	21004R2206RK00048118 - CLERMONT TO DURBAN FROM CLERMONT TAXI RANK TURN RIGHT INTO CLERMONT ROAD, JOI ROAD, TURN RIGHT INTO M13 JOIN N3, WESTERN FREE WAY, TURN RIG ALIWAL STREET, TURN LEFT INTO PINE STREET, TURN RIGHT INTO RU UNIVERSITY AVENUE TURN RIGHT INTO RANK NO.231 WARWICK AVENI ROAD ONTO N3 OFF RAMP AND USE SAME ROUTE TO CLERMONT TAXI	GHT INTO GR SSELL STRE UE AND RET	EY STREET, TURN LEFT INTO WEST STREET, TURN LEFT INTO ET, TURN LEFT INTO LEOPOLD STREET, JOIN MARKET STREET,
12.4	21004R2206RK00048119 - CLERMONT TO PINETOWN		
	FROM CLERMONT TAXI RANK TURN RIGHT INTO CLERMONT ROAD JOI STREET, TURN RIGHT INTO UNION LANE, TURN LEFT INTO GLENUGIE F TAXI RANK.		
	RETURN		
	FROM HILL STREET TURN LEFT INTO MOODIE STREET JOIN GLENUGIE STREET, TURN LEFT INTO SHEPSTONE ROAD JOIN POSSELT ROAD JOI RANK.		
12.5	2206LS2206P900050254 - DURBAN TO WESTVILLE PRISON		
	FROM UNIVERSITY AVENUE TAXI RANK INTO WARWICK AVENUE, LEFT RAMP TO SPINE ROAD ALONG SPINE ROAD, RIGHT INTO SPINE ROAD E LEFT INTO SPINE ROAD, TURN TO N3, JOIN WESTERN FREE WAY, TURN NO.231 WARWICK AVENUE.	EXT. LEADING	G TO THE WESTVILLE PRISON. FROM WESTVILLE PRISON TURN
12.6	2206LS2206RK00050252 - DURBAN TO PINETOWN		
12.7	FROM RANK NO. 231 TAKING CANNONGATE ROAD OFF-RAMP, JOIN N3, LEFT INTO RAILWAY STREET TURN LEFT INTO HILL STREET AND INTO 1 2206PB21004R00048115 - CLERMONT TO DURBAN		
	FROM CLERMONT TAXI RANK TURN RIGHT INTO CLERMONT ROAD TUF M13 JOIN N3, WESTERN FREE WAY TURN RIGHT INTO GREY STREET TI INTO PINE STREET, TURN RIGHT INTO RUSSEL STREET, TURN LEFT IN RANK NO. 231 WARWICK AVENUE AND RETURN WITH WARWICK AVENU ROUTE TO CLERMONT TAXI RANK.	URN LEFT IN TO LEOPOLD	TO WEST STREET TURN LEFT INTO ALIWAL STREET TURN LEFT D, JOIN MARKET STREET, UNIVERSITY AVENUE TURN RIGHT INTO

	1	4 wa man a wt	0 A 7 F 7 F
2		transport	GAZETTE
25		Department: Transport	LGKZNG41-2020-JAN
		Province of KwaZulu-Natal	REGION: ALL
12.8	2206PB2206R40	0048117 - CLERMONT TO WESTMEAD	
	TURN RIGHT IN TRAFFORD RO/ ROUTE TO CLE CLERMONT RO, LEFT INTO GLE MONZA ROAD T WESTMEAD/BA TURN RIGHT IN JOIN RICHMONI, CLARK ROAD T	TO LAUGHT STREET TURN LEFT INTO G AD JOIN GOODWOOD ROAD, TURN LEFT RMONT TAXI RANK. (II)CLERMONT TO V AD JOIN POSSELT ROAD JOIN SHEPSTG NUGIE ROAD TURN RIGHT INTO OLD M/ O A DESIGNATED TAXI STOP AND RETT KERY AND RETURN FROM CLERMONT T TO CROMPTON STREET TURN RIGHT IN D ROAD TURN RIGHT INTO ALEXANDER URN LEFT INTO ALEXANDER ROAD TO /	MONT ROAD JOIN POSSELT ROAD SHEPSTONE ROAD, TURN RIGHT INTO CROMPTON STREET SLENUGIE ROAD, TURN LEFT INTO OLD MAIN ROAD, JOIN RICHMOND ROAD, TURN RIGHT INTO T INTO MAHOGANY ROAD A TO A DESIGNATED TAXI STOP AND RETURN ALONG THE SAME WESTMEAD/ METROFILE AND RETURN FROM CLERMONT TAXI RANK TURN RIGHT INTO DNE ROAD TURN RIGHT INTO CROMPTON STREET TURN RIGHT INTO LAUGHT STREET TURN AIN ROAD JOIN RICHMOND ROAD TURN RIGHT INTO TRAFFORD ROAD JOIN HILLCLIMB ROAD TO JURN TO CLERMONT TAXI RANK ALONG THE SAME ROUTE. (III) CLERMONT TO TAXI RANK TURN RIGHT INTO CLERMONT ROAD JOIN PHEPSTONE ROAD JTO LAUGHT STREET TURN LEFT INTO GLENUGIE ROAD TURN RIGHT INTO OLD MAIN ROAD A DESIGNATED TAXI STOP AND RETURN ALONG THE SAME ROUTE TO CLERMONT TAXI RANK ALONG THAN ROAD TURN RIGHT INTO A DESIGNATED TAXI STOP AND RETURN ALONG THE SAME ROUTE TO CLERMONT TAXI RANK.
12.9		00048116 - CLERMONT TO PINETOWN	
	STREET, TURN RANK AND RET INTO CROMPTO NORTH TO CLE	RIGHT INTO UNION LANE, TURN LEFT IN URN WITH HILL STREET TURN LEFT INT IN STREET, TURN LEFT INTO SHEPSTO RMONT TAXI RANK.	MONT ROAD JOIN POSSELT ROAD JOIN SHEPSTONE ROAD, TURN RIGHT INTO CROMPTON NTO GLENUGIE ROAD JOIN MOODIE, TURN RIGHT INTO HILL STREET INTO HILL STREET TAXI O MOODIE STREET JOIN GLENUGIE ROAD TURN RIGHT INTO LAUGHT STREET, TURN LEFT NE ROAD JOIN POLSSELT ROAD CLERMONT ROAD JOIN CLERMONT ROAD TURN RIGHT INTO
12.10		0048108 - KWADABEKA TO DURBAN	
	JOINING OTTO TURN LEFT INT INTO LEOPOLD	VOLEK ROAD, JOIN STAPLETON ROAD, O WEST STREET, TURN LEFT INTO ALIV STREET, TO CITY MARKET, UNIVERSIT LEFT INTO CANNONGATE ROAD ALONG	L TURN LEFT INTO NORTH ROAD, TURN RIGHT INTO 3RD AVENUE JOIN DINKELMAN ROAD, JOIN M13, JOIN N3 TURN RIGHT INTO WESTERN FREEWAY, TURN RIGHT INTO GREY STREET VAL STREET, TURN LEFT INTO PINE STREET, TURN RIGHT INTO RUSSEL STREET, TURN LEFT Y AVENUE TURN RIGHT INTO RANK NO. 231 WARWICK AVENUE AND RETURN WITH WARWICK & N3 OFF RAMP AND USING THE SAME ROUTE IN THE OPPOSITE DIRECTION AND PROCEED TO
12.11	2206PC21004R0	0048109 - KWADABEKA A TO DURBAN	
	JOINING OTTO TURN LEFT INT INTO LEOPOLD	VOLEK ROAD, JOIN STAPLETON ROAD, O WEST STREET, TURN LEFT INTO ALIV STREET, TO CITY MARKET, UNIVERSIT LEFT INTO CANNONGATE ROAD ALONG	L TURN LEFT INTO NORTH ROAD, TURN RIGHT INTO 3RD AVENUE JOIN DINKELMAN ROAD, JOIN M13, JOIN N3 TURN RIGHT INTO WESTERN FREEWAY, TURN RIGHT INTO GREY STREET VAL STREET, TURN LEFT INTO PINE STREET, TURN RIGHT INTO RUSSEL STREET, TURN LEFT Y AVENUE TURN RIGHT INTO RANK NO. 231 WARWICK AVENUE AND RETURN WITH WARWICK & N3 OFF RAMP AND USING THE SAME ROUTE IN THE OPPOSITE DIRECTION AND PROCEED TO
12.12	2206PC21004R0	0048111 - KWADABEKA D TO DURBAN	
	ROAD, JOIN OT INTO WEST STR STREET TURN I	TO VOLEK ROAD JOIN STAPLETON ROA REET TURN LEFT INTO ALIWAL STREET RIGHT INTO CITY MARKET UNIVERSITY LEFT INTO CANNONGATE ROAD ALONG	EKA CLINIC TURN RIGHT INTO NORTH ROAD TURN RIGHT INTO 3RD AVENUE JOIN DINKELMAN ND, TURN LEFT TO M13 JOIN WESTERN FREE WAY, TURN RIGHT INTO GREY STREET TURN LEFT TURN LEFT INTO PINE STREET, TURN RIGHT INTO RUSSEL STREET TURN LEFT INTO LEOPOLD AVENUE TURN RIGHT INTO RANK NO.231 WARWICK AVENUE AND RETURN WITH WARWICK & N3 OFF RAMP AND USING THE SAME ROUTE IN THE OPPOSITE DIRECTION AND PROCEED TO
12.13	2206PC21004R0	0048112 - KWADABEKA KK HOSTEL TO	DURBAN
	ROAD TURN RIG TURN LEFT INT MARKET, UNIVE	GHT INTO M13 JOIN N3 TURN RIGHT INT O ALIWAY STREET TURN LEFT INTO PIN ERSITY AVENUE TURN RIGHT INTO RAN	URN RIGHT INTO 12TH STREET JOIN DINKELMAN ROAD OTTO VOLEK ROAD JOIN STAPLETON O WESTERN FREEWAY, TURN RIGHT INTO GREY STREET TURN LEFT INTO WEST STREET JE STREET, TURN RIGHT INTO RUSSEL STREET, TURN LEFT INTO LEOPOLD STREET, TO CITY K NO.231/ WARWICK AVENUE AND RETURN AND RETURN WITH WARWICK AVENUE TURNING AND USING THE SAME ROUTE PROCEEDING TO KK HOSTEL TAXI RANK.
12.14	2206PC2206LS0	0050241 - KWADABEKA D TO DURBAN	
	ROAD, JOIN OT LEFT INTO WES LEOPOLD STRE WARWICK AVE	TO VOLEK ROAD, JOIN STAPLETON RO/ IT STREET, TURN LEFT INTO ALIWAL ST IET, TURN RIGHT INTO CITY MARKET, U	KA CLINIC TURN RIGHT INTO NORTH ROAD, TURN RIGHT INTO 3RD AVENUE, JOIN DINKLEMAN AD, TURN LEFT TO M13, JOIN N3, WESTERN FREE WAY, TURN RIGHT INTO GREY STREET, TURN REET, TURN LEFT INTO PINE STREET, TURN RIGHT INTO RUSSEL STREET, TURN LEFT INTO NIVERSITY AVENUE, TURN RIGHT INTO RANK NO. 231 WARWICK AVENUE AND RETURN WITH OAD ALONG N3 OFF RAMP AND USING THE SAME ROUTE IN THE OPPOSITE DIRECTION AND
12.15	2206PC2206LS0	0050243 - KK HOSTEL TO DURBAN	
	STAPLETON RC STREET, TURN TO CITY MARKE	AD, TURN RIGHT INTO M13 JOIN N3, TU LEFT INTO AILWAL STREET, TURN LEFT T, UNIVERSITY AVENUE, TURN RIGHT I	'URN RIGHT INTO 12TH STREET JOIN DINKELMAN ROAD JOIN OTTO VOLEK ROAD, JOIN IRN RIGHT INTO WESTERN FREEWAY, TURN RIGHT INTO GREY STREET, TURN LEFT INTO WEST I INTO PINE STREET, TURN RIGHT INTO RUSSEL STREET, TURN LEFT INTO LEOPOLD STREET, NTO RANK NO. 231/ WARWICK AVENUE AND RETURN WITH WARWICK AVENUE TURNING LEFT JSING THE SAME ROUTE PROCEEDING TO KK HOSTEL TAXI RANK.
12.16	2206PC2206R40	0048114 - KWADABEKA KK TO WESTME	AD
	TURN LEFT INT RICHMOND ROJ AND RETURN A TURN RIGHT IN INTO LAUGHT S JOIN HILLCLIME WESTMEAD / BJ SHEPSTONE RC OLD MAIN ROAI	D CROMPTON STREET TURN RIGHT INT AD TURN RIGHT INTO TRAFFORD STREE LONG THE SAME ROUTE TO KK TAXI RÅ TO 12TH STREET JOIN DINKELMAN ROA ITREET TURN LEFT INTO GLENUGIE RO 8 ROAD TO MONZA ROAD TO A DESIGN. AKERYFROM KK TAXI RANK TURN LEFT DAD TURN RIGHT INTO CROMPTON STF D RICHMOND ROAD TURN RIGHT INTO A	URN RIGHT INTO 12TH STREET, JOIN DINKELMAN ROAD TURN RIGHT INTO SHEPSTONE ROAD TO LAUTH STREET TURN LEFT INTO GLENUGIE ROAD TURN RIGHT INTO OLD MAIN ROAD, ET JOIN GODWOOD ROAD TURN LEFT INTO MANGANY ROAD TO A DESIGNATED TAXI STOP ANK. (11) KK TO WESTMEAD / METROFILE FROM KK TAXI RANK TURN LEFT INTO NORTH ROAD AD TURN RIGHT INTO SHEPSTONE ROAD TURN RIGHT INTO CROMPTON STREET TURN RIGHT ADTURN RIGHT INTO OLD MAIN ROAD RICHMOND ROAD TURN RIGHT INTO TRAFFORD STREET ATED TAXI STOP AND RETURN ALONG THE SAME ROUTE TO KK TAXI RANK. (111) KK TO INTO NORTH ROAD, TURN RIGHT INTO 3RD AVENUE JOIN DINKELMAN ROAD TURN RIGHT INTO EET TURN RIGHT INTO LAUGHT ROAD, TURN LEFT INTO GLENUGIE ROAD, TURN RIGHT INTO ALEXANDE ROAD, TURN LEFT INTO MALCOM ROAD TURN RIGHT INTO ALEXANDE ROAD, TURN LEFT INTO MALCOM ROAD TURN RIGHT INTO R ROAD TO A DESIGNATED TAXI STOP AND RETURN ALONG THE SAME ROUTE TO KK TAXI
12.17	2206PC2206RK	00048107 - KWADABEKA TO PINETOWN	
	TURN RIGHT IN JOINING MOOD STREET JOIN S	TO SHEPSTONE ROAD, TURN RIGHT IN IE STREET, TURN LEFT INTO HILL STRE TREET JOIN GLENUGIE ROAD TURN RIC	L TURN LEFT INTO NORTH ROAD, TURN LEFT INTO 3RD AVENUE, JOINING DINKELMAN ROAD, TO CROMPTON STREET, TURN RIGHT INTO UNION LANE, TURN LEFT INTO GLENUGIE ROAD IET, INTO HILL STREET TAXI RANK AND RETURN WITH HILL STREET, TURN LEFT INTO MOODIE 3HT INTO LAUTH STREET, TURN LEFT INTO CROMPTON STREET, TURN LEFT INTO SHEPSTONE T INTO NORTH ROAD, AND PROCEED TO KWA-DABEKA "A" TAXI RANK.

1	24			
The		transport		GAZETTE
26		Department:		LGKZNG41-2020-JAN
	A A	Transport		
	And a state of	Province of KwaZulu-Natal		REGION: ALL
12.18	2206PC2206RK0	0048110 - KWADABEKA TO PINETOWN		
	ROAD, TURN RIG JOIN MOODIE ST JOIN GLENUGIE	GHT INTO SHEPSTONE ROAD, TURN RIGH FREET, TURN RIGHT INTO HILL STREET, I ROAD, TURN RIGHT INTO LAUTH STREE	A CLINIC TURN RIGHT INTO NORTH ROAD, TUI HT CROMPTON STREET, TURN RIGHT INTO UN NTO HILL TAXI RANK AND RETURN WITH HILL T, TURN LEFT INTO CROMPTON STREET, TURN LEFT INTO NORTH ROAD AND PROCEED TO KW	STREET, TURN LEFT INTO MOODIE STREET I LEFT INTO SHEPTONE ROAD, TURN RIGHT
12.19	2206PC2206RK0	0048113 - KWADABEKA KK HOSTEL TO PI	NETOWN	
	RIGHT INTO CRO STREET INTO HI LAUTH STREET	OMPTON STREET TURN RIGHT INTO UNIC LL STREET TAXI RANK AND RETURN WIT	GHT INTO 12TH STREET JOIN DINKELMAN ROA ON LANE TURN LEFT INTO GLENUGIE ROAD JO 'H HILL STREET TURN LEFT INTO MOODIE STR IRN LEFT INTO SHEPSTONE ROAD TURN RIGH T INTO AND INTO KK TAXI RANK.	IN MOODIE STREET TURN LEFT INTO HILL EET JOIN GLENUGIE ROAD TURN RIGHT INTO
12.20	2206PC2206RK0	0050236 - KWADABEKA A TO PINETOWN		
	TURN RIGHT INT JOINING MOODI STREET JOIN GI	O SHEPSTONE ROAD, TURN RIGHT INTO E STREET, TURN LEFT INTO HILL STREET LENUGIE ROAD TURN RIGHT INTO LAUTH	URN LEFT INTO NORTH ROAD, TURN LEFT INT 0 CROMPTON STREET, TURN RIGHT INTO UNIC 1, INTO HILL STREET TAXI RANK AND RETURN 1 STREET, TURN LEFT INTO CROMPTON STREE ROAD, AND PROCEED TO KWA-DABEKA A TAX	N LANE, TURN LEFT INTO GLENUGIE ROAD WITH HILL STREET, TURN LEFT INTO MOODIE T, TURN LEFT INTO SHEPSTONE ROAD TURN
12.21	2206PC2206RK0	0050238 - KWADABEKA D TO PINETOWN		
	ROAD, TURN RIC ROAD JOIN MOO STREET JOIN GL	GHT INTO SHEPSTONE ROAD, TURN RIGH DDIE STREET, TURN RIGHT INTO HILL STF LENUGIE ROAD, TURN RIGHT INTO LAUTH	IT INTO CROMPTON STREET, TURN RIGHT INT REET, INTO HILL TAXI RANK AND RETURN WITH	HILL STREET, TURN LEFT INTO MOODIE ET, TURN LEFT INTO SHEPSTONE ROAD, TURN
12.22	2206PC2206RK0	0050246 - KK HOSTEL TO PINETOWN		
	TURN RIGHT INT HILL STREET IN INTO LAUTH STR	O CROMPTON STREET, TURN RIGHT INT TO HILL STREET TAXI RANK AND RETURN	EET, TURN LEFT INTO SHEPSTONE ROAD, TUR	
12.23	2206PC2206RK0	0050247 - KK HOSTEL TO WESTMEAD		
	TURN LEFT INTO RICHMOND ROA	CROMPTON STREET, TURN RIGHT INTO) LAUTH STREET, TURN LEFT INTO GLENUGIE T, JOIN GOODWOOD ROAD, TURN LEFT INTO M	N ROAD, TURN RIGHT INTO SHEPSTONE ROAD, ROAD, TURN RIGHT INTO OLD MAIN ROAD, IAHOGANY ROAD TO A DESIGNATED TAXI STOP
	ROAD, TURN RIG GLENUGIE ROAI	GHT INTO SHEPSTONE ROAD, TURN RIGH	RN RIGHT INTO 12TH STREET JOIN DINKELMAN HT INTO CROMPTON STREET, TURN RIGHT INT CHMOND ROAD, TURN RIGHT INTO TRAFFORD IG THE SAME ROUTE TO KK TAXI RANK.	O LAUGHT STREET, TURN LEFT INTO
	ROAD, TURN RIC ROAD, TURN RIC INTO CIRCUIT R	GHT INTO SHEPSTONE ROAD, TURN RIGH GHT INTO OLD MAIN ROAD, RICHMOND R	RN RIGHT INTO 3RD AVENUE JOIN DINKELMAN IT INTO CROMPTON STREET, TURN RIGHT INT OAD, TURN RIGHT INTO ALEXANDER ROAD, TU JRN LEFT UNTO ALEXANDER ROAD TO A DESIG	O LAUGHT ROAD, TURN LEFT INTO GLENUGIE

		transport		GAZETTE	
9		Department:		LGKZNG41-2020-JAN	
Ę		Transport Province of KwaZulu-Natal		REGION: ALL	
1)	Application Nun	nber: APP0121209	2)	Gazette Number: LGKZNG41-2020-JAN	
3)	Applicant: NA N ID NO. 82122657 Association: ST		4)	Applicant Address: P O BOX 2794 PINETOWN KWA-ZULU NATAL 3600	
5)	Existing Licence ID NO. 48081552	e Holder: TDN NGOBESE 255088	6)	Existing Licence Holder Address: 12093 HLONIPHA ROAD ST WENDOLINS KWA-ZULU NATAL	
				3609	
7)			8)	Operating Licence Number: LGKZN1503002301	
9)	Vehicle Type: M Region: DURBA		10)	1 X 15 (SEATED) + 0 (STANDING)	
11)		0051171 - ST WENDOLINS TO PINETOWN			
	FROM APPROVE HOSPITAL ROAD LEFT INTO M1 (F RIGHT INTO ALE INTO ANDERSO	ED TAXI RANK IN ST WENDOLINS TURN RIGHT INTO M1 (RII 0, LEFT INTO MARIANHILL HOSPITAL TAXI RANK AND BACK RICHMOND ROAD) TURN LEFT INTO WESTMEAD ROAD, TUI XANDER ROAD, TURN LEFT INTO M1 (RICHMOND ROAD) B N TAXI RANK AND BACK TO ST WENDOLINS TAXI RANK.	INTO HO RN RIGHT ECOMINO	ROAD) TURN LEFT INTO ABBOT FRANCIS ROAD, TURN RIGHT INTO ISPITAL ROAD, TURN LEFT INTO ABBOT FRANCIS ROAD, TURN TINTO CIRCUIT ROAD, TURN RIGHT INTO CLARK ROAD, TURN 3 OLD MAIN ROAD, TURN RIGHT INTO ANDERSON ROAD STRAIGHT	
	ROAD), TURN LE HOSPITAL ROAD INTO CIRCUIT R	EFT INTO ABBOT FRANCIS ROAD, TURN RIGHT INTO HOSPI), TURN LEFT INTO ABBOT FRANCIS ROAD, TURN LEFT INT OAD, TURN RIGHT INTO CLARK ROAD, TURN RIGHT INTO A RN RIGHT INTO ANDERSON ROAD STRAIGHT INTO ANDER:	TAL RÓA O M1 (RI ALEXAND	URN RIGHT INTO INTAKE ROAD, TURN LEFT INTO M1 (RICHMOND D, LEFT INTO MARIANHILL HOSPITAL TAXI RANK AND BACK INTO CHMOND ROAD) TURN LEFT INTO WESTMEAD ROAD, TURN RIGHT ER ROAD, TURN LEFT INTO M1 (RICHMOND ROAD) BECOMING OLD RANK AND BACK TO KLAARWATER TAXI RANK AND ST	
	FROM ST WENDOLINS TAXI RANK INTO KLAARWATER ROAD, RIGHT INTO DERMAT ROAD TO LUGANDA, TURN LEFT INTO INTAKE ROAD, TURN LEFT INTO M1 (RICHMOND ROAD), TURN LEFT INTO ABBOT FRANCIS ROAD, TURN RIGHT INTO HOSPITAL ROAD, LEFT INTO MARIANHILL HOSPITAL TAXI RANK AND BACK INTO HOSPITAL ROAD, TURN LEFT INTO ABBOT FRANCIS ROAD, TURN LEFT INTO M1 (RICHMOND ROAD) TURN LEFT INTO WESTMEAD ROAD, TURN RIGHT INTO CIRCUIT ROAD, TURN RIGHT INTO CLARK ROAD, TURN RIGHT INTO ALEXANDER ROAD, TURN LEFT INTO M1 (RICHMOND ROAD) BECOMING OLD MAIN ROAD, TURN RIGHT INTO ANDERSON ROAD STRAIGHT INTO ANDERSON TAXI RANK AND BACK INTO LUGAND TAXI, RANK KLARWATER TAXI RANK AND ST WENDOLINS TAXI RANK.				
	TURN LEFT INTO HOSPITAL TAXI INTO WESTMEA M1 (RICHMOND) M1 (RICHMOND ROAD) TURN LEFT INTO ABBOT FRANCIS RANK AND BACK INTO HOSPITAL ROAD, TURN LEFT INTO J D ROAD, TURN RIGHT INTO CIRCUIT ROAD, TURN RIGHT IN ROAD) BECOMING OLD MAIN ROAD.	ROAD, T ABBOT FI	RN RIGHT TO THORNTREE AVENUE JOINING SAVANNA DRIVE, URN RIGHT INTO HOSPITAL ROAD, LEFT INTO MARIANHILL RANCIS ROAD, TURN LEFT INTO M1 (RICHMOND ROAD) TURN LEFT RK ROAD, TURN RIGHT INTO ALEXANDER ROAD, TURN LEFT INTO	
12.2	2206R621004R0	0048151 - ST WENDOLINS - DURBAN VIA JACOBS			
	TURN RIGHT IN QUALITY STREE	FO M1 (HIGGINSON HIGHWAY), TURN LEFT INTO SOUTH CO	DAST RO	RN RIGHT INTO THORNTREE AVENUE JOINING SAVANNA DRIVE, AD (R102) TURN LEFT INTO BARRIER LANE, TURN LEFT INTO SHT INTO M4 PROCEED TO DURBAN, TURN LEFT INTO SMITH UE AND RETURN TO ST WENDOLINS TAXI RANK.	
12.3	2206R62209WC0	00048152 - ST WENDOLINS TO ISIPINGO			
	TURN RIGHT IN		DAST RO	RN RIGHT INTO THORNTREE AVENUE JOINING SAVANNA DRIVE, AD (R102) TURN LEFT INTO PRINCE MCWAYIZENI DRIVE, LEFT INTO WELBEDATCH WEST AND ST WENDOLINS TAXI RANK.	
12.4	2206R621004R0	0048150 - ST WENDOLINS TO DURBAN			
				OND ROAD) TURN RIGHT INTO N3 TURN LEFT INTO OLD DUCHT LISH MARKET, RIGHT INTO WARWICK AVENUE RANK NO.107 AND	
	TURN LEFT INTO STREET, TURN	O OLD DUTCH ROAD, JOINING ALICE STREET TURN RIGHT	INTO SO	R, TURN LEFT INTO M1 (RICHMOND ROAD) TURN RIGHT INTO N3 LDIERS WAY, RIGHT INTO PINE STREET, TURN RIGHT INTO RUSSEL E ROAD TO ENGLISH MARKET, RIGHT INTO WARWICK AVENUE	
	RIGHT INTO N3,		D, RIGHT	TO LUGANDA, TURN LEFT INTO INTAKE ROAD, TURN LEFT M1 TURN SERVICE ROAD BEHIND ENGLISH MARKET, TURN LEFT INTO F WENDOLINS TAXI RANK.	
	SAVANNA DRIVE	E, TURN RIGHT INTO M1, TURN LEFT INTO HANS DETTMAN FO STAPLETON ROAD, TURN RIGHT M13, TURN LEFT INTO BEHIND ENGLISH MARKET, RIGHT INTO WARWICK AVENU	HIGHWA N3, TURN	TO LUGANDA TURN RIGHT INTO THORNTREE AVENUE JOINING Y (M34) INTO LIMPUS ROAD, LEFT INTO (M5) UNDERWOOD ROAD, I LEFT INTO OLD DUTCH ROAD, RIGHT MARKET ROAD, RIGHT NK NO.107 AND BACK TO WELBEDATCH WEST AND ST	

		transport Department: Transport		GAZETTE LGKZNG41-2020-JAN
	STORESS STORE	Province of KwaZulu-Natal		REGION: ALL
1) 3)	Applicant: J BAL ID NO. 54102050		2) 4)	Gazette Number: LGKZNG41-2020-JAN Applicant Address: PO BOX10692 UMZINTO KWA ZULU-NATAL
5)	Existing Licence ID NO. NOT APP	Holder: NOT APPLICABLE	6)	4200 Existing Licence Holder Address: NOT APPLICABLE
7)	Type of applicat	ion: NEW OPERATING LICENCE	8)	Operating Licence Number: LKNKZN0116093
9)	Vehicle Type: M		10)	1 X 15 (SEATED) + 0 (STANDING)
11)	Region: UGU-O			
12.1	DEPART FROM U R6129 (PARK RY INTO JEFFELS R INTO PRINCE MO MANGOSUTHU H S.J.SMITH HOST COAST ROAD, T PROCEED ALON 293 AND OFFLO. (RETURN JOURN DEPART FROM INTERSECTION LEFT INTO THE RIGHT INTO R61 UMZINTO OLD M	NIE IXOPO ROAD), TURN LEFT INTO R104, THEN OAD, DROP OFF POINT AT THE INTERSECTION YWAYIZENI DRICE, DROP OFF POINT EZIMBUZIN IIGHWAY, DROP OFF POINT AT THE UMLAZI TEH EL ENTRANCE, PROCEED ALONG THE SOUTH C HEN TURN LEFT INTO EDWIN SWALES VC DRIVE G UMBILO ROAD THEN TURN RIGHT INTO GALE AD PASSENGERS. JEY) THE TAXI RANK 290-293 WARWICK AVENUE, DUF WITH SMITH STREET, TURN RIGHT INTO SOUTH R100, TURN RIGHT INTO R120, DROP OFF POINT	I INTO N2 FREEWAY OF PROSPECTION F II TAXI RANK, PROCI UIS HOTEL ENTRAN COAST, DROP OFF P , PROCEED TO UME STREET, TURN LEF RBAN, TURN LEFT IN ERN FREEWAY (M4) A T THE GJ CROOKI I ENTRANCE, TURN	URN LEFT INTO PARK RYNIE – UMZINTO ROAD, TURN LEFT INTO NORTH BOUND, TURN LEFT INTO JOYNER ROAD, TURN RIGHT KOAD, TURN RIGHT INTO OLD SOUTH COAST ROAD, TURN RIGHT EED ALONG PRINCE MCWAYIZENI DRIVE, TURN RIGHT INTO VCE, PROCEED ALONG SOUTH COAST ROAD, DROP OFF POINT AT OINT AT MEREBANK RAILWAY STATION, PROCEED ALONG SOUTH BILO ROAD DROP OFF POINT AT KING EDWARD ENTRANCE, T INTO WARWICK AVENUE, TURN RIGHT INTO THE RANK NO 2900- ITO WEST STREET, TURN RIGHT INTO PARK STREET AT THE I, LEFT INTO THE N2 SOUTH BOUND, PROCEED STRAIGHT, TURN RIGHT INTO PARK RYNIE UMZINTO ROAD, TURN RIGHT INTO THE PASSENGERS.
	FIRST NATIONAI THE SAME ROAD PICK UP PASSEI PROCEED ALON INTERSECTION, INTERSECTION, INTERSECTION, PICK UP PASSEI DROP OFF AT N OFF AND PICK UP AT ALONG D13 ROA ROAD, DROP OF MHANGAMKHUL UNNAMED ROAD ROAD, DROP OF AND PICK UP AT ESPERANZA SE INTERSECTION SAME ROAD, DR AT UMZINTO ST, OFF AND PICK U	THE UMZINTO TAXI RANK, TURN LEFT INTO THE BANKS, TURN LEFT INTO ESPERANZA SEZELA D, DROP AND PICK UP PASSENGERS AT ESPERA NGERS AT DRIFT STORE, PROCEED ALONG THE G THE SAME ROAD, DROP AND PICK UP PASSEI DROP AND PICK UP PASSENGERS AT MAHLUB DROP AND PICK UP PASSENGERS AT NDLOVIN NGERS AT SHABALALA POINT, PROCEED ALONG R102, D P AT THE D13 ROAD INTERSECTION, TURN LEFF D, DROP OFF AND PICK UP AT NKOMBO INTERS F AND PICK UP AT KWAMNGOMA TURN RIGHT II U SCHOOL. PROCEED ALONG MISI, DROP F AND PICK UP AT KWAMSITHELA, TURN LEFF KWAMTHIYANE. PROCEED ALONG THE UNNAM ZELA ROAD, DROP OFF AND PICK UP AT EZIMAN (PLANGWENI), DROP OFF AND PICK UP AT EZIMAN (PLANGWENI), DROP OFF AND PICK UP AT EZIMAN (PLANGWENI), DROP OFF AND PICK UP AT ECHINA ZITON, TURN RIGHT INTO UMZINTO OLD MAIN R	ROAD, DROP AND F ANZA OLD MILL, DRO SAME ROAD, DROF NGERS AT EZIMANG BI STORE (KWAHLAN I, DROP OFF AND PICK ROP OFF AND PICK T INTO D13. DROP OF SECTION THEN TURI NTO D13 ROAD. PR THE INTERSECTION OFF AND PICK UP / INTO BENEVA COM IED ROAD UNTIL BE IGWENI. DROP OFF AND, DROP OFF AND RIMIL, DROPP OFF AND, DROP OFF AN PICK UP AT CURRY	² AND PICK UP PASSENGERS AT D13 INTERSECTION (PLANGWENI), GWENI, DROP OFF AND PICK UP PASSENGERS AT BENEVA ITI), DROP OFF AND PICK UP PASSENGERS AT KWAJIJI ICK UP PASSENGERS AT GLIBENI INTERSECTION, DROP OFF AND DROP AND PICK UP AT N2 ON RAMP, PROCEED INTO R102 ROAD, UP PASSENGERS AT OLD SEZELA ROAD INTERSECTION, DROP OFF AND PICK UP AT KWASHANGE LOADING ZONE, PROCEED N RIGHT INTO AN UNNAMED ROAD, PROCEED ALONG THE SAME OCEED ALONG THE SAME ROAD, PICK UP AND DROP OFF AT I WITH ESPERANZA SEZELA ROAD, CROSS OVER TO THE AT MNGQUBUZENI CIRCLE, PROCEED ALONG THE UNNAMED IPOUND, DROP OFF AND PICK UP AT MAGUNDENYANA, DROP OFF INEVA ESPARANZA SEZELA ROAD INTERSECTION, TURN LEFT INTO AND PICK UP AT PLANGWENI AND ESPERANZA SEZELA ROAD D PICK UP AT PLANGWENI AND ESPERANZA SEZELA ROAD D PICK UP AT DRIFT STORE TURN OFF. PROCEED ALONG THE AND PICK UP AT SOMKHANDI HOSPITAL. DROP OFF AND PICK UP D PICK UP AT SANDARD BANK AND FIRST NATIONAL BANK. DROP DAR, DROP OFF AD PICK UP AT CHECKOUT. PROCEED ALONG
12.3	DEPART FROM I D13 ROAD, PRO ENTRANCE, PRC KELSO CLINIC S SAME ROAD AT RIGHT INTO R10 HOLIDAY RESOF RYNIE STATION, RETURN JOURN DEPART FROM F INTO R102, DRO STATION ROAD, PASSENGERS A NKOMBO POINT	CEED, TURN LEFT INTO R102, DROP OFF AND PICK U NCEED AT TEA GARDEN, DROP OFF AND PICK U HELTER, PROCEED AND TURN RIGHT INTO KELS HAPPY WANDERERS CARAVAN PARK CIRCLE, D 2, DROP OFF AND PICK UP AT ABRAMS FARM, T T, PROCEED, DROP OFF AND PICK UP AT HALF DROP OFF AND PICK UP PASSENGERS EY) PARK RYNIE STATION, TURN LEFT INTO R612, DF P OFF AND PICK UP PASSENGERS AT ABRAMS I TURN OFF PROCEED ALONG R102, DROP OFF A T PENNINGTON TEA GARDENS, TURN OFF, PROC	ICK UP AT SELBOUF P AT AIRES NURSEF SO STATION ROAD,)ROP OFF AND PICK URN OFF, PROCEEI WAY SERVICE STAT ROP OFF AND PICK FARMS, PROCEED A AND PICK UP PASSE OCEED, TURN RIGHT	LEFT INTO ESPERANZA SEZELA ROAD PROCEED, TURN LEFT INTO INE HOTEL GOLF CLUB, DROP AND PICK UP AT UMDONI PARK RY TURN OFF, PROCEED ALONG R102, DROP OFF AND PICK UP AT DROP OFF AND PICK UP AT THE STATION, PROCEED ALONG THE UP PASSENGERS, TURN BACK ALONG STATION ROAD, TURN D ALONG R102, DROP OFF AND PICK UP AT ELLINGHAM ESTATE TION, PROCEED RIGHT INTO R612, PROCEED STRAIGHT TO PARK UP PASSENGERS, AT PARK RYNIE SERVICE STATION, TURN LEFT LONG R102, DROP OFF AND PICK UP PASSENGERS AT KELSO INGERS AT THE CLINIC SHELTER, DROP OFF AND PICK UP I INTO D13 ROAD, DROP OFF AND PICK UP PASSENGERS AT O SEZELA ESPERANZA ROAD, TURN RIGHT AGAIN INTO OLD MAIN



transport Department: Transport Province of KwaZulu-Natal

GAZETTE LGKZNG41-2020-JAN

REGION: ALL

12.4 2209WC2206LS00053657 - UMZINTO TO SCOTTBURGH & RETURN.

DEPART FROM UMZINTO TAXI RANK, TURN LEFT INTO UMZINTO OLD MAIN ROAD, TURN LEFT INTO UMZINTO PARK RYNIE ROAD, DROP OFF AND PICK UP AT UMZINTO SECONDARY SCHOOL POINT, TURN LEFT INTO COURT ROAD DROP OFF AND PICK UP AT OK FOOD MARKET PROCEED AND TURN LEFT INTO R612 DROP OFF AND PICK UP AT UMZINTO PRISON, PROCEED ALONG R612 PICK UP AND DROP OFF AT KWAMELHLOENTOMBI POINT, PROCEED PICK UP AND DROP OFF AT KWA SMITH TURN OFF, PROCEED ALONG R612 PICK UP AND DROP OFF AT KWAMELHLOENTOMBI POINT, ALONG R612, PICK UP AND DROP OFF AT PENNY ROAD (PARK HILL GARAGE) PROCEED ALONG THE SAME ROAD PICK UP AND DROP OFF AT KARIMS LANE, PICK UP AND DROP OFF AT HOME AFFAIRS TURN OFF, DROP OFF AND PICK UP AT CAFÉ ERICA AND TOTAL GARAGE POINT, DROP OFF AND PICK UP AT RAILWAY STATION , DROP OFF AND PICK UP AT CONVENT ROAD TURN OFF, PROCEED ALONG FIRST STREET PARK RYNIE TURN LEFT INTO MAIN STREET, BEACH ROAD, DROP OFF AND PICK AT THE PILLAY MARKET, PROCEED ALONG MAIN STREET AT THE INTERSECTION TURN RIGHT INTO R102 DROP OFF AND PICK UP AT MONTANA POINT, PROCEED ALONG R102 DROP OFF AT SCOTTBURGH MALLTURN OFF , DROP OFF AND PICK UP AT GJ CROOKES HOSPITAL, PROCEED ON THE SAME ROAD INTO SCOTTBURGH TAXI RANK.

		transport Department: Transport Province of KwaZulu-Natal		GAZETTE LGKZNG41-2020-JAN REGION: ALL
1)	••	nber: APP0121229	2)	Gazette Number: LGKZNG41-2020-JAN
3)	Applicant: MM I ID NO. 7507025 Association: ST		4)	Applicant Address: P O BOX 3724 STANGER KWAZULU NATAL 4450
5)	Existing Licence ID NO. NOT APP	e Holder: NOT APPLICABLE PLICABLE	6)	Existing Licence Holder Address: NOT APPLICABLE
7)	Type of applica	tion: NEW OPERATING LICENCE	8)	Operating Licence Number: NOTAVAILABLE
9)	Vehicle Type: M		10)	1 X 15 (SEATED) + 0 (STANDING)
11)	Region: ILEMBE			
12.1	FROM STANGE GLEDOWMILL R PASS MTUNZIN PROCEED AND	OAD, TURN LEFT INTO R102 PASSING MANDINI , I, PASS EMPANGENI USING R102 JOIN N2 TO MTU TURN RIGHT INTO P55/2 PROCEED TO OPHOND	GINGINDLOVU AND IBATUBA PASS HLL WENI AND DROP O	REET, TURN LEFT INTO BALCOMB STREET, TURN RIGHT INTO DTURN LEFT INTO R66, TURN RIGHT INTO R102 TO MTHUNZINI, IHLUWE, PASS MKHUZE, TURN RIGHT INTO P522/1 PASS JOZINI FF PASSENGERS PROCEED AND JOIN R22, PROCEED UNTIL ASSENGERS AND BACK TO STANGER TAXI RANK)
12.2	FROM STANGE ROAD, TURN RI SHAKASKRAAL SIZANI SCHOOL PROCEED AND PICK UP PASSE CALTEX GARAC TO STANGER T. PASS UMHLALI	GHT INTO R102 PASS NTSHAWINI, MELLVILLE, GF RAILWAY STATION (PICK AND DROP) PROCEED , PASS SHELL GARAGE, PASS SALT ROCK HOTEL TURN RIGHT INTO COMPENSATION BEACH BOUL NGERS), RETURN USING COMPENSATION BEACH BE PROCEED TO A TRAFFIC CIRCLE AND TURN LE AXI RANK USING BALLITO DRIVE TURN LEFT TO J	ROUTVILLE START AND TURN LEFT IN . JOIN DOLPHIN CI LEVARD ROAD PRC H ROAD , TURN LEF EFT INTO BALLITO F INTO BALLITO F ON JOIN ALBERT LI	RN LEFT INTO BALCOMB STREET, TURN RIGHT INTO GLEDOWMILL PICKING UP AND DROPPING OFF AT ETETE PROCEED TO ITO SALT ROCK ROAD CROSS N2 FREEWAY PROCEED PASS RESCENT ROAD, JOIN OCEAN DRIVE, JOIN DOLPHIN CRESCENT CEED AND TURN INTO TAXI STOP NEXT TO SPAR (DROP OFF AND T TO JOIN HAWKINS ROAD, LEFT INTO BALLITO DRIVE PASS BUSINESS PARK (DROP OFF AND PICK UP PASSENGERS) RETURN TURN LEFT TO JOIN SALT ROCK ROAD, TURN RIGHT TO JOIN R102 JTHULI STREET, TURN RIGHT INTO BALCOMB STREET AND TURN
12.3	22027Q22068T1	0191820 - STANGER TO PIETERMARITZBURG.		
	STREET, TURN AND PROCEED LEFT TO BHAM	RIGHT INTO MAHTMA GHANDI STREET WHICH BE WITH R74 PROCEED AND TURN LEFT INTO R33 P	COMES ALBERT LI ROCEED PASSING LA ROAD BECOMIN	ET, TURN RIGHT INTO BALCOMB STREET, TURN LEFT INTO CATO JTHULI STREET, JOIN R74, PASS MAPHUMULO, PASS KRANSKOP SEVEN OAK, PASS NEW HANOVER PROCEED WITH R33 AND TURN IG CHURCH STREET TURN LEFT TO PIETERMARITZBURG TAXI SAME ROUTE).
12.4	22027Q2206W10	00191815 - STANGER TO DARNALL		
	GLEDOWMILL F	OAD, TURN LEFT INTO R102 TURN LEFT INTO D1	59 CROSS RAILWA	REET, TURN LEFT INTO BALCOMB STREET, TURN RIGHT INTO Y BRIDGE (PICK AND DROP PASSENGERS) PROCEED AND TURN PASSENGERS AT THE CORNER OF NALLAH AND SAMARDEE ROAD
12.5	22027Q2209QU	10191818 - STANGER TO MANDENI.		
	ROAD, TURN LE PROCEED AND	FT TO JOIN R102 PROCEED PASSING NEWGEUD	ELAND, DARNAL, Z FT AT THE SET OF	RN LEFT INTO BALCOMB STREET, TURN RIGHT INTO GLEDOWMILL NKWAZI, FORT PEARSON TUGELA, TURN LEFT TO JOIN D258 ROBOTS, PROCEED AND TURN LEFT INTO MANDENI TAXI RANK, NG THE SAME ROUTE.
12.6	22027Q220HJ00	197122 - STANGER TO BALLITO BAY.		
	ROAD, TURN RI SHAKASKRAAL SIZANI SCHOOL PROCEED AND PICK UP PASSE CALTEX GARAG TO STANGER T. PASS UMHLALI	GHT INTO R102 PASS NTSHAWINI, MELLVILLE, GF RAILWAY STATION (PICK AND DROP) PROCEED , PASS SHELL GARAGE, PASS SALT ROCK HOTEL TURN RIGHT INTO COMPENSATION BEACH BOUL NGERS), RETURN USING COMPENSATION BEACH SE PROCEED TO A TRAFFIC CIRCLE AND TURN LE AXI RANK USING BALLITO DRIVE TURN LEFT TO J	ROUTVILLE START AND TURN LEFT IN JOIN DOLPHIN CI LEVARD ROAD PRC HROAD, TURN LEF EFT INTO BALLITO F OIN N2 PROCEED ON JOIN ALBERT LI	RN LEFT INTO BALCOMB STREET, TURN RIGHT INTO GLEDOWMILL PICKING UP AND DROPPING OFF AT ETETE PROCEED TO ITO SALT ROCK ROAD CROSS N2 FREEWAY PROCEED PASS RESCENT ROAD, JOIN OCEAN DRIVE, JOIN DOLPHIN CRESCENT CEED AND TURN INTO TAXI STOP NEXT TO SPAR (DROP OFF AND T TO JOIN HAWKINS ROAD, LEFT INTO BALLITO DRIVE PASS 3USINESS PARK (DROP OFF AND PICK UP PASSENGERS) RETURN FURN LEFT TO JOIN SALT ROCK ROAD, TURN RIGHT TO JOIN R102 JTHULI STREET, TURN RIGHT INTO BALCOMB STREET AND TURN
12.7	FROM STANGE STATION JOIN F		URN RIGHT INTO N	HIEF ALBERT STREET PROCEED STANGER PASSING POLICE TSHAWINI AREA THEN LEFT AT MAGANGA COTTAGE TO DROP AND
12.8	FROM STANGE			2, TURN LEFT BEFORE PASSING GROUTVILLE HIGH SCHOOL THEN GERS AND RETURN TO STANGER TAXI RANK ON THE SAME
12.9	FROM STANGE MILL ROAD PAS PROCEED TO G	SING GLEDOW SUGAR MILL DROP OFF PASSENG	GERS TO GLEDOW	LEDOW MILL ROAD CROSS R102 THEN PROCEED ALONG GLEDOW MINI MARKET AND DROP OFF AND PICK UP PASSENGERS ERS AND RETURN TO STANGER TAXI RANK IN THE SAME ROUTE.
12.10	FROM STANGE PROCEED TO B	LYTHEDALE BEACH TO DROP OFF AND PICK UP I		OOW MILL ROAD TURN LEFT INTO R102 TURN RIGHT INTO R74 RETURN TO STANGER TAXI RANK ON THE SAMEROUTE.
12.11	FROM STANGE MAHATMA GAN INTO SHAKAVIL	DI ROAD TURN RIGHT INTO CATO STREET ALONO	G SHAKAVILLE, DRO IDIMA RIGHT TO MA	EDOW MILL RAOD TURN RIGHT INTO KING SHAKA, TURN LEFT INTO OP OFF PASSENGER AND PICK UP TURN LEFT TO BAUHINIA RIGHT AFAVUKE, RIGHT TO NOBAMBA RIGHT TO MFECANE AND DROP ME ROUTE.

2		transport Department: Transport	GAZETTE LGKZNG41-2020-JAN
	States of Lot of	Province of KwaZulu-Natal	REGION: ALL
12.12	FROM STANGER		O GLEDMILL ROAD, TURN RIGHT INTO KING SHAKA PROCEED INTO DOESBURG GERS AND RETURN TO STANGER TAXI RANK ON THE SAME ROUTE.
12.13	FROM STANGER GROUTVILLE CL		TURN RIGHT INTO R102 PROCEED ALONG R102,, TURN LEFT AND PASS CHARLOTEDALE RAILWAY STATION, TURN LEFT TO CHARLOTEDALE INFORMAL IANGER TAXI RANK ON THE SAME ROUTE.
12.14	FROM STANGER RIGHT TO R102	PASSING CRANBROOK ROAD PROCEED ALONG CRA	HEF ALBERT STREET PROCEED PASSING STANGER POLICE STATION, TURN NBOOK ROAD AND PASS ZILUNGISELE PRIOMARY SCHOOL AND MGIGIMBE ID DROP PASSENGERS AND RETURN TO STANGER TAXI RANK ON THE SAME
12.15	FROM STANGER NOKUKHANYA L	S112642 - STANGER TO GROUTVILLE TAXI RANK TURN RIGHT TO BALCOMB STREET AND UTHULI STREET PASS LUTHULI MUSEUM, TURN LEFT NGERS AND RETURN TO STANGER TAXI RANK ON TH	LEFT TO ALBERT LUTHULI STREET JOIN R102 PROCEED AND TURN RIGHT TO AT THE T JUNCTION PASS THE GRAVE YARD AT MELANDA TO DROP OF AND E SAME ROUTE.
12.16	FROM STANGER STRAIGHT UNTIL FREEWAY, TUR	L YOU JOIN N2 SOUTH FREEWAY PROCEED AND TUR	O GLEDOW MILL ROAD, LEFT TO R102 TURN RIGHT TO JOIN R74 PROCEED N TO THE FIRST LEFT TURN OFF, TURN RIGHT TO D226 AND CROSS OVER N2 B TO ETHEMBENI TWO DROP OFF AND PICK UP PASSENGERS AND RETURN TO
12.17	FROM STANGER		T INTO CHIEF ALBERT LUTHULI STREET PROCEED PASSING STANGER POLICE D PASS UNDERNEATH THE BRIDGE PROCEED STRAIGHT TO TINLEY MANOR D STANGER TAXI RANK ON THE SAME ROUTE.
12.18	FROM STANGER JOIN N2 NORTH	FREEWAY PASS MTHUNZINI TOLL PLAZA, PROCEED	SHT INTO GLEDOW MILL ROAD LEFT INTO R102 RIGHT INTO R74 PROCEED TO UNTIL TURN RIGHT TO JOIN TO JOIN R618 TURN LEFT TO INYATHI ROAD AND RETURN TO STANGER TAXI RANK ON THE SAME ROUTE.
12.19	FROM STANGER STATION, TURN		TO CHIEF ALBERT LUTHULI STREET PROCEED PASSING STANGER POLICE ON COMPENSATION ROAD PROCEED TO DRIEFONTEIN TAXI RANK DROP AND E SAME ROUTE.
12.20	FROM STANGER ALONG R102 TU	RN LEFT SALT ROCK ROAD AND CROSSOVER N2 FRE RS PASSING CBD TO BP GARAGE TO SHEFIELD BEAC	RIGHT TO GLEDOW MILL ROAD PROCEED AND TURN RIGHT TO JOIN R102 EEWAY INTO SHEFIELD BEACH ROAD PROCEED SHEFIELD BEACH ROAD DROP CH DROP OFF AND PICK UP PASSENGERS AND RETURN TO STANGER TAXI RANK
12.21	FROM STANGER R74, PROCEED	S112983 - STANGER TO GREYTOWN TAXI RANK TURN LEFT INTO BELCOMB STREET TUR AND TURN LEFT INTO DURBAN STREET INTO GREYT HE SAME ROUTE.	IN LEFT INTO GLEDOW MILL ROUTE, RIGHT INTO KING SHAKA STREET LEFT INTO OWN TAXI RANK DROP OFF AND PICK UP PASSENGERS RETURN TO STANGER
12.22	FROM STANGER		FT INTO CHIEF ALBERT LUTHULI PROCEED PASSING STANGER POLICE STATION F AND PICK UP PASSENGER AND RETURN TO STANGER TAXI RANK ON THE
12.23	FROM STANGER R102 TURN RIGH		T INTO CHIEF ALBERT STREET PASSING STANGER POLICE STATION TURN INTO LEFT PROCEED TO SHOMBELA TOWNSHIP DROP OFF AND PICK UP PASSENGER
12.24	FROM STANGER R102 TURN RIGH		T INTO CHIEF ALBERT STREET PASSING STANGER POLICE STATION TURN INTO TOWNSHIP DROP OFF AND PICK UP PASSENGER AND RETURN TO STQANGER
12.25	FROM STANGER R102 INTO SHAK		T INTO CHIEF ALBERT STREET PASSING STANGER POLICE STATION TURN INTO OCEED TO NKOBONGO TOWNSHIP DROP OFF AND PICK UP PASSENGER AND
12.26	FROM STANGER TO JOIN R102 PA		T INTO CHIEF ALBERT STREET PASSING STANGER POLICE STATIONTURN RIGHT ROP OFF AND PICK UP PASSENGER AND TURN RIGHT TO D393 AT GROUTVILLE AXI RANK ON THE SAME ROUTE.
12.27	FROM STANGER	PROCEED NYATHIKAZI PROCEED TO NYATHIKAZI DI	HT GELDOW MILL ROAD, TURN LEFT INTO R102, TURN LEFT TO DARNALL ROAD, ROP OFF AND PICK UP PASSENGER AND RETURN TO STANGER TAXI RANK ON
		S113479 - STANGER TO HLOMENDLINI.	

S.		transport Department: Transport		GAZETTE LGKZNG41-2020-JAN	
	And and a state of the	Province of KwaZulu-Natal		REGION: ALL	
1)	Application Num	ber: APP0121231	2)	Gazette Number: LGKZNG41-2020-JAN	
	Applicant: BM No ID NO. 68092056 Association: STA		4)	Applicant Address: P O BOX 4555 KWADUKUZA KWAZULU NATAL 4450	
5)	Existing Licence ID NO. NOT APP	Holder: NOT APPLICABLE LICABLE	6)	Existing Licence Holder Address: NOT APPLICABLE	
7)	Type of applicati	on: NEW OPERATING LICENCE	8)	Operating Licence Number: NOTAVAILABLE	
9)	Vehicle Type: MI	NIBUS	10)	1 X 15 (SEATED) + 15 (STANDING)	
11)	Region: ILEMBE				
12.1	22027Q2201EM10191823 - STANGER TO MANGUZI FROM STANGER TAXI RANK AT THE CORNER OF CATO STREET AND BALCOMB STREET, TURN LEFT INTO BALCOMB STREET, TURN RIGHT INTO GLEDOWMILL ROAD, TURN LEFT INTO R102 PASSING MANDINI, GINGINDLOVU AND TURN LEFT INTO R66, TURN RIGHT INTO R102 TO MTHUNZINI, PASS MTUNZINI, PASS EMPANGENI USING R102 JOIN N2 TO MTUBATUBA PASS HLUHLUWE, PASS MKHUZE, TURN RIGHT INTO P522/1 PASS JOZINI PROCEED AND TURN RIGHT INTO P55/2 PROCEED TO OPHONDWENI AND DROP OFF PASSENGERS PROCEED AND JOIN R22, PROCEED UNTIL MANGUZI THEN TURN RIGHT INTO MANGUZI TAXI RANK (DROP OFF AND PICK UP PASSENGERS AND BACK TO STANGER TAXI RANK)				
12.2	FROM STANGER ROAD, TURN RIG SHAKASKRAAL F SIZANI SCHOOL, PROCEED AND T PICK UP PASSEN CALTEX GARAGE TO STANGER TA PASS UMHLALI P	IHT INTO R102 PASS NTSHAWINI, MELLVILLE, GROUTVILLE XAILWAY STATION (PICK AND DROP) PROCEED AND TURN PASS SHELL GARAGE, PASS SALT ROCK HOTEL, JOIN DOL 'URN RIGHT INTO COMPENSATION BEACH BOULEVARD RO IGERS), RETURN USING COMPENSATION BEACH ROAD, TI E PROCEED TO A TRAFFIC CIRCLE AND TURN LEFT INTO B, XI RANK USING BALLITO DRIVE TURN LEFT TO JOIN N2 PR	START F LEFT IN PHIN CR AD PROO JRN LEF ALLITO B DCEED T	RN LEFT INTO BALCOMB STREET, TURN RIGHT INTO GLEDOWMILL ICKING UP AND DROPPING OFF AT ETETE PROCEED TO TO SALT ROCK ROAD CROSS N2 FREEWAY PROCEED PASS ESCENT ROAD, JOIN OCEAN DRIVE, JOIN DOLPHIN CRESCENT CED AND TURN INTO TAXI STOP NEXT TO SPAR (DROP OFF AND TO JOIN HAWKINS ROAD, LEFT INTO BALLITO DRIVE PASS USINESS PARK (DROP OFF AND PICK UP PASSENGERS) RETURN URN LEFT TO JOIN SALT ROCK ROAD, TURN RIGHT TO JOIN R102 THULI STREET, TURN RIGHT INTO BALCOMB STREET AND TURN	
12.3	22027Q22068T10	191820 - STANGER TO PIETERMARITZBURG.			
	STREET, TURN R AND PROCEED V LEFT TO BHAMB	NGHT INTO MAHTMA GHANDI STREET WHICH BECOMES AL WITH R74 PROCEED AND TURN LEFT INTO R33 PROCEED P.	BERT LU ASSING S ECOMIN	ET, TURN RIGHT INTO BALCOMB STREET, TURN LEFT INTO CATO THULI STREET, JOIN R74, PASS MAPHUMULO, PASS KRANSKOP SEVEN OAK, PASS NEW HANOVER PROCEED WITH R33 AND TURN 3 CHURCH STREET TURN LEFT TO PIETERMARITZBURG TAXI SAME ROUTE).	
12.4	22027Q2206W100191815 - STANGER TO DARNALL				
	GLEDOWMILL RC	DAD, TURN LEFT INTO R102 TURN LEFT INTO D159 CROSS F	RAILWAY	EET, TURN LEFT INTO BALCOMB STREET, TURN RIGHT INTO BRIDGE (PICK AND DROP PASSENGERS) PROCEED AND TURN ASSENGERS AT THE CORNER OF NALLAH AND SAMARDEE ROAD	
12.5	22027Q2209QU10	0191818 - STANGER TO MANDENI.			
	ROAD, TURN LEF PROCEED AND T	T TO JOIN R102 PROCEED PASSING NEWGEUDELAND, DA	RNAL, ZII SET OF F	IN LEFT INTO BALCOMB STREET, TURN RIGHT INTO GLEDOWMILL NKWAZI, FORT PEARSON TUGELA, TURN LEFT TO JOIN D258 (D8DTS, PROCEED AND TURN LEFT INTO MANDENI TAXI RANK, IG THE SAME ROUTE.	
12.6	22027Q220HJ001	97122 - STANGER TO BALLITO BAY.			
	ROAD, TURN RIG SHAKASKRAAL F SIZANI SCHOOL, PROCEED AND T PICK UP PASSEN CALTEX GARAGE TO STANGER TA PASS UMHLALI P LEFT INTO STAN	IHT INTO R102 PASS NTSHAWINI, MELLVILLE, GROUTVILLE KAILWAY STATION (PICK AND DROP) PROCED AND TURN PASS SHELL GARAGE, PASS SALT ROCK HOTEL, JOIN DOL URN RIGHT INTO COMPENSATION BEACH BOULEVARD RO IGERS), RETURN USING COMPENSATION BEACH ROAD, TU E PROCEED TO A TRAFFIC CIRCLE AND TURN LEFT INTO B, XI RANK USING BALLITO DRIVE TURN LEFT TO JOIN N2 PR OLICE STATION, PASS STANGER POLICE STATION JOIN AL GER TAXI RANK (DROP OFF AND PICK UP PASSENGERS).	START F LEFT IN PHIN CR AD PROO JRN LEF ALLITO B DCEED T	IN LEFT INTO BALCOMB STREET, TURN RIGHT INTO GLEDOWMILL ICKING UP AND DROPPING OFF AT ETETE PROCEED TO TO SALT ROCK ROAD CROSS N2 FREEWAY PROCEED PASS ESCENT ROAD, JOIN OCEAN DRIVE, JOIN DOLPHIN CRESCENT ZEED AND TURN INTO TAXI STOP NEXT TO SPAR (DROP OFF AND TO JOIN HAWKINS ROAD, LEFT INTO BALLITO DRIVE PASS USINESS PARK (DROP OFF AND PICK UP PASSENGERS) RETURN URN LEFT TO JOIN SALT ROCK ROAD, TURN RIGHT TO JOIN R102 THULI STREET, TURN RIGHT INTO BALCOMB STREET AND TURN	
12.7	FROM STANGER			IIEF ALBERT STREET PROCEED STANGER PASSING POLICE SHAWINI AREA THEN LEFT AT MAGANGA COTTAGE TO DROP AND	
12.8	FROM STANGER			2, TURN LEFT BEFORE PASSING GROUTVILLE HIGH SCHOOL THEN SERS AND RETURN TO STANGER TAXI RANK ON THE SAME	
12.9	FROM STANGER MILL ROAD PASS PROCEED TO GL	SING GLEDOW SUGAR MILL DROP OFF PASSENGERS TO G EDOW MILL MINI MARKET AND DROP OFF AND PICK UP PA	EDOW N	EDOW MILL ROAD CROSS R102 THEN PROCEED ALONG GLEDOW IINI MARKET AND DROP OFF AND PICK UP PASSENGERS RS AND RETURN TO STANGER TAXI RANK IN THE SAME ROUTE.	
12.10	FROM STANGER PROCEED TO BL	YTHEDALE BEACH TO DROP OFF AND PICK UP PASSENGE		OW MILL ROAD TURN LEFT INTO R102 TURN RIGHT INTO R74 RETURN TO STANGER TAXI RANK ON THE SAMEROUTE.	
12.11	FROM STANGER MAHATMA GAND INTO SHAKAVILL	I ROAD TURN RIGHT INTO CATO STREET ALONG SHAKAVIL	LE, DRO T TO MA	EDOW MILL RAOD TURN RIGHT INTO KING SHAKA, TURN LEFT INTO P OFF PASSENGER AND PICK UP TURN LEFT TO BAUHINIA RIGHT FAVUKE, RIGHT TO NOBAMBA RIGHT TO MFECANE AND DROP ME ROUTE.	

2		transport Department: Transport	GAZETTE LGKZNG41-2020-JAN	
		Province of KwaZulu-Natal	REGION: ALL	
12.12	FROM STANGER) GLEDMILL ROAD, TURN RIGHT INTO KING SHAKA PROCEED INTO DOESBURG ERS AND RETURN TO STANGER TAXI RANK ON THE SAME ROUTE.	
12.13	FROM STANGER GROUTVILLE CL		FURN RIGHT INTO R102 PROCEED ALONG R102,, TURN LEFT AND PASS CHARLOTEDALE RAILWAY STATION, TURN LEFT TO CHARLOTEDALE INFORMAL INGER TAXI RANK ON THE SAME ROUTE.	
12.14	FROM STANGER RIGHT TO R102	PASSING CRANBROOK ROAD PROCEED ALONG CRAN	IEF ALBERT STREET PROCEED PASSING STANGER POLICE STATION, TURN BOOK ROAD AND PASS ZILUNGISELE PRIOMARY SCHOOL AND MGIGIMBE D DROP PASSENGERS AND RETURN TO STANGER TAXI RANK ON THE SAME	
12.15	FROM STANGER NOKUKHANYA L		EFT TO ALBERT LUTHULI STREET JOIN R102 PROCEED AND TURN RIGHT TO AT THE T JUNCTION PASS THE GRAVE YARD AT MELANDA TO DROP OF AND SAME ROUTE.	
12.16	FROM STANGER STRAIGHT UNTIL FREEWAY, TURN	YOU JOIN N2 SOUTH FREEWAY PROCEED AND TURN) GLEDOW MILL ROAD, LEFT TO R102 TURN RIGHT TO JOIN R74 PROCEED I TO THE FIRST LEFT TURN OFF, TURN RIGHT TO D226 AND CROSS OVER N2 TO ETHEMBENI TWO DROP OFF AND PICK UP PASSENGERS AND RETURN TO	
12.17	FROM STANGER STATION TURN		INTO CHIEF ALBERT LUTHULI STREET PROCEED PASSING STANGER POLICE PASS UNDERNEATH THE BRIDGE PROCEED STRAIGHT TO TINLEY MANOR STANGER TAXI RANK ON THE SAME ROUTE.	
12.18	KZNNRCBC601NS112797 - STANGER TO MTUBATUBA FROM STANGER TAXI RANK LEFT ONTO BALCOMB STREET TURN RIGHT INTO GLEDOW MILL ROAD LEFT INTO R102 RIGHT INTO R74 PROCEED TO JOIN N2 NORTH FREEWAY PASS MTHUNZINI TOLL PLAZA, PROCEED UNTIL TURN RIGHT TO JOIN TO JOIN R018 TURN LEFT TO INYATHI ROAD AND TURN RIGHT INTO MTUBATUBA TAXI RANK. DROP OFF AND PICK UP RETURN TO STANGER TAXI RANK ON THE SAME ROUTE.			
12.19	KZNNRCBC601NS112921 - STANGER TO DRIEFONTEIN FROM STANGER TAXI RANK, RIGHT BALCOMBE STREET, TURN LEFT TO CHIEF ALBERT LUTHULI STREET PROCEED PASSING STANGER POLICE STATION, TURN RIGHT TO R102 PROCEED ALONG R102, TURN RIGHT ON COMPENSATION ROAD PROCEED TO DRIEFONTEIN TAXI RANK DROP AND PICK UP PASSENGERS AND RETURN TO STANGER TAXI RANK ON THE SAME ROUTE.			
12.20	FROM STANGER ALONG R102 TU	RN LEFT SALT ROCK ROAD AND CROSSOVER N2 FREE RS PASSING CBD TO BP GARAGE TO SHEFIELD BEACH	RIGHT TO GLEDOW MILL ROAD PROCEED AND TURN RIGHT TO JOIN R102 EWAY INTO SHEFIELD BEACH ROAD PROCEED SHEFIELD BEACH ROAD DROP I DROP OFF AND PICK UP PASSENGERS AND RETURN TO STANGER TAXI RANK	
12.21	FROM STANGER R74, PROCEED		I LEFT INTO GLEDOW MILL ROUTE, RIGHT INTO KING SHAKA STREET LEFT INTO WN TAXI RANK DROP OFF AND PICK UP PASSENGERS RETURN TO STANGER	
12.22	FROM STANGER		T INTO CHIEF ALBERT LUTHULI PROCEED PASSING STANGER POLICE STATION AND PICK UP PASSENGER AND RETURN TO STANGER TAXI RANK ON THE	
12.23	FROM STANGER R102 TURN RIGH		INTO CHIEF ALBERT STREET PASSING STANGER POLICE STATION TURN INTO EFT PROCEED TO SHOMBELA TOWNSHIP DROP OFF AND PICK UP PASSENGER	
12.24	FROM STANGER R102 TURN RIGH		INTO CHIEF ALBERT STREET PASSING STANGER POLICE STATION TURN INTO OWNSHIP DROP OFF AND PICK UP PASSENGER AND RETURN TO STQANGER	
12.25	FROM STANGER R102 INTO SHAK		INTO CHIEF ALBERT STREET PASSING STANGER POLICE STATION TURN INTO CEED TO NKOBONGO TOWNSHIP DROP OFF AND PICK UP PASSENGER AND	
12.26	FROM STANGER TO JOIN R102 PA		TINTO CHIEF ALBERT STREET PASSING STANGER POLICE STATIONTURN RIGHT OP OFF AND PICK UP PASSENGER AND TURN RIGHT TO D393 AT GROUTVILLE XI RANK ON THE SAME ROUTE.	
12.27	FROM STANGER	PROCEED NYATHIKAZI PROCEED TO NYATHIKAZI DRO	IT GELDOW MILL ROAD, TURN LEFT INTO R102, TURN LEFT TO DARNALL ROAD, OP OFF AND PICK UP PASSENGER AND RETURN TO STANGER TAXI RANK ON	
		S113479 - STANGER TO HLOMENDLINI.		

		transport Department: Transport Province of KwaZulu-Natal		GAZETTE LGKZNG41-2020-JAN REGION: ALL
1) 3)	Applicant: BC M ID NO. 71031650		2) 4)	Gazette Number: LGKZNG41-2020-JAN Applicant Address: 681KOKOTI ROAD SHAKAVILLE STANGER KWA-ZULU NATAL 4450
5)	Existing Licenc ID NO. NOT APP	e Holder: NOT APPLICABLE PLICABLE	6)	Existing Licence Holder Address: NOT APPLICABLE
7) 9) 11)	Vehicle Type: N Region: ILEMBE	E	8) 10)	Operating Licence Number: NOTAVAILABLE 1 X 15 (SEATED) + 0 (STANDING)
12.1	FROM STANGER GLEDOWMILL R PASS MTUNZIN PROCEED AND MANGUZI THEN	OAD, TURN LEFT INTO R102 PASSING MANDINI ,GINGINI , PASS EMPANGENI USING R102 JOIN N2 TO MTUBATUB, TURN RIGHT INTO P55/2 PROCEED TO OPHONDWENI AI TURN RIGHT INTO MANGUZI TAXI RANK (DROP OFF AND	DLOVU AND A PASS HLU ND DROP OI	REET, TURN LEFT INTO BALCOMB STREET, TURN RIGHT INTO TURN LEFT INTO R66, TURN RIGHT INTO R102 TO MTHUNZINI, IHLUWE, PASS MKHUZE, TURN RIGHT INTO P522/1 PASS JOZINI FF PASSENGERS PROCEED AND JOIN R22, PROCEED UNTIL ASSENGERS AND BACK TO STANGER TAXI RANK)
12.2	2202702202HJ00191826 - STANGER TO BALLITO BAY. FROM STANGER TAXI RANK AT THE CORNER OF CATO AND BALCOMB STREET, TURN LEFT INTO BALCOMB STREET, TURN RIGHT INTO GLEDOWMIL ROAD, TURN RIGHT INTO R102 PASS NTSHAWINI, MELLVILLE, GROUTVILLE START PICKING UP AND DROPPING OFF AT ETETE PROCEED TO SHAKASKRAAL RAILWAY STATION (PICK AND DROP) PROCEED AND TURN LEFT INTO SALT ROCK ROAD CROSS N2 FREEWAY PROCEED PASS SIZANI SCHOL, PASS SHELL GARAGE, PASS SALT ROCK HOTEL, JOIN DOLPHIN CRESCENT ROAD, JOIN OCEAND DRIVE, JOIN DOLPHIN CRESCENT ROAD, JOIN OCEAND DRIVE, JOIN DOLPHIN CRESCENT ROAD, JOIN OCEAND DRIVE, JOIN DOLPHIN CRESCENT PROCEED AND TURN RIGHT INTO COMPENSATION BEACH BOULEVARD ROAD PROCEED AND TURN INTO TAXI STOP NEXT TO SPAR (DROP OFF AND PICK UP PASSENGERS), RETURN USING COMPENSATION BEACH ROAD, TURN LEFT TO JOIN HAWKINS ROAD, LEFT INTO BALLITO DRIVE PASS CALTEX GARAGE PROCEED TO A TRAFFIC CIRCLE AND TURN LEFT INTO BALLITO BUSINESS PARK (DROP OFF AND PICK UP PASSENGERS), RETURN TO STANGER TAXI RANK USING BALLITO DRIVE TURN LEFT TO JOIN N2 PROCEED TURN LEFT TO JOIN SALT ROCK ROAD, TURN RIGHT TO JOIN RIGH PASS UMHLALI POLICE STATION, PASS STANGER POLICE STATION JOIN ALBERT LUTHULI STREET, TURN RIGHT INTO BALCOMB STREET AND TURN LEFT INTO STANGER TAXI RANK (DROP OFF AND PICK UP PASSENGERS).			
12.3	22027Q22068T10191820 - STANGER TO PIETERMARITZBURG. FROM STANGER TAXI RANK RIGHT AT THE CORNER OF CATO AND BALCOMB STREET, TURN RIGHT INTO BALCOMB STREET, TURN LEFT INTO CATO STREET, TURN RIGHT INTO MAHTMA GHANDI STREET WHICH BECOMES ALBERT LUTHULI STREET, JOIN R74, PASS MAPHUMULO, PASS KRANSKOP AND PROCEED WITH R74 PROCEED AND TURN LEFT INTO R33 PROCEED PASSING SEVEN OAK, PASS NEW HANOVER PROCEED WITH R33 AND TURN LEFT TO BHAMBATHA ROAD WHICH BECOMES DR CHOTA MOTALA ROAD BECOMING CHURCH STREET TURN LEFT TO PIETERMARITZBURG TAXI RANK (DROP OFF AND PICK UP PASSENGERS TO STANGER TAXI RANK USING THE SAME ROUTE).			
12.4	22027Q2206W100191815 - STANGER TO DARNALL FROM STANGER TAXI RANK AT THE CORNER OF CATO STREET AND BALCOMB STREET, TURN LEFT INTO BALCOMB STREET, TURN RIGHT INTO GLEDOWMILL ROAD, TURN LEFT INTO R102 TURN LEFT INTO D159 CROSS RAILWAY BRIDGE (PICK AND DROP PASSENGERS) PROCEED AND TURN RIGHT, CROSS A BRIDGE TOWARDS HULLET SUGARMILL DROP OFF AND PICK UP PASSENGERS AT THE CORNER OF NALLAH AND SAMARDEE ROAD IN DARNALL.			
12.5	FROM STANGER ROAD, TURN LE PROCEED AND	FT TO JOIN R102 PROCEED PASSING NEWGEUDELAND,	DARNAL, Z HE SET OF	RN LEFT INTO BALCOMB STREET, TURN RIGHT INTO GLEDOWMILL NKWAZI, FORT PEARSON TUGELA, TURN LEFT TO JOIN D258 ROBOTS, PROCEED AND TURN LEFT INTO MANDENI TAXI RANK, NG THE SAME ROUTE.
12.6	22027Q220HJ00197122 - STANGER TO BALLITO BAY. FROM STANGER TAXI RANK AT THE CORNER OF CATO AND BALCOMB STREET, TURN LEFT INTO BALCOMB STREET, TURN RIGHT INTO GLEDOWMILL ROAD, TURN RIGHT INTO R102 PASS NTSHAWINI, MELLVILLE, GROUTVILLE START PICKING UP AND DROPPING OFF AT ETETE PROCEED TO SHAKASKRAAL RAILWAY STATION (PICK AND DROP) PROCEED AND TURN LEFT INTO SALT ROCK ROAD CROSS N2 FREEWAY PROCEED PASS SIZANI SCHOOL, PASS SHELL GARAGE, PASS SALT ROCK HOTEL, JOIN DOLPHIN CRESCENT ROAD JOIN OCEAN DRIVE, JOIN DOLPHIN CRESCENT PROCEED AND TURN RIGHT INTO COMPENSATION BEACH BOULEVARD ROAD PROCEED AND TURN INTO TAXI STOP NEXT TO SPAR (DROP OFF AND PICK UP PASSENGERS), RETURN USING COMPENSATION BEACH BOULEVARD ROAD , TURN LEFT TO JOIN HAWKINS ROAD, LEFT INTO BALLITO DRIVE PASS CALTEX GARAGE PROCEED TO A TRAFFIC CIRCLE AND TURN LEFT TO BALLITO BUSINESS PARK (DROP OFF AND PICK UP PASSENGERS), RETURN TO STANGER TAXI RANK USING BALLITO DRIVE TURN LEFT TO JOIN N2 PROCEED TURN LEFT TO JOIN SALT ROCK ROAD, TURN RIGHT TO JOIN R102 PASS UMHLALI POLICE STATION, PASS STANGER POLICE STATION JOIN ALBERT LUTHULI STREET, TURN RIGHT INTO BALCOMB STREET AND TURN LEFT INTO STANGER TAXI RANK (DROP OFF AND PICK UP PASSENGERS).			
12.7	FROM STANGER STATION JOIN F PICK PASSENG	R102 TURN RIGHT AT GLEDOW CROSSING AND TURN RIC ERS AND RETURN TO STANGER TAXI RANK ON THE SAM	GHT INTO N	HIEF ALBERT STREET PROCEED STANGER PASSING POLICE ISHAWINI AREA THEN LEFT AT MAGANGA COTTAGE TO DROP AND
12.8	FROM STANGER	KZNNRCBC601NS112363 - STANGER TO THEMBENI ONE FROM STANGER TAXI RANK TURN LEFT TO BALCOMB STREET TURN RIGHT TO R102, TURN LEFT BEFORE PASSING GROUTVILLE HIGH SCHOOL THEN INTO D226 AT THEMBENI ONE (MJOSTY STOP) TO DROP OFF AND PICK UP PASSENGERS AND RETURN TO STANGER TAXI RANK ON THE SAME ROUTE.		
12.9	FROM STANGER MILL ROAD PAS	SING GLEDOW SUGAR MILL DROP OFF PASSENGERS TO	O GLEDOW	LEDOW MILL ROAD CROSS R102 THEN PROCEED ALONG GLEDOW MINI MARKET AND DROP OFF AND PICK UP PASSENGERS ERS AND RETURN TO STANGER TAXI RANK IN THE SAME ROUTE.
12.10	FROM STANGER			OW MILL ROAD TURN LEFT INTO R102 TURN RIGHT INTO R74 RETURN TO STANGER TAXI RANK ON THE SAMEROUTE.

		transport		GAZETTE
25		Department:		
	A A	Transport		
	ADDRESS STOL	Province of KwaZulu-Natal		REGION: ALL
12.11	FROM STANGER MAHATMA GAN INTO SHAKAVIL	DI ROAD TURN RIGHT INTO CATO STRE LE STREET LEFT TO SCHOOL STREET L		TURN RIGHT INTO KING SHAKA, TURN LEFT INTO R AND PICK UP TURN LEFT TO BAUHINIA RIGHT O NOBAMBA RIGHT TO MFECANE AND DROP
12.12	FROM STANGER	NS112518 - STANGER TO LINDELANI R TAXI RANK RIGHT INTO BALCOMB STF O LINDELANI ROAD DROP OFF AND PIC	REET LEFT INTO GLEDMILL ROAD, TURN RIGHT X UP PASSENGERS AND RETURN TO STANGEI	INTO KING SHAKA PROCEED INTO DOESBURG R TAXI RANK ON THE SAME ROUTE.
12.13	FROM STANGER GROUTVILLE CI	INIC PASS ALDENVILLE PRIMARY SCHO	W MILL ROAD, TURN RIGHT INTO R102 PROCE	ION, TURN LEFT TO CHARLOTEDALE INFORMAL
12.14	FROM STANGER RIGHT TO R102	PASSING CRANBROOK ROAD PROCEEI	ET LEFT TO CHIEF ALBERT STREET PROCEED D ALONG CRANBOOK ROAD AND PASS ZILUNG ROOK PICK AND DROP PASSENGERS AND RET	ISELE PRIOMARY SCHOOL AND MGIGIMBE
12.15	FROM STANGER NOKUKHANYA L	IS112642 - STANGER TO GROUTVILLE R TAXI RANK TURN RIGHT TO BALCOME UTHULI STREET PASS LUTHULI MUSEU NGERS AND RETURN TO STANGER TAX	S STREET AND LEFT TO ALBERT LUTHULI STRE IM, TURN LEFT AT THE T JUNCTION PASS THE (KI RANK ON THE SAME ROUTE.	ET JOIN R102 PROCEED AND TURN RIGHT TO GRAVE YARD AT MELANDA TO DROP OF AND
12.16	FROM STANGER STRAIGHT UNTI FREEWAY, TUR	L YOU JOIN N2 SOUTH FREEWAY PROC	TURN, RIGHT TO GLEDOW MILL ROAD, LEFT TO CEED AND TURN TO THE FIRST LEFT TURN OFF	
12.17	FROM STANGER	RIGHT TO JOIN R102 TURN LEFT TINLE'	२ EET TURN LEFT INTO CHIEF ALBERT LUTHULI S Y MANOR ROAD PASS UNDERNEATH THE BRID ND RETURN TO STANGER TAXI RANK ON THE S	GE PROCEED STRAIGHT TO TINLEY MANOR
12.18	FROM STANGER	FREEWAY PASS MTHUNZINI TOLL PLAZ	REET TURN RIGHT INTO GLEDOW MILL ROAD LE ZA, PROCEED UNTIL TURN RIGHT TO JOIN TO J AND PICK UP RETURN TO STANGER TAXI RANI	OIN R618 TURN LEFT TO INYATHI ROAD AND
12.19	FROM STANGER STATION, TURN	NS112921 - STANGER TO DRIEFONTEIN R TAXI RANK, RIGHT BALCOMBE STREE RIGHT TO R102 PROCEED ALONG R102 NGERS AND RETURN TO STANGER TAX	T, TURN LEFT TO CHIEF ALBERT LUTHULI STRE 2, TURN RIGHT ON COMPENSATION ROAD PRO XI RANK ON THE SAME ROUTE.	EET PROCEED PASSING STANGER POLICE CEED TO DRIEFONTEIN TAXI RANK DROP AND
12.20	FROM STANGER ALONG R102 TU	IRN LEFT SALT ROCK ROAD AND CROS RS PASSING CBD TO BP GARAGE TO S	STREET TURN RIGHT TO GLEDOW MILL ROAD F SOVER N2 FREEWAY INTO SHEFIELD BEACH R HEFIELD BEACH DROP OFF AND PICK UP PASS	
12.21	FROM STANGER R74, PROCEED	IS112983 - STANGER TO GREYTOWN R TAXI RANK TURN LEFT INTO BELCOMI AND TURN LEFT INTO DURBAN STREET I'HE SAME ROUTE.	B STREET TURN LEFT INTO GLEDOW MILL ROU INTO GREYTOWN TAXI RANK DROP OFF AND	TE, RIGHT INTO KING SHAKA STREET LEFT INTO PICK UP PASSENGERS RETURN TO STANGER
12.22	FROM STANGER		REET TURN LEFT INTO CHIEF ALBERT LUTHULI SHIP DROP OFF AND PICK UP PASSENGER AND	PROCEED PASSING STANGER POLICE STATION D RETURN TO STANGER TAXI RANK ON THE
12.23	FROM STANGER R102 TURN RIG		CHOOL TURN LEFT PROCEED TO SHOMBELA T	PASSING STANGER POLICE STATION TURN INTO OWNSHIP DROP OFF AND PICK UP PASSENGER
12.24	FROM STANGER R102 TURN RIG		EET TURN LEFT INTO CHIEF ALBERT STREET F O NKOBONGO TOWNSHIP DROP OFF AND PICK	PASSING STANGER POLICE STATION TURN INTO UP PASSENGER AND RETURN TO STQANGER
12.25	FROM STANGER R102 INTO SHAR		ÈÈT TURN LEFT INTO CHIEF ALBERT STREET F OOL ROAD PROCEED TO NKOBONGO TOWNSH	PASSING STANGER POLICE STATION TURN INTO IP DROP OFF AND PICK UP PASSENGER AND
12.26	FROM STANGER TO JOIN R102 P	ASSING NONHLEVU HIGH SCHOOL AT G		PASSING STANGER POLICE STATIONTURN RIGHT SER AND TURN RIGHT TO D393 AT GROUTVILLE
12.27	FROM STANGER	PROCEED NYATHIKAZI PROCEED TO N	EET TURN RIGHT GELDOW MILL ROAD, TURN L NYATHIKAZI DROP OFF AND PICK UP PASSENG	EFT INTO R102, TURN LEFT TO DARNALL ROAD, ER AND RETURN TO STANGER TAXI RANK ON
12.28	KZNNRCBC601N	NS113479 - STANGER TO HLOMENDLINI.		
		ROAD PASS BP GARAGE PROCEED HLC	B STREET TURN RIGHT INTO GLEDOW MILL RO DMENDLINI TOWNSHIP DROP OF AND PICK UP I	AD, TURN LEFT INTO R102 PROCEED, TURN PASSENGERS AND RETURN TO STANGER TAXI

-		transport		GAZETTE
Q		Department:		LGKZNG41-2020-JAN
Ę		Transport Province of KwaZulu-Natal		REGION: ALL
1)	Application Nur	nber: APP0121253	2)	Gazette Number: LGKZNG41-2020-JAN
3)	Applicant: E MC ID NO. 72012852 Association: FC		4)	Applicant Address: 14 SPENCER RD AMANZIMTOTI 4126
5)	Existing Licence ID NO. NOT APP	e Holder: NOT APPLICABLE PLICABLE	6)	Existing Licence Holder Address: NOT APPLICABLE
7)	Type of applicat	tion: NEW OPERATING LICENCE	8)	Operating Licence Number: LGKZN1103000191
9)	Vehicle Type: M		10)	1 X 12 (SEATED) + 0 (STANDING)
11)	Region: NINGIZ	MU 1		
12.1	.1 2206PT2209WC00051018 - FOLWENI TO ISIPINGO FROM ISIPINGO RANK ON JADWAT STREET, RIGHT OLD MAIN ROAD, TURN RIGHT TO M35, PROCEED TOWARDS MALUKAZI TOWNSHIP. AFTER PASSING MBHOKODWENI BRIDGE, DROPPING AND PICKING OF PASSENGERS GOING TO FOLWENI, PASSING EMATSHENI AMHLOPHE, NSIMBINI, POLICE STATION, NKONKA RESERVE, DODOZA RESERVE, FOLWENI GARAGE, FOLWENI POLICE STATION, TURN LEFT NDABEZITHA ROAD, INTO FOLWENI TAXI RANK AND RETURN BACK ON THE SAME ROUTE.			
12.2	2206PT2202JB0	0051019 - 2. FOLWENI TO JACOBS.		
	FROM FOLWENI TAXI RANK ON NDABEZITHA ROAD, PROCEED ALONG NDABEZITHA ROAD, TURN RIGHT M35, TURN LEFT TO OLD MAIN ROAD, INTO JEFFELS ROAD, INTO WILCOX ROAD, PASS TRADE CENTRE, TURN RIGHT TO PROSPECTON ROAD, TURN LEFT INTO N2, PASS DURBAN INTERNATIONAL AIRPORT, LEFT INTO INKOSI ALBERT LUTHULI HIGHWAY, TURN OFF MEREWENT, RIGHT DURANTA ROAD, TURN LEFT LANSDOWNE ROAD, RIGHT LERWICK ROAD, LEFT CHAMBERLAIN ROAD, LEFT BLUFF ROAD, TURN RIGHT BLAFOUR ROAD, PROCEED STRAIGHT THEN TURN LEFT INTO TEAKWOOD ROAD, INTO JACOBS ROAD, TURN AROUND AT THE M4 INTERCHANGE, BACK ALONG BALFOUR ROAD, RIGHT INTO QUALITY STREET, LEFT M4 / INKOSI ALBERT LUTHULI HIGHWAY, LEFT N2, RIGHT PROSPECTON ROAD, LEFT OLD MAIN ROAD, RIGHT TO JADWAT STREET, INTO ISIPINGO TAXI RANK.			
12.3	2206PT2206MF0	0051020 - 3. FOLWENI TO PROSPECTON.		
	FROM AN APPROVED TAXI RANK IN FOLWENI, PROCEED ALONG NDABEZITHA ROAD, TURN RIGHT M35, PROCEED ALONG M35, LEFT INTO OLD MAIN ROAD, TURN RIGHT JEFFELS ROAD, INTO JOYNER ROAD, PASS TOYOTA COMPANY, TURN LEFT TO THE AVENUE EAST, TURN RIGHT PROSPECTON ROAD, LEFT OLD MAIN ROAD, RIGHT JADWAT STREET, TO AN APPROVED RANK AT ISIPINGO.			
12.4	2206PT2209WC00051021 - 4. FOLWENI TO WINKELSPRUIT.			
	FROM FOLWENI TAXI RANK, PROCEED ALONG NDABEZITHA ROAD, RIGHT TO M35, LEFT OLD MAIN ROAD, TURN RIGHT JEFFELS ROAD, INTO JOYNER ROAD, TURN RIGHT INTO KINGSWAY, OVER MBHOKODWENI BRIDGE, PASS ATHLONE PARK, KINGSWAY HOSPITAL, PROCEED ALONG R102, PASS AMANZIMTOTI, WARNER BEACH, DOONSIDE, TURN AROUND AT THE WINKELSPRUIT TESTING CENTRE, ALONG R102, BECOMING KINGSWAY, INTO PROSPECTON ROAD, LEFT OLD MAIN ROAD, RIGHT JADWAT STREET INTO RANK.			
12.5	2206PT2209WC0	00051022 - 5. GOLOKODO RESERVE TO ISIPINGO		
	M35, PASSING A SCHOOL, TURN	MATSHE AMHLOPHE RESERVE, NKONKA RESERVE, NS LEFT INTO ENHLE HIGH SCHOOL, TURN AROUND AT AN	SIMBINI POLI	RN RIGHT M35, PASSING MALUKAZI TOWNSHIP, PROCEED ALONG CE STATION, TURN LEFT GOLOKODO HIGHWAY, PASS GOLOKODO URCH, RETURN TO ISIPINGO RANK ON THE SAME ROUTE.
12.6	2206PT21004R0	0051023 - FOLWENI TO DURBAN		
	STARTING POINT ON D994, PASSING DEPARTMENT OF AGRICULTURE, NJAPHA STORE, ZAMAKAHLE STORE, CHARLES SABLEO HIGH SCHOOL, NATHANIEN HP SCHOOL, TURN RIGHT R603, LEFT M35, LEFT OLD MAIN ROAD, INTO JEFFELS ROAD, INTO WILCOX ROAD, PASS TRADE CENTRE, RIGHT R102/PROSPECTO ROAD, LEFT N2, LEFT INTO M4, LEFT MOORE ROAD, RIGHT WARWICK AVENUE, INTO UNIVERSITY AVENUE AND PROCEED TO THE UNIVERSITY CAR PARK RANK.			
	RETURN TRIP.			
	PARK STREET, I LEFT WILCOX R	NTO M4 / INKOSI ALBERT LUTHULI HIGHWAY, LEFT N2,	PASS DURB/ KAZI TOWNS	T SYRINGA ROAD, LEFT BEREA ROAD, INTO WEST STREET, RIGHT AN INTERNATIONAL AIRPORT, TURN RIGHT PROSPECTON ROAD, HIP, AFTER MBHOKODWENI BRIDGE, PICK AND DROP OFF

MUNICIPAL NOTICES • MUNISIPALE KENNISGEWINGS

MUNICIPAL NOTICE 3 OF 2020



Notice is hereby given in terms of Section 49 (1)(a)(i) of the Local Government: Municipal Property Rates Act, 2004 (Act No. 6 of 2004), hereinafter referred to as the "Act", that the general valuation roll for the financial years 01 July 2020 to 30 June 2025 is open for public inspection at the following offices:

- 1. Municipal Head Office and the Library Hutchinson Street, Eshowe
- 2. Gingindlovu Municipal Offices
- 3. Mtunzini Offices

Inspections can be done during office hours 07:30 to 15:30 from Mondays to Thursdays and on Fridays from 07:30 to 14:30

In addition the valuation roll is available at website: <u>www.umlalazi.org.za</u>

An invitation is hereby made in terms of section 49(1)(a)(ii) of the Act that any owner of property or other person who so desires may lodge an objection, in a prescribed form, with the municipal manager in respect of any matter reflected in, or omitted from, the valuation roll on or before 31 March 2020.

Attention is specifically drawn to the fact that in terms of section 50(2) of the Act an objection must be in relation to a specific individual property and not against the valuation roll as such

R P Mnguni Municipal Manager

Display date: 10.02.2020

MUNICIPAL NOTICE 4 OF 2020



PUBLIC NOTICE CALLING FOR INSPECTION OF VALUATION ROLL AND LODGING OF OBJECTIONS

Notice is hereby given in terms of Section 49(1)(a)(i) of the Local Government Municipal Property Rates Act, of 2004 (Act No.6 of 2004 as amended), hereinafter referred to as the "Act", that the valuation roll for the financial years 1 July 2020 to 30 June 2025 is open for public inspection at the Municipal offices as per listed below from the 24 February 2020 to 7 April 2020, during office hours 07:45 to 16:30 (Monday to Friday). In addition the valuation roll will be available on the Municipal website www.umvoti.gov.za

An invitation is hereby made in terms of Section 49(1)(a)(i) of the Act that any owner of property, or other person who so desires, should lodge an objection with the Municipal Manager in respect of any matter reflected in, or omitted from, the valuation roll within the abovementioned period.

Attention is specifically drawn to the fact that in terms of Section 50(2) of the Act, an objection must be in relation to a specific individual property and not against the valuation roll as such.

The forms for lodging of objections are obtainable at the following address: as per offices listed below, or on the Municipal website <u>www.umvoti.gov.za</u>. Completed forms must be returned to: The Municipal Manager, Umvoti Municipality, Valuations, P O BOX 71, Greytown, 3250, 41 King DinuZulu Street.

Municipal Offices: Finance Department, Town Hall, Greytown Library , Kranskop Office

For enquiries please telephone (033) 41 39143/156 or e-mail: vikesh.ori@umvoti.gov.za

MRS TN NGIBA MUNICIPAL MANAGER P O BOX 71 GREYTOWN, 3250 NOTICE NO: 4520

MUNICIPAL NOTICE 5 OF 2020



EDUMBE MUNICIPALITY MUNICIPAL NOTICE No. EDUMN-10/2019/20

PUBLIC NOTICE CALLING FOR INSPECTION OF VALUATION ROLL AND LODGING OF OBJECTIONS

Notice is hereby given in terms of Section 49(1)(a)(i) of the Local Government Municipal Property Rates Act, of 2004 (Act No.6 of 2004 as amended), hereinafter referred to as the "Act", that the valuation roll for the financial years 1 July 2020 to 30 June 2025 is open for public inspection at the office of the Chief Financial Officer (Rates Department), 10 Hoog Street Paulpietersbug, during office hours 07:30 to 16:30 (Mondays to Thursday) and 07:30 to 13:30 on Fridays from 22 February 2020 to 31 March 2020. In addition the valuation roll will be available on the Municipal website www.edumbe.gov.za

An invitation is hereby made in terms of Section 49(1)(a)(i) of the Act that any owner of property, or other person who so desires, should lodge an objection with the Municipal Manager in respect of any matter reflected in, or omitted from, the valuation roll within the abovementioned period.

Attention is specifically drawn to the fact that in terms of Section 50(2) of the Act, an objection must be in relation to a specific individual property and not against the valuation roll as such.

The forms for lodging of objections are obtainable at the following address: municipal records office, or on the Municipal website <u>www.edumbe.gov.za</u>. Completed forms must be returned to: The Municipal Manager, éDumbe Municipality, 10 Hoog Street Paulpietersburg.

For enquiries please telephone (034) 995 1650 or e-mail: mm@edumbe.gov.za

ISAZISO SOMPHAKATHI SOKUHLOLA UMQULU WAMANANI EMIZI KANYE NOKUFAKA IZIPHIKISO

Isaziso ngokwesigaba 49(1)(a)(i) somthetho wohulumeni wezindawo wezintela zomasipala, ka 2004 (Umthetho Nombolo 6 ka 2004 njengoba uchitshiyelwe), ngemuva kwalokhu kubizwa ngokuthi "Umthetho", wokuthi Umqulu wamanani weminyaka yezimali kusukela nge-1 Julayi 2020 kuya ku-30 Juni 2025 uvulelekile ukuthi umphakathi ukwazi ukuwuhlola ehhovisi le-Chief Financial Officer (Rates department), 10 Hoog Street Paulpitersbug, ngezikhathi zomsebenzi ngo-07: 30 kuya ku-16: 30 (uMsombuluko kuya NgoLwesine) kanye no-07: 30 kuya ku-13: 30 ngolwesiHlanu kusukela mhla zingama-22 kuFebhuwari 2020 kuya kumhla zingama-31 kuNdasa ngo-2020. Ngaphezu kwalokho uhlelo lokuqalwa kwezimali luzotholakala kwisizindalwazi sikaMasipala esithi: www.edumbe.gov.za

Lesimemo senziwe ngokweSigaba 49(1)(a)(i) soMthetho sokuthi noma yimuphi umnikazi wempahla, noma omunye umuntu ofisa kanjalo, kufanele afake isikhalazo kuMenenja kaMasipala maqondana nanoma yiluphi udaba olukhonjisiwe, noma olungatholakali, kumqulu wamanani emizi singakapheli isikhathi esibekiwe ngasenhla.

Sigxile kwimigomo etholakala kwisigaba 50(2) soMthetho, ukuphikisa kumele kuqondane nomuzi othile kungabi ukuphikiswa komqulu wamanani wonkana.

Amafomu okufaka izikhalazo ayatholakala kuleli kheli elilandelayo: ihhovisi lamarekhodi kamasipala, noma kwisizindalwazi sikaMasipala esithi: <u>www.edumbe.gov.za.</u> Amafomu agcwalisiwe kufanele abuyiselwe: kuMenenja kaMasipala, kuMasipala waseDumbe, 10 Hoog Street Paulpietersburg.

Ngemibuzo sithinte kulenombolo (034) 995 1650 or e-mail: mm@edumbe.gov.za

MP KHATHIDE MUNICIPAL MANAGER EDUMBE MUNICIPALITY PRIVATE BAG X 308 PAULPIETERSBURG 3180

Printed by and obtainable from the Government Printer, Bosman Street, Private Bag X85, Pretoria, 0001. Contact Centre Tel: 012-748 6200. eMail: info.egazette@gpw.gov.za Publications: Tel: (012) 748 6053, 748 6061, 748 6065