

KwaZulu-Natal Province KwaZulu-Natal Province Isifundazwe saKwaZulu-Natali

Provincial Gazette • Provinsiale Koerant • Igazethi Yesifundazwe

(Registered at the post office as a newspaper) • (As 'n nuusblad by die poskantoor geregistreer) (Irejistiwee njengephephandaba eposihhovisi)

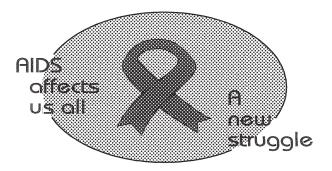
PIETERMARITZBURG

Vol. 14

19 MARCH 2020 19 MAART 2020 19 KUNDASA 2020 No. 2176

Part 1 of 3

We all have the power to prevent AIDS



Prevention is the cure

AIDS HEWUNE

0800 012 322

DEPARTMENT OF HEALTH

N.B. The Government Printing Works will not be held responsible for the quality of "Hard Copies" or "Electronic Files" submitted for publication purposes





IMPORTANT NOTICE OF OFFICE RELOCATION



Private Bag X85, PRETORIA, 0001 149 Bosman Street, PRETORIA Tel: 012 748 6197, Website: www.gpwonline.co.za

URGENT NOTICE TO OUR VALUED CUSTOMERS: PUBLICATIONS OFFICE'S RELOCATION HAS BEEN TEMPORARILY SUSPENDED.

Please be advised that the GPW Publications office will no longer move to 88 Visagie Street as indicated in the previous notices.

The move has been suspended due to the fact that the new building in 88 Visagie Street is not ready for occupation yet.

We will later on issue another notice informing you of the new date of relocation.

We are doing everything possible to ensure that our service to you is not disrupted.

As things stand, we will continue providing you with our normal service from the current location at 196 Paul Kruger Street, Masada building.

Customers who seek further information and or have any questions or concerns are free to contact us through telephone 012 748 6066 or email Ms Maureen Toka at Maureen. Toka@gpw.gov.za or cell phone at 082 859 4910.

Please note that you will still be able to download gazettes free of charge from our website www.gpwonline.co.za.

We apologies for any inconvenience this might have caused.

Issued by GPW Communications

IMPORTANT NOTICE:

THE GOVERNMENT PRINTING WORKS WILL NOT BE HELD RESPONSIBLE FOR ANY ERRORS THAT MIGHT OCCUR DUE TO THE SUBMISSION OF INCOMPLETE / INCORRECT / ILLEGIBLE COPY.

No future queries will be handled in connection with the above.

CONTENTS

		Gazette No.	Page No.
	GENERAL NOTICES • ALGEMENE KENNISGEWINGS		
7	KwaZulu-Natal Gaming and Betting Act, 2010 (Act No. 8 of 2010): Notice of application for Regisration for a Certificate of Suitability in terms of section 46 of the Act	2176	14
7	KwaZulu-Natal Gaming and Betting Act, 2010 (Wet No. 8 van 2010): Kennisgewing van aansoek om 'n Sertifikaat vir Geskiktheid ingevolge Artikel 46 van die Wet	2176	15
12	Road Carrier Permits: KwaZulu-Natal	2176	17
	MUNICIPAL NOTICES • MUNISIPALE KENNISGEWINGS		
13	Local Government: Municipal Property Rates (Act 6/2004): Public notice calling for inspection of Supplementary Valuation Roll No. 10: 01 March 2018 to 30 June 2019 and lodging of objections	2176	296
14	Local Government: Municipal Property Rates Act,2004(Act no 6 of 2004): Dannhauser Municipality: Public Notice Calling for Inspection of Supplementary Valuation Roll No. 10, 01 March 2018 to 30 June 2019 and		
	Lodging of Objections	2176	297



HIGH ALERT: SCAM WARNING!!!

TO ALL SUPPLIERS AND SERVICE PROVIDERS OF THE GOVERNMENT PRINTING WORKS

It has come to the attention of the GOVERNMENT PRINTING WORKS that there are certain unscrupulous companies and individuals who are defrauding unsuspecting businesses disguised as representatives of the Government Printing Works (GPW).

The scam involves the fraudsters using the letterhead of *GPW* to send out fake tender bids to companies and requests to supply equipment and goods.

Although the contact person's name on the letter may be of an existing official, the contact details on the letter are not the same as the *Government Printing Works*'. When searching on the Internet for the address of the company that has sent the fake tender document, the address does not exist.

The banking details are in a private name and not company name. Government will never ask you to deposit any funds for any business transaction. *GPW* has alerted the relevant law enforcement authorities to investigate this scam to protect legitimate businesses as well as the name of the organisation.

Example of e-mails these fraudsters are using:

PROCUREMENT@GPW-GOV.ORG

Should you suspect that you are a victim of a scam, you must urgently contact the police and inform the *GPW*.

GPW has an official email with the domain as @gpw.gov.za

Government e-mails DO NOT have org in their e-mail addresses. All of these fraudsters also use the same or very similar telephone numbers. Although such number with an area code 012 looks like a landline, it is not fixed to any property.

GPW will never send you an e-mail asking you to supply equipment and goods without a purchase/order number. GPW does not procure goods for another level of Government. The organisation will not be liable for actions that result in companies or individuals being resultant victims of such a scam.

Government Printing Works gives businesses the opportunity to supply goods and services through RFQ / Tendering process. In order to be eligible to bid to provide goods and services, suppliers must be registered on the National Treasury's Central Supplier Database (CSD). To be registered, they must meet all current legislative requirements (e.g. have a valid tax clearance certificate and be in good standing with the South African Revenue Services - SARS).

The tender process is managed through the Supply Chain Management (SCM) system of the department. SCM is highly regulated to minimise the risk of fraud, and to meet objectives which include value for money, open and effective competition, equitability, accountability, fair dealing, transparency and an ethical approach. Relevant legislation, regulations, policies, guidelines and instructions can be found on the tender's website.

Fake Tenders

National Treasury's CSD has launched the Government Order Scam campaign to combat fraudulent requests for quotes (RFQs). Such fraudulent requests have resulted in innocent companies losing money. We work hard at preventing and fighting fraud, but criminal activity is always a risk.

How tender scams work

There are many types of tender scams. Here are some of the more frequent scenarios:

Fraudsters use what appears to be government department stationery with fictitious logos and contact details to send a fake RFQ to a company to invite it to urgently supply goods. Shortly after the company has submitted its quote, it receives notification that it has won the tender. The company delivers the goods to someone who poses as an official or at a fake site. The Department has no idea of this transaction made in its name. The company is then never paid and suffers a loss.

OB

Fraudsters use what appears to be government department stationery with fictitious logos and contact details to send a fake RFQ to Company A to invite it to urgently supply goods. Typically, the tender specification is so unique that only Company B (a fictitious company created by the fraudster) can supply the goods in question.

Shortly after Company A has submitted its quote it receives notification that it has won the tender. Company A orders the goods and pays a deposit to the fictitious Company B. Once Company B receives the money, it disappears. Company A's money is stolen in the process.

Protect yourself from being scammed

- If you are registered on the supplier databases and you receive a request to tender or quote that seems to be from a government department, contact the department to confirm that the request is legitimate. Do not use the contact details on the tender document as these might be fraudulent.
- Compare tender details with those that appear in the Tender Bulletin, available online at www.gpwonline.co.za
- Make sure you familiarise yourself with how government procures goods and services. Visit the tender website for more information on how to tender.
- If you are uncomfortable about the request received, consider visiting the government department and/or the place of delivery and/or the service provider from whom you will be sourcing the goods.
- In the unlikely event that you are asked for a deposit to make a bid, contact the SCM unit of the department in question to ask whether this is in fact correct.

Any incidents of corruption, fraud, theft and misuse of government property in the *Government Printing Works* can be reported to:

Supply Chain Management: Ms. Anna Marie Du Toit, Tel. (012) 748 6292.

Email: Annamarie.DuToit@gpw.gov.za

Marketing and Stakeholder Relations: Ms Bonakele Mbhele, at Tel. (012) 748 6193.

Email: Bonakele.Mbhele@gpw.gov.za

Security Services: Mr Daniel Legoabe, at tel. (012) 748 6176.

Email: <u>Daniel.Legoabe@gpw.gov.za</u>

Closing times for **ORDINARY WEEKLY** (2020) KWAZULU-NATAL PROVINCIAL GAZETTE

The closing time is **15:00** sharp on the following days:

- > 23 December 2019, Monday for the issue of Thursday 02 January 2020
- ➤ 02 January, Thursday for the issue of Thursday 09 January 2020
- ➤ 09 January, Thursday for the issue of Thursday 16 January 2020
- ➤ 16 January, Thursday for the issue of Thursday 23 January 2020
- 23 January, Thursday for the issue of Thursday 30 January 2020
- ➤ 30 January, Thursday for the issue of Thursday 06 February 2020
- ➤ 06 February, Thursday for the issue of Thursday 13 February 2020
- ➤ 13 February, Thursday for the issue of Thursday 20 February 2020
- 20 February, Thursday for the issue of Thursday 27 February 2020
- > 27 February, Thursday for the issue of Thursday 05 March 2020
- ➤ 05 March, Thursday for the issue of Thursday 12 March 2020
- ➤ 12 March, Thursday for the issue of Thursday 19 March 2020
- ➤ 19 March, Thursday for the issue of Thursday 26 March 2020
- 26 March, Thursday for the issue of Thursday 02 April 2020
- ➤ 02 April, Thursday for the issue of Thursday 09 April 2020
- O7 April, Thursday for the issue of Thursday 16 April 2020
- ➤ 16 April, Thursday for the issue of Thursday 23 April 2020
- > 22 April, Wednesday for the issue of Thursday 30 April 2020
- > 29 April, Wednesday for the issue of Thursday 07 May 2020
- > 07 May, Thursday for the issue of Thursday 14 May 2020
- ➤ 14 May, Thursday for the issue of Thursday 21 May 2020
- ➤ 21 May, Thursday for the issue of Thursday 28 May 2020
- 28 May, Thursday for the issue of Thursday 04 June 2020
 04 June, Thursday for the issue of Thursday 11 June 2020
- ➤ 10 June, Wednesday for the issue of Thursday 18 June 2020
- ➤ 18 June, Thursday for the issue of Thursday 25 June 2020
- > 25 June, Thursday for the issue of Thursday 02 July 2020
- ➤ 02 July,Thursday for the issue of Thursday 09 July 2020
- > 09 July, Thursday for the issue of Thursday 16 July 2020
- ➤ 16 July, Thursday for the issue of Thursday 23 July 2020
- > 23 July, Thursday for the issue of Thursday 30 July 2020
- > 30 July, Thursday for the issue of Thursday 06 August 2020
- ➤ 05 August, Wednesday for the issue of Thursday 13 August 2020
- ➤ 13 August, Thursday for the issue of Thursday 20 August 2020
- 20 August, Thursday for the issue of Thursday 27 August 2020
- 27 August, Thursday for the issue of Thursday 03 September 2020
- ➤ 03 September, Thursday for the issue of Thursday 10 September 2020
- ➤ 10 September, Thursday for the issue of Thursday 17 September 2020
- ➤ 17 September, Thursday for the issue of Thursday 24 September 2020
- ➤ 23 September, Wednesday for the issue of Thursday 01 October 2020
- 01 October, Thursday for the issue of Thursday 08 October 2020
- ➤ 08 October, Thursday for the issue of Thursday 15 October 2020
- ➤ 15 October, Thursday for the issue of Thursday 22 October 2020
- 22 October, Thursday for the issue of Thursday 29 October 2020
 29 October, Thursday for the issue of Thursday 05 November 2020
- ➤ 05 November, Thursday for the issue of Thursday 12 November 2020
- ➤ 12 November, Thursday for the issue of Thursday 19 November 2020
- ➤ 19 November, Thursday for the issue of Thursday 26 November 2020
- > 26 November, Thursday for the issue of Thursday 03 December 2020
- 03 December, Thursday for the issue of Thursday 10 December 2020
 09 December, Wednesday for the issue of Thursday 17 December 2020
- ➤ 17 December, Wednesday for the issue of Thursday 24 December 2020
- > 23 December, Wednesday for the issue of Thursday 31 December 2020

LIST OF TARIFF RATES

FOR PUBLICATION OF NOTICES

COMMENCEMENT: 1 APRIL 2018

NATIONAL AND PROVINCIAL

Notice sizes for National, Provincial & Tender gazettes 1/4, 2/4, 3/4, 4/4 per page. Notices submitted will be charged at R1008.80 per full page, pro-rated based on the above categories.

Pricing for National, Provincial - Variable Priced Notices				
Notice Type	Page Space	New Price (R)		
Ordinary National, Provincial	1/4 - Quarter Page	252.20		
Ordinary National, Provincial	2/4 - Half Page	504.40		
Ordinary National, Provincial	3/4 - Three Quarter Page	756.60		
Ordinary National, Provincial	4/4 - Full Page	1008.80		

EXTRA-ORDINARY

All Extra-ordinary National and Provincial gazette notices are non-standard notices and attract a variable price based on the number of pages submitted.

The pricing structure for National and Provincial notices which are submitted as **Extra ordinary submissions** will be charged at R3026.32 per page.

The **Government Printing Works** (**GPW**) has established rules for submitting notices in line with its electronic notice processing system, which requires the use of electronic *Adobe* Forms. Please ensure that you adhere to these guidelines when completing and submitting your notice submission.

CLOSING TIMES FOR ACCEPTANCE OF NOTICES

- 1. The Government Gazette and Government Tender Bulletin are weekly publications that are published on Fridays and the closing time for the acceptance of notices is strictly applied according to the scheduled time for each gazette.
- 2. Please refer to the Submission Notice Deadline schedule in the table below. This schedule is also published online on the Government Printing works website www.gpwonline.co.za

All re-submissions will be subject to the standard cut-off times. All notices received after the closing time will be rejected.

Government Gazette Type	Publication	Publication Date	Submission Deadline	Cancellations Deadline
	Frequency			
National Gazette	Weekly	Friday	Friday 15h00 for next Friday	Tuesday, 15h00 - 3 working days prior to publication
Regulation Gazette	Weekly	Friday	Friday 15h00 for next Friday	Tuesday, 15h00 - 3 working days prior to publication
Petrol Price Gazette	Monthly	Tuesday before 1st Wednesday of the month	One day before publication	1 working day prior to publication
Road Carrier Permits	Weekly	Friday	Thursday 15h00 for next Friday	3 working days prior to publication
Unclaimed Monies (Justice, Labour or Lawyers)	January / September 2 per year	Last Friday	One week before publication	3 working days prior to publication
Parliament (Acts, White Paper, Green Paper)	As required	Any day of the week	None	3 working days prior to publication
Manuals	Bi- Monthly	2nd and last Thursday of the month	One week before publication	3 working days prior to publication
State of Budget (National Treasury)	Monthly	30th or last Friday of the month	One week before publication	3 working days prior to publication
Extraordinary Gazettes	As required	Any day of the week	Before 10h00 on publication date	Before 10h00 on publication date
Legal Gazettes A, B and C	Weekly	Friday	One week before publication	Tuesday, 15h00 - 3 working days prior to publication
Tender Bulletin	Weekly	Friday	Friday 15h00 for next Friday	Tuesday, 15h00 - 3 working days prior to publication
Gauteng	Weekly	Wednesday	Two weeks before publication	3 days after submission deadline
Eastern Cape	Weekly	Monday	One week before publication	3 working days prior to publication
Northern Cape	Weekly	Monday	One week before publication	3 working days prior to publication
North West	Weekly	Tuesday	One week before publication	3 working days prior to publication
KwaZulu-Natal	Weekly	Thursday	One week before publication	3 working days prior to publication
Limpopo	Weekly	Friday	One week before publication	3 working days prior to publication
Mpumalanga	Weekly	Friday	One week before publication	3 working days prior to publication

Government Gazette Type	Publication Frequency	Publication Date	Submission Deadline	Cancellations Deadline
Gauteng Liquor License Gazette	Monthly	Wednesday before the First Friday of the month	Two weeks before publication	3 working days after submission deadline
Northern Cape Liquor License Gazette	Monthly	First Friday of the month	Two weeks before publication	3 working days after submission deadline
National Liquor License Gazette	Monthly	First Friday of the month	Two weeks before publication	3 working days after submission deadline
Mpumalanga Liquor License Gazette	Bi-Monthly	Second & Fourth Friday	One week before publication	3 working days prior to publication

EXTRAORDINARY GAZETTES

3. Extraordinary Gazettes can have only one publication date. If multiple publications of an Extraordinary Gazette are required, a separate Z95/Z95Prov Adobe Forms for each publication date must be submitted.

Notice Submission Process

- 4. Download the latest *Adobe* form, for the relevant notice to be placed, from the **Government Printing Works** website <u>www.gpwonline.co.za</u>.
- 5. The *Adobe* form needs to be completed electronically using *Adobe Acrobat / Acrobat Reader*. Only electronically completed *Adobe* forms will be accepted. No printed, handwritten and/or scanned *Adobe* forms will be accepted.
- 6. The completed electronic *Adobe* form has to be submitted via email to submit.egazette@gpw.gov.za. The form needs to be submitted in its original electronic *Adobe* format to enable the system to extract the completed information from the form for placement in the publication.
- 7. Every notice submitted **must** be accompanied by an official **GPW** quotation. This must be obtained from the *eGazette* Contact Centre.
- 8. Each notice submission should be sent as a single email. The email **must** contain **all documentation relating to a particular notice submission**.
 - 8.1. Each of the following documents must be attached to the email as a separate attachment:
 - 8.1.1. An electronically completed *Adobe* form, specific to the type of notice that is to be placed.
 - 8.1.1.1. For National *Government Gazette* or *Provincial Gazette* notices, the notices must be accompanied by an electronic Z95 or Z95Prov *Adobe* form
 - 8.1.1.2. The notice content (body copy) **MUST** be a separate attachment.
 - 8.1.2. A copy of the official **Government Printing Works** quotation you received for your notice. (*Please see Quotation section below for further details*)
 - 8.1.3. A valid and legible Proof of Payment / Purchase Order: **Government Printing Works** account customer must include a copy of their Purchase Order. **Non-Government Printing Works** account customer needs to submit the proof of payment for the notice
 - 8.1.4. Where separate notice content is applicable (Z95, Z95 Prov and TForm 3, it should **also** be attached as a separate attachment. (*Please see the Copy Section below, for the specifications*).
 - 8.1.5. Any additional notice information if applicable.

- 9. The electronic *Adobe* form will be taken as the primary source for the notice information to be published. Instructions that are on the email body or covering letter that contradicts the notice form content will not be considered. The information submitted on the electronic *Adobe* form will be published as-is.
- To avoid duplicated publication of the same notice and double billing, Please submit your notice ONLY ONCE.
- 11. Notices brought to **GPW** by "walk-in" customers on electronic media can only be submitted in *Adobe* electronic form format. All "walk-in" customers with notices that are not on electronic *Adobe* forms will be routed to the Contact Centre where they will be assisted to complete the forms in the required format.
- 12. Should a customer submit a bulk submission of hard copy notices delivered by a messenger on behalf of any organisation e.g. newspaper publisher, the messenger will be referred back to the sender as the submission does not adhere to the submission rules.

QUOTATIONS

- 13. Quotations are valid until the next tariff change.
 - 13.1. Take note: GPW's annual tariff increase takes place on 1 April therefore any quotations issued, accepted and submitted for publication up to 31 March will keep the old tariff. For notices to be published from 1 April, a quotation must be obtained from GPW with the new tariffs. Where a tariff increase is implemented during the year, GPW endeavours to provide customers with 30 days' notice of such changes.
- 14. Each quotation has a unique number.
- 15. Form Content notices must be emailed to the *eGazette* Contact Centre for a quotation.
 - 15.1. The *Adobe* form supplied is uploaded by the Contact Centre Agent and the system automatically calculates the cost of your notice based on the layout/format of the content supplied.
 - 15.2. It is critical that these *Adobe* Forms are completed correctly and adhere to the guidelines as stipulated by **GPW**.

16. APPLICABLE ONLY TO GPW ACCOUNT HOLDERS:

- 16.1. **GPW** Account Customers must provide a valid **GPW** account number to obtain a quotation.
- 16.2. Accounts for GPW account customers must be active with sufficient credit to transact with GPW to submit notices.
 - 16.2.1. If you are unsure about or need to resolve the status of your account, please contact the GPW Finance Department prior to submitting your notices. (If the account status is not resolved prior to submission of your notice, the notice will be failed during the process).

17. APPLICABLE ONLY TO CASH CUSTOMERS:

- 17.1. Cash customers doing **bulk payments** must use a **single email address** in order to use the **same proof of payment** for submitting multiple notices.
- 18. The responsibility lies with you, the customer, to ensure that the payment made for your notice(s) to be published is sufficient to cover the cost of the notice(s).
- 19. Each quotation will be associated with one proof of payment / purchase order / cash receipt.
 - 19.1. This means that the quotation number can only be used once to make a payment.

COPY (SEPARATE NOTICE CONTENT DOCUMENT)

- 20. Where the copy is part of a separate attachment document for Z95, Z95Prov and TForm03
 - 20.1. Copy of notices must be supplied in a separate document and may not constitute part of any covering letter, purchase order, proof of payment or other attached documents.

The content document should contain only one notice. (You may include the different translations of the same notice in the same document).

20.2. The notice should be set on an A4 page, with margins and fonts set as follows:

Page size = A4 Portrait with page margins: Top = 40mm, LH/RH = 16mm, Bottom = 40mm; Use font size: Arial or Helvetica 10pt with 11pt line spacing;

Page size = A4 Landscape with page margins: Top = 16mm, LH/RH = 40mm, Bottom = 16mm; Use font size: Arial or Helvetica 10pt with 11pt line spacing;

CANCELLATIONS

- 21. Cancellation of notice submissions are accepted by GPW according to the deadlines stated in the table above in point 2. Non-compliance to these deadlines will result in your request being failed. Please pay special attention to the different deadlines for each gazette. Please note that any notices cancelled after the cancellation deadline will be published and charged at full cost.
- 22. Requests for cancellation must be sent by the original sender of the notice and must accompanied by the relevant notice reference number (N-) in the email body.

AMENDMENTS TO NOTICES

23. With effect from 01 October 2015, **GPW** will not longer accept amendments to notices. The cancellation process will need to be followed according to the deadline and a new notice submitted thereafter for the next available publication date.

REJECTIONS

- 24. All notices not meeting the submission rules will be rejected to the customer to be corrected and resubmitted. Assistance will be available through the Contact Centre should help be required when completing the forms. (012-748 6200 or email info.egazette@gpw.gov.za). Reasons for rejections include the following:
 - 24.1. Incorrectly completed forms and notices submitted in the wrong format, will be rejected.
 - 24.2. Any notice submissions not on the correct Adobe electronic form, will be rejected.
 - 24.3. Any notice submissions not accompanied by the proof of payment / purchase order will be rejected and the notice will not be processed.
 - 24.4. Any submissions or re-submissions that miss the submission cut-off times will be rejected to the customer. The Notice needs to be re-submitted with a new publication date.

APPROVAL OF NOTICES

- 25. Any notices other than legal notices are subject to the approval of the Government Printer, who may refuse acceptance or further publication of any notice.
- 26. No amendments will be accepted in respect to separate notice content that was sent with a Z95 or Z95Prov notice submissions. The copy of notice in layout format (previously known as proof-out) is only provided where requested, for Advertiser to see the notice in final Gazette layout. Should they find that the information submitted was incorrect, they should request for a notice cancellation and resubmit the corrected notice, subject to standard submission deadlines. The cancellation is also subject to the stages in the publishing process, i.e. If cancellation is received when production (printing process) has commenced, then the notice cannot be cancelled.

GOVERNMENT PRINTER INDEMNIFIED AGAINST LIABILITY

- 27. The Government Printer will assume no liability in respect of—
 - 27.1. any delay in the publication of a notice or publication of such notice on any date other than that stipulated by the advertiser;
 - 27.2. erroneous classification of a notice, or the placement of such notice in any section or under any heading other than the section or heading stipulated by the advertiser;
 - 27.3. any editing, revision, omission, typographical errors or errors resulting from faint or indistinct copy.

LIABILITY OF ADVERTISER

28. Advertisers will be held liable for any compensation and costs arising from any action which may be instituted against the Government Printer in consequence of the publication of any notice.

CUSTOMER INQUIRIES

Many of our customers request immediate feedback/confirmation of notice placement in the gazette from our Contact Centre once they have submitted their notice – While **GPW** deems it one of their highest priorities and responsibilities to provide customers with this requested feedback and the best service at all times, we are only able to do so once we have started processing your notice submission.

GPW has a 2-working day turnaround time for processing notices received according to the business rules and deadline submissions.

Please keep this in mind when making inquiries about your notice submission at the Contact Centre.

- 29. Requests for information, quotations and inquiries must be sent to the Contact Centre ONLY.
- Requests for Quotations (RFQs) should be received by the Contact Centre at least 2 working days before the submission deadline for that specific publication.

PAYMENT OF COST

- 31. The Request for Quotation for placement of the notice should be sent to the Gazette Contact Centre as indicated above, prior to submission of notice for advertising.
- 32. Payment should then be made, or Purchase Order prepared based on the received quotation, prior to the submission of the notice for advertising as these documents i.e. proof of payment or Purchase order will be required as part of the notice submission, as indicated earlier.
- 33. Every proof of payment must have a valid **GPW** quotation number as a reference on the proof of payment document.
- 34. Where there is any doubt about the cost of publication of a notice, and in the case of copy, an enquiry, accompanied by the relevant copy, should be addressed to the Gazette Contact Centre, **Government Printing Works**, Private Bag X85, Pretoria, 0001 email: info.egazette@gpw.gov.za before publication.
- 35. Overpayment resulting from miscalculation on the part of the advertiser of the cost of publication of a notice will not be refunded, unless the advertiser furnishes adequate reasons why such miscalculation occurred. In the event of underpayments, the difference will be recovered from the advertiser, and future notice(s) will not be published until such time as the full cost of such publication has been duly paid in cash or electronic funds transfer into the **Government Printing Works** banking account.
- 36. In the event of a notice being cancelled, a refund will be made only if no cost regarding the placing of the notice has been incurred by the **Government Printing Works**.
- 37. The **Government Printing Works** reserves the right to levy an additional charge in cases where notices, the cost of which has been calculated in accordance with the List of Fixed Tariff Rates, are subsequently found to be excessively lengthy or to contain overmuch or complicated tabulation.

Proof of publication

- 38. Copies of any of the *Government Gazette* or *Provincial Gazette* can be downloaded from the **Government Printing Works** website www.gpwonline.co.za free of charge, should a proof of publication be required.
- 39. Printed copies may be ordered from the Publications department at the ruling price. The **Government Printing Works** will assume no liability for any failure to post or for any delay in despatching of such *Government Gazette*(s)

GOVERNMENT PRINTING WORKS CONTACT INFORMATION

Physical Address:Postal Address:GPW Banking Details:Government Printing WorksPrivate Bag X85Bank: ABSA Bosman Street149 Bosman StreetPretoriaAccount No.: 405 7114 016Pretoria0001Branch Code: 632-005

For Gazette and Notice submissions: Gazette Submissions: E-mail: submit.egazette@gpw.gov.za
For queries and quotations, contact: Gazette Contact Centre: E-mail: info.egazette@gpw.gov.za

Tel: 012-748 6200

Contact person for subscribers: Mrs M. Toka: E-mail: subscriptions@gpw.gov.za

Tel: 012-748-6066 / 6060 / 6058

Fax: 012-323-9574

GENERAL NOTICES • ALGEMENE KENNISGEWINGS

NOTICE 7 OF 2020



NOTICE OF APPLICATION FOR REGISTRATION FOR A CERTIFICATE OF SUITABILITY IN TERMS OF SECTION 46 OF THE KWAZULU-NATAL GAMING AND BETTING ACT, 2010 (ACT NO. 8 OF 2010).

In terms of Section 34, read with Regulation 14 of the KwaZulu-Natal Gaming and Betting Act, 2010 (Act No. 8 of 2010), notice is hereby given of a application for registration for a Certificate of Suitability received from the Applicant mentioned below:

Applicant	Address
Thembanathi Security Safety & Cleaning Services (Pty) Ltd	Unit 7 Ithala Centre Umlazi V Secftion Durban

2. Public inspection of application

The above mentioned application will, subject to any ruling by the Board to the contrary in accordance with the provisions of section 34 of the KwaZulu-Natal Gaming and Betting Act, 2010 (Act No. 08 of 2010), be open for public inspection at the offices of the Board at the address mentioned below for the period from 19 March 2020 to 09 April 2020.

The KZN Gaming & Betting Board 1 George MacFarlane Drive, Redlands Estate, Wembley, Pietermaritzburg, 3201

3. Invitation to lodge representations

Interested persons are hereby invited to lodge any representations in respect of the application by no later than **16:00** on **09 April 2020.** Representations should be in writing and must contain at least the following information:

- (a) The name of the applicant to whom the representations relate
- (b) The ground(s) on which representations are made.
- (c) The name, address and telephone number of the person submitting the representations.
- (d) An indication as to whether or not the person making the representations wishes to make oral representations when the Board hears the application.

Any representations that do not contain all of the information referred to in paragraph 3 above, will be deemed not to have been lodged with the Board and will not be considered by the Board.

Representations should be addressed to:

By Post: The Chief Executive Officer, KwaZulu-Natal Gaming and Betting Board, Private Bag X9102,

PIETERMARITZBURG, 3200

Hand delivered: The Chief Executive Officer, The KZN Gaming & Betting Board, Redlands Estate, 1 George

MacFarlane, Wembley, Pietermaritzburg

KENNISGEWING 7 VAN 2020



KENNISGEWING VAN AANSOEK OM 'N SERTIFIKAAT VIR GESKIKTHEID INGEVOLGE ARTIKEL 46 VAN DIE KWAZULU-NATAL WET OP WET OP SPEL EN WET, 2010 (WET 8 VAN 2010).

 Ingevolge Artikel 34, gelees met Regulasie 14 van die KwaZulu-Natal Gaming and Betting Act, 2010 (Wet No. 8 van 2010), word hierby kennis gegee vir 'n aansoek om registrasie vir sertifikaat van geskiktheid. Die aansoeker word hieronder genoem:

Applikaant	Adres
Thembanathi Security Safety & Cleaning Services (Pty) Ltd	Unit 7 Ithala Centre Umlazi V Secftion Durban

2. Openbare inspeksie van aansoek

Die aansoek lê, behoudens enige teenstrydige reëling deur die raad in ooreenstemming met die bepalings van artikel 34 van die KwaZulu-Natal Dobbelary en Weddery Wet, 2010 (Wet No. 08 van 2010 soos gewysig), vir openbare inspeksie ter insae by die kantoor van die Raad by die ondergemelde adres vir die tydperk van **19 Maart 2020** tot **08 April 2020**.

Die KZN Gaming & Betting Board 1 George MacFarlane Rylaan, Redlands Estate, Wembley, Pietermaritzburg, 3201

3. Uitnodiging om vertoë te rig

Belanghebbende persone word hierby uitgenooi om enige vertoë ten opsigte van die aansoeker te rig teen nie later as **16:00** op **08 April 2020**. Vertoë moet skriftelik geskied en moet minstens die volgende inligting bevat:

- (a) Die name van die aansoeker waarop die vertoë betrekking het;
- (b) Die grond(e) waarop die vertoë berus;
- (c) Die naam, adres en telefoonnommer van die persoon wat die vertoë rig en
- (d) 'n Aanduiding of die persoon wat die vertoë rig ook mondelikse vertoë wil rig, aldan nie, wanneer die raad die aansoek aanhoor.

Enige vertoë wat nie al die besonderhede bevat wat in paragraaf 3 vermeld word nie, sal geag word nie by die raad ingedien te wees nie en sal nie deur die raad oorweeg word nie.

Vertoë moet gerig word aan:

Per Pos: Die Hoof- Uitvoerende Beampte, KwaZulu-Natal Dobbelary en Weddery Raad, Private sak 9102,

Pietermaritzburg 3200

handaftlewerings: Die Hoof- Uitvoerende Beampte, KZN Gaming & Betting Board, Redlands Estate, 1 George

MacFarlane Wembley, Pietermaritzburg



ISAZISO NGESICELO SESOKUFANELEKA ESAMUKELIWE NGOKOMTHETHO 46 WEZOKUGEMBULA WAKWAZULU-NATALI 2010

1. Ngokomthetho 34 wezokuGembula, ofundwa kanye Nomthethonqubo 14 waKwaZulu-Natali (uMthetho No. 08 ka 2010), kuyanikezwa isaziso sesicelo sesitifiketi Sokufanelekela esilethwe ngokwesicelo esibhalwe ngezansi :

Umfakisicelo	Ikheli
Thembanathi Security Safety & Cleaning Services (Pty) Ltd	Unit 7 Ithala Centre Umlazi V Secftion Durban

2. Ukuhlolwa kwesicelo ngumphakathi

Lesi sicelo esibalulwe ngenhla, kuye ngokuhambisana nanoma yisiphi isinqumo seBhodi esiphikisayo ngokwezinhlinzeko zesigaba 34 soMthetho wezokuGembula waKwaZulu-Natali ka2010 (uMthetho No. 08 ka 2010) obukeziwe, ngesicelo ngaphansi kwesigaba 46 ngokushintshwa ukubonwa ngumphakathi emahhovisi eBhodi kuleli kheli elibhalwe ngezansi esikhathini esisukela kumhla zingu **19 kuNdasa** kuya mhla zingu **09 kuMbasa 2020.**

Ibhodi lezokuGembula nokuBheja lase KZN 1 George MacFarlane Drive, Redlands Estate, Wembley, Pietermaritzburg, 3201

3. Isimemo sokwenza izethulo

Abantu abanentshisekelo bayamenywa ukuba benze izethulo lungakadluli mhla zinga **09 kuMbasa 2020** ngaphambi **kwehora lesine ntambama**. Izethulo kufanele zibhalwe futhi zibe nalemininingwane elandelayo:

- (a) Igama lomfakisicelo izethulo ezigondene naye;
- (b) Izizathu izethulo ezenziwa ngaphansi kwazo;
- (c) Igama, ikheli kanye nenombolo yocingo yomuntu oletha izethulo; kanye;
- (d) Nokubalula ukuthi umuntu owenza izethulo ufisa ukwenza izethulo ngomlomo uma iBhodi isilalela isicelo.

Noma iziphi izethulo ezingaluqukethe lonke lolu lwazi olubalulwe endimeni 3 ngenhla zizothathwa ngokuthi azikaze zethulwe kwiBhodi futhi iBhodi angeke izicubungule.

Izethulo kufanele zithunyelwe ku:

Ngeposi: The Chief Executive Officer, KwaZulu-Natal Gaming and Betting Board, Private Bag X9102,

PIETERMARITZBURG

3200

Ngesandla: The Chief Executive Officer, The KZN Gaming & Betting Board, Redlands Estate, 1 George MacFarlane,

Wembley, Pietermaritzburg



LGKZNG45-2020-FEB

REGION: ALL

Application Number: APP0121829 1)

Applicant: □ UMBALA TRADING CC ID NO. 2011/101740/23
Association: NOT AVAILABLE 3)

Existing Licence Holder: NOT APPLICABLE ID NO. NOT APPLICABLE 5)

Type of application: NEW OPERATING LICENCE 7)

Vehicle Type: BUS 9)

11) Region: UTHUKELA

12.1

Gazette Number: LGKZNG45-2020-FEB 2)

Applicant Address: P.O BOX 2237 PRESTONDALE 4) 4021

Existing Licence Holder Address: NOT APPLICABLE 6)

Operating Licence Number: NOTAVAILABLE 8)

1 X 56 (SEATED) + 18 (STANDING) 10)

KZPRERC2817757 - FROM 129 PRINCESS STREET ESTCOURT DEPOT TO PRE- ARRANGED PICK UP POINTS WITHIN THE PROVINCE OF KWA-ZULU NATAL AND FROM SUCH POINTS TO PRE- ARRANGED PICK UP POINTS WITHIN THE REPUBLIC OF SOUTH AFRICA DIRECT AND RETURN.



LGKZNG45-2020-FEB

REGION: ALL

1) Application Number: APP0121834

3) Applicant: ☐ UMBALA TRADING CC ID NO. 2011/101740/23 Association: NOT AVAILABLE

Existing Licence Holder: NOT APPLICABLE ID NO. NOT APPLICABLE 5)

Type of application: NEW OPERATING LICENCE 7)

Vehicle Type: BUS 9)

12.1

Region: UTHUKELA 11)

2) Gazette Number: LGKZNG45-2020-FEB

4) Applicant Address: P.O BOX 2237 PRESTONDALE 4021

Existing Licence Holder Address: 6)

NOT APPLICABLE

Operating Licence Number: NOTAVAILABLE 8)

10) 1 X 50 (SEATED) + 33 (STANDING)

KZPRERC2817757 - FROM 129 PRINCESS STREET ESTCOURT DEPOT TO PRE- ARRANGED PICK UP POINTS WITHIN THE PROVINCE OF KWA-ZULU NATAL AND FROM SUCH POINTS TO PRE- ARRANGED PICK UP POINTS WITHIN THE REPUBLIC OF SOUTH AFRICA DIRECT AND RETURN.

This gazette is also available free online at www.gpwonline.co.za



LGKZNG45-2020-FEB

REGION: ALL

1) Application Number: APP0121837

Applicant: □ UMBALA TRADING CC ID NO. 2011/101740/23
Association: NOT AVAILABLE 3)

Existing Licence Holder: NOT APPLICABLE 5)

ID NO. NOT APPLICABLE

Type of application: NEW OPERATING LICENCE 7)

Vehicle Type: BUS 9)

Region: UTHUKELA 11)

2) Gazette Number: LGKZNG45-2020-FEB

4) Applicant Address: P.O BOX 2237 PRESTONDALE 4021

Existing Licence Holder Address: NOT APPLICABLE 6)

Operating Licence Number: NOTAVAILABLE 8)

1 X 62 (SEATED) + 15 (STANDING) 10)

KZPRERC2817757 - FROM 129 PRINCESS STREET ESTCOURT DEPOT TO PRE- ARRANGED PICK UP POINTS WITHIN THE PROVINCE OF KWA-ZULU NATAL AND FROM SUCH POINTS TO PRE- ARRANGED PICK UP POINTS WITHIN THE REPUBLIC OF SOUTH AFRICA DIRECT AND RETURN. 12.1



LGKZNG45-2020-FEB

REGION: ALL

Applicant: □ UMBALA TRADING ID NO. 2011/101740/23
Association: NOT AVAILABLE 3)

4) Applicant Address:

BOX 2237 PRESTONDALE

4021

2)

Existing Licence Holder: NOT APPLICABLE ID NO. NOT APPLICABLE 5)

Existing Licence Holder Address: NOT APPLICABLE 6)

Type of application: NEW OPERATING LICENCE 7)

Operating Licence Number: NOTAVAILABLE 8)

Vehicle Type: BUS 9)

1 X 65 (SEATED) + 20 (STANDING) 10)

Region: UTHUKELA 11)

12.1

Gazette Number: LGKZNG45-2020-FEB

KZPRERC2817757 - FROM 129 PRINCESS STREET ESTCOURT DEPOT TO PRE- ARRANGED PICK UP POINTS WITHIN THE PROVINCE OF KWA-ZULU NATAL AND FROM SUCH POINTS TO PRE- ARRANGED PICK UP POINTS WITHIN THE REPUBLIC OF SOUTH AFRICA DIRECT AND RETURN.



LGKZNG45-2020-FEB

- 1) Application Number: APP0121840
- 3) Applicant:
 UMBALA TRADING ID NO. 2011/101740/23 Association: NOT AVAILABLE
- 5) Existing Licence Holder: NOT APPLICABLE ID NO. NOT APPLICABLE
- 7) Type of application: NEW OPERATING LICENCE
- 9) Vehicle Type: BUS
- 11) Region: UTHUKELA

- 2) Gazette Number: LGKZNG45-2020-FEB
- 4) Applicant Address: P.O BOX 2237 PRESTONDALE 4021
- 6) Existing Licence Holder Address: NOT APPLICABLE
- 8) Operating Licence Number: NOTAVAILABLE
- 10) 1 X 62 (SEATED) + 0 (STANDING)
- 12.1 KZPRERC2817757 FROM 129 PRINCESS STREET ESTCOURT DEPOT TO PRE- ARRANGED PICK UP POINTS WITHIN THE PROVINCE OF KWA-ZULU NATAL AND FROM SUCH POINTS TO PRE- ARRANGED PICK UP POINTS WITHIN THE REPUBLIC OF SOUTH AFRICA DIRECT AND RETURN.



LGKZNG45-2020-FEB

REGION: ALL

1) Application Number: APP0121847

3) **Applicant:** □ UMBALA TRADING ID NO. 2011/101740/23 Association: NOT AVAILABLE

Existing Licence Holder: NOT APPLICABLE ID NO. NOT APPLICABLE 5)

Type of application: NEW OPERATING LICENCE 7)

Vehicle Type: BUS 9)

Region: UTHUKELA 11)

P.O BOX 2237 PRESTONDALE 4021

Existing Licence Holder Address: NOT APPLICABLE 6)

Applicant Address:

Operating Licence Number: NOTAVAILABLE 8)

Gazette Number: LGKZNG45-2020-FEB

10) 1 X 65 (SEATED) + 12 (STANDING)

KZPRERC2817757 - FROM 129 PRINCESS STREET ESTCOURT DEPOT TO PRE- ARRANGED PICK UP POINTS WITHIN THE PROVINCE OF KWA-ZULU NATAL AND FROM SUCH POINTS TO PRE- ARRANGED PICK UP POINTS WITHIN THE REPUBLIC OF SOUTH AFRICA DIRECT AND RETURN. 12.1

2)

4)



LGKZNG45-2020-FEB

- 1) Application Number: APP0121852
- 3) Applicant: □ UMBALA TRADING ID NO. 2011/101740/23 Association: NOT AVAILABLE
- 5) Existing Licence Holder: NOT APPLICABLE ID NO. NOT APPLICABLE
- 7) Type of application: NEW OPERATING LICENCE
- 9) Vehicle Type: BUS
- 11) Region: UTHUKELA

- 2) Gazette Number: LGKZNG45-2020-FEB
- 4) Applicant Address: BOX 2237 PRESTONDALE
- 6) Existing Licence Holder Address: NOT APPLICABLE
- 8) Operating Licence Number: NOTAVAILABLE
- 10) 1 X 60 (SEATED) + 19 (STANDING)
- 12.1 KZPRERC2817757 FROM 129 PRINCESS STREET ESTCOURT DEPOT TO PRE- ARRANGED PICK UP POINTS WITHIN THE PROVINCE OF KWA-ZULU NATAL AND FROM SUCH POINTS TO PRE- ARRANGED PICK UP POINTS WITHIN THE REPUBLIC OF SOUTH AFRICA DIRECT AND RETURN.

3)



GAZETTE

LGKZNG45-2020-FEB

REGION: ALL Gazette Number: LGKZNG45-2020-FEB

1) Application Number: APP0121854

> **Applicant:** □ UMBALA TRADING ID NO. 2011/101740/23 Association: NOT AVAILABLE

Existing Licence Holder: NOT APPLICABLE ID NO. NOT APPLICABLE 5)

Type of application: NEW OPERATING LICENCE 7)

Vehicle Type: BUS 9)

Region: UTHUKELA 11)

PO BOX 2237 PRESTONDALE 4021

2)

4)

6)

Existing Licence Holder Address: NOT APPLICABLE

Applicant Address:

Operating Licence Number: NOTAVAILABLE 8)

10) 1 X 61 (SEATED) + 21 (STANDING)

KZPRERC2817757 - FROM 129 PRINCESS STREET ESTCOURT DEPOT TO PRE- ARRANGED PICK UP POINTS WITHIN THE PROVINCE OF KWA-ZULU NATAL AND FROM SUCH POINTS TO PRE- ARRANGED PICK UP POINTS WITHIN THE REPUBLIC OF SOUTH AFRICA DIRECT AND RETURN. 12.1



LGKZNG45-2020-FEB

REGION: ALL

- 1) Application Number: APP0121862
- Applicant: □ UMBALA TRADING ID NO. 2011/101740/23
 Association: NOT AVAILABLE 3)

12.1

- Existing Licence Holder: NOT APPLICABLE 5) **ID NO.** NOT APPLICABLE
- Type of application: NEW OPERATING LICENCE 7)
- Vehicle Type: BUS 9) Region: UTHUKELA 11)
- Operating Licence Number: NOTAVAILABLE 8)
- 1 X 13 (SEATED) + 0 (STANDING) 10)
- KZPRERC2817757 FROM 129 PRINCESS STREET ESTCOURT DEPOT TO PRE- ARRANGED PICK UP POINTS WITHIN THE PROVINCE OF KWA-ZULU NATAL AND FROM SUCH POINTS TO PRE- ARRANGED PICK UP POINTS WITHIN THE REPUBLIC OF SOUTH AFRICA DIRECT AND RETURN.

Gazette Number: LGKZNG45-2020-FEB

4) P.O BOX 2237 PRESTONDALE 4021

2)

6)



LGKZNG45-2020-FEB

REGION: ALL

Applicant: □ UMBALA TRADING ID NO. 2011/101740/23
Association: NOT AVAILABLE 3)

Existing Licence Holder: NOT APPLICABLE ID NO. NOT APPLICABLE 5)

Type of application: NEW OPERATING LICENCE 7)

Vehicle Type: BUS 9)

Region: UTHUKELA 11)

2) Gazette Number: LGKZNG45-2020-FEB

4) Applicant Address: P O BOX 2237 PRESTONDALE 4021

Existing Licence Holder Address: NOT APPLICABLE 6)

Operating Licence Number: NOTAVAILABLE 8)

10) 1 X 65 (SEATED) + 8 (STANDING)

KZPRERC2817757 - FROM 129 PRINCESS STREET ESTCOURT DEPOT TO PRE- ARRANGED PICK UP POINTS WITHIN THE PROVINCE OF KWA-ZULU NATAL AND FROM SUCH POINTS TO PRE- ARRANGED PICK UP POINTS WITHIN THE REPUBLIC OF SOUTH AFRICA DIRECT AND RETURN. 12.1



LGKZNG45-2020-FEB

- 1) Application Number: APP0121870
- 3) Applicant: □ UMBALA TRADING ID NO. 2011/101740/23 Association: NOT AVAILABLE
- 5) Existing Licence Holder: NOT APPLICABLE ID NO. NOT APPLICABLE
- 7) Type of application: NEW OPERATING LICENCE
- 9) Vehicle Type: BUS
- 11) Region: UTHUKELA

- 2) Gazette Number: LGKZNG45-2020-FEB
- 4) Applicant Address: P.O BOX 2237 PRESTONDALE 4021
- 6) Existing Licence Holder Address: NOT APPLICABLE
- 8) Operating Licence Number: NOTAVAILABLE
- 10) 1 X 63 (SEATED) + 25 (STANDING)
- 12.1 KZPRERC2817757 FROM 129 PRINCESS STREET ESTCOURT DEPOT TO PRE- ARRANGED PICK UP POINTS WITHIN THE PROVINCE OF KWA-ZULU NATAL AND FROM SUCH POINTS TO PRE- ARRANGED PICK UP POINTS WITHIN THE REPUBLIC OF SOUTH AFRICA DIRECT AND RETURN.



LGKZNG45-2020-FEB **REGION: ALL**

- 1) Application Number: APP0121885
- 3) **Applicant:** □ UMBALA TRADING ID NO. 2011/101740/23 Association: NOT AVAILABLE
- Existing Licence Holder: NOT APPLICABLE ID NO. NOT APPLICABLE 5)
- Type of application: NEW OPERATING LICENCE 7)
- Vehicle Type: BUS 9)

12.1

- 11)
- Region: UTHUKELA

- 2) Gazette Number: LGKZNG45-2020-FEB
- 4) Applicant Address: P.O BOX 2237 PRESTONDALE 4021
- Existing Licence Holder Address: NOT APPLICABLE 6)
- Operating Licence Number: NOTAVAILABLE 8)
- 10) 1 X 65 (SEATED) + 0 (STANDING)
- KZPRERC2817757 FROM 129 PRINCESS STREET ESTCOURT DEPOT TO PRE- ARRANGED PICK UP POINTS WITHIN THE PROVINCE OF KWA-ZULU NATAL AND FROM SUCH POINTS TO PRE- ARRANGED PICK UP POINTS WITHIN THE REPUBLIC OF SOUTH AFRICA DIRECT AND RETURN.

2)

4)



GAZETTE

LGKZNG45-2020-FEB

REGION: ALL

- 1) Application Number: APP0121890
- Applicant: □ UMBALA TRADING ID NO. 2011/101740/23
 Association: NOT AVAILABLE 3)
- Existing Licence Holder: NOT APPLICABLE 5) **ID NO.** NOT APPLICABLE
- Type of application: NEW OPERATING LICENCE 7)
- Vehicle Type: BUS 9) Region: UTHUKELA 11)
- Existing Licence Holder Address: NOT APPLICABLE 6)

Applicant Address:

P O BOX 2237 PRESTONDALE 4021

Operating Licence Number: NOTAVAILABLE 8)

Gazette Number: LGKZNG45-2020-FEB

- 1 X 56 (SEATED) + 29 (STANDING) 10)
- KZPRERC2817757 FROM 129 PRINCESS STREET ESTCOURT DEPOT TO PRE- ARRANGED PICK UP POINTS WITHIN THE PROVINCE OF KWA-ZULU NATAL AND FROM SUCH POINTS TO PRE- ARRANGED PICK UP POINTS WITHIN THE REPUBLIC OF SOUTH AFRICA DIRECT AND RETURN. 12.1



LGKZNG45-2020-FEB

- 1) Application Number: APP0121891
- 3) Applicant: ☐ UMBALA TRADING CC ID NO. 2011/101740/23 Association: NOT AVAILABLE
- Existing Licence Holder: NOT APPLICABLE ID NO. NOT APPLICABLE 5)
- Type of application: NEW OPERATING LICENCE 7)
- Vehicle Type: BUS 9) Region: UTHUKELA 11)
- Operating Licence Number: NOTAVAILABLE 8)

2)

4)

6)

10) 1 X 58 (SEATED) + 16 (STANDING)

Applicant Address:

P.O BOX 2237 PRESTONDALE 4021

NOT APPLICABLE

Existing Licence Holder Address:

KZPRERC2817757 - FROM 129 PRINCESS STREET ESTCOURT DEPOT TO PRE- ARRANGED PICK UP POINTS WITHIN THE PROVINCE OF KWA-ZULU NATAL AND FROM SUCH POINTS TO PRE- ARRANGED PICK UP POINTS WITHIN THE REPUBLIC OF SOUTH AFRICA DIRECT AND RETURN. 12.1



LGKZNG45-2020-FEB

- 1) Application Number: APP0121893
- Applicant: □ UMBALA TRADING ID NO. 2011/101740/23
 Association: NOT AVAILABLE 3)
- Existing Licence Holder: NOT APPLICABLE 5) **ID NO.** NOT APPLICABLE
- Type of application: NEW OPERATING LICENCE 7)
- Vehicle Type: BUS 9)
- Region: UTHUKELA 11)

- 2) Gazette Number: LGKZNG45-2020-FEB
- Applicant Address: 4) P O BOX 2237 PRESTONDALE 4021
- Existing Licence Holder Address: NOT APPLICABLE 6)
- Operating Licence Number: NOTAVAILABLE 8)
- 1 X 65 (SEATED) + 27 (STANDING) 10)
- KZPRERC2817757 FROM 129 PRINCESS STREET ESTCOURT DEPOT TO PRE- ARRANGED PICK UP POINTS WITHIN THE PROVINCE OF KWA-ZULU NATAL AND FROM SUCH POINTS TO PRE- ARRANGED PICK UP POINTS WITHIN THE REPUBLIC OF SOUTH AFRICA DIRECT AND RETURN. 12.1



LGKZNG45-2020-FEB

- 1) Application Number: APP0121895
- 3) Applicant: ☐ UMBALA TRADING CC ID NO. 2011/101740/23 Association: NOT AVAILABLE
- Existing Licence Holder: NOT APPLICABLE ID NO. NOT APPLICABLE 5)
- Type of application: NEW OPERATING LICENCE 7)

- 2) Gazette Number: LGKZNG45-2020-FEB
- 4) Applicant Address: P.O BOX 2237 PRESTONDALE 4021
- **Existing Licence Holder Address:** 6) NOT APPLICABLE
- Operating Licence Number: NOTAVAILABLE 8)
- Vehicle Type: BUS 10) 1 X 60 (SEATED) + 18 (STANDING) 9) Region: UTHUKELA 11) KZPRERC2817757 - FROM 129 PRINCESS STREET ESTCOURT DEPOT TO PRE- ARRANGED PICK UP POINTS WITHIN THE PROVINCE OF KWA-ZULU NATAL AND FROM SUCH POINTS TO PRE- ARRANGED PICK UP POINTS WITHIN THE REPUBLIC OF SOUTH AFRICA DIRECT AND RETURN. 12.1



LGKZNG45-2020-FEB

- 1) Application Number: APP0121903
- Applicant: □ UMBALA TRADING ID NO. 2011/101740/23
 Association: NOT AVAILABLE 3)
- Existing Licence Holder: NOT APPLICABLE 5) **ID NO.** NOT APPLICABLE
- Type of application: NEW OPERATING LICENCE 7)
- Vehicle Type: BUS 9)
- Region: UTHUKELA 11)

- 2) Gazette Number: LGKZNG45-2020-FEB
- Applicant Address: 4) P O BOX 2237 PRESTONDALE 4021
- Existing Licence Holder Address: NOT APPLICABLE 6)
- Operating Licence Number: NOTAVAILABLE 8)
- 1 X 65 (SEATED) + 27 (STANDING) 10)
- KZPRERC2817757 FROM 129 PRINCESS STREET ESTCOURT DEPOT TO PRE- ARRANGED PICK UP POINTS WITHIN THE PROVINCE OF KWA-ZULU NATAL AND FROM SUCH POINTS TO PRE- ARRANGED PICK UP POINTS WITHIN THE REPUBLIC OF SOUTH AFRICA DIRECT AND RETURN. 12.1



LGKZNG45-2020-FEB **REGION: ALL**

- 1) Application Number: APP0121905
- 3) **Applicant:** □ UMBALA TRADING ID NO. 2011/101740/23 Association: NOT AVAILABLE
- Existing Licence Holder: NOT APPLICABLE ID NO. NOT APPLICABLE 5)
- Type of application: NEW OPERATING LICENCE 7)
- Vehicle Type: BUS 9) Region: UTHUKELA

11)

- 2) Gazette Number: LGKZNG45-2020-FEB
- 4) Applicant Address: P O BOX 2237 PRESTONDALE 4021
- **Existing Licence Holder Address:** 6) NOT APPLICABLE
- Operating Licence Number: NOTAVAILABLE 8)
- 10) 1 X 62 (SEATED) + 21 (STANDING)
- KZPRERC2817757 FROM 129 PRINCESS STREET ESTCOURT DEPOT TO PRE- ARRANGED PICK UP POINTS WITHIN THE PROVINCE OF KWA-ZULU NATAL AND FROM SUCH POINTS TO PRE- ARRANGED PICK UP POINTS WITHIN THE REPUBLIC OF SOUTH AFRICA DIRECT AND RETURN. 12.1



LGKZNG45-2020-FEB

- 1) Application Number: APP0121907
- 3) Applicant: □ UMBALA TRADING ID NO. 2011/101740/23 Association: NOT AVAILABLE
- 5) Existing Licence Holder: NOT APPLICABLE ID NO. NOT APPLICABLE
- 7) Type of application: NEW OPERATING LICENCE
- 9) Vehicle Type: BUS
- 11) Region: UTHUKELA

- 2) Gazette Number: LGKZNG45-2020-FEB
- 4) Applicant Address: P O BOX 2237 PRESTONDALE 4021
- 6) Existing Licence Holder Address: NOT APPLICABLE
- 8) Operating Licence Number: NOTAVAILABLE
- 10) 1 X 65 (SEATED) + 16 (STANDING)
- 12.1 KZPRERC2817757 FROM 129 PRINCESS STREET ESTCOURT DEPOT TO PRE- ARRANGED PICK UP POINTS WITHIN THE PROVINCE OF KWA-ZULU NATAL AND FROM SUCH POINTS TO PRE- ARRANGED PICK UP POINTS WITHIN THE REPUBLIC OF SOUTH AFRICA DIRECT AND RETURN.



LGKZNG45-2020-FEB

REGION: ALL

1) Application Number: APP0121925

3) **Applicant:** □ UMBALA TRADING ID NO. 2011/101740/23 Association: NOT AVAILABLE

Existing Licence Holder: NOT APPLICABLE ID NO. NOT APPLICABLE 5)

Type of application: NEW OPERATING LICENCE 7)

Vehicle Type: BUS 9)

12.1

11)

Region: UTHUKELA

2) Gazette Number: LGKZNG45-2020-FEB

4) Applicant Address: P.O BOX 2237 PRESTONDALE 4021

Existing Licence Holder Address: 6)

NOT APPLICABLE

Operating Licence Number: NOTAVAILABLE 8)

10) 1 X 50 (SEATED) + 40 (STANDING)

KZPRERC2817757 - FROM 129 PRINCESS STREET ESTCOURT DEPOT TO PRE- ARRANGED PICK UP POINTS WITHIN THE PROVINCE OF KWA-ZULU NATAL AND FROM SUCH POINTS TO PRE- ARRANGED PICK UP POINTS WITHIN THE REPUBLIC OF SOUTH AFRICA DIRECT AND RETURN.



REGION: ALL

LGKZNG45-2020-FEB

2)

4)

Applicant: □ UMBALA TRADING ID NO. 2011/101740/23
Association: NOT AVAILABLE

Existing Licence Holder: NOT APPLICABLE 5)

ID NO. NOT APPLICABLE

Type of application: NEW OPERATING LICENCE 7)

Vehicle Type: BUS 9)

3)

Region: UTHUKELA 11)

Applicant Address:

P.O BOX 2237 PRESTONDALE 4021

Existing Licence Holder Address: NOT APPLICABLE 6)

Operating Licence Number: NOTAVAILABLE 8)

Gazette Number: LGKZNG45-2020-FEB

10) 1 X 65 (SEATED) + 0 (STANDING)

KZPRERC2817757 - FROM 129 PRINCESS STREET ESTCOURT DEPOT TO PRE- ARRANGED PICK UP POINTS WITHIN THE PROVINCE OF KWA-ZULU NATAL AND FROM SUCH POINTS TO PRE- ARRANGED PICK UP POINTS WITHIN THE REPUBLIC OF SOUTH AFRICA DIRECT AND RETURN. 12.1



LGKZNG45-2020-FEB

REGION: ALL

TI) Application Hamber. 7th 1 0121000		1)	Application	Number:	APP0121909
---------------------------------------	--	----	-------------	---------	------------

Applicant: □ UMBALA TRADING ID NO. 2011/101740/23
Association: NOT AVAILABLE 3)

Existing Licence Holder: NOT APPLICABLE ID NO. NOT APPLICABLE 5)

Vehicle Type: BUS 9)

Type of application: NEW OPERATING LICENCE 7)

Region: UTHUKELA 11)

2) Gazette Number: LGKZNG45-2020-FEB

4) Applicant Address: P O BOX 2237 PRESTONDALE 4021

Existing Licence Holder Address: NOT APPLICABLE 6)

Operating Licence Number: NOTAVAILABLE 8)

10) 1 X 60 (SEATED) + 10 (STANDING)

KZPRERC2817757 - FROM 129 PRINCESS STREET ESTCOURT DEPOT TO PRE- ARRANGED PICK UP POINTS WITHIN THE PROVINCE OF KWA-ZULU NATAL AND FROM SUCH POINTS TO PRE- ARRANGED PICK UP POINTS WITHIN THE REPUBLIC OF SOUTH AFRICA DIRECT AND RETURN. 12.1



LGKZNG45-2020-FEB

- 1) Application Number: APP0121911
- 3) Applicant: □ UMBALA TRADING ID NO. 2011/101740/23 Association: NOT AVAILABLE
- 5) Existing Licence Holder: NOT APPLICABLE ID NO. NOT APPLICABLE
- 7) Type of application: NEW OPERATING LICENCE
- 9) Vehicle Type: BUS
- 11) Region: UTHUKELA

- 2) Gazette Number: LGKZNG45-2020-FEB
- 4) Applicant Address: P O BOX 2237 PRESTONDALE 4021
- 6) Existing Licence Holder Address: NOT APPLICABLE
- 8) Operating Licence Number: NOTAVAILABLE
- 10) 1 X 50 (SEATED) + 40 (STANDING)
- 12.1 KZPRERC2817757 FROM 129 PRINCESS STREET ESTCOURT DEPOT TO PRE- ARRANGED PICK UP POINTS WITHIN THE PROVINCE OF KWA-ZULU NATAL AND FROM SUCH POINTS TO PRE- ARRANGED PICK UP POINTS WITHIN THE REPUBLIC OF SOUTH AFRICA DIRECT AND RETURN.



LGKZNG45-2020-FEB

- 1) Application Number: APP0121914
- 3) Applicant:
 UMBALA TRADING CC ID NO. 2011/101740/23
 Association: NOT AVAILABLE
- 5) Existing Licence Holder: NOT APPLICABLE ID NO. NOT APPLICABLE
- 7) Type of application: NEW OPERATING LICENCE
- 9) Vehicle Type: BUS
- 11) Region: UTHUKELA

- 2) Gazette Number: LGKZNG45-2020-FEB
- 4) Applicant Address: P.O BOX 2237 PRSTORIDALE 4021
- 6) Existing Licence Holder Address: NOT APPLICABLE
- 8) Operating Licence Number: NOTAVAILABLE
- 10) 1 X 60 (SEATED) + 18 (STANDING)
- 12.1 KZPRERC2817757 FROM 129 PRINCESS STREET ESTCOURT DEPOT TO PRE- ARRANGED PICK UP POINTS WITHIN THE PROVINCE OF KWA-ZULU NATAL AND FROM SUCH POINTS TO PRE- ARRANGED PICK UP POINTS WITHIN THE REPUBLIC OF SOUTH AFRICA DIRECT AND RETURN.



LGKZNG45-2020-FEB

- 1) Application Number: APP0121921
- Applicant: □ UMBALA TRADING ID NO. 2011/101740/23
 Association: NOT AVAILABLE 3)
- Existing Licence Holder: NOT APPLICABLE 5) **ID NO.** NOT APPLICABLE
- Type of application: NEW OPERATING LICENCE 7)
- Vehicle Type: BUS 9) 11)
- Region: UTHUKELA

- 2) Gazette Number: LGKZNG45-2020-FEB
- Applicant Address: 4) P O BOX 2237 PRESTONDALE 4021
- Existing Licence Holder Address: NOT APPLICABLE 6)
- Operating Licence Number: NOTAVAILABLE 8)
- 1 X 65 (SEATED) + 27 (STANDING) 10)
- KZPRERC2817757 FROM 129 PRINCESS STREET ESTCOURT DEPOT TO PRE- ARRANGED PICK UP POINTS WITHIN THE PROVINCE OF KWA-ZULU NATAL AND FROM SUCH POINTS TO PRE- ARRANGED PICK UP POINTS WITHIN THE REPUBLIC OF SOUTH AFRICA DIRECT AND RETURN. 12.1



REGION: ALL

LGKZNG45-2020-FEB

1) Application Number: APP0121922

3) **Applicant:** □ UMBALA TRADING ID NO. 2011/101740/23 Association: NOT AVAILABLE

Existing Licence Holder: NOT APPLICABLE ID NO. NOT APPLICABLE 5)

Type of application: NEW OPERATING LICENCE 7)

Region: UTHUKELA 11)

12.1

Vehicle Type: BUS 9)

4)

Applicant Address: P O BOX 2237 PRESTONDALE 4021

Existing Licence Holder Address: 6)

NOT APPLICABLE

Operating Licence Number: NOTAVAILABLE 8)

Gazette Number: LGKZNG45-2020-FEB

10) 1 X 65 (SEATED) + 12 (STANDING)

KZPRERC2817757 - FROM 129 PRINCESS STREET ESTCOURT DEPOT TO PRE- ARRANGED PICK UP POINTS WITHIN THE PROVINCE OF KWA-ZULU NATAL AND FROM SUCH POINTS TO PRE- ARRANGED PICK UP POINTS WITHIN THE REPUBLIC OF SOUTH AFRICA DIRECT AND RETURN.

2)



LGKZNG45-2020-FEB

- 1) Application Number: APP0122060
- Applicant: □ RURAL UPLIFTMENT TRANSPORT CC ID NO. 1999/055362/23
 Association: NOT AVAILABLE 3)
- Existing Licence Holder: NOT APPLICABLE 5) **ID NO.** NOT APPLICABLE
- Type of application: NEW OPERATING LICENCE 7)
- Vehicle Type: BUS 9)
- Region: UMGUNGUNDLOVU 11)

- 2) Gazette Number: LGKZNG45-2020-FEB
- Applicant Address: 34 VOORTREKKER STREET GREYTOWN 4) 3250
- Existing Licence Holder Address: NOT APPLICABLE 6)
- Operating Licence Number: NOTAVAILABLE 8)
- 1 X 36+ (SEATED) + 0 (STANDING) 10)
- KZPRERC2817953 FROM 1 OF ERF 454 GREYTOWN TO POINTS WITHIN PROVINCE OF KWAZULU-NATAL AND POINTS WITHIN RSA AND RETURN. 12.1



LGKZNG45-2020-FEB

REGION: ALL

3) Applicant: □ RURAL UPLIFTMENT TRANSPORT CC ID NO. 1999/055362/23
Association: NOT AVAILABLE

5) Existing Licence Holder: NOT APPLICABLE ID NO. NOT APPLICABLE

7) Type of application: NEW OPERATING LICENCE

9) Vehicle Type: BUS

12.1

11) Region: UMGUNGUNDLOVU

2) Gazette Number: LGKZNG45-2020-FEB

4) Applicant Address: 34 VOORTREKKER STREET GREYTOWN 3250

6) Existing Licence Holder Address: NOT APPLICABLE

8) Operating Licence Number: NOTAVAILABLE

10) 1 X 36+ (SEATED) + 0 (STANDING)

2)

4)

KZPRERC2817953 - FROM 1 OF ERF 454 GREYTOWN TO POINTS WITHIN PROVINCE OF KWAZULU-NATAL AND POINTS WITHIN RSA AND RETURN.



GAZETTE

REGION: ALL

LGKZNG45-2020-FEB

Applicant: □ RURAL UPLIFTMENT TRANSPORT CC ID NO. 1999/055362/23
Association: NOT AVAILABLE 3)

Existing Licence Holder: NOT APPLICABLE **ID NO.** NOT APPLICABLE 5)

Type of application: NEW OPERATING LICENCE 7)

Vehicle Type: BUS 9)

12.1

11)

Region: GREATER NORTH

3250 Existing Licence Holder Address: NOT APPLICABLE 6)

Applicant Address: 34 VOORTREKKER STREET GREYTOWN

Operating Licence Number: NOTAVAILABLE 8)

Gazette Number: LGKZNG45-2020-FEB

1 X 36+ (SEATED) + 0 (STANDING) 10)



LGKZNG45-2020-FEB **REGION: ALL**

11	1)	Application	Number:	APP0122085
----	----	-------------	---------	------------

Applicant: □ RURAL UPLIFTMENT TRANSPORT CC ID NO. 1999/055362/23
Association: NOT AVAILABLE 3)

Existing Licence Holder: NOT APPLICABLE ID NO. NOT APPLICABLE 5)

Type of application: NEW OPERATING LICENCE 7)

Vehicle Type: BUS 9)

12.1

Region: GREATER NORTH 11)

4) Applicant Address: 34 VOORTREKKER STREET GREYTOWN 3250

Existing Licence Holder Address: NOT APPLICABLE 6)

Operating Licence Number: NOTAVAILABLE 8)

Gazette Number: LGKZNG45-2020-FEB

1 X 36+ (SEATED) + 0 (STANDING) 10)

2)



LGKZNG45-2020-FEB

REGION: ALL

-	1)	Application	Number:	APP0122086
---	----	-------------	---------	------------

Applicant: □ RURAL UPLIFTMENT TRANSPORT CC ID NO. 1999/055362/23
Association: NOT AVAILABLE 3)

Existing Licence Holder: NOT APPLICABLE **ID NO.** NOT APPLICABLE 5)

Type of application: NEW OPERATING LICENCE 7)

Vehicle Type: BUS 9)

12.1

Region: UMGUNGUNDLOVU 11)

2) Gazette Number: LGKZNG45-2020-FEB

4) Applicant Address: 34 VOORTREKKER STREET GREYTOWN 3250

Existing Licence Holder Address: NOT APPLICABLE 6)

Operating Licence Number: NOTAVAILABLE 8)

1 X 36+ (SEATED) + 0 (STANDING) 10)



LGKZNG45-2020-FEB

REGION: ALL

Applicant: □ RURAL UPLIFTMENT TRANSPORT CC ID NO. 1999/055362/23
Association: NOT AVAILABLE 3)

Existing Licence Holder: NOT APPLICABLE ID NO. NOT APPLICABLE 5)

Vehicle Type: BUS 9)

12.1

11)

Type of application: NEW OPERATING LICENCE 7)

Region: UMGUNGUNDLOVU

2) Gazette Number: LGKZNG45-2020-FEB

4) Applicant Address: 34 VOORTREKKER STREET GREYTOWN 3250

Existing Licence Holder Address: NOT APPLICABLE 6)

Operating Licence Number: NOTAVAILABLE 8)

1 X 36+ (SEATED) + 0 (STANDING) 10)



LGKZNG45-2020-FEB

REGION: ALL

Applicant: □ RURAL UPLIFTMENT TRANSPORT CC ID NO. 1999/055362/23
Association: NOT AVAILABLE 3)

Existing Licence Holder: NOT APPLICABLE **ID NO.** NOT APPLICABLE 5)

Type of application: NEW OPERATING LICENCE 7)

Vehicle Type: BUS 9)

12.1

11)

Region: GREATER NORTH

2) Gazette Number: LGKZNG45-2020-FEB

4) Applicant Address: 34 VOORTREKKER STREET GREYTOWN 3250

Existing Licence Holder Address: NOT APPLICABLE 6)

Operating Licence Number: NOTAVAILABLE 8)

1 X 36+ (SEATED) + 0 (STANDING) 10)



REGION: ALL

LGKZNG45-2020-FEB

ŀ	1)	Application	Number:	APP0122090
---	----	-------------	---------	------------

3) Applicant: □ RURAL UPLIFTMENT TRANSPORT CC ID NO. 1999/055362/23
Association: NOT AVAILABLE

5) Existing Licence Holder: NOT APPLICABLE ID NO. NOT APPLICABLE

7) Type of application: NEW OPERATING LICENCE

9) Vehicle Type: BUS

12.1

11) Region: UMGUNGUNDLOVU

2) Gazette Number: LGKZNG45-2020-FEB

4) Applicant Address: 34 VOORTREKKER STREET GREYTOWN 3250

6) Existing Licence Holder Address: NOT APPLICABLE

8) Operating Licence Number: NOTAVAILABLE

10) 1 X 36+ (SEATED) + 0 (STANDING)

2)



GAZETTE

LGKZNG45-2020-FEB

REGION: ALL

1	1)	Application	Number:	APP0122071
---	----	-------------	---------	------------

3) Applicant: □ RURAL UPLIFTMENT TRANSPORT CC ID NO. 1999/055362/23
Association: NOT AVAILABLE

5) Existing Licence Holder: NOT APPLICABLE ID NO. NOT APPLICABLE

7) Type of application: NEW OPERATING LICENCE

9) Vehicle Type: BUS

12.1

11) Region: UMGUNGUNDLOVU

4) Applicant Address: 34 VOORTREKKER STREET GREYTOWN 3250

6) Existing Licence Holder Address: NOT APPLICABLE

8) Operating Licence Number: NOTAVAILABLE

Gazette Number: LGKZNG45-2020-FEB

10) 1 X 36+ (SEATED) + 0 (STANDING)



LGKZNG45-2020-FEB

REGION: ALL

3) Applicant: □ RURAL UPLIFTMENT TRANSPORT CC ID NO. 1999/055362/23
Association: NOT AVAILABLE

5) Existing Licence Holder: NOT APPLICABLE ID NO. NOT APPLICABLE

7) Type of application: NEW OPERATING LICENCE

9) Vehicle Type: BUS

12.1

11) Region: UMGUNGUNDLOVU

2) Gazette Number: LGKZNG45-2020-FEB

4) Applicant Address: 34 VOORTREKKER STREET GREYTOWN 3250

6) Existing Licence Holder Address: NOT APPLICABLE

8) Operating Licence Number: NOTAVAILABLE

10) 1 X 36+ (SEATED) + 0 (STANDING)

8)



GAZETTE

REGION: ALL

LGKZNG45-2020-FEB

1)	Application	Number:	APP0122075
----	-------------	---------	------------

3) Applicant: □ RURAL UPLIFTMENT TRANSPORT CC ID NO. 1999/055362/23
Association: NOT AVAILABLE

5) Existing Licence Holder: NOT APPLICABLE ID NO. NOT APPLICABLE

7) Type of application: NEW OPERATING LICENCE

9) Vehicle Type: BUS

12.1

11) Region: UMGUNGUNDLOVU

The State of Company Holdow NOT APPLICABLE

2) Gazette Number: LGKZNG45-2020-FEB

4) Applicant Address: 34 VOORTREKKER STREET GREYTOWN 3250

6) Existing Licence Holder Address: NOT APPLICABLE

Operating Licence Number: NOTAVAILABLE

10) 1 X 36+ (SEATED) + 0 (STANDING)



LGKZNG45-2020-FEB

REGION: ALL

1	Application	Number:	APP0122076
---	-------------	---------	------------

Applicant: □ RURAL UPLIFTMENT TRANSPORT CC ID NO. 1999/055362/23
Association: NOT AVAILABLE 3)

Existing Licence Holder: NOT APPLICABLE ID NO. NOT APPLICABLE 5)

Type of application: NEW OPERATING LICENCE 7)

9)

12.1

Vehicle Type: BUS Region: UMGUNGUNDLOVU 11)

2) Gazette Number: LGKZNG45-2020-FEB

4) Applicant Address: 34 VOORTREKKER STREET GREYTOWN 3250

Existing Licence Holder Address: NOT APPLICABLE 6)

Operating Licence Number: NOTAVAILABLE 8)

1 X 36+ (SEATED) + 0 (STANDING) 10)



LGKZNG45-2020-FEB

- 1) Application Number: APP0121898
- 3) Applicant: □ UMBALA TRADING ID NO. 2011/101740/23 Association: NOT AVAILABLE
- 5) Existing Licence Holder: NOT APPLICABLE ID NO. NOT APPLICABLE
- 7) Type of application: NEW OPERATING LICENCE
- 9) Vehicle Type: BUS
- 11) Region: UTHUKELA

- 2) Gazette Number: LGKZNG45-2020-FEB
- 4) Applicant Address: P.O BOX 2237 PRESTONDALE 4021
- 6) Existing Licence Holder Address: NOT APPLICABLE
- 8) Operating Licence Number: NOTAVAILABLE
- 10) 1 X 65 (SEATED) + 17 (STANDING)
- 12.1 KZPRERC2817757 FROM 129 PRINCESS STREET ESTCOURT DEPOT TO PRE- ARRANGED PICK UP POINTS WITHIN THE PROVINCE OF KWA-ZULU NATAL AND FROM SUCH POINTS TO PRE- ARRANGED PICK UP POINTS WITHIN THE REPUBLIC OF SOUTH AFRICA DIRECT AND RETURN.



LGKZNG45-2020-FEB

REGION: ALL

3) Applicant: D GANGAI ID NO. 6005020172089 Association: NOT AVAILABLE

5) Existing Licence Holder: NOT APPLICABLE ID NO. NOT APPLICABLE

7) Type of application: NEW OPERATING LICENCE

9) Vehicle Type: BUS

11) Region: UMGUNGUNDLOVU

Association: NOT AVAILABLE

2) Gazette Number: LGKZNG45-2020-FEB

4) Applicant Address:
34 VOORTREKKER STREET
UMVOTI
GREYTOWN
3250

6) Existing Licence Holder Address: NOT APPLICABLE

8) Operating Licence Number: NOTAVAILABLE

10) 1 X 36+ (SEATED) + 0 (STANDING)



LGKZNG45-2020-FEB

- 1) Application Number: APP0122164
- 3) Applicant: AR GANGAI ID NO. 5807135112087 Association: NOT AVAILABLE
- 5) Existing Licence Holder: NOT APPLICABLE ID NO. NOT APPLICABLE
- 7) Type of application: NEW OPERATING LICENCE
- 9) Vehicle Type: BUS
- 11) Region: UMGUNGUNDLOVU

- 2) Gazette Number: LGKZNG45-2020-FEB
- 4) Applicant Address:
 34 VOORTREKKER STREET
 GREYTOWN
 KWA-ZULU NATAL
 3250
- 6) Existing Licence Holder Address: NOT APPLICABLE
- 8) Operating Licence Number: NOTAVAILABLE
- 10) 1 X 36+ (SEATED) + 0 (STANDING)
- 12.1 KZPRERC2818051 CHARTER SERVICE AND THEIR PERSONAL EFFECTS:
 FROM PORTION 1 OF ERF 454 GREYTOWN FOR THE GANGAI TRADING AS EMQANGENI TO PRE -ARRANGED PICK UP POINTS WITHIN THE REPUBLIC
 OF SOUTH AFRICA AND RETURN.



LGKZNG45-2020-FEB

REGION: ALL

1) Application Number: APP0122166

3) Applicant: AR GANGAI ID NO. 5807135112087 Association: NOT AVAILABLE 2) Gazette Number: LGKZNG45-2020-FEB 4) Applicant Address:

34 VOORTREKKER ROAD GREYTOWN KWAZULU NATAL

3250

Existing Licence Holder: NOT APPLICABLE ID NO. NOT APPLICABLE 5)

Existing Licence Holder Address: NOT APPLICABLE 6)

Type of application: NEW OPERATING LICENCE 7)

8)

Operating Licence Number: NOTAVAILABLE

Vehicle Type: BUS 9)

1 X 36+ (SEATED) + 0 (STANDING) 10)

Region: UMGUNGUNDLOVU 11)



LGKZNG45-2020-FEB

REGION: ALL

I	1)	Application	Number:	APP0122168

3) Applicant: AR GANGAI ID NO. 5807135112087 Association: NOT AVAILABLE

5) Existing Licence Holder: NOT APPLICABLE ID NO. NOT APPLICABLE

7) Type of application: NEW OPERATING LICENCE

11) Region: UMGUNGUNDLOVU

9) Vehicle Type: BUS

2) Gazette Number: LGKZNG45-2020-FEB

4) Applicant Address: 34 VOORTREKKER ROAD GREYTOWN KWAZULU NATAL 3250

6) Existing Licence Holder Address: NOT APPLICABLE

8) Operating Licence Number: NOTAVAILABLE

10) 1 X 36+ (SEATED) + 0 (STANDING)



LGKZNG45-2020-FEB

REGION: ALL

- 1) Application Number: APP0122169
- 3) Applicant: AR GANGAI ID NO. 5807135112087 Association: NOT AVAILABLE
- Existing Licence Holder: NOT APPLICABLE ID NO. NOT APPLICABLE 5)
- Type of application: NEW OPERATING LICENCE 7)
- Vehicle Type: BUS 9)
- Region: UMGUNGUNDLOVU 11)
- **Existing Licence Holder Address:** NOT APPLICABLE 6)

Applicant Address: 34 VOORTREKKER ROAD GREYTOWN

KWAZULU NATAL

3250

Operating Licence Number: NOTAVAILABLE 8)

Gazette Number: LGKZNG45-2020-FEB

- 1 X 36+ (SEATED) + 0 (STANDING) 10)
- KZPRERC2818051 CHARTER SERVICE AND THEIR PERSONAL EFFECTS:
 FROM PORTION 1 OF ERF 454 GREYTOWN FOR THE GANGAI TRADING AS EMQANGENI TO PRE -ARRANGED PICK UP POINTS WITHIN THE REPUBLIC OF SOUTH AFRICA AND RETURN. 12.1

2)

4)



LGKZNG45-2020-FEB

- 1) Application Number: APP0122170
- 3) Applicant: AR GANGAI ID NO. 5807135112087 Association: NOT AVAILABLE
- 5) Existing Licence Holder: NOT APPLICABLE ID NO. NOT APPLICABLE
- 7) Type of application: NEW OPERATING LICENCE
- 9) Vehicle Type: BUS
- 11) Region: UMGUNGUNDLOVU

- 2) Gazette Number: LGKZNG45-2020-FEB
- 4) Applicant Address: 34 VOORTREKKER ROAD GREYTOWN KWAZULU NATAL 3250
- 6) Existing Licence Holder Address: NOT APPLICABLE
- 8) Operating Licence Number: NOTAVAILABLE
- 10) 1 X 36+ (SEATED) + 0 (STANDING)
- 2.1 KZPRERC2817953 FROM 1 OF ERF 454 GREYTOWN TO POINTS WITHIN PROVINCE OF KWAZULU-NATAL AND POINTS WITHIN RSA AND RETURN.

12.1



GAZETTE

LGKZNG45-2020-FEB REGION: ALL

3) Applicant: AR GANGAI ID NO. 5807135112087 Association: NOT AVAILABLE 2) Gazette Number: LGKZNG45-2020-FEB

4) Applicant Address: 34 VOORTREKKER ROAD GREYTOWN KWAZULU NATAL 3250

5) Existing Licence Holder: NOT APPLICABLE ID NO. NOT APPLICABLE

6) Existing Licence Holder Address: NOT APPLICABLE

7) Type of application: NEW OPERATING LICENCE

9) Vehicle Type: BUS

8) Operating Licence Number: NOTAVAILABLE

10) 1 X 36+ (SEATED) + 0 (STANDING)

11) Region: UMGUNGUNDLOVU

KZPRERC2818051 - CHARTER SERVICE AND THEIR PERSONAL EFFECTS:
FROM PORTION 1 OF ERF 454 GREYTOWN FOR THE GANGAI TRADING AS EMQANGENI TO PRE -ARRANGED PICK UP POINTS WITHIN THE REPUBLIC OF SOUTH AFRICA AND RETURN.



GAZETTE LGKZNG45-2020-FEB

REGION: ALL

Applicant: AR GANGAI ID NO. 5807135112087 Association: NOT AVAILABLE 3)

2) Gazette Number: LGKZNG45-2020-FEB

4) Applicant Address: 34 VOORTREKKER ROAD UMVOTI GREYTOWN

6)

Existing Licence Holder: NOT APPLICABLE ID NO. NOT APPLICABLE 5)

Existing Licence Holder Address: NOT APPLICABLE

Type of application: NEW OPERATING LICENCE 7)

Vehicle Type: BUS 9)

Region: UMGUNGUNDLOVU

8) 1 X 36+ (SEATED) + 0 (STANDING)

10)

Operating Licence Number: NOTAVAILABLE



LGKZNG45-2020-FEB

REGION: ALL

1) Application	Number:	APP0122175
---	---------------	---------	------------

3) Applicant: AR GANGAI ID NO. 5807135112087 Association: NOT AVAILABLE

5) Existing Licence Holder: NOT APPLICABLE ID NO. NOT APPLICABLE

7) Type of application: NEW OPERATING LICENCE

9) Vehicle Type: BUS

11) Region: GREATER NORTH

2) Gazette Number: LGKZNG45-2020-FEB

4) Applicant Address: 34 VOORTREKKER ROAD GREYTOWN KWAZULU NATAL 3250

6) Existing Licence Holder Address: NOT APPLICABLE

Operating Licence Number: NOTAVAILABLE

10) 1 X 36+ (SEATED) + 0 (STANDING)

12.1 KZPRERC2818002 - FROM PORTION 1 OF EFR 454 GREYTOWN TO PRE-ARRANGED PICK UP POINTS WITHIN THE PROVINCE OF KWAZULU NATAL AND RETURN.

8)



LGKZNG45-2020-FEB **REGION: ALL**

Applicant: AR GANGAI ID NO. 5807135112087 Association: NOT AVAILABLE 3)

2) Gazette Number: LGKZNG45-2020-FEB

4) Applicant Address: 34 VOORTREKKER ROAD UMVOTI GREYTOWN

Existing Licence Holder: NOT APPLICABLE ID NO. NOT APPLICABLE 5)

Existing Licence Holder Address: NOT APPLICABLE 6)

Type of application: NEW OPERATING LICENCE 7)

Vehicle Type: BUS

9) Region: UMGUNGUNDLOVU

Operating Licence Number: NOTAVAILABLE 8)

1 X 36+ (SEATED) + 0 (STANDING) 10)



REGION: ALL

LGKZNG45-2020-FEB

3) Applicant: D GANGAI ID NO. 6005020172089 Association: NOT AVAILABLE

5) Existing Licence Holder: NOT APPLICABLE ID NO. NOT APPLICABLE

7) Type of application: NEW OPERATING LICENCE

9) Vehicle Type: BUS

11) Region: UMGUNGUNDLOVU

2) Gazette Number: LGKZNG45-2020-FEB

4) Applicant Address:
34 VOORTREKKER STREET
UMVOTI
GREYTOWN
3250

6) Existing Licence Holder Address: NOT APPLICABLE

8) Operating Licence Number: NOTAVAILABLE

10) 1 X 36+ (SEATED) + 0 (STANDING)



LGKZNG45-2020-FEB

REGION: ALL

1) Application Number: APP0122144

Applicant: GE MAZIBUKO 3)

ID NO. 7301105706084 Association: KLIPRIVER TAXI ASSOCIATION

Existing Licence Holder: NOT APPLICABLE 5)

ID NO. NOT APPLICABLE

Type of application: INCREASE IN CARRYING CAPACITY AND COV 7)

Vehicle Type: MIDIBUS 9)

Region: UTHUKELA 11)

Gazette Number: LGKZNG45-2020-FEB 2)

Applicant Address: 4) PO BOX 4699 **EZAKHENI** KWAZULU- NATAL

Existing Licence Holder Address: 6) NOT APPLICABLE

Operating Licence Number: LGKZN0303000878 8) 1 X 21 (SEATED) + 0 (STANDING)

12.1

2202DK2100BF00051105 - BURFORD TO LADYSMITH/EMNAMBITHI
FROM APPROVED TAXI RANK AT BURFORD - ESIDAKENI, TURN LEFT OR RIGHT INTO287 AND PROCEED ALONG D287 INTO SGODIPHOLA, LOAD AND
OFFLOAD ALONG D287 AND TURN RIGHT INTO DRIEFONTEIN ROAD AND TURN RIGHT INTO NEWCASTLE ROAD N1.TURN LEFT INTO THOMPSON ROAD AND PROCEED WITH THOMPSON ROAD INTO ILLING ROAD, OFFLOAD, TURN RIGHT INTO ALFRED STREET ALONG SALLFRED STREET AND TURN LEFT INTO MURCHISON STREET ALONG MURCHISON OFFLOAD AND TURN LEFT INTO KING STREET AND TURN LEFT INTO LYELL STREET AND TURN RIGH INTO LYELL STREET TAXI RANK AND RETURN TO ILLING ROAD.

10)

AI TERNATIVE

FROM ALFRED STREET TURN LEFT INTO CRAWSHAW ROAD INTO CRAWSHAW ROAD INTO LYELL STREET ALONG LYELL STREET TURN LEFT INTO LYELL STREET TAXI RANK, AND RETURN TO ILLING ROAD TAXI RANK.

12.2 2202DH2202DH00051141 - CONDITIONS/RESTRICTIONS

PASSENGERS MAY BE PICKED UP AND/OR SET DOWN ONLY AT DESIGNATED TAXI RANK OR TAXI STOP, WHICH SHALL EXCLUDE BUS STOPS.

ON THE INBOUND TRIP TO DURBAN, NEWCASTLE, DUNDEE, COLENSO, GREYTOWN NO PASSENGERS MAY BE PICKED UP ENROUTE FROM LEAVING THE MAGISTERIAL OF KLIPRIVER UNTIL REACHING THE DESTINATION RANK.

ON THE RETURN TRIP TO KKLIPRIVER, NO PASSENGERS MAY BE SET DOWN UNTIL REACHING THE MAGISTERIAL DISTRICT OF KLIPRIVER.

ENTRY OR RANKING ON PRIVATE PROPERTY IS NOT PERMITTED WITHOUT PERMISSION OF THE LANDLORD, A COPY OF WHICH MUST BE SUPPLIED TO THE BOARD BEFORE ISSUE OPERATING LICENCE.

WITHOUT HAVING ENTERED INTO AN AGREEMENT WITH OTHER OPERATORS ON A COMMON ROUTE, AS CONTEMPLATED BY SECTION88 (2) (B) OF ACT 22 OF 2000, THE PICKING UP OR SETTING DOWN OF PASSENGERS ON SUCH ROUTE IS NOT PERMITTED. A COPY OF SUCH AGREEMENT MUST BE SUPPLIED TO THE BOARD.

AT RANKS, WHETHER ON -STREET OR OFF-STREET, ONLY THE TAXIS THAT CAN BE ACCOMMODATED IN THE DEMARCATED AREA MAY OCCUPY THE RANK, EXCESS VEHICLES MUST HOLD ELSEWHERE AT DESIGNATED HOLDING AREAS.

RANK PERMITS OR LETTERS OF AUTHORITY MUST BE PRODUCED IN RESPECT OF ALL RANKS IN MUNICIPAL ARREARS, IN PARTICULAR MAJOR TOWNS AND CITIES.

THE ALLOCATION OF ANY ROUTE OR PORTION OF A ROUTE IS SUBJECT TO THE CONDITION THAT IT HAS BEEN APPROVED AND ALLOCATED IN GOOD FAITH AND THAT SUCH ROUTE WILL BE INVALID SHOULD IT TRANSPIRE THAT THE ROUTE OR PORTION THEREOF WILL, OR HAS CAUSED CONFLICT DUE TO IT HAVING BEEN APPROVED BASED ON INCORRECT OR FALSE INFORMATION SUPPLIED TO THE BOARD OR AS A RESULT OF AN ERROR. IN SUCH INSTANCE THE OPERATING LICENCE MUST BE RETURNED TO THE BOARD FOR CORRECTION.

THE VEHICLE MUST BE COVERED BY MOTOR VEHICLE INSURANCE AS WELL AS PERSONAL LIABILITY INSURANCE.



LGKZNG45-2020-FEB

REGION: ALL

1) Application Number: APP0121958

Applicant: MS MAPHUMULO 3) ID NO. 4610185210087

Association: DURBAN-VERULAM TAXI ASSOCIATION

Existing Licence Holder: NOT APPLICABLE ID NO. NOT APPLICABLE 5)

Type of application: NEW OPERATING LICENCE 7)

Vehicle Type: MIDIBUS 9)

Region: GREATER NORTH 11)

Gazette Number: LGKZNG45-2020-FEB 2)

Applicant Address: 4) 105 HIGHLANDS ROAD DURBAN NORTH KWA-ZULU NATAL 4051

Existing Licence Holder Address: NOT APPLICABLE 6)

Operating Licence Number: LGKZN1403002451 8)

1 X 16 (SEATED) + 0 (STANDING) 10)

12.1 21004R22027Q10049654 - DURBAN TO STANGER

> FROM RANKS 55 IN BROOK STREET, RIGHT INTO RUSSELL STREET, RIGHT INTO ALICE STREET BECOMING OLD FORT ROAD, LEFT INTO STANGER STREET BECOMING NORTHERN FREEWAY M4 PROCEEDING TO LEO BOYD HIGHWAY, BECOMING R998, LEFT P445, RIGHT N2, R74, LEFT INTO KING GEORGE ROAD, LEFT INTO BALCOM STREET INTO STANGER TAXI RANK, AND RETURN ALONG THE SAME ROUTE IN REVERSE.

FROM RANK 55 IN BROOK STREET, RIGHT INTO RUSSELL STREET, LEFT INTO LEOPOLD STREET BECOMING CANONGATE ROAD, RIGHT TO JOIN 18 TO SPAGHETTI JUNCTION, TAKE № NORTH, LEFT ON R74 PROCEED SAME AS IN 1A TO BALCOM STREET TAXI RANK, STANGER AND RETURN.

FROM TAXI RANK IN BALCOM STREET (STANGER) RIGHT INTO 174, ON RAMP N2 SOUTH, LEFT N3, LEFT OLD DUTCH ROAD, BECOMING ALICE STREET, RIGHT INTO GREY STREET, RIGHT INTO PRINCE EDWARD STREET, LEFT INTO BROOK STREET TAXI RANK55.

12.2 21004R22027Q10049655 - DURBAN TO STANGER

FROM TAXI RANK 55 IN BROOK STREET, RIGHT INTO RUSSELL STREET, RIGHT INTO ALICE STREET BECOMING OLD FORT ROAD, LEFT INTO STANGER STREET BECOMING M4, LEFT ON M43 / WATSON HIGHWAY, LEFT INTO R02, RIGHT INTO MARKET LANE INTO TONGAAT TAXI RANK AND RETURN TO R102 AND PROCEED TO STANGER OR VERULAM TAXI RANK AND RETURN TO DURBAN.

12.3 21004R2206U200049656 - DURBAN TO VERULAM

> FROM BANK 62 IN PRINCE EDWARD STREET, ALONG PRINCE EDWARD STREET, LEFT INTO FIELD STREET, RIGHT INTO OLD FORT BOAD, LEFT INTO M4, LEFT OFF RAMP ON M41 PROCEED TO R102, RIGHT INTO WICK STREET, LEFT INTO IRELAND STREET TAXI RANK AND RETURN ALONG THE SAME ROUTE AS PER C BELOW.

ALTERNATIVE

SAME ROUTE AS SET OUT IN 3A, ALONG M4, LEFT ON M27 / UMDLOTI LINK ROAD, PROCEED TO IRELAND STREET TAXI RANK AND RETURN ALONG THE SAME ROUTE IN REVERSE.

FROM TAXI RANK IN IRELAND STREET, ALONG IRELAND STREET, RIGHT INTO WICK STREET, LEFT INTO R02 BECOMING M41, RIGHT INTO M4
STANGER STREET, PRINCE ALFRED STREET RIGHT INTO ORDNANCE ROAD, BECOMING LEOPOLD STREET, LEFT INTO GREY STREET, RIGHT INTO
PRINCE EDWARD STREET INTO TAXI RANK62.



LGKZNG45-2020-FEB

ľ	1)	Application Number: APP0121072
---	----	--------------------------------

3) Applicant: PM DUBE ID NO. 6311095510082

ID NO. 6311095510082
Association: MTUBATUBA TAXI OWNERS L&L DISTANCE ASS.

5) Existing Licence Holder: NOT APPLICABLE ID NO. NOT APPLICABLE

7) Type of application: NEW OPERATING LICENCE

9) Vehicle Type: MIDIBUS

11) Region: UMKHANYAKUDE

12.1 22074422074400053407 - KWAMSANE TAXI RANK TO MTUBATUBA TAXI RANK

FROM APPROVED TAXI RANK IN MTUBATUBA TO APPROVED TAXI RANK IN KWAMSANE TOWNSHIP FROM MTUBATUBA TAXI RANK, TURN LEFT ON INYATHI ROAD, TURN LEFT ON RIVERVIEW ROAD, THEN TURN RIGHT ON ROAD P237, TURN LEFT ON N2 ROAD PASS FOUR OF US, MKHONZA, EGUGULETHU SUPERMARKET KWAMKHONZA, TURN TO THE TAXI RANK AND RETURN NO RESTRICTION ON PICK UP AND DROP PASSENGERS.

12.2 22074422074400053409 - FROM MTUBATUBA TAXI RANK TO POINTS WITHIN THE PROVINCE OF KWAZULU-NATAL ONLY. NO PICKING UP OR SETTING DOWN OF PASSENGERS EN ROUTE.

REGION: ALL

2) Gazette Number: LGKZNG45-2020-FEB

4) Applicant Address: PO BOX 3443 MATUBATUBA

3935

6) Existing Licence Holder Address: NOT APPLICABLE

8) Operating Licence Number: LKNKZN0150070

10) 1 X 21 (SEATED) + 0 (STANDING)



LGKZNG45-2020-FEB REGION: ALL

1)	Application Number: APP0120411	2)	Gazette Number: LGKZNG45-2020-FEB
3)	Applicant: SI MAZIBUKO ID NO. 5604265453088 Association: MANDINI-SUNDUMBILI AND TUGELA TAXI O.A	4)	Applicant Address: P.O. BOX 4419 SUNDUMBILI
5)	Existing Licence Holder: NOT APPLICABLE ID NO. NOT APPLICABLE	6)	4491 Existing Licence Holder Address: NOT APPLICABLE
7)	Type of application: NEW OPERATING LICENCE	8)	Operating Licence Number: NOTAVAILABLE
9)	Vehicle Type: MIDIBUS	10)	1 X 16 (SEATED) + 0 (STANDING)
11)	Region: ILEMBE		
12.1	196RCN8500T508 - MANDINI TO OTHINI FROM MANDENI TAXI RANK TURNS LEFT TO P459, RIGHT TO UNNAMED ROA LEFT TO P459 AND THEN TURN RIGHT AND IMMEDIATE LEFT TO MANDENI TA NOTE: TO ALL ROADS THAT HAVE BEEN MENTIONED ABOVE ARE LOCAL OP REACHING MANDENI TAXI RANK.	XI RANK	ζ.
12.2	196RCN8500T516 - MANDINI TO VUTHA FROM MANDENI TAXI RANK LEFT TO P459, LEFT TO UNNAMED ROAD AND R CLINIC. PASS NYONI UNTIL REACHING VUTHA AND RETURN BACK WITH P458 NOTE: TO ALL ROADS THAT HAVE BEEN MENTIONED ABOVE ARE LOCAL OP REACHING MANDENI TAXI RANK.	TO MAN	IDENI TAXI RANK.
12.3	196RCN8500T532 - MANDENI TO KWATASI FROM MANDENI TAXI RANK RIGHT TO P459, AND RIGHT TO ROAD 258, RIGHT ROAD LEFT TO P458 LEFT TO P569 AND RETURN TO MANDENI TAXI RANK ON NOTE: TO ALL ROADS THATHAVE BEEN MENTIONED ABOVE ARE LOCAL OPE REACHING MANDENITAXI RANK.	I THE SA	ME ROUTE.
12.4	196RCN8500T540 - MANDINI TO PMB/MSUNDUZI FROM MANDENI TAXI RANK LEFT TO P459, LEFT TO BROXWN STREET, RIGHT RIVER AND RETURN TO UNNAMED STREET, TO YELLOW STREET RIGHTTO ON NOTE: TO ALL ROADS THAT HAVE BEEN MENTIONED ABOVE ARE LOCAL OP REACHING MANDENI TAXI RANK.	REEN S	TREET, RIGHT TO 1459 INTO MANDENI TAXI RANK.
12.5	196RCN8500T548 - MANDINI TO MASOMONCO FROM MANDENI TAXI RANK LEFT TO P459, LEFT TO MASOMONCO ROAD, PA: NOTE: TO ALL ROADS THAT HAVE BEEN MENTIONED ABOVE ARE LOCAL OP REACHING MANDENI TAXI RANK.		
12.6	196RCN8500T564 - MANDINI TO WHITE CITY FROM MANDENI TAXI RANK LEFTTO P459 LEFTTO LNKONJANE ROAD, RIGHT RIGHT TO MALANDELA ROAD INTO P459 AND TURN RIGHT TO MANDENI TAX NOTE: TO'ALL ROADS THAT HAVE BEEN MENTIONED ABOVE ARE IOCAL OPE REACHING MANDENITAXI RANK.	RANK.	
12.7	196RCN8500T572 - MANDINI TO CHAPPIES FROM MANDENI TAXI RANK LEFT TO PA59, LEFT TO NKONJANE ROAD, RIGHT LEFT TO ROAD R116, LEFT TO, GCUMASHE ROAD, RIGHT TO INTSHE ROAD, ROAD 92, RIGHT TO EKUTHULENI ROAD. LEFT TO MASAKHANE ROAD, LNTO NOTE: TO ALL ROADS THAT HAVEBEEN MENTIONED ABOVE ARE LOCAL OPEREACHING MANDENITAXI RANK.	right to P459 ani	D MABHENGWANE ROAD, LEFT TO MASAKHANE ROAD, LEFT TO D RIGHT TO MANDENI TAXI RANK
12.8	196RCN8500T596 - MANDINI TO IRELAND STREET FROM MANDENI TAXI RANK LEFT TO P459 LEFT TO NKONJANE STREET, RIGI SALVESH ROAD, IEFT TO UMVEMVE, RIGHT TO IMBILA ROAD, LEFT TO SIYA 61, LEFT TO PHUMULA ROAD AND RETURN ON THE SAME ROUTE TO MANDE NOTE: TO ALL ROADS THAT HAVE BEEN MENTIONED ABOVE ARE LOCAL OP REACHING MANDENI TAXI RANK.	KHULA R NI TAXI I	OAD RIGHT TO ROAD67, RIGHT TO NDUMO ROAD, LEFT TO ROAD RANK.
12.9	2206WA1205GJ10047523 - MANDINI TO STANGER		
	FROM MANDINI TAXI RANK MAKE USE OF OUTWARD ROUTES AS DETAILED BEACH IN STANGER TURN RIGHT INTO LINK STREET AND RIGHT AGAIN JOIL USING THE SAME ROUTE		
12.10	2206WA2100DX10047487 - MANDINI TAXI RANK TO MELMOTH TAXI RANK FROM MANDINI TAXI RANK USE THE OUTWARD ROUTES AS STATED IN ROU STREET TURN RIGHT INTO VICTORIA STREET AND THEN TURN LEFT INTO M		
	FROM MELMOTH TAXI RANK TURN RIGHT INTO VICTORIA STREET AND LEFT BACKWARDS TO THE STARTING POINT USING THE SAME FORWARD ROUTE		ET RETIEF STREET BECOMING R66 PROCEED ALONG
12.11	2206WA2202H110047518 - MANDINI TO EMPANGENI		
	FROM MANDINI TAXI RANK EITHER DRIVE ALONG ROAD NO.P459 THEN JOIN NO.P459 BECOMING WHITE STREET AT ISITHEBE AND PROCEED ALONG AS BECOMES GRANTHAM HIGHWAY THEN TURN RIGHT TOWARDS FOURTH AVI INTO A DRIVE-WAY WHICH LEADS TO EMPANGENI TAXI RANK A AND FINALL	DETAILE ENUE CIF	ED ABOVE IN ROUTE2 TOWARDS R102,AT EMPANGENI R102 RCLE THEN LEFT AND DRIVE ALONG TANNER ROAD THEN RIGHT
	REVERSE ROUTE.		
	FROM EMPANGENI TAXI RANK JOIN TANNER ROAD THEN TURN LEFT AND D SAME FORWARD ROUTE TO DRIVE BACK TO THE STARTING POINT.	RIVE INT	O FOURTH AVENUE CIRCLE AND PROCEED ALONG R02, USE THE



LGKZNG45-2020-FEB

REGION: ALL

12.12

2206WA2206LS10047529 - MANDINI TAXI RANK TO DURBAN TAXI RANK
FROM MANDINI TAXI RANK PROCEED ALONG AN OUTWARD ROAD FROM THE RANK THEN TURN RIGHT INTO ROAD NO.R59, DRIVE ALONG THEN
TURN LEFT INTO ROAD NO.258 THEN PROCEED ONTO AN ON RAMP TO RIO2, TURN LEFT SOUTHWARDS ALONG RIO2.AT STANGER TURN LEFT INTO
BLYTHEDALE BEACH DRIVE ALONG R74 AND THEN JOIN INTO N2 FREEWAY. PROCEED ALONG N2 FREEWAY AND TURN LEFT AT UMHLANGA INTO M1
LEFT INTO M4, THEN PROCEED TOWARDS THE CITY CENTRE ALONG M4 AND TURN RIGHT INTO M7W ARGYLE ROAD THEN LEFT INTO RIO2 UMGENI
ROAD, PROCEED ALONG AND TURN RIGHT INTO LEOPOLD STREET THEN LEFT MARKET ROAD AND THEN JOIN WILLIAMS ROAD. TURN RIGHT INTO SMITH STREET THEN RIGHT INTO WARWICK AVENUE. RIGHT INTO ALICE STREET AND THEN LEFT INTO ALBERT STREET AND PARK ON THE RIGHT INTO THE TEACHER'S CENTRE TAXI RANK.

ALTERNATIVE ROUTE

FROM MANDINI TAXI RANK PROCEED AS STATED ABOVE IN ROUTE1.ALONG ROAD NO.258 TURN RIGHT INTO N2 FREEWAY DRIVE ALONG AND AT E.B. CLOETE JUNCTION TURN LEFT INTO N3 TOWARDS EAST THEN JOIN OLD DUTCH ROAD BECOMING ALICE STREET THEN RIGHT INTO MARKET ROAD PROCEED ALONG AND DROP OFF PASSENGERS AT BEREA STATION THEN PROCEED ALONG WILLIAMS ROAD AND TURN RIGHT INTO SMIT STREET AND PROCEED AS STATED ABOVE TO THE FINAL DESTINATION.

FROM TEACHER'S CENTRE TAXI RANK EITHER RIGHT INTO UMGENI ROAD TURN RIGHT INTO LEOPOLD STREET AND JOIN CANONGATE ROAD THEN PROCEED STRAIGHT INTO N3 FREEWAY AND DRIVE BACKWARDS USING THE SAME FORWARD ROUTE AS STATED ABOVE OR DRIVE ALONG UMGENI ROAD THEN PROCEED AS STATED IN THE FORWARD ROUTE ABOVE.

12.13 2206WA2206W900047516 - MANDINI TAXI RANK TO MTUBATUBA TAXI RANK

ALONG N2 FREE WAY. DRIVE ALONG N2 AND AFTER PASSING KWAMSANE TOWNSHIP TURN RIGHT INTO ROAD NO. 258 TURN LEFT AND PROCEED ALONG N2 FREE WAY. DRIVE ALONG N2 AND AFTER PASSING KWAMSANE TOWNSHIP TURN RIGHT INTO ROAD NO. 1237/ R618 PROCEED ALONG THEN TURN LEFT INTO RIVERVIEW ROAD AND THEN RIGHT INTO INYATHI ROAD RIGHT AGAIN INTO INKOSI MTUBATUBA ROAD THEN PROCEED STRAIGHT TO THE TAXI RANK.

RETURN ROUTE

THE SAME FORWARD ROUTE.

2206WA2206W900047517 - MANDINI TAXI RANK TO NONGOMA 12.14

> FROM MANDINI TAXI RANK USE THE OUTWARDS ROUTES AS STATED IN ROUTE2 ABOVE THEN ALONG R66 BECOMING KING DINIZULU HIGHWAY IN ULUNDI WHICH CHANGES BACK TO P66 AFTER PASSING ULUNDI THEN IN NONGOMA STILL ALONG THE SAME ROUTE TURN LEFT INTO NONGOMA TAXI RANK.

FROM NONGOMA TAXI RANK TURN RIGHT INTO F66 THEN PROCEED STRAIGHT TO THE STARTING POINT USING THE SAME FORWARD ROUTE

12.15 2206WA22071T10047514 - MANDINI TO ESHOWE

> FROM MANDINI TAXI RANK TURN LEFT INTO ROAD NO P459 BECOMING WHITE STREET AT ISITHEBE WHICH ALSO CHANGES INTO ROAD NO P265, PROCEED ALONG AND TURN LEFT AND JOIN R102.TURN LEFT AND PROCEED ALONG R66, TURN LEFT INTO ROAD NO P323 BECOMING JOHN ROSS HIGHWAY THEN RIGHT INTO OSBORNE ROAD AND INTO A ROAD WHICH LEADS TO ESHOWE TAXI RANK

FROM MANDINI TAXI RANK TURN RIGHT INTO ROAD NO.459 TURN LEFT INTO ROAD NO. 258 PROCEED STRAIGHT AND TURN LEFT INTO R102 THEN DRIVE ALONG AS STATED ABOVE TO THE FINAL DESTINATION.

DRIVE ALONG ROAD NO.258 AND TURN LEFT INTO N2 FREE WAY THEN LEFT INTO R66 ESHOWE DIRECTION AND PROCEED ALONG R66 THEN LEFT TURN INTO KANGELA ROAD AND LEFT TURN IN TO MANGOSUTHU BUTHELEZI DRIVE AND LEFT INTO OSBORNE ROAD THEN RIGHT INTO A ROAD WHICH LEADS TO ESHOWE

REVERSE ROUTE:
FROM ESHOWE TAXI RANK TURN LEFT INTO MAIN ROAD THEN RIGHT INTO JOHN ROSS HIGHWAY BECOMING ROAD NO.F323 AND THEN DRIVE
BACKWARDS USING THE SAME FORWARD ROUTE OR FROM JOHN ROSS HIGHWAY PROCEED INTO OSBORNE ROAD, THEN RIGHT INTO MANGOSUTHU BUTHELEZI DRIVE AND RIGHT INTO KANGELA ROAD THEN RIGHT INTO 1666 AND DRIVE BACKWARDS USING THE SAME FORWARD

2206WA22074410047527 - MANDINI TAXI RANK TO MKUZE TAXI RANK 12.16

FROM MANDINI TAXI RANK MAKE USE OF OUTWARDS ROUTES AS DETAILED IN ROUTES8 & 9 ABOVE, THEN ALONG R102 PROCEED ALONG AS STATED IN ROUTE 14 ABOVE AND ARRIVE AT MKUZE TAXI RANK.

2206WA22076I10047489 - MANDINI TAXI RANK TO ULUNDI TAXI RANK 12.17

FROM MANDINI TAXI RANK USE THE OUTWARD ROUTES AS STATED IN ROUTE2 ABOVE THEN ALONG R66/ R34 BECOMING R66 WHICH CHANGES INTO KING DINIZULU HIGHWAY IN ULUNDI TURN RIGHT INTO PRINCESS MAGOGO STREET THEN LEFT INTO ULUNDI TAXI RANK.

FROM ULUNDI TAXI RANK TURN RIGHT INTO PRINCESS MAGOGO STREET THEN LEFT INTO KING DINIZULU HIGHWAY BECOMING 186 THEN DRIVE BACKWARDS ALONG THE SAME FORWARD ROUTE.

12.18 2206WA2209QT00047515 - UNIVERSITY PARK TO REKENS/ISITHEBE, SUNDUMBILI TO ISITHEBE INDUSTRIAL AREA FROM MANDINI TAXI RANK DRIVE ALONG AS DETAILED IN ROLITE? ABOVE THEN AT ISITHERE TURN LEFT INTO BLUE STREET THEN GO ALONG GREEN

STREET THEN DRIVE ALONG ALL THE MAIN STREETS SUCH AS YELLOW STREET , BROWN STREET, ORANGE STREET AND RED STREET

RETURN ROUTE

FROM AGREED UPON PICK-UP POINTS IN ISITHEBE INDUSTRIAL AREA DRIVE ALONG ALL MAIN STREETS BACK TO THE STARTING POINT USING THE SAME FORWARD ROUTE.

12.19 KZNNRCBC601NS110596 - MANDENI TO REDHILL

FROM MANDENI TAXI RANK LEFT TO P459, RIGHT TO NKONJANE ROAD, RIGHT TO MAFUNDA ROAD, LEFT TO BAMBANANI ROAD, LEFT TO INSIMBA ROAD, LEFT TO IMVUBU ROAD, RIGHT TO ROAD 55, LEFT TO NEMBE ROAD, INTO P459, RIGHT TO MANDENI TAXI RANK.



REVERSE ROUTE.

GAZETTE

LGKZNG45-2020-FEB REGION: ALL

1)	Application Number: APP0120415	2)	Gazette Number: LGKZNG45-2020-FEB
3)	Applicant: MS MHLONGO ID NO. 7512225652087 Association: MANDINI-SUNDUMBILI AND TUGELA TAXI O.A	4)	Applicant Address: NOYAKA AREA MANDENI 4490
5)	Existing Licence Holder: NOT APPLICABLE ID NO. NOT APPLICABLE	6)	Existing Licence Holder Address: NOT APPLICABLE
7)	Type of application: NEW OPERATING LICENCE	8)	Operating Licence Number: NOTAVAILABLE
9)	Vehicle Type: MINIBUS	10)	1 X 15 (SEATED) + 0 (STANDING)
11)	Region: ILEMBE		
12.1	196RCN8500T508 - MANDINI TO OTHINI FROM MANDENI TAXI RANK TURNS LEFT TO P459, RIGHT TO UNNAMED RO LEFT TO P459 AND THEN TURN RIGHT AND IMMEDIATE LEFT TO MANDENI T NOTE: TO ALL ROADS THAT HAVE BEEN MENTIONED ABOVE ARE LOCAL OF REACHING MANDENI TAXI RANK.	TAXI RAN	K.
12.2	196RCN8500T516 - MANDINI TO VUTHA FROM MANDENI TAXI RANK LEFT TO P459, LEFT TO UNNAMED ROAD AND F CLINIC .PASS NYONI UNTIL REACHING VUTHA AND RETURN BACK WITH R45 NOTE: TO ALL ROADS THAT HAVE BEEN MENTIONED ABOVE ARE LOCAL OI REACHING MANDENI TAXI RANK.	9 TO MA	NDENI TAXI RANK.
12.3	196RCN8500T532 - MANDENI TO KWATASI FROM MANDENI TAXI RANK RIGHT TO P459, AND RIGHT TO ROAD 258, RIGHT TO UNNAMED ROAD AND REACH INDIAN VILLAGE, RETURN TO UNNAMED ROAD LEFT TO P458 LEFT TO P569 AND RETURN TO MANDENI TAXI RANK ON THE SAME ROUTE. NOTE: TO ALL ROADS THATHAVE BEEN MENTIONED ABOVE ARE LOCAL OPERATION, THERE IS PICKING AND SETTING DOWN OF PASSENGERS UNTIL REACHING MANDENITAXI RANK.		
12.4	196RCN8500T540 - MANDINI TO PMB/MSUNDUZI FROM MANDENI TAXI RANK LEFT TO P459, LEFT TO BROXWN STREET, RIGH RIVER AND RETURN TO UNNAMED STREET, TO YELLOW STREET RIGHTTO NOTE: TO ALL ROADS THAT HAVE BEEN MENTIONED ABOVE ARE LOCAL OF REACHING MANDENI TAXI RANK.	GREEN S	STREET, RIGHT TO 1459 INTO MANDENI TAXI RANK.
12.5	196RCN8500T548 - MANDINI TO MASOMONCO FROM MANDENI TAXI RANK LEFT TO P459, LEFT TO MASOMONCO ROAD, PA NOTE: TO ALL ROADS THAT HAVE BEEN MENTIONED ABOVE ARE LOCAL OI REACHING MANDENI TAXI RANK.		
12.6	196RCN8500T564 - MANDINI TO WHITE CITY FROM MANDENI TAXI RANK LEFTTO P459 LEFTTO LNKONJANE ROAD, RIGH RIGHT TO MALANDELA ROAD INTO P459 AND TURN RIGHT TO MANDENI TAXI NOTE: TO'ALL ROADS THAT HAVE BEEN MENTIONED ABOVE ARE IOCAL OP REACHING MANDENITAXI RANK.	XI RANK.	
12.7	196RCN8500T572 - MANDINI TO CHAPPIES FROM MANDENI TAXI RANK LEFT TO P459, LEFT TO NKONJANE ROAD, RIGH LEFT TO ROAD R116, LEFT TO, GCUMASHE ROAD, RIGHT TO INTSHE ROAD, ROAD 92, RIGHT TO EKUTHULENI ROAD. LEFT TO MASAKHANE ROAD, LNTC NOTE: TO ALL ROADS THAT HAVEBEEN MENTIONED ABOVE ARE LOCAL OF REACHING MANDENITAXI RANK.	, RIGHT T D P459 AN	O MABHENGWANE ROAD, LEFT TO MASAKHANE ROAD, LEFT TO ID RIGHT TO MANDENI TAXI RANK
12.8	196RCN8500T596 - MANDINI TO IRELAND STREET FROM MANDENI TAXI RANK LEFT TO P459 LEFT TO NKONJANE STREET, RIGHT TO MAFUNDA STREET, LEFT TO BAMBANANI STREET, RIGHT TO SALVESH ROAD, IEFT TO UMVEMVE, RIGHT TO IMBILA ROAD, LEFT TO SIYAKHULA ROAD RIGHT TO ROAD67, RIGHT TO NDUMO ROAD, LEFT TO ROAD 61, LEFT TO PHUMULA ROAD AND RETURN ON THE SAME ROUTE TO MANDENI TAXI RANK. NOTE: TO ALL ROADS THAT HAVE BEEN MENTIONED ABOVE ARE LOCAL OPERATION, THERE IS PICKING AND SETTING DOWN OF PASSENGERS UNTI REACHING MANDENI TAXI RANK.		
12.9	2206WA1205GJ10047523 - MANDINI TO STANGER		
	FROM MANDINI TAXI RANK MAKE USE OF OUTWARD ROUTES AS DETAILED BEACH IN STANGER TURN RIGHT INTO LINK STREET AND RIGHT AGAIN JOUSING THE SAME ROUTE		
12.10	2206WA2100DX10047487 - MANDINI TAXI RANK TO MELMOTH TAXI RANK FROM MANDINI TAXI RANK USE THE OUTWARD ROUTES AS STATED IN ROU STREET TURN RIGHT INTO VICTORIA STREET AND THEN TURN LEFT INTO N		
	FROM MELMOTH TAXI RANK TURN RIGHT INTO VICTORIA STREET AND LEF BACKWARDS TO THE STARTING POINT USING THE SAME FORWARD ROUT!		IET RETIEF STREET BECOMING R66 PROCEED ALONG
12.11	2206WA2202H110047518 - MANDINI TO EMPANGENI		
	FROM MANDINI TAXI RANK EITHER DRIVE ALONG ROAD NO.P459 THEN JOIN NO.P459 BECOMING WHITE STREET AT ISITHEBE AND PROCEED ALONG AS BECOMES GRANTHAM HIGHWAY THEN TURN RIGHT TOWARDS FOURTH AVINTO A DRIVE-WAY WHICH LEADS TO EMPANGENI TAXI RANK A AND FINALI	S DETAILI	ED ABOVE IN ROUTE2 TOWARDS R102,AT EMPANGENI R102 RCLE THEN LEFT AND DRIVE ALONG TANNER ROAD THEN RIGHT

FROM EMPANGENI TAXI RANK JOIN TANNER ROAD THEN TURN LEFT AND DRIVE INTO FOURTH AVENUE CIRCLE AND PROCEED ALONG 1802, USE THE SAME FORWARD ROUTE TO DRIVE BACK TO THE STARTING POINT.



LGKZNG45-2020-FEB

REGION: ALL

12.12

2206WA2206LS10047529 - MANDINI TAXI RANK TO DURBAN TAXI RANK
FROM MANDINI TAXI RANK PROCEED ALONG AN OUTWARD ROAD FROM THE RANK THEN TURN RIGHT INTO ROAD NO.R59, DRIVE ALONG THEN
TURN LEFT INTO ROAD NO.258 THEN PROCEED ONTO AN ON RAMP TO RIO2, TURN LEFT SOUTHWARDS ALONG RIO2.AT STANGER TURN LEFT INTO
BLYTHEDALE BEACH DRIVE ALONG R74 AND THEN JOIN INTO N2 FREEWAY. PROCEED ALONG N2 FREEWAY AND TURN LEFT AT UMHLANGA INTO M1
LEFT INTO M4, THEN PROCEED TOWARDS THE CITY CENTRE ALONG M4 AND TURN RIGHT INTO M7W ARGYLE ROAD THEN LEFT INTO RIO2 UMGENI
ROAD, PROCEED ALONG AND TURN RIGHT INTO LEOPOLD STREET THEN LEFT MARKET ROAD AND THEN JOIN WILLIAMS ROAD. TURN RIGHT INTO SMITH STREET THEN RIGHT INTO WARWICK AVENUE. RIGHT INTO ALICE STREET AND THEN LEFT INTO ALBERT STREET AND PARK ON THE RIGHT INTO THE TEACHER'S CENTRE TAXI RANK.

ALTERNATIVE ROUTE

FROM MANDINI TAXI RANK PROCEED AS STATED ABOVE IN ROUTE1.ALONG ROAD NO.258 TURN RIGHT INTO N2 FREEWAY DRIVE ALONG AND AT E.B. CLOETE JUNCTION TURN LEFT INTO N3 TOWARDS EAST THEN JOIN OLD DUTCH ROAD BECOMING ALICE STREET THEN RIGHT INTO MARKET ROAD PROCEED ALONG AND DROP OFF PASSENGERS AT BEREA STATION THEN PROCEED ALONG WILLIAMS ROAD AND TURN RIGHT INTO SMIT STREET AND PROCEED AS STATED ABOVE TO THE FINAL DESTINATION.

FROM TEACHER'S CENTRE TAXI RANK EITHER RIGHT INTO UMGENI ROAD TURN RIGHT INTO LEOPOLD STREET AND JOIN CANONGATE ROAD THEN PROCEED STRAIGHT INTO N3 FREEWAY AND DRIVE BACKWARDS USING THE SAME FORWARD ROUTE AS STATED ABOVE OR DRIVE ALONG UMGENI ROAD THEN PROCEED AS STATED IN THE FORWARD ROUTE ABOVE.

12.13 2206WA2206W900047516 - MANDINI TAXI RANK TO MTUBATUBA TAXI RANK

FROM MANDINI TAXI RANK USE THE OUTWARD ROUTES MENTIONED IN ROUTE 2 ABOVE THEN ALONG ROAD NO. 258 TURN LEFT AND PROCEED ALONG N2 FREE WAY. DRIVE ALONG N2 AND AFTER PASSING KWAMSANE TOWNSHIP TURN RIGHT INTO ROAD NO. 19237/ R618 PROCEED ALONG THEN TURN LEFT INTO RIVERVIEW ROAD AND THEN RIGHT INTO INYATHI ROAD RIGHT AGAIN INTO INKOSI MTUBATUBA ROAD THEN PROCEED STRAIGHT TO THE TAXI RANK.

RETURN ROUTE

FROM MTUBATUBA TAXI RANK DRIVE ALONG INKOSI MTUBATUBA ROAD THE TURN LEFT INTO INYATHI ROAD AND THEN DRIVE BACKWARDS USING THE SAME FORWARD ROUTE.

2206WA2206W900047517 - MANDINI TAXI RANK TO NONGOMA 12.14

> FROM MANDINI TAXI RANK USE THE OUTWARDS ROUTES AS STATED IN ROUTE2 ABOVE THEN ALONG R66 BECOMING KING DINIZULU HIGHWAY IN ULUNDI WHICH CHANGES BACK TO P66 AFTER PASSING ULUNDI THEN IN NONGOMA STILL ALONG THE SAME ROUTE TURN LEFT INTO NONGOMA TAXI RANK.

FROM NONGOMA TAXI RANK TURN RIGHT INTO F66 THEN PROCEED STRAIGHT TO THE STARTING POINT USING THE SAME FORWARD ROUTE

12.15 2206WA22071T10047514 - MANDINI TO ESHOWE

> FROM MANDINI TAXI RANK TURN LEFT INTO ROAD NO P459 BECOMING WHITE STREET AT ISITHEBE WHICH ALSO CHANGES INTO ROAD NO P265, PROCEED ALONG AND TURN LEFT AND JOIN R102.TURN LEFT AND PROCEED ALONG R66, TURN LEFT INTO ROAD NO P323 BECOMING JOHN ROSS HIGHWAY THEN RIGHT INTO OSBORNE ROAD AND INTO A ROAD WHICH LEADS TO ESHOWE TAXI RANK

FROM MANDINI TAXI RANK TURN RIGHT INTO ROAD NO.459 TURN LEFT INTO ROAD NO. 258 PROCEED STRAIGHT AND TURN LEFT INTO R102 THEN DRIVE ALONG AS STATED ABOVE TO THE FINAL DESTINATION.

ALTERNATIVELY

DRIVE ALONG ROAD NO.258 AND TURN LEFT INTO N2 FREE WAY THEN LEFT INTO R66 ESHOWE DIRECTION AND PROCEED ALONG R66 THEN LEFT TURN INTO KANGELA ROAD AND LEFT TURN IN TO MANGOSUTHU BUTHELEZI DRIVE AND LEFT INTO OSBORNE ROAD THEN RIGHT INTO A ROAD WHICH LEADS TO ESHOWE

REVERSE ROUTE:
FROM ESHOWE TAXI RANK TURN LEFT INTO MAIN ROAD THEN RIGHT INTO JOHN ROSS HIGHWAY BECOMING ROAD NO.F323 AND THEN DRIVE
BACKWARDS USING THE SAME FORWARD ROUTE OR FROM JOHN ROSS HIGHWAY PROCEED INTO OSBORNE ROAD, THEN RIGHT INTO MANGOSUTHU BUTHELEZI DRIVE AND RIGHT INTO KANGELA ROAD THEN RIGHT INTO 166 AND DRIVE BACKWARDS USING THE SAME FORWARD

2206WA22074410047527 - MANDINI TAXI RANK TO MKUZE TAXI RANK 12.16

FROM MANDINI TAXI RANK MAKE USE OF OUTWARDS ROUTES AS DETAILED IN ROUTES8 & 9 ABOVE, THEN ALONG R102 PROCEED ALONG AS STATED IN ROUTE 14 ABOVE AND ARRIVE AT MKUZE TAXI RANK.

2206WA22076I10047489 - MANDINI TAXI RANK TO ULUNDI TAXI RANK 12.17

FROM MANDINI TAXI RANK USE THE OUTWARD ROUTES AS STATED IN ROUTE2 ABOVE THEN ALONG R66/ R34 BECOMING R66 WHICH CHANGES INTO KING DINIZULU HIGHWAY IN ULUNDI TURN RIGHT INTO PRINCESS MAGOGO STREET THEN LEFT INTO ULUNDI TAXI RANK.

FROM ULUNDI TAXI RANK TURN RIGHT INTO PRINCESS MAGOGO STREET THEN LEFT INTO KING DINIZULU HIGHWAY BECOMING R66 THEN DRIVE BACKWARDS ALONG THE SAME FORWARD ROUTE.

12.18

2206WA2207XJ10047520 - MANDINI TAXI RANK TO EMPANGENI TAXI RANK FROM MANDINI TAXI RANK TO EMPANGENI TAXI RANK, TURN RIGHT FROM MANDINI ROBOT, TURN LEFT INTO R02 (N2), TURN RIGHT USING TANNER ROAD TO EMPANGENI TAXI RANK DROP OFF AND PICK UP AT THE RANK, BACK TO MANDINI USING THE SAME ROUTE

2206WA2209QT00047515 - UNIVERSITY PARK TO REKENS/ISITHEBE, SUNDUMBILI TO ISITHEBE INDUSTRIAL AREA FROM MANDINI TAXI RANK DRIVE ALONG AS DETAILED IN ROUTE2 ABOVE THEN AT ISITHEBE TURN LEFT INTO BLUE STREET THEN GO ALONG GREEN 12.19

STREET THEN DRIVE ALONG ALL THE MAIN STREETS SUCH AS YELLOW STREET, BROWN STREET, ORANGE STREET AND RED STREET

RETURN ROUTE

FROM AGREED UPON PICK-UP POINTS IN ISITHEBE INDUSTRIAL AREA DRIVE ALONG ALL MAIN STREETS BACK TO THE STARTING POINT USING THE SAME FORWARD ROUTE

12.20 KZNNRCBC601NS110596 - MANDENI TO REDHILL

FROM MANDENI TAXI RANK LEFT TO P459, RIGHT TO NKONJANE ROAD, RIGHT TO MAFUNDA ROAD, LEFT TO BAMBANANI ROAD, LEFT TO INSIMBA ROAD, LEFT TO IMVUBU ROAD, RIGHT TO ROAD 55, LEFT TO NEMBE ROAD, INTO P459, RIGHT TO MANDENI TAXI RANK.



LGKZNG45-2020-FEB

	Province of KwaZulu-Natal		REGION: ALL
1)	Application Number: APP0120423	2)	Gazette Number: LGKZNG45-2020-FEB
3)	Applicant: GT ZULU ID NO. 5408210843082 Association: NONGOMA TAXI ASSOCIATION	4)	Applicant Address: P O BOX 1851 NONGOMA 3950
5)	Existing Licence Holder: KJ ZULU ID NO. 5804025386087	6)	Existing Licence Holder Address: P.O. BOX1851 NONGOMA
			3950
7)	Type of application: DECEASED TRANSFER	8)	Operating Licence Number: LGKZN0803000634
9)	Vehicle Type: MINIBUS	10)	1 X 15 (SEATED) + 0 (STANDING)
11)	Region: ZULULAND		
12.1	22076I2206YH10050369 - FROM NONGOMA TO ULUNDI AND RETURN		
12.2	22076l2206WA10050370 - FROM NONGOMA TO MANDINI AND RETURN		
12.3	22076l22074410050371 - FROM NONGOMA TO MTUBATUBA AND RETUI	RN	
12.4	22076l2207SN10050372 - NONGOMA TO HLABISA		
	FROM NONGOMA TO HLABISA AND RETURN		
12.5	22076l21004R10050355 - NONGOMA TO DURBAN		
	FROM AN APPROVED NONGOMA TAXI RANK, TURN RIGHT TO NONGO MELMOTH (NO DROP OR PICK UP WILL BE MADE). PROCEED INTO ROW ESHOWE TOWN TURN LEFT TO TOTAL GARAGE (WHICH IS REFRESHIN PASS GINGINDLOVU (NO DROP OR PICK UP WILL BE MADE), AND PROPOSE THROUGH UMVOTI PLAZA AND PASS BALLITO AND TURN INTO DURBAN INTO ORDINANCE ROAD, TURN LEFT INTO SOLDIERS WAY (I WARWICK AVENUE, TURN RIGHT AND (DROP CAN BE MADE AT MARK ROAD, AND EXIT LEFT TO OSBORNE STREET AT THE APPROVED TAX REVERSE.	4 AND PASS NEMENT AREA. NO DEEED TO DOK RIGHT INTO MAD DROP OFF AT 1 ET, NO PICK-U	DUNDULU ÅND TURN RIGHT INTO R66 AND PASS ESHOWE. FROM D DROP OR PICK UP WILL BE MADE). PROCEED ALONG R66 AND ODWEN N2 ON-RAMP TURN RIGHT AND JOIN N2 TOLL ROAD, (DROP MAY BE MADE, NO PICKUPS), AND PROCEED ALONG M4 TC THE KINGS GATE), TURN RIGHT INTO LEOPOLD ROAD REACHING PS. PROCEED TO ALBERT ROAD AND TURN RIGHT TO UMNGEN!
	ALTERANTIVE ROUTE FROM APPROVED TAXI RANK IN NONGOMA FOLLOW ROUTE AS PER I PLAZA AND EXIT TO R102 AT THE GATEWAY MALL TO UMNGENI ROAD ROAD AND DROP OFF AT KINGS GATE AND PROCEED ALONG AS DET), TURN LEFT A	IND DROP OFF AT THE DURBAN STATION, PROCEED TO LEOPOLD
	ALTERNATIVE ROUTE FROM APPROVED TAXI RANK IN NONGOMA, PROCEED TO Nº TOLL RC ENGEN GARAGE, CROSS OVER TO WARWICK AVENUE, INTO ALICE RI AT OSBORNE STREET AND RETURN ALONG ROUTE NUMBER1 ABOVE	OAD (DROP WI	
12.6	22076I2202BQ10050359 - NONGOMA TO NEWCASTLE		
	FROM NONGOMA TAXI RANK, TURN LEFT INTO F618, PROCEED ALONG R618 TO NGOME (DROP ONLY), AND TURN LEFT INTO F69, AND CROSS OVER TO R33 ALONG VRYHEID. PROCEED ALONG R33 AND BLOOD RIVIER T-JUNCTION TURN RIGHT INTO F34 PROCEED ALONG R34 TO UTRECHT (DROP CAN BE MADE ONLY). PROCEED ALONG R34 AND PASS OSIZWENI AND MADADENI (NO DROP ONLY) AND PROCEED TO NEWCASTLE, INTO NEWCASTLE TAXI RANK. OFF LOAD, LOAD AND RETURN ALONG THE FORWARD ROUTE IN REVERSE.		
12.7	2207612207J510050360 - NONGOMA TO VRYHEID		
	FROM NONGOMA TAXI RANK, TURN LEFT INTO 1618, PROCEED ALONI TURN LEFT INTO 1669, PROCEED ALONG TO VRYHEID TAXI RANK. OFF		
12.8	22076I22076I00050361 - NONGOMA TO PONGOLA		
	FROM NONGOMA TAXI RANK, TURN RIGHT INTO R66, PROCEED ALON MAGUDU ALONG R66, AT THE T JUNCTION TURN LEFT ALONG № ROA PONGOLA. OFF-LOAD, LOAD AND RETURN ALONG FORWARD ROUTE	D, ENTERING 1	SS MAHLANGASI (DROP CAN BE MADE), AND PROCEED TO FOWN, AND TURN RIGHT TO THE APPROVED TAXI RANK IN
12.9	22076122077Z10050362 - NONGOMA TO MKHUZE		
	FROM NONGOMA TAXI RANK, TURN LEFT TO MAIN ROAD AND PROCE LEFT ALONG P234, AND PASS EKUTHOKOZENI (PICK-UPS IS MADE SI OVER TO N2 TO MKHUZE MAIN ROAD AND TURN LEFT TO APPROVED ROUTE IN REVERSE.	UBJECT TO CC	NDITION5 BELOW), PROCEED ALONG P234 TO N2 AND CROSS
12.10	22076I2207XJ10050363 - NONGOMA TO EMPANGENI		
	FROM NONGOMA TAXI RANK TURN LEFT TO THE MAIN ROAD AT THE. (NO PICK AND DROP MADE), PROCEED TO MATUBATUBA, AT THE 12 J MADE, NO PICK UPS). PROCEED ALONG R34 TO EMPANGENI AND DROLOAD AND RETURN ALONG THE FORWARD ROUTE IN REVERSE.	UNCTION, TUR	N RIGHT INTO N2 AND PROCEED TO RICHARDS BAY (DROP IS
	ALTERNATIVE ROUTE FROM NONGOMA TAXI RANK, TURN RIGHT ALONG F66 AND PASS ULU WILL BE MADE ONLY. PROCEED ALONG F84 TO NDUNDULU (DROP ON EMPANGENI 'A' RANK AND RETURN ALONG THE FORWARD ROUTE IN	NLY), AND PRO	
12.11	22076I11008Z10050364 - NONGOMA TO JOHANNESBURG		
	FROM NONGOMA APPROVED TAXI RANK, TURN LEFT AT JUNCTION, T AND PASS VRYHEID AND CROSS OVER INTO R33; AT BLOOD RIVIER T PICK UP OR DROP WILL BE MADE). AT NEWCASTLE TURN RIGHT INTO PICK), TURN LEFT INTO R23 AND PROCEED TO STANDERTON, HEIDEL N3 SUBWAY AND TURN RIGHT INTO N8. PROCEED ALONG N3 TO JOHA LEFT INTO M2. PROCEED ALONG M3 AND TURN LEFT INTO RISSIK STR TURN LEFT INTO AN APPROVED TAXI RANK. OFFLOAD AND LOAD AND	JUNCTION TUI O NI 1. PROCEED BERG AND BA INNESBURG, A REET, INTO WO	RN RIGHT INTO 184, AND PASS UTRECHT AND NEWCASTLE (NO D ALONG N11 TO VOLKRUST (REFRESHMENT POINT) (NO PICK UP LFOUR (DROP CAN BE MADE, NO PICKS UPS), AND PROCED INT ND PASS BOKSBURG, VOSLOORUS (NO PICK OR DROP) AND TUP DLMARANS STREET, TURN RIGHT INTO WANDERERS STREET AND



REGION: ALL

12.12 22076122076100050365 - NONGOMA TO UMFOLOZI

FROM APPROVED TAXI RANK IN NONGOMA, TURN RIGHT INTO F66, PROCEED ALONG R66 AND PASS HOLINYOKA (DROPPING ONLY), TURN LEFT TO L428 TO EZIMPISINI AREA (DROPPING ONLY) AND RETURN TO F66, PROCEEDING ALONG R66 TO DENGE AREA (DROP ONLY), TURN RIGHT INTO DI819 TO KWA-MINYA AREA, INTO F618, TURN RIGHT TO NONGOMA TOWN2 INTO R66 AND PROCEED TO KWA-GOMONDO AREA, TURN LEFT ALONG DI818 AND PROCEED TO KWA-MPUNZA AREA AND RETURN TO F66. PROCEED ALONG R66 TO ESIGANGENI AREA AND TURN RIGHT INTO DI821 TO PHANGODE AND RETURN TO F66. PROCEED ALONG R66 TO MFEMFENI AREA, TURN LEFT INTO P703 TO MATHENI AREA AND UKHUKHO AND RETURN TO F66. PROCEED ALONG R66 TO KWA-MUSI AREA AND TO MFOLOZI APPROVED TAXI RANK AND RETURN ALONG THE FORWARD ROUTE IN REVERSE

12.13 22076122076100050366 - NONGOMA TO MAPHOPHOMA

FROM APPROVE TAXI RANK IN NONGOMA, TURN LEFT INTO MAIN ROAD, INTO ESIKHALENI AREAS TURN LEFT INTO D810 TO MAPHOPHOMA. TURN LEFT INTO D1855 TO EKUVUKENI AREA AND RETURN BACK INTO D1810. PROCEED ALONG D1810 AND TURN RIGHT INTO D1853 TO SHELEZA AND PASS MPUMALANGA AREA AND RETURN BACK INTO D1810. PROCEED ALONG D1810 AND TURN LEFT INTO D1903 TO DABHAZI AREA AND RETURN BACK INTO D1810. PROCEED ALONG D1810 AND PASS HLAMBANYATHI AREA, INTO ®18 AND PASS HLABISA AND PROCEED TO MAPHOPHOMA APPROVED TAXI RANK. OFFLOAD, LOAD AND RETURN ALONG THE FORWARD ROUTE IN REVERSE.

22076I22076I00050367 - NONGOMA TO BUXEDEN

FROM APPROVED TAXI RANK IN NONGOMA, INTO P618, AT ESIPHAMBANWENI TURN RIGHT INTO D1801 TO ESIKHOKHWANENI, TURN RIGHT INTO P618. AT ODUSHWINI AREA TURN RIGHT INTO D1856 TO ESIDINSINI AND PASS NJAMPELA AREA INTO D1810, TURN RIGHT INTO R66 INTO NONGOMA MAIN ROAD.

ALTERNATIVE ROUTE
FROM APPROVED TAXI RANK IN NONGOMA UP TO F618 PROCEED TO DUSHWINI, TURN LEFT INTO D1857 TO DONGOTHULI AREA, AND RETURN BACK
TO R618 AND PROCEED TO ESINKONKONKO AREA, TURN LEFT INTO 12032 TO MTHWADLANA AREA AND RETURN BACK INTO R618 TO BUXEDEN TAXI
RANK. OFFLOAD, LOAD AND RETURN ALONG THE FORWARD ROUTE IN REVERSE.

12.15 22076I22076I00050368 - NONGOMA TO USUTHU

FROM APPROVED TAXI RANK IN NONGOMA TURN LEFT INTO 166, AT ESIGANGENI AREA TURN RIGHT TO D1821 TO PHANGODE, TURN RIGHT INTO D1820 TO USUTHU APPROVED TAXI RANK. OFFLOAD, LOAD AND RETURN ALONG THE FORWARD ROUTE IN REVERSE.



LGKZNG45-2020-FEB

REGION: ALL

1) Application Number: APP0120424

3) Applicant: GT ZULU ID NO. 5408210843082

Association: NONGOMA TAXI ASSOCIATION

5) Existing Licence Holder: KJ ZULU

ID NO. 5804025386087

2) Gazette Number: LGKZNG45-2020-FEB

4) Applicant Address: P O BOX 1851 NONGOMA 3950

6) Existing Licence Holder Address:

P.O. BOX 1851 NONGOMA

3950

8) Operating Licence Number: LGKZN0803000294

10) 1 X 15 (SEATED) + 0 (STANDING)

7) Type of application: RENEWAL AND DECEASED TRANSFER

9) Vehicle Type: MINIBUS

11) Region: ZULULAND

12.1 22076I21004R10050355 - NONGOMA TO DURBAN

FROM AN APPROVED NONGOMA TAXI RANK, TURN RIGHT TO NONGOMA MAIN ROAD INTO 1866, PROCEED ALONG 1866 AND PASS ULUNDI AND MELMOTH (NO DROP OR PICK UP WILL BE MADE). PROCEED INTO 1834 AND PASS NDUNDULU AND TURN RIGHT INTO 1866 AND PASS ESHOWE. FROM ESHOWE TOWN TURN LEFT TO TOTAL GARAGE (WHICH IS REFRESHMENT AREA. NO DROP OR PICK UP WILL BE MADE). PROCEED ALONG 1866 AND PASS GIRIONLOVU (NO DROP OR PICK UP WILL BE MADE), AND PROCEED TO DOKODWENI 182 ON-RAMP TURN RIGHT AND JOIN 182 TOLL ROAD, PASS THROUGH UMVOTI PLAZA AND PASS BALLITO AND TURN INTO RIGHT INTO ME (DROP MAY BE MADE, NO PICKUPS), AND PROCEED ALONG ME TO DURBAN INTO ORDINANCE ROAD, TURN LEFT INTO SOLDIERS WAY (DROP OFF AT THE KINGS GATE), TURN RIGHT INTO LEOPOLD ROAD REACHING WARWICK AVENUE, TURN RIGHT AND (DROP CAN BE MADE AT MARKET, NO PICK-UPS. PROCEED TO ALBERT ROAD AND TURN RIGHT TO UMNGENI ROAD, AND EXIT LEFT TO OSBORNE STREET AT THE APPROVED TAXI RANK. OFF LOAD, LOAD AND RETURN ALONG THE FORWARD ROUTE IN

ALTERANTIVE BOLITE

PROM APPROVED TAXI RANK IN NONGOMA FOLLOW ROUTE AS PER NO1 ABOVE UP TO BALLITO, PROCEED ALONG Nº TOLL ROAD THROUGH UMVOTI PLAZA AND EXIT TO R102 AT THE GATEWAY MALL TO UMNGENI ROAD, TURN LEFT AND DROP OFF AT THE DURBAN STATION, PROCEED TO LEOPOLD ROAD AND DROP OFF AT KINGS GATE AND PROCEED ALONG AS DETAILED ABOVE.

ALTERNATIVE ROUTE

FROM APPROVED TAXI RANK IN NONGOMA, PROCEED TO Nº TOLL ROAD, EXITING LEFT INTO N3. PROCEED ALONG N3, EXIT TO M13. DROP-OFF AT ENGEN GARAGE, CROSS OVER TO WARWICK AVENUE, INTO ALICE ROAD (DROP WILL BE MADE AT GREY STREET), PROCEED TO AN APPROVED RANK AT OSBORNE STREET AND RETURN ALONG ROUTE NUMBER1 ABOVE.

12.2 22076I2202BQ10050359 - NONGOMA TO NEWCASTLE

FROM NONGOMA TAXI RANK, TURN LEFT INTO F618, PROCEED ALONG R618 TO NGOME (DROP ONLY), AND TURN LEFT INTO F69, AND CROSS OVER TO R33 ALONG VRYHEID. PROCEED ALONG R33 AND BLOOD RIVIER T-JUNCTION TURN RIGHT INTO F84 PROCEED ALONG R34 TO UTRECHT (DROP CAN BE MADE ONLY). PROCEED ALONG F34 AND PASS OSIZWENI AND MADADENI (NO DROP ONLY) AND PROCEED TO NEWCASTLE, INTO NEWCASTLE TAXI RANK. OFF LOAD, LOAD AND RETURN ALONG THE FORWARD ROUTE IN REVERSE.

12.3 2207612207J510050360 - NONGOMA TO VRYHEID

FROM NONGOMA TAXI RANK, TURN LEFT INTO P618, PROCEED ALONG R618 TO NGOME (DROP CAN BE MADE ONLY), PROCEED ALONG P618 AND TURN LEFT INTO R69, PROCEED ALONG TO VRYHEID TAXI RANK. OFFLOAD, LOAD AND RETURN ALONG FORWARD ROUTE IN REVERSE.

12.4 22076I22076I00050361 - NONGOMA TO PONGOLA

FROM NONGOMA TAXI RANK, TURN RIGHT INTO 1666, PROCEED ALONG 1666 AND PASS MAHLANGASI (DROP CAN BE MADE), AND PROCEED TO MAGUDU ALONG 1666, AT THE T JUNCTION TURN LEFT ALONG № ROAD, ENTERING TOWN, AND TURN RIGHT TO THE APPROVED TAXI RANK IN PONGOLA. OFF-LOAD, LOAD AND RETURN ALONG FORWARD ROUTE IN REVERSE.

12.5 22076122077Z10050362 - NONGOMA TO MKHUZE

FROM NONGOMA TAXI RANK, TURN LEFT TO MAIN ROAD AND PROCEED TO THE JUNCTION AND TAKE RIGHT ALONG 1818 AT SIPHAMBANWENI, TURN LEFT ALONG P234, AND PASS EKUTHOKOZENI (PICK-UPS IS MADE SUBJECT TO CONDITIONS BELOW), PROCEED ALONG P234 TO N2 AND CROSS OVER TO N2 TO MKHUZE MAIN ROAD AND TURN LEFT TO APPROVED TAXI RANK AT MKHUZE. OFFLOAD AND LOAD RETURN ALONG THE FORWARD ROUTE IN REVERSE.

12.6 2207612207XJ10050363 - NONGOMA TO EMPANGENI

FROM NONGOMA TAXI RANK TURN LEFT TO THE MAIN ROAD AT THE JUNCTION TURN RIGHT ALONG 1818, AND PASS ALONG BUXEDEN AND HLABISA (NO PICK AND DROP MADE), PROCEED TO MATUBATUBA, AT THE 12 JUNCTION, TURN RIGHT INTO N2 AND PROCEED TO RICHARDS BAY (DROP IS MADE, NO PICK UPS). PROCEED ALONG R34 TO EMPANGENI AND DROP OFF ONLY PASSENGERS ATB' RANK AND PROCEED TO 'A' RANK. OFF-LOAD, LOAD AND RETURN ALONG THE FORWARD ROUTE IN REVERSE.

ALTERNATIVE ROUTE

FROM NONGOMA TAXI RANK, TURN RIGHT ALONG F66 AND PASS ULUNDI (NO PICK OR DROP) AND PROCEED TO MELMOTH ALONG F66 AND DROP WILL BE MADE ONLY. PROCEED ALONG F84 TO NDUNDULU (DROP ONLY), AND PROCEED ALONG F84 TO EMPANGENI. OFFLOAD AND LOAD AT EMPANGENI'A' RANK AND RETURN ALONG THE FORWARD ROUTE IN REVERSE.

12.7 22076I11008Z10050364 - NONGOMA TO JOHANNESBURG

FROM NONGOMA APPROVED TAXI RANK, TURN LEFT AT JUNCTION, TURN RIGHT INTO 1618, PROCEED ALONG R618 INTO R69. PROCEED ALONG R69
AND PASS VRYHEID AND CROSS OVER INTO R3; AT BLOOD RIVIER T JUNCTION TURN RIGHT INTO R4, AND PASS UTRECHT AND NEWCASTLE (NO
PICK UP OR DROP WILL BE MADE). AT NEWCASTLE TURN RIGHT INTO N1. PROCEED ALONG N11 TO VOLKRUST (REFRESHMENT POINT) (NO PICK UP
PICK), TURN LEFT INTO R23 AND PROCEED TO STANDERTON, HEIDELBERG AND BALFOUR (DROP CAN BE MADE, NO PICKS UPS), AND PROCEED INTO
N3 SUBWAY AND TURN RIGHT INTO N8. PROCEED ALONG N3 TO JOHANNESBURG, AND PASS BOKSBURG, VOSLOORUS (NO PICK OR DROP) AND TURN
LEFT INTO M2. PROCEED ALONG M2 AND TURN LEFT INTO RISSIK STREET, INTO WOLMARANS STREET, TURN RIGHT INTO WANDERERS STREET AND
TURN LEFT INTO AN APPROVED TAXI RANK. OFFLOAD AND LOAD AND RETURN ALONG THE FORWARD ROUTE IN REVERSE.

12.8 22076|22076|00050365 - NONGOMA TO UMFOLOZI

FROM APPROVED TAXI RANK IN NONGOMA, TURN RIGHT INTO F66, PROCEED ALONG R66 AND PASS HOLINYOKA (DROPPING ONLY), TURN LEFT TO L428 TO EZIMPISINI AREA (DROPPING ONLY) AND RETURN TO F66, PROCEEDING ALONG R66 TO DENGE AREA (DROP ONLY), TURN RIGHT INTO D1819 TO KWA-MINYA AREA, INTO F618, TURN RIGHT TO NONGOMA TOWN2 INTO R66 AND PROCEED TO KWA-GOMONDO AREA, TURN LEFT ALONG D1818 AND PROCEED TO KWAMPUNZA AREA AND RETURN TO F66, PROCEED ALONG R66 TO ESIGANGENI AREA AND TURN RIGHT INTO D1821 TO PHANGODE AND RETURN TO R66. PROCEED ALONG R66 TO MFEMFENI AREA, TURN LEFT INTO P703 TO MATHENI AREA AND UKHUKHO AND RETURN TO R66. PROCEED ALONG R66 TO MFEMFENI AREA, TURN LEFT INTO P703 TO MATHENI AREA AND UKHUKHO AND RETURN TO R66. PROCEED ALONG R66 TO KWA-MUSI AREA AND TO MFOLOZI APPROVED TAXI RANK AND RETURN ALONG THE FORWARD ROUTE IN REVERSE



REGION: ALL

12.9 22076I22076I00050366 - NONGOMA TO MAPHOPHOMA

> FROM APPROVE TAXI RANK IN NONGOMA, TURN LEFT INTO MAIN ROAD, INTO ESIKHALENI AREAS TURN LEFT INTO D810 TO MAPHOPHOMA. TURN LEFT INTO D1855 TO EKUVUKENI AREA AND RETURN BACK INTO D1810. PROCEED ALONG D1810 AND TURN RIGHT INTO D1863 TO SHELEZA AND PASS MPUMALANGA AREA AND RETURN BACK INTO D1810. PROCEED ALONG D1810 AND TURN LEFT INTO D1903 TO D4BHAZI AREA AND RETURN BACK INTO D1810. PROCEED ALONG D1810 AND PROVED D1810. PROCEED ALONG D1810 AND PASS HLAMBANYATHI AREA , INTO M818 AND PASS HLABISA AND PROCEED TO MAPHOPHOMA APPROVED TAXI RANK. OFFLOAD, LOAD AND RETURN ALONG THE FORWARD ROUTE IN REVERSE

12.10 22076I22076I00050367 - NONGOMA TO BUXEDEN

> FROM APPROVED TAXI RANK IN NONGOMA, INTO P618, AT ESIPHAMBANWENI TURN RIGHT INTO D1801 TO ESIKHOKHWANENI, TURN RIGHT INTO P618. AT ODUSHWINI AREA TURN RIGHT INTO DI856 TO ESIDINSINI AND PASS NJAMPELA AREA INTO DI810, TURN RIGHT INTO R66 INTO NONGOMA MAIN ROAD.

ALTERNATIVE ROUTE
FROM APPROVED TAXI RANK IN NONGOMA UP TO R618 PROCEED TO DUSHWINI, TURN LEFT INTO D1857 TO DONGOTHULI AREA, AND RETURN BACK
TO R618 AND PROCEED TO ESINKONKONKO AREA, TURN LEFT INTO D2032 TO MTHWADLANA AREA AND RETURN BACK INTO R618 TO BUXEDEN TAXI
RANK. OFFLOAD, LOAD AND RETURN ALONG THE FORWARD ROUTE IN REVERSE.

12.11 22076I22076I00050368 - NONGOMA TO USUTHU

FROM APPROVED TAXI RANK IN NONGOMA TURN LEFT INTO 766, AT ESIGANGENI AREA TURN RIGHT TO D1821 TO PHANGODE, TURN RIGHT INTO D1820 TO USUTHU APPROVED TAXI RANK. OFFLOAD, LOAD AND RETURN ALONG THE FORWARD ROUTE IN REVERSE.



LGKZNG45-2020-FEB

REGION: ALL

1) Application Number: APP0120443

Applicant: MB NGCOBO 3) ID NO. 6506225703081

Association: LINDELANI TAXI ASSOCIATION

Existing Licence Holder: NOT APPLICABLE 5)

ID NO. NOT APPLICABLE

Existing Licence Holder Address: 6)

4360

2)

4)

NOT APPLICABLE

Applicant Address:

D303 NTUZUMA T/SHIP PO NTUZUMA

Type of application: NEW OPERATING LICENCE 7)

Vehicle Type: MINIBUS 9)

Operating Licence Number: NOTAVAILABLE 8)

Gazette Number: LGKZNG45-2020-FEB

1 X 15 (SEATED) + 0 (STANDING) 10)

Region: GREATER NORTH 11)

12.1 2206MK21004R00049182 - LINDELANI TO DURBAN

2206MK21004R00049182 - LINDELANI TO DURBAN FORWARD ROUTE A FROM AND ROUTE A FROM AN INFORMAL RANK (KWANDLANZI) ON NEW ROAD, ALONG NEW ROAD, LEFT INTO VXAMU AVENUE, OR, (RIGHT INTO DUKUZA STREET, LEFT INTO STREET NO.106604), RIGHT INTO STREET NO.106487, ALONG STREET NO.106687, TURN RIGHT INTO STREET NO.1065858, INTO STREET NO.106688, RIGHT INTO INTO INFORMACILA STREET, RIGHT INTO NEWLANDS EXPRESS WAY, LEFT INTO NEWLANDS EXPRESS WAY, RIGHT INTO HOLD RIGHT INTO MEWLANDS EXPRESS WAY, LEFT INTO CASTLEHILL DRIVE, LEFT INTO HILLDALE DRIVE, RIGHT INTO BRIARDALE DRIVE, RIGHT INTO INANDA ROAD (M21).

1.2 FROM AN INFORMAL RANK (KWANDLANZI) LINDELANI ON NEW ROAD, ALONG NEW ROAD, LEFT INTO NEWLANDS EXPRESS WAY, TURN RIGHT INTO AN UNNAMED ROAD TO THE QUARRY, ALONG THIS ROAD PASSING THE ROAD TO EMOLWENI CEMETERY, CONTINUE UNTIL THE QUARRY AND RETURN ALONG THE SAME ROUTE TO NEWLANDS EXPRESS WAY, TURN RIGHT INTO NEWLANDS EXPRESS WAY, TURN RIGHT INTO NEWLANDS EXPRESS WAY, TURN RIGHT INTO NEWLANDS EXPRESS WAY, LEFT INTO KHANGELA STREET, ALONG KHANGELA STREET, RIGHT INTO NEWLANDS EXPRESS WAY, LEFT INTO HANGELA STREET, ALONG KHANGELA STREET, RIGHT INTO NEWLANDS EXPRESS WAY, LEFT INTO CASTLEHILL DRIVE, LEFT INTO HILLDALE DRIVE, RIGHT INTO BRIADALE DRIVE, RIGHT INTO INANDA ROAD (M21).

1.3 FORWARD ROUTE FROM INFORMAL TAXI RANK ON DUKUZA STREET LINDELANI NEAR NEWLANDS EXPRESS WAY (DIRT ROAD), ALONG DUKUZA STREET, INTO VXAMU AVENUE, RIGHT INTO STREET NO106487, ALONG STREET NO 106487, TURN RIGHT INTO STREET NO 106583, RIGHT INTO MIGCEBO DRIVE, LEFT INTO NEWLANDS EXPRESS WAY, RIGHT INTO KHANGELA STREET, ALONG KHANGELA STREET, RIGHT INTO NEWLANDS EXPRESS WAY, RIGHT INTO KHANGELA STREET, ALONG KHANGELA STREET, RIGHT INTO NEWLANDS EXPRESS WAY, LEFT INTO CASTLEHILL DRIVE, LEFT INTO HILLDALE DRIVE, RIGHT INTO BRIADALE DRIVE, RIGHT INTO INANDA ROAD \$\(21 \).

NB ALL THE ROUTES BELOW ORIGINATE FROM THE ABOVE STARTING POINTS.

ALTERNATE ROUTE

FORWARD BOLITE

1.4. FORWARD HOUTE
INANDA ROAD (M21), INTO INANDA HIGHWAY, BACK INTO INANDA ROAD (M21), INTO SEA COWALAKE ROAD, RIGHT INTO NORTH COAST ROAD, INTO
UMGENI ROAD (R102), INTO SOLDIERS WAY TAXIRANK, OR FIELD STREET, LEFT INTO LEOPOLD STREET, RIGHT INTO WARWICK AVENUE, LEFT INTO
ETNA LANE PROCEEDING TO WARWICK AVENUE/CANONGATE ROAD TAXI RANK.

I.3 FUHWARID HOUTE
INANDA ROAD (M21), INTO INANDA HIGHWAY, BACK INTO INANDA ROAD (M21), RIGHT INTO AN ON RAMP TO THE N2, LEFT INTO NEW UMGENI ROAD
(M19), ALONG M19, RIGHT INTO ALPINE ROAD (M10), INTO BRICKFIELD ROAD, RIGHT INTO RANDLES ROAD, LEFT INTO AN ON RAMP TO THE N3,
EASTBOUND, ALONG THE N3, INTO COMMERCIAL RAO, LEFT INTO FIELD STREET, AND PROCEED TO SOLDIERS WAY TAXI RANK, OR ALONG FIELD
STREET, LEFT INTO LEOPOLD STREET, RIGHT INTO WARWICK AVENUE, LEFT INTO ETNA AND PROCEED TO WARWICK AVENUE/CANONGATE ROAD
TAXI RANK.

1 6 FORWARD ROUTE

INDICAL MANDA PLOVE INANDA HIGHWAY, BACK INTO INANDA ROAD (1/21), RIGHT INTO THE ON RAMP TO THE NZ, ALONG THE NZ, LEFT INTO N3 OFF-RAMP, ALONG THE NZ, INTO COMMERCIAL ROAD, LEFT INTO FIELD STREET AND PROCEED TO SOLDIERS WAY, OR ALONG FIELD STREET, LEFT INTO LEOPOLD STREET, RIGHT INTO WARWICK AVENUE, LEFT INTO ETNA LANE AND PROCEED TO WARWICK AVENUE/CANONGATE ROAD TAXI RANK. N.B. ALL THE ROUTES BELOW (ROUTES 1-7) ORIGINATE FROM THE ABOVE ROUTES. A, B OR C.

FORWARD ROUTE 1A

INANDA ROAD (M21), INTO INANDA HIGHWAY, BACK INTO INANDA ROAD (M21) INTO SEA COW LAKE ROAD, RIGHT INTO NORTH COAST ROAD, INTO UMGENI ROAD, INTO SOLDIERS WAY, RIGHT INTO FIELD STREET AND PROCEED TO SOLDIERS WAY TAXI RANK, OR ALONG FIELD STREET, LEFT INTO LEOPOLD STREET, RIGHT INTO WARWICK AVENUE, LEFT INTO ETNA LANE PROCEEDING TO WARWICK AVENUE/CANONGATE ROAD TAXI RANK. A, B

FORWARD BOLITE 1B

INANDA ROAD (M21) INTO INANDA HIGHWAY, BACK INTO INANDA ROAD (M21), RIGHT INTO AN ON-RAMP TO THE N2, LEFT INTO NEW UMGENI ROAD (M19), ALONG M19, RIGHT INTO ALPINE ROAD (M10), INTO BRICKFIELAD ROAD, RIGHT INTO RANDLES ROAD, LEFT INTO AN ON-RAMPT O THE N3, EASTBOUND, ALONG THE N5, INTO COMMERCIAL ROAD, LEFT INTO FIELD STREET AND PROCEED TO SOLDIERS WAY TAXI RANK, OR ALONG FIELD EASTBOUND, ALONG THE NS, INTO COMMERCIAL ROAD, LEFT INTO FIELD STREET AND PROCEED TO SOLDIERS WAT TAX HANN, OF ALONG FIEL STREET, LEFT INTO LEOPOLD STREET, RIGHT INTO WARWICK AVENUE, LEFT INTO ETNA LANE PROCEEDING TO WARWICK AVENUE/CANONGATE ROAD TAXI RANK.
FORWARD ROUTE 1C

INANDA ROAD (M21) INTO INANDA HIGHWAY, BACK INTO INANDA ROAD (M21), RIGHT INTO AN ON-RAMP TO THE N2, ALONG THE N2, LEFT INTO THE N3
OFF-RAMP, ALONG THE N3, INTO COMMERCIAL ROAD, LEFT INTO FIELD STREET AND PROCEED TO SOLDIERS WAY, OR. ALONG FIELD STREET, LEFT
INTO LEOPOLD STREET, RIGHT INTO WARWICK AVENUE, LEFT INTO ETNA LANE AND PROCEED TO WARWICK AVENUE/ CANONGATE ROAD TAXI RANK

12.2 2206MK2206M100049179 - LINDELANI TO POINT

FROM INANDA ROAD (M21), INTO INANDA HIGHWAY, BACK INTO INANDA ROAD (M21), INTO SEA COW LAKE ROAD, RIGHT ITNO NORTH COAST ROAD, INTO UMGENI ROAD, LEFT INTO ARGYLE ROAD, RIGHT INTO BRICKHILL ROAD, INTO POINT ROAD, RIGHT INTO BAY TERRACE, RIGHT INTO STANGER STREET, LEFT INTO ORDINANCE ROAD, LEFT INTO SOLDIERS WAY, RIGHT INTO QUEEN STREET, RIGHT INTO FIELD STREET, AND PROCEED TO SOLDIERS WAY TAXI RANK, OR, LEFT INTO LEOPOLD STREET, RIGHT INTO WARWICK AVENUE, LEFT INTO ETNA LANE AND PROCEED TO WARWICK AVENUE/CANONGATE TAXI RANK.

12.3 2206MK2206M100049191 - LINDELANI TO POINT

2206M10049191 - LINDELANI 10 POINT INANDA ROAD (M21), INTO SEA COW LAKE ROAD, RIGHT INTO NORTH COAST ROAD, INTO IMANDA ROAD (M21), INTO SEA COW LAKE ROAD, RIGHT INTO NORTH COAST ROAD, INTO UMGENI ROAD(R102), LEFT INTO ARGYLE ROAD, RIGHT INTO BRICKHILL ROAD, INTO POINT, INTO POINT ROAD, RIGHT INTO BAY TERRACE, RIGHT INTO STANGER STREET, LEFT INTO ORDNANCE ROAD, LEFT INTO SOLDIERS WAY, RIGHT INTO QUEEN STREET, RIGHT INTO FIELD STREET, AND PROCEED TO SOLDIERS WAY TAXI RANK, OR LEFT INTO LEOPOLD STREET, RIGHT INTO WARWICK AVENUE, LEFT INTO ETNA LANE AND PROCEED TO WARWICK AVENUE. WARWICK AVENUE/CANONGATE ROAD TAXI RANK.

2206MK2206MK00049172 - LINDELANI TO KWAMASHU STATION- TOWN CENTRE. 12.4

FROM LINDELANI TAXI RANK ALONG THE ROUTES DETAILED ABOVE WITHIN LINDELANI AREA, INTO NEWLANDS EXPRESS WAY, LEFT INTO MPANGELE ROAD, LEFT INTO MALANDELA ROAD AND PROCEED ALONG MALANDELA ROAD TO KWAMASHU MAIN / MALANDELA ROAD TAXI RANK AT THE TOWN CENTRE DIRECT AND RETURN ALONG THE SAME ROUTE IN REVERSE.



REGION: ALL

12.5 2206MK2206RK00049180 - LINDELANI TO PINETOWN.

> FROM INANDA ROAD (M21), INTO INANDA HIGHWAY, BACK INTO INANDA ROAD (M21), RIGHT INTO THE ON-RAMP TO THE N2, RIGHT INTO UMGENI ROAD (M19), ALONG M19,, TURN RIGHT INTO BLAIR ATHOLL ROAD (M32), INTO SHEPSTONE ROAD (M32), OR LEFT INTO CHELSEA AVENUE. LEFT INTO ESCOM ROAD, RIGHT INTO ST. JOHN'S AVENUE, RIGHT INTO OLD MAIN ROAD, LEFT INTO CROMPTON ROAD, RIGHT INTO HILL STREET AND PROCEED TO THE END POINT DIRECT AND RETURN.

2.2 ALONG THE ABOVE ROUTES, INTO OLD MAIN ROAD, INTO RICHMOND ROAD, RIGHT INTO ALEXANDER ROAD, LEFT INTO ALBERT STREET, RIGHT INTO MALCOLM ROAD, RIGHT INTO CIRCUIT ROAD, INTO KYALAMI ROAD, RIGHT INTO HILLCLIMB ROAD, LEFT INTO TRAFFORD ROAD, RIGHT INTO ALEXANDER ROAD, TO THE END POINT ON ALEXANDER ROAD DIRECT AND RETURN.

12.6 2206MK2206S900049181 - LINDELANI TO KWAMASHU STATION -TOWN CENTRE.

ALONG THE ROUTES DETAILED ABOVE WITHIN LINDELANI AREA (A, B OR C), INTO NEWLANDS EXPRESS WAY, LEFT INTO MPANGELE ROAD, LEFT INTO MALANDELA ROAD AND PROCEED ALONG MALANDELA ROAD TO KWAMASHU MAIN / MALANDELA ROAD TAXI RANK AT THE TOWN CENTRE DIRECT AND RETURN ALONG THE SAME ROUTE IN REVERSE.

2206MK2206SA00049184 - LINDELANI TO PHOENIX TAXI RANK 12.7

FORWARD
INTO DUKUZA STREET, INTO VXAMU DRIVE, RIGHT INTO IHOLBHE DRIVE, RIGHT INTO ITHENDELE DRIVE, LEFT INTO NTUZUMA ACCESS ROAD, INTO INDUSTRIAL PARK ROAD, LEFT INTO PHOENIX HIGHWAY, RIGHT INTO PARTHENON STREET, LEFT AND PROCEED TO PHOENIX TAXI RANK DIRECT AND RETURN ALONG THE SAME ROUTE IN REVERSE.

2206MK2206SA00049192 - FORWARD ROUTE

3. LINDELANI TO PHOENIX TAXI RANK
FROM LINDELANI TO PHOENIX TAXI RANK
FROM LINDELANI TAXI RANK ON DUKUZA STREET, ALONG DUKUZA STREET, INTO VXAMU DRIVE, RIGHT INTO IHOLBHE DRIVE, RIGHT INTO
ITHENDELE DRIVE, LEFT INTO NTUZUMA ACCESS ROAD, INTO INDUSTRIAL PARK ROAD, LEFT ONTO PHOENIX HIGHWAY, RIGHT INTO PARTHENON
STREET, LEFT AND PROCEED TO PHOENIX TAXI RANK DIRECT AND RETURN ALONG THE SAME ROUTE IN REVERSE.

12.9 2206MK2206U800049183 - LINDELANI TO UMHLANGA ROCKS

ALONG THE ROUTES DESCRIBED IN (A, B OR C) ABOVE, INTO NEWLANDE EXPRESS WAY, LEFT INTO MPANGELE ROAD, ALONG MPANGELE ROAD, LEFT INTO MALANDELA ROAD, ALONG MALANDELA ROAD, RIGHT INTO THE ON-RAMP TO KWAMASHU HIGHWAY (M25), ALONG M25 INTO R102, LEFT INTO RINALDO ROAD, LEFT INTO UMHLANGA ROCKS DRIVE (M12), INTO LIGHTHOUSE ROAD TO AN APPROVED TAXI RANK ON TANAGER WAY.

ALTERNATIVE ROUTE

FROM KWAMASHU HIGHWAY (M25), LEFT INTO THE ON-RAMP TO THE NATIONAL ROUTE (N2), ALONG THE N2, LEFT INTO THE OFF-RAMP TO M41, RIGHT ITNO M41, ALONG M41, LEFT INTO UMHLANGA ROCKS DRIVE OFF-RAMP, TURN LEFT INTO UMHLANGA ROCKS DRIVE, ALONG UMHLANGA ROCKS DRIVE, TURN RIGHT INTO LIGHTHOUSE ROAD, LEFT INTO TANAGER WAY AND PROCEED TO THE END POINT ON TANAGER WAY DIRECT AND RETURN ALONG THE SAME ROUTE IN REVERSE

12.10 2206MK2206U800049193 - LINDELANI TO UMHLANGA ROCKS

> FROM LINDELANI TAXI RANK, ALONG THE ROUTES DESCRIBED IN ABOVE, INTO NEWLANDS EXPRESS WAY, LEFT INTO MPANGELE ROAD, ALONG MPANGELE ROAD, LEFT INTO MALANDELA ROAD, ALONG MZS MZS, LEFT INTO MALANDELA ROAD, ALONG MZS MZS, LEFT INTO RINALDO ROAD, LEFT INTO WHILANGA ROCKS DRIVE, MIZ), INTO LIGHTHOUSE ROAD, LEFT INTO TANAGER WAY AND PROCEED TO AN APPROVED TAXI RANK ON TANAGER WAY DIRECT AND RETURN ALONG THE SAME ROUTE IN REVERSE ALTERNATE

> KWAMASHU HIGHWAY (M25), LEFT INTO THE ON-RAMP TO THE NATIONAL ROUTE (N2), ALONG THE N2, LEFT INTO THE OFF-RAMP TO M41, RIGHT INTO M41, ALONG M41, LEFT INTO UMHLANGA ROCKS DRIVE OFF-RAMP, TURN LEFT INTO UMHLANGA ROCKS DRIVE, ALONG UMHLANGA ROCKS DRIVE, TURN RIGHT INTO LIGHTHOUSE ROAD, LEFT INTO TANAGER WAY AND PROCEED TO THE APPROVED TAXI RANK ON TANAGER WAY DIRECT AND RETURN ALONG THE SAME ROUTE IN REVERSE.

12.11

FROM LINDELANI TAXI RANK. ALONG THE ROLITES WITHIN LINDELANI AS PER3.4 AND 5 DESCRIBED ABOVE. INTO INANDA ROAD (M21). INTO INANDA FROM EINDECAM FAX RAME, ALCING THE ROUTES WITHIN LINDELAM AS FERS, 4 AND DESCRIBED ABOVE, INTO IMANDA ROAD (MZ), INTO IMANDA HIGHWAY, INTO IMANDA ROAD, TURN RIGHT INTO THE M2 ON-RAMP, INTO THE M2, ALONG THE M2, TURN LEFT INTO PROSPECTON/ISIPINGO OFF-RAMP, TURN RIGHT INTO PROSPECTON ROAD (M102), ALONG PROSPECTON ROAD, TURN LEFT INTO OLD SOUTH COAST ROAD AND PROCEED TO THE APPROVED TAXI RANK IN ISIPINGO CENTRAL BUSINESS DISTRICT DIRECT AND RETURN ALONG THE SAME ROUTE IN REVERSE.

LGKZNG45-2020-FEB

REGION: ALL

1) Application Number: APP0120444

Applicant: ZJ DUBE 3) ID NO. 7808085570082

Association: LINDELANI TAXI ASSOCIATION

Existing Licence Holder: NOT APPLICABLE 5) ID NO. NOT APPLICABLE

Type of application: NEW OPERATING LICENCE 7)

Vehicle Type: MINIBUS 9)

Region: GREATER NORTH 11)

Gazette Number: LGKZNG45-2020-FEB 2)

Applicant Address: 4) 147 BLAIR ATHOL ROAD WESTVILLE DURBAN 4001

Existing Licence Holder Address: 6)

NOT APPLICABLE

Operating Licence Number: NOTAVAILABLE 8)

1 X 15 (SEATED) + 0 (STANDING) 10)

12.1 2206MK21004R00049182 - LINDELANI TO DURBAN FORWARD BOUTE A

FORMAND HOUTE A FROM KWANDLANZI) ON NEW ROAD, ALONG NEW ROAD, LEFT INTO VXAMU AVENUE, OR, (RIGHT INTO DUKUZA STREET, LEFT INTO STREET NO.106604), RIGHT INTO STREET NO.106487, ALONG STREET NO.106487, TURN RIGHT INTO STREET NO.106885, INTO STREET NO.106886, RIGHT INTO NOTHER OF NOTHING STREET, RIGHT NOTHING STREET, ALONG KHANGELA STREET, ALONG KHANGELA STREET, ALONG KHANGELA STREET, RIGHT INTO NEWLANDS EXPRESS WAY, LEFT INTO CASTLEHILL DRIVE, LEFT INTO HILLDALE DRIVE, RIGHT INTO BRIARDALE DRIVE, RIGHT INTO INANDA ROAD (M21)

1.2 FROM AN INFORMAL RANK (KWANDLANZI) LINDELANI ON NEW ROAD, ALONG NEW ROAD, LEFT INTO NEWLANDS EXPRESS WAY, TURN RIGHT INTO AN UNNAMED ROAD TO THE QUARRY, ALONG THIS ROAD PASSING THE ROAD TO EMOLWENI CEMETERY, CONTINUE UNTIL THE QUARRY AND RETURN ALONG THE SAME ROUTE TO NEWLANDS EXPRESS WAY, TURN RIGHT INTO NEWLANDS EXPRESS WAY, TURN RIGHT INTO DUKUZA ROAD, TURN RIGHT INTO NEWLANDS EXPRESS WAY, LEFT INTO KHANGELA STREET, ALONG KHANGELA STREET, RIGHT INTO NEWLANDS EXPRESS WAY, LEFT INTO CASTLEHILL DRIVE, LEFT INTO HILLDALE DRIVE, RIGHT INTO BRIADALE DRIVE, RIGHT INTO INANDA ROAD (№1).

1.3 FORWARD ROUTE FROM INFORMAL TAXI RANK ON DUKUZA STREET LINDELANI NEAR NEWLANDS EXPRESS WAY (DIRT ROAD), ALONG DUKUZA STREET, INTO VXAMU AVENUE, RIGHT INTO STREET NO 106847, ALONG STREET NO 106487, TURN RIGHT INTO STREET NO 106885, INTO STREET NO 106583, RIGHT INTO INGCEBO DRIVE, LEFT INTO NEWLANDS EXPRESS WAY, RIGHT INTO KHANGELA STREET, ALONG KHANGELA STREET, RIGHT INTO NEWLANDS EXPRESS WAY, LEFT INTO CASTLEHILL DRIVE, LEFT INTO HILLDALE DRIVE, RIGHT INTO BRIADALE DRIVE, RIGHT INTO INANDA ROAD \$1).

NB ALL THE ROUTES BELOW ORIGINATE FROM THE ABOVE STARTING POINTS

ALTERNATE ROUTE

INANDA ROAD (M21), INTO INANDA HIGHWAY, BACK INTO INANDA ROAD (M21), INTO SEA COWALAKE ROAD, RIGHT INTO NORTH COAST ROAD, INTO UMGENI ROAD (R102), INTO SOLDIERS WAY TAXIRANK, OR FIELD STREET, LEFT INTO LEOPOLD STREET, RIGHT INTO WARWICK AVENUE, LEFT INTO ETNA LANE PROCEEDING TO WARWICK AVENUE/CANONGATE ROAD TAXI RANK.

1.5 FORWARD ROUTE

ILS FORWARD RUOTE
INANDA ROAD (M21), INTO INANDA HIGHWAY, BACK INTO INANDA ROAD (M21), RIGHT INTO AN ON RAMP TO THE N2, LEFT INTO NEW UMGENI ROAD
(M19), ALONG M19, RIGHT INTO ALPINE ROAD (M10), INTO BRICKFIELD ROAD, RIGHT INTO RANDLES ROAD, LEFT INTO AN ON RAMP TO THE N3,
EASTBOUND, ALONG THE N3, INTO COMMERCIAL RAO, LEFT INTO FIELD STREET, AND PROCEED TO SOLDIERS WAY TAXI RANK, OR ALONG FIELD
STREET, LEFT INTO LEOPOLD STREET, RIGHT INTO WARWICK AVENUE, LEFT INTO ETNA AND PROCEED TO WARWICK AVENUE/CANONGATE ROAD

1.6 FORWARD ROUTE

INANDA ROAD (21), INTO INANDA HIGHWAY, BACK INTO INANDA ROAD (N21), RIGHT INTO THE ON RAMP TO THE N2, ALONG THE N2, LEFT INTO N3 OFF-RAMP, ALONG THE N3, INTO COMMERCIAL ROAD, LEFT INTO FIELD STREET AND PROCEED TO SOLDIERS WAY, OR ALONG FIELD STREET, LEFT INTO THE N5 OFF-LEOPOLD STREET, RIGHT INTO WARWICK AVENUE, LEFT INTO ETNA LANE AND PROCEED TO WARWICK AVENUE/CANONGATE ROAD TAXI RANK. N.B. ALL THE ROUTES BELOW (ROUTES 1-7) ORIGINATE FROM THE ABOVE ROUTES. A, B OR C.

INANDA ROAD (M21), INTO INANDA HIGHWAY, BACK INTO INANDA ROAD (M21) INTO SEA COW LAKE ROAD, RIGHT INTO NORTH COAST ROAD, INTO UMGENI ROAD, INTO SOLDIERS WAY, RIGHT INTO FIELD STREET AND PROCEED TO SOLDIERS WAY TAXI RANK, OR ALONG FIELD STREET, LEFT INTO LEOPOLD STREET, RIGHT INTO WARWICK AVENUE, LEFT INTO ETNA LANE PROCEEDING TO WARWICK AVENUE/CANONGATE ROAD TAXI RANK. A, B

OR C. FORWARD ROUTE 1B

INANDA ROAD (M21) INTO INANDA HIGHWAY, BACK INTO INANDA ROAD (M21), RIGHT INTO AN ON-RAMP TO THE N2, LEFT INTO NEW UMGENI ROAD (M19), ALONG M19, RIGHT INTO ALPINE ROAD (M10), INTO BRICKFIELAD ROAD, RIGHT INTO RANDLES ROAD, LEFT INTO AN ON-RAMPT O THE N8, EASTBOUND, ALONG THE N5, INTO COMMERCIAL ROAD, LEFT INTO FIELD STREET AND PROCEED TO SOLDIERS WAY TAXI RANK, OR ALONG FIELD STREET, LEFT INTO LEOPOLD STREET, RIGHT INTO WARWICK AVENUE, LEFT INTO ETNA LANE PROCEEDING TO WARWICK AVENUE/CANONGATE **ROAD TAXI BANK**

FORWARD ROUTE 1C
INANDA ROAD (M21) INTO INANDA HIGHWAY, BACK INTO INANDA ROAD (M21), RIGHT INTO AN ON-RAMP TO THE N2, ALONG THE N2, LEFT INTO THE N3
OFF-RAMP, ALONG THE N3, INTO COMMERCIAL ROAD, LEFT INTO FIELD STREET AND PROCEED TO SOLDIERS WAY, OR. ALONG FIELD STREET, LEFT INTO LEOPOLD STREET, RIGHT INTO WARWICK AVENUE, LEFT INTO ETNA LANE AND PROCEED TO WARWICK AVENUE/ CANONGATE ROAD TAXI RANK

FROM INANDA ROAD (M21), INTO INANDA HIGHWAY, BACK INTO INANDA ROAD (M21), INTO SEA COW LAKE ROAD, RIGHT ITNO NORTH COAST ROAD, INTO UMGENI ROAD, LEFT INTO ARGYLE ROAD, RIGHT INTO BRICKHILL ROAD, INTO POINT ROAD, RIGHT INTO BAY TERRACE, RIGHT INTO STANGER STREET, LEFT INTO ORDINANCE ROAD, LEFT INTO SOLDIERS WAY, RIGHT INTO QUEEN STREET, RIGHT INTO FILD STREET, AND PROCEED TO SOLDIERS WAY TAXI RANK, OR, LEFT INTO LEOPOLD STREET, RIGHT INTO WARWICK AVENUE, LEFT INTO ETNA LANE AND PROCEED TO WARWICK AVENUE/CANONGATE TAXI RANK

12.3

2206MK2206M100049191 - LINDELANI TO POINT
INANDA ROAD (M21), INTO INANDA HIGHWAY, BACK INTO INANDA ROAD (M21), INTO SEA COW LAKE ROAD, RIGHT INTO NORTH COAST ROAD, INTO
UMGENI ROAD(R102), LEFT INTO ARGYLE ROAD, RIGHT INTO BRICKHILL ROAD, INTO POINT, INTO POINT ROAD, RIGHT INTO BAY TERRACE, RIGHT
INTO STANGER STREET, LEFT INTO ORDNANCE ROAD, LEFT INTO SOLDIERS WAY, RIGHT INTO QUEEN STREET, RIGHT INTO FIELD STREET, AND
PROCEED TO SOLDIERS WAY TAXI RANK, OR LEFT INTO LEOPOLD STREET, RIGHT INTO WARWICK AVENUE, LEFT INTO ETNA LANE AND PROCEED TO WARWICK AVENUE/CANONGATE ROAD TAXI RANK



REGION: ALL

12.4 2206MK2206MK00049172 - LINDELANI TO KWAMASHU STATION- TOWN CENTRE.

FROM LINDELANI TAXI RANK ALONG THE ROUTES DETAILED ABOVE WITHIN LINDELANI AREA, INTO NEWLANDS EXPRESS WAY, LEFT INTO MPANGELE ROAD, LEFT INTO MALANDELA ROAD AND PROCEED ALONG MALANDELA ROAD TO KWAMASHU MAIN / MALANDELA ROAD TAXI RANK AT THE TOWN CENTRE DIRECT AND RETURN ALONG THE SAME ROUTE IN REVERSE.

12.5 2206MK2206RK00049180 - LINDELANI TO PINETOWN.

> FROM INANDA ROAD (M21), INTO INANDA HIGHWAY, BACK INTO INANDA ROAD (M21), RIGHT INTO THE ON-RAMP TO THE N2, RIGHT INTO UMGENI ROAD (M19), ALONG M19,, TURN RIGHT INTO BLAIR ATHOLL ROAD (M32), INTO SHEPSTONE ROAD (M32), OR LEFT INTO CHELSEA AVENUE. LEFT INTO ESCOM ROAD, RIGHT INTO ST. JOHN'S AVENUE, RIGHT INTO OLD MAIN ROAD, LEFT INTO CROMPTON ROAD, RIGHT INTO HILL STREET AND PROCEED TO THE END POINT DIRECT AND RETURN.

2.2 ALONG THE ABOVE ROUTES, INTO OLD MAIN ROAD, INTO RICHMOND ROAD, RIGHT INTO ALEXANDER ROAD, LEFT INTO ALBERT STREET, RIGHT INTO MALCOLM ROAD, RIGHT INTO CIRCUIT ROAD, INTO KYALAMI ROAD, RIGHT INTO HILLCLIMB ROAD, LEFT INTO TRAFFORD ROAD, RIGHT INTO ALEXANDER ROAD, TO THE END POINT ON ALEXANDER ROAD DIRECT AND RETURN.

2206MK2206S900049181 - LINDELANI TO KWAMASHU STATION -TOWN CENTRE. 12.6

ALONG THE ROUTES DETAILED ABOVE WITHIN LINDELANI AREA (A, B OR C), INTO NEWLANDS EXPRESS WAY, LEFT INTO MPANGELE ROAD, LEFT INTO MALANDELA ROAD AND PROCEED ALONG MALANDELA ROAD TO KWAMASHU MAIN / MALANDELA ROAD TAXI RANK AT THE TOWN CENTRE DIRECT AND RETURN ALONG THE SAME ROUTE IN REVERSE.

12.7 2206MK2206SA00049184 - LINDELANI TO PHOENIX TAXI RANK

FORWARD

INTO DUKUZA STREET, INTO VXAMU DRIVE, RIGHT INTO IHOLBHE DRIVE, RIGHT INTO ITHENDELE DRIVE, LEFT INTO NTUZUMA ACCESS ROAD, INTO INDUSTRIAL PARK ROAD, LEFT INTO PHOENIX HIGHWAY, RIGHT INTO PARTHENON STREET, LEFT AND PROCEED TO PHOENIX TAXI RANK DIRECT AND RETURN ALONG THE SAME ROUTE IN REVERSE.

12.8 2206MK2206SA00049192 - FORWARD ROUTE

22. SIMDELANI TO PHOENIX TAXI RANK
FROM LINDELANI TO PHOENIX TAXI RANK
FROM LINDELANI TO PHOENIX TAXI RANK
ON DUKUZA STREET, ALONG DUKUZA STREET, INTO VXAMU DRIVE, RIGHT INTO IHOLBHE DRIVE, RIGHT INTO
ITHENDELE DRIVE, LEFT INTO NTUZUMA ACCESS ROAD, INTO INDUSTRIAL PARK ROAD, LEFT ONTO PHOENIX HIGHWAY, RIGHT INTO PARTHENON
STREET, LEFT AND PROCEED TO PHOENIX TAXI RANK DIRECT AND RETURN ALONG THE SAME ROUTE IN REVERSE.

2206MK2206U800049183 - LINDELANI TO UMHLANGA ROCKS

ALONG THE ROUTES DESCRIBED IN (A. B OR C) ABOVE. INTO NEWLANDE EXPRESS WAY, LEFT INTO MPANGELE ROAD, ALONG MPANGELE ROAD. LEFT INTO MALANDELA ROAD, ALONG MALANDELA ROAD, RIGHT INTO THE ON-RAMP TO KWAMASHU HIGHWAY (M25), ALONG M3 INTO R102, LEFT INTO RINALDO ROAD, LEFT INTO UMHLANGA ROCKS DRIVE (M12), INTO LIGHTHOUSE ROAD TO AN APPROVED TAXI RANK ON TANAGER WAY.

FROM KWAMASHU HIGHWAY (M25), LEFT INTO THE ON-RAMP TO THE NATIONAL ROUTE (N2), ALONG THE N2, LEFT INTO THE OFF-RAMP TO M41, RIGHT ITNO M41, ÅLONG M41, LEFT INTO UMHLANGA ROCKS DRIVE OFF-RAMP, TURN LEFT INTO UMHLANGA ROCKS DRIVE, ÅLONG UMHLANGA ROCKS DRIVE, TURN RIGHT INTO LIGHTHOUSE ROAD, LEFT INTO TANAGER WAY AND PROCEED TO THE END POINT ON TANAGER WAY DIRECT AND RETURN ALONG THE SAME ROUTE IN REVERSE

12.10 2206MK2206U800049193 - LINDELANI TO UMHLANGA ROCKS

> FROM LINDELANI TAXI RANK, ALONG THE ROUTES DESCRIBED IN ABOVE, INTO NEWLANDS EXPRESS WAY, LEFT INTO MPANGELE ROAD, ALONG MPANGELE ROAD, LEFT INTO MALANDELA ROAD, ALONG MALANDELA ROAD, RIGHT INTO THE ON-RAMP TO KWAMASHU HIGHWAY (1/185), ALONG M25 INTO R102, LEFT INTO RINALDO ROAD, LEFT INTO UMHLANGA ROCKS DRIVE, ALONG UMHLANGA ROCKS DRIVE (M12), INTO LIGHTHOUSE ROAD, LEFT INTO TANÁGER WAY AND PROCEED TÓ AN APPROVED TAXI RANK ON TANAGER WAY DIRECT AND RETURN ALONG THE SAME ROUTE IN REVERSE

> IALIEHNATE
>
> KWAMASHU HIGHWAY (M25), LEFT INTO THE ON-RAMP TO THE NATIONAL ROUTE (N2), ALONG THE N2, LEFT INTO THE OFF-RAMP TO M41, RIGHT INTO
>
> M41, ALONG M41, LEFT INTO UMHLANGA ROCKS DRIVE OFF-RAMP, TURN LEFT INTO UMHLANGA ROCKS DRIVE, ALONG UMHLANGA ROCKS DRIVE,
>
> TURN RIGHT INTO LIGHTHOUSE ROAD, LEFT INTO TANAGER WAY AND PROCEED TO THE APPROVED TAXI RANK ON TANAGER WAY DIRECT AND
>
> RETURN ALONG THE SAME ROUTE IN REVERSE.

12.11 2206MK2209WC00049194 - LINDELANI TO ISIPINGO

> FROM LINDELANI TAXI RANK, ALONG THE ROUTES WITHIN LINDELANI AS PER3,4 AND 5 DESCRIBED ABOVE, INTO INANDA ROAD (M21), INTO INANDA HIGHWAY, INTO INANDA ROAD, TURN RIGHT INTO THE N2 ON-RAMP, INTO THE N2, ALONG THE N2, TURN LEFT INTO PROSPECTON/ISIPINGO OFF-RAMP, TURN RIGHT INTO PROSPECTON ROAD (R102), ALONG PROSPECTON ROAD, TURN LEFT INTO OLD SOUTH COAST ROAD AND PROCEED TO THE APPROVED TAXI RANK IN ISIPINGO CENTRAL BUSINESS DISTRICT DIRECT AND RETURN ALONG THE SAME ROUTE IN REVERSE

LGKZNG45-2020-FEB

REGION: ALL

1) Application Number: APP0120448

Applicant: SP MKIZE 3) ID NO. 8503225354088

Association: LINDELANI TAXI ASSOCIATION

Existing Licence Holder: NOT APPLICABLE **ID NO.** NOT APPLICABLE 5)

Type of application: NEW OPERATING LICENCE 7)

Vehicle Type: MINIBUS 9)

Region: GREATER NORTH 11)

Gazette Number: LGKZNG45-2020-FEB 2)

Applicant Address: 4) 2806 DRUMCASTLE NEWLANDS WEST, DURBAN KWA ZULU NATAL 4037

Existing Licence Holder Address: 6)

NOT APPLICABLE

Operating Licence Number: NOTAVAILABLE 8)

1 X 13 (SEATED) + 0 (STANDING) 10)

12.1 2206MK21004R00049182 - LINDELANI TO DURBAN FORWARD BOUTE A

FORMAND HOUTE A FROM (KWANDLANZI) ON NEW ROAD, ALONG NEW ROAD, LEFT INTO VXAMU AVENUE, OR, (RIGHT INTO DUKUZA STREET, LEFT INTO STREET NO.106604), RIGHT INTO STREET NO.106487, ALONG STREET NO.106487, TURN RIGHT INTO STREET NO.106885, INTO STREET NO.106886, RIGHT INTO INGCEBO DRIVE, LEFT INTO NEWLANDS EXPRESS WAY, RIGHT INTO HOCEBO DRIVE, LEFT INTO CASTLEHILL DRIVE, LEFT INTO HILLDALE DRIVE, RIGHT INTO BRIARDALE DRIVE, RIGHT INTO INANDA ROAD (M21)

1.2 FROM AN INFORMAL RANK (KWANDLANZI) LINDELANI ON NEW ROAD, ALONG NEW ROAD, LEFT INTO NEWLANDS EXPRESS WAY, TURN RIGHT INTO AN UNNAMED ROAD TO THE QUARRY, ALONG THIS ROAD PASSING THE ROAD TO EMOLWENI CEMETERY, CONTINUE UNTIL THE QUARRY AND RETURN ALONG THE SAME ROUTE TO NEWLANDS EXPRESS WAY, TURN RIGHT INTO NEWLANDS EXPRESS WAY, TURN RIGHT INTO DUKUZA ROAD, TURN RIGHT INTO NEWLANDS EXPRESS WAY, LEFT INTO KHANGELA STREET, ALONG KHANGELA STREET, RIGHT INTO NEWLANDS EXPRESS WAY, LEFT INTO CASTLEHILL DRIVE, LEFT INTO HILLDALE DRIVE, RIGHT INTO BRIADALE DRIVE, RIGHT INTO INANDA ROAD (№1).

1.3 FORWARD ROUTE FROM INFORMAL TAXI RANK ON DUKUZA STREET LINDELANI NEAR NEWLANDS EXPRESS WAY (DIRT ROAD), ALONG DUKUZA STREET, INTO VXAMU AVENUE, RIGHT INTO STREET NO 106847, ALONG STREET NO 106487, TURN RIGHT INTO STREET NO 106885, INTO STREET NO 106583, RIGHT INTO INGCEBO DRIVE, LEFT INTO NEWLANDS EXPRESS WAY, RIGHT INTO KHANGELA STREET, ALONG KHANGELA STREET, RIGHT INTO NEWLANDS EXPRESS WAY, LEFT INTO CASTLEHILL DRIVE, LEFT INTO HILLDALE DRIVE, RIGHT INTO BRIADALE DRIVE, RIGHT INTO INANDA ROAD \$1).

NB ALL THE ROUTES BELOW ORIGINATE FROM THE ABOVE STARTING POINTS

ALTERNATE ROUTE

INANDA ROAD (M21), INTO INANDA HIGHWAY, BACK INTO INANDA ROAD (M21), INTO SEA COWALAKE ROAD, RIGHT INTO NORTH COAST ROAD, INTO UMGENI ROAD (R102), INTO SOLDIERS WAY TAXIRANK, OR FIELD STREET, LEFT INTO LEOPOLD STREET, RIGHT INTO WARWICK AVENUE, LEFT INTO ETNA LANE PROCEEDING TO WARWICK AVENUE/CANONGATE ROAD TAXI RANK.

1.5 FORWARD ROUTE

ILS FORWARD RUOTE
INANDA ROAD (M21), INTO INANDA HIGHWAY, BACK INTO INANDA ROAD (M21), RIGHT INTO AN ON RAMP TO THE N2, LEFT INTO NEW UMGENI ROAD
(M19), ALONG M19, RIGHT INTO ALPINE ROAD (M10), INTO BRICKFIELD ROAD, RIGHT INTO RANDLES ROAD, LEFT INTO AN ON RAMP TO THE N3,
EASTBOUND, ALONG THE N3, INTO COMMERCIAL RAO, LEFT INTO FIELD STREET, AND PROCEED TO SOLDIERS WAY TAXI RANK, OR ALONG FIELD
STREET, LEFT INTO LEOPOLD STREET, RIGHT INTO WARWICK AVENUE, LEFT INTO ETNA AND PROCEED TO WARWICK AVENUE/CANONGATE ROAD

1.6 FORWARD ROUTE

INANDA ROAD (21), INTO INANDA HIGHWAY, BACK INTO INANDA ROAD (N21), RIGHT INTO THE ON RAMP TO THE N2, ALONG THE N2, LEFT INTO N3 OFF-RAMP, ALONG THE N3, INTO COMMERCIAL ROAD, LEFT INTO FIELD STREET AND PROCEED TO SOLDIERS WAY, OR ALONG FIELD STREET, LEFT INTO THE N5 OFF-LEOPOLD STREET, RIGHT INTO WARWICK AVENUE, LEFT INTO ETNA LANE AND PROCEED TO WARWICK AVENUE/CANONGATE ROAD TAXI RANK. N.B. ALL THE ROUTES BELOW (ROUTES 1-7) ORIGINATE FROM THE ABOVE ROUTES. A, B OR C.

INANDA ROAD (M21), INTO INANDA HIGHWAY, BACK INTO INANDA ROAD (M21) INTO SEA COW LAKE ROAD, RIGHT INTO NORTH COAST ROAD, INTO UMGENI ROAD, INTO SOLDIERS WAY, RIGHT INTO FIELD STREET AND PROCEED TO SOLDIERS WAY TAXI RANK, OR ALONG FIELD STREET, LEFT INTO LEOPOLD STREET, RIGHT INTO WARWICK AVENUE, LEFT INTO ETNA LANE PROCEEDING TO WARWICK AVENUE/CANONGATE ROAD TAXI RANK. A, B

OR C. FORWARD ROUTE 1B

INANDA ROAD (M21) INTO INANDA HIGHWAY, BACK INTO INANDA ROAD (M21), RIGHT INTO AN ON-RAMP TO THE N2, LEFT INTO NEW UMGENI ROAD (M19), ALONG M19, RIGHT INTO ALPINE ROAD (M10), INTO BRICKFIELAD ROAD, RIGHT INTO RANDLES ROAD, LEFT INTO AN ON-RAMPT O THE N8, EASTBOUND, ALONG THE N5, INTO COMMERCIAL ROAD, LEFT INTO FIELD STREET AND PROCEED TO SOLDIERS WAY TAXI RANK, OR ALONG FIELD STREET, LEFT INTO LEOPOLD STREET, RIGHT INTO WARWICK AVENUE, LEFT INTO ETNA LANE PROCEEDING TO WARWICK AVENUE/CANONGATE **ROAD TAXI BANK**

FORWARD ROUTE 1C
INANDA ROAD (M21) INTO INANDA HIGHWAY, BACK INTO INANDA ROAD (M21), RIGHT INTO AN ON-RAMP TO THE N2, ALONG THE N2, LEFT INTO THE N3
OFF-RAMP, ALONG THE N3, INTO COMMERCIAL ROAD, LEFT INTO FIELD STREET AND PROCEED TO SOLDIERS WAY, OR. ALONG FIELD STREET, LEFT INTO LEOPOLD STREET, RIGHT INTO WARWICK AVENUE, LEFT INTO ETNA LANE AND PROCEED TO WARWICK AVENUE/ CANONGATE ROAD TAXI RANK

FROM INANDA ROAD (M21), INTO INANDA HIGHWAY, BACK INTO INANDA ROAD (M21), INTO SEA COW LAKE ROAD, RIGHT ITNO NORTH COAST ROAD, INTO UMGENI ROAD, LEFT INTO ARGYLE ROAD, RIGHT INTO BRICKHILL ROAD, INTO POINT ROAD, RIGHT INTO BAY TERRACE, RIGHT INTO STANGER STREET, LEFT INTO ORDINANCE ROAD, LEFT INTO SOLDIERS WAY, RIGHT INTO QUEEN STREET, RIGHT INTO FILD STREET, AND PROCEED TO SOLDIERS WAY TAXI RANK, OR, LEFT INTO LEOPOLD STREET, RIGHT INTO WARWICK AVENUE, LEFT INTO ETNA LANE AND PROCEED TO WARWICK AVENUE/CANONGATE TAXI RANK

12.3

2206MK2206M100049191 - LINDELANI TO POINT
INANDA ROAD (M21), INTO INANDA HIGHWAY, BACK INTO INANDA ROAD (M21), INTO SEA COW LAKE ROAD, RIGHT INTO NORTH COAST ROAD, INTO
UMGENI ROAD(R102), LEFT INTO ARGYLE ROAD, RIGHT INTO BRICKHILL ROAD, INTO POINT, INTO POINT ROAD, RIGHT INTO BAY TERRACE, RIGHT
INTO STANGER STREET, LEFT INTO ORDNANCE ROAD, LEFT INTO SOLDIERS WAY, RIGHT INTO QUEEN STREET, RIGHT INTO FIELD STREET, AND
PROCEED TO SOLDIERS WAY TAXI RANK, OR LEFT INTO LEOPOLD STREET, RIGHT INTO WARWICK AVENUE, LEFT INTO ETNA LANE AND PROCEED TO WARWICK AVENUE/CANONGATE ROAD TAXI RANK



REGION: ALL

12.4 2206MK2206MK00049172 - LINDELANI TO KWAMASHU STATION- TOWN CENTRE. FROM LINDELANI TAXI RANK ALONG THE ROUTES DETAILED ABOVE WITHIN LINDELANI AREA, INTO NEWLANDS EXPRESS WAY, LEFT INTO MPANGELE ROAD, LEFT INTO MALANDELA ROAD AND PROCEED ALONG MALANDELA ROAD TO KWAMASHU MAIN / MALANDELA ROAD TAXI RANK AT THE TOWN CENTRE DIRECT AND RETURN ALONG THE SAME ROUTE IN REVERSE. 12.5 2206MK2206RK00049180 - LINDELANI TO PINETOWN. FROM INANDA ROAD (M21), INTO INANDA HIGHWAY, BACK INTO INANDA ROAD (M21), RIGHT INTO THE ON-RAMP TO THE N2, RIGHT INTO UMGENI ROAD (M19), ALONG M19,, TURN RIGHT INTO BLAIR ATHOLL ROAD (M32), INTO SHEPSTONE ROAD (M32), OR LEFT INTO CHELSEA AVENUE. LEFT INTO ESCOM ROAD, RIGHT INTO ST. JOHN'S AVENUE, RIGHT INTO OLD MAIN ROAD, LEFT INTO CROMPTON ROAD, RIGHT INTO HILL STREET AND PROCEED TO THE END POINT DIRECT AND RETURN. 2.2 ALONG THE ABOVE ROUTES, INTO OLD MAIN ROAD, INTO RICHMOND ROAD, RIGHT INTO ALEXANDER ROAD, LEFT INTO ALBERT STREET, RIGHT INTO MALCOLM ROAD, RIGHT INTO CIRCUIT ROAD, INTO KYALAMI ROAD, RIGHT INTO HILLCLIMB ROAD, LEFT INTO TRAFFORD ROAD, RIGHT INTO ALEXANDER ROAD, TO THE END POINT ON ALEXANDER ROAD DIRECT AND RETURN. 2206MK2206S900049181 - LINDELANI TO KWAMASHU STATION -TOWN CENTRE. 12.6 ALONG THE ROUTES DETAILED ABOVE WITHIN LINDELANI AREA (A, B OR C), INTO NEWLANDS EXPRESS WAY, LEFT INTO MPANGELE ROAD, LEFT INTO MALANDELA ROAD AND PROCEED ALONG MALANDELA ROAD TO KWAMASHU MAIN / MALANDELA ROAD TAXI RANK AT THE TOWN CENTRE DIRECT AND RETURN ALONG THE SAME ROUTE IN REVERSE. 12.7 2206MK2206SA00049184 - LINDELANI TO PHOENIX TAXI RANK FORWARD INTO DUKUZA STREET, INTO VXAMU DRIVE, RIGHT INTO IHOLBHE DRIVE, RIGHT INTO ITHENDELE DRIVE, LEFT INTO NTUZUMA ACCESS ROAD, INTO INDUSTRIAL PARK ROAD, LEFT INTO PHOENIX HIGHWAY, RIGHT INTO PARTHENON STREET, LEFT AND PROCEED TO PHOENIX TAXI RANK DIRECT AND RETURN ALONG THE SAME ROUTE IN REVERSE. 12.8 2206MK2206SA00049192 - FORWARD ROUTE 22. SIMDELANI TO PHOENIX TAXI RANK
FROM LINDELANI TO PHOENIX TAXI RANK
FROM LINDELANI TO PHOENIX TAXI RANK
ON DUKUZA STREET, ALONG DUKUZA STREET, INTO VXAMU DRIVE, RIGHT INTO IHOLBHE DRIVE, RIGHT INTO
ITHENDELE DRIVE, LEFT INTO NTUZUMA ACCESS ROAD, INTO INDUSTRIAL PARK ROAD, LEFT ONTO PHOENIX HIGHWAY, RIGHT INTO PARTHENON
STREET, LEFT AND PROCEED TO PHOENIX TAXI RANK DIRECT AND RETURN ALONG THE SAME ROUTE IN REVERSE. 2206MK2206U800049183 - LINDELANI TO UMHLANGA ROCKS ALONG THE ROUTES DESCRIBED IN (A. B OR C) ABOVE. INTO NEWLANDE EXPRESS WAY, LEFT INTO MPANGELE ROAD, ALONG MPANGELE ROAD. LEFT INTO MALANDELA ROAD, ALONG MALANDELA ROAD, RIGHT INTO THE ON-RAMP TO KWAMASHU HIGHWAY (M25), ALONG M3 INTO R102, LEFT INTO RINALDO ROAD, LEFT INTO UMHLANGA ROCKS DRIVE (M12), INTO LIGHTHOUSE ROAD TO AN APPROVED TAXI RANK ON TANAGER WAY. FROM KWAMASHU HIGHWAY (M25), LEFT INTO THE ON-RAMP TO THE NATIONAL ROUTE (N2), ALONG THE N2, LEFT INTO THE OFF-RAMP TO M41, RIGHT ITNO M41, ÅLONG M41, LEFT INTO UMHLANGA ROCKS DRIVE OFF-RAMP, TURN LEFT INTO UMHLANGA ROCKS DRIVE, ÅLONG UMHLANGA ROCKS DRIVE, TURN RIGHT INTO LIGHTHOUSE ROAD, LEFT INTO TANAGER WAY AND PROCEED TO THE END POINT ON TANAGER WAY DIRECT AND RETURN ALONG THE SAME ROUTE IN REVERSE 12.10 2206MK2206U800049193 - LINDELANI TO UMHLANGA ROCKS FROM LINDELANI TAXI RANK, ALONG THE ROUTES DESCRIBED IN ABOVE, INTO NEWLANDS EXPRESS WAY, LEFT INTO MPANGELE ROAD, ALONG MPANGELE ROAD, LEFT INTO MALANDELA ROAD, ALONG MALANDELA ROAD, RIGHT INTO THE ON-RAMP TO KWAMASHU HIGHWAY (1/185), ALONG M25 INTO R102, LEFT INTO RINALDO ROAD, LEFT INTO UMHLANGA ROCKS DRIVE, ALONG UMHLANGA ROCKS DRIVE (M12), INTO LIGHTHOUSE ROAD, LEFT INTO TANÁGER WAY AND PROCEED TÓ AN APPROVED TAXI RANK ON TANAGER WAY DIRECT AND RETURN ALONG THE SAME ROUTE IN REVERSE IALIEHNATE

KWAMASHU HIGHWAY (M25), LEFT INTO THE ON-RAMP TO THE NATIONAL ROUTE (N2), ALONG THE N2, LEFT INTO THE OFF-RAMP TO M41, RIGHT INTO

M41, ALONG M41, LEFT INTO UMHLANGA ROCKS DRIVE OFF-RAMP, TURN LEFT INTO UMHLANGA ROCKS DRIVE, ALONG UMHLANGA ROCKS DRIVE,

TURN RIGHT INTO LIGHTHOUSE ROAD, LEFT INTO TANAGER WAY AND PROCEED TO THE APPROVED TAXI RANK ON TANAGER WAY DIRECT AND

RETURN ALONG THE SAME ROUTE IN REVERSE. 12.11 2206MK2209WC00049194 - LINDELANI TO ISIPINGO

FROM LINDELANI TAXI RANK, ALONG THE ROUTES WITHIN LINDELANI AS PER3,4 AND 5 DESCRIBED ABOVE, INTO INANDA ROAD (M21), INTO INANDA HIGHWAY, INTO INANDA ROAD, TURN RIGHT INTO THE N2 ON-RAMP, INTO THE N2, ALONG THE N2, TURN LEFT INTO PROSPECTON/ISIPINGO OFF-RAMP, TURN RIGHT INTO PROSPECTON ROAD (R102), ALONG PROSPECTON ROAD, TURN LEFT INTO OLD SOUTH COAST ROAD AND PROCEED TO THE

APPROVED TAXI RANK IN ISIPINGO CENTRAL BUSINESS DISTRICT DIRECT AND RETURN ALONG THE SAME ROUTE IN REVERSE



LGKZNG45-2020-FEB

REGION: ALL

1) Application Number: APP0120451

Applicant: SP MKIZE 3) ID NO. 8503225354088

Association: LINDELANI TAXI ASSOCIATION

Existing Licence Holder: NOT APPLICABLE **ID NO.** NOT APPLICABLE 5)

Type of application: NEW OPERATING LICENCE 7)

Vehicle Type: MINIBUS 9)

Region: GREATER NORTH 11)

Gazette Number: LGKZNG45-2020-FEB 2)

Applicant Address: 4) 2806 DRUMCASTLE NEWLANDS WEST, DURBAN KWA ZULU NATAL 4037

Existing Licence Holder Address: 6) NOT APPLICABLE

Operating Licence Number: NOTAVAILABLE 8)

1 X 13 (SEATED) + 0 (STANDING) 10)

12.1 2206MK21004R00049182 - LINDELANI TO DURBAN FORWARD BOUTE A

FORMAND HOUTE A FROM (KWANDLANZI) ON NEW ROAD, ALONG NEW ROAD, LEFT INTO VXAMU AVENUE, OR, (RIGHT INTO DUKUZA STREET, LEFT INTO STREET NO.106604), RIGHT INTO STREET NO.106487, ALONG STREET NO.106487, TURN RIGHT INTO STREET NO.106885, INTO STREET NO.106886, RIGHT INTO INGCEBO DRIVE, LEFT INTO NEWLANDS EXPRESS WAY, RIGHT INTO HOCEBO DRIVE, LEFT INTO CASTLEHILL DRIVE, LEFT INTO HILLDALE DRIVE, RIGHT INTO BRIARDALE DRIVE, RIGHT INTO INANDA ROAD (M21)

1.2 FROM AN INFORMAL RANK (KWANDLANZI) LINDELANI ON NEW ROAD, ALONG NEW ROAD, LEFT INTO NEWLANDS EXPRESS WAY, TURN RIGHT INTO AN UNNAMED ROAD TO THE QUARRY, ALONG THIS ROAD PASSING THE ROAD TO EMOLWENI CEMETERY, CONTINUE UNTIL THE QUARRY AND RETURN ALONG THE SAME ROUTE TO NEWLANDS EXPRESS WAY, TURN RIGHT INTO NEWLANDS EXPRESS WAY, TURN RIGHT INTO DUKUZA ROAD, TURN RIGHT INTO NEWLANDS EXPRESS WAY, LEFT INTO KHANGELA STREET, ALONG KHANGELA STREET, RIGHT INTO NEWLANDS EXPRESS WAY, LEFT INTO CASTLEHILL DRIVE, LEFT INTO HILLDALE DRIVE, RIGHT INTO BRIADALE DRIVE, RIGHT INTO INANDA ROAD (№1).

1.3 FORWARD ROUTE FROM INFORMAL TAXI RANK ON DUKUZA STREET LINDELANI NEAR NEWLANDS EXPRESS WAY (DIRT ROAD), ALONG DUKUZA STREET, INTO VXAMU AVENUE, RIGHT INTO STREET NO 106847, ALONG STREET NO 106487, TURN RIGHT INTO STREET NO 106885, INTO STREET NO 106583, RIGHT INTO INGCEBO DRIVE, LEFT INTO NEWLANDS EXPRESS WAY, RIGHT INTO KHANGELA STREET, ALONG KHANGELA STREET, RIGHT INTO NEWLANDS EXPRESS WAY, LEFT INTO CASTLEHILL DRIVE, LEFT INTO HILLDALE DRIVE, RIGHT INTO BRIADALE DRIVE, RIGHT INTO INANDA ROAD \$1).

NB ALL THE ROUTES BELOW ORIGINATE FROM THE ABOVE STARTING POINTS

ALTERNATE ROUTE

INANDA ROAD (M21), INTO INANDA HIGHWAY, BACK INTO INANDA ROAD (M21), INTO SEA COWALAKE ROAD, RIGHT INTO NORTH COAST ROAD, INTO UMGENI ROAD (R102), INTO SOLDIERS WAY TAXIRANK, OR FIELD STREET, LEFT INTO LEOPOLD STREET, RIGHT INTO WARWICK AVENUE, LEFT INTO ETNA LANE PROCEEDING TO WARWICK AVENUE/CANONGATE ROAD TAXI RANK.

1.5 FORWARD ROUTE

ILS FORWARD RUOTE
INANDA ROAD (M21), INTO INANDA HIGHWAY, BACK INTO INANDA ROAD (M21), RIGHT INTO AN ON RAMP TO THE N2, LEFT INTO NEW UMGENI ROAD
(M19), ALONG M19, RIGHT INTO ALPINE ROAD (M10), INTO BRICKFIELD ROAD, RIGHT INTO RANDLES ROAD, LEFT INTO AN ON RAMP TO THE N3,
EASTBOUND, ALONG THE N3, INTO COMMERCIAL RAO, LEFT INTO FIELD STREET, AND PROCEED TO SOLDIERS WAY TAXI RANK, OR ALONG FIELD
STREET, LEFT INTO LEOPOLD STREET, RIGHT INTO WARWICK AVENUE, LEFT INTO ETNA AND PROCEED TO WARWICK AVENUE/CANONGATE ROAD

1.6 FORWARD ROUTE

INANDA ROAD (21), INTO INANDA HIGHWAY, BACK INTO INANDA ROAD (N21), RIGHT INTO THE ON RAMP TO THE N2, ALONG THE N2, LEFT INTO N3 OFF-RAMP, ALONG THE N3, INTO COMMERCIAL ROAD, LEFT INTO FIELD STREET AND PROCEED TO SOLDIERS WAY, OR ALONG FIELD STREET, LEFT INTO THE N5 OFF-LEOPOLD STREET, RIGHT INTO WARWICK AVENUE, LEFT INTO ETNA LANE AND PROCEED TO WARWICK AVENUE/CANONGATE ROAD TAXI RANK. N.B. ALL THE ROUTES BELOW (ROUTES 1-7) ORIGINATE FROM THE ABOVE ROUTES. A, B OR C.

INANDA ROAD (M21), INTO INANDA HIGHWAY, BACK INTO INANDA ROAD (M21) INTO SEA COW LAKE ROAD, RIGHT INTO NORTH COAST ROAD, INTO UMGENI ROAD, INTO SOLDIERS WAY, RIGHT INTO FIELD STREET AND PROCEED TO SOLDIERS WAY TAXI RANK, OR ALONG FIELD STREET, LEFT INTO LEOPOLD STREET, RIGHT INTO WARWICK AVENUE, LEFT INTO ETNA LANE PROCEEDING TO WARWICK AVENUE/CANONGATE ROAD TAXI RANK. A, B

OR C. FORWARD ROUTE 1B

INANDA ROAD (M21) INTO INANDA HIGHWAY, BACK INTO INANDA ROAD (M21), RIGHT INTO AN ON-RAMP TO THE N2, LEFT INTO NEW UMGENI ROAD (M19), ALONG M19, RIGHT INTO ALPINE ROAD (M10), INTO BRICKFIELAD ROAD, RIGHT INTO RANDLES ROAD, LEFT INTO AN ON-RAMPT O THE N8, EASTBOUND, ALONG THE N5, INTO COMMERCIAL ROAD, LEFT INTO FIELD STREET AND PROCEED TO SOLDIERS WAY TAXI RANK, OR ALONG FIELD STREET, LEFT INTO LEOPOLD STREET, RIGHT INTO WARWICK AVENUE, LEFT INTO ETNA LANE PROCEEDING TO WARWICK AVENUE/CANONGATE **ROAD TAXI BANK**

FORWARD ROUTE 1C
INANDA ROAD (M21) INTO INANDA HIGHWAY, BACK INTO INANDA ROAD (M21), RIGHT INTO AN ON-RAMP TO THE N2, ALONG THE N2, LEFT INTO THE N3
OFF-RAMP, ALONG THE N3, INTO COMMERCIAL ROAD, LEFT INTO FIELD STREET AND PROCEED TO SOLDIERS WAY, OR. ALONG FIELD STREET, LEFT INTO LEOPOLD STREET, RIGHT INTO WARWICK AVENUE, LEFT INTO ETNA LANE AND PROCEED TO WARWICK AVENUE/ CANONGATE ROAD TAXI RANK

FROM INANDA ROAD (M21), INTO INANDA HIGHWAY, BACK INTO INANDA ROAD (M21), INTO SEA COW LAKE ROAD, RIGHT ITNO NORTH COAST ROAD, INTO UMGENI ROAD, LEFT INTO ARGYLE ROAD, RIGHT INTO BRICKHILL ROAD, INTO POINT ROAD, RIGHT INTO BAY TERRACE, RIGHT INTO STANGER STREET, LEFT INTO ORDINANCE ROAD, LEFT INTO SOLDIERS WAY, RIGHT INTO QUEEN STREET, RIGHT INTO FILD STREET, AND PROCEED TO SOLDIERS WAY TAXI RANK, OR, LEFT INTO LEOPOLD STREET, RIGHT INTO WARWICK AVENUE, LEFT INTO ETNA LANE AND PROCEED TO WARWICK AVENUE/CANONGATE TAXI RANK

12.3

2206MK2206M100049191 - LINDELANI TO POINT
INANDA ROAD (M21), INTO INANDA HIGHWAY, BACK INTO INANDA ROAD (M21), INTO SEA COW LAKE ROAD, RIGHT INTO NORTH COAST ROAD, INTO
UMGENI ROAD(R102), LEFT INTO ARGYLE ROAD, RIGHT INTO BRICKHILL ROAD, INTO POINT, INTO POINT ROAD, RIGHT INTO BAY TERRACE, RIGHT
INTO STANGER STREET, LEFT INTO ORDNANCE ROAD, LEFT INTO SOLDIERS WAY, RIGHT INTO QUEEN STREET, RIGHT INTO FIELD STREET, AND
PROCEED TO SOLDIERS WAY TAXI RANK, OR LEFT INTO LEOPOLD STREET, RIGHT INTO WARWICK AVENUE, LEFT INTO ETNA LANE AND PROCEED TO WARWICK AVENUE/CANONGATE ROAD TAXI RANK



REGION: ALL

12.4 2206MK2206MK00049172 - LINDELANI TO KWAMASHU STATION- TOWN CENTRE.

FROM LINDELANI TAXI RANK ALONG THE ROUTES DETAILED ABOVE WITHIN LINDELANI AREA, INTO NEWLANDS EXPRESS WAY, LEFT INTO MPANGELE ROAD, LEFT INTO MALANDELA ROAD AND PROCEED ALONG MALANDELA ROAD TO KWAMASHU MAIN / MALANDELA ROAD TAXI RANK AT THE TOWN CENTRE DIRECT AND RETURN ALONG THE SAME ROUTE IN REVERSE.

12.5 2206MK2206RK00049180 - LINDELANI TO PINETOWN.

> FROM INANDA ROAD (M21), INTO INANDA HIGHWAY, BACK INTO INANDA ROAD (M21), RIGHT INTO THE ON-RAMP TO THE N2, RIGHT INTO UMGENI ROAD (M19), ALONG M19,, TURN RIGHT INTO BLAIR ATHOLL ROAD (M32), INTO SHEPSTONE ROAD (M32), OR LEFT INTO CHELSEA AVENUE. LEFT INTO ESCOM ROAD, RIGHT INTO ST. JOHN'S AVENUE, RIGHT INTO OLD MAIN ROAD, LEFT INTO CROMPTON ROAD, RIGHT INTO HILL STREET AND PROCEED TO THE END POINT DIRECT AND RETURN.

2.2 ALONG THE ABOVE ROUTES, INTO OLD MAIN ROAD, INTO RICHMOND ROAD, RIGHT INTO ALEXANDER ROAD, LEFT INTO ALBERT STREET, RIGHT INTO MALCOLM ROAD, RIGHT INTO CIRCUIT ROAD, INTO KYALAMI ROAD, RIGHT INTO HILLCLIMB ROAD, LEFT INTO TRAFFORD ROAD, RIGHT INTO ALEXANDER ROAD, TO THE END POINT ON ALEXANDER ROAD DIRECT AND RETURN.

2206MK2206S900049181 - LINDELANI TO KWAMASHU STATION -TOWN CENTRE. 12.6

ALONG THE ROUTES DETAILED ABOVE WITHIN LINDELANI AREA (A, B OR C), INTO NEWLANDS EXPRESS WAY, LEFT INTO MPANGELE ROAD, LEFT INTO MALANDELA ROAD AND PROCEED ALONG MALANDELA ROAD TO KWAMASHU MAIN / MALANDELA ROAD TAXI RANK AT THE TOWN CENTRE DIRECT AND RETURN ALONG THE SAME ROUTE IN REVERSE.

12.7 2206MK2206SA00049184 - LINDELANI TO PHOENIX TAXI RANK

FORWARD

INTO DUKUZA STREET, INTO VXAMU DRIVE, RIGHT INTO IHOLBHE DRIVE, RIGHT INTO ITHENDELE DRIVE, LEFT INTO NTUZUMA ACCESS ROAD, INTO INDUSTRIAL PARK ROAD, LEFT INTO PHOENIX HIGHWAY, RIGHT INTO PARTHENON STREET, LEFT AND PROCEED TO PHOENIX TAXI RANK DIRECT AND RETURN ALONG THE SAME ROUTE IN REVERSE.

12.8 2206MK2206SA00049192 - FORWARD ROUTE

22. SIMDELANI TO PHOENIX TAXI RANK
FROM LINDELANI TO PHOENIX TAXI RANK
FROM LINDELANI TO PHOENIX TAXI RANK
ON DUKUZA STREET, ALONG DUKUZA STREET, INTO VXAMU DRIVE, RIGHT INTO IHOLBHE DRIVE, RIGHT INTO
ITHENDELE DRIVE, LEFT INTO NTUZUMA ACCESS ROAD, INTO INDUSTRIAL PARK ROAD, LEFT ONTO PHOENIX HIGHWAY, RIGHT INTO PARTHENON
STREET, LEFT AND PROCEED TO PHOENIX TAXI RANK DIRECT AND RETURN ALONG THE SAME ROUTE IN REVERSE.

2206MK2206U800049183 - LINDELANI TO UMHLANGA ROCKS

ALONG THE ROUTES DESCRIBED IN (A. B OR C) ABOVE. INTO NEWLANDE EXPRESS WAY, LEFT INTO MPANGELE ROAD, ALONG MPANGELE ROAD. LEFT INTO MALANDELA ROAD, ALONG MALANDELA ROAD, RIGHT INTO THE ON-RAMP TO KWAMASHU HIGHWAY (M25), ALONG M3 INTO R102, LEFT INTO RINALDO ROAD, LEFT INTO UMHLANGA ROCKS DRIVE (M12), INTO LIGHTHOUSE ROAD TO AN APPROVED TAXI RANK ON TANAGER WAY.

FROM KWAMASHU HIGHWAY (M25), LEFT INTO THE ON-RAMP TO THE NATIONAL ROUTE (N2), ALONG THE N2, LEFT INTO THE OFF-RAMP TO M41, RIGHT ITNO M41, ÅLONG M41, LEFT INTO UMHLANGA ROCKS DRIVE OFF-RAMP, TURN LEFT INTO UMHLANGA ROCKS DRIVE, ÅLONG UMHLANGA ROCKS DRIVE, TURN RIGHT INTO LIGHTHOUSE ROAD, LEFT INTO TANAGER WAY AND PROCEED TO THE END POINT ON TANAGER WAY DIRECT AND RETURN ALONG THE SAME ROUTE IN REVERSE

12.10 2206MK2206U800049193 - LINDELANI TO UMHLANGA ROCKS

> FROM LINDELANI TAXI RANK, ALONG THE ROUTES DESCRIBED IN ABOVE, INTO NEWLANDS EXPRESS WAY, LEFT INTO MPANGELE ROAD, ALONG MPANGELE ROAD, LEFT INTO MALANDELA ROAD, ALONG MALANDELA ROAD, RIGHT INTO THE ON-RAMP TO KWAMASHU HIGHWAY (1/185), ALONG M25 INTO R102, LEFT INTO RINALDO ROAD, LEFT INTO UMHLANGA ROCKS DRIVE, ALONG UMHLANGA ROCKS DRIVE (M12), INTO LIGHTHOUSE ROAD, LEFT INTO TANÁGER WAY AND PROCEED TÓ AN APPROVED TAXI RANK ON TANAGER WAY DIRECT AND RETURN ALONG THE SAME ROUTE IN REVERSE

> IALIEHNATE
>
> KWAMASHU HIGHWAY (M25), LEFT INTO THE ON-RAMP TO THE NATIONAL ROUTE (N2), ALONG THE N2, LEFT INTO THE OFF-RAMP TO M41, RIGHT INTO
>
> M41, ALONG M41, LEFT INTO UMHLANGA ROCKS DRIVE OFF-RAMP, TURN LEFT INTO UMHLANGA ROCKS DRIVE, ALONG UMHLANGA ROCKS DRIVE,
>
> TURN RIGHT INTO LIGHTHOUSE ROAD, LEFT INTO TANAGER WAY AND PROCEED TO THE APPROVED TAXI RANK ON TANAGER WAY DIRECT AND
>
> RETURN ALONG THE SAME ROUTE IN REVERSE.

12.11 2206MK2209WC00049194 - LINDELANI TO ISIPINGO

> FROM LINDELANI TAXI RANK, ALONG THE ROUTES WITHIN LINDELANI AS PER3,4 AND 5 DESCRIBED ABOVE, INTO INANDA ROAD (M21), INTO INANDA HIGHWAY, INTO INANDA ROAD, TURN RIGHT INTO THE N2 ON-RAMP, INTO THE N2, ALONG THE N2, TURN LEFT INTO PROSPECTON/ISIPINGO OFF-RAMP, TURN RIGHT INTO PROSPECTON ROAD (R102), ALONG PROSPECTON ROAD, TURN LEFT INTO OLD SOUTH COAST ROAD AND PROCEED TO THE APPROVED TAXI RANK IN ISIPINGO CENTRAL BUSINESS DISTRICT DIRECT AND RETURN ALONG THE SAME ROUTE IN REVERSE

2)

4)

8)



GAZETTE

LGKZNG45-2020-FEB

REGION: ALL

Gazette Number: LGKZNG45-2020-FEB

Operating Licence Number: LKNKZN0120748

1) Application Number: APP0120526

Applicant: T NAIDOO 3)

ID NO. 9612080051082
Association: NORTHERN SUBURBS TAXI ASSOCIATION

Existing Licence Holder: M GOUNDEN

5) **ID NO.** 5910150264088

Existing Licence Holder Address: 55 BRIXHAM ROAD ORIENT HEIGHTS 6)

KWA-ZULU NATAL 3201

Applicant Address:

56 JUPITER ROAD NORTHDALE PIETERMATZBURG KWA-ZULU NATAL

3201

Type of application: DECEASED TRANSFER AND NEW OPERATING 7) LICENCE

Vehicle Type: MINIBUS 9)

10) 1 X 11 (SEATED) + 0 (STANDING)

Region: UMGUNGUNDLOVU 11)

12.1 22068T22068T00053104 - NORTHDALE NO.3 - BALHAMBRA WAY TO FREEDOM SQUARE TERMINAL

INBOUND: BOMBAY/SHAMROCK - IN BOMBAY (KPC0001) TO FREEDOM SQUARE TERMINAL NO2 - OFF CHURCH (KPC0001).

FROM BOMBAY, GANGEA, HIMALAYA, CACTUS, BOMBAY, BALHAMBRA, NAIDOO, CHOTA MOTALA (OLD GREYTOWN), BHAMBATHA (GREYTOWN). CHURCH.

OUTBOUND: FREEDOM SQUARE TERMINAL NO2 - OFF CHURCH (KPC0001) TO BOMBAY/SHAMROCK - IN BOMBAY (KPC00031).

FROM OLD MARKET, LANGALIBALELE (LONGMARKET), MURPH, CHURCH, BHAMBATHA (GREYTOWN), CHOTA MOTALA (OLD GREYTOWN), NAIDOO, **BOMBAY**

ALTERNATIVE ROUTING.

OUTBOUND

A. CHURCH, GREYTOWN, OLD GREYTOWN.

RESTRICTIONS.

ONLY OFF-LOADING OF PASSENGERS IS PERMITTED ALONG GREYTOWN ROAD FROM MANCHESTER ROAD TO OLD GREYTOWN ROAD AND IN

OHRTMANN ROAD FROM MANNING AVENUE TO ECHO ROAD.

SECONDARY ROUTES: ADMIRAL

AINTREE

ALLANDALE : KHAN – OLD GREYTOWN AMRITSAR

AUGUSTA

BAIJOO : ALLANDALE - NAIDOO

BALHAMBRA: BOMBAY – BOMBAY BELFORT: BOUNDARY BELFORT – FAIRBREEZE BERTHA BOMBAY: BALHAMBRA – BALHAMBRA

BOMBAY: BALHAMBHA- BALHAMBHA
BOSHOF: CHURCH - LOOP
BOUNDARY: BELFORT FAIRBREEZE
DEHLI: BOMBAY MYSORE
DRESDA: JUPITER - NORTHDALE PRIMARY
EAST: CHURCH - LOOP
EAST: LONGMARKET - CHURCH
FAILSWORTH
EADDBEETE

FARBREEZE

FLAMINGO GANGES: BOUNDARY – HILALAYA GHANDHI: BALHAMBRA – MYSORE

GHANDHI: BALHAMBRA – MYSORE
GLADIOLA: BERTHA – LARKSPUR
HEATHER
HIMALAYA: CACTUS FAIBREEZE
JUPITER: DRESDA – GHANDI
KHAN: ALLANDALE – OLD GREYTOWN
LARKSPUR: BERTHA GLADIOLA
LONGMARKET: MURPHY – EAST
MANNING: EAST ORTHMANN
MEDINA: AMRITSAR – BOMBAY
MYSORE
NAIDOO: KHAN – OLD GREYTOWN
OLD GREYTOWN: KHAN – NAIDOO
OLD GREYTOWN: MANCHESTER - GREYTOWN
PRIMROSE: BOMBAY – DAHLIA
SEAGULL: ADMIRAL – AMRITSAR
SWALLOW
TULSHI

TULSHI WREN.



12.9

2206YH2209QU10051910 - ULUNDI TO MANDINI

GAZETTE LGKZNG45-2020-FEB

REGION: ALL

	Province of KwaZulu-Natal		TEGION: ALL
1)	Application Number: APP0120570	2)	Gazette Number: LGKZNG45-2020-FEB
3)	Applicant: MW ZUNGU ID NO. 7410045482084 Association: MAHLABATHINI-ULUNDI TRANS. ASSOCIATION	4)	Applicant Address: PO BOX 20 CEZA
5)	Existing Licence Holder: NOT APPLICABLE ID NO. NOT APPLICABLE	6)	3866 Existing Licence Holder Address: NOT APPLICABLE
7)	Type of application: NEW OPERATING LICENCE	8)	Operating Licence Number: NOTAVAILABLE
9)	Vehicle Type: MINIBUS	10)	1 X 15 (SEATED) + 0 (STANDING)
11)	Region: ZULULAND		
12.1	2206YH11008Z10051912 - ULUNDI TO JOHANNESBURG		
	FROM ULUNDI PLAZA TAXI RANK JOIN PRINCESS MAGOGO ROAD AND J PASSING VOLKRUST AND JOIN 13 NORTH AND TURN LEFT INTO VOSLO EAST TURNING INTO RISSIK STREET PROCEED AND TURN RIGHT INTO TAXI RANK, OFF-LOAD AND LOAD. RETURN TO ULUNDI PLAZA TAXI RAN	ORUS TAXI DEVILLIERS	RANK, OFFLOAD AND REJOIN N3 NORTH. JOIN M1 NORTH INTO M2 S STREET AND TURN LEFT INTO WANDERERS STREET, PARK CITY
12.2	2206YH21004R10051909 - ULUNDI TO DURBAN FROM ULUNDI PLAZA TAXI RANK JOIN PRINCESS MAGOGO ROAD AND J STRAIGHT INTO N3. PROCEED ALONG N3 UNTIL DURBAN, TURN LEFT IN TURN RIGHT INTO OSBORNE TAXI RANK (DURBAN STATION) OFF-LOAD ARGYLE STREET (M4) NORTH COAST, TURN LEFT INTO UMHLANGA RID BALLITO JUNCTION. RETURN TO ULUNDI PLAZA TAXI RANK USING THE	ITO ALICE S AND LOAD, GE INTO N2	TREET AND OFF-LOAD, TURN RIGHT UMNGENI ROAD (RIO2) AND PROCEED WITH STAMFORT HILL ROAD AND TURN RIGHT INTO NORTH OR PROCEED WITH M4 NORTH AND JOIN N2 NORTH AT
12.3	2206YH2206Y410051906 - ULUNDI TO MELMOTH	2005ED T	O VINE BRITTIN I HOUWAY (BO) AND JON DO THEN SET TO
	FROM ULUNDI PLAZA TAXI RANK JOIN PRINCESS MAGOGO ROAD AND F MELMOTH, TURN LEFT INTO VICTORIA STREET INTO MELMOTH TAXI RA		
12.4	2206YH2206YH00051915 - ULUNDI TO NQUTHU VIA BABANANGO		
	FROM ULUNDI PLAZA TAXI RANK JOIN PRINCESS MAGOGO ROAD AND ITAXI RANK. PROCEED ALONG R68 TO NQUTHU TAXI RANK, OFF-LOAD A ROUTE.		
12.5	2206YH22076I10051908 - ULUNDI TO NONGOMA		
	FROM ULUNDI PLAZA TAXI RANK JOIN PRINCESS MAGOGO ROAD AND F TO NONGOMA, OFF-LOAD AND LOAD. RETURN TO ULUNDI PLAZA TAXI		
12.6	2206YH2207EP10051913 - ULUNDI TO NKANDLA		
	FROM ULUNDI PLAZA TAXI RANK JOIN PRINCESS MAGOGO ROAD AND J PROCEED TO NKANDLA TAXI RANK, OFF-LOAD AND LOAD. RETURN TO		
12.7	2206YH2207J510051907 - ULUNDI TO VRYHEID		
	FROM ULUNDI PLAZA TAXI RANK JOIN PRINCESS MAGOGO ROAD AND F PROCEED ALONG THE ROAD INTO VRYHEID AND JOIN CHURCH STREE' STRETCH CRESCENT STREET DIRECT TO THE RAILWAY STATION TAXI	T INTO VRY	HEID PLAZA TAXI RANK, OFF-LOAD AND LOAD. PROCEED TO
12.8	2206YH2207XJ10051905 - ULUNDI TO EMPANGENI		
	FROM ULUNDI PLAZA TAXI RANK JOIN PRINCESS MAGOGO ROAD AND F BIYELA STREET TO OK TAXI RANK, OFFLOADING AND LOADING , REJOIN PLAZA TAXI RANK USING THE SAME ROUTE.		

FROM ULUNDI PLAZA TAXI RANK JOIN PRINCESS MAGOGO ROAD AND JOIN F66, PROCEED UNTIL JOINING R102 AND TURN RIGHT PASSING GINGINDLOVU, TURN RIGHT INTO MANDINI ROAD AND PROCEED TO MANDINI PLAZA TAXI RANK. RETURN TO ULUNDI PLAZA TAXI RANK USING THE SAME ROUTE.



LGKZNG45-2020-FEB REGION: ALL

1)	Application Number: APP0120571	2)	Gazette Number: LGKZNG45-2020-FEB	
3)	Applicant: MW ZUNGU ID NO. 7410045482084 Association: MAHLABATHINI-ULUNDI TRANS. ASSOCIATION	4)	Applicant Address: PO BOX 20 CEZA	
5)	Existing Licence Holder: NOT APPLICABLE ID NO. NOT APPLICABLE	6)	3866 Existing Licence Holder Address: NOT APPLICABLE	
7)	Type of application: NEW OPERATING LICENCE	8)	Operating Licence Number: NOTAVAILABLE	
9)	Vehicle Type: MINIBUS	10)	1 X 13 (SEATED) + 0 (STANDING)	
11)	Region: ZULULAND	,		
12.1	2206YH11008Z10051912 - ULUNDI TO JOHANNESBURG			
	FROM ULUNDI PLAZA TAXI RANK JOIN PRINCESS MAGOGO ROAD AND JOIN P66 SOUTH, PROCEED AND JOIN R34 NORTH, JOIN N11 NORTH TO R23 PASSING VOLKRUST AND JOIN N3 NORTH AND TURN LEFT INTO VOSLOORUS TAXI RANK, OFFLOAD AND REJOIN N3 NORTH. JOIN M1 NORTH INTO M2 EAST TURNING INTO RISSIK STREET PROCEED AND TURN RIGHT INTO DEVILLIERS STREET AND TURN LEFT INTO WANDERERS STREET, PARK CITY TAXI RANK, OFF-LOAD AND LOAD. RETURN TO ULUNDI PLAZA TAXI RANK USING THE SAME ROUTE.			
12.2	2206YH21004R10051909 - ULUNDI TO DURBAN			
	FROM ULUNDI PLAZA TAXI RANK JOIN PRINCESS MAGOGO ROAD AND JOIN F66, PROCEED LEFT ALONG R66 UNTIL JOINING DOKODWENI RAM PLAZA STRAIGHT INTO N3. PROCEED ALONG N3 UNTIL DURBAN, TURN LEFT INTO ALICE STREET AND OFF-LOAD, TURN RIGHT UMNGENI ROAD (R102) AND TURN RIGHT INTO OSBORNE TAXI RANK (DURBAN STATION) OFF-LOAD AND LOAD, PROCEED WITH STAMFORT HILL ROAD AND TURN RIGHT INTO ARGYLE STREET (M4) NORTH COAST, TURN LEFT INTO UMHLANGA RIDGE INTO N2 NORTH OR PROCEED WITH M4 NORTH AND JOIN N2 NORTH AT BALLITO JUNCTION. RETURN TO ULUNDI PLAZA TAXI RANK USING THE SAME ROUTE.			
12.3	2206YH2206Y410051906 - ULUNDI TO MELMOTH			
	FROM ULUNDI PLAZA TAXI RANK JOIN PRINCESS MAGOGO ROAD AND PROCEED TO KIND DINIZULU HIGHWAY (R66) AND JOIN R34, TURN LEFT TO MELMOTH, TURN LEFT INTO VICTORIA STREET INTO MELMOTH TAXI RANK. RETURN TO ULUNDI PLAZA TAXI RANK USING THE SAME ROUTE.			
12.4	2206YH2206YH00051915 - ULUNDI TO NQUTHU VIA BABANANGO			
	FROM ULUNDI PLAZA TAXI RANK JOIN PRINCESS MAGOGO ROAD AND JOIN TAXI RANK. PROCEED ALONG R68 TO NQUTHU TAXI RANK, OFF-LOAD AND ROUTE.			
12.5	2206YH22076I10051908 - ULUNDI TO NONGOMA			
	FROM ULUNDI PLAZA TAXI RANK JOIN PRINCESS MAGOGO ROAD AND PRO TO NONGOMA, OFF-LOAD AND LOAD. RETURN TO ULUNDI PLAZA TAXI RAI			
12.6	2206YH2207EP10051913 - ULUNDI TO NKANDLA			
	FROM ULUNDI PLAZA TAXI RANK JOIN PRINCESS MAGOGO ROAD AND JOIN PROCEED TO NKANDLA TAXI RANK, OFF-LOAD AND LOAD. RETURN TO UL			
12.7	2206YH2207J510051907 - ULUNDI TO VRYHEID			
	FROM ULUNDI PLAZA TAXI RANK JOIN PRINCESS MAGOGO ROAD AND PROPROCEED ALONG THE ROAD INTO VRYHEID AND JOIN CHURCH STREET IN STRETCH CRESCENT STREET DIRECT TO THE RAILWAY STATION TAXI RAI	TO VRY	HEID PLAZA TAXI RANK, OFF-LOAD AND LOAD. PROCEED TO	
12.8	2206YH2207XJ10051905 - ULUNDI TO EMPANGENI			
	FROM ULUNDI PLAZA TAXI RANK JOIN PRINCESS MAGOGO ROAD AND PROBIYELA STREET TO OK TAXI RANK, OFFLOADING AND LOADING , REJOIN REPLAZA TAXI RANK USING THE SAME ROUTE.			
12.9	2206YH2209QU10051910 - ULUNDI TO MANDINI			
1	1			

FROM ULUNDI PLAZA TAXI RANK JOIN PRINCESS MAGOGO ROAD AND JOIN F66, PROCEED UNTIL JOINING R102 AND TURN RIGHT PASSING GINGINDLOVU, TURN RIGHT INTO MANDINI ROAD AND PROCEED TO MANDINI PLAZA TAXI RANK. RETURN TO ULUNDI PLAZA TAXI RANK USING THE SAME ROUTE.



LGKZNG45-2020-FEB **REGION: ALL**

Gazette Number: LGKZNG45-2020-FEB

Operating Licence Number: NOTAVAILABLE

Existing Licence Holder Address:

1 X 15 (SEATED) + 0 (STANDING)

Applicant Address:

NOT APPLICABLE

P O BOX 922

ULUNDI 3838

11) Application Number: APP0120578	1)	1) /	Application Number: APP0120578
------------------------------------	----	------	--------------------------------

Applicant: MJ SITHOLE ID NO. 7107015687086 3)

Association: MAHLABATHINI-ULUNDI TRANS. ASSOCIATION

Existing Licence Holder: NOT APPLICABLE 5) ID NO. NOT APPLICABLE

7)

Vehicle Type: MINIBUS 9)

11) Region: ZULULAND

Type of application: NEW OPERATING LICENCE

12.1 2206YH11008Z10051912 - ULUNDI TO JOHANNESBURG

FROM ULUNDI PLAZA TAXI RANK JOIN PRINCESS MAGOGO ROAD AND JOIN F66 SOUTH, PROCEED AND JOIN R34 NORTH, JOIN N11 NORTH TO R23
PASSING VOLKRUST AND JOIN N3 NORTH AND TURN LEFT INTO VOSLOORUS TAXI RANK, OFFLOAD AND REJOIN N3 NORTH. JOIN M1 NORTH INTO M2
EAST TURNING INTO RISSIK STREET PROCEED AND TURN RIGHT INTO DEVILLIERS STREET AND TURN LEFT INTO WANDERERS STREET, PARK CITY
TAXI RANK, OFF-LOAD AND LOAD. RETURN TO ULUNDI PLAZA TAXI RANK USING THE SAME ROUTE.

2)

4)

6)

8)

10)

12.2 2206YH21004R10051909 - ULUNDI TO DURBAN

FROM ULUNDI PLAZA TAXI RANK JOIN PRINCESS MAGOGO ROAD AND JOIN 1766, PROCEED LEFT ALONG 1866 UNTIL JOINING DOKODWENI RAM PLAZA STRAIGHT INTO N3. PROCEED ALONG N3. UNTIL DURBAN, TURN LEFT INTO ALICE STREET AND OFF-LOAD, TURN RIGHT UMNGENI ROAD (17102) AND TURN RIGHT INTO OSBORNE TAXI RANK (DURBAN STATION) OFF-LOAD AND LOAD, PROCEED WITH STAMFORT HILL ROAD AND TURN RIGHT INTO ARGYLE STREET (1M4) NORTH COAST, TURN LEFT INTO UMHLANGA RIDGE INTO Nº NORTH OR PROCEED WITH M4 NORTH AND JOIN Nº NORTH AT BALLITO JUNCTION. RETURN TO ULUNDI PLAZA TAXI RANK USING THE SAME ROUTE.

12.3 2206YH2206Y410051906 - ULUNDI TO MELMOTH

FROM ULUNDI PLAZA TAXI RANK JOIN PRINCESS MAGOGO ROAD AND PROCEED TO KIND DINIZULU HIGHWAY (R86) AND JOIN R34, TURN LEFT TO MELMOTH, TURN LEFT INTO VICTORIA STREET INTO MELMOTH TAXI RANK. RETURN TO ULUNDI PLAZA TAXI RANK USING THE SAME ROUTE.

12.4 2206YH2206YH00051915 - ULUNDI TO NQUTHU VIA BABANANGO

FROM ULUNDI PLAZA TAXI RANK JOIN PRINCESS MAGOGO ROAD AND JOIN F66 SOUTH AND JOIN R68 TO BABANANGO, OFF-LOAD AT BABANANGO TAXI RANK. PROCEED ALONG F68 TO NQUTHU TAXI RANK, OFF-LOAD AND LOAD. RETURN BACK TO ULUNDI PLAZA TAXI RANK USING THE SAME

12.5 2206YH22076I10051908 - ULUNDI TO NONGOMA

FROM ULUNDI PLAZA TAXI RANK JOIN PRINCESS MAGOGO ROAD AND PROCEED TO KIND DINIZULU HIGHWAY, TURN RIGHT INTO **R**6 AND PROCEED TO NONGOMA, OFF-LOAD AND LOAD. RETURN TO ULUNDI PLAZA TAXI RANK USING THE SAME ROUTE.

12.6 2206YH2207EP10051913 - ULUNDI TO NKANDLA

FROM ULUNDI PLAZA TAXI RANK JOIN PRINCESS MAGOGO ROAD AND JOIN F66 SOUTH AND JOIN R68 NORTH. TURN LEFT INTO NKANDLA ROAD AND PROCEED TO NKANDLA TAXI RANK, OFF-LOAD AND LOAD. RETURN TO ULUNDI PLAZA TAXI RANK USING THE SAME ROUTE.

12.7 2206YH2207J510051907 - ULUNDI TO VRYHEID

FROM ULUNDI PLAZA TAXI RANK JOIN PRINCESS MAGOGO ROAD AND PROCEED TO KIND DINIZULU HIGHWAY (186). TURN LEFT INTO R34 AND PROCEED ALONG THE ROAD INTO VRYHEID AND JOIN CHURCH STREET INTO VRYHEID PLAZA TAXI RANK, OFF-LOAD AND LOAD. PROCEED TO STRETCH CRESCENT STREET DIRECT TO THE RAILWAY STATION TAXI RANK. RETURN TO ULUNDI PLAZA TAXI RANK USING THE SAME ROUTE.

12.8 2206YH2207XJ10051905 - ULUNDI TO EMPANGENI

FROM ULUNDI PLAZA TAXI RANK JOIN PRINCESS MAGOGO ROAD AND PROCEED TO KIND DINIZULU HIGHWAY (186) AND JOIN R34 AND TURN INTO BIYELA STREET TO OK TAXI RANK, OFFLOADING AND LOADING , REJOIN R34 TO MAXWELL OLD TAXI RANK LOAD AND OFF-LOAD. RETURN TO ULUNDI PLAZA TAXI RANK USING THE SAME ROUTE.

12.9 2206YH2209QU10051910 - ULUNDI TO MANDINI

FROM ULUNDI PLAZA TAXI RANK JOIN PRINCESS MAGOGO ROAD AND JOIN F66, PROCEED UNTIL JOINING R102 AND TURN RIGHT PASSING GINGINDLOVU, TURN RIGHT INTO MANDINI ROAD AND PROCEED TO MANDINI PLAZA TAXI RANK. RETURN TO ULUNDI PLAZA TAXI RANK USING THE

12.9

2206YH2209QU10051910 - ULUNDI TO MANDINI



GAZETTE

LGKZNG45-2020-FEB REGION: ALL

	Flovince of Rwazulu-Natai			
1)	Application Number: APP0120752	2)	Gazette Number: LGKZNG45-2020-FEB	
3)	Applicant: MS MBATHA ID NO. 6406085772088 Association: MAHLABATHINI-ULUNDI TRANS. ASSOCIATION	4)	Applicant Address: P. O. BOX 196 CEZA 3866	
5)	Existing Licence Holder: NOT APPLICABLE ID NO. NOT APPLICABLE	6)	Existing Licence Holder Address: NOT APPLICABLE	
7)	Type of application: NEW OPERATING LICENCE	8)	Operating Licence Number: NOTAVAILABLE	
9)	Vehicle Type: MINIBUS	10)	1 X 13 (SEATED) + 0 (STANDING)	
11)	Region: ZULULAND			
12.1	2206YH11008Z10051912 - ULUNDI TO JOHANNESBURG FROM ULUNDI PLAZA TAXI RANK JOIN PRINCESS MAGOGO ROAD AN PASSING VOLKRUST AND JOIN 18 NORTH AND TURN LEFT INTO VOS: EAST TURNING INTO RISSIK STREET PROCEED AND TURN RIGHT INT	LOORUS TAXI TO DEVILLIERS	RANK, OFFLOAD AND REJOIN 18 NORTH. JOIN M1 NORTH INTO M2 STREET AND TURN LEFT INTO WANDERERS STREET, PARK CITY	
12.2	2206YH21004R10051909 - ULUNDI TO DURBAN FROM ULUNDI PLAZA TAXI RANK JOIN PRINCESS MAGOGO ROAD AND JOIN F66, PROCEED LEFT ALONG R66 UNTIL JOINING DOKODWENI RAM PLAZ/ STRAIGHT INTO N3. PROCEED ALONG N3 UNTIL DURBAN, TURN LEFT INTO ALICE STREET AND OFF-LOAD, TURN RIGHT UMNGENI ROAD (R102) AND TURN RIGHT INTO OSBORNE TAXI RANK (DURBAN STATION) OFF-LOAD AND LOAD, PROCEED WITH STAMFORT HILL ROAD AND TURN RIGHT INTO ARGYLE STREET (M4) NORTH COAST, TURN LEFT INTO UMHLANGA RIDGE INTO N2 NORTH OR PROCEED WITH M4 NORTH AND JOIN N2 NORTH AT BALLITO JUNCTION. RETURN TO ULUNDI PLAZA TAXI RANK USING THE SAME ROUTE.			
12.3	2206YH2206Y410051906 - ULUNDI TO MELMOTH FROM ULUNDI PLAZA TAXI RANK JOIN PRINCESS MAGOGO ROAD AND PROCEED TO KIND DINIZULU HIGHWAY (R66) AND JOIN R34, TURN LEFT TO MELMOTH, TURN LEFT INTO VICTORIA STREET INTO MELMOTH TAXI RANK. RETURN TO ULUNDI PLAZA TAXI RANK USING THE SAME ROUTE.			
12.4	2206YH2206YH00051915 - ULUNDI TO NQUTHU VIA BABANANGO FROM ULUNDI PLAZA TAXI RANK JOIN PRINCESS MAGOGO ROAD AND JOIN R66 SOUTH AND JOIN R68 TO BABANANGO, OFF-LOAD AT BABANANGO TAXI RANK. PROCEED ALONG R68 TO NQUTHU TAXI RANK, OFF-LOAD AND LOAD. RETURN BACK TO ULUNDI PLAZA TAXI RANK USING THE SAME ROUTE.			
12.5	2206YH22076I10051908 - ULUNDI TO NONGOMA FROM ULUNDI PLAZA TAXI RANK JOIN PRINCESS MAGOGO ROAD AN TO NONGOMA, OFF-LOAD AND LOAD. RETURN TO ULUNDI PLAZA TA			
12.6	2206YH2207EP10051913 - ULUNDI TO NKANDLA FROM ULUNDI PLAZA TAXI RANK JOIN PRINCESS MAGOGO ROAD AN PROCEED TO NKANDLA TAXI RANK, OFF-LOAD AND LOAD. RETURN			
12.7	2206YH2207J510051907 - ULUNDI TO VRYHEID FROM ULUNDI PLAZA TAXI RANK JOIN PRINCESS MAGOGO ROAD AND PROCEED TO KIND DINIZULU HIGHWAY (R66). TURN LEFT INTO R34 AND PROCEED ALONG THE ROAD INTO VRYHEID AND JOIN CHURCH STREET INTO VRYHEID PLAZA TAXI RANK, OFF-LOAD AND LOAD. PROCEED TO STRETCH CRESCENT STREET DIRECT TO THE RAILWAY STATION TAXI RANK. RETURN TO ULUNDI PLAZA TAXI RANK USING THE SAME ROUTE.			
12.8	2206YH2207XJ10051905 - ULUNDI TO THE HAILWAY STATION TAXTHAINK. RETURN TO OLUNDI PLAZA TAXTHAIN OSING THE SAME HOUTE. 2206YH2207XJ10051905 - ULUNDI TO EMPANGENI FROM ULUNDI PLAZA TAXTHAINK JOIN PRINCESS MAGOGO ROAD AND PROCEED TO KIND DINIZULU HIGHWAY (R66) AND JOIN R34 AND TURN INTO BIYELA STREET TO OK TAXTHAINK, OFFICADING AND LOADING, REJOIN R34 TO MAXWELL OLD TAXTHAINK LOAD AND OFF-LOAD. RETURN TO ULUNDI PLAZA TAXTHAINK USING THE SAME ROUTE.			
	T			

FROM ULUNDI PLAZA TAXI RANK JOIN PRINCESS MAGOGO ROAD AND JOIN 66, PROCEED UNTIL JOINING R102 AND TURN RIGHT PASSING GINGINDLOVU, TURN RIGHT INTO MANDINI ROAD AND PROCEED TO MANDINI PLAZA TAXI RANK. RETURN TO ULUNDI PLAZA TAXI RANK USING THE SAME ROUTE.



REGION: ALL

	Trovinos of Kwazara Watar		
1)	Application Number: APP0120760	2)	Gazette Number: LGKZNG45-2020-FEB
3)	Applicant: BF SITHEBE ID NO. 6807155883087 Association: MAHLABATHINI-ULUNDI TRANS. ASSOCIATION	4)	Applicant Address: PO BOX 111 MAHLABATHINI
5)	Existing Licence Holder: NOT APPLICABLE ID NO. NOT APPLICABLE	6)	3865 Existing Licence Holder Address: NOT APPLICABLE
7)	Type of application: NEW OPERATING LICENCE	8)	Operating Licence Number: LKNKZN0126224
9)	Vehicle Type: MINIBUS	10)	1 X 13 (SEATED) + 0 (STANDING)
11)	Region: ZULULAND		
12.1	2206YH2207XJ10051905 - ULUNDI TO EMPANGENI FROM ULUNDI PLAZA TAXI RANK JOIN PRINCESS MAGOGO ROAD AND BIYELA STREET TO OK TAXI RANK, OFFLOADING AND LOADING, REJOI PLAZA TAXI RANK USING THE SAME ROUTE.		
12.2	2206YH2206Y410051906 - ULUNDI TO MELMOTH FROM ULUNDI PLAZA TAXI RANK JOIN PRINCESS MAGOGO ROAD AND MELMOTH, TURN LEFT INTO VICTORIA STREET INTO MELMOTH TAXI RA		
12.3	2206YH2207J510051907 - ULUNDI TO VRYHEID FROM ULUNDI PLAZA TAXI RANK JOIN PRINCESS MAGOGO ROAD AND PROCEED ALONG THE ROAD INTO VRYHEID AND JOIN CHURCH STREESTRETCH CRESCENT STREET DIRECT TO THE RAILWAY STATION TAXI	T INTO VRYI	HEID PLAZA TAXI RANK, OFF-LOAD AND LOAD. PROCEED TO
12.4	2206YH22076I10051908 - ULUNDI TO NONGOMA FROM ULUNDI PLAZA TAXI RANK JOIN PRINCESS MAGOGO ROAD AND PROCEED TO KIND DINIZULU HIGHWAY, TURN RIGHT INTO 166 AND PROCEED TO NONGOMA, OFF-LOAD AND LOAD. RETURN TO ULUNDI PLAZA TAXI RANK USING THE SAME ROUTE.		
12.5	2206YH21004R10051909 - ULUNDI TO DURBAN FROM ULUNDI PLAZA TAXI RANK JOIN PRINCESS MAGOGO ROAD AND JOIN R66, PROCEED LEFT ALONG R66 UNTIL JOINING DOKODWENI RAM PLAZA STRAIGHT INTO N3. PROCEED ALONG N3 UNTIL DURBAN, TURN LEFT INTO ALICE STREET AND OFF-LOAD, TURN RIGHT UMNGENI ROAD (R102) AND TURN RIGHT INTO OSBORNE TAXI RANK (DURBAN STATION) OFF-LOAD AND LOAD, PROCEED WITH STAMFORT HILL ROAD AND TURN RIGHT INTO ARGYLE STREET (M4) NORTH COAST, TURN LEFT INTO UMHLANGA RIIDGE INTO N2. NORTH OR PROCEED WITH M4 NORTH AND JOIN N2. NORTH AT BALLITO JUNCTION. RETURN TO ULUNDI PLAZA TAXI RANK USING THE SAME ROUTE.		
12.6	2206YH2209QU10051910 - ULUNDI TO MANDINI FROM ULUNDI PLAZA TAXI RANK JOIN PRINCESS MAGOGO ROAD AND GINGINDLOVU, TURN RIGHT INTO MANDINI ROAD AND PROCEED TO M. SAME ROUTE.		
12.7	2206YH11008Z10051912 - ULUNDI TO JOHANNESBURG FROM ULUNDI PLAZA TAXI RANK JOIN PRINCESS MAGOGO ROAD AND JOIN R66 SOUTH, PROCEED AND JOIN R34 NORTH, JOIN N11 NORTH TO R23 PASSING VOLKRUST AND JOIN N3 NORTH AND TURN LEFT INTO VOSLOORUS TAXI RANK, OFFLOAD AND REJOIN N3 NORTH. JOIN M1 NORTH INTO N EAST TURNING INTO RISSIK STREET PROCEED AND TURN RIGHT INTO DEVILLIERS STREET AND TURN LEFT INTO WANDERERS STREET, PARK CIT TAXI RANK, OFF-LOAD AND LOAD. RETURN TO ULUNDI PLAZA TAXI RANK USING THE SAME ROUTE.		
12.8	2206YH2207EP10051913 - ULUNDI TO NKANDLA FROM ULUNDI PLAZA TAXI RANK JOIN PRINCESS MAGOGO ROAD AND	JOIN P66 SO	UTH AND JOIN B68 NORTH. TURN LEFT INTO NKANDI A BOAD AND
	PROCEED TO NKANDLA TAXI RANK, OFF-LOAD AND LOAD. RETURN TO		
12.9	2206YH2206YH00051915 - ULUNDI TO NQUTHU VIA BABANANGO		
	FROM ULUNDI PLAZA TAXI RANK JOIN PRINCESS MAGOGO ROAD AND TAXI RANK. PROCEED ALONG R68 TO NQUTHU TAXI RANK, OFF-LOAD . ROUTE.		



LGKZNG45-2020-FEB REGION: ALL

1)	Application Number: APP0120770	2)	Gazette Number: LGKZNG45-2020-FEB
3)	Applicant: MNE MSEZANE ID NO. 9404205286086	4)	Applicant Address: P O BOX 484
	Association: MAHLABATHINI-ULUNDI TRANS. ASSOCIATION		MAHLABATHINI 3865
5)	Existing Licence Holder: JR MSEZANE ID NO. 5604190555080	6)	Existing Licence Holder Address: DECEASED 0012
7)	Type of application: DECEASED TRANSFER AND NEW OPERATING LICENCE	8)	Operating Licence Number: LKNKZN0111814
9)	Vehicle Type: MINIBUS	10)	1 X 15 (SEATED) + 0 (STANDING)
11)	Region: ZULULAND		
12.1	2206YH2207XJ10051905 - ULUNDI TO EMPANGENI		
	FROM ULUNDI PLAZA TAXI RANK JOIN PRINCESS MAGOGO ROAD AND PROBIYELA STREET TO OK TAXI RANK, OFFLOADING AND LOADING , REJOIN BYPLAZA TAXI RANK USING THE SAME ROUTE.		
12.2	2206YH2206Y410051906 - ULUNDI TO MELMOTH		
	FROM ULUNDI PLAZA TAXI RANK JOIN PRINCESS MAGOGO ROAD AND PROMELMOTH, TURN LEFT INTO VICTORIA STREET INTO MELMOTH TAXI RANK.	CEED TO RETUR	O KIND DINIZULU HIGHWAY (R66) AND JOIN R34, TURN LEFT TO N TO ULUNDI PLAZA TAXI RANK USING THE SAME ROUTE.
12.3	2206YH2207J510051907 - ULUNDI TO VRYHEID		
	FROM ULUNDI PLAZA TAXI RANK JOIN PRINCESS MAGOGO ROAD AND PRO PROCEED ALONG THE ROAD INTO VRYHEID AND JOIN CHURCH STREET IN STRETCH CRESCENT STREET DIRECT TO THE RAILWAY STATION TAXI RAN	TO VRYE	HEID PLAZA TAXI RANK, OFF-LOAD AND LOAD. PROCEED TO
12.4	2206YH22076I10051908 - ULUNDI TO NONGOMA		
	FROM ULUNDI PLAZA TAXI RANK JOIN PRINCESS MAGOGO ROAD AND PRO TO NONGOMA, OFF-LOAD AND LOAD. RETURN TO ULUNDI PLAZA TAXI RAN		
12.5	2206YH21004R10051909 - ULUNDI TO DURBAN		
	FROM ULUNDI PLAZA TAXI RANK JOIN PRINCESS MAGOGO ROAD AND JOIN F66, PROCEED LEFT ALONG R66 UNTIL JOINING DOKODWENI RAM PLAZA STRAIGHT INTO N3. PROCEED ALONG N3 UNTIL DURBAN, TURN LEFT INTO ALICE STREET AND OFF-LOAD, TURN RIGHT UMNGENI ROAD (RI02) AND TURN RIGHT INTO OSBORNE TAXI RANK (DURBAN STATION) OFF-LOAD AND LOAD, PROCEED WITH STAMFORT HILL ROAD AND TURN RIGHT INTO ARGYLE STREET (M4) NORTH COAST, TURN LEFT INTO UMHLANGA RIDGE INTO № NORTH OR PROCEED WITH M4 NORTH AND JOIN № NORTH AT BALLITO JUNCTION. RETURN TO ULUNDI PLAZA TAXI RANK USING THE SAME ROUTE.		
12.6	2206YH2209QU10051910 - ULUNDI TO MANDINI		
	FROM ULUNDI PLAZA TAXI RANK JOIN PRINCESS MAGOGO ROAD AND JOIN GINGINDLOVU, TURN RIGHT INTO MANDINI ROAD AND PROCEED TO MANDI SAME ROUTE.		
12.7	2206YH11008Z10051912 - ULUNDI TO JOHANNESBURG		
	FROM ULUNDI PLAZA TAXI RANK JOIN PRINCESS MAGOGO ROAD AND JOIN F86 SOUTH, PROCEED AND JOIN R34 NORTH, JOIN N11 NORTH TO R23 PASSING VOLKRUST AND JOIN N5 NORTH AND TURN LEFT INTO VOSLOORUS TAXI RANK, OFFLOAD AND REJOIN N5 NORTH. JOIN M1 NORTH INTO M2 EAST TURNING INTO RISSIK STREET PROCEED AND TURN RIGHT INTO DEVILLIERS STREET AND TURN LEFT INTO WANDERERS STREET, PARK CITY TAXI RANK, OFFLOAD AND LOAD. RETURN TO ULUNDI PLAZA TAXI RANK USING THE SAME ROUTE.		
12.8	2206YH2207EP10051913 - ULUNDI TO NKANDLA		
	FROM ULUNDI PLAZA TAXI RANK JOIN PRINCESS MAGOGO ROAD AND JOIN PROCEED TO NKANDLA TAXI RANK, OFF-LOAD AND LOAD. RETURN TO ULU		
12.9	2206YH2206YH00051915 - ULUNDI TO NQUTHU VIA BABANANGO		
	FROM ULUNDI PLAZA TAXI RANK JOIN PRINCESS MAGOGO ROAD AND JOIN TAXI RANK. PROCEED ALONG R68 TO NQUTHU TAXI RANK, OFF-LOAD AND ROUTE.		
12.10	2206YH2206YH00051917 - CHARTER SERVICE		_
L	FROM MAHLABATHINI ULUNDI TAXI RANK TO POINTS WITHIN KZN PROVINC	E ONLY.	NO PICKING UP OR SETTING DOWN OF PASSENGERS.
	-		



LGKZNG45-2020-FEB **REGION: ALL**

Applicant: SENZO NTULI 3)

ID NO. 8409086015083
Association: MANDINI-SUNDUMBILI AND TUGELA TAXI O.A

Existing Licence Holder: NOT APPLICABLE 5)

ID NO. NOT APPLICABLE

Gazette Number: LGKZNG45-2020-FEB 2)

Applicant Address: 4) 37 PATRYS ROAD MANDENI 4490

Existing Licence Holder Address: 6)

NOT APPLICABLE

Type of application: NEW OPERATING LICENCE 7)

Vehicle Type: MINIBUS 9)

- Operating Licence Number: NOTAVAILABLE 8)
- 1 X 15 (SEATED) + 0 (STANDING) 10)

11) Region: ILEMBE

12.2

12.7

12.1

196RCN8500T508 - MANDINI TO OTHINI FROM MANDENI TAXI RANK TURNS LEFT TO P459, RIGHT TO UNNAMED ROAD, UNTIL REACHING KHENANA, AND RETURN ON THE UNNAMED ROAD, LEFT TO P459 AND THEN TURN RIGHT AND IMMEDIATE LEFT TO MANDENI TAXI RANK. NOTE: TO ALL ROADS THAT HAVE BEEN MENTIONED ABOVE ARE LOCAL OPERATION, THERE IS PICKING AND SETTING DOWN OF PASSENGERS UNTIL

REACHING MANDENI TAXI RANK.

196RCN8500T516 - MANDINI TO VUTHA
FROM MANDENI TAXI RANK LEFT TO P459, LEFT TO UNNAMED ROAD AND RETURN ON AN UNNAMED ROAD, TURN RIGHT TO P459 PASS ISITHEBE CLINIC, PASS NYONI UNTIL REACHING VUTHA AND RETURN BACK WITH F459 TO MANDENI TAXI RANK.
NOTE: TO ALL ROADS THAT HAVE BEEN MENTIONED ABOVE ARE LOCAL OPERATION, THERE IS PICKING AND SETTING DOWN OF PASSENGERS UNTIL REACHING MANDENI TAXI RANK

12.3 196BCN8500T532 - MANDENLTO KWATASI

TROID MANDEN TAXI RANK RIGHT TO P459, AND RIGHT TO ROAD 258, RIGHT TO UNNAMED ROAD AND REACH INDIAN VILLAGE, RETURN TO UNNAMED ROAD LEFT TO P458 LEFT TO P569 AND RETURN TO MANDENI TAXI RANK ON THE SAME ROUTE.

NOTE: TO ALL ROADS THATHAVE BEEN MENTIONED ABOVE ARE LOCAL OPERATION, THERE IS PICKING AND SETTING DOWN OF PASSENGERS UNTIL REACHING MANDENITAXI RANK.

12.4 196RCN8500T540 - MANDINI TO PMB/MSUNDUZI

FROM MANDENI TAXI RANK LEFT TO P459, LEFT TO BROXWN STREET, RIGHT TO YELLOW STREET RIGHT TO UNNAMED ROAD PASS UMSUNDUZI RIVER AND RETURN TO UNNAMED STREET, TO YELLOW STREET RIGHTTO GREEN STREET, RIGHT TO P59 INTO MANDENI TAXI RANK. NOTE: TO ALL ROADS THAT HAVE BEEN MENTIONED ABOVE ARE LOCAL OPERATION, THERE IS PICKING AND SETTING DOWN OF PASSENGERS UNTIT REACHING MANDENI TAXI RANK.

12 5

196RCN8500T548 - MANDINI TO MASOMONCO FROM MANDENI TAXI RANK LEFT TO P459, LEFT TO MASOMONCO ROAD, PASS ZITHULELE STORE RIGHT TO P459 AND RIGHT TO MANDENI TAXI RANK. NOTE: TO ALL ROADS THAT HAVE BEEN MENTIONED ABOVE ARE LOCAL OPERATION, THERE IS PICKING AND SETTING DOWN OF PASSENGERS UNTIL REACHING MANDENI TAXI RANK

12.6

196RCN8500T564 - MANDINI TO WHITE CITY
FROM MANDENI TAXI RANK LEFTTO P459 LEFTTO LNKONJANE ROAD, RIGHTTO MAFUNDA ROAD, LEFT TO NEMBE ROAD, RIGHT TO PHUMULA ROAD, RIGHT TO MALANDELA ROAD INTO P459 AND TURN RIGHT TO MANDENI TAXI RANK.

NOTE: TO ALL ROADS THAT HAVE BEEN MENTIONED ABOVE ARE IOCAL OPERATION, THERE IS PICKING AND SETTING DOWN OF PASSENGERS UNTIL REACHING MANDENITAXI RANK.

196RCN8500T572 - MANDINI TO CHAPPIES 199H-CNRSUU1572 - MANDINI TO CHAPTIES
FROM MANDENI TAXI RANK LEFT TO P459, LEFT TO NKONJANE ROAD, RIGHT TO MAFUNDA ROAD, LEFT TO NEMBE ROAD, LEFT TO MASAKHANE ROAD
LEFT TO ROAD R116, LEFT TO, GCUMASHE ROAD, RIGHT TO INTSHE ROAD, RIGHT TO MABHENGWANE ROAD, LEFT TO MASAKHANE ROAD, LEFT TO
ROAD 92, RIGHT TO EKUTHULENI ROAD. LEFT TO MASAKHANE ROAD, LNTO P459 AND RIGHT TO MADDENI TAXI RANK
NOTE: TO ALL ROADS THAT HAVEBEEN MENTIONED ABOVE ARE LOCAL OPERATION, THERE IS PICKING AND SETTING DOWN OF PASSENGERS UNTIL REACHING MANDENITAXI RANK

12.8

199RCN05500T596 - MANDINI TO IRELAND STREET
FROM MANDENI TAXI RANK LEFT TO R459 LEFT TO NKONJANE STREET, RIGHT TO MAFUNDA STREET, LEFT TO BAMBANANI STREET, RIGHT TO
SALVESH ROAD, IEFT TO UMVEMVE, RIGHT TO IMBILA ROAD, LEFT TO SIYAKHULA ROAD RIGHT TO ROAD67, RIGHT TO NDUMO ROAD, LEFT TO ROAD
61, LEFT TO PHUMULA ROAD AND RETURN ON THE SAME ROUTE TO MANDENI TAXI RANK.
NOTE: TO ALL ROADS THAT HAVE BEEN MENTIONED ABOVE ARE LOCAL OPERATION, THERE IS PICKING AND SETTING DOWN OF PASSENGERS UNTIL REACHING MANDENI TAXI RANK.

12.9 2206WA1205GJ10047523 - MANDINI TO STANGER

> FROM MANDINI TAXI RANK MAKE USE OF OUTWARD ROUTES AS DETAILED IN ROUTE1 ABOVE THEN AT AN INTERSECTION OF RI02 AND BLYTHEDALE BEACH IN STANGER TURN RIGHT INTO LINK STREET AND RIGHT AGAIN JOINING BALCOMB STREET THEN LEFT INTO STANGER TAXI RANK. RETURN

12.10

2206WA2100DX10047487 - MANDINI TAXI RANK TO MELMOTH TAXI RANK FROM MANDINI TAXI RANK USE THE OUTWARD ROUTES AS STATED IN ROUTE2 ABOVE THEN ALONG R66/ R34 MELMOTH BECOMING PIET RETIEF STREET TURN RIGHT INTO VICTORIA STREET AND THEN TURN LEFT INTO MELMOTH TAXI RANK

FROM MELMOTH TAXI RANK TURN RIGHT INTO VICTORIA STREET AND LEFT INTO PIET RETIEF STREET BECOMING R66 PROCEED ALONG BACKWARDS TO THE STARTING POINT USING THE SAME FORWARD ROUTE.

12.11 2206WA2202H110047518 - MANDINI TO EMPANGENI

> FROM MANDINI TAXI RANK EITHER DRIVE ALONG ROAD NO.P459 THEN JOIN ROAD NO.258 TOWARDS R102 NORTHWARDS OR DRIVE ALONG ROAD NO.P459 BECOMING WHITE STREET AT ISITHEBE AND PROCEED ALONG AS DETAILED ABOVE IN ROUTEZ TOWARDS R102,AT EMPANGENI R102 BECOMES GRANTHAM HIGHWAY THEN TURN RIGHT TOWARDS FOURTH AVENUE CIRCLE THEN LEFT AND DRIVE ALONG TANNER ROAD THEN RIGHT INTO A DRIVE-WAY WHICH LEADS TO EMPANGENI TAXI RANK A AND FINALLY LEFT INTO A LONG DISTANCE TAXI RANK.

FROM EMPANGENI TAXI RANK JOIN TANNER ROAD THEN TURN LEFT AND DRIVE INTO FOURTH AVENUE CIRCLE AND PROCEED ALONG #02, USE THE SAME FORWARD ROUTE TO DRIVE BACK TO THE STARTING POINT



LGKZNG45-2020-FEB

REGION: ALL

12.12

2206WA2206LS10047529 - MANDINI TAXI RANK TO DURBAN TAXI RANK
FROM MANDINI TAXI RANK PROCEED ALONG AN OUTWARD ROAD FROM THE RANK THEN TURN RIGHT INTO ROAD NO.R459, DRIVE ALONG THEN
TURN LEFT INTO ROAD NO.258 THEN PROCEED ONTO AN ON RAMP TO RIO2, TURN LEFT SOUTHWARDS ALONG RIO2.AT STANGER TURN LEFT INTO
BLYTHEDALE BEACH DRIVE ALONG R74 AND THEN JOIN INTO N2 FREEWAY. PROCEED ALONG N2 FREEWAY AND TURN LEFT AT UMHLANGA INTO M1
LEFT INTO M4, THEN PROCEED TOWARDS THE CITY CENTRE ALONG M4 AND TURN RIGHT INTO M17W ARGYLE ROAD THEN LEFT INTO RIO2 UMGENI
ROAD. PROCEED ALONG AND TURN RIGHT INTO LEOPOLD STREET THEN LEFT MARKET ROAD AND THEN JOIN WILLIAMS ROAD. TURN RIGHT INTO SMITH STREET THEN RIGHT INTO WARWICK AVENUE. RIGHT INTO ALICE STREET AND THEN LEFT INTO ALBERT STREET AND PARK ON THE RIGHT INTO THE TEACHER'S CENTRE TAXI RANK

ALTERNATIVE ROUTE

FROM MANDINI TAXI RANK PROCEED AS STATED ABOVE IN ROUTE1.ALONG ROAD NO.258 TURN RIGHT INTO N2 FREEWAY DRIVE ALONG AND AT E.B. CLOETE JUNCTION TURN LEFT INTO N3 TOWARDS EAST THEN JOIN OLD DUTCH ROAD BECOMING ALICE STREET THEN RIGHT INTO MARKET ROAD PROCEED ALONG AND DROP OFF PASSENGERS AT BEREA STATION THEN PROCEED ALONG WILLIAMS ROAD AND TURN RIGHT INTO SMIT STREET AND PROCEED AS STATED ABOVE TO THE FINAL DESTINATION.

FROM TEACHER'S CENTRE TAXI RANK EITHER RIGHT INTO UMGENI ROAD TURN RIGHT INTO LEOPOLD STREET AND JOIN CANONGATE ROAD THEN PROCEED STRAIGHT INTO N3 FREEWAY AND DRIVE BACKWARDS USING THE SAME FORWARD ROUTE AS STATED ABOVE OR DRIVE ALONG UMGENI ROAD THEN PROCEED AS STATED IN THE FORWARD ROUTE ABOVE.

12.13 2206WA2206W900047516 - MANDINI TAXI RANK TO MTUBATUBA TAXI RANK

ALONG N2 FREE WAY. DRIVE ALONG N2 AND AFTER PASSING KWAMSANE TOWNSHIP TURN RIGHT INTO ROAD NO. 258 TURN LEFT AND PROCEED ALONG N2 FREE WAY. DRIVE ALONG N2 AND AFTER PASSING KWAMSANE TOWNSHIP TURN RIGHT INTO ROAD NO. 258 TURN LEFT AND PROCEED ALONG THEN TURN LEFT INTO RIVERVIEW ROAD AND THEN RIGHT INTO INYATHI ROAD RIGHT AGAIN INTO INKOSI MTUBATUBA ROAD THEN PROCEED STRAIGHT TO THE TAXI RANK.

RETURN ROUTE

ROM MTUBATUBA TAXI RANK DRIVE ALONG INKOSI MTUBATUBA ROAD THE TURN LEFT INTO INYATHI ROAD AND THEN DRIVE BACKWARDS USING THE SAME FORWARD ROUTE.

12.14 2206WA2206W900047517 - MANDINI TAXI RANK TO NONGOMA

> FROM MANDINI TAXI RANK USE THE OUTWARDS ROUTES AS STATED IN ROUTE2 ABOVE THEN ALONG R66 BECOMING KING DINIZULU HIGHWAY IN ULUNDI WHICH CHANGES BACK TO P66 AFTER PASSING ULUNDI THEN IN NONGOMA STILL ALONG THE SAME ROUTE TURN LEFT INTO NONGOMA TAXI RANK.

FROM NONGOMA TAXI RANK TURN RIGHT INTO P66 THEN PROCEED STRAIGHT TO THE STARTING POINT USING THE SAME FORWARD ROUTE.

12.15 2206WA22071T10047514 - MANDINI TO ESHOWE

> FROM MANDINI TAXI RANK TURN LEFT INTO ROAD NO.P459 BECOMING WHITE STREET AT ISITHEBE WHICH ALSO CHANGES INTO ROAD NO.P265, PROCEED ALONG AND TURN LEFT AND JOIN R102.TURN LEFT AND PROCEED ALONG R66, TURN LEFT INTO ROAD NO.P323 BECOMING JOHN ROSS HIGHWAY THEN RIGHT INTO OSBORNE ROAD AND INTO A ROAD WHICH LEADS TO ESHOWE TAXI RANK

FROM MANDINI TAXI BANK TURN RIGHT INTO ROAD NO.459 TURN LEFT INTO ROAD NO. 258 PROCEED STRAIGHT AND TURN LEFT INTO R102 THEN DRIVE ALONG AS STATED ABOVE TO THE FINAL DESTINATION.

DRIVE ALONG ROAD NO.258 AND TURN LEFT INTO N2 FREE WAY THEN LEFT INTO P66 ESHOWE DIRECTION AND PROCEED ALONG R66 THEN LEFT TURN INTO KANGELA ROAD AND LEFT TURN IN TO MANGOSUTHU BUTHELEZI DRIVE AND LEFT INTO OSBORNE ROAD THEN RIGHT INTO A ROAD WHICH LEADS TO ESHOWE

REVERSE ROUTE:
FROM ESHOWE TAXI RANK TURN LEFT INTO MAIN ROAD THEN RIGHT INTO JOHN ROSS HIGHWAY BECOMING ROAD NO.1823 AND THEN DRIVE
BACKWARDS USING THE SAME FORWARD ROUTE OR FROM JOHN ROSS HIGHWAY PROCEED INTO OSBORNE ROAD, THEN RIGHT INTO MANGOSUTHU BUTHELEZI DRIVE AND RIGHT INTO KANGELA ROAD THEN RIGHT INTO 1666 AND DRIVE BACKWARDS USING THE SAME FORWARD

12.16 2206WA22074410047527 - MANDINI TAXI RANK TO MKUZE TAXI RANK

22000 MANDINI TAXI RANK MAKE USE OF OUTWARDS ROUTES AS DETAILED IN ROUTES8 & 9 ABOVE, THEN ALONG R102 PROCEED ALONG AS STATED IN ROUTE 14 ABOVE AND ARRIVE AT MKUZE TAXI RANK

2206WA22076I10047489 - MANDINI TAXI RANK TO ULUNDI TAXI RANK 12.17

FROM MANDINI TAXI RANK USE THE OUTWARD ROUTES AS STATED IN ROUTE2 ABOVE THEN ALONG R66/ R34 BECOMING R66 WHICH CHANGES INTO KING DINIZULU HIGHWAY IN ULUNDI TURN RIGHT INTO PRINCESS MAGOGO STREET THEN LEFT INTO ULUNDI TAXI RANK.

FROM ULUNDI TAXI RANK TURN RIGHT INTO PRINCESS MAGOGO STREET THEN LEFT INTO KING DINIZULU HIGHWAY BECOMING R66 THEN DRIVE BACKWARDS ALONG THE SAME FORWARD ROUTE.

2206WA2209QT00047515 - UNIVERSITY PARK TO REKENS/ISITHEBE, SUNDUMBILI TO ISITHEBE INDUSTRIAL AREA
FROM MANDINI TAXI RANK DRIVE ALONG AS DETAILED IN ROUTE2 ABOVE THEN AT ISITHEBE TURN LEFT INTO BLUE STREET THEN GO ALONG GREEN 12.18

STREET THEN DRIVE ALONG ALL THE MAIN STREETS SUCH AS YELLOW STREET, BROWN STREET, ORANGE STREET AND RED STREET

RETURN ROUTE

FROM AGREED UPON PICK-UP POINTS IN ISITHEBE INDUSTRIAL AREA DRIVE ALONG ALL MAIN STREETS BACK TO THE STARTING POINT USING THE SAME FORWARD ROUTE.

12.19 KZNNRCBC601NS110596 - MANDENI TO REDHILL

FROM MANDENI TAXI RANK LEFT TO P459, RIGHT TO NKONJANE ROAD, RIGHT TO MAFUNDA ROAD, LEFT TO BAMBANANI ROAD, LEFT TO INSIMBA ROAD, LEFT TO IMVUBU ROAD, RIGHT TO ROAD 55, LEFT TO NEMBE ROAD, INTO P459, RIGHT TO MANDENI TAXI RANK.

SUNDUMBILL TO ISITHEBE INDUSTRIAL AREA - NULL EXISTING AUTHORITY IN THE CURRENT ROUTE NETWORK ROUTE 10 UNIVERSITY PARK TO 12.20 REKENS/ ISITHEBE, SUNDUMBILI TO ISITHEBE INDUSTRIAL AREA-FROM MANDINI TAXI RANK DRIVE ALONG AS DETAILED IN ROUTE 2 ABOVE THEN AT ISITHEBE TURN LEFT INTO BLUE STREET THEN GO ALONG GREEN STREET THEN DRIVE ALONG AS DETAILED IN ROUTE 2 ABOVE THEN AT ISITHEBE TURN LEFT INTO BLUE STREET THEN GO ALONG GREEN STREET THEN DRIVE ALONG ALL THE MAIN STREETS SUCH AS YELLOW STREET, BROWN STREET, ORANGE STREET AND RED STREET. REVERSE ROUTE. FROM AGREED UPON PICK-UP POINTS IN ISITHEBE INDUSTRIAL AREA DRIVE ALONG ALL MAIN STREETS BACK TO THE STARTING POINT USING THE SAME FORWARD ROUTE.



LGKZNG45-2020-FEB **REGION: ALL**

1) Application	Number: APP0120774
---	---------------	---------------------------

Applicant: BHEKI MAPHUMULO 3)

ID NO. 8711295767085 Association: MANDINI-SUNDUMBILI AND TUGELA TAXI O.A

Existing Licence Holder: NOT APPLICABLE 5)

ID NO. NOT APPLICABLE

Gazette Number: LGKZNG45-2020-FEB 2)

Applicant Address: 4) 145 HILLDALE DRIVE NEWLANDS WEST 4037

Existing Licence Holder Address: 6)

NOT APPLICABLE

Type of application: NEW OPERATING LICENCE 7)

Vehicle Type: MINIBUS 9)

Operating Licence Number: NOTAVAILABLE 8)

1 X 15 (SEATED) + 0 (STANDING) 10)

11) Region: ILEMBE

12.2

12.1

196RCN8500T508 - MANDINI TO OTHINI FROM MANDENI TAXI RANK TURNS LEFT TO P459, RIGHT TO UNNAMED ROAD, UNTIL REACHING KHENANA, AND RETURN ON THE UNNAMED ROAD, LEFT TO P459 AND THEN TURN RIGHT AND IMMEDIATE LEFT TO MANDENI TAXI RANK. NOTE: TO ALL ROADS THAT HAVE BEEN MENTIONED ABOVE ARE LOCAL OPERATION, THERE IS PICKING AND SETTING DOWN OF PASSENGERS UNTIL

REACHING MANDENI TAXI RANK.

196RCN8500T516 - MANDINI TO VUTHA
FROM MANDENI TAXI RANK LEFT TO P459, LEFT TO UNNAMED ROAD AND RETURN ON AN UNNAMED ROAD, TURN RIGHT TO P459 PASS ISITHEBE CLINIC, PASS NYONI UNTIL REACHING VUTHA AND RETURN BACK WITH F459 TO MANDENI TAXI RANK.
NOTE: TO ALL ROADS THAT HAVE BEEN MENTIONED ABOVE ARE LOCAL OPERATION, THERE IS PICKING AND SETTING DOWN OF PASSENGERS UNTIL REACHING MANDENI TAXI RANK

12.3 196BCN8500T532 - MANDENLTO KWATASI

TROID MANDEN TAXI RANK RIGHT TO P459, AND RIGHT TO ROAD 258, RIGHT TO UNNAMED ROAD AND REACH INDIAN VILLAGE, RETURN TO UNNAMED ROAD LEFT TO P458 LEFT TO P569 AND RETURN TO MANDENI TAXI RANK ON THE SAME ROUTE.

NOTE: TO ALL ROADS THATHAVE BEEN MENTIONED ABOVE ARE LOCAL OPERATION, THERE IS PICKING AND SETTING DOWN OF PASSENGERS UNTIL REACHING MANDENITAXI RANK.

12.4 196RCN8500T540 - MANDINI TO PMB/MSUNDUZI

FROM MANDENI TAXI RANK LEFT TO P459, LEFT TO BROXWN STREET, RIGHT TO YELLOW STREET RIGHT TO UNNAMED ROAD PASS UMSUNDUZI RIVER AND RETURN TO UNNAMED STREET, TO YELLOW STREET RIGHTTO GREEN STREET, RIGHT TO P59 INTO MANDENI TAXI RANK. NOTE: TO ALL ROADS THAT HAVE BEEN MENTIONED ABOVE ARE LOCAL OPERATION, THERE IS PICKING AND SETTING DOWN OF PASSENGERS UNTIT REACHING MANDENI TAXI RANK.

12 5

196RCN8500T548 - MANDINI TO MASOMONCO FROM MANDENI TAXI RANK LEFT TO P459, LEFT TO MASOMONCO ROAD, PASS ZITHULELE STORE RIGHT TO P459 AND RIGHT TO MANDENI TAXI RANK. NOTE: TO ALL ROADS THAT HAVE BEEN MENTIONED ABOVE ARE LOCAL OPERATION, THERE IS PICKING AND SETTING DOWN OF PASSENGERS UNTIL REACHING MANDENI TAXI RANK

12.6

196RCN8500T564 - MANDINI TO WHITE CITY
FROM MANDENI TAXI RANK LEFTTO P459 LEFTTO LNKONJANE ROAD, RIGHTTO MAFUNDA ROAD, LEFT TO NEMBE ROAD, RIGHT TO PHUMULA ROAD, RIGHT TO MALANDELA ROAD INTO P459 AND TURN RIGHT TO MANDENI TAXI RANK. NOTE: TO ALL ROADS THAT HAVE BEEN MENTIONED ABOVE ARE IOCAL OPERATION, THERE IS PICKING AND SETTING DOWN OF PASSENGERS UNTIL REACHING MANDENITAXI RANK.

12.7

196RCN8500T572 - MANDINI TO CHAPPIES 199H-CNRSUU1572 - MANDINI TO CHAPTIES
FROM MANDENI TAXI RANK LEFT TO P459, LEFT TO NKONJANE ROAD, RIGHT TO MAFUNDA ROAD, LEFT TO NEMBE ROAD, LEFT TO MASAKHANE ROAD
LEFT TO ROAD R116, LEFT TO, GCUMASHE ROAD, RIGHT TO INTSHE ROAD, RIGHT TO MABHENGWANE ROAD, LEFT TO MASAKHANE ROAD, LEFT TO
ROAD 92, RIGHT TO EKUTHULENI ROAD. LEFT TO MASAKHANE ROAD, LNTO P459 AND RIGHT TO MADDENI TAXI RANK
NOTE: TO ALL ROADS THAT HAVEBEEN MENTIONED ABOVE ARE LOCAL OPERATION, THERE IS PICKING AND SETTING DOWN OF PASSENGERS UNTIL REACHING MANDENITAXI RANK

12.8

199RCN05500T596 - MANDINI TO IRELAND STREET
FROM MANDENI TAXI RANK LEFT TO R459 LEFT TO NKONJANE STREET, RIGHT TO MAFUNDA STREET, LEFT TO BAMBANANI STREET, RIGHT TO
SALVESH ROAD, IEFT TO UMVEMVE, RIGHT TO IMBILA ROAD, LEFT TO SIYAKHULA ROAD RIGHT TO ROAD67, RIGHT TO NDUMO ROAD, LEFT TO ROAD
61, LEFT TO PHUMULA ROAD AND RETURN ON THE SAME ROUTE TO MANDENI TAXI RANK.
NOTE: TO ALL ROADS THAT HAVE BEEN MENTIONED ABOVE ARE LOCAL OPERATION, THERE IS PICKING AND SETTING DOWN OF PASSENGERS UNTIL REACHING MANDENI TAXI RANK.

12.9 2206WA1205GJ10047523 - MANDINI TO STANGER

> FROM MANDINI TAXI RANK MAKE USE OF OUTWARD ROUTES AS DETAILED IN ROUTE1 ABOVE THEN AT AN INTERSECTION OF RI02 AND BLYTHEDALE BEACH IN STANGER TURN RIGHT INTO LINK STREET AND RIGHT AGAIN JOINING BALCOMB STREET THEN LEFT INTO STANGER TAXI RANK. RETURN

12.10

2206WA2100DX10047487 - MANDINI TAXI RANK TO MELMOTH TAXI RANK FROM MANDINI TAXI RANK USE THE OUTWARD ROUTES AS STATED IN ROUTE2 ABOVE THEN ALONG R66/ R34 MELMOTH BECOMING PIET RETIEF STREET TURN RIGHT INTO VICTORIA STREET AND THEN TURN LEFT INTO MELMOTH TAXI RANK

FROM MELMOTH TAXI RANK TURN RIGHT INTO VICTORIA STREET AND LEFT INTO PIET RETIEF STREET BECOMING R66 PROCEED ALONG BACKWARDS TO THE STARTING POINT USING THE SAME FORWARD ROUTE.

12.11 2206WA2202H110047518 - MANDINI TO EMPANGENI

> FROM MANDINI TAXI RANK EITHER DRIVE ALONG ROAD NO.P459 THEN JOIN ROAD NO.258 TOWARDS R102 NORTHWARDS OR DRIVE ALONG ROAD NO.P459 BECOMING WHITE STREET AT ISITHEBE AND PROCEED ALONG AS DETAILED ABOVE IN ROUTEZ TOWARDS R102,AT EMPANGENI R102 BECOMES GRANTHAM HIGHWAY THEN TURN RIGHT TOWARDS FOURTH AVENUE CIRCLE THEN LEFT AND DRIVE ALONG TANNER ROAD THEN RIGHT INTO A DRIVE-WAY WHICH LEADS TO EMPANGENI TAXI RANK A AND FINALLY LEFT INTO A LONG DISTANCE TAXI RANK.

FROM EMPANGENI TAXI RANK JOIN TANNER ROAD THEN TURN LEFT AND DRIVE INTO FOURTH AVENUE CIRCLE AND PROCEED ALONG #02, USE THE SAME FORWARD ROUTE TO DRIVE BACK TO THE STARTING POINT



LGKZNG45-2020-FEB

REGION: ALL

12.12

2206WA2206LS10047529 - MANDINI TAXI RANK TO DURBAN TAXI RANK
FROM MANDINI TAXI RANK PROCEED ALONG AN OUTWARD ROAD FROM THE RANK THEN TURN RIGHT INTO ROAD NO.R459, DRIVE ALONG THEN
TURN LEFT INTO ROAD NO.258 THEN PROCEED ONTO AN ON RAMP TO RIO2, TURN LEFT SOUTHWARDS ALONG RIO2.AT STANGER TURN LEFT INTO
BLYTHEDALE BEACH DRIVE ALONG R74 AND THEN JOIN INTO N2 FREEWAY. PROCEED ALONG N2 FREEWAY AND TURN LEFT AT UMHLANGA INTO M1
LEFT INTO M4, THEN PROCEED TOWARDS THE CITY CENTRE ALONG M4 AND TURN RIGHT INTO M17W ARGYLE ROAD THEN LEFT INTO RIO2 UMGENI
ROAD. PROCEED ALONG AND TURN RIGHT INTO LEOPOLD STREET THEN LEFT MARKET ROAD AND THEN JOIN WILLIAMS ROAD. TURN RIGHT INTO SMITH STREET THEN RIGHT INTO WARWICK AVENUE. RIGHT INTO ALICE STREET AND THEN LEFT INTO ALBERT STREET AND PARK ON THE RIGHT INTO THE TEACHER'S CENTRE TAXI RANK.

ALTERNATIVE ROUTE

FROM MANDINI TAXI RANK PROCEED AS STATED ABOVE IN ROUTE1.ALONG ROAD NO.258 TURN RIGHT INTO N2 FREEWAY DRIVE ALONG AND AT E.B. CLOETE JUNCTION TURN LEFT INTO N3 TOWARDS EAST THEN JOIN OLD DUTCH ROAD BECOMING ALICE STREET THEN RIGHT INTO MARKET ROAD PROCEED ALONG AND DROP OFF PASSENGERS AT BEREA STATION THEN PROCEED ALONG WILLIAMS ROAD AND TURN RIGHT INTO SMIT STREET AND PROCEED AS STATED ABOVE TO THE FINAL DESTINATION.

FROM TEACHER'S CENTRE TAXI RANK EITHER RIGHT INTO UMGENI ROAD TURN RIGHT INTO LEOPOLD STREET AND JOIN CANONGATE ROAD THEN PROCEED STRAIGHT INTO N3 FREEWAY AND DRIVE BACKWARDS USING THE SAME FORWARD ROUTE AS STATED ABOVE OR DRIVE ALONG UMGENI ROAD THEN PROCEED AS STATED IN THE FORWARD ROUTE ABOVE.

12.13 2206WA2206W900047516 - MANDINI TAXI RANK TO MTUBATUBA TAXI RANK

ALONG N2 FREE WAY. DRIVE ALONG N2 AND AFTER PASSING KWAMSANE TOWNSHIP TURN RIGHT INTO ROAD NO. 258 TURN LEFT AND PROCEED ALONG N2 FREE WAY. DRIVE ALONG N2 AND AFTER PASSING KWAMSANE TOWNSHIP TURN RIGHT INTO ROAD NO. 258 TURN LEFT AND PROCEED ALONG THEN TURN LEFT INTO RIVERVIEW ROAD AND THEN RIGHT INTO INYATHI ROAD RIGHT AGAIN INTO INKOSI MTUBATUBA ROAD THEN PROCEED STRAIGHT TO THE TAXI RANK.

RETURN ROUTE

ROM MTUBATUBA TAXI RANK DRIVE ALONG INKOSI MTUBATUBA ROAD THE TURN LEFT INTO INYATHI ROAD AND THEN DRIVE BACKWARDS USING THE SAME FORWARD ROUTE.

12.14 2206WA2206W900047517 - MANDINI TAXI RANK TO NONGOMA

> FROM MANDINI TAXI RANK USE THE OUTWARDS ROUTES AS STATED IN ROUTE2 ABOVE THEN ALONG R66 BECOMING KING DINIZULU HIGHWAY IN ULUNDI WHICH CHANGES BACK TO P66 AFTER PASSING ULUNDI THEN IN NONGOMA STILL ALONG THE SAME ROUTE TURN LEFT INTO NONGOMA TAXI RANK.

FROM NONGOMA TAXI RANK TURN RIGHT INTO P66 THEN PROCEED STRAIGHT TO THE STARTING POINT USING THE SAME FORWARD ROUTE.

12.15 2206WA22071T10047514 - MANDINI TO ESHOWE

> FROM MANDINI TAXI RANK TURN LEFT INTO ROAD NO.P459 BECOMING WHITE STREET AT ISITHEBE WHICH ALSO CHANGES INTO ROAD NO.P265, PROCEED ALONG AND TURN LEFT AND JOIN R102.TURN LEFT AND PROCEED ALONG R66, TURN LEFT INTO ROAD NO.P323 BECOMING JOHN ROSS HIGHWAY THEN RIGHT INTO OSBORNE ROAD AND INTO A ROAD WHICH LEADS TO ESHOWE TAXI RANK

FROM MANDINI TAXI BANK TURN RIGHT INTO ROAD NO.459 TURN LEFT INTO ROAD NO. 258 PROCEED STRAIGHT AND TURN LEFT INTO R102 THEN DRIVE ALONG AS STATED ABOVE TO THE FINAL DESTINATION.

DRIVE ALONG ROAD NO.258 AND TURN LEFT INTO N2 FREE WAY THEN LEFT INTO P66 ESHOWE DIRECTION AND PROCEED ALONG R66 THEN LEFT TURN INTO KANGELA ROAD AND LEFT TURN IN TO MANGOSUTHU BUTHELEZI DRIVE AND LEFT INTO OSBORNE ROAD THEN RIGHT INTO A ROAD WHICH LEADS TO ESHOWE

REVERSE ROUTE: FROM ESHOWE TAXI RANK TURN LEFT INTO MAIN ROAD THEN RIGHT INTO JOHN ROSS HIGHWAY BECOMING ROAD NO.1823 AND THEN DRIVE BACKWARDS USING THE SAME FORWARD ROUTE OR FROM JOHN ROSS HIGHWAY PROCEED INTO OSBORNE ROAD, THEN RIGHT INTO MANGOSUTHU BUTHELEZI DRIVE AND RIGHT INTO KANGELA ROAD THEN RIGHT INTO P66 AND DRIVE BACKWARDS USING THE SAME FORWARD

12.16 2206WA22074410047527 - MANDINI TAXI RANK TO MKUZE TAXI RANK

22000 MANDINI TAXI RANK MAKE USE OF OUTWARDS ROUTES AS DETAILED IN ROUTES8 & 9 ABOVE, THEN ALONG R102 PROCEED ALONG AS STATED IN ROUTE 14 ABOVE AND ARRIVE AT MKUZE TAXI RANK.

2206WA22076I10047489 - MANDINI TAXI RANK TO ULUNDI TAXI RANK 12.17

FROM MANDINI TAXI RANK USE THE OUTWARD ROUTES AS STATED IN ROUTE2 ABOVE THEN ALONG R66/ R34 BECOMING R66 WHICH CHANGES INTO KING DINIZULU HIGHWAY IN ULUNDI TURN RIGHT INTO PRINCESS MAGOGO STREET THEN LEFT INTO ULUNDI TAXI RANK.

FROM ULUNDI TAXI RANK TURN RIGHT INTO PRINCESS MAGOGO STREET THEN LEFT INTO KING DINIZULU HIGHWAY BECOMING R66 THEN DRIVE BACKWARDS ALONG THE SAME FORWARD ROUTE.

2206WA2209QT00047515 - UNIVERSITY PARK TO REKENS/ISITHEBE, SUNDUMBILI TO ISITHEBE INDUSTRIAL AREA
FROM MANDINI TAXI RANK DRIVE ALONG AS DETAILED IN ROUTE2 ABOVE THEN AT ISITHEBE TURN LEFT INTO BLUE STREET THEN GO ALONG GREEN 12.18

STREET THEN DRIVE ALONG ALL THE MAIN STREETS SUCH AS YELLOW STREET, BROWN STREET, ORANGE STREET AND RED STREET

RETURN ROUTE

FROM AGREED UPON PICK-UP POINTS IN ISITHEBE INDUSTRIAL AREA DRIVE ALONG ALL MAIN STREETS BACK TO THE STARTING POINT USING THE SAME FORWARD ROUTE.

12.19 KZNNRCBC601NS110596 - MANDENI TO REDHILL

> FROM MANDENI TAXI RANK LEFT TO P459. RIGHT TO NKONJANE ROAD, RIGHT TO MAFUNDA ROAD, LEFT TO BAMBANANI ROAD, LEFT TO INSIMBA ROAD, LEFT TO IMVUBU ROAD, RIGHT TO ROAD 55, LEFT TO NEMBE ROAD, INTO P459, RIGHT TO MANDENI TAXI RANK.



LGKZNG45-2020-FEB

REGION: ALL

1) Application Number: APP0120821

Applicant: SE NDWANDWE 3) ID NO. 7002045376083

Association: NONGOMA TAXI ASSOCIATION

Existing Licence Holder: NOT APPLICABLE 5) **ID NO. NOT APPLICABLE**

Type of application: NEW OPERATING LICENCE 7)

Vehicle Type: MINIBUS 9)

Region: ZULULAND 11)

Gazette Number: LGKZNG45-2020-FEB 2)

Applicant Address: 4) P O BOX 1851 NONGOMA

3950

Existing Licence Holder Address: 6) NOT APPLICABLE

Operating Licence Number: NOTAVAILABLE 8)

1 X 15 (SEATED) + 0 (STANDING) 10)

12.1 22076I11008Z10050364 - NONGOMA TO JOHANNESBURG

> FROM NONGOMA APPROVED TAXI RANK, TURN LEFT AT JUNCTION, TURN RIGHT INTO 1818, PROCEED ALONG R618 INTO R69. PROCEED ALONG R69 AND PASS VRYHEID AND CROSS OVER INTO R33; AT BLOOD RIVIER T JUNCTION TURN RIGHT INTO R34, AND PASS UTRECHT AND NEWCASTLE (NO PICK UP OR DROP WILL BE MADE). AT NEWCASTLE TURN RIGHT INTO N1. PROCEED ALONG N1 TO VOLKRUST (REFRESHMENT POINT) (NO PICK UP PICK), TURN LEFT INTO R23 AND PROCEED TO STANDERTON, HEIDELBERG AND BALFOUR (DROP CAN BE MADE, NO PICKS UPS), AND PROCEED INTO N3 SUBWAY AND TURN RIGHT INTO N3. PROCEED ALONG N3 TO JOHANNESBURG, AND PASS BOKSBURG, VOSLOORUS (NO PICK OR DROP) AND TURN LEFT INTO W. PROCEED ALONG M2 AND TURN LEFT INTO WISSIK STREET, INTO WOLMARANS STREET, TURN RIGHT INTO WANDERERS STREET AND TURN LEFT INTO WANDERERS AND TAX PROVED AND REST AND AND PERFECTION AND PROPERTY OF THE PROVINCE TURN LEFT INTO AN APPROVED TAXI RANK. OFFLOAD AND LOAD AND RETURN ALONG THE FORWARD ROUTE IN REVERSE.

12.2 22076I1205CN10151387 - NONGOMA TO VOSLOORUS

> FROM NONGOMA TAXI RANK TURN LEFT AT JUNCTION ALONG ROAD 16:18 PROCEED STRAIGHT ALONG THE MAIN ROAD PASS NGOME BEFORE FROM NONGOMA TAXI HANK TURN LEFT AT JUNCTION ALONG ROAD 1618 PROCEED STRAIGHT ALONG THE MAIN ROAD PASS NGOME BEFORE WRYHEID TURN LEFT INTO ROAD R89 AND CROSS OVER R34 REACHING T JUNCTION TAKE LEFT ALONG ROAD R81 TO DUNDEE AT BLOOD RIVER TURN RIGHT INTO ROAD R34 PROCEED STRAIGHT ALONG THE MAIN ROAD PASS UTRECHT (NO PICK UP OR DROP) AND PROCEED TO NEWCASTLE T JUNCTION TURN RIGHT ALONG N11 PROCEED STRAIGHT TO VOLKRUST AS OUR REFREHMENT POINT (NO PASSENGERS WILL BE PICKED UP) AND PROCEED TO ROBOTS TURN LEFT ALONG ROAD P23 TO HEIDELBURG PROCEED STRAIGHT TO BELFOUR (DROP CAN BE MADE AT BELFOUR, NO PICK UPS) ON PROCEEDING JUST BEFORE HEIDELBURG CROSS OVER N3 SUBWAY, DROP CAN BE MADE AT HEILDELBURG IF NO PASSENGERS TO BE DROPPED OFF, TURN RIGHT AND ENTER N3 HIGHWAY TO JOHANNESBURG. AT BOKSBURG VOLKRUST TURN LEFT ALONG BARRY MARIAN STREET AND CROSS OVER TO ROBOTS TO THE APPROVED TAXI RANK AND RETURN WITH A LOAD ALONG THE SAME ROUTE (NO PICK UPS TO BE MADE ON THE WAY BACK) THE WAY BACK)

12.3 2207611205GJ10151381 - NONGOMA TO JOHANNESBURG

> FROM NONGOMA TAXI RANK TURN LEFT AT JUNCTION ALONG ROAD 1818 PROCEED STRAIGHT ALONG THE MAIN ROAD PASS NGOME BEFORE FROM NONGOMA TAXI RANK TURN LEFT AT JUNCTION ALONG ROAD 18/18 PROCEED STRAIGHT ALONG THE MAIN ROAD PASS NGOME BEFORE VRYHIED TURN LEFT INTO ROAD R69 AND CROSS OVER R34 AND REACH T JUNCTION TAK LEFT ON ROAD R33 TO DUNDEE. AT BLOOD RIVER TURN RIGHT TO ROAD R34 PROCEED STRAIGHT ALONG THE MAIN ROAD PASS UTRECHT (NO PICK OR DROP) AND PROCEED TO NEWCASTLE T JUNCTION TURN RIGHT ALONG N11 PROCEED STRAIGHT TO VOLKRUST AS OUR REFRESTMENT POINT (NO PASSENGERS TO BE PICKED UP) AND PROCEED TO THE ROBOTS TURN LEFT ALONG ROAD PAST DELEFOUR (ROPO CAN BE MADE AT BELFOUR (NO PICK UPS) AND PROCEED BEFORE REACHING HEILDELBERG PROCED STRAIGHT ALONG THE MAIN ROAD PASS BELFOUR (ROPO CAN BE MADE AT BELFOUR (NO PICK UPS) AND PROCEED BEFORE REACHING HEILDELBERG CROSS OVER N3 SUBWAY AND TURN RIGHT ENTERING N5 HIGHWAY TO JOHANNESBURG PROCEED STRAIGHT ALONG THE MAIN ROAD PASS BOKSBURG REACHING VOSLOORUS (NO PICK OR DROP IS MADE) AND EXIT LEFT ROAD M2 TO THE CITY, WHEN IN TOWN LEFT FROM M2 AND TAKE RISSIS STREET AND TURN RIGHT AT THE ROBOTS TURN RIGHT ALONG WANDERERS STREET AND TURN LEFT TURN LEFT TO THE TAXI CITY AS OUR DESTINATION, LOAD WILL BE TAKEN AND RETURN ALONG THE SAME ROUTE, NO DROP WILL BE MADE UNTIL REACHING NONGOMA MAGISTERIAL DISTRICT.

22076I21004R10050355 - NONGOMA TO DURBAN

FROM AN APPROVED NONGOMA TAXI RANK, TURN RIGHT TO NONGOMA MAIN ROAD INTO 1866, PROCEED ALONG 1866 AND PASS ULUNDI AND MELMOTH (NO DROP OR PICK UP WILL BE MADE), PROCEED INTO 784 AND PASS NDUNDULU AND TURN RIGHT INTO 786 AND PASS ESHOWE. FROM ESHOWE TOWN TURN LEFT TO TOTAL GARAGE (WHICH IS REFRESHMENT AREA. NO DROP OR PICK UP WILL BE MADE), PROCEED ALONG 1866 AND PASS GINGINDLOVU (NO DROP OR PICK UP WILL BE MADE), AND PROCEED TO DOKODWENI 12 ON-RAMP TURN RIGHT AND JOIN 12 TOLL ROAD, PASS THROUGH UMVOTI PLAZA AND PASS BALLITO AND TURN INTO RIGHT INTO 16 (DROP MAY BE MADE), NO PICKUPS), AND PROCEED ALONG 184 TO DURBAN INTO ORDINANCE ROAD, TURN LEFT INTO SOLDIERS WAY (DROP OFF AT THE KINGS GATE), TURN RIGHT INTO LEOPOLD ROAD REACHING WARWICK AVENUE, TURN RIGHT AND (DROP CAN BE MADE AT MARKET, NO PICK-UPS, PROCEED TO ALBERT ROAD AND TURN RIGHT TO UMNGENI ROAD, AND EXIT LEFT TO OSBORNE STREET AT THE APPROVED TAXI RANK. OFF LOAD, LOAD AND RETURN ALONG THE FORWARD ROUTE IN

ALTERANTIVE ROUTE

RECEIVANTIVE MOSTE
FROM APPROVED TAXI RANK IN NONGOMA FOLLOW ROUTE AS PER NO1 ABOVE UP TO BALLITO, PROCEED ALONG № TOLL ROAD THROUGH UMVOTI
PLAZA AND EXIT TO RI02 AT THE GATEWAY MALL TO UMNGENI ROAD, TURN LEFT AND DROP OFF AT THE DURBAN STATION, PROCEED TO LEOPOLD
ROAD AND DROP OFF AT KINGS GATE AND PROCEED ALONG AS DETAILED ABOVE.

RECLIBERTURE TO TAXI RANK IN NONGOMA, PROCEED TO № TOLL ROAD, EXITING LEFT INTO N3. PROCEED ALONG N3, EXIT TO M13. DROP-OFF AT ENGEN GARAGE, CROSS OVER TO WARWICK AVENUE, INTO ALICE ROAD (DROP WILL BE MADE AT GREY STREET), PROCEED TO AN APPROVED RANK AT OSBORNE STREET AND RETURN ALONG ROUTE NUMBER 1 ABOVE.

12.5 22076I21007X10151382 - NONGOMA TO HLABISA

> FROM NONGOMA TAXI RANK TURN (L) TO MAIN ROAD AND TURN (R) ALONG (R618) VIA BUXEDEN TO APPROVED TAXI RANK IN HLABISA (NO PICK OR DROPS SHOULD BE MANDE ALONG THIS ROUTE).

12.6 22076I2202BQ10050359 - NONGOMA TO NEWCASTLE

> FROM NONGOMA TAXI RANK, TURN LEFT INTO 1618, PROCEED ALONG R618 TO NGOME (DROP ONLY), AND TURN LEFT INTO 169, AND CROSS OVER TO R33 ALONG VRYHEID. PROCEED ALONG R33 AND BLOOD RIVIER T-JUNCTION TURN RIGHT INTO 1634 PROCEED ALONG R34 TO UTRECHT (DROP CAN BE MADE ONLY). PROCEED ALONG R34 AND PASS OSIZWENI AND MADADENI (NO DROP ONLY) AND PROCEED TO NEWCASTLE, INTO NEWCASTLE TAXI RANK. OFF LOAD, LOAD AND RETURN ALONG THE FORWARD ROUTE IN REVERSE

12.7 22076I2206WA10050370 - FROM NONGOMA TO MANDINI AND RETURN

2207612206YH10050369 - FROM NONGOMA TO ULUNDI AND RETURN 12.8

LGKZNG45-2020-FEB REGION: ALL

12.9	22076I2206YH10151386 - NONGOMA TO ULUNDI.		
	FROM THE TAXI RANK, TURN RIGHT TO THE MAIN ROAD AND JOIN F66 AND PROCEED TO ULUNDI, AT THE SECOND ROBOT, TURN LEFT INTO APPROVED TAXI RANK IN ULUNDI WHERE LOAD OFF PASSENGERS WILL BE PICKED UP AT THE RANK IN RETURN (DROP AND PICK UP WILL BE MADE ALONG THE ROUTE).		
12.10	22076I22074410050371 - FROM NONGOMA TO MTUBATUBA AND RETURN		
12.11	22076l22074410151388 - NONGOMA TO MTUBATUBA:		
	FROM NONGOMA TAXI RANK TURN LEFT TO MAIN ROAD AND TURN RIGHT ALONG R\$18 VIA HLABISA, DROP IS MADE (NO PICK-UPS) AND PROCEED ALONG ROAD R\$18, CROSS OVER N2 TO MTUBATUBA TAXI RANK WHERE OFF-LOADING AND LOADING IS DONE ON RETURN. (NO PICK-UPS SHALL BE MADE ON RETURN)		
12.12	22076l22076l00050361 - NONGOMA TO PONGOLA		
	FROM NONGOMA TAXI RANK, TURN RIGHT INTO F66, PROCEED ALONG R66 AND PASS MAHLANGASI (DROP CAN BE MADE), AND PROCEED TO MAGUDU ALONG R66, AT THE T JUNCTION TURN LEFT ALONG № ROAD, ENTERING TOWN, AND TURN RIGHT TO THE APPROVED TAXI RANK IN PONGOLA. OFF-LOAD, LOAD AND RETURN ALONG FORWARD ROUTE IN REVERSE.		
12.13	22076I22076I00050365 - NONGOMA TO UMFOLOZI		
	FROM APPROVED TAXI RANK IN NONGOMA, TURN RIGHT INTO F66, PROCEED ALONG R66 AND PASS HOLINYOKA (DROPPING ONLY), TURN LEFT TO L428 TO EZIMPISINI AREA (DROPPING ONLY), AND RETURN TO F66, PROCEEDING ALONG R66 TO DENGE AREA (DROP ONLY), TURN RIGHT INTO D819 TO KWA-MINYA AREA, INTO F818, TURN RIGHT TO NONGOMA TOWN2 INTO R66 AND PROCEED TO KWA-GOMONDO AREA, TURN LEFT ALONG D1818 AND PROCEED TO KWA-MPUNZA AREA AND RETURN TO F66, PROCEED ALONG R66 TO ESIGANGENI AREA AND TURN RIGHT INTO D1821 TO PHANGODE AND RETURN TO F66. PROCEED ALONG R66 TO MFEMFENI AREA, TURN LEFT INTO P703 TO MATHENI AREA AND LIKHUKHO AND RETURN TO R66. PROCEED ALONG R66 TO KWA-MUSI AREA AND TO MFEOLOZI APPROVED TAXI RANK AND RETURN ALONG THE FORWARD ROUTE IN REVERSE		
12.14	22076122076100050366 - NONGOMA TO MAPHOPHOMA		
	FROM APPROVE TAXI RANK IN NONGOMA, TURN LEFT INTO MAIN ROAD, INTO ESIKHALENI AREAS TURN LEFT INTO DI810 TO MAPHOPHOMA. TURN LEFT INTO D1855 TO EKUVUKENI AREA AND RETURN BACK INTO D1810. PROCEED ALONG D1810 AND TURN RIGHT INTO D1853 TO SHELEZA AND PASS MPUMALANGA AREA AND RETURN BACK INTO D1810. PROCEED ALONG D1810 AND TURN LEFT INTO D1903 TO DABHAZI AREA AND RETURN BACK INTO D1810. PROCEED ALONG D1810 AND TURN AREA, INTO D818 AND PASS HLABISA AND PROCEED TO MAPHOPHOMA APPROVED TAXI RANK. OFFLOAD, LOAD AND RETURN ALONG THE FORWARD ROUTE IN REVERSE.		
12.15	22076l22076l00050367 - NONGOMA TO BUXEDEN		
	FROM APPROVED TAXI RANK IN NONGOMA, INTO P618, AT ESIPHAMBANWENI TURN RIGHT INTO D1801 TO ESIKHOKHWANENI, TURN RIGHT INTO P618. AT ODUSHWINI AREA TURN RIGHT INTO D1856 TO ESIDINSINI AND PASS NJAMPELA AREA INTO D1810, TURN RIGHT INTO R66 INTO NONGOMA MAIN ROAD.		
	ALTERNATIVE ROUTE FROM APPROVED TAXI RANK IN NONGOMA UP TO 1618 PROCEED TO DUSHWINI, TURN LEFT INTO D1857 TO DONGOTHULI AREA, AND RETURN BACK TO R618 AND PROCEED TO ESINKONKONKO AREA, TURN LEFT INTO D2032 TO MTHWADLANA AREA AND RETURN BACK INTO 1618 TO BUXEDEN TAXI RANK. OFFLOAD, LOAD AND RETURN ALONG THE FORWARD ROUTE IN REVERSE.		
12.16	22076122076100050368 - NONGOMA TO USUTHU		
	FROM APPROVED TAXI RANK IN NONGOMA TURN LEFT INTO F66, AT ESIGANGENI AREA TURN RIGHT TO DI821 TO PHANGODE, TURN RIGHT INTO D1820 TO USUTHU APPROVED TAXI RANK. OFFLOAD, LOAD AND RETURN ALONG THE FORWARD ROUTE IN REVERSE.		
12.17	22076122076100151383 - NONGOMA TO MAHHASHINI		
	FROM LOCAL TAXI RANK IN NONGOMA TURN (R) TO MAIN ROAD AND TAKE (L) ALONG ROAD 1818 TO NGOMI AREA, AT NHLOPHENKULU AREA TURN (R) ALONG ROAD R66. AT MSHANELO AREA TURN (L) ON ROAD D1817 TO ESIQOKOLWENI AREA AND RETURN ALONG THE SAME ROUTE TO ROAD TO 1818 AND PROCEED TO MAHHASHINI AREA TURN (L) ALONG ROAD D1820 WHERE COMMUNITY RANK IS PASSENGERS WILL BE OFF-LOADED AND PICKED UP BACK TO NONGOMA ALONG THE SAME ROUTE (PICK AND DROP IS MADE ALL THE WAY).		
12.18	22076122076100151385 - NONGOMA TO NJOKWE		
	FROM NONGOMA LOCAL TAXI RANK TURN RIGHT ALONG ROAD 7618 TO ESIPHAMBANWENI, TURN LEFT ALONG ROAD 7234. AT NGXONGWANE AREA, TURN LEFT ALONG D 1860 TO MADUMA AREA AND REACH ROAD D1859 TURN LEFT VIA KWA-VILANE RETURNING BACK TO ROAD 7618 BACK TO NONGOMA TOWN.		
	ALTERNATIVELY, ALONG THE ROAD \$234 AT NGOXNGWANE AREA, TURN RIGHT ALONG ROAD \$\text{D1813} TO ESIBONELO AREA, AND RETURN TO NONGOMA OR TURN LEFT ALONG ROAD \$\text{D1803} VIA ESIXENI AREA TO NJOKWE COMMUNITY TAXI STOP AND RETURN ALONG THE SAME ROUTE.		
	ALTERNATIVELY, ALONG THE ROAD \$234 AT NGXONGWANE AREA, PROCEED TO NJOKWE AREA WHERE THE TAXI STOP IS. ON RETURN, FROM NJOKWE CLINIC TURN RIGHT ALONG ROAD D1814 VIA SINQANDA, ESHESHI AND JOIN ROAD D1815 FROM SOVANE AREA AND JOIN ROAD \$234 TO NONGOMA TOWN.		
	ALTERNATIVELY, ALONG THE ROAD \$24AT KWA-NYAWO AREA, TURN LEFT ALONG ROAD \$15 TO SOVANE AND RETURN ALONG THE SAME ROAD. (PICK AND DROP WILL BE MADE ALL THE WAY).		
12.19	22076I22077Z10050362 - NONGOMA TO MKHUZE		
	FROM NONGOMA TAXI RANK, TURN LEFT TO MAIN ROAD AND PROCEED TO THE JUNCTION AND TAKE RIGHT ALONG 1818 AT SIPHAMBANWENI, TURN LEFT ALONG P234, AND PASS EKUTHOKOZENI (PICK-UPS IS MADE SUBJECT TO CONDITION5 BELOW), PROCEED ALONG P234 TO N2 AND CROSS OVER TO N2 TO MKHUZE MAIN ROAD AND TURN LEFT TO APPROVED TAXI RANK AT MKHUZE. OFFLOAD AND LOAD RETURN ALONG THE FORWARD ROUTE IN REVERSE.		
12.20	22076l2207J510050360 - NONGOMA TO VRYHEID		
	FROM NONGOMA TAXI RANK, TURN LEFT INTO F618, PROCEED ALONG R618 TO NGOME (DROP CAN BE MADE ONLY), PROCEED ALONG F618 AND TURN LEFT INTO R69, PROCEED ALONG TO VRYHEID TAXI RANK. OFFLOAD, LOAD AND RETURN ALONG FORWARD ROUTE IN REVERSE.		
12.21	2207612207SN10050372 - NONGOMA TO HLABISA		
	FROM NONGOMA TO HLABISA AND RETURN		



LGKZNG45-2020-FEB

REGION: ALL

12.22 | 22076|2207XJ10050363 - NONGOMA TO EMPANGENI

FROM NONGOMA TAXI RANK TURN LEFT TO THE MAIN ROAD AT THE JUNCTION TURN RIGHT ALONG 1818, AND PASS ALONG BUXEDEN AND HLABISA (NO PICK AND DROP MADE), PROCEED TO MATUBATUBA, AT THE 1½ JUNCTION, TURN RIGHT INTO № AND PROCEED TO RICHARDS BAY (DROP IS MADE, NO PICK UPS). PROCEED ALONG R34 TO EMPANGENI AND DROP OFF ONLY PASSENGERS ATB'RANK AND PROCEED TO 'A' RANK. OFF-LOAD, LOAD AND RETURN ALONG THE FORWARD ROUTE IN REVERSE.

ALTERNATIVE ROUTE

FROM NONGOMA TAXI RANK, TURN RIGHT ALONG F66 AND PASS ULUNDI (NO PICK OR DROP) AND PROCEED TO MELMOTH ALONG F66 AND DROP WILL BE MADE ONLY. PROCEED ALONG F84 TO NDUNDULU (DROP ONLY), AND PROCEED ALONG F84 TO EMPANGENI. OFFLOAD AND LOAD AT EMPANGENI 'A' RANK AND RETURN ALONG THE FORWARD ROUTE IN REVERSE.

12.23 22076I2209QU10151384 - NONGOMA TO MANDENI

FROM NONGOMA TAXI RANK TURN (R) JOINING ROAD F66 TO ULUDI, NO PICK-UP. PROCEED TO THE JUNCTION, TURN (L) AND PROCEED TO MELMOTH (DROP CAN BE MADE, NO PICK-UP) AND PROCEED ALONG THE SAME ROAD BUT RETURN TO BE F84 TO NDUNDULE WHERE THE ROAD BECOME R66 AND REACH ESHOWE, (DROP OFF IS MADE NO PICK-UP) AND PROCEED TO GINGINDLOVU AND TURN (R) ALONG RD F102 TO DARNAL. TURN (R) TO ROAD R258 VIA AMATIKULU DROP OFF NO PICK UPS AND PROCEED TO ISITHEBE ON THE SAME ROAD, OFF LOADING IS MADE AND PROCEED TO MANDENI TAXI RANK WHERE PASSENGERS WILL BE PICKED UP IN RETURN TRIP.



LGKZNG45-2020-FEB

REGION: ALL

1) Application Number: APP0120822

 Applicant: SE NDWANDWE ID NO. 7002045376083

Association: NONGOMA TAXI ASSOCIATION

5) Existing Licence Holder: NOT APPLICABLE ID NO. NOT APPLICABLE

7) Type of application: NEW OPERATING LICENCE

9) Vehicle Type: MINIBUS

11) Region: ZULULAND

2) Gazette Number: LGKZNG45-2020-FEB

4) Applicant Address: P O BOX 1851 NONGOMA

3950

6) Existing Licence Holder Address: NOT APPLICABLE

8) Operating Licence Number: NOTAVAILABLE

10) 1 X 15 (SEATED) + 0 (STANDING)

12.1 22076I11008Z10050364 - NONGOMA TO JOHANNESBURG

FROM NONGOMA APPROVED TAXI RANK, TURN LEFT AT JUNCTION, TURN RIGHT INTO 1818, PROCEED ALONG R618 INTO R69. PROCEED ALONG R69
AND PASS VRYHEID AND CROSS OVER INTO R33; AT BLOOD RIVIER T JUNCTION TURN RIGHT INTO R4, AND PASS UTRECHT AND NEWCASTLE (NO
PICK UP OR DROP WILL BE MADE). AT NEWCASTLE TURN RIGHT INTO N1. PROCEED ALONG N1 1TO VOLKRUST (REFRESHMENT POINT) (NO PICK UP
PICK), TURN LEFT INTO R23 AND PROCEED TO STANDERTON, HEIDELBERG AND BALFOUR (DROP CAN BE MADE, NO PICKS UPS), AND PROCEED INTO
N3 SUBWAY AND TURN RIGHT INTO N8. PROCEED ALONG N3 TO JOHANNESBURG, AND PASS BOKSBURG, VOSLOORUS (NO PICK OR DROP) AND TURN
LEFT INTO M2. PROCEED ALONG M2 AND TURN LEFT INTO RISSIK STREET, INTO WOLMARANS STREET, TURN RIGHT INTO WANDERERS STREET AND
TURN LEFT INTO AN APPROVED TAXI RANK. OFFLOAD AND LOAD AND RETURN ALONG THE FORWARD ROUTE IN REVERSE.

12.2 22076I1205CN10151387 - NONGOMA TO VOSLOORUS

FROM NONGOMA TAXI RANK TURN LEFT AT JUNCTION ALONG ROAD 1618 PROCEED STRAIGHT ALONG THE MAIN ROAD PASS NGOME BEFORE VRYHEID TURN LEFT INTO ROAD R69 AND CROSS OVER R34 REACHING T JUNCTION TAKE LEFT ALONG ROAD R33 TO DUNDEE AT BLOOD RIVER TURN RIGHT INTO ROAD R34 PROCEED STRAIGHT ALONG THE MAIN ROAD PASS UTRECHT (NO PICK UP OR DROP) AND PROCEED TO NEWCASTLE T JUNCTION TURN RIGHT ALONG N11 PROCEED STRAIGHT TO VOLKRUST AS OUR REFREHMENT POINT (NO PASSENGERS WILL BE PICKED UP) AND PROCEED TO ROBOTS TURN LEFT ALONG ROAD R23 TO HEIDELBURG PROCEED STRAIGHT TO BELFOUR, NO PICK UPS) ON PROCEEDING JUST BEFORE HEIDELBURG CROSS OVER R3 SUBWAY, DROP CAN BE MADE AT BEILDELBURG IF NO PASSENGERS TO BE DROPPED OFF, TURN RIGHT AND ENTER 18 HIGHWAY TO JOHANNESBURG. AT BOKSBURG VOLKRUST TURN LEFT ALONG BARRY MARIAN STREET AND CROSS OVER TO ROBOTS TO THE APPROVED TAXI RANK AND RETURN WITH A LOAD ALONG THE SAME ROUTE (NO PICK UPS TO BE MADE ON THE WAY BACK).

12.3 22076I1205GJ10151381 - NONGOMA TO JOHANNESBURG

FROM NONGOMA TAXI RANK TURN LEFT AT JUNCTION ALONG ROAD 16:18 PROCEED STRAIGHT ALONG THE MAIN ROAD PASS NGOME BEFORE VRYHIED TURN LEFT INTO ROAD 16:3 AND CROSS OVER 13:4 AND REACH T JUNCTION TAX LEFT ON ROAD 16:3 TO DUNDEE. AT BLOOD RIVER TURN RIGHT TO ROAD 16:3 PROCEED STRAIGHT ALONG THE MAIN ROAD PASS UTRECHT (NO PICK OR DROP) AND PROCEED TO NEWCASTLE T JUNCTION TURN RIGHT ALONG 11:1 PROCEED STRAIGHT TO VOLKRUST AS OUR REFRESTMENT POINT (NO PASSENGERS TO BE PICKED UP) AND PROCEED TO THE ROBOTS TURN LEFT ALONG ROAD 12:3 TO HEILDELBERG PROCEED STRAIGHT ALONG THE MAIN ROAD PAST BELFOUR (DROP CAN BE MADE AT BELFOUR NO PICK UPS) AND PROCEED BEFORE REACHING HEILDELBERG CROSS OVER 13: SUBWAY AND TURN RIGHT ENTERING 18: HIGHWAY TO JOHANNESBURG PROCEED STRAIGHT ALONG THE MAIN ROAD PASS BOKSBURG REACHING VOSLOORUS (NO PICK OR DROP IS MADE) AND EXIT LEFT ROAD 12: TO THE CITY, WHEN IN TOWN LEFT FROM 12 AND EXIT LEFT ROAD 12: TO THE CITY, WHEN IN TOWN LEFT FROM 12 AND EXIT LEFT ROAD 12: TO THE CITY, WHEN IN TOWN LEFT TO THE TAXI CITY AS OUR DESTINATION, LOAD WILL BE TAKEN AND RETURN ALONG THE SAME ROUTE, NO DROP WILL BE MADE UNTIL REACHING NONGOMA MAGISTERIAL DISTRICT.

12.4 22076I21004R10050355 - NONGOMA TO DURBAN

FROM AN APPROVED NONGOMA TAXI RANK, TURN RIGHT TO NONGOMA MAIN ROAD INTO 1866, PROCEED ALONG R66 AND PASS ULUNDI AND MELMOTH (NO DROP OR PICK UP WILL BE MADE). PROCEED INTO R34 AND PASS NDUNDULU AND TURN RIGHT INTO R66 AND PASS ESHOWE. FROM ESHOWE TOWN TURN LEFT TO TOTAL GARAGE (WHICH IS REFRESHMENT AREA. NO DROP OR PICK UP WILL BE MADE). PROCEED ALONG 186 AND PASS GINGINDLOVU (NO DROP OR PICK UP WILL BE MADE), AND PROCEED TO DOKODWEN IVE ON-RAMP TURN RIGHT AND JOIN NE TOLL ROAD, PASS THROUGH UMVOTI PLAZA AND PASS BALLITO AND TURN INTO RIGHT INTO M (DROP MAY BE MADE, NO PICKUPS), AND PROCEED ALONG M8 TO DURBAN INTO ORDINANCE ROAD, TURN LEFT INTO SOLDIERS WAY (DROP OFF AT THE KINGS GATE), TURN RIGHT INTO LEOPOLD ROAD REACHING WARWICK AVENUE, TURN RIGHT AND (DROP CAN BE MADE AT MARKET, NO PICK-UPS. PROCEED TO ALBERT ROAD AND TURN RIGHT TO UMNGENI ROAD, AND EXIT LEFT TO OSBORNE STREET AT THE APPROVED TAXI RANK. OFF LOAD, LOAD AND RETURN ALONG THE FORWARD ROUTE IN IBPEYERSE

ALTERANTIVE ROUTE

RECEIVANTIVE MOSTE
FROM APPROVED TAXI RANK IN NONGOMA FOLLOW ROUTE AS PER NO1 ABOVE UP TO BALLITO, PROCEED ALONG № TOLL ROAD THROUGH UMVOTI
PLAZA AND EXIT TO RI02 AT THE GATEWAY MALL TO UMNGENI ROAD, TURN LEFT AND DROP OFF AT THE DURBAN STATION, PROCEED TO LEOPOLD
ROAD AND DROP OFF AT KINGS GATE AND PROCEED ALONG AS DETAILED ABOVE.

ALTERNATIVE ROUTE

RECOM APPROVED TAXI RANK IN NONGOMA, PROCEED TO № TOLL ROAD, EXITING LEFT INTO N3. PROCEED ALONG N3, EXIT TO M13. DROP-OFF AT ENGEN GARAGE, CROSS OVER TO WARWICK AVENUE, INTO ALICE ROAD, (DROP WILL BE MADE AT GREY STREET), PROCEED TO AN APPROVED RANK AT OSBORNE STREET AND RETURN ALONG ROUTE NUMBER I ABOVE.

12.5 22076I21007X10151382 - NONGOMA TO HLABISA

FROM NONGOMA TAXI RANK TURN (L) TO MAIN ROAD AND TURN (R) ALONG (R618) VIA BUXEDEN TO APPROVED TAXI RANK IN HLABISA (NO PICK OR DROPS SHOULD BE MANDE ALONG THIS ROUTE).

12.6 22076I2202BQ10050359 - NONGOMA TO NEWCASTLE

FROM NONGOMA TAXI RANK, TURN LEFT INTO 1618, PROCEED ALONG R618 TO NGOME (DROP ONLY), AND TURN LEFT INTO 169, AND CROSS OVER TO R33 ALONG VRYHEID. PROCEED ALONG R34 AND BLOOD RIVIER T-JUNCTION TURN RIGHT INTO 1634 PROCEED ALONG R34 TO UTRECHT (DROP CAN BE MADE ONLY). PROCEED ALONG R34 AND PASS OSIZWENI AND MADADENI (NO DROP ONLY) AND PROCEED TO NEWCASTLE, INTO NEWCASTLE TAXI RANK. OFF LOAD, LOAD AND RETURN ALONG THE FORWARD ROUTE IN REVERSE.

12.7 22076I2206WA10050370 - FROM NONGOMA TO MANDINI AND RETURN

12.8 2207612206YH10050369 - FROM NONGOMA TO ULUNDI AND RETURN



REGION: ALL

12.9	22076l2206YH10151386 - NONGOMA TO ULUNDI.		
	FROM THE TAXI RANK, TURN RIGHT TO THE MAIN ROAD AND JOIN F66 AND PROCEED TO ULUNDI, AT THE SECOND ROBOT, TURN LEFT INTO APPROVED TAXI RANK IN ULUNDI WHERE LOAD OFF PASSENGERS WILL BE PICKED UP AT THE RANK IN RETURN (DROP AND PICK UP WILL BE MADE ALONG THE ROUTE).		
12.10	22076I22074410050371 - FROM NONGOMA TO MTUBATUBA AND RETURN		
12.11	22076I22074410151388 - NONGOMA TO MTUBATUBA:		
	FROM NONGOMA TAXI RANK TURN LEFT TO MAIN ROAD AND TURN RIGHT ALONG R618 VIA HLABISA, DROP IS MADE (NO PICK-UPS) AND PROCEED ALONG ROAD R618, CROSS OVER N2 TO MTUBATUBA TAXI RANK WHERE OFF-LOADING AND LOADING IS DONE ON RETURN. (NO PICK-UPS SHALL BE MADE ON RETURN)		
12.12	22076122076100050361 - NONGOMA TO PONGOLA		
	FROM NONGOMA TAXI RANK, TURN RIGHT INTO 1666, PROCEED ALONG 1866 AND PASS MAHLANGASI (DROP CAN BE MADE), AND PROCEED TO MAGUDU ALONG 1866, AT THE T JUNCTION TURN LEFT ALONG № ROAD, ENTERING TOWN, AND TURN RIGHT TO THE APPROVED TAXI RANK IN PONGOLA. OFF-LOAD, LOAD AND RETURN ALONG FORWARD ROUTE IN REVERSE.		
12.13	22076 22076 00050365 - NONGOMA TO UMFOLOZI		
	FROM APPROVED TAXI RANK IN NONGOMA, TURN RIGHT INTO F66, PROCEED ALONG R66 AND PASS HOLINYOKA (DROPPING ONLY), TURN LEFT TO L428 TO EZIMPISINI AREA (DROPPING ONLY) AND RETURN TO F66, PROCEEDING ALONG R66 TO DENGE AREA (DROP ONLY), TURN RIGHT INTO DI819 TO KWA-MINYA AREA, INTO F618, TURN RIGHT TO NONGOMA TOWN2 INTO R66 AND PROCEED TO KWA-GOMONDO AREA, TURN LEFT ALONG DI818 AND PROCEED TO KWAMPUNZA AREA AND RETURN TO F66. PROCEED ALONG R66 TO ESIGANGENI AREA AND TURN RIGHT INTO DI821 TO PHANGODE AND RETURN TO F66. PROCEED ALONG R66 TO MFEMFENI AREA, TURN LEFT INTO P703 TO MATHENI AREA AND UKHUKHO AND RETURN TO R66. PROCEED ALONG R66 TO MFEMFENI AREA, TURN LEFT INTO P703 TO MATHENI AREA AND UKHUKHO AND RETURN TO R66. PROCEED ALONG R66 TO KWA-MUSI AREA AND TO MFOLOZI APPROVED TAXI RANK AND RETURN ALONG THE FORWARD ROUTE IN REVERSE		
12.14	22076122076100050366 - NONGOMA TO MAPHOPHOMA		
	FROM APPROVE TAXI RANK IN NONGOMA, TURN LEFT INTO MAIN ROAD, INTO ESIKHALENI AREAS TURN LEFT INTO D 810 TO MAPHOPHOMA. TURN LEFT INTO D 1855 TO EKUVUKENI AREA AND RETURN BACK INTO D1810. PROCEED ALONG D1810 AND TURN RIGHT INTO D1853 TO SHELEZA AND PASS MPUMALANGA AREA AND RETURN BACK INTO D1810. PROCEED ALONG D1810 AND TURN LEFT INTO D1903 TO DABHAZI AREA AND RETURN BACK INTO D1810. PROCEED ALONG D1810 AND TURN LEFT INTO D1903 TO DABHAZI AREA AND RETURN BACK INTO D1810. PROCEED ALONG D1810 AND PASS HLABISA AND PROCEED TO MAPHOPHOMA APPROVED TAXI RANK. OFFLOAD, LOAD AND RETURN ALONG THE FORWARD ROUTE IN REVERSE.		
12.15	22076I22076I00050367 - NONGOMA TO BUXEDEN		
	FROM APPROVED TAXI RANK IN NONGOMA, INTO R618, AT ESIPHAMBANWENI TURN RIGHT INTO D1801 TO ESIKHOKHWANENI, TURN RIGHT INTO R618. AT ODUSHWINI AREA TURN RIGHT INTO D1856 TO ESIDINSINI AND PASS NJAMPELA AREA INTO D1810, TURN RIGHT INTO R66 INTO NONGOMA MAIN ROAD.		
	ALTERNATIVE ROUTE FROM APPROVED TAXI RANK IN NONGOMA UP TO 1618 PROCEED TO DUSHWINI, TURN LEFT INTO D1857 TO DONGOTHULI AREA, AND RETURN BACK TO 1618 AND PROCEED TO ESINKONKONKO AREA, TURN LEFT INTO 12032 TO MTHWADLANA AREA AND RETURN BACK INTO 1618 TO BUXEDEN TAXI RANK. OFFLOAD, LOAD AND RETURN ALONG THE FORWARD ROUTE IN REVERSE.		
12.16	22076I22076I00050368 - NONGOMA TO USUTHU		
	FROM APPROVED TAXI RANK IN NONGOMA TURN LEFT INTO F66, AT ESIGANGENI AREA TURN RIGHT TO DI821 TO PHANGODE, TURN RIGHT INTO D1820 TO USUTHU APPROVED TAXI RANK. OFFLOAD, LOAD AND RETURN ALONG THE FORWARD ROUTE IN REVERSE.		
12.17	22076I22076I00151383 - NONGOMA TO MAHHASHINI		
	FROM LOCAL TAXI RANK IN NONGOMA TURN (R) TO MAIN ROAD AND TAKE (L) ALONG ROAD 1818 TO NGOMI AREA, AT NHLOPHENKULU AREA TURN (R) ALONG ROAD 1866. AT MSHANELO AREA TURN (L) ON ROAD DI817 TO ESIQOKOLWENI AREA AND RETURN ALONG THE SAME ROUTE TO ROAD TO 1818 AND PROCEED TO MAHHASHINI AREA TURN (L) ALONG ROAD DI820 WHERE COMMUNITY RANK IS PASSENGERS WILL BE OFF-LOADED AND PICKED UP BACK TO NONGOMA ALONG THE SAME ROUTE (PICK AND DROP IS MADE ALL THE WAY).		
12.18	22076 22076 00151385 - NONGOMA TO NJOKWE		
	FROM NONGOMA LOCAL TAXI RANK TURN RIGHT ALONG ROAD F618 TO ESIPHAMBANWENI, TURN LEFT ALONG ROAD P234. AT NGXONGWANE AREA, TURN LEFT ALONG D 1860 TO MADUMA AREA AND REACH ROAD D1859 TURN LEFT VIA KWA-VILANE RETURNING BACK TO ROAD F618 BACK TO NONGOMA TOWN.		
	ALTERNATIVELY, ALONG THE ROAD 1234 AT NGOXNGWANE AREA, TURN RIGHT ALONG ROAD 12813 TO ESIBONELO AREA, AND RETURN TO NONGOMA OR TURN LEFT ALONG ROAD D1803 VIA ESIXENI AREA TO NJOKWE COMMUNITY TAXI STOP AND RETURN ALONG THE SAME ROUTE.		
	ALTERNATIVELY, ALONG THE ROAD \$234 AT NGXONGWANE AREA, PROCEED TO NJOKWE AREA WHERE THE TAXI STOP IS. ON RETURN, FROM NJOKWE CLINIC TURN RIGHT ALONG ROAD D1814 VIA SINQANDA, ESHESHI AND JOIN ROAD D1815 FROM SOVANE AREA AND JOIN ROAD \$234 TO NONGOMA TOWN.		
	ALTERNATIVELY, ALONG THE ROAD \$234AT KWA-NYAWO AREA, TURN LEFT ALONG ROAD \$15 TO SOVANE AND RETURN ALONG THE SAME ROAD.		
12.19	(PICK AND DROP WILL BE MADE ALL THE WAY). 22076122077Z10050362 - NONGOMA TO MKHUZE		
12.13			
	FROM NONGOMA TAXI RANK, TURN LEFT TO MAIN ROAD AND PROCEED TO THE JUNCTION AND TAKE RIGHT ALONG B 18 AT SIPHAMBANWENI, TURN LEFT ALONG P234, AND PASS EKUTHOKOZENI (PICK-UPS IS MADE SUBJECT TO CONDITIONS BELOW), PROCEED ALONG P234 TO N2 AND CROSS OVER TO N2 TO MKHUZE MAIN ROAD AND TURN LEFT TO APPROVED TAXI RANK AT MKHUZE. OFFLOAD AND LOAD RETURN ALONG THE FORWARD ROUTE IN REVERSE.		
12.20	22076l2207J510050360 - NONGOMA TO VRYHEID		
	FROM NONGOMA TAXI RANK, TURN LEFT INTO R618, PROCEED ALONG R618 TO NGOME (DROP CAN BE MADE ONLY), PROCEED ALONG R618 AND TURN LEFT INTO R69, PROCEED ALONG TO VRYHEID TAXI RANK. OFFLOAD, LOAD AND RETURN ALONG FORWARD ROUTE IN REVERSE.		
12.21	22076l2207SN10050372 - NONGOMA TO HLABISA		
	FROM NONGOMA TO HLABISA AND RETURN		



LGKZNG45-2020-FEB

REGION: ALL

12.22 22076I2207XJ10050363 - NONGOMA TO EMPANGENI

FROM NONGOMA TAXI RANK TURN LEFT TO THE MAIN ROAD AT THE JUNCTION TURN RIGHT ALONG 1818, AND PASS ALONG BUXEDEN AND HLABISA (NO PICK AND DROP MADE), PROCEED TO MATUBATUBA, AT THE 18 JUNCTION, TURN RIGHT INTO 1/2 AND PROCEED TO RICHARDS BAY (DROP IS MADE, NO PICK UPS). PROCEED ALONG 1/34 TO EMPANGENI AND DROP OFF ONLY PASSENGERS ATB' RANK AND PROCEED TO 'A' RANK. OFF-LOAD, LOAD AND RETURN ALONG THE FORWARD ROUTE IN REVERSE.

ALTERNATIVE ROUTE
FROM NONGOMA TAXI RANK, TURN RIGHT ALONG F66 AND PASS ULUNDI (NO PICK OR DROP) AND PROCEED TO MELMOTH ALONG F66 AND DROP
WILL BE MADE ONLY. PROCEED ALONG F84 TO NDUNDULU (DROP ONLY), AND PROCEED ALONG F84 TO EMPANGENI. OFFLOAD AND LOAD AT
EMPANGENI'A' RANK AND RETURN ALONG THE FORWARD ROUTE IN REVERSE.

22076I2209QU10151384 - NONGOMA TO MANDENI

FROM NONGOMA TAXI RANK TURN (R) JOINING ROAD F66 TO ULUDI, NO PICK-UP. PROCEED TO THE JUNCTION, TURN (L) AND PROCEED TO MELMOTH (DROP CAN BE MADE, NO PICK-UP) AND PROCEED ALONG THE SAME ROAD BUT RETURN TO BE F84 TO NDUNDULE WHERE THE ROAD BECOME R66 AND REACH ESHOWE, (DROP OFF IS MADE NO PICK-UP) AND PROCEED TO GINGINDLOVU AND TURN (R) ALONG RD F102 TO DARNAL. TURN (R) TO ROAD R258 VIA AMATIKULU DROP OFF NO PICK UPS AND PROCEED TO ISITHEBE ON THE SAME ROAD, OFF LOADING IS MADE AND PROCEED TO MANDENI TAXI RANK WHERE PASSENGERS WILL BE PICKED UP IN RETURN TRIP.



REGION: ALL

1)	Application Number: APP0120892	2)	Gazette Number: LGKZNG45-2020-FEB
3)	Applicant: T NGQULUNGA	4)	Applicant Address:
3)	ID NO. 5907300720084	٦)	PO BOX 678
	Association: A RANK TAXI ASSOCIATION		KWAMBONAMBI
			3915
5)	Existing Licence Holder: NOT APPLICABLE	6)	Existing Licence Holder Address:
	ID NO. NOT APPLICABLE		NOT APPLICABLE
7)	Type of application: NEW OPERATING LICENCE	8)	Operating Licence Number: LGKZN0703000341
7) 9)	Vehicle Type: MINIBUS	8) 10)	1 X 15 (SEATED) + 0 (STANDING)
11)	Region: UTHUNGULU	10)	1 X 13 (SEATED) + 0 (STANDING)
12.1	2207XJ22071T10052057 - A-RANK TO ESHOWE		
12.1			
12.2	FROM APPROVED A-RANK INTO R34, INTO R66 INTO OSBORN ROAD TO ES 2207XJ2206Y410052058 - A-RANK TO MELMOTH	SHOWE	RANK PICK AND DROP AND RETURN WITH PASSENGERS.
12.2			
	FROM APPROVED A-RANK INTO R34 INTO PIET RETIEF INTO REKENHOLDM WITH PASSENGERS	INTO VI	CTORIA STREET TO MELMOTH RANK PICK AND DROP AND RETURN
12.3	2207XJ2202BQ10052061 - A-RANK TO NEWCASTLE		
	FROM APPROVED A-RANK INTO R34 INTO NII KERK HAND INTO VOORTREK PASSENGERS.	KER & PI	ROCEED TO NEWCASTLE TAXI RANK AND RETURN WITH
12.4	2207XJ2206LS10052063 - A-RANK TO DURBAN		
	FROM APPROVED A-RANK R34, N2, M27, M4, R102, M17 TO DURBAN STATIC	N AND F	ASS BEREA AND RETURN WITH PASSENGERS.
12.5	2207XJ2202EN10052067 - A-RANK TO ESTCOURT		
	FROM APPROVED A-RANK R34, BIYELA STREET, BRYN STREET, OK BAZAAR, HANDSON ROAD, TANNER ROAD, 1½, PASS GINGINDLOVU PASS MANDENI PASS TUGELA, MAPHUMULO PASS GREYTOWN ALONG 174 PASS MOOI-RIVER ALONG 1622, R103, DIAMOND ROAD, HARDING STREET, ALEXANDER STREET TO ESTCOURT AND RETURN WITH PASSENGERS.		
12.6	2207XJ2207XJ00052068 - A-RANK TO MKUZE		
	FROM APPROVE A-RANK R34 BIYELA STREET, BRYN STREET, OK BAZAAR, UNION STREET, Z.S. M ROAD Nº PASS NSELENI INTO R102 PASS MTUBATUBA ALONG P237 PASS HLUHLUWE AND PROCEED TO MKUZE AND RETURN WITH PASSENGERS.		
12.7	2207XJ2207W300052056 - A-RANK TO RICHARDS BAY		
	FROM APPROVED A-RANK INTO R34, INTO JOHN ROSS HIGHWAY TO RICHA	RDSBAY	C.B.D. APPROVED TAXI RANK, RETURN WITH PASSENGERS.
12.8	2207XJ2207EP10052065 - A-RANK TO NKANDLA		
	FROM APPROVED A-RANK R34, PIET RETIEF, R226, P503, TO NKANDLA AND	RETUR	N WITH PASSENGERS.
12.9	290909369000HUM93954 - A-RANK TO ULUNDI		
	FROM APPROVED A-RANK IN EMPANGENI TURN RIGHT MAIN ROAD R64 TURN LEFT BIYELA STREET, TURN RIGHT BRYNE STREET TO OK BAZAAR PICK UP AND DROP OFF, PROCEED TO BIYELA STREET AT THE ROBOT TURN RIGHT TO B4 MAIN ROAD PROCEED TO NKWALINI T JUNCTION. TURN RIGHT TO R66 PROCEED WITH R66, TURN RIGHT TO P/. PROCEED TO ULUNDI TAXI RANK AND RETURN WITH THE SAME ROUTE TO A RANK WITH PASSENGERS.		
12.10	290909369000HUM94273 - A-RANK TO KWANGWANASE		
	FROM APPROVED A-RANK IN EMPANGENI TURN RIGHT MAIN ROAD R94 TURN LEFT BIYELA STREET, TURN RIGHT BRYNE STREET TO OK BAZAAR PIC UP AND DROP OFF, PROCEED TO TURN RIGHT TO MAXWELL STREET AT THE ROBOT TURN LEFT TO JOIN 84 PROCEED STRAIGHT AT THE ROBOT TURN LEFT TO JOIN N2 PROCEED TURN RIGHT TO P522/1 PROCEED TO D850 TURN LEFT TO P443 KWA NGWANASE TAXI RANK RETURN WITH ALONG THE SAME ROUTE TO A RANK WITH PASSENGERS.		
12.11	290909369000HUM94592 - A-RANK TO MTUBATUBA		
	FROM APPROVED A-RANK IN EMPANGENI TURN RIGHT MAIN ROAD F84 TU UP AND DROP OFF, PROCEED TO TURN RIGHT TO MAXWELL STREET AT T TURN LEFT TO JOIN R102 PROCEED TO JOIN N2 FROM THE SOUTH AND TU ROAD TURN RIGHT TO INYATHI ROAD TO MTUBATUBA RANK AND RETURN	HE ROBO	OT TURN LEFT TO JOIN B 4 PROCEED STRAIGHT AT THE ROBOT IT TO P237 ROAD TO MTUBATUBA THEN TURN LEFT TO RIVERVIEW
12.12	290909369000HUM94911 - A-RANK TO TONGAAT		
	FROM APPROVED A-RANK IN EMPANGENI TURN RIGHT MAIN ROAD R84, TL UP AND DROP OFF, PROCEED TO MAXWELL STREET AT THE ROBOT TURN TURN RIGHT TO JOIN N2 PROCEED WITH N2 TURN LEFT OFF RAMP BEFOR PROCEED TO TONGAAT TAXI RANK AND RETURN ALONG THE SAME ROUT	LEFT TO	O JOIN 184 MAIN ROAD AT THE ROBOT (JOHN ROSS HIGHWAY), NAT PLAZA (TOLLGATE), TURN RIGHT TO WATSON HIGHWAY
	•		



LGKZNG45-2020-FEB REGION: ALL

1)	Application Number: APP0120918	2)	Gazette Number: LGKZNG45-2020-FEB			
3)	Applicant: TM MTIYANE ID NO. 7512175507083 Association: GINGINDLOVU TAXI ASSOCIATION	4)	Applicant Address: PO BOX 60015 EMPANGENI			
			0000			
5)	Existing Licence Holder: NOT APPLICABLE ID NO. NOT APPLICABLE	6)	3880 Existing Licence Holder Address: NOT APPLICABLE			
7)	Type of application: NEW OPERATING LICENCE	8)	Operating Licence Number: NOTAVAILABLE			
9)	Vehicle Type: MINIBUS	10)	1 X 14 (SEATED) + 0 (STANDING)			
11)	Region: UTHUNGULU					
12.1	21005H21004R10048957 - GINGINDLOVU TO DURBAN					
	FROM GINGINDLOVU TAXI RANK, TAKE RIGHT TO RI02 PROCEED UNTIL SIG COAST, N3 DURBAN, TURN LEFT REACH DURBAN CITY TAKE MA REACH TA STREET, TURN LEFT, TAKE R02, TURN RIGHT TO FIRST AVENUE, LOAD, TA LEOPOLD STREET, TURN RIGHT WARWICK AVEUNUE, BEREA MARKET, PR	KE LEFT KE RIGH	, ALBERT STREET, PROCEED REACH #102 MNGENI ROAD, KOLLING IT ARGLE ROAD, READ ROAD, M7, M4 NORTH COAST BEACHES N3,			
12.2	21005H21005H00048958 - GINGINDLOVU TO ESHOWE					
	FROM GINGINDLOVU TAXI RANK, TAKE LEFT RI02, PROCEED TO R66 TAKE ESHOWE RAILWAY LINE AND TAKE LEFT REACH THE MAIN ROAD TO THE 1 ROUTE.					
12.3	21005H2100JU10048956 - GINGINDLOVU TO STANGER					
	FROM GINGINDLOVU TAXI RANK R102, TAKE RIGHT OFF RAMP PROCEED TUGELA MOUTH, MANDINI25, TURN LEFT, TURN RIGHT, R102, CROSS TUGELA RIVER, TAKE GREYTOWN ROAD R74, TAKE RIGHT, REACH KING SHAKA ROAD, TURN LEFT REACH STANGER TAXI RANK, OFF LOAD AND LOAD THE PASSENGERS DIRECT AND RETURN ALONG THE SAME ROUTE.					
12.4	21005H2206XI00048967 - GINGINDLOVU TO SALVESHE					
	FROM GINGINDLOVU TAXI RANK TURN RIGHT TO R102 PROCEED TURN RIG RIGHT TO D134 TO SALVESHE OFF LOAD AND LOAD THE PASSENGERS DIF					
12.5	21005H2206XI00048968 - GINGINDLOVU TO EMHLUBULWENI					
	FROM GINGINDLOVU TAXI RANK TURN RIGHT R102 PROCEED TO AMATIKULU BRIDGE TURN LEFT REACH P23 GO UP STRAIGHT REACH KWAMHLONGO STOP TURN LEFT REACH 0719 PROCEED REACH A2539 TO EMHLUBULWENI OFF LOAD THE PASSENGERS DIRECT AND RETURN ALONG THE SAME ROUTE.					
12.6	21005H22071T00048969 - GINGINDLOVU TO DOKODWENI NQUTSHININGULULE MBIZIBELWE					
	FROM GINGINDLOVU TAXI RANK MAIN STREET TURN LEFT TO RI02 REACH TOLL PLAZA OFF LOAD AND LOAD PASSENGERS DIRECT AND RETURN ALI					
12.7	2206WA2100CQ00048955 - GINGINDLOVU TO MANDINI					
	FROM GINGINDLOVU TAXI RANK TAKE RIGHT REACH RIO2 PROCEED PASS PROCEED TURN RIGHT TO GCALEKA, PROCEED TAKE RIGHT UNTIL YOU F PASSENGERS DIRECT AND RETURN ALONG THE SAME ROUTE.	S AMATIK REACH M	ULU SUGAR MILL UNTIL 1924 PROCEED PASS ISITHEBE INDUSTRY ANDINI SUNDUMBILI TAXI RANK OFF LOAD AND LOAD THE			
12.8	2206YH2206Y410048959 - GINGINDLOVU TAXI RANK TO MTUNZINI					
	FROM GINGINDLOVU TAXI RANK, TAKE LEFT R102, TAKE LEFT R66, REACH OFF LOAD AND LOAD THE PASSENGERS DIRECT AND RETURN ALONG THI					
12.9	22071T21005B10048960 - GINGINDLOVU TO EMPANGENI					
	FROM GINGINDLOVU TAXI RANK, R102 TAKE LEFT R66, REACH T JUNCTION TAKE R102, TAKE RIGHT REACH EMPANGENI TAXI RANK OFF LOAD AND LC	I, TURN F DAD THE	RIGHT PROCEED, CROSS UMLALAZI BRIDGE, GO STRAIGHT TO PASSENGERS DIRECT AND RETURN ALONG THE SAME ROUTE.			
12.10	22071T21005H00048963 - GINGINDLOVU TO ESHOWE HOSPITAL					
	FROM GINGINDLOVU TAXI RANK, TAKE RI02 TURN LEFT R66, PROCEED STRAIGHT AND TAKE KANGELLA STREET BUSINESS CENTRE, OSBORNE ROAD, TURN LEFT REACH ESHOWE HOSPITAL OFF LOAD AND LOAD PASSENGERS DIRECT AND RETURN.					
12.11	22071T2206Y410048962 - GINGINDLOVU TO MELMOTH					
	FROM GINGINDLOVU TAXI RANK, TAKE LEFT RI02 AND TAKE LEFT R66, GO STRAIGHT AND REACH THE RIGHT, TURN REINHOLD STREET, PIET RETIEF STREET, TAKE RIGHT TO VICTORIA STREET, GO STRAIGHT, REACH MELOMOTH TAXI RANK OFF LOAD AND LOAD THE PASSENGERS DIRECT AND RETURN ALONG THE SAME ROUTE.					
12.12	22071T22071T00048964 - GINGINDLOVU TO EMABHOKWENI					
	FROM GINGINDLOVU TAXI RANK, TAKE LEFT TO RI02, PROCEED TO STOP STREET, TAKE LEFT TO RI6 PROCEED REACH INCINYANE, TURN RIGHT INTO D1656, PROCEED TO EMABHOKWENI OFF LOAD AND LOAD THE PASSENGERS DIRECT AND RETURN ALONG THE SAME ROUTE.					
12.13	22071T22071T00048965 - GINGINDLOVU TO ENHLANGENYUKE					
	FROM GINGINDLOVU TAXI RANK, TURN LEFT INTO R102, REACH STOP STREET, TURN LEFT TO R66, REACH T-JUNCTION TURN RIGHT TO R102 PROCEED PASS INYEZANE RIVER MASUNDWINI PROCEED TURN LEFT TO P240 PROCEED REACH D1553 PROCEED UNTIL YOU REACH D1552 TO ENHLANGENYUKE OFFLOAD, AND LOAD THE PASSENGERS DIRECT AND RETURN ALONG THE SAME ROUTE.					
12.14	22071T22072Z00048966 - GINGINDLOVU TO OBANJENI					
	FROM GINGINDLOVU TAXI RANK TURN LEFT TO R102 PROCEED REACH ST TO R102 PROCEED PASS INVEZANE RIVER PASS AMASUNDWINI PROCEED AND LOAD THE PASSENGERS DIRECT AND RETURN ALONG THE SAME RO	REACH				
	•					



REGION: ALL

	Province of KwaZulu-Natal					
1)	Application Number: APP0120919	2)	Gazette Number: LGKZNG45-2020-FEB			
3)	Applicant: CS GUMEDE	4)	Applicant Address:			
	ID NO. 8001195347083 Association: GINGINDLOVU TAXI ASSOCIATION		PÖ BOX 328 GINGINDLOVU			
E)	Existing Licence Holder: NOT APPLICABLE	6)	3800 Existing Licence Holder Address:			
5)	ID NO. NOT APPLICABLE	0)	NOT APPLICABLE			
7)	Type of application: NEW OPERATING LICENCE	8)	Operating Licence Number: NOTAVAILABLE			
9)	Vehicle Type: MINIBUS	10)	1 X 15 (SEATED) + 0 (STANDING)			
11)	Region: UTHUNGULU					
12.1	21005H21004R10048957 - GINGINDLOVU TO DURBAN					
	FROM GINGINDLOVU TAXI RANK, TAKE RIGHT TO RI02 PROCEED UNTIL S COAST, N3 DURBAN, TURN LEFT REACH DURBAN CITY TAKE NA REACH T STREET, TURN LEFT, TAKE RI02, TURN RIGHT TO FIRST AVENUE, LOAD, LEOPOLD STREET, TURN RIGHT WARWICK AVEUNUE, BEREA MARKET, P	AKE LEFT TAKE RIGH	, ALBERT STREET, PROCEED REACH FIO2 MNGENI ROAD, KOLLING IT ARGLE ROAD, READ ROAD, M7, M4 NORTH COAST BEACHES N3,			
12.2	21005H21005H00048958 - GINGINDLOVU TO ESHOWE					
	FROM GINGINDLOVU TAXI RANK, TAKE LEFT RI02, PROCEED TO R66 TAKE KANGELA STREET, BUSINESS CENTRE OSBORN ROAD, TURN LEFT, ESHOWE RAILWAY LINE AND TAKE LEFT REACH THE MAIN ROAD TO THE TAXI RANK OFF LOAD AND LOAD DIRECT AND RETURN ALONG THE SAME ROUTE.					
12.3	21005H2100JU10048956 - GINGINDLOVU TO STANGER					
	FROM GINGINDLOVU TAXI RANK R102, TAKE RIGHT OFF RAMP PROCEED TUGELA MOUTH, MANDINI25, TURN LEFT, TURN RIGHT, R102, CROSS TUGELA RIVER, TAKE GREYTOWN ROAD 174, TAKE RIGHT, REACH KING SHAKA ROAD, TURN LEFT REACH STANGER TAXI RANK, OFF LOAD AND LOAD THE PASSENGERS DIRECT AND RETURN ALONG THE SAME ROUTE.					
12.4	21005H2206XI00048967 - GINGINDLOVU TO SALVESHE					
	FROM GINGINDLOVU TAXI RANK TURN RIGHT TO RI02 PROCEED TURN RIGHT PROCEED TO AMATIKULU SUBURBS REACH THE CROSSING TURN RIGHT TO D134 TO SALVESHE OFF LOAD AND LOAD THE PASSENGERS DIRECT AND RETURN ALONG THE SAME ROUTE.					
12.5	21005H2206XI00048968 - GINGINDLOVU TO EMHLUBULWENI					
	FROM GINGINDLOVU TAXI RANK TURN RIGHT R102 PROCEED TO AMATIKULU BRIDGE TURN LEFT REACH P23 GO UP STRAIGHT REACH KWAMHLONGC STOP TURN LEFT REACH 0719 PROCEED REACH A2539 TO EMHLUBULWENI OFF LOAD THE PASSENGERS DIRECT AND RETURN ALONG THE SAME ROUTE.					
12.6	21005H22071T00048969 - GINGINDLOVU TO DOKODWENI NQUTSHININGU	LULE MBIZ	IBELWE			
	FROM GINGINDLOVU TAXI RANK MAIN STREET TURN LEFT TO R102 REACTOLL PLAZA OFF LOAD AND LOAD PASSENGERS DIRECT AND RETURN A					
12.7	2206WA2100CQ00048955 - GINGINDLOVU TO MANDINI					
	FROM GINGINDLOVU TAXI RANK TAKE RIGHT REACH RI02 PROCEED PAS PROCEED TURN RIGHT TO GCALEKA, PROCEED TAKE RIGHT UNTIL YOU PASSENGERS DIRECT AND RETURN ALONG THE SAME ROUTE.					
12.8	2206YH2206Y410048959 - GINGINDLOVU TAXI RANK TO MTUNZINI					
	FROM GINGINDLOVU TAXI RANK, TAKE LEFT R102, TAKE LEFT R66, REAC OFF LOAD AND LOAD THE PASSENGERS DIRECT AND RETURN ALONG TI	H T JUNCT HE SAME I	'ION, TURN RIGHT R102, TURN RIGHT REACH MTUNZINI TAXI RANK ROUTE.			
12.9	22071T21005B10048960 - GINGINDLOVU TO EMPANGENI					
	FROM GINGINDLOVU TAXI RANK, R102 TAKE LEFT R66, REACH T JUNCTIC TAKE R102, TAKE RIGHT REACH EMPANGENI TAXI RANK OFF LOAD AND I					
12.10	22071T21005H00048963 - GINGINDLOVU TO ESHOWE HOSPITAL					
	FROM GINGINDLOVU TAXI RANK, TAKE R102 TURN LEFT R66, PROCEED STRAIGHT AND TAKE KANGELLA STREET BUSINESS CENTRE, OSBORNE ROAD, TURN LEFT REACH ESHOWE HOSPITAL OFF LOAD AND LOAD PASSENGERS DIRECT AND RETURN.					
12.11	22071T2206Y410048962 - GINGINDLOVU TO MELMOTH					
	FROM GINGINDLOVU TAXI RANK, TAKE LEFT RI02 AND TAKE LEFT R66, G STREET, TAKE RIGHT TO VICTORIA STREET, GO STRAIGHT, REACH MELO RETURN ALONG THE SAME ROUTE.					
12.12	22071T22071T00048964 - GINGINDLOVU TO EMABHOKWENI					
	FROM GINGINDLOVU TAXI RANK, TAKE LEFT TO RIO2, PROCEED TO STOP STREET, TAKE LEFT TO RIG6 PROCEED REACH INCINYANE, TURN RIGHT INTO D1656, PROCEED TO EMABHOKWENI OFF LOAD AND LOAD THE PASSENGERS DIRECT AND RETURN ALONG THE SAME ROUTE.					
12.13	22071T22071T00048965 - GINGINDLOVU TO ENHLANGENYUKE					
	FROM GINGINDLOVU TAXI RANK, TURN LEFT INTO R102, REACH STOP ST PROCEED PASS INYEZANE RIVER MASUNDWINI PROCEED TURN LEFT TO ENHLANGENYUKE OFFLOAD, AND LOAD THE PASSENGERS DIRECT AND	D P240 PR	DCEED REACH D1553 PROCEED UNTIL YOU REACH D1552 TO			
12.14	22071T22072Z00048966 - GINGINDLOVU TO OBANJENI					
	FROM GINGINDLOVU TAXI RANK TURN LEFT TO R102 PROCEED REACH S TO R102 PROCEED PASS INYEZANE RIVER PASS AMASUNDWINI PROCEE AND LOAD THE PASSENGERS DIRECT AND RETURN ALONG THE SAME R	D REACH				



LGKZNG45-2020-FEB REGION: ALL

- 1) Application Number: APP0121071
- 3) Applicant: PM DUBE ID NO. 6311095510082

ID NO. 6311095510082 Association: MTUBATUBA TAXI OWNERS L&L DISTANCE ASS.

- 5) Existing Licence Holder: NOT APPLICABLE ID NO. NOT APPLICABLE
- 7) Type of application: NEW OPERATING LICENCE
- 9) Vehicle Type: MINIBUS
- 11) Region: UMKHANYAKUDE

- 2) Gazette Number: LGKZNG45-2020-FEB
- 4) Applicant Address: PO BOX 3443 MATUBATUBA

3935

- 6) Existing Licence Holder Address: NOT APPLICABLE
- 8) Operating Licence Number: LKNKZN0127980
- 10) 1 X 15 (SEATED) + 0 (STANDING)

12.1 22074422074400053407 - KWAMSANE TAXI RANK TO MTUBATUBA TAXI RANK

FROM APPROVED TAXI RANK IN MTUBATUBA TO APPROVED TAXI RANK IN KWAMSANE TOWNSHIP FROM MTUBATUBA TAXI RANK, TURN LEFT ON INYATHI ROAD, TURN LEFT ON RIVERVIEW ROAD, THEN TURN RIGHT ON ROAD F237, TURN LEFT ON N2 ROAD PASS FOUR OF US, MKHONZA, EGUGULETHU SUPERMARKET KWAMKHONZA, TURN TO THE TAXI RANK AND RETURN NO RESTRICTION ON PICK UP AND DROP PASSENGERS.



LGKZNG45-2020-FEB

REGION: ALL

1) Application Number: APP0119445

Applicant: WS MBATHA 3) ID NO. 7311105680080

Association: NONGOMA TAXI ASSOCIATION

Existing Licence Holder: SC MBATHA 5)

ID NO. 6602270484089

- Type of application: NORMAL TRANSFER 7)
- Vehicle Type: MINIBUS 9)
- 11) Region: ZULULAND

- Gazette Number: LGKZNG45-2020-FEB 2)
- Applicant Address: 4) P O BOX 1851 NONGOMA 3950
- **Existing Licence Holder Address:** 6) PO. BOX 1851 NONGOMA
- Operating Licence Number: LGKZN0803000410 8)
- 1 X 15 (SEATED) + 0 (STANDING) 10)

12.1 22076I21004R10050355 - NONGOMA TO DURBAN

> FROM AN APPROVED NONGOMA TAXI RANK, TURN RIGHT TO NONGOMA MAIN ROAD INTO 1866, PROCEED ALONG 1866 AND PASS ULUNDI AND MELMOTH (NO DROP OR PICK UP WILL BE MADE). PROCEED INTO 1834 AND PASS INDUNDULU AND TURN RIGHT INTO 1866 AND PASS ESHOWE. FROM ESHOWE TOWN TURN LEFT TO TOTAL GARAGE (WHICH IS REFRESHMENT AREA. NO DROP OR PICK UP WILL BE MADE). PROCEED ALONG 1866 AND PASS GIRINDLOVU (NO DROP OR PICK UP WILL BE MADE), AND PROCEED TO DOKODWEN IN 20 ON-RAMP TURN RIGHT AND JOIN 182 TOLL ROAD, PASS THROUGH UMVOTI PLAZA AND PASS BALLITO AND TURN INTO RIGHT INTO 184 (DROP MAY BE MADE, NO PICKUPS), AND PROCEED ALONG 184 TO DURBAN INTO ORDINANCE ROAD, TURN LEFT INTO SOLDIERS WAY (DROP OFF AT THE KINGS GATE), TURN RIGHT INTO LEOPOLD ROAD REACHING WARWICK AVENUE, TURN RIGHT AND (DROP CAN BE MADE AT MARKET, NO PICK-UPS. PROCEED TO ALBERT ROAD AND TURN RIGHT TO UMNGENI ROAD, AND EXIT LEFT TO OSBORNE STREET AT THE APPROVED TAXI RANK. OFF LOAD, LOAD AND RETURN ALONG THE FORWARD ROUTE IN REVERSE.

ALTERANTIVE ROUTE
FROM APPROVED TAXI RANK IN NONGOMA FOLLOW ROUTE AS PER NO₁ ABOVE UP TO BALLITO, PROCEED ALONG № TOLL ROAD THROUGH UMVOTI
PLAZA AND EXIT TO RI02 AT THE GATEWAY MALL TO UMNGENI ROAD, TURN LEFT AND DROP OFF AT THE DURBAN STATION, PROCEED TO LEOPOLD ROAD AND DROP OFF AT KINGS GATE AND PROCEED ALONG AS DETAILED ABOVE.

ALTERNATIVE ROUTE

RECHINATIVE HOUSE FROM A PROCED TO № TOLL ROAD, EXITING LEFT INTO N3. PROCEED ALONG N3, EXIT TO M13. DROP-OFF AT ENGEN GARAGE, CROSS OVER TO WARWICK AVENUE, INTO ALICE ROAD (DROP WILL BE MADE AT GREY STREET), PROCEED TO AN APPROVED RANK AT OSBORNE STREET AND RETURN ALONG ROUTE NUMBER1 ABOVE.

12.2 22076I2202BQ10050359 - NONGOMA TO NEWCASTLE

> FROM NONGOMA TAXI RANK, TURN LEFT INTO 1618, PROCEED ALONG R618 TO NGOME (DROP ONLY), AND TURN LEFT INTO 169, AND CROSS OVER TO R33 ALONG VRYHEID. PROCEED ALONG R33 AND BLOOD RIVIER T-JUNCTION TURN RIGHT INTO 1634 PROCEED ALONG R34 TO UTRECHT (DROP CAN BE MADE ONLY). PROCEED ALONG R34 AND PASS OSIZWENI AND MADADENI (NO DROP ONLY) AND PROCEED TO NEWCASTLE, INTO NEWCASTLE TAXI RANK. OFF LOAD, LOAD AND RETURN ALONG THE FORWARD ROUTE IN REVERSE

12.3 22076I2207J510050360 - NONGOMA TO VRYHEID

FROM NONGOMA TAXI RANK, TURN LEFT INTO R618, PROCEED ALONG R618 TO NGOME (DROP CAN BE MADE ONLY), PROCEED ALONG R618 AND TURN LEFT INTO R69, PROCEED ALONG TO VRYHEID TAXI RANK. OFFLOAD, LOAD AND RETURN ALONG FORWARD ROUTE IN REVERSE.

12.4 22076I22076I00050361 - NONGOMA TO PONGOLA

> FROM NONGOMA TAXI RANK, TURN RIGHT INTO R66, PROCEED ALONG R66 AND PASS MAHLANGASI (DROP CAN BE MADE), AND PROCEED TO MAGUDU ALONG R66, AT THE T JUNCTION TURN LEFT ALONG № ROAD, ENTERING TOWN, AND TURN RIGHT TO THE APPROVED TAXI RANK IN PONGOLA. OFF-LOAD, LOAD AND RETURN ALONG FORWARD ROUTE IN REVERSE.

12.5 22076I22077Z10050362 - NONGOMA TO MKHUZE

> FROM NONGOMA TAXI RANK, TURN LEFT TO MAIN ROAD AND PROCEED TO THE JUNCTION AND TAKE RIGHT ALONG **B**18 AT SIPHAMBANWENI, TURN LEFT ALONG P234, AND PASS EKUTHOKOZENI (PICK-UPS IS MADE SUBJECT TO CONDITION5 BELOW), PROCEED ALONG P234 TO N2 AND CROSS OVER TO N2 TO MKHUZE MAIN ROAD AND TURN LEFT TO APPROVED TAXI RANK AT MKHUZE. OFFLOAD AND LOAD RETURN ALONG THE FORWARD ROUTE IN REVERSE.

126 22076I2207XJ10050363 - NONGOMA TO EMPANGENI

FROM NONGOMA TAXI RANK TURN LEFT TO THE MAIN ROAD AT THE JUNCTION TURN RIGHT ALONG 1818, AND PASS ALONG BUXEDEN AND HLABISA (NO PICK AND DROP MADE), PROCEED TO MATUBATUBA, AT THE 1½ JUNCTION, TURN RIGHT INTO № AND PROCEED TO RICHARDS BAY (DROP IS MADE, NO PICK UPS). PROCEED ALONG R34 TO EMPANGENI AND DROP OFF ONLY PASSENGERS ATB' RANK AND PROCEED TO 'A' RANK. OFF-LOAD, LOAD AND RETURN ALONG THE FORWARD ROUTE IN REVERSE.

ALTERNATIVE BOUTE

FROM NONGOMA TAXI RANK, TURN RIGHT ALONG R66 AND PASS ULUNDI (NO PICK OR DROP) AND PROCEED TO MELMOTH ALONG R66 AND DROP WILL BE MADE ONLY. PROCEED ALONG R84 TO INDUNDULU (DROP ONLY), AND PROCEED ALONG R84 TO EMPANGENI. OFFLOAD AND LOAD AT EMPANGENI'A' RANK AND RETURN ALONG THE FORWARD ROUTE IN REVERSE.

12.7 22076I22076I00050365 - NONGOMA TO UMFOLOZI

FROM APPROVED TAXI RANK IN NONGOMA, TURN RIGHT INTO F66, PROCEED ALONG R66 AND PASS HOLINYOKA (DROPPING ONLY), TURN LEFT TO L428 TO EZIMPISINI AREA (DROP ONLY), TURN RIGHT INTO D819 TO KWA-MINYA AREA, INTO F618, TURN RIGHT TO NONGOMA TOWN2 INTO R66 AND PROCEED TO KWA-GOMONDO AREA, TURN LEFT ALONG D1818 AND PROCEED TO KWA-GOMONDO AREA, TURN LEFT ALONG D1818 AND PROCEED TO KWA-GOMONDO AREA, TURN LEFT ALONG D1818 AND PROCEED TO KWA-GOMONDO AREA, TURN D1821 TO PHANGODE AND RETURN TO R66. PROCEED ALONG R66 TO ESIGANGENI AREA AND TURN RIGHT INTO D1821 TO PHANGODE AND RETURN TO R66. PROCEED ALONG R66 TO MFEMFENI AREA, TURN LEFT INTO P703 TO MATHENI AREA AND UKHUKHO AND RETURN TO R66. PROCEED ALONG R66 TO KWA-MUSI AREA AND TO MFOLOZI APPROVED TAXI RANK AND RETURN ALONG THE FORWARD ROUTE IN REVERSE



LGKZNG45-2020-FEB REGION: ALL

1)	Application Number: APP0119516	2)	Gazette Number: LGKZNG45-2020-FEB		
3)	Applicant: MA BUTHELEZI ID NO. 7807065398084 Association: RICHARDS BAY TAXI ASSOCIATION	4)	Applicant Address: P.O. BOX 10564 EMPANGENI RICHARDS BAY KWA-ZULU NATAL 3880		
5)	Existing Licence Holder: NOT APPLICABLE ID NO. NOT APPLICABLE	6)	Existing Licence Holder Address: NOT APPLICABLE		
7)	Type of application: NEW OPERATING LICENCE	8)	Operating Licence Number: LGKZN0703000097		
9)	Vehicle Type: MINIBUS	10)	1 X 15 (SEATED) + 0 (STANDING)		
11)	Region: UTHUNGULU				
12.1	2207W32207W000051543 - RICHARDS BAY TO BRACKENHAM FROM RICHARDSBAY TAXI RANK, JOIN WEST CENTRAL ARTERIAL, PROCEED TO THE LEFT, JOINING 184, ENTERING VELDENVLEI, PASS VERBAN, OFFLOAD PASSENGERS, PASSING WILDENWEIDE, USING ANTELOPE ALLEY, OFFLOAD PASSENGERS, ENTER BRACKENHAM, VIA FIBROS, OFFLOAD AND LOAD PASSENGERS THEN BACK TO THE RICHARDSBAY TAXI RANK.				
12.2	2207W32207XJ00051536 - RICHARDSBAY TO EMPANGENI FROM RICHARDSBAY TAXI RANK, ENTERING WEST CENTRAL ARTERIAL, PROCEEDING TO THE JOHN ROSS PARKWAY UNTIL TURNING ON THE LEFT OF THE ROBOT USING TURNER ROAD UNTIL ENTERING EMPANGENI STATION TAXI RANK, OFFLOAD AND LOAD PASSENGERS, TAKE UP TURNER ROAD, GOING TO EMPANGENI A RANK USING R84 IF GOING TO THE RANK AT OK BAZAAR AND LOAD, THEN GO BACK TO THE RICHARDSBAY RANK.				
12.3	2207W32206LS10051537 - RICHARDSBAY TO DURBAN FROM RICHARDSBAY RANK JOIN WEST ARTERIAL, PROCEED WITH THE SAME ROAD TO JOHN ROSS PARKWAY, JOIN IT ON THE RIGHT SIDE, STRAIGHT, TURN LEFT, AT THE ROBOT ENTER MR, PROCEED ALONG N2 AND PASS BALLITO, PROCEED TO DURBAN, TURN LEFT TO UMNGENI ROAD AND PROCEED TO DURBAN STATION RANK, OFFLOAD PASSENGERS AND RETURN TO RICHARDSBAY.				
12.4	2207W32206YH10051538 - RICHARDSBAY TO NONGOMA VIA ULUNDI FROM RICHARDSBAY RANK JOINING WEST CENTRAL ARTERIAL, CARRY ON WITH THE SAME ROAD, JOINING JOHN ROSS PARKWAY, PROCEED UNTIL JOINING WITH R34, JOIN R66 AT NOUNDULU MOUNTAIN, TURN RIGHT AT 186, PROCEED STRAIGHT UNTIL REACHING ULUNDI TURN OFF, STRAIGHT UNTIL REACHING MASHONA TURN-OFF, ARRIVING AT NONGOMA TOWN / VILLAGE, OFFLOAD AND LOAD PASSENGERS, RETURN TO RICHARDSBAY RANK.				
12.5	2207W322074410051539 - RICHARDSBAY TO MTUBATUBA FROM RICHARDSBAY RANK ENTERING AT WEST CENTRAL ARTERIAL, TAKE 184, JOINING N2, STRAIGHT TO MTUBA, PASS KWAMBONAMBI TURN OFF, CARRY ON WITH N2, TURNING TO R618 TO R618 TO MTUBATUBA TAXI RANK OFF LOAD, LOAD AND RETURN ALONG THE FORWARD ROUTE IN REVERSE.				
12.6	2207W322077Z10051540 - RICHARDS BAY TO MKUZE FROM RICHARDSBAY RANK ENTERING WEST CENTRAL ARTERIAL, TURNING LEFT MF2-31, STRAIGHT UNTIL TURNING TO THE RIGHT HAND SIDE, ENTERING N2, PROCEED STRAIGHT TO MKUZE TAXI RANK OFF LOAD, LOAD AND RETURN ALONG THE FORWARD ROUTE IN REVERSE.				
12.7	2207W32207W200051541 - RICHARDS BAY TO MEERENSEE FROM RICHARDSBAY RANK, ENTER WEST CENTRAL ARTERIAL, TURN RIGHT, TAKE NORTH CENTRAL ATERIAL, PROCEED UNTIL TURNING LEFT ON TH JOHN ROSS PARKWAY, PROCEED WITH THE SAME ROAD, PASS SMALLROADS, E.G. BAYVIEW, BOULEVARD ENTERING THE BEACH, THEN ENTER MEERENSEE SUBURB, PASS ROAD LIKE PIENKIE POOL, CRAYFISH CREEK, KREWELKRING, MEDWAY ROAD TO THE HARBOUR, ENTERING MEERENSEE STOP & RETURN				
12.8	2207W32207W100051542 - RICHARDS BAY TO AQUADENE RICHARDSBAY TAXI RANK TO WEST CENTRAL ARTERIAL, PROCEED LEFT ARCURUS ANCHOR STREET, ENTER INSIDE AQUADENE SUBURB, OFFLOA				



REGION: ALL

LGKZNG45-2020-FEB

1) Application Number: APP0119618

Applicant: J SINGH 3) ID NO. 4803100176083

Association: CHATSWORTH MINIBUS ASSOCIATION

Existing Licence Holder: NOT APPLICABLE 5)

ID NO. NOT APPLICABLE

Type of application: NEW OPERATING LICENCE 7)

Vehicle Type: MINIBUS 9)

Region: NINGIZMU 2 11)

Gazette Number: LGKZNG45-2020-FEB 2)

Applicant Address: 4) 12 TRAVERA PLACE MOORTON CHATSWORTH DURBAN

Existing Licence Holder Address: 6) NOT APPLICABLE

Operating Licence Number: NOTAVAILABLE 8)

1 X 12 (SEATED) + 0 (STANDING) 10)

12.1

21004R21004R00050288 - RESTRICTIONS
ROUTE 5 (FROM CHECKERS CENTRE IN JOYHURST STREET IN CHATSWORTH, TO DURBAN) IS LIMITED TO300 VEHICLES PER DAY TO BE IDENTIFIED
BY THE TAXI ASSOCIATION BY MEANS OF AN OPERATIONAL SCHEDULE WHICH MUST BE SUBMITTED TO THE BOARD AND THE METRO POLICE ON A MONTHLY BASIS OR WHEN A CHANGE OCCURS.

12.2 22064S22064S00050291 - MONTFORD TO MONTFORD

> FROM RANK NO. 113 AT MONTFORD SHOPPING COMPLEX TO SEVEN TANKS, LEFT INTO ROAD701, RIGHT INTO ROAD 702, RIGHT INTO ROAD 704, RIGHT INTO NATURE RESERVE ROAD, PROCEED TO SEVEN TANKS AND RETURN ALONG THE FORWARD ROUTE IN REVERSE TO RANK NO.113 AT MONTFORD SHOPPING COMPLEX

12.3

22064X21004R00050283 - CHATSWORTH TO DURBAN METRO
FROM PRIVATE RANKING FACILITIES: CHECKERS CENTRE IN JOYHURST STREET TO SHALLCROSS RIDGE CENTRE IN LINK ROAD, TURN RIGHT INTO
JOYHURST STREET, TURN RIGHT INTO CHATSWORTH CIRCLE, LEFT INTO CROFTDENE DRIVE, RIGHT INTO MONTDENE DRIVE, LEFT INTO ROAD/20, RIGHT INTO ROAD 701, RIGHT INTO ROAD 701, RIGHT INTO MORD ROAD 751, RIGHT INTO LINK ROAD, UP UNTIL SHALLCROSS RIDGE
CENTRE AND RETURN ALONG THE SAME ROUTE TO CHECKERS CENTRE IN JOYHURST STREET.

12.4 22064X21004R00050286 - CHECKERS CENTRE IN JOYHURST STREET IN CHATSWORTH, TO DURBAN:

FROM CHECKERS CENTRE IN JOYHURST STREET, CHATSWORTH, RIGHT INTO MAIN STREET, LEFT INTO CHATSDENE STREET, RIGHT INTO FLORENC NIGHTINGALE DRIVE, LEFT INTO HIGGINSON HIGHWAY, RIGHT INTO CROSSMOOR DRIVE, LEFT INTO MOORCROSS DRIVE, LEFT INTO ROAD1124 UP UNTIL THE CORNER WITH KLAARWATER DRIVE, AND RETURN ALONG ROAD1124, LEFT INTO MOORCROSS DRIVE, INTO ARENA PARK DRIVE, RIGHT INTO MOORTON DRIVE, LEFT INTO ROAD 501, RIGHT INTO ROAD 701, RIGHT INTO 702, RIGHT INTO ROAD 502, LEFT INTO ROAD 501, RIGHT INTO ARENA PARK DRIVE, LEFT INTO CHATSWORTH CIRCLE, RIGHT INTO MAIN STREET, INTO ROAD301, RIGHT INTO WOODHURST DRIVE, INTO COLLIER AVENUE, RIGHT INTO HIGGINSON HIGHWAY, INTO GRIMBBYS ROAD, LEFT INTO SOUTH COAST ROAD, RIGHT INTO SOUTHERN FREEWAY, LEFT INTO MOORE ROAD, RIGHT INTO MARWICI AVENUE, RIGHT INTO ALICE STREET, RIGHT INTO SOLDIERS WAY, RIGHT INTO PINE STREET RANK NO84 OR ALTERNATIVELY INTO ALBERT STREET, THEN LEFT INTO PRINCE EDWARD STREET INTO RANK 116 AND RETURN ALONG PRINCE ALFRED, INTO SMITH STREET, INTO SOUTHERN FREEWAY AND RETURN ALONG THE FORWARD ROUTE IN REVERSE. AND RETURN ALONG THE FORWARD ROUTE IN REVERSE.

12.5 22064X21004R00050287 - CHECKERS CENTRE IN JOYHURST STREET IN CHATSWORTH, TO DURBAN:

FROM CHECKERS CENTRE IN JOYHURST STREET, CHATSWORTH, RIGHT INTO MAIN STREET, LEFT INTO CHATSDENE STREET, RIGHT INTO FLORENC NIGHTINGALE DRIVE, LEFT INTO HIGGINSON HIGHWAY, RIGHT INTO CROSSMOOR DRIVE, LEFT INTO MOORCROSS DRIVE, LEFT INTO ROAD1124 UP NIGHTINGALE DRIVE, LEFT INTO HIGGINSON HIGHWAY, RIGHT INTO CROSSMOOR DRIVE, LEFT INTO MOORCROSS DRIVE, LEFT INTO ROAD1124 UP UNTIL THE CORNER WITH KLAARWATER DRIVE, AND RETURN ALONG ROAD1124, LEFT INTO MOORCROSS DRIVE, INTO ARENA PARK DRIVE, RIGHT INTO MOORTON DRIVE, LEFT INTO ROAD 501, RIGHT INTO ROAD 502, RIGHT INTO ROAD 502, LEFT INTO ROAD 501, RIGHT INTO ARENA PARK DRIVE, LEFT INTO CHATSWORTH CIRCLE, RIGHT INTO MAIN STREET, INTO ROAD301, RIGHT INTO WOODHURST DRIVE, INTO COLLIER AVENUE, RIGHT INTO CHATSWORTH MAIN ROAD, INTO PELICAN DRIVE, LEFT INTO HAVENSIDE DRIVE, RIGHT INTO IMPALA DRIVE, RIGHT INTO HIGHISON HIGHWAY, INTO GRIMBYS ROAD, LEFT INTO SOUTH COAST ROAD, RIGHT INTO SOUTHERN FREEWAY, LEFT INTO MOORE ROAD, RIGHT INTO WARWICI AVENUE, RIGHT INTO ALICE STREET, RIGHT INTO SOLDIERS WAY, RIGHT INTO PINE STREET RANK NO84 OR ALTERNATIVELY INTO ALBERT STREET, THEN LEFT INTO PRINCE EDWARD STREET INTO RANK 116 AND RETURN ALONG PRINCE ALFRED, INTO SMITH STREET, INTO SOUTHERN FREEWAY AND RETURN ALONG THE FORWARD ROUTE IN REVERSE

12.6

22064X2202J000050289 - 6.CHATSWORTH TO MOBENI HEIGHTS FROM RANK NO 80 AT R. K. KHANS HOSPITAL IN CHATSWORTH CIRCLE TO MOBENI HEIGHTS SHOPPING CENTRE IN IMPALA DRIVE, RIGHT INTO CHATSWORTH CIRCLE, RIGHT INTO FLORENCE NIGHTINGALE DRIVE, RIGHT INTO WESTCLIFF DRIVE, DIRECT INTO PELICAN DRIVE, RIGHT INTO HAVENSIDE DRIVE, RIGHT INTO MEDICE, RIGHT INTO MOBENI HEIGHTS SHOPPING CENTRE AND RETURN ALONG THE FORWARD ROUTE IN REVERSE TO R. K. KHAN HOSPITAL IN CHATSWORTH CIRCLE.

12.7 22064X22064X00050284 - CHATSWORTH TOWN CENTRE TO CHATSWORTH

> RIGHT BHAKTIVEDANTA SWAMI CIRCLE, RIGHT INTO MAIN STREET, DIRECT INTO FLORENCE NIGHTINGALE DRIVE, LEFT INTO SUNSET AVENUE, LEFT INTO ERICA AVENUE, RIGHT INTO SYRINGA AVENUE, LEFT INTO WOOHURST DRIVE, RIGHT INTO COLLIER AVENUE, LEFT INTO CHATSWORTH MAIN ROAD, AND PROCEED TO LOTUS GARAGE AND RETURN ALONG THE FORWARD ROUTE IN REVERSE TO CHECKERS CENTRE IN JOYHURST STREET.

RIGHT INTO JOYHUBST STREET. RIGHT INTO CHATSWORTH CIRCLE LEFT INTO CROETDENE DRIVE. RIGHT INTO SILVERGLEN DRIVE. DIRECT INTO BULL-BULL DRIVE, LEFT INTO HAVENSIDE DRIVE, LEFT INTO SUMMERFIELD ROAD, LEFT INTO PELICAN DRIVE, LEFT INTO SILVERGLEN DRIVE, AND PROCEED INTO SILVERGLEN SHOPPING MALL AND RETURN ALONG THE FORWARD ROUTE IN REVERSE TO CHECKERS IN JOYHURST STREET.

12.9 22064X22064X00050290 - CHATSWORTH CIRCLE TO CHATSWORTH RIDGE CENTRE

FROM RANK NO. 80 AT R. K. KHANS HOSPITAL IN CHATSWORTH CIRCLE TO CHATSWORTH RIDGE CENTRE IN LINK ROAD, LEFT INTO CHATSWORTH CIRCLE, LEFT INTO ROAD 701, RIGHT INTO ROAD 751, RIGHT INTO MORTON DRIVE, LEFT INTO ROAD 701, RIGHT INTO ROAD 751, RIGHT INTO MOORTON DRIVE, LEFT INTO ARENA PARK DRIVE, DIRECT INTO MOORCROSS DRIVE, RIGHT INTO CROSSMOOR DRIVE, LEFT INTO MOORCROSS DRIVE, RIGHT INTO KLAARWATER ROAD, RIGHT INTO LINK ROAD, PROCEED TO CHATSWORTH RIDGE CENTRE AND RETURN ALONG THE FORWARD ROUTE IN REVERSE TO R. K. KHANS HOSPITAL IN CHATSWORTH CIRCLE.

12.10 22064X22064X00051643 - CHARTER SERVICE

FROM CHATSWORTH TAXI RANK TO POINT WITHIN THE PROVINCE OF KZN ONLY. NO PICKING UP OR SETTING DOWN OF PASSENGERS EN ROUTE



LGKZNG45-2020-FEB

REGION: ALL

12.11 KZPRERC2789974 - CHATSWORTH TO SAVANNAH PARK

FROM PRIVATE CHECKERS RANK IN CHATSWORTH TURN LEFT MAIN ROAD INTO RIGHT BHAKTIVEDANTA SWAMI CIRCLE, LEFT R K KHAN CIRCLE, TURN RIGHT SHALLCROSS ROAD PICK AND DROP, TURN RIGHT RIDGE SHOPPING COMPLEX DROPS AND PICK UP PASSENGERS AND TURN BACK RIGHT INTO SHALLCROSS ROAD, LEFT INTO KLAARWATER ROAD, LEFT HANS DETTMAN HIGHWAY, RIGHT HIGGINSON HIGHWAY, LEFT MEADOCS ROAD, RIGHT SAVANAH DRIVE, INTO THORN TREE, RIGHT PROCEED INTO RIGHT GROSSLAND, LEFT DEMAT ROAD PROCEED STRAIGHT THEN TURN LEFT MAJOLA ROAD INTO RIGHT DEMAT ROAD AND INTAKE ROAD AND RETURN BACK WITH PASSENGERS TO PRIVATE CHECKERS RANK IN CHATSWORTH

12.12 KZPRERC2790023 - CHATSWORTH TO JACOBS

FROM PRIVATE CHECKERS RANK IN CHATSWORTH TURN LEFT MAIN ROAD, INTO RIGHT BHAKTIVEDANTA SWAMI TO FLORENCE NIGHTINGALE HIGHWAY, LEFT R K KHAN, RIGHT SHALLCROSS JOINS RIGHT HIGGINSON HIGHWAY EAST (M) (WITH PASSENGERS ON), INTO GRIMSBY, LEFT TO SOUTH COAST ROAD, TURN RIGHT BLUFF ROAD (M16), RIGHT CHAMBERLAIN ROAD, LEFT QUALITY STREET, RIGHT LAWLEY STREET DROPS THEN LEFT HIME STREET, THEN RIGHT BROOKLYN ROAD SATTING DOWN PASSENGERS RIGHT SHETLAND ROAD, LEFT CHAMBERLAIN ROAD CIRCLE TO RIGHT THEN, LEFT PHILLIP FRAME, RIGHT BALFOUR ROAD SATTING DOWN PASSENGERS LEFT TO BLUFF ROAD IN RETURN TO CHATSWORTH.

12.13 KZPRERC2790072 - CHATSWORTH TO GALLERIA
FROM PRIVATE CHECKERS RANK IN CHATSWORTH TURN LEFT MAIN ROAD, INTO RIGHT BHAKTIVEDANTA SWAMI TO FLORENCE NIGHTINGALE
HIGHWAY, LEFT R K KHAN, RIGHT SHALLCROSS JOINS RIGHT HIGGINSON HIGHWAY EAST (M) (WITH PASSENGERS ON) FROM CHATSWORTH, TURN
RIGHT NZ SOUTH COAST PROCEED THEN TURN LEFT MOSS KOLNIK DRIVE INTO RIGHT ARBOUR ROAD TAXI RANK DROPPING OFF / PICKING UP AND
RETURN THE SAME ROUTE IN REVERSE TO CHATSWORTH WITH PASSENGERS.

12.14 KZPRERC2790121 - CHATSWORTH TO BURLINGTON

FROM PRIVATE CHECKERS RANK IN CHATSWORTH TURN LEFT MAIN ROAD INTO RIGHT BHAKTIVEDANTA SWAMI CIRCLE, LEFT R K KHAN CIRCLE TURN RIGHT SHALLCROSS ROAD WITH PASSENGERS RIGHT TO BURLINGTON ROAD, SATTING DOWN AND PICK PASSENGERS INTO PIET RETIEF, RIGHT MARTIN ROAD INTO DOWNIE CRESCENT CIRCLE INTO MARTIN ROAD THEN LEFT BURLINGTON ROAD IN REVERSE TO CHATSWORTH.

12.15 KZPRERC2790170 - CHATSWORTH TO NORTHDENE

FROM PRIVATE CHECKERS RANK IN CHATSWORTH TURN LEFT MAIN ROAD INTO RIGHT BHAKTIVEDANTA SWAMI CIRCLE, LEFT R K KHAN CIRCLE, TURN RIGHT SHALLCROSS ROAD, LEFT HIGGINSON HIGHWAY (M) WITH PASSENGERS, TURN RIGHT HANS DETTMAN HIGHWAY (M4), TURN RIGHT WILTSHIRE, LEFT BROOCKDALE ROAD PICK AND DROP INTO RITZ ROAD, RIGHT TAGORE ROAD INTO KASHMIR AVE, RIGHT MARCELLINE DRIVE INTO RIGHT BROOCKDALE ROAD, LEFT TO WILTSHIRE, LEFT TO HANS DETTMAN HIGHWAY IN REVERSE WITH PASSENGERS TO CHATSWORTH.



LGKZNG45-2020-FEB

REGION: ALL

1) Application Number: APP0119647

Applicant: J SINGH 3) ID NO. 4803100176083

Association: CHATSWORTH MINIBUS ASSOCIATION

Existing Licence Holder: NOT APPLICABLE 5)

ID NO. NOT APPLICABLE

Type of application: NEW OPERATING LICENCE 7)

Vehicle Type: MINIBUS 9)

Region: NINGIZMU 2 11)

Gazette Number: LGKZNG45-2020-FEB 2)

Applicant Address: 4) 12 TRAVERA PLACE MOORTON CHATSWORTH DURBAN

Existing Licence Holder Address: 6) NOT APPLICABLE

Operating Licence Number: NOTAVAILABLE 8)

1 X 15 (SEATED) + 0 (STANDING) 10)

12.1

21004R21004R00050288 - RESTRICTIONS
ROUTE 5 (FROM CHECKERS CENTRE IN JOYHURST STREET IN CHATSWORTH, TO DURBAN) IS LIMITED TO300 VEHICLES PER DAY TO BE IDENTIFIED
BY THE TAXI ASSOCIATION BY MEANS OF AN OPERATIONAL SCHEDULE WHICH MUST BE SUBMITTED TO THE BOARD AND THE METRO POLICE ON A MONTHLY BASIS OR WHEN A CHANGE OCCURS.

12.2 22064S22064S00050291 - MONTFORD TO MONTFORD

> FROM RANK NO. 113 AT MONTFORD SHOPPING COMPLEX TO SEVEN TANKS, LEFT INTO ROAD701, RIGHT INTO ROAD 702, RIGHT INTO ROAD 704, RIGHT INTO NATURE RESERVE ROAD, PROCEED TO SEVEN TANKS AND RETURN ALONG THE FORWARD ROUTE IN REVERSE TO RANK NO.113 AT MONTFORD SHOPPING COMPLEX

12.3

22064X21004R00050283 - CHATSWORTH TO DURBAN METRO
FROM PRIVATE RANKING FACILITIES: CHECKERS CENTRE IN JOYHURST STREET TO SHALLCROSS RIDGE CENTRE IN LINK ROAD, TURN RIGHT INTO
JOYHURST STREET, TURN RIGHT INTO CHATSWORTH CIRCLE, LEFT INTO CROFTDENE DRIVE, RIGHT INTO MONTDENE DRIVE, LEFT INTO ROAD/20, RIGHT INTO ROAD 701, RIGHT INTO ROAD 701, RIGHT INTO MORD ROAD 751, RIGHT INTO LINK ROAD, UP UNTIL SHALLCROSS RIDGE
CENTRE AND RETURN ALONG THE SAME ROUTE TO CHECKERS CENTRE IN JOYHURST STREET.

12.4 22064X21004R00050286 - CHECKERS CENTRE IN JOYHURST STREET IN CHATSWORTH, TO DURBAN:

FROM CHECKERS CENTRE IN JOYHURST STREET, CHATSWORTH, RIGHT INTO MAIN STREET, LEFT INTO CHATSDENE STREET, RIGHT INTO FLORENC NIGHTINGALE DRIVE, LEFT INTO HIGGINSON HIGHWAY, RIGHT INTO CROSSMOOR DRIVE, LEFT INTO MOORCROSS DRIVE, LEFT INTO ROAD1124 UP UNTIL THE CORNER WITH KLAARWATER DRIVE, AND RETURN ALONG ROAD1124, LEFT INTO MOORCROSS DRIVE, INTO ARENA PARK DRIVE, RIGHT INTO MOORTON DRIVE, LEFT INTO ROAD 501, RIGHT INTO ROAD 701, RIGHT INTO 702, RIGHT INTO ROAD 502, LEFT INTO ROAD 501, RIGHT INTO ARENA PARK DRIVE, LEFT INTO CHATSWORTH CIRCLE, RIGHT INTO MAIN STREET, INTO ROAD301, RIGHT INTO WOODHURST DRIVE, INTO COLLIER AVENUE, RIGHT INTO HIGGINSON HIGHWAY, INTO GRIMBBYS ROAD, LEFT INTO SOUTH COAST ROAD, RIGHT INTO SOUTHERN FREEWAY, LEFT INTO MOORE ROAD, RIGHT INTO MARWICI AVENUE, RIGHT INTO ALICE STREET, RIGHT INTO SOLDIERS WAY, RIGHT INTO PINE STREET RANK NO84 OR ALTERNATIVELY INTO ALBERT STREET, THEN LEFT INTO PRINCE EDWARD STREET INTO RANK 116 AND RETURN ALONG PRINCE ALFRED, INTO SMITH STREET, INTO SOUTHERN FREEWAY AND RETURN ALONG THE FORWARD ROUTE IN REVERSE. AND RETURN ALONG THE FORWARD ROUTE IN REVERSE.

12.5 22064X21004R00050287 - CHECKERS CENTRE IN JOYHURST STREET IN CHATSWORTH, TO DURBAN:

FROM CHECKERS CENTRE IN JOYHURST STREET, CHATSWORTH, RIGHT INTO MAIN STREET, LEFT INTO CHATSDENE STREET, RIGHT INTO FLORENC NIGHTINGALE DRIVE, LEFT INTO HIGGINSON HIGHWAY, RIGHT INTO CROSSMOOR DRIVE, LEFT INTO MOORCROSS DRIVE, LEFT INTO ROAD1124 UP NIGHTINGALE DRIVE, LEFT INTO HIGGINSON HIGHWAY, RIGHT INTO CROSSMOOR DRIVE, LEFT INTO MOORCROSS DRIVE, LEFT INTO ROAD1124 UP UNTIL THE CORNER WITH KLAARWATER DRIVE, AND RETURN ALONG ROAD1124, LEFT INTO MOORCROSS DRIVE, INTO ARENA PARK DRIVE, RIGHT INTO MOORTON DRIVE, LEFT INTO ROAD 501, RIGHT INTO ROAD 502, RIGHT INTO ROAD 502, LEFT INTO ROAD 501, RIGHT INTO ARENA PARK DRIVE, LEFT INTO CHATSWORTH CIRCLE, RIGHT INTO MAIN STREET, INTO ROAD301, RIGHT INTO WOODHURST DRIVE, INTO COLLIER AVENUE, RIGHT INTO CHATSWORTH MAIN ROAD, INTO PELICAN DRIVE, LEFT INTO HAVENSIDE DRIVE, RIGHT INTO IMPALA DRIVE, RIGHT INTO HIGHISON HIGHWAY, INTO GRIMBYS ROAD, LEFT INTO SOUTH COAST ROAD, RIGHT INTO SOUTHERN FREEWAY, LEFT INTO MOORE ROAD, RIGHT INTO WARWICI AVENUE, RIGHT INTO ALICE STREET, RIGHT INTO SOLDIERS WAY, RIGHT INTO PINE STREET RANK NO84 OR ALTERNATIVELY INTO ALBERT STREET, THEN LEFT INTO PRINCE EDWARD STREET INTO RANK 116 AND RETURN ALONG PRINCE ALFRED, INTO SMITH STREET, INTO SOUTHERN FREEWAY AND RETURN ALONG THE FORWARD ROUTE IN REVERSE

12.6

22064X2202J000050289 - 6.CHATSWORTH TO MOBENI HEIGHTS FROM RANK NO 80 AT R. K. KHANS HOSPITAL IN CHATSWORTH CIRCLE TO MOBENI HEIGHTS SHOPPING CENTRE IN IMPALA DRIVE, RIGHT INTO CHATSWORTH CIRCLE, RIGHT INTO FLORENCE NIGHTINGALE DRIVE, RIGHT INTO WESTCLIFF DRIVE, DIRECT INTO PELICAN DRIVE, RIGHT INTO HAVENSIDE DRIVE, RIGHT INTO MEDICE, RIGHT INTO MOBENI HEIGHTS SHOPPING CENTRE AND RETURN ALONG THE FORWARD ROUTE IN REVERSE TO R. K. KHAN HOSPITAL IN CHATSWORTH CIRCLE.

12.7 22064X22064X00050284 - CHATSWORTH TOWN CENTRE TO CHATSWORTH

> RIGHT BHAKTIVEDANTA SWAMI CIRCLE, RIGHT INTO MAIN STREET, DIRECT INTO FLORENCE NIGHTINGALE DRIVE, LEFT INTO SUNSET AVENUE, LEFT INTO ERICA AVENUE, RIGHT INTO SYRINGA AVENUE, LEFT INTO WOOHURST DRIVE, RIGHT INTO COLLIER AVENUE, LEFT INTO CHATSWORTH MAIN ROAD, AND PROCEED TO LOTUS GARAGE AND RETURN ALONG THE FORWARD ROUTE IN REVERSE TO CHECKERS CENTRE IN JOYHURST STREET.

RIGHT INTO JOYHUBST STREET. RIGHT INTO CHATSWORTH CIRCLE LEFT INTO CROETDENE DRIVE. RIGHT INTO SILVERGLEN DRIVE. DIRECT INTO BULL-BULL DRIVE, LEFT INTO HAVENSIDE DRIVE, LEFT INTO SUMMERFIELD ROAD, LEFT INTO PELICAN DRIVE, LEFT INTO SILVERGLEN DRIVE, AND PROCEED INTO SILVERGLEN SHOPPING MALL AND RETURN ALONG THE FORWARD ROUTE IN REVERSE TO CHECKERS IN JOYHURST STREET.

12.9 22064X22064X00050290 - CHATSWORTH CIRCLE TO CHATSWORTH RIDGE CENTRE

FROM RANK NO. 80 AT R. K. KHANS HOSPITAL IN CHATSWORTH CIRCLE TO CHATSWORTH RIDGE CENTRE IN LINK ROAD, LEFT INTO CHATSWORTH CIRCLE, LEFT INTO ROAD 701, RIGHT INTO ROAD 751, RIGHT INTO MORTON DRIVE, LEFT INTO ROAD 701, RIGHT INTO ROAD 751, RIGHT INTO MOORTON DRIVE, LEFT INTO ARENA PARK DRIVE, DIRECT INTO MOORCROSS DRIVE, RIGHT INTO CROSSMOOR DRIVE, LEFT INTO MOORCROSS DRIVE, RIGHT INTO KLAARWATER ROAD, RIGHT INTO LINK ROAD, PROCEED TO CHATSWORTH RIDGE CENTRE AND RETURN ALONG THE FORWARD ROUTE IN REVERSE TO R. K. KHANS HOSPITAL IN CHATSWORTH CIRCLE.

12.10 22064X22064X00051643 - CHARTER SERVICE

FROM CHATSWORTH TAXI RANK TO POINT WITHIN THE PROVINCE OF KZN ONLY. NO PICKING UP OR SETTING DOWN OF PASSENGERS EN ROUTE



LGKZNG45-2020-FEB

REGION: ALL

12.11 KZPRERC2789974 - CHATSWORTH TO SAVANNAH PARK

> FROM PRIVATE CHECKERS BANK IN CHATSWORTH TURN LEFT MAIN BOAD INTO BIGHT BHAKTIVEDANTA SWAMI CIRCLE. LEFT BIK KHAN CIRCLE TURN RIGHT SHALLCROSS ROAD PICK AND DROP, TURN RIGHT RIDGE SHOPPING COMPLEX DROPS AND PICK UP PASSENGERS AND TURN BACK RIGHT INTO SHALLCROSS ROAD, LEFT INTO KLAARWATER ROAD,LEFT HANS DETTMAN HIGHWAY, RIGHT HIGGINSON HIGHWAY, LEFT MEADOCS ROAD, RIGHT SAVANAH DRIVE, INTO THORN TREE, RIGHT PROCEED INTO RIGHT GROSSLAND, LEFT DEMAT ROAD PROCEED STRAIGHT THEN TURN LEFT MAJOLA ROAD INTO RIGHT DEMAT ROAD AND INTAKE ROAD AND RETURN BACK WITH PASSENGERS TO PRIVATE CHECKERS RANK IN

12.12 KZPRERC2790023 - CHATSWORTH TO JACOBS

> FROM PRIVATE CHECKERS RANK IN CHATSWORTH TURN LEFT MAIN ROAD, INTO RIGHT BHAKTIVEDANTA SWAMI TO FLORENCE NIGHTINGALE HIGHWAY, LEFT R K KHAN, RIGHT SHALLCROSS JOINS RIGHT HIGGINSON HIGHWAY EAST (M) (WITH PASSENGERS ON), INTO GRIMSBY, LEFT TO SOUTH COAST ROAD, TURN RIGHT BLUFF ROAD (M16), RIGHT CHAMBERLAIN ROAD, LEFT QUALITY STREET, RIGHT LAWLEY STREET DROPS THEN LEFT HIME STREET, THEN RIGHT BROOKLYN ROAD SATTING DOWN PASSENGERS RIGHT SHETLAND ROAD, LEFT CHAMBERLAIN ROAD CIRCLE TO RIGHT THEN, LEFT PHILLIP FRAME, RIGHT BALFOUR ROAD SATTING DOWN PASSENGERS LEFT TO BLUFF ROAD IN RETURN TO CHATSWORTH.

KZPRERC2790072 - CHATSWORTH TO GALLERIA 12.13

NZPHEROZ/990/2 - CHATSWORTH TO GALLEHIA.
FROM PRIVATE CHECKERS RANK IN CHATSWORTH TURN LEFT MAIN ROAD, INTO RIGHT BHAKTIVEDANTA SWAMI TO FLORENCE NIGHTINGALE
HIGHWAY, LEFT R K KHAN, RIGHT SHALLCROSS JOINS RIGHT HIGGINSON HIGHWAY EAST (M) (WITH PASSENGERS ON) FROM CHATSWORTH, TURN
RIGHT NZ SOUTH COAST PROCEED THEN TURN LEFT MOSS KOLNIK DRIVE INTO RIGHT ARBOUR ROAD TAXI RANK DROPPING OFF / PICKING UP AND
RETURN THE SAME ROUTE IN REVERSE TO CHATSWORTH WITH PASSENGERS.

12.14 KZPRERC2790121 - CHATSWORTH TO BURLINGTON

FROM PRIVATE CHECKERS RANK IN CHATSWORTH TURN LEFT MAIN ROAD INTO RIGHT BHAKTIVEDANTA SWAMI CIRCLE, LEFT R K KHAN CIRCLE TURN RIGHT SHALLCROSS ROAD WITH PASSENGERS RIGHT TO BURLINGTON ROAD, SATTING DOWN AND PICK PASSENGERS INTO PIET RETIEF, RIGHT MARTIN ROAD INTO DOWNIE CRESCENT CIRCLE INTO MARTIN ROAD THEN LEFT BURLINGTON ROAD IN REVERSE TO CHATSWORTH.

12.15 KZPRERC2790170 - CHATSWORTH TO NORTHDENE

FROM PRIVATE CHECKERS RANK IN CHATSWORTH TURN LEFT MAIN ROAD INTO RIGHT BHAKTIVEDANTA SWAMI CIRCLE, LEFT R K KHAN CIRCLE, TURN RIGHT SHALLCROSS ROAD, LEFT HIGGINSON HIGHWAY (MI), WITH PASSENGERS, TURN RIGHT HANS DETTMAN HIGHWAY (MA), TURN RIGHT WILTSHIRE, LEFT BROOCKDALE ROAD PICK AND DROP INTO RITZ ROAD, RIGHT TAGORE ROAD INTO KASHMIR AVE, RIGHT MARCELLINE DRIVE INTO RIGHT BROOCKDALE ROAD, LEFT TO WILTSHIRE, LEFT TO HANS DETTMAN HIGHWAY IN REVERSE WITH PASSENGERS TO CHATSWORTH.



LGKZNG45-2020-FEB

REGION: ALL

1) Application Number: APP0119660

Applicant: D NAIDOO 3) ID NO. 7411085140087

Association: CHATSWORTH MINIBUS ASSOCIATION

Existing Licence Holder: NOT APPLICABLE 5)

ID NO. NOT APPLICABLE

Type of application: NEW OPERATING LICENCE 7)

Vehicle Type: MINIBUS Region: NINGIZMU 2 11)

9)

Gazette Number: LGKZNG45-2020-FEB 2)

Applicant Address: 4) 81 KAPOTA STREET ARENA PARK CHATSWORTH

Existing Licence Holder Address: 6) NOT APPLICABLE

Operating Licence Number: NOTAVAILABLE 8)

1 X 15 (SEATED) + 0 (STANDING) 10)

12.1

21004R21004R00050288 - RESTRICTIONS
ROUTE 5 (FROM CHECKERS CENTRE IN JOYHURST STREET IN CHATSWORTH, TO DURBAN) IS LIMITED TO300 VEHICLES PER DAY TO BE IDENTIFIED
BY THE TAXI ASSOCIATION BY MEANS OF AN OPERATIONAL SCHEDULE WHICH MUST BE SUBMITTED TO THE BOARD AND THE METRO POLICE ON A MONTHLY BASIS OR WHEN A CHANGE OCCURS.

12.2 22064S22064S00050291 - MONTFORD TO MONTFORD

> FROM RANK NO. 113 AT MONTFORD SHOPPING COMPLEX TO SEVEN TANKS, LEFT INTO ROAD701, RIGHT INTO ROAD 702, RIGHT INTO ROAD 704, RIGHT INTO NATURE RESERVE ROAD, PROCEED TO SEVEN TANKS AND RETURN ALONG THE FORWARD ROUTE IN REVERSE TO RANK NO.113 AT MONTFORD SHOPPING COMPLEX

12.3

22064X21004R00050283 - CHATSWORTH TO DURBAN METRO
FROM PRIVATE RANKING FACILITIES: CHECKERS CENTRE IN JOYHURST STREET TO SHALLCROSS RIDGE CENTRE IN LINK ROAD, TURN RIGHT INTO
JOYHURST STREET, TURN RIGHT INTO CHATSWORTH CIRCLE, LEFT INTO CROFTDENE DRIVE, RIGHT INTO MONTDENE DRIVE, LEFT INTO ROAD/20, RIGHT INTO ROAD 701, RIGHT INTO ROAD 701, RIGHT INTO MORD ROAD 701, RIGHT INTO MORD ROAD 701, RIGHT INTO MORD ROAD 751, RIGHT INTO MORD ROAD 751, RIGHT INTO MORD ROAD 751, RIGHT INTO LINK ROAD, UP UNTIL SHALLCROSS RIDGE
CENTRE AND RETURN ALONG THE SAME ROUTE TO CHECKERS CENTRE IN JOYHURST STREET.

12.4 22064X21004R00050286 - CHECKERS CENTRE IN JOYHURST STREET IN CHATSWORTH, TO DURBAN:

FROM CHECKERS CENTRE IN JOYHURST STREET, CHATSWORTH, RIGHT INTO MAIN STREET, LEFT INTO CHATSDENE STREET, RIGHT INTO FLORENC NIGHTINGALE DRIVE, LEFT INTO HIGGINSON HIGHWAY, RIGHT INTO CROSSMOOR DRIVE, LEFT INTO MOORCROSS DRIVE, LEFT INTO ROAD1124 UP UNTIL THE CORNER WITH KLAARWATER DRIVE, AND RETURN ALONG ROAD1124, LEFT INTO MOORCROSS DRIVE, INTO ARENA PARK DRIVE, RIGHT INTO MOORTON DRIVE, LEFT INTO ROAD 751, LEFT INTO ROAD 761, RIGHT INTO 762, RIGHT INTO ADAD 502, LEFT INTO ROAD 501, RIGHT INTO ARENA PARK DRIVE, LEFT INTO CHATSWORTH CIRCLE, RIGHT INTO MAIN STREET, INTO ROAD501, RIGHT INTO WOODHURST DRIVE, INTO COLLER AVENUE, RIGHT INTO CHATSWORTH MAIN ROAD, INTO PELICAN DRIVE, LEFT INTO HAVENSIDE DRIVE, RIGHT INTO IMPALA DRIVE, RIGHT INTO HIGGINSON HIGHWAY, INTO GRIMBYS ROAD, LEFT INTO SOUTH COAST ROAD, RIGHT INTO SOUTHERN FREEWAY, LEFT INTO MOORE ROAD, RIGHT INTO WARWICI AVENUE, RIGHT INTO ALICE STREET, RIGHT INTO SOUTHERN FREEWAY, RIGHT INTO WARD AVENUE, RIGHT INTO ALICE STREET, RIGHT INTO SOUTHERN FREEWAY, LEFT INTO PRINCE EDWARD STREET INTO RANK 116 AND RETURN ALONG PRINCE ALFRED, INTO SMITH STREET, INTO SOUTHERN FREEWAY AND RETURN ALONG THE FORWARD ROUTE IN REVERSE.

12.5 22064X21004R00050287 - CHECKERS CENTRE IN JOYHURST STREET IN CHATSWORTH, TO DURBAN:

FROM CHECKERS CENTRE IN JOYHURST STREET, CHATSWORTH, RIGHT INTO MAIN STREET, LEFT INTO CHATSDENE STREET, RIGHT INTO FLORENC NIGHTINGALE DRIVE, LEFT INTO HIGGINSON HIGHWAY, RIGHT INTO CROSSMOOR DRIVE, LEFT INTO MOORCROSS DRIVE, LEFT INTO ROAD1124 UP NIGHTINGALE DRIVE, LEFT INTO HIGGINSON HIGHWAY, RIGHT INTO CROSSMOOR DRIVE, LEFT INTO MOORCROSS DRIVE, LEFT INTO ROAD1124 UP UNTIL THE CORNER WITH KLAARWATER DRIVE, AND RETURN ALONG ROAD1124, LEFT INTO MOORCROSS DRIVE, INTO ARENA PARK DRIVE, RIGHT INTO MOORTON DRIVE, LEFT INTO ROAD 501, RIGHT INTO ROAD 502, RIGHT INTO ROAD 502, LEFT INTO ROAD 501, RIGHT INTO ARENA PARK DRIVE, LEFT INTO CHATSWORTH CIRCLE, RIGHT INTO MAIN STREET, INTO ROAD301, RIGHT INTO WOODHURST DRIVE, INTO COLLIER AVENUE, RIGHT INTO CHATSWORTH MAIN ROAD, INTO PELICAN DRIVE, LEFT INTO HAVENSIDE DRIVE, RIGHT INTO IMPALA DRIVE, RIGHT INTO HIGHISON HIGHWAY, INTO GRIMBYS ROAD, LEFT INTO SOUTH COAST ROAD, RIGHT INTO SOUTHERN FREEWAY, LEFT INTO MOORE ROAD, RIGHT INTO WARWICI AVENUE, RIGHT INTO ALICE STREET, RIGHT INTO SOLDIERS WAY, RIGHT INTO PINE STREET RANK NO84 OR ALTERNATIVELY INTO ALBERT STREET, THEN LEFT INTO PRINCE EDWARD STREET INTO RANK 116 AND RETURN ALONG PRINCE ALFRED, INTO SMITH STREET, INTO SOUTHERN FREEWAY AND RETURN ALONG THE FORWARD ROUTE IN REVERSE

12.6

22064X2202J000050289 - 6.CHATSWORTH TO MOBENI HEIGHTS FROM RANK NO 80 AT R. K. KHANS HOSPITAL IN CHATSWORTH CIRCLE TO MOBENI HEIGHTS SHOPPING CENTRE IN IMPALA DRIVE, RIGHT INTO CHATSWORTH CIRCLE, RIGHT INTO FLORENCE NIGHTINGALE DRIVE, RIGHT INTO WESTCLIFF DRIVE, DIRECT INTO PELICAN DRIVE, RIGHT INTO HAVENSIDE DRIVE, RIGHT INTO MEDICE, RIGHT INTO MOBENI HEIGHTS SHOPPING CENTRE AND RETURN ALONG THE FORWARD ROUTE IN REVERSE TO R. K. KHAN HOSPITAL IN CHATSWORTH CIRCLE.

12.7 22064X22064X00050284 - CHATSWORTH TOWN CENTRE TO CHATSWORTH

> RIGHT BHAKTIVEDANTA SWAMI CIRCLE, RIGHT INTO MAIN STREET, DIRECT INTO FLORENCE NIGHTINGALE DRIVE, LEFT INTO SUNSET AVENUE, LEFT INTO ERICA AVENUE, RIGHT INTO SYRINGA AVENUE, LEFT INTO WOOHURST DRIVE, RIGHT INTO COLLIER AVENUE, LEFT INTO CHATSWORTH MAIN ROAD, AND PROCEED TO LOTUS GARAGE AND RETURN ALONG THE FORWARD ROUTE IN REVERSE TO CHECKERS CENTRE IN JOYHURST STREET

RIGHT INTO JOYHUBST STREET. RIGHT INTO CHATSWORTH CIRCLE LEFT INTO CROETDENE DRIVE. RIGHT INTO SILVERGLEN DRIVE. DIRECT INTO BULL-BULL DRIVE, LEFT INTO HAVENSIDE DRIVE, LEFT INTO SUMMERFIELD ROAD, LEFT INTO PELICAN DRIVE, LEFT INTO SILVERGLEN DRIVE, AND PROCEED INTO SILVERGLEN SHOPPING MALL AND RETURN ALONG THE FORWARD ROUTE IN REVERSE TO CHECKERS IN JOYHURST STREET.

12.9 22064X22064X00050290 - CHATSWORTH CIRCLE TO CHATSWORTH RIDGE CENTRE

FROM RANK NO. 80 AT R. K. KHANS HOSPITAL IN CHATSWORTH CIRCLE TO CHATSWORTH RIDGE CENTRE IN LINK ROAD, LEFT INTO CHATSWORTH CIRCLE, LEFT INTO ROAD 701, RIGHT INTO ROAD 751, RIGHT INTO MONTDENE DRIVE, LEFT INTO ROAD 701, RIGHT INTO ROAD 751, RIGHT INTO MOORTON DRIVE, LEFT INTO ARENA PARK DRIVE, DIRECT INTO MOORCROSS DRIVE, RIGHT INTO CROSSMOOR DRIVE, LEFT INTO MOORCROSS DRIVE, RIGHT INTO KLAARWATER ROAD, RIGHT INTO LINK ROAD, PROCEED TO CHATSWORTH RIDGE CENTRE AND RETURN ALONG THE FORWARD ROUTE IN REVERSE TO R. K. KHANS HOSPITAL IN CHATSWORTH CIRCLE.

12.10 22064X22064X00051643 - CHARTER SERVICE

FROM CHATSWORTH TAXI RANK TO POINT WITHIN THE PROVINCE OF KZN ONLY. NO PICKING UP OR SETTING DOWN OF PASSENGERS EN ROUTE



LGKZNG45-2020-FEB

REGION: ALL

12.11 KZPRERC2789974 - CHATSWORTH TO SAVANNAH PARK

FROM PRIVATE CHECKERS RANK IN CHATSWORTH TURN LEFT MAIN ROAD INTO RIGHT BHAKTIVEDANTA SWAMI CIRCLE, LEFT R K KHAN CIRCLE, TURN RIGHT SHALLCROSS ROAD PICK AND DROP, TURN RIGHT RIDGE SHOPPING COMPLEX DROPS AND PICK UP PASSENGERS AND TURN BACK RIGHT INTO SHALLCROSS ROAD, LEFT INTO KLAARWATER ROAD, LEFT HANS DETTMAN HIGHWAY, RIGHT HIGGINSON HIGHWAY, LEFT MEADOCS ROAD, RIGHT SAVANAH DRIVE, INTO THORN TREE, RIGHT PROCEED INTO RIGHT GROSSLAND, LEFT DEMAT ROAD PROCEED STRAIGHT THEN TURN LEFT MAJOLA ROAD INTO RIGHT DEMAT ROAD AND INTAKE ROAD AND RETURN BACK WITH PASSENGERS TO PRIVATE CHECKERS RANK IN CHATSWORTH.

12.12 KZPRERC2790023 - CHATSWORTH TO JACOBS

FROM PRIVATE CHECKERS RANK IN CHATSWORTH TURN LEFT MAIN ROAD, INTO RIGHT BHAKTIVEDANTA SWAMI TO FLORENCE NIGHTINGALE HIGHWAY, LEFT R K KHAN, RIGHT SHALLCROSS JOINS RIGHT HIGGINSON HIGHWAY EAST (M) (WITH PASSENGERS ON), INTO GRIMSBY, LEFT TO SOUTH COAST ROAD, TURN RIGHT BLUFF ROAD (M16), RIGHT CHAMBERLAIN ROAD, LEFT QUALITY STREET, RIGHT LAWLEY STREET DROPS THEN LEFT HIME STREET, THEN RIGHT BROOKLYN ROAD SATTING DOWN PASSENGERS RIGHT SHETLAND ROAD, LEFT CHAMBERLAIN ROAD CIRCLE TO RIGHT THEN, LEFT PHILLIP FRAME, RIGHT BALFOUR ROAD SATTING DOWN PASSENGERS LEFT TO BLUFF ROAD IN RETURN TO CHATSWORTH.

12.13 KZPRERC2790072 - CHATSWORTH TO GALLERIA
FROM PRIVATE CHECKERS RANK IN CHATSWORTH TURN LEFT MAIN ROAD, INTO RIGHT BHAKTIVEDANTA SWAMI TO FLORENCE NIGHTINGALE
HIGHWAY, LEFT R K KHAN, RIGHT SHALLCROSS JOINS RIGHT HIGGINSON HIGHWAY EAST (M) (WITH PASSENGERS ON) FROM CHATSWORTH, TURN
RIGHT NZ SOUTH COAST PROCEED THEN TURN LEFT MOSS KOLNIK DRIVE INTO RIGHT ARBOUR ROAD TAXI RANK DROPPING OFF / PICKING UP AND
RETURN THE SAME ROUTE IN REVERSE TO CHATSWORTH WITH PASSENGERS.

12.14 KZPRERC2790121 - CHATSWORTH TO BURLINGTON

FROM PRIVATE CHECKERS RANK IN CHATSWORTH TURN LEFT MAIN ROAD INTO RIGHT BHAKTIVEDANTA SWAMI CIRCLE, LEFT R K KHAN CIRCLE TURN RIGHT SHALLCROSS ROAD WITH PASSENGERS RIGHT TO BURLINGTON ROAD, SATTING DOWN AND PICK PASSENGERS INTO PIET RETIEF, RIGHT MARTIN ROAD INTO DOWNIE CRESCENT CIRCLE INTO MARTIN ROAD THEN LEFT BURLINGTON ROAD IN REVERSE TO CHATSWORTH.

12.15 KZPRERC2790170 - CHATSWORTH TO NORTHDENE

FROM PRIVATE CHECKERS RANK IN CHATSWORTH TURN LEFT MAIN ROAD INTO RIGHT BHAKTIVEDANTA SWAMI CIRCLE, LEFT R K KHAN CIRCLE, TURN RIGHT SHALLCROSS ROAD, LEFT HIGGINSON HIGHWAY (M) WITH PASSENGERS, TURN RIGHT HANS DETTMAN HIGHWAY (M4), TURN RIGHT WILTSHIRE, LEFT BROOCKDALE ROAD PICK AND DROP INTO RITZ ROAD, RIGHT TAGORE ROAD INTO KASHMIR AVE, RIGHT MARCELLINE DRIVE INTO RIGHT BROOCKDALE ROAD, LEFT TO WILTSHIRE, LEFT TO HANS DETTMAN HIGHWAY IN REVERSE WITH PASSENGERS TO CHATSWORTH.



LGKZNG45-2020-FEB REGION: ALL

	1 TOVITION OF INVALIDITY MALE					
1)	Application Number: APP0119705	2)	Gazette Number: LGKZNG45-2020-FEB			
3)	Applicant: BT MNQAYI ID NO. 5701046058085 Association: KWAMBONAMBI LOCAL & LONG D. TAXI ASS.	4)	Applicant Address: PO BOX 2258 RICHARDS BAY 3900			
5)	Existing Licence Holder: NOT APPLICABLE ID NO. NOT APPLICABLE	6)	Existing Licence Holder Address: NOT APPLICABLE			
7)	Type of application: NEW OPERATING LICENCE	8)	Operating Licence Number: LGKZN0703000203			
9)	Vehicle Type: MINIBUS	10)	1 X 13 (SEATED) + 0 (STANDING)			
11)	Region: UTHUNGULU					
12.1	2207UV2207XJ10055888 - KWAMBONAMBI TO EMPANGENI					
	FROM KWAMBONAMBI TAXI RANK IN REGIA STREET AT KWAMBONAMI TO P497, TURN RIGHT TO P511 TO BHUBHUBHU & MTHWANA THEN TU TURN TO R34, GO DOWN UKULA STREET, TURN RIGHT TO BIYELA STR RETURN WITH PASSENGERS.	RN BACK TO I	P497, AGAIN PASS ZONZA, MBABE & MABHUYENI, GO DOWN AND			
12.2	2207UV2207UV00055889 - KWAMBONAMBI TO KWANGWANASE					
	FROM KWAMBONAMBI TAXI RANK IN REGIA STREET AT KWAMBONAMI LEFT TO N2 FREEWAY, GO DOWN JOZINI19 ROAD TO R22, DOWN TO IT					
12.3	2207UV2207W310055890 - KWAMBONAMBI TO RICHARDS BAY					
	FROM KWAMBONAMBI TAXI RANK IN REGIA STREET AT KWAMBONAMI LEFT TO N2 FREEWAY, GO DOWN PASS MPOSA, PASS ENSELENI, TUR DOWN TO CBD TAXI RANK AT RICHARDS BAY, OFFLOAD AND RETURN	N LEFT TO 124	49, GO UP THE ROAD TURNING LEFT TO KRUGERRAND ROAD, GO			
12.4	2207UV2207UV00055891 - SOKHULU TO KWAMBONAMBI					
	FROM SOKHULU TAXI RANK, GO DOWN MAPHELANE ROAD, PASS CAS ACROSS N2 FREEWAY, GO UP P232 ROAD, TURN LEFT TO REGIA STRE					
12.5	2207UV2207UV00055892 - KWAMBONAMBI TO DONDOTHA					
	FROM KWAMBONAMBI IN REGIA STREET AT KWAMBONAMBI, GO DOW CROSS JUNCTION (OLD MTUBATUBA ROAD), GO STRAIGHT ACROSS T CONTINUE UNTIL YOU REACH DONDITHA TAXI RANK, OFFLOAD AND F	O P497, PASS	TANDAZA STORE, TURN RIGHT INTO P499, PASS ESIGAGANENI,			
12.6	2207UV22074410055893 - KWAMBONAMBI TO MTUBATUBA					
	FROM KWAMBONAMBI TAXI RANK IN REGIA STREET AT KWAMBONAMI THE ROAD, TURN LEFT INTO N2 FREEWAY, PASS PENICUICK, TEZA, SA					
	ALTERNATIVE: FROM KWAMBONAMBI TAXI RANK IN REGIA STREET AT KWAMBONAMI THE ROAD, TURN LEFT ONTO N2 FREEWAY, PASS PENICUICK, TEZA, S OFFLOAD AND RETURN WITHOUT PASSENGERS.					
12.7	2207UV2209Q910055894 - KWAMBONAMBI TO NHLABANE RESERVE					
	FROM KWAMBONAMBI TAXI RANK IN REGIA STREET, GO DOWN THE R FREEWAY, TURN RIGHT INTO TANER ROAD, GO DOWN TO B-RANK, OF					
12.8	2207UV2207UV00055883 - GOINTETHE TO KWA MBONAMBI,					
	FROM GOINTHETHE STORE, TURN LEFT PASS MNDENI, PASS MHLAHL (MAPHELANE ROAD), GO ACROSS N2 FREEWAY, TO P232, TURN LEFT					
12.9	2207UV2206LS10055887 - KWAMBONAMBI TO DURBAN STATION.					

FROM KWAMBONAMBI TAXI RANK (LOT NO. 15977) IN REGIA STREET AT KWAMBONAMBI, GO DOWN THE ROAD (REGIA STREET), TURN RIGHT TO 1232, GO DOWN, TURN LEFT TO N2 FREEWAY, TURN LEFT TO M3, GO DOWN THE ROAD, TURN RIGHT TO M17, GO DOWN THEN TURN LEFT TO R102, DOWN TO DURBAN STATION, OFFLOAD AND RETURN WITHOUT PASSENGERS.



LGKZNG45-2020-FEB

REGION: ALL

1) Application Number: APP0119836

Applicant: PZ MBHELE 3) ID NO. 7501210795084

Association: BHEKISIZWE TAXI ASSOCIATION

Existing Licence Holder: MG SITHOLE 5)

ID NO. 7512255706084

Type of application: DECEASED TRANSFER 7)

Vehicle Type: MINIBUS 9)

Region: UTHUNGULU 11)

Gazette Number: LGKZNG45-2020-FEB 2)

Applicant Address: 4) P O BOX 121 NKANDLA 3855

Existing Licence Holder Address: 6) P O BOX 130

KRANSKOP 3268

Operating Licence Number: LGKZN0703000064 8)

1 X 14 (SEATED) + 0 (STANDING) 10)

12.1

2207EP2206Y410121267 - DOLWANE TO MELMOTH
FROM DOLWANE TAXI RANK, TURN LEFT TO JOIN P16/2, PICK UP AND SET DOWN PASSENGERS, GO AHEAD TILL Y-JUNCTION, WRITTEN QUDENI AND
NQUTU, PICK UP AND SET DOWN PASSENGERS, TAKE THE RIGHT HAND TO JOIN 80, GO DOWN AND CROSS NSUZE BRIDGE, PICK UP AND SET DOWN
PASSENGERS, GO AND PASS VULEKA, GO AHEAD AGAIN TILL STOP SIGN, TURN LEFT TO JOIN 80, GO ON AND CROSS MHLATHUZE BRIDGE, SET
DOWN PASSENGERS, GO PASS KTAZA, STRAIGHT ON TILL STOP SIGN, TURN RIGHT TO JOIN 84, FROM ULUNDI, SET DOWN PASSENGERS, GO
STRAIGHT TILL PASS GARAGE, TURN LEFT ON VICTORIA STREET, TURN LEFT AGAIN INTO MELMOTH TAXI RANK.

12.2 2207EP1205G.I10121271 - NKANDI A TO JOHANNESBURG CBD

2207EP1205GJ10121271 - NKANDLA TO JOHANNESBURG CBD FROM DOLWANE (NKANDLA) TAXI RANK TAKE P16/2 & P16/3 ROAD, TO RS5, TURN LEFT TO R48, THEN LEFT TO R68 IN NQUTHU TO BLOOD RIVER STREET, INTO R34, UTRECHT CONTINUE TO STOP STREET, TURN RIGHT INTO R23 VOLKSRUST ROAD, INTO LAINGNEK STREET, TURN LEFT INTO JOUBERT STREET, RIGHT AGAIN INTO PIENAAR STREET IN VOLKSRUST, CONTINUE ALONG R3, INTO BOTHA STREET, RIGHT ON LOMBARD STREET, LEFT TO R23, PASS ON KROGH STREET, STANDERTON, CONTINUE ON R23, PASS GREVILINGSTAD, BALFOUR, TURNING RIGHT INTO NG CONTINUE LEFT INTO M2 WEST, SET DOWN PASSENGERS, RIGHT INTO MAIN REEF ROAD, TURNING LEFT ON THE SAME STREET, JOIN JOHN PAGE ROAD, INTO JEPPE STATION, TURN LEFT INTO COMMISSIONER STREET SET DOWN PASSENGERS, CONTINUE TURN RIGHT INTO VON WIELLIGH, SET DOWN PASSENGERS, CONTINUE TURN RIGHT INTO RISSIK STREET, SET DOWN PASSENGERS, CONTINUE TURN RIGHT INTO RISSIK STREET, SET DOWN PASSENGERS, CONTINUE TURN RIGHT INTO RISSIK STREET, SET DOWN PASSENGERS, CONTINUE INTO PARK CITY IN THE MUNICIPALITY OF LOWAN PASSENGERS, CONTINUE TURN RIGHT INTO DEVILIERS STREET, SET DOWN PASSENGERS, CONTINUE INTO PARK CITY IN THE MUNICIPALITY OF LOWAN PASSENGERS, CONTINUE TURN RIGHT INTO DEVILIERS STREET, SET DOWN PASSENGERS, CONTINUE INTO PARK CITY IN THE MUNICIPALITY OF LOWAN PASSENGERS.

FROM PARK CITY ON THE DE VILLIERS, TURN LEFT INTO HARRISON STREET, CONTINUE TURN LEFT INTO MARKET STREET, CONTINUE TURN RIGHT INTO JOHN PAGE INTO MAIN REEF TURN INTO M2, CONTINUE LEFT INTO FREEWAY, CONTINUE SAME ROUTE AS ON THE FORWARD JOURNEY.

12.3

2207EP2207GY10121288 - DOLWANE TO NQUTU
FROM (NKANDLA) DOLWANE TAXI RANK, TURN LEFT TO JOIN PI6/2, PICK UP SET DOWN GO ON THE Y-JUNCTION, WRITTEN QUDENI AND NQUTU, TAKE
THE LEFT HAND TO JOIN PI6/3, PICK UP AND SET DOWN PASSENGERS, DRIVE ON TO PASS EKOMBE POLICE STATION AND HOSPITAL, PASS QUDENI
TAXI RANK, PASS MACHUWNINI CLINIC, UP TO SLUTSHANA PICK UP AND SET DOWN PASSENGERS, ON THE STOP SIGN TURN LEFT TO JOIN B8, SET
DOWN PASSENGERS AND GO STRAIGHT TO NQUTU, AT THE4 WAY STOP, TURN RIGHT TO SET DOWN PASSENGERS, TURN LEFT TO NQUTU TAXI RANI
AND RETURN THE SAME AS ABOVE.

12.4 2207EP2206YH10121270 - 8.DOLWANE TO ULUNDI

FROM (NKANDLA) DOLWANE TAXI RANK, TURN LEFT TO JOIN PI6/2, PICK UP AND SET DOWN PASSENGERS, GO ON TILL Y-JUNCTION WRITTEN QUDEN AND NQUTU, PICK UP AND SET DOWN PASSENGERS, TAKE THE RIGHT HAND TO JOIN 790, PICK UP AND SET DOWN PASSENGERS, GO DOWN TILL NSUZE BRIDGE, GO ON AND PASS VILLEKA TILL STOP SIGN, SET DOWN PASSENGERS ONLY, TURN LEFT TO JOIN 50/3, DRIVE 1KM, TURN RIGHT TO JOIN 68/8, GO ON AND CROSS MHLATHUZE BRIDGE, SET DOWN PASS KATAZA, JUST AFTER KATAZA, TURN LEFT, GO STRAIGHT PASS MTHONJANENI LODGE TILL STOP SIGN, TURN LEFT TO JOIN 76/6, GO DOWN TURN RIGHT TILL UNDER RAILWAY BRIDGE, TURN RIGHT TO ULUNDI TAXI RANK AND NO

12.5 2207EP22068T10121256 - DOLWANE TO PIETERMARITZBURG

IZZUZEPZZUBBI 10121ZB6 - UDLWANE TO PIETEHMAHITZBURG
FROM (NKANDLA) DOLWANE TAXI RANK, TURN RIGHT ON PI6/2, PICK UP AND SET DOWN, TO JOHNSONS DRIFT UP TO KRANSKOP, PICK UP ON THE
STOP SIGN, TURN RIGHT SET DOWN TO JOIN 774, GO (RESTRICTED FROM PICKING UP AND SETTING DOWN) PASS KRANSKOP, BEFORE GREYTOWN,
TURN LEFT TO JOIN R33, GO AHEAD TO PASS MISAPH, AT THE STOP SIGN TURN LEFT TO JOIN R33 AND GREYTOWN ROAD, BHAMBATHA ROAD, JUST
BEFORE ENTERING THE TOWN (PIETERMARITZBURG), TURN RIGHT TO MASUKWANE TAXI RANK AND NOT RETURN TRIP.

12.6

2207EP2206LS10121257 - DOLWANE TO DURBAN
FROM (NKANDLA) DOLWANE TAXI RANK, TURN RIGHT O JOIN RI6/2, DOWN TO JOHNSON'S DRIFT UP TO KRANSKOP, ON THE STOP SIGN TURN RIGHT
TO JOIN R74, PASS KRANSKOP, DOWN TO STANGER, PASS STANGER AND KEEP LEFT TO JOIN 10 TO DURBAN, TURN LEFT TO JOIN VICTORY STREET,
TURN LEFT TO JOIN MARKET STREET, TURN LEFT TO MARKET TAXI RANK AND RETURN

12.7

2207EP2207KA10121258 - DOLWANE TO KRANSKOP FROM (NKANDLA) DOLWANE TAXI RANK, TURN RIGHT TO JOIN RI6/2, PICK UP AND SET DOWN PASSENGERS TO JOHNSONS DRIFT, PICK UP AND SET DOWN PASSENGERS, CROSS THE TUGELA BRIDGE, GO UP AND PASS GCOTHOYI, PICK UP AND SET DOWN PASSENGERS, TILL TO KRANSKOP, AT THE STOP SIGN TURN RIGHT TO KRANSKOP TAXI RANK AND RETURN

12.8

2207EP2207EP00121259 - DOLWANE TO NKANDLA
FROM (NKANDLA) DOLWANE TAXI RANK, TURN LEFT TO JOIN PICK UP AND SET DOWN PASSENGERS R6/2, GO AHEAD TILL Y-JUNCTION, WRITTEN
QUDENI AND NQUTU, TAKE THE RIGHT HAND, JOIN P90, PICK UP AND SET DOWN PASSENGERS, GO ON TILL NSUZE BRIDGE, NO PICK UP AND SET
DOWN, CROSS IT GO ON AND PASS VULEKA ON THE TARRED ROAD TILL STOP SIGN, TURN RIGHT TO JOIN B0/3, GO STRAIGHT TO TOWN PASS
POLICE STATION, TURN RIGHT TO NKANDLA TAXI RANK AND RETURN

12.9 2207EP22071T10121260 - DOLWANE TO ESHOWE

220/EP220/110121260 - DOLWANE TO ESHOWE
FROM (NKANDLA) DOLWANE TAXI RANK, TURN RIGHT TO JOIN P16/3, SET DOWN, PICK UP PASSENGERS, JUST BEFORE JOHNSONS DRIFT BRIDGE,
TURN LEFT TO JOIN P15, PICK UP AND SET DOWN PASSENGERS, GO AHEAD TILL NSUZE BRIDGE, PICK AND SET DOWN PASSENGERS, CROSS IT UF
TO LINDELA, AT THE STOP SIGN, SET DOWN PASSENGERS ONLY, RIGHT ON P5, GO AHEAD TILL STOP SIGN P50/2, TURN RIGHT, GO STRAIGHT AND
PASS GEORGE HOTEL AT ESHOWE, TAKE LEFT TO ESHOWE TAXI RANK AND RETURN.



REGION: ALL

1) Application Number: APP0120272

3) Applicant: J MAPHANGA ID NO. 7609185305084

Association: MTUBATUBA TAXI OWNERS L&L DISTANCE ASS.

5) Existing Licence Holder: NOT APPLICABLE

ID NO. NOT APPLICABLE

2) Gazette Number: LGKZNG45-2020-FEB

4) Applicant Address: PO BOX 80043 MTUBATUBA 3935

6) Existing Licence Holder Address:

NOT APPLICABLE

7) Type of application: INCREASE IN CARRYING CAPACITY AND COV

9) Vehicle Type: MINIBUS

8) Operating Licence Number: LGKZN0603000552

10) 1 X 22 (SEATED) + 0 (STANDING)

11) Region: UMKHANYAKUDE

12.1 22074422077Z10146175 - 29. MTUBATUBA TAXI RANK TO MKHUZE TAXI RANK.

FROM APPROVED TAXI RANK IN MTUBATUBA TO APPROVED TAXI RANK IN MKHUZE TURN INTO JOHN ROSS HIGHWAY JOIN **2**37 ROAD AND JOIN P235
-1 STRAIGHT TO N2 ROAD THEN TURN RIGHT ON THE ROAD P234. PROCEED STRAIGHT TO MKHUZE TAXI RANK AND RETURN

12.2 22074422074400146170 - MONZI TO MTUBATUBA

FROM APPROVED TAXI RANK MONZI ON ROAD P397 TO APPROVED TAXI RANK IN MTUBATUBA VIA EGALOFINI, ESILENGENI, EMBANGWENI, E ONE AND JOIN ROAD P237AND TURN LEFT VIA PINE CAM SAFCOL, 121 BATTALION, NORDAZE DIRECT AND RETURN.

12.3 22074422074400146171 - MTUBATUBA TO KWANGWANASE

FROM MTUBATUBA TAXI RANK STRAIGHT TO JOHN ROSS HIGHWAY JOIN 12/37 ROAD AND JOIN P235 - 1 STRAIGHT TO N2 ROAD PROCEED STRAIGHT IN N2 ROAD THEN TURN RIGHT ON ROAD P522-1 VIA JOZINI PROCEED STRAIGHT ON N2 ROAD THEN TURN RIGHT ON ROAD P522-1 VIA BHAMBANANA, SIKHEMELELE, PHELANDABA DIRECT TO MANGUZI TAXI RANK AND RETURN.

12.4 22074422074400146173 - MTUBATUBA TO MBAZWANA.

FROM MTUBATUBA TAXI RANK STRAIGHT TO JOHN ROSS HIGHWAY JOIN 1237 ROAD AND JOIN P 235-1 STRAIGHT TO N2 ROAD AND TURN RIGHT PROCEED STRAIGHT AND JOIN P453 VIA HLUHLUWE PROCEED TO JOIN ROAD P2-8 AND TURN LEFT THEN TURN RIGHT TO JOIN ROAD P466-1 PROCEED STRAIGHT VIA LOWER MKHUZE AND PROCEED STRAIGHT TO MBAZWANE TAXI RANK AND RETURN.

12.5 22074I22074400147457 - ST LUCIA TO MTUBATUBA TAXI RANK

FROM APPROVED TAXI RANK IN ST LUCIA TO APPROVED TAXI RANK IN MTUBATUBA GO STRAIGHT ON ROAD £37 STRAIGHT TO MTUBA TAXI RANK AND RETURN (NO INTERMIEDIATE PASSENGERS TO BE CONVEYED).

12.6 2207442207XJ10053397 - MTUBATUBA TO EMPANGENI.

3. FROM APPROVED TAXI RANK IN MTUBATUBA, TURN LEFT ON INYATHI ROAD, TURN LEFT ON RIVERVIEW ROAD, TURN RIGHT ON 1237 ROAD, JOIN N2, TURN LEFT AND PROCEED STRAIGHT, TURN RIGHT TO JOIN ROAD RI02, PROCEED STRAIGHT TO EMPANGENI, TAKE TURNER ROAD, STRAIGHT TO B-RANK RETURN BACK ON TURNER ROAD, TURN LEFT ON R34, TURN RIGHT TO A-RANK AND RETURN.

12.7 2207442209QU10053396 - MTUBATUBA TO MANDENI

FROM APPROVED TAXI RANK IN MTUBATUBA, TURN LEFT ON INYATHI ROAD, TURN LEFT ON RIVERVIEW ROAD, TURN RIGHT ON £37 ROAD, JOIN N2, BEFORE EMPANGENI, TURN RIGHT, JOIN ROAD RIO2, PASS EMPANGENI, PASS GINGINDLOVU, TURN RIGHT ON ROAD RIO9, STRAIGHT TO MANDENI TAXI RANK AND RETURN.

RESTRICTION: ONLY DROPPING OF PASSENGERS IS ALLOWED.

12.8 22074420018410053408 - MTUBATUBATO DURBAN.

1. FROM APPROVED TAXI RANK IN MTUBATUBA, TURN LEFT ON INYATHI ROAD, LEFT ON RIVERVIEW ROAD, TURN RIGHT ON 1237 ROAD, JOIN N2
ROAD, TURN LEFT, STRAIGHT EMPANGENI, TURN RIGHT TO ROAD RIO2, PASS EMPANGENI, STANGER, TONGAAT, VERULAM (DROPPING OFF
PASSENGERS CAN ONLY BE DONE) THAN JOIN M41 ROAD, PASS GATEWAY AND JOIN M4, PROCEED STRAIGHT TO DURBAN, TURN RIGHT ON ARGYLE
STREET, TURN LEFT ON UMNGENI ROAD, PROCEED TO LEOPARD ROAD, TURN RIGHT TO ALICE STREET STRAIGHT TO UMNGENI, TURN LEFT,
PROCEED TO UMNGENI ROAD, STRAIGHT TO DURBAN STATION AND RETURN NO IMMEDIATE PASSENGERS BETWEEN THE TWO POINTS.

RESTRICTIONS: NO PICKING UP ALONG THE ROUTE.

ALTERNATIVE ROUTE

FROM APPROVED TAXI RANK IN MTUBATUBA, TURN LEFT IN INYATHI ROAD, TURN LEFT ON RIVERVIEW ROAD, TURN RIGHT ON £37 ROAD, JOIN N2, PROCEED STRAIGHT ON FREEWAY, PASS MTHUNZINI TOLLGATE, MVOTI PLAZA, TURN LEFT ON M ROAD, PASS BALLITO, MHLANGA, LALUCIA, STRAIGHT TO DURBAN, JOIN ARGYLE STREET, TURN LEFT UMNGENI ROAD, PROCEED LEOPARD ROAD, TURN RIGHT PROCEED TO WARWICK AVENUE, TURN RIGHT ALICE STREET, STRAIGHT TO UMNGENI ROAD, TURN LEFT, PROCEED ON UMNGENI ROAD, STRAIGHT TO DURBAN STATION ANI RETURN.

ALTERNATIVE ROUTE.

FROM APPROVED TAXI RANK IN MTUBATUBA, TURN LEFT ON INYATHI ROAD, TURN LEFT ON RIVERVIEW, TURN RIGHT ON £37 ROAD, JOIN N2, TURN LEFT, PROCEED STRAIGHT PASS MTHUNZINI TOLLGATE, UMVOTI PLAZA, TONGATHI TOLLGATE PROCEED STRAIGHT, TURN LEFT ON ROAD £02, PROCEED STRAIGHT AND JOIN UMNGENI ROAD, TURN LEFT PROCEED AND UMNGENI ROAD, STRAIGHT TO DURBAN STATION AND RETURN.

ONLY DROPPING OF PASSENGERS IS ALLOWED.

12.9 2207442207W310053398 - MTUBATUBA TO RICHARDS BAY

FROM APPROVED TAXI RANK IN MTUBATUBA, TURN LEFT INYATHI ROAD, LEFT ON RIVERVIEW ROAD, TURN RIGHT ON \$237 ROAD, JOIN N2, TURN LEFT PROCEED STRAIGHT, TURN RIGHT ON \$249, STRAIGHT TO ENSELENI, DROP AND PROCEED ON ROAD \$517,CROSS N2, JOIN \$231, STRAIGHT TO RICHARDS BAY AND RETURN.

12.10 22074422076I10053400 - MTUBATUBA TO NONGOMA.

FROM APPROVED TAXI RANK IN MTUBATUBA TO APPROVED TAXI RANK IN NONGOMA, FROM MTUBATUBA TAXI RANK, JOIN INYATHI ROAD, TURN RIGHT ON RIVERVIEW ROAD, STRAIGHT TO JOIN ROAD P235/1, PASS HLABISA, NO PICKING UP ANDDROPPING OFF OF PASSENGERS, PROCEED STRAIGHT TO ROAD P235/1, PROCEED STRAIGHT TO NONGOMA TAXI RANK AND RETURN.



LGKZNG45-2020-FEB REGION: ALL

12.11	22074422074400053418 - NTONDWENI TAXI RANK TO MTUBATUBA TAXI RANK.
	FROM APPROVED TAXI RANK NTONDWENI TO APPROVED TAXI RANK IN MTUBTUBA PASS ZAMANI STORE ON ROAD 1895, DUMA SCHOOL, MEYIWA, BUTHELEZI, HLAZANE, SIKOTHINI STORE, NDIMANDE HIGH SCHOOL, WOZA STORE, EMBONGOLWENI AND KOIN RAOD DI913 TURN RIGHT PASS KHULEKANI STORE, NDIMANDE BRIDGE, SEBENZANATHI TEA ROOM, MANZAMNANDI SCHOOL, KHULEKANI STORE, NDIMANDE BRIDGE, SEBENZANATHI TEA ROOM, MANZAMNANDI SCHOOL, BHEKUMUSA CHURCH, QEDUMONA STORE, EZAGILENI, EMGANWINI EMKHUHLWINI, CROSS IHLAZANE RIVER STRAIGH TO JOIN 12 ROAD AND TURN RIGHT AT KWASQUMBE INTERSECTION THEN LEFT AT NKODIBE INTERSECTION TO JOIN ROAD P235/1DIRECT TO MTUBATUBA TAXI RANK.
12.12	22074422074400053407 - KWAMSANE TAXI RANK TO MTUBATUBA TAXI RANK
	FROM APPROVED TAXI RANK IN MTUBATUBA TO APPROVED TAXI RANK IN KWAMSANE TOWNSHIP FROM MTUBATUBA TAXI RANK, TURN LEFT ON INYATHI ROAD, TURN LEFT ON RIVERVIEW ROAD, THEN TURN RIGHT ON ROAD P237, TURN LEFT ON N2 ROAD PASS FOUR OF US, MKHONZA, EGUGULETHU SUPERMARKET KWAMKHONZA, TURN TO THE TAXI RANK AND RETURN NO RESTRICTION ON PICK UP AND DROP PASSENGERS.
12.13	22074422074400053405 - RIVERVIEW TAXI RANK TO MTUBATUBA TAXI RANK.
	FROM APPROVED TAXI RANK IN RIVERVIEW TO APPROVED TAXI RANK IN MTUBATUBA, PROCEED ON RIVERVIEW ROAD, PASS MTUBATUBA PRIMARY SCHOOL, DIRECT TO MTUBATUBA TAXI RANK AND RETURN.
12.14	2207442207TM10053401 - 7. MTUBATUBA TO HLUHLUWE.
	FROM APPROVED TAXI RANK IN MTUBATUBA TO APPROVED TAXI RANK IN HLUHLUWE, FROM MTUBATUBA TAXI RANK, STRAIGHT TO JOHN ROSS HIGHWAY, JOIN ROAD ₱327, TURN LEFT JOINING RIVERVIEW ROAD, TURN RIGHT AND PROCEED STRAIGHT JOINING № ROAD, PROCEED STRAIGHT JOINING № ROAD, PROCEED STRAIGHT JOINING P453, STRAIGHT TO HLUHLUWE TAXI RANK AND RETURN.
12.15	22074422074400053399 - MTUBATUBA TO HLABISA

FROM APPROVED TAXI RANK IN MTUBATUBA TO APPROVED TAXI RANK IN HLABISA, FROM MTUBA TAXI RANK GO STRAIGHT, JOIN JOHN ROSS HIGHWAY, TURN LEFT JOIN ROAD P237,TURN RIGHT, JOIN ROAD P235-1, PROCEED STRAIGHT TO HLABISA AND RETURN.



LGKZNG45-2020-FEB

REGION: ALL

1) Application Number: APP0120303

Applicant: TP MHLONGO 3) ID NO. 9310090468087

Association: ESIKHAWINI TAXI ASSOCIATION

Existing Licence Holder: TF MBHENSE 5)

ID NO. 5810101429089

- Type of application: NORMAL TRANSFER 7)
- Vehicle Type: MINIBUS 9)
- Region: UTHUNGULU 11)

- Gazette Number: LGKZNG45-2020-FEB 2)
- Applicant Address: 4) P O BOX 1479 ESIKHAWINI 3887
- **Existing Licence Holder Address:** 6)

P O BOX 2398 ESIKHAWINI

- Operating Licence Number: LGKZN0703001437 8)
- 1 X 13 (SEATED) + 0 (STANDING) 10)

12.1 2207YW220B8L00179114 - ESIKHAWINI TO KWADLANGEZWA.

> FROM ESIKHAWINI AND THEREAFTER TURNING INTO MTHOMBONI ROAD ACROSS THE ROBOTS AND CARRYING STRAIGHT D.567 AND STRAIGHT ACROSS P2 (NGOYE ROAD) AND STRAIGHT INTO D361 AND THERE AFTER TURNING RIGHT TO UNGOYE UNIVERSITY, KWADLANGEZWA TAXI RANK (POST OFFICE) PICKING UP PASSENGERS AT KWADLANGEZWA TAXI RANK AND RETURN ALONG THE SAME ROUTE IN RESPECT OF ETA AND THE ROUTE DEPARTING KWADLANGEZWA TAXI RANK TO POST OFFICE, MFUNDO STREET, PICK UP AND DROP OFF PASSENGERS, STRAIGHT TO CROSS ROAD R102 TO ESIKHAWINI TAXI RANK SITUATED AT MTHOMBENI ROAD DROP OFF AND PICK UP, PASSENGERS AT ESIKHAWINI TAXI RANK AND RETURN ALONG THE SAME ROUTE IN RESPECT OF KTA, THE RETURN ROUTE FOR KTA SHALL EXACTLY BE SIMILAR AS THAT OF ETA BY DEFINITION.

12.2 2207YW2207W300050655 - ESIKHAWINI (MPEMBENI) TO RICHARDS BAY

DEPART ESIKHAWINI TAXI RANK, TURN RIGHT INTO MTHOMBONI ROAD, CARRY STRAIGHT ACROSS MDLEBE MPUMA ROBOTS ALONG 1887 TO MPEMBENI (LEXON TEA ROOM), TURN BACK ALONG 1887, STRAIGHT DOWN THE B10 (P106), PAST MADLANKALA, TURN RIGHT INTO R34 (JOHN ROSS PARKWAY), TURN LEFT INTO WEST CENTRAL ARTERIAL, CARRY STRAIGHT TO BULLION BOULEVARD, THEN LEFT INTO TAXI CITY RANK RICHARDSBAY ALONG THE SAME ROUTE.

12.3 2207YW2207W300050647 - ESIKHAWINI TO RICHARDSBAY

> DEPART ESIKHAWINI TAXI RANK, TURN LEFT INTO MTHOMBONI ROAD, RIGHT INTO MDLEBE MPUMA (EAST), INTO MELONI (🕫 06). CARRY STRAIGHT DOWN THE B10 (P106), PAST MADLANKALA, TURN RIGHT INTO R34 (JOHN ROSS PARKWAY), TURN LEFT WEST CENTRAL ARTERIAL CARRY STRAIGHT INTO BULLION BOULEVARD, THEN TURN LEFT INTO TAXI CITY RANK RICHARDSBAY, RETURN ALONG THE SAME ROUTE.

2207YW2207XJ00050654 - ESIKHAWINI TO EMPANGENI LOT 63 12.4

DEPART ESIKHAWINI RANK, TURN LEFT INTO MTHOMBONI ROAD, STRAIGHT INTO D1567, TURN RIGHT INTO N2, LEFT INTO R34 (JOHN ROSS PARKWAY), STRAIGHT INTO MAIN ROAD, OFF LOADING AT SPEEDY, TURN LEFT INTO PRESIDENT SWART AVENUE, OFF LOADING AT CENTRAL PARK, TOTAL GARAGE, TURN RIGHT INTO MAXWELL STREET, THEN LEFT INTO LOT63 TAXI RANK EMPANGENI AND RETURN ALONG THE SAME ROUTE.

12.5 2207YW2207W300050648 - ESIKHAWINI TO RICHARDS BAY VIA ALTON

2. DEPART ESIKHAWINI RANK, LEFT INTO MTHOMBONI ROAD, RIGHT INTO MDLEBE MPUMA (EAST), INTO MELONI (P106), CARRY ON STRAIGHT DOWN THE B10 (P106), PAST MADLANKALA, TURN RIGHT INTO R34 (JOHN ROSS PARKWAY), TURN RIGHT INTO ALUMINA ALLEE,100 METRES AWAY FROM THE ROAD, OFF LOADING AT BUS STOP (MARINGINI), RETURN. STRAIGHT ACROSS ALUMINA ALLEE, OFF LOADING AT AMALGAMATED, ENGINE GARAGE, IKHWEZI DEPORT BELL, SHELL GARAGE, ZCBF, DOLLAR DRIVE, TURN RIGHT AND LEFT INTO BULLION BOULEVARD AND TURN LEFT INTO TAXI RANK RICHARDSBAY, AND RETURN ALONG THE SAME

2207YW2207XJ00050650 - ESIKHAWINI TO EMPANGENI RAIL

DEPART ESIKHAWINI RANK, TURN LEFT INTO MTHOMBONI ROAD, CARRY STRAIGHT INTO DI567, TURN RIGHT INTO N2 (FREEWAY), TURN LEFT INTO R34 (JOHN ROSS PARKWAY), STRAIGHT INTO TANNER ROAD, OFF LOADING AT KENTUCKY, POST OFFICE, EMRICMOTORS AND TURN LEFT INTO B RANK, OFF LOADING THEN TURN INTO MAIN ROAD, TURN LEFT AND RIGHT GRANTHAM HIGHWAY, BACK INTO 184, TURN RIGHT INTO MAXWELL STREET, THEN LEFT INTO LOTES TAXI RANK, TURN RIGHT INTO WE, (RIGOYA X ROADS) STRAIGHT
TO EMPANGNI CIRCLE, LEFT INTO TANNER ROAD, THEN RIGHT INTO B-RANK, TURN RIGHT INTO TANNER ROAD, TURN LEFT INTO 184, RIGHT INTO MAXWELL STREET, LEFT INTO LOT63, TAXI RANK EMPANGENI AND RETURN ALONG THE SAME ROUTE.

12.7 2207YW2207XJ00050657 - ESIKHAWINI (PORT DUNFORD) TO EMPANGENI

DEPART ESIKHAWINI RANK TO PORT DUNFORD, ALONG D37 TO KWAMOLI TEA ROOM AND TURN BACK ALONG D37, TURN LEFT INTO D1597, STRAIGHT TO MASONGO X ROADS, TURN LEFT INTO MDLEBE MPUMA, RIGHT INTO MELONI (P106), CARRY STRAIGHT DOWNTHE B10 (P106), PAST MADLANKAL, TURN LEFT INTO R34 (JOHN ROSS PARKWAY), TURN LEFT INTO TANNER ROAD, OFFLOADING AT KENTUCKY, POST OFFICE, EMRIC MOTORS, LEFT INTO B-RANK, BACK INTO MAIN ROAD, LEFT AND RIGHT INTO GRANTAM HIGHWAY, TURN RIGHT INTO MAXWELL STREET, THEN LEFT INTO LOT 63 TAXI RANK EMPANGNI, AND RETURN ALONG THE SAME ROUTE.



LGKZNG45-2020-FEB **REGION: ALL**

1) Application Number: APP0120322

Applicant: VP MSWELI 3) ID NO. 7701215704087

Association: MTUBATUBA TAXI OWNERS L&L DISTANCE ASS.

Existing Licence Holder: NOT APPLICABLE 5)

ID NO. NOT APPLICABLE

MTUBATUBA 3935

Gazette Number: LGKZNG45-2020-FEB

Existing Licence Holder Address:

P O BOX 1582

NOT APPLICABLE

Applicant Address:

Type of application: NEW OPERATING LICENCE 7)

Vehicle Type: MINIBUS 9)

Operating Licence Number: LKNKZN0113996 8)

1 X 14 (SEATED) + 0 (STANDING) 10)

Region: UMKHANYAKUDE 11)

12.1 2207442209QU10053396 - MTUBATUBA TO MANDENI

> FROM APPROVED TAXI RANK IN MTUBATUBA, TURN LEFT ON INYATHI ROAD, TURN LEFT ON RIVERVIEW ROAD, TURN RIGHT ON 1237 ROAD, JOIN N2, BEFORE EMPANGENI, TURN RIGHT, JOIN ROAD 13:09, STRAIGHT TO MANDENI TAXI RANK AND RETURN.

2)

4)

6)

RESTRICTION: ONLY DROPPING OF PASSENGERS IS ALLOWED.

12.2 2207442207XJ10053397 - MTUBATUBA TO EMPANGENI.

3. FROM APPROVED TAXI RANK IN MTUBATUBA, TURN LEFT ON INYATHI ROAD, TURN LEFT ON RIVERVIEW ROAD, TURN RIGHT ON ®37 ROAD, JOIN N2, TURN LEFT AND PROCEED STRAIGHT, TURN RIGHT TO JOIN ROAD RI02, PROCEED STRAIGHT TO EMPANGENI, TAKE TURNER ROAD, STRAIGHT TC B-RANK RETURN BACK ON TURNER ROAD, TURN LEFT ON R34, TURN RIGHT TO A-RANK AND RETURN.

12.3 2207442207W310053398 - MTUBATUBA TO RICHARDS BAY

FROM APPROVED TAXI RANK IN MTUBATUBA, TURN LEFT INYATHI ROAD, LEFT ON RIVERVIEW ROAD, TURN RIGHT ON £37 ROAD, JOIN N2, TURN LEFT PROCEED STRAIGHT, TURN RIGHT ON £37 ROAD, STRAIGHT TO ENSELENI, DROP AND PROCEED ON ROAD £517, CROSS N2, JOIN £231, STRAIGHT TO RICHARDS BAY AND RETURN.

12.4

22074422074400053399 - 5. TO HLABISA
From Approved Taxi Rank in Mtubatuba to Approved Taxi Rank in Hlabisa, from Mtuba join Taxi Rank, go straight, join JohnRoss Highway, turn left join Road 237, turn right, join Road P235-1, proceed straight to Hlabisa and return

22074422076I10053400 - MTUBATUBA TO NONGOMA. 12.5

FROM APPROVED TAXI RANK IN MTUBATUBA TO APPROVED TAXI RANK IN NONGOMA, FROM MTUBATUBA TAXI RANK, JOIN INYATHI ROAD, TURN RIGHT ON RIVERVIEW ROAD, STRAIGHT TO JOIN ROAD P235/1, PASS HLABISA, NO PICKING UP ANDDROPPING OFF OF PASSENGERS, PROCEED STRAIGHT TO ROAD P235/1, PROCEED STRAIGHT TO NONGOMA TAXI RANK AND RETURN.

12.6 2207442207TM10053401 - 7. MTUBATUBA TO HLUHLUWE.

> FROM APPROVED TAXI RANK IN MTUBATUBA TO APPROVED TAXI RANK IN HLUHLUWE, FROM MTUBATUBA TAXI RANK, STRAIGHT TO JOHN ROSS HIGHWAY, JOIN ROAD 7827, TURN LEFT JOINING RIVERVIEW ROAD, TURN RIGHT AND PROCEED STRAIGHT JOINING Nº ROAD, PROCEED STRAIGHT JOINING P453, STRAIGHT TO HLUHLUWE TAXI RANK AND RETURN.

12.7 22074422074400053405 - RIVERVIEW TAXI RANK TO MTUBATUBA TAXI RANK.

FROM APPROVED TAXI RANK IN RIVERVIEW TO APPROVED TAXI RANK IN MTUBATUBA, PROCEED ON RIVERVIEW ROAD, PASS MTUBATUBA PRIMARY SCHOOL, DIRECT TO MTUBATUBA TAXI RANK AND RETURN.

12.8 22074422074400053406 - VULAMEHLO TAXI BANK TO MTUBATUBA TAXI BANK.

FROM APPROVED TAXI RANK IN VULAMEHLO, PASS EMALANDA H.P.SCHOOL, EMAJUBENI, BHEKANI EZINGQAWENI, KWANSISANDE JOIN ROAD \$235, STRAIGHT TO MTUBATUBA TAXI RANK AND RETURN.

12.9 22074420018410053408 - MTUBATUBATO DURBAN.

1. FROM APPROVED TAXI RANK IN MTUBATUBA, TURN LEFT ON INYATHI ROAD, LEFT ON RIVERVIEW ROAD, TURN RIGHT ON \$23 ROAD, JOIN N2 ROAD, TURN LEFT, STRAIGHT EMPANGENI, TURN RIGHT TO ROAD RIO2, PASS EMPANGENI, STANGER, TONGAAT, VERULAM (DROPPING OFF PASSENGERS CAN ONLY BE DONE) THAN JOIN WHI ROAD, PASS GATEWAY AND JOIN WH, PROCEED STRAIGHT TO DURBAN, TURN RIGHT ON ARGYLE STREET, TURN LEFT ON UMNGENI ROAD, PROCEED TO LEOPARD ROAD, TURN RIGHT TO ALICE STREET STRAIGHT TO UMNGENI, TURN LEFT, PROCEED TO UMNGENI ROAD, STRAIGHT TO DURBAN STATION AND RETURN NO IMMEDIATE PASSENGERS BETWEEN THE TWO POINTS.

RESTRICTIONS: NO PICKING UP ALONG THE ROUTE.

ALTERNATIVE ROUTE.

FROM APPROVED TAXI RANK IN MTUBATUBA, TURN LEFT IN INYATHI ROAD, TURN LEFT ON RIVERVIEW ROAD, TURN RIGHT ON 1237 ROAD, JOIN N2, PROCEED STRAIGHT ON FREEWAY, PASS MTHUNZINI TOLLGATE, MYOTI PLAZA, TURN LEFT ON 14 ROAD, PASS BALLITO, MHLANGA, LALUCIA, STRAIGHT TO DURBAN, JOIN ARGYLE STREET, TURN LEFT UMNGENI ROAD, PROCEED LEOPARD ROAD, TURN RIGHT PROCEED TO WARWICK AVENUE, TURN RIGHT ALICE STREET, STRAIGHT TO UMNGENI ROAD, TURN LEFT, PROCEED ON UMNGENI ROAD, STRAIGHT TO DURBAN STATION ANI

ALTERNATIVE ROUTE.

FROM APPROVED TAXI RANK IN MTUBATUBA, TURN LEFT ON INYATHI ROAD, TURN LEFT ON RIVERVIEW, TURN RIGHT ON £37 ROAD, JOIN N2, TURN LEFT, PROCEED STRAIGHT PASS MTHUNZINI TOLLGATE, UMVOTI PLAZA, TONGATHI TOLLGATE PROCEED STRAIGHT, TURN LEFT ON ROAD £02, PROCEED STRAIGHT AND JOIN UMNGENI ROAD, TURN LEFT PROCEED AND UMNGENI ROAD, STRAIGHT TO DURBAN STATION AND RETURN.

ONLY DROPPING OF PASSENGERS IS ALLOWED

22074422074400053411 - FROM TAXI RANK IN NKUNDUSI TO MTUBATUBA TAXI RANK. 12.10

FROM APPROVED TAXI RANK IN NKUNDUSI, JOIN ROAD D1992 TO APPROVED TAXI RANK IN MTUBATUBA, PASS NKUNDUSI, QAKWINI, MFEKAYI, EMPANGENI, JOIN ROAD P380, TURN RIGHT TO JOIN N2 ROAD AND TURN LEFT ON ROAD P237, NQIMULANE, TURN RIGHT ON JOHN ROSS HIGHWAY, STRAIGHT TO MTUBATUBA TAXI RANK AND RETURN.



REGION: ALL

12.11	22074422074400053414 - GUNJANENI TAXI RANK TO MTUBATUBA TAXI RANK	
	FROM APPROVED TAXI RANK IN GUNJANENI TO APPROVED TAXI RANK IN MTUBATUBA, FROM MTSHENGWANA, PASS KWADLAMINI, KWAMBUYISA, KWAMANQELE, KWANKANYEZI, EGOSPEL, KWAMAKOTI NGENZENI, KWAGUMBI, KWAMABHALANE, KWASHOZI, KWAMAFELENTWENI, JOIN ROAD R948 VIA EGEDENI ESIQIWINI, GUNJANENI H.P.SCHOOL, KWAHLUMIZINQ, EMBENGENI, KWANKOSI, ESHESHEVENI, KWAXULU, KWADINGA, KWASHANGASE, KWAMANQELE, KWAFUKULA, EPARADAYISI, KWAZONDI, EPHAYINDINI, KWAQUBUKA, JOIN ROAD R935/I PASS EMGXANYINI, ESIGQOGQOGQOWENI, GO STRAIGHT TO MTUBATUBA, TURN RIGHT JOHN ROSS HIGHWAY DIRECT TO MTUBA TAXI RANK AND RETURN	
12.12	2207TM22074410053419 - HLUHLUWE DAM.	1
	FROM APPROVED TAXI RANK IN HLUHLUWE DAM TO APPROVED TAXI RANK IN MTUBATUBA VIAMVUTSHINI ON ROAD 18:56 VIA MVUTSHINI DEEP TANK, ETHEMPELINI, KWAMTHOLO SCHOOL,NIJIKIJELA, MPUKANE, GWABALANDA, DUTCH CHURCH, HLAZANE, THULASIBONE HIGH SCHOOL,MADANISHINI THEN JOIN ROAD P495 VIA OPHONDWENI, MGINIDI TEA ROOM, LINDOKUHLE STOREMSIZI LP SCHOOL THEN JOIN ROAD P235 – 1, GO STRAIGHT TO MTUBATUBA AND RETURN.	
12.13	22074422074400146170 - MONZI TO MTUBATUBA	1
	FROM APPROVED TAXI RANK MONZI ON ROAD P397 TO APPROVED TAXI RANK IN MTUBATUBA VIA EGALOFINI, ESILENGENI, EMBANGWENI, E ONE ANI JOIN ROAD P237AND TURN LEFT VIA PINE CAM SAFCOL, 121 BATTALION, NORDAZE DIRECT AND RETURN.	כ
12.14	22074422074400146171 - MTUBATUBA TO KWANGWANASE]
	FROM MTUBATUBA TAXI RANK STRAIGHT TO JOHN ROSS HIGHWAY JOIN 1237 ROAD AND JOIN 1235 - 1 STRAIGHT TO N2 ROAD PROCEED STRAIGHT IN N2 ROAD THEN TURN RIGHT ON ROAD 1222-1 VIA BHAMBANANA, SIKHEMELELE, PHELANDABA DIRECT TO MANGUZI TAXI RANK AND RETURN.	
12.15	22074422074400146173 - MTUBATUBA TO MBAZWANA.	1
	FROM MTUBATUBA TAXI RANK STRAIGHT TO JOHN ROSS HIGHWAY JOIN £237 ROAD AND JOIN P 235-1 STRAIGHT TO N2 ROAD AND TURN RIGHT PROCEED STRAIGHT AND JOIN P453 VIA HLUHLUWE PROCEED TO JOIN ROAD P2-8 AND TURN LEFT THEN TURN RIGHT TO JOIN ROAD P466-1 PROCEED STRAIGHT VIA LOWER MKHUZE AND PROCEED STRAIGHT TO P466-2 ROAD PROCEED STRAIGHT TO MBAZWANE TAXI RANK AND RETURN.	
12.16	22074422077Z10146175 - 29. MTUBATUBA TAXI RANK TO MKHUZE TAXI RANK.	1
	FROM APPROVED TAXI RANK IN MTUBATUBA TO APPROVED TAXI RANK IN MKHUZE TURN INTO JOHN ROSS HIGHWAY JOIN 237 ROAD AND JOIN P235 -1 STRAIGHT TO N2 ROAD THEN TURN RIGHT ON THE ROAD P234. PROCEED STRAIGHT TO MKHUZE TAXI RANK AND RETURN	
12.17	22074I22074400147457 - ST LUCIA TO MTUBATUBA TAXI RANK	1
	FROM APPROVED TAXI RANK IN ST LUCIA TO APPROVED TAXI RANK IN MTUBATUBA GO STRAIGHT ON ROAD 237 STRAIGHT TO MTUBA TAXI RANK AND RETURN (NO INTERMIEDIATE PASSENGERS TO BE CONVEYED).	



LGKZNG45-2020-FEB REGION: ALL

1)	Application Number: APP0120326	2)	Gazette Number: LGKZNG45-2020-FEB
'	Applicant: MHLONGO JT ID NO. 6506095473088 Association: MTUBATUBA TAXI OWNERS L&L DISTANCE ASS.	4)	Applicant Address: PO BOX 3445 MTUBATUBA 3935
	Existing Licence Holder: NOT APPLICABLE ID NO. NOT APPLICABLE	6)	Existing Licence Holder Address: NOT APPLICABLE
l '	Type of application: NEW OPERATING LICENCE	8)	Operating Licence Number: LGKZN0603000148
- '	Vehicle Type: MINIBUS	10)	1 X 15 (SEATED) + 0 (STANDING)
	Region: UMKHANYAKUDE		
12.1	2207TM22074410146169 - HLUHLUWE TO MTUBATUBA	(IN I NATI	DATUDA WA MALITOUNI ON DOAD BEGAVIA MALITOUNI DEED TANK
	FROM APPROVED TAXI RANK IN HLUHLUWE DAM TO APPROVED TAXI RANK ETHEMPELINI, KWAMTHOLO SCHOOL, NIJIKIJELA, MPUKANE, GWABALANDA THEN JOIN ROAD P495 VIA OPHONDWENI, MGINIDI TEA ROOM, LINDOKUHLI MTUBATUBA AND RETURN.	, DUTC E STORE	H CHURCH, HLAZANE, THULASIBONE HIGH SCHOOL, MADANISHINI
12.2	22074422077Z10146175 - 29. MTUBATUBA TAXI RANK TO MKHUZE TAXI RANK	<.	
	FROM APPROVED TAXI RANK IN MTUBATUBA TO APPROVED TAXI RANK IN -1 STRAIGHT TO N2 ROAD THEN TURN RIGHT ON THE ROAD P234. PROCEEI		
12.3	22074422074400146082 - BHEKUZULU TO MTUBATUBA		
	FROM APPROVED TAXI RANK IN BHEKUZULU TO APPROVED TAXI RANK IN I ROAD P235 - VIA KWANINELA MANYAMFU,THANDANANI STORE STAIGHT TO	MTUBA MTUBA	TUBA, PASS ENKOSI THABETHE STORE, ESIBHAYI, TURN LEFT ON TUBA.
12.4	22074422074400146170 - MONZI TO MTUBATUBA		
	FROM APPROVED TAXI RANK MONZI ON ROAD P397 TO APPROVED TAXI RA JOIN ROAD P237AND TURN LEFT VIA PINE CAM SAFCOL, 121 BATTALION, NO		
12.5	22074422074400146171 - MTUBATUBA TO KWANGWANASE		
	FROM MTUBATUBA TAXI RANK STRAIGHT TO JOHN ROSS HIGHWAY JOIN 12 IN N2 ROAD THEN TURN RIGHT ON ROAD P522-1 VIA JOZINI PROCEED STRA SIKHEMELELE, PHELANDABA DIRECT TO MANGUZI TAXI RANK AND RETURN	IGHT O	
12.6	22074422074400146173 - MTUBATUBA TO MBAZWANA.		
	FROM MTUBATUBA TAXI RANK STRAIGHT TO JOHN ROSS HIGHWAY JOIN REPROCEED STRAIGHT AND JOIN P453 VIA HLUHLUWE PROCEED TO JOIN ROPROCEED STRAIGHT VIA LOWER MKHUZE AND PROCEED STRAIGHT TO P46	AD P2-8	AND TURN LEFT THEN TURN RIGHT TO JOIN ROAD P466-1
12.7	22074422074400146174 - NTAMU TO MTUBATUBA		
	FROM APPROVED TAXI RANK IN NTAMU STORE TO APPROVED TAXI RANK I ETHANDENI, EKWAKHENI SCHOOL AND TURN LEFT ON ROAD P235-1 THEN RETURN.	N MTUB JOIN JO	ATUBA TAXI RANK VIA NKONYANA SCHOOL, MASANGO, KWANTULI, HN ROSS HIGHWAY DIRECT TO MTUBATUBA TAXI RANK AND
12.8	22074422074400146177 - PHAPHASI TO MTUBATUBA		
	FROM APPROVED TAXI RANK IN PHAPHASI TO APPROVED TAXI RANK IN MT N2 ROAD AND JOIN ROAD P237 TURN LEFT ON RIVERVIEW ROAD AND TURN JOHNROSS HIGHWAY AND GO STRAIGHT TO MTUBATUBA AND RETURN.		
12.9	22074422074400146178 - 31. FROM TAXI RANK IN BHEKAMANDLA TO TAXI RA	ANK IN N	ITUBATUBA.
	FROM APPROVED TAXI RANK IN BHEKAMANDLA TO APPROVED TAXI RANK KWANQIMULANE, TURN RIGHT ON N2, VIA EMASUNDWINI, MANGENEHLATH HEADING TO MTUBATUBA DIRECT TO MTUBATUBA TAXI RANK AND RETURN	INI, KWA	
12.10	22074422074400146179 - 32. FROM TAXI RANK IN SHIKISHELA TO MTUBATUB	BA TAXI	RANK.
	FROM APPROVED TAXI RANK IN SHIKISHELA TO APPROVED TAXI RANK IN N KWAMADABULI, SPHONGO, TURN LEFT TO JOIN ROAD P235/1, DIRECT TO M		
12.11	22074422074400146180 - 33. FROM APPROVED TAXI RANK IN MAZALA TO AP	PROVE	D TAXI RANK IN MTUBATUBA.
	FROM APPROVED TAXI RANK IN MAZALA TO APPROVED TAXI RANK IN MTU EMASUNDWINI, MONDI STRAIGHT, TURN LEFT AT NKODIBE INTERSECTION,		
12.12	22074422074400146182 - 34. FROM APPROVED TAXI RANK IN OGENGELE TO		
	FROM APPROVED TAXI RANK IN OGENGELE TO APPROVED TAXI RANK IN N PHUMLANI, SOLOMDONI, MTHETHWA, SIBHAYI STORE, NDLAZI, JOIN ROAD		
12.13	22074I22074400147457 - ST LUCIA TO MTUBATUBA TAXI RANK		
	FROM APPROVED TAXI RANK IN STLUCIA TO APPROVED TAXI RANK IN MTU AND RETURN (NO INTERMIEDIATE PASSENGERS TO BE CONVEYED).	JBATUB	A GO STRAIGHT ON ROAD P37 STRAIGHT TO MTUBA TAXI RANK
12.14	2207442207XJ10053397 - MTUBATUBA TO EMPANGENI.		
	3. FROM APPROVED TAXI RANK IN MTUBATUBA, TURN LEFT ON INYATHI ROAD, TURN LEFT ON RIVERVIEW ROAD, TURN RIGHT ON \$237 ROAD, JOIN N2, TURN LEFT AND PROCEED STRAIGHT, TURN RIGHT TO JOIN ROAD RIO2, PROCEED STRAIGHT TO EMPANGENI, TAKE TURNER ROAD, STRAIGHT TO B-RANK RETURN BACK ON TURNER ROAD, TURN LEFT ON R34, TURN RIGHT TO A-RANK AND RETURN.		



REGION: ALL

12.15 2207442209QU10053396 - MTUBATUBA TO MANDENI

FROM APPROVED TAXI RANK IN MTUBATUBA, TURN LEFT ON INYATHI ROAD, TURN LEFT ON RIVERVIEW ROAD, TURN RIGHT ON 1237 ROAD, JOIN N2, BEFORE EMPANGENI, TURN RIGHT, JOIN ROAD 1359, STRAIGHT TO MANDENI TAXI RANK AND RETURN.

RESTRICTION: ONLY DROPPING OF PASSENGERS IS ALLOWED.

12.16 | 22074420018410053408 - MTUBATUBATO DURBAN.

1. FROM APPROVED TAXI RANK IN MTUBATUBA, TURN LEFT ON INYATHI ROAD, LEFT ON RIVERVIEW ROAD, TURN RIGHT ON 1237 ROAD, JOIN N2
ROAD, TURN LEFT, STRAIGHT EMPANGENI, TURN RIGHT TO ROAD RIO2, PASS EMPANGENI, STANGER, TONGAAT, VERULAM (DROPPING OFF
PASSENGERS CAN ONLY BE DONE) THAN JOIN M1 ROAD, PASS GATEWAY AND JOIN M1, PROCEED STRAIGHT TO DURBAN, TURN RIGHT ON ARGYLE
STREET, TURN LEFT ON UMNGENI ROAD, PROCEED TO LEOPARD ROAD, TURN RIGHT TO ALICE STREET STRAIGHT TO UMNGENI, TURN LEFT,
PROCEED TO UMNGENI ROAD, STRAIGHT TO DURBAN STATION AND RETURN NO IMMEDIATE PASSENGERS BETWEEN THE TWO POINTS.

RESTRICTIONS: NO PICKING UP ALONG THE ROUTE.

ALTERNATIVE ROUTE.

FROM APPROVED TAXI RANK IN MTUBATUBA, TURN LEFT IN INYATHI ROAD, TURN LEFT ON RIVERVIEW ROAD, TURN RIGHT ON \$27 ROAD, JOIN N2, PROCEED STRAIGHT ON FREEWAY, PASS MTHUNZINI TOLLGATE, MVOTI PLAZA, TURN LEFT ON M ROAD, PASS BALLITO, MHLANGA, LALUCIA, STRAIGHT TO DURBAN, JOIN ARGYLE STREET, TURN LEFT UMNGENI ROAD, PROCEED LEOPARD ROAD, TURN RIGHT PROCEED TO WARWICK AVENUE, TURN RIGHT ALICE STREET, STRAIGHT TO UMNGENI ROAD, TURN LEFT, PROCEED ON UMNGENI ROAD, STRAIGHT TO DURBAN STATION ANI IBETURN.

ALTERNATIVE BOLITE

FROM APPROVED TAXI RANK IN MTUBATUBA, TURN LEFT ON INYATHI ROAD, TURN LEFT ON RIVERVIEW, TURN RIGHT ON £37 ROAD, JOIN N2, TURN LEFT, PROCEED STRAIGHT PASS MTHUNZINI TOLLGATE, UMVOTI PLAZA, TONGATHI TOLLGATE PROCEED STRAIGHT, TURN LEFT ON ROAD £02, PROCEED STRAIGHT AND JOIN UMNGENI ROAD, TURN LEFT PROCEED AND UMNGENI ROAD, STRAIGHT TO DURBAN STATION AND RETURN.

ONLY DROPPING OF PASSENGERS IS ALLOWED

12.17 2207442207W310053398 - MTUBATUBA TO RICHARDS BAY

FROM APPROVED TAXI RANK IN MTUBATUBA, TURN LEFT INYATHI ROAD, LEFT ON RIVERVIEW ROAD, TURN RIGHT ON £37 ROAD, JOIN N2, TURN LEFT PROCEED STRAIGHT, TURN RIGHT ON £249, STRAIGHT TO ENSELENI, DROP AND PROCEED ON ROAD £517, CROSS N2, JOIN £231, STRAIGHT TO RICHARDS BAY AND RETURN.

12.18 22074422076I10053400 - MTUBATUBA TO NONGOMA.

FROM APPROVED TAXI RANK IN MTUBATUBA TO APPROVED TAXI RANK IN NONGOMA, FROM MTUBATUBA TAXI RANK, JOIN INYATHI ROAD, TURN RIGHT ON RIVERVIEW ROAD, STRAIGHT TO JOIN ROAD P235/1, PASS HLABISA, NO PICKING UP ANDDROPPING OFF OF PASSENGERS, PROCEED STRAIGHT TO ROAD P235/1, PROCEED STRAIGHT TO NONGOMA TAXI RANK AND RETURN.

12.19 22074422074400053418 - NTONDWENI TAXI RANK TO MTUBATUBA TAXI RANK.

FROM APPROVED TAXI RANK NTONDWENI TO APPROVED TAXI RANK IN MTUBTUBA PASS ZAMANI STORE ON ROAD 1995, DUMA SCHOOL, MEYIWA, BUTHELEZI, HLAZANE, SIKOTHINI STORE, NDIMANDE HIGH SCHOOL, WOZA STORE, EMBONGOLWENI AND KOIN RAOD D1913 TURN RIGHT PASS KHULEKANI STORE, NDIMANDE BRIDGE, SEBENZANATHI TEA ROOM, MANZAMNANDI SCHOOL, KHULEKANI STORE, NDIMANDE BRIDGE, SEBENZANATHI TEA ROOM, MANZAMNANDI SCHOOL, MBONGWENI SCHOOL, BHEKUMUSA CHURCH, QEDUMONA STORE, EZAGILENI, EMGANWINI EMKHUHLWINI, CROSS IHLAZANE RIVER STRAIGH TO JOIN Nº ROAD AND TURN RIGHT AT KWASQUMBE INTERSECTION THEN LEFT AT NKODIBE INTERSECTION TO JOIN ROAD P235/1DIRECT TO MTUBATUBA TAXI RANK.

12.20 22074422074400053407 - KWAMSANE TAXI RANK TO MTUBATUBA TAXI RANK

FROM APPROVED TAXI RANK IN MTUBATUBA TO APPROVED TAXI RANK IN KWAMSANE TOWNSHIP FROM MTUBATUBA TAXI RANK, TURN LEFT ON INYATHI ROAD, TURN LEFT ON N2 ROAD PASS FOUR OF US, MKHONZA, EGUGULETHU SUPERMARKET KWAMKHONZA, TURN TO THE TAXI RANK AND RETURN NO RESTRICTION ON PICK UP AND DROP PASSENGERS.

12.21 22074422074400053406 - VULAMEHLO TAXI RANK TO MTUBATUBA TAXI RANK

FROM APPROVED TAXI RANK IN VULAMEHLO, PASS EMALANDA H.P.SCHOOL, EMAJUBENI, BHEKANI EZINGQAWENI, KWANSISANDE JOIN ROAD @35, STRAIGHT TO MTUBATUBA TAXI RANK AND RETURN.

12.22 22074422074400053405 - RIVERVIEW TAXI RANK TO MTUBATUBA TAXI RANK.

FROM APPROVED TAXI RANK IN RIVERVIEW TO APPROVED TAXI RANK IN MTUBATUBA, PROCEED ON RIVERVIEW ROAD, PASS MTUBATUBA PRIMARY SCHOOL, DIRECT TO MTUBATUBA TAXI RANK AND RETURN.

12.23 | 22074422074400053404 - PHAPHASI TAXI RANK TO MTUBATUBA TAXI RANK

FROM APPROVED TAXI RANK IN PHAPHASI TO APPROVED TAXI RANK IN MTUBATUBA, PASS BONGANI STORE, DUTCH REFORM CHURCH, KWASHANDU STORE, JOIN ROAD P484, VIA SWELIHLE STORE, ESIGQOKWENI, NKOMBOSE, MNYAKAZI, MDUNGE BUTCHERY, EMNGAMAZINI, FOUR OF US SERVICE STATION, CROSS № ROAD, JOIN P237, TURN LEFT ON RIVERVIEW ROAD, TURN RIGHT ON INYATHI ROAD, STRAIGHT TO MTUBATUBA TAXI RANK AND RETURN.

ALTERNATIVE ROUTE

FROM APPROVED TAXI RANK IN PHAPHASI TO APPROVED TAXI RANK IN MTUBATUBA. FROM R84 ROAD VIA MYAKAZA, NKOMBOSE, BHOBOZA, CROSS N2 AND JOIN ROAD P237 TURN LEFT ON RIVERVIEW ROAD AND TURN RIGHT TO JOIN INYATHI ROAD, AND TURN RIGHT AGAIN TO JOIN JOHNROSS HIGHWAY AND GO STRAIGHT TO MTUBATUBA TAXI RANK AND RETURN.

12.24 22074422074400053403 - SOMKHELE TAXI RANK TO MTUBATUBA TAXI RANK.

FROM APPROVED TAXI RANK IN SOMKHELE TO APPROVED TAXI RANK IN MTUBATUBA, PROCEED STRAIGHT TO ROAD 1235/1, PASS MGWAZENI SCHOOL, MGEZA, NKWALINI, MDOLOMBA, NINELA MANYAMFO, THANDANANI STORE, ZAKHE BOTTLE STORE, MASUKU DIRECT TO MTUBATUBA TAXI RANK AND RETURN.

12.25 | 22074422074400053402 - 8. FROM KWAMAZIBUKO TAXI RANK TO MTUBATUBA TAXI RANK.

FROM APPROVED TAXI RANK IN KWAMAZIBUKO TO APPROVED TAXI RANK IN MTUBATUBA, PASS ECHIBINI, PROCEED STRAIGHT ON **2**35/1, AND PASS MPUKUNYONI, MADIDA, EKUPHELENI, NKODIBE N2 INTERSECTION, ESKOM DIRECT TO MTUBATUBA TAXI RANK.



LGKZNG45-2020-FEB REGION: ALL

1	2.26	2207442207TM10053401 - 7. MTUBATUBA TO HLUHLUWE.			
		FROM APPROVED TAXI RANK IN MTUBATUBA TO APPROVED TAXI RANK IN HLUHLUWE, FROM MTUBATUBA TAXI RANK, STRAIGHT TO JOHN ROSS HIGHWAY, JOIN ROAD №27, TURN LEFT JOINING RIVERVIEW ROAD, TURN RIGHT AND PROCEED STRAIGHT JOINING № ROAD, PROCEED STRAIGHT JOINING P453, STRAIGHT TO HLUHLUWE TAXI RANK AND RETURN.			
1	2.27	22074422074400053399 - MTUBATUBA TO HLABISA			
FROM APPROVED TAXI RANK IN MTUBATUBA TO APPROVED TAXI RANK IN HLABISA, FROM MTUBA TAXI RANK GO STRAIGHT, JOHN HIGHWAY, TURN LEFT JOIN ROAD P237,TURN RIGHT, JOIN ROAD P235-1, PROCEED STRAIGHT TO HLABISA AND RETURN. 12.28 22074422074400147455 - NKUNDUSI TAXI RANK TO MTUBATUBA TAXI RANK		FROM APPROVED TAXI RANK IN MTUBATUBA TO APPROVED TAXI RANK IN HLABISA, FROM MTUBA TAXI RANK GO STRAIGHT, JOIN JOHN ROSS HIGHWAY, TURN LEFT JOIN ROAD 1237,TURN RIGHT, JOIN ROAD 1235-1, PROCEED STRAIGHT TO HLABISA AND RETURN.			
		22074422074400147455 - NKUNDUSI TAXI RANK TO MTUBATUBA TAXI RANK			
		FROM APPROVED TAXI RANK IN NKUNDUSI, JOIN ROAD D1992 TO APPROVED TAXI RANK IN MTUBATUBA, PASS NKUNDUSI, QAKWINI, MFEKAYI, EMPANGENI, JOIN ROAD P380, TURN RIGHT TO JOIN N2 ROAD AND TURN LEFT ON ROAD P237, NQIMULANE, TURN RIGHT ON JOHN ROSS HIGHWAY, STRAIGHT TO MTUBATUBA TAXI RANK AND RETURN.			



12.12

22071T22076I10052089 - ESHOWE TO NONGOMA

GAZETTE LGKZNG45-2020-FEB

REGION: ALL

	Province of KwaZulu-Natal		REGION: ALL		
1)	Application Number: APP0120335	2)	Gazette Number: LGKZNG45-2020-FEB		
3)	Applicant: Z HLATSHWAYO ID NO. 6005065698089 Association: ESHOWE & DISTRICT TAXI OWNERS ASS.	4)	Applicant Address: P O BOX 38309 EMLALAZI		
5)	Existing Licence Holder: NOT APPLICABLE ID NO. NOT APPLICABLE	6)	3894 Existing Licence Holder Address: NOT APPLICABLE		
7)	Type of application: NEW OPERATING LICENCE	8)	Operating Licence Number: NOTAVAILABLE		
9)	Vehicle Type: MINIBUS	10)	1 X 12 (SEATED) + 0 (STANDING)		
11)	Region: UTHUNGULU				
12.1	22071T12059J10052082 - ESHOWE TO JOHANNESBURG				
	FROM ESHOWE TAXI RANK (NO.47) TURN LEFT TO OSBORN ROAD TU PROCEED R66, PROCEED R66 TO NDUNDULU MOUNTAIN PASS MELM DOWN PASSENGERS IN NEWCASTLE GO STRAIGHT TO (T-JUNCTION) TURN RIGHT TO R23 HIDLERBURG PASS GREYLENSTAND AND BALFO TURN RIGHT DEVELOUS, PROCEED TO SIZWE TAXI RANK, RETURN AI	OTH, TURN R TURN RIGHT OUR TURN RIG	14 TO VRYHEID DROP PASSENGERS,PROCEED PASS UTRECHT S TO NI 1, VOLKSRUST TURN LEFT TO R543, STANDERTON PROCEI HT TO NI FREEWAY, PROCEED AND TURN RIGHT RISSIK STREET		
12.2	22071T22027Q10052090 - ESHOWE TO STANGER				
	FROM ESHOWE TAXI RANK (NO.47) MAIN ROAD, TURN RIGHT TO JOHN PROCEED TO NEW GUELDERLAND TO STANGER, TURN RIGHT TO F74 PICK UP PASSENGERS, RETURN USE THE SAME AS PER FORWARD J	I, TURN LEFT	TO KING SHAKA ROAD, TURN RIGHT TO KWADUKUZA TAXI RANK		
12.3	22071T2206LS10052080 - ESHOWE TO DURBAN				
	FROM ESHOWE TAXI RANK (NO.47) MAIN ROAD TURN RIGHT TO JOHN PLAZA, N2 FREEWAY STRAIGHT TO MVOTI PLAZA PROCEED HERE WE TO M4, SECOND WAY PROCEED N2 TO TONGAAT PLAZA PASS AND TU PASS VIRGINIA AIRPORT PROCEED ALONG M4. TURN RIGHT TO ARGYI STATION PROCEED MNGENI ROAD, TURN RIGHT TO LEOPARD STREE ALICE STREET TO MNGENI ROAD TO DURBAN LONG DISTANCE TAXI F	E USE TWO W. JRN LEFT TO I LE ROAD TO M ET DROP PASS	AYS (DROP PASSENGERS) FIRST WAY: TURN LEFT TO BALLITO I MBO, PASS GATEWAY TO METWO WAYS COME TOGETHER TO ME MIGENI ROAD TURN LEFT DROP PASSENGERS TO DURBAN SENGERS ALL THE WAY TO BEREA STATION AND TURN BACK TO		
12.4	RETURN USE SAME AS PER FORWARD JOURNEY. 22071T2206WA10052085 - ESHOWE TO MANDINI				
12.4	FROM ESHOWE TAXI RANK (NO.47) MAIN ROAD, TURN RIGHT TO JOHI TURN RIGHT P224, PASS AMATIKULU MILL, PASS INYONI, PASS ISITHE SUNDUMBILI TAXI RANK, RETURN USE THE SAME AS PER FORWARD.	BE INDUSTRI	AL AREA, ENTER SUNDUMBILI TOWNSHIP TUN RIGHT TO		
12.5	22071T2206Y410052087 - ESHOWE TO MELMOTH				
	FROM ESHOWE TAXI RANK (NO.47) TO MAIN ROAD TO OSBORN ROAD PROCEED R66, DROP PASSENGERS ALL THE WAY R66, TURN RIGHT RANK, RETURN USE SAME AS PER FORWARD JOURNEY, DROP PASS	TO VICTORIA S	STREET, TO ENTER MELMOTH TOWN, TURN LEFT TO MELMOTH		
12.6	22071T2206YH10164284 - ESHOWE TO ULUNDI				
	FROM ESHOWE TAXI RANK(NO.47) TURN LEFT TO OSBORNE ROAD, TI MOUNTAIN PASS MELMOTH. PROCEED WITH 1866, TURN RIGHT TO PS ULUNDI TAXI RANK, RETURN USING THE SAME AS PER FORWARD JO	2/R66 AND GO	STRAIGHT, TURN RIGHT TO PRINCESS MAGOGO STREET TO		
12.7	22071T22071P00052084 - ESHOWE TO GINGINDLOVU				
	FROM ESHOWE TAXI RANK (NO.47) MAIN ROAD, TURN RIGHT TO JOHN GINGINDLOVU TAXI RANK, RETURN USE THE SAME AS PER FORWARI				
12.8	22071T22071T00052078 - CHARTER SERVICE	D JOURNEY, L	HOP PASSENGERS ALL THE WAY TO ESHOWE.		
	FROM ESHOWE & DISTRICT TAXI RANK TO POINTS WITHIN THE PROVIDE.	INCE OF KZN	ONLY.NO PICKING UP OR SETTING DOWN OF PASSENGERS EN		
12.9	22071T22071T00052091 - ESHOWE TO MBONGOLWANE				
	FROM ESHOWE TAXI RANK (NO.47) TO MAIN ROAD, TURN LEFT TO OS TO P218, PROCEED TO MBONGOLWANE HOSPITAL AND MBONGOLWA JOURNEY AND DROP PASSENGERS.				
12.10	22071T22071T00052092 - ESHOWE TO ZIQWAQWENI				
	FROM ESHOWE TAXI RANK (NO.47) TO MAIN ROAD TO OSBORN ROAD BRIDGE AND TURN LEFT TO IZIQWAQWENI AREA, RETURN USING THE ESHOWE.				
12.11	22071T22071T00052093 - ESHOWE TO LINDELA				
	FROM ESHOWE TAXI RANK (NO.47) TO MAIN ROAD TO OSBORN ROAD NKANDLA WAY, TURN LEFT TO P.5 LINDELA AREA, RETURN USING TH TO ESHOWE.), TURN LEFT E SAME ROUT	TO KANGELA STREET, TO 150-1 PASS NTUMENI PROCEED P50-1 TE AS PER FORWARD JOURNEY, DROP PASSENGERS ALL THE V		
10 10	00074T00070I400F0000 FOLIOWE TO NONCOMA				

8. FROM ESHOWE TAXI RANK (NO.47), TURN LEFT TO OSBORNE ROAD, TURN RIGHT TO KANGELA STREET, TURN LEFT JOIN 1866, PASS NKWALENI PROCEED R66, PROCEED R66 TO NDUNDULU MOUNTAIN, PASS MELMOTH, PROCEED 1866, TURN RIGHT TO ULUNDI DROP SOME PASSENGERS, GO BACK TO 1866, PROCEED TO NONGOMA TAXI RANK, RETURN FROM NONGOMA TAXI RANK TO 1866, DROP PASSENGERS ALL THE WAY 1866 TO ESHOWE.



LGKZNG45-2020-FEB

REGION: ALL

22071T2207EP10052088 - ESHOWE TO NKANDLA :FROM ESHOWE TAXI RANK (NO.47),TURN LEFT TO OSBORN ROAD, TURN RIGHT TO KANGELA STREET, TURN LEFT JOIN P66, PASS NKWALENI PROCEED P66, PASS MELMOTH TOWN AND TURN RIGHT TO P68, STRAIGHT TO NKANDLA TAXI RANK (PICK UP PASSENGERS), RETURN USE SAME AS FORWARD JOURNEY. ESHOWE TO NKANDLA 2) FROM ESHOWE TAXI RANK (NO.47) TO MAIN ROAD TO OSBORN ROAD, TURN LEFT TO KANGELA STREET, TO P6-1 PASS NTUMENI PROCEED P50-1 PROCEED TO NKANDLA TAXI RANK, PICK PASSENGERS, RETURN USING THE SAME ROUTE AS FORWARD JOURNEY 12.13

ESHOWE - NONGOMA,22071T22076I10052089,KZNBRCEMP0000761

BOLITE 8

HOUTE 8.

ESHOWE TO NONGOMA: FROM ESHOWE TAXI RANK (NO.47), TURN LEFT TO OSBORNE ROAD, TURN RIGHT TO KANGELA STREET, TURN LEFT JOIN
R66, PASS NKWALENI PROCEED R66, PROCEED R66 TO NDUNDULU MOUNTAIN, PASS MELMOTH, PROCEED R66, TURN RIGHT TO ULUNDI DROP SOME
PASSENGERS, GO BACK TO R66, PROCEED TO NONGOMA TAXI RANK, RETURN FROM NONGOMA TAXI RANK TO R66, DROP PASSENGERS ALL THE WAY R66 TO ESHOWE. ESHOWE - STANGER,22071T22027Q10052090,KZNBRCEMP0000762

ESHOWE - STANGER, 2207 IT 22027 (10092090), KZINGNCENIPOU00762
ESHOWE TO STANGER: FROM ESHOWE TAXI RANK (NO47) MAIN ROAD, TURN RIGHT TO JOHN ROSS HIGHWAY TO R66, TURN RIGHT PASS
GINGINDLOVU, TURN RIGHT R102, PROCEED TO NEW GUELDERLAND TO STANGER, TURN RIGHT TO R74, TURN LEFT TO KING SHAKA ROAD, TURN
RIGHT TO KWADUKUZA TAXI RANK, PICK UP PASSENGERS, RETURN USE THE SAME AS PER FORWARD JOURNEY, DROP PASSENGERS ALL THE WAY
TO ESHOWE

ESHOWE - MBONGOLWANE 22071T22071T00052091.KZNBRCEMP0000764

ESTIONE - MIDDINGCLWAND 2207 T12207 T

ESHOWE - ZIQWAQWENI,22071T22071T00052092,KZNBRCEMP0000765

ESHOWE TO ZIQWAQWENI: FROM ESHOWE TAXI RANK (NO.47) TO MAIN ROAD TO OSBORN ROAD, TURN RIGHT TO KANGELA STREET, JOIN F66, TURN LEFT, CROSS UMLALAZI BRIDGE AND TURN LEFT TO IZIQWAQ WENI AREA, RETURN USING THE SAME AS PER FORWARD JOURNEY, DROP PASSENGERS ALL THE WAY TO ESHOWE

ESHOWE - LINDELA,22071T22071T00052093,KZNBRCEMP0000766

ROUTE 12.

ESHOWE TO LINDELA :FROM ESHOWE TAXI RANK (NO47) TO MAIN ROAD TO OSBORN ROAD, TURN LEFT TO KANGELA STREET, TO 150-1 PASS NTUMENI PROCEED P50-1 NKANDLA WAY, TURN LEFT TO 195 LINDELA AREA, RETURN USING THE SAME ROUTE AS PER FORWARD JOURNEY, DROP PASSENGERS ALL THE WAY TO ESHOWE.

12.14 22071T2207GY10164289 - ESHOWE TO NQUTU.

FROM ESHOWE TAXI RANK (NO.47) TO OLD MAIN ROAD, TURN LEFT TO OSBORNE ROAD, TURN RIGHT TO KANGELA ROAD, TURN LEFT TO R66 CROSS UMLALAZI BRIDGE AND PROCEED STRAIGHT TO PASS NKWALINI, PROCEED WITH MELMOTH ROAD TO PASS MELMOTH TOWN, TURN RIGHT TO R68 NKANDLA ROAD, GO STRAIGHT AND TURN RIGHT TO PROCEED WITH BABANAND ROAD, TURN LEFT TO R6 DUNDEE ROAD AND GO STRAIGHT, PROCEED TO NQUTU TOWN(NQUTU TAXI RANK),DROP AND PICK PASSENGERS, RETURN USING THE SAME ROUTE AS PER FORWARD JOURNEY.

22071T2207J510164287 - ESHOWE TO VRYHEID. 12.15

FROM ESHOWE TAXI RANK (NO.47) TURN LEFT TO OSBORN ROAD. TURN RIGHT TO KANGELA STREET. TURN LEFT AND JOIN 766 PASS NKWALINI PROCEED WITH R66,PASS MELMOTH TOWN AND GO STRAIGHT WITH 766 BECOMING R34.TURN RIGHT TO SCRATCH CRESCENT ROAD TO VRYHEID TAXI RANK TO DROP AND PICK PASSENGERS. RETURN USING AS PER FORWARD JOURNEY.

12.16 22071T2207XJ10052083 - ESHOWE TO EMPANGENI

ESHOWE TAXI RANK (NO.47), TURN LEFT OSBORN ROAD, TURN RIGHT TO KANGELA STREET, TURN LEFT JOIN 166, CROSS UMLALAZI BRIDGE, PROCEED R66, TURN RIGHT TO P230, TURN RIGHT TO P230 TO NQOLENI TO MHLATHUZE BRIDGE JOIN 1734 OR 1766, PASS NKWALENI, TURN RIGHT TO R34 PROCEED, DROP ALL THE WAY TO EMPANGENI TOWN MAIN ROAD, TURN LEFT TO BIYELA ROAD, TURN RIGHT TO BYRNE STREET, TURN RIGHT O.K. RANK, DROP PASSENGERS PICK SOME PASSENGERS, TURN BACK TO BYRNE STREET, TO BIYELA ROAD TO EMPANGENI TAXI RANK (A.RANK), RETURN USE SAME AS PER FORWARD JOURNEY, DROP PASSENGERS ALL ALONG THE WAY 184 TO 1766 TO ESHOWE.

12.17

FROM ESHOWE TAXI RANK (NO.47) TO OLD MAIN ROAD, TURN LEFT TO OSBORNE ROAD, TURN RIGHT TO KANGELA STREET. TURN LEFT TO R66 CROSS UMLALAZI BRIDGE, TURN RIGHT TO P230 GO STRAIGHT TO MAQHWAKAZI AREA, RETURN USE SAME AS PER FORWARD JOURNEY PICK AND

12.18 22071T220B4F00164285 - ESHOWE TO NKWALINI.

FROM ESHOWE TAXI RANK (NO.47) TO OLD MAIN ROAD TURN LEFT TO OSBORNE ROAD. TURN RIGHT TO KANGELA STREET. TURN LEFT TO 1866 CROSS UMLALAZI BRIDGE, PICK AND DROP ALL THE WAY TO NKWALINI STORE.
RETURN USING THE SAME AS PER FORWARD JOURNEY.

12.19 22071T220B4G00164288 - ESHOWE TO STILO.

> FROM ESHOWE TAXI RANK(NO.47) TO MAIN ROAD. TURN LEFT TO OSBORN ROAD .TURN LEFT TO KANGELA STREET TO 150-1 NTUMENI. TURN LEFT TO P218 AND PROCEED TO MBONGOLWANE HOSPITAL AND MBONGOLWANE POLICE STATION, PASS MBONGOLWANE HOSPITAL & POLICE STATION, TURN RIGHT TO D1544 AND PROCEED TO STILO ,DROP & PICK PASSENGERS AND RETURN USING THE SAME ROUTE AS PER FORWARD JOURNEY.

12.20 22071T220B4H00164290 - ESHOWE TO NTUMENI

FROM ESHOWE TAXI RANK(NO47) TO MAIN ROAD, TURN LEFT TO OSBORNE ROAD AND TURN RIGHT TO KANGELA STREET, PASS ESHOWE HOSPITAL AND GO STRAIGHT PASS MPUSHINI PARK, PROCEED TO 150-1 TO NTUMENI , DROP AND PICK PASSENGERS ALL WAY BACK TO ESHOWE, RETURN USING THE SAME ROUTE AS PER FORWARD JOURNEY



REGION: ALL

1) Application Number: APP0120336

3) Applicant: Z HLATSHWAYO ID NO. 6005065698089

Association: ESHOWE & DISTRICT TAXI OWNERS ASS.

5) Existing Licence Holder: NOT APPLICABLE ID NO. NOT APPLICABLE

7) Type of application: NEW OPERATING LICENCE

9) Vehicle Type: MINIBUS

11) Region: UTHUNGULU

Gazette Number: LGKZNG45-2020-FEB

4) Applicant Address: P O BOX 38309 EMLALAZI

3894

2)

6) Existing Licence Holder Address: NOT APPLICABLE

8) Operating Licence Number: NOTAVAILABLE

10) 1 X 14 (SEATED) + 0 (STANDING)

12.1 22071T12059J10052082 - ESHOWE TO JOHANNESBURG

FROM ESHOWE TAXI RANK (NO.47) TURN LEFT TO OSBORN ROAD TURN RIGHT TO KANGELA STREET, TURN LEFT JOIN R66, PASS NKWALENI PROCEED R66, PROCEED R66 TO NDUNDULU MOUNTAIN PASS MELMOTH, TURN R34 TO VRYHEID DROP PASSENGERS,PROCEED PASS UTRECHT SET DOWN PASSENGERS IN NEWCASTLE GO STRAIGHT TO (T-JUNCTION) TURN RIGHT TO N1, VOLKSRUST TURN LEFT TO R543, STANDERTON PROCEED, TURN RIGHT TO R23 HIDLERBURG PASS GREYLENSTAND AND BALFOUR TURN RIGHT TO N8 FREEWAY, PROCEED AND TURN RIGHT RISSIK STREET, TURN RIGHT DEVELOUS, PROCEED TO SIZWE TAXI RANK, RETURN ALONG THE SAME ROUTE.

12.2 22071T22027Q10052090 - ESHOWE TO STANGER

FROM ESHOWE TAXI RANK (NO.47) MAIN ROAD, TURN RIGHT TO JOHN ROSS HIGHWAY TO F66, TURN RIGHT PASS GINGINDLOVU, TURN RIGHT RIO2, PROCEED TO NEW GUELDERLAND TO STANGER, TURN RIGHT TO F74, TURN LEFT TO KING SHAKA ROAD, TURN RIGHT TO KWADUKUZA TAXI RANK, PICK UP PASSENGERS, RETURN USE THE SAME AS PER FORWARD JOURNEY, DROP PASSENGERS ALL THE WAY TO ESHOWE.

12.3 22071T2206LS10052080 - ESHOWE TO DURBAN

FROM ESHOWE TAXI RANK (NO.47) MAIN ROAD TURN RIGHT TO JOHN ROASS HIGHWAY TO F66, TURN RIGHT PASS GINGINDLOVU TO DOKODWENI PLAZA, N2 FREEWAY STRAIGHT TO MYOTI PLAZA PROCEED HERE WE USE TWO WAYS (DROP PASSENGERS) FIRST WAY: TURN LEFT TO BALLITO MY TO M4, TWO WAYS COME TOGETHER TO M4 TO MY TO M4 TWO WAYS COME TOGETHER TO M4 PASS VIRGINIA AIRPORT PROCEED ALONG M4.TURN RIGHT TO ARGYLE ROAD TO MNGENI ROAD TURN LEFT DROP PASSENGERS TO DURBAN STATION PROCEED MNGENI ROAD, TURN RIGHT TO LEOPARD STREET DROP PASSENGERS ALL THE WAY TO BEREA STATION AND TURN BACK TO ALICE STREET TO MNGENI ROAD TO DURBAN LONG DISTANCE TAXI RANK (NO.35) PICK PASSENGERS.

RETURN USE SAME AS PER FORWARD JOURNEY.

12.4 22071T2206WA10052085 - ESHOWE TO MANDINI

FROM ESHOWE TAXI RANK (NO.47) MAIN ROAD, TURN RIGHT TO JOHN ROASS HIGHWAY TO F66, TURN RIGHT PASS GINGINDLOVU, TURN RIGHT R102, TURN RIGHT P224, PASS AMATIKULU MILL, PASS INYONI, PASS ISITHEBE INDUSTRIAL AREA, ENTER SUNDUMBILI TOWNSHIP TUN RIGHT TO SUNDUMBILI TAXI RANK, RETURN USE THE SAME AS PER FORWARD JOURNEY PICK AND DROP PASSENGERS ALL THE WAY TO ESHOWE.

12.5 22071T2206Y410052087 - ESHOWE TO MELMOTH

FROM ESHOWE TAXI RANK (NO.47) TO MAIN ROAD TO OSBORN ROAD, TURN RIGHT TO KANGELA STREET, TURN LEFT JOIN R66, PASS NKWALENI PROCEED R66, DROP PASSENGERS ALL THE WAY R66, TURN RIGHT TO VICTORIA STREET, TO ENTER MELMOTH TOWN, TURN LEFT TO MELMOTH RANK, RETURN USE SAME AS PER FORWARD JOURNEY, DROP PASSENGERS ALL THE WAY TO ESHOWE.

12.6 22071T2206YH10164284 - ESHOWE TO ULUNDI

FROM ESHOWE TAXI RANK(NO.47) TURN LEFT TO OSBORNE ROAD, TURN LEFT TO KANGELA STREET. TURN LEFT TO JOIN 166 TO NDUNDULU MOUNTAIN PASS MELMOTH. PROCEED WITH 166, TURN RIGHT TO P52/1766 AND GO STRAIGHT, TURN RIGHT TO PRINCESS MAGOGO STREET TO ULUNDI TAXI RANK, RETURN USING THE SAME AS PER FORWARD JOURNEY, PICK AND DROP PASSENGERS AL THE WAY TO ESHOWE.

12.7 | 22071T22071P00052084 - ESHOWE TO GINGINDLOVU

FROM ESHOWE TAXI RANK (NO.47) MAIN ROAD, TURN RIGHT TO JOHN ROSS HIGHWAY TO F66, PICK AND DROP PASSENGERS. ALL THE WAY TO GINGINDLOVU TAXI RANK, RETURN USE THE SAME AS PER FORWARD JOURNEY, DROP PASSENGERS ALL THE WAY TO ESHOWE.

12.8 22071T22071T00052078 - CHARTER SERVICE

FROM ESHOWE & DISTRICT TAXI RANK TO POINTS WITHIN THE PROVINCE OF KZN ONLY.NO PICKING UP OR SETTING DOWN OF PASSENGERS EN ROUTE.

12.9 22071T22071T00052091 - ESHOWE TO MBONGOLWANE

FROM ESHOWE TAXI RANK (NO.47) TO MAIN ROAD, TURN LEFT TO OSBORN ROAD, TURN RIGHT TO KANGELA STREET TO 150-1, NTUMENI, TURN LEFT TO P218, PROCEED TO MBONGOLWANE HOSPITAL AND MBONGOLWANE POLICE STATION, RETURN USING THE SAME ROUTE AS PER FORWARD JOURNEY AND DROP PASSENGERS.

12.10 22071T22071T00052092 - ESHOWE TO ZIQWAQWENI

FROM ESHOWE TAXI RANK (NO.47) TO MAIN ROAD TO OSBORN ROAD, TURN RIGHT TO KANGELA STREET, JOIN R66, TURN LEFT, CROSS UMLALAZI BRIDGE AND TURN LEFT TO IZIQWAQWENI AREA, RETURN USING THE SAME AS PER FORWARD JOURNEY, DROP PASSENGERS ALL THE WAY TO ESHOWE.

12.11 22071T22071T00052093 - ESHOWE TO LINDELA

FROM ESHOWE TAXI RANK (NO.47) TO MAIN ROAD TO OSBORN ROAD, TURN LEFT TO KANGELA STREET, TO 150-1 PASS NTUMENI PROCEED P50-1 NKANDLA WAY, TURN LEFT TO 195 LINDELA AREA, RETURN USING THE SAME ROUTE AS PER FORWARD JOURNEY, DROP PASSENGERS ALL THE WAY TO ESHOWE

12.12 22071T22076I10052089 - ESHOWE TO NONGOMA

8. FROM ESHOWE TAXI RANK (NO.47), TURN LEFT TO OSBORNE ROAD, TURN RIGHT TO KANGELA STREET, TURN LEFT JOIN 166, PASS NKWALENI PROCEED R66, PROCEED R66 TO NDUNDULU MOUNTAIN, PASS MELMOTH, PROCEED 166, TURN RIGHT TO ULUNDI DROP SOME PASSENGERS, GO BACK TO R66, PROCEED TO NONGOMA TAXI RANK, RETURN FROM NONGOMA TAXI RANK TO 166, DROP PASSENGERS ALL THE WAY 166 TO ESHOWE.

CONTINUES ON PAGE 130 - PART 2



KwaZulu-Natal Province KwaZulu-Natal Province Isifundazwe saKwaZulu-Natali

Provincial Gazette • Provinsiale Koerant • Igazethi Yesifundazwe

(Registered at the post office as a newspaper) • (As 'n nuusblad by die poskantoor geregistreer) (Irejistiwee njengephephandaba eposihhovisi)

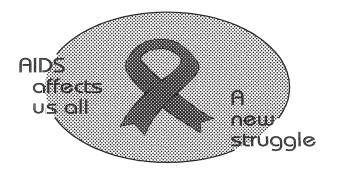
PIETERMARITZBURG

Vol. 14

19 MARCH 2020 19 MAART 2020 19 KUNDASA 2020 No. 2176

Part 2 of 3

We all have the power to prevent AIDS



Prevention is the cure

AIDS HEWUNE

0800 012 322

DEPARTMENT OF HEALTH

N.B. The Government Printing Works will not be held responsible for the quality of "Hard Copies" or "Electronic Files" submitted for publication purposes







LGKZNG45-2020-FEB

REGION: ALL

22071T2207EP10052088 - ESHOWE TO NKANDLA :FROM ESHOWE TAXI RANK (NO.47),TURN LEFT TO OSBORN ROAD, TURN RIGHT TO KANGELA STREET, TURN LEFT JOIN P66, PASS NKWALENI PROCEED P66, PASS MELMOTH TOWN AND TURN RIGHT TO P68, STRAIGHT TO NKANDLA TAXI RANK (PICK UP PASSENGERS), RETURN USE SAME AS FORWARD JOURNEY. ESHOWE TO NKANDLA 2) FROM ESHOWE TAXI RANK (NO.47) TO MAIN ROAD TO OSBORN ROAD, TURN LEFT TO KANGELA STREET, TO P6-1 PASS NTUMENI PROCEED P50-1 PROCEED TO NKANDLA TAXI RANK, PICK PASSENGERS, RETURN USING THE SAME ROUTE AS FORWARD JOURNEY 12.13

ESHOWE - NONGOMA,22071T22076I10052089,KZNBRCEMP0000761

BOLITE 8

HOUTE 8.

ESHOWE TO NONGOMA: FROM ESHOWE TAXI RANK (NO.47), TURN LEFT TO OSBORNE ROAD, TURN RIGHT TO KANGELA STREET, TURN LEFT JOIN
R66, PASS NKWALENI PROCEED R66, PROCEED R66 TO NDUNDULU MOUNTAIN, PASS MELMOTH, PROCEED R66, TURN RIGHT TO ULUNDI DROP SOME
PASSENGERS, GO BACK TO R66, PROCEED TO NONGOMA TAXI RANK, RETURN FROM NONGOMA TAXI RANK TO R66, DROP PASSENGERS ALL THE WAY R66 TO ESHOWE. ESHOWE - STANGER,22071T22027Q10052090,KZNBRCEMP0000762

ESHOWE - STANGER, 2207 IT 22027 (10092090), KZINGNCENIPOU00762
ESHOWE TO STANGER: FROM ESHOWE TAXI RANK (NO47) MAIN ROAD, TURN RIGHT TO JOHN ROSS HIGHWAY TO R66, TURN RIGHT PASS
GINGINDLOVU, TURN RIGHT R102, PROCEED TO NEW GUELDERLAND TO STANGER, TURN RIGHT TO R74, TURN LEFT TO KING SHAKA ROAD, TURN
RIGHT TO KWADUKUZA TAXI RANK, PICK UP PASSENGERS, RETURN USE THE SAME AS PER FORWARD JOURNEY, DROP PASSENGERS ALL THE WAY
TO ESHOWE

ESHOWE - MBONGOLWANE 22071T22071T00052091.KZNBRCEMP0000764

ESTIONE - MIDDINGCLWAND 2207 T12207 T

ESHOWE - ZIQWAQWENI,22071T22071T00052092,KZNBRCEMP0000765

ESHOWE TO ZIQWAQWENI: FROM ESHOWE TAXI RANK (NO.47) TO MAIN ROAD TO OSBORN ROAD, TURN RIGHT TO KANGELA STREET, JOIN F66, TURN LEFT, CROSS UMLALAZI BRIDGE AND TURN LEFT TO IZIQWAQ WENI AREA, RETURN USING THE SAME AS PER FORWARD JOURNEY, DROP PASSENGERS ALL THE WAY TO ESHOWE

ESHOWE - LINDELA,22071T22071T00052093,KZNBRCEMP0000766

ROUTE 12.

ESHOWE TO LINDELA :FROM ESHOWE TAXI RANK (NO47) TO MAIN ROAD TO OSBORN ROAD, TURN LEFT TO KANGELA STREET, TO 150-1 PASS NTUMENI PROCEED P50-1 NKANDLA WAY, TURN LEFT TO 195 LINDELA AREA, RETURN USING THE SAME ROUTE AS PER FORWARD JOURNEY, DROP PASSENGERS ALL THE WAY TO ESHOWE.

12.14 22071T2207GY10164289 - ESHOWE TO NQUTU.

FROM ESHOWE TAXI RANK (NO.47) TO OLD MAIN ROAD, TURN LEFT TO OSBORNE ROAD, TURN RIGHT TO KANGELA ROAD, TURN LEFT TO R66 CROSS UMLALAZI BRIDGE AND PROCEED STRAIGHT TO PASS NKWALINI, PROCEED WITH MELMOTH ROAD TO PASS MELMOTH TOWN, TURN RIGHT TO R68 NKANDLA ROAD, GO STRAIGHT AND TURN RIGHT TO PROCEED WITH BABANAND ROAD, TURN LEFT TO R6 DUNDEE ROAD AND GO STRAIGHT, PROCEED TO NQUTU TOWN(NQUTU TAXI RANK),DROP AND PICK PASSENGERS, RETURN USING THE SAME ROUTE AS PER FORWARD JOURNEY.

22071T2207J510164287 - ESHOWE TO VRYHEID. 12.15

FROM ESHOWE TAXI RANK (NO.47) TURN LEFT TO OSBORN ROAD. TURN RIGHT TO KANGELA STREET. TURN LEFT AND JOIN 766 PASS NKWALINI PROCEED WITH R66,PASS MELMOTH TOWN AND GO STRAIGHT WITH 766 BECOMING R34.TURN RIGHT TO SCRATCH CRESCENT ROAD TO VRYHEID TAXI RANK TO DROP AND PICK PASSENGERS. RETURN USING AS PER FORWARD JOURNEY.

12.16 22071T2207XJ10052083 - ESHOWE TO EMPANGENI

ESHOWE TAXI RANK (NO.47), TURN LEFT OSBORN ROAD, TURN RIGHT TO KANGELA STREET, TURN LEFT JOIN 166, CROSS UMLALAZI BRIDGE, PROCEED R66, TURN RIGHT TO P230, TURN RIGHT TO P230 TO NQOLENI TO MHLATHUZE BRIDGE JOIN 1734 OR 1766, PASS NKWALENI, TURN RIGHT TO R34 PROCEED, DROP ALL THE WAY TO EMPANGENI TOWN MAIN ROAD, TURN LEFT TO BIYELA ROAD, TURN RIGHT TO BYRNE STREET, TURN RIGHT O.K. RANK, DROP PASSENGERS PICK SOME PASSENGERS, TURN BACK TO BYRNE STREET, TO BIYELA ROAD TO EMPANGENI TAXI RANK (A.RANK), RETURN USE SAME AS PER FORWARD JOURNEY, DROP PASSENGERS ALL ALONG THE WAY 184 TO 1766 TO ESHOWE.

12.17

FROM ESHOWE TAXI RANK (NO.47) TO OLD MAIN ROAD, TURN LEFT TO OSBORNE ROAD, TURN RIGHT TO KANGELA STREET. TURN LEFT TO R66 CROSS UMLALAZI BRIDGE, TURN RIGHT TO P230 GO STRAIGHT TO MAQHWAKAZI AREA, RETURN USE SAME AS PER FORWARD JOURNEY PICK AND

12.18 22071T220B4F00164285 - ESHOWE TO NKWALINI.

FROM ESHOWE TAXI RANK (NO.47) TO OLD MAIN ROAD TURN LEFT TO OSBORNE ROAD. TURN RIGHT TO KANGELA STREET. TURN LEFT TO 1866 CROSS UMLALAZI BRIDGE, PICK AND DROP ALL THE WAY TO NKWALINI STORE.
RETURN USING THE SAME AS PER FORWARD JOURNEY.

12.19 22071T220B4G00164288 - ESHOWE TO STILO.

> FROM ESHOWE TAXI RANK(NO.47) TO MAIN ROAD. TURN LEFT TO OSBORN ROAD .TURN LEFT TO KANGELA STREET TO 150-1 NTUMENI. TURN LEFT TO P218 AND PROCEED TO MBONGOLWANE HOSPITAL AND MBONGOLWANE POLICE STATION, PASS MBONGOLWANE HOSPITAL & POLICE STATION, TURN RIGHT TO D1544 AND PROCEED TO STILO ,DROP & PICK PASSENGERS AND RETURN USING THE SAME ROUTE AS PER FORWARD JOURNEY.

12.20 22071T220B4H00164290 - ESHOWE TO NTUMENI

FROM ESHOWE TAXI RANK(NO47) TO MAIN ROAD, TURN LEFT TO OSBORNE ROAD AND TURN RIGHT TO KANGELA STREET, PASS ESHOWE HOSPITAL AND GO STRAIGHT PASS MPUSHINI PARK, PROCEED TO 150-1 TO NTUMENI , DROP AND PICK PASSENGERS ALL WAY BACK TO ESHOWE, RETURN USING THE SAME ROUTE AS PER FORWARD JOURNEY



REGION: ALL

1)	Application Number: APP0121269	2)	Gazette Number: LGKZNG45-2020-FEB
3)	Applicant: MZ HLONGWANE ID NO. 6310305512086 Association: OLD ESHOWE ROAD TAXI ASSOCIATION	4)	Applicant Address: P.O. BOX 1225 EMPANGENI KWA ZULU-NATAL
			3880
5)	Existing Licence Holder: NOT APPLICABLE ID NO. NOT APPLICABLE	6)	Existing Licence Holder Address: NOT APPLICABLE
7)	Type of application: NEW OPERATING LICENCE	8)	Operating Licence Number: LKNKZN0113663
9)	Vehicle Type: MINIBUS TAXI	10)	1 X 9-16 (SEATED) + 0 (STANDING)
11)	Region: UTHUNGULU		
12.1	2207XJ2207XJ00051587 - OLD ESHOWE TO EMPANGENIE (EKUPHUMULE FROM OLD ESHOWE,PICK AND DROPS EMHLALINI, ENKWALINI, KWAQI MATSHAMNYAMA DROP PASSENGERS TO BOXER RANK RETURN DOING	HAMUKA, MS	
12.2	22071T2207XJ10051588 - OLD ESHOWE (MEVAMHLOPHE) TO EMPANGEN	NI	
	BINGOMA, ESIPHETHWINI, ENQATHAYI,KWAMSWELI, KHELI,QHUBANDAI RETURN DOING PICK AND DROPS TO BOXER RANK EMPANGENI.	BA, MANKW	ANYANENI, DIPHINI, SUNDWINI, MEVAMHLOPHE DIRECT AND
12.3	22071T2207XJ10051590 - OLD ESHOWE (NQOLENI) TO EMPANGENI		
	BHOFANISI, DLANGUBO, FASIMBA, KWAMTHEMBU, MNQADAYI, NOMNY/BOXER RANK, EMPANGENI DIRECT AND RETURN AND DROP DOING THI		NI, NGODINI, MAKHEHLE, NTSHELUNTSHELU, MNGAMPONDO TO
	ALTERNATIVE ROUTE TO EMPANGENI.		

TURN LEFT WEIGHTMON, STRAIGHT ALONG BIYELA STREET, TURN RIGHT BRYNE STREET, DROP OFF PASSENGERS, BACK TO THE RANK.

5)



GAZETTE

LGKZNG45-2020-FEB

REGION: ALL

1) Application Number: APP0121270

Applicant: MZ HLONGWANE 3)

ID NO. 6310305512086 Association: NGWELEZANE TAXI ASSOCIATION

2)

4)

Applicant Address: P.O. BOX 1225 EMPANGENI KWA ZULU-NATAL

Existing Licence Holder Address: NOT APPLICABLE 6)

Type of application: NEW OPERATING LICENCE 7)

Existing Licence Holder: NOT APPLICABLE

Vehicle Type: MINIBUS TAXI 9)

ID NO. NOT APPLICABLE

Region: UTHUNGULU 11)

Operating Licence Number: LKNKZN0114467 8)

Gazette Number: LGKZNG45-2020-FEB

1 X 9-16 (SEATED) + 0 (STANDING) 10)

12.1

2207XF2207XJ00052134 - NGWELEZANE TO EMPANGENI AND EMPANGENI RAIL
FROM NGWELEZANE INTO NGWELEZANE ROAD TURN LEFT INTO TANNER ROAD AND TURN RIGHT INTO RANK B AND RETURN OR PROCEED TO
TANNER ROAD AND TURN RIGHT THEN TURN LEFT INTO MAIN ROAD(ESHOWE ROAD) AND LEFT INTO FRANK BULL AND RIGHT INTO OLD MAIN ROAD, TANNER ROAD AND TURN RIGHT THEN TURN LEFT INTO MAIN ROAD(ESHOWE ROAD) AND LEFT INTO FRANK BULL AND RIGHT INTO OLD MAIN ROAD, TURN RIGHT OXLAND ROAD TO MAXWELL ROAD AND TURN LEFT INTO LOT63 OR PROCEED TO COMMERCIAL ROAD AND TURN RIGHT THEN LEFT INTO WIND STREET TO NPA (WAR MEMORIAL HOSPITAL) AND LEFT INTO UNION STREET TURN RIGHT INTO BIYELA STREET AND LEFT INTO MAXWELL STREET AND TURN LEFT INTO SMITH STREET AND RIGHT TO COMMERCIAL ROAD OR TURN LEFT FROM NGWELEZANE INTO WESTERN BYPASS MR 166 (MELMOTH ROAD) AND PROCEED TO UKHULA STREET OR TURN RIGHT INTO MAIN ROAD R34 (ESHOWE ROAD) AND TURN LEFT INTO MAXWELL STREET AND RETURN OR FROM NGWELEZANE ROAD TURN LEFT INTO DUNFORD ROAD AND TURN LEFT INTO GEMIN ROAD AND LEFT INTO SIGMA CRESCENT PROCEED TO GEMIN ROAD TURN LEFT TO DUNFORD ROAD AND TURN RIGHT INTO PRESIDENT SWART AND LEFT INTO MAIN ROAD OR TURN LEFT INTO PRESIDENT SWART TURN RIGHT INTO DUNN ROAD AND LEFT OR RIGHT TO FRANK BULL.

12.2

2207XF2207XJ00052135 - NGWELEZANE TO KWADLANGWEZWA FROM NGWELEZANE INTO NGWELEZANE ROAD TURN RIGHT INTO (OLD N3) R102 TURN RIGHT INTO UNIVERSITY PARK AND RETURN.

2207XF2207W300052136 - NGWELEZANE TO RICHARDSBAY 12.3

220/AF220/W30U02136 - NOWELEZANE TO HICHARDSBAY
FROM NGWELEZANE INTO NGWELEZANE ROAD LEFT INTO TANNER AND RIGHT INTO MAIN ROAD R84 (JOHN ROSS HIGHWAY) TURN LEFT INTO
GELEIRGANG AND TURN INTO ALLUMINA ALLE TO CHACKLINE TURN RIGHT INTO GUIDEN GRACHT TURN LEFT INTO BULLION BOULAVARD TURN LEFT
OR RIGHT INTO CBD AND RETURN PROCEED TO JOHN ROSS HIGHWAY BY KRUGER RAND AND TURN RIGHT INTO R84 (MTUBA ROAD) TURN RIGHT ALKAN STRAND (BEACHES) AND RETURN.



REGION: ALL

1)	Application Number: APP0121346	2)	Gazette Number: LGKZNG45-2020-FEB		
3)	Applicant: XT NDLOVU ID NO. 7702065270088 Association: INSELENI TAXI ASSOCIATION	4)	Applicant Address: PO BOX 82005 EMPANGENI		
5)	Existing Licence Holder: NOT APPLICABLE ID NO. NOT APPLICABLE	6)	3880 Existing Licence Holder Address: NOT APPLICABLE		
7)	Type of application: NEW OPERATING LICENCE	8)	Operating Licence Number: LGKZN0703000338		
9)	Vehicle Type: MINIBUS	10)	1 X 13 (SEATED) + 0 (STANDING)		
11)	Region: UTHUNGULU				
12.1	2207W32207W300053133 - NSELENI TO RICHARDS BAY.				
	FROM NSELENI TAXI RANK INTO N2, INTO R34 AND PROCEED INTO RICHAF INDUSTRIES, INTO HABOUR, AND INTO RICHARDS BAY TAXI RANK AND RE		AND INTO BRACKEHAM ROAD, INTO ALTON ROAD, INTO BUSINESS		
12.2	2207W322074410053135 - NSELENI TO MTUBATUBA				
	NSELENI TAXI RANK TURN LEFT INTO N2, PROCEED ALONG N2 AND TURN I	RIGHT IN	TO R102 & PROCEED TO MTUBATUBA TAXI RANK AND RETURN.		
12.3	2207W32100DX10053137 - NSELENI TO MKUZE				
	NSELENI INTO N2, PROCEED ALONG N2, TURN LEFT INTO MKHUZE TAXI RA	NK AND	RETURN.		
12.4	2207W32100DX10053139 - NSELENI TO EMPANGENI				
	NSELENI TAXI RANK TO EMPANGENI TURN RIGHT JOINING № SOUTH DRIV EMPANGENI RAIL, TURN LEFT TO MAIN ROAD THEN TURN RIGHT BY USINC EMPANGENI RAIL, THEN DRIVE TO EMPANGENI UP TOWN BY USING TANNI EMPANGENI TAXI RANK AND RETURN.	TANNE	R ROAD, LEAVE TANNER ROAD STRAIGHT TO THE TAXI RANK AT		
12.5	2207W32100DX10053142 - NSELENI TO MKHOMA				
	FROM NSELENI TAXI RANK INTO BHEJANE ROAD, PROCEED ALONG BHEJARETURN.	NE, PAS	S MKHOMA (PICK UP PASSENGERS), MKHOMA TAXI RANK AND		
12.6	2207W32100DX10053143 - NSELENI TO MABHUYENI				
	FROM NSELENI TAXI RANK USING BHEJANE ROAD TO MABHUYENI (PICK U ABOVE.	P PASSE	NGER), RETURN OR PROCEED TO EMPANGENI AS PER ROUTE4		
12.7	2207W32100DX10053144 - NSELENI TO KWANGWANASE				
	FROM NESLENI INTO N2, PROCEED ALONG N2 PASS MKHUZE & TURN LEFT RETURN.	INTO P	\$22/1 AND PROCEED INTO KWANGWANASE TAXI RANK AND		



LGKZNG45-2020-FEB REGION: ALL

1) Application Number: APP0121531

 Applicant: L ZIKHALI ID NO. 9104045984086

Association: DUKUDUKU TAXI ASSOCIATION

5) Existing Licence Holder: TB ZIKHALI

ID NO. 5610101160084

7) Type of application: DECEASED TRANSFER AND NEW OPERATING LICENCE

9) Vehicle Type: MINIBUS

11) Region: UMKHANYAKUDE

2) Gazette Number: LGKZNG45-2020-FEB

4) Applicant Address: P O BOX 9684 ST LUCIA 3936

6) Existing Licence Holder Address:

DECEASED 3936

Operating Licence Number: LKNKZN0121012

10) 1 X 14 (SEATED) + 0 (STANDING)

12.1 22074H22074H00051949 - DUKUDUKU TO ST LUCIA

DEPART FROM DUKUDUKU NORTH (KHULA VILLAGE) PICK UP AND DROP OFF AT KWANTOMBELA, KWAMSIMANGO, KWAHLUMIZINGWE, KWADUBE, KWAXABA, EDIBHENI, KWANKOSI, KWAMBOKAZI, KWASANGWENI, KWANGCULAZA, KWANTULI, AND KWAMKHWEBEZI. TURN LEFT INTO \$18. DROP OFF AND PICK-UP AT KWAMKHWANAZI, WHITE CITY, NDONYANA, KWANDABA, KWASITHOLE, EPOWER, THAWULENI TO ST. LUCIA TAXI RANK AND RETURN THE FORWARD ROUTE IN REVERSE.

8)

12.2 22074H22074H00051950 - DUKUDUKU TO MONZI

DEPART FROM DUKUDUKU NORTH (KHULA VILLAGE) PICK UP AND DROP OFF AT KWANTOMBELA, KWAMSIMANGO, KWAHLUMIZINGWE, KWADUBE, KWAXABA, EDIBHENI, KWANKOSI, KWAMBOKAZI, KWASANGWENI, KWANGCULAZA, KWANTULI, KWAMKHWEBEZI. TURN LEFT INTO R618 THEN INTO KHAYELISHA, NTOKOZWENI, GAWUZA, B86,22, EZINYAMENI, EMAGWABABENI, E19, CHECKERS, MONZI CLINIC, FROM CLINIC TO DUKUDUKU, RE-SETTLEMENT AND BACK TO MONZI ROAD, TURN LEFT AT ESLANGENI AND RETURN THE FORWARD ROUTE IN REVERSE.

12.3 22074H22074400051951 - DUKUDUKU TO MTUBATUBA

FROM KWANKUZI PICK UP AND DROP OFF AT KWANKUNZI, KWAMTHEMBU, KHIPHINKUNZI SCHOOL KWAGAZU, KWATHEMBA AND TURN LEFT INTO R618, NTOKOZWENI, GAWUZA, B86, E22, ENYAMAZANENI, MGQWABAGQWABENI, E19, CHECKERS, ECROSINI, NATAL TIMBER, SAFCOL, 121, KWALAHLUMLENZE, NORDALE THEN INTO MTUBATUBA TAXI RANK AND RETURN ALONG THE FORWARD ROUTE IN REVERSE



LGKZNG45-2020-FEB

REGION: ALL

1) Application Number: APP0121543

Applicant: NHLANHLA INNOCENT SITHOLE 3) ID NO. 8610015810086 Association: BHEKISIZWE TAXI ASSOCIATION

Existing Licence Holder: NOT APPLICABLE 5) ID NO. NOT APPLICABLE

Type of application: NEW OPERATING LICENCE 7)

Vehicle Type: MINIBUS 9)

Region: UTHUNGULU 11)

Gazette Number: LGKZNG45-2020-FEB 2)

Applicant Address: 4) P O BOX 5520 NQUTHU 3135

Existing Licence Holder Address: 6) NOT APPLICABLE

Operating Licence Number: NOTAVAILABLE 8)

1 X 15 (SEATED) + 0 (STANDING) 10)

12.1

2207EP1205GJ10121271 - NKANDLA TO JOHANNESBURG CBD
FROM DOLWANE (NKANDLA) TAXI RANK TAKE PI6/2 & P16/3 ROAD, TO R55, TURN LEFT TO R48, THEN LEFT TO R68 IN NOUTHU TO BLOOD RIVER
STREET, INTO R34, UTRECHT CONTINUE TO STOP STREET, TURN RIGHT INTO P23 VOLKSRUST ROAD, INTO LAINGNER STREET, TURN LEFT INTO
JOUBERT STREET, RIGHT AGAIN INTO PIENARA STREET IN VOLKSRUST, CONTINUE ALONG P32, INTO BOTHA STREET, RIGHT ON LOMBARD STREET,
LEFT TO R23, PASS ON KROGH STREET, IN STANDERTON, CONTINUE ON P23, PASS GREYLINGSTAD, BALFOUR, TURNING RIGHT INTO N5, CONTINUE
LEFT INTO M2 WEST, SET DOWN PASSENGERS, RIGHT INTO MAIN REEF ROAD, TURNING LEFT ON THE SAME STREET, JOIN JOHN PAGE ROAD, INTO
JEPPE STATION, TURN LEFT INTO COMMISSIONER STREET SET DOWN PASSENGERS, CONTINUE TURN RIGHT INTO VON WIELLIGH, SET DOWN
PASSENGERS, CONTINUE TURN LEFT INTO PLEIN STREET, SET DOWN PASSENGERS, CONTINUE TURN RIGHT INTO RISSIK STREET, SET DOWN
PASSENGERS, CONTINUE TURN RIGHT INTO DE VILIERS STREET, SET DOWN PASSENGERS, CONTINUE INTO PARK CITY IN THE MUNICIPALITY OF
JOHANNESBURG

FROM PARK CITY ON THE DE VILLIERS, TURN LEFT INTO HARRISON STREET, CONTINUE TURN LEFT INTO MARKET STREET, CONTINUE TURN RIGHT INTO JOHN PAGE INTO MAIN REEF TURN INTO M2, CONTINUE LEFT INTO FREEWAY, CONTINUE SAME ROUTE AS ON THE FORWARD JOURNEY.

2207EP22068T10121256 - DOLWANE TO PIETERMARITZBURG 12.2 FROM (NKANDLA) DOLWANE TAXI RANK, TURN RIGHT ON P16/2, PICK UP AND SET DOWN, TO JOHNSONS DRIFT UP TO KRANSKOP, PICK UP ON THE STOP SIGN, TURN RIGHT SET DOWN TO JOIN R74, GO (RESTRICTED FROM PICKING UP AND SETTING DOWN) PASS KRANSKOP, BEFORE GREYTOWN TURN LEFT TO JOIN R33, GO AHEAD TO PASS MISAPH, AT THE STOP SIGN TURN LEFT TO JOIN R33 AND GREYTOWN ROAD, BHAMBATHA ROAD, JUST

BEFORE ENTERING THE TOWN (PIETERMARITZBURG), TURN RIGHT TO MASUKWANE TAXI RANK AND NOT RETURN TRIP 2207EP2206LS10121257 - DOLWANE TO DURBAN
FROM (NKANDLA) DOLWANE TAXI RANK, TURN RIGHT O JOIN RI6/2, DOWN TO JOHNSON'S DRIFT UP TO KRANSKOP, ON THE STOP SIGN TURN RIGHT
TO JOIN R74, PASS KRANSKOP, DOWN TO STANGER, PASS STANGER AND KEEP LEFT TO JOIN № TO DURBAN, TURN LEFT TO JOIN VICTORY STREET,
TURN LEFT TO JOIN MARKET STREET, TURN LEFT TO MARKET TAXI RANK AND RETURN 12.3

2207EP2206Y410121267 - DOLWANE TO MELMOTH
FROM DOLWANE TAXI RANK, TURN LEFT TO JOIN P16/2, PICK UP AND SET DOWN PASSENGERS, GO AHEAD TILL Y-JUNCTION, WRITTEN QUDENI AND
NQUTU, PICK UP AND SET DOWN PASSENGERS, TAKE THE RIGHT HAND TO JOIN R90, GO DOWN AND CROSS NSUZE BRIDGE, PICK UP AND SET DOWN
PASSENGERS, GO AND PASS VULEKA, GO AHEAD AGAIN TILL STOP SIGN, TURN LEFT TO JOIN R98, GO ON AND CROSS MHLATHUZE BRIDGE, SET
DOWN PASSENGERS, GO PASS KTAZA, STRAIGHT ON TILL STOP SIGN, TURN RIGHT TO JOIN R94, FROM ULUNDI, SET DOWN PASSENGERS, GO
STRAIGHT TILL PASS GARAGE, TURN LEFT ON VICTORIA STREET, TURN LEFT AGAIN INTO MELMOTH TAXI RANK. 12.4

12.5 2207EP2206YH10121270 - 8.DOLWANE TO ULUNDI.

> FROM (NKANDLA) DOLWANE TAXI RANK, TURN LEFT TO JOIN PI6/2, PICK UP AND SET DOWN PASSENGERS, GO ON TILL Y-JUNCTION WRITTEN QUDEN AND NQUTU, PICK UP AND SET DOWN PASSENGERS, TAKE THE RIGHT HAND TO JOIN PBO, PICK UP AND SET DOWN PASSENGERS, GO DOWN TILL NSIZE BRIDGE, GO ON AND PASS VULEKA TILL STOP SIGN, SET DOWN PASSENGERS ONLY, TURN LEFT TO JOIN POS), DRIVE THM, TURN RIGHT TO JOIN R68, GO ON AND CROSS MHLATHUZE BRIDGE, SET DOWN PASS KATAZA, JUST AFTER KATAZA, TURN LEFT, GO STRAIGHT PASS MTHONJANENI LODGE TÍLL STOP SIGN, TURN LEFT TO JOIN 166, GÓ DOWN TURN RIGHT TILL ÚNDER RAILWAY BRIÓGE, TURN RÍGHT TO ULUNDI TAXI RANK AND NO

12.6

2207EP22071T10121260 - DOLWANE TO ESHOWE
FROM (NKANDLA) DOLWANE TAXI RANK, TURN RIGHT TO JOIN P16/3, SET DOWN, PICK UP PASSENGERS, JUST BEFORE JOHNSONS DRIFT BRIDGE,
TURN LEFT TO JOIN P15, PICK UP AND SET DOWN PASSENGERS, GO AHEAD TILL NSUZE BRIDGE, PICK AND SET DOWN PASSENGERS, CROSS IT UP
TO LINDELA, AT THE STOP SIGN, SET DOWN PASSENGERS ONLY, RIGHT ON P5, GO AHEAD TILL STOP SIGN P50/2, TURN RIGHT, GO STRAIGHT AND
PASS GEORGE HOTEL AT ESHOWE, TAKE LEFT TO ESHOWE TAXI RANK AND RETURN.

12.7

2207EP2207EP00121259 - DOLWANE TO NKANDLA
FROM (NKANDLA) DOLWANE TAXI RANK, TURN LEFT TO JOIN PICK UP AND SET DOWN PASSENGERS R6/2, GO AHEAD TILL Y-JUNCTION, WRITTEN
QUDENI AND NQUTU, TAKE THE RIGHT HAND, JOIN P90, PICK UP AND SET DOWN PASSENGERS, GO ON TILL NSUZE BRIDGE, NO PICK UP AND SET
DOWN, CROSS IT GO ON AND PASS VULEKA ON THE TARRED ROAD TILL STOP SIGN, TURN RIGHT TO JOIN 80/3, GO STRAIGHT TO TOWN PASS
POLICE STATION, TURN RIGHT TO NKANDLA TAXI RANK AND RETURN

2207EP2207GY10121268 - DOLWANE TO NQUTU 12.8

2207E72207GY10121288 - DOLWANE 10 NQUTU
FROM (IKANDLA) DOLWANE TAXI RANK, TURN LEFT TO JOIN PI6/2, PICK UP SET DOWN GO ON THE Y-JUNCTION, WRITTEN QUDENI AND NQUTU, TAKE
THE LEFT HAND TO JOIN PI6/3, PICK UP AND SET DOWN PASSENGERS, DRIVE ON TO PASS EKOMBE POLICE STATION AND HOSPITAL, PASS QUDENI
TAXI RANK, PASS MACHUWNINI CLINIC, UP TO SLUTSHANA PICK UP AND SET DOWN PASSENGERS, ON THE STOP SIGN TURN LEFT TO JOIN B8, SET
DOWN PASSENGERS AND GO STRAIGHT TO NQUTU, AT THE4 WAY STOP, TURN RIGHT TO SET DOWN PASSENGERS, TURN LEFT TO NQUTU TAXI RANK AND RETURN THE SAME AS ABOVE

12.9

2207EP2207KA10121258 - DOLWANE TO KRANSKOP
FROM (NKANDLA) DOLWANE TAXI RANK, TURN RIGHT TO JOIN RI6/2, PICK UP AND SET DOWN PASSENGERS TO JOHNSONS DRIFT, PICK UP AND SET
DOWN PASSENGERS, CROSS THE TUGELA BRIDGE, GO UP AND PASS GCOTHOYI, PICK UP AND SET DOWN PASSENGERS, TILL TO KRANSKOP, AT THE STOP SIGN TURN RIGHT TO KRANSKOP TAXI RANK AND RETURN



LGKZNG45-2020-FEB

-		Transport Province of KwaZulu-Natal			REGION: ALL
1)	Application Numb	Der: APP0121557		2)	Gazette Number: LGKZNG45-2020-FEB
3)	Applicant: DUMIS	SANI ERIC MDAKANE		4)	Applicant Address:
,	ID NO. 491014548			,	P.O.BOX 7288 MHLATHUZE
	ASSOCIATION: D-NA	ANK TAXI ASSOCIATION			3880
5)		Holder: NOT APPLICABLE	(6)	Existing Licence Holder Address:
	ID NO. NOT APPL	ICABLE			NOT APPLICABLE
7)		on: NEW OPERATING LICENCE		B)	Operating Licence Number: LGKZN0703000331
9)	Vehicle Type: MIN			10)	1 X 15 (SEATED) + 0 (STANDING)
11)	Region: UTHUNG				
12.1					IGENI TURN LEFT INTO TANNER ROAD AND PROCEED TO JOIN GE, AND RETURN WITH THE SAME ROUTES TO B-RANK.
12.2	2207XJ2207XJ0004	49005 - B-RANK TO LOT 63			
	FROM B-RANK AT	EMPANGENI TURN RIGHT TO JOIN TANNE	ER ROAD AND PRO	CEED	LEFT TO JOIN 184 TO CENTRAL PARK, LOFTHEIM AND TURN RIGHT
40.0		HEN LEFT TO R84 TO A-RANK AND PROCEE	ED TO LOT63 AND I	RETUF	RN ALONG THE SAME ROUTE TO B-RANK.
12.3		49006 - B-RANK TO MTUBATUBA			
	FROM B-RANK TAX R102, JOIN N2 FRO	XI RANK IN EMPANGENI, TURN RIGHT TO ' OM THE SOUTH AND TURN RIGHT TO P615	TANNER ROAD ANI 5 TO MTUBA, TURN	D PRO RIGH	DCEED AND TURN LEFT TO JOIN 184 AT THE ROBOT, TURN RIGHT T TO INKOSI MTUBATUBA ROAD AND PROCEED TO MTUBATUBA
		ETURN ALONG THE SAME ROUTE TO B-R.	ANK.		
12.4	2207XJ2207WL100	049013 - B-RANK TO PONGOLA			
					CEED AND TURN LEFT TO JOIN 184 AT THE ROBOT, TURN RIGHT TO JRN AROUND AND PROCEED ALONG THE N2, RIGHT INTO R29 TO
		RANK, RETURN ALONG THE SAME ROUTE		LA, 10	THE ALOUND AND PROCEED ALONG THE 12, HIGH INTO 123 TO
12.5	2207XJ21007X1004	49014 - B-RANK TO HLABISA			
					PROCEED AND TURN LEFT TO JOIN 8 4 AT THE ROBOT TURN A TAXI RANK, AND RETURN WITH THE SAME ROUTE.
12.6	_	48996 - B-RANK TO STANGER	TO JOIN HOTS TO HE	ABISA	TAXI HANK, AND RETURN WITH THE SAME ROUTE.
12.0			AND DECOTED WIT	TII DIA	DO LINETIL DE ACUINO CINCINDI OVIL TUDNI EET INTO DOCAND
	TURN RIGHT TO R	R102, TURN RIGHT WITH R74 AND TURN LE	FT TO KING SHAKA	A ROA	12 UNTIL REACHING GINGINDLOVU, TURN LEFT INTO R66 AND .D, TURN LEFT INTO LINK ROAD, TURN RIGHT TO BALCOMB ROAD,
	TURN RIGHT AGAI	IN INTO THE STANGER RANK. FROM STAN	NGER TURN LEFT T	O BAL	COMB ROAD AND TURN RIGHT TO 1902 AND RETURN WITH THE
12.7		048997 - B-RANK TO MANDINI			
	FROM B-RANK TAX	XI RANK IN EMPANGENI TO AND ALONG T	ANNER ROAD TUR	N INTO	O F102 AND TURN INTO R66 AND TURN RIGHT TO JOIN R102 AGAIN
					FPASS SUNDUMBILI AND PROCEED TO MANDINI TAXI RANK. FROM 8 TO R102, TURN LEFT AT R102 AND RETURN ALONG THE SAME
	ROUTE TO B-RANI		WE TOTAL ELL THE	10120	o to those, form the first made the original trib original
12.8	2207XJ2206WA100	049002 - B-RANK TO GINGINDLOVU			
					CEED TO 1802 TURN LEFT AT 1866 AND TURN RIGHT TO 18102 AGAIN
12.9		TO GINGINDLOVU TAXI RANK RETURN WI 49007 - B-RANK TO MBAZWANA	ITH THE SAME HOU) I E I C	J B-HANK.
12.0			D DOAD AND LEFT	TO 10	IN 184 AT DODOT THEN DIGHT TO BEGO JOIN NO FROM COUTH AND
	PROCEED TO HLU				IN 13 4 AT ROBOT, TURN RIGHT TO 1 3 02, JOIN N2 FROM SOUTH ANI IT TO MBAZWANA TAXI RANK RETURN ALONG THE SAME ROUTE 1
10.10	B-RANK.	ACCORD D DANK TO MICH 175			
12.10		49008 - B-RANK TO MKHUZE			
					CEED AND TURN LEFT TO JOIN 184 AT THE ROBOT TURN RIGHT TO IRN ALONG THE SAME ROUTE TO B-RANK.
12.11	2207XJ22076I1004	9015 - B-RANK TO NONGOMA			
	FROM B-RANK IN I	EMPANGENI TURN RIGHT TO TANNER RO	AD AND PROCEED	AND 1	TURN LEFT TO JOIN 1834 AT THE ROBOTS TURN RIGHT JOIN 18102
					HLABISA STRAIGHT TO NONGOMA, PROCEED ALONG F66 TO EFT AT NKWALINE CONTINUE WITH F84 AND PROCEED TO B-RANK
	TAXI RANK.				
12.12	2207XJ2100I70004	9016 - B-RANK TO RICHARDS BAY			
					READ STRAIGHT TO 13 4, TURN RIGHT INTO R34 AND PROCEED, ION BOULEVARD STRAIGHT AND TURN LEFT TO GO TOWARDS THI
		URN ALONG BULLION BOULEVARD TO R84			
12.13	2207XJ2207W2000	049017 - B-RANK TO MEERENSEE			
					TURN RIGHT TO 184 STRAIGHT TO RICHARDS BAY TAXI RANK ANI
12 11		<u>'</u>	BORETUM AND PRO	CEEL	O STRAIGHT TO B-RANK AT EMPANGENI ALONG THE SAME ROUTE
12.14		49151 - B-RANK TO DURBAN			
					TUNZINI GARAGE TURN LEFT INTO ROAD297 AND TURN RIGHT MP AND PROCEED TO DURBAN TURN RIGHT INTO ARGYLE ROAD
	AND TURN LEFT T	TO UMGENI ROAD (R102), TURN RIGHT INT	O LEOPOLD STREE	ET ANI	D PROCEED TO WARWICK AVENUE AND OFF-LOAD, PROCEED WIT O RANK35 RETURN FROM OSBORNE ROAD RANK AND TURN RIGH
	FIRST AVENUE AN	ND PROCEED WITH RIGHT HAND SIDE INTO	O STANFORD HILL	ROAD	, TURN RIGHT TO ARGYLE ROAD AND PROCEED, TURN LEFT AND
	JOIN M4 THEN LEF	FT M4 TO JOIN N2 AND RETURN TO B-RAN	IK ALONG THE SAM	IE ROI	UTES.



LGKZNG45-2020-FEB REGION: ALL

12.15 | 2207XJ2207XJ00146103 - B-RANK TO MANGUZA

FROM B-RANK TAXI RANK IN EMPANGENI TURN RIGHT TO JOIN TANNER ROAD AND PROCEED AND TURN LEFT TO JOIN **13**4 AT THE ROBOT, TURN RIGHT TO JOIN R102 PROCEED STRAIGHT AND JOIN THE N2 FROM THE SOUTH PROCEED ALONG N2 AND TURN RIGHT TO JOIN P522/1 TO BHAMBANANA, TURN RIGHT TO JOIN P522/2 TO PHELANDABA ON THE CHELE TO JOIN R22 FROM MBAZWANA AND PROCEED ALONG R22 TO MANGUZA TAXI RANK WE RETURN WITH R22 VIA MBAZWANA, HLUHLUWE AND JOIN N2 STRAIGHT WITH THE SAME ROUTE.

12.16 2207XJ2207XJ00146104 - B-RANK TO MANGUZA

FROM B-RANK TAXI RANK IN EMPANGENI TURN RIGHT TO JOIN TANNER ROAD AND PROCEED AND TURN LEFT TO JOIN **84** AT THE ROBOT, TURN RIGHT TO JOIN R102 PROCEED STRAIGHT AND JOIN THE N2 FROM THE SOUTH PROCEED ALONG N2 AND TURN RIGHT TO JOIN P522/1 TO BHAMBANANA, TURN RIGHT TO JOIN P522/2 TO PHELANDABA ON THE CHELE ROOM DBAZWANA AND PROCEED ALONG R2 TO MANGUZA TAXI RANK WE RETURN WITH F22 VIA MBAZWANA, HLUHLUWE AND JOIN N2 STRAIGHT WITH THE SAME ROUTE.

12.9

2206YH2209QU10051910 - ULUNDI TO MANDINI



GAZETTE

LGKZNG45-2020-FEB REGION: ALL

1)	Application Number: APP0121592	2)	Gazette Number: LGKZNG45-2020-FEB	
3)	Applicant: ME NGOBESE ID NO. 6810265496089 Association: MAHLABATHINI-ULUNDI TRANS. ASSOCIATION	4)	Applicant Address: PO BOX 28099 MELMOTH 3835	
5)	Existing Licence Holder: NOT APPLICABLE ID NO. NOT APPLICABLE	6)	Existing Licence Holder Address: NOT APPLICABLE	
7)	Type of application: NEW OPERATING LICENCE	8)	Operating Licence Number: NOTAVAILABLE	
9)	Vehicle Type: MINIBUS	10)	1 X 14 (SEATED) + 0 (STANDING)	
11)	Region: ZULULAND			
12.1	2206YH11008Z10051912 - ULUNDI TO JOHANNESBURG FROM ULUNDI PLAZA TAXI RANK JOIN PRINCESS MAGOGO ROAD AND J PASSING VOLKRUST AND JOIN N3 NORTH AND TURN LEFT INTO VOSLO: EAST TURNING INTO RISSIK STREET PROCEED AND TURN RIGHT INTO TAXI RANK, OFF-LOAD AND LOAD. RETURN TO ULUNDI PLAZA TAXI RAN	ORUS TAXI DEVILLIERS	RANK, OFFLOAD AND REJOIN NONTH. JOIN M1 NORTH INTO M2 STREET AND TURN LEFT INTO WANDERERS STREET, PARK CITY	
12.2	2206YH21004R10051909 - ULUNDI TO DURBAN FROM ULUNDI PLAZA TAXI RANK JOIN PRINCESS MAGOGO ROAD AND J STRAIGHT INTO N3. PROCEED ALONG N3 UNTIL DURBAN, TURN LEFT IN TURN RIGHT INTO OSBORNE TAXI RANK (DURBAN STATION) OFF-LOAD ARGYLE STREET (M4) NORTH COAST, TURN LEFT INTO UMHLANGA RID BALLITO JUNCTION. RETURN TO ULUNDI PLAZA TAXI RANK USING THE	ITO ALICE S AND LOAD, GE INTO N2	TREET AND OFF-LOAD. TURN RIGHT UMNGENI ROAD (RI02) AND PROCEED WITH STAMFORT HILL ROAD AND TURN RIGHT INTO NORTH OR PROCEED WITH M4 NORTH AND JOIN 1/2 NORTH AT	
12.3	2206YH2206Y410051906 - ULUNDI TO MELMOTH FROM ULUNDI PLAZA TAXI RANK JOIN PRINCESS MAGOGO ROAD AND F MELMOTH, TURN LEFT INTO VICTORIA STREET INTO MELMOTH TAXI RA			
12.4	2206YH2206YH00051915 - ULUNDI TO NQUTHU VIA BABANANGO FROM ULUNDI PLAZA TAXI RANK JOIN PRINCESS MAGOGO ROAD AND JOIN R66 SOUTH AND JOIN R68 TO BABANANGO, OFF-LOAD AT BABANANGO TAXI RANK. PROCEED ALONG R68 TO NQUTHU TAXI RANK, OFF-LOAD AND LOAD. RETURN BACK TO ULUNDI PLAZA TAXI RANK USING THE SAME ROUTE.			
12.5	2206YH22076 10051908 - ULUNDI TO NONGOMA FROM ULUNDI PLAZA TAXI RANK JOIN PRINCESS MAGOGO ROAD AND F TO NONGOMA, OFF-LOAD AND LOAD. RETURN TO ULUNDI PLAZA TAXI			
12.6	2206YH2207EP10051913 - ULUNDI TO NKANDLA FROM ULUNDI PLAZA TAXI RANK JOIN PRINCESS MAGOGO ROAD AND JOIN R66 SOUTH AND JOIN R68 NORTH. TURN LEFT INTO NKANDLA ROAD AND PROCEED TO NKANDLA TAXI RANK, OFF-LOAD AND LOAD. RETURN TO ULUNDI PLAZA TAXI RANK USING THE SAME ROUTE.			
12.7	2206YH2207J510051907 - ULUNDI TO VRYHEID FROM ULUNDI PLAZA TAXI RANK JOIN PRINCESS MAGOGO ROAD AND F PROCEED ALONG THE ROAD INTO VRYHEID AND JOIN CHURCH STREE' STRETCH CRESCENT STREET DIRECT TO THE RAILWAY STATION TAXI	T INTO VRYI	HEID PLAZA TAXI RANK, OFF-LOAD AND LOAD. PROCEED TO	
12.8	2206YH2207XJ10051905 - ULUNDI TO EMPANGENI FROM ULUNDI PLAZA TAXI RANK JOHN PRINCESS MAGOGO ROAD AND PROCEED TO KIND DINIZULU HIGHWAY (R66) AND JOIN R34 AND TURN INTO BIYELA STREET TO OK TAXI RANK, OFFLOADING AND LOADING, REJOIN R34 TO MAXWELL OLD TAXI RANK LOAD AND OFF-LOAD. RETURN TO ULUNDI PLAZA TAXI RANK USING THE SAME ROUTE.			

FROM ULUNDI PLAZA TAXI RANK JOIN PRINCESS MAGOGO ROAD AND JOIN 66, PROCEED UNTIL JOINING R102 AND TURN RIGHT PASSING GINGINDLOVU, TURN RIGHT INTO MANDINI ROAD AND PROCEED TO MANDINI PLAZA TAXI RANK. RETURN TO ULUNDI PLAZA TAXI RANK USING THE SAME ROUTE.



REGION: ALL

Gazette Number: LGKZNG45-2020-FEB

Operating Licence Number: NOTAVAILABLE

Existing Licence Holder Address:

1 X 15 (SEATED) + 0 (STANDING)

Applicant Address:

PO BOX 28099

NOT APPLICABLE

MELMOTH 3835

3) Applicant: ME NGOBESE ID NO. 6810265496089

Association: MAHLABATHINI-ULUNDI TRANS. ASSOCIATION

5) Existing Licence Holder: NOT APPLICABLE

ID NO. NOT APPLICABLE

9) Vehicle Type: MINIBUS

11) Region: ZULULAND

7) Type of application: NEW OPERATING LICENCE

12.1 2206YH11008Z10051912 - ULUNDI TO JOHANNESBURG

FROM ULUNDI PLAZA TAXI RANK JOIN PRINCESS MAGOGO ROAD AND JOIN F66 SOUTH, PROCEED AND JOIN R34 NORTH, JOIN N11 NORTH TO R23
PASSING VOLKRUST AND JOIN N3 NORTH AND TURN LEFT INTO VOSLOORUS TAXI RANK, OFFLOAD AND REJOIN N3 NORTH. JOIN M1 NORTH INTO M2
EAST TURNING INTO RISSIK STREET PROCEED AND TURN RIGHT INTO DEVILLIERS STREET AND TURN LEFT INTO WANDERERS STREET, PARK CITY
TAXI RANK, OFF-LOAD AND LOAD. RETURN TO ULUNDI PLAZA TAXI RANK USING THE SAME ROUTE.

2)

4)

6)

8)

10)

12.2 2206YH21004B10051909 - ULUNDI TO DUBBAN

FROM ULUNDI PLAZA TAXI RANK JOIN PRINCESS MAGOGO ROAD AND JOIN 166, PROCEED LEFT ALONG 166 UNTIL JOINING DOKODWENI RAM PLAZA STRAIGHT INTO N3. PROCEED ALONG N3. UNTIL DURBAN, TURN LEFT INTO ALICE STREET AND OFF-LOAD, TURN RIGHT UMNGENI ROAD (16102) AND TURN RIGHT INTO OSBORNE TAXI RANK (DURBAN STATION) OFF-LOAD AND LOAD, PROCEED WITH STAMFORT HILL ROAD AND TURN RIGHT INTO ARGYLE STREET (1M4) NORTH COAST, TURN LEFT INTO UMHLANGA RIDGE INTO 1/2 NORTH OR PROCEED WITH M4 NORTH AND JOIN N2 NORTH AT BALLITO JUNCTION. RETURN TO ULUNDI PLAZA TAXI RANK USING THE SAME ROUTE.

12.3 2206YH2206Y410051906 - ULUNDI TO MELMOTH

FROM ULUNDI PLAZA TAXI RANK JOIN PRINCESS MAGOGO ROAD AND PROCEED TO KIND DINIZULU HIGHWAY (R86) AND JOIN R34, TURN LEFT TO MELMOTH, TURN LEFT INTO VICTORIA STREET INTO MELMOTH TAXI RANK. RETURN TO ULUNDI PLAZA TAXI RANK USING THE SAME ROUTE.

12.4 2206YH2206YH00051915 - ULUNDI TO NQUTHU VIA BABANANGO

FROM ULUNDI PLAZA TAXI RANK JOIN PRINCESS MAGOGO ROAD AND JOIN F66 SOUTH AND JOIN F68 TO BABANANGO, OFF-LOAD AT BABANANGO TAXI RANK. PROCEED ALONG F68 TO NQUTHU TAXI RANK, OFF-LOAD AND LOAD. RETURN BACK TO ULUNDI PLAZA TAXI RANK USING THE SAME ROUTE

12.5 2206YH22076I10051908 - ULUNDI TO NONGOMA

FROM ULUNDI PLAZA TAXI RANK JOIN PRINCESS MAGOGO ROAD AND PROCEED TO KIND DINIZULU HIGHWAY, TURN RIGHT INTO **R**6 AND PROCEED TO NONGOMA, OFF-LOAD AND LOAD. RETURN TO ULUNDI PLAZA TAXI RANK USING THE SAME ROUTE.

12.6 2206YH2207EP10051913 - ULUNDI TO NKANDLA

FROM ULUNDI PLAZA TAXI RANK JOIN PRINCESS MAGOGO ROAD AND JOIN F66 SOUTH AND JOIN R68 NORTH. TURN LEFT INTO NKANDLA ROAD AND PROCEED TO NKANDLA TAXI RANK, OFF-LOAD AND LOAD. RETURN TO ULUNDI PLAZA TAXI RANK USING THE SAME ROUTE.

12.7 2206YH2207J510051907 - ULUNDI TO VRYHEID

FROM ULUNDI PLAZA TAXI RANK JOIN PRINCESS MAGOGO ROAD AND PROCEED TO KIND DINIZULU HIGHWAY (R66). TURN LEFT INTO R34 AND PROCEED ALONG THE ROAD INTO VRYHEID AND JOIN CHURCH STREET INTO VRYHEID PLAZA TAXI RANK, OFF-LOAD AND LOAD. PROCEED TO STRETCH CRESCENT STREET DIRECT TO THE RAILWAY STATION TAXI RANK. RETURN TO ULUNDI PLAZA TAXI RANK USING THE SAME ROUTE.

12.8 2206YH2207XJ10051905 - ULUNDI TO EMPANGENI

FROM ULUNDI PLAZA TAXI RANK JOIN PRINCESS MAGOGO ROAD AND PROCEED TO KIND DINIZULU HIGHWAY (186) AND JOIN R34 AND TURN INTO BIYELA STREET TO OK TAXI RANK, OFFLOADING AND LOADING , REJOIN R34 TO MAXWELL OLD TAXI RANK LOAD AND OFF-LOAD. RETURN TO ULUNDI PLAZA TAXI RANK USING THE SAME ROUTE.

12.9 2206YH2209QU10051910 - ULUNDI TO MANDINI

FROM ULUNDI PLAZA TAXI RANK JOIN PRINCESS MAGOGO ROAD AND JOIN F66, PROCEED UNTIL JOINING R102 AND TURN RIGHT PASSING GINGINDLOVU, TURN RIGHT INTO MANDINI ROAD AND PROCEED TO MANDINI PLAZA TAXI RANK. RETURN TO ULUNDI PLAZA TAXI RANK USING THE SAME ROLITE



LGKZNG45-2020-FEB

REGION: ALL

1) Application Number: APP0121609

Applicant: BV MNGUNI 3) ID NO. 7310065554087

Association: MTUBATUBA TAXI OWNERS L&L DISTANCE ASS.

Existing Licence Holder: S MNGUNI 5)

ID NO. 5408115615080

Gazette Number: LGKZNG45-2020-FEB 2)

Applicant Address: 4) P O BOX 1536 MTUBATUBA 3935

Existing Licence Holder Address: 6)

DECEASED 3935

Type of application: DECEASED TRANSFER AND NEW OPERATING 7) LICENCE

9) Vehicle Type: MINIBUS Operating Licence Number: LKNKZN0115373 1 X 15 (SEATED) + 0 (STANDING)

Region: UMKHANYAKUDE 11)

12.1 2207442206LS10053395 - MTUBATUBA TO DURBAN.

FROM APPROVED TAXI RANK IN MTUBATUBA, TURN LEFT ON INYATHI ROAD, LEFT ON RIVERVIEW ROAD, TURN RIGHT ON 1237 ROAD, JOIN N2 ROAD, TURN LEFT, STRAIGHT EMPANGENI, TURN RIGHT TO ROAD 1302, PASS EMPANGENI, STANGER, TONGAAT, VERULAM (DROPPING OFF PASSENGERS CAN ONLY BE DONE) THEN JOIN 141 ROAD, PASS GATEWAY AND JOIN 141, PROCEED STRAIGHT TO DURBAN, TURN RIGHT ON ARGYLE STREET, TURN LEFT ON UNNGENI ROAD, PROCEED TO LEOPARD ROAD, TURN RIGHT TO ALICE STREET STRAIGHT TO UNNGENI, TURN LEFT, PROCEED TO UNNGENI ROAD, STRAIGHT TO DURBAN STATION AND RETURN NO IMMEDIATE PASSENGERS BETWEEN THE TWO POINTS.

8)

10)

RESTRICTION-NO PICKING UP ALONG THE ROUTE

ALTERNATIVE ROUTE.

FROM APPROVED TAXI RANK IN MTUBATUBA, TURN LEFT IN INYATHI ROAD, TURN LEFT ON RIVERVIEW ROAD, TURN RIGHT ON 1237 ROAD, JOIN N2, PROCEED STRAIGHT ON FREEWAY, PASS MTHUNZINI TOLLGATE, MYOTI PLAZA, TURN LEFT ON 14 ROAD, PASS BALLITO, MHLANGA, LA LUCIA, STRAIGHT TO DURBAN, JOIN ARGYLE STREET, TURN LEFT UMNGENI ROAD, PROCEED LEOPARD ROAD, TURN RIGHT PROCEED TO WARWICK AVENUE, TURN RIGHT ALICE STREET, STRAIGHT TO UMNGENI ROAD, TURN LEFT, PROCEED ON UMNGENI ROAD, STRAIGHT TO DURBAN STATION ANI

ALTERNATIVE ROUTE.

FROM APPROVED TAXI RANK IN MTUBATUBA, TURN LEFT ON INYATHI ROAD, TURN LEFT ON RIVERVIEW, TURN RIGHT ON £37 ROAD, JOIN N2, TURN LEFT, PROCEED STRAIGHT PASS MTHUNZINI TOLLGATE, UMVOTI PLAZA, TONGAAT TOLLGATE PROCEED STRAIGHT, TURN LEFT ON ROAD £02, PROCEED STRAIGHT AND JOIN UMNGENI ROAD, TURN LEFT PROCEED AND UMNGENI ROAD, STRAIGHT TO DURBAN STATION AND RETURN.

12.2 2207442209QU10053396 - MTUBATUBA TO MANDENI

> FROM APPROVED TAXI RANK IN MTUBATUBA, TURN LEFT ON INYATHI ROAD, TURN LEFT ON RIVERVIEW ROAD, TURN RIGHT ON \$237 ROAD, JOIN N2. BEFORE EMPANGENI, TURN RIGHT, JOIN ROAD R102, PASS EMPANGENI, PAŚS GINGINDLOVU, TURN RIGHT ON ROAD P459, STRAIGHT TO MANDENI TAXI RANK AND RETURN

RESTRICTION: ONLY DROPPING OF PASSENGERS IS ALLOWED.

12.3 2207442207XJ10053397 - MTUBATUBA TO EMPANGENI

3. FROM APPROVED TAXI RANK IN MTUBATUBA, TURN LEFT ON INYATHI ROAD, TURN LEFT ON RIVERVIEW ROAD, TURN RIGHT ON £37 ROAD, JOIN N2, TURN LEFT AND PROCEED STRAIGHT, TURN RIGHT TO JOIN ROAD RI02, PROCEED STRAIGHT TO EMPANGENI, TAKE TURNER ROAD, STRAIGHT TO B-RANK RETURN BACK ON TURNER ROAD, TURN LEFT ON R34, TURN RIGHT TO A-RANK AND RETURN.

12.4 2207442207W310053398 - MTUBATUBA TO RICHARDS BAY

FROM APPROVED TAXI RANK IN MTUBATUBA, TURN LEFT INYATHI ROAD, LEFT ON RIVERVIEW ROAD, TURN RIGHT ON £37 ROAD, JOIN N2, TURN LEFT PROCEED STRAIGHT, TURN RIGHT ON £37 ROAD, STRAIGHT TO ENSELENI, DROP AND PROCEED ON ROAD £517, CROSS N2, JOIN £231, STRAIGHT TO RICHARDS BAY AND RETURN.

12.5

22074422074400053399 - 5. TO HLABISA
From Approved Taxi Rank in Mtubatuba to Approved Taxi Rank in Hlabisa, from Mtuba join Taxi Rank, go straight, join JohnRoss Highway, turn left join Road 237, turn right, join Road P235-1, proceed straight to Hlabisa and return

12.6 22074422076I10053400 - MTUBATUBA TO NONGOMA.

FROM APPROVED TAXI RANK IN MTUBATUBA TO APPROVED TAXI RANK IN NONGOMA, FROM MTUBATUBA TAXI RANK, JOIN INYATHI ROAD, TURN RIGHT ON RIVERVIEW ROAD, STRAIGHT TO JOIN ROAD P235/1, PASS HLABISA, NO PICKING UP ANDDROPPING OFF OF PASSENGERS, PROCEED STRAIGHT TO ROAD P235/1, PROCEED STRAIGHT TO NONGOMA TAXI RANK AND RETURN.

12.7 2207442207TM10053401 - 7. MTUBATUBA TO HLUHLUWE.

FROM APPROVED TAXI RANK IN MTUBATUBA TO APPROVED TAXI RANK IN HLUHLUWE, FROM MTUBATUBA TAXI RANK, STRAIGHT TO JOHN ROSS HIGHWAY, JOIN ROAD №27, TURN LEFT JOINING RIVERVIEW ROAD, TURN RIGHT AND PROCEED STRAIGHT JOINING № ROAD, PROCEED STRAIGHT JOINING P453, STRAIGHT TO HLUHLUWE TAXI RANK AND RETURN.

12.8 22074422074400053405 - RIVERVIEW TAXI RANK TO MTUBATUBA TAXI RANK.

FROM APPROVED TAXI RANK IN RIVERVIEW TO APPROVED TAXI RANK IN MTUBATUBA, PROCEED ON RIVERVIEW ROAD, PASS MTUBATUBA PRIMARY SCHOOL, DIRECT TO MTUBATUBA TAXI RANK AND RETURN

12.9 22074422074400053407 - KWAMSANE TAXI RANK TO MTUBATUBA TAXI RANK

FROM APPROVED TAXI RANK IN MTUBATUBA TO APPROVED TAXI RANK IN KWAMSANE TOWNSHIP FROM MTUBATUBA TAXI RANK, TURN LEFT ON INYATHI ROAD, TURN LEFT ON N2 ROAD PASS FOUR OF US, MKHONZA, EGUGULETHU SUPERMARKET KWAMKHONZA, TURN TO THE TAXI RANK AND RETURN NO RESTRICTION ON PICK UP AND DROP PASSENGERS.



REGION: ALL

12.10 | 22074420018410053408 - MTUBATUBATO DURBAN.

1. FROM APPROVED TAXI RANK IN MTUBATUBA, TURN LEFT ON INYATHI ROAD, LEFT ON RIVERVIEW ROAD, TURN RIGHT ON 1237 ROAD, JOIN N2
ROAD, TURN LEFT, STRAIGHT EMPANGENI, TURN RIGHT TO ROAD 18/02, PASS EMPANGENI, STANGER, TONGAAT, VERULAM (DROPPING OFF
PASSENGERS CAN ONLY BE DONE) THAN JOIN Mª1 ROAD, PASS GATEWAY AND JOIN Mª, PROCEED STRAIGHT TO DURBAN, TURN RIGHT ON ARGYLE
STREET, TURN LEFT ON UMNGENI ROAD, PROCEED TO LEOPARD ROAD, TURN RIGHT TO ALICE STREET STRAIGHT TO UMNGENI, TURN LEFT,
PROCEED TO UMNGENI ROAD, STRAIGHT TO DURBAN STATION AND RETURN NO IMMEDIATE PASSENGERS BETWEEN THE TWO POINTS.

RESTRICTIONS: NO PICKING UP ALONG THE ROUTE.

ALTERNATIVE ROUTE.

FROM APPROVED TAXI RANK IN MTUBATUBA, TURN LEFT IN INYATHI ROAD, TURN LEFT ON RIVERVIEW ROAD, TURN RIGHT ON \$23 ROAD, JOIN N2, PROCEED STRAIGHT ON FREEWAY, PASS MTHUNZINI TOLLGATE, MVOTI PLAZA, TURN LEFT ON M ROAD, PASS BALLITO, MHLANGA, LALUCIA, STRAIGHT TO DURBAN, JOIN ARGYLE STREET, TURN LEFT UMNGENI ROAD, PROCEED LEOPARD ROAD, TURN RIGHT PROCEED TO WARWICK AVENUE, TURN RIGHT ALICE STREET, STRAIGHT TO UMNGENI ROAD, TURN LEFT, PROCEED ON UMNGENI ROAD, STRAIGHT TO DURBAN STATION ANI RETURN.

ALTERNATIVE ROUTE.

FROM APPROVED TAXI RANK IN MTUBATUBA, TURN LEFT ON INYATHI ROAD, TURN LEFT ON RIVERVIEW, TURN RIGHT ON 237 ROAD, JOIN N2, TURN LEFT, PROCEED STRAIGHT PASS MTHUNZINI TOLLGATE, UMVOTI PLAZA, TONGATHI TOLLGATE PROCEED STRAIGHT, TURN LEFT ON ROAD #02, PROCEED STRAIGHT AND JOIN UMNGENI ROAD, TURN LEFT PROCEED AND UMNGENI ROAD, STRAIGHT TO DURBAN STATION AND RETURN.

ONLY DROPPING OF PASSENGERS IS ALLOWED.

12.11 22074422074400053411 - FROM TAXI RANK IN NKUNDUSI TO MTUBATUBA TAXI RANK.

FROM APPROVED TAXI RANK IN NKUNDUSI, JOIN ROAD D1992 TO APPROVED TAXI RANK IN MTUBATUBA, PASS NKUNDUSI, QAKWINI, MFEKAYI, EMPANGENI, JOIN ROAD P380, TURN RIGHT TO JOIN N2 ROAD AND TURN LEFT ON ROAD P237, NQIMULANE, TURN RIGHT ON JOHN ROSS HIGHWAY, STRAIGHT TO MTUBATUBA TAXI RANK AND RETURN.

12.12 2100DX22074410053420 - FROM MTUBATUBA TAXI RANK TO MKHUZE TAXI RANK

FROM APPROVED TAXI RANK IN MTUBATUBA TO APPROVED TAXI RANK IN MKHUZE TURN INTO JOHN ROSS HIGHWAY JOIN 27 ROAD AND JOIN P235
-1 STRAIGHT TO N2 ROAD THEN TURN RIGHT ON THE ROAD P234. PROCEED STRAIGHT TO MKHUZE TAXI RANK AND RETURN.

12.13 22074422074400146171 - MTUBATUBA TO KWANGWANASE

FROM MTUBATUBA TAXI RANK STRAIGHT TO JOHN ROSS HIGHWAY JOIN 1237 ROAD AND JOIN P235 - 1 STRAIGHT TO N2 ROAD PROCEED STRAIGHT IN N2 ROAD THEN TURN RIGHT ON ROAD P522-1 VIA JOZINI PROCEED STRAIGHT ON N2 ROAD THEN TURN RIGHT ON ROAD P522-1 VIA BHAMBANANA, SIKHEMELELE, PHELANDABA DIRECT TO MANGUZI TAXI RANK AND RETURN.

12.14 22074422074400146173 - MTUBATUBA TO MBAZWANA.

FROM MTUBATUBA TAXI RANK STRAIGHT TO JOHN ROSS HIGHWAY JOIN 1237 ROAD AND JOIN P 235-1 STRAIGHT TO N2 ROAD AND TURN RIGHT PROCEED STRAIGHT AND JOIN P453 VIA HLUHLUWE PROCEED TO JOIN ROAD P2-8 AND TURN LEFT THEN TURN RIGHT TO JOIN ROAD P466-1 PROCEED STRAIGHT VIA LOWER MKHUZE AND PROCEED STRAIGHT TO MBAZWANE TAXI RANK AND RETURN.

12.15 22074422077Z10146175 - 29. MTUBATUBA TAXI RANK TO MKHUZE TAXI RANK

FROM APPROVED TAXI RANK IN MTUBATUBA TO APPROVED TAXI RANK IN MKHUZE TURN INTO JOHN ROSS HIGHWAY JOIN 237 ROAD AND JOIN P235 -1 STRAIGHT TO N2 ROAD THEN TURN RIGHT ON THE ROAD P234. PROCEED STRAIGHT TO MKHUZE TAXI RANK AND RETURN

12.16 22074422074400147455 - NKUNDUSI TAXI RANK TO MTUBATUBA TAXI RANK

FROM APPROVED TAXI RANK IN NKUNDUSI, JOIN ROAD D1992 TO APPROVED TAXI RANK IN MTUBATUBA, PASS NKUNDUSI, QAKWINI, MFEKAYI, EMPANGENI, JOIN ROAD P380, TURN RIGHT TO JOIN № ROAD AND TURN LEFT ON ROAD P237, NQIMULANE, TURN RIGHT ON JOHN ROSS HIGHWAY, STRAIGHT TO MTUBATUBA TAXI RANK AND RETURN.



LGKZNG45-2020-FEB

REGION: ALL

1)	Application Number: APP0121787	2)	Gazette Number: LGKZNG45-2020-FEB		
3)	Applicant: SS CHILI ID NO. 7709295523087 Association: ESIKHAWINI TAXI ASSOCIATION	4)	Applicant Address: PO BOX 60119 RICHARDS BAY 3900		
5)	Existing Licence Holder: VA MAVIMBELA ID NO. 4904185603080	6)	Existing Licence Holder Address: PO BOX 225 ESIKHAWINI 3887		
7)	Type of application: NORMAL TRANSFER	8)	Operating Licence Number: LGKZN0703000641		
9)	Vehicle Type: MINIBUS	10)	1 X 15 (SEATED) + 0 (STANDING)		
11)	Region: UTHUNGULU				
12.1	2207YW2207W300050655 - ESIKHAWINI (MPEMBENI) TO RICHARDS BAY				
	DEPART ESIKHAWINI TAXI RANK, TURN RIGHT INTO MTHOMBONI ROAD MPEMBENI (LEXON TEA ROOM), TURN BACK ALONG D87, STRAIGHT DC PARKWAY), TURN LEFT INTO WEST CENTRAL ARTERIAL, CARRY STRAIGALONG THE SAME ROUTE.	OWN THE B1	0 (P106), PAST MADLANKALA, TURN RIGHT INTO R34 (JOHN ROSS		
12.2	2207YW2207W300050647 - ESIKHAWINI TO RICHARDSBAY				
	DEPART ESIKHAWINI TAXI RANK, TURN LEFT INTO MTHOMBONI ROAD, DOWN THE B10 (P106), PAST MADLANKALA, TURN RIGHT INTO R94 (JOH INTO BULLION BOULEVARD, THEN TURN LEFT INTO TAXI CITY RANK RIG	IN ROSS PAI	RKWAY), TURN LEFT WEST CENTRAL ARTERIAL CARRY STRAIGHT		
12.3	2207YW2207XJ00050654 - ESIKHAWINI TO EMPANGENI LOT63				
	DEPART ESIKHAWINI RANK, TURN LEFT INTO MTHOMBONI ROAD, STRAIGHT INTO DI567, TURN RIGHT INTO N2, LEFT INTO R34 (JOHN ROSS PARKWAY), STRAIGHT INTO MAIN ROAD, OFF LOADING AT SPEEDY, TURN LEFT INTO PRESIDENT SWART AVENUE, OFF LOADING AT CENTRAL PARK, TOTAL GARAGE, TURN RIGHT INTO MAXWELL STREET, THEN LEFT INTO LOT63 TAXI RANK EMPANGENI AND RETURN ALONG THE SAME ROUTE.				
12.4	2207YW2207W300050648 - ESIKHAWINI TO RICHARDS BAY VIA ALTON				
	2. DEPART ESIKHAWINI RANK, LEFT INTO MTHOMBONI ROAD, RIGHT INTO MDLEBE MPUMA (EAST), INTO MELONI (P106), CARRY ON STRAIGHT DOWN THE B10 (P106), PAST MADLANKALA, TURN RIGHT INTO R34 (JOHN ROSS PARKWAY), TURN RIGHT INTO ALUMINA ALLEE,100 METRES AWAY FROM THE ROAD, OFF LOADING AT BUS STOP (MARINGINI), RETURN. STRAIGHT ACROSS ALUMINA ALLEE, OFF LOADING AT AMALGAMATED, ENGINE GARAGE, IKHWEZI DEPORT BELL, SHELL GARAGE, ZCBF, DOLLAR DRIVE, TURN RIGHT AND LEFT INTO BULLION BOULEVARD AND TURN LEFT INTO TAXI RANK RICHARDSBAY, AND RETURN ALONG THE SAME ROUTE.				
12.5	2207YW2207XJ00050650 - ESIKHAWINI TO EMPANGENI RAIL				
	DEPART ESIKHAWINI RANK, TURN LEFT INTO MTHOMBONI ROAD, CARRY STRAIGHT INTO DI567, TURN RIGHT INTO N2 (FREEWAY), TURN LEFT INTO R34 (JOHN ROSS PARKWAY), STRAIGHT INTO TANNER ROAD, OFF LOADING AT KENTUCKY, POST OFFICE, EMRICMOTORS AND TURN LEFT INTO B RANK, OFF LOADING THEN TURN INTO MAIN ROAD, TURN LEFT AND RIGHT GRANTHAM HIGHWAY, BACK INTO R34, TURN RIGHT INTO MAXWELL STREET, THEN LEFT INTO LOT63 TAXI RANK, TURN RIGHT INTO N2 (NGOYA X ROADS) STRAIGHT TO EMPANGNI CIRCLE, LEFT INTO TANNER ROAD, THEN RIGHT INTO B-RANK, TURN RIGHT INTO TANNER ROAD, TURN LEFT INTO MAXWELL STREET, LEFT INTO LOT63, TAXI RANK EMPANGENI AND RETURN ALONG THE SAME ROUTE.				

12.6 2207YW2207XJ00050657 - ESIKHAWINI (PORT DUNFORD) TO EMPANGENI

DEPART ESIKHAWINI RANK TO PORT DUNFORD, ALONG 1537 TO KWAMOLI TEA ROOM AND TURN BACK ALONG 1537, TURN LEFT INTO D1597, STRAIGHT TO MASONGO X ROADS, TURN LEFT INTO MOLEBE MPUMA, RIGHT INTO MELONI (P106), CARRY STRAIGHT DOWNTHE B10 (P106), PAST MADLANKAL, TURN LEFT INTO R34 (JOHN ROSS PARKWAY), TURN LEFT INTO TANNER ROAD, OFFLOADING AT KENTUCKY, POST OFFICE, EMRIC MOTORS, LEFT INTO B-RANK, BACK INTO MAIN ROAD, LEFT AND RIGHT INTO GRANTAM HIGHWAY, TURN RIGHT INTO MAXWELL STREET, THEN LEFT INTO LOT 63 TAXI RANK EMPANGNI, AND RETURN ALONG THE SAME ROUTE.

12.7 2207YW21004R10050659 - ESIKHAWINI TO DURBAN

DEPART ESIKHAWINI RANK, CARRY STRAIGHT INTO D1567, TURN LEFT INTO N2 FREEWAY, CARRY ON STRAIGHT AND TURN RIGHT INTO ARGYLE ROAD, TURN LEFT INTO UMGENI ROAD, TURN RIGHT INTO LEOPOLD STREET, OFF LOADING AT DURBAN STATION, CARRY STRAIGHT TO MARKET STREET, OFF LOADING AT BEREA NEW MARKET DURBAN, RETURN ALONG THE SAME ROUTE.



LGKZNG45-2020-FEB REGION: ALL

1)	Application Number: APP0000465	2)	Gazette Number: LGKZNG45-2020-FEB
3)	Applicant: S HLOPHE ID NO. 6504145303082 Association: ZAMOKUHLE TAXI ASSSOCIATION (PORT SHEPS)	4)	Applicant Address: P O BOX 2287 PORT SHEPSTONE
5)	Existing Licence Holder: NOT APPLICABLE ID NO. NOT APPLICABLE	6)	4240 Existing Licence Holder Address: NOT APPLICABLE
7)	Type of application: NEW OPERATING LICENCE	8)	Operating Licence Number: LKNKZN0117933
7) 9)	Type of application: NEW OPERATING LICENCE Vehicle Type: MINIBUS	8) 10)	Operating Licence Number: LKNKZN0117933 1 X 15 (SEATED) + 0 (STANDING)
'		•	, ,
9)	Vehicle Type: MINIBUS	10) E LOAD H	1 X 15 (SEATED) + 0 (STANDING) IBBERDENE, FAFA, UMKOMAAS, AMANZIMTOTI JOINING JOURNEY

PORT SHEPSTONE TAXI RANK ALONG RYDER STREET JOINING RI02 TO HIBBERDEN JOINING SEZELA ROAD TO UMZINTO TAXI RANK RETURN TO PORT SHEPSTONE TAXI RANK OFF LOAD FAFA, HIBBERDENE DIRECT TO PORT SHEPSTONE TAXI RANK.



LGKZNG45-2020-FEB REGION: ALL

1)	Application Number: APP0000494	2)	Gazette Number: LGKZNG45-2020-FEB		
3)	Applicant: BA MADLALA ID NO. 4901185211088 Association: ZAMOKUHLE TAXI ASSSOCIATION (PORT SHEPS)	4)	Applicant Address: PO BOX 128 ANERLEY 4240		
5)	Existing Licence Holder: NOT APPLICABLE ID NO. NOT APPLICABLE	6)	Existing Licence Holder Address: NOT APPLICABLE		
7)	Type of application: NEW OPERATING LICENCE	8)	Operating Licence Number: LKNKZN0117096		
9)	Vehicle Type: MINIBUS	10)	1 X 15 (SEATED) + 0 (STANDING)		
11)	Region: UGU-OGWINI				
12.1	2100HE21004R10054976 - PORT SHEPSTONE TO DURBAN				
	PORT SHEPSTONE ALONG RYDER STREET JOINING R102 TO HIBBERDENE LOAD HIBBERDENE, FAFA, UMKOMAAS, AMANZIMTOTI JOINING JOURNEY ROAD TO OFF LOAD ISIPHINGO, REUNION, WEMA TO BROOK STREET 61, AND RETURN TO PORT SHEPSTONE OFFLOAD, UMTHWALUME, HIBBERDENE TO PORT SHEPSTONE TAXI RANK RYDER STREET.				
12.2	22067A22066O10054977 - 2. PORT SHEPSTONE TO UMZINTO				
	PORT SHEPSTONE TAXI RANK ALONG RYDER STREET JOINING RI02 TO HIBBERDEN JOINING SEZELA ROAD TO UMZINTO TAXI RANK RETURN TO PORT SHEPSTONE TAXI RANK.				
12.3	2100HE3202US10054979 - PORT SHEPSTONE TO MTATA				
	PORT SHEPSTONE TAXI RANK TO MANDELA DRIVE ALONG № IZINGOLWENI- HARDING- KOKSTAD OFF LOAD MT AYLIFF, QUMBU, TSOLO, MT FREE TO UMTATA TO MADERIA STREET, AND RETURN TO PORT SHEPSTONE. OFF LOAD PADDOCK, MURCHISON, BOBOYI, MARBURG BATES DIRECT TO PORT SHEPSTONE TAXI RANK.				



REGION: ALL

1) Application Number: APP0039618

Applicant: SJ NHLEBELA 3) ID NO. 6601021022081

Association: NONGOMA TAXI ASSOCIATION

Existing Licence Holder: NOT APPLICABLE 5)

ID NO. NOT APPLICABLE

Type of application: ADD AUTHORISATIONS/ROUTES 7)

Vehicle Type: MINIBUS 9)

11) Region: ZULULAND

Gazette Number: LGKZNG45-2020-FEB 2)

Applicant Address: 4) P O BOX 1851 NONGOMA 3950

Existing Licence Holder Address: 6) NOT APPLICABLE

Operating Licence Number: LGKZN0803000255 8)

1 X 15 (SEATED) + 0 (STANDING) 10)

12.1 22076I11008Z10050364 - NONGOMA TO JOHANNESBURG

> FROM NONGOMA APPROVED TAXI RANK, TURN LEFT AT JUNCTION, TURN RIGHT INTO 1818, PROCEED ALONG R618 INTO R69. PROCEED ALONG R69
> AND PASS VRYHEID AND CROSS OVER INTO R3; AT BLOOD RIVIER T JUNCTION TURN RIGHT INTO R4, AND PASS UTRECHT AND NEWCASTLE (NO
> PICK UP OR DROP WILL BE MADE). AT NEWCASTLE TURN RIGHT INTO N1. PROCEED ALONG N11 TO VOLKRUST (REFRESHMENT POINT) (NO PICK UP
> PICK), TURN LEFT INTO R23 AND PROCEED TO STANDERTON, HEIDELBERG AND BALFOUR (DROP CAN BE MADE, NO PICKS UPS), AND PROCEED INTO
> N3 SUBWAY AND TURN RIGHT INTO N3. PROCEED ALONG N3 TO JOHANNESBURG, AND PASS BOKSBURG, VOSLOORUS (NO PICK OR DROP) AND TURN
> LEFT INTO M2. PROCEED ALONG M2 AND TURN LEFT INTO RISSIK STREET, INTO WOLMARANS STREET, TURN RIGHT INTO WANDERERS STREET AND TURN LEFT INTO AN APPROVED TAXI RANK. OFFLOAD AND LOAD AND RETURN ALONG THE FORWARD ROUTE IN REVERSE.

12.2 22076I1205CN10151387 - NONGOMA TO VOSLOORUS.

FROM NONGOMA TAXI RANK TURN LEFT AT JUNCTION ALONG ROAD 16:18 PROCEED STRAIGHT ALONG THE MAIN ROAD PASS NGOME BEFORE VRYHEID TURN LEFT INTO ROAD R6:9 AND CROSS OVER R34 REACHING T JUNCTION TAKE LEFT ALONG ROAD R33 TO DUNDEE AT BLOOD RIVER TURN RIGHT INTO ROAD R34 PROCEED STRAIGHT ALONG THE MAIN ROAD PASS UTRECHT (NO PICK UP OR DROP) AND PROCEED TO NEWCASTLE T JUNCTION TURN RIGHT ALONG N11 PROCEED STRAIGHT TO VOLKRUST AS OUT REFREHMENT POINT (NO PASSENGERS WILL BE PICKED UP) AND PROCEED TO ROBOTS TURN LEFT ALONG ROAD R23 TO HEIDELBURG PROCEED STRAIGHT TO BELFOUR (DROP CAN BE MADE AT BELFOUR, NO PICK UPS) ON PROCEEDING JUST BEFORE HEIDELBURG CROSS OVER N3 SUBWAY, DROP CAN BE MADE AT HEIDELBURG IF NO PASSENGERS TO BE DROPPED OFF, TURN RIGHT AND ENTER N5 HIGHWAY TO JOHANNESBURG. AT BOKSBURG VOLKRUST TURN LEFT ALONG BARRY MARIAN STREET AND CROSS OVER N3 OVER N3 ROBOTS TO THE APPROVED TAXI RANK AND RETURN WITH A LOAD ALONG THE SAME ROUTE (NO PICK UPS TO BE MADE ON THE WARK). THE WAY BACK).

12.3 22076I2206YH10151386 - NONGOMA TO ULUNDI.

> FROM THE TAXI RANK, TURN RIGHT TO THE MAIN ROAD AND JOIN F66 AND PROCEED TO ULUNDI, AT THE SECOND ROBOT, TURN LEFT INTO APPROVED TAXI RANK IN ULUNDI WHERE LOAD OFF PASSENGERS WILL BE PICKED UP AT THE RANK IN RETURN (DROP AND PICK UP WILL BE MADE ALONG THE ROUTE)

12.4 22076I2209QU10151384 - NONGOMA TO MANDENI

> FROM NONGOMA TAXI RANK TURN (R) JOINING ROAD R66 TO ULUDI, NO PICK-UP. PROCEED TO THE JUNCTION, TURN (L) AND PROCEED TO MELMOTI (DROP CAN BE MADE, NO PICK-UP) AND PROCEED ALONG THE SAME ROAD BUT RETURN TO BE R34 TO NDUNDULE WHERE THE ROAD BECOME R66 AND REACH ESHOWE, (DROP OFF IS MADE NO PICK-UP) AND PROCEED TO GINGINDLOVU AND TURN (R) ALONG RD R102 TO DARNAL. TURN (R) TO ROAD R258 VIA AMATIKULU DROP OFF NO PICK UPS AND PROCEED TO ISITIED ON THE SAME ROAD, OFF LOADING IS MADE AND PROCEED TO MANDENI TAXI RANK WHERE PASSENGERS WILL BE PICKED UP IN RETURN TRIP.

12.5 22076I22074410151388 - NONGOMA TO MTUBATUBA:

> FROM NONGOMA TAXI RANK TURN LEFT TO MAIN ROAD AND TURN RIGHT ALONG 16/18 VIA HLABISA, DROP IS MADE (NO PICK-UPS) AND PROCEED ALONG ROAD R618, CROSS OVER N2 TO MTUBATUBA TAXI RANK WHERE OFF-LOADING AND LOADING IS DONE ON RETURN. (NO PICK-UPS SHALL BE MADE ON RETURN)

22076I2207SN10050372 - NONGOMA TO HLABISA 12.6

FROM NONGOMA TO HLABISA AND RETURN

22076I22076I00050368 - NONGOMA TO USUTHU 12.7

FROM APPROVED TAXI RANK IN NONGOMA TURN LEFT INTO 166, AT ESIGANGENI AREA TURN RIGHT TO D1821 TO PHANGODE, TURN RIGHT INTO D1820 TO USUTHU APPROVED TAXI RANK. OFFLOAD, LOAD AND RETURN ALONG THE FORWARD ROUTE IN REVERSE.

12.8 22076121007X10151382 - NONGOMA TO HLABISA

5)



GAZETTE

LGKZNG45-2020-FEB **REGION: ALL**

1) Application Number: APP0039620

Applicant: MM NDWANDWE ID NO. 5211255847087 Association: NONGOMA TAXI ASSOCIATION 3)

Existing Licence Holder: NOT APPLICABLE ID NO. NOT APPLICABLE

2) Gazette Number: LGKZNG45-2020-FEB

4) Applicant Address: P.O. BOX 475 NONGOMA KWAZULU-NATAL

Existing Licence Holder Address: NOT APPLICABLE 6)

Type of application: ADD AUTHORISATIONS/ROUTES 7)

Vehicle Type: NOT AVAILABLE 9)

11) Region: ZULULAND

Operating Licence Number: LKNKZN0114020 8)

1 X 15 (SEATED) + 0 (STANDING) 10)

12.1 22076I21007X10151382 - NONGOMA TO HLABISA



LGKZNG45-2020-FEB

REGION: ALL

1) Application Number: APP0039622

3) Applicant: MM NDWANDWE ID NO. 5211255847087

ID NO. 5211255847087 Association: NONGOMA TAXI ASSOCIATION

5) Existing Licence Holder: NOT APPLICABLE

ID NO. NOT APPLICABLE

7) Type of application: ADD AUTHORISATIONS/ROUTES

9) Vehicle Type: MINIBUS

11) Region: ZULULAND

2) Gazette Number: LGKZNG45-2020-FEB

4) Applicant Address: P.O. BOX 475 NONGOMA KWAZULU-NATAL

3950

6) Existing Licence Holder Address: NOT APPLICABLE

8) Operating Licence Number: LGKZN0803000222

10) 1 X 15 (SEATED) + 0 (STANDING)

12.1 22076I11008Z10050364 - NONGOMA TO JOHANNESBURG

FROM NONGOMA APPROVED TAXI RANK, TURN LEFT AT JUNCTION, TURN RIGHT INTO 1818, PROCEED ALONG R618 INTO R69. PROCEED ALONG R69
AND PASS VRYHEID AND CROSS OVER INTO R33; AT BLOOD RIVIER T JUNCTION TURN RIGHT INTO 184, AND PASS UTRECHT AND NEWCASTLE (NO
PICK UP OR DROP WILL BE MADE). AT NEWCASTLE TURN RIGHT INTO N1. PROCEED ALONG N11 TO VOLKRUST (REFRESHMENT POINT) (NO PICK UP
PICK), TURN LEFT INTO R23 AND PROCEED TO STANDERTON, HEIDELBERG AND BALFOUR (DROP CAN BE MADE, NO PICKS UPS), AND PROCEED INTO
N3 SUBWAY AND TURN RIGHT INTO N8. PROCEED ALONG N3 TO JOHANNESBURG, AND PASS BOKSBURG, VOSLOORUS (NO PICK OR DROP) AND TURN
LEFT INTO M2. PROCEED ALONG M2 AND TURN LEFT INTO RISSIK STREET, INTO WOLMARANS STREET, TURN RIGHT INTO WANDERERS STREET AND
TURN LEFT INTO AN APPROVED TAXI RANK. OFFLOAD AND LOAD AND RETURN ALONG THE FORWARD ROUTE IN REVERSE.

12.2 2207611205CN10151387 - NONGOMA TO VOSLOORUS.

FROM NONGOMA TAXI RANK TURN LEFT AT JUNCTION ALONG ROAD 16:18 PROCEED STRAIGHT ALONG THE MAIN ROAD PASS NGOME BEFORE VRYHEID TURN LEFT INTO ROAD R6:9 AND CROSS OVER R34 REACHING T JUNCTION TAKE LEFT ALONG ROAD R3: TO DUNDEE AT BLOOD RIVER TURN RIGHT INTO ROAD R3:4 PROCEED TO RIFINGHT IALONG THE MAIN ROAD PASS UTRECHT (NO PICK UP OR DROP) AND PROCEED TO NEWCASTLE TURN JUNCTION TURN RIGHT ALONG NI1 PROCEED STRAIGHT TO VOLKRUST AS OUR REFREHMENT POINT (NO PASSENGERS WILL BE PICKED UP) AND PROCEED TO ROBOTS TURN LEFT ALONG ROAD R23 TO HEIDELBURG PROCEED STRAIGHT TO BELFOUR (DROP CAN BE MADE AT BELFOUR, NO PICK UPS) ON PROCEEDING JUST BEFORE HEIDELBURG CROSS OVER N3 SUBWAY, DROP CAN BE MADE AT HEILDELBURG IF NO PASSENGERS TO BE DROPPED OFF, TURN RIGHT AND ENTER N5 HIGHWAY TO JOHANNESBURG. AT BOKSBURG VOLKRUST TURN LEFT ALONG BARRY MARIAN STREET AND CROSS OVER TO ROBOTS TO THE APPROVED TAXI RANK AND RETURN WITH A LOAD ALONG THE SAME ROUTE (NO PICK UPS TO BE MADE ON THE WAY BACK).

12.3 22076I2206YH10151386 - NONGOMA TO ULUNDI.

FROM THE TAXI RANK, TURN RIGHT TO THE MAIN ROAD AND JOIN F66 AND PROCEED TO ULUNDI, AT THE SECOND ROBOT, TURN LEFT INTO APPROVED TAXI RANK IN ULUNDI WHERE LOAD OFF PASSENGERS WILL BE PICKED UP AT THE RANK IN RETURN (DROP AND PICK UP WILL BE MADE ALONG THE ROUTE).

12.4 2207612209QU10151384 - NONGOMA TO MANDENI

FROM NONGOMA TAXI RANK TURN (R) JOINING ROAD F66 TO ULUDI, NO PICK-UP. PROCEED TO THE JUNCTION, TURN (L) AND PROCEED TO MELMOTH (DROP CAN BE MADE, NO PICK-UP) AND PROCEED ALONG THE SAME ROAD BUT RETURN TO BE F34 TO NDUNDULE WHERE THE ROAD BECOME F66 AND REACH ESHOWE, (DROP OFF IS MADE NO PICK-UP) AND PROCEED TO GINGINDLOVU AND TURN (R) ALONG RD RIO2 TO DARNAL. TURN (R) TO ROAD R258 VIA AMATIKULU DROP OFF NO PICK UPS AND PROCEED TO ISITHEBE ON THE SAME ROAD, OFF LOADING IS MADE AND PROCEED TO MANDEN! TAXI RANK WHERE PASSENGERS WILL BE PICKED UP IN RETURN TRIP.

12.5 22076I22076I00050366 - NONGOMA TO MAPHOPHOMA

FROM APPROVE TAXI RANK IN NONGOMA, TURN LEFT INTO MAIN ROAD, INTO ESIKHALENI AREAS TURN LEFT INTO DI810 TO MAPHOPHOMA. TURN LEFT INTO DI855 TO EKUVUKENI AREA AND RETURN BACK INTO DI810. PROCEED ALONG DI810 AND TURN RIGHT INTO DI853 TO SHELEZA AND PASS MPUMALANGA AREA AND RETURN BACK INTO DI810. PROCEED ALONG DI810 AND TURN LEFT INTO DI903 TO DABHAZI AREA AND RETURN BACK INTO DI810. PROCEED ALONG DI810 AND TURN LEFT INTO DI903 TO DABHAZI AREA AND RETURN BACK INTO DI810. PROCEED ALONG DI810 AND PASS HLABISA AND PROCEED TO MAPHOPHOMA APPROVED TAXI RANK. OFFLOAD, LOAD AND RETURN ALONG THE FORWARD ROUTE IN REVERSE.

12.6 22076l22074410151388 - NONGOMA TO MTUBATUBA:

FROM NONGOMA TAXI RANK TURN LEFT TO MAIN ROAD AND TURN RIGHT ALONG 1618 VIA HLABISA, DROP IS MADE (NO PICK-UPS) AND PROCEED ALONG ROAD R618, CROSS OVER N2 TO MTUBATUBA TAXI RANK WHERE OFF-LOADING AND LOADING IS DONE ON RETURN. (NO PICK-UPS SHALL BE MADE ON RETURN)

12.7 | 2207612207SN10050372 - NONGOMA TO HLABISA

FROM NONGOMA TO HLABISA AND RETURN

12.8 22076I21007X10151382 - NONGOMA TO HLABISA

5)



GAZETTE

REGION: ALL

LGKZNG45-2020-FEB

ı	1)	Application Number: APP0039629	•

3)

Applicant: MM NDWANDWE ID NO. 5211255847087 Association: NONGOMA TAXI ASSOCIATION

2) Gazette Number: LGKZNG45-2020-FEB

4) Applicant Address: P.O. BOX 475 NONGOMA KWAZULU-NATAL

Existing Licence Holder Address: NOT APPLICABLE 6)

Existing Licence Holder: NOT APPLICABLE ID NO. NOT APPLICABLE

Type of application: ADD AUTHORISATIONS/ROUTES

7) Vehicle Type: NOT AVAILABLE 9)

11) Region: ZULULAND

Operating Licence Number: LGKZN0803000776

1 X 15 (SEATED) + 0 (STANDING) 10)

12.1 22076I21007X10151382 - NONGOMA TO HLABISA

FROM NONGOMA TAXI RANK TURN (L) TO MAIN ROAD AND TURN (R) ALONG (R618) VIA BUXEDEN TO APPROVED TAXI RANK IN HLABISA (NO PICK OR DROPS SHOULD BE MANDE ALONG THIS ROUTE).

8)



LGKZNG45-2020-FEB

REGION: ALL

1) Application Number: APP0040672

3) Applicant: JB MKHIZE ID NO. 5512275542081

Association: NONGOMA TAXI ASSOCIATION

5) Existing Licence Holder: NOT APPLICABLE ID NO. NOT APPLICABLE

7) Type of application: ADD AUTHORISATIONS/ROUTES

9) Vehicle Type: MINIBUS

11) Region: ZULULAND

2) Gazette Number: LGKZNG45-2020-FEB

4) Applicant Address: P.O. BOX 1851 NONGOMA

3950

6) Existing Licence Holder Address: NOT APPLICABLE

Operating Licence Number: LGKZN0803000381

10) 1 X 15 (SEATED) + 0 (STANDING)

12.1 22076I11008Z10050364 - NONGOMA TO JOHANNESBURG

FROM NONGOMA APPROVED TAXI RANK, TURN LEFT AT JUNCTION, TURN RIGHT INTO 1818, PROCEED ALONG R618 INTO R69. PROCEED ALONG R69 AND PASS VRYHEID AND CROSS OVER INTO R33; AT BLOOD RIVIER T JUNCTION TURN RIGHT INTO R44, AND PASS UTRECHT AND NEWCASTLE (NO PICK UP OR DROP WILL BE MADE). AT NEWCASTLE TURN RIGHT INTO N1. PROCEED ALONG N11 TO VOLKRUST (REFRESHMENT POINT) (NO PICK UP PICK), TURN LEFT INTO R23 AND PROCEED TO STANDERTON, HEIDELBERG AND BALFOUR (DROP CAN BE MADE, NO PICKS UPS), AND PROCEED INTO N3 SUBWAY AND TURN RIGHT INTO N3. PROCEED ALONG N3 TO JOHANNESBURG, AND PASS BOKSBURG, VOSLOORUS (NO PICK OR DROP) AND TURN LEFT INTO M2. PROCEED ALONG N3 TO JOHANNESBURG, AND PASS BOKSBURG, VOSLOORUS (NO PICK OR DROP) AND TURN LEFT INTO M2. PROCEED ALONG M2 AND TURN LEFT INTO RISSIK STREET, INTO WOLMARANS STREET, TURN RIGHT INTO WANDERERS STREET AND TURN LEFT INTO AN APPROVED TAXI RANK. OFFLOAD AND LOAD AND RETURN ALONG THE FORWARD ROUTE IN REVERSE.

8)

12.2 | 22076|1205CN10151387 - NONGOMA TO VOSLOORUS

FROM NONGOMA TAXI RANK TURN LEFT AT JUNCTION ALONG ROAD 16:18 PROCEED STRAIGHT ALONG THE MAIN ROAD PASS NGOME BEFORE VRYHEID TURN LEFT INTO ROAD 8:9 AND CROSS OVER 18:4 REACHING T JUNCTION TAKE LEFT ALONG ROAD 16:3 TO DUNDEE AT BLOOD RIVER TURN RIGHT INTO ROAD 7:8 APROCEED TO NEWCASTLE T JUNCTION TURN RIGHT ALONG THE MAIN ROAD PASS UTRECHT (NO PICK UP OR DROP) AND PROCEED TO NOBOTS TURN LEFT ALONG ROAD 7:8 TO HEIDELBURG PROCEED STRAIGHT TO BELFOUR (DROP CAN BE MADE AT BELFOUR, NO PICK UPS) ON PROCEEDING JUST BEFORE HEIDELBURG CROSS OVER 18:3 SUBWAY, DROP CAN BE MADE AT BELIDELBURG IF NO PASSENGERS TO BE DROPPED OFF, TURN RIGHT AND ENTER 18: HIGHWAY TO JOHANNESBURG. AT BOKSBURG VOLKRUST TURN LEFT ALONG BARRY MARIAN STREET AND CROSS OVER 10: AND RETURN WITH A LOAD ALONG THE SAME ROUTE (NO PICK UPS TO BE MADE ON THE APPROVED TAXI RANK AND RETURN WITH A LOAD ALONG THE SAME ROUTE (NO PICK UPS TO BE MADE ON THE WAY BACK).

12.3 22076I2206YH10151386 - NONGOMA TO ULUNDI.

FROM THE TAXI RANK, TURN RIGHT TO THE MAIN ROAD AND JOIN F66 AND PROCEED TO ULUNDI, AT THE SECOND ROBOT, TURN LEFT INTO APPROVED TAXI RANK IN ULUNDI WHERE LOAD OFF PASSENGERS WILL BE PICKED UP AT THE RANK IN RETURN (DROP AND PICK UP WILL BE MADE ALONG THE ROUTE).

12.4 22076I2209QU10151384 - NONGOMA TO MANDENI

FROM NONGOMA TAXI RANK TURN (R) JOINING ROAD F66 TO ULUDI, NO PICK-UP. PROCEED TO THE JUNCTION, TURN (L) AND PROCEED TO MELMOTH (DROP CAN BE MADE, NO PICK-UP) AND PROCEED ALONG THE SAME ROAD BUT RETURN TO BE F84 TO NDUNDULE WHERE THE ROAD BECOME R66 AND REACH ESHOWE, (DROP OFF IS MADE NO PICK-UP) AND PROCEED TO GINGINDLOVU AND TURN (R) ALONG RD F102 TO DARNAL. TURN (R) TO ROAD R258 VIA AMATIKULU DROP OFF NO PICK UPS AND PROCEED TO ISITHEBE ON THE SAME ROAD, OFF LOADING IS MADE AND PROCEED TO MANDENI TAXI RANK WHERE PASSENGERS WILL BE PICKED UP IN RETURN TRIP.

12.5 22076I22076I00050365 - NONGOMA TO UMFOLOZI

FROM APPROVED TAXI RANK IN NONGOMA, TURN RIGHT INTO F66, PROCEED ALONG R66 AND PASS HOLINYOKA (DROPPING ONLY), TURN LEFT TO L428 TO EZIMPISINI AREA (DROPPING ONLY) AND RETURN TO F66, PROCEEDING ALONG R66 TO DENGE AREA (DROP ONLY), TURN RIGHT INTO D819 TO KWA-MINYA AREA, INTO F618, TURN RIGHT TO NONGOMA TOWN2 INTO R66 AND PROCEED TO KWA-GOMONDO AREA, TURN LEFT ALONG D1818 AND PROCEED TO KWAMPUNZA AREA AND RETURN TO F66. PROCEED ALONG R66 TO ESIGANGENI AREA AND TURN RIGHT INTO D1821 TO PHANGODE AND RETURN TO F66. PROCEED ALONG R66 TO MFEMFENI AREA, TURN LEFT INTO P703 TO MATHENI AREA AND UKHUKHO AND RETURN TO R66. PROCEED ALONG R66 TO MFEMFENI AREA, TURN LEFT INTO P703 TO MATHENI AREA AND UKHUKHO AND RETURN TO R66. PROCEED ALONG R66 TO KWA-MUSI AREA AND TO MFOLOZI APPROVED TAXI RANK AND RETURN ALONG THE FORWARD ROUTE IN REVERSE

12.6 22076l22074410151388 - NONGOMA TO MTUBATUBA:

FROM NONGOMA TAXI RANK TURN LEFT TO MAIN ROAD AND TURN RIGHT ALONG 1618 VIA HLABISA, DROP IS MADE (NO PICK-UPS) AND PROCEED ALONG ROAD R618, CROSS OVER N2 TO MTUBATUBA TAXI RANK WHERE OFF-LOADING AND LOADING IS DONE ON RETURN. (NO PICK-UPS SHALL BE MADE ON RETURN)

12.7 22076I21007X10151382 - NONGOMA TO HLABISA



LGKZNG45-2020-FEB REGION: ALL

1)	Application Number: APP0042394	2)	Gazette Number: LGKZNG45-2020-FEB
ļ [*]	Applicant: MV SOSIBO	4)	Applicant Address:
3)	ID NO. 7507235353080 Association: BULWER & DONNYBROOK TAXI ASSOCIATION	4)	PO BOX 260 DONNYBROOK KWA-ZULU NATAL 3237
5)	Existing Licence Holder: NOT APPLICABLE ID NO. NOT APPLICABLE	6)	Existing Licence Holder Address: NOT APPLICABLE
7)	Type of application: ADD AUTHORISATIONS/ROUTES	8)	Operating Licence Number: LGKZN0503000004
9)	Vehicle Type: MINIBUS	10)	1 X 15 (SEATED) + 0 (STANDING)
11)	Region: SISONKE		
12.1	KZPRERC2808741 - BULWER TO NKWEZELA FROM APPROVED BULWER TAXI RANK JOIN 1617, INTO P123 PICK AND DRO TURN LEFT INTO ZM204, PICK AND DROP ALONG THE ROUTE TO THE DESTI		
12.2	KZPRERC2808790 - BULWER TO MPUMLWANE FROM APPROVED BULWER TAXI RANK TURN LEFT, JOIN 1617, PASSING PHO P429, TURN INTO D200 PICK ALONG THE ROUTE AND PROCEED TO THE DES RETURN BACK USING THE SAME ROUTE.		
12.3	KZPRERC2808839 - BULWER TO GQULASHE FROM APPROVED BULWER TAXI RANK TURN LEFT, JOIN R617, TURN LEFT IN GQULASHE, PICK AND DROP AND RETURN BACK USING THE SAME ROUTE.	ITO D3, F	PICK AND DROP ALONG THE ROUTE TO THE DESTINATION OF
12.4	KZPRERC2808888 - BULWER TO DURBAN (ALTERNATIVE) FROM BULWER TAXI RANK TURN RIGHT JOIN FB17, PASSING BOSTON, PRO (PIETERMARITZBURG), PROCEED TURN LEFT INTO M13 DROP OFF IN PINET OLD MAIN ROAD, STRAIGHT INTO N3 TO THE DESTINATION OF DURBAN IN A RIGHT INTO GREY STREET, TURN RIGHT INTO LEOPARD STREET JOIN 8P, HOWICK PASSING BOSTON TO THE DESTINATION OF BULWER TAXI RANK A	OWN BU LICE ST ASSING N	IS STOP, THEN TURN RIGHT IN CROMPTON ROAD, TURN LEFT IN REET, DROP OFF AND PICKING PASSENGERS AND RETURN, TURN MARIANHILL PLAZA, PROCEED WITH N3, TURN LEFT JOIN R617 IN
12.5	KZPRERC2808937 - BULWER TO DEEPDALE FROM BULWER TAXI RANK TURN RIGHT JOIN R617 PICK AND DROP ALONG AND DROP AND RETURN BACK USING THE SAME ROUTE WITH PASSENGER	THE ROU	JTES, TURN RIGHT INTO THE DESTINATION OF DEEPDALE, PICK
12.6	KZPRERC2809133 - BULWER TO CENTOCOW FROM BULWER TAXI RANK TURN LEFT INTO R617 PICK AND DROP, THEN TU CENTOCOW MISSION DROP OFF AND PICK UP AND RETURN BACK USING TI		
12.7	KZPRERC2809182 - BULWER (CENTOCOW) TO UNDERBERG FROM MISSION JOIN D429, TURN LEFT INTO D422, PICK AND DROP ALONG T TAXI RANK AND RETURN BACK USING SAME ROUTE.	HE ROU	TE, TURN LEFT INTO R617 TO THE DESTINATION OF UNDERBERG
12.8	KZPRERC2809231 - BULWER TO CREIGHTON FROM BULWER TAXI RANK TURN LEFT JOIN F612, TURN LEFT INTO R612, TU INTO P8-3 TO THE DESTINATION OF CREIGHTON TAXI RANK DROP OFF AND		
12.9	KZPRERC2809035 - DONNYBROOK TO NOMANDLOVU FROM DONNYBROOK TAXI RANK TURN RIGHT JOIN D713, TURN RIGHT INTO PICK AND DROP PASSING MJILA TO THE DESTINATION OF NOMANDLOVU, D ROUTE.		
12.10	KZPRERC2809084 - DONNYBROOK TO GQUDENI FROM DONNYBROOK TAXI RANK TURN RIGHT JOIN D731, TURN RIGHT R612 LEFT INTO P299 INTO P123 TO DESTINATION OF GQUDENI.	PICK AN	ID DROP ALONG THE ROUTE, PICK AND DROP INTO ZM204, TURN
12.11	KZPRERC2808986 - DONNYBROOK TO SANDANEZWE FROM APPROVED BULWER TAXI RANK TURN RIGHT TO JOIN D'31, TURN RIG D2316 PICK AND DROP PASSING MJILA TO THE DESTINATION OF NOMANDL PASSENGERS USING THE SAME ROUTE.		
12.12	KZPRERC2809280 - MADZIKANE TO PIETERMARITZBURG FROM MADZIKANE TRIBAL COURT JOIN D1202, JOIN D1358, A1821, A1819 TU CREIGHTON, P246, TURN INTO R612, TURN LEFT INTO R56 PASSING RICHMO INTO LONGMARKET, TURN LEFT INTO RETIEF, LEFT INTO PIETERMARITZ UF RETURN BACK WITH PASSENGERS USING THE SAME ROUTE.	OND, ALE	EXANDRA ROAD, COLLEAGE ROAD, WEST STREET, TURN RIGHT
12.13	KZPRERC2809329 - DONNYBROOK TO PIETERMARITZBURG (AMENDED) FROM APPROVED TAXI RANK IN DONNYBROOK, TURN RIGHT JOIN D731 AND BULWER AND BOSTON, TURN RIGHT INTO MF7 (EDENDALE ROAD), JOIN MO OFF, TURN LEFT INTO RETIEF STREET DROP OFF AND TURN LEFT INTO PIE RANK AND RETURN BACK USING THE SAME ROUTE.	SES MAI	BHIDA ROAD, TURN RIGHT INTO LANGALIBALELE STREET DROP
12.14	KZPRERC2809378 - DONNYBROOK (CENTOCOW MISSION) TO PIETERMARIT. FROM CENTOCOW MISSION TURN LEFT JOIN D429, TURN LEFT JOIN D429 A BULWER, BOSTON AND TURN RIGHT INTO MRY (EDENDALE ROAD) JOIN MOS ROUTE, THEN TURN LEFT TO RETIEF DROP OFF, AND LEFT INTO PIETERMA AND RETURN BACK USING THE SAME ROUTE.	ND TURÎ SES MAE	N LEFT INTO D422, PROCEED AND TURN RIGHT INTO R617 PASSING BHIDA AND RIGHT INTO LANGALIBALELE DROP OFF ALONG THE
12.15	KZPRERC2809476 - BULWER TO HLANGANANI (AMENDED) FROM BULWER TAXI RANK TURN RIGHT JOIN 7617 PICK AND DROP ALONG HLANGANANI TAXI RANK AND RETURN BACK USING THE SAME ROUTE.	THE ROL	JTE, TURN RIGHT INTO ZM204, PICK AND DROP, PROCEED INTO
12.16	KZPRERC2809525 - BULWER TO MANGWANENI FROM BULWER TAXI RANK TURN RIGHT INTO R617, PICK AND DROP ALONG INTO MANGWANENI AND RETURN BACK USING THE SAME ROUTE.	THE RO	UTE, TURN LEFT INTO D1220 PICK AND DROP ALONG THE ROUTE
12.17	KZPRERC2809672 - BULWER TO UNDERBERG (AMENDED) FROM BULWER TAXI RANK, TURN LEFT JOIN R617 PROCEED UNTIL UNDERB BACK WITH PASSENGERS USING THE SAME ROUTE.	ERG, TU	IRN RIGHT INTO UNDERBERG TAXI RANK DROP OFF AND RETURN



12.18	KZPRERC2809770 - BULWER (CENTOCOW) TO IXOPO FROM CENTOCOW MISSION JOIN P429, TURN RIGHT INTO P8-3 PICK AND DROP ALONG THE ROUTE PASSING RIVERSIDE GINYANE SCHOOL, A1819,1821, D1358 PICK AND DROP ALONG THE ROAD, TURN INTO D1202 PICK AND DROP, TURN B-3 TO CREIGHTON PICK AND DROP ALONG THE ROUTE, PROCEED JOIN P246, TURN RIGHT INTO R612, FROM GLEN MAIZE SCHOOL NO PICKING OF PASSENGERS, TURN LEFT INTO MARGERETT TO THE DESTINATION OF IXOPO TAXI RANK AND RETURN BACK WITH PASSENGERS USING THE SAME ROUTE.
12.19	KZPRERC2809868 - BULWER (CENTOCOW) TO DURBAN (AMENDED) FROM CENTOCOW MISSION AT BULWER JOIN D249, TURN LEFT TO P8-3 PASSING CREIGHTON, P246 TURN RIGHT INTO R612 PASSING IXOPO, TURN LEFT JOIN R56, PASSING RICHMOND, TURN RIGHT INTO UMLAAS ROAD, N3, M13, CROMTON ROAD, M13 TO N3 STRAIGHT TO DURBAN DROP OFF ALONG THE ROAD TO THE DESTINATION OF ALICE STREET TAXI RANK DROP OFF AND RETURN BACK WITH PASSENGERS USING THE SAME ROUTE.
12.20	KZPRERC2809917 - DONNYBROOK TO IXOPO FROM DONNYBROOK TAXI RANK TURN LEFT INTO D731, TURN RIGHT INTO R612 PICK AND DROP ALONG THE ROAD FROM GLEN MAIZE SCHOOL NO PICKING UP OFF PASSENGER, DROP OFF ONLY TURN RIGHT TO MARGARETTE STREET TO THE DESTINATION OF IXOPO TAXI RANK DROP AND RETURN BACK WITH PASSENGERS USING THE SAME ROUTE.
12.21	KZPRERC2809819 - DONNYBROOK TO UNDERBERG FROM DONNYBROOK TAXI RANK JOIN D713, TURN LEFT JOIN R612 PICK AND DROP ALONG THE ROAD, ZM24, INTO P299, INTO P123 ROADS PICK AND DROP, THEN TURN LEFT INTO B6 17 PROCEED TO UNDERBERG AND TURN RIGHT INTO UNDERBERG TAXI RANK AND RETURN BACK WITH PASSENGERS USING THE SAME ROUTE.
12.22	KZPRERC2809721 - DONNYBROOK TO CREIGHTON (AMENDED) FROM DONNYBROOK TAXI RANK TURN LEFT INTO D731 TURN RIGHT INTO R612 PICK AND DROP ALONG THE SCHOOL, P8-3, INTO D429 PICK AND DROP ALONG THE ROAD UP TO CREIGHTON TAXI RANK.
12.23	KZPRERC2810015 - DONNYBROOK TO DURBAN FROM DONNYBROOK TO DURBAN FROM DONNYBROOK TAXI RANK TURN LEFT JOIN D731, TURN LEFT JOIN R612 PROCEED TURN RIGHT INTO R617 PASSING BULWER, BOSTON, TURN RIGHT JOIN MR7, EDENDALE ROAD TURN RIGHT INTO ARCHIE GUMEDE ROAD, GLADYS MANZI (MURRAY) ROAD, C.B DOWNS, NB, TURN LEFT INTO M13, OLD MAIN ROAD TO PINETOWN, DROP OFF ONLY IN PINETOWN BUS STOP, THEN PROCEED TURN INTO CROMTON STREET, M3, JOIN N3 TO ALICE STREET TAXI RANK.
12.24	KZPRERC2809966 - BULWER TO PIETERMARITZBURG FROM BULWER TAXI RANK TURN RIGHT JOIN R617 PASSING BOSTON, TURN RIGHT JOIN M67, EDENDALE ROAD, MOSES MABHIDA, TURN RIGHT INTO LONGMARKET STREET, TURN LEFT INTO RETIEF STREET, TURN LEFT PIETEMARITZBURG STREET DROP OFF TO THE CORNER OF HAVELOCK AND PINE STREET TAXI RANK AND RETURN BACK WITH PASSENGERS USING THE SAME ROUTE.
12.25	KZPRERC2809623 - BULWER TO IXOPO (AMENDED) FROM BULWER TAXI RANK TURN LEFT INTO RI67, PASSING PHOLELA SCHOOL TURN LEFT INTO R612 PICK AND DROP ALONG THE ROUTE, TURN RIGHT INTO D731, (DONNYBROOK) PICK AND DROP, TURN RIGHT INTO R612 PICK AND DROP, FROM GEN MAIZE SCHOOL NO PICKING OF PASSENGERS DROP OFF ONLY,THEN TURN INTO MARGARET STREET DROP OFF IN IXOPO AND RETURN BACK WITH PASSENGERS USING THE SAME ROUTE.
12.26	KZPRERC2809574 - BULWER TO STOFFELTON FROM BULWER TAXI RANK TURN RIGHT INTO P617, TURN LEFT INTO P128, PROCEED WITH PICK AND DROP ALONG THE ROUTE, PASSING SOLOKHLO RIVER, PICK AND DROP TO THE DESTINATION OF STOFEL AND RETURN BACK USING THE SAME ROUTE.
12.27	KZPRERC2809427 - BULWER TO DURBAN (AMENDED) FROM BULWER TAXI RANK TURN RIGHT JOIN 1617 PASSING BOSTON, TURN RIGHT INTO MF7 (EDENDALE ROAD), TURN RIGHT INTO ARCHIE GUMEDE, GLADYS MANZI (MURRAY ROAD), C.B DOWNS, MARKET, 18, MARKET ROAD, CB DOWNS, GLADYS MANZI (MURRAY), ARCHIE GUMEDE, MOSES MABHIDA, EDENDALE, MR7, TURN LEFT INTO 1617 PASSING BOSTON TO DESTINATION AT BULWER TAXI RANK.



LGKZNG45-2020-FEB

REGION: ALL

1) Application Number: APP0042905

Applicant: MG ZULU 3) ID NO. 7704285411088

Association: NONGOMA TAXI ASSOCIATION

Existing Licence Holder: NOT APPLICABLE 5)

ID NO. NOT APPLICABLE

Type of application: ADD AUTHORISATIONS/ROUTES 7)

Vehicle Type: MINIBUS 9)

Region: ZULULAND 11)

Gazette Number: LGKZNG45-2020-FEB 2)

Applicant Address: 4) P O BOX 1851 NONGOMA 3950

Existing Licence Holder Address: 6)

NOT APPLICABLE

Operating Licence Number: LGKZN0803000319 8)

1 X 14 (SEATED) + 0 (STANDING) 10)

22076I1205CN10151387 - NONGOMA TO VOSLOORUS. 12.1

FROM NONGOMA TAXI RANK TURN LEFT AT JUNCTION ALONG ROAD 16/18 PROCEED STRAIGHT ALONG THE MAIN ROAD PASS NGOME BEFORE VRYHEID TURN LEFT INTO ROAD R69 AND CROSS OVER R34 REACHING T JUNCTION TAKE LEFT ALONG ROAD R33 TO DUNDEE AT BLOOD RIVER TURN RIGHT INTO ROAD R34 PROCEED TO RAIGHT ALONG THE MAIN ROAD PASS UTRECHT (NO PICK UP OR DROP) AND PROCEED TO NEWCASTLE T JUNCTION TURN RIGHT ALONG N11 PROCEED STRAIGHT TO VOLKRUST AS OUR REFREHMENT POINT (NO PASSENGERS WILL BE PICKED UP) AND PROCEED TO ROBOTS TURN LEFT ALONG ROAD R23 TO HEIDELBURG PROCEED STRAIGHT TO BELFOUR (DROP CAN BE MADE AT BELFOUR, NO PICK UPS) ON PROCEEDING JUST BEFORE HEIDELBURG CROSS OVER N3 SUBWAY, DROP CAN BE MADE AT HEIDELBURG IF NO PASSENGERS TO BE DROPPED OFF, TURN RIGHT AND ENTER N5 HIGHWAY TO JOHANNESBURG. AT BOKSBURG VOLKRUST TURN LEFT ALONG BARRY MARIAN STREET AND CROSS OVER TO ROBOTS TO THE APPROVED TAXI RANK AND RETURN WITH A LOAD ALONG THE SAME ROUTE (NO PICK UPS TO BE MADE ON THE WARK AND CROSS OVER TO ROBOTS TO THE APPROVED TAXI RANK AND RETURN WITH A LOAD ALONG THE SAME ROUTE (NO PICK UPS TO BE MADE ON THE WARK AND RETURN WITH A LOAD ALONG THE SAME ROUTE (NO PICK UPS TO BE MADE ON THE WARK AND RETURN WITH A LOAD ALONG THE SAME ROUTE (NO PICK UPS TO BE MADE ON THE WARK AND RETURN WITH A LOAD ALONG THE SAME ROUTE (NO PICK UPS TO BE MADE ON THE WAY BACK)

12.2 22076I2206YH10151386 - NONGOMA TO ULUNDI.

FROM THE TAXI RANK, TURN RIGHT TO THE MAIN ROAD AND JOIN F66 AND PROCEED TO ULUNDI, AT THE SECOND ROBOT, TURN LEFT INTO APPROVED TAXI RANK IN ULUNDI WHERE LOAD OFF PASSENGERS WILL BE PICKED UP AT THE RANK IN RETURN (DROP AND PICK UP WILL BE MADE ALONG THE ROUTE).

22076I11008Z10050364 - NONGOMA TO JOHANNESBURG 12.3

FROM NONGOMA APPROVED TAXI RANK, TURN LEFT AT JUNCTION, TURN RIGHT INTO 1618, PROCEED ALONG R618 INTO R69. PROCEED ALONG R69
AND PASS VRYHEID AND CROSS OVER INTO R3; AT BLOOD RIVIER T JUNCTION TURN RIGHT INTO R4, AND PASS UTRECHT AND NEWCASTLE (NO
PICK UP OR DROP WILL BE MADE). AT NEWCASTLE TURN RIGHT INTO N1. PROCEED ALONG N11 TO VOLKRUST (REFRESHMENT POINT) (NO PICK UP
PICK), TURN LEFT INTO R23 AND PROCEED TO STANDERTON, HEIDELBERG AND BALFOUR (DROP CAN BE MADE, NO PICKS UPS), AND PROCEED INTO
N3 SUBWAY AND TURN RIGHT INTO N8. PROCEED ALONG N3 TO JOHANNESBURG, AND PASS BOKSBURG, VOSLOORUS (NO PICK OR DROP) AND TURN
LEFT INTO M2. PROCEED ALONG M2 AND TURN LEFT INTO RISSIK STREET, INTO WOLMARANS STREET, TURN RIGHT INTO WANDERERS STREET AND
TURN LEFT INTO AN APPROVED TAXI RANK. OFFLOAD AND LOAD AND RETURN ALONG THE FORWARD ROUTE IN REVERSE.

12.4 22076I2209QU10151384 - NONGOMA TO MANDEN

FROM NONGOMA TAXI RANK TURN (R) JOINING ROAD F66 TO ULUDI, NO PICK-UP. PROCEED TO THE JUNCTION, TURN (L) AND PROCEED TO MELMOTF (DROP CAN BE MADE, NO PICK-UP) AND PROCEED ALONG THE SAME ROAD BUT RETURN TO BE F84 TO NDUNDULE WHERE THE ROAD BECOME F86 AND REACH ESHOWE, (DROP OFF IS MADE NO PICK-UP) AND PROCEED TO GINGINDLOVU AND TURN (R) ALONG RD F102 TO DARNAL. TURN (R) TO ROAD PASS VIA AMATIKULU DROP OFF NO PICK UPS AND PROCEED TO ISITHEBE ON THE SAME ROAD, OFF LOADING IS MADE AND PROCEED TO MANDENI TAXI RANK WHERE PASSENGERS WILL BE PICKED UP IN RETURN TRIP.

12.5 22076I22076I00151383 - NONGOMA TO MAHHASHINI

FROM LOCAL TAXI RANK IN NONGOMA TURN (R) TO MAIN ROAD AND TAKE (L) ALONG ROAD 18:18 TO NGOMI AREA, AT NHLOPHENKULU AREA TURN (R) ALONG ROAD R66. AT MSHANELO AREA TURN (L) ON ROAD D18:17 TO ESIQOKOLWENI AREA AND RETURN ALONG THE SAME ROUTE TO ROAD TO 18:18 AND PROCEED TO MAHHASHINI AREA TURN (L) ALONG ROAD D18:20 WHERE COMMUNITY RANK IS PASSENGERS WILL BE OFF-LOADED AND PICKED UP BACK TO NONGOMA ALONG THE SAME ROUTE (PICK AND DROP IS MADE ALL THE WAY).

12.6 22076I22074410151388 - NONGOMA TO MTUBATUBA:

> FROM NONGOMA TAXI RANK TURN LEFT TO MAIN ROAD AND TURN RIGHT ALONG 16:18 VIA HLABISA, DROP IS MADE (NO PICK-UPS) AND PROCEED ALONG ROAD R6:18, CROSS OVER N2 TO MTUBATUBA TAXI RANK WHERE OFF-LOADING AND LOADING IS DONE ON RETURN. (NO PICK-UPS SHALL BE MADE ON RETURN)

12.7 22076I21007X10151382 - NONGOMA TO HLABISA



LGKZNG45-2020-FEB

REGION: ALL

1) Application Number: APP0042970

Applicant: PO NTSHANGASE 3) ID NO. 4103175191087

Association: NONGOMA TAXI ASSOCIATION

Existing Licence Holder: NOT APPLICABLE 5) **ID NO. NOT APPLICABLE**

Type of application: ADD AUTHORISATIONS/ROUTES 7)

Vehicle Type: MINIBUS 9)

Region: ZULULAND 11)

Gazette Number: LGKZNG45-2020-FEB 2)

Applicant Address: 4) P.O. BOX 1851 NONGOMA

3950

Existing Licence Holder Address: 6) NOT APPLICABLE

Operating Licence Number: LGKZN0803000406

1 X 15 (SEATED) + 0 (STANDING) 10)

12.1 22076I11008Z10050364 - NONGOMA TO JOHANNESBURG

> FROM NONGOMA APPROVED TAXI RANK, TURN LEFT AT JUNCTION, TURN RIGHT INTO 1818, PROCEED ALONG R618 INTO R69. PROCEED ALONG R69 AND PASS VRYHEID AND CROSS OVER INTO 783; AT BLOOD RIVIER T JUNCTION TURN RIGHT INTO 784, AND PASS UTRECHT AND NEWCASTLE (NO PICK UP OR DROP WILL BE MADE). AT NEWCASTLE TURN RIGHT INTO N1. PROCEED ALONG N1 TO VOLKRUST (REFRESHMENT POINT) (NO PICK UP PICK), TURN LEFT INTO R23 AND PROCEED TO STANDERTON, HEIDELBERG AND BALFOUR (DROP CAN BE MADE, NO PICKS UPS), AND PROCEED INTO N3 SUBWAY AND TURN RIGHT INTO N3. PROCEED ALONG N3 TO JOHANNESSURG, AND PASS BOKSBURG, VOSLOORUS (NO PICK OR DROP) AND TURN LEFT INTO W2. PROCEED ALONG M2 AND TURN LEFT INTO W3. PROCEED ALONG M3. PROCEED ALONG M3. PROCEED ALONG M3. PROCEED ALONG M3. PROCEST AND W3. PROCEST AND W3 TURN LEFT INTO AN APPROVED TAXI RANK. OFFLOAD AND LOAD AND RETURN ALONG THE FORWARD ROUTE IN REVERSE.

8)

12.2 22076I1205CN10151387 - NONGOMA TO VOSLOORUS

> FROM NONGOMA TAXI RANK TURN LEFT AT JUNCTION ALONG ROAD 16:18 PROCEED STRAIGHT ALONG THE MAIN ROAD PASS NGOME BEFORE FROM NONGOMA TAXI HANK TURN LEFT AT JUNCTION ALONG ROAD 1618 PROCEED STRAIGHT ALONG THE MAIN ROAD PASS NGOME BEFORE WRYHEID TURN LEFT INTO ROAD R89 AND CROSS OVER R34 REACHING T JUNCTION TAKE LEFT ALONG ROAD R81 TO DUNDEE AT BLOOD RIVER TURN RIGHT INTO ROAD R34 PROCEED STRAIGHT ALONG THE MAIN ROAD PASS UTRECHT (NO PICK UP OR DROP) AND PROCEED TO NEWCASTLE T JUNCTION TURN RIGHT ALONG N11 PROCEED STRAIGHT TO VOLKRUST AS OUR REFREHMENT POINT (NO PASSENGERS WILL BE PICKED UP) AND PROCEED TO ROBOTS TURN LEFT ALONG ROAD P23 TO HEIDELBURG PROCEED STRAIGHT TO BELFOUR (DROP CAN BE MADE AT BELFOUR, NO PICK UPS) ON PROCEEDING JUST BEFORE HEIDELBURG CROSS OVER N3 SUBWAY, DROP CAN BE MADE AT HEILDELBURG IF NO PASSENGERS TO BE DROPPED OFF, TURN RIGHT AND ENTER N3 HIGHWAY TO JOHANNESBURG. AT BOKSBURG VOLKRUST TURN LEFT ALONG BARRY MARIAN STREET AND CROSS OVER TO ROBOTS TO THE APPROVED TAXI RANK AND RETURN WITH A LOAD ALONG THE SAME ROUTE (NO PICK UPS TO BE MADE ON THE WAY BACK) THE WAY BACK).

2207612206WA10050370 - ROUTE 13: FROM NONGOMA TO MANDENI:
FROM NONGOMA TAXI RANK TURN LEFT INTO F66. PASS MELMOTH (DROP CAN BE MADE) AND PROCEED INTO F34 INTO F66 AND TURN RIGHT INTO
R102 AND PASS GINGINDLOVU, AMMITTKULU AND NYONI AND PROCEED TO MANDENI APPROVED TAXI RANK WHERE PASSENGERS WILL BE
PICKEDAND OFFLOADED AND RETURN ALONG FORWARD ROUTE IN REVERSE 12.3

12.4 22076I2206YH10151386 - NONGOMA TO ULUNDI

FROM THE TAXI RANK, TURN RIGHT TO THE MAIN ROAD AND JOIN F66 AND PROCEED TO ULUNDI, AT THE SECOND ROBOT, TURN LEFT INTO APPROVED TAXI RANK IN ULUNDI WHERE LOAD OFF PASSENGERS WILL BE PICKED UP AT THE RANK IN RETURN (DROP AND PICK UP WILL BE MADE ALONG THE ROUTE).

12.5 22076I22074410151388 - NONGOMA TO MTUBATUBA:

> FROM NONGOMA TAXI RANK TURN LEFT TO MAIN ROAD AND TURN RIGHT ALONG 16:18 VIA HLABISA, DROP IS MADE (NO PICK-UPS) AND PROCEED ALONG ROAD R618, CROSS OVER N2 TO MTUBATUBA TAXI RANK WHERE OFF-LOADING AND LOADING IS DONE ON RETURN. (NO PICK-UPS SHALL BE MADE ON RETURN)

22076I21007X10151382 - NONGOMA TO HLABISA 12.6

FROM NONGOMA TAXI RANK TURN (L) TO MAIN ROAD AND TURN (R) ALONG (R618) VIA BUXEDEN TO APPROVED TAXI RANK IN HLABISA (NO PICK OR DROPS SHOULD BE MANDE ALONG THIS ROUTE).

12.7 22076122076100151383 - NONGOMA TO MAHHASHINI

FROM LOCAL TAXI RANK IN NONGOMA TURN (R) TO MAIN ROAD AND TAKE (L) ALONG ROAD 18:18 TO NGOMI AREA, AT NHLOPHENKULU AREA TURN (R) ALONG ROAD R66. AT MSHANELO AREA TURN (L) ON ROAD D18:17 TO ESIQOKOLWENI AREA AND RETURN ALONG THE SAME ROUTE TO ROAD TO 18:18 AND PROCEED TO MAHHASHINI AREA TURN (L) ALONG ROAD D18:20 WHERE COMMUNITY RANK IS PASSENGERS WILL BE OFF-LOADED AND PICKED UP BACK TO NONGOMA ALONG THE SAME ROUTE (PICK AND DROP IS MADE ALL THE WAY).

12.8 22076|2209QU10151384 - NONGOMA TO MANDENI

FROM NONGOMA TAXI RANK TURN (R) JOINING ROAD F66 TO ULUDI, NO PICK-UP. PROCEED TO THE JUNCTION, TURN (L) AND PROCEED TO MELMOTH (DROP CAN BE MADE, NO PICK-UP) AND PROCEED ALONG THE SAME ROAD BUT RETURN TO BE F84 TO NDUNDULE WHERE THE ROAD BECOME R66 AND REACH ESHOWE, (DROP OFF IS MADE NO PICK-UP) AND PROCEED TO GINGINDLOVU AND TURN (R) ALONG RD F102 TO DARNAL. TURN (R) TO ROAD R258 VIA AMATIKULU DROP OFF NO PICK UPS AND PROCEED TO ISITHEBE ON THE SAME ROAD, OFF LOADING IS MADE AND PROCEED TO MANDENI TAXI RANK WHERE PASSENGERS WILL BE PICKED UP IN RETURN TRIP.

5)

11)



GAZETTE

LGKZNG45-2020-FEB

REGION: ALL

1) Application Number: APP0044279

Applicant: MW NTSHANGASE 3) ID NO. 6408235661088

Association: NONGOMA TAXI ASSOCIATION

Existing Licence Holder: NOT APPLICABLE

Gazette Number: LGKZNG45-2020-FEB 2)

Applicant Address: 4) P.O. BOX 1851 NONGOMA

3950

Existing Licence Holder Address: NOT APPLICABLE 6)

Type of application: ADD AUTHORISATIONS/ROUTES 7)

Vehicle Type: MINIBUS

ID NO. NOT APPLICABLE

9) Region: ZULULAND

Operating Licence Number: LGKZN0803000136 8)

1 X 14 (SEATED) + 0 (STANDING) 10)

12.1 22076I1205CN10151387 - NONGOMA TO VOSLOORUS.

> FROM NONGOMA TAXI RANK TURN LEFT AT JUNCTION ALONG ROAD 1618 PROCEED STRAIGHT ALONG THE MAIN ROAD PASS NGOME BEFORE VRYHEID TURN LEFT INTO ROAD R69 AND CROSS OVER R34 REACHING T JUNCTION TAKE LEFT ALONG ROAD R33 TO DUNDEE AT BLOOD RIVER TURN RIGHT INTO ROAD R34 PROCEED STRAIGHT ALONG THE MAIN ROAD PASS UTRECHT (NO PICK UP OR DROP) AND PROCEED TO NEWCASTLE T JUNCTION TURN RIGHT ALONG N11 PROCEED STRAIGHT TO VOLKRUST AS OUR REFREHMENT POINT (NO PASSENGERS WILL BE PICKED UP) AND PROCEED TO ROBOTS TURN LEFT ALONG ROAD R23 TO HEIDELBURG PROCEED STRAIGHT TO BELFOUR (DROP CAN BE MADE AT BELFOUR, NO PICK PROCEED TO HOBOTS TURN LEFT ALONG HOAD M23 TO HEIDELBURG PROCEED STRAIGHT TO BELFOUR (DROP CAN BE MADE AT BELFOUR, NO PIC UPS) ON PROCEEDING JUST BEFORE HEIDELBURG CROSS OVER N3 SUBWAY, DROP CAN BE MADE AT HEILDELBURG IF NO PASSENGERS TO BE DROPPED OFF, TURN RIGHT AND ENTER N8 HIGHWAY TO JOHANNESBURG. AT BOKSBURG VOLKRUST TURN LEFT ALONG BARRY MARIAN STREET AND CROSS OVER TO ROBOTS TO THE APPROVED TAXI RANK AND RETURN WITH A LOAD ALONG THE SAME ROUTE (NO PICK UPS TO BE MADE ON THE WAY BACK).

12.2 22076I2206YH10151386 - NONGOMA TO ULUNDI.

FROM THE TAXI RANK, TURN RIGHT TO THE MAIN ROAD AND JOIN F66 AND PROCEED TO ULUNDI, AT THE SECOND ROBOT, TURN LEFT INTO APPROVED TAXI RANK IN ULUNDI WHERE LOAD OFF PASSENGERS WILL BE PICKED UP AT THE RANK IN RETURN (DROP AND PICK UP WILL BE MADE ALONG THE ROUTE).

12.3 22076I2209QU10151384 - NONGOMA TO MANDENI

FROM NONGOMA TAXI RANK TURN (R) JOINING ROAD F66 TO ULUDI, NO PICK-UP. PROCEED TO THE JUNCTION, TURN (L) AND PROCEED TO MELMOTI (DROP CAN BE MADE, NO PICK-UP) AND PROCEED ALONG THE SAME ROAD BUT RETURN TO BE F84 TO NDUNDULE WHERE THE ROAD BECOME F86 AND REACH ESHOWE, (DROP OFF IS MADE NO PICK-UP) AND PROCEED TO GINGINDLOVU AND TURN (R) ALONG RD F102 TO DARNAL. TURN (R) TO ROAD P258 VIA AMATIKULU DROP OFF NO PICK UPS AND PROCEED TO ISITHEBE ON THE SAME ROAD, OFF LOADING IS MADE AND PROCEED TO MANDENI TAXI RANK WHERE PASSENGERS WILL BE PICKED UP IN RETURN TRIP.

12.4 22076I22074410151388 - NONGOMA TO MTUBATUBA:

> FROM NONGOMA TAXI RANK TURN LEFT TO MAIN ROAD AND TURN RIGHT ALONG 18:18 VIA HLABISA, DROP IS MADE (NO PICK-UPS) AND PROCEED ALONG ROAD R8:18, CROSS OVER N2 TO MTUBATUBA TAXI RANK WHERE OFF-LOADING AND LOADING IS DONE ON RETURN. (NO PICK-UPS SHALL BE MADE ON RETURN)

12.5 22076I2207SN10050372 - NONGOMA TO HLABISA

FROM NONGOMA TO HI ARISA AND RETURN

22076I22076I00151385 - NONGOMA TO NJOKWE 12.6

> FROM NONGOMA LOCAL TAXI BANK TURN RIGHT ALONG ROAD R618 TO ESIPHAMBANWENI, TURN LEFT ALONG ROAD P234, AT NGXONGWANE AREA TURN LEFT ALONG D 1860 TO MADUMA AREA AND REACH ROAD D1859 TURN LEFT VIA KWA-VILANE RETURNING BACK TO ROAD F618 BACK TO

ALTERNATIVELY, ALONG THE ROAD 1234 AT NGOXNGWANE AREA, TURN RIGHT ALONG ROAD 12813 TO ESIBONELO AREA, AND RETURN TO NONGOMA OR TURN LEFT ALONG ROAD 12803 VIA ESIXENI AREA TO NJOKWE COMMUNITY TAXI STOP AND RETURN ALONG THE SAME ROUTE.

ALTERNATIVELY, ALONG THE ROAD 1234 AT NGXONGWANE AREA, PROCEED TO NJOKWE AREA WHERE THE TAXI STOP IS, ON RETURN, FROM NJOKWE CLINIC TURN RIGHT ALONG ROAD D1814 VIA SINQANDA, ESHESHI AND JOIN ROAD D1815 FROM SOVANE AREA AND JOIN ROAD P234 TO NONGOMA TOWN.

ALTERNATIVELY, ALONG THE ROAD \$234AT KWA-NYAWO AREA. TURN LEFT ALONG ROAD \$15 TO SOVANE AND RETURN ALONG THE SAME ROAD. (PICK AND DROP WILL BE MADE ALL THE WAY).

12.7 22076I21007X10151382 - NONGOMA TO HLABISA



LGKZNG45-2020-FEB

REGION: ALL

1) Application Number: APP0044282

3) Applicant: MW NTSHANGASE

ID NO. 6408235661088
Association: NONGOMA TAXI ASSOCIATION

5) Existing Licence Holder: NOT APPLICABLE

ID NO. NOT APPLICABLE

7) Type of application: ADD AUTHORISATIONS/ROUTES

9) Vehicle Type: MINIBUS

11) Region: ZULULAND

2) Gazette Number: LGKZNG45-2020-FEB

4) Applicant Address: P.O. BOX 1851 NONGOMA

3950

6) Existing Licence Holder Address: NOT APPLICABLE

8) Operating Licence Number: LGKZN0803000061

10) 1 X 14 (SEATED) + 0 (STANDING)

12.1 22076I1205CN10151387 - NONGOMA TO VOSLOORUS.

FROM NONGOMA TAXI RANK TURN LEFT AT JUNCTION ALONG ROAD 16:18 PROCEED STRAIGHT ALONG THE MAIN ROAD PASS NGOME BEFORE VRYHEID TURN LEFT INTO ROAD R69 AND CROSS OVER R34 REACHING T JUNCTION TAKE LEFT ALONG ROAD R33 TO DUNDE AT BLOOD RIVER TURN RIGHT INTO ROAD R34 PROCEED STRAIGHT ALONG THE MAIN ROAD PASS UTBECHT (NO PICK UP OR DROP) AND PROCEED TO NEWCASTLE T JUNCTION TURN RIGHT ALONG N11 PROCEED STRAIGHT TO VOLKRUST AS OUR REFREHMENT POINT (NO PASSENGERS WILL BE PICKED UP) AND PROCEED TO ROBOTS TURN LEFT ALONG ROAD ROS TO HEIDELBURG PROCEED STRAIGHT TO BELFOUR, OR MADE AT BELFOUR, NO PICK UPS) ON PROCEEDING JUST BEFORE HEIDELBURG CROSS OVER N3 SUBWAY, DROP CAN BE MADE AT HEILDELBURG IF NO PASSENGERS TO BE DROPPED OFF, TURN RIGHT AND ENTER 18 HIGHWAY TO JOHANNESBURG. AT BOKSBURG VOLKRUST TURN LEFT ALONG BARRY MARIAN STREET AND CROSS OVER TO ROBOTS TO THE APPROVED TAXI RANK AND RETURN WITH A LOAD ALONG THE SAME ROUTE (NO PICK UPS TO BE MADE ON THE WAY BACK).

12.2 22076I2206YH10151386 - NONGOMA TO ULUNDI.

FROM THE TAXI RANK, TURN RIGHT TO THE MAIN ROAD AND JOIN F66 AND PROCEED TO ULUNDI, AT THE SECOND ROBOT, TURN LEFT INTO APPROVED TAXI RANK IN ULUNDI WHERE LOAD OFF PASSENGERS WILL BE PICKED UP AT THE RANK IN RETURN (DROP AND PICK UP WILL BE MADE ALONG THE ROUTE).

12.3 2207612209QU10151384 - NONGOMA TO MANDENI

FROM NONGOMA TAXI RANK TURN (R) JOINING ROAD F66 TO ULUDI, NO PICK-UP. PROCEED TO THE JUNCTION, TURN (L) AND PROCEED TO MELMOTI (DROP CAN BE MADE, NO PICK-UP) AND PROCEED ALONG THE SAME ROAD BUT RETURN TO BE F34 TO NDUNDULE WHERE THE ROAD BECOME F66 AND REACH ESHOWE, (DROP OFF IS MADE NO PICK-UP) AND PROCEED TO GINGINDLOVU AND TURN (R) ALONG RD F102 TO DARNAL TURN (R) TO ROAD P258 VIA AMATIKULU DROP OFF NO PICK UPS AND PROCEED TO ISITHEBE ON THE SAME ROAD, OFF LOADING IS MADE AND PROCEED TO MANDENI TAXI RANK WHERE PASSENGERS WILL BE PICKED UP IN RETURN TRIP.

12.4 22076l22076l00151385 - NONGOMA TO NJOKWE

FROM NONGOMA LOCAL TAXI RANK TURN RIGHT ALONG ROAD R618 TO ESIPHAMBANWENI, TURN LEFT ALONG ROAD P234. AT NGXONGWANE AREA, TURN LEFT ALONG D 1860 TO MADUMA AREA AND REACH ROAD D1859 TURN LEFT VIA KWA-VILANE RETURNING BACK TO ROAD R618 BACK TO NONGOMA TOWN.

ALTERNATIVELY, ALONG THE ROAD 1234 AT NGOXNGWANE AREA, TURN RIGHT ALONG ROAD DI813 TO ESIBONELO AREA, AND RETURN TO NONGOMA OR TURN LEFT ALONG ROAD DI803 VIA ESIXENI AREA TO NJOKWE COMMUNITY TAXI STOP AND RETURN ALONG THE SAME ROUTE.

ALTERNATIVELY, ALONG THE ROAD **2**34 AT NGXONGWANE AREA, PROCEED TO NJOKWE AREA WHERE THE TAXI STOP IS. ON RETURN, FROM NJOKWE CLINIC TURN RIGHT ALONG ROAD D1814 VIA SINQANDA, ESHESHI AND JOIN ROAD D1815 FROM SOVANE AREA AND JOIN ROAD P234 TO NONGOMA TOWN.

ALTERNATIVELY, ALONG THE ROAD \$234AT KWA-NYAWO AREA, TURN LEFT ALONG ROAD \$15 TO SOVANE AND RETURN ALONG THE SAME ROAD. (PICK AND DROP WILL BE MADE ALL THE WAY).

12.5 22076I22074410151388 - NONGOMA TO MTUBATUBA

FROM NONGOMA TAXI RANK TURN LEFT TO MAIN ROAD AND TURN RIGHT ALONG R618 VIA HLABISA, DROP IS MADE (NO PICK-UPS) AND PROCEED ALONG ROAD R618, CROSS OVER N2 TO MTUBATUBA TAXI RANK WHERE OFF-LOADING AND LOADING IS DONE ON RETURN. (NO PICK-UPS SHALL BE MADE ON RETURN).

12.6 2207612207SN10050372 - NONGOMA TO HLABISA

FROM NONGOMA TO HLABISA AND RETURN

12.7 22076l21007X10151382 - NONGOMA TO HLABISA



LGKZNG45-2020-FEB REGION: ALL

1)	Application Number: APP0103398	2)	Gazette Number: LGKZNG45-2020-FEB				
3)	Applicant: VB SHEZI	4)	Applicant Address:				
	ID NO. 5910150871080 Association: M.N.R (UMLAZI WEST) TAXI ASSOCIATION		201 ALEVO ROAD MONTCLAIR				
	ASSOCIATION (UNICAZI WEST) TAXI ASSOCIATION		4004				
5)	Existing Licence Holder: BJ SHEZI	6)	Existing Licence Holder Address:				
,	ID NO. 5205125792085		D 1585 UMLAZI TOWNSHIP				
			UMLAZI KWAZULU-NATAL				
			KWA-ZULU NATAL				
_			4031				
7)	Type of application: DECEASED TRANSFER AND NEW OPERATING LICENCE	8)	Operating Licence Number: LKNKZN0119822				
9)	Vehicle Type: MINIBUS TAXI	10)	1 X 9-16 (SEATED) + 0 (STANDING)				
11)	Region: NINGIZMU 2	,					
12.1	2202IR2202IR00049122 - APPROVED ROUTES						
	M.N.R. UMLAZI WEST TAXI ASSOCIATION						
	Route 1 From the corner of Ngewele Road and Ukhozi Road (Umlazi Station) along Ngqwe						
	Mangosuthu Highway and proceed to cnr rd 1202 and Mangosuthu Highway (Ezino	dongeni).					
12.2	2202IR2202IR00049123 - Route 2						
	From Corner Ngqwele Road and Ukhozi Road (Umlazi Station), along Ukhozi Road Mangosuthu Highway (Ezindongeni)	d, left into	Mangosuthu Highway, and proceed to corner of road 1202 and				
	Iwangosunu riignway (Ezindongeni)						
12.3	2202IR2202IR00049124 - 3a. From the corner of Ngqwele Road and Ukhozi Road(Umlazi Station), along Ngqwele Road, right into Mangosuthu Highway, left into Josiah Dlamini Road, into Road no.1102, left into Road no.1103, right into Mangosuthu Highway and proceed to Ezindongeni.						
12.4	2202IR2202IR00049125 - 3b. From the corner of Ngqwele Road and Ukhozi Road(Umlazi Station), along Ukhozi Road, right into Mangosuthu Highway, left into Josiah Dlamini Road, right into Mpevu Road, left into Road no.108075 and return, left into Mpevu Road, left into Scqalaba Avenue, right into Mpevu Road, right into						
12.5	Road no.1002, left into Road no.1103, right into Mangosuthu Highway and proceed		•				
12.5	2202IR2202IR00049126 - 4. From the corner of Ngqwele Road and Ukhozi Road(land proceed to Ezindongeni.	Jiniazi Si	ation), along Ngqwele Hoad, into Hoad no.1103, left into Hoad no.1204				
12.6	2202IR2202IR00049127 - 5. From the corner of Ngqwele Road and Ukhozi Road (Road no.1403, into Road no.1203, right into Road no.1204 and proceed to Ezindor		tation), along Ngqwele Road, left into Mangosuthu Highway, right into				
12.7	2202IR2202IR00049128 - 6. From corner of Ngqwele Road and Ukhozi Road (Uml						
	no.1204, left into Road no.1203, into road no.1403, left intoPhila Ndwandwe Road,						
12.8	2202IR2202IR00049129 - 8. From the corner of Ngqwele Road and Ukhozi Road (Road, left into Mgangala Road, right into Maphutha Road, and return along Maphiti						
	Maphutha Road, left into Mqangala Road, right into Mabhuda Road, right into Road						
12.9	2202IR2202IR00049130 - 9. From corner of Ngqwele Road and Ukhozi Road (Uml 403, right into Veni Yeni Road, right into Solomon Mahlangu Road, left into Mangos						
12.10	2202IR2202IR00049131 - FROM ALL THE ROUTES (1-) ABOVE INTO MANGOSI		•				
	(A) EMAWELENI						
	Left into Road No. 2003 and proceed to Emalweni and return to Umlazi Station along any of the routes above.						
	(B) UMSHIYENI HOSPITAL						
	(C) EZIMBUZINI TAXI RANK:	Left into road leading to Emshiyeni Hospital dropping off and picking up passengers and return to Umlazi Station along any of the routes. (C) EZIMBUZINI TAXI RANK:					
	Right into Veni Yeni Road, into road No 12, into Old South Coast Road, to Reunion No 12 and proceed to Ezimbuzini Taxi Rank.	Station t	o drop off passengers and return along Old South Coast Road, into Road				
	RETURN:	RETURN:					
	From Ezimbuzini Taxi Rank, into Road No 12 into Veni Yeni, Mangosuthu Highway and proceed along any routes (1-9) above.						



REGION: ALL

12.11

2202IR21004R00049133 - D.UMLAZI TO DURBAN (i)Pine Street North Taxi Rank into the M4, right into West Street, Field Street, Pine Street

(ii)University Avenue Taxi Rank into M4, left into Moore Road, Warwick Avenue, Alice Street, Soldiers Way, Pine Street, Russell Street, Leopold Road, Market Road, Service Road, University Avenue Taxi Rank

(iii)Point Road into West Street, right into Point Road, Waterfront, return along Point Road, into Shepstone Street, Bay Terrace, Stanger Street, Pine Street to

(mi) rount hoad into West Street, right into Point Hoad, waterfront, return along Point Hoad, into Snepstone Street, Bay Terrace, Stanger Street, Prine Street.

(iv) Dalton Taxi Rank: Mt (Southern Freeway), left Edwin Swales off -ramp, right into South Coast Road, into Edwin Swales VC Drive, into Umbilo Road, Gale Street, Moore Road, right into Sydney Road/ Williams Road to Dalton Taxi Rank. Alternatively South Coast Road, Wisely Road, Maydon Road, left into Moore Road, into Williams Road/Sydney Road, into Dalton Road Taxi Rank.

(v)Clairwood

(a) Clairwood via Montclair - Mangosuthu Highway, left Old South Coast Road, left into Pendlebury Road, right into Leicester Road, left into Kenyon Howden Road, right into Montclair Road, right into Wood Road, into Roland Chapman Drive, right into Blamey Road, right into South Coast Road, Mangosuthu Highway...Umlazi

(b) Clairwood - Mangosuthu Highway, Old South Coast Road, South Coast Road, right into Sirdar Road, and return along South Coast Road, right into Mangosuthu

Highway...Umlazi
RESTRICTION: NO PICKING UP OF PASSENGERS WITHIN THE MONTCLAIR AREA FROM ENTERING PENDLEBURY ROAD UNTIL REACHING SOUTH COAST ROAD.

(vi) Jacobs:

(a). Mangosuthu Highway, M4 (Southern Freeway), Himalayas Road off-ramp, right into

Duranta Road, left into Lansdowne Road, right into Lerwick Road, left into Chamberlain
Road, left into Bluff Road, left into South Coast Road or return along some route to Umlazi.
(b). Jacobs via Werna- Mangosuthu Highway, South Coast Road, right into Himalayas Road, Continue along Himalayas Road and continue as per route (a) above.

Mangosuthu Highway, M4 (Southern Freeway), Himalayas off-ramp into Services Road, right into Duranta Road, left into Tara Road, into Grays Inn Road, and proceed right into Tara Road, into Richarson Road, into Wesely Road left Into Lighthouse Road, left into Bluff Road (M16), and proceed to South Coast Road left into South Coast Road, right into Mangosuthu Highway and proceed to starting point as per the forward route in reverse.

CONDITIONS: NO PICKING UP OF PASSENGERS ALONG THE ROUTE OTHER THAN THOSE DESTINED FOR UMLAZI

(viii) Springfield Park:

From Ezindongeni as referred to in route 1 to 9 proceed from Mangosuthu Highway into and along N2, right into Inanda Road (M21) to Springfield Industrial Area, dropping off passengers and picking up at designated Taxi Stops and turn left into Seacow Lake Road and return along SeaCow Lake Road to Inanda Road (M21) at Rochdale Park intersection, turn right into Inanda Road, left onto N2 and return to Umlazi along the same route in reverse.

CONDITIONS: NO PASSENGERS MAY BE PICKED UP AT SPRINGFIELD PARK OR ALONG INANDA ROAD AND SEA COW LAKE ROAD, OTHER THAN THOSE DESTINED FOR UMLAZI

12.12 2202IR2206RK00049134 - 11, Pinetown

11.1- via New Germany
Mangosuthu Highway, N2 fREEWAY, r8(Western Freeway), M13, left into Eden Road, off-ramp right into Stapleton Road, left into Old Main Road, right intoEskim Road, left into Shepstone Road, right into Crompton Street, right into Hill Street and proceed to Taxi Rank 11.2- Old Main Road

Mangosuthu Highway, N2 Freeway, N3 Western Freeway, M13 left into Eden Road, off-ramp right into Stapleton Road, left into Old Main Road, left into Crompton Street, right into Hill Street and proceed to Taxi Rank.

11.3- Westmead

Mangosuthu Highway, N2 Freeway, N3 Western Freeway, right into Richmond Road, left into Westmead Road, right into Albert Road, left into Alexander Road, left into Trafford Road, right into Gillits Road, left into Richmond Road, into Old Main Road, right into Crompton Street, right into Hill Street and proceed to the Taxi Rank

2202JH2202IR00049480 - ROUTE 10A(iv)Dalton Taxi Rank 12.13

M4(Southern Freeway), left Edwin Swales off-ramp, right into South Coast Road, into Edwin Swales VC Drive, into Umbilo Road, Gale Street, Moore Road, right into Sydney Road / Williams Road to Dalton Taxi Rank.

Alternatively South Coast Road, Wesley Road, Maydon Road, left into Moore Road, into Williams Road / Sydney Road, into Dalton Taxi Rank.

(V) Clairwood:

(a) Clairwood via Montclair - Mangosuthu Highway, left Old South Coast, left into Pendlebury Road, right into Leiscester Road, left intop Kenyon Howden Road, right into Montclair Road, right into Wood Road, into Roland Chapman Drive, right into Blamey Road, right into South Coast Road, Mangosuthu Highway....Umlazi

Mangosuthu Highway, Old South Coast Road, South Coast Road, right into Sirdar Road, and return along South Coast Road, right into Mangosuthu Highway....Umlazi

RESTRICTION: NO PICKING UP OF PASSENGERS WITHIN THE MONTCLAIR ARE FROM ENTERING PENDLEBURY ROAD UNTIL REACHING SOUTH COAST ROAD.

(Vii) Bluff

Mangosuthu Highway, M4 (Southern Freeway), Himalayas off- ramp into Services Road right into Duranta Road left into Tara Road into Grays Inn Road and proceed right into Tara Road, into Richardson Road into Weseley Road left into Lighthouse Road left into Bluff Road (M16) and proceed to South Coast Road Left into South Coast Road right into Mangosuthu Highway and proceed to Starting point as per the forward route route in reverse.

CONDITIONS: NO PICKING UP OF PASSENGERS ALONG THE ROUTE OTHER THAT THOSE DESTINATED FOR UMLAZI.



REGION: ALL

12.14

2202IR2206LS00049481 - ROUTE 10B FROM ALL THE ROUTES (1 – 9) ABOVE INTO MANGOSUTHU HIGHWAY THEN:

(A.) EMAWELENI:
 Left into road no. 2003 and proceed to Emaweleni and return to Umlazi Station along any

(B.) UMSHIYENI HOSPITAL:
 Left into a road leading to Emshiyeni Hospital dropping off and picking up passengers and return to Umlazi Station along any of the routes above.

10. (C.) EZIMBUZINI TAXI RANK: Right into Veni Yeni Road, into road no.12, into Old South Coast Road, to Reunion Station to Drop off passengers and return along Old South Coast Road, into Road no. 12 and proceed to Ezimbuzini Taxi Rank.

RETURN – From Ezimbuzini Taxi Rank, into Road no. 12 into Veni Yeni, Mangosuthu

Highway and proceed along any of routes (1-9) above.

10 (D.) UMLAZI TO DURBAN: (i) Pine Street North Taxi Rank: Into the M4, right into West Street, Field Street, Pine Street

(ii) University Avenue Taxi Rank: Into M4, left into Moore Road, Warwick Avenue, Alice Street, Right into Grey Street, Pine, Russel, Leopold Road, Market, Service

(iii) Point Road: West Street, right into Point Road, right into Bay Terrace, right into Shepstone Street, left into Pine Street to Pine Street or University Avenue Taxi

(iv) Dalton Taxi Rank: M4 (Southern Freeway), left Edwin Swales off-ramp, right into South Coast Road, into Edwin Swales VC Drive, into Umbilo Road, Gale Street, Moore Road, Right into Sydney Road / Williams Road to Dalton Taxi Rank. Alternatively South Coast Road, Wisely Road, Maydon Road, Left into Moore Road, into Williams Road / Sydney Road, into Dalton Road Taxi Rank.

(a) Clairwood via Montclair – Mangosuthu Highway, left Old South Coast Road, left into Pendlebury Road, right into Leiscester Road, left into Kenyon Howden Road, Right into Montclair Road, right Road, right into Wood Road, into Roland Chapman Drive, right into Blamey Road, right into South Coast Road, Mangosuthu Highway.... Umlazi.

(b) Clairwood - Mangosuthu Highway, Old South Coast Road, South Coast Road, right into Sirdar Road, and return along South Coast Road, right into Mangosuthu (a) Claimsout in Managesting Highway, Sid South Coast Hoad, South Coast Hoad, Highway...Umilazi
RESTRICTION: NO PICKING UP OF PASSENGERS WITHIN THE MONTCLAIR AREA FROM ENTERING PENDLEBURY ROAD UNTIL REACHING SOUTH

COAST ROAD.

(a). Mangosuthu Highway, M4 (Southern Freeway), Himalayas Road off-ramp, right into Duranta Road, left into Lansdowne Road, right into Lerwick Road, left into Chamberlain Road, left into South Coast Road or return along some route to Umlazi.
(b). Jacobs via Werna- Mangosuthu Highway, South Coast Road, right into Himalayas Road, Continue along Himalayas Road and continue as per route (a) above.

(vii) Bluff:
Mangosuthu Highway, M4 (Southern Freeway), Himalayas off-ramp into Services Road, right into Duranta Road, left into Tara Road, into Grays Inn Road, and proceed right into Tara Road, into Richarson Road, into Wesely Road left Into Lighthouse Road, left into Bluff Road (M16), and proceed to South Coast Road left into South Coast Road, right into Mangosuthu Highway and proceed to starting point as per the forward route in reverse.

CONDITIONS: NO PICKING UP OF PASSENGERS ALONG THE ROUTE OTHER THAN THOSE DESTINED FOR UMLAZI



LGKZNG45-2020-FEB

REGION: ALL

Operating Licence Number: LGKZN1003001066

Gazette Number: LGKZNG45-2020-FEB

Existing Licence Holder Address:

Applicant Address:

NOT APPLICABLE

PO BOX 11830 BRAEMAR 4202

1)	Application	Number:	APP0104350
----	-------------	---------	------------

Applicant: IT JWARA 3)

ID NO. 7408075309086 Association: ZAKHELE TAXI OWNERS ASSOCIATION

Existing Licence Holder: NOT APPLICABLE 5) **ID NO. NOT APPLICABLE**

Type of application: ADD AUTHORISATIONS/ROUTES 7)

Vehicle Type: MINIBUS 9)

Region: UGU-OGWINI 11)

1 X 15 (SEATED) + 0 (STANDING) 10)

12.1 22067A22067A00053169 - KENTERTON TO DURBAN

2. FROM APPROVED TAXI RANK AT KENTERTON ALONG ANY OF THE ROUTES IN UP TO THE R612 TO UMZINTO TAXI RANK (DROPPING OFF ONLY)
AND RETURN TO R612, LEFT INTO THE R102 AND PROCEED TO THE GJ CROOKS HOSPITAL AT SCOTTSBURGH (DROPPING OFF ONLY), PROCEED
ALONG R102, LEFT INTO D188, RIGHT INTO N2 AND PROCEED DIRECT TO DURBAN, ALONG THE N2, WHICH BECOMES THE N4 FREEWAY, LEFT INTO
MOORE ROAD, RIGHT INTO WARWICK AVENUE AND PROCEED TO RANK292/4 OF WARWICK AVENUE AND RETURN ALONG WARMICK AVENUE, RIGHT
INTO ALICE STREET, RIGHT INTO MARKET STREET, PROCEED TO RECT INTO THE M4, RETURN ALONG THE FORWARD ROUTE IN REVERSE.

2)

4)

6)

8)

12.2 20018A22067A00053170 - KENTERTON TO HIGHFLATS

> FROM APPROVED TAXI RANK IN KENTERTON, RIGHT INTO AND ALONG 1612, TO HIGHFLATS TAXI RANK AND RETURN ALONG THE FORWARD ROUTE IN REVERSE



LGKZNG45-2020-FEB

1)	Application Number: APP0104549	2)	Gazette Number: LGKZNG45-2020-FEB
3)	Applicant: TU THWALA ID NO. 6406235611087 Association: OSIZWENI UTRECHT B.TAXI ASSOCIATION	4)	Applicant Address: P O BOX 16331 NEWCASTLE KWAZULU-NATAL
5)	Existing Licence Holder: NOT APPLICABLE ID NO. NOT APPLICABLE	6)	2940 Existing Licence Holder Address: NOT APPLICABLE
7)	Type of application: ADD AUTHORISATIONS/ROUTES	8)	Operating Licence Number: LGKZN0103000409
9)	Vehicle Type: MINIBUS	10)	1 X 15 (SEATED) + 0 (STANDING)
11)	Region: AMAJUBA		
12.1	KZPRERC2794629 - NEWCASTLE TAXI RANK TO VEREENIGING TAXI RANK (ROUTE NO44) FROM NEWCASTLE TAXI RANK IN TERMINUS STREET PROCEED STRAIGHT INTO VOORTREKKER STREET TURN LEFT INTO KIRKLAND TURN RIGHT INTO ALLEN STREET TURN LEFT INTO R34 TURN LEFT INTO GENERAL HERTZOG ROAD TURN LEFT INTO UNION STREET TURN LEFT INTO VEREENIGING (ORANGE VAAL) TAXI RANK AND RETURN.		
12.2	KZPRERC2794678 - NEWCASTLE TAXI RANK TO ERMELO TAXI RANK (ROUTE NO45) FROM NEWCASTLE TAXI RANK IN TERMINUS STREET PROCEED STRAIGHT INTO VOORTREKKER STREET TURN LEFT INTO KIRKLAND TURN RIGHT INTO ALLEN STREET TURN LEFT ONTO N1 ROAD TO JOIN VOLKRUST ENTER TO VOLKRUST WITH LAINGSNEK STREET AMERSFOORT ENTER WITH N11 ROAD TO ERMELO WITH KIRKLAND STREET TURN RIGHT INTO JOUBERT STREET TURN LEFT INTO ENNIS STREET TURN RIGHT INTO NAUDE STREET INTO APPROVED TAXI RANK IN ERMELO AND RETURN.		
12.3	KZPRERC2794727 - NEWCASTLE TAXI RANK TO PIET RETIEF TAXI RANK (R FROM NEWCASTLE TAXI RANK IN TERMINUS STREET PROCEED STRAIGHT INTO ALLEN STREET TURN LEFT TO 111 PASS CHARLESTOWN INTO LANGS TOWNSHIP INTO VAN RIEBIEK STREET AT WAKKERSTROOM TURN LEFT TO STREET AT PIET RETIEF TURN RIGHT TO ZUIDEND STREET TURN LEFT INT	T INTO VO SNEK STI O KRUGE	DOÅTREKKER STREET TURN LEFT INTO KIRKLAND TURN RIGHT REET AT VOLKRUST, TURN RIGHT INTO 1843 PASS VUKUZAKHE IR STREET INTO 1843 PASS DURKES DROP (MAPOLA) INTO KERK
12.4	KZPRERC2794776 - NEWCASTLE TAXI RANK TO SECUNDA (ROUTE NO 49) FROM NEWCASTLE TAXI RANK IN TERMINUS STREET LEFT KIRKLAND STR PASS STANDERTON PROCEED STRAIGHT TURN LEFT P23 RIGHT INTO R544 TAXI RANK AND RETURN.		
12.5	KZPRERC2814964 - NEWCASTLE TAXI RANK TO WITBANK FROM NEWCASTLE TAXI RANK EXIT WITH VOORTREKKER STREET, TURN I WITH LAINGSNEK STREET TO AMERSFOOTH N1, ENTER WITH SCHOENING MARGEZON, ENTER WITH R39, TURN RIGHT TO R17, TURN LEFT TO R39 TC STREET, TURN LEFT WITH R645, TURN LEFT TO PROVINCIAL ROAD TO WIT STREET, LEFT EADIE STREET IN WITBANK TO APPROVED WITBANK TAXI R	G STREE BETHAL BANK EN	T, TURN LEFT TO SYBRAND VAN NIEKERK STREET 189 TO , ENTER WITH 1545 CHURCH STREET TURN RIGHT WITH CLER JTER PROVINCIAL STREET, TURN RIGHT TO VOORTREKKER
12.6	KZPRERC2794825 - NEWCASTLE TAXI RANK TO LADYSMITH TAXI RANK (RC FROM NEWCASTLE TAXI RANK IN TERMINUS STREET PROCED STRAIGHT INTO ALLEN STREET TURN RIGHT INTO NI 1 TURN RIGHT ONTO CROWSHO FORBES STREET TURN RIGHT INTO QUEEN STREET INTO APPROVED TAX	T INTO VO W STREE	DORTREKKER STREET TURN LEFT INTO KIRKLAND TURN RIGHT ET TURN LEFT INTO ALEXANDRA STREET TURN RIGHT INTO



	Province of Kwazulu-Natal		
1)	Application Number: APP0104552	2)	Gazette Number: LGKZNG45-2020-FEB
3)	Applicant: TU THWALA ID NO. 6406235611087 Association: OSIZWENI UTRECHT B.TAXI ASSOCIATION	4)	Applicant Address: P O BOX 16331 NEWCASTLE KWAZULU-NATAL
5)	Existing Licence Holder: NOT APPLICABLE ID NO. NOT APPLICABLE	6)	2940 Existing Licence Holder Address: NOT APPLICABLE
7)	Type of application: ADD AUTHORISATIONS/ROUTES	8)	Operating Licence Number: LGKZN0103000360
9)	Vehicle Type: MINIBUS	10)	1 X 15 (SEATED) + 0 (STANDING)
11)	Region: AMAJUBA		
12.1	KZPRERC2794629 - NEWCASTLE TAXI RANK TO VEREENIGING TAXI RAY FROM NEWCASTLE TAXI RANK IN TERMINUS STREET PROCEED STRAIG INTO ALLEN STREET TURN LEFT INTO RSA TURN LEFT INTO GENERAL H VEREENIGING (ORANGE VAAL) TAXI RANK AND RETURN.	GHŤ INTO VO	OORTREKKER STREET TURN LEFT INTO KIRKLAND TURN RIGHT
12.2	KZPRERC2794678 - NEWCASTLE TAXI RANK TO ERMELO TAXI RANK (ROFROM NEWCASTLE TAXI RANK IN TERMINUS STREET PROCEED STRAIN INTO ALLEN STREET TURN LEFT ONTO N11 ROAD TO JOIN VOLKRUST EN N11 ROAD TO ERMELO WITH KIRKLAND STREET TURN RIGHT INTO JOU STREET INTO APPROVED TAXI RANK IN ERMELO AND RETURN.	GHT INTO VO ENTER TO VO	DORTREKKER STREET TURN LEFT INTO KIRKLAND TURN RIGHT DLKRUST WITH LAINGSNEK STREET AMERSFOORT ENTER WITH
12.3	KZPRERC2794727 - NEWCASTLE TAXI RANK TO PIET RETIEF TAXI RANK FROM NEWCASTLE TAXI RANK IN TERMINUS STREET PROCEED STRAIL INTO ALLEN STREET TURN LEFT TO N11 PASS CHARLESTOWN INTO LAI TOWNSHIP INTO VAN RIEBIEK STREET AT WAKKERSTROOM TURN LEF STREET AT PIET RETIEF TURN RIGHT TO ZUIDEND STREET TURN LEFT	GHT INTO VO NGSNEK STI T TO KRUGE	DOÁTREKKER STREET TURN LEFT INTO KIRKLAND TURN RIGHT REET AT VOLKRUST, TURN RIGHT INTO 1843 PASS VUKUZAKHE IR STREET INTO 1843 PASS DURKES DROP (MAPOLA) INTO KERK
12.4	KZPRERC2794776 - NEWCASTLE TAXI RANK TO SECUNDA (ROUTE NO4 FROM NEWCASTLE TAXI RANK IN TERMINUS STREET LEFT KIRKLAND S PASS STANDERTON PROCEED STRAIGHT TURN LEFT P23 RIGHT INTO F TAXI RANK AND RETURN.	SŤREET TUR	
12.5	KZPRERC2814964 - NEWCASTLE TAXI RANK TO WITBANK FROM NEWCASTLE TAXI RANK EXIT WITH VOORTREKKER STREET, TUI WITH LAINGSNEK STREET TO AMERSFOORT N11, ENTER WITH SCHOEN MARGEZON, ENTER WITH R39, TURN RIGHT TO R17, TURN LEFT TO R83 STREET, TURN LEFT WITH R645, TURN LEFT TO PROVINCIAL ROAD TO ' STREET, LEFT EADIE STREET IN WITBANK TO APPROVED WITBANK TAX	NING STREET TO BETHAL WITBANK EN	T, TURN LEFT TO SYBRAND VAN NIEKERK STREET R9 TO , ENTER WITH R545 CHURCH STREET TURN RIGHT WITH CLER JTER PROVINCIAL STREET. TURN RIGHT TO VOORTREKKER
12.6	KZPRERC2794825 - NEWCASTLE TAXI RANK TO LADYSMITH TAXI RANK FROM NEWCASTLE TAXI RANK IN TERMINUS STREET PROCEED STRAIG INTO ALLEN STREET TURN RIGHT INTO NI1 TURN RIGHT ONTO CROWS FORBES STREET TURN RIGHT INTO QUEEN STREET INTO APPROVED T	ĞHT INTO VO SHOW STREE	OORTREKKER STREET TURN LEFT INTO KIRKLAND TURN RIGHT ET TURN LEFT INTO ALEXANDRA STREET TURN RIGHT INTO



LGKZNG45-2020-FEB

1)	Application Number: APP0105152	2)	Gazette Number: LGKZNG45-2020-FEB		
3)	Applicant: AJ BUTHELEZI	4)	Applicant Address:		
	ID NO. 5208195280080 Association: OSIZWENI UTRECHT B.TAXI ASSOCIATION		P O BOX 621 NEWCASTLE		
	ASSOCIATION. USIZWENI UTRECITI B.TAXI ASSOCIATION		KWA-ZULU NATAL		
			2940		
5)	Existing Licence Holder: NOT APPLICABLE ID NO. NOT APPLICABLE	6)	Existing Licence Holder Address: NOT APPLICABLE		
	ID NO. NOT AFFLICABLE		NOT APPLICABLE		
7)	Type of application: ADD AUTHORISATIONS/ROUTES	8)	Operating Licence Number: LGKZN0103000037		
<i>1)</i> 9)	Vehicle Type: MINIBUS	10)	1 X 15 (SEATED) + 0 (STANDING)		
ອງ 11)	Region: AMAJUBA	10)	TX 13 (SEATED) + 0 (STANDING)		
12.1	KZPRERC2794629 - NEWCASTLE TAXI RANK TO VEREENIGING TAXI RAI	NK (BOUTE N	IO44)		
	FROM NEWCASTLE TAXI RANK IN TERMINUS STREET PROCEED STRAIG INTO ALLEN STREET TURN LEFT INTO R34 TURN LEFT INTO GENERAL H VEREENIGING (ORANGE VAAL) TAXI RANK AND RETURN.	ght into vo	OORTREKKER STREET TURN LEFT INTO KIRKLAND TURN RIGHT		
12.2	KZPRERC2794678 - NEWCASTLE TAXI RANK TO ERMELO TAXI RANK (ROFROM NEWCASTLE TAXI RANK IN TERMINUS STREET PROCEED STRAIN		OODTDEKKED STDEET TIIDNII EET INTO KIDKI AND TIIDNI DIGHT		
	INTO ALLEN STREET TURN LEFT ONTO N1 ROAD TO JOIN VOLKRUST E N11 ROAD TO ERMELO WITH KIRKLAND STREET TURN RIGHT INTO JOU STREET INTO APPROVED TAXI RANK IN ERMELO AND RETURN.	ENTER TO VO	DLKRUST WITH LAINGSNEK STREET AMERSFOORT ENTER WITH		
12.3	KZPRERC2794727 - NEWCASTLE TAXI RANK TO PIET RETIEF TAXI RANK				
	FROM NEWCASTLE TAXI RANK IN TERMINUS STREET PROCEED STRAIN INTO ALLEN STREET TURN LEFT TO N11 PASS CHARLESTOWN INTO LA	GHT INTO VO NGSNEK STI	DORTREKKER STREET TURN LEFT INTO KIRKLAND TURN RIGHT REET AT VOLKRUST, TURN RIGHT INTO 1543 PASS VUKUZAKHE		
	TOWNSHIP INTO VAN RIEBIEK STREET AT WAKKERSTROOM TURN LEF STREET AT PIET RETIEF TURN RIGHT TO ZUIDEND STREET TURN LEFT				
12.4	KZPRERC2794776 - NEWCASTLE TAXI RANK TO SECUNDA (ROUTE NO4		END OTHER INTO FOET HETEL TAXITIANICAND HETOTIN.		
	FROM NEWCASTLE TAXI RANK IN TERMINUS STREET LEFT KIRKLAND S PASS STANDERTON PROCEED STRAIGHT TURN LEFT F23 RIGHT INTO F				
	TAXI RANK AND RETURN.	1540 1011111	Idii 10 A Edinoel dineel doerobibend dineel 10 dedonbi		
12.5	KZPRERC2814964 - NEWCASTLE TAXI RANK TO WITBANK	DNI EET TO	KIDKI AND TUDNI EET INTO ALI EN OTDEET ENTED VOLKDUOT		
	FROM NEWCASTLE TAXI RANK EXIT WITH VOORTREKKER STREET, TUI WITH LAINGSNEK STREET TO AMERSFOORT N11, ENTER WITH SCHOEN	NING STREE	T, TURN LEFT TO SYBRAND VAN NIEKERK STREET R89 TO		
	MARGEZON, ENTER WITH R39, TURN RIGHT TO R17, TURN LEFT TO R39 TO BETHAL, ENTER WITH R545 CHURCH STREET TURN RIGHT WITH CLER STREET, TURN LEFT WITH R545, TURN LEFT TO PROVINCIAL ROAD TO WITBANK ENTER PROVINCIAL STREET, TURN RIGHT TO VOORTREKKER				
	STREET, LEFT EADIE STREET IN WITBANK TO APPROVED WITBANK TAXI RANK AND RETURN.				
12.6	KZPRERC2794825 - NEWCASTLE TAXI RANK TO LADYSMITH TAXI RANK (ROUTE NO56) FROM NEWCASTLE TAXI RANK IN TERMINUS STREET PROCEED STRAIGHT INTO VOORTREKKER STREET TURN LEFT INTO KIRKLAND TURN RIGHT				
	INTO ALLEN STREET TURN RIGHT INTO MIT TURN RIGHT ONTO CROWSHOW STREET TURN LEFT INTO MIRKLAND TURN RIGHT INTO ALLEXANDRA STREET TURN RIGHT INTO ALEXANDRA STREET TURN RIGHT INTO FORBES STREET TURN RIGHT INTO ALEXANDRA STREET TURN RIGHT INTO APPROVED TAXI RANK IN LADYSMITH AND RETURN.				
12.7	2100F62100F500047414 - DICKS FARM (MR483) TO NEWCASTLE (TERMIN				
	, , ,		,		
	FROM DICKS FARM IN OSIZWENI ALONG MP483, TURN RIGHT INTO ALBERT WESSELS STREET, TURN RIGHT INTO HARDWICK STREET, TURN LEFT INTO HARDING STREET, RIGHT INTO ALLEN STREET, LEFT INTO KIRKLAND STREET, RIGHT INTO VOORTREKKER STREET, RIGHT INTO TERMINUS STREET TAXI RANK NEWCASTLE AND RETURN				
12.8	2100F52100F500047404 - NEWCASTLE TO NEWCASTLE (TERMINUS STR	EET TAXI RA	NK)		
	FROM NEWCASTLE TAXI RANK, RIGHT INTO SUTHERLAND STREET, RIGHT INTO KIRKLAND STREET, ONTO HATHORN STREET, LEFT PANORAMA DRIVE LEFT BOUNDRY ROAD (LENNOXTON), RIGHT INTO LINK STREET, INTO HOSPITAL STREET, LEFT INTO SUTHERLAND STREET, RIGHT INTO TERMINUS STREET TAXI RANK NEWCASTLE AND RETURN.				
12.9	2100F52100F500047403 - NEWCASTLE (TERMINUS STREET TAXI RANK)	TO NEWCAS	TLE (KIRKLAND STREET)		
	FROM NEWCASTLE TAXI RANK TERMINUS STREET, LEFT KIRKLAND STREET, RIGHT ALLEN STREET, LEFT OAK STREET (ARBOR PARK), LEFT ALBERT				
	WESSELS, RIGHT HARDWICK, LEFT ALLEN, LEFT KIRKLAND TO TAXI RANK.				
12.10	2202BQ2207BP10189241 - NEWCASTLE TO DUNDEE				
	FROM NEWCASTLE TAXI RANK, LEFT KIRKLAND, RIGHT ALLEN STREET	, RIGHT NI 1,	LEFT R621 LEFT R68 TO DUNDEE TAXI RANK AND RETURN		
12.11	2100F521004P10047400 - NEWCASTLE TO PIETERMARITZBURG				
	FROM NEWCASTLE TAXI RANK, LEFT KIRKLAND, RIGHT ALLEN STREET, RIGHT N1, LEFT INTO N3 RIGHT INTO CHURCH STREET TO				
10.10	PIETERMARITZBURG TAXI RANK AND RETURN.				
12.12	2202BQ2206LS10189243 - NEWCASTLE TO DURBAN				
	FROM NEWCASTLE TAXI RANK TURN LEFT INTO KIRKLAND THEN TURN INTO N3 THEN TURNS LEFT INTO ALICE STREET THEN TURNS LEFT INT RANK AND RETURN.				
12.13	2100F521004R10047398 - NEWCASTLE TO VRYHEID				
	FROM NEWCASTLE TAXI RANK, LEFT INTO KIRKLAND RIGHT ALLEN STR RETURN.	REET LEFT M	IR483 RIGHT R34 LEFT R33 LEFT TO R33 VRYHEID TAXI RANK AND		
12.14	2100F52100M110047397 - NEWCASTLE TO DUMBE				
	FROM NEWCASTLE TAXI RANK, LEFT KIRKLAND RIGHT ALLEN LEFT N11 LEFT MR483 RIGHT R34 LEFT R33 RIGHT DUMBE TAXI RANK IN PAULPIETERSBURG AND RETURN.				
12.15	2100F52100GN10047396 - NEWCASTLE TO NQUTHU				



GAZETTE LGKZNG45-2020-FEB REGION: ALL

12.16	2100F52100NE10047395 - NEWCASTLE TO EMPANGENI
	FROM NEWCASTLE TAXI RANK TURN LEFT INTO KIRKLAND STREET, TURN RIGHT INTO ALLEN STREET, TURN LEFT INTO N1, TURN RIGHT INTO MR483, TURN RIGHT INTO R34, INTO THE TAXI RANK IN EMPANGENI AND RETURN.
12.17	2100F521005B10047394 - NEWCASTLE TO NONGOMA
	FROM NEWCASTLE TAXI RANK, LEFT KIRKLAND, RIGHT ALLEN STREET, LEFT N1, RIGHT MR483, RIGHT R34 LEFT R33 ONTO R69 RIGHT INTO R618 TO NONGOMA TAXI RANK AND RETURN.
12.18	2100F521003Q10047401 - NEWCASTLE TO DUNDEE
	FROM NEWCASTI E TAXI RANK I EET KIRKI AND RIGHT ALI EN STREET RIGHT NITI EET R621 I EET R68 TO DUNDEE TAXI RANK AND RETURN



LGKZNG45-2020-FEB REGION: ALL

1)	Application Number: APP0105265	2)	Gazette Number: LGKZNG45-2020-FEB
3)	Applicant: PL NYAWO ID NO. 7204060685089 Association: OSIZWENI UTRECHT B.TAXI ASSOCIATION	4)	Applicant Address: P O BOX 50227 OSIZWENI NEWCASTLE
5)	Existing Licence Holder: NOT APPLICABLE ID NO. NOT APPLICABLE	6)	2952 Existing Licence Holder Address: NOT APPLICABLE
7)	Type of application: ADD AUTHORISATIONS/ROUTES	8)	Operating Licence Number: LGKZN0103000210
9) 11)	Vehicle Type: MINIBUS Region: AMAJUBA	10)	1 X 15 (SEATED) + 0 (STANDING)
12.1	KZPRERC2794629 - NEWCASTLE TAXI RANK TO VEREENIGING TAXI RANK (ROUTE NO44) FROM NEWCASTLE TAXI RANK IN TERMINUS STREET PROCEED STRAIGHT INTO VOORTREKKER STREET TURN LEFT INTO KIRKLAND TURN RIGHT INTO ALLEN STREET TURN LEFT INTO R94 TURN LEFT INTO GENERAL HERTZOG ROAD TURN LEFT INTO UNION STREET TURN LEFT INTO VEREENIGING (ORANGE VAAL) TAXI RANK AND RETURN.		
12.2	KZPRERC2794678 - NEWCASTLE TAXI RANK TO ERMELO TAXI RANK (ROUTE NO45) FROM NEWCASTLE TAXI RANK IN TERMINUS STREET PROCEED STRAIGHT INTO VOORTREKKER STREET TURN LEFT INTO KIRKLAND TURN RIGHT INTO ALLEN STREET TURN LEFT ONTO N'11 ROAD TO JOIN VOLKRUST ENTER TO VOLKRUST WITH LAINGSNEK STREET AMERSFOORT ENTER WITH N11 ROAD TO ERMELO WITH KIRKLAND STREET TURN RIGHT INTO JOUBERT STREET TURN LEFT INTO ENNIS STREET TURN RIGHT INTO NAUDE STREET INTO APPROVED TAXI RANK IN ERMELO AND RETURN.		
12.3	KZPRERC2794727 - NEWCASTLE TAXI RANK TO PIET RETIEF TAXI RANK (RC FROM NEWCASTLE TAXI RANK IN TERMINUS STREET PROCEED STRAIGHT INTO ALLEN STREET TURN LEFT TO N11 PASS CHARLESTOWN INTO LANGS TOWNSHIP INTO VAN RIEBIEK STREET AT WAKKERSTROOM TURN LEFT TO STREET AT PIET RETIEF TURN RIGHT TO ZUIDEND STREET TURN LEFT INTO	INTO VO NEK STE KRUGE)OÁTREKKER STREET TURN LEFT INTO KIRKLAND TURN RIGHT REET AT VOLKRUST, TURN RIGHT INTO 1843 PASS VUKUZAKHE R STREET INTO 1843 PASS DURKES DROP (MAPOLA) INTO KERK
12.4	KZPRERC2794776 - NEWCASTLE TAXI RANK TO SECUNDA (ROUTE NO 49) FROM NEWCASTLE TAXI RANK IN TERMINUS STREET LEFT KIRKLAND STRE PASS STANDERTON PROCEED STRAIGHT TURN LEFT P23 RIGHT INTO R546 TAXI RANK AND RETURN.		
12.5	KZPRERC2814964 - NEWCASTLE TAXI RANK TO WITBANK FROM NEWGASTLE TAXI RANK EXIT WITH VOORTREKKER STREET, TURN L WITH LAINGSNEK STREET TO AMERSFOORT N1, ENTER WITH SCHOENING MARGEZON, ENTER WITH R39, TURN RIGHT TO R17, TURN LEFT TO R39 TO STREET, TURN LEFT WITH R645, TURN LEFT TO PROVINCIAL ROAD TO WITE STREET, LEFT EADIE STREET IN WITBANK TO APPROVED WITBANK TAXI RA	STREET BETHAL BANK EN	T, TURN LÉFT TO SYBRAND VAN NIEKERK STREET R9 TO , ENTER WITH R545 CHURCH STREET TURN RIGHT WITH CLER TER PROVINCIAL STREET, TURN RIGHT TO VOORTREKKER
12.6	KZPRERC2794825 - NEWCASTLE TAXI RANK TO LADYSMITH TAXI RANK (ROUTE NO56) FROM NEWCASTLE TAXI RANK IN TERMINUS STREET PROCEED STRAIGHT INTO VOORTREKKER STREET TURN LEFT INTO KIRKLAND TURN RIGHT INTO ALLEN STREET TURN RIGHT INTO NI 1 TURN RIGHT ONTO CROWSHOW STREET TURN LEFT INTO ALEXANDRA STREET TURN RIGHT INTO FORBES STREET TURN RIGHT INTO QUEEN STREET INTO APPROVED TAXI RANK IN LADYSMITH AND RETURN.		



LGKZNG45-2020-FEB

1)	Application Number: APP0106480	2)	Gazette Number: LGKZNG45-2020-FEB		
3)	Applicant: TW ZULU ID NO. 7011210518080 Association: OSIZWENI UTRECHT B.TAXI ASSOCIATION	4)	Applicant Address: P.O. BOX 50036 OSIZWENI NEWCASTLE KWA-ZULU NATAL 2952		
5)	Existing Licence Holder: NOT APPLICABLE ID NO. NOT APPLICABLE	6)	Existing Licence Holder Address: NOT APPLICABLE		
7)	Type of application: ADD AUTHORISATIONS/ROUTES	8)	Operating Licence Number: LGKZN0103000305		
9)	Vehicle Type: MINIBUS	10)	1 X 14 (SEATED) + 0 (STANDING)		
11)	Region: AMAJUBA				
12.1	2100F62100F500047424 - MAKHANYA TAXI RANK OA75 TO NEWCASTLE (TER	MINUS S	TREET)		
	FROM MAKHANYA TAXI RANK IN OSIZWENI ALONG OÆ5, TURN RIGHT INTO INTO ALBERT WESSELS STREET, TURN RIGHT INTO HARDWICK STREET, LE KIRKLAND STREET, RIGHT INTO VOORTREKKER STREET TO TERMINUS STI	EFT INTO	HARDING STREET, RIGHT INTO ALLEN STREET, LEFT INTO		
12.2	2202BS2100F500047413 - OSIZWENI POST OFFICE TO NEWCASTLE (TERMIN	IUS STRE	EET TAXI RANK)		
	FROM OSIZWENI POST OFFICE ALONG OSIZ3 STREET, TURN LEFT INTO OB STREET, TURN LEFT INTO OSIZ1 STREET, TURN LEFT INTO MR483, LEFT INT RIGHT INTO VOORTREKKER STREET TO TERMINUS STREET TAXI RANK NE	O N11, T WCASTL	URN RIGHT INTO ALLEN STREET, LEFT INTO KIRKLAND STREET, E AND RETURN.		
12.3	2100F62100F500047414 - DICKS FARM (MR483) TO NEWCASTLE (TERMINUS	STREET	TAXI RANK)		
	FROM DICKS FARM IN OSIZWENI ALONG MR483, TURN RIGHT INTO ALBERT INTO HARDING STREET, RIGHT INTO ALLEN STREET, LEFT INTO KIRKLAND STREET TAXI RANK NEWCASTLE AND RETURN				
12.4	2100F52100F500047404 - NEWCASTLE TO NEWCASTLE (TERMINUS STREET	TAXI RA	NK)		
	FROM NEWCASTLE TAXI RANK, RIGHT INTO SUTHERLAND STREET, RIGHT LEFT BOUNDRY ROAD (LENNOXTON), RIGHT INTO LINK STREET, INTO HOSI STREET TAXI RANK NEWCASTLE AND RETURN.	INTO KIR PITAL ST	IKLAND STREET, ONTO HATHORN STREET, LEFT PANORAMA DRIVE REET, LEFT INTO SUTHERLAND STREET, RIGHT INTO TERMINUS		
12.5	2100F52100F500047403 - NEWCASTLE (TERMINUS STREET TAXI RANK) TO N	NEWCAS	TLE (KIRKLAND STREET)		
	FROM NEWCASTLE TAXI RANK TERMINUS STREET, LEFT KIRKLAND STREE WESSELS, RIGHT HARDWICK, LEFT ALLEN, LEFT KIRKLAND TO TAXI RANK.	T, RIGHT	ALLEN STREET, LEFT OAK STREET (ARBOR PARK), LEFT ALBERT		
12.6	2100F521003Q10047401 - NEWCASTLE TO DUNDEE FROM NEWCASTLE TAXI RANK, LEFT KIRKLAND RIGHT ALLEN STREET RIGH	HT NI 1 LE	EFT R621 LEFT R68 TO DUNDEE TAXI RANK AND RETURN.		
12.7	2100F521004P10047400 - NEWCASTLE TO PIETERMARITZBURG FROM NEWCASTLE TAXI RANK, LEFT KIRKLAND, RIGHT ALLEN STREET, RIGHT N 1, LEFT INTO N3 RIGHT INTO CHURCH STREET TO PIETERMARITZBURG TAXI RANK AND RETURN.				
12.8	2100F521004R10047398 - NEWCASTLE TO VRYHEID FROM NEWCASTLE TAXI RANK, LEFT INTO KIRKLAND RIGHT ALLEN STREET RETURN.	Γ LEFT M	R483 RIGHT R34 LEFT R33 LEFT TO R33 VRYHEID TAXI RANK AND		
12.9	2100F52100M110047397 - NEWCASTLE TO DUMBE				
	FROM NEWCASTLE TAXI RANK, LEFT KIRKLAND RIGHT ALLEN LEFT Ni 1 LEF PAULPIETERSBURG AND RETURN.	T MR483	RIGHT R34 LEFT R33 RIGHT DUMBE TAXI RANK IN		
12.10	2100F521005B10047394 - Newcastle to Nongoma				
	FROM NEWCASTLE TAXI RANK, LEFT KIRKLAND, RIGHT ALLEN STREET, LEF NONGOMA TAXI RANK AND RETURN.	FT Ni 1, RI	GHT MR483, RIGHT R34 LEFT R33 ONTO R69 RIGHT INTO R618 TO		
12.11	2100F57100LX10047419 - OSIZWENI TO MADADENI				
	FROM OSIZWENI TOWNSHIP ALL UNITS TO MADADENI TOWNSHIP ALL SECTION OF THE PROPERTY OF THE PROPE				
12.12	2100F52100F500047405 - NEWCASTLE (TERMINUS STREET) TO NEWCASTLE (ALLEN STREET TAXI RANK)				
	FROM NEWCASTLE TAXI RANK, TERMINUS STREET, LEFT INTO KIRKLAND S TUGELA STREET (INCANDU PARK), RIGHT INTO HJ VAN ECK STREET, LEFT DRAKENSBERG STREET, LEFT INTO VICTORIA ROAD, RIGHT INTO ALLEN S'	INTO AQ	UAMARINE STREET, RIGHT AMETHYST STREET, RIGHT		
12.13	2202BQ2207BP10189241 - NEWCASTLE TO DUNDEE				
40	FROM NEWCASTLE TAXI RANK, LEFT KIRKLAND, RIGHT ALLEN STREET, RIG	SHT NI 1, I	LEFT R621 LEFT R68 TO DUNDEE TAXI RANK AND RETURN		
12.14	2202BQ2206LS10189243 - NEWCASTLE TO DURBAN FROM NEWCASTLE TAXI RANK TURN LEFT INTO KIRKLAND THEN TURNS RI INTO N3 THEN TURNS LEFT INTO ALICE STREET THEN TURNS LEFT INTO AL RANK AND RETURN.	IGHT INT LBERT S	O ALLEN STREET THEN TURNS RIGHT INTO N1 THEN TURNS LEFT TREET THEN TURNS RIGHT INTO UMGENI ROAD DURBAN TAXI		
12.15	KZPRERC2794629 - NEWCASTLE TAXI RANK TO VEREENIGING TAXI RANK (FROM NEWCASTLE TAXI RANK IN TERMINUS STREET PROCEED STRAIGHT INTO ALLEN STREET TURN LEFT INTO R4 TURN LEFT INTO GENERAL HERT VEREENIGING (ORANGE VAAL) TAXI RANK AND RETURN.	INTO VC	ORTREKKER STREET TURN LEFT INTO KIRKLAND TURN RIGHT		
	<u>'</u>				



LGKZNG45-2020-FEB REGION: ALL

12.16	KZPRERC2794678 - NEWCASTLE TAXI RANK TO ERMELO TAXI RANK (ROUTE NO45) FROM NEWCASTLE TAXI RANK IN TERMINUS STREET PROCEED STRAIGHT INTO VOORTREKKER STREET TURN LEFT INTO KIRKLAND TURN RIGHT INTO ALLEN STREET TURN LEFT ONTO M1 ROAD TO JOIN VOLKRUST ENTER TO VOLKRUST WITH LAINGSNEK STREET AMERSFOORT ENTER WITH N11 ROAD TO ERMELO WITH KIRKLAND STREET TURN RIGHT INTO JOUBERT STREET TURN LEFT INTO ENNIS STREET TURN RIGHT INTO NAUDE STREET INTO APPROVED TAXI RANK IN ERMELO AND RETURN.
12.17	KZPRERC2794727 - NEWCASTLE TAXI RANK TO PIET RETIEF TAXI RANK (ROUTE NO46) FROM NEWCASTLE TAXI RANK IN TERMINUS STREET PROCEED STRAIGHT INTO VOORTREKKER STREET TURN LEFT INTO KIRKLAND TURN RIGHT INTO ALLEN STREET TURN LEFT TO N11 PASS CHARLESTOWN INTO LANGSNEK STREET AT VOLKRUST, TURN RIGHT INTO 1843 PASS VUKUZAKHE TOWNSHIP INTO VAN RIEBIEK STREET AT WAKKERSTROOM TURN LEFT TO KRUGER STREET INTO 1843 PASS DURKES DROP (MAPOLA) INTO KERK STREET AT PIET RETIEF TURN RIGHT TO ZUIDEND STREET TURN LEFT INTO WEST END STREET INTO POET RETIEF TAXI RANK AND RETURN.
12.18	KZPRERC2794776 - NEWCASTLE TAXI RANK TO SECUNDA (ROUTE NO49) FROM NEWCASTLE TAXI RANK IN TERMINUS STREET LEFT KIRKLAND STREET TURN LEFT ALLEN STREET LEFT JOINING NI1 PROCEED STRAIGHT PASS STANDERTON PROCEED STRAIGHT TURN LEFT P23 RIGHT INTO R546 TURN RIGHT TO A LUTHULI STREET SOEKODIBENG STREET TO SECUNDA TAXI RANK AND RETURN.
12.19	KZPRERC2814964 - NEWCASTLE TAXI RANK TO WITBANK FROM NEWCASTLE TAXI RANK EXIT WITH VOORTREKKER STREET, TURN LEFT TO KIRKLAND, TURN LEFT INTO ALLEN STREET, ENTER VOLKRUST WITH LAINGSNEK STREET TO AMERSFOORT N'1, ENTER WITH SCHOENING STREET, TURN LEFT TO SYBRAND VAN NIEKERK STREET F89 TO MARGEZON, ENTER WITH R39, TURN RIGHT TO R17, TURN LEFT TO R39 TO BETHAL, ENTER WITH R545 CHURCH STREET TURN RIGHT WITH CLER STREET, TURN LEFT WITH F845, TURN LEFT TO PROVINCIAL ROAD TO WITBANK ENTER PROVINCIAL STREET, TURN RIGHT TO VOORTREKKER STREET, LEFT EADIE STREET IN WITBANK TO APPROVED WITBANK TAXI RANK AND RETURN.
12.20	KZPRERC2794825 - NEWCASTLE TAXI RANK TO LADYSMITH TAXI RANK (ROUTE NO56) FROM NEWCASTLE TAXI RANK IN TERMINUS STREET PROCEED STRAIGHT INTO VOORTREKKER STREET TURN LEFT INTO KIRKLAND TURN RIGHT INTO ALLEN STREET TURN RIGHT INTO NI 1 TURN RIGHT ONTO CROWSHOW STREET TURN LEFT INTO ALEXANDRA STREET TURN RIGHT INTO FORBES STREET TURN RIGHT INTO QUEEN STREET INTO APPROVED TAXI RANK IN LADYSMITH AND RETURN.



LGKZNG45-2020-FEB

REGION: ALL

1) Application Number: APP0106768

3) Applicant: SZ MSANE ID NO. 6802160365089

Association: NGWELEZANE TAXI ASSOCIATION

5) Existing Licence Holder: NOT APPLICABLE ID NO. NOT APPLICABLE

7) Type of application: ADD AUTHORISATIONS/ROUTES

9) Vehicle Type: MINIBUS

11) Region: UTHUNGULU

2) Gazette Number: LGKZNG45-2020-FEB

4) Applicant Address: PO BOX 78800 EMPANGENI

3880

6) Existing Licence Holder Address: NOT APPLICABLE

8) Operating Licence Number: LGKZN0703000292

10) 1 X 15 (SEATED) + 0 (STANDING)

12.1 KZPRERC2796148 - NGWELEZANE TO EMPANGENI AMENDED ROUTE

KZPRERCZ796148 - NGWELEZANE TO EMPANGENI AMENDED ROUTE FROM APPROVED TAXI RANK IN NGWELEZANE INTO THE CIRCLE LEADING TO NGWELEZANE ROAD PICK AND DROP PASSENGERS PASSING THE FIRST AND SECOND ROBOT, TURN LEFT INKANYAMBA DRIVE AT DUMISANE MAKHAYE VILLAGE (UMHLATHUZE VILLAGE) PICK AND DROP LEFT INTO INGE AVENUE PICK AND DROP ALONG THE ROAD JOINING INTO LEFT INKANYAMBA DRIVE STRAIGHT TILL THE T JUNCTION THEN TURN RIGHT INTO MR166 WESTERN BYPASS PICK AND DROP TURN RIGHT ON THE ROBOT INTO 84 ESHOWE ROAD BECOMES MAIN ROAD, TURN RIGHT OPPOSITE BIVELA STREET INTO WEIGHTMAN AVENUE PICK AND DROP, TURN LEFT INTO PRES SWART (APOLO AVENUE, HEUWELLAND SCHOOL) STRAIGHT TILL THE ROAD BECOMES PRESIDENT SWART PICK AND DROP AND TURN LEFT THE ROAD BECOMES MAIN ROAD BEFORE THE ROBOTS, LEFT TURN HIGGS ROAD THEN RIGHT INTO REX HENDERSON PICK AND DROP, TURN RIGHT INTO MAXWELL STREET THEN LEFT INTO LOTS RANK EMPANGENI TOWN DROPPING PASSENGERS AND PICKING THEN RETURN TO NGWELEZANE.

EMPANGENI TOWN DROPPING PASSENGERS AND PICKING THEN HE I OHN TO NGWELEZANE.
ALTERNATIVE ROUTE
FROM APPROVED TAXI RANK IN NGWELEZANE INTO THE CIRCLE LEADING TO NGWELEZANE ROAD PICK AND DROP PASSENGERS PASSING THE
FIRST AND SECOND ROBOT, TURN LEFT INKANYAMBA DRIVE AT DUMISANE MAKHAYE VILLAGE (UMHLATHUZE VILLAGE) PICK AND DROP LEFT INTO
INGE AVENUE PICK AND DROP ALONG THE ROAD JOINING INTO LEFT INKANYAMBA DRIVE STRAIGHT TILL THE T JUNCTION THEN TURN RIGHT INTO
MR166 WESTERN BYPASS PICK AND DROP TURN RIGHT ON THE ROBOT INTO R4 ESHOWE ROAD BECOMES MAIN ROAD PASSING ROBOT THEN TURN
LEFT INTO MAXWELL STREET THEN LEFT INTO LOT63 RANK EMPANGENI TOWN DROPPING PASSENGERS AND PICKING THEN RETURN TO
NGWELEFANE

5)



GAZETTE

LGKZNG45-2020-FEB

REGION: ALL

1) Application Number: APP0106769

Applicant: TI MDLETSHE 3) ID NO. 6801165543088

Association: NGWELEZANE TAXI ASSOCIATION

Existing Licence Holder: NOT APPLICABLE ID NO. NOT APPLICABLE

Type of application: ADD AUTHORISATIONS/ROUTES 7)

Vehicle Type: MINIBUS 9)

Region: UTHUNGULU 11)

Gazette Number: LGKZNG45-2020-FEB 2)

Applicant Address: 4) P.O. BOX 79325 **EMPANGENI**

3880

Existing Licence Holder Address: NOT APPLICABLE 6)

Operating Licence Number: LGKZN0703000832 8)

1 X 13 (SEATED) + 0 (STANDING) 10)

12.1 KZPRERC2796148 - NGWELEZANE TO EMPANGENI AMENDED ROUTE

IXZPRERCZ796148 - NGWELEZANE TO EMPANGENI AMENDED ROUTE FROM APPROVED TAXI RANK IN NGWELEZANE INTO THE CIRCLE LEADING TO NGWELEZANE ROAD PICK AND DROP PASSENGERS PASSING THE FIRST AND SECOND ROBOT, TURN LEFT INKANYAMBA DRIVE AT DUMISANE MAKHAYE VILLAGE (UMHLATHUZE VILLAGE) PICK AND DROP LEFT INTO INGE AVENUE PICK AND DROP ALONG THE ROAD JOINING INTO LEFT INKANYAMBA DRIVE STRAIGHT TILL THE T JUNCTION THEN TURN RIGHT INTO MR166 WESTERN BYPASS PICK AND DROP TURN RIGHT ON THE ROBOT INTO 84 ESHOWE ROAD BECOMES MAIN ROAD, TURN RIGHT OPPOSITE BIVELA STREET INTO WEIGHTMAN AVENUE PICK AND DROP, TURN LEFT INTO PRES SWART (APOLO AVENUE HEUWELLAND SCHOOL) STRAIGHT TILL THE ROAD BECOMES PRESIDENT SWART PICK AND DROP AND TURN LEFT 84 ESHOWE ROAD BECOMES MAIN ROAD BEFORE THE ROBOTS, LEFT TURN HIGGS ROAD THEN RIGHT INTO REX HENDERSON PICK AND DROP, TURN RIGHT INTO MAXWELL STREET THEN LEFT INTO LOTBS RANK EMPANGEN! TOWN DROPPING PASSENGERS AND PICKING THEN RETURN TO NGWELEZANE.

EMPANGENT TOWN DHOPPING PASSENGERS AND PICKING THEN RETURN TO NGWELEZANE.
ALTERNATIVE ROUTE
FROM APPROVED TAXI RANK IN NGWELEZANE INTO THE CIRCLE LEADING TO NGWELEZANE ROAD PICK AND DROP PASSENGERS PASSING THE
FIRST AND SECOND ROBOT, TURN LEFT INKANYAMBA DRIVE AT DUMISANE MAKHAYE VILLAGE (UMHLATHUZE VILLAGE) PICK AND DROP ALONG THE ROAD JOINING INTO LEFT INKANYAMBA DRIVE STRAIGHT TILL THE T JUNCTION THEN TURN RIGHT INTO
MR166 WESTERN BYPASS PICK AND DROP ALONG THE ROAD JOINING INTO LEFT INKANYAMBA DRIVE STRAIGHT TILL THE T JUNCTION THEN TURN RIGHT INTO
MR166 WESTERN BYPASS PICK AND DROP TURN RIGHT ON THE ROBOT INTO R84 ESHOWE ROAD BECOMES MAIN ROAD PASSING ROBOT THEN TURN
LEFT INTO MAXWELL STREET THEN LEFT INTO LOT 63 RANK EMPANGENI TOWN DROPPING PASSENGERS AND PICKING THEN RETURN TO
NEGMET ETANE



LGKZNG45-2020-FEB

REGION: ALL

Application Number: APP0106770 1)

Applicant: MS NTANZI 3) ID NO. 7108265623086

Association: NGWELEZANE TAXI ASSOCIATION

Existing Licence Holder: NOT APPLICABLE 5) ID NO. NOT APPLICABLE

Type of application: ADD AUTHORISATIONS/ROUTES 7)

Vehicle Type: MINIBUS 9)

Region: UTHUNGULU 11)

Gazette Number: LGKZNG45-2020-FEB 2)

Applicant Address: 4) PO BOX 78130 EMPANGENI 3880

Existing Licence Holder Address: 6) NOT APPLICABLE

Operating Licence Number: LGKZN0703000380 8)

1 X 15 (SEATED) + 0 (STANDING) 10)

12.1

KZPRERC2796148 - NGWELEZANE TO EMPANGENI AMENDED ROUTE
FROM APPROVED TAXI RANK IN NGWELEZANE INTO THE CIRCLE LEADING TO NGWELEZANE ROAD PICK AND DROP PASSENGERS PASSING THE
FIRST AND SECOND ROBOT, TURN LEFT INKANYAMBA DRIVE AT DUMISANE MAKHAYE VILLAGE (UMHLATHUZE VILLAGE) PICK AND DROP LEFT INTO
INCE AVENUE PICK AND DROP ALONG THE ROAD JOINING INTO LEFT INKANYAMBA DRIVE STRAIGHT TILL THE T JUNCTION THEN TURN RIGHT INTO
MR166 WESTERN BYPASS PICK AND DROP TURN RIGHT ON THE ROBOT INTO 84 ESHOWE ROAD BECOMES MAIN ROAD, TURN RIGHT OPPOSITE
BIYELA STREET INTO WEIGHTMAN AVENUE PICK AND DROP, TURN LEFT INTO PRES SWART (APOLO AVENUE HEUWELLAND SCHOOL) STRAIGHT TILL
THE ROAD BECOMES PRESIDENT SWART PICK AND DROP AND TURN LEFT 84 ESHOWE ROAD BECOMES MAIN ROAD BEFORE THE ROBOTS, LEFT
TURN HIGGS ROAD THEN RIGHT INTO REX HENDERSON PICK AND DROP, TURN RIGHT INTO MAXWELL STREET THEN LEFT INTO LOT63 RANK
EMPANGEN! TOWN DROPPING PASSENGERS AND PICKING THEN RETURN TO NGWELEZANE.
ALTERNATIVE ROUTE
FROM APPROVED TAXI RANK IN NGWELEZANE INTO THE CIRCLE LEADING TO NGWELEZANE ROAD PICK AND DROP PASSENGERS PASSING THE

FROM APPROVED TAXI RANK IN NGWELEZANE INTO THE CIRCLE LEADING TO NGWELEZANE BOAD PICK AND DROP PASSENGERS PASSING THE

I HOM APPHOVED I AXI HANK IN NGWELEZANE INTO THE CIRCLE LEADING TO NGWELEZANE ROAD PICK AND DROP PASSENGERS PASSING THE FIRST AND SECOND ROBOT, TURN LEFT INKANYAMBA DRIVE AT DUMISANE MAKHAYE VILLAGE (UMHLATHUZE VILLAGE) PICK AND DROP LEFT INTO INQE AVENUE PICK AND DROP ALONG THE ROAD JOINING INTO LEFT INKANYAMBA DRIVE STRAIGHT TILL THE T JUNCTION THEN TURN RIGHT INTO MR166 WESTERN BYPASS PICK AND DROP TURN RIGHT ON THE ROBOT INTO R34 ESHOWE ROAD BECOMES MAIN ROAD PASSING ROBOT THEN TURN LEFT INTO MAXWELL STREET THEN LEFT INTO LOT63 RANK EMPANGENI TOWN DROPPING PASSENGERS AND PICKING THEN RETURN TO NOWN INCOME TO AN AN AND PASSING ROBOT THEN TO NOWN INCOME TO AN AND PASSING ROBOT THEN TO NOWN INCOME TO AN AND PASSING ROBOT THEN TO NOWN INCOME TO AN AND PASSING ROBOT THEN TO NOW INCOME TO AN AND PASSING ROBOT THEN TO NOW INCOME TO AN AND PASSING ROBOT THEN TO NOW INCOME TO AN AND PASSING ROBOT THEN TO NOW INCOME TO AN AND PASSING ROBOT THEN TO NOW INCOME TO AN AND PASSING ROBOT THEN THE PASSING ROBOT THE PASSING ROBOT THEN THE PASSING ROBOT NGWELEZANE



LGKZNG45-2020-FEB

REGION: ALL

1)	Application	Number:	APP0106875
----	-------------	---------	------------

Applicant: MT SANGWENI 3) ID NO. 5707175438089

Association: OSIZWENI UTRECHT B.TAXI ASSOCIATION

Existing Licence Holder: NOT APPLICABLE 5) **ID NO. NOT APPLICABLE**

Type of application: ADD AUTHORISATIONS/ROUTES 7)

Vehicle Type: MINIBUS 9)

Region: AMAJUBA 11)

Gazette Number: LGKZNG45-2020-FEB 2)

Applicant Address: 4) P O BOX 621 NEWCASTLE KWAZULU- NATAL 2940

Existing Licence Holder Address: NOT APPLICABLE 6)

Operating Licence Number: LGKZN0103000604

1 X 14 (SEATED) + 0 (STANDING) 10)

12.1 KZPRERC2794629 - NEWCASTLE TAXI RANK TO VEREENIGING TAXI RANK (ROUTE NO44) FROM NEWCASTLE TAXI RANK IN TERMINUS STREET PROCEED STRAIGHT INTO VOORTREKKER STREET TURN LEFT INTO KIRKLAND TURN RIGHT INTO ALLEN STREET TURN LEFT INTO RATTURN LEFT INTO GENERAL HERTZOG ROAD TURN LEFT INTO UNION STREET TURN LEFT INTO VEREENIGING (ORANGE VAAL) TAXI RANK AND RETURN.

KZPRERC2794678 - NEWCASTLE TAXI RANK TO ERMELO TAXI RANK (ROUTE NO45)
FROM NEWCASTLE TAXI RANK IN TERMINUS STREET PROCEED STRAIGHT INTO VOORTREKKER STREET TURN LEFT INTO KIRKLAND TURN RIGHT
INTO ALLEN STREET TURN LEFT ONTO NI1 ROAD TO JOIN VOLKRUST ENTER TO VOLKRUST WITH LAINGSNEK STREET AMERSFOORT ENTER WITH
N11 ROAD TO ERMELO WITH KIRKLAND STREET TURN RIGHT INTO JOUBERT STREET TURN LEFT INTO ENNIS STREET TURN RIGHT INTO NAUDE 12.2 STREET INTO APPROVED TAXI RANK IN ERMELO AND RETURN.

KZPRERCZ794727 - NEWCASTLE TAXI RANK TO PIET RETIEF TAXI RANK (ROUTE NO46)
FROM NEWCASTLE TAXI RANK IN TERMINUS STREET PROCEED STRAIGHT INTO VOORTREKKER STREET TURN LEFT INTO KIRKLAND TURN RIGHT INTO ALLEN STREET TURN LEFT TO NI 1 PASS CHARLESTOWN INTO LANGSNEK STREET AT VOLKRUST, TURN RIGHT INTO 1843 PASS VUKUZAKHE TOWNSHIP INTO VAN RIEBIEK STREET AT WAKKERSTROOM TURN LEFT TO KRUGER STREET INTO 1843 PASS DURKES DROP (MAPOLA) INTO KERK STREET AT PIET RETIEF TURN RIGHT TO ZUIDEND STREET TURN LEFT TO KRUGER STREET INTO 1843 PASS DURKES DROP (MAPOLA) INTO KERK STREET AT PIET RETIEF TURN RIGHT TO ZUIDEND STREET TURN LEFT INTO WEST END STREET INTO POET RETIEF TAXI RANK AND RETURN. 12.3

12.4 KZPRERC2794776 - NEWCASTLE TAXI RANK TO SECUNDA (ROUTE NO 49) FROM NEWCASTLE TAXI RANK IN TERMINUS STREET LEFT KIRKLAND STREET TURN LEFT ALLEN STREET LEFT JOINING N11 PROCEED STRAIGHT PASS STANDERTON PROCEED STRAIGHT TURN LEFT 12:3 RIGHT INTO R546 TURN RIGHT TO A LUTHULI STREET SOEKODIBENG STREET TO SECUNDA TAXI RANK AND RETURN.

KZPRERC2794825 · NEWCASTLE TAXI RANK TO LADYSMITH TAXI RANK (ROUTE NO56)
FROM NEWCASTLE TAXI RANK IN TERMINUS STREET PROCEED STRAIGHT INTO VOORTREKKER STREET TURN LEFT INTO KIRKLAND TURN RIGHT INTO ALLEN STREET TURN RIGHT INTO MI1 TURN RIGHT ONTO CROWSHOW STREET TURN LEFT INTO ALEXANDRA STREET TURN RIGHT INTO 12.5 FORBES STREET TURN RIGHT INTO QUEEN STREET INTO APPROVED TAXI RANK IN LADYSMITH AND RETURN.

KZPRERC2814964 - NEWCASTLE TAXI RANK TO WITBANK
FROM NEWCASTLE TAXI RANK EXIT WITH VOORTREKKER STREET, TURN LEFT TO KIRKLAND, TURN LEFT INTO ALLEN STREET, ENTER VOLKRUST
WITH LAINGSNEK STREET TO AMERSFOORT M1, ENTER WITH SCHOENING STREET, TURN LEFT TO SYBRAND VAN NIEKERK STREET R99 TO
MARGEZON, ENTER WITH R39, TURN RIGHT TO R17, TURN LEFT TO R39 TO BETHAL, ENTER WITH R545 CHURCH STREET TURN RIGHT WITH CLER
STREET, TURN LEFT WITH R545, TURN LEFT TO PROVINCIAL ROAD TO WITBANK ENTER PROVINCIAL STREET, TURN RIGHT TO VOORTREKKER
STREET, LEFT EADIE STREET IN WITBANK TO APPROVED WITBANK TAXI RANK AND RETURN. 12.6



1)	Application Number: APP0107528	2)	Gazette Number: LGKZNG45-2020-FEB	
3)	Applicant: KJ SIBEKO	4)	Applicant Address:	
	ID NO. 6202075769089 Association: OSIZWENI UTRECHT B.TAXI ASSOCIATION		P O BOX 77162 OSIZWENI	
			NEWCASTLE	
			2952	
5)	Existing Licence Holder: NOT APPLICABLE ID NO. NOT APPLICABLE	6)	Existing Licence Holder Address: NOT APPLICABLE	
	ID NO. NOT AFFEIGABLE		NOT AFFLIOADLE	
7)	Type of application: ADD AUTHORISATIONS/ROUTES	8)	Operating Licence Number: LGKZN0103000216	
9)	Vehicle Type: MINIBUS	10)	1 X 13 (SEATED) + 0 (STANDING)	
11)	Region: AMAJUBA	,		
12.1	KZPRERC2794629 - NEWCASTLE TAXI RANK TO VEREENIGING TAXI RANK (I FROM NEWCASTLE TAXI RANK IN TERMINUS STREET PROCEED STRAIGHT INTO ALLEN STREET TURN LEFT INTO R34 TURN LEFT INTO GENERAL HER' VEREENIGING (ORANGE VAAL) TAXI RANK AND RETURN.	INTO VO	ORTREKKER STREET TURN LEFT INTO KIRKLAND TURN RIGHT	
12.2	KZPRERC2794678 - NEWCASTLE TAXI RANK TO ERMELO TAXI RANK (ROUT FROM NEWCASTLE TAXI RANK IN TERMINUS STREET PROCEED STRAIGHT INTO ALLEN STREET TURN LEFT ONTO N11 ROAD TO JOIN VOLKRUST ENTE N11 ROAD TO ERMELO WITH KIRKLAND STREET TURN RIGHT INTO JOUBEF STREET INTO APPROVED TAXI RANK IN ERMELO AND RETURN.	INTO VO	LKRUST WITH LAINGSNEK STREET AMERSFOORT ENTER WITH	
12.3	KZPRERC2794727 - NEWCASTLE TAXI RANK TO PIET RETIEF TAXI RANK (RCFROM NEWCASTLE TAXI RANK IN TERMINUS STREET PROCEED STRAIGHT INTO ALLEN STREET TURN LEFT TO N11 PASS CHARLESTOWN INTO LANGS TOWNSHIP INTO VAN RIEBIEK STREET AT WAKKERSTROOM TURN LEFT TO STREET AT PIET RETIEF TURN RIGHT TO ZUIDEND STREET TURN LEFT INTO ALLEST TOWN TOWN TOWN THE TO	INTO VO NEK STF KRUGE	IORTREKKER STREET TURN LEFT INTO KIRKLAND TURN RIGHT REET AT VOLKRUST, TURN RIGHT INTO 1843 PASS VUKUZAKHE R STREET INTO 1843 PASS DURKES DROP (MAPOLA) INTO KERK	
12.4	KZPRERC2794776 - NEWCASTLE TAXI RANK TO SECUNDA (ROUTE NO 49) FROM NEWCASTLE TAXI RANK IN TERMINUS STREET LEFT KIRKLAND STRE PASS STANDERTON PROCEED STRAIGHT TURN LEFT P23 RIGHT INTO R546 TAXI RANK AND RETURN.			
12.5	KZPRERC2814964 - NEWCASTLE TAXI RANK TO WITBANK FROM NEWCASTLE TAXI RANK EXIT WITH VOORTREKKER STREET, TURN LEFT TO KIRKLAND, TURN LEFT INTO ALLEN STREET, ENTER VOLKRUST WITH LAINGSNEK STREET TO AMERSFOORT 111, ENTER WITH SCHOENING STREET, TURN LEFT TO SYBRAND VAN NIEKERK STREET F89 TO MARGEZON, ENTER WITH R39, TURN RIGHT TO R17, TURN LEFT TO R39 TO BETHAL, ENTER WITH R545 CHURCH STREET TURN RIGHT WITH CLER STREET, TURN LEFT WITH F645, TURN LEFT TO PROVINCIAL ROAD TO WITBANK ENTER PROVINCIAL STREET, TURN RIGHT TO VOORTREKKER STREET, LEFT EADIE STREET IN WITBANK TO APPROVED WITBANK TAXI RANK AND RETURN.			
12.6	KZPRERC2794825 - NEWCASTLE TAXI RANK TO LADYSMITH TAXI RANK (ROUTE NO56) FROM NEWCASTLE TAXI RANK IN TERMINUS STREET PROCEED STRAIGHT INTO VOORTREKKER STREET TURN LEFT INTO KIRKLAND TURN RIGHT INTO ALLEN STREET TURN RIGHT INTO MIT TURN RIGHT INTO ALLEN STREET TURN LEFT INTO ALEXANDRA STREET TURN RIGHT INTO FORBES STREET TURN RIGHT INTO QUEEN STREET INTO APPROVED TAXI RANK IN LADYSMITH AND RETURN.			
12.7	2100F52100F500047405 - NEWCASTLE (TERMINUS STREET) TO NEWCASTLE	(ALLEN	STREET TAXI RANK)	
	TUGELA STREET (INCANDU PARK), RIGHT INTO HJ VAN ECK STREET, LEFT	FROM NEWCASTLE TAXI RANK, TERMINUS STREET, LEFT INTO KIRKLAND STREET, LEFT INTO ALLEN STREET, RIGHT INTO DRAKENSBERG, LEFT INTO TUGELA STREET (INCANDU PARK), RIGHT INTO HJ VAN ECK STREET, LEFT INTO AQUAMARINE STREET, RIGHT AMETHYST STREET, RIGHT DRAKENSBERG STREET, LEFT INTO VICTORIA ROAD, RIGHT INTO ALLEN STREET TAXI RANK		
12.8	2100F52100F500047404 - NEWCASTLE TO NEWCASTLE (TERMINUS STREET	TAXI RA	NK)	
	FROM NEWCASTLE TAXI RANK, RIGHT INTO SUTHERLAND STREET, RIGHT LEFT BOUNDRY ROAD (LENNOXTON), RIGHT INTO LINK STREET, INTO HOSI STREET TAXI RANK NEWCASTLE AND RETURN.			
12.9	2100F52100F500047403 - NEWCASTLE (TERMINUS STREET TAXI RANK) TO N	NEWCAS	TLE (KIRKLAND STREET)	
	FROM NEWCASTLE TAXI RANK TERMINUS STREET, LEFT KIRKLAND STREE WESSELS, RIGHT HARDWICK, LEFT ALLEN, LEFT KIRKLAND TO TAXI RANK.	FROM NEWCASTLE TAXI RANK TERMINUS STREET, LEFT KIRKLAND STREET, RIGHT ALLEN STREET, LEFT OAK STREET (ARBOR PARK), LEFT ALBERT WESSELS, RIGHT HARDWICK, LEFT ALLEN, LEFT KIRKLAND TO TAXI RANK.		
12.10				
12.11	FROM NEWCASTLE TAXI RANK, LEFT KIRKLAND RIGHT ALLEN STREET RIGI 2202BQ2207BP10189241 - NEWCASTLE TO DUNDEE	HT NI 1 LE	EFT R621 LEFT R68 TO DUNDEE TAXI RANK AND RETURN.	
12.11		NUT NA 4	FET DOOM LEFT DOO. TO DUNIDEE TAYL DANK AND DETUDN	
12.12	FROM NEWCASTLE TAXI RANK, LEFT KIRKLAND, RIGHT ALLEN STREET, RIG 2100F521004P10047400 - NEWCASTLE TO PIETERMARITZBURG	amını, L	LEFT H62T LEFT H68 TO DUNDEE TAXTHAINK AND RETURN	
	FROM NEWCASTLE TAXI RANK, LEFT KIRKLAND, RIGHT ALLEN STREET, RIGHT N.1, LEFT INTO N3 RIGHT INTO CHURCH STREET TO PIETERMARITZBURG TAXI RANK AND RETURN.			
12.13	2100F52100GN10047396 - NEWCASTLE TO NQUTHU			
	FROM NEWCASTLE TAXI RANK LEFT KIRKLAND RIGHT ALLEN STREET LEFT AND RETURN.	Ni 1 RIGI	HT MR483 RIGHT R34 ONTO NKANDE ROAD TO NQUTHU TAXI RANK	
12.14	2100F52100NE10047395 - NEWCASTLE TO EMPANGENI			
	FROM NEWCASTLE TAXI RANK TURN LEFT INTO KIRKLAND STREET, TURN TURN RIGHT INTO R34, INTO THE TAXI RANK IN EMPANGENI AND RETURN.	RIGHT IN	ITO ALLEN STREET, TURN LEFT INTO N1, TURN RIGHT INTO MR483,	
12.15	2100F521005B10047394 - NEWCASTLE TO NONGOMA			
	FROM NEWCASTLE TAXI RANK, LEFT KIRKLAND, RIGHT ALLEN STREET, LEI NONGOMA TAXI RANK AND RETURN.	FT NI 1, RI	GHT MR483, RIGHT R34 LEFT R33 ONTO R69 RIGHT INTO R618 TO	



LGKZNG45-2020-FEB REGION: ALL

1\	Application Number: APP0111752	2)	Gazette Number: LGKZNG45-2020-FEB
1)	• •	,	
3)	Applicant: JD MAKHOBA ID NO. 5411105331080 Association: OSIZWENI UTRECHT B.TAXI ASSOCIATION	4)	Applicant Address: P O BOX 51472 OSIZWENI KWAZULU- NATAL
5)	Existing Licence Holder: NOT APPLICABLE ID NO. NOT APPLICABLE	6)	2952 Existing Licence Holder Address: NOT APPLICABLE
7)	Type of application: ADD AUTHORISATIONS/ROUTES	8)	Operating Licence Number: LGKZN0103000795
9)	Vehicle Type: MINIBUS	10)	1 X 15 (SEATED) + 0 (STANDING)
11)	Region: AMAJUBA		
12.1	KZPRERC2794629 - NEWCASTLE TAXI RANK TO VEREENIGING TAXI RANK (R FROM NEWCASTLE TAXI RANK IN TERMINUS STREET PROCEED STRAIGHT I INTO ALLEN STREET TURN LEFT INTO R84 TURN LEFT INTO GENERAL HERT: VEREENIGING (ORANGE VAAL) TAXI RANK AND RETURN.	NTO VO	ORTREKKER STREET TURN LEFT INTO KIRKLAND TURN RIGHT
12.2	KZPRERC2794678 - NEWCASTLE TAXI RANK TO ERMELO TAXI RANK (ROUTE NO45) FROM NEWCASTLE TAXI RANK IN TERMINUS STREET PROCEED STRAIGHT INTO VOORTREKKER STREET TURN LEFT INTO KIRKLAND TURN RIGHT INTO ALLEN STREET TURN LEFT ONTO N11 ROAD TO JOIN VOLKRUST ENTER TO VOLKRUST WITH LAINGSNEK STREET AMERSFOORT ENTER WITH N11 ROAD TO ERMELO WITH KIRKLAND STREET TURN RIGHT INTO JOUBERT STREET TURN LEFT INTO ENNIS STREET TURN RIGHT INTO NAUDE STREET INTO APPROVED TAXI RANK IN ERMELO AND RETURN.		
12.3	KZPRERC2794727 - NEWCASTLE TAXI RANK TO PIET RETIEF TAXI RANK (ROI FROM NEWCASTLE TAXI RANK IN TERMINUS STREET PROCEED STRAIGHT I INTO ALLEN STREET TURN LEFT TO NI1 PASS CHARLESTOWN INTO LANGSN TOWNSHIP INTO VAN RIEBIEK STREET AT WAKKERSTROOM TURN LEFT TO STREET AT PIET RETIEF TURN RIGHT TO ZUIDEND STREET TURN LEFT INTO	NTO VO NEK STR KRUGEF	ORTREKKER STREET TURN LEFT INTO KIRKLAND TURN RIGHT IEET AT VOLKRUST, TURN RIGHT INTO 1843 PASS VUKUZAKHE R STREET INTO 1843 PASS DURKES DROP (MAPOLA) INTO KERK
12.4	KZPRERC2794776 - NEWCASTLE TAXI RANK TO SECUNDA (ROUTE NO 49) FROM NEWCASTLE TAXI RANK IN TERMINUS STREET LEFT KIRKLAND STREET TURN LEFT ALLEN STREET LEFT JOINING N1 PROCEED STRAIGHT PASS STANDERTON PROCEED STRAIGHT TURN LEFT P23 RIGHT INTO R546 TURN RIGHT TO A LUTHULI STREET SOEKODIBENG STREET TO SECUNDA TAXI RANK AND RETURN.		
12.5	KZPRERC2814964 - NEWCASTLE TAXI RANK TO WITBANK FROM NEWCASTLE TAXI RANK EXIT WITH VOORTREKKER STREET, TURN LEFT TO KIRKLAND, TURN LEFT INTO ALLEN STREET, ENTER VOLKRUST WITH LAINGSNEK STREET TO AMERSFOORT N1, ENTER WITH SCHOENING STREET, TURN LEFT TO SYBRAND VAN NIEKERK STREET R9 TO MARGEZON, ENTER WITH R39, TURN RIGHT TO R17, TURN LEFT TO R39 TO BETHAL, ENTER WITH R545 CHURCH STREET TURN RIGHT WITH CLER STREET, TURN LEFT WITH R645, TURN LEFT TO PROVINCIAL ROAD TO WITBANK TER PROVINCIAL STREET, TURN RIGHT TO VOORTREKKER STREET, LEFT EADIE STREET IN WITBANK TO APPROVED WITBANK TAXI RANK AND RETURN.		
12.6			
12.7	KZPRERC2794972 - UTRECHT TAXI RANK TO PARK CITY (JHB) TAXI RANK (ROUTE NO57) FROM UTRECHT TAXI RANK TO HOOG STREET RIGHT VAN ROYEN STREET LEFT VOOR STREET RIGHT R84 MEMEL ROAD PROCEED AND JOIN N3 TURN LEFT TO JOHANNESBURG INTO M2 WEST OFF RAMP LEFT HARROW ROAD LEFT MOSLEY STREET 6 RIGHT END STREET LEFT JOBBE STREET INTO VAN WELLEIGH LEFT PLEIN STREET RIGHT RISSIK STREET RIGHT BEVIER STREET LEFT WANDERER LEFT TO PARK CITY TAXI RANK AND RETURN.		
12.8	KZPRERC2795119 - UTRECHT TAXI RANK TO VEREENIGING TAXI RANK (ROUTE NO66) FROM UTRECHT TAXI RANK HOOK STREET TURN RIGHT TO VAN ROYEN STREET TURN LEFT VOOR STREET TURN RIGHT TO 184 TURN RIGHT TO N11 TURN RIGHT R34 RIGHT R103 TURN R51 TURN RIGHT INTO N3 TURN LEFT R54 TO VEREENIGING INTO GENERAL HERTZOG STREET TURN LEFT TO UNION STREET TURN LEFT TO VEREENIGING (ORANGE VAAL TAXI RANK) AND RETURN.		
12.9	KZPRERC2795070 - UTRECHT TAXI RANK TO BARAGWANETH TAXI RANK (ROUTE NO60) FROM UTRECHT TAXI RANK HOOK STREET TURN RIGHT TO VAN ROYEN STREET TURN LEFT VOOR STREET TURN RIGHT TO N11 INTO VOLKSRUST TURN LEFT ADELAIDE TAMBO TURN RIGHT B3 LEFT ONTO N3 LEFT INTO M2 WEST TURN LEFT INTO M1 SOUTH ONTO VAN DER BYL PARK/ SOWETO (131) FOLLOW 115A SOWETO ROUTE BARAGWANETH TAXI RANK AND RETURN.		
12.10	KZPRERC2795168 - UTRECHT TAXI RANK TO WITBANK TAXI RANK (ROUTE NO67) FROM UTRECHT TAXI RANK HOOK STREET TURN RIGHT TO VAN ROYEN STREET TURN LEFT VOOR STREET TURN RIGHT TO 184 TURN RIGHT TO 111 AMERSFOORT SCHOENING STREET TURN LEFT TO SYBRAND VAN NIEKERK STREET 189 TO MARGEZON 1839 TURN RIGHT TO 1817 TURN LEFT TO 1839 TO BETHEL 18545 CHURCH STREET TURN RIGHT WITH CLER STREET TURN 18545 TURN LEFT TO PROVINCIAL ROAD TURN RIGHT TO VOORTREKKER STREET TURN LEFT TO EADIE STREET TO WITBANK TAXI RANK AND RETURN.		
12.11	KZPRERC2795021 - UTRECHT TAXI RANK TO FRANKFORT TAXI RANK (ROUTI UTRECHT TAXI RANK HOOG STREET TURN RIGHT TO VAN ROOYEN STREET TURN RIGHT TO R103 TURN LEFT INTO R34 WITH BACK STREET IN FRANKFO FRANKFORT AND RETURN.	TURN Ĺ ORT TUR	N RIGHT INTO NAMAHADI STREET INTO APPROVED TAXI RANK IN
12.12	KZPRERC2794874 - NEWCASTLE TAXI RANK TO FRANKFORT TAXI RANK (ROFROM NEWCASTLE TAXI RANK IN TRAININUS STREET PROCEED STRAIGHT I INTO ALLEN STREET TURN LEFT INTO R94 TURN RIGHT INTO R103 TURN LEF NAMAHADI STREET INTO APPROVED TAXI RANK IN FRANKFORT AND RETURN LEFT INTO R94 TURN LEFT NAMAHADI STREET INTO APPROVED TAXI RANK IN FRANKFORT AND RETURN RANK RANK IN FRANKFORT AND RETURN RANK RANK RANK RANK RANK RANK RANK RA	NTO VO	ORTREKKER STREET TURN LEFT INTO KIRKLAND TURN RIGHT



LGKZNG45-2020-FEB REGION: ALL

1)	Application Number: APP0111756	2)	Gazette Number: LGKZNG45-2020-FEB
3)	Applicant: JD MAKHOBA ID NO. 5411105331080	4)	Applicant Address:
	Association: OSIZWENI UTRECHT B.TAXI ASSOCIATION		P O BOX 51472 OSIZWENI
			KWAZULU- NATAL
			2952
5)	Existing Licence Holder: NOT APPLICABLE	6)	Existing Licence Holder Address:
3)	ID NO. NOT APPLICABLE	0)	NOT APPLICABLE
7)	Type of application: ADD AUTHORISATIONS/ROUTES	8)	Operating Licence Number: LGKZN0103000261
9)	Vehicle Type: MINIBUS	10)	1 X 15 (SEATED) + 0 (STANDING)
11)	Region: AMAJUBA	.0,	
12.1	KZPRERC2794629 - NEWCASTLE TAXI RANK TO VEREENIGING TAXI RANK (F	OUTE N	044)
12.1	FROM NEWCASTLE TAXI RANK IN TERMINUS STREET PROCEED STRAIGHT	INTO VO	ORTREKKER STREET TURN LEFT INTO KIRKLAND TURN RIGHT
	INTO ALLEN STREET TURN LEFT INTO R34 TURN LEFT INTO GENERAL HERT VEREENIGING (ORANGE VAAL) TAXI RANK AND RETURN.	ZOG RO	AD TURN LEFT INTO UNION STREET TURN LEFT INTO
12.2	KZPRERC2794678 - NEWCASTLE TAXI RANK TO ERMELO TAXI RANK (ROUTE	NO45)	
	FROM NEWCASTLE TAXI RANK IN TERMINUS STREET PROCEED STRAIGHT INTO ALLEN STREET TURN LEFT ONTO N11 ROAD TO JOIN VOLKRUST ENTE	INTO VO	ORTREKKER STREET TURN LEFT INTO KIRKLAND TURN RIGHT
	N11 ROAD TO ERMELO WITH KIRKLAND STREET TURN RIGHT INTO JOUBER	T STREE	T TURN LEFT INTO ENNIS STREET TURN RIGHT INTO NAUDE
	STREET INTO APPROVED TAXI RANK IN ERMELO AND RETURN.		
12.3	KZPRERC2794727 - NEWCASTLE TAXI RANK TO PIET RETIEF TAXI RANK (RC FROM NEWCASTLE TAXI RANK IN TERMINUS STREET PROCEED STRAIGHT	IUTE NO INTO VO	46) ORTREKKER STREET TURN LEFT INTO KIRKLAND TURN RIGHT
	INTO ALLEN STREET TURN LEFT TO N11 PASS CHARLESTOWN INTO LANGS	NEK STF	REET AT VOLKRUST, TURN RIGHT INTO 15/43 PASS VUKUZAKHE
	TOWNSHIP INTO VAN RIEBIEK STREET AT WAKKERSTROOM TURN LEFT TO STREET AT PIET RETIEF TURN RIGHT TO ZUIDEND STREET TURN LEFT INTO	KRUGEI D WEST	R STREET INTO 1943 PASS DURKES DROP (MAPOLA) INTO KERK END STREET INTO POET RETIEF TAXI RANK AND RETURN.
12.4	KZPRERC2794776 - NEWCASTLE TAXI RANK TO SECUNDA (ROUTE NO 49)		
	FROM NEWCASTLE TAXI RANK IN TERMINUS STREET LEFT KIRKLAND STRE PASS STANDERTON PROCEED STRAIGHT TURN LEFT P23 RIGHT INTO R546	ET TURN	N LEFT ALLEN STREET LEFT JOINING N1 PROCEED STRAIGHT
	TAXI RANK AND RETURN.	IUNIN	IGHT TO A LUTHOLI STREET SOERODIBENG STREET TO SECONDA
12.5	KZPRERC2814964 - NEWCASTLE TAXI RANK TO WITBANK		(ID)(1.11) T. ID) (ID) (ID) (ID) (ID) (ID) (ID) (ID)
	FROM NEWCASTLE TAXI RANK EXIT WITH VOORTREKKER STREET, TURN LI WITH LAINGSNEK STREET TO AMERSFOORT N11, ENTER WITH SCHOENING	STREET	, TURN LEFT TO SYBRAND VAN NIEKERK STREET R9 TO
	MARGEZON, ENTER WITH R39, TURN RIGHT TO R17, TURN LEFT TO R39 TO BETHAL, ENTER WITH R545 CHURCH STREET TURN RIGHT WITH CLER STREET, TURN LEFT WITH R545, TURN LEFT TO PROVINCIAL ROAD TO WITBANK ENTER PROVINCIAL STREET, TURN RIGHT TO VOORTREKKER		
	STREET, LEFT EADIE STREET IN WITBANK TO APPROVED WITBANK TAXI RA		
12.6	KZPRERC2794825 - NEWCASTLE TAXI RANK TO LADYSMITH TAXI RANK (ROI	JTE NO	56)
	FROM NEWCASTLE TAXI RANK IN TERMINUS STREET PROCEED STRAIGHT INTO ALLEN STREET TURN RIGHT INTO N11 TURN RIGHT ONTO CROWSHOW		
	FORBES STREET TURN RIGHT INTO QUEEN STREET INTO APPROVED TAXI		
12.7	KZPRERC2794972 - UTRECHT TAXI RANK TO PARK CITY (JHB) TAXI RANK (R FROM UTRECHT TAXI RANK TO HOOG STREET RIGHT VAN ROYEN STREET	OUTE NO	057)
	TURN LEFT TO JOHANNESBURG INTO M2 WEST OFF RAMP LEFT HARROW F	ROAD LE	FT MOSLEY STREET 6 RIGHT END STREET LEFT JOBBE STREET
	INTO VAN WELLEIGH LEFT PLEIN STREET RIGHT RISSIK STREET RIGHT BEV RETURN.	IER STF	REET LEFT WANDERER LEFT TO PARK CITY TAXI RANK AND
12.8	KZPRERC2795119 - UTRECHT TAXI RANK TO VEREENIGING TAXI RANK (ROU	ITE NO6	8)
1.2.0	FROM UTRECHT TAXI RANK HOOK STREET TURN RIGHT TO VAN ROYEN ST	REET TU	JRN LEFT VOOR STREET TURN RIGHT TO 1834 TURN RIGHT TO N11
	TURN RIGHT R34 RIGHT R103 TURN R51 TURN RIGHT INTO N3 TURN LEFT R UNION STREET TURN LEFT TO VEREENIGING (ORANGE VAAL TAXI RANK) AI		
12.9	KZPRERC2795070 - UTRECHT TAXI RANK TO BARAGWANETH TAXI RANK (RO		
	FROM UTRECHT TAXI RANK HOOK STREET TURN RIGHT TO VAN ROYEN ST		
	INTO VOLKSRUST TURN LEFT ADELAIDE TAMBO TURN RIGHT R3 LEFT ONT PARK/ SOWETO (131) FOLLOW 115A SOWETO ROUTE BARAGWANETH TAXI I		
12.10	KZPRERC2795168 - UTRECHT TAXI RANK TO WITBANK TAXI RANK (ROUTE N		
	FROM UTRECHT TAXI RANK HOOK STREET TURN RIGHT TO VAN ROYEN ST AMERSFOORT SCHOENING STREET TURN LEFT TO SYBRAND VAN NIEKER	REET TU	JRN LEFT VOOR STREET TURN RIGHT TO 1834 TURN RIGHT TO N11 T R39 TO MARGEZON R39 TURN RIGHT TO R17 TURN LEFT TO R39
	TO BETHEL R545 CHURCH STREET TURN RIGHT WITH CLER STREET TURN	R545 TUI	
12.11	STREET TURN LEFT TO EADIE STREET TO WITBANK TAXI RANK AND RETUR		
12.11	KZPRERC2795021 - UTRECHT TAXI RANK TO FRANKFORT TAXI RANK (ROUT UTRECHT TAXI RANK HOOG STREET TURN RIGHT TO VAN ROOYEN STREET	TURN Ĺ	EFT VOOR STREET TURN RIGHT 1834 TURN LEFT N11 RIGHT R34
	TURN RIGHT TO R103 TURN LEFT INTO R34 WITH BACK STREET IN FRANKFO FRANKFORT AND RETURN.	ORT TUR	IN RIGHT INTO NAMAHADI STREET INTO APPROVED TAXI RANK IN
12.12	KZPRERC2794874 - NEWCASTLE TAXI RANK TO FRANKFORT TAXI RANK (RC	UTF NO	58)
	FROM NEWCASTLE TAXI RANK IN TERMINUS STREET PROCEED STRAIGHT	INTO VO	ORTREKKER STREET TURN LEFT INTO KIRKLAND TURN RIGHT
	INTO ALLEN STREET TURN LEFT INTO R34 TURN RIGHT INTO R103 TURN LE NAMAHADI STREET INTO APPROVED TAXI RANK IN FRANKFORT AND RETUR		H34 ENTER WITH BACK STREET IN FRANKFORT TURN RIGHT INTO
	I		



LGKZNG45-2020-FEB REGION: ALL

	Provir	ce of KwaZulu-Natal		REGION: ALL
1)	Application Number: APF	P0113471	2)	Gazette Number: LGKZNG45-2020-FEB
3)	Applicant: SIFISO DERRI ID NO. 7601016950089		4)	Applicant Address: P.O BOX 81546
		JTRECHT B.TAXI ASSOCIATION		OSIZWENI 2952
5)	Existing Licence Holder: ID NO. NOT APPLICABLE		6)	Existing Licence Holder Address: NOT APPLICABLE
7)		AUTHORISATIONS/ROUTES	8)	Operating Licence Number: LGKZN0103001018
9)	Vehicle Type: MINIBUS		10)	1 X 15 (SEATED) + 0 (STANDING)
11) 12.1	Region: AMAJUBA	MANUANIVA TAVI DANIV OAZE TO NEWCARTI E (TE	DMINI IC C	TDEET
12.1	2100F62100F500047424 - MAKHANYA TAXI RANK OA75 TO NEWCASTLE (TERMINUS STREET) FROM MAKHANYA TAXI RANK IN OSIZWENI ALONG OA75, TURN RIGHT INTO OSIZ3 STREET, TURN LEFT OSIZ1, TURN LEFT INTO MR483, TURN RIGHT			
	INTO ALBERT WESSELS S		LEFT INTO	HARDING STREET, RIGHT INTO ALLEN STREET, LEFT INTO
12.2	2202BS2100F500047413 - 0	OSIZWENI POST OFFICE TO NEWCASTLE (TERM	IINUS STRE	EET TAXI RANK)
	STREET, TURN LEFT INTO	FICE ALONG OSIZ3 STREET, TURN LEFT INTO C OSIZ1 STREET, TURN LEFT INTO MR483, LEFT II ER STREET TO TERMINUS STREET TAXI RANK N	NTO N11, T	ET, TURN RIGHT INTO OE STREET, TURN LEFT INTO OSIZI URN RIGHT INTO ALLEN STREET, LEFT INTO KIRKLAND STREET, E AND RETURN.
12.3	2100F62100F500047414 - E	ICKS FARM (MR483) TO NEWCASTLE (TERMINU	S STREET	TAXI RANK)
		IGHT INTO ALLEN STREET, LEFT INTO KIRKLAN		LS STREET, TURN RIGHT INTO HARDWICK STREET, TURN LEFT RIGHT INTO VOORTREKKER STREET, RIGHT INTO TERMINUS
12.4	2100F57100LX10047419 - 0	OSIZWENI TO MADADENI		
		IIP ALL UNITS TO MADADENI TOWNSHIP ALL SE		
12.5		IEWCASTLE (TERMINUS STREET) TO NEWCAST	•	,
	FROM NEWCASTLE TAXI RANK, TERMINUS STREET, LEFT INTO KIRKLAND STREET, LEFT INTO ALLEN STREET, RIGHT INTO DRAKENSBERG, LEFT INTO TUGELA STREET (INCANDU PARK), RIGHT INTO HJ VAN ECK STREET, LEFT INTO AQUAMARINE STREET, RIGHT AMETHYST STREET, RIGHT DRAKENSBERG STREET, LEFT INTO VICTORIA ROAD, RIGHT INTO ALLEN STREET TAXI RANK			
12.6	2100F52100F500047404 - N	EWCASTLE TO NEWCASTLE (TERMINUS STREE	T TAXI RA	NK)
		NNOXTON), RIGHT INTO LINK STREET, INTO HO		IKLAND STREET, ONTO HATHORN STREET, LEFT PANORAMA DRIVE REET, LEFT INTO SUTHERLAND STREET, RIGHT INTO TERMINUS
12.7	2100F521003Q10047401 - NEWCASTLE TO DUNDEE			
			GHT N11 LE	EFT R621 LEFT R68 TO DUNDEE TAXI RANK AND RETURN.
12.8	FROM NEWCASTLE TAXI F		RIGHT NI 1, I	LEFT INTO N3 RIGHT INTO CHURCH STREET TO
12.9	PIETERMARITZBURG TAX 2100F521004R10047398 - N			
12.5			ETLEETM	IDAGO DIOUT DOALET DOOLET TO DOO VIDVUEID TAVI DANIK AND
	RETURN.	ANK, LEFT INTO KIRKLAND RIGHT ALLEN STRE	ELLEFIN	R483 RIGHT R34 LEFT R33 LEFT TO R33 VRYHEID TAXI RANK AND
12.10	2100F52100M110047397 - N	NEWCASTLE TO DUMBE		
	FROM NEWCASTLE TAXI RANK, LEFT KIRKLAND RIGHT ALLEN LEFT N11 LEFT MR483 RIGHT R34 LEFT R33 RIGHT DUMBE TAXI RANK IN PAULPIETERSBURG AND RETURN.			
12.11	2100F52100GN10047396 -	NEWCASTLE TO NQUTHU		
ı	FROM NEWCASTLE TAXI RANK LEFT KIRKLAND RIGHT ALLEN STREET LEFT N11 RIGHT MR483 RIGHT R34 ONTO NKANDE ROAD TO NQUTHU TAXI RANK AND RETURN.			
12.12	2100F52100NE10047395 - I	NEWCASTLE TO EMPANGENI		
		RANK TURN LEFT INTO KIRKLAND STREET, TURI TO THE TAXI RANK IN EMPANGENI AND RETURN		ITO ALLEN STREET, TURN LEFT INTO N11, TURN RIGHT INTO MR483,
12.13	2100F521005B10047394 - N	IEWCASTLE TO NONGOMA		
	FROM NEWCASTLE TAXI F NONGOMA TAXI RANK AN		EFT NI1, R	IGHT MR483, RIGHT R34 LEFT R33 ONTO R69 RIGHT INTO R618 TO
12.14	2202BQ2206LS10189243 -	NEWCASTLE TO DURBAN		
	FROM NEWCASTLE TAXI FINTO N3 THEN TURNS LEF	RANK TURN LEFT INTO KIRKLAND THEN TURNS T INTO ALICE STREET THEN TURNS LEFT INTO	RIGHT INT ALBERT S	O ALLEN STREET THEN TURNS RIGHT INTO N 1 THEN TURNS LEFT TREET THEN TURNS RIGHT INTO UMGENI ROAD DURBAN TAXI
12.15		EWCASTLE (TERMINUS STREET TAXI RANK) TO	NEWCAS	TLE (KIRKLAND STREET)
<u></u>		RANK TERMINUS STREET, LEFT KIRKLAND STRE CK, LEFT ALLEN, LEFT KIRKLAND TO TAXI RANI		ALLEN STREET, LEFT OAK STREET (ARBOR PARK), LEFT ALBERT
12.16	2202BQ2207BP10189241 -	NEWCASTLE TO DUNDEE		

FROM NEWCASTLE TAXI RANK, LEFT KIRKLAND, RIGHT ALLEN STREET, RIGHT N 1, LEFT R621 LEFT R68 TO DUNDEE TAXI RANK AND RETURN





LGKZNG45-2020-FEB

1)	Application Number: APP0114675	2)	Gazette Number: LGKZNG45-2020-FEB
3)	Applicant: BR MKHIZE ID NO. 4803165657084 Association: BAMBANANI TAXI ASSOCIATION(KZN)	4)	Applicant Address: P O BOX 2362 MARGATE
5)	Existing Licence Holder: NOT APPLICABLE ID NO. NOT APPLICABLE	6)	4275 Existing Licence Holder Address: NOT APPLICABLE
7)	Type of application: ADD AUTHORISATIONS/ROUTES	8)	Operating Licence Number: LGKZN1003000050
9)	Vehicle Type: MINIBUS	10)	1 X 15 (SEATED) + 0 (STANDING)
11)	Region: UGU-OGWINI		
12.1	KZPRERC2807320 - PORT EDWARD TO WOZA (ALTERNATIVE ROUTE) FROM WOZA NKONENI SPORTS FIELD PROCEED TO WOZA PICK AND DROI ALONG D0861 TURN LEFT P69 DROP OFF KWAMHAMBULA, TURN RIGHT D1 RIGHT INTO R61, PROCEED TO LEISURE BAY PICK AND DROP, THEN PROC TURN LEFT TO PORT EDWARD TAXI RANK AND RETURN BACK USING THE	097, PRO	ICEED ALONG PICK AND DROP AT THONGATHI BUS STOP, TURN PORT EDWARD AT THE ROBOT TURN RIGHT TO IZINGOLWENI AND
12.2	KZPRERC2807369 - PHENDUKA TO MARGATE FROM PHENDUKA PICK AND DROP ESIDODANENI, PROCEED ALONG WITH DROP AT THOKOTHE, PROCEED PASS OKHUSHWINI, PROCEED PICK AND I PICK AND DROP TO SOUTHBROOM, TURN LEFT WITH #820 PICK UP AND DI DROP, TURN RIGHT TO EMOYENI CENTRE TAXI RANK AND RETURN BACK I	DROP TH	IOLOTHE, PROCEED PICK AND DROP OFF JABULA INN, PROCEED AT PISTOL SALOON, PROCEED TO RAMSGATE BUS STOP PICK AN
12.3	KZPRERC2807418 - BRAEMAR TO MARGATE FROM BRAEMAR STORE TURN RIGHT TO IZINGOLWENI ROAD, TURN LEFT INTO R9 PICK UP AND DROP OFF AT GATE STORE, PROCEED TO MUNSTER ROAD, T JUNCTION TURN LEFT OR RIGHT TO MUNSTER PICK AND DROP AT MUNSTER SHOPPING CENTER, THEN TURN LEFT INTO R81 BOTH JOIN R61, PROCEED PICK AND DROP PASS TRAFALGAR, SAN-LAMEER, PROCEED PICK AND DROP MARINA BEACH, SOUTHBROOM, PROCEED WITH R61 PICK AND DROP, RAMSGATE NORTH OFF RAMP PASS ALFORD ROAD, TURN LEFT INTO R20 PICK AND DROP AT RAMSGATE NORTH BUS STOP, PROCEED AND TURN RIGHT EMOYENI CENTRE TAXI RANK AND RETURN BACK USING THE SAME ROUTE.		
12.4	KZPRERC2807467 - NKONENI TO MARGATE FROM NKONENI OPPOSITE NKONENI SPORT FIELD PROCEED WITH D0861 PICK AND DROP KWANDELU, PROCEED MSINSINI TURN LEFT INTO R69 DROP OFF BHAMBULA TAXI RANK, PROCEED PICK AND DROP AT GATE STORE, PROCEED TO MUNSTER SHOPPING CENTRE, TURN LEFT INTO R1 PROCEED PICK AND DROP TRAFALGAR, PROCEED PICK AND DROP SAN-LAMEER, PROCEED PICK AND DROP MARINA BEACH, PROCEED PICK AND DROP OFF SOUTH BROOM, TURN LEFT R620 PICK AND DROP PISTOL SALOON, THEN PROCEED PICK AND DROP AT RAMSGATE BUS STOP, THEN PROCEED AND TURN RIGHT INTO EMOYENI CENTRE (MARGATE) TAXI RANK AND RETURN BACK USING THE SAME ROUTE.		
12.5	KZPRERC2807516 - KWALATSHODA TO MARGATE FROM KWALATSHODA PROCEED WITH LATSHODA TURN LEFT INTO R61 PICK AND DROP MUNSTER, TRAFALGAR, SAN-LAMEER, PICK AND DROP MARINA BEACH, PROCEED PASS SOUTHBROOM, TURN LEFT INTO R620 PICK AND DROP PASS PISTOL SALOON, PROCEED PICK AND DROP PASS RAMSGATE BUS STOP PROCEED AND TURN RIGHT MARGATE/EMOYENI CENTRE TAXI RANK AND RETURN BACK USING THE SAME ROUTE.		
12.6	KZPRERC2807565 - KWALATSHODA TO PORT EDWARD FROM KWALATSHODA PROCEED TO KWALATSHODA PROCEED TO KWALATSHODA ROAD, TURN RIGHT \$1, PROCEED PICK AND DROP PASS MATIRSON SQUARE, PICK AND DROP ESTUARY HOTEL, PROCEED AND TURN RIGHT AT THE ROBOT TO IZINGOLWENI ROAD, PROCEED AND TURN LEFT INTO PORT EDWARD TAXI RANK AND RETURN BACK USING THE SAME ROUTE.		
12.7	KZPRERC2807614 - MARGATE TO PORT SHEPSTONE FROM MARGATE TAXI RANK TURN RIGHT INTO RE20, TURN RIGHT WITH UPLAND ROAD, TURN LEFT WITH MARIINE DRIVE TO ST MICHAEL PICK AND DROP, PROCEED TO SHELLY BEACH PICK AND DROP, PASS SHELLY BEACH, PROCEED AND TURN LEFT WITH \$5, TURN RIGHT TO SOUTH COAST MALL PICK AND DROP, THEN TURN LEFT INTO MARINE DRIVE AND PROCEED TO PORT SHEPSTONE TECHNILON PICK AND DROP, PROCEED WITH \$1, THEN TURN RIGHT AT QUARRY INTERSECTION, TURN LEFT IN CONNOR STREET, THEN TURN RIGHT IN MC ARTHUR STREET, TURN RIGHT IN DENNIS PORT SHEPSTONE, TURN LEFT IN RYDER STREET, TURN RIGHT IN DENNIS PORT SHEPSTONE, PROCEED THEN TURN LEFT IN RYSER STREET, ACROSS NELSON MANDELA DRIVE INTO PORT SHEPSTONE TAXI RANK AND RETURN BACK USING THE SAME ROUTE.		
12.8	KZPRERC2807663 - MARGATE TO DURBAN FROM MARGATE TAXI RANK JOIN R620 ALONG MARINE DRIVE TO MANABA AT ROBOT TURN LEFT INTO SEA-SLOPES DRIVE, PROCEED TO R61, TURN RIGHT TO R61, PROCEED WITH R61 AND JOIN N2 TO DURBAN, TURN LEFT TO ISIPHINGO DROP OFF ISIPHINGO, PROCEED WITH REUNION, TURN LEFT TO WEMA DROP OFF AND TURN BACK TO M4 THEN PROCEED WITH M4 TO REACH MARKET STREET (RANK 59) AND RETURN BACK USING THE SAME ROUTES TO MARGATE.		
12.9	KZPRERC2807712 - MARGATE TO BIZANA FROM EMOYENI CENTRE TAXI RANK TURN LEFT INTO P620, PROCEED AND BIZANA AND RETURN BACK USING THE SAME ROUTE.	TURN R	IGHT INTO ALFORD AVENUE, PROCEED AND TURN LEFT INTO R61,
12.10	KZPRERC2807761 - MARGATE TO LUSIKISIKI FROM MARGATE (EMOYENI) CENTRE TAXI RANK LEFT R620, PROCEED AND LUSIKISIKI AND RETURN BACK USING THE SAME ROUTE TO MARGATE(EMO	TURN F	RIGHT ALFRED AVENUE, PROCEED ALONG THAT ROAD UP TO
12.11	KZPRERC2807810 - NOSITHE TO MARGATE FROM EMBHOSHONGWENI (NOSITHA) PROCEED WITH D337, THEN TURN L DROP, GAYRDGE CHICKEN FARM, THEN PROCEED PASS KWAMASINENGE, DROP, PASS MARGATE HOTEL, PROCEED PICK AND DROP PASS KINGS VIE POLICE STATION DROP OFF, THEN TURN LEFT INTO MARGATE /EMOYENI C	TURN R	IGHT MARINE DRIVE PICK AND DROP, PASS MANABA PICK AND N TURN RIGHT INTO ERASMUS ROAD, PROCEED PASS MARGATE



1)	Application Number: APP0114897	2)	Gazette Number: LGKZNG45-2020-FEB	
3)	Applicant: DT LUBANYANA ID NO. 5704075493082 Association: BAMBANANI TAXI ASSOCIATION(KZN)	4)	Applicant Address: P.O.BOX 1945 MARGATE	
			4275	
5)	Existing Licence Holder: NOT APPLICABLE ID NO. NOT APPLICABLE	6)	Existing Licence Holder Address: NOT APPLICABLE	
7)	Type of application: ADD AUTHORISATIONS/ROUTES	8)	Operating Licence Number: LGKZN1003000765	
9)	Vehicle Type: MINIBUS	10)	1 X 15 (SEATED) + 0 (STANDING)	
11)	Region: UGU-OGWINI			
12.1	KZPRERC2807320 - PORT EDWARD TO WOZA (ALTERNATIVE ROUTE) FROM WOZA NKONENI SPORTS FIELD PROCEED TO WOZA PICK AND DROI ALONG D0861 TURN LEFT P69 DROP OFF KWAMHAMBULA, TURN RIGHT DT RIGHT INTO R61, PROCEED TO LEISURE BAY PICK AND DROP, THEN PROC TURN LEFT TO PORT EDWARD TAXI RANK AND RETURN BACK USING THE	097, PRO	DCEED ALONG PICK AND DROP AT THONGATHI BUS STOP, TURN PORT EDWARD AT THE ROBOT TURN RIGHT TO IZINGOLWENI AND	
12.2	KZPRERC2807369 - PHENDUKA TO MARGATE FROM PHENDUKA PICK AND DROP ESIDODANENI, PROCEED ALONG WITH P732 PICK AND DROP AT MANZAMHLOPHE MPCC, PROCEED PICK AND DROP AT THOKOTHE, PROCEED PASS OKHUSHWINI, PROCEED PICK AND DROP THOLOTHE, PROCEED PICK AND DROP OFF JABULA INN, PROCEED PICK AND DROP TO SOUTHBROOM, TURN LEFT WITH R620 PICK UP AND DROP OFF AT PISTOL SALOON, PROCEED TO RAMSGATE BUS STOP PICK ANI DROP, TURN RIGHT TO EMOYENI CENTRE TAXI RANK AND RETURN BACK USING THE SAME ROUTE.			
12.3	KZPRERC2807418 - BRAEMAR TO MARGATE FROM BRAEMAR STORE TURN RIGHT TO IZINGOLWENI ROAD, TURN LEFT INTO R69 PICK UP AND DROP OFF AT GATE STORE, PROCEED TO MUNSTER ROAD, T JUNCTION TURN LEFT OR RIGHT TO MUNSTER PICK AND DROP AT MUNSTER SHOPPING CENTER, THEN TURN LEFT INTO R61 BOTH JOIN R61, PROCEED PICK AND DROP PASS TRAFALGAR, SAN-LAMEER, PROCEED PICK AND DROP MARINA BEACH, SOUTHBROOM, PROCEED WITH R61 PICK AND DROP, RAMSGATE NORTH OFF RAMP PASS ALFORD ROAD, TURN LEFT INTO R620 PICK AND DROP AT RAMSGATE NORTH BUS STOP, PROCEED AND TURN RIGHT EMOYENI CENTRE TAXI RANK AND RETURN BACK USING THE SAME ROUTE.			
12.4	KZPRERC2807467 - NKONENI TO MARGATE FROM NKONENI OPPOSITE NKONENI SPORT FIELD PROCEED WITH D0861 PICK AND DROP KWANDELU, PROCEED MSINSINI TURN LEFT INTO F69 DROP OFF BHAMBULA TAXI RANK, PROCEED PICK AND DROP AT GATE STORE, PROCEED TO MUNSTER SHOPPING CENTRE, TURN LEFT INTO B1 PROCEED PICK AND DROP TRAFALGAR, PROCEED PICK AND DROP SAN-LAMEER, PROCEED PICK AND DROP MARINA BEACH, PROCEED PICK AND DROP OFF SOUTH BROOM, TURN LEFT R620 PICK AND DROP PISTOL SALOON, THEN PROCEED PICK AND DROP AT RAMSGATE BUS STOP, THEN PROCEED AND TURN RIGHT INTO EMOYENI CENTRE (MARGATE) TAXI RANK AND RETURN BACK USING THE SAME ROUTE.			
12.5	KZPRERC2807516 - KWALATSHODA TO MARGATE FROM KWALATSHODA PROCEED WITH LATSHODA TURN LEFT INTO 161 PICK AND DROP MUNSTER, TRAFALGAR, SAN-LAMEER, PICK AND DROP MARINA BEACH, PROCEED PASS SOUTHBROOM, TURN LEFT INTO 1620 PICK AND DROP PASS PISTOL SALOON, PROCEED PICK AND DROP PASS RAMSGATE BUS STOP PROCEED AND TURN RIGHT MARGATE/EMOYENI CENTRE TAXI RANK AND RETURN BACK USING THE SAME ROUTE.			
12.6	KZPRERC2807565 - KWALATSHODA TO PORT EDWARD FROM KWALATSHODA PROCEED TO KWALATSHODA PROCEED TO KWALATSHODA ROAD, TURN RIGHT B1, PROCEED PICK AND DROP PASS MATIRSON SQUARE, PICK AND DROP ESTUARY HOTEL, PROCEED AND TURN RIGHT AT THE ROBOT TO IZINGOLWENI ROAD, PROCEED AND TURN LEFT INTO PORT EDWARD TAXI RANK AND RETURN BACK USING THE SAME ROUTE.			
12.7	KZPRERC2807614 - MARGATE TO PORT SHEPSTONE FROM MARGATE TAXI RANK TURN RIGHT INTO F620, TURN RIGHT WITH UPLAND ROAD, TURN LEFT WITH MARIINE DRIVE TO ST MICHAEL PICK AND DROP, PROCEED TO SHELLY BEACH PICK AND DROP, PASS SHELLY BEACH, PROCEED AND TURN LEFT WITH 55, TURN RIGHT TO SOUTH COAST MALL PICK AND DROP, THEN TURN LEFT INTO MARINE DRIVE AND PROCEED TO PORT SHEPSTONE TECHNILON PICK AND DROP, PROCEED WITH B1, THEN TURN RIGHT AT QUARRY INTERSECTION, TURN LEFT IN CONNOR STREET, THEN TURN RIGHT IN MC ARTHUR STREET, TURN RIGHT IN DENNIS PORT SHEPSTONE, TURN LEFT IN RYDER STREET, TURN RIGHT IN DENNIS PORT SHEPSTONE, PROCEED THEN TURN LEFT IN RYSER STREET, ACROSS NELSON MANDELA DRIVE INTO PORT SHEPSTONE TAXI RANK AND RETURN BACK USING THE SAME ROUTE.			
12.8	KZPRERC2807663 - MARGATE TO DURBAN FROM MARGATE TAXI RANK JOIN P620 ALONG MARINE DRIVE TO MANABA AT ROBOT TURN LEFT INTO SEA-SLOPES DRIVE, PROCEED TO R61, TURN RIGHT TO R61, PROCEED WITH R61 AND JOIN N2 TO DURBAN, TURN LEFT TO ISIPHINGO DROP OFF ISIPHINGO, PROCEED WITH REUNION, TURN LEFT TO WEMA DROP OFF AND TURN BACK TO M4 THEN PROCEED WITH M4 TO REACH MARKET STREET (RANK 59) AND RETURN BACK USING THE SAME ROUTES TO MARGATE.			
12.9	KZPRERC2807712 - MARGATE TO BIZANA FROM EMOYENI CENTRE TAXI RANK TURN LEFT INTO R620, PROCEED AND BIZANA AND RETURN BACK USING THE SAME ROUTE.	FROM EMOYENI CENTRE TAXI RANK TURN LEFT INTO R620, PROCEED AND TURN RIGHT INTO ALFORD AVENUE, PROCEED AND TURN LEFT INTO R61,		
12.10	KZPRERC2807761 - MARGATE TO LUSIKISIKI FROM MARGATE (EMOYENI) CENTRE TAXI RANK LEFT F620, PROCEED AND LUSIKISIKI AND RETURN BACK USING THE SAME ROUTE TO MARGATE(EM		RIGHT ALFRED AVENUE, PROCEED ALONG THAT ROAD UP TO	
12.11	, ,			



LGKZNG45-2020-FEB

REGION: ALL

Gazette Number: LGKZNG45-2020-FEB

Application Number: APP0115472 1)

Applicant: N MLAMBO 3) ID NO. 7503050744081

Association: MADADENI TAXI OWNERS ASSOCIATION

Existing Licence Holder: NOT APPLICABLE 5)

ID NO. NOT APPLICABLE

MADADENI

Existing Licence Holder Address: NOT APPLICABLE

Applicant Address:

P.O BOX 7058

Type of application: ADD AUTHORISATIONS/ROUTES 7)

Vehicle Type: MINIBUS 9) Region: AMAJUBA

11)

- Operating Licence Number: LGKZN0103000834 8)
- 10) 1 X 15 (SEATED) + 0 (STANDING)

12.1

2202BQ2202BQ00057642 - NEWCASTLE TO DANNHAUSER
FROM NEWCASTLE TAXI RANK ENTER TERMINUS STREET, TURN LEFT AT VOORTREKKER STREET TURN LEFT KIRKLAND STREET, TURN RIGHT INTO
ALLEN STREET PROCEED STRAIGHT TO ARBOR PARK SUBURB, TURN RIGHT INTO NI1 ROAD PROCEED STRAIGHT TO BALLENGICH TURN LEFT INTO
R621 ROAD TO SKOBARIN SETTLEMENT PROCEED STRAIGHT TURN RIGHT ENTER DANNHAUSER TOWN TURN LEFT TO DANNHAUSER APPROVED TAXI RANK, RETURN WITH SAME ROUTE TO NEWCASTLE.

2)

4)

6)

12.2

2202BR2100F500057617 - MADADENI (KWANYEMBE) TO NEWCASTLE FROM N SECTION TAXI RANK KWANYEMBE. TURN RIGHT ENTER P SECTION ENTER ROAD FROM PI STOP. VIA POST BOX. TURN LEFT AT STAFFORD FROM N SECTION TAXI RANK KWANYEMBE, TURN RIGHT ENTER P SECTION ENTER ROAD FROM PI STOP, VIA POST BOX, TURN LEFT AT STAFFORD CLINIC OR RIGHT. TURN RIGHT ENTER M SECTION. TURN RIGHT AT ROAD INTERSECTION VIA DEDANGIFUNDE HIGH SCHOOL, TURN LEFT MUZIKAYISE JUNIOR PRIMARY, TURN RIGHT ENTER L SECTION STRAIGHT TURN LEFT ON ROAD BETWEEN SECTION? AND SECTION 6 TO MADADENI BREWERY VIA VIRGINIA SUPERMARKET, VIA MADADENI LIGHT INDUSTRIES, VIA BINDA HARDWARE MOYOMUHLE TAXI RANK AND COMMUNITY CENTRE. AT ROBOT TURN RIGHT ENTER MAIN ROAD P483 FROM NEWCASTLE TO OSIZWENI, BUFFALO FLATS AND UTRECHT TO NEWCASTLE AT INGAGANE ROBOT CROSS-OVER INGAGANE RIVER TURN LEFT AT KEYWAY MOTORS ROBOT INTO ASIPHEPHE ROAD ENTER ALBERT WESSELS ROAD. VIA LIGHT AND TEXTILE INDUSTRIES EMABHODINI TO NEWCASTLE VIA PROTECTION SERVICE TURN RIGHT ALLEN STREET PROCEED TURN LEFT AT KIRKLAND STREET, TURN RIGHT AT VOORTREKKER STREET PROCEED ACROSS TERMINUS STREET, ENTER APPROVED NEWCASTLE TAXI RANK. RETURN WITH SAME ROUTE TO MADADAENI TOWNSHIP

2202BR2202BS00057622 - MADADENI TO OSIZWENI FROM MADADENI TO OSIZWENI TOWNSHIP FROM MAGISTRATE OFFICE, MADADENI TOWNSHIP, TURN LEFT ENTER ROAD BETWEEN SECTION2 AND FROM MADADENI TO OSIZWENI TOWNSHIP FROM MAGISTRATE OFFICE, MADADENI TOWNSHIP, TURN LEFT ENTER ROAD BETWEEN SECTION2 AND MUNICIPALITY OFFICES. TURN RIGHT AT BP GARAGE PROCEED STRAIGHT VIA IMBONGOLWENI CHURCH, VIA KHUZANI SHOPPING CENTRE VIA METHODIST CHURCH. SECTIONS 1 PROCEED STRAIGHT AT FOUR WAY STOP ON ROAD BETWEEN RIVERSIDE HOUSES AND SECTIONS TURN RIGHT AT KWAMABOYA, VIA EHASHINI STOP, VIA ST HOHN CHURCH, TURN RIGHT AT CHECKERS SHOPPING CENTER VIA CLINIC SECTIONS, TURN LEFT AT CLINIC, AND PROCEED VIA MADADENI LIBRARY, VIA BEER WHOLESALE DEPORT, VIA MAZIBUYE TESTING STATION. PROCEED STRAIGHT, AT ZENZELE SHOPPING CENTER, TURN RIGHT AND TURN LEFT VIA MADADENI HOSPITAL ROAD BETWEEN SECTIONG AND MADADENI HOSPITAL, TURN LEFT AT AMAZULU HIGH SCHOOL, TURN RIGHT AT ROAD INTERSECTION (ROAD BETWEEN SECTIONG AND MADADENI HOSPITAL, TURN LEFT AT TURN RIGHT AT MADADENI HOSPITAL, TURN LEFT AT THE ROBOT ENTER ROAD TO OSIZWENI AND UTRECHT VIA NINE MILE STOP, VIA BLAAUBOSCH AREA, TURN RIGHT AT EMPANGENI, TURN LEFT AT THE ROBOT ENTER ROAD TO OSIZWENI AND UTRECHT VIA NINE MILE STOP, VIA BLAAUBOSCH AREA, TURN RIGHT AT EMPANGENI, TURN LIGHT ENTER OSIZWENI TOWNSHIP (SOUTH), PROCEED STRAIGHT VIA CHUBIMFUNDO S. P. SCHOOL AND VIA XOLANI HIGH SCHOOL. TURN RIGHT AT KWAMMASHU STOP. TURN LEFT AT MPHAZIMA RESTAURANT AND HLANGGANANI SHOPPING CENTER, PROCEED STRAIGHT, TURN RIGHT AT KWAMMASHU STOP. TURN LEFT AT MPHAZIMA RESTAURANT AND HLANGGANANI SHOPPING CENTER, PROCEED STRAIGHT, TURN RIGHT AT KWAMMASHU STOP. TURN LEFT AT MPHAZIMA RESTAURANT AND HLANGGANANI SHOPPING CENTER, PROCEED STRAIGHT, TURN RIGHT AT KWAMMASHU STOP. TURN LEFT AT MPHAZIMA TESTAURANT AND HLANGGANANI SHOPPING CENTER, PROCEED STRAIGHT, TURN RIGHT AT KWAMMASHU STOP. TURN LEFT AT MPHAZIMA TESTAURANT AND HLENGRAD SHOPPING CENTER, PROCEED STRAIGHT ON THE THIRD ROAD FROM KHUZANI SHOPPING CENTER, TURN RIGHT AT TURN LEFT AT DEPOT. ON THE THIRD ROAD FROM KHUZANI SHOPPING CENTER, TURN RIGHT AT KWA VILLAKAZI CORNER HOUSE, VIA 5 STAR CENTRE AND FIRE STATION OSIZWENI, RIDHI RETURN SAM

12.4 K2NPR32000882OL98657 - MADADENI TO NEWCASTLE MALL

> FROM MADADENI TOWNSHIP IN SECTION 7 ALONG BHUNGANE ROAD PROCEED TO MBALENHLE TRADING STORE, AND RETURN ALONG BHUNGANE FROM MADDAGEN TOWNSHIP IN SECTION 7 ALLOING SHOWGANE HOAD PROCEED TO MADALENHLE THADING STORE, AND TRICK HOTH ALLOING SHOWGANE STREET, RIGHT TO MP1, PICK AND DOND, LEFT TO UNNAMED STREET, PICK UP PASSENGERS, RIGHT TO MAD (NKOSI MMJ NGUBANE), PICK UP PASSENGERS, RIGHT TO UNNAMED STREET PICK UP PASSENGERS, RIGHT TO UNNAMED STREET, PICK UP PASSENGERS, RIGHT TO UNNAMED STREET, PICK UP PASSENGERS, RIGHT TO UNNAMED STREET, PICK UP PASSENGERS, LEFT TO MF6 STREET, PICK UP PASSENGERS, RIGHT TO APARINCE MANGOSUTHU BUTHELEZI ROAD, LEFT TO PRINCE SHINGANGE ROAD, PICK UP PASSENGERS, RIGHT TO NKOSI BHAMBATHA ROAD, LEFT TO DR. F MDLALOSE STREET, LEFT TO AMAJUBA ROAD, PASS BY PETROL STATION, PASS AMAJUBA DISTRICT MUNICIPALITY OFFICES, RIGHT TO DR. MANDELA ROAD, RIGHT TO PASSENGERS, PASS KWAMATHUKUZA, PICK AND DROP, LEFT TO N1, RIGHT TO ALLEN STREET, LEFT TO OAK STREET, LEFT TO NEWCASFLE MALL RAXI RANK AND RETURN ON THE SAME ROUTE TO MADADENI.



LGKZNG45-2020-FEB

1)	Application Number: APP0115517	2)	Gazette Number: LGKZNG45-2020-FEB
3)	Applicant: NV NGILANDE ID NO. 6211280781086 Association: BAMBANANI TAXI ASSOCIATION(KZN)	4)	Applicant Address: P.O.BOX1403 MARGATE
5)	Existing Licence Holder: NOT APPLICABLE ID NO. NOT APPLICABLE	6)	4275 Existing Licence Holder Address: NOT APPLICABLE
7)	Type of application: ADD AUTHORISATIONS/ROUTES	8)	Operating Licence Number: LGKZN1003001264
9)	Vehicle Type: MINIBUS	10)	1 X 15 (SEATED) + 0 (STANDING)
11)	Region: UGU-OGWINI	•	
12.1	KZPRERC2807320 - PORT EDWARD TO WOZA (ALTERNATIVE ROUTE) FROM WOZA NKONENI SPORTS FIELD PROCEED TO WOZA PICK AND DRO ALONG D0861 TURN LEFT P69 DROP OFF KWAMHAMBULA, TURN RIGHT DI RIGHT INTO R61, PROCEED TO LEISURE BAY PICK AND DROP, THEN PROC TURN LEFT TO PORT EDWARD TAXI RANK AND RETURN BACK USING THE	1097, PRO CEED TO	CEED ALONG PICK AND DROP AT THONGATHI BUS STOP, TURN PORT EDWARD AT THE ROBOT TURN RIGHT TO IZINGOLWENI AND
12.2	KZPRERC2807369 - PHENDUKA TO MARGATE FROM PHENDUKA PICK AND DROP ESIDODANENI, PROCEED ALONG WITH P732 PICK AND DROP AT MANZAMHLOPHE MPCC, PROCEED PICK AND DROP AT THOKOTHE, PROCEED PASS OKHUSHWINI, PROCEED PICK AND DROP THOLOTHE, PROCEED PICK AND DROP OFF JABULA INN, PROCEED PICK AND DROP TO SOUTHBROOM, TURN LEFT WITH P620 PICK UP AND DROP OFF AT PISTOL SALOON, PROCEED TO RAMSGATE BUS STOP PICK ANI DROP, TURN RIGHT TO EMOYEN! CENTRE TAXI RANK AND RETURN BACK USING THE SAME ROUTE.		
12.3	KZPRERC2807418 - BRAEMAR TO MARGATE FROM BRAEMAR STORE TURN RIGHT TO IZINGOLWENI ROAD, TURN LEFT INTO R69 PICK UP AND DROP OFF AT GATE STORE, PROCEED TO MUNSTER ROAD, T JUNCTION TURN LEFT OR RIGHT TO MUNSTER PICK AND DROP AT MUNSTER SHOPPING CENTER, THEN TURN LEFT INTO R61 BOTH JOIN R61, PROCEED PICK AND DROP PASS TRAFALGAR, SAN-LAMEER, PROCEED PICK AND DROP MARINA BEACH, SOUTHBROOM, PROCEED WITH R61 PICK AND DROP, RAMSGATE NORTH OFF RAMIP PASS ALFORD ROAD, TURN LEFT INTO R620 PICK AND DROP AT RAMSGATE NORTH BUS STOP, PROCEED AND TURN RIGHT EMOYENI CENTRE TAXI RANK AND RETURN BACK USING THE SAME ROUTE.		
12.4	KZPRERC2807467 - NKONENI TO MARGATE FROM NKONENI OPPOSITE NKONENI SPORT FIELD PROCEED WITH D0861 PICK AND DROP KWANDELU, PROCEED MSINSINI TURN LEFT INTO F69 DROP OFF BHAMBULA TAXI RANK, PROCEED PICK AND DROP AT GATE STORE, PROCEED TO MUNSTER SHOPPING CENTRE, TURN LEFT INTO B1 PROCEED PICK AND DROP TRAFALGAR, PROCEED PICK AND DROP SAN-LAMEER, PROCEED PICK AND DROP MARINA BEACH, PROCEED PICK AND DROP OFF SOUTH BROOM, TURN LEFT R620 PICK AND DROP PISTOL SALOON, THEN PROCEED PICK AND DROP AT RAMSGATE BUS STOP, THEN PROCEED AND TURN RIGHT INTO EMOVENI CENTRE (MARGATE) TAXI RANK AND RETURN BACK USING THE SAME ROUTE.		
12.5	KZPRERC2807516 - KWALATSHODA TO MARGATE FROM KWALATSHODA PROCEED WITH LATSHODA TURN LEFT INTO 161 PICK AND DROP MUNSTER, TRAFALGAR, SAN-LAMEER, PICK AND DROP MARINA BEACH, PROCEED PASS SOUTHBROOM, TURN LEFT INTO 1620 PICK AND DROP PASS PISTOL SALOON, PROCEED PICK AND DROP PASS RAMSGATE BUS STOP PROCEED AND TURN RIGHT MARGATE/EMOYENI CENTRE TAXI RANK AND RETURN BACK USING THE SAME ROUTE.		
12.6	KZPRERC2807565 - KWALATSHODA TO PORT EDWARD FROM KWALATSHODA PROCEED TO KWALATSHODA PROCEED TO KWALATSHODA ROAD, TURN RIGHT B1, PROCEED PICK AND DROP PASS MATIRSON SQUARE, PICK AND DROP ESTUARY HOTEL, PROCEED AND TURN RIGHT AT THE ROBOT TO IZINGOLWENI ROAD, PROCEED AND TURN LEFT INTO PORT EDWARD TAXI RANK AND RETURN BACK USING THE SAME ROUTE.		
12.7	KZPRERC2807614 - MARGATE TO PORT SHEPSTONE FROM MARGATE TAXI RANK TURN RIGHT INTO F820, TURN RIGHT WITH UPLAND ROAD, TURN LEFT WITH MARIINE DRIVE TO ST MICHAEL PICK AND DROP, PROCEED TO SHELLY BEACH PICK AND DROP, PASS SHELLY BEACH, PROCEED AND TURN LEFT WITH \$5, TURN RIGHT TO SOUTH COAST MALL PICK AND DROP, THEN TURN LEFT INTO MARINE DRIVE AND PROCEED TO PORT SHEPSTONE TECHNILON PICK AND DROP, PROCEED WITH B1, THEN TURN RIGHT AT QUARRY INTERSECTION, TURN LEFT IN CONNOR STREET, THEN TURN RIGHT IN MC ARTHUR STREET, TURN RIGHT IN DENNIS PORT SHEPSTONE, TURN LEFT IN RYDER STREET, THEN RIGHT IN DENNIS PORT SHEPSTONE, PROCEED THEN TURN LEFT IN RYSER STREET, ACROSS NELSON MANDELA DRIVE INTO PORT SHEPSTONE TAXI RANK AND RETURN BACK USING THE SAME ROUTE.		
12.8	KZPRERC2807663 - MARGATE TO DURBAN FROM MARGATE TAXI RANK JOIN R620 ALONG MARINE DRIVE TO MANABA AT ROBOT TURN LEFT INTO SEA-SLOPES DRIVE, PROCEED TO R61, TURN RIGHT TO R61, PROCEED WITH R61 AND JOIN N2 TO DURBAN, TURN LEFT TO ISIPHINGO DROP OFF ISIPHINGO, PROCEED WITH REUNION, TURN LEFT TO WEMA DROP OFF AND TURN BACK TO M4 THEN PROCEED WITH M4 TO REACH MARKET STREET (RANK 59) AND RETURN BACK USING THE SAME ROUTES TO MARGATE.		
12.9	KZPRERC2807712 - MARGATE TO BIZANA FROM EMOYENI CENTRE TAXI RANK TURN LEFT INTO R620, PROCEED ANI BIZANA AND RETURN BACK USING THE SAME ROUTE.	D TURN F	IIGHT INTO ALFORD AVENUE, PROCEED AND TURN LEFT INTO 161,
12.10	KZPRERC2807761 - MARGATE TO LUSIKISIKI FROM MARGATE (EMOYENI) CENTRE TAXI RANK LEFT R620, PROCEED AN LUSIKISIKI AND RETURN BACK USING THE SAME ROUTE TO MARGATE(EM	D TURN F IOYENI).	RIGHT ALFRED AVENUE, PROCEED ALONG THAT ROAD UP TO
12.11	KZPRERC2807810 - NOSITHE TO MARGATE FROM EMBHOSHONGWENI (NOSITHA) PROCEED WITH D337, THEN TURN I DROP, GAYPDGE CHICKEN FARM, THEN PROCEED PASS KWAMASINENGE DROP, PASS MARGATE HOTEL, PROCEED PICK AND DROP PASS KINGS VI POLICE STATION DROP OFF, THEN TURN LEFT INTO MARGATE /EMOYENI	E, TURN F EW, THEI	IGHT MARINE DRIVE PICK AND DROP, PASS MANABA PICK AND N TURN RIGHT INTO ERASMUS ROAD, PROCEED PASS MARGATE



LGKZNG45-2020-FEB

41	Application Number: APP0115658	٥١	Gazette Number: LGKZNG45-2020-FEB
ı''	••	2)	
'	Applicant: JP SIBISI ID NO. 5709215333080 Association: MADADENI TAXI OWNERS ASSOCIATION	4)	Applicant Address: P O BOX 2277 NEWCASTLE KWAZULU-NATAL 2940
	Existing Licence Holder: NOT APPLICABLE ID NO. NOT APPLICABLE	6)	Existing Licence Holder Address: NOT APPLICABLE
7)	Type of application: ADD AUTHORISATIONS/ROUTES	8)	Operating Licence Number: LGKZN0103000031
9)	Vehicle Type: MINIBUS	10)	1 X 15 (SEATED) + 0 (STANDING)
11)	Region: AMAJUBA		
12.1	2202BQ8203FF10189337 - NEWCASTLE TO WITBANK		
	FROM NEWCASTLE TAXI RANK EXIT WITH VOLTREKKER STREET AND TURN ENTER VOLKRUST WITH LAINGSNEK STREET TO AMESFOORT N11 ENTER W R39 TO MARGEZON ENTER WITH R39 TURN RIGHT TO R17 TURN LEFT TO R:	VITH SCH	HEOING STREET TURN LEFT TO SYBRAND VAN NIE KERK STREET
12.2	2100F58203DW10057647 - NEWCASTLE TO SECUNDA		
	FROM NEWCASTLE TAXI RANK EXIT WITH VOLTREK STREET AND TURN LEFT TURN LEFT TO JOIN N11 ROAD TO VOLKRUST ENTER TO VOLKRUST WITH L RIGHT TO DANPIENAAR STREET ROAD P23 ENTER TO STANDERTON WITH I BOUMANN STREET RSO AND TURN RIGHT TO ROAD RS46 AND TURN RIGHT APPROVED SECUNDA TAXI RANK WITH PAUL KRUGER STREET EXIT WITH E	AINGSNI BOTHA S TO A LU	EK STREET AND TURN LEFT TO JOUBERT STREET AND TURN ITREET AND TURN RIGHT TO LOMBATH STREET AND TURN LEFT TO ITHULI STREET AND TURN LEFT TO SEOKODIBENG ENTER TO
12.3	2202BQ8100JS10057644 - NEWCASTLE TO STANDERTON FROM NEWCASTLE TAXI RANK EXIT WITH VOLKTREKER STREET TURN LEF TO JOIN ROAD N11 TO VOLKRUST TO ENTER VOLKRUST WITH LAINGSNEK STREET ROAD R23ENTER STANDERTON WITH BOTHA STREET TURN RIGHT WITH ANDRIES PRETORIUS STREET AND RETURN USING THE SAME ROUTE	STREET. TO VRY	AND TURN LEFT TO JOUBERT AND TURN RIGHT TO DANPIENAAR
12.4	2100F582026010057648 - NEWCASTLE TO ERMELO		
	FROM NEWCASTLE TAXI RANK EXIT WITH VOLKTREKKER STREET AND TUR AND TURN LEFT TO JOIN N1 ROAD TO VOLKRUST ENTER TO VOLKRUST W ERMELO WITH KIRK STREET AND TURN RIGHT TO JOUBERT STREET AND T APPROVED ERMELO TAXI RANK AND RETURN USING THE SAME ROUTE.	ITH LAIN	GSNEK STREET AREMESFORT ENTER WITH NI1 ROAD TO
12.5	2100F58201I410057649 - NEWCASTLE TO PIET RETIET		
	FROM NEWCASTLE TAXI RANK EXIT WITH VOLKTREKKER STREET AND TUR AND TURN LEFT VOLKRUST ROAD N11 ROAD TO VOLKRUST WITH LAINGSN AMABOLA ENTER WITH R643 TO PIET RETIEF ENTER WITH KRUGER STREE' STREET AND TURN LEFT WITH MARK STREET ENTER INTO APPROVED TAX	EK STRE T AND TU	ET AND TURN RIGHT TO ROAD R543 TO WAKKERSTROOM TO JRN WITH WEST END STREET AND TURN LEFT WITH BRAND
12.6	2100F582011410057634 - NEWCASTLE TO PIET RETIEF FROM NEWCASTLE TAXI RANK ENTER TERMINUS STREET, TURN RIGHT AT STRAIGHT. TURN LEFT AT KIRKLAND STREET, TURN LEFT INTO ALLEN STRI STRAIGHT TO CHARLESTOWN ENTER LANGS NEL STREET AT VOLKRUST P PROCEED STRAIGHT TO VUKUZAKHE TOWN SHIP PROCEED ALONG F643 E STREET PROCEED STRAIGHT THROUGH WAKKERSTROOM ENTER R64 PRO	EET PRO ROCEED NTER VA	ICEED STRAIGHT, TURN LEFT NEAR RTI OFFICE ROAD PROCEED I STRAIGHT, TURN RIGHT AT DE KOCK STREET INTO B4 3, IN REBECK STREET AT WAKKERSTROOM, TURN LEFT AT KRUGER
12.7	2100F51205S210057657 - NEWCASTLE TO VEREENIGING		
	FROM NEWCASTLE TAXI RANK EXIT WITH VOLKTREKKER STREET AND TUR AND TURN LEFT TO ROAD R34 TURN RIGHT TO R103 AND TURN LEFT TO R5 ENTER THE GENGHERTZOG STREET TURN RIGHT WITH STADICITY AND TU APPROVED VEREENIGING TAXI RANK AND RETURN USING THE SAME ROUT	1 AND TU RN LEFT	JRN RIGHT TO ROAD N3 AND TURN LEFT R54 TO VEREENIGING
12.8	2100F582025L10057652 - NEWCASTLE TO BETHAL FROM NEWCASTLE TAXI RANK EXIT WITH VOLTREKKER STREET AND TURN LEFT TO 84 KIRKLAND STREET AND TURN LEFT TO 31 ALLEN STREET ENTER TO VOLKRUST WITH LAINGSNEK TO AMEEFOORT M1 ENTER WITH SCHEPING STREET, TURN LEFT TO SYBRANDS VAN NIE KERK STREET R9 TO MARGEZON ENTER WITH R39 TURN RIGHT TO R17, TURN RIGHT TO R39 TO BETHAL TURN LEFT N17 ERMELO ROAD ENTER TO BETHAL SCHWEPING STREET, TURN LEFT TO CHURCH STREET TURN LEFT AND TURN RIGHT TO CLER STREET TO APPROVED TAXI RANK TO BETHAL AND RETURN USING THE SAME ROUTE.		
12.9	2100F57207DR10057654 - NEWCASTLE TO MEMELSDORP FROM NEWCASTLE TAXI RANK EXIT VOLTREKKER STREET TURN LEFT TO3. R34 TO MEMEL TURN RIGHT WITH EELIFEES STREET TO APPROVED MEMEL		
12.10	2202BR1205D010057666 - MADADENI TO GERMISTON FROM MADADENI CHECKERS LEFT TO BEER WHOLESALE, TURN RIGHT BE' PASS MAGISTRATE OFFICE PROCEED TO TURN RIGHT AT INGAGANE RIVEF STATION KARBOCHEM, TURN LEFT ENTER ROAD N1 AND TURN RIGHT INT M2 NORTH LEFT TO RAILWAY STREET GERMISTON TAXI RANK AND RETURI	R PROCE D ALLEN	ED TO MATUKUZA ROBOT PROCEED STRAIGHT TO RAILWAY
12.11	2100F58202BV10057643 - NEWCASTLE TO VOLKSRUST FROM NEWCASTLE TAXI RANK EXIT WITH VOLTREKER STREET, TURN LEFT LEFT TO N11 ROAD VOLKRUST ENTER TO VOLKRUST WITH LAINGNEK STRE APPROVED VOLKSRUST TAXI RANK AND RETURN RIGHT WITH LOUWES STI ROUTE.	ET, TUR	N LEFT TO SAREL CILLIERS STREET AND TURN RIGHT INTO



LGKZNG45-2020-FEB

9) Vehicle Type: MINIBUS 10) 1 X 15 (SEATED) + 0 (1) 11) Region: UGU-OGWINI 12.1 KZPRERC2807320 - PORT EDWARD TO WOZA (ALTERNATIVE ROUTE) FROM WOZA NKONENI SPORTS FIELD PROCEED TO WOZA PICK AND DROP OFF KWANDELU, PROCEED TO NALONG D0861 TURN LEFT P69 DROP OFF KWAMHAMBULA, TURN RIGHT D1097, PROCEED ALONG PICK AND DRIGHT INTO R61, PROCEED TO LEISURE BAY PICK AND DROP, THEN PROCEED TO PORT EDWARD TAXI RANK AND RETURN BACK USING THE SAME ROUTE. 12.2 KZPRERC2807369 - PHENDUKA TO MARGATE FROM PHENDUKA PICK AND DROP ESIDODANENI, PROCEED ALONG WITH P732 PICK AND DROP AT MANZAM DROP AT THOKOTHE, PROCEED PASS OKHUSHWINI, PROCEED PICK AND DROP THOLOTHE, PROCEED PICK PICK AND DROP TO SOUTHBROOM, TURN LEFT WITH P620 PICK UP AND DROP OFF AT PISTOL SALOON, PRO DROP, TURN RIGHT TO EMOYENI CENTRE TAXI RANK AND RETURN BACK USING THE SAME ROUTE. 12.3 KZPRERC2807418 - BRAEMAR TO MARGATE FROM BRAEMAR STORE TURN RIGHT TO IZINGOLWENI ROAD, TURN LEFT INTO R69 PICK UP AND DROP OFF ROAD, T JUNCTION TURN LEFT OR RIGHT TO MUNSTER PICK AND DROP AT MUNSTER SHOPPING CENTER, T R61, PROCEED PICK AND DROP PASS TRAFALGARS, SAN-LAMEER, PROCEED PICK AND DROP DROP, RAMSGATE NORTH OFF RAMP PASS ALFORD ROAD, TURN LEFT INTO R20 PICK AND DROP PROCEED AND TURN RIGHT EMOYENI CENTRE TAXI RANK AND RETURN BACK USING THE SAME ROUTE.	ZNG45-2020-FEB			
ID NO. 5109180365086 Association: BAMBANANI TAXI ASSOCIATION(KZN) Existing Licence Holder: NOT APPLICABLE ID NO. NOT APPLICABLE 7) Type of application: ADD AUTHORISATIONS/ROUTES 8) Operating Licence Not APPLICABLE 7) Type of application: ADD AUTHORISATIONS/ROUTES 8) Operating Licence Not APPLICABLE 7) Type of application: ADD AUTHORISATIONS/ROUTES 8) Operating Licence Not APPLICABLE 10) 1 X 15 (SEATED) + 0 of APPLICABLE 11) Region: UGU-OGWINI 12.1 KZPRERC2807320 - PORT EDWARD TO WOZA (ALTERNATIVE ROUTE) FROM WOZA NKONENI SPORTS FIELD PROCEED TO WOZA PICK AND DROP OFF KWANDELU, PROCEED TO NOTE ALONG D0861 TURN LEFT P69 DROP OFF KWAMHAMBULA, TURN RIGHT D1097, PROCEED ALONG PICK AND ENGIGHT INTO R61, PROCEED TO LEISURE BAY PICK AND DROP, THEN PROCEED TO PORT EDWARD AT THE ROUTE. 12.2 KZPRERC2807369 - PHENDUKA TO MARGATE FROM PHENDUKA PICK AND DROP ESIDODANENI, PROCEED PICK AND DROP THOLOTHE, PROCEED PICK PICK AND DROP AT THOKOTHE, PROCEED PICK PICK AND DROP TO SUNTHBROOM, TURN LEFT WITH R620 PICK AND DROP OFF AT PISTOL SALOON, PRODROP, TURN RIGHT TO EMOYENI CENTRE TAXI RANK AND RETURN BACK USING THE SAME ROUTE. 12.3 KZPRERC2807418 - BRAEMAR TO MARGATE FROM BRAEMAR STORE TURN RIGHT TO ZURGOLWENI ROAD, TURN LEFT INTO R69 PICK UP AND DROP OFF ROAD, T JUNCTION TURN LEFT OR RIGHT TO MUNSTER PICK AND DROP AT MUNSTER SHOPPING CENTER, T R61, PROCEED PICK AND DROP PASS TRAFALGAR, SAN-LAMEER, PROCEED PICK AND DROP MARINA BEACH PICK AND DROP, PAMSGATE NORTH OFF RAMP PASS ALFORD ROAD, TURN LEFT INTO R620 PICK AND DROP PROCEED AND TURN RIGHT EMOYENI CENTRE TAXI RANK AND RETURN BACK USING THE SAME ROUTE.				
5) Existing Licence Holder: NOT APPLICABLE (ID NO. NOT APPLICABLE) 7) Type of application: ADD AUTHORISATIONS/ROUTES 8) Operating Licence Not APPLICABLE 7) Vehicle Type: MINIBUS 10) 1 X 15 (SEATED) + 0 or 10 MINIBUS 10 MI				
9) Vehicle Type: MINIBUS 10) 1 X 15 (SEATED) + 0 (1) Region: UGU-OGWINI 12.1 KZPRERC2807320 - PORT EDWARD TO WOZA (ALTERNATIVE ROUTE) FROM WOZA NKONENI SPORTS FIELD PROCEED TO WOZA PICK AND DROP OFF KWANDELU, PROCEED TO NALONG DO861 TURN LEFT P69 DROP OFF KWAMHAMBULA, TURN RIGHT D1097, PROCEED ALONG PICK AND DRIGHT INTO R61, PROCEED TO LEISURE BAY PICK AND DROP, THEN PROCEED TO PORT EDWARD AXI RANK AND RETURN BACK USING THE SAME ROUTE. 12.2 KZPRERC2807369 - PHENDUKA TO MARGATE FROM PHENDUKA PICK AND DROP ESIDODANENI, PROCEED ALONG WITH P732 PICK AND DROP AT MANZAM DROP AT THOKOTHE, PROCEED PASS OKHUSHWINI, PROCEED PICK AND DROP THOLOTHE, PROCEED PICK PICK AND DROP TO SOUTHBROOM, TURN LEFT WITH R620 PICK UP AND DROP OFF AT PISTOL SALOON, PRO DROP, TURN RIGHT TO EMOYENI CENTRE TAXI RANK AND RETURN BACK USING THE SAME ROUTE. 12.3 KZPRERC2807418 - BRAEMAR TO MARGATE FROM BRAEMAR STORE TURN RIGHT TO IZINGOLWENI ROAD, TURN LEFT INTO R69 PICK UP AND DROP OFF ROAD, T JUNCTION TURN LEFT OR RIGHT TO MUNSTER PICK AND DROP AT MUNSTER SHOPPING CENTER, T R61, PROCEED PICK AND DROP PASS TRAFALGAR, SAN-LAMEER, PROCEED PICK AND DROP PROCEED PICK AND DROP PROCEED AND TURN RIGHT EMOYENI CENTRE TAXI RANK AND RETURN BACK USING THE SAME ROUTE.	der Address:			
11.) Region: UGU-OGWINI 12.1 KZPRERC2807320 - PORT EDWARD TO WOZA (ALTERNATIVE ROUTE) FROM WOZA NKONENI SPORTS FIELD PROCEED TO WOZA PICK AND DROP OFF KWANDELU, PROCEED TO MALONG DO861 TURN LEFT P69 DROP OFF KWAMHAMBULA, TURN RIGHT D1097, PROCEED ALONG PICK AND DRIGHT NITO R61, PROCEED TO LEISURE BAY PICK AND DROP, THEN PROCEED TO PORT EDWARD AT THE ROTURN LEFT TO PORT EDWARD TAXI RANK AND RETURN BACK USING THE SAME ROUTE. 12.2 KZPRERC2807369 - PHENDUKA TO MARGATE FROM PHENDUKA PICK AND DROP ESIDODANENI, PROCEED ALONG WITH P732 PICK AND DROP AT MANZAM DROP AT THOKOTHE, PROCEED PASS OKHUSHWINI, PROCEED PICK AND DROP THOLOTHE, PROCEED PICK AND DROP, TURN RIGHT TO SOUTHBROOM, TURN LEFT WITH R620 PICK UP AND DROP OFF AT PISTOL SALOON, PRODROP, TURN RIGHT TO EMOVENI CENTRE TAXI RANK AND RETURN BACK USING THE SAME ROUTE. 12.3 KZPRERC2807418 - BRAEMAR TO MARGATE FROM BRAEMAR STORE TURN RIGHT TO IZINGOLWENI ROAD, TURN LEFT INTO R69 PICK UP AND DROP OFF ROAD, T JUNCTION TURN LEFT OR RIGHT TO MUNSTER PICK AND DROP AT MUNSTER SHOPPING CENTER, TR61, PROCEED PICK AND DROP PASS TRAFALGAR, SAN-LAMEER, PROCEED PICK AND DROP DROP PROCEED AND TURN RIGHT EMOYENI CENTRE TAXI RANK AND RETURN BACK USING THE SAME ROUTE.	ımber: LGKZN1003000606			
 IZPRERC2807320 - PORT EDWARD TO WOZA (ALTERNATIVE ROUTE)	STANDING)			
FROM WOZA NKONENI SPORTS FIELD PROCEED TO WOZA PICK AND DROP OFF KWANDELU, PROCEED TO M ALONG D0861 TURN LEFT P69 DNOP OFF KWAMHAMBULA, TURN RIGHT D1097, PROCEED ALONG PICK AND D RIGHT INTO R61, PROCEED TO LEISURE BAY PICK AND DROP, THEN PROCEED TO PORT EDWARD AT THE RC TURN LEFT TO PORT EDWARD TAXI RANK AND RETURN BACK USING THE SAME ROUTE. 12.2 KZPRERC2807369 - PHENDUKA TO MARGATE FROM PHENDUKA PICK AND DROP ESIDODANENI, PROCEED ALONG WITH P732 PICK AND DROP AT MANZAM DROP AT THOKOTHE, PROCEED PASS OKHUSHWINI, PROCEED PICK AND DROP THOLOTHE, PROCEED PICK PICK AND DROP TO SOUTHBROOM, TURN LEFT WITH P620 PICK UP AND DROP OFF AT PISTOL SALOON, PRODROP, TURN RIGHT TO EMOVENI CENTRE TAXI RANK AND RETURN BACK USING THE SAME ROUTE. 12.3 KZPRERC2807418 - BRAEMAR TO MARGATE FROM BRAEMAR STORE TURN RIGHT TO IZINGOLWENI ROAD, TURN LEFT INTO R69 PICK UP AND DROP OFF ROAD, T JUNCTION TURN LEFT OR RIGHT TO MUNSTER PICK AND DROP AT MUNSTER SHOPPING CENTER, TR61, PROCEED PICK AND DROP PASS TRAFALGAR, SAN-LAMEER, PROCEED PICK AND DROP MARINA BEACH PICK AND DROP, RAMSGATE NORTH OFF RAMP PASS ALFORD ROAD, TURN LEFT INTO R620 PICK AND DROP PROCEED AND TURN RIGHT EMOYENI CENTRE TAXI RANK AND RETURN BACK USING THE SAME ROUTE.				
FROM PHENDUKA PICK AND DROP ESIDODANENI, PROCEED ALONG WITH P732 PICK AND DROP AT MANZAM DROP AT THOKOTHE, PROCEED PASS OKHUSHWINI, PROCEED PICK AND DROP THOLOTHE, PROCEED PICK PICK AND DROP TO SOUTHBROOM, TURN LEFT WITH R620 PICK UP AND DROP OFF AT PISTOL SALOON, PRODROP, TURN RIGHT TO EMOYENI CENTRE TAXI RANK AND RETURN BACK USING THE SAME ROUTE. 12.3 KZPRERC2807418 - BRAEMAR TO MARGATE FROM BRAEMAR STORE TURN RIGHT TO IZINGOLWENI ROAD, TURN LEFT INTO R69 PICK UP AND DROP OFF ROAD, T JUNCTION TURN LEFT OR RIGHT TO MUNSTER PICK AND DROP AT MUNSTER SHOPPING CENTER, TR61, PROCEED PICK AND DROP PASS TRAFALGAR, SAN-LAMEER, PROCEED PICK AND DROP MARINA BEACH PICK AND DROP, RAMSGATE NORTH OFF RAMP PASS ALFORD ROAD, TURN LEFT INTO R620 PICK AND DROP PROCEED AND TURN RIGHT EMOYENI CENTRE TAXI RANK AND RETURN BACK USING THE SAME ROUTE.	ROP AT THONGATHI BUS STOP, TURN			
FROM BRAEMAR STORE TURN RIGHT TO IZINGOLWENI ROAD, TURN LEFT INTO F69 PICK UP AND DROP OFF. ROAD, T JUNCTION TURN LEFT OR RIGHT TO MUNSTER PICK AND DROP AT MUNSTER SHOPPING CENTER, TR61, PROCEED PICK AND DROP PASS TRAFALGAR, SAN-LAMEER, PROCEED PICK AND DROP MARINA BEACH PICK AND DROP, RAMSGATE NORTH OFF RAMP PASS ALFORD ROAD, TURN LEFT INTO F320 PICK AND DROP PROCEED AND TURN RIGHT EMOYENI CENTRE TAXI RANK AND RETURN BACK USING THE SAME ROUTE.	AND DROP OFF JABULA INN, PROCEED			
	FROM BRAEMAR STORE TURN RIGHT TO IZINGOLWENI ROAD, TURN LEFT INTO P69 PICK UP AND DROP OFF AT GATE STORE, PROCEED TO MUNSTER ROAD, T JUNCTION TURN LEFT OR RIGHT TO MUNSTER PICK AND DROP AT MUNSTER SHOPPING CENTER, THEN TURN LEFT INTO R61 BOTH JOIN RO1, PROCEED PICK AND DROP MARINA BEACH, SOUTHBROOM, PROCEED WITH R61 PICK AND DROP, RAMSGATE NORTH DFF RAMP PASS ALFORD ROAD. TURN LEFT INTO R20 PICK AND DROP AT RAMSGATE NORTH BUS STOP.			
FROM NKONENI OPPOSITE NKONENI SPORT FIELD PROCEED WITH D0861 PICK AND DROP KWANDELU, PRO DROP OFF BHAMBULA TAXI RANK, PROCEED PICK AND DROP AT GATE STORE, PROCEED TO MUNSTER SHC PROCEED PICK AND DROP TRAFALGAR, PROCEED PICK AND DROP SAN-LAMEER, PROCEED PICK AND DROI	KZPRERC2807467 - NKONENI TO MARGATE FROM NKONENI OPPOSITE NKONENI SPORT FIELD PROCEED WITH D0861 PICK AND DROP KWANDELU, PROCEED MSINSINI TURN LEFT INTO P69 DROP OFF BHAMBULA TAXI RANK, PROCEED PICK AND DROP AT GATE STORE, PROCEED TO MUNSTER SHOPPING CENTRE, TURN LEFT INTO B1 PROCEED PICK AND DROP TRAFALGAR, PROCEED PICK AND DROP SAN-LAMEER, PROCEED PICK AND DROP MARINA BEACH, PROCEED PICK AND DROP OFF SOUTH BROOM, TURN LEFT R620 PICK AND DROP PISTOL SALOON, THEN PROCEED PICK AND DROP AT RAMSGATE BUS STOP, THEN			
KZPRERC2807516 - KWALATSHODA TO MARGATE FROM KWALATSHODA PROCEED WITH LATSHODA TURN LEFT INTO R61 PICK AND DROP MUNSTER, TRAFALGAR, SAN-LAMEER, PICK AND DROP MARINA BEACH, PROCEED PASS SOUTHBROOM, TURN LEFT INTO R620 PICK AND DROP PASS PISTOL SALOON, PROCEED PICK AND DROP PASS RAMSGATE BUS STOP PROCEED AND TURN RIGHT MARGATE/EMOYENI CENTRE TAXI RANK AND RETURN BACK USING THE SAME ROUTE.				
DROP, PROCEED TO SHELLY BEACH PICK AND DROP, PASS SHELLY BEACH, PROCEED AND TURN LEFT WITI MALL PICK AND DROP, THEN TURN LEFT INTO MARINE DRIVE AND PROCEED TO PORT SHEPSTONE TECHNIL THEN TURN RIGHT AT QUARRY INTERSECTION, TURN LEFT IN CONNOR STREET, THEN TURN RIGHT IN MC A PORT SHEPSTONE, TURN LEFT IN RYDER STREET, TURN RIGHT IN DENNIS PORT SHEPSTONE, PROCEED THE	KZPRERC2807614 - MARGATE TO PORT SHEPSTONE FROM MARGATE TAXI RANK TURN RIGHT INTO F920, TURN RIGHT WITH UPLAND ROAD, TURN LEFT WITH MARIINE DRIVE TO ST MICHAEL PICK AND DROP, PROCEED TO SHELLY BEACH PICK AND DROP, PASS SHELLY BEACH, PROCEED AND TURN LEFT WITH 55, TURN RIGHT TO SOUTH COAST MALL PICK AND DROP, THEN TURN LEFT INTO MARINE DRIVE AND PROCEED TO PORT SHEPSTONE TECHNILON PICK AND DROP, PROCEED WITH 61, THEN TURN RIGHT AT QUARRY INTERSECTION, TURN LEFT IN CONNOR STREET, THEN TURN RIGHT IN MC ARTHUR STREET, TURN RIGHT IN DENNIS PORT SHEPSTONE, TURN LEFT IN RYDER STREET, TURN RIGHT IN DENNIS PORT SHEPSTONE, PROCEED THEN TURN LEFT IN RYSER STREET, ACROSS NELSON MANDELA DRIVE INTO PORT SHEPSTONE TAXI RANK AND RETURN BACK USING THE SAME ROUTE.			
RIGHT TO R61, PROCEED WITH R61 AND JOIN N2 TO DURBAN, TURN LEFT TO ISIPHINGO DROP OFF ISIPHING	FROM MARGATE TAXI RANK JOIN 1820 ALONG MARINE DRIVE TO MANABA AT ROBOT TURN LEFT INTO SEA-SLOPES DRIVE, PROCEED TO 181, TURN RIGHT TO 1861, PROCEED WITH R61 AND JOIN 1/2 TO DURBAN, TURN LEFT TO ISIPHINGO DROP OFF ISIPHINGO, PROCEED WITH REUNION, TURN LEFT TO WEMA DROP OFF AND TURN BACK TO M4 THEN PROCEED WITH M4 TO REACH MARKET STREET (RANK 59) AND RETURN BACK USING THE SAME			
12.8 KZPRERC2807712 - MARGATE TO BIZANA FROM EMOYENI CENTRE TAXI RANK TURN LEFT INTO R620, PROCEED AND TURN RIGHT INTO ALFORD AVEN BIZANA AND RETURN BACK USING THE SAME ROUTE.	UE, PROCEED AND TURN LEFT INTO R61,			
12.9 KZPRERC2807761 - MARGATE TO LUSIKISIKI FROM MARGATE (EMOYENI) CENTRE TAXI RANK LEFT P620, PROCEED AND TURN RIGHT ALFRED AVENUE, P LUSIKISIKI AND RETURN BACK USING THE SAME ROUTE TO MARGATE(EMOYENI).	ROCEED ALONG THAT ROAD UP TO			
12.10 KZPRERC2807810 - NOSITHE TO MARGATE FROM EMBHOSHONGWENI (NOSITHA) PROCEED WITH D337, THEN TURN LEFT INTO OATLANDS ROAD, PROC DROP, GAYRDGE CHICKEN FARM, THEN PROCEED PASS KWAMASINENGE, TURN RIGHT MARINE DRIVE PICK DROP, PASS MARGATE HOTEL, PROCEED PICK AND DROP PASS KINGS VIEW, THEN TURN RIGHT INTO ERAS POLICE STATION DROP OFF, THEN TURN LEFT INTO MARGATE /EMOYENI CENTRE TAXI RANK AND RETURN I	EED TURN RIGHT TO WINGATE PICK AND			
KZPRERC2807565 - KWALATSHODA TO PORT EDWARD FROM KWALATSHODA PROCEED TO KWALATSHODA PROCEED TO KWALATSHODA ROAD, TURN RIGHT B 1, PROCEED PICK AND DROP PASS MATIRSON SQUARE, PICK AND DROP ESTUARY HOTEL, PROCEED AND TURN RIGHT AT THE ROBOT TO IZINGOLWENI ROAD, PROCEED AND TURN LEFT INTO PORT EDWARD TAXI RANK AND RETURN BACK USING THE SAME ROUTE.				



LGKZNG45-2020-FEB

1)	Application Number: APP0116229	2)	Gazette Number: LGKZNG45-2020-FEB
3)	Applicant: DJ GUMEDE	4)	Applicant Address:
3)	ID NO. 5109180365086 Association: BAMBANANI TAXI ASSOCIATION(KZN)	7)	P O BOX 14082 MARGATE
			4275
5)	Existing Licence Holder: NOT APPLICABLE ID NO. NOT APPLICABLE	6)	Existing Licence Holder Address: NOT APPLICABLE
7)	Type of application: ADD AUTHORISATIONS/ROUTES		Operating Licence Number: LGKZN1003000240
9)	Vehicle Type: MINIBUS	10)	1 X 15 (SEATED) + 0 (STANDING)
11)	Region: UGU-OGWINI		
12.1	KZPRERC2807320 - PORT EDWARD TO WOZA (ALTERNATIVE ROUTE) FROM WOZA NKONENI SPORTS FIELD PROCEED TO WOZA PICK AND DROP ALONG D0861 TURN LEFT P69 DROP OFF KWAMHAMBULA, TURN RIGHT D10 RIGHT INTO R61, PROCEED TO LEISURE BAY PICK AND DROP, THEN PROCE TURN LEFT TO PORT EDWARD TAXI RANK AND RETURN BACK USING THE S	97, PRO	CEED ALONG PICK AND DROP AT THONGATHI BUS STOP, TURN
12.2	KZPRERC2807369 - PHENDUKA TO MARGATE FROM PHENDUKA PICK AND DROP ESIDODANENI, PROCEED ALONG WITH F DROP AT THOKOTHE, PROCEED PASS OKHUSHWINI, PROCEED PICK AND D PICK AND DROP TO SOUTHBROOM, TURN LEFT WITH RE20 PICK UP AND DR DROP, TURN RIGHT TO EMOYENI CENTRE TAXI RANK AND RETURN BACK U	ROP TH	OLOTHE, PROCEED PICK AND DROP OFF JABULA INN, PROCEED AT PISTOL SALOON, PROCEED TO RAMSGATE BUS STOP PICK ANI
12.3			
12.4	KZPRERC2807467 - NKONENI TO MARGATE FROM NKONENI OPPOSITE NKONENI SPORT FIELD PROCEED WITH D0861 PICK AND DROP KWANDELU, PROCEED MSINSINI TURN LEFT INTO P69 DROP OPF BHAMBULA TAXI RANK, PROCEED PICK AND DROP AT GATE STORE, PROCEED TO MUNSTER SHOPPING CENTRE, TURN LEFT INTO B1 PROCEED PICK AND DROP TRAFALGAR, PROCEED PICK AND DROP SAN-LAMEER, PROCEED PICK AND DROP MARINA BEACH, PROCEED PICK AND DROP OFF SOUTH BROOM, TURN LEFT R620 PICK AND DROP PISTOL SALOON, THEN PROCEED PICK AND DROP AT RAMSGATE BUS STOP, THEN PROCEED AND TURN RIGHT INTO EMOYENI CENTRE (MARGATE) TAXI RANK AND RETURN BACK USING THE SAME ROUTE.		
12.5	KZPRERC2807516 - KWALATSHODA TO MARGATE FROM KWALATSHODA PROCEED WITH LATSHODA TURN LEFT INTO R61 PICK AND DROP MUNSTER, TRAFALGAR, SAN-LAMEER, PICK AND DROP MARINA BEACH, PROCEED PASS SOUTHBROOM, TURN LEFT INTO R620 PICK AND DROP PASS PISTOL SALOON, PROCEED PICK AND DROP PASS RAMSGATE BUS STOP PROCEED AND TURN RIGHT MARGATE/EMOYEN CENTRE TAXI RANK AND RETURN BACK USING THE SAME ROUTE.		
12.6	KZPRERC2807565 - KWALATSHODA TO PORT EDWARD FROM KWALATSHODA PROCEED TO KWALATSHODA PROCEED TO KWALAT MATIRSON SQUARE, PICK AND DROP ESTUARY HOTEL, PROCEED AND TUF LEFT INTO PORT EDWARD TAXI RANK AND RETURN BACK USING THE SAME	RN RIGHT	FAT THE ROBOT TO IZINGOLWENI ROAD, PROCEED AND TURN
12.7	KZPRERC2807614 - MARGATE TO PORT SHEPSTONE FROM MARGATE TAXI RANK TURN RIGHT INTO F620, TURN RIGHT WITH UPLAND ROAD, TURN LEFT WITH MARIINE DRIVE TO ST MICHAEL PICK AND DROP, PROCEED TO SHELLY BEACH PICK AND DROP, PASS SHELLY BEACH, PROCEED AND TURN LEFT WITH 55, TURN RIGHT TO SOUTH COAST MALL PICK AND DROP, THEN TURN LEFT INTO MARINE DRIVE AND PROCEED TO PORT SHEPSTONE TECHNILON PICK AND DROP, PROCEED WITH 61, THEN TURN RIGHT AT QUARRY INTERSECTION, TURN LEFT IN CONNOR STREET, THEN TURN RIGHT IN MC ARTHUR STREET, TURN RIGHT IN DENNIS PORT SHEPSTONE, TURN LEFT IN RYDER STREET, TURN RIGHT IN DENNIS PORT SHEPSTONE, PROCEED THEN TURN LEFT IN RYSER STREET, ACROSS NELSON MANDELA DRIVE INTO PORT SHEPSTONE TAXI RANK AND RETURN BACK USING THE SAME ROUTE.		
12.8	KZPRERC2807663 - MARGATE TO DURBAN FROM MARGATE TAXI RANK JOIN R620 ALONG MARINE DRIVE TO MANABA AT ROBOT TURN LEFT INTO SEA-SLOPES DRIVE, PROCEED TO R61, TURN RIGHT TO R61, PROCEED WITH R61 AND JOIN N2 TO DURBAN, TURN LEFT TO ISIPHINGO DROP OFF ISIPHINGO, PROCEED WITH REUNION, TURN LEFT TO WEMA DROP OFF AND TURN BACK TO M4 THEN PROCEED WITH M4 TO REACH MARKET STREET (RANK 59) AND RETURN BACK USING THE SAME ROUTES TO MARGATE.		
12.9	KZPRERC2807712 - MARGATE TO BIZANA FROM EMOYENI CENTRE TAXI RANK TURN LEFT INTO R620, PROCEED AND BIZANA AND RETURN BACK USING THE SAME ROUTE.	TURN RI	GHT INTO ALFORD AVENUE, PROCEED AND TURN LEFT INTO R61,
12.10	KZPRERC2807761 - MARGATE TO LUSIKISIKI FROM MARGATE (EMOYENI) CENTRE TAXI RANK LEFT R620, PROCEED AND LUSIKISIKI AND RETURN BACK USING THE SAME ROUTE TO MARGATE(EMC		IGHT ALFRED AVENUE, PROCEED ALONG THAT ROAD UP TO
12.11	KZPRERC2807810 - NOSITHE TO MARGATE FROM EMBHOSHONGWENI (NOSITHA) PROCEED WITH D337, THEN TURN LEFT INTO OATLANDS ROAD, PROCEED TURN RIGHT TO WINGATE PICK AND DROP, GAYRDGE CHICKEN FARM, THEN PROCEED PASS KWAMASINENGE, TURN RIGHT MARINE DRIVE PICK AND DROP, PASS MANBA PICK AND DROP, PASS MARGATE HOTEL, PROCEED PICK AND DROP PASS KINGS VIEW, THEN TURN RIGHT INTO ERASMUS ROAD, PROCEED PASS MARGATE POLICE STATION DROP OFF, THEN TURN LEFT INTO MARGATE /EMOYENI CENTRE TAXI RANK AND RETURN BACK USING THE SAME ROUTE.		



GAZETTE LGKZNG45-2020-FEB

	SASSO	Province of KwaZulu-Natal			REGION. ALL
1)	Application Num	nber: APP0116230	2))	Gazette Number: LGKZNG45-2020-FEB
3)	Applicant: DJ Gl ID NO. 51091803 Association: BA		4) N))	Applicant Address: P O BOX 14082 MARGATE
5)	Existing Licence ID NO. NOT APP	: Holder: NOT APPLICABLE LICABLE	6))	4275 Existing Licence Holder Address: NOT APPLICABLE
7)	Type of applicati	ion: ADD AUTHORISATIONS/ROUT	res 8))	Operating Licence Number: LGKZN1003000610
9)	Vehicle Type: MI	NIBUS	10	0)	1 X 14 (SEATED) + 0 (STANDING)
11)	Region: UGU-OG	BWINI			
12.1	FROM WOZA NKI ALONG D0861 TU RIGHT INTO R61.	JRN LEFT P69 DROP OFF KWAMHAMB	VOZA PICK AND DROP OF ULA, TURN RIGHT D1097, D DROP, THEN PROCEED	PROC TO P	ANDELU, PROCEED TO MSINSINI PICK AND DROP OFF, PROCEED CEED ALONG PICK AND DROP AT THONGATHI BUS STOP, TURN ORT EDWARD AT THE ROBOT TURN RIGHT TO IZINGOLWENI AND UTE.
12.2	FROM PHENDUK DROP AT THOKO PICK AND DROP	THE, PROCEED PASS OKHUSHWINI, I	PROCEED PICK AND DRO R620 PICK UP AND DROP	P THO	AND DROP AT MANZAMHLOPHE MPCC, PROCEED PICK AND DLOTHE, PROCEED PICK AND DROP OFF JABULA INN, PROCEED AT PISTOL SALOON, PROCEED TO RAMSGATE BUS STOP PICK AN E SAME ROUTE.
12.3	KZPRERC2807418 - BRAEMAR TO MARGATE FROM BRAEMAR STORE TURN RIGHT TO IZINGOLWENI ROAD, TURN LEFT INTO R69 PICK UP AND DROP OFF AT GATE STORE, PROCEED TO MUNSTER ROAD, T JUNCTION TURN LEFT OR RIGHT TO MUNSTER PICK AND DROP AT MUNSTER SHOPPING CENTER, THEN TURN LEFT INTO R61 BOTH JOIN R61, PROCEED PICK AND DROP PASS TRAFALGAR, SAN-LAMEER, PROCEED PICK AND DROP MARINA BEACH, SOUTHBROOM, PROCEED WITH R61 PICK AND DROP, RAMSGATE NORTH OFF RAMP PASS ALFORD ROAD, TURN LEFT INTO R620 PICK AND DROP AT RAMSGATE NORTH BUS STOP, PROCEED AND TURN RIGHT EMOYENI CENTRE TAXI RANK AND RETURN BACK USING THE SAME ROUTE.				
12.4	KZPRERC2807467 - NKONENI TO MARGATE FROM NKONENI OPPOSITE NKONENI SPORT FIELD PROCEED WITH D0861 PICK AND DROP KWANDELU, PROCEED MSINSINI TURN LEFT INTO F69 DROP OFF BHAMBUL A TAXI RANK, PROCEED PICK AND DROP AT GATE STORE, PROCEED TO MUNSTER SHOPPING CENTRE, TURN LEFT INTO 61 PROCEED PICK AND DROP TRAFALGAR, PROCEED PICK AND DROP SAN-LAMEER, PROCEED PICK AND DROP MARINA BEACH, PROCEED PICK AND DROP OFF SOUTH BROOM, TURN LEFT R620 PICK AND DROP PISTOL SALOON, THEN PROCEED PICK AND DROP AT RAMSGATE BUS STOP, THEN PROCEED AND TURN RIGHT INTO EMOVENI CENTRE (MARGATE) TAXI RANK AND RETURN BACK USING THE SAME ROUTE.				
12.5	KZPRERC2807516 - KWALATSHODA TO MARGATE FROM KWALATSHODA PROCEED WITH LATSHODA TURN LEFT INTO R61 PICK AND DROP MUNSTER, TRAFALGAR, SAN-LAMEER, PICK AND DROP MARINA BEACH, PROCEED PASS SOUTHBROOM, TURN LEFT INTO R620 PICK AND DROP PASS PISTOL SALOON, PROCEED PICK AND DROP PASS RAMSGATE BUS STOP PROCEED AND TURN RIGHT MARGATE/EMOYENI CENTRE TAXI RANK AND RETURN BACK USING THE SAME ROUTE.				
12.6	KZPRERC2807565 - KWALATSHODA TO PORT EDWARD FROM KWALATSHODA PROCEED TO KWALATSHODA PROCEED TO KWALATSHODA ROAD, TURN RIGHT B1, PROCEED PICK AND DROP PASS MATIRSON SQUARE, PICK AND DROP ESTUARY HOTEL, PROCEED AND TURN RIGHT AT THE ROBOT TO IZINGOLWENI ROAD, PROCEED AND TURN LEFT INTO PORT EDWARD TAXI RANK AND RETURN BACK USING THE SAME ROUTE.				
12.7	KZPRERC2807614 - MARGATE TO PORT SHEPSTONE FROM MARGATE TAXI RANK TURN RIGHT INTO R620, TURN RIGHT WITH UPLAND ROAD, TURN LEFT WITH MARIINE DRIVE TO ST MICHAEL PICK AND DROP, PROCEED TO SHELLY BEACH PICK AND DROP, PASS SHELLY BEACH, PROCEED AND TURN LEFT WITH 55, TURN RIGHT TO SOUTH COAST MALL PICK AND DROP, THEN TURN LEFT IN TOM MARINE DRIVE AND PROCEED TO PORT SHEPSTONE TECHNILON PICK AND DROP, PROCEED WITH B1, THEN TURN RIGHT AT QUARRY INTERSECTION, TURN LEFT IN CONNOR STREET, THEN TURN RIGHT IN MC ARTHUR STREET, TURN RIGHT IN DENNIS PORT SHEPSTONE, TURN LEFT IN RYDER STREET, TURN RIGHT IN DENNIS PORT SHEPSTONE, PROCEED THEN TURN LEFT IN RYSER STREET, ACROSS NELSON MANDELA DRIVE INTO PORT SHEPSTONE TAXI RANK AND RETURN BACK USING THE SAME ROUTE.				
12.8	FROM MARGATE RIGHT TO R61, P	ROCEED WITH R61 AND JOIN N2 TO D OFF AND TURN BACK TO M4 THEN PR	URBAN, TURN LEFT TO IS	SIPHIN	T TURN LEFT INTO SEA-SLOPES DRIVE, PROCEED TO 1861, TURN NGO DROP OFF ISIPHINGO, PROCEED WITH REUNION, TURN LEFT ARKET STREET (RANK 59) AND RETURN BACK USING THE SAME
12.9	FROM EMOYENI	2 - MARGATE TO BIZANA CENTRE TAXI RANK TURN LEFT INTO FURN BACK USING THE SAME ROUTE.	R620, PROCEED AND TUR	RN RI	GHT INTO ALFORD AVENUE, PROCEED AND TURN LEFT INTO R61,
12.10	FROM MARGATE	:1 - MARGATE TO LUSIKISIKI E (EMOYENI) CENTRE TAXI RANK LEFT RETURN BACK USING THE SAME ROU			GHT ALFRED AVENUE, PROCEED ALONG THAT ROAD UP TO
12.11	KZPRERC2807810 - NOSITHE TO MARGATE FROM EMBHOSHONGWENI (NOSITHA) PROCEED WITH D337, THEN TURN LEFT INTO OATLANDS ROAD, PROCEED TURN RIGHT TO WINGATE PICK AND DROP, GAYRDGE CHICKEN FARM, THEN PROCEED PASS KWAMASINENGE, TURN RIGHT MARINE DRIVE PICK AND DROP, PASS MANABA PICK AND DROP, PASS MARGATE HOTEL, PROCEED PICK AND DROP PASS KINGS VIEW, THEN TURN RIGHT INTO ERASMUS ROAD, PROCEED PASS MARGATE POLICE STATION DROP OFF, THEN TURN LEFT INTO MARGATE /EMOYENI CENTRE TAXI RANK AND RETURN BACK USING THE SAME ROUTE.				



LGKZNG45-2020-FEB

1)	Application Number: APP0116234	2)	Gazette Number: LGKZNG45-2020-FEB	
3)	Applicant: DJ GUMEDE ID NO. 5109180365086 Association: BAMBANANI TAXI ASSOCIATION(KZN)	4)	Applicant Address: P O BOX 14082 MARGATE	
	ASSOCIATION(NZIV)		4275	
5)	Existing Licence Holder: NOT APPLICABLE ID NO. NOT APPLICABLE	6)	Existing Licence Holder Address: NOT APPLICABLE	
7)	Type of application: ADD AUTHORISATIONS/ROUTES	8)	Operating Licence Number: LGKZN1003000810	
9)	Vehicle Type: MINIBUS	10)	1 X 15 (SEATED) + 0 (STANDING)	
11)	Region: UGU-OGWINI			
12.1	KZPRERC2807320 - PORT EDWARD TO WOZA (ALTERNATIVE ROUTE) FROM WOZA NKONENI SPORTS FIELD PROCEED TO WOZA PICK AND DROP OFF KWANDELU, PROCEED TO MSINSINI PICK AND DROP OFF, PROCEED ALONG D0861 TURN LEFT P69 DROP OFF KWAMHAMBULA, TURN RIGHT D1097, PROCEED ALONG PICK AND DROP AT THONGATHI BUS STOP, TURN RIGHT INTO R61, PROCEED TO LEISURE BAY PICK AND DROP, THEN PROCEED TO PORT EDWARD AT THE ROBOT TURN RIGHT TO IZINGOLWENI AND TURN LEFT TO PORT EDWARD TAXI RANK AND RETURN BACK USING THE SAME ROUTE.			
12.2	KZPRERC2807369 - PHENDUKA TO MARGATE FROM PHENDUKA PICK AND DROP ESIDODANENI, PROCEED ALONG WITH P DROP AT THOKOTHE, PROCEED PASS OKHUSHWINI, PROCEED PICK AND DI PICK AND DROP TO SOUTHBROOM, TURN LEFT WITH 1820 PICK UP AND DRO DROP, TURN RIGHT TO EMOYENI CENTRE TAXI RANK AND RETURN BACK US	ROP TH	OLOTHE, PROCEED PICK AND DROP OFF JABULA INN, PROCEED AT PISTOL SALOON, PROCEED TO RAMSGATE BUS STOP PICK ANI	
12.3	KZPRERC2807418 - BRAEMAR TO MARGATE FROM BRAEMAR STORE TURN RIGHT TO IZINGOLWENI ROAD, TURN LEFT INTO R69 PICK UP AND DROP OFF AT GATE STORE, PROCEED TO MUNSTER ROAD, T JUNCTION TURN LEFT OR RIGHT TO MUNSTER PICK AND DROP AT MUNSTER SHOPPING CENTER, THEN TURN LEFT INTO R61 BOTH JOIN R61, PROCEED PICK AND DROP PASS TRAFALGAR, SAN-LAMEER, PROCEED PICK AND DROP MARINA BEACH, SOUTHBROOM, PROCEED WITH R61 PICK AND DROP, RAMSGATE NORTH OFF RAMP PASS ALFORD ROAD, TURN LEFT INTO R620 PICK AND DROP AT RAMSGATE NORTH BUS STOP, PROCEED AND TURN RIGHT EMOYENI CENTRE TAXI RANK AND RETURN BOKC USING THE SAME ROUTE.			
12.4	KZPRERC2807467 - NKONENI TO MARGATE FROM NKONENI OPPOSITE NKONENI SPORT FIELD PROCEED WITH D0861 PICK AND DROP KWANDELU, PROCEED MSINSINI TURN LEFT INTO P69 DROP OFF BHAMBULA TAXI RANK, PROCEED PICK AND DROP AT GATE STORE, PROCEED TO MUNSTER SHOPPING CENTRE, TURN LEFT INTO B1 PROCEED PICK AND DROP TRAFALGAR, PROCEED PICK AND DROP SAN-LAMEER, PROCEED PICK AND DROP MARINA BEACH, PROCEED PICK AND DROP OFF SOUTH BROOM, TURN LEFT R620 PICK AND DROP PISTOL SALOON, THEN PROCEED PICK AND DROP AT RAMSGATE BUS STOP, THEN PROCEED AND TURN RIGHT INTO EMOYENI CENTRE (MARGATE) TAXI RANK AND RETURN BACK USING THE SAME ROUTE.			
12.5	KZPRERC2807516 - KWALATSHODA TO MARGATE FROM KWALATSHODA PROCEED WITH LATSHODA TURN LEFT INTO R61 PICK AND DROP MUNSTER, TRAFALGAR, SAN-LAMEER, PICK AND DROP MARINA BEACH, PROCEED PASS SOUTHBROOM, TURN LEFT INTO R620 PICK AND DROP PASS PISTOL SALOON, PROCEED PICK AND DROP PASS RAMSGATE BUS STOP PROCEED AND TURN RIGHT MARGATE/EMOYENI CENTRE TAXI RANK AND RETURN BACK USING THE SAME ROUTE.			
12.6	KZPRERC2807565 - KWALATSHODA TO PORT EDWARD FROM KWALATSHODA PROCEED TO KWALATSHODA PROCEED TO KWALAT MATIRSON SQUARE, PICK AND DROP ESTUARY HOTEL, PROCEED AND TUR LEFT INTO PORT EDWARD TAXI RANK AND RETURN BACK USING THE SAME	N RIGHT	FAT THE ROBOT TO IZINGOLWENI ROAD, PROCEED AND TURN	
12.7	KZPRERC2807614 - MARGATE TO PORT SHEPSTONE FROM MARGATE TAXI RANK TURN RIGHT INTO F020, TURN RIGHT WITH UPLAND ROAD, TURN LEFT WITH MARIINE DRIVE TO ST MICHAEL PICK AND DROP, PROCEED TO SHELLY BEACH PICK AND DROP, PASS SHELLY BEACH, PROCEED AND TURN LEFT WITH \$5, TURN RIGHT TO SOUTH COAST MALL PICK AND DROP, THEN TURN LEFT INTO MARINE DRIVE AND PROCEED TO PORT SHEPSTONE TECHNILON PICK AND DROP, PROCEED WITH \$1, THEN TURN RIGHT AT QUARRY INTERSECTION, TURN LEFT IN CONNOR STREET, THEN TURN RIGHT IN MC ARTHUR STREET, TURN RIGHT IN DENNIS PORT SHEPSTONE, TURN LEFT IN RYDER STREET, TURN RIGHT IN DENNIS PORT SHEPSTONE, PROCEED THEN TURN LEFT IN RYSER STREET, ACROSS NELSON MANDELA DRIVE INTO PORT SHEPSTONE TAXI RANK AND RETURN BACK USING THE SAME ROUTE.			
12.8	KZPRERC2807663 - MARGATE TO DURBAN FROM MARGATE TAXI RANK JOIN F820 ALONG MARINE DRIVE TO MANABA A RIGHT TO R61, PROCEED WITH R61 AND JOIN N2 TO DURBAN, TURN LEFT TO TO WEMA DROP OFF AND TURN BACK TO M4 THEN PROCEED WITH M4 TO R ROUTES TO MARGATE.	O ISIPHII	NGO DROP OFF ISIPHINGO, PROCEED WITH REUNION, TURN LEFT	
12.9	KZPRERC2807712 - MARGATE TO BIZANA FROM EMOYENI CENTRE TAXI RANK TURN LEFT INTO R620, PROCEED AND BIZANA AND RETURN BACK USING THE SAME ROUTE.	TURN RI	GHT INTO ALFORD AVENUE, PROCEED AND TURN LEFT INTO R61,	
12.10	KZPRERC2807761 - MARGATE TO LUSIKISIKI FROM MARGATE (EMOYENI) CENTRE TAXI RANK LEFT R620, PROCEED AND LUSIKISIKI AND RETURN BACK USING THE SAME ROUTE TO MARGATE(EMO	TURN R YENI).	IGHT ALFRED AVENUE, PROCEED ALONG THAT ROAD UP TO	
12.11	KZPRERC2807810 - NOSITHE TO MARGATE FROM EMBHOSHONGWENI (NOSITHA) PROCEED WITH D337, THEN TURN LE DROP, GAYADGE CHICKEN FARM, THEN PROCEED PASS KWAMASINENGE, DROP, PASS MARGATE HOTEL, PROCEED PICK AND DROP PASS KINGS VIEW POLICE STATION DROP OFF, THEN TURN LEFT INTO MARGATE /EMOYENI CE	TURN RI W, THEN	GHT MARINE DRIVE PICK AND DROP, PASS MANABA PICK AND I TURN RIGHT INTO ERASMUS ROAD, PROCEED PASS MARGATE	



LGKZNG45-2020-FEB

REGION: ALL

1) Application Number: APP0116867

Applicant: VL MABASO 3) ID NO. 6912065564080

Association: ESTCOURT DISTRICT TAXI ASSOCIATION

Existing Licence Holder: NOT APPLICABLE 5)

ID NO. NOT APPLICABLE

Type of application: ADD AUTHORISATIONS/ROUTES 7)

Vehicle Type: MINIBUS 9)

11) Region: UTHUKELA

Gazette Number: LGKZNG45-2020-FEB 2)

Applicant Address: 4) P.O. BOX 51613 ESTCOURT KWAZULU-NATAL

Existing Licence Holder Address: NOT APPLICABLE 6)

Operating Licence Number: LGKZN0303000708 8)

1 X 15 (SEATED) + 0 (STANDING) 10)

12.1

KZPRERC2813690 - ESTCOURT TO MOOI RIVER
FROM APPROVED TAXI RANK IN ESTCOURT WITH PASSENGERS, TURN RIGHT INTO ALEXANDRA STREET, TURN RIGHT HARDING STREET, BECOMES
LORNE STREET CROSSING BRIDGE INTO R103 STRAIGHT THEN, TURN LEFT P1/8 DROP / PICK PASSENGERS ALONG, PROCEED ALONG THE ROAD
(MABHALONINI, WILLOW GRANGER) INTO THE CIRCLE, THEN OUT INTO LEFT LAWRENCE ROAD, STRAIGHT ACROSS ROBOT INTO RIGHT PKX0064
MOOI RIVER TAXI RANK, ALLOCATED BAY DROPPING OFF PASSENGERS AND PICKING UP PASSENGERS IN REVERSE ROUTE TO ESTCOURT TAXI
RANK,
ALTERNATIVE ROUTE

FROM APPROVED TAXI RANK IN ESTCOURT WITH PASSENGERS, TURN RIGHT INTO ALEXANDRA STREET, TURN RIGHT HARDING BECOMES LORNE STREET CROSSING BRIDGE INTO R103 STRAIGHT ALONG INTO LEFT JOINING N3, PROCEED ALONG THEN LEFT TREVERTON PLAZZA INTO CLAUGHTO TERRACE, LEFT TURN IN MARKET STREET, THEN RIGHT TURN INTO LAWRENCE ROAD, INTO RIGHT PKX0064 MOOI RIVER TAXI RANK, ALLOCATED BAY DROPPING OFF AND PICKING UP PASSENGERS IN REVERSE ROUTE TO ESTCOURT TAXI RANK.



LGKZNG45-2020-FEB REGION: ALL

1)	Application Number: APP0117337	2)	Gazette Number: LGKZNG45-2020-FEB
3)	Applicant: ZJ HLATSHWAYO	4)	Applicant Address:
,	ID NO. 6904115559087 Association: OSIZWENI UTRECHT B.TAXI ASSOCIATION	,	P.O BOX 50167 OSIZWENI
			2952
5)	Existing Licence Holder: NOT APPLICABLE ID NO. NOT APPLICABLE	6)	Existing Licence Holder Address: NOT APPLICABLE
7)	Type of application: ADD AUTHORISATIONS/ROUTES	8)	Operating Licence Number: LGKZN0103001008
9)	Vehicle Type: MINIBUS	10)	1 X 15 (SEATED) + 0 (STANDING)
11)	Region: AMAJUBA		
12.1	2202BS2100F600047418 - OSIZWENI TOP RANK P209 TO KWA-MDAKANE TAX	IRANK	
	FROM OSIZWENI TOP RANK P209 ROAD TO KWA-MDAKANE TAXI RANK AND	RETURN	N.
12.2	2202BQ2207BP10189241 - NEWCASTLE TO DUNDEE		
	FROM NEWCASTLE TAXI RANK, LEFT KIRKLAND, RIGHT ALLEN STREET, RIG	iHT N11, I	EFT R621 LEFT R68 TO DUNDEE TAXI RANK AND RETURN
12.3	K2NPR32000882OL98665 - OSIZWENI TO NEWCASTLE MALL.		
	FROM OSIZWENI TAXI RANK PICK UP PASSENGERS AT OBI STREET, LEFT T PICK UP PASSENGERS, PASS MADADENI INTERSECTION, LEFT TO N1, PICK NEWCASTLE MALL AND RETURN ON THE SAME ROUTE.		
12.4	2100F521003Q10047401 - NEWCASTLE TO DUNDEE		
	FROM NEWCASTLE TAXI RANK, LEFT KIRKLAND RIGHT ALLEN STREET RIGH	IT N11 LE	FT R621 LEFT R68 TO DUNDEE TAXI RANK AND RETURN.
12.5	2100F521004P10047400 - NEWCASTLE TO PIETERMARITZBURG		
	FROM NEWCASTLE TAXI RANK, LEFT KIRKLAND, RIGHT ALLEN STREET, RIG PIETERMARITZBURG TAXI RANK AND RETURN.	iHT NI 1, I	LEFT INTO N3 RIGHT INTO CHURCH STREET TO
12.6	2100F521004R10047398 - NEWCASTLE TO VRYHEID		
	FROM NEWCASTLE TAXI RANK, LEFT INTO KIRKLAND RIGHT ALLEN STREET RETURN.	LEFT M	R483 RIGHT R34 LEFT R33 LEFT TO R33 VRYHEID TAXI RANK AND
12.7	2100F52100M110047397 - NEWCASTLE TO DUMBE		
	FROM NEWCASTLE TAXI RANK, LEFT KIRKLAND RIGHT ALLEN LEFT Ni 1 LEF PAULPIETERSBURG AND RETURN.	T MR483	RIGHT R34 LEFT R33 RIGHT DUMBE TAXI RANK IN
12.8	2100F52100H310047399 - NEWCASTLE TO DURBAN		
	FROM NEWCASTLE TAXI RANK, LEFT KIRKLAND, RIGHT ALLEN STREET, RIG RIGHT TO UMGENI ROAD DURBAN TAXI RANK AND RETURN.	iHT NI 1, I	EFT N3, LEFT INTO ALICE STREET LEFT INTO ALBERT STREET
12.9	2100F52100GN10047396 - NEWCASTLE TO NQUTHU		
	FROM NEWCASTLE TAXI RANK LEFT KIRKLAND RIGHT ALLEN STREET LEFT AND RETURN.	N11 RIG	HT MR483 RIGHT R34 ONTO NKANDE ROAD TO NQUTHU TAXI RANK
12.10	2100F521005B10047394 - NEWCASTLE TO NONGOMA		
	FROM NEWCASTLE TAXI RANK, LEFT KIRKLAND, RIGHT ALLEN STREET, LEFNONGOMA TAXI RANK AND RETURN.	T NI 1, R	GHT MR483, RIGHT R34 LEFT R33 ONTO R69 RIGHT INTO R618 TO
12.11	KZPRERC2794629 - NEWCASTLE TAXI RANK TO VEREENIGING TAXI RANK (F FROM NEWCASTLE TAXI RANK IN TERMINUS STREET PROCEED STRAIGHT INTO ALLEN STREET TURN LEFT INTO R34 TURN LEFT INTO GENERAL HERT VEREENIGING (ORANGE VAAL) TAXI RANK AND RETURN.	INTO VO	ORTREKKER STREET TURN LEFT INTO KIRKLAND TURN RIGHT
12.12			
12.13	KZPRERC2794727 · NEWCASTLE TAXI RANK TO PIET RETIEF TAXI RANK (ROUTE NO46) FROM NEWCASTLE TAXI RANK IN TERMINUS STREET PROCEED STRAIGHT INTO VOORTREKKER STREET TURN LEFT INTO KIRKLAND TURN RIGHT INTO ALLEN STREET TURN LEFT TO M1 PASS CHARLESTOWN INTO LANGSNEK STREET AT VOLKRUST, TURN RIGHT INTO 843 PASS VUKUZAKHE TOWNSHIP INTO VAN RIEBIEK STREET AT WAKKERSTROOM TURN LEFT TO KRUGER STREET INTO 843 PASS DURKES DROP (MAPOLA) INTO KERK STREET AT PIET RETIEF TURN RIGHT TO ZUIDEND STREET TURN LEFT INTO WEST END STREET INTO POET RETIEF TAXI RANK AND RETURN.		
12.14	KZPRERC2794776 - NEWCASTLE TAXI RANK TO SECUNDA (ROUTE NO 49) FROM NEWCASTLE TAXI RANK IN TERMINUS STREET LEFT KIRKLAND STREET TURN LEFT ALLEN STREET LEFT JOINING N1 PROCEED STRAIGHT PASS STANDERTON PROCEED STRAIGHT TURN LEFT P23 RIGHT INTO R546 TURN RIGHT TO A LUTHULI STREET SOEKODIBENG STREET TO SECUNDA TAXI RANK AND RETURN.		
12.15	5 KZPRERC2814964 - NEWCASTLE TAXI RANK TO WITBANK FROM NEWCASTLE TAXI RANK EXIT WITH VOORTREKKER STREET, TURN LEFT TO KIRKLAND, TURN LEFT INTO ALLEN STREET, ENTER VOLKRUST WITH LAINGSNEK STREET TO AMERSFOORT N11, ENTER WITH SCHOENING STREET, TURN LEFT TO SYBRAND VAN NIEKERK STREET R9 TO MARGEZON, ENTER WITH R39, TURN RIGHT TO R17, TURN LEFT TO R99 TO BETHAL, ENTER WITH R545 CHURCH STREET TURN RIGHT WITH CLER STREET, TURN LEFT WITH R545, TURN LEFT TO PROVINCIAL ROAD TO WITBANK ENTER PROVINCIAL STREET, TURN RIGHT TO VOORTREKKER STREET, LEFT EADIE STREET IN WITBANK TO APPROVED WITBANK TAXI RANK AND RETURN.		
12.16	EXZPRERC2794874 - NEWCASTLE TAXI RANK TO FRANKFORT TAXI RANK (ROUTE NO58) FROM NEWCASTLE TAXI RANK IN TERMINUS STREET PROCEED STRAIGHT INTO OORTREKKER STREET TURN LEFT INTO KIRKLAND TURN RIGHT INTO ALLEN STREET TURN LEFT INTO R94 TURN RIGHT INTO R103 TURN LEFT INTO R34 ENTER WITH BACK STREET IN FRANKFORT TURN RIGHT INTO NAMAHADI STREET INTO APPROVED TAXI RANK IN FRANKFORT AND RETURN.		



GAZETTE LGKZNG45-2020-FEB REGION: ALL

12.17	KZPRERC2794972 - UTRECHT TAXI RANK TO PARK CITY (JHB) TAXI RANK (ROUTE NO57) FROM UTRECHT TAXI RANK TO HOOG STREET RIGHT VAN ROYEN STREET LEFT VOOR STREET RIGHT 184 MEMEL ROAD PROCEED AND JOIN N3 TURN LEFT TO JOHANNESBURG INTO M2 WEST OFF RAMP LEFT HARROW ROAD LEFT MOSLEY STREET 6 RIGHT END STREET LEFT JOBBE STREET INTO VAN WELLEIGH LEFT PLEIN STREET RIGHT RISSIK STREET RIGHT BEVIER STREET LEFT WANDERER LEFT TO PARK CITY TAXI RANK AND RETURN.
12.18	KZPRERC2795119 - UTRECHT TAXI RANK TO VEREENIGING TAXI RANK (ROUTE NO66) FROM UTRECHT TAXI RANK HOOK STREET TURN RIGHT TO VAN ROYEN STREET TURN LEFT VOOR STREET TURN RIGHT TO 184 TURN RIGHT TO 111 TURN RIGHT R34 RIGHT R103 TURN R51 TURN RIGHT HITO N3 TURN LEFT R54 TO VEREENIGING INTO GENERAL HERTZOG STREET TURN LEFT TO UNION STREET TURN LEFT TO VEREENIGING (ORANGE VAAL TAXI RANK) AND RETURN.
12.19	KZPRERC2795070 - UTRECHT TAXI RANK TO BARAGWANETH TAXI RANK (ROUTE NO60) FROM UTRECHT TAXI RANK HOOK STREET TURN RIGHT TO VAN ROYEN STREET TURN LEFT VOOR STREET TURN RIGHT TO 184 TURN RIGHT TO 111 INTO VOLKSRUST TURN LEFT ADELAIDE TAMBO TURN RIGHT RIS LEFT ONTO 18 LEFT INTO M2 WEST TURN LEFT INTO M1 SOUTH ONTO VAN DER BYL PARK/ SOWETO (131) FOLLOW 115A SOWETO ROUTE BARAGWANETH TAXI RANK AND RETURN.
12.20	KZPRERC2795168 - UTRECHT TAXI RANK TO WITBANK TAXI RANK (ROUTE NO67) FROM UTRECHT TAXI RANK HOOK STREET TURN RIGHT TO VAN ROYEN STREET TURN LEFT VOOR STREET TURN RIGHT TO 184 TURN RIGHT TO 111 AMERSFOORT SCHOENING STREET TURN LEFT TO SYBRAND VAN NIEKERK STREET 189 TO MARGEZON R39 TURN RIGHT TO 17 TURN LEFT TO R39 TO BETHEL R545 CHURCH STREET TURN RIGHT WITH CLER STREET TURN R545 TURN LEFT TO PROVINCIAL ROAD TURN RIGHT TO VOORTREKKER STREET TURN LEFT TO EADIE STREET TO WITBANK TAXI RANK AND RETURN.
12.21	KZPRERC2795021 - UTRECHT TAXI RANK TO FRANKFORT TAXI RANK (ROUTE NO68) UTRECHT TAXI RANK HOOG STREET TURN RIGHT TO VAN ROOYEN STREET TURN LEFT VOOR STREET TURN RIGHT 184 TURN LEFT N11 RIGHT R34 TURN RIGHT TO R103 TURN LEFT INTO R34 WITH BACK STREET IN FRANKFORT TURN RIGHT INTO NAMAHADI STREET INTO APPROVED TAXI RANK IN FRANKFORT AND RETURN.



LGKZNG45-2020-FEB REGION: ALL

1)	Application Number: APP0117969	2)	Gazette Number: LGKZNG45-2020-FEB
3)	Applicant: TL VILAKAZI ID NO. 6412075480088 Association: OSIZWENI UTRECHT B.TAXI ASSOCIATION	4)	Applicant Address: P.O BOX 50007 OSIZWENI NEWCASTLE
5)	Existing Licence Holder: NOT APPLICABLE ID NO. NOT APPLICABLE	6)	2952 Existing Licence Holder Address: NOT APPLICABLE
7)	Type of application: ADD AUTHORISATIONS/ROUTES	8)	Operating Licence Number: LGKZN0103000174
9)	Vehicle Type: MINIBUS	10)	1 X 15 (SEATED) + 0 (STANDING)
11)	Region: AMAJUBA		
12.1	2100F52100F500047404 - NEWCASTLE TO NEWCASTLE (TERMINUS STREET FROM NEWCASTLE TAXI RANK, RIGHT INTO SUTHERLAND STREET, RIGHT LEFT BOUNDRY ROAD (LENNOXTON), RIGHT INTO LINK STREET, INTO HOS STREET TAXI RANK NEWCASTLE AND RETURN.	INTO KIF	KLAND STREET, ONTO HATHORN STREET, LEFT PANORAMA DRIVE
12.2	2100F52100F500047403 - NEWCASTLE (TERMINUS STREET TAXI RANK) TO N	NEWCAS	TLE (KIRKLAND STREET)
	FROM NEWCASTLE TAXI RANK TERMINUS STREET, LEFT KIRKLAND STREE WESSELS, RIGHT HARDWICK, LEFT ALLEN, LEFT KIRKLAND TO TAXI RANK.		ALLEN STREET, LEFT OAK STREET (ARBOR PARK), LEFT ALBERT
12.3	2100F521004P10047400 - NEWCASTLE TO PIETERMARITZBURG		
	FROM NEWCASTLE TAXI RANK, LEFT KIRKLAND, RIGHT ALLEN STREET, RIC PIETERMARITZBURG TAXI RANK AND RETURN.	GHT NI 1, I	LEFT INTO N3 RIGHT INTO CHURCH STREET TO
12.4	2100F521003Q10047401 - NEWCASTLE TO DUNDEE		
12.5	FROM NEWCASTLE TAXI RANK, LEFT KIRKLAND RIGHT ALLEN STREET RIG 2100F52100H310047399 - NEWCASTLE TO DURBAN	HT N11 LE	FT R621 LEFT R68 TO DUNDEE TAXI RANK AND RETURN.
	FROM NEWCASTLE TAXI RANK, LEFT KIRKLAND, RIGHT ALLEN STREET, RIGHT TO UMGENI ROAD DURBAN TAXI RANK AND RETURN.	GHT N I 1, I	LEFT N3, LEFT INTO ALICE STREET LEFT INTO ALBERT STREET
12.6	2100F521004R10047398 - NEWCASTLE TO VRYHEID		
	FROM NEWCASTLE TAXI RANK, LEFT INTO KIRKLAND RIGHT ALLEN STREE RETURN.	T LEFT M	R483 RIGHT R34 LEFT R33 LEFT TO R33 VRYHEID TAXI RANK AND
12.7	2100F52100M110047397 - NEWCASTLE TO DUMBE		
	FROM NEWCASTLE TAXI RANK, LEFT KIRKLAND RIGHT ALLEN LEFT N11 LEFT PAULPIETERSBURG AND RETURN.	T MR483	RIGHT R34 LEFT R33 RIGHT DUMBE TAXI RANK IN
12.8	2100F52100GN10047396 - NEWCASTLE TO NQUTHU		
	FROM NEWCASTLE TAXI RANK LEFT KIRKLAND RIGHT ALLEN STREET LEFT AND RETURN.	ΓN11 RIG	HT MR483 RIGHT R34 ONTO NKANDE ROAD TO NQUTHU TAXI RANK
12.9	2100F52100NE10047395 - NEWCASTLE TO EMPANGENI		
	FROM NEWCASTLE TAXI RANK TURN LEFT INTO KIRKLAND STREET, TURN TURN RIGHT INTO R34, INTO THE TAXI RANK IN EMPANGENI AND RETURN.	RIGHT IN	TO ALLEN STREET, TURN LEFT INTO N1, TURN RIGHT INTO MR483,
12.10	2100F521005B10047394 - NEWCASTLE TO NONGOMA		
	FROM NEWCASTLE TAXI RANK, LEFT KIRKLAND, RIGHT ALLEN STREET, LE NONGOMA TAXI RANK AND RETURN.	FT NI1, R	GHT MR483, RIGHT R34 LEFT R33 ONTO R69 RIGHT INTO R618 TO
12.11	1 KZPRERC2794629 - NEWCASTLE TAXI RANK TO VEREENIGING TAXI RANK (ROUTE NO44) FROM NEWCASTLE TAXI RANK IN TERMINUS STREET PROCEED STRAIGHT INTO VOORTREKKER STREET TURN LEFT INTO KIRKLAND TURN RIGHT INTO ALLEN STREET TURN LEFT INTO R34 TURN LEFT INTO GENERAL HERTZOG ROAD TURN LEFT INTO UNION STREET TURN LEFT INTO VEREENIGING (ORANGE VAAL) TAXI RANK AND RETURN.		
12.12	KZPRERC2794678 - NEWCASTLE TAXI RANK TO ERMELO TAXI RANK (ROUTE NO45) FROM NEWCASTLE TAXI RANK IN TERMINUS STREET PROCEED STRAIGHT INTO VOORTREKKER STREET TURN LEFT INTO KIRKLAND TURN RIGHT INTO ALLEN STREET TURN LEFT ONTO N11 ROAD TO JOIN VOLKRUST ENTER TO VOLKRUST WITH LAINGSNEK STREET AMERSFOORT ENTER WITH N11 ROAD TO ERMELO WITH KIRKLAND STREET TURN RIGHT INTO JOUBERT STREET TURN LEFT INTO ENNIS STREET TURN RIGHT INTO NAUDE STREET INTO APPROVED TAXI RANK IN ERMELO AND RETURN.		
12.13	KZPRERC2794727 - NEWCASTLE TAXI RANK TO PIET RETIEF TAXI RANK (ROUTE NO46) FROM NEWCASTLE TAXI RANK IN TERMINUS STREET PROCEED STRAIGHT INTO VOORTREKKER STREET TURN LEFT INTO KIRKLAND TURN RIGHT INTO ALLEN STREET TURN LEFT TO M1 PASS CHARLESTOWN INTO LANGSNEK STREET AT VOLKRUST, TURN RIGHT INTO 1843 PASS VUKUZAKHE TOWNSHIP INTO VAN RIEBIEK STREET AT WAKKERSTROOM TURN LEFT TO KRUGER STREET INTO 1843 PASS DURKES DROP (MAPOLA) INTO KERK STREET AT PIET RETIEF TURN RIGHT TO ZUIDEND STREET TURN LEFT INTO WEST END STREET INTO POET RETIEF TAXI RANK AND RETURN.		
12.14	KZPRERC2794776 - NEWCASTLE TAXI RANK TO SECUNDA (ROUTE NO 49) FROM NEWCASTLE TAXI RANK IN TERMINUS STREET LEFT KIRKLAND STRI PASS STANDERTON PROCEED STRAIGHT TURN LEFT P23 RIGHT INTO R546 TAXI RANK AND RETURN.		
12.15	KZPRERC2814964 - NEWCASTLE TAXI RANK TO WITBANK FROM NEWCASTLE TAXI RANK EXIT WITH VOORTREKKER STREET, TURN LEFT TO KIRKLAND, TURN LEFT INTO ALLEN STREET, ENTER VOLKRUST WITH LAINGSNEK STREET TO AMERSFOORT NI, ENTER WITH SCHOENING STREET, TURN LEFT TO SYBRAND VAN NIEKERK STREET R9 TO MARGEZON, ENTER WITH R93, TURN RIGHT TO R17, TURN LEFT TO R93 TO BETHAL, ENTER WITH R545 CHURCH STREET TURN RIGHT WITH CLER STREET, TURN LEFT WITH R645, TURN LEFT TO PROVINCIAL ROAD TO WITBANK ENTER PROVINCIAL STREET, TURN RIGHT TO VOORTREKKER STREET, LEFT EADIE STREET IN WITBANK TO APPROVED WITBANK TAXI RANK AND RETURN.		



GAZETTE LGKZNG45-2020-FEB REGION: ALL

12.16	KZPRERC2794874 - NEWCASTLE TAXI RANK TO FRANKFORT TAXI RANK (ROUTE NO58) FROM NEWCASTLE TAXI RANK IN TERMINUS STREET PROCEED STRAIGHT INTO VOORTREKKER STREET TURN LEFT INTO KIRKLAND TURN RIGHT INTO ALLEN STREET TURN LEFT INTO R94 TURN RIGHT INTO R103 TURN LEFT INTO R34 ENTER WITH BACK STREET IN FRANKFORT TURN RIGHT INTO NAMAHADI STREET INTO APPROVED TAXI RANK IN FRANKFORT AND RETURN.
12.17	KZPRERC2794972 - UTRECHT TAXI RANK TO PARK CITY (JHB) TAXI RANK (ROUTE NO57) FROM UTRECHT TAXI RANK TO HOOG STREET RIGHT VAN ROYEN STREET LEFT VOOR STREET RIGHT R84 MEMEL ROAD PROCEED AND JOIN N3 TURN LEFT TO JOHANNESBURG INTO M2 WEST OFF RAMP LEFT HARROW ROAD LEFT MOSLEY STREET 6 RIGHT END STREET LEFT JOBBE STREET IINTO VAN WELLEIGH LEFT PLEIN STREET RIGHT RISSIK STREET RIGHT BEVIER STREET LEFT WANDERER LEFT TO PARK CITY TAXI RANK AND RETURN.
12.18	KZPRERC2795119 - UTRECHT TAXI RANK TO VEREENIGING TAXI RANK (ROUTE NO66) FROM UTRECHT TAXI RANK HOOK STREET TURN RIGHT TO VAN ROYEN STREET TURN LEFT VOOR STREET TURN RIGHT TO 184 TURN RIGHT TO N11 TURN RIGHT R34 RIGHT R103 TURN R151 TURN RIGHT INTO N3 TURN LEFT R54 TO VEREENIGING INTO GENERAL HERTZOG STREET TURN LEFT TO UNION STREET TURN LEFT TO VEREENIGING (ORANGE VAAL TAXI RANK) AND RETURN.
12.19	KZPRERC2795070 - UTRECHT TAXI RANK TO BARAGWANETH TAXI RANK (ROUTE NO60) FROM UTRECHT TAXI RANK HOOK STREET TURN RIGHT TO VAN ROYEN STREET TURN LEFT VOOR STREET TURN RIGHT TO 184 TURN RIGHT TO N11 INTO VOLKSRUST TURN LEFT ADELAIDE TAMBO TURN RIGHT RS LEFT ONTO NS LEFT INTO M2 WEST TURN LEFT INTO M1 SOUTH ONTO VAN DER BYL PARK/ SOWETO (131) FOLLOW 115A SOWETO ROUTE BARAGWANETH TAXI RANK AND RETURN.
12.20	KZPRERC2795168 - UTRECHT TAXI RANK TO WITBANK TAXI RANK (ROUTE NO67) FROM UTRECHT TAXI RANK HOOK STREET TURN RIGHT TO VAN ROYEN STREET TURN LEFT VOOR STREET TURN RIGHT TO 184 TURN RIGHT TO 111 AMERSFOORT SCHOENING STREET TURN LEFT TO SYBRAND VAN NIEKERK STREET 189 TO MARGEZON R39 TURN RIGHT TO R17 TURN LEFT TO R39 TO BETHEL R545 CHURCH STREET TURN RIGHT WITH CLER STREET TURN 1845 TURN LEFT TO PROVINCIAL ROAD TURN RIGHT TO VOORTREKKER STREET TURN LEFT TO EADIE STREET TO WITBANK TAXI RANK AND RETURN.
12.21	KZPRERC2795021 - UTRECHT TAXI RANK TO FRANKFORT TAXI RANK (ROUTE NO68) UTRECHT TAXI RANK HOOG STREET TURN RIGHT TO VAN ROOYEN STREET TURN LEFT VOOR STREET TURN RIGHT R\$4 TURN LEFT N11 RIGHT R\$4 TURN RIGHT TO R103 TURN LEFT INTO R34 WITH BACK STREET IN FRANKFORT TURN RIGHT INTO NAMAHADI STREET INTO APPROVED TAXI RANK IN FRANKFORT AND RETURN.
12.22	KZPRERC2815013 - NEWCASTLE TAXI RANK TO VOLKRUST FROM NEWCASTLE TAXI RANK IN TERMINUS STREET PROCEED STRAIGHT INTO VOORTREKKER STREET, TURN LEFT TO KIRKLAND STREET, TURN RIGHT TO ALLEN STREET, TURN LEFT JOIN NI ROAD, ENTER VOLKRUST WITH LAINEGNEK STREET, TURN TO SAREL CILLIERS STREET, TURN TO VOLKRUST TAXI RANK AND RETURN.
12.23	KZPRERC2815062 - NEWCASTLE TAXI RANK TO JOHANNESBURG (PARK CITY) TAXI RANK FROM NEWCASTLE TAXI RANK IN TERMINUS STREET PROCEED STRAIGHT INTO VOORTREKKER STREET, TURN LEFT TO KIRKLAND STREET, TURN RIGHT TO ALLEN STREET, TURN LEFT INTO MZ WEST INO RISSIK STREET, TURN RIGHT INTO DE VILLIERS STREET, PROCEED TO WANDERES PARK CITY TAXI RANK IN JOHANNESBURG AND RETURN.
12.24	2202BQ2207BP10189241 - NEWCASTLE TO DUNDEE FROM NEWCASTLE TAXI RANK, LEFT KIRKLAND, RIGHT ALLEN STREET, RIGHT N.1, LEFT R621 LEFT R68 TO DUNDEE TAXI RANK AND RETURN
12.25	KZPRERC2794825 - NEWCASTLE TAXI RANK TO LADYSMITH TAXI RANK (ROUTE NO56) FROM NEWCASTLE TAXI RANK IN TERMINUS STREET PROCEED STRAIGHT INTO VOORTREKKER STREET TURN LEFT INTO KIRKLAND TURN RIGHT INTO ALLEN STREET TURN RIGHT INTO N11 TURN RIGHT ONTO CROWSHOW STREET TURN LEFT INTO ALEXANDRA STREET TURN RIGHT INTO FORBES STREET TURN RIGHT INTO QUEEN STREET INTO APPROVED TAXI RANK IN LADYSMITH AND RETURN.



LGKZNG45-2020-FEB

1)	Application Number: APP0118017	2)	Gazette Number: LGKZNG45-2020-FEB		
1) 3)	Applicant: MS NTANZI	2) 4)	Applicant Address:		
3)	ID NO. 7108265623086	4)	PO BOX 78130		
	Association: NGWELEZANE TAXI ASSOCIATION		EMPANGENI 3880		
5)	Existing Licence Holder: NOT APPLICABLE	6)	Existing Licence Holder Address:		
3)	ID NO. NOT APPLICABLE	0)	NOT APPLICABLE		
7)	Type of application: INCREASE CARRYING CAPACITY	8)	Operating Licence Number: LGKZN0703001403		
9)	Vehicle Type: MINIBUS	10)	1 X 15 (SEATED) + 0 (STANDING)		
11)	Region: UTHUNGULU				
12.1	2207XF2207W300052136 - NGWELEZANE TO RICHARDSBAY FROM NGWELEZANE INTO NGWELEZANE ROAD LEFT INTO TANNER AND FGELEIRGANG AND TURN INTO ALLUMINA ALLE TO CHACKLINE TURN RIGH OR RIGHT INTO CBD AND RETURN PROCEED TO JOHN ROSS HIGHWAY BY ALKAN STRAND (BEACHES) AND RETURN.	T INTO G	UIDEN GRACHT TURN LEFT INTO BULLION BOULAVARD TURN LEFT		
12.2	2207XF2207XE00057777 - NGWELEZANE TO NDABAYAKHE FROM NGWELEZANE INTO NGWELEZANE ROAD TURN RIGHT INTO (OLD N NGWELEZANE HOSPITAL.	2) R102 T	URN RIGHT INTO D1557 AND RETURN OR PROCEED TO		
12.3	2207XF2207XF00057778 - NGWELEZANE TO NQUTSHINI FROM NGWELEZANE INTO NGWELEZANE INTO THANDUYISE DRIVE OR MANGOSUTHU HIGHWAY TURN RIGHT).	NGOSUT	'HU HIGHWAY TURN LEFT INTO DI557 AND RETURN (IF		
12.4	2207XF2207UI00057779 - NGWELEZANE TO MATSHANA FROM NGWELEZANE INTO AMANGWE HIGHWAY PROCEED TO D880 AND R	ETURN C	OR TURN LEFT INTO MADLEBE ROAD AND RETURN.		
12.5	2207XF2207XJ00181460 - NGWELEZANE TO EMPANGENI AND EMPANGENI	RAIL.			
	FROM APPROVED TAXI RANK IN NGWELEZANE BY NGWELEZANE ROAD PICK UP AND DROP OF LEFT INTO INKANYAMBA DRIVE AT UMHLATHUZE VILLAGE PICK AND DROP LEFT INTO INGO AVENUE PICK AND DROP LEFT INTO INKANYAMBA DRIVE TURN RIGHT INTO MR66 WESTERN BYPASS PICK AND DROP TURN RIGHT INTO R34 ESHOWE ROAD TURN LEFT INTO MAXWELL STREET DROP OFF TURN RIGHT INTO R34 ESHOWE ROAD TURN LEFT INTO APOLO AVE PICK AND DROP TO PRESIDENT SWART AND RETURN.				
12.6	2207XF2207XJ00181463 - ALTERNATIVE.				
	FROM NGWELEZANE ROAD LEFT INTO INKANYAMBA DRIVE PICK AND DROP LEFT INTO INQE AVENUE AT UMHLATHUZE VILLAGE PICK AND DROP TURN RIGHT INTO INKANYAMBA DRIVE PICK AND DRIVE TURN LEFT INTO NGWELEZANE ROAD PICK AND DROP TURN LEFT INTO TANNER ROAD TURN RIGHT INTO APPROVED TAXI RANK AND RETURN.				
12.7	2207XF2207XJ00181464 - NGWELEZANE TO EMPANGENI AND EMPANGENI ALTERNATIVE	RAIL			
	FROM NGWELEZANE ROAD TURN LEFT INTO DUNNFORD ROAD PICK AND INTO WEIGHTMAN AVENUE TURN RIGHT INTO OXLAND STRAIGHT TO MAX RETURN.	DROP TU WELL ST	JRN LEFT INTO PRESIDENT SWART PICK UP AND DROP TURN RIGHT REET PICK AND DROP TURN LEFT INTO LOT63 DROP OFF AND		
12.8	2207XF2207XJ00181465 - NGWELEZANE TO EMPANGENI AND EMPANGENI ALTERNATIVE.	RAIL			
	FROM DUNNFORD ROAD TURN RIGHT INTO PRESIDENT SWART PICK AND DROP TURN LEFT INTO PAUL AVENUE PICK AND DROP TURN LEFT INTO HOSPITAL ROAD PICK AND DROP TURN LEFT INTO UNION STREET PICK AND DROP TURN RIGHT INTO COMMERCIAL ROAD PICK AND DROP TURN LEFT INTO MAXWELL STREET TURN RIGHT INTO LOT63 DROP OFF AND RETURN.				
12.9	2207XF220BBU00181466 - NGWELEZANE TO ISIGISI.				
	FROM APPROVED TAXI RANK IN NGWELEZANE LEFT INTO EMANGWENI HI INKANYEZI ROAD PICK AND DROP TURN LEFT INTO MADLEBE ROAD PICK				
12.10	2207XF2207XJ00052134 - NGWELEZANE TO EMPANGENI AND EMPANGENI RAIL FROM NGWELEZANE INTO NGWELEZANE ROAD TURN LEFT INTO TANNER ROAD AND TURN RIGHT INTO RANK B AND RETURN OR PROCEED TO TANNER ROAD AND TURN RIGHT THEN TURN LEFT INTO MAIN ROAD (ESHOWE ROAD) AND LEFT INTO FRANK BULL AND RIGHT INTO OLD MAIN ROAD, TURN RIGHT OXLAND ROAD TO MAXWELL ROAD AND TURN LEFT INTO LOT63 OR PROCEED TO COMMERCIAL ROAD AND TURN RIGHT THEN LEFT INTO UNION STREET TO NPA (WAR MEMORIAL HOSPITAL) AND LEFT INTO UKHULA STREET TURN RIGHT INTO BIYELA STREET AND LEFT INTO MAXWELL STREET AND TURN LEFT INTO SWITH STREET AND RIGHT TO COMMERCIAL ROAD OR TURN LEFT FROM NGWELEZANE INTO WESTERN BYPASS MR 166 (MELMOTH ROAD) AND PROCEED TO UKHULA STREET OR TURN RIGHT INTO MAIN ROAD R34 (ESHOWE ROAD) AND TURN LEFT INTO MAXWELL STREET AND RETURN OR FROM NGWELEZANE ROAD TURN LEFT INTO DUNFORD ROAD AND TURN LEFT INTO GEMIN ROAD AND LEFT INTO SIGMA CRESCENT PROCEED TO GEMIN ROAD TURN LEFT TO DUNFORD ROAD AND TURN RIGHT INTO PRESIDENT SWART AND LEFT INTO MAIN ROAD OR TURN LEFT INTO PRESIDENT SWART TURN RIGHT INTO DUNN ROAD AND LEFT OR RIGHT TO FRANK BULL.				
12.11	2207XF2207XJ00052135 - NGWELEZANE TO KWADLANGWEZWA FROM NGWELEZANE INTO NGWELEZANE ROAD TURN RIGHT INTO (OLD N	3) R102 T	URN RIGHT INTO UNIVERSITY PARK AND RETURN.		



LGKZNG45-2020-FEB

REGION: ALL

1)	Application Number: APP0118019

3) Applicant: TB MDLETSHE ID NO. 6902015608087

Association: NGWELEZANE TAXI ASSOCIATION

5) Existing Licence Holder: NOT APPLICABLE ID NO. NOT APPLICABLE

7) Type of application: NEW OPERATING LICENCE

ALKAN STRAND (BEACHES) AND RETURN.

9) Vehicle Type: MINIBUS

11) Region: UTHUNGULU

2) Gazette Number: LGKZNG45-2020-FEB

4) Applicant Address: P O BOX 516 KWAMBONAMBI 3880

6) Existing Licence Holder Address: NOT APPLICABLE

8) Operating Licence Number: LKNKZN0125790

10) 1 X 15 (SEATED) + 0 (STANDING)

12.1 2207XF2207XJ00052134 - NGWELEZANE TO EMPANGENI AND EMPANGENI RAIL
FROM NGWELEZANE INTO NGWELEZANE ROAD TURN LEFT INTO TANNER ROAD AND TURN RIGHT INTO RANK B AND RETURN OR PROCEED TO
TANNER ROAD AND TURN RIGHT THEN TURN LEFT INTO MAIN ROAD(ESHOWE ROAD) AND LEFT INTO FRANK BULL AND RIGHT INTO OLD MAIN ROAD,
TURN RIGHT OXLAND ROAD TO MAXWELL ROAD AND TURN LEFT INTO LOTES OR PROCEED TO COMMERCIAL ROAD AND TURN RIGHT INTO RIVE IS STREET AND LEFT INTO LIKE INTO LIKE INTO RIVE IS STREET AND LEFT INTO

TURN RIGHT OXLAND ROAD TO MAXWELL ROAD AND TURN LEFT INTO LOT63 OR PROCEED TO COMMERCIAL ROAD AND TURN RIGHT THEN LEFT INTO UNION STREET TO NPA (WAR MEMORIAL HOSPITAL) AND LEFT INTO UKHULA STREET TURN RIGHT INTO BIYELA STREET AND LEFT INTO MAXWELL STREET AND TURN LEFT INTO SMITH STREET AND RIGHT TO COMMERCIAL ROAD OR TURN LEFT FROM NGWELEZANE INTO WESTERN BYPASS MR 166 (MELMOTH ROAD) AND PROCEED TO UKHULA STREET OR TURN RIGHT INTO MAIN ROAD R84 (ESHOWE ROAD) AND TURN LEFT INTO MAXWELL STREET AND RETURN OR FROM NGWELEZANE ROAD TURN LEFT INTO DUNFORD ROAD AND TURN LEFT INTO GEMIN ROAD AND LEFT INTO SIGMA CRESCENT PROCEED TO GEMIN ROAD TURN LEFT INTO MAIN ROAD AND TURN RIGHT INTO PRESIDENT SWART AND LEFT INTO MAIN ROAD OR TURN LEFT INTO PRESIDENT SWART AND LEFT INTO MAIN ROAD OR TURN LEFT INTO PRESIDENT SWART AND LEFT INTO DUNN ROAD AND LEFT OR RIGHT TO FRANK BULL.

12.2 2207XF2207XJ00052135 - NGWELEZANE TO KWADLANGWEZWA FROM NGWELEZANE INTO NGWELEZANE ROAD TURN RIGHT INTO (OLD N3) R102 TURN RIGHT INTO UNIVERSITY PARK AND RETURN

12.3 2207XF2207W300052136 - NGWELEZANE TO RICHARDSBAY
FROM NGWELEZANE INTO NGWELEZANE ROAD LEFT INTO TANNER AND RIGHT INTO MAIN ROAD R34 (JOHN ROSS HIGHWAY) TURN LEFT INTO
GELEIRGANG AND TURN INTO ALLUMINA ALLE TO CHACKLINE TURN RIGHT INTO GUIDEN GRACHT TURN LEFT INTO BULLION BOULAVARD TURN LEFT
OR RIGHT INTO CBD AND RETURN PROCEED TO JOHN ROSS HIGHWAY BY KRUGER RAND AND TURN RIGHT INTO R34 (MTUBA ROAD) TURN RIGHT

12.4 2207XF2207XE00057777 - NGWELEZANE TO NDABAYAKHE
FROM NGWELEZANE INTO NGWELEZANE ROAD TURN RIGHT INTO (OLD N2) R102 TURN RIGHT INTO D1557 AND RETURN OR PROCEED TO
NGWELEZANE HOSPITAL.

12.5 2207XF2207XF00057778 - NGWELEZANE TO NQUTSHINI FROM NGWELEZANE INTO NGWELEZANE INTO THANDUYISE DRIVE OR MANGOSUTHU HIGHWAY TURN LEFT INTO DI557 AND RETURN (IF MANGOSUTHU HIGHWAY TURN RIGHT).

12.6 2207XF2207UI00057779 - NGWELEZANE TO MATSHANA FROM NGWELEZANE INTO AMANGWE HIGHWAY PROCEED TO D880 AND RETURN OR TURN LEFT INTO MADLEBE ROAD AND RETURN.



RESTRICTION NONE

NONE

NONE

SPECIAL CONDITIONS

DISPUTES AGAINST MAFUNZE, MPUMUZA, INADI, INCWADI TAXI ASSOCIATION

GAZETTE

LGKZNG45-2020-FEB

REGION: ALL

1) Application Number: APP0121208 Gazette Number: LGKZNG45-2020-FEB 2) Applicant: CV NENE **Applicant Address:** 3) 4) ID NO. 7112075432084 260410 KWADINDI LOCATION Association: MAFUNZE MPUMUZA INADI INCWADI T.O.A PIETERMARITZBURG 3201 Existing Licence Holder: NOT APPLICABLE **Existing Licence Holder Address:** 5) 6) **ID NO. NOT APPLICABLE** NOT APPLICABLE Type of application: NEW OPERATING LICENCE Operating Licence Number: NOTAVAILABLE 7) 8) Vehicle Type: MINIBUS 1 X 15 (SEATED) + 0 (STANDING) 9) 10) Region: UMGUNGUNDLOVU 11) 12.1 22068T22068T00053555 - 1. MAFUNZE TO PIETERMARITZBURG INBOUND. RECOND. MAFIINZE ROLITE VIA D1123 D1124 MR 7 EDENDALE LONGMARKET RETIEE BERG TO BERG STREET BANK NO 5 – BELOW EAST (KPC0028) FROM BERG STREET RANK NO. 5 - BELOW EAST (KPC0028)"
ROUTE VIA BERG, EAST, PIETERMARITZ, PINE, KEATE, EDENDALE, MR7, D1124, D1123 TO MAFUNZE – D1123(KPV0036). 12.2 22068T22068T00053556 - 2. GIBSON GATE TO PITERMARITZBURG INBOUND FROM: GIBSON GATE TERMINUS - SEVONTEIN PRISON (KPV0032) ROUTE: VIA UNNAMED ROAD, D1124, MR7, EDENDALE, LONGMARKET, RETIEF, BERG TO BERG STREET RANK NO.5 – BELOW EAST (KPC0028). OUTBOUND FROM: BERG STREET RANK, NO. 5 BELOW EAST (KPC0028). ROUTE VIA BERG, EAST, PIETERMARITZ, PINE, KEATE, EDENDALE, MR7, D1124, UNNAMED ROAD TO GIBSON GATE TERMINUS – SEVONTEIN PRISON (KPV0032). 12.3 22068T22068T00053557 - 3. ZONDI STORE TO PIETERMARITZBURG INBOUND FROM: MAFAKATHINI – ZONDI STORE – D1122/P 402 (KPV0012). ROUTE VIA D1122, MR7, EDENDALE, LONGMARKET, RETIEF, BERG TO BERG STREET RANK NO5 – BELOW EAST (KPC0028). OUTBOUND FROM:BERG STREET RANK NO.5 BELOW EAST (KPC0028). ROUTE VIA BERG, EAST, PIETERMARITZ, PINE, KEATE, EDENDALE, MR, D112 TO MAFAKATHINI-ZONDI STORE - D1122/P402 (KPV0012). 12.4 22068T22068T00053558 - 4, MASWAZINI TO PIETERMARITZBURG INBOUND FROM: MASWAZINI TERMINUS – D1139 (KPV0084). ROUTE VIA D1139, P402, MR7, EDENDALE, LONGMARKET, RETIEF, BERG TO BERG STREET RANK NO5 – BELOW EAST (KPC0028). OUTBOUND FROM: BERG STREET RANK NO.5 BELOW EAST (KPC0028)
"ROUTE VIA BERG, EAST, PIETERMARITZ, PINE, KEATE, EDENDALE, MP7, D1139 TO MASWAZINI TERMINUS – D1139 (KPV0084). 12.5 22068T22068T00053559 - MAGWAGWA TO PIETERMARITZBURG INBOUND: FROM MAGWAGWA TERMINUS – P390 (KPV0016). ROUTE: VIA P390, P399, MR7, EDENDALE, LONGMARKET, RETIEF, BERG TO EAST STREET CLINIC RANK – EAST OF BOOM (KPC0084). OUTBOUND: FROM EAST STREET CLINIC RANK- EAST OFF BOOM (KPC0084) ROUTE: VIA EAST, BOOM, PINE, KEATE, EDENDALE, MR7, P390, P399 TO MAGWAGWA TERMINUS- P390 (KPV0016). 12.6 22068T22068T00053560 - TAFULENI TO PIETERMARITZBURG INBOUND: FROM TAFULENI TERMINUS – D1128 (KPV0062)
ROUTE VIA D1128, MR7, EDENDALE, LONGMARKET, RETIEF, BERG, EAST TO EAST STREET CLINIC RANK- EAST OF BOOM (KPC0084). OUTBOUND:FROM EAST STREET CLINIC RANK- EAST OFF BOOM (KPC0084)
ROUTE VIA EAST, BOOM, PINE, KEATE, EDENDALE, MP7, D1128 TO TAFULENI TERMINUS – D1128 (KPV0062). 12.7 22068T22068T00053561 - DINDI TO PIETERMARITZBURG INBOUND: FROM DINDI TERMINUS – D1126 (KPV0068) TO EAST STREET CLINIC RANK – EAST OFF BOOM (KPC0084). ROUTE: D1126, MR7, MOSES MABHIDA (EDENDALE), LANGALIBALELE (LONGMARKET), RETIEF, HOOSEN HAFFEJEE (BERG), MASUKWANA (EAST). OUTBOUND: FROM EAST STREET CLINIC RANK – EAST OFF BOOM (KPC0084) TO DINDI TERMINUS – (KPV0068) ROUTE: MASUKWANA (EAST), BOON, PINE, MOSES MABHIDA (EDENDALE), MP7, D1126. ALTERNATIVE ROUTINGS NONE



GAZETTE LGKZNG45-2020-FEB

REGION: ALL

12.8 22068T22068T00053563 - ELANDSKOP TO PIETERMARITZBURG

INBOUND: FROM ELANDSKOP – ZONDI STORE TAXI TERMINUS MR7/ D1123 (KPV0023) TO BERG STREET RANK – BELOW EAST (KPC0028). ROUTE: D1122, MR7, MOSES MABHIDA (EDENDALE), LANGALIBALELE (LONGMARKET), RETIEF, HOOSEN HAFFEJEE (BERG).

OUTBOUND: FROM EAST STREET RANK NO.5 - BELOW EAST (KPC0028) TO ELANDSKOP - ZONDI STORE TAXI TERMINUS MR &/D1122(KPV0023). ROUTE: HOOSEN HAFFEJEE (BERG), MASUKWANA (EAST), BOOM, PIETERMARITZ, PINE, MOSES MABHIDA (EDENDALE), MR7, D1122. ALTERNATIVE ROUTINGS.

NONE.

RESTRICTION.

NONE.
SPECIAL CONDITIONS

NONE

DISPUTES AGAINST MAFUNZE, MPUMUZA, INADI, INCWADI TAXI ASSOCIATION.

22068T22068T00053564 - 9. DEEPDALE TO PIETERMARITZBURG

INBOUND FROM: DEEPDALE TO BERG STREET RANK NO9.5 - BELOW EAST (KPC0028).

ROUTE: P124, MR7, MOSES MABHIDA (EDENDALE), LANGALIBALELE (LONGMARKET), RETIEF, HOOSEN HAFFEJEE (BERG).

OUTBOUND FROM: BERG STREET RANK NO.5 – BELOW EAST (KPC0028) TO DEEPDALE.

ROUTE: HOOSEN HAFFEJEE (BERG), MASUKWANA (EAST), PIETERMARITZ, PINE, MOSES MABHIDA(EDENDALE), MR7, P124.

ALTERNATIVE ROUTINGS

NONE RESTRICTION

NONE

NONE
SPECIAL CONDITIONS
NONE
DISPUTES AGAINST MAFUNZE, MPUMUZA, INADI, INCWADI TAXI ASSOCIATION

NONE

22068T22068T00053565 - 10. NCWADI TO PIETERMARITZBURG

INBOUND FROM: NCWADI TO BERG STREET RANK NO.5 - BELOW EAST (KPC0028).

ROUTE: P121, MR7, MOSES MABHIDA (EDENDALE), LANGALIBALELE (LONGMARKET), RETIEF, HOOSEN HAFFEJEE (BERG).

OUTBOUND FROM: BERG STREET RANK NO.5 - BELOW EAST (KPC0028) TO NCWADI.

ROUTE: HOOSEN HAFFEJEE (BERG), MASUKWANA (EAST), PIETERMARITZ, PINE, MOSES MABHIDA (EDENDALE), MR7, P121.

DISPUTES AGAINST MAFUNZE, MPUMUZA, INADI, INCWADI TAXI ASSOCIATION NONE

12.11 22068T22068T00053566 - 11, QANDA TO PIETERMARITZBURG

INBOUND FROM: QANDA TERMINUS – D1127 (KPV0065) TO EAST STREET CLINIC RANK – EAST OFF BOOM (KPC0084).
ROUTE: D1127, MR7, MOSES MABHIDA (EDENDALE), LANGALIBALELE (LONGMARKET), RETIEF, HOOSEN HAFFEJEE (BERG), MASUKWANA (EAST).

OUTBOUND FROM: EAST STREET CLINIC RANK - EAST OFF BOOM (KPC0084) TO QANDA TERMINUS - D1127 (KPV0065). ROUTE: MASUKWANA (EAST), BOOM, PINE, MOSES MABHIDA (EDENDALE) MR7, D1127.

ALTERNATIVE ROUTINGS

NONE RESTRICTION

NONE

SPECIAL CONDITIONS

NONE
DISPUTES AGAINST MAFUNZE, MPUMUZA, INADI, INCWADI TAXI ASSOCIATION

NONE



LGKZNG45-2020-FEB

REGION: ALL

1) Application Number: APP0118299

Applicant: MM BUTHELEZI 3)

ID NO. 7712265712086 Association: NONGOMA TAXI ASSOCIATION

Existing Licence Holder: DJ BUTHELEZI 5)

ID NO. 8212155569083

- Type of application: DECEASED TRANSFER 7)
- Vehicle Type: MINIBUS 9)
- Region: ZULULAND 11)

- Gazette Number: LGKZNG45-2020-FEB 2)
- Applicant Address: 4) P O BOX 1851 NONGOMA 3950
- **Existing Licence Holder Address:** 6) P O BOX 1851 NONGOMA

- Operating Licence Number: LGKZN0803000527 8)
- 1 X 15 (SEATED) + 0 (STANDING) 10)
- 12.1 22076I2202BQ10050359 - NONGOMA TO NEWCASTLE

FROM NONGOMA TAXI RANK, TURN LEFT INTO R618, PROCEED ALONG R618 TO NGOME (DROP ONLY), AND TURN LEFT INTO R69, AND CROSS OVER TO R33 ALONG VRYHEID. PROCEED ALONG R33 AND BLOOD RIVIER T-JUNCTION TURN RIGHT INTO R4 PROCEED ALONG R34 TO UTRECHT (DROP CAN BE MADE ONLY). PROCEED ALONG R34 AND PASS OSIZWENI AND MADADONI (NO DROP ONLY) AND PROCEED TO NEWCASTLE, INTO NEWCASTLE TAXI RANK. OFF LOAD, LOAD AND RETURN ALONG THE FORWARD ROUTE IN REVERSE.

12.2 22076J2207J510050360 - NONGOMA TO VRYHEID

FROM NONGOMA TAXI RANK, TURN LEFT INTO 1618, PROCEED ALONG 1618 TO NGOME (DROP CAN BE MADE ONLY), PROCEED ALONG 1618 AND TURN LEFT INTO 168, PROCEED ALONG TO VRYHEID TAXI RANK. OFFLOAD, LOAD AND RETURN ALONG FORWARD ROUTE IN REVERSE.

12.3 22076I11008Z10050364 - NONGOMA TO JOHANNESBURG

FROM NONGOMA APPROVED TAXI RANK, TURN LEFT AT JUNCTION, TURN RIGHT INTO 1618, PROCEED ALONG R618 INTO R69. PROCEED ALONG R69 AND PASS VRYHEID AND CROSS OVER INTO R3; AT BLOOD RIVIER T JUNCTION TURN RIGHT INTO R4, AND PASS UTRECHT AND NEWCASTLE (NO PICK UP OR DROP WILL BE MADE). AT NEWCASTLE TURN RIGHT INTO N1. PROCEED ALONG N11 TO VOLKRUST (REFRESHMENT POINT) (NO PICK UP PICK), TURN LEFT INTO R23 AND PROCEED TO STANDERTON, HEIDELBERG AND BALFOUR (DROP CAN BE MADE, NO PICKS UPS), AND PROCEED INTO N3 SUBWAY AND TURN RIGHT INTO N8. PROCEED ALONG N3 TO JOHANNESBURG, AND PASS BOKSBURG, VOSLOORUS (NO PICK OR DROP) AND TURN LEFT INTO M2. PROCEED ALONG M2 AND TURN LEFT INTO RISSIK STREET, INTO WOLMARANS STREET, TURN RIGHT INTO WANDERERS STREET AND TURN LEFT INTO AN APPROVED TAXI RANK. OFFLOAD AND LOAD AND RETURN ALONG THE FORWARD ROUTE IN REVERSE.



LGKZNG45-2020-FEB

REGION: ALL

1) Application Number: APP0121841

3) Applicant: TJ MAKANYA ID NO. 5606125978089

Association: KWAMAKHUTHA UTD TAXI OWNERS ASSOCIATION

5) Existing Licence Holder: NOT APPLICABLE ID NO. NOT APPLICABLE

7) Type of application: NEW OPERATING LICENCE

9) Vehicle Type: MINIBUS

11) Region: NINGIZMU 1

2) Gazette Number: LGKZNG45-2020-FEB

4) Applicant Address: 707 FLAMINGO COURT UMBILO DURBAN KWA-ZULU NATAL

4110

Existing Licence Holder Address:
NOT APPLICABLE

8) Operating Licence Number: LGKZN1103000060

10) 1 X 15 (SEATED) + 0 (STANDING)

6)

2206QO2209WC00050300 - KWAMAKHUTHA TO ISIPINGO
FROM KWAMAKHUTHA TAXI RANK MTHAMBO ROAD PASSING KWAMAKHUTHA WASTE WATER TURN RIGHT TO SECTION, 10,11 TURN LEFT TO
KWAMAKHUTHA COMPREHENSIVE HIGH SCHOOL PASSING SIFISO SUPERMARKET TO KWAMAKHUTHA COMPREHENSIVE HIGH SCHOOL PASSING
KWAMAKHUTHA SPORTS GROUND PROCEED TO SECTION 19,20,21,22,23 PASSING GOSPEL CHURCH TURN RIGHT USING SOMPUKANE ROAD TO
TIOXIDE, EZIMBOKODWENI PASSING KUSAKUSA PRIMARY SCHOOL, ZUZUMQHUELE HIGH SCHOOL, PASSING EKUHLENGI HOSPITAL, ORIENT
PRIMARY SCHOOL LEFT INTO OLD MAIN ROAD, LEFT INTO PARDY ROAD AND PROCEED TO THE TAXI RANK IN PARDY ROAD, ISIPINGO, AND RETURN
ALONG THE SAME ROUTE IN REVERSE.

12.2 2206QO2209WC00050301 - MAKHUTHA TO ISIPINGO FROM WADE ROAD EZIMANGWENI TURN RIGHT TO ADAMS ROAD STRAIGHT TO WOODHOUSE SUPERMARKET THEN TURN RIGHT M85, PASSING KWAMAKHUTHA CEMETERY, KWAMBONWA, TIOXIDE, EKHLENGENI HOSPITAL, ORIENT PRIMARY SCHOOL IN LOTUS PARK STRAIGHT TO ISIPINGO PARDY ROAD TAXI RANK DIRECT AND RETURN.

12.3 2206QO2209WC00050303 - KWAMAKHUTHA TO ISIPINGO FROM KWAMAKHUTHA TAXI RANK, MTHAMBO ROAD TO KWASHABALALA USING OLD MAIN ROAD (N85), TURN TO AMANZIMTOTI ROAD TURN LEFT TO M37 PROCEED TO MOSS KOLNICK ROAD TURN LEFT TO LAVENDER GATE DRIVE TO INDUSTRIAL PARK AUNDE FACTORY AND RETURN ALONG THE SAME ROUTE IN REVERSE.



LGKZNG45-2020-FEB

REGION: ALL

1) Application Number: APP0121892 Gazette Number: LGKZNG45-2020-FEB 2) Applicant: DW KHUMALO Applicant Address: 3) 4) ID NO. 5407075785081 Association: JOLIVET TAXI OWNERS ASSOCIATION P O BOX 162 HIGHFLATS **HIGHFLATS** KWA-ZULU NATAL 3306 Existing Licence Holder: NOT APPLICABLE **Existing Licence Holder Address:** NOT APPLICABLE 5) 6) **ID NO.** NOT APPLICABLE Type of application: NEW OPERATING LICENCE Operating Licence Number: NOTAVAILABLE 7) 8) Vehicle Type: MINIBUS 1 X 15 (SEATED) + 15 (STANDING) 9) 10) Region: SISONKE 11) 2100HE22067A00049321 - IMPUNGA TO HIGHFLATS
IMPUNGA TO HIGHFLATS FROM APPROVED TAXI RANK IN IMPUNGA,KENTERTON INTO AND ALONG 1812 TO HIGHFLATS TAXI RANK AND RETURN WITH
OWN PASSENGERS. (DROP AND PICK UP AT MACKENZIE KNOGHKAR MASHU,STUARTVILLE, HLUTANKUNGU, GOXE NKAWINI, JOLIVET, NJANE 12.1 R,SJAHILE, KENTERTON, IMPUNGA. 12.2 22063U22067A00049325 - JOLIVET TO UMZINTO FROM APPROVED TAXI RANK IN JOLIVET PASSING THROUGH NKAWINI, GOXE, STUARTVILLE, NJANE R, SJAHILE, KENTERTON, IMPUNGA INTO AND ALONG R612 DROP ONLY. PROCEED TO UMZINTO TAXI RANK AND WAIT FOR OWN PASSENGERS, RETURN ALONG **B**12. START DROPPING AT KENTERTON IMPUNGASJAHILE, NJANE R, JOLIVET, NKAWINI GOXE, HLUTHANKUNGU, STUARTVILLE UNTIL REACHING JOLIVET. 12.3 22066O2206F110120894 - UMZINTO TO HIGHELATS FROM APPROVED RANK IN UMZINTO,PI CKUP PASSENGERS, UMZINTO MAIN ROAD, LEFT PARK RYNIE ROAD, RIGHT 1612, RIGHT INTO HIGHFLATS TAXI RANK, DROP OFF PASSENGERS AND RETURN EMPTY TO UMZINTO TAXI RANK. 12.4 22067A21004R10049320 - JOLIVET TO DURBAN FROM APPROVED TAXI RANK IN IMPUNGA INTO AND ALONG 1612, DROP ONLY ALONG 1612 TO UMZINTO DROP IN UMZINTO, BACK TO F612 AND TURN LEFT TO JOIN NE FREEWAY AND PROCEED INTO MA! / ALBERT LUTHULI HIGHWAY, LEFT INTO SMITH STREET, RIGHT INTO WARWICK AVENUE TO RANK 292C ON WARWICK AVENUE, DURBAN AND RETURN WITH PASSENGERS FROM BANK292C, WARWICK AVENUE DURBAN. TURN LEFT TO JOIN WEST STREET AND TURN RIGHT ALONG PARK STREET RIGHT TO JOIN (Ms) / ALBERT LUTHULI HIGHWAY INTO Nº FREEWAY, TURN LEFT AND RIGHT AGAIN TO JOIN R612 AND PROCEED TO THE STARTING POINT AT IMPUNGA. 22067A21004R10049323 - JOLIVET TO DURBAN:
FROM APPROVED TAXI RANK IN JOLIVET TO DURBAN RANK NO.292C WARWICK AVENUE ALONG R612 TURN RIGHT INTO UMZINTO. (DROP ONLY) BACK
TO R612 AND TURN LEFT INTO N2 FREEWAY AND PROCEEDDIRECT INTO M / ALBERT LUTHULI HIGHWAY, LEFT INTO SMITH STREET, RIGHT INTO
WARWICK AVENUE TO RANK292C ON WARWICK AVENUE, DURBAN AND RETURN. TURN LEFT INTO WEST STREET, TURN RIGHT INTO PARK STREET,
RIGHT INTO INKOSI ALBERT LUTHULI HIGHWAY, INTO (12) SOUTH COAST FREEWAY TURN LEFT INTO PARK RYNIE INTO R612 AND START DROPPING IN
KENTERTON, IMPUNGA, SJAHILE, NJANE R JOLIVET, NKAWINI, GOXE, HLUTHAKUNGU, STUARTVILLE MASHU UNTIL REACHING THE STARTING POINT 12.5 OF JOLIVET 22067A21004R10049326 - NYAVINI TO DURBAN
FROM APPROVED TAXI RANK IN NYAVINI, PASSING THROUGH FLANTCHI HLONGWA, MNGOMENI, ARD STORE, BHEKIZIZWE SGHAKAZILE, OGODWENI,
MA SHANELA, JABULANE, UMHLOKLANEB, ALONG DIST ROAD D20 TO TURN LEFT IN JOLIVET AND TAKE R612. DROP ONLY AND PROCEED STRAIGHT
TURN RIGHT INTO UMZINTO (DROP ONLY) AND BACK INTO R612. TURN LEFT AT PARK RYNIE INTO ME FREEWAY, AND PROCEED DIRECT INTO
M4/ALBERT LUTHULI HIGHWAY, LEFT INTO SMITH STREET, RIGHT INTO WARWICK AVENUE TO RANK922 C ON WARWICK AVENUE AND RETURN. LEFT
INTO WEST STREET, RIGHT PARK STREET, RIGHT TO JOIN M/ ALBERT LUTHULI HIGHWAY, INTO THE SOUTH COAST FREEWAY (12) AND PROCEED TO
NAVAVANIA LONG THE GODWARD POLITE IN BEYEDSE 12.6 NYAVANI ALONG THE FORWARD ROUTE IN REVERSE. 22067A22067A00049322 - IMPUNGA TO UMZINTO
FROM APPROVED TAXI RANK IN IMPUNGA, KENTERTON INTO AND ALONG 1612 (DROP ONLY) STRAIGHT INTO UMZINTO AND RETURN ALONG THE
SAME ROUTE WITH PASSENGERS. START DROPPING IN KENTERTON, IMPUNGA SJAHILE, NJANE R, JOLIVET, NKAWINI, GOXE HLUTHANKUNGU, NGU, 12.7 AND STUARTVILLE 22067A22067A00049324 - JOLIVET TO HIGHFLATS:
FROM APPROVED TAXI RANK IN JOLIVET, PASSING THROUGH NKAWINI, GOXI, STUARTVILLE, NJANE R, SJAHILE, KENTERTON, IMPUNGA MASHU, KNOGHKAR, MACKENZIE INTO AND ALONG R612. AND PROCEED INTO HIGHFLATS TAXI RANK AND WAIT FOR OWN PASSENGERS BEFORE RETURNING ALONG R612 DROP AND PICK TO MACKENZIE, KNOGHKAR, MASHU, STUARTVILLE, HLUTHANKUNGU, GOXE, NKAWINI, JOLIVET R SJAHILE, KENTTERTON, IMPUNGA UNTIL REACHING JOLIVET. 12.8 22067A22067A00049327 - NYAVINI TO UMZINTO: FROM APPROVED TAXI RANK IN NYAVINI PASSING THROUGH, FLANTCHI, HLONGWA, OGODWENI, MASHANELA, JABULANI, UMHLAHLANE ALONG DIST ROAD D20, TURN LEFT IN JOLIVET AND TAKE F812 (DROP ONLY) PROCEED STRAIGHT, TURN RIGHT INTO UMZINTO AND WAIT FOR OWN PASSENGERS AND RETURN ALONG R612. TURN LEFT INTO JOLIVET INTO D20 STRAIGHT TO NYAVINI, PASSING THROUGH FLENCHI, HLONGWA, MNGOMENI, ARD 12.9 STORE, BHEKIZIZWE SQHA/KAZILE, MHLAHLANE. 2206LS2206LS00050317 - CONDITIONS:

1.PASSENGERS MAY BE PICKED UP AND/OR SET DOWN ONLY AT DESIGNATED TAXI RANK OR TAXI STOP, WHICH SHALL EXCLUDE BUS STOPS.

2.ON THE INBOUND TRIE TO DURBAN, NO PASSENGERS MAY BE PICKED UP END ROUTE FROM ENTERING ROAD R612, UNTIL REACHING THE WARWICK AVENUE RANK NO 292C TAXI RANK.

3.ON THE RETURN TRIP TO JOLIVET, NO PASSENGERS MAY BE SET DOWN UNTIL LEAVING ROAD R612.

4.ENTRY OR RANKING ON PRIVATE PROPERTY IS NOT PERMITTED WITHOUT WRITTEN PERMISSION OF THE LANDLORD, A COPY OF WHICH MUST BE SUPPLIED TO THE ROADD SUPPLIED TO THE BOARD.

5.WITHOUT HAVING ENTERED INTO AN AGREEMENT WITH OTHER OPERATORS ON A COMMON ROUTE, AS CONTEMPLATED BY SECTIONS8(2)(B) OF ACT 22 OF 2000, THE PICKING UP OR SETTING DOWN OF PASSENGERS ON SUCH ROUTE IS NOT PERMITTED. A COPY OF SUCH AGREEMENT MUST BE SUPPLIED TO THE BOARD. SUPPLIED TO THE BOARD.

6.AT RANKS, WHETHER ON – STREET OR OFF – STREET, ONLY THE TAXIS THAT CAN BE ACCOMODATED IN THE DEMARCATED AREA MAY OCCUPY THE RANK, EXCESS VEHICLES MUST HOLD ELSEWHERE AT DESIGNATED HOLDING AREAS.

7.RANK PERMITS OR LETTERS OF AUTHORITY MUST BE PRODUCED IN RESPECT OF ALL RANKS IN MUNICIPAL AREAS, IN PARTICULAR MAJOR TOWNS AND CITIES SUCH AS DURBAN AND UMZINTO.

8.THE ALLOCATION OF ANY ROUTE OR PORTION OF A ROUTE IS SUBJECT TO THE CONDITION THAT IT HAS BEEN APPROVED AND ALLOCATED IN GOOD FAITH AND THAT SUCH ROUTE WILL BE INVALID SHOULD IT TRANSPIRE THAT THE ROUTE OR PORTION THEREOF WILL, OR HAS CAUSED CONFLICT DUE TO IT HAVING BEEN APPROVED BASED ON INCORRECT OR FALSE INFORMATION SUPPLIED TO THE BOARD OR AS A RESUL*

OF AN ERROR. IN SUCH INSTANCE THE OPERATING LICENCE MUST BE RETURNED TO THE BOARD FOR CORRECTION. 9.THE VEHICLE MUST BE COVERED BY MOTOR VEHICLE INSURANCE AS WELL AS PERSONAL LIABILITY INSURANCE



GAZETTE LGKZNG45-2020-FEB



LGKZNG45-2020-FEB

REGION: ALL

1) Application Number: APP0121857

Applicant: C KEWAL 3)

ID NO. 6603245194084 Association: PHOENIX TAXI ASSOCIATION

Existing Licence Holder: NOT APPLICABLE 5) **ID NO. NOT APPLICABLE**

Type of application: NEW OPERATING LICENCE 7)

Vehicle Type: MINIBUS 9)

Region: GREATER NORTH 11)

Gazette Number: LGKZNG45-2020-FEB 2)

Applicant Address: 4) 28 SHELLBROOKE ROAD DURBAN KWA-ZULU NATAL 4068

Existing Licence Holder Address: 6)

NOT APPLICABLE

Operating Licence Number: 1270062 8)

10) 1 X 15 (SEATED) + 0 (STANDING)

12.1

KZPRERC2759398 - PHOENIX INNER CIRCLE ROUTE UNIT 1 — UNIT 13
FROM PHOENIX TAXI RANK NO.86 INTO PANDORA ROAD, PICK UP PASSENGERS, LEFT TO LONGCROFT ROAD, PICK UP PASSENGERS, RIGHT TO
PHOENIX HIGHWAY, PICK UP PASSENGERS, RIGHT TO LONG BURY, PICK UP PASSENGERS, CROSS PHOENIX HIGHWAY TO LENHAM DRIVE PICK UP
PASSENGERS, LEFT TO FERNHAM DRIE, PICK UP PASSENGERS INTO INDUSTRIAL PARK DRIVE PICK UP PASSENGERS LEFT TO HUNSLET DRIVE PICK
UP PASSENGERS, RIGHT TO ABERDARE DRIVE PICK UP PASSENGERS RIGHT TO PHOENIX HIGHWAY, PICK UP PASSENGERS TO HILLHEAD DRIVE
RIGHT TO WHITE HOUSE AND RETURN TO PHOENIX ON THE SAME ROUTE.

- STONEBRIDGE DRIVE, LEFT TO ACARA STREET, LEFT TO STONEBRIDGE DRIVE, LEFT TO PHOENIX HIGHWAY, RIGHT TO PANDORA INTO PHOENIX
- KZPRERC2759496 INNER CIRCLE UNIT 1, 2, 3, 4, 5, 6, 7, 8, 9, 10, 11, 12 AND 13
 FROM PHOENIX TAXI RANK NO. 86 TO PANDORA ROAD, RIGHT TO LONGCROFT PICK UP PASSENGERS, RIGHT TO LONGBURY DRIVE PICK UP
 PASSENGERS, INTO LENHAM DRIVE PICK UP PASSENGERS, LEFT TO WHETSTONE DRIVE, PICK UP PASSENGERS, LEFT TO BROCKSTONE DRIVE PICK
 UP PASSENGERS AND RETURN AT THE CLINIC, PICK UP PASSENGERS, LEFT TO FERNHAM DRIVE PICK UP PASSENGERS, LEFT TO PHOENIX
 INDUTRIAL PARK PICK UP PASSENGERS RIGHT TO PHOENIX HIGHWAY PICK UP PASSENGERS LEFT TO CLAYFIELD DRIVE PICK UP PASSENGERS, LEFT 12.3 TO CRANBROOK DRIVE PICK UP PASSENGERS, RIGHT TO ROCKFORD DRIVE, LEFT TO REDBURY DRIVE, LEFT TO RUSTON PLACE PICK UP PASSENGERS, LEFT TO PHOENIX HIGHWAY PICK UP PASSENGERS, RIGHT TO ROS INTO WHITE HOUSE AND RETURN ON THE SAME ROUTE
- PASSENGERS, LEFT TO PHOENIX HIGHWAY PICK UP PASSENGERS, RIGHT TO R03 INTO WHITE HOUSE AND RETURN ON THE SAME ROUTE.

 KZPRERC2759545 INNER CIRCLE UNTI 13, 14, 15 AND 16
 FROM PHOENIX PLAZA TAXI RANK NO86, RIGHT TO PANDORA STREET PICK UP PASSENGERS, RIGHT TO J G CHAMPION DRIVE PICK UP PASSENGERS, RIGHT TO BRAISFORD AVENUE PICK UP PASSENGERS INTO TATFORD AVENUE PICK UP PASSENGERS, RIGHT TO BRAISFORD AVENUE PICK UP PASSENGERS, RIGHT TO LENHAM DRIVE PICK UP PASSENGERS, LEFT TO NORTHCROFT AVENUE PICK UP PASSENGERS, LEFT TO AVELEN CRESCENT PICK UP PASSENGERS RIGHT TO LENHAM DRIVE PICK UP PASSENGERS, RIGHT TO ESLEEN CRESCENT PICK UP PASSENGERS LEFT TO NORTHCROFT DRIVE PICK UP PASSENGERS, LEFT TO WESTHAM DRIVE PICK UP PASSENGERS, LEFT TO WESTHAM DRIVE, PICK UP PASSENGERS, LEFT TO WESTHAM DRIVE, PICK UP PASSENGERS RIGHT TO HEXHAM ROAD, PICK UP PASSENGERS, LEFT TO IVERHAM ROAD, PICK UP PASSENGERS, LEFT TO WESTHAM BOAD, PICK UP PASSENGERS, LEFT TO WESTHAM BOAD, PICK UP PASSENGERS, LEFT TO WESTHAM ROAD, PICK UP PASSENGERS, LEFT TO PASSENGERS RIGHT TO CHIPPENHAM BACK AT KWAMAMBA STORES ON WESTHAM ROAD, PICK UP PASSENGERS LEFT TO BROCKSFERN ROAD, PICK UP PASSENGERS RIGHT TO TO TOTTENHAM PLACE, PICK UP PASSENGERS LEFT TO HEXHAM, LEFT TO TWICKENHAM PLACE, PICK UP PASSENGERS LEFT TO HEXHAM, LEFT TO TO WESTHAM ROAD PICK UP PASSENGERS LEFT TO HEXHAM, LEFT TO WESTHAM ROAD PICK UP PASSENGERS LEFT TO HEXAM, LEFT TO WESTHAM ROAD PICK UP PASSENGERS LEFT TO HEXHAM, LEFT TO TWICKENHAM PLACE PICK UP PASSENGERS LEFT TO HEXHAM, LEFT TO WESTHAM ROAD PICK UP PASSENGERS LEFT TO HEXHAM, LEFT TO TWICKENHAM PLACE PICK UP PASSENGERS LEFT TO HEXHAM, LEFT TO TWICKENHAM PLACE PICK UP PASSENGERS LEFT TO HEXHAM, LEFT TO TWICKENHAM PLACE PICK UP PASSENGERS LEFT TO THEXAM, LEFT TO TWICKENHAM PLACE PICK UP PASSENGERS LEFT TO THEXAM, LEFT TO TWICKENHAM PLACE PICK UP PASSENGERS LEFT TO THEXAM, LEFT TO TWICKENHAM PLACE PICK UP PASSENGERS LEFT TO THEXAM, LEFT TO TWICKENHAM PLACE PICK UP PASSENGERS LEFT TO THEXAM, LEFT TO TWICKENHAM PLACE PICK UP PASSENGERS L 12.4
- PHOENIX HIGHWAY RIGHT TO PHATHEON INTO PHOENIX PLAZA TAXI RANK NO86. 12.5 KZPRERC2759594 - PALM VIEW ROUTE INNER CIRCLE UNIT 20, 21, 23 AND 25 NZPHEHCIZ/199944 - PALM VIEW HOUTE INNER CIRCLE UNIT 20, 21, 23 AND 25
 FROM PHOENIX PLAZA TAXI RANK NO.86 LEFT TO PERGUSUS ROAD PICK UP PASSENGERS, RIGHT TO PHOENIX HIGHWAY PICK UP PASSENGERS,
 LEFT TO HANNAFORD DRIVE PICK UP PASSENGERS, RIGHT TO CANEHAVEN DRIVE PICK UP PASSENGERS, RIGHT TO JG CHAMPION DRIVE PICK UP
 PASSENGERS, LEFT TO PALMVIEW DRIVE PICK UP PASSENGERS, RIGHT TO TRENANCE PARK DRIVE PICK UP PASSENGERS, LEFT TO CENTRAL PARK
 DRIVE PICK UP PASSENGERS LEFT TO PALMVIEW DRIVE PICK UP PASSENGERS, RIGHT TO JG CHAMPION DRIVE PICK UP PASSENGERS, LEFT TO
 CANEHAVEN DRIVE PICK UP PASSENGERS, LEFT TO HANNAFORD DRIVE PICK UP PASSENGERS RIGHT TO TO PHOENIX HIGHWAY PICK UP PASSENGERS,
 LEFT TO LONGCROFT, RIGHT TO PANDORA ROAD TO PHOENIX TAXI RANK NO86 IN PHOENIX PLAZA.
- KZPRERC2759643 TERRANCE MANOR ROUTE UNTI 15, 19, 20, 23 AND 24
 FROM PHOENIX PLAZA RANK NO.86 PICK UP PASSENGERS, RIGHT TO PANDORA ROAD PICK UP PASSENGERS RIGHT TO PHARTHENON STREET PICK
 UP PASSENGERS RIGHT TO CHARTFORD DRIVE PICK UP PASSENGERS, RIGHT TO CHARTFORD DRIVE PICK UP PASSENGERS, LEFT TO SUNFORD
 DRIVE PICK UP PASSENGERS, RIGHT TO ALLENFORD DRIVE PICK UP PASSENGERS, LEFT TO DRIVE PICK UP PASSENGERS, LEFT TO SUNFORD
 DRIVE PICK UP PASSENGERS, RIGHT TO ALLENFORD DRIVE PICK UP PASSENGERS, INTO BROOKDALE DRIVE PICKUP PASSENGERS, LEFT TO CANEHAVEN DRIVE PICK UP PASSENGERS, INTO BROOKDALE DRIVE PICKUP PASSENGERS, LEFT TO CARDHAM DRIVE AND RETURN ON CARDHAM DRIVE TO JOIN CRESTBROOK DRIVE, LEFT TO PALMVIEW DRIVE PICK UP PASSENGERS LEFT
 TO TENANCE PARK DRIVE PICK UP PASSENGERS, RIGHT TO CENTRAL PARK DRIVE PICK UP PASSENGERS, RIGHT TO PALMVIEW DRIVE PICK UP PASSENGERS, RIGHT TO PASSENGERS TO CANEHAVEN DRIVE
 PICK UP PASSENGERS, RIGHT TO HANNAFORD DRIVE PICK UP PASSENGERS, RIGHT TO PHOENIX HIGHWAY, PICK UP PASSENGERS, LEFT TO
 LONGCROFT, RIGHT TO PANDORA STREET TO PHOENIX TAXI RANK NO86 IN PHOENIX PLAZA.
- KZPRERC2759692 UNIT 17, 18, 19, 20, 21 AND 22
 FROM PHOENIX TAXI RANK NO.86 IN PHOENIX PLAZA, PICK UP PASSENGERS, LEFT TO PARTHENON PICK UP PASSENGERS, RIGHT TO PHOENIX HIGHWAY PICK UP PASSENGERS, LEFT TO SROVE END DRIVE PICK UP PASSENGERS, LEFT TO RIUDMORE DRIVE PICK UP PASSENGERS, LEFT TO RIUDMORE DRIVE PICK UP PASSENGERS, LEFT TO SOLVE PICK UP PASSENGERS, LEFT TO SOLVE PICK UP PASSENGERS, LEFT TO SOLVE PICK UP PASSENGERS, LEFT TO FOREST HAVEN DRIVE PICK UP PASSENGERS, LEFT TO FOREST HAVEN DRIVE PICK UP PASSENGERS, LEFT TO FOREST HAVEN DRIVE PICK UP PASSENGERS, LIGHT TO PHOENIX HIGHWAY, PICK UP PASSENGERS, LEFT TO LONGCROFT, RIGHT TO PANDORA ROAD TO PHOENIX HIGHWAY, PICK UP PASSENGERS, LEFT TO LONGCROFT, RIGHT TO PANDORA ROAD TO PHOENIX 12.7 TAXI RANK IN PHOENIX PLAZA



GAZETTE LGKZNG45-2020-FEB

REGION: ALL

12.8

KZPRERC2759741 - PHOENIX TO VERULAM
FROM PHOENIX PLAZA TAXI RANK NO.86 TOPHOENIX HIGHWAY PCIK UP PASSENGER, TO RANK NO.103 PICK UP PASSENGERS, RIGHT TO
WHITEHOUSE PICK UP POINT, PICK UP PASSENGERS CONTINUE TO MT EDGECOMBE PICK UP POINT PICK UP PASSENGERS CONTINUE ON R.03, LEFT
TO M27 (JABU NGCOBO DRIVE) INTO IRELAND STREET VERULAM AND RETURN ON THE SAME ROUTE.

PHOENIX TO VERULAM (ALTERNATIVE ROUTE)

FROM PHOENIX TAXI RANK NO.86 PICK UP PASSENGERS LEFT TO PEGASUS STREET PICK UP PASSENGERS LEFT TO PHOENIX HIGHWAY PCIK UP PASSENGERS RIGHT TO INDUSTRIAL PARK PICK UP PASSENGERS, RIGHT TO FERNHAM DRIVE PICK UP PASSENGERS, LEFT TO LENHAM DRIVE PICK UP PASSENGERS, LEFT TO JG CHAMPION DRIVE PICK UP PASSENGERS, LEFT TO RIO2 (GOPALAL HURBANS) RIGHT TO M27, LEFT RO IRELNAD STREET TAXI RANK IN VERULAM.

FROM IRELAND STREET TAXI RANK IN VERULAM, INTO M27 (JABU NGCOBO) RIGHT TO OLD MAIN ROAD, RIGHT TO PHOENIX PLAZA TAXI RANK IN PHOENIX PLAZA.

12.9

KZPRERC2759790 - PHOENIX TO MT EDGECOMBE
FROM PHOENIX TAXI RANK NO.86 IN PHOENIX PLAZA PICK UP PASSENGERS LEFT TO PANDORA STREET PICK UP PASSENGERS LEFT TO PARTHENON
PICK UP PASSENGERS RIGHT TO PHOENIX HIGHWAY PICK UP PASSENGERS RIGHT TO RO2, LEFT TO SIPHOSETHU ROAD, LEFT TO FLANDERS DRIVE
TO FLANDERS MALL IN MT. EDGECOMBE AND RETURN TO PHOENIX PLAZA TAXI RANK NO86 IN PHOENIX PLAZA ON THE SAME ROUTE.

12.10

KZPRERC2759839 - PHOENIX TO DURBAN
FROM PHOENIX TAXI RANK NO.86 IN PHOENIX PLAZA PICK UP PASSENGERS, LEFT TO PANDORA STREET PICK UP PASSENGERS, LEFT TO
PARTHENON PICK UP PASSENGERS, RIGHT TOPHOENIX HIGHWAY PICK UP PASSENGERS, RIGHT TO R02, LEFT TO SIPHOSETHU ROAD, LEFT TO
FLANDERS DRIVE, INTO M41, RIGHT INTO BRAMFISHER ROAD, LEFT TO SOLDIERS WAY LEFT TO DENNIS HURLEY STREET, LEFT TO INGCUCE STREET
LEFT TO A B XUMA STREET INTO RANK NO79 IN DURBAN.
RANK 39 IN DURBAN

FROM BRAMFISHER ROAD LEFT TO GREY STREET LEFT TO PRINCE EDWARD STREET TO RANK NO39 IN DURBAN AND RETURN TO PHOENIX.

FROM JULIUS NYERERE AVENUE RIGHT TO MARKET ROAD RIGHT TO JOHANNES NKOSI STREET TO RANK57 IN DURBAN AND RETURN TO PHOENIX. RANK 250 IN DURBAN

FROM BRAMFISHER ROAD INTO DAVID WEBSTER STREET RIGHT TO JULIUS NYERERE AVENUE, RIGHT TO MARKET ROAD TAXI RANKNŒ50 AND



LGKZNG45-2020-FEB

REGION: ALL

1) Application Number: APP0121860

3) **Applicant:** □ UMBALA TRADING ID NO. 2011/101740/23 Association: NOT AVAILABLE

Existing Licence Holder: NOT APPLICABLE ID NO. NOT APPLICABLE 5)

Type of application: NEW OPERATING LICENCE 7)

Vehicle Type: MINIBUS 9)

Region: UTHUKELA 11)

2) Gazette Number: LGKZNG45-2020-FEB

4) Applicant Address: PO BOX 2237 PRESTONDALE 4021

Existing Licence Holder Address: 6)

NOT APPLICABLE

Operating Licence Number: NOTAVAILABLE 8)

10) 1 X 15 (SEATED) + 0 (STANDING)

KZPRERC2817757 - FROM 129 PRINCESS STREET ESTCOURT DEPOT TO PRE- ARRANGED PICK UP POINTS WITHIN THE PROVINCE OF KWA-ZULU NATAL AND FROM SUCH POINTS TO PRE- ARRANGED PICK UP POINTS WITHIN THE REPUBLIC OF SOUTH AFRICA DIRECT AND RETURN. 12.1



REGION: ALL

Gazette Number: LGKZNG45-2020-FEB

Existing Licence Holder Address:

1 X 15 (SEATED) + 0 (STANDING)

Operating Licence Number: NOTAVAILABLE

Applicant Address:

NOT APPLICABLE

DYRBAN 4037

14 LONERICH PLACE NEWLANDS WEST

LGKZNG45-2020-FEB

1) Application Number: APP0121853

Applicant: NA SIBIYA 3) ID NO. 5205095508081

Association: LINDELANI TAXI ASSOCIATION

Existing Licence Holder: NOT APPLICABLE **ID NO.** NOT APPLICABLE 5)

Type of application: NEW OPERATING LICENCE 7)

Vehicle Type: MINIBUS 9)

Region: GREATER NORTH 11)

12.1 21004R21004R00049190 - DURBAN METRO TO DURBAN METRO

ALTERNATIVELY
FROM SOLDIERS WAY TAXI RANK, RIGHT INTO FIELD STREET, LEFT INTO LEOPOLD STREET, ALONG LEOPOLD STREET, INTO CANNONGATE ROAD,
INTO THE N3, WESTBOUND, ALONG THE N3, INTO THE ON- RAMP TO THE N2, ALONG THE N2, LEFT INTO INANDA ROAD OFF RAMP, LEFT INTO INANDA
ROAD (M21), INTO INANDA HIGHWAY AND CONTINUE AS PER ANY OF THE ABOVE ROUTES.

2)

4)

6)

8)

10)

21004R2206MK00049186 - DURBAN METRO TO LINDELANI

7.1. DURBAN TO LINDELANI FROM CANONGATE ROAD / WARWICK AVENUE TAXI RANK.

RIGHT INTO ETNA LANE, LEFT INTO WARWICK AVENUE, RIGHT INTO ALICE STREET, LEFT INTO ALBERT STREET, INTO UMGENI ROAD, ALONG UMGEN ROAD, INTO NORTH COAST ROAD, LEFT INTO SEA COW LAKE ROAD, INTO INANDA ROAD (M21), INTO INANDA HIGHWAY, LEFT INTO NEWLANDS WEST DRIVE, ALONG NEWLANDS WEST DRIVE, RIGHT INTO CASTLEHILL DRIVE, LEFT INTO NEWLANDS EXPRESS WAY AND PROCEED TO LINDELANI USING EITHER ROUTE 1.1,1.2,OR 1.3 ABOVE IN REVERSE DIRECTION.

7.2 ALTERNATIVELY.

INANDA ROAD (M21), LEFT INTO BRIADALE DRIVE, LEFT INTO HILLDALE DRIVE, RIGHT INTO CASTLEHILL DRIVE, RIGHT INTO NEWLANDS EXPRESS WAY AND PROVED TO LINDELANI USING ANY OF ROUTES1.1, 1.2 OR 1.3 IN REVERSE.

12.3 2206MK21004R00049178 - LINDELANI TO DURBAN.

> 1.1 FROM AN INFORMAL RANK (KWANDLANZI), LINDELANI ON NEW ROAD, ALONG NEW ROAD, LEFT INTO VXAMU AVENUE, OR, (RIGHT INTO DUKUZA STREET, LEFT INTO STREET NO.106604), RIGHT INTO STREET NO.106487, ALONG STREET NO.106487, TURN RIGHT INTO STREET NO.106585, INTO STREET NO.106583, RIGHT INTO INGCEBO DRIVE, LEFT INTO NEWLANDS EXPRESS WAY, RIGHT INTO KHANGELA STREET, ALONG KHANGELA STREET, RIGHT INTO NEWLANDS EXPRESS WAY, LEFT INTO CASTLEHILL DRIVE, LEFT INTO HILLDALE DRIVE, RIGHT INTO BRIARDALE DRIVE, RIGHT INTO INANDA ROAD (M21).

1.2 FROM AN INFORMAL RANK (KWANDLANZI), LINDELANI ON NEW ROAD, ALONG NEW ROAD, LEFT INTO NEWLANDS EXPRESS WAY, TURN RIGHT INTO AN UNNAMED ROAD TO THE QUARRY, ALONG THIS ROAD PASSING THE ROAD TO EMOLWENI CEMETRY, CONTINUE UNTIL THE QUARRY AND RETURN ALONG THE SAME ROUTE TO NEWLANDS EXPRESS WAY, TURN RIGHT INTO DUKUZA ROAD, TURN RIGHT INTO DUKUZA ROAD, TURN RIGHT INTO DUKUZA ROAD, TURN RIGHT INTO MEWLANDS EXPRESS WAY, TURN RIGHT INTO MEWLANDS EXPRESS WAY, TURN RIGHT INTO CASTLEHILL DRIVE, LEFT INTO HILLDALE DRIVE, RIGHT INTO BRIARDALE DRIVE, RIGHT INTO INANDA ROAD (№1).

1.3 FROM AN INFORMAL TAXI RANK ON DUKUZA STREET LINDELANI NEAR NEWLANDS EXPRESS WAY (DIRT ROAD), ALONG DUKUZA STREET, INTO VXAMU AVENUE, RIGHT INTO STREET NO.106487. ALONG STREET NO.106487, TURN RIGHT INTO STREET NO.106585, INTO STREET NO.106583, RIGHT INTO INGCEBO DRIVE, LEFT INTO NEWLANDS EXPRESS WAY, RIGHT INTO KHANGELA STREET, ALONG KHANGELA STREET, RIGHT INTO NEWLANDS EXPRESS WAY, LEFT INTO CASTLEHILL DRIVE, LEFT INTO HILLDALE DRIVE, RIGHT INTO BRIARDALE DRIVE, RIGHT INTO INANDA ROAD (M21).

N.B. ALL THE ROUTES BELOW ORIGINATE FROM THE ABOVE STARTING POINTS.

ALTERNATE ROUTE: 1.4 FORWARD ROUTE INANDA ROAD (M21), INTO INANDA HIGHWAY, BACK INTO INANDA ROAD (M21), INTO SEA COW LAKE ROAD, RIGHT INTO NORTH COAST ROAD, INTO UMGENI ROAD (R102), INTO SOLDIERS WAY, RIGHT INTO PINE STREET INTO FIELD STREET AND PROCEED TO SOLDIERS WAY TAXI RANK, OR FIELD STREET, LEFT INTO LEOPOLD STREET, RIGHT INTO WARWICK AVENUE, LEFT INTO ETNA LANE PROCEEDING TO WARWICK AVENUE/CANONGATE ROAD TAXI RANK.

1.5 FROM INANDA ROAD (№1), INTO INANDA HIGHWAY, BACK INTO INANDA ROAD (№1), RIGHT INTO AN ON-RAMP TO THE №, LEFT INTO NEW UMGENI ROAD (M19), ALONG M19, RIGHT INTO ALPINE ROAD (M10), INTO BRICKFIELD ROAD, RIGHT INTO RANDLES ROAD, LEFT INTO AN ON-RAMP.



LGKZNG45-2020-FEB

REGION: ALL

12.4 2206MK21004R00049182 - LINDELANI TO DURBAN

FORWARD ROUTE A
FROM AN INFORMAL RANK (KWANDLANZI) ON NEW ROAD, ALONG NEW ROAD, LEFT INTO VXAMU AVENUE, OR, (RIGHT INTO DUKUZA STREET, LEFT
INTO STREET NO.106604), RIGHT INTO STREET NO.106487, ALONG STREET NO.106487, TURN RIGHT INTO STREET NO.106585, INTO STREET
NO.106583, RIGHT INTO INGCEBO DRIVE, LEFT INTO NEWLANDS EXPRESS WAY, RIGHT INTO KHANGELA STREET, ALONG KHANGELA STREET, RIGHT
INTO NEWLANDS EXPRESS WAY, LEFT INTO CASTLEHILL DRIVE, LEFT INTO HILLDALE DRIVE, RIGHT INTO BRIARDALE DRIVE, RIGHT INTO INANDA ROAD (M21)

1.2 FROM AN INFORMAL RANK (KWANDLANZI) LINDELANI ON NEW ROAD, ALONG NEW ROAD, LEFT INTO NEWLANDS EXPRESS WAY, TURN RIGHT INTO AN UNNAMED ROAD TO THE QUARRY, ALONG THIS ROAD PASSING THE ROAD TO EMOLWENI CEMETERY, CONTINUE UNTIL THE QUARRY AND RETURN ALONG THE SAME ROUTE TO NEWLANDS EXPRESS WAY, TURN RIGHT INTO NEWLANDS EXPRESS WAY, TURN RIGHT INTO NEWLANDS EXPRESS WAY, TURN RIGHT INTO NEWLANDS EXPRESS WAY, LEFT INTO KHANGELA STREET, ALONG KHANGELA STREET, RIGHT INTO NEWLANDS EXPRESS WAY, LEFT INTO CASTLEHILL DRIVE, LEFT INTO HILLDALE DRIVE, RIGHT INTO BRIADALE DRIVE, RIGHT INTO INANDA ROAD (№1).

1.3 FORWARD ROUTE FROM INFORMAL TAXI RANK ON DUKUZA STREET LINDELANI NEAR NEWLANDS EXPRESS WAY (DIRT ROAD), ALONG DUKUZA STREET, INTO VXAMU AVENUE, RIGHT INTO STREET NO 106487, TURN RIGHT INTO STREET NO 106585, INTO STREET NO 106585, INTO STREET NO 106587, TURN RIGHT INTO INGCEBO DRIVE, LEFT INTO NEWLANDS EXPRESS WAY, RIGHT INTO KHANGELA STREET, ALONG KHANGELA STREET, RIGHT INTO KHANGELA STREET, ALONG KHANGELA STREET, RIGHT INTO NEWLANDS EXPRESS WAY, LEFT INTO CASTLEHILL DRIVE, LEFT INTO HILLDALE DRIVE, RIGHT INTO BRIADALE DRIVE, RIGHT INTO INANDA ROAD 21).

NB ALL THE ROUTES BELOW ORIGINATE FROM THE ABOVE STARTING POINTS

ALTERNATE ROUTE

1.4. FORWARD ROUTE
INANDA ROAD (M21), INTO INANDA HIGHWAY, BACK INTO INANDA ROAD (№1), INTO SEA COWALAKE ROAD, RIGHT INTO NORTH COAST ROAD, INTO
UMGENI ROAD (R102), INTO SOLDIERS WAY TAXIRANK, OR FIELD STREET, LEFT INTO LEOPOLD STREET, RIGHT INTO WARWICK AVENUE, LEFT INTO
ETNA LANE PROCEEDING TO WARWICK AVENUE/CANONGATE ROAD TAXI RANK.

INANDA ROAD (M21), INTO INANDA HIGHWAY, BACK INTO INANDA ROAD (M21), RIGHT INTO AN ON RAMP TO THE N2, LEFT INTO NEW UMGENI ROAD (M19), ALONG M19, RIGHT INTO ALPINE ROAD (M10), INTO BRICKFIELD ROAD, RIGHT INTO RANDLES ROAD, LEFT INTO AN ON RAMP TO THE N3, REASTBOUND, ALONG THE N3, INTO COMMERCIAL RAO, LEFT INTO FIELD STREET, AND PROCEED TO SOLDIERS WAY TAXI RANK, OR ALONG FIELD STREET, LEFT INTO LEOPOLD STREET, RIGHT INTO WARWICK AVENUE, LEFT INTO ETNA AND PROCEED TO WARWICK AVENUE/CANONGATE ROAD

1.6 FORWARD ROUTE
INANDA ROOD (21), INTO INANDA HIGHWAY, BACK INTO INANDA ROAD (121), RIGHT INTO THE ON RAMP TO THE N2, ALONG THE N2, LEFT INTO N3 OFFRAMP, ALONG THE N3, INTO COMMERCIAL ROAD, LEFT INTO FIELD STREET AND PROCEED TO SOLDIERS WAY, OR ALONG FIELD STREET, LEFT INTO
LEOPOLD STREET, RIGHT INTO WARWICK AVENUE, LEFT INTO ETNA LANE AND PROCEED TO WARWICK AVENUE/CANONGATE ROAD TAXI RANK.

N.B. ALL THE ROUTES BELOW (ROUTES 1-7) ORIGINATE FROM THE ABOVE ROUTES. A, B OR C.

FORWARD ROUTE 1A

INANDA ROAD (M21), INTO INANDA HIGHWAY, BACK INTO INANDA ROAD (M21) INTO SEA COW LAKE ROAD, RIGHT INTO NORTH COAST ROAD, INTO UMGENI ROAD, INTO SOLDIERS WAY, RIGHT INTO FIELD STREET AND PROCEED TO SOLDIERS WAY TAXI RANK, OR ALONG FIELD STREET, LEFT INTO LEOPOLD STREET, RIGHT INTO WARWICK AVENUE, LEFT INTO ETNA LANE PROCEEDING TO WARWICK AVENUE/CANONGATE ROAD TAXI RANK. A, B

FORWARD ROUTE 1B

IFORWARD ROAD (M21) INTO INANDA HIGHWAY, BACK INTO INANDA ROAD (M21), RIGHT INTO AN ON-RAMP TO THE N2, LEFT INTO NEW UMGENI ROAD (M19), ALONG M19, RIGHT INTO ALPINE ROAD (M10), INTO BRICKFIELAD ROAD, RIGHT INTO RANDLES ROAD, LEFT INTO AN ON-RAMPT O THE N3, EASTBOUND, ALONG THE N5, INTO COMMERCIAL ROAD, LEFT INTO FIELD STREET AND PROCEED TO SOLDIERS WAY TAXI RANK, OR ALONG FIELD STREET, LEFT INTO LEOPOLD STREET, RIGHT INTO WARWICK AVENUE, LEFT INTO ETNA LANE PROCEEDING TO WARWICK AVENUE/CANONGATE ROAD TAXI RANK. FORWARD ROUTE 1C

FORWARD ROUTE IC INANDA HIGHWAY, BACK INTO INANDA ROAD (M21), RIGHT INTO AN ON-RAMP TO THE N2, ALONG THE N2, LEFT INTO THE N3 OFF-RAMP, ALONG THE N3, INTO COMMERCIAL ROAD, LEFT INTO FIELD STREET AND PROCEED TO SOLDIERS WAY, OR. ALONG FIELD STREET, LEFT INTO LEOPOLD STREET, RIGHT INTO WARWICK AVENUE, LEFT INTO ETNA LANE AND PROCEED TO WARWICK AVENUE/ CANONGATE ROAD TAXI RANK

12.5 2206MK21004B00049185 - LINDELANLTO DURBAN METRO

> N.B. ALL THE ROUTES BELOW (ROUTES 1-7) ORIGINATE FROM THE ABOVE ROUTES. A, B OR C. FORWARD ROUTE 1A

INANDA ROAD (M21), INTO INANDA HIGHWAY, BACK INTO INANDA ROAD (M21) INTO SEA COW LAKE ROAD, RIGHT INTO NORTH COAST ROAD, INTO UMGENI ROAD, INTO SOLDIERS WAY, RIGHT INTO FIELD STREET AND PROCEED TO SOLDIERS WAY TAXI RANK, OR ALONG FIELD STREET, LEFT INTO LEOPOLD STREET, RIGHT INTO WARWICK AVENUE, LEFT INTO ETNA LANE PROCEEDING TO WARWICK AVENUE/CANONGATE ROAD TAXI RANK.

12.6 2206MK2206M100049179 - LINDELANI TO POINT

FROM INANDA ROAD (M21), INTO INANDA HIGHWAY, BACK INTO INANDA ROAD (M21), INTO SEA COW LAKE ROAD, RIGHT ITNO NORTH COAST ROAD, INTO UMGENI ROAD, LEFT INTO ARGYLE ROAD, RIGHT INTO BRICKHILL ROAD, INTO POINT ROAD, RIGHT INTO BAY TERRACE, RIGHT INTO STANGER STREET, LEFT INTO ORDINANCE ROAD, LEFT INTO SOLDIERS WAY, RIGHT INTO QUEEN STREET, RIGHT INTO FIELD STREET, AND PROCEED TO SOLDIERS WAY TAXI RANK, OR, LEFT INTO LEOPOLD STREET, RIGHT INTO WARWICK AVENUE, LEFT INTO ETNA LANE AND PROCEED TO WARWICK AVENUE/CANONGATE TAXI RANK.

12.7

2206MK2206M100049191 - LINDELANI TO POINT
INANDA ROAD (M21), INTO INANDA HIGHWAY, BACK INTO INANDA ROAD (M21), INTO SEA COW LAKE ROAD, RIGHT INTO NORTH COAST ROAD, INTO
UMGENI ROAD(R102), LEFT INTO ARBYLE ROAD, RIGHT INTO BRICKHILL ROAD, INTO POINT, INTO POINT ROAD, RIGHT INTO BAY TERRACE, RIGHT
INTO STANGER STREET, LEFT INTO ORDNANCE ROAD, LEFT INTO SOLDIERS WAY, RIGHT INTO QUEEN STREET, RIGHT INTO FIELD STREET, AND
PROCEED TO SOLDIERS WAY TAXI RANK, OR LEFT INTO LEOPOLD STREET, RIGHT INTO WARWICK AVENUE, LEFT INTO ETNA LANE AND PROCEED TO
WARWICK AVENUE/CANONGATE ROAD TAXI RANK.

12.8 2206MK2206MK00049172 - LINDELANI TO KWAMASHU STATION - TOWN CENTRE.

FROM LINDELANI TAXI RANK ALONG THE ROUTES DETAILED ABOVE WITHIN LINDELANI AREA, INTO NEWLANDS EXPRESS WAY, LEFT INTO MPANGELE ROAD, LEFT INTO MALANDELA ROAD AND PROCEED ALONG MALANDELA ROAD TO KWAMASHU MAIN / MALANDELA ROAD TAXI RANK AT THE TOWN CENTRE DIRECT AND RETURN ALONG THE SAME ROUTE IN REVERSE.

12.9 2206MK2206MK00049195 - DURBAN CBD TO LINDELANI

FROM SOLDIERS WAY TAXI RANK, RIGHT INTO FIELD STREET, INTO ALBERT STREET, INTO UMGENI ROAD (R02), INTO NORTH COAST ROAD, LEFT INTO SEA COW LAKE ROAD, INTO INANDA ROAD (21), ALONG INANDA ROAD, INTO INANDA HIGHWAY AND CONTINUE AS PER THE RETURN ROUTES IN 7.1 OR 7.3 ABOVE.



LGKZNG45-2020-FEB

REGION: ALL

12.10 2206MK2206RK00049180 - LINDELANI TO PINETOWN

> FROM INANDA ROAD (M21), INTO INANDA HIGHWAY, BACK INTO INANDA ROAD (M21), RIGHT INTO THE ON-RAMP TO THE N2, RIGHT INTO UMGENI ROAD (M19), ALONG M19,, TURN RIGHT INTO BLAIR ATHOLL ROAD (M32), INTO SHEPSTONE ROAD (M32), OR LEFT INTO CHELSEA AVENUE. LEFT INTO ESCOM ROAD, RIGHT INTO ST. JOHN'S AVENUE, RIGHT INTO OLD MAIN ROAD, LEFT INTO CROMPTON ROAD, RIGHT INTO HILL STREET AND PROCEED TO THE END POINT DIRECT AND RETURN.

2.2 ALONG THE ABOVE ROUTES, INTO OLD MAIN ROAD, INTO RICHMOND ROAD, RIGHT INTO ALEXANDER ROAD, LEFT INTO ALBERT STREET, RIGHT INTO MALCOLM ROAD, RIGHT INTO CIRCUIT ROAD, INTO KYALAMI ROAD, RIGHT INTO HILLCLIMB ROAD, LEFT INTO TRAFFORD ROAD, RIGHT INTO ALEXANDER ROAD, TO THE END POINT ON ALEXANDER ROAD DIRECT AND RETURN.

12.11 2206MK2206S900049181 - LINDELANI TO KWAMASHU STATION -TOWN CENTRE.

ALONG THE ROUTES DETAILED ABOVE WITHIN LINDELANI AREA (A, B OR C), INTO NEWLANDS EXPRESS WAY, LEFT INTO MPANGELE ROAD, LEFT INTO MALANDELA ROAD AND PROCEED ALONG MALANDELA ROAD TO KWAMASHU MAIN / MALANDELA ROAD TAXI RANK AT THE TOWN CENTRE DIRECT AND RETURN ALONG THE SAME ROUTE IN REVERSE.

2206MK2206SA00049184 - LINDELANI TO PHOENIX TAXI RANK 12.12

FORWARD
INTO DUKUZA STREET, INTO VXAMU DRIVE, RIGHT INTO IHOLBHE DRIVE, RIGHT INTO ITHENDELE DRIVE, LEFT INTO NTUZUMA ACCESS ROAD, INTO INDUSTRIAL PARK ROAD, LEFT INTO PHOENIX HIGHWAY, RIGHT INTO PARTHENON STREET, LEFT AND PROCEED TO PHOENIX TAXI RANK DIRECT AND RETURN ALONG THE SAME ROUTE IN REVERSE.

12.13 2206MK2206SA00049192 - FORWARD ROUTE

3. LINDELANI TO PHOENIX TAXI RANK
FROM LINDELANI TO PHOENIX TAXI RANK
FROM LINDELANI TAXI RANK ON DUKUZA STREET, ALONG DUKUZA STREET, INTO VXAMU DRIVE, RIGHT INTO IHOLBHE DRIVE, RIGHT INTO
ITHENDELE DRIVE, LEFT INTO NTUZUMA ACCESS ROAD, INTO INDUSTRIAL PARK ROAD, LEFT ONTO PHOENIX HIGHWAY, RIGHT INTO PARTHENON
STREET, LEFT AND PROCEED TO PHOENIX TAXI RANK DIRECT AND RETURN ALONG THE SAME ROUTE IN REVERSE.

12.14 2206MK2206U800049183 - LINDELANI TO UMHLANGA ROCKS

ALONG THE ROUTES DESCRIBED IN (A, B OR C) ABOVE, INTO NEWLANDE EXPRESS WAY, LEFT INTO MPANGELE ROAD, ALONG MPANGELE ROAD, LEFT INTO MALANDELA ROAD, ALONG MALANDELA ROAD, RIGHT INTO THE ON-RAMP TO KWAMASHU HIGHWAY (M25), ALONG M25 INTO R102, LEFT INTO RINALDO ROAD, LEFT INTO UMHLANGA ROCKS DRIVE (M12), INTO LIGHTHOUSE ROAD TO AN APPROVED TAXI RANK ON TANAGER WAY.

ALTERNATIVE ROUTE

FROM KWAMASHU HIGHWAY (M25), LEFT INTO THE ON-RAMP TO THE NATIONAL ROUTE (N2), ALONG THE N2, LEFT INTO THE OFF-RAMP TO M41, RIGHT ITNO M41, ALONG M41, LEFT INTO UMHLANGA ROCKS DRIVE OFF-RAMP, TURN LEFT INTO UMHLANGA ROCKS DRIVE, ALONG UMHLANGA ROCKS DRIVE, TURN RIGHT INTO LIGHTHOUSE ROAD, LEFT INTO TANAGER WAY AND PROCEED TO THE END POINT ON TANAGER WAY DIRECT AND RETURN ALONG THE SAME ROUTE IN REVERSE

12.15 2206MK2206U800049193 - LINDELANI TO UMHLANGA ROCKS

> FROM LINDELANI TAXI RANK, ALONG THE ROUTES DESCRIBED IN ABOVE, INTO NEWLANDS EXPRESS WAY, LEFT INTO MPANGELE ROAD, ALONG MPANGELE ROAD, LEFT INTO MALANDELA ROAD, ALONG M25 MPANGELE ROAD, LEFT INTO MALANDELA ROAD, ALONG M25 MITO THE ON-RAMP TO KWAMASHU HIGHWAY (M25), ALONG M25 MITO TO TANAGER WAY AND PROCEED TO AN APPROVED TAXI RANK ON TANAGER WAY DIRECT AND RETURN ALONG THE SAME ROUTE IN REVERSE ALTERNATE

> KWAMASHU HIGHWAY (M25), LEFT INTO THE ON-RAMP TO THE NATIONAL ROUTE (N2), ALONG THE N2, LEFT INTO THE OFF-RAMP TO M41, RIGHT INTO M41, ALONG M41, LEFT INTO UMHLANGA ROCKS DRIVE OFF-RAMP, TURN LEFT INTO UMHLANGA ROCKS DRIVE, ALONG UMHLANGA ROCKS DRIVE, TURN RIGHT INTO LIGHTHOUSE ROAD, LEFT INTO TANAGER WAY AND PROCEED TO THE APPROVED TAXI RANK ON TANAGER WAY DIRECT AND RETURN ALONG THE SAME ROUTE IN REVERSE

12.16 2206MK2209WC00049194 - LINDELANI TO ISIPINGC

> FROM LINDELANI TAXI RANK. ALONG THE ROLITES WITHIN LINDELANI AS PER3.4 AND 5 DESCRIBED ABOVE. INTO INANDA ROAD (M21). INTO INANDA FROM EINDECAM FAX RAME, ALCING THE ROUTES WITHIN LINDELAM AS FERS, 4 AND DESCRIBED ABOVE, INTO IMANDA ROAD (MZ), INTO IMANDA HIGHWAY, INTO IMANDA ROAD, TURN RIGHT INTO THE M2 ON-RAMP, INTO THE M2, ALONG THE M2, TURN LEFT INTO PROSPECTON/ISIPINGO OFF-RAMP, TURN RIGHT INTO PROSPECTON ROAD (M102), ALONG PROSPECTON ROAD, TURN LEFT INTO OLD SOUTH COAST ROAD AND PROCEED TO THE APPROVED TAXI RANK IN ISIPINGO CENTRAL BUSINESS DISTRICT DIRECT AND RETURN ALONG THE SAME ROUTE IN REVERSE.

12.17 239J2Q2206MK00049188 - SOLDIERS WAY (DURBAN CBD) TO LINDELANI

> FROM SOLDIERS WAY TAXI RANK, RIGHT INTO FIELD STREET, INTO ALBERT STREET, INTO UMGENI ROAD (#02), INTO NORTH COAST ROAD, LEFT INTO SEA COW LAKE ROAD, INTO INANDA ROAD (M21), ALONG INANDA ROAD, INTO INANDA HIGHWAY AND CONTINUE AS PER THE RETURN ROUTES IN 1A OR 1C ABOVE

ALTERNATIVELY

FROM SOLDIERS WAY TAXI RANK, RIGHT INTO FIELD STREET, LEFT INTO LEOPOLD STREET, ALONG LEOPOLD STREET, INTO CANONGATE ROAD, INTO THE N3, WESTBOUND, ALONG THE N3, INTO THE ON-RAMP TO THE N2, ALONG THE N2, LEFT INTO INANDA ROAD OFF-RAMP, LEFT INTO INANDA ROAD (M21), INTO INANDA HIGHWAY AND CONTINUE AS PER ANY OF THE ABOVE ROUTES.

12.18 239J992206MK00049187 - WARWICK AVENUE TO LINDELANI

7.3 FROM CANONGATE ROAD / WARWICK AVENUE TAXI RANK.

RIGHT INTO ETNA LANE, LEFT INTO WARWICK AVENUE, RIGHT INTO ALICE STREET, RIGHT INTO ALICE STREET, RIGHT INTO MARKET ROAD, RIGHT INTO LEOPOLD STREET, INTO CANONGATE ROAD, INTO THE WESTERN FREEWAY (NS), INTO THE ON- RAMP TO THE N2, ALONG THE N2, LEFT INTO THE OFF-RAMP TO INANDA ROAD, LEFT INTO INANDA ROAD (N21, INTO INANDA HIGHWAY, AND PROCEED AS PER THE RETURN ROUTE/.1 AND ALTERNATIVE ROUTE 7.2 ABOVE

7)



GAZETTE

LGKZNG45-2020-FEB

REGION: ALL

1) Application Number: APP0121980

Applicant: MR MSWELI 3)

ID NO. 6507015422080 Association: MTUBATUBA TAXI OWNERS L&L DISTANCE ASS.

Existing Licence Holder: A GUMEDE 5)

ID NO. 5612245837080

Gazette Number: LGKZNG45-2020-FEB 2)

Applicant Address: 4) P O BOX 3221 MTUBATUBA 3935

Existing Licence Holder Address: 6)

P O BOX 419 MTUBATUBA

Type of application: NORMAL TRANSFER 8)

Vehicle Type: MINIBUS 9)

Region: UMKHANYAKUDE 11)

Operating Licence Number: LGKZN0603000826

1 X 14 (SEATED) + 0 (STANDING) 10)

2207442206LS10053395 - MTUBATUBA TO DURBAN. 12.1

> FROM APPROVED TAXI RANK IN MTUBATUBA, TURN LEFT ON INYATHI ROAD, LEFT ON RIVERVIEW ROAD, TURN RIGHT ON \$27 ROAD, JOIN N2 ROAD, TURN LEFT, STRAIGHT EMPANGENI, TURN RIGHT TO ROAD RIO2, PASS EMPANGENI, STANGER, TONGAAT, VERULAM (DROPPING OFF PASSENGERS CAN ONLY BE DONE) THEN JOIN M41 ROAD, PASS GATEWAY AND JOIN M4. PROCEED STRAIGHT TO DURBAN, TURN RIGHT ON ARGYLE STREET, TURN LEFT ON UMNGENI ROAD, PROCEED TO LEOPARD ROAD, TURN RIGHT TO ALICE STREET STRAIGHT TO UMNGENI, TURN LEFT, PROCEED TO UMNGENI ROAD, STRAIGHT TO DURBAN STATION AND RETURN NO IMMEDIATE PASSENGERS BETWEEN THE TWO POINTS.

RESTRICTION-NO PICKING UP ALONG THE ROUTE.

ALTERNATIVE ROUTE

FROM APPROVED TAXI RANK IN MTUBATUBA, TURN LEFT IN INYATHI ROAD, TURN LEFT ON RIVERVIEW ROAD, TURN RIGHT ON \$27 ROAD, JOIN N2, PROCEED STRAIGHT ON FREEWAY, PASS MTHUNZINI TOLLGATE, MVOTI PLAZA, TURN LEFT ON M ROAD, PASS BALLITO, MHLANGA, LA LUCIA, STRAIGHT TO DURBAN, JOIN ARGYLE STREET, TURN LEFT UMNGENI ROAD, PROCEED LEOPARD ROAD, TURN RIGHT PROCEED TO WARWICK AVENUE, TURN RIGHT ALICE STREET, STRAIGHT TO UMNGENI ROAD, TURN LEFT, PROCEED ON UMNGENI ROAD, STRAIGHT TO DURBAN STATION AND

ALTERNATIVE ROUTE.

FROM APPROVED TAXI RANK IN MTUBATUBA, TURN LEFT ON INYATHI ROAD, TURN LEFT ON RIVERVIEW, TURN RIGHT ON 237 ROAD, JOIN N2, TURN LEFT, PROCEED STRAIGHT PASS MTHUNZINI TOLLGATE, UMVOTI PLAZA, TONGAAT TOLLGATE PROCEED STRAIGHT, TURN LEFT ON ROAD #02, PROCEED STRAIGHT AND JOIN UMNGENI ROAD, TURN LEFT PROCEED AND UMNGENI ROAD, STRAIGHT TO DURBAN STATION AND RETURN.

2207442207XJ10053397 - MTUBATUBA TO EMPANGENI. 12.2

3. FROM APPROVED TAXI RANK IN MTUBATUBA, TURN LEFT ON INYATHI ROAD, TURN LEFT ON RIVERVIEW ROAD, TURN RIGHT ON £37 ROAD, JOIN N2, TURN LEFT AND PROCEED STRAIGHT, TURN RIGHT TO JOIN ROAD RI02, PROCEED STRAIGHT TO EMPANGENI, TAKE TURNER ROAD, STRAIGHT TO B-RANK RETURN BACK ON TURNER ROAD, TURN LEFT ON R34, TURN RIGHT TO A-RANK AND RETURN.

12.3 2207442209QU10053396 - MTUBATUBA TO MANDENI

> FROM APPROVED TAXI RANK IN MTUBATUBA, TURN LEFT ON INYATHI ROAD, TURN LEFT ON RIVERVIEW ROAD, TURN RIGHT ON 1237 ROAD, JOIN N2, BEFORE EMPANGENI, TURN RIGHT, JOIN ROAD 1302, PASS EMPANGENI, PASS GINGINDLOVU, TURN RIGHT ON ROAD 1359, STRAIGHT TO MANDENI TAXI RANK AND RETURN.

RESTRICTION: ONLY DROPPING OF PASSENGERS IS ALLOWED.

12.4 22074420018410053408 - MTUBATUBATO DURBAN.

1. FROM APPROVED TAXI RANK IN MTUBATUBA, TURN LEFT ON INYATHI ROAD, LEFT ON RIVERVIEW ROAD, TURN RIGHT ON \$23 ROAD, JOIN N2 ROAD, TURN LEFT, STRAIGHT EMPANGENI, TURN RIGHT TO ROAD RIO2, PASS EMPANGENI, STANGER, TONGAAT, VERULAM (DROPPING OFF PASSENGERS CAN ONLY BE DONE) THAN JOIN Mª1 ROAD, PASS GATEWAY AND JOIN Mª, PROCEED STRAIGHT TO DURBAN, TURN RIGHT ON ARGYLE STREET, TURN LEFT TO NUMNGENI ROAD, PROCEED TO LEOPARD ROAD, TURN RIGHT TO ALICE STREET STRAIGHT TO DURBENI, TURN LEFT, PROCEED TO UMNGENI ROAD, STRAIGHT TO DURBAN STATION AND RETURN NO IMMEDIATE PASSENGERS BETWEEN THE TWO POINTS.

RESTRICTIONS: NO PICKING UP ALONG THE ROUTE.

ALTERNATIVE ROUTE.

FROM APPROVED TAXI RANK IN MTUBATUBA, TURN LEFT IN INYATHI ROAD, TURN LEFT ON RIVERVIEW ROAD, TURN RIGHT ON 1237 ROAD, JOIN N2, PROCEED STRAIGHT ON FREEWAY, PASS MTHUNZINI TOLLGATE, MYOTI PLAZA, TURN LEFT ON 14 ROAD, PASS BALLITO, MHLANGA, LALUCIA, STRAIGHT TO DURBAN, JOIN ARGYLE STREET, TURN LEFT UMNGENI ROAD, PROCEED LEOPARD ROAD, TURN RIGHT PROCEED TO WARWICK AVENUE, TURN RIGHT ALICE STREET, STRAIGHT TO UMNGENI ROAD, TURN LEFT, PROCEED ON UMNGENI ROAD, STRAIGHT TO DURBAN STATION AND

ALTERNATIVE ROUTE

FROM APPROVED TAXI RANK IN MTUBATUBA, TURN LEFT ON INYATHI ROAD, TURN LEFT ON RIVERVIEW, TURN RIGHT ON £37 ROAD, JOIN N2, TURN LEFT, PROCEED STRAIGHT PASS MTHUNZINI TOLLGATE, UMVOTI PLAZA, TONGATHI TOLLGATE PROCEED STRAIGHT, TURN LEFT ON ROAD £02, PROCEED STRAIGHT AND JOIN UMNGENI ROAD, TURN LEFT PROCEED AND UMNGENI ROAD, STRAIGHT TO DURBAN STATION AND RETURN.

ONLY DROPPING OF PASSENGERS IS ALLOWED

12.5 2207442207W310053398 - MTUBATUBA TO RICHARDS BAY

FROM APPROVED TAXI RANK IN MTUBATUBA, TURN LEFT INYATHI ROAD, LEFT ON RIVERVIEW ROAD, TURN RIGHT ON \$237 ROAD, JOIN N2, TURN LEFT PROCEED STRAIGHT, TURN RIGHT ON \$249, STRAIGHT TO ENSELENI, DROP AND PROCEED ON ROAD \$17,CROSS N2, JOIN P231, STRAIGHT TO RICHARDS BAY AND RETURN.

12.6 22074422076I10053400 - MTUBATUBA TO NONGOMA

> FROM APPROVED TAXI RANK IN MILIBATURA TO APPROVED TAXI RANK IN NONGOMA FROM MILIBATURA TAXI RANK JOIN INVATHI ROAD TURN RIGHT ON RIVERVIEW ROAD, STRAIGHT TO JOIN ROAD P235/1, PASS HLABISA, NO PICKING UP ANDDROPPING OFF OF PASSENGERS, PROCEED STRAIGHT TO ROAD P235/1, PROCEED STRAIGHT TO NONGOMA TAXI RANK AND RETURN.



GAZETTE LGKZNG45-2020-FEB

REGION: ALL

12.7 22074422074400053418 - NTONDWENI TAXI RANK TO MTUBATUBA TAXI RANK.
 FROM APPROVED TAXI RANK NTONDWENI TO APPROVED TAXI RANK IN MTUBTUBA PASS ZAMANI STORE ON ROAD 1895, DUMA SCHOOL, MEYIWA, BUTHELEZI, HLAZANE, SIKOTHINI STORE, NDIMANDE HIGH SCHOOL, WOZA STORE, EMBONGOLWENI AND KOIN RAOD D1913 TURN RIGHT PASS KHULEKANI STORE, NDIMANDE BRIDGE, SEBENZANATHI TEA ROOM, MANZAMNANDI SCHOOL, HERUMUSA CHURCH, QEDUMONA STORE, EZAGILENI, EMGANWINI EMKHUHLWINI, CROSS IHLAZANE RIVER STRAIGH TO JOIN № ROAD AND TURN RIGHT AT KWASQUMBE INTERSECTION THEN LEFT AT NKODIBE INTERSECTION TO JOIN ROAD P235/1DIRECT TO MTUBATUBA TAXI RANK.
 12.8 2207TM22074410053419 - HLUHLUWE DAM.
 FROM APPROVED TAXI RANK IN HLUHLUWE DAM TO APPROVED TAXI RANK IN MTUBATUBA VIAMVUTSHINI ON ROAD 1856 VIA MVUTSHINI DEEP TANK, ETHEMPELINI, KWAMTHOLO SCHOOL, NIJIKIJELA, MPUKANE, GWABALANDA, DUTCH CHURCH, HLAZANE, THULASIBONE HIGH SCHOOL, MADANISHINI THEN JOIN ROAD P495 VIA OPHONDWENI, MGINIDI TEA ROOM, LINDOKUHLE STOREMSIZI LP SCHOOL THEN JOIN ROAD P235 – 1, GO STRAIGHT TO

MTUBATUBA AND RETURN.

12.9 22074422074400053411 - FROM TAXI RANK IN NKUNDUSI TO MTUBATUBA TAXI RANK

FROM APPROVED TAXI RANK IN NKUNDUSI, JOIN ROAD D1992 TO APPROVED TAXI RANK IN MTUBATUBA, PASS NKUNDUSI, QAKWINI, MFEKAYI, EMPANGENI, JOIN ROAD P380, TURN RIGHT ON JOHN ROSS HIGHWAY, STRAIGHT TO MTUBATUBA TAXI RANK AND RETURN.

12.10 | 22074422074400053410 - FROM TAXI BANK IN BHEKUZULU TO MTUBATUBA TAXI BANK

FROM APPROVED TAXI RANK IN BHEKUZULU TO APPROVED TAXI RANK IN MTUBATUBA, PASS ENKOSI, THABETHE STORE, ESIBHAYI, TURN LEFT ON ROAD P235-1 VIA KWANINELA MANYAMFU,THANDANANI STORE, STRAIGHT TO MTUBATUBA TAXI RANK AND RETURN.

12.11 22074422074400053407 - KWAMSANE TAXI RANK TO MTUBATUBA TAXI RANK

FROM APPROVED TAXI RANK IN MTUBATUBA TO APPROVED TAXI RANK IN KWAMSANE TOWNSHIP FROM MTUBATUBA TAXI RANK, TURN LEFT ON INYATHI ROAD, TURN LEFT ON N2 ROAD PASS FOUR OF US, MKHONZA, EGUGULETHU SUPERMARKET KWAMKHONZA, TURN TO THE TAXI RANK AND RETURN NO RESTRICTION ON PICK UP AND DROP PASSENGERS.

12.12 2100DX22074410053420 - FROM MTUBATUBA TAXI RANK TO MKHUZE TAXI RANK

FROM APPROVED TAXI RANK IN MTUBATUBA TO APPROVED TAXI RANK IN MKHUZE TURN INTO JOHN ROSS HIGHWAY JOIN 27 ROAD AND JOIN P235 -1 STRAIGHT TO N2 ROAD THEN TURN RIGHT ON THE ROAD P234. PROCEED STRAIGHT TO MKHUZE TAXI RANK AND RETURN.

12.13 22074422074400053406 - VULAMEHLO TAXI RANK TO MTUBATUBA TAXI RANK.

FROM APPROVED TAXI RANK IN VULAMEHLO, PASS EMALANDA H.P.SCHOOL, EMAJUBENI, BHEKANI EZINGQAWENI, KWANSISANDE JOIN ROAD 1235, STRAIGHT TO MTUBATUBA TAXI RANK AND RETURN.

12.14 22074422074400053405 - RIVERVIEW TAXI RANK TO MTUBATUBA TAXI RANK.

FROM APPROVED TAXI RANK IN RIVERVIEW TO APPROVED TAXI RANK IN MTUBATUBA, PROCEED ON RIVERVIEW ROAD, PASS MTUBATUBA PRIMARY SCHOOL, DIRECT TO MTUBATUBA TAXI RANK AND RETURN.

12.15 22074422074400053404 - PHAPHASI TAXI RANK TO MTUBATUBA TAXI RANK.

FROM APPROVED TAXI RANK IN PHAPHASI TO APPROVED TAXI RANK IN MTUBATUBA, PASS BONGANI STORE, DUTCH REFORM CHURCH, KWASHANDU STORE, JOIN ROAD P484, VIA SWELIHLE STORE, ESIGQOKWENI, NKOMBOSE, MNYAKAZI, MDUNGE BUTCHERY, EMNGAMAZINI, FOUR OF US SERVICE STATION, CROSS № ROAD, JOIN P237, TURN LEFT ON RIVERVIEW ROAD, TURN RIGHT ON INYATHI ROAD, STRAIGHT TO MTUBATUBA TAXI RANK AND RETURN.

ALTERNATIVE ROUTE

FROM APPROVED TAXI RANK IN PHAPHASI TO APPROVED TAXI RANK IN MTUBATUBA. FROM R84 ROAD VIA MYAKAZA, NKOMBOSE, BHOBOZA, CROSS N2 AND JOIN ROAD P237 TURN LEFT ON RIVERVIEW ROAD AND TURN RIGHT TO JOIN INYATHI ROAD, AND TURN RIGHT AGAIN TO JOIN JOHNROSS HIGHWAY AND GO STRAIGHT TO MTUBATUBA TAXI RANK AND RETURN.

12.16 22074422074400053403 - SOMKHELE TAXI RANK TO MTUBATUBA TAXI RANK.

FROM APPROVED TAXI RANK IN SOMKHELE TO APPROVED TAXI RANK IN MTUBATUBA, PROCEED STRAIGHT TO ROAD 1235/1, PASS MGWAZENI SCHOOL, MGEZA, NKWALINI, MDOLOMBA, NINELA MANYAMFO, THANDANANI STORE, ZAKHE BOTTLE STORE, MASUKU DIRECT TO MTUBATUBA TAXI RANK AND RETURN.

12.17 22074422074400053402 - 8. FROM KWAMAZIBUKO TAXI RANK TO MTUBATUBA TAXI RANK.

FROM APPROVED TAXI RANK IN KWAMAZIBUKO TO APPROVED TAXI RANK IN MTUBATUBA, PASS ECHIBINI, PROCEED STRAIGHT ON £35/1, AND PASS MPUKUNYONI, MADIDA, EKUPHELENI, NKODIBE N2 INTERSECTION, ESKOM DIRECT TO MTUBATUBA TAXI RANK.

12.18 2207442207TM10053401 - 7. MTUBATUBA TO HLUHLUWE.

FROM APPROVED TAXI RANK IN MTUBATUBA TO APPROVED TAXI RANK IN HLUHLUWE, FROM MTUBATUBA TAXI RANK, STRAIGHT TO JOHN ROSS HIGHWAY, JOIN ROAD №27, TURN LEFT JOINING RIVERVIEW ROAD, TURN RIGHT AND PROCEED STRAIGHT JOINING № ROAD, PROCEED STRAIGHT JOINING PROCEED STRAIGHT JOINING PAS3, STRAIGHT TO HLUHLUWE TAXI RANK AND RETURN.

12.19 | 22074422074400053421 - 25. FROM TAXI RANK IN BHEKAMANDLA TO TAXI RANK IN MTUBATUBA.

FROM APPROVED TAXI RANK IN BHEKAMANDLA TO APPROVED TAXI RANK IN MTUBATUBA, PASS MDUNGANDLOVU, ZAMOKUHLE BAR, KWANQIMULANE, TURN RIGHT ON N2, VIA EMASUNDWINI, MANGENEHLATHINI, KWAMKHONO, GO STRAIGHT AND TURN LEFT TO JOIN ROAD P235/1, HEADING TO MTUBATUBA DIRECT TO MTUBATUBA TAXI RANK AND RETURN.

12.20 22074422074400053422 - 26. FROM TAXI RANK IN SHIKISHELA TO MTUBATUBA TAXI RANK

FROM APPROVED TAXI RANK IN SHIKISHELA TO APPROVED TAXI RANK IN MTUBATUBA, PASS SQUMBE STORE, TURN RIGHT ON 12 ROAD, PASS KWAMADABULI, SPHONGO, TURN LEFT TO JOIN ROAD P235/1, DIRECT TO MTUBATUBA TAXI RANK AND RETURN.

12.21 22074422074400053423 - 27. FROM APPROVED TAXI RANK IN MAZALA TO APPROVED TAXI RANK IN MTUBATUBA

FROM APPROVED TAXI RANK IN MAZALA TO APPROVED TAXI RANK IN MTUBATUBA, PASS MQELANEMARKET, JOIN 🛭 ROAD, TURN RIGHT, PASS EMASUNDWINI, MONDI STRAIGHT, TURN LEFT AT NKODIBE INTERSECTION, JOIN ROAD 1235/1 HEADING TO MTUBATUBA TAXI RANK AND RETURN.

12.22 22074422074400053424 - 28. FROM APPROVED TAXI RANK IN OGENGELE TO APPROVED TAXI RANK IN MTUBATUBA.

FROM APPROVED TAXI RANK IN OGENGELE TO APPROVED TAXI RANK IN MTUBATUBA, PASS ENKASENI, MDLETSHE, MGEZA, THANDANANI STORE, PHUMLANI, SOLOMDONI, MTHETHWA, SIBHAYI STORE, NDLAZI, JOIN ROAD P231/1, PROCEED STRAIGHT TO MTUBATUBA TAX RANK AND RETURN.



GAZETTE LGKZNG45-2020-FEB

12.23	22074422074400053399 - MTUBATUBA TO HLABISA			
	FROM APPROVED TAXI RANK IN MTUBATUBA TO APPROVED TAXI RANK IN HLABISA, FROM MTUBA TAXI RANK GO STRAIGHT, JOIN JOHN ROSS HIGHWAY, TURN LEFT JOIN ROAD P237,TURN RIGHT, JOIN ROAD P235-1, PROCEED STRAIGHT TO HLABISA AND RETURN.			
12.24	22074422074400053413 - MACHIBINI TO MTUBATUBA TAXI RANK			
	FROM APPROVED TAXI RANK IN SIYEMBENI TO APPROVED TAXI RANK IN MTUBATUBA, ROAD 1857 PASS NKONYANE H.P.SCHOOL, EMANDLENI STORE, GUGULETHU STORE, MLAMULI L.P. SCHOOL, GO STRAIGHT AND JOIN P235/1 ROAD AND TURN RIGHT VIA BHEDANGAYE, QUBUKA, MGXANYINI, ESIGQOGQOGQWENI, GO STRAIGHT TO MTUBATUBA, TURN RIGHT ON JOHN ROSS HIGHWAY, DIRECT TO MTUBATUBA TAXI RANK AND RETURN			
12.25	22074422074400053414 - GUNJANENI TAXI RANK TO MTUBATUBA TAXI RANK			
	FROM APPROVED TAXI RANK IN GUNJANENI TO APPROVED TAXI RANK IN MTUBATUBA, FROM MTSHENGWANA, PASS KWADLAMINI, KWAMBUYISA, KWAMANQELE, KWANKANYEZI, EGOSPEL, KWAMAKOTI NGENZENI, KWAGUMBI, KWAMABHALANE, KWASHOZI, KWAMAFELENTWENI, JOIN ROAD R348 VIA EGEDENI ESIQIWINI, GUNJANENI H.P.SCHOOL, KWAHLUMIZINQ, EMBENGENI, KWANKOSI, ESHESHEVENI, KWAXULU, KWADINGA, KWASHANGASE, KWAMANGOELE, KWAFENKULA, EPARADAYISI, KWAZONDI, EPHAYINDINI, KWAQUBUKA, JOIN ROAD R3517 PASS EMGXANYINI, ESIGQOGQOGQOWENI, GO STRAIGHT TO MTUBATUBA, TURN RIGHT JOHN ROSS HIGHWAY DIRECT TO MTUBA TAXI RANK AND RETURN			
12.26	22074422074400053415 - MANANDINI TAXI RANK TO MTUBATUBA TAXI RANK			
	FROM APPROVED TAXI RANK IN MANANDI TO APPROVED TAXI RANK IN MTUBATUBA, ROAD 1759 VIA KWANDODA, MTHIYANE, VUMASE, MNTAMBO, KWILIZA, JOIN N2 ROAD, TURN RIGHT PASS EMATSHALINI, KWAZULU, TURN LEFT ON ROAD 1235/1, TURN LEFT ON ROAD 1237 AND TURN RIGHT ON JOHN ROSS HIGHWAY, GO STRAIGHT TO MTUBATUBA TAXI RANK AND RETURN			
12.27	22074422074400053416 - KWAMSHAYA TAXI RANK TO MTUBATUBA TAXI RANK			
	FROM ROAD P484, PASS KWAMSHAYA SCHOOL, MBUYASE, MGENGE, GUMEDE, MPINGO, MDLETSHE, MKHIZE, SAGM CHURCH, NDLOVU MAJAMISA, MTHIYANE, ESIPHEKEPHEKENI, GEZINHLINIZIYO TRADING STORE, PASS BHOBOZA CROSS ROADS, GO STRAIGHT JOINING RIVERVIEW ROAD, TURN LEFT, STRAIGHT, TURN RIGHT ON INYATHI ROAD, RIGHT ON JOHN ROSS HIGHWAY, STRAIGHT TO MTUBATUBA TAXI RANK AND RETURN.			
12.28	22074422074400053417 - MGASELA TAXI RANK TO MTUBATUBA TAXI RANK			
	FROM APPROVED TAXI RANK IN MGASELA TO APPROVED TAXI RANK IN MTUBATUBA PASS MCHAKNWINI SCHOOL, KWAJUBISA STORE, ZENZELE, ETHAYINI, KWANDABANDABA AND JOIN RAOD D395 TURN RIGHT PASS KWAMAFULEKA CROSS ROAD, MNGOMEZULU, MCHAKWINI MARKET, MGUNDANDLOVU, HAMBANATHI STORE, KWANGQIMLANE MARKET THEN TURN LEFT AND JOIN RAOD P235/1 DIRECT TO MTUBATUBA TAXI RANK AND RETURN.			



LGKZNG45-2020-FEB

REGION: ALL

1) Application Number: APP0122001

Applicant: M MZIMELA 3) ID NO. 5106305238081

Association: DURBAN LONG DISTANCE TAXI ASSOCIATION

Existing Licence Holder: NOT APPLICABLE 5)

ID NO. NOT APPLICABLE

Type of application: NEW OPERATING LICENCE 7)

Vehicle Type: MINIBUS 9)

Region: DURBAN CENTRAL 11)

Gazette Number: LGKZNG45-2020-FEB 2)

Applicant Address: 4) 273 UMNGENI ROAD SUITE CENTRE DURBAN KWA-7UI U NATAI 4001

Existing Licence Holder Address: 6) NOT APPLICABLE

Operating Licence Number: LGKZN1303000055 8)

1 X 13 (SEATED) + 0 (STANDING) 10)

21004R2207FP10049745 - DURBAN TO BABANANGO FROM APPROVED TAXI RANK IN DURBAN TO APPROVED TAXI RANK IN BABANANGO DIRECT AND RETURN. 12.1

FROM CARTWRIGHT FLATS TAXI RANK INTO UMGENI ROAD TURN INTO ARGYLE ROAD AND JOIN Mª PROCEED TO N2 AT BALLITO, INTO AND ALONG THE N2 TO R66, INTO AND ALONG P66, LEFT INTO AND ALONG P68 TO TAXI RANK AT BABANANGO AND RETURN.

RETURN TRIP

FROM BABANANGO TAXI RANK INTO AND ALONG F88, INTO AND ALONG F86, INTO N2, JOIN M4 AT BALLITO; PROCEED ALONG M4 TO DURBAN, RIGHT INTO ARGYLE ROAD, LEFT INTO UMGENI ROAD, RIGHT INTO LEOPOLD STREET, RIGHT INTO WARWICK AVENUE, RIGHT INTO ALICE STREET, LEFT INTO ALBERT STREET, TO CARTWRIGHT FLATS TAXI RANK

21004R21004R00049746 - DURBAN TO MANGUZA FROM APPROVED TAXI RANKS IN DURBAN TO APPROVED TAXI RANKS IN MANGUZA DIRECT AND RETURN.

FROM CARTWRIGHT FLATS TAXI RANK INTO UMGENI ROAD TURN INTO ARGYLE ROAD AND JOIN MA PROCEED TO N2 AT BALLITO, INTO AND ALONG N2, INTO AND ALONG R38, INTO AND ALONG R38, INTO AND ALONG R38, INTO AND ALONG R38, INTO MAIN ROAD KWANGWANASE TO KWANGWANSE TAXI RANK AND RETURN.

FROM KWANGWANASE TAXI RANK INTO MAIN ROAD. INTO AND ALONG P22, INTO AND ALONG R38 PASSING JOZINI, INTO AND ALONG R2. JOIN M4 AT BALLITO, PROCEED ALONG M4 TO DURBAN, RIGHT INTO ARGYLE STREET, LEFT INTO UMGENI ROAD, RIGHT INTO LEOPOLD STREET, RIGHT INTO WARWICK AVENUE, RIGHT INTO ALICE STREET, LEFT INTO ALBERT STREET, TO CARTWRIGHT FLATS TAXI RANK.

12.3 2206LS22071T10049748 - DURBAN TO ESHOWE

FROM APPROVED TAXI RANK IN DURBAN TO APPROVED TAXI RANK IN ESHOWE DIRECT AND RETURN

FROM CRABBE STREET TAXI RANK, LEFT INTO OSBORNE STREET INTO FIRST AVENUE / STAMFORDHILL ROAD INTO ARGYLE ROAD JOIN M PROCEED TO N2 AT BALLITO, CONTINUE ALONG № TO R66, INTO AND ALONG R66, TO ESHOWE, INTO AND ALONG JOHN ROSS HIGHWAY, INTO OSBORNE ROAD TO ESHOWE TAXI RANK AND RETURN.

FROM ESHOWE TAXI RANK INTO OSBORNE ROAD, INTO AND ALONG JOHN ROSS HIGHWAY, INTO AND ALONG **8**6, INTO AND ALONG **N**2, JOIN M4 AT BALLITO, PROCEED ALONG M4 TO DURBAN, RIGHT INTO ARGYLE ROAD, LEFT INTO UMGENI ROAD, RIGHT INTO LEOPOLD STREET, RIGHT INTO WARWICK AVENUE, RIGHT INTO ALICE STREET, LEFT INTO ALBERT STREET, UMGENI ROAD TO CRABBE STREET TAXI RANK.

12.4 21004B2206LS00049749 - DUBBAN TO MKUZE

FROM APPROVED TAXI RANK IN DURBAN TO APPROVED TAXI RANK IN MKUZE DIRECT AND RETURN.

FROM CARTWRIGHT FLATS TAXI RANK INTO UMGENI ROAD TURN INTO ARGYLE ROAD AND JOIN M4 PROCEED TO N2 AT BALLITO, INTO AND ALONG N2 RIGHT INTO MKUZE MAIN ROAD, INTO EAGLE AVENUE TO MKUZE TAXI RANK AND RETURN.

FROM MKUZE TAXI RANK INTO EAGLE AVENUE, INTO MAIN ROAD, INTO AND ALONG M2, JOIN M4 AT BALLITO, PROCEED ALONG M4 TO DURBAN, RIGHT INTO ARGYLE ROAD, LEFT INTO UMGENI ROAD, RIGHT INTO LEOPOLD STREET, RIGHT INTO WARWICK AVENUE, RIGHT INTO ALICE STREET, LEFT INTO ALBERT STREET TO CARTWRIGHT FLATS TAXI RANK.

12.5

21004R21004R00049751 - DURBAN TO PONGOLA APPROVED TAXI RANKS IN DURBAN TO APPROVED TAXI RANKS IN PONGOLA DIRECT AND RETURN.

FROM CARTWRIGHT FLATS TAXI RANK, INTO UMGENI ROAD, INTO ARGYLE ROAD JOIN M4 PROCEED TO N2 AT BALLITO, INTO AND ALONG № TO PONGOLA, TURNING INTO PONGOLA TAXI RANK AND RETURN.

RETURN

FROM PONGOLA TAXI RANK, INTO AND ALONG Nº, JOIN M4 AT BALLITO, PROCEED ALONG M4 TO DURBAN, RIGHT INTO ARGYLE ROAD, LEFT INTO UMGENI ROAD, RIGHT INTO LEOPOLD STREET, RIGHT INTO WARWICK AVENUE, RIGHT INTO ALICE STREET LEFT INTO ALBERT STREET, INTO CARTWRIGHT FLATS TAXI RANK

12.6

21004R21007X10049753 - DURBAN TO HLABISA
FROM CRABBE STREET TAXI RANK LEFT INTO OSBORNE STREET, INTO FIRST AVENUE / STAMFORDHILL ROAD INTO ARGYLE ROAD JOIN MI PROCEED
TO N2 AT BALLITO, INTO AND ALONG № TO R618 AT MTUBATUBA, INTO AND ALONG № 18 TO TAXI RANK AT HLABISA AND RETURN.

FROM HLABISA TAXI RANK INTO AND ALONG R618, INTO AND ALONG N2, JOIN M4 AT BALLITO, PROCEED ALONG M4 TO DURBAN, RIGHT INTO ARGYLE ROAD, LEFT INTO UMGENI ROAD, RIGHT INTO LEOPOLD STREET, RIGHT INTO WARWICK AVENUE, RIGHT INTO ALICE STREET, LEFT INTO ALBERT STREET, UMGENI ROAD TO CRABBE STREET TAXI RANK.



LGKZNG45-2020-FEB

REGION: ALL

12.7

2206LS2206YW10049731 - DURBAN TO MAHLABATHINI
FROM CRABBE STREET TAXI RANK, INTO OSBORNE STREET, INTO FIRST AVENUE / STAMFORDHILL ROAD INTO ARGYLE ROAD AND JOIN MI PROCEED
TO N2 AT BALLITO, INTO AND ALONG M? TO R66, INTO AND ALONG R66 BY PASSING ESHOWE, INTO AND ALONG R94, RIGHT INTO AND ALONG R66 TO
ULUNDI, INTO PRINCESS MAGOGO STREET TO ULUNDI TAXI RANK AND RETURN.

FROM ULUNDI TAXI RANK INTO PRINCESS MGOGO STREET, INTO AND ALONG R66, INTO AND ALONG R34, INTO AND ALONG R66 BY PASSING ESHOWE INTO AND ALONG N2, JOIN M4 AT BALLITO, PROCEED ALONG M4 TO DURBAN, RIGHT INTO ARGYLE ROAD, LEFT INTO UMGENI ROAD, RIGHT INTO LEOPOLD STREET, RIGHT INTO WARWICK AVENUE, RIGHT INTO ALICE STREET, LEFT INTO ALBERT STREET, INTO UMGENI ROAD TO CRABBE STREET

12.8 21004B21004B00049732 - DURBAN TO KRANSKOP

PROM CARTWRIGHT FLATS TAXI RANK, INTO UMGENI ROAD TURN INTO ARGYLE ROAD AND JOIN MEPROCEED TO N2 AT BALLITO, PROCEED ALONG N2 INTO AND ALONG R74 BY PASSING STANGER TO KRANSKOP, RIGHT INTO MAIN ROAD KRANSKOP TO KRANSKOP TAXI RANK AND RETURN.

FROM KRANSKOP TAXI RANK, INTO MAIN ROAD, INTO AND ALONG 174 BY PASSING STANGER, INTO AND ALONG 12, JOIN M4 AT BALLITO, PROCEED ALONG M4 TO DURBAN, RIGHT INTO ARGYLE ROAD, LEFT INTO UMGENI ROAD, RIGHT INTO LEOPOLD STREET, RIGHT INTO WARWICK AVENUE, RIGHT INTO ALICE STREET, LEFT INTO ALBERT STREET TO CARTWRIGHT FLATS TAXI RANK.

12.9 21004B2207BP10049733 - DUBBAN TO DUNDEE

> FROM CRABBE STREET TAXI RANK, INTO OSBORNE STREET, INTO FIRST AVENUE JOIN EPSOME ROAD, UMGENI ROAD INTO LEOPOLD STREET JOIN N3 AND PROCEED ALONG N3 TO R103 AT COLENSO, ALONG R103, JOIN N11 PROCEED TO R692 TO DUNDEE INTO AND ALONG R68, INTO DUNDEE AND TURN TO VICTORIA STREET TAXI RANK IN DUNDEE AND RETURN.

> FROM VICTORIA STREET TAXI RANK INTO AND ALONG F68, INTO AND ALONG F692, INTO AND ALONG N11, INTO AND ALONG R103, JOIN N3 AT COLENSO, INTO AND ALONG N3 TO DURBAN, OLD DUTCH ROAD, ALICE STREET, LEFT INTO ALBERT STREET, UMGENI ROAD TO CRABBE STREET TAXI

12.10 21004R2207W310049734 - DURBAN TO RICHARDS BAY

> FROM CRABBE STREET TAXI RANK, INTO OSBORNE STREET, INTO FIRST AVENUE / STAMFORDHILL ROAD INTO ARGYLE ROAD JOIN M PROCEED TO NO ABLANCE OF ROAD, INTO AND ALONG IN TO ROAD, INTO AND ALONG INTO KRUGER RAND ROAD, INTO AND ALONG INTO KRUGER RAND ROAD, INTO AND ALONG BULLION ROAD, INTO KRUGER RAND ROAD TO RICHARDSBAY TAXI RANK AND RETURN.

FROM RICHARDSBAY TAXI RANK, INTO KRUGER RAND ROAD, INTO AND ALONG BULLION ROAD, ALONG 1834 (JOHN ROSS HIGHWAY), INTO AND ALONG N2, JOIN M4 AT BALLITO, PROCEED ALONG M4 TO DURBAN, RIGHT INTO ARGYLE ROAD, LEFT INTO UMGENI ROAD, RIGHT INTO LEOPOLD STREET, RIGHT INTO WARWICK AVENUE, RIGHT INTO ALICE STREET, LEFT INTO ALBERT STREET, INTO UMGENI ROAD INTO CRABBE STREET TAXI RANK.

12.11 21004B2207TM10049736 - DUBBAN TO HI UHI UWE

FROM CRABBE STREET TAXI RANK, INTO OSBORNE STREET, INTO FIRST AVENUE / STAMFORDHILL ROAD INTO ARGYLE ROAD JOIN MI PROCEED TO N2 AT BALLITO, INTO AND ALONG N2 TO R22 AT HLUHLUWE INTO MAIN ROAD HLULUWE, INTO HLULUWE TAXI RANK AND RETURN.

FROM HLULUWE TAXI RANK, INTO MAIN ROAD, INTO AND ALONG P2, INTO AND ALONG N2, JOIN M4 AT BALLITO; PROCEED ALONG M4 TO DURBAN, RIGHT INTO ARGYLE ROAD, LEFT INTO UMGENI ROAD, RIGHT INTO LEOPOLD STREET, RIGHT INTO WARWICK AVENUE, RIGHT INTO ALICE STREET, LEFT INTO ALBERT STREET, INTO UMGENI ROAD TO CRABBE STREET TAXI RANK

12.12 21004R2100F510049737 - DURBAN TO NEWCASTLE

FROM CRABBE STREET TAXI RANK, INTO OSBORNE STREET, INTO FIRST AVENUE INTO EPSOME ROAD AND TURN INTO LEOPOLD STREET, INTO AND ALONG N3 AND PROCEED TO R103 AT COLENSO INTO AND ALONG R103, INTO AND ALONG N11 TO NEWCASTLE, TURN INTO ALLEN STREET, INTO KIRKLAND STREET, VOORTREKKER STREET TO NEWCASTLE TAXI RANK AND RETURN.

FROM NEWCASTLE TAXI RANK INTO VOORTREKKER STREET, INTO KIRKLAND STREET, INTO ALLEN STREET, INTO AND ALONG MI, INTO AND ALONG R103, JOIN N3 AT COLENSO, INTO AND ALONG N5 TO DURBAN, INTO OLD DUTCH ROAD, ALICE STREET

21004R2100BF10049739 - DURBAN TO LADYSMITH/ EMNAMBITHI 12.13

> FROM CRABBE STREET TAXI RANK, INTO OSBORNE STREET INTO FIRST AVENUE, JOIN EPSOME ROAD, UMGENI ROAD INTO LEOPOLD STREET, JOIN N3 AND PROCEED ALONG N3, FROM N3 ONTO R103 AT COLENSO JOIN N11 INTO LADYSMITH AND TURN AT QUEEN STREET TO LADYSMITH TAXI RANK AND RETURN.

FROM LADYSMITH TAXI RANK INTO QUEEN STREET, INTO NI1, INTO AND ALONG R103, JOIN N3 AT COLENSO, INTO AND ALONG N8 TO DURBAN, INTO OLD DUTCH ROAD, ALICE STREET, LEFT INTO ALBERT STREET, UMGENI ROAD TO CRABBE STREET TAXI RANK.

21004R2207XJ10049741 - DURBAN TO EMPANGENI 12.14

FROM APPROVED TAXI BANK IN DUBBAN TO APPROVED TAXI BANKS IN EMPANGENI DIRECT AND RETURN.

FROM CRABBE STREET TAXI RANK, INTO OSBORNE STREET, INTO FIRST AVENUE / STAMFORDHILL ROAD INTO ARGYLE ROAD JOIN MI PROCEED TO N2 AT BALLITO, INTO AND ALONG № TO R66, INTO AND ALONG R66 BY PASSING GINGINDLOVU, INTO ALONG R102 TO EMPANGENI, LEFT INTO AND ALONG JOHN ROSS HIGHWAY TO EMPANGENI"A" TAXI RANK AND RETURN.

FROM EMPANGENI "A" TAXI RANK INTO AND ALONG JOHN ROSS HIGHWAY, RIGHT INTO 1902, INTO AND ALONG 1966 BY PASSING GINGINDLOVU, INTO AND ALONG N2, JOIN M4 AT BALLITO, PROCEED ALONG M4 TO DURBAN, RIGHT INTO ARGYLE ROAD, LEFT INTO UMGENI ROAD, RIGHT INTO LEOPOLD STREET, RIGHT INTO WARWICK AVENUE, RIGHT INTO ALICE STREET, LEFT INTO ALBERT STREET, INTO UMGENI ROAD TO CRABBE STREET TAXI RANI

FROM CRABBE STREET TAXI RANK, INTO OSBORNE STREET, INTO FIRST AVENUE / STAMFORDHILL ROAD INTO ARGYLE ROAD JOIN M PROCEED TO N2 AT BALLITO, INTO AND ALONG Nº TO R66, INTO AND ALONG R66 BY PASSING GINGINDLOVU INTO AND ALONG R102, INTO AND ALONG TANNER ROAD (EMPANGENI RAIL), TO "B" RANK EMPANGENI RAIL AND RETURN.

FROM "B" RANK EMPANGENI RAIL INTO AND ALONG TANNER ROAD, INTO AND ALONG R02, INTO AND ALONG R66 BY PASSING GINGINDLOVU, INTO N2, JOIN M4 AT BALLITO, PROCEED ALONG M4 TO DURBAN, RIGHT INTO ARGYLE ROAD, INTO UMGENI ROAD, RIGHT INTO LEOPOLD STREET, RIGHT INTO WARWICK AVENUE, RIGHT INTO ALICE STREET, LEFT INTO ALBERT STREET, INTO UMGENI ROAD TO CRABBE STREET TAXI RANK.



LGKZNG45-2020-FEB

REGION: ALL

12.15

21004R2206Y410049743 - DURBAN TO MELMOTH FROM APPROVED TAXI RANKS IN DURBAN TO APPROVED TAXI RANK IN MELMOTH DIRECT AND RETURN.

FROM CRABBE STREET TAXI RANK, LEFT INTO OSBORNE, INTO FIRST AVENUE / STAMFORDHILL ROAD INTO ARGYLE ROAD JOIN M4 PROCEED TO N2 AT BALLITO, INTO AND ALONG № TO R66, INTO AND ALONG R66 TO MELMOTH, INTO AND VICTORIA STREET TO MELMOTH TAXI RANK AND RETURN.

FROM MELMOTH TAXI RANK INTO VICTORIA STREET, INTO AND ALONG 1866, INTO AND ALONG №, JOIN M4 AT BALLITO; PROCEED ALONG M4 TO DURBAN, RIGHT INTO ARGYLE ROAD, LEFT INTO UMGENI ROAD, RIGHT INTO LEOPOLD STREET, RIGHT IN TO WARWICK AVENUE, RIGHT INTO ALICE STREET, LEFT INTO ALBERT STREET, INTO UMGENI ROAD TO CRABBE STREET TAXI RANK.

12.16

21004R2100CQ10049742 - DURBAN TO MANDENI FROM APPROVED TAXI RANK IN DURBAN TO APPROVED TAXI RANK IN MANDINI DIRECT AND RETURN FORWARD TRIP

ROUTE: FROM CARTWRIGHT FLATS TAXI RANK INTO UMGENI ROAD TURN INTO ARGYLE ROAD AND JOIN Mª PROCEED TO N2 AT BALLITO, INTO AND ALONG N2 UNTIL R245, INTO AND ALONG F245 VIA DARNALL TO R102, INTO AND ALONG R102 TO R258 INTO MANDINI, INTO AND ALONG MAIN ROAD MANDINI TO AMATIKULU RANKING AT THE MANDINI TAXI RANK AND RETURN.

RETURN TRIP.

ROUTE: FROM MANDINI TAXI RANK INTO AND ALONG MAIN ROAD FROM AMATIKULU, INTO 1258, INTO AND ALONG R102 VIA DARNALL INTO AND ALONG R245, INTO N2, JOIN M4 AT BALLITO, PROCEED ALONG M4 TO DURBAN, RIGHT INTO ARGYLE ROAD, LEFT INTO UMGENI ROAD, RIGHT INTO LEOPOLD STREET, RIGHT INTO WARWICK AVENUE, RIGHT INTO ALICE STREET, LEFT INTO ALBERT STREET TO CARTWRIGHT FLATS TAXI RANK.

12.17 21004R22074410049747 - DURBAN TO MTUBATUBA

ROM APPROVED TAXI RANK IN DURBAN TO APPROVED TAXI RANK IN MTUBATUBA DIRECT AND RETURN

ROUTE: FROM CRABBE STREET TAXI RANK, LEFT INTO OSBORNE STREET INTO FIRST AVENUE / STAMFORDHILL ROAD INTO ARGYLE ROAD JOIN M PROCEED TO № AT BALLITO, INTO AND ALONG № TO BHOBOZA ROAD (MTUBATUBA) INTO AND ALONG BHOBOZA ROAD, INTO AND ALONG RIVERVIEW ROAD, INTO AND ALONG JOHN ROSS ROAD, INTO AND ALONG NYATHI ROAD TO MTUBATUBA TAXI RANK AND RETURN.

ROUTE: FROM MTUBATUBA TAXI RANK, INTO AND ALONG NYATHI ROAD, INTO AND ALONG JOHN ROSS ROAD, INTO AND ALONG RIVERVIEW ROAD, INTO AND ALONG BHOBOZA ROAD, INTO AND ALONG N. JOIN M4 AT BALLITO, PROCEED ALONG M4 TO DURBAN, RIGHT INTO ARGYLE ROAD, LEFT INTO UMGENI ROAD, RIGHT INTO LEOPOLD STREET, RIGHT INTO WARWICK AVENUE, RIGHT INTO ALICE STREET, LEFT INTO ALBERT STREET, UMGENI ROAD TO CRABBE STREET TAXI RANK

21004B22027Q10049750 - DURBAN TO STANGER 12.18

FROM APPROVED TAXI RANK IN DURBAN TO APPROVED TAXI RANK IN STANGER DIRECT AND RE TURN FORWARD TRIF

ROUTE: FROM CARTWRIGHT FLATS TAXI RANK INTO UMGENI ROAD TURN INTO ARGYLE ROAD AND JOIN M, INTO AND ALONG M, INTO R214 VIA UMHLALI, JOIN R102 VIA SHAKASKRAAL TURN INTO CHIEF ALBERT LUTHULI STREET INTO BALCOMBE ROAD TO KWA DUKUZA/STANGER TAXI RANK AND RETURN.

RETURN TRIP.

ROUTE: FROM KWADUKUZA / STANGER TAXI RANK INTO BALCOMBE ROAD, INTO CHIEF ALBERT LUTHULI STREET, JOIN THE 1802 VIA SHAKASKRAAL, INTO R214 VIA UMHLALI . INTO AND ALONG M4 TO DURBAN. INTO ARGYLE ROAD. LEFT INTO UMGENI ROAD. RIGHT INTO LEOPOLD STREET. RIGHT INTO WARWICK AVENUE, RIGHT INTO ALICE STREET LEFT INTO ALBERT STREET, INTO CARTWRIGHT FLATS TAXI RANK

12.19

21004R22076I10049752 - DURBAN TO NONGOMA FROM APPROVED TAXI RANK IN DURBAN TO APPROVED TAXI RANK IN NONGOMA .

FORWARD TRIP

ROUTE: FROM CRABBE STREET TAXI RANK LEFT INTO OSBORNE STREET. INTO FIRST AVENUE / STAMFORDHILL ROAD INTO ARGYLE ROAD AND JOIN M4 PROCEED TO N2 AT BALLITO, INTO AND ALONG № TO R66, INTO AND ALONG R66 BY PASSING ESHOWE, INTO AND ALONG R84, TURN TO R66 TO NONGOMA BY PASSING ULUNDI TO NONGOMA TAXI RANK AND RETURN.

RETURN TRIP.

ROUTE: FROM NONGOMA TAXI RANK, TURN INTO F66 BY PASSING ULUNDI, INTO AND ALONG F84, INTO AND ALONG F66 BY PASSING ESHOWE, INTO AND ALONG N2, JOIN M4 AT BALLITO, PROCEED ALONG M4 TO DURBAN, RIGHT INTO ARGYLE ROAD, LEFT INTO UMGENI ROAD, RIGHT INTO LEOPOLD STREET, RIGHT INTO WARWICK AVENUE, RIGHT INTO ALICE STREET, LÉFT INTO ALBERT STREET, ÚMGENI ROAD, TO CRABBE STREET TAXI RANK.

21004R2207J510049756 - DURBAN TO VRYHEID FROM APPROVED TAXI RANK IN DURBAN TO APPROVED TAXI RANK IN VRYHEID DIRECT AND RETURN 12.20

FORWARD TRIP

ROUTE: FROM CRABBE STREET TAXI RANK LEFT INTO OSBORNE STREET, INTO FIRST AVENUE, STAMFORDHILL ROAD JOIN MA PROCEED TO N2 AT BALLITO INTO AND ALONG N2, TO R66 VIA GINGINDLOVU INTO AND ALONG R34 VIA MELMOTH AND CONTINUE TO VRYHEID EAST ON R34 JOIN STRETCH STREET AND TURN AT BOCRET STREET TO VRYHEID TAXI RANK AND RETURN.

ROUTE: FROM VRYHEID TAXI RANK INTO BOCRET STREET, INTO STRETCH STREET, INTO 1844 WEST, INTO AND ALONG 1834 VIA MELMOTH, INTO AND ALONG R66 VIA GINGINDLOVU, INTO AND ALONG 12, JOIN M4 AT BALLITO, PROCEED ALONG M4 TO DURBAN, RIGHT INTO ARGYLE ROAD, LEFT INTO UMGENI ROAD, RIGHT INTO LEOPOLD STREET, RIGHT INTO WARWICK AVENUE, RIGHT INTO ALICE STREET, LEFT INTO ALBERT STREET, UMGENI ROAD TO CRABBE STREET TAXI BANK.

NB: RETURN JOURNEY THE RETURN TRIP IS THE FORWARD TRIP IN REVERSE SAVE AND EXCEPT WHERE ONE WAY STREETS IN CITY AREAS DO NOT ALLOW THIS WHEREUPON THE ROUTE SHALL BE AS CLOSE AS POSSIBLE TO THAT OF THE FORWARD TRIP AND AS PRESCRIBED BY THE RELEVANT LOCAL



LGKZNG45-2020-FEB

REGION: ALL

12.21

21004R21004R00049757 - DURBAN TO FICKSBURG FROM APPROVED TAXI RANK IN DURBAN TO APPROVED TAXI RANK IN FICKSBURG DIRECT AND RETURN FORWARD TRIP

ROUTE: FROM CARTWRIGHT FLATS TAXI RANK INTO AND ALONG UMGENI ROAD RIGHT INTO AND ALONG LEOPOLD STREET INTO AND ALONG **N** TO HARRISMITH INTO AND ALONG R712, INTO AND ALONG R711 VIA FOURIESBERG, INTO AND ALONG R26 TO FICKSBURG, INTO MC CABE STREET, INTO AND ALONG TOORN STREET TO TAX! RANK IN FICKSBURG AND RETURN.

ROUTE: FROM FICKSBURG TAXI RANK INTO AND ALONG TOORN STREET, INTO MCCABE STREET INTO AND ALONG 1266, INTO AND ALONG R711 VIA FICKSBURG, INTO AND ALONG R712 TO HARRISMITH INTO AND ALONG N3 TO DURBAN, INTO OLD DUTCH ROAD, ALICE STREET, LEFT INTO ALBERT STREET, INTO CARTWRIGHT FLATS TAXI RANK.

ALTERNATIVELY: VIA PINETOWN ON RETURN TRIPS TO DURBAN (DROP PASSENGERS ONLY):
FROM FICKSBURG TAXI RANK...TO N3 INTO AND ALONG M13 TO PINETOWN INTO AND ALONG OLD MAIN ROAD RIGHT INTO CROMPTON STREET TO
M13, JOIN N3 AT PARADISE VALLEY INTO AND ALONG N3 TO DURBAN, INTO OLD DUTCH ROAD, ALICE STREET LEFT INTO ALBERT STREET TO

NO PASSENGERS TO BE PICKED UP IN PINETOWN.

12.22 21004R11008Z10049758 - DURBAN TO JOHANNESBURG

CARTWRIGHT FLATS TAXI RANK

FROM APPROVED TAXI RANK IN DURBAN TO WANDERERS STREET, JOHANNESBURG TO PARK CITY TAXI RANK NO2 DIRECT AND RETURN.

ROUTE: FROM CRABBE STREET / OSBORNE STREET TAXI RANK INTO FIRST AVENUE, EPSOME ROAD, UMGENI ROAD, LEOPOLD STREET, INTO AND ALONG N3 BY PASSING PIETERMARTIZBURG, HARRISMITH TO M2 WEST JOHANNESBURG, INTO AND ALONG HARROW ROAD, ANDERSON STREET, TROY STREET, PLAIN STREET, WANDERERS STREET, TO WANDERERS STREET TAXI RANK JOHANNESBURG AND RETURN.

RETURN TRIP.

ROLITE: FROM WANDERERS STREET TAXI RANK INTO PLAIN STREET, TROY STREET, ANDERSON STREET, INTO AND ALONG HARROW ROAD, INTO ANI ALONG M2 EAST, INTO AND ALONG N3 PASSING HARRISMITH, AND PIETERMARITZBURG TO DURBAN, INTO OLD DUTCH ROAD, ALICE STREET, LEFT INTO ALBERT STREET, UMGENI ROAD INTO CRABBE STREET / OSBORNE STREET TAXI RANK.

21004B7203CE10049759 - DURBAN TO OWA OWA 12.23

FROM APPROVED TAXI RANK IN DURBAN TO APPROVED TAXI RANK IN QWAQWA DIRECT AND RETURN

ROUTE: FROM CARTWRIGHT FLATS TAXI RANK INTO AND ALONG UMGENI ROAD, INTO AND ALONG LEOPOLD STREET, INTO AND ALONG NOTO HARRISMITH FROM HARRISMITH ALONG R712, INTO AND ALONG P57 TO PHUTHADITJABA INTO AND ALONG MAMPOI STREET TO QWAQWA TAXI RANK

ALTERNATIVELY...INTO AND ALONG N3 TO R74, INTO AND ALONG R74, TO R712, INTO AND ALONG R712, INTO AND ALONG R57 TO PHUTHADITJABA, MAMPOI STREET TO QWAQWA TAXI RANK AND RETURN.

ROUTE: FROM QWAQWA TAXI RANK INTO AND ALONG MAMPOI STREET, INTO AND ALONG **8**7, INTO AND ALONG R712 TO HARRISMITH, INTO AND ALONG N3 TO DURBAN, INTO OLD DUTCH ROAD, ALICE STREET, LEFT INTO ALBERT STREET, INTO CARTWRIGHT FLATS TAXI RANK.

ALTERNATIVELY: VIA PINETOWN ON RETURN TRIPS TO DURBAN (DROP PASSENGERS ONLY).

FROM: QWAQWA TAXI RANK..TO N3 INTO AND ALONG M13 TO PINETOWN INTO AND ALONG OLD MAIN ROAD RIGHT INTO CROMPTON STREET TO M13, JOIN N3 AT PARADISE VALLEY INTO AND ALONG N6 TO DURBAN INTO OLD DUTCH ROAD, ALICE STREET LEFT INTO ALBERT STREET TO CARTWRIGHT FLATS TAXI RANK

NO PASSENGERS TO BE PICKED UP IN PINETOWN.

12.24 21004R7100MF10049760 - DURBAN TO WELKOM.

ROUTE: FROM CARTWRIGHT FLATS TAXI RANK INTO AND ALONG UMGENI ROAD, RIGHT INTO AND ALONG LEOPOLD STREET INTO AND ALONG **IN** TO HARRISMITH, INTO AND ALONG N5 VIA BETHLEHEM, SENEKAL, INTO AND ALONG F70 VIA VENTERSBERG, INTO AND ALONG F73 VIA VIRGINIA INTO AND ALONG POWER ROAD TO CONSTANTIA / MOTHUSI ROAD TO TAXI RANK IN WELKOM AND RETURN.

ROUTE: FROM WELKOM TAXI BANK INTO CONSTANTIA / MOTHUSI BOAD, INTO AND ALONG POWER BOAD, INTO AND ALONG R3 VIA VIRGINIA, INTO AND ALONG R70 VIA VENTERSBERG, INTO AND ALONG N5 VIA SENEKAL AND BETHLEHEM, INTO HARRISMITH, INTO AND ALONG N8 TO DURBAN, INTO OLD DUTCH ROAD, ALICE STREET, LEFT INTO ALBERT STREET, INTO CARTWRIGHT FLATS TAXI RANK.

ALTERNATIVELY: VIA PINETOWN ON RETURN TRIPS TO DURBAN (DROP PASSENGERS ONLY).

FROM WELKOM...TO N3 INTO AND ALONG M13 TO PINETOWN INTO AND ALONG OLD MAIN ROAD RIGHT INTO CROMPTON STREET TO M13, JOIN N3 AT PARADISE VALLEY INTO AND ALONG N3 TO DURBAN INTO OLD DUTCH ROAD, ALICE STREET TO CARTWRIGHT FLATS TAXI RANK.

NO PASSENGERS TO BE PICKED UP IN PINETOWN.

THE RETURN JOURNEY

THE RETURN TRIP IS THE FORWARD TRIP IN REVERSE SAVE AND EXCEPT WHERE ONE WAY STREETS IN CITY AREAS DO NOT ALLOW THIS WHER EUPON THE ROUTE SHALL BE AS CLOSE AS POSSIBLE TO THAT OF THE FORWARD TRIP AND AS PRESCRIBED BY THE RELEVANT LOCAL AUTHORITY.

12.25 2206LS22071P10053699 - DURBAN TO GINGINDLOVU

FROM APPROVED TAXI BANK IN DURBAN TO APPROVED TAXI BANK IN GINGINDLOVU DIRECT AND RETURN.

ROUTE: FROM CRABBE STREET TAXI RANK, INTO OSBORNE STREET, INTO FIRST AVENUE/STAMFORDHILL ROAD INTO ARGYLE ROAD JOIN M PROCEED TO N2 AT BALLITO, PROCEED ALONG THE № TO R258, INTO AND ALONG P258, INTO AND ALONG ROAD R102 TO MAIN STREET, GINGINDLOVU, CONTINUE ALONG MAIN STREET TO GINGINDLOVU TAXI RANK AND RETURN.

ROUTE: FROM GINGINDLOVU TAXI RANK INTO MAIN STREET, INTO AND ALONG F258, INTO N2, JOIN M4 AT BALLITO; PROCEED ALONG M4 TO DURBAN, RIGHT INTO ARGYLE ROAD, LEFT INTO UMGENI ROAD, RIGHT INTO LEOPOLD STREET, RIGHT INTO WARWICK AVENUE, RIGHT INTO ALICE STREET, LEFT INTO ALBERT STREET, INTO UMGENI ROAD TO CRABBE STREET TAXI RANK.



GAZETTE LGKZNG45-2020-FEB

REGION: ALL

12.26 KZPRERC2728038 - DURBAN TO STANDERTON.

FROM OSBORNE ROAD TAXI RANK, LEFT TO FIRST AVENUE, BECOMES EPSOM ROAD, WHICH BECOMES INGUCE, RIGHT DAVID WEBSTER (LEOPOLD STREET), INTO N3, PASS MOOI RIVER OFF RAMP AND TURN RIGHT TO RIO3, PASS COLENSO, PASS ROOSBOM OFF RAMP AND TURN RIGHT TO N1, INTO LYELL STREET, LYELL STREET BECOMES N1, PASS NEWCASTLE, LEFT TO ADELADE TAMBO STREET, PASS VOLKSRUST, RIGHT TO GOVAN MBEKI DRIVE, INTO R23 PASS PERDEKOP, P23 BECOMES R546, RIGHT TO VRY STREET, RIGHT TO BURGER STREET INTO BURGER STREET INTO BURGER STREET TAXI RANK.

RETURN ROUTE

FROM STANDERTON TAXI RANK IN BURGER STREET, INTO MONANI MASIYELA STREET, LEFT TO VRY STREET, LEFT TO £3, RIGHT TO ADELADE TAMBO STREET, LEFT TO N1 OFF RAMP AND TURN LEFT TO RIO3, PASS ROOSBOM AND COLENSO OFF RAMP AND LEFT TO N5, PASS ALL PLACES MENTIONED BEFORE ON N3, LEFT TO OLD DUTCH ROAD, INTO JOHANNES NKOSI (ALICE STREET), LEFT TO INGCUCE (ALBERT STREET), INTO UMNGENI ROAD, LEFT TO CRABBE STREET TAXI RANK.

12.27 KZPRERC2728283 - DURBAN TO WITBANK.

FROM OSBORNE ROAD TAXI RANK, LEFT TO FIRST AVENUE, BECOMES EPSOM ROAD, WHICH BECOMES INGUCE, RIGHT DAVID WEBSTER (LEOPOLD STREET), INTO N3, PASS MOOI RIVER OFF RAMP AND TURN RIGHT TO N11, INTO LYELL STREET, LYELL STREET BECOMING N1, PASS LADYSMITH, PASS NEWCASTLE, PASS CHARLESTOWN, PASS VOLKSRUST, PASS AMERSFORT, PASS ERMELO, PASS HENDRINA, LEFT TO R88, RIGHT TO R542, RIGHT TO R544, RIGHT TO BEAUTY AVENUE, TO DUVAN TAXI RANK IN WITBANK.

RETURN ROUTE

FROM DUVAN TAXI RANK IN WITBANK, LEFT TO BEAUTY STREET, LEFT TO R\$44, RIGHT TO M35, LEFT TO N17, RIGHT TO M35, INTO N11 OFF RAMP AND LEFT TO R103, PASS ROOSBOM AND COLENSO OFF RAMP AND LEFT TO N8, LEFT TO OLD DUTCH ROAD, INTO JOHANNES NKOSI (ALICE STREET), LEFT TO INGCUCE (ALBERT STREET), INTO UMNGENI ROAD, LEFT TO CRABBE STREET TAXI RANK.

12.28 KZPRERC2728577 - DURBAN TO VEREENIGING

FROM OSBORNE ROAD TAXI RANK, LEFT TO FIRST AVENUE, BECOMES EPSOM ROAD, WHICH BECOMES INGUCE, RIGHT DAVID WEBSTER (LEOPOLD STREET), INTO N3, PASS PIETERMARITZBURG, PASS MOOI RIVER, PASS HARRISMITH, PASS WARDEN, LEFT TO B4, LEFT TO R42, RIGHT TO GENERAL HERTZOG STREET, LEFT TO UNION STREET, TO VEREENIGING TAXI RANK (R\$22) AND RETURN ON THE SAME ROUTE.

RETURN ROUTE

FROM VEREENIGING TAXI RANK (R\$022), RIGHT TO GENERAL HERTZOG, RIGHT F64, TO N3, PASS ALL ABOVE MENTIONED PLACES THAT ARE ON THE N3 AND THEN LEFT TO OLD DUTCH ROAD, INTO JOHANNES NKOSI (ALICE STREET), LEFT TO INGUCE (ALBERT STREET), INTO UMGENI ROAD, LEFT TO CRABBE STREET TAXI RANK.



LGKZNG45-2020-FEB REGION: ALL

	A I' I' NoI ADR0400000		0
1)	Application Number: APP0122008	2)	Gazette Number: LGKZNG45-2020-FEB
3)	Applicant: JD ZULU	4)	Applicant Address:
	ID NO. 5607175580080		P O BOX 1893
	Association: OLD ESHOWE ROAD TAXI ASSOCIATION		RICHARDS BAY 3900
5)	Existing Licence Holder: NOT APPLICABLE	6)	Existing Licence Holder Address:
,	ID NO. NOT APPLICABLE	٠,	NOT APPLICABLE
7)	Type of application: NEW OPERATING LICENCE	8)	Operating Licence Number: LKNKZN019806
9)	Vehicle Type: MINIBUS TAXI	10)	1 X 9-16 (SEATED) + 0 (STANDING)
11)	Region: UTHUNGULU		
12.1	2207XJ2207XJ00051587 - OLD ESHOWE TO EMPANGENIE (EKUPHUMU		
	FROM OLD ESHOWE, PICK AND DROPS EMHLALINI, ENKWALINI, KWAMATSHAMNYAMA DROP PASSENGERS TO BOXER BANK RETURN DO		
			•
12.2	22071T2207XJ10051588 - OLD ESHOWE (MEVAMHLOPHE) TO EMPANO	3ENI	
	BINGOMA, ESIPHETHWINI, ENQATHAYI,KWAMSWELI, KHELI,QHUBANI	DABA. MANKWA	NYANENI, DIPHINI, SUNDWINI, MEVAMHLOPHE DIRECT AND
	RETURN DOING PICK AND DROPS TO BOXER RANK EMPANGENI.	,	
12.3	22071T2207XJ10051590 - OLD ESHOWE (NQOLENI) TO EMPANGENI		
	BHOFANISI, DLANGUBO, FASIMBA, KWAMTHEMBU, MNQADAYI, NOMI	NVAKA OVEME	NI NGODINI MAKHEHLE NTSHELLINTSHELLI MNGAMPONDO TO
	BOXER RANK, EMPANGENI DIRECT AND RETURN AND DROP DOING		NI, NGODINI, MANITETIEE, NTOFIEEONTOFIEEO, MINGAWIF ONDO TO
	·		
	ALTERNATIVE ROUTE TO EMPANGENI.		

TURN LEFT WEIGHTMON, STRAIGHT ALONG BIYELA STREET, TURN RIGHT BRYNE STREET, DROP OFF PASSENGERS, BACK TO THE RANK.



LGKZNG45-2020-FEB

REGION: ALL

1) Application Number: APP0122028

Applicant: Z AYOB 3) ID NO. 8108295109089

Association: PHOENIX TAXI ASSOCIATION

Existing Licence Holder: NOT APPLICABLE **ID NO.** NOT APPLICABLE 5)

Type of application: NEW OPERATING LICENCE 7)

Vehicle Type: MINIBUS TAXI 9)

Region: GREATER NORTH 11)

Gazette Number: LGKZNG45-2020-FEB 2)

Applicant Address: 4) 1186 HENDRY ROAD OVERPORT KWA-ZULU NATAL 4091

Existing Licence Holder Address: 6) NOT APPLICABLE

Operating Licence Number: 1275482 8)

1 X 9-16 (SEATED) + 0 (STANDING) 10)

12.1 KZPRERC2759398 - PHOENIX INNER CIRCLE ROUTE UNIT 1 - UNIT 13

NZTHENGZ/99598 - PHOLENIX INNEH CIHCLE HOU I E UNII 13 - UNIT 13
FROM PHOENIX TAXI RANK NO.86 INTO PANDORA ROAD, PICK UP PASSENGERS, LEFT TO LONGCROFT ROAD, PICK UP PASSENGERS, RIGHT TO PHOENIX HIGHWAY, PICK UP PASSENGERS, LEFT TO LENHAM DRIVE PICK UP PASSENGERS, LEFT TO FERNHAM DRIF, PICK UP PASSENGERS INTO INDUSTRIAL PARK DRIVE PICK UP PASSENGERS LEFT TO HUNSLET DRIVE PICK UP PASSENGERS, LEFT TO FERNHAM DRIVE PICK UP PASSENGERS INTO INDUSTRIAL PARK DRIVE PICK UP PASSENGERS LEFT TO HUNSLET DRIVE PICK UP PASSENGERS, RIGHT TO ABENDARE DRIVE PICK UP PASSENGERS TO HILLHEAD DRIVE RIGHT TO WHITE HOUSE AND RETURN TO PHOENIX ON THE SAME ROUTE.

STONEBRIDGE DRIVE, LEFT TO ACARA STREET, LEFT TÓ STONEBRIDGE DRIVE, LEFT TO PHOENIX HIGHWAY, RÍGHT TO PANDORA INTO PHOENIX

12.3

KZPRERC2759496 - INNER CIRCLE UNIT 1, 2, 3, 4, 5, 6, 7, 8, 9, 10, 11, 12 AND 13
FROM PHOENIX TAXI RANK NO. 86 TO PANDORA ROAD, RIGHT TO LONGCROFT PICK UP PASSENGERS, RIGHT TO LONGBURY DRIVE PICK UP
PASSENGERS, INTO LENHAM DRIVE PICK UP PASSENGERS, LEFT TO WHETSTONE DRIVE, PICK UP PASSENGERS, LEFT TO BROOKSTONE DRIVE PICK
UP PASSENGERS AND RETURN AT THE CLINIC, PICK UP PASSENGERS, LEFT TO FERNHAM DRIVE PICK UP PASSENGERS, LEFT TO PHOENIX
INDUTRIAL PARK PICK UP PASSENGERS RIGHT TO PHOENIX HIGHWAY PICK UP PASSENGERS LEFT TO CLAYFIELD DRIVE PICK UP PASSENGERS, LEFT TO CRANBROOK DRIVE PICK UP PASSENGERS, RIGHT TO ROCKFORD DRIVE, LEFT TO REDBURY DRIVE, LEFT TO RUSTON PLACE PICK UP PASSENGERS, LEFT TO PHOENIX HIGHWAY PICK UP PASSENGERS, RIGHT TO ROS INTO WHITE HOUSE AND RETURN ON THE SAME ROUTE

12.4

PASSENGERS, LEFT TO PHOENIX HIGHWAY PICK UP PASSENGERS, RIGHT TO R03 INTO WHITE HOUSE AND RETURN ON THE SAME ROUTE.

KZPRERC2759545 - INNER CIRCLE UNTI 13, 14, 15 AND 16
FROM PHOENIX PLAZA TAXI RANK NO 86, RIGHT TO PANDORA STREET PICK UP PASSENGERS, RIGHT TO PHATHEON STREET PICK UP PASSENGERS, RIGHT TO J G CHAMPION DRIVE PICK UP PASSENGERS, RIGHT TO BRAISFORD AVENUE PICK UP PASSENGERS INTO TATFORD AVENUE PICK UP PASSENGERS, RIGHT TO RUEFORD AVENUE PICK UP PASSENGERS, RIGHT TO RIGHTAND DRIVE PICK UP PASSENGERS, LEFT TO NORTHCROFT AVENUE PICK UP PASSENGERS, LEFT TO AVELEN CRESCENT PICK UP PASSENGERS RIGHT TO REDLEN ROAD PICK UP PASSENGERS, RIGHT TO ESLEEN CRESCENT PICK UP PASSENGERS LEFT TO NORTHCROFT DRIVE PICK UP PASSENGERS, LEFT TO WESTHAM DRIVE PICK UP PASSENGERS, LEFT TO WESTHAM DRIVE, PICK UP PASSENGERS RIGHT TO HEXHAM ROAD, PICK UP PASSENGERS, LEFT TO IVERHAM ROAD, PICK UP PASSENGERS RIGHT TO HEXHAM ROAD, PICK UP PASSENGERS AND TURN BACK AT KWAMAMBA STORES ON WESTHAM ROAD, PICK UP PASSENGERS LEFT TO BROCKSFERN ROAD, PICK UP PASSENGERS RIGHT TO TO TOTTENHAM PLACE, PICK UP PASSENGERS LEFT TO HEXHAM, LEFT TO TWICKENHAM PLACE, PICK UP PASSENGERS LEFT TO HEXHAM, LEFT TO TO WESTHAM ROAD PICK UP PASSENGERS LEFT TO HEXAM, LEFT TO WESTHAM ROAD PICK UP PASSENGERS LEFT TO HEXHAM, LEFT TO TWICKENHAM PLACE, PICK UP PASSENGERS LEFT TO HEXHAM, LEFT TO TWICKENHAM PLACE PICK UP PASSENGERS LEFT TO HEXHAM, LEFT TO TWICKENHAM PLACE PICK UP PASSENGERS LEFT TO HEXHAM, LEFT TO TWICKENHAM PLACE PICK UP PASSENGERS LEFT TO HEXAM, LEFT TO TWICKENHAM PLACE PICK UP PASSENGERS LEFT TO HEXHAM, LEFT TO TWICKENHAM PLACE PICK UP PASSENGERS LEFT TO HEXAM, LEFT TO TWICKENHAM PLACE PICK UP PASSENGERS LEFT TO THE TO THE PROBLEM PLACE PICK UP PASSENGERS LEFT TO THE PASSENGERS RIGHT TO JECK UP PASSENGERS LEFT TO THE PASSENGERS RIGHT TO JECK UP PASSENGERS LEFT TO THE PASSENGERS RIGHT TO JECK UP PASSENGERS LEFT TO THE TO THE PLACE RIGHT TO JECK UP PASSENGERS LEFT TO THE TO THE PLACE RIGHT TO JECK UP PASSENGERS LEFT TO THE TO THE PLACE RIGHT TO JEC PHOENIX HIGHWAY RIGHT TO PHATHEON INTO PHOENIX PLAZA TAXI RANK NO86.

12.5

FROENIX HIGHWAY RIGHT TO PHATHEON INTO PHOENIX PLAZA TAXI HANK NO86.

KZPRERC2759594 - PALM VIEW ROUTE INNER CIRCLE UNIT 20, 21, 23 AND 25

FROM PHOENIX PLAZA TAXI RANK NO86 LEFT TO PERGUSUS ROAD PICK UP PASSENGERS, RIGHT TO PHOENIX HIGHWAY PICK UP PASSENGERS,
LEFT TO HANNAFORD DRIVE PICK UP PASSENGERS, RIGHT TO CANEHAVEN DRIVE PICK UP PASSENGERS, RIGHT TO JG CHAMPION DRIVE PICK UP
PASSENGERS, LEFT TO PALMVIEW DRIVE PICK UP PASSENGERS, RIGHT TO TRENANCE PARK DRIVE PICK UP PASSENGERS, LEFT TO CENTRAL PARK
DRIVE PICK UP PASSENGERS LEFT TO PALMVIEW DRIVE PICK UP PASSENGERS RIGHT TO JG CHAMPION DRIVE PICK UP PASSENGERS, LEFT TO
CANEHAVEN DRIVE PICK UP PASSENGERS, LEFT TO HANNAFORD DRIVE PICK UP PASSENGERS RIGHT TO PHOENIX HIGHWAY PICK UP PASSENGERS
LEFT TO LONGCROFT, RIGHT TO PANDORA ROAD TO PHOENIX TAXI RANK NO86 IN PHOENIX PLAZA.

KZPRERC2759643 - TERRANCE MANOR ROUTE UNTI 15, 19, 20, 23 AND 24
FROM PHOENIX PLAZA RANK NO.86 PICK UP PASSENGERS, RIGHT TO PANDORA ROAD PICK UP PASSENGERS RIGHT TO PHARTHENON STREET PICK
UP PASSENGERS RIGHT TO CHARTFORD DRIVE PCICK UP PASSENGERS, RIGHT TO CHARTFORD DRIVE PICK UP PASSENGERS, LEFT TO SUNFORD
DRIVE PICK UP PASSENGERS, RIGHT TO ALLENFORD DRIVE PICK UP PASSENGERS, LEFT TO DIPSIDE ROAD PICK UP PASSENGERS, LEFT TO
HANNAFORD DRIVE PICK UP PASSENGERS, LEFT TO CANEHAVEN DRIVE PICK UP PASSENGERS, INTO BROOKDALE DRIVE PICKUP PASSENGERS,
LEFT TO CARDHAM DRIVE AND RETURN ON CARDHAM DRIVE TO JOIN CRESTBROOK DRIVE, LEFT TO PALMVIEW DRIVE PICK UP PASSENGERS,
TO TENANCE PARK DRIVE PICK UP PASSENGERS, RIGHT TO CENTRAL PARK DRIVE PICKUP PASSENGERS, RIGHT TO PALMVIEW DRIVE PICKUP
PASSENGERS, RIGHT TO CRESTBROOK DRIVE PICK UP PASSENGERS, LEFT TO BROOKDALE DRIVE PICK UP PASSENGERS TO CANEHAVEN DRIVE
PICK UP PASSENGERS, RIGHT TO HANNAFORD DRIVE PICK UP PASSENGERS, RIGHT TO PHOENIX HIGHWAY, PICK UP PASSENGERS, LEFT TO
LONGCROFT, RIGHT TO PANDORA STREET TO PHOENIX TAXI RANK NO86 IN PHOENIX PLAZA.

12.7

KZPRERC2759692 - UNIT 17, 18, 19, 20, 21 AND 22 FROM PHOENIX TAXI RANK NO.86 IN PHOENIX PLAZA, PICK UP PASSENGERS, LEFT TO PARTHENON PICK UP PASSENGERS, RIGHT TO PHOENIX HIGHWAY PICK UP PASSENGERS, LEFT TO STANMORE DRIVE PICK UP PASSENGERS, LEFT TO GROVE END DRIVE PICK UP PASSENGERS, LEFT TO RUDMORE DRIVE PICK UP PASSENGERS, LEFT TO FORESTHAVEN DRIVE PICK UP PASSENGERS, RIGHT TO VIEWHAVEN DRIVE PICK UP PASSENGERS LEFT TO JAC CHAMPION PICK UP PASSENGERS, LEFT TO FOREST HAVEN DRIVE PICK UP PASSENGERS, RIGHT TO HANNAFORD DRIVE PICK UP PASSENGERS, RIGHT TO PHOENIX HIGHWAY, PICK UP PASSENGERS, RIGHT TO PHOENIX HIGHWAY, PICK UP PASSENGERS, RIGHT TO PANDORA ROAD TO PHOENIX TAXI RANK IN PHOENIX PLAZA



LGKZNG45-2020-FEB

REGION: ALL

12.8

KZPRERC2759741 - PHOENIX TO VERULAM
FROM PHOENIX PLAZA TAXI RANK NO36 TOPHOENIX HIGHWAY PCIK UP PASSENGER, TO RANK NO103 PICK UP PASSENGERS, RIGHT TO
WHITEHOUSE PICK UP POINT, PICK UP PASSENGERS CONTINUE TO MT EDGECOMBE PICK UP POINT PICK UP PASSENGERS CONTINUE ON R03, LEFT
TO M27 (JABU NGCOBO DRIVE) INTO IRELAND STREET VERULAM AND RETURN ON THE SAME ROUTE.

PHOENIX TO VERULAM (ALTERNATIVE ROUTE)

FROM PHOENIX TAXI RANK NO 86 PICK UP PASSENGERS LEFT TO PEGASUS STREET PICK UP PASSENGERS LEFT TO PHOENIX HIGHWAY PCIK UP PASSENGERS RIGHT TO INDUSTRIAL PARK PICK UP PASSENGERS, RIGHT TO IED PASSENGERS, LEFT TO LENHAM DRIVE PICK UP PASSENGERS, LEFT TO JC CHAMPION DRIVE PICK UP PASSENGERS, LEFT TO JC CHAMPION DRIVE PICK UP PASSENGERS, LEFT TO JC COPALAL HURBANS) RIGHT TO M27, LEFT RO IRELNAD STREET TAXI RANK IN VERULAM.

FROM IRELAND STREET TAXI RANK IN VERULAM, INTO M27 (JABU NGCOBO) RIGHT TO OLD MAIN ROAD, RIGHT TO PHOENIX PLAZA TAXI RANK IN PHOENIX PLAZA.

12.9

KZPRERC2759790 - PHOENIX TO MT EDGECOMBE FROM PHOENIX TAXI RANK NO.86 IN PHOENIX PLAZA PICK UP PASSENGERS LEFT TO PANDORA STREET PICK UP PASSENGERS LEFT TO PARTHENON PICK UP PASSENGERS RIGHT TO PHOENIX HIGHWAY PICK UP PASSENGERS RIGHT TO RO2, LEFT TO SIPHOSETHU ROAD, LEFT TO FLANDERS DRIVE TO FLANDERS MALL IN MT. EDGECOMBE AND RETURN TO PHOENIX PLAZA TAXI RANK NO.86 IN PHOENIX PLAZA ON THE SAME ROUTE.

KZPRERC2759839 - PHOENIX TO DURBAN 12.10

INZPHENIZ/59839 - PHIJENIX TO DUHBAN
FROM PHOENIX TAXI RANK NO 86 IN PHOENIX PLAZA PICK UP PASSENGERS, LEFT TO PANDORA STREET PICK UP PASSENGERS, LEFT TO
PARTHENON PICK UP PASSENGERS, RIGHT TOPHOENIX HIGHWAY PICK UP PASSENGERS, RIGHT TO R02, LEFT TO SIPHOSETHU ROAD, LEFT TO
FLANDERS DRIVE, INTO M41, RIGHT INTO BRAMFISHER ROAD, LEFT TO SOLDIERS WAY LEFT TO DENNIS HURLEY STREET, LEFT TO INGCUCE STREET
LEFT TO A B XUMA STREET INTO RANK NO79 IN DURBAN.
RANK 39 IN DURBAN

FROM BRAMFISHER ROAD LEFT TO GREY STREET LEFT TO PRINCE EDWARD STREET TO RANK NO39 IN DURBAN AND RETURN TO PHOENIX. RANK 57 IN DURBAN

FROM JULIUS NYERERE AVENUE RIGHT TO MARKET ROAD RIGHT TO JOHANNES NKOSI STREET TO RANK57 IN DURBAN AND RETURN TO PHOENIX. RANK 250 IN DURBAN

FROM BRAMFISHER ROAD INTO DAVID WEBSTER STREET RIGHT TO JULIUS NYERERE AVENUE, RIGHT TO MARKET ROAD TAXI RANKNQ250 AND RETURN TO PHOENIX.



LGKZNG45-2020-FEB

REGION: ALL

1) Application Number: APP0122031

Applicant: D NAIDOO 3)

ID NO. 5712280177085
Association: PHOENIX TAXI ASSOCIATION

Existing Licence Holder: NOT APPLICABLE 5)

ID NO. NOT APPLICABLE

Type of application: NEW OPERATING LICENCE 7)

Vehicle Type: MINIBUS 9)

Region: GREATER NORTH 11)

Gazette Number: LGKZNG45-2020-FEB 2)

Applicant Address: 4) 46 BUCKHAM CICLE WESTHAM PHOENIX KWA-ZULU NATAL 4068

Existing Licence Holder Address: 6)

NOT APPLICABLE

Operating Licence Number: 1357035 8)

1 X 15 (SEATED) + 0 (STANDING) 10)

12.1

KZPRERC2759398 - PHOENIX INNER CIRCLE ROUTE UNIT 1 – UNIT 13
FROM PHOENIX TAXI RANK NO.86 INTO PANDORA ROAD, PICK UP PASSENGERS, LEFT TO LONGCROFT ROAD, PICK UP PASSENGERS, RIGHT TO
PHOENIX HIGHWAY, PICK UP PASSENGERS, RIGHT TO LONG BURY, PICK UP PASSENGERS, CROSS PHOENIX HIGHWAY TO LENHAM DRIVE PICK UP
PASSENGERS, LEFT TO FERNHAM DRIE, PICK UP PASSENGERS INTO INDUSTRIAL PARK DRIVE PICK UP PASSENGERS LEFT TO HUNSLET DRIVE PICK
UP PASSENGERS, RIGHT TO ABERDARE DRIVE PICK UP PASSENGERS RIGHT TO PHOENIX HIGHWAY, PICK UP PASSENGERS TO HILLHEAD DRIVE RIGHT TO WHITE HOUSE AND RETURN TO PHOENIX ON THE SAME ROUTE.

12.2

KZPRERC2759447 - INNER CIRCLE UNIT 1, 2, 3, 4, 7 AND 8
FROM PHOEMIX TAXI RANK NO.86, LEFT TO LONGCROFT PICK UP PASSENGERS, RIGHT TO PHOENIX HIGHWAY PICK UP PASSENGERS, RIGHT TO RIDGECRORT DRIVE PICK UP PASSENGERS, RIGHT TO LONGBURRY DRIVE PICK UP PASSENGERS, LEFT TO CROFTBURY DRIVE PICK UP PASSENGERS, LEFT TO CROFTBURY DRIVE PICK UP PASSENGERS, LEFT TO CASTBURY DRIVE PICK UP PASSENGERS, LEFT TO CASTBURY DRIVE PICK UP PASSENGERS, RIGHT TO WHITE HOUSE SHOPPING CENTRE. FROM WHITE HOUSE SHOPPING CENTRE INTO RIOS LEFT INTO PHOENIX HIGHWAY, LEFT TO GREENBURY DRIVE, LEFT TO DALEVIEW DRIVE, LEFT TO STONEBRIDGE DRIVE, LEFT TO RISEGATE DRIVE, LEFT TO STONEBRIDGE DRIVE AGAIN, RIGHT TO GREENBURY DRIVE, LEFT TO TOWER ROAD, LEFT TO CARDINAL ROAD, RIGHT TO STONEBRIDGE DRIVE, LEFT TO ACARA STREET, LEFT TO STONEBRIDGE DRIVE, LEFT TO PHOENIX HIGHWAY, RIGHT TO PANDORA INTO PHOENIX PLAZA TAXI PANIK NO 86

KZPRERC2759496 - INNER CIRCLE UNIT 1, 2, 3, 4, 5, 6, 7, 8, 9, 10, 11, 12 AND 13 FROM PHOENIX TAXI RANK NO. 86 TO PANDORA ROAD, RIGHT TO LONGCROFT PICK UP PASSENGERS, RIGHT TO LONGBURY DRIVE PICK UF 12.3 PASSENGERS, INTO LENHAM DRIVE PICK UP PASSENGERS, LEFT TO WHETSTONE DRIVE, PICK UP PASSENGERS, LEFT TO BROOKSTONE DRIVE PICK UP PASSENGERS, LEFT TO BROOKSTONE DRIVE PICK UP PASSENGERS, LEFT TO PHOENIX INDUTRIAL PARK PICK UP PASSENGERS LEFT TO PHOENIX INDUTRIAL PARK PICK UP PASSENGERS RIGHT TO PHOENIX HIGHWAY PICK UP PASSENGERS EIET TO CLAYFIELD DRIVE PICK UP PASSENGERS, LEFT TO CRANBROOK DRIVE, LEFT TO RUSTON PLACE PICK UP PASSENGERS, LEFT TO PHOENIX HIGHWAY PIĆK UP PASSENGERS, RIGHT TÓ 1703 INTO WHITE HOUSE AND RETURN ON THE SAME ROUTE.

KZPRERC2759545 - INNER CIRCLE UNTI 13, 14, 15 AND 16
FROM PHOENIX PLAZA TAXI RANK NO86, RIGHT TO PASSENGERS, RIGHT TO HOS INTO WHITE HOUSE AND HETURN ON THE SAME HOUTE.

KZPRERC2759545 - INNER CIRCLE UNTI 13, 14, 15 AND 16
FROM PHOENIX PLAZA TAXI RANK NO86, RIGHT TO PANDORA STREET PICK UP PASSENGERS, RIGHT TO PHOTHOR OF THE PROPERTY OF THE PROPERTY

12.5

KZPRERC2759594 - PALM VIEW ROUTE INNER CIRCLE UNIT 20, 21, 23 AND 25
FROM PHOENIX PLAZA TAXI RANK NO.86 LEFT TO PERGUSUS ROAD PICK UP PASSENGERS, RIGHT TO PHOENIX HIGHWAY PICK UP PASSENGERS,
LEFT TO HANNAFORD DRIVE PICK UP PASSENGERS, RIGHT TO CANEHAVEN DRIVE PICK UP PASSENGERS, RIGHT TO JG CHAMPION DRIVE PICK UP
PASSENGERS, LEFT TO PALMVIEW DRIVE PICK UP PASSENGERS, RIGHT TO TRENANCE PARK DRIVE PICK UP PASSENGERS, LEFT TO CENTRAL PARK
DRIVE PICK UP PASSENGERS LEFT TO PALMVIEW DRIVE PICK UP PASSENGERS RIGHT TO JG CHAMPION DRIVE PICK UP PASSENGERS, LEFT TO
CANEHAVEN DRIVE PICK UP PASSENGERS, LEFT TO HANNAFORD DRIVE PICK UP PASSENGERS RIGHT TO PHOENIX HIGHWAY PICK UP PASSENGERS
LEFT TO LONGCROFT, RIGHT TO PANDORA ROAD TO PHOENIX TAXI RANK NO36 IN PHOENIX PLAZA.

12.6

KZPRERC2759643 - TERRANCE MANOR ROUTE UNTI 15, 19, 20, 23 AND 24
FROM PHOENIX PLAZA RANK NO.86 PICK UP PASSENGERS, RIGHT TO PANDORA ROAD PICK UP PASSENGERS RIGHT TO PHARTHENON STREET PICK
UP PASSENGERS RIGHT TO CHARTFORD DRIVE PCICK UP PASSENGERS, RIGHT TO CHARTFORD DRIVE PICK UP PASSENGERS, LEFT TO SUNFORD
DRIVE PICK UP PASSENGERS, RIGHT TO ALLENFORD DRIVE PICK UP PASSENGERS, LEFT TO DRIVE PICK UP PASSENGERS, LEFT TO SUNFORD
DRIVE PICK UP PASSENGERS, RIGHT TO ALLENFORD DRIVE PICK UP PASSENGERS, INTO BROOKDALE DRIVE PICKUP PASSENGERS,
LEFT TO CARDHAM DRIVE AND RETURN ON CARDHAM DRIVE TO JOIN CRESTBROOK DRIVE, LEFT TO PALMVIEW DRIVE PICK UP PASSENGERS LEFT
TO TENANCE PARK DRIVE PICK UP PASSENGERS, RIGHT TO CENTRAL PARK DRIVE PICK UP PASSENGERS, RIGHT TO PALMVIEW DRIVE PICK UP
PASSENGERS, RIGHT TO CRESTBROOK DRIVE PICK UP PASSENGERS, LEFT TO BROOKDALE DRIVE PICK UP PASSENGERS TO CANEHAVEN DRIVE
PICK UP PASSENGERS, RIGHT TO HANNAFORD DRIVE PICK UP PASSENGERS, RIGHT TO PHOENIX HIGHWAY, PICK UP PASSENGERS, LEFT TO
LONGCROFT, RIGHT TO PANDORA STREET TO PHOENIX TAXI RANK NC86 IN PHOENIX PLAZA.

12.7



LGKZNG45-2020-FEB

REGION: ALL

12.8

KZPRERC2759741 - PHOENIX TO VERULAM
FROM PHOENIX PLAZA TAXI RANK NO36 TOPHOENIX HIGHWAY PCIK UP PASSENGER, TO RANK NO103 PICK UP PASSENGERS, RIGHT TO
WHITEHOUSE PICK UP POINT, PICK UP PASSENGERS CONTINUE TO MT EDGECOMBE PICK UP POINT PICK UP PASSENGERS CONTINUE ON R03, LEFT
TO M27 (JABU NGCOBO DRIVE) INTO IRELAND STREET VERULAM AND RETURN ON THE SAME ROUTE.

PHOENIX TO VERULAM (ALTERNATIVE ROUTE)

FROM PHOENIX TAXI RANK NO 86 PICK UP PASSENGERS LEFT TO PEGASUS STREET PICK UP PASSENGERS LEFT TO PHOENIX HIGHWAY PCIK UP PASSENGERS RIGHT TO INDUSTRIAL PARK PICK UP PASSENGERS, RIGHT TO IED PASSENGERS, LEFT TO LENHAM DRIVE PICK UP PASSENGERS, LEFT TO JC CHAMPION DRIVE PICK UP PASSENGERS, LEFT TO JC CHAMPION DRIVE PICK UP PASSENGERS, LEFT TO JC COPALAL HURBANS) RIGHT TO M27, LEFT RO IRELNAD STREET TAXI RANK IN VERULAM.

FROM IRELAND STREET TAXI RANK IN VERULAM, INTO M27 (JABU NGCOBO) RIGHT TO OLD MAIN ROAD, RIGHT TO PHOENIX PLAZA TAXI RANK IN PHOENIX PLAZA.

12.9

KZPRERC2759790 - PHOENIX TO MT EDGECOMBE FROM PHOENIX TAXI RANK NO.86 IN PHOENIX PLAZA PICK UP PASSENGERS LEFT TO PANDORA STREET PICK UP PASSENGERS LEFT TO PARTHENON PICK UP PASSENGERS RIGHT TO PHOENIX HIGHWAY PICK UP PASSENGERS RIGHT TO RO.2, LEFT TO SIPHOSETHU ROAD, LEFT TO FLANDERS DRIVE TO FLANDERS MALL IN MT. EDGECOMBE AND RETURN TO PHOENIX PLAZA TAXI RANK NO.86 IN PHOENIX PLAZA ON THE SAME ROUTE.

KZPRERC2759839 - PHOENIX TO DURBAN 12.10

INZPHENIZ/59839 - PHIJENIX TO DUHBAN
FROM PHOENIX TAXI RANK NO 86 IN PHOENIX PLAZA PICK UP PASSENGERS, LEFT TO PANDORA STREET PICK UP PASSENGERS, LEFT TO
PARTHENON PICK UP PASSENGERS, RIGHT TOPHOENIX HIGHWAY PICK UP PASSENGERS, RIGHT TO R02, LEFT TO SIPHOSETHU ROAD, LEFT TO
FLANDERS DRIVE, INTO M41, RIGHT INTO BRAMFISHER ROAD, LEFT TO SOLDIERS WAY LEFT TO DENNIS HURLEY STREET, LEFT TO INGCUCE STREET
LEFT TO A B XUMA STREET INTO RANK NO79 IN DURBAN.
RANK 39 IN DURBAN

FROM BRAMFISHER ROAD LEFT TO GREY STREET LEFT TO PRINCE EDWARD STREET TO RANK NO39 IN DURBAN AND RETURN TO PHOENIX. RANK 57 IN DURBAN

FROM JULIUS NYERERE AVENUE RIGHT TO MARKET ROAD RIGHT TO JOHANNES NKOSI STREET TO RANK57 IN DURBAN AND RETURN TO PHOENIX. RANK 250 IN DURBAN

FROM BRAMFISHER ROAD INTO DAVID WEBSTER STREET RIGHT TO JULIUS NYERERE AVENUE, RIGHT TO MARKET ROAD TAXI RANKNQ250 AND RETURN TO PHOENIX.



LGKZNG45-2020-FEB

REGION: ALL

- 1) Application Number: APP0121908
- 3) Applicant:
 UMBALA TRADING ID NO. 2011/101740/23 Association: NOT AVAILABLE
- 5) Existing Licence Holder: NOT APPLICABLE ID NO. NOT APPLICABLE
- 7) Type of application: NEW OPERATING LICENCE
- 9) Vehicle Type: MINIBUS
- 11) Region: UTHUKELA

- 2) Gazette Number: LGKZNG45-2020-FEB
- 4) Applicant Address: P O BOX 2237 PRESTONDALE 4021
- 6) Existing Licence Holder Address: NOT APPLICABLE
- 8) Operating Licence Number: NOTAVAILABLE
- 10) 1 X 15 (SEATED) + 0 (STANDING)
- 12.1 KZPRERC2817757 FROM 129 PRINCESS STREET ESTCOURT DEPOT TO PRE- ARRANGED PICK UP POINTS WITHIN THE PROVINCE OF KWA-ZULU NATAL AND FROM SUCH POINTS TO PRE- ARRANGED PICK UP POINTS WITHIN THE REPUBLIC OF SOUTH AFRICA DIRECT AND RETURN.



LGKZNG45-2020-FEB

REGION: ALL

1) Application Number: APP0121897

Applicant: SD MKHIZE 3) ID NO. 6711155575083

Association: MUSGRAVE TAXLASSOCIATION (M&M)

Existing Licence Holder: NOT APPLICABLE **ID NO.** NOT APPLICABLE 5)

Type of application: NEW OPERATING LICENCE 7)

Vehicle Type: MINIBUS 9)

Region: DURBAN CENTRAL 11)

Gazette Number: LGKZNG45-2020-FEB 2)

Applicant Address: 4) 57 CANFORTH AVENUE **BONELLA** KWAZULU-NATAL 4091

Existing Licence Holder Address: 6)

NOT APPLICABLE

Operating Licence Number: NOTAVAILABLE 8)

1 X 14 (SEATED) + 0 (STANDING) 10)

- 21004R2206LT00049196 FROM APPROVED TAXI RANK IN PINE STREET (RANK 115) TURN LEFT INTO GARDNER STREET, TURN INTO SMITH STREET, PICK UP AND DROP OFF ALONG SMITH STREET, THEN TURN RIGHT INTO FIELD STREET, PICK UP ALL COMMUTERS INTENDED TO BE CONVEYED TO KWAMASHU TAXI RANK, TEACHERS CENTRE, DURBAN RAILWAY STATION, GAME CITY AND ALL THE WAY TO MORNINGSIDE AND BEREA AREAS. THEN PROCEED INTO ALIBERT STREET PROCEED INTO (RIGHT) UNDAED ROPO OFF, THEN TURN LEFT INTO KENT ROAD, PICK UP DROP AT GAME CITY PROCEED INTO FIRST AVENUE, THEN MITCHELL CIRCLE, PROCEED INTO FLORIDA ROAD. PICK UP AND DROP OFF EN-ROUTE, THEN TURN LEFT INTO MUSGRAVE CENTRE, PROCEED AND TURN LEFT INTO (M13) BEREA ROAD NORTH PICK UP AND DROP OFF. THEN PROCEED AT BEREA CENTRE AND ALONG BEREA ROAD. PROCEED INTO WEST STREET ONLY DROPPING OFF, TURN LEFT INTO ALIWAL STREET THEN LEFT INTO PINE STREET TAXI RANK 115. 12.1
- 12.2 21004R2206LW00049337 - CITY TO MITCHELL PARK (MORNINGSIDE & BEREA):

FROM RANK 115 IN PINE STREET, TURN LEFT INTO GARDINER STREET, TURN RIGHT INTO SMITH STREET THEN RIGHT INTO FIELD STREET, INTO ALBERT STREET PROCEED INTO (R102) UMGENI ROAD, PICK UP AND DROP OFF AT DURBAN RAILWAY STATION, THEN TURN LEFT INTO KENT ROAD, PICK UP AND DROP OFF AT GAME CITY, PROCEED LEFT INTOIST AVENUE, RIGHT INTO OSBORNE ROAD TO MITCHELL CIRCLE, PROCEED INTO FLORIDA ROAD, PICK UP AND DROP OFF EN-ROUTE, THEN TURN LEFT INTO MUSGRAVE ROAD, PICK UP AND DROP OFF ALONG THE ROUTE AND AT MUSGRAVE CENTRE, PROCEED AND TURN LEFT INTO (M13) BEREA ROAD NORTH, PICK UP AND DROP OFF, THEN TURN RIGHT INTO BOTANIC GARDENS ROAD, TURN LEFT INTO (M13), BEREA ROAD, PICK UP AND DROP OFF AT BEREA CENTRE AND ALONG BEREA ROAD, PROCEED INTO WEST STREET AND DROPPING OFF ONLY UP TO ALIWAL STREET, LEFT INTO ALIWAL STREET, LEFT INTO PINE STREET TO THE STARTING POINT, RANKIS.

12.3 21004R2206LW00049338 - 3(I), CITY TO KENSINGTON HEIGHTS (MORNINGSIDE)

FROM RANK 115 IN PINE STREET, TURN LEFT INTO GARDINER STREET, THEN RIGHT INTO SMITH STREET, THEN RIGHT INTO FIELD STREET, THEN PROCEED INTO ALBERT STREET, THEN PROCEED RIGHT INTO1ST AVENUE, PICK UP AND DROP OFF, PROCEED TO MITCHEL CIRCLE, RIGHT INTO WINDERMERE ROAD, PICK UP AND DROP OFF, LEFT INTO GOODWIN DRIVE, RIGHT INTO BURNMAN DRIVE, PROCEED INTO ST. MATHLAS ROAD, PICK UP AND DROP OFF, THEN TURN LEFT INTO (RIO2) UMGENI ROAD, THEN TURN LEFT INTO SALISBURY ROAD, THEN RIGHT INTO ST. MATHLAS ROAD AND BURNMAN DRIVE, LEFT INTO GOODWILL DRIVE, THEN RIGHT INTO TREMATON DRIVE, PICK UP AND DROP OFF, THEN TURN RIGHT INTO BURNMAN DRIVE TO KENSINGTON HEIGHTS, PICK UP AND DROP OFF, THEN TURN LEFT INTO NORTHRIDGE ROAD, THEN TURN LEFT INTO VALLEY VIEW ROAD AND TURN LEFT INTO TREMATON DRIVE, PROCEED ALONG THE SAME ROUTE BACK TO CITY TILL EPSOM ROAD RIGHT INTO UMGENI ROAD, INTO SOLDIERS WAY AND PROCEED AS PER ROUTE1 TO PINE STREET TAXI RANK 115.

3. (II) CITY TO KENSTNGTON HETGHTS (VIA STAMFORD HILL ROAD).

FROM RANK 115 IN PINE STREET, PROCEED AND FOLLOW ROUTE 3(I) UP TO 15 AVENUE, THEN INTO STAMFORD HILL ROAD AND THEN PICK UP AND DROP OFF ALONG THE WAY AND THEN PROCEED INTO PERCY OSBORNE ROAD, PICK UP AND DROP OFF THEN CROSS GOBLE ROAD, PICK UP AND DROP OFF AT LICENSING OFFICE BUREAU AND THE PROCEED AND TURN LEFT INTO ARNERLEY ROAD AND TURN LEFT INTO WINDERMERE ROAD, TURN RIGHT INTO TREMATON DRIVE AND FOLLOW ROUTES. (I) ALL THE WAY TO KENSINGTON HEIGHTS AND OPERATE AS PER ROUTES. (I) ALL THE WAY BACK TO CITY CENTRE TILL EPSOM ROAD THEN PROCEED ACCORDING TO ROUTE (1) TO CITY.

WAY BACK TO CITY CENTRE TILL EPSOM ROAD THEN PROCEED ACCORDTNG TO ROUTE () TO CITY.

21004R2206R200049340 - 1 CITY TO TOLLGATE (GLENWOOD & BEREA)
FROM TAXI RANK 115 IN PINE STREET, TURN LEFT INTO GARDINER STREET, THEN TURN RIGHT INTO SMITH STREET TO PICK UP, THEN LEFT TO
SYDNEY ROAD, PICK UP AND DROP OFF, THEN RIGHT INTO (M 1) MOORE ROAD, PICK UP AND DROP OFF, THEN TURN LEFT INTO BRAND ROAD, PICK
UP AND DROP OFF AT DAVENPORT CENTRE, THEN PROCEED AND TURN RIGHT INTO MCDONALD ROAD, THEN TURN RIGHT INTO CHELMSFORD ROAD
PICK UP AND DROP OFF, THEN TURN LEFT INTO CLARK ROAD, PICK UP AND DROP OFF, THEN TURN RIGHT INTO SOUTH RIDGE ROAD (ENTRY OR
RANKING ON PRIVATE PROPERTY IS NOT PERMITTED WITHOUT THE WRITTEN PERMISSION OF THE LANDLORD, A COPY OF WHICH MUST BE
SUPPLIED TO BOARD), TURN RIGTH INTO ENTABENI HOSPITAL TO PICK UP AND DROP OFF, FROM ENTABENI HOSPITAL (ENTRY OR RANKING ON
PRIVATE PROPERTY IS NOT PERMITTED WITHOUT THE WRITTEN PERMISSION OF THE LANDLORD, A COPY OF WHICH MUST BE
SUPPLIED TO BOARD), TURN RIGTH INTO SOUTH RIDGE ROAD, RIGHT INTO SOUTH RIDGE ROAD, RIGHT INTO SOUTH RIDGE ROAD, RIGHT INTO CHEMSFORD ROAD, RIGHT INTO MOORE ROAD, LEFT INTO
UMBILO ROAD, RIGHT INTO SOUTH RIDGE ROAD, PROCEED TO AND ALONG WEST STREET, OFF-LOADING ONLY, TURN LEFT INTO ALIWAL STREET, LEFT INTO
PINE STREET INTO TAXI RANKI 115, 4.11. ALTERNATIVE RETURN ROUTEFROM ENTABENI HOSPITAL FOR UPEN TERE INTO SOUTH RIDGE
ROAD, TURN RIGHT INTO CLARK ROAD, TURN RIGHT INTO CHELMSFORD ROAD, TO PICK UP AND TURN LEFT INTO BERRET, OFF-LOADING ONLY,
TURN LEFT INTO ALIWAL STREET, LEFT INTO UMBILO ROAD, RIGHT INTO BERRET, OFF-LOADING ONLY,
TURN LEFT INTO ALIWAL STREET, LEFT INTO HIR STREET INTO SOUTH RIDGE
ROAD, TURN RIGHT INTO ALIWAL STREET, LEFT INTO DIRE STREET TO TAXI RANKI 115 M PINE STREET, OFF-LOADING ONLY,
TURN LEFT INTO ALIWAL STREET, LEFT INTO PINE STREET TO TAXI RANKI 115 M PINE STREET TO FILO BRAND ROAD TO PICK UP AND DROP OFF AT DAVENPORT CENTRE, TURN RIGHT
INTO MOORE ROAD, PICK UP AND DROP OFF, LEFT INTO OBTAIN HIRDOR ROAD, PICK UP AND 12.4

12.5 2206LS2206LT00149227 - 1 1 CITY TO MUSGRAVE (BEREA & MORNINGSIDE)

FROM RANK 115 IN PINE STREET TURN LEFT INTO GARDINER STREET, TURN RIGHT INTO SMITH STREET, PICK UP ALONG SMITH STREET ALL COMMUTERS INTENDED TO BE CONVEYED TO BEREA ROAD AND BEREA CENTRE THEN PROCEED TO (M3), BEREA ROAD, PICK UP AND DROP OFF ALONG BEREA ROAD, THEN TURN RIGHT TO ESSENWOOD ROAD, PICK UP AND DROP OFF AT MUSGRAVE CENTRE, PICK UP AND DROP OFF AND PROCEED, THEN RIGHT INTO ST THOMAS ROAD, PICK UP AND DROP OFF, THEN TURN LEFT INTO MUSGRAVE ROAD AND PROCEED AND THEN PICK UP AND DROP OFF ALONG THE WAY TILL MITCHELL PARK, THEN TURN RIGHT INTO FLORIDA ROAD, PICK UP AND DROP OFF AND PROCEED RIGHT INTO WINDERMERE ROAD TO MITCHELL CIRCLE AND PICK UP AND DROP OFF THEN LEFT INTO OSBORNE ROAD, LEFT INTO 15T AVENUE, THEN RIGHT INTO KENT ROAD, PICK UP AND DROP OFF A GAME CITY, THEN TURN RIGHT INTO (RO2), UMGENI ROAD, (PICK UP AND THEN PROCEED INTO GARDINER STREET THEN TURN LEFT INTO WEST STREET, DROP OFF ONLY AND TURN LEFT INTO ALIWAL STREET, THEN LEFT INTO PINE STREET TO STARTING POINT RANK115.



LGKZNG45-2020-FEB

REGION: ALL

12.6

2206LT21004R00049336 - MUSGRAVE TO DURBAN
FROM RANK 115 IN PINE STREET TURN LEFT INTO GARDINER STREET, TURN RIGHT INTO SMITH STREET, PICK UP ALONG SMITH STREET ALL
COMMUTERS INTENDED TO BE CONVEYED TO BEREA ROAD AND BEREA CENTRE THEN PROCEED TO (M3), BEREA ROAD, PICK UP AND DROP OFF
ALONG BEREA ROAD, THEN TURN RIGHT TO ESSENWOOD ROAD, PICK UP AND DROP OFF AT MUSGRAVE CENTRE, PICK UP AND DROP OFF AND
PROCEED. THEN RIGHT INTO ST THOMAS ROAD, PICK UP AND DROP OFF, THEN TURN LEFT INTO MUSGRAVE ROAD AND PROCEED AND THEN PICK
UP AND DROP OFF ALONG THE WAY TILL MITCHELL PARK, THEN TURN RIGHT INTO FLORIDA ROAD, PICK UP AND DROP OFF AND PROCEED RIGHT
INTO WINDERMERE ROAD TO MITCHELL CIRCLE AND PICK UP AND DROP OFF THEN LEFT INTO OSBORNE ROAD, LIEFT INTO SY AVENUE, THEN RIGHT
INTO KENT ROAD, PICK UP AND DROP OFF AT GAME CITY, THEN TURN RIGHT INTO (R02), UMNGENI ROAD, (NO PICKING UP ALONG UMNGENI),
PROCEED INTO SOLDIERS WAY THEN PROCEED INTO GARDINER STREET THEN TURN LEFT INTO WEST STREET, DROP OFF ONLY AND TURN LEFT
INTO ALIWAL STREET, THEN LEFT INTO PINE STREET TO STARTING POINT RANK15.

12.7

22088Q2206LT00179196 - INTER-CITY TO MUSGRAVE (BEREA & MORNINGSIDE):
FROM APPROVED TAXI RANK IN PINE STREET TURN LEFT INTO GARDINER STREET TURN RIGHT INTO SMITH STREET PICK UP ALONG SMITH STREET ALL COMMUTERS INTENDED TO BE CONVEY TO BEREA ROAD AND BEREA CENTRE THEN PROCEED TO (M3) BEREA ROAD PICK UP AND DROP-OFF ALONG BEREA ROAD THEN TURN RIGHT INTO ESSENWOOD ROAD PICK UP AND DROP-OFF AT MUSGRAVE CENTRE, PICK- UP AND DROP-OFF AND PROCEED THEN TURN RIGHT INTO ST THOMAS ROAD PICK-UP AND DROP-OFF THEN TURN LEFT INTO MUSGRAVE ROAD AND PROCEED AND THEN PICK-UP AND DROP-OFF, AND PROCEED AND THEN PICK-UP AND DROP-OFF ALONG THE WAY TILL MITCHELL PARK THEN TURN RIGHT INTO FLORIDA ROAD PICK-UP AND DROP DROP-OFF AND PROCEEI INTO WINDERMERE ROAD, MITCHELL CIRCLE AND PICK-UP AND DROP-OFF THEN LEFT INTO TAVE THEN LEFT INTO KENT ROAD, PICK-UP AND DROP-OFF AT GAME CITY THEN TURN RIGHT INTO (102)UMGENI ROAD PICK-UP AND DROP-OFF ALL COMMUTERS INTENDED TO BE CONVEY INTO CITY CENTRE, TEACHERS CENTRE, KWAMASHU-RANK. NEWLANDS EAST TAXI RANK, WENTWORTH TAXI RANK AND THE WORKSHOP, PROCEED INTO SOLDIERS WAY THEN PROCEED INTO GARDINERS THEET THEN TURN LEFT INTO PICES TSREET WHERE THE STARTING POINT IS STUINTED. RANK115. STREET THEN LEFT INTO PINE STREET WHERE THE STARTING POINT IS SITUATED, RANK115.

12.8 220B8Q2206LT00179197 - INTER - CITY TO MITCHELL PARK (MORNING & BEREA)

> FROM APPROVED TAXI RANK IN PINE STREET TURN LEFT INTO GARDINER STREET THEN TURN RIGHT INTO SMITH STREET THEN RIGHT INTO FIELD STREET, PICK-UP ALL COMMUTERS INTENDED TO BE CONVEY TO KWAMASHU RANK, TEACHERS CENTRE, DURBAN RAILWAY STATION, GAME CITY AND ALL THE WAY TO MORNINGSIDE AND BEREA AREAS THEN PROCEED INTO ALBERT STREET AND PROCEED INTO (1802) UMGENI ROAD PICK-UP AND DROP-OFF AT DURBAN RAILWAY STATION PICK-UP AND DROP-OFF THEN TURN LEFT INTO KENT ROAD PICK-UP AND DROP-OFF AT THE GAME CITY PROCEED INTO IST AVE THEN MITCHELL CIRCLE PROCEED INTO FLORIDA PICK-

> UP AND DROP-OFF EN ROUTE THEN TURN LEFT INTO MUSGRAVE ROAD PICK-UP AND DROP-OFF ALONG THE ROUTE AND AT MUSGRAVE CENTRE
> THEN PROCEED AND TURN LEFT INTO (M:3)BEREA ROAD NORTH PICK-UP AND DROP-OFF THEN TURN RIGHT INTO BOTANIC GARDENS AND ALONG
> BEREA ROAD THEN PROCEED INTO WEST STREET AND DROPPING-OFF ONLY TILL TURN LEFT INTO ALIWAL STREET THEN LEFT INTO PINE STREET WHERE THE STARTING POINT IS SITUATED, RANK 115.

12.9

220B8Q220B8R00179197 - INTER - CITY TO MITCHELL PARK
FROM APPROVED TAXI RANK IN PINE STREET TURN LEFT INTO GARDINER STREET THEN TURN RIGHT INTO SMITH STREET THEN RIGHT INTO FIELD
STREET, PICK-UP ALL COMMUTERS INTENDED TO BE CONVEY TO KWAMASHU RANK, TEACHERS CENTRE, DURBAN RAILWAY STATION, GAME CITY
AND ALL THE WAY TO MORNINGSIDE AND BEREA AREAS THEN PROCEED INTO ALBERT STREET AND PROCEED INTO (MO2) UMGENI ROAD PICK-UP
AND DROP- OFF AT DURBAN RAILWAY STATION PICK-UP AND DROP-OFF THEN TURN LEFT INTO KENT ROAD PICK-UP AND DROP-OFF AT THE GAME
CITY PROCEED INTO 1ST AVE THEN MITCHELL CIRCLE PROCEED INTO FLORIDA PICK-UP AND DROP-OFF EN ROUTE THEN TURN LEFT INTO MUSGRAVE ROAD PICK-UP AND DROP-OFF ALONG THE ROUTE AND AT MUSGRAVE CENTRE THEN PROCEED AND TURN LEFT INTO (MS)BEREA ROAD NORTH PICK-UP AND DROP-OFF THEN TURN RIGHT INTO BOTANIC GARDENS AND ALONG BEREA ROAD THEN PROCEED INTO WEST STREET AND DROPPING-OFF ONLY TILL TURN LEFT INTO ALIWAL STREET THEN LEFT INTO PINE STREET WHERE THE STARTING POINT IS SITUATED, RANK 15.

220B8Q220BFY00191367 - INTER - CITY TO KENSINGTON HIEGHTS (MORNINGSIDE) 12.10

2208802208FY00191367 - INTER - CITY TO KENSINGTON HIEGHTS (MORNINGSIDE)
FROM APPROVED TAXI RANK IN PINE STREET TURN LEFT INTO GARDINER STREET THEN TURN RIGHT INTO SMITH STREET THEN TURN RIGHT INTO
FIELD STREET PICK-UP ALL COMMUTERS INTENDED TO BE CONVEY TO KWAMASHU TAXI RANK, TEACHERS CENTRE, STANDARD BANK, NATAL
NEWSPAPERS, GAME CITY WINDERMERE CENTRE AND MORNINGSIDE AREA, THEN PROCEED INTO ALBERT STREET THEN PROCEED INTOIST AVE
PICK-UP AND DROP-OFF PROCEED TO MITCHEL CIRCLE RIGHT INTO BURMAN DRIVE PROCEED INTO ST.MATHIAS ROAD PICK-UP AND DROP-OFF
THEN TURN LEFT INTO (R102) UMGENI ROAD THEN TURN LEFT INTO SALISBURY ROAD THEN RIGHT INTO ST.MATHIAS ROAD AND BURMAN DRIVE
LEFT GOODWILL DRIVE THEN TURN RIGHT INTO TREMATON. DRIVE PICK-UP AND DROP-OFF THEN TURN RIGHT INTO BURMAN DRIVE TO KENSINGTON
HEIGHTS PICK-UP AND DROP-OFF THEN TURN LEFT INTO NORTH RIDGE ROAD THEN TURN LEFT INTO VALLEY VIEW ROAD AND TURN LEFT INTO TREMATON DRIVE PROCEED ALONG THE SAME ROUTE BACK TO CITY TILL EPSOM ROAD THEN PROCEED ACCORDING TO ROUTE() TO CITY CENTRE

- 220B8Q220BFY00191384 INTER CITY TO KENSINGTON HEIGHT (VIA STAMFORDHILL ROAD) FROM APPROVED TAXI RANK IN PINE STREET PROCEED AND FOLLOW ROUTE(3.1) UP TO 1ST AVENUE THEN STAMFORD HILL ROAD AND THEN PICK-UP AND DROP-OFF ALONG THE WAY AND THEN PROCEED INTO PERCY OSBORNE ROAD PICK-UP AND DROP-OFF THEN CROSS GOBLE ROAD AND PICK-UP AND DROP-OFF AT LICENSING OFFICE BUREAU AND THEN PROCEED AND TURN LEFT INTO WINDERMERE ROAD AND TURN RIGHT INTO TREMATION DRIVE AND FOLLOW ROUTE(3.(1) ALL THE WAY TO 12.11 KENSINGTON HEIGHT AND OPERATE AS PER ROUTE(3(I) ALL THE WAY BACK TO CITY CENTRE TILL EPSOM ROAD THEN PRÒCÈED ACCORDING TO ROUTE, PINE STREET RANK 115
- 220B8Q220BFZ00191412 INTER CITY TO TOLGATE (GLENWOOD & BEREA)
 FROM APPROVED TAXI RANK IN PINE STREET TURN LEFT INTO GARDINER STREET THEN TURN LEFT INTO WEST STREET THEN TURN RIGHT INTO
 ALIWAL STREET TO PICK-UP AND THEN TURN RIGHT INTO SMITH STREET TO PICK-UP AT ALL TOLLGATE BUS STOPS ALL COMMUTERS INTENDED TO
 BE CONVEYED TO ENTABENI HOSPITAL, ST AUGUSTINE HOSPITAL, GLENWOOD AND DAVENPORT CENTRE, THEN LEFT TO SYDNEY ROAD PICK-UP
 AND DROP-OFF THEN TURN RIGHT INTO (M11) MOORE ROAD PICK-UP AND DROP-OFF THEN TURN LEFT INTO BRAND ROAD PICK-UP AND DROP OFF
 AT DAVENPORT CENTRE THEN PROCEED AND TURN RIGHT INTO MCDONALD ROAD THEN TURN RIGHT INTO CHELMSFORD ROAD PICK-UP AND DROP
 OFF THEN TURN LEFT INTO CLARK ROAD PICK-UP AND DROP-OFF THEN TURN LEFT INTO SOUTH RIDGE ROAD TURN RIGHT INTO ENTABENI
 HOSPITAL TO PICK-UP AND DROP-OFF EN ROUTE TILL WARWICK AVENUE AND BEREA ROAD AT CHRISTIAN CENTRE RIGHT INTO CLARK ROAD, LEFT
 CHELMSFORD, RIGHT MOORE ROAD, LEFT UMBILO ROAD, RIGHT BEREA ROAD, PROCEED WEST STREET OFF-LOADING ONLY TILL TURN LEFT ALIWAL
 STREET, LEFT PINE STREET TAXI RANK115.

ACLERIVATIVE ACCORDANCE TO THE TOP AND TURN LEFT INTO SOUTH RIDGE ROAD TURN RIGHT INTO CLARK ROAD TURN RIGHT INTO CHELMSFORD ROAD TO PICK-UP AT ST.AUGUSTINE HOSPITAL AND EN ROUTE TURN LEFT MCDONALD ROAD PICK-UP AND DROP-OFF AND AT GLENWOOD BOYS HIGH THEN TURN LEFT INTO BRAND ROAD TO PICK-UP AND DROP-OFF AT DAVENPORT CENTRE AND EN-ROUTE TILL TURN RIGHT INTO MOORE ROAL PICK-UP AND DROP-OFF LEFT UMBILO ROAD RIGHT BEREA ROAD PROCEED TO WEST STREET OFF-LOADING ONLY TILL TURN LEFT ALIWAL STREET LEFT INTO PINE STREET TAXI RANK 115.

220B8Q220BFZ00191414 - INTER - CITY TO TOLGATE (GLENWOOD & BEREA)
FROM APPROVED TAXI RANK IN PINE STREET TILL MOORE AS PER ROUTE4.1 THEN PROCEED ALONG MOORE ROAD PICK-UP AND DROP-OFF AT
BUXTON CENTRE (GLENWOOD VILLAGE) THEN TURN LEFT INTO CHELMSFORD ROAD PICK-UP AND DROP-OFF AT ST AUGUSTINE HOSPITAL THEN
TURN RIGHT INTO CLARK ROAD THEN LEFT TURN INTO SOUTH RIDGE ROAD THEN TURN RIGHT INTO ENTABENI HOSPITAL TO PICK-UP AND DROP-OFF
FROM ENTABENI HOSPITAL OPERATE AS PER ROUTE4.1 ALL THE WAY TILL TURN LEFT INTO UMBILO ROAD PICK-UP AND DROP-UP AND DROP-OFF
THEN TURN RIGHT INTO (M13) BEREA ROAD PROCEED TO WEST STREET OFF-LOADING ONLY TILL TURN LEFT INTO ALIWAL STREET THEN TURN LEFT
INTO PINE STREET WHERE THE STARTING POINT IS SITUATED, RANK115 12.13



12.14	220BG02206LS00191418 - FROM ENTABENI HOSPITAL.	
	TURN LEFT INTO SOUTH RIDGE ROAD THEN TURN RIGHT INTO (M13) BEREA ROAD NORTH PICK-UP AND DROP-OFF THEN PROCEED TO OLD DUTCH ROAD PICK-UP AND DROP-OFF EN-ROUTE THEN PROCEED INTO R102) ALICE STREET PICK-UP AND DROP-OFF THEN PROCEED AND TURN RIGHT INT SOLDIERS WAY, OFF-LOADING ONLY AT KWAMASHU TAXI RANK, NEWLANDS EAST TAXI RANK, WENTWORTH TAXI RANK AND THE WORKSHOP, THEN PROCEED INTO GARDINER STREET TURN LEFT IN WEST STREET TO OFF-LOAD ONLY AT DURBAN MAIN POST OFFICE THEN PROCEED AND TURN LEFT INTO PINE STREET TAXI RANK115.	С
12.15	220BG1220BFZ00191415 - 4.3.MARKET TO TOLGATE (VIA MOORE ROAD).	7
	FROM APPROVED TAXI RANK IN MARKET ROAD PROCEED ALONG MARKET ROAD THEN TURN RIGHT INTO SMITH STREET AND LEFT TO SYDNEY ROAD OPERATE AS PER ROUTE(*4.2) ALL THE WAY TO ENTABENI HOSPITAL & ST AUGUSTINE HOSPITAL.	ιE
12.16	220BG1220BFZ00191416 - 4.3.FROM MARKET TO TOLLGATE (VIA BEREA ROAD).	1
	(MORNING SERVICE ONLY FROM 04:30 AM TO 07:45AM) PROCEED ALONG MARKET ROAD THEN TURN RIGHT INTO SMITH STREET AND PROCEED INTO (M13) BEREA ROAD AND OPERATE AS PER ROUTE 4.2 ALL THE WAY TO AUGUSTINE AND ENTABENI HOSPITAL FROM ENTABENI HOSPITAL OPERATE A THE FOLLOWING ROUTE (4.3 BELOW).	



LGKZNG45-2020-FEB

REGION: ALL

1) Application Number: APP0121894

Applicant: SD MKHIZE 3) ID NO. 6711155575083

Association: MUSGRAVE TAXI ASSOCIATION (M&M)

Existing Licence Holder: NOT APPLICABLE **ID NO.** NOT APPLICABLE 5)

Type of application: NEW OPERATING LICENCE 7)

Vehicle Type: MINIBUS 9)

Region: DURBAN CENTRAL 11)

Gazette Number: LGKZNG45-2020-FEB 2)

Applicant Address: 4) 57 CANFORTH AVENUE BONELLA KWAZULU-NATAL 4091

Existing Licence Holder Address: 6) NOT APPLICABLE

Operating Licence Number: NOTAVAILABLE 8)

1 X 15 (SEATED) + 0 (STANDING) 10)

- 21004R2206LT00049196 FROM APPROVED TAXI RANK IN PINE STREET (RANK 115) TURN LEFT INTO GARDNER STREET, TURN INTO SMITH STREET, PICK UP AND DROP OFF ALONG SMITH STREET, THEN TURN RIGHT INTO FIELD STREET, PICK UP ALL COMMUTERS INTENDED TO BE CONVEYED TO KWAMASHU TAXI RANK, TEACHERS CENTRE, DURBAN RAILWAY STATION, GAME CITY AND ALL THE WAY TO MORNINGSIDE AND BEREA AREAS. THEN PROCEED INTO ALBERT STREET PROCEED INTO (BIED) UNMOSENI ROAD, PICK UP AND DROP OFF AT DURBAN RAILWAY STATION, PICK UP AND DROP OFF, THEN TURN LEFT INTO KENT ROAD, PICK UP DROP AT GAME CITY PROCEED INTO FIRST AVENUE, THEN MITCHELL CIRCLE, PROCEED INTO FLORIDA ROAD. PICK UP AND DROP OFF EN-ROUTE, THEN TURN LEFT INTO MUSGRAVE CENTRE, PROCEED AND TURN LEFT INTO (M13) BEREA ROAD NORTH PICK UP AND DROP OFF. THEN PROCEED AT BEREA CENTRE AND ALONG BEREA ROAD. PROCEED INTO WEST STREET ONLY DROPPING OFF, TURN LEFT INTO ALIWAL STREET THEN LEFT INTO PINE STREET TAXI RANK 115. 12.1
- 12.2 21004R2206LW00049337 - CITY TO MITCHELL PARK (MORNINGSIDE & BEREA):

FROM RANK 115 IN PINE STREET, TURN LEFT INTO GARDINER STREET, TURN RIGHT INTO SMITH STREET THEN RIGHT INTO FIELD STREET, INTO ALBERT STREET PROCEED INTO (R102) UMGENI ROAD, PICK UP AND DROP OFF AT DURBAN RAILWAY STATION, THEN TURN LEFT INTO KENT ROAD, PICK UP AND DROP OFF AT GAME CITY, PROCEED LEFT INTOIST AVENUE, RIGHT INTO OSBORNE ROAD TO MITCHELL CIRCLE, PROCEED INTO FLORIDA ROAD, PICK UP AND DROP OFF EN-ROUTE, THEN TURN LEFT INTO MUSGRAVE ROAD, PICK UP AND DROP OFF ALONG THE ROUTE AND AT MUSGRAVE CENTRE, PROCEED AND TURN LEFT INTO (M13), BEREA ROAD, NOTH, PICK UP AND DROP OFF, THEN TURN RIGHT INTO BOTANIC GARDENS ROAD, TURN LEFT INTO (M13), BEREA ROAD, PICK UP AND DROP OFF AT BEREA CENTRE AND ALONG BEREA ROAD, PROCEED INTO WEST STREET AND DROPPING OFF ONLY UP TO ALIWAL STREET, LEFT INTO ALIWAL STREET, LEFT INTO PINE STREET TO THE STARTING POINT, RANKIS.

12.3 21004R2206LW00049338 - 3(I), CITY TO KENSINGTON HEIGHTS (MORNINGSIDE)

FROM RANK 115 IN PINE STREET, TURN LEFT INTO GARDINER STREET, THEN RIGHT INTO SMITH STREET, THEN RIGHT INTO FIELD STREET, THEN PROCEED INTO ALBERT STREET, THEN PROCEED RIGHT INTO1ST AVENUE, PICK UP AND DROP OFF, PROCEED TO MITCHEL CIRCLE, RIGHT INTO WINDERMERE ROAD, PICK UP AND DROP OFF, LEFT INTO GOODWIN DRIVE, RIGHT INTO BURNMAN DRIVE, PROCEED INTO ST. MATHIAS ROAD, PICK UP AND DROP OFF, THEN TURN LEFT INTO (RI02) UMGENI ROAD, THEN TURN LEFT INTO SALISBURY ROAD, THEN RIGHT INTO ST. MATHIAS ROAD AND BURNMAN DRIVE, LEFT INTO GOODWILL DRIVE, THEN RIGHT INTO TREMATON DRIVE, PICK UP AND DROP OFF, THEN TURN RIGHT INTO BURNMAN DRIVE TO KENSINGTON HEIGHTS, PICK UP AND DROP OFF, THEN TURN LEFT INTO VALLEY VIEW ROAD AND TURN LEFT INTO TREMATON DRIVE, PROCEED ALONG THE SAME ROUTE BACK TO CITY TILL EPSOM ROAD RIGHT INTO UMGENI ROAD, INTO SOLDIERS WAY AND PROCEED AS PER ROUTE1 TO PINE STREET TAXI RANK 115

3. (II) CITY TO KENSTNGTON HETGHTS (VIA STAMFORD HILL ROAD).

FROM RANK 115 IN PINE STREET, PROCEED AND FOLLOW ROUTE3(I) UP TO 15 AVENUE, THEN INTO STAMFORD HILL ROAD AND THEN PICK UP AND DROP OFF ALONG THE WAY AND THEN PROCEED INTO PERCY OSBORNE ROAD, PICK UP AND DROP OFF THEN CROSS GOBLE ROAD, PICK UP AND DROP OFF AT LICENSING OFFICE BUREAU AND THE PROCEED AND TURN LEFT INTO ARNERIELY ROAD AND TURN LEFT INTO WINDERMERE ROAD, TURN RIGHT INTO TREMATON DRIVE AND FOLLOW ROUTE3. (I) ALL THE WAY TO KENSINGTON HEIGHTS AND OPERATE AS PER ROUTE3. (I) ALL THE WAY BACK TO CITY CENTRE TILL EPSOM ROAD THEN PROCEED ACCORDING TO ROUTE (1) TO CITY.

WAY BACK TO CITY CENTRE TILL EPSOM ROAD THEN PROCEED ACCORDTNG TO ROUTE () TO CITY.

21004R2206R200049340 - 1 CITY TO TOLLGATE (GLENWOOD & BEREA)
FROM TAXI RANK 115 IN PINE STREET, TURN LEFT INTO GARDINER STREET, THEN TURN RIGHT INTO SMITH STREET TO PICK UP, THEN LEFT TO
SYDNEY ROAD, PICK UP AND DROP OFF, THEN RIGHT INTO (MI) MOORE ROAD, PICK UP AND DROP OFF, THEN TURN LEFT INTO BRAND ROAD, PICK
UP AND DROP OFF AT DAVENPORT CENTRE, THEN PROCEED AND TURN RIGHT INTO MCDONALD ROAD, THEN TURN RIGHT INTO CHELMSFORD ROAD
PICK UP AND DROP OFF, THEN TURN LEFT INTO CLARK ROAD, PICK UP AND DROP OFF, THEN TURN RIGHT INTO SOUTH RIDGE ROAD (ENTRY OR
RANKING ON PRIVATE PROPERTY IS NOT PERMITTED WITHOUT THE WRITTEN PERMISSION OF THE LANDLORD, A COPY OF WHICH MUST BE
SUPPLIED TO BOARD), TURN RIGHT INTO ENTABENI HOSPITAL TO PICK UP AND DROP OFF FROM ENTABENI HOSPITAL (ENTRY OR RANKING ON
PRIVATE PROPERTY IS NOT PERMITTED WITHOUT THE WRITTEN PERMISSION OF THE LANDLORD, A COPY OF WHICH MUST BE
SUPPLIED TO BOARD), TURN RIGHT INTO SOUTH RIDGE ROAD, RIGHT INTO CLARK ROAD, LEFT INTO CHELMSFORD ROAD, RIGHT INTO MOORE ROAD, LEFT INTO
UMBILO ROAD, RIGHT INTO SEREA ROAD, PROCEED TO AND ALONG WEST STREET, OFF-LOADING ONLY, TURN LEFT INTO ALIWAL STREET, LEFT INTO
PINE STREET INTO ALIVAL RANK 115 4.11. ALTERNATIVE RETURN ROUTEFROM BYTABENI HOSPITAL PICK UP AND TURN LEFT INTO SOUTH RIDGE
ROAD, TURN RIGHT INTO CLARK ROAD, TURN RIGHT INTO CHELMSFORD ROAD, TO PICK UP AND TURN LEFT INTO SOUTH RIDGE
ROAD, TURN RIGHT INTO CLARK ROAD, TURN RIGHT INTO WBILD ROAD, PICK UP AND TURN LEFT INTO SOUTH RIDGE
ROAD, TURN RIGHT INTO CLARK ROAD, TURN RIGHT INTO UMBILD ROAD, PICK UP AND TURN LEFT INTO SOUTH RIDGE
ROAD, TURN RIGHT INTO ALIWAL STREET, LEFT INTO PINE STREET TO TAXI RANK 115 IN PINE STREET, OFF-LOADING ONLY,
TURN LEFT INTO ALIWAL STREET, LEFT INTO PINE STREET TO TAXI RANK 115 IN PINE STREET, OFF-LOADING ONLY,
TURN RIGHT INTO CLARK ROAD, LEFT INTO PINE STREET TO TAXI RANK 115 IN PINE STREET, OFF-LOADING ONLY,
THEN THE TORSON WAS AND THE PROCEED TO T 12.4

12.5 2206LS2206LT00149227 - 1 1 CITY TO MUSGRAVE (BEREA & MORNINGSIDE)

FROM RANK 115 IN PINE STREET TURN LEFT INTO GARDINER STREET, TURN RIGHT INTO SMITH STREET, PICK UP ALONG SMITH STREET ALL COMMUTERS INTENDED TO BE CONVEYED TO BEREA ROAD AND BEREA CENTRE THEN PROCEED TO (M3), BEREA ROAD, PICK UP AND DROP OFF ALONG BEREA ROAD, THEN TURN RIGHT TO ESSENWOOD ROAD, PICK UP AND DROP OFF AT MUSGRAVE CENTRE, PICK UP AND DROP OFF AND PROCEED, THEN RIGHT INTO ST THOMAS ROAD, PICK UP AND DROP OFF, THEN TURN LEFT INTO MUSGRAVE ROAD AND PROCEED AND THEN PICK UP AND DROP OFF ALONG THE WAY TILL MITCHELL PARK, THEN TURN RIGHT INTO FLORIDA ROAD, PICK UP AND DROP OFF AND PROCEED RIGHT INTO WINDERMERE ROAD TO MITCHELL CIRCLE AND PICK UP AND DROP OFF THEN LEFT INTO OSBORNE ROAD, LEFT INTO 15T AVENUE, THEN RIGHT INTO KENT ROAD, PICK UP AND DROP OFF A GAME CITY, THEN TURN RIGHT INTO (RO2), UMGENI ROAD, (PICK UP AND TURN BOAD), PROCEED INTO SOLDIERS WAY THEN PROCEED INTO GARDINER STREET THEN TURN LEFT INTO WEST STREET, DROP OFF ONLY AND TURN LEFT INTO ALIWAL STREET, THEN LEFT INTO PINE STREET TO STARTING POINT RANK115.



LGKZNG45-2020-FEB

REGION: ALL

12.6

2206LT21004R00049336 - MUSGRAVE TO DURBAN
FROM RANK 115 IN PINE STREET TURN LEFT INTO GARDINER STREET, TURN RIGHT INTO SMITH STREET, PICK UP ALONG SMITH STREET ALL
COMMUTERS INTENDED TO BE CONVEYED TO BEREA ROAD AND BEREA CENTRE THEN PROCEED TO (M3), BEREA ROAD, PICK UP AND DROP OFF
ALONG BEREA ROAD, THEN TURN RIGHT TO ESSENWOOD ROAD, PICK UP AND DROP OFF AT MUSGRAVE CENTRE, PICK UP AND DROP OFF AND
PROCEED. THEN RIGHT INTO ST THOMAS ROAD, PICK UP AND DROP OFF, THEN TURN LEFT INTO MUSGRAVE ROAD AND PROCEED AND THEN PICK
UP AND DROP OFF ALONG THE WAY TILL MITCHELL PARK, THEN TURN RIGHT INTO FLORIDA ROAD, PICK UP AND DROP OFF AND PROCEED RIGHT
INTO WINDERMERE ROAD TO MITCHELL CIRCLE AND PICK UP AND DROP OFF THEN LEFT INTO OSBORNE ROAD, LEFT INTO IST AVENUE, THEN RIGHT
INTO KENT ROAD, PICK UP AND DROP OFF AT GAME CITY, THEN TURN RIGHT INTO (R02), UMGENI ROAD, (NO PICKING UP ALONG UMNGENI),
PROCEED INTO SOLDIERS WAY THEN PROCEED INTO GARDINER STREET THEN TURN LEFT INTO WEST STREET, DROP OFF ONLY AND TURN LEFT
INTO ALIWAL STREET, THEN LEFT INTO PINE STREET TO STARTING POINT RANK15.

12.7

22088Q2206LT00179196 - INTER-CITY TO MUSGRAVE (BEREA & MORNINGSIDE):
FROM APPROVED TAXI RANK IN PINE STREET TURN LEFT INTO GARDINER STREET TURN RIGHT INTO SMITH STREET PICK UP ALONG SMITH STREET ALL COMMUTERS INTENDED TO BE CONVEY TO BEREA ROAD AND BEREA CENTRE THEN PROCEED TO (M.3) BEREA ROAD PICK UP AND DROP-OFF ALONG BEREA ROAD THEN TURN RIGHT INTO ESSENWOOD ROAD PICK UP AND DROP-OFF AT MUSGRAVE CENTRE, PICK-UP AND DROP-OFF AND PROCEED THEN TURN RIGHT INTO ST THOMAS ROAD PICK-UP AND DROP-OFF THEN TURN LEFT INTO MUSGRAVE ROAD AND PROCEED AND THEN PICK-UP AND DROP-OFF ALLONG THE WAY TILL MITCHELL PARK THEN TURN RIGHT INTO FLORIDA ROAD PICK-UP AND DROP-OFF AND PROCEEI INTO WINDERMERE ROAD, MITCHELL CIRCLE AND PICK-UP AND DROP-OFF THEN LEFT INTO IST AVE THEN LEFT INTO KENT ROAD, PICK-UP AND DROP-OFF AT GAME CITY THEN TURN RIGHT INTO (RIQ2)UMGENI ROAD PICK-UP AND DROP-OFF ALL COMMUTERS INTENDED TO BE CONVEY INTO CITY CENTRE, TEACHERS CENTRE, KWAMASHU-RANK. NEWLANDS EAST TAXI RANK, WENTWORTH TAXI RANK AND THE WORKSHOP, PROCEED INTO SOLDIERS WAY THEN PROCEED INTO GARDINER STREET THEN TURN LEFT INTO WEST STREET TOPOP-OFF ONLY AND TURN LEFT INTO ALIWAL STREET THEN LEFT INTO PINE STREET WHERE THE STARTING POINT IS SITUATED. BANK115F. STREET THEN LEFT INTO PINE STREET WHERE THE STARTING POINT IS SITUATED, RANK115.

12.8 220B8Q2206LT00179197 - INTER - CITY TO MITCHELL PARK (MORNING & BEREA)

FROM APPROVED TAXI RANK IN PINE STREET TURN LEFT INTO GARDINER STREET THEN TURN RIGHT INTO SMITH STREET THEN RIGHT INTO FIELD STREET, PICK-UP ALL COMMUTERS INTENDED TO BE CONVEY TO KWAMASHU RANK, TEACHERS CENTRE, DURBAN RAILWAY STATION, GAME CITY AND ALL THE WAY TO MORNINGSIDE AND BEREA AREAS THEN PROCEED INTO ALBERT STREET AND PROCEED INTO (1802) UMGENI ROAD PICK-UP AND DROP-OFF AT DURBAN RAILWAY STATION PICK-UP AND DROP-OFF THEN TURN LEFT INTO KENT ROAD PICK-UP AND DROP-OFF AT THE GAME CITY PROCEED INTO IST AVE THEN MITCHELL CIRCLE PROCEED INTO FLORIDA PICK-

UP AND DROP-OFF EN ROUTE THEN TURN LEFT INTO MUSGRAVE ROAD PICK-UP AND DROP-OFF ALONG THE ROUTE AND AT MUSGRAVE CENTRE
THEN PROCEED AND TURN LEFT INTO (M13)BEREA ROAD NORTH PICK-UP AND DROP-OFF THEN TURN RIGHT INTO BOTANIC GARDENS AND ALONG
BEREA ROAD THEN PROCEED INTO WEST STREET AND DROPPING-OFF ONLY TILL TURN LEFT INTO ALIWAL STREET THEN LEFT INTO PINE STREET WHERE THE STARTING POINT IS SITUATED, RANK115.

12.9

220B8Q220B8R00179197 - INTER - CITY TO MITCHELL PARK
FROM APPROVED TAXI RANK IN PINE STREET TURN LEFT INTO GARDINER STREET THEN TURN RIGHT INTO SMITH STREET THEN RIGHT INTO FIELD
STREET, PICK-UP ALL COMMUTERS INTENDED TO BE CONVEY TO KWAMASHU RANK, TEACHERS CENTRE, DURBAN RAILWAY STATION, GAME CITY
AND ALL THE WAY TO MORNINGSIDE AND BEREA AREAS THEN PROCEED INTO ALBERT STREET AND PROCEED INTO (R02) UMGENI ROAD PICK-UP
AND DROP- OFF AT DURBAN RAILWAY STATION PICK-UP AND DROP-OFF THEN TURN LEFT INTO KENT ROAD PICK-UP AND DROP-OFF AT THE GAME
CITY PROCEED INTO 1ST AVE THEN MITCHELL CIRCLE PROCEED INTO FLORIDA PICK-UP AND DROP-OFF EN ROUTE THEN TURN LEFT INTO MUSGRAVE ROAD PICK-UP AND DROP-OFF ALONG THE ROUTE AND AT MUSGRAVE CENTRE THEN PROCEED AND TURN LEFT INTO (MS)BEREA ROAD NORTH PICK-UP AND DROP-OFF THEN TURN RIGHT INTO BOTANIC GARDENS AND ALONG BEREA ROAD THEN PROCEED INTO WEST STREET AND DROPPING-OFF ONLY TILL TURN LEFT INTO ALIWAL STREET THEN LEFT INTO PINE STREET WHERE THE STARTING POINT IS SITUATED, RANK 15.

12.10

220B80220BFV00191367 - INTER - CITY TO KENSINGTON HIEGHTS (MORNINGSIDE)
FROM APPROVED TAXI RANK IN PINE STREET TURN LEFT INTO GARDINER STREET THEN TURN RIGHT INTO SMITH STREET THEN TURN RIGHT INTO
FIELD STREET PICK-UP ALL COMMUTERS INTENDED TO BE CONVEY TO KWAMASHU TAXI RANK, TEACHERS CENTRE, STANDARD BANK, NATAL
NEWSPAPERS. GAME CITY WINDERMERE CENTRE AND MORNINGSIDE AREA, THEN PROCEED INTO ALBERT STREET THEN PROCEED INTO ST AVE
PICK-UP AND DROP-OFF PROCEED TO MITCHEL CIRCLE RIGHT INTO BURMAN DRIVE PROCEED INTO ST. MATHIAS ROAD PICK-UP AND DROP-OFF
THEN TURN LEFT INTO (R102) UMGENI ROAD THEN TURN LEFT INTO SALISBURY ROAD THEN RIGHT INTO ST. MATHIAS ROAD AND BURMAN DRIVE
LEFT GOODWILL DRIVE THEN TURN RIGHT INTO TREMATON. DRIVE PICK-UP AND DROP-OFF THEN TURN RIGHT INTO BURMAN DRIVE TO KENSINGTOI
HEIGHTS PICK-UP AND DROP-OFF THEN TURN LEFT INTO NORTH RIDGE ROAD THEN TURN LEFT INTO VALLEY VIEW ROAD AND TURN LEFT INTO
TERMATON DRIVE BOOCEED AND ONG THE RANCE TO CITY TILL ERSON PROAD THEN BROCKED ACCORDING TO BUILTEN TO CITY CENTRE TREMATON DRIVE PROCEED ALONG THE SAME ROUTE BACK TO CITY TILL EPSOM ROAD THEN PROCEED ACCORDING TO ROUTE() TO CITY CENTRE

- 220B8Q220BFY00191384 INTER CITY TO KENSINGTON HEIGHT (VIA STAMFORDHILL ROAD) FROM APPROVED TAXI RANK IN PINE STREET PROCEED AND FOLLOW ROUTE(3.1) UP TO 1ST AVENUE THEN STAMFORD HILL ROAD AND THEN PICK-UP AND DROP-OFF ALONG THE WAY AND THEN PROCEED INTO PERCY OSBORNE ROAD PICK-UP AND DROP-OFF THEN CROSS GOBLE ROAD AND PICK-UP AND DROP-OFF AT LICENSING OFFICE BUREAU AND THEN PROCEED AND TURN LEFT INTO WINDERMERE ROAD AND TURN RIGHT INTO TREMATION DRIVE AND FOLLOW ROUTE(3.(1) ALL THE WAY TO 12.11 KENSINGTON HEIGHT AND OPERATE AS PER ROUTE(3(I) ALL THE WAY BACK TO CITY CENTRE TILL EPSOM ROAD THEN PROCEED ACCORDING TO ROUTE, PINE STREET RANK 115
- 220B8Q220BFZ00191412 INTER CITY TO TOLGATE (GLENWOOD & BEREA)
 FROM APPROVED TAXI RANK IN PINE STREET TURN LEFT INTO GARDINER STREET THEN TURN LEFT INTO WEST STREET THEN TURN RIGHT INTO
 ALIWAL STREET TO PICK-UP AND THEN TURN RIGHT INTO SMITH STREET TO PICK-UP AND DAVENPORT CENTRE, THEN LEFT TO SYDNEY ROAD PICK-UP
 AND DROP-OFF THEN TURN RIGHT INTO (M11) MOORE ROAD PICK-UP AND DROP-OFF THEN TURN LEFT INTO BRAND ROAD PICK-UP AND DROP
 AT DAVENPORT CENTRE THEN PROCEED AND TURN RIGHT INTO MCDONALD ROAD THEN TURN RIGHT INTO CHEMISFORD ROAD PICK-UP AND DROP
 OFF THEN TURN LEFT INTO CLARK ROAD PICK-UP AND DROP-OFF THEN TURN RIGHT INTO CHEMISFORD ROAD PICK-UP AND DROP
 OFF THEN TURN LEFT INTO CLARK ROAD PICK-UP AND DROP-OFF THEN TURN LEFT INTO SOUTH RIDGE ROAD TURN RIGHT INTO ENTABENI
 HOSPITAL TO PICK-UP AND DROP-OFF EN ROUTE TILL WARWICK AVENUE AND BEREA ROAD AT CHRISTIAN CENTRE RIGHT INTO CLARK ROAD, LEFT
 CHELMSFORD, RIGHT MOORE ROAD, LEFT UMBILO ROAD, RIGHT BEREA ROAD, PROCEED WEST STREET OFF-LOADING ONLY TILL TURN LEFT ALIWAL
 STREET. LEFT PINE STREET TAXI RANK115. 12.12 STREET, LEFT PINE STREET TAXI RANK115.

RELEANATIVE HOUSE THE HOSPITAL PICK-UP AND TURN LEFT INTO SOUTH RIDGE ROAD TURN RIGHT INTO CLARK ROAD TURN RIGHT INTO CHELMSFORD ROAD TO PICK-UP AT ST.AUGUSTINE HOSPITAL AND EN ROUTE TURN LEFT MCDONALD ROAD PICK-UP AND DROP-OFF AND AT GLENWOOD BOYS HIGH THIGH THEN TURN LEFT INTO BRAND ROAD TO PICK-UP AND TORPO-OFF AT DAVENPORT CENTRE AND EN-ROUTE TILL TURN RIGHT INTO MOORE ROAD PICK-UP AND DROP-OFF LEFT UMBILO ROAD RIGHT BEREA ROAD PROCEED TO WEST STREET OFF-LOADING ONLY TILL TURN LEFT ALIWAL STREET LEFT INTO PINE STREET TAXI RANK 115.

220B8Q220BFZ00191414 - INTER - CITY TO TOLGATE (GLENWOOD & BEREA)
FROM APPROVED TAXI RANK IN PINE STREET TILL MOORE AS PER ROUTE4.1 THEN PROCEED ALONG MOORE ROAD PICK-UP AND DROP-OFF AT
BUXTON CENTRE (GLENWOOD VILLAGE) THEN TURN LEFT INTO CHELMSFORD ROAD PICK-UP AND DROP-OFF AT ST AUGUSTINE HOSPITAL THEN
TURN RIGHT INTO CLARK ROAD THEN LEFT TURN INTO SOUTH RIDGE ROAD THEN TURN RIGHT INTO ENTABENI HOSPITAL TO PICK-UP AND DROP-OF
FROM ENTABENI HOSPITAL OPERATE AS PER ROUTE4.1 ALL THE WAY TILL TURN LEFT INTO UMBILO ROAD PICK-UP AND DROP-UP AND DROP-OFF
THEN TURN RIGHT INTO (M13) BEREA ROAD PROCEED TO WEST STREET OFF-LOADING ONLY TILL TURN LEFT INTO ALIWAL STREET THEN TURN LEFT
INTO PINE STREET WHERE THE STARTING POINT IS SITUATED, RANK115 12.13



REGION: ALL

12	2.14	220BG02206LS00191418 - FROM ENTABENI HOSPITAL.
		TURN LEFT INTO SOUTH RIDGE ROAD THEN TURN RIGHT INTO (M13) BEREA ROAD NORTH PICK-UP AND DROP-OFF THEN PROCEED TO OLD DUTCH ROAD PICK-UP AND DROP-OFF EN-ROUTE THEN PROCEED INTO RIO2) ALICE STREET PICK-UP AND DROP-OFF THEN PROCEED AND TURN RIGHT INTO SOLDIERS WAY, OFF-LOADING ONLY AT KWAMASHU TAXI RANK, NEWLANDS EAST TAXI RANK, WENTWORTH TAXI RANK AND THE WORKSHOP, THEN PROCEED INTO GARDINER STREET TURN LEFT IN WEST STREET TO OFF-LOAD ONLY AT DURBAN MAIN POST OFFICE THEN PROCEED AND TURN LEFT INTO PINE STREET TAXI RANK115.
12	2.15	220BG1220BFZ00191415 - 4.3.MARKET TO TOLGATE (VIA MOORE ROAD).
		FROM APPROVED TAXI RANK IN MARKET ROAD PROCEED ALONG MARKET ROAD THEN TURN RIGHT INTO SMITH STREET AND LEFT TO SYDNEY ROAL OPERATE AS PER ROUTE(*4.2) ALL THE WAY TO ENTABENI HOSPITAL & ST AUGUSTINE HOSPITAL.
12	2.16	220BG1220BFZ00191416 - 4.3.FROM MARKET TO TOLLGATE (VIA BEREA ROAD).
		(MORNING SERVICE ONLY FROM 04:30 AM TO 07:45AM) PROCEED ALONG MARKET ROAD THEN TURN RIGHT INTO SMITH STREET AND PROCEED INTO (M13) BEREA ROAD AND OPERATE AS PER ROUTE4.2 ALL THE WAY TO AUGUSTINE AND ENTABENI HOSPITAL FROM ENTABENI HOSPITAL OPERATE A: THE FOLL OWING ROLITE (4.3 RE) (DW)



LGKZNG45-2020-FEB

REGION: ALL

1) Application Number: APP0121899

Applicant: SD MKHIZE 3) ID NO. 6711155575083

Association: MUSGRAVE TAXLASSOCIATION (M&M)

Existing Licence Holder: NOT APPLICABLE **ID NO.** NOT APPLICABLE 5)

Type of application: NEW OPERATING LICENCE 7)

Vehicle Type: MINIBUS 9)

Region: DURBAN CENTRAL 11)

- Gazette Number: LGKZNG45-2020-FEB 2)
- Applicant Address: 4) 57 CANFORTH AVENUE **BONELLA** KWAZULU-NATAL 4091
- **Existing Licence Holder Address:** 6) NOT APPLICABLE
- Operating Licence Number: NOTAVAILABLE 8)
- 1 X 15 (SEATED) + 0 (STANDING) 10)
- 21004R2206LT00049196 FROM APPROVED TAXI RANK IN PINE STREET (RANK 115) TURN LEFT INTO GARDNER STREET, TURN INTO SMITH STREET, PICK UP AND DROP OFF ALONG SMITH STREET, THEN TURN RIGHT INTO FIELD STREET, PICK UP ALL COMMUTERS INTENDED TO BE CONVEYED TO KWAMASHU TAXI RANK, TEACHERS CENTRE, DURBAN RAILWAY STATION, GAME CITY AND ALL THE WAY TO MORNINGSIDE AND BEREA AREAS. THEN PROCEED INTO ALIBERT STREET PROCEED INTO (RIGHT) UNDAD PROP OFF, THEN TURN LEFT INTO KENT ROAD, PICK UP DROP AT GAME CITY PROCEED INTO FIRST AVENUE, THEN MITCHELL CIRCLE, PROCEED INTO FLORIDA ROAD. PICK UP AND DROP OFF EN-ROUTE, THEN TURN LEFT INTO MUSGRAVE CENTRE, PROCEED AND TURN LEFT INTO (M13) BEREA ROAD NORTH PICK UP AND DROP OFF. THEN PROCEED AT BEREA CENTRE AND ALONG BEREA ROAD. PROCEED INTO WEST STREET ONLY DROPPING OFF, TURN LEFT INTO ALIWAL STREET THEN LEFT INTO PINE STREET TAXI RANK 115. 12.1
- 12.2 21004R2206LW00049337 - CITY TO MITCHELL PARK (MORNINGSIDE & BEREA):

FROM RANK 115 IN PINE STREET, TURN LEFT INTO GARDINER STREET, TURN RIGHT INTO SMITH STREET THEN RIGHT INTO FIELD STREET, INTO ALBERT STREET PROCEED INTO (R102) UMGENI ROAD, PICK UP AND DROP OFF AT DURBAN RAILWAY STATION, THEN TURN LEFT INTO KENT ROAD, PICK UP AND DROP OFF AT GAME CITY, PROCEED LEFT INTOIST AVENUE, RIGHT INTO OSBORNE ROAD TO MITCHELL CIRCLE, PROCEED INTO FLORIDA ROAD, PICK UP AND DROP OFF EN-ROUTE, THEN TURN LEFT INTO MUSGRAVE ROAD, PICK UP AND DROP OFF ALONG THE ROUTE AND AT MUSGRAVE CENTRE, PROCEED AND TURN LEFT INTO (M13), BEREA ROAD NORTH, PICK UP AND DROP OFF, THEN TURN RIGHT INTO BOTANIC GARDENS ROAD, TURN LEFT INTO (M13), BEREA ROAD, PICK UP AND DROP OFF AT BEREA CENTRE AND ALONG BEREA ROAD, PROCEED INTO WEST STREET AND DROPPING OFF ONLY UP TO ALIWAL STREET, LEFT INTO ALIWAL STREET, LEFT INTO PINE STREET TO THE STARTING POINT, RANKIS.

12.3 21004R2206LW00049338 - 3(I), CITY TO KENSINGTON HEIGHTS (MORNINGSIDE)

FROM RANK 115 IN PINE STREET, TURN LEFT INTO GARDINER STREET, THEN RIGHT INTO SMITH STREET, THEN RIGHT INTO FIELD STREET, THEN PROCEED INTO ALBERT STREET, THEN PROCEED RIGHT INTO1ST AVENUE, PICK UP AND DROP OFF, PROCEED TO MITCHEL CIRCLE, RIGHT INTO WINDERMERE ROAD, PICK UP AND DROP OFF, LEFT INTO GOODWIN DRIVE, RIGHT INTO BURNMAN DRIVE, PROCEED INTO ST. MATHLAS ROAD, PICK UP AND DROP OFF, THEN TURN LEFT INTO (RIO2) UMGENI ROAD, THEN TURN LEFT INTO SALISBURY ROAD, THEN RIGHT INTO ST. MATHLAS ROAD AND BURNMAN DRIVE, LEFT INTO GOODWILL DRIVE, THEN RIGHT INTO TREMATON DRIVE, PICK UP AND DROP OFF, THEN TURN RIGHT INTO BURNMAN DRIVE TO KENSINGTON HEIGHTS, PICK UP AND DROP OFF, THEN TURN LEFT INTO NORTHRIDGE ROAD, THEN TURN LEFT INTO VALLEY VIEW ROAD AND TURN LEFT INTO TREMATON DRIVE, PROCEED ALONG THE SAME ROUTE BACK TO CITY TILL EPSOM ROAD RIGHT INTO UMGENI ROAD, INTO SOLDIERS WAY AND PROCEED AS PER ROUTE1 TO PINE STREET TAXI RANK 115.

3. (II) CITY TO KENSTNGTON HETGHTS (VIA STAMFORD HILL ROAD).

FROM RANK 115 IN PINE STREET, PROCEED AND FOLLOW ROUTE 3(I) UP TO 15 AVENUE, THEN INTO STAMFORD HILL ROAD AND THEN PICK UP AND DROP OFF ALONG THE WAY AND THEN PROCEED INTO PERCY OSBORNE ROAD, PICK UP AND DROP OFF THEN CROSS GOBLE ROAD, PICK UP AND DROP OFF AT LICENSING OFFICE BUREAU AND THE PROCEED AND TURN LEFT INTO ARNERLEY ROAD AND TURN LEFT INTO WINDERMERE ROAD, TURN RIGHT INTO TREMATON DRIVE AND FOLLOW ROUTES. (I) ALL THE WAY TO KENSINGTON HEIGHTS AND OPERATE AS PER ROUTES. (I) ALL THE WAY BACK TO CITY CENTRE TILL EPSOM ROAD THEN PROCEED ACCORDING TO ROUTE (1) TO CITY.

WAY BACK TO CITY CENTRE TILL EPSOM ROAD THEN PROCEED ACCORDTNG TO ROUTE () TO CITY.

21004R2206R200049340 - 1 CITY TO TOLLGATE (GLENWOOD & BEREA)
FROM TAXI RANK 115 IN PINE STREET, TURN LEFT INTO GARDINER STREET, THEN TURN RIGHT INTO SMITH STREET TO PICK UP, THEN LEFT TO
SYDNEY ROAD, PICK UP AND DROP OFF, THEN RIGHT INTO (M 1) MOORE ROAD, PICK UP AND DROP OFF, THEN TURN LEFT INTO BRAND ROAD, PICK
UP AND DROP OFF AT DAVENPORT CENTRE, THEN PROCEED AND TURN RIGHT INTO MCDONALD ROAD, THEN TURN RIGHT INTO CHELMSFORD ROAD
PICK UP AND DROP OFF, THEN TURN LEFT INTO CLARK ROAD, PICK UP AND DROP OFF, THEN TURN RIGHT INTO SOUTH RIDGE ROAD (ENTRY OR
RANKING ON PRIVATE PROPERTY IS NOT PERMITTED WITHOUT THE WRITTEN PERMISSION OF THE LANDLORD, A COPY OF WHICH MUST BE
SUPPLIED TO BOARD), TURN RIGTH INTO ENTABENI HOSPITAL TO PICK UP AND DROP OFF, FROM ENTABENI HOSPITAL (ENTRY OR RANKING ON
PRIVATE PROPERTY IS NOT PERMITTED WITHOUT THE WRITTEN PERMISSION OF THE LANDLORD, A COPY OF WHICH MUST BE
SUPPLIED TO BOARD), TURN RIGTH INTO SOUTH RIDGE ROAD, RIGHT INTO SOUTH RIDGE ROAD, RIGHT INTO SOUTH RIDGE ROAD, RIGHT INTO CHEMSFORD ROAD, RIGHT INTO MOORE ROAD, LEFT INTO
UMBILO ROAD, RIGHT INTO SOUTH RIDGE ROAD, PROCEED TO AND ALONG WEST STREET, OFF-LOADING ONLY, TURN LEFT INTO ALIWAL STREET, LEFT INTO
PINE STREET INTO TAXI RANKI 115, 4.11. ALTERNATIVE RETURN ROUTEFROM ENTABENI HOSPITAL FOR UPEN TENTE INTO SOUTH RIDGE
ROAD, TURN RIGHT INTO CLARK ROAD, TURN RIGHT INTO CHELMSFORD ROAD, TO PICK UP AND TURN LEFT INTO SOUTH RIDGE
ROAD, TURN RIGHT INTO CLARK ROAD, TURN RIGHT INTO UMBILO ROAD, RIGHT INTO BEREA ROAD, PROCEED TO AND ALONG WEST STREET, OFF-LOADING ONLY, TURN LEFT INTO ROBORD OFF, LEFT INTO OMBILO ROAD, RIGHT INTO BEREA ROAD, PROCEED TO TO SOUTH RIDGE ROAD, RIGHT INTO BEREA ROAD, PROCEED TO WEST STREET, TOFF-LOADING ONLY,
TURN LEFT INTO ALIWAL STREET, LEFT INTO OMBILO ROAD, RIGHT INTO BEREA ROAD, PROCEED TO WEST STREET, OFF-LOADING ONLY,
TURN LEFT INTO ALIWAL STREET, INTO SOUTH RIDGE ROAD, RIGHT INTO BEREA ROAD, PROCEED TO ROAD, 12.4

12.5 2206LS2206LT00149227 - 1 1 CITY TO MUSGRAVE (BEREA & MORNINGSIDE)

FROM RANK 115 IN PINE STREET TURN LEFT INTO GARDINER STREET, TURN RIGHT INTO SMITH STREET, PICK UP ALONG SMITH STREET ALL COMMUTERS INTENDED TO BE CONVEYED TO BEREA ROAD AND BEREA CENTRE THEN PROCEED TO (M3), BEREA ROAD, PICK UP AND DROP OFF ALONG BEREA ROAD, THEN TURN RIGHT TO ESSENWOOD ROAD, PICK UP AND DROP OFF AT MUSGRAVE CENTRE, PICK UP AND DROP OFF AND PROCEED, THEN RIGHT INTO ST THOMAS ROAD, PICK UP AND DROP OFF, THEN TURN LEFT INTO MUSGRAVE ROAD AND PROCEED AND THEN PICK UP AND DROP OFF ALONG THE WAY TILL MITCHELL PARK, THEN TURN RIGHT INTO FLORIDA ROAD, PICK UP AND DROP OFF AND PROCEED RIGHT INTO WINDERMERE ROAD TO MITCHELL CIRCLE AND PICK UP AND DROP OFF THEN LEFT INTO OSBORNE ROAD, LEFT INTO 15T AVENUE, THEN RIGHT INTO KENT ROAD, PICK UP AND DROP OFF A GAME CITY, THEN TURN RIGHT INTO (RO2), UMGENI ROAD, (PICK UP AND CONG MROAD), PROCEED INTO SOLDIERS WAY THEN PROCEED INTO GARDINER STREET THEN TURN LEFT INTO WEST STREET, DROP OFF ONLY AND TURN LEFT INTO ALIWAL STREET, THEN LEFT INTO PINE STREET TO STARTING POINT RANK115.



LGKZNG45-2020-FEB

REGION: ALL

12.6

2206LT21004R00049336 - MUSGRAVE TO DURBAN
FROM RANK 115 IN PINE STREET TURN LEFT INTO GARDINER STREET, TURN RIGHT INTO SMITH STREET, PICK UP ALONG SMITH STREET ALL
COMMUTERS INTENDED TO BE CONVEYED TO BEREA ROAD AND BEREA CENTRE THEN PROCEED TO (M3), BEREA ROAD, PICK UP AND DROP OFF
ALONG BEREA ROAD, THEN TURN RIGHT TO ESSENWOOD ROAD, PICK UP AND DROP OFF AT MUSGRAVE CENTRE, PICK UP AND DROP OFF AND
PROCEED. THEN RIGHT INTO ST THOMAS ROAD, PICK UP AND DROP OFF, THEN TURN LEFT INTO MUSGRAVE ROAD AND PROCEED AND THEN PICK
UP AND DROP OFF ALONG THE WAY TILL MITCHELL PARK, THEN TURN RIGHT INTO FLORIDA ROAD, PICK UP AND DROP OFF AND PROCEED RIGHT
INTO WINDERMERE ROAD TO MITCHELL CIRCLE AND PICK UP AND DROP OFF THEN LEFT INTO OSBORNE ROAD, LIEFT INTO SY AVENUE, THEN RIGHT
INTO KENT ROAD, PICK UP AND DROP OFF AT GAME CITY, THEN TURN RIGHT INTO (R02), UMNGENI ROAD, (NO PICKING UP ALONG UMNGENI),
PROCEED INTO SOLDIERS WAY THEN PROCEED INTO GARDINER STREET THEN TURN LEFT INTO WEST STREET, DROP OFF ONLY AND TURN LEFT
INTO ALIWAL STREET, THEN LEFT INTO PINE STREET TO STARTING POINT RANK15.

12.7

22088Q2206LT00179196 - INTER-CITY TO MUSGRAVE (BEREA & MORNINGSIDE):
FROM APPROVED TAXI RANK IN PINE STREET TURN LEFT INTO GARDINER STREET TURN RIGHT INTO SMITH STREET PICK UP ALONG SMITH STREET ALL COMMUTERS INTENDED TO BE CONVEY TO BEREA ROAD AND BEREA CENTRE THEN PROCEED TO (M3) BEREA ROAD PICK UP AND DROP-OFF ALONG BEREA ROAD THEN TURN RIGHT INTO ESSENWOOD ROAD PICK UP AND DROP-OFF AT MUSGRAVE CENTRE, PICK- UP AND DROP-OFF AND PROCEED THEN TURN RIGHT INTO ST THOMAS ROAD PICK-UP AND DROP-OFF THEN TURN LEFT INTO MUSGRAVE ROAD AND PROCEED AND THEN PICK-UP AND DROP-OFF, AND PROCEED AND THEN PICK-UP AND DROP-OFF ALONG THE WAY TILL MITCHELL PARK THEN TURN RIGHT INTO FLORIDA ROAD PICK-UP AND DROP DROP-OFF AND PROCEEI INTO WINDERMERE ROAD, MITCHELL CIRCLE AND PICK-UP AND DROP-OFF THEN LEFT INTO TAVE THEN LEFT INTO KENT ROAD, PICK-UP AND DROP-OFF AT GAME CITY THEN TURN RIGHT INTO (102)UMGENI ROAD PICK-UP AND DROP-OFF ALL COMMUTERS INTENDED TO BE CONVEY INTO CITY CENTRE, TEACHERS CENTRE, KWAMASHU-RANK. NEWLANDS EAST TAXI RANK, WENTWORTH TAXI RANK AND THE WORKSHOP, PROCEED INTO SOLDIERS WAY THEN PROCEED INTO GARDINERS THEET THEN TURN LEFT INTO PICES TSREET WHERE THE STARTING POINT IS STUINTED. RANK115. STREET THEN LEFT INTO PINE STREET WHERE THE STARTING POINT IS SITUATED, RANK115.

12.8 220B8Q2206LT00179197 - INTER - CITY TO MITCHELL PARK (MORNING & BEREA)

FROM APPROVED TAXI RANK IN PINE STREET TURN LEFT INTO GARDINER STREET THEN TURN RIGHT INTO SMITH STREET THEN RIGHT INTO FIELD STREET, PICK-UP ALL COMMUTERS INTENDED TO BE CONVEY TO KWAMASHU RANK, TEACHERS CENTRE, DURBAN RAILWAY STATION, GAME CITY AND ALL THE WAY TO MORNINGSIDE AND BEREA AREAS THEN PROCEED INTO ALBERT STREET AND PROCEED INTO (1802) UMGENI ROAD PICK-UP AND DROP-OFF AT DURBAN RAILWAY STATION PICK-UP AND DROP-OFF THEN TURN LEFT INTO KENT ROAD PICK-UP AND DROP-OFF AT THE GAME CITY PROCEED INTO IST AVE THEN MITCHELL CIRCLE PROCEED INTO FLORIDA PICK-

UP AND DROP-OFF EN ROUTE THEN TURN LEFT INTO MUSGRAVE ROAD PICK-UP AND DROP-OFF ALONG THE ROUTE AND AT MUSGRAVE CENTRE
THEN PROCEED AND TURN LEFT INTO (M:3)BEREA ROAD NORTH PICK-UP AND DROP-OFF THEN TURN RIGHT INTO BOTANIC GARDENS AND ALONG
BEREA ROAD THEN PROCEED INTO WEST STREET AND DROPPING-OFF ONLY TILL TURN LEFT INTO ALIWAL STREET THEN LEFT INTO PINE STREET WHERE THE STARTING POINT IS SITUATED, RANK 115.

12.9

220B8Q220B8R00179197 - INTER - CITY TO MITCHELL PARK
FROM APPROVED TAXI RANK IN PINE STREET TURN LEFT INTO GARDINER STREET THEN TURN RIGHT INTO SMITH STREET THEN RIGHT INTO FIELD
STREET, PICK-UP ALL COMMUTERS INTENDED TO BE CONVEY TO KWAMASHU RANK, TEACHERS CENTRE, DURBAN RAILWAY STATION, GAME CITY
AND ALL THE WAY TO MORNINGSIDE AND BEREA AREAS THEN PROCEED INTO ALBERT STREET AND PROCEED INTO (MO2) UMGENI ROAD PICK-UP
AND DROP- OFF AT DURBAN RAILWAY STATION PICK-UP AND DROP-OFF THEN TURN LEFT INTO KENT ROAD PICK-UP AND DROP-OFF AT THE GAME
CITY PROCEED INTO 1ST AVE THEN MITCHELL CIRCLE PROCEED INTO FLORIDA PICK-UP AND DROP-OFF EN ROUTE THEN TURN LEFT INTO MUSGRAVE ROAD PICK-UP AND DROP-OFF ALONG THE ROUTE AND AT MUSGRAVE CENTRE THEN PROCEED AND TURN LEFT INTO (MS)BEREA ROAD NORTH PICK-UP AND DROP-OFF THEN TURN RIGHT INTO BOTANIC GARDENS AND ALONG BEREA ROAD THEN PROCEED INTO WEST STREET AND DROPPING-OFF ONLY TILL TURN LEFT INTO ALIWAL STREET THEN LEFT INTO PINE STREET WHERE THE STARTING POINT IS SITUATED, RANK 15.

220B8Q220BFY00191367 - INTER - CITY TO KENSINGTON HIEGHTS (MORNINGSIDE) 12.10

2208802208FY00191367 - INTER - CITY TO KENSINGTON HIEGHTS (MORNINGSIDE)
FROM APPROVED TAXI RANK IN PINE STREET TURN LEFT INTO GARDINER STREET THEN TURN RIGHT INTO SMITH STREET THEN TURN RIGHT INTO
FIELD STREET PICK-UP ALL COMMUTERS INTENDED TO BE CONVEY TO KWAMASHU TAXI RANK, TEACHERS CENTRE, STANDARD BANK, NATAL
NEWSPAPERS, GAME CITY WINDERMERE CENTRE AND MORNINGSIDE AREA, THEN PROCEED INTO ALBERT STREET THEN PROCEED INTOIST AVE
PICK-UP AND DROP-OFF PROCEED TO MITCHEL CIRCLE RIGHT INTO BURMAN DRIVE PROCEED INTO ST.MATHIAS ROAD PICK-UP AND DROP-OFF
THEN TURN LEFT INTO (R102) UMGENI ROAD THEN TURN LEFT INTO SALISBURY ROAD THEN RIGHT INTO ST.MATHIAS ROAD AND BURMAN DRIVE
LEFT GOODWILL DRIVE THEN TURN RIGHT INTO TREMATON. DRIVE PICK-UP AND DROP-OFF THEN TURN RIGHT INTO BURMAN DRIVE TO KENSINGTON
HEIGHTS PICK-UP AND DROP-OFF THEN TURN LEFT INTO NORTH RIDGE ROAD THEN TURN LEFT INTO VALLEY VIEW ROAD AND TURN LEFT INTO TREMATON DRIVE PROCEED ALONG THE SAME ROUTE BACK TO CITY TILL EPSOM ROAD THEN PROCEED ACCORDING TO ROUTE() TO CITY CENTRE

- 220B8Q220BFY00191384 INTER CITY TO KENSINGTON HEIGHT (VIA STAMFORDHILL ROAD) FROM APPROVED TAXI RANK IN PINE STREET PROCEED AND FOLLOW ROUTE(3.1) UP TO 1ST AVENUE THEN STAMFORD HILL ROAD AND THEN PICK-UP AND DROP-OFF ALONG THE WAY AND THEN PROCEED INTO PERCY OSBORNE ROAD PICK-UP AND DROP-OFF THEN CROSS GOBLE ROAD AND PICK-UP AND DROP-OFF AT LICENSING OFFICE BUREAU AND THEN PROCEED AND TURN LEFT INTO WINDERMERE ROAD AND TURN RIGHT INTO TREMATION DRIVE AND FOLLOW ROUTE(3.(1) ALL THE WAY TO 12.11 KENSINGTON HEIGHT AND OPERATE AS PER ROUTE(3(I) ALL THE WAY BACK TO CITY CENTRE TILL EPSOM ROAD THEN PRÒCÈED ACCORDING TO ROUTE, PINE STREET RANK 115
- 220B8Q220BFZ00191412 INTER CITY TO TOLGATE (GLENWOOD & BEREA)
 FROM APPROVED TAXI RANK IN PINE STREET TURN LEFT INTO GARDINER STREET THEN TURN LEFT INTO WEST STREET THEN TURN RIGHT INTO
 ALIWAL STREET TO PICK-UP AND THEN TURN RIGHT INTO SMITH STREET TO PICK-UP AT ALL TOLLGATE BUS STOPS ALL COMMUTERS INTENDED TO
 BE CONVEYED TO ENTABENI HOSPITAL, ST AUGUSTINE HOSPITAL, GLENWOOD AND DAVENPORT CENTRE, THEN LEFT TO SYDNEY ROAD PICK-UP
 AND DROP-OFF THEN TURN RIGHT INTO (M11) MOORE ROAD PICK-UP AND DROP-OFF THEN TURN LEFT INTO BRAND ROAD PICK-UP AND DROP OFF
 AT DAVENPORT CENTRE THEN PROCEED AND TURN RIGHT INTO MCDONALD ROAD THEN TURN RIGHT INTO CHELMSFORD ROAD PICK-UP AND DROP
 OFF THEN TURN LEFT INTO CLARK ROAD PICK-UP AND DROP-OFF THEN TURN LEFT INTO SOUTH RIDGE ROAD TURN RIGHT INTO ENTABENI
 HOSPITAL TO PICK-UP AND DROP-OFF EN ROUTE TILL WARWICK AVENUE AND BEREA ROAD AT CHRISTIAN CENTRE RIGHT INTO CLARK ROAD, LEFT
 CHELMSFORD, RIGHT MOORE ROAD, LEFT UMBILO ROAD, RIGHT BEREA ROAD, PROCEED WEST STREET OFF-LOADING ONLY TILL TURN LEFT ALIWAL
 STREET, LEFT PINE STREET TAXI RANK115.

ACLERIVATIVE ACCORDANCE TO THE TOP AND TURN LEFT INTO SOUTH RIDGE ROAD TURN RIGHT INTO CLARK ROAD TURN RIGHT INTO CHELMSFORD ROAD TO PICK-UP AT ST.AUGUSTINE HOSPITAL AND EN ROUTE TURN LEFT MCDONALD ROAD PICK-UP AND DROP-OFF AND AT GLENWOOD BOYS HIGH THEN TURN LEFT INTO BRAND ROAD TO PICK-UP AND DROP-OFF AT DAVENPORT CENTRE AND EN-ROUTE TILL TURN RIGHT INTO MOORE ROAL PICK-UP AND DROP-OFF LEFT UMBILO ROAD RIGHT BEREA ROAD PROCEED TO WEST STREET OFF-LOADING ONLY TILL TURN LEFT ALIWAL STREET LEFT INTO PINE STREET TAXI RANK 115.

220B8Q220BFZ00191414 - INTER - CITY TO TOLGATE (GLENWOOD & BEREA)
FROM APPROVED TAXI RANK IN PINE STREET TILL MOORE AS PER ROUTE4.1 THEN PROCEED ALONG MOORE ROAD PICK-UP AND DROP-OFF AT
BUXTON CENTRE (GLENWOOD VILLAGE) THEN TURN LEFT INTO CHELMSFORD ROAD PICK-UP AND DROP-OFF AT ST AUGUSTINE HOSPITAL THEN
TURN RIGHT INTO CLARK ROAD THEN LEFT TURN INTO SOUTH RIDGE ROAD THEN TURN RIGHT INTO ENTABENI HOSPITAL TO PICK-UP AND DROP-OFF
FROM ENTABENI HOSPITAL OPERATE AS PER ROUTE4.1 ALL THE WAY TILL TURN LEFT INTO UMBILO ROAD PICK-UP AND DROP-UP AND DROP-OFF
THEN TURN RIGHT INTO (M13) BEREA ROAD PROCEED TO WEST STREET OFF-LOADING ONLY TILL TURN LEFT INTO ALIWAL STREET THEN TURN LEFT
INTO PINE STREET WHERE THE STARTING POINT IS SITUATED, RANK115 12.13



12.14	220BG02206LS00191418 - FROM ENTABENI HOSPITAL.
	TURN LEFT INTO SOUTH RIDGE ROAD THEN TURN RIGHT INTO (M13) BEREA ROAD NORTH PICK-UP AND DROP-OFF THEN PROCEED TO OLD DUTCH ROAD PICK-UP AND DROP-OFF EN-ROUTE THEN PROCEED INTO R102) ALICE STREET PICK-UP AND DROP-OFF THEN PROCEED AND TURN RIGHT INTO SOLDIERS WAY, OFF-LOADING ONLY AT KWAMASHU TAXI RANK, NEWLANDS EAST TAXI RANK, WENTWORTH TAXI RANK AND THE WORKSHOP, THEN PROCEED INTO GARDINER STREET TURN LEFT IN WEST STREET TO OFF-LOAD ONLY AT DURBAN MAIN POST OFFICE THEN PROCEED AND TURN LEFT INTO PINE STREET TAXI RANK115.
12.15	220BG1220BFZ00191415 - 4.3.MARKET TO TOLGATE (VIA MOORE ROAD).
	FROM APPROVED TAXI RANK IN MARKET ROAD PROCEED ALONG MARKET ROAD THEN TURN RIGHT INTO SMITH STREET AND LEFT TO SYDNEY ROAD OPERATE AS PER ROUTE('4.2) ALL THE WAY TO ENTABENI HOSPITAL & ST AUGUSTINE HOSPITAL.
12.16	220BG1220BFZ00191416 - 4.3.FROM MARKET TO TOLLGATE (VIA BEREA ROAD).
	(MORNING SERVICE ONLY FROM 04:30 AM TO 07:45AM) PROCEED ALONG MARKET ROAD THEN TURN RIGHT INTO SMITH STREET AND PROCEED INTO (M13) BEREA ROAD AND OPERATE AS PER ROUTE 4.2 ALL THE WAY TO AUGUSTINE AND ENTABENI HOSPITAL FROM ENTABENI HOSPITAL OPERATE AS THE FOLLOWING ROUTE (4.3 BELOW).



LGKZNG45-2020-FEB

REGION: ALL

Gazette Number: LGKZNG45-2020-FEB

Existing Licence Holder Address:

Operating Licence Number: 1355235

1 X 9-16 (SEATED) + 0 (STANDING)

Applicant Address:

L710 WISA ROAD

NOT APPLICABLE

KWA-MASHU 4360

1) Application Number: APP0122077

Applicant: M NTULI 3) ID NO. 6209175604082

Association: NTUZUMA TAXI ASSOCIATION

Existing Licence Holder: NOT APPLICABLE 5) ID NO. NOT APPLICABLE

7)

Vehicle Type: MINIBUS TAXI 9)

Region: GREATER NORTH 11)

Type of application: NEW OPERATING LICENCE

12.1 21004R2206MY00049299 - DURBAN TO NTUZUMA

> FROM SOLDIER'S WAY TAXI RANK RIGHT INTO FIELD STREET INTO ALBERT STREET INTO UMGENI ROAD INTO NORTH COAST ROAD INTO KWAMASHU HIGHWAY (M25) LEFT INTO NTUZUMA ACCESS ROAD ALONG NTUZUMA ACCESS ROAD RIGHT INTO ITHENDELE DRIVE AND PROCEED TO NTUZUMA ALONG ANY OF THE INNER CIRLE ROUTES WITHIN NTUZUMA.

2)

4)

6)

8)

10)

FROM CENTENARY ROAD TAXI RANK RIGHT INTO MARKET ROAD LEFT INTO ALICE STREET LEFT INTO ALBERT STREET INTO UMGENI ROAD INTO NORTH COAST ROAD INTO KWAMASHU HIGHWAY (M25) AND PROCEED TO THE END POINT ALONG ROUTES IN 5.1 ABOVE

FROM SOLDIER'S WAY TAXI RANK RIGHT INTO FIELD STREET LEFT INTO LEOPOLD STREET INTO CANONGATE ROAD OR FROM CENTENARY ROAD TAXI RANK RIGHT INTO MARKET ROAD RIGHT INTO LEOPOLD STREET INTO CANONGATE ROAD INTO THE WESTERN FREEWAY (18) INTO THE N2 LEFT INTO KWAMASHU HIGHWAY (M25) AND PROCEED TO THE END POINT ALONG ROUTES IN5.1 ABOVE.

12.2 2206MY21004R00049295 - NTUZUMA TO DURBAN

FROM ITHENDELE DRIVE TAXI RANK NEAR KWANOZAZA SHOPPING CENTRE ALONG ANY OF ROUTES (S)1 TO 4 ABOVE INTO NTUZUMA ACESS ROAD RIGHT INTO KWAMASHU HIGHWAY (M25) INTO NORTH COAST ROAD INTO UMGENI ROAD (PROCEED TO SOLDIER'S WAY AND TO SOLDIER'S WAY TAXI RANK OR RIGHT INTO LEOPOLD STREET RIGHT INTO WARWICK AVENUE INTO CENTENARY ROAD AND PROCEED TO CENTENARY ROAD TAXI RANK.

FROM ITHENDELE DRIVE TAXI RANK NEAR KWANOZAZA SHOPPING CENTRE ALONG ANY OF THE INNER CIRCLE ROUTES WITHIN NTUZUMA AS PER ROUTES 1 TO 4 ABOVE INTO KWAMASHU HIGHWAY(M25) RIGHT INTO THE N2 LEFT INTO INANDA ROAD (M21) INTO SEA COW LAKE ROAD RIGHT INTO NORTH COAST ROAD AND PROCEED TO THE END POINTS AS IN1.1 ABOVE.

FROM THE STATING POINT IN 1.1 ABOVE INTO KWAMASHU HIGHWAY (M25 RIGHT INTO THE N2 LEFT INTO INANDA ROAD (M21) OFF RAMP LEFT INTO UMGENI ROAD (M19) ALONG UMGENI ROAD AND PROCEED TO THE END POINTS AS IN1.1

FROM THE STARTING POINT IN 1.1 ABOVE INTO KWAMASHU HIGHWAY RIGHT INTO THE № ALONG THE № LEFT INTO THE № ALONG THE № INTO OLD DUTCH ROAD (LEFT INTO CENTENARY ROAD AND PROCEED TO CENTENARY ROAD TAXI RANK OR INTO ALICE STREET RIGHT INTO SOLDIER'S WAY AND PROCEED TO SOLDIER'S WAY TAXI RANK.

FROM THE STARTING POINT IN 1.1 ABOVE INTO KWAMASHU HIGHWAY (M25) INTO NORTH COAST ROAD INTO UMGENI ROAD LEFT INTO ARGYLE ROAD RIGHT INTO BRICKHILL ROAD INTO POINT ROAD RIGHT INTO BAY TERRACE RIGHT INTO STANGER STREET LEFT INTO ORDNANCE ROAD LEFT INTO SOLDIER'S WAY RIGHT INTO QUEEN STREET RIGHT INTO FIELD STREET AND PROCEED TO SOLDIER'S WAY TAXI RANK OR INTO LEOPOLD STREET RIGHT INTO WARWICK AVENUE INTO CENTENARY ROAD AND PROCEED TO CENTENARY ROAD TAXI RANK.

12.3 2206MY2206RK00049296 - NTUZUMA TO PINETOWN

FROM THE STARTING POINT ON ITHENDELE DRIVE NEAR KWANOZAZA SHOPPING CENTRE ALONG ANY OF THE INNER CIRCLE ROUTES! TO 4 WITHIN NTUZUMA TOWNSHIP ALONG ITHENDELE DRIVE LEFT INTO NTUZUMA ACCEDD ROAD RIGHT INTO KWAMASHU HIGHWAY (126) TURN RIGHT INTO THE NZ ALONG THE NZ LEFT INTO INANDA ROAD (121) OFF RAMP RIGHT INTO UNGEN IN OAD (MI) OFF INTO STARD RIGHT INTO WORD INTO ST JOHNS AVENUE RIGHT INTO OLD MAIN ROAD LEFT INTO MOODIE STREET RIGHT INTO HILL STREET AND PROCEED TO THE END POINT ON HILL STREET.

AND FROM THE STARTING POINT ABOVE ALONG THE ROUTES INDICATED ABOVE RIGHT INTO THE N2 ALONG THE N2 INTO THE N3 INTO THE M13 RIGHT INTO THE STARTING POINT ON HILL STREET.

INTO OLD MAIN HUAD HIGHT INTO MOODIE STREET FLOOR.

AND
FROM THE STARTING POINT ABOVE ALONG THE ROUTES INDICATED ABOVE RIGHT INTO UMGENI ROAD (M9) ALONG THE M19 RIGHT INTO OTTO
VOLEK ROAD LEFT INTO SHEPSTONE ROAD LEFT INTO REGENT STREET RIGHT INTO CHELSEA AVENUE LEFT INTO CHELSEA AVENUE LEFT INTO
SECOM ROAD RIGHT INTO OLD MAIN ROAD RIGHT INTO TRAFFORD ROAD LEFT INTO HILLCLIMB ROAD LEFT INTO KYALAMI ROAD INTO CIRCUIT ROAD
LEFT INTO MALCOLM ROAD LEFT INTO ALBERT ROAD LEFT INTO ALEXANDER ROAD LEFT INTO OLD MAIN ROAD RIGHT INTO MOODIE STREET RIGHT
INTO HILL STREET AND PROCEED TO THE TAXI RANK ON HILL STREET.

12.4

FROM THE STARTING POINT (ITHENDELE DRIVE TAXI RANK)NEAR KWANOZAZA SHOPPING CENTRE ALONG ANY OF THE INNER CIRCLE ROUTESI TO 4 WITHIN NTUZUMA TOWNSHIP ALONG ITHENDELE DRIVE LEFT INTO NTUZUMA ACCESS ROAD INTO INDUSTRIAL PARK ROAD LEFT INTO PHOENIX HIGHWAY RIGHT INTO INTO IM1 LEFT INTO UMHLANGA ROCKS DRIVE INTO LIGHTHOUSE ROAD LEFT INTO TANAGER WAY RIGHT INTO LAGOON DRIVE RIGHT INTO LIGHT HOUSE ROAD LEFT INTO AND N RAMP TO THE Mª RIGHT INTO ARGYLE ROAD LEFT INTO UMGENI ROAD AND PROCEED TO THE RANK (S) AS PER ANY OF THE ROUTES (1.1 TO 1.5) ALTERNATIVE ROUTE ALONG THE M25 LEFT INTO THE N2 RIGHT INTO THE M41 AND PROCEED AS PER THE ABOVE ROUTE.

12.5 2206MY2206U200049297 - NTUZUMA TO VERULAM

> FROM THE STARTING POINT (ITHENDELE DRIVE TAXI RANK) NEAR KWANOZAZA SHOPPING CENTRE ALONG ANY OF THE INNER CIRCLE ROUTES WITHIN NTUZUMA TOWNSHIP ALONG ITHENDELE DRIVE LEFT INTO NTUZUMA ACCESS ROAD RIGHT INTO KWAMASHU HIGHWAY (M25) ALONG THE M25 LEFT INTO R102 PASS WHITE HOUSE SHOPPING CENTRE ALONG R102 RIGHT INTO WICK STREET LEFT INTO IRELAND STREET AND PROCEED TO AN APPROVED TAXI RANK ON IRELAND STREET.

ALTERNATIVE ROUTE

ALONG THE SAME ROUTE ABOVE INTO NTUZUMA ACCESS ROAD INTO INDUSTRIAL PARK ROAD LEFT INTO PHOENIX HIGHWAY LEFT INTO R02 AND PROCEED TO VERULAM AS PER THE ABOVE ROUTE.

RESTRICTION: NO PICKING UP OF PASSENGERS ON PHOENIX HIGHWAY



LGKZNG45-2020-FEB

REGION: ALL

12.6 2206S92206MY00049300 - KWAMASHU TO NTUZUMA

FROM KWAMASHU MAIN TAXI RANK ON MALANDELA ROAD, INTO BHEJANE ROAD, LEFT INTO NYALA ROAD, INTO ITHENDELE DRIVE AND PROCEED TO THE INNER CIRCLE ROUTES WITHIN NTUZUMA AND TO THE RANK ON ITHENDELE DRIVE NEAR BHEKUZULU DRIVE.
6.1.1 ALTERNATIVE ROUTE

FROM KWAMASHU MAIN TAXI RANK ON MALANDELA ROAD. INTO BHEJANE ROAD. LEFT INTO NYALA ROAD. INTO UNDIYAZANA GROVE. INTO INGCEBO DRIVE, RIGHT INTO IBHUCU DRIVE, RIGHT INTO UMBHALANE, RIGHT INTO IHOBHE AVENUE, LEFT INTO ITHENDELE DRIVE AND PROCEED TO THE INNER CIRCLE ROUTES WITHIN NTUZUMA TAKE-OUT AND TO THE END POINT ON ITHENDELE DRIVE NEAR BHEKUZULU DROVE.
6.2. BESTER'S TAXI RANK TO NTUZUMA
FROM BESTER'S TAXI RANK, LEFT INTO NTUZUMA ACCESS ROAD, RIGHT INTO ITHENDELE DRIVE AND PROCEED TO ANY OF THE INNER CIRCLE

ROUTE(S) 1 TO 4 ABOVE, AND TO THE END POINT ON ITHENDELE DRIVE AND BHEKUZULU DRIVE TAXI RANK. 6.3. KWAMASHU CROSSROADS TO NTUZUMA

FROM KWAMASHU CROSSROADS TAXI RANK, LEFT INTO MALANDELA ROAD, LEFT INTO KWAMASHU HIGHWAY (M25), LEFT INTO NTUZUMA ACCESS ROAD, RIGHT INTO ITHENDELE DRIVE AND PROCEED TO ANY OF THE INNER CIRCLE ROUTE(S)1 TO 4 ABOVE, UNTIL THE END POINT ON ITHENDELE NEAR BHEKUZULU DRIVE TAXI RANK.

KZN601NS118055 - NTUZUMA TO DURBAN

FROM NTUZUMA TAXI RANK TO LHOBHE ROAD LEFT TO MBALANE ROAD (PICK UP PASSENGERS), LEFT TO LBHUCE DRIVE PICK AND DROP, RIGHT TO INGCEBO DRIVE PICK AND DROP, RIGHT TO MBALANE ROAD (PICK UP PASSENGERS), LEFT TO INGCEBO DRIVE (PICK AND DROP), RIGHT TO NDIVAZANA (PICK AND DROP), LEFT TO INGCEBO DRIVE (PICK UP PASSENGERS), RIGHT TO INTSISHO PASS NTUZUMA POLICE STATION LEFT TO UNNAMED ROAD RIGHT TO LBHUCE (PICK UP PASSENGERS) RIGHT TO XAMU (PICK UP), LEFT TO LHOBHE PICK AND DROP PASSENGERS), LEFT TO ITHENDELE DRIVE (PICK AND DROP) AND TURN BACK TO ENGEN GARAGE WITH ITHENDELE DRIVE (PICK UP PASSENGERS), LEFT TO IVONDWE (PICK AND DROP), RIGHT TO BUHLE BODWA WALK (PICK AND DROP), RETURN WITH BUHLE BODWA WALK (PICK AND DROP) LEFT TO IVONDWE (PICK AND DROP), LEFT TO ITHENDELE DRIVE (PICK AND DROP) LEFT TO BHEKUZULU DRIVE (PICK AND DROP), RETURN AND WHEN REACHING SANDLWANA DRIVE, LEFT TO ITHENDELE DRIVE (PICK AND DROP) PASS NTUZUMA TAXI RANK, LEFT TO KING DINUZULU DRIVE (PICK AND DROP), AND TURN BACK TO SINAMUVA DRIVE, (PICK AND DROP), RETURN TO KING DINUZULU DRIVE (PICK AND DROP), RIGHT TO SIOURDUS POOR), RETURN TO KING DINUZULU DRIVE (PICK AND DROP), RIGHT TO NKATHAZO ROAD (PICK AND DROP) TURN RIGHT THEN IMMEDIATE LEFT TO ITHENDELE DRIVE (PICK UP AND DROP), RIGHT TO NKATHAZO ROAD (NEW ROAD- PICK AND DROP) TURN RIGHT THEN IMMEDIATE LEFT TO ITHENDELE DRIVE (PICK UP AND DROP), THEN LEFT TO NTUZUMA ACCESS (NHLUNWANE) PICK AND DROP).

FROM NTUZUMA ACCESS (NHLUNGWANE) TURN RIGHT TO M25, RIGHT TO N2, LEFT TO INANDA ROAD (M21), INTO SEA COW LAKE, RIGHT TO NORTH COAST ROAD AND PROCEED TO CENTENARY ROAD TAXI RANK AND RETURN TO NTUZUMA ON THE SAME ROUTE.

ALTERNATIVE TWO:

FROM NTUZUMA ACCESS, TURN RIGHT TO M25, INTO N2, LEFT TO INANDA ROAD (M21) OFF RAMP AND LEFT TO UMNGENI ROAD (M19), AND PROCEED TO CENTENARY ROAD TAXI RANK AND RETURN TO NTUZUMA ON THE SAME ROUTE.

ALTERNATIVE THREE:

FROM NTUZUMA ACCESS TURN RIGHT TO M25, RIGHT TO M2, LEFT TO N3 INTO OLD DUTCH ROAD, INTO ALICE STREET, RIGHT TO SOLDIERS WAY AND PROCCED TO SOLDIERS WAY TAXI RANK AND RETURN TO NTUZUMA ON THE SAME ROUTE.

FROM NTUZUMA ACCESS (NHLUNGWANE), RIGHT TO M25, RIGHT TO N2, RIGHT TO NORTH COAST ROAD, TO UMNGENI LEFT TO ARGYLE ROAD, RIGHT TO BRICKFIELD, INTO POINT ROAD, RIGHT TO BAY TERRACE, RIGHT TO STANGER STREET, LEFT TO ORDINANCE ROAD, LEFT TO SOLDIERS WAY, RIGHT TO QUEEN STREET, RIGHT TO FIELD STREET AND PROCEED TO SOLDIERS WAY TAXI RANK AND RETURN ON THE SAME ROUTE.

12.8 KZN601NS118104 - NTUZUMA TO CROSSROAD

FROM NTUZUMA TAXI RANK TO LHOBHE ROAD LEFT TO MBALANE ROAD (PICK UP PASSENGERS), LEFT TO IBHUCE DRIVE PICK AND DROP, RIGHT TO INGCEBO DRIVE PICK AND DROP, RIGHT TO MTHELEKISI (PICK AND DROP), RIGHT TO MADAMFANA (PICK AND DROP), RIGHT TO IBHUCE DRIVE (PICK AND DROP), LEFT TO INGCEBO DRIVE (PICK UP PASSENGERS), RIGHT TO INTSISHO PASS NTUZUMA POLICE STATION LEFT TO UNNAMED ROAD RIGHT TO IBHUCE (PICK UP PASSENGERS) RIGHT TO XAMU (PICK UP), LEFT TO ITHENDELE DRIVE (PICK AND DROP) AND TURN BACK TO ENGEN GARAGE WITH ITHENDELE DRIVE (PICK AND DROP) AND TURN BACK TO ENGEN GARAGE WITH ITHENDELE DRIVE (PICK AND DROP) AND TURN BACK TO ENGEN GARAGE WITH ITHENDELE DRIVE (PICK AND DROP) AND TURN BACK AND DROP), RETURN WITH BUHLE BODWA WALK (PICK AND DROP) LEFT TO IVONDWE (PICK AND DROP), RIGHT TO BURLE BODWA WALK (PICK AND DROP) LEFT TO IVONDWE (PICK AND DROP), LEFT TO ITHENDELE DRIVE (PICK AND DROP), LEFT TO BHEKUZULU DRIVE (PICK AND DROP), RETURN AND WHEN REACHING SANDLWAND DRIVE, LEFT TO ITHENDELE DRIVE (PICK AND DROP) ASS NTUZUMA TAXI RANK, LEFT TO KING DINUZULU DRIVE (PICK AND DROP), RETURN TO KING DINUZULU DRIVE (PICK AND DROP), RETURN TO KING DINUZULU DRIVE (PICK AND DROP), RETURN TO KING DINUZULU DRIVE (PICK AND DROP), RIGHT TO NOLANI NGCOBO WALK (PICK AND DROP) RIGHT TO SIQUBUQUBU ROAD (PICK AND DROP), RIGHT TO NATHAZO ROAD (NEW ROAD PICK AND DROP), THEN RIGHT THEN IMMEDIATE LEFT TO ITHENDELE DRIVE (PICK UP AND DROP), THEN LEFT TO NTUZUMA (NHLUNGWANE) PICK AND DROP), RIGHT TO M25 OFF RAMP ON CURNICK NDLOVU WAY, DROP OFF PASSENGERS RIGHT TO MALANDELA ROAD INTO CROSSROAD TAXI RANK AND RETURN ON THE SAME ROUTE.

12.9 KZN601NS118153 - NTUZUMA TO INDUSTRIAL PARK

FROM NTUZUMA TAXI RANK TO IHOBHE ROAD LEFT TO MBALANE ROAD (PICK UP PASSENGERS), LEFT TO IBHUCE DRIVE PICK AND DROP, RIGHT TO INGCEBO DRIVE PICK AND DROP, RIGHT TO MTHELEKISI (PICK AND DROP), RIGHT TO MADAMFANA (PICK AND DROP), RIGHT TO IBHUCE DRIVE (PICK AND DROP), LEFT TO INGCEBO DRIVE (PICK UP PASSENGERS), RIGHT TO INTSISHO PASS NTUZUMA POLICE STATION LEFT TO UNNAMED ROAD RIGHT TO IBHUCE (PICK UP PASSENGERS) RIGHT TO XAMU (PICK UP), LEFT TO IHOBHE PICK AND DROP PASSENGERS), LEFT TO ITHENDELE DRIVE (PICK AND DROP) AND TURN BACK TO ENGEN GARAGE WITH ITHENDELE DRIVE (PICK AND DROP) ASSENGERS), LEFT TO IVONDWE (PICK AND DROP), LEFT TO BUHLLE BODWA WALK (PICK AND DROP), RETURN WITH BUHLE BODWA WALK (PICK AND DROP), LEFT TO INDOWE (PICK AND DROP) LEFT TO ITHENDELE DRIVE (PICK AND DROP) PASS NTUZUMA TAXI RANK, LEFT TO KING DINUZULU DRIVE (PICK AND DROP), LEFT TO SINAMUVA DRIVE, LEFT TO ITHENDELE DRIVE (PICK AND DROP) PASS NTUZUMA TAXI RANK, LEFT TO KING DINUZULU DRIVE (PICK AND DROP), RETURN TO KING DINUZULU DRIVE (PICK AND DROP), RIGHT TO SINAMUVA DRIVE, LEFT TO ITHENDELE DRIVE (PICK AND DROP), RIGHT TO NINAMED BROAD (PICK AND DROP), RIGHT TO UNNAMED ROAD (PICK AND DROP), RIGHT TO UNNAMED ROAD (PICK AND DROP), RIGHT TO UNNAMED ROAD (PICK AND DROP), RIGHT TO NINAMED ROAD (PICK AND DROP), RIGHT TO UNNAMED ROAD (PICK AND DROP), RIGHT TO UNNAMED ROAD (PICK AND DROP), RIGHT TO UNNAMED ROAD (PICK AND DROP) AND REFT TO NITUZUMA ACCESS (MHLUNGWANE) PICK AND DROP, RIGHT TO MEST TO HEST TO NITUZUMA TO AND BROP), THEN LEFT TO NITUZUMA ACCESS (MHLUNGWANE) PICK AND DROP, RIGHT TO MEST TO ROAD AND RIGHT TO ABERDINE ROAD , PICK AND DROP AND BETURN TO NITUZUMA TO THE SAME ROUTE. AND DROP AND RETURN TO NTUZUMA ON THE SAME ROUTE.



LGKZNG45-2020-FEB

REGION: ALL

12.10 KZN601NS118202 - NTUZUMA TO KWAMASHU

FROM NTUZUMA TAXI RANK TO IHOBHE ROAD LEFT TO MBALANE ROAD (PICK UP PASSENGERS), LEFT TO IBHUCE DRIVE PICK AND DROP, RIGHT TO INGCEBO DRIVE PICK AND DROP, RIGHT TO MTHELEKISI (PICK AND DROP), RIGHT TO MADAMFANA (PICK AND DROP), RIGHT TO IBHUCE DRIVE (PICK AND DROP), LEFT TO INGCEBO DRIVE (PICK AND DROP), RIGHT TO NDIVAZANA (PICK AND DROP), LEFT TO INGCEBO DRIVE (PICK UP PASSENGERS), RIGHT TO INSTSHO PASS NTUZUMA POLICE STATION LEFT TO UNNAMED ROAD RIGHT TO IBHUCE (PICK UP PASSENGERS) RIGHT TO XAMU (PICK UP), LEFT TO INTSISHO PASS NTUZUMA POLICE STATION LEFT TO UNNAMED ROAD RIGHT TO BHUCE (PICK UP PASSENGERS) RIGHT TO XAMU (PICK UP), LEFT TO IHOBHE PICK AND DROP PASSENGERS), LEFT TO IVONDWE (PICK AND DROP), RIGHT TO BUHLE BODWA WALK (PICK AND DROP), RETURN WITH BUHLE BODWA WALK (PICK AND DROP) LEFT TO IVONDWE (PICK AND DROP), RIGHT TO BUHLE BODWA WALK (PICK AND DROP), LEFT TO INONDWE (PICK AND DROP), LEFT TO ITHENDELE DRIVE (PICK AND DROP), LEFT TO BHEKUZULU DRIVE (PICK AND DROP), RETURN NOTH REACHING SANDLWANA DRIVE, LEFT TO ITHENDELE DRIVE (PICK AND DROP), PASS NTUZUMA TAXI RANK, LEFT TO KING DINUZULU DRIVE (PICK AND DROP), RETURN TO KING DINUZULU DRIVE (PICK AND DROP), RETURN TO KING DINUZULU DRIVE (PICK AND DROP), RETURN TO KING DINUZULU DRIVE (PICK AND DROP), RIGHT TO VINAMED ROAD (PICK AND DROP), RIGHT TO VINAMED ROAD (PICK AND DROP), RIGHT TO INTENDELE DRIVE (PICK AND DROP), RIGHT TO UNNAMED ROAD (PICK AND DROP), RIGHT TO INTENDELE DRIVE (PICK UP AND DROP), RIGHT TO NTUZUMA ACCESS (NHLUNGWANE) PICK AND DROP, INTO ITHENDELE DRIVE , JOIN LINDA ROAD (NO PICKING UP AND DROP), RIGHT TO BHEJANE ROAD (NO PICKING AND DROP), RIGHT TO INTENDELE DRIVE (PICK WAND AND ROP) RIGHT TO BHEJANE ROAD (NO PICKING AND DROP), RIGHT TO NTUZUMA ACCESS (NHLUNGWANE) PICK AND DROP), RIGHT TO NTUZUMA ACCESS (NHLUNGWANE) PICK AND DROP), RIGHT TO NTUZUMA ACCESS (NHLUNGWANE) PICK AND DROP), RIGHT TO NTUZUMA COCESS (NHLUNGWANE) PICK AND DROP), RIGHT TO NTUZUMA ACCESS (NHLUNGWANE) PICK AND DROP), RIGHT TO LINDA ROAD (NO PICKING AND DRO

12.11 KZN601NS118251 - NTUZUMA TO UMHLANGA ROCKS

FROM NTUZUMA TAXI RANK TO IHOBHE ROAD LEFT TO MBALANE ROAD (PICK UP PASSENGERS), LEFT TO IBHUCE DRIVE PICK AND DROP, RIGHT TO INGCEBO DRIVE PICK AND DROP, RIGHT TO MTHELEKISI (PICK AND DROP), RIGHT TO MADAMFANA (PICK AND DROP), RIGHT TO IBHUCE DRIVE (PICK AND DROP), LEFT TO INGCEBO DRIVE (PICK AND DROP), RIGHT TO NDIYAZANA (PICK AND DROP), LEFT TO INGCEBO DRIVE (PICK UP PASSENGERS), RIGHT TO INTISISHO PASS NTUZUMA POLICE STATION LEFT TO UNNAMED ROAD RIGHT TO IBHUCE (PICK UP PASSENGERS) RIGHT TO XAMU (PICK UP PASSENGERS) RIGHT TO XAMU (PICK UP PASSENGERS), LEFT TO ITHENDELE DRIVE (PICK AND DROP) AND TURN TO ENGEN GARAGE WITH ITHENDELE DRIVE (PICK AND DROP) AND TURN TO ENGEN GARAGE WITH ITHENDELE DRIVE (PICK UP PASSENGERS)). LEFT TO IVONDWE (PICK AND DROP), RIGHT TO BUHLE BODWA WALK (PICK AND DROP), RETURN WITH BUHLE BODWA WALK (PICK AND DROP), LEFT TO INDONDWE (PICK AND DROP), LEFT TO ITHENDELE DRIVE (PICK AND DROP) PASS NTUZUMA TAXI RANK, LEFT TO KING DINUZULU DRIVE (PICK AND DROP), AND TURN BACK TO SINAMUVA DRIVE (PICK AND DROP), RETURN TO KING DINUZULU DRIVE (PICK AND DROP), AND TURN BACK TO SINAMUVA DRIVE (PICK AND DROP), RETURN TO KING DINUZULU DRIVE (PICK AND DROP), LEFT TO SIQUBUQUBU ROAD (PICK AND DROP), RIGHT TO UNNAMED ROAD (PICK AND DROP), TURN RIGHT THEN IMMEDIATE LEFT TO ITHENDELE DRIVE (PICK UP AND DROP), THEN LEFT TO NUZUMA ACCESS (NHLUNGWANE) PICK AND DROP, RIGHT TO NIS, LEFT TO N2, LEFT TO M41, RIGHT WITH M41 AND OFF RAMP TO M12, LEFT WITH M12, INTO TRAFFIC CIRCLE, RIGHT TO UNHALANGA ROCKS DRIVE LEFT TO TANAGER WAY INTO UMHLANGA TAXI RANK AND RETURN TO NTUZUMA ON THE SAME ROUTE.

RETURN 2

FROM UMHLANGA TAXI RANK RIGHT TO CHATWEL, RIGHT TO UMHLANGA ROCKS DRIVE, BECOMES LIGHTHOUSE STREET, LEFT TO M12, RIGHT TO M41, INTO N2, OFF RAMP, RIGHT TO M25.

12.12 KZN601NS118447 - NTUZUMA TO VERULAM.

FROM NTUZUMA TAXI RANK TO IHOBHE ROAD LEFT TO MBALANE ROAD (PICK UP PASSENGERS), LEFT TO IBHUCE DRIVE PICK AND DROP, RIGHT TO INGCEBO DRIVE PICK AND DROP, RIGHT TO MTHELEKISI (PICK AND DROP), RIGHT TO MADAMFANA (PICK AND DROP), RIGHT TO IBHUCE DRIVE (PICK AND DROP), RIGHT TO INTSISHO PASS NTUZUMA POLICE STATION LEFT TO UNIVAZANA (PICK AND DROP), LEFT TO INGCEBO DRIVE (PICK UP PASSENGERS), RIGHT TO INTSISHO PASS NTUZUMA POLICE STATION LEFT TO UNIVAMED ROAD RIGHT TO IBHUCE (PICK UP PASSENGERS) RIGHT TO XAMU (PICK UP), LEFT TO IHOBHE PICK AND DROP PASSENGERS), LEFT TO ITHENDELE DRIVE (PICK AND DROP) AND TURN BACK TO ENGEN GARAGE WITH ITHENDELE DRIVE (PICK AND PROP), RETURN WITH BUHLE BODWA WALK (PICK AND DROP), RETURN WITH BUHLE BODWA WALK (PICK AND DROP), RETURN AND WHEN REACHING SANDLWANA DRIVE, LEFT TO ITHENDELE DRIVE (PICK AND DROP) PASS NTUZURNATAXI RANK, LEFT TO KING DINUZULU DRIVE (PICK AND DROP) AND TURN TO SINAMUVA DRIVE, LEFT TO ITHENDELE DRIVE (PICK AND DROP) PASS NTUZURNATAXI RANK, LEFT TO KING DINUZULU DRIVE (PICK AND DROP) AND TURN TO SINAMUVA DRIVE, LEFT TO ITHENDELE DRIVE (PICK AND DROP) PASS NTUZURNATAXI RANK, LEFT TO XOLANI RAGCOBO WALK (PICK AND DROP) AND TURN TO SINAMUVA DRIVE (PICK AND DROP), RIGHT TO UNINAMED ROAD (PICK AND DROP), RIGHT TO UNINAMED ROAD (PICK AND DROP), RIGHT TO UNINAMED ROAD (PICK AND DROP), RIGHT TO NINAMUVA DROP) PICK AND DROP), RIGHT TO NINAMATAZO ROAD (NEW ROAD-PICK ANDDROP), TURN RIGHT THEN IMMEDIATE LEFT TO ITHENDELE DRIVE (PICK UP AND DROP), THEN LEFT TO NTUZUMA ACCESS (INHLUNGWANE) PICK AND DROP, RIGHT TO MES OFF RAMP AND TURN TO RIOZ (MT. EDGE COME) PASS OTTALL RETURN TO NTUZUMA ACCESS (INHLUNGWANE) PICK AND DROP, RIGHT TO MES OFF RAMP AND TURN TO RIOZ (MT. EDGE COME) PASS OTTALL RANK (DROP OFF ONLY), LEFT TO MES AND STREET TO IRLAND STREET TO IRLAND RAND RETURN ON THE SAME ROUTE.

12.13 KZN601NS118496 - NTUZUMA TO PINETOWN

FROM NTUZUMA TAXI RANK TO IHOBHE ROAD LEFT TO MBALANE ROAD (PICK UP PASSENGERS), LEFT TO IBHUCE DRIVE PICK AND DROP, RIGHT TO INGCEBO DRIVE PICK AND DROP, RIGHT TO MTHELEKISI (PICK AND DROP), RIGHT TO MADAMFANA (PICK AND DROP), RIGHT TO IBHUCE DRIVE (PICK AND DROP), LEFT TO INGCEBO DRIVE (PICK AND DROP), RIGHT TO NDIYAZANA (PICK AND DROP), LEFT TO INGCEBO DRIVE (PICK UP PASSENGERS), RIGHT TO INTSISHO PASS NTUZUMA POLICE STATION LEFT TO UNNAMED ROAD RIGHT TO IBHUCE (PICK UP PASSENGERS) RIGHT TO XAMU (PICK UP PASSENGERS), LEFT TO ITHENDELE DRIVE (PICK AND DROP) AND TURN TO ENGEN GARAGE WITH ITHENDELE DRIVE (PICK AND DROP) AND TURN TO ENGEN GARAGE WITH ITHENDELE DRIVE (PICK AND DROP) AND TURN TO TO SUBJECT TO INFORME (PICK AND DROP), RIGHT TO BUHLE BODWA WALK (PICK AND DROP), RETURN WITH BUHLE BODWA WALK (PICK AND DROP), LEFT TO INFORME (PICK AND DROP), LEFT TO ITHENDELE DRIVE (PICK AND DROP) PASS NTUZUMA TAXI RANK, LEFT TO KING DROP), LEFT TO ITHENDELE DRIVE (PICK AND DROP) PASS NTUZUMA TAXI RANK, LEFT TO KING DINUZULU DRIVE (PICK AND DROP), RIGHT TO SIDAMUVA DRIVE (PICK AND DROP), RETURN AND SINUZUMA TAXI RANK, LEFT TO KING DROP), LEFT TO ITHENDELE DRIVE (PICK AND DROP) PASS NTUZUMA TAXI RANK, LEFT TO KING DROP), LEFT TO THENDELE DRIVE (PICK AND DROP) PASS NTUZUMA TAXI RANK, LEFT TO KING DROP), THEN TO KING DINUZULU DRIVE (PICK AND DROP), RIGHT TO SIDAMUVA DRIVE (PICK AND DROP), RIGHT TO KING DINUZULU DRIVE (PICK AND DROP), RIGHT TO SIDAMUVA DRIVE (PICK AND DROP), RIGHT TO UNNAMED ROAD (PICK AND DROP), THEN LEFT TO NOON TO NOON THE SAME ROUTE. LEFT TO THENDELE DRIVE (PICK OVER PAND DROP), THEN LEFT TO NOON THE SAME ROUTE.

RETURN.

FROM HILL STREET TAXI RANK , LEFT TO MOODIE STREET, RIGHT TO JOSIAH GUMEDE STREET, LEFT TO BERMS ROAD, RIGHT TO 1019, OFF RAMP TO N2, OFF RAMP TO M25 , LEFT TO NTUZUMA ACCESS, PICK AND DROP, RIGHT TO ITHENDELE DRIVE , PICK AND DROP PASS NKATHAZO ROAD, PICK AND DROP AROUND NTUZUMA UNITS UNTLL REACHING NTUZUMA TAXI RANK.



1)	Application Number: APP0122078	2)	Gazette Number: LGKZNG45-2020-FEB
3)	Applicant: PD MZIMBOMVU ID NO. 6602045414080 Association: BEKEZELA TAXI OWNERS ASSOCIATION	4)	Applicant Address: PO BOX 28441 HIBBERDENE 4220
5)	Existing Licence Holder: NOT APPLICABLE ID NO. NOT APPLICABLE	6)	Existing Licence Holder Address: NOT APPLICABLE
7)	Type of application: NEW OPERATING LICENCE	8)	Operating Licence Number: NOTAVAILABLE
9)	Vehicle Type: MINIBUS	10)	1 X 15 (SEATED) + 0 (STANDING)
11)	Region: UGU-OGWINI		
12.1	22067A22067A00052413 - ST FAITHS TO PORT SHEPSTONE FROM APPROVED TAXI RANK IN ST FAITHS TURN INTO F88/1 AND INTO P68		
12.2	SHEPSTONE. OFFLOAD, LOAD AND RETURN ALONG THE FORWARD ROUT 22067A22067A00052414 - ENQANQALA TO PORT SHEPSTONE	IE IN KEV	'EHSE.
12.2	FROM APPROVED TAXI RANK IN ENQANQALA TURN INTO DB21, PROCEED ALONG P68/1, INTO P68/2. PROCEED ALONG P68/2, INTO P3-1 INTO APPRO ALONG THE FORWARD ROUTE IN REVERSE.		
12.3	22067A22067A00052415 - EMVUZANA TO PORT SHEPSTONE		
	FROM APPROVED TAXI RANK IN EMVUZANA INTO #2366 AT THE T-JUNCTIC INTO P68/2. PROCEED ALONG INTO P68/2, INTO P3-1, INTO AN APPROVED THE FORWARD ROUTE IN REVERSE.		
12.4	22067A22067A00052417 - EMVUZANA TO PORT SHEPSTONE		
	FROM APPROVED TAXI RANK IN EMVUZANA INTO #2366 AT THE T-JUNCTIC INTO P68/2, PROCEED ALONG INTO P68/2, INTO P3-1, INTO AN APPROVED FORWARD ROUTE IN REVERSE.		
12.5	22067A22067A00052418 - NYAMANDE TO PORT SHEPSTONE		
	FROM APPROVED TAXI RANK IN NYAMANDE INTO D859, AT THE T-JUNCTIC JUNCTION TURN RIGHT INTO P68/2, PROCEED ALONG P68/2, INTO P3-1 INT RETURN ALONG FORWARD ROUTE IN REVERSE.		
12.6	22067A22067A00052419 - ST. FAITHS MISSION TO PORT SHEPSTONE		
	FROM APPROVED TAXI RANK IN ST. FAITHS MISSION TURN RIGHT INTO DINTO APPROVED TAXI RANK IN PORT SHEPSTONE. OFFLOAD, LOAD AND		
12.7	22067A22067A00052420 - MAHLOMENYAMA TO PORT SHEPSTONE		
	FROM APPROVED TAXI RANK IN MAHLOMENYAMA INTO Æ384 INTO, P68/2, LOAD AND RETURN ALONG THE FORWARD ROUTE IN REVERSE.	INTO P3-	1, INTO APPROVED TAXI RANK IN PORT SHEPSTONE. OFFLOAD,
12.8	22067A22067A00052421 - NQCAZOLO TO PORT SHEPSTONE		
	APPROVED TAXI RANK IN NQCAZOLO PROCEED ALONG D933 ROAD A2338 ALONG P68/1 INTO P68/2, INTO P3-1, INTO APPROVED TAXI RANK TAXI RAN ROUTE IN REVERSE.		
12.9	22067A22067A00052422 - EMABHELENI TO PORT SHEPSTONE		
	FROM APPROVED TAX RANK IN EMABHELENI PROCEED ALONG D23, INTO P68/2, INTO P3-1, INTO APPROVED TAXI RANK IN PORT SHEPSTONE. OFFI	D D1115, I LOAD, LO	NTO A2340 AND AT THE T-JUNCTION, TURN LEFT INTO 188/1, INTO AD AND RETURN ALONG FORWARD ROUTE IN REVERSE.
12.10	22067A22067A00052423 - MAWULENI TO PORT SHEPSTONE		
	FROM MAWULENI TO PORT SHEPSTONE: FROM APPROVED TAXI RANK IN THE T-JUNCTION, TURN RIGHT INTO P68/1, INTO P68/2. PROCEED ALONG OFFLOAD, LOAD AND RETURN ALONG FORWARD ROUTE IN REVERSE.		
12.11	22068T22068T00052141 - CHARTER SERVICE.		
	FROM MOPHELA ESTON TAXI RANK TO POINT WITHIN THE PROVINCE OF	KZN ONL'	Y. NO PICKING UP OR SETTING DOWN OF PASSENGERS EN ROUTE
12.12	2206F12206LS10119263 - GUBHUZA TO DURBAN.		
	FROM GUBHUZA ON ROAD D1054 TO ITS JUNCTION WITH D924 BECOMING WITH N2 (TOLL ROAD) ALONG THE N2 LEFT M4 (CHIEF ALBERT LUTHULI FF INTO WARWICK AVENUE, LEFT INTO ETNA LANE AND PROCEED TO THE R	REEWAY)	LEFT TO MOORE ROAD OFF RAMP, ALONG MOORE ROAD RIGHT
	RESTRICTION: RESTRICTED FROM PICKINGUP ON THE INRWARD JOURNED DURBAN AND RESTRICTEDE FROM SETTING DOWN ON THE OUTWARD JOURNESSECTION.		
12.13	2206LS22067A10052412 - ST WILLIAMS TO PORT SHEPSTONE		
	FROM APPROVED TAXI RANK IN ST WILLIAM TURN INTO 1924, AND PROCE INTO P68/2, INTO P3-1, INTO APPROVED TAXI RANK IN PORT SHEPSTONE.		



REGION: ALL

	STATE STATE	Province of KwaZulu-Natal		REGION: ALL
1)	Application Nur	mber: APP0122079	2)	Gazette Number: LGKZNG45-2020-FEB
3)	Applicant: PD M ID NO. 66020454 Association: BE		4)	Applicant Address: PO BOX 122 HIBBERDENE 4220
5)	Existing Licence ID NO. NOT APP	e Holder: NOT APPLICABLE PLICABLE	6)	Existing Licence Holder Address: NOT APPLICABLE
7)	Type of applicat	tion: NEW OPERATING LICENCE	8)	Operating Licence Number: NOTAVAILABLE
9)	Vehicle Type: M	INIBUS	10)	1 X 15 (SEATED) + 0 (STANDING)
11)	Region: UGU-O	GWINI		
12.1	22067A22067A00	0052413 - ST FAITHS TO PORT SHEPSTONE		
		ED TAXI RANK IN ST FAITHS TURN INTO F68/1 AND INTO P68 FFLOAD, LOAD AND RETURN ALONG THE FORWARD ROU		CEED ALONG P68/2, INTO P3-1, INTO APPROVED TAXI RANK IN PORT /ERSE.
12.2	22067A22067A00	0052414 - ENQANQALA TO PORT SHEPSTONE		
	ALONG P68/1, IN			921 AND AT THE T-JUNCTION, TURN RIGHT INTO R8/1. PROCEED RANK IN PORT SHEPSTONE. OFFLOAD, LOAD AND RETURN
12.3	22067A22067A00	0052415 - EMVUZANA TO PORT SHEPSTONE		
	INTO P68/2. PR			RIGHT INTO D115OR INTO D945 AND / OR PROCEED WITH D1115, NK IN PORT SHEPSTONE. OFFLOAD, LOAD AND RETURN ALONG
12.4	22067A22067A00	0052417 - EMVUZANA TO PORT SHEPSTONE		
	INTO P68/2, PRO			RIGHT INTODI 115 OR INTO D945 AND / OR PROCEED WITH D1115, IK IN PORT SHEPSTONE. OFFLOAD, LOAD AND RETURN ALONG THE
12.5	22067A22067A00	0052418 - NYAMANDE TO PORT SHEPSTONE		
	JUNCTION TURN			INTO Æ899. PROCEED ALONG A2899 INTO A2900 AND AT THE T- DVED TAX RANK IN PORT SHEPSTONE. OFFLOAD, LOAD AND
12.6	22067A22067A00	0052419 - ST. FAITHS MISSION TO PORT SHEPSTONE		
	INTO APPROVE	D TAXI RANK IN PORT SHEPSTONE. OFFLOAD, LOAD AND		A2337, INTO A2337, INTO D1054, INTO A2331, INTO P68/2 INTO P3-1 ALONG THE FORWARD ROUTE IN REVERSE.
12.7	22067A22067A00	0052420 - MAHLOMENYAMA TO PORT SHEPSTONE		
		ED TAXI RANK IN MAHLOMENYAMA INTO A2384 INTO, P68/2, URN ALONG THE FORWARD ROUTE IN REVERSE.	INTO P3-	1, INTO APPROVED TAXI RANK IN PORT SHEPSTONE. OFFLOAD,
12.8	22067A22067A00	0052421 - NQCAZOLO TO PORT SHEPSTONE		
		ITO P68/2, INTO P3-1, INTO APPROVED TAXI RANK TAXI RAN		NTO D923 AT THE T-JUNCTION TURN LEFT INTO F88/1, PROCEED RT SHEPSTONE. OFFLOAD, LOAD AND RETURN ALONG FORWARD
12.9	22067A22067A00	0052422 - EMABHELENI TO PORT SHEPSTONE		
		ED TAX RANK IN EMABHELENI PROCEED ALONG D923, INTO 1, INTO APPROVED TAXI RANK IN PORT SHEPSTONE. OFFI		NTO A2340 AND AT THE T-JUNCTION, TURN LEFT INTO R8/1, INTO AD AND RETURN ALONG FORWARD ROUTE IN REVERSE.
12.10	22067A22067A00	0052423 - MAWULENI TO PORT SHEPSTONE		
	THE T-JUNCTIO			NI, INTO 0859. PROCEED ALONG D859 AND PASS DWESHULU, AT O P3-1, INTO APPROVED TAXI RANK IN PORT SHEPSTONE.
12.11	22068T22068T00	0052141 - CHARTER SERVICE.		
	FROM MOPHEL	A ESTON TAXI RANK TO POINT WITHIN THE PROVINCE OF	KZN ONL	Y. NO PICKING UP OR SETTING DOWN OF PASSENGERS EN ROUTE
12.12	2206F12206LS10	0119263 - GUBHUZA TO DURBAN.		
	WITH N2 (TOLL I		REEWAY)	ITS JUNCTION WITH P68/1 BECOMING P68/2 TO ITS JUNCTION LEFT TO MOORE ROAD OFF RAMP, ALONG MOORE ROAD RIGHT TNA LANE AND RETURN.
	RESTRICTION: F DURBAN AND R INTERSECTION.	ESTRICTEDE FROM SETTING DOWN ON THE OUTWARD JO	Y AFTER OURNEY A	RECEIVING THE UMTENTWENI INTERSECTION UNTIL REACHING AFTER LEAVING DURBAN UNTIL PASSING UMTETWENI
12.13	2206LS22067A10	0052412 - ST WILLIAMS TO PORT SHEPSTONE		

FROM APPROVED TAXI RANK IN ST WILLIAM TURN INTO D924, AND PROCEED INTO D923. PROCEED ALONG D923 INTO P68/1. PROCEED ALONG P68/1 INTO P68/2, INTO P3-1, INTO APPROVED TAXI RANK IN PORT SHEPSTONE. OFFLOAD, LOAD AND RETURN ALONG THE FORWARD ROUTE IN REVERSE



LGKZNG45-2020-FEB

REGION: ALL

1) Application Number: APP0122119

Applicant: WT BOUCHER 3)

ID NO. 7907055149081 Association: AUSWENT TAXI ASSOCIATION

Existing Licence Holder: MY BOUCHER 5)

ID NO. 5201190151083

Type of application: NORMAL TRANSFER 7)

Vehicle Type: MINIBUS 9)

Region: DURBAN CENTRAL 11)

Gazette Number: LGKZNG45-2020-FEB 2)

Applicant Address: 4) 20 FIG GROVE AUSTERVILLE DURBAN KWA-ZULU NATAL

Existing Licence Holder Address: 129 CROTON ROAD 6)

DURBAN

Operating Licence Number: LGKZN1303000538

1 X 15 (SEATED) + 0 (STANDING) 10)

12.1 2202JE21004R00053150 - WENTWORTH TO DURBAN METRO

FORWARD JOURNEY - WENTWORTH TO CITY

FORWARD JOURNEY - WENTWORTH TO CITY
FROM WENTWORTH STARTING POINT TO RANK53B IN DURBAN INTO ST. GERAN GROVE, RIGHT INTO TREASURE BEACH ROAD, LEFT INTO IPANEMA
AVENUE, LEFT INTO OCEANDALE ROAD, RIGHT INTO TREASURE BEACH ROAD, RIGHT INTO MARINE DRIVE, LEFT INTO NERISSA ROAD, LEFT INTO
HIGHBURY ROAD, INTO QUALITY STREET, LEFT INTO OGLE ROAD, RIGHT INTO RETREAT STREET, LEFT INTO ALBAMA ROAD, RIGHT INTO TARA ROAL
RIGHT INTO AMOORA ROAD, RIGHT INTO CYCAS ROAD, RIGHT INTO WHITEHEAD ROAD, LEFT INTO WIEST ROAD, LEFT INTO CROTON ROAD, RIGHT
INTO AMOORA ROAD, INTO OLIVE GROVE, RIGHT INTO IXORA ROAD, RIGHT INTO AROALL CRESCENT, INTO VICTOR LAWLER ROAD, LEFT INTO
AUSTERVILLE DRIVE, INTO CHAMBERLAIN ROAD, LEFT INTO BLUFF ROAD, LEFT INTO SAGE ROAD, LEFT INTO MINDER STREET, LEFT INTO BALFOUR
ROAD, INTO JACOBS ROAD, INTO BLAMEY ROAD, RIGHT INTO THE ON-RAMP TO THE SOUTHERN FREEWAY, (Ma), ALONG THE SOUTHERN FREEWAY,

LEFT INTO PAINTER SEN INVORTING ALLONG MOORE DOAD. LEFT INTO THE OFF-RAMP TO MOORE ROAD, ALONG MOORE ROAD, RIGHT INTO WARWICK AVENUE - INTO RANKSB IN WARWICK AVENUE

8)

RIGHT INTO ALICE STREET, RIGHT INTO GREY STREET, LEFT INTO COMMERCIAL ROAD, LEFT INTO FIELD STREET, RIGHT INTO PRINCE EDWARD STREET, RIGHT INTO SOLDIERS WAY AND PROCEED TO RANK53B IN SOLDIERS-WAY

12.2 2202JE21004R00053155 - RANK NO.53B IN WARWICK AVENUE TO ADDINGTON HOSPITAL AND RETURN.

FROM RANK NO.53B IN WARWICK AVENUE TO ADDINGTON HOSPITAL AND RETURN INTO MARKET LINK ROAD, RIGHT INTO MARKET ROAD, LEFT INTO WEST STREET, RIGHT INTO POINT ROAD, LEFT INTO SOUTH BEACH AVENUE/BELL STREET - LEFT INTO PRINCE STREET, INTO GILLESPIE STREET LEFT INTO RESKINE TERRACE, ALONG ERSKINE TERRACE, LEFT INTO RUTHERPRO STREET, RIGHT INTO GILLESPIE STREET - LEFT INTO WEST STREET, RIGHT INTO GILLESPIE STREET - LEFT INTO WEST STREET, RIGHT INTO MARWICK AVENUE, INTO RANISS IN WARWICK AVENUE.

12.3 2202JE21004R00053153 - CITY TO WENTWORTH

> RETURN JOURNEY FROM EACH RANK - CITY TO WENTWORTH 2.1 RETURN ROUTE NO.1.

FROM RANK NO.53B IN SOLDIERS WAY TO WENTWORTH ALONG SOLDIERS WAY, INTO GARDINER STREET, RIGHT INTO VICTORIA EMBANKMENT, INTO THE ON-RAMP TO THE SOUTHERN FREEWAY (MM), ALONG THE SOUTHERN FREEWAY, LEFT INTO JACOBS OFF-RAMP, LEFT INTO QUALITY STREET, RIGHT INTO AUSTERVILLE DRIVE, LEFT INTO VICTOR LAWLER ROAD, INTO ARALIA CRESCENT, LEFT INTO IXORA ROAD, LEFT INTO OLIVE GROVE, INTO AMOORA ROAD, LEFT INTO CROTON ROAD, RIGHT INTO WIEST ROAD, RIGHT INTO WHITEHEAD ROAD, LEFT INTO CYCAS ROAD, LEFT INTO AMOORA ROAD, LEFT INTO ALABAMA ROAD, RIGHT INTO RETREET STREET, LEFT INTO GELE ROAD, RIGHT INTO QUALITY STREET, INTO HIGHBURY ROAD, RIGHT INTO NERRISA ROAD, RIGHT INTO MARINE DRIVE, LEFT INTO TREASURE BEACH ROAD, LEFT INTO OCEANDALE ROAD, RIGHT INTO TREASURE BEACH ROAD, LEFT INTO THE END POINT AT HAWAII PLACE.

RETURN ROUTE NO.2.

FROM BANK NO.53B IN WARWICK AVENUE TO WENTWORTH INTO MARKET LINK BOAD, RIGHT INTO MARKET BOAD, INTO WILLIAMS BOAD, LEFT INTO FROM RANK NO.538 IN WARWICK AVENUE TO WENTWORTH INTO MARKET LINK ROAD, RIGHT INTO MARKET ROAD, INTO WILLIAMS ROAD, LEFT INTO MOORE ROAD, INTO THE ON-RAMP TO THE SOUTHERN FREEWAY (M4), ALONG THE SOUTHERN FREEWAY, LEFT INTO CLAIRWOOD/JACOBS OFF-RAMF ALONG JACOBS ROAD, INTO BALFOUR ROAD, LEFT INTO PHILLIP FRAME STREET, INTO HIME STREET, LEFT INTO LAWLEY STREET, RIGHT INTO QUALITY STREET, RIGHT INTO AUSTERVILLE DRIVE, LEFT INTO VICTOR LAWLER ROAD, INTO ARALIA CRESCENT, LEFT INTO IXORA ROAD, LEFT INTO OLIVE GROVE, INTO ARALIA CRESCENT, LEFT INTO IXORA ROAD, LEFT INTO OLIVE GROVE, INTO ARALIA CRESCENT, LEFT INTO IXORA ROAD, LEFT INTO CYCAS ROAD, RIGHT INTO WHITEHEAD ROAD, LEFT INTO CYCAS ROAD, LEFT INTO AMOORA ROAD, LEFT INTO TARA ROAD, LEFT INTO ALABAMA ROAD, RIGHT INTO RETREAT STREET, LEFT INTO GOLE ROAD, RIGHT INTO QUALITY STREET, INTO HIGHBURY ROAD, RIGHT INTO NERRISA ROAD, RIGHT INTO MARINE DRIVE, LEFT INTO TREASURE BEACH ROAD, LEFT INTO COCANDALE ROAD, RIGHT INTO IPANEMA AVENUE, RIGHT INTO TREASURE BEACH ROAD, LEFT INTO ST. GERAN GROVE, TO THE END POINT AT HAWAUI IF LACE



12.7

GAZETTE

LGKZNG45-2020-FEB REGION: ALL

1)	Application Number: APP0122121	2)	Gazette Number: LGKZNG45-2020-FEB
3)	Applicant: CB RIGALA ID NO. 7810090617080 Association: DOLPHIN COAST TAXI OWNERS ASSOCIATION	4)	Applicant Address: HOUSE NO 934 NKOBONGO TOWNSHIP SHAKASKRALL 4430
5)	Existing Licence Holder: NOT APPLICABLE ID NO. NOT APPLICABLE	6)	Existing Licence Holder Address: NOT APPLICABLE
7)	Type of application: NEW OPERATING LICENCE	8)	Operating Licence Number: NOTAVAILABLE
9)	Vehicle Type: MINIBUS	10)	1 X 15 (SEATED) + 0 (STANDING)
11)	Region: ILEMBE		
12.1	2100JU2206LS10047557 - SHAKASKRAAL - TONGAAT BALLITO VIA SHAKASKRAAL TO TONGAAT FROM BALLITO BUSINESS PARK TAXI RANK (PICK UP PASSENGERS) JOI UMHLALL,SHAKAHEAD,COMPENSATION AND FRASERS AND DROPPING O ROUTE TO FRASERS,SHAKASHEAD,COMPENSATION,UMHLALI, SHAKASI	OFF IN TOW	VN CENTRE AT TONGAAT TAXI RANK AND RETURN ALONG SAME
12.2	2206LS22027Q10047560 - BALLITO TO STANGER FROM BALLITO BUSINESS PARK TAXI RANK (PICK & DROP), ZIMBALI ENT OCEAN DRIVE, SHEFFIELD DRIVE, MR474,N2 TO SHAKA'S HEAD,R102,UMI TOWNSHIP, GLENDALE,R102 TO ETETE TOWNSHIP, SHAVIN'S TRANING S TO BALLITO BUSINESS PARK TAXI RANK.	HLALI VÍLL	AGE,R102 TO SHAKA KRAAL, NKOBONGO
12.3	2206LS2206LS00047558 - BALLITO TO TONGAAT FROM BALLITO BUSINESS PARK, NORTH ALONG N2,MR474,SHEFFIELD D BALLITO DRIVE,MR SOUTH, ZIMBALI(PICK AND DROP) AND FINALLY ALON RETURN ALONG THE SAME ROUTE.		
12.4	2206LS2206LS00047561 - BALLITO TO DURBAN FROM BALLITO BUSINESS PARK TAXI RANK,PICK UP,ALONG M SOUTH,Z SAME ROUTE TO BALLITO BUSINESS PARK.	IMBALI (PIC	CK UP) TO DURBAN CITY CENTRE PICK UP AND RETURN ALONG
12.5	2206LS2206LS00047563 - BALLITO TO EMPANGENI FROM BALLITO BUSINESS PARK TAXI RANK, M4 NORTH, DIRECT TO TAW/ BALLITO BUSINESS PARK.	A ROAD,F84	4, TO "A" TAXI RANK DROPPING OFF ONLY AND RETURN EMPTY TO
12.6	2206LS2206LS00047564 - BALLITO TO DRIEFONTEIN		
	FROM BALLITO BUSINESS PARK TAXI RANK, PICK UP, SHAKASKRAAL TA) SAME ROUTE TO BALLITO BUSINESS PARK TAXI RANK.	KI RANK TO	D DRIEFONTEIN (DROP OFF AND PICK UP) AND RETURN ALONG

2206LS2206LS00047565 - BALLITO TO GLENDALE FROM BALLITO BUSINESS PARK, PICKING UP AND DROPPING OFF ALONG N2, SHAKASHEAD, UMHLALI, BHIDAKHONA PRIMARY, GLENDALE SAPS AND RETURN ALONG SAME ROUTE TO BALLITO BUSINESS PARK PICKING UP & DROPPING OFF ALONG THE ROAD.



1)	Application Number: APP0122122	2)	Gazette Number: LGKZNG45-2020-FEB
3)	Applicant: CB RIGALA ID NO. 7810090617080 Association: DOLPHIN COAST TAXI OWNERS ASSOCIATION	4)	Applicant Address: HOUSE NO 934 NKOBONGO TOWNSHIP SHAKASKRALL 4430
5)	Existing Licence Holder: NOT APPLICABLE ID NO. NOT APPLICABLE	6)	Existing Licence Holder Address: NOT APPLICABLE
7)	Type of application: NEW OPERATING LICENCE	8)	Operating Licence Number: NOTAVAILABLE
9)	Vehicle Type: MINIBUS	10)	1 X 15 (SEATED) + 0 (STANDING)
11)	Region: ILEMBE		
12.1	2100JU2206LS10047557 - SHAKASKRAAL - TONGAAT BALLITO VIA SHAKASKRAAL TO TONGAAT FROM BALLITO BUSINESS PARK TAXI RANK (PICK UP PASSENGERS) JOIN UMHLALI, SHAKAHEAD,COMPENSATION AND FRASERS AND DROPPING O ROUTE TO FRASERS,SHAKASHEAD,COMPENSATION,UMHLALI, SHAKASK	FF IN TOV	VN CENTRE AT TONGAAT TAXI RANK AND RETURN ALONG SAME
12.2	2206LS22027Q10047560 - BALLITO TO STANGER FROM BALLITO BUSINESS PARK TAXI RANK (PICK & DROP), ZIMBALI ENTF OCEAN DRIVE, SHEFFIELD DRIVE,MR474,NZ TO SHAKA'S HEAD,R102,UMH TOWNSHIP,GLENDALE,R102 TO ETETE TOWNSHIP, SHAVIN'S TRANING ST TO BALLITO BUSINESS PARK TAXI RANK.	ILALI VİLL	AGE,R102 TO SHAKA KRAAL, NKOBONGO
12.3	2206LS2206LS00047558 - BALLITO TO TONGAAT FROM BALLITO BUSINESS PARK, NORTH ALONG N2,MR474,SHEFFIELD DF BALLITO DRIVE,M4 SOUTH, ZIMBALI(PICK AND DROP) AND FINALLY ALON RETURN ALONG THE SAME ROUTE.		
12.4	2206LS2206LS00047561 - BALLITO TO DURBAN FROM BALLITO BUSINESS PARK TAXI RANK,PICK UP,ALONG M4 SOUTH,ZI SAME ROUTE TO BALLITO BUSINESS PARK.	MBALI (PI	CK UP) TO DURBAN CITY CENTRE PICK UP AND RETURN ALONG
12.5	2206LS2206LS00047563 - BALLITO TO EMPANGENI FROM BALLITO BUSINESS PARK TAXI RANK, M4 NORTH, DIRECT TO TAWA BALLITO BUSINESS PARK.	ROAD,F84	4, TO "A" TAXI RANK DROPPING OFF ONLY AND RETURN EMPTY TO
12.6	2206LS2206LS00047564 - BALLITO TO DRIEFONTEIN		
	FROM BALLITO BUSINESS PARK TAXI RANK, PICK UP, SHAKASKRAAL TAX SAME ROUTE TO BALLITO BUSINESS PARK TAXI RANK.	I RANK TO	D DRIEFONTEIN (DROP OFF AND PICK UP) AND RETURN ALONG
12.7	2206LS2206LS00047565 - BALLITO TO GLENDALE FROM BALLITO BUSINESS PARK,PICKING UP AND DROPPING OFF ALONG RETURN ALONG SAME ROUTE TO BALLITO BUSINESS PARK PICKING UP	3 N2, SHAK & DROPPI	ASHEAD, UMHLALI, BHIDAKHONA PRIMARY, GLENDALE SAPS AND NG OFF ALONG THE ROAD.



GAZETTE LGKZNG45-2020-FEB

REGION: ALL

1)	Application Number: APP0122124	2)	Gazette Number: LGKZNG45-2020-FEB	
3)	Applicant: CB RIGALA ID NO. 7810090617080 Association: DOLPHIN COAST TAXI OWNERS ASSOCIATION	4)	Applicant Address: P O BOX 770 BALLITO KWAZULU NATAL 4420	
5)	Existing Licence Holder: NOT APPLICABLE ID NO. NOT APPLICABLE	6)	Existing Licence Holder Address: NOT APPLICABLE	
7)	Type of application: NEW OPERATING LICENCE	8)	Operating Licence Number: NOTAVAILABLE	
9)	Vehicle Type: MINIBUS	10)	1 X 15 (SEATED) + 0 (STANDING)	
11)	Region: ILEMBE			
12.1	.1 2100JU2206LS10047557 - SHAKASKRAAL - TONGAAT BALLITO VIA SHAKASKRAAL TO TONGAAT FROM BALLITO BUSINESS PARK TAXI RANK (PICK UP PASSENGERS) JOIN RI02 SHAKASKRAAL (PICKING UP AND DROPPING OFF) UMHLALI,SHAKAHEAD,COMPENSATION AND FRASERS AND DROPPING OFF IN TOWN CENTRE AT TONGAAT TAXI RANK AND RETURN ALONG SAME ROUTE TO FRASERS,SHAKASHEAD,COMPENSATION, UMHLALI, SHAKASKRAAL AND FINALLY TO BALLITO BUSINESS PARK TAXI RANK.			
12.2	2206LS22027Q10047560 - BALLITO TO STANGER FROM BALLITO BUSINESS PARK TAXI RANK (PICK & DROP), ZIMBALI ENT OCEAN DRIVE, SHEFFIELD DRIVE,MR74,N2 TO SHAKA'S HEAD,R102,UMH TOWNSHIP,GLENDALE,R102 TO ETETE TOWNSHIP, SHAVIN'S TRANING S' TO BALLITO BUSINESS PARK TAXI RANK.	HLALI VİLLA	AGE,R102 TO SHAKA KRAAL, NKOBONGO	
12.3	2206LS2206LS00047558 - BALLITO TO TONGAAT FROM BALLITO BUSINESS PARK, NORTH ALONG N2,MR474,SHEFFIELD DI BALLITO DRIVE,M4 SOUTH, ZIMBALI(PICK AND DROP) AND FINALLY ALON RETURN ALONG THE SAME ROUTE.			
12.4	2206LS2206LS00047561 - BALLITO TO DURBAN FROM BALLITO BUSINESS PARK TAXI RANK,PICK UP,ALONG M4 SOUTH,Z SAME ROUTE TO BALLITO BUSINESS PARK.	IMBALI (PIC	CK UP) TO DURBAN CITY CENTRE PICK UP AND RETURN ALONG	
12.5	2206LS2206LS00047563 - BALLITO TO EMPANGENI FROM BALLITO BUSINESS PARK TAXI RANK, M4 NORTH, DIRECT TO TAWA BALLITO BUSINESS PARK.	A ROAD,F84	, TO "A" TAXI RANK DROPPING OFF ONLY AND RETURN EMPTY TO	
12.6	2206LS2206LS00047564 - BALLITO TO DRIEFONTEIN			
	FROM BALLITO BUSINESS PARK TAXI RANK, PICK UP, SHAKASKRAAL TAX SAME ROUTE TO BALLITO BUSINESS PARK TAXI RANK.	(I RANK TO	DRIEFONTEIN (DROP OFF AND PICK UP) AND RETURN ALONG	
12.7	2206LS2206LS00047565 - BALLITO TO GLENDALE FROM BALLITO BUSINESS PARK,PICKING UP AND DROPPING OFF ALONO RETURN ALONG SAME ROUTE TO BALLITO BUSINESS PARK PICKING UP			



LGKZNG45-2020-FEB

REGION: ALL

1) Application Number: APP0122125

Applicant: SIPHO CYPRIAN MTHEMBU 3) ID NO. 5711265367083

Association: NTSHONGWENI TAXI ASSOCIATION

Existing Licence Holder: NOT APPLICABLE 5) ID NO. NOT APPLICABLE

Type of application: NEW OPERATING LICENCE 7)

Vehicle Type: MINIBUS TAXI 9)

Region: DURBAN WEST 11)

Gazette Number: LGKZNG45-2020-FEB 2)

Applicant Address: 4) P.O.BOX 881 MARIANHILL NAGINA 3610

Existing Licence Holder Address: NOT APPLICABLE 6)

Operating Licence Number: LGKZN1503000180 8)

1 X 9-16 (SEATED) + 0 (STANDING) 10)

12.1 2202L622065P00169925 - NTSHONGWENI TO HAMMARSDALE

> FROM NTSHONGWENI TAXI RANK, RIGHT TURN INTO D210 NTSHONGWENI MAIN ROAD,PASS MATHE STORE,LUTHULI
> STORE,KWASHENGU,EKWANDENI,PASS EMALANGENI CEMETERY,PASS ERASTENI WHERE NTSHONGWENI AREA ENDS AND NTSHONGWENI MAIN
> ROAD ENDS,BECOMING SIBISI ROAD,PROCEED PASS UNIT 6 AS IT BEGINS,NO PICKING UP 0° PASSENGERS DROP OFF ONLY,PASS FIRST TRAFFIC
> CIRCLE,PASS MAGISTRATE COURT,TURN RIGHT INTO BUTHELEZI ROAD,RIGHT TURN INTO HAMMERSDALE OLD MAIN ROAD,RIGHT TURN INTO KELLY ROAD TAXI RANK,AND RETURN TO NTSHONGWENI.

ALTERNATIVE 1

AE 2. ALONG NTSHONGWENI MAIN ROAD,PASS MATHE STORE,LUTHULI STORE,KWABHENGU,EMALANGENI,RIGHT TURN INTO UNNAMED ROAD
BECOMING BUCKAM ROAD,PASS LUBEX FACTORY,RIGHT TURN INTO HAMMERSDALE MAIN ROAD,LEFT INTO RAINBOW CHICKEN FACTORY,RETURN
BACK TO HAMMERSDALE MAIN ROAD,RIGHT TURN INTO KELLY ROAD TAXI RANK,DROP OFF PICK UP TO ALL ABOVEMENTIONED ROUTES AND RETURNED SAME ROUTES

12.2 2202L62206RK00169923 - NTSHONGWENI TO PINETOWN

> FROM NTSHONGWENI TAXI RANK LEFT TURN INTO D210 NTSHONGWENI MAIN ROAD PASS MNCADODO BRIDGE.LEFT TURN INTO D359.RIGHT TURN FROM NTSHONGWENI TAXI RANK LEFT TURN INTO 12/10 NTSHONGWENI MAIN ROAD PASS MNCADODO BRIDGE, LEFT TURN INTO 13/59, RIGHT TURN INTO 13/59, RIGHT TURN P95/51 BECOMING KASSIER ROAD LEFT TURN P94/54/J.B. MCINTOSH ROAD SUMMERVELD DROP OFF AND PICK UP AND RETURN BACK INTO KASSIER ROAD, PASS N3 BRIDGE, PASS POLO POLY GARAGE DROP OFF AND PICK UP, PASS M3 BRIDGE DROP OFF AND PICK UP, LEFT TURN INTO FRASER ROAD DROP OFF AND PICK UP AND BACK, PROCEED ALONG KASSIER ROAD PASS ASSAGAY AND HILLCREST RIGHT TURN INTO RIG3/OLD MAIN ROAD, RIGHT TURN INTO ALALIA ROAD AND PASS INTO INANDA ROAD HILLCREST TAXI RANKDROP OFF AND PICK UP PROCEED ALONG RIG3/OLD MAIN ROAD, LEFT TURN INTO M13 EMBERTON STOP DROP OFF AND PICK UP, AND PROCEED ALONG M3 TO PINETOWN PASS ELVERSTONE STOP DROP OFF AND PICK UP, GILLITTS STOP OFF AND PICK UP, MAYTIME STOP DROP OFF AND PICK UP, KLOOF VILLAGE ROAD OFF RAMP DROP OFF AND PICK UP, FROM M13 LEFT TURN INTO M31/OLD MAIN ROAD, RIGHT TURN INTO ANDERSON ROAD TAXI RANK DROP OFF AND PICK UP AND RETURN LEACK SAME ROLITES PICK UP AND DROP OFF

> PICK UP, FROM M13 LEFT TURN INTO M31/OLD MAIN HOAD, RIGHT TORN INTO ANDELEGON ROAD TRANSPORT OF THE TORN THE TO USERS,AND RETURN BACK ON THE SAME ROUTES DROP OFF AND PICK UP.

> A.3.FROM NTSHONGWENI TO PINETOWN AND RETURN TO ALTERNATIVE ROUTES
> 1.FROM NTSHONGWENI TAXI RANK,LEFT INTO D210 NTSHONGWENI MAIN ROAD PASS MNCADODO BRIDGE,LEFT TURN INTO D359,RIGHT INTO P551
> BECOMING KASSIER ROAD SUMMERVELD,RIGHT TURN INTO N3 ON RAMP,PASS MARIANNHILL TOLL PLAZA,LEFT TURN INTO M/OLD RICHMOND
> ROAD,PASS WEASTMEAD ROAD,PASS CIRCUIT ROAD, PASS MALCOLM ROAD, PASS OLD RICHMOND ROAD PROCEED TO OLD MAIN ROAD AND RIGHT
> TO ANDERSON ROAD TAXSI RANK.ALSO DROP OFF AND PICK UP TO ALL STOP AND WHERE IS NOT INCONVENIENCING OTHER ROAD USERS AND



REGION: ALL

43	Application Number: APP0400407		Gazette Number: LGKZNG45-2020-FEB
1)	Application Number: APP0122127	2)	
3)	Applicant: NJ MOLEFE ID NO. 5207300579089	4)	Applicant Address: PO BOX 55
	Association: UNDERBERG TAXI ASSOCIATION		UNDERBERG
			KWAZULU NATAL
			3257
5)	Existing Licence Holder: NOT APPLICABLE	6)	Existing Licence Holder Address:
	ID NO. NOT APPLICABLE		NOT APPLICABLE
7)	Type of application: NEW OPERATING LICENCE	8)	Operating Licence Number: NOTAVAILABLE
9)	Vehicle Type: MINIBUS	10)	1 X 15 (SEATED) + 0 (STANDING)
11)	Region: SISONKE		
12.1	2202B922024E10137029 - UNDERBERG – KOKSTAD .		
	INBOUND FROM : MR7(R617) HOPE STREET LOAD AT TAXI RANK TURN RIG FRANKLIN TO KOKSTAD .	GHT ONTO	D MP/(R617),SPAR ALL STOP TO OFF LOAD & LOAD IN SWARTBERG,
	OUTBOUND FROM: HOPE STREET,MR7(R617)LOAD& OFFLOAD IN KOKSTAI THE ROUTE TO UNDERBERG & TURN LEFT INTO TAXI RANK.	D, FRANK	LIN, SWARTBERG & TURN RIGHT ONTO MR7(R617)&ALL STOP ON
12.2	2202B92202B900137019 - DRAKENSBERG - UNDERBERG.	TEL CACT	LE BUIDNIG ALL CTORG ON POLITER TURN BIOLIT ON BIOC/DC47\ 0
	INBOUND FROM: P317 MR7,P126LOAD & OFFLOAD AT DRAKENSBERG HOT LEFT INTO THE RAXI RANK.	IEL,CAST	LE DUNINA ALL STUPS UN MUUTEA TUKIN KIGHT UN M26(K617) &
	OUTBOUND FROM:MR(R617),P317LOAD AT UNERBERG TAXI RANK TURN F	RIGHT ON	(F617) MB7.TURN RIGHT ON P317 & LOAD ON THE ALL STOPS TO
	DRAKENSBERG GARDENS. "		(,
12.3	2202B92202B900137020 - UNDERBERG FARMS - UNDERBERG		
	INBOUND FROM: D163,D334,D8,D259,MR7(R617).		
	OUTBOUND FROM UNDERBERG TO FARMS		
	LOAD ON ALL FARMS AROUND HIMEVILLE & UNDERBERG TO UNDERBERG	G TO UND	ERBERG TAXI RANK.
	OUTBOUND FROM UNDERBERG TO FARMS		
	LOAD AT TAXI RANK TURN RIGHT MF7(R617)TURN RIGHT ON HIMMEVILLE ROUTE MR7,D259,D8,D334,D163.	ROUTE T	O FARMS
12.4	2202B92202B900137022 - 4. UNDERBERG - BULWER.		
	INBOUND FROM: UNDERBERG TAXI RANK TO BULWER TAXI RANK. ROUTE MR7 (R617) LOAD AT UNDERBERG TAXI RANK TURN LEFT ONTO R RANK OFF CENTECOW TURN OFF, FARMS TURN RIGHT INTO TAXI RANK.	617 &LOA	D ON ALL STOPS TO BULWER & TURN RIGHT INTO BULWER TAXI
	OUTBOUND: FROM BULWER TAXI RANK TO UNDERBERG TAXI RANK. ROUTE MR(617) LOAD AT BULWER TAXI RANK, POLICE STATION, PHOLELA	A, DONNY	BROOK TURN OFF GQUMENI TURN.
12.5	2202B92202B900137024 - NDAWANA, BUSHMANSNEK-UNDERBERG		
	INBOUND.		
	NDAWANA, BUSHMANSNEK TO UNDERBERG		
	FROM P616,P320,P265,MR7,(P316-1)LOAD FROM NDAWANA LOCATION (TA HOTEL,BORDER POST (SAPS) & ALL FARMS TO UNDERBERG TAXI RANK.	XI RANK)	ONTO R616,P320,P265,&RIGHTON TO MR7(617) BUSHMANSNEK
	OUTBOUMD: FROM UNDERBERG TAXI RANK TO NDAWAN,BUSHAMANSNEK.		
	ROUTE MR7(617-1)P265 P320,P616LOAD AT UNDERBERG TAXI RANK TURN STOP ON ROUTE TO BUSHMANSNEK & NDAWANA.	I RIGHT C	NTO MF7(R617)P316-1,P265,P320,P616& OFF-LOAD ON ALL FARMS &
	ALTERNATIVE ROUTINGS.		
	INBOUND P616, P320, P265, P316-1.		
	OUTBOUND: MR7, P125, MR7(P316-1)P265,P320,P616.		
12.6	2202B92202B900137030 - MQATSHENI - UNDERBERG.		
	INBOUND:UNDERBERG LOAD AT MQATSHENI LOCATION JOIN 1933,D1243	TURN RIG	HT P346,P27-2,P126 TURN LEFT MR7 TO TAXI RANK.
	OUTBOUND FROM: MQATSHENI LOAD AT TAXI RANK TURN RIGHT MP, TUF		, , , , , , , , , , , , , , , , , , , ,
	TOO TOO TOO TOOM WIGHT OF ILIVE LOAD AT TAKE HARK TONK HIGHT WIT, TO	IIN HIGHT	10 1 120,1 21-2,1 040 10 NIN LEFT 10 D1240,12300.



REGION: ALL

12.7	2202B92202B900137032 - 10. INBOUND FROM: KILMUN TO UNDERBERG.
	ROUTE:P429,D1201,D243,P322,MR7. LOAD FROM KILMUN LOCATION (DOZEN, NSIMBINI, MAGCAKINI, MASHAYILANGA, CLINIC, MADWALENI, SHOBA, THONSINI, QAQENI, NGXOLA, SDANGENIA, ALL FARMS, MBATINIMPUMULWANE, KILMUN STORE TURN LEFT TO 1820,TURN LEFT MR7,RIGHT TO TAXI RANK.
	OUTBOUND FROM: UNDERBERG TO KILMUN.
	ROUTE:MR7,P322,P320,D1201,P429 LOAD FROM TAXI RANK TURN LEFT MR7TURN RIGHT P322OFF-LOAD ALL STOP TO KILMUN TURN LEFT P320 & ALL LOCATION.
	ALTERNATIVE ROUTES.
	INBOUND:P429,D2160,D200,P320,MR7. OUTBOUND: MR7, P320, D200, D2160, P429.
12.8	2202B92202B900137037 - MAHLATHINI - UNDERBERG.
	INBOUND: FROM:(ORIGIN) MAHLATHINI TO (DESTINATION) UNDERBERG ROUTE D3,MR7 LOAD FROM TAXI RANK TURN LEFT MR7 TURN RIGHT D3 OFF-LOAD /LOAD ALL STOPS TO.
12.9	2202B92202B900137038 - LOTENI TO UNDERBERG FROM LOTENI, NHLAMBAMASOKA, LOTENI STORE, TURN RIGHT TO MAHLUTSHINI, STEPMORE ALL FARMS, HIMEVILLE OFF-LOAD TURN LEFT MR/LEFT INTO TAXI RANK.
	FROM TAXI RANK TURN RIGHT TO MR7 TURN RIGHT TO P126,P27LEFT TO D1250 & OFF-LOAD ALL STOPS TO LOTENI.
12.10	2202B92202B900137041 - MAHWAQA TO UNDERBERG FROM MAHWAQA D505 TURN RIGHT ON P27-1, OKHALWENI TURN LEFT ON P320 MAKHOLWENI LOCATION TURN RIGHT D4 TURN RIGHT ON MR7 & PICK UP ON ALL STOPS TO UNDERBERG & RIGHT INTO TAXI RANK
	FROM TAXI RANK TURN LEFT ONTO MF7 (R617) LOAD/OFF-LOAF ALL STOPS TURN LEFT D4 (P320) TO MAKHOLWENI TURN RIGHT P27-1,TURN LEFT D505 TO MAHWAQA
	ALTERNATIVE INBOUND: D2168, P320,P27-1, P126, MR7 OUTBOUND: MR7, D8,P27-1, P320, D2168MR7, P126, P27-1, P320, D192, D2168
12.11	2202B92202B900137042 - MAHAHE TO UNDERBERG FROM MAHAHE, GXA,SANI PASS HOTEL & ALL FARMS ON R318 TURN RIGHT TO P126 TURN LEFT TO MR7, LEFT TO TAXI RANK.
	FROM TAXI RANK TURN RIGHT MR7(R617), TURN RIGHT TO P126, TURN LEFT P318 TO MAHAHE & OFF-LOAD ALL STOPS
12.12	2202B92202B900137044 - HIMEVILLE TO UNDERBERG FROM TAXI RANK ON P126 ALL STOPS TURN LEFT MF7 LEFT INTO TAXI RANK. INBOUND: FROM (ORIGIN): HIMEVILLE TO (DESTINATION): UNDERBERG ROUTE: MR7, P126, D7 LOAD FROM TAXI RANK TURN RIGHT MF7 TURN RIGHT P126 OFF-LOAD/LOAD ALL STOP TO HIMEVILLE & FARMS
12.13	2202B92202CW10137040 - LOTENI - IMPENDLE.
	INBOUND FROM: IMPENDLE ROUTE: D1243, D2150, P346 ,P27, D1357, D363, P127, P130 LOAD FROM LOTENI LOCATION, NHLAMBAMASOKA, NKANGALA, STEPMORE, TURN LEFT TO THUNZI & PROCEED TO IMPENDLE TAXI RANK.
	OUTBOUND
	FROM P130, P127, D363, D1357, P27, P346, D2150, D1243 LOAD FROM IMPENDLE TAXI RANK TURN RIGHT TO P127, TURN RIGHT TO P346 & PROCEED TO LOTENI OFF-LOAD/LOAD.
12.14	2202B922069U10137028 - 6. UNDERBERG-IXOPO.
	FROM: UNDERBERG TO IXOPO. ROUTE:MR7,P23-2,MAGARET STREET.
	OUTBOUND FROM:IXOPO TO UNDERBERG.
	ROUTE :IXOPO TAXI RANK TURN RIGHT ONTO MARGARET STREET, LEFT ONTO P23-2 (R612)LEFT INTO DONNYBROOK PICK UP & LEFT ONTO (R612) P23-2&LEFT ONTO MR7 (R617) & PICK UP & OFF-LOAD ON ALL STOP & RIGHT TO TAXI RANK IN UNDERBERG.
	ALTENATIVE ROUTINGS.
	INBOUND: MR7,P320,D243,P429,P422,P299,P8-3,P23-2,MAGARET LOAD AT UNDERBERG TAXI RANK TURN LEFT ONTO MF7(R617),PICK UP ON ALL STOPS ON FARMS OFFLOAD IN DONNYBROOK, NKWEZELA & OTHER STOPS INTO IXOPO TAXI RANK.
	OUTBOUND.
	MARGARET STREET,P23-2,P8-3,P299,P422,P429,D243,P320,MR7.
12.15	2202B92206LS10137031 - HIMEVILLE &UNDERBERG - DURBAN.
	INBOUND: FROM HIMEVILLE & UNDERBERG TO DURBAN.
	ROUTE: VIA P126, MR7, EDENDALE, NEW PORT, MURRAY, CB DOWNES, MARKET, 18, ALICE STREET. LOAD AT TAXI AT TAXI RANK TURN LEFT ONTO MR (R617) & ALL STOP TO BULWER & OFF-LOAD IN ALL STOPS TO DURBAN TURN RIGHT TO EDENDALE TURN RIGHT MARKET & LEFT TO N3 TURN LEFT TO M13 TURN LEFT TO OLD MAIN ROAD TURN RIGHT TO CROMPTON TURN LEFT TO M13 TURN LEFT TO ALICE STREET.
	OUTBOUND: FROM ALICE STREET TO UNDERBERG.
	LOAD ALICE STREET TURN RIGHT FIELD STREET TURN RIGHT BEREA ON RAMP TO N8 TURN LEFT MARKET TURN LEFT CB DOWENS TURN RIGHT MURRAY, NEWPORT TURN LEFT EDENDALE LEFT MF7 TO TAXI RANK.



REGION: ALL

12.16 22068T22068T00050640 - 1. HIMEVILLE & UNDERBERG -PIETERMARITZBURG.

INBOUND FROM: HIMEVILLE & UNDERBERG TO CHURCH STREET RANK NO.1 CHURCH/PINE (KPC0031).
ROUTE: VIA P126, MR7, EDENDALE, LONGMARKET, RITIEF, BOOM, PINE.
FROM UNDERBERG TAXI RANK TURN LEFT ONTO R617 PICK UP, AT FARM UNTIL PEVENSEY TURN OFF (SECOND TURN OFF) & OFFLOAD IN BULWER, KUMBA, NCWADI, BOSTON, ELANDSKOP, TAYLORS HALT, EDENDALE & P.M.BURG.

OUTBOUND FROM:CHURCH STREET RANK NO.1-CHURCH/PINE (KPC0031) TO HIMEVILLE & UNDERBERG.
ROUTE: VIA CHURCH KEATE, EDENDALE, MR7 AND P126.
LOAD IN P.M.B TAXI RANK TURN LEFT ON TO KEATE, EDENDALE, MR7 & TURN ONTO P126 & PACK UP IN BOSTON, ELANSKOP, TAYLORS HART, TURN OFF, NKUMBA, BULWER, CENTECOW TURN-OFF FARMS TO UNDERBERG.



1)	Application Number: APP0122134	2)	Gazette Number: LGKZNG45-2020-FEB
3)	Applicant: MN BENGU ID NO. 7304056478083	4)	Applicant Address: P O BOX142
	Association: KRANSKOP TAXI ASSOCIATION		KRANSKOP 3268
5)	Existing Licence Holder: NOT APPLICABLE	6)	Existing Licence Holder Address:
	ID NO. NOT APPLICABLE		NOT APPLICABLE
7)	Type of application: NEW OPERATING LICENCE	8)	Operating Licence Number: NOTAVAILABLE
9)	Vehicle Type: MINIBUS	10)	1 X 15 (SEATED) + 0 (STANDING)
11)	Region: UMGUNGUNDLOVU		
12.1	2202C722068T10054174 - KRANSKOP TO PIETERMARITZBURG AND RETURN	1	
	FROM KRANSKOP TAXI RANK TURN RIGHT ALWYN STREET AND JOIN MAIN R33 TO LEFT MISPAH R33 DELIVER PASSENGERS TO PIETERMARITZBURG PIETERMARITZBURGIN CHURCH STREET AND DELIVER THE PASSENGERS	ON R33 I	ROAD, PICK AND DROP NEW HANOVER, MPOLWENI UNTIL
12.2	2207KA1205GJ10054181 - KRANSKOP TO JOHANNESBURG AND RETURN.		
	FROM KRANSKOP TAXI RANK JOIN ALWYN STREET AND TURN RIGHT AT M. WEENEN, JOIN R104 TO N11, FROM N11 TO N3 AND M1 IN JOHANNESBURG COMMITION INTO WANDERES TAXI AND RETURN.	AIN ROA FROM M	D STRAIGHT TO 174 TURN RIGHT AT 174 PASS GREYTOWN TO 1 JOIN JOE SLOVO STREET TO ANDERSON STREET AND THEN TO
12.3	2207KA22027Q10054167 - KRANSKOP TO STANGER AND RETURN.		
	FROM KRANSKOP TAXI RANK TO ALWYN STREET AND TURN TO MAIN ROAI STANGER AT STANGER 17'4 TURN RIGHT KINGSHAKA ROAD AND LEFT LINK STANGER TAXI RANK AND RETURN.		
12.4	2207KA2202C700054172 - KRANSKOP TO GREYTOWN. FROM KRANSKOP TA MAIN ROAD AND TURN RIGHT R74 STRAIGHT TO GREYTOWN FROM DURBASTREET TO GREYTOWN TAXI RANK AND RETURN.		
12.5	2207KA2206LS10054162 - KRANSKOP TO DURBAN AND RETURN:		
	FROM KRANSKOP TAXI RANK TURN RIGHT TO ALWYN STREET, FROM ALW STANGER. FROM STANGER JOIN № STRAIGHT TO DURBAN FROM № TURN ROAD AND TURN RIGHT TO LEOPOLD ROAD FROM THERE TO M13 BEREA, NORTH COAST ALICE STREET TO YMCA RANK IN DURBAN AND RETURN.	LEFT TO	O M41 AND TURN LEFT TO M4, JOIN M17 FROM M4 TO UMNGENI
12.6	2207KA2206WA10054166 - FROM KRANSKOP TO MANDINI AND RETURN		
	FROM KRANSKOP TAXI RANK TO ALWYN STREET FROM ALWYN STREET TU FROM R102 TOP P415 AND TURN RIGHT TO P459 AND LEFT MANDINI TAXI R		
12.7	2207KA2207EP10054176 - KRANSKOP TO NKANDLA AND RETURN. FROM KRANSKOP TAXI RANK TURN RIGHT ALWYN STREET AND LEFT TO MAIN ROAD, FROM MAIN ROAD TURN LEFT P162 PICK AND DROP MAKHABELENI , DOLWANE AND NSUZE AREA TO NKANDLA TURN RIGHT HADEBE STREET THEN RIGHT TO NKANDLA TAXI RANK AND RETURN.		
12.8	2207KA2207KA00054169 - KRANSKOP TO MAPHUMALO AND RETURN.		
	FROM KRANSKOP TAXI RANK JOIN ALWYN STREET AND RIGHT MAIN ROAD DROP RIGHT TO KWAMAPHUMALO. FROM R74 TURN RIGHT D893 TO MAPHI		
12.9	2207KA2207KA00054178 - KRANSKOP TO NTUNJAMBALI AND RETURN.		
	FROM KRANSKOP TAXI RANK TURN RIGHT ALWYN STREET TO MAIN ROAD AND DROP AND RETURN.	, TURN L	EFT TO MAIN ROAD STRAIGHT TO D338 NTUNJAMBILI RANK PICK
12.10	2207KA2207KA00054180 - KRANSKOP TO NDONDONDWANE AND RETURN		
	FROM KRANSKOP TAXI RANK TURN RIGHT ALWYN STREET AND THEN TO N NDONDONWANE TAXI RANK USING D881 AND RETURN - PICK AND DROP.	MAIN RO	AD , TAKE LEFT FROM ALWYN AND PASS NTUNJAMBILI TO
12.11	2207KA2207KA00054185 - CHARTER SERVICE		
	FROM KRANSKOP TAXI RANK TO POINT WITHIN THE PROVINCE OF KZN ON	ILY. NO I	PICKING UP OR SETTING DOWN OF PASSENGERS EN ROUTE
12.12	2207KA2207XJ10054164 - KRANSKOP TO EMPANGENI AND RETURN		
	FROM KRANSKOP TAXI RANK TO ALWYN STREET TURN RIGHT TO MAN RO. P110, TURN LEFT TO R102, FROM P110 STRAIGHT TO GINGINDLOVU AND LE RAIL TAXI RANK OFF LOAD AND CONTINUE TO EMPANGENI TOP RANK, FRC ROAD TO MAXWELL STREET AND THEN TURN LEFT TO BYNNE STREET AN	FT R66	TO RIGHT R102 AGAIN STRAIGHT TO EMPANGENI, AT EMPANGENI AMGENI RAIL TAXI RANK TURN RIGHT TO TANNER ROAD TO MAIN
	1		



LGKZNG45-2020-FEB

REGION: ALL

1) Application Number: APP0122135

Applicant: D MOODLEY 3)

ID NO. 7206275206080 Association: NORTHERN SUBURBS TAXI ASSOCIATION

Existing Licence Holder: NOT APPLICABLE ID NO. NOT APPLICABLE 5)

Type of application: NEW OPERATING LICENCE 7)

Vehicle Type: MINIBUS TAXI 9)

Region: UMGUNGUNDLOVU 11)

Gazette Number: LGKZNG45-2020-FEB 2)

Applicant Address: 4) 7 STERCURA CRESENT MOUNTAIN RISE KWA-ZULU NATAL 3201

Existing Licence Holder Address: 6) NOT APPLICABLE

8) Operating Licence Number: LGKZN0403001684

1 X 9-16 (SEATED) + 0 (STANDING) 10)

12.1 22068T22068T00053108 - NORTHDALE NO.6 - KHAN ROAD TO FREEDOM SQUARE TERMINAL

FROM: REGINA / SPRINGVALE – IN REGINA (KPR0030) TO FREEDOM SQUARE TERMINAL NO2-OFF CHURCH (KPC0001).

FROM: REGINA, KHAN, CHOTA MOTALA (OLD GREYTOWN), BHAMBATHA (GREYTOWN), CHURCH.

OUTBOUND: FROM FREEDOM SQUARE TERMINAL NO2 -OFF CHURCH (KPC0001) TO MARS/PLUTO (KPR0016).

FROM: OLD MARKET, LANGALIBALELE LONGMARKET), MURPHY, CHURCH, BHAMBATHA (GREYTOWN), CHOTA MOTALA (OLD GREYTOWN), KHAN, REGINA.

ALTRNATIVE ROUTINGS

OUTBOUND

A. CHURCH, NEW GREYTOWN, ROAD, OLD GREYTOWN.

RESTRICTIONS

ONLY OFF-LOADING OF PASSENGERS PERMITTED ALONG GREYTOWN ROAD FROM MANCHESTER ROAD TO OLD GREYTOWN ROAD, AND IN OHRTMANN ROAD FROM MANNING AVENUE TO ECHO ROAD. ALONG THIS SECTION OF THE ROUTE, THE LOADING OF PASSENGERS IS NOT PERMITTED.

SPECIAL ROUTES:

AGNES AKBAR

ALLANDALE: KHAN – OLD GREYTOWN AURORA

BOSHOP: CHURCH – LOOP
EAST: CHURCH – LOOP
EAST: LONGMARKET – CHURCH

FAILSWORTH
FIRWOOD: KHAN – NEHRU
KHAN: ALLANDALE – OLD GREYTOWN
LONGMARKET: MURPH EAST

LONGMARKET: MUHPH EAST MAINNING: EAST - ORTHMANN MAINTING: EAST - ORTHMANN MAIDOO: KHAN - OLD GREYTOWN NEWHOLME: AGNES - TANJORE OLD GREYTOWN: MANCHESTER - NEW GREYTOWN REGINA; KHAN -KNOLL

SPRINGVALE: KHAN - MATTISON

UNION



1)	Application Number: APP0122136	2)	Gazette Number: LGKZNG45-2020-FEB	
3)	Applicant: MN BENGU	4)	Applicant Address:	
	ID NO. 7304056478083 Association: KRANSKOP TAXI ASSOCIATION		P O BOX142 KRANSKOP	
	Additional Manager 1750/1600000000000000000000000000000000000		3268	
5)	Existing Licence Holder: NOT APPLICABLE	6)	Existing Licence Holder Address:	
	ID NO. NOT APPLICABLE		NOT APPLICABLE	
7)	Type of application: NEW OPERATING LICENCE	8)	Operating Licence Number: NOTAVAILABLE	
9)	Vehicle Type: MINIBUS	10)	1 X 15 (SEATED) + 0 (STANDING)	
11)	Region: UMGUNGUNDLOVU			
12.1	2202C722068T10054174 - KRANSKOP TO PIETERMARITZBURG AND RETURN			
	FROM KRANSKOP TAXI RANK TURN RIGHT ALWYN STREET AND JOIN MAIN	BUAD I	FROM MAIN ROAD TURN RIGHT RV AND THEN TURN LEET AHERNS	
	R33 TO LEFT MISPAH R33 DELIVER PASSENGERS TO PIETERMARITZBURG PIETERMARITZBURGIN CHURCH STREET AND DELIVER THE PASSENGERS	ON R33 F	ROAD, PICK AND DROP NEW HANOVER, MPOLWENI UNTIL	
12.2	2207KA1205GJ10054181 - KRANSKOP TO JOHANNESBURG AND RETURN.			
	FROM KRANSKOP TAXI RANK JOIN ALWYN STREET AND TURN RIGHT AT M.	AIN ROA	D STRAIGHT TO 174 TURN RIGHT AT 1774 PASS GREYTOWN TO	
	WEENEN, JOIN R104 TO N11, FROM N11 TO N3 AND M1 IN JOHANNESBURG I COMMITION INTO WANDERES TAXI AND RETURN.	FROM M	1 JOIN JOE SLOVO STREET TO ANDERSON STREET AND THEN TO	
12.3	2207KA22027Q10054167 - KRANSKOP TO STANGER AND RETURN.			
	FROM KRANSKOP TAXI RANK TO ALWYN STREET AND TURN TO MAIN ROAI			
	STANGER AT STANGER F74 TURN RIGHT KINGSHAKA ROAD AND LEFT LINK STANGER TAXI RANK AND RETURN.	ROAD F	ROM LINK ROAD TURN RIGHT TO BALCOMB STREET AND RIGHT TO	
12.4	2207KA2202C700054172 - KRANSKOP TO GREYTOWN. FROM KRANSKOP TA			
	MAIN ROAD AND TURN RIGHT R74 STRAIGHT TO GREYTOWN FROM DURBA STREET TO GREYTOWN TAXI RANK AND RETURN.	N STRE	ET TURN LEFT MAIKLAND STREET AND TURN RIGHT SARGEANT	
12.5	2207KA2206LS10054162 - KRANSKOP TO DURBAN AND RETURN:			
	EDOM KDANSKOD TAVI DANK TUDN DIGHT TO ALWAN STREET, EDOM ALWA	√NI TI IDN	I DIGHT TO MAIN DOAD, AND THEN THEN I SET TO 124 DOWN TO	
	FROM KRANSKOP TAXI RANK TURN RIGHT TO ALWYN STREET, FROM ALWYN TURN RIGHT TO MAIN ROAD, AND THEN TURN LEFT TO 74 DOV STANGER. FROM STANGER JOIN N2 STRAIGHT TO DURBAN FROM N2 TURN LEFT TO M41 AND TURN LEFT TO M4, JOIN M17 FROM M4 TO UMN			
	ROAD AND TURN RIGHT TO LEOPOLD ROAD FROM THERE TO MI3 BEREA, NORTH COAST ALICE STREET TO YMCA RANK IN DURBAN AND RETURN.	TURN RI	GHT TO WARWICK AVENUE ROM MI3 BEREA AND THEN JOIN M4	
12.6	2207KA2206WA10054166 - FROM KRANSKOP TO MANDINI AND RETURN			
	FROM KRANSKOP TAXI RANK TO ALWYN STREET FROM ALWYN STREET TU FROM R102 TOP P415 AND TURN RIGHT TO P459 AND LEFT MANDINI TAXI R			
12.7	2207KA2207EP10054176 - KRANSKOP TO NKANDLA AND RETURN. FROM KR	ANSKOF	TAXI RANK TURN RIGHT ALWYN STREET AND LEFT TO MAIN	
	ROAD, FROM MAIN ROAD TURN LEFT P162 PICK AND DROP MAKHABELENI THEN RIGHT TO NKANDLA TAXI RANK AND RETURN.	, DOLWA	NE AND NSUZE AREA TO NKANDLA TURN RIGHT HADEBE STREET	
12.8	2207KA2207KA00054169 - KRANSKOP TO MAPHUMALO AND RETURN.			
	FROM KRANSKOP TAXI BANK JOIN ALWYN STREET AND RIGHT MAIN ROAD	FROM	MAIN BOAD TURN LEFT 174 PASS KWAMYHOSA RANK PICK AND	
	DROP RIGHT TO KWAMAPHUMALO. FROM R74 TURN RIGHT D893 TO MAPH			
12.9	2207KA2207KA00054178 - KRANSKOP TO NTUNJAMBALI AND RETURN.			
	FROM KRANSKOP TAXI RANK TURN RIGHT ALWYN STREET TO MAIN ROAD, TURN LEFT TO MAIN ROAD STRAIGHT TO D338 NTUNJAMBILI RANK PICK AND DROP AND RETURN.			
12.10	2207KA2207KA00054180 - KRANSKOP TO NDONDONDWANE AND RETURN			
	FROM KRANSKOP TAXI RANK TURN RIGHT ALWYN STREET AND THEN TO N	MAINI DO	AD TAKE LEET EROM ALWAN AND DASS VITUNIAMBILLTO	
	NDONDONWANE TAXI RANK USING D881 AND RETURN - PICK AND DROP.	IAIN NO	NU, TANE LET T POW ALW TH AND PASS INTUNDAMBLE TO	
12.11	2207KA2207KA00054185 - CHARTER SERVICE			
	FROM KRANSKOP TAXI RANK TO POINT WITHIN THE PROVINCE OF KZN ON	LY. NO F	PICKING UP OR SETTING DOWN OF PASSENGERS EN ROUTE	
12.12	2207KA2207XJ10054164 - KRANSKOP TO EMPANGENI AND RETURN			
	FROM KRANSKOP TAXI RANK TO ALWYN STREET TURN RIGHT TO MAN ROA	AD AND	THEN TURN LEFT TO F 4, FROM P74 TURN LEFT AT KWAJIM TO	
	P110, TURN LEFT TO R102, FROM P110 STRAIGHT TO GINGINDLOVU AND LEFT R66 TO RIGHT R102 AGAIN STRAIGHT TO EMPANGENI, AT EMPANGENI RAIL TAXI RANK OFF LOAD AND CONTINUE TO EMPANGENI TOP RANK, FROM EMPANGENI RAIL TAXI RANK TURN RIGHT TO TANNER ROAD TO MAIN			
	ROAD TO MAXWELL STREET AND THEN TURN LEFT TO BYNNE STREET AND			



LGKZNG45-2020-FEB

REGION: ALL

1) Application Number: APP0122137

3) Applicant: NC KHUZWAYO ID NO. 8106160618085

ID NO. 8106160618085 Association: NTUZUMA TAXI ASSOCIATION

5) Existing Licence Holder: KE KHUZWAYO

ID NO. 3608260201089

2) Gazette Number: LGKZNG45-2020-FEB

4) Applicant Address: F1007 NTUZUMA TOWNSHIP KWAMASHU 4359

6) Existing Licence Holder Address: F 1007 NTUZUMA T/SHIP KWA-MASHU DURBAN KWA-ZULU NATAL

8) Operating Licence Number: LGKZN1403000616

10) 1 X 15 (SEATED) + 0 (STANDING)

7) Type of application: RENEWAL AND DECEASED TRANSFER

9) Vehicle Type: MINIBUS

11) Region: GREATER NORTH

12.1 2206MY2206SA00049298 - NTUZUMA TO PHOENIX (UMHLANGA)

FROM THE STARTING POINT (ITHENDELE DRIVE TAXI RANK)NEAR KWANOZAZA SHOPPING CENTRE ALONG ANY OF THE INNER CIRCLE ROUTES! TO 4 WITHIN NTUZUMA TOWNSHIP ALONG ITHENDELE DRIVE LEFT INTO NTUZUMA ACCESS ROAD INTO INDUSTRIAL PARK ROAD LEFT INTO PHOENIX HIGHWAY RIGHT INTO INTO MIT LEFT INTO UMHLANGA ROCKS DRIVE INTO LIGHTHOUSE ROAD LEFT INTO TANAGER WAY RIGHT INTO LAGOON DRIVE RIGHT INTO LIGHT HOUSE ROAD LEFT INTO AN ON RAMP TO THE MITRIGHT INTO ARGYLE ROAD LEFT INTO UMGENI ROAD LEFT INTO UMGENI ROAD ROCEED TO THE RANK (S) AS PER ANY OF THE ROUTES (1.1 TO 1.5) ALTERNATIVE ROUTE ALONG THE M25 LEFT INTO THE N2 RIGHT INTO THE M41 AND PROCEED AS PER THE ABOVE ROUTE.

12.2 2206S92206MY00049300 - KWAMASHU TO NTUZUMA

FROM KWAMASHU MAIN TAXI RANK ON MALANDELA ROAD, INTO BHEJANE ROAD, LEFT INTO NYALA ROAD, INTO ITHENDELE DRIVE AND PROCEED TO THE INNER CIRCLE ROUTES WITHIN NTUZUMA AND TO THE RANK ON ITHENDELE DRIVE NEAR BHEKUZULU DRIVE. 6.1.1 ALTERNATIVE ROUTE

THE INNER CIRCLE ROUTES WITHIN TUZUMA TAKE-OUT AND TO THE END POINT ON ITHENDELE DRIVE NEAR BHEKUZULU DROVE.

THE INNER CIRCLE ROUTES WITHIN NI OZUMA TARE-OUT AND TO THE END POINT ON THEINDELE DRIVE NEAR BHEROZULU DROVE.

6.2. BESTER'S TAXI RANK TO NI OZUMA
FROM BESTER'S TAXI RANK, LEFT INTO NI OZUMA ACCESS ROAD, RIGHT INTO ITHENDELE DRIVE AND PROCEED TO ANY OF THE INNER CIRCLE
ROUTE(S) 1 TO 4 ABOVE, AND TO THE END POINT ON ITHENDELE DRIVE AND BHEKUZULU DRIVE TAXI RANK.

6.3. KWAMASHU CROSSROADS TO NI UZUMA
FROM KWAMASHU CROSSROADS TAXI RANK, LEFT INTO MALANDELA ROAD, LEFT INTO KWAMASHU HIGHWAY (N25), LEFT INTO NI UZUMA ACCESS

FROM KWAMASHU CROSSROADS TAXI RANK, LEFT INTO MALANDELA ROAD, LEFT INTO KWAMASHU HIGHWAY (M25), LEFT INTO NTUZUMA ACCESS ROAD, RIGHT INTO ITHENDELE DRIVE AND PROCEED TO ANY OF THE INNER CIRCLE ROUTE(S)1 TO 4 ABOVE, UNTIL THE END POINT ON ITHENDELE NEAR BHEKUZULU DRIVE TAXI RANK.

12.3 2206MY21004R00049295 - NTUZUMA TO DURBAN

FROM ITHENDELE DRIVE TAXI RANK NEAR KWANOZAZA SHOPPING CENTRE ALONG ANY OF ROUTES (S)1 TO 4 ABOVE INTO NTUZUMA ACESS ROAD RIGHT INTO KWAMASHU HIGHWAY (M25) INTO NORTH COAST ROAD INTO UMGENI ROAD (PROCEED TO SOLDIER'S WAY AND TO SOLDIER'S WAY TAX RANK OR RIGHT INTO LEOPOLD STREET RIGHT INTO WARWICK AVENUE INTO CENTENARY ROAD AND PROCEED TO CENTENARY ROAD TAXI RANK.

FROM ITHENDELE DRIVE TAXI RANK NEAR KWANOZAZA SHOPPING CENTRE ALONG ANY OF THE INNER CIRCLE ROUTES WITHIN NTUZUMA AS PER ROUTES 1 TO 4 ABOVE INTO KWAMASHU HIGHWAY(M25) RIGHT INTO THE N2 LEFT INTO INANDA ROAD (M21) INTO SEA COW LAKE ROAD RIGHT INTO NORTH COAST ROAD AND PROCEED TO THE END POINTS AS IN1.1 ABOVE.

FROM THE STATING POINT IN1.1 ABOVE INTO KWAMASHU HIGHWAY (M25 RIGHT INTO THE N2 LEFT INTO INANDA ROAD (M21) OFF RAMP LEFT INTO UMGENI ROAD (M19) ALONG UMGENI ROAD AND PROCEED TO THE END POINTS AS IN1.1

FROM THE STARTING POINT IN 1.1 ABOVE INTO KWAMASHU HIGHWAY RIGHT INTO THE N2 ALONG THE N2 LEFT INTO THE N3 ALONG THE N3 INTO OLD DUTCH ROAD (LEFT INTO CENTENARY ROAD AND PROCEED TO CENTENARY ROAD TAXI RANK OR INTO ALICE STREET RIGHT INTO SOLDIER'S WAY AND PROCEED TO SOLDIER'S WAY TAXI RANK.

FROM THE STARTING POINT IN 1.1 ABOVE INTO KWAMASHU HIGHWAY (M25) INTO NORTH COAST ROAD INTO UMGENI ROAD LEFT INTO ARGYLE ROAD RIGHT INTO BRICKHILL ROAD INTO POINT ROAD RIGHT INTO BAY TERRACE RIGHT INTO STANGER STREET LEFT INTO ORDNANCE ROAD LEFT INTO SOLDIER'S WAY RIGHT INTO QUEEN STREET RIGHT INTO FIELD STREET AND PROCEED TO SOLDIER'S WAY TAXI RANK OR INTO LEOPOLD STREET RIGHT INTO WARWICK AVENUE INTO CENTENARY ROAD AND PROCEED TO CENTENARY ROAD TAXI RANK.

12.4 2206MY2206RK00049296 - NTUZUMA TO PINETOWN

FROM THE STARTING POINT ON ITHENDELE DRIVE NEAR KWANOZAZA SHOPPING CENTRE ALONG ANY OF THE INNER CIRCLE ROUTES! TO 4 WITHIN NTUZUMA TOWNSHIP ALONG ITHENDELE DRIVE LEFT INTO NTUZUMA ACCEDD ROAD RIGHT INTO KWAMASHU HIGHWAY (\$25) TURN RIGHT INTO THE NZ ALONG THE NZ LEFT INTO INANDA ROAD (\$21) OFF RAMP RIGHT INTO UNGENI ROAD (M92) OFF SAMP RIGHT INTO WOODIE STREET RIGHT INTO HILL STREET AND PROCEED TO THE END POINT ON HILL STREET.

FROM THE STARTING POINT ABOVE ALONG THE ROUTES INDICATED ABOVE RIGHT INTO THE 122 ALONG THE N2 INTO THE N3 INTO THE M13 RIGHT INTO OLD MAIN ROAD RIGHT INTO MOODIE STREET RIGHT INTO HILL STREET AND PROCEED TO THE END POINT ON HILL STREET.

FROM THE STARTING POINT ABOVE ALONG THE ROUTES INDICATED ABOVE RIGHT INTO UMGENI ROAD (M9) ALONG THE M19 RIGHT INTO OTTO VOLEK ROAD LEFT INTO SHEPSTONE ROAD LEFT INTO REGENT STREET RIGHT INTO CHELSEA AVENUE LEFT INTO CHELSEA AVENUE LEFT INTO ELECOM ROAD RIGHT INTO OLD MAIN ROAD RIGHT INTO TRAFFORD ROAD LEFT INTO HILLCLIMB ROAD LEFT INTO KYALAMI ROAD INTO CIRCUIT ROAL LEFT INTO MALCOLM ROAD LEFT INTO ALESANDER ROAD LEFT INTO OLD MAIN ROAD RIGHT INTO MOODIE STREET RIGHT INTO HILL STREET AND PROCEED TO THE TAXI RANK ON HILL STREET.

12.5 2206MY2206U200049297 - NTUZUMA TO VERULAM

FROM THE STARTING POINT (ITHENDELE DRIVE TAXI RANK) NEAR KWANOZAZA SHOPPING CENTRE ALONG ANY OF THE INNER CIRCLE ROUTES WITHIN NTUZUMA TOWNSHIP ALONG ITHENDELE DRIVE LEFT INTO NTUZUMA ACCESS ROAD RIGHT INTO KWAMASHU HIGHWAY (126) ALONG THE M25 LEFT INTO R102 PASS WHITE HOUSE SHOPPING CENTRE ALONG R102 RIGHT INTO WICK STREET LEFT INTO IRELAND STREET AND PROCEED TO AN APPROVED TAXI RANK ON IRELAND STREET.

ALTERNATIVE ROUTE

ALONG THE SAME ROUTE ABOVE INTO NTUZUMA ACCESS ROAD INTO INDUSTRIAL PARK ROAD LEFT INTO PHOENIX HIGHWAY LEFT INTO R02 AND PROCEED TO VERULAM AS PER THE ABOVE ROUTE.

RESTRICTION: NO PICKING UP OF PASSENGERS ON PHOENIX HIGHWAY



LGKZNG45-2020-FEB REGION: ALL

12.6 21004R2206MY00049299 - DURBAN TO NTUZUMA

FROM SOLDIER'S WAY TAXI RANK RIGHT INTO FIELD STREET INTO ALBERT STREET INTO UMGENI ROAD INTO NORTH COAST ROAD INTO KWAMASHU HIGHWAY (M25) LEFT INTO NTUZUMA ACCESS ROAD ALONG NTUZUMA ACCESS ROAD RIGHT INTO ITHENDELE DRIVE AND PROCEED TO NTUZUMA ALONG ANY OF THE INNER CIRLE ROUTES WITHIN NTUZUMA.

FROM CENTENARY ROAD TAXI RANK RIGHT INTO MARKET ROAD LEFT INTO ALICE STREET LEFT INTO ALBERT STREET INTO UMGENI ROAD INTO NORTH COAST ROAD INTO KWAMASHU HIGHWAY (M25) AND PROCEED TO THE END POINT ALONG ROUTES IN5.1 ABOVE.

FROM SOLDIER'S WAY TAXI RANK RIGHT INTO FIELD STREET LEFT INTO LEOPOLD STREET INTO CANONGATE ROAD OR FROM CENTENARY ROAD TAXI RANK RIGHT INTO MARKET ROAD RIGHT INTO LEOPOLD STREET INTO CANONGATE ROAD INTO THE WESTERN FREEWAY (18) INTO THE N2 LEFT INTO KWAMASHU HIGHWAY (1825) AND PROCEED TO THE END POINT ALONG ROUTES IN5.1 ABOVE.



LGKZNG45-2020-FEB

REGION: ALL

1) Application Number: APP0122093

3) Applicant: IS MBONAMBI ID NO. 7512126457081

ID NO. 7512126457081
Association: THUTHUKANIMATHULI TAXI ASSOCIATION

5) Existing Licence Holder: NOT APPLICABLE

ID NO. NOT APPLICABLE

7) Type of application: NEW OPERATING LICENCE

9) Vehicle Type: MINIBUS

11) Region: NINGIZMU 1

2) Gazette Number: LGKZNG45-2020-FEB

4) Applicant Address: PO BOX423 AMANZIMTOTI KWAZULU-NATAL KWA-ZULU NATAL

6) Existing Licence Holder Address: NOT APPLICABLE

8) Operating Licence Number: LKNKZN0151059

10) 1 X 11 (SEATED) + 0 (STANDING)

12.1 2206SV2206LS00055022 - MAGABHENI TO DURBAN

FROM MAGABHENI TAXI RANK SIDIYA HIGHWAY TURN RIGHT PICK AND DROP IN THE TOWNSHIP TURN LEFT 1997 PICK AND DROP. TURN FIRST RIGHT 1997 PICK AND DROP, TURN LEFT 18102 AT EMAKETHE EBOMVU, DROP ONLY. TURN LEFT 1878 DROP, TURN RIGHT N2 (128), LEFT M4 INKOSI ALBERT LUTHULI FREEWAY STRAIGHT TO BROOK STREET. RANK68. PROCEED WITH R102 DROP TO WINKLESPRUIT, TURN LEFT 1603, TURN RIGHT N2 FREEWAY, TURN M4 INKOSI ALBERT LUTHULI TO BROOK STRRET RANK68. FROM P197, RIGHT TURN P578 DROP ONLY, TURN LEFT TO N2 (128), TURN LEFT M4 INKOSI ALBERT LUTHULI FREEWAY STRAIGHT TO BROOK STREET RANK68.

ALTERNATIVE ROUTE

FROM MAGABHENI TAXI RANK RIGHT SIDIYA HIGHWAY PICK AND DROP, TURN RIGHT #97 PICK AND DROP, TURN LEFT D800 TO IFRACOM RAILWAY STATION, TURN LEFT R102 DROP TURN, LEFT P97 DROP, TURN RIGHT P197 PICK AND DROP, RIGHT F578 OR R603 DROP LEFT N2 FREEWAY, TURN RIGHT ADAMS ROAD AMANZIMTOTI, TURN RIGHT R102 KINGSWAY ROAD, TURN AROUND AT AMANZIMTOTII RAILWAY STATION, PROCEED WITH F02 /KINGSWAYO, ROAD STRAIGHT TO PROSPECTON ROAD BECOMING R102, TURN LEFT OLD MAIN ROAD, RIGHT INWABI ROAD, LEFT THOMAS LANE-ISPHINGO RANK. BACK TO N2 NORTHBOUND, TURN LEFT TO M4 INKOSI ALBERT LUTHUL, LEFT HIMALAYAS ROAD DROP OUT ONLY, TURN RIGHT SOUTH RIGHT SOUTH COAST ROAD, TURN LEFT M7, RIGHT M5/SARNIA ROAD BECOMING UMBILO ROAD, TURN RIGHT GALE STREET, TURN RIGHT BEREA ROAD, STRAIGHT TO WEST STREET, LEFT BROOK STREET RANK68.

12.2 2206SV2209WC00055023 - MAGABHENI TO ISIPINGO

THE ROUTES ARE SAME AS TO DURBAN BUT ISIPHINGO IS THE DESTINATION. ON Nº NORTHBOUND, TURN LEFT JOYNER ROAD BECOMING JEFFELS ROAD, LEFT JEFFELS ROAD, RIGHT OLD MAIN ROAD, LEFT INWABI ROAD, LEFT THOMAS LANE TO THE RANK. OR Nº NORTHBOUND, RURN RIGHT JOYNER ROAD, TURN LEFT PROSPECTION ROAD BECOMING R102, TURN LEFT OLD MAIN ROAD, TURN RIGHT INWABI ROAD, TURN LEFT THOMAS LANE TO THE RANK AND RETURN ALONG THE SAME ROUTE

12.3 2206SV2206SW00055024 - MAGABHENI TO UMKOMAAS

FROM MAGABHENI TAXI RANK, TURN LEFT SIDIYA HIGHWAY, TURN RIGHT 1997, TURN LEFT P541, TURN LEFT PP78 SHERPSTONE ROAD AND MACLEAN ROAD, RANK AT UMKOMAAS RAILWAY STATION AND RETURN ON THE SAME ROUTE.



LGKZNG45-2020-FEB

REGION: ALL

- 1) Application Number: APP0122097
- Applicant: M THUSI ID NO. 6002035433085

Association: DALTON TAXI ASSOCIATION (DBN)

- 5) Existing Licence Holder: NOT APPLICABLE ID NO. NOT APPLICABLE
- 7) Type of application: NEW OPERATING LICENCE
- 9) Vehicle Type: MINIBUS
- 11) Region: DURBAN CENTRAL

- 2) Gazette Number: LGKZNG45-2020-FEB
- 4) Applicant Address: P O BOX 314 NTUMENI 3830
- 6) Existing Licence Holder Address: NOT APPLICABLE
- 8) Operating Licence Number: LKNKZN0118924
- 10) 1 X 15 (SEATED) + 0 (STANDING)
- 12.1

 2206LS22071T10054023 DURBAN TO ESHOWE
 FROM RANK NUMBER 100 ON SYDNEY ROAD, TURN RIGHT CANBERRA ROAD, RIGHT INTO GALE STREET, TURN LEFT INTO BEREA ROAD, INTO THE
 WESTERN FREEWAY (N3), INTO THE N2 AND PROCEED ALONG THE N2, PASS TONGAAT TOLLGATE, PASS MYOTI TOLLGATE AND ACROSS TUGELA
 RIVER, PASS DOKODWENI PLAZA, TURN LEFT AND JOIN ESHOWE MAIN ROAD, FROM ESHOWE STRAIGHT TO OSBORNE ROAD, TURN LEFT TO
 NTUMENI, INTO OSUNGULWENI, THAT IS WHERE WE START TO PICK UP AND DROP OFF PASSENGERS, GO THROUGH TO LINDELA, PASS
 MTHUNGWENI, PASS TULWANE TO JAMESON DRIFT AND RETURN.
- 12.2 2206LS2207EP10054038 DURBAN TO NKANDLA
 FROM RANK NUMBER 100 ON SYDNEY ROAD, TURN RIGHT CANBERRA ROAD, TURN RIGHT INTO GALE STREET, TURN LEFT INTO BEREA ROAD, INTO
 THE N3, INTO THE N2 NORTH COAST AND ALONG THE N2, PASS TONGAAT TOLLGATE, PASS MYOTI TOLLGATE, KEEP LEFT TO TAKE KWADUKUZA OFF
 RAMP, FROM STANGER, PASS KRANSKOP, PASS GCOTHOYI, PASS VUKAPHANSI, PASS JAMESON DRIFT, PASS DOLWANE MFONGOSI, DIRECT AND
 RETURN.



1)	Application Number: APP0122100	2)	Gazette Number: LGKZNG45-2020-FEB	
3)	Applicant: DI MNTUNGWA ID NO. 7408155346081 Association: TUGELA FERRY TAXI ASSOCIATION	4)	Applicant Address: P O BOX 210 TUGELA FERRY KWAZULU- NATAL 3010	
5)	Existing Licence Holder: NOT APPLICABLE ID NO. NOT APPLICABLE	6)	Existing Licence Holder Address: NOT APPLICABLE	
7)	Type of application: NEW OPERATING LICENCE	8)	Operating Licence Number: NOTAVAILABLE	
9)	Vehicle Type: MINIBUS	10)	1 X 15 (SEATED) + 0 (STANDING)	
11)	Region: UMZINYATHI			
12.1	2202C722068T10052777 - TUGELA FERRY TO PIETERMARITZBURG FROM APPROVED TAXI RANK IN TUGELA FERRY INTO B3 PASS GREYTOWN, PASS NEW HANOVER INTO OLD GREYTOWN ROAD INTO PIETERMARITZBURG TAXI RANK, RETURN ALONG FORWARD ROUTE IN REVERSE.			
12.2	2202DH1205GJ10052783 - TUGELA FERRY TO JOHANNESBURG: FROM APPROVED RANK IN TUGELA FERRY PASS POMEROY, DUNDEE PASS NEW CASTLE PASS VOLKSRUST, STANDERTON PASS BALFOUR INTO HEIDELBURG INTO N3 PROCEED TO JOHANNESBURG TAXI RANK OFFLOAD, LOAD AND RETURN ALONG THE FORWARD ROUTE IN RESERVE.			
12.3	2202DH2202C710052780 - TUGELA FERRY TO GREYTOWN FROM APPROVED TAXI RANK IN TUGELA FERRY INTO R3 ROADS, PASS KEATES DRIFT - INTO GREYTOWN TAXI RANK RETURN ALONG THE SAME ROUTE.			
12.4	2202DH2202DH00052779 - FROM TUGELA FERRY TAXI RANK TO POINT WITHIN THE PROVINCE OF KZN ONLY. NO PICKING UP OR SETTING DOWN OF PASSENGERS EN ROUTE.			
12.5	2202DH2202DH00052781 - TUGELA FERRY TO POMEROY FROM APPROVED TAXI RANK, RETURN ALONG THE SAME ROUTE.			
12.6	2202DH2206LS10052782 - TUGELA FERRY TO DURBAN FROM APPROVED TAXI RANK IN TUGELA FERRY INTO R3 PASS GRE PASSENGERS ONLY AT PINETOWN M3, BACK INTO N3 INTO ALICE S RESERVE.			



	A II II A APPRICATE		0 II N 1 101/7N0 15 0000 550			
1)	Application Number: APP0122105	2)	Gazette Number: LGKZNG45-2020-FEB			
3)	Applicant: SM GASA	4)	Applicant Address:			
	ID NO. 7008205312081 Association: KRANSKOP TAXI ASSOCIATION		PO BOX 48906 KRANSKOP			
	ASSOCIATION TAXIAGGGGIATION		3268			
5)	Existing Licence Holder: NOT APPLICABLE	6)	Existing Licence Holder Address:			
'	ID NO. NOT APPLICABLE	-,	NOT APPLICABLE			
7)	Type of application: NEW OPERATING LICENCE	8)	Operating Licence Number: NOTAVAILABLE			
9)	Vehicle Type: MINIBUS	10)	1 X 15 (SEATED) + 0 (STANDING)			
11)	Region: UMGUNGUNDLOVU	10)	1 X 13 (SEXTED) + 0 (STANDING)			
<u> </u>						
12.1	2202C722068T10054174 - KRANSKOP TO PIETERMARITZBURG AND RETURN					
	FROM KRANSKOP TAXI RANK TURN RIGHT ALWYN STREET AND JOIN MAIN ROAD, FROM MAIN ROAD TURN RIGHT #4 AND THEN TURN LEFT AHERNS					
	R33 TO LEFT MISPAH R33 DELIVER PASSENGERS TO PIETERMARITZBURG ON R33 ROAD, PICK AND DROP NEW HANOVER, MPOLWENI UNTIL PIETERMARITZBURGIN CHURCH STREET AND DELIVER THE PASSENGERS TOWN TO MASUKWANA TAXI ASSOCIATION AND RETURN.					
12.2						
12.2						
	FROM KRANSKOP TAXI RANK JOIN ALWYN STREET AND TURN RIGHT AT MAIN ROAD STRAIGHT TO 174 TURN RIGHT AT 174 PASS GREYTOWN TO WEENEN, JOIN R104 TO N11, FROM N11 TO N3 AND M1 IN JOHANNESBURG FROM M1 JOIN JOE SLOVO STREET TO ANDERSON STREET AND THEN TO					
	COMMITION INTO WANDERES TAXI AND RETURN.					
12.3	2207KA22027Q10054167 - KRANSKOP TO STANGER AND RETURN.					
	FROM KRANSKOP TAXI RANK TO ALWYN STREET AND TURN TO MAIN ROAD, FROM MAIN ROAD TURN LEFT 174 PASS MAPHUMALO STRAIGHT TO					
	STANGER AT STANGER 17/4 TURN RIGHT KINGSHAKA ROAD AND LEFT LINK ROAD FROM LINK ROAD TURN RIGHT TO BALCOMB STREET AND RIGHT TO					
	STANGER TAXI RANK AND RETURN.					
12.4	2207KA2202C700054172 - KRANSKOP TO GREYTOWN, FROM KRANSKOP T					
	MAIN ROAD AND TURN RIGHT R74 STRAIGHT TO GREYTOWN FROM DURBAN STREET TURN LEFT MAIKLAND STREET AND TURN RIGHT SARGEANT STREET TO GREYTOWN TAXI RANK AND RETURN.					
12.5	2207KA2206LS10054162 - KRANSKOP TO DURBAN AND RETURN:					
	FROM KRANSKOP TAXI RANK TURN RIGHT TO ALWYN STREET, FROM ALWYN TURN RIGHT TO MAIN ROAD, AND THEN TURN LEFT TO 74 DOWN TO					
	STANGER. FROM STANGER JOIN Nº STRAIGHT TO DURBAN FROM Nº TURN LEFT TO M41 AND TURN LEFT TO M4, JOIN M17 FROM M4 TO UMNGENI					
	ROAD AND TURN RIGHT TO LEOPOLD ROAD FROM THERE TO MI3 BEREA, TURN RIGHT TO WARWICK AVENUE ROM MI3 BEREA AND THEN JOIN MA NORTH COAST ALICE STREET TO YMCA RANK IN DURBAN AND RETURN.					
12.6	2207KA2206WA10054166 - FROM KRANSKOP TO MANDINI AND RETURN					
12.0						
	FROM KRANSKOP TAXI RANK TO ALWYN STREET FROM ALWYN STREET TURN RIGHT TO MAIN TURN ELFT KWAJIM R4 TIO P110 AND TURN LEFT R102, FROM R102 TOP P415 AND TURN RIGHT TO P459 AND LEFT MANDINI TAXI RANK AND RETURN.					
12.7						
12.7	2207KA2207EP10054176 - KRANSKOP TO NKANDLA AND RETURN. FROM KRANSKOP TAXI RANK TURN RIGHT ALWYN STREET AND LEFT TO MAIN ROAD, FROM MAIN ROAD TURN LEFT P162 PICK AND DROP MAKHABELENI , DOLWANE AND NSUZE AREA TO NKANDLA TURN RIGHT HADEBE STREET					
	THEN RIGHT TO NKANDLA TAXI RANK AND RETURN.					
12.8	2207KA2207KA00054169 - KRANSKOP TO MAPHUMALO AND RETURN.					
	FROM KRANSKOP TAXI RANK JOIN ALWYN STREET AND RIGHT MAIN ROAD, FROM MAIN ROAD TURN LEFT 174 PASS KWAMXHOSA RANK PICK AND					
	DROP RIGHT TO KWAMAPHUMALO. FROM R74 TURN RIGHT D893 TO MAPHÚMALO TAXI RANK AND RETURN.					
12.9	2207KA2207KA00054178 - KRANSKOP TO NTUNJAMBALI AND RETURN.					
	FROM KRANSKOP TAXI RANK TURN RIGHT ALWYN STREET TO MAIN ROAD, TURN LEFT TO MAIN ROAD STRAIGHT TO D338 NTUNJAMBILI RANK PICK					
	AND DROP AND RETURN.					
12.10	2207KA2207KA00054180 - KRANSKOP TO NDONDONDWANE AND RETURN					
	FROM KRANSKOP TAXI RANK TURN RIGHT ALWYN STREET AND THEN TO MAIN ROAD , TAKE LEFT FROM ALWYN AND PASS NTUNJAMBILI TO					
	NDONDONWANE TAXI RANK USING D881 AND RETURN - PICK AND DROP.					
12.11	2207KA2207XJ10054164 - KRANSKOP TO EMPANGENI AND RETURN					
	FROM KRANSKOP TAXI RANK TO ALWYN STREET TURN RIGHT TO MAN ROAD AND THEN TURN LEFT TO 174, FROM P74 TURN LEFT AT KWAJIM TO					
	P110, TURN LEFT TO R102, FROM P110 STRAIGHT TO GINGINDLOVU AND LEFT R66 TO RIGHT R102 AGAIN STRAIGHT TO EMPANGENI, AT EMPANGENI RAIL TAXI RANK OFF LOAD AND CONTINUE TO EMPANGENI TOP RANK, FROM EMPANGENI RAIL TAXI RANK TURN RIGHT TO TANNER ROAD TO MAIN					
	ROAD TO MAXWELL STREET AND THEN TURN LEFT TO BYNNE STREET AN					



LGKZNG45-2020-FEB

REGION: ALL

1) Application Number: APP0122109

Applicant: TJ MTHEMBU 3) ID NO. 4511170223087

Association: DURBAN LONG DISTANCE TAXI ASSOCIATION

Existing Licence Holder: NOT APPLICABLE **ID NO.** NOT APPLICABLE 5)

Type of application: NEW OPERATING LICENCE 7)

Vehicle Type: MINIBUS 9)

Region: DURBAN CENTRAL 11)

Gazette Number: LGKZNG45-2020-FEB 2)

Applicant Address: 4) P O BOX 7441 EMPANGENI RAIL

3910

Existing Licence Holder Address: 6) NOT APPLICABLE

Operating Licence Number: LKNKZN017643 8)

1 X 15 (SEATED) + 0 (STANDING) 10)

12.1

2206LS2206YW10049731 - DURBAN TO MAHLABATHINI
FROM CRABBE STREET TAXI RANK, INTO OSBORNE STREET, INTO FIRST AVENUE / STAMFORDHILL ROAD INTO ARGYLE ROAD AND JOIN MIPROCEED
TO N2 AT BALLITO, INTO AND ALONG N2 TO R66, INTO AND ALONG R66 BY PASSING ESHOWE, INTO AND ALONG R84, RIGHT INTO AND ALONG R66 TO
ULUNDI, INTO PRINCESS MAGOGO STREET TO ULUNDI TAXI RANK AND RETURN.

FROM ULUNDI TAXI RANK INTO PRINCESS MGOGO STREET, INTO AND ALONG R66, INTO AND ALONG R64, INTO AND ALONG R66 BY PASSING ESHOWE, INTO AND ALONG N2, JOIN M4 AT BALLITO, PROCEED ALONG M4 TO DURBAN, RIGHT INTO ARGYLE ROAD, LEFT INTO UMGENI ROAD, RIGHT INTO LEOPOLD STREET, RIGHT INTO WARWICK AVENUE, RIGHT INTO ALICE STREET, LEFT INTO ALBERT STREET, INTO UMGENI ROAD TO CRABBE STREET TAXI RANK

12.2

21004R21004R00049732 - DURBAN TO KRANSKOP FROM CARTWRIGHT FLATS TAXI RANK, INTO UMGENI ROAD TURN INTO ARGYLE ROAD AND JOIN M4 PROCEED TO N2 AT BALLITO, PROCEED ALONG N2 INTO AND ALONG R74 BY PASSING STANGER TO KRANSKOP, RIGHT INTO MAIN ROAD KRANSKOP TO KRANSKOP TAXI RANK AND RETURN.

FROM KRANSKOP TAXI RANK, INTO MAIN ROAD, INTO AND ALONG 174 BY PASSING STANGER, INTO AND ALONG 12, JOIN M4 AT BALLITO, PROCEED ALONG M4 TO DURBAN, RIGHT INTO ARGYLE ROAD, LEFT INTO UMGENI ROAD, RIGHT INTO LEOPOLD STREET, RIGHT INTO WARWICK AVENUE, RIGHT INTO ALICE STREET, LEFT INTO ALBERT STREET TO CARTWRIGHT FLATS TAXI RANK.

12.3 21004R2207BP10049733 - DURBAN TO DUNDEE

> FROM CRABBE STREET TAXI RANK, INTO OSBORNE STREET, INTO FIRST AVENUE JOIN EPSOME ROAD, UMGENI ROAD INTO LEOPOLD STREET JOIN N3 AND PROCEED ALONG N3 TO F103 AT COLENSO, ALONG R103, JOIN N11 PROCEED TO R692 TO DUNDEE INTO AND ALONG R68, INTO DUNDEE AND TURN TO VICTORIA STREET TAXI RANK IN DUNDEE AND RETURN.

> FROM VICTORIA STREET TAXI RANK INTO AND ALONG F68, INTO AND ALONG F692, INTO AND ALONG N11, INTO AND ALONG F103, JOIN N3 AT COLENSO, INTO AND ALONG N3 TO DURBAN, OLD DUTCH ROAD, ALICE STREET, LEFT INTO ALBERT STREET, UMGENI ROAD TO CRABBE STREET TAXI

12.4 21004R2207W310049734 - DURBAN TO RICHARDS BAY

> FROM CRABBE STREET TAXI RANK, INTO OSBORNE STREET, INTO FIRST AVENUE / STAMFORDHILL ROAD INTO ARGYLE ROAD JOIN MI PROCEED TO N2 AT BALLITO, INTO AND ALONG N2 TO R34, INTO AND ALONG R34 (JOHN ROSS HIGHWAY), INTO AND ALONG BULLION ROAD, INTO KRUGER RAND ROAD TO RICHARDSBAY TAXI RANK AND RETURN.

FROM RICHARDSBAY TAXI RANK, INTO KRUGER RAND ROAD, INTO AND ALONG BULLION ROAD, ALONG 184 (JOHN ROSS HIGHWAY), INTO AND ALONG N2, JOIN M4 AT BALLITO, PROCEED ALONG M4 TO DURBAN, RIGHT INTO ARGYLE ROAD, LEFT INTO UMGENI ROAD, RIGHT INTO LEOPOLD STREET, RIGHT INTO WARWICK ÄVENUE, RIGHT INTO ALICE STREET, LEFT INTO ALBERT STREET, INTO UMGENI ROAD INTO CRABBE STREET TAXI RANK

12.5

FROM CRABBE STREET TAXI RANK, INTO OSBORNE STREET, INTO FIRST AVENUE / STAMFORDHILL ROAD INTO ARGYLE ROAD JOIN MI PROCEED TO N2 AT BALLITO, INTO AND ALONG № TO R22 AT HLUHLUWE INTO MAIN ROAD HLULUWE, INTO HLULUWE TAXI RANK AND RETURN.

FROM HLULUWE TAXI RANK, INTO MAIN ROAD, INTO AND ALONG P22. INTO AND ALONG N2, JOIN M4 AT BALLITO: PROCEED ALONG M4 TO DURBAN. RIGHT INTO ARGYLE ROAD, LEFT INTO UMGENI ROAD, RIGHT INTO LEOPOLD STREET, RIGHT INTO WARWICK AVENUE, RIGHT INTO ALICE STREET, LEFT INTO ALBERT STREET, INTO UMGENI ROAD TO CRABBE STREET TAXI RANK

12.6 21004R2100F510049737 - DURBAN TO NEWCASTLE

FROM CRABBE STREET TAXI RANK, INTO OSBORNE STREET, INTO FIRST AVENUE INTO EPSOME ROAD AND TURN INTO LEOPOLD STREET, INTO AND ALONG N3 AND PROCEED TO R103 AT COLENSO INTO AND ALONG R103, INTO AND ALONG N11 TO NEWCASTLE, TURN INTO ALLEN STREET, INTO KIRKLAND STREET, VOORTREKKER STREET TO NEWCASTLE TAXI RANK AND RETURN.

FROM NEWCASTLE TAXI RANK INTO VOORTREKKER STREET, INTO KIRKLAND STREET, INTO ALLEN STREET, INTO AND ALONG IN1, INTO AND ALONG R103, JOIN N3 AT COLENSO, INTO AND ALONG N5 TO DURBAN, INTO OLD DUTCH ROAD, ALICE STREET

12.7 21004B2100BF10049739 - DURBAN TO LADYSMITH/ EMNAMBITHI

FROM CRABBE STREET TAXI RANK, INTO OSBORNE STREET INTO FIRST AVENUE, JOIN EPSOME ROAD, UMGENI ROAD INTO LEOPOLD STREET, JOIN N3 AND PROCEED ALONG N3, FROM N3 ONTO R103 AT COLENSO JOIN N11 INTO LADYSMITH AND TURN AT QUEEN STREET TO LADYSMITH TAXI RANK AND RETURN.

FROM LADYSMITH TAXI RANK INTO QUEEN STREET, INTO N11, INTO AND ALONG R103, JOIN N3 AT COLENSO, INTO AND ALONG N8 TO DURBAN, INTO OLD DUTCH ROAD, ALICE STREET, LEFT INTO ALBERT STREET, UMGENI ROAD TO CRABBE STREET TAXI RANK



LGKZNG45-2020-FEB

REGION: ALL

12.8 21004R22071P10049740 - DURBAN TO GINGINDLOVU

FROM APPROVED TAXI RANK IN DURBAN TO APPROVED TAXI RANK IN GINGINDLOVU DIRECT AND RETURN

FORWARD TRIP ROUTE: FROM CRABBE STREET TAXI RANK, INTO OSBORNE STREET, INTO FIRST AVENUE / STAMFORDHILL ROAD INTO ARGYLE ROAI JOIN M4 PROCEED TO N2 AT BALLITO, PROCEED ALONG THE N2 TO R258, INTO AND ALONG F258, INTO AND ALONG ROAD R102 TO MAIN STREET, GINGINDLOVU, CONTINUE ALONG MAIN STREET TO GINGINDLOVU TAXI RANK AND RETURN.

RETURN TRIP ROUTE: FROM GINGINDLOVU TAXI RANK INTO MAIN STREET, INTO AND ALONG R02, INTO AND ALONG R258, INTO N2, JOIN M4 AT BALLITO, PROCEED ALONG M4 TO DURBAN, RIGHT INTO ARGYLE ROAD, LEFT INTO UMGENI ROAD, RIGHT INTO LEOPOLD STREET, RIGHT INTO WARWICK AVENUE, RIGHT INTO ALICE STREET, LEFT INTO ALBERT STREET, INTO UMGENI ROAD TO CRABBE STREET TAXI RANK.

12.9 21004R2207XJ10049741 - DURBAN TO EMPANGENI

FROM APPROVED TAXI RANK IN DURBAN TO APPROVED TAXI RANKS IN EMPANGENI DIRECT AND RETURN.

FROM CRABBE STREET TAXI RANK, INTO OSBORNE STREET, INTO FIRST AVENUE / STAMFORDHILL ROAD INTO ARGYLE ROAD JOIN M PROCEED TO N2 AT BALLITO, INTO AND ALONG N2 TO R66, INTO AND ALONG R66 BY PASSING GINGINDLOVU, INTO ALONG R102 TO EMPANGENI, LEFT INTO AND ALONG JOHN ROSS HIGHWAY TO EMPANGENI"A" TAXI RANK AND RETURN.

FROM EMPANGENI "A" TAXI RANK INTO AND ALONG JOHN ROSS HIGHWAY, RIGHT INTO ROZ, INTO AND ALONG R66 BY PASSING GINGINDLOVU, INTO AND ALONG N2, JOIN M4 AT BALLITO, PROCEED ALONG M4 TO DURBAN, RIGHT INTO ARGYLE ROAD, LEFT INTO UMGENI ROAD, RIGHT INTO LEOPOLD STREET, RIGHT INTO WARWICK AVENUE, RIGHT INTO ALICE STREET, LEFT INTO ALBERT STREET, INTO UMGENI ROAD TO CRABBE STREET TAXI RANI

FROM CRABBE STREET TAXI RANK, INTO OSBORNE STREET, INTO FIRST AVENUE / STAMFORDHILL ROAD INTO ARGYLE ROAD JOIN M PROCEED TO N2 AT BALLITO, INTO AND ALONG Nº TO R66, INTO AND ALONG R66 BY PASSING GINGINDLOVU INTO AND ALONG R102, INTO AND ALONG TANNER ROAD (EMPANGENI RAIL), TO "B" RANK EMPANGENI RAIL AND RETURN.

FROM "B" RANK EMPANGENI RAIL INTO AND ALONG TANNER ROAD, INTO AND ALONG R02, INTO AND ALONG R66 BY PASSING GINGINDLOVU, INTO N2, JOIN M4 AT BALLITO, PROCEED ALONG M4 TO DURBAN, RIGHT INTO ARGYLE ROAD, INTO UMGENI ROAD, RIGHT INTO LEOPOLD STREET, RIGHT INTO WARWICK AVENUE, RIGHT INTO ALICE STREET, LEFT INTO ALBERT STREET, INTO UMGENI ROAD TO CRABBE STREET TAXI RANK.

12.10

21004R2100CQ10049742 - DURBAN TO MANDENI FROM APPROVED TAXI RANK IN DURBAN TO APPROVED TAXI RANK IN MANDINI DIRECT AND RETURN FORWARD TRIP

ROUTE: FROM CARTWRIGHT FLATS TAXI RANK INTO UMGENI ROAD TURN INTO ARGYLE ROAD AND JOIN M4 PROCEED TO N2 AT BALLITO, INTO AND ALONG N2 UNTIL R245, INTO AND ALONG R245 VIA DARNALL TO R102, INTO AND ALONG R102 TO R258 INTO MANDINI, INTO AND ALONG MAIN ROAD MANDINI TO AMATIKULU RANKING AT THE MANDINI TAXI RANK AND RETURN.

ROUTE: FROM MANDINI TAXI RANK INTO AND ALONG MAIN ROAD FROM AMATIKULU, INTO 1258, INTO AND ALONG R102 VIA DARNALL INTO AND ALONG R245, INTO N2, JOIN M4 AT BALLITO, PROCEED ALONG M4 TO DURBAN, RIGHT INTO ARGYLE ROAD, LEFT INTO UMGENI ROAD, RIGHT INTO LEOPOLD STREET, RIGHT INTO WARWICK AVENUE, RIGHT INTO ALICE STREET, LEFT INTO ALBERT STREET TO CARTWRIGHT FLATS TAXI RANK.

12.11 21004B2206Y410049743 - DUBBAN TO MELMOTH

ROM APPROVED TAXI RANKS IN DURBAN TO APPROVED TAXI RANK IN MELMOTH DIRECT AND RETURN

FROM CRABBE STREET TAXI RANK, LEFT INTO OSBORNE. INTO FIRST AVENUE / STAMFORDHILL ROAD INTO ARGYLE ROAD JOIN M PROCEED TO N2 AT BALLITO, INTO AND ALONG Nº TO R66, INTO AND ALONG R66 TO MELMOTH, INTO AND VICTORIA STREET TO MELMOTH TAXI RANK AND RETURN.

FROM MELMOTH TAXI RANK INTO VICTORIA STREET, INTO AND ALONG №6, INTO AND ALONG №, JOIN M4 AT BALLITO; PROCEED ALONG M4 TO DURBAN, RIGHT INTO ARGYLE ROAD, LEFT INTO UMGENI ROAD, RIGHT INTO LEOPOLD STREET, RIGHT IN TO WARWICK AVENUE, RIGHT INTO ALICE STREET, LEFT INTO ALBERT STREET, INTO UMGENI ROAD TO CRABBE STREET TAXI RANK.

12.12 21004B2207FP10049745 - DUBBAN TO BABANANGO

FROM APPROVED TAXI RANK IN DURBAN TO APPROVED TAXI RANK IN BABANANGO DIRECT AND RETURN.

FROM CARTWRIGHT FLATS TAXI RANK INTO UMGENI ROAD TURN INTO ARGYLE ROAD AND JOIN Mª PROCEED TO N2 AT BALLITO, INTO AND ALONG THE N2 TO R66, INTO AND ALONG P66, LEFT INTO AND ALONG P68 TO TAXI RANK AT BABANANGO AND RETURN.

FROM BABANANGO TAXI RANK INTO AND ALONG F68, INTO AND ALONG F66, INTO N2, JOIN M4 AT BALLITO; PROCEED ALONG M4 TO DURBAN, RIGHT INTO ARGYLE ROAD, LEFT INTO UMGENI ROAD, RIGHT INTO LEOPOLD STREET, RIGHT INTO WARWICK AVENUE, RIGHT INTO ALICE STREET, LEFT INTO ALBERT STREET, TO CARTWRIGHT FLATS TAXI RANK.

12.13 21004B21004B00049746 - DURBAN TO MANGUZA

FROM APPROVED TAXI RANKS IN DURBAN TO APPROVED TAXI RANKS IN MANGUZA DIRECT AND RETURN.

FROM CARTWRIGHT FLATS TAXI RANK INTO UMGENI ROAD TURN INTO ARGYLE ROAD AND JOIN M4 PROCEED TO N2 AT BALLITO, INTO AND ALONG N2, INTO AND ALONG R38, INTO AND ALONG R38, INTO AND ALONG R38, INTO AND ALONG R38, INTO MAIN ROAD KWANGWANASE TO KWANGWANSE TAXI RANK AND RETURN.

FROM KWANGWANASE TAXI RANK INTO MAIN ROAD, INTO AND ALONG F22, INTO AND ALONG F38 PASSING JOZINI, INTO AND ALONG N2, JOIN M4 AT BALLITO, PROCEED ALONG M4 TO DURBAN, RIGHT INTO ARGYLE STREET, LEFT INTO UMGENI ROAD, RIGHT INTO LEOPOLD STREET, RIGHT INTO WARNICK AVENUE, RIGHT INTO ALICE STREET, LEFT INTO ALBERT STREET, TO CARTWRIGHT FLATS TAXI RANK.



REGION: ALL

12.14

21004R22074410049747 - DURBAN TO MTUBATUBA FROM APPROVED TAXI RANK IN DURBAN TO APPROVED TAXI RANK IN MTUBATUBA DIRECT AND RETURN FORWARD TRIP

ROUTE: FROM CRABBE STREET TAXI RANK, LEFT INTO OSBORNE STREET INTO FIRST AVENUE / STAMFORDHILL ROAD INTO ARGYLE ROAD JOIN M PROCEED TO N2 AT BALLITO, INTO AND ALONG № TO BHOBOZA ROAD (MTUBATUBA) INTO AND ALONG BHOBOZA ROAD, INTO AND ALONG RIVERVIEW ROAD, INTO AND ALONG JOHN ROSS ROAD, INTO AND ALONG NYATHI ROAD TO MTÚBATUBA TAXI RANK AND RETURN.

ROUTE: FROM MTUBATUBA TAXI RANK, INTO AND ALONG NYATHI ROAD, INTO AND ALONG JOHN ROSS ROAD, INTO AND ALONG RIVERVIEW ROAD, INTO AND ALONG BHOBOZA ROAD, INTO AND ALONG M2, JOIN M4 AT BALLITO, PROCEED ALONG M2 TO DURBAN, RIGHT INTO ARGYLE ROAD, LEFT INTO UMGENI ROAD, RIGHT INTO LEOPOLD STREET, RIGHT INTO WARWICK AVENUE, RIGHT INTO ALICE STREET, LEFT INTO ALBERT STREET, UMGEN ROAD TO CRABBE STREET TAXI RANK

12.15

2206LS22071T10049748 - DURBAN TO ESHOWE FROM APPROVED TAXI RANK IN ESHOWE DIRECT AND RETURN.

FROM CRABBE STREET TAXI RANK, LEFT INTO OSBORNE STREET INTO FIRST AVENUE / STAMFORDHILL ROAD INTO ARGYLE ROAD JOIN M PROCEED TO N2 AT BALLITO, CONTINUE ALONG N2 TO R66, INTO AND ALONG R66, TO ESHOWE, INTO AND ALONG JOHN ROSS HIGHWAY, INTO OSBORNE ROAD TO ESHOWE TAXI RANK AND RETURN.

FROM ESHOWE TAXI RANK INTO OSBORNE ROAD, INTO AND ALONG JOHN ROSS HIGHWAY, INTO AND ALONG **B**6, INTO AND ALONG N2, JOIN M4 AT BALLITO, PROCEED ALONG M4 TO DURBAN, RIGHT INTO ARGYLE ROAD, LEFT INTO UMGENI ROAD, RIGHT INTO LEOPOLD STREET, RIGHT INTO WARWICK AVENUE, RIGHT INTO ALICE STREET, LEFT INTO ALBERT STREET, UMGENI ROAD TO CRABBE STREET TAXI RANK.

12.16

21004R2206LS00049749 - DURBAN TO MKUZE FROM APPROVED TAXI RANK IN DURBAN TO APPROVED TAXI RANK IN MKUZE DIRECT AND RETURN.

FROM CARTWRIGHT FLATS TAXI RANK INTO UMGENI ROAD TURN INTO ARGYLE ROAD AND JOIN M4 PROCEED TO N2 AT BALLITO, INTO AND ALONG N2 RIGHT INTO MKUZE MAIN ROAD, INTO EAGLE AVENUE TO MKUZE TAXI RANK AND RETURN.

FROM MKUZE TAXI RANK INTO EAGLE AVENUE, INTO MAIN ROAD, INTO AND ALONG M, JOIN M4 AT BALLITO, PROCEED ALONG M4 TO DURBAN, RIGHT INTO ARGYLE ROAD, LEFT INTO UMBENI ROAD, RIGHT INTO LEOPOLD STREET, RIGHT INTO WARWICK AVENUE, RIGHT INTO ALICE STREET, LEFT INTO ALBERT STREET TO CARTWRIGHT FLATS TAXI RANK.

21004R22027Q10049750 - DURBAN TO STANGER 12.17

FROM APPROVED TAXI RANK IN DURBAN TO APPROVED TAXI RANK IN STANGER DIRECT AND RE TURN FORWARD TRIP

ROUTE: FROM CARTWRIGHT FLATS TAXI RANK INTO UMGENI ROAD TURN INTO ARGYLE ROAD AND JOIN M, INTO AND ALONG M4, INTO R214 VIA UMHLALI, JOIN R102 VIA SHAKASKRAAL TURN INTO CHIEF ALBERT LUTHULI STREET INTO BALCOMBE ROAD TO KWA DUKUZA/STANGER TAXI RANK AND RETURN.

ROUTE: FROM KWADUKUZA / STANGER TAXI RANK INTO BALCOMBE ROAD, INTO CHIEF ALBERT LUTHULI STREET, JOIN THE R02 VIA SHAKASKRAAL, INTO R214 VIA UMHLALI , INTO AND ALONG M4 TO DURBAN, INTO ARGYLE ROAD, LEFT INTO UMGENI ROAD, RIGHT INTO LEOPOLD STREET, RIGHT INTO WARWICK AVENUE, RIGHT INTO ALICE STREET LEFT INTO ALBERT STREET, INTO CARTWRIGHT FLATS TAXI RANK.

12.18

21004R21004R00049751 - DURBAN TO PONGOLA APPROVED TAXI RANKS IN DURBAN TO APPROVED TAXI RANKS IN PONGOLA DIRECT AND RETURN.

FROM CARTWRIGHT FLATS TAXI RANK, INTO UMGENI ROAD, INTO ARGYLE ROAD JOIN M4 PROCEED TO N2 AT BALLITO, INTO AND ALONG № TO PONGOLA, TURNING INTO PONGOLA TAXI RANK AND RETURN.

FROM PONGOLA TAXI RANK, INTO AND ALONG N2, JOIN M4 AT BALLITO, PROCEED ALONG M4 TO DURBAN, RIGHT INTO ARGYLE ROAD, LEFT INTO UMGENI ROAD, RIGHT INTO LEOPOLD STREET, RIGHT INTO WARWICK AVENUE, RIGHT INTO ALICE STREET LEFT INTO ALBERT STREET, INTO

CARTWRIGHT FLATS TAXI RANK.

12.19 21004R22076I10049752 - DURBAN TO NONGOMA FROM APPROVED TAXI RANK IN DURBAN TO APPROVED TAXI RANK IN NONGOMA .

FORWARD TRIP

ROUTE: FROM CRABBE STREET TAXI RANK LEFT INTO OSBORNE STREET, INTO FIRST AVENUE / STAMFORDHILL ROAD INTO ARGYLE ROAD AND JOIN M4 PROCEED TO N2 AT BALLITO, INTO AND ALONG N2 TO R66, INTO AND ALONG R66 BY PASSING ESHOWE, INTO AND ALONG R84, TURN TO R66 TO NONGOMA BY PASSING ULUNDI TO NONGOMA TAXI RANK AND RETURN.

RETURN TRIP.

ROUTE: FROM NONGOMA TAXI RANK, TURN INTO F66 BY PASSING ULUNDI, INTO AND ALONG F84, INTO AND ALONG F66 BY PASSING ESHOWE, INTO AND ALONG N2, JOIN M4 AT BALLITO, PROCEED ALONG M4 TO DURBAN, RIGHT INTO ARGYLE ROAD, LEFT INTO UMGENI ROAD, RIGHT INTO LEOPOLD STREET, RIGHT INTO WARWICK AVENUE, RIGHT INTO ALICE STREET, LEFT INTO ALBERT STREET, UMGENI ROAD, TO CRABBE STREET TAXI RANK.

12.20

21004R21007X10049753 - DURBAN TO HLABISA
FROM CRABBE STREET TAXI RANK LEFT INTO OSBORNE STREET, INTO FIRST AVENUE / STAMFORDHILL ROAD INTO ARGYLE ROAD JOIN MIPROCEED TO N2 AT BALLITO, INTO AND ALONG Nº TO R618 AT MTUBATUBA, INTO AND ALONG R618 TO TAXI RANK AT HLABISA AND RETURN.

FROM HLABISA TAXI RANK INTO AND ALONG R618, INTO AND ALONG N2, JOIN M4 AT BALLITO, PROCEED ALONG M4 TO DURBAN, RIGHT INTO ARGYLE ROAD, LEFT INTO UMGENI ROAD, RIGHT INTO LEOPOLD STREET, RIGHT INTO WARWICK AVENUE, RIGHT INTO ALICE STREET, LEFT INTO ALBERT STREET, UMGENI ROAD TO CRABBE STREET TAXI RANK.



LGKZNG45-2020-FEB

REGION: ALL

12.21

21004R2207J510049756 - DURBAN TO VRYHEID FROM APPROVED TAXI RANK IN VRYHEID DIRECT AND RETURN FORWARD TRIP.

ROUTE: FROM CRABBE STREET TAXI RANK LEFT INTO OSBORNE STREET, INTO FIRST AVENUE, STAMFORDHILL ROAD JOIN M PROCEED TO N2 AT BALLITO INTO AND ALONG N2, TO R66 VIA GINGINDLOVU INTO AND ALONG R34 VIA MELMOTH AND CONTINUE TO VRYHEID EAST ON R34 JOIN STRETCH STREET AND TURN AT BOCRET STREET TO VRYHEID TAXI RANK AND RETURN.

ROUTE: FROM VRYHEID TAXI RANK INTO BOCRET STREET, INTO STRETCH STREET, INTO R34 WEST, INTO AND ALONG R94 VIA MELMOTH, INTO AND ALONG R96 VIA GINGINDLOVU, INTO AND ALONG R2, JOIN M4 AT BALLITO, PROCEED ALONG M4 TO DURBAN, RIGHT INTO ARGYLE ROAD, LEFT INTO UMGENI ROAD, RIGHT INTO LEFT INTO ALBERT STREET, UMGENI ROAD RIGHT INTO LEFT INTO ALBERT STREET, UMGENI ROA TO CRABBE STREET TAXI RANK.

NB: RETURN JOURNEY
THE RETURN TRIP IS THE FORWARD TRIP IN REVERSE SAVE AND EXCEPT WHERE ONE WAY STREETS IN CITY AREAS DO NOT ALLOW THIS
WHEREUPON THE ROUTE SHALL BE AS CLOSE AS POSSIBLE TO THAT OF THE FORWARD TRIP AND AS PRESCRIBED BY THE RELEVANT LOCAL
AUTHORITY.



LGKZNG45-2020-FEB

REGION: ALL

1) Application Number: APP0122061

Applicant: MT TOMLINSON 3)

ID NO. 4809215628082 Association: WOODLANDS TAXI ASSOCIATION

Type of application: NEW OPERATING LICENCE

Gazette Number: LGKZNG45-2020-FEB 2) **Applicant Address:** 4)

37 HICRORY ROAD WOODLANDS PIETERMARITZBURG

KWA-ZULU NATAL 3201

Existing Licence Holder Address: NOT APPLICABLE 6)

Existing Licence Holder: NOT APPLICABLE 5) ID NO. NOT APPLICABLE

> Operating Licence Number: LKNKZN0124952 8)

1 X 15 (SEATED) + 0 (STANDING) 10)

Vehicle Type: MINIBUS 9)

Region: UMGUNGUNDLOVU 11)

12.1 20018322068U00053123 - WOODLANDS TO FREEDOM SQUARE

7)

FROM: WOODLANDS TERMINUS - COMMUNITY HALL ROAD (KPR0122) TO FREEDOM SQUARE TERMINAL NO.2 OFF CHURCH STREET (KPC0001) OLD MARKET STREET -ADJACENT LIBRARY(KPC0009).

COMMUNITY HALL, CEDAR, OTTOS BLUFF, CHOTA MOTALA (OLD GREYTOWN ROAD) TO NORTHDALE HOSPITAL, BHAMBHATHA (GREYTOWN), CHURCH

OUTBOUND
FROM: FREEDOM SQUARE TERMINAL NO.2 OFF CHURCH (KPC0001) OLD MARKET STREET ADJACENT LIBRARY (KPC0009) TO OLD MARKET, LANGALIBALELE (LONGMARKET)MURPHY, CHURCH ,BHAMBATHA (GREYTOWN),OTTOS BLUFF, CEDAR, MELSETTER, COMMUNITY HALL.

ALTERNATE ROUTINGS: INBOUND:

INBOUND:
A. COMMUNITY HALL, CAMPHOR OTTOS BLUFF, SITE 11, RETURN TO OTTOSBLUFF, CHOTA MOTALA(OLD GREYTOWN) TO NORTHDALE HOSPITALBHAMBATHA(GREYTOWN), CHURCH.
B. COMMUNITY HALL CEDAR, OTTOS BLUFF, ROYSTON, MAANING, MASUKLWANA(EAST), CHURCH.
C. COMMUNITY HALL, CEDAR, OTTOSBLUFF, ROYSTON, MANNING JABU NDLOVU (LOOP), BETIEF, CHURCH.
D. COMMUNITY HALL, CEDAR, OTTOS BLUFF ROYSTON MANNING JABU NDLOVU(LOOP) BOSHOFF, CHURCH.

OUTBOUND:

A. OLD MARKET, LANGALIBALELE (LONGMARKET) MASUKWANA STREET (EAST)MANNING ROYSTON OTTOS BLUFF, CEDAR, MELSETTER, COMMUNITY HALL

HALL
B. OLD MARKET, LANGALIBALELE(LONGMARKET), MASUKWANA STREET (EAST, MANNING ROYSTON OTTOS BLUFF SITE11, RETURN TO OTTOS BLUFF CAMPHOR, COMMUNITY HALL.
RESTRICTION:

BETWEEN OTTOS BLUFF ROAD AND NORTHDALE HOSPITAL, ONLY OFF - LOADING OF PASSENGERS IS PERMITTED.



LGKZNG45-2020-FEB

REGION: ALL

1)	Application Number: APP0122063	2)	Gazette Number: LGKZNG45-2020-FEB			
3)	Applicant: PN KANYILE ID NO. 4907135635086 Association: DURBAN LINER TAXI ASSOCIATION	4)	Applicant Address: 58 BRIGE ROAD SEA VIEW DURBAN KWA-ZULU NATAL 4000			
5)	Existing Licence Holder: NOT APPLICABLE ID NO. NOT APPLICABLE	6)	Existing Licence Holder Address: NOT APPLICABLE			
7)	Type of application: NEW OPERATING LICENCE	8)	Operating Licence Number: LGKZN1303000046			
9)	Vehicle Type: MINIBUS	10)	1 X 15 (SEATED) + 0 (STANDING)			
11)	Region: DURBAN CENTRAL					
12.1	2.1 21004R21004R00047273 - DURBAN METRO TO REDHILL POST OFFICE DURBAN TO REDHILL VIA ALICE STREET, RUSSEL STREET, UMGENI ROAD					
12.2	21004R21004R00047274 - DURBAN METRO TO REDHILL POST OFFICE DURBAN TO REDHILL VIA ALICE STREET, RUSSEL STREET, UMGENI ROAD					
12.3	2206LS2206LS00147581 - DURBAN LINER FROM THEATRE LANE, RANK NO. 82 WEST STREET, LEFT INTO RUSSELL STREET, RIGHT INTO ALICE STREET, LEFT INTO ALBERT STREET INTO UMGENI ROAD, NO PICKING UP OF PASSENGERS, INTO NORTH COAST ROAD, RIGHT INTO OLD NORTH COAST ROAD TO RED HILL POST OFFICE, NO PICKING UP OF PASSENGERS AND RETURN ALONG NORTH COAST ROAD, UMGENI ROAD, SOLDIERS WAY, RIGHT INTO QUEEN STREET, RIGHT INTO RUSSELL STREET, LEFT INTO LEOPOLD STREET, RIGHT INTO WARWICK AVENUE, RIGHT INTO ALICE STREET, RIGHT INTO MARKET ROAD, LEFT INTO WEST STREET, LEFT INTO BROOK STREET, RIGHT INTO THEATRE LANE AND PROCEED TO RANK92.					



LGKZNG45-2020-FEB

REGION: ALL

Operating Licence Number: LGKZN0703000036

Gazette Number: LGKZNG45-2020-FEB

Existing Licence Holder Address:

1 X 15 (SEATED) + 0 (STANDING)

Applicant Address:

NOT APPLICABLE

PO. BOX 7288 EMPANGENI

3880

Applicant: SB MTHIMKHULU 3) ID NO. 5407175818089

Association: B-RANK TAXI ASSOCIATION

Existing Licence Holder: NOT APPLICABLE 5)

ID NO. NOT APPLICABLE

Type of application: NEW OPERATING LICENCE 7)

Vehicle Type: MINIBUS 9)

Region: UTHUNGULU 11)

12.1 2207XJ22074410049006 - B-RANK TO MTUBATUBA

> FROM B-RANK TAXI RANK IN EMPANGENI, TURN RIGHT TO TANNER ROAD AND PROCEED AND TURN LEFT TO JOIN 184 AT THE ROBOT, TURN RIGHT R102, JOIN N2 FROM THE SOUTH AND TURN RIGHT TO 1615 TO MTUBA, TURN RIGHT TO INKOSI MTUBATUBA ROAD AND PROCEED TO MTUBATUBA TAXI RANK AND RETURN ALONG THE SAME ROUTE TO B-RANK.

12.2 2207XJ2207WL10049013 - B-RANK TO PONGOLA

FROM B-RANK TAXI RANK IN EMPANGENI TURN RIGHT TO TANNER ROAD AND PROCEED AND TURN LEFT TO JOIN **18**4 AT THE ROBOT, TURN RIGHT TO R102 PROCEED AND FOLLOW N2 FROM THE SOUTH AND PROCEED TO GOGELA, TURN AROUND AND PROCEED ALONG THE N2, RIGHT INTO R29 TO PHONGOLA TAXI RANK, RETURN ALONG THE SAME ROUTE TO B-RANK.

2)

4)

6)

8)

10)

12.3 2207XJ21007X10049014 - B-RANK TO HLABISA

FROM B-RANK TAXI RANK IN EMPANGENI TURN RIGHT TO JOIN TANNER ROAD AND PROCEED AND TURN LEFT TO JOIN 184 AT THE ROBOT TURN RIGHT AND JOIN № NORTH AND TURN LEFT AT NKOBIDE TO JOIN 1618 TO HLABISA TAXI RANK, AND RETURN WITH THE SAME ROUTE.

12.4 2207XJ22027Q10048996 - B-RANK TO STANGER

> FROM B-RANK IN EMPANGENI ALONG TANNER ROAD INTO AND PROCEED WITH RI02 UNTIL REACHING GINGINDLOVU, TURN LEFT INTO R66 AND TURN RIGHT TO R102, TURN RIGHT WITH R74 AND TURN LEFT TO KING SHAKA ROAD, TURN LEFT INTO LINK ROAD, TURN RIGHT TO BALCOMB ROAD, TURN RIGHT AGAIN INTO THE STANGER RANK. FROM STANGER TURN LEFT TO BALCOMB ROAD AND TURN RIGHT TO R02 AND RETURN WITH THE SAME ROUTES.

12 5 2207XJ2206WA10048997 - B-RANK TO MANDINI

> FROM B-RANK TAXI RANK IN EMPANGENI TO AND ALONG TANNER ROAD TURN INTO R02 AND TURN INTO R66 AND TURN RIGHT TO JOIN R102 AGAIN TURN RIGHT INTO SITHEBE AND PROCEED TO MANDINI. TURN INTO WHITE STREET PASS SUNDUMBILI AND PROCEED TO MANDINI TAXI RANK. FROM MANDINI TAXI RANK TURN RIGHT TO JOIN WHITE STREET AND TURN LEFT INTO P258 TO R102, TURN LEFT AT R102 AND RETURN ALONG THE SAME

12.6 2207XJ2100DX10049008 - B-RANK TO MKHUZE

FROM B-RANK TAXI RANK IN EMPANGENI TURN RIGHT TO TANNER ROAD AND PROCEED AND TURN LEFT TO JOIN 184 AT THE ROBOT TURN RIGHT TO R102, JOIN N2 FROM THE SOUTH AND PROCEED TO MKHUZE TAXI RANK AND RETURN ALONG THE SAME ROUTE TO B-RANK.

12.7 2207XJ2206LS10049151 - B-RANK TO DURBAN

> FROM B-RANK IN EMPANGENI ALONG TANNER ROAD, TURN RIGHT INTO RIO2, AT MTUNZINI GARAGE TURN LEFT INTO ROAD297 AND TURN RIGHT INTO AND PROCEED WITH N2 TO JOIN M4 BALLITO OR MOUNT EDGECOMBE ON RAMP AND PROCEED TO DURBAN TURN RIGHT INTO ARGYLE ROAD AND TURN LEFT TO UMGENI ROAD (RIO2), TURN RIGHT INTO LEOPOLD STREET AND PROCEED TO WARWICK AVENUE AND OFF-LOAD, PROCEED WITH WARWICK AVENUE, RIGHT INTO ALICE STREET, TURN LEFT INTO OSBORNE ROAD OR RANKS RETURN FROM OSBORNE ROAD RANK AND TURN RIGHT FIRST AVENUE AND PROCEED WITH RIGHT HAND SIDE INTO STANFORD HILL ROAD, TURN RIGHT TO ARGYLE ROAD AND PROCEED, TURN LEFT AND JOIN M4 THEN LEFT M4 TO JOIN N2 AND RETURN TO B-RANK ALONG THE SAME ROUTES.

CONTINUES ON PAGE 258 - PART 3



KwaZulu-Natal Province KwaZulu-Natal Province Isifundazwe saKwaZulu-Natali

Provincial Gazette • Provinsiale Koerant • Igazethi Yesifundazwe

(Registered at the post office as a newspaper) • (As 'n nuusblad by die poskantoor geregistreer) (Irejistiwee njengephephandaba eposihhovisi)

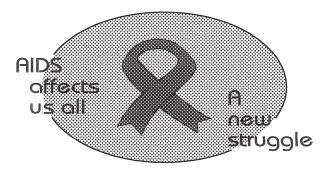
PIETERMARITZBURG

Vol. 14

19 MARCH 2020 19 MAART 2020 19 KUNDASA 2020 No. 2176

Part3 of 3

We all have the power to prevent AIDS



Prevention is the cure

AIDS HEWUNE

0800 012 322

DEPARTMENT OF HEALTH

N.B. The Government Printing Works will not be held responsible for the quality of "Hard Copies" or "Electronic Files" submitted for publication purposes







LGKZNG45-2020-FEB REGION: ALL

1)	Application Number: APP0122070	2)	Gazette Number: LGKZNG45-2020-FEB		
3)	Applicant: JV MBUYISA ID NO. 5906025709083 Association: KRANSKOP TAXI ASSOCIATION	4)	Applicant Address: PO BOX 60 KRANSKOP KWAZULU-NATAL		
5)	Existing Licence Holder: NOT APPLICABLE ID NO. NOT APPLICABLE	6)	3268 Existing Licence Holder Address: NOT APPLICABLE		
7)	Type of application: NEW OPERATING LICENCE	8)	Operating Licence Number: NOTAVAILABLE		
9)	Vehicle Type: MINIBUS	10)	1 X 15 (SEATED) + 0 (STANDING)		
11)	Region: UMGUNGUNDLOVU	-			
12.1	2202C722068T10054174 - KRANSKOP TO PIETERMARITZBURG AND RETURN				
	FROM KRANSKOP TAXI RANK TURN RIGHT ALWYN STREET AND JOIN MAIN ROAD, FROM MAIN ROAD TURN RIGHT IT 4 AND THEN TURN LEFT AHERNS R33 TO LEFT MISPAH R33 DELIVER PASSENGERS TO PIETERMARITZBURG ON R33 ROAD, PICK AND DROP NEW HANOVER, MPOLWENI UNTIL PIETERMARITZBURGIN CHURCH STREET AND DELIVER THE PASSENGERS TOWN TO MASUKWANA TAXI ASSOCIATION AND RETURN.				
12.2	2207KA1205GJ10054181 - KRANSKOP TO JOHANNESBURG AND RETURN. FROM KRANSKOP TAXI RANK JOIN ALWYN STREET AND TURN RIGHT AT MAIN ROAD STRAIGHT TO 1744 TURN RIGHT AT 1774 PASS GREYTOWN TO WEENEN, JOIN R104 TO N11, FROM N11 TO N3 AND M1 IN JOHANNESBURG FROM M1 JOIN JOE SLOVO STREET TO ANDERSON STREET AND THEN TO COMMITTION INTO WANDERES TAXI AND RETURN.				
12.3	2207KA22027Q10054167 - KRANSKOP TO STANGER AND RETURN. FROM KRANSKOP TAXI RANK TO ALWYN STREET AND TURN TO MAIN ROAD, FROM MAIN ROAD TURN LEFT #4 PASS MAPHUMALO STRAIGHT TO STANGER AT STANGER #74 TURN RIGHT KINGSHAKA ROAD AND LEFT LINK ROAD FROM LINK ROAD TURN RIGHT TO BALCOMB STREET AND RIGHT TO STANGER TAXI RANK AND RETURN.				
12.4	2207KA2202C700054172 - KRANSKOP TO GREYTOWN. FROM KRANSKOP TAXI RANK TURN RIGHT ALWYN STREET, FROM ALWYN STREET TURN RIGHT MAIN ROAD AND TURN RIGHT R74 STRAIGHT TO GREYTOWN FROM DURBAN STREET TURN LEFT MAIKLAND STREET AND TURN RIGHT SARGEANT STREET TO GREYTOWN TAXI RANK AND RETURN.				
12.5	2207KA2206LS10054162 - KRANSKOP TO DURBAN AND RETURN: FROM KRANSKOP TAXI RANK TURN RIGHT TO ALWYN STREET, FROM ALWYN TURN RIGHT TO MAIN ROAD, AND THEN TURN LEFT TO 74 DOWN TO STANGER. FROM STANGER JOIN N2 STRAIGHT TO DURBAN FROM N2 TURN LEFT TO M41 AND TURN LEFT TO M4, JOIN M17 FROM M4 TO UMNGENI ROAD AND TURN RIGHT TO LEOPOLD ROAD FROM THERE TO M13 BEREA, TURN RIGHT TO WARWICK AVENUE ROM M13 BEREA AND THEN JOIN M4 NORTH COAST ALICE STREET TO YMCA RANK IN DURBAN AND RETURN.				
12.6	2207KA2207EP10054176 - KRANSKOP TO NKANDLA AND RETURN. FROM KRANSKOP TAXI RANK TURN RIGHT ALWYN STREET AND LEFT TO MAIN ROAD, FROM MAIN ROAD TURN LEFT P162 PICK AND DROP MAKHABELENI , DOLWANE AND NSUZE AREA TO NKANDLA TURN RIGHT HADEBE STREET THEN RIGHT TO NKANDLA TAXI RANK AND RETURN.				
12.7	2207KA2207KA00054169 - KRANSKOP TO MAPHUMALO AND RETURN. FROM KRANSKOP TAXI RANK JOIN ALWYN STREET AND RIGHT MAIN ROAD, FROM MAIN ROAD TURN LEFT 174 PASS KWAMXHOSA RANK PICK AND DROP RIGHT TO KWAMAPHUMALO. FROM 174 TURN RIGHT D893 TO MAPHUMALO TAXI RANK AND RETURN.				
12.8	2207KA2207KA00054178 - KRANSKOP TO NTUNJAMBALI AND RETURN. FROM KRANSKOP TAXI RANK TURN RIGHT ALWYN STREET TO MAIN ROAD, TURN LEFT TO MAIN ROAD STRAIGHT TO D338 NTUNJAMBILI RANK PICK				
12.9	AND DROP AND RETURN. 2207KA2207KA00054180 - KRANSKOP TO NDONDONDWANE AND RETURN				
12.9	2207KA2207KA00054180 - KRANSKOP TO NDONDONDWANE AND RETURN FROM KRANSKOP TAXI RANK TURN RIGHT ALWYN STREET AND THEN TO MAIN ROAD , TAKE LEFT FROM ALWYN AND PASS NTUNJAMBILI TO NDONDONWANE TAXI RANK USING D881 AND RETURN - PICK AND DROP.				
12.10	2207KA2207XJ10054164 - KRANSKOP TO EMPANGENI AND RETURN				
	FROM KRANSKOP TAXI RANK TO ALWYN STREET TURN RIGHT TO MAN ROAD AND THEN TURN LEFT TO 17-4, FROM P7-4 TURN LEFT AT KWAJIM TO P110, TURN LEFT TO R102, FROM P110 STRAIGHT TO GINGINDLOVU AND LEFT P66 TO RIGHT R102 AGAIN STRAIGHT TO EMPANGENI, AT EMPANGENI RAIL TAXI RANK OFF LOAD AND CONTINUE TO EMPANGENI TOP RANK, FROM EMPANGENI RAIL TAXI RANK TURN RIGHT TO TANNER ROAD TO MAIN ROAD TO MAXWELL STREET AND THEN TURN RIGHT TO EMPANGENI TOP RANK AND RETURN.				



LGKZNG45-2020-FEB

REGION: ALL

1) Application Number: APP0121923

Applicant: □ UMBALA TRADING ID NO. 2011/101740/23
Association: NOT AVAILABLE 3)

Existing Licence Holder: NOT APPLICABLE 5)

ID NO. NOT APPLICABLE

Type of application: NEW OPERATING LICENCE 7)

Vehicle Type: MINIBUS 9)

Region: UTHUKELA 11)

2) Gazette Number: LGKZNG45-2020-FEB Applicant Address: 4)

P.O BOX 2237 PRESTONDALE 4021

Existing Licence Holder Address: NOT APPLICABLE 6)

Operating Licence Number: NOTAVAILABLE 8)

1 X 15 (SEATED) + 0 (STANDING) 10)

KZPRERC2817757 - FROM 129 PRINCESS STREET ESTCOURT DEPOT TO PRE- ARRANGED PICK UP POINTS WITHIN THE PROVINCE OF KWA-ZULU NATAL AND FROM SUCH POINTS TO PRE- ARRANGED PICK UP POINTS WITHIN THE REPUBLIC OF SOUTH AFRICA DIRECT AND RETURN. 12.1



LGKZNG45-2020-FEB

REGION: ALL

1) Application Number: APP0122146

Applicant: ECH LYONS 3) ID NO. 6706155806082

Association: EDENDALE ESIGODINI TAXI ASSOCIATION

Existing Licence Holder: NOT APPLICABLE ID NO. NOT APPLICABLE 5)

Type of application: NEW OPERATING LICENCE 7)

Vehicle Type: MINIBUS 9)

Region: UMGUNGUNDLOVU 11)

Gazette Number: LGKZNG45-2020-FEB 2)

Applicant Address: 4) P O BOX 177 MSUNDUZI PIETERMARITZBURG 3217

Existing Licence Holder Address: NOT APPLICABLE 6)

Operating Licence Number: NOTAVAILABLE 8)

1 X 14 (SEATED) + 0 (STANDING) 10)

12.1 2202GR2100H300049114 - ESIGODINI TO PIETERMARITZBURG

ESIGODINI ROUTE
FROM ESIGODINI TERMINUS THROUGH GEORGETOWN ROAD 6 TO MUNICIPAL ROAD 7 INTO EDENDALE ROAD RIGHT INTO LONGMARKET STREET
LEFT INTO RETIEF STREET TO DESTINATION AT RETEIF STREET TERMINAL.
FROM DESTINATION ALONG PIETERMARITZ STREET LEFT INTO WEST STREET RIGHT INTO LOOP STREET LEFT INTO EDENDALE ROAD TO MUNICIPAL
ROAD 7 THROUGH GEORGETOWN ROAD 6 TO ESIGODENI TERMINUS.

12.2 2206952100H300049113 - SMERO TO PIETERMARITZBURG

SMERO ROUTE
FROM SMERO TERMINUS AT WATERWORKS THROUGH GEORGETOWN ROADS, 9, 8, 6 TURN RIGHT TO MUNICIPAL ROAD? TO EDENDALE ROAD RIGHT
AT LONGMARKET STREET LEFT AT RETIEF STREET LEFT AT PIETERMARITZ STREET TO DESTINATION AT ASMAL'S CAR PARK OFF PIETERMARITZ
STREET FROM DESTINATION ALONG PIETERMARITZ STREET LEFT INTO WEST STREET RIGHT AT LOOP STREET LEFT INTO EDENDALE ROAD TO
MUNICIPAL ROAD? GEORGETOWN ROADS 6, 8, & 9 TO SMERO TERMINUS AT WATERWORKS.

2206952100H300049117 - EDENDALE TO PIETERMARITZBURG 12.3

ENHLAZATSHE ROUTE

ENHLAZATSHE HOUTE
FROM TERMINUS AT ENHLAZATSHE THROUGH GEORGETOWN ROAD5 TO MUNICIPAL ROAD7 LEFT INTO EDENDALE ROAD RIGHT AT LONGMARKET
STREET LEFT AT RETIEF STREET LEFT AT PIETERMARITZ STREET TO DESTINATION POINT AT ASMALLS CAR PARK OFF PIETERMARITZ STREET. FROM
DESTINATION ALONG PIETERMARITZ STREET LEFT INTO WEST STREET RIGHT AT LOOP STREET LEFT AT EDENDALE ROAD TO MUNICIPAL ROAD
THROUGH GEORGETOWN ROAD 5 TO ENHLAZATSHE TERMINUS.

12.4 22069B2100H300049115 - EDENDALE TO PIETERMARITZBURG

EDENDALE HOUTE
FROM GEORGETOWN LIBRARY TERMINUS THROUGH GEORGETOWN ROAD 6 TO MUNICIPAL ROAD 7 TO EDENDALE ROAD. RIGHT INTO LONGMARKET
STREET LEFT AT RETIEF STREET LEFT AT PIETERMARITZ STREET TO DESTINATION AT ASMALLS CAR PARK SITE OFF PIETERMARITZ STREET. FROM
DESTINATION ALONG PIETERMARITZ STREET LEFT INTO WEST STREET. RIGHT INTO LOOP STREET LEFT INTO EDENDALE TO MUNICIPAL ROAD
THROUGH GEORGETOWN ROAD 6 TO ORIGIN AT GEORGETOWN LIBRARY TERMINUS.



LGKZNG45-2020-FEB

REGION: ALL

1) Application Number: APP0122158

3) Applicant: SM ZONDI ID NO. 5712235700080

Association: LINDELANI TAXI ASSOCIATION

5) Existing Licence Holder: NOT APPLICABLE ID NO. NOT APPLICABLE

7) Type of application: NEW OPERATING LICENCE

9) Vehicle Type: MINIBUS TAXI

11) Region: GREATER NORTH

2) Gazette Number: LGKZNG45-2020-FEB

4) Applicant Address: A770 KHANGELA ROAD LINDELANI P.O. KWA MASHU 4360

6) Existing Licence Holder Address:

NOT APPLICABLE

8) Operating Licence Number: LKNKZN017244

10) 1 X 9-16 (SEATED) + 0 (STANDING)

12.1 2206MK21004R00049178 - LINDELANI TO DURBAN.

1.1 FROM AN INFORMAL RANK (KWANDLANZI), LINDELANI ON NEW ROAD, ALONG NEW ROAD, LEFT INTO VXAMU AVENUE, OR, (RIGHT INTO DUKUZA STREET, LEFT INTO STREET NO.106604), RIGHT INTO STREET NO.106487, ALONG STREET NO.106487, TURN RIGHT INTO STREET NO.106585, INTO STREET NO.106583, RIGHT INTO INGCEBO DRIVE, LEFT INTO NEWLANDS EXPRESS WAY, RIGHT INTO KHANGELA STREET, ALONG KHANGELA STREET, RIGHT INTO NEWLANDS EXPRESS WAY, RIGHT INTO BRIARDALE DRIVE, RIVE BR

1.2 FROM AN INFORMAL RANK (KWANDLANZI), LINDELANI ON NEW ROAD, ALONG NEW ROAD, LEFT INTO NEWLANDS EXPRESS WAY, TURN RIGHT INTO AN UNNAMED ROAD TO THE QUARRY, ALONG THIS ROAD PASSING THE ROAD TO EMOLWENI CEMETRY, CONTINUE UNTIL THE QUARRY AND RETURN ALONG THE SAME ROUTE TO NEWLANDS EXPRESS WAY, TURN RIGHT INTO DUKUZA ROAD, TURN RIGHT INTO NEWLANDS EXPRESS WAY, TURN RIGHT INTO DUKUZA ROAD, TURN RIGHT INTO NEWLANDS EXPRESS WAY, LEFT INTO KHANGELA STREET, ALONG KHANGELA STREET, RIGHT INTO NEWLANDS EXPRESS WAY, LEFT INTO KHANGELA STREET, ALONG KHANGELA STREET, RIGHT INTO NEWLANDS EXPRESS WAY, LEFT INTO CASTLEHILL DRIVE, LEFT INTO HILDALE DRIVE, RIGHT INTO BRIARDALE DRIVE, RIGHT INTO INANDA ROAD (№1).

1.3 FROM AN INFORMAL TAXI RANK ON DUKUZA STREET LINDELANI NEAR NEWLANDS EXPRESS WAY (DIRT ROAD), ALONG DUKUZA STREET, INTO VXAMU AVENUE, RIGHT INTO STREET NO.106487, ALONG STREET NO.106487, TURN RIGHT INTO STREET NO.106585, INTO STREET NO.106583, RIGHT INTO INGCEBO DRIVE, LEFT INTO NEWLANDS EXPRESS WAY, RIGHT INTO KHANGELA STREET, ALONG KHANGELA STREET, RIGHT INTO NEWLANDS EXPRESS WAY, LEFT INTO CASTLEHILL DRIVE, LEFT INTO HILLDALE DRIVE, RIGHT INTO BRIARDALE DRIVE, RIGHT INTO INANDA ROAD (M21).

N.B. ALL THE ROUTES BELOW ORIGINATE FROM THE ABOVE STARTING POINTS.

ALTERNATE ROUTE: 1.4 FORWARD ROUTE INANDA ROAD (M21), INTO INANDA HIGHWAY, BACK INTO INANDA ROAD (M21), INTO SEA COW LAKE ROAD, RIGHT INTO NORTH COAST ROAD, INTO UMGENI ROAD (R102), INTO SOLDIERS WAY, RIGHT INTO PINE STREET INTO FIELD STREET AND PROCEED TO SOLDIERS WAY TAXI RANK, OR FIELD STREET, LEFT INTO LEOPOLD STREET, RIGHT INTO WARWICK AVENUE, LEFT INTO ETNA LANE PROCEEDING TO WARWICK AVENUE/CANONGATE ROAD TAXI RANK.

1.5 FROM INANDA ROAD (M21), INTO INANDA HIGHWAY, BACK INTO INANDA ROAD (M21), RIGHT INTO AN ON-RAMP TO THE N2, LEFT INTO NEW UMGENI ROAD (M19), ALONG M19, RIGHT INTO ALPINE ROAD (M10), INTO BRICKFIELD ROAD, RIGHT INTO RANDLES ROAD, LEFT INTO AN ON-RAMP.

12.2 2206MK2206M100049179 - LINDELANI TO POINT

FROM INANDA ROAD (M21), INTO INANDA HIGHWAY, BACK INTO INANDA ROAD (M21), INTO SEA COW LAKE ROAD, RIGHT ITNO NORTH COAST ROAD, INTO UMGENI ROAD, LEFT INTO ARGYLE ROAD, RIGHT INTO BRICKHILL ROAD, INTO POINT ROAD, RIGHT INTO BAY TERRACE, RIGHT INTO STANGER STREET, LEFT INTO ORDINANCE ROAD, LEFT INTO SOLDIERS WAY, RIGHT INTO QUEEN STREET, RIGHT INTO FIELD STREET, AND PROCEED TO SOLDIERS WAY TAXI RANK, OR, LEFT INTO LEOPOLD STREET, RIGHT INTO WARWICK AVENUE, LEFT INTO ETNA LANE AND PROCEED TO WARWICK AVENUE/CANONGATE TAXI RANK.

12.3 2206MK2206RK00049180 - LINDELANI TO PINETOWN.

FROM INANDA ROAD (M21), INTO INANDA HIGHWAY, BACK INTO INANDA ROAD (M21), RIGHT INTO THE ON-RAMP TO THE N2, RIGHT INTO UMGENI ROAD (M19), ALONG M19,, TURN RIGHT INTO BLAIR ATHOLL ROAD (M32), INTO SHEPSTONE ROAD (M32), OR LEFT INTO CHELSEA AVENUE. LEFT INTO ESCOM ROAD, RIGHT INTO ST. JOHN'S AVENUE, RIGHT INTO OLD MAIN ROAD, LEFT INTO CROMPTON ROAD, RIGHT INTO HILL STREET AND PROCEED TO THE END POINT DIRECT AND RETURN.

2.2 ALONG THE ABOVE ROUTES, INTO OLD MAIN ROAD, INTO RICHMOND ROAD, RIGHT INTO ALEXANDER ROAD, LEFT INTO ALBERT STREET, RIGHT INTO MALCOLM ROAD, RIGHT INTO CIRCUIT ROAD, INTO KYALAMI ROAD, RIGHT INTO HILLCLIMB ROAD, LEFT INTO TRAFFORD ROAD, RIGHT INTO ALEXANDER ROAD, TO THE END POINT ON ALEXANDER ROAD DIRECT AND RETURN.

12.4 2206MK2206S900049181 - LINDELANI TO KWAMASHU STATION -TOWN CENTRE

ALONG THE ROUTES DETAILED ABOVE WITHIN LINDELANI AREA (A, B OR C), INTO NEWLANDS EXPRESS WAY, LEFT INTO MPANGELE ROAD, LEFT INT MALANDELA ROAD AND PROCEED ALONG MALANDELA ROAD TO KWAMASHU MAIN / MALANDELA ROAD TAXI RANK AT THE TOWN CENTRE DIRECT AND RETURN ALONG THE SAME ROUTE IN REVERSE.



LGKZNG45-2020-FEB

REGION: ALL

12.5 2206MK21004R00049182 - LINDELANI TO DURBAN

FORWARD ROUTE A
FROM AN INFORMAL RANK (KWANDLANZI) ON NEW ROAD, ALONG NEW ROAD, LEFT INTO VXAMU AVENUE, OR, (RIGHT INTO DUKUZA STREET, LEFT
INTO STREET NO.106604), RIGHT INTO STREET NO.106487, ALONG STREET NO.106487, TURN RIGHT INTO STREET NO.106585, INTO STREET
NO.106583, RIGHT INTO INGCEBO DRIVE, LEFT INTO NEWLANDS EXPRESS WAY, RIGHT INTO KHANGELA STREET, ALONG KHANGELA STREET, RIGHT
INTO NEWLANDS EXPRESS WAY, LEFT INTO CASTLEHILL DRIVE, LEFT INTO HILLDALE DRIVE, RIGHT INTO BRIARDALE DRIVE, RIGHT INTO INANDA ROAD (M21)

1.2 FROM AN INFORMAL RANK (KWANDLANZI) LINDELANI ON NEW ROAD, ALONG NEW ROAD, LEFT INTO NEWLANDS EXPRESS WAY, TURN RIGHT INTO AN UNNAMED ROAD TO THE QUARRY, ALONG THIS ROAD PASSING THE ROAD TO EMOLWENI CEMETERY, CONTINUE UNTIL THE QUARRY AND RETURN ALONG THE SAME ROUTE TO NEWLANDS EXPRESS WAY, TURN RIGHT INTO NEWLANDS EXPRESS WAY, TURN RIGHT INTO NEWLANDS EXPRESS WAY, TURN RIGHT INTO NEWLANDS EXPRESS WAY, LEFT INTO KHANGELA STREET, ALONG KHANGELA STREET, RIGHT INTO NEWLANDS EXPRESS WAY, LEFT INTO CASTLEHILL DRIVE, LEFT INTO HILLDALE DRIVE, RIGHT INTO BRIADALE DRIVE, RIGHT INTO INANDA ROAD (№1).

1.3 FORWARD ROUTE FROM INFORMAL TAXI RANK ON DUKUZA STREET LINDELANI NEAR NEWLANDS EXPRESS WAY (DIRT ROAD), ALONG DUKUZA STREET, INTO VXAMU AVENUE, RIGHT INTO STREET NO 106487, TURN RIGHT INTO STREET NO 106585, INTO STREET NO 106585, INTO STREET NO 106587, TURN RIGHT INTO INGCEBO DRIVE, LEFT INTO NEWLANDS EXPRESS WAY, RIGHT INTO KHANGELA STREET, ALONG KHANGELA STREET, RIGHT INTO KHANGELA STREET, ALONG KHANGELA STREET, RIGHT INTO NEWLANDS EXPRESS WAY, LEFT INTO CASTLEHILL DRIVE, LEFT INTO HILLDALE DRIVE, RIGHT INTO BRIADALE DRIVE, RIGHT INTO INANDA ROAD 21).

NB ALL THE ROUTES BELOW ORIGINATE FROM THE ABOVE STARTING POINTS

ALTERNATE ROUTE

1.4. FORWARD ROUTE
INANDA ROAD (M21), INTO INANDA HIGHWAY, BACK INTO INANDA ROAD (№1), INTO SEA COWALAKE ROAD, RIGHT INTO NORTH COAST ROAD, INTO
UMGENI ROAD (R102), INTO SOLDIERS WAY TAXIRANK, OR FIELD STREET, LEFT INTO LEOPOLD STREET, RIGHT INTO WARWICK AVENUE, LEFT INTO
ETNA LANE PROCEEDING TO WARWICK AVENUE/CANONGATE ROAD TAXI RANK.

INANDA ROAD (M21), INTO INANDA HIGHWAY, BACK INTO INANDA ROAD (M21), RIGHT INTO AN ON RAMP TO THE N2, LEFT INTO NEW UMGENI ROAD (M19), ALONG M19, RIGHT INTO ALPINE ROAD (M10), INTO BRICKFIELD ROAD, RIGHT INTO RANDLES ROAD, LEFT INTO AN ON RAMP TO THE N3, REASTBOUND, ALONG THE N3, INTO COMMERCIAL RAO, LEFT INTO FIELD STREET, AND PROCEED TO SOLDIERS WAY TAXI RANK, OR ALONG FIELD STREET, LEFT INTO LEOPOLD STREET, RIGHT INTO WARWICK AVENUE, LEFT INTO ETNA AND PROCEED TO WARWICK AVENUE/CANONGATE ROAD

1.6 FORWARD ROUTE
INANDA ROOD (21), INTO INANDA HIGHWAY, BACK INTO INANDA ROAD (121), RIGHT INTO THE ON RAMP TO THE N2, ALONG THE N2, LEFT INTO N3 OFFRAMP, ALONG THE N3, INTO COMMERCIAL ROAD, LEFT INTO FIELD STREET AND PROCEED TO SOLDIERS WAY, OR ALONG FIELD STREET, LEFT INTO
LEOPOLD STREET, RIGHT INTO WARWICK AVENUE, LEFT INTO ETNA LANE AND PROCEED TO WARWICK AVENUE/CANONGATE ROAD TAXI RANK.

N.B. ALL THE ROUTES BELOW (ROUTES 1-7) ORIGINATE FROM THE ABOVE ROUTES. A, B OR C.

FORWARD ROUTE 1A

INANDA ROAD (M21), INTO INANDA HIGHWAY, BACK INTO INANDA ROAD (M21) INTO SEA COW LAKE ROAD, RIGHT INTO NORTH COAST ROAD, INTO UMGENI ROAD, INTO SOLDIERS WAY, RIGHT INTO FIELD STREET AND PROCEED TO SOLDIERS WAY TAXI RANK, OR ALONG FIELD STREET, LEFT INTO LEOPOLD STREET, RIGHT INTO WARWICK AVENUE, LEFT INTO ETNA LANE PROCEEDING TO WARWICK AVENUE/CANONGATE ROAD TAXI RANK. A, B

FORWARD ROUTE 1B

IFORWARD ROAD (M21) INTO INANDA HIGHWAY, BACK INTO INANDA ROAD (M21), RIGHT INTO AN ON-RAMP TO THE N2, LEFT INTO NEW UMGENI ROAD (M19), ALONG M19, RIGHT INTO ALPINE ROAD (M10), INTO BRICKFIELAD ROAD, RIGHT INTO RANDLES ROAD, LEFT INTO AN ON-RAMPT O THE N3, EASTBOUND, ALONG THE N5, INTO COMMERCIAL ROAD, LEFT INTO FIELD STREET AND PROCEED TO SOLDIERS WAY TAXI RANK, OR ALONG FIELD STREET, LEFT INTO LEOPOLD STREET, RIGHT INTO WARWICK AVENUE, LEFT INTO ETNA LANE PROCEEDING TO WARWICK AVENUE/CANONGATE ROAD TAXI RANK. FORWARD ROUTE 1C

INANDA ROAD (M21) INTO INANDA HIGHWAY, BACK INTO INANDA ROAD (M21), RIGHT INTO AN ON-RAMP TO THE N2, ALONG THE N2, LEFT INTO THE N3
OFF-RAMP, ALONG THE N3, INTO COMMERCIAL ROAD, LEFT INTO FIELD STREET AND PROCEED TO SOLDIERS WAY, OR. ALONG FIELD STREET, LEFT
INTO LEOPOLD STREET, RIGHT INTO WARWICK AVENUE, LEFT INTO ETNA LANE AND PROCEED TO WARWICK AVENUE/ CANONGATE ROAD TAXI RANK

12.6 2206MK2206U800049183 - LINDELANLTO UMHLANGA BOCKS

ALONG THE ROUTES DESCRIBED IN (A, B OR C) ABOVE, INTO NEWLANDE EXPRESS WAY, LEFT INTO MPANGELE ROAD, ALONG MPANGELE ROAD, LEFT INTO MALANDELA ROAD, ALONG MALANDELA ROAD, RIGHT INTO THE ON-RAMP TO KWAMASHU HIGHWAY (195), ALONG M25 INTO R102, LEFT INTO RINALDO ROAD, LEFT INTO UMHLANGA ROCKS DRIVE (M12), INTO LIGHTHOUSE ROAD TO AN APPROVED TAXI RANK ON TANAGER WAY.

FROM KWAMASHU HIGHWAY (№5), LEFT INTO THE ON-RAMP TO THE NATIONAL ROUTE (№), ALONG THE №, LEFT INTO THE OFF-RAMP TO M41, RIGHT ITNO M41, ALONG M41, LEFT INTO UMHLANGA ROCKS DRIVE, ALONG UMHLANGA ROCKS DRIVE, ALONG UMHLANGA ROCKS DRIVE, ALONG UMHLANGA ROCKS DRIVE, TURN RIGHT INTO LIGHTHOUSE ROAD, LEFT INTO TANAGER WAY AND PROCEED TO THE END POINT ON TANAGER WAY DIRECT AND RETURN ALONG THE SAME ROUTE IN REVERSE

12.7 2206MK2206SA00049184 - LINDELANI TO PHOENIX TAXI RANK

FORWARD

INTO DUKUZA STREET, INTO VXAMU DRIVE, RIGHT INTO IHOLBHE DRIVE, RIGHT INTO ITHENDELE DRIVE, LEFT INTO NTUZUMA ACCESS ROAD, INTO INDUSTRIAL PARK ROAD, LEFT INTO PHOENIX HIGHWAY, RIGHT INTO PARTHENON STREET, LEFT AND PROCEED TO PHOENIX TAXI RANK DIRECT AND RETURN ALONG THE SAME ROUTE IN REVERSE.

12.8 2206MK21004R00049185 - LINDELANI TO DURBAN METRO

N.B. ALL THE ROUTES BELOW (ROUTES 1-7) ORIGINATE FROM THE ABOVE ROUTES. A. B OR C.

N.B. ALL THE HOUTES BELOW (HOUTES 1-7) ORIGINATE FROM THE ABOVE HOUTES. 3, 5 5 7 7 8.
FORWARD ROUTE 1A
INANDA ROAD (M21), INTO INANDA HIGHWAY, BACK INTO INANDA ROAD (M21) INTO SEA COW LAKE ROAD, RIGHT INTO NORTH COAST ROAD, INTO
UMGENI ROAD, INTO SOLDIERS WAY, RIGHT INTO FIELD STREET AND PROCEED TO SOLDIERS WAY TAXI RANK, OR ALONG FIELD STREET, LEFT INTO
LEOPOLD STREET, RIGHT INTO WARWICK AVENUE, LEFT INTO ETNA LANE PROCEEDING TO WARWICK AVENUE/CANONGATE ROAD TAXI RANK.



GAZETTE LGKZNG45-2020-FEB

REGION: ALL

12.9 21004R2206MK00049186 - DURBAN METRO TO LINDELANI

7.1. DURBAN TO LINDELANI FROM CANONGATE ROAD / WARWICK AVENUE TAXI RANK.

RIGHT INTO ETNA LANE, LEFT INTO WARWICK AVENUE, RIGHT INTO ALICE STREET, LEFT INTO ALBERT STREET, INTO UMGENI ROAD, ALONG UMGEN ROAD, INTO NORTH COAST ROAD, LEFT INTO SEA COW LAKE ROAD, INTO INANDA ROAD (M21), INTO INANDA HIGHWAY, LEFT INTO NEWLANDS WEST DRIVÉ, ALONG NEWLANDS WEST DRIVE, RIGHT INTO CASTLEHILL DRIVE, LEFT INTO NEWLANDS EXPRESS WAY AND PROCEED TO LINDELANI USING EITHER ROUTE 1.1,1.2,OR 1.3 ABOVE IN REVERSE DIRECTION.

7.2 ALTERNATIVELY.

INANDA ROAD (M21), LEFT INTO BRIADALE DRIVE, LEFT INTO HILLDALE DRIVE, RIGHT INTO CASTLEHILL DRIVE, RIGHT INTO NEWLANDS EXPRESS WAY AND PROVED TO LINDELANI USING ANY OF ROUTES1.1, 1.2 OR 1.3 IN REVERSE.

12.10 239J992206MK00049187 - WARWICK AVENUE TO LINDELANI

7.3 FROM CANONGATE ROAD / WARWICK AVENUE TAXI RANK.

RIGHT INTO ETNA LANE, LEFT INTO WARWICK AVENUE, RIGHT INTO ALICE STREET, RIGHT INTO ALICE STREET, RIGHT INTO MARKET ROAD, RIGHT INTO LEOPOLD STREET, INTO CANONGATE ROAD, INTO THE WESTERN FREEWAY (18), INTO THE ON- RAMP TO THE N2, ALONG THE N2, LEFT INTO THE OFF-RAMP TO INANDA ROAD, LEFT INTO INANDA ROAD (M21, INTO INANDA HIGHWAY, AND PROCEED AS PER THE RETURN ROUTE7.1 AND ALTERNATIVE ROUTE 7.2 ABOVE

12.11 239J2Q2206MK00049188 - SOLDIERS WAY (DURBAN CBD) TO LINDELANI

> FROM SOLDIERS WAY TAXI RANK, RIGHT INTO FIELD STREET, INTO ALBERT STREET, INTO UMGENI ROAD (R02), INTO NORTH COAST ROAD, LEFT INTO SEA COW LAKE ROAD, INTO ÍNANDA ROAD (M21), ALONG ÍNANDA ROAD, INTO INÁNDA HIGHWAY AND CONTINUE AS PER THE RETURN ROUTES II

ALTERNATIVELY.

FROM SOLDIERS WAY TAXI RANK, RIGHT INTO FIELD STREET, LEFT INTO LEOPOLD STREET, ALONG LEOPOLD STREET, INTO CANONGATE ROAD, INTO THE N3, WESTBOUND, ALONG THE N3, INTO THE ON-RAMP TO THE N2, ALONG THE N2, LEFT INTO INANDA ROAD OFF-RAMP, LEFT INTO INANDA ROAD (M21), INTO INANDA HIGHWAY AND CONTINUE AS PER ANY OF THE ABOVE ROUTES.

12.12 21004R21004R00049190 - DURBAN METRO TO DURBAN METRO

AI TERNATIVEI Y

ALTERINATIVELY
FROM SOLDIERS WAY TAXI RANK, RIGHT INTO FIELD STREET, LEFT INTO LEOPOLD STREET, ALONG LEOPOLD STREET, INTO CANNONGATE ROAD,
INTO THE N3, WESTBOUND, ALONG THE N3, INTO THE ON- RAMP TO THE N2, ALONG THE N2, LEFT INTO INANDA ROAD OFF RAMP, LEFT INTO INANDA
ROAD (M21), INTO INANDA HIGHWAY AND CONTINUE AS PER ANY OF THE ABOVE ROUTES.

12.13 2206MK2206M100049191 - LINDELANLTO POINT

2206M/2206M100049191 - LINDELANI TO POINT INANDA ROAD (M21), INTO SEA COW LAKE ROAD, RIGHT INTO NORTH COAST ROAD, INTO IMANDA ROAD (M21), INTO INTO INTO INTO HIGHWAY, BACK INTO INANDA ROAD (M21), INTO POINT, INTO POINT ROAD, RIGHT INTO BAY TERRACE, RIGHT INTO STANGER STREET, LEFT INTO ORDNANCE ROAD, LEFT INTO SOLDIERS WAY, RIGHT INTO QUEEN STREET, RIGHT INTO FIELD STREET, AND PROCEED TO SOLDIERS WAY TAXI RANK, OR LEFT INTO LEOPOLD STREET, RIGHT INTO WARWICK AVENUE, LEFT INTO ETNA LANE AND PROCEED TO WARWICK AVENUE/CANONGATE ROAD TAXI RANK.

12.14 2206MK2206SA00049192 - FORWARD ROUTE

2200MR220530009382 -1 0TWARID TROTE
3. LINDELANI TO PHOENIX TAXI RANK
FROM LINDELANI TO PHOENIX TAXI RANK
FROM LINDELANI TAXI RANK ON DUKUZA STREET, ALONG DUKUZA STREET, INTO VXAMU DRIVE, RIGHT INTO IHOLBHE DRIVE, RIGHT INTO
ITHENDELE DRIVE, LEFT INTO NITUZUMA ACCESS ROAD, INTO INDUSTRIAL PARK ROAD, LEFT ONTO PHOENIX HIGHWAY, RIGHT INTO PARTHENON
STREET, LEFT AND PROCEED TO PHOENIX TAXI RANK DIRECT AND RETURN ALONG THE SAME ROUTE IN REVERSE.

12.15 2206MK2206U800049193 - LINDELANI TO UMHLANGA ROCKS

> FROM LINDELANI TAXI BANK, ALONG THE ROLITES DESCRIBED IN ABOVE INTO NEWLANDS EXPRESS WAY, LEFT INTO MPANGELE ROAD, ALONG MPANGELE ROAD, LEFT INTO MALANDELA ROAD, ALONG MALANDELA ROAD, RIGHT INTO THE ON-RAMP TO KWAMASHU HIGHWAY (1935), ALONG M25 INTO R102, LEFT INTO RINALDO ROAD, LEFT INTO UMHLANGA ROCKS DRIVE, ALONG UMHLANGA ROCKS DRIVE (1812), INTO LIGHTHOUSE ROAD, LEFT INTO TANAGER WAY AND PROCEED TO AN APPROVED TAXI RANK ON TANAGER WAY DIRECT AND RETURN ALONG THE SAME ROUTE IN REVERSE ALTERNATE

> ALTERINATE
> KWAMASHU HIGHWAY (M25), LEFT INTO THE ON-RAMP TO THE NATIONAL ROUTE (N2), ALONG THE N2, LEFT INTO THE OFF-RAMP TO M41, RIGHT INTO
> M41, ALONG M41, LEFT INTO UMHLANGA ROCKS DRIVE OFF-RAMP, TURN LEFT INTO UMHLANGA ROCKS DRIVE, ALONG UMHLANGA ROCKS DRIVE,
> TURN RIGHT INTO LIGHTHOUSE ROAD, LEFT INTO TANAGER WAY AND PROCEED TO THE APPROVED TAXI RANK ON TANAGER WAY DIRECT AND RETURN ALONG THE SAME ROUTE IN REVERSE

12.16 2206MK2206MK00049195 - DURBAN CBD TO LINDELANI

FROM SOLDIERS WAY TAXI RANK, RIGHT INTO FIELD STREET, INTO ALBERT STREET, INTO UMGENI ROAD (\$02), INTO NORTH COAST ROAD, LEFT INTO SEA COW LAKE ROAD, INTO INANDA ROAD (21), ALONG INANDA ROAD, INTO INANDA HIGHWAY AND CONTINUE AS PER THE RETURN ROUTES IN 7.1 OR 7.3 ABOVE.



LGKZNG45-2020-FEB

REGION: ALL

1) Application Number: APP0122140

Applicant: NC KHUZWAYO 3) ID NO. 8106160618085

Association: NTUZUMA TAXI ASSOCIATION

Existing Licence Holder: KE KHUZWAYO 5)

ID NO. 3608260201089

Gazette Number: LGKZNG45-2020-FEB 2)

Applicant Address: 4) 5 GLENBROOK CLOSE PHOENIX 4068

Existing Licence Holder Address: 6) F 1007 NTUZUMA T/SHIP KWA-MASHU

DURBAN KWA-ZULU NATAL

Operating Licence Number: LGKZN1403000617 8)

1 X 14 (SEATED) + 0 (STANDING) 10)

Type of application: RENEWAL AND DECEASED TRANSFER 7)

Vehicle Type: MINIBUS 9) Region: GREATER NORTH 11)

2206MY2206SA00049298 - NTUZUMA TO PHOENIX (UMHLANGA) 12.1

> FROM THE STARTING POINT (ITHENDELE DRIVE TAXI RANK) NEAR KWANOZAZA SHOPPING CENTRE ALONG ANY OF THE INNER CIRCLE ROUTESI TO 4 FROM THE STARTING POINT (ITHENDELE DRIVE TAX HANK) IN ARK WANOZAZ SHOPPING CENTRE ALDING ANY OF THE INNER CIRCLE HOUTEST TO 4 WITHIN NTUZUMA TOWNSHIP ALONG ITHENDELE DRIVE LEFT INTO NTUZUMA ACCESS ROAD INTO INDUSTRIAL PARK ROAD LEFT INTO HOENIX HIGHWAY RIGHT INTO INTO M41 LEFT INTO UMHLANGA ROCKS DRIVE INTO LIGHTHOUSE ROAD LEFT INTO TANAGER WAY RIGHT INTO LAGOON DRIVE RIGHT INTO LIGHT HOUSE ROAD LEFT INTO WHEN AN ON RAMP TO THE M4 RIGHT INTO ARGYLE ROAD LEFT INTO UMGENI ROAD LEFT INTO UMGENI ROAD AND PROCEED TO THE RANK (S) AS PER ANY OF THE ROUTES (1.1 TO 1.5) ALTERNATIVE ROUTE ALONG THE M25 LEFT INTO THE N2 RIGHT INTO THE M41 AND PROCEED AS PER THE ABOVE ROUTE.

12.2 2206S92206MY00049300 - KWAMASHU TO NTUZUMA

> FROM KWAMASHU MAIN TAXI RANK ON MALANDELA ROAD, INTO BHEJANE ROAD, LEFT INTO NYALA ROAD, INTO ITHENDELE DRIVE AND PROCEED TO THE INNER CIRCLE ROUTES WITHIN NTUZUMA AND TO THE RANK ON ITHENDELE DRIVE NEAR BHEKUZULU DRIVE. 6.1.1 ALTERNATIVE ROUTE

> GOTT ACTENIATIVE ROOTE.
>
> FROM KWAMASHU MAIN TAXI RANK ON MALANDELA ROAD, INTO BHEJANE ROAD, LEFT INTO NYALA ROAD, INTO UNDIYAZANA GROVE, INTO INGCEBO DRIVE, RIGHT INTO IBHUCU DRIVE, RIGHT INTO UMBHALANE, RIGHT INTO IHOBHE AVENUE, LEFT INTO ITHENDELE DRIVE AND PROTEINER CIRCLE ROUTES WITHIN NTUZUMA TAKE-OUT AND TO THE END POINT ON ITHENDELE DRIVE NEAR BHEKUZULU DROVE.

THE INNER CIRCLE ROUTES WITHIN N TUZUMA TAKE-OUT AND TO THE EAST SOME SETER'S TAXI RANK TO NTUZUMA TAKE-OUT AND TO THE EAST SOME SETER'S TAXI RANK LEFT INTO NTUZUMA ACCESS ROAD, RIGHT INTO ITHENDELE DRIVE AND PROCEED TO ANY OF THE INNER CIRCLE ROUTE(S) 1 TO 4 ABOVE, AND TO THE END POINT ON ITHENDELE DRIVE AND BHEKUZULU DRIVE TAXI RANK.
6.3. KWAMASHU CROSSROADS TO NTUZUMA
FROM KWAMASHU CROSSROADS TAXI RANK, LEFT INTO MALANDELA ROAD, LEFT INTO KWAMASHU HIGHWAY (M25), LEFT INTO NTUZUMA ACCESS ROAD, RIGHT INTO ITHENDELE DRIVE AND PROCEED TO ANY OF THE INNER CIRCLE ROUTE(S)1 TO 4 ABOVE, UNTIL THE END POINT ON ITHENDELE

12.3 2206MY21004R00049295 - NTUZUMA TO DURBAN

FROM ITHENDELE DRIVE TAXI RANK NEAR KWANOZAZA SHOPPING CENTRE ALONG ANY OF ROUTES (S)1 TO 4 ABOVE INTO NTUZUMA ACESS ROAD RIGHT INTO KWAMASHU HIGHWAY (M25) INTO NORTH COAST ROAD INTO UMGENI ROAD (PROCEED TO SOLDIER'S WAY AND TO SOLDIER'S WAY TAX RANK OR RIGHT INTO LEOPOLD STREET RIGHT INTO WARWICK AVENUE INTO CENTENARY ROAD AND PROCEED TO CENTENARY ROAD TAXI RANK.

FROM ITHENDELE DRIVE TAXI RANK NEAR KWANOZAZA SHOPPING CENTRE ALONG ANY OF THE INNER CIRCLE ROUTES WITHIN NTUZUMA AS PER ROUTES 1 TO 4 ABOVE INTO KWAMASHU HIGHWAY(M25) RIGHT INTO THE N2 LEFT INTO INANDA ROAD (M21) INTO SEA COW LAKE ROAD RIGHT INTO NORTH COAST ROAD AND PROCEED TO THE END POINTS AS IN 1.1 ABOVE.

FROM THE STATING POINT IN 1.1 ABOVE INTO KWAMASHU HIGHWAY (M25 RIGHT INTO THE N2 LEFT INTO INANDA ROAD (M21) OFF RAMP LEFT INTO UMGENI ROAD (M19) ALONG UMGENI ROAD AND PROCEED TO THE END POINTS AS IN 1.1

FROM THE STARTING POINT IN 1.1 ABOVE INTO KWAMASHU HIGHWAY RIGHT INTO THE N2 ALONG THE N2 LEFT INTO THE N3 ALONG THE N3 INTO OLD DUTCH ROAD (LEFT INTO CENTENARY ROAD AND PROCEED TO CENTENARY ROAD TAXI RANK OR INTO ALICE STREET RIGHT INTO SOLDIER'S WAY AND PROCEED TO SOLDIER'S WAY TAXI RANK.

FROM THE STARTING POINT IN 1.1 ABOVE INTO KWAMASHU HIGHWAY (M25) INTO NORTH COAST ROAD INTO UMGENI ROAD LEFT INTO ARGYLE ROAD RIGHT INTO BRICKHILL ROAD INTO POINT ROAD RIGHT INTO BAY TERRACE RIGHT INTO STANGER STREET LEFT INTO ORDNANCE ROAD LEFT INTO SOLDIER'S WAY RIGHT INTO QUEEN STREET RIGHT INTO FIELD STREET AND PROCEED TO SOLDIER'S WAY TAXI RANK OR INTO LEOPOLD STREET RIGHT INTO WARWICK AVENUE INTO CENTENARY ROAD AND PROCEED TO CENTENARY ROAD TAXI RANK.

12.4 2206MY2206RK00049296 - NTUZUMA TO PINETOWN

> FROM THE STARTING POINT ON ITHENDELE DRIVE NEAR KWANOZAZA SHOPPING CENTRE ALONG ANY OF THE INNER CIRCLE ROUTES1 TO 4 WITHIN NTUZUMA TOWNSHIP ALONG ITHENDELE DRIVE LEFT INTO NTUZUMA ACCEDID ROAD RIGHT INTO KWAMASHU HIGHWAY (185) TURN RIGHT INTO THE N2 ALONG THE N2 LEFT INTO INANDA ROAD (181) OFF RAMP RIGHT INTO UMGENI ROAD (1819) INTO ST JOHNS AVENUE RIGHT INTO OLD MAIN ROAD LEFT INTO MOODIE STREET RIGHT INTO HILL STREET AND PROCEED TO THE END POINT ON HILL STREET. AND

FROM THE STARTING POINT ABOVE ALONG THE ROUTES INDICATED ABOVE RIGHT INTO THE N2 ALONG THE N2 INTO THE N3 INTO THE M13 RIGHT INTO OLD MAIN ROAD RIGHT INTO MOODIE STREET RIGHT INTO HILL STREET AND PROCEED TO THE END POINT ON HILL STREET.

FROM THE STARTING POINT ABOVE ALONG THE ROUTES INDICATED ABOVE RIGHT INTO UMGENI ROAD (M9) ALONG THE M19 RIGHT INTO OTTO VOLEK ROAD LEFT INTO SHEPSTONE ROAD LEFT INTO REGENT STREET RIGHT INTO CHELSEA AVENUE LEFT INTO ESCOM ROAD RIGHT INTO CHELSEA AVENUE LEFT INTO CHE INTO HILL STREET AND PROCEED TO THE TAXI RANK ON HILL STREET.

12.5 2206MY2206U200049297 - NTUZUMA TO VERULAM

> FROM THE STARTING POINT (ITHENDELE DRIVE TAXI RANK) NEAR KWANOZAZA SHOPPING CENTRE ALONG ANY OF THE INNER CIRCLE ROUTES WITHIN NTUZUMA TOWNSHIP ALONG ITHENDELE DRIVE LEFT INTO NTUZUMA ACCESS ROAD RIGHT INTO KWAMASHU HIGHWAY (M25) ALONG THE M25 LEFT INTO R102 PASS WHITE HOUSE SHOPPING CENTRE ALONG R102 RIGHT INTO WICK STREET LEFT INTO IRELAND STREET AND PROCEED TO AN APPROVED TAXI RANK ON IRELAND STREET.

ALTERNATIVE BOLITE

ACLONG THE SAME ROUTE ABOVE INTO NTUZUMA ACCESS ROAD INTO INDUSTRIAL PARK ROAD LEFT INTO PHOENIX HIGHWAY LEFT INTO 1802 AND PROCEED TO VERULAM AS PER THE ABOVE ROUTE.

RESTRICTION: NO PICKING UP OF PASSENGERS ON PHOENIX HIGHWAY



GAZETTE LGKZNG45-2020-FEB

REGION: ALL

12.6 21004R2206MY00049299 - DURBAN TO NTUZUMA

FROM SOLDIER'S WAY TAXI RANK RIGHT INTO FIELD STREET INTO ALBERT STREET INTO UMGENI ROAD INTO NORTH COAST ROAD INTO KWAMASHU HIGHWAY (№5) LEFT INTO NTUZUMA ACCESS ROAD ALONG NTUZUMA ACCESS ROAD RIGHT INTO ITHENDELE DRIVE AND PROCEED TO NTUZUMA ALONG ANY OF THE INNER CIRLE ROUTES WITHIN NTUZUMA.

FROM CENTENARY ROAD TAXI RANK RIGHT INTO MARKET ROAD LEFT INTO ALICE STREET LEFT INTO ALBERT STREET INTO UMGENI ROAD INTO NORTH COAST ROAD INTO KWAMASHU HIGHWAY (№5) AND PROCEED TO THE END POINT ALONG ROUTES IN5.1 ABOVE.

FROM SOLDIER'S WAY TAXI RANK RIGHT INTO FIELD STREET LEFT INTO LEOPOLD STREET INTO CANONGATE ROAD OR FROM CENTENARY ROAD TAXI RANK RIGHT INTO MARKET ROAD RIGHT INTO LEOPOLD STREET INTO CANONGATE ROAD INTO THE WESTERN FREEWAY (18) INTO THE N2 LEFT INTO KWAMASHU HIGHWAY (M25) AND PROCEED TO THE END POINT ALONG ROUTES IN5.1 ABOVE.



LGKZNG45-2020-FEB

REGION: ALL

1) Application Number: APP0122141

Applicant: NC KHUZWAYO 3) ID NO. 8106160618085

Association: NTUZUMA TAXI ASSOCIATION

Existing Licence Holder: KE KHUZWAYO 5)

ID NO. 3608260201089

Gazette Number: LGKZNG45-2020-FEB 2)

Applicant Address: 4) 5 GLENBROOK CLOSE PHOENIX 4068

Existing Licence Holder Address: 6) F 1007 NTUZUMA T/SHIP KWA-MASHU

DURBAN KWA-ZULU NATAL

Type of application: RENEWAL AND DECEASED TRANSFER 7)

Vehicle Type: MINIBUS 9)

11)

Region: GREATER NORTH

Operating Licence Number: LGKZN1403000615 8)

1 X 15 (SEATED) + 0 (STANDING) 10)

2206MY2206SA00049298 - NTUZUMA TO PHOENIX (UMHLANGA) 12.1

> FROM THE STARTING POINT (ITHENDELE DRIVE TAXI RANK) NEAR KWANOZAZA SHOPPING CENTRE ALONG ANY OF THE INNER CIRCLE ROUTESI TO 4 FROM THE STARTING POINT (ITHENDELE DRIVE TAX HANK) IN ARK WANOZAZ SHOPPING CENTRE ALDING ANY OF THE INNER CIRCLE HOUTEST TO 4 WITHIN NTUZUMA TOWNSHIP ALONG ITHENDELE DRIVE LEFT INTO NTUZUMA ACCESS ROAD INTO INDUSTRIAL PARK ROAD LEFT INTO HOENIX HIGHWAY RIGHT INTO INTO M41 LEFT INTO UMHLANGA ROCKS DRIVE INTO LIGHTHOUSE ROAD LEFT INTO TANAGER WAY RIGHT INTO LAGOON DRIVE RIGHT INTO LIGHT HOUSE ROAD LEFT INTO WHEN AN ON RAMP TO THE M4 RIGHT INTO ARGYLE ROAD LEFT INTO UMGENI ROAD LEFT INTO UMGENI ROAD AND PROCEED TO THE RANK (S) AS PER ANY OF THE ROUTES (1.1 TO 1.5) ALTERNATIVE ROUTE ALONG THE M25 LEFT INTO THE N2 RIGHT INTO THE M41 AND PROCEED AS PER THE ABOVE ROUTE.

12.2 2206S92206MY00049300 - KWAMASHU TO NTUZUMA

> FROM KWAMASHU MAIN TAXI RANK ON MALANDELA ROAD, INTO BHEJANE ROAD, LEFT INTO NYALA ROAD, INTO ITHENDELE DRIVE AND PROCEED TO THE INNER CIRCLE ROUTES WITHIN NTUZUMA AND TO THE RANK ON ITHENDELE DRIVE NEAR BHEKUZULU DRIVE. 6.1.1 ALTERNATIVE ROUTE

> THE INNER CIRCLE ROUTES WITHIN NTUZUMA TAKE-OUT AND TO THE END POINT ON ITHENDELE DRIVE NEAR BHEKUZULU DROVE.

THE INNER CIRCLE ROUTES WITHIN N TUZUMA TAKE-OUT AND TO THE EAST SOME SETER'S TAXI RANK TO NTUZUMA TAKE-OUT AND TO THE EAST SOME SETER'S TAXI RANK LEFT INTO NTUZUMA ACCESS ROAD, RIGHT INTO ITHENDELE DRIVE AND PROCEED TO ANY OF THE INNER CIRCLE ROUTE(S) 1 TO 4 ABOVE, AND TO THE END POINT ON ITHENDELE DRIVE AND BHEKUZULU DRIVE TAXI RANK.
6.3. KWAMASHU CROSSROADS TO NTUZUMA
FROM KWAMASHU CROSSROADS TAXI RANK, LEFT INTO MALANDELA ROAD, LEFT INTO KWAMASHU HIGHWAY (M25), LEFT INTO NTUZUMA ACCESS ROAD, RIGHT INTO ITHENDELE DRIVE AND PROCEED TO ANY OF THE INNER CIRCLE ROUTE(S)1 TO 4 ABOVE, UNTIL THE END POINT ON ITHENDELE

12.3 2206MY21004R00049295 - NTUZUMA TO DURBAN

FROM ITHENDELE DRIVE TAXI RANK NEAR KWANOZAZA SHOPPING CENTRE ALONG ANY OF ROUTES (S)1 TO 4 ABOVE INTO NTUZUMA ACESS ROAD RIGHT INTO KWAMASHU HIGHWAY (M25) INTO NORTH COAST ROAD INTO UMGENI ROAD (PROCEED TO SOLDIER'S WAY AND TO SOLDIER'S WAY TAX RANK OR RIGHT INTO LEOPOLD STREET RIGHT INTO WARWICK AVENUE INTO CENTENARY ROAD AND PROCEED TO CENTENARY ROAD TAXI RANK.

FROM ITHENDELE DRIVE TAXI RANK NEAR KWANOZAZA SHOPPING CENTRE ALONG ANY OF THE INNER CIRCLE ROUTES WITHIN NTUZUMA AS PER ROUTES 1 TO 4 ABOVE INTO KWAMASHU HIGHWAY(M25) RIGHT INTO THE N2 LEFT INTO INANDA ROAD (M21) INTO SEA COW LAKE ROAD RIGHT INTO NORTH COAST ROAD AND PROCEED TO THE END POINTS AS IN 1.1 ABOVE.

FROM THE STATING POINT IN 1.1 ABOVE INTO KWAMASHU HIGHWAY (M25 RIGHT INTO THE N2 LEFT INTO INANDA ROAD (M21) OFF RAMP LEFT INTO UMGENI ROAD (M19) ALONG UMGENI ROAD AND PROCEED TO THE END POINTS AS IN 1.1

FROM THE STARTING POINT IN 1.1 ABOVE INTO KWAMASHU HIGHWAY RIGHT INTO THE N2 ALONG THE N2 LEFT INTO THE N3 ALONG THE N3 INTO OLD DUTCH ROAD (LEFT INTO CENTENARY ROAD AND PROCEED TO CENTENARY ROAD TAXI RANK OR INTO ALICE STREET RIGHT INTO SOLDIER'S WAY AND PROCEED TO SOLDIER'S WAY TAXI RANK.

FROM THE STARTING POINT IN 1.1 ABOVE INTO KWAMASHU HIGHWAY (M25) INTO NORTH COAST ROAD INTO UMGENI ROAD LEFT INTO ARGYLE ROAD RIGHT INTO BRICKHILL ROAD INTO POINT ROAD RIGHT INTO BAY TERRACE RIGHT INTO STANGER STREET LEFT INTO ORDNANCE ROAD LEFT INTO SOLDIER'S WAY RIGHT INTO QUEEN STREET RIGHT INTO FIELD STREET AND PROCEED TO SOLDIER'S WAY TAXI RANK OR INTO LEOPOLD STREET RIGHT INTO WARWICK AVENUE INTO CENTENARY ROAD AND PROCEED TO CENTENARY ROAD TAXI RANK.

12.4 2206MY2206RK00049296 - NTUZUMA TO PINETOWN

> FROM THE STARTING POINT ON ITHENDELE DRIVE NEAR KWANOZAZA SHOPPING CENTRE ALONG ANY OF THE INNER CIRCLE ROUTES1 TO 4 WITHIN NTUZUMA TOWNSHIP ALONG ITHENDELE DRIVE LEFT INTO NTUZUMA ACCEDID ROAD RIGHT INTO KWAMASHU HIGHWAY (185) TURN RIGHT INTO THE N2 ALONG THE N2 LEFT INTO INANDA ROAD (181) OFF RAMP RIGHT INTO UMGENI ROAD (1819) INTO ST JOHNS AVENUE RIGHT INTO OLD MAIN ROAD LEFT INTO MOODIE STREET RIGHT INTO HILL STREET AND PROCEED TO THE END POINT ON HILL STREET. AND

FROM THE STARTING POINT ABOVE ALONG THE ROUTES INDICATED ABOVE RIGHT INTO THE N2 ALONG THE N2 INTO THE N3 INTO THE M13 RIGHT INTO OLD MAIN ROAD RIGHT INTO MOODIE STREET RIGHT INTO HILL STREET AND PROCEED TO THE END POINT ON HILL STREET.

FROM THE STARTING POINT ABOVE ALONG THE ROUTES INDICATED ABOVE RIGHT INTO UMGENI ROAD (M9) ALONG THE M19 RIGHT INTO OTTO VOLEK ROAD LEFT INTO SHEPSTONE ROAD LEFT INTO REGENT STREET RIGHT INTO CHELSEA AVENUE LEFT INTO ESCOM ROAD RIGHT INTO CHELSEA AVENUE LEFT INTO CHE INTO HILL STREET AND PROCEED TO THE TAXI RANK ON HILL STREET.

12.5 2206MY2206U200049297 - NTUZUMA TO VERULAM

> FROM THE STARTING POINT (ITHENDELE DRIVE TAXI RANK) NEAR KWANOZAZA SHOPPING CENTRE ALONG ANY OF THE INNER CIRCLE ROUTES WITHIN NTUZUMA TOWNSHIP ALONG ITHENDELE DRIVE LEFT INTO NTUZUMA ACCESS ROAD RIGHT INTO KWAMASHU HIGHWAY (M25) ALONG THE M25 LEFT INTO R102 PASS WHITE HOUSE SHOPPING CENTRE ALONG R102 RIGHT INTO WICK STREET LEFT INTO IRELAND STREET AND PROCEED TO AN APPROVED TAXI RANK ON IRELAND STREET.

ALTERNATIVE BOLITE

ACLONG THE SAME ROUTE ABOVE INTO NTUZUMA ACCESS ROAD INTO INDUSTRIAL PARK ROAD LEFT INTO PHOENIX HIGHWAY LEFT INTO 1802 AND PROCEED TO VERULAM AS PER THE ABOVE ROUTE.

RESTRICTION: NO PICKING UP OF PASSENGERS ON PHOENIX HIGHWAY



GAZETTE LGKZNG45-2020-FEB

REGION: ALL

12.6 21004R2206MY00049299 - DURBAN TO NTUZUMA

FROM SOLDIER'S WAY TAXI RANK RIGHT INTO FIELD STREET INTO ALBERT STREET INTO UMGENI ROAD INTO NORTH COAST ROAD INTO KWAMASHU HIGHWAY (№5) LEFT INTO NTUZUMA ACCESS ROAD ALONG NTUZUMA ACCESS ROAD RIGHT INTO ITHENDELE DRIVE AND PROCEED TO NTUZUMA ALONG ANY OF THE INNER CIRLE ROUTES WITHIN NTUZUMA.

FROM CENTENARY ROAD TAXI RANK RIGHT INTO MARKET ROAD LEFT INTO ALICE STREET LEFT INTO ALBERT STREET INTO UMGENI ROAD INTO NORTH COAST ROAD INTO KWAMASHU HIGHWAY (№5) AND PROCEED TO THE END POINT ALONG ROUTES IN5.1 ABOVE.

FROM SOLDIER'S WAY TAXI RANK RIGHT INTO FIELD STREET LEFT INTO LEOPOLD STREET INTO CANONGATE ROAD OR FROM CENTENARY ROAD TAXI RANK RIGHT INTO MARKET ROAD RIGHT INTO LEOPOLD STREET INTO CANONGATE ROAD INTO THE WESTERN FREEWAY (18) INTO THE N2 LEFT INTO KWAMASHU HIGHWAY (M25) AND PROCEED TO THE END POINT ALONG ROUTES IN5.1 ABOVE.



LGKZNG45-2020-FEB

REGION: ALL

1) Application Number: APP0122178

Applicant: TI MAHLASELA 3) ID NO. 8203126060088

Association: BONELLA TAXI ASSOCIATION

Existing Licence Holder: T GOVENDER 5)

ID NO. 5512210111083

Gazette Number: LGKZNG45-2020-FEB 2)

Applicant Address: 4) 3 UMLAZI LODGE BLOCK 20 ROOOM 411 UMLAZI T/SHIP KWA-ZULU NATAL 4066

Existing Licence Holder Address: 6)

30 PALACE PLACE **BONFIIA** KWA-ZULU NATAL 4001

Operating Licence Number: LGKZN1303001215 8)

1 X 15 (SEATED) + 0 (STANDING) 10)

Type of application: NORMAL TRANSFER 7)

Vehicle Type: MINIBUS 9) Region: DURBAN CENTRAL 11)

12.1 2206L221004R00141397 - BONELA TO DURBAN

BONELLA TO RANK 46 DENNIS HURLEY STREET DURBAN (QUEEN STREET)

BONELLA TO RANK 46 DENNIS HURLEY STREET DURBAN (QUEEN STREET)

FROM AN APPROVED RANK 46 BLINKBONNIE ROAD OPPOSITE JABULA SUPERMARKET, PROCEED ALONG BLINKBONNIE ROAD, LEFT TURN INTO BUCKINGHAM ROAD, PROCEED ALONG BUCKINGHAM ROAD RIGHT INTO BARNSLEY GROVE, PROCEED ALONG BARNSLEY GROVE AND TURN LEFT INTO BLINKBONNIE ROAD, RIGHT INTO BONELA ROAD, LEFT INTO ESKOTENE GROVE PROCEED ALONG STANFIELD ROAD, PROCEED ALONG PROCEED ALONG PROCEED ALONG AND TURN LEFT INTO WESTMEATH AVENUE, PROCEED ALONG WESTMEATH AVENUE, RIGHT INTO STANFIELD ROAD, PROCEED ALONG CANDELLA ROAD TURN LEFT INTO WESTMEATH AVENUE, PROCEED ALONG WESTMEATH AVENUE AND TURN RIGHT INTO CANDELLA ROAD, PROCEED ALONG CANDELLA ROAD TURN LEFT INTO WIGGINS ROAD, PROCEED ALONG WESTMEATH AVENUE AND TURN LEFT INTO CARLOW ROAD, PROCEED ALONG CANDELLA ROAD TURN LEFT INTO WIGGINS ROAD, PROCEED ALONG BLINKBONNIE ROAD, PROCEED ALONG BILINKBONNIE ROAD, EFT ONTO NO FRIEWAY, PROCEED ALONG NORTH INTO LARD ROAD, BREAD FRAMP (TOLLGATE BRIDGE), ACROSS RIDGE ROAD INTO BEREA ROAD NORTH, PROCEED ALONG NORTH INTO CHRIS NTULI ROAD (OLD DUTCH ROAD), PROCEED ALONG BREAD ROAD (OLD DUTCH ROAD), PROCEED ALONG BREAD ROAD (OLD DUTCH ROAD), PROCEED ALONG STREET (ALICE STREET), RIGHT INTO SOLDIERS WAY, PROCEED ALONG SOLDIERS WAY, RIGHR INTO DENNIS HURLEY STREET (QUEEN STREET), RIGHT INTO INGCUCE STREET (ALBERT STREET (QUEEN STREET), DURBAN TO BONELA PROCEED ALONG DENNIS HURLEY STREET (QUEEN STREET), RIGHT INTO INGCUCE STREET (ALBERT STREET (LEOPOLD STREET) ROBOLD STREET) REPROCEED ALONG DAVID WEBSTER STREET (LEOPOLD STREET) ROOD DENNIS HURLEY STREET (QUEEN STREET), RIGHT INTO INGCUCE STREET (ALBERT STREET (LEOPOLD STREET) ROOD DENNIS HURLEY STREET (ALBERT STREET (LEOPOLD STREET) ROOD DENNIS HURLEY

12.2

2206L221004R00141398 - ALTERNATIVE ROUTE 1 BONELA TO DURBAN
FROM AN APPROVED RANK - 46 BLINKBONNIE ROAD OPPOSITE JABULA SUPERMARKET, PROCEED ALONG BLINKBONNIE ROAD, LEFT TURN INTO
BUCKINGHAM ROAD, PROCEED ALONG BUCKINGHAM ROAD RIGHT INTO BARNSLEY GROVE, PROCEED ALONG BARNSLEY GROVE AND TURN LEFT
INTO BLINKBONNIE ROAD, RIGHT INTO BONELLA ROAD, PROCEED ALONG BONELLA ROAD, LEFT INTO ESKOTENE GROVE PROCEED ALONG
ESKOTENE GROVE ACROSS TO CANDELLA ROAD INTO WESTMEATH AVENUE, RIGHT INTO STANFIELD ROAD, PROCEED ALONG STANFIELD ROAD ANI
TURN RIGHT INTO WESTMEATH AVENUE, PROCEED ALONG WESTMEATH AVENUE AND LEFT INTO CANDELLA, PROCEED ALONG CANDELLA ROAD,
RIGHT INTO JAN SMUTS HIGHWAY, PROCEED JAN SMUTS HIGHWAY, LEFT INTO BEREA ROAD NORTH, PROCEED ALONG BEREA ROAD NORTH, PROCEED ALONG BEREA ROAD NORTH, TURN
RIGHT INTO BOTANICAL GARDENS ROAD, PROCEED ALONG BOTANICAL GARDENS ROAD, LEFT INTO BEREA ROAD, PROCEED ALONG BEREA ROAD,
LEFT INTO JULIUS NYERERE AVENUE (WARWICK AVENUE) PROCEED ALONG JULIUS NYERERE AVENUE (WARWICK AVENUE), PROCEED ALONG BEREA ROAD,
RKOSI STREET, (ALICE STREET) PROCEED ALONG JOHANNES NKOSI STREET, (ALICE STREET), RIGHT TURN INTO YUSUF DADDOO STREET (GREY
STREET) PROCEED ALONG YUSUF DADDOO STREET (GREY STREET)LEFT TURN INTO PIXLEY KA SEME STREET (WEST STREET) PROCEED ALONG
PIXLEY KA SEME STREET (WEST STREET), LEFT INTO SRAMFISCHER ROAD (ORDNANCE ROAD) PROCEED ALONG BRAM FISCHER ROAD (ORDNANCE ROAD) PROCEED ALONG BRAM FISCHER ROAD (ORDNANCE ROAD) PROCEED ALONG BRAM FISCHER ROAD (ORDNANCE ROAD) PROCEED ALONG JOSEPH NOLULI STREET
STREET (PINE STREET), RIGHT TURN INTO JOSEPH NDLULI STREET (RUSSEL STREET) PROCEED ALONG JOSEPH NDLULI STREET (RUSSEL STREET),
RIGHT TURN INTO JOHANNES NKOSI STREET (ALICE STREET), RIGHT INTO SOLDIERS
WAY, PROCEED ALONG SOLDIERS WAY, RIGHT INTO DENIS HURLEYSTREET (QUEEN STREET) RANK66, DURBAN.
ALTERNATIVE RETURN ROUTE:
RANK 46 DENNIS HURLEY STREET (QUEEN STREET), DURBAN TO BONELLA

ALTERNATIVE RETURN ROUTE:

RANK 46 DENNIS HURLEY STREET (QUEEN STREET), DURBAN TO BONELLA

PROCEED ALONG DENNIS HURLEY STREET (QUEEN STREET), LEFT INTO YUSUF DADDOO STREET (GREY STREET) PROCEED ALONG YUSUF

DADDOO STREET (GREY STREET), RIGHT INTO MONTY NAICKER STREET (PINE STREET) PROCEED ALONG MONTY NAICKER STREET (PINE STREET),

PROCEED INTO AND ALONG THE NG EXITING AT BEREA ROAD SOUTH (TOLLGATE BRIDGE) OFF RAMP, PROCEED ALONG BEREA ROAD SOUTH INTO

JAN SMUTS HIGHWAY, PROCEED ALONG JAN SMUTS HIGHWAY, RIGHT TURN INTO FELIX DLAMINI ROAD (BRICKFIELD ROAD), LEFT TURN INTO GARTH ROAD, PROCEED ALONG GARTH ROAD, LEFT TURN INTO BURD CRESCENT, PROCEED

ALONG BURO CRESCENT, RIGHT TURN INTO JAN SMUTS HIGHWAY, PROCEED ALONG JAN SMUTS HIGHWAY, LEFT INTO CANDELLA ROAD, PROCEED

ALONG CANDELLA ROAD TO RANK 46 CANDELLA ROAD, BONELLA.

NE: AL COMMUTERS TO BE RICKED LIE AND DROADED OFE ONLY AT THE DESIGNATED TAYLSTORD NETTER PRESCRIBED DOUTE.

NB: ALL COMMUTERS TO BE PICKED UP AND DROPPED OFF ONLY AT THE DESIGNATED TAXI STOP ON THE PRESCRIBED ROUTE.



LGKZNG45-2020-FEB REGION: ALL

1)	Application Number: APP0122181	2)	Gazette Number: LGKZNG45-2020-FEB		
3)	Applicant: NA CELE ID NO. 5512255823089 Association: NHLABANE TAXI ASSOCIATION	4)	Applicant Address: P O BOX 40848 RICHARDS BAY 3900		
5)	Existing Licence Holder: PG MALINGA ID NO. 5105185559087	6)	Existing Licence Holder Address: PO BOX 411 KWADLANGEZWA		
			3886		
7)	Type of application: NORMAL TRANSFER	8)	Operating Licence Number: LGKZN0703001293		
9)	Vehicle Type: MINIBUS	10)	1 X 15 (SEATED) + 0 (STANDING)		
11)	Region: UTHUNGULU				
12.1	2209Q922074410052128 - NHLABANE TO MTUBATUBA				
	FROM SOKHULU TAXI RANK INTO ZM350, TURN RIGHT TO N2 - R102 TO MTUBATUBA TAXI RANK DIRECT AND RETURN.				
12.2	2209Q92207UV10052129 - NHLABANE TO KWAMBONAMBI FROM SOKHULU TAXI RANK INTO ZM350, CONTINUE WITH ZM 350 AND CROSS N2 R102 TO KWA-MBONAMBI TAXI RANK, DIRECT AND RETURN.				
12.3	2209Q92207W300052130 - NHLABANE TO RICHARDS BAY FROM SOKHULU TAXI RANK INTO ZM350, TURN LEFT TO P515, CONTINUE WITH P515, JOIN WITH D1559, TURN RIGHT INTO RBM ROAD, CONTINUE WITH P515, VIA MEERENSEE, DROP PASSENGERS ONLY, ANGLERS ROD, RIGHT TO JOHN ROSS PARKWAY B4 TO CBD TAXI RANK, RICHARDSBAY, DIRECT AND RETURN.				
12.4	2209Q92207XJ00052131 - NHLABANE TO EMPANGENI FROM SOKHULU TAXI RANK INTO ZM350, LEFT TO P515, RIGHT TO RBM ROAD, VIA MEERENSEE, DROP PASSENGERS ONLY, ANGLERS ROD, CONTINU WITH R34 TO EMPANGENI, A-RANK, DIRECT AND RETURN.				



LGKZNG45-2020-FEB

REGION: ALL

1) Application Number: APP0122191

3) Applicant: PV SIBISI ID NO. 4202045581087

ID NO. 4202045581087 Association: PIESANG RIVER TRANSPORT SERVICES

5) Existing Licence Holder: NOT APPLICABLE ID NO. NOT APPLICABLE

7) Type of application: NEW OPERATING LICENCE

9) Vehicle Type: MINIBUS

11) Region: GREATER NORTH

2) Gazette Number: LGKZNG45-2020-FEB

4) Applicant Address: P O BOX 60237 PHOENIX KWA-ZULU NATAL 4080

6) Existing Licence Holder Address: NOT APPLICABLE

8) Operating Licence Number: LGKZN1403000166

10) 1 X 15 (SEATED) + 0 (STANDING)

12.1 2206LS2206LS00054214 - PIESANG TO DURBAN

FROM RANK ROAD 108466 (NEW ROAD) LEFT DALMENY ROAD, LEFT NTUZUMA ACCESS ROAD BECOMING ROAD 102 UMNGENI ROAD, SOLDIERS WAY TO SOLDIERS WAY TAXI RANK, RIGHT INTO FIELD STREET, LEFT INTO LEOPOLD STREET TO CENTENARY ROAD RANK.

FROM RANK ROAD 108466 (NEW ROAD), LEFT DALMENY ROAD, LEFT NTUZUMA ACCESS ROAD RIGHT BECOMING RI02, M25, RIGHT ALONG N2 TO N2 OFF RAMP WITH INANDA ROAD, LEFT M21 INANDA ROAD THROUGH SPRINGFIELD PARK, RIGHT NORTH COAST ROAD, BECOMING UMNGENI ROAD, RIGHT LEOPOLD STREET WARWICK AVENUE TO CENTENARY ROAD TAXI RANK. (NO PICKING UP OF PASSENGERS ALONG UMNGENI ROAD).

FROM RANK ROAD 108466 (NEW ROAD), LEFT DALMENY ROAD LEFT NTUZUMA ACCESS ROAD BECOMING ROAD 102 M25, RIGHT N2 ALONG N2 TO ITS OFF RAMPWITH M21 AND UMNGENI LEFT M19, INTO UMNGENI M19 CONNAUGHT BRIDGE, UMNGENI ROAD SOLDIERS WAY TAXI RANK, RIGHT INTO FIELD STREET, LEFT INTO LEOPOLD STREET, WARWICK AVENUE TO CENTENARY ROAD TAXI RANK.(NO PICKING UP OF PASSENGERS ALONG UMNGENI ROAD).

2)



2207XJ2207J510054638 - MVUNYANE TO VRYHEID

Application Number: APP0122193

1)

12.6

12.7

GAZETTE

LGKZNG45-2020-FEB REGION: ALL

Gazette Number: LGKZNG45-2020-FEB

١٠,		-,	
3)	Applicant: E NGEMA ID NO. 5905085588082 Association: HLAHLINDLELA TAXI ASSOCIATION	4)	Applicant Address: P.OP BOX 1788 EMONDLO 3105
5)	Existing Licence Holder: NOT APPLICABLE ID NO. NOT APPLICABLE	6)	Existing Licence Holder Address: NOT APPLICABLE
7)	Type of application: NEW OPERATING LICENCE	8)	Operating Licence Number: NOTAVAILABLE
9)	Vehicle Type: MINIBUS	10)	1 X 15 (SEATED) + 0 (STANDING)
11)	Region: ZULULAND		
12.1	2207W31205GJ10054643 - MVUNYANE TO JOHANNESBURG		
	FROM MVUNYANE TAXI RANK, JOIN P199 TO P258, TURN LEFT PROCEI TAKE R34, PASS UTRECHT, UNTIL YOU REACH N11, TURN RIGHT TO YO STANDERTON, TURN RIGHT USING R44 TO N3 TO HEIDELBERG, TURN AND PROCEED TO JOHANNESBURG TAXI RANK, OFF LOAD AND PICK	OLKSRUST, US I TO VOSLOOF	SING P23, CONTINUE ON P4/6, THAT BECOMES P4/5, CONTINUE RUS TAXI RANK, OFF LOAD PASSENGERS AND PROCEED ALONG N
12.2	2207XJ2202BQ10054640 - MVUNYANE TO NEWCASTLE		
	FROM MVUNYANE TAXI RANK, JOIN P199, TURN LEFT INTO P258 TO MI R34, AND PASS UTRECHT, TURN LEFT INTO R87, INTO OSIZWENI ROAL ALLEN STREET, PROCEED TO NEWCASTLE TAXI RANK AND RETURN A	D, TURN LEFT	INTO N11 TURN LEFT SHORTLY AND TURN RIGHT INTO F84 INTO
12.3	2207XJ2206LS10054644 - MVUNYANE TO DURBAN		
	FROM MNUVYANE TAXI RANK, JOIN P199 AT THE STOP SIGN, TURN RI INTO R34 AND PASS MELMOTH, TURN RIGHT INTO R34, PASS MELMOT STANGER AND PASS INTO RIS INTO FREEWAY P28, OFF RAMP BALLIT TO BEREA MARKET AND INTO UNIVERSITY PARK TAXI RANK AND RET	TH INTO R32 A O, INTO UMGE	ND PASS ESHOWE INTO F20, PASS GINGINDLOVU INTO F23 INTO ENI ROAD, PASS DURBAN STATION INTO SOLDIERS WAY, PROCEED
12.4	2207XJ2207BP10054641 - MVUNYANE TO DUNDEE		
	FROM MVUNYANE TAXI RANK, JOIN P199 AT THE INTERSECTION TURN PASS GRACE INTO P54, TURN RIGHT TO BLOODRIVER, INTO R33, TURN AND PICK UP AND RETURN ALONG THE SAME ROUTE		
12.5	2207XJ2207GY10054642 - MVUNYANE TO NQUTU		

FROM MVUNYANE TAXI RANK JOIN P199, AT THE INTERSECTION, TURN RIGHT INTO P258 INTO R9, TURN LEFT AND PROCEED TO NQUTU TAXI RANK, OFF LOAD AND PICK UP PASSENGERS AND RETURN ALONG THE SAME ROUTE.

FROM MYUHYANE TAXI RANK JOIN P199, PROCEED TO THE INTERSECTION TO MEET P258 WHICH IS MONDLO, NQUTU ROAD, TURN RIGHT UNTIL YOU REACH EMONDLO, AT THE FOUR WAY STOP, TURN RIGHT AT GOBINSIMBI ROAD, TURN LEFT #4 TO VRYHEID INTO VRYHEID ROAD, INTO R34, TURN INTO CHURCH STREET, AND PROCEED INTO THE VRYHEID PLAZA TAXI RANK, PICK UP AND RETURN,

KZPPERCZ728675 - MVUNYANE TO GERMISTON
FROM MNVUNYANE TAXI RANK JOIN P199 BECOMING P258 PROCEED AND TURN RIGHT TO JOIN BLOODRIVER ROAD, CROSS R33 AND JOIN R34 PASS
UTRECHT, TURN RIGHT TO N11 PROCEED PASS VOLKSRUST USING R23 CONTINUE PASS STANDERTON PASS BALFOUR TURN RIGHT TO JOIN IN IN
HEIDELBERG PROCEED ON N3 PASS VOSLOORUS PROCEED AND TAKE REFINERY ROAD OFFRAMP JOIN ALBANY ROAD, TURN LEFT TO JOIN JACK
STREET AND PROCEED STRAIGHT TO RAILWAY STREET. DROP PASSENGERS, PICK PASSENGERS AND RETURN TO MVUNYANE TAXI RANK.



LGKZNG45-2020-FEB

REGION: ALL

1) Application Number: APP0122199

Applicant: KE MBATHA 3) ID NO. 5004195209082

Association: KENVILLE TAXI ASSOCIATION

Existing Licence Holder: NOT APPLICABLE 5) **ID NO. NOT APPLICABLE**

Type of application: NEW OPERATING LICENCE 7)

Vehicle Type: MINIBUS 9)

Region: GREATER NORTH 11)

Gazette Number: LGKZNG45-2020-FEB 2)

Applicant Address: 4) 2531 PHAPHAMA ROAD EXT3 CHESTERVILLE DURBAN 4091

Existing Licence Holder Address: 6) NOT APPLICABLE

Operating Licence Number: NOTAVAILABLE 8)

1 X 13 (SEATED) + 0 (STANDING) 10)

12.1 21004R2206M900047789 - KENVILLE TO DURBAN

21004R2206M900047789 - KENVILLE TO DURBAN
FROM THE STARTING POINT TRIUMPH ROAD KENVILLE RIGHT INTO MYHILL ROAD INTO BOXWOOD PLACE, ROGHT INTO MAYNARD ROAD LEFT INTO
JOHANNA ROAD INTO SEA COW LAKE ROAD INTO MYHILL ROAD INTO GUM ROAD TREE ROAD RIGHT INTO SMITTFIELD ROAD RIGHT INTO STEEPLE
ROAD INTO TEMPLE ROAD RETURN ALONG TEMPLE ROAD INTO STEEPLE ROAD RIGHT INTO SMITTFIELD ROAD INTO KENVILLE ROAD LEFT INTO
INANDA ROAD (M21), RIGHT INTO NOTHT COAST ROAD, PASS CONNAUGHT BRIDGE INTO UMGENI ROAD INTO SOLDIERS WAY, RIGHT INTO QUEEN
STREET RIGHT INTO RUSSEL STREET LEFT INTO - (OR) - RIGHT INTO LEOPOLD STREET, RIGHT INTO WARWICK AVENUE, DROP OFF POINT, RIGHT
INTO ALLICE STREET AND PROCEED TO THE END POINT ON ALICE STREET TAX! RANK (RANK NO11) AND RETURN AS FOLLOWS. FROM RANK NO. 111
ON ALICE STREET, RIGHT INTO SOLDIERS WAY, RIGHT INTO LEOPOLD STREET, RIGHT INTO WARWICK AVENUE PICKING UP PASSENGERS, RIGHT INTO
ALICE STREET, LEFT INTO ALBERT STREET, LEFT INTO BEATRICE STREET, LEFT INTO WARWICK AVENUE PICKING UP PASSENGERS, RIGHT INTO
STREET, INTO UMNGENI ROAD, INTO NORTH COAST ROAD, LEFT INTO INANDA, LEFT INTO WILLOW FIELD CRESCENT, RIGHT INTO MAHOGANY FIELD
WAY, LEFT INTO ASH FIELD AVENUE, LEFT INTO PALMFIELD, RIGHT INTO WILLOW FIELD CRESCENT, LEFT INTO INANDA ROAD, RIGHT INTO
BOXWOOD PLACE AND RETURN INTO MYHILL ROAD, INTO SUM TREE ROAD, LEFT INTO SMITHFIELD ROAD, RIGHT INTO HANDAN ROAD, LEFT INTO
BOXWOOD PLACE AND RETURN INTO MYHILL ROAD, INTO GUM TREE ROAD, LEFT INTO SMITHFIELD ROAD, RIGHT INTO HENDON ROAD, RIGHT INTO
ROSARY ROAD, LEFT INTO MIMOSA ROAD, RIGHT INTO PARK STATION ROAD, RETURN ALONG PARK STATION ROAD, INTO MIMOSA ROAD, RIGHT INTO
ROSARY ROAD, LEFT INTO HENDON ROAD, LEFT INTO SMITHFIELD, INTO GUM TREE ROAD AND PROCEED INTO THE END POINT ON TRIUMPH ROAD. ROSARY ROAD, INTO HENDON ROAD, LEFT INTO SMITHFIELD, INTO GUM TREE ROAD AND PROCEED INTO THE END POINT ON TRIUMPH ROAD.

12.2 2206M921004R00047788 - KENVILLE TO DURBAN METRO
FROM THE STARTING POINT ON TRIUMPH ROAD, RIGHT INTO MYHILL ROAD, INTO BOXWOOD PLACE, RIGHT INTO MAYNARD ROAD, LEFT INTO
JOHANNA ROAD, INTO SEA COW LAKE ROAD, INTO MYHILL ROAD, INTO GUM TREE ROAD, RIGHT INTO SMITHFIELD ROAD, RIGHT INTO STEEPLE
ROAD, INTO TEMPLE ROAD, RETURN ALONG TEMPLE ROAD, INTO STEEPLE ROAD, RIGHT INTO SMITHFIELD ROAD, INTO KENVILLE ROAD, LEFT INTO
ROAD, INTO TEMPLE ROAD, RETURN ALONG TEMPLE ROAD, PASS CONNAUGHT BRIDGE, INTO UNNGENI ROAD, INTO SCIDIERS WAY, RIGHT INTO QUEEN
STREET, RIGHT INTO RUSSELL STREET, LEFT INTO LEOPOLD STREET, RIGHT INTO WARWICK AVENUE (DROP OFF POINT, RIGHT INTO ALICE STREET
AND PROCEED TO THE END POINT ON POINT, RIGHT INTO ALICE STREET, AND PROCEED TO THE END POINT ON ALICE STREET TAXI RANK(RANK NO.
111) AND RETURN AS FOLLOWS:FROM RANK NO. 111 ON ALICE STREET, RIGHT INTO SOLDIERS WAY, RIGHT INTO LEOPOLD STREET, RIGHT INTO
WARWICK AVENUE PICKING UP PASSENGERS, RIGHT INTO ALICE STREET, LEFT INTO ALIBERT STREET, LEFT INTO GRE
STREET, LEFT INTO ALICE STREET, LEFT INTO ALIBERT STREET, LIFT INTO NORTH COAST ROAD, LEFT INTO BATRICE STREET, LEFT INTO GRE
STREET, LEFT INTO ALICE STREET, LEFT INTO ALIBERT STREET, LIFT INTO NORTH COAST ROAD, LEFT INTO INANDA, LEFT INTO
WILLOW FIELD CRESCENT, RIGHT INTO MAHOGANY FIELD WAY, LEFT INTO SSH FIELD AVENUE, LEFT INTO PALIFIELD, RIGHT INTO WILLOW FIELD
CRESCENT, LEFT INTO INANDA ROAD, RIGHT INTO PETER ROAD AND RETURN, LEFT INTO INANDA ROAD, LEFT INTO SEA COW LAKE ROAD, INTO
JOHANNA ROAD, RIGHT INTO MAYNARD ROAD, LEFT INTO BOXWOOD PLACE AND RETURN INTO MYHILL ROAD, INTO GUM TREE ROAD, LEFT INTO
SMITHFIELD ROAD, RIGHT INTO MAYNARD ROAD, LEFT INTO ROSARY ROAD, LEFT INTO MIMOSA ROAD, INTO GUM TREE ROAD, RETURN ALONG PARK
STATION ROAD, INTO MIMOSA ROAD, RIGHT INTO ROAD, ROSARY ROAD INTO HENDON ROAD, LEFT INTO SMITHFIELD ROAD INTO GUM TREE ROAD AND
PROCEED INTO THE END POINT ON TRIUMPH ROAD. 2206M921004R00047788 - KENVILLE TO DURBAN METRO



GAZETTE LGKZNG45-2020-FEB

1) Application Number: APP0122227

Applicant: NA NKANDI 3) ID NO. 5811115366085

Association: MAFUNZE MPUMUZA INADI INCWADI T.O.A

Existing Licence Holder: NOT APPLICABLE 5)

ID NO. NOT APPLICABLE

Type of application: NEW OPERATING LICENCE 7)

Vehicle Type: MINIBUS 9)

Region: UMGUNGUNDLOVU 11)

12.1 22068T22068T00053555 - 1. MAFUNZE TO PIETERMARITZBURG

> INBOUND. RECOND. MAFIINZE ROLITE VIA D1123 D1124 MR 7. EDENDALE LONGMARKET, RETIEF BERG TO BERG STREET BANK NO 5 – BELOW FAST (KPC0028).

FROM BERG STREET RANK NO. 5 - BELOW EAST (KPC0028)"

ROUTE VIA BERG, EAST, PIETERMARITZ, PINE, KEATE, EDENDALE, MR7, D1124, D1123 TO MAFUNZE - D1123(KPV0036).

12.2 22068T22068T00053556 - 2. GIBSON GATE TO PITERMARITZBURG

> INBOUND FROM: GIBSON GATE TERMINUS - SEVONTEIN PRISON (KPV0032) ROUTE: VIA UNNAMED ROAD, D1124, MR7, EDENDALE, LONGMARKET, RETIEF, BERG TO BERG STREET RANK NO.5 – BELOW EAST (KPC0028).

OUTBOUND FROM: BERG STREET RANK, NO. 5 BELOW EAST (KPC0028). ROUTE VIA BERG, EAST, PIETERMARITZ, PINE, KEATE, EDENDALE, MR7, D1124, UNNAMED ROAD TO GIBSON GATE TERMINUS – SEVONTEIN PRISON (KPV0032).

12.3 22068T22068T00053557 - 3. ZONDI STORE TO PIETERMARITZBURG

INBOUND FROM: MAFAKATHINI – ZONDI STORE – D1122/P 402 (KPV0012). ROUTE VIA D1122, MR7, EDENDALE, LONGMARKET, RETIEF, BERG TO BERG STREET RANK NO5 – BELOW EAST (KPC0028).

OUTBOUND FROM:BERG STREET RANK NO.5 BELOW EAST (KPC0028).
ROUTE VIA BERG, EAST, PIETERMARITZ, PINE, KEATE, EDENDALE, MP7, D112 TO MAFAKATHINI – ZONDI STORE – D1122/P402 (KPV0012).

22068T22068T00053558 - 4. MASWAZINI TO PIETERMARITZBURG

124

INBOUND FROM: MASWAZINI TERMINUS – D1139 (KPV0084). ROUTE VIA D1139, P402, MR7, EDENDALE, LONGMARKET, RETIEF, BERG TO BERG STREET RANK NO5 – BELOW EAST (KPC0028).

OUTBOUND FROM: BERG STREET RANK NO.5 BELOW EAST (KPC0028)
"ROUTE VIA BERG, EAST, PIETERMARITZ, PINE, KEATE, EDENDALE, MP7, D1139 TO MASWAZINI TERMINUS – D1139 (KPV0084).

12.5 22068T22068T00053559 - MAGWAGWA TO PIETERMARITZBURG

INBOUND: FROM MAGWAGWA TERMINUS – P390 (KPV0016). ROUTE: VIA P390, P399, MR7, EDENDALE, LONGMARKET, RETIEF, BERG TO EAST STREET CLINIC RANK – EAST OF BOOM (KPC0084).

OUTBOUND: FROM EAST STREET CLINIC RANK- EAST OFF BOOM (KPC0084)
ROUTE: VIA EAST, BOOM, PINE, KEATE, EDENDALE, MR7, P390, P399 TO MAGWAGWA TERMINUS- P390 (KPV0016).

12.6 22068T22068T00053560 - TAFULENI TO PIETERMARITZBURG

INBOUND: FROM TAFULENI TERMINUS – D1128 (KPV0062)
ROUTE VIA D1128, MR7, EDENDALE, LONGMARKET, RETIEF, BERG, EAST TO EAST STREET CLINIC RANK- EAST OF BOOM (KPC0084).

OUTBOUND:FROM EAST STREET CLINIC RANK- EAST OFF BOOM (KPC0084)
ROUTE VIA EAST, BOOM, PINE, KEATE, EDENDALE, MP7, D1128 TO TAFULENI TERMINUS – D1128 (KPV0062).

12.7 22068T22068T00053561 - DINDI TO PIETERMARITZBURG

INBOUND: FROM DINDI TERMINUS – D1126 (KPV0068) TO EAST STREET CLINIC RANK – EAST OFF BOOM (KPC0084). ROUTE: D1126, MR7, MOSES MABHIDA (EDENDALE), LANGALIBALELE (LONGMARKET), RETIEF, HOOSEN HAFFEJEE (BERG), MASUKWANA (EAST).

OUTBOUND: FROM EAST STREET CLINIC RANK – EAST OFF BOOM (KPC0084) TO DINDI TERMINUS – (KPV0068) ROUTE: MASUKWANA (EAST), BOON, PINE, MOSES MABHIDA (EDENDALE), MP7, D1126.

ALTERNATIVE ROUTINGS

NONE

RESTRICTION

NONE

SPECIAL CONDITIONS

NONE

DISPUTES AGAINST MAFUNZE, MPUMUZA, INADI, INCWADI TAXI ASSOCIATION

NONE

REGION: ALL

Gazette Number: LGKZNG45-2020-FEB 2)

Applicant Address: 4) 410676 KHOKHWANA LOCATION **PMBUURG** 3201

Existing Licence Holder Address: 6)

NOT APPLICABLE

Operating Licence Number: NOTAVAILABLE

8)

1 X 15 (SEATED) + 0 (STANDING) 10)



LGKZNG45-2020-FEB

REGION: ALL

12.8 22068T22068T00053563 - ELANDSKOP TO PIETERMARITZBURG

INBOUND: FROM ELANDSKOP – ZONDI STORE TAXI TERMINUS MR7/ D1123 (KPV0023) TO BERG STREET RANK – BELOW EAST (KPC0028). ROUTE: D1122, MR7, MOSES MABHIDA (EDENDALE), LANGALIBALELE (LONGMARKET), RETIEF, HOOSEN HAFFEJEE (BERG).

OUTBOUND: FROM EAST STREET RANK NO.5 - BELOW EAST (KPC0028) TO ELANDSKOP - ZONDI STORE TAXI TERMINUS MR &/D1122(KPV0023). ROUTE: HOOSEN HAFFEJEE (BERG), MASUKWANA (EAST), BOOM, PIETERMARITZ, PINE, MOSES MABHIDA (EDENDALE), MR7, D1122. ALTERNATIVE ROUTINGS.

NONE.

RESTRICTION.

NONE. SPECIAL CONDITIONS

DISPUTES AGAINST MAFUNZE, MPUMUZA, INADI, INCWADI TAXI ASSOCIATION.

12.9 22068T22068T00053564 - 9. DEEPDALE TO PIETERMARITZBURG

INBOUND FROM: DEEPDALE TO BERG STREET RANK NO9.5 - BELOW EAST (KPC0028)

ROUTE: P124, MR7, MOSES MABHIDA (EDENDALE), LANGALIBALELE (LONGMARKET), RETIEF, HOOSEN HAFFEJEE (BERG).

OUTBOUND FROM: BERG STREET RANK NO.5 - BELOW EAST (KPC0028) TO DEEPDALE.

ROUTE: HOOSEN HAFFEJEE (BERG), MASUKWANA (EAST), PIETERMARITZ, PINE, MOSES MABHIDA(EDENDALE), MR7, P124.

ALTERNATIVE ROUTINGS

NONE RESTRICTION

NONE

SPECIAL CONDITIONS NONE

DISPUTES AGAINST MAFUNZE, MPUMUZA, INADI, INCWADI TAXI ASSOCIATION

NONE

22068T22068T00053565 - 10. NCWADI TO PIETERMARITZBURG

INBOUND FROM: NCWADI TO BERG STREET RANK NO.5 - BELOW EAST (KPC0028).

ROUTE: P121, MR7, MOSES MABHIDA (EDENDALE), LANGALIBALELE (LONGMARKET), RETIEF, HOOSEN HAFFEJEE (BERG).

OUTBOUND FROM: BERG STREET RANK NO.5 - BELOW EAST (KPC0028) TO NCWADI.

ROUTE: HOOSEN HAFFEJEE (BERG), MASUKWANA (EAST), PIETERMARITZ, PINE, MOSES MABHIDA (EDENDALE), MR7, P121,

DISPUTES AGAINST MAFUNZE, MPUMUZA, INADI, INCWADI TAXI ASSOCIATION NONE

12.11 22068T22068T00053566 - 11, QANDA TO PIETERMARITZBURG

INBOUND FROM: QANDA TERMINUS – D1127 (KPV0065) TO EAST STREET CLINIC RANK – EAST OFF BOOM (KPC0084).
ROUTE: D1127, MR7, MOSES MABHIDA (EDENDALE), LANGALIBALELE (LONGMARKET), RETIEF, HOOSEN HAFFEJEE (BERG), MASUKWANA (EAST).

OUTBOUND FROM: EAST STREET CLINIC RANK - EAST OFF BOOM (KPC0084) TO QANDA TERMINUS - D1127 (KPV0065). ROUTE: MASUKWANA (EAST), BOOM, PINE, MOSES MABHIDA (EDENDALE) MR7, D1127.

ALTERNATIVE ROUTINGS

NONE RESTRICTION NONE

SPECIAL CONDITIONS

DISPUTES AGAINST MAFUNZE, MPUMUZA, INADI, INCWADI TAXI ASSOCIATION

NONE.

12.12

KZPRERC2792669 - KWA-SHANGE TO PIETERMARITZBURG
FROM KWA-SHANGE TERMINUS IN D1138 PICK UP PASSENGERS TURN LEFT TO P412, TURN LEFT TO MR7 BECOMING EDENDALE ROAD (MOSES
MABHIDA ROAD), TURN RIGHT TO LONG MARKET STREET (LANGALIBALELE STREET), TURN LEFT TO RETIEF STREET, RIGHT TO BERG STREET, LEFT
TO EAST STREET, TURN LEFT TO BOOM STREET PROCEED TO RETIEF STREET TAXI RANK AT THE CORNER OF BOOM STREET AND RETIEF STREET,
SET DOWN AND PICK UP PASSENGERS.
OUTBOUND/ RETURN ROUTE
FROM RETIEF STREET TAXI RANK PROCEED AND TURN RIGHT TO PIETERMARITZ STREET, TURN LEFT TO PINE STREET BECOMING MOSES MABHIDA
POAD BECOMING MAY THEN BIGHT TO JOIN 19412 THEN BIGHT TO JOIN 19412 TO DOOR AND BICK PASSENGERS AT KWA SHANGE

ROAD BECOMING MR7, TURN RIGHT TO JOIN P412, TURN RIGHT TO JOIN D1138 TO DROP AND PICK PASSENGERS AT KWA-SHANGE



LGKZNG45-2020-FEB

REGION: ALL

1) Application Number: APP0122237

Applicant: SG MARIME 3) ID NO. 7105075674085

Association: CLERMONT AND KWADABEKA TAXI OWNERS ASS.

Existing Licence Holder: NOT APPLICABLE **ID NO.** NOT APPLICABLE 5)

Type of application: NEW OPERATING LICENCE 7)

Vehicle Type: MINIBUS 9)

Region: DURBAN WEST 11)

Gazette Number: LGKZNG45-2020-FEB 2)

Applicant Address: 4) PO BOX 21130 NEW GERMANY, PINETOWN KWA ZULU NATAL 3600

Existing Licence Holder Address: 6)

NOT APPLICABLE

Operating Licence Number: NOTAVAILABLE 8)

1 X 14 (SEATED) + 0 (STANDING) 10)

12.1 21004R2206P900048120 - CLERMONT TO WESTMEAD

> FROM CLERMONT TAXI RANK TURN INTO CLERMONT ROAD JOIN POSSELT ROAD JOIN SHEPSTONE ROAD, TURN RIGHT INTO CROMPTON STREET, TURN RIGHT INTO LAUGHT STREET, TURN LEFT INTO GLENUGIE ROAD, TURN LEFT INTO OLD MAIN ROAD, JOIN RICHMOND ROAD, TURN RIGHT INTO TRAFFORD ROAD JOIN GOODWOOD ROAD, TURN LEFT INTO MAHOGANY ROAD A TO A DESIGNATED TAXI STOP AND RETURN ALONG THE SAME ROUTE TO CLERMONT TAXI RANK.

> FROM CLERMONT TAXI RANK TURN RIGHT INTO CLERMONT ROAD JOIN POSSELT ROAD JOIN SHEPSTONE ROAD, TURN RIGHT INTO CROMPTON STREET, TURN RIGHT INTO LAUTH STREET, TURN LEFT INTO GLENUGIE ROAD, TURN RIGHT INTO OLD MAIN ROAD JOIN RICHMOND ROAD, TURN RIGHT INTO TRAFFORD ROAD JOIN HILLCLIMB ROAD TO MONZA TO A DESIGNATED TAXI STOP AND RETURN TO CLERMONT TAXI RANK ALONG THE

FROM CLERMONT TAXI RANK TURN RIGHT INTO CLERMONT ROAD JOIN POSSELT ROAD SHEPSTONE ROAD, TURN RIGHT INTO CROMPTON STREET, TURN RIGHT INTO LAUTH STREET, TURN LEFT INTO GLENUGIE ROAD TURN RIGHT INTO OLD MAIN ROAD JOIN RICHMOND ROAD, TURN RIGHT INTO ALEXANDER ROAD, TURN LEFT TO MALCOLM ROAD, TURN RIGHT INTO CIRCUR RIGHT INTO CLERK ROAD, TURN LEFT INTO ALEXANDER ROAD TO A DESIGNATED TAXI STOP AND RETURN ALONG THE SAME ROUTE TO CLERMONT TAXI RANK.

12.2

21004R2206P900048121 - CONDITIONS
GENERAL CONDITIONS APPLICABLE TO ALL ROUTES:
1), PASSENGERS MAY BE PICKED UP AND/OR SET DOWN ONLY AT DESIGNATED TAXI RANKS OR TAXI STOPS, WHICH SHALL EXCLUDE BUS STOPS.
2) ON THE INBOUND TRIP TO DURBAN, NO PASSENGERS MAY BE PICKED UPEN ROUTE FROM ENTERING THE N3, UNTIL REACHING UNIVERSITY

2) ON THE INBOUND TRIP TO DURBAN, NO PASSENGERS MAY BE PICKED UPEN ROUTE FROM ENTERING THE NS, UNTIL REACHING UNIVERSITY AVENUE TAXI RANK NO.231

3) ON THE TRIP TO MOLWEN WYEBANK, NO PASSENGERS MAY BE SET DOWN UNTIL REACHING M3.

4) ENTRY OR RANKING ON PRIVATE PROPERTY IS NOT PERMITTED WITHOUT THE WRITTEN PERMISSION OF THE LANDLORD, A COPY OF WHICH MUST BE SUPPLIED TO THE BOARD.

5) WITHOUT HAVING ENTERED INTO AN AGREEMENT WITH OTHER OPERATORS ON A COMMON ROUTE, AS CONTEMPLATED BY SECTIONS8(2) OF ACT 2000, THE PICKING UP OR SETTING OF PASSENGERS ON SUCH AGREEMENT MUST BE SUPPLIED TO THE BOARD.

6) AT RANKS, WHETHER ON-STREET OR OFF-STREET, ONLY THE TAXIS THAT CAN BE ACCOMADATED IN THE DEMARCATED AREA MAY OCCUPY THE RANK. EXCESS VEHICLES MUST HOLD ELSEWHERE.

7) RANK PERMITS OR LETTERS OF AUTHORITY MUST BE PRODUCED IN RESPECT OF ALL RANKS IN MUNICIPAL AREAS, IN PARTICULAR MAJOR TOWNS AND CITIES AND IN PARTICULAR INTER-PROVINCIAL DESTINATIONS.

8) THE ALLOCATION OF ANY ROUTE OR PORTION OF ROUTE IS SUBJECT TO THE CONDITION THAT IT HAS BEEN APPROVED AND ALLOCATED IN GOOD FAITH AND THAT SUCH ROUTE WILL BE INVALID HANDED THAT THE ROUTE OR PORTION THERE OF WILL, OR HAS CAUSED CONFLICT DUE TO IT HAVING BEEN APPROVED BASED ON INCORRECT OR FALSE INFORMATION SUPPLIED TO THE BOARD OR AS RESULT OF AN ERROR. IN SUCH INSTANCE THE OPERATING LICENCE MUST BE RETURNED TO THE BOARD FOR CORRECTION.

9) THE VEHICLE MUST BE COVERED BY MOTOR VEHICLE INSURANCE AS WELL AS PERSONAL LIABILITY INSURANCE.

12.3 21004R2206RK00048118 - CLERMONT TO DURBAN

> FROM CLERMONT TAXI RANK TURN RIGHT INTO CLERMONT ROAD. JOIN POSSELT ROAD, TURN LEFT INTO OTTO VOLEK ROAD JOIN STAPLETON FAUNI CLERNING TAX BANK TORN RIGHT INTO CLERNING HOAD, JOHN FUSSELT ROAD, TORN LEFT INTO WILL RAND JOHN STAFLET INTO ROAD TO STAFLET INTO WEST STREET, TURN LEFT INTO MISSEST STREET, TURN LEFT INTO MISSEST STREET, TURN LEFT INTO MISSEST STREET, TURN LEFT INTO LEOPOLD STREET, JURN LEFT INTO CHANNONGATE UNIVERSITY AVENUE TURN RIGHT INTO RANK NO231 WARWICK AVENUE AND RETURN WITH WARWICK AVENUE, TURN LEFT INTO CANNONGATE ROAD ONTO N3 OFF RAMP AND USE SAME ROUTE TO CLERMONT TAXI RANK.

12.4 21004R2206RK00048119 - CLERMONT TO PINETOWN

FROM CLERMONT TAXI RANK TURN RIGHT INTO CLERMONT ROAD JOIN POSSELT ROAD JOIN SHEPSTONE ROAD, TURN RIGHT INTO CROMPTON STREET, TURN RIGHT INTO UNION LANE, TURN LEFT INTO GLENUGIE ROAD JOIN MOODIE STREET, TURN RIGHT INTO HILL STREET INTO HILL STREET TAXI RANK.

RETURN

FROM HILL STREET TURN LEFT INTO MOODIE STREET JOIN GLENUGIE ROAD, TURN RIGHT INTO LAUTH STREET, TURN LEFT INTO CROMPTON STREET, TURN LEFT INTO SHEPSTONE ROAD JOIN POSSELT ROAD JOIN CLERMONT ROAD TURN RIGHT INTO NORTH ROAD TO CLERMONT TAXI

2206LS2206P900050254 - DURBAN TO WESTVILLE PRISON 12.5

> FROM UNIVERSITY AVENUE TAXI RANK INTO WARWICK AVENUE, LEFT INTO CANNONGATE ROAD, INTO WESTERN FREEWAY (8) LEFT INTO OFF-RAMP TO SPINE ROAD ALONG SPINE ROAD, RIGHT INTO SPINE ROAD EXT. LEADING TO THE WESTVILLE PRISON. FROM WESTVILLE PRISON TURN LEFT INTO SPINE ROAD, TURN TO N3, JOIN WESTERN FREE WAY, TURN RIGHT TO MARKET STREET, UNIVERSITY AVENUE TURN RIGHT TO RANK NO.231 WARWICK AVENUE.

12.6 2206LS2206RK00050252 - DURBAN TO PINETOWN

FROM RANK NO. 231 TAKING CANNONGATE ROAD OFF-RAMP, JOIN N8, TO JOIN M13 TO JOIN UNDERWOOD ROAD TURN INTO CAVERSHAME TURN LEFT INTO RAILWAY STREET TURN LEFT INTO HILL STREET AND INTO HILL STREET TAXI RANK AND RETURN ALONG THE SAME ROUTE IN REVERSE

2206PB21004R00048115 - CLERMONT TO DURBAN

FROM CLERMONT TAXI RANK TURN RIGHT INTO CLERMONT ROAD TURN LEFT INTO OTTO VOLEK ROAD JOIN STAPLETON ROAD, TURN RIGHT INTO MIS JOIN NS, WESTERN FREE WAY TURN RIGHT INTO GREY STREET TURN LEFT INTO WEST STREET TURN LEFT INTO ALIWAL STREET TURN LEFT INTO LEOPOLD, JOIN MARKET STREET, UNIVERSITY AVENUE TURN RIGHT INTO RANK NO. 231 WARWICK AVENUE AND RETURN WITH WARWICK AVENUE TURN LEFT INTO CANNONGATE ROAD INTO 18 OFF RAMP AND USE SAME ROUTE TO CLERMONT TAXI RANK



LGKZNG45-2020-FEB

REGION: ALL

12.8 2206PB2206R400048117 - CLERMONT TO WESTMEAD

FROM CLERMONT TAXI RANK TURN RIGHT INTO CLERMONT ROAD JOIN POSSELT ROAD SHEPSTONE ROAD, TURN RIGHT INTO CROMPTON STREET TURN RIGHT INTO LAUGHT STREET TURN LEFT INTO GLENUGIE ROAD, TURN LEFT INTO OLD MAIN ROAD, JOIN RICHMOND ROAD, TURN RIGHT INTO TRAFFORD ROAD JOIN GOODWOOD ROAD, TURN LEFT INTO MAHOGANY ROAD A TO A DESIGNATED TAXI STOP AND RETURN ALONG THE SAME ROUTE TO CLERMONT TAXI RANK. (II)CLERMONT TO WESTMEAD/ METROFILE AND RETURN FROM CLERMONT TAXI RANK TURN RIGHT INTO CLERMONT ROAD JOIN POSSELT ROAD JOIN SHEPSTONE ROAD TURN RIGHT INTO CROMPTON STREET TURN RIGHT INTO LAUGHT STREET TURN LEFT INTO GLENUGIE ROAD TURN RIGHT INTO CLEMAN ROAD TO A DESIGNATED TAXI STOP AND RETURN TO CLERMONT TAXI RANK ALONG THE SAME ROUTE. (III) CLERMONT TO WESTMEAD/BAKERY AND RETURN FROM CLERMONT TAXI RANK TURN RIGHT INTO CROMPTON STREET TURN RIGHT INTO CROMPTON STREE

12.9 2206PB2206RK00048116 - CLERMONT TO PINETOWN

FROM CLERMONT TAXI RANK TURN RIGHT INTO CLERMONT ROAD JOIN POSSELT ROAD JOIN SHEPSTONE ROAD, TURN RIGHT INTO CROMPTON STREET, TURN RIGHT INTO UNION LANE, TURN LEFT INTO GLENUGIE ROAD JOIN MOODIE, TURN RIGHT INTO HILL STREET INTO HILL STREET TAXI RANK AND RETURN WITH HILL STREET TURN LEFT INTO MOODIE STREET JOIN GLENUGIE ROAD TURN RIGHT INTO LAUGHT STREET, TURN LEFT INTO CROMPTON STREET, TURN LEFT INTO SHEPSTONE ROAD JOIN POLSSELT ROAD CLERMONT ROAD JOIN CLERMONT ROAD TURN RIGHT INTO NORTH TO CLERMONT TAXI RANK.

12.10 2206PC21004R00048108 - KWADABEKA TO DURBAN

FROM KWADABEKA A TAXI RANK, PASSING KK HOSTEL TURN LEFT INTO NORTH ROAD, TURN RIGHT INTORD AVENUE JOIN DINKELMAN ROAD, JOINING OTTO VOLEK ROAD, JOIN STAPLETON ROAD, JOIN MI3, JOIN NS TURN RIGHT INTO WESTERN FREEWAY, TURN RIGHT INTO GREY STREET TURN LEFT INTO AUSENT TURN LEFT INTO AUSENT STREET, TURN LEFT INTO AUSENT STREET, TURN LEFT INTO AUSENT STREET, TURN LEFT INTO AUSENT STREET, TURN LEFT INTO AUSENT STREET, TURN LEFT INTO AUSENT STREET, TURN LEFT INTO AUSENT STREET, TURN LEFT INTO AUSENT STREET, TURN LEFT INTO CANNONGATE ROAD ALONG NO OFF RAMP AND USING THE SAME ROUTE IN THE OPPOSITE DIRECTION AND PROCEED TO KWA-DABEKA "A" TAXI RANK.

12.11 2206PC21004R00048109 - KWADABEKA A TO DURBAN

FROM KWADABEKA A TAXI RANK, PASSING KK HOSTEL TURN LEFT INTO NORTH ROAD, TURN RIGHT INTORD AVENUE JOIN DINKELMAN ROAD, JOINING OTTO VOLEK ROAD, JOIN STAPLETON ROAD, JOIN M13, JOIN M3 TURN RIGHT INTO WESTERN FREEWAY, TURN RIGHT INTO GREY STREET TURN LEFT INTO WEST STREET, TURN LEFT INTO WEST STREET, TURN LEFT INTO WEST STREET, TURN LEFT INTO WEST STREET, TURN LEFT INTO AVENUE AVENUE AND RETURN WITH WARWICK AVENUE AND RETURN WITH WARWICK AVENUE TURN LEFT INTO CANNONGATE ROAD ALONG NS OFF RAMP AND USING THE SAME ROUTE IN THE OPPOSITE DIRECTION AND PROCEED TO KWA-DABEKA "A" TAXI RANK.

12.12 2206PC21004R00048111 - KWADABEKA D TO DURBAN

FROM KWA-DABEKA D TAXI RANK, PASSING KWA-DABEKA CLINIC TURN RIGHT INTO NORTH ROAD TURN RIGHT INTO:RD AVENUE JOIN DINKELMAN ROAD, JOIN OTTO VOLEK ROAD JOIN STAPLETON ROAD, TURN LEFT TO MIS JOIN WESTERN FREE WAY, TURN RIGHT INTO GREY STREET TURN LEFT INTO MISTORES TREET TURN LEFT INTO ALIWAL STREET TURN LEFT INTO PINE STREET, TURN RIGHT INTO RUSSEL STREET TURN LEFT INTO LEOPOLD STREET TURN RIGHT INTO CITY MARKET UNIVERSITY AVENUE TURN RIGHT INTO RANK NO231 WARWICK AVENUE AND RETURN WITH WARWICK AVENUE TURN LEFT INTO CANNONGATE ROAD ALONG NO OFF RAMP AND USING THE SAME ROUTE IN THE OPPOSITE DIRECTION AND PROCEED TO KWA-DABEKA "D" TAXI RANK.

12.13 2206PC21004R00048112 - KWADABEKA KK HOSTEL TO DURBAN

FROM KK TAXI RANK TURN LEFT INTO NORTH ROAD TURN RIGHT INTO 12TH STREET JOIN DINKELMAN ROAD OTTO VOLEK ROAD JOIN STAPLETON ROAD TURN RIGHT INTO M13 JOIN N3 TURN RIGHT INTO WESTERN FREEWAY, TURN RIGHT INTO GREY STREET TURN LEFT INTO WEST STREET TURN LEFT INTO ALIWAY STREET TURN LEFT INTO PINE STREET, TURN RIGHT INTO RUSSEL STREET, TURN LEFT INTO LEOPOLD STREET, TO CITY MARKET UNIVERSITY AVENUE TURN RIGHT INTO RANK NO231/ WARWICK AVENUE AND RETURN AND RETURN WITH WARWICK AVENUE TURN RIGHT INTO CANNONGATE ROAD ALONG N3 OFF RAMP AND USING THE SAME ROUTE PROCEEDING TO KK HOSTEL TAXI RANK.

12.14 2206PC2206LS00050241 - KWADABEKA D TO DURBAN

FROM KWADABEKA D TAXI RANK, PASSING KWADABEKA CLINIC TURN RIGHT INTO NORTH ROAD, TURN RIGHT INTORD AVENUE, JOIN DINKLEMAN ROAD, JOIN OTTO VOLEK ROAD, JOIN STAPLETON ROAD, TURN LEFT TO MI3, JOIN N3, WESTERN FREE WAY, TURN RIGHT INTO GREY STREET, TURN LEFT INTO WEST STREET, TURN LEFT INTO HEFT INTO WEST STREET, TURN LEFT INTO LEFT INTO LEFT INTO RIGHT INTO RUSSEL STREET, TURN LEFT INTO LEFOPOLD STREET, TURN RIGHT INTO CITY MARKET, UNIVERSITY AVENUE, TURN RIGHT INTO RANK NO231 WARWICK AVENUE AND RETURN WITH WARWICK AVENUE, TURN LEFT INTO CANNONGATE ROAD ALONG NO OFF RAMP AND USING THE SAME ROUTE IN THE OPPOSITE DIRECTION AND PROCEED TO KWADABEKA D TAXI RANK.

12.15 2206PC2206LS00050243 - KK HOSTEL TO DURBAN

FROM KK TAXI RANK TURN LEFT INTO NORTH ROAD, TURN RIGHT INTO 12TH STREET JOIN DINKELMAN ROAD JOIN OTTO VOLEK ROAD, JOIN STAPLETON ROAD, TURN RIGHT INTO MI3 JOIN N3, TURN RIGHT INTO WESTERN FREEWAY, TURN RIGHT INTO GREY STREET, TURN LEFT INTO HIS STREET, TURN LEFT INTO PINE STREET, TURN LEFT INTO BUSSEL STREET, TURN LEFT INTO LEOPOLD STREET

12.16 2206PC2206R400048114 - KWADABEKA KK TO WESTMEAD

FROM KK TAXI RANK TURN LEFT INTO NORTH ROAD, TURN RIGHT INTO 12TH STREET, JOIN DINKELMAN ROAD TURN RIGHT INTO SHEPSTONE ROAD TURN LEFT INTO CROMPTON STREET TURN RIGHT INTO LAUTH STREET TURN LEFT INTO GLENUGIE ROAD TURN RIGHT INTO OLD MAIN ROAD, RICHMOND ROAD TURN RIGHT INTO TRAFFORD STREET JOIN GOODWOOD ROAD TURN LEFT INTO MAHOGANY ROAD TO A DESIGNATED TAXI STOP AND RETURN ALONG THE SAME ROUTE TO KK TAXI RANK. (1) KK TO WESTMEAD / METROFILE FROM KK TAXI RANK TURN LEFT INTO NORTH ROAD TURN RIGHT INTO 12TH STREET JOIN DINKELMAN ROAD TURN RIGHT INTO SHEPSTONE ROAD TURN RIGHT INTO CROMPTON STREET TURN RIGHT INTO LAUGHT STREET TURN LEFT INTO ROAD TURN RIGHT INTO CROMPTON STREET TURN RIGHT INTO LAUGHT STREET TURN LEFT INTO ROAD TURN RIGHT INTO RAFFORD STREET JOIN HILLCLIMB ROAD TO MONZA ROAD TO A DESIGNATED TAXI STOP AND RETURN ALONG THE SAME ROUTE TO KK TAXI RANK. (1) KK TO WESTMEAD / BAKERYFROM KK TAXI RANK TURN LEFT INTO NORTH ROAD, TURN RIGHT INTOSRD AVENUE JOIN DINKELMAN ROAD TURN RIGHT INTO SHEPSTONE ROAD TURN RIGHT INTO CROMPTON STREET TURN RIGHT INTO GUADH TROAD, TURN RIGHT INTO CROMPTON STREET TURN RIGHT INTO MALCOM ROAD TURN RIGHT INTO CIRCUIT ROAD TURN RIGHT INTO CROUTE TO KK TAXI RAND TURN RIGHT INTO ALEXANDER ROAD TURN LEFT INTO ALEXANDER ROAD TURN RIGHT INTO CIRCUIT ROAD TURN RIGHT INTO CROUTE TO KK TAXI RANK.

12.17 2206PC2206RK00048107 - KWADABEKA TO PINETOWN

FROM KWADABEKA A TAXI RANK, PASSING KK HOSTEL TURN LEFT INTO NORTH ROAD, TURN LEFT INTO&RD AVENUE, JOINING DINKELMAN ROAD, TURN RIGHT INTO SHEPSTONE ROAD, TURN RIGHT INTO CROMPTON STREET, TURN RIGHT INTO UNION LANE, TURN LEFT INTO GLENUGIE ROAD JOINING MOODIE STREET, TURN LEFT INTO HILL STREET, INTO HILL STREET TAXI RANK AND RETURN WITH HILL STREET, TURN LEFT INTO MOODIE STREET JOIN GLENUGIE ROAD TURN RIGHT INTO AUTH STREET, TURN LEFT INTO SHEPSTONE ROAD TURN RIGHT INTO LORDER TO SINCH STREET SHOW TO SHEPSTONE ROAD TURN RIGHT INTO DINKELMAN ROAD TURN LEFT INTO NORTH ROAD, AND PROCEED TO KWA-DABEKA "A" TAXI RANK.



LGKZNG45-2020-FEB

REGION: ALL

12.18 | 2206PC2206RK00048110 - KWADABEKA TO PINETOWN

FROM KWA-DABEKA D TAXI RANK. PASSING KWA-DABEKA CLINIC TURN RIGHT INTO NORTH ROAD, TURN RIGHT INTO:RD AVENUE JOIN DINKELMAN ROAD, TURN RIGHT INTO SHEPSTONE ROAD, TURN RIGHT CROMPTON STREET, TURN RIGHT INTO UNION LANE, TURN LEFT INTO GLENUGIE ROAD JOIN MOODIE STREET, TURN RIGHT INTO HILL STREET, INTO HILL STREET, HINTO HILL STREET, TURN ROODIE STREET JOIN GLENUGIE ROAD, TURN RIGHT INTO LAUTH STREET, TURN LEFT INTO CROMPTON STREET, TURN LEFT INTO SHEPTONE ROAD, TURN RIGHT INTO SHEPTONE ROAD, TURN RIGHT INTO SHEPTONE ROAD, TURN RIGHT INTO SHEPTONE ROAD, TURN ROAD, TURN ROAD, TURN ROAD, TURN ROAD, TURN ROAD, TURN ROAD, TURN ROAD, TURN ROAD, TURN ROAD, TURN ROAD, TURN ROAD, TURN ROAD, TURN ROAD, TO STREET, TURN ROAD, TURN

12.19 2206PC2206RK00048113 - KWADABEKA KK HOSTEL TO PINETOWN

FROM KK RANK TURN LEFT INTO NORTH ROAD TURN RIGHT INTO 12TH STREET JOIN DINKELMAN ROAD TURN RIGHT INTO SHEPSTONE ROAD TURN RIGHT INTO CROMPTON STREET TURN RIGHT INTO UNION LANE TURN LEFT INTO GLENUGIE ROAD JOIN MOODIE STREET TURN LEFT INTO HILL STREET INTO HILL STREET TAXI RANK AND RETURN WITH HILL STREET TURN LEFT INTO MOODIE STREET JOIN GLENUGIE ROAD TURN RIGHT INTO LAUTH STREET TURN LEFT INTO CROMPTON STREET TURN LEFT INTO SHEPSTONE ROAD TURN RIGHT INTO DUNKELMAN ROAD TURN RIGHT INTO 1ST AVENUE TURN LEFT INTO NORTH ROAD TURN RIGHT INTO AND INTO KK TAXI RANK.

12.20 2206PC2206RK00050236 - KWADABEKA A TO PINETOWN

FROM KWADABEKA A TAXI RANK, PASSING KK HOSTEL TURN LEFT INTO NORTH ROAD, TURN LEFT INTO&RD AVENUE JOINING DINKELMAN ROAD, TURN RIGHT INTO SHEPSTONE ROAD, TURN RIGHT INTO CROMPTON STREET, TURN RIGHT INTO UNION LANE, TURN LEFT INTO GLENUGIE ROAD JOINING MOODIE STREET, TURN LEFT INTO HILL STREET, INTO HILL STREET TAXI RANK AND RETURN WITH HILL STREET, TURN LEFT INTO MOODIE STREET JOIN GLENUGIE ROAD TURN RIGHT INTO LAUTH STREET, TURN LEFT INTO CROMPTON STREET, TURN LEFT INTO SHEPSTONE ROAD TURN RIGHT INTO DINKELMAN ROAD TURN LEFT INTO NORTH ROAD, AND PROCEED TO KWA-DABEKA A TAXI RANK.

12.21 2206PC2206RK00050238 - KWADABEKA D TO PINETOWN

FROM KWA DABEKA, D TAXI RANK, PASSING KWA- DABEKA CLINIC TURN RIGHT INTO NORTH ROAD, TURN RIGHT INTO:RD AVENUE JOIN DINKELMAN ROAD, TURN RIGHT INTO SHEPSTONE ROAD, TURN RIGHT INTO CROMPTON STREET, TURN RIGHT INTO UNION LANE, TURN LEFT INTO GLENUGIE ROAD JOIN MOODIE STREET, TURN RIGHT INTO HILL STREET, INTO HILL TAXI RANK AND RETURN WITH HILL STREET, TURN LEFT INTO MOODIE STREET JOIN GLENUGIE ROAD, TURN RIGHT INTO LAUTH STREET, TURN LEFT INTO CROMPTON STREET, TURN LEFT INTO SHEPSTONE ROAD, TURN RIGHT INTO DINKELMAN ROAD, TURN LEFT INTO 1ST AVENUE, LEFT INTO NORTH ROAD AND PROCEED TO KWA DABEKA'D" TAXI RANK.

12.22 2206PC2206RK00050246 - KK HOSTEL TO PINETOWN

FROM KK RANK TURN LEFT INTO NORTH ROAD, TURN RIGHT INTO 12TH STREET, JOIN DINKELMAN ROAD, TURN RIGHT INTO SHEPSTONE ROAD, TURN RIGHT INTO CROMPTON STREET, TURN RIGHT INTO UNION LANE, TURN LEFT INTO GLENUGIE ROAD, JOIN MOODIE STREET, TURN LEFT INTO HILL STREET INTO HILL STREET TAXI RANK AND RETURN WITH HILL STREET, TURN LEFT INTO MOODIE STREET, JOIN GLENUGIE ROAD, TURN RIGHT INTO LOUTH STREET, TURN LEFT INTO CROMPTON STREET, TURN LEFT INTO SHEPSTONE ROAD, TURN RIGHT INTO DINKELMAN ROAD, TURN RIGHT INTO 1ST AVENUE, TURN LEFT INTO NORTH ROAD, TURN RIGHT INTO MOTON KK TAXI RANK.

12.23 2206PC2206RK00050247 - KK HOSTEL TO WESTMEAD

FROM KK TAXI RANK TURN LEFT INTO NORTH ROAD, TURN RIGHT INTO 12TH STREET, JOIN DINKELMAN ROAD, TURN RIGHT INTO SHEPSTONE ROAD, TURN LEFT INTO CROMPTON STREET, TURN RIGHT INTO LAUTH STREET, TURN LEFT INTO GLENUGIE ROAD, TURN RIGHT INTO OLD MAIN ROAD, RICHMOND ROAD, TURN RIGHT INTO TRAFFORD STREET, JOIN GOODWOOD ROAD, TURN LEFT INTO MAHOGANY ROAD TO A DESIGNATED TAXI STOP AND RETURN ALONG THE SAME ROUTE TO KK TAXI RANK.

FROM KK TAXI RANK TURN LEFT INTO NORTH ROAD, TURN RIGHT INTO 12TH STREET JOIN DINKELMAN
ROAD, TURN RIGHT INTO SHEPSTONE ROAD, TURN RIGHT INTO CROMPTON STREET, TURN RIGHT INTO LAUGHT STREET, TURN LEFT INTO GLENUGIE
ROAD, TURN RIGHT INTO OLD MAIN ROAD, RICHMOND ROAD, TURN RIGHT INTO TRAFFORD STREET JOIN HILLCLIMB ROAD, TO MONZA ROAD TO A
DESIGNATED TAXI STOP, AND RETURN ALONG THE SAME ROUTE TO KK TAXI RANK.

FROM KK TAXI RANK TURN LEFT INTO NORTH ROAD, TURN RIGHT INTO3RD AVENUE JOIN DINKELMAN ROAD, TURN RIGHT INTO SHEPSTONE ROAD, TURN RIGHT INTO CROMPTON STREET, TURN RIGHT INTO LAUGHT ROAD, TURN LEFT INTO GLENUGIE ROAD, TURN RIGHT INTO OLD MAIN ROAD, RICHMOND ROAD, TURN RIGHT INTO ALEXANDER ROAD, TURN LEFT INTO MALCOM ROAD, TURN RIGHT INTO CIRCUIT ROAD, TURN RIGHT INTO CLARK ROAD, TURN LEFT UNTO ALEXANDER ROAD TO A DESIGNATED TAXI STOP, AND RETURN ALONG THE SAME ROUTE TO KK TAXI RANK.



LGKZNG45-2020-FEB REGION: ALL

- 1) Application Number: APP0122238
- 3) Applicant: MA KHUMALO ID NO. 5306285549081

ID NO. 5306285549081 Association: OSIZWENI UTRECHT B.TAXI ASSOCIATION

- 5) Existing Licence Holder: AB BUTHELEZI ID NO. 6902075322082
- 7) Type of application: NORMAL TRANSFER
- 9) Vehicle Type: MINIBUS
- 11) Region: AMAJUBA

12.1

- 2100F52100NE10047395 NEWCASTLE TO EMPANGENI
- P.O BOX 10504 OSIZWENI 2952

Existing Licence Holder Address:

8) Operating Licence Number: LGKZN0103001114

Gazette Number: LGKZNG45-2020-FEB

10) 1 X 15 (SEATED) + 0 (STANDING)

Applicant Address:

PO BOX 51961 OSIZWENI 2952

FROM NEWCASTLE TAXI RANK TURN LEFT INTO KIRKLAND STREET, TURN RIGHT INTO ALLEN STREET, TURN LEFT INTO N1, TURN RIGHT INTO MR483, TURN RIGHT INTO R34, INTO THE TAXI RANK IN EMPANGENI AND RETURN.

2)

4)

6)



LGKZNG45-2020-FEB

REGION: ALL

Gazette Number: LGKZNG45-2020-FEB

Existing Licence Holder Address:

1 X 9-16 (SEATED) + 0 (STANDING)

Operating Licence Number: LGKZN0403001253

Applicant Address:

PIETERMARITZBURG KWAZULU NATAL

NOT APPLICABLE

P O BOX 15001 **FRANCE**

3201

1) Application Number: APP0122253

Applicant: SJ MTHEMBU 3)

ID NO. 5201085277084 Association: GRANGE AND WESTGATE TAXI ASSOCIATION

Existing Licence Holder: NOT APPLICABLE 5)

ID NO. NOT APPLICABLE

Type of application: NEW OPERATING LICENCE 7)

Vehicle Type: MINIBUS TAXI 9)

Region: UMGUNGUNDLOVU 11)

12.1 22069M22069L00049772 - CHARTER SERVICE

FROM GRANGE AND WESTGATE TO POINT WITHIN PROVINCE OF KZN ONLY. NO PICKING UP OR SETTINH DOWN OF PASSENGERS EN ROUTE.

22069M22068T00049291 - GRANGE / WESTGATE TO CITY TERMINAL - PMB 12.2

> FROM GRANGE TERMINUS OFF WHITE AND TURNBULL ROAD INTO WHITE ROAD, RIGHT INTO JORDAN ROAD, RIGHT INTO CORBETT, LEFT INTO JEFFRIES ROAD, LEFT INTO WHITE ROAD, RIGHT INTO TRELAWNEY ROAD, LEFT INTO RICHMOND ROAD, INTO ALEXANDRA ROAD, LEFT INTO COLLEGE ROAD, INTO WEST STREET, RIGHT INTO LONGMARKET STREET, LEFT INTO RETIEF STREET, LEFT INTO CHURCH STREET, LEFT INTO OLD MARKET STREET TO CITY TERMINUS.

2)

4)

6)

8)

10)

FROM CITY TERMINUS INTO CEMMERICIAL ROAD, RIGHT INTO LOOP STREET, LEFT INTO WEST STREET, INTO COLLEGE, RIGHT INTO ALEXANDRA ROAD, INTO RICHMOND ROAD, RIGHT INTO TRELAWNEY ROAD, RIGHT INTO WHITE ROAD TO GRANGE TERMINUS.

22069M22068T00049293 - GRANGE TERMINUS TO CITY TERMINUS (PMB) VIA CAMPS DRIFT 12.3

FROM GRANGE TERMINUS AT WHITE ROAD / TURNBULL ROAD, INTO WHITE ROAD, LEFT INTO HARTFORD ROAD, RIGHT INTO SLANGSPRUIT ROAD, INTO PENTRITCH ROAD, LEFT INTO CAMPS DRIFT ROAD, LEFT INTO BARNSLEY RETURN TO CAMPS DRIFT, RIGHT INTO EDENDALE ROAD, RIGHT INTO LONGMARKET STREET, LEFT TO RETIEF STREET, LEFT INTO PIETERMARITZ STREET, LEFT INTO BOSHOFF STREET, RIGHT INTO CHURCH STREET, LEFT INTO OLD MARKET ROAD TO CITY TERMINUS.

FROM CITY TERMINUS INTO COMMERCIAL ROAD, RIGHT INTO LOOP STREET, LEFT INTO EDENDALE, LEFT INTO CAMPS DRIFT ROAD, RIGHT INTO BARNSLEY ROAD, RETURN TO CAMPS DRIFT ROAD, RIGHT INTO PENTRITCH ROAD INTO SLANGSPRUIT, LEFT INTO HARTFORD, RIGHT INTO WHITE ROAD TO TERMINUS AT WHITE / TURNBULL ROAD.

TO WHITE ROAD, LEFT INTO HARTFORD ROAD, RIGHT INTO SLANGSPRUIT ROAD, INTO PENTRITCH ROAD, LEFT INTO CAMPS DRIFT ROAD, LEFT INTO

RARNSI FY RETURN TO CAMPS DRIFT, RIGHT INTO EDENDALE ROAD, RIGHT INTO LONGMARKET STREET, LEFT TO RITIEF STREET, LEFT INTO PIETERMARITZ STREET, LEFT INTO BOSHOFF STREET, RIGHT INTO CHURCH STREET, LEFT INTO OLD MARKET ROAD TO CITY TERMINUS.

FROM CITY TERMINUS INTO COMMERCIAL ROAD. RIGHT INTO LOOP STREET, LEFT INTO EDENDALE, LEFT INTO CAMPS DRIFT ROAD. RIGHT INTO BARNSLEY ROAD, RETURN TO CAMPS DRIFT ROAD, RIGHT INTO PENTRITCH ROAD INTO SLANGSPRUIT, LEFT INTO HARTFORD, RIGHT INTO WHITE ROAD TO TERMINUS AT WHITE / TURNBULL ROAD.

12.4 22068O22068T00049294 - NAPIERVILLE TO CITY TERMINUS PMB (VIA EDENDALE ROAD)

FROM TERMINUS AT NEW PRISON PMB INTO EUGENE MARAIS ROAD, LEFT INTO ROY CAMPBELL DR, LEFT INTO LANGENHOVEN ROAD, RIGHT INTO ARUM ROAD, RIGHT INTO ROY CAMPBELL DR, RIGHT INTO EUGENE MARAIS ROAD, RIGHT INTO SHERWOOD ROAD, RIGHT INTO DEVONSHIRE ROAD, LEFT INTO EDENDALE ROAD, RIGHT INTO LONGMARKET STREET, LEFT INTO RETIEF STREET, LEFT INTO CHURCH STREET, LEFT INTO OLD MARKET TO CITY TERMINUS

FROM CITY TERMINUS INTO COMMERCIAL ROAD, RIGHT INTO LOOP STREET, LEFT INTO EDENDALE ROAD, RIGHT INTO DEVONSHIRE, INTO EUGENE MARAIS TO TERMINUS AT NEW PRISON PMB

12.5 22069M22069M00052173 - NAPIERVILLE TO CITY TERMINUS (VIA MAYOR'S WALK).

ROAD, RIGHT INTO ARUM ROAD LEFT INTO ROY CAMPBELL DR, LEFT INTO EUGENE MARAIS ROAD, LEFT INTO ROY CAMPBELL DR, LEFT INTO LANGENHOVEN ROAD, RIGHT INTO ARUM ROAD LEFT INTO ROY CAMPBELL DR, LEFT INTO NEVILLE ROAD, RIGHT INTO NEVILLE ROAD, LEFT INTO GARDENS ROAD, RIGHT INTO BEVERLEY ROAD, RIGHT INTO LAFFAN ROAD, LEFT INTO NEVILLE ROAD, RIGHT INTO MAYORS WALK, INTO BERG STREET, RIGHT INTO RETIEF STREET, RIGHT INTO PIETERMARITZ STREET, LEFT INTO BOSHOFF, RIGHT INTO CHURCH STREET, LEFT INTO MARKET TO CITY TERMINUS. INBOUND ROUTE: FROM TERMINUS AT NEW PRISON PMB INTO EUGENE MARAIS ROAD, LEFT INTO ROY CAMPBELL DR. LEFT INTO LANGENHOVEN

FROM CITY TERMINUS INTO COMMERCIAL ROAD, RIGHT INTO LOOP STREET LEFT INTO EDENDALE ROAD, RIGHT INTO DEVONSHIRE ROAD, INTO EUGENE MARAIS ROAD TO TERMINUS AT NEW PRISON PMB

12.6 22069M22069M00052174 - 5. SLANGSPRUIT TO CITY TERMINUS (PMB).

INBOUND ROUTE:FROM SLANGSPRUIT TERMINUS AT MATHUNGA ROAD, INTO SLANGSPRUIT ROAD, INTO BAKEWELL ROAD, LEFT INTO TURNBULL ROAD, INTO WHITE ROAD, TO GRANGE SCHOOL, RETURN TO TURNBULL ROAD, RIGHT INTO BAKEWELL ROAD, RIGHT INTO SLANGSPRUIT ROAD, INTO PENTRICH ROAD LEFT INTO CAMPS ORIFT ROAD, RIGHT INTO EDENDALE, RIGHT INTO LONGMARKET STREET, LEFT INTO RETIEF STREET, LEFT INTO CHURCH STREET, LEFT INTO OLD MARKET ROAD TO CITY TERMINUS.

OUTBOUND ROUTE: FROM CITY TERMINUS INTO COMMERCIAL ROAD, RIGHT INTO LOOP STREET, LEFT INTO EDENDALE ROAD, LEFT INTO CAMPS DRIFT ROAD, RIGHT INTO PENTRICH ROAD, INTO SLANGSPRUIT ROAD, LEFT INTO BAKEWELL, INTO TURNBULL ROAD, INTO WHITE ROAD, TO GRANGE SCHOOL RETURN TO TURNBULL ROAD, INTO BAKEWELL INTO SLANGSPRUIT ROAD TO TERMINUS AT MATHUNGA ROAD.



LGKZNG45-2020-FEB REGION: ALL

12.7 | 22069M22069M00052175 - 6. RICHMOND CREST TO CITY TERMINUS (PMB).

INBOUND ROUTE: FROM SOUTHGATE SHOPPING CENTRE / RICHMOND ROAD, INTO ALEXANDRA ROAD, LEFT INTO COLLEGE ROAD, INTO WEST STREET, RIGHT INTO LONGMARKET STREET, LEFT AT RETIEF STREET, LEFT INTO CHURCH STREET, LEFT INTO OLD MARKET ROAD TO CITY TERMINUS.

OUTBOUND ROUTE: FROM CITY TERMINUS INTO COMMERCIAL ROAD, RIGHT INTO LOOP STREET LEFT INTO WEST STREET, INTO COLLEGE ROAD, RIGHT INTO ALEXANDRA ROAD, INTO RICHMOND ROAD TO CORNER MURRAY ROAD AND RETURN TO SOUTHGATE SHOPPING CENTRE / RICHMOND ROAD TERMINUS.

2)



GAZETTE

LGKZNG45-2020-FEB

REGION: ALL

Gazette Number: LGKZNG45-2020-FEB

1) Application	Number:	APP0122262

Applicant: SP PHUNGULA ID NO. 7502185405089 3)

Association: DURBAN LINER TAXI ASSOCIATION

Existing Licence Holder: B JILI 5) **ID NO**. 7312255857080

7) Type of application: NORMAL TRANSFER

Vehicle Type: MINIBUS 9)

12.3

Region: DURBAN CENTRAL 11)

21004R21004R00047273 - DURBAN METRO TO REDHILL POST OFFICE DURBAN TO REDHILL VIA ALICE STREET, RUSSEL STREET, UMGENI ROAD 12.1

12.2

21004R21004R00047274 - DURBAN METRO TO REDHILL POST OFFICE DURBAN TO REDHILL VIA ALICE STREET, RUSSEL STREET, UMGENI ROAD

Applicant Address: 4) 59 ST ANDREWS STREET DURBAN 4000

Existing Licence Holder Address: 6) UMLAZI K495 MABELE ROAD

MOLWENI 4066

Operating Licence Number: LGKZN1303001399

1 X 15 (SEATED) + 0 (STANDING) 10)

2206LS2206LS00147581 - DURBAN LINER 2206L52206L500147581 - DUHBAN LINER
FROM THEATRE LANE, RANK NO. 82 WEST STREET, LEFT INTO RUSSELL STREET, RIGHT INTO ALICE STREET, LEFT INTO ALBERT STREET INTO
UMGENI ROAD, NO PICKING UP OF PASSENGERS, INTO NORTH COAST ROAD, RIGHT INTO OLD NORTH COAST ROAD TO RED HILL POST OFFICE, NO
PICKING UP OF PASSENGERS AND RETURN ALONG NORTH COAST ROAD, VIMERIN ROAD, SOLDIERS WAY, RIGHT INTO QUEEN STREET, RIGHT INTO
RUSSELL STREET, LEFT INTO LEOPOLD STREET, RIGHT INTO WARWICK AVENUE, RIGHT INTO ALICE STREET, RIGHT INTO MARKET ROAD, LEFT INTO
WEST STREET, LEFT INTO BROOK STREET, RIGHT INTO THEATRE LANE AND PROCEED TO RANK82.



LGKZNG45-2020-FEB

REGION: ALL

1)	Application Number: APP0122263	2)	Gazette Number: LGKZNG45-2020-FEB		
3)	Applicant: NF MKIZE ID NO. 5310205393083 Association: DURBAN LINER TAXI ASSOCIATION	4)	Applicant Address: 59 ST ANDREWS STREET DURBAN 4000		
5)	Existing Licence Holder: SL GUMEDE ID NO. 5409015426081	6)	Existing Licence Holder Address: P O BOX 23796 ISIPINGO KWA-ZULU NATAL 4126		
7)	Type of application: NORMAL TRANSFER	8)	Operating Licence Number: LGKZN1303000597		
9)	Vehicle Type: MINIBUS	10)	1 X 14 (SEATED) + 0 (STANDING)		
11)	Region: DURBAN CENTRAL				
12.1	21004R21004R00047273 - DURBAN METRO TO REDHILL POST OFFICE DURBAN TO REDHILL VIA ALICE STREET, RUSSEL STREET, UMGENI ROAD				
12.2	21004R21004R00047274 - DURBAN METRO TO REDHILL POST OFFICE DURBAN TO REDHILL VIA ALICE STREET, RUSSEL STREET, UMGENI ROAD				
12.3	2206LS2206LS00147581 - DURBAN LINER FROM THEATRE LANE, RANK NO. 82 WEST STREET, LEFT INTO RUSSELL STREET, RIGHT INTO ALICE STREET, LEFT INTO ALBERT STREET INTO UMGENI ROAD, NO PICKING UP OF PASSENGERS, INTO NORTH COAST ROAD, RIGHT INTO OLD NORTH COAST ROAD TO RED HILL POST OFFICE, NO PICKING UP OF PASSENGERS AND RETURN ALONG NORTH COAST ROAD, UMGENI ROAD, SOLDIERS WAY, RIGHT INTO QUEEN STREET, RIGHT INTO RUSSELL STREET, LEFT INTO LEOPOLD STREET, RIGHT INTO WARWICK AVENUE, RIGHT INTO ALICE STREET, RIGHT INTO MARKET ROAD, LEFT INTO WEST STREET, LEFT INTO BROOK STREET, RIGHT INTO THEATRE LANE AND PROCEED TO RANK82.				



LGKZNG45-2020-FEB

REGION: ALL

1) Application Number: APP0122277

Applicant: T NHLAPHO 3) ID NO. 7201225370086

Association: MADADENI TAXI OWNERS ASSOCIATION

Existing Licence Holder: ES PAGATI 5)

ID NO. 5212260323080

4)

Gazette Number: LGKZNG45-2020-FEB

Applicant Address: PO BOX 60169 INGQAYIZIVELE 2957

Existing Licence Holder Address: 6) P O BOX 10211 MADADENI

2957

Operating Licence Number: LGKZN0103001203 8)

1 X 13 (SEATED) + 0 (STANDING) 10)

KWA-ZULU NATAL

Type of application: NORMAL TRANSFER 7)

Vehicle Type: MINIBUS 9)

Region: AMAJUBA 11)

12.1

2202BR2100F500057617 - MADADENI (KWANYEMBE) TO NEWCASTLE FROM N SECTION TAXI RANK KWANYEMBE, TURN RIGHT ENTER P SECTION ENTER ROAD FROM PI STOP, VIA POST BOX, TURN LEFT AT STAFFORD CLINIC OR RIGHT. TURN RIGHT ENTER M SECTION. TURN RIGHT AT ROAD INTERSECTION VIA DEDANGIFUNDE HIGH SCHOOL, TURN LEFT MUZIKAYISE JUNIOR PRIMARY, TURN RIGHT ENTER L SECTION STAIGHT TURN LEFT ON ROAD BETWEEN SECTIONS AND SECTIONS OF MADADENI BREWERFY VIA VIRGINIA SUPERMARKET, VIA MADADENI LIGHT INDUSTRIES, VIA BINDA HARDWARE MOYOMUHLE TAXI RANK AND COMMUNITY CENTRE. AT ROBOT TURN RIGHT ENTER MAIN ROAD P483 FROM NEWCASTLE TO OSIZWENI, BUFFALO FLATS AND UTRECHT TO NEWCASTLE AT INGAGANE ROBOT CROSS-OVER INGAGANE RIVER TURN LEFT AT KEYWAY MOTORS ROBOT INTO ASIPHEPHE ROAD ENTER ALBERT WESSELS ROAD. VIA LIGHT AND TEXTILE INDUSTRIES EMABHODIN TO NEWCASTLE VIA PROTECTION SERVICE TURN RIGHT ALLEN STREET PROCEED TURN LEFT AT KIRKLAND STREET, TURN RIGHT AT VOORTREKKER STREET PROCEED ACROSS TERMINUS STREET, ENTER APPROVED NEWCASTLE TAXI RANK. RETURN WITH SAME ROUTE TO MADADAENI TOWNSHIP

2)

12.2

2202BQ2100F500057632 - NEWCASTLE TAXI RANK TO NEWCASTLE TOWNLANDS
FROM TAXI RANK INTO TERMINUS STREET TURN LEFT AT VOORTREKKER STREET TURN LEFT INTO KIRKLAND STREET, TURN LEFT INTO ALLEN
STREET, PROCEED STRAIGHT TURN RIGHT AT DRAKENSBURG DRIVE PROCEED STRAIGHT, VIA MONTE VISTA, TURN LEFT INTO AQUAMARINE DRIVE,
TURN RIGHT INTO AMETHYST ROAD PROCEED STRAIGHT TURN RIGHT AT DRAKENSBURG DRIVE, TURN LEFT INTO VICTORIA ROAD PROCEED
STRAIGHT VIA AMAJUBA LODGE, CHECKERS SHOPPING CENTRE, TURN RIGHT AT ROBOT INTO ALLEN STREET PICK AND DROP TO AND FROM.
RETURN WITH SAME ROUTE TO NEWCASTLE TAXI RANK.

12.3 2100F52202BQ00057662 - NEWCASTLE TO NORMANDEEN

> FROM NEWCASTI.E TAXI RANK EXIT WITH TERMINUS STREET TURN LEFT WITH SUTHERLAND STREET TURN RIGHT WITH SCOTT STREET TO LENNOXTON WITH ROAD P39 TO NORMANDIEN PICK AND DROP RETURNING USING SAME ROUTE

12.4

2202BR2202BS00057622 - MADADENI TO OSIZWENI FROM MADADENI TO OSIZWENI TOWNSHIP FROM MAGISTRATE OFFICE, MADADENI TOWNSHIP, TURN LEFT ENTER ROAD BETWEEN SECTION2 AND FROM MADADENI TO OSIZWENI TOWNSHIP FROM MAGISTRATE OFFICE, MADADENI TOWNSHIP, TURN LEFT ENTER ROAD BETWEEN SECTION2 AND MUNICIPALITY OFFICES. TURN RIGHT AT BP GARAGE PROCEED STRAIGHT VIA IMBONGOLWENI CHURCH, VIA KHUZANI SHOPPING CENTRE VIA METHODIST CHURCH. SECTIONS 1 PROCEED STRAIGHT AT FOUR WAY STOP ON ROAD BETWEEN RIVERSIDE HOUSES AND SECTIONS TURN RIGHT AT KWAMABOYA, VIA EHASHINI STOP. VIA ST HOHN CHURCH, TURN RIGHT AT CHECKERS SHOPPING CENTER VIA CLINIC SECTIONS, TURN LEFT AT CLINIC, AND PROCEED VIA MADADENI LIBRARY, VIA BEER WHOLESALE DEPORT, VIA MAZIBUYE TESTING STATION. PROCEED STRAIGHT, AT ZENZELE SHOPPING CENTER, TURN RIGHT AND TURN LEFT VIA MADADENI HOSPITAL ROAD BETWEEN SECTION6 AND MADADENI HOSPITAL, TURN LEFT AT AMAZULU HIGH SCHOOL, TURN RIGHT AT ROAD INTERSECTION (ROAD BETWEEN SECTION6 AND SECTION7), VIA MADODA SHOPPING ENTERPRISE, TURN RIGHT AT MADADENI HOSPITAL TOWN SHIP (SOUTH), PROCEED STRAIGHT VIA OHUBIMFUNDO S. P. SCHOOL AND VIA XOLANI HIGH SCHOOL. TURN RIGHT AT KWAMASHU STOP. TURN LEFT AT MPHAZIMA RESTAURANT AND HILANGANANI SHOPPING CENTER, PROCEED STRAIGHT, TURN RIGHT AT KWAMASHU STOP. TURN LEFT AT MPHAZIMA RESTAURANT AND HILANGANANI SHOPPING CENTER, PROCEED STRAIGHT, TURN RIGHT AT KWAMASHU STOP. TURN LEFT AT MPHAZIMA RESTAURANT AND HILANGANANI SHOPPING CENTER, PROCEED STRAIGHT TO TOP TANK, TURN LEFT KWAMBHOKO (SAND SUPPLY DEPORT) VIA LONG HOMES HOUSING, TURN RIGHT AT MATSHEKETSHENI SECTION, VIA KWA BOB SHOPPING CENTER, AND MASKOPHASINI, TURN LEFT AT DEPOT. ON THE THIRD ROAD FROM KHUZANI SHOPPING CENTER, TURN RIGHT AT KWA VILLAKAZI CORNER HOUSE, VIA 5 STAR CENTER AND FIGE STATION OSIZWENI, AND TURN RIGHT AT TA KWA VILLAKAZI CORNER HOUSE, VIA 5 STAR CENTER AND FIRE STATION OSIZWENI, AND TURN RIGHT AT TA WA VILLAKAZI CORNER HOUSE, VIA 5 STAR CENTER AND FIRE STATION OSIZWENI, REDURN SHOPPING CENTER, AND ROCEED STRAIGHT VIA KWAMASHUNTA SHOPPING CENTER, FURN RIGHT AT KWA VILLAKAZI CORNER HOUSE, VIA 5 STAR CENTER AND FIRE STATION OSIZWENI, RAND TURN RIGHT AT T.V. LIQUOR STORE PROCEED STRAIGHT V

12.5

2202BQ2028DQ0057642 - NEWCASTLE TO DANNHAUSER
FROM NEWCASTLE TAXI RANK ENTER TERMINUS STREET, TURN LEFT AT VOORTREKKER STREET TURN LEFT KIRKLAND STREET, TURN RIGHT INTO
ALLEN STREET PROCEED STRAIGHT TO ARBOR PARK SUBURB, TURN RIGHT INTO N: 1 ROAD PROCEED STRAIGHT TO BALLENGICH TURN LEFT INTO
R621 ROAD TO SKOBARIN SETTLEMENT PROCEED STRAIGHT TURN RIGHT ENTER DANNHAUSER TOWN TURN LEFT TO DANNHAUSER APPROVED TAXI RANK, RETURN WITH SAME ROUTE TO NEWCASTLE



LGKZNG45-2020-FEB

REGION: ALL

Application Number: APP0122283 1)

Applicant: T NHLAPHO 3) ID NO. 7201225370086

Association: MADADENI TAXI OWNERS ASSOCIATION

Existing Licence Holder: ES PAGATI 5)

ID NO. 5212260323080

Gazette Number: LGKZNG45-2020-FEB 2)

Applicant Address: 4) PO BOX 60169 INGQAYIZIVELE

Existing Licence Holder Address: 6)

P O BOX 10211 MADADENI KWA-ZULU NATAL 2957

Operating Licence Number: LGKZN0103001183 8)

1 X 13 (SEATED) + 0 (STANDING) 10)

Type of application: NORMAL TRANSFER 7)

Vehicle Type: MINIBUS 9)

Region: AMAJUBA 11)

12.1 2202BR2100F500057617 - MADADENI (KWANYEMBE) TO NEWCASTLE

2202BR2100F500057617 - MADADENI (KWANYEMBE) TO NEWCASTLE FROM N SECTION TAXI RANK KWANYEMBE, TURN RIGHT ENTER P SECTION ENTER ROAD FROM PI STOP, VIA POST BOX, TURN LEFT AT STAFFORD CLINIC OR RIGHT. TURN RIGHT ENTER M SECTION. TURN RIGHT AT ROAD INTERSECTION VIA DEDANGIFUNDE HIGH SCHOOL, TURN LEFT MUZIKAYISE JUNIOR PRIMARY, TURN RIGHT ENTER L SECTION STRAIGHT TURN LEFT ON ROAD BETWEEN SECTION? AND SECTION 6 TO MADADENI BREWERY VIA VIRGINIA SUPERMARKET, VIA MADADENI LIGHT INDUSTRIES, VIA BINDA HARDWARE MOYOMUHLE TAXI RANK AND COMMUNITY CENTRE. AT ROBOT TURN RIGHT ENTER MAIN ROAD P483 FROM NEWCASTLE TO OSIZWENI, BUFFALO FLATS AND UTRECHT TO NEWCASTLE AT INGAGANE ROBOT CROSS-OVER INGAGANE RIVER TURN LEFT AT KEYWAY MOTORS ROBOT INTO ASIPHEPHE ROAD ENTER ALBERT WESSELS ROAD. VIA LIGHT AND TEXTILE INDUSTRIES EMABHODINI TO NEWCASTLE VIA PROTECTION SERVICE TURN GIGHT ALLEN STREET PROCEED TURN LEFT AT KIRKLAND STREET, TURN RIGHT AT VOORTREKKER STREET PROCEED ACROSS TERMINUS STREET, ENTER APPROVED NEWCASTLE TAXI RANK. RETURN WITH SAME ROUTE TO MADADAENI TOWNSHIP.

12.2

2202BQ2100F500057632 - NEWCASTLE TAXI RANK TO NEWCASTLE TOWNLANDS
FROM TAXI RANK INTO TERMINUS STREET TURN LEFT AT VOORTREKKER STREET TURN LEFT INTO KIRKLAND STREET, TURN LEFT INTO ALLEN
STREET, PROCEED STRAIGHT TURN RIGHT AT DRAKENSBURG DRIVE PROCEED STRAIGHT, VIA MONTE VISTA, TURN LEFT INTO AQUAMARINE DRIVE,
TURN RIGHT INTO AMETHYST ROAD PROCEED STRAIGHT TURN RIGHT AT DRAKENSBURG DRIVE, TURN LEFT INTO VICTORIA ROAD PROCEED
STRAIGHT VIA AMAJUBA LODGE, CHECKERS SHOPPING CENTRE, TURN RIGHT AT ROBOT INTO ALLEN STREET PICK AND DROP TO AND FROM.
RETURN WITH SAME ROUTE TO NEWCASTLE TAXI RANK.

12.3 2100F52202BQ00057662 - NEWCASTLE TO NORMANDEEN

> FROM NEWCASTI.E TAXI RANK EXIT WITH TERMINUS STREET TURN LEFT WITH SUTHERLAND STREET TURN RIGHT WITH SCOTT STREET TO LENNOXTON WITH ROAD P39 TO NORMANDIEN PICK AND DROP RETURNING USING SAME ROUTE

12.4

2202BR2202BS00057622 - MADADENI TO OSIZWENI
FROM MADADENI TO OSIZWENI TOWNSHIP FROM MAGISTRATE OFFICE, MADADENI TOWNSHIP, TURN LEFT ENTER ROAD BETWEEN SECTIONS AND FROM MADADENI TO OSIZWENI TOWNSHIP FROM MAGISTRATE OFFICE, MADADENI TOWNSHIP, TURN LEFT ENTER ROAD BETWEEN SECTION2 AND MUNICIPALITY OFFICES. TURN RIGHT AT BP GARAGE PROCEED STRAIGHT VIA IMBONGOLWENI CHURCH, VIA KHUZANI SHOPPING CENTRE VIA METHODIST CHURCH. SECTIONS 1 PROCEED STRAIGHT AT FOUR WAY STOP ON ROAD BETWEEN RIVERSIDE HOUSES AND SECTIONS TURN RIGHT AT KWAMABOYA. VIA EHASHINI STOP. VIA ST HOHN CHURCH, TURN RIGHT AT CHECKERS SHOPPING CENTER VIA CLINIC SECTIONS, TURN LEFT AT CLINIC, AND PROCEED VIA MADADENI LIBRARY, VIA BEER WHOLESALE DEPORT, VIA MAZIBUYE TESTING STATION. PROCEED STRAIGHT, AT ZENZELE SHOPPING CENTER, TURN RIGHT AND TURN LEFT AT WADADENI HOSPITAL ROAD BETWEEN SECTIONS AND MADADENI HOSPITAL, TURN LEFT AT AMAZULU HIGH SCHOOL, TURN RIGHT AT ROAD INTERSECTION (ROAD BETWEEN SECTIONS AND MADADENI HOSPITAL, TURN LEFT AT TURN RIGHT AT MADADENI BREWERY VIA MOYOMUHLE TAXI RANK, TURN LEFT AT THE ROBOT ENTER ROAD TO OSIZWENI AND UTRECHT VIA NINE MILE STOP, VIA BLAAUBOSCH AREA, TURN RIGHT AT EMPANGENI, TURN LEFT ENTER OSIZWENI TOWNSHIP (SOUTH), PROCEED STRAIGHT VIA CHUBIMFUNDO S. P. SCHOOL AND VIA XOLANI HIGH SCHOOL. TURN RIGHT AT KWAMMASHU STOP. TURN LEFT AT MPHAZIMA RESTAURANT AND HLANGANANI SHOPPING CENTER, PROCEED STRAIGHT, TURN RIGHT AT KWAMMASHU STOP. TURN LEFT AT MPHAZIMA RESTAURANT AND HLANGANANI SHOPPING CENTER, PROCEED STRAIGHT, TURN RIGHT AT KWAMMASHU STOP. TURN LEFT AT MPHAZIMA RESTAURANT AND HLANGANANI SHOPPING CENTER, PROCEED STRAIGHT, TURN RIGHT AT KWAMMASHU STOP. TURN LEFT AT MPHAZIMA RESTAURANT AND HLANGANANI SHOPPING CENTER, PROCEED STRAIGHT, TURN RIGHT AT KWAMMASHU STOP. TURN LEFT AT MPHAZIMA RESTAURANT AND HLANGANONI SHOPPING CENTER, PROCEED STRAIGHT TO TOP TANK, TURN LEFT KWAMBHOKO (SAND SUPPLY DEPORT) VIA LONG HOMES HOUSING, TURN RIGHT AT MATSHEKETSHENI SECTION, VIA KWA BOB SHOPPING CENTER, AND MASKOPHASINI, TURN LEFT AT DEPOT. ON THE THIRD ROAD FROM KHUZANI SHOPPING CENTER, TURN RIGHT AT KWA VILLAKAZI CORNER HOUSE, VIA 5 STAR CENTER AND FIRE STATION OSIZWENI, RAND TURN RIGHT AT T

12.5

2202BQ2028DQ0057642 - NEWCASTLE TO DANNHAUSER
FROM NEWCASTLE TAXI RANK ENTER TERMINUS STREET, TURN LEFT AT VOORTREKKER STREET TURN LEFT KIRKLAND STREET, TURN RIGHT INTO
ALLEN STREET PROCEED STRAIGHT TO ARBOR PARK SUBURB, TURN RIGHT INTO N:1 ROAD PROCEED STRAIGHT TO BALLENGICH TURN LEFT INTO
R621 ROAD TO SKOBARIN SETTLEMENT PROCEED STRAIGHT TURN RIGHT ENTER DANNHAUSER TOWN TURN LEFT TO DANNHAUSER APPROVED TAXI RANK, RETURN WITH SAME ROUTE TO NEWCASTLE



REGION: ALL

LGKZNG45-2020-FEB

1) Application Number: APP0122296

Applicant: BB ZONDI 3) ID NO. 6712065604088

Association: CALUZA TAXI ASSOCIATION

Existing Licence Holder: NOT APPLICABLE 5) **ID NO. NOT APPLICABLE**

Type of application: NEW OPERATING LICENCE 7)

Vehicle Type: MINIBUS 9)

Region: UMGUNGUNDLOVU 11)

Gazette Number: LGKZNG45-2020-FEB 2)

Applicant Address: 4) P O BOX 3476 PIETERMARITZBURG KWA ZULU NATAL 3200

Existing Licence Holder Address: 6) NOT APPLICABLE

Operating Licence Number: NOTAVAILABLE 8)

1 X 14 (SEATED) + 0 (STANDING) 10)

12.1 2100H32100H300050897 - CALUZA / KWA-RISHO

INBOUND ORIGIN: CALUZA RESERVOIR TERMINUS (KPE0043) TO PROFESSOR NYEMBEZI (SYMONS CENTRE) TAXI TERMINAL (KPC0093).

FROM: C1, CALUZA, MR7, MOSES MABHIDA (EDENDALE), LANGALIBALELE (LONGMARKET STREET), BOSHOFF STREET.

OUTBOUND"ORIGIN: PROFESSOR NYEMBEZI (SYMONS CENTRE) TAXI TERMINAL (KPC0093) TO CALUZA RESERVOIR TERMINUS (KPE0043).

FROM: PIETERMARITZ STREET, PINE STREET, MOSES MABHIDA (EDENDALE), MP7, CALUZA, C1.

ALTERNATIVE ROUTINGS

INBOUND FROM: C1, CALUZA, MR7, MOSES MABHIDA (EDENDALE), LANGALIBALELE (LONGMARKET STREET), RETIEF STREET, CHURCH STREET.

FROM: C1, CALUZA, MR7, MOSES MABHIDA (EDENDALE), LANGALIBALELE (LONGMARKET STREET), RETIEF STREET, PIETERMARITZ STREET, BOURKE STREET, CHURCH STREET.

FROM: C1, CALUZA, MR7, MOSES MABHIDA (EDENDALE), LANGALIBALELE (LONGMARKET STREET), RETIEF STREET, PIETERMARITZ STREET, SYMONS, CHURCH STREET, BOSHOFF STREET

FROM: PIETERMARITZ STREET, WEST STREET BUS / TAXI STATION, WEST STREET, JABU NDLOVU STREET, MOSES MABHIDA (EDENDALE), MR, CALUZA, C1.

FROM: PIETERMARITZ STREET, WEST STREET BUS / TAXI STATION, WEST STREET, BURGER STREET, MOSES MABHIDA (EDENDALE), MR, CALUZA, C1. FROM: PIETERMARITZ STREET, WEST STREET BUS / TAXI STATION, WEST STREET, PRINCE ALFRED STREET, CAMPSDRIFT, MOSES MABHIDA

12.2 2100H322069B00050847 - 2. MBANJWA.

ORIGIN: MBANJWA TERMINUS (KPE0045)
DESTINATION: PROFESSOR NYEMBEZI (SYMONS CENTRE) TAXI TERMINAL (KPC0093)

ROUTE: MBANJWA, CALUZA, MR7, MOSES MABHIDA (EDENDALE), LANGALIBALELE (LONGMARKET STREET), BOSHOFF STREET.

OUTBOUND

ORIGIN: PROFESSOR NYEMBEZI (SYMONS CENTRE) TAXI TERMINAL (KPC0093) MBANJWA TERMINUS (KPC0045). ROUTE: PIETERMARITZ STREET, PINE STREET, EDENDALE, MP7, CALUZA, MBANJWA.

ALTERNATIVE ROUTINGS.

INBOUND: MBANJWA, CALUZA, MR7, MOSES MABHIDA (EDENDALE), LANGALIBALELE (LONGMARKET STREET), RETIEF STREET, CHURCH STREET. MBANJWA, CALUZA, MR7, MOSES MABHIDA (EDENDALE), LANGILABELELE (LONGMARKET STREET), RETIEF STREET, PIETERMARITZ STREET, BOURKE STREET, CHURCH STREET.
MBANJWA, CALUZA, MR7, MOSES MABHIDA (EDENDALE), LANGALIBALELE (LONGMARKET STREET), RETIEF STREET, PIETERMARITZ STREET,

SYMONS, CHURCH STREET, BOSHOFF STREET.

OUTBOUND: PIETERMARITZ STREET, WEST STREET BUS / TAXI STATION, WEST STREET, JABU NDLOVU STREET, MOSES MABHIDA (EDENDALE), MR, OUI BOUND. FIERMAND STREET, WEST STREET BOS / TAX STATION, WEST STREET, BURGER STREET, MOSES MABHIDA (EDENDALE), MR, CALUZA,
PIETERMARITZ STREET, WEST STREET BUS / TAXI STATION, WEST STREET, BURGER STREET, MOSES MABHIDA (EDENDALE), MR, CALUZA,

MBANJWA. PIETERMARITZ STREET, WEST STREET BUS / TAXI STATION, WEST STREET, PRINCE ALFRED STREET, CAMPSDRIFT, MOSES MABHIDA (EDENDALE),

MR7, CALUZA, MBANJWA



LGKZNG45-2020-FEB **REGION: ALL**

12.3 22069B22069B00050846 - HAREWOOD / DAMBULA

INBOUND" ORIGIN: HAREWOOD TERMINUS (KPE0050) TO PROFESSOR NYEMBEZI (SYMONS CENTRE) TAXI TERMINAL (KPC0093) FROM: C19, C9, CALUZA, MR7, MOSES MABHIDA (EDENDALE), LANGALIBALELE (LONGMARKET STREET), BOSHOFF STREET.

OUTBOUND ORIGIN: PROFESSOR NYEMBEZI (SYMONS CENTRE) TAXI TERMINAL (KPC0093) TO HAREWOOD TERMINUS (KPE050). FROM: PIETERMARITZ STREET, PINE STREET, EDENDALE, MR7, CALUZA, C9, C19.

ALTERNATIVE ROUTINGS

INBOUND: C19, C9, CALUZA, MR7, MOSES MABHIDA (EDENDALE), LANGALIBALELE (LONGMARKET STREET), RETIEF STREET, CHURCH STREET.

FROM: C19, C9, CALUZA, MR7, MOSES MABHIDA (EDENDALE), LANGALIBALELE (LONGMARKET STREET), RETIEF STREET, PIETERMARITZ STREET, BOURKE STREET, CHURCH STREET.

FROM: C19, C9, CALUZA, MR7, MOSES MABHIDA (EDENDALE), LANGALIBALELE (LONGMARKET STREET), RETIEF STREET, PIETERMARITZ STREET, SYMONS, CHURCH STREET, BOSHOFF STREET.

FROM: PIETERMARITZ STREET, WEST STREET BUS / TAXI STATION, WEST STREET, JABU NDLOVU STREET, MOSES MABHIDA (EDENDALE), MR. CALUZA, C9, C19

FROM: PIETERMARITZ STREET, WEST STREET BUS / TAXI STATION, WEST STREET, BURGER STREET, MOSES MABHIDA (EDENDALE), MR, CALUZA, C9,

FROM: PIETERMARITZ STREET, WEST STREET BUS / TAXI STATION, WEST STREET, PRINCE ALFRED STREET, CAMPSDRIFT, MOSES MABHIDA (EDENDALE), MR7, CALUZA, C9, C19.

12.4 22069J22069J00051757 - IMBALI 1&2 (VIA HLOKOHLOKO ROAD) TO SLATTER STREET PMB

FROM MATHUNGA, HLOKOHLOKO, SIGWACA, HLAKANYATHINKWAZI, NTENGU, NTIYANE, NQIMFI, THENDELE, NKOMBE, NKWAZI, MPALA, SINKWAZI, MBHELEMBHELE, NOGWAJA, MPUNZI, NXALA, WILLOFONTEIN, F.J.SITHOLE SUTHERLAND, MOSES MABHIDA(EDENDALE), LONGMARKET (LANGALIBALIBALELE), RETIEF, PIETERMARITZ, SLATTER

OUTBOUND: FROM PIETERMARITZ, PINE, MOSES MABHIDA (EDENDALE), SUTHERLAND, F. J. SITHOLE, WILLOFONTEIN, NXALA, MPUNZI, NOGWAJA, MBHELEBHELE, SINKWAZI, MPALA, NKWAZIKHOMBE, THENDELE, NQOMFI, NTIYANE, NTENGU, NKWAZI, HLALANYATHI, SIGWACA, HLOKOHLOKO, MATHUNGA

ALTERNATIVE ROUTE

MATHUNGA, HLOKOHLOKO, SIGWACA, HLAKANYATHINKWAZI, NTENGU, NTIYANE, NQOMFI, THENDELEKHOMBE, NKWAZI, MPALA, SINKWAZI, MBHELEMBHELE, NOGWAJAMPUNZI, NXALA, NKONKA, WILLOWFONTEIN, F.J.SITHOLE, SUTHERLAND, MOSES MABHIDA(EDENDALE), LONG MARKET (LANGALIBALELE), RETIEF, PIETERMARITZ, SLATTER

INBOUND OUTBOUND

PIETERMARITZ, PINE, MOSES MABHIDA(EDENDALE) SUTHERLAND, F.J. SITHOLE, WILLOWFONTEIN, NKONKA, NXALA, MPUNZI, NOGWAJA, MBHELEMBHELE, SINKWAZI, MPALA, NKWAZI, KHOMBE, THENDELE NQOMFI, NTIYANE, NTENGU, NKAZI, HLALANYATHI, SIGWACA, HLOKOHLOKO, MATHUNGA

FROM C19, C9, CALUZA, MR7, MOSES MABHIDA (EDENDALE), LANGALIBALELE (LONGMARKET STREET), BOSHOFF STREET

OUTBOUND: PIETERMARITZ STREET, PINE STREET, EDENDALE, MR7, CALUZA, C9, C19

ACTERNATIVE HOUTE
FROM C19, C9, CALUZA, MR7, MOSES MABHIDA (EDENDALE), LANGALIBALELE (LONGMARKET STREET), RETIEF STREET, CHURCH STREET C19, C9,
CALUZA, MR7, MOSES MABHIDA (EDENDALE), LANGALIBALELE (LONGMARKET STREET), RETIEF STREET, PIETERMARITZ STREET, BOURKE STREET,
CHURCH STREET C19, C9, CALUZA, MR7, MOSES MABHIDA (EDENDALE), LANGALIBALELE (LONGMARKET STREET), RETIEF STREET, PIETERMARITZ STREET, SYMONS, CHURCH STREET, BOSHOFF STREET

OUTBOUND: PIETERMARITZ STREET, WEST STREET BUS / TAXI STATION, WEST STREET, JABU NDLOVU STREET, MOSES MABHIDA (EDENDALE), MR, CALUZA, C9, C19, PIETERMARITZ STREET, WEST STREET BUS / TAXI STATION



GAZETTE LGKZNG45-2020-FEB

REGION: ALL

3) Applicant: MJ NGCOBO ID NO. 6408215400085 Association: GINGINDLOVU TAXI ASSOCIATION 5) Existing Licence Holder: NOT APPLICABLE ID NO. NOT APPLICABLE 7) Type of application: NEW OPERATING LICENCE 9) Vehicle Type: MINIBUS 11) Region: UTHUNGULU	6) 8) 10) N 102 PROCEED UNTIL SIBIYA, N ITY TAKE M4 REACH TAKE LEI	P O BO: ESIKHA 3887 Existing NOT AP Operati 1 X 15 (
7) Type of application: NEW OPERATING LICENCE 9) Vehicle Type: MINIBUS	E 8) 10) N 102 PROCEED UNTIL SIBIYA, N ITY TAKE M4 REACH TAKE LEI	Operation 1 X 15 (PLICABLE ng Licence Number: NOTAVAILABLE			
9) Vehicle Type: MINIBUS	N 10) N 102 PROCEED UNTIL SIBIYA, N 11TY TAKE M4 REACH TAKE LEI	1 X 15 (•			
1.	N 1102 PROCEED UNTIL SIBIYA, N ITY TAKE M4 REACH TAKE LEI		SEATED) + 0 (STANDING)			
44) Posion, LITHI INCLULI	1102 PROCEED UNTIL SIBIYA, N CITY TAKE M4 REACH TAKE LEI					
11) Region: UTHUNGULU	1102 PROCEED UNTIL SIBIYA, N CITY TAKE M4 REACH TAKE LEI					
12.1 21005H21004R10048957 - GINGINDLOVU TO DURBA	ITY TAKE M4 REACH TAKE LEI					
COAST, N3 DURBAN, TURN LEFT REACH DURBAN C STREET, TURN LEFT, TAKE RIO2, TURN RIGHT TO F		FROM GINGINDLOVU TAXI RANK, TAKE RIGHT TO RI02 PROCEED UNTIL SIBIYA, M4 TAKE M41 GATEWAY, TURN LEFT, REACH M25 INANDA R102 NORTH COAST, N3 DURBAN, TURN LEFT REACH DURBAN CITY TAKE M4 REACH TAKE LEFT, ALBERT STREET, PROCEED REACH R102 MNGENI ROAD, KOLLING STREET, TURN LEFT, TAKE R102, TURN RIGHT TO FIRST AVENUE, LOAD, TAKE RIGHT ARGLE ROAD, READ ROAD, M7, M4 NORTH COAST BEACHES N3, LEOPOLD STREET, TURN RIGHT WARWICK AVEUNUE, BEREA MARKET, PROCEED UNTIL YOU REACH DURBAN STATION DIRECT AND RETURN.				
12.2 21005H21005H00048958 - GINGINDLOVU TO ESHOW	/E					
	FROM GINGINDLOVU TAXI RANK, TAKE LEFT RI02, PROCEED TO R66 TAKE KANGELA STREET, BUSINESS CENTRE OSBORN ROAD, TURN LEFT, ESHOWE RAILWAY LINE AND TAKE LEFT REACH THE MAIN ROAD TO THE TAXI RANK OFF LOAD AND LOAD DIRECT AND RETURN ALONG THE SAME ROUTE.					
12.3 21005H2100JU10048956 - GINGINDLOVU TO STANGI	ER					
FROM GINGINDLOVU TAXI RANK R102, TAKE RIGHT TUGELA RIVER, TAKE GREYTOWN ROAD R74, TAKE THE PASSENGERS DIRECT AND RETURN ALONG TI	RIGHT, REACH KING SHAKA I		NDINI25, TURN LEFT, TURN RIGHT, RI02, CROSS LEFT REACH STANGER TAXI RANK, OFF LOAD AND LOAD			
12.4 21005H2206XI00048967 - GINGINDLOVU TO SALVES	HE					
	FROM GINGINDLOVU TAXI RANK TURN RIGHT TO RI02 PROCEED TURN RIGHT PROCEED TO AMATIKULU SUBURBS REACH THE CROSSING TURN RIGHT TO D134 TO SALVESHE OFF LOAD AND LOAD THE PASSENGERS DIRECT AND RETURN ALONG THE SAME ROUTE.					
12.5 21005H2206XI00048968 - GINGINDLOVU TO EMHLUE	21005H2206XI00048968 - GINGINDLOVU TO EMHLUBULWENI					
			EFT REACH P23 GO UP STRAIGHT REACH KWAMHLONGO ASSENGERS DIRECT AND RETURN ALONG THE SAME			
.6 21005H22071T00048969 - GINGINDLOVU TO DOKODWENI NQUTSHININGULULE MBIZIBELWE						
FROM GINGINDLOVU TAXI RANK MAIN STREET TUF TOLL PLAZA OFF LOAD AND LOAD PASSENGERS D			TURN RIGHT ROAD R66 PROCEED TO DOKODWENI JTE.			
12.7 2206WA2100CQ00048955 - GINGINDLOVU TO MAND	INI					
PROCEED TURN RIGHT TO GCALEKA, PROCEED TA	FROM GINGINDLOVU TAXI RANK TAKE RIGHT REACH RI02 PROCEED PASS AMATIKULU SUGAR MILL UNTIL P224 PROCEED PASS ISITHEBE INDUSTRY PROCEED TURN RIGHT TO GCALEKA, PROCEED TAKE RIGHT UNTIL YOU REACH MANDINI SUNDUMBILI TAXI RANK OFF LOAD AND LOAD THE PASSENGERS DIRECT AND RETURN ALONG THE SAME ROUTE.					
12.8 2206YH2206Y410048959 - GINGINDLOVU TAXI RANK	2206YH2206Y410048959 - GINGINDLOVU TAXI RANK TO MTUNZINI					
FROM GINGINDLOVU TAXI RANK, TAKE LEFT R102, OFF LOAD AND LOAD THE PASSENGERS DIRECT A			RIGHT R102, TURN RIGHT REACH MTUNZINI TAXI RANK			
12.9 22071T21005B10048960 - GINGINDLOVU TO EMPAN	22071T21005B10048960 - GINGINDLOVU TO EMPANGENI					
			CEED, CROSS UMLALAZI BRIDGE, GO STRAIGHT TO FRS DIRECT AND RETURN ALONG THE SAME ROUTE.			
12.10 22071T21005H00048963 - GINGINDLOVU TO ESHOW	E HOSPITAL					
FROM GINGINDLOVU TAXI RANK, TAKE R102 TURN ROAD, TURN LEFT REACH ESHOWE HOSPITAL OFF						
12.11 22071T2206Y410048962 - GINGINDLOVU TO MELMO	TH					
			ACH THE RIGHT, TURN REINHOLD STREET, PIET RETIEF FF LOAD AND LOAD THE PASSENGERS DIRECT AND			
12.12 22071T22071T00048964 - GINGINDLOVU TO EMABHO	OKWENI					
FROM GINGINDLOVU TAXI RANK, TAKE LEFT TO RI INTO D1656, PROCEED TO EMABHOKWENI OFF LOA			TO R66 PROCEED REACH INCINYANE, TURN RIGHT ND RETURN ALONG THE SAME ROUTE.			
12.13 22071T22071T00048965 - GINGINDLOVU TO ENHLAN	IGENYUKE					
FROM GINGINDLOVU TAXI RANK, TURN LEFT INTO PROCEED PASS INYEZANE RIVER MASUNDWINI PR ENHLANGENYUKE OFFLOAD, AND LOAD THE PASS	OCEED TURN LEFT TO P240 P	ROCEED REA	CH D1553 PROCEED UNTIL YOU REACH D1552 TO			
12.14 22071T22072Z00048966 - GINGINDLOVU TO OBANJE	ENI					
	MASUNDWINI PROCEED REAC		LEFT TO F66 PROCEED REACH T JUNCTION TURN RIGHT EED TURN LEFT REACH D1659 TO OBANJENI OFFLOAD			

5)



GAZETTE

LGKZNG45-2020-FEB

REGION: ALL

1) Application Number: APP0122139

Applicant: SIKELELA TAXI CABS CC ID NO. 2008/193795/23 Association: NOT AVAILABLE 3)

2) Gazette Number: LGKZNG45-2020-FEB

Applicant Address: 49 ARCHSTONE AVENUE UNIT 11 4) PHOENIX

4068

Existing Licence Holder Address: NOT APPLICABLE 6)

Existing Licence Holder: NOT APPLICABLE ID NO. NOT APPLICABLE

Type of application: NEW OPERATING LICENCE 7)

Operating Licence Number: NOTAVAILABLE 8)

Vehicle Type: METERED TAXI 9)

1 X 0-8 (SEATED) + 0 (STANDING) 10)

11) Region: DURBAN CENTRAL 12.1

KZPRERC2775078 - 41 CORDOVA CLOSE, BRIARDENE TO POINTS WITHIN THE REPUBLIC OF SOUTH AFRICA AND RETURN. FROM 41 CORDOVA CLOSE, BRIARDENE INDUSTRIAL PARK, SITUATED WITHIN THE MAGISTERIAL DISTRICT TO POINTS WITHIN #60KM RADIUS THEREFROM AND RETURN.
CASUAL TRIPS FROM 41 CORDOVA CLOSE TO POINTS WITHIN THE REPUBLIC OF SOUTH AFRICA AND RETURN.



REGION: ALL

LGKZNG45-2020-FEB

1)	Application	Number:	APP0118970

Applicant: NS LEMBEDE ID NO. 8404015292085 Association: NOT AVAILABLE 3)

2) Gazette Number: LGKZNG45-2020-FEB

4) Applicant Address: P O BOX 40017 VELDENVLEI

6)

Existing Licence Holder: NOT APPLICABLE ID NO. NOT APPLICABLE 5)

Existing Licence Holder Address: NOT APPLICABLE

Type of application: NEW OPERATING LICENCE 7)

Vehicle Type: METERED TAXI 9)

Operating Licence Number: NOTAVAILABLE 8) 1 X 0-8 (SEATED) + 0 (STANDING) 10)

Region: UTHUNGULU 11)

KZPRERC2817855 - FROM 74 WEIGILLIA STREET, VLEDENVLEI TO DIFFERENT DESTINATION WITHIN 50KM RADUIS AND RETURN.

3)

12.1



GAZETTE

LGKZNG45-2020-FEB

REGION: ALL

Applicant: SF NTULI ID NO. 7901285266088 Association: NOT AVAILABLE

Existing Licence Holder: NOT APPLICABLE ID NO. NOT APPLICABLE 5)

Type of application: NEW OPERATING LICENCE 7)

Vehicle Type: METERED TAXI 9)

Region: UTHUNGULU

11)

2) Gazette Number: LGKZNG45-2020-FEB

4) Applicant Address: PO BOX 1457 RICHARDS BAY 3900

Existing Licence Holder Address: NOT APPLICABLE 6)

Operating Licence Number: NOTAVAILABLE 8)

10) 1 X 0-8 (SEATED) + 0 (STANDING)

KZPRERC2817806 - FROM 13658B MANDLANZINI VILLAGE TO DIFFERENT DESTINATION WITHIN 50KM RADUIS AND RETURN.



LGKZNG45-2020-FEB

REGION: ALL

1) Application Number: APP0121226

Applicant: D CELE ID NO. 8710225636089 Association: NOT AVAILABLE 3)

Existing Licence Holder: NOT APPLICABLE 5) **ID NO.** NOT APPLICABLE

Type of application: NEW OPERATING LICENCE 7)

Vehicle Type: METERED TAXI 9)

12.1

Region: UTHUNGULU 11)

2) Gazette Number: LGKZNG45-2020-FEB

Applicant Address: PO BOX 957 RICHARDS BAY 4)

Existing Licence Holder Address: NOT APPLICABLE 6)

Operating Licence Number: NOTAVAILABLE 8)

1 X 0-8 (SEATED) + 0 (STANDING) 10)

KZPRERC2817904 - FROM LOT NO.9 MANDLANZINI AGRIVILLAGE IN RICHARDS BAY TO DIFFERENT DESTIANTIONS WITHIN 50KM RADUIS AND RETURN.



LGKZNG45-2020-FEB

REGION: ALL

- 1) Application Number: APP0118286
- Applicant: PB NENE ID NO. 6402026361081 Association: NOT AVAILABLE 3)
- Existing Licence Holder: ME MVUBU 5)

ID NO. 5002070331088

- Type of application: NORMAL TRANSFER 7)
- Vehicle Type: MOTORCAR 9)
- Region: UMKHANYAKUDE 11)

- 2) Gazette Number: LGKZNG45-2020-FEB
- 4) Applicant Address: P O BOX 479 MTUBATUBA 3935
- **Existing Licence Holder Address:** 6) P O BOX 419 MTUBATUBA

3539

- Operating Licence Number: LGKZN0604000175 8)
- 10) 1 X 4 (SEATED) + 0 (STANDING)
- 12.1 KZPRERC2755429 - FROM TOTAL BONJOUR GARAGE IN MTUBATUBA TO DIFFERENT POINTS WITHIN 50KM RADUIS AND RETURN.



LGKZNG45-2020-FEB

REGION: ALL

1) Application Number: APP0122115

Applicant: D GANGAI ID NO. 6005020172089 Association: NOT AVAILABLE 3)

Type of application: NEW OPERATING LICENCE 7)

Vehicle Type: OTHER 9)

Region: UMGUNGUNDLOVU 11)

Existing Licence Holder: NOT APPLICABLE ID NO. NOT APPLICABLE 5)

2) Gazette Number: LGKZNG45-2020-FEB

4) Applicant Address: 34 VOORTREKKER STREET UMVOTI GREYTOWN 3250

Existing Licence Holder Address: NOT APPLICABLE 6)

Operating Licence Number: NOTAVAILABLE 8)

1 X 0 (SEATED) 10)

KZPRERC2818002 - FROM PORTION 1 OF EFR 454 GREYTOWN TO PRE-ARRANGED PICK UP POINTS WITHIN THE PROVINCE OF KWAZULU NATAL AND RETURN. 12.1



LGKZNG45-2020-FEB

REGION: ALL

- 1) Application Number: APP0122113
- 3) Applicant: P GANGAI ID NO. 8304250236088 Association: NOT AVAILABLE
- 5) Existing Licence Holder: NOT APPLICABLE ID NO. NOT APPLICABLE
- 7) Type of application: NEW OPERATING LICENCE
- 9) Vehicle Type: OTHER
- 11) Region: UMGUNGUNDLOVU

- 2) Gazette Number: LGKZNG45-2020-FEB
- 4) Applicant Address: 34 VOORTREKER ROAD GREYTOWN 3250
- 6) Existing Licence Holder Address: NOT APPLICABLE
- 8) Operating Licence Number: NOTAVAILABLE
- 10) 1 X 0 (SEATED)
- 12.1 KZPRERC2818002 FROM PORTION 1 OF EFR 454 GREYTOWN TO PRE-ARRANGED PICK UP POINTS WITHIN THE PROVINCE OF KWAZULU NATAL AND RETURN.



REGION: ALL

LGKZNG45-2020-FEB

1) Application Number: APP0122117

Applicant: P GANGAI ID NO. 8304250236088 Association: NOT AVAILABLE 3)

Existing Licence Holder: NOT APPLICABLE 5) **ID NO.** NOT APPLICABLE

Type of application: NEW OPERATING LICENCE 7)

Vehicle Type: OTHER 9)

Region: UMGUNGUNDLOVU 11)

2) Gazette Number: LGKZNG45-2020-FEB

Applicant Address: 34 VOORTREKER ROAD GREYTOWN 4) 3250

Existing Licence Holder Address: NOT APPLICABLE 6)

Operating Licence Number: NOTAVAILABLE 8)

1 X 0 (SEATED) 10)

KZPRERC2818002 - FROM PORTION 1 OF EFR 454 GREYTOWN TO PRE-ARRANGED PICK UP POINTS WITHIN THE PROVINCE OF KWAZULU NATAL AND RETURN. 12.1

MUNICIPAL NOTICES • MUNISIPALE KENNISGEWINGS

MUNICIPAL NOTICE 13 OF 2020



DANNHAUSER LOCAL MUNICIPALITY

DANNHAUSER MUNICIPALITY

PUBLIC NOTICE CALLING FOR INSPECTION OF SUPPLEMENTARY VALUATION ROLL NO.10 01 March 2018 TO 30 JUNE 2019 AND LODGING OF OBJECTIONS

Notice is hereby given in terms of section 49(1)(a)(i) of the Local Government: Municipal Property Rates Act,2004(Act no 6 of 2004), hereinafter referred to as the 'Act' that the supplementary valuation roll of the financial year 2019/2020 is open for public inspection at the Municipal Offices 08 church street Dannhauser, The Dannhauser Library at 08 church street dannhauser, as well as on the municipality's website www.dannhauser.gov.za from 12 March 2020 to 17 April 2020.

An invitation is hereby made in terms of section 49(1)(a)(ii) read with section 78(2) of the Municipal Property Rates Act, that any owner of property or other person who so desire, may lodge an objection with the municipal Manager in respect of any matter reflected in or omitted from the supplementary valuation roll within the above mentioned period.

Attention is specifically drawn to the fact that in terms of section 50(2) of the act an objection must be in relation to a specific individual property and not against the supplementary valuation roll as such.

The form for the lodging of an objection is obtainable at the aforementioned municipal offices.

The completed forms must be returned to the following address on or before the expiry date of the period afforded for public inspection as stated above:

The Municipal Manger

Private Bag X 1011

Dannhauser

3080

Any enquiries with regards to the above may be directed to the , **Mr M.J. Hlongwane** at 08 church Street or telephonically on 034- 621 2666 during working hours, between 07H30 and 16H00 with lunch interval from 13H00 to 13H30, Monday to Friday.

WB NKOSI MUNICIPAL MANAGER **NOTICE NUMBER: 13/02/2020**

MUNICIPAL NOTICE 14 OF 2020



DANNHAUSER LOCAL MUNICIPALITY

DANNHAUSER MUNICIPALITY

PUBLIC NOTICE CALLING FOR INSPECTION OF SUPPLEMENTARY VALUATION ROLL NO.10 01 March 2018 TO 30 JUNE 2019 AND LODGING OF OBJECTIONS

Notice is hereby given in terms of section 49(1)(a)(i) of the Local Government: Municipal Property Rates Act,2004(Act no 6 of 2004), hereinafter referred to as the 'Act' that the supplementary valuation roll of the financial year 2019/2020 is open for public inspection at the Municipal Offices 08 church street Dannhauser, The Dannhauser Library at 08 church street dannhauser, as well as on the municipality's website www.dannhauser.gov.za from 12 March 2020 to 17 April 2020.

An invitation is hereby made in terms of section 49(1)(a)(ii) read with section 78(2) of the Municipal Property Rates Act, that any owner of property or other person who so desire, may lodge an objection with the municipal Manager in respect of any matter reflected in or omitted from the supplementary valuation roll within the above mentioned period.

Attention is specifically drawn to the fact that in terms of section 50(2) of the act an objection must be in relation to a specific individual property and not against the supplementary valuation roll as such.

The form for the lodging of an objection is obtainable at the aforementioned municipal offices.

The completed forms must be returned to the following address on or before the expiry date of the period afforded for public inspection as stated above:

The Municipal Manger

Private Bag X 1011

Dannhauser

3080

Any enquiries with regards to the above may be directed to the , **Mr M.J. Hlongwane** at 08 church Street or telephonically on 034- 621 2666 during working hours, between 07H30 and 16H00 with lunch interval from 13H00 to 13H30, Monday to Friday.

WB NKOSI MUNICIPAL MANAGER NOTICE NUMBER: 13/02/2020

12-19

Printed by and obtainable from the Government Printer, Bosman Street, Private Bag X85, Pretoria, 0001. Contact Centre Tel: 012-748 6200. eMail: info.egazette@gpw.gov.za Publications: Tel: (012) 748 6053, 748 6061, 748 6065