

KwaZulu-Natal Province KwaZulu-Natal Provinsie

ISIFUNDAZWE SAKWAZULU-NATALI

Provincial Gazette • Provinsiale Koerant • Igazethi Yesifundazwe

(Registered at the post office as a newspaper) • (As 'n nuusblad by die poskantoor geregistreer) (Irejistiwee njengephephandaba eposihhovisi)

Vol: 15

PIETERMARITZBURG 28 OCTOBER 2021 28 OKTOBER 2021

No: 2331

 We all have the power to prevent AIDS

 AIDS
 AIDS

 affects
 Aineus

 us all
 Aineus

 bit
 Aineus

 Bart 1 of 2
 AIDS

 AIDS
 AIDS

 Us all
 Aineus

 Bart 1 of 2
 AIDS

 AIDS
 AIDS

 AIDS
 AIDS

 Us all
 Aineus

 Bart Ment of Health
 Department of Health

 Prevention is the cure
 AIDS

N.B. The Government Printing Works will not be held responsible for the quality of "Hard Copies" or "Electronic Files" submitted for publication purposes



IMPORTANT NOTICE:

THE GOVERNMENT PRINTING WORKS WILL NOT BE HELD RESPONSIBLE FOR ANY ERRORS THAT MIGHT OCCUR DUE TO THE SUBMISSION OF INCOMPLETE / INCORRECT / ILLEGIBLE COPY.

NO FUTURE QUERIES WILL BE HANDLED IN CONNECTION WITH THE ABOVE.

Contents

	G	azette	Page
No.		No.	No.
	GENERAL NOTICES • ALGEMENE KENNISGEWINGS		
19	Land Reform (Labour Tenants) Act, 1996 (Act No 3 of 1996): Various applications	2331	3
	MUNICIPAL NOTICES • MUNISIPALE KENNISGEWINGS		
101 102	Local Government: Municipal Property Rates Act, 2004: Resolution levying property rates for the financial year 1 July 2021 to 30 June 2022 Spatial Planning and Land Use Management Act, 2013 (Act No. 16 of 2013): Establishment of the King	2331	9
	Cetshwayo North Joint Municipal Planning Tribunal and Commencement Operations	2331	11
	PROVINCIAL NOTICES • PROVINSIALE KENNISGEWINGS		
117	KwaZulu-Natal Gaming and Betting Act, 2010 (Act No 8 of 2010) as amended: Notice of public hearings for applications received	2331	13
117	KwaZulu-Natalse Spel- en Weddenskapwet, 2010 (Wet No. 8 van 2010), soos gewysig: Kennisgewing van		47
118	openbare verhore ontvang Road Carrier Permits: KwaZulu-Natal	2331 2331	17 24

È	
ίΠ.	
ΜЩ	
Ë	
Ö	
щ	
ш	
1	
◄	
2	
2	
-	
9	
5	
◄	
Σ	
R	
ö	
Щ	
ш	
2	
-	
≘	
z	
◄	
ш	
R	
E	
Ë	
ΰ	
₹	
μ.	
Q	
∢	
ш	
Ο	
Ē	
È	
ίΠ.	
Ψ	
F	
Ř	
A	
Ш	
-	

LAND REFORM: LABOUR TENANTS ACT NO.3 OF 1996

Notice is hereby given, in terms of Section 17 (2) (c) of the Land Reform (Labour Tenants) Act, 1996 (Act No 3 of 1996) ("the LTA"), that applications for acquisition of land or rights in land were lodged with the Director General of the erstwhile Department of Land Affairs by the applicants, and in respect of the property, described in the Schedule. Any party who may have an interest in the applications appearing in the Schedule is hereby invited to make written representations to the Director General, within 30 days from the publication of this Notice. The representations must be forwarded to:

The Director General c/o Director: Tenure Reform Implementation Department of Agriculture, Land Reform and Rural Development PSSC: KZN 188 Hoossen Haffeejee 188 Hoossen Haffeejee Pietermaritzburg 3200 Tel (033) 355 4300, Tel (033) 355 4300, File Reference: **See attachment**

FOR DIRECTOR- GENERAL: DEPARTMENT OF AGRICULTURE, LAND REFORM AND RURAL DEVELOPMENT **DIRECTOR: TENURE REFORM IMPLEMENTATIONS** SIGNED BY: MR. J NTULI DULY AUTHORISED

GENERAL NOTICE • ALGEMENE KENNISGEWINGS GENERAL NOTICE 19 OF 2021

PROVINSIALE KOERANT, 28 OKTOBER 2021

٩D	ADMIN DETAILS	DETAILS OF THE APPLICANTS	ANTS				DETAILS OF THE PROPERTY	
		2						
No.	File No /	Name and Surname	Identity Number	Property	Locality	Current	Current	Bonds and
	Kererence			Description	(DISTRICT)	Deed No	Owner	Restrictive Conditions (Interdicts)
1.	Gorton	Ms. Jama Babhekile	540223 0214 085	Ptn 1 of the farm	Harry Gwala	T18329/2 017	Gorton Land Trust	B11242/2017 FirstRand Bank
		Mr. Cele Clement	490621 5697 081	Murchison	Cwara		1001	Limited
		Mr. Dennis Z.		NO.2000, L I				
2.	Ringstead	Ms. Mvubu Victoria P.	330129 0212 082	Lot FP of farm	Harry Gwala	T7080/19	Clough Hilda May	V/N
		Ms. Mvubu Gladys B	770913 0119 083	Ringstead	Cwara	t	widy	
		Mr. Mtambo Thuboyi S	530220 5746 089	NU.3320, F3				
		Mr. Ntshiza Michael T.	631215 5906 087					
		Mr. Memela Ndivi P.	501110 0524 083					
3.	GlenLea	Mr. Losi Z. Mbanjwa (Deceased)	400505 5228 083	Lot FP 96 of Glenlea Farm	Harry Gwala	T39736/2 013	Matthew	FirstRand Bank Limited
		Mr. Patrick Xolani, Mbanjwa (Associate)	710324 5684 084	No. 8414, FS		2		
4.	Centenary	Mr. Kwazikwakhe Petrus Tshabalala	731010 6635 085	FP 194 B of Centenary Earm	Harry Gwala	T15982/2 018	R G Trust	N/A
		Mr. Phathokwakhe B. Dlamini (Deceased)	731225 6398 084	No.8304, FS				
		Mr. Jili Sibongiseni Nicholas (Associate)	780808 5802 089					
		Ms. Zanele Ncobeni	541009 0715 083					

SCHEDULE

This gazette is also available free online at www.gpwonline.co.za

Page **2** of **6**

AD	ADMIN DETAILS	DETAILS OF THE APPLICANTS	ANTS		D	DETAILS OF THE PROPERTY	PROPERTY	
5.	Glendariff	Ms. Pholoni Paulina Mbanjwa	731010 6635 085	Lot FP 205 Glennariff	Harry Gwala	T4890/19 73	Quathlamba ntv Itd	FirstRand Bank Limited
		Ms. Shonisile Ntombi, Dlamini	550721 0798 087	Farm No.)	2	21 frd	
		Mr. Mhlanganyelwa Reuben, Shezi (Deceased)	310101 6042 080					
		Mr. Mlungisi Shezi (Associate)						
		Ms. Viola Camangile, Shezi	420521 0291 085		_			
		Ms. Bayekile Priscilla, Mzolo	650808 0767 086		_			
		Ms. Utah Buyaphi, Shezi	470516 0431 086		_			
		Mr. Mzanywa Beatus, Mzolo	540204 5573 089					
Ö	Bush hill	Mr. Thulani Richard Biyase (Deceased)	580322 5296 088	PTN 0 of the farm Bush	Harry Gwala	T27483/2 011	Herdstown Trust -	B19584/2011 FirstRand Bank
		Mr. Biyase Bongani (Associate)	610309 5302 085	ET ET	_			
		Ms. Kunto Protasia Shezi	450815 0312 088					
7.	The Rock	Mr. Shezi Mzikayifani (Deceased)	260219 5156 089	Ptn 0 of Lot FP 108 of the	Harry Gwala	T46723/1 999	Qhawe Trust- Trustees	B4182/2009 Standard Bank
		Mr. Shezi Mnyamezeli (Associate)	650604 5273 083	farm The Rock No. 8563	5			Of South Africa Ltd
œ	Castledene	Mr. Khumalo Mabiga Cornelius (Deceased)	370201 5323 080	Lot FP 195B of the farm Castledane	Harry Gwala			
		Ms. Jalinani Elizabeth Khumalo (Associate)	380205 0257 084	No.8396				
		Mr. Ngcobo January Mikion (Deceased)	580702 5253 082					
		Ms. Ngcobo Collina						

AD	ADMIN DETAILS	DETAILS OF THE APPLICANTS	CANTS		ā	DETAILS OF THE PROPERTY	PROPERTY	
No.	File No / Reference	Name and Surname	Identity Number	Property Description	Locality (District)	Current Title Deed No	Current Owner	Bonds and Restrictive Conditions (Interdicts)
9.	Good Hope	Mr. Ganani Zuma	390519 5290 082	Portion 1 of	Harry Gwala	T790/201	Glendy Land	ABSA Bank Limited
		Mr. Toshi Ngcobo	290519 5290 082	Goodhope	Qwaia	t		
		Ms. Helziphi Dlamini	290130 0097 083	107.1021.0				
		Mr. Dunisani Mboni	600721 5577 080					
		Ms Pheteni Mtolo	660502 0566 089					
		Mr. Lungisane. Reginald Mtolo) (Associate)	840706 6104 083					
		Geza Dlamini	Unknown					
		Delisile.P. Zondi	Unknown					
		Winephi Biyase	Unknown					
		Mseko Biyase	Unknown					
10.	Ellerslie	Mr. Msayinelwa Mdeva Nzimande	660402 5779 086	Ptn 2 of the	Harry	T21503/2	The Scaffel	B11609/2017 Ctondord Book
		Mr. Robert Ngcobo	600628 5540 085	Iarm Ellerslie No.7756, FS	Gwala	010	ILUSI	of South Africa
		Mr. Michion Zikode	781106 5286 083					L L
11.	Splashy Fen	Mr. Anton Khokhi Pungula	590227 5322 081	Splashy Fan	Harry	T13704/2	Huyssteen Stochomic	K146/1989S
		Ms. Kate Nomasonto Songoni	500807 0235 08	15472, FS	Gwala	כומ	John Van	
		Mr. Jele Mkhize	471207 5301 081					
AD	ADMIN DETAILS	DETAILS OF THE APPLICANTS	CANTS		ā	DETAILS OF THE PROPERTY	PROPERTY	

This gazette is also available free online at www.gpwonline.co.za

No.	File No / Reference	Name and Surname	Identity Number	Property Description	Locality (District)	Current Title	Current Owner	Bonds and Restrictive
						Deed No		Conditions (Interdicts)
12.	Goxhill	Mr. Solomon Gerald, Mnguni (Deceased)	400729 5342 084	Goxhill Farm No. 15871, FS	Harry Gwala	T24069/2 005	Goxhill Farm PTY LTD	Nedbank Limited
		Mr. Michael Mnguni	770128 5304 081	0				
		Mr. Thabo Vitus Mndaweni (Deceased)	591129 5274 080					
		Mr. Thabo Mndaweni (Associate)	740715 6020 083					
		Ms. Nana Gloria, Shabalala	621108 0656 082					
		Mr. Gugulethu Allen, Majozi	630205 5831 089					
		Mr. Nikho Agrippa, Dlamini (Deceased)	530810 5481 081					
		Sipho Dlamini (Associate)	791016 5326 086					
13.	Riversdale	Ms. Madlala Sylvia Khalo (Deceased)	640503 0270 081	Ptn 13 of the farm Riversdale	Harry Gwala	T10468/2 010	Barrowdale Family Trust - Trustees	B6702/2010 Scott Rosemary
		Ms. Gcume Princess Zanile		Farm No. 11287, FS				2
14.	Stoney Hall	Mr. Mhambi Sweetmilk Sosibo	310701 5298 086	Ptn 4 of Stoney Hall No.2, Farm No. 8961, FS	Harry Gwala	T531/198 6	Mackay Cyril John	1 – 12861/2000C 3847/2000
17.	Lynton	Mr. Hlabeyakhe Raphael Mkhize Mr. Mala Petros Mkhize	630315 5944 087 580102 5990 082	Lot FP 377 of Lynton Farm No. 10934	Harry Gwala	T35088/2 007	RG Trust- Trustees	B18523/2015 ABSA Bank Limited

This gazette is also available free online at www.gpwonline.co.za

AD	ADMIN DETAILS	DETAILS OF THE APPLICANTS	ANTS			DETAILS OF THE PROPERTY	E PROPERTY	
No.	File No / Poforonco	Name and Surname	Identity Number	Property Descrimti	Locality	Locality Current Current Current	Current	Bonds and
					()		OWIGI	Conditions
					_			(Interdicts)
15.	Home Rule	Mr. Magogo Vivian Mbanjwa	430606 5150 085	Lot FP	Harry	T9133/196	Taylor Harold	
				183 of	Gwala	ი	George	
		Mr.		Home				
				Rule Farm				
		Mr. Zithulele Petros Hlophe		No.				
		(Associate)		8122,FS				
		Mr. Bondinkosi Vitus Mhaniwa						
		(Deceased)						
		Mr. Mlandeni Simon Mbanjwa						
		(Associate)						

Page **6** of **6**

MUNICIPAL NOTICE • MUNISIPALE KENNISGEWINGS MUNICIPAL NOTICE 101 OF 2021



RESOLUTION ON LEYVING PROPERTY RATES IN TERMS OF SECTION 14 OF THE LOCAL GOVERNMENT: MUNICIPAL PROPERTY RATES ACT, 2004. (ACT NO.6 OF 2004)

Date 19 AUGUST 2021

MUNICIPAL NOTICE

EMADLANGENI MUNICIPALITY

RESOLUTION LEVYING PROPERTY RATES FOR THE FINANCIAL YEAR 1 JULY 2021 TO 30 JUNE 2022

Notice is hereby given in terms of section 14(1) and (2) of the Local Government: Municipal Property Rates Act, 2004 that the council resolved by way of council resolution number A03/2021, to levy the rates on properties reflected in the schedule below with effect from 1 July 2021

CODE	CATEGORIES OF PROPERTY	CENT AMOUNT IN THE RAND RATE
	(Based on the actual use of the property)	
AGA	Agriculture properties used for agricultural purposes	0.15400
BUS	Business and commercial properties	3.90200
IND	Industrial properties	3.90200
MIN	Mining properties	4.96300
MUN	Municipal properties	-
PBO	Public benefit organisation	
PSI	Public service infrastructure	-
RES	Residential properties	1.44900
pSp	Public Service Purpose	5.61900
VL	Vacant land (other than residential)	11.40500
VR	Vacant land zoned residential	8.94800
woc	Public worship	

In accordance with the rates policy, the following reduction on the market value of the property and rebates on rates payable and exemptions be and hereby granted.

Category of Property	Reduction/Exemptions	Rebates	
Residential	R 125 000.00	20%	
Vacant Property- Residential	R 45 000.00	10%	
Vacant Property	R 45 000.00	-	
PSI		30%	
Industrial	R 45 000.00	10%	
Business	R 45 000.00	10%	
Agriculture	R 45 000.00	50%	

Full details of the council resolution and rebates, reduction and exclusions specific to each category of owners of properties or owners of specific category of properties as determined through criteria in the municipality's rates policy are available for inspection on the municipality's offices, website and library.

KO.

S 5 de Klerk

Municipal manager

34 Voor Street

Utrecht

2980

034 331 3041

MUNICIPAL NOTICE 102 OF 2021

NOTICE IN TERMS OF SECTION 37(4) and 37(5) OF THE SPATIAL PLANNING AND LAND USE MANAGEMENT ACT – ESTABLISHMENT OF THE KING CETSHWAYO NORTH JOINT MUNICIPAL PLANNING TRIBUNAL AND COMMENCEMENT OF OPERATIONS

As contemplated in Section 37(4) of Spatial Planning and Land Use Management Act, 2013 (Act No. 16 of 2013), the following persons have been appointed for a period of five years to serve as members of the King Cetshwayo North Joint Municipal Planning Tribunal:

F Mdletshe	Mark Faku	SG Hlatswayo
Dr Koyi Mchunu	Mthokozisi Mhlongo	Stanley Mngutshini
Gcina Dlamini	Nontsundu Ndonga	Thabani Mtetwa
Gcobani Ceza	Nontyatyambo Ndwandwa	Wisdom Mpofu
Gift Mathalise	Senamile Mnguni	Xolani Chonco
Jacolette Adam	Sharin Govender	

In accordance with Section 37(5) of the Act, notice is given that the Joint Municipal Planning Tribunal will commence its operations on publication of this notice.

KZ281 Civic Offices PO Box 96 KWAMBONAMBI 3915

MR KE GAMEDE MUNICIPAL MANAGER UMFOLOZI MUNICIPALITY DC28 King Cetshwayo House Private Bag X1025 RICHARDS BAY 3900 MUNICIPALITY

MS MTB NDLOVU M H NKOSI MUNICIPAL MANAGER KING CETSHWAYO DIST

DISTRICT

KZ282 Civic Offices Private Bag X1004 RICHARDS BAY 3900

MR LH MAPHOLOBA MUNICIPAL MANAGER UMHLATHUZE MUNICIPALITY

NOTICE IN TERMS OF SECTION 34(3) OF THE SPATIAL PLANNING AND LAND USE MANAGEMENT ACT – ESTABLISHMENT OF THE KING CETSHWAYO NORTH JOINT MUNICIPAL PLANNING TRIBUNAL

As contemplated in Sections 34(1) and 35(1) of Spatial Planning and Land Use Management Act, 2013 (Act No. 16 of 2013), the following Councils resolved to establish a Joint Municipal Planning Tribunal:

uMhlathuze Local Municipality uMfolozi Local Municipality King Cetshwayo District Municipality

Details of the Memorandum of Agreement as contemplated in Section 34(1) of the Act are open for inspection during office hours and by prior appointment with:

- Mr. Themba Mdumela at the uMhlathuze Civic Centre, 5 Mark Strasse Richards Bay, via telephone at 035 907 5608 or email <u>MdumelaT@umhlathuze.gov.za</u>; or
- Mr. Gift Mathalise at the King Cetshwayo District Offices, 1 Kruger Grove Richards Bay, via telephone at 035 799 2682 or email <u>mathaliseg@kingcetshwayo.gov.za</u>; or
- Mr. Gcobani Ceza at the uMfolozi Municipality Offices, 25 Bredelia Street KwaMbonambi, via telephone at 035 754 1352 or email cezag@umhlathuze.org.za.

The purpose of the Joint Municipal Planning Tribunal is to consider and decide on land development and land use applications as per the categorisation of applications adopted by the parties. An applicant may submit a land development and land use application to the relevant local municipality within which the application site is located.

KZ281 Civic Offices PO Box 96 MR KE G KWAMBONAMBI MUNICIP 3915 UMFOLO

MR KE GAMEDE MUNICIPAL MANAGER UMFOLOZI MUNICIPALITY DC28 King Cetshwayo House Private Bag X1025 RICHARDS BAY 3900 MUNICIPALITY

MS MTB NDLOVU MUNICIPAL MANAGER KING CETSWHAYO

DISTRICT

KZ282 Civic Offices Private Bag X1004 RICHARDS BAY 3900

MR LH MAPHOLOBA MUNICIPAL MANAGER UMHLATHUZE MUNICIPALITY

PROVINCIAL NOTICES • PROVINSIALE KENNISGEWINGS

PROVINCIAL NOTICE 117 OF 2021





KWAZULU-NATAL GAMING AND BETTING BOARD

NOTICE OF PUBLIC HEARINGS FOR APPLICATIONS RECEIVED

Notice is hereby given of a public hearing to be held in terms of section 37 of the KwaZulu-Natal Gaming and Betting Act, 2010 (Act No 8 of 2010) as amended in relation to the applications set out hereunder.

The public hearings is aimed at providing the general public and other interested parties a reasonable opportunity to make representations on any aspect of the undermentioned applications. The public hearing will be conducted through a virtual platform of MicrosoftTeams on Friday, 05 November 2021 at 9:30.

Any person who is interested in participating in this public hearings is advised to forward a request for the link to the Communications Manager, Mrs Clarissa Naidoo, through the email below:

enquiries@kzngbb.org.za or alternatively 082 922 8965

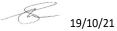
The details of the applications and the names of the applicants are as follows:

1. APPLICATION FOR CONSENT TO ACQUIRE A FINANCIAL INTEREST IN A BOOKMAKER LICENSEE IN TERMS OF SECTION 43A OF THE KWAZULU-NATAL GAMING AND BETTING ACT, 2010 (ACT NO. 8 OF 2010) AS AMENDED

#	APPLICANT	LICENSEE	LICENSEE'S ADDRESS	INTEREST ACQUIRED
1.	Playabets KZN (Pty) Ltd	Debbie-Lee Du Toit trading as Playa Umzinto: Bookmaking Right Ugu4	Trafford Building Sub3 ERF357 Umzinto KwaZulu-Natal	100%
2.	Nokuthula Precious Nyongwana	Ngunezi Racing and Sport (Pty) Ltd	Shop 31, Theku Plaza, Portion 121 (of 04) of the Farm, Blauwbosch Laagte A, No.8892 Newcastle	20%
3.	Morgan Sikholiwe Shandu	MHS Betting Mirror (Pty) Ltd	Shop 09, Stanger Market Plaza, Cato Street, Stanger, KwaDukuza	20%
4.	Phelelani Duma	Nemacron (Pty) Ltd	Shop 2 9 Margaret Street Ixopo	11%
5.	Khulekani Mdadane	Nemacron (Pty) Ltd	Shop 2 9 Margaret Street Ixopo	11%
6.	Phelelani Mkhwanazi	Nemacron (Pty) Ltd	Shop 2 9 Margaret Street Ixopo	6%
7.	Mbalenhle Thwala	Nemacron (Pty) Ltd	Shop 2 9 Margaret Street Ixopo	6%
8.	Handman Gumede	Nemacron (Pty) Ltd	Shop 2 9 Margaret Street Ixopo	6%

2. APPLICATION FOR RELOCATION OF A BUSINESS TO OTHER PREMISES IN TERMS OF SECTION 44 (1) OF THE KWAZULU-NATAL GAMING AND BETTING ACT NO. 08 OF 2010, AS AMENDED

APPLICANT	TYPE OF LICENCE	CURRENT LOCATION OF PREMISES	PROPOSED LOCATION OF PREMISES
Estate Late Albert Nobel	Bookmaker Licence	503 Old Greytown Road,	420 Pietermaritz Street,
Noel T/A Noel's Surebet		Raisethorpe, Pietermaritzburg	Pietermaritzburg



3. BOOKMAKER LICENCES IN RELATION TO RIGHT UMGUN07 IN TERMS OF SECTION 94 OF THE KZN GAMING AND BETTING ACT, NO.08 OF 2010

APPLICANT	APPLICANT'S ADDRESS
Gomaling (Pty) Ltd t/a Topbet	Shop 1, 15 Main Street, Howick

4. APPLICATION FOR TYPE "B" SITE OPERATOR LICENCES IN TERMS OF SECTION 56 OF THE KZN GAMING AND BETTING ACT, 2010 (ACT NO. 08 OF 2010 AS AMENDED)

ROUTE OPERATOR	TYPE "B" SITE OPERATOR APPLICANT	ADDRESS	NUMBER OF ADDITIONAL LIMITED PAYOUT MACHINES SOUGHT
Grand Gaming KwaZulu-Natal	1. SACT Trading CC t/a Reds Sports Bar	Shop 5, 8 Joyhurst Street, Chatsworth, Durban	5
(RF) (Pty) Ltd t /a Kingdomslots	2. Stormes Liquors Cc T/A Westside Cellars Sports	Shop 5, 2 Community Centre, Community Hall Road, Woodlands, Pietermaritzburg	5
	3. Durban Wanderers Club	42 Benson Road, Montclair	5
	 Rivernorth Trading 196 Cc t/a Canecutters 	Shop 1 - 2, 3 M Centre, 235 Main Road, Tongaat	3
Luck At It KZN (Pty) Ltd t/a Luck @ It	5. Marrier (Pty) Ltd t/a Bootleggers	Shop no. 16 Heritage Market, 9 Old Main Road, Hillcrest, Pinetown, Durban	15

5. APPLICATIONS FOR AMENDMENT OF LICENCE CONDITIONS IN TERMS OF SECTION 30 (A) (2) READ WITH SECTION 30 (A) (4 & 5) OF THE KZN GAMING AND BETTING ACT, 2010 (ACT NO. 08 OF 2010 AS AMENDED)

APPLICANT	CURRENT LICENCE CONDITION	PROPOSED LICENCE CONDITION
1. Emikamark (Pty) Ltd t/a Goldrush Bingo & Entertainment- Richards Bay: Shop U1, The Bay Centre, Corner Mark Strasse & Boulevard, Richards Bay	 Schedule E (5) Job creation: (a) The licence holder shall ensure that a minimum of 36 employees are engaged on indefinite contracts of employment. 	 Schedule E (5) Job creation: (a) The licence holder shall ensure that a minimum of thirty -four (34) employees are engaged on indefinite contracts of employment, always, the number of employees permanently employed does not fall below thirty (30) as of March 2022, thirty-two (32) as at March 2023, and thirty-four (34) as at March 2024;
2.Vangitrax Pty Ltd t/a Goldrush Bingo & Entertainment – Ballito: Shop 26 Upper Level, Ballito Junction, ERF 1692, Ballitoville	 Schedule E (5) Job creation: (a) The licence holder shall ensure that a minimum of 36 employees are engaged on indefinite contracts of employment. 	 Schedule E (5) Job creation: (a) The licence holder shall ensure that a minimum of thirty -four (34) employees are engaged on indefinite contracts of employment, always, the number of employees permanently employed does not fall below thirty-one (31) as of March 2022, thirty-two (32) as at March 2023, and thirty-four (34) as at March 2024;
3. Silvercrest Bingo (Pty) Ltd t/a Goldrush Bingo & Entertainment – Stanger: 124 King Shaka Street, Stanger Central, KwaDukuza	 Schedule E (5) Job creation: (a) The licence holder shall ensure that a minimum of 40 employees are engaged on indefinite contracts of employment. 	 Schedule E (5) Job creation: (a) The licence holder shall ensure that a minimum of thirty -four (34) employees are engaged on indefinite contracts of employment, always, the number of employees permanently employed does not fall below thirty- (31) as of March 2022, thirty-two (32) as at March 2023, and thirty-four (34) as at March 2024.
4. Silvercrest Bingo (Pty) Ltd t/a Goldrush Bingo & Entertainment – Hillcrest: 63 Old Main Road, Hillcrest	 Schedule E (5) Job creation 5.1 The licence holder shall ensure that a minimum of 40 employees are engaged on indefinite contracts of employment. 	 Schedule E (5) Job creation 5.1 The licence holder shall ensure that a minimum of thirty -four (34) employees are engaged on indefinite contracts of employment, always, the number of employees permanently employed does not fall below thirty (30) as of March 2022, thirty-two (32) as at March 2023, and thirty-four (34) as at March 2024.



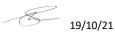
19	/10	/21

5.Alexigenix (Pty) Ltd t/a Goldrush Bingo &	Schedule E (5) Job creation:	Schedule E (5) Job creation:
Entertainment - Chatsworth : Shop 26 Chatsworth Town	(a) The licence holder shall ensure that a minimum of 36 employees	The licence holder shall:
Centre, 12 Tranquil Street, Chatsworth	are engaged on indefinite contracts of employment.	(a) Ensure that a minimum of thirty -four (34) employees are engaged on indefinite contracts of employment, always, the number of employees permanently employed does not fall below thirty (30) as of March 2022, thirty-two (32) as at March 2023, and thirty-four (34) as at March 2024;
		(b) Ensure that the minimum number of seven (7) persons are employed at the Regional Office and are based at Goldrush Bingo Chatsworth Branch;
		(c) Ensure that the minimum number of thirteen (13) persons are employed at the Central Surveillance Unit and are based at Goldrush Bingo Chatsworth branch;
6.Viturbyte (Pty) Ltd t/a	Schedule E (5) Job creation:	Schedule E (5) Job creation:
Goldrush Bingo & Entertainment – Malvern: 5 Purity Lane, Malvern	5.1 The licence holder shall ensure that a minimum of 36 employees are engaged on indefinite contracts of employment.	5.1 The licence holder shall ensure that a minimum of thirty -four (34) employees are engaged on indefinite contracts of employment, always, the number of employees permanently employed does not fall below thirty-one (31) as of March 2022, thirty-two (32) as of March 2023, and thirty-four (34) as at March 2024.
7.Bingo KwaZulu-Natal (Pty)	Schedule E (5) Job creation:	Schedule E (5) Job creation:
Ltd t/a Goldrush Bingo & Entertainment – Margate: Granada Building, Corner Marine Drive & Harvey Street, Margate	(a) The licence holder shall ensure that a minimum of 33 employees are engaged on indefinite contracts of employment.	(a) The licence holder shall ensure that a minimum of thirty -three (33) employees are engaged on indefinite contracts of employment, always, the number of employees permanently employed does not fall below twenty-three (23) as of March 2022, twenty-eight (28) as of March 2023, and thirty-three (33) as at March 2024.
8.Zatopix (Pty) Ltd t/a Goldrush Bingo &	Schedule E (5) Job creation:	Schedule E (5) Job creation:
Entertainment Scottburgh Mall: Shop U1 Upper Level Scottburgh Mall, Corner R102 Road & Margaret Avenue, Scottburgh	5.1 The licence holder shall ensure that a minimum of 33 employees are engaged on indefinite contracts of employment.	5.1 The licence holder shall ensure that a minimum of thirty -three (33) employees are engaged on indefinite contracts of employment, always, the number of employees permanently employed does not fall below twenty-nine (29) as of March 2022, thirty-one (31) as of March 2023, and thirty-three (33) as at March 2024.
9.Bingo KwaZulu-Natal (Pty)	Schedule E (5) Job creation:	Schedule E (5) Job creation:
Ltd t/a Goldrush Bingo & Entertainment- Pietermaritzburg: 594 Chota Motala Road, Raisethorpe in Pietermaritzburg	5.1 The licence holder shall ensure that a minimum of 33 employees are engaged on indefinite contracts of employment.	5.1 The licence holder shall ensure that a minimum of thirty -three (33) employees are engaged on indefinite contracts of employment, always, the number of employees permanently employed does not fall below twenty-nine (29) as of March 2022, thirty-one (31) as of March 2023, and thirty-three (33) as at March 2024.
10. Chestnut Hill Investments	Schedule E (5) Job creation:	Schedule E (5) Job creation:
61 (Pty) Ltd t/a Goldrush Bingo & Entertainment – Phoenix: Ground Floor, Shop 20 - 21, 91 Parthenon Street, Phoenix	5.1 The licence holder shall ensure that a minimum of 33 employees are engaged on indefinite contracts of employment.	5.1 The licence holder shall ensure that a minimum of thirty -three (33) employees are engaged on indefinite contracts of employment, always, the number of employees permanently employed does not fall below twenty-nine (29) as of March 2022, thirty-one (31) as of March 2023, and thirty-three (33) as at March 2024.
11. Galaxy Bingo Pavilion (Pty) Ltd t/a Galaxy Bingo:	Schedule E (5) Job creation:	Schedule E (5) Job Creation:
(Pty) Lit va Galaxy Birgo. Shop Mezzanine 2, The Pavilion, Jack Maartens Drive, Westville	(a) The licence holder shall, on or before 31 March 2021, ensure that a minimum of 60 employees are employed on permanent contracts of employment.	(a) The licensee shall employ a minimum of sixty (60) permanent employees and shall ensure that, always, the number of employees permanently employed does not fall below forty (40).

19/10/21

12.	Galaxy Bingo KwaZulu-	Schedule E (5) Job creation:	Schedule E (5) Job Creation:
	Natal (Pty) Ltd t/a		
	Galaxy Bingo: Pinecrest	(a) The licence holder shall ensure	(a) The licensee shall employ a minimum of sixty (60) permanent
	Centre, 17 Kings Road,	that, on a date to be determined	employees and shall ensure that, always, the number of
	Pinetown	by the Board prior to certification	employees permanently employed does not fall below thirty-
		of the bingo hall, a minimum of 60	three (33).
		employees are employed on	
		permanent contracts of	
		employment.	

PROVINSIALE KENNISGEWING 117 VAN 2021



1



KWAZULU-NATAL GAMING AND BETTING RAAD

KENNISGEWING VAN OPENBARE VERHOOR

Kennis geskied hiermee van 'n openbare verhoor wat gehou moet word ingevolge artikel 37 van die KwaZulu-Natalse spel- en weddenskapwet, 2010 (Wet No. 8 van 2010), soos gewysig met betrekking tot die aansoeke hieronder uiteengesit.

Die openbare verhore is daarop gemik om die algemene publiek en ander belangstellendes 'n redelike geleentheid te bied om vertoë te lewer oor enige aspek van die onderstaande aansoeke. Die openbare verhoor word op 'n virtuele platform van MicrosoftTeams gehou op VRYDAG, 5 November 2021 om 9:30.

Enige persoon wat belangstel om aan hierdie openbare verhore deel te neem, word versoek om die kommunikasiebestuurder, mev Clarissa Naidoo, te kontak deur :

enquiries@kzngbb.org.za of alternatiewelik 082 922 8965

Die besonderhede van die aansoeke en die name van die aansoekers is soos volg:

1. AANSOEK OM TOESTEMMING OM 'N FINANSIËLE BELANG IN A BOEKMAKERLISENSIE INGEVOLGE ARTIKEL 43 (A) VAN KWAZULU-NATAL GAMING & BETTING ACT 08 OF 2010

#	APPLIKAANT	LICENSEE	LISENSIE SE ADRES	GESOEKTE PERSENTASIE
1.	Playabets KZN (Pty) Ltd Debbie-Lee Du Toit trading as Playa Umzinto: Bookmaking Right Ugu4		Trafford Building Sub3 ERF357 Umzinto KwaZulu-Natal	100%
2.	Nokuthula Precious Nyongwana	Ngunezi Racing and Sport (Pty) Ltd	Shop 31, Theku Plaza, Portion 121 (of 04) of the Farm, Blauwbosch Laagte A, No.8892 Newcastle	20%
3.	Morgan Sikholiwe Shandu	MHS Betting Mirror (Pty) Ltd	Shop 09, Stanger Market Plaza, Cato Street, Stanger, KwaDukuza	20%
4.	Phelelani Duma	Nemacron (Pty) Ltd	Shop 2 9 Margaret Street Ixopo	11%
5.	Khulekani Mdadane	Nemacron (Pty) Ltd	Shop 2 9 Margaret Street Ixopo	11%
6.	Phelelani Mkhwanazi	Nemacron (Pty) Ltd	Shop 2 9 Margaret Street Ixopo	6%
7.	Mbalenhle Thwala	Nemacron (Pty) Ltd	Shop 2 9 Margaret Street Ixopo	6%
8.	Handman Gumede	Nemacron (Pty) Ltd	Shop 2 9 Margaret Street Ixopo	6%



2. GOEDKEURING VAN VERHOUDING VAN 'N BESIGHEID TOT ANDER PREMIES INGEVOLGE ARTIKEL 44 (1) VAN DIE KWAZULU-NATAL GAMING AND BETTING ACT NO. 08 VAN 2010, SOOS GEWYSIG

AANSOEKER	DIE SOORT VAN LISENSIE	HUIDIGE ADRES	VOORGESTELDE ADRES
Estate Late Albert Nobel Noel	Bookmaker Licence	503 Old Greytown Road,	420 Pietermaritz Street,
T/A Noel's Surebet		Raisethorpe, Pietermaritzburg	Pietermaritzburg

3. KENNISGEWING VAN AANSOEKE ONTVANG VIR BEROEPSWEDDERSLISENSIES MET BETREKKING TOT REGTER UMGUN07 IN TERME VAN ARTIKEL 94 VAN DIE KZN DOBBELARY EN WEDDERY, NO.08 VAN 2010

AANSOEKER	AANSOEKER ADRES
Gomaling (Pty) Ltd t/a Topbet	Shop 1, 15 Main Street, Howick

4. AANSOEKE OM TIPE 'B' OPERATOR LISENSIES TIPE A AAN ARTIKEL 56 VAN DIE KZN WET OP WET OP SPEL EN WET, 2010 (WET NO. 08 VAN 2010 SOOS GEWYSIG

ROETE OPERATEUR	TIP	E "B" OPERATEUR APPLIKANT	ADRES	AANTAL BEPERKTE UITBETAALMASJIENE
Grand Gaming KwaZulu-Natal	1.	SACT Trading CC t/a Reds Sports Bar	Shop 5, 8 Joyhurst Street, Chatsworth, Durban	5
(RF) (Pty) Ltd t /a Kingdomslots	2.	Stormes Liquors Cc T/A Westside Cellars Sports	Shop 5, 2 Community Centre, Community Hall Road, Woodlands, Pietermaritzburg	5
	3.	Durban Wanderers Club	42 Benson Road, Montclair	5
	4.	Rivernorth Trading 196 Cc t/a Canecutters	Shop 1 - 2, 3 M Centre, 235 Main Road, Tongaat	3
Luck At It KZN (Pty) Ltd t/a Luck @ It	5.	Marrier (Pty) Ltd t/a Bootleggers	Shop no. 16 Heritage Market, 9 Old Main Road, Hillcrest, Pinetown, Durban	15

5. AANSOEKE OM WYSIGING VAN LISENSIEVOORWAARDES INGEVOLGE ARTIKEL 30 (A) (2) GELEES MET AFDELING 30 (A) (4 & 5) VAN DIE KZN SPEL- EN BETINGWET, 2010 (WET NO. 08 VAN 2010 SOOS GEWYSIGD)

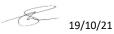
APPLIKAANT	HUIDIGE LISENSIEVOORWAARDE	VOORGESTELDE VOORWAARDE
1. Emikamark (Pty) Ltd t/a Goldrush Bingo & Entertainment- Richards Bay: Shop U1, The Bay Centre, Corner Mark Strasse & Boulevard, Richards Bay	Schedule E (5) Job creation: (a) The licence holder shall ensure that a minimum of 36 employees are engaged on indefinite contracts of employment.	 Schedule E (5) Job creation: (a) The licence holder shall ensure that a minimum of thirty -four (34) employees are engaged on indefinite contracts of employment, always, the number of employees permanently employed does not fall below thirty (30) as of March 2022, thirty-two (32) as at March 2023, and thirty-four (34) as at March 2024;
2.Vangitrax Pty Ltd t/a Goldrush Bingo &	Schedule E (5) Job creation:	Schedule E (5) Job creation:
Entertainment – Ballito: Shop 26 Upper Level, Ballito Junction, ERF 1692, Ballitoville	(a) The licence holder shall ensure that a minimum of 36 employees are engaged on indefinite contracts of employment.	(a) The licence holder shall ensure that a minimum of thirty -four (34) employees are engaged on indefinite contracts of employment, always, the number of employees permanently employed does not fall below thirty-one (31) as of March 2022, thirty-two (32) as at March 2023, and thirty-four (34) as at March 2024;



3. Silvercrest Bingo (Pty) Ltd	Schedule E (5) Job creation:	Schedule E (5) Job creation:
t/a Goldrush Bingo & Entertainment – Stanger: 124 King Shaka Street, Stanger Central, KwaDukuza	(a) The licence holder shall ensure that a minimum of 40 employees are engaged on indefinite contracts of employment.	(a) The licence holder shall ensure that a minimum of thirty -four (34) employees are engaged on indefinite contracts of employment, always, the number of employees permanently employed does not fall below thirty- (31) as of March 2022, thirty-two (32) as at March 2023, and thirty-four (34) as at March 2024.
4. Silvercrest Bingo (Pty) Ltd	Schedule E (5) Job creation	Schedule E (5) Job creation
t/a Goldrush Bingo & Entertainment – Hillcrest: 63 Old Main Road, Hillcrest	5.1 The licence holder shall ensure that a minimum of 40 employees are engaged on indefinite contracts of employment.	5.1 The licence holder shall ensure that a minimum of thirty -four (34) employees are engaged on indefinite contracts of employment, always, the number of employees permanently employed does not fall below thirty (30) as of March 2022, thirty-two (32) as at March 2023, and thirty-four (34) as at March 2024.
5. Alexigenix (Pty) Ltd t/a	Schedule E (5) Job creation:	Schedule E (5) Job creation:
Goldrush Bingo & Entertainment - Chatsworth : Shop 26 Chatsworth Town	(a) The licence holder shall ensure that a minimum of 36 employees	The licence holder shall:
Centre, 12 Tranquil Street, Chatsworth	are engaged on indefinite contracts of employment.	(a) Ensure that a minimum of thirty -four (34) employees are engaged on indefinite contracts of employment, always, the number of employees permanently employed does not fall below thirty (30) as of March 2022, thirty-two (32) as at March 2023, and thirty-four (34) as at March 2024;
		(b) Ensure that the minimum number of seven (7) persons are employed at the Regional Office and are based at Goldrush Bingo Chatsworth Branch;
		(c) Ensure that the minimum number of thirteen (13) persons are employed at the Central Surveillance Unit and are based at Goldrush Bingo Chatsworth branch;
6.Viturbyte (Pty) Ltd t/a Goldrush Bingo &	Schedule E (5) Job creation:	Schedule E (5) Job creation:
Goldrush Bingo & Entertainment – Malvern: 5 Purity Lane, Malvern	5.1 The licence holder shall ensure that a minimum of 36 employees are engaged on indefinite contracts of employment.	5.1 The licence holder shall ensure that a minimum of thirty -four (34) employees are engaged on indefinite contracts of employment, always, the number of employees permanently employed does not fall below thirty-one (31) as of March 2022, thirty-two (32) as of March 2023, and thirty-four (34) as at March 2024.
7.Bingo KwaZulu-Natal (Pty) Ltd t/a Goldrush Bingo &	Schedule E (5) Job creation:	Schedule E (5) Job creation:
Entertainment – Margate: Granada Building, Corner Marine Drive & Harvey Street, Margate	(c) The licence holder shall ensure that a minimum of 33 employees are engaged on indefinite contracts of employment.	(c) The licence holder shall ensure that a minimum of thirty -three (33) employees are engaged on indefinite contracts of employment, always, the number of employees permanently employed does not fall below twenty-three (23) as of March 2022, twenty-eight (28) as of March 2023, and thirty-three (33) as at March 2024.
8.Zatopix (Pty) Ltd t/a	Schedule E (5) Job creation:	Schedule E (5) Job creation:
Goldrush Bingo & Entertainment Scottburgh Mall: Shop U1 Upper Level Scottburgh Mall, Corner R102 Road & Margaret Avenue, Scottburgh	5.1 The licence holder shall ensure that a minimum of 33 employees are engaged on indefinite contracts of employment.	5.1 The licence holder shall ensure that a minimum of thirty-three (33) employees are engaged on indefinite contracts of employment, always, the number of employees permanently employed does not fall below twenty-nine (29) as of March 2022, thirty-one (31) as of March 2023, and thirty-three (33) as at March 2024.
9.Bingo KwaZulu-Natal (Pty)	Schedule E (5) Job creation:	Schedule E (5) Job creation:
Ltd t/a Goldrush Bingo & Entertainment- Pietermaritzburg: 594 Chota Motala Road, Raisethorpe in Pietermaritzburg	5.1 The licence holder shall ensure that a minimum of 33 employees are engaged on indefinite contracts of employment.	5.1 The licence holder shall ensure that a minimum of thirty -three (33) employees are engaged on indefinite contracts of employment, always, the number of employees permanently employed does not fall below twenty-nine (29) as of March 2022, thirty-one (31) as of March 2023, and thirty-three (33) as at March 2024.
10. Chestnut Hill Investments	Schedule E (5) Job creation:	Schedule E (5) Job creation:
61 (Pty) Ltd t/a Goldrush Bingo & Entertainment – Phoenix: Ground Floor, Shop 20 - 21, 91 Parthenon Street, Phoenix	5.1 The licence holder shall ensure that a minimum of 33 employees are engaged on indefinite contracts of employment.	5.1 The licence holder shall ensure that a minimum of thirty – three (33) employees are engaged on indefinite contracts of employment, always, the number of employees permanently employed does not fall below twenty-nine (29) as of March 2022, thirty-one (31) as of March 2023, and thirty-three (33) as at March 2024.



11. Galaxy Bingo Pavilion Schedule E (5) Job creation: (Pty) Ltd t/a Galaxy Bingo:		Schedule E (5) Job Creation:		
Shop Mezzanine 2, The Pavilion, Jack Maartens Drive, Westville	(c) The licence holder shall, on or before 31 March 2021, ensure that a minimum of 60 employees are employed on permanent contracts of employment.	(a) The licensee shall employ a minimum of sixty (60) permanent employees and shall ensure that, always, the number of employees permanently employed does not fall below forty (40).		
12. Galaxy Bingo KwaZulu- Natal (Pty) Ltd t/a	Schedule E (5) Job creation:	Schedule E (5) Job Creation:		
Galaxy Bingo: Pinecrest Centre, 17 Kings Road, Pinetown	(a) The licence holder shall ensure that, on a date to be determined by the Board prior to certification of the bingo hall, a minimum of 60 employees are employed on permanent contracts of employment.	(c) The licensee shall employ a minimum of sixty (60) permanent employees and shall ensure that, always, the number of employees permanently employed does not fall below thirty-three (33).		



GAMING & BETTING BOARD

IBHODI YEZOKUGEMBULA NEZOKUBHEJA YAKWAZULU-NATALI

ISAZISO NGESIGCAWU SOKULALELWA KWEZICELO EZAMUKELIWE

Ngalokhu lapha kukhishwa isaziso sokulalelwa komphakathi esizobanjwa ngokwesigaba **37** soMthetho Wezokugembula nokuBheja waKwaZulu-Natali, 2010 (uMthetho No 8 ka-2010) ochitshiyelwe maqondana nezicelo ezibekwe lapha ngezansi.

Ukulalelwa kwezimvo zomphakathi kuhlose ukuhlinzeka umphakathi jikelele kanye namanye amaqembu anentshisekelo ithuba elifanele lokwenza izethulo nganoma yiluphi uhlangothi lwezicelo ezichazwe lapha ngezansi. Ukulalelwa komphakathi kuzokwenziwa ngeplatifomu ebonakalayo yeMicrosoftTeams **ngoLwesihlanu, ngezi 05 kuLwezi 2021 ngo-9: 30**.

Noma ngubani onentshisekelo yokubamba iqhaza kulokhu kulalelwa komphakathi uyacelwa athinte u Mphathi Wezokuxhumana, uNkk Clarissa Naidoo, nge-imeyili engezansi:

enquiries@kzngbb.org.za noma kumakhalekhukhwini 082 922 8965

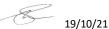
Imininingwane yezicelo namagama abafake izicelo imi kanje:

1. ISICELO ESAMUKELIWE SELUNGELO LOKUHLOMULA NGOKWEZIMALI NGOKOMTHETHO 43 (A) WEZOKUGEMBULA WAKWAZULU-NATALI KA 2010, ESISUKA KUMNINI WEMINININGWANE EBALULWE NGAPHANSI:

#	UMFAKISICELO	UMNINILAYISENSI	IDILESI YO MNINILAYISENSI	INGXENYE YOMHLOMULO
1.	Playabets KZN (Pty) Ltd	Debbie-Lee Du Toit trading as Playa Umzinto: Bookmaking Right Ugu4	Trafford Building Sub3 ERF357 Umzinto KwaZulu-Natal	100%
2.	Nokuthula Precious Nyongwana	Ngunezi Racing and Sport (Pty) Ltd	Shop 31, Theku Plaza, Portion 121 (of 04) of the Farm, Blauwbosch Laagte A, No.8892 Newcastle	20%
3.	Morgan Sikholiwe Shandu	MHS Betting Mirror (Pty) Ltd	Shop 09, Stanger Market Plaza, Cato Street, Stanger, KwaDukuza	20%
4.	Phelelani Duma	Nemacron (Pty) Ltd	Shop 2 9 Margaret Street Ixopo	11%
5.	Khulekani Mdadane	Nemacron (Pty) Ltd	Shop 2 9 Margaret Street Ixopo	11%
6.	Phelelani Mkhwanazi	Nemacron (Pty) Ltd	Shop 2 9 Margaret Street Ixopo	6%
7.	Mbalenhle Thwala	Nemacron (Pty) Ltd	Shop 2 9 Margaret Street Ixopo	6%
8.	Handman Gumede	Nemacron (Pty) Ltd	Shop 2 9 Margaret Street Ixopo	6%

2. ISICELO MAYELANA NOKUSHINTSHWA KWENDAWO YOKUSEBENZELA

UMFAKISICELO	UHLOBO LWE LAYISENSI	INDAWO YOKUSEBENZELA YAMANJE	INDAWO OKUZOTHUTHELWA
Estate Late Albert Nobel Noel T/A Noel's Surebet	Bookmaker Licence	503 Old Greytown Road, Raisethorpe, Pietermaritzburg	420 Pietermaritz Street, Pietermaritzburg



3. ISICELO MAYELANA NELAYISENSI YOKUQHUBA AMABHIZINISI EZOKUGEMBULA MAYELANA NELUNGELO UMGUN07 NGOKOMTHETHO 94 WEZOKUGEMBULA WAKWAZULU-NATALI KA 2010

UMFAKISICELO	IKHELI LOMFAKISICELO
Gomaling (Pty) Ltd t/a Topbet	Shop 1, 15 Main Street, Howick

4. IZICELO ZAMALAYISENSI OKUSEBENZISA UHLOBO "B" NGOKWESIGABA 56 SOMTHETHO WEZEMIDLALO NEZOKUBHEJA KA E-KZN, 2010 (UMTHETHO NO. 08 KA-2010 NJENGOBA UCHIBIYELWE)

UMNIKAZI WEMISHINI	UMFAKISICELO WOHLOBO "B" LWAMALAYISENSI	INDAWO YOKUSEBENZELA	INANI LEMISHINI YESICELO OKWANDISWA NGAYO
Grand Gaming KwaZulu-Natal	1. SACT Trading CC t/a Reds Sports Bar	Shop 5, 8 Joyhurst Street, Chatsworth, Durban	5
(RF) (Pty) Ltd t /a Kingdomslots	 Stormes Liquors Cc T/A Westside Cellars Sports 	Shop 5, 2 Community Centre, Community Hall Road, Woodlands, Pietermaritzburg	5
	3. Durban Wanderers Club	42 Benson Road, Montclair	5
	 Rivernorth Trading 196 Cc t/a Canecutters 	Shop 1 - 2, 3 M Centre, 235 Main Road, Tongaat	3
Luck At It KZN (Pty) Ltd t/a Luck @ It	5. Marrier (Pty) Ltd t/a Bootleggers	Shop no. 16 Heritage Market, 9 Old Main Road, Hillcrest, Pinetown, Durban	15

IZICELO ZOKUCHITSHIYELWA KWEMIBANDELA KANYE NEZIMVUME ZAMALAYISENSI NGOKWESIGABA 30 (A) (2) ESIFUNDWE NESIGABA 30 (A) (4 & 5) SOMTHETHO WEZEMIDLALO NEZOKUBHEJA KA E-KZN, 2010 (UMTHETHO NO. 08 KA-2010 NJENGOBA UCHIBIYELWE)

ABAFAKI BEZICELO	IMIBANDELA YELAYISENSI	IMIBANDELA YELAYISENSI EHLONGOZWAYO
1. Emikamark (Pty) Ltd t/a Goldrush Bingo & Entertainment- Richards Bay: Shop U1, The Bay Centre, Corner Mark Strasse & Boulevard, Richards Bay	 Schedule E (5) Job creation: (a) The licence holder shall ensure that a minimum of 36 employees are engaged on indefinite contracts of employment. 	 Schedule E (5) Job creation: (a) The licence holder shall ensure that a minimum of thirty -four (34) employees are engaged on indefinite contracts of employment, always, the number of employees permanently employed does not fall below thirty (30) as of March 2022, thirty-two (32) as at March 2023, and thirty-four (34) as at March 2024;
2.Vangitrax Pty Ltd t/a Goldrush Bingo & Entertainment – Ballito: Shop 26 Upper Level, Ballito Junction, ERF 1692, Ballitoville	 Schedule E (5) Job creation: (a) The licence holder shall ensure that a minimum of 36 employees are engaged on indefinite contracts of employment. 	 Schedule E (5) Job creation: (a) The licence holder shall ensure that a minimum of thirty -four (34) employees are engaged on indefinite contracts of employment, always, the number of employees permanently employed does not fall below thirty-one (31) as of March 2022, thirty-two (32) as at March 2023, and thirty-four (34) as at March 2024;
3. Silvercrest Bingo (Pty) Ltd t/a Goldrush Bingo & Entertainment – Stanger: 124 King Shaka Street, Stanger Central, KwaDukuza	Schedule E (5) Job creation: (a) The licence holder shall ensure that a minimum of 40 employees are engaged on indefinite contracts of employment.	 Schedule E (5) Job creation: (a) The licence holder shall ensure that a minimum of thirty -four (34) employees are engaged on indefinite contracts of employment, always, the number of employees permanently employed does not fall below thirty-(31) as of March 2022, thirty-two (32) as at March 2023, and thirty-four (34) as at March 2024.
4. Silvercrest Bingo (Pty) Ltd t/a Goldrush Bingo & Entertainment – Hillcrest: 63 Old Main Road, Hillcrest	Schedule E (5) Job creation 5.1 The licence holder shall ensure that a minimum of 40 employees are engaged on indefinite contracts of employment.	 Schedule E (5) Job creation 5.1 The licence holder shall ensure that a minimum of thirty -four (34) employees are engaged on indefinite contracts of employment, always, the number of employees permanently employed does not fall below thirty (30) as of March 2022, thirty-two (32) as at March 2023, and thirty-four (34) as at March 2024.



,	19/10/21	

5.Alexigenix (Pty) Ltd t/a	Schedule E (5) Job creation:	Schedule E (5) Job creation:
Goldrush Bingo & Entertainment - Chatsworth	(a) The licence holder shall ensure	The licence holder shall:
: Shop 26 Chatsworth Town	that a minimum of 36 employees	
Centre, 12 Tranquil Street, Chatsworth	are engaged on indefinite contracts of employment.	(a) Ensure that a minimum of thirty -four (34) employees are engaged on indefinite contracts of employment, always, the number of employees permanently employed does not fall below thirty (30) as of March 2022, thirty-two (32) as at March 2023, and thirty-four (34) as at March 2024;
		(b) Ensure that the minimum number of seven (7) persons are employed at the Regional Office and are based at Goldrush Bingo Chatsworth Branch;
		(c) Ensure that the minimum number of thirteen (13) persons are employed at the Central Surveillance Unit and are based at Goldrush Bingo Chatsworth branch;
6.Viturbyte (Pty) Ltd t/a Goldrush Bingo &	Schedule E (5) Job creation:	Schedule E (5) Job creation:
Entertainment – Malvern: 5 Purity Lane, Malvern	5.1 The licence holder shall ensure that a minimum of 36 employees are engaged on indefinite contracts of employment.	5.1 The licence holder shall ensure that a minimum of thirty -four (34) employees are engaged on indefinite contracts of employment, always, the number of employees permanently employed does not fall below thirty-one (31) as of March 2022, thirty-two (32) as of March 2023, and thirty-four (34) as at March 2024.
7.Bingo KwaZulu-Natal (Pty)	Schedule E (5) Job creation:	Schedule E (5) Job creation:
Ltd t/a Goldrush Bingo & Entertainment – Margate: Granada Building, Corner Marine Drive & Harvey Street, Margate	(b) The licence holder shall ensure that a minimum of 33 employees are engaged on indefinite contracts of employment.	(b) The licence holder shall ensure that a minimum of thirty -three (33) employees are engaged on indefinite contracts of employment, always, the number of employees permanently employed does not fall below twenty-three (23) as of March 2022, twenty-eight (28) as of March 2023, and thirty-three (33) as at March 2024.
8.Zatopix (Pty) Ltd t/a	Schedule E (5) Job creation:	Schedule E (5) Job creation:
Goldrush Bingo & Entertainment Scottburgh Mall: Shop U1 Upper Level Scottburgh Mall, Corner R102 Road & Margaret Avenue, Scottburgh	5.1 The licence holder shall ensure that a minimum of 33 employees are engaged on indefinite contracts of employment.	5.1 The licence holder shall ensure that a minimum of thirty -three (33) employees are engaged on indefinite contracts of employment, always, the number of employees permanently employed does not fall below twenty-nine (29) as of March 2022, thirty-one (31) as of March 2023, and thirty-three (33) as at March 2024.
9.Bingo KwaZulu-Natal (Pty)	Schedule E (5) Job creation:	Schedule E (5) Job creation:
Ltd t/a Goldrush Bingo & Entertainment- Pietermaritzburg: 594 Chota Motala Road, Raisethorpe in Pietermaritzburg	5.1 The licence holder shall ensure that a minimum of 33 employees are engaged on indefinite contracts of employment.	5.1 The licence holder shall ensure that a minimum of thirty -three (33) employees are engaged on indefinite contracts of employment, always, the number of employees permanently employed does not fall below twenty-nine (29) as of March 2022, thirty-one (31) as of March 2023, and thirty-three (33) as at March 2024.
10. Chestnut Hill Investments	Schedule E (5) Job creation:	Schedule E (5) Job creation:
61 (Pty) Ltd t/a Goldrush Bingo & Entertainment – Phoenix: Ground Floor, Shop 20 - 21, 91 Parthenon Street, Phoenix	5.1 The licence holder shall ensure that a minimum of 33 employees are engaged on indefinite contracts of employment.	5.1 The licence holder shall ensure that a minimum of thirty -three (33) employees are engaged on indefinite contracts of employment, always, the number of employees permanently employed does not fall below twenty-nine (29) as of March 2022, thirty-one (31) as of March 2023, and thirty-three (33) as at March 2024.
11. Galaxy Bingo Pavilion (Pty) Ltd t/a Galaxy Bingo:	Schedule E (5) Job creation:	Schedule E (5) Job Creation:
Shóp Mezzanine 2, The Pavilion, Jack Maartens Drive, Westville	(b) The licence holder shall, on or before 31 March 2021, ensure that a minimum of 60 employees are employed on permanent contracts of employment.	(a) The licensee shall employ a minimum of sixty (60) permanent employees and shall ensure that, always, the number of employees permanently employed does not fall below forty (40).
12. Galaxy Bingo KwaZulu- Natal (Pty) Ltd t/a	Schedule E (5) Job creation:	Schedule E (5) Job Creation:
Galaxy Bingo: Pinecrest Centre, 17 Kings Road, Pinetown	(a) The licence holder shall ensure that, on a date to be determined by the Board prior to certification of the bingo hall, a minimum of 60 employees are employed on permanent contracts of employment.	(b) The licensee shall employ a minimum of sixty (60) permanent employees and shall ensure that, always, the number of employees permanently employed does not fall below thirty-three (33).

PROVINCIAL NOTICE 118 OF 2021

	transport Department: Transport Province of KwaZulu-Natal		GAZETTE LGKZNG22-2021-SEP REGION: ALL	
1)	Application Number: APP0121035	2)	Gazette Number: LGKZNG22-2021-SEP	
3)	Applicant: ML XABA ID NO. 6602245255085 Association: DURBAN-VERULAM TAXI ASSOCIATION	4)	Applicant Address: 48 WOODCASTLE CLOSE NEWLANDS WEST,DURBAN KWA ZULU NATAL 4037	
5)	Existing Licence Holder: NOT APPLICABLE ID NO. NOT APPLICABLE	6)	Existing Licence Holder Address: NOT APPLICABLE	
7)	Type of application: ADD AUTHORISATIONS/ROUTES	8)	Operating Licence Number: LGKZN1403000906	
9)	Vehicle Type: MIDIBUS	10)	1 X 22 (SEATED) + 0 (STANDING)	
11)	Region: GREATER NORTH			
12.1	 2.1 KZPRERC2818835 - DURBAN TO CORNUBIA FROM APPROVED TAXI RANK NO62 ALONG DR. GOONAM STREET TURN LEFT TO JOE SLOVO STREET, RIGHT TO DAVID WEBSTER STREET BECOMING KE MASINGA ROAD, LEFT TO M4 (NUTH FIRST) LEFT TO M41/R102, RIGHT TO JG CHAMPION DRIVE, RIGHT TO CHRIS HANI ROAD, LEFT INTO ACCESS ROAD RIGHT INTO CORNUBIA MEDIUM DENSITY HOUSING SETTLEMENT DROP AND PICK UP PASSENGERS AND RETURN ON THE SAME ROUTE. ALTERNATIVE A: ALONG JG CHAMPION DRIVE INTO CORNUBIA HOUSING DEVELOPMENT, RIGHT INTO DUBE EAST RESIDENTIAL SPINE INTO MEDIUM DENSITY HOUSING AND RESIDENTIAL SETTLEMENT DROP AND PICK UP PASSENGERS. ALTERNATIVE B: ALONG M41/R102 RIGHT TO DUBE EAST RESIDENTIAL SPINE LEFT TO CORNUBIA BOULEVARD, RIGHT TO MEDIUM DENSITY AND HIGH DENSITY RESIDENTIAL SETTLEMENT TAXI DROP OFF AND PICK UP PASSENGERS. 			

		transport		GAZETTE
22		Department:		LGKZNG22-2021-SEP
4		Transport Province of KwaZulu-Natal		REGION: ALL
1)	Application Nun	nber: APP0127230	2)	Gazette Number: LGKZNG22-2021-SEP
3)	Applicant: MZ C ID NO. 59060654 Association: MA		4)	Applicant Address: P.O.BOX 627 STANGER 4450
	Existing Licence ID NO. NOT APF	• Holder: NOT APPLICABLE LICABLE	6)	Existing Licence Holder Address: NOT APPLICABLE
7)	Type of applicat	ion: NEW OPERATING LICENCE	8)	Operating Licence Number: 1270883
	Vehicle Type: M		10)	1 X 9-16 (SEATED) + 0 (STANDING)
11) 12.1				VU AND TURN BACK USING D79 PICK AND DROP ÅT THULIMI STORE TO PICK AND DROP PASSENGERS AND TURN BACK TO F4, HONO SCHOOL AND BACK WITH D541 CROSS R74 AND JOIN ICK AND DROP AT IMPANGELE SCHOOL AND TURN BACK USING TO D1540, PROCEED AND PICK AND DROP AT EMTHOMBENI WITH D1540 AND TURN LEFT TO R74, PROCEED TURN RIGHT TO DIN R74, PROCEED AND TURN RIGHT TO D1528, PROCEED AND NG D528 AND TURN LEFT TO PICK AND DROP AT VUMA SCHOOL LEFT TO JOIN D881 TO MPHISE PICK AND DROP ALONG THE PHISE SCHOOL/MPHISE CLINIC TURN BACK AND TURN LEFT TO DCEED WITH D881 AND CROSS R74 TO KWANOMBOKOJWANE TO GHT TO PICK UP AT UMPHUMULO HOSPITAL PICK AND DROP AND D DROP AT SIKHONANGENKOSI STORE, PROCEED AND DROP AND D NET TO JOIN R74, PROCEED AND TURN RIGHT TO JOIN D893 IT OR LEFT PROCEED AND TURN RIGHT TO JOIN D893
12.2	KZPRERC2804527 - MAPHUMULO TO STANGER MAPHUMULO TAXI RANK ALONG TURN LEFT TO 0083, THEN TURN RIGHT TO P711, PROCEED AND TURN RIGHT TO 01527, PROCEED PICK AND DROP AT SIPHAMANDLA SCHOOL, PROCEED TO PICK AND DROP AT HLIMBITHWA SCHOOL AND TURN BACK USING 0527, PROCEED AND TURN LEFT TO JOIN P711, PROCEED AND TURN LEFT TO JOIN 0933, TURN RIGHT TO PICK AND DROP AT MAPHUMULO TAXI RANK, TURN BACK AND TURN LEFT TO RIGHT WITH 0893, PROCEED AND TURN RIGHT TO JOIN 74, PROCEED AND TURN TO JOIN KING SHAKA TURN LEFT TO GLEDOW MILL ROAD AND RIGHT TO BALCOMB STREET AND TURN RIGHT TO STANGER TAXI RANK TO DROP AND PICK PASSENGERS AND RETURN TO MAPHUMULO.			L AND TURN BACK USING Ø527, PROCEED AND TURN LEFT TO JOIN MAPHUMULO TAXI RANK, TURN BACK AND TURN LEFT OR RIGHT I KING SHAKA TURN LEFT TO GLEDOW MILL ROAD AND RIGHT TO
12.3	KZPRERC2804576 - MAPHUMULO TO STANGER MAPHUMULO TAXI RANK TURN LEFT, PROCEED WITH DB93 AND TURN RIGHT TO JOIN P711, PROCEED AND TURN RIGHT TO JOIN P549, PROCEED TO SITHUNDU SCHOOL TO PICK AND DROP AND TURN BACK USING THE SAME ROAD AND TURN LEFT D 1632, PROCEED AND PICK AND DROP PASSENGERS AND TURN BACK USING THE SAME ROAD, TURN LEFT TO F549 AND TURN RIGHT TO JOIN P71 1, PROCEED TO PICK PASSENGERS AT DLAKATHI ALONG P711, TURN BACK AND PROCEED THEN TURN LEFT TO D893, PROCEED AND TURN LEFT TO R74, PROCEED AND TURN TO JOIN KING SHAKA, TURN LEFT TO GLEDOW MILL ROAD AND RIGHT TO BALCOMB STREET AND TURN RIGHT TO STANGER TAXI RANK TO DROP AND PICK PASSENGERS AND RETURN TO MAPHUMULO.			IND TURN LEFT D 632, PROCEED AND PICK AND DROP URN RIGHT TO JOIN P71 1, PROCEED TO PICK PASSENGERS AT CEED AND TURN LEFT TO R74, PROCEED AND TURN TO JOIN KING
12.4	KZPRERC2804625 - MAPHUMULO TO STANGER FROM MAPHUMULO TAXI RANK ALONG D893 AND PROCEED WITH D893, TURN LEFT TO JOIN R74 TO GREYTOWN PASS KRANSKOP INTERSECTION, PROCEED AND TURN LEFT AND TURN RIGHT, PROCEED TO MATIMATOLO AND PICK UP AT BUSANE HIGH SCHOOL, PROCEED PASS MATIMATOLO PRIMARY, PROCEED WITH F849 (MATIMATOLO ROAD) VIKINDLALA VILLAGE PICK UP AT SITHUNDU, PROCEED AND TURN RIGHT THE 711, TURN RIGHT CROSS MVOTI RIVER, PICK UP ON D980 ZAMANTUNGWA TRADING STORE, HLALAKAHLE SCHOOL ZAKHELE, TURN LEFT TO ESIDUMBINI SCHOOL PICK AND DROP AND TURN BACK PROCEED AND TURN RIGHT TO JOIN B90, PROCEED AND TURN RIGHT AND PICK UP AT MVOZANE SCHOOL THEN BACK AND DROP AND TURN BACK PROCEED AND TURN RIGHT TO JOIN B90, PROCEED AND TURN RIGHT AND PICK UP AT MVOZANE SCHOOL THEN BACK AND DROP AND TURN BACK PROCEED AND TURN RIGHT TO JOIN B90, PROCEED AND TURN RIGHT AND PICK UP AT MVOZANE SCHOOL THEN BACK AND DROP AND TURN BACK, PROCEED AND TURN RIGHT TO JOIN B90, PROCEED AND TURN RIGHT TO RIGHT TO RUNN RIGHT TO BACK AND DROP AT MUSHANE, PROCEED AND TURN LEFT TO JOIN F11, PICK AND DROP AT MTHANDENI, PROCEED AND TURN RIGHT TO PICK AND DROP AT MUSHANE, PROCEED AND TURN LEFT TO JOIN F11, PICK AND DROP AT MTHANDENI, PROCEED AND PICK UP AT KWA GANI, PROCEED WITH P711 PASS GLENDALE DISTILLERY AND TURN LEFT TO JOIN PI04, PROCEED AND DROP AT MKHAMBENI AND PROCEED AND TURN RIGHT TO STANGER TAXI RANK TO DROP AND PICK PASSENGERS AND RETURN TO MAPHUMULO.			
12.5	KZPRERC2804674 - MAPHUMULO TO STANGER MAPHUMULO TAXI RANK TURN LEFT TO 0283, THEN TURN RIGHT TO JOIN P711, TURN RIGHT BEFORE WOZA PRIMARY, PICK AND DROP AT SIPHAMANDLA PRIMARY SCHOOL, TURN BACK ON THE SAME ROUTE TO MAPHUMULO TAXI RANK ALONG 0293 PICK AND DROP AND PROCEED WITH D893 AND TURN RIGHT TO R74 PROCEED AND TURN TO JOIN KING SHAKA, TURN LEFT TO GLEDOW MILL ROAD AND RIGHT TO BALCOMB STREET AND TURN RIGHT TO STANGER TAXI RANK TO DROP AND PICK PASSENGERS AND RETURN TO MAPHUMULO.			ILO TAXI RANK ALONG 0893 PICK AND DROP AND PROCEED WITH FT TO GLEDOW MILL ROAD AND RIGHT TO BALCOMB STREET AND
12.6	KZPRERC2804723 - MAPHUMULO TO STANGER MAPHUMULO TAXI RANK TURN LEFT TO JOIN D893, TURN RIGHT TO SABUYAZE SECONDARY SCHOOL TO PICK AND DROP AND TURN BACK TO MAPHUMULO TAXI RANK USING THE SAME ROUTE ALONG D893, PICK AND DROP AND PROCEED WITH D893 AND TURN RIGHT TO R74 PROCEED AND TURN TO JOIN KING SHAKA, TURN LEFT TO GLEDOW MILL ROAD AND RIGHT TO BALCOMB STREET AND TURN RIGHT TO STANGER TAXI RANK TO DROP AND PICK PASSENGERS AND RETURN TO MAPHUMULO.			
12.7	KZPRERC2804772 - MAPHUMULO TO STANGER MAPHUMULO TAXI RANK TURN LEFT TO JOIN D893, PROCEED AND TURN RIGHT TO 74, TURN LEFT TO D1533 PROCEED AND TURN LEFT TO D1534 PICK AND DROP, PROCEED AND JOIN D1537 PICK UP AND DROP, PROCEED AND TURN RIGHT TO JOIN D1533, PROCEED AND TURN LEFT TO D1534 PICK AND DROP, PROCEED AND TURN RIGHT TO JOIN D1537, PROCEED AND TURN RIGHT TO JOIN D1533, PROCEED AND DROP AT MABHOBHANE STORE, PROCEED AND TURN RIGHT TO JOIN D1537, PROCEED AND TURN RIGHT, THEN PICK AND DROP AT NSUNGWINI SCHOOL AND TURN BACK USING THE.SAME ROAD PICK AND DROP AT MAQUMBI PRIMARY SCHOOL, PROCEED AND TURN RIGHT TO JOIN F4, PROCEED TURN RIGHT TO JOIN D1531, PROCEED AND PICK AND DROP AT SAKHUMUZI PRIRNARY AND TURN BACK USING D531 AND TURN LEFT TO 74, PROCEED AND TURN TO JOIN KING SHAKA, TURN LEFT TO GLEDOW MILL ROAD AND RIGHT TO BALCOMB STREET AND TURN RIGHT TO STANGER TAXI RANK TO DROP AND PICK PASSENGERS AND RETURN TO MAPHUMULO.			

		transport		GAZETTE
- Sh		Department: Transport		LGKZNG22-2021-SEP
~	States and States	Province of KwaZulu-Natal		REGION: ALL
1)	Application Nun	nber: APP0130332	2)	Gazette Number: LGKZNG22-2021-SEP
	Applicant: MM N		4)	Applicant Address:
	ID NO. 62112452 Association: A F	RANK TAXI ASSOCIATION		P O BOX 847 EMPANGENI
				3880
	Existing Licence ID NO. NOT APF	Beneficial Holder: NOT APPLICABLE	6)	Existing Licence Holder Address: NOT APPLICABLE
7)	Type of applicat	ion: NEW OPERATING LICENCE	8)	Operating Licence Number: LGKZN0703000602
9)	Vehicle Type: M	INIBUS	10)	1 X 15 (SEATED) + 0 (STANDING)
11)	Region: UTHUN	GULU		
12.1	2207XJ22071T10	052057 - A-RANK TO ESHOWE		
	FROM APPROVE	ED A-RANK INTO R34, INTO R66 INTO OSBORN ROA	AD TO ESHOWE R	ANK PICK AND DROP AND RETURN WITH PASSENGERS.
12.2	2207XJ2206Y410	0052058 - A-RANK TO MELMOTH		
	FROM APPROVE		NHOLDM INTO VIC	TORIA STREET TO MELMOTH RANK PICK AND DROP AND RETURN
12.3	_	052059 - A-RANK TO VRYHEID		
	FROM APPROVE	ED A-RANK R34 INTO EAST STREET INTO CHURCH S	STREET INTO VRY	HEID PLAZA PICK AND DROP AND RETURN WITH PASSENGERS.
12.4	2207XJ2202BQ10	0052061 - A-RANK TO NEWCASTLE		
		ED A-RANK INTO R34 INTO NII KERK HAND INTO VOO	ORTREKKER & PF	OCEED TO NEWCASTLE TAXI RANK AND RETURN WITH
12.5	PASSENGERS. 2207XJ11008Z10	052062 - A-RANK TO JOHANNESBURG		
			BS STREET PARK	CITY TAXI RANK NO2, JOHANNESBURG DIRECT AND RETURN
	WITH PASSENG		no officer, r An	
12.6	2207XJ2206LS10052063 - A-RANK TO DURBAN			
	FROM APPROVED A-RANK R34, N2, M27, M4, R102, M17 TO DURBAN STATION AND PASS BEREA AND RETURN WITH PASSENGERS.			
12.7	FROM APPROVE	0052066 - A-RANK TO MANDINI ED A-RANK R34, BRYN STREET INTO OK BAZAAR HA 1ANK AND RETURN WITH PASSENGERS.	ANDSON ROAD, TA	ANNER ROAD, N2 PASS GINGINDLOVU AND PROCEED TO
12.8	_	0052067 - A-RANK TO ESTCOURT		
	PASS TUGELA, N	ED A-RANK R34, BIYELA STREET, BRYN STREET, OK MAPHUMULO PASS GREYTOWN ALONG R74 PASS N COURT AND RETURN WITH PASSENGERS.	(BAZAAR, HANDS 1001-RIVER ALON	CON ROAD, TANNER ROAD, №, PASS GINGINDLOVU PASS MANDENI IG P622, R103, DIAMOND ROAD, HARDING STREET, ALEXANDER
12.9		052068 - A-RANK TO MKUZE		
	FROM APPROVE	E A-RANK R34 BIYELA STREET, BRYN STREET, OK B ONG P237 PASS HLUHLUWE AND PROCEED TO MKI	AZAAR, UNION S	TREET, Z.S. M ROAD NO PASS NSELENI INTO R102 PASS
12.10	2207XJ2207W30	0052056 - A-RANK TO RICHARDS BAY		
	FROM APPROVE	ED A-RANK INTO R34, INTO JOHN ROSS HIGHWAY T	O RICHARDSBAY	C.B.D. APPROVED TAXI RANK, RETURN WITH PASSENGERS.
12.11	2207XJ2207XJ00	052064 - A-RANK TO EMPANGENI		
	FROM APPROVE	ED A-RANK F34, R68 FORTH LIOUS BABANANGU INT	O NQUTHU TAXI	RANK TO EMPANGENI WITH PASSENGERS.
12.12	2207XJ2207EP10	0052065 - A-RANK TO NKANDLA		
		ED A-RANK R34, PIET RETIEF, R226, P503, TO NKAND	OLA AND RETURN	WITH PASSENGERS.
12.13	290909369000HU	JM93954 - A-RANK TO ULUNDI		
	UP AND DROP C	FF, PROCEED TO BIYELA STREET AT THE ROBOT	TURN RIGHT TO R	BIYELA STREET, TURN RIGHT BRYNE STREET TO OK BAZAAR PICK 34 MAIN ROAD PROCEED TO NKWALINI T JUNCTION. TURN RIGHT ND RETURN WITH THE SAME ROUTE TO A RANK WITH
12.14	290909369000HU	JM94273 - A-RANK TO KWANGWANASE		
	UP AND DROP C TURN LEFT TO J	OFF, PROCEED TO TURN RIGHT TO MAXWELL STRE	ET AT THE ROBO	BIYELA STREET, TURN RIGHT BRYNE STREET TO OK BAZAAR PICK IT TURN LEFT TO JOIN B4 PROCEED STRAIGHT AT THE ROBOT LEFT TO P443 KWA NGWANASE TAXI RANK RETURN WITH ALONG
12.15	290909369000HU	JM94592 - A-RANK TO MTUBATUBA		
	UP AND DROP C TURN LEFT TO	0FF, PROCEED TO TURN RIGHT TO MAXWELL STRE IOIN R102 PROCEED TO JOIN N2 FROM THE SOUTH	ET AT THE ROBO	BIYELA STREET, TURN RIGHT BRYNE STREET TO OK BAZAAR PICK IT TURN LEFT TO JOIN B 4 PROCEED STRAIGHT AT THE ROBOT T TO P237 ROAD TO MTUBATUBA THEN TURN LEFT TO RIVERVIEW HE SAME ROUTES TO A RANK WITH PASSENGERS.



transport

Province of KwaZulu-Natal

GAZETTE LGKZNG22-2021-SEP **REGION: ALL**

12.16 290909369000HUM94911 - A-RANK TO TONGAAT

FROM APPROVED A-RANK IN EMPANGENI TURN RIGHT MAIN ROAD R04, TURN LEFT BIYELA STREET, TURN RIGHT BRYNE STREET TO OK BAZAAR PICK UP AND DROP OFF, PROCEED TO MAXWELL STREET AT THE ROBOT TURN LEFT TO JOIN R4 MAIN ROAD AT THE ROBOT (JOHN ROSS HIGHWAY), TURN RIGHT TO JOIN N2 PROCEED WITH N2 TURN LEFT OFF RAMP BEFORE TONGAAT PLAZA (TOLLGATE), TURN RIGHT TO WATSON HIGHWAY PROCEED TO TONGAAT TAXI RANK AND RETURN ALONG THE SAME ROUTE TO A RANK WITH PASSENGERS

		transport Department: Transport Province of KwaZulu-Natal		GAZETTE LGKZNG22-2021-SEP REGION: ALL
1)	Application Nun	nber: APP0130980	2)	Gazette Number: LGKZNG22-2021-SEP
3)	Applicant: BNZ I ID NO. 86081806 Association: NC	28085	4)	Applicant Address: P O BOX 11388 EMPANGENI 3880
5)	Existing Licence ID NO. NOT APP	• Holder: NOT APPLICABLE LICABLE	6)	Existing Licence Holder Address: NOT APPLICABLE
7)	Type of applicat	ion: NEW OPERATING LICENCE	8)	Operating Licence Number: NOTAVAILABLE
9)	Vehicle Type: M	ETERED TAXI	10)	1 X 0-8 (SEATED) + 0 (STANDING)
11)	Region: UTHUN	GULU		
12.1	KZPRERC284024 AND RETURN.	8 - FROM NO.17 MC DIVITT CRESCENT KILDARE	- EMPANGENI TO V	ARIOUS DESTINATIONS WITHIN A FIFTY (50) KILOMETERS RADIUS

		transport Department: Transport Province of KwaZulu-Natal		GAZETTE LGKZNG22-2021-SEP REGION: ALL
1)	Application Num	nber: APP0131042	2)	Gazette Number: LGKZNG22-2021-SEP
3)	Applicant: ZK N ID NO. 72081556 Association: NC	52086	4)	Applicant Address: P O BOX 7408 EMPANGENI RAIL 3880
5)	Existing Licence Holder: NOT APPLICABLE ID NO. NOT APPLICABLE		6)	Existing Licence Holder Address: NOT APPLICABLE
7)	Type of applicat	ion: NEW OPERATING LICENCE	8)	Operating Licence Number: NOTAVAILABLE
9)	Vehicle Type: METERED TAXI		10)	1 X 0-8 (SEATED) + 0 (STANDING)
11)	Region: UTHUN	GULU		
12.1	KZPRERC2833437 - FROM A.1610 KHANYISA ROAD NGWELEZANE TO VARIOUS DESTINATION POINTS WITHIN A FIFTY (50) KILOMETERS RADIUS AND RETURN.			

		transport Department: Transport Province of KwaZulu-Natal		GAZETTE LGKZNG22-2021-SEP REGION: ALL
1)	Application Num	nber: APP0131152	2)	Gazette Number: LGKZNG22-2021-SEP
3)	Applicant: SV M ID NO. 83041357 Association: NC	29083	4)	Applicant Address: P O BOX 1685 RICHARDS BAY 3900
5)	Existing Licence ID NO. NOT APP	Holder: NOT APPLICABLE LICABLE	6)	Existing Licence Holder Address: NOT APPLICABLE
7)	Type of applicat	ion: NEW OPERATING LICENCE	8)	Operating Licence Number: NOTAVAILABLE
9)	Vehicle Type: M	ETERED TAXI	10)	1 X 0-8 (SEATED) + 0 (STANDING)
11)	Region: UTHUN	GULU		
12.1	KZPRERC284377 RADIUS AND RE		VE PHASE 7 TO VAR	IOUS DESTINATION POINTS WITHIN A FIFTY (50) KILOMETERS

		transport Department: Transport Province of KwaZulu-Natal		GAZETTE LGKZNG22-2021-SEP REGION: ALL
1)	Application Nun	nber: APP0131154	2)	Gazette Number: LGKZNG22-2021-SEP
3)	Applicant: SV MTSHALI ID NO. 8304135729083 Association: NOT AVAILABLE		4)	Applicant Address: P O BOX 1685 RICHARDS BAY 3900
5)	Existing Licence Holder: NOT APPLICABLE ID NO. NOT APPLICABLE		6)	Existing Licence Holder Address: NOT APPLICABLE
7)	Type of applicat	ion: NEW OPERATING LICENCE	8)	Operating Licence Number: NOTAVAILABLE
9)	Vehicle Type: M	ETERED TAXI	10)	1 X 0-8 (SEATED) + 0 (STANDING)
11)	Region: UTHUN	GULU		
12.1	KZPRERC28437 RADIUS AND RE		E PHASE 7 TO VAR	IOUS DESTINATION POINTS WITHIN A FIFTY (50) KILOMETERS

		transport Department: Transport Province of KwaZulu-Natal		GAZETTE LGKZNG22-2021-SEP REGION: ALL	
1)	Application Num	iber: APP0132310	2)	Gazette Number: LGKZNG22-2021-SEP	
3)	Applicant: RZ ZA ID NO. 84012207 Association: NO	67083	4)	Applicant Address: 3521 KRISHNA ROAD DRIARDENE 4051	
5)	Existing Licence ID NO. NOT APP	• Holder: NOT APPLICABLE LICABLE	6)	Existing Licence Holder Address: NOT APPLICABLE	
7)	Type of applicat	ion: NEW OPERATING LICENCE	8)	Operating Licence Number: NOTAVAILABLE	
9)	Vehicle Type: OT	THER	10)	1 X 0 (SEATED)	
11)	Region: ETHEKW	VENI AND ILEMBE			
12.1	KZPRERC2842845 - SCHOLARS AND THEIR PERSONAL EFFECTS: NO.3521 KHRISHNA ROAD, BRIARDENE TO CORNUBIA PRIMARY SCHOOL THE VEHICLE STARTS FROM HOME HOUSE NO.3521 AT KHRISHNA ROAD, BRIARDENE TURN LEFT PROCEED STRAIGHT AND LEFT TO JOIN ACAT ROAD PROCEED STRAIGHT THEN TURN LEFT TO JOIN EVEREST ROAD AND PICK UP 4 LEARNERS AT HOUSE NO.34 ROSEBELL ROAD THEN U-TURN TO EVEREST ROAD AND PICK UP 1 LEARNER AT HOUSE NO.32 STAN HOPE PLACE PROCEED STRAIGHT AND JOIN ACAT ROAD PROCEED STRAIGHT AND JOIN BLACKBURN ROAD PICK UP 1 LEARNER AT HOUSE NO.32 STAN HOPE PLACE PROCEED STRAIGHT AND JOIN ACAT ROAD PROCEED STRAIGHT AND JOIN BLACKBURN ROAD PICK UP 1 LEARNER AT HOUSE NO.32 STAN HOPE PLACE PROCEED STRAIGHT TO PICK UP 1 LEARNER AT HOUSE NO.73 PROCEED STRAIGHT AND TURN LEFT DAFFODILE ROAD TO PICK UP 1 LEARNER AT HOUSE NO.118 DAFFORD ROAD PROCEED STRAIGHT AND PICK UP 1 LEARNER AT HOUSE NO.12 PROCEED STRAIGHT UP THEN TURN LEFT KHRISNA ROAD PICK UP 1 LEARNER AT HOUSE NO.3520 PROCEED STRAIGHT TO PICK UP 1 LEARNER AT HOUSE NO.3528 U-TURN PROCEED WITH KHRISNA ROAD PROCEED STRAIGHT TO PICK UP 1. LEARNER AT HOUSE NO.3518 PROCEED STRAIGHT AND TURN LEFT TO JOIN PARK STATION THEN TO BRIARDALE PRIMARY SCHOOL TO DROP OFF9 LEARNERS U-TURN TO PARKSTATION AND PROCEED STRAIGHT TO CORNUBIA PRIMARY SCHOOL AND DROP OFF9 LEARNERS U-TURN TO PARKSTATION AND PROCEED STRAIGHT FOR SCHOOL TO DEPARTURE. USE THE SAME ROUTE GOING BACK TO PICK UP LEARNERS AND DROP THEM AT THEIR STATIONS.				

		transport Department: Transport Province of KwaZulu-Natal		GAZETTE LGKZNG22-2021-SEP REGION: ALL	
1)	Application Num	nber: APP0132313	2)	Gazette Number: LGKZNG22-2021-SEP	
3)	Applicant: M ZW ID NO. 76122253 Association: NC	54088	4)	Applicant Address: A 713 UNIT 9 MUSA ROAD KWAMASHU 4360	
5)	Existing Licence ID NO. NOT APP	• Holder: NOT APPLICABLE LICABLE	6)	Existing Licence Holder Address: NOT APPLICABLE	
7)	Type of applicat	ion: NEW OPERATING LICENCE	8)	Operating Licence Number: NOTAVAILABLE	
9)	Vehicle Type: O	THER	10)	1 X 0 (SEATED)	
11)	Region: ETHEK	VENI AND ILEMBE			
12.1	1 KZPRERC2842894 - SCHOLARS AND THEIR PERSONAL EFFECTS: NO. A713 UNIT 9 MUSA ROAD, KWAMASHU TO NATEST PRIMARY SCHOOL THE VEHICLE STARTS AT HOME HOUSE NO.4713 UNIT 9 AT MUSA ROAD, KWAMASHU WITH4 LEARNERS THEN TURN LEFT TO JOIN THULA ROAD THEN PROCEED STRAIGHT AND TURN RIGHT TO JOIN MUSA ROAD TO PICK UP1 LEARNER AT HOUSE NO.504 THEN PROCEED AND TURN RIGHT TO JOIN ICHEBA ROAD TO PICK UP4 LEARNERS AT HOUSE NO.344 THEN PROCEED STRAIGHT AND TURN LEFT TO JOIN THULA ROAD TO PICK UP3 LEARNERS TA HOUSE NO.403 THEN PROCEED STRAIGHT AND TURN RIGHT TO JOIN MALALNDELA ROAD THEN PROCEED STRAIGHT AND TURN RIGHT TO JOIN HAYFIETD ROAD THEN PROCEED STRAIGHT AND TURN RIGHT TO JOIN MALALNDELA ROAD THEN PROCEED STRAIGHT AND TURN LEFT TO JOIN PHOENIX HIGHWAY THEN PROCEED STRAIGHT AND TURN RIGHT TO JOIN MABDARE ROAD THEN PROCEED STRAIGHT AND TURN LEFT TO JOIN PHOENIX HIGHWAY THEN PROCEED STRAIGHT PASS CALTEX GARAGE THEN PROCEED STRAIGHT UP PASS MAHATMA GHANDI HOSPITAL AND TURN RIGHT TO JOIN REDBERRY DRIVE THEN PROCEED STRAIGHT FOR COL THEN PROCEED STRAIGHT AND TURN RIGHT TO JOIN REDBERRY DRIVE THEN PROCEED STRAIGHT FOR SCHOOL TO DROP OFF ALL LEARNERS. THEN GO BACK HOME TO PARK WAIT FOR SCHOOL DEPARTURES. USE THE SAME ROUTE AFTERNOON WHEN PICK UP LEARNERS FROM SCHOOL TO DROP THEM AT THEIR STATION.				

		transport Department: Transport Province of KwaZulu-Natal		GAZETTE LGKZNG22-2021-SEP REGION: ALL
1)	Application Nur	nber: APP0132322	2)	Gazette Number: LGKZNG22-2021-SEP
3)	Applicant: IB BI ID NO. 8601280 Association: NO	648087	4)	Applicant Address: B 410 UMLAZI DURBAN 4066
5)	Existing Licenc ID NO. NOT APF	e Holder: NOT APPLICABLE PLICABLE	6)	Existing Licence Holder Address: NOT APPLICABLE
7)	Type of application	tion: NEW OPERATING LICENCE	8)	Operating Licence Number: NOTAVAILABLE
9)	Vehicle Type: O	THER	10)	1 X 0 (SEATED)
11)	Region: ETHEK	WENI AND ILEMBE		
12.1	NO.66 CITY LIFE THE VEHICLE S WEST STREET MAHATMA GHAI ADDINGTON PR JOIN SYDNEY R	THEN JOIN VICTORIA EMBARKMENT STREET PRO NDI ROAD PROCEED STRAIGHT PASS CHINA MAL IMARY SCHOOL THEN PROCEED DOWN STRAIGH OAD THEN PROCEED STRAIGHT PASS DALTON H	ARY SCHOOL RUSSELL STREET DEED STRAIGHT P LL THEN PROCEED HT CROSS MAHATM HOSTEL THEN PROC	THEN PICK UP7 LEARNERS AT FIAT NO777 THEN PROCEED TO ASS KFC THEN TURN RIGHT PROCEED STRAIGHT THEN JOIN STRAIGHT AND JOIN SOUTH BEACH TO DROP OFR LEARNERS AT IA GHANDI ROAD THEN JOIN SMITH STREET THEN PROCEED AND CEED STRAIGHT PASS KING EDWARD HOSPITAL THEN TAKE RIGHT IRN RIGHT TO DROP OFF4 LEARNERS AT CARRINGTON PRIMARY

SCHOOL THEN GO BACK HOME TO PARK WAIT FOR SCHOOL DEPARTURES. USE THE SAME ROUTE AFTERNOON WHEN PICK UP LEARNERS FROM SCHOOL TO DROP THEM AT THEIR STATION.

	Depar Transp			GAZETTE LGKZNG22-2021-SEP REGION: ALL
1)	Application Number: APF	0132324	2)	Gazette Number: LGKZNG22-2021-SEP
3)	Applicant: NC MAKHELE ID NO. 5202200696083 Association: NOT AVAILA		4)	Applicant Address: B166 ZITIMININI ROAD UMLAZI 4066
5)	Existing Licence Holder: ID NO. NOT APPLICABLE		6)	Existing Licence Holder Address: NOT APPLICABLE
7)	Type of application: NEW	OPERATING LICENCE	8)	Operating Licence Number: NOTAVAILABLE
9)	Vehicle Type: OTHER		10)	1 X 0 (SEATED)
11)	Region: ETHEKWENI ANI) ILEMBE		
12.1	NO. B166 ZITINI DRIVE TO THE VEHICLE STARTS AT 8154. PERFORM A U-TURN CIRCLE, THEN TURN LEFT CONTINUES TO TURN RIG HIGHWAY, JOIN RI02, TUR AT EVERGREEN PRIMARY	I, TURN LEFT ONTO SIBUSISO MDAKANE ONTO JOSIA MAPHOLOBA ROAD TO PIC HT ONTO K. HLABANGANE ROAD, TURN N LEFT ONTO HIGGINSON HIGHWAY, TU SCHOOL. THE VEHICLE TURNS RIGHT C	E DRIVE, TURN RIG CK UP ENHLE DLAI LEFT ONTO SIBUS JRN LEFT ONTO HA ONTO HAVENSIDE	YE TO PICK UP EZINHLE AND NOSIPHO MTHEMBU AT HOUSE NO HIT ONTO K. HLABANGANE ROAD, TURN RIGHT ONTO MNOMIYA MINI AND AMILE DLAMINI AT HOUSE NO \$258. THE VEHICLE SISO MDAKANE DRIVE, TURN LEFT ONTO GRIFFITS MXENGE AVENSIDE DRIVE TO DROP OFF ENHLE DLAMINI AND AMILE DLAMIN DRIVE, TURN RIGHT ONTO HIGGINSON HIGHWAY, TURN LEFT MTHEMBU AT DURBAN SOUTH PRIMARY SCHOOL.

2		transport Department: Transport Province of KwaZulu-Natal		GAZETTE LGKZNG22-2021-SEP REGION: ALL
1)	Application Nur	nber: APP0132325	2)	Gazette Number: LGKZNG22-2021-SEP
3)	Applicant: N NX ID NO. 64021153 Association: NC	568083	4)	Applicant Address: G 2803 KING BEKUZULU NTUZUMA DURBAN 4360
5)	Existing Licenc ID NO. NOT APP	e Holder: NOT APPLICABLE PLICABLE	6)	Existing Licence Holder Address: NOT APPLICABLE
7)	Type of applica	tion: NEW OPERATING LICENCE	8)	Operating Licence Number: NOTAVAILABLE
9)	Vehicle Type: O	THER	10)	1 X 0 (SEATED)
11)	Region: ETHEK	WENI AND ILEMBE		
12.1	C2803 KING BHI THE VEHICLE S STRAIGHT TO T THEN PROCEEL HIGHWAY THEN CROSS TRAFFIC UNTILL PASS S/ RIGHT THEN DF STRAIGHT THEN DF STRAIGHT TO J OF DURBAN TH TILL PASS PAVI CONTINUE STR STRAIGHT TILL TURN LEFT TO	JUNCTION THEN TURN PROCEED STRAIGHT TO T > STRAIGHT TO JG ZUMA SECONDARY SCHOOL TH PROCEED STRAIGHT TILL REACH COROBRICK FA C LIGHT THEN JOIN CHRIS HAN ROAD THEN PROC APS STATION ON THE RIGHT SIDE THEN PASS FIR NIVE STRAIGHT TO PICK UP3 LEARNERS THEN PRO CIN BAYVIEW THEN TURN LEFT THEN PROCEED S EN TURN RIGHT TO JOIN PRINCE STRAET THEN TH LION HOTEL THEN TURN LEFT ON TRAFFIC LIGHT AIGHT THEN TURN LEFT TO ARGYLE ROAD THEN F PASS WINDERMERE CENTRE THEN DRIVE STRAIG	HENDELE ROAD T HEN PROCEED STR CCTORY AND SASS EED STRAIGHT UF ST TRAFFIC LIGHT DCEED STRAIGHT TRAIGHT TILL TUF HEN PROCEED ST THEN TURN RIGH- PROCEED STRAIG HHT TO GOFDEN R WY ROAD THEN G	ER AT NXELE RESIDENT THEN TURN LEFT THEN PROCEED HEN PROCEED STRAIGHT TO PASS OLD MAGISTRATE COURT RAIGHT TILL PASS TRAFFIC LIGHT THEN TURN RIGHT TO JOIN M25 OL GARAGE THEN PROCEED STRAIGHT TO JOIN M2 ROAD THEN UNTIL I REACH ARGYLE ROAD THEN GO STRAIGHT DOWN UP THEN TURN LEFT PASS THE SECOND TRAFFIC LIGHT THEN TURN USING BRICKHILL ROAD TO JOIN POINT ROAD THEN DRIVE IN LEFT ON TRAFFIC CIRCLE THEN PICK UP3 LEARNERS AT PORT RAIGHT TILL PASS EDWARD HOTEL THEN DRIVE STRAIGHT DOWN I TO GORDEN ROAD GIRLS SCHOOL TO DROPI LEARNER THEN HT THEN TURN RIGHT TO WINDERMERE ROAD THEN DRIVE OAD TO DROPA LEARNERS AT GORDON PRIMARY SCHOOL THEN OSTRAIGHT THEN PASS BOTANIC GARDEN UP UNTILL CROSS NO

THEN GO BACK HOME AND PARK AND WAIT FOR SCHOOL DEPARTURE. USE THE SAME ROUTE IN THE AFTERNOON WHEN PICKING THEM UP FROM SCHOOLS TO DROP THEM OFF AT THEIR STATION.

		transport Department: Transport Province of KwaZulu-Natal		GAZETTE LGKZNG22-2021-SEP REGION: ALL
1)	Application Num	iber: APP0132326	2)	Gazette Number: LGKZNG22-2021-SEP
3)	Applicant: BP N ID NO. 64062558 Association: NC	81081	4)	Applicant Address: 189070 MZINYATHI PLACE INANDA 4309
5)	Existing Licence ID NO. NOT APP	• Holder: NOT APPLICABLE LICABLE	6)	Existing Licence Holder Address: NOT APPLICABLE
7)	Type of applicat	ion: NEW OPERATING LICENCE	8)	Operating Licence Number: NOTAVAILABLE
9)	Vehicle Type: O	THER	10)	1 X 0 (SEATED)
11)	Region: ETHEK	VENI AND ILEMBE		
12.1	NO:189070 ESIKI THE VEHICLE ST 073918 THEN PR STRAIGHT AND J LEARNERS AT H BRIDGE THEN P SASSA OFFICE A PROCEED STRA AND PASS SASC JOIN HYACINTH ROAD THEN PRC MAKE A U-TURN STATION ROAD THEN DG BACK	OCEED STRAIGHT AND TURN RIGHT TO JOIN MADALA F PICK UP 4 LEARNERS AT HOUSE NOOT0913 THEN PROCI OUSE NO.176324 THEN PROCEED STRAIGHT UP AND KV ROCEED STRAIGHT UP TILL REACH STOP STREET AND IND TURN RIGHT TO JOIN ILZONJANI ROAD THEN PROC IGHT DOWN AND PASS ENGEN GARAGE PROCEED STR. I GARAGE THEN PROCEED STRAIGHT AND TURN RIGH ROAD AT ST MICHAEL PRIMARY SCHOOL DROP OFF5 LE OCEED STRAIGHT AND TURN LEFT TO JOIN BLACK BURN	REA AND TU ROAD AND P EED STRAIG WAGENCE PI TURN LEFT EED STRAIG AIGHT DOWI T TO JOIN M EARNERS TH N ROAD AT N IANI ROAD T DROP OFF2 L	

		transport Department: Transport Province of KwaZulu-Natal		GAZETTE LGKZNG22-2021-SEP REGION: ALL
1)	Application Nun	nber: APP0132329	2)	Gazette Number: LGKZNG22-2021-SEP
3)	Applicant: SB S ID NO. 4706195 ⁻ Association: NC	33085	4)	Applicant Address: 2 HOPECROFT PLACE PHOENIX 4068
5)	Existing Licence ID NO. NOT APP	e Holder: NOT APPLICABLE PLICABLE	6)	Existing Licence Holder Address: NOT APPLICABLE
7)	Type of applicat	ion: NEW OPERATING LICENCE	8)	Operating Licence Number: NOTAVAILABLE
9)	Vehicle Type: O	THER	10)	1 X 0 (SEATED)
11)	Region: ETHEK	WENI AND ILEMBE		
12.1	KZPRERC2843139 - SCHOLARS AND THEIR PERSONAL EFFECTS: 2 HOPECROFT PLACE TO WOODVIEW PRIMARY SCHOOL THE VEHICLE STARTS FROM 2 HOPECROFT PLACE AT 07:00 AND PROCEED INTO HERRENCROFT DRIVE. PROCEED AND TURN INTO HANNAFORD DRIVE 1 PICK UP (2) LEARNERS AT46 HANNAFORD DRIVE, AT THE SHOP TURN RIGHT INTO FORESTHAVEN AND THEN RIGHT INTO VIEWHAVEN DRIVE PICK UP (3) LEARNERS FROM 26 VIEWHAVEN DRIVE PROCEED TO 274 VIEWHAVEN DRIVE AND PICK UP (2) LEARNERS TURN RIGHT INTO RINGWOOD PLACE AT21 RINGWOOD PICK UP (1) LEARNER AND 46 RINGWOOD (4) LEARNERS PROCEED TO 18 FINCHWOOD AND PICK UP (2) LEARNERS AND NO: 41 PICK UP (1) LEARNER AT THE STOP STREET TURN LEFT INTO MARCHWOOD AND PICK UP (2) LEARNERS FROM NO.10 AND (2) LEARNERS FROM NO.24 AT THE STOP STREET TURN RIGHT INTO CHERRYWOOD AND THEN TO WOODVIEW PRIMARY SCHOOL. I USE THE SAME ROUTE TO DROP OFF LEARNERS AND RETURN HOME AT15:00.			

		transport Department: Transport Province of KwaZulu-Natal		GAZETTE LGKZNG22-2021-SEP REGION: ALL
1)	Application Nun	nber: APP0132331	2)	Gazette Number: LGKZNG22-2021-SEP
3)	Applicant: S ZAI ID NO. 73100353 Association: NC	388087	4)	Applicant Address: 5 DAFODALE PLACE DURBAN 4001
5)	Existing Licence ID NO. NOT APP	e Holder: NOT APPLICABLE LICABLE	6)	Existing Licence Holder Address: NOT APPLICABLE
7)	Type of applicat	ion: NEW OPERATING LICENCE	8)	Operating Licence Number: NOTAVAILABLE
9)	Vehicle Type: O	THER	10)	1 X 0 (SEATED)
11)	Region: ETHEK	WENI AND ILEMBE		
12.1	NO:3521 KHRISH THE VEHICLE ST PROCEED STRA LEARNERS AT H PROCEED STRA TURN LEFT TO J LEARNER AT HC HOUSE NO:3525 JOIN DAFFODILE THEN TURN BAC ROADHOUSE AN MIMOSA ROAD / PARK STATION / THEN GO BACK	IGHT AND TURN LEFT TO JOIN ACAT ROAD AND PROC OUSE NO29 THEN PROCEED STRAIGHT TO PICK UP 2 IGHT AND TURN LEFT TO JOIN ACAT ROAD THEN PRO OIN BRIARDENE ROAD TO PICK UP 2 LEARNERS AT H DUSE 3619 THEN PROCEED STRAIGHT AND PICK UP 1 THEN PROCEED STRAIGHT AND PICK UP 1 LEARNER E ROAD AND PICK UP 5 LEARNERS AT HOUSE NO11 AN CK TO KRISHNA ROAD THEN PROCEED STRAIGHT AND ID MAKE A U-TURN THEN PROCEED STRAIGHT AND ID MAKE A U-TURN THEN PROCEED STRAIGHT AND	AD, BRIARDEN DEED STRAIGH LEARNERS AT DCEED STRAIGI OUSE NO:74 AM LEARNER AT NO AT HOUSE NO: ND TURN BACK D TURN LEFT AT URN LEFT AT NIMARY SCHOOL -	

	transport Department: Transport Province of KwaZulu-Natal		GAZETTE LGKZNG22-2021-SEP REGION: ALL
1)	Application Number: APP0132375	2)	Gazette Number: LGKZNG22-2021-SEP
3)	Applicant: MK NGCOBO ID NO. 5607175871083 Association: NOT AVAILABLE	4)	Applicant Address: 453846 QADI AREA UMZINYATHI INANDA 4309
5)	Existing Licence Holder: NOT APPLICABLE ID NO. NOT APPLICABLE	6)	Existing Licence Holder Address: NOT APPLICABLE
7)	Type of application: NEW OPERATING LICENCE	8)	Operating Licence Number: NOTAVAILABLE
9)	Vehicle Type: OTHER	10)	1 X 0 (SEATED)
11)	Region: ETHEKWENI AND ILEMBE		
12.1	KZPRERC2843237 - SCHOLARS AND THEIR PERSONAL EFFECTS: NO:453846 UMZINYATHI AREA TO BRIADENE PRIMARY SGHOOL THE VEHICLE STARTS FROM HOME AT HOUSE NO453846 UMZINYA7 PROCEED STRAIGHT TO PICK UP 1 LEARNER AT HOUSE NO:0800120 PROCEED STRAIGHT TO PICK UP 1 LEARNER AT HOUSE NO:0802021 HOUSE NO:080410 AND PROCEED STRAIGHT USING DR MZUNJAN LEARNERS AT HOUSE NO460382 THEN PROCEED STRAIGHT USING AND TURN RIGHT TO JOIN NDUMISO ROAD THEN PROCEED TO PIC HOUSE NO:100119 THEN MAKE A U-TURN BACK TO DR MZUNJANI R THEN PROCEED STRAIGHT TO PICK UP 1 LEARNER AT HOUSE NO: PROCEED STRAIGHT TO JOIN MAFUKUZELA HIGHWAY PROCEED STRAIGHT GURNICK NDLOVU HIGHWAY AND PROCEED STRAIGHT DOWN PAS STRAIGHT PASS TOTAL GRAAGE AT UMNGENI ROAD AND CONTINUL LEARNERS AT GREENWOOD PARK PRIMARY SCHOOL THEN TURN IG STRAIGHT AND TURN RIGHT TO JOIN 123 HYCINTH ROAD STRAIGHT AND TURN RIGHT PASS TOP OF THE ROCKS STORE THE LEARNERS AT BRIADENE PRIMARY SCHOOL.	D AND CONTINUE 1, AND PROCEED 3 DR MZUNIANI I K3 LEARNERS A 0AD AND CONTI 072196 THEN PR(3HT PASS SEME 5 ENGEN GARA(JE STRAIGHT AN BACK TO UMNGE D TO DROP OFF	E STRAIGHT TO PICK UP 1 LEARNER AT HOUSE NO:084060 AND) STRAIGHT PASS MATHININI SHOPS AND PICK UP2 LEARNERS AT STRAIGHT PASS SEAZOKUHLE PRIMARY SCHOOL AND PICK UP2 DRIVE AND PROCEED STRAIGHT AND AT THE OFF RAMP AT MATAT/ IT HOUSE NO:98278 THEN PROCEED TO PICK UP 2 LEARNERS AT INUE STRAIGHT TO PICK UP1 LEARNER AT HOUSE NO:44507G OCEED TO HOUSE NO:0170138 TO PICK UP 1 LEARNER, THEN STORE AND CONTINUE STRAIGHT TILL REACH STOP STREET AND ITHE TRAFFIC GIRCLE AT MTSHEBHENI AND TURN LEFT TO JOIN GE AND CONTINUE STRAIGHT DOWN PASS BESTER AND CONTINUE D TURN RIGHT TO JOIN 26 PARK STATION ROAD TO DROP OFF5 ENI ROAD AND TURN RIGHT TO JOIN MHLANGANE ROAD AND TO 7 LEARNERS AT ST MICHAEL PRIMARY SGHOOL THEN PROCEED

LEARNERS AT BRIADENE PHIMARY SGHOOL. THEN GO TO PARK AND WAIT FOR SCHOOL DEPARTURE. USE THE SAME ROUTE IN THE AFTERNOON WHEN PICKING THEM UP FROM SCHOOL TO DROP THEM OFF AT THEIR STATIONS.

		transport Department: Transport Province of KwaZulu-Natal		GAZETTE LGKZNG22-2021-SEP REGION: ALL
1)	Application Nur	nber: APP0132378	2)	Gazette Number: LGKZNG22-2021-SEP
3)	Applicant: A NA ID NO. 81032403 Association: NO	229082	4)	Applicant Address: 98D TASVIR MANSIONS LONGCROFT PHOENIX 4068
5)	Existing Licenc ID NO. NOT APP	e Holder: NOT APPLICABLE PLICABLE	6)	Existing Licence Holder Address: NOT APPLICABLE
7)	Type of applica	tion: NEW OPERATING LICENCE	8)	Operating Licence Number: NOTAVAILABLE
9)	Vehicle Type: O	THER	10)	1 X 0 (SEATED)
11)	Region: ETHEK	WENI AND ILEMBE		
12.1	NO.98D TRASH THE VEHICLE S JOIN RYALVALE PROCEED STR/ REDFERN DRIV LEARNER THEN HIGHSTONE DF REDFERN DRIV U- TURN PROC PROCEED STR/ HOUSE NO.20 F	E DRIVE PROCEED STRAIGHT DOWN AND PASS THE IGHT UP AT NORTHMEAD SECONDARY SCHOOL DI E AND PROCEED STRAIGHT AND TURN RIGHT TO J IMAKE A U-TURN PROCEED STRAIGHT AND TURN I IVE PROCEED STRAIGHT AND TURN RIGHT TO WALL E PROCEED STRAIGHT AND TURN RIGHT TO WALL SED STRAIGHT AND TURN RIGHT TO JOIN REDFERM NIGHT AT HOUSE NO-66 PICK UP 1 LEARNER THEN M	MANSION PICK UF E ROBOTS PROCE ROP OFF5 LEARN OIN TIPSTONE DF LEFT TO JOIN REI 2 L LEARNER THE FERN DRIVE PRO N PROCEED STRA MAKE A U-TURN F D STRAIGHT AND	5 LEARNERS THEN PROCEED STRAIGHT AND TURN RIGHT TO EED STRAIGHT UP AND TURN LEFT TO WHETSTONE DRIVE IERS THEN PROCEED STRAIGHT UP AND TURN RIGHT TO JOIN RIVE THEN PROCEED STRAIGHT AT HOUSE NC88 PICK UP L DFERN DRIVE PROCEED STRAIGHT AND TURN LEFT TO JOIN IN MAKE A U-TURN PROCEED STRAIGHT AND TURN LEFT TO JOIN CEED STRAIGHT AT HOUSE NO15 PICK 1 LEARNER THEN MAKE A NIGHT DOWN AND TURN RIGHT TO JOIN SWANFERN DRIVE ROCEED STRAIGHT AND TURN RIGHT TO JOIN RUSTFERN DRIVE TURN LEFT TO JOIN REDFERN DRIVE PROCEED STRAIGHT UP ANE

USE THE SAME ROUTE TO GO BACK HOME AND PARK. USE THE SAME ROUTE TO GO BACK HOME AND PARK. USE THE SAME ROUTE IN THE AFTERNOON TO GO AND PICK UP LEARNERS AND DROP OFF LEARNERS AT THEIR STATIONS.

		transport Department: Transport Province of KwaZulu-Natal		GAZETTE LGKZNG22-2021-SEP REGION: ALL
1)	Application Nun	nber: APP0132381	2)	Gazette Number: LGKZNG22-2021-SEP
3)	Applicant: ME M ID NO. 53033056 Association: NC	593080	4)	Applicant Address: 5716 JUBA STREET LAMONTVILLE 4027
5)	Existing Licence ID NO. NOT APP	e Holder: NOT APPLICABLE PLICABLE	6)	Existing Licence Holder Address: NOT APPLICABLE
7)	Type of applicat	ion: NEW OPERATING LICENCE	8)	Operating Licence Number: NOTAVAILABLE
9)	Vehicle Type: O	THER	10)	1 X 0 (SEATED)
11)	Region: ETHEK	WENI AND ILEMBE		
12.1	NO.5716 JUBA S THE VEHICLE S IHLOKOKOHLOW VEHICLE THEN THEN BACK TO AND TAKE A RIG TURN ON LUSH HADEBE ROAD ROAD AND PRO ANOTHER RIGH STRAIGHT DOW ROAD ONE AND TURN TO BASIL AUSTERVILLE P	TAKES A U-TURN ON IHLOKOHLOKO ROAD, TAKE A R IHLOKOHLOKO ROAD PROCEED STRAIGHT TO MANG SHT TURN TO SHANGE ROAD AND PICK UP ONE CHIL DZI ROAD AND PICK UP ONE CHILD AT HOUSE NO14J PROCEED STRAIGHT TO TAKE RIGHT TURN ON NTU CEED TO TAKE A RIGHT TURN TO MHLONGO ROAD F T TURN TO MSANE ROAD AND PICK UP 5 CHILDREN A N AND TAKE A LEFT TURN TO MPANZA ROAD PROCE PROCEED STRAIGHT TO MEREWENT ROAD AND PR FEBRUARY ROAD THEN CONTINUE STRAIGHT TO M RIMARY SCHOOL AND DROP OFF5 CHILDREN FROM CEED STRAIGHT VIA RICHARD WINN AND MAKE A LE	ONTVILLE THEN FT ON SIPHIWE IIGHT TURN ON DELE ROAD THE D AT HOUSE NO 9 WE THEN TAH LI ROAD AND PIO PROCEED STRAIGHT LI OCEED STRAIGHT LI OCEED STRAIGHT TU AUSTERVILLE V	PROCEED STRAIGHT AND TAKE A RIGHT TURN ON LUTHULI ROAD AND PICK UP ONE CHILD AT HOUSE NOS43 THE IPHOTHWE STREET AND PICK UP ONE CHILD AT HOUSE NOS704 N TAKE A RIGHT TURN TO HADEBE ROAD PROCEED STRAIGHT 5194 PROCEED STRAIGHT VIA SHANGE ROAD AND TAKE A RIGHT CK UP ONE CHILD AT HOUSE NO4373 MAKE A U-TURN ON NTULI IGHT AND TAKE A RIGHT TURN TO NTWASA ROAD AND TAKE 77 WE THEN MAKE A U-TURN BACK TO NTWASA ROAD PROCEED JP AND MAKE A RIGHT TURN TO MHLONGO ROAD PROCEED TO HT TO HIMALAYA ROAD AND PROCEED STRAIGHT TO VE PROCEED STRAIGHT TO MAKE A LEFT RN TO SILVERTREE ROAD WE THE PROCEED STRAIGHT TO VE PROCEED STRAIGHT TO MAKE A LEFT TURN RICHARD WINN E DROP AND DROP OFF ALL CHILDREN AT COLLINGWOOD

		transport Department: Transport Province of KwaZulu-Natal		GAZETTE LGKZNG22-2021-SEP REGION: ALL
1)	Application Nun	nber: APP0132382	2)	Gazette Number: LGKZNG22-2021-SEP
3)	Applicant: LW M ID NO. 76013156 Association: NC	673085	4)	Applicant Address: 57 SIMELANE DRIVE LOT 119 SECTION AA UMLAZI 4066
5)	Existing Licence ID NO. NOT APP	e Holder: NOT APPLICABLE PLICABLE	6)	Existing Licence Holder Address: NOT APPLICABLE
7)	Type of applicat	ion: NEW OPERATING LICENCE	8)	Operating Licence Number: NOTAVAILABLE
9)	Vehicle Type: O	THER	10)	1 X 0 (SEATED)
11)	Region: ETHEK	WENI AND ILEMBE		
12.1	57 SIMELANE DF THE VEHICLE ST CONTINUE STRA/ CIRCLE PASS TT AND PICK UP ON STRAIGHT UP AI SOUTH SPINAL I JOIN ZWIDE RO. STRAIGHT AND TURN RIGHT TO JOIN KUYAKHAM PROCEED TO H AVD PROCEED ST AND TURN RIGH PROCEED AND AND TURN RIGH PROCEED AND AND TURN LEFT AND TURN LEFT TURN RIGHT TO LEFT TO JOIN K PICK 1 LEANER. STRAIGHT UP AI PROCEED STRA WITH CITRUS RC LEFT TO JOIN S, PROCEED STRA CROSS TO DLAL	AIGHT THEN TURN LEFT TO JOIN SOUTH SPINAL ROAD PRO HE BB SWIMMING POOL ON MY LEFT THEN TURN RIGHT TO VE LEARNER AT HOUSE BBI670 THEN TURN BACK WITH UM ND TURN LEFT TO JOIN KING SEZANGAKHONA CIRCLE PAS: ROAD PROCEED STRAIGHT DOWN TO THE ZLRATLIC LIGHT: AD THEN TURN LEFT TO JOIN KHONTO CIRCLE PROCEED ST TURN LEFT TO JOIN MASIMIBONGE ROAD THEN TURN RIGH JOIN INTIBANE CIRCLE AND PICK UP 1 LEARNER AT HOUSE VA AVENUE PROCEED STRAIGHT TO HOUSE Z306 AND PIC OUSE Z 1306 AND PICK UP 2 LEARNERS AND TURN BACK W ROCEED STRAIGHT AND TURN RIGHT TO JOIN SOUTH SPIN/ STRAIGHT DOWN AND TURN LEFT TO JOIN ROAD 2476 AND 6 AND PROCEED STRAIGHT AND PROCEED TO HOUSE Z1806 TURN RIGHT TO JOIN SOUTH SPINAL ROAD AND PROCEED 7 TO JOIN ITSHITSHI ROAD AND PROCEED TO HOUSE Z1806 TO JOIN BALUNGILE GROOVE AND PICK LEARNER AT HOUS JOIN SWEETY LANE THEN TURN RIGHT TO JOIN THAMELA' TO JOIN BALUNGILE GROOVE AND PICK LEARNER AT HOUS TO JOIN BALUNGILE GROOVE AND PICK LEARNER AT HOUS JOIN SWEETY LANE THEN TURN RIGHT TO JOIN THAMELA' OTAPEYA LANE PROCEED STRAIGHT AND TURN LEFT TO JO AT U368 THEN PROCEED STRAIGHT AND TURN LEFT TO JO AT U368 THEN PROCEED STRAIGHT AND PROCEED STRAIGHT UNTIL THE IGHT AND TURN LEFT TO JOIN CITRUS DRIVE AND DROV OND TURN LEFT TO JOIN CITRUS DRIVE AND DROVE OI DAD AND TURN RIGHT TO JOIN CITRUS DRIVE AND DROV OI DAD AND TURN RIGHT TO JOIN CITRUS DRIVE AND DROV OI DAD AND TURN LEFT TO JOIN CITRUS DRIVE AND DROVE OI DAD AND TURN LEFT TO JOIN CITRUS DRIVE AND DROVCEI AUNDRES AVENUE AND TURN LEFT TO JOIN SAROJINI CIRC	CEED S JOIN NC BELEBE S THE B S AND T T TO JC Z Z1371 T K UP 1 L TT I NDI AL ROAL PROCEE D248G A S AND P AND TA SE UT72 S AND TA SE UT72 CIRCLE DIN MNG NNER AN E TRAFF FF FOUF D STRAIL LE AND ED UP P ED UP P	DIN KUYAKHANYA AVENUE PASS THE Z PARK ON MY LEFT THEN THEN TURN BACK WITH INTIBANE CIRCLE AND TURN RIGHT TO LEARNER PROCEED AND TURN LEFT TO JOIN INDUNA PLACE AND UNA PLACE PROCEED AND TURN LEFT TO JOIN KUYAKHANYA D PROCEED STRAIGHT DOWN AND TURN RIGHT TO JOIN ROAD2483 ED TO HOUSE Z2071 AND PICK UP 1 LEARNER AND TURN BACK AND PROCEED UP AND TURN LEFT TO JOIN SOUTH SPINAL ROAD ICK UP 1 LEARNER AND TURN BACK WITH ITSHITSHI ROAD ICK UP 1 LEARNER AND TURN BACK WITH ISHITSHI ROAD TO JOIN MAURICE GUMEDE ROAD PROCEED STRAIGHT TO JOIN MAURICE GUMEDE ROAD PROCEED STRAIGHT TO JOIN MAURICE GUMEDE ROAD PROCEED STRAIGHT TO JOIN MAURICE GUMEDE ROAD PROCEED STRAIGHT DWN AND AND PICK UP2 LEARNERS AND PROCEED STRAIGHT AND TURN SANGA WALK AND TURN RIGHT TO JOIN WANDA CELE ROAD AND IC LIGHTS AND TURN RIGHT TO JOIN WANDA CELE ROAD AND RI EARNERS AT ORIENT HILL PRIMARY SCHOOL AND TURN BACK IGHT PASS THE FIRST AND SECOND TRAFFIC LIGHTS AND TURN ASS THE PIRST AND SECOND TRAFFIC LIGHTS AND TURN ASS THE PARK AND TURN RIGHT TO JOIN TULIP PLACE THEN

		transport Department: Transport Province of KwaZulu-Natal		GAZETTE LGKZNG22-2021-SEP REGION: ALL
1)	Application Nun	nber: APP0132384	2)	Gazette Number: LGKZNG22-2021-SEP
3)	Applicant: LW M ID NO. 76013156 Association: NC	673085	4)	Applicant Address: 57 SIMELANE DRIVE LOT 119 SECTION AA UMLAZI 4066
5)	Existing Licence ID NO. NOT APF	e Holder: NOT APPLICABLE PLICABLE	6)	Existing Licence Holder Address: NOT APPLICABLE
7)	Type of applicat	tion: NEW OPERATING LICENCE	8)	Operating Licence Number: NOTAVAILABLE
9)	Vehicle Type: O	THER	10)	1 X 0 (SEATED)
11)	Region: ETHEK	WENI AND ILEMBE		
	THE VEHICLE S' AVENUE THEN 1 337 AA SECTION RIGHT TO JOIN STRAIGHT AT H JOIN NGCEDE G LEFT TO BOY SI PICK UP 1 LEAR PROCEED TO H TO JOIN SOUTH STRAIGHT THEN PICK UP ONE LE CRESCENT THE SENZANGAKHO S	TURN LEFT TO DALUXOLO ROAD PROCEED STRAIGHT UP A I PICK UP 1 LEARNER THEN TURN BACK WITH KOTANI CIRC MPANDE AVENUE THEN TURN LEFT TO JOIN SIMELANE DR OUSE 120 AA SECTION AND PICK UP ONE LEANER AND PRC BROVE THEN TURN RIGHT TO JOIN SIMELANE DRIVE THE! MELANE PROCEED STRAIGHT AT HOUSE974 AA SECTION A NER THEN TURN BACK WITH BOY SIMELANE ROAD AND PF OUSE 99 AA SECTION AND PICK UP ONE LEARNER AND TUU SPINAL ROAD AND PROCEED STRAIGHT PASS BB CONTAIL TURN LEFT TO JOIN MATHICK UP ONE LEARNER AND TUU SPINAL ROAD AND PROCEED STRAIGHT PASS BB CONTAIL TURN LEFT TO JOIN MACK WITH NSIMBI CL THEN TURN RIGH TARNER AND TURN BACK WITH NSIMBI CL THEN TURN RIGH NA CIRCLE AND TURN BACK WITH NSIMBI CL THEN TURN RIGH TO JOIN MASIMBONGE DRIVE TURN THE CORNER DOWN AN CIRCLE AND PROCEED TO HOUSE 1735 BB SECTION AND NA CIRCLE AND TURN RIGHT TO JOIN SOUTH SPINAL ROAD USE 583 Z SECTION AND PICK UP ONE LEARNER AND PRC O JOIN KUYAKHANYA DRIVE PASSING THE Z PARK AND PRC JOIN KUYAKHANYA DRIVE TURN LEFT TO JOIN BALUNG THEN TURN RIGHT TO JOIN BUSOBUHLE WALK TO HOUSE14 ALK THEN TURN RIGHT TO JOIN MEYIWA AVENUE AND PRC JI MAS UNTIL REACH THE TRAFFIC LIGHTS AND TURN RIGH RIVE AND DROO OFF SIX LEARNERS AT ORIENT HILL PRIMA LE ROAD PROCEED STRAIGHT AND TURN LEFT TO JOIN SAUNT LER AND ROPO OFF SIX LEARNERS AT ORIENT HILL PRIMA LER CADD PROCEED STRAIGHT PASS THE TRAFFIC LIGHT PRIMARY SCHOOLS THEN TURN BACK WITH SPATHODIA D J STRAIGHT AND TURN LEFT TO JOIN SAUNDRES AVENUE POTUS ROAD AND TWON LEFT TO JOIN SAUNDRES AVENUE POTUS ROAD AND TWON LEFT TO JOIN SAUNDRES AVENUE POTUS ROAD AND TWON DEFT TO JOIN SAUNDRES AVENUE POTUS ROAD AND DROO OFF ULARNERS AT ISIPINOR POR D STUS ROAD AND DROP OFF JEARNERS AT ISIPINOR POR POTUS ROAD AND DROP OFF JEARNERS AT ISIPINOR POR POTUS POAD AND DROP OFF SIX LEARNERS AT ISIPINOR POR POR POTUS	NND TURR CLE STRA IVE PROC OCEED S' AND PICK AND PICK NO CONCEPD S AND PICK NO CONCEPD S AND PICK UP OCEED S IVE STATE INCE TO S IVE STATE IVE STATE I	TO MUGABE ROAD AND PROCEED UP STRAIGHT AND TURN RIGHT D TURN RIGHT TO JOIN CHICAGO CRESCENT THEN PROCEED DIN NSIMBI CL AND PROCEED TO HOUSEI1114 AA SECTION AND FIKIZOLO GROOVE THEN TURN RIGHT TO JOIN CHICAGO AD PROCEED UP STRAIGHT THEN TURN RIGHT TO JOIN KING P ONE LEARNER AND PROCEED STRAIGHT WITH KING NOCEED STRAIGHT AND PICK UP ONE LEARNER AT BB31 ZUMLAZI RN LEFT TO JOIN UBANANA AVENUE THEN TURN LEFT TO JOIN 2 LEARNERS AND TURN BACK WITH KHONTO CIRCLE AND TRAIGHT AND PICK UP ONE LEARNER AT BB31 ZUMLAZI RAIGHT AND PICK UP ONE LEARNER AT BB31 ZUMLAZI TRAIGHT AND PICK UP ONE LEARNER AT BB31 ZUMLAZI TRAIGHT AND PICK UP ONE LEARNER AT B331 AND PROCEED 3 UMLAZI AND TURN BACK TO JOIN SOUTH SPINAL ROAD AND DVE AND PICK UP ONE LEARNER AT B331 AND PROCEED TION AND PICK UP 1 LEARNER THEN TURN BACK WITH RAIGHT TO JOIN BALUNGILE GROOVE AT LEFT THEN TURN LEFT TO FIN PROCEED STRAIGHT PASS THE SHELL GARAGE AND GO N WANDA CELE DRIVE PROCEED STRAIGHT AND TURN LEFT TO JOL THEN TURN BACK WITH CITRUS DRIVE THEN TURN LEFT TO TION AND RACK WITH CITRUS DRIVE THEN TURN LEFT TO JOL THEN TURN BACK WITH CITRUS DRIVE THEN TURN LEFT TO JOL THEN TURN BACK WITH CITRUS DRIVE THEN TURN LEFT TO JOL THEN TURN BACK WITH CITRUS DRIVE THEN TURN LEFT TO JOL THEN TURN BACK WITH CITRUS DRIVE THEN TURN SAT TN RIGHT TO JOIN PLATDRIVE THEN LEFT TO JOIN PLATDRIVE TION ON MY RIGHT AND THEN DROP OFF FOUR LEARNERS AT NN RIGHT TO JOIN PLATORIVE THEN LEFT TO JOIN PROTEA JNH TO JOIN TULIP PLACE STRAIGHT TO JAHLA PLACE THEN

		transport Department: Transport Province of KwaZulu-Natal		GAZETTE LGKZNG22-2021-SEP REGION: ALL
1)	Application Nun	nber: APP0132387	2)	Gazette Number: LGKZNG22-2021-SEP
3)	Applicant: LI NC ID NO. 70073003 Association: NC	309083	4)	Applicant Address: 298 KENILWORTH ROAD SYDENHAM 4091
5)	Existing Licence ID NO. NOT APP	• Holder: NOT APPLICABLE ·LICABLE	6)	Existing Licence Holder Address: NOT APPLICABLE
7)	Type of applicat	ion: NEW OPERATING LICENCE	8)	Operating Licence Number: NOTAVAILABLE
9)	Vehicle Type: O	THER	10)	1 X 0 (SEATED)
11)	Region: ETHEK	WENI AND ILEMBE		
12.1	NO.298 KENILWI THE VEHICLE ST TURN RIGHT PR LEFT TO JOIN M AND TURN LEFT TO RANDLES RC HOUSE NO.71 AI LEARNER THEN MEADOW ROAD ROAD AND PRO STRAIGHT AND DROP OFF ALL L SECOND LOAD: TO JOIN BLISTO WATERFALL RO AND PROCEED ST PICK UP 3 LEARI TO JOIN RANDLI PROCEED STRA MAYFLOWER RC PROCEED STRA USE THE SAME	OCEED STRAIGHT AND TURN LEFT TO JOIN BARNS RI (CHAN ROAD PROCEED STRAIGHT AND TURN LEFT TO JOIN ST THERESA'S ROAD PROCEED STRAIGHT A DAD PROCEED STRAIGHT AND TURN LEFT TO JOIN KE NAKE A U-TURN PROCEED STRAIGHT AND TURN RIG AND PROCEED STRAIGHT AND TURN RIGHT TO JOIN CEED STRAIGHT AND TURN RIGHT TO JOIN CEED STRAIGHT AND TURN RIGHT TO JOIN STRAIGHT AND TURN LEFT TO JOIN SMUTS HIG TURN LEFT TO JOIN SPORT ROAD AND PROCEED STF EARNERS. MAKE A U-TURN AND PROCEED STRAIGHT DOWN ANI N ROAD PROCEED STRAIGHT AND TURN LEFT TO JOIN STRAIGHT AND TURN RIGHT TO JOIN STRAIGHT AND TURN LEFT TO JOIN METTO JOIN STRAIGHT AND TURN LEFT TO JOIN METHODIST ROAD NER THEN MAKE A U-TURN PROCEED STRAIGHT AND STRAIGHT AND TURN PROCEED STRAIGHT AND CS ROAD AND PROCEED STRAIGHT TO JOIN MAYFLOV IGHT AT SAINT THERESA'S R.C PRIMARY SCHOOL DR	INHAM PROCE OAD AT HOUS O JOIN FERRIS ND TURN RIG NILWORTH PF ND TURN RIG HT TO JOIN W. VILLA ROAD A HWAY PROCE RAIGHT AND TI D TURN RIGHT N JAN SMUTS ENILWORTH R D PROCEED S' TURN LEFT TI WER PROCEEI OP OFF2 LEAR PILGRIM ROAD FF3 LEARNERS JOLS TO DEPA	RTURE.

		transport Department: Transport Province of KwaZulu-Natal		GAZETTE LGKZNG22-2021-SEP REGION: ALL
1)	Application Nun	nber: APP0132388	2)	Gazette Number: LGKZNG22-2021-SEP
3)	Applicant: TLS N ID NO. 81122609 Association: NC	62084	4)	Applicant Address: 518 RAMNAIDOO ROAD SPRING FIELD DURBAN 4091
5)	Existing Licence ID NO. NOT APP	• Holder: NOT APPLICABLE LICABLE	6)	Existing Licence Holder Address: NOT APPLICABLE
7)	Type of applicat	ion: NEW OPERATING LICENCE	8)	Operating Licence Number: NOTAVAILABLE
9)	Vehicle Type: O	THER	10)	1 X 0 (SEATED)
11)	Region: ETHEK	WENI AND ILEMBE		
12.1	NO.518 RAM NAI FIRST LOAD: THE VEHICLE ST HOUSE NO.309 PROCEED AND HOUSE NO.554 PICK UP 2 LEAR AND TURN RIGH SECOND LOAD: FROM OVERPOR ROAD TO PICK U LEFT TO JABUT/ ROAD TO PICK U ULEFT TO JABUT/ ROAD TO DROP TURN LEFT TO C PROCEED AND ROAD TO DROP TURN LEFT TO F PRIMARY SCHO TO CRESCENT F GO BACK HOME	THEN PROCEED TO PICK UP 1 LEARNER AT HOUSE NO.2 FURN RIGHT TO SIKO CIRCLE TO PICK UP 1 LEARNER AT HEN PROCEED AND TURN LEFT TO JOIN QUARY ROAD NERS AT HOUSE NO.48 THEN PROCEED TO PICK UP 1 LE IT TO JOIN SILVER PALM ROAD TO DROP OFF ALL OVER AT SRS PRIMARY SCHOOL THEN TURN RIGHT TO ATPHA P1 LEARNER AT HOUSE NO.569 THEN PROCEED TO PIC A ROAD THEN PROCEED RAM NAIDOO ROAD TO PICK UF JP 2 LEARNERS AT HOUSE NO.569 THEN PROCEED TO PIC QUARY ROAD EAST TO PICK UP 3 LEARNERS AT HOUSE FURN RIGHT TO JOIN LASPA ROAD THEN PROCEED STR OFF 3 LEARNERS AT NAGARI PRACHARNT PRIMARY SC QOSTAIN ROAD THEN TURN RIGHT TO POSTORAT ROAD	SPRINGFIEL 328 THEN PF THOUSE NO EAST PROCE ARNER AT PORT SRS I IN ROAD TH OK UP 5 LEA 22 LEARNEF SHA ROAD T NO 522 THE AIGHT AND HOOL THEN AND TURN ATLE PRIMA EARNERS A	EN PROCEED STRAIGHT AND TURN RIGHT TO UBUNTU CLOSE RNERS AT HOUSE NO.589 THEN PROCEED STRAIGHT AND TURN IS AT HOUSE NO.402 PROCEED AND TURN RIGHT TO JOIN ISIKO TO PICK UP2 LEARNERS AT HOUSE NO.29 THEN PROCEED AND N PROCEED STRAIGHT AND TURN LEFT TO ALPINE ROAD TURN RIGHT TO DAHTI ROAD THEN TURN LEFT TO JOIN MASCART I PROCEED AND TURN RIGHT TO JOIN DR NAIDOO ROAD THEN LEFT TO CLAYTON ROAD TO DROP OFFS LEARNERS AT CLAYTON RY SCHOOL THEN TURN IEFT TO ATPHAN ROAD AND TURN RIGHT T OVERPORT SRS PRIMARY SCHOOL.

		transport Department: Transport Province of KwaZulu-Natal		GAZETTE LGKZNG22-2021-SEP REGION: ALL
1)	Application Num	ber: APP0132389	2)	Gazette Number: LGKZNG22-2021-SEP
3)	Applicant: M MPA ID NO. 560526531 Association: NOT	5086	4)	Applicant Address: C2530 INTUMA WALK NTUZUMA 4359
5)	Existing Licence ID NO. NOT APPL	Holder: NOT APPLICABLE ICABLE	6)	Existing Licence Holder Address: NOT APPLICABLE
7)	Type of application	on: NEW OPERATING LICENCE	8)	Operating Licence Number: NOTAVAILABLE
9)	Vehicle Type: OT	HER	10)	1 X 0 (SEATED)
11)	Region: ETHEKW	ENI AND ILEMBE		
12.1	NO: C2530 INTUM THE VEHICLE ST/ RIGHT TO JOIN IE MAIN ROAD PRO(NAME ROAD THEI 1742 INANDA GLE TO CROSS THE R STRAIGHT AND P PROCEED STRAIG STRAIGHT TURN ROAD PROCEED ROAD THEN TURN MAKE A U-TURN T CHRISHANI ROAD DROP OF 2 LEARI OFF 7 LEARNERS THEN GO BACK H	HUCU DRIVE PROCEED STRAIGHT AND TURN LEFT TO J DEED AND TURN RIGHT TO JOIN INANDA MAIN ROAD TUF N PROCEED STRAIGHT AND PICK 1 LEARNER AT HOUSE BE PROCEED STRAIGHT AND PICK AND PICK UP2 LEARN OAD THEN TURN LEFT TO JOIN UNNAMED ROAD AND TU ICK UP ANOTHER 1 LEARNER AT HOUSE NO: 1911 PROCE BHT AND PICK UP 1 LEARNER AT HOUSE NO: 219 PROCEI LEFT TO JOIN UNNAMED ROAD THEN PICK UP 1 LEARNEI STRAIGHT THEN TURN LEFT TO JOIN CURNICK NDLOVU N LEFT TO JOIN BLACK BURN ROAD TURN RIGHT TO JOIN TO JOIN MORNINGTOM ROAD THEN TURN LEFT TO JOIN STRAIGHT PROCEED STRAIGHT AND TURN RIGHT TO JOIN MIMOS	OIN UXAM N RIGHT NO: 40196 VERS AT H IRN RIGHT ED STRAIL ED STRAIL ROAD THE N MORNIN ROAD THE ROAD PR ROCEED S	N RIGHT TO JOIN ISIHLE DRIVE PROCEED STRAIGHT THEN TURN U STREET PROCEED STRAIGHT TURN RIGHT TO JOIN NTUZUMA TO JOIN NO NAME ROAD PROCEED AND TURN LEFT TO JOIN NO O PROCEED STRAIGHT AND PICK UP 1 LEARNER AT HOUSE NO: IOUSE NO26 PROCEED STRAIGHT AND TURN LEFT GO STRAIGHT THEN PICK UP1 LEARNER AT HOUSE NO:2016 PROCEED GHT AND TURN LEFT TO PICK UP 1 LEARNER AT HOUSE NO.42 GHT AND TURN LEFT TO PICK UP 1 LEARNER AT HOUSE NO.42 GHT AND TURN RIGHT THEN CROSS THE ROAD THEN PROCEED SE NO: 187911 PROCEED STRAIGHT AND TURN LEFT TO JOIN MAIN PROCEED STRAIGHT AND TURN RIGHT TO JOIN NORTH COAST GTOM ROAD TO DROP OFF1 LEARNER AT PENGUIN CRECHE THEN RN ROAD TO DROP OFF1 LEARNER AT PENGUIN CRECHE THEN RN ROAD PROCEED STRAIGHT AND TURN LEFT TO JOIN STRAIGHT AND TURN LEFT TO JOIN BOW ROAD AND STRAIGHT AND TURN LEFT TO JOIN BOW ROAD AND STRAIGHT AND TURN LEFT TO JOIN BOW ROAD AND STRAIGHT AND TURN LEFT TO JOIN BOW ROAD TO DROP PL TO DROP OFF AT THEIR STATIONS.

		transport Department: Transport Province of KwaZulu-Natal		GAZETTE LGKZNG22-2021-SEP REGION: ALL
1)	Application Nun	nber: APP0132392	2)	Gazette Number: LGKZNG22-2021-SEP
3)	Applicant: MM S ID NO. 89120359 Association: NC	27084	4)	Applicant Address: Y620 MPILONHLE STREET UMLAZI 4066
5)	Existing Licence ID NO. NOT APP	e Holder: NOT APPLICABLE LICABLE	6)	Existing Licence Holder Address: NOT APPLICABLE
7)	Type of applicat	ion: NEW OPERATING LICENCE	8)	Operating Licence Number: NOTAVAILABLE
9)	Vehicle Type: O	THER	10)	1 X 0 (SEATED)
11)	Region: ETHEK	WENI AND ILEMBE		
12.1	NO.12 MPILONH THE VEHICLE ST NO.7565 TO PIC CWAKA STREET THEN TURN RIG STRAIGHT EZIM EZIMBOTODWER CONTINUES STR STRAIGHT TO M THE VEHICLE TH CONTINUES STF UMBILO ROAD P DURBAN EAST F THE VEHICLE RI	K UP ONE LEARNER AND TURN LEFT PROCEED TO M TO PICK UP ONE LEANER AT HOUSE NO. ½154 THE V HT DRIVE STRAIGHT UP THEN TURN RIGHT TO EZIME BOKODWENI DRIVE AND PICK UP ONE LEARNER AT H U DRIVE THEN TURN RIGHT PROCEED STRAIGHT TO RAIGHT AND TAKES A RIGHT TURN PASS PHILANI VEL 35 HIGHWAY PASS THE FIRST RIGHT THAKE A RIGHT TI 401 TURNS BACK TO M35 HIGHWAY TAKE A RIGHT TI RAIGHT THEN TURNS TO M2 DURBAN AND PROCEEDS ROCEED STRAIGHT TO WENTWORTH THE VEHICLE F RIMARY SCHOOL.	20 UMLAZI-Y WI IPISI STREET TH VEHICLE TURNS 80KODWENI DR 40USE NS.1455 CWEBANI ROA LLY MAILL PROE IGHT TURN TO JRN AND CONT 5 STRAIGHT PAS PROCEED STRA	TH TWO LEARNERS THE VEHICLE PROCEED STRAIGHT AT HOUSE HE VEHICLE CONTINUES STRAIGHT TAKES A RIGHT TURN TO BACK PROCEED AND TAKE A RIGHT TURN TO PHOLA STREET IXVE PICK UP ONE LEARNER AT HOUSE NO. '890 THEN GO THE VEHICLE TURNS BACK AND PROCEED STRAIGHT TO D AND PICK UP ONE LEARNER AT HOUSE NO. '2741 THE VEHICLE EED STRAIGHT TURN RIGHT TO SBU NGWENYA PROCEED MALUKAZI PHUKUDE PICK UP TWO LEARNERS AT HOUSE NO.053 INUES STRAIGHT TURN TO MS ISIPINGO THE VEHICLE SS THE OLD AIRPORT AND JOIN ME DURBAN THEN TURN LEFT TO NGHT TO SILVER TREE ROAD AND DROP OF ALL LEARNERS AT THEIR CLASSES. THEN VEHICLE USES THE SAME ROUTE WHEN

		transport Department: Transport Province of KwaZulu-Natal		GAZETTE LGKZNG22-2021-SEP REGION: ALL
1)	Application Nur	nber: APP0132397	2)	Gazette Number: LGKZNG22-2021-SEP
3)	Applicant: OV M ID NO. 5812225 Association: NO	748089	4)	Applicant Address: 2235 14 CUCUMBER ROAD WATERLOO 4319
5)	Existing Licence ID NO. NOT APP	e Holder: NOT APPLICABLE PLICABLE	6)	Existing Licence Holder Address: NOT APPLICABLE
7)	Type of applicat	tion: NEW OPERATING LICENCE	8)	Operating Licence Number: NOTAVAILABLE
9)	Vehicle Type: O	THER	10)	1 X 0 (SEATED)
11)	Region: ETHEK	WENI AND ILEMBE		
12.1	LOT 2235, 14 CU THE VEHICLE S' PICK UP 3 LEAR NKOSI JOHNSO AND TURN RIGH STRAIGHT TILL PICK UP 1 LEAR LEARNER AT LC AT LOT NO.1232 STRAIGHT TO P EXIT HAMOND'S TILL REACH THH OFF 6 LEARNEF EVEREST HEIGI THEN GO BACK	INERS AT HOUSE NO: LOT2240 AND THEN TAKE R N RD TO PICK UP 1 LEARNER AT HOUSE NO: LOT7 T TO JOIN GROCODILE RD AND CONTINUE STRAI REACH HAMOND'S FARM AND TURN LEFT TO PICH INER AT LOT NO: 11628 AND PROCEED STRAIGHT TO NO:11540 THEN PROCEED STRAIGHT TO PICK L 4 THEN CONTINUE STRAIGHT AND TURN RIGHT TO ICK UP 1 LEARNER AT LOT NO:11092L THEN PROC 5 FARM AND AT THE ROBOT TURN RIGHT TO JOIN E ROBOTS AND TAKE RIGHT TO JOIN RUSSOM STI	2235 14 CUCUMBEF IGHT TO JOIN PRIC 108 THEN MAKE A GHT TILL REACH T (UP1 LEARNER AT TO PICK UP 1 LEAR IP 1 LEARNER AT L JOIN610432 STF EED STRAIGHT TO JABU NGCOBO RD REET THEN PROCE ET AND TAKE RIGF 3, URE.	R ROAD, WATERLOO AND TAKE LEFT TO JOIN POTATOE RD TO CKLEPEAR RD AND PROCEED STRAIGHT AND TAKE RIGHT TO JOIN U-TURN BACK TO PRICKLEPEAR RD THEN CONTINUE STRAIGHT HE ROBOT AND CROSS JABU NGCOBO RD AND PROCEED TLOT NO: 11840 AND TURN BACK AND PROCEED STRAIGHT TO INER AT LOT NO:11637 THEN PROCEED FORWARD TO PICK UP 1 OT NO:11577 THEN PROCEED STRAIGHT TO PICK UP 1 LEARNER EET TO PICK UP 2 LEARNERS AT LOT NO 12540 THEN PROCEED PICK UP 1 LEARNER AT LOT NO 12540 THEN PROCEED STRAIGHT TUL AND CONTINUE STRAIGHT PASS BP GARAGE PROCEED STRAIGHT EED STRAIGHT TILL REACH VERULAM FRIMARY SCHOOL TO DROP HT TO JOIN AUSTINE AVENUE AND PROCEED STRAIGHT TILL REACI

	transport Department: Transport Province of KwaZulu-Natal		GAZETTE LGKZNG22-2021-SEP REGION: ALL
Application Nur	nber: APP0132475	2)	Gazette Number: LGKZNG22-2021-SEP
Applicant: □ MA ID NO. 1970/014 Association: NC		4)	Applicant Address: PO BOX 386 PINETOWN 3600
Existing Licenc ID NO. NOT APF	e Holder: NOT APPLICABLE 'LICABLE	6)	Existing Licence Holder Address: NOT APPLICABLE
Type of applicat	tion: NEW OPERATING LICENCE	8)	Operating Licence Number: LGKZN1501000216
Vehicle Type: BI Region: ETHEK	US WENI AND ILEMBE	10)	1 X 36+ (SEATED) + 0 (STANDING)
ROUTE 1	68 - PERSONS AND THEIR PERSONAL EFFECTS:		
MARIANNHILL H MAIN ROAD, CR STREET, MASOI POINTS. ALTERNATIVEL	OSPITAL, MARIANNHILL ROAD, RICHMOND ROA OMPTON STREET, SHEPSTONE ROAD, CHELSE N STREET, OLD MAIN ROAD, ANDERSON ROAD 1 Y	D, OLD MAIN ROAD, A A AVENUE, RICHMON TO HILL STREET BUS	RMANY INDUSTRIAL AREA VIA MARIANNHILL STATION. ANDERSON ROAD, HILL STREET BUS RANK, MOODIE STREET, (ID AVENUE, PINESIDE ROAD, ESCOM ROAD, OPPENHEIMER IS RANK AND RETURN VIA THE SAME ROUTE TO OUTER TERMIN
MARIANNHILL. H GILLITTS ROAD, ROUTE 2	IOSPITAL, MARIANNHILL ROAD, WESTMEAD RO. AND THE NORMAL ROUTE TO PINETOWN/ NEW	AD, CIRCUIT ROAD, (GERMANY AND RET	
STATION, MARIA STREET, OLD M	ANNHILL HOSPITAL, MARIANNHILL ROAD, RICHM AIN ROAD, CROMPTON STREET, SHEPSTONE R EIMER STREET, MASON STREET, OLD MAIN RO/	IOND ROAD, OLD MA OAD, BLAZE ROAD. (RIAL AREA VIA KLAARWATER ROAD, ROAD MBS, MARIANNHILL IN ROAD, ANDERSON ROAD, HILL STREET BUS RANK, MOODIE JHELSEA AVENUE, RICHMOND AVENUE. PINESIDE ROAD, ESCC D TO HILL STREET BUS RANK AND RETURN TO OUTER TERMIN
FROM INTAKE T STATION, MARIA	O PINETOWN (HILL STREET BUS RANK) AND NE ANNHILL HOSPITAL, MARIANNHILL ROAD, WESTI	MEAD ROAD, CIRCUI	TRIAL AREA, VIA KLAARWATER ROAD, ROAD M B 5, MARIANNHIL T ROAD, CLARK ROAD, MOSS ROAD, ALEXANDER ROAD, IERMANY AND RETURN TO OUTER TERMINALS POINTS.
FROM MOTALA MARIANNHILL S MOODIE STREE	TATION, MARIANNHILL HOSPITAL, MARIANNHILL T, OLD MAIN ROAD, CROMPTON STREET, SHEP OPPENHEIMER STREET, MASON ROAD, OLD MA ITS.	ROAD, RICHMOND I STONE ROAD, BLAZE	JNNAMED ROADS INTAKE ROAD, KLAARWATER ROAD, ROAD M ROAD,014 MAIN ROAD, ANDERSON ROAD, HILL STREET BUS RA E ROAD, CHELSEA VENUE, RICHMOND ROAD. PINESIDE ROAD N ROAD TO HILL STREET BUS RANK AND RETURN TO OUTER
FROM MOTALA MARIANNHILL S	STORE TO PINETOWN AND NEW GERMANY IND TATION, MARIANNHILL HOSPITAL, MARIANNHILL	ROAD, WESTMEAD	JNNAMED ROAD, INTAKE ROAD, KLAARWATER ROAD. ROAD MI ROAD, CIRCUIT ROAD, CLARK ROAD, MOSS ROAD. ALEXANDEI / NEW GERMANY AND RETURN TO OUTER TERMINAL POINTS.
MARIANNHILL R STREET, SHEPS	OAD, RICHMOND ROAD, OLD MAIN ROAD, ANDE	RSON ROAD, HILL S RICHMOND AVENUE	ERRMANY INDUSTRIAL AREA VIA MARIANNHILL HOSPITAL, TREET BUS RANK, MOODIE STREET, OLD MAIN ROAD, CROMP1 , PINESIDE ROAD, ESCOM ROAD, OPPENHEIMER STREET, MAS O OUTER TERMINAL POINTS.
MARIANNHILL R	OAD, RICHMOND ROAD, OLD MAIN ROAD, ANDE DAD, BLAZE ROAD, CHELSEA AVENUE, RICHMON ON ROAD TO HILL STREET BUS RANK, RETURN	RSON ROAD, HILL S	ERMANY INDUSTRIAL AREA, VIA MARIANNHILL HOSPITAL, TREET BUS RANK, STREET, OLD MAIN ROAD, CROMPTON STRE SCOM ROAD, OPPENHEIMER STREET, MASON ROAD, OLD MAI L POINTS.
VIA MARIANNHI			D, CLARK ROAD, MOSS ROAD, ALEXANDER ROAD, TRAFFORD ND RETURN TO OUTER TERMINAL.
FROM UMLAAS ROAD 917, HIGO MOBENI TO PIN	INSON HIGHWAY, GRIMSBY ROAD, LEICESTER ETOWN AND NEW GERMANY	ROAD, AND RETURN	
HIGHWAY OFF F ROAD, INTO HAI ANDERSON ROA	RAMP INTO ARENA PARK DRIVE, RIGHT INTO MC NS DETTMAN HIGHWAY, RIGHT ONTO (MI) HIGGI	ORCROSS DRIVE, R INSON HIGHWAY, (M NK, HILL STREET, AI	AD, HIGGINSON HIGHWAY VIA ALL SLIPWAYS ALONG HIGGINS(IGHT INTO CROSSMOOR ROAD, GRANADA STREET, KLAARWA') MARIANNHILL ROAD, RICHMOND ROAD, OLD MAIN ROAD, NDERSON ROAD, OLD MAIN ROAD, CROMPTON, SHEPSTONE ITO HILL STREET.
HILL STREET, A KLAARWATER F ROUTE 7	ROAD, GRANADA STREET, CROSSMOOR DRIVE,	MOORTON DRIVE, C	ROAD, (MI) HIGGINSON HIGHWAY, (MI) HANS DETTMAN, LINIC ROAD, HIGGINSON HIGHWAY, GRIMSBY ROAD.
HILL STREET BU ROUTE 8	JS RANK AND RETURN VIA MÒODIE STREET TO	OUTER TERMINAL P	HILL ROAD, RICHMOND ROAD, OLD MAIN ROAD, ANDERSON RO OINTS. MARIANNHILL ROAD, ROAD MR85, HIGGINSON HIGHWAY, GRIMS
ROAD, SOUTH C AND RETURN VICTOR	COAST ROAD, SARNIA ROAD, UMBILO ROAD, SYI	DNEY ROAD, WARWI LIAMS ROAD, CANBE	CK AVENUE, VICTORIA STREET BUS RANK. ERRA ROAD, SYDNEY ROAD, UMBILO ROAD, ROAD, SOUTH COA
ROUTE 9 PERSONS AND FROM MARIANN RICHMOND ROA FREEWAY, AND	THEIR PERSONAL EFFECTS IRIDGE TOWNSHIP TO DURBAN (WINTERTON W. ND, SWANFIELD ROAD, BIERS RANK, GILLITTS R O RETURN VIA MANSFIELD ROAD, CENTENARY I ELD ROAD, BIERS RANK, GILLITTS ROAD, RICHMA	ALK BUS RANK) VIA N OAD, RICHMOND RC ROAD, MARKET ROA	SHIP. MARIANNHILL ROAD, ST. MARY'S HOSPITAL, MARIANNHILL ROA JAD, OLD MAIN ROAD, KIRK ROAD, NATIONAL ROAD NB, WESTEI D, LEOPOLD STREET, BEREA ROAD, OFF RAMP INTO RICHMON NHILL ROAD, ST. MARY'S HOSPITAL , MARIANNHILL ROAD INTO



Department: Transport Province of KwaZulu-Natal

LGKZNG22-2021-SEP

GAZETTE

REGION: ALL

MARIANNHILL ROAD, RICHMOND ROAD, OLD MAIN ROAD, GLENUGIE ROAD, LAUTH ROAD, CROMPTON STREET, SHEPSTONE ROAD, BLAZE ROAD, CHELSEA AVENUE, RICHMOND AVENUE, VALLEY VIEW ROAD, RICHMOND AVENUE, ESCOM ROAD, HENDERSON ROAD, OPPENHEIMER STREET, MASON ROAD, OLD MAIN ROAD AND RETURN TO OUTER TERMINAL POINTS.
1 (B) FROM UMLAAS STORE TO PINETOWN VIA MARIANNHILL STATION, MARIANNHILL HOSPITAL, MARIANNHILL ROAD, RICHMOND ROAD, OLD MAIN ROAD, AND RETURN TO OUTER TERMINAL POINTS.
2 (A) FROM INTAKE TO PINETOWN AND NEW GERMANY INDUSTRIAL AREAS VIA KLAARWATER ROAD, CROMPTON STREET, SHEPSTONE ROAD, BLAZE ROAD, CHAGNA, CHAGNA, MARIANNHILL ROAD, RICHMOND ROAD, OLD MAIN ROAD, OLD MAIN ROAD, AND RETURN TO OUTER TERMINAL POINTS.
2 (A) FROM INTAKE TO PINETOWN AND NEW GERMANY INDUSTRIAL AREAS VIA KLAARWATER ROAD, ROAD MRBS, MARIANNHILL STATION.
MARIANNHILL HOSPITAL, MARIANNHILL ROAD, OLD MAIN ROAD, GLENUGIE ROAD, LAUTH ROAD, CROMPTON STREET, SHEPSTONE ROAD, BLAZE ROAD, CHELSEA AVENUE, RICHMOND AVENUE, VALLEY VIEW ROAD, RICHMOND AVENUE, ESCOM ROAD, HENDERSON ROAD, OPPENHEIMER STREET, MASON ROAD, OLD MAIN ROAD AND RETURN TO OUTER TERMINAL POINTS.
2 (B) FROM INTAKE TO PINETOWN VIA KLAARWATER ROAD, ROAD MRBS, MARIANNHILL STATION, MARIANNHILH HOSPITAL, MARIANNHILL ROAD, RICHMOND ROAD, OLD MAIN ROAD, AND RETURN TO OUTER TERMINAL POINTS.
3 (A) FROM MOTALA STORE TO PINETOWN AND NEW GERMANY INDUSTRIA L AREAS VIA UNNAMED ROAD, INTAKE ROAD, KLAARWATER ROAD, KIAGS ROAD, ANDERSON ROAD, OLD MAIN ROAD, GLENUGIE ROAD, LAUTH ROAD, RICHMOND ROAD, OLD MAIN ROAD, BLAZE ROAD, CHELSEA AVENUE, RICHMOND AVENUE, VALLEY VIEW ROAD, RICHMOND AVENUE, ESCOM ROAD, OLD MAIN ROAD, BLAZE ROAD, CHELSEA AVENUE, RICHMOND AVENUE, VALLEY VIEW ROAD, RICHMOND AVENUE, ESCOM ROAD, OLD MAIN ROAD, OLD MAIN ROAD, AND RETURN TO OUTER TERMINAL POINTS.
3 (A) FROM MOTALA STORE TO PINETOWN AND NEW GERMANY INDUSTRIA L AREAS VIA UNNAMED ROAD, INTAKE ROAD, KLAARWATER ROAD, LAUTH ROAD, RICHMOND AVENUE, VALLEY VIEW ROAD, RI

ROAD AND RETURN TO OUTER TERMINAL POINTS. ROUTE 11

PERSONS AND THEIR PERSONAL EFFECTS

MARIANNHILL TOWNSHIP TO PINETOWN (HILL STREET BUS RANK) AND NEW GERMANY INDUSTRIAL AREA VIA UNNAMED ROAD , MARIANNHILL HOSPITAL, MARIANNHILL ROAD, RICHMOND ROAD, MAIN ROAD, CROMPTON SHEPSTONE ROAD, BLAZE ROAD, CHELSEA AVENUE, RICHMOND AVENUE, PINESIDE ROAD, ESCOM ROAD, OPPENHEIMER STREET, MASON ROAD, OLD MAIN ROAD, ANDERSON ROAD TO HILL STREET BUS RANK AND RETURN

ROUTE 12 MARIANNRIDGE TOWNSHIP TO DURBAN

MARIANNRIDGE TOWNSHIP TO DURBAN (U) INWARDS FROM TERMINAL POINT IN NEPTUNE DRIVE AT MERCURY CRESCENT, THEN LEFT ALONG MERCURY CRESCENT, RIGHT INTO NEPTUNE DRIVE, LEFT INTO MILKY WAY, RIGHT INTO CENTRAL DRIVE, LEFT INTO CARINA ROAD, RIGHT INTO GEMINI WAY, LEFT INTO MILKY WAY, CROSS OVER RICHMOND ROAD, OLD RICHMOND ROAD, CROSS OVER 455, OLD RICHMOND ROAD, SARNIA ROAD, R610, N2, N3, WESTERN FREEWAY, RAMSEY AVENUE, BEREA ROAD NORTH, OLD DUTCH ROAD, ALICE STREET, CENTENARY ROAD, MANSFIELD ROAD TO WINTERTON WALK BUS RANK.

AS PER ROUTE (I) ABOVE TO GEMINI WAY, THEN MILKY WAY, CROSS OVER RICHMOND ROAD, OLD RICHMOND ROAD, MR55, R610, THENCE AS PER ROUTE (I) TO TERMINAL POINT AT WINTERTON WALK BUS RANK. (II) OUTWARDS

WINTERTON WALK BUS RANK, MANSFIELD ROAD, CENTENARY ROAD, MARKET ROAD, LEOPOLD STREET, CANONGATE ROAD , BEREA ROAD. BEREA ROAD SOUTH, WESTERN FREEWAY, N3, N2, R610, SARNIA ROAD, OLD RICHMOND ROAD, CROSS OVER RICHMOND ROAD, MILKY WAY, RIGHT INTO GEMINI WAY, LEFT INTO CARINA ROAD, RIGHT INTO CENTRAL DRIVE, LEFT INTO MILKY WAY, RIGHT INTO NEPTUNE DRIVE, RIGHT INTO MERCURY CRESCENT TO TERMINAL POINT IN NEPTUNE DRIVE AT MERCURY CRESCENT. (IV) ALTERNATIVELY AS PER ROUTE (III) ABOVE TO R610, THEN MR 455, OLD RICHMOND ROAD, CROSS OVER RICHMOND ROAD, MILKY WAY, THENCE AS PER ROUTE (III)

TO TERMINAL POINT IN NEPTUNE DRIVE AT MERCURY CRESCENT

PERSONS AND THEIR PERSONAL EFFECTS

FEMOLUTSHWAYO'S KRAAL ADJOINING JOE BHANA'S FARM TO NEW GERMANY FROM CUTSHWAYO'S KRAAL ADJOINING JOE BHANA'S FARM ALONG MR518, 468, 85 MARIANNHILL ROAD, TURN LEFT INTO MONASTERY/ ST. MARY'S JUNCTION AND TRAVEL ALONG OLD MR85 MARIANNHILL ROAD UNTIL WE REACH THE MONASTERY/ ST. MARY'S BUS STOP, MAKE U TURN AND TRAVE ALONG OLD MR 85, MARIANNHILL ROAD, AT THE T JUNCTION TURN LEFT INTO MARIANNHILL ROAD, WESTMEAD ROAD, CIRCUIT ROAD, CLARK ROAD, AL EXINDER ROAD, BUCHMOND ROAD, STANDED AD AN UNDER POAD. ALEXNNDER ROAD, RICHMOND ROAD, SWANFIELD ROAD, AUBREY ROAD. ROUTE 14

MARIANNRDGE TO PINETOWN AND NEW GERMANY

TROM TERMINAL POINT IN NEPTUNE DRIVE AT MERCURY CRESCENT THEN LEFT ALONG MERCURY CRESCENT, RIGHT INTO NEPTUNE DRIVE, LEFT INTO MILKY WAY, RIGHT INTO CENTRAL DRIVE, LEFT INTO CARINA ROAD, RIGHT INTO GEMINI WAY, LEFT INTO MILKY WAY, LEFT INTO MARIANNHILL ROAD, RICHMOND ROAD, OLD MAIN ROAD, ANDERSON ROAD, STANFIELD LANE, INTO HILL BUS RANK, INTO HILL STREET, ANDERSON ROAD, OLD MAIN ROAD, GLENUGIE ROAD, LAUTH ROAD, CROMPTON STREET, SHEPSTONE ROAD, OTTO VOLEK ROAD, VALLEY VIEW ROAD, ESCOM ROAD, CHELSEA AVENUE, BLASE ROAD, TO TERMINUS AT NOTEX FACTORY.

FROM NOTEX FACTORY IN BLASE ROAD, ALONG BLASE ROAD, CHELSEA AVENUE, ESCOM ROAD, VALLEY VIEW ROAD, OTTO VOLEK ROAD SHEPSTONE ROAD, CROMPTON STREET, LAUTH ROAD, GLENGIE ROAD, OLD MAIN ROAD, ANDERSON ROAD, STANFORD LANE, INTO HILL STREET BUS RANK, INTO HILL STREET, ANDERSON ROAD, OLD MAIN ROAD, RICHMOND ROAD, MARIANNHILL ROAD, MILKY WAY, LEFT INTO GEMINI WAY, LEFT INTO CARINA WAY, RIGHT INTO CENTRAL DRIVE, LEFT INTO MILKY WAY, RIGHT INTO NEPTUNE DRIVE, RIGHT INTO MERCURY CRESCENT TO TERMINA POINT IN NEPTUNE DRIVE IT MERCURY CRESCENT.

ROUTE 15 MARIANNRIDGE TOWNSHIP TO DURBAN (WINTERTON ROAD BUS RANK) FROM THE CORNER OF NEPTUNE DRIVE AND MERCURY CRESCENT ALONG MERCURY CRESCENT, NEPTUNE DRIVE, MILKY WAY, MARIANNHILL ROAD RICHMOND ROAD, SWANFIELD ROAD, AUBREY ROAD, GILLITTS ROAD INTO SURPRISE FARM BUS RANK (BIERS RANK) SWANFIELD, RICHMOND ROAD, OLD MAIN ROAD, ANDERSON ROAD, STANFIELD LANE INTO PINETOWN HILL STREET BUS RANK THEN ALONG HILL STREET, ANDERSON ROAD, OLD MAIN ROAD, ANDERSON ROAD, STANFIELD LANE INTO PINETOWN HILL STREET BUS RANK THEN ALONG HILL STREET, ANDERSON ROAD, OLD MAIN ROAD, STAPLETON ROAD, GLIDE ON N3, R 103, JAN SMUTS HIGHWAY, BRICKFIELD ROAD, TO WINTERTON ROAD BUS RANK, AND RETURN FREEWAY) RAMSEY AVENUE, BEREA ROAD, OLD DUTCH ROAD, CENTENAR Y ROAD, MANSFIELD ROAD, TO WINTERTON ROAD BUS RANK, AND RETURN FROM WINTERTON ROAD BUS RANK ALONG MANSFIELD ROAD, CENTENARY ROAD, MANSFIELD ROAD, LOPOLD STREET, CANONGATE ROAD, N3, (WESTERN FREEWAY), OFF RAMP INTO BRICKFIELD ROAD, JAN SMUTS HIGHWAY, R103, GLIDE OF INTO UNNAMED ROAD LEADING TO STAPLETON ROAD, DUD MAIN ROAD, ANDERSON ROAD, OLD MAIN ROAD, SWANFIELD LANE, INTO PINETOWN HILL STREET BUS RANK THEN ALONG HILL STREET, ANDERSON ROAD, SWANFIELD ROAD, AUBREY ROAD, GILLITTS ROAD, INTO SURPRISE FARM BUS RANK (BIERS RANK), SWANFIELD ROAD, RICHMOND ROAD, MARIANNHILL ROAD, MULKY WAY, NEPTUNE DRIVE, TO THE TERMINUS AT THE COMER OF NEPTUNE DRIVE AND MERCURY CRESCENT. ROUTE 16 BOUTE 16

PERSONS AND THEIR PERSONAL EFFECTS FROM TERMINAL POINT TO NEPTUNE DRIVE AT MERCURY CRESCENT THEN LEFT ALONG MERCURY CRESCENT, RIGHT INTO NEPTUNE DRIVE, LEFT FROM TERMINAL POINT TO NEPTUNE DRIVE AT MERCURY CRESCENT THEN LEFT ALONG MERCURY CRESCENT, RIGHT INTO NEPTUNE DRIVE, LEFT INTO MILKY WAY, RIGHT INTO CENTRA L DRIVE, LEFT INTO CARINA ROAD, RIGHT INTO GEMINI WAY, LEFT INTO MIKY WAY, LEFT INTO MIKY ROAD, RICHMOND ROAD, OLD MAIN ROAD, ANDERSON ROAD, STANFIELD LANE, INTO HILL STREET BUS RANK, INTO HILL STREET, ANDERSON ROAD, OLD MAIN ROAD. STAPLETON ROAD, LINK ROAD N3, R 103, JAN SMUTS HIGHWAY, GLIDE ONTO N8, WESTERN FREEWAY, OLD DUTCH ROAD, CENTENARY ROAD, MANSFIELD ROAD INTO WINTERTON WALK BUS RANK, FROM WINTERTON WALK BUS RANK INTO MAISTELD ROAD, CENTENARY ROAD, MARKET ROAD, LEOPOLD STREET, CANONGATE ROAD, N8 WESTERN FREEWAY, GLIDE ON INTO JAN SMUTS HIGHWAY, RI03, GLIDE OFF INTO UNNAMED ROAD LEADING TO STAPLETON ROAD, STAPLETON ROAD, OLD MAIN ROAD, ANDERSON ROAD, STANFIELD LANE, INTO HILL STREET BUS RANK, INTO HILL STREET, ANDERSON ROAD, OLD MAIN ROAD, OLD MAIN ROAD, MANDERSON ROAD, STANFIELD LANE, INTO HILL STREET BUS RANK, INTO HILL STREET, MILKY WAY, RIGHT NEPTUNE DRIVE, RIGHT MERCURY CRESCENT, TO TERMINAL POINT IN NEPTUNE DRIVE AT MERCURY CERSCENT. CRESCENT

FROM MARIANNHILL, RICHMOND, OLD MAIN, ANDERSON ROADS, HILL AND MOODIE STREETS, OLD MAIN, STAPLETON ROAD, NATIONAL Nº ROADS, JAN SMUTS HIGHWAY, RANDLES ROAD, BRICKFIELD ROADS, TILLS CRESCENT, GLIDE ON FREEWAY, BEREA, OLD DUTCH, LEATHERN, MANSFIELD ROADS TO BUS RANK AND RETURN.

FROM DEMAT (TERMINAL POINT AT E.M. MOTALA STORE) VIA DEMAT ROAD, INTAKE ROAD, KLAARWATER ROAD, MB5, MR 455, KLAARWATER ROAD,



Department: Transport Province of KwaZulu-Natal GAZETTE LGKZNG22-2021-SEP

REGION: ALL

SHALLCROSS ROAD, BLUNDELL ROAD, MAIN ROAD, SARNIA ROAD, UNNAMED ROAD, SARNIA ROAD, UMBILO ROAD, SYDNEY ROAD, WARWICK AVENUE, INTO VICTORIA BUS TERMINUS AND RETURN FROM VICTORIA BUS TERMINUS INTO WARWICK AVENUE, WILLIAMS ROAD, SYDNEY ROAD, UMBILO ROAD, SARNIA ROAD, MAIN ROAD, BLUNDELL ROAD, SHALLCROSS ROAD, KLAARWATER ROAD, MR455, MR 85, KLAARWATER ROAD, INTAKE ROAD, DRAAT ROAD, TO TERMINICA AT EXAMONAL A CROSS TO STATE ROAD, DEMAT ROAD, TO TERMINUS AT E.M MOTALA STORE AT DEMAT. ROUTE 18

DEMAT TO DURBAN PERSONS AND THEIR PERSONAL EFFECTS

DEMAT (TERMINAL POINT AT E.M. MOTALA STORE) ALONG DEMAT ROAD (PILLAY'S ROAD) RIGHT INTO PEARL ROAD, LEFT INTO THORNTREE AVENUE, INTO SAVANNA ROAD, LEFT INTO ACCESS ROAD, RIGHT INTO M®5, LEFT INTO MR 455, RIGHT INTO KLAARWATER ROAD, RIGHT INTO GRANADA STREET, LEFT INTO CROSSMONR DRIVE, LEFT INTO MOORCROSS DRIVE, LEFT INTO SLIPWAY INTO HIGGINSON HIGHWAY, GRIMSBY ROAD , LEFT INTO SOUTH COAST ROAD, LEFT INTO EDWIN SWALES DRIVE (P610) ACCESS ROAD INTO SARNIA ROAD, UMBILO ROAD, SYDNEY ROAD, WARWICK

INTO SOUTH COAST HOAD, LEFT INTO EDWIN SWALES DHIVE (HE10) ACCESS HOAD INTO SANNA HOAD, UMBILO HOAD, SYDNEY HOAD, WARWICK AVENUE, INTO VICTORIA STREET BUS RANK. FROM VICTORIA STREET BUS RANK INTO WARWICK AVENUE, WILLIAMS ROAD, SYDNEY ROAD, UMBILO ROAD, SARNIA ROAD, ACCESS ROAD IN TO EDWIN SWALES DRIVE (R610) RIGHT INTO SOUTH COAST ROAD, RIGHT INTO GRIMSBY ROAD, HIGGINSON HIGHWAY, ACCESS ROAD INTO MOORCROSS DRIVE, RIGHT INTO CROSSMOOR DRIVE, RIGHT INTO GRANADA STREET, LEFT INTO KLAARWATER ROAD, LEFT INTO ME455, RIGHT INTO MR 85, LEFT INTO ACCESS ROAD, INTO SAVANNA DRIVE, IN TO THORNTREE AVENUE INTO PEARL ROAD, LEFT INTO DEMAT ROAD (PILLAY ROAD TO TERMINUS AT E.M MOTALA STORE IN DEMAT.

TO TERMINUS AT E.M. MOTALA STORE IN DEIVIAT. ROUTE 19 FROM INTAKE (MOTALA STORE) TO DURBAN (VICTORIA STREET BUS RANK) VIA UNNAMED ROAD, INTAKE ROAD, KLAARWATER ROAD, ROAD MR85, UNNAMED ROAD, GRANADA STREET, ROAD 1101, ROAD 934, ROAD 917, INTO SLIPWAY AND THEN ALONG HIGGINSON HIGHWAY, GRIMSBY ROAD, SOUTH COAST ROAD, EDWIN SWALES V C DRIVE, SARNIA ROAD, UNBILO ROAD, CONGELLA ROAD, SYDNEY ROAD, WARWICK AVENUE, TO TERMINAL POINT AT VICTORIA STREET BUS RANK AND RETURN VIA WARWICK AVENUE, WILLIAMS ROAD, CANBERRA ROAD, SYDNEY ROAD, CONGELLA ROAD, UMBILO ROAD, SARNIA ROAD, EDWIN SWALES V C DRIVE, SOUTH COAST ROAD, GRIMSBY ROAD, HIGGINSON HIGHWAY, INTO SLIPWAY AND THEN ALONG ROAD, SARNIA ROAD, EDWIN SWALES V C DRIVE, SOUTH COAST ROAD, GRIMSBY ROAD, HIGGINSON HIGHWAY, INTO SLIPWAY AND THEN ALONG ROAD 917, ROAD 934, ROAD 1101, GRANADA STREET, UNNAMED ROAD, ROAD MR85, KLAARWATER ROAD, INTAKE ROAD, UNNAMED ROAD TO ALONG ROAD 917, ROAD 934, ROAD 1101, GRANADA STREET, UNNAMED ROAD, ROAD MR85, KLAARWATER ROAD, INTAKE ROAD, UNNAMED ROAD TO TERMINAL POINT AT MOLALA STORE.

ROUTE 20

ROUTE 20 FROM MARINPINE'S BUS DEPOT IN MARIANNHILL TO POINT AND RETURN FROM MARINPINE'S BUS DEPOT IN MARIANNHILL, ALONG MR 468, RIGHT INTO MR 85, LEFT I NTO M R455, RIGHT INTO KL AARWATER ROAD, RIGHT INTO GRANADA STREET, LEFT INTO ROAD 1101 (CROSSMOOR,) LEFT INTO ROAD 917 (MOORCROSS DRIVE,) LINK ROAD INTO HIGGINSON HIGHWAY, ALONG HIGGINSON HIGHWAY INTO GRIMSBY ROAD, LEFT INTO SOUTH COAST ROAD, ALONG SOUTH COAST ROAD, LEFT INTO EDWIN SWALES VC DRIVE (R610) LINK ROAD INTO SARNIA ROAD, UMBILO ROAD, RIGHT INTO SYDNEY ROAD, WARWICK AVENUE, RIGHT INTO ALICE STREET, ALONG ALICE STREET, INTO OLD FORT ROAD, RIGHT INTO PRINCE ALFRED STREET, ALONG PRINCE ALFRED STREET, INTO CATO STREET, LEFT INTO WINDER STREET, ALONG WINDER STREET, RIGHT INTO POINT ROAD TO AUTHORIZED TERMINAL POINT AT THE END OF POINT ROAD IN VICINITY OF SIGNAL ROAD

AND RETURN FROM TERMINAL POINT AT END OF POINT ROAD IN THE VICINITY OF SIGNAL ROAD, ALONG POINT ROAD, LEFT INTO AND ALONG BAY AND RETURN FROM TERMINAL POINT AT END OF POINT ROAD IN THE VICINITY OF SIGNAL ROAD, ALONG POINT ROAD, LEFT INTO AND ALONG BAY TERRACE, LEFT INTO AND ALONG VICTORIA EMBANKMENT, RIGHT INTO AND ALONG STANGER STREET, LEFT INTO AND ALONG ORDNANCE ROAD, RIGHT INTO PRIOR ROAD, ALONG PRIOR ROAD, LEFT INTO AND ALONG OLD FORT ROAD, INTO AND ALONG LEOPOLD STREET, LEFT INTO AND ALONG MARKET ROAD, LEFT INTO WARWICK AVENUE, RIGHT INTO WILLIAMS ROAD, INTO SYDNEY ROAD, LEFT INTO UMBILO ROAD, INTO SARNIA ROAD, LINK ROAD INTO EDWIN SWALES DRIVE 8610), RIGHT INTO SOUTH COAST ROAD, ALONG SOUTH COAST ROAD, RIGHT INTO GRIMSBY ROAD, INTO HIGGINSON HIGHWAY, ALONG HIGGINSON HIGHWAY LINK ROAD INTO ROAD 601 (ARENA PARK) ROAD 917 (MOORCROSS DRIVE), RIGHT INTO ROAD 917 (MOORCROSS DRIVE), RIGHT INTO ROAD 1101 (CROSSRNOOR DRIVE), ALONG CROSSMOOR DRIVE, RIGHT INTO GRANADA STREET, LEFT INTO KLAARWATER ROAD, LEFT INTO MR455 RIGHT INTO MR 85, LEFT INTO MR 468 TO TERMINAL POINT AT MARINPINE'S BUS DEPOT. ROUTE 21 - CIRCULAR SERVICE FROM CUTSHWAYO'S KRAAL ADJOINING JOE BHANAS FARM TO MALVERN SHOPPING CENTRE PERSONS AND THEIR PERSONAL FEFECTS.

FROM CUTSHWAYO'S KRAAL ADJOINING JOE BHANAS FARM TO MALVERN SHOPPING CENTRE PERSONS AND THEIR PERSONAL EFFECTS FROM CUTSHWAYO'S KRAAL ADJOINING JOE BHANA'S FARM ALONG MR518, 468, 85, 455, RIGHT INTO KLAARWATER ROAD, RIGHT INTO GRANADA STREET, LEFT INTO ROAD 1101, LEFT INTO 917, LEFT INTO RAMP INTO HIGGINSON HIGHWAY, LEFT OFF RAMP INTO ASTRAL DRIVE, ALONG ASTRAL DRIVE, ERICA AVENUE, CROSS BRIDGE (UMHLATUZANA RIVER) INTO GARRICK ROAD, (CAVENDISH RAILWAY STATION) TURN LEFT OVER RAILWAY BRIDGE, PROCEED ALONG GARRICK ROAD, TURN LEFT INTO STELLA ROAD, ALONG STELLA ROAD, TURN RIGHT INTO RIDLEY PARK ROAD, RIGHT INTO MAIN ROAD (MALVERN RAILWAY STATION) ALONG MAIN ROAD, INTO SARNIA ROAD, TURN RIGHT INTO STELLA ROAD, TURN LEFT GARRICK ROAT OVER RAILWAY BRIDGE, TURN RIGHT (CAVENDISH RAILWAY STATION) GARRICK ROAD, ACROSS BRIDGE (UMHLATUZANA RIVER) INTO ERICA AVENUE ASTRAL DRIVE, UNDER WESTCLIFF RAILWAY STATION BRIDGE, TURN RIGHT ONTO RAMP INTO HIGGINSON HIGHWAY, INTO ROADD11, TURN LEFT GARRICK ROAT INTO RAIN ROAD 17, TURN RIGHT (CAVENDISH RAILWAY STATION) GARRICK ROAD, ACROSS BRIDGE (UMHLATUZANA RIVER) INTO ERICA AVENUE ASTRAL DRIVE, UNDER WESTCLIFF RAILWAY STATION BRIDGE, TURN RIGHT ONTO RAMP INTO HIGGINSON HIGHWAY, INTO ROADD11, TURN RIGHT INTO RAMP INTO HIGGINSON HIGHWAY, INTO ROADD11, TURN RIGHT INTO RANDA STREET, LEFT INTO KLAARWATER LEFT INTO MA455, 85, 468, 518, TO TERMINUS AT CUTSHWAYO'S KRAAL ADJOINING JOE BHANA'S FARM. SUBJECT TO THE CONDITION THAT ON THE FORWARD TRIP TO MALVERN SHOPPING CENTRE NO PASSENGERS BE PICKED UP AFTER THE JUNCTION OF ROAD 601 AND ROAD 917 IS REACHED AND ON THE RETURN TRIP FROM MALVERN SHOPPING CENTRE NO PASSENGERS BE SET DOWN UNTIL THE OF ROAD 601 AND ROAD 917 IS REACHED.

OF BOAD 601 AND BOAD 917 IS REACHED

SUBJECT TO THE FURTHER CONDITION THAT APPLICANT OBTAINS PERMISSION FROM THE MUNICIPALITY TO OPERATE THE SERVICE BOUTE 22

MARIANNHILL TO DURBAN (FREEWAY EXPRESS) FROM MARINPINE BUS DEPOT IN MARIANNHILL ALONG MR 468, MR 85, HIGGINSON HIGHWAY, GRIMSBY ROAD, SOUTH COAST ROAD, BLAMEY ROAD, LINK ROAD INTO SOUTHERN FREEWAY, LINK ROAD INTO MOORE ROAD, MOORE ROAD, SYDNEY ROAD, WARWICK AVENUE INTO VICTORIA STREET BUS BANK

AND RETURN

FROM VICTORIA STREET BUS RANK ALONG WARWICK AVENUE, WILLIAMS ROAD, LINK ROAD INTO SOUTHERN FREEWAY, LINK ROAD INTO BLAMEY ROAD, SOUTH COAST ROAD, GRIMSBY ROAD, HIGGINSON HIGHWAY, MR5, MR 468, TO TERMINUS AT MARINPINE BUS DEPOT IN MARIANNHILL. ROUTE 23 MARIANNRIDGE TO POINT ROAD

MARIANNRIDGE TO POINT ROAD FROM THE CORNER OF NEPTUNE DRIVE AND MERCURY CRESCENT ALONG MERCURY CRESCENT, NEPTUNE DRIVE, MILKY WAY, LEFT, RIGHT INTO CENTRAL DRIVE, LEFT IN TO CARINA ROAD, RIGHT INTO GEMINI WAY, LEFT INTO MILKY WAY, LEFT INTO MARIANNHILL ROAD, RICHMOND ROAD, OLD MAIN ROAD, STAPLETON ROAD, LINK ROAD N3, R 103, JAN SMUTS HIGHWAY, WESTRIDGE OVERPASS BRIDGE, RAMSEY AVENUE, BEREA ROAD NORTH, OLD DUTCH ROAD, ALICE STREET, OLD FORT ROAD, PRINCE ALFRED STREET, CATO STREET, WINDER STREET, POINT ROAD TO AUTHORISEI TERMINUS AT END OF POINT ROAD NEAR SIGNAL ROAD. FROM TERMINAL POINT AT END OF POINT ROAD NEAR SIGNAL ROAD, ALONG POINT ROAD TO AUTHORISEI BAY TERRACE, VICTORIA EMBANKMENT, STANGER STREET, ORDINANCE ROAD, PRIOR ROAD, OLD FORT ROAD, LEOPOLD STREET, CANONGATE ROAD, BEREA ROAD, BEREA ROAD SOUTH, JAN SMUTS HIGHWAY, R103, GLIDE OFF INTO UNNAMED ROAD LEADING TO STAPLETON ROAD, STAPLETON ROAD, LEFT INTO OLD MAIN ROAD, RICHMOND ROAD, MARIANNHILL ROAD, RIGHT IN TO MILKY WAY, RIGHT INTO GEMINI WAY, LEFT INTO CARINA ROAD, RIGHT INTO CENTRAL DRIVE, LEFT INTO MILKY WAY, RIGHT INTO NEPTUNE DRIVE, RIGHT INTO MERCURY CRESCENT TO TERMINAL POINT IN NEFTUNE DRIVE A MERCURY CRESCENT. POINT IN NEPTUNE DRIVE AT MERCURY CRESCENT.

BOUTE 24

ROUTE 24 CUTSHWAYO'S KRAA L TO DURBAN (VICTORIA STREET BUS RANK) FROM CUTSHWAYO'S KRAAL ALONG MR518, 468, 85, 455, RIGHT INTO KLAARWATER ROAD, RIGHT INTO GRANADA STREET, LEFT INTO ROADI 101, LEFT INTO ROAD 917, ON RAMP INTO HIGGINSON HIGHWAY, GRIMSBY ROAD, LEFT INTO SOUTH COAST ROAD, LEFT INTO EDWIN SWALES DRIVE (**16** 10), RIGHT INTO LINK ROAD INTO SARNIA ROAD, CONGELLA ROAD, UMBILO ROAD, RIGHT INTO SYDNEY ROAD, WARWICK AVENUE, OLD DUTCH ROAD, ALICE STREET, RIGHT INTO MARKET ROAD, INTO VICTORIA BUS RANK AND RETURN FROM VICTORIA STREET BUS RANK, WARWICK AVENUE, WILLIAMS ROAD, CANBERRA ROAD, LEFT INTO SYDNEY ROAD, LEFT INTO GRIMSBY ROAD, HIGHINSON HIGHWAY, OFF RAMP INTO ROAD601/917, RIGHT INTO GRANADA STREET, LEFT INTO GRANADA STREET, LEFT INTO GRANADA STREET, LEFT INTO GRANADA STREET, BUS RANK, WARWICK AVENUE, OLD DUTCH ROAD, CANBERRA ROAD, LEFT INTO SYDNEY ROAD, LEFT INTO GRIMSBY ROAD, HIGHWAY, OFF RAMP INTO ROAD601/917, RIGHT INTO GRANADA STREET, LEFT INTO KLAARWATER ROAD, LEFT INTO GRANADA STREET, LEFT INTO KLAARWATER ROAD, LEFT INTO MR455, MR 85, MR 468, MR 518 TO CUTSHWAYO'S KRAAL CUTSHWAYO'S KRAAL.

ROUTE 25 A PARTY OF PERSONS WHO HAVE ORGANISED THEMSELVES INTO A GROUP, AND THEIR PERSONAL EFFECTS, FROM POINTS WITHIN A RADIUS OF



(I) A WEDDING (II) A FUNERAL

transport

Department: Transport Province of KwaZulu-Natal

OB MORE OF THE FOLLOWING OCCASIONS

GAZETTE

LGKZNG22-2021-SEP

25KM (TWENTY-FIVE KILOMETRES) FROM MARIANNHILL POST OFFICE TO POINTS WITHIN THE REPUBLIC OF SOUTH AFRICA AND RETURN TO POINTS WITHIN A RADIUS OF 25KM (TWENTY-FIVE KILOMETRES) FROM MARIANNHILL POST OFFICE. SUBJECT: TO THE EXPLICIT CONDITION THAT THE CONVEYANCE OF SUCH A GROUP OF PERSONS MAY ONLY BE UNDERTAKEN IF SAME GROUP OF PERSONS UNDERTAKE THE FORWARD JOURNEY AND THE RETURN JOURNEY AS A PARTY FOR THE EXCLUSIVE MUTUAL PURPOSE TO ATTEND ONE

REGION: ALL

(III) A RELIGIOUS GATHERING (V) A PICNIC OF ANY OTHER SIMILAR FORM OF ORGANISED AMUSEMENT OR RECREATION (V) A PICNIC OF ANY OTHER SIMILAR FORM OF ORGANISED AMUSEMENT OR RECREATION RÓUTE 25 PERSONS WHO ARE IN POSSESSION OF VAL ID RAIL OR S.A RAILWAY ROAD TRANSPORT SERVICE TICKET AND PARCELS ON A VEHICLE HIRE BASIS ON BEHALF OF THE S.A RAILWAYS, ON ROUTES OR WITHIN AREAS COVERED BY PERMITS ISSUED TO THE S.A RAIL WAYS BY LOCAL ROAD TRANSPORTATION BOARDS, WITHIN THE PROVINCE OF NATAL. TRANSPORTATION BUARDS, WITHIN THE PROVINCE OF NATAL. ROUTE 26A FROM ST. WENDOLIN TO DURBAN VIA ESCOMBE FROM ST. WENDOLIN ALONG ST. WENDOLIN ROAD MR85 (M 1) MR 455 (M34), KLAARWATER ROAD, SHALLCROSS ROAD, BLUNDELL ROAD, MAIN ROAD, SARNIA ROAD, UMBILO ROAD, SYDNEY ROAD, WARWICK AVENUE INTO VICTORIA STREET. AND RETURN FROM VICTORIA STREET BUS RANK INTO WARWICK AVENUE, WILLIAM ROAD, SYDNEY ROAD, UMBILO ROAD, SARNIA ROAD , MAIN ROAD ROUTEN FROM VICTORIA STREET BUS RANK INTO WARWICK AVENUE (M44) MR856 (M41) STONEY ROAD, UMBILO ROAD, SARNIA ROAD , MAIN ROAD, BLUNDELL ROAD, SHALLCROSS ROAD, KLAARWATER ROAD, MR455 (M34) MR85 (M 1) ST, WENDOLIN ROAD, ROUTE 26B BREDASFONTEIN TO DURBAN FROM BREDASFONTEIN ALONG D 72, D561, 2M 65, EASTERLY DIRECTION KNOWN AS MNTANONTENENGAYO, PASS CLIFTON HEIGHTS STORE, ALONG 2016 KNOWN AS ZWELIBONUU PASS MKHIZE STORE PASS AMADUNGE BOTTLE STORE WERE WE MEET UMLAAS BRIDGE RIGHT MR518, MR 468, M1, UNNAMED ROAD, KLAARWATER ROAD, GRANADA STREET, CROSSMOOR DRIVE, MOORCROSS DRIVE, LINK ROAD, HIGGINSON HIGHWAY, GRIMSBY ROAD, SOUTH COAST ROAD, EDWIN SWALES DRIVE, UMBILO ROAD, GALE STREET, WARWICK AVENUE TO VICTORIA BUS TERMINAL AND RETURN VIA THE SAME ROUTE. ROUTE 27 ROUTE 27 FROM ST. WENDOLIN TERMINUS ALONG ST. WENDOLIN ROAD, MR85, MARIANNHILL ROAD, WESTMEAD ROAD, CIRCUIT ROAD, CLARK ROAD, MOSS ROAD. ALEXANDRA ROAD, TRAFFORD ROAD, GILLITTS ROAD, RICHMOND ROAD, OLD MAIN ROAD, ANDERSON ROAD, STANFIELD LANE, HILL STREET BUS TERMINUS, HILL STREET, ANDERSON ROAD, OLD MAIN ROAD, CROMPTON ROAD, SHEPSTONE ROAD, OTTO VOLEK ROAD, VALLEY VIEW ROAD, ESCOM ROAD, CHELSEA ROAD, BLASE ROAD, TO AT NOTEX FACTORY IN BLASE ROAD. AND RETURN FROM NOTEX FACTORY IN BLASE ROAD, ALONG BLASE ROAD, CHELSEA AVENUE, ESCOM ROAD, VALLEY VIEW ROAD, OTTO VOLEK ROAD, SHEPSTONE ROAD, CROMPTON STREET, OLD MAIN ROAD, ANDERSON ROAD, STANFIELD ROAD, HILL STREET BUS RANK, HILL STREET, ANDERSON ROAD, OLD MAIN ROAD, RICHMOND ROAD, ALEXANDRA ROAD, MALCOLM ROAD, CIRCUIT ROAD, WESTMEAD ROAD, MARIANNHILL ROAD, MR 85, ST WENDOLIN ROAD TO TERMINUS AT ST WENDOLIN. ROUTE 28 ROUTE 28 KLAARWATER TOWNSH IP ALONG KLAARWATER ROAD, MR85, MARIANNHILL ROAD, WESTMEAD ROAD, CIRCUIT ROAD, CLARK ROAD, MOSS ROAD, ALEXANDRA ROAD, TRAFFORD ROAD, GILLITTS ROAD, RICHMOND ROAD, OLD MAIN ROAD, ANDERSON ROAD, STANFIELD ROAD, HILL STREET TERMINUS, HILL STREET, ANDERSON ROAD, OLD MAIN ROAD, CROMPTON ROAD, SHEPSTONE ROAD, OTTO VOLEK ROAD, VALLEY VIEW ROAD, ESCOM ROAD, CHELSEA AVENUE, BLASE ROAD, TO TERMINUS AT NOTEX FACTORY IN BLASE ROAD. AND RETURN FROM NOTEX FACTORY IN BLASE ROAD, ALONG BLASE ROAD, CHELSEA AVENUE, ESCOM ROAD, VALLEY VIEW ROAD, OTTO VOLEK ROAD, SHEPSTONE ROAD, CROMPTON STREET, OLD MAIN ROAD, ANDERSON ROAD, STANFIELD ROAD, HILL STREET TERMINUS, HILL STREET, ANDERSON ROAD, OLD MAIN ROAD, RICHMOND ROAD, ALEXANDRA ROAD, ALBERT ROAD, MALCOLM ROAD, CIRCUIT ROAD, WESTMEAD ROAD, MARDIANDHUL POAD NR 95 (MARDING TO TERMINUS AT KIAADWATER DOAD DA LEXANDRA ROAD, ALBERT ROAD, MALCOLM ROAD, CIRCUIT ROAD, WESTMEAD ROAD, AND RETURN UL POAD NR 95 (MARDING TO TERMINUS AT NOTEX FACTORY IN BLASE ROAD, CHELSEA AVENUE, BODY AND ROAD, OLD MAIN ROAD, RICHMOND ROAD, ALEXANDRA ROAD, ALBERT ROAD, MALCOLM ROAD, CIRCUIT ROAD, WESTMEAD ROAD, AND RESTING ROAD, DAR 95 (MARDING TO TERMINUS AT KIAADWATER DOAD DAN DE ADWATER TOWNSHING TOWNSHING AND ROAD DAR DAR ADWATER DOAD TO TERMINE AT KIAADWATER DOAD DAN DE ADWATER TOWNSHING ADWATER DOAD DAN DE ADWATER DOAD DAN DE ADWATER DOAD ADWATER DOAD DAN DE MARDAD. MABIANNHILL ROAD. MR 85. KLAARWATER ROAD TO TERMINUS AT KLAARWATER ROAD IN KLAARWATER TOWNSHIP KWA NDENGEZI TO PINETOWN AND NEW GERMANY KWA NDENGEZI TO PINETOWN AND NEW GERMANY FROM KWA NDENGEZI STARTING POINT OPPOSITE KWA NDENGEZI SHOPPING CENTRE ALONG UNNAMED ROAD FOR APPROXIMATEL%.0 KILOMETRES, TURN LEFT INTO ROAD 518 PROCEED ALONG ROAD 518, PASS LINDA STORE AT JUNCTION OF ROAD559 TURN RIGHT VIA ST. XAVIER SCHOOL ALONG ROAD 559, TURN LEFT INTO MI VIA ST MARY'S HOSPITAL, MARIANNHILL ROAD, WESTMEAD ROAD, RIGHT INTO CIRCUIT ROAD, RIGHT INTO CLARK ROAD, RIGHT INTO A LEXANDRA ROAD, LEFT INTO MI ROAD, OLD MAIN ROAD, ANDERSON ROAD, STANFIELD LANE, INTO HILL STREET BUS TERMINUS INTO HILL STREET, ANDERSON ROAD, RIGHT INTO OLD MAIN ROAD, LEFT GLENRIDGE ROAD, LAUTH ROAD, LEFT INTO CROMPTON LEFT SHEPSTONE ROAD, RIGHT BLASE AVENUE, RIGHT CHELSEA AVENUE, TO TERMINAL POINT IN CHELSEA AVENUE, (OPPOSITE NOTEX FACTORY). RETHRN FOM NOTEX FACTORY IN CHELSEA AVENUES LEFT INTO ESCOM ROAD, PINESIDE ROAD, RIGHT INTO ST JOHNS AVENUE, LEFT INTO CROMPTON STREET, RIGHT INTO LAUTH ROAD, LEFT INTO GLENRIDGE ROAD, RIGHT INTO OLD MAIN ROAD, LEFT INTO ANDERSON ROAD, LEFT INTO STANFIELD LANE, INTO HILL STREET BUS TERMINUS, INTO HILL STREET, ANDERSON ROAD, LEFT INTO OLD MAIN ROAD, M, RIGHT INTO ALEXANDRA ROAD, LEFT INTO ALBERT ROAD, RIGHT INTO MALCOLM ROAD, LEFT INTO CIRCUIT ROAD, LEFT INTO WESTMEAD ROAD, RIGHT INTO MLEXANDRA ROAD, STARY'S HOSPITAL, MARIANNHILL ROAD, RIGHT INTO ROAD 559 VIA ST XAVIER SCHOOL LEFT INTO ROAD518 PASS LINDA STORE RIGHT INTO KWA NDENGEZI TOWNSHIP, ALONG TOWNSHIP FOR APPROXIMATELY4.0 KILOMETRES TO TERMINUS AT KWA NDENGEZI SHOPPING CENTRE. ROUTE 30 PERSONS AND THEIR PERSONA L EFFECTS PERSONS AND THEIR PERSONA LEFECTS KWA NDENGEZI TO PINETOWN AND RETURN FORWARD JOURNEY FROM KWA NDENGEZI (STARTING POINT OPPOSITE KWA NDENGEZI SHOPPING CENTRE) (MAGISTERIAL DISTRICT OF PINETOWN) ALONG UNNAMEDA, 0 KILOMETRES, TURN RIGHT ONTO ROAD 518 PROCEED ALONG ROAD 518 TO ROAD 468, PROCEED ALONG ROAD 468 TO THE JUNCTION WITH ROAD 85, TURN LEFT ONTO ROAD 85 CONTINUE ALONG ROAD 85 PAST THE JUNCTION OF ROAD 559, PROCEEDING ALONG ROAD 85, MARIANNHLL ROAD, RICHMOND ROAD, WESTERN INTERCHANGE AND OLD MAIN ROAD, FROM OLD MAIN ROAD TURN RIGHT INTO ANDERSON STREET TURN LEFT INTO STANFIELD LANE TO THE HILL BUS RANK. FRUNN JOURNEY FROM HILL STREET BUS RANK TURN RIGHT INTO HILL STREET AND RIGHT INTO ANDERSON STREET, FROM ANDERSON STREET TURN LEFT INTO OLD MAIN ROAD FOLLOW FORWARD JOURNEY IN REVERSE. ALTERNATE FORWARD JOURNEY FROM KWA NDENGEZI STARTING POINT OPPOSITE KWA NDENGEZI SHOPPING CENTRE (MAGISTERIAL DISTRICT OF PINETOWN) ALONG UNNAMED FROM THE STARTING POINT IN CHELSEA AVENUE LEFT ESCOM BOAD PINESIDE AVENUE BIGHT ST. JOHN'S AVENUE LEFT CROMPTON STREFT FROM THE STARTING POINT IN CHELSEA AVENUE, LEFT ESCOM HOAD, PINESIDE AVENUE, RIGHT ST. JOHN'S AVENUE, LEFT CHOMPTON STREET, RIGHT LAUTH ROAD. LEFT GLENUGIE ROAD, LEFT GLENUGIE AVENUE, RIGHT OLD MAIN ROAD, LEFT ANDERSON STREET, LEFT STANSFIELD LANE, RIGHT INTO HILL STREET BUS RANK, FROM HILL STREET BUS RANK TURN RIGHT INTO HILL STREET, RIGHT INTO ANDERSON STREET, FROM ANDERSON STREET TURN LEFT INTO OLD MAIN ROAD, VIA WESTERN INTER-CHANGE AND RICHMOND ROAD TO SWANSFIELD ROAD, TURN RIGHT INTO SWANSFIELD ROAD, LEFT INTO OLD MAIN ROAD, VIA WESTERN INTER-CHANGE AND RICHMOND ROAD TO SWANSFIELD ROAD, TURN RIGHT INTO SWANSFIELD ROAD, LEFT INTO AUBREY ROAD TO JUNCTION OR AUBREY ROAD AND RICHMOND ROAD TURN LEFT INTO GLITTS ROAD AND AND LEFT INTO SWANSFIELD ROAD, LEFT INTO AUBREY ROAD TO JUNCTION OF SWANSFIELD ROAD AND RICHMOND FOAD TO SWANSFIELD ROAD AND AND LEFT



Department: Transport Province of KwaZulu-Natal

GAZETTE LGKZNG22-2021-SEP

REGION: ALL

RICHMOND ROAD, TURN RIGHT INTO RICHMOND ROAD AND PROCEED ALONG RICHMOND ROAD TO JUNCTION OF RICHMOND ROAD AND RIGHT INTO ALEXANDER ROAD, TURN RIGHT INTO ALEXANDER ROAD TURN LEFT INTO ALBERT ROAD, RIGHT INTO MALCOLM ROAD TO JUNCTION OF MALCOLM ROAD, TURN LEFT INTO CIRCUIT ROAD TO JUNCTION OF CIRCUIT ROAD AND WESTMEAD ROAD TURN LEFT INTO WESTMEAD ROAD AND

MARIANNHILL ROAD. TURN RIGHT INTO ROAD 468 AND PROCEED ALONG ROAD 468 WHICH BECOMES ROAD 518 PROCEED ALONG ROAD 518 TO KWA NDENGEZI TURN RIGHT INTO ROAD 468 AND PROCEED ALONG ROAD 468 WHICH BECOMES ROAD 518 PROCEED ALONG ROAD 518 TO KWA NDENGEZI TOWNSHIP TURN OFF, TURN LEFT INTO UNNAMED ROAD AND PROCEED ALONG APPROXIMATELY4.0 KILOMETRES OF UNNAMED ROAD TO STARTING POINT OPPOSITE KWA NDENGEZI SHOPPING CENTRE.

ROUTE 32

PERSONS AND THEIR PERSONAL EFFECTS FROM KWA NDENGEZI TOWNSHIP TO MPUMALANGA COURT HOUSE AND RETURN

ROUTE DESCRIPTION

HOUTE DESCHIPTION FROM KWA NDENGEZI TOWNSHIP ALONG MAIN KWA NDENGEZI ROAD VIA LINDA STORE TO INTERSECTION OF PROVINCIAL ROAD559 THEN LEFT IN PR 559, PROCEED WITH PR 559 UNTIL INTERSECTION OF PR 559 WITH PR 454 THEN RIGHT ALONG PR 454 UNTIL INTERSECTION WITH NATIONAL ROAD N3, TUBN LEFT INTO N3 AND PROCEED ALONG THIS ROAD UNTIL THE HAMMERSDALE TURN-OFF THEN LEFT INTO PR385 TO HAMMERSDALE, PROCEED ALONG THIS ROAD UNTIL KELLY ROAD TURN-OFF, THEN LEFT INTO KELLY ROAD BUS RANK, BACK ALONG KELLY ROAD AND THEN LEFT INTO PR385, PROCEED ALONG THIS ROAD UNTIL THE MPUMALANGA TURN-OFF, THEN LEFT UNTIL MPUMALANGA MAGISTRATES COURT AND RETURN ALONG THE SAME ROUTE.

ROUTE 33

TEOM KRANSKLOO F FARM DURBAN (WINTERTON) VIA CLAIRMONT ROAD (WYEBANK) FIELDS HILL 1613 PINETOWN, OLD MAIN ROAD, ANDERSON ROAD, HILL STREET BUS RANK, ANDERSON ROAD, OLD MAIN ROAD, STAPLETON ROAD, JAN SMUTS HIGHWAY, WESTERN FREEWAY B, SUBJECT TO THE RESTRICTION THAT ON JOURNEYS FROM KRANSKLOOF NO PASSENGERS BE PICKED UP AT ANY POINT WITHIN HALF A MILE FROM WYEBANK RAIWAY STATION AND ON JOURNEYS TO KRANSKLOOF NO PASSENGERS BE SET DOWN AT ANY POINT WITH IN HALF A MILE FROM WYEBANK RAILWAY STATION .

ROUTE 35 MARIANNHILL -SOLDIERS WAY BUS RANK FROM CUTSHWAYO KRAAL ALONG MF518, MR 468, MR 85, MR455, KLAARWATER ROAD, GRANADA STREET, CROSSMOOR DRIVE, MOORCROSS DRIVE,

HIGGINSON HIGHWAYO KHAAL ALONG MIB 18, MH 468, MH 85, MH 459, KLAARWATEH HOAD, GHANADA STHEET, CHOSSMOOH DHIVE, MOOHCHOSS DHIVE HIGGINSON HIGHWAY, GRIMSBY ROAD, SOUTH COAST ROAD, EDWIN SWALES DRIVE (R610) LINK ROAD INTO SARNIA ROAD, UMBI LO ROAD, SYDNEY ROAD, WARWICK AVENUE, AL ICE STREET, SOLDIERS WAY BUS RANK. AND RETURN FROM SOLDIERS WAY BUS RANK ALONG QUEEN STREET, FIELD STREET, LEOPOLD STREET, MARKET ROAD, WARWICK AVENUE, WILLIAM ROAD, SYDNEY ROAD, UMBILO ROAD, SARNIA ROAD, EDWIN SWALES DRIVE (R610) SOUTH COAST ROAD, GRIMSBY ROAD, HIGGINSON HIGHWAY, LINK ROAD INTO MOORCROSS DRIVE, CROSSMOOR DRIVE, GRANADA STREET, KLAARWATER ROAD, MRI55, MR 85, MR 468, MR 518 TO TERMINUS AT CUTSHWAYO KRAAL.

ALTERNATIVELY SOLDIERS WAY BUS RANK, QUEEN STREET, RUSSEL STREET, LEOPOLD STREET, MARKET ROAD, WARWICK AVENUE.

OR SOLDIERS WAY, QUEEN STREET, ALBERT STREET, LEOPOLD STREET, MARKET ROAD, WARWICK AVENUE

FOOLD SO FROM DURBAN (VICTORIA STREET BUS RANK) TO WELBEDACHT (BHANA'S STORE) AND RETURN VIA WARWICK AVENUE, GALE STREET ALTERNATIVELY SYDNEY, UMBILO, STELLA, CARRICK, WELBEDACHT ROAD TO OUTER TERMINAL.

FROM BHANA'S STORE (WELBEDACHT) AND ROAD 751 AND ROAD 918 AND ALTERNATIVELY ROAD901 AND ROAD 601, AND INTO HIGGINSON HIGHWAY AND INTO A PORTION OF ERICA AVENUE, ALTERNATIVELY, FALCON STREET, SYRINGA AVENUE, FINCH STREET, AND ERICA ROAD (STOR/CARRICK ROAD, STELLA ROAD, UMBILO ROAD, CONGELLA ROAD, ALTERNATIVELY GALE STREET, WARWICK AVENUE AND INTO VICTORIA STREET BUS RANK EXTENSION AND RETURN VIA THE ABOVE MENTIONED ROUTES.

BOUTE 38 FROM BHANA'S STORE (WELBEDACHT) TO DURBAN VIA ROAD 915, AND ROAD 918 AND 917 AND ALTERNATIVELY ROAD901 AND 601 INTO HIGGINSON HIGHWAY, GRIMSBY ROAD, SOUTH COAST ROAD, EDWIN SWALES DRIVE, SARNIA ROAD, UMBILO, CONGELLA ROAD ALTERNATIVELY, GALE STREET, SYDNEY ROAD, WARWICK AVENUE, AND VICTORIA STREET BUS RANK EXTENSION AND RETURN VIA THE ABOVE-MENTIONED ROUTES.

SYDNEY ROAD, WARWICK AVENUE, AND VICTORIA STREET BUS RANK EXTENSION AND RETURN VIA THE ABOVE-MENTIONED ROUTES. ROUTE 39 FROM VICTORIA BUS RANK INTO WARWICK AVENUE, WILLIAMS ROAD, SYDNEY ROAD, UMBILO ROAD, CONGELLA ROAD, SARNIA ROAD, ACCESS ROAD, INTO EDWIN SWALES DRIVE, SOUTH COAST ROAD, GRIMSBY ROAD, HIGGINSON HIGHWAY, ACCESS ROAD INTO MOORCROSS DRIVE, CROSSMOOR DRIVE, GRANADA STREET, KLAARWATER ROAD, MR455, MR85, MARIANNHILL ROAD, RICHMOND ROAD, OLD MAIN ROAD, ANDERSON ROAD, STANFIELD LANE INTO HILL STREET BUS RANK, AND RETURN FROM HILL STREET BUS RANK INTO HILL STREET, ANDERSON ROAD, OLD MAIN ROAD, RICHMOND ROAD, MARIANNHILL ROAD, MR 85, MR 455, KLAARWATER ROAD, GRANADA STREET, CROSSMOOR DRIVE, LEFT INTO MOORCROSS DRIVE, ACCESS ROAD, INTO HIGGINSON HIGHWAY, GRIMSBY ROAD, SOUTH COAST ROAD, EDWIN SWALES DRIVE, ACCESS ROAD INTO SARNIA ROAD DRIVE, ACCESS ROAD, INTO HIGGINSON HIGHWAY, GRIMSBY ROAD, SOUTH COAST ROAD, EDWIN SWALES DRIVE, ACCESS ROAD INTO SARNIA ROAD UMBILO ROAD, SYDNEY ROAD, WARWICK AVENUE INTO VICTORIA BUS RANK. BOUTE 40

ROUTE 40 FROM TERMINUS IN INTAKE (MOTALA STORE) ALONG INTAKE ROAD, DEMAT ROAD, (PIILAY ROAD), PEARL ROAD, THORNTREE AVENUE, SAVANNA ROAD, ACCESS ROAD, MR 85, HIGGINSON HIGHWAY, GRIMSBY ROAD, SOUTH COAST ROAD, EDWIN SWALES DRIVE (RE10), LINK ROAD INTO SARNIA ROAD, UMBILO ROAD, SYDNEY ROAD, WARWICK AVENUE, ALICE STREET, OLD FORT ROAD, PRINCE ALFRED STREET, CATO STREET, WINDER STREET POINT ROAD, TO AUTHORISED TERMINUS AT THE END OF POINT ROAD NEAR SIGNAL ROAD. FROM TERMINAL AT POINT AT THE END OF SIGNAL ROAD ALONG POINT ROAD, BAY TERRACE, VICTORIA EMBANKMENT, STANGER STREET, ORDINANCE ROAD, LEOPOLD STREET, WARWICK AVENUE, WILLIAMS ROAD, SYDNEY ROAD, UMBILO ROAD, SARNIA, LINK ROAD INTO EDWIN SWALES DRIVE. (R610), SOUTH COAST ROAD, GRIMSBY ROAD, HIGGINSON HIGHWAY, MR85, ACCESS ROAD, SAVANNA DRIVE, THORNTREE AVENUE, PEARL ROAD, DEMAT ROAD (PILLAY ROAD), INTAKE TO TERMINUS AT MOTAL A STORE INTAKE TERMINUS AT MOTALA STORE INTAKE. BOUTE 41

ST. MARY'S HOSPITAL TO POINT ROAD

ST. MARY'S HOSPITAL TO POINT HOAD FROM TERMINAL POINT AT ST. MARY'S HOSPITAL ALONG UNNAMED ROAD, MRB5, MARIANNHILL ROAD, RICHMOND ROAD, OLD MAIN ROAD, ANDERSON ROAD, STANFIELD LANE, HILL STREET BUS RANK, INTO HILL STREET BUS RANK, ANDERSON ROAD, OLD MAIN ROAD, STAPLETON ROAD, LINK ROAD INTO N3. R103, JAN SMUTS HIGHWAY, WESTRIDGE OVERPASS BRIDGE, RAMSEY AVENUE, BEREA ROAD NORTH, OLD DUTCH ROAD, CENTENARY ROAD, MANSFIELD ROAD, WINTERTON WALK BUS RANK, MANSFIELD ROAD, CENTENARY ROAD, ALICE STREET, OLD FORT ROAD, NMR

AVENUE, SOMTSEU ROAD, STANGER STREET, PRINCE ALFRED STREET, CATO STREET, WINDER STREET, POINT ROAD, ALCE STREET, OLD FORT ROAD, MWR AVENUE, SOMTSEU ROAD, STANGER STREET, PRINCE ALFRED STREET, CATO STREET, WINDER STREET, POINT ROAD TO TERMINAL POINT AT END C POINT ROAD IN THE VICINITY OF SIGNAL ROAD. AND RETURN FROM TERMINAL POINT ALONG POINT ROAD, BAY TERRACE, VICTORIA EMBANKMENT, STANGER STREET, SOMTSEU ROAD, NMR AVENUE. WALNUT ROAD, ORDINANCE ROAD, PRIOR ROAD, OLD FORT ROAD, LEOPOLD STREET, CANONGATE ROAD, BEREA ROAD, BEREA ROAD, SOUTH, JAN SMUTS HIGHWAY. R103, N3, GLIDE OFF INTO UNNAMED ROAD LEADING TO STAPLETON ROAD, OLD MAIN ROAD, ANDERSON ROAD, STANFIELD LANE, HILL STREET BUS RANK, HILL STREET, ANDERSON ROAD, OLD MAIN ROAD, RICHMOND ROAD, MARIANNHILL ROAD, MB5, TO TERMINUS AT ST. MARY'S HOSPITAL.

ROUTE 42 FROM CORNER OF NEPTUNE DRIVE AND MERCURY CRESCENT ALONG MERCURY CRESCENT, NEPTUNE DRIVE, MILKY WAY, RIGHT INTO CENTRAL DF FROM CORNER OF NEPTUNE DRIVE AND MERCURY CRESCENT ALONG MERCURY CRESCENT, NEPTUNE DRIVE, MILKY WAY, RIGHT INTO CENTRAL DF FROM CORNER OF NEPTUNE DRIVE AND MERCURY CRESCENT ALONG MERCURY CRESCENT, NEPTUNE DRIVE, MILKY WAY, RIGHT INTO CENTRAL DF VE, LEFT INTO CARINA ROAD, RIGHT INTO GEMINI WAY, LEFT INTO MILKY WAY, RIGHT INTO MARIANNHILL ROAD, MBS, HIGGINSON HIGHWAY, GRIMSBY ROAD, SOUTH COAST ROAD, EDWIN SWALES DRIVE (R610), ACCESS ROAD INTO SARNIA ROAD, UMBILO ROAD, SYDNEY ROAD, WARWICK AVENUE, ALICE STREET, OLD FORT ROAD, NMR AVENUE, SOMTSEU ROAD, STANGER STREET, PRINCE ALFRED STREET, CATO STREET, WINDER STREET, POINT ROAD, TO TERMINAL POINT AT THE END OF POINT ROAD IN THE VICINITY OF SIGNAL ROAD. RETURN FROM TERMINAL POINT IN POIN ROAD IN THE VICINITY OF SIGNAL ROAD, POINT ROAD, BAY TERRACE, VICTORIA EMBANKMENT, STANGER STREET, SOMTSEU ROAD, NMR AVENUE, WALNUT ROAD, ORDINANCE ROAD, LEOPOLD STREET, WARWICK AVENUE. WILLIAMS ROAD, SYDNEY ROAD, UMBILO ROAD, SARNIA ROAD, ACCESS ROAD INTO EDWIN SWALES DRIVE (R610) SOUTH COAST ROAD, GRIMSBY ROAD, HIGGINSON HIGHWAY, M R85, MARIANNHILL ROAD, MILKY WAY, RIGHT INTO GEMINI WAY, LEFT INTO CARINA ROAD, RIGHT INTO CENTRAL DRIVE, LEFT INTO MILKY WAY, RIGHT INTO NEPTUNE DRIVE, RIGHT INTO MERCURY CRESCENT TO TERMINAL POINT IN NEPTUNE DRI VE AT MERCURY CRESCENT.

CRESCENT.

ROUTE 43 HILLVIEW - SHALLCROSS - DURBAN





Department: Transport Province of KwaZulu-Natal

GAZETTE LGKZNG22-2021-SEP

REGION: ALL

SHALLCROSS-DURBAN

SHALLCROSS-DUHBAN KLAARWATER ROAD, WINGEN WALK, RAS DASHAN STREET, HILLVIEW DRIVE, CHILTERN DRIVE, SHALLCROSS ROAD, BLUNDELL ROAD, MAIN ROAD, SARNIA ROAD, UMBILO ROAD, BEREA ROAD, WEST STREET, BRICKHILL ROAD, PINE STREET TO TERMINUS IN PINE STREET, PINE STREET ALONG PINE STREET, FIELD STREET, COMMERCIAL ROAD, PINE STREET, BRICKHILL ROAD, SMITH STREET, SYDNEY ROAD, UMBILO ROAD, SARNIA ROAD, MAIN ROAD, BLUNDELL ROAD, SHALLCROSS ROAD, CHILTERN ROAD, HILLVIEW ROAD, RAS DASHAN STREET, WINGEN WALK TO TERMINUS KLAARWATER ROAD. ROUTE 51

PINETOWN - DURBAN

FROM HILL STREET BUS TERMINUS ALONG HILL STREET ANDERSON ROAD, OLD MAIN ROAD, STAPLETON ROAD, 1813, N3, R103, JAN SMUTS HIGHWAY, BRICKFIELD ROAD, TILLS CRESCENT, 18, BEREA ROAD, OLD DUTCH ROAD, ALICE STREET , MARKET ROAD INTO VICTORIA BUS RANK. ALTERNATIVELY

NS, WESTERN FREEWAY, OFF RAMP RAMSEY AVENUE, BEREA ROAD NORTH, CLEAVER ROAD BRIDGE, BEREA ROAD, WEST STREET, POINT ROAD, ROCHESTER STREET, GILLESPIE STREET, PRINCE STREET TO TERMINUS IN BELL STREET. RETURN

BELL STREET, ERSKINE TERRACE, RUTHERFORD STREET, POINT ROAD, WEST STREET, FAREWELL STREET, SMITH STREET, BEREA ROAD, & GLIDE OFF RAMP INTO BRICKFIELD ROAD, JAN SMUTS HIGHWAY, R103, N3, R613, STAPLETON ROAD, OLD MAIN ROAD, ANDERSON ROAD, STANFIELD LANE INTO HILL STREET BUS RANK.

RETURN VICTORIA STREET RANK INTO WARWICK AVENUE, CANONGATE ROAD, WESTERN FREEWAY, 10, OFF RAMP INTO BRICKFIELD ROAD, JAN SMUTS HIGHWAY, R103, N3, R613, STANFIELD LANE INTO HILL STREET BUS RANK.

ROUTE 52

SHALLCROSS- DURBAN KLAARWATER ROAD, WINGEN WALK, RAS DASHAN STREET, HILLVIEW DRIVE, CHILTERN DRIVE, SHALLCROSS ROAD, BLUNDELL ROAD, MAIN ROAD, SARNIA ROAD UMBILO ROAD, BEREA ROAD, WEST STREET, BRICKHILL ROAD, PINE STREET, TO TERMINUS IN PINE STREET, FINE STREET, ALONG PINE STREET, FIELD STREET, COMMERCIAL ROAD, PINE STREET, BRICKHILL ROAD, SMITH STREET, SYDNEY ROAD, UMBILO ROAD, SARNIA ROAD, MAIN ROAD, BLUNDELL ROAD, SHALLCROSS ROAD, CHILTERN ROAD, HILLVIEW ROAD, RAS DASHAN STREET, WINGEN WALK TO TERMINUS KLAARWATER ROAD. ROUTE 53

OUTWARD

FROM TERMINAL POINT AT INTERSECTION OF PROGRESS PLACE AND DEMAT ROAD, ALONG DEMAT MUD, RIGHT INTO THORNTREE.

ALTERNATIVELY ALONG THORNTREE DRIVE INTO SAVANNAH DRIVE LEFT INTO MEADOW ROAD RIGHT INTO PEARL ROAD, ALONG PEARL ROAD RIGHT INTO GRASSLANDS AVENUE, ALONG GRASSLAND AVENUE RIGHT INTO MEADOW ROAD, ALONG MEADOW ROAD, ALONG MEADOW ROAD, ALONG MEADOW ROAD RIGHT INTO M, ALONG MI RIGHT INTO M34 ALONG M34 RIGHT INTO WINGEN WALK, ALONG WINGEN WALK RIGHT INTO RAS DASHAN STREET, ALONG RAS DASHAN STREET, LEFT INTO HILLVIEW DRIVE INTO CHILTERN DRIVE RIGHT INTO SHALLCROSS ROAD, ALONG SHALLCROSS ROAD.

HILDIVEW DRIVE INTO CHIETERIA DRIVE RIGHT INTO SHALLCROSS ADAD, ALONG SHALLCROSS ROAD. ALTERNATIVELY LINK ROAD, HIGGINSON HIGHWAY, KLAARWATER ROAD, LEFT GRANADA STREET, LEFT CROSSMOOR DRIVE, LEFT MOORCROSS DRIVE, LINK ROAD INTO HIGGINSON HIGHWAY, GRIMSBY ROAD LEFT INTO SOUTH COAST ROAD LEFT INTO EDWIN SWALES DRIVE, LINK ROAD TO JUNCTION WITH SARNIA ROAD, TO JUNC TION WITH UMBILO ROAD, ALONG UMBILO ROAD TO JUNCTION WITH BEREA ROAD, ALONG BEREA ROAD TO JUNCTION WITH WARWICK AVENUE, ALONG WARWICK AVENUE INTO VICTORIA BUS RANK. ALTERNATIVELY

WARWICK AVENUE, ALICE STREET, GREY STREET, COMMERCIAL ROAD, SOLDIERS WAY, GARDINER STREET, WEST STREET, STANGER STREET, PINE STREET, TO TERMINUS IN PINE STREET. ALTERNATIVELY

WARWICK AVENUE, ALICE STREET, OLD FORT ROAD, BRICKHILL ROAD, PINE STREET INTO PINE STREET TERMINUS.

PINE STREET, FIELD STREET, QUEEN STREET, RUSSEL STREET, LEOPOLD STREET, WARWICK AVENUE, INTO VICTORIA BUS RANK, WARWICK AVENUE SYDNEY ROAD, UMBILO ROAD, LINK ROAD INTO EDWIN SWALES DRIVE, SOUTH COAST ROAD, GRIMSBY ROAD, HIGGINSON HIGHWAY AND FOLLOW FORWARD JOURNEY IN REVERSE TO TERMINAL TO SAVANNA PARK.

ROUTE 54 FROM KWA NDENGEZI SHOPPING CENTRE (MAGISTERIAL DISTRICT OF PINETOWN) ALONG UNNAMED ROAD IN THE TOWNSHIP OF KWA NDENGEZI RIGHT INTO MR518, 468, 85, 455 KLAARWATER ROAD, GRANADA STREET, CROSSMOOR DRIVE, MOORCROSS DRIVE, HIGGINSON HIGHWAY, GRIMSBY ROAD, SOUTH COAST ROAD, EDWIN SWALES DRIVE, SARNIA ROAD, UMBILO ROAD, BEREA ROAD, WEST STREET, STANGER STREET TO TERMINUS IN PINE STREET.

RETURN

PINE STREET TERMINUS ALONG PINE STREET, ALBERT STREET, QUEEN STREET, RUSSEL STREET, LEOPOLD STREET, MARKET ROAD, WARWICK PINE STREET TERMINUS ALONG PINE STREET, ALBERT, ALBERT, STREET, GUSSEL STREET, LEOPOLD STREET, MARKET HOAD, WARWICK AVENUE, VICTORIA BUS RANK, WARWICK AVENUE, SYDNEY ROAD, UMBILO ROAD, SARNIA ROAD, LINK ROAD INTO EDWIN SWALES DRIVE, SOUTH COAST ROAD, GRIMSBY ROAD, HIGGINSON HIGHWAY, LINK ROAD INTO MOORCROSS DRIVE, CROSSMOOR DRIVE, GRANADA STREET, KLAARWATER ROAD, MR 455, MR85 MR468, MR 518 INTO KWA NDENGEZI TOWNSHIP TO KWA NDENGEZI SHOPPING CENTRE, DRIVE, SOUTH COAST ROAD, GRIMSBY ROAD, HIGGINSON HIGHWAY, LINK ROAD INTO MOORCROSS DRIVE, CROSSMOOR DRIVE, GRANADA STREET, KLAARWATER ROAD, HIGGINSON HIGHWAY, LINK ROAD INTO MOORCROSS DRIVE, CROSSMOOR DRIVE, GRANADA STREET, KLAARWATER ROAD, MR55, MR 85, MR468, MR 518 INTO KWA-NDENGEZI TOWNSHIP TO KWA NDENGEZI SHOPPING CENTRE. ALTERNATIVELY

WEST STREET, BRICKHILL ROAD, SMITH STREET, WARWICK AVENUE TO VICTORIA BUS RANK.

KWA NDENGEZI TO DURBAN

FROM KWA NDCNGEZI SHOPPING CENTRE SITUATED WITHIN THE MAGISTERIAL DISTRICT OF PINETOWN ALONG UNNAMED ROAD-MB318, MR468, RNOW KWA NDENGEZI SHOPPING CENTRE SITUATED WITHIN THE MAGISTERIAL DISTRICT OF PINETOWN ALONG UNNAMED HOAD-MB18, MH488, MR85, R455, KLAARWATER ROAD, GRANADA STREET, CROSSMOOR DRIVE, MOORCROSS DRIVE, ARENA PARK DRIVE, TRISULA AVENUE, CHATSWORTH CIRCLE, ROAD 337, HIGGINSON HIGHWAY, GRIMSBY ROAD, SOUTH COAST ROAD, EDWIN SWALES DRIVE (M) SARNIA ROAD, UMBILO ROAD, MOORE ROAD ALTERNATIVE GALE STREET, BEREA ROAD, WARWICK AVENUE, VICTORIA BUS RANK, WARWICK AVENUE, AL ICE STREET, OLD FORT ROAD, BRICKHILL ROAD, PINE STREET, FIELD STREET, QUEEN STREET, RUSSELL STREET, LEOPOLD STREET (M), MARKET ROAD, WARWICK AVENUE, VICTORIA BUD RANKE, MICH AVENUE, VICTORIA BUD ROAD, SOUTH COAST ROAD, BUD RANK, WARWICK AVENUE, AL ICE STREET, OLD AVENUE, VICTORIA BUS RANK

RETURN

HE I DHN FROM VICTORIA BUS RANK INTO WARWICK AVENUE, ACCESS ROAD, MARKET ROAD, WILLIAMS ROAD, ALTERNATIVE SYDNEY ROAD, UMBILO ROAD, SARNIA ROAD, (M7), EDWIN SWALES DRIVE, SOUTH COAST ROAD, GRIMSBY ROAD, HIGGINSON HIGHWAY, ROAD337, CHATSWORTH CIRCLE, TRISULA AVENUE, ARENA PARK DRIVE, MOORCROSS DRIVE, CROSSMOOR DRIVE, GRANADA STREET, KLAARWATER ROAD, M®55, MR85, MR468, MR518 INTO KWA NDENGEZI TOWNSHIP TO TERMINAL POINT AT KWA NDENGEZI SHOPPING CENTRE IN KWA NDENGEZI. ROUTE

TAFELKOP TO DUBBAN

TAFELKOP TO DURBAN FROM TERMINUS IN TAFELKOP ALONG UNNAMED ROAD PASS MOTALA STORE IN INTAKE ALONG INTAKE ROAD, DEMAT ROAD, (PILLAY ROAD), PEARL ROAD, THORNTREE AVENUE, SAVANNA ROAD, ACCESS ROAD, MR5, MR455, KLAARWATER ROAD, GRANADA STREET, CROSSMOOR DRIVE, MOORCROSS DRIVE, ARENA PARK DRIVE, TRISULA AVENUE, CHATSWORTH CIRCLE, ROAD837, HIGGINSON HIGHWAY, GRIMSBY ROAD, SOUTH COAST ROAD, EDWIN SWALES DRIVE (M7), SARNIA ROAD, UMBILO ROAD, MOORE ROAD ALTERNATIVE GALE STREET, BEREA ROAD, WARWICK AVENUE, VICTORIA BUS RANK, WARWICK AVENUE, ALICE STREET, OLD FORT ROAD, BRICKHILL ROAD, PINE STREET, FIELD STREET, OUEEN STREET, RUSSELL STREET, LEOPOLD STREET (M4), MARKET ROAD. WARWICK AVENUE, VICTORIA BUS RANK. RETURN

HE IOHN FROM VICTORIA BUS RANK INTO WARWICK AVENUE, ACCESS ROAD, MARKET ROAD, WILLIAMS ROAD, ALTERNATIVE SYDNEY ROAD, UMBILO ROAD. SARNIA ROAD, (M7), EDWIN SWALES DRIVE, SOUTH COAST ROAD, GRIMSBY ROAD, HIGGINSON HIGHWAY, ROAD337, CHATSWORTH CIRCLE, TRISULA AVENUE, ARENA PARK DRIVE, MOORCROSS DRIVE, CROSSMOOR DRIVE, GRANADA STREET, KLAARWATER ROAD, MR55, MR65, ACCESS ROAD, SAVANNA ROAD, THOMTREE AVENUE, PEARL ROAD (PILLAY ROAD), DEMAT ROAD, PASS MOTALA STORE IN INTAKE ALONG INTAKE ROAD, TO TAFELKOP TERMINUS.

FROM KWA NDENGEZI SHOPPING CENTRE IN KWA NDENGEZI ALONG UNNAMED ROAD MF518, MR468, MR85 RICHMOND ROAD, HIGGINSON HIGHWAY

GAZETTE

REGION: ALL

LGKZNG22-2021-SEP



transport

Department: Transport Province of KwaZulu-Natal

OFF RAMP INTO MOORCROSS DRIVE, MOORTON DRIVE, TRISULA AVENUE, CHATSWORTH CIRCLE, JOYHURST STREET, MAIN STREET, CHATSWORTH CIRCLE, ROAD 337 LINK ROAD INTO HIGGINSON HIGHWAY, GRIMSBY ROAD, SOUTH COAST ROAD, BLAYMEY ROAD, SOUTHERN FREE WAY OFF RAMP INTO MOORE ROAD, SYDNEY ROAD, WARWICK AVENUE, ALICE STREET, SOLDIERS WAY, INTO TERMINUS IN SOLDIERS WAY. RETURN

ERON SOLDIERS WAY BUS TERMINUS INTO QUEEN STREET, BUSSEL STREET, LEOPOLD STREET, MARKET BOAD, ON BAMP INTO SOUTHERN FROM SOLDIERS WAY BUS LEHMINUS INTO QUEEN STREET, RUSSEL STREET, LEOPOLD STREET, MARKET ROAD, ON RAMP INTO SOUTHERN FREEWAY, OFF RAMP INTO BLARNEY ROAD, SOUTH COAST ROAD, GRIMSBY ROAD, HIGGINSON HIGHWAY OFF RAMP INTO ROADS7, CHATSWORTH CIRCLE, JOYHURST STREET, MAI N STREET, CHATSWORTH CIRCLE, TRISULA AVENUE, MOORTON DRIVE, ALONG MOORTON DRIVE, MOORCROSS DRIVE ON RAMP INTO HIGGINSON HIGHWAY, HIGGINSON HIGHWAY, MB5, RICHMOND ROAD, MR468, MR518 INTO KWA NDENGEZI TOWNSHIP ALONG UNNAMED ROAD TO KWA NDENGEZI SHOPPING CENTRE. CHARTER SERVICE

CHARTER SERVICE IN TERMS OF SECTION 1 (VI) OF ACT 22 OF 2000. FROM PLACE OF BUSINESS AT 245 RICHMOND ROAD, MARIANNHILL, PINETOWN FROM WHERE THE VEHICLE WILL BE DISPATCHED TO A PRE-ARRANGED PICK UP POINT WITHIN THE PROVINCE OF KWA ZULU AND FROM SUCH POINT TO POINTS WITHIN THE REPUBLIC OF SOULH AFRICA AND RETURN TO PRE-ARRANGED PICK UP POINTS.

RETURN TO PRE-ARRANGED PICK UP POINTS. RENDER A "CHARTER SERVICE" AS CONTEMPLATED BY SECTION1 (VI) OF ACT 22 OF 2000, TO A GROUP OF PERSONS WHO HIRE THE VEHICLE AND DRIVER FOR A JOURNEY, AT A CHARGE ARRANGED BEFOREHAND, TO A COMMON DESTINATION ON A ROUTE, DATE AND TIME OF THEIR OWN CHOIC WITHIN THE SAID PROVINCE/S, AND RETURN TO THE STARTING POINT. SUBJECT TO THE CONDITIONS THAT: 1. NO "COMMUTER SERVICE" AS DEFINED BY SECTION 1 (IX), "LONG DISTANCE SERVICE" AS DEFINED BY SECTION 1 (XXXIII) OR "SCHEDULED SERVICE" AS DEFINED BY SECTION 1 (LXXII) OF ACT 22 OF 2000 WILL BE OPERATED WITHIN OR FROM PIETERMARITZBURG 2. ONCE THE VEHICLE HAS BEEN ALLOCATED TO A GROUP OF PERSONS AS SPECIFIED THE PERSONS SHALL BE PICKED UP AS A GROUP AND SET DOWN AS A GROUP NOTWITHSTANDING THE FACT THAT THE PICK-UP POINT AND THE SET DOWN POINTS NEED NOT BE THE SAME POINT. 3. THE DRIVER OF THE VEHICLE MUST BE IN POSSESSION OF A PROFESSIONAL DRIVERS PERMIT IN TERMS OF REGULATION1 15 OF THE ROAD

THE DIRUCTION THE VEHICLE MODIFIEST OF DESCRIPTION CONTRACTION AND ADDRESS OF ADDRESS

5. THE VEHICLE WILL BE AIR-CONDITIONED.
6. THE PERMIT MUST BE RENEWED BEFORE THE EXPIRY DATE.
7. THIS SERVICE MAY NOT ENCROACH ON ROUTES OR SERVICES PROVIDED BY DULY AUTHORIZED PUBLIC TRANSPORT OPERATORS.
8. THIS PERMIT SHALL BE REVIEWABLE ANNUALLY.
9. IN TERMS OF SECTION 41 (2)(A)(I) OF ACT 22 OF 2000, AND SUBJECT TO THE DEFINITION OF "APPROPRIATE REGISTRATION AUTHORITY" IN TERMS OF SECTION 41 (2)(A)(I) OF ACT 22 OF 2000, AND SUBJECT TO THE DEFINITION OF "APPROPRIATE REGISTRATION AUTHORITY" IN TERMS OF REGULATION 1 OF THE NATIONAL TRAFFIC REGULATIONS GN. P25 OF 1 7.3.2000, THE VEHICLE SHALL BE REGISTERED IN THE DISTRICT WHERE THE SERVICE COMMENCES. IF THE HOLDER IS A MEMBER OF A REGISTERED COMPANY OR CLOSE CORPORATION, HE/SHE SHALL AT ALL TIME COMPLY WITH THE STATUTES OR LEGAL PROVISIONS APPLICABLE TO THE RELEVANT BODY, WHICHEVER IS APPLICABLE.
10. THE PERMIT SHALL LAPSE UPON BREACH OF THE PROVISIONS OF SECTION 24 OF ACT 74 OF 1977.
11. NO LOUD MUSIC SHALL BE PLAYED IN THE VEHICLE.
12. THE HOLDER SHALL BE PLAYED IN THE VEHICLE.
12. THE HOLDER OF LITTER WHILE EN ROUTE SEC 20. (2)(B).
13. THE PERMIT MAY BE REVIEWED AT ANY TIME.
14. THE HOLDER OF THE PERMIT TOR OPERATING LICENCE SHALL NOT PERMIT ANY OTHER PERSON TO UNDERTAKE ROAD TRANSPORTATION UNDEI THA AUTHORITY. NOR SHALL HE/SHE ALLOW ANY PERSON TO HAVE CONTROL OVER THE PERMI T/OPERATING LICENCE IN ANY WHATSOEVER OTHER THAN WHILST IN THE EMPLOY OF THE HOLDER.
15. NO GOODS OR PERSONAL EFFECTS OF PASSENGERS MAY BE CONVEYED CONTRARY TO THE PROVISIONS OF REGULATION257 OF THE ROAD

15. NO GOODS OR PERSONAL EFFECTS OF PASSENGERS MAY BE CONVEYED CONTRARY TO THE PROVISIONS OF REGULATION257 OF THE ROAD TRAFFIC A. REGULATIONS, UNLESS SUCH GOODS ARE PLACED IN A SUITABLE GOODS COMPARTMENT, OR SO PLACED THAT IT DOES NOT OBSTRUCT ANY

ENTRANCE, EXIT OR PASSAGEWAY SO AS TO CONSTITUTE A DANGER TO PASSENGERS. 16. THE PERMIT OR OPERATING LICENCE SHALL LAPSE IMMEDIATELY UPON BREACH OF ANY OF THESE CONDITIONS AND MUST BE RETURNED TO

THE BOARD WITHIN 7 DAYS. 17. THE VEHICLE MUST BE CLEARLY MARKED "CHARTER SERVICE" THE MINIMUM DIMENSIONS OF ALL LETTERS USED SHALL BE AS FOLLOWS: HEIGHT 120MM WIDTH 60MM.

	transport Department: Transport Province of KwaZulu-Natal		GAZETTE LGKZNG22-2021-SEP REGION: ALL
Application Nun	nber: APP0132485	2)	Gazette Number: LGKZNG22-2021-SEP
Applicant: MA ID NO. 1970/014 Association: NC		4)	Applicant Address: PO BOX 386 PINETOWN 3600
Existing Licence ID NO. NOT APF	e Holder: NOT APPLICABLE PLICABLE	6)	Existing Licence Holder Address: NOT APPLICABLE
Type of applicat	tion: NEW OPERATING LICENCE	8)	Operating Licence Number: LGKZN1501000214
Vehicle Type: B	s	10)	1 X 36+ (SEATED) + 0 (STANDING)
Region: ETHEK	WENI AND ILEMBE		
ROUTE 1 FROM DESAI ST MARIANNHILL H MAIN ROAD, CR STREET, MASOI POINTS. ALTERNATIVELY FROM DESAI ST MARIANNHILL. F	OSPITAL, MARIANNHILL ROAD, RICHMOND RC OMPTON STREET, SHEPSTONE ROAD, CHELS N STREET, OLD MAIN ROAD, ANDERSON ROAE (ORE (UMLAAS) TO PINETOWN (HILL STREET E IOSPITAL, MARIANNHILL ROAD, WESTMEAD R	US RANK AND NEW GEF DAD, OLD MAIN ROAD, J SEA AVENUE, RICHMON D TO HILL STREET BUS BUS RANK) AND NEW G ROAD, CIRCUIT ROAD, C	RMANY INDUSTRIAL AREA VIA MARIANNHILL STATION. ANDERSON ROAD, HILL STREET BUS RANK, MOODIE STREET, O ID AVENUE, PINESIDE ROAD, ESCOM ROAD, OPPENHEIMER RANK AND RETURN VIA THE SAME ROUTE TO OUTER TERMINA RERMANY INDUSTRIAL AREA VIA MARIANNHILL STATION CLARK ROAD, MOSS ROAD, ALEXANDER ROAD, TRAFFORD ROA
GILLITTS ROAD, ROUTE 2 FROM INTAKE T STATION, MARI/ STREET, OLD M ROAD, OPPENH POINTS.	AND THE NORMAL ROUTE TO PINETOWN/ NE O PINETOWN HILL STREET BUS RANK AND NE ANNHILL HOSPITAL, MARIANNHILL ROAD, RICH AIN ROAD, CROMPTON STREET, SHEPSTONE EIMER STREET, MASON STREET, OLD MAIN R	EW GÉRMANY AND RÉT EW GERMANY INDUSTF HMOND ROAD, OLD MA E ROAD, BLAZE ROAD, O	
STATION, MARIA	O PINETOWN (HILL STREET BUS RANK) AND N ANNHILL HOSPITAL, MARIANNHILL ROAD, WES	STMEAD ROAD, CIRCUI	TRIAL AREA, VIA KLAARWATER ROAD, ROAD M B 5, MARIANNHILI T ROAD, CLARK ROAD, MOSS ROAD, ALEXANDER ROAD, ERMANY AND RETURN TO OUTER TERMINALS POINTS.
MARIANNHILL S MOODIE STREE ESCOM ROAD, O TERMINAL POIN ALTERNATIVELY FROM MOTALA MARIANNHILL S	TATION, MARIANNHILL HOSPITAL, MARIANNHI T, OLD MAIN ROAD, CROMPTON STREET, SHE DPPENHEIMER STREET, MASON ROAD, OLD N TS. (STORE TO PINETOWN AND NEW GERMANY IN TATION, MARIANNHILL HOSPITAL, MARIANNHI	ILL ROAD, RICHMOND F PSTONE ROAD, BLAZE IAIN ROAD, ANDERSON IDUSTRIAL AREA, VIA U ILL ROAD, WESTMEAD	INNAMED ROADS INTAKE ROAD, KLAARWATER ROAD, ROAD M ROAD,014 MAIN ROAD, ANDERSON ROAD, HILL STREET BUS RA ROAD, CHELSEA AVENUE, RICHMOND ROAD. PINESIDE ROAD, I ROAD TO HILL STREET BUS RANK AND RETURN TO OUTER INNAMED ROAD, INTAKE ROAD, KLAARWATER ROAD. ROAD ME ROAD, CIRCUIT ROAD, CLARK ROAD, MOSS ROAD. ALEXANDEF
ROUTE 4 FROM KLAARW/ MARIANNHILL R STREET, SHEPS	ATER STATION TO PINETOWN (HILL STREET B OAD, RICHMOND ROAD, OLD MAIN ROAD, AND	BUS RANK) AND NEW G DERSON ROAD, HILL S E, RICHMOND AVENUE,	' NEW GERMANY AND RETURN TO OUTER TERMINAL POINTS. ERRMANY INDUSTRIAL AREA VIA MARIANNHILL HOSPITAL, TREET BUS RANK, MOODIE STREET, OLD MAIN ROAD, CROMPT , PINESIDE ROAD, ESCOM ROAD, OPPENHEIMER STREET, MASO O OUTER TERMINAL POINTS.
FROM MARIANN MARIANNHILL R SHEPSTONE RC ROAD, ANDERS ALTERNATIVEL	OAD, RICHMOND ROAD, OLD MAIN ROAD, ANI NAD, BLAZE ROAD, CHELSEA AVENUE, RICHM ON ROAD TO HILL STREET BUS RANK, RETUR (DERSON ROAD, HILL S OND AVENUE, ROAD, E RN TO OUTER TERMINA	
	LL HOSPITAL, MARIANNHILL ROAD, WESTMEA ROAD, AND THE NORMAL ROUTE TO PINETO		D, CLARK ROAD, MOSS ROAD, ALEXANDER ROAD, TRAFFORD ND RETURN TO OUTER TERMINAL.
FROM UMLAAS ROAD 917, HIGO MOBENI TO PINI	INSON HIGHWAY, GRIMSBY ROAD, LEICESTE ETOWN AND NEW GERMANY	R ROAD, AND RETURN	DAD MR 85, UNNAMED ROAD, STREET, ROAD 110I, ROAD 934, TO CORNER TERMINAL POINTS. AD. HIGGINSON HIGHWAY VIA ALL SLIPWAYS ALONG HIGGINSC
HIGHWAY OFF F ROAD, INTO HAI ANDERSON ROA	RAMP INTO ARENA PARK DRIVE, RIGHT INTO N NS DETTMAN HIGHWAY, RIGHT ONTO (MI) HIG	MOORCROSS DRIVE, R GGINSON HIGHWAY, (MI RANK, HILL STREET, AN	IGHT INTO CROSSMOOR ROAD, GRANADA STREET, KLAARWAT) MARIANNHILL ROAD, RICHMOND ROAD, OLD MAIN ROAD, IDERSON ROAD, OLD MAIN ROAD, CROMPTON, SHEPSTONE
HILL STREET, AI KLAARWATER F ROUTE 7	ROAD, GRANADA STREET, CROSSMOOR DRIVE	E, MOORTON DRIVE, CI	ROAD, (MI) HIGGINSON HIGHWAY, (MI) HANS DETTMAN, LINIC ROAD, HIGGINSON HIGHWAY, GRIMSBY ROAD.
HILL STREET BU ROUTE 8	JS RANK AND RETURN VIA MÒODIE STREET T	O OUTER TERMINAL PO	HILL ROAD, RICHMOND ROAD, OLD MAIN ROAD, ANDERSON RC DINTS. IARIANNHILL ROAD, ROAD MR85, HIGGINSON HIGHWAY, GRIMS
ROAD, SOUTH C AND RETURN VICTO	COAST ROAD, SARNIA ROAD, UMBILO ROAD, S	SYDNEY ROAD, WARWI VILLIAMS ROAD, CANBE	CK AVENUE, VICTORIA STREET BUS RANK. ERRA ROAD, SYDNEY ROAD, UMBILO ROAD, ROAD, SOUTH COA
ROUTE 9 PERSONS AND FROM MARIANN RICHMOND ROA FREEWAY, AND	THEIR PERSONAL EFFECTS RIDGE TOWNSHIP TO DURBAN (WINTERTON ' D, SWANFIELD ROAD, BIERS RANK, GILLITTS PRETURN VIA MANSFIELD ROAD, CENTENAR' ELD ROAD, BIERS RANK,GILLITTS ROAD, RICH	WALK BUS RANK) VIA N S ROAD, RICHMOND RO Y ROAD, MARKET ROAI	JAMA MARIANNHILL ROAD, ST. MARY'S HOSPITAL, MARIANNHILL ROA AD, OLD MAIN ROAD, KIRK ROAD, NATIONAL ROAD N3, WESTER D, LEOPOLD STREET, BEREA ROAD, OFF RAMP INTO RICHMON IHILL ROAD, ST. MARY'S HOSPITAL , MARIANNHILL ROAD INTO
PERSONS AND	THEIR PERSONAL EFFECTS AAS (DESAI STORE) TO PINETOWN AND NEW	GERMANY INDUSTRIA	L AREAS VIA MARIANNHILL STATION, MARIANNHILL HOSPITAL



Department: Transport Province of KwaZulu-Natal LGKZNG22-2021-SEP

GAZETTE

REGION: ALL

MARIANNHILL ROAD, RICHMOND ROAD, OLD MAIN ROAD, GLENUGIE ROAD, LAUTH ROAD, CROMPTON STREET, SHEPSTONE ROAD, BLAZE ROAD, CHELSEA AVENUE, RICHMOND AVENUE, VALLEY VIEW ROAD, RICHMOND AVENUE, ESCOM ROAD, HENDERSON ROAD, OPPENHEIMER STREET, MASON ROAD, OLD MAIN ROAD AND RETURN TO OUTER TERMINAL POINTS.
1 (B) FROM UMLAAS STORE TO PINETOWN VIA MARIANNHILL STATION, MARIANNHILL HOSPITAL, MARIANNHILL ROAD, RICHMOND ROAD, OLD MAIN ROAD, AND RETURN TO OUTER TERMINAL POINTS.
2 (A) FROM INTAKE TO PINETOWN AND NEW GERMANY INDUSTRIAL AREAS VIA KLAARWATER ROAD, CROMPTON STREET, SHEPSTONE ROAD, BLAZE ROAD, CHAGNA, CHAGNA, MARIANNHILL ROAD, RICHMOND ROAD, OLD MAIN ROAD, OLD MAIN ROAD, AND RETURN TO OUTER TERMINAL POINTS.
2 (A) FROM INTAKE TO PINETOWN AND NEW GERMANY INDUSTRIAL AREAS VIA KLAARWATER ROAD, ROAD MRBS, MARIANNHILL STATION.
MARIANNHILL HOSPITAL, MARIANNHILL ROAD, OLD MAIN ROAD, GLENUGIE ROAD, LAUTH ROAD, CROMPTON STREET, SHEPSTONE ROAD, BLAZE ROAD, CHELSEA AVENUE, RICHMOND AVENUE, VALLEY VIEW ROAD, RICHMOND AVENUE, ESCOM ROAD, HENDERSON ROAD, OPPENHEIMER STREET, MASON ROAD, OLD MAIN ROAD AND RETURN TO OUTER TERMINAL POINTS.
2 (B) FROM INTAKE TO PINETOWN VIA KLAARWATER ROAD, ROAD MRBS, MARIANNHILL STATION, MARIANNHILH HOSPITAL, MARIANNHILL ROAD, RICHMOND ROAD, OLD MAIN ROAD, AND RETURN TO OUTER TERMINAL POINTS.
3 (A) FROM MOTALA STORE TO PINETOWN AND NEW GERMANY INDUSTRIA L AREAS VIA UNNAMED ROAD, INTAKE ROAD, KLAARWATER ROAD, KIAGS ROAD, ANDERSON ROAD, OLD MAIN ROAD, GLENUGIE ROAD, LAUTH ROAD, RICHMOND ROAD, OLD MAIN ROAD, BLAZE ROAD, CHELSEA AVENUE, RICHMOND AVENUE, VALLEY VIEW ROAD, RICHMOND AVENUE, ESCOM ROAD, OLD MAIN ROAD, BLAZE ROAD, CHELSEA AVENUE, RICHMOND AVENUE, VALLEY VIEW ROAD, RICHMOND AVENUE, ESCOM ROAD, OLD MAIN ROAD, OLD MAIN ROAD, AND RETURN TO OUTER TERMINAL POINTS.
3 (A) FROM MOTALA STORE TO PINETOWN AND NEW GERMANY INDUSTRIA L AREAS VIA UNNAMED ROAD, INTAKE ROAD, KLAARWATER ROAD, LAUTH ROAD, RICHMOND AVENUE, VALLEY VIEW ROAD, RI

ROAD AND RETURN TO OUTER TERMINAL POINTS. ROUTE 11

PERSONS AND THEIR PERSONAL EFFECTS

MARIANNHILL TOWNSHIP TO PINETOWN (HILL STREET BUS RANK) AND NEW GERMANY INDUSTRIAL AREA VIA UNNAMED ROAD , MARIANNHILL HOSPITAL, MARIANNHILL ROAD, RICHMOND ROAD, MAIN ROAD, CROMPTON SHEPSTONE ROAD, BLAZE ROAD, CHELSEA AVENUE, RICHMOND AVENUE, PINESIDE ROAD, ESCOM ROAD, OPPENHEIMER STREET, MASON ROAD, OLD MAIN ROAD, ANDERSON ROAD TO HILL STREET BUS RANK AND RETURN

ROUTE 12 MARIANNRIDGE TOWNSHIP TO DURBAN

MARIANNRIDGE TOWNSHIP TO DURBAN (U) INWARDS FROM TERMINAL POINT IN NEPTUNE DRIVE AT MERCURY CRESCENT, THEN LEFT ALONG MERCURY CRESCENT, RIGHT INTO NEPTUNE DRIVE, LEFT INTO MILKY WAY, RIGHT INTO CENTRAL DRIVE, LEFT INTO CARINA ROAD, RIGHT INTO GEMINI WAY, LEFT INTO MILKY WAY, CROSS OVER RICHMOND ROAD, OLD RICHMOND ROAD, CROSS OVER 455, OLD RICHMOND ROAD, SARNIA ROAD, R610, N2, N3, WESTERN FREEWAY, RAMSEY AVENUE, BEREA ROAD NORTH, OLD DUTCH ROAD, ALICE STREET, CENTENARY ROAD, MANSFIELD ROAD TO WINTERTON WALK BUS RANK.

AS PER ROUTE (I) ABOVE TO GEMINI WAY, THEN MILKY WAY, CROSS OVER RICHMOND ROAD, OLD RICHMOND ROAD, MR55, R610, THENCE AS PER ROUTE (I) TO TERMINAL POINT AT WINTERTON WALK BUS RANK. (II) OUTWARDS

WINTERTON WALK BUS RANK, MANSFIELD ROAD, CENTENARY ROAD, MARKET ROAD, LEOPOLD STREET, CANONGATE ROAD , BEREA ROAD. BEREA ROAD SOUTH, WESTERN FREEWAY, N3, N2, R610, SARNIA ROAD, OLD RICHMOND ROAD, CROSS OVER RICHMOND ROAD, MILKY WAY, RIGHT INTO GEMINI WAY, LEFT INTO CARINA ROAD, RIGHT INTO CENTRAL DRIVE, LEFT INTO MILKY WAY, RIGHT INTO NEPTUNE DRIVE, RIGHT INTO MERCURY CRESCENT TO TERMINAL POINT IN NEPTUNE DRIVE AT MERCURY CRESCENT. (IV) ALTERNATIVELY AS PER ROUTE (III) ABOVE TO R610, THEN MR 455, OLD RICHMOND ROAD, CROSS OVER RICHMOND ROAD, MILKY WAY, THENCE AS PER ROUTE (III)

TO TERMINAL POINT IN NEPTUNE DRIVE AT MERCURY CRESCENT

PERSONS AND THEIR PERSONAL EFFECTS

FEMOLUTSHWAYO'S KRAAL ADJOINING JOE BHANA'S FARM TO NEW GERMANY FROM CUTSHWAYO'S KRAAL ADJOINING JOE BHANA'S FARM ALONG MR518, 468, 85 MARIANNHILL ROAD, TURN LEFT INTO MONASTERY/ ST. MARY'S JUNCTION AND TRAVEL ALONG OLD MR85 MARIANNHILL ROAD UNTIL WE REACH THE MONASTERY/ ST. MARY'S BUS STOP, MAKE U TURN AND TRAVE ALONG OLD MR 85, MARIANNHILL ROAD, AT THE T JUNCTION TURN LEFT INTO MARIANNHILL ROAD, WESTMEAD ROAD, CIRCUIT ROAD, CLARK ROAD, AL EXINDER ROAD, BUCHMOND ROAD, STANDED AD AN UNDER POAD. ALEXNNDER ROAD, RICHMOND ROAD, SWANFIELD ROAD, AUBREY ROAD. ROUTE 14

MARIANNRDGE TO PINETOWN AND NEW GERMANY

TROM TERMINAL POINT IN NEPTUNE DRIVE AT MERCURY CRESCENT THEN LEFT ALONG MERCURY CRESCENT, RIGHT INTO NEPTUNE DRIVE, LEFT INTO MILKY WAY, RIGHT INTO CENTRAL DRIVE, LEFT INTO CARINA ROAD, RIGHT INTO GEMINI WAY, LEFT INTO MILKY WAY, LEFT INTO MARIANNHILL ROAD, RICHMOND ROAD, OLD MAIN ROAD, ANDERSON ROAD, STANFIELD LANE, INTO HILL BUS RANK, INTO HILL STREET, ANDERSON ROAD, OLD MAIN ROAD, GLENUGIE ROAD, LAUTH ROAD, CROMPTON STREET, SHEPSTONE ROAD, OTTO VOLEK ROAD, VALLEY VIEW ROAD, ESCOM ROAD, CHELSEA AVENUE, BLASE ROAD, TO TERMINUS AT NOTEX FACTORY.

FROM NOTEX FACTORY IN BLASE ROAD, ALONG BLASE ROAD, CHELSEA AVENUE, ESCOM ROAD, VALLEY VIEW ROAD, OTTO VOLEK ROAD SHEPSTONE ROAD, CROMPTON STREET, LAUTH ROAD, GLENGIE ROAD, OLD MAIN ROAD, ANDERSON ROAD, STANFORD LANE, INTO HILL STREET BUS RANK, INTO HILL STREET, ANDERSON ROAD, OLD MAIN ROAD, RICHMOND ROAD, MARIANNHILL ROAD, MILKY WAY, LEFT INTO GEMINI WAY, LEFT INTO CARINA WAY, RIGHT INTO CENTRAL DRIVE, LEFT INTO MILKY WAY, RIGHT INTO NEPTUNE DRIVE, RIGHT INTO MERCURY CRESCENT TO TERMINA POINT IN NEPTUNE DRIVE IT MERCURY CRESCENT.

ROUTE 15 MARIANNRIDGE TOWNSHIP TO DURBAN (WINTERTON ROAD BUS RANK) FROM THE CORNER OF NEPTUNE DRIVE AND MERCURY CRESCENT ALONG MERCURY CRESCENT, NEPTUNE DRIVE, MILKY WAY, MARIANNHILL ROAD RICHMOND ROAD, SWANFIELD ROAD, AUBREY ROAD, GILLITTS ROAD INTO SURPRISE FARM BUS RANK (BIERS RANK) SWANFIELD, RICHMOND ROAD, OLD MAIN ROAD, ANDERSON ROAD, STANFIELD LANE INTO PINETOWN HILL STREET BUS RANK THEN ALONG HILL STREET, ANDERSON ROAD, OLD MAIN ROAD, ANDERSON ROAD, STANFIELD LANE INTO PINETOWN HILL STREET BUS RANK THEN ALONG HILL STREET, ANDERSON ROAD, OLD MAIN ROAD, STAPLETON ROAD, GLIDE ON N3, R 103, JAN SMUTS HIGHWAY, BRICKFIELD ROAD, TO WINTERTON ROAD BUS RANK, AND RETURN FREEWAY) RAMSEY AVENUE, BEREA ROAD, OLD DUTCH ROAD, CENTENAR Y ROAD, MANSFIELD ROAD, TO WINTERTON ROAD BUS RANK, AND RETURN FROM WINTERTON ROAD BUS RANK ALONG MANSFIELD ROAD, CENTENARY ROAD, MANSFIELD ROAD, LOPOLD STREET, CANONGATE ROAD, N3, (WESTERN FREEWAY), OFF RAMP INTO BRICKFIELD ROAD, JAN SMUTS HIGHWAY, R103, GLIDE OF INTO UNNAMED ROAD LEADING TO STAPLETON ROAD, DUD MAIN ROAD, ANDERSON ROAD, OLD MAIN ROAD, SWANFIELD LANE, INTO PINETOWN HILL STREET BUS RANK THEN ALONG HILL STREET, ANDERSON ROAD, SWANFIELD ROAD, AUBREY ROAD, GILLITTS ROAD, INTO SURPRISE FARM BUS RANK (BIERS RANK), SWANFIELD ROAD, RICHMOND ROAD, MARIANNHILL ROAD, MULKY WAY, NEPTUNE DRIVE, TO THE TERMINUS AT THE COMER OF NEPTUNE DRIVE AND MERCURY CRESCENT. ROUTE 16 BOUTE 16

PERSONS AND THEIR PERSONAL EFFECTS FROM TERMINAL POINT TO NEPTUNE DRIVE AT MERCURY CRESCENT THEN LEFT ALONG MERCURY CRESCENT, RIGHT INTO NEPTUNE DRIVE, LEFT FROM TERMINAL POINT TO NEPTUNE DRIVE AT MERCURY CRESCENT THEN LEFT ALONG MERCURY CRESCENT, RIGHT INTO NEPTUNE DRIVE, LEFT INTO MILKY WAY, RIGHT INTO CENTRA L DRIVE, LEFT INTO CARINA ROAD, RIGHT INTO GEMINI WAY, LEFT INTO MIKY WAY, LEFT INTO MIKY ROAD, RICHMOND ROAD, OLD MAIN ROAD, ANDERSON ROAD, STANFIELD LANE, INTO HILL STREET BUS RANK, INTO HILL STREET, ANDERSON ROAD, OLD MAIN ROAD. STAPLETON ROAD, LINK ROAD N3, R 103, JAN SMUTS HIGHWAY, GLIDE ONTO N8, WESTERN FREEWAY, OLD DUTCH ROAD, CENTENARY ROAD, MANSFIELD ROAD INTO WINTERTON WALK BUS RANK, FROM WINTERTON WALK BUS RANK INTO MAISTELD ROAD, CENTENARY ROAD, MARKET ROAD, LEOPOLD STREET, CANONGATE ROAD, N8 WESTERN FREEWAY, GLIDE ON INTO JAN SMUTS HIGHWAY, RI03, GLIDE OFF INTO UNNAMED ROAD LEADING TO STAPLETON ROAD, STAPLETON ROAD, OLD MAIN ROAD, ANDERSON ROAD, STANFIELD LANE, INTO HILL STREET BUS RANK, INTO HILL STREET, ANDERSON ROAD, OLD MAIN ROAD, OLD MAIN ROAD, MANDERSON ROAD, STANFIELD LANE, INTO HILL STREET BUS RANK, INTO HILL STREET, MILKY WAY, RIGHT NEPTUNE DRIVE, RIGHT MERCURY CRESCENT, TO TERMINAL POINT IN NEPTUNE DRIVE AT MERCURY CERSCENT. CRESCENT

FROM MARIANNHILL, RICHMOND, OLD MAIN, ANDERSON ROADS, HILL AND MOODIE STREETS, OLD MAIN, STAPLETON ROAD, NATIONAL Nº ROADS, JAN SMUTS HIGHWAY, RANDLES ROAD, BRICKFIELD ROADS, TILLS CRESCENT, GLIDE ON FREEWAY, BEREA, OLD DUTCH, LEATHERN, MANSFIELD ROADS TO BUS RANK AND RETURN.

FROM DEMAT (TERMINAL POINT AT E.M. MOTALA STORE) VIA DEMAT ROAD, INTAKE ROAD, KLAARWATER ROAD, MB5, MR 455, KLAARWATER ROAD,



Department: Transport Province of KwaZulu-Natal GAZETTE LGKZNG22-2021-SEP

REGION: ALL

SHALLCROSS ROAD, BLUNDELL ROAD, MAIN ROAD, SARNIA ROAD, UNNAMED ROAD, SARNIA ROAD, UMBILO ROAD, SYDNEY ROAD, WARWICK AVENUE, INTO VICTORIA BUS TERMINUS AND RETURN FROM VICTORIA BUS TERMINUS INTO WARWICK AVENUE, WILLIAMS ROAD, SYDNEY ROAD, UMBILO ROAD, SARNIA ROAD, MAIN ROAD, BLUNDELL ROAD, SHALLCROSS ROAD, KLAARWATER ROAD, MR455, MR 85, KLAARWATER ROAD, INTAKE ROAD, DRAAT ROAD, TO TERMINICA AT EXAMONAL A CROSS TO STATE ROAD, DEMAT ROAD, TO TERMINUS AT E.M MOTALA STORE AT DEMAT. ROUTE 18

DEMAT TO DURBAN PERSONS AND THEIR PERSONAL EFFECTS

DEMAT (TERMINAL POINT AT E.M. MOTALA STORE) ALONG DEMAT ROAD (PILLAY'S ROAD) RIGHT INTO PEARL ROAD, LEFT INTO THORNTREE AVENUE, INTO SAVANNA ROAD, LEFT INTO ACCESS ROAD, RIGHT INTO M®5, LEFT INTO MR 455, RIGHT INTO KLAARWATER ROAD, RIGHT INTO GRANADA STREET, LEFT INTO CROSSMONR DRIVE, LEFT INTO MOORCROSS DRIVE, LEFT INTO SLIPWAY INTO HIGGINSON HIGHWAY, GRIMSBY ROAD , LEFT INTO SOUTH COAST ROAD, LEFT INTO EDWIN SWALES DRIVE (P610) ACCESS ROAD INTO SARNIA ROAD, UMBILO ROAD, SYDNEY ROAD, WARWICK

INTO SOUTH COAST HOAD, LEFT INTO EDWIN SWALES DHIVE (HE10) ACCESS HOAD INTO SANNA HOAD, UMBILO HOAD, SYDNEY HOAD, WARWICK AVENUE, INTO VICTORIA STREET BUS RANK. FROM VICTORIA STREET BUS RANK INTO WARWICK AVENUE, WILLIAMS ROAD, SYDNEY ROAD, UMBILO ROAD, SARNIA ROAD, ACCESS ROAD IN TO EDWIN SWALES DRIVE (R610) RIGHT INTO SOUTH COAST ROAD, RIGHT INTO GRIMSBY ROAD, HIGGINSON HIGHWAY, ACCESS ROAD INTO MOORCROSS DRIVE, RIGHT INTO CROSSMOOR DRIVE, RIGHT INTO GRANADA STREET, LEFT INTO KLAARWATER ROAD, LEFT INTO ME455, RIGHT INTO MR 85, LEFT INTO ACCESS ROAD, INTO SAVANNA DRIVE, IN TO THORNTREE AVENUE INTO PEARL ROAD, LEFT INTO DEMAT ROAD (PILLAY ROAD TO TERMINUS AT E.M MOTALA STORE IN DEMAT.

TO TERMINUS AT E.M. MOTALA STORE IN DEIVIAL. ROUTE 19 FROM INTAKE (MOTALA STORE) TO DURBAN (VICTORIA STREET BUS RANK) VIA UNNAMED ROAD, INTAKE ROAD, KLAARWATER ROAD, ROAD MR85, UNNAMED ROAD, GRANADA STREET, ROAD 1101, ROAD 934, ROAD 917, INTO SLIPWAY AND THEN ALONG HIGGINSON HIGHWAY, GRIMSBY ROAD, SOUTH COAST ROAD, EDWIN SWALES V C DRIVE, SARNIA ROAD, UMBILO ROAD, CONGELLA ROAD, SYDNEY ROAD, WARWICK AVENUE, TO TERMINAL POINT AT VICTORIA STREET BUS RANK AND RETURN VIA WARWICK AVENUE, WILLIAMS ROAD, CANBERRA ROAD, SYDNEY ROAD, CONGELLA ROAD, UMBILO ROAD, SARNIA ROAD, EDWIN SWALES V C DRIVE, SOUTH COAST ROAD, GRIMSBY ROAD, HIGHWAY, INTO SLIPWAY AND THEN ALONG ROAD, SARNIA ROAD, EDWIN SWALES V C DRIVE, SOUTH COAST ROAD, GRIMSBY ROAD, HIGGINSON HIGHWAY, INTO SLIPWAY AND THEN ALONG ROAD 917, ROAD 934, ROAD 1101, GRANADA STREET. UNNAMED ROAD, ROAD MR85, KLAARWATER ROAD, INTAKE ROAD, UNNAMED ROAD TO ALONG ROAD 917, ROAD 934, ROAD 1101, GRANADA STREET, UNNAMED ROAD, ROAD MR85, KLAARWATER ROAD, INTAKE ROAD, UNNAMED ROAD TO TERMINAL POINT AT MOLALA STORE.

ROUTE 20

ROUTE 20 FROM MARINPINE'S BUS DEPOT IN MARIANNHILL TO POINT AND RETURN FROM MARINPINE'S BUS DEPOT IN MARIANNHILL, ALONG MR 468, RIGHT INTO MR 85, LEFT I NTO M R455, RIGHT INTO KL AARWATER ROAD, RIGHT INTO GRANADA STREET, LEFT INTO ROAD 1101 (CROSSMOOR,) LEFT INTO ROAD 917 (MOORCROSS DRIVE,) LINK ROAD INTO HIGGINSON HIGHWAY, ALONG HIGGINSON HIGHWAY INTO GRIMSBY ROAD, LEFT INTO SOUTH COAST ROAD, ALONG SOUTH COAST ROAD, LEFT INTO EDWIN SWALES VC DRIVE (R610) LINK ROAD INTO SARNIA ROAD, UMBILO ROAD, RIGHT INTO SYDNEY ROAD, WARWICK AVENUE, RIGHT INTO ALICE STREET, ALONG ALICE STREET, INTO OLD FORT ROAD, RIGHT INTO PRINCE ALFRED STREET, ALONG PRINCE ALFRED STREET, INTO CATO STREET, LEFT INTO WINDER STREET, ALONG WINDER STREET, RIGHT INTO POINT ROAD TO AUTHORIZED TERMINAL POINT AT THE END OF POINT ROAD IN VICINITY OF SIGNAL ROAD

AND RETURN FROM TERMINAL POINT AT END OF POINT ROAD IN THE VICINITY OF SIGNAL ROAD, ALONG POINT ROAD, LEFT INTO AND ALONG BAY AND RETURN FROM TERMINAL POINT AT END OF POINT ROAD IN THE VICINITY OF SIGNAL ROAD, ALONG POINT ROAD, LEFT INTO AND ALONG BAY TERRACE, LEFT INTO AND ALONG VICTORIA EMBANKMENT, RIGHT INTO AND ALONG STANGER STREET, LEFT INTO AND ALONG ORDNANCE ROAD, RIGHT INTO PRIOR ROAD, ALONG PRIOR ROAD, LEFT INTO AND ALONG OLD FORT ROAD, INTO AND ALONG LEOPOLD STREET, LEFT INTO AND ALONG MARKET ROAD, LEFT INTO WARWICK AVENUE, RIGHT INTO WILLIAMS ROAD, INTO SYDNEY ROAD, LEFT INTO UMBILO ROAD, INTO SARNIA ROAD, LINK ROAD INTO EDWIN SWALES DRIVE 8610), RIGHT INTO SOUTH COAST ROAD, ALONG SOUTH COAST ROAD, RIGHT INTO GRIMSBY ROAD, INTO HIGGINSON HIGHWAY, ALONG HIGGINSON HIGHWAY LINK ROAD INTO ROAD 601 (ARENA PARK) ROAD 917 (MOORCROSS DRIVE), RIGHT INTO ROAD 917 (MOORCROSS DRIVE), RIGHT INTO ROAD 1101 (CROSSRNOOR DRIVE), ALONG CROSSMOOR DRIVE, RIGHT INTO GRANADA STREET, LEFT INTO KLAARWATER ROAD, LEFT INTO MR455 RIGHT INTO MR 85, LEFT INTO MR 468 TO TERMINAL POINT AT MARINPINE'S BUS DEPOT. ROUTE 21 - CIRCULAR SERVICE FROM CUTSHWAYO'S KRAAL ADJOINING JOE BHANAS FARM TO MALVERN SHOPPING CENTRE PERSONS AND THEIR PERSONAL FEFECTS.

FROM CUTSHWAYO'S KRAAL ADJOINING JOE BHANAS FARM TO MALVERN SHOPPING CENTRE PERSONS AND THEIR PERSONAL EFFECTS FROM CUTSHWAYO'S KRAAL ADJOINING JOE BHANA'S FARM ALONG MR518, 468, 85, 455, RIGHT INTO KLAARWATER ROAD, RIGHT INTO GRANADA STREET, LEFT INTO ROAD 1101, LEFT INTO 917, LEFT INTO RAMP INTO HIGGINSON HIGHWAY, LEFT OFF RAMP INTO ASTRAL DRIVE, ALONG ASTRAL DRIVE, ERICA AVENUE, CROSS BRIDGE (UMHLATUZANA RIVER) INTO GARRICK ROAD, (CAVENDISH RAILWAY STATION) TURN LEFT OVER RAILWAY BRIDGE, PROCEED ALONG GARRICK ROAD, TURN LEFT INTO STELLA ROAD, ALONG STELLA ROAD, TURN RIGHT INTO RIDLEY PARK ROAD, RIGHT INTO MAIN ROAD (MALVERN RAILWAY STATION) ALONG MAIN ROAD, INTO SARNIA ROAD, TURN RIGHT INTO STELLA ROAD, TURN LEFT GARRICK ROAT OVER RAILWAY BRIDGE, TURN RIGHT (CAVENDISH RAILWAY STATION) GARRICK ROAD, ACROSS BRIDGE (UMHLATUZANA RIVER) INTO ERICA AVENUE ASTRAL DRIVE, UNDER WESTCLIFF RAILWAY STATION BRIDGE, TURN RIGHT ONTO RAMP INTO HIGGINSON HIGHWAY, INTO ROADD11, TURN LEFT GARRICK ROAT INTO RAIN ROAD 17, TURN RIGHT (CAVENDISH RAILWAY STATION) GARRICK ROAD, ACROSS BRIDGE (UMHLATUZANA RIVER) INTO ERICA AVENUE ASTRAL DRIVE, UNDER WESTCLIFF RAILWAY STATION BRIDGE, TURN RIGHT ONTO RAMP INTO HIGGINSON HIGHWAY, INTO ROADD11, TURN RIGHT INTO RAMP INTO HIGGINSON HIGHWAY, INTO ROADD11, TURN RIGHT INTO RANDA STREET, LEFT INTO KLAARWATER LEFT INTO MA455, 85, 468, 518, TO TERMINUS AT CUTSHWAYO'S KRAAL ADJOINING JOE BHANA'S FARM. SUBJECT TO THE CONDITION THAT ON THE FORWARD TRIP TO MALVERN SHOPPING CENTRE NO PASSENGERS BE PICKED UP AFTER THE JUNCTION OF ROAD 601 AND ROAD 917 IS REACHED AND ON THE RETURN TRIP FROM MALVERN SHOPPING CENTRE NO PASSENGERS BE SET DOWN UNTIL THE OF ROAD 601 AND ROAD 917 IS REACHED.

OF BOAD 601 AND BOAD 917 IS REACHED

SUBJECT TO THE FURTHER CONDITION THAT APPLICANT OBTAINS PERMISSION FROM THE MUNICIPALITY TO OPERATE THE SERVICE BOUTE 22

MARIANNHILL TO DURBAN (FREEWAY EXPRESS) FROM MARINPINE BUS DEPOT IN MARIANNHILL ALONG MR 468, MR 85, HIGGINSON HIGHWAY, GRIMSBY ROAD, SOUTH COAST ROAD, BLAMEY ROAD, LINK ROAD INTO SOUTHERN FREEWAY, LINK ROAD INTO MOORE ROAD, MOORE ROAD, SYDNEY ROAD, WARWICK AVENUE INTO VICTORIA STREET BUS BANK

AND RETURN

FROM VICTORIA STREET BUS RANK ALONG WARWICK AVENUE, WILLIAMS ROAD, LINK ROAD INTO SOUTHERN FREEWAY, LINK ROAD INTO BLAMEY ROAD, SOUTH COAST ROAD, GRIMSBY ROAD, HIGGINSON HIGHWAY, MR5, MR 468, TO TERMINUS AT MARINPINE BUS DEPOT IN MARIANNHILL. ROUTE 23 MARIANNRIDGE TO POINT ROAD

MARIANNRIDGE TO POINT ROAD FROM THE CORNER OF NEPTUNE DRIVE AND MERCURY CRESCENT ALONG MERCURY CRESCENT, NEPTUNE DRIVE, MILKY WAY, LEFT, RIGHT INTO CENTRAL DRIVE, LEFT IN TO CARINA ROAD, RIGHT INTO GEMINI WAY, LEFT INTO MILKY WAY, LEFT INTO MARIANNHILL ROAD, RICHMOND ROAD, OLD MAIN ROAD, STAPLETON ROAD, LINK ROAD N3, R 103, JAN SMUTS HIGHWAY, WESTRIDGE OVERPASS BRIDGE, RAMSEY AVENUE, BEREA ROAD NORTH, OLD DUTCH ROAD, ALICE STREET, OLD FORT ROAD, PRINCE ALFRED STREET, CATO STREET, WINDER STREET, POINT ROAD TO AUTHORISEI TERMINUS AT END OF POINT ROAD NEAR SIGNAL ROAD. FROM TERMINAL POINT AT END OF POINT ROAD NEAR SIGNAL ROAD, ALONG POINT ROAD TO AUTHORISEI BAY TERRACE, VICTORIA EMBANKMENT, STANGER STREET, ORDINANCE ROAD, PRIOR ROAD, OLD FORT ROAD, LEOPOLD STREET, CANONGATE ROAD, BEREA ROAD, BEREA ROAD SOUTH, JAN SMUTS HIGHWAY, R103, GLIDE OFF INTO UNNAMED ROAD LEADING TO STAPLETON ROAD, STAPLETON ROAD, LEFT INTO OLD MAIN ROAD, RICHMOND ROAD, MARIANNHILL ROAD, RIGHT IN TO MILKY WAY, RIGHT INTO GEMINI WAY, LEFT INTO CARINA ROAD, RIGHT INTO CENTRAL DRIVE, LEFT INTO MILKY WAY, RIGHT INTO NEPTUNE DRIVE, RIGHT INTO MERCURY CRESCENT TO TERMINAL POINT IN NEFTUNE DRIVE A MERCURY CRESCENT. POINT IN NEPTUNE DRIVE AT MERCURY CRESCENT.

BOUTE 24

ROUTE 24 CUTSHWAYO'S KRAA L TO DURBAN (VICTORIA STREET BUS RANK) FROM CUTSHWAYO'S KRAAL ALONG MR518, 468, 85, 455, RIGHT INTO KLAARWATER ROAD, RIGHT INTO GRANADA STREET, LEFT INTO ROADI 101, LEFT INTO ROAD 917, ON RAMP INTO HIGGINSON HIGHWAY, GRIMSBY ROAD, LEFT INTO SOUTH COAST ROAD, LEFT INTO EDWIN SWALES DRIVE (**16** 10), RIGHT INTO LINK ROAD INTO SARNIA ROAD, CONGELLA ROAD, UMBILO ROAD, RIGHT INTO SYDNEY ROAD, WARWICK AVENUE, OLD DUTCH ROAD, ALICE STREET, RIGHT INTO MARKET ROAD, INTO VICTORIA BUS RANK AND RETURN FROM VICTORIA STREET BUS RANK, WARWICK AVENUE, WILLIAMS ROAD, CANBERRA ROAD, LEFT INTO SYDNEY ROAD, LEFT INTO GRIMSBY ROAD, HIGHINSON HIGHWAY, OFF RAMP INTO ROAD601/917, RIGHT INTO GRANADA STREET, LEFT INTO GRANADA STREET, LEFT INTO GRANADA STREET, LEFT INTO GRANADA STREET, BUS RANK, WARWICK AVENUE, OLD DUTCH ROAD, CANBERRA ROAD, LEFT INTO SYDNEY ROAD, LEFT INTO GRIMSBY ROAD, HIGHWAY, OFF RAMP INTO ROAD601/917, RIGHT INTO GRANADA STREET, LEFT INTO KLAARWATER ROAD, LEFT INTO GRANADA STREET, LEFT INTO KLAARWATER ROAD, LEFT INTO MR455, MR 85, MR 468, MR 518 TO CUTSHWAYO'S KRAAL CUTSHWAYO'S KRAAL.

ROUTE 25 A PARTY OF PERSONS WHO HAVE ORGANISED THEMSELVES INTO A GROUP, AND THEIR PERSONAL EFFECTS, FROM POINTS WITHIN A RADIUS OF



(I) A WEDDING (II) A FUNERAL

(III) A RELIGIOUS GATHERING

transport

Department: Transport Province of KwaZulu-Natal

OB MORE OF THE FOLLOWING OCCASIONS

GAZETTE

LGKZNG22-2021-SEP

REGION: ALL

(V) A PICNIC OF ANY OTHER SIMILAR FORM OF ORGANISED AMUSEMENT OR RECREATION (V) A PICNIC OF ANY OTHER SIMILAR FORM OF ORGANISED AMUSEMENT OR RECREATION RÓUTE 25 PERSONS WHO ARE IN POSSESSION OF VAL ID RAIL OR S.A RAILWAY ROAD TRANSPORT SERVICE TICKET AND PARCELS ON A VEHICLE HIRE BASIS ON BEHALF OF THE S.A RAILWAYS, ON ROUTES OR WITHIN AREAS COVERED BY PERMITS ISSUED TO THE S.A RAIL WAYS BY LOCAL ROAD TRANSPORTATION BOARDS, WITHIN THE PROVINCE OF NATAL. TRANSPORTATION BUARDS, WITHIN THE PROVINCE OF NATAL. ROUTE 26A FROM ST. WENDOLIN TO DURBAN VIA ESCOMBE FROM ST. WENDOLIN ALONG ST. WENDOLIN ROAD MR85 (M 1) MR 455 (M34), KLAARWATER ROAD, SHALLCROSS ROAD, BLUNDELL ROAD, MAIN ROAD, SARNIA ROAD, UMBILO ROAD, SYDNEY ROAD, WARWICK AVENUE INTO VICTORIA STREET. AND RETURN FROM VICTORIA STREET BUS RANK INTO WARWICK AVENUE, WILLIAM ROAD, SYDNEY ROAD, UMBILO ROAD, SARNIA ROAD , MAIN ROAD ROUTEN FROM VICTORIA STREET BUS RANK INTO WARWICK AVENUE (M44) MR856 (M41) STONEY ROAD, UMBILO ROAD, SARNIA ROAD , MAIN ROAD, BLUNDELL ROAD, SHALLCROSS ROAD, KLAARWATER ROAD, MR455 (M34) MR85 (M 1) ST, WENDOLIN ROAD, ROUTE 26B BREDASFONTEIN TO DURBAN FROM BREDASFONTEIN ALONG D 72, D561, 2M 65, EASTERLY DIRECTION KNOWN AS MNTANONTENENGAYO, PASS CLIFTON HEIGHTS STORE, ALONG 2016 KNOWN AS ZWELIBONUU PASS MKHIZE STORE PASS AMADUNGE BOTTLE STORE WERE WE MEET UMLAAS BRIDGE RIGHT MR518, MR 468, M1, UNNAMED ROAD, KLAARWATER ROAD, GRANADA STREET, CROSSMOOR DRIVE, MOORCROSS DRIVE, LINK ROAD, HIGGINSON HIGHWAY, GRIMSBY ROAD, SOUTH COAST ROAD, EDWIN SWALES DRIVE, UMBILO ROAD, GALE STREET, WARWICK AVENUE TO VICTORIA BUS TERMINAL AND RETURN VIA THE SAME ROUTE. ROUTE 27 ROUTE 27 FROM ST. WENDOLIN TERMINUS ALONG ST. WENDOLIN ROAD, MR85, MARIANNHILL ROAD, WESTMEAD ROAD, CIRCUIT ROAD, CLARK ROAD, MOSS ROAD. ALEXANDRA ROAD, TRAFFORD ROAD, GILLITTS ROAD, RICHMOND ROAD, OLD MAIN ROAD, ANDERSON ROAD, STANFIELD LANE, HILL STREET BUS TERMINUS, HILL STREET, ANDERSON ROAD, OLD MAIN ROAD, CROMPTON ROAD, SHEPSTONE ROAD, OTTO VOLEK ROAD, VALLEY VIEW ROAD, ESCOM ROAD, CHELSEA ROAD, BLASE ROAD, TO AT NOTEX FACTORY IN BLASE ROAD. AND RETURN FROM NOTEX FACTORY IN BLASE ROAD, ALONG BLASE ROAD, CHELSEA AVENUE, ESCOM ROAD, VALLEY VIEW ROAD, OTTO VOLEK ROAD, SHEPSTONE ROAD, CROMPTON STREET, OLD MAIN ROAD, ANDERSON ROAD, STANFIELD ROAD, HILL STREET BUS RANK, HILL STREET, ANDERSON ROAD, OLD MAIN ROAD, RICHMOND ROAD, ALEXANDRA ROAD, MALCOLM ROAD, CIRCUIT ROAD, WESTMEAD ROAD, MARIANNHILL ROAD, MR 85, ST WENDOLIN ROAD TO TERMINUS AT ST WENDOLIN. ROUTE 28 ROUTE 28 KLAARWATER TOWNSH IP ALONG KLAARWATER ROAD, MR85, MARIANNHILL ROAD, WESTMEAD ROAD, CIRCUIT ROAD, CLARK ROAD, MOSS ROAD, ALEXANDRA ROAD, TRAFFORD ROAD, GILLITTS ROAD, RICHMOND ROAD, OLD MAIN ROAD, ANDERSON ROAD, STANFIELD ROAD, HILL STREET TERMINUS, HILL STREET, ANDERSON ROAD, OLD MAIN ROAD, CROMPTON ROAD, SHEPSTONE ROAD, OTTO VOLEK ROAD, VALLEY VIEW ROAD, ESCOM ROAD, CHELSEA AVENUE, BLASE ROAD, TO TERMINUS AT NOTEX FACTORY IN BLASE ROAD. AND RETURN FROM NOTEX FACTORY IN BLASE ROAD, ALONG BLASE ROAD, CHELSEA AVENUE, ESCOM ROAD, VALLEY VIEW ROAD, OTTO VOLEK ROAD, SHEPSTONE ROAD, CROMPTON STREET, OLD MAIN ROAD, ANDERSON ROAD, STANFIELD ROAD, HILL STREET TERMINUS, HILL STREET, ANDERSON ROAD, OLD MAIN ROAD, RICHMOND ROAD, ALEXANDRA ROAD, ALBERT ROAD, MALCOLM ROAD, CIRCUIT ROAD, WESTMEAD ROAD, MARDIANDHUL POAD NR 95 (MARDING TO TERMINUS AT KIAADWATER DOAD DA LEXANDRA ROAD, ALBERT ROAD, MALCOLM ROAD, CIRCUIT ROAD, WESTMEAD ROAD, AND RETURN DR 95 (MARDING TO TERMINUS AT NOTEX FACTORY IN BLASE ROAD, CINCUIT ROAD, WESTMEAD ROAD, AND RETURN FROM NOTEX FACTORY IN BLASE ROAD, ALDERSON ROAD, STANFIELD ROAD, HILL STREET TERMINUS, HILL STREET, ANDERSON ROAD, OLD MAIN ROAD, RICHMOND ROAD, ALEXANDRA ROAD, ALBERT ROAD, MALCOLM ROAD, CIRCUIT ROAD, WESTMEAD ROAD, AND RESTING ROAD, DID MAIN ROAD, AND TEX FACTORY IN BLASE ROAD, MALCOLM ROAD, CIRCUIT ROAD, WESTMEAD ROAD, AND RESTING ROAD, DID MAIN ROAD, AND TEX PROVIDE AT KI ANDWATER DOAD DUNK A ADWATER TOWN FOR TOWNED. MABIANNHILL ROAD. MR 85. KLAARWATER ROAD TO TERMINUS AT KLAARWATER ROAD IN KLAARWATER TOWNSHIP KWA NDENGEZI TO PINETOWN AND NEW GERMANY KWA NDENGEZI TO PINETOWN AND NEW GERMANY FROM KWA NDENGEZI STARTING POINT OPPOSITE KWA NDENGEZI SHOPPING CENTRE ALONG UNNAMED ROAD FOR APPROXIMATEL%.0 KILOMETRES, TURN LEFT INTO ROAD 518 PROCEED ALONG ROAD 518, PASS LINDA STORE AT JUNCTION OF ROAD559 TURN RIGHT VIA ST. XAVIER SCHOOL ALONG ROAD 559, TURN LEFT INTO MI VIA ST MARY'S HOSPITAL, MARIANNHILL ROAD, WESTMEAD ROAD, RIGHT INTO CIRCUIT ROAD, RIGHT INTO CLARK ROAD, RIGHT INTO A LEXANDRA ROAD, LEFT INTO MI ROAD, OLD MAIN ROAD, ANDERSON ROAD, STANFIELD LANE, INTO HILL STREET BUS TERMINUS INTO HILL STREET, ANDERSON ROAD, RIGHT INTO OLD MAIN ROAD, LEFT GLENRIDGE ROAD, LAUTH ROAD, LEFT INTO CROMPTON LEFT SHEPSTONE ROAD, RIGHT BLASE AVENUE, RIGHT CHELSEA AVENUE, TO TERMINAL POINT IN CHELSEA AVENUE, (OPPOSITE NOTEX FACTORY). RETHRN FOM NOTEX FACTORY IN CHELSEA AVENUES LEFT INTO ESCOM ROAD, PINESIDE ROAD, RIGHT INTO ST JOHNS AVENUE, LEFT INTO CROMPTON STREET, RIGHT INTO LAUTH ROAD, LEFT INTO GLENRIDGE ROAD, RIGHT INTO OLD MAIN ROAD, LEFT INTO ANDERSON ROAD, LEFT INTO STANFIELD LANE, INTO HILL STREET BUS TERMINUS, INTO HILL STREET, ANDERSON ROAD, LEFT INTO OLD MAIN ROAD, M, RIGHT INTO ALEXANDRA ROAD, LEFT INTO ALBERT ROAD, RIGHT INTO MALCOLM ROAD, LEFT INTO CIRCUIT ROAD, LEFT INTO WESTMEAD ROAD, RIGHT INTO MLEXANDRA ROAD, STARY'S HOSPITAL, MARIANNHILL ROAD, RIGHT INTO ROAD 559 VIA ST XAVIER SCHOOL LEFT INTO ROAD518 PASS LINDA STORE RIGHT INTO KWA NDENGEZI TOWNSHIP, ALONG TOWNSHIP FOR APPROXIMATELY4.0 KILOMETRES TO TERMINUS AT KWA NDENGEZI SHOPPING CENTRE. ROUTE 30 PERSONS AND THEIR PERSONA L EFFECTS PERSONS AND THEIR PERSONA LEFECTS KWA NDENGEZI TO PINETOWN AND RETURN FORWARD JOURNEY FROM KWA NDENGEZI (STARTING POINT OPPOSITE KWA NDENGEZI SHOPPING CENTRE) (MAGISTERIAL DISTRICT OF PINETOWN) ALONG UNNAMEDA, 0 KILOMETRES, TURN RIGHT ONTO ROAD 518 PROCEED ALONG ROAD 518 TO ROAD 468, PROCEED ALONG ROAD 468 TO THE JUNCTION WITH ROAD 85, TURN LEFT ONTO ROAD 85 CONTINUE ALONG ROAD 85 PAST THE JUNCTION OF ROAD 559, PROCEEDING ALONG ROAD 85, MARIANNHLL ROAD, RICHMOND ROAD, WESTERN INTERCHANGE AND OLD MAIN ROAD, FROM OLD MAIN ROAD TURN RIGHT INTO ANDERSON STREET TURN LEFT INTO STANFIELD LANE TO THE HILL BUS RANK. FRUNN JOURNEY FROM HILL STREET BUS RANK TURN RIGHT INTO HILL STREET AND RIGHT INTO ANDERSON STREET, FROM ANDERSON STREET TURN LEFT INTO OLD MAIN ROAD FOLLOW FORWARD JOURNEY IN REVERSE. ALTERNATE FORWARD JOURNEY FROM KWA NDENGEZI STARTING POINT OPPOSITE KWA NDENGEZI SHOPPING CENTRE (MAGISTERIAL DISTRICT OF PINETOWN) ALONG UNNAMED FROM THE STARTING POINT IN CHELSEA AVENUE LEFT ESCOM BOAD PINESIDE AVENUE BIGHT ST. JOHN'S AVENUE LEFT CROMPTON STREFT FROM THE STARTING POINT IN CHELSEA AVENUE, LEFT ESCOM HOAD, PINESIDE AVENUE, RIGHT ST. JOHN'S AVENUE, LEFT CHOMPTON STREET, RIGHT LAUTH ROAD. LEFT GLENUGIE ROAD, LEFT GLENUGIE AVENUE, RIGHT OLD MAIN ROAD, LEFT ANDERSON STREET, LEFT STANSFIELD LANE, RIGHT INTO HILL STREET BUS RANK, FROM HILL STREET BUS RANK TURN RIGHT INTO HILL STREET, RIGHT INTO ANDERSON STREET, FROM ANDERSON STREET TURN LEFT INTO OLD MAIN ROAD, VIA WESTERN INTER-CHANGE AND RICHMOND ROAD TO SWANSFIELD ROAD, TURN RIGHT INTO SWANSFIELD ROAD, LEFT INTO OLD MAIN ROAD, VIA WESTERN INTER-CHANGE AND RICHMOND ROAD TO SWANSFIELD ROAD, TURN RIGHT INTO SWANSFIELD ROAD, LEFT INTO AUBREY ROAD TO JUNCTION OR AUBREY ROAD AND RICHMOND ROAD TURN LEFT INTO GLITTS ROAD AND AND LEFT INTO SWANSFIELD ROAD, LEFT INTO AUBREY ROAD TO JUNCTION OF SWANSFIELD ROAD AND RICHMOND FOAD TO SWANSFIELD ROAD AND AND LEFT This gazette is also available free online at **www.gpwonline.co.za**



Department: Transport Province of KwaZulu-Natal GAZETTE LGKZNG22-2021-SEP

REGION: ALL

RICHMOND ROAD, TURN RIGHT INTO RICHMOND ROAD AND PROCEED ALONG RICHMOND ROAD TO JUNCTION OF RICHMOND ROAD AND RIGHT INTO ALEXANDER ROAD, TURN RIGHT INTO ALEXANDER ROAD TURN LEFT INTO ALBERT ROAD, RIGHT INTO MALCOLM ROAD TO JUNCTION OF MALCOLM ROAD, TURN LEFT INTO CIRCUIT ROAD TO JUNCTION OF CIRCUIT ROAD AND WESTMEAD ROAD TURN LEFT INTO WESTMEAD ROAD AND

MARIANNHILL ROAD. TURN RIGHT INTO ROAD 468 AND PROCEED ALONG ROAD 468 WHICH BECOMES ROAD 518 PROCEED ALONG ROAD 518 TO KWA NDENGEZI TURN RIGHT INTO ROAD 468 AND PROCEED ALONG ROAD 468 WHICH BECOMES ROAD 518 PROCEED ALONG ROAD 518 TO KWA NDENGEZI TOWNSHIP TURN OFF, TURN LEFT INTO UNNAMED ROAD AND PROCEED ALONG APPROXIMATELY4.0 KILOMETRES OF UNNAMED ROAD TO STARTING POINT OPPOSITE KWA NDENGEZI SHOPPING CENTRE.

ROUTE 32

PERSONS AND THEIR PERSONAL EFFECTS FROM KWA NDENGEZI TOWNSHIP TO MPUMALANGA COURT HOUSE AND RETURN

ROUTE DESCRIPTION

HOUTE DESCHIPTION FROM KWA NDENGEZI TOWNSHIP ALONG MAIN KWA NDENGEZI ROAD VIA LINDA STORE TO INTERSECTION OF PROVINCIAL ROAD559 THEN LEFT IN PR 559, PROCEED WITH PR 559 UNTIL INTERSECTION OF PR 559 WITH PR 454 THEN RIGHT ALONG PR 454 UNTIL INTERSECTION WITH NATIONAL ROAD N3, TUBN LEFT INTO N3 AND PROCEED ALONG THIS ROAD UNTIL THE HAMMERSDALE TURN-OFF THEN LEFT INTO PR385 TO HAMMERSDALE, PROCEED ALONG THIS ROAD UNTIL KELLY ROAD TURN-OFF, THEN LEFT INTO KELLY ROAD BUS RANK, BACK ALONG KELLY ROAD AND THEN LEFT INTO PR385, PROCEED ALONG THIS ROAD UNTIL THE MPUMALANGA TURN-OFF, THEN LEFT UNTIL MPUMALANGA MAGISTRATES COURT AND RETURN ALONG THE SAME ROUTE.

ROUTE 33

TEOM KRANSKLOO F FARM DURBAN (WINTERTON) VIA CLAIRMONT ROAD (WYEBANK) FIELDS HILL 1613 PINETOWN, OLD MAIN ROAD, ANDERSON ROAD, HILL STREET BUS RANK, ANDERSON ROAD, OLD MAIN ROAD, STAPLETON ROAD, JAN SMUTS HIGHWAY, WESTERN FREEWAY B, SUBJECT TO THE RESTRICTION THAT ON JOURNEYS FROM KRANSKLOOF NO PASSENGERS BE PICKED UP AT ANY POINT WITHIN HALF A MILE FROM WYEBANK RAIWAY STATION AND ON JOURNEYS TO KRANSKLOOF NO PASSENGERS BE SET DOWN AT ANY POINT WITH IN HALF A MILE FROM WYEBANK RAILWAY STATION .

ROUTE 35 MARIANNHILL -SOLDIERS WAY BUS RANK FROM CUTSHWAYO KRAAL ALONG MF518, MR 468, MR 85, MR455, KLAARWATER ROAD, GRANADA STREET, CROSSMOOR DRIVE, MOORCROSS DRIVE,

HIGGINSON HIGHWAYO KHAAL ALONG MHD18, MH 489, MH 489, MH 459, MH459, KLAAHWATEH ROAD, GHANADA STHEET, CHOSSMOOR DHIVE, MOORCHOSS DHIVE HIGGINSON HIGHWAYO KHAAL ALONG NOAST ROAD, EDWIN SWALES DRIVE (H610) LINK ROAD INTO SARNIA ROAD, UMBI LO ROAD, SYDNEY ROAD, WARWICK AVENUE, AL ICE STREET, SOLDIERS WAY BUS RANK. AND RETURN FROM SOLDIERS WAY BUS RANK ALONG QUEEN STREET, FIELD STREET, LEOPOLD STREET, MARKET ROAD, WARWICK AVENUE, WILLIAM ROAD, SYDNEY ROAD, UMBILO ROAD, SARNIA ROAD, EDWIN SWALES DRIVE (H610) SOUTH COAST ROAD, GRIMSBY ROAD, HIGGINSON HIGHWAY, LINK ROAD INTO MOORCROSS DRIVE, CROSSMOOR DRIVE, GRANADA STREET, KLAARWATER ROAD, MR455, MR 85, MR 468, MR 518 TO TERMINUS AT CUTSHWAYO KRAAL.

ALTERNATIVELY SOLDIERS WAY BUS RANK, QUEEN STREET, RUSSEL STREET, LEOPOLD STREET, MARKET ROAD, WARWICK AVENUE.

OR SOLDIERS WAY, QUEEN STREET, ALBERT STREET, LEOPOLD STREET, MARKET ROAD, WARWICK AVENUE

FOOLD SO FROM DURBAN (VICTORIA STREET BUS RANK) TO WELBEDACHT (BHANA'S STORE) AND RETURN VIA WARWICK AVENUE, GALE STREET ALTERNATIVELY SYDNEY, UMBILO, STELLA, CARRICK, WELBEDACHT ROAD TO OUTER TERMINAL.

FROM BHANA'S STORE (WELBEDACHT) AND ROAD 751 AND ROAD 918 AND ALTERNATIVELY ROAD901 AND ROAD 601, AND INTO HIGGINSON HIGHWAY AND INTO A PORTION OF ERICA AVENUE, ALTERNATIVELY, FALCON STREET, SYRINGA AVENUE, FINCH STREET, AND ERICA ROAD (STOR/CARRICK ROAD, STELLA ROAD, UMBILO ROAD, CONGELLA ROAD, ALTERNATIVELY GALE STREET, WARWICK AVENUE AND INTO VICTORIA STREET BUS RANK EXTENSION AND RETURN VIA THE ABOVE MENTIONED ROUTES.

BOUTE 38 FROM BHANA'S STORE (WELBEDACHT) TO DURBAN VIA ROAD 915, AND ROAD 918 AND 917 AND ALTERNATIVELY ROAD901 AND 601 INTO HIGGINSON HIGHWAY, GRIMSBY ROAD, SOUTH COAST ROAD, EDWIN SWALES DRIVE, SARNIA ROAD, UMBILO, CONGELLA ROAD ALTERNATIVELY, GALE STREET, SYDNEY ROAD, WARWICK AVENUE, AND VICTORIA STREET BUS RANK EXTENSION AND RETURN VIA THE ABOVE-MENTIONED ROUTES.

SYDNEY ROAD, WARWICK AVENUE, AND VICTORIA STREET BUS RANK EXTENSION AND RETURN VIA THE ABOVE-MENTIONED ROUTES. ROUTE 39 FROM VICTORIA BUS RANK INTO WARWICK AVENUE, WILLIAMS ROAD, SYDNEY ROAD, UMBILO ROAD, CONGELLA ROAD, SARNIA ROAD, ACCESS ROAD, INTO EDWIN SWALES DRIVE, SOUTH COAST ROAD, GRIMSBY ROAD, HIGGINSON HIGHWAY, ACCESS ROAD INTO MOORCROSS DRIVE, CROSSMOOR DRIVE, GRANADA STREET, KLAARWATER ROAD, MR455, MR85, MARIANNHILL ROAD, RICHMOND ROAD, OLD MAIN ROAD, ANDERSON ROAD, STANFIELD LANE INTO HILL STREET BUS RANK, AND RETURN FROM HILL STREET BUS RANK INTO HILL STREET, ANDERSON ROAD, OLD MAIN ROAD, RICHMOND ROAD, MARIANNHILL ROAD, MR 85, MR 455, KLAARWATER ROAD, GRANADA STREET, CROSSMOOR DRIVE, LEFT INTO MOORCROSS DRIVE, ACCESS ROAD, INTO HIGGINSON HIGHWAY, GRIMSBY ROAD, SOUTH COAST ROAD, EDWIN SWALES DRIVE, ACCESS ROAD INTO SARNIA ROAD DRIVE, ACCESS ROAD, INTO HIGGINSON HIGHWAY, GRIMSBY ROAD, SOUTH COAST ROAD, EDWIN SWALES DRIVE, ACCESS ROAD INTO SARNIA ROAD UMBILO ROAD, SYDNEY ROAD, WARWICK AVENUE INTO VICTORIA BUS RANK. BOUTE 40

ROUTE 40 FROM TERMINUS IN INTAKE (MOTALA STORE) ALONG INTAKE ROAD, DEMAT ROAD, (PIILAY ROAD), PEARL ROAD, THORNTREE AVENUE, SAVANNA ROAD, ACCESS ROAD, MR 85, HIGGINSON HIGHWAY, GRIMSBY ROAD, SOUTH COAST ROAD, EDWIN SWALES DRIVE (RE10), LINK ROAD INTO SARNIA ROAD, UMBILO ROAD, SYDNEY ROAD, WARWICK AVENUE, ALICE STREET, OLD FORT ROAD, PRINCE ALFRED STREET, CATO STREET, WINDER STREET POINT ROAD, TO AUTHORISED TERMINUS AT THE END OF POINT ROAD NEAR SIGNAL ROAD. FROM TERMINAL AT POINT AT THE END OF SIGNAL ROAD ALONG POINT ROAD, BAY TERRACE, VICTORIA EMBANKMENT, STANGER STREET, ORDINANCE ROAD, LEOPOLD STREET, WARWICK AVENUE, WILLIAMS ROAD, SYDNEY ROAD, UMBILO ROAD, SARNIA, LINK ROAD INTO EDWIN SWALES DRIVE. (R610), SOUTH COAST ROAD, GRIMSBY ROAD, HIGGINSON HIGHWAY, MR85, ACCESS ROAD, SAVANNA DRIVE, THORNTREE AVENUE, PEARL ROAD, DEMAT ROAD (PILLAY ROAD), INTAKE TO TERMINUS AT MOTAL A STORE INTAKE TERMINUS AT MOTALA STORE INTAKE. BOUTE 41

ST. MARY'S HOSPITAL TO POINT ROAD

ST. MARY'S HOSPITAL TO POINT HOAD FROM TERMINAL POINT AT ST. MARY'S HOSPITAL ALONG UNNAMED ROAD, MRB5, MARIANNHILL ROAD, RICHMOND ROAD, OLD MAIN ROAD, ANDERSON ROAD, STANFIELD LANE, HILL STREET BUS RANK, INTO HILL STREET BUS RANK, ANDERSON ROAD, OLD MAIN ROAD, STAPLETON ROAD, LINK ROAD INTO N3. R103, JAN SMUTS HIGHWAY, WESTRIDGE OVERPASS BRIDGE, RAMSEY AVENUE, BEREA ROAD NORTH, OLD DUTCH ROAD, CENTENARY ROAD, MANSFIELD ROAD, WINTERTON WALK BUS RANK, MANSFIELD ROAD, CENTENARY ROAD, ALICE STREET, OLD FORT ROAD, NMR

AVENUE, SOMTSEU ROAD, STANGER STREET, PRINCE ALFRED STREET, CATO STREET, WINDER STREET, POINT ROAD, ALCE STREET, OLD FORT ROAD, MWR AVENUE, SOMTSEU ROAD, STANGER STREET, PRINCE ALFRED STREET, CATO STREET, WINDER STREET, POINT ROAD TO TERMINAL POINT AT END C POINT ROAD IN THE VICINITY OF SIGNAL ROAD. AND RETURN FROM TERMINAL POINT ALONG POINT ROAD, BAY TERRACE, VICTORIA EMBANKMENT, STANGER STREET, SOMTSEU ROAD, NMR AVENUE. WALNUT ROAD, ORDINANCE ROAD, PRIOR ROAD, OLD FORT ROAD, LEOPOLD STREET, CANONGATE ROAD, BEREA ROAD, BEREA ROAD, SOUTH, JAN SMUTS HIGHWAY. R103, N3, GLIDE OFF INTO UNNAMED ROAD LEADING TO STAPLETON ROAD, OLD MAIN ROAD, ANDERSON ROAD, STANFIELD LANE, HILL STREET BUS RANK, HILL STREET, ANDERSON ROAD, OLD MAIN ROAD, RICHMOND ROAD, MARIANNHILL ROAD, MB5, TO TERMINUS AT ST. MARY'S HOSPITAL.

ROUTE 42 FROM CORNER OF NEPTUNE DRIVE AND MERCURY CRESCENT ALONG MERCURY CRESCENT, NEPTUNE DRIVE, MILKY WAY, RIGHT INTO CENTRAL DF FROM CORNER OF NEPTUNE DRIVE AND MERCURY CRESCENT ALONG MERCURY CRESCENT, NEPTUNE DRIVE, MILKY WAY, RIGHT INTO CENTRAL DF FROM CORNER OF NEPTUNE DRIVE AND MERCURY CRESCENT ALONG MERCURY CRESCENT, NEPTUNE DRIVE, MILKY WAY, RIGHT INTO CENTRAL DF VE, LEFT INTO CARINA ROAD, RIGHT INTO GEMINI WAY, LEFT INTO MILKY WAY, RIGHT INTO MARIANNHILL ROAD, MBS, HIGGINSON HIGHWAY, GRIMSBY ROAD, SOUTH COAST ROAD, EDWIN SWALES DRIVE (R610), ACCESS ROAD INTO SARNIA ROAD, UMBILO ROAD, SYDNEY ROAD, WARWICK AVENUE, ALICE STREET, OLD FORT ROAD, NMR AVENUE, SOMTSEU ROAD, STANGER STREET, PRINCE ALFRED STREET, CATO STREET, WINDER STREET, POINT ROAD, TO TERMINAL POINT AT THE END OF POINT ROAD IN THE VICINITY OF SIGNAL ROAD. RETURN FROM TERMINAL POINT IN POIN ROAD IN THE VICINITY OF SIGNAL ROAD, POINT ROAD, BAY TERRACE, VICTORIA EMBANKMENT, STANGER STREET, SOMTSEU ROAD, NMR AVENUE, WALNUT ROAD, ORDINANCE ROAD, LEOPOLD STREET, WARWICK AVENUE. WILLIAMS ROAD, SYDNEY ROAD, UMBILO ROAD, SARNIA ROAD, ACCESS ROAD INTO EDWIN SWALES DRIVE (R610) SOUTH COAST ROAD, GRIMSBY ROAD, HIGGINSON HIGHWAY, M R85, MARIANNHILL ROAD, MILKY WAY, RIGHT INTO GEMINI WAY, LEFT INTO CARINA ROAD, RIGHT INTO CENTRAL DRIVE, LEFT INTO MILKY WAY, RIGHT INTO NEPTUNE DRIVE, RIGHT INTO MERCURY CRESCENT TO TERMINAL POINT IN NEPTUNE DRI VE AT MERCURY CRESCENT.

CRESCENT.

ROUTE 43 HILLVIEW - SHALLCROSS - DURBAN





Department: Transport Province of KwaZulu-Natal

GAZETTE LGKZNG22-2021-SEP

REGION: ALL

SHALLCROSS-DURBAN

SHALLCROSS-DUHBAN KLAARWATER ROAD, WINGEN WALK, RAS DASHAN STREET, HILLVIEW DRIVE, CHILTERN DRIVE, SHALLCROSS ROAD, BLUNDELL ROAD, MAIN ROAD, SARNIA ROAD, UMBILO ROAD, BEREA ROAD, WEST STREET, BRICKHILL ROAD, PINE STREET TO TERMINUS IN PINE STREET, PINE STREET ALONG PINE STREET, FIELD STREET, COMMERCIAL ROAD, PINE STREET, BRICKHILL ROAD, SMITH STREET, SYDNEY ROAD, UMBILO ROAD, SARNIA ROAD, MAIN ROAD, BLUNDELL ROAD, SHALLCROSS ROAD, CHILTERN ROAD, HILLVIEW ROAD, RAS DASHAN STREET, WINGEN WALK TO TERMINUS KLAARWATER ROAD. ROUTE 51

PINETOWN - DURBAN

FROM HILL STREET BUS TERMINUS ALONG HILL STREET ANDERSON ROAD, OLD MAIN ROAD, STAPLETON ROAD, 1813, N3, R103, JAN SMUTS HIGHWAY, BRICKFIELD ROAD, TILLS CRESCENT, 18, BEREA ROAD, OLD DUTCH ROAD, ALICE STREET , MARKET ROAD INTO VICTORIA BUS RANK. ALTERNATIVELY

NS, WESTERN FREEWAY, OFF RAMP RAMSEY AVENUE, BEREA ROAD NORTH, CLEAVER ROAD BRIDGE, BEREA ROAD, WEST STREET, POINT ROAD, ROCHESTER STREET, GILLESPIE STREET, PRINCE STREET TO TERMINUS IN BELL STREET. RETURN

BELL STREET, ERSKINE TERRACE, RUTHERFORD STREET, POINT ROAD, WEST STREET, FAREWELL STREET, SMITH STREET, BEREA ROAD, & GLIDE OFF RAMP INTO BRICKFIELD ROAD, JAN SMUTS HIGHWAY, R103, N3, R613, STAPLETON ROAD, OLD MAIN ROAD, ANDERSON ROAD, STANFIELD LANE INTO HILL STREET BUS RANK. RETURN

VICTORIA STREET RANK INTO WARWICK AVENUE, CANONGATE ROAD, WESTERN FREEWAY, 10, OFF RAMP INTO BRICKFIELD ROAD, JAN SMUTS HIGHWAY, R103, N3, R613, STANFIELD LANE INTO HILL STREET BUS RANK.

ROUTE 52

SHALLCROSS- DURBAN KLAARWATER ROAD, WINGEN WALK, RAS DASHAN STREET, HILLVIEW DRIVE, CHILTERN DRIVE, SHALLCROSS ROAD, BLUNDELL ROAD, MAIN ROAD, SARNIA ROAD UMBILO ROAD, BEREA ROAD, WEST STREET, BRICKHILL ROAD, PINE STREET, TO TERMINUS IN PINE STREET, FINE STREET, ALONG PINE STREET, FIELD STREET, COMMERCIAL ROAD, PINE STREET, BRICKHILL ROAD, SMITH STREET, SYDNEY ROAD, UMBILO ROAD, SARNIA ROAD, MAIN ROAD, BLUNDELL ROAD, SHALLCROSS ROAD, CHILTERN ROAD, HILLVIEW ROAD, RAS DASHAN STREET, WINGEN WALK TO TERMINUS KLAARWATER ROAD. ROUTE 53

OUTWARD

FROM TERMINAL POINT AT INTERSECTION OF PROGRESS PLACE AND DEMAT ROAD, ALONG DEMAT MUD, RIGHT INTO THORNTREE. ALTERNATIVELY ALONG THORNTREE DRIVE INTO SAVANNAH DRIVE LEFT INTO MEADOW ROAD RIGHT INTO PEARL ROAD, ALONG PEARL ROAD RIGHT INTO

GRASSLANDS AVENUE, ALONG GRASSLAND AVENUE RIGHT INTO MEADOW ROAD, ALONG MEADOW ROAD, ALONG MEADOW ROAD, ALONG MEADOW ROAD RIGHT INTO M, ALONG MI RIGHT INTO M34 ALONG M34 RIGHT INTO WINGEN WALK, ALONG WINGEN WALK RIGHT INTO RAS DASHAN STREET, ALONG RAS DASHAN STREET, LEFT INTO HILLVIEW DRIVE INTO CHILTERN DRIVE RIGHT INTO SHALLCROSS ROAD, ALONG SHALLCROSS ROAD.

HILDIVEW DRIVE INTO CHIETERIA DRIVE RIGHT INTO SHALLCROSS ROAD, ALONG SHALLCROSS ROAD. ALTERNATIVELY LINK ROAD, HIGGINSON HIGHWAY, KLAARWATER ROAD, LEFT GRANADA STREET, LEFT CROSSMOOR DRIVE, LEFT MOORCROSS DRIVE, LINK ROAD INTO HIGGINSON HIGHWAY, GRIMSBY ROAD LEFT INTO SOUTH COAST ROAD LEFT INTO EDWIN SWALES DRIVE, LINK ROAD TO JUNCTION WITH SARNIA ROAD, TO JUNC TION WITH UMBILO ROAD, ALONG UMBILO ROAD TO JUNCTION WITH BEREA ROAD, ALONG BEREA ROAD TO JUNCTION WITH WARWICK AVENUE, ALONG WARWICK AVENUE INTO VICTORIA BUS RANK. ALTERNATIVELY

WARWICK AVENUE, ALICE STREET, GREY STREET, COMMERCIAL ROAD, SOLDIERS WAY, GARDINER STREET, WEST STREET, STANGER STREET, PINE STREET, TO TERMINUS IN PINE STREET. ALTERNATIVELY

WARWICK AVENUE, ALICE STREET, OLD FORT ROAD, BRICKHILL ROAD, PINE STREET INTO PINE STREET TERMINUS.

PINE STREET, FIELD STREET, QUEEN STREET, RUSSEL STREET, LEOPOLD STREET, WARWICK AVENUE, INTO VICTORIA BUS RANK, WARWICK AVENUE SYDNEY ROAD, UMBILO ROAD, LINK ROAD INTO EDWIN SWALES DRIVE, SOUTH COAST ROAD, GRIMSBY ROAD, HIGGINSON HIGHWAY AND FOLLOW FORWARD JOURNEY IN REVERSE TO TERMINAL TO SAVANNA PARK. ROUTE 54

FROM KWA NDENGEZI SHOPPING CENTRE (MAGISTERIAL DISTRICT OF PINETOWN) ALONG UNNAMED ROAD IN THE TOWNSHIP OF KWA NDENGEZI RIGHT INTO MR518, 468, 85, 455 KLAARWATER ROAD, GRANADA STREET, CROSSMOOR DRIVE, MOORCROSS DRIVE, HIGGINSON HIGHWAY, GRIMSBY ROAD, SOUTH COAST ROAD, EDWIN SWALES DRIVE, SARNIA ROAD, UMBILO ROAD, BEREA ROAD, WEST STREET, STANGER STREET TO TERMINUS IN PINE STREET.

RETURN

PINE STREET TERMINUS ALONG PINE STREET, ALBERT STREET, QUEEN STREET, RUSSEL STREET, LEOPOLD STREET, MARKET ROAD, WARWICK PINE STREET TERMINUS ALONG PINE STREET, ALBERT, ALBERT, STREET, GUSSEL STREET, LEOPOLD STREET, MARKET HOAD, WARWICK AVENUE, VICTORIA BUS RANK, WARWICK AVENUE, SYDNEY ROAD, UMBILO ROAD, SARNIA ROAD, LINK ROAD INTO EDWIN SWALES DRIVE, SOUTH COAST ROAD, GRIMSBY ROAD, HIGGINSON HIGHWAY, LINK ROAD INTO MOORCROSS DRIVE, CROSSMOOR DRIVE, GRANADA STREET, KLAARWATER ROAD, MR 455, MR85 MR468, MR 518 INTO KWA NDENGEZI TOWNSHIP TO KWA NDENGEZI SHOPPING CENTRE, DRIVE, SOUTH COAST ROAD, GRIMSBY ROAD, HIGGINSON HIGHWAY, LINK ROAD INTO MOORCROSS DRIVE, CROSSMOOR DRIVE, GRANADA STREET, KLAARWATER ROAD, HIGGINSON HIGHWAY, LINK ROAD INTO MOORCROSS DRIVE, CROSSMOOR DRIVE, GRANADA STREET, KLAARWATER ROAD, MR55, MR 85, MR468, MR 518 INTO KWA-NDENGEZI TOWNSHIP TO KWA NDENGEZI SHOPPING CENTRE. ALTERNATIVELY

WEST STREET, BRICKHILL ROAD, SMITH STREET, WARWICK AVENUE TO VICTORIA BUS RANK.

KWA NDENGEZI TO DURBAN

FROM KWA NDCNGEZI SHOPPING CENTRE SITUATED WITHIN THE MAGISTERIAL DISTRICT OF PINETOWN ALONG UNNAMED ROAD-MB318, MR468, RNOW KWA NDENGEZI SHOPPING CENTRE SITUATED WITHIN THE MAGISTERIAL DISTRICT OF PINETOWN ALONG UNNAMED HOAD-MB18, MH488, MR85, R455, KLAARWATER ROAD, GRANADA STREET, CROSSMOOR DRIVE, MOORCROSS DRIVE, ARENA PARK DRIVE, TRISULA AVENUE, CHATSWORTH CIRCLE, ROAD 337, HIGGINSON HIGHWAY, GRIMSBY ROAD, SOUTH COAST ROAD, EDWIN SWALES DRIVE (M) SARNIA ROAD, UMBILO ROAD, MOORE ROAD ALTERNATIVE GALE STREET, BEREA ROAD, WARWICK AVENUE, VICTORIA BUS RANK, WARWICK AVENUE, AL ICE STREET, OLD FORT ROAD, BRICKHILL ROAD, PINE STREET, FIELD STREET, QUEEN STREET, RUSSELL STREET, LEOPOLD STREET (M), MARKET ROAD, WARWICK AVENUE, VICTORIA BUD RANKE, MICH AVENUE, VICTORIA BUD ROAD, SOUTH COAST ROAD, BUD RANK, WARWICK AVENUE, AL ICE STREET, OLD AVENUE, VICTORIA BUS RANK

RETURN

HE I DHN FROM VICTORIA BUS RANK INTO WARWICK AVENUE, ACCESS ROAD, MARKET ROAD, WILLIAMS ROAD, ALTERNATIVE SYDNEY ROAD, UMBILO ROAD, SARNIA ROAD, (M7), EDWIN SWALES DRIVE, SOUTH COAST ROAD, GRIMSBY ROAD, HIGGINSON HIGHWAY, ROAD337, CHATSWORTH CIRCLE, TRISULA AVENUE, ARENA PARK DRIVE, MOORCROSS DRIVE, CROSSMOOR DRIVE, GRANADA STREET, KLAARWATER ROAD, M®55, MR85, MR468, MR518 INTO KWA NDENGEZI TOWNSHIP TO TERMINAL POINT AT KWA NDENGEZI SHOPPING CENTRE IN KWA NDENGEZI. ROUTE

TAFELKOP TO DUBBAN

TAFELKOP TO DURBAN FROM TERMINUS IN TAFELKOP ALONG UNNAMED ROAD PASS MOTALA STORE IN INTAKE ALONG INTAKE ROAD, DEMAT ROAD, (PILLAY ROAD), PEARL ROAD, THORNTREE AVENUE, SAVANNA ROAD, ACCESS ROAD, MR5, MR455, KLAARWATER ROAD, GRANADA STREET, CROSSMOOR DRIVE, MOORCROSS DRIVE, ARENA PARK DRIVE, TRISULA AVENUE, CHATSWORTH CIRCLE, ROAD837, HIGGINSON HIGHWAY, GRIMSBY ROAD, SOUTH COAST ROAD, EDWIN SWALES DRIVE (M7), SARNIA ROAD, UMBILO ROAD, MOORE ROAD ALTERNATIVE GALE STREET, BEREA ROAD, WARWICK AVENUE, VICTORIA BUS RANK, WARWICK AVENUE, ALICE STREET, OLD FORT ROAD, BRICKHILL ROAD, PINE STREET, FIELD STREET, OUEEN STREET, RUSSELL STREET, LEOPOLD STREET (M4), MARKET ROAD. WARWICK AVENUE, VICTORIA BUS RANK. RETURN

HE I DHN FROM VICTORIA BUS RANK INTO WARWICK AVENUE, ACCESS ROAD, MARKET ROAD, WILLIAMS ROAD, ALTERNATIVE SYDNEY ROAD, UMBILO ROAD. SARNIA ROAD, (M7), EDWIN SWALES DRIVE, SOUTH COAST ROAD, GRIMSBY ROAD, HIGGINSON HIGHWAY, ROAD337, CHATSWORTH CIRCLE, TRISULA AVENUE, ARENA PARK DRIVE, MOORCROSS DRIVE, CROSSMOOR DRIVE, GRANADA STREET, KLAARWATER ROAD, MR55, MR65, ACCESS ROAD, SAVANNA ROAD, THOMTREE AVENUE, PEARL ROAD (PILLAY ROAD), DEMAT ROAD, PASS MOTALA STORE IN INTAKE ALONG INTAKE ROAD, TO TAFELKOP TERMINUS.

FROM KWA NDENGEZI SHOPPING CENTRE IN KWA NDENGEZI ALONG UNNAMED ROAD MF518, MR468, MR85 RICHMOND ROAD, HIGGINSON HIGHWAY

GAZETTE

REGION: ALL

LGKZNG22-2021-SEP



transport

Department: Transport Province of KwaZulu-Natal

OFF RAMP INTO MOORCROSS DRIVE, MOORTON DRIVE, TRISULA AVENUE, CHATSWORTH CIRCLE, JOYHURST STREET, MAIN STREET, CHATSWORTH CIRCLE, ROAD 337 LINK ROAD INTO HIGGINSON HIGHWAY, GRIMSBY ROAD, SOUTH COAST ROAD, BLAYMEY ROAD, SOUTHERN FREE WAY OFF RAMP INTO MOORE ROAD, SYDNEY ROAD, WARWICK AVENUE, ALICE STREET, SOLDIERS WAY, INTO TERMINUS IN SOLDIERS WAY. RETURN

ERON SOLDIERS WAY BUS TERMINUS INTO QUEEN STREET, BUSSEL STREET, LEOPOLD STREET, MARKET BOAD, ON BAMP INTO SOUTHERN FROM SOLDIERS WAY BUS LEHMINUS INTO QUEEN STREET, RUSSEL STREET, LEOPOLD STREET, MARKET ROAD, ON RAMP INTO SOUTHERN FREEWAY, OFF RAMP INTO BLARNEY ROAD, SOUTH COAST ROAD, GRIMSBY ROAD, HIGGINSON HIGHWAY OFF RAMP INTO ROAD37, CHATSWORTH CIRCLE, JOYHURST STREET, MAI N STREET, CHATSWORTH CIRCLE, TRISULA AVENUE, MOORTON DRIVE, ALONG MOORTON DRIVE, MOORCROSS DRIVE ON RAMP INTO HIGGINSON HIGHWAY, HIGGINSON HIGHWAY, MB5, RICHMOND ROAD, MR468, MR518 INTO KWA NDENGEZI TOWNSHIP ALONG UNNAMED ROAD TO KWA NDENGEZI SHOPPING CENTRE. CHARTER SERVICE

CHARTER SERVICE IN TERMS OF SECTION 1 (VI) OF ACT 22 OF 2000. FROM PLACE OF BUSINESS AT 245 RICHMOND ROAD, MARIANNHILL, PINETOWN FROM WHERE THE VEHICLE WILL BE DISPATCHED TO A PRE-ARRANGED PICK UP POINT WITHIN THE PROVINCE OF KWA ZULU AND FROM SUCH POINT TO POINTS WITHIN THE REPUBLIC OF SOULH AFRICA AND RETURN TO PRE-ARRANGED PICK UP POINTS.

RETURN TO PRE-ARRANGED PICK UP POINTS. RENDER A "CHARTER SERVICE" AS CONTEMPLATED BY SECTION1 (VI) OF ACT 22 OF 2000, TO A GROUP OF PERSONS WHO HIRE THE VEHICLE AND DRIVER FOR A JOURNEY, AT A CHARGE ARRANGED BEFOREHAND, TO A COMMON DESTINATION ON A ROUTE, DATE AND TIME OF THEIR OWN CHOIC WITHIN THE SAID PROVINCE/S, AND RETURN TO THE STARTING POINT. SUBJECT TO THE CONDITIONS THAT: 1. NO "COMMUTER SERVICE" AS DEFINED BY SECTION 1 (IX), "LONG DISTANCE SERVICE" AS DEFINED BY SECTION 1 (XXXIII) OR "SCHEDULED SERVICE" AS DEFINED BY SECTION 1 (LXXII) OF ACT 22 OF 2000 WILL BE OPERATED WITHIN OR FROM PIETERMARITZBURG 2. ONCE THE VEHICLE HAS BEEN ALLOCATED TO A GROUP OF PERSONS AS SPECIFIED THE PERSONS SHALL BE PICKED UP AS A GROUP AND SET DOWN AS A GROUP NOTWITHSTANDING THE FACT THAT THE PICK-UP POINT AND THE SET DOWN POINTS NEED NOT BE THE SAME POINT. 3. THE DRIVER OF THE VEHICLE MUST BE IN POSSESSION OF A PROFESSIONAL DRIVERS PERMIT IN TERMS OF REGULATION1 15 OF THE ROAD

THE DIRUCTION THE VEHICLE MODIFIEST OF DESCRIPTION CONTRACTION AND ADDRESS OF ADDRESS

5. THE VEHICLE WILL BE AIR-CONDITIONED.
6. THE PERMIT MUST BE RENEWED BEFORE THE EXPIRY DATE.
7. THIS SERVICE MAY NOT ENCROACH ON ROUTES OR SERVICES PROVIDED BY DULY AUTHORIZED PUBLIC TRANSPORT OPERATORS.
8. THIS PERMIT SHALL BE REVIEWABLE ANNUALLY.
9. IN TERMS OF SECTION 41 (2)(A)(I) OF ACT 22 OF 2000, AND SUBJECT TO THE DEFINITION OF "APPROPRIATE REGISTRATION AUTHORITY" IN TERMS OF SECTION 41 (2)(A)(I) OF ACT 22 OF 2000, AND SUBJECT TO THE DEFINITION OF "APPROPRIATE REGISTRATION AUTHORITY" IN TERMS OF REGULATION 1 OF THE NATIONAL TRAFFIC REGULATIONS GN. P25 OF 1 7.3.2000, THE VEHICLE SHALL BE REGISTERED IN THE DISTRICT WHERE THE SERVICE COMMENCES. IF THE HOLDER IS A MEMBER OF A REGISTERED COMPANY OR CLOSE CORPORATION, HE/SHE SHALL AT ALL TIME COMPLY WITH THE STATUTES OR LEGAL PROVISIONS APPLICABLE TO THE RELEVANT BODY, WHICHEVER IS APPLICABLE.
10. THE PERMIT SHALL LAPSE UPON BREACH OF THE PROVISIONS OF SECTION 24 OF ACT 74 OF 1977.
11. NO LOUD MUSIC SHALL BE PLAYED IN THE VEHICLE.
12. THE HOLDER SHALL BE PLAYED IN THE VEHICLE.
12. THE HOLDER OF LITTER WHILE EN ROUTE SEC 20. (2)(B).
13. THE PERMIT MAY BE REVIEWED AT ANY TIME.
14. THE HOLDER OF THE PERMIT TOR OPERATING LICENCE SHALL NOT PERMIT ANY OTHER PERSON TO UNDERTAKE ROAD TRANSPORTATION UNDEI THA AUTHORITY. NOR SHALL HE/SHE ALLOW ANY PERSON TO HAVE CONTROL OVER THE PERMI T/OPERATING LICENCE IN ANY WHATSOEVER OTHER THAN WHILST IN THE EMPLOY OF THE HOLDER.
15. NO GOODS OR PERSONAL EFFECTS OF PASSENGERS MAY BE CONVEYED CONTRARY TO THE PROVISIONS OF REGULATION257 OF THE ROAD

15. NO GOODS OR PERSONAL EFFECTS OF PASSENGERS MAY BE CONVEYED CONTRARY TO THE PROVISIONS OF REGULATION257 OF THE ROAD TRAFFIC A. REGULATIONS, UNLESS SUCH GOODS ARE PLACED IN A SUITABLE GOODS COMPARTMENT, OR SO PLACED THAT IT DOES NOT OBSTRUCT ANY

ENTRANCE, EXIT OR PASSAGEWAY SO AS TO CONSTITUTE A DANGER TO PASSENGERS. 16. THE PERMIT OR OPERATING LICENCE SHALL LAPSE IMMEDIATELY UPON BREACH OF ANY OF THESE CONDITIONS AND MUST BE RETURNED TO

THE BOARD WITHIN 7 DAYS. 17. THE VEHICLE MUST BE CLEARLY MARKED "CHARTER SERVICE" THE MINIMUM DIMENSIONS OF ALL LETTERS USED SHALL BE AS FOLLOWS: HEIGHT 120MM WIDTH 60MM.

	Transport Department: Transport Province of KwaZulu-Natal		GAZETTE LGKZNG22-2021-SEP REGION: ALL
Application N	lumber: APP0132486	2)	Gazette Number: LGKZNG22-2021-SEP
I D NO. 1970/0	MARINPINE TRANSPORT(PTY) LTD)14849/07 NOT AVAILABLE	4)	Applicant Address: PO BOX 386 PINETOWN 3600
Existing Lice ID NO. NOT A	nce Holder: NOT APPLICABLE PPLICABLE	6)	Existing Licence Holder Address: NOT APPLICABLE
•• ••	cation: NEW OPERATING LICENCE	8)	Operating Licence Number: LGKZN1501000213
Vehicle Type: Region: ETHE	: BUS EKWENI AND ILEMBE	10)	1 X 36+ (SEATED) + 0 (STANDING)
	30468 - PERSONS AND THEIR PERSONAL EFFECTS:		
MARIANNHILI MAIN ROAD, STREET, MAS POINTS. ALTERNATIVI FROM DESAI MARIANNHILI	L HOSPITAL, MARIANNHILL ROAD, RICHMOND ROAD CROMPTON STREET, SHEPSTONE ROAD, CHELSEA SON STREET, OLD MAIN ROAD, ANDERSON ROAD T ELY STORE (UMLAAS) TO PINETOWN (HILL STREET BUS L. HOSPITAL, MARIANNHILL ROAD, WESTMEAD ROA), OLD MAIN ROAD, , AVENUE, RICHMON O HILL STREET BUS S RANK) AND NEW G D, CIRCUIT ROAD, (RMANY INDUSTRIAL AREA VIA MARIANNHILL STATION. ANDERSON ROAD, HILL STREET BUS RANK, MOODIE STREET, G ID AVENUE, PINESIDE ROAD, ESCOM ROAD, OPPENHEIMER BRANK AND RETURN VIA THE SAME ROUTE TO OUTER TERMIN BERMANY INDUSTRIAL AREA VIA MARIANNHILL STATION CLARK ROAD, MOSS ROAD, ALEXANDER ROAD, TRAFFORD RO/
ROUTE 2 FROM INTAKI STATION, MA STREET, OLD	RIANNHILL HOSPITAL, MARIANNHILL ROAD, RICHMO MAIN ROAD, CROMPTON STREET, SHEPSTONE RC	GERMANY INDUSTF OND ROAD, OLD MA DAD, BLAZE ROAD. (URN TO OUTER TERMINAL POINTS. RIAL AREA VIA KLAARWATER ROAD, ROAD M B 5, MARIANNHILL IN ROAD, ANDERSON ROAD, HILL STREET BUS RANK, MOODIE HELSEA AVENUE, RICHMOND AVENUE. PINESIDE ROAD, ESCO D TO HILL STREET BUS RANK AND RETURN TO OUTER TERMIN
STATION, MA	E TO PINETOWN (HILL STREET BUS RANK) AND NEV RIANNHILL HOSPITAL, MARIANNHILL ROAD, WESTM	IEAD ROAD, CIRCUI	TRIAL AREA, VIA KLAARWATER ROAD, ROAD M B 5, MARIANNHIL T ROAD, CLARK ROAD, MOSS ROAD, ALEXANDER ROAD, IERMANY AND RETURN TO OUTER TERMINALS POINTS.
FROM MOTAL MARIANNHILI MOODIE STR	L STATION, MARIANNHILL HOSPITAL, MARIANNHILL EET, OLD MAIN ROAD, CROMPTON STREET, SHEPS D, OPPENHEIMER STREET, MASON ROAD, OLD MAIN DINTS.	ROAD, RICHMOND F TONE ROAD, BLAZE	JNNAMED ROADS INTAKE ROAD, KLAARWATER ROAD, ROAD M ROAD,014 MAIN ROAD, ANDERSON ROAD, HILL STREET BUS RA E ROAD, CHELSEA AVENUE, RICHMOND ROAD. PINESIDE ROAD N ROAD TO HILL STREET BUS RANK AND RETURN TO OUTER
MARIANNHILI ROAD, TRAFF ROUTE 4	L STATION, MARIANNHILL HOSPITAL, MARIANNHILL FORD ROAD, GILLITTS ROAD AND THE NORMAL ROU	ROAD, WESTMEAD	JNNAMED ROAD, INTAKE ROAD, KLAARWATER ROAD. ROAD MI ROAD, CIRCUIT ROAD, CLARK ROAD, MOSS ROAD. ALEXANDE! / NEW GERMANY AND RETURN TO OUTER TERMINAL POINTS.
MARIANNHILI STREET, SHE	L ROAD, RICHMOND ROAD, OLD MAIN ROAD, ANDEF	RSON ROAD, HILL S RICHMOND AVENUE	ERRMANY INDUSTRIAL AREA VIA MARIANNHILL HOSPITAL, TREET BUS RANK, MOODIE STREET, OLD MAIN ROAD, CROMPT , PINESIDE ROAD, ESCOM ROAD, OPPENHEIMER STREET, MAS O OUTER TERMINAL POINTS.
MARIANNHILI	L ROAD, RICHMOND ROAD, OLD MAIN ROAD, ANDEF ROAD, BLAZE ROAD, CHELSEA AVENUE, RICHMONI RSON ROAD TO HILL STREET BUS RANK, RETURN T	RSON ROAD, HILL S D AVENUE, ROAD, E	ERMANY INDUSTRIAL AREA, VIA MARIANNHILL HOSPITAL, TREET BUS RANK, STREET, OLD MAIN ROAD, CROMPTON STRE SCOM ROAD, OPPENHEIMER STREET, MASON ROAD, OLD MAI L POINTS.
VIA MARIANN			D, CLARK ROAD, MOSS ROAD, ALEXANDER ROAD, TRAFFORD ND RETURN TO OUTER TERMINAL.
FROM UMLAA ROAD 917, HI MOBENI TO F	IGGINSON HIGHWAY, GRIMSBY ROAD, LÉICESTER F PINETOWN AND NEW GERMANY	ROAD, AND RETURN	
HIGHWAY OF ROAD, INTO I ANDERSON F	F RAMP INTO ARENA PARK DRIVE, RIGHT INTO MOO HANS DETTMAN HIGHWAY, RIGHT ONTO (MI) HIGGIN	ORCROSS DRIVE, R NSON HIGHWAY, (MI NK, HILL STREET, AN	AD, HIGGINSON HIGHWAY VIA ALL SLIPWAYS ALONG HIGGINS(IGHT INTO CROSSMOOR ROAD, GRANADA STREET, KLAARWA') MARIANNHILL ROAD, RICHMOND ROAD, OLD MAIN ROAD, NDERSON ROAD, OLD MAIN ROAD, CROMPTON, SHEPSTONE ITO HILL STREET.
HILL STREET KLAARWATE ROUTE 7	R ROAD, GRANADA STREET, CROSSMOOR DRIVE, N	100RTON DRIVE, C	ROAD, (M) HIGGINSON HIGHWAY, (M) HANS DETTMAN, LINIC ROAD, HIGGINSON HIGHWAY, GRIMSBY ROAD.
HILL STREET ROUTE 8	BUS RANK AND RETURN VIA MOODIE STREET TO C	DUTER TERMINAL P	
ROAD, SOUT AND	H COAST ROAD, SARNIA ROAD, UMBILO ROAD, SYD	NEY ROAD, WARWI	IARIANNHILL ROAD, ROAD MR85, HIGGINSON HIGHWAY, GRIMS CK AVENUE, VICTORIA STREET BUS RANK. ERRA ROAD, SYDNEY ROAD, UMBILO ROAD, ROAD, SOUTH CO/
ROAD, GRIMS ROUTE 9	ID THEIR PERSONAL EFFECTS		
FROM MARIA RICHMOND F FREEWAY, A ROAD, SWAN	NNRIDGE TOWNSHIP TO DURBAN (WINTERTON WA ROAD , SWANFIELD ROAD, BIERS RANK, GILLITTS RO ND RETURN VIA MANSFIELD ROAD , CENTENARY R	DAD, RICHMOŃD RC OAD, MARKET ROA	VARIANNHILL ROAD, ST. MARY'S HOSPITAL, MARIANNHILL ROA NAD, OLD MAIN ROAD, KIRK ROAD, NATIONAL ROAD NS, WESTE D, LEOPOLD STREET, BEREA ROAD, OFF RAMP INTO RICHMON HILL ROAD, ST. MARY'S HOSPITAL , MARIANNHILL ROAD INTO



Department: Transport Province of KwaZulu-Natal

LGKZNG22-2021-SEP

REGION: ALL

GAZETTE

MARIANNHILL ROAD, RICHMOND ROAD, OLD MAIN ROAD, GLENUGIE ROAD, LAUTH ROAD, CROMPTON STREET, SHEPSTONE ROAD, BLAZE ROAD, CHELSEA AVENUE, RICHMOND AVENUE, VALLEY VIEW ROAD, RICHMOND AVENUE, ESCOM ROAD, HENDERSON ROAD, OPPENHEIMER STREET, MASON ROAD, OLD MAIN ROAD AND RETURN TO OUTER TERMINAL POINTS.
1 (B) FROM UMLAAS STORE TO PINETOWN VIA MARIANNHILL STATION, MARIANNHILL HOSPITAL, MARIANNHILL ROAD, RICHMOND ROAD, OLD MAIN ROAD, AND RETURN TO OUTER TERMINAL POINTS.
2 (A) FROM INTAKE TO PINETOWN AND NEW GERMANY INDUSTRIAL AREAS VIA KLAARWATER ROAD, CROMPTON STREET, SHEPSTONE ROAD, BLAZE ROAD, CHAGNA, CHAGNA, MARIANNHILL ROAD, RICHMOND ROAD, OLD MAIN ROAD, OLD MAIN ROAD, AND RETURN TO OUTER TERMINAL POINTS.
2 (A) FROM INTAKE TO PINETOWN AND NEW GERMANY INDUSTRIAL AREAS VIA KLAARWATER ROAD, ROAD MRBS, MARIANNHILL STATION.
MARIANNHILL HOSPITAL, MARIANNHILL ROAD, OLD MAIN ROAD, GLENUGIE ROAD, LAUTH ROAD, CROMPTON STREET, SHEPSTONE ROAD, BLAZE ROAD, CHELSEA AVENUE, RICHMOND AVENUE, VALLEY VIEW ROAD, RICHMOND AVENUE, ESCOM ROAD, HENDERSON ROAD, OPPENHEIMER STREET, MASON ROAD, OLD MAIN ROAD AND RETURN TO OUTER TERMINAL POINTS.
2 (B) FROM INTAKE TO PINETOWN VIA KLAARWATER ROAD, ROAD MRBS, MARIANNHILL STATION, MARIANNHILH HOSPITAL, MARIANNHILL ROAD, RICHMOND ROAD, OLD MAIN ROAD, AND RETURN TO OUTER TERMINAL POINTS.
3 (A) FROM MOTALA STORE TO PINETOWN AND NEW GERMANY INDUSTRIA L AREAS VIA UNNAMED ROAD, INTAKE ROAD, KLAARWATER ROAD, KIAGS ROAD, ANDERSON ROAD, OLD MAIN ROAD, GLENUGIE ROAD, LAUTH ROAD, RICHMOND ROAD, OLD MAIN ROAD, BLAZE ROAD, CHELSEA AVENUE, RICHMOND AVENUE, VALLEY VIEW ROAD, RICHMOND AVENUE, ESCOM ROAD, OLD MAIN ROAD, BLAZE ROAD, CHELSEA AVENUE, RICHMOND AVENUE, VALLEY VIEW ROAD, RICHMOND AVENUE, ESCOM ROAD, OLD MAIN ROAD, OLD MAIN ROAD, AND RETURN TO OUTER TERMINAL POINTS.
3 (A) FROM MOTALA STORE TO PINETOWN AND NEW GERMANY INDUSTRIA L AREAS VIA UNNAMED ROAD, INTAKE ROAD, KLAARWATER ROAD, LAUTH ROAD, RICHMOND AVENUE, VALLEY VIEW ROAD, RI

ROAD AND RETURN TO OUTER TERMINAL POINTS. ROUTE 11

PERSONS AND THEIR PERSONAL EFFECTS

MARIANNHILL TOWNSHIP TO PINETOWN (HILL STREET BUS RANK) AND NEW GERMANY INDUSTRIAL AREA VIA UNNAMED ROAD , MARIANNHILL HOSPITAL, MARIANNHILL ROAD, RICHMOND ROAD, MAIN ROAD, CROMPTON SHEPSTONE ROAD, BLAZE ROAD, CHELSEA AVENUE, RICHMOND AVENUE, PINESIDE ROAD, ESCOM ROAD, OPPENHEIMER STREET, MASON ROAD, OLD MAIN ROAD, ANDERSON ROAD TO HILL STREET BUS RANK AND RETURN

ROUTE 12 MARIANNRIDGE TOWNSHIP TO DURBAN

MARIANNRIDGE TOWNSHIP TO DURBAN (U) INWARDS FROM TERMINAL POINT IN NEPTUNE DRIVE AT MERCURY CRESCENT, THEN LEFT ALONG MERCURY CRESCENT, RIGHT INTO NEPTUNE DRIVE, LEFT INTO MILKY WAY, RIGHT INTO CENTRAL DRIVE, LEFT INTO CARINA ROAD, RIGHT INTO GEMINI WAY, LEFT INTO MILKY WAY, CROSS OVER RICHMOND ROAD, OLD RICHMOND ROAD, CROSS OVER 455, OLD RICHMOND ROAD, SARNIA ROAD, R610, N2, N3, WESTERN FREEWAY, RAMSEY AVENUE, BEREA ROAD NORTH, OLD DUTCH ROAD, ALICE STREET, CENTENARY ROAD, MANSFIELD ROAD TO WINTERTON WALK BUS RANK.

AS PER ROUTE (I) ABOVE TO GEMINI WAY, THEN MILKY WAY, CROSS OVER RICHMOND ROAD, OLD RICHMOND ROAD, MR55, R610, THENCE AS PER ROUTE (I) TO TERMINAL POINT AT WINTERTON WALK BUS RANK. (II) OUTWARDS

WINTERTON WALK BUS RANK, MANSFIELD ROAD, CENTENARY ROAD, MARKET ROAD, LEOPOLD STREET, CANONGATE ROAD , BEREA ROAD. BEREA ROAD SOUTH, WESTERN FREEWAY, N3, N2, R610, SARNIA ROAD, OLD RICHMOND ROAD, CROSS OVER RICHMOND ROAD, MILKY WAY, RIGHT INTO GEMINI WAY, LEFT INTO CARINA ROAD, RIGHT INTO CENTRAL DRIVE, LEFT INTO MILKY WAY, RIGHT INTO NEPTUNE DRIVE, RIGHT INTO MERCURY CRESCENT TO TERMINAL POINT IN NEPTUNE DRIVE AT MERCURY CRESCENT. (IV) ALTERNATIVELY AS PER ROUTE (III) ABOVE TO R610, THEN MR 455, OLD RICHMOND ROAD, CROSS OVER RICHMOND ROAD, MILKY WAY, THENCE AS PER ROUTE (III)

TO TERMINAL POINT IN NEPTUNE DRIVE AT MERCURY CRESCENT

PERSONS AND THEIR PERSONAL EFFECTS

FEMOLUTSHWAYO'S KRAAL ADJOINING JOE BHANA'S FARM TO NEW GERMANY FROM CUTSHWAYO'S KRAAL ADJOINING JOE BHANA'S FARM ALONG MR518, 468, 85 MARIANNHILL ROAD, TURN LEFT INTO MONASTERY/ ST. MARY'S JUNCTION AND TRAVEL ALONG OLD MR85 MARIANNHILL ROAD UNTIL WE REACH THE MONASTERY/ ST. MARY'S BUS STOP, MAKE U TURN AND TRAVE ALONG OLD MR 85, MARIANNHILL ROAD, AT THE T JUNCTION TURN LEFT INTO MARIANNHILL ROAD, WESTMEAD ROAD, CIRCUIT ROAD, CLARK ROAD, AL EXINDER ROAD, BUCHMOND ROAD, STANDED AD AN UNDER POAD. ALEXNNDER ROAD, RICHMOND ROAD, SWANFIELD ROAD, AUBREY ROAD. ROUTE 14

MARIANNRDGE TO PINETOWN AND NEW GERMANY

TROM TERMINAL POINT IN NEPTUNE DRIVE AT MERCURY CRESCENT THEN LEFT ALONG MERCURY CRESCENT, RIGHT INTO NEPTUNE DRIVE, LEFT INTO MILKY WAY, RIGHT INTO CENTRAL DRIVE, LEFT INTO CARINA ROAD, RIGHT INTO GEMINI WAY, LEFT INTO MILKY WAY, LEFT INTO MARIANNHILL ROAD, RICHMOND ROAD, OLD MAIN ROAD, ANDERSON ROAD, STANFIELD LANE, INTO HILL BUS RANK, INTO HILL STREET, ANDERSON ROAD, OLD MAIN ROAD, GLENUGIE ROAD, LAUTH ROAD, CROMPTON STREET, SHEPSTONE ROAD, OTTO VOLEK ROAD, VALLEY VIEW ROAD, ESCOM ROAD, CHELSEA AVENUE, BLASE ROAD, TO TERMINUS AT NOTEX FACTORY.

FROM NOTEX FACTORY IN BLASE ROAD, ALONG BLASE ROAD, CHELSEA AVENUE, ESCOM ROAD, VALLEY VIEW ROAD, OTTO VOLEK ROAD SHEPSTONE ROAD, CROMPTON STREET, LAUTH ROAD, GLENGIE ROAD, OLD MAIN ROAD, ANDERSON ROAD, STANFORD LANE, INTO HILL STREET BUS RANK, INTO HILL STREET, ANDERSON ROAD, OLD MAIN ROAD, RICHMOND ROAD, MARIANNHILL ROAD, MILKY WAY, LEFT INTO GEMINI WAY, LEFT INTO CARINA WAY, RIGHT INTO CENTRAL DRIVE, LEFT INTO MILKY WAY, RIGHT INTO NEPTUNE DRIVE, RIGHT INTO MERCURY CRESCENT TO TERMINA POINT IN NEPTUNE DRIVE IT MERCURY CRESCENT.

ROUTE 15 MARIANNRIDGE TOWNSHIP TO DURBAN (WINTERTON ROAD BUS RANK) FROM THE CORNER OF NEPTUNE DRIVE AND MERCURY CRESCENT ALONG MERCURY CRESCENT, NEPTUNE DRIVE, MILKY WAY, MARIANNHILL ROAD RICHMOND ROAD, SWANFIELD ROAD, AUBREY ROAD, GILLITTS ROAD INTO SURPRISE FARM BUS RANK (BIERS RANK) SWANFIELD, RICHMOND ROAD, OLD MAIN ROAD, ANDERSON ROAD, STANFIELD LANE INTO PINETOWN HILL STREET BUS RANK THEN ALONG HILL STREET, ANDERSON ROAD, OLD MAIN ROAD, ANDERSON ROAD, STANFIELD LANE INTO PINETOWN HILL STREET BUS RANK THEN ALONG HILL STREET, ANDERSON ROAD, OLD MAIN ROAD, STAPLETON ROAD, GLIDE ON N3, R 103, JAN SMUTS HIGHWAY, BRICKFIELD ROAD, TO WINTERTON ROAD BUS RANK, AND RETURN FREEWAY) RAMSEY AVENUE, BEREA ROAD, OLD DUTCH ROAD, CENTENAR Y ROAD, MANSFIELD ROAD, TO WINTERTON ROAD BUS RANK, AND RETURN FROM WINTERTON ROAD BUS RANK ALONG MANSFIELD ROAD, CENTENARY ROAD, MANSFIELD ROAD, LOPOLD STREET, CANONGATE ROAD, N3, (WESTERN FREEWAY), OFF RAMP INTO BRICKFIELD ROAD, JAN SMUTS HIGHWAY, R103, GLIDE OF INTO UNNAMED ROAD LEADING TO STAPLETON ROAD, DUD MAIN ROAD, ANDERSON ROAD, OLD MAIN ROAD, SWANFIELD LANE, INTO PINETOWN HILL STREET BUS RANK THEN ALONG HILL STREET, ANDERSON ROAD, SWANFIELD ROAD, AUBREY ROAD, GILLITTS ROAD, INTO SURPRISE FARM BUS RANK (BIERS RANK), SWANFIELD ROAD, RICHMOND ROAD, MARIANNHILL ROAD, MULKY WAY, NEPTUNE DRIVE, TO THE TERMINUS AT THE COMER OF NEPTUNE DRIVE AND MERCURY CRESCENT. ROUTE 16 BOUTE 16

PERSONS AND THEIR PERSONAL EFFECTS FROM TERMINAL POINT TO NEPTUNE DRIVE AT MERCURY CRESCENT THEN LEFT ALONG MERCURY CRESCENT, RIGHT INTO NEPTUNE DRIVE, LEFT FROM TERMINAL POINT TO NEPTUNE DRIVE AT MERCURY CRESCENT THEN LEFT ALONG MERCURY CRESCENT, RIGHT INTO NEPTUNE DRIVE, LEFT INTO MILKY WAY, RIGHT INTO CENTRA L DRIVE, LEFT INTO CARINA ROAD, RIGHT INTO GEMINI WAY, LEFT INTO MIKY WAY, LEFT INTO MIKY ROAD, RICHMOND ROAD, OLD MAIN ROAD, ANDERSON ROAD, STANFIELD LANE, INTO HILL STREET BUS RANK, INTO HILL STREET, ANDERSON ROAD, OLD MAIN ROAD. STAPLETON ROAD, LINK ROAD N3, R 103, JAN SMUTS HIGHWAY, GLIDE ONTO N8, WESTERN FREEWAY, OLD DUTCH ROAD, CENTENARY ROAD, MANSFIELD ROAD INTO WINTERTON WALK BUS RANK, FROM WINTERTON WALK BUS RANK INTO MAISTELD ROAD, CENTENARY ROAD, MARKET ROAD, LEOPOLD STREET, CANONGATE ROAD, N8 WESTERN FREEWAY, GLIDE ON INTO JAN SMUTS HIGHWAY, RI03, GLIDE OFF INTO UNNAMED ROAD LEADING TO STAPLETON ROAD, STAPLETON ROAD, OLD MAIN ROAD, ANDERSON ROAD, STANFIELD LANE, INTO HILL STREET BUS RANK, INTO HILL STREET, ANDERSON ROAD, OLD MAIN ROAD, OLD MAIN ROAD, MANDERSON ROAD, STANFIELD LANE, INTO HILL STREET BUS RANK, INTO HILL STREET, MILKY WAY, RIGHT NEPTUNE DRIVE, RIGHT MERCURY CRESCENT, TO TERMINAL POINT IN NEPTUNE DRIVE AT MERCURY CERSCENT. CRESCENT

GRESSENT. FROM MARIANNHILL, RICHMOND, OLD MAIN, ANDERSON ROADS, HILL AND MOODIE STREETS, OLD MAIN, STAPLETON ROAD, NATIONAL 18 ROADS, JAN SMUTS HIGHWAY, RANDLES ROAD, BRICKFIELD ROADS, TILLS CRESCENT, GLIDE ON FREEWAY, BEREA, OLD DUTCH, LEATHERN, MANSFIELD ROADS TO BUS RANK AND RETURN.

FROM DEMAT (TERMINAL POINT AT E.M. MOTALA STORE) VIA DEMAT ROAD, INTAKE ROAD, KLAARWATER ROAD, MB5, MR 455, KLAARWATER ROAD,



Department: Transport Province of KwaZulu-Natal GAZETTE LGKZNG22-2021-SEP

REGION: ALL

SHALLCROSS ROAD, BLUNDELL ROAD, MAIN ROAD, SARNIA ROAD, UNNAMED ROAD, SARNIA ROAD, UMBILO ROAD, SYDNEY ROAD, WARWICK AVENUE, INTO VICTORIA BUS TERMINUS AND RETURN FROM VICTORIA BUS TERMINUS INTO WARWICK AVENUE, WILLIAMS ROAD, SYDNEY ROAD, UMBILO ROAD, SARNIA ROAD, MAIN ROAD, BLUNDELL ROAD, SHALLCROSS ROAD, KLAARWATER ROAD, MR455, MR 85, KLAARWATER ROAD, INTAKE ROAD, DRAAT ROAD, TO TERMINICA AT EXAMONAL A CROSS TO STATE ROAD, DEMAT ROAD, TO TERMINUS AT E.M MOTALA STORE AT DEMAT. ROUTE 18

DEMAT TO DURBAN PERSONS AND THEIR PERSONAL EFFECTS

DEMAT (TERMINAL POINT AT E.M. MOTALA STORE) ALONG DEMAT ROAD (PILLAY'S ROAD) RIGHT INTO PEARL ROAD, LEFT INTO THORNTREE AVENUE, INTO SAVANNA ROAD, LEFT INTO ACCESS ROAD, RIGHT INTO M®5, LEFT INTO MR 455, RIGHT INTO KLAARWATER ROAD, RIGHT INTO GRANADA STREET, LEFT INTO CROSSMONR DRIVE, LEFT INTO MOORCROSS DRIVE, LEFT INTO SLIPWAY INTO HIGGINSON HIGHWAY, GRIMSBY ROAD , LEFT INTO SOUTH COAST ROAD, LEFT INTO EDWIN SWALES DRIVE (P610) ACCESS ROAD INTO SARNIA ROAD, UMBILO ROAD, SYDNEY ROAD, WARWICK

INTO SOUTH COAST HOAD, LEFT INTO EDWIN SWALES DHIVE (HE10) ACCESS HOAD INTO SANNA HOAD, UMBILO HOAD, SYDNEY HOAD, WARWICK AVENUE, INTO VICTORIA STREET BUS RANK. FROM VICTORIA STREET BUS RANK INTO WARWICK AVENUE, WILLIAMS ROAD, SYDNEY ROAD, UMBILO ROAD, SARNIA ROAD, ACCESS ROAD IN TO EDWIN SWALES DRIVE (R610) RIGHT INTO SOUTH COAST ROAD, RIGHT INTO GRIMSBY ROAD, HIGGINSON HIGHWAY, ACCESS ROAD INTO MOORCROSS DRIVE, RIGHT INTO CROSSMOOR DRIVE, RIGHT INTO GRANADA STREET, LEFT INTO KLAARWATER ROAD, LEFT INTO ME455, RIGHT INTO MR 85, LEFT INTO ACCESS ROAD, INTO SAVANNA DRIVE, IN TO THORNTREE AVENUE INTO PEARL ROAD, LEFT INTO DEMAT ROAD (PILLAY ROAD TO TERMINUS AT E.M MOTALA STORE IN DEMAT.

TO TERMINUS AT E.M. MOTALA STORE IN DEIVIAL. ROUTE 19 FROM INTAKE (MOTALA STORE) TO DURBAN (VICTORIA STREET BUS RANK) VIA UNNAMED ROAD, INTAKE ROAD, KLAARWATER ROAD, ROAD MR85, UNNAMED ROAD, GRANADA STREET, ROAD 1101, ROAD 934, ROAD 917, INTO SLIPWAY AND THEN ALONG HIGGINSON HIGHWAY, GRIMSBY ROAD, SOUTH COAST ROAD, EDWIN SWALES V C DRIVE, SARNIA ROAD, UMBILO ROAD, CONGELLA ROAD, SYDNEY ROAD, WARWICK AVENUE, TO TERMINAL POINT AT VICTORIA STREET BUS RANK AND RETURN VIA WARWICK AVENUE, WILLIAMS ROAD, CANBERRA ROAD, SYDNEY ROAD, CONGELLA ROAD, UMBILO ROAD, SARNIA ROAD, EDWIN SWALES V C DRIVE, SOUTH COAST ROAD, GRIMSBY ROAD, HIGHWAY, INTO SLIPWAY AND THEN ALONG ROAD, SARNIA ROAD, EDWIN SWALES V C DRIVE, SOUTH COAST ROAD, GRIMSBY ROAD, HIGGINSON HIGHWAY, INTO SLIPWAY AND THEN ALONG ROAD 917, ROAD 934, ROAD 1101, GRANADA STREET. UNNAMED ROAD, ROAD MR85, KLAARWATER ROAD, INTAKE ROAD, UNNAMED ROAD TO ALONG ROAD 917, ROAD 934, ROAD 1101, GRANADA STREET, UNNAMED ROAD, ROAD MR85, KLAARWATER ROAD, INTAKE ROAD, UNNAMED ROAD TO TERMINAL POINT AT MOLALA STORE.

ROUTE 20

ROUTE 20 FROM MARINPINE'S BUS DEPOT IN MARIANNHILL TO POINT AND RETURN FROM MARINPINE'S BUS DEPOT IN MARIANNHILL, ALONG MR 468, RIGHT INTO MR 85, LEFT I NTO M R455, RIGHT INTO KL AARWATER ROAD, RIGHT INTO GRANADA STREET, LEFT INTO ROAD 1101 (CROSSMOOR,) LEFT INTO ROAD 917 (MOORCROSS DRIVE,) LINK ROAD INTO HIGGINSON HIGHWAY, ALONG HIGGINSON HIGHWAY INTO GRIMSBY ROAD, LEFT INTO SOUTH COAST ROAD, ALONG SOUTH COAST ROAD, LEFT INTO EDWIN SWALES VC DRIVE (R610) LINK ROAD INTO SARNIA ROAD, UMBILO ROAD, RIGHT INTO SYDNEY ROAD, WARWICK AVENUE, RIGHT INTO ALICE STREET, ALONG ALICE STREET, INTO OLD FORT ROAD, RIGHT INTO PRINCE ALFRED STREET, ALONG PRINCE ALFRED STREET, INTO CATO STREET, LEFT INTO WINDER STREET, ALONG WINDER STREET, RIGHT INTO POINT ROAD TO AUTHORIZED TERMINAL POINT AT THE END OF POINT ROAD IN VICINITY OF SIGNAL ROAD

AND RETURN FROM TERMINAL POINT AT END OF POINT ROAD IN THE VICINITY OF SIGNAL ROAD, ALONG POINT ROAD, LEFT INTO AND ALONG BAY AND RETURN FROM TERMINAL POINT AT END OF POINT ROAD IN THE VICINITY OF SIGNAL ROAD, ALONG POINT ROAD, LEFT INTO AND ALONG BAY TERRACE, LEFT INTO AND ALONG VICTORIA EMBANKMENT, RIGHT INTO AND ALONG STANGER STREET, LEFT INTO AND ALONG ORDNANCE ROAD, RIGHT INTO PRIOR ROAD, ALONG PRIOR ROAD, LEFT INTO AND ALONG OLD FORT ROAD, INTO AND ALONG LEOPOLD STREET, LEFT INTO AND ALONG MARKET ROAD, LEFT INTO WARWICK AVENUE, RIGHT INTO WILLIAMS ROAD, INTO SYDNEY ROAD, LEFT INTO UMBILO ROAD, INTO SARNIA ROAD, LINK ROAD INTO EDWIN SWALES DRIVE 8610), RIGHT INTO SOUTH COAST ROAD, ALONG SOUTH COAST ROAD, RIGHT INTO GRIMSBY ROAD, INTO HIGGINSON HIGHWAY, ALONG HIGGINSON HIGHWAY LINK ROAD INTO ROAD 601 (ARENA PARK) ROAD 917 (MOORCROSS DRIVE), RIGHT INTO ROAD 917 (MOORCROSS DRIVE), RIGHT INTO ROAD 1101 (CROSSRNOOR DRIVE), ALONG CROSSMOOR DRIVE, RIGHT INTO GRANADA STREET, LEFT INTO KLAARWATER ROAD, LEFT INTO MR455 RIGHT INTO MR 85, LEFT INTO MR 468 TO TERMINAL POINT AT MARINPINE'S BUS DEPOT. ROUTE 21 - CIRCULAR SERVICE FROM CUTSHWAYO'S KRAAL ADJOINING JOE BHANAS FARM TO MALVERN SHOPPING CENTRE PERSONS AND THEIR PERSONAL FEFECTS.

FROM CUTSHWAYO'S KRAAL ADJOINING JOE BHANAS FARM TO MALVERN SHOPPING CENTRE PERSONS AND THEIR PERSONAL EFFECTS FROM CUTSHWAYO'S KRAAL ADJOINING JOE BHANA'S FARM ALONG MR518, 468, 85, 455, RIGHT INTO KLAARWATER ROAD, RIGHT INTO GRANADA STREET, LEFT INTO ROAD 1101, LEFT INTO 917, LEFT INTO RAMP INTO HIGGINSON HIGHWAY, LEFT OFF RAMP INTO ASTRAL DRIVE, ALONG ASTRAL DRIVE, ERICA AVENUE, CROSS BRIDGE (UMHLATUZANA RIVER) INTO GARRICK ROAD, (CAVENDISH RAILWAY STATION) TURN LEFT OVER RAILWAY BRIDGE, PROCEED ALONG GARRICK ROAD, TURN LEFT INTO STELLA ROAD, ALONG STELLA ROAD, TURN RIGHT INTO RIDLEY PARK ROAD, RIGHT INTO MAIN ROAD (MALVERN RAILWAY STATION) ALONG MAIN ROAD, INTO SARNIA ROAD, TURN RIGHT INTO STELLA ROAD, TURN LEFT GARRICK ROAT OVER RAILWAY BRIDGE, TURN RIGHT (CAVENDISH RAILWAY STATION) GARRICK ROAD, ACROSS BRIDGE (UMHLATUZANA RIVER) INTO ERICA AVENUE ASTRAL DRIVE, UNDER WESTCLIFF RAILWAY STATION BRIDGE, TURN RIGHT ONTO RAMP INTO HIGGINSON HIGHWAY, INTO ROADD11, TURN LEFT GARRICK ROAT INTO RAIN ROAD 17, TURN RIGHT (CAVENDISH RAILWAY STATION) GARRICK ROAD, ACROSS BRIDGE (UMHLATUZANA RIVER) INTO ERICA AVENUE ASTRAL DRIVE, UNDER WESTCLIFF RAILWAY STATION BRIDGE, TURN RIGHT ONTO RAMP INTO HIGGINSON HIGHWAY, INTO ROADD11, TURN RIGHT INTO RAMP INTO HIGGINSON HIGHWAY, INTO ROADD11, TURN RIGHT INTO RANDA STREET, LEFT INTO KLAARWATER LEFT INTO MA455, 85, 468, 518, TO TERMINUS AT CUTSHWAYO'S KRAAL ADJOINING JOE BHANA'S FARM. SUBJECT TO THE CONDITION THAT ON THE FORWARD TRIP TO MALVERN SHOPPING CENTRE NO PASSENGERS BE PICKED UP AFTER THE JUNCTION OF ROAD 601 AND ROAD 917 IS REACHED AND ON THE RETURN TRIP FROM MALVERN SHOPPING CENTRE NO PASSENGERS BE SET DOWN UNTIL THE OF ROAD 601 AND ROAD 917 IS REACHED.

OF BOAD 601 AND BOAD 917 IS REACHED

SUBJECT TO THE FURTHER CONDITION THAT APPLICANT OBTAINS PERMISSION FROM THE MUNICIPALITY TO OPERATE THE SERVICE BOUTE 22

MARIANNHILL TO DURBAN (FREEWAY EXPRESS) FROM MARINPINE BUS DEPOT IN MARIANNHILL ALONG MR 468, MR 85, HIGGINSON HIGHWAY, GRIMSBY ROAD, SOUTH COAST ROAD, BLAMEY ROAD, LINK ROAD INTO SOUTHERN FREEWAY, LINK ROAD INTO MOORE ROAD, MOORE ROAD, SYDNEY ROAD, WARWICK AVENUE INTO VICTORIA STREET BUS BANK

AND RETURN

FROM VICTORIA STREET BUS RANK ALONG WARWICK AVENUE, WILLIAMS ROAD, LINK ROAD INTO SOUTHERN FREEWAY, LINK ROAD INTO BLAMEY ROAD, SOUTH COAST ROAD, GRIMSBY ROAD, HIGGINSON HIGHWAY, MR5, MR 468, TO TERMINUS AT MARINPINE BUS DEPOT IN MARIANNHILL. ROUTE 23 MARIANNRIDGE TO POINT ROAD

MARIANNRIDGE TO POINT ROAD FROM THE CORNER OF NEPTUNE DRIVE AND MERCURY CRESCENT ALONG MERCURY CRESCENT, NEPTUNE DRIVE, MILKY WAY, LEFT, RIGHT INTO CENTRAL DRIVE, LEFT IN TO CARINA ROAD, RIGHT INTO GEMINI WAY, LEFT INTO MILKY WAY, LEFT INTO MARIANNHILL ROAD, RICHMOND ROAD, OLD MAIN ROAD, STAPLETON ROAD, LINK ROAD N3, R 103, JAN SMUTS HIGHWAY, WESTRIDGE OVERPASS BRIDGE, RAMSEY AVENUE, BEREA ROAD NORTH, OLD DUTCH ROAD, ALICE STREET, OLD FORT ROAD, PRINCE ALFRED STREET, CATO STREET, WINDER STREET, POINT ROAD TO AUTHORISEI TERMINUS AT END OF POINT ROAD NEAR SIGNAL ROAD. FROM TERMINAL POINT AT END OF POINT ROAD NEAR SIGNAL ROAD, ALONG POINT ROAD TO AUTHORISEI BAY TERRACE, VICTORIA EMBANKMENT, STANGER STREET, ORDINANCE ROAD, PRIOR ROAD, OLD FORT ROAD, LEOPOLD STREET, CANONGATE ROAD, BEREA ROAD, BEREA ROAD SOUTH, JAN SMUTS HIGHWAY, R103, GLIDE OFF INTO UNNAMED ROAD LEADING TO STAPLETON ROAD, STAPLETON ROAD, LEFT INTO OLD MAIN ROAD, RICHMOND ROAD, MARIANNHILL ROAD, RIGHT IN TO MILKY WAY, RIGHT INTO GEMINI WAY, LEFT INTO CARINA ROAD, RIGHT INTO CENTRAL DRIVE, LEFT INTO MILKY WAY, RIGHT INTO NEPTUNE DRIVE, RIGHT INTO MERCURY CRESCENT TO TERMINAL POINT IN NEFTUNE DRIVE A MERCURY CRESCENT. POINT IN NEPTUNE DRIVE AT MERCURY CRESCENT.

BOUTE 24

ROUTE 24 CUTSHWAYO'S KRAA L TO DURBAN (VICTORIA STREET BUS RANK) FROM CUTSHWAYO'S KRAAL ALONG MR518, 468, 85, 455, RIGHT INTO KLAARWATER ROAD, RIGHT INTO GRANADA STREET, LEFT INTO ROADI 101, LEFT INTO ROAD 917, ON RAMP INTO HIGGINSON HIGHWAY, GRIMSBY ROAD, LEFT INTO SOUTH COAST ROAD, LEFT INTO EDWIN SWALES DRIVE (**16** 10), RIGHT INTO LINK ROAD INTO SARNIA ROAD, CONGELLA ROAD, UMBILO ROAD, RIGHT INTO SYDNEY ROAD, WARWICK AVENUE, OLD DUTCH ROAD, ALICE STREET, RIGHT INTO MARKET ROAD, INTO VICTORIA BUS RANK AND RETURN FROM VICTORIA STREET BUS RANK, WARWICK AVENUE, WILLIAMS ROAD, CANBERRA ROAD, LEFT INTO SYDNEY ROAD, LEFT INTO GRIMSBY ROAD, HIGHINSON HIGHWAY, OFF RAMP INTO ROAD601/917, RIGHT INTO GRANADA STREET, LEFT INTO GRANADA STREET, LEFT INTO GRANADA STREET, LEFT INTO GRANADA STREET, BUS RANK, WARWICK AVENUE, OLD DUTCH ROAD, CANBERRA ROAD, LEFT INTO SYDNEY ROAD, LEFT INTO GRIMSBY ROAD, HIGHWAY, OFF RAMP INTO ROAD601/917, RIGHT INTO GRANADA STREET, LEFT INTO KLAARWATER ROAD, LEFT INTO GRANADA STREET, LEFT INTO KLAARWATER ROAD, LEFT INTO MR455, MR 85, MR 468, MR 518 TO CUTSHWAYO'S KRAAL CUTSHWAYO'S KRAAL.

ROUTE 25 A PARTY OF PERSONS WHO HAVE ORGANISED THEMSELVES INTO A GROUP, AND THEIR PERSONAL EFFECTS, FROM POINTS WITHIN A RADIUS OF

25KM (TWENTY-FIVE KILOMETRES) FROM MARIANNHILL POST OFFICE TO POINTS WITHIN THE REPUBLIC OF SOUTH AFRICA AND RETURN TO POINTS WITHIN A RADIUS OF 25KM (TWENTY-FIVE KILOMETRES) FROM MARIANNHILL POST OFFICE. SUBJECT: TO THE EXPLICIT CONDITION THAT THE CONVEYANCE OF SUCH A GROUP OF PERSONS MAY ONLY BE UNDERTAKEN IF SAME GROUP OF PERSONS UNDERTAKE THE FORWARD JOURNEY AND THE RETURN JOURNEY AS A PARTY FOR THE EXCLUSIVE MUTUAL PURPOSE TO ATTEND ONE



(I) A WEDDING (II) A FUNERAL

(III) A RELIGIOUS GATHERING

transport

Department: Transport Province of KwaZulu-Natal

OB MORE OF THE FOLLOWING OCCASIONS

GAZETTE

LGKZNG22-2021-SEP

REGION: ALL

(V) A PICNIC OF ANY OTHER SIMILAR FORM OF ORGANISED AMUSEMENT OR RECREATION (V) A PICNIC OF ANY OTHER SIMILAR FORM OF ORGANISED AMUSEMENT OR RECREATION RÓUTE 25 PERSONS WHO ARE IN POSSESSION OF VAL ID RAIL OR S.A RAILWAY ROAD TRANSPORT SERVICE TICKET AND PARCELS ON A VEHICLE HIRE BASIS ON BEHALF OF THE S.A RAILWAYS, ON ROUTES OR WITHIN AREAS COVERED BY PERMITS ISSUED TO THE S.A RAIL WAYS BY LOCAL ROAD TRANSPORTATION BOARDS, WITHIN THE PROVINCE OF NATAL. TRANSPORTATION BUARDS, WITHIN THE PROVINCE OF NATAL. ROUTE 26A FROM ST. WENDOLIN TO DURBAN VIA ESCOMBE FROM ST. WENDOLIN ALONG ST. WENDOLIN ROAD MR85 (M 1) MR 455 (M34), KLAARWATER ROAD, SHALLCROSS ROAD, BLUNDELL ROAD, MAIN ROAD, SARNIA ROAD, UMBILO ROAD, SYDNEY ROAD, WARWICK AVENUE INTO VICTORIA STREET. AND RETURN FROM VICTORIA STREET BUS RANK INTO WARWICK AVENUE, WILLIAM ROAD, SYDNEY ROAD, UMBILO ROAD, SARNIA ROAD , MAIN ROAD ROUTEN FROM VICTORIA STREET BUS RANK INTO WARWICK AVENUE (M44) MR856 (M41) STONEY ROAD, UMBILO ROAD, SARNIA ROAD , MAIN ROAD, BLUNDELL ROAD, SHALLCROSS ROAD, KLAARWATER ROAD, MR455 (M34) MR85 (M 1) ST, WENDOLIN ROAD, ROUTE 26B BREDASFONTEIN TO DURBAN FROM BREDASFONTEIN ALONG D 72, D561, 2M 65, EASTERLY DIRECTION KNOWN AS MNTANONTENENGAYO, PASS CLIFTON HEIGHTS STORE, ALONG 2016 KNOWN AS ZWELIBONUU PASS MKHIZE STORE PASS AMADUNGE BOTTLE STORE WERE WE MEET UMLAAS BRIDGE RIGHT MR518, MR 468, M1, UNNAMED ROAD, KLAARWATER ROAD, GRANADA STREET, CROSSMOOR DRIVE, MOORCROSS DRIVE, LINK ROAD, HIGGINSON HIGHWAY, GRIMSBY ROAD, SOUTH COAST ROAD, EDWIN SWALES DRIVE, UMBILO ROAD, GALE STREET, WARWICK AVENUE TO VICTORIA BUS TERMINAL AND RETURN VIA THE SAME ROUTE. ROUTE 27 ROUTE 27 FROM ST. WENDOLIN TERMINUS ALONG ST. WENDOLIN ROAD, MR85, MARIANNHILL ROAD, WESTMEAD ROAD, CIRCUIT ROAD, CLARK ROAD, MOSS ROAD. ALEXANDRA ROAD, TRAFFORD ROAD, GILLITTS ROAD, RICHMOND ROAD, OLD MAIN ROAD, ANDERSON ROAD, STANFIELD LANE, HILL STREET BUS TERMINUS, HILL STREET, ANDERSON ROAD, OLD MAIN ROAD, CROMPTON ROAD, SHEPSTONE ROAD, OTTO VOLEK ROAD, VALLEY VIEW ROAD, ESCOM ROAD, CHELSEA ROAD, BLASE ROAD, TO AT NOTEX FACTORY IN BLASE ROAD. AND RETURN FROM NOTEX FACTORY IN BLASE ROAD, ALONG BLASE ROAD, CHELSEA AVENUE, ESCOM ROAD, VALLEY VIEW ROAD, OTTO VOLEK ROAD, SHEPSTONE ROAD, CROMPTON STREET, OLD MAIN ROAD, ANDERSON ROAD, STANFIELD ROAD, HILL STREET BUS RANK, HILL STREET, ANDERSON ROAD, OLD MAIN ROAD, RICHMOND ROAD, ALEXANDRA ROAD, MALCOLM ROAD, CIRCUIT ROAD, WESTMEAD ROAD, MARIANNHILL ROAD, MR 85, ST WENDOLIN ROAD TO TERMINUS AT ST WENDOLIN. ROUTE 28 ROUTE 28 KLAARWATER TOWNSH IP ALONG KLAARWATER ROAD, MR85, MARIANNHILL ROAD, WESTMEAD ROAD, CIRCUIT ROAD, CLARK ROAD, MOSS ROAD, ALEXANDRA ROAD, TRAFFORD ROAD, GILLITTS ROAD, RICHMOND ROAD, OLD MAIN ROAD, ANDERSON ROAD, STANFIELD ROAD, HILL STREET TERMINUS, HILL STREET, ANDERSON ROAD, OLD MAIN ROAD, CROMPTON ROAD, SHEPSTONE ROAD, OTTO VOLEK ROAD, VALLEY VIEW ROAD, ESCOM ROAD, CHELSEA AVENUE, BLASE ROAD, TO TERMINUS AT NOTEX FACTORY IN BLASE ROAD. AND RETURN FROM NOTEX FACTORY IN BLASE ROAD, ALONG BLASE ROAD, CHELSEA AVENUE, ESCOM ROAD, VALLEY VIEW ROAD, OTTO VOLEK ROAD, SHEPSTONE ROAD, CROMPTON STREET, OLD MAIN ROAD, ANDERSON ROAD, STANFIELD ROAD, HILL STREET TERMINUS, HILL STREET, ANDERSON ROAD, OLD MAIN ROAD, RICHMOND ROAD, ALEXANDRA ROAD, ALBERT ROAD, MALCOLM ROAD, CIRCUIT ROAD, WESTMEAD ROAD, MARDIANDHUL POAD NR 95 (MARDING TO TERMINUS AT KIAADWATER DOAD DA LEXANDRA ROAD, ALBERT ROAD, MALCOLM ROAD, CIRCUIT ROAD, WESTMEAD ROAD, AND RETURN DR 95 (MARDING TO TERMINUS AT NOTEX FACTORY IN BLASE ROAD, CINCUIT ROAD, WESTMEAD ROAD, AND RETURN FROM NOTEX FACTORY IN BLASE ROAD, ALDERSON ROAD, STANFIELD ROAD, HILL STREET TERMINUS, HILL STREET, ANDERSON ROAD, OLD MAIN ROAD, RICHMOND ROAD, ALEXANDRA ROAD, ALBERT ROAD, MALCOLM ROAD, CIRCUIT ROAD, WESTMEAD ROAD, AND RESTING ROAD, DID MAIN ROAD, AND TEX FACTORY IN BLASE ROAD, MALCOLM ROAD, CIRCUIT ROAD, WESTMEAD ROAD, AND RESTING ROAD, DID MAIN ROAD, AND TEX PROVIDE AT KI ANDWATER DOAD DUNK A ADWATER TOWN FOR TOWNED. MABIANNHILL ROAD. MR 85. KLAARWATER ROAD TO TERMINUS AT KLAARWATER ROAD IN KLAARWATER TOWNSHIP KWA NDENGEZI TO PINETOWN AND NEW GERMANY KWA NDENGEZI TO PINETOWN AND NEW GERMANY FROM KWA NDENGEZI STARTING POINT OPPOSITE KWA NDENGEZI SHOPPING CENTRE ALONG UNNAMED ROAD FOR APPROXIMATEL%.0 KILOMETRES, TURN LEFT INTO ROAD 518 PROCEED ALONG ROAD 518, PASS LINDA STORE AT JUNCTION OF ROAD559 TURN RIGHT VIA ST. XAVIER SCHOOL ALONG ROAD 559, TURN LEFT INTO MI VIA ST MARY'S HOSPITAL, MARIANNHILL ROAD, WESTMEAD ROAD, RIGHT INTO CIRCUIT ROAD, RIGHT INTO CLARK ROAD, RIGHT INTO A LEXANDRA ROAD, LEFT INTO MI ROAD, OLD MAIN ROAD, ANDERSON ROAD, STANFIELD LANE, INTO HILL STREET BUS TERMINUS INTO HILL STREET, ANDERSON ROAD, RIGHT INTO OLD MAIN ROAD, LEFT GLENRIDGE ROAD, LAUTH ROAD, LEFT INTO CROMPTON LEFT SHEPSTONE ROAD, RIGHT BLASE AVENUE, RIGHT CHELSEA AVENUE, TO TERMINAL POINT IN CHELSEA AVENUE, (OPPOSITE NOTEX FACTORY). RETHRN FOM NOTEX FACTORY IN CHELSEA AVENUES LEFT INTO ESCOM ROAD, PINESIDE ROAD, RIGHT INTO ST JOHNS AVENUE, LEFT INTO CROMPTON STREET, RIGHT INTO LAUTH ROAD, LEFT INTO GLENRIDGE ROAD, RIGHT INTO OLD MAIN ROAD, LEFT INTO ANDERSON ROAD, LEFT INTO STANFIELD LANE, INTO HILL STREET BUS TERMINUS, INTO HILL STREET, ANDERSON ROAD, LEFT INTO OLD MAIN ROAD, M, RIGHT INTO ALEXANDRA ROAD, LEFT INTO ALBERT ROAD, RIGHT INTO MALCOLM ROAD, LEFT INTO CIRCUIT ROAD, LEFT INTO WESTMEAD ROAD, RIGHT INTO MLEXANDRA ROAD, STARY'S HOSPITAL, MARIANNHILL ROAD, RIGHT INTO ROAD 559 VIA ST XAVIER SCHOOL LEFT INTO ROAD518 PASS LINDA STORE RIGHT INTO KWA NDENGEZI TOWNSHIP, ALONG TOWNSHIP FOR APPROXIMATELY4.0 KILOMETRES TO TERMINUS AT KWA NDENGEZI SHOPPING CENTRE. ROUTE 30 PERSONS AND THEIR PERSONA L EFFECTS PERSONS AND THEIR PERSONA LEFECTS KWA NDENGEZI TO PINETOWN AND RETURN FORWARD JOURNEY FROM KWA NDENGEZI (STARTING POINT OPPOSITE KWA NDENGEZI SHOPPING CENTRE) (MAGISTERIAL DISTRICT OF PINETOWN) ALONG UNNAMEDA, 0 KILOMETRES, TURN RIGHT ONTO ROAD 518 PROCEED ALONG ROAD 518 TO ROAD 468, PROCEED ALONG ROAD 468 TO THE JUNCTION WITH ROAD 85, TURN LEFT ONTO ROAD 85 CONTINUE ALONG ROAD 85 PAST THE JUNCTION OF ROAD 559, PROCEEDING ALONG ROAD 85, MARIANNHLL ROAD, RICHMOND ROAD, WESTERN INTERCHANGE AND OLD MAIN ROAD, FROM OLD MAIN ROAD TURN RIGHT INTO ANDERSON STREET TURN LEFT INTO STANFIELD LANE TO THE HILL BUS RANK. FRUNN JOURNEY FROM HILL STREET BUS RANK TURN RIGHT INTO HILL STREET AND RIGHT INTO ANDERSON STREET, FROM ANDERSON STREET TURN LEFT INTO OLD MAIN ROAD FOLLOW FORWARD JOURNEY IN REVERSE. ALTERNATE FORWARD JOURNEY FROM KWA NDENGEZI STARTING POINT OPPOSITE KWA NDENGEZI SHOPPING CENTRE (MAGISTERIAL DISTRICT OF PINETOWN) ALONG UNNAMED FROM THE STARTING POINT IN CHELSEA AVENUE LEFT ESCOM BOAD PINESIDE AVENUE BIGHT ST. JOHN'S AVENUE LEFT CROMPTON STREFT FROM THE STARTING POINT IN CHELSEA AVENUE, LEFT ESCOM HOAD, PINESIDE AVENUE, RIGHT ST. JOHN'S AVENUE, LEFT CHOMPTON STREET, RIGHT LAUTH ROAD. LEFT GLENUGIE ROAD, LEFT GLENUGIE AVENUE, RIGHT OLD MAIN ROAD, LEFT ANDERSON STREET, LEFT STANSFIELD LANE, RIGHT INTO HILL STREET BUS RANK, FROM HILL STREET BUS RANK TURN RIGHT INTO HILL STREET, RIGHT INTO ANDERSON STREET, FROM ANDERSON STREET TURN LEFT INTO OLD MAIN ROAD, VIA WESTERN INTER-CHANGE AND RICHMOND ROAD TO SWANSFIELD ROAD, TURN RIGHT INTO SWANSFIELD ROAD, LEFT INTO OLD MAIN ROAD, VIA WESTERN INTER-CHANGE AND RICHMOND ROAD TO SWANSFIELD ROAD, TURN RIGHT INTO SWANSFIELD ROAD, LEFT INTO AUBREY ROAD TO JUNCTION OR AUBREY ROAD AND RICHMOND ROAD TURN LEFT INTO GLITTS ROAD AND AND LEFT INTO SWANSFIELD ROAD, LEFT INTO AUBREY ROAD TO JUNCTION OF SWANSFIELD ROAD AND RICHMOND FOAD TO SWANSFIELD ROAD AND AND LEFT This gazette is also available free online at **www.gpwonline.co.za**



Department: Transport Province of KwaZulu-Natal

GAZETTE LGKZNG22-2021-SEP

REGION: ALL

RICHMOND ROAD, TURN RIGHT INTO RICHMOND ROAD AND PROCEED ALONG RICHMOND ROAD TO JUNCTION OF RICHMOND ROAD AND RIGHT INTO ALEXANDER ROAD, TURN RIGHT INTO ALEXANDER ROAD TURN LEFT INTO ALBERT ROAD, RIGHT INTO MALCOLM ROAD TO JUNCTION OF MALCOLM ROAD, TURN LEFT INTO CIRCUIT ROAD TO JUNCTION OF CIRCUIT ROAD AND WESTMEAD ROAD TURN LEFT INTO WESTMEAD ROAD AND

MARIANNHILL ROAD. TURN RIGHT INTO ROAD 468 AND PROCEED ALONG ROAD 468 WHICH BECOMES ROAD 518 PROCEED ALONG ROAD 518 TO KWA NDENGEZI TURN RIGHT INTO ROAD 468 AND PROCEED ALONG ROAD 468 WHICH BECOMES ROAD 518 PROCEED ALONG ROAD 518 TO KWA NDENGEZI TOWNSHIP TURN OFF, TURN LEFT INTO UNNAMED ROAD AND PROCEED ALONG APPROXIMATELY4.0 KILOMETRES OF UNNAMED ROAD TO STARTING POINT OPPOSITE KWA NDENGEZI SHOPPING CENTRE.

ROUTE 32

PERSONS AND THEIR PERSONAL EFFECTS FROM KWA NDENGEZI TOWNSHIP TO MPUMALANGA COURT HOUSE AND RETURN

ROUTE DESCRIPTION

HOUTE DESCHIPTION FROM KWA NDENGEZI TOWNSHIP ALONG MAIN KWA NDENGEZI ROAD VIA LINDA STORE TO INTERSECTION OF PROVINCIAL ROAD559 THEN LEFT IN PR 559, PROCEED WITH PR 559 UNTIL INTERSECTION OF PR 559 WITH PR 454 THEN RIGHT ALONG PR 454 UNTIL INTERSECTION WITH NATIONAL ROAD N3, TUBN LEFT INTO N3 AND PROCEED ALONG THIS ROAD UNTIL THE HAMMERSDALE TURN-OFF THEN LEFT INTO PR385 TO HAMMERSDALE, PROCEED ALONG THIS ROAD UNTIL KELLY ROAD TURN-OFF, THEN LEFT INTO KELLY ROAD BUS RANK, BACK ALONG KELLY ROAD AND THEN LEFT INTO PR385, PROCEED ALONG THIS ROAD UNTIL THE MPUMALANGA TURN-OFF, THEN LEFT UNTIL MPUMALANGA MAGISTRATES COURT AND RETURN ALONG THE SAME ROUTE. ROUTE 33

TEOM KRANSKLOO F FARM DURBAN (WINTERTON) VIA CLAIRMONT ROAD (WYEBANK) FIELDS HILL 1613 PINETOWN, OLD MAIN ROAD, ANDERSON ROAD, HILL STREET BUS RANK, ANDERSON ROAD, OLD MAIN ROAD, STAPLETON ROAD, JAN SMUTS HIGHWAY, WESTERN FREEWAY B, SUBJECT TO THE RESTRICTION THAT ON JOURNEYS FROM KRANSKLOOF NO PASSENGERS BE PICKED UP AT ANY POINT WITHIN HALF A MILE FROM WYEBANK RAIWAY STATION AND ON JOURNEYS TO KRANSKLOOF NO PASSENGERS BE SET DOWN AT ANY POINT WITH IN HALF A MILE FROM WYEBANK RAILWAY STATION .

ROUTE 35 MARIANNHILL -SOLDIERS WAY BUS RANK FROM CUTSHWAYO KRAAL ALONG MF518, MR 468, MR 85, MR455, KLAARWATER ROAD, GRANADA STREET, CROSSMOOR DRIVE, MOORCROSS DRIVE,

HIGGINSON HIGHWAYO KHAAL ALONG MHD18, MH 489, MH 489, MH 459, MH459, KLAAHWATEH ROAD, GHANADA STHEET, CHOSSMOOR DHIVE, MOORCHOSS DHIVE HIGGINSON HIGHWAYO KHAAL ALONG NOAST ROAD, EDWIN SWALES DRIVE (H610) LINK ROAD INTO SARNIA ROAD, UMBI LO ROAD, SYDNEY ROAD, WARWICK AVENUE, AL ICE STREET, SOLDIERS WAY BUS RANK. AND RETURN FROM SOLDIERS WAY BUS RANK ALONG QUEEN STREET, FIELD STREET, LEOPOLD STREET, MARKET ROAD, WARWICK AVENUE, WILLIAM ROAD, SYDNEY ROAD, UMBILO ROAD, SARNIA ROAD, EDWIN SWALES DRIVE (H610) SOUTH COAST ROAD, GRIMSBY ROAD, HIGGINSON HIGHWAY, LINK ROAD INTO MOORCROSS DRIVE, CROSSMOOR DRIVE, GRANADA STREET, KLAARWATER ROAD, MR455, MR 85, MR 468, MR 518 TO TERMINUS AT CUTSHWAYO KRAAL.

ALTERNATIVELY SOLDIERS WAY BUS RANK, QUEEN STREET, RUSSEL STREET, LEOPOLD STREET, MARKET ROAD, WARWICK AVENUE.

OR SOLDIERS WAY, QUEEN STREET, ALBERT STREET, LEOPOLD STREET, MARKET ROAD, WARWICK AVENUE

FOOLD SO FROM DURBAN (VICTORIA STREET BUS RANK) TO WELBEDACHT (BHANA'S STORE) AND RETURN VIA WARWICK AVENUE, GALE STREET ALTERNATIVELY SYDNEY, UMBILO, STELLA, CARRICK, WELBEDACHT ROAD TO OUTER TERMINAL.

FROM BHANA'S STORE (WELBEDACHT) AND ROAD 751 AND ROAD 918 AND ALTERNATIVELY ROAD901 AND ROAD 601, AND INTO HIGGINSON HIGHWAY AND INTO A PORTION OF ERICA AVENUE, ALTERNATIVELY, FALCON STREET, SYRINGA AVENUE, FINCH STREET, AND ERICA ROAD (STOR/CARRICK ROAD, STELLA ROAD, UMBILO ROAD, CONGELLA ROAD, ALTERNATIVELY GALE STREET, WARWICK AVENUE AND INTO VICTORIA STREET BUS RANK EXTENSION AND RETURN VIA THE ABOVE MENTIONED ROUTES.

BOUTE 38 FROM BHANA'S STORE (WELBEDACHT) TO DURBAN VIA ROAD 915, AND ROAD 918 AND 917 AND ALTERNATIVELY ROAD901 AND 601 INTO HIGGINSON HIGHWAY, GRIMSBY ROAD, SOUTH COAST ROAD, EDWIN SWALES DRIVE, SARNIA ROAD, UMBILO, CONGELLA ROAD ALTERNATIVELY, GALE STREET, SYDNEY ROAD, WARWICK AVENUE, AND VICTORIA STREET BUS RANK EXTENSION AND RETURN VIA THE ABOVE-MENTIONED ROUTES.

SYDNEY ROAD, WARWICK AVENUE, AND VICTORIA STREET BUS RANK EXTENSION AND RETURN VIA THE ABOVE-MENTIONED ROUTES. ROUTE 39 FROM VICTORIA BUS RANK INTO WARWICK AVENUE, WILLIAMS ROAD, SYDNEY ROAD, UMBILO ROAD, CONGELLA ROAD, SARNIA ROAD, ACCESS ROAD, INTO EDWIN SWALES DRIVE, SOUTH COAST ROAD, GRIMSBY ROAD, HIGGINSON HIGHWAY, ACCESS ROAD INTO MOORCROSS DRIVE, CROSSMOOR DRIVE, GRANADA STREET, KLAARWATER ROAD, MR455,MR85, MARIANNHILL ROAD, RICHMOND ROAD, OLD MAIN ROAD, ANDERSON ROAD, STANFIELD LANE INTO HILL STREET BUS RANK, AND RETURN FROM HILL STREET BUS RANK INTO HILL STREET, ANDERSON ROAD, OLD MAIN ROAD, RICHMOND ROAD, MARIANNHILL ROAD, MR 45, KLAARWATER ROAD, GRANADA STREET, CROSSMOOR DRIVE, LEFT INTO MOORCROSS DRIVE, ACCESS ROAD, INTO HIGHINSON, GRIMSBY ROAD, SOUTH COAST ROAD, EDWIN SWALES DRIVE, ACCESS ROAD INTO SARNIA ROAD UMBILO ROAD, SYDNEY ROAD, WARWICK AVENUE INTO VICTORIA BUS RANK. BOUTE 40

ROUTE 40 FROM TERMINUS IN INTAKE (MOTALA STORE) ALONG INTAKE ROAD, DEMAT ROAD, (PIILAY ROAD), PEARL ROAD, THORNTREE AVENUE, SAVANNA ROAD, ACCESS ROAD, MR 85, HIGGINSON HIGHWAY, GRIMSBY ROAD, SOUTH COAST ROAD, EDWIN SWALES DRIVE (RE10), LINK ROAD INTO SARNIA ROAD, UMBILO ROAD, SYDNEY ROAD, WARWICK AVENUE, ALICE STREET, OLD FORT ROAD, PRINCE ALFRED STREET, CATO STREET, WINDER STREET POINT ROAD, TO AUTHORISED TERMINUS AT THE END OF POINT ROAD NEAR SIGNAL ROAD. FROM TERMINAL AT POINT AT THE END OF SIGNAL ROAD ALONG POINT ROAD, BAY TERRACE, VICTORIA EMBANKMENT, STANGER STREET, ORDINANCE ROAD, LEOPOLD STREET, WARWICK AVENUE, WILLIAMS ROAD, SYDNEY ROAD, UMBILO ROAD, SARNIA, LINK ROAD INTO EDWIN SWALES DRIVE. (R610), SOUTH COAST ROAD, GRIMSBY ROAD, HIGGINSON HIGHWAY, MR85, ACCESS ROAD, SAVANNA DRIVE, THORNTREE AVENUE, PEARL ROAD, DEMAT ROAD (PILLAY ROAD), INTAKE TO TERMINUS AT MOTAL A STORE INTAKE TERMINUS AT MOTALA STORE INTAKE. BOUTE 41

ST. MARY'S HOSPITAL TO POINT ROAD

ST. MARY'S HOSPITAL TO POINT HOAD FROM TERMINAL POINT AT ST. MARY'S HOSPITAL ALONG UNNAMED ROAD, MRB5, MARIANNHILL ROAD, RICHMOND ROAD, OLD MAIN ROAD, ANDERSON ROAD, STANFIELD LANE, HILL STREET BUS RANK, INTO HILL STREET BUS RANK, ANDERSON ROAD, OLD MAIN ROAD, STAPLETON ROAD, LINK ROAD INTO N3. R103, JAN SMUTS HIGHWAY, WESTRIDGE OVERPASS BRIDGE, RAMSEY AVENUE, BEREA ROAD NORTH, OLD DUTCH ROAD, CENTENARY ROAD, MANSFIELD ROAD, WINTERTON WALK BUS RANK, MANSFIELD ROAD, CENTENARY ROAD, ALICE STREET, OLD FORT ROAD, NMR

AVENUE, SOMTSEU ROAD, STANGER STREET, PRINCE ALFRED STREET, CATO STREET, WINDER STREET, POINT ROAD, ALCE STREET, OLD FORT ROAD, MWR AVENUE, SOMTSEU ROAD, STANGER STREET, PRINCE ALFRED STREET, CATO STREET, WINDER STREET, POINT ROAD TO TERMINAL POINT AT END C POINT ROAD IN THE VICINITY OF SIGNAL ROAD. AND RETURN FROM TERMINAL POINT ALONG POINT ROAD, BAY TERRACE, VICTORIA EMBANKMENT, STANGER STREET, SOMTSEU ROAD, NMR AVENUE. WALNUT ROAD, ORDINANCE ROAD, PRIOR ROAD, OLD FORT ROAD, LEOPOLD STREET, CANONGATE ROAD, BEREA ROAD, BEREA ROAD, SOUTH, JAN SMUTS HIGHWAY. R103, N3, GLIDE OFF INTO UNNAMED ROAD LEADING TO STAPLETON ROAD, OLD MAIN ROAD, ANDERSON ROAD, STANFIELD LANE, HILL STREET BUS RANK, HILL STREET, ANDERSON ROAD, OLD MAIN ROAD, RICHMOND ROAD, MARIANNHILL ROAD, MB5, TO TERMINUS AT ST. MARY'S HOSPITAL.

ROUTE 42 FROM CORNER OF NEPTUNE DRIVE AND MERCURY CRESCENT ALONG MERCURY CRESCENT, NEPTUNE DRIVE, MILKY WAY, RIGHT INTO CENTRAL DF FROM CORNER OF NEPTUNE DRIVE AND MERCURY CRESCENT ALONG MERCURY CRESCENT, NEPTUNE DRIVE, MILKY WAY, RIGHT INTO CENTRAL DF VE, LEFT INTO CARINA ROAD, RIGHT INTO GEMINI WAY, LEFT INTO MILKY WAY, RIGHT INTO MARIANNHILL ROAD, MBS, HIGGINSON HIGHWAY, GRIMSBY ROAD, SOUTH COAST ROAD, EDWIN SWALES DRIVE (R610), ACCESS ROAD INTO SARNIA ROAD, UMBILO ROAD, SYDNEY ROAD, WARWICK AVENUE, ALICE STREET, OLD FORT ROAD, NMR AVENUE, SOMTSEU ROAD, STANGER STREET, PRINCE ALFRED STREET, CATO STREET, WINDER STREET, POINT ROAD, TO TERMINAL POINT AT THE END OF POINT ROAD IN THE VICINITY OF SIGNAL ROAD. RETURN FROM TERMINAL POINT IN POIN ROAD IN THE VICINITY OF SIGNAL ROAD, POINT ROAD, BAY TERRACE, VICTORIA EMBANKMENT, STANGER STREET, SOMTSEU ROAD, NMR AVENUE, WALNUT ROAD, ORDINANCE ROAD, LEOPOLD STREET, WARWICK AVENUE. WILLIAMS ROAD, SYDNEY ROAD, UMBILO ROAD, SARNIA ROAD, ACCESS ROAD INTO EDWIN SWALES DRIVE (R610) SOUTH COAST ROAD, GRIMSBY ROAD, HIGGINSON HIGHWAY, M R85, MARIANNHILL ROAD, MILKY WAY, RIGHT INTO GEMINI WAY, LEFT INTO CARINA ROAD, RIGHT INTO CENTRAL DRIVE, LEFT INTO MILKY WAY, RIGHT INTO NEPTUNE DRIVE, RIGHT INTO MERCURY CRESCENT TO TERMINAL POINT IN NEPTUNE DRI VE AT MERCURY CRESCENT.

CRESCENT.

ROUTE 43 HILLVIEW - SHALLCROSS - DURBAN





Department: Transport Province of KwaZulu-Natal

GAZETTE LGKZNG22-2021-SEP

REGION: ALL

SHALLCROSS-DURBAN

SHALLCROSS-DUHBAN KLAARWATER ROAD, WINGEN WALK, RAS DASHAN STREET, HILLVIEW DRIVE, CHILTERN DRIVE, SHALLCROSS ROAD, BLUNDELL ROAD, MAIN ROAD, SARNIA ROAD, UMBILO ROAD, BEREA ROAD, WEST STREET, BRICKHILL ROAD, PINE STREET TO TERMINUS IN PINE STREET, PINE STREET ALONG PINE STREET, FIELD STREET, COMMERCIAL ROAD, PINE STREET, BRICKHILL ROAD, SMITH STREET, SYDNEY ROAD, UMBILO ROAD, SARNIA ROAD, MAIN ROAD, BLUNDELL ROAD, SHALLCROSS ROAD, CHILTERN ROAD, HILLVIEW ROAD, RAS DASHAN STREET, WINGEN WALK TO TERMINUS KLAARWATER ROAD. ROUTE 51

PINETOWN - DURBAN

FROM HILL STREET BUS TERMINUS ALONG HILL STREET ANDERSON ROAD, OLD MAIN ROAD, STAPLETON ROAD, 1813, N3, R103, JAN SMUTS HIGHWAY, BRICKFIELD ROAD, TILLS CRESCENT, 18, BEREA ROAD, OLD DUTCH ROAD, ALICE STREET , MARKET ROAD INTO VICTORIA BUS RANK. ALTERNATIVELY

NS, WESTERN FREEWAY, OFF RAMP RAMSEY AVENUE, BEREA ROAD NORTH, CLEAVER ROAD BRIDGE, BEREA ROAD, WEST STREET, POINT ROAD, ROCHESTER STREET, GILLESPIE STREET, PRINCE STREET TO TERMINUS IN BELL STREET. RETURN

BELL STREET, ERSKINE TERRACE, RUTHERFORD STREET, POINT ROAD, WEST STREET, FAREWELL STREET, SMITH STREET, BEREA ROAD, & GLIDE OFF RAMP INTO BRICKFIELD ROAD, JAN SMUTS HIGHWAY, R103, N3, R613, STAPLETON ROAD, OLD MAIN ROAD, ANDERSON ROAD, STANFIELD LANE INTO HILL STREET BUS RANK.

INTO HILL STREET DUS RAINS. RETURN VICTORIA STREET RANK INTO WARWICK AVENUE, CANONGATE ROAD, WESTERN FREEWAY, **13**, OFF RAMP INTO BRICKFIELD ROAD, JAN SMUTS HIGHWAY, R103, N3, R613, STANFIELD LANE INTO HILL STREET BUS RANK.

ROUTE 52

SHALLCROSS- DURBAN KLAARWATER ROAD, WINGEN WALK, RAS DASHAN STREET, HILLVIEW DRIVE, CHILTERN DRIVE, SHALLCROSS ROAD, BLUNDELL ROAD, MAIN ROAD, SARNIA ROAD UMBILO ROAD, BEREA ROAD, WEST STREET, BRICKHILL ROAD, PINE STREET, TO TERMINUS IN PINE STREET, FINE STREET, ALONG PINE STREET, FIELD STREET, COMMERCIAL ROAD, PINE STREET, BRICKHILL ROAD, SMITH STREET, SYDNEY ROAD, UMBILO ROAD, SARNIA ROAD, MAIN ROAD, BLUNDELL ROAD, SHALLCROSS ROAD, CHILTERN ROAD, HILLVIEW ROAD, RAS DASHAN STREET, WINGEN WALK TO TERMINUS KLAARWATER ROAD. ROUTE 53

OUTWARD

FROM TERMINAL POINT AT INTERSECTION OF PROGRESS PLACE AND DEMAT ROAD, ALONG DEMAT MUD, RIGHT INTO THORNTREE. ALTERNATIVELY ALONG THORNTREE DRIVE INTO SAVANNAH DRIVE LEFT INTO MEADOW ROAD RIGHT INTO PEARL ROAD, ALONG PEARL ROAD RIGHT INTO

GRASSLANDS AVENUE, ALONG GRASSLAND AVENUE RIGHT INTO MEADOW ROAD, ALONG MEADOW ROAD, ALONG MEADOW ROAD, ALONG MEADOW ROAD RIGHT INTO M, ALONG MI RIGHT INTO M34 ALONG M34 RIGHT INTO WINGEN WALK, ALONG WINGEN WALK RIGHT INTO RAS DASHAN STREET, ALONG RAS DASHAN STREET, LEFT INTO HILLVIEW DRIVE INTO CHILTERN DRIVE RIGHT INTO SHALLCROSS ROAD, ALONG SHALLCROSS ROAD.

HILDIVEW DRIVE INTO CHIETERIA DRIVE RIGHT INTO SHALLCROSS ROAD, ALONG SHALLCROSS ROAD. ALTERNATIVELY LINK ROAD, HIGGINSON HIGHWAY, KLAARWATER ROAD, LEFT GRANADA STREET, LEFT CROSSMOOR DRIVE, LEFT MOORCROSS DRIVE, LINK ROAD INTO HIGGINSON HIGHWAY, GRIMSBY ROAD LEFT INTO SOUTH COAST ROAD LEFT INTO EDWIN SWALES DRIVE, LINK ROAD TO JUNCTION WITH SARNIA ROAD, TO JUNC TION WITH UMBILO ROAD, ALONG UMBILO ROAD TO JUNCTION WITH BEREA ROAD, ALONG BEREA ROAD TO JUNCTION WITH WARWICK AVENUE, ALONG WARWICK AVENUE INTO VICTORIA BUS RANK. ALTERNATIVELY

WARWICK AVENUE, ALICE STREET, GREY STREET, COMMERCIAL ROAD, SOLDIERS WAY, GARDINER STREET, WEST STREET, STANGER STREET, PINE STREET, TO TERMINUS IN PINE STREET. ALTERNATIVELY

WARWICK AVENUE, ALICE STREET, OLD FORT ROAD, BRICKHILL ROAD, PINE STREET INTO PINE STREET TERMINUS.

PINE STREET, FIELD STREET, QUEEN STREET, RUSSEL STREET, LEOPOLD STREET, WARWICK AVENUE, INTO VICTORIA BUS RANK, WARWICK AVENUE SYDNEY ROAD, UMBILO ROAD, LINK ROAD INTO EDWIN SWALES DRIVE, SOUTH COAST ROAD, GRIMSBY ROAD, HIGGINSON HIGHWAY AND FOLLOW FORWARD JOURNEY IN REVERSE TO TERMINAL TO SAVANNA PARK.

ROUTE 54 FROM KWA NDENGEZI SHOPPING CENTRE (MAGISTERIAL DISTRICT OF PINETOWN) ALONG UNNAMED ROAD IN THE TOWNSHIP OF KWA NDENGEZI RIGHT INTO MR518, 468, 85, 455 KLAARWATER ROAD, GRANADA STREET, CROSSMOOR DRIVE, MOORCROSS DRIVE, HIGGINSON HIGHWAY, GRIMSBY ROAD, SOUTH COAST ROAD, EDWIN SWALES DRIVE, SARNIA ROAD, UMBILO ROAD, BEREA ROAD, WEST STREET, STANGER STREET TO TERMINUS IN PINE STREET.

RETURN

PINE STREET TERMINUS ALONG PINE STREET, ALBERT STREET, QUEEN STREET, RUSSEL STREET, LEOPOLD STREET, MARKET ROAD, WARWICK PINE STREET TERMINUS ALONG PINE STREET, ALBERT, ALBERT, STREET, GUSSEL STREET, LEOPOLD STREET, MARKET HOAD, WARWICK AVENUE, VICTORIA BUS RANK, WARWICK AVENUE, SYDNEY ROAD, UMBILO ROAD, SARNIA ROAD, LINK ROAD INTO EDWIN SWALES DRIVE, SOUTH COAST ROAD, GRIMSBY ROAD, HIGGINSON HIGHWAY, LINK ROAD INTO MOORCROSS DRIVE, CROSSMOOR DRIVE, GRANADA STREET, KLAARWATER ROAD, MR 455, MR85 MR468, MR 518 INTO KWA NDENGEZI TOWNSHIP TO KWA NDENGEZI SHOPPING CENTRE, DRIVE, SOUTH COAST ROAD, GRIMSBY ROAD, HIGGINSON HIGHWAY, LINK ROAD INTO MOORCROSS DRIVE, CROSSMOOR DRIVE, GRANADA STREET, KLAARWATER ROAD, HIGGINSON HIGHWAY, LINK ROAD INTO MOORCROSS DRIVE, CROSSMOOR DRIVE, GRANADA STREET, KLAARWATER ROAD, MR55, MR 85, MR468, MR 518 INTO KWA-NDENGEZI TOWNSHIP TO KWA NDENGEZI SHOPPING CENTRE. ALTERNATIVELY

WEST STREET, BRICKHILL ROAD, SMITH STREET, WARWICK AVENUE TO VICTORIA BUS RANK.

KWA NDENGEZI TO DURBAN

FROM KWA NDCNGEZI SHOPPING CENTRE SITUATED WITHIN THE MAGISTERIAL DISTRICT OF PINETOWN ALONG UNNAMED ROAD-MB318, MR468, RNOW KWA NDENGEZI SHOPPING CENTRE SITUATED WITHIN THE MAGISTERIAL DISTRICT OF PINETOWN ALONG UNNAMED HOAD-MB18, MH488, MR85, R455, KLAARWATER ROAD, GRANADA STREET, CROSSMOOR DRIVE, MOORCROSS DRIVE, ARENA PARK DRIVE, TRISULA AVENUE, CHATSWORTH CIRCLE, ROAD 337, HIGGINSON HIGHWAY, GRIMSBY ROAD, SOUTH COAST ROAD, EDWIN SWALES DRIVE (M) SARNIA ROAD, UMBILO ROAD, MOORE ROAD ALTERNATIVE GALE STREET, BEREA ROAD, WARWICK AVENUE, VICTORIA BUS RANK, WARWICK AVENUE, AL ICE STREET, OLD FORT ROAD, BRICKHILL ROAD, PINE STREET, FIELD STREET, QUEEN STREET, RUSSELL STREET, LEOPOLD STREET (M), MARKET ROAD, WARWICK AVENUE, VICTORIA BUD RANKE, MICH AVENUE, VICTORIA BUD ROAD, SOUTH COAST ROAD, BUD RANK, WARWICK AVENUE, AL ICE STREET, OLD AVENUE, VICTORIA BUS RANK

RETURN

HE I DHN FROM VICTORIA BUS RANK INTO WARWICK AVENUE, ACCESS ROAD, MARKET ROAD, WILLIAMS ROAD, ALTERNATIVE SYDNEY ROAD, UMBILO ROAD, SARNIA ROAD, (M7), EDWIN SWALES DRIVE, SOUTH COAST ROAD, GRIMSBY ROAD, HIGGINSON HIGHWAY, ROAD337, CHATSWORTH CIRCLE, TRISULA AVENUE, ARENA PARK DRIVE, MOORCROSS DRIVE, CROSSMOOR DRIVE, GRANADA STREET, KLAARWATER ROAD, M®55, MR85, MR468, MR518 INTO KWA NDENGEZI TOWNSHIP TO TERMINAL POINT AT KWA NDENGEZI SHOPPING CENTRE IN KWA NDENGEZI. ROUTE

TAFELKOP TO DUBBAN

TAFELKOP TO DURBAN FROM TERMINUS IN TAFELKOP ALONG UNNAMED ROAD PASS MOTALA STORE IN INTAKE ALONG INTAKE ROAD, DEMAT ROAD, (PILLAY ROAD), PEARL ROAD, THORNTREE AVENUE, SAVANNA ROAD, ACCESS ROAD, MR5, MR455, KLAARWATER ROAD, GRANADA STREET, CROSSMOOR DRIVE, MOORCROSS DRIVE, ARENA PARK DRIVE, TRISULA AVENUE, CHATSWORTH CIRCLE, ROAD837, HIGGINSON HIGHWAY, GRIMSBY ROAD, SOUTH COAST ROAD, EDWIN SWALES DRIVE (M7), SARNIA ROAD, UMBILO ROAD, MOORE ROAD ALTERNATIVE GALE STREET, BEREA ROAD, WARWICK AVENUE, VICTORIA BUS RANK, WARWICK AVENUE, ALICE STREET, OLD FORT ROAD, BRICKHILL ROAD, PINE STREET, FIELD STREET, OUEEN STREET, RUSSELL STREET, LEOPOLD STREET (M4), MARKET ROAD. WARWICK AVENUE, VICTORIA BUS RANK. RETURN

HE I DHN FROM VICTORIA BUS RANK INTO WARWICK AVENUE, ACCESS ROAD, MARKET ROAD, WILLIAMS ROAD, ALTERNATIVE SYDNEY ROAD, UMBILO ROAD. SARNIA ROAD, (M7), EDWIN SWALES DRIVE, SOUTH COAST ROAD, GRIMSBY ROAD, HIGGINSON HIGHWAY, ROAD337, CHATSWORTH CIRCLE, TRISULA AVENUE, ARENA PARK DRIVE, MOORCROSS DRIVE, CROSSMOOR DRIVE, GRANADA STREET, KLAARWATER ROAD, MR55, MR65, ACCESS ROAD, SAVANNA ROAD, THOMTREE AVENUE, PEARL ROAD (PILLAY ROAD), DEMAT ROAD, PASS MOTALA STORE IN INTAKE ALONG INTAKE ROAD, TO TAFELKOP TERMINUS.

FROM KWA NDENGEZI SHOPPING CENTRE IN KWA NDENGEZI ALONG UNNAMED ROAD MF518, MR468, MR85 RICHMOND ROAD, HIGGINSON HIGHWAY

GAZETTE

REGION: ALL

LGKZNG22-2021-SEP



transport

Department: Transport Province of KwaZulu-Natal

OFF RAMP INTO MOORCROSS DRIVE, MOORTON DRIVE, TRISULA AVENUE, CHATSWORTH CIRCLE, JOYHURST STREET, MAIN STREET, CHATSWORTH CIRCLE, ROAD 337 LINK ROAD INTO HIGGINSON HIGHWAY, GRIMSBY ROAD, SOUTH COAST ROAD, BLAYMEY ROAD, SOUTHERN FREE WAY OFF RAMP INTO MOORE ROAD, SYDNEY ROAD, WARWICK AVENUE, ALICE STREET, SOLDIERS WAY, INTO TERMINUS IN SOLDIERS WAY. RETURN

ERON SOLDIERS WAY BUS TERMINUS INTO QUEEN STREET, BUSSEL STREET, LEOPOLD STREET, MARKET BOAD, ON BAMP INTO SOUTHERN FROM SOLDIERS WAY BUS LEHMINUS INTO QUEEN STREET, RUSSEL STREET, LEOPOLD STREET, MARKET ROAD, ON RAMP INTO SOUTHERN FREEWAY, OFF RAMP INTO BLARNEY ROAD, SOUTH COAST ROAD, GRIMSBY ROAD, HIGGINSON HIGHWAY OFF RAMP INTO ROAD37, CHATSWORTH CIRCLE, JOYHURST STREET, MAI N STREET, CHATSWORTH CIRCLE, TRISULA AVENUE, MOORTON DRIVE, ALONG MOORTON DRIVE, MOORCROSS DRIVE ON RAMP INTO HIGGINSON HIGHWAY, HIGGINSON HIGHWAY, MB5, RICHMOND ROAD, MR468, MR518 INTO KWA NDENGEZI TOWNSHIP ALONG UNNAMED ROAD TO KWA NDENGEZI SHOPPING CENTRE. CHARTER SERVICE

CHARTER SERVICE IN TERMS OF SECTION 1 (VI) OF ACT 22 OF 2000. FROM PLACE OF BUSINESS AT 245 RICHMOND ROAD, MARIANNHILL, PINETOWN FROM WHERE THE VEHICLE WILL BE DISPATCHED TO A PRE-ARRANGED PICK UP POINT WITHIN THE PROVINCE OF KWA ZULU AND FROM SUCH POINT TO POINTS WITHIN THE REPUBLIC OF SOULH AFRICA AND RETURN TO PRE-ARRANGED PICK UP POINTS.

RETURN TO PRE-ARRANGED PICK UP POINTS. RENDER A "CHARTER SERVICE" AS CONTEMPLATED BY SECTION1 (VI) OF ACT 22 OF 2000, TO A GROUP OF PERSONS WHO HIRE THE VEHICLE AND DRIVER FOR A JOURNEY, AT A CHARGE ARRANGED BEFOREHAND, TO A COMMON DESTINATION ON A ROUTE, DATE AND TIME OF THEIR OWN CHOIC WITHIN THE SAID PROVINCE/S, AND RETURN TO THE STARTING POINT. SUBJECT TO THE CONDITIONS THAT: 1. NO "COMMUTER SERVICE" AS DEFINED BY SECTION 1 (IX), "LONG DISTANCE SERVICE" AS DEFINED BY SECTION 1 (XXXIII) OR "SCHEDULED SERVICE" AS DEFINED BY SECTION 1 (LXXII) OF ACT 22 OF 2000 WILL BE OPERATED WITHIN OR FROM PIETERMARITZBURG 2. ONCE THE VEHICLE HAS BEEN ALLOCATED TO A GROUP OF PERSONS AS SPECIFIED THE PERSONS SHALL BE PICKED UP AS A GROUP AND SET DOWN AS A GROUP NOTWITHSTANDING THE FACT THAT THE PICK-UP POINT AND THE SET DOWN POINTS NEED NOT BE THE SAME POINT. 3. THE DRIVER OF THE VEHICLE MUST BE IN POSSESSION OF A PROFESSIONAL DRIVERS PERMIT IN TERMS OF REGULATION1 15 OF THE ROAD

THE DIRUCTION THE VEHICLE MODIFIEST OF DESCRIPTION CONTRACTION AND ADDRESS OF ADDRESS

5. THE VEHICLE WILL BE AIR-CONDITIONED.
6. THE PERMIT MUST BE RENEWED BEFORE THE EXPIRY DATE.
7. THIS SERVICE MAY NOT ENCROACH ON ROUTES OR SERVICES PROVIDED BY DULY AUTHORIZED PUBLIC TRANSPORT OPERATORS.
8. THIS PERMIT SHALL BE REVIEWABLE ANNUALLY.
9. IN TERMS OF SECTION 41 (2)(A)(I) OF ACT 22 OF 2000, AND SUBJECT TO THE DEFINITION OF "APPROPRIATE REGISTRATION AUTHORITY" IN TERMS OF SECTION 41 (2)(A)(I) OF ACT 22 OF 2000, AND SUBJECT TO THE DEFINITION OF "APPROPRIATE REGISTRATION AUTHORITY" IN TERMS OF REGULATION 1 OF THE NATIONAL TRAFFIC REGULATIONS GN. P25 OF 1 7.3.2000, THE VEHICLE SHALL BE REGISTERED IN THE DISTRICT WHERE THE SERVICE COMMENCES. IF THE HOLDER IS A MEMBER OF A REGISTERED COMPANY OR CLOSE CORPORATION, HE/SHE SHALL AT ALL TIME COMPLY WITH THE STATUTES OR LEGAL PROVISIONS APPLICABLE TO THE RELEVANT BODY, WHICHEVER IS APPLICABLE.
10. THE PERMIT SHALL LAPSE UPON BREACH OF THE PROVISIONS OF SECTION 24 OF ACT 74 OF 1977.
11. NO LOUD MUSIC SHALL BE PLAYED IN THE VEHICLE.
12. THE HOLDER SHALL BE PLAYED IN THE VEHICLE.
12. THE HOLDER OF LITTER WHILE EN ROUTE SEC 20. (2)(B).
13. THE PERMIT MAY BE REVIEWED AT ANY TIME.
14. THE HOLDER OF THE PERMIT TOR OPERATING LICENCE SHALL NOT PERMIT ANY OTHER PERSON TO UNDERTAKE ROAD TRANSPORTATION UNDEI THA AUTHORITY. NOR SHALL HE/SHE ALLOW ANY PERSON TO HAVE CONTROL OVER THE PERMI T/OPERATING LICENCE IN ANY WHATSOEVER OTHER THAN WHILST IN THE EMPLOY OF THE HOLDER.
15. NO GOODS OR PERSONAL EFFECTS OF PASSENGERS MAY BE CONVEYED CONTRARY TO THE PROVISIONS OF REGULATION257 OF THE ROAD

15. NO GOODS OR PERSONAL EFFECTS OF PASSENGERS MAY BE CONVEYED CONTRARY TO THE PROVISIONS OF REGULATION257 OF THE ROAD TRAFFIC A. REGULATIONS, UNLESS SUCH GOODS ARE PLACED IN A SUITABLE GOODS COMPARTMENT, OR SO PLACED THAT IT DOES NOT OBSTRUCT ANY

ENTRANCE, EXIT OR PASSAGEWAY SO AS TO CONSTITUTE A DANGER TO PASSENGERS. 16. THE PERMIT OR OPERATING LICENCE SHALL LAPSE IMMEDIATELY UPON BREACH OF ANY OF THESE CONDITIONS AND MUST BE RETURNED TO

	transport Department: Transport		GAZETTE LGKZNG22-2021-SEP		
ASSESSMENT SALES	Province of KwaZulu-Natal		REGION: ALL		
Application Nu	mber: APP0132487	2)	Gazette Number: LGKZNG22-2021-SEP		
Applicant: Mild NO. 1970/014 Association: No.		4)	Applicant Address: PO BOX 386 PINETOWN 3600		
Existing Licence ID NO. NOT AP	e Holder: NOT APPLICABLE PLICABLE	6)	Existing Licence Holder Address: NOT APPLICABLE		
Type of applica	tion: NEW OPERATING LICENCE	8)	Operating Licence Number: LGKZN1501000212		
Vehicle Type: B		10)	1 X 61 (SEATED) + 34 (STANDING)		
-	WENI AND ILEMBE 168 - PERSONS AND THEIR PERSONAL EFFECTS:				
MARIANNHILL F MAIN ROAD, CF STREET, MASO POINTS. ALTERNATIVEL FROM DESAI S	HOSPITAL, MARIANNHILL ROAD, RICHMOND ROAJ ROMPTON STREET, SHEPSTONE ROAD, CHELSE/ N STREET, OLD MAIN ROAD, ANDERSON ROAD T Y TORE (UMLAAS) TO PINETOWN (HILL STREET BU	D, OLD MAIN ROAD, A AVENUE, RICHMON TO HILL STREET BUS S RANK) AND NEW (RMANY INDUSTRIAL AREA VIA MARIANNHILL STATION. ANDERSON ROAD, HILL STREET BUS RANK, MOODIE STREET, VD AVENUE, PINESIDE ROAD, ESCOM ROAD, OPPENHEIMER SRANK AND RETURN VIA THE SAME ROUTE TO OUTER TERMIN SERMANY INDUSTRIAL AREA VIA MARIANNHILL STATION		
GILLITTS ROAD ROUTE 2 FROM INTAKE ⁻ STATION, MARI), AND THE NORMAL ROUTE TO PINETOWN/ NEW TO PINETOWN HILL STREET BUS RANK AND NEW ANNHILL HOSPITAL, MARIANNHILL ROAD, RICHM	GÉRMANY AND RÉT / GERMANY INDUSTI IOND ROAD, OLD MA	RIAL AREA VIA KLAARWATER ROAD, ROAD M B 5, MARIANNHILL NN ROAD, ANDERSON ROAD, HILL STREET BUS RANK, MOODIE		
ROAD, OPPENH POINTS. ALTERNATIVEL	IEIMER STREET, MASON STREET, OLD MAIN ROA Y	AD, ÁNDERSON ROA	CHELSEA AVENUE, RICHMOND AVENUE. PINESIDE ROAD, ESCO D TO HILL STREET BUS RANK AND RETURN TO OUTER TERMIN TRIAL AREA, VIA KLAARWATER ROAD, ROAD M B 5, MARIANNHII		
STATION, MARI TRAFFORD RO. ROUTE 3	ANNHILL HOSPITAL, MARIANNHILL ROAD, WESTI AD, GILLITTS ROAD AND THE NORMAL ROUTE TO	MEAD ROAD, CIRCU D PINETOWN/ NEW G	IT ROAD, CLARK ROAD, MOSS ROAD, ALEXANDER ROAD, BERMANY AND RETURN TO OUTER TERMINALS POINTS.		
MARIANNHILL S	STATION, MARIANNHILL HOSPITAL, MARIANNHILL ET, OLD MAIN ROAD, CROMPTON STREET, SHEPS OPPENHEIMER STREET, MASON ROAD, OLD MAI VTS.	. ROAD, RICHMOND STONE ROAD, BLAZE	JNNAMED ROADS INTAKE ROAD, KLAARWATER ROAD, ROAD M ROAD,014 MAIN ROAD, ANDERSON ROAD, HILL STREET BUS RÅ E ROAD, CHELSEA AVENUE, RICHMOND ROAD, PINESIDE ROAD N ROAD TO HILL STREET BUS RANK AND RETURN TO OUTER		
FROM MOTALA	STORE TO PINETOWN AND NEW GERMANY INDU STATION, MARIANNHILL HOSPITAL, MARIANNHILL	ROAD, WESTMEAD	JNNAMED ROAD, INTAKE ROAD, KLAARWATER ROAD. ROAD MI ROAD, CIRCUIT ROAD, CLARK ROAD, MOSS ROAD. ALEXANDE / NEW GERMANY AND RETURN TO OUTER TERMINAL POINTS.		
MARIANNHILL F STREET, SHEP ROAD, OLD MA ROUTE 5	ROAD, RICHMOND ROAD, OLD MAIN ROAD, ANDE STONE ROAD, BLAZE ROAD, CHELSEA AVENUE, I IN ROAD, ANDERSON ROAD, HILL STREET BUS R	RSON ŔOAD, HILL S RICHMOND AVENUE ANK AND RETURN T			
MARIANNHILL F	ROAD, RICHMOND ROAD, OLD MAIN ROAD, ANDE DAD, BLAZE ROAD, CHELSEA AVENUE, RICHMON SON ROAD TO HILL STREET BUS RANK, RETURN	RSON ROAD, HILL S ID AVENUE, ROAD, E	ERMANY INDUSTRIAL AREA, VIA MARIANNHILL HOSPITAL, TREET BUS RANK, STREET, OLD MAIN ROAD, CROMPTON STRI ESCOM ROAD, OPPENHEIMER STREET, MASON ROAD, OLD MAI IL POINTS.		
	ILL HOSPITAL, MARIANNHILL ROAD, WESTMEAD S ROAD, AND THE NORMAL ROUTE TO PINETOWI		ND, CLARK ROAD, MOSS ROAD, ALEXANDER ROAD, TRAFFORD ND RETURN TO OUTER TERMINAL.		
ROAD 917, HIG MOBENI TO PIN	GINSON HIGHWAY, GRIMSBY ROAD, LEICESTER I IETOWN AND NEW GERMANY	ROAD, AND RETURN	OAD MR 85, UNNAMED ROAD, STREET, ROAD 1101, ROAD 934, I TO CORNER TERMINAL POINTS. IAD. HIGGINSON HIGHWAY VIA ALL SLIPWAYS ALONG HIGGINSI		
HIGHWAY OFF ROAD, INTO HA ANDERSON RO	RAMP INTO ARENA PARK DRIVE, RIGHT INTO MC NS DETTMAN HIGHWAY, RIGHT ONTO (MI) HIGGI	ORCROSS DRIVE, F NSON HIGHWAY, (M NK, HILL STREET, A	IIGHT INTO CROSSMOOR ROAD, GRANADA STREET, KLAARWA' I) MARIANNHILL ROAD, RICHMOND ROAD, OLD MAIN ROAD, NDERSON ROAD, OLD MAIN ROAD, CROMPTON, SHEPSTONE		
HILL STREET, A KLAARWATER I ROUTE 7	ROAD, GRANADA STREET, CROSSMOOR DRIVE, I	MOORTON DRIVE, C	. ROAD, (MI) HIGGINSON HIGHWAY, (MI) HANS DETTMAN, LINIC ROAD, HIGGINSON HIGHWAY, GRIMSBY ROAD.		
HILL STREET B ROUTE 8 FROM MARIANI	US RANK AND RETURN VIA MOODIE STREET TO NRIDGE TOWNSHIP TO DURBAN (VICTORIA STRE	OUTER TERMINAL P ET BUS RANK) VIA N	MARIANNHILL ROAD, ROAD MR85, HIGGINSON HIGHWAY, GRIM		
ROAD, SOUTH AND RETURN VICTO	COAST ROAD, SARNIA ROAD, UMBILO ROAD, SYI	DNEY ROAD, WARWI LIAMS ROAD, CANBI	ICK AVENUE, VICTORIA STREET BUS RANK. ERRA ROAD, SYDNEY ROAD, UMBILO ROAD, ROAD, SOUTH CO/		
ROUTE 9 PERSONS AND FROM MARIANI RICHMOND RO FREEWAY, ANI	THEIR PERSONAL EFFECTS VRIDGE TOWNSHIP TO DURBAN (WINTERTON W/ AD , SWANFIELD ROAD, BIERS RANK, GILLITTS R D RETURN VIA MANSFIELD ROAD , CENTENARY F ELD ROAD, BIERS RANK, GILLITTS ROAD, RICHMC	ALK BUS RANK) VIA I OAD, RICHMOND RC ROAD, MARKET ROA	SHIP. MARIANNHILL ROAD, ST. MARY'S HOSPITAL, MARIANNHILL ROA DAD, OLD MAIN ROAD, KIRK ROAD, NATIONAL ROAD N3, WESTE D, LEOPOLD STREET, BEREA ROAD, OFF RAMP INTO RICHMON NHILL ROAD, ST. MARY'S HOSPITAL , MARIANNHILL ROAD INTO		



Department: Transport Province of KwaZulu-Natal LGKZNG22-2021-SEP

GAZETTE

REGION: ALL

MARIANNHILL ROAD, RICHMOND ROAD, OLD MAIN ROAD, GLENUGIE ROAD, LAUTH ROAD, CROMPTON STREET, SHEPSTONE ROAD, BLAZE ROAD, CHELSEA AVENUE, RICHMOND AVENUE, VALLEY VIEW ROAD, RICHMOND AVENUE, ESCOM ROAD, HENDERSON ROAD, OPPENHEIMER STREET, MASON ROAD, OLD MAIN ROAD AND RETURN TO OUTER TERMINAL POINTS.
1 (B) FROM UMLAAS STORE TO PINETOWN VIA MARIANNHILL STATION, MARIANNHILL HOSPITAL, MARIANNHILL ROAD, RICHMOND ROAD, OLD MAIN ROAD, AND RETURN TO OUTER TERMINAL POINTS.
2 (A) FROM INTAKE TO PINETOWN AND NEW GERMANY INDUSTRIAL AREAS VIA KLAARWATER ROAD, CROMPTON STREET, SHEPSTONE ROAD, BLAZE ROAD, CHAGNA, CHAGNA, MARIANNHILL ROAD, RICHMOND ROAD, OLD MAIN ROAD, OLD MAIN ROAD, AND RETURN TO OUTER TERMINAL POINTS.
2 (A) FROM INTAKE TO PINETOWN AND NEW GERMANY INDUSTRIAL AREAS VIA KLAARWATER ROAD, ROAD MRBS, MARIANNHILL STATION.
MARIANNHILL HOSPITAL, MARIANNHILL ROAD, OLD MAIN ROAD, GLENUGIE ROAD, LAUTH ROAD, CROMPTON STREET, SHEPSTONE ROAD, BLAZE ROAD, CHELSEA AVENUE, RICHMOND AVENUE, VALLEY VIEW ROAD, RICHMOND AVENUE, ESCOM ROAD, HENDERSON ROAD, OPPENHEIMER STREET, MASON ROAD, OLD MAIN ROAD AND RETURN TO OUTER TERMINAL POINTS.
2 (B) FROM INTAKE TO PINETOWN VIA KLAARWATER ROAD, ROAD MRBS, MARIANNHILL STATION, MARIANNHILH HOSPITAL, MARIANNHILL ROAD, RICHMOND ROAD, OLD MAIN ROAD, AND RETURN TO OUTER TERMINAL POINTS.
3 (A) FROM MOTALA STORE TO PINETOWN AND NEW GERMANY INDUSTRIA L AREAS VIA UNNAMED ROAD, INTAKE ROAD, KLAARWATER ROAD, KIAGS ROAD, ANDERSON ROAD, OLD MAIN ROAD, GLENUGIE ROAD, LAUTH ROAD, RICHMOND ROAD, OLD MAIN ROAD, BLAZE ROAD, CHELSEA AVENUE, RICHMOND AVENUE, VALLEY VIEW ROAD, RICHMOND AVENUE, ESCOM ROAD, OLD MAIN ROAD, BLAZE ROAD, CHELSEA AVENUE, RICHMOND AVENUE, VALLEY VIEW ROAD, RICHMOND AVENUE, ESCOM ROAD, OLD MAIN ROAD, OLD MAIN ROAD, AND RETURN TO OUTER TERMINAL POINTS.
3 (A) FROM MOTALA STORE TO PINETOWN AND NEW GERMANY INDUSTRIA L AREAS VIA UNNAMED ROAD, INTAKE ROAD, KLAARWATER ROAD, LAUTH ROAD, RICHMOND AVENUE, VALLEY VIEW ROAD, RI

ROAD AND RETURN TO OUTER TERMINAL POINTS. ROUTE 11

PERSONS AND THEIR PERSONAL EFFECTS

MARIANNHILL TOWNSHIP TO PINETOWN (HILL STREET BUS RANK) AND NEW GERMANY INDUSTRIAL AREA VIA UNNAMED ROAD , MARIANNHILL HOSPITAL, MARIANNHILL ROAD, RICHMOND ROAD, MAIN ROAD, CROMPTON SHEPSTONE ROAD, BLAZE ROAD, CHELSEA AVENUE, RICHMOND AVENUE, PINESIDE ROAD, ESCOM ROAD, OPPENHEIMER STREET, MASON ROAD, OLD MAIN ROAD, ANDERSON ROAD TO HILL STREET BUS RANK AND RETURN

ROUTE 12 MARIANNRIDGE TOWNSHIP TO DURBAN

MARIANNRIDGE TOWNSHIP TO DURBAN (U) INWARDS FROM TERMINAL POINT IN NEPTUNE DRIVE AT MERCURY CRESCENT, THEN LEFT ALONG MERCURY CRESCENT, RIGHT INTO NEPTUNE DRIVE, LEFT INTO MILKY WAY, RIGHT INTO CENTRAL DRIVE, LEFT INTO CARINA ROAD, RIGHT INTO GEMINI WAY, LEFT INTO MILKY WAY, CROSS OVER RICHMOND ROAD, OLD RICHMOND ROAD, CROSS OVER 455, OLD RICHMOND ROAD, SARNIA ROAD, R610, N2, N3, WESTERN FREEWAY, RAMSEY AVENUE, BEREA ROAD NORTH, OLD DUTCH ROAD, ALICE STREET, CENTENARY ROAD, MANSFIELD ROAD TO WINTERTON WALK BUS RANK.

AS PER ROUTE (I) ABOVE TO GEMINI WAY, THEN MILKY WAY, CROSS OVER RICHMOND ROAD, OLD RICHMOND ROAD, MR55, R610, THENCE AS PER ROUTE (I) TO TERMINAL POINT AT WINTERTON WALK BUS RANK. (II) OUTWARDS

WINTERTON WALK BUS RANK, MANSFIELD ROAD, CENTENARY ROAD, MARKET ROAD, LEOPOLD STREET, CANONGATE ROAD , BEREA ROAD. BEREA ROAD SOUTH, WESTERN FREEWAY, N3, N2, R610, SARNIA ROAD, OLD RICHMOND ROAD, CROSS OVER RICHMOND ROAD, MILKY WAY, RIGHT INTO GEMINI WAY, LEFT INTO CARINA ROAD, RIGHT INTO CENTRAL DRIVE, LEFT INTO MILKY WAY, RIGHT INTO NEPTUNE DRIVE, RIGHT INTO MERCURY CRESCENT TO TERMINAL POINT IN NEPTUNE DRIVE AT MERCURY CRESCENT. (IV) ALTERNATIVELY AS PER ROUTE (III) ABOVE TO R610, THEN MR 455, OLD RICHMOND ROAD, CROSS OVER RICHMOND ROAD, MILKY WAY, THENCE AS PER ROUTE (III)

TO TERMINAL POINT IN NEPTUNE DRIVE AT MERCURY CRESCENT

PERSONS AND THEIR PERSONAL EFFECTS

FEMOLUTSHWAYO'S KRAAL ADJOINING JOE BHANA'S FARM TO NEW GERMANY FROM CUTSHWAYO'S KRAAL ADJOINING JOE BHANA'S FARM ALONG MR518, 468, 85 MARIANNHILL ROAD, TURN LEFT INTO MONASTERY/ ST. MARY'S JUNCTION AND TRAVEL ALONG OLD MR85 MARIANNHILL ROAD UNTIL WE REACH THE MONASTERY/ ST. MARY'S BUS STOP, MAKE U TURN AND TRAVE ALONG OLD MR 85, MARIANNHILL ROAD, AT THE T JUNCTION TURN LEFT INTO MARIANNHILL ROAD, WESTMEAD ROAD, CIRCUIT ROAD, CLARK ROAD, AL EXINDER ROAD, BUCHMOND ROAD, STANDED AD AN UNDER POAD. ALEXNNDER ROAD, RICHMOND ROAD, SWANFIELD ROAD, AUBREY ROAD. ROUTE 14

MARIANNRDGE TO PINETOWN AND NEW GERMANY

TROM TERMINAL POINT IN NEPTUNE DRIVE AT MERCURY CRESCENT THEN LEFT ALONG MERCURY CRESCENT, RIGHT INTO NEPTUNE DRIVE, LEFT INTO MILKY WAY, RIGHT INTO CENTRAL DRIVE, LEFT INTO CARINA ROAD, RIGHT INTO GEMINI WAY, LEFT INTO MILKY WAY, LEFT INTO MARIANNHILL ROAD, RICHMOND ROAD, OLD MAIN ROAD, ANDERSON ROAD, STANFIELD LANE, INTO HILL BUS RANK, INTO HILL STREET, ANDERSON ROAD, OLD MAIN ROAD, GLENUGIE ROAD, LAUTH ROAD, CROMPTON STREET, SHEPSTONE ROAD, OTTO VOLEK ROAD, VALLEY VIEW ROAD, ESCOM ROAD, CHELSEA AVENUE, BLASE ROAD, TO TERMINUS AT NOTEX FACTORY.

FROM NOTEX FACTORY IN BLASE ROAD, ALONG BLASE ROAD, CHELSEA AVENUE, ESCOM ROAD, VALLEY VIEW ROAD, OTTO VOLEK ROAD POINT IN NEPTUNE DRIVE IT MERCURY CRESCENT.

ROUTE 15 MARIANNRIDGE TOWNSHIP TO DURBAN (WINTERTON ROAD BUS RANK) FROM THE CORNER OF NEPTUNE DRIVE AND MERCURY CRESCENT ALONG MERCURY CRESCENT, NEPTUNE DRIVE, MILKY WAY, MARIANNHILL ROAD RICHMOND ROAD, SWANFIELD ROAD, AUBREY ROAD, GILLITTS ROAD INTO SURPRISE FARM BUS RANK (BIERS RANK) SWANFIELD, RICHMOND ROAD, OLD MAIN ROAD, ANDERSON ROAD, STANFIELD LANE INTO PINETOWN HILL STREET BUS RANK THEN ALONG HILL STREET, ANDERSON ROAD, OLD MAIN ROAD, ANDERSON ROAD, STANFIELD LANE INTO PINETOWN HILL STREET BUS RANK THEN ALONG HILL STREET, ANDERSON ROAD, OLD MAIN ROAD, STAPLETON ROAD, GLIDE ON N3, R 103, JAN SMUTS HIGHWAY, BRICKFIELD ROAD, TO WINTERTON ROAD BUS RANK, AND RETURN FREEWAY) RAMSEY AVENUE, BEREA ROAD, OLD DUTCH ROAD, CENTENAR Y ROAD, MANSFIELD ROAD, TO WINTERTON ROAD BUS RANK, AND RETURN FROM WINTERTON ROAD BUS RANK ALONG MANSFIELD ROAD, CENTENARY ROAD, MANSFIELD ROAD, LOPOLD STREET, CANONGATE ROAD, N3, (WESTERN FREEWAY), OFF RAMP INTO BRICKFIELD ROAD, JAN SMUTS HIGHWAY, R103, GLIDE OF INTO UNNAMED ROAD LEADING TO STAPLETON ROAD, DUD MAIN ROAD, ANDERSON ROAD, OLD MAIN ROAD, SWANFIELD LANE, INTO PINETOWN HILL STREET BUS RANK THEN ALONG HILL STREET, ANDERSON ROAD, SWANFIELD ROAD, AUBREY ROAD, GILLITTS ROAD, INTO SURPRISE FARM BUS RANK (BIERS RANK), SWANFIELD ROAD, RICHMOND ROAD, MARIANNHILL ROAD, MULKY WAY, NEPTUNE DRIVE, TO THE TERMINUS AT THE COMER OF NEPTUNE DRIVE AND MERCURY CRESCENT. ROUTE 16 BOUTE 16

PERSONS AND THEIR PERSONAL EFFECTS FROM TERMINAL POINT TO NEPTUNE DRIVE AT MERCURY CRESCENT THEN LEFT ALONG MERCURY CRESCENT, RIGHT INTO NEPTUNE DRIVE, LEFT FROM TERMINAL POINT TO NEPTUNE DRIVE AT MERCURY CRESCENT THEN LEFT ALONG MERCURY CRESCENT, RIGHT INTO NEPTUNE DRIVE, LEFT INTO MILKY WAY, RIGHT INTO CENTRA L DRIVE, LEFT INTO CARINA ROAD, RIGHT INTO GEMINI WAY, LEFT INTO MIKY WAY, LEFT INTO MIKY ROAD, RICHMOND ROAD, OLD MAIN ROAD, ANDERSON ROAD, STANFIELD LANE, INTO HILL STREET BUS RANK, INTO HILL STREET, ANDERSON ROAD, OLD MAIN ROAD. STAPLETON ROAD, LINK ROAD N3, R 103, JAN SMUTS HIGHWAY, GLIDE ONTO N8, WESTERN FREEWAY, OLD DUTCH ROAD, CENTENARY ROAD, MANSFIELD ROAD INTO WINTERTON WALK BUS RANK, FROM WINTERTON WALK BUS RANK INTO MAISTELD ROAD, CENTENARY ROAD, MARKET ROAD, LEOPOLD STREET, CANONGATE ROAD, N8 WESTERN FREEWAY, GLIDE ON INTO JAN SMUTS HIGHWAY, RI03, GLIDE OFF INTO UNNAMED ROAD LEADING TO STAPLETON ROAD, STAPLETON ROAD, OLD MAIN ROAD, ANDERSON ROAD, STANFIELD LANE, INTO HILL STREET BUS RANK, INTO HILL STREET, ANDERSON ROAD, OLD MAIN ROAD, OLD MAIN ROAD, MANDERSON ROAD, STANFIELD LANE, INTO HILL STREET BUS RANK, INTO HILL STREET, MILKY WAY, RIGHT NEPTUNE DRIVE, RIGHT MERCURY CRESCENT, TO TERMINAL POINT IN NEPTUNE DRIVE AT MERCURY CERSCENT. CRESCENT

FROM MARIANNHILL, RICHMOND, OLD MAIN, ANDERSON ROADS, HILL AND MOODIE STREETS, OLD MAIN, STAPLETON ROAD, NATIONAL Nº ROADS, JAN SMUTS HIGHWAY, RANDLES ROAD, BRICKFIELD ROADS, TILLS CRESCENT, GLIDE ON FREEWAY, BEREA, OLD DUTCH, LEATHERN, MANSFIELD ROADS TO BUS RANK AND RETURN.

FROM DEMAT (TERMINAL POINT AT E.M. MOTALA STORE) VIA DEMAT ROAD, INTAKE ROAD, KLAARWATER ROAD, MB5, MR 455, KLAARWATER ROAD,



Department: Transport Province of KwaZulu-Natal GAZETTE LGKZNG22-2021-SEP

REGION: ALL

SHALLCROSS ROAD, BLUNDELL ROAD, MAIN ROAD, SARNIA ROAD, UNNAMED ROAD, SARNIA ROAD, UMBILO ROAD, SYDNEY ROAD, WARWICK AVENUE, INTO VICTORIA BUS TERMINUS AND RETURN FROM VICTORIA BUS TERMINUS INTO WARWICK AVENUE, WILLIAMS ROAD, SYDNEY ROAD, UMBILO ROAD, SARNIA ROAD, MAIN ROAD, BLUNDELL ROAD, SHALLCROSS ROAD, KLAARWATER ROAD, MR455, MR 85, KLAARWATER ROAD, INTAKE ROAD, DEMAT ROAD, TO TERMINUS AT E.M MOTALA STORE AT DEMAT. ROUTE 18

DEMAT TO DURBAN PERSONS AND THEIR PERSONAL EFFECTS

DEMAT (TERMINAL POINT AT E.M. MOTALA STORE) ALONG DEMAT ROAD (PILLAY'S ROAD) RIGHT INTO PEARL ROAD, LEFT INTO THORNTREE AVENUE, INTO SAVANNA ROAD, LEFT INTO ACCESS ROAD, RIGHT INTO M®5, LEFT INTO MR 455, RIGHT INTO KLAARWATER ROAD, RIGHT INTO GRANADA STREET, LEFT INTO CROSSMONR DRIVE, LEFT INTO MOORCROSS DRIVE, LEFT INTO SLIPWAY INTO HIGGINSON HIGHWAY, GRIMSBY ROAD , LEFT INTO SOUTH COAST ROAD, LEFT INTO EDWIN SWALES DRIVE (P610) ACCESS ROAD INTO SARNIA ROAD, UMBILO ROAD, SYDNEY ROAD, WARWICK

INTO SOUTH COAST HOAD, LEFT INTO EDWIN SWALES DHIVE (HE10) ACCESS HOAD INTO SANNA HOAD, UMBILO HOAD, SYDNEY HOAD, WAHVICK AVENUE, INTO VICTORIA STREET BUS RANK. FROM VICTORIA STREET BUS RANK INTO WARWICK AVENUE, WILLIAMS ROAD, SYDNEY ROAD, UMBILO ROAD, SARNIA ROAD, ACCESS ROAD IN TO EDWIN SWALES DRIVE (R610) RIGHT INTO SOUTH COAST ROAD, RIGHT INTO GRIMSBY ROAD, HIGGINSON HIGHWAY, ACCESS ROAD INTO MOORCROSS DRIVE, RIGHT INTO CROSSMOOR DRIVE, RIGHT INTO GRANADA STREET, LEFT INTO KLAARWATER ROAD, LEFT INTO ME455, RIGHT INTO MR 85, LEFT INTO ACCESS ROAD, INTO SAVANNA DRIVE, IN TO THORNTREE AVENUE INTO PEARL ROAD, LEFT INTO DEMAT ROAD (PILLAY ROAD TO TERMINUS AT E.M MOTALA STORE IN DEMAT.

TO TERMINUS AT E.M. MOTALA STORE IN DEIVIAL. ROUTE 19 FROM INTAKE (MOTALA STORE) TO DURBAN (VICTORIA STREET BUS RANK) VIA UNNAMED ROAD, INTAKE ROAD, KLAARWATER ROAD, ROAD MR65, UNNAMED ROAD, GRANADA STREET, ROAD 1101, ROAD 934, ROAD 917, INTO SLIPWAY AND THEN ALONG HIGGINSON HIGHWAY, GRIMSBY ROAD, SOUTH COAST ROAD, EDWIN SWALES V C DRIVE, SARNIA ROAD, UNBILO ROAD, CONGELLA ROAD, SYDNEY ROAD, WARWICK AVENUE, TO TERMINAL POINT AT VICTORIA STREET BUS RANK AND RETURN VIA WARWICK AVENUE, WILLIAMS ROAD, CANBERRA ROAD, SYDNEY ROAD, CONGELLA ROAD, UMBILO ROAD, SARNIA ROAD, EDWIN SWALES V C DRIVE, SOUTH COAST ROAD, GRIMSBY ROAD, HIGGINSON HIGHWAY, INTO SLIPWAY AND THEN ALONG ROAD, SARNIA ROAD, EDWIN SWALES V C DRIVE, SOUTH COAST ROAD, GRIMSBY ROAD, HIGGINSON HIGHWAY, INTO SLIPWAY AND THEN ALONG ROAD 917, ROAD 934, ROAD 1101, GRANADA STREET, UNNAMED ROAD, ROAD MR85, KLAARWATER ROAD, INTAKE ROAD, UNNAMED ROAD TO ALONG ROAD 917, ROAD 934, ROAD 1101, GRANADA STREET, UNNAMED ROAD, ROAD MR85, KLAARWATER ROAD, INTAKE ROAD, UNNAMED ROAD TO TERMINAL POINT AT MOLALA STORE.

ROUTE 20

ROUTE 20 FROM MARINPINE'S BUS DEPOT IN MARIANNHILL TO POINT AND RETURN FROM MARINPINE'S BUS DEPOT IN MARIANNHILL, ALONG MR 468, RIGHT INTO MR 85, LEFT I NTO M R455, RIGHT INTO KL AARWATER ROAD, RIGHT INTO GRANADA STREET, LEFT INTO ROAD 1101 (CROSSMOOR,) LEFT INTO ROAD 917 (MOORCROSS DRIVE,) LINK ROAD INTO HIGGINSON HIGHWAY, ALONG HIGGINSON HIGHWAY INTO GRIMSBY ROAD, LEFT INTO SOUTH COAST ROAD, ALONG SOUTH COAST ROAD, LEFT INTO EDWIN SWALES VC DRIVE (R610) LINK ROAD INTO SARNIA ROAD, UMBILO ROAD, RIGHT INTO SYDNEY ROAD, WARWICK AVENUE, RIGHT INTO ALICE STREET, ALONG ALICE STREET, INTO OLD FORT ROAD, RIGHT INTO PRINCE ALFRED STREET, ALONG PRINCE ALFRED STREET, INTO CATO STREET, LEFT INTO WINDER STREET, ALONG WINDER STREET, RIGHT INTO POINT ROAD TO AUTHORIZED TERMINAL POINT AT THE END OF POINT ROAD IN VICINITY OF SIGNAL ROAD

AND RETURN FROM TERMINAL POINT AT END OF POINT ROAD IN THE VICINITY OF SIGNAL ROAD, ALONG POINT ROAD, LEFT INTO AND ALONG BAY AND RETURN FROM TERMINAL POINT AT END OF POINT ROAD IN THE VICINITY OF SIGNAL ROAD, ALONG POINT ROAD, LEFT INTO AND ALONG BAY TERRACE, LEFT INTO AND ALONG VICTORIA EMBANKMENT, RIGHT INTO AND ALONG STANGER STREET, LEFT INTO AND ALONG ORDNANCE ROAD, RIGHT INTO PRIOR ROAD, ALONG PRIOR ROAD, LEFT INTO AND ALONG OLD FORT ROAD, INTO AND ALONG LEOPOLD STREET, LEFT INTO AND ALONG MARKET ROAD, LEFT INTO WARWICK AVENUE, RIGHT INTO WILLIAMS ROAD, INTO SYDNEY ROAD, LEFT INTO UMBILO ROAD, INTO SARNIA ROAD, LINK ROAD INTO EDWIN SWALES DRIVE 8610), RIGHT INTO SOUTH COAST ROAD, ALONG SOUTH COAST ROAD, RIGHT INTO GRIMSBY ROAD, INTO HIGGINSON HIGHWAY, ALONG HIGGINSON HIGHWAY LINK ROAD INTO ROAD 601 (ARENA PARK) ROAD 917 (MOORCROSS DRIVE), RIGHT INTO ROAD 917 (MOORCROSS DRIVE), RIGHT INTO ROAD 1101 (CROSSRNOOR DRIVE), ALONG CROSSMOOR DRIVE, RIGHT INTO GRANADA STREET, LEFT INTO KLAARWATER ROAD, LEFT INTO MR455 RIGHT INTO MR 85, LEFT INTO MR 468 TO TERMINAL POINT AT MARINPINE'S BUS DEPOT. ROUTE 21 - CIRCULAR SERVICE FROM CUTSHWAYO'S KRAAL ADJOINING JOE BHANAS FARM TO MALVERN SHOPPING CENTRE PERSONS AND THEIR PERSONAL FEFCTS

FROM CUTSHWAYO'S KRAAL ADJOINING JOE BHANAS FARM TO MALVERN SHOPPING CENTRE PERSONS AND THEIR PERSONAL EFFECTS FROM CUTSHWAYO'S KRAAL ADJOINING JOE BHANA'S FARM ALONG MR518, 468, 85, 455, RIGHT INTO KLAARWATER ROAD, RIGHT INTO GRANADA STREET, LEFT INTO ROAD 1101, LEFT INTO 917, LEFT INTO RAMP INTO HIGGINSON HIGHWAY, LEFT OFF RAMP INTO ASTRAL DRIVE, ALONG ASTRAL DRIVE, ERICA AVENUE, CROSS BRIDGE (UMHLATUZANA RIVER) INTO GARRICK ROAD, (CAVENDISH RAILWAY STATION) TURN LEFT OVER RAILWAY BRIDGE, PROCEED ALONG GARRICK ROAD, TURN LEFT INTO STELLA ROAD, ALONG STELLA ROAD, TURN RIGHT INTO RIDLEY PARK ROAD, RIGHT INTO MAIN ROAD (MALVERN RAILWAY STATION) ALONG MAIN ROAD, INTO SARNIA ROAD, TURN RIGHT INTO STELLA ROAD, TURN LEFT GARRICK ROAT OVER RAILWAY BRIDGE, TURN RIGHT (CAVENDISH RAILWAY STATION) GARRICK ROAD, ACROSS BRIDGE (UMHLATUZANA RIVER) INTO ERICA AVENUE ASTRAL DRIVE, UNDER WESTCLIFF RAILWAY STATION BRIDGE, TURN RIGHT ONTO RAMP INTO HIGGINSON HIGHWAY, INTO ROADD11, TURN LEFT GARRICK ROAT INTO RAIN ROAD 17, TURN RIGHT (CAVENDISH RAILWAY STATION) GARRICK ROAD, ACROSS BRIDGE (UMHLATUZANA RIVER) INTO ERICA AVENUE ASTRAL DRIVE, UNDER WESTCLIFF RAILWAY STATION BRIDGE, TURN RIGHT ONTO RAMP INTO HIGGINSON HIGHWAY, INTO ROADD11, TURN RIGHT INTO RAMP INTO HIGGINSON HIGHWAY, INTO ROADD11, TURN RIGHT INTO RANDA STREET, LEFT INTO KLAARWATER LEFT INTO MA455, 85, 468, 518, TO TERMINUS AT CUTSHWAYO'S KRAAL ADJOINING JOE BHANA'S FARM. SUBJECT TO THE CONDITION THAT ON THE FORWARD TRIP TO MALVERN SHOPPING CENTRE NO PASSENGERS BE PICKED UP AFTER THE JUNCTION OF ROAD 601 AND ROAD 917 IS REACHED AND ON THE RETURN TRIP FROM MALVERN SHOPPING CENTRE NO PASSENGERS BE SET DOWN UNTIL THE OF ROAD 601 AND ROAD 917 IS REACHED.

OF BOAD 601 AND BOAD 917 IS REACHED

SUBJECT TO THE FURTHER CONDITION THAT APPLICANT OBTAINS PERMISSION FROM THE MUNICIPALITY TO OPERATE THE SERVICE BOUTE 22

MARIANNHILL TO DURBAN (FREEWAY EXPRESS) FROM MARINPINE BUS DEPOT IN MARIANNHILL ALONG MR 468, MR 85, HIGGINSON HIGHWAY, GRIMSBY ROAD, SOUTH COAST ROAD, BLAMEY ROAD, LINK ROAD INTO SOUTHERN FREEWAY, LINK ROAD INTO MOORE ROAD, MOORE ROAD, SYDNEY ROAD, WARWICK AVENUE INTO VICTORIA STREET BUS BANK

AND RETURN

FROM VICTORIA STREET BUS RANK ALONG WARWICK AVENUE, WILLIAMS ROAD, LINK ROAD INTO SOUTHERN FREEWAY, LINK ROAD INTO BLAMEY ROAD, SOUTH COAST ROAD, GRIMSBY ROAD, HIGGINSON HIGHWAY, MR5, MR 468, TO TERMINUS AT MARINPINE BUS DEPOT IN MARIANNHILL. ROUTE 23 MARIANNRIDGE TO POINT ROAD

MARIANNRIDGE TO POINT ROAD FROM THE CORNER OF NEPTUNE DRIVE AND MERCURY CRESCENT ALONG MERCURY CRESCENT, NEPTUNE DRIVE, MILKY WAY, LEFT, RIGHT INTO CENTRAL DRIVE, LEFT IN TO CARINA ROAD, RIGHT INTO GEMINI WAY, LEFT INTO MILKY WAY, LEFT INTO MARIANNHILL ROAD, RICHMOND ROAD, OLD MAIN ROAD, STAPLETON ROAD, LINK ROAD N3, R 103, JAN SMUTS HIGHWAY, WESTRIDGE OVERPASS BRIDGE, RAMSEY AVENUE, BEREA ROAD NORTH, OLD DUTCH ROAD, ALICE STREET, OLD FORT ROAD, PRINCE ALFRED STREET, CATO STREET, WINDER STREET, POINT ROAD TO AUTHORISEI TERMINUS AT END OF POINT ROAD NEAR SIGNAL ROAD. FROM TERMINAL POINT AT END OF POINT ROAD NEAR SIGNAL ROAD, ALONG POINT ROAD TO AUTHORISEI BAY TERRACE, VICTORIA EMBANKMENT, STANGER STREET, ORDINANCE ROAD, PRIOR ROAD, OLD FORT ROAD, LEOPOLD STREET, CANONGATE ROAD, BEREA ROAD, BEREA ROAD SOUTH, JAN SMUTS HIGHWAY, R103, GLIDE OFF INTO UNNAMED ROAD LEADING TO STAPLETON ROAD, STAPLETON ROAD, LEFT INTO OLD MAIN ROAD, RICHMOND ROAD, MARIANNHILL ROAD, RIGHT IN TO MILKY WAY, RIGHT INTO GEMINI WAY, LEFT INTO CARINA ROAD, RIGHT INTO CENTRAL DRIVE, LEFT INTO MILKY WAY, RIGHT INTO NEPTUNE DRIVE, RIGHT INTO MERCURY CRESCENT TO TERMINAL POINT IN NEFTUNE DRIVE A MERCURY CRESCENT. POINT IN NEPTUNE DRIVE AT MERCURY CRESCENT.

BOUTE 24

ROUTE 24 CUTSHWAYO'S KRAA L TO DURBAN (VICTORIA STREET BUS RANK) FROM CUTSHWAYO'S KRAAL ALONG MR518, 468, 85, 455, RIGHT INTO KLAARWATER ROAD, RIGHT INTO GRANADA STREET, LEFT INTO ROADI 101, LEFT INTO ROAD 917, ON RAMP INTO HIGGINSON HIGHWAY, GRIMSBY ROAD, LEFT INTO SOUTH COAST ROAD, LEFT INTO EDWIN SWALES DRIVE (**16** 10), RIGHT INTO LINK ROAD INTO SARNIA ROAD, CONGELLA ROAD, UMBILO ROAD, RIGHT INTO SYDNEY ROAD, WARWICK AVENUE, OLD DUTCH ROAD, ALICE STREET, RIGHT INTO MARKET ROAD, INTO VICTORIA BUS RANK AND RETURN FROM VICTORIA STREET BUS RANK, WARWICK AVENUE, WILLIAMS ROAD, CANBERRA ROAD, LEFT INTO SYDNEY ROAD, LEFT INTO GRIMSBY ROAD, HIGHINSON HIGHWAY, OFF RAMP INTO ROAD601/917, RIGHT INTO GRANADA STREET, LEFT INTO GRANADA STREET, LEFT INTO GRANADA STREET, LEFT INTO GRANADA STREET, BUS RANK, WARWICK AVENUE, OLD DUTCH ROAD, CANBERRA ROAD, LEFT INTO SYDNEY ROAD, LEFT INTO GRIMSBY ROAD, HIGHWAY, OFF RAMP INTO ROAD601/917, RIGHT INTO GRANADA STREET, LEFT INTO KLAARWATER ROAD, LEFT INTO GRANADA STREET, LEFT INTO KLAARWATER ROAD, LEFT INTO MR455, MR 85, MR 468, MR 518 TO CUTSHWAYO'S KRAAL CUTSHWAYO'S KRAAL.

ROUTE 25 A PARTY OF PERSONS WHO HAVE ORGANISED THEMSELVES INTO A GROUP, AND THEIR PERSONAL EFFECTS, FROM POINTS WITHIN A RADIUS OF

25KM (TWENTY-FIVE KILOMETRES) FROM MARIANNHILL POST OFFICE TO POINTS WITHIN THE REPUBLIC OF SOUTH AFRICA AND RETURN TO POINTS WITHIN A RADIUS OF 25KM (TWENTY-FIVE KILOMETRES) FROM MARIANNHILL POST OFFICE. SUBJECT: TO THE EXPLICIT CONDITION THAT THE CONVEYANCE OF SUCH A GROUP OF PERSONS MAY ONLY BE UNDERTAKEN IF SAME GROUP OF PERSONS UNDERTAKE THE FORWARD JOURNEY AND THE RETURN JOURNEY AS A PARTY FOR THE EXCLUSIVE MUTUAL PURPOSE TO ATTEND ONE



transport

Department: Transport

OB MORE OF THE FOLLOWING OCCASIONS

GAZETTE

LGKZNG22-2021-SEP

Province of KwaZulu-Natal

REGION: ALL

(I) A WEDDING (II) A FUNERAL (III) A RELIGIOUS GATHERING (V) A PICNIC OF ANY OTHER SIMILAR FORM OF ORGANISED AMUSEMENT OR RECREATION (V) A PICNIC OF ANY OTHER SIMILAR FORM OF ORGANISED AMUSEMENT OR RECREATION RÓUTE 25 PERSONS WHO ARE IN POSSESSION OF VAL ID RAIL OR S.A RAILWAY ROAD TRANSPORT SERVICE TICKET AND PARCELS ON A VEHICLE HIRE BASIS ON BEHALF OF THE S.A RAILWAYS, ON ROUTES OR WITHIN AREAS COVERED BY PERMITS ISSUED TO THE S.A RAIL WAYS BY LOCAL ROAD TRANSPORTATION BOARDS, WITHIN THE PROVINCE OF NATAL. TRANSPORTATION BUARDS, WITHIN THE PROVINCE OF NATAL. ROUTE 26A FROM ST. WENDOLIN TO DURBAN VIA ESCOMBE FROM ST. WENDOLIN ALONG ST. WENDOLIN ROAD MR85 (M 1) MR 455 (M34), KLAARWATER ROAD, SHALLCROSS ROAD, BLUNDELL ROAD, MAIN ROAD, SARNIA ROAD, UMBILO ROAD, SYDNEY ROAD, WARWICK AVENUE INTO VICTORIA STREET. AND RETURN FROM VICTORIA STREET BUS RANK INTO WARWICK AVENUE, WILLIAM ROAD, SYDNEY ROAD, UMBILO ROAD, SARNIA ROAD , MAIN ROAD ROUTEN FROM VICTORIA STREET BUS RANK INTO WARWICK AVENUE (M44) MR856 (M41) STONEY ROAD, UMBILO ROAD, SARNIA ROAD , MAIN ROAD, BLUNDELL ROAD, SHALLCROSS ROAD, KLAARWATER ROAD, MR455 (M34) MR85 (M 1) ST, WENDOLIN ROAD, ROUTE 26B BREDASFONTEIN TO DURBAN FROM BREDASFONTEIN ALONG D 72, D561, 2M 65, EASTERLY DIRECTION KNOWN AS MNTANONTENENGAYO, PASS CLIFTON HEIGHTS STORE, ALONG 2016 KNOWN AS ZWELIBONUU PASS MKHIZE STORE PASS AMADUNGE BOTTLE STORE WERE WE MEET UMLAAS BRIDGE RIGHT MR518, MR 468, M1, UNNAMED ROAD, KLAARWATER ROAD, GRANADA STREET, CROSSMOOR DRIVE, MOORCROSS DRIVE, LINK ROAD, HIGGINSON HIGHWAY, GRIMSBY ROAD, SOUTH COAST ROAD, EDWIN SWALES DRIVE, UMBILO ROAD, GALE STREET, WARWICK AVENUE TO VICTORIA BUS TERMINAL AND RETURN VIA THE SAME ROUTE. ROUTE 27 ROUTE 27 FROM ST. WENDOLIN TERMINUS ALONG ST. WENDOLIN ROAD, MR85, MARIANNHILL ROAD, WESTMEAD ROAD, CIRCUIT ROAD, CLARK ROAD, MOSS ROAD. ALEXANDRA ROAD, TRAFFORD ROAD, GILLITTS ROAD, RICHMOND ROAD, OLD MAIN ROAD, ANDERSON ROAD, STANFIELD LANE, HILL STREET BUS TERMINUS, HILL STREET, ANDERSON ROAD, OLD MAIN ROAD, CROMPTON ROAD, SHEPSTONE ROAD, OTTO VOLEK ROAD, VALLEY VIEW ROAD, ESCOM ROAD, CHELSEA ROAD, BLASE ROAD, TO AT NOTEX FACTORY IN BLASE ROAD. AND RETURN FROM NOTEX FACTORY IN BLASE ROAD, ALONG BLASE ROAD, CHELSEA AVENUE, ESCOM ROAD, VALLEY VIEW ROAD, OTTO VOLEK ROAD, SHEPSTONE ROAD, CROMPTON STREET, OLD MAIN ROAD, ANDERSON ROAD, STANFIELD ROAD, HILL STREET BUS RANK, HILL STREET, ANDERSON ROAD, OLD MAIN ROAD, RICHMOND ROAD, ALEXANDRA ROAD, MALCOLM ROAD, CIRCUIT ROAD, WESTMEAD ROAD, MARIANNHILL ROAD, MR 85, ST WENDOLIN ROAD TO TERMINUS AT ST WENDOLIN. ROUTE 28 ROUTE 28 KLAARWATER TOWNSH IP ALONG KLAARWATER ROAD, MR85, MARIANNHILL ROAD, WESTMEAD ROAD, CIRCUIT ROAD, CLARK ROAD, MOSS ROAD, ALEXANDRA ROAD, TRAFFORD ROAD, GILLITTS ROAD, RICHMOND ROAD, OLD MAIN ROAD, ANDERSON ROAD, STANFIELD ROAD, HILL STREET TERMINUS, HILL STREET, ANDERSON ROAD, OLD MAIN ROAD, CROMPTON ROAD, SHEPSTONE ROAD, OTTO VOLEK ROAD, VALLEY VIEW ROAD, ESCOM ROAD, CHELSEA AVENUE, BLASE ROAD, TO TERMINUS AT NOTEX FACTORY IN BLASE ROAD. AND RETURN FROM NOTEX FACTORY IN BLASE ROAD, ALONG BLASE ROAD, CHELSEA AVENUE, ESCOM ROAD, VALLEY VIEW ROAD, OTTO VOLEK ROAD, SHEPSTONE ROAD, CROMPTON STREET, OLD MAIN ROAD, ANDERSON ROAD, STANFIELD ROAD, HILL STREET TERMINUS, HILL STREET, ANDERSON ROAD, OLD MAIN ROAD, RICHMOND ROAD, ALEXANDRA ROAD, ALBERT ROAD, MALCOLM ROAD, CIRCUIT ROAD, WESTMEAD ROAD, MARDIANDHUL POAD NR 95 (MARDING TO TERMINUS AT KIAADWATER DOAD DA LEXANDRA ROAD, ALBERT ROAD, MALCOLM ROAD, CIRCUIT ROAD, WESTMEAD ROAD, AND RETURN DR 95 (MARDING TO TERMINUS AT NOTEX FACTORY IN BLASE ROAD, CINCUIT ROAD, WESTMEAD ROAD, AND RETURN FROM NOTEX FACTORY IN BLASE ROAD, ALDERSON ROAD, STANFIELD ROAD, HILL STREET TERMINUS, HILL STREET, ANDERSON ROAD, OLD MAIN ROAD, RICHMOND ROAD, ALEXANDRA ROAD, ALBERT ROAD, MALCOLM ROAD, CIRCUIT ROAD, WESTMEAD ROAD, AND RESTING ROAD, DID MAIN ROAD, AND TEX FACTORY IN BLASE ROAD, MALCOLM ROAD, CIRCUIT ROAD, WESTMEAD ROAD, AND RESTING ROAD, DID MAIN ROAD, AND TEX PROVIDE AT KI ANDWATER DOAD DUNK A ADWATER TOWN FOR TOWNING AND WESTMEAD ROAD, HILL STREET TOWNING AND HIS AT KI ANDWATER DOAD DUNK A ADWATER PROVIDER DOAD DUNK A ADWATER PROVIDER DOAD DUNK A ADWATER PROVIDER DOAD AND HIS AND HILL PONDEND HILL ANDWATER DOAD DUNK A ADWATER DOAD DUNK A A MABIANNHILL ROAD. MR 85. KLAARWATER ROAD TO TERMINUS AT KLAARWATER ROAD IN KLAARWATER TOWNSHIP KWA NDENGEZI TO PINETOWN AND NEW GERMANY KWA NDENGEZI TO PINETOWN AND NEW GERMANY FROM KWA NDENGEZI STARTING POINT OPPOSITE KWA NDENGEZI SHOPPING CENTRE ALONG UNNAMED ROAD FOR APPROXIMATEL%.0 KILOMETRES, TURN LEFT INTO ROAD 518 PROCEED ALONG ROAD 518, PASS LINDA STORE AT JUNCTION OF ROAD559 TURN RIGHT VIA ST. XAVIER SCHOOL ALONG ROAD 559, TURN LEFT INTO MI VIA ST MARY'S HOSPITAL, MARIANNHILL ROAD, WESTMEAD ROAD, RIGHT INTO CIRCUIT ROAD, RIGHT INTO CLARK ROAD, RIGHT INTO A LEXANDRA ROAD, LEFT INTO MI ROAD, OLD MAIN ROAD, ANDERSON ROAD, STANFIELD LANE, INTO HILL STREET BUS TERMINUS INTO HILL STREET, ANDERSON ROAD, RIGHT INTO OLD MAIN ROAD, LEFT GLENRIDGE ROAD, LAUTH ROAD, LEFT INTO CROMPTON LEFT SHEPSTONE ROAD, RIGHT BLASE AVENUE, RIGHT CHELSEA AVENUE, TO TERMINAL POINT IN CHELSEA AVENUE, (OPPOSITE NOTEX FACTORY). RETHRN FOM NOTEX FACTORY IN CHELSEA AVENUES LEFT INTO ESCOM ROAD, PINESIDE ROAD, RIGHT INTO ST JOHNS AVENUE, LEFT INTO CROMPTON STREET, RIGHT INTO LAUTH ROAD, LEFT INTO GLENRIDGE ROAD, RIGHT INTO OLD MAIN ROAD, LEFT INTO ANDERSON ROAD, LEFT INTO STANFIELD LANE, INTO HILL STREET BUS TERMINUS, INTO HILL STREET, ANDERSON ROAD, LEFT INTO OLD MAIN ROAD, M, RIGHT INTO ALEXANDRA ROAD, LEFT INTO ALBERT ROAD, RIGHT INTO MALCOLM ROAD, LEFT INTO CIRCUIT ROAD, LEFT INTO WESTMEAD ROAD, RIGHT INTO MLEXANDRA ROAD, STARY'S HOSPITAL, MARIANNHILL ROAD, RIGHT INTO ROAD 559 VIA ST XAVIER SCHOOL LEFT INTO ROAD518 PASS LINDA STORE RIGHT INTO KWA NDENGEZI TOWNSHIP, ALONG TOWNSHIP FOR APPROXIMATELY4.0 KILOMETRES TO TERMINUS AT KWA NDENGEZI SHOPPING CENTRE. ROUTE 30 PERSONS AND THEIR PERSONA L EFFECTS PERSONS AND THEIR PERSONA LEFECTS KWA NDENGEZI TO PINETOWN AND RETURN FORWARD JOURNEY FROM KWA NDENGEZI (STARTING POINT OPPOSITE KWA NDENGEZI SHOPPING CENTRE) (MAGISTERIAL DISTRICT OF PINETOWN) ALONG UNNAMEDA, 0 KILOMETRES, TURN RIGHT ONTO ROAD 518 PROCEED ALONG ROAD 518 TO ROAD 468, PROCEED ALONG ROAD 468 TO THE JUNCTION WITH ROAD 85, TURN LEFT ONTO ROAD 85 CONTINUE ALONG ROAD 85 PAST THE JUNCTION OF ROAD 559, PROCEEDING ALONG ROAD 85, MARIANNHLL ROAD, RICHMOND ROAD, WESTERN INTERCHANGE AND OLD MAIN ROAD, FROM OLD MAIN ROAD TURN RIGHT INTO ANDERSON STREET TURN LEFT INTO STANFIELD LANE TO THE HILL BUS RANK. FRUNN JOURNEY FROM HILL STREET BUS RANK TURN RIGHT INTO HILL STREET AND RIGHT INTO ANDERSON STREET, FROM ANDERSON STREET TURN LEFT INTO OLD MAIN ROAD FOLLOW FORWARD JOURNEY IN REVERSE. ALTERNATE FORWARD JOURNEY FROM KWA NDENGEZI STARTING POINT OPPOSITE KWA NDENGEZI SHOPPING CENTRE (MAGISTERIAL DISTRICT OF PINETOWN) ALONG UNNAMED FROM THE STARTING POINT IN CHELSEA AVENUE LEFT ESCOM BOAD PINESIDE AVENUE BIGHT ST. JOHN'S AVENUE LEFT CROMPTON STREFT FROM THE STARTING POINT IN CHELSEA AVENUE, LEFT ESCOM HOAD, PINESIDE AVENUE, RIGHT ST. JOHN'S AVENUE, LEFT CHOMPTON STREET, RIGHT LAUTH ROAD. LEFT GLENUGIE ROAD, LEFT GLENUGIE AVENUE, RIGHT OLD MAIN ROAD, LEFT ANDERSON STREET, LEFT STANSFIELD LANE, RIGHT INTO HILL STREET BUS RANK, FROM HILL STREET BUS RANK TURN RIGHT INTO HILL STREET, RIGHT INTO ANDERSON STREET, FROM ANDERSON STREET TURN LEFT INTO OLD MAIN ROAD, VIA WESTERN INTER-CHANGE AND RICHMOND ROAD TO SWANSFIELD ROAD, TURN RIGHT INTO SWANSFIELD ROAD, LEFT INTO OLD MAIN ROAD, VIA WESTERN INTER-CHANGE AND RICHMOND ROAD TO SWANSFIELD ROAD, TURN RIGHT INTO SWANSFIELD ROAD, LEFT INTO AUBREY ROAD TO JUNCTION OR AUBREY ROAD AND RICHMOND ROAD TURN LEFT INTO GLITTS ROAD AND AND LEFT INTO SWANSFIELD ROAD, LEFT INTO AUBREY ROAD TO JUNCTION OF SWANSFIELD ROAD TO SWANSFIELD ROAD AND AND LEFT



Department: Transport Province of KwaZulu-Natal GAZETTE LGKZNG22-2021-SEP

REGION: ALL

RICHMOND ROAD, TURN RIGHT INTO RICHMOND ROAD AND PROCEED ALONG RICHMOND ROAD TO JUNCTION OF RICHMOND ROAD AND RIGHT INTO ALEXANDER ROAD, TURN RIGHT INTO ALEXANDER ROAD TURN LEFT INTO ALBERT ROAD, RIGHT INTO MALCOLM ROAD TO JUNCTION OF MALCOLM ROAD, TURN LEFT INTO CIRCUIT ROAD TO JUNCTION OF CIRCUIT ROAD AND WESTMEAD ROAD TURN LEFT INTO WESTMEAD ROAD AND

MARIANNHILL ROAD. TURN RIGHT INTO ROAD 468 AND PROCEED ALONG ROAD 468 WHICH BECOMES ROAD 518 PROCEED ALONG ROAD 518 TO KWA NDENGEZI TURN RIGHT INTO ROAD 468 AND PROCEED ALONG ROAD 468 WHICH BECOMES ROAD 518 PROCEED ALONG ROAD 518 TO KWA NDENGEZI TOWNSHIP TURN OFF, TURN LEFT INTO UNNAMED ROAD AND PROCEED ALONG APPROXIMATELY4.0 KILOMETRES OF UNNAMED ROAD TO STARTING POINT OPPOSITE KWA NDENGEZI SHOPPING CENTRE.

ROUTE 32

PERSONS AND THEIR PERSONAL EFFECTS FROM KWA NDENGEZI TOWNSHIP TO MPUMALANGA COURT HOUSE AND RETURN

ROUTE DESCRIPTION

HOUTE DESCHIPTION FROM KWA NDENGEZI TOWNSHIP ALONG MAIN KWA NDENGEZI ROAD VIA LINDA STORE TO INTERSECTION OF PROVINCIAL ROAD559 THEN LEFT IN PR 559, PROCEED WITH PR 559 UNTIL INTERSECTION OF PR 559 WITH PR 454 THEN RIGHT ALONG PR 454 UNTIL INTERSECTION WITH NATIONAL ROAD N3, TUBN LEFT INTO N3 AND PROCEED ALONG THIS ROAD UNTIL THE HAMMERSDALE TURN-OFF THEN LEFT INTO PR385 TO HAMMERSDALE, PROCEED ALONG THIS ROAD UNTIL KELLY ROAD TURN-OFF, THEN LEFT INTO KELLY ROAD BUS RANK, BACK ALONG KELLY ROAD AND THEN LEFT INTO PR385, PROCEED ALONG THIS ROAD UNTIL THE MPUMALANGA TURN-OFF, THEN LEFT UNTIL MPUMALANGA MAGISTRATES COURT AND RETURN ALONG THE SAME ROUTE. ROUTE 33

TEOM KRANSKLOO F FARM DURBAN (WINTERTON) VIA CLAIRMONT ROAD (WYEBANK) FIELDS HILL 1613 PINETOWN, OLD MAIN ROAD, ANDERSON ROAD, HILL STREET BUS RANK, ANDERSON ROAD, OLD MAIN ROAD, STAPLETON ROAD, JAN SMUTS HIGHWAY, WESTERN FREEWAY B, SUBJECT TO THE RESTRICTION THAT ON JOURNEYS FROM KRANSKLOOF NO PASSENGERS BE PICKED UP AT ANY POINT WITHIN HALF A MILE FROM WYEBANK RAIWAY STATION AND ON JOURNEYS TO KRANSKLOOF NO PASSENGERS BE SET DOWN AT ANY POINT WITH IN HALF A MILE FROM WYEBANK RAILWAY STATION .

ROUTE 35 MARIANNHILL -SOLDIERS WAY BUS RANK FROM CUTSHWAYO KRAAL ALONG MF518, MR 468, MR 85, MR455, KLAARWATER ROAD, GRANADA STREET, CROSSMOOR DRIVE, MOORCROSS DRIVE,

HIGGINSON HIGHWAYO KHAAL ALONG MHD18, MH 489, MH 489, MH 459, MH459, KLAAHWATEH ROAD, GHANADA STHEET, CHOSSMOOR DHIVE, MOORCHOSS DHIVE HIGGINSON HIGHWAYO KHAAL ALONG NOAST ROAD, EDWIN SWALES DRIVE (H610) LINK ROAD INTO SARNIA ROAD, UMBI LO ROAD, SYDNEY ROAD, WARWICK AVENUE, AL ICE STREET, SOLDIERS WAY BUS RANK. AND RETURN FROM SOLDIERS WAY BUS RANK ALONG QUEEN STREET, FIELD STREET, LEOPOLD STREET, MARKET ROAD, WARWICK AVENUE, WILLIAM ROAD, SYDNEY ROAD, UMBILO ROAD, SARNIA ROAD, EDWIN SWALES DRIVE (H610) SOUTH COAST ROAD, GRIMSBY ROAD, HIGGINSON HIGHWAY, LINK ROAD INTO MOORCROSS DRIVE, CROSSMOOR DRIVE, GRANADA STREET, KLAARWATER ROAD, MR455, MR 85, MR 468, MR 518 TO TERMINUS AT CUTSHWAYO KRAAL.

ALTERNATIVELY SOLDIERS WAY BUS RANK, QUEEN STREET, RUSSEL STREET, LEOPOLD STREET, MARKET ROAD, WARWICK AVENUE.

OR SOLDIERS WAY, QUEEN STREET, ALBERT STREET, LEOPOLD STREET, MARKET ROAD, WARWICK AVENUE

FOOLD SO FROM DURBAN (VICTORIA STREET BUS RANK) TO WELBEDACHT (BHANA'S STORE) AND RETURN VIA WARWICK AVENUE, GALE STREET ALTERNATIVELY SYDNEY, UMBILO, STELLA, CARRICK, WELBEDACHT ROAD TO OUTER TERMINAL.

FROM BHANA'S STORE (WELBEDACHT) AND ROAD 751 AND ROAD 918 AND ALTERNATIVELY ROAD901 AND ROAD 601, AND INTO HIGGINSON HIGHWAY AND INTO A PORTION OF ERICA AVENUE, ALTERNATIVELY, FALCON STREET, SYRINGA AVENUE, FINCH STREET, AND ERICA ROAD (STOR/CARRICK ROAD, STELLA ROAD, UMBILO ROAD, CONGELLA ROAD, ALTERNATIVELY GALE STREET, WARWICK AVENUE AND INTO VICTORIA STREET BUS RANK EXTENSION AND RETURN VIA THE ABOVE MENTIONED ROUTES.

BOUTE 38 FROM BHANA'S STORE (WELBEDACHT) TO DURBAN VIA ROAD 915, AND ROAD 918 AND 917 AND ALTERNATIVELY ROAD901 AND 601 INTO HIGGINSON HIGHWAY, GRIMSBY ROAD, SOUTH COAST ROAD, EDWIN SWALES DRIVE, SARNIA ROAD, UMBILO, CONGELLA ROAD ALTERNATIVELY, GALE STREET, SYDNEY ROAD, WARWICK AVENUE, AND VICTORIA STREET BUS RANK EXTENSION AND RETURN VIA THE ABOVE-MENTIONED ROUTES.

SYDNEY ROAD, WARWICK AVENUE, AND VICTORIA STREET BUS RANK EXTENSION AND RETURN VIA THE ABOVE-MENTIONED ROUTES. ROUTE 39 FROM VICTORIA BUS RANK INTO WARWICK AVENUE, WILLIAMS ROAD, SYDNEY ROAD, UMBILO ROAD, CONGELLA ROAD, SARNIA ROAD, ACCESS ROAD, INTO EDWIN SWALES DRIVE, SOUTH COAST ROAD, GRIMSBY ROAD, HIGGINSON HIGHWAY, ACCESS ROAD INTO MOORCROSS DRIVE, CROSSMOOR DRIVE, GRANADA STREET, KLAARWATER ROAD, MR455,MR85, MARIANNHILL ROAD, RICHMOND ROAD, OLD MAIN ROAD, ANDERSON ROAD, STANFIELD LANE INTO HILL STREET BUS RANK, AND RETURN FROM HILL STREET BUS RANK INTO HILL STREET, ANDERSON ROAD, OLD MAIN ROAD, RICHMOND ROAD, MARIANNHILL ROAD, MR 45, KLAARWATER ROAD, GRANADA STREET, CROSSMOOR DRIVE, LEFT INTO MOORCROSS DRIVE, ACCESS ROAD, INTO HIGHINSON, GRIMSBY ROAD, SOUTH COAST ROAD, EDWIN SWALES DRIVE, ACCESS ROAD INTO SARNIA ROAD UMBILO ROAD, SYDNEY ROAD, WARWICK AVENUE INTO VICTORIA BUS RANK. BOUTE 40

ROUTE 40 FROM TERMINUS IN INTAKE (MOTALA STORE) ALONG INTAKE ROAD, DEMAT ROAD, (PIILAY ROAD), PEARL ROAD, THORNTREE AVENUE, SAVANNA ROAD, ACCESS ROAD, MR 85, HIGGINSON HIGHWAY, GRIMSBY ROAD, SOUTH COAST ROAD, EDWIN SWALES DRIVE (RE10), LINK ROAD INTO SARNIA ROAD, UMBILO ROAD, SYDNEY ROAD, WARWICK AVENUE, ALICE STREET, OLD FORT ROAD, PRINCE ALFRED STREET, CATO STREET, WINDER STREET POINT ROAD, TO AUTHORISED TERMINUS AT THE END OF POINT ROAD NEAR SIGNAL ROAD. FROM TERMINAL AT POINT AT THE END OF SIGNAL ROAD ALONG POINT ROAD, BAY TERRACE, VICTORIA EMBANKMENT, STANGER STREET, ORDINANCE ROAD, LEOPOLD STREET, WARWICK AVENUE, WILLIAMS ROAD, SYDNEY ROAD, UMBILO ROAD, SARNIA, LINK ROAD INTO EDWIN SWALES DRIVE. (R610), SOUTH COAST ROAD, GRIMSBY ROAD, HIGGINSON HIGHWAY, MR85, ACCESS ROAD, SAVANNA DRIVE, THORNTREE AVENUE, PEARL ROAD, DEMAT ROAD (PILLAY ROAD), INTAKE TO TERMINUS AT MOTAL A STORE INTAKE TERMINUS AT MOTALA STORE INTAKE. BOUTE 41

ST. MARY'S HOSPITAL TO POINT ROAD

ST. MARY'S HOSPITAL TO POINT HOAD FROM TERMINAL POINT AT ST. MARY'S HOSPITAL ALONG UNNAMED ROAD, MRB5, MARIANNHILL ROAD, RICHMOND ROAD, OLD MAIN ROAD, ANDERSON ROAD, STANFIELD LANE, HILL STREET BUS RANK, INTO HILL STREET BUS RANK, ANDERSON ROAD, OLD MAIN ROAD, STAPLETON ROAD, LINK ROAD INTO N3. R103, JAN SMUTS HIGHWAY, WESTRIDGE OVERPASS BRIDGE, RAMSEY AVENUE, BEREA ROAD NORTH, OLD DUTCH ROAD, CENTENARY ROAD, MANSFIELD ROAD, WINTERTON WALK BUS RANK, MANSFIELD ROAD, CENTENARY ROAD, ALICE STREET, OLD FORT ROAD, NMR

AVENUE, SOMTSEU ROAD, STANGER STREET, PRINCE ALFRED STREET, CATO STREET, WINDER STREET, POINT ROAD, ALCE STREET, OLD FORT ROAD, MWR AVENUE, SOMTSEU ROAD, STANGER STREET, PRINCE ALFRED STREET, CATO STREET, WINDER STREET, POINT ROAD TO TERMINAL POINT AT END C POINT ROAD IN THE VICINITY OF SIGNAL ROAD. AND RETURN FROM TERMINAL POINT ALONG POINT ROAD, BAY TERRACE, VICTORIA EMBANKMENT, STANGER STREET, SOMTSEU ROAD, NMR AVENUE. WALNUT ROAD, ORDINANCE ROAD, PRIOR ROAD, OLD FORT ROAD, LEOPOLD STREET, CANONGATE ROAD, BEREA ROAD, BEREA ROAD, SOUTH, JAN SMUTS HIGHWAY. R103, N3, GLIDE OFF INTO UNNAMED ROAD LEADING TO STAPLETON ROAD, OLD MAIN ROAD, ANDERSON ROAD, STANFIELD LANE, HILL STREET BUS RANK, HILL STREET, ANDERSON ROAD, OLD MAIN ROAD, RICHMOND ROAD, MARIANNHILL ROAD, MB5, TO TERMINUS AT ST. MARY'S HOSPITAL.

ROUTE 42 FROM CORNER OF NEPTUNE DRIVE AND MERCURY CRESCENT ALONG MERCURY CRESCENT, NEPTUNE DRIVE, MILKY WAY, RIGHT INTO CENTRAL DF FROM CORNER OF NEPTUNE DRIVE AND MERCURY CRESCENT ALONG MERCURY CRESCENT, NEPTUNE DRIVE, MILKY WAY, RIGHT INTO CENTRAL DF FROM CORNER OF NEPTUNE DRIVE AND MERCURY CRESCENT ALONG MERCURY CRESCENT, NEPTUNE DRIVE, MILKY WAY, RIGHT INTO CENTRAL DF VE, LEFT INTO CARINA ROAD, RIGHT INTO GEMINI WAY, LEFT INTO MILKY WAY, RIGHT INTO MARIANNHILL ROAD, MBS, HIGGINSON HIGHWAY, GRIMSBY ROAD, SOUTH COAST ROAD, EDWIN SWALES DRIVE (R610), ACCESS ROAD INTO SARNIA ROAD, UMBILO ROAD, SYDNEY ROAD, WARWICK AVENUE, ALICE STREET, OLD FORT ROAD, NMR AVENUE, SOMTSEU ROAD, STANGER STREET, PRINCE ALFRED STREET, CATO STREET, WINDER STREET, POINT ROAD, TO TERMINAL POINT AT THE END OF POINT ROAD IN THE VICINITY OF SIGNAL ROAD. RETURN FROM TERMINAL POINT IN POIN ROAD IN THE VICINITY OF SIGNAL ROAD, POINT ROAD, BAY TERRACE, VICTORIA EMBANKMENT, STANGER STREET, SOMTSEU ROAD, NMR AVENUE, WALNUT ROAD, ORDINANCE ROAD, LEOPOLD STREET, WARWICK AVENUE. WILLIAMS ROAD, SYDNEY ROAD, UMBILO ROAD, SARNIA ROAD, ACCESS ROAD INTO EDWIN SWALES DRIVE (R610) SOUTH COAST ROAD, GRIMSBY ROAD, HIGGINSON HIGHWAY, M R85, MARIANNHILL ROAD, MILKY WAY, RIGHT INTO GEMINI WAY, LEFT INTO CARINA ROAD, RIGHT INTO CENTRAL DRIVE, LEFT INTO MILKY WAY, RIGHT INTO NEPTUNE DRIVE, RIGHT INTO MERCURY CRESCENT TO TERMINAL POINT IN NEPTUNE DRI VE AT MERCURY CRESCENT.

CRESCENT.

ROUTE 43 HILLVIEW - SHALLCROSS - DURBAN





Department: Transport Province of KwaZulu-Natal

GAZETTE LGKZNG22-2021-SEP

REGION: ALL

SHALLCROSS-DURBAN

SHALLCROSS-DUHBAIN KLAARWATER ROAD, WINGEN WALK, RAS DASHAN STREET, HILLVIEW DRIVE, CHILTERN DRIVE, SHALLCROSS ROAD, BLUNDELL ROAD, MAIN ROAD, SARNIA ROAD, UMBILO ROAD, BEREA ROAD, WEST STREET, BRICKHILL ROAD, PINE STREET TO TERMINUS IN PINE STREET, PINE STREET ALONG PINE STREET, FIELD STREET, COMMERCIAL ROAD, PINE STREET, BRICKHILL ROAD, SMITH STREET, SYDNEY ROAD, UMBILO ROAD, SARNIA ROAD, MAIN ROAD, BLUNDELL ROAD, SHALLCROSS ROAD, CHILTERN ROAD, HILLVIEW ROAD, RAS DASHAN STREET, WINGEN WALK TO TERMINUS KLAARWATER ROAD. ROUTE 51

PINETOWN - DURBAN

FROM HILL STREET BUS TERMINUS ALONG HILL STREET ANDERSON ROAD, OLD MAIN ROAD, STAPLETON ROAD, R613, N3, R103, JAN SMUTS HIGHWAY, BRICKFIELD ROAD, TILLS CRESCENT, N3, BEREA ROAD, OLD DUTCH ROAD, ALICE STREET , MARKET ROAD INTO VICTORIA BUS RANK. ALTERNATIVELY

NS, WESTERN FREEWAY, OFF RAMP RAMSEY AVENUE, BEREA ROAD NORTH, CLEAVER ROAD BRIDGE, BEREA ROAD, WEST STREET, POINT ROAD, ROCHESTER STREET, GILLESPIE STREET, PRINCE STREET TO TERMINUS IN BELL STREET. RETURN

BELL STREET, ERSKINE TERRACE, RUTHERFORD STREET, POINT ROAD, WEST STREET, FAREWELL STREET, SMITH STREET, BEREA ROAD, & GLIDE OFF RAMP INTO BRICKFIELD ROAD, JAN SMUTS HIGHWAY, R103, N3, R613, STAPLETON ROAD, OLD MAIN ROAD, ANDERSON ROAD, STANFIELD LANE INTO HILL STREET BUS RANK. RETURN

VICTORIA STREET RANK INTO WARWICK AVENUE, CANONGATE ROAD, WESTERN FREEWAY, 10, OFF RAMP INTO BRICKFIELD ROAD, JAN SMUTS HIGHWAY, R103, N3, R613, STANFIELD LANE INTO HILL STREET BUS RANK.

ROUTE 52

SHALLCROSS- DURBAN KLAARWATER ROAD, WINGEN WALK, RAS DASHAN STREET, HILLVIEW DRIVE, CHILTERN DRIVE, SHALLCROSS ROAD, BLUNDELL ROAD, MAIN ROAD, SARNIA ROAD UMBILO ROAD, BEREA ROAD, WEST STREET, BRICKHILL ROAD, PINE STREET, TO TERMINUS IN PINE STREET, FINE STREET, ALONG PINE STREET, FIELD STREET, COMMERCIAL ROAD, PINE STREET, BRICKHILL ROAD, SMITH STREET, SYDNEY ROAD, UMBILO ROAD, SARNIA ROAD, MAIN ROAD, BLUNDELL ROAD, SHALLCROSS ROAD, CHILTERN ROAD, HILLVIEW ROAD, RAS DASHAN STREET, WINGEN WALK TO TERMINUS KLAARWATER ROAD. ROUTE 53

OUTWARD

FROM TERMINAL POINT AT INTERSECTION OF PROGRESS PLACE AND DEMAT ROAD, ALONG DEMAT MUD, RIGHT INTO THORNTREE.

ALTERNATIVELY ALONG THORNTREE DRIVE INTO SAVANNAH DRIVE LEFT INTO MEADOW ROAD RIGHT INTO PEARL ROAD, ALONG PEARL ROAD RIGHT INTO GRASSLANDS AVENUE, ALONG GRASSLAND AVENUE RIGHT INTO MEADOW ROAD, ALONG MEADOW ROAD, ALONG MEADOW ROAD, ALONG MEADOW ROAD RIGHT INTO M, ALONG MI RIGHT INTO M34 ALONG M34 RIGHT INTO WINGEN WALK, ALONG WINGEN WALK RIGHT INTO RAS DASHAN STREET, ALONG RAS DASHAN STREET, LEFT INTO HILLVIEW DRIVE INTO CHILTERN DRIVE RIGHT INTO SHALLCROSS ROAD, ALONG SHALLCROSS ROAD.

HILDIVEW DRIVE INTO CHIETERIA DRIVE RIGHT INTO SHALLCROSS ROAD, ALONG SHALLCROSS ROAD. ALTERNATIVELY LINK ROAD, HIGGINSON HIGHWAY, KLAARWATER ROAD, LEFT GRANADA STREET, LEFT CROSSMOOR DRIVE, LEFT MOORCROSS DRIVE, LINK ROAD INTO HIGGINSON HIGHWAY, GRIMSBY ROAD LEFT INTO SOUTH COAST ROAD LEFT INTO EDWIN SWALES DRIVE, LINK ROAD TO JUNCTION WITH SARNIA ROAD, TO JUNC TION WITH UMBILO ROAD, ALONG UMBILO ROAD TO JUNCTION WITH BEREA ROAD, ALONG BEREA ROAD TO JUNCTION WITH WARWICK AVENUE, ALONG WARWICK AVENUE INTO VICTORIA BUS RANK. ALTERNATIVELY

WARWICK AVENUE, ALICE STREET, GREY STREET, COMMERCIAL ROAD, SOLDIERS WAY, GARDINER STREET, WEST STREET, STANGER STREET, PINE STREET, TO TERMINUS IN PINE STREET. ALTERNATIVELY

WARWICK AVENUE, ALICE STREET, OLD FORT ROAD, BRICKHILL ROAD, PINE STREET INTO PINE STREET TERMINUS.

PINE STREET, FIELD STREET, QUEEN STREET, RUSSEL STREET, LEOPOLD STREET, WARWICK AVENUE, INTO VICTORIA BUS RANK, WARWICK AVENUE SYDNEY ROAD, UMBILO ROAD, LINK ROAD INTO EDWIN SWALES DRIVE, SOUTH COAST ROAD, GRIMSBY ROAD, HIGGINSON HIGHWAY AND FOLLOW FORWARD JOURNEY IN REVERSE TO TERMINAL TO SAVANNA PARK.

ROUTE 54 FROM KWA NDENGEZI SHOPPING CENTRE (MAGISTERIAL DISTRICT OF PINETOWN) ALONG UNNAMED ROAD IN THE TOWNSHIP OF KWA NDENGEZI RIGHT INTO MR518, 468, 85, 455 KLAARWATER ROAD, GRANADA STREET, CROSSMOOR DRIVE, MOORCROSS DRIVE, HIGGINSON HIGHWAY, GRIMSBY ROAD, SOUTH COAST ROAD, EDWIN SWALES DRIVE, SARNIA ROAD, UMBILO ROAD, BEREA ROAD, WEST STREET, STANGER STREET TO TERMINUS IN PINE STREET.

RETURN

PINE STREET TERMINUS ALONG PINE STREET, ALBERT STREET, QUEEN STREET, RUSSEL STREET, LEOPOLD STREET, MARKET ROAD, WARWICK PINE STREET TERMINUS ALONG PINE STREET, ALBERT, ALBERT, STREET, GUSSEL STREET, LEOPOLD STREET, MARKET HOAD, WARWICK AVENUE, VICTORIA BUS RANK, WARWICK AVENUE, SYDNEY ROAD, UMBILO ROAD, SARNIA ROAD, LINK ROAD INTO EDWIN SWALES DRIVE, SOUTH COAST ROAD, GRIMSBY ROAD, HIGGINSON HIGHWAY, LINK ROAD INTO MOORCROSS DRIVE, CROSSMOOR DRIVE, GRANADA STREET, KLAARWATER ROAD, MR 455, MR85 MR468, MR 518 INTO KWA NDENGEZI TOWNSHIP TO KWA NDENGEZI SHOPPING CENTRE, DRIVE, SOUTH COAST ROAD, GRIMSBY ROAD, HIGGINSON HIGHWAY, LINK ROAD INTO MOORCROSS DRIVE, CROSSMOOR DRIVE, GRANADA STREET, KLAARWATER ROAD, HIGGINSON HIGHWAY, LINK ROAD INTO MOORCROSS DRIVE, CROSSMOOR DRIVE, GRANADA STREET, KLAARWATER ROAD, MR55, MR 85, MR468, MR 518 INTO KWA-NDENGEZI TOWNSHIP TO KWA NDENGEZI SHOPPING CENTRE. ALTERNATIVELY

WEST STREET, BRICKHILL ROAD, SMITH STREET, WARWICK AVENUE TO VICTORIA BUS RANK.

KWA NDENGEZI TO DURBAN

FROM KWA NDCNGEZI SHOPPING CENTRE SITUATED WITHIN THE MAGISTERIAL DISTRICT OF PINETOWN ALONG UNNAMED ROAD-MB318, MR468, RNOW KWA NDENGEZI SHOPPING CENTRE SITUATED WITHIN THE MAGISTERIAL DISTRICT OF PINETOWN ALONG UNNAMED HOAD-MB18, MH488, MR85, R455, KLAARWATER ROAD, GRANADA STREET, CROSSMOOR DRIVE, MOORCROSS DRIVE, ARENA PARK DRIVE, TRISULA AVENUE, CHATSWORTH CIRCLE, ROAD 337, HIGGINSON HIGHWAY, GRIMSBY ROAD, SOUTH COAST ROAD, EDWIN SWALES DRIVE (M) SARNIA ROAD, UMBILO ROAD, MOORE ROAD ALTERNATIVE GALE STREET, BEREA ROAD, WARWICK AVENUE, VICTORIA BUS RANK, WARWICK AVENUE, AL ICE STREET, OLD FORT ROAD, BRICKHILL ROAD, PINE STREET, FIELD STREET, QUEEN STREET, RUSSELL STREET, LEOPOLD STREET (M), MARKET ROAD, WARWICK AVENUE, VICTORIA BUD RANKE, MICH AVENUE, VICTORIA BUD ROAD, SOUTH COAST ROAD, BUD RANK, WARWICK AVENUE, AL ICE STREET, OLD AVENUE, VICTORIA BUS RANK

RETURN

HE I DHN FROM VICTORIA BUS RANK INTO WARWICK AVENUE, ACCESS ROAD, MARKET ROAD, WILLIAMS ROAD, ALTERNATIVE SYDNEY ROAD, UMBILO ROAD, SARNIA ROAD, (M7), EDWIN SWALES DRIVE, SOUTH COAST ROAD, GRIMSBY ROAD, HIGGINSON HIGHWAY, ROAD337, CHATSWORTH CIRCLE, TRISULA AVENUE, ARENA PARK DRIVE, MOORCROSS DRIVE, CROSSMOOR DRIVE, GRANADA STREET, KLAARWATER ROAD, M®55, MR85, MR468, MR518 INTO KWA NDENGEZI TOWNSHIP TO TERMINAL POINT AT KWA NDENGEZI SHOPPING CENTRE IN KWA NDENGEZI. ROUTE

TAFELKOP TO DUBBAN

TAFELKOP TO DURBAN FROM TERMINUS IN TAFELKOP ALONG UNNAMED ROAD PASS MOTALA STORE IN INTAKE ALONG INTAKE ROAD, DEMAT ROAD, (PILLAY ROAD), PEARL ROAD, THORNTREE AVENUE, SAVANNA ROAD, ACCESS ROAD, MR5, MR455, KLAARWATER ROAD, GRANADA STREET, CROSSMOOR DRIVE, MOORCROSS DRIVE, ARENA PARK DRIVE, TRISULA AVENUE, CHATSWORTH CIRCLE, ROAD837, HIGGINSON HIGHWAY, GRIMSBY ROAD, SOUTH COAST ROAD, EDWIN SWALES DRIVE (M7), SARNIA ROAD, UMBILO ROAD, MOORE ROAD ALTERNATIVE GALE STREET, BEREA ROAD, WARWICK AVENUE, VICTORIA BUS RANK, WARWICK AVENUE, ALICE STREET, OLD FORT ROAD, BRICKHILL ROAD, PINE STREET, FIELD STREET, OUEEN STREET, RUSSELL STREET, LEOPOLD STREET (M4), MARKET ROAD. WARWICK AVENUE, VICTORIA BUS RANK. RETURN

HE I DHN FROM VICTORIA BUS RANK INTO WARWICK AVENUE, ACCESS ROAD, MARKET ROAD, WILLIAMS ROAD, ALTERNATIVE SYDNEY ROAD, UMBILO ROAD. SARNIA ROAD, (M7), EDWIN SWALES DRIVE, SOUTH COAST ROAD, GRIMSBY ROAD, HIGGINSON HIGHWAY, ROAD337, CHATSWORTH CIRCLE, TRISULA AVENUE, ARENA PARK DRIVE, MOORCROSS DRIVE, CROSSMOOR DRIVE, GRANADA STREET, KLAARWATER ROAD, MR55, MR65, ACCESS ROAD, SAVANNA ROAD, THOMTREE AVENUE, PEARL ROAD (PILLAY ROAD), DEMAT ROAD, PASS MOTALA STORE IN INTAKE ALONG INTAKE ROAD, TO TAFELKOP TERMINUS.

FROM KWA NDENGEZI SHOPPING CENTRE IN KWA NDENGEZI ALONG UNNAMED ROAD MF518, MR468, MR85 RICHMOND ROAD, HIGGINSON HIGHWAY



Department: Transport Province of KwaZulu-Natal

GAZETTE LGKZNG22-2021-SEP

REGION: ALL

OFF RAMP INTO MOORCROSS DRIVE, MOORTON DRIVE, TRISULA AVENUE, CHATSWORTH CIRCLE, JOYHURST STREET, MAIN STREET, CHATSWORTH CIRCLE, ROAD 337 LINK ROAD INTO HIGGINSON HIGHWAY, GRIMSBY ROAD, SOUTH COAST ROAD, BLAYMEY ROAD, SOUTHERN FREE WAY OFF RAMP INTO MOORE ROAD, SYDNEY ROAD, WARWICK AVENUE, ALICE STREET, SOLDIERS WAY, INTO TERMINUS IN SOLDIERS WAY. RETURN

ERON SOLDIERS WAY BUS TERMINUS INTO QUEEN STREET, BUSSEL STREET, LEOPOLD STREET, MARKET BOAD, ON BAMP INTO SOUTHERN FROM SOLDIERS WAY BUS LEHMINUS INTO QUEEN STREET, RUSSEL STREET, LEOPOLD STREET, MARKET ROAD, ON RAMP INTO SOUTHERN FREEWAY, OFF RAMP INTO BLARNEY ROAD, SOUTH COAST ROAD, GRIMSBY ROAD, HIGGINSON HIGHWAY OFF RAMP INTO ROAD37, CHATSWORTH CIRCLE, JOYHURST STREET, MAI N STREET, CHATSWORTH CIRCLE, TRISULA AVENUE, MOORTON DRIVE, ALONG MOORTON DRIVE, MOORCROSS DRIVE ON RAMP INTO HIGGINSON HIGHWAY, HIGGINSON HIGHWAY, MB5, RICHMOND ROAD, MR468, MR518 INTO KWA NDENGEZI TOWNSHIP ALONG UNNAMED ROAD TO KWA NDENGEZI SHOPPING CENTRE. CHARTER SERVICE

CHARTER SERVICE IN TERMS OF SECTION 1 (VI) OF ACT 22 OF 2000. FROM PLACE OF BUSINESS AT 245 RICHMOND ROAD, MARIANNHILL, PINETOWN FROM WHERE THE VEHICLE WILL BE DISPATCHED TO A PRE-ARRANGED PICK UP POINT WITHIN THE PROVINCE OF KWA ZULU AND FROM SUCH POINT TO POINTS WITHIN THE REPUBLIC OF SOULH AFRICA AND RETURN TO PRE-ARRANGED PICK UP POINTS.

RETURN TO PRE-ARRANGED PICK UP POINTS. RENDER A "CHARTER SERVICE" AS CONTEMPLATED BY SECTION1 (VI) OF ACT 22 OF 2000, TO A GROUP OF PERSONS WHO HIRE THE VEHICLE AND DRIVER FOR A JOURNEY, AT A CHARGE ARRANGED BEFOREHAND, TO A COMMON DESTINATION ON A ROUTE, DATE AND TIME OF THEIR OWN CHOIC WITHIN THE SAID PROVINCE/S, AND RETURN TO THE STARTING POINT. SUBJECT TO THE CONDITIONS THAT: 1. NO "COMMUTER SERVICE" AS DEFINED BY SECTION 1 (IX), "LONG DISTANCE SERVICE" AS DEFINED BY SECTION 1 (XXXIII) OR "SCHEDULED SERVICE" AS DEFINED BY SECTION 1 (LXXII) OF ACT 22 OF 2000 WILL BE OPERATED WITHIN OR FROM PIETERMARITZBURG 2. ONCE THE VEHICLE HAS BEEN ALLOCATED TO A GROUP OF PERSONS AS SPECIFIED THE PERSONS SHALL BE PICKED UP AS A GROUP AND SET DOWN AS A GROUP NOTWITHSTANDING THE FACT THAT THE PICK-UP POINT AND THE SET DOWN POINTS NEED NOT BE THE SAME POINT. 3. THE DRIVER OF THE VEHICLE MUST BE IN POSSESSION OF A PROFESSIONAL DRIVERS PERMIT IN TERMS OF REGULATION1 15 OF THE ROAD

THE DIRUCTION THE VEHICLE MODIFIEST OF DESCRIPTION CONTRACTION AND ADDRESS OF ADDRESS

5. THE VEHICLE WILL BE AIR-CONDITIONED.
6. THE PERMIT MUST BE RENEWED BEFORE THE EXPIRY DATE.
7. THIS SERVICE MAY NOT ENCROACH ON ROUTES OR SERVICES PROVIDED BY DULY AUTHORIZED PUBLIC TRANSPORT OPERATORS.
8. THIS PERMIT SHALL BE REVIEWABLE ANNUALLY.
9. IN TERMS OF SECTION 41 (2)(A)(I) OF ACT 22 OF 2000, AND SUBJECT TO THE DEFINITION OF "APPROPRIATE REGISTRATION AUTHORITY" IN TERMS OF SECTION 41 (2)(A)(I) OF ACT 22 OF 2000, AND SUBJECT TO THE DEFINITION OF "APPROPRIATE REGISTRATION AUTHORITY" IN TERMS OF REGULATION 1 OF THE NATIONAL TRAFFIC REGULATIONS GN. P25 OF 1 7.3.2000, THE VEHICLE SHALL BE REGISTERED IN THE DISTRICT WHERE THE SERVICE COMMENCES. IF THE HOLDER IS A MEMBER OF A REGISTERED COMPANY OR CLOSE CORPORATION, HE/SHE SHALL AT ALL TIME COMPLY WITH THE STATUTES OR LEGAL PROVISIONS APPLICABLE TO THE RELEVANT BODY, WHICHEVER IS APPLICABLE.
10. THE PERMIT SHALL LAPSE UPON BREACH OF THE PROVISIONS OF SECTION 24 OF ACT 74 OF 1977.
11. NO LOUD MUSIC SHALL BE PLAYED IN THE VEHICLE.
12. THE HOLDER SHALL BE PLAYED IN THE VEHICLE.
12. THE HOLDER OF LITTER WHILE EN ROUTE SEC 20. (2)(B).
13. THE PERMIT MAY BE REVIEWED AT ANY TIME.
14. THE HOLDER OF THE PERMIT TOR OPERATING LICENCE SHALL NOT PERMIT ANY OTHER PERSON TO UNDERTAKE ROAD TRANSPORTATION UNDEI THA AUTHORITY. NOR SHALL HE/SHE ALLOW ANY PERSON TO HAVE CONTROL OVER THE PERMI T/OPERATING LICENCE IN ANY WHATSOEVER OTHER THAN WHILST IN THE EMPLOY OF THE HOLDER.
15. NO GOODS OR PERSONAL EFFECTS OF PASSENGERS MAY BE CONVEYED CONTRARY TO THE PROVISIONS OF REGULATION257 OF THE ROAD

15. NO GOODS OR PERSONAL EFFECTS OF PASSENGERS MAY BE CONVEYED CONTRARY TO THE PROVISIONS OF REGULATION257 OF THE ROAD TRAFFIC A. REGULATIONS, UNLESS SUCH GOODS ARE PLACED IN A SUITABLE GOODS COMPARTMENT, OR SO PLACED THAT IT DOES NOT OBSTRUCT ANY

ENTRANCE, EXIT OR PASSAGEWAY SO AS TO CONSTITUTE A DANGER TO PASSENGERS. 16. THE PERMIT OR OPERATING LICENCE SHALL LAPSE IMMEDIATELY UPON BREACH OF ANY OF THESE CONDITIONS AND MUST BE RETURNED TO

	transport Department: Transport Province of KwaZulu-Natal		GAZETTE LGKZNG22-2021-SEP REGION: ALL
Application Nu	mber: APP0132489	2)	Gazette Number: LGKZNG22-2021-SEP
Applicant: □ M ID NO. 1970/01	ARINPINE TRANSPORT(PTY) LTD	4)	Applicant Address: PO BOX 386 PINETOWN 3600
Existing Licend ID NO. NOT AP	We Holder: NOT APPLICABLE PLICABLE	6)	Existing Licence Holder Address: NOT APPLICABLE
Type of applica	tion: NEW OPERATING LICENCE	8)	Operating Licence Number: LGKZN1501000215
Vehicle Type: E Region: ETHER	BUS KWENI AND ILEMBE	10)	1 X 36+ (SEATED) + 0 (STANDING)
	468 - PERSONS AND THEIR PERSONAL EFFECTS:		
MARIANNHILL I MAIN ROAD, CF STREET, MASC POINTS. ALTERNATIVEL FROM DESAI S	HOSPITAL, MARIANNHILL ROAD, RICHMOND ROAI ROMPTON STREET, SHEPSTONE ROAD, CHELSEA IN STREET, OLD MAIN ROAD, ANDERSON ROAD T .Y TORE (UMLAAS) TO PINETOWN (HILL STREET BU:	D, OLD MAIN ROAD, A AVENUE, RICHMON O HILL STREET BUS S RANK) AND NEW (RMANY INDUSTRIAL AREA VIA MARIANNHILL STATION. ANDERSON ROAD, HILL STREET BUS RANK, MOODIE STREET, ND AVENUE, PINESIDE ROAD, ESCOM ROAD, OPPENHEIMER S RANK AND RETURN VIA THE SAME ROUTE TO OUTER TERMIN SERMANY INDUSTRIAL AREA VIA MARIANNHILL STATION CLARK ROAD, MOSS ROAD, ALEXANDER ROAD, TRAFFORD RO.
GILLITTS ROAD ROUTE 2 FROM INTAKE STATION, MAR STREET, OLD M ROAD, OPPENI	D, AND THE NORMAL ROUTE TO PINETOWN/ NEW TO PINETOWN HILL STREET BUS RANK AND NEW IANNHILL HOSPITAL, MARIANNHILL ROAD, RICHM IAIN ROAD, CROMPTON STREET, SHEPSTONE RO	GERMANY AND RET GERMANY INDUSTI OND ROAD, OLD MA OAD, BLAZE ROAD. (
STATION, MAR TRAFFORD RO	TO PINETOWN (HILL STREET BUS RANK) AND NE\ IANNHILL HOSPITAL, MARIANNHILL ROAD, WESTN	MEAD ROAD, CIRCUI	TRIAL AREA, VIA KLAARWATER ROAD, ROAD M 8 5, MARIANNHIL IT ROAD, CLARK ROAD, MOSS ROAD, ALEXANDER ROAD, SERMANY AND RETURN TO OUTER TERMINALS POINTS.
MARIANNHILL S MOODIE STREI ESCOM ROAD, TERMINAL POI	STATION, MARIANNHILL HOSPITAL, MARIANNHILL ET, OLD MAIN ROAD, CROMPTON STREET, SHEPS OPPENHEIMER STREET, MASON ROAD, OLD MAI VTS.	ROAD, RICHMOND	UNNAMED ROADS INTAKE ROAD, KLAARWATER ROAD, ROAD M ROAD,014 MAIN ROAD, ANDERSON ROAD, HILL STREET BUS RA E ROAD, CHELSEA AVENUE, RICHMOND ROAD. PINESIDE ROAD N ROAD TO HILL STREET BUS RANK AND RETURN TO OUTER
MARIANNHILLS	STORE TO PINETOWN AND NEW GERMANY INDU STATION, MARIANNHILL HOSPITAL, MARIANNHILL	ROAD, WESTMEAD	JNNAMED ROAD, INTAKE ROAD, KLAARWATER ROAD. ROAD MI ROAD, CIRCUIT ROAD, CLARK ROAD, MOSS ROAD. ALEXANDEI / NEW GERMANY AND RETURN TO OUTER TERMINAL POINTS.
FROM KLAARW MARIANNHILL I STREET, SHEP	ROAD, RICHMOND ROAD, OLD MAIN ROAD, ANDE	RSON ROAD, HILL S RICHMOND AVENUE	ERRMANY INDUSTRIAL AREA VIA MARIANNHILL HOSPITAL, TREET BUS RANK, MOODIE STREET, OLD MAIN ROAD, CROMPT , PINESIDE ROAD, ESCOM ROAD, OPPENHEIMER STREET, MAS O OUTER TERMINAL POINTS.
FROM MARIAN MARIANNHILL I SHEPSTONE R	ROAD, RICHMOND ROAD, OLD MAIN ROAD, ANDE OAD, BLAZE ROAD, CHELSEA AVENUE, RICHMON SON ROAD TO HILL STREET BUS RANK, RETURN	RSON ROAD, HILL S ID AVENUE, ROAD, E	ERMANY INDUSTRIAL AREA, VIA MARIANNHILL HOSPITAL, TREET BUS RANK, STREET, OLD MAIN ROAD, CROMPTON STRE SCOM ROAD, OPPENHEIMER STREET, MASON ROAD, OLD MAI IL POINTS.
VIA MARIANNH			ND, CLARK ROAD, MOSS ROAD, ALEXANDER ROAD, TRAFFORD ND RETURN TO OUTER TERMINAL.
FROM UMLAAS ROAD 917, HIG MOBENI TO PIN	GINSON HIGHWAY, GRIMSBY ROAD, LEICESTER F NETOWN AND NEW GERMANY	ROAD, AND RETURN	
HIGHWAY OFF ROAD, INTO HA ANDERSON RC	RAMP INTO ARENA PARK DRIVE, RIGHT INTO MO ANS DETTMAN HIGHWAY, RIGHT ONTO (MI) HIGGI	ORCROSS DRIVE, R NSON HIGHWAY, (M NK, HILL STREET, AI	IAD, HIGGINSON HIGHWAY VIA ALL SLIPWAYS ALONG HIGGINS(IIGHT INTO CROSSMOOR ROAD, GRANADA STREET, KLAARWA' I) MARIANNHILL ROAD, RICHMOND ROAD, OLD MAIN ROAD, NDERSON ROAD, OLD MAIN ROAD, CROMPTON, SHEPSTONE NTO HILL STREET.
HILL STREET, A KLAARWATER ROUTE 7	ROAD, GRANADA STREET, CROSSMOOR DRIVE, I	MOORTON DRIVE, C	. ROAD, (MI) HIGGINSON HIGHWAY, (MI) HANS DETTMAN, LINIC ROAD, HIGGINSON HIGHWAY, GRIMSBY ROAD.
HILL STREET B ROUTE 8	US RANK AND RETURN VIA MOODIE STREET TO (OUTER TERMINAL P	IHILL ROAD, RICHMOND ROAD, OLD MAIN ROAD, ANDERSON R OINTS. /IARIANNHILL ROAD, ROAD MR85, HIGGINSON HIGHWAY, GRIM:
ROAD, SOUTH AND	COAST ROAD, SARNIA ROAD, UMBILO ROAD, SYE	DNEY ROAD, ŴARWI	
ROAD, GRIMSE ROUTE 9 PERSONS AND	IY ROAD, HIGGINSON HIGHWAY, ROAD MR85, MA THEIR PERSONAL EFFECTS	RIANNRIDGE TOWN	SHIP.
FROM MARIAN RICHMOND RO FREEWAY, AN	NRIDGE TOWNSHIP TO DURBAN (WINTERTON WA AD , SWANFIELD ROAD, BIERS RANK, GILLITTS R D RETURN VIA MANSFIELD ROAD , CENTENARY F IELD ROAD, BIERS RANK,GILLITTS ROAD, RICHMC	OAD, RICHMOŃD RO ROAD, MARKET ROA	VARIANNHILL ROAD, ST. MARY'S HOSPITAL, MARIANNHILL ROA DAD, OLD MAIN ROAD, KIRK ROAD, NATIONAL ROAD N3, WESTE D, LEOPOLD STREET, BEREA ROAD, OFF RAMP INTO RICHMON NHILL ROAD, ST. MARY'S HOSPITAL, MARIANNHILL ROAD INTO



Department: Transport Province of KwaZulu-Natal LGKZNG22-2021-SEP

GAZETTE

REGION: ALL

MARIANNHILL ROAD, RICHMOND ROAD, OLD MAIN ROAD, GLENUGIE ROAD, LAUTH ROAD, CROMPTON STREET, SHEPSTONE ROAD, BLAZE ROAD, CHELSEA AVENUE, RICHMOND AVENUE, VALLEY VIEW ROAD, RICHMOND AVENUE, ESCOM ROAD, HENDERSON ROAD, OPPENHEIMER STREET, MASON ROAD, OLD MAIN ROAD AND RETURN TO OUTER TERMINAL POINTS.
1 (B) FROM UMLAAS STORE TO PINETOWN VIA MARIANNHILL STATION, MARIANNHILL HOSPITAL, MARIANNHILL ROAD, RICHMOND ROAD, OLD MAIN ROAD, AND RETURN TO OUTER TERMINAL POINTS.
2 (A) FROM INTAKE TO PINETOWN AND NEW GERMANY INDUSTRIAL AREAS VIA KLAARWATER ROAD, CROMPTON STREET, SHEPSTONE ROAD, BLAZE ROAD, CHAGNA, CHAGNA, MARIANNHILL ROAD, RICHMOND ROAD, OLD MAIN ROAD, OLD MAIN ROAD, AND RETURN TO OUTER TERMINAL POINTS.
2 (A) FROM INTAKE TO PINETOWN AND NEW GERMANY INDUSTRIAL AREAS VIA KLAARWATER ROAD, ROAD MRBS, MARIANNHILL STATION.
MARIANNHILL HOSPITAL, MARIANNHILL ROAD, OLD MAIN ROAD, GLENUGIE ROAD, LAUTH ROAD, CROMPTON STREET, SHEPSTONE ROAD, BLAZE ROAD, CHELSEA AVENUE, RICHMOND AVENUE, VALLEY VIEW ROAD, RICHMOND AVENUE, ESCOM ROAD, HENDERSON ROAD, OPPENHEIMER STREET, MASON ROAD, OLD MAIN ROAD AND RETURN TO OUTER TERMINAL POINTS.
2 (B) FROM INTAKE TO PINETOWN VIA KLAARWATER ROAD, ROAD MRBS, MARIANNHILL STATION, MARIANNHILH HOSPITAL, MARIANNHILL ROAD, RICHMOND ROAD, OLD MAIN ROAD, AND RETURN TO OUTER TERMINAL POINTS.
3 (A) FROM MOTALA STORE TO PINETOWN AND NEW GERMANY INDUSTRIA L AREAS VIA UNNAMED ROAD, INTAKE ROAD, KLAARWATER ROAD, KIAGS ROAD, ANDERSON ROAD, OLD MAIN ROAD, GLENUGIE ROAD, LAUTH ROAD, RICHMOND ROAD, OLD MAIN ROAD, BLAZE ROAD, CHELSEA AVENUE, RICHMOND AVENUE, VALLEY VIEW ROAD, RICHMOND AVENUE, ESCOM ROAD, OLD MAIN ROAD, BLAZE ROAD, CHELSEA AVENUE, RICHMOND AVENUE, VALLEY VIEW ROAD, RICHMOND AVENUE, ESCOM ROAD, OLD MAIN ROAD, OLD MAIN ROAD, AND RETURN TO OUTER TERMINAL POINTS.
3 (A) FROM MOTALA STORE TO PINETOWN AND NEW GERMANY INDUSTRIA L AREAS VIA UNNAMED ROAD, INTAKE ROAD, KLAARWATER ROAD, LAUTH ROAD, RICHMOND AVENUE, VALLEY VIEW ROAD, RI

ROAD AND RETURN TO OUTER TERMINAL POINTS. ROUTE 11

PERSONS AND THEIR PERSONAL EFFECTS

MARIANNHILL TOWNSHIP TO PINETOWN (HILL STREET BUS RANK) AND NEW GERMANY INDUSTRIAL AREA VIA UNNAMED ROAD , MARIANNHILL HOSPITAL, MARIANNHILL ROAD, RICHMOND ROAD, MAIN ROAD, CROMPTON SHEPSTONE ROAD, BLAZE ROAD, CHELSEA AVENUE, RICHMOND AVENUE, PINESIDE ROAD, ESCOM ROAD, OPPENHEIMER STREET, MASON ROAD, OLD MAIN ROAD, ANDERSON ROAD TO HILL STREET BUS RANK AND RETURN

ROUTE 12 MARIANNRIDGE TOWNSHIP TO DURBAN

MARIANNRIDGE TOWNSHIP TO DURBAN (U) INWARDS FROM TERMINAL POINT IN NEPTUNE DRIVE AT MERCURY CRESCENT, THEN LEFT ALONG MERCURY CRESCENT, RIGHT INTO NEPTUNE DRIVE, LEFT INTO MILKY WAY, RIGHT INTO CENTRAL DRIVE, LEFT INTO CARINA ROAD, RIGHT INTO GEMINI WAY, LEFT INTO MILKY WAY, CROSS OVER RICHMOND ROAD, OLD RICHMOND ROAD, CROSS OVER 455, OLD RICHMOND ROAD, SARNIA ROAD, R610, N2, N3, WESTERN FREEWAY, RAMSEY AVENUE, BEREA ROAD NORTH, OLD DUTCH ROAD, ALICE STREET, CENTENARY ROAD, MANSFIELD ROAD TO WINTERTON WALK BUS RANK.

AS PER ROUTE (I) ABOVE TO GEMINI WAY, THEN MILKY WAY, CROSS OVER RICHMOND ROAD, OLD RICHMOND ROAD, MR55, R610, THENCE AS PER ROUTE (I) TO TERMINAL POINT AT WINTERTON WALK BUS RANK. (II) OUTWARDS

WINTERTON WALK BUS RANK, MANSFIELD ROAD, CENTENARY ROAD, MARKET ROAD, LEOPOLD STREET, CANONGATE ROAD , BEREA ROAD. BEREA ROAD SOUTH, WESTERN FREEWAY, N3, N2, R610, SARNIA ROAD, OLD RICHMOND ROAD, CROSS OVER RICHMOND ROAD, MILKY WAY, RIGHT INTO GEMINI WAY, LEFT INTO CARINA ROAD, RIGHT INTO CENTRAL DRIVE, LEFT INTO MILKY WAY, RIGHT INTO NEPTUNE DRIVE, RIGHT INTO MERCURY CRESCENT TO TERMINAL POINT IN NEPTUNE DRIVE AT MERCURY CRESCENT. (IV) ALTERNATIVELY AS PER ROUTE (III) ABOVE TO R610, THEN MR 455, OLD RICHMOND ROAD, CROSS OVER RICHMOND ROAD, MILKY WAY, THENCE AS PER ROUTE (III)

TO TERMINAL POINT IN NEPTUNE DRIVE AT MERCURY CRESCENT

PERSONS AND THEIR PERSONAL EFFECTS

FEMOLUTSHWAYO'S KRAAL ADJOINING JOE BHANA'S FARM TO NEW GERMANY FROM CUTSHWAYO'S KRAAL ADJOINING JOE BHANA'S FARM ALONG MR518, 468, 85 MARIANNHILL ROAD, TURN LEFT INTO MONASTERY/ ST. MARY'S JUNCTION AND TRAVEL ALONG OLD MR85 MARIANNHILL ROAD UNTIL WE REACH THE MONASTERY/ ST. MARY'S BUS STOP, MAKE U TURN AND TRAVE ALONG OLD MR 85, MARIANNHILL ROAD, AT THE T JUNCTION TURN LEFT INTO MARIANNHILL ROAD, WESTMEAD ROAD, CIRCUIT ROAD, CLARK ROAD, AL EXINDER ROAD, BUCHMOND ROAD, STANDED AD AN UNDER POAD. ALEXNNDER ROAD, RICHMOND ROAD, SWANFIELD ROAD, AUBREY ROAD. ROUTE 14

MARIANNRDGE TO PINETOWN AND NEW GERMANY

TROM TERMINAL POINT IN NEPTUNE DRIVE AT MERCURY CRESCENT THEN LEFT ALONG MERCURY CRESCENT, RIGHT INTO NEPTUNE DRIVE, LEFT INTO MILKY WAY, RIGHT INTO CENTRAL DRIVE, LEFT INTO CARINA ROAD, RIGHT INTO GEMINI WAY, LEFT INTO MILKY WAY, LEFT INTO MARIANNHILL ROAD, RICHMOND ROAD, OLD MAIN ROAD, ANDERSON ROAD, STANFIELD LANE, INTO HILL BUS RANK, INTO HILL STREET, ANDERSON ROAD, OLD MAIN ROAD, GLENUGIE ROAD, LAUTH ROAD, CROMPTON STREET, SHEPSTONE ROAD, OTTO VOLEK ROAD, VALLEY VIEW ROAD, ESCOM ROAD, CHELSEA AVENUE, BLASE ROAD, TO TERMINUS AT NOTEX FACTORY.

FROM NOTEX FACTORY IN BLASE ROAD, ALONG BLASE ROAD, CHELSEA AVENUE, ESCOM ROAD, VALLEY VIEW ROAD, OTTO VOLEK ROAD SHEPSTONE ROAD, CROMPTON STREET, LAUTH ROAD, GLENGIE ROAD, OLD MAIN ROAD, ANDERSON ROAD, STANFORD LANE, INTO HILL STREET BUS RANK, INTO HILL STREET, ANDERSON ROAD, OLD MAIN ROAD, RICHMOND ROAD, MARIANNHILL ROAD, MILKY WAY, LEFT INTO GEMINI WAY, LEFT INTO CARINA WAY, RIGHT INTO CENTRAL DRIVE, LEFT INTO MILKY WAY, RIGHT INTO NEPTUNE DRIVE, RIGHT INTO MERCURY CRESCENT TO TERMINA POINT IN NEPTUNE DRIVE IT MERCURY CRESCENT.

ROUTE 15 MARIANNRIDGE TOWNSHIP TO DURBAN (WINTERTON ROAD BUS RANK) FROM THE CORNER OF NEPTUNE DRIVE AND MERCURY CRESCENT ALONG MERCURY CRESCENT, NEPTUNE DRIVE, MILKY WAY, MARIANNHILL ROAD RICHMOND ROAD, SWANFIELD ROAD, AUBREY ROAD, GILLITTS ROAD INTO SURPRISE FARM BUS RANK (BIERS RANK) SWANFIELD, RICHMOND ROAD, OLD MAIN ROAD, ANDERSON ROAD, STANFIELD LANE INTO PINETOWN HILL STREET BUS RANK THEN ALONG HILL STREET, ANDERSON ROAD, OLD MAIN ROAD, ANDERSON ROAD, STANFIELD LANE INTO PINETOWN HILL STREET BUS RANK THEN ALONG HILL STREET, ANDERSON ROAD, OLD MAIN ROAD, STAPLETON ROAD, GLIDE ON N3, R 103, JAN SMUTS HIGHWAY, BRICKFIELD ROAD, TO WINTERTON ROAD BUS RANK, AND RETURN FREEWAY) RAMSEY AVENUE, BEREA ROAD, OLD DUTCH ROAD, CENTENAR Y ROAD, MANSFIELD ROAD, TO WINTERTON ROAD BUS RANK, AND RETURN FROM WINTERTON ROAD BUS RANK ALONG MANSFIELD ROAD, CENTENARY ROAD, MANSFIELD ROAD, LOPOLD STREET, CANONGATE ROAD, N3, (WESTERN FREEWAY), OFF RAMP INTO BRICKFIELD ROAD, JAN SMUTS HIGHWAY, R103, GLIDE OF INTO UNNAMED ROAD LEADING TO STAPLETON ROAD, DUD MAIN ROAD, ANDERSON ROAD, OLD MAIN ROAD, SWANFIELD LANE, INTO PINETOWN HILL STREET BUS RANK THEN ALONG HILL STREET, ANDERSON ROAD, SWANFIELD ROAD, AUBREY ROAD, GILLITTS ROAD, INTO SURPRISE FARM BUS RANK (BIERS RANK), SWANFIELD ROAD, RICHMOND ROAD, MARIANNHILL ROAD, MULKY WAY, NEPTUNE DRIVE, TO THE TERMINUS AT THE COMER OF NEPTUNE DRIVE AND MERCURY CRESCENT. ROUTE 16 BOUTE 16

PERSONS AND THEIR PERSONAL EFFECTS FROM TERMINAL POINT TO NEPTUNE DRIVE AT MERCURY CRESCENT THEN LEFT ALONG MERCURY CRESCENT, RIGHT INTO NEPTUNE DRIVE, LEFT FROM TERMINAL POINT TO NEPTUNE DRIVE AT MERCURY CRESCENT THEN LEFT ALONG MERCURY CRESCENT, RIGHT INTO NEPTUNE DRIVE, LEFT INTO MILKY WAY, RIGHT INTO CENTRA L DRIVE, LEFT INTO CARINA ROAD, RIGHT INTO GEMINI WAY, LEFT INTO MIKY WAY, LEFT INTO MIKY ROAD, RICHMOND ROAD, OLD MAIN ROAD, ANDERSON ROAD, STANFIELD LANE, INTO HILL STREET BUS RANK, INTO HILL STREET, ANDERSON ROAD, OLD MAIN ROAD. STAPLETON ROAD, LINK ROAD N3, R 103, JAN SMUTS HIGHWAY, GLIDE ONTO N8, WESTERN FREEWAY, OLD DUTCH ROAD, CENTENARY ROAD, MANSFIELD ROAD INTO WINTERTON WALK BUS RANK, FROM WINTERTON WALK BUS RANK INTO MAISTELD ROAD, CENTENARY ROAD, MARKET ROAD, LEOPOLD STREET, CANONGATE ROAD, N8 WESTERN FREEWAY, GLIDE ON INTO JAN SMUTS HIGHWAY, RI03, GLIDE OFF INTO UNNAMED ROAD LEADING TO STAPLETON ROAD, STAPLETON ROAD, OLD MAIN ROAD, ANDERSON ROAD, STANFIELD LANE, INTO HILL STREET BUS RANK, INTO HILL STREET, ANDERSON ROAD, OLD MAIN ROAD, OLD MAIN ROAD, MANDERSON ROAD, STANFIELD LANE, INTO HILL STREET BUS RANK, INTO HILL STREET, ANDERSON ROAD, OLD MAIN ROAD, OLD MAIN ROAD, MANDERSON ROAD, STANFIELD LANE, INTO HILL STREET BUS RANK, INTO HILL STREET, MILKY WAY, RIGHT NEPTUNE DRIVE, RIGHT MERCURY CRESCENT, TO TERMINAL POINT IN NEPTUNE DRIVE AT MERCURY CERSCENT. CRESCENT

FROM MARIANNHILL, RICHMOND, OLD MAIN, ANDERSON ROADS, HILL AND MOODIE STREETS, OLD MAIN, STAPLETON ROAD, NATIONAL Nº ROADS, JAN SMUTS HIGHWAY, RANDLES ROAD, BRICKFIELD ROADS, TILLS CRESCENT, GLIDE ON FREEWAY, BEREA, OLD DUTCH, LEATHERN, MANSFIELD ROADS TO BUS RANK AND RETURN.

FROM DEMAT (TERMINAL POINT AT E.M. MOTALA STORE) VIA DEMAT ROAD, INTAKE ROAD, KLAARWATER ROAD, MB5, MR 455, KLAARWATER ROAD,



Department: Transport Province of KwaZulu-Natal GAZETTE LGKZNG22-2021-SEP

REGION: ALL

SHALLCROSS ROAD, BLUNDELL ROAD, MAIN ROAD, SARNIA ROAD, UNNAMED ROAD, SARNIA ROAD, UMBILO ROAD, SYDNEY ROAD, WARWICK AVENUE, INTO VICTORIA BUS TERMINUS AND RETURN FROM VICTORIA BUS TERMINUS INTO WARWICK AVENUE, WILLIAMS ROAD, SYDNEY ROAD, UMBILO ROAD, SARNIA ROAD, MAIN ROAD, BLUNDELL ROAD, SHALLCROSS ROAD, KLAARWATER ROAD, MR455, MR 85, KLAARWATER ROAD, INTAKE ROAD, DRAAT ROAD, TO TERMINICA AT EXAMONAL A CTORY A DESTANT. ROAD, DEMAT ROAD, TO TERMINUS AT E.M MOTALA STORE AT DEMAT. ROUTE 18

DEMAT TO DURBAN PERSONS AND THEIR PERSONAL EFFECTS

DEMAT (TERMINAL POINT AT E.M. MOTALA STORE) ALONG DEMAT ROAD (PILLAY'S ROAD) RIGHT INTO PEARL ROAD, LEFT INTO THORNTREE AVENUE, INTO SAVANNA ROAD, LEFT INTO ACCESS ROAD, RIGHT INTO M®5, LEFT INTO MR 455, RIGHT INTO KLAARWATER ROAD, RIGHT INTO GRANADA STREET, LEFT INTO CROSSMONR DRIVE, LEFT INTO MOORCROSS DRIVE, LEFT INTO SLIPWAY INTO HIGGINSON HIGHWAY, GRIMSBY ROAD , LEFT INTO SOUTH COAST ROAD, LEFT INTO EDWIN SWALES DRIVE (P610) ACCESS ROAD INTO SARNIA ROAD, UMBILO ROAD, SYDNEY ROAD, WARWICK

INTO SOUTH COAST HOAD, LEFT INTO EDWIN SWALES DHIVE (HE10) ACCESS HOAD INTO SANNA HOAD, UMBILO HOAD, SYDNEY HOAD, WARWICK AVENUE, INTO VICTORIA STREET BUS RANK. FROM VICTORIA STREET BUS RANK INTO WARWICK AVENUE, WILLIAMS ROAD, SYDNEY ROAD, UMBILO ROAD, SARNIA ROAD, ACCESS ROAD IN TO EDWIN SWALES DRIVE (R610) RIGHT INTO SOUTH COAST ROAD, RIGHT INTO GRIMSBY ROAD, HIGGINSON HIGHWAY, ACCESS ROAD INTO MOORCROSS DRIVE, RIGHT INTO CROSSMOOR DRIVE, RIGHT INTO GRANADA STREET, LEFT INTO KLAARWATER ROAD, LEFT INTO ME455, RIGHT INTO MR 85, LEFT INTO ACCESS ROAD, INTO SAVANNA DRIVE, IN TO THORNTREE AVENUE INTO PEARL ROAD, LEFT INTO DEMAT ROAD (PILLAY ROAD TO TERMINUS AT E.M MOTALA STORE IN DEMAT.

TO TERMINUS AT E.M. MOTALA STORE IN DEIVIAL. ROUTE 19 FROM INTAKE (MOTALA STORE) TO DURBAN (VICTORIA STREET BUS RANK) VIA UNNAMED ROAD, INTAKE ROAD, KLAARWATER ROAD, ROAD MR85, UNNAMED ROAD, GRANADA STREET, ROAD 1101, ROAD 934, ROAD 917, INTO SLIPWAY AND THEN ALONG HIGGINSON HIGHWAY, GRIMSBY ROAD, SOUTH COAST ROAD, EDWIN SWALES V C DRIVE, SARNIA ROAD, UMBILO ROAD, CONGELLA ROAD, SYDNEY ROAD, WARWICK AVENUE, TO TERMINAL POINT AT VICTORIA STREET BUS RANK AND RETURN VIA WARWICK AVENUE, WILLIAMS ROAD, CANBERRA ROAD, SYDNEY ROAD, CONGELLA ROAD, UMBILO ROAD, SARNIA ROAD, EDWIN SWALES V C DRIVE, SOUTH COAST ROAD, GRIMSBY ROAD, HIGHWAY, INTO SLIPWAY AND THEN ALONG ROAD, SARNIA ROAD, EDWIN SWALES V C DRIVE, SOUTH COAST ROAD, GRIMSBY ROAD, HIGGINSON HIGHWAY, INTO SLIPWAY AND THEN ALONG ROAD 917, ROAD 934, ROAD 1101, GRANADA STREET. UNNAMED ROAD, ROAD MR85, KLAARWATER ROAD, INTAKE ROAD, UNNAMED ROAD TO ALONG ROAD 917, ROAD 934, ROAD 1101, GRANADA STREET, UNNAMED ROAD, ROAD MR85, KLAARWATER ROAD, INTAKE ROAD, UNNAMED ROAD TO TERMINAL POINT AT MOLALA STORE.

ROUTE 20

ROUTE 20 FROM MARINPINE'S BUS DEPOT IN MARIANNHILL TO POINT AND RETURN FROM MARINPINE'S BUS DEPOT IN MARIANNHILL, ALONG MR 468, RIGHT INTO MR 85, LEFT I NTO M R455, RIGHT INTO KL AARWATER ROAD, RIGHT INTO GRANADA STREET, LEFT INTO ROAD 1101 (CROSSMOOR,) LEFT INTO ROAD 917 (MOORCROSS DRIVE,) LINK ROAD INTO HIGGINSON HIGHWAY, ALONG HIGGINSON HIGHWAY INTO GRIMSBY ROAD, LEFT INTO SOUTH COAST ROAD, ALONG SOUTH COAST ROAD, LEFT INTO EDWIN SWALES VC DRIVE (R610) LINK ROAD INTO SARNIA ROAD, UMBILO ROAD, RIGHT INTO SYDNEY ROAD, WARWICK AVENUE, RIGHT INTO ALICE STREET, ALONG ALICE STREET, INTO OLD FORT ROAD, RIGHT INTO PRINCE ALFRED STREET, ALONG PRINCE ALFRED STREET, INTO CATO STREET, LEFT INTO WINDER STREET, ALONG WINDER STREET, RIGHT INTO POINT ROAD TO AUTHORIZED TERMINAL POINT AT THE END OF POINT ROAD IN VICINITY OF SIGNAL ROAD

AND RETURN FROM TERMINAL POINT AT END OF POINT ROAD IN THE VICINITY OF SIGNAL ROAD, ALONG POINT ROAD, LEFT INTO AND ALONG BAY AND RETURN FROM TERMINAL POINT AT END OF POINT ROAD IN THE VICINITY OF SIGNAL ROAD, ALONG POINT ROAD, LEFT INTO AND ALONG BAY TERRACE, LEFT INTO AND ALONG VICTORIA EMBANKMENT, RIGHT INTO AND ALONG STANGER STREET, LEFT INTO AND ALONG ORDNANCE ROAD, RIGHT INTO PRIOR ROAD, ALONG PRIOR ROAD, LEFT INTO AND ALONG OLD FORT ROAD, INTO AND ALONG LEOPOLD STREET, LEFT INTO AND ALONG MARKET ROAD, LEFT INTO WARWICK AVENUE, RIGHT INTO WILLIAMS ROAD, INTO SYDNEY ROAD, LEFT INTO UMBILO ROAD, INTO SARNIA ROAD, LINK ROAD INTO EDWIN SWALES DRIVE 8610), RIGHT INTO SOUTH COAST ROAD, ALONG SOUTH COAST ROAD, RIGHT INTO GRIMSBY ROAD, INTO HIGGINSON HIGHWAY, ALONG HIGGINSON HIGHWAY LINK ROAD INTO ROAD 601 (ARENA PARK) ROAD 917 (MOORCROSS DRIVE), RIGHT INTO ROAD 917 (MOORCROSS DRIVE), RIGHT INTO ROAD 1101 (CROSSRNOOR DRIVE), ALONG CROSSMOOR DRIVE, RIGHT INTO GRANADA STREET, LEFT INTO KLAARWATER ROAD, LEFT INTO MR455 RIGHT INTO MR 85, LEFT INTO MR 468 TO TERMINAL POINT AT MARINPINE'S BUS DEPOT. ROUTE 21 - CIRCULAR SERVICE FROM CUTSHWAYO'S KRAAL ADJOINING JOE BHANAS FARM TO MALVERN SHOPPING CENTRE PERSONS AND THEIR PERSONAL FEFCTS

FROM CUTSHWAYO'S KRAAL ADJOINING JOE BHANAS FARM TO MALVERN SHOPPING CENTRE PERSONS AND THEIR PERSONAL EFFECTS FROM CUTSHWAYO'S KRAAL ADJOINING JOE BHANA'S FARM ALONG MR518, 468, 85, 455, RIGHT INTO KLAARWATER ROAD, RIGHT INTO GRANADA STREET, LEFT INTO ROAD 1101, LEFT INTO 917, LEFT INTO RAMP INTO HIGGINSON HIGHWAY, LEFT OFF RAMP INTO ASTRAL DRIVE, ALONG ASTRAL DRIVE, ERICA AVENUE, CROSS BRIDGE (UMHLATUZANA RIVER) INTO GARRICK ROAD, (CAVENDISH RAILWAY STATION) TURN LEFT OVER RAILWAY BRIDGE, PROCEED ALONG GARRICK ROAD, TURN LEFT INTO STELLA ROAD, ALONG STELLA ROAD, TURN RIGHT INTO RIDLEY PARK ROAD, RIGHT INTO MAIN ROAD (MALVERN RAILWAY STATION) ALONG MAIN ROAD, INTO SARNIA ROAD, TURN RIGHT INTO STELLA ROAD, TURN LEFT GARRICK ROAT OVER RAILWAY BRIDGE, TURN RIGHT (CAVENDISH RAILWAY STATION) GARRICK ROAD, ACROSS BRIDGE (UMHLATUZANA RIVER) INTO ERICA AVENUE ASTRAL DRIVE, UNDER WESTCLIFF RAILWAY STATION BRIDGE, TURN RIGHT ONTO RAMP INTO HIGGINSON HIGHWAY, INTO ROADD11, TURN LEFT GARRICK ROAT INTO RAIN ROAD 17, TURN RIGHT (CAVENDISH RAILWAY STATION) GARRICK ROAD, ACROSS BRIDGE (UMHLATUZANA RIVER) INTO ERICA AVENUE ASTRAL DRIVE, UNDER WESTCLIFF RAILWAY STATION BRIDGE, TURN RIGHT ONTO RAMP INTO HIGGINSON HIGHWAY, INTO ROADD11, TURN RIGHT INTO RAMP INTO HIGGINSON HIGHWAY, INTO ROADD11, TURN RIGHT INTO RANDA STREET, LEFT INTO KLAARWATER LEFT INTO MA455, 85, 468, 518, TO TERMINUS AT CUTSHWAYO'S KRAAL ADJOINING JOE BHANA'S FARM. SUBJECT TO THE CONDITION THAT ON THE FORWARD TRIP TO MALVERN SHOPPING CENTRE NO PASSENGERS BE PICKED UP AFTER THE JUNCTION OF ROAD 601 AND ROAD 917 IS REACHED AND ON THE RETURN TRIP FROM MALVERN SHOPPING CENTRE NO PASSENGERS BE SET DOWN UNTIL THE OF ROAD 601 AND ROAD 917 IS REACHED.

OF BOAD 601 AND BOAD 917 IS REACHED

SUBJECT TO THE FURTHER CONDITION THAT APPLICANT OBTAINS PERMISSION FROM THE MUNICIPALITY TO OPERATE THE SERVICE BOUTE 22

MARIANNHILL TO DURBAN (FREEWAY EXPRESS) FROM MARINPINE BUS DEPOT IN MARIANNHILL ALONG MR 468, MR 85, HIGGINSON HIGHWAY, GRIMSBY ROAD, SOUTH COAST ROAD, BLAMEY ROAD, LINK ROAD INTO SOUTHERN FREEWAY, LINK ROAD INTO MOORE ROAD, MOORE ROAD, SYDNEY ROAD, WARWICK AVENUE INTO VICTORIA STREET BUS BANK

AND RETURN

FROM VICTORIA STREET BUS RANK ALONG WARWICK AVENUE, WILLIAMS ROAD, LINK ROAD INTO SOUTHERN FREEWAY, LINK ROAD INTO BLAMEY ROAD, SOUTH COAST ROAD, GRIMSBY ROAD, HIGGINSON HIGHWAY, MR5, MR 468, TO TERMINUS AT MARINPINE BUS DEPOT IN MARIANNHILL. ROUTE 23 MARIANNRIDGE TO POINT ROAD

MARIANNRIDGE TO POINT ROAD FROM THE CORNER OF NEPTUNE DRIVE AND MERCURY CRESCENT ALONG MERCURY CRESCENT, NEPTUNE DRIVE, MILKY WAY, LEFT, RIGHT INTO CENTRAL DRIVE, LEFT IN TO CARINA ROAD, RIGHT INTO GEMINI WAY, LEFT INTO MILKY WAY, LEFT INTO MARIANNHILL ROAD, RICHMOND ROAD, OLD MAIN ROAD, STAPLETON ROAD, LINK ROAD N3, R 103, JAN SMUTS HIGHWAY, WESTRIDGE OVERPASS BRIDGE, RAMSEY AVENUE, BEREA ROAD NORTH, OLD DUTCH ROAD, ALICE STREET, OLD FORT ROAD, PRINCE ALFRED STREET, CATO STREET, WINDER STREET, POINT ROAD TO AUTHORISEI TERMINUS AT END OF POINT ROAD NEAR SIGNAL ROAD. FROM TERMINAL POINT AT END OF POINT ROAD NEAR SIGNAL ROAD, ALONG POINT ROAD TO AUTHORISEI BAY TERRACE, VICTORIA EMBANKMENT, STANGER STREET, ORDINANCE ROAD, PRIOR ROAD, OLD FORT ROAD, LEOPOLD STREET, CANONGATE ROAD, BEREA ROAD, BEREA ROAD SOUTH, JAN SMUTS HIGHWAY, R103, GLIDE OFF INTO UNNAMED ROAD LEADING TO STAPLETON ROAD, STAPLETON ROAD, LEFT INTO OLD MAIN ROAD, RICHMOND ROAD, MARIANNHILL ROAD, RIGHT IN TO MILKY WAY, RIGHT INTO GEMINI WAY, LEFT INTO CARINA ROAD, RIGHT INTO CENTRAL DRIVE, LEFT INTO MILKY WAY, RIGHT INTO NEPTUNE DRIVE, RIGHT INTO MERCURY CRESCENT TO TERMINAL POINT IN NEFTUNE DRIVE A MERCURY CRESCENT. POINT IN NEPTUNE DRIVE AT MERCURY CRESCENT.

BOUTE 24

ROUTE 24 CUTSHWAYO'S KRAA L TO DURBAN (VICTORIA STREET BUS RANK) FROM CUTSHWAYO'S KRAAL ALONG MR518, 468, 85, 455, RIGHT INTO KLAARWATER ROAD, RIGHT INTO GRANADA STREET, LEFT INTO ROADI 101, LEFT INTO ROAD 917, ON RAMP INTO HIGGINSON HIGHWAY, GRIMSBY ROAD, LEFT INTO SOUTH COAST ROAD, LEFT INTO EDWIN SWALES DRIVE (**16** 10), RIGHT INTO LINK ROAD INTO SARNIA ROAD, CONGELLA ROAD, UMBILO ROAD, RIGHT INTO SYDNEY ROAD, WARWICK AVENUE, OLD DUTCH ROAD, ALICE STREET, RIGHT INTO MARKET ROAD, INTO VICTORIA BUS RANK AND RETURN FROM VICTORIA STREET BUS RANK, WARWICK AVENUE, WILLIAMS ROAD, CANBERRA ROAD, LEFT INTO SYDNEY ROAD, LEFT INTO GRIMSBY ROAD, HIGHINSON HIGHWAY, OFF RAMP INTO ROAD601/917, RIGHT INTO GRANADA STREET, LEFT INTO GRANADA STREET, LEFT INTO GRANADA STREET, LEFT INTO GRANADA STREET, BUS RANK, WARWICK AVENUE, OLD DUTCH ROAD, CANBERRA ROAD, LEFT INTO SYDNEY ROAD, LEFT INTO GRIMSBY ROAD, HIGHWAY, OFF RAMP INTO ROAD601/917, RIGHT INTO GRANADA STREET, LEFT INTO KLAARWATER ROAD, LEFT INTO GRANADA STREET, LEFT INTO KLAARWATER ROAD, LEFT INTO MR455, MR 85, MR 468, MR 518 TO CUTSHWAYO'S KRAAL CUTSHWAYO'S KRAAL.

ROUTE 25 A PARTY OF PERSONS WHO HAVE ORGANISED THEMSELVES INTO A GROUP, AND THEIR PERSONAL EFFECTS, FROM POINTS WITHIN A RADIUS OF



(I) A WEDDING (II) A FUNERAL

(III) A RELIGIOUS GATHERING

transport

Department: Transport Province of KwaZulu-Natal

OB MORE OF THE FOLLOWING OCCASIONS

GAZETTE

LGKZNG22-2021-SEP

REGION: ALL

25KM (TWENTY-FIVE KILOMETRES) FROM MARIANNHILL POST OFFICE TO POINTS WITHIN THE REPUBLIC OF SOUTH AFRICA AND RETURN TO POINTS WITHIN A RADIUS OF 25KM (TWENTY-FIVE KILOMETRES) FROM MARIANNHILL POST OFFICE. SUBJECT: TO THE EXPLICIT CONDITION THAT THE CONVEYANCE OF SUCH A GROUP OF PERSONS MAY ONLY BE UNDERTAKEN IF SAME GROUP OF PERSONS UNDERTAKE THE FORWARD JOURNEY AND THE RETURN JOURNEY AS A PARTY FOR THE EXCLUSIVE MUTUAL PURPOSE TO ATTEND ONE

(V) A PICNIC OF ANY OTHER SIMILAR FORM OF ORGANISED AMUSEMENT OR RECREATION (V) A PICNIC OF ANY OTHER SIMILAR FORM OF ORGANISED AMUSEMENT OR RECREATION RÓUTE 25 PERSONS WHO ARE IN POSSESSION OF VAL ID RAIL OR S.A RAILWAY ROAD TRANSPORT SERVICE TICKET AND PARCELS ON A VEHICLE HIRE BASIS ON BEHALF OF THE S.A RAILWAYS, ON ROUTES OR WITHIN AREAS COVERED BY PERMITS ISSUED TO THE S.A RAIL WAYS BY LOCAL ROAD TRANSPORTATION BOARDS, WITHIN THE PROVINCE OF NATAL. TRANSPORTATION BUARDS, WITHIN THE PROVINCE OF NATAL. ROUTE 26A FROM ST. WENDOLIN TO DURBAN VIA ESCOMBE FROM ST. WENDOLIN ALONG ST. WENDOLIN ROAD MR85 (M 1) MR 455 (M34), KLAARWATER ROAD, SHALLCROSS ROAD, BLUNDELL ROAD, MAIN ROAD, SARNIA ROAD, UMBILO ROAD, SYDNEY ROAD, WARWICK AVENUE INTO VICTORIA STREET. AND RETURN FROM VICTORIA STREET BUS RANK INTO WARWICK AVENUE, WILLIAM ROAD, SYDNEY ROAD, UMBILO ROAD, SARNIA ROAD , MAIN ROAD ROUTEN FROM VICTORIA STREET BUS RANK INTO WARWICK AVENUE (M44) MR856 (M41) STONEY ROAD, UMBILO ROAD, SARNIA ROAD , MAIN ROAD, BLUNDELL ROAD, SHALLCROSS ROAD, KLAARWATER ROAD, MR455 (M34) MR85 (M 1) ST, WENDOLIN ROAD, ROUTE 26B BREDASFONTEIN TO DURBAN FROM BREDASFONTEIN ALONG D 72, D561, 2M 65, EASTERLY DIRECTION KNOWN AS MNTANONTENENGAYO, PASS CLIFTON HEIGHTS STORE, ALONG 2016 KNOWN AS ZWELIBONUU PASS MKHIZE STORE PASS AMADUNGE BOTTLE STORE WERE WE MEET UMLAAS BRIDGE RIGHT MR518, MR 468, M1, UNNAMED ROAD, KLAARWATER ROAD, GRANADA STREET, CROSSMOOR DRIVE, MOORCROSS DRIVE, LINK ROAD, HIGGINSON HIGHWAY, GRIMSBY ROAD, SOUTH COAST ROAD, EDWIN SWALES DRIVE, UMBILO ROAD, GALE STREET, WARWICK AVENUE TO VICTORIA BUS TERMINAL AND RETURN VIA THE SAME ROUTE. ROUTE 27 ROUTE 27 FROM ST. WENDOLIN TERMINUS ALONG ST. WENDOLIN ROAD, MR85, MARIANNHILL ROAD, WESTMEAD ROAD, CIRCUIT ROAD, CLARK ROAD, MOSS ROAD. ALEXANDRA ROAD, TRAFFORD ROAD, GILLITTS ROAD, RICHMOND ROAD, OLD MAIN ROAD, ANDERSON ROAD, STANFIELD LANE, HILL STREET BUS TERMINUS, HILL STREET, ANDERSON ROAD, OLD MAIN ROAD, CROMPTON ROAD, SHEPSTONE ROAD, OTTO VOLEK ROAD, VALLEY VIEW ROAD, ESCOM ROAD, CHELSEA ROAD, BLASE ROAD, TO AT NOTEX FACTORY IN BLASE ROAD. AND RETURN FROM NOTEX FACTORY IN BLASE ROAD, ALONG BLASE ROAD, CHELSEA AVENUE, ESCOM ROAD, VALLEY VIEW ROAD, OTTO VOLEK ROAD, SHEPSTONE ROAD, CROMPTON STREET, OLD MAIN ROAD, ANDERSON ROAD, STANFIELD ROAD, HILL STREET BUS RANK, HILL STREET, ANDERSON ROAD, OLD MAIN ROAD, RICHMOND ROAD, ALEXANDRA ROAD, MALCOLM ROAD, CIRCUIT ROAD, WESTMEAD ROAD, MARIANNHILL ROAD, MR 85, ST WENDOLIN ROAD TO TERMINUS AT ST WENDOLIN. ROUTE 28 ROUTE 28 KLAARWATER TOWNSH IP ALONG KLAARWATER ROAD, MR85, MARIANNHILL ROAD, WESTMEAD ROAD, CIRCUIT ROAD, CLARK ROAD, MOSS ROAD, ALEXANDRA ROAD, TRAFFORD ROAD, GILLITTS ROAD, RICHMOND ROAD, OLD MAIN ROAD, ANDERSON ROAD, STANFIELD ROAD, HILL STREET TERMINUS, HILL STREET, ANDERSON ROAD, OLD MAIN ROAD, CROMPTON ROAD, SHEPSTONE ROAD, OTTO VOLEK ROAD, VALLEY VIEW ROAD, ESCOM ROAD, CHELSEA AVENUE, BLASE ROAD, TO TERMINUS AT NOTEX FACTORY IN BLASE ROAD. AND RETURN FROM NOTEX FACTORY IN BLASE ROAD, ALONG BLASE ROAD, CHELSEA AVENUE, ESCOM ROAD, VALLEY VIEW ROAD, OTTO VOLEK ROAD, SHEPSTONE ROAD, CROMPTON STREET, OLD MAIN ROAD, ANDERSON ROAD, STANFIELD ROAD, HILL STREET TERMINUS, HILL STREET, ANDERSON ROAD, OLD MAIN ROAD, RICHMOND ROAD, ALEXANDRA ROAD, ALBERT ROAD, MALCOLM ROAD, CIRCUIT ROAD, WESTMEAD ROAD, MARDIANDHUL POAD NR 95 (MARDING TO TERMINUS AT KIAADWATER DOAD DA LEXANDRA ROAD, ALBERT ROAD, MALCOLM ROAD, CIRCUIT ROAD, WESTMEAD ROAD, AND RETURN DR 95 (MARDING TO TERMINUS AT NOTEX FACTORY IN BLASE ROAD, CINCUIT ROAD, WESTMEAD ROAD, AND RETURN FROM NOTEX FACTORY IN BLASE ROAD, ALDERSON ROAD, STANFIELD ROAD, HILL STREET TERMINUS, HILL STREET, ANDERSON ROAD, OLD MAIN ROAD, RICHMOND ROAD, ALEXANDRA ROAD, ALBERT ROAD, MALCOLM ROAD, CIRCUIT ROAD, WESTMEAD ROAD, AND RESTING ROAD, DID MAIN ROAD, AND TEX FACTORY IN BLASE ROAD, MALCOLM ROAD, CIRCUIT ROAD, WESTMEAD ROAD, AND RESTING ROAD, DID MAIN ROAD, AND TEX PROVIDE AT KI ANDWATER DOAD DUNK A ADWATER TOWN FOR TOWNING AND WESTMEAD ROAD, HILL STREET TOWNING AND HIS AT KI ANDWATER DOAD DUNK A ADWATER PROVIDER DOAD DUNK A ADWATER PROVIDER DOAD DUNK A ADWATER PROVIDER DOAD AND HIS AND HILL PONDEND HILL ANDWATER DOAD DUNK A ADWATER DOAD DUNK A A MABIANNHILL ROAD. MR 85. KLAARWATER ROAD TO TERMINUS AT KLAARWATER ROAD IN KLAARWATER TOWNSHIP KWA NDENGEZI TO PINETOWN AND NEW GERMANY KWA NDENGEZI TO PINETOWN AND NEW GERMANY FROM KWA NDENGEZI STARTING POINT OPPOSITE KWA NDENGEZI SHOPPING CENTRE ALONG UNNAMED ROAD FOR APPROXIMATEL%.0 KILOMETRES, TURN LEFT INTO ROAD 518 PROCEED ALONG ROAD 518, PASS LINDA STORE AT JUNCTION OF ROAD559 TURN RIGHT VIA ST. XAVIER SCHOOL ALONG ROAD 559, TURN LEFT INTO MI VIA ST MARY'S HOSPITAL, MARIANNHILL ROAD, WESTMEAD ROAD, RIGHT INTO CIRCUIT ROAD, RIGHT INTO CLARK ROAD, RIGHT INTO A LEXANDRA ROAD, LEFT INTO MI ROAD, OLD MAIN ROAD, ANDERSON ROAD, STANFIELD LANE, INTO HILL STREET BUS TERMINUS INTO HILL STREET, ANDERSON ROAD, RIGHT INTO OLD MAIN ROAD, LEFT GLENRIDGE ROAD, LAUTH ROAD, LEFT INTO CROMPTON LEFT SHEPSTONE ROAD, RIGHT BLASE AVENUE, RIGHT CHELSEA AVENUE, TO TERMINAL POINT IN CHELSEA AVENUE, (OPPOSITE NOTEX FACTORY). RETHRN FOM NOTEX FACTORY IN CHELSEA AVENUES LEFT INTO ESCOM ROAD, PINESIDE ROAD, RIGHT INTO ST JOHNS AVENUE, LEFT INTO CROMPTON STREET, RIGHT INTO LAUTH ROAD, LEFT INTO GLENRIDGE ROAD, RIGHT INTO OLD MAIN ROAD, LEFT INTO ANDERSON ROAD, LEFT INTO STANFIELD LANE, INTO HILL STREET BUS TERMINUS, INTO HILL STREET, ANDERSON ROAD, LEFT INTO OLD MAIN ROAD, M, RIGHT INTO ALEXANDRA ROAD, LEFT INTO ALBERT ROAD, RIGHT INTO MALCOLM ROAD, LEFT INTO CIRCUIT ROAD, LEFT INTO WESTMEAD ROAD, RIGHT INTO MLEXANDRA ROAD, STARY'S HOSPITAL, MARIANNHILL ROAD, RIGHT INTO ROAD 559 VIA ST XAVIER SCHOOL LEFT INTO ROAD518 PASS LINDA STORE RIGHT INTO KWA NDENGEZI TOWNSHIP, ALONG TOWNSHIP FOR APPROXIMATELY4.0 KILOMETRES TO TERMINUS AT KWA NDENGEZI SHOPPING CENTRE. ROUTE 30 PERSONS AND THEIR PERSONA L EFFECTS PERSONS AND THEIR PERSONA LEFECTS KWA NDENGEZI TO PINETOWN AND RETURN FORWARD JOURNEY FROM KWA NDENGEZI (STARTING POINT OPPOSITE KWA NDENGEZI SHOPPING CENTRE) (MAGISTERIAL DISTRICT OF PINETOWN) ALONG UNNAMEDA, 0 KILOMETRES, TURN RIGHT ONTO ROAD 518 PROCEED ALONG ROAD 518 TO ROAD 468, PROCEED ALONG ROAD 468 TO THE JUNCTION WITH ROAD 85, TURN LEFT ONTO ROAD 85 CONTINUE ALONG ROAD 85 PAST THE JUNCTION OF ROAD 559, PROCEEDING ALONG ROAD 85, MARIANNHLL ROAD, RICHMOND ROAD, WESTERN INTERCHANGE AND OLD MAIN ROAD, FROM OLD MAIN ROAD TURN RIGHT INTO ANDERSON STREET TURN LEFT INTO STANFIELD LANE TO THE HILL BUS RANK. FRUNN JOURNEY FROM HILL STREET BUS RANK TURN RIGHT INTO HILL STREET AND RIGHT INTO ANDERSON STREET, FROM ANDERSON STREET TURN LEFT INTO OLD MAIN ROAD FOLLOW FORWARD JOURNEY IN REVERSE. ALTERNATE FORWARD JOURNEY FROM KWA NDENGEZI STARTING POINT OPPOSITE KWA NDENGEZI SHOPPING CENTRE (MAGISTERIAL DISTRICT OF PINETOWN) ALONG UNNAMED FROM THE STARTING POINT IN CHELSEA AVENUE LEFT ESCOM BOAD PINESIDE AVENUE BIGHT ST. JOHN'S AVENUE LEFT CROMPTON STREFT FROM THE STARTING POINT IN CHELSEA AVENUE, LEFT ESCOM HOAD, PINESIDE AVENUE, RIGHT ST. JOHN'S AVENUE, LEFT CHOMPTON STREET, RIGHT LAUTH ROAD. LEFT GLENUGIE ROAD, LEFT GLENUGIE AVENUE, RIGHT OLD MAIN ROAD, LEFT ANDERSON STREET, LEFT STANSFIELD LANE, RIGHT INTO HILL STREET BUS RANK, FROM HILL STREET BUS RANK TURN RIGHT INTO HILL STREET, RIGHT INTO ANDERSON STREET, FROM ANDERSON STREET TURN LEFT INTO OLD MAIN ROAD, VIA WESTERN INTER-CHANGE AND RICHMOND ROAD TO SWANSFIELD ROAD, TURN RIGHT INTO SWANSFIELD ROAD, LEFT INTO OLD MAIN ROAD, VIA WESTERN INTER-CHANGE AND RICHMOND ROAD TO SWANSFIELD ROAD, TURN RIGHT INTO SWANSFIELD ROAD, LEFT INTO AUBREY ROAD TO JUNCTION OR AUBREY ROAD AND RICHMOND ROAD TURN LEFT INTO GLITTS ROAD AND AND LEFT INTO SWANSFIELD ROAD, LEFT INTO AUBREY ROAD TO JUNCTION OF SWANSFIELD ROAD TO SWANSFIELD ROAD AND AND LEFT This gazette is also available free online at **www.gpwonline.co.za**



Department: Transport Province of KwaZulu-Natal GAZETTE LGKZNG22-2021-SEP

REGION: ALL

RICHMOND ROAD, TURN RIGHT INTO RICHMOND ROAD AND PROCEED ALONG RICHMOND ROAD TO JUNCTION OF RICHMOND ROAD AND RIGHT INTO ALEXANDER ROAD, TURN RIGHT INTO ALEXANDER ROAD TURN LEFT INTO ALBERT ROAD, RIGHT INTO MALCOLM ROAD TO JUNCTION OF MALCOLM ROAD, TURN LEFT INTO CIRCUIT ROAD TO JUNCTION OF CIRCUIT ROAD AND WESTMEAD ROAD TURN LEFT INTO WESTMEAD ROAD AND

MARIANNHILL ROAD. TURN RIGHT INTO ROAD 468 AND PROCEED ALONG ROAD 468 WHICH BECOMES ROAD 518 PROCEED ALONG ROAD 518 TO KWA NDENGEZI TURN RIGHT INTO ROAD 468 AND PROCEED ALONG ROAD 468 WHICH BECOMES ROAD 518 PROCEED ALONG ROAD 518 TO KWA NDENGEZI TOWNSHIP TURN OFF, TURN LEFT INTO UNNAMED ROAD AND PROCEED ALONG APPROXIMATELY4.0 KILOMETRES OF UNNAMED ROAD TO STARTING POINT OPPOSITE KWA NDENGEZI SHOPPING CENTRE.

ROUTE 32

PERSONS AND THEIR PERSONAL EFFECTS FROM KWA NDENGEZI TOWNSHIP TO MPUMALANGA COURT HOUSE AND RETURN

ROUTE DESCRIPTION

HOUTE DESCHIPTION FROM KWA NDENGEZI TOWNSHIP ALONG MAIN KWA NDENGEZI ROAD VIA LINDA STORE TO INTERSECTION OF PROVINCIAL ROAD559 THEN LEFT IN PR 559, PROCEED WITH PR 559 UNTIL INTERSECTION OF PR 559 WITH PR 454 THEN RIGHT ALONG PR 454 UNTIL INTERSECTION WITH NATIONAL ROAD N3, TUBN LEFT INTO N3 AND PROCEED ALONG THIS ROAD UNTIL THE HAMMERSDALE TURN-OFF THEN LEFT INTO PR385 TO HAMMERSDALE, PROCEED ALONG THIS ROAD UNTIL KELLY ROAD TURN-OFF, THEN LEFT INTO KELLY ROAD BUS RANK, BACK ALONG KELLY ROAD AND THEN LEFT INTO PR385, PROCEED ALONG THIS ROAD UNTIL THE MPUMALANGA TURN-OFF, THEN LEFT UNTIL MPUMALANGA MAGISTRATES COURT AND RETURN ALONG THE SAME ROUTE. ROUTE 33

TEOM KRANSKLOO F FARM DURBAN (WINTERTON) VIA CLAIRMONT ROAD (WYEBANK) FIELDS HILL 1613 PINETOWN, OLD MAIN ROAD, ANDERSON ROAD, HILL STREET BUS RANK, ANDERSON ROAD, OLD MAIN ROAD, STAPLETON ROAD, JAN SMUTS HIGHWAY, WESTERN FREEWAY B, SUBJECT TO THE RESTRICTION THAT ON JOURNEYS FROM KRANSKLOOF NO PASSENGERS BE PICKED UP AT ANY POINT WITHIN HALF A MILE FROM WYEBANK RAIWAY STATION AND ON JOURNEYS TO KRANSKLOOF NO PASSENGERS BE SET DOWN AT ANY POINT WITH IN HALF A MILE FROM WYEBANK RAILWAY STATION .

WTEDAIN RALEWAT STATES ROUTE 35 MARIANNHILL-SOLDIERS WAY BUS RANK FROM CUTSHWAYO KRAAL ALONG MF518, MR 468, MR 85, MR455, KLAARWATER ROAD, GRANADA STREET, CROSSMOOR DRIVE, MOORCROSS DRIVE, FROM CUTSHWAYO KRAAL ALONG MF518, MR 468, MR 85, MR455, KLAARWATER ROAD, GRANADA STREET, CROSSMOOR DRIVE, MOORCROSS DRIVE, FROM CUTSHWAYO GRIMSBY ROAD, SOUTH COAST ROAD, EDWIN SWALES DRIVE (F610) LINK ROAD INTO SARNIA ROAD, UMBI LO ROAD, SYDNEY

HIGGINSON HIGHWAYO KHAAL ALONG MIB 18, MH 468, MH 85, MH 459, KLAARWATEH HOAD, GHANADA STHEET, CHOSSMOOH DHIVE, MOOHCHOSS DHIVE HIGGINSON HIGHWAY, GRIMSBY ROAD, SOUTH COAST ROAD, EDWIN SWALES DRIVE (R610) LINK ROAD INTO SARNIA ROAD, UMBI LO ROAD, SYDNEY ROAD, WARWICK AVENUE, AL ICE STREET, SOLDIERS WAY BUS RANK. AND RETURN FROM SOLDIERS WAY BUS RANK ALONG QUEEN STREET, FIELD STREET, LEOPOLD STREET, MARKET ROAD, WARWICK AVENUE, WILLIAM ROAD, SYDNEY ROAD, UMBILO ROAD, SARNIA ROAD, EDWIN SWALES DRIVE (R610) SOUTH COAST ROAD, GRIMSBY ROAD, HIGGINSON HIGHWAY, LINK ROAD INTO MOORCROSS DRIVE, CROSSMOOR DRIVE, GRANADA STREET, KLAARWATER ROAD, MRI55, MR 85, MR 468, MR 518 TO TERMINUS AT CUTSHWAYO KRAAL.

ALTERNATIVELY SOLDIERS WAY BUS RANK, QUEEN STREET, RUSSEL STREET, LEOPOLD STREET, MARKET ROAD, WARWICK AVENUE.

OR SOLDIERS WAY, QUEEN STREET, ALBERT STREET, LEOPOLD STREET, MARKET ROAD, WARWICK AVENUE

FOOLD SO FROM DURBAN (VICTORIA STREET BUS RANK) TO WELBEDACHT (BHANA'S STORE) AND RETURN VIA WARWICK AVENUE, GALE STREET ALTERNATIVELY SYDNEY, UMBILO, STELLA, CARRICK, WELBEDACHT ROAD TO OUTER TERMINAL.

FROM BHANA'S STORE (WELBEDACHT) AND ROAD 751 AND ROAD 918 AND ALTERNATIVELY ROAD901 AND ROAD 601, AND INTO HIGGINSON HIGHWAY AND INTO A PORTION OF ERICA AVENUE, ALTERNATIVELY, FALCON STREET, SYRINGA AVENUE, FINCH STREET, AND ERICA ROAD (STOR/CARRICK ROAD, STELLA ROAD, UMBILO ROAD, CONGELLA ROAD, ALTERNATIVELY GALE STREET, WARWICK AVENUE AND INTO VICTORIA STREET BUS RANK EXTENSION AND RETURN VIA THE ABOVE MENTIONED ROUTES.

BOUTE 38 FROM BHANA'S STORE (WELBEDACHT) TO DURBAN VIA ROAD 915, AND ROAD 918 AND 917 AND ALTERNATIVELY ROAD901 AND 601 INTO HIGGINSON HIGHWAY, GRIMSBY ROAD, SOUTH COAST ROAD, EDWIN SWALES DRIVE, SARNIA ROAD, UMBILO, CONGELLA ROAD ALTERNATIVELY, GALE STREET, SYDNEY ROAD, WARWICK AVENUE, AND VICTORIA STREET BUS RANK EXTENSION AND RETURN VIA THE ABOVE-MENTIONED ROUTES.

SYDNEY ROAD, WARWICK AVENUE, AND VICTORIA STREET BUS RANK EXTENSION AND RETURN VIA THE ABOVE-MENTIONED ROUTES. ROUTE 39 FROM VICTORIA BUS RANK INTO WARWICK AVENUE, WILLIAMS ROAD, SYDNEY ROAD, UMBILO ROAD, CONGELLA ROAD, SARNIA ROAD, ACCESS ROAD, INTO EDWIN SWALES DRIVE, SOUTH COAST ROAD, GRIMSBY ROAD, HIGGINSON HIGHWAY, ACCESS ROAD INTO MOORCROSS DRIVE, CROSSMOOR DRIVE, GRANADA STREET, KLAARWATER ROAD, MR455, MR85, MARIANNHILL ROAD, RICHMOND ROAD, OLD MAIN ROAD, ANDERSON ROAD, STANFIELD LANE INTO HILL STREET BUS RANK, AND RETURN FROM HILL STREET BUS RANK INTO HILL STREET, ANDERSON ROAD, OLD MAIN ROAD, RICHMOND ROAD, MARIANNHILL ROAD, MR 85, MR 455, KLAARWATER ROAD, GRANADA STREET, CROSSMOOR DRIVE, LEFT INTO MOORCROSS DRIVE, ACCESS ROAD, INTO HIGGINSON HIGHWAY, GRIMSBY ROAD, SOUTH COAST ROAD, EDWIN SWALES DRIVE, ACCESS ROAD INTO SARNIA ROAD DRIVE, ACCESS ROAD, INTO HIGGINSON HIGHWAY, GRIMSBY ROAD, SOUTH COAST ROAD, EDWIN SWALES DRIVE, ACCESS ROAD INTO SARNIA ROAD UMBILO ROAD, SYDNEY ROAD, WARWICK AVENUE INTO VICTORIA BUS RANK. BOUTE 40

ROUTE 40 FROM TERMINUS IN INTAKE (MOTALA STORE) ALONG INTAKE ROAD, DEMAT ROAD, (PIILAY ROAD), PEARL ROAD, THORNTREE AVENUE, SAVANNA ROAD, ACCESS ROAD, MR 85, HIGGINSON HIGHWAY, GRIMSBY ROAD, SOUTH COAST ROAD, EDWIN SWALES DRIVE (RE10), LINK ROAD INTO SARNIA ROAD, UMBILO ROAD, SYDNEY ROAD, WARWICK AVENUE, ALICE STREET, OLD FORT ROAD, PRINCE ALFRED STREET, CATO STREET, WINDER STREET POINT ROAD, TO AUTHORISED TERMINUS AT THE END OF POINT ROAD NEAR SIGNAL ROAD. FROM TERMINAL AT POINT AT THE END OF SIGNAL ROAD ALONG POINT ROAD, BAY TERRACE, VICTORIA EMBANKMENT, STANGER STREET, ORDINANCE ROAD, LEOPOLD STREET, WARWICK AVENUE, WILLIAMS ROAD, SYDNEY ROAD, UMBILO ROAD, SARNIA, LINK ROAD INTO EDWIN SWALES DRIVE. (R610), SOUTH COAST ROAD, GRIMSBY ROAD, HIGGINSON HIGHWAY, MR85, ACCESS ROAD, SAVANNA DRIVE, THORNTREE AVENUE, PEARL ROAD, DEMAT ROAD (PILLAY ROAD), INTAKE TO TERMINUS AT MOTAL A STORE INTAKE TERMINUS AT MOTALA STORE INTAKE. BOUTE 41

ST. MARY'S HOSPITAL TO POINT ROAD

ST. MARY'S HOSPITAL TO POINT HOAD FROM TERMINAL POINT AT ST. MARY'S HOSPITAL ALONG UNNAMED ROAD, MRB5, MARIANNHILL ROAD, RICHMOND ROAD, OLD MAIN ROAD, ANDERSON ROAD, STANFIELD LANE, HILL STREET BUS RANK, INTO HILL STREET BUS RANK, ANDERSON ROAD, OLD MAIN ROAD, STAPLETON ROAD, LINK ROAD INTO N3. R103, JAN SMUTS HIGHWAY, WESTRIDGE OVERPASS BRIDGE, RAMSEY AVENUE, BEREA ROAD NORTH, OLD DUTCH ROAD, CENTENARY ROAD, MANSFIELD ROAD, WINTERTON WALK BUS RANK, MANSFIELD ROAD, CENTENARY ROAD, ALICE STREET, OLD FORT ROAD, NMR

AVENUE, SOMTSEU ROAD, STANGER STREET, PRINCE ALFRED STREET, CATO STREET, WINDER STREET, POINT ROAD, ALCE STREET, OLD FORT ROAD, MWR AVENUE, SOMTSEU ROAD, STANGER STREET, PRINCE ALFRED STREET, CATO STREET, WINDER STREET, POINT ROAD TO TERMINAL POINT AT END C POINT ROAD IN THE VICINITY OF SIGNAL ROAD. AND RETURN FROM TERMINAL POINT ALONG POINT ROAD, BAY TERRACE, VICTORIA EMBANKMENT, STANGER STREET, SOMTSEU ROAD, NMR AVENUE. WALNUT ROAD, ORDINANCE ROAD, PRIOR ROAD, OLD FORT ROAD, LEOPOLD STREET, CANONGATE ROAD, BEREA ROAD, BEREA ROAD, SOUTH, JAN SMUTS HIGHWAY. R103, N3, GLIDE OFF INTO UNNAMED ROAD LEADING TO STAPLETON ROAD, OLD MAIN ROAD, ANDERSON ROAD, STANFIELD LANE, HILL STREET BUS RANK, HILL STREET, ANDERSON ROAD, OLD MAIN ROAD, RICHMOND ROAD, MARIANNHILL ROAD, MB5, TO TERMINUS AT ST. MARY'S HOSPITAL.

ROUTE 42 FROM CORNER OF NEPTUNE DRIVE AND MERCURY CRESCENT ALONG MERCURY CRESCENT, NEPTUNE DRIVE, MILKY WAY, RIGHT INTO CENTRAL DF FROM CORNER OF NEPTUNE DRIVE AND MERCURY CRESCENT ALONG MERCURY CRESCENT, NEPTUNE DRIVE, MILKY WAY, RIGHT INTO CENTRAL DF VE, LEFT INTO CARINA ROAD, RIGHT INTO GEMINI WAY, LEFT INTO MILKY WAY, RIGHT INTO MARIANNHILL ROAD, MBS, HIGGINSON HIGHWAY, GRIMSBY ROAD, SOUTH COAST ROAD, EDWIN SWALES DRIVE (R610), ACCESS ROAD INTO SARNIA ROAD, UMBILO ROAD, SYDNEY ROAD, WARWICK AVENUE, ALICE STREET, OLD FORT ROAD, NMR AVENUE, SOMTSEU ROAD, STANGER STREET, PRINCE ALFRED STREET, CATO STREET, WINDER STREET, POINT ROAD, TO TERMINAL POINT AT THE END OF POINT ROAD IN THE VICINITY OF SIGNAL ROAD. RETURN FROM TERMINAL POINT IN POIN ROAD IN THE VICINITY OF SIGNAL ROAD, POINT ROAD, BAY TERRACE, VICTORIA EMBANKMENT, STANGER STREET, SOMTSEU ROAD, NMR AVENUE, WALNUT ROAD, ORDINANCE ROAD, LEOPOLD STREET, WARWICK AVENUE. WILLIAMS ROAD, SYDNEY ROAD, UMBILO ROAD, SARNIA ROAD, ACCESS ROAD INTO EDWIN SWALES DRIVE (R610) SOUTH COAST ROAD, GRIMSBY ROAD, HIGGINSON HIGHWAY, M R85, MARIANNHILL ROAD, MILKY WAY, RIGHT INTO GEMINI WAY, LEFT INTO CARINA ROAD, RIGHT INTO CENTRAL DRIVE, LEFT INTO MILKY WAY, RIGHT INTO NEPTUNE DRIVE, RIGHT INTO MERCURY CRESCENT TO TERMINAL POINT IN NEPTUNE DRI VE AT MERCURY CRESCENT.

CRESCENT.

ROUTE 43 HILLVIEW - SHALLCROSS - DURBAN





Department: Transport Province of KwaZulu-Natal

GAZETTE LGKZNG22-2021-SEP

REGION: ALL

SHALLCROSS-DURBAN

SHALLCROSS-DUHBAIN KLAARWATER ROAD, WINGEN WALK, RAS DASHAN STREET, HILLVIEW DRIVE, CHILTERN DRIVE, SHALLCROSS ROAD, BLUNDELL ROAD, MAIN ROAD, SARNIA ROAD, UMBILO ROAD, BEREA ROAD, WEST STREET, BRICKHILL ROAD, PINE STREET TO TERMINUS IN PINE STREET, PINE STREET ALONG PINE STREET, FIELD STREET, COMMERCIAL ROAD, PINE STREET, BRICKHILL ROAD, SMITH STREET, SYDNEY ROAD, UMBILO ROAD, SARNIA ROAD, MAIN ROAD, BLUNDELL ROAD, SHALLCROSS ROAD, CHILTERN ROAD, HILLVIEW ROAD, RAS DASHAN STREET, WINGEN WALK TO TERMINUS KLAARWATER ROAD. ROUTE 51

PINETOWN - DURBAN

FROM HILL STREET BUS TERMINUS ALONG HILL STREET ANDERSON ROAD, OLD MAIN ROAD, STAPLETON ROAD, R613, N3, R103, JAN SMUTS HIGHWAY, BRICKFIELD ROAD, TILLS CRESCENT, N3, BEREA ROAD, OLD DUTCH ROAD, ALICE STREET , MARKET ROAD INTO VICTORIA BUS RANK. ALTERNATIVELY

NS, WESTERN FREEWAY, OFF RAMP RAMSEY AVENUE, BEREA ROAD NORTH, CLEAVER ROAD BRIDGE, BEREA ROAD, WEST STREET, POINT ROAD, ROCHESTER STREET, GILLESPIE STREET, PRINCE STREET TO TERMINUS IN BELL STREET. RETURN

BELL STREET, ERSKINE TERRACE, RUTHERFORD STREET, POINT ROAD, WEST STREET, FAREWELL STREET, SMITH STREET, BEREA ROAD, & GLIDE OFF RAMP INTO BRICKFIELD ROAD, JAN SMUTS HIGHWAY, R103, N3, R613, STAPLETON ROAD, OLD MAIN ROAD, ANDERSON ROAD, STANFIELD LANE INTO HILL STREET BUS RANK. RETURN

VICTORIA STREET RANK INTO WARWICK AVENUE, CANONGATE ROAD, WESTERN FREEWAY, 10, OFF RAMP INTO BRICKFIELD ROAD, JAN SMUTS HIGHWAY, R103, N3, R613, STANFIELD LANE INTO HILL STREET BUS RANK.

ROUTE 52

SHALLCROSS- DURBAN KLAARWATER ROAD, WINGEN WALK, RAS DASHAN STREET, HILLVIEW DRIVE, CHILTERN DRIVE, SHALLCROSS ROAD, BLUNDELL ROAD, MAIN ROAD, SARNIA ROAD UMBILO ROAD, BEREA ROAD, WEST STREET, BRICKHILL ROAD, PINE STREET, TO TERMINUS IN PINE STREET, FINE STREET, ALONG PINE STREET, FIELD STREET, COMMERCIAL ROAD, PINE STREET, BRICKHILL ROAD, SMITH STREET, SYDNEY ROAD, UMBILO ROAD, SARNIA ROAD, MAIN ROAD, BLUNDELL ROAD, SHALLCROSS ROAD, CHILTERN ROAD, HILLVIEW ROAD, RAS DASHAN STREET, WINGEN WALK TO TERMINUS KLAARWATER ROAD. ROUTE 53

OUTWARD

FROM TERMINAL POINT AT INTERSECTION OF PROGRESS PLACE AND DEMAT ROAD, ALONG DEMAT MUD, RIGHT INTO THORNTREE. ALTERNATIVELY ALONG THORNTREE DRIVE INTO SAVANNAH DRIVE LEFT INTO MEADOW ROAD RIGHT INTO PEARL ROAD, ALONG PEARL ROAD RIGHT INTO

GRASSLANDS AVENUE, ALONG GRASSLAND AVENUE RIGHT INTO MEADOW ROAD, ALONG MEADOW ROAD, ALONG MEADOW ROAD, ALONG MEADOW ROAD RIGHT INTO M, ALONG MI RIGHT INTO M34 ALONG M34 RIGHT INTO WINGEN WALK, ALONG WINGEN WALK RIGHT INTO RAS DASHAN STREET, ALONG RAS DASHAN STREET, LEFT INTO HILLVIEW DRIVE INTO CHILTERN DRIVE RIGHT INTO SHALLCROSS ROAD, ALONG SHALLCROSS ROAD.

HILDIVEW DRIVE INTO CHIETERIA DRIVE RIGHT INTO SHALLCROSS ROAD, ALONG SHALLCROSS ROAD. ALTERNATIVELY LINK ROAD, HIGGINSON HIGHWAY, KLAARWATER ROAD, LEFT GRANADA STREET, LEFT CROSSMOOR DRIVE, LEFT MOORCROSS DRIVE, LINK ROAD INTO HIGGINSON HIGHWAY, GRIMSBY ROAD LEFT INTO SOUTH COAST ROAD LEFT INTO EDWIN SWALES DRIVE, LINK ROAD TO JUNCTION WITH SARNIA ROAD, TO JUNC TION WITH UMBILO ROAD, ALONG UMBILO ROAD TO JUNCTION WITH BEREA ROAD, ALONG BEREA ROAD TO JUNCTION WITH WARWICK AVENUE, ALONG WARWICK AVENUE INTO VICTORIA BUS RANK. ALTERNATIVELY

WARWICK AVENUE, ALICE STREET, GREY STREET, COMMERCIAL ROAD, SOLDIERS WAY, GARDINER STREET, WEST STREET, STANGER STREET, PINE STREET, TO TERMINUS IN PINE STREET. ALTERNATIVELY

WARWICK AVENUE, ALICE STREET, OLD FORT ROAD, BRICKHILL ROAD, PINE STREET INTO PINE STREET TERMINUS.

PINE STREET, FIELD STREET, QUEEN STREET, RUSSEL STREET, LEOPOLD STREET, WARWICK AVENUE, INTO VICTORIA BUS RANK, WARWICK AVENUE SYDNEY ROAD, UMBILO ROAD, LINK ROAD INTO EDWIN SWALES DRIVE, SOUTH COAST ROAD, GRIMSBY ROAD, HIGGINSON HIGHWAY AND FOLLOW FORWARD JOURNEY IN REVERSE TO TERMINAL TO SAVANNA PARK.

ROUTE 54 FROM KWA NDENGEZI SHOPPING CENTRE (MAGISTERIAL DISTRICT OF PINETOWN) ALONG UNNAMED ROAD IN THE TOWNSHIP OF KWA NDENGEZI RIGHT INTO MR518, 468, 85, 455 KLAARWATER ROAD, GRANADA STREET, CROSSMOOR DRIVE, MOORCROSS DRIVE, HIGGINSON HIGHWAY, GRIMSBY ROAD, SOUTH COAST ROAD, EDWIN SWALES DRIVE, SARNIA ROAD, UMBILO ROAD, BEREA ROAD, WEST STREET, STANGER STREET TO TERMINUS IN PINE STREET.

RETURN

PINE STREET TERMINUS ALONG PINE STREET, ALBERT STREET, QUEEN STREET, RUSSEL STREET, LEOPOLD STREET, MARKET ROAD, WARWICK PINE STREET TERMINUS ALONG PINE STREET, ALBERT, ALBERT, STREET, GUSSEL STREET, LEOPOLD STREET, MARKET HOAD, WARWICK AVENUE, VICTORIA BUS RANK, WARWICK AVENUE, SYDNEY ROAD, UMBILO ROAD, SARNIA ROAD, LINK ROAD INTO EDWIN SWALES DRIVE, SOUTH COAST ROAD, GRIMSBY ROAD, HIGGINSON HIGHWAY, LINK ROAD INTO MOORCROSS DRIVE, CROSSMOOR DRIVE, GRANADA STREET, KLAARWATER ROAD, MR 455, MR85 MR468, MR 518 INTO KWA NDENGEZI TOWNSHIP TO KWA NDENGEZI SHOPPING CENTRE, DRIVE, SOUTH COAST ROAD, GRIMSBY ROAD, HIGGINSON HIGHWAY, LINK ROAD INTO MOORCROSS DRIVE, CROSSMOOR DRIVE, GRANADA STREET, KLAARWATER ROAD, HIGGINSON HIGHWAY, LINK ROAD INTO MOORCROSS DRIVE, CROSSMOOR DRIVE, GRANADA STREET, KLAARWATER ROAD, MR55, MR 85, MR468, MR 518 INTO KWA-NDENGEZI TOWNSHIP TO KWA NDENGEZI SHOPPING CENTRE. ALTERNATIVELY

WEST STREET, BRICKHILL ROAD, SMITH STREET, WARWICK AVENUE TO VICTORIA BUS RANK.

KWA NDENGEZI TO DURBAN

FROM KWA NDCNGEZI SHOPPING CENTRE SITUATED WITHIN THE MAGISTERIAL DISTRICT OF PINETOWN ALONG UNNAMED ROAD-MB318, MR468, RNDM KWA NDENGEZI SHOPPING CENTRE SITUATED WITHIN THE MAGISTERIAL DISTRICT OF PINETOWN ALONG UNNAMED HOAD-MBT8, MH488, MR85, R455, KLAARWATER ROAD, GRANADA STREET, CROSSMOOR DRIVE, MOORCROSS DRIVE, ARENA PARK DRIVE, TRISULA AVENUE, CHATSWORTH CIRCLE, ROAD 337, HIGGINSON HIGHWAY, GRIMSBY ROAD, SOUTH COAST ROAD, EDWIN SWALES DRIVE (M) SARNIA ROAD, UMBILO ROAD, MOORE ROAD ALTERNATIVE GALE STREET, BEREA ROAD, WARWICK AVENUE, VICTORIA BUS RANK, WARWICK AVENUE, AL ICE STREET, OLD FORT ROAD, BRICKHILL ROAD, PINE STREET, FIELD STREET, QUEEN STREET, RUSSELL STREET, LEOPOLD STREET (M), MARKET ROAD, WARWICK AVENUE, VICTORIA BUD RANKE, MICH AVENUE, VICTORIA BUD ROAD, SOUTH COAST ROAD, BUD RANK, WARWICK AVENUE, AL ICE STREET, OLD AVENUE, VICTORIA BUS RANK

RETURN

HE I DHN FROM VICTORIA BUS RANK INTO WARWICK AVENUE, ACCESS ROAD, MARKET ROAD, WILLIAMS ROAD, ALTERNATIVE SYDNEY ROAD, UMBILO ROAD, SARNIA ROAD, (M7), EDWIN SWALES DRIVE, SOUTH COAST ROAD, GRIMSBY ROAD, HIGGINSON HIGHWAY, ROAD337, CHATSWORTH CIRCLE, TRISULA AVENUE, ARENA PARK DRIVE, MOORCROSS DRIVE, CROSSMOOR DRIVE, GRANADA STREET, KLAARWATER ROAD, M®55, MR85, MR468, MR518 INTO KWA NDENGEZI TOWNSHIP TO TERMINAL POINT AT KWA NDENGEZI SHOPPING CENTRE IN KWA NDENGEZI. ROUTE

TAFELKOP TO DUBBAN

TAFELKOP TO DURBAN FROM TERMINUS IN TAFELKOP ALONG UNNAMED ROAD PASS MOTALA STORE IN INTAKE ALONG INTAKE ROAD, DEMAT ROAD, (PILLAY ROAD), PEARL ROAD, THORNTREE AVENUE, SAVANNA ROAD, ACCESS ROAD, MR5, MR455, KLAARWATER ROAD, GRANADA STREET, CROSSMOOR DRIVE, MOORCROSS DRIVE, ARENA PARK DRIVE, TRISULA AVENUE, CHATSWORTH CIRCLE, ROAD837, HIGGINSON HIGHWAY, GRIMSBY ROAD, SOUTH COAST ROAD, EDWIN SWALES DRIVE (M7), SARNIA ROAD, UMBILO ROAD, MOORE ROAD ALTERNATIVE GALE STREET, BEREA ROAD, WARWICK AVENUE, VICTORIA BUS RANK, WARWICK AVENUE, ALICE STREET, OLD FORT ROAD, BRICKHILL ROAD, PINE STREET, FIELD STREET, OUEEN STREET, RUSSELL STREET, LEOPOLD STREET (M4), MARKET ROAD. WARWICK AVENUE, VICTORIA BUS RANK. RETURN

HE IOHN FROM VICTORIA BUS RANK INTO WARWICK AVENUE, ACCESS ROAD, MARKET ROAD, WILLIAMS ROAD, ALTERNATIVE SYDNEY ROAD, UMBILO ROAD. SARNIA ROAD, (M7), EDWIN SWALES DRIVE, SOUTH COAST ROAD, GRIMSBY ROAD, HIGGINSON HIGHWAY, ROAD337, CHATSWORTH CIRCLE, TRISULA AVENUE, ARENA PARK DRIVE, MOORCROSS DRIVE, CROSSMOOR DRIVE, GRANADA STREET, KLAARWATER ROAD, MR55, MR65, ACCESS ROAD, SAVANNA ROAD, THOMTREE AVENUE, PEARL ROAD (PILLAY ROAD), DEMAT ROAD, PASS MOTALA STORE IN INTAKE ALONG INTAKE ROAD, TO TAFELKOP TERMINUS.

FROM KWA NDENGEZI SHOPPING CENTRE IN KWA NDENGEZI ALONG UNNAMED ROAD MF518, MR468, MR85 RICHMOND ROAD, HIGGINSON HIGHWAY

GAZETTE

REGION: ALL

LGKZNG22-2021-SEP



transport

Department: Transport Province of KwaZulu-Natal

OFF RAMP INTO MOORCROSS DRIVE, MOORTON DRIVE, TRISULA AVENUE, CHATSWORTH CIRCLE, JOYHURST STREET, MAIN STREET, CHATSWORTH CIRCLE, ROAD 337 LINK ROAD INTO HIGGINSON HIGHWAY, GRIMSBY ROAD, SOUTH COAST ROAD, BLAYMEY ROAD, SOUTHERN FREE WAY OFF RAMP INTO MOORE ROAD, SYDNEY ROAD, WARWICK AVENUE, ALICE STREET, SOLDIERS WAY, INTO TERMINUS IN SOLDIERS WAY. RETURN

ERON SOLDIERS WAY BUS TERMINUS INTO QUEEN STREET, BUSSEL STREET, LEOPOLD STREET, MARKET BOAD, ON BAMP INTO SOUTHERN FROM SOLDIERS WAY BUS LEHMINUS INTO QUEEN STREET, RUSSEL STREET, LEOPOLD STREET, MARKET ROAD, ON RAMP INTO SOUTHERN FREEWAY, OFF RAMP INTO BLARNEY ROAD, SOUTH COAST ROAD, GRIMSBY ROAD, HIGGINSON HIGHWAY OFF RAMP INTO ROAD37, CHATSWORTH CIRCLE, JOYHURST STREET, MAI N STREET, CHATSWORTH CIRCLE, TRISULA AVENUE, MOORTON DRIVE, ALONG MOORTON DRIVE, MOORCROSS DRIVE ON RAMP INTO HIGGINSON HIGHWAY, HIGGINSON HIGHWAY, MB5, RICHMOND ROAD, MR468, MR518 INTO KWA NDENGEZI TOWNSHIP ALONG UNNAMED ROAD TO KWA NDENGEZI SHOPPING CENTRE. CHARTER SERVICE

CHARTER SERVICE IN TERMS OF SECTION 1 (VI) OF ACT 22 OF 2000. FROM PLACE OF BUSINESS AT 245 RICHMOND ROAD, MARIANNHILL, PINETOWN FROM WHERE THE VEHICLE WILL BE DISPATCHED TO A PRE-ARRANGED PICK UP POINT WITHIN THE PROVINCE OF KWA ZULU AND FROM SUCH POINT TO POINTS WITHIN THE REPUBLIC OF SOULH AFRICA AND RETURN TO PRE-ARRANGED PICK UP POINTS.

RETURN TO PRE-ARRANGED PICK UP POINTS. RENDER A "CHARTER SERVICE" AS CONTEMPLATED BY SECTION1 (VI) OF ACT 22 OF 2000, TO A GROUP OF PERSONS WHO HIRE THE VEHICLE AND DRIVER FOR A JOURNEY, AT A CHARGE ARRANGED BEFOREHAND, TO A COMMON DESTINATION ON A ROUTE, DATE AND TIME OF THEIR OWN CHOIC WITHIN THE SAID PROVINCE/S, AND RETURN TO THE STARTING POINT. SUBJECT TO THE CONDITIONS THAT: 1. NO "COMMUTER SERVICE" AS DEFINED BY SECTION 1 (IX), "LONG DISTANCE SERVICE" AS DEFINED BY SECTION 1 (XXXIII) OR "SCHEDULED SERVICE" AS DEFINED BY SECTION 1 (LXXII) OF ACT 22 OF 2000 WILL BE OPERATED WITHIN OR FROM PIETERMARITZBURG 2. ONCE THE VEHICLE HAS BEEN ALLOCATED TO A GROUP OF PERSONS AS SPECIFIED THE PERSONS SHALL BE PICKED UP AS A GROUP AND SET DOWN AS A GROUP NOTWITHSTANDING THE FACT THAT THE PICK-UP POINT AND THE SET DOWN POINTS NEED NOT BE THE SAME POINT. 3. THE DRIVER OF THE VEHICLE MUST BE IN POSSESSION OF A PROFESSIONAL DRIVERS PERMIT IN TERMS OF REGULATION1 15 OF THE ROAD

THE DIRUCTION THE VEHICLE MODIFIEST OF DESCRIPTION CONTRACTION AND ADDRESS OF ADDRESS

5. THE VEHICLE WILL BE AIR-CONDITIONED.
6. THE PERMIT MUST BE RENEWED BEFORE THE EXPIRY DATE.
7. THIS SERVICE MAY NOT ENCROACH ON ROUTES OR SERVICES PROVIDED BY DULY AUTHORIZED PUBLIC TRANSPORT OPERATORS.
8. THIS PERMIT SHALL BE REVIEWABLE ANNUALLY.
9. IN TERMS OF SECTION 41 (2)(A)(I) OF ACT 22 OF 2000, AND SUBJECT TO THE DEFINITION OF "APPROPRIATE REGISTRATION AUTHORITY" IN TERMS OF SECTION 41 (2)(A)(I) OF ACT 22 OF 2000, AND SUBJECT TO THE DEFINITION OF "APPROPRIATE REGISTRATION AUTHORITY" IN TERMS OF REGULATION 1 OF THE NATIONAL TRAFFIC REGULATIONS GN. P25 OF 1 7.3.2000, THE VEHICLE SHALL BE REGISTERED IN THE DISTRICT WHERE THE SERVICE COMMENCES. IF THE HOLDER IS A MEMBER OF A REGISTERED COMPANY OR CLOSE CORPORATION, HE/SHE SHALL AT ALL TIME COMPLY WITH THE STATUTES OR LEGAL PROVISIONS APPLICABLE TO THE RELEVANT BODY, WHICHEVER IS APPLICABLE.
10. THE PERMIT SHALL LAPSE UPON BREACH OF THE PROVISIONS OF SECTION 24 OF ACT 74 OF 1977.
11. NO LOUD MUSIC SHALL BE PLAYED IN THE VEHICLE.
12. THE HOLDER SHALL BE PLAYED IN THE VEHICLE.
12. THE HOLDER OF LITTER WHILE EN ROUTE SEC 20. (2)(B).
13. THE PERMIT MAY BE REVIEWED AT ANY TIME.
14. THE HOLDER OF THE PERMIT TOR OPERATING LICENCE SHALL NOT PERMIT ANY OTHER PERSON TO UNDERTAKE ROAD TRANSPORTATION UNDEI THA AUTHORITY. NOR SHALL HE/SHE ALLOW ANY PERSON TO HAVE CONTROL OVER THE PERMI T/OPERATING LICENCE IN ANY WHATSOEVER OTHER THAN WHILST IN THE EMPLOY OF THE HOLDER.
15. NO GOODS OR PERSONAL EFFECTS OF PASSENGERS MAY BE CONVEYED CONTRARY TO THE PROVISIONS OF REGULATION257 OF THE ROAD

15. NO GOODS OR PERSONAL EFFECTS OF PASSENGERS MAY BE CONVEYED CONTRARY TO THE PROVISIONS OF REGULATION257 OF THE ROAD TRAFFIC A. REGULATIONS, UNLESS SUCH GOODS ARE PLACED IN A SUITABLE GOODS COMPARTMENT, OR SO PLACED THAT IT DOES NOT OBSTRUCT ANY

ENTRANCE, EXIT OR PASSAGEWAY SO AS TO CONSTITUTE A DANGER TO PASSENGERS. 16. THE PERMIT OR OPERATING LICENCE SHALL LAPSE IMMEDIATELY UPON BREACH OF ANY OF THESE CONDITIONS AND MUST BE RETURNED TO

		transport Department: Transport Province of KwaZulu-Natal		GAZETTE LGKZNG22-2021-SEP REGION: ALL
1)	Application Num	nber: APP0132498	2)	Gazette Number: LGKZNG22-2021-SEP
3)	Applicant: FLY ID NO. IT928201 Association: NC		4)	Applicant Address: P O BOX 163 NONGOMA 3950
5)	Existing Licence ID NO. NOT APP	• Holder: NOT APPLICABLE LICABLE	6)	Existing Licence Holder Address: NOT APPLICABLE
7)	Type of applicat	ion: NEW OPERATING LICENCE	8)	Operating Licence Number: NOTAVAILABLE
9)	Vehicle Type: O	THER	10)	1 X 0 (SEATED)
11)	Region: ZULULA	ND		
12.1	KZPRERC284264 AND RETURN.	9 - FROM LOT.413 MASSON STREET AT NONGOMA TO	PRE-ARRAN	GED PICK-UP POINTS WITHIN THE PROVINCE OF KWAZULU NATAL

		transport Department: Transport Province of KwaZulu-Natal		GAZETTE LGKZNG22-2021-SEP REGION: ALL
1)	Application Nun	nber: APP0132499	2)	Gazette Number: LGKZNG22-2021-SEP
3)	Applicant: FL' ID NO. IT928201 Association: NC		4)	Applicant Address: P O BOX 163 NONGOMA 3950
5)	Existing Licence ID NO. NOT APP	• Holder: NOT APPLICABLE LICABLE	6)	Existing Licence Holder Address: NOT APPLICABLE
7)	Type of applicat	ion: NEW OPERATING LICENCE	8)	Operating Licence Number: NOTAVAILABLE
9)	Vehicle Type: O	THER	10)	1 X 0 (SEATED)
11)	Region: ZULULA	ND		
12.1	KZPRERC284264 AND RETURN.	9 - FROM LOT.413 MASSON STREET AT NONGOMA TO	PRE-ARRAN	GED PICK-UP POINTS WITHIN THE PROVINCE OF KWAZULU NATAL

	transport Department: Transport Province of KwaZulu-Natal		GAZETTE LGKZNG22-2021-SEP REGION: ALL
Application Nu	mber: APP0132504	2)	Gazette Number: LGKZNG22-2021-SEP
	ARINPINE TRANSPORT(PTY) LTD 4849/07	4)	Applicant Address: PO BOX 386 PINETOWN 3600
Existing Licence ID NO. NOT AP	e Holder: NOT APPLICABLE PLICABLE	6)	Existing Licence Holder Address: NOT APPLICABLE
Type of applica	tion: NEW OPERATING LICENCE	8)	Operating Licence Number: LGKZN1501000211
Vehicle Type: B Region: ETHEK	US WENI AND ILEMBE	10)	1 X 36+ (SEATED) + 0 (STANDING)
	168 - PERSONS AND THEIR PERSONAL EFFECTS:		
MARIANNHILL H MAIN ROAD, CF STREET, MASO POINTS. ALTERNATIVEL FROM DESAI S	HOSPITAL, MARIANNHILL ROAD, RICHMOND ROAL ROMPTON STREET, SHEPSTONE ROAD, CHELSEA N STREET, OLD MAIN ROAD, ANDERSON ROAD T Y TORE (UMLAAS) TO PINETOWN (HILL STREET BU:	D, OLD MAIN ROAD, A AVENUE, RICHMON O HILL STREET BUS S RANK) AND NEW (RMANY INDUSTRIAL AREA VIA MARIANNHILL STATION. ANDERSON ROAD, HILL STREET BUS RANK, MOODIE STREET, (ND AVENUE, PINESIDE ROAD, ESCOM ROAD, OPPENHEIMER SRANK AND RETURN VIA THE SAME ROUTE TO OUTER TERMIN SERMANY INDUSTRIAL AREA VIA MARIANNHILL STATION
GILLITTS ROAD ROUTE 2 FROM INTAKE ⁻ STATION, MARI), AND THE NORMAL ROUTE TO PINETOWN/ NEW TO PINETOWN HILL STREET BUS RANK AND NEW ANNHILL HOSPITAL, MARIANNHILL ROAD, RICHM	GERMANY AND RET GERMANY INDUSTI OND ROAD, OLD MA	CLARK ROAD, MOSS ROAD, ALEXANDER ROAD, TRAFFORD RO. TURN TO OUTER TERMINAL POINTS. RIAL AREA VIA KLAARWATER ROAD, ROAD M B 5, MARIANNHILL NN ROAD, ANDERSON ROAD, HILL STREET BUS RANK, MOODIE CHELSEA AVENUE, RICHMOND AVENUE, PINESIDE ROAD, ESCC
ROAD, OPPENH POINTS. ALTERNATIVEL FROM INTAKE	HEIMER STREET, MASON STREET, OLD MAIN ROA Y TO PINETOWN (HILL STREET BUS RANK) AND NE\	AD, ÁNDERSON ROA W GERMANY INDUS	D TO HILL STREET BUS RANK AND RETURN TO OUTER TERMIN TRIAL AREA, VIA KLAARWATER ROAD, ROAD MB5, MARIANNHIL IT ROAD, CLARK ROAD, MOSS ROAD, ALEXANDER ROAD,
TRAFFORD RO. ROUTE 3 FROM MOTALA MARIANNHILL S	AD, GILLITTS ROAD AND THE NORMAL ROUTE TO STORE TO PINETOWN AND NEW GERMANY LND STATION, MARIANNHILL HOSPITAL, MARIANNHILL) PINETOWN/ NEW G USTRIAL AREA VIA (. ROAD, RICHMOND	SERMANY AND RETURN TO OUTER TERMINALS POINTS. JNNAMED ROADS INTAKE ROAD, KLAARWATER ROAD, ROAD M ROAD,014 MAIN ROAD, ANDERSON ROAD, HILL STREET BUS RA
ESCOM ROAD, TERMINAL POIN ALTERNATIVEL	OPPENHEIMER STREET, MASON ROAD, OLD MAI NTS. Y	N ROAD, ANDERSOI	E ROAD, CHELSEA AVENUE, RICHMOND ROAD, PINESIDE ROAD
MARIANNHILL S ROAD, TRAFFO ROUTE 4	STATION, MARIANNHILL HOSPITAL, MARIANNHILL IRD ROAD, GILLITTS ROAD AND THE NORMAL RO	ROAD, WESTMEAD	JNNAMED ROAD, INTAKE ROAD, KLAARWATER ROAD. ROAD MI ROAD, CIRCUIT ROAD, CLARK ROAD, MOSS ROAD. ALEXANDE! / NEW GERMANY AND RETURN TO OUTER TERMINAL POINTS. IERRMANY INDUSTRIAL AREA VIA MARIANNHILL HOSPITAL,
MARIANNHILL F STREET, SHEP ROAD, OLD MA ROUTE 5	ROAD, RICHMOND ROAD, OLD MAIN ROAD, ANDE STONE ROAD, BLAZE ROAD, CHELSEA AVENUE, I IN ROAD, ANDERSON ROAD, HILL STREET BUS R	RSON ROAD, HILL S RICHMOND AVENUE ANK AND RETURN T	TREET BUS RANK, MOODIE STREET, OLD MAIN ROAD, CROMPT ;, PINESIDE ROAD, ESCOM ROAD, OPPENHEIMER STREET, MAS 'O OUTER TERMINAL POINTS.
MARIANNHILL F	ROAD, RICHMOND ROAD, OLD MAIN ROAD, ANDE DAD, BLAZE ROAD, CHELSEA AVENUE, RICHMON SON ROAD TO HILL STREET BUS RANK, RETURN	RSON ROAD, HILL S ID AVENUE, ROAD, E	ERMANY INDUSTRIAL AREA, VIA MARIANNHILL HOSPITAL, TREET BUS RANK, STREET, OLD MAIN ROAD, CROMPTON STRE SCOM ROAD, OPPENHEIMER STREET, MASON ROAD, OLD MAI AL POINTS.
VIA MARIANNH ROAD, GILLITTS ROUTE 6	ILL HOSPITAL, MARIANNHILL ROAD, WESTMEAD F S ROAD, AND THE NORMAL ROUTE TO PINETOWN	N/ NEW GERMANY A	
ROAD 917, HIG MOBENI TO PIN	GINSON HIGHWAY, GRIMSBY ROAD, LEICESTER F IETOWN AND NEW GERMANY	ROAD, AND RETURN	OAD MR85, UNNAMED ROAD, STREET, ROAD 1101, ROAD 934, I TO CORNER TERMINAL POINTS. IAD, HIGGINSON HIGHWAY VIA ALL SLIPWAYS ALONG HIGGINSO
ROAD, INTO HA ANDERSON RO	NS DETTMAN HIGHWAY, RIGHT ONTO (MI) HIGGI	NSON HIGHWAY, (M NK, HILL STREET, A	NGHT INTO CROSSMOOR ROAD, GRANADA STREET, KLAARWA 1) MARIANNHILL ROAD, RICHMOND ROAD, OLD MAIN ROAD, NDERSON ROAD, OLD MAIN ROAD, CROMPTON, SHEPSTONE NTO HILL STREET.
KLAARWATER I ROUTE 7	ROAD, GRANADA STREET, CROSSMOOR DRIVE, I	MOORTON DRIVE, C	. ROAD, (MI) HIGGINSON HIGHWAY, (MI) HANS DETTMAN, LINIC ROAD, HIGGINSON HIGHWAY, GRIMSBY ROAD.
HILL STREET B ROUTE 8 FROM MARIANI	US RANK AND RETURN VIA MOODIE STREET TO (NRIDGE TOWNSHIP TO DURBAN (VICTORIA STRE	OUTER TERMINAL P ET BUS RANK) VIA N	MARIANNHILL ROAD, ROAD MR85, HIGGINSON HIGHWAY, GRIMS
AND RETURN VICTO ROAD, GRIMSB	COAST ROAD, SARNIA ROAD, UMBILO ROAD, SYE PRIA STREET BUS RANK, WARWICK AVENUE, WILI Y ROAD, HIGGINSON HIGHWAY, ROAD MR85, MAI	LIAMS ROAD, CANBI	ERRA ROAD, SYDNEY ROAD, UMBILO ROAD, ROAD, SOUTH CO/
FROM MARIANI RICHMOND RO FREEWAY, ANI	AD , SWANFIELD ROAD, BIERS RÀNK, GILLITTS R D RETURN VIA MANSFIELD ROAD , CENTENARY F ELD ROAD, BIERS RANK,GILLITTS ROAD, RICHMC	OAD, RICHMOŃD RO ROAD, MARKET ROA	MARIANNHILL ROAD, ST. MARY'S HOSPITAL, MARIANNHILL ROA DAD, OLD MAIN ROAD, KIRK ROAD, NATIONAL ROAD N3, WESTE ID, LEOPOLD STREET, BEREA ROAD, OFF RAMP INTO RICHMON NHILL ROAD, ST. MARY'S HOSPITAL , MARIANNHILL ROAD INTO



Department: Transport Province of KwaZulu-Natal LGKZNG22-2021-SEP

GAZETTE

REGION: ALL

MARIANNHILL ROAD, RICHMOND ROAD, OLD MAIN ROAD, GLENUGIE ROAD, LAUTH ROAD, CROMPTON STREET, SHEPSTONE ROAD, BLAZE ROAD, CHELSEA AVENUE, RICHMOND AVENUE, VALLEY VIEW ROAD, RICHMOND AVENUE, ESCOM ROAD, HENDERSON ROAD, OPPENHEIMER STREET, MASON ROAD, OLD MAIN ROAD AND RETURN TO OUTER TERMINAL POINTS.
1 (B) FROM UMLAAS STORE TO PINETOWN VIA MARIANNHILL STATION, MARIANNHILL HOSPITAL, MARIANNHILL ROAD, RICHMOND ROAD, OLD MAIN ROAD, AND RETURN TO OUTER TERMINAL POINTS.
2 (A) FROM INTAKE TO PINETOWN AND NEW GERMANY INDUSTRIAL AREAS VIA KLAARWATER ROAD, CROMPTON STREET, SHEPSTONE ROAD, BLAZE ROAD, CHAGNA, CHAGNA, MARIANNHILL ROAD, RICHMOND ROAD, OLD MAIN ROAD, OLD MAIN ROAD, AND RETURN TO OUTER TERMINAL POINTS.
2 (A) FROM INTAKE TO PINETOWN AND NEW GERMANY INDUSTRIAL AREAS VIA KLAARWATER ROAD, ROAD MRBS, MARIANNHILL STATION.
MARIANNHILL HOSPITAL, MARIANNHILL ROAD, OLD MAIN ROAD, GLENUGIE ROAD, LAUTH ROAD, CROMPTON STREET, SHEPSTONE ROAD, BLAZE ROAD, CHELSEA AVENUE, RICHMOND AVENUE, VALLEY VIEW ROAD, RICHMOND AVENUE, ESCOM ROAD, HENDERSON ROAD, OPPENHEIMER STREET, MASON ROAD, OLD MAIN ROAD AND RETURN TO OUTER TERMINAL POINTS.
2 (B) FROM INTAKE TO PINETOWN VIA KLAARWATER ROAD, ROAD MRBS, MARIANNHILL STATION, MARIANNHILH HOSPITAL, MARIANNHILL ROAD, RICHMOND ROAD, OLD MAIN ROAD, AND RETURN TO OUTER TERMINAL POINTS.
3 (A) FROM MOTALA STORE TO PINETOWN AND NEW GERMANY INDUSTRIA L AREAS VIA UNNAMED ROAD, INTAKE ROAD, KLAARWATER ROAD, KIAGS ROAD, ANDERSON ROAD, OLD MAIN ROAD, GLENUGIE ROAD, LAUTH ROAD, RICHMOND ROAD, OLD MAIN ROAD, BLAZE ROAD, CHELSEA AVENUE, RICHMOND AVENUE, VALLEY VIEW ROAD, RICHMOND AVENUE, ESCOM ROAD, OLD MAIN ROAD, BLAZE ROAD, CHELSEA AVENUE, RICHMOND AVENUE, VALLEY VIEW ROAD, RICHMOND AVENUE, ESCOM ROAD, OLD MAIN ROAD, OLD MAIN ROAD, AND RETURN TO OUTER TERMINAL POINTS.
3 (A) FROM MOTALA STORE TO PINETOWN AND NEW GERMANY INDUSTRIA L AREAS VIA UNNAMED ROAD, INTAKE ROAD, KLAARWATER ROAD, LAUTH ROAD, RICHMOND AVENUE, VALLEY VIEW ROAD, RI

ROAD AND RETURN TO OUTER TERMINAL POINTS. ROUTE 11

PERSONS AND THEIR PERSONAL EFFECTS

MARIANNHILL TOWNSHIP TO PINETOWN (HILL STREET BUS RANK) AND NEW GERMANY INDUSTRIAL AREA VIA UNNAMED ROAD , MARIANNHILL HOSPITAL, MARIANNHILL ROAD, RICHMOND ROAD, MAIN ROAD, CROMPTON SHEPSTONE ROAD, BLAZE ROAD, CHELSEA AVENUE, RICHMOND AVENUE, PINESIDE ROAD, ESCOM ROAD, OPPENHEIMER STREET, MASON ROAD, OLD MAIN ROAD, ANDERSON ROAD TO HILL STREET BUS RANK AND RETURN

ROUTE 12 MARIANNRIDGE TOWNSHIP TO DURBAN

MARIANNRIDGE TOWNSHIP TO DURBAN (U) INWARDS FROM TERMINAL POINT IN NEPTUNE DRIVE AT MERCURY CRESCENT, THEN LEFT ALONG MERCURY CRESCENT, RIGHT INTO NEPTUNE DRIVE, LEFT INTO MILKY WAY, RIGHT INTO CENTRAL DRIVE, LEFT INTO CARINA ROAD, RIGHT INTO GEMINI WAY, LEFT INTO MILKY WAY, CROSS OVER RICHMOND ROAD, OLD RICHMOND ROAD, CROSS OVER 455, OLD RICHMOND ROAD, SARNIA ROAD, R610, N2, N3, WESTERN FREEWAY, RAMSEY AVENUE, BEREA ROAD NORTH, OLD DUTCH ROAD, ALICE STREET, CENTENARY ROAD, MANSFIELD ROAD TO WINTERTON WALK BUS RANK.

AS PER ROUTE (I) ABOVE TO GEMINI WAY, THEN MILKY WAY, CROSS OVER RICHMOND ROAD, OLD RICHMOND ROAD, MR55, R610, THENCE AS PER ROUTE (I) TO TERMINAL POINT AT WINTERTON WALK BUS RANK. (II) OUTWARDS

WINTERTON WALK BUS RANK, MANSFIELD ROAD, CENTENARY ROAD, MARKET ROAD, LEOPOLD STREET, CANONGATE ROAD , BEREA ROAD. BEREA ROAD SOUTH, WESTERN FREEWAY, N3, N2, R610, SARNIA ROAD, OLD RICHMOND ROAD, CROSS OVER RICHMOND ROAD, MILKY WAY, RIGHT INTO GEMINI WAY, LEFT INTO CARINA ROAD, RIGHT INTO CENTRAL DRIVE, LEFT INTO MILKY WAY, RIGHT INTO NEPTUNE DRIVE, RIGHT INTO MERCURY CRESCENT TO TERMINAL POINT IN NEPTUNE DRIVE AT MERCURY CRESCENT. (IV) ALTERNATIVELY AS PER ROUTE (III) ABOVE TO R610, THEN MR 455, OLD RICHMOND ROAD, CROSS OVER RICHMOND ROAD, MILKY WAY, THENCE AS PER ROUTE (III)

TO TERMINAL POINT IN NEPTUNE DRIVE AT MERCURY CRESCENT

PERSONS AND THEIR PERSONAL EFFECTS

FEMOLUTSHWAYO'S KRAAL ADJOINING JOE BHANA'S FARM TO NEW GERMANY FROM CUTSHWAYO'S KRAAL ADJOINING JOE BHANA'S FARM ALONG MR518, 468, 85 MARIANNHILL ROAD, TURN LEFT INTO MONASTERY/ ST. MARY'S JUNCTION AND TRAVEL ALONG OLD MR85 MARIANNHILL ROAD UNTIL WE REACH THE MONASTERY/ ST. MARY'S BUS STOP, MAKE U TURN AND TRAVE ALONG OLD MR 85, MARIANNHILL ROAD, AT THE T JUNCTION TURN LEFT INTO MARIANNHILL ROAD, WESTMEAD ROAD, CIRCUIT ROAD, CLARK ROAD, AL EXINDER ROAD, BUCHMOND ROAD, STANDED AD AN UNDER POAD. ALEXNNDER ROAD, RICHMOND ROAD, SWANFIELD ROAD, AUBREY ROAD. ROUTE 14

MARIANNRDGE TO PINETOWN AND NEW GERMANY

TROM TERMINAL POINT IN NEPTUNE DRIVE AT MERCURY CRESCENT THEN LEFT ALONG MERCURY CRESCENT, RIGHT INTO NEPTUNE DRIVE, LEFT INTO MILKY WAY, RIGHT INTO CENTRAL DRIVE, LEFT INTO CARINA ROAD, RIGHT INTO GEMINI WAY, LEFT INTO MILKY WAY, LEFT INTO MARIANNHILL ROAD, RICHMOND ROAD, OLD MAIN ROAD, ANDERSON ROAD, STANFIELD LANE, INTO HILL BUS RANK, INTO HILL STREET, ANDERSON ROAD, OLD MAIN ROAD, GLENUGIE ROAD, LAUTH ROAD, CROMPTON STREET, SHEPSTONE ROAD, OTTO VOLEK ROAD, VALLEY VIEW ROAD, ESCOM ROAD, CHELSEA AVENUE, BLASE ROAD, TO TERMINUS AT NOTEX FACTORY.

FROM NOTEX FACTORY IN BLASE ROAD, ALONG BLASE ROAD, CHELSEA AVENUE, ESCOM ROAD, VALLEY VIEW ROAD, OTTO VOLEK ROAD SHEPSTONE ROAD, CROMPTON STREET, LAUTH ROAD, GLENGIE ROAD, OLD MAIN ROAD, ANDERSON ROAD, STANFORD LANE, INTO HILL STREET BUS RANK, INTO HILL STREET, ANDERSON ROAD, OLD MAIN ROAD, RICHMOND ROAD, MARIANNHILL ROAD, MILKY WAY, LEFT INTO GEMINI WAY, LEFT INTO CARINA WAY, RIGHT INTO CENTRAL DRIVE, LEFT INTO MILKY WAY, RIGHT INTO NEPTUNE DRIVE, RIGHT INTO MERCURY CRESCENT TO TERMINA POINT IN NEPTUNE DRIVE IT MERCURY CRESCENT.

ROUTE 15 MARIANNRIDGE TOWNSHIP TO DURBAN (WINTERTON ROAD BUS RANK) FROM THE CORNER OF NEPTUNE DRIVE AND MERCURY CRESCENT ALONG MERCURY CRESCENT, NEPTUNE DRIVE, MILKY WAY, MARIANNHILL ROAD RICHMOND ROAD, SWANFIELD ROAD, AUBREY ROAD, GILLITTS ROAD INTO SURPRISE FARM BUS RANK (BIERS RANK) SWANFIELD, RICHMOND ROAD, OLD MAIN ROAD, ANDERSON ROAD, STANFIELD LANE INTO PINETOWN HILL STREET BUS RANK THEN ALONG HILL STREET, ANDERSON ROAD, OLD MAIN ROAD, ANDERSON ROAD, STANFIELD LANE INTO PINETOWN HILL STREET BUS RANK THEN ALONG HILL STREET, ANDERSON ROAD, OLD MAIN ROAD, STAPLETON ROAD, GLIDE ON N3, R 103, JAN SMUTS HIGHWAY, BRICKFIELD ROAD, TO WINTERTON ROAD BUS RANK, AND RETURN FREEWAY) RAMSEY AVENUE, BEREA ROAD, OLD DUTCH ROAD, CENTENAR Y ROAD, MANSFIELD ROAD, TO WINTERTON ROAD BUS RANK, AND RETURN FROM WINTERTON ROAD BUS RANK ALONG MANSFIELD ROAD, CENTENARY ROAD, MANSFIELD ROAD, LOPOLD STREET, CANONGATE ROAD, N3, (WESTERN FREEWAY), OFF RAMP INTO BRICKFIELD ROAD, JAN SMUTS HIGHWAY, R103, GLIDE OF INTO UNNAMED ROAD LEADING TO STAPLETON ROAD, DUD MAIN ROAD, ANDERSON ROAD, OLD MAIN ROAD, SWANFIELD LANE, INTO PINETOWN HILL STREET BUS RANK THEN ALONG HILL STREET, ANDERSON ROAD, SWANFIELD ROAD, AUBREY ROAD, GILLITTS ROAD, INTO SURPRISE FARM BUS RANK (BIERS RANK), SWANFIELD ROAD, RICHMOND ROAD, MARIANNHILL ROAD, MULKY WAY, NEPTUNE DRIVE, TO THE TERMINUS AT THE COMER OF NEPTUNE DRIVE AND MERCURY CRESCENT. ROUTE 16 BOUTE 16

PERSONS AND THEIR PERSONAL EFFECTS FROM TERMINAL POINT TO NEPTUNE DRIVE AT MERCURY CRESCENT THEN LEFT ALONG MERCURY CRESCENT, RIGHT INTO NEPTUNE DRIVE, LEFT FROM TERMINAL POINT TO NEPTUNE DRIVE AT MERCURY CRESCENT THEN LEFT ALONG MERCURY CRESCENT, RIGHT INTO NEPTUNE DRIVE, LEFT INTO MILKY WAY, RIGHT INTO CENTRA L DRIVE, LEFT INTO CARINA ROAD, RIGHT INTO GEMINI WAY, LEFT INTO MIKY WAY, LEFT INTO MIKY ROAD, RICHMOND ROAD, OLD MAIN ROAD, ANDERSON ROAD, STANFIELD LANE, INTO HILL STREET BUS RANK, INTO HILL STREET, ANDERSON ROAD, OLD MAIN ROAD. STAPLETON ROAD, LINK ROAD N3, R 103, JAN SMUTS HIGHWAY, GLIDE ONTO N8, WESTERN FREEWAY, OLD DUTCH ROAD, CENTENARY ROAD, MANSFIELD ROAD INTO WINTERTON WALK BUS RANK, FROM WINTERTON WALK BUS RANK INTO MAISTELD ROAD, CENTENARY ROAD, MARKET ROAD, LEOPOLD STREET, CANONGATE ROAD, N8 WESTERN FREEWAY, GLIDE ON INTO JAN SMUTS HIGHWAY, RI03, GLIDE OFF INTO UNNAMED ROAD LEADING TO STAPLETON ROAD, STAPLETON ROAD, OLD MAIN ROAD, ANDERSON ROAD, STANFIELD LANE, INTO HILL STREET BUS RANK, INTO HILL STREET, ANDERSON ROAD, OLD MAIN ROAD, OLD MAIN ROAD, MANDERSON ROAD, STANFIELD LANE, INTO HILL STREET BUS RANK, INTO HILL STREET, MILKY WAY, RIGHT NEPTUNE DRIVE, RIGHT MERCURY CRESCENT, TO TERMINAL POINT IN NEPTUNE DRIVE AT MERCURY CERSCENT. CRESCENT

FROM MARIANNHILL, RICHMOND, OLD MAIN, ANDERSON ROADS, HILL AND MOODIE STREETS, OLD MAIN, STAPLETON ROAD, NATIONAL Nº ROADS, JAN SMUTS HIGHWAY, RANDLES ROAD, BRICKFIELD ROADS, TILLS CRESCENT, GLIDE ON FREEWAY, BEREA, OLD DUTCH, LEATHERN, MANSFIELD ROADS TO BUS RANK AND RETURN.

FROM DEMAT (TERMINAL POINT AT E.M. MOTALA STORE) VIA DEMAT ROAD, INTAKE ROAD, KLAARWATER ROAD, MB5, MR 455, KLAARWATER ROAD,



Department: Transport Province of KwaZulu-Natal GAZETTE LGKZNG22-2021-SEP

REGION: ALL

SHALLCROSS ROAD, BLUNDELL ROAD, MAIN ROAD, SARNIA ROAD, UNNAMED ROAD, SARNIA ROAD, UMBILO ROAD, SYDNEY ROAD, WARWICK AVENUE, INTO VICTORIA BUS TERMINUS AND RETURN FROM VICTORIA BUS TERMINUS INTO WARWICK AVENUE, WILLIAMS ROAD, SYDNEY ROAD, UMBILO ROAD, SARNIA ROAD, MAIN ROAD, BLUNDELL ROAD, SHALLCROSS ROAD, KLAARWATER ROAD, MR455, MR 85, KLAARWATER ROAD, INTAKE ROAD, DRAAT ROAD, TO TERMINICA AT EXAMONAL A CTORY A DESTANT. ROAD, DEMAT ROAD, TO TERMINUS AT E.M MOTALA STORE AT DEMAT. ROUTE 18

DEMAT TO DURBAN PERSONS AND THEIR PERSONAL EFFECTS

DEMAT (TERMINAL POINT AT E.M. MOTALA STORE) ALONG DEMAT ROAD (PILLAY'S ROAD) RIGHT INTO PEARL ROAD, LEFT INTO THORNTREE AVENUE, INTO SAVANNA ROAD, LEFT INTO ACCESS ROAD, RIGHT INTO M®5, LEFT INTO MR 455, RIGHT INTO KLAARWATER ROAD, RIGHT INTO GRANADA STREET, LEFT INTO CROSSMONR DRIVE, LEFT INTO MOORCROSS DRIVE, LEFT INTO SLIPWAY INTO HIGGINSON HIGHWAY, GRIMSBY ROAD , LEFT INTO SOUTH COAST ROAD, LEFT INTO EDWIN SWALES DRIVE (P610) ACCESS ROAD INTO SARNIA ROAD, UMBILO ROAD, SYDNEY ROAD, WARWICK

INTO SOUTH COAST HOAD, LEFT INTO EDWIN SWALES DHIVE (HE10) ACCESS HOAD INTO SANNA HOAD, UMBILO HOAD, SYDNEY HOAD, WARWICK AVENUE, INTO VICTORIA STREET BUS RANK. FROM VICTORIA STREET BUS RANK INTO WARWICK AVENUE, WILLIAMS ROAD, SYDNEY ROAD, UMBILO ROAD, SARNIA ROAD, ACCESS ROAD IN TO EDWIN SWALES DRIVE (R610) RIGHT INTO SOUTH COAST ROAD, RIGHT INTO GRIMSBY ROAD, HIGGINSON HIGHWAY, ACCESS ROAD INTO MOORCROSS DRIVE, RIGHT INTO CROSSMOOR DRIVE, RIGHT INTO GRANADA STREET, LEFT INTO KLAARWATER ROAD, LEFT INTO ME455, RIGHT INTO MR 85, LEFT INTO ACCESS ROAD, INTO SAVANNA DRIVE, IN TO THORNTREE AVENUE INTO PEARL ROAD, LEFT INTO DEMAT ROAD (PILLAY ROAD TO TERMINUS AT E.M MOTALA STORE IN DEMAT.

TO TERMINUS AT E.M. MOTALA STORE IN DEIVIAL. ROUTE 19 FROM INTAKE (MOTALA STORE) TO DURBAN (VICTORIA STREET BUS RANK) VIA UNNAMED ROAD, INTAKE ROAD, KLAARWATER ROAD, ROAD MR85, UNNAMED ROAD, GRANADA STREET, ROAD 1101, ROAD 934, ROAD 917, INTO SLIPWAY AND THEN ALONG HIGGINSON HIGHWAY, GRIMSBY ROAD, SOUTH COAST ROAD, EDWIN SWALES V C DRIVE, SARNIA ROAD, UNBILO ROAD, CONGELLA ROAD, SYDNEY ROAD, WARWICK AVENUE, TO TERMINAL POINT AT VICTORIA STREET BUS RANK AND RETURN VIA WARWICK AVENUE, WILLIAMS ROAD, CANBERRA ROAD, SYDNEY ROAD, CONGELLA ROAD, UMBILO ROAD, SARNIA ROAD, EDWIN SWALES V C DRIVE, SOUTH COAST ROAD, GRIMSBY ROAD, HIGGINSON HIGHWAY, INTO SLIPWAY AND THEN ALONG ROAD, SARNIA ROAD, EDWIN SWALES V C DRIVE, SOUTH COAST ROAD, GRIMSBY ROAD, HIGGINSON HIGHWAY, INTO SLIPWAY AND THEN ALONG ROAD 917, ROAD 934, ROAD 1101, GRANADA STREET, UNNAMED ROAD, ROAD MR85, KLAARWATER ROAD, INTAKE ROAD, UNNAMED ROAD TO ALONG ROAD 917, ROAD 934, ROAD 1101, GRANADA STREET, UNNAMED ROAD, ROAD MR85, KLAARWATER ROAD, INTAKE ROAD, UNNAMED ROAD TO TERMINAL POINT AT MOLALA STORE. ROUTE 20

ROUTE 20 FROM MARINPINE'S BUS DEPOT IN MARIANNHILL TO POINT AND RETURN FROM MARINPINE'S BUS DEPOT IN MARIANNHILL, ALONG MR 468, RIGHT INTO MR 85, LEFT I NTO M R455, RIGHT INTO KL AARWATER ROAD, RIGHT INTO GRANADA STREET, LEFT INTO ROAD 1101 (CROSSMOOR,) LEFT INTO ROAD 917 (MOORCROSS DRIVE,) LINK ROAD INTO HIGGINSON HIGHWAY, ALONG HIGGINSON HIGHWAY INTO GRIMSBY ROAD, LEFT INTO SOUTH COAST ROAD, ALONG SOUTH COAST ROAD, LEFT INTO EDWIN SWALES VC DRIVE (R610) LINK ROAD INTO SARNIA ROAD, UMBILO ROAD, RIGHT INTO SYDNEY ROAD, WARWICK AVENUE, RIGHT INTO ALICE STREET, ALONG ALICE STREET, INTO OLD FORT ROAD, RIGHT INTO PRINCE ALFRED STREET, ALONG PRINCE ALFRED STREET, INTO CATO STREET, LEFT INTO WINDER STREET, ALONG WINDER STREET, RIGHT INTO POINT ROAD TO AUTHORIZED TERMINAL POINT AT THE END OF POINT ROAD IN VICINITY OF SIGNAL ROAD

AND RETURN FROM TERMINAL POINT AT END OF POINT ROAD IN THE VICINITY OF SIGNAL ROAD, ALONG POINT ROAD, LEFT INTO AND ALONG BAY AND RETURN FROM TERMINAL POINT AT END OF POINT ROAD IN THE VICINITY OF SIGNAL ROAD, ALONG POINT ROAD, LEFT INTO AND ALONG BAY TERRACE, LEFT INTO AND ALONG VICTORIA EMBANKMENT, RIGHT INTO AND ALONG STANGER STREET, LEFT INTO AND ALONG ORDNANCE ROAD, RIGHT INTO PRIOR ROAD, ALONG PRIOR ROAD, LEFT INTO AND ALONG OLD FORT ROAD, INTO AND ALONG LEOPOLD STREET, LEFT INTO AND ALONG MARKET ROAD, LEFT INTO WARWICK AVENUE, RIGHT INTO WILLIAMS ROAD, INTO SYDNEY ROAD, LEFT INTO UMBILO ROAD, INTO SARNIA ROAD, LINK ROAD INTO EDWIN SWALES DRIVE 8610), RIGHT INTO SOUTH COAST ROAD, ALONG SOUTH COAST ROAD, RIGHT INTO GRIMSBY ROAD, INTO HIGGINSON HIGHWAY, ALONG HIGGINSON HIGHWAY LINK ROAD INTO ROAD 601 (ARENA PARK) ROAD 917 (MOORCROSS DRIVE), RIGHT INTO ROAD 917 (MOORCROSS DRIVE), RIGHT INTO ROAD 1101 (CROSSRNOOR DRIVE), ALONG CROSSMOOR DRIVE, RIGHT INTO GRANADA STREET, LEFT INTO KLAARWATER ROAD, LEFT INTO MR455 RIGHT INTO MR 85, LEFT INTO MR 468 TO TERMINAL POINT AT MARINPINE'S BUS DEPOT. ROUTE 21 - CIRCULAR SERVICE FROM CUTSHWAYO'S KRAAL ADJOINING JOE BHANAS FARM TO MALVERN SHOPPING CENTRE PERSONS AND THEIR PERSONAL FEFECTS.

FROM CUTSHWAYO'S KRAAL ADJOINING JOE BHANAS FARM TO MALVERN SHOPPING CENTRE PERSONS AND THEIR PERSONAL EFFECTS FROM CUTSHWAYO'S KRAAL ADJOINING JOE BHANA'S FARM ALONG MR518, 468, 85, 455, RIGHT INTO KLAARWATER ROAD, RIGHT INTO GRANADA STREET, LEFT INTO ROAD 1101, LEFT INTO 917, LEFT INTO RAMP INTO HIGGINSON HIGHWAY, LEFT OFF RAMP INTO ASTRAL DRIVE, ALONG ASTRAL DRIVE, ERICA AVENUE, CROSS BRIDGE (UMHLATUZANA RIVER) INTO GARRICK ROAD, (CAVENDISH RAILWAY STATION) TURN LEFT OVER RAILWAY BRIDGE, PROCEED ALONG GARRICK ROAD, TURN LEFT INTO STELLA ROAD, ALONG STELLA ROAD, TURN RIGHT INTO RIDLEY PARK ROAD, RIGHT INTO MAIN ROAD (MALVERN RAILWAY STATION) ALONG MAIN ROAD, INTO SARNIA ROAD, TURN RIGHT INTO STELLA ROAD, TURN LEFT GARRICK ROAT OVER RAILWAY BRIDGE, TURN RIGHT (CAVENDISH RAILWAY STATION) GARRICK ROAD, ACROSS BRIDGE (UMHLATUZANA RIVER) INTO ERICA AVENUE ASTRAL DRIVE, UNDER WESTCLIFF RAILWAY STATION BRIDGE, TURN RIGHT ONTO RAMP INTO HIGGINSON HIGHWAY, INTO ROADD11, TURN LEFT GARRICK ROAT INTO RAIN ROAD 17, TURN RIGHT (CAVENDISH RAILWAY STATION) GARRICK ROAD, ACROSS BRIDGE (UMHLATUZANA RIVER) INTO ERICA AVENUE ASTRAL DRIVE, UNDER WESTCLIFF RAILWAY STATION BRIDGE, TURN RIGHT ONTO RAMP INTO HIGGINSON HIGHWAY, INTO ROADD11, TURN RIGHT INTO RAMP INTO HIGGINSON HIGHWAY, INTO ROADD11, TURN RIGHT INTO RANDA STREET, LEFT INTO KLAARWATER LEFT INTO MA455, 85, 468, 518, TO TERMINUS AT CUTSHWAYO'S KRAAL ADJOINING JOE BHANA'S FARM. SUBJECT TO THE CONDITION THAT ON THE FORWARD TRIP TO MALVERN SHOPPING CENTRE NO PASSENGERS BE PICKED UP AFTER THE JUNCTION OF ROAD 601 AND ROAD 917 IS REACHED AND ON THE RETURN TRIP FROM MALVERN SHOPPING CENTRE NO PASSENGERS BE SET DOWN UNTIL THE OF ROAD 601 AND ROAD 917 IS REACHED.

OF BOAD 601 AND BOAD 917 IS REACHED

SUBJECT TO THE FURTHER CONDITION THAT APPLICANT OBTAINS PERMISSION FROM THE MUNICIPALITY TO OPERATE THE SERVICE BOUTE 22

MARIANNHILL TO DURBAN (FREEWAY EXPRESS) FROM MARINPINE BUS DEPOT IN MARIANNHILL ALONG MR 468, MR 85, HIGGINSON HIGHWAY, GRIMSBY ROAD, SOUTH COAST ROAD, BLAMEY ROAD, LINK ROAD INTO SOUTHERN FREEWAY, LINK ROAD INTO MOORE ROAD, MOORE ROAD, SYDNEY ROAD, WARWICK AVENUE INTO VICTORIA STREET BUS BANK

AND RETURN

FROM VICTORIA STREET BUS RANK ALONG WARWICK AVENUE, WILLIAMS ROAD, LINK ROAD INTO SOUTHERN FREEWAY, LINK ROAD INTO BLAMEY ROAD, SOUTH COAST ROAD, GRIMSBY ROAD, HIGGINSON HIGHWAY, MR5, MR 468, TO TERMINUS AT MARINPINE BUS DEPOT IN MARIANNHILL. ROUTE 23 MARIANNRIDGE TO POINT ROAD

MARIANNRIDGE TO POINT ROAD FROM THE CORNER OF NEPTUNE DRIVE AND MERCURY CRESCENT ALONG MERCURY CRESCENT, NEPTUNE DRIVE, MILKY WAY, LEFT, RIGHT INTO CENTRAL DRIVE, LEFT IN TO CARINA ROAD, RIGHT INTO GEMINI WAY, LEFT INTO MILKY WAY, LEFT INTO MARIANNHILL ROAD, RICHMOND ROAD, OLD MAIN ROAD, STAPLETON ROAD, LINK ROAD N3, R 103, JAN SMUTS HIGHWAY, WESTRIDGE OVERPASS BRIDGE, RAMSEY AVENUE, BEREA ROAD NORTH, OLD DUTCH ROAD, ALICE STREET, OLD FORT ROAD, PRINCE ALFRED STREET, CATO STREET, WINDER STREET, POINT ROAD TO AUTHORISEI TERMINUS AT END OF POINT ROAD NEAR SIGNAL ROAD. FROM TERMINAL POINT AT END OF POINT ROAD NEAR SIGNAL ROAD, ALONG POINT ROAD TO AUTHORISEI BAY TERRACE, VICTORIA EMBANKMENT, STANGER STREET, ORDINANCE ROAD, PRIOR ROAD, OLD FORT ROAD, LEOPOLD STREET, CANONGATE ROAD, BEREA ROAD, BEREA ROAD SOUTH, JAN SMUTS HIGHWAY, R103, GLIDE OFF INTO UNNAMED ROAD LEADING TO STAPLETON ROAD, STAPLETON ROAD, LEFT INTO OLD MAIN ROAD, RICHMOND ROAD, MARIANNHILL ROAD, RIGHT IN TO MILKY WAY, RIGHT INTO GEMINI WAY, LEFT INTO CARINA ROAD, RIGHT INTO CENTRAL DRIVE, LEFT INTO MILKY WAY, RIGHT INTO NEPTUNE DRIVE, RIGHT INTO MERCURY CRESCENT TO TERMINAL POINT IN NEFTUNE DRIVE A MERCURY CRESCENT. POINT IN NEPTUNE DRIVE AT MERCURY CRESCENT.

BOUTE 24

ROUTE 24 CUTSHWAYO'S KRAA L TO DURBAN (VICTORIA STREET BUS RANK) FROM CUTSHWAYO'S KRAAL ALONG MR518, 468, 85, 455, RIGHT INTO KLAARWATER ROAD, RIGHT INTO GRANADA STREET, LEFT INTO ROADI 101, LEFT INTO ROAD 917, ON RAMP INTO HIGGINSON HIGHWAY, GRIMSBY ROAD, LEFT INTO SOUTH COAST ROAD, LEFT INTO EDWIN SWALES DRIVE (**16** 10), RIGHT INTO LINK ROAD INTO SARNIA ROAD, CONGELLA ROAD, UMBILO ROAD, RIGHT INTO SYDNEY ROAD, WARWICK AVENUE, OLD DUTCH ROAD, ALICE STREET, RIGHT INTO MARKET ROAD, INTO VICTORIA BUS RANK AND RETURN FROM VICTORIA STREET BUS RANK, WARWICK AVENUE, WILLIAMS ROAD, CANBERRA ROAD, LEFT INTO SYDNEY ROAD, LEFT INTO GRIMSBY ROAD, HIGHINSON HIGHWAY, OFF RAMP INTO ROAD601/917, RIGHT INTO GRANADA STREET, LEFT INTO GRANADA STREET, LEFT INTO GRANADA STREET, LEFT INTO GRANADA STREET, BUS RANK, WARWICK AVENUE, OLD DUTCH ROAD, CANBERRA ROAD, LEFT INTO SYDNEY ROAD, LEFT INTO GRIMSBY ROAD, HIGHWAY, OFF RAMP INTO ROAD601/917, RIGHT INTO GRANADA STREET, LEFT INTO KLAARWATER ROAD, LEFT INTO GRANADA STREET, LEFT INTO KLAARWATER ROAD, LEFT INTO MR455, MR 85, MR 468, MR 518 TO CUTSHWAYO'S KRAAL CUTSHWAYO'S KRAAL.

ROUTE 25 A PARTY OF PERSONS WHO HAVE ORGANISED THEMSELVES INTO A GROUP, AND THEIR PERSONAL EFFECTS, FROM POINTS WITHIN A RADIUS OF



(I) A WEDDING (II) A FUNERAL

(III) A RELIGIOUS GATHERING

transport

Department: Transport Province of KwaZulu-Natal

OB MORE OF THE FOLLOWING OCCASIONS

GAZETTE

LGKZNG22-2021-SEP

REGION: ALL

25KM (TWENTY-FIVE KILOMETRES) FROM MARIANNHILL POST OFFICE TO POINTS WITHIN THE REPUBLIC OF SOUTH AFRICA AND RETURN TO POINTS WITHIN A RADIUS OF 25KM (TWENTY-FIVE KILOMETRES) FROM MARIANNHILL POST OFFICE. SUBJECT: TO THE EXPLICIT CONDITION THAT THE CONVEYANCE OF SUCH A GROUP OF PERSONS MAY ONLY BE UNDERTAKEN IF SAME GROUP OF PERSONS UNDERTAKE THE FORWARD JOURNEY AND THE RETURN JOURNEY AS A PARTY FOR THE EXCLUSIVE MUTUAL PURPOSE TO ATTEND ONE

(V) A PICNIC OF ANY OTHER SIMILAR FORM OF ORGANISED AMUSEMENT OR RECREATION (V) A PICNIC OF ANY OTHER SIMILAR FORM OF ORGANISED AMUSEMENT OR RECREATION RÓUTE 25 PERSONS WHO ARE IN POSSESSION OF VAL ID RAIL OR S.A RAILWAY ROAD TRANSPORT SERVICE TICKET AND PARCELS ON A VEHICLE HIRE BASIS ON BEHALF OF THE S.A RAILWAYS, ON ROUTES OR WITHIN AREAS COVERED BY PERMITS ISSUED TO THE S.A RAIL WAYS BY LOCAL ROAD TRANSPORTATION BOARDS, WITHIN THE PROVINCE OF NATAL. TRANSPORTATION BUARDS, WITHIN THE PROVINCE OF NATAL. ROUTE 26A FROM ST. WENDOLIN TO DURBAN VIA ESCOMBE FROM ST. WENDOLIN ALONG ST. WENDOLIN ROAD MR85 (M 1) MR 455 (M34), KLAARWATER ROAD, SHALLCROSS ROAD, BLUNDELL ROAD, MAIN ROAD, SARNIA ROAD, UMBILO ROAD, SYDNEY ROAD, WARWICK AVENUE INTO VICTORIA STREET. AND RETURN FROM VICTORIA STREET BUS RANK INTO WARWICK AVENUE, WILLIAM ROAD, SYDNEY ROAD, UMBILO ROAD, SARNIA ROAD , MAIN ROAD ROUTEN FROM VICTORIA STREET BUS RANK INTO WARWICK AVENUE (M44) MR856 (M41) STONEY ROAD, UMBILO ROAD, SARNIA ROAD , MAIN ROAD, BLUNDELL ROAD, SHALLCROSS ROAD, KLAARWATER ROAD, MR455 (M34) MR85 (M 1) ST, WENDOLIN ROAD, ROUTE 26B BREDASFONTEIN TO DURBAN FROM BREDASFONTEIN ALONG D 72, D561, 2M 65, EASTERLY DIRECTION KNOWN AS MNTANONTENENGAYO, PASS CLIFTON HEIGHTS STORE, ALONG 2016 KNOWN AS ZWELIBONUU PASS MKHIZE STORE PASS AMADUNGE BOTTLE STORE WERE WE MEET UMLAAS BRIDGE RIGHT MR518, MR 468, M1, UNNAMED ROAD, KLAARWATER ROAD, GRANADA STREET, CROSSMOOR DRIVE, MOORCROSS DRIVE, LINK ROAD, HIGGINSON HIGHWAY, GRIMSBY ROAD, SOUTH COAST ROAD, EDWIN SWALES DRIVE, UMBILO ROAD, GALE STREET, WARWICK AVENUE TO VICTORIA BUS TERMINAL AND RETURN VIA THE SAME ROUTE. ROUTE 27 ROUTE 27 FROM ST. WENDOLIN TERMINUS ALONG ST. WENDOLIN ROAD, MR85, MARIANNHILL ROAD, WESTMEAD ROAD, CIRCUIT ROAD, CLARK ROAD, MOSS ROAD. ALEXANDRA ROAD, TRAFFORD ROAD, GILLITTS ROAD, RICHMOND ROAD, OLD MAIN ROAD, ANDERSON ROAD, STANFIELD LANE, HILL STREET BUS TERMINUS, HILL STREET, ANDERSON ROAD, OLD MAIN ROAD, CROMPTON ROAD, SHEPSTONE ROAD, OTTO VOLEK ROAD, VALLEY VIEW ROAD, ESCOM ROAD, CHELSEA ROAD, BLASE ROAD, TO AT NOTEX FACTORY IN BLASE ROAD. AND RETURN FROM NOTEX FACTORY IN BLASE ROAD, ALONG BLASE ROAD, CHELSEA AVENUE, ESCOM ROAD, VALLEY VIEW ROAD, OTTO VOLEK ROAD, SHEPSTONE ROAD, CROMPTON STREET, OLD MAIN ROAD, ANDERSON ROAD, STANFIELD ROAD, HILL STREET BUS RANK, HILL STREET, ANDERSON ROAD, OLD MAIN ROAD, RICHMOND ROAD, ALEXANDRA ROAD, MALCOLM ROAD, CIRCUIT ROAD, WESTMEAD ROAD, MARIANNHILL ROAD, MR 85, ST WENDOLIN ROAD TO TERMINUS AT ST WENDOLIN. ROUTE 28 ROUTE 28 KLAARWATER TOWNSH IP ALONG KLAARWATER ROAD, MR85, MARIANNHILL ROAD, WESTMEAD ROAD, CIRCUIT ROAD, CLARK ROAD, MOSS ROAD, ALEXANDRA ROAD, TRAFFORD ROAD, GILLITTS ROAD, RICHMOND ROAD, OLD MAIN ROAD, ANDERSON ROAD, STANFIELD ROAD, HILL STREET TERMINUS, HILL STREET, ANDERSON ROAD, OLD MAIN ROAD, CROMPTON ROAD, SHEPSTONE ROAD, OTTO VOLEK ROAD, VALLEY VIEW ROAD, ESCOM ROAD, CHELSEA AVENUE, BLASE ROAD, TO TERMINUS AT NOTEX FACTORY IN BLASE ROAD. AND RETURN FROM NOTEX FACTORY IN BLASE ROAD, ALONG BLASE ROAD, CHELSEA AVENUE, ESCOM ROAD, VALLEY VIEW ROAD, OTTO VOLEK ROAD, SHEPSTONE ROAD, CROMPTON STREET, OLD MAIN ROAD, ANDERSON ROAD, STANFIELD ROAD, HILL STREET TERMINUS, HILL STREET, ANDERSON ROAD, OLD MAIN ROAD, RICHMOND ROAD, ALEXANDRA ROAD, ALBERT ROAD, MALCOLM ROAD, CIRCUIT ROAD, WESTMEAD ROAD, MARDIANDHUL POAD NR 95 (MARDING TO TERMINUS AT KIAADWATER DOAD DA LEXANDRA ROAD, ALBERT ROAD, MALCOLM ROAD, CIRCUIT ROAD, WESTMEAD ROAD, AND RETURN UL POAD NR 95 (MARDING TO TERMINUS AT NOTEX FACTORY IN BLASE ROAD, CHELSEA AVENUE, BODY AND ROAD, OLD MAIN ROAD, RICHMOND ROAD, ALEXANDRA ROAD, ALBERT ROAD, MALCOLM ROAD, CIRCUIT ROAD, WESTMEAD ROAD, AND RESTING ROAD, DAR 95 (MARDING TO TERMINUS AT MARDING THE AT KIAADWATER DOAD DANG AND ROAD, MENTREAT TOWNSHING AND WESTMEAD ROAD, ALBERT ROAD IN KIAADWATER TOWN DAND AND WESTMEAD ROAD, MARDING AND HEAD AND TEX FACTORY IN BLADEWATER TOWN DAND AND AND AND AND ROAD, MENTREAD ROAD, MARDING AND HILL ADMATER DOAD TOWN DAND HILL ADMATER DOAD TOWNSHING AND HILL ADMATER DOAD DANG AND AND HILL ADMATER DOAD AND AND HILL ADMATER DOAD AND FENDING AND HILL ADMATER DOAD DANG HILL ADMATER DOAD HILL ADMATER MABIANNHILL ROAD. MR 85. KLAARWATER ROAD TO TERMINUS AT KLAARWATER ROAD IN KLAARWATER TOWNSHIP KWA NDENGEZI TO PINETOWN AND NEW GERMANY KWA NDENGEZI TO PINETOWN AND NEW GERMANY FROM KWA NDENGEZI STARTING POINT OPPOSITE KWA NDENGEZI SHOPPING CENTRE ALONG UNNAMED ROAD FOR APPROXIMATEL%.0 KILOMETRES, TURN LEFT INTO ROAD 518 PROCEED ALONG ROAD 518, PASS LINDA STORE AT JUNCTION OF ROAD559 TURN RIGHT VIA ST. XAVIER SCHOOL ALONG ROAD 559, TURN LEFT INTO MI VIA ST MARY'S HOSPITAL, MARIANNHILL ROAD, WESTMEAD ROAD, RIGHT INTO CIRCUIT ROAD, RIGHT INTO CLARK ROAD, RIGHT INTO A LEXANDRA ROAD, LEFT INTO MI ROAD, OLD MAIN ROAD, ANDERSON ROAD, STANFIELD LANE, INTO HILL STREET BUS TERMINUS INTO HILL STREET, ANDERSON ROAD, RIGHT INTO OLD MAIN ROAD, LEFT GLENRIDGE ROAD, LAUTH ROAD, LEFT INTO CROMPTON LEFT SHEPSTONE ROAD, RIGHT BLASE AVENUE, RIGHT CHELSEA AVENUE, TO TERMINAL POINT IN CHELSEA AVENUE, (OPPOSITE NOTEX FACTORY). RETHRN FOM NOTEX FACTORY IN CHELSEA AVENUES LEFT INTO ESCOM ROAD, PINESIDE ROAD, RIGHT INTO ST JOHNS AVENUE, LEFT INTO CROMPTON STREET, RIGHT INTO LAUTH ROAD, LEFT INTO GLENRIDGE ROAD, RIGHT INTO OLD MAIN ROAD, LEFT INTO ANDERSON ROAD, LEFT INTO STANFIELD LANE, INTO HILL STREET BUS TERMINUS, INTO HILL STREET, ANDERSON ROAD, LEFT INTO OLD MAIN ROAD, M, RIGHT INTO ALEXANDRA ROAD, LEFT INTO ALBERT ROAD, RIGHT INTO MALCOLM ROAD, LEFT INTO CIRCUIT ROAD, LEFT INTO WESTMEAD ROAD, RIGHT INTO MLEXANDRA ROAD, STARY'S HOSPITAL, MARIANNHILL ROAD, RIGHT INTO ROAD 559 VIA ST XAVIER SCHOOL LEFT INTO ROAD518 PASS LINDA STORE RIGHT INTO KWA NDENGEZI TOWNSHIP, ALONG TOWNSHIP FOR APPROXIMATELY4.0 KILOMETRES TO TERMINUS AT KWA NDENGEZI SHOPPING CENTRE. ROUTE 30 PERSONS AND THEIR PERSONA L EFFECTS PERSONS AND THEIR PERSONA LEFECTS KWA NDENGEZI TO PINETOWN AND RETURN FORWARD JOURNEY FROM KWA NDENGEZI (STARTING POINT OPPOSITE KWA NDENGEZI SHOPPING CENTRE) (MAGISTERIAL DISTRICT OF PINETOWN) ALONG UNNAMEDA, 0 KILOMETRES, TURN RIGHT ONTO ROAD 518 PROCEED ALONG ROAD 518 TO ROAD 468, PROCEED ALONG ROAD 468 TO THE JUNCTION WITH ROAD 85, TURN LEFT ONTO ROAD 85 CONTINUE ALONG ROAD 85 PAST THE JUNCTION OF ROAD 559, PROCEEDING ALONG ROAD 85, MARIANNHLL ROAD, RICHMOND ROAD, WESTERN INTERCHANGE AND OLD MAIN ROAD, FROM OLD MAIN ROAD TURN RIGHT INTO ANDERSON STREET TURN LEFT INTO STANFIELD LANE TO THE HILL BUS RANK. FRUNN JOURNEY FROM HILL STREET BUS RANK TURN RIGHT INTO HILL STREET AND RIGHT INTO ANDERSON STREET, FROM ANDERSON STREET TURN LEFT INTO OLD MAIN ROAD FOLLOW FORWARD JOURNEY IN REVERSE. ALTERNATE FORWARD JOURNEY FROM KWA NDENGEZI STARTING POINT OPPOSITE KWA NDENGEZI SHOPPING CENTRE (MAGISTERIAL DISTRICT OF PINETOWN) ALONG UNNAMED FROM THE STARTING POINT IN CHELSEA AVENUE LEFT ESCOM BOAD PINESIDE AVENUE BIGHT ST. JOHN'S AVENUE LEFT CROMPTON STREFT FROM THE STARTING POINT IN CHELSEA AVENUE, LEFT ESCOM HOAD, PINESIDE AVENUE, RIGHT ST. JOHN'S AVENUE, LEFT CHOMPTON STREET, RIGHT LAUTH ROAD. LEFT GLENUGIE ROAD, LEFT GLENUGIE AVENUE, RIGHT OLD MAIN ROAD, LEFT ANDERSON STREET, LEFT STANSFIELD LANE, RIGHT INTO HILL STREET BUS RANK, FROM HILL STREET BUS RANK TURN RIGHT INTO HILL STREET, RIGHT INTO ANDERSON STREET, FROM ANDERSON STREET TURN LEFT INTO OLD MAIN ROAD, VIA WESTERN INTER-CHANGE AND RICHMOND ROAD TO SWANSFIELD ROAD, TURN RIGHT INTO SWANSFIELD ROAD, LEFT INTO OLD MAIN ROAD, VIA WESTERN INTER-CHANGE AND RICHMOND ROAD TO SWANSFIELD ROAD, TURN RIGHT INTO SWANSFIELD ROAD, LEFT INTO AUBREY ROAD TO JUNCTION OR AUBREY ROAD AND GILLITTS ROAD TURN LEFT INTO GLITTS ROAD AND LEFT INTO SWANSFIELD ROAD, LEFT INTO AUBREY ROAD TO JUNCTION OF SWANSFIELD ROAD TO SWANSFIELD ROAD AND AND LEFT This gazette is also available free online at **www.gpwonline.co.za**



Department: Transport Province of KwaZulu-Natal GAZETTE LGKZNG22-2021-SEP

REGION: ALL

RICHMOND ROAD, TURN RIGHT INTO RICHMOND ROAD AND PROCEED ALONG RICHMOND ROAD TO JUNCTION OF RICHMOND ROAD AND RIGHT INTO ALEXANDER ROAD, TURN RIGHT INTO ALEXANDER ROAD TURN LEFT INTO ALBERT ROAD, RIGHT INTO MALCOLM ROAD TO JUNCTION OF MALCOLM ROAD, TURN LEFT INTO CIRCUIT ROAD TO JUNCTION OF CIRCUIT ROAD AND WESTMEAD ROAD TURN LEFT INTO WESTMEAD ROAD AND

MARIANNHILL ROAD. TURN RIGHT INTO ROAD 468 AND PROCEED ALONG ROAD 468 WHICH BECOMES ROAD 518 PROCEED ALONG ROAD 518 TO KWA NDENGEZI TURN RIGHT INTO ROAD 468 AND PROCEED ALONG ROAD 468 WHICH BECOMES ROAD 518 PROCEED ALONG ROAD 518 TO KWA NDENGEZI TOWNSHIP TURN OFF, TURN LEFT INTO UNNAMED ROAD AND PROCEED ALONG APPROXIMATELY4.0 KILOMETRES OF UNNAMED ROAD TO STARTING POINT OPPOSITE KWA NDENGEZI SHOPPING CENTRE.

ROUTE 32

PERSONS AND THEIR PERSONAL EFFECTS FROM KWA NDENGEZI TOWNSHIP TO MPUMALANGA COURT HOUSE AND RETURN

ROUTE DESCRIPTION

HOUTE DESCHIPTION FROM KWA NDENGEZI TOWNSHIP ALONG MAIN KWA NDENGEZI ROAD VIA LINDA STORE TO INTERSECTION OF PROVINCIAL ROAD559 THEN LEFT IN PR 559, PROCEED WITH PR 559 UNTIL INTERSECTION OF PR 559 WITH PR 454 THEN RIGHT ALONG PR 454 UNTIL INTERSECTION WITH NATIONAL ROAD N3, TUBN LEFT INTO N3 AND PROCEED ALONG THIS ROAD UNTIL THE HAMMERSDALE TURN-OFF THEN LEFT INTO PR385 TO HAMMERSDALE, PROCEED ALONG THIS ROAD UNTIL KELLY ROAD TURN-OFF, THEN LEFT INTO KELLY ROAD BUS RANK, BACK ALONG KELLY ROAD AND THEN LEFT INTO PR385, PROCEED ALONG THIS ROAD UNTIL THE MPUMALANGA TURN-OFF, THEN LEFT UNTIL MPUMALANGA MAGISTRATES COURT AND RETURN ALONG THE SAME ROUTE. ROUTE 33

TEOM KRANSKLOO F FARM DURBAN (WINTERTON) VIA CLAIRMONT ROAD (WYEBANK) FIELDS HILL 1613 PINETOWN, OLD MAIN ROAD, ANDERSON ROAD, HILL STREET BUS RANK, ANDERSON ROAD, OLD MAIN ROAD, STAPLETON ROAD, JAN SMUTS HIGHWAY, WESTERN FREEWAY B, SUBJECT TO THE RESTRICTION THAT ON JOURNEYS FROM KRANSKLOOF NO PASSENGERS BE PICKED UP AT ANY POINT WITHIN HALF A MILE FROM WYEBANK RAIWAY STATION AND ON JOURNEYS TO KRANSKLOOF NO PASSENGERS BE SET DOWN AT ANY POINT WITH IN HALF A MILE FROM WYEBANK RAILWAY STATION .

WTEDAIN RALEWAT STATES ROUTE 35 MARIANNHILL-SOLDIERS WAY BUS RANK FROM CUTSHWAYO KRAAL ALONG MF518, MR 468, MR 85, MR455, KLAARWATER ROAD, GRANADA STREET, CROSSMOOR DRIVE, MOORCROSS DRIVE, FROM CUTSHWAYO GRIMSBY ROAD, SOUTH COAST ROAD, EDWIN SWALES DRIVE (F610) LINK ROAD INTO SARNIA ROAD, UMBI LO ROAD, SYDNEY

HIGGINSON HIGHWAYO KHAAL ALONG MHD18, MH 489, MH 489, MH 459, MH459, KLAAHWATEH ROAD, GHANADA STHEET, CHOSSMOOR DHIVE, MOORCHOSS DHIVE HIGGINSON HIGHWAYO KHAAL ALONG NOAST ROAD, EDWIN SWALES DRIVE (H610) LINK ROAD INTO SARNIA ROAD, UMBI LO ROAD, SYDNEY ROAD, WARWICK AVENUE, AL ICE STREET, SOLDIERS WAY BUS RANK. AND RETURN FROM SOLDIERS WAY BUS RANK ALONG QUEEN STREET, FIELD STREET, LEOPOLD STREET, MARKET ROAD, WARWICK AVENUE, WILLIAM ROAD, SYDNEY ROAD, UMBILO ROAD, SARNIA ROAD, EDWIN SWALES DRIVE (H610) SOUTH COAST ROAD, GRIMSBY ROAD, HIGGINSON HIGHWAY, LINK ROAD INTO MOORCROSS DRIVE, CROSSMOOR DRIVE, GRANADA STREET, KLAARWATER ROAD, MR455, MR 85, MR 468, MR 518 TO TERMINUS AT CUTSHWAYO KRAAL.

ALTERNATIVELY SOLDIERS WAY BUS RANK, QUEEN STREET, RUSSEL STREET, LEOPOLD STREET, MARKET ROAD, WARWICK AVENUE.

OR SOLDIERS WAY, QUEEN STREET, ALBERT STREET, LEOPOLD STREET, MARKET ROAD, WARWICK AVENUE

FOOLD SO FROM DURBAN (VICTORIA STREET BUS RANK) TO WELBEDACHT (BHANA'S STORE) AND RETURN VIA WARWICK AVENUE, GALE STREET ALTERNATIVELY SYDNEY, UMBILO, STELLA, CARRICK, WELBEDACHT ROAD TO OUTER TERMINAL.

FROM BHANA'S STORE (WELBEDACHT) AND ROAD 751 AND ROAD 918 AND ALTERNATIVELY ROAD901 AND ROAD 601, AND INTO HIGGINSON HIGHWAY AND INTO A PORTION OF ERICA AVENUE, ALTERNATIVELY, FALCON STREET, SYRINGA AVENUE, FINCH STREET, AND ERICA ROAD (STOR/CARRICK ROAD, STELLA ROAD, UMBILO ROAD, CONGELLA ROAD, ALTERNATIVELY GALE STREET, WARWICK AVENUE AND INTO VICTORIA STREET BUS RANK EXTENSION AND RETURN VIA THE ABOVE MENTIONED ROUTES.

BOUTE 38 FROM BHANA'S STORE (WELBEDACHT) TO DURBAN VIA ROAD 915, AND ROAD 918 AND 917 AND ALTERNATIVELY ROAD901 AND 601 INTO HIGGINSON HIGHWAY, GRIMSBY ROAD, SOUTH COAST ROAD, EDWIN SWALES DRIVE, SARNIA ROAD, UMBILO, CONGELLA ROAD ALTERNATIVELY, GALE STREET, SYDNEY ROAD, WARWICK AVENUE, AND VICTORIA STREET BUS RANK EXTENSION AND RETURN VIA THE ABOVE-MENTIONED ROUTES.

SYDNEY ROAD, WARWICK AVENUE, AND VICTORIA STREET BUS RANK EXTENSION AND RETURN VIA THE ABOVE-MENTIONED ROUTES. ROUTE 39 FROM VICTORIA BUS RANK INTO WARWICK AVENUE, WILLIAMS ROAD, SYDNEY ROAD, UMBILO ROAD, CONGELLA ROAD, SARNIA ROAD, ACCESS ROAD, INTO EDWIN SWALES DRIVE, SOUTH COAST ROAD, GRIMSBY ROAD, HIGGINSON HIGHWAY, ACCESS ROAD INTO MOORCROSS DRIVE, CROSSMOOR DRIVE, GRANADA STREET, KLAARWATER ROAD, MR455, MR85, MARIANNHILL ROAD, RICHMOND ROAD, OLD MAIN ROAD, ANDERSON ROAD, STANFIELD LANE INTO HILL STREET BUS RANK, AND RETURN FROM HILL STREET BUS RANK INTO HILL STREET, ANDERSON ROAD, OLD MAIN ROAD, RICHMOND ROAD, MARIANNHILL ROAD, MR 85, MR 455, KLAARWATER ROAD, GRANADA STREET, CROSSMOOR DRIVE, LEFT INTO MOORCROSS DRIVE, ACCESS ROAD, INTO HIGGINSON HIGHWAY, GRIMSBY ROAD, SOUTH COAST ROAD, EDWIN SWALES DRIVE, ACCESS ROAD INTO SARNIA ROAD DRIVE, ACCESS ROAD, INTO HIGGINSON HIGHWAY, GRIMSBY ROAD, SOUTH COAST ROAD, EDWIN SWALES DRIVE, ACCESS ROAD INTO SARNIA ROAD UMBILO ROAD, SYDNEY ROAD, WARWICK AVENUE INTO VICTORIA BUS RANK. BOUTE 40

ROUTE 40 FROM TERMINUS IN INTAKE (MOTALA STORE) ALONG INTAKE ROAD, DEMAT ROAD, (PIILAY ROAD), PEARL ROAD, THORNTREE AVENUE, SAVANNA ROAD, ACCESS ROAD, MR 85, HIGGINSON HIGHWAY, GRIMSBY ROAD, SOUTH COAST ROAD, EDWIN SWALES DRIVE (RE10), LINK ROAD INTO SARNIA ROAD, UMBILO ROAD, SYDNEY ROAD, WARWICK AVENUE, ALICE STREET, OLD FORT ROAD, PRINCE ALFRED STREET, CATO STREET, WINDER STREET POINT ROAD, TO AUTHORISED TERMINUS AT THE END OF POINT ROAD NEAR SIGNAL ROAD. FROM TERMINAL AT POINT AT THE END OF SIGNAL ROAD ALONG POINT ROAD, BAY TERRACE, VICTORIA EMBANKMENT, STANGER STREET, ORDINANCE ROAD, LEOPOLD STREET, WARWICK AVENUE, WILLIAMS ROAD, SYDNEY ROAD, UMBILO ROAD, SARNIA, LINK ROAD INTO EDWIN SWALES DRIVE. (R610), SOUTH COAST ROAD, GRIMSBY ROAD, HIGGINSON HIGHWAY, MR85, ACCESS ROAD, SAVANNA DRIVE, THORNTREE AVENUE, PEARL ROAD, DEMAT ROAD (PILLAY ROAD), INTAKE TO TERMINUS AT MOTAL A STORE INTAKE TERMINUS AT MOTALA STORE INTAKE. BOUTE 41

ST. MARY'S HOSPITAL TO POINT ROAD

ST. MARY'S HOSPITAL TO POINT HOAD FROM TERMINAL POINT AT ST. MARY'S HOSPITAL ALONG UNNAMED ROAD, MRB5, MARIANNHILL ROAD, RICHMOND ROAD, OLD MAIN ROAD, ANDERSON ROAD, STANFIELD LANE, HILL STREET BUS RANK, INTO HILL STREET BUS RANK, ANDERSON ROAD, OLD MAIN ROAD, STAPLETON ROAD, LINK ROAD INTO N3. R103, JAN SMUTS HIGHWAY, WESTRIDGE OVERPASS BRIDGE, RAMSEY AVENUE, BEREA ROAD NORTH, OLD DUTCH ROAD, CENTENARY ROAD, MANSFIELD ROAD, WINTERTON WALK BUS RANK, MANSFIELD ROAD, CENTENARY ROAD, ALICE STREET, OLD FORT ROAD, NMR

AVENUE, SOMTSEU ROAD, STANGER STREET, PRINCE ALFRED STREET, CATO STREET, WINDER STREET, POINT ROAD, ALCE STREET, OLD FORT ROAD, MWR AVENUE, SOMTSEU ROAD, STANGER STREET, PRINCE ALFRED STREET, CATO STREET, WINDER STREET, POINT ROAD TO TERMINAL POINT AT END C POINT ROAD IN THE VICINITY OF SIGNAL ROAD. AND RETURN FROM TERMINAL POINT ALONG POINT ROAD, BAY TERRACE, VICTORIA EMBANKMENT, STANGER STREET, SOMTSEU ROAD, NMR AVENUE. WALNUT ROAD, ORDINANCE ROAD, PRIOR ROAD, OLD FORT ROAD, LEOPOLD STREET, CANONGATE ROAD, BEREA ROAD, BEREA ROAD, SOUTH, JAN SMUTS HIGHWAY. R103, N3, GLIDE OFF INTO UNNAMED ROAD LEADING TO STAPLETON ROAD, OLD MAIN ROAD, ANDERSON ROAD, STANFIELD LANE, HILL STREET BUS RANK, HILL STREET, ANDERSON ROAD, OLD MAIN ROAD, RICHMOND ROAD, MARIANNHILL ROAD, MB5, TO TERMINUS AT ST. MARY'S HOSPITAL.

ROUTE 42 FROM CORNER OF NEPTUNE DRIVE AND MERCURY CRESCENT ALONG MERCURY CRESCENT, NEPTUNE DRIVE, MILKY WAY, RIGHT INTO CENTRAL DF FROM CORNER OF NEPTUNE DRIVE AND MERCURY CRESCENT ALONG MERCURY CRESCENT, NEPTUNE DRIVE, MILKY WAY, RIGHT INTO CENTRAL DF VE, LEFT INTO CARINA ROAD, RIGHT INTO GEMINI WAY, LEFT INTO MILKY WAY, RIGHT INTO MARIANNHILL ROAD, MBS, HIGGINSON HIGHWAY, GRIMSBY ROAD, SOUTH COAST ROAD, EDWIN SWALES DRIVE (R610), ACCESS ROAD INTO SARNIA ROAD, UMBILO ROAD, SYDNEY ROAD, WARWICK AVENUE, ALICE STREET, OLD FORT ROAD, NMR AVENUE, SOMTSEU ROAD, STANGER STREET, PRINCE ALFRED STREET, CATO STREET, WINDER STREET, POINT ROAD, TO TERMINAL POINT AT THE END OF POINT ROAD IN THE VICINITY OF SIGNAL ROAD. RETURN FROM TERMINAL POINT IN POIN ROAD IN THE VICINITY OF SIGNAL ROAD, POINT ROAD, BAY TERRACE, VICTORIA EMBANKMENT, STANGER STREET, SOMTSEU ROAD, NMR AVENUE, WALNUT ROAD, ORDINANCE ROAD, LEOPOLD STREET, WARWICK AVENUE. WILLIAMS ROAD, SYDNEY ROAD, UMBILO ROAD, SARNIA ROAD, ACCESS ROAD INTO EDWIN SWALES DRIVE (R610) SOUTH COAST ROAD, GRIMSBY ROAD, HIGGINSON HIGHWAY, M R85, MARIANNHILL ROAD, MILKY WAY, RIGHT INTO GEMINI WAY, LEFT INTO CARINA ROAD, RIGHT INTO CENTRAL DRIVE, LEFT INTO MILKY WAY, RIGHT INTO NEPTUNE DRIVE, RIGHT INTO MERCURY CRESCENT TO TERMINAL POINT IN NEPTUNE DRI VE AT MERCURY CRESCENT.

CRESCENT.

ROUTE 43 HILLVIEW - SHALLCROSS - DURBAN





Department: Transport Province of KwaZulu-Natal

GAZETTE LGKZNG22-2021-SEP

REGION: ALL

SHALLCROSS-DURBAN

SHALLCROSS-DUHBAIN KLAARWATER ROAD, WINGEN WALK, RAS DASHAN STREET, HILLVIEW DRIVE, CHILTERN DRIVE, SHALLCROSS ROAD, BLUNDELL ROAD, MAIN ROAD, SARNIA ROAD, UMBILO ROAD, BEREA ROAD, WEST STREET, BRICKHILL ROAD, PINE STREET TO TERMINUS IN PINE STREET, PINE STREET ALONG PINE STREET, FIELD STREET, COMMERCIAL ROAD, PINE STREET, BRICKHILL ROAD, SMITH STREET, SYDNEY ROAD, UMBILO ROAD, SARNIA ROAD, MAIN ROAD, BLUNDELL ROAD, SHALLCROSS ROAD, CHILTERN ROAD, HILLVIEW ROAD, RAS DASHAN STREET, WINGEN WALK TO TERMINUS KLAARWATER ROAD. ROUTE 51

PINETOWN - DURBAN

FROM HILL STREET BUS TERMINUS ALONG HILL STREET ANDERSON ROAD, OLD MAIN ROAD, STAPLETON ROAD, R613, N3, R103, JAN SMUTS HIGHWAY, BRICKFIELD ROAD, TILLS CRESCENT, N3, BEREA ROAD, OLD DUTCH ROAD, ALICE STREET , MARKET ROAD INTO VICTORIA BUS RANK. ALTERNATIVELY

NS, WESTERN FREEWAY, OFF RAMP RAMSEY AVENUE, BEREA ROAD NORTH, CLEAVER ROAD BRIDGE, BEREA ROAD, WEST STREET, POINT ROAD, ROCHESTER STREET, GILLESPIE STREET, PRINCE STREET TO TERMINUS IN BELL STREET. RETURN

BELL STREET, ERSKINE TERRACE, RUTHERFORD STREET, POINT ROAD, WEST STREET, FAREWELL STREET, SMITH STREET, BEREA ROAD, & GLIDE OFF RAMP INTO BRICKFIELD ROAD, JAN SMUTS HIGHWAY, R103, N3, R613, STAPLETON ROAD, OLD MAIN ROAD, ANDERSON ROAD, STANFIELD LANE INTO HILL STREET BUS RANK. RETURN

VICTORIA STREET RANK INTO WARWICK AVENUE, CANONGATE ROAD, WESTERN FREEWAY, 10, OFF RAMP INTO BRICKFIELD ROAD, JAN SMUTS HIGHWAY, R103, N3, R613, STANFIELD LANE INTO HILL STREET BUS RANK.

ROUTE 52

SHALLCROSS- DURBAN KLAARWATER ROAD, WINGEN WALK, RAS DASHAN STREET, HILLVIEW DRIVE, CHILTERN DRIVE, SHALLCROSS ROAD, BLUNDELL ROAD, MAIN ROAD, SARNIA ROAD UMBILO ROAD, BEREA ROAD, WEST STREET, BRICKHILL ROAD, PINE STREET, TO TERMINUS IN PINE STREET, FINE STREET, ALONG PINE STREET, FIELD STREET, COMMERCIAL ROAD, PINE STREET, BRICKHILL ROAD, SMITH STREET, SYDNEY ROAD, UMBILO ROAD, SARNIA ROAD, MAIN ROAD, BLUNDELL ROAD, SHALLCROSS ROAD, CHILTERN ROAD, HILLVIEW ROAD, RAS DASHAN STREET, WINGEN WALK TO TERMINUS KLAARWATER ROAD. ROUTE 53

OUTWARD

FROM TERMINAL POINT AT INTERSECTION OF PROGRESS PLACE AND DEMAT ROAD, ALONG DEMAT MUD, RIGHT INTO THORNTREE.

ALTERNATIVELY ALONG THORNTREE DRIVE INTO SAVANNAH DRIVE LEFT INTO MEADOW ROAD RIGHT INTO PEARL ROAD, ALONG PEARL ROAD RIGHT INTO GRASSLANDS AVENUE, ALONG GRASSLAND AVENUE RIGHT INTO MEADOW ROAD, ALONG MEADOW ROAD, ALONG MEADOW ROAD, ALONG MEADOW ROAD RIGHT INTO M, ALONG MI RIGHT INTO M34 ALONG M34 RIGHT INTO WINGEN WALK, ALONG WINGEN WALK RIGHT INTO RAS DASHAN STREET, ALONG RAS DASHAN STREET, LEFT INTO HILLVIEW DRIVE INTO CHILTERN DRIVE RIGHT INTO SHALLCROSS ROAD, ALONG SHALLCROSS ROAD.

HILDIVEW DRIVE INTO CHILTERIN DRIVE RIGHT INTO SHALLCROSS NOAD, ALONG SHALLCROSS HOAD. ALTERNATIVELY LINK ROAD, HIGGINSON HIGHWAY, KLAARWATER ROAD, LEFT GRANADA STREET, LEFT CROSSMOOR DRIVE, LEFT MOORCROSS DRIVE, LINK ROAD INTO HIGGINSON HIGHWAY, GRIMSBY ROAD LEFT INTO SOUTH COAST ROAD LEFT INTO EDWIN SWALES DRIVE, LINK ROAD TO JUNCTION WITH SARNIA ROAD, TO JUNC TION WITH UMBILO ROAD, ALONG UMBILO ROAD TO JUNCTION WITH BEREA ROAD, ALONG BEREA ROAD TO JUNCTION WITH WARWICK AVENUE, ALONG WARWICK AVENUE INTO VICTORIA BUS RANK. ALTERNATIVELY

WARWICK AVENUE, ALICE STREET, GREY STREET, COMMERCIAL ROAD, SOLDIERS WAY, GARDINER STREET, WEST STREET, STANGER STREET, PINE STREET, TO TERMINUS IN PINE STREET. ALTERNATIVELY

WARWICK AVENUE, ALICE STREET, OLD FORT ROAD, BRICKHILL ROAD, PINE STREET INTO PINE STREET TERMINUS.

PINE STREET, FIELD STREET, QUEEN STREET, RUSSEL STREET, LEOPOLD STREET, WARWICK AVENUE, INTO VICTORIA BUS RANK, WARWICK AVENUE SYDNEY ROAD, UMBILO ROAD, LINK ROAD INTO EDWIN SWALES DRIVE, SOUTH COAST ROAD, GRIMSBY ROAD, HIGGINSON HIGHWAY AND FOLLOW FORWARD JOURNEY IN REVERSE TO TERMINAL TO SAVANNA PARK.

ROUTE 54 FROM KWA NDENGEZI SHOPPING CENTRE (MAGISTERIAL DISTRICT OF PINETOWN) ALONG UNNAMED ROAD IN THE TOWNSHIP OF KWA NDENGEZI RIGHT INTO MR518, 468, 85, 455 KLAARWATER ROAD, GRANADA STREET, CROSSMOOR DRIVE, MOORCROSS DRIVE, HIGGINSON HIGHWAY, GRIMSBY ROAD, SOUTH COAST ROAD, EDWIN SWALES DRIVE, SARNIA ROAD, UMBILO ROAD, BEREA ROAD, WEST STREET, STANGER STREET TO TERMINUS IN PINE STREET.

RETURN

PINE STREET TERMINUS ALONG PINE STREET, ALBERT STREET, QUEEN STREET, RUSSEL STREET, LEOPOLD STREET, MARKET ROAD, WARWICK PINE STREET TERMINUS ALONG PINE STREET, ALBERT, ALBERT, STREET, GUSSEL STREET, LEOPOLD STREET, MARKET HOAD, WARWICK AVENUE, VICTORIA BUS RANK, WARWICK AVENUE, SYDNEY ROAD, UMBILO ROAD, SARNIA ROAD, LINK ROAD INTO EDWIN SWALES DRIVE, SOUTH COAST ROAD, GRIMSBY ROAD, HIGGINSON HIGHWAY, LINK ROAD INTO MOORCROSS DRIVE, CROSSMOOR DRIVE, GRANADA STREET, KLAARWATER ROAD, MR 455, MR85 MR468, MR 518 INTO KWA NDENGEZI TOWNSHIP TO KWA NDENGEZI SHOPPING CENTRE, DRIVE, SOUTH COAST ROAD, GRIMSBY ROAD, HIGGINSON HIGHWAY, LINK ROAD INTO MOORCROSS DRIVE, CROSSMOOR DRIVE, GRANADA STREET, KLAARWATER ROAD, HIGGINSON HIGHWAY, LINK ROAD INTO MOORCROSS DRIVE, CROSSMOOR DRIVE, GRANADA STREET, KLAARWATER ROAD, MR55, MR 85, MR468, MR 518 INTO KWA-NDENGEZI TOWNSHIP TO KWA NDENGEZI SHOPPING CENTRE. ALTERNATIVELY

WEST STREET, BRICKHILL ROAD, SMITH STREET, WARWICK AVENUE TO VICTORIA BUS RANK.

KWA NDENGEZI TO DURBAN

FROM KWA NDCNGEZI SHOPPING CENTRE SITUATED WITHIN THE MAGISTERIAL DISTRICT OF PINETOWN ALONG UNNAMED ROAD-MB318, MR468, RNDM KWA NDENGEZI SHOPPING CENTRE SITUATED WITHIN THE MAGISTERIAL DISTRICT OF PINETOWN ALONG UNNAMED HOAD-MBT8, MH488, MR85, R455, KLAARWATER ROAD, GRANADA STREET, CROSSMOOR DRIVE, MOORCROSS DRIVE, ARENA PARK DRIVE, TRISULA AVENUE, CHATSWORTH CIRCLE, ROAD 337, HIGGINSON HIGHWAY, GRIMSBY ROAD, SOUTH COAST ROAD, EDWIN SWALES DRIVE (M) SARNIA ROAD, UMBILO ROAD, MOORE ROAD ALTERNATIVE GALE STREET, BEREA ROAD, WARWICK AVENUE, VICTORIA BUS RANK, WARWICK AVENUE, AL ICE STREET, OLD FORT ROAD, BRICKHILL ROAD, PINE STREET, FIELD STREET, QUEEN STREET, RUSSELL STREET, LEOPOLD STREET (M), MARKET ROAD, WARWICK AVENUE, VICTORIA BUD RANKE, MICH AVENUE, VICTORIA BUD ROAD, SOUTH COAST ROAD, BUD RANK, WARWICK AVENUE, AL ICE STREET, OLD AVENUE, VICTORIA BUS RANK

RETURN

HE I DHN FROM VICTORIA BUS RANK INTO WARWICK AVENUE, ACCESS ROAD, MARKET ROAD, WILLIAMS ROAD, ALTERNATIVE SYDNEY ROAD, UMBILO ROAD, SARNIA ROAD, (M7), EDWIN SWALES DRIVE, SOUTH COAST ROAD, GRIMSBY ROAD, HIGGINSON HIGHWAY, ROAD337, CHATSWORTH CIRCLE, TRISULA AVENUE, ARENA PARK DRIVE, MOORCROSS DRIVE, CROSSMOOR DRIVE, GRANADA STREET, KLAARWATER ROAD, M®55, MR85, MR468, MR518 INTO KWA NDENGEZI TOWNSHIP TO TERMINAL POINT AT KWA NDENGEZI SHOPPING CENTRE IN KWA NDENGEZI. ROUTE

TAFELKOP TO DUBBAN

TAFELKOP TO DURBAN FROM TERMINUS IN TAFELKOP ALONG UNNAMED ROAD PASS MOTALA STORE IN INTAKE ALONG INTAKE ROAD, DEMAT ROAD, (PILLAY ROAD), PEARL ROAD, THORNTREE AVENUE, SAVANNA ROAD, ACCESS ROAD, MR5, MR455, KLAARWATER ROAD, GRANADA STREET, CROSSMOOR DRIVE, MOORCROSS DRIVE, ARENA PARK DRIVE, TRISULA AVENUE, CHATSWORTH CIRCLE, ROAD837, HIGGINSON HIGHWAY, GRIMSBY ROAD, SOUTH COAST ROAD, EDWIN SWALES DRIVE (M7), SARNIA ROAD, UMBILO ROAD, MOORE ROAD ALTERNATIVE GALE STREET, BEREA ROAD, WARWICK AVENUE, VICTORIA BUS RANK, WARWICK AVENUE, ALICE STREET, OLD FORT ROAD, BRICKHILL ROAD, PINE STREET, FIELD STREET, OUEEN STREET, RUSSELL STREET, LEOPOLD STREET (M4), MARKET ROAD. WARWICK AVENUE, VICTORIA BUS RANK. RETURN

HE IOHN FROM VICTORIA BUS RANK INTO WARWICK AVENUE, ACCESS ROAD, MARKET ROAD, WILLIAMS ROAD, ALTERNATIVE SYDNEY ROAD, UMBILO ROAD. SARNIA ROAD, (M7), EDWIN SWALES DRIVE, SOUTH COAST ROAD, GRIMSBY ROAD, HIGGINSON HIGHWAY, ROAD337, CHATSWORTH CIRCLE, TRISULA AVENUE, ARENA PARK DRIVE, MOORCROSS DRIVE, CROSSMOOR DRIVE, GRANADA STREET, KLAARWATER ROAD, MR55, MR65, ACCESS ROAD, SAVANNA ROAD, THOMTREE AVENUE, PEARL ROAD (PILLAY ROAD), DEMAT ROAD, PASS MOTALA STORE IN INTAKE ALONG INTAKE ROAD, TO TAFELKOP TERMINUS.

FROM KWA NDENGEZI SHOPPING CENTRE IN KWA NDENGEZI ALONG UNNAMED ROAD MF518, MR468, MR85 RICHMOND ROAD, HIGGINSON HIGHWAY

GAZETTE

REGION: ALL

LGKZNG22-2021-SEP



transport

Department: Transport Province of KwaZulu-Natal

OFF RAMP INTO MOORCROSS DRIVE, MOORTON DRIVE, TRISULA AVENUE, CHATSWORTH CIRCLE, JOYHURST STREET, MAIN STREET, CHATSWORTH CIRCLE, ROAD 337 LINK ROAD INTO HIGGINSON HIGHWAY, GRIMSBY ROAD, SOUTH COAST ROAD, BLAYMEY ROAD, SOUTHERN FREE WAY OFF RAMP INTO MOORE ROAD, SYDNEY ROAD, WARWICK AVENUE, ALICE STREET, SOLDIERS WAY, INTO TERMINUS IN SOLDIERS WAY. RETURN

ERON SOLDIERS WAY BUS TERMINUS INTO QUEEN STREET, BUSSEL STREET, LEOPOLD STREET, MARKET BOAD, ON BAMP INTO SOUTHERN FROM SOLDIERS WAY BUS LEHMINUS INTO QUEEN STREET, RUSSEL STREET, LEOPOLD STREET, MARKET ROAD, ON RAMP INTO SOUTHERN FREEWAY, OFF RAMP INTO BLARNEY ROAD, SOUTH COAST ROAD, GRIMSBY ROAD, HIGGINSON HIGHWAY OFF RAMP INTO ROAD37, CHATSWORTH CIRCLE, JOYHURST STREET, MAI N STREET, CHATSWORTH CIRCLE, TRISULA AVENUE, MOORTON DRIVE, ALONG MOORTON DRIVE, MOORCROSS DRIVE ON RAMP INTO HIGGINSON HIGHWAY, HIGGINSON HIGHWAY, MB5, RICHMOND ROAD, MR468, MR518 INTO KWA NDENGEZI TOWNSHIP ALONG UNNAMED ROAD TO KWA NDENGEZI SHOPPING CENTRE. CHARTER SERVICE

CHARTER SERVICE IN TERMS OF SECTION 1 (VI) OF ACT 22 OF 2000. FROM PLACE OF BUSINESS AT 245 RICHMOND ROAD, MARIANNHILL, PINETOWN FROM WHERE THE VEHICLE WILL BE DISPATCHED TO A PRE-ARRANGED PICK UP POINT WITHIN THE PROVINCE OF KWA ZULU AND FROM SUCH POINT TO POINTS WITHIN THE REPUBLIC OF SOULH AFRICA AND RETURN TO PRE-ARRANGED PICK UP POINTS.

RETURN TO PRE-ARRANGED PICK UP POINTS. RENDER A "CHARTER SERVICE" AS CONTEMPLATED BY SECTION1 (VI) OF ACT 22 OF 2000, TO A GROUP OF PERSONS WHO HIRE THE VEHICLE AND DRIVER FOR A JOURNEY, AT A CHARGE ARRANGED BEFOREHAND, TO A COMMON DESTINATION ON A ROUTE, DATE AND TIME OF THEIR OWN CHOIC WITHIN THE SAID PROVINCE/S, AND RETURN TO THE STARTING POINT. SUBJECT TO THE CONDITIONS THAT: 1. NO "COMMUTER SERVICE" AS DEFINED BY SECTION 1 (IX), "LONG DISTANCE SERVICE" AS DEFINED BY SECTION 1 (XXXIII) OR "SCHEDULED SERVICE" AS DEFINED BY SECTION 1 (LXXII) OF ACT 22 OF 2000 WILL BE OPERATED WITHIN OR FROM PIETERMARITZBURG 2. ONCE THE VEHICLE HAS BEEN ALLOCATED TO A GROUP OF PERSONS AS SPECIFIED THE PERSONS SHALL BE PICKED UP AS A GROUP AND SET DOWN AS A GROUP NOTWITHSTANDING THE FACT THAT THE PICK-UP POINT AND THE SET DOWN POINTS NEED NOT BE THE SAME POINT. 3. THE DRIVER OF THE VEHICLE MUST BE IN POSSESSION OF A PROFESSIONAL DRIVERS PERMIT IN TERMS OF REGULATION1 15 OF THE ROAD

THE DIRUCTION THE VEHICLE MODIFIEST OF DESCRIPTION CONTRACTION AND ADDRESS OF ADDRESS

5. THE VEHICLE WILL BE AIR-CONDITIONED.
6. THE PERMIT MUST BE RENEWED BEFORE THE EXPIRY DATE.
7. THIS SERVICE MAY NOT ENCROACH ON ROUTES OR SERVICES PROVIDED BY DULY AUTHORIZED PUBLIC TRANSPORT OPERATORS.
8. THIS PERMIT SHALL BE REVIEWABLE ANNUALLY.
9. IN TERMS OF SECTION 41 (2)(A)(I) OF ACT 22 OF 2000, AND SUBJECT TO THE DEFINITION OF "APPROPRIATE REGISTRATION AUTHORITY" IN TERMS OF SECTION 41 (2)(A)(I) OF ACT 22 OF 2000, AND SUBJECT TO THE DEFINITION OF "APPROPRIATE REGISTRATION AUTHORITY" IN TERMS OF REGULATION 1 OF THE NATIONAL TRAFFIC REGULATIONS GN. P25 OF 1 7.3.2000, THE VEHICLE SHALL BE REGISTERED IN THE DISTRICT WHERE THE SERVICE COMMENCES. IF THE HOLDER IS A MEMBER OF A REGISTERED COMPANY OR CLOSE CORPORATION, HE/SHE SHALL AT ALL TIME COMPLY WITH THE STATUTES OR LEGAL PROVISIONS APPLICABLE TO THE RELEVANT BODY, WHICHEVER IS APPLICABLE.
10. THE PERMIT SHALL LAPSE UPON BREACH OF THE PROVISIONS OF SECTION 24 OF ACT 74 OF 1977.
11. NO LOUD MUSIC SHALL BE PLAYED IN THE VEHICLE.
12. THE HOLDER SHALL BE PLAYED IN THE VEHICLE.
12. THE HOLDER OF LITTER WHILE EN ROUTE SEC 20. (2)(B).
13. THE PERMIT MAY BE REVIEWED AT ANY TIME.
14. THE HOLDER OF THE PERMIT TOR OPERATING LICENCE SHALL NOT PERMIT ANY OTHER PERSON TO UNDERTAKE ROAD TRANSPORTATION UNDEI THA AUTHORITY. NOR SHALL HE/SHE ALLOW ANY PERSON TO HAVE CONTROL OVER THE PERMI T/OPERATING LICENCE IN ANY WHATSOEVER OTHER THAN WHILST IN THE EMPLOY OF THE HOLDER.
15. NO GOODS OR PERSONAL EFFECTS OF PASSENGERS MAY BE CONVEYED CONTRARY TO THE PROVISIONS OF REGULATION257 OF THE ROAD

15. NO GOODS OR PERSONAL EFFECTS OF PASSENGERS MAY BE CONVEYED CONTRARY TO THE PROVISIONS OF REGULATION257 OF THE ROAD TRAFFIC A. REGULATIONS, UNLESS SUCH GOODS ARE PLACED IN A SUITABLE GOODS COMPARTMENT, OR SO PLACED THAT IT DOES NOT OBSTRUCT ANY

ENTRANCE, EXIT OR PASSAGEWAY SO AS TO CONSTITUTE A DANGER TO PASSENGERS. 16. THE PERMIT OR OPERATING LICENCE SHALL LAPSE IMMEDIATELY UPON BREACH OF ANY OF THESE CONDITIONS AND MUST BE RETURNED TO

	transport Department: Transport Province of KwaZulu-Natal		GAZETTE LGKZNG22-2021-SEP REGION: ALL
Application Nur	nber: APP0132505	2)	Gazette Number: LGKZNG22-2021-SEP
Applicant: M/ ID NO. 1970/014 Association: NO		4)	Applicant Address: PO BOX 386 PINETOWN 3600
Existing Licenc ID NO. NOT API	e Holder: NOT APPLICABLE PLICABLE	6)	Existing Licence Holder Address: NOT APPLICABLE
Type of applica	tion: NEW OPERATING LICENCE	8)	Operating Licence Number: LGKZN1501000217
Vehicle Type: B		10)	1 X 36+ (SEATED) + 0 (STANDING)
	WENI AND ILEMBE		
ROUTE 1 FROM DESAI ST MARIANNHILL F MAIN ROAD, CR STREET, MASO POINTS. ALTERNATIVEL' FROM DESAI ST	IOSPITAL, MARIANNHILL ROAD, RICHMOND ROAD IOMPTON STREET, SHEPSTONE ROAD, CHELSEA N STREET, OLD MAIN ROAD, ANDERSON ROAD TO Y 'ORE (UMLAAS) TO PINETOWN (HILL STREET BUS	9, OLD MAIN ROAD, J AVENUE, RICHMON D HILL STREET BUS RANK) AND NEW G	RMANY INDUSTRIAL AREA VIA MARIANNHILL STATION. ANDERSON ROAD, HILL STREET BUS RANK, MOODIE STREET, (ID AVENUE, PINESIDE ROAD, ESCOM ROAD, OPPENHEIMER RANK AND RETURN VIA THE SAME ROUTE TO OUTER TERMIN. ERMANY INDUSTRIAL AREA VIA MARIANNHILL STATION 2LARK ROAD, MOSS ROAD, ALEXANDER ROAD, TRAFFORD ROA
ROUTE 2 FROM INTAKE T STATION, MARIA STREET, OLD M	ANNHILL HOSPITAL, MARIANNHILL ROAD, RICHMO IAIN ROAD, CROMPTON STREET, SHEPSTONE RO	GERMANY INDUSTF DND ROAD, OLD MA AD, BLAZE ROAD. (URN TO OUTER TERMINAL POINTS. RIAL AREA VIA KLAARWATER ROAD, ROAD M B 5, MARIANNHILL IN ROAD, ANDERSON ROAD, HILL STREET BUS RANK, MOODIE CHELSEA AVENUE, RICHMOND AVENUE. PINESIDE ROAD, ESCO D TO HILL STREET BUS RANK AND RETURN TO OUTER TERMIN
ALTERNATIVEL FROM INTAKE T STATION, MARI	O PINETOWN (HILL STREET BUS RANK) AND NEW ANNHILL HOSPITAL, MARIANNHILL ROAD, WESTM	EAD ROAD, CIRCUI	IRIAL AREA, VIA KLAARWATER ROAD, ROAD M185, MARIANNHIL T ROAD, CLARK ROAD, MOSS ROAD, ALEXANDER ROAD, ERMANY AND RETURN TO OUTER TERMINALS POINTS.
FROM MOTALA MARIANNHILL S MOODIE STREE ESCOM ROAD, TERMINAL POIN ALTERNATIVEL	TATION, MARIANNHILL HOSPITAL, MARIANNHILL IT, OLD MAIN ROAD, CROMPTON STREET, SHEPS OPPENHEIMER STREET, MASON ROAD, OLD MAIN ITS. Y	ROAD, RICHMOND F TONE ROAD, BLAZE I ROAD, ANDERSON	JNNAMED ROADS INTAKE ROAD, KLAARWATER ROAD, ROAD M ROAD,014 MAIN ROAD, ANDERSON ROAD, HILL STREET BUS RA E ROAD, CHELSEA AVENUE, RICHMOND ROAD. PINESIDE ROAD I ROAD TO HILL STREET BUS RANK AND RETURN TO OUTER JNNAMED ROAD, INTAKE ROAD, KLAARWATER ROAD. ROAD MI
ROAD, TRAFFO ROUTE 4 FROM KLAARW. MARIANNHILL F STREET, SHEPS	RD ROAD, GILLITTS ROAD AND THE NORMAL ROL ATER STATION TO PINETOWN (HILL STREET BUS ROAD, RICHMOND ROAD, OLD MAIN ROAD, ANDEF STONE ROAD, BLAZE ROAD, CHELSEA AVENUE, R	JTE TÓ PINETOWN / RANK) AND NEW G RSON ROAD, HILL S RICHMOND AVENUE	ROAD, CIRCUIT ROAD, CLARK ROAD, MOSS ROAD. ALEXANDEI / NEW GERMANY AND RETURN TO OUTER TERMINAL POINTS. ERRMANY INDUSTRIAL AREA VIA MARIANNHILL HOSPITAL, TREET BUS RANK, MOODIE STREET, OLD MAIN ROAD, CROMPT , PINESIDE ROAD, ESCOM ROAD, OPPENHEIMER STREET, MAS
ROUTE 5 FROM MARIANN MARIANNHILL F SHEPSTONE RO ROAD, ANDERS	IOAD, RICHMOND ROAD, OLD MAIN ROAD, ANDEF DAD, BLAZE ROAD, CHELSEA AVENUE, RICHMONI ON ROAD TO HILL STREET BUS RANK, RETURN T	RANK) AND NEW GI ISON ROAD, HILL S DAVENUE, ROAD, E	ERMANY INDUSTRIAL AREA, VIA MARIANNHILL HOSPITAL, TREET BUS RANK, STREET, OLD MAIN ROAD, CROMPTON STRE SCOM ROAD, OPPENHEIMER STREET, MASON ROAD, OLD MAI
ROAD, GILLITTS			D, CLARK ROAD, MOSS ROAD, ALEXANDER ROAD, TRAFFORD ND RETURN TO OUTER TERMINAL.
ROAD 917, HIGO MOBENI TO PIN	GINSON HIGHWAY, GRIMSBY ROAD, LEICESTER R ETOWN AND NEW GERMANY	OAD, AND RETURN	
HIGHWAY OFF I ROAD, INTO HA ANDERSON RO	RAMP INTO ARENA PARK DRIVE, RIGHT INTO MOO NS DETTMAN HIGHWAY, RIGHT ONTO (MI) HIGGIN	DRCROSS DRIVE, R ISON HIGHWAY, (MI IK, HILL STREET, AN	AD, HIGGINSON HIGHWAY VIA ALL SLIPWAYS ALONG HIGGINS IGHT INTO CROSSMOOR ROAD, GRANADA STREET, KLAARWA') MARIANNHILL ROAD, RICHMOND ROAD, OLD MAIN ROAD, NDERSON ROAD, OLD MAIN ROAD, CROMPTON, SHEPSTONE ITO HILL STREET.
HILL STREET, A KLAARWATER F ROUTE 7	ROAD, GRANADA STREET, CROSSMOOR DRIVE, M	IOORTON DRIVE, C	ROAD, (MI) HIGGINSON HIGHWAY, (MI) HANS DETTMAN, LINIC ROAD, HIGGINSON HIGHWAY, GRIMSBY ROAD.
HILL STREET BU ROUTE 8	JS RANK AND RETURN VIA MÒODIE STREET TO C	OUTER TERMINAL P	HILL ROAD, RICHMOND ROAD, OLD MAIN ROAD, ANDERSON RO DINTS. 1ARIANNHILL ROAD. ROAD MR85. HIGGINSON HIGHWAY. GRIMS
ROAD, SOUTH (AND	COAST ROAD, SARNIA ROAD, UMBILO ROAD, SYD	NEY ROAD, WARWI	
ROAD, GRIMSB ROUTE 9 PERSONS AND FROM MARIANN RICHMOND RO/ FREEWAY, AND	Y ROAD, HIGGINSON HIGHWAY, ROAD MR85, MAF THEIR PERSONAL EFFECTS IRIDGE TOWNSHIP TO DURBAN (WINTERTON WA AD , SWANFIELD ROAD, BIERS RANK, GILLITTS RC D RETURN VIA MANSFIELD ROAD , CENTENARY R ELD ROAD, BIERS RANK,GILLITTS ROAD, RICHMO	NANNRIDGE TOWN LK BUS RANK) VIA M DAD, RICHMOND RC OAD, MARKET ROA	
ROUTE 10 PERSONS AND	THEIR PERSONAL EFFECTS	RMANY INDUSTRIA	L AREAS VIA MARIANNHILL STATION, MARIANNHILL HOSPITAL,



Department: Transport Province of KwaZulu-Natal

GAZETTE LGKZNG22-2021-SEP

REGION: ALL

MARIANNHILL ROAD, RICHMOND ROAD, OLD MAIN ROAD, GLENUGIE ROAD, LAUTH ROAD, CROMPTON STREET, SHEPSTONE ROAD, BLAZE ROAD, CHELSEA AVENUE, RICHMOND AVENUE, VALLEY VIEW ROAD, RICHMOND AVENUE, ESCOM ROAD, HENDERSON ROAD, OPPENHEIMER STREET, MASON ROAD, OLD MAIN ROAD AND RETURN TO OUTER TERMINAL POINTS.
1 (B) FROM UMLAAS STORE TO PINETOWN VIA MARIANNHILL STATION, MARIANNHILL HOSPITAL, MARIANNHILL ROAD, RICHMOND ROAD, OLD MAIN ROAD, AND RETURN TO OUTER TERMINAL POINTS.
2 (A) FROM INTAKE TO PINETOWN AND NEW GERMANY INDUSTRIAL AREAS VIA KLAARWATER ROAD, CROMPTON STREET, SHEPSTONE ROAD, BLAZE ROAD, CHAGNA, CHAGNA, MARIANNHILL ROAD, RICHMOND ROAD, OLD MAIN ROAD, OLD MAIN ROAD, AND RETURN TO OUTER TERMINAL POINTS.
2 (A) FROM INTAKE TO PINETOWN AND NEW GERMANY INDUSTRIAL AREAS VIA KLAARWATER ROAD, ROAD MRBS, MARIANNHILL STATION.
MARIANNHILL HOSPITAL, MARIANNHILL ROAD, OLD MAIN ROAD, GLENUGIE ROAD, LAUTH ROAD, CROMPTON STREET, SHEPSTONE ROAD, BLAZE ROAD, CHELSEA AVENUE, RICHMOND AVENUE, VALLEY VIEW ROAD, RICHMOND AVENUE, ESCOM ROAD, HENDERSON ROAD, OPPENHEIMER STREET, MASON ROAD, OLD MAIN ROAD AND RETURN TO OUTER TERMINAL POINTS.
2 (B) FROM INTAKE TO PINETOWN VIA KLAARWATER ROAD, ROAD MRBS, MARIANNHILL STATION, MARIANNHILH HOSPITAL, MARIANNHILL ROAD, RICHMOND ROAD, OLD MAIN ROAD, AND RETURN TO OUTER TERMINAL POINTS.
3 (A) FROM MOTALA STORE TO PINETOWN AND NEW GERMANY INDUSTRIA L AREAS VIA UNNAMED ROAD, INTAKE ROAD, KLAARWATER ROAD, KIAGS ROAD, ANDERSON ROAD, OLD MAIN ROAD, GLENUGIE ROAD, LAUTH ROAD, RICHMOND ROAD, OLD MAIN ROAD, BLAZE ROAD, CHELSEA AVENUE, RICHMOND AVENUE, VALLEY VIEW ROAD, RICHMOND AVENUE, ESCOM ROAD, OLD MAIN ROAD, BLAZE ROAD, CHELSEA AVENUE, RICHMOND AVENUE, VALLEY VIEW ROAD, RICHMOND AVENUE, ESCOM ROAD, OLD MAIN ROAD, OLD MAIN ROAD, AND RETURN TO OUTER TERMINAL POINTS.
3 (A) FROM MOTALA STORE TO PINETOWN AND NEW GERMANY INDUSTRIA L AREAS VIA UNNAMED ROAD, INTAKE ROAD, KLAARWATER ROAD, LAUTH ROAD, RICHMOND AVENUE, VALLEY VIEW ROAD, RI

ROAD AND RETURN TO OUTER TERMINAL POINTS. ROUTE 11

PERSONS AND THEIR PERSONAL EFFECTS

MARIANNHILL TOWNSHIP TO PINETOWN (HILL STREET BUS RANK) AND NEW GERMANY INDUSTRIAL AREA VIA UNNAMED ROAD , MARIANNHILL HOSPITAL, MARIANNHILL ROAD, RICHMOND ROAD, MAIN ROAD, CROMPTON SHEPSTONE ROAD, BLAZE ROAD, CHELSEA AVENUE, RICHMOND AVENUE, PINESIDE ROAD, ESCOM ROAD, OPPENHEIMER STREET, MASON ROAD, OLD MAIN ROAD, ANDERSON ROAD TO HILL STREET BUS RANK AND RETURN

ROUTE 12 MARIANNRIDGE TOWNSHIP TO DURBAN

MARIANNRIDGE TOWNSHIP TO DURBAN (U) INWARDS FROM TERMINAL POINT IN NEPTUNE DRIVE AT MERCURY CRESCENT, THEN LEFT ALONG MERCURY CRESCENT, RIGHT INTO NEPTUNE DRIVE, LEFT INTO MILKY WAY, RIGHT INTO CENTRAL DRIVE, LEFT INTO CARINA ROAD, RIGHT INTO GEMINI WAY, LEFT INTO MILKY WAY, CROSS OVER RICHMOND ROAD, OLD RICHMOND ROAD, CROSS OVER 455, OLD RICHMOND ROAD, SARNIA ROAD, R610, N2, N3, WESTERN FREEWAY, RAMSEY AVENUE, BEREA ROAD NORTH, OLD DUTCH ROAD, ALICE STREET, CENTENARY ROAD, MANSFIELD ROAD TO WINTERTON WALK BUS RANK.

AS PER ROUTE (I) ABOVE TO GEMINI WAY, THEN MILKY WAY, CROSS OVER RICHMOND ROAD, OLD RICHMOND ROAD, MR55, R610, THENCE AS PER ROUTE (I) TO TERMINAL POINT AT WINTERTON WALK BUS RANK. (II) OUTWARDS

WINTERTON WALK BUS RANK, MANSFIELD ROAD, CENTENARY ROAD, MARKET ROAD, LEOPOLD STREET, CANONGATE ROAD , BEREA ROAD. BEREA ROAD SOUTH, WESTERN FREEWAY, N3, N2, R610, SARNIA ROAD, OLD RICHMOND ROAD, CROSS OVER RICHMOND ROAD, MILKY WAY, RIGHT INTO GEMINI WAY, LEFT INTO CARINA ROAD, RIGHT INTO CENTRAL DRIVE, LEFT INTO MILKY WAY, RIGHT INTO NEPTUNE DRIVE, RIGHT INTO MERCURY CRESCENT TO TERMINAL POINT IN NEPTUNE DRIVE AT MERCURY CRESCENT. (IV) ALTERNATIVELY AS PER ROUTE (III) ABOVE TO R610, THEN MR 455, OLD RICHMOND ROAD, CROSS OVER RICHMOND ROAD, MILKY WAY, THENCE AS PER ROUTE (III)

TO TERMINAL POINT IN NEPTUNE DRIVE AT MERCURY CRESCENT

PERSONS AND THEIR PERSONAL EFFECTS

FEMOLUTSHWAYO'S KRAAL ADJOINING JOE BHANA'S FARM TO NEW GERMANY FROM CUTSHWAYO'S KRAAL ADJOINING JOE BHANA'S FARM ALONG MR518, 468, 85 MARIANNHILL ROAD, TURN LEFT INTO MONASTERY/ ST. MARY'S JUNCTION AND TRAVEL ALONG OLD MR85 MARIANNHILL ROAD UNTIL WE REACH THE MONASTERY/ ST. MARY'S BUS STOP, MAKE U TURN AND TRAVE ALONG OLD MR 85, MARIANNHILL ROAD, AT THE T JUNCTION TURN LEFT INTO MARIANNHILL ROAD, WESTMEAD ROAD, CIRCUIT ROAD, CLARK ROAD, AL EXINDER ROAD, BUCHMOND ROAD, STANDED AD AN UNDER POAD. ALEXNNDER ROAD, RICHMOND ROAD, SWANFIELD ROAD, AUBREY ROAD. ROUTE 14

MARIANNRDGE TO PINETOWN AND NEW GERMANY

TROM TERMINAL POINT IN NEPTUNE DRIVE AT MERCURY CRESCENT THEN LEFT ALONG MERCURY CRESCENT, RIGHT INTO NEPTUNE DRIVE, LEFT INTO MILKY WAY, RIGHT INTO CENTRAL DRIVE, LEFT INTO CARINA ROAD, RIGHT INTO GEMINI WAY, LEFT INTO MILKY WAY, LEFT INTO MARIANNHILL ROAD, RICHMOND ROAD, OLD MAIN ROAD, ANDERSON ROAD, STANFIELD LANE, INTO HILL BUS RANK, INTO HILL STREET, ANDERSON ROAD, OLD MAIN ROAD, GLENUGIE ROAD, LAUTH ROAD, CROMPTON STREET, SHEPSTONE ROAD, OTTO VOLEK ROAD, VALLEY VIEW ROAD, ESCOM ROAD, CHELSEA AVENUE, BLASE ROAD, TO TERMINUS AT NOTEX FACTORY.

FROM NOTEX FACTORY IN BLASE ROAD, ALONG BLASE ROAD, CHELSEA AVENUE, ESCOM ROAD, VALLEY VIEW ROAD, OTTO VOLEK ROAD SHEPSTONE ROAD, CROMPTON STREET, LAUTH ROAD, GLENGIE ROAD, OLD MAIN ROAD, ANDERSON ROAD, STANFORD LANE, INTO HILL STREET BUS RANK, INTO HILL STREET, ANDERSON ROAD, OLD MAIN ROAD, RICHMOND ROAD, MARIANNHILL ROAD, MILKY WAY, LEFT INTO GEMINI WAY, LEFT INTO CARINA WAY, RIGHT INTO CENTRAL DRIVE, LEFT INTO MILKY WAY, RIGHT INTO NEPTUNE DRIVE, RIGHT INTO MERCURY CRESCENT TO TERMINA POINT IN NEPTUNE DRIVE IT MERCURY CRESCENT.

ROUTE 15 MARIANNRIDGE TOWNSHIP TO DURBAN (WINTERTON ROAD BUS RANK) FROM THE CORNER OF NEPTUNE DRIVE AND MERCURY CRESCENT ALONG MERCURY CRESCENT, NEPTUNE DRIVE, MILKY WAY, MARIANNHILL ROAD RICHMOND ROAD, SWANFIELD ROAD, AUBREY ROAD, GILLITTS ROAD INTO SURPRISE FARM BUS RANK (BIERS RANK) SWANFIELD, RICHMOND ROAD, OLD MAIN ROAD, ANDERSON ROAD, STANFIELD LANE INTO PINETOWN HILL STREET BUS RANK THEN ALONG HILL STREET, ANDERSON ROAD, OLD MAIN ROAD, ANDERSON ROAD, STANFIELD LANE INTO PINETOWN HILL STREET BUS RANK THEN ALONG HILL STREET, ANDERSON ROAD, OLD MAIN ROAD, STAPLETON ROAD, GLIDE ON N3, R 103, JAN SMUTS HIGHWAY, BRICKFIELD ROAD, TO WINTERTON ROAD BUS RANK, AND RETURN FREEWAY) RAMSEY AVENUE, BEREA ROAD, OLD DUTCH ROAD, CENTENAR Y ROAD, MANSFIELD ROAD, TO WINTERTON ROAD BUS RANK, AND RETURN FROM WINTERTON ROAD BUS RANK ALONG MANSFIELD ROAD, CENTENARY ROAD, MANSFIELD ROAD, LOPOLD STREET, CANONGATE ROAD, N3, (WESTERN FREEWAY), OFF RAMP INTO BRICKFIELD ROAD, JAN SMUTS HIGHWAY, R103, GLIDE OF INTO UNNAMED ROAD LEADING TO STAPLETON ROAD, DUD MAIN ROAD, ANDERSON ROAD, OLD MAIN ROAD, SWANFIELD LANE, INTO PINETOWN HILL STREET BUS RANK THEN ALONG HILL STREET, ANDERSON ROAD, SWANFIELD ROAD, AUBREY ROAD, GILLITTS ROAD, INTO SURPRISE FARM BUS RANK (BIERS RANK), SWANFIELD ROAD, RICHMOND ROAD, MARIANNHILL ROAD, MULKY WAY, NEPTUNE DRIVE, TO THE TERMINUS AT THE COMER OF NEPTUNE DRIVE AND MERCURY CRESCENT. ROUTE 16 BOUTE 16

PERSONS AND THEIR PERSONAL EFFECTS FROM TERMINAL POINT TO NEPTUNE DRIVE AT MERCURY CRESCENT THEN LEFT ALONG MERCURY CRESCENT, RIGHT INTO NEPTUNE DRIVE, LEFT FROM TERMINAL POINT TO NEPTUNE DRIVE AT MERCURY CRESCENT THEN LEFT ALONG MERCURY CRESCENT, RIGHT INTO NEPTUNE DRIVE, LEFT INTO MILKY WAY, RIGHT INTO CENTRA L DRIVE, LEFT INTO CARINA ROAD, RIGHT INTO GEMINI WAY, LEFT INTO MIKY WAY, LEFT INTO MIKY ROAD, RICHMOND ROAD, OLD MAIN ROAD, ANDERSON ROAD, STANFIELD LANE, INTO HILL STREET BUS RANK, INTO HILL STREET, ANDERSON ROAD, OLD MAIN ROAD. STAPLETON ROAD, LINK ROAD N3, R 103, JAN SMUTS HIGHWAY, GLIDE ONTO N8, WESTERN FREEWAY, OLD DUTCH ROAD, CENTENARY ROAD, MANSFIELD ROAD INTO WINTERTON WALK BUS RANK, FROM WINTERTON WALK BUS RANK INTO MAISTELD ROAD, CENTENARY ROAD, MARKET ROAD, LEOPOLD STREET, CANONGATE ROAD, N8 WESTERN FREEWAY, GLIDE ON INTO JAN SMUTS HIGHWAY, RI03, GLIDE OFF INTO UNNAMED ROAD LEADING TO STAPLETON ROAD, STAPLETON ROAD, OLD MAIN ROAD, ANDERSON ROAD, STANFIELD LANE, INTO HILL STREET BUS RANK, INTO HILL STREET, ANDERSON ROAD, OLD MAIN ROAD, OLD MAIN ROAD, MANDERSON ROAD, STANFIELD LANE, INTO HILL STREET BUS RANK, INTO HILL STREET, MILKY WAY, RIGHT NEPTUNE DRIVE, RIGHT MERCURY CRESCENT, TO TERMINAL POINT IN NEPTUNE DRIVE AT MERCURY CERSCENT. CRESCENT

GRESSENT. FROM MARIANNHILL, RICHMOND, OLD MAIN, ANDERSON ROADS, HILL AND MOODIE STREETS, OLD MAIN, STAPLETON ROAD, NATIONAL 18 ROADS, JAN SMUTS HIGHWAY, RANDLES ROAD, BRICKFIELD ROADS, TILLS CRESCENT, GLIDE ON FREEWAY, BEREA, OLD DUTCH, LEATHERN, MANSFIELD ROADS TO BUS RANK AND RETURN.

FROM DEMAT (TERMINAL POINT AT E.M. MOTALA STORE) VIA DEMAT ROAD, INTAKE ROAD, KLAARWATER ROAD, MB5, MR 455, KLAARWATER ROAD,



Department: Transport Province of KwaZulu-Natal GAZETTE LGKZNG22-2021-SEP

REGION: ALL

SHALLCROSS ROAD, BLUNDELL ROAD, MAIN ROAD, SARNIA ROAD, UNNAMED ROAD, SARNIA ROAD, UMBILO ROAD, SYDNEY ROAD, WARWICK AVENUE, INTO VICTORIA BUS TERMINUS AND RETURN FROM VICTORIA BUS TERMINUS INTO WARWICK AVENUE, WILLIAMS ROAD, SYDNEY ROAD, UMBILO ROAD, SARNIA ROAD, MAIN ROAD, BLUNDELL ROAD, SHALLCROSS ROAD, KLAARWATER ROAD, MR455, MR 85, KLAARWATER ROAD, INTAKE ROAD, DRAAT ROAD, TO TERMINICA AT EXAMONAL A CROSS TO STATE ROAD, DEMAT ROAD, TO TERMINUS AT E.M MOTALA STORE AT DEMAT. ROUTE 18

DEMAT TO DURBAN PERSONS AND THEIR PERSONAL EFFECTS

DEMAT (TERMINAL POINT AT E.M. MOTALA STORE) ALONG DEMAT ROAD (PILLAY'S ROAD) RIGHT INTO PEARL ROAD, LEFT INTO THORNTREE AVENUE, INTO SAVANNA ROAD, LEFT INTO ACCESS ROAD, RIGHT INTO M®5, LEFT INTO MR 455, RIGHT INTO KLAARWATER ROAD, RIGHT INTO GRANADA STREET, LEFT INTO CROSSMONR DRIVE, LEFT INTO MOORCROSS DRIVE, LEFT INTO SLIPWAY INTO HIGGINSON HIGHWAY, GRIMSBY ROAD , LEFT INTO SOUTH COAST ROAD, LEFT INTO EDWIN SWALES DRIVE (P610) ACCESS ROAD INTO SARNIA ROAD, UMBILO ROAD, SYDNEY ROAD, WARWICK

INTO SOUTH COAST HOAD, LEFT INTO EDWIN SWALES DHIVE (HE10) ACCESS HOAD INTO SANNA HOAD, UMBILO HOAD, SYDNEY HOAD, WARWICK AVENUE, INTO VICTORIA STREET BUS RANK. FROM VICTORIA STREET BUS RANK INTO WARWICK AVENUE, WILLIAMS ROAD, SYDNEY ROAD, UMBILO ROAD, SARNIA ROAD, ACCESS ROAD IN TO EDWIN SWALES DRIVE (R610) RIGHT INTO SOUTH COAST ROAD, RIGHT INTO GRIMSBY ROAD, HIGGINSON HIGHWAY, ACCESS ROAD INTO MOORCROSS DRIVE, RIGHT INTO CROSSMOOR DRIVE, RIGHT INTO GRANADA STREET, LEFT INTO KLAARWATER ROAD, LEFT INTO ME455, RIGHT INTO MR 85, LEFT INTO ACCESS ROAD, INTO SAVANNA DRIVE, IN TO THORNTREE AVENUE INTO PEARL ROAD, LEFT INTO DEMAT ROAD (PILLAY ROAD TO TERMINUS AT E.M MOTALA STORE IN DEMAT.

TO TERMINUS AT E.M. MOTALA STORE IN DEIVIAL. ROUTE 19 FROM INTAKE (MOTALA STORE) TO DURBAN (VICTORIA STREET BUS RANK) VIA UNNAMED ROAD, INTAKE ROAD, KLAARWATER ROAD, ROAD MR85, UNNAMED ROAD, GRANADA STREET, ROAD 1101, ROAD 934, ROAD 917, INTO SLIPWAY AND THEN ALONG HIGGINSON HIGHWAY, GRIMSBY ROAD, SOUTH COAST ROAD, EDWIN SWALES V C DRIVE, SARNIA ROAD, UNBILO ROAD, CONGELLA ROAD, SYDNEY ROAD, WARWICK AVENUE, TO TERMINAL POINT AT VICTORIA STREET BUS RANK AND RETURN VIA WARWICK AVENUE, WILLIAMS ROAD, CANBERRA ROAD, SYDNEY ROAD, CONGELLA ROAD, UMBILO ROAD, SARNIA ROAD, EDWIN SWALES V C DRIVE, SOUTH COAST ROAD, GRIMSBY ROAD, HIGGINSON HIGHWAY, INTO SLIPWAY AND THEN ALONG ROAD, SARNIA ROAD, EDWIN SWALES V C DRIVE, SOUTH COAST ROAD, GRIMSBY ROAD, HIGGINSON HIGHWAY, INTO SLIPWAY AND THEN ALONG ROAD 917, ROAD 934, ROAD 1101, GRANADA STREET, UNNAMED ROAD, ROAD MR85, KLAARWATER ROAD, INTAKE ROAD, UNNAMED ROAD TO ALONG ROAD 917, ROAD 934, ROAD 1101, GRANADA STREET, UNNAMED ROAD, ROAD MR85, KLAARWATER ROAD, INTAKE ROAD, UNNAMED ROAD TO TERMINAL POINT AT MOLALA STORE.

ROUTE 20

ROUTE 20 FROM MARINPINE'S BUS DEPOT IN MARIANNHILL TO POINT AND RETURN FROM MARINPINE'S BUS DEPOT IN MARIANNHILL, ALONG MR 468, RIGHT INTO MR 85, LEFT I NTO M R455, RIGHT INTO KL AARWATER ROAD, RIGHT INTO GRANADA STREET, LEFT INTO ROAD 1101 (CROSSMOOR,) LEFT INTO ROAD 917 (MOORCROSS DRIVE,) LINK ROAD INTO HIGGINSON HIGHWAY, ALONG HIGGINSON HIGHWAY INTO GRIMSBY ROAD, LEFT INTO SOUTH COAST ROAD, ALONG SOUTH COAST ROAD, LEFT INTO EDWIN SWALES VC DRIVE (R610) LINK ROAD INTO SARNIA ROAD, UMBILO ROAD, RIGHT INTO SYDNEY ROAD, WARWICK AVENUE, RIGHT INTO ALICE STREET, ALONG ALICE STREET, INTO OLD FORT ROAD, RIGHT INTO PRINCE ALFRED STREET, ALONG PRINCE ALFRED STREET, INTO CATO STREET, LEFT INTO WINDER STREET, ALONG WINDER STREET, RIGHT INTO POINT ROAD TO AUTHORIZED TERMINAL POINT AT THE END OF POINT ROAD IN VICINITY OF SIGNAL ROAD

AND RETURN FROM TERMINAL POINT AT END OF POINT ROAD IN THE VICINITY OF SIGNAL ROAD, ALONG POINT ROAD, LEFT INTO AND ALONG BAY AND RETURN FROM TERMINAL POINT AT END OF POINT ROAD IN THE VICINITY OF SIGNAL ROAD, ALONG POINT ROAD, LEFT INTO AND ALONG BAY TERRACE, LEFT INTO AND ALONG VICTORIA EMBANKMENT, RIGHT INTO AND ALONG STANGER STREET, LEFT INTO AND ALONG ORDNANCE ROAD, RIGHT INTO PRIOR ROAD, ALONG PRIOR ROAD, LEFT INTO AND ALONG OLD FORT ROAD, INTO AND ALONG LEOPOLD STREET, LEFT INTO AND ALONG MARKET ROAD, LEFT INTO WARWICK AVENUE, RIGHT INTO WILLIAMS ROAD, INTO SYDNEY ROAD, LEFT INTO UMBILO ROAD, INTO SARNIA ROAD, LINK ROAD INTO EDWIN SWALES DRIVE 8610), RIGHT INTO SOUTH COAST ROAD, ALONG SOUTH COAST ROAD, RIGHT INTO GRIMSBY ROAD, INTO HIGGINSON HIGHWAY, ALONG HIGGINSON HIGHWAY LINK ROAD INTO ROAD 601 (ARENA PARK) ROAD 917 (MOORCROSS DRIVE), RIGHT INTO ROAD 917 (MOORCROSS DRIVE), RIGHT INTO ROAD 1101 (CROSSRNOOR DRIVE), ALONG CROSSMOOR DRIVE, RIGHT INTO GRANADA STREET, LEFT INTO KLAARWATER ROAD, LEFT INTO MR455 RIGHT INTO MR 85, LEFT INTO MR 468 TO TERMINAL POINT AT MARINPINE'S BUS DEPOT. ROUTE 21 - CIRCULAR SERVICE FROM CUTSHWAYO'S KRAAL ADJOINING JOE BHANAS FARM TO MALVERN SHOPPING CENTRE PERSONS AND THEIR PERSONAL FEFECTS.

FROM CUTSHWAYO'S KRAAL ADJOINING JOE BHANAS FARM TO MALVERN SHOPPING CENTRE PERSONS AND THEIR PERSONAL EFFECTS FROM CUTSHWAYO'S KRAAL ADJOINING JOE BHANA'S FARM ALONG MR518, 468, 85, 455, RIGHT INTO KLAARWATER ROAD, RIGHT INTO GRANADA STREET, LEFT INTO ROAD 1101, LEFT INTO 917, LEFT INTO RAMP INTO HIGGINSON HIGHWAY, LEFT OFF RAMP INTO ASTRAL DRIVE, ALONG ASTRAL DRIVE, ERICA AVENUE, CROSS BRIDGE (UMHLATUZANA RIVER) INTO GARRICK ROAD, (CAVENDISH RAILWAY STATION) TURN LEFT OVER RAILWAY BRIDGE, PROCEED ALONG GARRICK ROAD, TURN LEFT INTO STELLA ROAD, ALONG STELLA ROAD, TURN RIGHT INTO RIDLEY PARK ROAD, RIGHT INTO MAIN ROAD (MALVERN RAILWAY STATION) ALONG MAIN ROAD, INTO SARNIA ROAD, TURN RIGHT INTO STELLA ROAD, TURN LEFT GARRICK ROAT OVER RAILWAY BRIDGE, TURN RIGHT (CAVENDISH RAILWAY STATION) GARRICK ROAD, ACROSS BRIDGE (UMHLATUZANA RIVER) INTO ERICA AVENUE ASTRAL DRIVE, UNDER WESTCLIFF RAILWAY STATION BRIDGE, TURN RIGHT ONTO RAMP INTO HIGGINSON HIGHWAY, INTO ROADD11, TURN LEFT GARRICK ROAT INTO RAIN ROAD 17, TURN RIGHT (CAVENDISH RAILWAY STATION) GARRICK ROAD, ACROSS BRIDGE (UMHLATUZANA RIVER) INTO ERICA AVENUE ASTRAL DRIVE, UNDER WESTCLIFF RAILWAY STATION BRIDGE, TURN RIGHT ONTO RAMP INTO HIGGINSON HIGHWAY, INTO ROADD11, TURN RIGHT INTO RAMP INTO HIGGINSON HIGHWAY, INTO ROADD11, TURN RIGHT INTO RANDA STREET, LEFT INTO KLAARWATER LEFT INTO MA455, 85, 468, 518, TO TERMINUS AT CUTSHWAYO'S KRAAL ADJOINING JOE BHANA'S FARM. SUBJECT TO THE CONDITION THAT ON THE FORWARD TRIP TO MALVERN SHOPPING CENTRE NO PASSENGERS BE PICKED UP AFTER THE JUNCTION OF ROAD 601 AND ROAD 917 IS REACHED AND ON THE RETURN TRIP FROM MALVERN SHOPPING CENTRE NO PASSENGERS BE SET DOWN UNTIL THE OF ROAD 601 AND ROAD 917 IS REACHED.

OF BOAD 601 AND BOAD 917 IS REACHED

SUBJECT TO THE FURTHER CONDITION THAT APPLICANT OBTAINS PERMISSION FROM THE MUNICIPALITY TO OPERATE THE SERVICE BOUTE 22

MARIANNHILL TO DURBAN (FREEWAY EXPRESS) FROM MARINPINE BUS DEPOT IN MARIANNHILL ALONG MR 468, MR 85, HIGGINSON HIGHWAY, GRIMSBY ROAD, SOUTH COAST ROAD, BLAMEY ROAD, LINK ROAD INTO SOUTHERN FREEWAY, LINK ROAD INTO MOORE ROAD, MOORE ROAD, SYDNEY ROAD, WARWICK AVENUE INTO VICTORIA STREET BUS BANK

AND RETURN

FROM VICTORIA STREET BUS RANK ALONG WARWICK AVENUE, WILLIAMS ROAD, LINK ROAD INTO SOUTHERN FREEWAY, LINK ROAD INTO BLAMEY ROAD, SOUTH COAST ROAD, GRIMSBY ROAD, HIGGINSON HIGHWAY, MR5, MR 468, TO TERMINUS AT MARINPINE BUS DEPOT IN MARIANNHILL. ROUTE 23 MARIANNRIDGE TO POINT ROAD

MARIANNRIDGE TO POINT ROAD FROM THE CORNER OF NEPTUNE DRIVE AND MERCURY CRESCENT ALONG MERCURY CRESCENT, NEPTUNE DRIVE, MILKY WAY, LEFT, RIGHT INTO CENTRAL DRIVE, LEFT IN TO CARINA ROAD, RIGHT INTO GEMINI WAY, LEFT INTO MILKY WAY, LEFT INTO MARIANNHILL ROAD, RICHMOND ROAD, OLD MAIN ROAD, STAPLETON ROAD, LINK ROAD N3, R 103, JAN SMUTS HIGHWAY, WESTRIDGE OVERPASS BRIDGE, RAMSEY AVENUE, BEREA ROAD NORTH, OLD DUTCH ROAD, ALICE STREET, OLD FORT ROAD, PRINCE ALFRED STREET, CATO STREET, WINDER STREET, POINT ROAD TO AUTHORISEI TERMINUS AT END OF POINT ROAD NEAR SIGNAL ROAD. FROM TERMINAL POINT AT END OF POINT ROAD NEAR SIGNAL ROAD, ALONG POINT ROAD TO AUTHORISEI BAY TERRACE, VICTORIA EMBANKMENT, STANGER STREET, ORDINANCE ROAD, PRIOR ROAD, OLD FORT ROAD, LEOPOLD STREET, CANONGATE ROAD, BEREA ROAD, BEREA ROAD SOUTH, JAN SMUTS HIGHWAY, R103, GLIDE OFF INTO UNNAMED ROAD LEADING TO STAPLETON ROAD, STAPLETON ROAD, LEFT INTO OLD MAIN ROAD, RICHMOND ROAD, MARIANNHILL ROAD, RIGHT IN TO MILKY WAY, RIGHT INTO GEMINI WAY, LEFT INTO CARINA ROAD, RIGHT INTO CENTRAL DRIVE, LEFT INTO MILKY WAY, RIGHT INTO NEPTUNE DRIVE, RIGHT INTO MERCURY CRESCENT TO TERMINAL POINT IN NEFTUNE DRIVE A MERCURY CRESCENT. POINT IN NEPTUNE DRIVE AT MERCURY CRESCENT.

BOUTE 24

ROUTE 24 CUTSHWAYO'S KRAA L TO DURBAN (VICTORIA STREET BUS RANK) FROM CUTSHWAYO'S KRAAL ALONG MR518, 468, 85, 455, RIGHT INTO KLAARWATER ROAD, RIGHT INTO GRANADA STREET, LEFT INTO ROADI 101, LEFT INTO ROAD 917, ON RAMP INTO HIGGINSON HIGHWAY, GRIMSBY ROAD, LEFT INTO SOUTH COAST ROAD, LEFT INTO EDWIN SWALES DRIVE (**16** 10), RIGHT INTO LINK ROAD INTO SARNIA ROAD, CONGELLA ROAD, UMBILO ROAD, RIGHT INTO SYDNEY ROAD, WARWICK AVENUE, OLD DUTCH ROAD, ALICE STREET, RIGHT INTO MARKET ROAD, INTO VICTORIA BUS RANK AND RETURN FROM VICTORIA STREET BUS RANK, WARWICK AVENUE, WILLIAMS ROAD, CANBERRA ROAD, LEFT INTO SYDNEY ROAD, LEFT INTO GRIMSBY ROAD, HIGHINSON HIGHWAY, OFF RAMP INTO ROAD601/917, RIGHT INTO GRAD 917, RIGHT INTO ROAD 1101, RIGHT INTO GRANADA STREET, LEFT INTO KLAARWATER ROAD, LEFT INTO MR455, MR 85, MR 468, MR 518 TO CUTSHWAYO'S KRAAL CUTSHWAYO'S KRAAL.

ROUTE 25 A PARTY OF PERSONS WHO HAVE ORGANISED THEMSELVES INTO A GROUP, AND THEIR PERSONAL EFFECTS, FROM POINTS WITHIN A RADIUS OF

25KM (TWENTY-FIVE KILOMETRES) FROM MARIANNHILL POST OFFICE TO POINTS WITHIN THE REPUBLIC OF SOUTH AFRICA AND RETURN TO POINTS WITHIN A RADIUS OF 25KM (TWENTY-FIVE KILOMETRES) FROM MARIANNHILL POST OFFICE. SUBJECT: TO THE EXPLICIT CONDITION THAT THE CONVEYANCE OF SUCH A GROUP OF PERSONS MAY ONLY BE UNDERTAKEN IF SAME GROUP OF PERSONS UNDERTAKE THE FORWARD JOURNEY AND THE RETURN JOURNEY AS A PARTY FOR THE EXCLUSIVE MUTUAL PURPOSE TO ATTEND ONE



(I) A WEDDING (II) A FUNERAL

transport

Department: Transport Province of KwaZulu-Natal

OB MORE OF THE FOLLOWING OCCASIONS

GAZETTE

LGKZNG22-2021-SEP

REGION: ALL

(III) A RELIGIOUS GATHERING (V) A PICNIC OF ANY OTHER SIMILAR FORM OF ORGANISED AMUSEMENT OR RECREATION (V) A PICNIC OF ANY OTHER SIMILAR FORM OF ORGANISED AMUSEMENT OR RECREATION RÓUTE 25 PERSONS WHO ARE IN POSSESSION OF VAL ID RAIL OR S.A RAILWAY ROAD TRANSPORT SERVICE TICKET AND PARCELS ON A VEHICLE HIRE BASIS ON BEHALF OF THE S.A RAILWAYS, ON ROUTES OR WITHIN AREAS COVERED BY PERMITS ISSUED TO THE S.A RAIL WAYS BY LOCAL ROAD TRANSPORTATION BOARDS, WITHIN THE PROVINCE OF NATAL. TRANSPORTATION BUARDS, WITHIN THE PROVINCE OF NATAL. ROUTE 26A FROM ST. WENDOLIN TO DURBAN VIA ESCOMBE FROM ST. WENDOLIN ALONG ST. WENDOLIN ROAD MR85 (M 1) MR 455 (M34), KLAARWATER ROAD, SHALLCROSS ROAD, BLUNDELL ROAD, MAIN ROAD, SARNIA ROAD, UMBILO ROAD, SYDNEY ROAD, WARWICK AVENUE INTO VICTORIA STREET. AND RETURN FROM VICTORIA STREET BUS RANK INTO WARWICK AVENUE, WILLIAM ROAD, SYDNEY ROAD, UMBILO ROAD, SARNIA ROAD , MAIN ROAD ROUTEN FROM VICTORIA STREET BUS RANK INTO WARWICK AVENUE (M44) MR856 (M41) STONEY ROAD, UMBILO ROAD, SARNIA ROAD , MAIN ROAD, BLUNDELL ROAD, SHALLCROSS ROAD, KLAARWATER ROAD, MR455 (M34) MR85 (M 1) ST, WENDOLIN ROAD, ROUTE 26B BREDASFONTEIN TO DURBAN FROM BREDASFONTEIN ALONG D 72, D561, 2M 65, EASTERLY DIRECTION KNOWN AS MNTANONTENENGAYO, PASS CLIFTON HEIGHTS STORE, ALONG 2016 KNOWN AS ZWELIBONUU PASS MKHIZE STORE PASS AMADUNGE BOTTLE STORE WERE WE MEET UMLAAS BRIDGE RIGHT MR518, MR 468, M1, UNNAMED ROAD, KLAARWATER ROAD, GRANADA STREET, CROSSMOOR DRIVE, MOORCROSS DRIVE, LINK ROAD, HIGGINSON HIGHWAY, GRIMSBY ROAD, SOUTH COAST ROAD, EDWIN SWALES DRIVE, UMBILO ROAD, GALE STREET, WARWICK AVENUE TO VICTORIA BUS TERMINAL AND RETURN VIA THE SAME ROUTE. ROUTE 27 ROUTE 27 FROM ST. WENDOLIN TERMINUS ALONG ST. WENDOLIN ROAD, MR85, MARIANNHILL ROAD, WESTMEAD ROAD, CIRCUIT ROAD, CLARK ROAD, MOSS ROAD. ALEXANDRA ROAD, TRAFFORD ROAD, GILLITTS ROAD, RICHMOND ROAD, OLD MAIN ROAD, ANDERSON ROAD, STANFIELD LANE, HILL STREET BUS TERMINUS, HILL STREET, ANDERSON ROAD, OLD MAIN ROAD, CROMPTON ROAD, SHEPSTONE ROAD, OTTO VOLEK ROAD, VALLEY VIEW ROAD, ESCOM ROAD, CHELSEA ROAD, BLASE ROAD, TO AT NOTEX FACTORY IN BLASE ROAD. AND RETURN FROM NOTEX FACTORY IN BLASE ROAD, ALONG BLASE ROAD, CHELSEA AVENUE, ESCOM ROAD, VALLEY VIEW ROAD, OTTO VOLEK ROAD, SHEPSTONE ROAD, CROMPTON STREET, OLD MAIN ROAD, ANDERSON ROAD, STANFIELD ROAD, HILL STREET BUS RANK, HILL STREET, ANDERSON ROAD, OLD MAIN ROAD, RICHMOND ROAD, ALEXANDRA ROAD, MALCOLM ROAD, CIRCUIT ROAD, WESTMEAD ROAD, MARIANNHILL ROAD, MR 85, ST WENDOLIN ROAD TO TERMINUS AT ST WENDOLIN. ROUTE 28 ROUTE 28 KLAARWATER TOWNSH IP ALONG KLAARWATER ROAD, MR85, MARIANNHILL ROAD, WESTMEAD ROAD, CIRCUIT ROAD, CLARK ROAD, MOSS ROAD, ALEXANDRA ROAD, TRAFFORD ROAD, GILLITTS ROAD, RICHMOND ROAD, OLD MAIN ROAD, ANDERSON ROAD, STANFIELD ROAD, HILL STREET TERMINUS, HILL STREET, ANDERSON ROAD, OLD MAIN ROAD, CROMPTON ROAD, SHEPSTONE ROAD, OTTO VOLEK ROAD, VALLEY VIEW ROAD, ESCOM ROAD, CHELSEA AVENUE, BLASE ROAD, TO TERMINUS AT NOTEX FACTORY IN BLASE ROAD. AND RETURN FROM NOTEX FACTORY IN BLASE ROAD, ALONG BLASE ROAD, CHELSEA AVENUE, ESCOM ROAD, VALLEY VIEW ROAD, OTTO VOLEK ROAD, SHEPSTONE ROAD, CROMPTON STREET, OLD MAIN ROAD, ANDERSON ROAD, STANFIELD ROAD, HILL STREET TERMINUS, HILL STREET, ANDERSON ROAD, OLD MAIN ROAD, RICHMOND ROAD, ALEXANDRA ROAD, ALBERT ROAD, MALCOLM ROAD, CIRCUIT ROAD, WESTMEAD ROAD, MARDIANDHUL POAD NR 95 (MARDING TO TERMINUS AT KIAADWATER DOAD DA LEXANDRA ROAD, ALBERT ROAD, MALCOLM ROAD, CIRCUIT ROAD, WESTMEAD ROAD, AND RETURN UL POAD NR 95 (MARDING TO TERMINUS AT NOTEX FACTORY IN BLASE ROAD, CHELSEA AVENUE, BODY AND ROAD, OLD MAIN ROAD, RICHMOND ROAD, ALEXANDRA ROAD, ALBERT ROAD, MALCOLM ROAD, CIRCUIT ROAD, WESTMEAD ROAD, AND RESTING ROAD, DAR 95 (MARDING TO TERMINUS AT MARDING THE AT KIAADWATER DOAD DANG AND ROAD, MENTREAT TOWNSHING AND WESTMEAD ROAD, ALBERT ROAD IN KIAADWATER TOWN DAND AND WESTMEAD ROAD, MARDING AND HEAD AND TEX FACTORY IN BLADEWATER TOWN DAND AND AND AND AND ROAD, MENTREAD ROAD, MARDING AND HILL ADMATER DOAD TOWN DAND HILL ADMATER DOAD TOWNSHING AND HILL ADMATER DOAD DANG AND AND HILL ADMATER DOAD AND AND HILL ADMATER DOAD AND FENDING AND HILL ADMATER DOAD DANG HILL ADMATER DOAD HILL ADMATER MABIANNHILL ROAD. MR 85. KLAARWATER ROAD TO TERMINUS AT KLAARWATER ROAD IN KLAARWATER TOWNSHIP KWA NDENGEZI TO PINETOWN AND NEW GERMANY KWA NDENGEZI TO PINETOWN AND NEW GERMANY FROM KWA NDENGEZI STARTING POINT OPPOSITE KWA NDENGEZI SHOPPING CENTRE ALONG UNNAMED ROAD FOR APPROXIMATEL%.0 KILOMETRES, TURN LEFT INTO ROAD 518 PROCEED ALONG ROAD 518, PASS LINDA STORE AT JUNCTION OF ROAD559 TURN RIGHT VIA ST. XAVIER SCHOOL ALONG ROAD 559, TURN LEFT INTO MI VIA ST MARY'S HOSPITAL, MARIANNHILL ROAD, WESTMEAD ROAD, RIGHT INTO CIRCUIT ROAD, RIGHT INTO CLARK ROAD, RIGHT INTO A LEXANDRA ROAD, LEFT INTO MI ROAD, OLD MAIN ROAD, ANDERSON ROAD, STANFIELD LANE, INTO HILL STREET BUS TERMINUS INTO HILL STREET, ANDERSON ROAD, RIGHT INTO OLD MAIN ROAD, LEFT GLENRIDGE ROAD, LAUTH ROAD, LEFT INTO CROMPTON LEFT SHEPSTONE ROAD, RIGHT BLASE AVENUE, RIGHT CHELSEA AVENUE, TO TERMINAL POINT IN CHELSEA AVENUE, (OPPOSITE NOTEX FACTORY). RETHRN FOM NOTEX FACTORY IN CHELSEA AVENUES LEFT INTO ESCOM ROAD, PINESIDE ROAD, RIGHT INTO ST JOHNS AVENUE, LEFT INTO CROMPTON STREET, RIGHT INTO LAUTH ROAD, LEFT INTO GLENRIDGE ROAD, RIGHT INTO OLD MAIN ROAD, LEFT INTO ANDERSON ROAD, LEFT INTO STANFIELD LANE, INTO HILL STREET BUS TERMINUS, INTO HILL STREET, ANDERSON ROAD, LEFT INTO OLD MAIN ROAD, M, RIGHT INTO ALEXANDRA ROAD, LEFT INTO ALBERT ROAD, RIGHT INTO MALCOLM ROAD, LEFT INTO CIRCUIT ROAD, LEFT INTO WESTMEAD ROAD, RIGHT INTO MLEXANDRA ROAD, STARY'S HOSPITAL, MARIANNHILL ROAD, RIGHT INTO ROAD 559 VIA ST XAVIER SCHOOL LEFT INTO ROAD518 PASS LINDA STORE RIGHT INTO KWA NDENGEZI TOWNSHIP, ALONG TOWNSHIP FOR APPROXIMATELY4.0 KILOMETRES TO TERMINUS AT KWA NDENGEZI SHOPPING CENTRE. ROUTE 30 PERSONS AND THEIR PERSONA L EFFECTS PERSONS AND THEIR PERSONA LEFECTS KWA NDENGEZI TO PINETOWN AND RETURN FORWARD JOURNEY FROM KWA NDENGEZI (STARTING POINT OPPOSITE KWA NDENGEZI SHOPPING CENTRE) (MAGISTERIAL DISTRICT OF PINETOWN) ALONG UNNAMEDA, 0 KILOMETRES, TURN RIGHT ONTO ROAD 518 PROCEED ALONG ROAD 518 TO ROAD 468, PROCEED ALONG ROAD 468 TO THE JUNCTION WITH ROAD 85, TURN LEFT ONTO ROAD 85 CONTINUE ALONG ROAD 85 PAST THE JUNCTION OF ROAD 559, PROCEEDING ALONG ROAD 85, MARIANNHLL ROAD, RICHMOND ROAD, WESTERN INTERCHANGE AND OLD MAIN ROAD, FROM OLD MAIN ROAD TURN RIGHT INTO ANDERSON STREET TURN LEFT INTO STANFIELD LANE TO THE HILL BUS RANK. FRUNN JOURNEY FROM HILL STREET BUS RANK TURN RIGHT INTO HILL STREET AND RIGHT INTO ANDERSON STREET, FROM ANDERSON STREET TURN LEFT INTO OLD MAIN ROAD FOLLOW FORWARD JOURNEY IN REVERSE. ALTERNATE FORWARD JOURNEY FROM KWA NDENGEZI STARTING POINT OPPOSITE KWA NDENGEZI SHOPPING CENTRE (MAGISTERIAL DISTRICT OF PINETOWN) ALONG UNNAMED FROM THE STARTING POINT IN CHELSEA AVENUE LEFT ESCOM BOAD PINESIDE AVENUE BIGHT ST. JOHN'S AVENUE LEFT CROMPTON STREFT FROM THE STARTING POINT IN CHELSEA AVENUE, LEFT ESCOM HOAD, PINESIDE AVENUE, RIGHT ST. JOHN'S AVENUE, LEFT CHOMPTON STREET, RIGHT LAUTH ROAD. LEFT GLENUGIE ROAD, LEFT GLENUGIE AVENUE, RIGHT OLD MAIN ROAD, LEFT ANDERSON STREET, LEFT STANSFIELD LANE, RIGHT INTO HILL STREET BUS RANK, FROM HILL STREET BUS RANK TURN RIGHT INTO HILL STREET, RIGHT INTO ANDERSON STREET, FROM ANDERSON STREET TURN LEFT INTO OLD MAIN ROAD, VIA WESTERN INTER-CHANGE AND RICHMOND ROAD TO SWANSFIELD ROAD, TURN RIGHT INTO SWANSFIELD ROAD, LEFT INTO OLD MAIN ROAD, VIA WESTERN INTER-CHANGE AND RICHMOND ROAD TO SWANSFIELD ROAD, TURN RIGHT INTO SWANSFIELD ROAD, LEFT INTO AUBREY ROAD TO JUNCTION OR AUBREY ROAD AND RICHMOND ROAD TURN LEFT INTO GLITTS ROAD AND AND LEFT INTO SWANSFIELD ROAD, LEFT INTO AUBREY ROAD TO JUNCTION OF SWANSFIELD ROAD AND RICHMOND FOAD TO SWANSFIELD ROAD AND AND LEFT



Department: Transport Province of KwaZulu-Natal GAZETTE LGKZNG22-2021-SEP

REGION: ALL

RICHMOND ROAD, TURN RIGHT INTO RICHMOND ROAD AND PROCEED ALONG RICHMOND ROAD TO JUNCTION OF RICHMOND ROAD AND RIGHT INTO ALEXANDER ROAD, TURN RIGHT INTO ALEXANDER ROAD TURN LEFT INTO ALBERT ROAD, RIGHT INTO MALCOLM ROAD TO JUNCTION OF MALCOLM ROAD, TURN LEFT INTO CIRCUIT ROAD TO JUNCTION OF CIRCUIT ROAD AND WESTMEAD ROAD TURN LEFT INTO WESTMEAD ROAD AND

MARIANNHILL ROAD. TURN RIGHT INTO ROAD 468 AND PROCEED ALONG ROAD 468 WHICH BECOMES ROAD 518 PROCEED ALONG ROAD 518 TO KWA NDENGEZI TURN RIGHT INTO ROAD 468 AND PROCEED ALONG ROAD 468 WHICH BECOMES ROAD 518 PROCEED ALONG ROAD 518 TO KWA NDENGEZI TOWNSHIP TURN OFF, TURN LEFT INTO UNNAMED ROAD AND PROCEED ALONG APPROXIMATELY4.0 KILOMETRES OF UNNAMED ROAD TO STARTING POINT OPPOSITE KWA NDENGEZI SHOPPING CENTRE.

ROUTE 32

PERSONS AND THEIR PERSONAL EFFECTS FROM KWA NDENGEZI TOWNSHIP TO MPUMALANGA COURT HOUSE AND RETURN

ROUTE DESCRIPTION

HOUTE DESCHIPTION FROM KWA NDENGEZI TOWNSHIP ALONG MAIN KWA NDENGEZI ROAD VIA LINDA STORE TO INTERSECTION OF PROVINCIAL ROAD559 THEN LEFT IN PR 559, PROCEED WITH PR 559 UNTIL INTERSECTION OF PR 559 WITH PR 454 THEN RIGHT ALONG PR 454 UNTIL INTERSECTION WITH NATIONAL ROAD N3, TUBN LEFT INTO N3 AND PROCEED ALONG THIS ROAD UNTIL THE HAMMERSDALE TURN-OFF THEN LEFT INTO PR385 TO HAMMERSDALE, PROCEED ALONG THIS ROAD UNTIL KELLY ROAD TURN-OFF, THEN LEFT INTO KELLY ROAD BUS RANK, BACK ALONG KELLY ROAD AND THEN LEFT INTO PR385, PROCEED ALONG THIS ROAD UNTIL THE MPUMALANGA TURN-OFF, THEN LEFT UNTIL MPUMALANGA MAGISTRATES COURT AND RETURN ALONG THE SAME ROUTE.

ROUTE 33

TEOM KRANSKLOO F FARM DURBAN (WINTERTON) VIA CLAIRMONT ROAD (WYEBANK) FIELDS HILL 1613 PINETOWN, OLD MAIN ROAD, ANDERSON ROAD, HILL STREET BUS RANK, ANDERSON ROAD, OLD MAIN ROAD, STAPLETON ROAD, JAN SMUTS HIGHWAY, WESTERN FREEWAY B, SUBJECT TO THE RESTRICTION THAT ON JOURNEYS FROM KRANSKLOOF NO PASSENGERS BE PICKED UP AT ANY POINT WITHIN HALF A MILE FROM WYEBANK RAIWAY STATION AND ON JOURNEYS TO KRANSKLOOF NO PASSENGERS BE SET DOWN AT ANY POINT WITH IN HALF A MILE FROM WYEBANK RAILWAY STATION .

ROUTE 35 MARIANNHILL -SOLDIERS WAY BUS RANK FROM CUTSHWAYO KRAAL ALONG MF518, MR 468, MR 85, MR455, KLAARWATER ROAD, GRANADA STREET, CROSSMOOR DRIVE, MOORCROSS DRIVE,

HIGGINSON HIGHWAYO KHAAL ALONG MHD18, MH 489, MH 489, MH 459, MH459, KLAAHWATEH ROAD, GHANADA STHEET, CHOSSMOOR DHIVE, MOORCHOSS DHIVE HIGGINSON HIGHWAYO KHAAL ALONG NOAST ROAD, EDWIN SWALES DRIVE (H610) LINK ROAD INTO SARNIA ROAD, UMBI LO ROAD, SYDNEY ROAD, WARWICK AVENUE, AL ICE STREET, SOLDIERS WAY BUS RANK. AND RETURN FROM SOLDIERS WAY BUS RANK ALONG QUEEN STREET, FIELD STREET, LEOPOLD STREET, MARKET ROAD, WARWICK AVENUE, WILLIAM ROAD, SYDNEY ROAD, UMBILO ROAD, SARNIA ROAD, EDWIN SWALES DRIVE (H610) SOUTH COAST ROAD, GRIMSBY ROAD, HIGGINSON HIGHWAY, LINK ROAD INTO MOORCROSS DRIVE, CROSSMOOR DRIVE, GRANADA STREET, KLAARWATER ROAD, MR455, MR 85, MR 468, MR 518 TO TERMINUS AT CUTSHWAYO KRAAL.

ALTERNATIVELY SOLDIERS WAY BUS RANK, QUEEN STREET, RUSSEL STREET, LEOPOLD STREET, MARKET ROAD, WARWICK AVENUE.

OR SOLDIERS WAY, QUEEN STREET, ALBERT STREET, LEOPOLD STREET, MARKET ROAD, WARWICK AVENUE

FOOLD SO FROM DURBAN (VICTORIA STREET BUS RANK) TO WELBEDACHT (BHANA'S STORE) AND RETURN VIA WARWICK AVENUE, GALE STREET ALTERNATIVELY SYDNEY, UMBILO, STELLA, CARRICK, WELBEDACHT ROAD TO OUTER TERMINAL.

FROM BHANA'S STORE (WELBEDACHT) AND ROAD 751 AND ROAD 918 AND ALTERNATIVELY ROAD901 AND ROAD 601, AND INTO HIGGINSON HIGHWAY AND INTO A PORTION OF ERICA AVENUE, ALTERNATIVELY, FALCON STREET, SYRINGA AVENUE, FINCH STREET, AND ERICA ROAD (STOR/CARRICK ROAD, STELLA ROAD, UMBILO ROAD, CONGELLA ROAD, ALTERNATIVELY GALE STREET, WARWICK AVENUE AND INTO VICTORIA STREET BUS RANK EXTENSION AND RETURN VIA THE ABOVE MENTIONED ROUTES.

BOUTE 38 FROM BHANA'S STORE (WELBEDACHT) TO DURBAN VIA ROAD 915, AND ROAD 918 AND 917 AND ALTERNATIVELY ROAD901 AND 601 INTO HIGGINSON HIGHWAY, GRIMSBY ROAD, SOUTH COAST ROAD, EDWIN SWALES DRIVE, SARNIA ROAD, UMBILO, CONGELLA ROAD ALTERNATIVELY, GALE STREET, SYDNEY ROAD, WARWICK AVENUE, AND VICTORIA STREET BUS RANK EXTENSION AND RETURN VIA THE ABOVE-MENTIONED ROUTES.

SYDNEY ROAD, WARWICK AVENUE, AND VICTORIA STREET BUS RANK EXTENSION AND RETURN VIA THE ABOVE-MENTIONED ROUTES. ROUTE 39 FROM VICTORIA BUS RANK INTO WARWICK AVENUE, WILLIAMS ROAD, SYDNEY ROAD, UMBILO ROAD, CONGELLA ROAD, SARNIA ROAD, ACCESS ROAD, INTO EDWIN SWALES DRIVE, SOUTH COAST ROAD, GRIMSBY ROAD, HIGGINSON HIGHWAY, ACCESS ROAD INTO MOORCROSS DRIVE, CROSSMOOR DRIVE, GRANADA STREET, KLAARWATER ROAD, MR455,MR85, MARIANNHILL ROAD, RICHMOND ROAD, OLD MAIN ROAD, ANDERSON ROAD, STANFIELD LANE INTO HILL STREET, KLAARWATER ROAD, MR455,MR85, MARIANNHILL ROAD, RICHMOND ROAD, OLD MAIN ROAD, ANDERSON ROAD, STANFIELD LANE INTO HILL STREET BUS RANK, AND RETURN FROM HILL STREET BUS RANK INTO HILL STREET, ANDERSON ROAD, OLD MAIN ROAD, RICHMOND ROAD, MARIANNHILL ROAD, MR 85, MR 455, KLAARWATER ROAD, GRANADA STREET, CROSSMOOR DRIVE, LEFT INTO MOORCROSS DRIVE, ACCESS ROAD, INTO HIGGINSON HIGHWAY, GRIMSBY ROAD, SOUTH COAST ROAD, EDWIN SWALES DRIVE, ACCESS ROAD INTO SARNIA ROAD UMBILO ROAD, SYDNEY ROAD, WARWICK AVENUE INTO VICTORIA BUS RANK. BOUTE 40

ROUTE 40 FROM TERMINUS IN INTAKE (MOTALA STORE) ALONG INTAKE ROAD, DEMAT ROAD, (PIILAY ROAD), PEARL ROAD, THORNTREE AVENUE, SAVANNA ROAD, ACCESS ROAD, MR 85, HIGGINSON HIGHWAY, GRIMSBY ROAD, SOUTH COAST ROAD, EDWIN SWALES DRIVE (RE10), LINK ROAD INTO SARNIA ROAD, UMBILO ROAD, SYDNEY ROAD, WARWICK AVENUE, ALICE STREET, OLD FORT ROAD, PRINCE ALFRED STREET, CATO STREET, WINDER STREET POINT ROAD, TO AUTHORISED TERMINUS AT THE END OF POINT ROAD NEAR SIGNAL ROAD. FROM TERMINAL AT POINT AT THE END OF SIGNAL ROAD ALONG POINT ROAD, BAY TERRACE, VICTORIA EMBANKMENT, STANGER STREET, ORDINANCE ROAD, LEOPOLD STREET, WARWICK AVENUE, WILLIAMS ROAD, SYDNEY ROAD, UMBILO ROAD, SARNIA, LINK ROAD INTO EDWIN SWALES DRIVE. (R610), SOUTH COAST ROAD, GRIMSBY ROAD, HIGGINSON HIGHWAY, MR85, ACCESS ROAD, SAVANNA DRIVE, THORNTREE AVENUE, PEARL ROAD, DEMAT ROAD (PILLAY ROAD), INTAKE TO TERMINUS AT MOTAL A STORE INTAKE TERMINUS AT MOTALA STORE INTAKE. BOUTE 41

ST. MARY'S HOSPITAL TO POINT ROAD

ST. MARY'S HOSPITAL TO POINT HOAD FROM TERMINAL POINT AT ST. MARY'S HOSPITAL ALONG UNNAMED ROAD, MRB5, MARIANNHILL ROAD, RICHMOND ROAD, OLD MAIN ROAD, ANDERSON ROAD, STANFIELD LANE, HILL STREET BUS RANK, INTO HILL STREET BUS RANK, ANDERSON ROAD, OLD MAIN ROAD, STAPLETON ROAD, LINK ROAD INTO N3. R103, JAN SMUTS HIGHWAY, WESTRIDGE OVERPASS BRIDGE, RAMSEY AVENUE, BEREA ROAD NORTH, OLD DUTCH ROAD, CENTENARY ROAD, MANSFIELD ROAD, WINTERTON WALK BUS RANK, MANSFIELD ROAD, CENTENARY ROAD, ALICE STREET, OLD FORT ROAD, NMR

AVENUE, SOMTSEU ROAD, STANGER STREET, PRINCE ALFRED STREET, CATO STREET, WINDER STREET, POINT ROAD, ALCE STREET, OLD FORT ROAD, MWR AVENUE, SOMTSEU ROAD, STANGER STREET, PRINCE ALFRED STREET, CATO STREET, WINDER STREET, POINT ROAD TO TERMINAL POINT AT END C POINT ROAD IN THE VICINITY OF SIGNAL ROAD. AND RETURN FROM TERMINAL POINT ALONG POINT ROAD, BAY TERRACE, VICTORIA EMBANKMENT, STANGER STREET, SOMTSEU ROAD, NMR AVENUE. WALNUT ROAD, ORDINANCE ROAD, PRIOR ROAD, OLD FORT ROAD, LEOPOLD STREET, CANONGATE ROAD, BEREA ROAD, BEREA ROAD, SOUTH, JAN SMUTS HIGHWAY. R103, N3, GLIDE OFF INTO UNNAMED ROAD LEADING TO STAPLETON ROAD, OLD MAIN ROAD, ANDERSON ROAD, STANFIELD LANE, HILL STREET BUS RANK, HILL STREET, ANDERSON ROAD, OLD MAIN ROAD, RICHMOND ROAD, MARIANNHILL ROAD, MB5, TO TERMINUS AT ST. MARY'S HOSPITAL.

ROUTE 42 FROM CORNER OF NEPTUNE DRIVE AND MERCURY CRESCENT ALONG MERCURY CRESCENT, NEPTUNE DRIVE, MILKY WAY, RIGHT INTO CENTRAL DF FROM CORNER OF NEPTUNE DRIVE AND MERCURY CRESCENT ALONG MERCURY CRESCENT, NEPTUNE DRIVE, MILKY WAY, RIGHT INTO CENTRAL DF FROM CORNER OF NEPTUNE DRIVE AND MERCURY CRESCENT ALONG MERCURY CRESCENT, NEPTUNE DRIVE, MILKY WAY, RIGHT INTO CENTRAL DF VE, LEFT INTO CARINA ROAD, RIGHT INTO GEMINI WAY, LEFT INTO MILKY WAY, RIGHT INTO MARIANNHILL ROAD, MBS, HIGGINSON HIGHWAY, GRIMSBY ROAD, SOUTH COAST ROAD, EDWIN SWALES DRIVE (R610), ACCESS ROAD INTO SARNIA ROAD, UMBILO ROAD, SYDNEY ROAD, WARWICK AVENUE, ALICE STREET, OLD FORT ROAD, NMR AVENUE, SOMTSEU ROAD, STANGER STREET, PRINCE ALFRED STREET, CATO STREET, WINDER STREET, POINT ROAD, TO TERMINAL POINT AT THE END OF POINT ROAD IN THE VICINITY OF SIGNAL ROAD. RETURN FROM TERMINAL POINT IN POIN ROAD IN THE VICINITY OF SIGNAL ROAD, POINT ROAD, BAY TERRACE, VICTORIA EMBANKMENT, STANGER STREET, SOMTSEU ROAD, NMR AVENUE, WALNUT ROAD, ORDINANCE ROAD, LEOPOLD STREET, WARWICK AVENUE. WILLIAMS ROAD, SYDNEY ROAD, UMBILO ROAD, SARNIA ROAD, ACCESS ROAD INTO EDWIN SWALES DRIVE (R610) SOUTH COAST ROAD, GRIMSBY ROAD, HIGGINSON HIGHWAY, M R85, MARIANNHILL ROAD, MILKY WAY, RIGHT INTO GEMINI WAY, LEFT INTO CARINA ROAD, RIGHT INTO CENTRAL DRIVE, LEFT INTO MILKY WAY, RIGHT INTO NEPTUNE DRIVE, RIGHT INTO MERCURY CRESCENT TO TERMINAL POINT IN NEPTUNE DRI VE AT MERCURY CRESCENT.

CRESCENT.

ROUTE 43 HILLVIEW - SHALLCROSS - DURBAN





Department: Transport Province of KwaZulu-Natal

GAZETTE LGKZNG22-2021-SEP

REGION: ALL

SHALLCROSS-DURBAN

SHALLCROSS-DUHBAIN KLAARWATER ROAD, WINGEN WALK, RAS DASHAN STREET, HILLVIEW DRIVE, CHILTERN DRIVE, SHALLCROSS ROAD, BLUNDELL ROAD, MAIN ROAD, SARNIA ROAD, UMBILO ROAD, BEREA ROAD, WEST STREET, BRICKHILL ROAD, PINE STREET TO TERMINUS IN PINE STREET, PINE STREET ALONG PINE STREET, FIELD STREET, COMMERCIAL ROAD, PINE STREET, BRICKHILL ROAD, SMITH STREET, SYDNEY ROAD, UMBILO ROAD, SARNIA ROAD, MAIN ROAD, BLUNDELL ROAD, SHALLCROSS ROAD, CHILTERN ROAD, HILLVIEW ROAD, RAS DASHAN STREET, WINGEN WALK TO TERMINUS KLAARWATER ROAD. ROUTE 51

PINETOWN - DURBAN

FROM HILL STREET BUS TERMINUS ALONG HILL STREET ANDERSON ROAD, OLD MAIN ROAD, STAPLETON ROAD, R613, N3, R103, JAN SMUTS HIGHWAY, BRICKFIELD ROAD, TILLS CRESCENT, N3, BEREA ROAD, OLD DUTCH ROAD, ALICE STREET , MARKET ROAD INTO VICTORIA BUS RANK. ALTERNATIVELY

NS, WESTERN FREEWAY, OFF RAMP RAMSEY AVENUE, BEREA ROAD NORTH, CLEAVER ROAD BRIDGE, BEREA ROAD, WEST STREET, POINT ROAD, ROCHESTER STREET, GILLESPIE STREET, PRINCE STREET TO TERMINUS IN BELL STREET. RETURN

BELL STREET, ERSKINE TERRACE, RUTHERFORD STREET, POINT ROAD, WEST STREET, FAREWELL STREET, SMITH STREET, BEREA ROAD, & GLIDE OFF RAMP INTO BRICKFIELD ROAD, JAN SMUTS HIGHWAY, R103, N3, R613, STAPLETON ROAD, OLD MAIN ROAD, ANDERSON ROAD, STANFIELD LANE INTO HILL STREET BUS RANK. RETURN

VICTORIA STREET RANK INTO WARWICK AVENUE, CANONGATE ROAD, WESTERN FREEWAY, 10, OFF RAMP INTO BRICKFIELD ROAD, JAN SMUTS HIGHWAY, R103, N3, R613, STANFIELD LANE INTO HILL STREET BUS RANK.

ROUTE 52

SHALLCROSS- DURBAN KLAARWATER ROAD, WINGEN WALK, RAS DASHAN STREET, HILLVIEW DRIVE, CHILTERN DRIVE, SHALLCROSS ROAD, BLUNDELL ROAD, MAIN ROAD, SARNIA ROAD UMBILO ROAD, BEREA ROAD, WEST STREET, BRICKHILL ROAD, PINE STREET, TO TERMINUS IN PINE STREET, FINE STREET, ALONG PINE STREET, FIELD STREET, COMMERCIAL ROAD, PINE STREET, BRICKHILL ROAD, SMITH STREET, SYDNEY ROAD, UMBILO ROAD, SARNIA ROAD, MAIN ROAD, BLUNDELL ROAD, SHALLCROSS ROAD, CHILTERN ROAD, HILLVIEW ROAD, RAS DASHAN STREET, WINGEN WALK TO TERMINUS KLAARWATER ROAD. ROUTE 53

OUTWARD

FROM TERMINAL POINT AT INTERSECTION OF PROGRESS PLACE AND DEMAT ROAD, ALONG DEMAT MUD, RIGHT INTO THORNTREE.

ALTERNATIVELY ALONG THORNTREE DRIVE INTO SAVANNAH DRIVE LEFT INTO MEADOW ROAD RIGHT INTO PEARL ROAD, ALONG PEARL ROAD RIGHT INTO GRASSLANDS AVENUE, ALONG GRASSLAND AVENUE RIGHT INTO MEADOW ROAD, ALONG MEADOW ROAD, ALONG MEADOW ROAD, ALONG MEADOW ROAD RIGHT INTO M, ALONG MI RIGHT INTO M34 ALONG M34 RIGHT INTO WINGEN WALK, ALONG WINGEN WALK RIGHT INTO RAS DASHAN STREET, ALONG RAS DASHAN STREET, LEFT INTO HILLVIEW DRIVE INTO CHILTERN DRIVE RIGHT INTO SHALLCROSS ROAD, ALONG SHALLCROSS ROAD.

HILDIVEW DRIVE INTO CHILTERIN DRIVE RIGHT INTO SHALLCROSS NOAD, ALONG SHALLCROSS HOAD. ALTERNATIVELY LINK ROAD, HIGGINSON HIGHWAY, KLAARWATER ROAD, LEFT GRANADA STREET, LEFT CROSSMOOR DRIVE, LEFT MOORCROSS DRIVE, LINK ROAD INTO HIGGINSON HIGHWAY, GRIMSBY ROAD LEFT INTO SOUTH COAST ROAD LEFT INTO EDWIN SWALES DRIVE, LINK ROAD TO JUNCTION WITH SARNIA ROAD, TO JUNC TION WITH UMBILO ROAD, ALONG UMBILO ROAD TO JUNCTION WITH BEREA ROAD, ALONG BEREA ROAD TO JUNCTION WITH WARWICK AVENUE, ALONG WARWICK AVENUE INTO VICTORIA BUS RANK. ALTERNATIVELY

WARWICK AVENUE, ALICE STREET, GREY STREET, COMMERCIAL ROAD, SOLDIERS WAY, GARDINER STREET, WEST STREET, STANGER STREET, PINE STREET, TO TERMINUS IN PINE STREET. ALTERNATIVELY

WARWICK AVENUE, ALICE STREET, OLD FORT ROAD, BRICKHILL ROAD, PINE STREET INTO PINE STREET TERMINUS.

PINE STREET, FIELD STREET, QUEEN STREET, RUSSEL STREET, LEOPOLD STREET, WARWICK AVENUE, INTO VICTORIA BUS RANK, WARWICK AVENUE SYDNEY ROAD, UMBILO ROAD, LINK ROAD INTO EDWIN SWALES DRIVE, SOUTH COAST ROAD, GRIMSBY ROAD, HIGGINSON HIGHWAY AND FOLLOW FORWARD JOURNEY IN REVERSE TO TERMINAL TO SAVANNA PARK.

ROUTE 54 FROM KWA NDENGEZI SHOPPING CENTRE (MAGISTERIAL DISTRICT OF PINETOWN) ALONG UNNAMED ROAD IN THE TOWNSHIP OF KWA NDENGEZI RIGHT INTO MR518, 468, 85, 455 KLAARWATER ROAD, GRANADA STREET, CROSSMOOR DRIVE, MOORCROSS DRIVE, HIGGINSON HIGHWAY, GRIMSBY ROAD, SOUTH COAST ROAD, EDWIN SWALES DRIVE, SARNIA ROAD, UMBILO ROAD, BEREA ROAD, WEST STREET, STANGER STREET TO TERMINUS IN PINE STREET.

RETURN

PINE STREET TERMINUS ALONG PINE STREET, ALBERT STREET, QUEEN STREET, RUSSEL STREET, LEOPOLD STREET, MARKET ROAD, WARWICK PINE STREET TERMINUS ALONG PINE STREET, ALBERT, ALBERT, STREET, GUSSEL STREET, LEOPOLD STREET, MARKET HOAD, WARWICK AVENUE, VICTORIA BUS RANK, WARWICK AVENUE, SYDNEY ROAD, UMBILO ROAD, SARNIA ROAD, LINK ROAD INTO EDWIN SWALES DRIVE, SOUTH COAST ROAD, GRIMSBY ROAD, HIGGINSON HIGHWAY, LINK ROAD INTO MOORCROSS DRIVE, CROSSMOOR DRIVE, GRANADA STREET, KLAARWATER ROAD, MR 455, MR85 MR468, MR 518 INTO KWA NDENGEZI TOWNSHIP TO KWA NDENGEZI SHOPPING CENTRE, DRIVE, SOUTH COAST ROAD, GRIMSBY ROAD, HIGGINSON HIGHWAY, LINK ROAD INTO MOORCROSS DRIVE, CROSSMOOR DRIVE, GRANADA STREET, KLAARWATER ROAD, HIGGINSON HIGHWAY, LINK ROAD INTO MOORCROSS DRIVE, CROSSMOOR DRIVE, GRANADA STREET, KLAARWATER ROAD, MR55, MR 85, MR468, MR 518 INTO KWA-NDENGEZI TOWNSHIP TO KWA NDENGEZI SHOPPING CENTRE. ALTERNATIVELY

WEST STREET, BRICKHILL ROAD, SMITH STREET, WARWICK AVENUE TO VICTORIA BUS RANK.

KWA NDENGEZI TO DURBAN

FROM KWA NDCNGEZI SHOPPING CENTRE SITUATED WITHIN THE MAGISTERIAL DISTRICT OF PINETOWN ALONG UNNAMED ROAD-MB318, MR468, RNDM KWA NDENGEZI SHOPPING CENTRE SITUATED WITHIN THE MAGISTERIAL DISTRICT OF PINETOWN ALONG UNNAMED HOAD-MBT8, MH488, MR85, R455, KLAARWATER ROAD, GRANADA STREET, CROSSMOOR DRIVE, MOORCROSS DRIVE, ARENA PARK DRIVE, TRISULA AVENUE, CHATSWORTH CIRCLE, ROAD 337, HIGGINSON HIGHWAY, GRIMSBY ROAD, SOUTH COAST ROAD, EDWIN SWALES DRIVE (M) SARNIA ROAD, UMBILO ROAD, MOORE ROAD ALTERNATIVE GALE STREET, BEREA ROAD, WARWICK AVENUE, VICTORIA BUS RANK, WARWICK AVENUE, AL ICE STREET, OLD FORT ROAD, BRICKHILL ROAD, PINE STREET, FIELD STREET, QUEEN STREET, RUSSELL STREET, LEOPOLD STREET (M), MARKET ROAD, WARWICK AVENUE, VICTORIA BUD RANKE, MICH AVENUE, VICTORIA BUD ROAD, SOUTH COAST ROAD, BUD RANK, WARWICK AVENUE, AL ICE STREET, OLD AVENUE, VICTORIA BUS RANK

RETURN

HE I DHN FROM VICTORIA BUS RANK INTO WARWICK AVENUE, ACCESS ROAD, MARKET ROAD, WILLIAMS ROAD, ALTERNATIVE SYDNEY ROAD, UMBILO ROAD, SARNIA ROAD, (M7), EDWIN SWALES DRIVE, SOUTH COAST ROAD, GRIMSBY ROAD, HIGGINSON HIGHWAY, ROAD337, CHATSWORTH CIRCLE, TRISULA AVENUE, ARENA PARK DRIVE, MOORCROSS DRIVE, CROSSMOOR DRIVE, GRANADA STREET, KLAARWATER ROAD, M®55, MR85, MR468, MR518 INTO KWA NDENGEZI TOWNSHIP TO TERMINAL POINT AT KWA NDENGEZI SHOPPING CENTRE IN KWA NDENGEZI. ROUTE

TAFELKOP TO DUBBAN

TAFELKOP TO DURBAN FROM TERMINUS IN TAFELKOP ALONG UNNAMED ROAD PASS MOTALA STORE IN INTAKE ALONG INTAKE ROAD, DEMAT ROAD, (PILLAY ROAD), PEARL ROAD, THORNTREE AVENUE, SAVANNA ROAD, ACCESS ROAD, MR5, MR455, KLAARWATER ROAD, GRANADA STREET, CROSSMOOR DRIVE, MOORCROSS DRIVE, ARENA PARK DRIVE, TRISULA AVENUE, CHATSWORTH CIRCLE, ROAD837, HIGGINSON HIGHWAY, GRIMSBY ROAD, SOUTH COAST ROAD, EDWIN SWALES DRIVE (M7), SARNIA ROAD, UMBILO ROAD, MOORE ROAD ALTERNATIVE GALE STREET, BEREA ROAD, WARWICK AVENUE, VICTORIA BUS RANK, WARWICK AVENUE, ALICE STREET, OLD FORT ROAD, BRICKHILL ROAD, PINE STREET, FIELD STREET, OUEEN STREET, RUSSELL STREET, LEOPOLD STREET (M4), MARKET ROAD. WARWICK AVENUE, VICTORIA BUS RANK. RETURN

HE IOHN FROM VICTORIA BUS RANK INTO WARWICK AVENUE, ACCESS ROAD, MARKET ROAD, WILLIAMS ROAD, ALTERNATIVE SYDNEY ROAD, UMBILO ROAD. SARNIA ROAD, (M7), EDWIN SWALES DRIVE, SOUTH COAST ROAD, GRIMSBY ROAD, HIGGINSON HIGHWAY, ROAD337, CHATSWORTH CIRCLE, TRISULA AVENUE, ARENA PARK DRIVE, MOORCROSS DRIVE, CROSSMOOR DRIVE, GRANADA STREET, KLAARWATER ROAD, MR55, MR65, ACCESS ROAD, SAVANNA ROAD, THOMTREE AVENUE, PEARL ROAD (PILLAY ROAD), DEMAT ROAD, PASS MOTALA STORE IN INTAKE ALONG INTAKE ROAD, TO TAFELKOP TERMINUS.

FROM KWA NDENGEZI SHOPPING CENTRE IN KWA NDENGEZI ALONG UNNAMED ROAD MF518, MR468, MR85 RICHMOND ROAD, HIGGINSON HIGHWAY



Department: Transport Province of KwaZulu-Natal

LGKZNG22-2021-SEP **REGION: ALL**

GAZETTE

OFF RAMP INTO MOORCROSS DRIVE, MOORTON DRIVE, TRISULA AVENUE, CHATSWORTH CIRCLE, JOYHURST STREET, MAIN STREET, CHATSWORTH CIRCLE, ROAD 337 LINK ROAD INTO HIGGINSON HIGHWAY, GRIMSBY ROAD, SOUTH COAST ROAD, BLAYMEY ROAD, SOUTHERN FREE WAY OFF RAMP INTO MOORE ROAD, SYDNEY ROAD, WARWICK AVENUE, ALICE STREET, SOLDIERS WAY, INTO TERMINUS IN SOLDIERS WAY. RETURN

ERON SOLDIERS WAY BUS TERMINUS INTO QUEEN STREET, BUSSEL STREET, LEOPOLD STREET, MARKET BOAD, ON BAMP INTO SOUTHERN FROM SOLDIERS WAY BUS LEHMINUS INTO QUEEN STREET, RUSSEL STREET, LEOPOLD STREET, MARKET ROAD, ON RAMP INTO SOUTHERN FREEWAY, OFF RAMP INTO BLARNEY ROAD, SOUTH COAST ROAD, GRIMSBY ROAD, HIGGINSON HIGHWAY OFF RAMP INTO ROAD37, CHATSWORTH CIRCLE, JOYHURST STREET, MAI N STREET, CHATSWORTH CIRCLE, TRISULA AVENUE, MOORTON DRIVE, ALONG MOORTON DRIVE, MOORCROSS DRIVE ON RAMP INTO HIGGINSON HIGHWAY, HIGGINSON HIGHWAY, MB5, RICHMOND ROAD, MR468, MR518 INTO KWA NDENGEZI TOWNSHIP ALONG UNNAMED ROAD TO KWA NDENGEZI SHOPPING CENTRE. CHARTER SERVICE

CHARTER SERVICE IN TERMS OF SECTION 1 (VI) OF ACT 22 OF 2000. FROM PLACE OF BUSINESS AT 245 RICHMOND ROAD, MARIANNHILL, PINETOWN FROM WHERE THE VEHICLE WILL BE DISPATCHED TO A PRE-ARRANGED PICK UP POINT WITHIN THE PROVINCE OF KWA ZULU AND FROM SUCH POINT TO POINTS WITHIN THE REPUBLIC OF SOULH AFRICA AND RETURN TO PRE-ARRANGED PICK UP POINTS.

RETURN TO PRE-ARRANGED PICK UP POINTS. RENDER A "CHARTER SERVICE" AS CONTEMPLATED BY SECTION1 (VI) OF ACT 22 OF 2000, TO A GROUP OF PERSONS WHO HIRE THE VEHICLE AND DRIVER FOR A JOURNEY, AT A CHARGE ARRANGED BEFOREHAND, TO A COMMON DESTINATION ON A ROUTE, DATE AND TIME OF THEIR OWN CHOIC WITHIN THE SAID PROVINCE/S, AND RETURN TO THE STARTING POINT. SUBJECT TO THE CONDITIONS THAT: 1. NO "COMMUTER SERVICE" AS DEFINED BY SECTION 1 (IX), "LONG DISTANCE SERVICE" AS DEFINED BY SECTION 1 (XXXIII) OR "SCHEDULED SERVICE" AS DEFINED BY SECTION 1 (LXXII) OF ACT 22 OF 2000 WILL BE OPERATED WITHIN OR FROM PIETERMARITZBURG 2. ONCE THE VEHICLE HAS BEEN ALLOCATED TO A GROUP OF PERSONS AS SPECIFIED THE PERSONS SHALL BE PICKED UP AS A GROUP AND SET DOWN AS A GROUP NOTWITHSTANDING THE FACT THAT THE PICK-UP POINT AND THE SET DOWN POINTS NEED NOT BE THE SAME POINT. 3. THE DRIVER OF THE VEHICLE MUST BE IN POSSESSION OF A PROFESSIONAL DRIVERS PERMIT IN TERMS OF REGULATION1 15 OF THE ROAD

THE DIRUCTION THE VEHICLE MODIFIEST OF DESCRIPTION CONTRACTION AND ADDRESS OF ADDRESS

5. THE VEHICLE WILL BE AIR-CONDITIONED.
6. THE PERMIT MUST BE RENEWED BEFORE THE EXPIRY DATE.
7. THIS SERVICE MAY NOT ENCROACH ON ROUTES OR SERVICES PROVIDED BY DULY AUTHORIZED PUBLIC TRANSPORT OPERATORS.
8. THIS PERMIT SHALL BE REVIEWABLE ANNUALLY.
9. IN TERMS OF SECTION 41 (2)(A)(I) OF ACT 22 OF 2000, AND SUBJECT TO THE DEFINITION OF "APPROPRIATE REGISTRATION AUTHORITY" IN TERMS OF SECTION 41 (2)(A)(I) OF ACT 22 OF 2000, AND SUBJECT TO THE DEFINITION OF "APPROPRIATE REGISTRATION AUTHORITY" IN TERMS OF REGULATION 1 OF THE NATIONAL TRAFFIC REGULATIONS GN. P25 OF 1 7.3.2000, THE VEHICLE SHALL BE REGISTERED IN THE DISTRICT WHERE THE SERVICE COMMENCES. IF THE HOLDER IS A MEMBER OF A REGISTERED COMPANY OR CLOSE CORPORATION, HE/SHE SHALL AT ALL TIME COMPLY WITH THE STATUTES OR LEGAL PROVISIONS APPLICABLE TO THE RELEVANT BODY, WHICHEVER IS APPLICABLE.
10. THE PERMIT SHALL LAPSE UPON BREACH OF THE PROVISIONS OF SECTION 24 OF ACT 74 OF 1977.
11. NO LOUD MUSIC SHALL BE PLAYED IN THE VEHICLE.
12. THE HOLDER SHALL BE PLAYED IN THE VEHICLE.
12. THE HOLDER OF LITTER WHILE EN ROUTE SEC 20. (2)(B).
13. THE PERMIT MAY BE REVIEWED AT ANY TIME.
14. THE HOLDER OF THE PERMIT TOR OPERATING LICENCE SHALL NOT PERMIT ANY OTHER PERSON TO UNDERTAKE ROAD TRANSPORTATION UNDEI THA AUTHORITY. NOR SHALL HE/SHE ALLOW ANY PERSON TO HAVE CONTROL OVER THE PERMI T/OPERATING LICENCE IN ANY WHATSOEVER OTHER THAN WHILST IN THE EMPLOY OF THE HOLDER.
15. NO GOODS OR PERSONAL EFFECTS OF PASSENGERS MAY BE CONVEYED CONTRARY TO THE PROVISIONS OF REGULATION257 OF THE ROAD

15. NO GOODS OR PERSONAL EFFECTS OF PASSENGERS MAY BE CONVEYED CONTRARY TO THE PROVISIONS OF REGULATION257 OF THE ROAD TRAFFIC A. REGULATIONS, UNLESS SUCH GOODS ARE PLACED IN A SUITABLE GOODS COMPARTMENT, OR SO PLACED THAT IT DOES NOT OBSTRUCT ANY

ENTRANCE, EXIT OR PASSAGEWAY SO AS TO CONSTITUTE A DANGER TO PASSENGERS. 16. THE PERMIT OR OPERATING LICENCE SHALL LAPSE IMMEDIATELY UPON BREACH OF ANY OF THESE CONDITIONS AND MUST BE RETURNED TO

	transport Department: Transport Province of KwaZulu-Natal		GAZETTE LGKZNG22-2021-SEP REGION: ALL
Application Nur	mber: APP0132506	2)	Gazette Number: LGKZNG22-2021-SEP
Applicant: M/ ID NO. 1970/014 Association: NO		4)	Applicant Address: PO BOX 386 PINETOWN 3600
Existing Licenc ID NO. NOT API	e Holder: NOT APPLICABLE PLICABLE	6)	Existing Licence Holder Address: NOT APPLICABLE
Type of applica	tion: NEW OPERATING LICENCE	8)	Operating Licence Number: LGKZN1501000218
Vehicle Type: B		10)	1 X 36+ (SEATED) + 0 (STANDING)
	WENI AND ILEMBE 68 - PERSONS AND THEIR PERSONAL EFFECTS:		
MARIANNHILL H MAIN ROAD, CR STREET, MASO POINTS. ALTERNATIVEL FROM DESAI ST	IOSPITAL, MARIANNHILL ROAD, RICHMOND ROAI IOMPTON STREET, SHEPSTONE ROAD, CHELSE/ N STREET, OLD MAIN ROAD, ANDERSON ROAD T Y TORE (UMLAAS) TO PINETOWN (HILL STREET BU	D, OLD MAIN ROAD, . A AVENUE, RICHMON O HILL STREET BUS S RANK) AND NEW G	RMANY INDUSTRIAL AREA VIA MARIANNHILL STATION. ANDERSON ROAD, HILL STREET BUS RANK, MOODIE STREET, (ID AVENUE, PINESIDE ROAD, ESCOM ROAD, OPPENHEIMER RANK AND RETURN VIA THE SAME ROUTE TO OUTER TERMIN BERMANY INDUSTRIAL AREA VIA MARIANNHILL STATION CLARK ROAD, MOSS ROAD, ALEXANDER ROAD, TRAFFORD RO/
GILLITTS ROAD ROUTE 2 FROM INTAKE T STATION, MARI STREET, OLD M	, AND THE NORMAL ROUTE TO PINETOWN/ NEW TO PINETOWN HILL STREET BUS RANK AND NEW ANNHILL HOSPITAL, MARIANNHILL ROAD, RICHM IAIN ROAD, CROMPTON STREET, SHEPSTONE R	GÉRMANY AND RÉT / GERMANY INDUSTF IOND ROAD, OLD MA OAD, BLAZE ROAD. (
ALTERNATIVEL FROM INTAKE T STATION, MARI	O PINETOWN (HILL STREET BUS RANK) AND NE ANNHILL HOSPITAL, MARIANNHILL ROAD, WEST	MEAD ROAD, CIRCUI	TRIAL AREA, VIA KLAARWATER ROAD, ROAD M B 5, MARIANNHIL T ROAD, CLARK ROAD, MOSS ROAD, ALEXANDER ROAD, ERMANY AND RETURN TO OUTER TERMINALS POINTS.
FROM MOTALA MARIANNHILL S MOODIE STREE ESCOM ROAD, TERMINAL POIN ALTERNATIVEL FROM MOTALA	STATION, MARIANNHILL HOSPITAL, MARIANNHILL ET, OLD MAIN ROAD, CROMPTON STREET, SHEPS OPPENHEIMER STREET, MASON ROAD, OLD MAI JTS. Y STORE TO PINETOWN AND NEW GERMANY INDU	. ROAD, RICHMOND I STONE ROAD, BLAZE N ROAD, ANDERSON JSTRIAL AREA, VIA U	JNNAMED ROADS INTAKE ROAD, KLAARWATER ROAD, ROAD M ROAD,014 MAIN ROAD, ANDERSON ROAD, HILL STREET BUS RA E ROAD, CHELSEA AVENUE, RICHMOND ROAD. PINESIDE ROAD N ROAD TO HILL STREET BUS RANK AND RETURN TO OUTER JNNAMED ROAD, INTAKE ROAD, KLAARWATER ROAD. ROAD MI
ROAD, TRAFFO ROUTE 4 FROM KLAARW. MARIANNHILL F STREET, SHEPS	RD ROAD, GILLITTS ROAD AND THE NORMAL RO ATER STATION TO PINETOWN (HILL STREET BUS 10AD, RICHMOND ROAD, OLD MAIN ROAD, ANDE	DUTE TO PINETOWN S RANK) AND NEW G RSON ROAD, HILL S RICHMOND AVENUE	ROAD, CIRCUIT ROAD, CLARK ROAD, MOSS ROAD. ALEXANDEI (NEW GERMANY AND RETURN TO OUTER TERMINAL POINTS. ERRMANY INDUSTRIAL AREA VIA MARIANNHILL HOSPITAL, TREET BUS RANK, MOODIE STREET, OLD MAIN ROAD, CROMPT , PINESIDE ROAD, ESCOM ROAD, OPPENHEIMER STREET, MAS O OUTER TERMINAL POINTS.
MARIANNHILL F	ROAD, RICHMOND ROAD, OLD MAIN ROAD, ANDE DAD, BLAZE ROAD, CHELSEA AVENUE, RICHMON ON ROAD TO HILL STREET BUS RANK, RETURN	RSON ROAD, HILL S ID AVENUE, ROAD, E	ERMANY INDUSTRIAL AREA, VIA MARIANNHILL HOSPITAL, TREET BUS RANK, STREET, OLD MAIN ROAD, CROMPTON STRE SCOM ROAD, OPPENHEIMER STREET, MASON ROAD, OLD MAI L POINTS.
VIA MARIANNHI			D, CLARK ROAD, MOSS ROAD, ALEXANDER ROAD, TRAFFORD ND RETURN TO OUTER TERMINAL.
FROM UMLAAS ROAD 917, HIGO MOBENI TO PIN	GINSON HIGHWAY, GRIMSBY ROAD, LEICESTER ETOWN AND NEW GERMANY	ROAD, AND RETURN	
HIGHWAY OFF I ROAD, INTO HA ANDERSON RO	RAMP INTO ARENA PARK DRIVE, RIGHT INTO MC NS DETTMAN HIGHWAY, RIGHT ONTO (MI) HIGGI	ORCROSS DRIVE, R NSON HIGHWAY, (M NK, HILL STREET, AI	AD, HIGGINSON HIGHWAY VIA ALL SLIPWAYS ALONG HIGGINS IGHT INTO CROSSMOOR ROAD, GRANADA STREET, KLAARWAT)) MARIANNHILL ROAD, RICHMOND ROAD, OLD MAIN ROAD, NDERSON ROAD, OLD MAIN ROAD, CROMPTON, SHEPSTONE NTO HILL STREET.
HILL STREET, A KLAARWATER F ROUTE 7	ROAD, GRANADA STREET, CROSSMOOR DRIVE,	MOORTON DRIVE, C	ROAD, (MI) HIGGINSON HIGHWAY, (MI) HANS DETTMAN, LINIC ROAD, HIGGINSON HIGHWAY, GRIMSBY ROAD.
HILL STREET BU ROUTE 8	US RANK AND RETURN VIA MÒODIE STREET TO	OUTER TERMINAL P	HILL ROAD, RICHMOND ROAD, OLD MAIN ROAD, ANDERSON RO OINTS. IARIANNHILL ROAD, ROAD MR85, HIGGINSON HIGHWAY, GRIMS
ROAD, SOUTH (AND RETURN VICTO	COAST ROAD, SARNIA ROAD, UMBILO ROAD, SYL	DNEY ROAD, WARWI LIAMS ROAD, CANBE	CK AVENUE, VICTORIA STREET BUS RANK. ERRA ROAD, SYDNEY ROAD, UMBILO ROAD, ROAD, SOUTH CO/
ROUTE 9 PERSONS AND FROM MARIANN RICHMOND RO/ FREEWAY, AND	THEIR PERSONAL EFFECTS VRIDGE TOWNSHIP TO DURBAN (WINTERTON W/ AD, SWANFIELD ROAD, BIERS RANK, GILLITTS R D RETURN VIA MANSFIELD ROAD, CENTENARY F ELD ROAD, BIERS RANK, GILLITTS ROAD, RICHMC	ALK BUS RANK) VIA M OAD, RICHMOND RC ROAD, MARKET ROA	MARIANNHILL ROAD, ST. MARY'S HOSPITAL, MARIANNHILL ROA NAD, OLD MAIN ROAD, KIRK ROAD, NATIONAL ROAD N3, WESTEI D, LEOPOLD STREET, BEREA ROAD, OFF RAMP INTO RICHMON NHILL ROAD, ST. MARY'S HOSPITAL, MARIANNHILL ROAD INTO



Department: Transport Province of KwaZulu-Natal

GAZETTE LGKZNG22-2021-SEP

REGION: ALL

MARIANNHILL ROAD, RICHMOND ROAD, OLD MAIN ROAD, GLENUGIE ROAD, LAUTH ROAD, CROMPTON STREET, SHEPSTONE ROAD, BLAZE ROAD, CHELSEA AVENUE, RICHMOND AVENUE, VALLEY VIEW ROAD, RICHMOND AVENUE, ESCOM ROAD, HENDERSON ROAD, OPPENHEIMER STREET, MASON ROAD, OLD MAIN ROAD AND RETURN TO OUTER TERMINAL POINTS.
1 (B) FROM UMLAAS STORE TO PINETOWN VIA MARIANNHILL STATION, MARIANNHILL HOSPITAL, MARIANNHILL ROAD, RICHMOND ROAD, OLD MAIN ROAD, AND RETURN TO OUTER TERMINAL POINTS.
2 (A) FROM INTAKE TO PINETOWN AND NEW GERMANY INDUSTRIAL AREAS VIA KLAARWATER ROAD, CROMPTON STREET, SHEPSTONE ROAD, BLAZE ROAD, CHAGNA, CHAGNA, MARIANNHILL ROAD, RICHMOND ROAD, OLD MAIN ROAD, OLD MAIN ROAD, AND RETURN TO OUTER TERMINAL POINTS.
2 (A) FROM INTAKE TO PINETOWN AND NEW GERMANY INDUSTRIAL AREAS VIA KLAARWATER ROAD, ROAD MRBS, MARIANNHILL STATION.
MARIANNHILL HOSPITAL, MARIANNHILL ROAD, OLD MAIN ROAD, GLENUGIE ROAD, LAUTH ROAD, CROMPTON STREET, SHEPSTONE ROAD, BLAZE ROAD, CHELSEA AVENUE, RICHMOND AVENUE, VALLEY VIEW ROAD, RICHMOND AVENUE, ESCOM ROAD, HENDERSON ROAD, OPPENHEIMER STREET, MASON ROAD, OLD MAIN ROAD AND RETURN TO OUTER TERMINAL POINTS.
2 (B) FROM INTAKE TO PINETOWN VIA KLAARWATER ROAD, ROAD MRBS, MARIANNHILL STATION, MARIANNHILH HOSPITAL, MARIANNHILL ROAD, RICHMOND ROAD, OLD MAIN ROAD, AND RETURN TO OUTER TERMINAL POINTS.
3 (A) FROM MOTALA STORE TO PINETOWN AND NEW GERMANY INDUSTRIA L AREAS VIA UNNAMED ROAD, INTAKE ROAD, KLAARWATER ROAD, KIAGS ROAD, ANDERSON ROAD, OLD MAIN ROAD, GLENUGIE ROAD, LAUTH ROAD, RICHMOND ROAD, OLD MAIN ROAD, BLAZE ROAD, CHELSEA AVENUE, RICHMOND AVENUE, VALLEY VIEW ROAD, RICHMOND AVENUE, ESCOM ROAD, OLD MAIN ROAD, BLAZE ROAD, CHELSEA AVENUE, RICHMOND AVENUE, VALLEY VIEW ROAD, RICHMOND AVENUE, ESCOM ROAD, OLD MAIN ROAD, OLD MAIN ROAD, AND RETURN TO OUTER TERMINAL POINTS.
3 (A) FROM MOTALA STORE TO PINETOWN AND NEW GERMANY INDUSTRIA L AREAS VIA UNNAMED ROAD, INTAKE ROAD, KLAARWATER ROAD, LAUTH ROAD, RICHMOND AVENUE, VALLEY VIEW ROAD, RI

ROAD AND RETURN TO OUTER TERMINAL POINTS. ROUTE 11

PERSONS AND THEIR PERSONAL EFFECTS

MARIANNHILL TOWNSHIP TO PINETOWN (HILL STREET BUS RANK) AND NEW GERMANY INDUSTRIAL AREA VIA UNNAMED ROAD , MARIANNHILL HOSPITAL, MARIANNHILL ROAD, RICHMOND ROAD, MAIN ROAD, CROMPTON SHEPSTONE ROAD, BLAZE ROAD, CHELSEA AVENUE, RICHMOND AVENUE, PINESIDE ROAD, ESCOM ROAD, OPPENHEIMER STREET, MASON ROAD, OLD MAIN ROAD, ANDERSON ROAD TO HILL STREET BUS RANK AND RETURN

ROUTE 12 MARIANNRIDGE TOWNSHIP TO DURBAN

MARIANNRIDGE TOWNSHIP TO DURBAN (U) INWARDS FROM TERMINAL POINT IN NEPTUNE DRIVE AT MERCURY CRESCENT, THEN LEFT ALONG MERCURY CRESCENT, RIGHT INTO NEPTUNE DRIVE, LEFT INTO MILKY WAY, RIGHT INTO CENTRAL DRIVE, LEFT INTO CARINA ROAD, RIGHT INTO GEMINI WAY, LEFT INTO MILKY WAY, CROSS OVER RICHMOND ROAD, OLD RICHMOND ROAD, CROSS OVER 455, OLD RICHMOND ROAD, SARNIA ROAD, R610, N2, N3, WESTERN FREEWAY, RAMSEY AVENUE, BEREA ROAD NORTH, OLD DUTCH ROAD, ALICE STREET, CENTENARY ROAD, MANSFIELD ROAD TO WINTERTON WALK BUS RANK.

AS PER ROUTE (I) ABOVE TO GEMINI WAY, THEN MILKY WAY, CROSS OVER RICHMOND ROAD, OLD RICHMOND ROAD, MR55, R610, THENCE AS PER ROUTE (I) TO TERMINAL POINT AT WINTERTON WALK BUS RANK. (II) OUTWARDS

WINTERTON WALK BUS RANK, MANSFIELD ROAD, CENTENARY ROAD, MARKET ROAD, LEOPOLD STREET, CANONGATE ROAD , BEREA ROAD. BEREA ROAD SOUTH, WESTERN FREEWAY, N3, N2, R610, SARNIA ROAD, OLD RICHMOND ROAD, CROSS OVER RICHMOND ROAD, MILKY WAY, RIGHT INTO GEMINI WAY, LEFT INTO CARINA ROAD, RIGHT INTO CENTRAL DRIVE, LEFT INTO MILKY WAY, RIGHT INTO NEPTUNE DRIVE, RIGHT INTO MERCURY CRESCENT TO TERMINAL POINT IN NEPTUNE DRIVE AT MERCURY CRESCENT. (IV) ALTERNATIVELY AS PER ROUTE (III) ABOVE TO R610, THEN MR 455, OLD RICHMOND ROAD, CROSS OVER RICHMOND ROAD, MILKY WAY, THENCE AS PER ROUTE (III)

TO TERMINAL POINT IN NEPTUNE DRIVE AT MERCURY CRESCENT

PERSONS AND THEIR PERSONAL EFFECTS

FEMOLUTSHWAYO'S KRAAL ADJOINING JOE BHANA'S FARM TO NEW GERMANY FROM CUTSHWAYO'S KRAAL ADJOINING JOE BHANA'S FARM ALONG MR518, 468, 85 MARIANNHILL ROAD, TURN LEFT INTO MONASTERY/ ST. MARY'S JUNCTION AND TRAVEL ALONG OLD MR85 MARIANNHILL ROAD UNTIL WE REACH THE MONASTERY/ ST. MARY'S BUS STOP, MAKE U TURN AND TRAVE ALONG OLD MR 85, MARIANNHILL ROAD, AT THE T JUNCTION TURN LEFT INTO MARIANNHILL ROAD, WESTMEAD ROAD, CIRCUIT ROAD, CLARK ROAD, AL EXINDER ROAD, BUCHMOND ROAD, STANDED AD AN UNDER POAD. ALEXNNDER ROAD, RICHMOND ROAD, SWANFIELD ROAD, AUBREY ROAD. ROUTE 14

MARIANNRDGE TO PINETOWN AND NEW GERMANY

TROM TERMINAL POINT IN NEPTUNE DRIVE AT MERCURY CRESCENT THEN LEFT ALONG MERCURY CRESCENT, RIGHT INTO NEPTUNE DRIVE, LEFT INTO MILKY WAY, RIGHT INTO CENTRAL DRIVE, LEFT INTO CARINA ROAD, RIGHT INTO GEMINI WAY, LEFT INTO MILKY WAY, LEFT INTO MARIANNHILL ROAD, RICHMOND ROAD, OLD MAIN ROAD, ANDERSON ROAD, STANFIELD LANE, INTO HILL BUS RANK, INTO HILL STREET, ANDERSON ROAD, OLD MAIN ROAD, GLENUGIE ROAD, LAUTH ROAD, CROMPTON STREET, SHEPSTONE ROAD, OTTO VOLEK ROAD, VALLEY VIEW ROAD, ESCOM ROAD, CHELSEA AVENUE, BLASE ROAD, TO TERMINUS AT NOTEX FACTORY.

FROM NOTEX FACTORY IN BLASE ROAD, ALONG BLASE ROAD, CHELSEA AVENUE, ESCOM ROAD, VALLEY VIEW ROAD, OTTO VOLEK ROAD POINT IN NEPTUNE DRIVE IT MERCURY CRESCENT.

ROUTE 15 MARIANNRIDGE TOWNSHIP TO DURBAN (WINTERTON ROAD BUS RANK) FROM THE CORNER OF NEPTUNE DRIVE AND MERCURY CRESCENT ALONG MERCURY CRESCENT, NEPTUNE DRIVE, MILKY WAY, MARIANNHILL ROAD RICHMOND ROAD, SWANFIELD ROAD, AUBREY ROAD, GILLITTS ROAD INTO SURPRISE FARM BUS RANK (BIERS RANK) SWANFIELD, RICHMOND ROAD, OLD MAIN ROAD, ANDERSON ROAD, STANFIELD LANE INTO PINETOWN HILL STREET BUS RANK THEN ALONG HILL STREET, ANDERSON ROAD, OLD MAIN ROAD, ANDERSON ROAD, STANFIELD LANE INTO PINETOWN HILL STREET BUS RANK THEN ALONG HILL STREET, ANDERSON ROAD, OLD MAIN ROAD, STAPLETON ROAD, GLIDE ON N3, R 103, JAN SMUTS HIGHWAY, BRICKFIELD ROAD, TO WINTERTON ROAD BUS RANK, AND RETURN FREEWAY) RAMSEY AVENUE, BEREA ROAD, OLD DUTCH ROAD, CENTENAR Y ROAD, MANSFIELD ROAD, TO WINTERTON ROAD BUS RANK, AND RETURN FROM WINTERTON ROAD BUS RANK ALONG MANSFIELD ROAD, CENTENARY ROAD, MANSFIELD ROAD, LOPOLD STREET, CANONGATE ROAD, N3, (WESTERN FREEWAY), OFF RAMP INTO BRICKFIELD ROAD, JAN SMUTS HIGHWAY, R103, GLIDE OF INTO UNNAMED ROAD LEADING TO STAPLETON ROAD, DUD MAIN ROAD, ANDERSON ROAD, OLD MAIN ROAD, SWANFIELD LANE, INTO PINETOWN HILL STREET BUS RANK THEN ALONG HILL STREET, ANDERSON ROAD, SWANFIELD ROAD, AUBREY ROAD, GILLITTS ROAD, INTO SURPRISE FARM BUS RANK (BIERS RANK), SWANFIELD ROAD, RICHMOND ROAD, MARIANNHILL ROAD, MULKY WAY, NEPTUNE DRIVE, TO THE TERMINUS AT THE COMER OF NEPTUNE DRIVE AND MERCURY CRESCENT. ROUTE 16 BOUTE 16

PERSONS AND THEIR PERSONAL EFFECTS FROM TERMINAL POINT TO NEPTUNE DRIVE AT MERCURY CRESCENT THEN LEFT ALONG MERCURY CRESCENT, RIGHT INTO NEPTUNE DRIVE, LEFT FROM TERMINAL POINT TO NEPTUNE DRIVE AT MERCURY CRESCENT THEN LEFT ALONG MERCURY CRESCENT, RIGHT INTO NEPTUNE DRIVE, LEFT INTO MILKY WAY, RIGHT INTO CENTRA L DRIVE, LEFT INTO CARINA ROAD, RIGHT INTO GEMINI WAY, LEFT INTO MIKY WAY, LEFT INTO MIKY ROAD, RICHMOND ROAD, OLD MAIN ROAD, ANDERSON ROAD, STANFIELD LANE, INTO HILL STREET BUS RANK, INTO HILL STREET, ANDERSON ROAD, OLD MAIN ROAD. STAPLETON ROAD, LINK ROAD N3, R 103, JAN SMUTS HIGHWAY, GLIDE ONTO N8, WESTERN FREEWAY, OLD DUTCH ROAD, CENTENARY ROAD, MANSFIELD ROAD INTO WINTERTON WALK BUS RANK, FROM WINTERTON WALK BUS RANK INTO MAISTELD ROAD, CENTENARY ROAD, MARKET ROAD, LEOPOLD STREET, CANONGATE ROAD, N8 WESTERN FREEWAY, GLIDE ON INTO JAN SMUTS HIGHWAY, RI03, GLIDE OFF INTO UNNAMED ROAD LEADING TO STAPLETON ROAD, STAPLETON ROAD, OLD MAIN ROAD, ANDERSON ROAD, STANFIELD LANE, INTO HILL STREET BUS RANK, INTO HILL STREET, ANDERSON ROAD, OLD MAIN ROAD, OLD MAIN ROAD, MANDERSON ROAD, STANFIELD LANE, INTO HILL STREET BUS RANK, INTO HILL STREET, MILKY WAY, RIGHT NEPTUNE DRIVE, RIGHT MERCURY CRESCENT, TO TERMINAL POINT IN NEPTUNE DRIVE AT MERCURY CERSCENT. CRESCENT

GRESSENT. FROM MARIANNHILL, RICHMOND, OLD MAIN, ANDERSON ROADS, HILL AND MOODIE STREETS, OLD MAIN, STAPLETON ROAD, NATIONAL 18 ROADS, JAN SMUTS HIGHWAY, RANDLES ROAD, BRICKFIELD ROADS, TILLS CRESCENT, GLIDE ON FREEWAY, BEREA, OLD DUTCH, LEATHERN, MANSFIELD ROADS TO BUS RANK AND RETURN.

FROM DEMAT (TERMINAL POINT AT E.M. MOTALA STORE) VIA DEMAT ROAD, INTAKE ROAD, KLAARWATER ROAD, MB5, MR 455, KLAARWATER ROAD,



Department: Transport Province of KwaZulu-Natal GAZETTE LGKZNG22-2021-SEP

REGION: ALL

SHALLCROSS ROAD, BLUNDELL ROAD, MAIN ROAD, SARNIA ROAD, UNNAMED ROAD, SARNIA ROAD, UMBILO ROAD, SYDNEY ROAD, WARWICK AVENUE, INTO VICTORIA BUS TERMINUS AND RETURN FROM VICTORIA BUS TERMINUS INTO WARWICK AVENUE, WILLIAMS ROAD, SYDNEY ROAD, UMBILO ROAD, SARNIA ROAD, MAIN ROAD, BLUNDELL ROAD, SHALLCROSS ROAD, KLAARWATER ROAD, MR455, MR 85, KLAARWATER ROAD, INTAKE ROAD, DRAAT ROAD, TO TERMINICA AT EXAMONAL A CROSS TO STATE ROAD, DEMAT ROAD, TO TERMINUS AT E.M MOTALA STORE AT DEMAT. ROUTE 18

DEMAT TO DURBAN PERSONS AND THEIR PERSONAL EFFECTS

DEMAT (TERMINAL POINT AT E.M. MOTALA STORE) ALONG DEMAT ROAD (PILLAY'S ROAD) RIGHT INTO PEARL ROAD, LEFT INTO THORNTREE AVENUE, INTO SAVANNA ROAD, LEFT INTO ACCESS ROAD, RIGHT INTO M®5, LEFT INTO MR 455, RIGHT INTO KLAARWATER ROAD, RIGHT INTO GRANADA STREET, LEFT INTO CROSSMONR DRIVE, LEFT INTO MOORCROSS DRIVE, LEFT INTO SLIPWAY INTO HIGGINSON HIGHWAY, GRIMSBY ROAD , LEFT INTO SOUTH COAST ROAD, LEFT INTO EDWIN SWALES DRIVE (P610) ACCESS ROAD INTO SARNIA ROAD, UMBILO ROAD, SYDNEY ROAD, WARWICK

INTO SOUTH COAST HOAD, LEFT INTO EDWIN SWALES DHIVE (HE10) ACCESS HOAD INTO SANNA HOAD, UMBILO HOAD, SYDNEY HOAD, WAHVICK AVENUE, INTO VICTORIA STREET BUS RANK. FROM VICTORIA STREET BUS RANK INTO WARWICK AVENUE, WILLIAMS ROAD, SYDNEY ROAD, UMBILO ROAD, SARNIA ROAD, ACCESS ROAD IN TO EDWIN SWALES DRIVE (R610) RIGHT INTO SOUTH COAST ROAD, RIGHT INTO GRIMSBY ROAD, HIGGINSON HIGHWAY, ACCESS ROAD INTO MOORCROSS DRIVE, RIGHT INTO CROSSMOOR DRIVE, RIGHT INTO GRANADA STREET, LEFT INTO KLAARWATER ROAD, LEFT INTO ME455, RIGHT INTO MR 85, LEFT INTO ACCESS ROAD, INTO SAVANNA DRIVE, IN TO THORNTREE AVENUE INTO PEARL ROAD, LEFT INTO DEMAT ROAD (PILLAY ROAD TO TERMINUS AT E.M MOTALA STORE IN DEMAT.

TO TERMINUS AT E.M. MOTALA STORE IN DEIVIAL. ROUTE 19 FROM INTAKE (MOTALA STORE) TO DURBAN (VICTORIA STREET BUS RANK) VIA UNNAMED ROAD, INTAKE ROAD, KLAARWATER ROAD, ROAD MR65, UNNAMED ROAD, GRANADA STREET, ROAD 1101, ROAD 934, ROAD 917, INTO SLIPWAY AND THEN ALONG HIGGINSON HIGHWAY, GRIMSBY ROAD, SOUTH COAST ROAD, EDWIN SWALES V C DRIVE, SARNIA ROAD, UNBILO ROAD, CONGELLA ROAD, SYDNEY ROAD, WARWICK AVENUE, TO TERMINAL POINT AT VICTORIA STREET BUS RANK AND RETURN VIA WARWICK AVENUE, WILLIAMS ROAD, CANBERRA ROAD, SYDNEY ROAD, CONGELLA ROAD, UMBILO ROAD, SARNIA ROAD, EDWIN SWALES V C DRIVE, SOUTH COAST ROAD, GRIMSBY ROAD, HIGGINSON HIGHWAY, INTO SLIPWAY AND THEN ALONG ROAD, SARNIA ROAD, EDWIN SWALES V C DRIVE, SOUTH COAST ROAD, GRIMSBY ROAD, HIGGINSON HIGHWAY, INTO SLIPWAY AND THEN ALONG ROAD 917, ROAD 934, ROAD 1101, GRANADA STREET, UNNAMED ROAD, ROAD MR85, KLAARWATER ROAD, INTAKE ROAD, UNNAMED ROAD TO ALONG ROAD 917, ROAD 934, ROAD 1101, GRANADA STREET, UNNAMED ROAD, ROAD MR85, KLAARWATER ROAD, INTAKE ROAD, UNNAMED ROAD TO TERMINAL POINT AT MOLALA STORE.

ROUTE 20

ROUTE 20 FROM MARINPINE'S BUS DEPOT IN MARIANNHILL TO POINT AND RETURN FROM MARINPINE'S BUS DEPOT IN MARIANNHILL, ALONG MR 468, RIGHT INTO MR 85, LEFT I NTO M R455, RIGHT INTO KL AARWATER ROAD, RIGHT INTO GRANADA STREET, LEFT INTO ROAD 1101 (CROSSMOOR,) LEFT INTO ROAD 917 (MOORCROSS DRIVE,) LINK ROAD INTO HIGGINSON HIGHWAY, ALONG HIGGINSON HIGHWAY INTO GRIMSBY ROAD, LEFT INTO SOUTH COAST ROAD, ALONG SOUTH COAST ROAD, LEFT INTO EDWIN SWALES VC DRIVE (R610) LINK ROAD INTO SARNIA ROAD, UMBILO ROAD, RIGHT INTO SYDNEY ROAD, WARWICK AVENUE, RIGHT INTO ALICE STREET, ALONG ALICE STREET, INTO OLD FORT ROAD, RIGHT INTO PRINCE ALFRED STREET, ALONG PRINCE ALFRED STREET, INTO CATO STREET, LEFT INTO WINDER STREET, ALONG WINDER STREET, RIGHT INTO POINT ROAD TO AUTHORIZED TERMINAL POINT AT THE END OF POINT ROAD IN VICINITY OF SIGNAL ROAD

AND RETURN FROM TERMINAL POINT AT END OF POINT ROAD IN THE VICINITY OF SIGNAL ROAD, ALONG POINT ROAD, LEFT INTO AND ALONG BAY AND RETURN FROM TERMINAL POINT AT END OF POINT ROAD IN THE VICINITY OF SIGNAL ROAD, ALONG POINT ROAD, LEFT INTO AND ALONG BAY TERRACE, LEFT INTO AND ALONG VICTORIA EMBANKMENT, RIGHT INTO AND ALONG STANGER STREET, LEFT INTO AND ALONG ORDNANCE ROAD, RIGHT INTO PRIOR ROAD, ALONG PRIOR ROAD, LEFT INTO AND ALONG OLD FORT ROAD, INTO AND ALONG LEOPOLD STREET, LEFT INTO AND ALONG MARKET ROAD, LEFT INTO WARWICK AVENUE, RIGHT INTO WILLIAMS ROAD, INTO SYDNEY ROAD, LEFT INTO UMBILO ROAD, INTO SARNIA ROAD, LINK ROAD INTO EDWIN SWALES DRIVE 8610), RIGHT INTO SOUTH COAST ROAD, ALONG SOUTH COAST ROAD, RIGHT INTO GRIMSBY ROAD, INTO HIGGINSON HIGHWAY, ALONG HIGGINSON HIGHWAY LINK ROAD INTO ROAD 601 (ARENA PARK) ROAD 917 (MOORCROSS DRIVE), RIGHT INTO ROAD 917 (MOORCROSS DRIVE), RIGHT INTO ROAD 1101 (CROSSRNOOR DRIVE), ALONG CROSSMOOR DRIVE, RIGHT INTO GRANADA STREET, LEFT INTO KLAARWATER ROAD, LEFT INTO MR455 RIGHT INTO MR 85, LEFT INTO MR 468 TO TERMINAL POINT AT MARINPINE'S BUS DEPOT. ROUTE 21 - CIRCULAR SERVICE FROM CUTSHWAYO'S KRAAL ADJOINING JOE BHANAS FARM TO MALVERN SHOPPING CENTRE PERSONS AND THEIR PERSONAL FEFECTS

FROM CUTSHWAYO'S KRAAL ADJOINING JOE BHANAS FARM TO MALVERN SHOPPING CENTRE PERSONS AND THEIR PERSONAL EFFECTS FROM CUTSHWAYO'S KRAAL ADJOINING JOE BHANA'S FARM ALONG MR518, 468, 85, 455, RIGHT INTO KLAARWATER ROAD, RIGHT INTO GRANADA STREET, LEFT INTO ROAD 1101, LEFT INTO 917, LEFT INTO RAMP INTO HIGGINSON HIGHWAY, LEFT OFF RAMP INTO ASTRAL DRIVE, ALONG ASTRAL DRIVE, ERICA AVENUE, CROSS BRIDGE (UMHLATUZANA RIVER) INTO GARRICK ROAD, (CAVENDISH RAILWAY STATION) TURN LEFT OVER RAILWAY BRIDGE, PROCEED ALONG GARRICK ROAD, TURN LEFT INTO STELLA ROAD, ALONG STELLA ROAD, TURN RIGHT INTO RIDLEY PARK ROAD, RIGHT INTO MAIN ROAD (MALVERN RAILWAY STATION) ALONG MAIN ROAD, INTO SARNIA ROAD, TURN RIGHT INTO STELLA ROAD, TURN LEFT GARRICK ROAT OVER RAILWAY BRIDGE, TURN RIGHT (CAVENDISH RAILWAY STATION) GARRICK ROAD, ACROSS BRIDGE (UMHLATUZANA RIVER) INTO ERICA AVENUE ASTRAL DRIVE, UNDER WESTCLIFF RAILWAY STATION BRIDGE, TURN RIGHT ONTO RAMP INTO HIGGINSON HIGHWAY, INTO ROADD11, TURN LEFT GARRICK ROAT INTO RAIN ROAD 17, TURN RIGHT (CAVENDISH RAILWAY STATION) GARRICK ROAD, ACROSS BRIDGE (UMHLATUZANA RIVER) INTO ERICA AVENUE ASTRAL DRIVE, UNDER WESTCLIFF RAILWAY STATION BRIDGE, TURN RIGHT ONTO RAMP INTO HIGGINSON HIGHWAY, INTO ROADD11, TURN RIGHT INTO RAMP INTO HIGGINSON HIGHWAY, INTO ROADD11, TURN RIGHT INTO RANDA STREET, LEFT INTO KLAARWATER LEFT INTO MA455, 85, 468, 518, TO TERMINUS AT CUTSHWAYO'S KRAAL ADJOINING JOE BHANA'S FARM. SUBJECT TO THE CONDITION THAT ON THE FORWARD TRIP TO MALVERN SHOPPING CENTRE NO PASSENGERS BE PICKED UP AFTER THE JUNCTION OF ROAD 601 AND ROAD 917 IS REACHED AND ON THE RETURN TRIP FROM MALVERN SHOPPING CENTRE NO PASSENGERS BE SET DOWN UNTIL THE OF ROAD 601 AND ROAD 917 IS REACHED.

OF BOAD 601 AND BOAD 917 IS REACHED

SUBJECT TO THE FURTHER CONDITION THAT APPLICANT OBTAINS PERMISSION FROM THE MUNICIPALITY TO OPERATE THE SERVICE BOUTE 22

MARIANNHILL TO DURBAN (FREEWAY EXPRESS) FROM MARINPINE BUS DEPOT IN MARIANNHILL ALONG MR 468, MR 85, HIGGINSON HIGHWAY, GRIMSBY ROAD, SOUTH COAST ROAD, BLAMEY ROAD, LINK ROAD INTO SOUTHERN FREEWAY, LINK ROAD INTO MOORE ROAD, MOORE ROAD, SYDNEY ROAD, WARWICK AVENUE INTO VICTORIA STREET BUS BANK

AND RETURN

FROM VICTORIA STREET BUS RANK ALONG WARWICK AVENUE, WILLIAMS ROAD, LINK ROAD INTO SOUTHERN FREEWAY, LINK ROAD INTO BLAMEY ROAD, SOUTH COAST ROAD, GRIMSBY ROAD, HIGGINSON HIGHWAY, MR5, MR 468, TO TERMINUS AT MARINPINE BUS DEPOT IN MARIANNHILL. ROUTE 23 MARIANNRIDGE TO POINT ROAD

MARIANNRIDGE TO POINT ROAD FROM THE CORNER OF NEPTUNE DRIVE AND MERCURY CRESCENT ALONG MERCURY CRESCENT, NEPTUNE DRIVE, MILKY WAY, LEFT, RIGHT INTO CENTRAL DRIVE, LEFT IN TO CARINA ROAD, RIGHT INTO GEMINI WAY, LEFT INTO MILKY WAY, LEFT INTO MARIANNHILL ROAD, RICHMOND ROAD, OLD MAIN ROAD, STAPLETON ROAD, LINK ROAD N3, R 103, JAN SMUTS HIGHWAY, WESTRIDGE OVERPASS BRIDGE, RAMSEY AVENUE, BEREA ROAD NORTH, OLD DUTCH ROAD, ALICE STREET, OLD FORT ROAD, PRINCE ALFRED STREET, CATO STREET, WINDER STREET, POINT ROAD TO AUTHORISEI TERMINUS AT END OF POINT ROAD NEAR SIGNAL ROAD. FROM TERMINAL POINT AT END OF POINT ROAD NEAR SIGNAL ROAD, ALONG POINT ROAD TO AUTHORISEI BAY TERRACE, VICTORIA EMBANKMENT, STANGER STREET, ORDINANCE ROAD, PRIOR ROAD, OLD FORT ROAD, LEOPOLD STREET, CANONGATE ROAD, BEREA ROAD, BEREA ROAD SOUTH, JAN SMUTS HIGHWAY, R103, GLIDE OFF INTO UNNAMED ROAD LEADING TO STAPLETON ROAD, STAPLETON ROAD, LEFT INTO OLD MAIN ROAD, RICHMOND ROAD, MARIANNHILL ROAD, RIGHT IN TO MILKY WAY, RIGHT INTO GEMINI WAY, LEFT INTO CARINA ROAD, RIGHT INTO CENTRAL DRIVE, LEFT INTO MILKY WAY, RIGHT INTO NEPTUNE DRIVE, RIGHT INTO MERCURY CRESCENT TO TERMINAL POINT IN NEFTUNE DRIVE A MERCURY CRESCENT. POINT IN NEPTUNE DRIVE AT MERCURY CRESCENT.

BOUTE 24

ROUTE 24 CUTSHWAYO'S KRAA L TO DURBAN (VICTORIA STREET BUS RANK) FROM CUTSHWAYO'S KRAAL ALONG MR518, 468, 85, 455, RIGHT INTO KLAARWATER ROAD, RIGHT INTO GRANADA STREET, LEFT INTO ROADI 101, LEFT INTO ROAD 917, ON RAMP INTO HIGGINSON HIGHWAY, GRIMSBY ROAD, LEFT INTO SOUTH COAST ROAD, LEFT INTO EDWIN SWALES DRIVE (**16** 10), RIGHT INTO LINK ROAD INTO SARNIA ROAD, CONGELLA ROAD, UMBILO ROAD, RIGHT INTO SYDNEY ROAD, WARWICK AVENUE, OLD DUTCH ROAD, ALICE STREET, RIGHT INTO MARKET ROAD, INTO VICTORIA BUS RANK AND RETURN FROM VICTORIA STREET BUS RANK, WARWICK AVENUE, WILLIAMS ROAD, CANBERRA ROAD, LEFT INTO SYDNEY ROAD, LEFT INTO GRIMSBY ROAD, HIGHINSON HIGHWAY, OFF RAMP INTO ROAD601/917, RIGHT INTO GRANADA STREET, LEFT INTO GRANADA STREET, LEFT INTO GRANADA STREET, LEFT INTO GRANADA STREET, BUS RANK, WARWICK AVENUE, OLD DUTCH ROAD, CANBERRA ROAD, LEFT INTO SYDNEY ROAD, LEFT INTO GRIMSBY ROAD, HIGHWAY, OFF RAMP INTO ROAD601/917, RIGHT INTO GRANADA STREET, LEFT INTO KLAARWATER ROAD, LEFT INTO GRANADA STREET, LEFT INTO KLAARWATER ROAD, LEFT INTO MR455, MR 85, MR 468, MR 518 TO CUTSHWAYO'S KRAAL CUTSHWAYO'S KRAAL.

ROUTE 25 A PARTY OF PERSONS WHO HAVE ORGANISED THEMSELVES INTO A GROUP, AND THEIR PERSONAL EFFECTS, FROM POINTS WITHIN A RADIUS OF

25KM (TWENTY-FIVE KILOMETRES) FROM MARIANNHILL POST OFFICE TO POINTS WITHIN THE REPUBLIC OF SOUTH AFRICA AND RETURN TO POINTS WITHIN A RADIUS OF 25KM (TWENTY-FIVE KILOMETRES) FROM MARIANNHILL POST OFFICE. SUBJECT: TO THE EXPLICIT CONDITION THAT THE CONVEYANCE OF SUCH A GROUP OF PERSONS MAY ONLY BE UNDERTAKEN IF SAME GROUP OF PERSONS UNDERTAKE THE FORWARD JOURNEY AND THE RETURN JOURNEY AS A PARTY FOR THE EXCLUSIVE MUTUAL PURPOSE TO ATTEND ONE



(I) A WEDDING (II) A FUNERAL

transport

Department: Transport Province of KwaZulu-Natal

OB MORE OF THE FOLLOWING OCCASIONS

GAZETTE

LGKZNG22-2021-SEP

REGION: ALL

(III) A RELIGIOUS GATHERING (V) A PICNIC OF ANY OTHER SIMILAR FORM OF ORGANISED AMUSEMENT OR RECREATION (V) A PICNIC OF ANY OTHER SIMILAR FORM OF ORGANISED AMUSEMENT OR RECREATION RÓUTE 25 PERSONS WHO ARE IN POSSESSION OF VAL ID RAIL OR S.A RAILWAY ROAD TRANSPORT SERVICE TICKET AND PARCELS ON A VEHICLE HIRE BASIS ON BEHALF OF THE S.A RAILWAYS, ON ROUTES OR WITHIN AREAS COVERED BY PERMITS ISSUED TO THE S.A RAIL WAYS BY LOCAL ROAD TRANSPORTATION BOARDS, WITHIN THE PROVINCE OF NATAL. TRANSPORTATION BUARDS, WITHIN THE PROVINCE OF NATAL. ROUTE 26A FROM ST. WENDOLIN TO DURBAN VIA ESCOMBE FROM ST. WENDOLIN ALONG ST. WENDOLIN ROAD MR85 (M 1) MR 455 (M34), KLAARWATER ROAD, SHALLCROSS ROAD, BLUNDELL ROAD, MAIN ROAD, SARNIA ROAD, UMBILO ROAD, SYDNEY ROAD, WARWICK AVENUE INTO VICTORIA STREET. AND RETURN FROM VICTORIA STREET BUS RANK INTO WARWICK AVENUE, WILLIAM ROAD, SYDNEY ROAD, UMBILO ROAD, SARNIA ROAD , MAIN ROAD ROUTEN FROM VICTORIA STREET BUS RANK INTO WARWICK AVENUE (M44) MR856 (M41) STONEY ROAD, UMBILO ROAD, SARNIA ROAD , MAIN ROAD, BLUNDELL ROAD, SHALLCROSS ROAD, KLAARWATER ROAD, MR455 (M34) MR85 (M 1) ST, WENDOLIN ROAD, ROUTE 26B BREDASFONTEIN TO DURBAN FROM BREDASFONTEIN ALONG D 72, D561, 2M 65, EASTERLY DIRECTION KNOWN AS MNTANONTENENGAYO, PASS CLIFTON HEIGHTS STORE, ALONG 2016 KNOWN AS ZWELIBONUU PASS MKHIZE STORE PASS AMADUNGE BOTTLE STORE WERE WE MEET UMLAAS BRIDGE RIGHT MR518, MR 468, M1, UNNAMED ROAD, KLAARWATER ROAD, GRANADA STREET, CROSSMOOR DRIVE, MOORCROSS DRIVE, LINK ROAD, HIGGINSON HIGHWAY, GRIMSBY ROAD, SOUTH COAST ROAD, EDWIN SWALES DRIVE, UMBILO ROAD, GALE STREET, WARWICK AVENUE TO VICTORIA BUS TERMINAL AND RETURN VIA THE SAME ROUTE. ROUTE 27 ROUTE 27 FROM ST. WENDOLIN TERMINUS ALONG ST. WENDOLIN ROAD, MR85, MARIANNHILL ROAD, WESTMEAD ROAD, CIRCUIT ROAD, CLARK ROAD, MOSS ROAD. ALEXANDRA ROAD, TRAFFORD ROAD, GILLITTS ROAD, RICHMOND ROAD, OLD MAIN ROAD, ANDERSON ROAD, STANFIELD LANE, HILL STREET BUS TERMINUS, HILL STREET, ANDERSON ROAD, OLD MAIN ROAD, CROMPTON ROAD, SHEPSTONE ROAD, OTTO VOLEK ROAD, VALLEY VIEW ROAD, ESCOM ROAD, CHELSEA ROAD, BLASE ROAD, TO AT NOTEX FACTORY IN BLASE ROAD. AND RETURN FROM NOTEX FACTORY IN BLASE ROAD, ALONG BLASE ROAD, CHELSEA AVENUE, ESCOM ROAD, VALLEY VIEW ROAD, OTTO VOLEK ROAD, SHEPSTONE ROAD, CROMPTON STREET, OLD MAIN ROAD, ANDERSON ROAD, STANFIELD ROAD, HILL STREET BUS RANK, HILL STREET, ANDERSON ROAD, OLD MAIN ROAD, RICHMOND ROAD, ALEXANDRA ROAD, MALCOLM ROAD, CIRCUIT ROAD, WESTMEAD ROAD, MARIANNHILL ROAD, MR 85, ST WENDOLIN ROAD TO TERMINUS AT ST WENDOLIN. ROUTE 28 ROUTE 28 KLAARWATER TOWNSH IP ALONG KLAARWATER ROAD, MR85, MARIANNHILL ROAD, WESTMEAD ROAD, CIRCUIT ROAD, CLARK ROAD, MOSS ROAD, ALEXANDRA ROAD, TRAFFORD ROAD, GILLITTS ROAD, RICHMOND ROAD, OLD MAIN ROAD, ANDERSON ROAD, STANFIELD ROAD, HILL STREET TERMINUS, HILL STREET, ANDERSON ROAD, OLD MAIN ROAD, CROMPTON ROAD, SHEPSTONE ROAD, OTTO VOLEK ROAD, VALLEY VIEW ROAD, ESCOM ROAD, CHELSEA AVENUE, BLASE ROAD, TO TERMINUS AT NOTEX FACTORY IN BLASE ROAD. AND RETURN FROM NOTEX FACTORY IN BLASE ROAD, ALONG BLASE ROAD, CHELSEA AVENUE, ESCOM ROAD, VALLEY VIEW ROAD, OTTO VOLEK ROAD, SHEPSTONE ROAD, CROMPTON STREET, OLD MAIN ROAD, ANDERSON ROAD, STANFIELD ROAD, HILL STREET TERMINUS, HILL STREET, ANDERSON ROAD, OLD MAIN ROAD, RICHMOND ROAD, ALEXANDRA ROAD, ALBERT ROAD, MALCOLM ROAD, CIRCUIT ROAD, WESTMEAD ROAD, MARDIANDHUL POAD NR 95 (MARDING TO TERMINUS AT KIAADWATER DOAD DA LEXANDRA ROAD, ALBERT ROAD, MALCOLM ROAD, CIRCUIT ROAD, WESTMEAD ROAD, AND RETURN DR 95 (MARDING TO TERMINUS AT NOTEX FACTORY IN BLASE ROAD, CINCUIT ROAD, WESTMEAD ROAD, AND RETURN FROM NOTEX FACTORY IN BLASE ROAD, ALDERSON ROAD, STANFIELD ROAD, HILL STREET TERMINUS, HILL STREET, ANDERSON ROAD, OLD MAIN ROAD, RICHMOND ROAD, ALEXANDRA ROAD, ALBERT ROAD, MALCOLM ROAD, CIRCUIT ROAD, WESTMEAD ROAD, AND RESTING ROAD, DID MAIN ROAD, AND TEX FACTORY IN BLASE ROAD, MALCOLM ROAD, CIRCUIT ROAD, WESTMEAD ROAD, AND RESTING ROAD, DID MAIN ROAD, AND TEX PROVIDE AT KI ANDWATER DOAD DUNK A ADWATER TOWN FOR TOWNED. MABIANNHILL ROAD. MR 85. KLAARWATER ROAD TO TERMINUS AT KLAARWATER ROAD IN KLAARWATER TOWNSHIP KWA NDENGEZI TO PINETOWN AND NEW GERMANY KWA NDENGEZI TO PINETOWN AND NEW GERMANY FROM KWA NDENGEZI STARTING POINT OPPOSITE KWA NDENGEZI SHOPPING CENTRE ALONG UNNAMED ROAD FOR APPROXIMATEL%.0 KILOMETRES, TURN LEFT INTO ROAD 518 PROCEED ALONG ROAD 518, PASS LINDA STORE AT JUNCTION OF ROAD559 TURN RIGHT VIA ST. XAVIER SCHOOL ALONG ROAD 559, TURN LEFT INTO MI VIA ST MARY'S HOSPITAL, MARIANNHILL ROAD, WESTMEAD ROAD, RIGHT INTO CIRCUIT ROAD, RIGHT INTO CLARK ROAD, RIGHT INTO A LEXANDRA ROAD, LEFT INTO MI ROAD, OLD MAIN ROAD, ANDERSON ROAD, STANFIELD LANE, INTO HILL STREET BUS TERMINUS INTO HILL STREET, ANDERSON ROAD, RIGHT INTO OLD MAIN ROAD, LEFT GLENRIDGE ROAD, LAUTH ROAD, LEFT INTO CROMPTON LEFT SHEPSTONE ROAD, RIGHT BLASE AVENUE, RIGHT CHELSEA AVENUE, TO TERMINAL POINT IN CHELSEA AVENUE, (OPPOSITE NOTEX FACTORY). RETHRN FOM NOTEX FACTORY IN CHELSEA AVENUES LEFT INTO ESCOM ROAD, PINESIDE ROAD, RIGHT INTO ST JOHNS AVENUE, LEFT INTO CROMPTON STREET, RIGHT INTO LAUTH ROAD, LEFT INTO GLENRIDGE ROAD, RIGHT INTO OLD MAIN ROAD, LEFT INTO ANDERSON ROAD, LEFT INTO STANFIELD LANE, INTO HILL STREET BUS TERMINUS, INTO HILL STREET, ANDERSON ROAD, LEFT INTO OLD MAIN ROAD, M, RIGHT INTO ALEXANDRA ROAD, LEFT INTO ALBERT ROAD, RIGHT INTO MALCOLM ROAD, LEFT INTO CIRCUIT ROAD, LEFT INTO WESTMEAD ROAD, RIGHT INTO MLEXANDRA ROAD, STARY'S HOSPITAL, MARIANNHILL ROAD, RIGHT INTO ROAD 559 VIA ST XAVIER SCHOOL LEFT INTO ROAD518 PASS LINDA STORE RIGHT INTO KWA NDENGEZI TOWNSHIP, ALONG TOWNSHIP FOR APPROXIMATELY4.0 KILOMETRES TO TERMINUS AT KWA NDENGEZI SHOPPING CENTRE. ROUTE 30 PERSONS AND THEIR PERSONA L EFFECTS PERSONS AND THEIR PERSONA LEFECTS KWA NDENGEZI TO PINETOWN AND RETURN FORWARD JOURNEY FROM KWA NDENGEZI (STARTING POINT OPPOSITE KWA NDENGEZI SHOPPING CENTRE) (MAGISTERIAL DISTRICT OF PINETOWN) ALONG UNNAMEDA, 0 KILOMETRES, TURN RIGHT ONTO ROAD 518 PROCEED ALONG ROAD 518 TO ROAD 468, PROCEED ALONG ROAD 468 TO THE JUNCTION WITH ROAD 85, TURN LEFT ONTO ROAD 85 CONTINUE ALONG ROAD 85 PAST THE JUNCTION OF ROAD 559, PROCEEDING ALONG ROAD 85, MARIANNHLL ROAD, RICHMOND ROAD, WESTERN INTERCHANGE AND OLD MAIN ROAD, FROM OLD MAIN ROAD TURN RIGHT INTO ANDERSON STREET TURN LEFT INTO STANFIELD LANE TO THE HILL BUS RANK. FRUNN JOURNEY FROM HILL STREET BUS RANK TURN RIGHT INTO HILL STREET AND RIGHT INTO ANDERSON STREET, FROM ANDERSON STREET TURN LEFT INTO OLD MAIN ROAD FOLLOW FORWARD JOURNEY IN REVERSE. ALTERNATE FORWARD JOURNEY FROM KWA NDENGEZI STARTING POINT OPPOSITE KWA NDENGEZI SHOPPING CENTRE (MAGISTERIAL DISTRICT OF PINETOWN) ALONG UNNAMED FROM THE STARTING POINT IN CHELSEA AVENUE LEFT ESCOM BOAD PINESIDE AVENUE BIGHT ST. JOHN'S AVENUE LEFT CROMPTON STREFT FROM THE STARTING POINT IN CHELSEA AVENUE, LEFT ESCOM HOAD, PINESIDE AVENUE, RIGHT ST. JOHN'S AVENUE, LEFT CHOMPTON STREET, RIGHT LAUTH ROAD. LEFT GLENUGIE ROAD, LEFT GLENUGIE AVENUE, RIGHT OLD MAIN ROAD, LEFT ANDERSON STREET, LEFT STANSFIELD LANE, RIGHT INTO HILL STREET BUS RANK, FROM HILL STREET BUS RANK TURN RIGHT INTO HILL STREET, RIGHT INTO ANDERSON STREET, FROM ANDERSON STREET TURN LEFT INTO OLD MAIN ROAD, VIA WESTERN INTER-CHANGE AND RICHMOND ROAD TO SWANSFIELD ROAD, TURN RIGHT INTO SWANSFIELD ROAD, LEFT INTO OLD MAIN ROAD, VIA WESTERN INTER-CHANGE AND RICHMOND ROAD TO SWANSFIELD ROAD, TURN RIGHT INTO SWANSFIELD ROAD, LEFT INTO AUBREY ROAD TO JUNCTION OR AUBREY ROAD AND RICHMOND ROAD TURN LEFT INTO GLITTS ROAD AND AND LEFT INTO SWANSFIELD ROAD, LEFT INTO AUBREY ROAD TO JUNCTION OF SWANSFIELD ROAD TO SWANSFIELD ROAD AND AND LEFT This gazette is also available free online at **www.gpwonline.co.za**



Department: Transport Province of KwaZulu-Natal GAZETTE LGKZNG22-2021-SEP

REGION: ALL

RICHMOND ROAD, TURN RIGHT INTO RICHMOND ROAD AND PROCEED ALONG RICHMOND ROAD TO JUNCTION OF RICHMOND ROAD AND RIGHT INTO ALEXANDER ROAD, TURN RIGHT INTO ALEXANDER ROAD TURN LEFT INTO ALBERT ROAD, RIGHT INTO MALCOLM ROAD TO JUNCTION OF MALCOLM ROAD, TURN LEFT INTO CIRCUIT ROAD TO JUNCTION OF CIRCUIT ROAD AND WESTMEAD ROAD TURN LEFT INTO WESTMEAD ROAD AND

MARIANNHILL ROAD. TURN RIGHT INTO ROAD 468 AND PROCEED ALONG ROAD 468 WHICH BECOMES ROAD 518 PROCEED ALONG ROAD 518 TO KWA NDENGEZI TURN RIGHT INTO ROAD 468 AND PROCEED ALONG ROAD 468 WHICH BECOMES ROAD 518 PROCEED ALONG ROAD 518 TO KWA NDENGEZI TOWNSHIP TURN OFF, TURN LEFT INTO UNNAMED ROAD AND PROCEED ALONG APPROXIMATEL%.0 KILOMETRES OF UNNAMED ROAD TO STARTING POINT OPPOSITE KWA NDENGEZI SHOPPING CENTRE.

ROUTE 32

PERSONS AND THEIR PERSONAL EFFECTS FROM KWA NDENGEZI TOWNSHIP TO MPUMALANGA COURT HOUSE AND RETURN

ROUTE DESCRIPTION

HOUTE DESCHIPTION FROM KWA NDENGEZI TOWNSHIP ALONG MAIN KWA NDENGEZI ROAD VIA LINDA STORE TO INTERSECTION OF PROVINCIAL ROAD559 THEN LEFT IN PR 559, PROCEED WITH PR 559 UNTIL INTERSECTION OF PR 559 WITH PR 454 THEN RIGHT ALONG PR 454 UNTIL INTERSECTION WITH NATIONAL ROAD N3, TUBN LEFT INTO N3 AND PROCEED ALONG THIS ROAD UNTIL THE HAMMERSDALE TURN-OFF THEN LEFT INTO PR385 TO HAMMERSDALE, PROCEED ALONG THIS ROAD UNTIL KELLY ROAD TURN-OFF, THEN LEFT INTO KELLY ROAD BUS RANK, BACK ALONG KELLY ROAD AND THEN LEFT INTO PR385, PROCEED ALONG THIS ROAD UNTIL THE MPUMALANGA TURN-OFF, THEN LEFT UNTIL MPUMALANGA MAGISTRATES COURT AND RETURN ALONG THE SAME ROUTE.

ROUTE 33

TEOM KRANSKLOO F FARM DURBAN (WINTERTON) VIA CLAIRMONT ROAD (WYEBANK) FIELDS HILL 1613 PINETOWN, OLD MAIN ROAD, ANDERSON ROAD, HILL STREET BUS RANK, ANDERSON ROAD, OLD MAIN ROAD, STAPLETON ROAD, JAN SMUTS HIGHWAY, WESTERN FREEWAY B, SUBJECT TO THE RESTRICTION THAT ON JOURNEYS FROM KRANSKLOOF NO PASSENGERS BE PICKED UP AT ANY POINT WITHIN HALF A MILE FROM WYEBANK RAIWAY STATION AND ON JOURNEYS TO KRANSKLOOF NO PASSENGERS BE SET DOWN AT ANY POINT WITH IN HALF A MILE FROM WYEBANK RAILWAY STATION .

ROUTE 35 MARIANNHILL -SOLDIERS WAY BUS RANK FROM CUTSHWAYO KRAAL ALONG MF518, MR 468, MR 85, MR455, KLAARWATER ROAD, GRANADA STREET, CROSSMOOR DRIVE, MOORCROSS DRIVE,

HIGGINSON HIGHWAYO KHAAL ALONG MHD18, MH 489, MH 489, MH 459, MH459, KLAAHWATEH ROAD, GHANADA STHEET, CHOSSMOOR DHIVE, MOORCHOSS DHIVE HIGGINSON HIGHWAYO KHAAL ALONG NOAST ROAD, EDWIN SWALES DRIVE (H610) LINK ROAD INTO SARNIA ROAD, UMBI LO ROAD, SYDNEY ROAD, WARWICK AVENUE, AL ICE STREET, SOLDIERS WAY BUS RANK. AND RETURN FROM SOLDIERS WAY BUS RANK ALONG QUEEN STREET, FIELD STREET, LEOPOLD STREET, MARKET ROAD, WARWICK AVENUE, WILLIAM ROAD, SYDNEY ROAD, UMBILO ROAD, SARNIA ROAD, EDWIN SWALES DRIVE (H610) SOUTH COAST ROAD, GRIMSBY ROAD, HIGGINSON HIGHWAY, LINK ROAD INTO MOORCROSS DRIVE, CROSSMOOR DRIVE, GRANADA STREET, KLAARWATER ROAD, MR455, MR 85, MR 468, MR 518 TO TERMINUS AT CUTSHWAYO KRAAL.

ALTERNATIVELY SOLDIERS WAY BUS RANK, QUEEN STREET, RUSSEL STREET, LEOPOLD STREET, MARKET ROAD, WARWICK AVENUE.

OR SOLDIERS WAY, QUEEN STREET, ALBERT STREET, LEOPOLD STREET, MARKET ROAD, WARWICK AVENUE

FOOLD SO FROM DURBAN (VICTORIA STREET BUS RANK) TO WELBEDACHT (BHANA'S STORE) AND RETURN VIA WARWICK AVENUE, GALE STREET ALTERNATIVELY SYDNEY, UMBILO, STELLA, CARRICK, WELBEDACHT ROAD TO OUTER TERMINAL.

FROM BHANA'S STORE (WELBEDACHT) AND ROAD 751 AND ROAD 918 AND ALTERNATIVELY ROAD901 AND ROAD 601, AND INTO HIGGINSON HIGHWAY AND INTO A PORTION OF ERICA AVENUE, ALTERNATIVELY, FALCON STREET, SYRINGA AVENUE, FINCH STREET, AND ERICA ROAD (STOR/CARRICK ROAD, STELLA ROAD, UMBILO ROAD, CONGELLA ROAD, ALTERNATIVELY GALE STREET, WARWICK AVENUE AND INTO VICTORIA STREET BUS RANK EXTENSION AND RETURN VIA THE ABOVE MENTIONED ROUTES.

BOUTE 38 FROM BHANA'S STORE (WELBEDACHT) TO DURBAN VIA ROAD 915, AND ROAD 918 AND 917 AND ALTERNATIVELY ROAD901 AND 601 INTO HIGGINSON HIGHWAY, GRIMSBY ROAD, SOUTH COAST ROAD, EDWIN SWALES DRIVE, SARNIA ROAD, UMBILO, CONGELLA ROAD ALTERNATIVELY, GALE STREET, SYDNEY ROAD, WARWICK AVENUE, AND VICTORIA STREET BUS RANK EXTENSION AND RETURN VIA THE ABOVE-MENTIONED ROUTES.

SYDNEY ROAD, WARWICK AVENUE, AND VICTORIA STREET BUS RANK EXTENSION AND RETURN VIA THE ABOVE-MENTIONED ROUTES. ROUTE 39 FROM VICTORIA BUS RANK INTO WARWICK AVENUE, WILLIAMS ROAD, SYDNEY ROAD, UMBILO ROAD, CONGELLA ROAD, SARNIA ROAD, ACCESS ROAD, INTO EDWIN SWALES DRIVE, SOUTH COAST ROAD, GRIMSBY ROAD, HIGGINSON HIGHWAY, ACCESS ROAD INTO MOORCROSS DRIVE, CROSSMOOR DRIVE, GRANADA STREET, KLAARWATER ROAD, MR455,MR85, MARIANNHILL ROAD, RICHMOND ROAD, OLD MAIN ROAD, ANDERSON ROAD, STANFIELD LANE INTO HILL STREET BUS RANK, AND RETURN FROM HILL STREET BUS RANK INTO HILL STREET, ANDERSON ROAD, OLD MAIN ROAD, RICHMOND ROAD, MARIANNHILL ROAD, MR 45, KLAARWATER ROAD, GRANADA STREET, CROSSMOOR DRIVE, LEFT INTO MOORCROSS DRIVE, ACCESS ROAD, INTO HIGHINSON, GRIMSBY ROAD, SOUTH COAST ROAD, EDWIN SWALES DRIVE, ACCESS ROAD INTO SARNIA ROAD UMBILO ROAD, SYDNEY ROAD, WARWICK AVENUE INTO VICTORIA BUS RANK. BOUTE 40

ROUTE 40 FROM TERMINUS IN INTAKE (MOTALA STORE) ALONG INTAKE ROAD, DEMAT ROAD, (PIILAY ROAD), PEARL ROAD, THORNTREE AVENUE, SAVANNA ROAD, ACCESS ROAD, MR 85, HIGGINSON HIGHWAY, GRIMSBY ROAD, SOUTH COAST ROAD, EDWIN SWALES DRIVE (RE10), LINK ROAD INTO SARNIA ROAD, UMBILO ROAD, SYDNEY ROAD, WARWICK AVENUE, ALICE STREET, OLD FORT ROAD, PRINCE ALFRED STREET, CATO STREET, WINDER STREET POINT ROAD, TO AUTHORISED TERMINUS AT THE END OF POINT ROAD NEAR SIGNAL ROAD. FROM TERMINAL AT POINT AT THE END OF SIGNAL ROAD ALONG POINT ROAD, BAY TERRACE, VICTORIA EMBANKMENT, STANGER STREET, ORDINANCE ROAD, LEOPOLD STREET, WARWICK AVENUE, WILLIAMS ROAD, SYDNEY ROAD, UMBILO ROAD, SARNIA, LINK ROAD INTO EDWIN SWALES DRIVE. (R610), SOUTH COAST ROAD, GRIMSBY ROAD, HIGGINSON HIGHWAY, MR85, ACCESS ROAD, SAVANNA DRIVE, THORNTREE AVENUE, PEARL ROAD, DEMAT ROAD (PILLAY ROAD), INTAKE TO TERMINUS AT MOTAL A STORE INTAKE TERMINUS AT MOTALA STORE INTAKE. BOUTE 41

ST. MARY'S HOSPITAL TO POINT ROAD

ST. MARY'S HOSPITAL TO POINT HOAD FROM TERMINAL POINT AT ST. MARY'S HOSPITAL ALONG UNNAMED ROAD, MRB5, MARIANNHILL ROAD, RICHMOND ROAD, OLD MAIN ROAD, ANDERSON ROAD, STANFIELD LANE, HILL STREET BUS RANK, INTO HILL STREET BUS RANK, ANDERSON ROAD, OLD MAIN ROAD, STAPLETON ROAD, LINK ROAD INTO N3. R103, JAN SMUTS HIGHWAY, WESTRIDGE OVERPASS BRIDGE, RAMSEY AVENUE, BEREA ROAD NORTH, OLD DUTCH ROAD, CENTENARY ROAD, MANSFIELD ROAD, WINTERTON WALK BUS RANK, MANSFIELD ROAD, CENTENARY ROAD, ALICE STREET, OLD FORT ROAD, NMR

AVENUE, SOMTSEU ROAD, STANGER STREET, PRINCE ALFRED STREET, CATO STREET, WINDER STREET, POINT ROAD, ALCE STREET, OLD FORT ROAD, MWR AVENUE, SOMTSEU ROAD, STANGER STREET, PRINCE ALFRED STREET, CATO STREET, WINDER STREET, POINT ROAD TO TERMINAL POINT AT END C POINT ROAD IN THE VICINITY OF SIGNAL ROAD. AND RETURN FROM TERMINAL POINT ALONG POINT ROAD, BAY TERRACE, VICTORIA EMBANKMENT, STANGER STREET, SOMTSEU ROAD, NMR AVENUE. WALNUT ROAD, ORDINANCE ROAD, PRIOR ROAD, OLD FORT ROAD, LEOPOLD STREET, CANONGATE ROAD, BEREA ROAD, BEREA ROAD, SOUTH, JAN SMUTS HIGHWAY. R103, N3, GLIDE OFF INTO UNNAMED ROAD LEADING TO STAPLETON ROAD, OLD MAIN ROAD, ANDERSON ROAD, STANFIELD LANE, HILL STREET BUS RANK, HILL STREET, ANDERSON ROAD, OLD MAIN ROAD, RICHMOND ROAD, MARIANNHILL ROAD, MB5, TO TERMINUS AT ST. MARY'S HOSPITAL.

ROUTE 42 FROM CORNER OF NEPTUNE DRIVE AND MERCURY CRESCENT ALONG MERCURY CRESCENT, NEPTUNE DRIVE, MILKY WAY, RIGHT INTO CENTRAL DF FROM CORNER OF NEPTUNE DRIVE AND MERCURY CRESCENT ALONG MERCURY CRESCENT, NEPTUNE DRIVE, MILKY WAY, RIGHT INTO CENTRAL DF VE, LEFT INTO CARINA ROAD, RIGHT INTO GEMINI WAY, LEFT INTO MILKY WAY, RIGHT INTO MARIANNHILL ROAD, MBS, HIGGINSON HIGHWAY, GRIMSBY ROAD, SOUTH COAST ROAD, EDWIN SWALES DRIVE (R610), ACCESS ROAD INTO SARNIA ROAD, UMBILO ROAD, SYDNEY ROAD, WARWICK AVENUE, ALICE STREET, OLD FORT ROAD, NMR AVENUE, SOMTSEU ROAD, STANGER STREET, PRINCE ALFRED STREET, CATO STREET, WINDER STREET, POINT ROAD, TO TERMINAL POINT AT THE END OF POINT ROAD IN THE VICINITY OF SIGNAL ROAD. RETURN FROM TERMINAL POINT IN POIN ROAD IN THE VICINITY OF SIGNAL ROAD, POINT ROAD, BAY TERRACE, VICTORIA EMBANKMENT, STANGER STREET, SOMTSEU ROAD, NMR AVENUE, WALNUT ROAD, ORDINANCE ROAD, LEOPOLD STREET, WARWICK AVENUE. WILLIAMS ROAD, SYDNEY ROAD, UMBILO ROAD, SARNIA ROAD, ACCESS ROAD INTO EDWIN SWALES DRIVE (R610) SOUTH COAST ROAD, GRIMSBY ROAD, HIGGINSON HIGHWAY, M R85, MARIANNHILL ROAD, MILKY WAY, RIGHT INTO GEMINI WAY, LEFT INTO CARINA ROAD, RIGHT INTO CENTRAL DRIVE, LEFT INTO MILKY WAY, RIGHT INTO NEPTUNE DRIVE, RIGHT INTO MERCURY CRESCENT TO TERMINAL POINT IN NEPTUNE DRI VE AT MERCURY CRESCENT.

CRESCENT.

ROUTE 43 HILLVIEW - SHALLCROSS - DURBAN





Department: Transport Province of KwaZulu-Natal

GAZETTE LGKZNG22-2021-SEP

REGION: ALL

SHALLCROSS-DURBAN

SHALLCROSS-DUHBAN KLAARWATER ROAD, WINGEN WALK, RAS DASHAN STREET, HILLVIEW DRIVE, CHILTERN DRIVE, SHALLCROSS ROAD, BLUNDELL ROAD, MAIN ROAD, SARNIA ROAD, UMBILO ROAD, BEREA ROAD, WEST STREET, BRICKHILL ROAD, PINE STREET TO TERMINUS IN PINE STREET, PINE STREET ALONG PINE STREET, FIELD STREET, COMMERCIAL ROAD, PINE STREET, BRICKHILL ROAD, SMITH STREET, SYDNEY ROAD, UMBILO ROAD, SARNIA ROAD, MAIN ROAD, BLUNDELL ROAD, SHALLCROSS ROAD, CHILTERN ROAD, HILLVIEW ROAD, RAS DASHAN STREET, WINGEN WALK TO TERMINUS KLAARWATER ROAD. ROUTE 51

PINETOWN - DURBAN

FROM HILL STREET BUS TERMINUS ALONG HILL STREET ANDERSON ROAD, OLD MAIN ROAD, STAPLETON ROAD, R613, N3, R103, JAN SMUTS HIGHWAY, BRICKFIELD ROAD, TILLS CRESCENT, N6, BEREA ROAD, OLD DUTCH ROAD, ALICE STREET , MARKET ROAD INTO VICTORIA BUS RANK. ALTERNATIVELY

NS, WESTERN FREEWAY, OFF RAMP RAMSEY AVENUE, BEREA ROAD NORTH, CLEAVER ROAD BRIDGE, BEREA ROAD, WEST STREET, POINT ROAD, ROCHESTER STREET, GILLESPIE STREET, PRINCE STREET TO TERMINUS IN BELL STREET. RETURN

BELL STREET, ERSKINE TERRACE, RUTHERFORD STREET, POINT ROAD, WEST STREET, FAREWELL STREET, SMITH STREET, BEREA ROAD, & GLIDE OFF RAMP INTO BRICKFIELD ROAD, JAN SMUTS HIGHWAY, R103, N3, R613, STAPLETON ROAD, OLD MAIN ROAD, ANDERSON ROAD, STANFIELD LANE INTO HILL STREET BUS RANK.

INTO HILL STREET DUS RAINS. RETURN VICTORIA STREET RANK INTO WARWICK AVENUE, CANONGATE ROAD, WESTERN FREEWAY, **13**, OFF RAMP INTO BRICKFIELD ROAD, JAN SMUTS HIGHWAY, R103, N3, R613, STANFIELD LANE INTO HILL STREET BUS RANK.

ROUTE 52

SHALLCROSS- DURBAN KLAARWATER ROAD, WINGEN WALK, RAS DASHAN STREET, HILLVIEW DRIVE, CHILTERN DRIVE, SHALLCROSS ROAD, BLUNDELL ROAD, MAIN ROAD, SARNIA ROAD UMBILO ROAD, BEREA ROAD, WEST STREET, BRICKHILL ROAD, PINE STREET, TO TERMINUS IN PINE STREET, ALONG PINE STREET, FIELD STREET, COMMERCIAL ROAD, PINE STREET, BRICKHILL ROAD, SMITH STREET, SYDNEY ROAD, UMBILO ROAD, SARNIA ROAD, MAIN ROAD, BLUNDELL ROAD, SHALLCROSS ROAD, CHILTERN ROAD, HILLVIEW ROAD, RAS DASHAN STREET, WINGEN WALK TO TERMINUS KLAARWATER ROAD. ROUTE 53

OUTWARD

FROM TERMINAL POINT AT INTERSECTION OF PROGRESS PLACE AND DEMAT ROAD, ALONG DEMAT MUD, RIGHT INTO THORNTREE.

ALTERNATIVELY ALONG THORNTREE DRIVE INTO SAVANNAH DRIVE LEFT INTO MEADOW ROAD RIGHT INTO PEARL ROAD, ALONG PEARL ROAD RIGHT INTO GRASSLANDS AVENUE, ALONG GRASSLAND AVENUE RIGHT INTO MEADOW ROAD, ALONG MEADOW ROAD, ALONG MEADOW ROAD, ALONG MEADOW ROAD RIGHT INTO M, ALONG MI RIGHT INTO M34 ALONG M34 RIGHT INTO WINGEN WALK, ALONG WINGEN WALK RIGHT INTO RAS DASHAN STREET, ALONG RAS DASHAN STREET, LEFT INTO HILLVIEW DRIVE INTO CHILTERN DRIVE RIGHT INTO SHALLCROSS ROAD, ALONG SHALLCROSS ROAD.

HILDIVEW DRIVE INTO CHIETERIA DRIVE RIGHT INTO SHALLCROSS ROAD, ALONG SHALLCROSS ROAD. ALTERNATIVELY LINK ROAD, HIGGINSON HIGHWAY, KLAARWATER ROAD, LEFT GRANADA STREET, LEFT CROSSMOOR DRIVE, LEFT MOORCROSS DRIVE, LINK ROAD INTO HIGGINSON HIGHWAY, GRIMSBY ROAD LEFT INTO SOUTH COAST ROAD LEFT INTO EDWIN SWALES DRIVE, LINK ROAD TO JUNCTION WITH SARNIA ROAD, TO JUNC TION WITH UMBILO ROAD, ALONG UMBILO ROAD TO JUNCTION WITH BEREA ROAD, ALONG BEREA ROAD TO JUNCTION WITH WARWICK AVENUE, ALONG WARWICK AVENUE INTO VICTORIA BUS RANK. ALTERNATIVELY

WARWICK AVENUE, ALICE STREET, GREY STREET, COMMERCIAL ROAD, SOLDIERS WAY, GARDINER STREET, WEST STREET, STANGER STREET, PINE STREET, TO TERMINUS IN PINE STREET. ALTERNATIVELY

WARWICK AVENUE, ALICE STREET, OLD FORT ROAD, BRICKHILL ROAD, PINE STREET INTO PINE STREET TERMINUS.

PINE STREET, FIELD STREET, QUEEN STREET, RUSSEL STREET, LEOPOLD STREET, WARWICK AVENUE, INTO VICTORIA BUS RANK, WARWICK AVENUE SYDNEY ROAD, UMBILO ROAD, LINK ROAD INTO EDWIN SWALES DRIVE, SOUTH COAST ROAD, GRIMSBY ROAD, HIGGINSON HIGHWAY AND FOLLOW FORWARD JOURNEY IN REVERSE TO TERMINAL TO SAVANNA PARK.

ROUTE 54 FROM KWA NDENGEZI SHOPPING CENTRE (MAGISTERIAL DISTRICT OF PINETOWN) ALONG UNNAMED ROAD IN THE TOWNSHIP OF KWA NDENGEZI RIGHT INTO MR518, 468, 85, 455 KLAARWATER ROAD, GRANADA STREET, CROSSMOOR DRIVE, MOORCROSS DRIVE, HIGGINSON HIGHWAY, GRIMSBY ROAD, SOUTH COAST ROAD, EDWIN SWALES DRIVE, SARNIA ROAD, UMBILO ROAD, BEREA ROAD, WEST STREET, STANGER STREET TO TERMINUS IN PINE STREET.

RETURN

PINE STREET TERMINUS ALONG PINE STREET, ALBERT STREET, QUEEN STREET, RUSSEL STREET, LEOPOLD STREET, MARKET ROAD, WARWICK PINE STREET TERMINUS ALONG PINE STREET, ALBERT, ALBERT, STREET, GUSSEL STREET, LEOPOLD STREET, MARKET HOAD, WARWICK AVENUE, VICTORIA BUS RANK, WARWICK AVENUE, SYDNEY ROAD, UMBILO ROAD, SARNIA ROAD, LINK ROAD INTO EDWIN SWALES DRIVE, SOUTH COAST ROAD, GRIMSBY ROAD, HIGGINSON HIGHWAY, LINK ROAD INTO MOORCROSS DRIVE, CROSSMOOR DRIVE, GRANADA STREET, KLAARWATER ROAD, MR 455, MR85 MR468, MR 518 INTO KWA NDENGEZI TOWNSHIP TO KWA NDENGEZI SHOPPING CENTRE, DRIVE, SOUTH COAST ROAD, GRIMSBY ROAD, HIGGINSON HIGHWAY, LINK ROAD INTO MOORCROSS DRIVE, CROSSMOOR DRIVE, GRANADA STREET, KLAARWATER ROAD, GRIMSBY ROAD, HIGGINSON HIGHWAY, LINK ROAD INTO MOORCROSS DRIVE, CROSSMOOR DRIVE, GRANADA STREET, KLAARWATER ROAD, MR55, MR 85, MR468, MR 518 INTO KWA-NDENGEZI TOWNSHIP TO KWA NDENGEZI SHOPPING CENTRE. ALTERNATIVELY

WEST STREET, BRICKHILL ROAD, SMITH STREET, WARWICK AVENUE TO VICTORIA BUS RANK.

KWA NDENGEZI TO DURBAN

FROM KWA NDCNGEZI SHOPPING CENTRE SITUATED WITHIN THE MAGISTERIAL DISTRICT OF PINETOWN ALONG UNNAMED ROAD-MB318, MR468, RNOW KWA NDENGEZI SHOPPING CENTRE SITUATED WITHIN THE MAGISTERIAL DISTRICT OF PINETOWN ALONG UNNAMED HOAD-MB18, MH488, MR85, R455, KLAARWATER ROAD, GRANADA STREET, CROSSMOOR DRIVE, MOORCROSS DRIVE, ARENA PARK DRIVE, TRISULA AVENUE, CHATSWORTH CIRCLE, ROAD 337, HIGGINSON HIGHWAY, GRIMSBY ROAD, SOUTH COAST ROAD, EDWIN SWALES DRIVE (M) SARNIA ROAD, UMBILO ROAD, MOORE ROAD ALTERNATIVE GALE STREET, BEREA ROAD, WARWICK AVENUE, VICTORIA BUS RANK, WARWICK AVENUE, AL ICE STREET, OLD FORT ROAD, BRICKHILL ROAD, PINE STREET, FIELD STREET, QUEEN STREET, RUSSELL STREET, LEOPOLD STREET (M), MARKET ROAD, WARWICK AVENUE, VICTORIA BUD RANKE, MICH AVENUE, VICTORIA BUD ROAD, SOUTH COAST ROAD, BUD RANK, WARWICK AVENUE, AL ICE STREET, OLD AVENUE, VICTORIA BUS RANK

RETURN

HE I DHN FROM VICTORIA BUS RANK INTO WARWICK AVENUE, ACCESS ROAD, MARKET ROAD, WILLIAMS ROAD, ALTERNATIVE SYDNEY ROAD, UMBILO ROAD, SARNIA ROAD, (M7), EDWIN SWALES DRIVE, SOUTH COAST ROAD, GRIMSBY ROAD, HIGGINSON HIGHWAY, ROAD337, CHATSWORTH CIRCLE, TRISULA AVENUE, ARENA PARK DRIVE, MOORCROSS DRIVE, CROSSMOOR DRIVE, GRANADA STREET, KLAARWATER ROAD, M®55, MR85, MR468, MR518 INTO KWA NDENGEZI TOWNSHIP TO TERMINAL POINT AT KWA NDENGEZI SHOPPING CENTRE IN KWA NDENGEZI. ROUTE

TAFELKOP TO DUBBAN

TAFELKOP TO DURBAN FROM TERMINUS IN TAFELKOP ALONG UNNAMED ROAD PASS MOTALA STORE IN INTAKE ALONG INTAKE ROAD, DEMAT ROAD, (PILLAY ROAD), PEARL ROAD, THORNTREE AVENUE, SAVANNA ROAD, ACCESS ROAD, MR5, MR455, KLAARWATER ROAD, GRANADA STREET, CROSSMOOR DRIVE, MOORCROSS DRIVE, ARENA PARK DRIVE, TRISULA AVENUE, CHATSWORTH CIRCLE, ROAD837, HIGGINSON HIGHWAY, GRIMSBY ROAD, SOUTH COAST ROAD, EDWIN SWALES DRIVE (M7), SARNIA ROAD, UMBILO ROAD, MOORE ROAD ALTERNATIVE GALE STREET, BEREA ROAD, WARWICK AVENUE, VICTORIA BUS RANK, WARWICK AVENUE, ALICE STREET, OLD FORT ROAD, BRICKHILL ROAD, PINE STREET, FIELD STREET, OUEEN STREET, RUSSELL STREET, LEOPOLD STREET (M4), MARKET ROAD. WARWICK AVENUE, VICTORIA BUS RANK. RETURN

HE I DHN FROM VICTORIA BUS RANK INTO WARWICK AVENUE, ACCESS ROAD, MARKET ROAD, WILLIAMS ROAD, ALTERNATIVE SYDNEY ROAD, UMBILO ROAD. SARNIA ROAD, (M7), EDWIN SWALES DRIVE, SOUTH COAST ROAD, GRIMSBY ROAD, HIGGINSON HIGHWAY, ROAD337, CHATSWORTH CIRCLE, TRISULA AVENUE, ARENA PARK DRIVE, MOORCROSS DRIVE, CROSSMOOR DRIVE, GRANADA STREET, KLAARWATER ROAD, MR55, MR65, ACCESS ROAD, SAVANNA ROAD, THOMTREE AVENUE, PEARL ROAD (PILLAY ROAD), DEMAT ROAD, PASS MOTALA STORE IN INTAKE ALONG INTAKE ROAD, TO TAFELKOP TERMINUS.

FROM KWA NDENGEZI SHOPPING CENTRE IN KWA NDENGEZI ALONG UNNAMED ROAD MF518, MR468, MR85 RICHMOND ROAD, HIGGINSON HIGHWAY



Department: Transport Province of KwaZulu-Natal

LGKZNG22-2021-SEP

REGION: ALL

GAZETTE

OFF RAMP INTO MOORCROSS DRIVE, MOORTON DRIVE, TRISULA AVENUE, CHATSWORTH CIRCLE, JOYHURST STREET, MAIN STREET, CHATSWORTH CIRCLE, ROAD 337 LINK ROAD INTO HIGGINSON HIGHWAY, GRIMSBY ROAD, SOUTH COAST ROAD, BLAYMEY ROAD, SOUTHERN FREE WAY OFF RAMP INTO MOORE ROAD, SYDNEY ROAD, WARWICK AVENUE, ALICE STREET, SOLDIERS WAY, INTO TERMINUS IN SOLDIERS WAY. RETURN

ERON SOLDIERS WAY BUS TERMINUS INTO QUEEN STREET, BUSSEL STREET, LEOPOLD STREET, MARKET BOAD, ON BAMP INTO SOUTHERN FROM SOLDIERS WAY BUS LEHMINUS INTO QUEEN STREET, RUSSEL STREET, LEOPOLD STREET, MARKET ROAD, ON RAMP INTO SOUTHERN FREEWAY, OFF RAMP INTO BLARNEY ROAD, SOUTH COAST ROAD, GRIMSBY ROAD, HIGGINSON HIGHWAY OFF RAMP INTO ROAD37, CHATSWORTH CIRCLE, JOYHURST STREET, MAI N STREET, CHATSWORTH CIRCLE, TRISULA AVENUE, MOORTON DRIVE, ALONG MOORTON DRIVE, MOORCROSS DRIVE ON RAMP INTO HIGGINSON HIGHWAY, HIGGINSON HIGHWAY, MB5, RICHMOND ROAD, MR468, MR518 INTO KWA NDENGEZI TOWNSHIP ALONG UNNAMED ROAD TO KWA NDENGEZI SHOPPING CENTRE. CHARTER SERVICE

CHARTER SERVICE IN TERMS OF SECTION 1 (VI) OF ACT 22 OF 2000. FROM PLACE OF BUSINESS AT 245 RICHMOND ROAD, MARIANNHILL, PINETOWN FROM WHERE THE VEHICLE WILL BE DISPATCHED TO A PRE-ARRANGED PICK UP POINT WITHIN THE PROVINCE OF KWA ZULU AND FROM SUCH POINT TO POINTS WITHIN THE REPUBLIC OF SOULH AFRICA AND RETURN TO PRE-ARRANGED PICK UP POINTS.

RETURN TO PRE-ARRANGED PICK UP POINTS. RENDER A "CHARTER SERVICE" AS CONTEMPLATED BY SECTION1 (VI) OF ACT 22 OF 2000, TO A GROUP OF PERSONS WHO HIRE THE VEHICLE AND DRIVER FOR A JOURNEY, AT A CHARGE ARRANGED BEFOREHAND, TO A COMMON DESTINATION ON A ROUTE, DATE AND TIME OF THEIR OWN CHOIC WITHIN THE SAID PROVINCE/S, AND RETURN TO THE STARTING POINT. SUBJECT TO THE CONDITIONS THAT: 1. NO "COMMUTER SERVICE" AS DEFINED BY SECTION 1 (IX), "LONG DISTANCE SERVICE" AS DEFINED BY SECTION 1 (XXXIII) OR "SCHEDULED SERVICE" AS DEFINED BY SECTION 1 (LXXII) OF ACT 22 OF 2000 WILL BE OPERATED WITHIN OR FROM PIETERMARITZBURG 2. ONCE THE VEHICLE HAS BEEN ALLOCATED TO A GROUP OF PERSONS AS SPECIFIED THE PERSONS SHALL BE PICKED UP AS A GROUP AND SET DOWN AS A GROUP NOTWITHSTANDING THE FACT THAT THE PICK-UP POINT AND THE SET DOWN POINTS NEED NOT BE THE SAME POINT. 3. THE DRIVER OF THE VEHICLE MUST BE IN POSSESSION OF A PROFESSIONAL DRIVERS PERMIT IN TERMS OF REGULATION1 15 OF THE ROAD

THE DIRUCTION THE VEHICLE MODIFIEST OF DESCRIPTION CONTRACTION AND ADDRESS OF ADDRESS

5. THE VEHICLE WILL BE AIR-CONDITIONED.
6. THE PERMIT MUST BE RENEWED BEFORE THE EXPIRY DATE.
7. THIS SERVICE MAY NOT ENCROACH ON ROUTES OR SERVICES PROVIDED BY DULY AUTHORIZED PUBLIC TRANSPORT OPERATORS.
8. THIS PERMIT SHALL BE REVIEWABLE ANNUALLY.
9. IN TERMS OF SECTION 41 (2)(A)(I) OF ACT 22 OF 2000, AND SUBJECT TO THE DEFINITION OF "APPROPRIATE REGISTRATION AUTHORITY" IN TERMS OF SECTION 41 (2)(A)(I) OF ACT 22 OF 2000, AND SUBJECT TO THE DEFINITION OF "APPROPRIATE REGISTRATION AUTHORITY" IN TERMS OF REGULATION 1 OF THE NATIONAL TRAFFIC REGULATIONS GN. P25 OF 1 7.3.2000, THE VEHICLE SHALL BE REGISTERED IN THE DISTRICT WHERE THE SERVICE COMMENCES. IF THE HOLDER IS A MEMBER OF A REGISTERED COMPANY OR CLOSE CORPORATION, HE/SHE SHALL AT ALL TIME COMPLY WITH THE STATUTES OR LEGAL PROVISIONS APPLICABLE TO THE RELEVANT BODY, WHICHEVER IS APPLICABLE.
10. THE PERMIT SHALL LAPSE UPON BREACH OF THE PROVISIONS OF SECTION 24 OF ACT 74 OF 1977.
11. NO LOUD MUSIC SHALL BE PLAYED IN THE VEHICLE.
12. THE HOLDER SHALL BE PLAYED IN THE VEHICLE.
12. THE HOLDER OF LITTER WHILE EN ROUTE SEC 20. (2)(B).
13. THE PERMIT MAY BE REVIEWED AT ANY TIME.
14. THE HOLDER OF THE PERMIT TOR OPERATING LICENCE SHALL NOT PERMIT ANY OTHER PERSON TO UNDERTAKE ROAD TRANSPORTATION UNDEI THA AUTHORITY. NOR SHALL HE/SHE ALLOW ANY PERSON TO HAVE CONTROL OVER THE PERMI T/OPERATING LICENCE IN ANY WHATSOEVER OTHER THAN WHILST IN THE EMPLOY OF THE HOLDER.
15. NO GOODS OR PERSONAL EFFECTS OF PASSENGERS MAY BE CONVEYED CONTRARY TO THE PROVISIONS OF REGULATION257 OF THE ROAD

15. NO GOODS OR PERSONAL EFFECTS OF PASSENGERS MAY BE CONVEYED CONTRARY TO THE PROVISIONS OF REGULATION257 OF THE ROAD TRAFFIC A. REGULATIONS, UNLESS SUCH GOODS ARE PLACED IN A SUITABLE GOODS COMPARTMENT, OR SO PLACED THAT IT DOES NOT OBSTRUCT ANY

ENTRANCE, EXIT OR PASSAGEWAY SO AS TO CONSTITUTE A DANGER TO PASSENGERS. 16. THE PERMIT OR OPERATING LICENCE SHALL LAPSE IMMEDIATELY UPON BREACH OF ANY OF THESE CONDITIONS AND MUST BE RETURNED TO

THE BOARD WITHIN 7 DAYS. 17. THE VEHICLE MUST BE CLEARLY MARKED "CHARTER SERVICE" THE MINIMUM DIMENSIONS OF ALL LETTERS USED SHALL BE AS FOLLOWS: HEIGHT 120MM WIDTH 60MM.

	transport Department: Transport Province of KwaZulu-Natal		GAZETTE LGKZNG22-2021-SEP REGION: ALL
Application Nu	mber: APP0132507	2)	Gazette Number: LGKZNG22-2021-SEP
Applicant: □ M ID NO. 1970/01/	ARINPINE TRANSPORT(PTY) LTD	4)	Applicant Address: PO BOX 386 PINETOWN 3600
Existing Licend ID NO. NOT AP	E Holder: NOT APPLICABLE PLICABLE	6)	Existing Licence Holder Address: NOT APPLICABLE
Type of applica	tion: NEW OPERATING LICENCE	8)	Operating Licence Number: LGKZN1301000272
Vehicle Type: E Region: ETHER	BUS KWENI AND ILEMBE	10)	1 X 36+ (SEATED) + 0 (STANDING)
	468 - PERSONS AND THEIR PERSONAL EFFECTS:		
MARIANNHILL I MAIN ROAD, CF STREET, MASC POINTS. ALTERNATIVEL FROM DESAI S	HOSPITAL, MARIANNHILL ROAD, RICHMOND ROAI ROMPTON STREET, SHEPSTONE ROAD, CHELSEA IN STREET, OLD MAIN ROAD, ANDERSON ROAD T .Y TORE (UMLAAS) TO PINETOWN (HILL STREET BU:	D, OLD MAIN ROAD, A AVENUE, RICHMON O HILL STREET BUS S RANK) AND NEW (RMANY INDUSTRIAL AREA VIA MARIANNHILL STATION. ANDERSON ROAD, HILL STREET BUS RANK, MOODIE STREET, ND AVENUE, PINESIDE ROAD, ESCOM ROAD, OPPENHEIMER S RANK AND RETURN VIA THE SAME ROUTE TO OUTER TERMIN GERMANY INDUSTRIAL AREA VIA MARIANNHILL STATION CLARK ROAD, MOSS ROAD, ALEXANDER ROAD, TRAFFORD RO.
GILLITTS ROAD ROUTE 2 FROM INTAKE STATION, MAR STREET, OLD M ROAD, OPPENI	D, AND THE NORMAL ROUTE TO PINETOWN/ NEW TO PINETOWN HILL STREET BUS RANK AND NEW IANNHILL HOSPITAL, MARIANNHILL ROAD, RICHM IAIN ROAD, CROMPTON STREET, SHEPSTONE RO	GÉRMANY AND RÉT GERMANY INDUSTI OND ROAD, OLD MA OAD, BLAZE ROAD. (
STATION, MAR TRAFFORD RO	TO PINETOWN (HILL STREET BUS RANK) AND NE\ IANNHILL HOSPITAL, MARIANNHILL ROAD, WESTN	MEAD ROAD, CIRCUI	TRIAL AREA, VIA KLAARWATER ROAD, ROAD M B 5, MARIANNHIL IT ROAD, CLARK ROAD, MOSS ROAD, ALEXANDER ROAD, SERMANY AND RETURN TO OUTER TERMINALS POINTS.
MARIANNHILL S MOODIE STREI ESCOM ROAD, TERMINAL POI	STATION, MARIANNHILL HOSPITAL, MARIANNHILL ET, OLD MAIN ROAD, CROMPTON STREET, SHEPS OPPENHEIMER STREET, MASON ROAD, OLD MAI VTS.	ROAD, RICHMOND	JNNAMED ROADS INTAKE ROAD, KLAARWATER ROAD, ROAD M ROAD,014 MAIN ROAD, ANDERSON ROAD, HILL STREET BUS RA E ROAD, CHELSEA AVENUE, RICHMOND ROAD. PINESIDE ROAD N ROAD TO HILL STREET BUS RANK AND RETURN TO OUTER
MARIANNHILLS	STORE TO PINETOWN AND NEW GERMANY INDU STATION, MARIANNHILL HOSPITAL, MARIANNHILL	ROAD, WESTMEAD	JNNAMED ROAD, INTAKE ROAD, KLAARWATER ROAD. ROAD MI ROAD, CIRCUIT ROAD, CLARK ROAD, MOSS ROAD. ALEXANDEI / NEW GERMANY AND RETURN TO OUTER TERMINAL POINTS.
FROM KLAARW MARIANNHILL I STREET, SHEP	ROAD, RICHMOND ROAD, OLD MAIN ROAD, ANDE	RSON ROAD, HILL S RICHMOND AVENUE	ERRMANY INDUSTRIAL AREA VIA MARIANNHILL HOSPITAL, TREET BUS RANK, MOODIE STREET, OLD MAIN ROAD, CROMPT , PINESIDE ROAD, ESCOM ROAD, OPPENHEIMER STREET, MAS O OUTER TERMINAL POINTS.
FROM MARIAN MARIANNHILL SHEPSTONE R	ROAD, RICHMOND ROAD, OLD MAIN ROAD, ANDE OAD, BLAZE ROAD, CHELSEA AVENUE, RICHMON SON ROAD TO HILL STREET BUS RANK, RETURN	RSON ROAD, HILL S ID AVENUE, ROAD, E	ERMANY INDUSTRIAL AREA, VIA MARIANNHILL HOSPITAL, TREET BUS RANK, STREET, OLD MAIN ROAD, OROMPTON STRE SCOM ROAD, OPPENHEIMER STREET, MASON ROAD, OLD MAI AL POINTS.
VIA MARIANNH			ID, CLARK ROAD, MOSS ROAD, ALEXANDER ROAD, TRAFFORD ND RETURN TO OUTER TERMINAL.
FROM UMLAAS ROAD 917, HIG MOBENI TO PIN	GINSON HIGHWAY, GRIMSBY ROAD, LEICESTER F NETOWN AND NEW GERMANY	ROAD, AND RETURN	
HIGHWAY OFF ROAD, INTO HA ANDERSON RC	RAMP INTO ARENA PARK DRIVE, RIGHT INTO MO ANS DETTMAN HIGHWAY, RIGHT ONTO (MI) HIGGI	ORCROSS DRIVE, R NSON HIGHWAY, (M NK, HILL STREET, AI	IAD, HIGGINSON HIGHWAY VIA ALL SLIPWAYS ALONG HIGGINS(IIGHT INTO CROSSMOOR ROAD, GRANADA STREET, KLAARWA' I) MARIANNHILL ROAD, RICHMOND ROAD, OLD MAIN ROAD, NDERSON ROAD, OLD MAIN ROAD, CROMPTON, SHEPSTONE NTO HILL STREET.
HILL STREET, A KLAARWATER ROUTE 7	ROAD, GRANADA STREET, CROSSMOOR DRIVE, I	MOORTON DRIVE, C	.ROAD, (MI) HIGGINSON HIGHWAY, (MI) HANS DETTMAN, LINIC ROAD, HIGGINSON HIGHWAY, GRIMSBY ROAD.
HILL STREET B ROUTE 8	US RANK AND RETURN VIA MOODIE STREET TO (OUTER TERMINAL P	IHILL ROAD, RICHMOND ROAD, OLD MAIN ROAD, ANDERSON RO OINTS. /IARIANNHILL ROAD, ROAD MR85, HIGGINSON HIGHWAY, GRIMS
ROAD, SOUTH AND	COAST ROAD, SARNIA ROAD, UMBILO ROAD, SYE	DNEY ROAD, ŴARWI	
ROAD, GRIMSE ROUTE 9	Y ROAD, HIGGINSON HIGHWAY, ROAD MR85, MAI		
FROM MARIAN RICHMOND RO FREEWAY, AN	NRIDGE TOWNSHIP TO DURBAN (WINTERTON WA AD , SWANFIELD ROAD, BIERS RANK, GILLITTS R D RETURN VIA MANSFIELD ROAD , CENTENARY F IELD ROAD, BIERS RANK,GILLITTS ROAD, RICHMC	OAD, RICHMOŃD RO ROAD, MARKET ROA	WARIANNHILL ROAD, ST. MARY'S HOSPITAL, MARIANNHILL ROA DAD, OLD MAIN ROAD, KIRK ROAD, NATIONAL ROAD NS, WESTE D, LEOPOLD STREET, BEREA ROAD, OFF RAMP INTO RICHMON NHILL ROAD, ST. MARY'S HOSPITAL, MARIANNHILL ROAD INTO



Department: Transport Province of KwaZulu-Natal

GAZETTE LGKZNG22-2021-SEP

REGION: ALL

MARIANNHILL ROAD, RICHMOND ROAD, OLD MAIN ROAD, GLENUGIE ROAD, LAUTH ROAD, CROMPTON STREET, SHEPSTONE ROAD, BLAZE ROAD, CHELSEA AVENUE, RICHMOND AVENUE, VALLEY VIEW ROAD, RICHMOND AVENUE, ESCOM ROAD, HENDERSON ROAD, OPPENHEIMER STREET, MASON ROAD, OLD MAIN ROAD AND RETURN TO OUTER TERMINAL POINTS.
1 (B) FROM UMLAAS STORE TO PINETOWN VIA MARIANNHILL STATION, MARIANNHILL HOSPITAL, MARIANNHILL ROAD, RICHMOND ROAD, OLD MAIN ROAD, AND RETURN TO OUTER TERMINAL POINTS.
2 (A) FROM INTAKE TO PINETOWN AND NEW GERMANY INDUSTRIAL AREAS VIA KLAARWATER ROAD, CROMPTON STREET, SHEPSTONE ROAD, BLAZE ROAD, CHAGNA, CHAGNA, MARIANNHILL ROAD, RICHMOND ROAD, OLD MAIN ROAD, OLD MAIN ROAD, AND RETURN TO OUTER TERMINAL POINTS.
2 (A) FROM INTAKE TO PINETOWN AND NEW GERMANY INDUSTRIAL AREAS VIA KLAARWATER ROAD, ROAD MRBS, MARIANNHILL STATION.
MARIANNHILL HOSPITAL, MARIANNHILL ROAD, OLD MAIN ROAD, GLENUGIE ROAD, LAUTH ROAD, CROMPTON STREET, SHEPSTONE ROAD, BLAZE ROAD, CHELSEA AVENUE, RICHMOND AVENUE, VALLEY VIEW ROAD, RICHMOND AVENUE, ESCOM ROAD, HENDERSON ROAD, OPPENHEIMER STREET, MASON ROAD, OLD MAIN ROAD AND RETURN TO OUTER TERMINAL POINTS.
2 (B) FROM INTAKE TO PINETOWN VIA KLAARWATER ROAD, ROAD MRBS, MARIANNHILL STATION, MARIANNHILH HOSPITAL, MARIANNHILL ROAD, RICHMOND ROAD, OLD MAIN ROAD, AND RETURN TO OUTER TERMINAL POINTS.
3 (A) FROM MOTALA STORE TO PINETOWN AND NEW GERMANY INDUSTRIA L AREAS VIA UNNAMED ROAD, INTAKE ROAD, KLAARWATER ROAD, KIAGS ROAD, ANDERSON ROAD, OLD MAIN ROAD, GLENUGIE ROAD, LAUTH ROAD, RICHMOND ROAD, OLD MAIN ROAD, BLAZE ROAD, CHELSEA AVENUE, RICHMOND AVENUE, VALLEY VIEW ROAD, RICHMOND AVENUE, ESCOM ROAD, OLD MAIN ROAD, BLAZE ROAD, CHELSEA AVENUE, RICHMOND AVENUE, VALLEY VIEW ROAD, RICHMOND AVENUE, ESCOM ROAD, OLD MAIN ROAD, OLD MAIN ROAD, AND RETURN TO OUTER TERMINAL POINTS.
3 (A) FROM MOTALA STORE TO PINETOWN AND NEW GERMANY INDUSTRIA L AREAS VIA UNNAMED ROAD, INTAKE ROAD, KLAARWATER ROAD, LAUTH ROAD, RICHMOND AVENUE, VALLEY VIEW ROAD, RI

ROAD AND RETURN TO OUTER TERMINAL POINTS. ROUTE 11

PERSONS AND THEIR PERSONAL EFFECTS

MARIANNHILL TOWNSHIP TO PINETOWN (HILL STREET BUS RANK) AND NEW GERMANY INDUSTRIAL AREA VIA UNNAMED ROAD , MARIANNHILL HOSPITAL, MARIANNHILL ROAD, RICHMOND ROAD, MAIN ROAD, CROMPTON SHEPSTONE ROAD, BLAZE ROAD, CHELSEA AVENUE, RICHMOND AVENUE, PINESIDE ROAD, ESCOM ROAD, OPPENHEIMER STREET, MASON ROAD, OLD MAIN ROAD, ANDERSON ROAD TO HILL STREET BUS RANK AND RETURN

ROUTE 12 MARIANNRIDGE TOWNSHIP TO DURBAN

MARIANNRIDGE TOWNSHIP TO DURBAN (U) INWARDS FROM TERMINAL POINT IN NEPTUNE DRIVE AT MERCURY CRESCENT, THEN LEFT ALONG MERCURY CRESCENT, RIGHT INTO NEPTUNE DRIVE, LEFT INTO MILKY WAY, RIGHT INTO CENTRAL DRIVE, LEFT INTO CARINA ROAD, RIGHT INTO GEMINI WAY, LEFT INTO MILKY WAY, CROSS OVER RICHMOND ROAD, OLD RICHMOND ROAD, CROSS OVER 455, OLD RICHMOND ROAD, SARNIA ROAD, R610, N2, N3, WESTERN FREEWAY, RAMSEY AVENUE, BEREA ROAD NORTH, OLD DUTCH ROAD, ALICE STREET, CENTENARY ROAD, MANSFIELD ROAD TO WINTERTON WALK BUS RANK.

AS PER ROUTE (I) ABOVE TO GEMINI WAY, THEN MILKY WAY, CROSS OVER RICHMOND ROAD, OLD RICHMOND ROAD, MR55, R610, THENCE AS PER ROUTE (I) TO TERMINAL POINT AT WINTERTON WALK BUS RANK. (II) OUTWARDS

WINTERTON WALK BUS RANK, MANSFIELD ROAD, CENTENARY ROAD, MARKET ROAD, LEOPOLD STREET, CANONGATE ROAD , BEREA ROAD. BEREA ROAD SOUTH, WESTERN FREEWAY, N3, N2, R610, SARNIA ROAD, OLD RICHMOND ROAD, CROSS OVER RICHMOND ROAD, MILKY WAY, RIGHT INTO GEMINI WAY, LEFT INTO CARINA ROAD, RIGHT INTO CENTRAL DRIVE, LEFT INTO MILKY WAY, RIGHT INTO NEPTUNE DRIVE, RIGHT INTO MERCURY CRESCENT TO TERMINAL POINT IN NEPTUNE DRIVE AT MERCURY CRESCENT. (IV) ALTERNATIVELY AS PER ROUTE (III) ABOVE TO R610, THEN MR 455, OLD RICHMOND ROAD, CROSS OVER RICHMOND ROAD, MILKY WAY, THENCE AS PER ROUTE (III)

TO TERMINAL POINT IN NEPTUNE DRIVE AT MERCURY CRESCENT

PERSONS AND THEIR PERSONAL EFFECTS

FEMOLUTSHWAYO'S KRAAL ADJOINING JOE BHANA'S FARM TO NEW GERMANY FROM CUTSHWAYO'S KRAAL ADJOINING JOE BHANA'S FARM ALONG MR518, 468, 85 MARIANNHILL ROAD, TURN LEFT INTO MONASTERY/ ST. MARY'S JUNCTION AND TRAVEL ALONG OLD MR85 MARIANNHILL ROAD UNTIL WE REACH THE MONASTERY/ ST. MARY'S BUS STOP, MAKE U TURN AND TRAVE ALONG OLD MR 85, MARIANNHILL ROAD, AT THE T JUNCTION TURN LEFT INTO MARIANNHILL ROAD, WESTMEAD ROAD, CIRCUIT ROAD, CLARK ROAD, AL EXINDER ROAD, BUCHMOND ROAD, STANDED AD AN UNDER POAD. ALEXNNDER ROAD, RICHMOND ROAD, SWANFIELD ROAD, AUBREY ROAD. ROUTE 14

MARIANNRDGE TO PINETOWN AND NEW GERMANY

TROM TERMINAL POINT IN NEPTUNE DRIVE AT MERCURY CRESCENT THEN LEFT ALONG MERCURY CRESCENT, RIGHT INTO NEPTUNE DRIVE, LEFT INTO MILKY WAY, RIGHT INTO CENTRAL DRIVE, LEFT INTO CARINA ROAD, RIGHT INTO GEMINI WAY, LEFT INTO MILKY WAY, LEFT INTO MARIANNHILL ROAD, RICHMOND ROAD, OLD MAIN ROAD, ANDERSON ROAD, STANFIELD LANE, INTO HILL BUS RANK, INTO HILL STREET, ANDERSON ROAD, OLD MAIN ROAD, GLENUGIE ROAD, LAUTH ROAD, CROMPTON STREET, SHEPSTONE ROAD, OTTO VOLEK ROAD, VALLEY VIEW ROAD, ESCOM ROAD, CHELSEA AVENUE, BLASE ROAD, TO TERMINUS AT NOTEX FACTORY.

FROM NOTEX FACTORY IN BLASE ROAD, ALONG BLASE ROAD, CHELSEA AVENUE, ESCOM ROAD, VALLEY VIEW ROAD, OTTO VOLEK ROAD POINT IN NEPTUNE DRIVE IT MERCURY CRESCENT.

ROUTE 15 MARIANNRIDGE TOWNSHIP TO DURBAN (WINTERTON ROAD BUS RANK) FROM THE CORNER OF NEPTUNE DRIVE AND MERCURY CRESCENT ALONG MERCURY CRESCENT, NEPTUNE DRIVE, MILKY WAY, MARIANNHILL ROAD RICHMOND ROAD, SWANFIELD ROAD, AUBREY ROAD, GILLITTS ROAD INTO SURPRISE FARM BUS RANK (BIERS RANK) SWANFIELD, RICHMOND ROAD, OLD MAIN ROAD, ANDERSON ROAD, STANFIELD LANE INTO PINETOWN HILL STREET BUS RANK THEN ALONG HILL STREET, ANDERSON ROAD, OLD MAIN ROAD, ANDERSON ROAD, STANFIELD LANE INTO PINETOWN HILL STREET BUS RANK THEN ALONG HILL STREET, ANDERSON ROAD, OLD MAIN ROAD, STAPLETON ROAD, GLIDE ON N3, R 103, JAN SMUTS HIGHWAY, BRICKFIELD ROAD, TO WINTERTON ROAD BUS RANK, AND RETURN FREEWAY) RAMSEY AVENUE, BEREA ROAD, OLD DUTCH ROAD, CENTENAR Y ROAD, MANSFIELD ROAD, TO WINTERTON ROAD BUS RANK, AND RETURN FROM WINTERTON ROAD BUS RANK ALONG MANSFIELD ROAD, CENTENARY ROAD, MANSFIELD ROAD, LOPOLD STREET, CANONGATE ROAD, N3, (WESTERN FREEWAY), OFF RAMP INTO BRICKFIELD ROAD, JAN SMUTS HIGHWAY, R103, GLIDE OF INTO UNNAMED ROAD LEADING TO STAPLETON ROAD, DUD MAIN ROAD, ANDERSON ROAD, OLD MAIN ROAD, SWANFIELD LANE, INTO PINETOWN HILL STREET BUS RANK THEN ALONG HILL STREET, ANDERSON ROAD, SWANFIELD ROAD, AUBREY ROAD, GILLITTS ROAD, INTO SURPRISE FARM BUS RANK (BIERS RANK), SWANFIELD ROAD, RICHMOND ROAD, MARIANNHILL ROAD, MULKY WAY, NEPTUNE DRIVE, TO THE TERMINUS AT THE COMER OF NEPTUNE DRIVE AND MERCURY CRESCENT. ROUTE 16 BOUTE 16

PERSONS AND THEIR PERSONAL EFFECTS FROM TERMINAL POINT TO NEPTUNE DRIVE AT MERCURY CRESCENT THEN LEFT ALONG MERCURY CRESCENT, RIGHT INTO NEPTUNE DRIVE, LEFT FROM TERMINAL POINT TO NEPTUNE DRIVE AT MERCURY CRESCENT THEN LEFT ALONG MERCURY CRESCENT, RIGHT INTO NEPTUNE DRIVE, LEFT INTO MILKY WAY, RIGHT INTO CENTRA L DRIVE, LEFT INTO CARINA ROAD, RIGHT INTO GEMINI WAY, LEFT INTO MIKY WAY, LEFT INTO MIKY ROAD, RICHMOND ROAD, OLD MAIN ROAD, ANDERSON ROAD, STANFIELD LANE, INTO HILL STREET BUS RANK, INTO HILL STREET, ANDERSON ROAD, OLD MAIN ROAD. STAPLETON ROAD, LINK ROAD N3, R 103, JAN SMUTS HIGHWAY, GLIDE ONTO N8, WESTERN FREEWAY, OLD DUTCH ROAD, CENTENARY ROAD, MANSFIELD ROAD INTO WINTERTON WALK BUS RANK, FROM WINTERTON WALK BUS RANK INTO MAISTELD ROAD, CENTENARY ROAD, MARKET ROAD, LEOPOLD STREET, CANONGATE ROAD, N8 WESTERN FREEWAY, GLIDE ON INTO JAN SMUTS HIGHWAY, RI03, GLIDE OFF INTO UNNAMED ROAD LEADING TO STAPLETON ROAD, STAPLETON ROAD, OLD MAIN ROAD, ANDERSON ROAD, STANFIELD LANE, INTO HILL STREET BUS RANK, INTO HILL STREET, ANDERSON ROAD, OLD MAIN ROAD, OLD MAIN ROAD, MANDERSON ROAD, STANFIELD LANE, INTO HILL STREET BUS RANK, INTO HILL STREET, MILKY WAY, RIGHT NEPTUNE DRIVE, RIGHT MERCURY CRESCENT, TO TERMINAL POINT IN NEPTUNE DRIVE AT MERCURY CERSCENT. CRESCENT

FROM MARIANNHILL, RICHMOND, OLD MAIN, ANDERSON ROADS, HILL AND MOODIE STREETS, OLD MAIN, STAPLETON ROAD, NATIONAL Nº ROADS, JAN SMUTS HIGHWAY, RANDLES ROAD, BRICKFIELD ROADS, TILLS CRESCENT, GLIDE ON FREEWAY, BEREA, OLD DUTCH, LEATHERN, MANSFIELD ROADS TO BUS RANK AND RETURN.

FROM DEMAT (TERMINAL POINT AT E.M. MOTALA STORE) VIA DEMAT ROAD, INTAKE ROAD, KLAARWATER ROAD, MB5, MR 455, KLAARWATER ROAD,



Department: Transport Province of KwaZulu-Natal GAZETTE LGKZNG22-2021-SEP

REGION: ALL

SHALLCROSS ROAD, BLUNDELL ROAD, MAIN ROAD, SARNIA ROAD, UNNAMED ROAD, SARNIA ROAD, UMBILO ROAD, SYDNEY ROAD, WARWICK AVENUE, INTO VICTORIA BUS TERMINUS AND RETURN FROM VICTORIA BUS TERMINUS INTO WARWICK AVENUE, WILLIAMS ROAD, SYDNEY ROAD, UMBILO ROAD, SARNIA ROAD, MAIN ROAD, BLUNDELL ROAD, SHALLCROSS ROAD, KLAARWATER ROAD, MR455, MR 85, KLAARWATER ROAD, INTAKE ROAD, DRAAT ROAD, TO TERMINICA AT EXAMONAL A CTORY A DESTANT. ROAD, DEMAT ROAD, TO TERMINUS AT E.M MOTALA STORE AT DEMAT. ROUTE 18

DEMAT TO DURBAN PERSONS AND THEIR PERSONAL EFFECTS

DEMAT (TERMINAL POINT AT E.M. MOTALA STORE) ALONG DEMAT ROAD (PILLAY'S ROAD) RIGHT INTO PEARL ROAD, LEFT INTO THORNTREE AVENUE, INTO SAVANNA ROAD, LEFT INTO ACCESS ROAD, RIGHT INTO M®5, LEFT INTO MR 455, RIGHT INTO KLAARWATER ROAD, RIGHT INTO GRANADA STREET, LEFT INTO CROSSMONR DRIVE, LEFT INTO MOORCROSS DRIVE, LEFT INTO SLIPWAY INTO HIGGINSON HIGHWAY, GRIMSBY ROAD , LEFT INTO SOUTH COAST ROAD, LEFT INTO EDWIN SWALES DRIVE (P610) ACCESS ROAD INTO SARNIA ROAD, UMBILO ROAD, SYDNEY ROAD, WARWICK

INTO SOUTH COAST HOAD, LEFT INTO EDWIN SWALES DHIVE (HE10) ACCESS HOAD INTO SANNA HOAD, UMBILO HOAD, SYDNEY HOAD, WAHVICK AVENUE, INTO VICTORIA STREET BUS RANK. FROM VICTORIA STREET BUS RANK INTO WARWICK AVENUE, WILLIAMS ROAD, SYDNEY ROAD, UMBILO ROAD, SARNIA ROAD, ACCESS ROAD IN TO EDWIN SWALES DRIVE (R610) RIGHT INTO SOUTH COAST ROAD, RIGHT INTO GRIMSBY ROAD, HIGGINSON HIGHWAY, ACCESS ROAD INTO MOORCROSS DRIVE, RIGHT INTO CROSSMOOR DRIVE, RIGHT INTO GRANADA STREET, LEFT INTO KLAARWATER ROAD, LEFT INTO ME455, RIGHT INTO MR 85, LEFT INTO ACCESS ROAD, INTO SAVANNA DRIVE, IN TO THORNTREE AVENUE INTO PEARL ROAD, LEFT INTO DEMAT ROAD (PILLAY ROAD TO TERMINUS AT E.M MOTALA STORE IN DEMAT.

TO TERMINUS AT E.M. MOTALA STORE IN DEIVIAL. ROUTE 19 FROM INTAKE (MOTALA STORE) TO DURBAN (VICTORIA STREET BUS RANK) VIA UNNAMED ROAD, INTAKE ROAD, KLAARWATER ROAD, ROAD MR65, UNNAMED ROAD, GRANADA STREET, ROAD 1101, ROAD 934, ROAD 917, INTO SLIPWAY AND THEN ALONG HIGGINSON HIGHWAY, GRIMSBY ROAD, SOUTH COAST ROAD, EDWIN SWALES V C DRIVE, SARNIA ROAD, UNBILO ROAD, CONGELLA ROAD, SYDNEY ROAD, WARWICK AVENUE, TO TERMINAL POINT AT VICTORIA STREET BUS RANK AND RETURN VIA WARWICK AVENUE, WILLIAMS ROAD, CANBERRA ROAD, SYDNEY ROAD, CONGELLA ROAD, UMBILO ROAD, SARNIA ROAD, EDWIN SWALES V C DRIVE, SOUTH COAST ROAD, GRIMSBY ROAD, HIGGINSON HIGHWAY, INTO SLIPWAY AND THEN ALONG ROAD, SARNIA ROAD, EDWIN SWALES V C DRIVE, SOUTH COAST ROAD, GRIMSBY ROAD, HIGGINSON HIGHWAY, INTO SLIPWAY AND THEN ALONG ROAD 917, ROAD 934, ROAD 1101, GRANADA STREET, UNNAMED ROAD, ROAD MR85, KLAARWATER ROAD, INTAKE ROAD, UNNAMED ROAD TO ALONG ROAD 917, ROAD 934, ROAD 1101, GRANADA STREET, UNNAMED ROAD, ROAD MR85, KLAARWATER ROAD, INTAKE ROAD, UNNAMED ROAD TO TERMINAL POINT AT MOLALA STORE.

ROUTE 20

ROUTE 20 FROM MARINPINE'S BUS DEPOT IN MARIANNHILL TO POINT AND RETURN FROM MARINPINE'S BUS DEPOT IN MARIANNHILL, ALONG MR 468, RIGHT INTO MR 85, LEFT I NTO M R455, RIGHT INTO KL AARWATER ROAD, RIGHT INTO GRANADA STREET, LEFT INTO ROAD 1101 (CROSSMOOR,) LEFT INTO ROAD 917 (MOORCROSS DRIVE,) LINK ROAD INTO HIGGINSON HIGHWAY, ALONG HIGGINSON HIGHWAY INTO GRIMSBY ROAD, LEFT INTO SOUTH COAST ROAD, ALONG SOUTH COAST ROAD, LEFT INTO EDWIN SWALES VC DRIVE (R610) LINK ROAD INTO SARNIA ROAD, UMBILO ROAD, RIGHT INTO SYDNEY ROAD, WARWICK AVENUE, RIGHT INTO ALICE STREET, ALONG ALICE STREET, INTO OLD FORT ROAD, RIGHT INTO PRINCE ALFRED STREET, ALONG PRINCE ALFRED STREET, INTO CATO STREET, LEFT INTO WINDER STREET, ALONG WINDER STREET, RIGHT INTO POINT ROAD TO AUTHORIZED TERMINAL POINT AT THE END OF POINT ROAD IN VICINITY OF SIGNAL ROAD

AND RETURN FROM TERMINAL POINT AT END OF POINT ROAD IN THE VICINITY OF SIGNAL ROAD, ALONG POINT ROAD, LEFT INTO AND ALONG BAY AND RETURN FROM TERMINAL POINT AT END OF POINT ROAD IN THE VICINITY OF SIGNAL ROAD, ALONG POINT ROAD, LEFT INTO AND ALONG BAY TERRACE, LEFT INTO AND ALONG VICTORIA EMBANKMENT, RIGHT INTO AND ALONG STANGER STREET, LEFT INTO AND ALONG ORDNANCE ROAD, RIGHT INTO PRIOR ROAD, ALONG PRIOR ROAD, LEFT INTO AND ALONG OLD FORT ROAD, INTO AND ALONG LEOPOLD STREET, LEFT INTO AND ALONG MARKET ROAD, LEFT INTO WARWICK AVENUE, RIGHT INTO WILLIAMS ROAD, INTO SYDNEY ROAD, LEFT INTO UMBILO ROAD, INTO SARNIA ROAD, LINK ROAD INTO EDWIN SWALES DRIVE 8610), RIGHT INTO SOUTH COAST ROAD, ALONG SOUTH COAST ROAD, RIGHT INTO GRIMSBY ROAD, INTO HIGGINSON HIGHWAY, ALONG HIGGINSON HIGHWAY LINK ROAD INTO ROAD 601 (ARENA PARK) ROAD 917 (MOORCROSS DRIVE), RIGHT INTO ROAD 917 (MOORCROSS DRIVE), RIGHT INTO ROAD 1101 (CROSSRNOOR DRIVE), ALONG CROSSMOOR DRIVE, RIGHT INTO GRANADA STREET, LEFT INTO KLAARWATER ROAD, LEFT INTO MR455 RIGHT INTO MR 85, LEFT INTO MR 468 TO TERMINAL POINT AT MARINPINE'S BUS DEPOT. ROUTE 21 - CIRCULAR SERVICE FROM CUTSHWAYO'S KRAAL ADJOINING JOE BHANAS FARM TO MALVERN SHOPPING CENTRE PERSONS AND THEIR PERSONAL FEFECTS

FROM CUTSHWAYO'S KRAAL ADJOINING JOE BHANAS FARM TO MALVERN SHOPPING CENTRE PERSONS AND THEIR PERSONAL EFFECTS FROM CUTSHWAYO'S KRAAL ADJOINING JOE BHANA'S FARM ALONG MR518, 468, 85, 455, RIGHT INTO KLAARWATER ROAD, RIGHT INTO GRANADA STREET, LEFT INTO ROAD 1101, LEFT INTO 917, LEFT INTO RAMP INTO HIGGINSON HIGHWAY, LEFT OFF RAMP INTO ASTRAL DRIVE, ALONG ASTRAL DRIVE, ERICA AVENUE, CROSS BRIDGE (UMHLATUZANA RIVER) INTO GARRICK ROAD, (CAVENDISH RAILWAY STATION) TURN LEFT OVER RAILWAY BRIDGE, PROCEED ALONG GARRICK ROAD, TURN LEFT INTO STELLA ROAD, ALONG STELLA ROAD, TURN RIGHT INTO RIDLEY PARK ROAD, RIGHT INTO MAIN ROAD (MALVERN RAILWAY STATION) ALONG MAIN ROAD, INTO SARNIA ROAD, TURN RIGHT INTO STELLA ROAD, TURN LEFT GARRICK ROAT OVER RAILWAY BRIDGE, TURN RIGHT (CAVENDISH RAILWAY STATION) GARRICK ROAD, ACROSS BRIDGE (UMHLATUZANA RIVER) INTO ERICA AVENUE ASTRAL DRIVE, UNDER WESTCLIFF RAILWAY STATION BRIDGE, TURN RIGHT ONTO RAMP INTO HIGGINSON HIGHWAY, INTO ROADD11, TURN LEFT GARRICK ROAT INTO RAIN ROAD 17, TURN RIGHT (CAVENDISH RAILWAY STATION) GARRICK ROAD, ACROSS BRIDGE (UMHLATUZANA RIVER) INTO ERICA AVENUE ASTRAL DRIVE, UNDER WESTCLIFF RAILWAY STATION BRIDGE, TURN RIGHT ONTO RAMP INTO HIGGINSON HIGHWAY, INTO ROADD11, TURN RIGHT INTO RAMP INTO HIGGINSON HIGHWAY, INTO ROADD11, TURN RIGHT INTO RANDA STREET, LEFT INTO KLAARWATER LEFT INTO MA455, 85, 468, 518, TO TERMINUS AT CUTSHWAYO'S KRAAL ADJOINING JOE BHANA'S FARM. SUBJECT TO THE CONDITION THAT ON THE FORWARD TRIP TO MALVERN SHOPPING CENTRE NO PASSENGERS BE PICKED UP AFTER THE JUNCTION OF ROAD 601 AND ROAD 917 IS REACHED AND ON THE RETURN TRIP FROM MALVERN SHOPPING CENTRE NO PASSENGERS BE SET DOWN UNTIL THE OF ROAD 601 AND ROAD 917 IS REACHED.

OF BOAD 601 AND BOAD 917 IS REACHED

SUBJECT TO THE FURTHER CONDITION THAT APPLICANT OBTAINS PERMISSION FROM THE MUNICIPALITY TO OPERATE THE SERVICE BOUTE 22

MARIANNHILL TO DURBAN (FREEWAY EXPRESS) FROM MARINPINE BUS DEPOT IN MARIANNHILL ALONG MR 468, MR 85, HIGGINSON HIGHWAY, GRIMSBY ROAD, SOUTH COAST ROAD, BLAMEY ROAD, LINK ROAD INTO SOUTHERN FREEWAY, LINK ROAD INTO MOORE ROAD, MOORE ROAD, SYDNEY ROAD, WARWICK AVENUE INTO VICTORIA STREET BUS BANK

AND RETURN

FROM VICTORIA STREET BUS RANK ALONG WARWICK AVENUE, WILLIAMS ROAD, LINK ROAD INTO SOUTHERN FREEWAY, LINK ROAD INTO BLAMEY ROAD, SOUTH COAST ROAD, GRIMSBY ROAD, HIGGINSON HIGHWAY, MR5, MR 468, TO TERMINUS AT MARINPINE BUS DEPOT IN MARIANNHILL. ROUTE 23 MARIANNRIDGE TO POINT ROAD

MARIANNRIDGE TO POINT ROAD FROM THE CORNER OF NEPTUNE DRIVE AND MERCURY CRESCENT ALONG MERCURY CRESCENT, NEPTUNE DRIVE, MILKY WAY, LEFT, RIGHT INTO CENTRAL DRIVE, LEFT IN TO CARINA ROAD, RIGHT INTO GEMINI WAY, LEFT INTO MILKY WAY, LEFT INTO MARIANNHILL ROAD, RICHMOND ROAD, OLD MAIN ROAD, STAPLETON ROAD, LINK ROAD N3, R 103, JAN SMUTS HIGHWAY, WESTRIDGE OVERPASS BRIDGE, RAMSEY AVENUE, BEREA ROAD NORTH, OLD DUTCH ROAD, ALICE STREET, OLD FORT ROAD, PRINCE ALFRED STREET, CATO STREET, WINDER STREET, POINT ROAD TO AUTHORISEI TERMINUS AT END OF POINT ROAD NEAR SIGNAL ROAD. FROM TERMINAL POINT AT END OF POINT ROAD NEAR SIGNAL ROAD, ALONG POINT ROAD TO AUTHORISEI BAY TERRACE, VICTORIA EMBANKMENT, STANGER STREET, ORDINANCE ROAD, PRIOR ROAD, OLD FORT ROAD, LEOPOLD STREET, CANONGATE ROAD, BEREA ROAD, BEREA ROAD SOUTH, JAN SMUTS HIGHWAY, R103, GLIDE OFF INTO UNNAMED ROAD LEADING TO STAPLETON ROAD, STAPLETON ROAD, LEFT INTO OLD MAIN ROAD, RICHMOND ROAD, MARIANNHILL ROAD, RIGHT IN TO MILKY WAY, RIGHT INTO GEMINI WAY, LEFT INTO CARINA ROAD, RIGHT INTO CENTRAL DRIVE, LEFT INTO MILKY WAY, RIGHT INTO NEPTUNE DRIVE, RIGHT INTO MERCURY CRESCENT TO TERMINAL POINT IN NEFTUNE DRIVE A MERCURY CRESCENT. POINT IN NEPTUNE DRIVE AT MERCURY CRESCENT.

BOUTE 24

ROUTE 24 CUTSHWAYO'S KRAA L TO DURBAN (VICTORIA STREET BUS RANK) FROM CUTSHWAYO'S KRAAL ALONG MR518, 468, 85, 455, RIGHT INTO KLAARWATER ROAD, RIGHT INTO GRANADA STREET, LEFT INTO ROADI 101, LEFT INTO ROAD 917, ON RAMP INTO HIGGINSON HIGHWAY, GRIMSBY ROAD, LEFT INTO SOUTH COAST ROAD, LEFT INTO EDWIN SWALES DRIVE (**16** 10), RIGHT INTO LINK ROAD INTO SARNIA ROAD, CONGELLA ROAD, UMBILO ROAD, RIGHT INTO SYDNEY ROAD, WARWICK AVENUE, OLD DUTCH ROAD, ALICE STREET, RIGHT INTO MARKET ROAD, INTO VICTORIA BUS RANK AND RETURN FROM VICTORIA STREET BUS RANK, WARWICK AVENUE, WILLIAMS ROAD, CANBERRA ROAD, LEFT INTO SYDNEY ROAD, LEFT INTO GRIMSBY ROAD, HIGHINSON HIGHWAY, OFF RAMP INTO ROAD601/917, RIGHT INTO GRANADA STREET, LEFT INTO GRANADA STREET, LEFT INTO GRANADA STREET, LEFT INTO GRANADA STREET, BUS RANK, WARWICK AVENUE, OLD DUTCH ROAD, CANBERRA ROAD, LEFT INTO SYDNEY ROAD, LEFT INTO GRIMSBY ROAD, HIGHWAY, OFF RAMP INTO ROAD601/917, RIGHT INTO GRANADA STREET, LEFT INTO KLAARWATER ROAD, LEFT INTO GRANADA STREET, LEFT INTO KLAARWATER ROAD, LEFT INTO MR455, MR 85, MR 468, MR 518 TO CUTSHWAYO'S KRAAL CUTSHWAYO'S KRAAL.

ROUTE 25 A PARTY OF PERSONS WHO HAVE ORGANISED THEMSELVES INTO A GROUP, AND THEIR PERSONAL EFFECTS, FROM POINTS WITHIN A RADIUS OF

25KM (TWENTY-FIVE KILOMETRES) FROM MARIANNHILL POST OFFICE TO POINTS WITHIN THE REPUBLIC OF SOUTH AFRICA AND RETURN TO POINTS WITHIN A RADIUS OF 25KM (TWENTY-FIVE KILOMETRES) FROM MARIANNHILL POST OFFICE. SUBJECT: TO THE EXPLICIT CONDITION THAT THE CONVEYANCE OF SUCH A GROUP OF PERSONS MAY ONLY BE UNDERTAKEN IF SAME GROUP OF PERSONS UNDERTAKE THE FORWARD JOURNEY AND THE RETURN JOURNEY AS A PARTY FOR THE EXCLUSIVE MUTUAL PURPOSE TO ATTEND ONE



(I) A WEDDING (II) A FUNERAL

transport

Department: Transport **Province of KwaZulu-Natal**

OB MORE OF THE FOLLOWING OCCASIONS

GAZETTE

LGKZNG22-2021-SEP

REGION: ALL

(III) A RELIGIOUS GATHERING (V) A PICNIC OF ANY OTHER SIMILAR FORM OF ORGANISED AMUSEMENT OR RECREATION (V) A PICNIC OF ANY OTHER SIMILAR FORM OF ORGANISED AMUSEMENT OR RECREATION RÓUTE 25 PERSONS WHO ARE IN POSSESSION OF VAL ID RAIL OR S.A RAILWAY ROAD TRANSPORT SERVICE TICKET AND PARCELS ON A VEHICLE HIRE BASIS ON BEHALF OF THE S.A RAILWAYS, ON ROUTES OR WITHIN AREAS COVERED BY PERMITS ISSUED TO THE S.A RAIL WAYS BY LOCAL ROAD TRANSPORTATION BOARDS, WITHIN THE PROVINCE OF NATAL. TRANSPORTATION BUARDS, WITHIN THE PROVINCE OF NATAL. ROUTE 26A FROM ST. WENDOLIN TO DURBAN VIA ESCOMBE FROM ST. WENDOLIN ALONG ST. WENDOLIN ROAD MR85 (M 1) MR 455 (M34), KLAARWATER ROAD, SHALLCROSS ROAD, BLUNDELL ROAD, MAIN ROAD, SARNIA ROAD, UMBILO ROAD, SYDNEY ROAD, WARWICK AVENUE INTO VICTORIA STREET. AND RETURN FROM VICTORIA STREET BUS RANK INTO WARWICK AVENUE, WILLIAM ROAD, SYDNEY ROAD, UMBILO ROAD, SARNIA ROAD , MAIN ROAD ROUTEN FROM VICTORIA STREET BUS RANK INTO WARWICK AVENUE (M44) MR856 (M41) STONEY ROAD, UMBILO ROAD, SARNIA ROAD , MAIN ROAD, BLUNDELL ROAD, SHALLCROSS ROAD, KLAARWATER ROAD, MR455 (M34) MR85 (M 1) ST, WENDOLIN ROAD, ROUTE 26B BREDASFONTEIN TO DURBAN FROM BREDASFONTEIN ALONG D 72, D561, 2M 65, EASTERLY DIRECTION KNOWN AS MNTANONTENENGAYO, PASS CLIFTON HEIGHTS STORE, ALONG 2016 KNOWN AS ZWELIBONUU PASS MKHIZE STORE PASS AMADUNGE BOTTLE STORE WERE WE MEET UMLAAS BRIDGE RIGHT MR518, MR 468, M1, UNNAMED ROAD, KLAARWATER ROAD, GRANADA STREET, CROSSMOOR DRIVE, MOORCROSS DRIVE, LINK ROAD, HIGGINSON HIGHWAY, GRIMSBY ROAD, SOUTH COAST ROAD, EDWIN SWALES DRIVE, UMBILO ROAD, GALE STREET, WARWICK AVENUE TO VICTORIA BUS TERMINAL AND RETURN VIA THE SAME ROUTE. ROUTE 27 ROUTE 27 FROM ST. WENDOLIN TERMINUS ALONG ST. WENDOLIN ROAD, MR85, MARIANNHILL ROAD, WESTMEAD ROAD, CIRCUIT ROAD, CLARK ROAD, MOSS ROAD. ALEXANDRA ROAD, TRAFFORD ROAD, GILLITTS ROAD, RICHMOND ROAD, OLD MAIN ROAD, ANDERSON ROAD, STANFIELD LANE, HILL STREET BUS TERMINUS, HILL STREET, ANDERSON ROAD, OLD MAIN ROAD, CROMPTON ROAD, SHEPSTONE ROAD, OTTO VOLEK ROAD, VALLEY VIEW ROAD, ESCOM ROAD, CHELSEA ROAD, BLASE ROAD, TO AT NOTEX FACTORY IN BLASE ROAD. AND RETURN FROM NOTEX FACTORY IN BLASE ROAD, ALONG BLASE ROAD, CHELSEA AVENUE, ESCOM ROAD, VALLEY VIEW ROAD, OTTO VOLEK ROAD, SHEPSTONE ROAD, CROMPTON STREET, OLD MAIN ROAD, ANDERSON ROAD, STANFIELD ROAD, HILL STREET BUS RANK, HILL STREET, ANDERSON ROAD, OLD MAIN ROAD, RICHMOND ROAD, ALEXANDRA ROAD, MALCOLM ROAD, CIRCUIT ROAD, WESTMEAD ROAD, MARIANNHILL ROAD, MR 85, ST WENDOLIN ROAD TO TERMINUS AT ST WENDOLIN. ROUTE 28 ROUTE 28 KLAARWATER TOWNSH IP ALONG KLAARWATER ROAD, MR85, MARIANNHILL ROAD, WESTMEAD ROAD, CIRCUIT ROAD, CLARK ROAD, MOSS ROAD, ALEXANDRA ROAD, TRAFFORD ROAD, GILLITTS ROAD, RICHMOND ROAD, OLD MAIN ROAD, ANDERSON ROAD, STANFIELD ROAD, HILL STREET TERMINUS, HILL STREET, ANDERSON ROAD, OLD MAIN ROAD, CROMPTON ROAD, SHEPSTONE ROAD, OTTO VOLEK ROAD, VALLEY VIEW ROAD, ESCOM ROAD, CHELSEA AVENUE, BLASE ROAD, TO TERMINUS AT NOTEX FACTORY IN BLASE ROAD. AND RETURN FROM NOTEX FACTORY IN BLASE ROAD, ALONG BLASE ROAD, CHELSEA AVENUE, ESCOM ROAD, VALLEY VIEW ROAD, OTTO VOLEK ROAD, SHEPSTONE ROAD, CROMPTON STREET, OLD MAIN ROAD, ANDERSON ROAD, STANFIELD ROAD, HILL STREET TERMINUS, HILL STREET, ANDERSON ROAD, OLD MAIN ROAD, RICHMOND ROAD, ALEXANDRA ROAD, ALBERT ROAD, MALCOLM ROAD, CIRCUIT ROAD, WESTMEAD ROAD, MARDIANDHUL POAD NR 95 (MARDING TO TERMINUS AT KIAADWATER DOAD DA LEXANDRA ROAD, ALBERT ROAD, MALCOLM ROAD, CIRCUIT ROAD, WESTMEAD ROAD, AND RETURN DR 95 (MARDING TO TERMINUS AT NOTEX FACTORY IN BLASE ROAD, CINCUIT ROAD, WESTMEAD ROAD, AND RETURN FROM NOTEX FACTORY IN BLASE ROAD, ALDERSON ROAD, STANFIELD ROAD, HILL STREET TERMINUS, HILL STREET, ANDERSON ROAD, OLD MAIN ROAD, RICHMOND ROAD, ALEXANDRA ROAD, ALBERT ROAD, MALCOLM ROAD, CIRCUIT ROAD, WESTMEAD ROAD, AND RESTING ROAD, DID MAIN ROAD, AND TEX FACTORY IN BLASE ROAD, MALCOLM ROAD, CIRCUIT ROAD, WESTMEAD ROAD, AND RESTING ROAD, DID MAIN ROAD, AND TEX PROVIDE AT KI ANDWATER DOAD DUNK A ADWATER TOWN FOR TOWNED. MABIANNHILL ROAD. MR 85. KLAARWATER ROAD TO TERMINUS AT KLAARWATER ROAD IN KLAARWATER TOWNSHIP KWA NDENGEZI TO PINETOWN AND NEW GERMANY KWA NDENGEZI TO PINETOWN AND NEW GERMANY FROM KWA NDENGEZI STARTING POINT OPPOSITE KWA NDENGEZI SHOPPING CENTRE ALONG UNNAMED ROAD FOR APPROXIMATEL%.0 KILOMETRES, TURN LEFT INTO ROAD 518 PROCEED ALONG ROAD 518, PASS LINDA STORE AT JUNCTION OF ROAD559 TURN RIGHT VIA ST. XAVIER SCHOOL ALONG ROAD 559, TURN LEFT INTO MI VIA ST MARY'S HOSPITAL, MARIANNHILL ROAD, WESTMEAD ROAD, RIGHT INTO CIRCUIT ROAD, RIGHT INTO CLARK ROAD, RIGHT INTO A LEXANDRA ROAD, LEFT INTO MI ROAD, OLD MAIN ROAD, ANDERSON ROAD, STANFIELD LANE, INTO HILL STREET BUS TERMINUS INTO HILL STREET, ANDERSON ROAD, RIGHT INTO OLD MAIN ROAD, LEFT GLENRIDGE ROAD, LAUTH ROAD, LEFT INTO CROMPTON LEFT SHEPSTONE ROAD, RIGHT BLASE AVENUE, RIGHT CHELSEA AVENUE, TO TERMINAL POINT IN CHELSEA AVENUE, (OPPOSITE NOTEX FACTORY). RETHRN FOM NOTEX FACTORY IN CHELSEA AVENUES LEFT INTO ESCOM ROAD, PINESIDE ROAD, RIGHT INTO ST JOHNS AVENUE, LEFT INTO CROMPTON STREET, RIGHT INTO LAUTH ROAD, LEFT INTO GLENRIDGE ROAD, RIGHT INTO OLD MAIN ROAD, LEFT INTO ANDERSON ROAD, LEFT INTO STANFIELD LANE, INTO HILL STREET BUS TERMINUS, INTO HILL STREET, ANDERSON ROAD, LEFT INTO OLD MAIN ROAD, M, RIGHT INTO ALEXANDRA ROAD, LEFT INTO ALBERT ROAD, RIGHT INTO MALCOLM ROAD, LEFT INTO CIRCUIT ROAD, LEFT INTO WESTMEAD ROAD, RIGHT INTO MLEXANDRA ROAD, STARY'S HOSPITAL, MARIANNHILL ROAD, RIGHT INTO ROAD 559 VIA ST XAVIER SCHOOL LEFT INTO ROAD518 PASS LINDA STORE RIGHT INTO KWA NDENGEZI TOWNSHIP, ALONG TOWNSHIP FOR APPROXIMATELY4.0 KILOMETRES TO TERMINUS AT KWA NDENGEZI SHOPPING CENTRE. ROUTE 30 PERSONS AND THEIR PERSONA L EFFECTS PERSONS AND THEIR PERSONA LEFECTS KWA NDENGEZI TO PINETOWN AND RETURN FORWARD JOURNEY FROM KWA NDENGEZI (STARTING POINT OPPOSITE KWA NDENGEZI SHOPPING CENTRE) (MAGISTERIAL DISTRICT OF PINETOWN) ALONG UNNAMEDA, 0 KILOMETRES, TURN RIGHT ONTO ROAD 518 PROCEED ALONG ROAD 518 TO ROAD 468, PROCEED ALONG ROAD 468 TO THE JUNCTION WITH ROAD 85, TURN LEFT ONTO ROAD 85 CONTINUE ALONG ROAD 85 PAST THE JUNCTION OF ROAD 559, PROCEEDING ALONG ROAD 85, MARIANNHLL ROAD, RICHMOND ROAD, WESTERN INTERCHANGE AND OLD MAIN ROAD, FROM OLD MAIN ROAD TURN RIGHT INTO ANDERSON STREET TURN LEFT INTO STANFIELD LANE TO THE HILL BUS RANK. FRUNN JOURNEY FROM HILL STREET BUS RANK TURN RIGHT INTO HILL STREET AND RIGHT INTO ANDERSON STREET, FROM ANDERSON STREET TURN LEFT INTO OLD MAIN ROAD FOLLOW FORWARD JOURNEY IN REVERSE. ALTERNATE FORWARD JOURNEY FROM KWA NDENGEZI STARTING POINT OPPOSITE KWA NDENGEZI SHOPPING CENTRE (MAGISTERIAL DISTRICT OF PINETOWN) ALONG UNNAMED FROM THE STARTING POINT IN CHELSEA AVENUE LEFT ESCOM BOAD PINESIDE AVENUE BIGHT ST. JOHN'S AVENUE LEFT CROMPTON STREFT FROM THE STARTING POINT IN CHELSEA AVENUE, LEFT ESCOM HOAD, PINESIDE AVENUE, RIGHT ST. JOHN'S AVENUE, LEFT CHOMPTON STREET, RIGHT LAUTH ROAD. LEFT GLENUGIE ROAD, LEFT GLENUGIE AVENUE, RIGHT OLD MAIN ROAD, LEFT ANDERSON STREET, LEFT STANSFIELD LANE, RIGHT INTO HILL STREET BUS RANK, FROM HILL STREET BUS RANK TURN RIGHT INTO HILL STREET, RIGHT INTO ANDERSON STREET, FROM ANDERSON STREET TURN LEFT INTO OLD MAIN ROAD, VIA WESTERN INTER-CHANGE AND RICHMOND ROAD TO SWANSFIELD ROAD, TURN RIGHT INTO SWANSFIELD ROAD, LEFT INTO OLD MAIN ROAD, VIA WESTERN INTER-CHANGE AND RICHMOND ROAD TO SWANSFIELD ROAD, TURN RIGHT INTO SWANSFIELD ROAD, LEFT INTO AUBREY ROAD TO JUNCTION OR AUBREY ROAD AND RICHMOND ROAD TURN LEFT INTO GLITTS ROAD AND AND LEFT INTO SWANSFIELD ROAD, LEFT INTO AUBREY ROAD TO JUNCTION OF SWANSFIELD ROAD TO SWANSFIELD ROAD AND AND LEFT



Department: Transport Province of KwaZulu-Natal GAZETTE LGKZNG22-2021-SEP

REGION: ALL

RICHMOND ROAD, TURN RIGHT INTO RICHMOND ROAD AND PROCEED ALONG RICHMOND ROAD TO JUNCTION OF RICHMOND ROAD AND RIGHT INTO ALEXANDER ROAD, TURN RIGHT INTO ALEXANDER ROAD TURN LEFT INTO ALBERT ROAD, RIGHT INTO MALCOLM ROAD TO JUNCTION OF MALCOLM ROAD, TURN LEFT INTO CIRCUIT ROAD TO JUNCTION OF CIRCUIT ROAD AND WESTMEAD ROAD TURN LEFT INTO WESTMEAD ROAD AND

MARIANNHILL ROAD. TURN RIGHT INTO ROAD 468 AND PROCEED ALONG ROAD 468 WHICH BECOMES ROAD 518 PROCEED ALONG ROAD 518 TO KWA NDENGEZI TURN RIGHT INTO ROAD 468 AND PROCEED ALONG ROAD 468 WHICH BECOMES ROAD 518 PROCEED ALONG ROAD 518 TO KWA NDENGEZI TOWNSHIP TURN OFF, TURN LEFT INTO UNNAMED ROAD AND PROCEED ALONG APPROXIMATELY4.0 KILOMETRES OF UNNAMED ROAD TO STARTING POINT OPPOSITE KWA NDENGEZI SHOPPING CENTRE.

ROUTE 32

PERSONS AND THEIR PERSONAL EFFECTS FROM KWA NDENGEZI TOWNSHIP TO MPUMALANGA COURT HOUSE AND RETURN

ROUTE DESCRIPTION

HOUTE DESCHIPTION FROM KWA NDENGEZI TOWNSHIP ALONG MAIN KWA NDENGEZI ROAD VIA LINDA STORE TO INTERSECTION OF PROVINCIAL ROAD559 THEN LEFT IN PR 559, PROCEED WITH PR 559 UNTIL INTERSECTION OF PR 559 WITH PR 454 THEN RIGHT ALONG PR 454 UNTIL INTERSECTION WITH NATIONAL ROAD N3, TUBN LEFT INTO N3 AND PROCEED ALONG THIS ROAD UNTIL THE HAMMERSDALE TURN-OFF THEN LEFT INTO PR385 TO HAMMERSDALE, PROCEED ALONG THIS ROAD UNTIL KELLY ROAD TURN-OFF, THEN LEFT INTO KELLY ROAD BUS RANK, BACK ALONG KELLY ROAD AND THEN LEFT INTO PR385, PROCEED ALONG THIS ROAD UNTIL THE MPUMALANGA TURN-OFF, THEN LEFT UNTIL MPUMALANGA MAGISTRATES COURT AND RETURN ALONG THE SAME ROUTE. ROUTE 33

TEOM KRANSKLOO F FARM DURBAN (WINTERTON) VIA CLAIRMONT ROAD (WYEBANK) FIELDS HILL 1613 PINETOWN, OLD MAIN ROAD, ANDERSON ROAD, HILL STREET BUS RANK, ANDERSON ROAD, OLD MAIN ROAD, STAPLETON ROAD, JAN SMUTS HIGHWAY, WESTERN FREEWAY B, SUBJECT TO THE RESTRICTION THAT ON JOURNEYS FROM KRANSKLOOF NO PASSENGERS BE PICKED UP AT ANY POINT WITHIN HALF A MILE FROM WYEBANK RAIWAY STATION AND ON JOURNEYS TO KRANSKLOOF NO PASSENGERS BE SET DOWN AT ANY POINT WITH IN HALF A MILE FROM WYEBANK RAILWAY STATION .

ROUTE 35 MARIANNHILL -SOLDIERS WAY BUS RANK FROM CUTSHWAYO KRAAL ALONG MF518, MR 468, MR 85, MR455, KLAARWATER ROAD, GRANADA STREET, CROSSMOOR DRIVE, MOORCROSS DRIVE,

HIGGINSON HIGHWAYO KHAAL ALONG MHD18, MH 489, MH 489, MH 459, MH459, KLAAHWATEH ROAD, GHANADA STHEET, CHOSSMOOR DHIVE, MOORCHOSS DHIVE HIGGINSON HIGHWAYO KHAAL ALONG NOAST ROAD, EDWIN SWALES DRIVE (H610) LINK ROAD INTO SARNIA ROAD, UMBI LO ROAD, SYDNEY ROAD, WARWICK AVENUE, AL ICE STREET, SOLDIERS WAY BUS RANK. AND RETURN FROM SOLDIERS WAY BUS RANK ALONG QUEEN STREET, FIELD STREET, LEOPOLD STREET, MARKET ROAD, WARWICK AVENUE, WILLIAM ROAD, SYDNEY ROAD, UMBILO ROAD, SARNIA ROAD, EDWIN SWALES DRIVE (H610) SOUTH COAST ROAD, GRIMSBY ROAD, HIGGINSON HIGHWAY, LINK ROAD INTO MOORCROSS DRIVE, CROSSMOOR DRIVE, GRANADA STREET, KLAARWATER ROAD, MR455, MR 85, MR 468, MR 518 TO TERMINUS AT CUTSHWAYO KRAAL.

ALTERNATIVELY SOLDIERS WAY BUS RANK, QUEEN STREET, RUSSEL STREET, LEOPOLD STREET, MARKET ROAD, WARWICK AVENUE.

OR SOLDIERS WAY, QUEEN STREET, ALBERT STREET, LEOPOLD STREET, MARKET ROAD, WARWICK AVENUE

FOOLD SO FROM DURBAN (VICTORIA STREET BUS RANK) TO WELBEDACHT (BHANA'S STORE) AND RETURN VIA WARWICK AVENUE, GALE STREET ALTERNATIVELY SYDNEY, UMBILO, STELLA, CARRICK, WELBEDACHT ROAD TO OUTER TERMINAL.

FROM BHANA'S STORE (WELBEDACHT) AND ROAD 751 AND ROAD 918 AND ALTERNATIVELY ROAD901 AND ROAD 601, AND INTO HIGGINSON HIGHWAY AND INTO A PORTION OF ERICA AVENUE, ALTERNATIVELY, FALCON STREET, SYRINGA AVENUE, FINCH STREET, AND ERICA ROAD (STOR/CARRICK ROAD, STELLA ROAD, UMBILO ROAD, CONGELLA ROAD, ALTERNATIVELY GALE STREET, WARWICK AVENUE AND INTO VICTORIA STREET BUS RANK EXTENSION AND RETURN VIA THE ABOVE MENTIONED ROUTES. BOUTE 38

FROM BHANA'S STORE (WELBEDACHT) TO DURBAN VIA ROAD 915, AND ROAD 918 AND 917 AND ALTERNATIVELY ROAD901 AND 601 INTO HIGGINSON HIGHWAY, GRIMSBY ROAD, SOUTH COAST ROAD, EDWIN SWALES DRIVE, SARNIA ROAD, UMBILO, CONGELLA ROAD ALTERNATIVELY, GALE STREET, SYDNEY ROAD, WARWICK AVENUE, AND VICTORIA STREET BUS RANK EXTENSION AND RETURN VIA THE ABOVE-MENTIONED ROUTES.

SYDNEY ROAD, WARWICK AVENUE, AND VICTORIA STREET BUS RANK EXTENSION AND RETURN VIA THE ABOVE-MENTIONED ROUTES. ROUTE 39 FROM VICTORIA BUS RANK INTO WARWICK AVENUE, WILLIAMS ROAD, SYDNEY ROAD, UMBILO ROAD, CONGELLA ROAD, SARNIA ROAD, ACCESS ROAD, INTO EDWIN SWALES DRIVE, SOUTH COAST ROAD, GRIMSBY ROAD, HIGGINSON HIGHWAY, ACCESS ROAD INTO MOORCROSS DRIVE, CROSSMOOR DRIVE, GRANADA STREET, KLAARWATER ROAD, MR455, MR85, MARIANNHILL ROAD, RICHMOND ROAD, OLD MAIN ROAD, ANDERSON ROAD, STANFIELD LANE INTO HILL STREET BUS RANK, AND RETURN FROM HILL STREET BUS RANK INTO HILL STREET, ANDERSON ROAD, OLD MAIN ROAD, RICHMOND ROAD, MARIANNHILL ROAD, MR 85, MR 455, KLAARWATER ROAD, GRANADA STREET, CROSSMOOR DRIVE, LEFT INTO MOORCROSS DRIVE, ACCESS ROAD, INTO HIGGINSON HIGHWAY, GRIMSBY ROAD, SOUTH COAST ROAD, EDWIN SWALES DRIVE, ACCESS ROAD INTO SARNIA ROAD DRIVE, ACCESS ROAD, INTO HIGGINSON HIGHWAY, GRIMSBY ROAD, SOUTH COAST ROAD, EDWIN SWALES DRIVE, ACCESS ROAD INTO SARNIA ROAD UMBILO ROAD, SYDNEY ROAD, WARWICK AVENUE INTO VICTORIA BUS RANK. BOUTE 40

ROUTE 40 FROM TERMINUS IN INTAKE (MOTALA STORE) ALONG INTAKE ROAD, DEMAT ROAD, (PIILAY ROAD), PEARL ROAD, THORNTREE AVENUE, SAVANNA ROAD, ACCESS ROAD, MR 85, HIGGINSON HIGHWAY, GRIMSBY ROAD, SOUTH COAST ROAD, EDWIN SWALES DRIVE (RE10), LINK ROAD INTO SARNIA ROAD, UMBILO ROAD, SYDNEY ROAD, WARWICK AVENUE, ALICE STREET, OLD FORT ROAD, PRINCE ALFRED STREET, CATO STREET, WINDER STREET POINT ROAD, TO AUTHORISED TERMINUS AT THE END OF POINT ROAD NEAR SIGNAL ROAD. FROM TERMINAL AT POINT AT THE END OF SIGNAL ROAD ALONG POINT ROAD, BAY TERRACE, VICTORIA EMBANKMENT, STANGER STREET, ORDINANCE ROAD, LEOPOLD STREET, WARWICK AVENUE, WILLIAMS ROAD, SYDNEY ROAD, UMBILO ROAD, SARNIA, LINK ROAD INTO EDWIN SWALES DRIVE. (R610), SOUTH COAST ROAD, GRIMSBY ROAD, HIGGINSON HIGHWAY, MR85, ACCESS ROAD, SAVANNA DRIVE, THORNTREE AVENUE, PEARL ROAD, DEMAT ROAD (PILLAY ROAD), INTAKE TO TERMINUS AT MOTAL A STORE INTAKE TERMINUS AT MOTALA STORE INTAKE. BOUTE 41

ST. MARY'S HOSPITAL TO POINT ROAD

ST. MARY'S HOSPITAL TO POINT HOAD FROM TERMINAL POINT AT ST. MARY'S HOSPITAL ALONG UNNAMED ROAD, MRB5, MARIANNHILL ROAD, RICHMOND ROAD, OLD MAIN ROAD, ANDERSON ROAD, STANFIELD LANE, HILL STREET BUS RANK, INTO HILL STREET BUS RANK, ANDERSON ROAD, OLD MAIN ROAD, STAPLETON ROAD, LINK ROAD INTO N3. R103, JAN SMUTS HIGHWAY, WESTRIDGE OVERPASS BRIDGE, RAMSEY AVENUE, BEREA ROAD NORTH, OLD DUTCH ROAD, CENTENARY ROAD, MANSFIELD ROAD, WINTERTON WALK BUS RANK, MANSFIELD ROAD, CENTENARY ROAD, ALICE STREET, OLD FORT ROAD, NMR

AVENUE, SOMTSEU ROAD, STANGER STREET, PRINCE ALFRED STREET, CATO STREET, WINDER STREET, POINT ROAD, ALCE STREET, OLD FORT ROAD, MWR AVENUE, SOMTSEU ROAD, STANGER STREET, PRINCE ALFRED STREET, CATO STREET, WINDER STREET, POINT ROAD TO TERMINAL POINT AT END C POINT ROAD IN THE VICINITY OF SIGNAL ROAD. AND RETURN FROM TERMINAL POINT ALONG POINT ROAD, BAY TERRACE, VICTORIA EMBANKMENT, STANGER STREET, SOMTSEU ROAD, NMR AVENUE. WALNUT ROAD, ORDINANCE ROAD, PRIOR ROAD, OLD FORT ROAD, LEOPOLD STREET, CANONGATE ROAD, BEREA ROAD, BEREA ROAD, SOUTH, JAN SMUTS HIGHWAY. R103, N3, GLIDE OFF INTO UNNAMED ROAD LEADING TO STAPLETON ROAD, OLD MAIN ROAD, ANDERSON ROAD, STANFIELD LANE, HILL STREET BUS RANK, HILL STREET, ANDERSON ROAD, OLD MAIN ROAD, RICHMOND ROAD, MARIANNHILL ROAD, MB5, TO TERMINUS AT ST. MARY'S HOSPITAL.

ROUTE 42 FROM CORNER OF NEPTUNE DRIVE AND MERCURY CRESCENT ALONG MERCURY CRESCENT, NEPTUNE DRIVE, MILKY WAY, RIGHT INTO CENTRAL DF FROM CORNER OF NEPTUNE DRIVE AND MERCURY CRESCENT ALONG MERCURY CRESCENT, NEPTUNE DRIVE, MILKY WAY, RIGHT INTO CENTRAL DF FROM CORNER OF NEPTUNE DRIVE AND MERCURY CRESCENT ALONG MERCURY CRESCENT, NEPTUNE DRIVE, MILKY WAY, RIGHT INTO CENTRAL DF VE, LEFT INTO CARINA ROAD, RIGHT INTO GEMINI WAY, LEFT INTO MILKY WAY, RIGHT INTO MARIANNHILL ROAD, MBS, HIGGINSON HIGHWAY, GRIMSBY ROAD, SOUTH COAST ROAD, EDWIN SWALES DRIVE (R610), ACCESS ROAD INTO SARNIA ROAD, UMBILO ROAD, SYDNEY ROAD, WARWICK AVENUE, ALICE STREET, OLD FORT ROAD, NMR AVENUE, SOMTSEU ROAD, STANGER STREET, PRINCE ALFRED STREET, CATO STREET, WINDER STREET, POINT ROAD, TO TERMINAL POINT AT THE END OF POINT ROAD IN THE VICINITY OF SIGNAL ROAD. RETURN FROM TERMINAL POINT IN POIN ROAD IN THE VICINITY OF SIGNAL ROAD, POINT ROAD, BAY TERRACE, VICTORIA EMBANKMENT, STANGER STREET, SOMTSEU ROAD, NMR AVENUE, WALNUT ROAD, ORDINANCE ROAD, LEOPOLD STREET, WARWICK AVENUE. WILLIAMS ROAD, SYDNEY ROAD, UMBILO ROAD, SARNIA ROAD, ACCESS ROAD INTO EDWIN SWALES DRIVE (R610) SOUTH COAST ROAD, GRIMSBY ROAD, HIGGINSON HIGHWAY, M R85, MARIANNHILL ROAD, MILKY WAY, RIGHT INTO GEMINI WAY, LEFT INTO CARINA ROAD, RIGHT INTO CENTRAL DRIVE, LEFT INTO MILKY WAY, RIGHT INTO NEPTUNE DRIVE, RIGHT INTO MERCURY CRESCENT TO TERMINAL POINT IN NEPTUNE DRI VE AT MERCURY CRESCENT.

CRESCENT.

ROUTE 43 HILLVIEW - SHALLCROSS - DURBAN





Department: Transport Province of KwaZulu-Natal

GAZETTE LGKZNG22-2021-SEP

REGION: ALL

SHALLCROSS-DURBAN

SHALLCROSS-DUHBAN KLAARWATER ROAD, WINGEN WALK, RAS DASHAN STREET, HILLVIEW DRIVE, CHILTERN DRIVE, SHALLCROSS ROAD, BLUNDELL ROAD, MAIN ROAD, SARNIA ROAD, UMBILO ROAD, BEREA ROAD, WEST STREET, BRICKHILL ROAD, PINE STREET TO TERMINUS IN PINE STREET, PINE STREET ALONG PINE STREET, FIELD STREET, COMMERCIAL ROAD, PINE STREET, BRICKHILL ROAD, SMITH STREET, SYDNEY ROAD, UMBILO ROAD, SARNIA ROAD, MAIN ROAD, BLUNDELL ROAD, SHALLCROSS ROAD, CHILTERN ROAD, HILLVIEW ROAD, RAS DASHAN STREET, WINGEN WALK TO TERMINUS KLAARWATER ROAD. ROUTE 51

PINETOWN - DURBAN

FROM HILL STREET BUS TERMINUS ALONG HILL STREET ANDERSON ROAD, OLD MAIN ROAD, STAPLETON ROAD, R613, N3, R103, JAN SMUTS HIGHWAY, BRICKFIELD ROAD, TILLS CRESCENT, N3, BEREA ROAD, OLD DUTCH ROAD, ALICE STREET , MARKET ROAD INTO VICTORIA BUS RANK. ALTERNATIVELY

NS, WESTERN FREEWAY, OFF RAMP RAMSEY AVENUE, BEREA ROAD NORTH, CLEAVER ROAD BRIDGE, BEREA ROAD, WEST STREET, POINT ROAD, ROCHESTER STREET, GILLESPIE STREET, PRINCE STREET TO TERMINUS IN BELL STREET. RETURN

BELL STREET, ERSKINE TERRACE, RUTHERFORD STREET, POINT ROAD, WEST STREET, FAREWELL STREET, SMITH STREET, BEREA ROAD, & GLIDE OFF RAMP INTO BRICKFIELD ROAD, JAN SMUTS HIGHWAY, R103, N3, R613, STAPLETON ROAD, OLD MAIN ROAD, ANDERSON ROAD, STANFIELD LANE INTO HILL STREET BUS RANK.

INTO HILL STREET DUS RAINS. RETURN VICTORIA STREET RANK INTO WARWICK AVENUE, CANONGATE ROAD, WESTERN FREEWAY, **13**, OFF RAMP INTO BRICKFIELD ROAD, JAN SMUTS HIGHWAY, R103, N3, R613, STANFIELD LANE INTO HILL STREET BUS RANK.

ROUTE 52

SHALLCROSS- DURBAN KLAARWATER ROAD, WINGEN WALK, RAS DASHAN STREET, HILLVIEW DRIVE, CHILTERN DRIVE, SHALLCROSS ROAD, BLUNDELL ROAD, MAIN ROAD, SARNIA ROAD UMBILO ROAD, BEREA ROAD, WEST STREET, BRICKHILL ROAD, PINE STREET, TO TERMINUS IN PINE STREET, ALONG PINE STREET, FIELD STREET, COMMERCIAL ROAD, PINE STREET, BRICKHILL ROAD, SMITH STREET, SYDNEY ROAD, UMBILO ROAD, SARNIA ROAD, MAIN ROAD, BLUNDELL ROAD, SHALLCROSS ROAD, CHILTERN ROAD, HILLVIEW ROAD, RAS DASHAN STREET, WINGEN WALK TO TERMINUS KLAARWATER ROAD. ROUTE 53

OUTWARD

FROM TERMINAL POINT AT INTERSECTION OF PROGRESS PLACE AND DEMAT ROAD, ALONG DEMAT MUD, RIGHT INTO THORNTREE. ALTERNATIVELY ALONG THORNTREE DRIVE INTO SAVANNAH DRIVE LEFT INTO MEADOW ROAD RIGHT INTO PEARL ROAD, ALONG PEARL ROAD RIGHT INTO

GRASSLANDS AVENUE, ALONG GRASSLAND AVENUE RIGHT INTO MEADOW ROAD, ALONG MEADOW ROAD, ALONG MEADOW ROAD, ALONG MEADOW ROAD RIGHT INTO M, ALONG MI RIGHT INTO M34 ALONG M34 RIGHT INTO WINGEN WALK, ALONG WINGEN WALK RIGHT INTO RAS DASHAN STREET, ALONG RAS DASHAN STREET, LEFT INTO HILLVIEW DRIVE INTO CHILTERN DRIVE RIGHT INTO SHALLCROSS ROAD, ALONG SHALLCROSS ROAD.

HILDIVEW DRIVE INTO CHIETERIA DRIVE RIGHT INTO SHALLCROSS ROAD, ALONG SHALLCROSS ROAD. ALTERNATIVELY LINK ROAD, HIGGINSON HIGHWAY, KLAARWATER ROAD, LEFT GRANADA STREET, LEFT CROSSMOOR DRIVE, LEFT MOORCROSS DRIVE, LINK ROAD INTO HIGGINSON HIGHWAY, GRIMSBY ROAD LEFT INTO SOUTH COAST ROAD LEFT INTO EDWIN SWALES DRIVE, LINK ROAD TO JUNCTION WITH SARNIA ROAD, TO JUNC TION WITH UMBILO ROAD, ALONG UMBILO ROAD TO JUNCTION WITH BEREA ROAD, ALONG BEREA ROAD TO JUNCTION WITH WARWICK AVENUE, ALONG WARWICK AVENUE INTO VICTORIA BUS RANK. ALTERNATIVELY

WARWICK AVENUE, ALICE STREET, GREY STREET, COMMERCIAL ROAD, SOLDIERS WAY, GARDINER STREET, WEST STREET, STANGER STREET, PINE STREET, TO TERMINUS IN PINE STREET. ALTERNATIVELY

WARWICK AVENUE, ALICE STREET, OLD FORT ROAD, BRICKHILL ROAD, PINE STREET INTO PINE STREET TERMINUS.

PINE STREET, FIELD STREET, QUEEN STREET, RUSSEL STREET, LEOPOLD STREET, WARWICK AVENUE, INTO VICTORIA BUS RANK, WARWICK AVENUE SYDNEY ROAD, UMBILO ROAD, LINK ROAD INTO EDWIN SWALES DRIVE, SOUTH COAST ROAD, GRIMSBY ROAD, HIGGINSON HIGHWAY AND FOLLOW FORWARD JOURNEY IN REVERSE TO TERMINAL TO SAVANNA PARK. ROUTE 54

FROM KWA NDENGEZI SHOPPING CENTRE (MAGISTERIAL DISTRICT OF PINETOWN) ALONG UNNAMED ROAD IN THE TOWNSHIP OF KWA NDENGEZI RIGHT INTO MR518, 468, 85, 455 KLAARWATER ROAD, GRANADA STREET, CROSSMOOR DRIVE, MOORCROSS DRIVE, HIGGINSON HIGHWAY, GRIMSBY ROAD, SOUTH COAST ROAD, EDWIN SWALES DRIVE, SARNIA ROAD, UMBILO ROAD, BEREA ROAD, WEST STREET, STANGER STREET TO TERMINUS IN PINE STREET.

RETURN

PINE STREET TERMINUS ALONG PINE STREET, ALBERT STREET, QUEEN STREET, RUSSEL STREET, LEOPOLD STREET, MARKET ROAD, WARWICK PINE STREET TERMINUS ALONG PINE STREET, ALBERT, ALBERT, STREET, GUSSEL STREET, LEOPOLD STREET, MARKET HOAD, WARWICK AVENUE, VICTORIA BUS RANK, WARWICK AVENUE, SYDNEY ROAD, UMBILO ROAD, SARNIA ROAD, LINK ROAD INTO EDWIN SWALES DRIVE, SOUTH COAST ROAD, GRIMSBY ROAD, HIGGINSON HIGHWAY, LINK ROAD INTO MOORCROSS DRIVE, CROSSMOOR DRIVE, GRANADA STREET, KLAARWATER ROAD, MR 455, MR85 MR468, MR 518 INTO KWA NDENGEZI TOWNSHIP TO KWA NDENGEZI SHOPPING CENTRE, DRIVE, SOUTH COAST ROAD, GRIMSBY ROAD, HIGGINSON HIGHWAY, LINK ROAD INTO MOORCROSS DRIVE, CROSSMOOR DRIVE, GRANADA STREET, KLAARWATER ROAD, HIGGINSON HIGHWAY, LINK ROAD INTO MOORCROSS DRIVE, CROSSMOOR DRIVE, GRANADA STREET, KLAARWATER ROAD, MR55, MR 85, MR468, MR 518 INTO KWA-NDENGEZI TOWNSHIP TO KWA NDENGEZI SHOPPING CENTRE. ALTERNATIVELY

WEST STREET, BRICKHILL ROAD, SMITH STREET, WARWICK AVENUE TO VICTORIA BUS RANK.

KWA NDENGEZI TO DURBAN

FROM KWA NDCNGEZI SHOPPING CENTRE SITUATED WITHIN THE MAGISTERIAL DISTRICT OF PINETOWN ALONG UNNAMED ROAD-MB318, MR468, RNDM KWA NDENGEZI SHOPPING CENTRE SITUATED WITHIN THE MAGISTERIAL DISTRICT OF PINETOWN ALONG UNNAMED HOAD-MBT8, MH488, MR85, R455, KLAARWATER ROAD, GRANADA STREET, CROSSMOOR DRIVE, MOORCROSS DRIVE, ARENA PARK DRIVE, TRISULA AVENUE, CHATSWORTH CIRCLE, ROAD 337, HIGGINSON HIGHWAY, GRIMSBY ROAD, SOUTH COAST ROAD, EDWIN SWALES DRIVE (M) SARNIA ROAD, UMBILO ROAD, MOORE ROAD ALTERNATIVE GALE STREET, BEREA ROAD, WARWICK AVENUE, VICTORIA BUS RANK, WARWICK AVENUE, AL ICE STREET, OLD FORT ROAD, BRICKHILL ROAD, PINE STREET, FIELD STREET, QUEEN STREET, RUSSELL STREET, LEOPOLD STREET (M), MARKET ROAD, WARWICK AVENUE, VICTORIA BUD RANKE, MICH AVENUE, VICTORIA BUD ROAD, SOUTH COAST ROAD, BUD RANK, WARWICK AVENUE, AL ICE STREET, OLD AVENUE, VICTORIA BUS RANK

RETURN

HE I DHN FROM VICTORIA BUS RANK INTO WARWICK AVENUE, ACCESS ROAD, MARKET ROAD, WILLIAMS ROAD, ALTERNATIVE SYDNEY ROAD, UMBILO ROAD, SARNIA ROAD, (M7), EDWIN SWALES DRIVE, SOUTH COAST ROAD, GRIMSBY ROAD, HIGGINSON HIGHWAY, ROAD337, CHATSWORTH CIRCLE, TRISULA AVENUE, ARENA PARK DRIVE, MOORCROSS DRIVE, CROSSMOOR DRIVE, GRANADA STREET, KLAARWATER ROAD, M®55, MR85, MR468, MR518 INTO KWA NDENGEZI TOWNSHIP TO TERMINAL POINT AT KWA NDENGEZI SHOPPING CENTRE IN KWA NDENGEZI. ROUTE

TAFELKOP TO DUBBAN

TAFELKOP TO DURBAN FROM TERMINUS IN TAFELKOP ALONG UNNAMED ROAD PASS MOTALA STORE IN INTAKE ALONG INTAKE ROAD, DEMAT ROAD, (PILLAY ROAD), PEARL ROAD, THORNTREE AVENUE, SAVANNA ROAD, ACCESS ROAD, MR5, MR455, KLAARWATER ROAD, GRANADA STREET, CROSSMOOR DRIVE, MOORCROSS DRIVE, ARENA PARK DRIVE, TRISULA AVENUE, CHATSWORTH CIRCLE, ROAD837, HIGGINSON HIGHWAY, GRIMSBY ROAD, SOUTH COAST ROAD, EDWIN SWALES DRIVE (M7), SARNIA ROAD, UMBILO ROAD, MOORE ROAD ALTERNATIVE GALE STREET, BEREA ROAD, WARWICK AVENUE, VICTORIA BUS RANK, WARWICK AVENUE, ALICE STREET, OLD FORT ROAD, BRICKHILL ROAD, PINE STREET, FIELD STREET, OUEEN STREET, RUSSELL STREET, LEOPOLD STREET (M4), MARKET ROAD. WARWICK AVENUE, VICTORIA BUS RANK. RETURN

HE I DHN FROM VICTORIA BUS RANK INTO WARWICK AVENUE, ACCESS ROAD, MARKET ROAD, WILLIAMS ROAD, ALTERNATIVE SYDNEY ROAD, UMBILO ROAD. SARNIA ROAD, (M7), EDWIN SWALES DRIVE, SOUTH COAST ROAD, GRIMSBY ROAD, HIGGINSON HIGHWAY, ROAD337, CHATSWORTH CIRCLE, TRISULA AVENUE, ARENA PARK DRIVE, MOORCROSS DRIVE, CROSSMOOR DRIVE, GRANADA STREET, KLAARWATER ROAD, MR55, MR65, ACCESS ROAD, SAVANNA ROAD, THOMTREE AVENUE, PEARL ROAD (PILLAY ROAD), DEMAT ROAD, PASS MOTALA STORE IN INTAKE ALONG INTAKE ROAD, TO TAFELKOP TERMINUS.

FROM KWA NDENGEZI SHOPPING CENTRE IN KWA NDENGEZI ALONG UNNAMED ROAD MF518, MR468, MR85 RICHMOND ROAD, HIGGINSON HIGHWAY



Department: Transport Province of KwaZulu-Natal

LGKZNG22-2021-SEP

REGION: ALL

GAZETTE

OFF RAMP INTO MOORCROSS DRIVE, MOORTON DRIVE, TRISULA AVENUE, CHATSWORTH CIRCLE, JOYHURST STREET, MAIN STREET, CHATSWORTH CIRCLE, ROAD 337 LINK ROAD INTO HIGGINSON HIGHWAY, GRIMSBY ROAD, SOUTH COAST ROAD, BLAYMEY ROAD, SOUTHERN FREE WAY OFF RAMP INTO MOORE ROAD, SYDNEY ROAD, WARWICK AVENUE, ALICE STREET, SOLDIERS WAY, INTO TERMINUS IN SOLDIERS WAY. RETURN

ERON SOLDIERS WAY BUS TERMINUS INTO QUEEN STREET, BUSSEL STREET, LEOPOLD STREET, MARKET BOAD, ON BAMP INTO SOUTHERN FROM SOLDIERS WAY BUS LEHMINUS INTO QUEEN STREET, RUSSEL STREET, LEOPOLD STREET, MARKET ROAD, ON RAMP INTO SOUTHERN FREEWAY, OFF RAMP INTO BLARNEY ROAD, SOUTH COAST ROAD, GRIMSBY ROAD, HIGGINSON HIGHWAY OFF RAMP INTO ROAD37, CHATSWORTH CIRCLE, JOYHURST STREET, MAI N STREET, CHATSWORTH CIRCLE, TRISULA AVENUE, MOORTON DRIVE, ALONG MOORTON DRIVE, MOORCROSS DRIVE ON RAMP INTO HIGGINSON HIGHWAY, HIGGINSON HIGHWAY, MB5, RICHMOND ROAD, MR468, MR518 INTO KWA NDENGEZI TOWNSHIP ALONG UNNAMED ROAD TO KWA NDENGEZI SHOPPING CENTRE. CHARTER SERVICE

CHARTER SERVICE IN TERMS OF SECTION 1 (VI) OF ACT 22 OF 2000. FROM PLACE OF BUSINESS AT 245 RICHMOND ROAD, MARIANNHILL, PINETOWN FROM WHERE THE VEHICLE WILL BE DISPATCHED TO A PRE-ARRANGED PICK UP POINT WITHIN THE PROVINCE OF KWA ZULU AND FROM SUCH POINT TO POINTS WITHIN THE REPUBLIC OF SOULH AFRICA AND RETURN TO PRE-ARRANGED PICK UP POINTS.

RETURN TO PRE-ARRANGED PICK UP POINTS. RENDER A "CHARTER SERVICE" AS CONTEMPLATED BY SECTION1 (VI) OF ACT 22 OF 2000, TO A GROUP OF PERSONS WHO HIRE THE VEHICLE AND DRIVER FOR A JOURNEY, AT A CHARGE ARRANGED BEFOREHAND, TO A COMMON DESTINATION ON A ROUTE, DATE AND TIME OF THEIR OWN CHOIC WITHIN THE SAID PROVINCE/S, AND RETURN TO THE STARTING POINT. SUBJECT TO THE CONDITIONS THAT: 1. NO "COMMUTER SERVICE" AS DEFINED BY SECTION 1 (IX), "LONG DISTANCE SERVICE" AS DEFINED BY SECTION 1 (XXXIII) OR "SCHEDULED SERVICE" AS DEFINED BY SECTION 1 (LXXII) OF ACT 22 OF 2000 WILL BE OPERATED WITHIN OR FROM PIETERMARITZBURG 2. ONCE THE VEHICLE HAS BEEN ALLOCATED TO A GROUP OF PERSONS AS SPECIFIED THE PERSONS SHALL BE PICKED UP AS A GROUP AND SET DOWN AS A GROUP NOTWITHSTANDING THE FACT THAT THE PICK-UP POINT AND THE SET DOWN POINTS NEED NOT BE THE SAME POINT. 3. THE DRIVER OF THE VEHICLE MUST BE IN POSSESSION OF A PROFESSIONAL DRIVERS PERMIT IN TERMS OF REGULATION1 15 OF THE ROAD

THE DIRUCTION THE VEHICLE MODIFIEST OF DESCRIPTION CONTRACTION AND ADDRESS OF ADDRESS

5. THE VEHICLE WILL BE AIR-CONDITIONED.
6. THE PERMIT MUST BE RENEWED BEFORE THE EXPIRY DATE.
7. THIS SERVICE MAY NOT ENCROACH ON ROUTES OR SERVICES PROVIDED BY DULY AUTHORIZED PUBLIC TRANSPORT OPERATORS.
8. THIS PERMIT SHALL BE REVIEWABLE ANNUALLY.
9. IN TERMS OF SECTION 41 (2)(A)(I) OF ACT 22 OF 2000, AND SUBJECT TO THE DEFINITION OF "APPROPRIATE REGISTRATION AUTHORITY" IN TERMS OF SECTION 41 (2)(A)(I) OF ACT 22 OF 2000, AND SUBJECT TO THE DEFINITION OF "APPROPRIATE REGISTRATION AUTHORITY" IN TERMS OF REGULATION 1 OF THE NATIONAL TRAFFIC REGULATIONS GN. P25 OF 1 7.3.2000, THE VEHICLE SHALL BE REGISTERED IN THE DISTRICT WHERE THE SERVICE COMMENCES. IF THE HOLDER IS A MEMBER OF A REGISTERED COMPANY OR CLOSE CORPORATION, HE/SHE SHALL AT ALL TIME COMPLY WITH THE STATUTES OR LEGAL PROVISIONS APPLICABLE TO THE RELEVANT BODY, WHICHEVER IS APPLICABLE.
10. THE PERMIT SHALL LAPSE UPON BREACH OF THE PROVISIONS OF SECTION 24 OF ACT 74 OF 1977.
11. NO LOUD MUSIC SHALL BE PLAYED IN THE VEHICLE.
12. THE HOLDER SHALL BE PLAYED IN THE VEHICLE.
12. THE HOLDER OF LITTER WHILE EN ROUTE SEC 20. (2)(B).
13. THE PERMIT MAY BE REVIEWED AT ANY TIME.
14. THE HOLDER OF THE PERMIT TOR OPERATING LICENCE SHALL NOT PERMIT ANY OTHER PERSON TO UNDERTAKE ROAD TRANSPORTATION UNDEI THA AUTHORITY. NOR SHALL HE/SHE ALLOW ANY PERSON TO HAVE CONTROL OVER THE PERMI T/OPERATING LICENCE IN ANY WHATSOEVER OTHER THAN WHILST IN THE EMPLOY OF THE HOLDER.
15. NO GOODS OR PERSONAL EFFECTS OF PASSENGERS MAY BE CONVEYED CONTRARY TO THE PROVISIONS OF REGULATION257 OF THE ROAD

15. NO GOODS OR PERSONAL EFFECTS OF PASSENGERS MAY BE CONVEYED CONTRARY TO THE PROVISIONS OF REGULATION257 OF THE ROAD TRAFFIC A. REGULATIONS, UNLESS SUCH GOODS ARE PLACED IN A SUITABLE GOODS COMPARTMENT, OR SO PLACED THAT IT DOES NOT OBSTRUCT ANY

ENTRANCE, EXIT OR PASSAGEWAY SO AS TO CONSTITUTE A DANGER TO PASSENGERS. 16. THE PERMIT OR OPERATING LICENCE SHALL LAPSE IMMEDIATELY UPON BREACH OF ANY OF THESE CONDITIONS AND MUST BE RETURNED TO

THE BOARD WITHIN 7 DAYS. 17. THE VEHICLE MUST BE CLEARLY MARKED "CHARTER SERVICE" THE MINIMUM DIMENSIONS OF ALL LETTERS USED SHALL BE AS FOLLOWS: HEIGHT 120MM WIDTH 60MM.

	transport Department: Transport Province of KwaZulu-Natal		GAZETTE LGKZNG22-2021-SEP REGION: ALL
Application Nu	mber: APP0132508	2)	Gazette Number: LGKZNG22-2021-SEP
••	ARINPINE TRANSPORT(PTY) LTD 4849/07	4)	Applicant Address: PO BOX 386 PINETOWN 3600
Existing Licenc ID NO. NOT API	e Holder: NOT APPLICABLE PLICABLE	6)	Existing Licence Holder Address: NOT APPLICABLE
Type of applica	tion: NEW OPERATING LICENCE	8)	Operating Licence Number: LGKZN1501000232
Vehicle Type: B	US WENI AND ILEMBE	10)	1 X 36+ (SEATED) + 0 (STANDING)
· · · · · · · · · · · · · · · · · · ·	168 - PERSONS AND THEIR PERSONAL EFFECTS:		
MARIANNHILL F MAIN ROAD, CF STREET, MASO POINTS. ALTERNATIVEL FROM DESAI S MARIANNHILL.	HOSPITAL, MARIANNHILL ROAD, RICHMOND ROAL ROMPTON STREET, SHEPSTONE ROAD, CHELSEA N STREET, OLD MAIN ROAD, ANDERSON ROAD T Y TORE (UMLAAS) TO PINETOWN (HILL STREET BU:	D, OLD MAIN ROAD, A AVENUE, RICHMON O HILL STREET BUS S RANK) AND NEW G AD, CIRCUIT ROAD, (RMANY INDUSTRIAL AREA VIA MARIANNHILL STATION. ANDERSON ROAD, HILL STREET BUS RANK, MOODIE STREET, (ND AVENUE, PINESIDE ROAD, ESCOM ROAD, OPPENHEIMER S RANK AND RETURN VIA THE SAME ROUTE TO OUTER TERMIN SERMANY INDUSTRIAL AREA VIA MARIANNHILL STATION CLARK ROAD, MOSS ROAD, ALEXANDER ROAD, TRAFFORD RO/ FURN TO OUTER TERMINAL POINTS.
FROM INTAKE T STATION, MARI STREET, OLD M ROAD, OPPENH POINTS.	ANNHILL HOSPITAL, MARIANNHILL ROAD, RICHM MAIN ROAD, CROMPTON STREET, SHEPSTONE R HEIMER STREET, MASON STREET, OLD MAIN ROA	OND ROAD, OLD MA DAD, BLAZE ROAD. (RIAL AREA VIA KLAARWATER ROAD, ROAD M B 5, MARIANNHILL IN ROAD, ANDERSON ROAD, HILL STREET BUS RANK, MOODIE CHELSEA AVENUE, RICHMOND AVENUE. PINESIDE ROAD, ESCO D TO HILL STREET BUS RANK AND RETURN TO OUTER TERMIN
STATION, MARI	TO PINETOWN (HILL STREET BUS RANK) AND NE ANNHILL HOSPITAL, MARIANNHILL ROAD, WESTM	MEAD ROAD, CIRCUI	TRIAL AREA, VIA KLAARWATER ROAD, ROAD M B 5, MARIANNHIL T ROAD, CLARK ROAD, MOSS ROAD, ALEXANDER ROAD, IERMANY AND RETURN TO OUTER TERMINALS POINTS.
FROM MOTALA MARIANNHILL S MOODIE STREE	STATION, MARIANNHILL HOSPITAL, MARIANNHILL ET, OLD MAIN ROAD, CROMPTON STREET, SHEPS OPPENHEIMER STREET, MASON ROAD, OLD MAI VTS.	ROAD, RICHMOND	JNNAMED ROADS INTAKE ROAD, KLAARWATER ROAD, ROAD M ROAD,014 MAIN ROAD, ANDERSON ROAD, HILL STREET BUS RA E ROAD, CHELSEA AVENUE, RICHMOND ROAD. PINESIDE ROAD N ROAD TO HILL STREET BUS RANK AND RETURN TO OUTER
FROM MOTALA	STORE TO PINETOWN AND NEW GERMANY INDU STATION, MARIANNHILL HOSPITAL, MARIANNHILL	ROAD, WESTMEAD	JNNAMED ROAD, INTAKE ROAD, KLAARWATER ROAD. ROAD MI ROAD, CIRCUIT ROAD, CLARK ROAD, MOSS ROAD. ALEXANDEI / NEW GERMANY AND RETURN TO OUTER TERMINAL POINTS.
MARIANNHILL F	ROAD, RICHMOND ROAD, OLD MAIN ROAD, ANDE	RSON ŔOAD, HILL S RICHMOND AVENUE	ERRMANY INDUSTRIAL AREA VIA MARIANNHILL HOSPITAL, TREET BUS RANK, MOODIE STREET, OLD MAIN ROAD, CROMPT , PINESIDE ROAD, ESCOM ROAD, OPPENHEIMER STREET, MAS O OUTER TERMINAL POINTS.
MARIANNHILL F	ROAD, RICHMOND ROAD, OLD MAIN ROAD, ANDE DAD, BLAZE ROAD, CHELSEA AVENUE, RICHMON SON ROAD TO HILL STREET BUS RANK, RETURN	RSON ROAD, HILL S ID AVENUE, ROAD, E	ERMANY INDUSTRIAL AREA, VIA MARIANNHILL HOSPITAL, TREET BUS RANK, STREET, OLD MAIN ROAD, CROMPTON STRE SCOM ROAD, OPPENHEIMER STREET, MASON ROAD, OLD MAI L POINTS.
VIA MARIANNHI			D, CLARK ROAD, MOSS ROAD, ALEXANDER ROAD, TRAFFORD ND RETURN TO OUTER TERMINAL.
FROM UMLAAS ROAD 917, HIGO MOBENI TO PIN	ĜINSON HIGHWAY, GRIMSBY ROAD, LEICESTER I IETOWN AND NEW GERMANY	ROAD, AND RETURN	
HIGHWAY OFF ROAD, INTO HA ANDERSON RO	RAMP INTO ARENA PARK DRIVE, RIGHT INTO MO NS DETTMAN HIGHWAY, RIGHT ONTO (MI) HIGGI	ORCROSS DRIVE, R NSON HIGHWAY, (M NK, HILL STREET, AI	AD, HIGGINSON HIGHWAY VIA ALL SLIPWAYS ALONG HIGGINSO IGHT INTO CROSSMOOR ROAD, GRANADA STREET, KLAARWA' I) MARIANNHILL ROAD, RICHMOND ROAD, OLD MAIN ROAD, NDERSON ROAD, OLD MAIN ROAD, CROMPTON, SHEPSTONE NTO HILL STREET.
HILL STREET, A KLAARWATER I ROUTE 7	ROAD, GRANADA STREET, CROSSMOOR DRIVE, I	MOORTON DRIVE, C	ROAD, (MI) HIGGINSON HIGHWAY, (MI) HANS DETTMAN, LINIC ROAD, HIGGINSON HIGHWAY, GRIMSBY ROAD.
HILL STREET BI ROUTE 8	US RANK AND RETURN VIA MÒODIE STREET TO	OUTER TERMINAL P	HILL ROAD, RICHMOND ROAD, OLD MAIN ROAD, ANDERSON RO OINTS. IARIANNHILL ROAD, ROAD MR85, HIGGINSON HIGHWAY, GRIMS
ROAD, SOUTH (AND	COAST ROAD, SARNIA ROAD, UMBILO ROAD, SYE	DNEY ROAD, WARWI	IARIANNHILL ROAD, HOAD MH85, HIGGINSON HIGHWAY, GRIMS CK AVENUE, VICTORIA STREET BUS RANK. ERRA ROAD, SYDNEY ROAD, UMBILO ROAD, ROAD, SOUTH CO/
ROAD, GRIMSB ROUTE 9 PERSONS AND	Y ROAD, HIGGINSON HIGHWAY, ROAD MR85, MA THEIR PERSONAL EFFECTS	RIANNRIDGE TOWN	
RICHMOND RO. FREEWAY, ANI	AD , SWANFIELD ROAD, BIERS RÀNK, GILLITTS R D RETURN VIA MANSFIELD ROAD , CENTENARY F ELD ROAD, BIERS RANK,GILLITTS ROAD, RICHMO	OAD, RICHMOŃD RC ROAD, MARKET ROA	VIANAVINIEL ROAD, 31. WART 3 HOSFITAL, WARDANINEL ROAD JAD, OLD MAIN ROAD, KIRK ROAD, NATIONAL ROAD N3, WESTEI D, LEOPOLD STREET, BEREA ROAD, OFF RAMP INTO RICHMON NHILL ROAD, ST. MARY'S HOSPITAL , MARIANNHILL ROAD INTO



Department: Transport Province of KwaZulu-Natal

GAZETTE LGKZNG22-2021-SEP

REGION: ALL

MARIANNHILL ROAD, RICHMOND ROAD, OLD MAIN ROAD, GLENUGIE ROAD, LAUTH ROAD, CROMPTON STREET, SHEPSTONE ROAD, BLAZE ROAD, CHELSEA AVENUE, RICHMOND AVENUE, VALLEY VIEW ROAD, RICHMOND AVENUE, ESCOM ROAD, HENDERSON ROAD, OPPENHEIMER STREET, MASON ROAD, OLD MAIN ROAD AND RETURN TO OUTER TERMINAL POINTS.
1 (B) FROM UMLAAS STORE TO PINETOWN VIA MARIANNHILL STATION, MARIANNHILL HOSPITAL, MARIANNHILL ROAD, RICHMOND ROAD, OLD MAIN ROAD, AND RETURN TO OUTER TERMINAL POINTS.
2 (A) FROM INTAKE TO PINETOWN AND NEW GERMANY INDUSTRIAL AREAS VIA KLAARWATER ROAD, CROMPTON STREET, SHEPSTONE ROAD, BLAZE ROAD, CHAGNA, CHAGNA, MARIANNHILL ROAD, RICHMOND ROAD, OLD MAIN ROAD, OLD MAIN ROAD, AND RETURN TO OUTER TERMINAL POINTS.
2 (A) FROM INTAKE TO PINETOWN AND NEW GERMANY INDUSTRIAL AREAS VIA KLAARWATER ROAD, ROAD MRBS, MARIANNHILL STATION.
MARIANNHILL HOSPITAL, MARIANNHILL ROAD, OLD MAIN ROAD, GLENUGIE ROAD, LAUTH ROAD, CROMPTON STREET, SHEPSTONE ROAD, BLAZE ROAD, CHELSEA AVENUE, RICHMOND AVENUE, VALLEY VIEW ROAD, RICHMOND AVENUE, ESCOM ROAD, HENDERSON ROAD, OPPENHEIMER STREET, MASON ROAD, OLD MAIN ROAD AND RETURN TO OUTER TERMINAL POINTS.
2 (B) FROM INTAKE TO PINETOWN VIA KLAARWATER ROAD, ROAD MRBS, MARIANNHILL STATION, MARIANNHILH HOSPITAL, MARIANNHILL ROAD, RICHMOND ROAD, OLD MAIN ROAD, AND RETURN TO OUTER TERMINAL POINTS.
3 (A) FROM MOTALA STORE TO PINETOWN AND NEW GERMANY INDUSTRIA L AREAS VIA UNNAMED ROAD, INTAKE ROAD, KLAARWATER ROAD, KIAGS ROAD, ANDERSON ROAD, OLD MAIN ROAD, GLENUGIE ROAD, LAUTH ROAD, RICHMOND ROAD, OLD MAIN ROAD, BLAZE ROAD, CHELSEA AVENUE, RICHMOND AVENUE, VALLEY VIEW ROAD, RICHMOND AVENUE, ESCOM ROAD, OLD MAIN ROAD, BLAZE ROAD, CHELSEA AVENUE, RICHMOND AVENUE, VALLEY VIEW ROAD, RICHMOND AVENUE, ESCOM ROAD, OLD MAIN ROAD, OLD MAIN ROAD, AND RETURN TO OUTER TERMINAL POINTS.
3 (A) FROM MOTALA STORE TO PINETOWN AND NEW GERMANY INDUSTRIA L AREAS VIA UNNAMED ROAD, INTAKE ROAD, KLAARWATER ROAD, LAUTH ROAD, RICHMOND AVENUE, VALLEY VIEW ROAD, RI

ROAD AND RETURN TO OUTER TERMINAL POINTS. ROUTE 11

PERSONS AND THEIR PERSONAL EFFECTS

MARIANNHILL TOWNSHIP TO PINETOWN (HILL STREET BUS RANK) AND NEW GERMANY INDUSTRIAL AREA VIA UNNAMED ROAD , MARIANNHILL HOSPITAL, MARIANNHILL ROAD, RICHMOND ROAD, MAIN ROAD, CROMPTON SHEPSTONE ROAD, BLAZE ROAD, CHELSEA AVENUE, RICHMOND AVENUE, PINESIDE ROAD, ESCOM ROAD, OPPENHEIMER STREET, MASON ROAD, OLD MAIN ROAD, ANDERSON ROAD TO HILL STREET BUS RANK AND RETURN

ROUTE 12 MARIANNRIDGE TOWNSHIP TO DURBAN

MARIANNRIDGE TOWNSHIP TO DURBAN (U) INWARDS FROM TERMINAL POINT IN NEPTUNE DRIVE AT MERCURY CRESCENT, THEN LEFT ALONG MERCURY CRESCENT, RIGHT INTO NEPTUNE DRIVE, LEFT INTO MILKY WAY, RIGHT INTO CENTRAL DRIVE, LEFT INTO CARINA ROAD, RIGHT INTO GEMINI WAY, LEFT INTO MILKY WAY, CROSS OVER RICHMOND ROAD, OLD RICHMOND ROAD, CROSS OVER 455, OLD RICHMOND ROAD, SARNIA ROAD, R610, N2, N3, WESTERN FREEWAY, RAMSEY AVENUE, BEREA ROAD NORTH, OLD DUTCH ROAD, ALICE STREET, CENTENARY ROAD, MANSFIELD ROAD TO WINTERTON WALK BUS RANK.

AS PER ROUTE (I) ABOVE TO GEMINI WAY, THEN MILKY WAY, CROSS OVER RICHMOND ROAD, OLD RICHMOND ROAD, MR55, R610, THENCE AS PER ROUTE (I) TO TERMINAL POINT AT WINTERTON WALK BUS RANK. (II) OUTWARDS

WINTERTON WALK BUS RANK, MANSFIELD ROAD, CENTENARY ROAD, MARKET ROAD, LEOPOLD STREET, CANONGATE ROAD , BEREA ROAD. BEREA ROAD SOUTH, WESTERN FREEWAY, N3, N2, R610, SARNIA ROAD, OLD RICHMOND ROAD, CROSS OVER RICHMOND ROAD, MILKY WAY, RIGHT INTO GEMINI WAY, LEFT INTO CARINA ROAD, RIGHT INTO CENTRAL DRIVE, LEFT INTO MILKY WAY, RIGHT INTO NEPTUNE DRIVE, RIGHT INTO MERCURY CRESCENT TO TERMINAL POINT IN NEPTUNE DRIVE AT MERCURY CRESCENT. (IV) ALTERNATIVELY AS PER ROUTE (III) ABOVE TO R610, THEN MR 455, OLD RICHMOND ROAD, CROSS OVER RICHMOND ROAD, MILKY WAY, THENCE AS PER ROUTE (III)

TO TERMINAL POINT IN NEPTUNE DRIVE AT MERCURY CRESCENT

PERSONS AND THEIR PERSONAL EFFECTS

FEMOLUTSHWAYO'S KRAAL ADJOINING JOE BHANA'S FARM TO NEW GERMANY FROM CUTSHWAYO'S KRAAL ADJOINING JOE BHANA'S FARM ALONG MR518, 468, 85 MARIANNHILL ROAD, TURN LEFT INTO MONASTERY/ ST. MARY'S JUNCTION AND TRAVEL ALONG OLD MR85 MARIANNHILL ROAD UNTIL WE REACH THE MONASTERY/ ST. MARY'S BUS STOP, MAKE U TURN AND TRAVE ALONG OLD MR 85, MARIANNHILL ROAD, AT THE T JUNCTION TURN LEFT INTO MARIANNHILL ROAD, WESTMEAD ROAD, CIRCUIT ROAD, CLARK ROAD, AL EXINDER ROAD, BUCHMOND ROAD, STANDED AD AN UNDER POAD. ALEXNNDER ROAD, RICHMOND ROAD, SWANFIELD ROAD, AUBREY ROAD. ROUTE 14

MARIANNRDGE TO PINETOWN AND NEW GERMANY

TROM TERMINAL POINT IN NEPTUNE DRIVE AT MERCURY CRESCENT THEN LEFT ALONG MERCURY CRESCENT, RIGHT INTO NEPTUNE DRIVE, LEFT INTO MILKY WAY, RIGHT INTO CENTRAL DRIVE, LEFT INTO CARINA ROAD, RIGHT INTO GEMINI WAY, LEFT INTO MILKY WAY, LEFT INTO MARIANNHILL ROAD, RICHMOND ROAD, OLD MAIN ROAD, ANDERSON ROAD, STANFIELD LANE, INTO HILL BUS RANK, INTO HILL STREET, ANDERSON ROAD, OLD MAIN ROAD, GLENUGIE ROAD, LAUTH ROAD, CROMPTON STREET, SHEPSTONE ROAD, OTTO VOLEK ROAD, VALLEY VIEW ROAD, ESCOM ROAD, CHELSEA AVENUE, BLASE ROAD, TO TERMINUS AT NOTEX FACTORY.

FROM NOTEX FACTORY IN BLASE ROAD, ALONG BLASE ROAD, CHELSEA AVENUE, ESCOM ROAD, VALLEY VIEW ROAD, OTTO VOLEK ROAD SHEPSTONE ROAD, CROMPTON STREET, LAUTH ROAD, GLENGIE ROAD, OLD MAIN ROAD, ANDERSON ROAD, STANFORD LANE, INTO HILL STREET BUS RANK, INTO HILL STREET, ANDERSON ROAD, OLD MAIN ROAD, RICHMOND ROAD, MARIANNHILL ROAD, MILKY WAY, LEFT INTO GEMINI WAY, LEFT INTO CARINA WAY, RIGHT INTO CENTRAL DRIVE, LEFT INTO MILKY WAY, RIGHT INTO NEPTUNE DRIVE, RIGHT INTO MERCURY CRESCENT TO TERMINA POINT IN NEPTUNE DRIVE IT MERCURY CRESCENT.

ROUTE 15 MARIANNRIDGE TOWNSHIP TO DURBAN (WINTERTON ROAD BUS RANK) FROM THE CORNER OF NEPTUNE DRIVE AND MERCURY CRESCENT ALONG MERCURY CRESCENT, NEPTUNE DRIVE, MILKY WAY, MARIANNHILL ROAD RICHMOND ROAD, SWANFIELD ROAD, AUBREY ROAD, GILLITTS ROAD INTO SURPRISE FARM BUS RANK (BIERS RANK) SWANFIELD, RICHMOND ROAD, OLD MAIN ROAD, ANDERSON ROAD, STANFIELD LANE INTO PINETOWN HILL STREET BUS RANK THEN ALONG HILL STREET, ANDERSON ROAD, OLD MAIN ROAD, ANDERSON ROAD, STANFIELD LANE INTO PINETOWN HILL STREET BUS RANK THEN ALONG HILL STREET, ANDERSON ROAD, OLD MAIN ROAD, STAPLETON ROAD, GLIDE ON N3, R 103, JAN SMUTS HIGHWAY, BRICKFIELD ROAD, TO WINTERTON ROAD BUS RANK, AND RETURN FREEWAY) RAMSEY AVENUE, BEREA ROAD, OLD DUTCH ROAD, CENTENAR Y ROAD, MANSFIELD ROAD, TO WINTERTON ROAD BUS RANK, AND RETURN FROM WINTERTON ROAD BUS RANK ALONG MANSFIELD ROAD, CENTENARY ROAD, MANSFIELD ROAD, LOPOLD STREET, CANONGATE ROAD, N3, (WESTERN FREEWAY), OFF RAMP INTO BRICKFIELD ROAD, JAN SMUTS HIGHWAY, R103, GLIDE OF INTO UNNAMED ROAD LEADING TO STAPLETON ROAD, DUD MAIN ROAD, ANDERSON ROAD, OLD MAIN ROAD, SWANFIELD LANE, INTO PINETOWN HILL STREET BUS RANK THEN ALONG HILL STREET, ANDERSON ROAD, SWANFIELD ROAD, AUBREY ROAD, GILLITTS ROAD, INTO SURPRISE FARM BUS RANK (BIERS RANK), SWANFIELD ROAD, RICHMOND ROAD, MARIANNHILL ROAD, MULKY WAY, NEPTUNE DRIVE, TO THE TERMINUS AT THE COMER OF NEPTUNE DRIVE AND MERCURY CRESCENT. ROUTE 16 BOUTE 16

PERSONS AND THEIR PERSONAL EFFECTS FROM TERMINAL POINT TO NEPTUNE DRIVE AT MERCURY CRESCENT THEN LEFT ALONG MERCURY CRESCENT, RIGHT INTO NEPTUNE DRIVE, LEFT FROM TERMINAL POINT TO NEPTUNE DRIVE AT MERCURY CRESCENT THEN LEFT ALONG MERCURY CRESCENT, RIGHT INTO NEPTUNE DRIVE, LEFT INTO MILKY WAY, RIGHT INTO CENTRA L DRIVE, LEFT INTO CARINA ROAD, RIGHT INTO GEMINI WAY, LEFT INTO MIKY WAY, LEFT INTO MIKY ROAD, RICHMOND ROAD, OLD MAIN ROAD, ANDERSON ROAD, STANFIELD LANE, INTO HILL STREET BUS RANK, INTO HILL STREET, ANDERSON ROAD, OLD MAIN ROAD. STAPLETON ROAD, LINK ROAD N3, R 103, JAN SMUTS HIGHWAY, GLIDE ONTO N8, WESTERN FREEWAY, OLD DUTCH ROAD, CENTENARY ROAD, MANSFIELD ROAD INTO WINTERTON WALK BUS RANK, FROM WINTERTON WALK BUS RANK INTO MAISTELD ROAD, CENTENARY ROAD, MARKET ROAD, LEOPOLD STREET, CANONGATE ROAD, N8 WESTERN FREEWAY, GLIDE ON INTO JAN SMUTS HIGHWAY, RI03, GLIDE OFF INTO UNNAMED ROAD LEADING TO STAPLETON ROAD, STAPLETON ROAD, OLD MAIN ROAD, ANDERSON ROAD, STANFIELD LANE, INTO HILL STREET BUS RANK, INTO HILL STREET, ANDERSON ROAD, OLD MAIN ROAD, OLD MAIN ROAD, MANDERSON ROAD, STANFIELD LANE, INTO HILL STREET BUS RANK, INTO HILL STREET, MILKY WAY, RIGHT NEPTUNE DRIVE, RIGHT MERCURY CRESCENT, TO TERMINAL POINT IN NEPTUNE DRIVE AT MERCURY CERSCENT. CRESCENT

FROM MARIANNHILL, RICHMOND, OLD MAIN, ANDERSON ROADS, HILL AND MOODIE STREETS, OLD MAIN, STAPLETON ROAD, NATIONAL Nº ROADS, JAN SMUTS HIGHWAY, RANDLES ROAD, BRICKFIELD ROADS, TILLS CRESCENT, GLIDE ON FREEWAY, BEREA, OLD DUTCH, LEATHERN, MANSFIELD ROADS TO BUS RANK AND RETURN.

FROM DEMAT (TERMINAL POINT AT E.M. MOTALA STORE) VIA DEMAT ROAD, INTAKE ROAD, KLAARWATER ROAD, MB5, MR 455, KLAARWATER ROAD,



Department: Transport Province of KwaZulu-Natal

GAZETTE LGKZNG22-2021-SEP

REGION: ALL

SHALLCROSS ROAD, BLUNDELL ROAD, MAIN ROAD, SARNIA ROAD, UNNAMED ROAD, SARNIA ROAD, UMBILO ROAD, SYDNEY ROAD, WARWICK AVENUE, INTO VICTORIA BUS TERMINUS AND RETURN FROM VICTORIA BUS TERMINUS INTO WARWICK AVENUE, WILLIAMS ROAD, SYDNEY ROAD, UMBILO ROAD, SARNIA ROAD, MAIN ROAD, BLUNDELL ROAD, SHALLCROSS ROAD, KLAARWATER ROAD, MR455, MR 85, KLAARWATER ROAD, INTAKE ROAD, DRAAT ROAD, TO TERMINICA AT EXAMONAL A CROSS TO STATE ROAD, DEMAT ROAD, TO TERMINUS AT E.M MOTALA STORE AT DEMAT. ROUTE 18

DEMAT TO DURBAN PERSONS AND THEIR PERSONAL EFFECTS

DEMAT (TERMINAL POINT AT E.M. MOTALA STORE) ALONG DEMAT ROAD (PILLAY'S ROAD) RIGHT INTO PEARL ROAD, LEFT INTO THORNTREE AVENUE, INTO SAVANNA ROAD, LEFT INTO ACCESS ROAD, RIGHT INTO M®5, LEFT INTO MR 455, RIGHT INTO KLAARWATER ROAD, RIGHT INTO GRANADA STREET, LEFT INTO CROSSMONR DRIVE, LEFT INTO MOORCROSS DRIVE, LEFT INTO SLIPWAY INTO HIGGINSON HIGHWAY, GRIMSBY ROAD , LEFT INTO SOUTH COAST ROAD, LEFT INTO EDWIN SWALES DRIVE (P610) ACCESS ROAD INTO SARNIA ROAD, UMBILO ROAD, SYDNEY ROAD, WARWICK

INTO SOUTH COAST HOAD, LEFT INTO EDWIN SWALES DHIVE (HE10) ACCESS HOAD INTO SANNA HOAD, UMBILO HOAD, SYDNEY HOAD, WARWICK AVENUE, INTO VICTORIA STREET BUS RANK. FROM VICTORIA STREET BUS RANK INTO WARWICK AVENUE, WILLIAMS ROAD, SYDNEY ROAD, UMBILO ROAD, SARNIA ROAD, ACCESS ROAD IN TO EDWIN SWALES DRIVE (R610) RIGHT INTO SOUTH COAST ROAD, RIGHT INTO GRIMSBY ROAD, HIGGINSON HIGHWAY, ACCESS ROAD INTO MOORCROSS DRIVE, RIGHT INTO CROSSMOOR DRIVE, RIGHT INTO GRANADA STREET, LEFT INTO KLAARWATER ROAD, LEFT INTO ME455, RIGHT INTO MR 85, LEFT INTO ACCESS ROAD, INTO SAVANNA DRIVE, IN TO THORNTREE AVENUE INTO PEARL ROAD, LEFT INTO DEMAT ROAD (PILLAY ROAD TO TERMINUS AT E.M MOTALA STORE IN DEMAT.

TO TERMINUS AT E.M. MOTALA STORE IN DEIVIAL. ROUTE 19 FROM INTAKE (MOTALA STORE) TO DURBAN (VICTORIA STREET BUS RANK) VIA UNNAMED ROAD, INTAKE ROAD, KLAARWATER ROAD, ROAD MR65, UNNAMED ROAD, GRANADA STREET, ROAD 1101, ROAD 934, ROAD 917, INTO SLIPWAY AND THEN ALONG HIGGINSON HIGHWAY, GRIMSBY ROAD, SOUTH COAST ROAD, EDWIN SWALES V C DRIVE, SARNIA ROAD, UNBILO ROAD, CONGELLA ROAD, SYDNEY ROAD, WARWICK AVENUE, TO TERMINAL POINT AT VICTORIA STREET BUS RANK AND RETURN VIA WARWICK AVENUE, WILLIAMS ROAD, CANBERRA ROAD, SYDNEY ROAD, CONGELLA ROAD, UMBILO ROAD, SARNIA ROAD, EDWIN SWALES V C DRIVE, SOUTH COAST ROAD, GRIMSBY ROAD, HIGGINSON HIGHWAY, INTO SLIPWAY AND THEN ALONG ROAD, SARNIA ROAD, EDWIN SWALES V C DRIVE, SOUTH COAST ROAD, GRIMSBY ROAD, HIGGINSON HIGHWAY, INTO SLIPWAY AND THEN ALONG ROAD 917, ROAD 934, ROAD 1101, GRANADA STREET, UNNAMED ROAD, ROAD MR85, KLAARWATER ROAD, INTAKE ROAD, UNNAMED ROAD TO ALONG ROAD 917, ROAD 934, ROAD 1101, GRANADA STREET, UNNAMED ROAD, ROAD MR85, KLAARWATER ROAD, INTAKE ROAD, UNNAMED ROAD TO TERMINAL POINT AT MOLALA STORE.

ROUTE 20

ROUTE 20 FROM MARINPINE'S BUS DEPOT IN MARIANNHILL TO POINT AND RETURN FROM MARINPINE'S BUS DEPOT IN MARIANNHILL, ALONG MR 468, RIGHT INTO MR 85, LEFT I NTO M R455, RIGHT INTO KL AARWATER ROAD, RIGHT INTO GRANADA STREET, LEFT INTO ROAD 1101 (CROSSMOOR,) LEFT INTO ROAD 917 (MOORCROSS DRIVE,) LINK ROAD INTO HIGGINSON HIGHWAY, ALONG HIGGINSON HIGHWAY INTO GRIMSBY ROAD, LEFT INTO SOUTH COAST ROAD, ALONG SOUTH COAST ROAD, LEFT INTO EDWIN SWALES VC DRIVE (R610) LINK ROAD INTO SARNIA ROAD, UMBILO ROAD, RIGHT INTO SYDNEY ROAD, WARWICK AVENUE, RIGHT INTO ALICE STREET, ALONG ALICE STREET, INTO OLD FORT ROAD, RIGHT INTO PRINCE ALFRED STREET, ALONG PRINCE ALFRED STREET, INTO CATO STREET, LEFT INTO WINDER STREET, ALONG WINDER STREET, RIGHT INTO POINT ROAD TO AUTHORIZED TERMINAL POINT AT THE END OF POINT ROAD IN VICINITY OF SIGNAL ROAD

AND RETURN FROM TERMINAL POINT AT END OF POINT ROAD IN THE VICINITY OF SIGNAL ROAD, ALONG POINT ROAD, LEFT INTO AND ALONG BAY AND RETURN FROM TERMINAL POINT AT END OF POINT ROAD IN THE VICINITY OF SIGNAL ROAD, ALONG POINT ROAD, LEFT INTO AND ALONG BAY TERRACE, LEFT INTO AND ALONG VICTORIA EMBANKMENT, RIGHT INTO AND ALONG STANGER STREET, LEFT INTO AND ALONG ORDNANCE ROAD, RIGHT INTO PRIOR ROAD, ALONG PRIOR ROAD, LEFT INTO AND ALONG OLD FORT ROAD, INTO AND ALONG LEOPOLD STREET, LEFT INTO AND ALONG MARKET ROAD, LEFT INTO WARWICK AVENUE, RIGHT INTO WILLIAMS ROAD, INTO SYDNEY ROAD, LEFT INTO UMBILO ROAD, INTO SARNIA ROAD, LINK ROAD INTO EDWIN SWALES DRIVE 8610), RIGHT INTO SOUTH COAST ROAD, ALONG SOUTH COAST ROAD, RIGHT INTO GRIMSBY ROAD, INTO HIGGINSON HIGHWAY, ALONG HIGGINSON HIGHWAY LINK ROAD INTO ROAD 601 (ARENA PARK) ROAD 917 (MOORCROSS DRIVE), RIGHT INTO ROAD 917 (MOORCROSS DRIVE), RIGHT INTO ROAD 1101 (CROSSRNOOR DRIVE), ALONG CROSSMOOR DRIVE, RIGHT INTO GRANADA STREET, LEFT INTO KLAARWATER ROAD, LEFT INTO MR455 RIGHT INTO MR 85, LEFT INTO MR 468 TO TERMINAL POINT AT MARINPINE'S BUS DEPOT. ROUTE 21 - CIRCULAR SERVICE FROM CUTSHWAYO'S KRAAL ADJOINING JOE BHANAS FARM TO MALVERN SHOPPING CENTRE PERSONS AND THEIR PERSONAL FEFECTS.

FROM CUTSHWAYO'S KRAAL ADJOINING JOE BHANAS FARM TO MALVERN SHOPPING CENTRE PERSONS AND THEIR PERSONAL EFFECTS FROM CUTSHWAYO'S KRAAL ADJOINING JOE BHANA'S FARM ALONG MR518, 468, 85, 455, RIGHT INTO KLAARWATER ROAD, RIGHT INTO GRANADA STREET, LEFT INTO ROAD 1101, LEFT INTO 917, LEFT INTO RAMP INTO HIGGINSON HIGHWAY, LEFT OFF RAMP INTO ASTRAL DRIVE, ALONG ASTRAL DRIVE, ERICA AVENUE, CROSS BRIDGE (UMHLATUZANA RIVER) INTO GARRICK ROAD, (CAVENDISH RAILWAY STATION) TURN LEFT OVER RAILWAY BRIDGE, PROCEED ALONG GARRICK ROAD, TURN LEFT INTO STELLA ROAD, ALONG STELLA ROAD, TURN RIGHT INTO RIDLEY PARK ROAD, RIGHT INTO MAIN ROAD (MALVERN RAILWAY STATION) ALONG MAIN ROAD, INTO SARNIA ROAD, TURN RIGHT INTO STELLA ROAD, TURN LEFT GARRICK ROAT OVER RAILWAY BRIDGE, TURN RIGHT (CAVENDISH RAILWAY STATION) GARRICK ROAD, ACROSS BRIDGE (UMHLATUZANA RIVER) INTO ERICA AVENUE ASTRAL DRIVE, UNDER WESTCLIFF RAILWAY STATION BRIDGE, TURN RIGHT ONTO RAMP INTO HIGGINSON HIGHWAY, INTO ROADD11, TURN LEFT GARRICK ROAT INTO RAIN ROAD 17, TURN RIGHT (CAVENDISH RAILWAY STATION) GARRICK ROAD, ACROSS BRIDGE (UMHLATUZANA RIVER) INTO ERICA AVENUE ASTRAL DRIVE, UNDER WESTCLIFF RAILWAY STATION BRIDGE, TURN RIGHT ONTO RAMP INTO HIGGINSON HIGHWAY, INTO ROADD11, TURN RIGHT INTO RAMP INTO HIGGINSON HIGHWAY, INTO ROADD11, TURN RIGHT INTO RANDA STREET, LEFT INTO KLAARWATER LEFT INTO MA455, 85, 468, 518, TO TERMINUS AT CUTSHWAYO'S KRAAL ADJOINING JOE BHANA'S FARM. SUBJECT TO THE CONDITION THAT ON THE FORWARD TRIP TO MALVERN SHOPPING CENTRE NO PASSENGERS BE PICKED UP AFTER THE JUNCTION OF ROAD 601 AND ROAD 917 IS REACHED AND ON THE RETURN TRIP FROM MALVERN SHOPPING CENTRE NO PASSENGERS BE SET DOWN UNTIL THE OF ROAD 601 AND ROAD 917 IS REACHED.

OF BOAD 601 AND BOAD 917 IS REACHED

SUBJECT TO THE FURTHER CONDITION THAT APPLICANT OBTAINS PERMISSION FROM THE MUNICIPALITY TO OPERATE THE SERVICE BOUTE 22

MARIANNHILL TO DURBAN (FREEWAY EXPRESS) FROM MARINPINE BUS DEPOT IN MARIANNHILL ALONG MR 468, MR 85, HIGGINSON HIGHWAY, GRIMSBY ROAD, SOUTH COAST ROAD, BLAMEY ROAD, LINK ROAD INTO SOUTHERN FREEWAY, LINK ROAD INTO MOORE ROAD, MOORE ROAD, SYDNEY ROAD, WARWICK AVENUE INTO VICTORIA STREET BUS BANK

AND RETURN

FROM VICTORIA STREET BUS RANK ALONG WARWICK AVENUE, WILLIAMS ROAD, LINK ROAD INTO SOUTHERN FREEWAY, LINK ROAD INTO BLAMEY ROAD, SOUTH COAST ROAD, GRIMSBY ROAD, HIGGINSON HIGHWAY, MR5, MR 468, TO TERMINUS AT MARINPINE BUS DEPOT IN MARIANNHILL. ROUTE 23 MARIANNRIDGE TO POINT ROAD

MARIANNRIDGE TO POINT ROAD FROM THE CORNER OF NEPTUNE DRIVE AND MERCURY CRESCENT ALONG MERCURY CRESCENT, NEPTUNE DRIVE, MILKY WAY, LEFT, RIGHT INTO CENTRAL DRIVE, LEFT IN TO CARINA ROAD, RIGHT INTO GEMINI WAY, LEFT INTO MILKY WAY, LEFT INTO MARIANNHILL ROAD, RICHMOND ROAD, OLD MAIN ROAD, STAPLETON ROAD, LINK ROAD N3, R 103, JAN SMUTS HIGHWAY, WESTRIDGE OVERPASS BRIDGE, RAMSEY AVENUE, BEREA ROAD NORTH, OLD DUTCH ROAD, ALICE STREET, OLD FORT ROAD, PRINCE ALFRED STREET, CATO STREET, WINDER STREET, POINT ROAD TO AUTHORISEI TERMINUS AT END OF POINT ROAD NEAR SIGNAL ROAD. FROM TERMINAL POINT AT END OF POINT ROAD NEAR SIGNAL ROAD, ALONG POINT ROAD TO AUTHORISEI BAY TERRACE, VICTORIA EMBANKMENT, STANGER STREET, ORDINANCE ROAD, PRIOR ROAD, OLD FORT ROAD, LEOPOLD STREET, CANONGATE ROAD, BEREA ROAD, BEREA ROAD SOUTH, JAN SMUTS HIGHWAY, R103, GLIDE OFF INTO UNNAMED ROAD LEADING TO STAPLETON ROAD, STAPLETON ROAD, LEFT INTO OLD MAIN ROAD, RICHMOND ROAD, MARIANNHILL ROAD, RIGHT IN TO MILKY WAY, RIGHT INTO GEMINI WAY, LEFT INTO CARINA ROAD, RIGHT INTO CENTRAL DRIVE, LEFT INTO MILKY WAY, RIGHT INTO NEPTUNE DRIVE, RIGHT INTO MERCURY CRESCENT TO TERMINAL POINT IN NEFTUNE DRIVE A MERCURY CRESCENT. POINT IN NEPTUNE DRIVE AT MERCURY CRESCENT.

BOUTE 24

ROUTE 24 CUTSHWAYO'S KRAA L TO DURBAN (VICTORIA STREET BUS RANK) FROM CUTSHWAYO'S KRAAL ALONG MR518, 468, 85, 455, RIGHT INTO KLAARWATER ROAD, RIGHT INTO GRANADA STREET, LEFT INTO ROADI 101, LEFT INTO ROAD 917, ON RAMP INTO HIGGINSON HIGHWAY, GRIMSBY ROAD, LEFT INTO SOUTH COAST ROAD, LEFT INTO EDWIN SWALES DRIVE (**16** 10), RIGHT INTO LINK ROAD INTO SARNIA ROAD, CONGELLA ROAD, UMBILO ROAD, RIGHT INTO SYDNEY ROAD, WARWICK AVENUE, OLD DUTCH ROAD, ALICE STREET, RIGHT INTO MARKET ROAD, INTO VICTORIA BUS RANK AND RETURN FROM VICTORIA STREET BUS RANK, WARWICK AVENUE, WILLIAMS ROAD, CANBERRA ROAD, LEFT INTO SYDNEY ROAD, LEFT INTO GRIMSBY ROAD, HIGHINSON HIGHWAY, OFF RAMP INTO ROAD601/917, RIGHT INTO GRANADA STREET, LEFT INTO GRANADA STREET, LEFT INTO GRANADA STREET, LEFT INTO GRANADA STREET, BUS RANK, WARWICK AVENUE, OLD DUTCH ROAD, CANBERRA ROAD, LEFT INTO SYDNEY ROAD, LEFT INTO GRIMSBY ROAD, HIGHWAY, OFF RAMP INTO ROAD601/917, RIGHT INTO GRANADA STREET, LEFT INTO KLAARWATER ROAD, LEFT INTO GRANADA STREET, LEFT INTO KLAARWATER ROAD, LEFT INTO MR455, MR 85, MR 468, MR 518 TO CUTSHWAYO'S KRAAL CUTSHWAYO'S KRAAL.

ROUTE 25 A PARTY OF PERSONS WHO HAVE ORGANISED THEMSELVES INTO A GROUP, AND THEIR PERSONAL EFFECTS, FROM POINTS WITHIN A RADIUS OF

25KM (TWENTY-FIVE KILOMETRES) FROM MARIANNHILL POST OFFICE TO POINTS WITHIN THE REPUBLIC OF SOUTH AFRICA AND RETURN TO POINTS WITHIN A RADIUS OF 25KM (TWENTY-FIVE KILOMETRES) FROM MARIANNHILL POST OFFICE. SUBJECT: TO THE EXPLICIT CONDITION THAT THE CONVEYANCE OF SUCH A GROUP OF PERSONS MAY ONLY BE UNDERTAKEN IF SAME GROUP OF PERSONS UNDERTAKE THE FORWARD JOURNEY AND THE RETURN JOURNEY AS A PARTY FOR THE EXCLUSIVE MUTUAL PURPOSE TO ATTEND ONE



transport

Department: Transport Province of KwaZulu-Natal

OB MORE OF THE FOLLOWING OCCASIONS

GAZETTE

LGKZNG22-2021-SEP

REGION: ALL

(I) A WEDDING (II) A FUNERAL (III) A RELIGIOUS GATHERING (V) A PICNIC OF ANY OTHER SIMILAR FORM OF ORGANISED AMUSEMENT OR RECREATION (V) A PICNIC OF ANY OTHER SIMILAR FORM OF ORGANISED AMUSEMENT OR RECREATION RÓUTE 25 PERSONS WHO ARE IN POSSESSION OF VAL ID RAIL OR S.A RAILWAY ROAD TRANSPORT SERVICE TICKET AND PARCELS ON A VEHICLE HIRE BASIS ON BEHALF OF THE S.A RAILWAYS, ON ROUTES OR WITHIN AREAS COVERED BY PERMITS ISSUED TO THE S.A RAIL WAYS BY LOCAL ROAD TRANSPORTATION BOARDS, WITHIN THE PROVINCE OF NATAL. TRANSPORTATION BUARDS, WITHIN THE PROVINCE OF NATAL. ROUTE 26A FROM ST. WENDOLIN TO DURBAN VIA ESCOMBE FROM ST. WENDOLIN ALONG ST. WENDOLIN ROAD MR85 (M 1) MR 455 (M34), KLAARWATER ROAD, SHALLCROSS ROAD, BLUNDELL ROAD, MAIN ROAD, SARNIA ROAD, UMBILO ROAD, SYDNEY ROAD, WARWICK AVENUE INTO VICTORIA STREET. AND RETURN FROM VICTORIA STREET BUS RANK INTO WARWICK AVENUE, WILLIAM ROAD, SYDNEY ROAD, UMBILO ROAD, SARNIA ROAD , MAIN ROAD ROUTEN FROM VICTORIA STREET BUS RANK INTO WARWICK AVENUE (M44) MR856 (M41) STONEY ROAD, UMBILO ROAD, SARNIA ROAD , MAIN ROAD, BLUNDELL ROAD, SHALLCROSS ROAD, KLAARWATER ROAD, MR455 (M34) MR85 (M 1) ST, WENDOLIN ROAD, ROUTE 26B BREDASFONTEIN TO DURBAN FROM BREDASFONTEIN ALONG D 72, D561, 2M 65, EASTERLY DIRECTION KNOWN AS MNTANONTENENGAYO, PASS CLIFTON HEIGHTS STORE, ALONG 2016 KNOWN AS ZWELIBONUU PASS MKHIZE STORE PASS AMADUNGE BOTTLE STORE WERE WE MEET UMLAAS BRIDGE RIGHT MR518, MR 468, M1, UNNAMED ROAD, KLAARWATER ROAD, GRANADA STREET, CROSSMOOR DRIVE, MOORCROSS DRIVE, LINK ROAD, HIGGINSON HIGHWAY, GRIMSBY ROAD, SOUTH COAST ROAD, EDWIN SWALES DRIVE, UMBILO ROAD, GALE STREET, WARWICK AVENUE TO VICTORIA BUS TERMINAL AND RETURN VIA THE SAME ROUTE. ROUTE 27 ROUTE 27 FROM ST. WENDOLIN TERMINUS ALONG ST. WENDOLIN ROAD, MR85, MARIANNHILL ROAD, WESTMEAD ROAD, CIRCUIT ROAD, CLARK ROAD, MOSS ROAD. ALEXANDRA ROAD, TRAFFORD ROAD, GILLITTS ROAD, RICHMOND ROAD, OLD MAIN ROAD, ANDERSON ROAD, STANFIELD LANE, HILL STREET BUS TERMINUS, HILL STREET, ANDERSON ROAD, OLD MAIN ROAD, CROMPTON ROAD, SHEPSTONE ROAD, OTTO VOLEK ROAD, VALLEY VIEW ROAD, ESCOM ROAD, CHELSEA ROAD, BLASE ROAD, TO AT NOTEX FACTORY IN BLASE ROAD. AND RETURN FROM NOTEX FACTORY IN BLASE ROAD, ALONG BLASE ROAD, CHELSEA AVENUE, ESCOM ROAD, VALLEY VIEW ROAD, OTTO VOLEK ROAD, SHEPSTONE ROAD, CROMPTON STREET, OLD MAIN ROAD, ANDERSON ROAD, STANFIELD ROAD, HILL STREET BUS RANK, HILL STREET, ANDERSON ROAD, OLD MAIN ROAD, RICHMOND ROAD, ALEXANDRA ROAD, MALCOLM ROAD, CIRCUIT ROAD, WESTMEAD ROAD, MARIANNHILL ROAD, MR 85, ST WENDOLIN ROAD TO TERMINUS AT ST WENDOLIN. ROUTE 28 ROUTE 28 KLAARWATER TOWNSH IP ALONG KLAARWATER ROAD, MR85, MARIANNHILL ROAD, WESTMEAD ROAD, CIRCUIT ROAD, CLARK ROAD, MOSS ROAD, ALEXANDRA ROAD, TRAFFORD ROAD, GILLITTS ROAD, RICHMOND ROAD, OLD MAIN ROAD, ANDERSON ROAD, STANFIELD ROAD, HILL STREET TERMINUS, HILL STREET, ANDERSON ROAD, OLD MAIN ROAD, CROMPTON ROAD, SHEPSTONE ROAD, OTTO VOLEK ROAD, VALLEY VIEW ROAD, ESCOM ROAD, CHELSEA AVENUE, BLASE ROAD, TO TERMINUS AT NOTEX FACTORY IN BLASE ROAD. AND RETURN FROM NOTEX FACTORY IN BLASE ROAD, ALONG BLASE ROAD, CHELSEA AVENUE, ESCOM ROAD, VALLEY VIEW ROAD, OTTO VOLEK ROAD, SHEPSTONE ROAD, CROMPTON STREET, OLD MAIN ROAD, ANDERSON ROAD, STANFIELD ROAD, HILL STREET TERMINUS, HILL STREET, ANDERSON ROAD, OLD MAIN ROAD, RICHMOND ROAD, ALEXANDRA ROAD, ALBERT ROAD, MALCOLM ROAD, CIRCUIT ROAD, WESTMEAD ROAD, MARDIANDHUL POAD NR 95 (MARDING TO TERMINUS AT KIAADWATER DOAD DA LEXANDRA ROAD, ALBERT ROAD, MALCOLM ROAD, CIRCUIT ROAD, WESTMEAD ROAD, AND RETURN UL POAD NR 95 (MARDING TO TERMINUS AT NOTEX FACTORY IN BLASE ROAD, CHELSEA AVENUE, BODY AND ROAD, OLD MAIN ROAD, RICHMOND ROAD, ALEXANDRA ROAD, ALBERT ROAD, MALCOLM ROAD, CIRCUIT ROAD, WESTMEAD ROAD, AND RESTING ROAD, DAR 95 (MARDING TO TERMINUS AT MARDING THE AT KIAADWATER DOAD DANG AND ROAD, MENTREAT TOWNSHING AND WESTMEAD ROAD, ALBERT ROAD IN KIAADWATER TOWN DAND AND WESTMEAD ROAD, MARDING AND HEAD AND TEX FACTORY IN BLADEWATER TOWN DAY AND ROAD. MABIANNHILL ROAD. MR 85. KLAARWATER ROAD TO TERMINUS AT KLAARWATER ROAD IN KLAARWATER TOWNSHIP KWA NDENGEZI TO PINETOWN AND NEW GERMANY KWA NDENGEZI TO PINETOWN AND NEW GERMANY FROM KWA NDENGEZI STARTING POINT OPPOSITE KWA NDENGEZI SHOPPING CENTRE ALONG UNNAMED ROAD FOR APPROXIMATEL%.0 KILOMETRES, TURN LEFT INTO ROAD 518 PROCEED ALONG ROAD 518, PASS LINDA STORE AT JUNCTION OF ROAD559 TURN RIGHT VIA ST. XAVIER SCHOOL ALONG ROAD 559, TURN LEFT INTO MI VIA ST MARY'S HOSPITAL, MARIANNHILL ROAD, WESTMEAD ROAD, RIGHT INTO CIRCUIT ROAD, RIGHT INTO CLARK ROAD, RIGHT INTO A LEXANDRA ROAD, LEFT INTO MI ROAD, OLD MAIN ROAD, ANDERSON ROAD, STANFIELD LANE, INTO HILL STREET BUS TERMINUS INTO HILL STREET, ANDERSON ROAD, RIGHT INTO OLD MAIN ROAD, LEFT GLENRIDGE ROAD, LAUTH ROAD, LEFT INTO CROMPTON LEFT SHEPSTONE ROAD, RIGHT BLASE AVENUE, RIGHT CHELSEA AVENUE, TO TERMINAL POINT IN CHELSEA AVENUE, (OPPOSITE NOTEX FACTORY). RETHRN FOM NOTEX FACTORY IN CHELSEA AVENUES LEFT INTO ESCOM ROAD, PINESIDE ROAD, RIGHT INTO ST JOHNS AVENUE, LEFT INTO CROMPTON STREET, RIGHT INTO LAUTH ROAD, LEFT INTO GLENRIDGE ROAD, RIGHT INTO OLD MAIN ROAD, LEFT INTO ANDERSON ROAD, LEFT INTO STANFIELD LANE, INTO HILL STREET BUS TERMINUS, INTO HILL STREET, ANDERSON ROAD, LEFT INTO OLD MAIN ROAD, M, RIGHT INTO ALEXANDRA ROAD, LEFT INTO ALBERT ROAD, RIGHT INTO MALCOLM ROAD, LEFT INTO CIRCUIT ROAD, LEFT INTO WESTMEAD ROAD, RIGHT INTO MLEXANDRA ROAD, STARY'S HOSPITAL, MARIANNHILL ROAD, RIGHT INTO ROAD 559 VIA ST XAVIER SCHOOL LEFT INTO ROAD518 PASS LINDA STORE RIGHT INTO KWA NDENGEZI TOWNSHIP, ALONG TOWNSHIP FOR APPROXIMATELY4.0 KILOMETRES TO TERMINUS AT KWA NDENGEZI SHOPPING CENTRE. ROUTE 30 PERSONS AND THEIR PERSONA L EFFECTS PERSONS AND THEIR PERSONA LEFECTS KWA NDENGEZI TO PINETOWN AND RETURN FORWARD JOURNEY FROM KWA NDENGEZI (STARTING POINT OPPOSITE KWA NDENGEZI SHOPPING CENTRE) (MAGISTERIAL DISTRICT OF PINETOWN) ALONG UNNAMEDA, 0 KILOMETRES, TURN RIGHT ONTO ROAD 518 PROCEED ALONG ROAD 518 TO ROAD 468, PROCEED ALONG ROAD 468 TO THE JUNCTION WITH ROAD 85, TURN LEFT ONTO ROAD 85 CONTINUE ALONG ROAD 85 PAST THE JUNCTION OF ROAD 559, PROCEEDING ALONG ROAD 85, MARIANNHLL ROAD, RICHMOND ROAD, WESTERN INTERCHANGE AND OLD MAIN ROAD, FROM OLD MAIN ROAD TURN RIGHT INTO ANDERSON STREET TURN LEFT INTO STANFIELD LANE TO THE HILL BUS RANK. FRUNN JOURNEY FROM HILL STREET BUS RANK TURN RIGHT INTO HILL STREET AND RIGHT INTO ANDERSON STREET, FROM ANDERSON STREET TURN LEFT INTO OLD MAIN ROAD FOLLOW FORWARD JOURNEY IN REVERSE. ALTERNATE FORWARD JOURNEY FROM KWA NDENGEZI STARTING POINT OPPOSITE KWA NDENGEZI SHOPPING CENTRE (MAGISTERIAL DISTRICT OF PINETOWN) ALONG UNNAMED FROM THE STARTING POINT IN CHELSEA AVENUE LEFT ESCOM BOAD PINESIDE AVENUE BIGHT ST. JOHN'S AVENUE LEFT CROMPTON STREFT FROM THE STARTING POINT IN CHELSEA AVENUE, LEFT ESCOM HOAD, PINESIDE AVENUE, RIGHT ST. JOHN'S AVENUE, LEFT CHOMPTON STREET, RIGHT LAUTH ROAD. LEFT GLENUGIE ROAD, LEFT GLENUGIE AVENUE, RIGHT OLD MAIN ROAD, LEFT ANDERSON STREET, LEFT STANSFIELD LANE, RIGHT INTO HILL STREET BUS RANK, FROM HILL STREET BUS RANK TURN RIGHT INTO HILL STREET, RIGHT INTO ANDERSON STREET, FROM ANDERSON STREET TURN LEFT INTO OLD MAIN ROAD, VIA WESTERN INTER-CHANGE AND RICHMOND ROAD TO SWANSFIELD ROAD, TURN RIGHT INTO SWANSFIELD ROAD, LEFT INTO OLD MAIN ROAD, VIA WESTERN INTER-CHANGE AND RICHMOND ROAD TO SWANSFIELD ROAD, TURN RIGHT INTO SWANSFIELD ROAD, LEFT INTO AUBREY ROAD TO JUNCTION OR AUBREY ROAD AND RICHMOND ROAD TURN LEFT INTO GLITTS ROAD AND AND LEFT INTO SWANSFIELD ROAD, LEFT INTO AUBREY ROAD TO JUNCTION OF SWANSFIELD ROAD AND RICHMOND FOAD TO SWANSFIELD ROAD AND AND LEFT

CONTINUES ON PAGE 130 OF BOOK 2

Printed by and obtainable from the Government Printer, Bosman Street, Private Bag X85, Pretoria, 0001. Contact Centre Tel: 012-748 6200. eMail: info.egazette@gpw.gov.za Publications: Tel: (012) 748 6053, 748 6061, 748 6065

This gazette is also available free online at www.gpwonline.co.za



KwaZulu-Natal Province KwaZulu-Natal Provinsie Isifundazwe saKwaZulu-Natali

Provincial Gazette • Provinsiale Koerant • Igazethi Yesifundazwe


(Registered at the post office as a newspaper) • (As 'n nuusblad by die poskantoor geregistreer) (Irejistiwee njengephephandaba eposihhovisi)

Vol: 15

PIETERMARITZBURG 28 OCTOBER 2021 28 OKTOBER 2021

No: 2331

PART 2 OF 2



a



Department: Transport Province of KwaZulu-Natal GAZETTE LGKZNG22-2021-SEP

REGION: ALL

RICHMOND ROAD, TURN RIGHT INTO RICHMOND ROAD AND PROCEED ALONG RICHMOND ROAD TO JUNCTION OF RICHMOND ROAD AND RIGHT INTO ALEXANDER ROAD, TURN RIGHT INTO ALEXANDER ROAD TURN LEFT INTO ALBERT ROAD, RIGHT INTO MALCOLM ROAD TO JUNCTION OF MALCOLM ROAD, TURN LEFT INTO CIRCUIT ROAD TO JUNCTION OF CIRCUIT ROAD AND WESTMEAD ROAD TURN LEFT INTO WESTMEAD ROAD AND

MARIANNHILL ROAD. TURN RIGHT INTO ROAD 468 AND PROCEED ALONG ROAD 468 WHICH BECOMES ROAD 518 PROCEED ALONG ROAD 518 TO KWA NDENGEZI TURN RIGHT INTO ROAD 468 AND PROCEED ALONG ROAD 468 WHICH BECOMES ROAD 518 PROCEED ALONG ROAD 518 TO KWA NDENGEZI TOWNSHIP TURN OFF, TURN LEFT INTO UNNAMED ROAD AND PROCEED ALONG APPROXIMATELY4.0 KILOMETRES OF UNNAMED ROAD TO STARTING POINT OPPOSITE KWA NDENGEZI SHOPPING CENTRE.

ROUTE 32

PERSONS AND THEIR PERSONAL EFFECTS FROM KWA NDENGEZI TOWNSHIP TO MPUMALANGA COURT HOUSE AND RETURN

ROUTE DESCRIPTION

HOUTE DESCHIPTION FROM KWA NDENGEZI TOWNSHIP ALONG MAIN KWA NDENGEZI ROAD VIA LINDA STORE TO INTERSECTION OF PROVINCIAL ROAD559 THEN LEFT IN PR 559, PROCEED WITH PR 559 UNTIL INTERSECTION OF PR 559 WITH PR 454 THEN RIGHT ALONG PR 454 UNTIL INTERSECTION WITH NATIONAL ROAD N3, TUBN LEFT INTO N3 AND PROCEED ALONG THIS ROAD UNTIL THE HAMMERSDALE TURN-OFF THEN LEFT INTO PR385 TO HAMMERSDALE, PROCEED ALONG THIS ROAD UNTIL KELLY ROAD TURN-OFF, THEN LEFT INTO KELLY ROAD BUS RANK, BACK ALONG KELLY ROAD AND THEN LEFT INTO PR385, PROCEED ALONG THIS ROAD UNTIL THE MPUMALANGA TURN-OFF, THEN LEFT UNTIL MPUMALANGA MAGISTRATES COURT AND RETURN ALONG THE SAME ROUTE.

ROUTE 33

TEOM KRANSKLOO F FARM DURBAN (WINTERTON) VIA CLAIRMONT ROAD (WYEBANK) FIELDS HILL 1613 PINETOWN, OLD MAIN ROAD, ANDERSON ROAD, HILL STREET BUS RANK, ANDERSON ROAD, OLD MAIN ROAD, STAPLETON ROAD, JAN SMUTS HIGHWAY, WESTERN FREEWAY B, SUBJECT TO THE RESTRICTION THAT ON JOURNEYS FROM KRANSKLOOF NO PASSENGERS BE PICKED UP AT ANY POINT WITHIN HALF A MILE FROM WYEBANK RAIWAY STATION AND ON JOURNEYS TO KRANSKLOOF NO PASSENGERS BE SET DOWN AT ANY POINT WITH IN HALF A MILE FROM WYEBANK RAILWAY STATION .

ROUTE 35 MARIANNHILL -SOLDIERS WAY BUS RANK FROM CUTSHWAYO KRAAL ALONG MF518, MR 468, MR 85, MR455, KLAARWATER ROAD, GRANADA STREET, CROSSMOOR DRIVE, MOORCROSS DRIVE,

HIGGINSON HIGHWAYO KHAAL ALONG MHD18, MH 489, MH 489, MH 459, MH459, KLAAHWATEH ROAD, GHANADA STHEET, CHOSSMOOR DHIVE, MOORCHOSS DHIVE HIGGINSON HIGHWAYO KHAAL ALONG NOAST ROAD, EDWIN SWALES DRIVE (H610) LINK ROAD INTO SARNIA ROAD, UMBI LO ROAD, SYDNEY ROAD, WARWICK AVENUE, AL ICE STREET, SOLDIERS WAY BUS RANK. AND RETURN FROM SOLDIERS WAY BUS RANK ALONG QUEEN STREET, FIELD STREET, LEOPOLD STREET, MARKET ROAD, WARWICK AVENUE, WILLIAM ROAD, SYDNEY ROAD, UMBILO ROAD, SARNIA ROAD, EDWIN SWALES DRIVE (H610) SOUTH COAST ROAD, GRIMSBY ROAD, HIGGINSON HIGHWAY, LINK ROAD INTO MOORCROSS DRIVE, CROSSMOOR DRIVE, GRANADA STREET, KLAARWATER ROAD, MR455, MR 85, MR 468, MR 518 TO TERMINUS AT CUTSHWAYO KRAAL.

ALTERNATIVELY SOLDIERS WAY BUS RANK, QUEEN STREET, RUSSEL STREET, LEOPOLD STREET, MARKET ROAD, WARWICK AVENUE.

OR SOLDIERS WAY, QUEEN STREET, ALBERT STREET, LEOPOLD STREET, MARKET ROAD, WARWICK AVENUE

FOOLD SO FROM DURBAN (VICTORIA STREET BUS RANK) TO WELBEDACHT (BHANA'S STORE) AND RETURN VIA WARWICK AVENUE, GALE STREET ALTERNATIVELY SYDNEY, UMBILO, STELLA, CARRICK, WELBEDACHT ROAD TO OUTER TERMINAL.

FROM BHANA'S STORE (WELBEDACHT) AND ROAD 751 AND ROAD 918 AND ALTERNATIVELY ROAD901 AND ROAD 601, AND INTO HIGGINSON HIGHWAY AND INTO A PORTION OF ERICA AVENUE, ALTERNATIVELY, FALCON STREET, SYRINGA AVENUE, FINCH STREET, AND ERICA ROAD (STOR/CARRICK ROAD, STELLA ROAD, UMBILO ROAD, CONGELLA ROAD, ALTERNATIVELY GALE STREET, WARWICK AVENUE AND INTO VICTORIA STREET BUS RANK EXTENSION AND RETURN VIA THE ABOVE MENTIONED ROUTES.

BOUTE 38 FROM BHANA'S STORE (WELBEDACHT) TO DURBAN VIA ROAD 915, AND ROAD 918 AND 917 AND ALTERNATIVELY ROAD901 AND 601 INTO HIGGINSON HIGHWAY, GRIMSBY ROAD, SOUTH COAST ROAD, EDWIN SWALES DRIVE, SARNIA ROAD, UMBILO, CONGELLA ROAD ALTERNATIVELY, GALE STREET, SYDNEY ROAD, WARWICK AVENUE, AND VICTORIA STREET BUS RANK EXTENSION AND RETURN VIA THE ABOVE-MENTIONED ROUTES.

SYDNEY ROAD, WARWICK AVENUE, AND VICTORIA STREET BUS RANK EXTENSION AND RETURN VIA THE ABOVE-MENTIONED ROUTES. ROUTE 39 FROM VICTORIA BUS RANK INTO WARWICK AVENUE, WILLIAMS ROAD, SYDNEY ROAD, UMBILO ROAD, CONGELLA ROAD, SARNIA ROAD, ACCESS ROAD, INTO EDWIN SWALES DRIVE, SOUTH COAST ROAD, GRIMSBY ROAD, HIGGINSON HIGHWAY, ACCESS ROAD INTO MOORCROSS DRIVE, CROSSMOOR DRIVE, GRANADA STREET, KLAARWATER ROAD, MR455, MR85, MARIANNHILL ROAD, RICHMOND ROAD, OLD MAIN ROAD, ANDERSON ROAD, STANFIELD LANE INTO HILL STREET BUS RANK, AND RETURN FROM HILL STREET BUS RANK INTO HILL STREET, ANDERSON ROAD, OLD MAIN ROAD, RICHMOND ROAD, MARIANNHILL ROAD, MR 85, MR 455, KLAARWATER ROAD, GRANADA STREET, CROSSMOOR DRIVE, LEFT INTO MOORCROSS DRIVE, ACCESS ROAD, INTO HIGGINSON HIGHWAY, GRIMSBY ROAD, SOUTH COAST ROAD, EDWIN SWALES DRIVE, ACCESS ROAD INTO SARNIA ROAD DRIVE, ACCESS ROAD, INTO HIGGINSON HIGHWAY, GRIMSBY ROAD, SOUTH COAST ROAD, EDWIN SWALES DRIVE, ACCESS ROAD INTO SARNIA ROAD UMBILO ROAD, SYDNEY ROAD, WARWICK AVENUE INTO VICTORIA BUS RANK. BOUTE 40

ROUTE 40 FROM TERMINUS IN INTAKE (MOTALA STORE) ALONG INTAKE ROAD, DEMAT ROAD, (PIILAY ROAD), PEARL ROAD, THORNTREE AVENUE, SAVANNA ROAD, ACCESS ROAD, MR 85, HIGGINSON HIGHWAY, GRIMSBY ROAD, SOUTH COAST ROAD, EDWIN SWALES DRIVE (RE10), LINK ROAD INTO SARNIA ROAD, UMBILO ROAD, SYDNEY ROAD, WARWICK AVENUE, ALICE STREET, OLD FORT ROAD, PRINCE ALFRED STREET, CATO STREET, WINDER STREET POINT ROAD, TO AUTHORISED TERMINUS AT THE END OF POINT ROAD NEAR SIGNAL ROAD. FROM TERMINAL AT POINT AT THE END OF SIGNAL ROAD ALONG POINT ROAD, BAY TERRACE, VICTORIA EMBANKMENT, STANGER STREET, ORDINANCE ROAD, LEOPOLD STREET, WARWICK AVENUE, WILLIAMS ROAD, SYDNEY ROAD, UMBILO ROAD, SARNIA, LINK ROAD INTO EDWIN SWALES DRIVE. (R610), SOUTH COAST ROAD, GRIMSBY ROAD, HIGGINSON HIGHWAY, MR85, ACCESS ROAD, SAVANNA DRIVE, THORNTREE AVENUE, PEARL ROAD, DEMAT ROAD (PILLAY ROAD), INTAKE TO TERMINUS AT MOTAL A STORE INTAKE TERMINUS AT MOTALA STORE INTAKE. BOUTE 41

ST. MARY'S HOSPITAL TO POINT ROAD

ST. MARY'S HOSPITAL TO POINT HOAD FROM TERMINAL POINT AT ST. MARY'S HOSPITAL ALONG UNNAMED ROAD, MRB5, MARIANNHILL ROAD, RICHMOND ROAD, OLD MAIN ROAD, ANDERSON ROAD, STANFIELD LANE, HILL STREET BUS RANK, INTO HILL STREET BUS RANK, ANDERSON ROAD, OLD MAIN ROAD, STAPLETON ROAD, LINK ROAD INTO N3. R103, JAN SMUTS HIGHWAY, WESTRIDGE OVERPASS BRIDGE, RAMSEY AVENUE, BEREA ROAD NORTH, OLD DUTCH ROAD, CENTENARY ROAD, MANSFIELD ROAD, WINTERTON WALK BUS RANK, MANSFIELD ROAD, CENTENARY ROAD, ALICE STREET, OLD FORT ROAD, NMR

AVENUE, SOMTSEU ROAD, STANGER STREET, PRINCE ALFRED STREET, CATO STREET, WINDER STREET, POINT ROAD, ALCE STREET, OLD FORT ROAD, MWR AVENUE, SOMTSEU ROAD, STANGER STREET, PRINCE ALFRED STREET, CATO STREET, WINDER STREET, POINT ROAD TO TERMINAL POINT AT END C POINT ROAD IN THE VICINITY OF SIGNAL ROAD. AND RETURN FROM TERMINAL POINT ALONG POINT ROAD, BAY TERRACE, VICTORIA EMBANKMENT, STANGER STREET, SOMTSEU ROAD, NMR AVENUE. WALNUT ROAD, ORDINANCE ROAD, PRIOR ROAD, OLD FORT ROAD, LEOPOLD STREET, CANONGATE ROAD, BEREA ROAD, BEREA ROAD, SOUTH, JAN SMUTS HIGHWAY. R103, N3, GLIDE OFF INTO UNNAMED ROAD LEADING TO STAPLETON ROAD, OLD MAIN ROAD, ANDERSON ROAD, STANFIELD LANE, HILL STREET BUS RANK, HILL STREET, ANDERSON ROAD, OLD MAIN ROAD, RICHMOND ROAD, MARIANNHILL ROAD, MB5, TO TERMINUS AT ST. MARY'S HOSPITAL.

ROUTE 42 FROM CORNER OF NEPTUNE DRIVE AND MERCURY CRESCENT ALONG MERCURY CRESCENT, NEPTUNE DRIVE, MILKY WAY, RIGHT INTO CENTRAL DF FROM CORNER OF NEPTUNE DRIVE AND MERCURY CRESCENT ALONG MERCURY CRESCENT, NEPTUNE DRIVE, MILKY WAY, RIGHT INTO CENTRAL DF FROM CORNER OF NEPTUNE DRIVE AND MERCURY CRESCENT ALONG MERCURY CRESCENT, NEPTUNE DRIVE, MILKY WAY, RIGHT INTO CENTRAL DF VE, LEFT INTO CARINA ROAD, RIGHT INTO GEMINI WAY, LEFT INTO MILKY WAY, RIGHT INTO MARIANNHILL ROAD, MBS, HIGGINSON HIGHWAY, GRIMSBY ROAD, SOUTH COAST ROAD, EDWIN SWALES DRIVE (R610), ACCESS ROAD INTO SARNIA ROAD, UMBILO ROAD, SYDNEY ROAD, WARWICK AVENUE, ALICE STREET, OLD FORT ROAD, NMR AVENUE, SOMTSEU ROAD, STANGER STREET, PRINCE ALFRED STREET, CATO STREET, WINDER STREET, POINT ROAD, TO TERMINAL POINT AT THE END OF POINT ROAD IN THE VICINITY OF SIGNAL ROAD. RETURN FROM TERMINAL POINT IN POIN ROAD IN THE VICINITY OF SIGNAL ROAD, POINT ROAD, BAY TERRACE, VICTORIA EMBANKMENT, STANGER STREET, SOMTSEU ROAD, NMR AVENUE, WALNUT ROAD, ORDINANCE ROAD, LEOPOLD STREET, WARWICK AVENUE. WILLIAMS ROAD, SYDNEY ROAD, UMBILO ROAD, SARNIA ROAD, ACCESS ROAD INTO EDWIN SWALES DRIVE (R610) SOUTH COAST ROAD, GRIMSBY ROAD, HIGGINSON HIGHWAY, M R85, MARIANNHILL ROAD, MILKY WAY, RIGHT INTO GEMINI WAY, LEFT INTO CARINA ROAD, RIGHT INTO CENTRAL DRIVE, LEFT INTO MILKY WAY, RIGHT INTO NEPTUNE DRIVE, RIGHT INTO MERCURY CRESCENT TO TERMINAL POINT IN NEPTUNE DRI VE AT MERCURY CRESCENT.

CRESCENT.

ROUTE 43 HILLVIEW - SHALLCROSS - DURBAN





Department: Transport Province of KwaZulu-Natal

GAZETTE LGKZNG22-2021-SEP

REGION: ALL

SHALLCROSS-DURBAN

SHALLCROSS-DUHBAN KLAARWATER ROAD, WINGEN WALK, RAS DASHAN STREET, HILLVIEW DRIVE, CHILTERN DRIVE, SHALLCROSS ROAD, BLUNDELL ROAD, MAIN ROAD, SARNIA ROAD, UMBILO ROAD, BEREA ROAD, WEST STREET, BRICKHILL ROAD, PINE STREET TO TERMINUS IN PINE STREET, PINE STREET ALONG PINE STREET, FIELD STREET, COMMERCIAL ROAD, PINE STREET, BRICKHILL ROAD, SMITH STREET, SYDNEY ROAD, UMBILO ROAD, SARNIA ROAD, MAIN ROAD, BLUNDELL ROAD, SHALLCROSS ROAD, CHILTERN ROAD, HILLVIEW ROAD, RAS DASHAN STREET, WINGEN WALK TO TERMINUS KLAARWATER ROAD. ROUTE 51

PINETOWN - DURBAN

FROM HILL STREET BUS TERMINUS ALONG HILL STREET ANDERSON ROAD, OLD MAIN ROAD, STAPLETON ROAD, R613, N3, R103, JAN SMUTS HIGHWAY, BRICKFIELD ROAD, TILLS CRESCENT, N3, BEREA ROAD, OLD DUTCH ROAD, ALICE STREET , MARKET ROAD INTO VICTORIA BUS RANK. ALTERNATIVELY

NS, WESTERN FREEWAY, OFF RAMP RAMSEY AVENUE, BEREA ROAD NORTH, CLEAVER ROAD BRIDGE, BEREA ROAD, WEST STREET, POINT ROAD, ROCHESTER STREET, GILLESPIE STREET, PRINCE STREET TO TERMINUS IN BELL STREET. RETURN

BELL STREET, ERSKINE TERRACE, RUTHERFORD STREET, POINT ROAD, WEST STREET, FAREWELL STREET, SMITH STREET, BEREA ROAD, & GLIDE OFF RAMP INTO BRICKFIELD ROAD, JAN SMUTS HIGHWAY, R103, N3, R613, STAPLETON ROAD, OLD MAIN ROAD, ANDERSON ROAD, STANFIELD LANE INTO HILL STREET BUS RANK.

INTO HILL STREET DUS RAINS. RETURN VICTORIA STREET RANK INTO WARWICK AVENUE, CANONGATE ROAD, WESTERN FREEWAY, **13**, OFF RAMP INTO BRICKFIELD ROAD, JAN SMUTS HIGHWAY, R103, N3, R613, STANFIELD LANE INTO HILL STREET BUS RANK.

ROUTE 52

SHALLCROSS- DURBAN KLAARWATER ROAD, WINGEN WALK, RAS DASHAN STREET, HILLVIEW DRIVE, CHILTERN DRIVE, SHALLCROSS ROAD, BLUNDELL ROAD, MAIN ROAD, SARNIA ROAD UMBILO ROAD, BEREA ROAD, WEST STREET, BRICKHILL ROAD, PINE STREET, TO TERMINUS IN PINE STREET, ALONG PINE STREET, FIELD STREET, COMMERCIAL ROAD, PINE STREET, BRICKHILL ROAD, SMITH STREET, SYDNEY ROAD, UMBILO ROAD, SARNIA ROAD, MAIN ROAD, BLUNDELL ROAD, SHALLCROSS ROAD, CHILTERN ROAD, HILLVIEW ROAD, RAS DASHAN STREET, WINGEN WALK TO TERMINUS KLAARWATER ROAD. ROUTE 53

OUTWARD

FROM TERMINAL POINT AT INTERSECTION OF PROGRESS PLACE AND DEMAT ROAD, ALONG DEMAT MUD, RIGHT INTO THORNTREE.

ALTERNATIVELY ALONG THORNTREE DRIVE INTO SAVANNAH DRIVE LEFT INTO MEADOW ROAD RIGHT INTO PEARL ROAD, ALONG PEARL ROAD RIGHT INTO GRASSLANDS AVENUE, ALONG GRASSLAND AVENUE RIGHT INTO MEADOW ROAD, ALONG MEADOW ROAD, ALONG MEADOW ROAD, ALONG MEADOW ROAD RIGHT INTO M, ALONG MI RIGHT INTO M34 ALONG M34 RIGHT INTO WINGEN WALK, ALONG WINGEN WALK RIGHT INTO RAS DASHAN STREET, ALONG RAS DASHAN STREET, LEFT INTO HILLVIEW DRIVE INTO CHILTERN DRIVE RIGHT INTO SHALLCROSS ROAD, ALONG SHALLCROSS ROAD.

HILDIVEW DRIVE INTO CHIETERIA DRIVE RIGHT INTO SHALLCROSS ROAD, ALONG SHALLCROSS ROAD. ALTERNATIVELY LINK ROAD, HIGGINSON HIGHWAY, KLAARWATER ROAD, LEFT GRANADA STREET, LEFT CROSSMOOR DRIVE, LEFT MOORCROSS DRIVE, LINK ROAD INTO HIGGINSON HIGHWAY, GRIMSBY ROAD LEFT INTO SOUTH COAST ROAD LEFT INTO EDWIN SWALES DRIVE, LINK ROAD TO JUNCTION WITH SARNIA ROAD, TO JUNC TION WITH UMBILO ROAD, ALONG UMBILO ROAD TO JUNCTION WITH BEREA ROAD, ALONG BEREA ROAD TO JUNCTION WITH WARWICK AVENUE, ALONG WARWICK AVENUE INTO VICTORIA BUS RANK. ALTERNATIVELY

WARWICK AVENUE, ALICE STREET, GREY STREET, COMMERCIAL ROAD, SOLDIERS WAY, GARDINER STREET, WEST STREET, STANGER STREET, PINE STREET, TO TERMINUS IN PINE STREET. ALTERNATIVELY

WARWICK AVENUE, ALICE STREET, OLD FORT ROAD, BRICKHILL ROAD, PINE STREET INTO PINE STREET TERMINUS.

PINE STREET, FIELD STREET, QUEEN STREET, RUSSEL STREET, LEOPOLD STREET, WARWICK AVENUE, INTO VICTORIA BUS RANK, WARWICK AVENUE SYDNEY ROAD, UMBILO ROAD, LINK ROAD INTO EDWIN SWALES DRIVE, SOUTH COAST ROAD, GRIMSBY ROAD, HIGGINSON HIGHWAY AND FOLLOW FORWARD JOURNEY IN REVERSE TO TERMINAL TO SAVANNA PARK.

ROUTE 54 FROM KWA NDENGEZI SHOPPING CENTRE (MAGISTERIAL DISTRICT OF PINETOWN) ALONG UNNAMED ROAD IN THE TOWNSHIP OF KWA NDENGEZI RIGHT INTO MR518, 468, 85, 455 KLAARWATER ROAD, GRANADA STREET, CROSSMOOR DRIVE, MOORCROSS DRIVE, HIGGINSON HIGHWAY, GRIMSBY ROAD, SOUTH COAST ROAD, EDWIN SWALES DRIVE, SARNIA ROAD, UMBILO ROAD, BEREA ROAD, WEST STREET, STANGER STREET TO TERMINUS IN PINE STREET.

RETURN

PINE STREET TERMINUS ALONG PINE STREET, ALBERT STREET, QUEEN STREET, RUSSEL STREET, LEOPOLD STREET, MARKET ROAD, WARWICK PINE STREET TERMINUS ALONG PINE STREET, ALBERT, ALBERT, STREET, GUSSEL STREET, LEOPOLD STREET, MARKET HOAD, WARWICK AVENUE, VICTORIA BUS RANK, WARWICK AVENUE, SYDNEY ROAD, UMBILO ROAD, SARNIA ROAD, LINK ROAD INTO EDWIN SWALES DRIVE, SOUTH COAST ROAD, GRIMSBY ROAD, HIGGINSON HIGHWAY, LINK ROAD INTO MOORCROSS DRIVE, CROSSMOOR DRIVE, GRANADA STREET, KLAARWATER ROAD, MR 455, MR85 MR468, MR 518 INTO KWA NDENGEZI TOWNSHIP TO KWA NDENGEZI SHOPPING CENTRE, DRIVE, SOUTH COAST ROAD, GRIMSBY ROAD, HIGGINSON HIGHWAY, LINK ROAD INTO MOORCROSS DRIVE, CROSSMOOR DRIVE, GRANADA STREET, KLAARWATER ROAD, HIGGINSON HIGHWAY, LINK ROAD INTO MOORCROSS DRIVE, CROSSMOOR DRIVE, GRANADA STREET, KLAARWATER ROAD, MR55, MR 85, MR468, MR 518 INTO KWA-NDENGEZI TOWNSHIP TO KWA NDENGEZI SHOPPING CENTRE. ALTERNATIVELY

WEST STREET, BRICKHILL ROAD, SMITH STREET, WARWICK AVENUE TO VICTORIA BUS RANK.

KWA NDENGEZI TO DURBAN

FROM KWA NDCNGEZI SHOPPING CENTRE SITUATED WITHIN THE MAGISTERIAL DISTRICT OF PINETOWN ALONG UNNAMED ROAD-MB318, MR468, RNDM KWA NDENGEZI SHOPPING CENTRE SITUATED WITHIN THE MAGISTERIAL DISTRICT OF PINETOWN ALONG UNNAMED HOAD-MBT8, MH488, MR85, R455, KLAARWATER ROAD, GRANADA STREET, CROSSMOOR DRIVE, MOORCROSS DRIVE, ARENA PARK DRIVE, TRISULA AVENUE, CHATSWORTH CIRCLE, ROAD 337, HIGGINSON HIGHWAY, GRIMSBY ROAD, SOUTH COAST ROAD, EDWIN SWALES DRIVE (M) SARNIA ROAD, UMBILO ROAD, MOORE ROAD ALTERNATIVE GALE STREET, BEREA ROAD, WARWICK AVENUE, VICTORIA BUS RANK, WARWICK AVENUE, AL ICE STREET, OLD FORT ROAD, BRICKHILL ROAD, PINE STREET, FIELD STREET, QUEEN STREET, RUSSELL STREET, LEOPOLD STREET (M), MARKET ROAD, WARWICK AVENUE, VICTORIA BUD RANKE, MICH AVENUE, VICTORIA BUD ROAD, SOUTH COAST ROAD, BUD RANK, WARWICK AVENUE, AL ICE STREET, OLD AVENUE, VICTORIA BUS RANK

RETURN

HE I DHN FROM VICTORIA BUS RANK INTO WARWICK AVENUE, ACCESS ROAD, MARKET ROAD, WILLIAMS ROAD, ALTERNATIVE SYDNEY ROAD, UMBILO ROAD, SARNIA ROAD, (M7), EDWIN SWALES DRIVE, SOUTH COAST ROAD, GRIMSBY ROAD, HIGGINSON HIGHWAY, ROAD337, CHATSWORTH CIRCLE, TRISULA AVENUE, ARENA PARK DRIVE, MOORCROSS DRIVE, CROSSMOOR DRIVE, GRANADA STREET, KLAARWATER ROAD, M®55, MR85, MR468, MR518 INTO KWA NDENGEZI TOWNSHIP TO TERMINAL POINT AT KWA NDENGEZI SHOPPING CENTRE IN KWA NDENGEZI. ROUTE

TAFELKOP TO DUBBAN

TAFELKOP TO DURBAN FROM TERMINUS IN TAFELKOP ALONG UNNAMED ROAD PASS MOTALA STORE IN INTAKE ALONG INTAKE ROAD, DEMAT ROAD, (PILLAY ROAD), PEARL ROAD, THORNTREE AVENUE, SAVANNA ROAD, ACCESS ROAD, MR5, MR455, KLAARWATER ROAD, GRANADA STREET, CROSSMOOR DRIVE, MOORCROSS DRIVE, ARENA PARK DRIVE, TRISULA AVENUE, CHATSWORTH CIRCLE, ROAD837, HIGGINSON HIGHWAY, GRIMSBY ROAD, SOUTH COAST ROAD, EDWIN SWALES DRIVE (M7), SARNIA ROAD, UMBILO ROAD, MOORE ROAD ALTERNATIVE GALE STREET, BEREA ROAD, WARWICK AVENUE, VICTORIA BUS RANK, WARWICK AVENUE, ALICE STREET, OLD FORT ROAD, BRICKHILL ROAD, PINE STREET, FIELD STREET, OUEEN STREET, RUSSELL STREET, LEOPOLD STREET (M4), MARKET ROAD. WARWICK AVENUE, VICTORIA BUS RANK. RETURN

HE I DHN FROM VICTORIA BUS RANK INTO WARWICK AVENUE, ACCESS ROAD, MARKET ROAD, WILLIAMS ROAD, ALTERNATIVE SYDNEY ROAD, UMBILO ROAD. SARNIA ROAD, (M7), EDWIN SWALES DRIVE, SOUTH COAST ROAD, GRIMSBY ROAD, HIGGINSON HIGHWAY, ROAD337, CHATSWORTH CIRCLE, TRISULA AVENUE, ARENA PARK DRIVE, MOORCROSS DRIVE, CROSSMOOR DRIVE, GRANADA STREET, KLAARWATER ROAD, MR55, MR65, ACCESS ROAD, SAVANNA ROAD, THOMTREE AVENUE, PEARL ROAD (PILLAY ROAD), DEMAT ROAD, PASS MOTALA STORE IN INTAKE ALONG INTAKE ROAD, TO TAFELKOP TERMINUS.

FROM KWA NDENGEZI SHOPPING CENTRE IN KWA NDENGEZI ALONG UNNAMED ROAD MF518, MR468, MR85 RICHMOND ROAD, HIGGINSON HIGHWAY



Department: Transport Province of KwaZulu-Natal

LGKZNG22-2021-SEP

REGION: ALL

GAZETTE

OFF RAMP INTO MOORCROSS DRIVE, MOORTON DRIVE, TRISULA AVENUE, CHATSWORTH CIRCLE, JOYHURST STREET, MAIN STREET, CHATSWORTH CIRCLE, ROAD 337 LINK ROAD INTO HIGGINSON HIGHWAY, GRIMSBY ROAD, SOUTH COAST ROAD, BLAYMEY ROAD, SOUTHERN FREE WAY OFF RAMP INTO MOORE ROAD, SYDNEY ROAD, WARWICK AVENUE, ALICE STREET, SOLDIERS WAY, INTO TERMINUS IN SOLDIERS WAY. RETURN

ERON SOLDIERS WAY BUS TERMINUS INTO QUEEN STREET, BUSSEL STREET, LEOPOLD STREET, MARKET BOAD, ON BAMP INTO SOUTHERN FROM SOLDIERS WAY BUS LEHMINUS INTO QUEEN STREET, RUSSEL STREET, LEOPOLD STREET, MARKET ROAD, ON RAMP INTO SOUTHERN FREEWAY, OFF RAMP INTO BLARNEY ROAD, SOUTH COAST ROAD, GRIMSBY ROAD, HIGGINSON HIGHWAY OFF RAMP INTO ROAD37, CHATSWORTH CIRCLE, JOYHURST STREET, MAI N STREET, CHATSWORTH CIRCLE, TRISULA AVENUE, MOORTON DRIVE, ALONG MOORTON DRIVE, MOORCROSS DRIVE ON RAMP INTO HIGGINSON HIGHWAY, HIGGINSON HIGHWAY, MB5, RICHMOND ROAD, MR468, MR518 INTO KWA NDENGEZI TOWNSHIP ALONG UNNAMED ROAD TO KWA NDENGEZI SHOPPING CENTRE. CHARTER SERVICE

CHARTER SERVICE IN TERMS OF SECTION 1 (VI) OF ACT 22 OF 2000. FROM PLACE OF BUSINESS AT 245 RICHMOND ROAD, MARIANNHILL, PINETOWN FROM WHERE THE VEHICLE WILL BE DISPATCHED TO A PRE-ARRANGED PICK UP POINT WITHIN THE PROVINCE OF KWA ZULU AND FROM SUCH POINT TO POINTS WITHIN THE REPUBLIC OF SOULH AFRICA AND RETURN TO PRE-ARRANGED PICK UP POINTS.

RETURN TO PRE-ARRANGED PICK UP POINTS. RENDER A "CHARTER SERVICE" AS CONTEMPLATED BY SECTION1 (VI) OF ACT 22 OF 2000, TO A GROUP OF PERSONS WHO HIRE THE VEHICLE AND DRIVER FOR A JOURNEY, AT A CHARGE ARRANGED BEFOREHAND, TO A COMMON DESTINATION ON A ROUTE, DATE AND TIME OF THEIR OWN CHOIC WITHIN THE SAID PROVINCE/S, AND RETURN TO THE STARTING POINT. SUBJECT TO THE CONDITIONS THAT: 1. NO "COMMUTER SERVICE" AS DEFINED BY SECTION 1 (IX), "LONG DISTANCE SERVICE" AS DEFINED BY SECTION 1 (XXXIII) OR "SCHEDULED SERVICE" AS DEFINED BY SECTION 1 (LXXII) OF ACT 22 OF 2000 WILL BE OPERATED WITHIN OR FROM PIETERMARITZBURG 2. ONCE THE VEHICLE HAS BEEN ALLOCATED TO A GROUP OF PERSONS AS SPECIFIED THE PERSONS SHALL BE PICKED UP AS A GROUP AND SET DOWN AS A GROUP NOTWITHSTANDING THE FACT THAT THE PICK-UP POINT AND THE SET DOWN POINTS NEED NOT BE THE SAME POINT. 3. THE DRIVER OF THE VEHICLE MUST BE IN POSSESSION OF A PROFESSIONAL DRIVERS PERMIT IN TERMS OF REGULATION1 15 OF THE ROAD

THE DIRUCTION THE VEHICLE MODIFIEST OF DESCRIPTION CONTRACTION AND ADDRESS OF ADDRESS

5. THE VEHICLE WILL BE AIR-CONDITIONED.
6. THE PERMIT MUST BE RENEWED BEFORE THE EXPIRY DATE.
7. THIS SERVICE MAY NOT ENCROACH ON ROUTES OR SERVICES PROVIDED BY DULY AUTHORIZED PUBLIC TRANSPORT OPERATORS.
8. THIS PERMIT SHALL BE REVIEWABLE ANNUALLY.
9. IN TERMS OF SECTION 41 (2)(A)(I) OF ACT 22 OF 2000, AND SUBJECT TO THE DEFINITION OF "APPROPRIATE REGISTRATION AUTHORITY" IN TERMS OF SECTION 41 (2)(A)(I) OF ACT 22 OF 2000, AND SUBJECT TO THE DEFINITION OF "APPROPRIATE REGISTRATION AUTHORITY" IN TERMS OF REGULATION 1 OF THE NATIONAL TRAFFIC REGULATIONS GN. P25 OF 1 7.3.2000, THE VEHICLE SHALL BE REGISTERED IN THE DISTRICT WHERE THE SERVICE COMMENCES. IF THE HOLDER IS A MEMBER OF A REGISTERED COMPANY OR CLOSE CORPORATION, HE/SHE SHALL AT ALL TIME COMPLY WITH THE STATUTES OR LEGAL PROVISIONS APPLICABLE TO THE RELEVANT BODY, WHICHEVER IS APPLICABLE.
10. THE PERMIT SHALL LAPSE UPON BREACH OF THE PROVISIONS OF SECTION 24 OF ACT 74 OF 1977.
11. NO LOUD MUSIC SHALL BE PLAYED IN THE VEHICLE.
12. THE HOLDER SHALL BE PLAYED IN THE VEHICLE.
12. THE HOLDER OF LITTER WHILE EN ROUTE SEC 20. (2)(B).
13. THE PERMIT MAY BE REVIEWED AT ANY TIME.
14. THE HOLDER OF THE PERMIT TOR OPERATING LICENCE SHALL NOT PERMIT ANY OTHER PERSON TO UNDERTAKE ROAD TRANSPORTATION UNDEI THA AUTHORITY. NOR SHALL HE/SHE ALLOW ANY PERSON TO HAVE CONTROL OVER THE PERMI T/OPERATING LICENCE IN ANY WHATSOEVER OTHER THAN WHILST IN THE EMPLOY OF THE HOLDER.
15. NO GOODS OR PERSONAL EFFECTS OF PASSENGERS MAY BE CONVEYED CONTRARY TO THE PROVISIONS OF REGULATION257 OF THE ROAD

15. NO GOODS OR PERSONAL EFFECTS OF PASSENGERS MAY BE CONVEYED CONTRARY TO THE PROVISIONS OF REGULATION257 OF THE ROAD TRAFFIC A. REGULATIONS, UNLESS SUCH GOODS ARE PLACED IN A SUITABLE GOODS COMPARTMENT, OR SO PLACED THAT IT DOES NOT OBSTRUCT ANY

ENTRANCE, EXIT OR PASSAGEWAY SO AS TO CONSTITUTE A DANGER TO PASSENGERS. 16. THE PERMIT OR OPERATING LICENCE SHALL LAPSE IMMEDIATELY UPON BREACH OF ANY OF THESE CONDITIONS AND MUST BE RETURNED TO

THE BOARD WITHIN 7 DAYS. 17. THE VEHICLE MUST BE CLEARLY MARKED "CHARTER SERVICE" THE MINIMUM DIMENSIONS OF ALL LETTERS USED SHALL BE AS FOLLOWS: HEIGHT 120MM WIDTH 60MM.

	transport Department: Transport Province of KwaZulu-Natal		GAZETTE LGKZNG22-2021-SEP REGION: ALL
Application Nur	nber: APP0132548	2)	Gazette Number: LGKZNG22-2021-SEP
••	ARINPINE TRANSPORT(PTY) LTD 1849/07	4)	Applicant Address: PO BOX 386 PINETOWN 3600
Existing Licenc ID NO. NOT APP	e Holder: NOT APPLICABLE PLICABLE	6)	Existing Licence Holder Address: NOT APPLICABLE
Type of applica	tion: NEW OPERATING LICENCE	8)	Operating Licence Number: 1285113
Vehicle Type: B Begion: ETHEK	US WENI AND ILEMBE	10)	1 X 36+ (SEATED) + 0 (STANDING)
	68 - PERSONS AND THEIR PERSONAL EFFECTS:		
MARIANNHILL F MAIN ROAD, CR STREET, MASO POINTS. ALTERNATIVEL FROM DESAI ST MARIANNHILL, F	IOSPITAL, MARIANNHILL ROAD, RICHMOND ROA IOMPTON STREET, SHEPSTONE ROAD, CHELSE/ N STREET, OLD MAIN ROAD, ANDERSON ROAD 1 Y 'ORE (UMLAAS) TO PINETOWN (HILL STREET BU	D, OLD MAIN ROAD, A AVENUE, RICHMON TO HILL STREET BUS IS RANK) AND NEW G AD, CIRCUIT ROAD, (RMANY INDUSTRIAL AREA VIA MARIANNHILL STATION. ANDERSON ROAD, HILL STREET BUS RANK, MOODIE STREET, (D AVENUE, PINESIDE ROAD, ESCOM ROAD, OPPENHEIMER SRANK AND RETURN VIA THE SAME ROUTE TO OUTER TERMIN SERMANY INDUSTRIAL AREA VIA MARIANNHILL STATION CLARK ROAD, MOSS ROAD, ALEXANDER ROAD, TRAFFORD RO/ TURN TO OUTER TERMINAL POINTS.
ROUTE 2 FROM INTAKE T STATION, MARI, STREET, OLD M ROAD, OPPENH POINTS.	O PINETOWN HILL STREET BUS RANK AND NEW ANNHILL HOSPITAL, MARIANNHILL ROAD, RICHM IAIN ROAD, CROMPTON STREET, SHEPSTONE R IEIMER STREET, MASON STREET, OLD MAIN RO/	V GERMANY INDUSTI IOND ROAD, OLD MA OAD, BLAZE ROAD. (RIAL AREA VIA KLAARWATER ROAD, ROAD M B 5, MARIANNHILL IN ROAD, ANDERSON ROAD, HILL STREET BUS RANK, MOODIE CHELSEA AVENUE, RICHMOND AVENUE, PINESIDE ROAD, ESCC D TO HILL STREET BUS RANK AND RETURN TO OUTER TERMIN
STATION, MARI	O PINETOWN (HILL STREET BUS RANK) AND NE ANNHILL HOSPITAL, MARIANNHILL ROAD, WESTI	MEAD ROAD, CIRCUI	TRIAL AREA, VIA KLAARWATER ROAD, ROAD M B 5, MARIANNHIL IT ROAD, CLARK ROAD, MOSS ROAD, ALEXANDER ROAD, SERMANY AND RETURN TO OUTER TERMINALS POINTS.
FROM MOTALA MARIANNHILL S MOODIE STREE	TATION, MARIANNHILL HOSPITAL, MARIANNHILL T, OLD MAIN ROAD, CROMPTON STREET, SHEP OPPENHEIMER STREET, MASON ROAD, OLD MA ITS.	ROAD, RICHMOND	JNNAMED ROADS INTAKE ROAD, KLAARWATER ROAD, ROAD M ROAD,014 MAIN ROAD, ANDERSON ROAD, HILL STREET BUS RA E ROAD, CHELSEA AVENUE, RICHMOND ROAD. PINESIDE ROAD N ROAD TO HILL STREET BUS RANK AND RETURN TO OUTER
FROM MOTALA MARIANNHILL S	STORE TO PINETOWN AND NEW GERMANY IND TATION, MARIANNHILL HOSPITAL, MARIANNHILL	ROAD, WESTMEAD	JNNAMED ROAD, INTAKE ROAD, KLAARWATER ROAD. ROAD MI ROAD, CIRCUIT ROAD, CLARK ROAD, MOSS ROAD. ALEXANDEI / NEW GERMANY AND RETURN TO OUTER TERMINAL POINTS.
MARIANNHILL F	ROAD, RICHMOND ROAD, OLD MAIN ROAD, ANDE	RSON ROAD, HILL S RICHMOND AVENUE	ERRMANY INDUSTRIAL AREA VIA MARIANNHILL HOSPITAL, TREET BUS RANK, MOODIE STREET, OLD MAIN ROAD, CROMPT ;, PINESIDE ROAD, ESCOM ROAD, OPPENHEIMER STREET, MAS O OUTER TERMINAL POINTS.
MARIANNHILL F	IOAD, RICHMOND ROAD, OLD MAIN ROAD, ANDE DAD, BLAZE ROAD, CHELSEA AVENUE, RICHMON ON ROAD TO HILL STREET BUS RANK, RETURN	ERSON ROAD, HILL S ND AVENUE, ROAD, E	ERMANY INDUSTRIAL AREA, VIA MARIANNHILL HOSPITAL, TREET BUS RANK, STREET, OLD MAIN ROAD, CROMPTON STRE SCOM ROAD, OPPENHEIMER STREET, MASON ROAD, OLD MAI AL POINTS.
VIA MARIANNHI			ID, CLARK ROAD, MOSS ROAD, ALEXANDER ROAD, TRAFFORD ND RETURN TO OUTER TERMINAL.
FROM UMLAAS ROAD 917, HIGO MOBENI TO PIN	GINSON HIGHWAY, GRIMSBY ROAD, LEICESTER ETOWN AND NEW GERMANY	ROAD, AND RETURN	
HIGHWAY OFF I ROAD, INTO HA ANDERSON RO	RAMP INTO ARENA PARK DRIVE, RIGHT INTO MC NS DETTMAN HIGHWAY, RIGHT ONTO (MI) HIGGI	OORCROSS DRIVE, R INSON HIGHWAY, (M NK, HILL STREET, AI	IAD, HIGGINSON HIGHWAY VIA ALL SLIPWAYS ALONG HIGGINSO IIGHT INTO CROSSMOOR ROAD, GRANADA STREET, KLAARWA' I) MARIANNHILL ROAD, RICHMOND ROAD, OLD MAIN ROAD, NDERSON ROAD, OLD MAIN ROAD, CROMPTON, SHEPSTONE NTO HILL STREET.
HILL STREET, A			. ROAD, (MI) HIGGINSON HIGHWAY, (MI) HANS DETTMAN, LINIC ROAD, HIGGINSON HIGHWAY, GRIMSBY ROAD.
HILL STREET BU ROUTE 8	JS RANK AND RETURN VIA MÒODIE STREET TO	OUTER TERMINAL P	
ROAD, SOUTH (AND	COAST ROAD, SARNIA ROAD, UMBILO ROAD, SYI	DNEY ROAD, WARWI	/ARIANNHILL ROAD, ROAD MR85, HIGGINSON HIGHWAY, GRIMS CK AVENUE, VICTORIA STREET BUS RANK. ERRA ROAD, SYDNEY ROAD, UMBILO ROAD, ROAD, SOUTH CO/
ROAD, GRIMSB ROUTE 9	Y ROAD, HIGGINSON HIGHWAY, ROAD MR85, MA THEIR PERSONAL EFFECTS		
FROM MARIANN RICHMOND ROA FREEWAY, AND	IRIDGE TOWNSHIP TO DURBAN (WINTERTON W, AD , SWANFIELD ROAD, BIERS RANK, GILLITTS R D RETURN VIA MANSFIELD ROAD , CENTENARY I ELD ROAD, BIERS RANK,GILLITTS ROAD, RICHMU	ROAD, RICHMOŃD RO ROAD, MARKET ROA	WARIANNHILL ROAD, ST. MARY'S HOSPITAL, MARIANNHILL ROA DAD, OLD MAIN ROAD, KIRK ROAD, NATIONAL ROAD NS, WESTEI D, LEOPOLD STREET, BEREA ROAD, OFF RAMP INTO RICHMON NHILL ROAD, ST. MARY'S HOSPITAL, MARIANNHILL ROAD INTO



Department: Transport Province of KwaZulu-Natal

GAZETTE LGKZNG22-2021-SEP

REGION: ALL

MARIANNHILL ROAD, RICHMOND ROAD, OLD MAIN ROAD, GLENUGIE ROAD, LAUTH ROAD, CROMPTON STREET, SHEPSTONE ROAD, BLAZE ROAD, CHELSEA AVENUE, RICHMOND AVENUE, VALLEY VIEW ROAD, RICHMOND AVENUE, ESCOM ROAD, HENDERSON ROAD, OPPENHEIMER STREET, MASON ROAD, OLD MAIN ROAD AND RETURN TO OUTER TERMINAL POINTS.
1 (B) FROM UMLAAS STORE TO PINETOWN VIA MARIANNHILL STATION, MARIANNHILL HOSPITAL, MARIANNHILL ROAD, RICHMOND ROAD, OLD MAIN ROAD, AND RETURN TO OUTER TERMINAL POINTS.
2 (A) FROM INTAKE TO PINETOWN AND NEW GERMANY INDUSTRIAL AREAS VIA KLAARWATER ROAD, CROMPTON STREET, SHEPSTONE ROAD, BLAZE ROAD, CHAGNA, CHAGNA, MARIANNHILL ROAD, RICHMOND ROAD, OLD MAIN ROAD, OLD MAIN ROAD, AND RETURN TO OUTER TERMINAL POINTS.
2 (A) FROM INTAKE TO PINETOWN AND NEW GERMANY INDUSTRIAL AREAS VIA KLAARWATER ROAD, ROAD MRBS, MARIANNHILL STATION.
MARIANNHILL HOSPITAL, MARIANNHILL ROAD, OLD MAIN ROAD, GLENUGIE ROAD, LAUTH ROAD, CROMPTON STREET, SHEPSTONE ROAD, BLAZE ROAD, CHELSEA AVENUE, RICHMOND AVENUE, VALLEY VIEW ROAD, RICHMOND AVENUE, ESCOM ROAD, HENDERSON ROAD, OPPENHEIMER STREET, MASON ROAD, OLD MAIN ROAD AND RETURN TO OUTER TERMINAL POINTS.
2 (B) FROM INTAKE TO PINETOWN VIA KLAARWATER ROAD, ROAD MRBS, MARIANNHILL STATION, MARIANNHILH HOSPITAL, MARIANNHILL ROAD, RICHMOND ROAD, OLD MAIN ROAD, AND RETURN TO OUTER TERMINAL POINTS.
3 (A) FROM MOTALA STORE TO PINETOWN AND NEW GERMANY INDUSTRIA L AREAS VIA UNNAMED ROAD, INTAKE ROAD, KLAARWATER ROAD, KIAGS ROAD, ANDERSON ROAD, OLD MAIN ROAD, GLENUGIE ROAD, LAUTH ROAD, RICHMOND ROAD, OLD MAIN ROAD, BLAZE ROAD, CHELSEA AVENUE, RICHMOND AVENUE, VALLEY VIEW ROAD, RICHMOND AVENUE, ESCOM ROAD, OLD MAIN ROAD, BLAZE ROAD, CHELSEA AVENUE, RICHMOND AVENUE, VALLEY VIEW ROAD, RICHMOND AVENUE, ESCOM ROAD, OLD MAIN ROAD, OLD MAIN ROAD, AND RETURN TO OUTER TERMINAL POINTS.
3 (A) FROM MOTALA STORE TO PINETOWN AND NEW GERMANY INDUSTRIA L AREAS VIA UNNAMED ROAD, INTAKE ROAD, KLAARWATER ROAD, LAUTH ROAD, RICHMOND AVENUE, VALLEY VIEW ROAD, RI

ROAD AND RETURN TO OUTER TERMINAL POINTS. ROUTE 11

PERSONS AND THEIR PERSONAL EFFECTS

MARIANNHILL TOWNSHIP TO PINETOWN (HILL STREET BUS RANK) AND NEW GERMANY INDUSTRIAL AREA VIA UNNAMED ROAD , MARIANNHILL HOSPITAL, MARIANNHILL ROAD, RICHMOND ROAD, MAIN ROAD, CROMPTON SHEPSTONE ROAD, BLAZE ROAD, CHELSEA AVENUE, RICHMOND AVENUE, PINESIDE ROAD, ESCOM ROAD, OPPENHEIMER STREET, MASON ROAD, OLD MAIN ROAD, ANDERSON ROAD TO HILL STREET BUS RANK AND RETURN

ROUTE 12 MARIANNRIDGE TOWNSHIP TO DURBAN

MARIANNRIDGE TOWNSHIP TO DURBAN (U) INWARDS FROM TERMINAL POINT IN NEPTUNE DRIVE AT MERCURY CRESCENT, THEN LEFT ALONG MERCURY CRESCENT, RIGHT INTO NEPTUNE DRIVE, LEFT INTO MILKY WAY, RIGHT INTO CENTRAL DRIVE, LEFT INTO CARINA ROAD, RIGHT INTO GEMINI WAY, LEFT INTO MILKY WAY, CROSS OVER RICHMOND ROAD, OLD RICHMOND ROAD, CROSS OVER 455, OLD RICHMOND ROAD, SARNIA ROAD, R610, N2, N3, WESTERN FREEWAY, RAMSEY AVENUE, BEREA ROAD NORTH, OLD DUTCH ROAD, ALICE STREET, CENTENARY ROAD, MANSFIELD ROAD TO WINTERTON WALK BUS RANK.

AS PER ROUTE (I) ABOVE TO GEMINI WAY, THEN MILKY WAY, CROSS OVER RICHMOND ROAD, OLD RICHMOND ROAD, MR55, R610, THENCE AS PER ROUTE (I) TO TERMINAL POINT AT WINTERTON WALK BUS RANK. (II) OUTWARDS

WINTERTON WALK BUS RANK, MANSFIELD ROAD, CENTENARY ROAD, MARKET ROAD, LEOPOLD STREET, CANONGATE ROAD , BEREA ROAD. BEREA ROAD SOUTH, WESTERN FREEWAY, N3, N2, R610, SARNIA ROAD, OLD RICHMOND ROAD, CROSS OVER RICHMOND ROAD, MILKY WAY, RIGHT INTO GEMINI WAY, LEFT INTO CARINA ROAD, RIGHT INTO CENTRAL DRIVE, LEFT INTO MILKY WAY, RIGHT INTO NEPTUNE DRIVE, RIGHT INTO MERCURY CRESCENT TO TERMINAL POINT IN NEPTUNE DRIVE AT MERCURY CRESCENT. (IV) ALTERNATIVELY AS PER ROUTE (III) ABOVE TO R610, THEN MR 455, OLD RICHMOND ROAD, CROSS OVER RICHMOND ROAD, MILKY WAY, THENCE AS PER ROUTE (III)

TO TERMINAL POINT IN NEPTUNE DRIVE AT MERCURY CRESCENT

PERSONS AND THEIR PERSONAL EFFECTS

FEMOLUTSHWAYO'S KRAAL ADJOINING JOE BHANA'S FARM TO NEW GERMANY FROM CUTSHWAYO'S KRAAL ADJOINING JOE BHANA'S FARM ALONG MR518, 468, 85 MARIANNHILL ROAD, TURN LEFT INTO MONASTERY/ ST. MARY'S JUNCTION AND TRAVEL ALONG OLD MR85 MARIANNHILL ROAD UNTIL WE REACH THE MONASTERY/ ST. MARY'S BUS STOP, MAKE U TURN AND TRAVE ALONG OLD MR 85, MARIANNHILL ROAD, AT THE T JUNCTION TURN LEFT INTO MARIANNHILL ROAD, WESTMEAD ROAD, CIRCUIT ROAD, CLARK ROAD, AL EXINDER ROAD, BUCHMOND ROAD, STANDED AD AN UNDER POAD. ALEXNNDER ROAD, RICHMOND ROAD, SWANFIELD ROAD, AUBREY ROAD. ROUTE 14

MARIANNRDGE TO PINETOWN AND NEW GERMANY

TROM TERMINAL POINT IN NEPTUNE DRIVE AT MERCURY CRESCENT THEN LEFT ALONG MERCURY CRESCENT, RIGHT INTO NEPTUNE DRIVE, LEFT INTO MILKY WAY, RIGHT INTO CENTRAL DRIVE, LEFT INTO CARINA ROAD, RIGHT INTO GEMINI WAY, LEFT INTO MILKY WAY, LEFT INTO MARIANNHILL ROAD, RICHMOND ROAD, OLD MAIN ROAD, ANDERSON ROAD, STANFIELD LANE, INTO HILL BUS RANK, INTO HILL STREET, ANDERSON ROAD, OLD MAIN ROAD, GLENUGIE ROAD, LAUTH ROAD, CROMPTON STREET, SHEPSTONE ROAD, OTTO VOLEK ROAD, VALLEY VIEW ROAD, ESCOM ROAD, CHELSEA AVENUE, BLASE ROAD, TO TERMINUS AT NOTEX FACTORY.

FROM NOTEX FACTORY IN BLASE ROAD, ALONG BLASE ROAD, CHELSEA AVENUE, ESCOM ROAD, VALLEY VIEW ROAD, OTTO VOLEK ROAD SHEPSTONE ROAD, CROMPTON STREET, LAUTH ROAD, GLENGIE ROAD, OLD MAIN ROAD, ANDERSON ROAD, STANFORD LANE, INTO HILL STREET BUS RANK, INTO HILL STREET, ANDERSON ROAD, OLD MAIN ROAD, RICHMOND ROAD, MARIANNHILL ROAD, MILKY WAY, LEFT INTO GEMINI WAY, LEFT INTO CARINA WAY, RIGHT INTO CENTRAL DRIVE, LEFT INTO MILKY WAY, RIGHT INTO NEPTUNE DRIVE, RIGHT INTO MERCURY CRESCENT TO TERMINA POINT IN NEPTUNE DRIVE IT MERCURY CRESCENT.

ROUTE 15 MARIANNRIDGE TOWNSHIP TO DURBAN (WINTERTON ROAD BUS RANK) FROM THE CORNER OF NEPTUNE DRIVE AND MERCURY CRESCENT ALONG MERCURY CRESCENT, NEPTUNE DRIVE, MILKY WAY, MARIANNHILL ROAD RICHMOND ROAD, SWANFIELD ROAD, AUBREY ROAD, GILLITTS ROAD INTO SURPRISE FARM BUS RANK (BIERS RANK) SWANFIELD, RICHMOND ROAD, OLD MAIN ROAD, ANDERSON ROAD, STANFIELD LANE INTO PINETOWN HILL STREET BUS RANK THEN ALONG HILL STREET, ANDERSON ROAD, OLD MAIN ROAD, ANDERSON ROAD, STANFIELD LANE INTO PINETOWN HILL STREET BUS RANK THEN ALONG HILL STREET, ANDERSON ROAD, OLD MAIN ROAD, STAPLETON ROAD, GLIDE ON N3, R 103, JAN SMUTS HIGHWAY, BRICKFIELD ROAD, TO WINTERTON ROAD BUS RANK, AND RETURN FREEWAY) RAMSEY AVENUE, BEREA ROAD, OLD DUTCH ROAD, CENTENAR Y ROAD, MANSFIELD ROAD, TO WINTERTON ROAD BUS RANK, AND RETURN FROM WINTERTON ROAD BUS RANK ALONG MANSFIELD ROAD, CENTENARY ROAD, MANSFIELD ROAD, LOPOLD STREET, CANONGATE ROAD, N3, (WESTERN FREEWAY), OFF RAMP INTO BRICKFIELD ROAD, JAN SMUTS HIGHWAY, R103, GLIDE OF INTO UNNAMED ROAD LEADING TO STAPLETON ROAD, DUD MAIN ROAD, ANDERSON ROAD, OLD MAIN ROAD, SWANFIELD LANE, INTO PINETOWN HILL STREET BUS RANK THEN ALONG HILL STREET, ANDERSON ROAD, SWANFIELD ROAD, AUBREY ROAD, GILLITTS ROAD, INTO SURPRISE FARM BUS RANK (BIERS RANK), SWANFIELD ROAD, RICHMOND ROAD, MARIANNHILL ROAD, MULKY WAY, NEPTUNE DRIVE, TO THE TERMINUS AT THE COMER OF NEPTUNE DRIVE AND MERCURY CRESCENT. ROUTE 16 BOUTE 16

PERSONS AND THEIR PERSONAL EFFECTS FROM TERMINAL POINT TO NEPTUNE DRIVE AT MERCURY CRESCENT THEN LEFT ALONG MERCURY CRESCENT, RIGHT INTO NEPTUNE DRIVE, LEFT FROM TERMINAL POINT TO NEPTUNE DRIVE AT MERCURY CRESCENT THEN LEFT ALONG MERCURY CRESCENT, RIGHT INTO NEPTUNE DRIVE, LEFT INTO MILKY WAY, RIGHT INTO CENTRA L DRIVE, LEFT INTO CARINA ROAD, RIGHT INTO GEMINI WAY, LEFT INTO MIKY WAY, LEFT INTO MIKY ROAD, RICHMOND ROAD, OLD MAIN ROAD, ANDERSON ROAD, STANFIELD LANE, INTO HILL STREET BUS RANK, INTO HILL STREET, ANDERSON ROAD, OLD MAIN ROAD. STAPLETON ROAD, LINK ROAD N3, R 103, JAN SMUTS HIGHWAY, GLIDE ONTO N8, WESTERN FREEWAY, OLD DUTCH ROAD, CENTENARY ROAD, MANSFIELD ROAD INTO WINTERTON WALK BUS RANK, FROM WINTERTON WALK BUS RANK INTO MAISTELD ROAD, CENTENARY ROAD, MARKET ROAD, LEOPOLD STREET, CANONGATE ROAD, N8 WESTERN FREEWAY, GLIDE ON INTO JAN SMUTS HIGHWAY, RI03, GLIDE OFF INTO UNNAMED ROAD LEADING TO STAPLETON ROAD, STAPLETON ROAD, OLD MAIN ROAD, ANDERSON ROAD, STANFIELD LANE, INTO HILL STREET BUS RANK, INTO HILL STREET, ANDERSON ROAD, OLD MAIN ROAD, OLD MAIN ROAD, MANDERSON ROAD, STANFIELD LANE, INTO HILL STREET BUS RANK, INTO HILL STREET, MILKY WAY, RIGHT NEPTUNE DRIVE, RIGHT MERCURY CRESCENT, TO TERMINAL POINT IN NEPTUNE DRIVE AT MERCURY CERSCENT. CRESCENT

FROM MARIANNHILL, RICHMOND, OLD MAIN, ANDERSON ROADS, HILL AND MOODIE STREETS, OLD MAIN, STAPLETON ROAD, NATIONAL Nº ROADS, JAN SMUTS HIGHWAY, RANDLES ROAD, BRICKFIELD ROADS, TILLS CRESCENT, GLIDE ON FREEWAY, BEREA, OLD DUTCH, LEATHERN, MANSFIELD ROADS TO BUS RANK AND RETURN.

FROM DEMAT (TERMINAL POINT AT E.M. MOTALA STORE) VIA DEMAT ROAD, INTAKE ROAD, KLAARWATER ROAD, MB5, MR 455, KLAARWATER ROAD,



Department: Transport Province of KwaZulu-Natal GAZETTE LGKZNG22-2021-SEP

REGION: ALL

SHALLCROSS ROAD, BLUNDELL ROAD, MAIN ROAD, SARNIA ROAD, UNNAMED ROAD, SARNIA ROAD, UMBILO ROAD, SYDNEY ROAD, WARWICK AVENUE, INTO VICTORIA BUS TERMINUS AND RETURN FROM VICTORIA BUS TERMINUS INTO WARWICK AVENUE, WILLIAMS ROAD, SYDNEY ROAD, UMBILO ROAD, SARNIA ROAD, MAIN ROAD, BLUNDELL ROAD, SHALLCROSS ROAD, KLAARWATER ROAD, MR455, MR 85, KLAARWATER ROAD, INTAKE ROAD, DRAAT ROAD, TO TERMINICA AT EXAMONAL A CTORY A DESTANT. ROAD, DEMAT ROAD, TO TERMINUS AT E.M MOTALA STORE AT DEMAT. ROUTE 18

DEMAT TO DURBAN PERSONS AND THEIR PERSONAL EFFECTS

DEMAT (TERMINAL POINT AT E.M. MOTALA STORE) ALONG DEMAT ROAD (PILLAY'S ROAD) RIGHT INTO PEARL ROAD, LEFT INTO THORNTREE AVENUE, INTO SAVANNA ROAD, LEFT INTO ACCESS ROAD, RIGHT INTO M®5, LEFT INTO MR 455, RIGHT INTO KLAARWATER ROAD, RIGHT INTO GRANADA STREET, LEFT INTO CROSSMONR DRIVE, LEFT INTO MOORCROSS DRIVE, LEFT INTO SLIPWAY INTO HIGGINSON HIGHWAY, GRIMSBY ROAD , LEFT INTO SOUTH COAST ROAD, LEFT INTO EDWIN SWALES DRIVE (P610) ACCESS ROAD INTO SARNIA ROAD, UMBILO ROAD, SYDNEY ROAD, WARWICK

INTO SOUTH COAST HOAD, LEFT INTO EDWIN SWALES DHIVE (HE10) ACCESS HOAD INTO SANNA HOAD, UMBILO HOAD, SYDNEY HOAD, WARWICK AVENUE, INTO VICTORIA STREET BUS RANK. FROM VICTORIA STREET BUS RANK INTO WARWICK AVENUE, WILLIAMS ROAD, SYDNEY ROAD, UMBILO ROAD, SARNIA ROAD, ACCESS ROAD IN TO EDWIN SWALES DRIVE (R610) RIGHT INTO SOUTH COAST ROAD, RIGHT INTO GRIMSBY ROAD, HIGGINSON HIGHWAY, ACCESS ROAD INTO MOORCROSS DRIVE, RIGHT INTO CROSSMOOR DRIVE, RIGHT INTO GRANADA STREET, LEFT INTO KLAARWATER ROAD, LEFT INTO ME455, RIGHT INTO MR 85, LEFT INTO ACCESS ROAD, INTO SAVANNA DRIVE, IN TO THORNTREE AVENUE INTO PEARL ROAD, LEFT INTO DEMAT ROAD (PILLAY ROAD TO TERMINUS AT E.M MOTALA STORE IN DEMAT.

TO TERMINUS AT E.M. MOTALA STORE IN DEIVIAL. ROUTE 19 FROM INTAKE (MOTALA STORE) TO DURBAN (VICTORIA STREET BUS RANK) VIA UNNAMED ROAD, INTAKE ROAD, KLAARWATER ROAD, ROAD MR65, UNNAMED ROAD, GRANADA STREET, ROAD 1101, ROAD 934, ROAD 917, INTO SLIPWAY AND THEN ALONG HIGGINSON HIGHWAY, GRIMSBY ROAD, SOUTH COAST ROAD, EDWIN SWALES V C DRIVE, SARNIA ROAD, UNBILO ROAD, CONGELLA ROAD, SYDNEY ROAD, WARWICK AVENUE, TO TERMINAL POINT AT VICTORIA STREET BUS RANK AND RETURN VIA WARWICK AVENUE, WILLIAMS ROAD, CANBERRA ROAD, SYDNEY ROAD, CONGELLA ROAD, UMBILO ROAD, SARNIA ROAD, EDWIN SWALES V C DRIVE, SOUTH COAST ROAD, GRIMSBY ROAD, HIGGINSON HIGHWAY, INTO SLIPWAY AND THEN ALONG ROAD, SARNIA ROAD, EDWIN SWALES V C DRIVE, SOUTH COAST ROAD, GRIMSBY ROAD, HIGGINSON HIGHWAY, INTO SLIPWAY AND THEN ALONG ROAD 917, ROAD 934, ROAD 1101, GRANADA STREET, UNNAMED ROAD, ROAD MR85, KLAARWATER ROAD, INTAKE ROAD, UNNAMED ROAD TO ALONG ROAD 917, ROAD 934, ROAD 1101, GRANADA STREET, UNNAMED ROAD, ROAD MR85, KLAARWATER ROAD, INTAKE ROAD, UNNAMED ROAD TO TERMINAL POINT AT MOLALA STORE.

ROUTE 20

ROUTE 20 FROM MARINPINE'S BUS DEPOT IN MARIANNHILL TO POINT AND RETURN FROM MARINPINE'S BUS DEPOT IN MARIANNHILL, ALONG MR 468, RIGHT INTO MR 85, LEFT I NTO M R455, RIGHT INTO KL AARWATER ROAD, RIGHT INTO GRANADA STREET, LEFT INTO ROAD 1101 (CROSSMOOR,) LEFT INTO ROAD 917 (MOORCROSS DRIVE,) LINK ROAD INTO HIGGINSON HIGHWAY, ALONG HIGGINSON HIGHWAY INTO GRIMSBY ROAD, LEFT INTO SOUTH COAST ROAD, ALONG SOUTH COAST ROAD, LEFT INTO EDWIN SWALES VC DRIVE (R610) LINK ROAD INTO SARNIA ROAD, UMBILO ROAD, RIGHT INTO SYDNEY ROAD, WARWICK AVENUE, RIGHT INTO ALICE STREET, ALONG ALICE STREET, INTO OLD FORT ROAD, RIGHT INTO PRINCE ALFRED STREET, ALONG PRINCE ALFRED STREET, INTO CATO STREET, LEFT INTO WINDER STREET, ALONG WINDER STREET, RIGHT INTO POINT ROAD TO AUTHORIZED TERMINAL POINT AT THE END OF POINT ROAD IN VICINITY OF SIGNAL ROAD

AND RETURN FROM TERMINAL POINT AT END OF POINT ROAD IN THE VICINITY OF SIGNAL ROAD, ALONG POINT ROAD, LEFT INTO AND ALONG BAY AND RETURN FROM TERMINAL POINT AT END OF POINT ROAD IN THE VICINITY OF SIGNAL ROAD, ALONG POINT ROAD, LEFT INTO AND ALONG BAY TERRACE, LEFT INTO AND ALONG VICTORIA EMBANKMENT, RIGHT INTO AND ALONG STANGER STREET, LEFT INTO AND ALONG ORDNANCE ROAD, RIGHT INTO PRIOR ROAD, ALONG PRIOR ROAD, LEFT INTO AND ALONG OLD FORT ROAD, INTO AND ALONG LEOPOLD STREET, LEFT INTO AND ALONG MARKET ROAD, LEFT INTO WARWICK AVENUE, RIGHT INTO WILLIAMS ROAD, INTO SYDNEY ROAD, LEFT INTO UMBILO ROAD, INTO SARNIA ROAD, LINK ROAD INTO EDWIN SWALES DRIVE 8610), RIGHT INTO SOUTH COAST ROAD, ALONG SOUTH COAST ROAD, RIGHT INTO GRIMSBY ROAD, INTO HIGGINSON HIGHWAY, ALONG HIGGINSON HIGHWAY LINK ROAD INTO ROAD 601 (ARENA PARK) ROAD 917 (MOORCROSS DRIVE), RIGHT INTO ROAD 917 (MOORCROSS DRIVE), RIGHT INTO ROAD 1101 (CROSSRNOOR DRIVE), ALONG CROSSMOOR DRIVE, RIGHT INTO GRANADA STREET, LEFT INTO KLAARWATER ROAD, LEFT INTO MR455 RIGHT INTO MR 85, LEFT INTO MR 468 TO TERMINAL POINT AT MARINPINE'S BUS DEPOT. ROUTE 21 - CIRCULAR SERVICE FROM CUTSHWAYO'S KRAAL ADJOINING JOE BHANAS FARM TO MALVERN SHOPPING CENTRE PERSONS AND THEIR PERSONAL FEFECTS.

FROM CUTSHWAYO'S KRAAL ADJOINING JOE BHANAS FARM TO MALVERN SHOPPING CENTRE PERSONS AND THEIR PERSONAL EFFECTS FROM CUTSHWAYO'S KRAAL ADJOINING JOE BHANA'S FARM ALONG MR518, 468, 85, 455, RIGHT INTO KLAARWATER ROAD, RIGHT INTO GRANADA STREET, LEFT INTO ROAD 1101, LEFT INTO 917, LEFT INTO RAMP INTO HIGGINSON HIGHWAY, LEFT OFF RAMP INTO ASTRAL DRIVE, ALONG ASTRAL DRIVE, ERICA AVENUE, CROSS BRIDGE (UMHLATUZANA RIVER) INTO GARRICK ROAD, (CAVENDISH RAILWAY STATION) TURN LEFT OVER RAILWAY BRIDGE, PROCEED ALONG GARRICK ROAD, TURN LEFT INTO STELLA ROAD, ALONG STELLA ROAD, TURN RIGHT INTO RIDLEY PARK ROAD, RIGHT INTO MAIN ROAD (MALVERN RAILWAY STATION) ALONG MAIN ROAD, INTO SARNIA ROAD, TURN RIGHT INTO STELLA ROAD, TURN LEFT GARRICK ROAT OVER RAILWAY BRIDGE, TURN RIGHT (CAVENDISH RAILWAY STATION) GARRICK ROAD, ACROSS BRIDGE (UMHLATUZANA RIVER) INTO ERICA AVENUE ASTRAL DRIVE, UNDER WESTCLIFF RAILWAY STATION BRIDGE, TURN RIGHT ONTO RAMP INTO HIGGINSON HIGHWAY, INTO ROADD11, TURN LEFT GARRICK ROAT INTO RAIN ROAD 17, TURN RIGHT (CAVENDISH RAILWAY STATION) GARRICK ROAD, ACROSS BRIDGE (UMHLATUZANA RIVER) INTO ERICA AVENUE ASTRAL DRIVE, UNDER WESTCLIFF RAILWAY STATION BRIDGE, TURN RIGHT ONTO RAMP INTO HIGGINSON HIGHWAY, INTO ROADD11, TURN RIGHT INTO RAMP INTO HIGGINSON HIGHWAY, INTO ROADD11, TURN RIGHT INTO RANDA STREET, LEFT INTO KLAARWATER LEFT INTO MA455, 85, 468, 518, TO TERMINUS AT CUTSHWAYO'S KRAAL ADJOINING JOE BHANA'S FARM. SUBJECT TO THE CONDITION THAT ON THE FORWARD TRIP TO MALVERN SHOPPING CENTRE NO PASSENGERS BE PICKED UP AFTER THE JUNCTION OF ROAD 601 AND ROAD 917 IS REACHED AND ON THE RETURN TRIP FROM MALVERN SHOPPING CENTRE NO PASSENGERS BE SET DOWN UNTIL THE OF ROAD 601 AND ROAD 917 IS REACHED.

OF BOAD 601 AND BOAD 917 IS REACHED

SUBJECT TO THE FURTHER CONDITION THAT APPLICANT OBTAINS PERMISSION FROM THE MUNICIPALITY TO OPERATE THE SERVICE BOUTE 22

MARIANNHILL TO DURBAN (FREEWAY EXPRESS) FROM MARINPINE BUS DEPOT IN MARIANNHILL ALONG MR 468, MR 85, HIGGINSON HIGHWAY, GRIMSBY ROAD, SOUTH COAST ROAD, BLAMEY ROAD, LINK ROAD INTO SOUTHERN FREEWAY, LINK ROAD INTO MOORE ROAD, MOORE ROAD, SYDNEY ROAD, WARWICK AVENUE INTO VICTORIA STREET BUS BANK

AND RETURN

FROM VICTORIA STREET BUS RANK ALONG WARWICK AVENUE, WILLIAMS ROAD, LINK ROAD INTO SOUTHERN FREEWAY, LINK ROAD INTO BLAMEY ROAD, SOUTH COAST ROAD, GRIMSBY ROAD, HIGGINSON HIGHWAY, MR5, MR 468, TO TERMINUS AT MARINPINE BUS DEPOT IN MARIANNHILL. ROUTE 23 MARIANNRIDGE TO POINT ROAD

MARIANNRIDGE TO POINT ROAD FROM THE CORNER OF NEPTUNE DRIVE AND MERCURY CRESCENT ALONG MERCURY CRESCENT, NEPTUNE DRIVE, MILKY WAY, LEFT, RIGHT INTO CENTRAL DRIVE, LEFT IN TO CARINA ROAD, RIGHT INTO GEMINI WAY, LEFT INTO MILKY WAY, LEFT INTO MARIANNHILL ROAD, RICHMOND ROAD, OLD MAIN ROAD, STAPLETON ROAD, LINK ROAD N3, R 103, JAN SMUTS HIGHWAY, WESTRIDGE OVERPASS BRIDGE, RAMSEY AVENUE, BEREA ROAD NORTH, OLD DUTCH ROAD, ALICE STREET, OLD FORT ROAD, PRINCE ALFRED STREET, CATO STREET, WINDER STREET, POINT ROAD TO AUTHORISEI TERMINUS AT END OF POINT ROAD NEAR SIGNAL ROAD. FROM TERMINAL POINT AT END OF POINT ROAD NEAR SIGNAL ROAD, ALONG POINT ROAD TO AUTHORISEI BAY TERRACE, VICTORIA EMBANKMENT, STANGER STREET, ORDINANCE ROAD, PRIOR ROAD, OLD FORT ROAD, LEOPOLD STREET, CANONGATE ROAD, BEREA ROAD, BEREA ROAD SOUTH, JAN SMUTS HIGHWAY, R103, GLIDE OFF INTO UNNAMED ROAD LEADING TO STAPLETON ROAD, STAPLETON ROAD, LEFT INTO OLD MAIN ROAD, RICHMOND ROAD, MARIANNHILL ROAD, RIGHT IN TO MILKY WAY, RIGHT INTO GEMINI WAY, LEFT INTO CARINA ROAD, RIGHT INTO CENTRAL DRIVE, LEFT INTO MILKY WAY, RIGHT INTO NEPTUNE DRIVE, RIGHT INTO MERCURY CRESCENT TO TERMINAL POINT IN NEFTUNE DRIVE A MERCURY CRESCENT. POINT IN NEPTUNE DRIVE AT MERCURY CRESCENT.

BOUTE 24

ROUTE 24 CUTSHWAYO'S KRAA L TO DURBAN (VICTORIA STREET BUS RANK) FROM CUTSHWAYO'S KRAAL ALONG MR518, 468, 85, 455, RIGHT INTO KLAARWATER ROAD, RIGHT INTO GRANADA STREET, LEFT INTO ROADI 101, LEFT INTO ROAD 917, ON RAMP INTO HIGGINSON HIGHWAY, GRIMSBY ROAD, LEFT INTO SOUTH COAST ROAD, LEFT INTO EDWIN SWALES DRIVE (**16** 10), RIGHT INTO LINK ROAD INTO SARNIA ROAD, CONGELLA ROAD, UMBILO ROAD, RIGHT INTO SYDNEY ROAD, WARWICK AVENUE, OLD DUTCH ROAD, ALICE STREET, RIGHT INTO MARKET ROAD, INTO VICTORIA BUS RANK AND RETURN FROM VICTORIA STREET BUS RANK, WARWICK AVENUE, WILLIAMS ROAD, CANBERRA ROAD, LEFT INTO SYDNEY ROAD, LEFT INTO GRIMSBY ROAD, HIGHINSON HIGHWAY, OFF RAMP INTO ROAD601/917, RIGHT INTO GRANADA STREET, LEFT INTO GRANADA STREET, LEFT INTO GRANADA STREET, LEFT INTO GRANADA STREET, BUS RANK, WARWICK AVENUE, OLD DUTCH ROAD, CANBERRA ROAD, LEFT INTO SYDNEY ROAD, LEFT INTO GRIMSBY ROAD, HIGHWAY, OFF RAMP INTO ROAD601/917, RIGHT INTO GRANADA STREET, LEFT INTO KLAARWATER ROAD, LEFT INTO GRANADA STREET, LEFT INTO KLAARWATER ROAD, LEFT INTO MR455, MR 85, MR 468, MR 518 TO CUTSHWAYO'S KRAAL CUTSHWAYO'S KRAAL.

ROUTE 25 A PARTY OF PERSONS WHO HAVE ORGANISED THEMSELVES INTO A GROUP, AND THEIR PERSONAL EFFECTS, FROM POINTS WITHIN A RADIUS OF



Department: Transport Province of KwaZulu-Natal

GAZETTE

LGKZNG22-2021-SEP

REGION: ALL

25KM (TWENTY-FIVE KILOMETRES) FROM MARIANNHILL POST OFFICE TO POINTS WITHIN THE REPUBLIC OF SOUTH AFRICA AND RETURN TO POINTS WITHIN A RADIUS OF 25KM (TWENTY-FIVE KILOMETRES) FROM MARIANNHILL POST OFFICE. SUBJECT: TO THE EXPLICIT CONDITION THAT THE CONVEYANCE OF SUCH A GROUP OF PERSONS MAY ONLY BE UNDERTAKEN IF SAME GROUP OF PERSONS UNDERTAKE THE FORWARD JOURNEY AND THE RETURN JOURNEY AS A PARTY FOR THE EXCLUSIVE MUTUAL PURPOSE TO ATTEND ONE OB MORE OF THE FOLLOWING OCCASIONS (I) A WEDDING (II) A FUNERAL

(III) A RELIGIOUS GATHERING

(V) A PICNIC OF ANY OTHER SIMILAR FORM OF ORGANISED AMUSEMENT OR RECREATION (V) A PICNIC OF ANY OTHER SIMILAR FORM OF ORGANISED AMUSEMENT OR RECREATION

RÓUTE 25

PERSONS WHO ARE IN POSSESSION OF VAL ID RAIL OR S.A RAILWAY ROAD TRANSPORT SERVICE TICKET AND PARCELS ON A VEHICLE HIRE BASIS ON BEHALF OF THE S.A RAILWAYS, ON ROUTES OR WITHIN AREAS COVERED BY PERMITS ISSUED TO THE S.A RAIL WAYS BY LOCAL ROAD TRANSPORTATION BOARDS, WITHIN THE PROVINCE OF NATAL.

TRANSPORTATION BUARDS, WITHIN THE PROVINCE OF NATAL. ROUTE 26A FROM ST. WENDOLIN TO DURBAN VIA ESCOMBE FROM ST. WENDOLIN ALONG ST. WENDOLIN ROAD MR85 (M 1) MR 455 (M34), KLAARWATER ROAD, SHALLCROSS ROAD, BLUNDELL ROAD, MAIN ROAD, SARNIA ROAD, UMBILO ROAD, SYDNEY ROAD, WARWICK AVENUE INTO VICTORIA STREET. AND RETURN FROM VICTORIA STREET BUS RANK INTO WARWICK AVENUE, WILLIAM ROAD, SYDNEY ROAD, UMBILO ROAD, SARNIA ROAD , MAIN ROAD ROUTEN FROM VICTORIA STREET BUS RANK INTO WARWICK AVENUE (M44) MR856 (M41) STONEY ROAD, UMBILO ROAD, SARNIA ROAD , MAIN ROAD, BLUNDELL ROAD, SHALLCROSS ROAD, KLAARWATER ROAD, MR455 (M34) MR85 (M 1) ST, WENDOLIN ROAD,

ROUTE 26B BREDASFONTEIN TO DURBAN FROM BREDASFONTEIN ALONG D 72, D561, 2M 65, EASTERLY DIRECTION KNOWN AS MNTANONTENENGAYO, PASS CLIFTON HEIGHTS STORE, ALONG 2016 KNOWN AS ZWELIBONUU PASS MKHIZE STORE PASS AMADUNGE BOTTLE STORE WERE WE MEET UMLAAS BRIDGE RIGHT MR518, MR 468, M1, UNNAMED ROAD, KLAARWATER ROAD, GRANADA STREET, CROSSMOOR DRIVE, MOORCROSS DRIVE, LINK ROAD, HIGGINSON HIGHWAY, GRIMSBY ROAD, SOUTH COAST ROAD, EDWIN SWALES DRIVE, UMBILO ROAD, GALE STREET, WARWICK AVENUE TO VICTORIA BUS TERMINAL AND RETURN VIA THE SAME ROUTE.

ROUTE 27

ROUTE 27 FROM ST. WENDOLIN TERMINUS ALONG ST. WENDOLIN ROAD, MR85, MARIANNHILL ROAD, WESTMEAD ROAD, CIRCUIT ROAD, CLARK ROAD, MOSS ROAD. ALEXANDRA ROAD, TRAFFORD ROAD, GILLITTS ROAD, RICHMOND ROAD, OLD MAIN ROAD, ANDERSON ROAD, STANFIELD LANE, HILL STREET BUS TERMINUS, HILL STREET, ANDERSON ROAD, OLD MAIN ROAD, CROMPTON ROAD, SHEPSTONE ROAD, OTTO VOLEK ROAD, VALLEY VIEW ROAD, ESCOM ROAD, CHELSEA ROAD, BLASE ROAD, TO AT NOTEX FACTORY IN BLASE ROAD. AND RETURN FROM NOTEX FACTORY IN BLASE ROAD, ALONG BLASE ROAD, CHELSEA AVENUE, ESCOM ROAD, VALLEY VIEW ROAD, OTTO VOLEK ROAD, SHEPSTONE ROAD, CROMPTON STREET, OLD MAIN ROAD, ANDERSON ROAD, STANFIELD ROAD, HILL STREET BUS RANK, HILL STREET, ANDERSON ROAD, OLD MAIN ROAD, RICHMOND ROAD, ALEXANDRA ROAD, MALCOLM ROAD, CIRCUIT ROAD, WESTMEAD ROAD, MARIANNHILL ROAD,

MR 85, ST WENDOLIN ROAD TO TERMINUS AT ST WENDOLIN. ROUTE 28

ROUTE 28 KLAARWATER TOWNSH IP ALONG KLAARWATER ROAD, MR85, MARIANNHILL ROAD, WESTMEAD ROAD, CIRCUIT ROAD, CLARK ROAD, MOSS ROAD, ALEXANDRA ROAD, TRAFFORD ROAD, GILLITTS ROAD, RICHMOND ROAD, OLD MAIN ROAD, ANDERSON ROAD, STANFIELD ROAD, HILL STREET TERMINUS, HILL STREET, ANDERSON ROAD, OLD MAIN ROAD, CROMPTON ROAD, SHEPSTONE ROAD, OTTO VOLEK ROAD, VALLEY VIEW ROAD, ESCOM ROAD, CHELSEA AVENUE, BLASE ROAD, TO TERMINUS AT NOTEX FACTORY IN BLASE ROAD. AND RETURN FROM NOTEX FACTORY IN BLASE ROAD, ALONG BLASE ROAD, CHELSEA AVENUE, ESCOM ROAD, VALLEY VIEW ROAD, OTTO VOLEK ROAD, SHEPSTONE ROAD, CROMPTON STREET, OLD MAIN ROAD, ANDERSON ROAD, STANFIELD ROAD, HILL STREET TERMINUS, HILL STREET, ANDERSON ROAD, OLD MAIN ROAD, RICHMOND ROAD, ALEXANDRA ROAD, ALBERT ROAD, MALCOLM ROAD, CIRCUIT ROAD, WESTMEAD ROAD, MARDIANDHUL POAD NR 95 (MARDING TO TERMINUS AT KIAADWATER DOAD DA LEXANDRA ROAD, ALBERT ROAD, MALCOLM ROAD, CIRCUIT ROAD, WESTMEAD ROAD, AND RETURN UL POAD NR 95 (MARDING TO TERMINUS AT NOTEX FACTORY IN BLASE ROAD, CHELSEA AVENUE, BODY AND ROAD, OLD MAIN ROAD, RICHMOND ROAD, ALEXANDRA ROAD, ALBERT ROAD, MALCOLM ROAD, CIRCUIT ROAD, WESTMEAD ROAD, AND RESTING ROAD, DAR 95 (MARDING TO TERMINUS AT MARDING THE AT KIAADWATER DOAD DANG AND ROAD, MENTREAT TOWNSHING AND WESTMEAD ROAD, ALBERT ROAD IN KIAADWATER TOWN DAND AND WESTMEAD ROAD, MARDING AND HEAD AND TEX FACTORY IN BLADEWATER TOWN DAY AND ROAD.

MABIANNHILL ROAD. MR 85. KLAARWATER ROAD TO TERMINUS AT KLAARWATER ROAD IN KLAARWATER TOWNSHIP

KWA NDENGEZI TO PINETOWN AND NEW GERMANY

KWA NDENGEZI TO PINETOWN AND NEW GERMANY FROM KWA NDENGEZI STARTING POINT OPPOSITE KWA NDENGEZI SHOPPING CENTRE ALONG UNNAMED ROAD FOR APPROXIMATEL%.0 KILOMETRES, TURN LEFT INTO ROAD 518 PROCEED ALONG ROAD 518, PASS LINDA STORE AT JUNCTION OF ROAD559 TURN RIGHT VIA ST. XAVIER SCHOOL ALONG ROAD 559, TURN LEFT INTO MI VIA ST MARY'S HOSPITAL, MARIANNHILL ROAD, WESTMEAD ROAD, RIGHT INTO CIRCUIT ROAD, RIGHT INTO CLARK ROAD, RIGHT INTO A LEXANDRA ROAD, LEFT INTO MI ROAD, OLD MAIN ROAD, ANDERSON ROAD, STANFIELD LANE, INTO HILL STREET BUS TERMINUS INTO HILL STREET, ANDERSON ROAD, RIGHT INTO OLD MAIN ROAD, LEFT GLENRIDGE ROAD, LAUTH ROAD, LEFT INTO CROMPTON LEFT SHEPSTONE ROAD, RIGHT BLASE AVENUE, RIGHT CHELSEA AVENUE, TO TERMINAL POINT IN CHELSEA AVENUE, (OPPOSITE NOTEX FACTORY). RETHRN

FOM NOTEX FACTORY IN CHELSEA AVENUES LEFT INTO ESCOM ROAD, PINESIDE ROAD, RIGHT INTO ST JOHNS AVENUE, LEFT INTO CROMPTON STREET, RIGHT INTO LAUTH ROAD, LEFT INTO GLENRIDGE ROAD, RIGHT INTO OLD MAIN ROAD, LEFT INTO ANDERSON ROAD, LEFT INTO STANFIELD LANE, INTO HILL STREET BUS TERMINUS, INTO HILL STREET, ANDERSON ROAD, LEFT INTO OLD MAIN ROAD, M, RIGHT INTO ALEXANDRA ROAD, LEFT INTO ALBERT ROAD, RIGHT INTO MALCOLM ROAD, LEFT INTO CIRCUIT ROAD, LEFT INTO WESTMEAD ROAD, RIGHT INTO MLEXANDRA ROAD, STARY'S HOSPITAL, MARIANNHILL ROAD, RIGHT INTO ROAD 559 VIA ST XAVIER SCHOOL LEFT INTO ROAD518 PASS LINDA STORE RIGHT INTO KWA NDENGEZI TOWNSHIP, ALONG TOWNSHIP FOR APPROXIMATELY4.0 KILOMETRES TO TERMINUS AT KWA NDENGEZI SHOPPING CENTRE.

ROUTE 30 PERSONS AND THEIR PERSONA L EFFECTS

PERSONS AND THEIR PERSONA LEFECTS KWA NDENGEZI TO PINETOWN AND RETURN FORWARD JOURNEY FROM KWA NDENGEZI (STARTING POINT OPPOSITE KWA NDENGEZI SHOPPING CENTRE) (MAGISTERIAL DISTRICT OF PINETOWN) ALONG UNNAMEDA, 0 KILOMETRES, TURN RIGHT ONTO ROAD 518 PROCEED ALONG ROAD 518 TO ROAD 468, PROCEED ALONG ROAD 468 TO THE JUNCTION WITH ROAD 85, TURN LEFT ONTO ROAD 85 CONTINUE ALONG ROAD 85 PAST THE JUNCTION OF ROAD 559, PROCEEDING ALONG ROAD 85, MARIANNHLL ROAD, RICHMOND ROAD, WESTERN INTERCHANGE AND OLD MAIN ROAD, FROM OLD MAIN ROAD TURN RIGHT INTO ANDERSON STREET TURN LEFT INTO STANFIELD LANE TO THE HILL BUS RANK.

FRUNN JOURNEY FROM HILL STREET BUS RANK TURN RIGHT INTO HILL STREET AND RIGHT INTO ANDERSON STREET, FROM ANDERSON STREET TURN LEFT INTO OLD

MAIN ROAD FOLLOW FORWARD JOURNEY IN REVERSE. ALTERNATE FORWARD JOURNEY FROM KWA NDENGEZI STARTING POINT OPPOSITE KWA NDENGEZI SHOPPING CENTRE (MAGISTERIAL DISTRICT OF PINETOWN) ALONG UNNAMED

FROM THE STARTING POINT IN CHELSEA AVENUE LEFT ESCOM BOAD PINESIDE AVENUE BIGHT ST. JOHN'S AVENUE LEFT CROMPTON STREFT FROM THE STARTING POINT IN CHELSEA AVENUE, LEFT ESCOM HOAD, PINESIDE AVENUE, RIGHT ST. JOHN'S AVENUE, LEFT CHOMPTON STREET, RIGHT LAUTH ROAD. LEFT GLENUGIE ROAD, LEFT GLENUGIE AVENUE, RIGHT OLD MAIN ROAD, LEFT ANDERSON STREET, LEFT STANSFIELD LANE, RIGHT INTO HILL STREET BUS RANK, FROM HILL STREET BUS RANK TURN RIGHT INTO HILL STREET, RIGHT INTO ANDERSON STREET, FROM ANDERSON STREET TURN LEFT INTO OLD MAIN ROAD, VIA WESTERN INTER-CHANGE AND RICHMOND ROAD TO SWANSFIELD ROAD, TURN RIGHT INTO SWANSFIELD ROAD, LEFT INTO OLD MAIN ROAD, VIA WESTERN INTER-CHANGE AND RICHMOND ROAD TO SWANSFIELD ROAD, TURN RIGHT INTO SWANSFIELD ROAD, LEFT INTO AUBREY ROAD TO JUNCTION OR AUBREY ROAD AND RICHMOND ROAD TURN LEFT INTO GLITTS ROAD AND AND LEFT INTO SWANSFIELD ROAD, LEFT INTO AUBREY ROAD TO JUNCTION OF SWANSFIELD ROAD AND RICHMOND FOAD TO SWANSFIELD ROAD AND AND LEFT



Department: Transport Province of KwaZulu-Natal GAZETTE LGKZNG22-2021-SEP

REGION: ALL

RICHMOND ROAD, TURN RIGHT INTO RICHMOND ROAD AND PROCEED ALONG RICHMOND ROAD TO JUNCTION OF RICHMOND ROAD AND RIGHT INTO ALEXANDER ROAD, TURN RIGHT INTO ALEXANDER ROAD TURN LEFT INTO ALBERT ROAD, RIGHT INTO MALCOLM ROAD TO JUNCTION OF MALCOLM ROAD, TURN LEFT INTO CIRCUIT ROAD TO JUNCTION OF CIRCUIT ROAD AND WESTMEAD ROAD TURN LEFT INTO WESTMEAD ROAD AND

MARIANNHILL ROAD. TURN RIGHT INTO ROAD 468 AND PROCEED ALONG ROAD 468 WHICH BECOMES ROAD 518 PROCEED ALONG ROAD 518 TO KWA NDENGEZI TURN RIGHT INTO ROAD 468 AND PROCEED ALONG ROAD 468 WHICH BECOMES ROAD 518 PROCEED ALONG ROAD 518 TO KWA NDENGEZI TOWNSHIP TURN OFF, TURN LEFT INTO UNNAMED ROAD AND PROCEED ALONG APPROXIMATELY4.0 KILOMETRES OF UNNAMED ROAD TO STARTING POINT OPPOSITE KWA NDENGEZI SHOPPING CENTRE.

ROUTE 32

PERSONS AND THEIR PERSONAL EFFECTS FROM KWA NDENGEZI TOWNSHIP TO MPUMALANGA COURT HOUSE AND RETURN

ROUTE DESCRIPTION

HOUTE DESCHIPTION FROM KWA NDENGEZI TOWNSHIP ALONG MAIN KWA NDENGEZI ROAD VIA LINDA STORE TO INTERSECTION OF PROVINCIAL ROAD559 THEN LEFT IN PR 559, PROCEED WITH PR 559 UNTIL INTERSECTION OF PR 559 WITH PR 454 THEN RIGHT ALONG PR 454 UNTIL INTERSECTION WITH NATIONAL ROAD N3, TUBN LEFT INTO N3 AND PROCEED ALONG THIS ROAD UNTIL THE HAMMERSDALE TURN-OFF THEN LEFT INTO PR385 TO HAMMERSDALE, PROCEED ALONG THIS ROAD UNTIL KELLY ROAD TURN-OFF, THEN LEFT INTO KELLY ROAD BUS RANK, BACK ALONG KELLY ROAD AND THEN LEFT INTO PR385, PROCEED ALONG THIS ROAD UNTIL THE MPUMALANGA TURN-OFF, THEN LEFT UNTIL MPUMALANGA MAGISTRATES COURT AND RETURN ALONG THE SAME ROUTE. ROUTE 33

TEOM KRANSKLOO F FARM DURBAN (WINTERTON) VIA CLAIRMONT ROAD (WYEBANK) FIELDS HILL 1613 PINETOWN, OLD MAIN ROAD, ANDERSON ROAD, HILL STREET BUS RANK, ANDERSON ROAD, OLD MAIN ROAD, STAPLETON ROAD, JAN SMUTS HIGHWAY, WESTERN FREEWAY B, SUBJECT TO THE RESTRICTION THAT ON JOURNEYS FROM KRANSKLOOF NO PASSENGERS BE PICKED UP AT ANY POINT WITHIN HALF A MILE FROM WYEBANK RAIWAY STATION AND ON JOURNEYS TO KRANSKLOOF NO PASSENGERS BE SET DOWN AT ANY POINT WITH IN HALF A MILE FROM WYEBANK RAILWAY STATION .

ROUTE 35 MARIANNHILL -SOLDIERS WAY BUS RANK FROM CUTSHWAYO KRAAL ALONG MF518, MR 468, MR 85, MR455, KLAARWATER ROAD, GRANADA STREET, CROSSMOOR DRIVE, MOORCROSS DRIVE,

HIGGINSON HIGHWAYO KHAAL ALONG MHD18, MH 489, MH 489, MH 459, MH459, KLAAHWATEH ROAD, GHANADA STHEET, CHOSSMOOR DHIVE, MOORCHOSS DHIVE HIGGINSON HIGHWAYO KHAAL ALONG NOAST ROAD, EDWIN SWALES DRIVE (H610) LINK ROAD INTO SARNIA ROAD, UMBI LO ROAD, SYDNEY ROAD, WARWICK AVENUE, AL ICE STREET, SOLDIERS WAY BUS RANK. AND RETURN FROM SOLDIERS WAY BUS RANK ALONG QUEEN STREET, FIELD STREET, LEOPOLD STREET, MARKET ROAD, WARWICK AVENUE, WILLIAM ROAD, SYDNEY ROAD, UMBILO ROAD, SARNIA ROAD, EDWIN SWALES DRIVE (H610) SOUTH COAST ROAD, GRIMSBY ROAD, HIGGINSON HIGHWAY, LINK ROAD INTO MOORCROSS DRIVE, CROSSMOOR DRIVE, GRANADA STREET, KLAARWATER ROAD, MR455, MR 85, MR 468, MR 518 TO TERMINUS AT CUTSHWAYO KRAAL.

ALTERNATIVELY SOLDIERS WAY BUS RANK, QUEEN STREET, RUSSEL STREET, LEOPOLD STREET, MARKET ROAD, WARWICK AVENUE.

OR SOLDIERS WAY, QUEEN STREET, ALBERT STREET, LEOPOLD STREET, MARKET ROAD, WARWICK AVENUE

FOOLD SO FROM DURBAN (VICTORIA STREET BUS RANK) TO WELBEDACHT (BHANA'S STORE) AND RETURN VIA WARWICK AVENUE, GALE STREET ALTERNATIVELY SYDNEY, UMBILO, STELLA, CARRICK, WELBEDACHT ROAD TO OUTER TERMINAL.

FROM BHANA'S STORE (WELBEDACHT) AND ROAD 751 AND ROAD 918 AND ALTERNATIVELY ROAD901 AND ROAD 601, AND INTO HIGGINSON HIGHWAY

AND INTO A PORTION OF ERICA AVENUE, ALTERNATIVELY, FALCON STREET, SYRINGA AVENUE, FINCH STREET, AND ERICA ROAD (STOR/CARRICK ROAD, STELLA ROAD, UMBILO ROAD, CONGELLA ROAD, ALTERNATIVELY GALE STREET, WARWICK AVENUE AND INTO VICTORIA STREET BUS RANK EXTENSION AND RETURN VIA THE ABOVE MENTIONED ROUTES. BOUTE 38

FROM BHANA'S STORE (WELBEDACHT) TO DURBAN VIA ROAD 915, AND ROAD 918 AND 917 AND ALTERNATIVELY ROAD901 AND 601 INTO HIGGINSON HIGHWAY, GRIMSBY ROAD, SOUTH COAST ROAD, EDWIN SWALES DRIVE, SARNIA ROAD, UMBILO, CONGELLA ROAD ALTERNATIVELY, GALE STREET, SYDNEY ROAD, WARWICK AVENUE, AND VICTORIA STREET BUS RANK EXTENSION AND RETURN VIA THE ABOVE-MENTIONED ROUTES.

SYDNEY ROAD, WARWICK AVENUE, AND VICTORIA STREET BUS RANK EXTENSION AND RETURN VIA THE ABOVE-MENTIONED ROUTES. ROUTE 39 FROM VICTORIA BUS RANK INTO WARWICK AVENUE, WILLIAMS ROAD, SYDNEY ROAD, UMBILO ROAD, CONGELLA ROAD, SARNIA ROAD, ACCESS ROAD, INTO EDWIN SWALES DRIVE, SOUTH COAST ROAD, GRIMSBY ROAD, HIGGINSON HIGHWAY, ACCESS ROAD INTO MOORCROSS DRIVE, CROSSMOOR DRIVE, GRANADA STREET, KLAARWATER ROAD, MR455, MR85, MARIANNHILL ROAD, RICHMOND ROAD, OLD MAIN ROAD, ANDERSON ROAD, STANFIELD LANE INTO HILL STREET BUS RANK, AND RETURN FROM HILL STREET BUS RANK INTO HILL STREET, ANDERSON ROAD, OLD MAIN ROAD, RICHMOND ROAD, MARIANNHILL ROAD, MR 85, MR 455, KLAARWATER ROAD, GRANADA STREET, CROSSMOOR DRIVE, LEFT INTO MOORCROSS DRIVE, ACCESS ROAD, INTO HIGGINSON HIGHWAY, GRIMSBY ROAD, SOUTH COAST ROAD, EDWIN SWALES DRIVE, ACCESS ROAD INTO SARNIA ROAD DRIVE, ACCESS ROAD, INTO HIGGINSON HIGHWAY, GRIMSBY ROAD, SOUTH COAST ROAD, EDWIN SWALES DRIVE, ACCESS ROAD INTO SARNIA ROAD UMBILO ROAD, SYDNEY ROAD, WARWICK AVENUE INTO VICTORIA BUS RANK. BOUTE 40

ROUTE 40 FROM TERMINUS IN INTAKE (MOTALA STORE) ALONG INTAKE ROAD, DEMAT ROAD, (PIILAY ROAD), PEARL ROAD, THORNTREE AVENUE, SAVANNA ROAD, ACCESS ROAD, MR 85, HIGGINSON HIGHWAY, GRIMSBY ROAD, SOUTH COAST ROAD, EDWIN SWALES DRIVE (RE10), LINK ROAD INTO SARNIA ROAD, UMBILO ROAD, SYDNEY ROAD, WARWICK AVENUE, ALICE STREET, OLD FORT ROAD, PRINCE ALFRED STREET, CATO STREET, WINDER STREET POINT ROAD, TO AUTHORISED TERMINUS AT THE END OF POINT ROAD NEAR SIGNAL ROAD. FROM TERMINAL AT POINT AT THE END OF SIGNAL ROAD ALONG POINT ROAD, BAY TERRACE, VICTORIA EMBANKMENT, STANGER STREET, ORDINANCE ROAD, LEOPOLD STREET, WARWICK AVENUE, WILLIAMS ROAD, SYDNEY ROAD, UMBILO ROAD, SARNIA, LINK ROAD INTO EDWIN SWALES DRIVE. (R610), SOUTH COAST ROAD, GRIMSBY ROAD, HIGGINSON HIGHWAY, MR85, ACCESS ROAD, SAVANNA DRIVE, THORNTREE AVENUE, PEARL ROAD, DEMAT ROAD (PILLAY ROAD), INTAKE TO TERMINUS AT MOTAL A STORE INTAKE TERMINUS AT MOTALA STORE INTAKE. BOUTE 41

ST. MARY'S HOSPITAL TO POINT ROAD

ST. MARY'S HOSPITAL TO POINT HOAD FROM TERMINAL POINT AT ST. MARY'S HOSPITAL ALONG UNNAMED ROAD, MRB5, MARIANNHILL ROAD, RICHMOND ROAD, OLD MAIN ROAD, ANDERSON ROAD, STANFIELD LANE, HILL STREET BUS RANK, INTO HILL STREET BUS RANK, ANDERSON ROAD, OLD MAIN ROAD, STAPLETON ROAD, LINK ROAD INTO N3. R103, JAN SMUTS HIGHWAY, WESTRIDGE OVERPASS BRIDGE, RAMSEY AVENUE, BEREA ROAD NORTH, OLD DUTCH ROAD, CENTENARY ROAD, MANSFIELD ROAD, WINTERTON WALK BUS RANK, MANSFIELD ROAD, CENTENARY ROAD, ALICE STREET, OLD FORT ROAD, NMR

AVENUE, SOMTSEU ROAD, STANGER STREET, PRINCE ALFRED STREET, CATO STREET, WINDER STREET, POINT ROAD, ALCE STREET, OLD FORT ROAD, MWR AVENUE, SOMTSEU ROAD, STANGER STREET, PRINCE ALFRED STREET, CATO STREET, WINDER STREET, POINT ROAD TO TERMINAL POINT AT END C POINT ROAD IN THE VICINITY OF SIGNAL ROAD. AND RETURN FROM TERMINAL POINT ALONG POINT ROAD, BAY TERRACE, VICTORIA EMBANKMENT, STANGER STREET, SOMTSEU ROAD, NMR AVENUE. WALNUT ROAD, ORDINANCE ROAD, PRIOR ROAD, OLD FORT ROAD, LEOPOLD STREET, CANONGATE ROAD, BEREA ROAD, BEREA ROAD, SOUTH, JAN SMUTS HIGHWAY. R103, N3, GLIDE OFF INTO UNNAMED ROAD LEADING TO STAPLETON ROAD, OLD MAIN ROAD, ANDERSON ROAD, STANFIELD LANE, HILL STREET BUS RANK, HILL STREET, ANDERSON ROAD, OLD MAIN ROAD, RICHMOND ROAD, MARIANNHILL ROAD, MB5, TO TERMINUS AT ST. MARY'S HOSPITAL.

ROUTE 42 FROM CORNER OF NEPTUNE DRIVE AND MERCURY CRESCENT ALONG MERCURY CRESCENT, NEPTUNE DRIVE, MILKY WAY, RIGHT INTO CENTRAL DF FROM CORNER OF NEPTUNE DRIVE AND MERCURY CRESCENT ALONG MERCURY CRESCENT, NEPTUNE DRIVE, MILKY WAY, RIGHT INTO CENTRAL DF FROM CORNER OF NEPTUNE DRIVE AND MERCURY CRESCENT ALONG MERCURY CRESCENT, NEPTUNE DRIVE, MILKY WAY, RIGHT INTO CENTRAL DF VE, LEFT INTO CARINA ROAD, RIGHT INTO GEMINI WAY, LEFT INTO MILKY WAY, RIGHT INTO MARIANNHILL ROAD, MBS, HIGGINSON HIGHWAY, GRIMSBY ROAD, SOUTH COAST ROAD, EDWIN SWALES DRIVE (R610), ACCESS ROAD INTO SARNIA ROAD, UMBILO ROAD, SYDNEY ROAD, WARWICK AVENUE, ALICE STREET, OLD FORT ROAD, NMR AVENUE, SOMTSEU ROAD, STANGER STREET, PRINCE ALFRED STREET, CATO STREET, WINDER STREET, POINT ROAD, TO TERMINAL POINT AT THE END OF POINT ROAD IN THE VICINITY OF SIGNAL ROAD. RETURN FROM TERMINAL POINT IN POIN ROAD IN THE VICINITY OF SIGNAL ROAD, POINT ROAD, BAY TERRACE, VICTORIA EMBANKMENT, STANGER STREET, SOMTSEU ROAD, NMR AVENUE, WALNUT ROAD, ORDINANCE ROAD, LEOPOLD STREET, WARWICK AVENUE. WILLIAMS ROAD, SYDNEY ROAD, UMBILO ROAD, SARNIA ROAD, ACCESS ROAD INTO EDWIN SWALES DRIVE (R610) SOUTH COAST ROAD, GRIMSBY ROAD, HIGGINSON HIGHWAY, M R85, MARIANNHILL ROAD, MILKY WAY, RIGHT INTO GEMINI WAY, LEFT INTO CARINA ROAD, RIGHT INTO CENTRAL DRIVE, LEFT INTO MILKY WAY, RIGHT INTO NEPTUNE DRIVE, RIGHT INTO MERCURY CRESCENT TO TERMINAL POINT IN NEPTUNE DRI VE AT MERCURY CRESCENT.

CRESCENT.

ROUTE 43 HILLVIEW - SHALLCROSS - DURBAN





Department: Transport Province of KwaZulu-Natal

GAZETTE LGKZNG22-2021-SEP

REGION: ALL

SHALLCROSS-DURBAN

SHALLCROSS-DUHBAN KLAARWATER ROAD, WINGEN WALK, RAS DASHAN STREET, HILLVIEW DRIVE, CHILTERN DRIVE, SHALLCROSS ROAD, BLUNDELL ROAD, MAIN ROAD, SARNIA ROAD, UMBILO ROAD, BEREA ROAD, WEST STREET, BRICKHILL ROAD, PINE STREET TO TERMINUS IN PINE STREET, PINE STREET ALONG PINE STREET, FIELD STREET, COMMERCIAL ROAD, PINE STREET, BRICKHILL ROAD, SMITH STREET, SYDNEY ROAD, UMBILO ROAD, SARNIA ROAD, MAIN ROAD, BLUNDELL ROAD, SHALLCROSS ROAD, CHILTERN ROAD, HILLVIEW ROAD, RAS DASHAN STREET, WINGEN WALK TO TERMINUS KLAARWATER ROAD. ROUTE 51

PINETOWN - DURBAN

FROM HILL STREET BUS TERMINUS ALONG HILL STREET ANDERSON ROAD, OLD MAIN ROAD, STAPLETON ROAD, R613, N3, R103, JAN SMUTS HIGHWAY, BRICKFIELD ROAD, TILLS CRESCENT, N3, BEREA ROAD, OLD DUTCH ROAD, ALICE STREET , MARKET ROAD INTO VICTORIA BUS RANK. ALTERNATIVELY

NS, WESTERN FREEWAY, OFF RAMP RAMSEY AVENUE, BEREA ROAD NORTH, CLEAVER ROAD BRIDGE, BEREA ROAD, WEST STREET, POINT ROAD, ROCHESTER STREET, GILLESPIE STREET, PRINCE STREET TO TERMINUS IN BELL STREET. RETURN

BELL STREET, ERSKINE TERRACE, RUTHERFORD STREET, POINT ROAD, WEST STREET, FAREWELL STREET, SMITH STREET, BEREA ROAD, & GLIDE OFF RAMP INTO BRICKFIELD ROAD, JAN SMUTS HIGHWAY, R103, N3, R613, STAPLETON ROAD, OLD MAIN ROAD, ANDERSON ROAD, STANFIELD LANE INTO HILL STREET BUS RANK. RETURN

VICTORIA STREET RANK INTO WARWICK AVENUE, CANONGATE ROAD, WESTERN FREEWAY, 10, OFF RAMP INTO BRICKFIELD ROAD, JAN SMUTS HIGHWAY, R103, N3, R613, STANFIELD LANE INTO HILL STREET BUS RANK.

ROUTE 52

SHALLCROSS- DURBAN KLAARWATER ROAD, WINGEN WALK, RAS DASHAN STREET, HILLVIEW DRIVE, CHILTERN DRIVE, SHALLCROSS ROAD, BLUNDELL ROAD, MAIN ROAD, SARNIA ROAD UMBILO ROAD, BEREA ROAD, WEST STREET, BRICKHILL ROAD, PINE STREET, TO TERMINUS IN PINE STREET, ALONG PINE STREET, FIELD STREET, COMMERCIAL ROAD, PINE STREET, BRICKHILL ROAD, SMITH STREET, SYDNEY ROAD, UMBILO ROAD, SARNIA ROAD, MAIN ROAD, BLUNDELL ROAD, SHALLCROSS ROAD, CHILTERN ROAD, HILLVIEW ROAD, RAS DASHAN STREET, WINGEN WALK TO TERMINUS KLAARWATER ROAD. ROUTE 53

OUTWARD

FROM TERMINAL POINT AT INTERSECTION OF PROGRESS PLACE AND DEMAT ROAD, ALONG DEMAT MUD, RIGHT INTO THORNTREE. ALTERNATIVELY ALONG THORNTREE DRIVE INTO SAVANNAH DRIVE LEFT INTO MEADOW ROAD RIGHT INTO PEARL ROAD, ALONG PEARL ROAD RIGHT INTO

GRASSLANDS AVENUE, ALONG GRASSLAND AVENUE RIGHT INTO MEADOW ROAD, ALONG MEADOW ROAD, ALONG MEADOW ROAD, ALONG MEADOW ROAD RIGHT INTO M, ALONG MI RIGHT INTO M34 ALONG M34 RIGHT INTO WINGEN WALK, ALONG WINGEN WALK RIGHT INTO RAS DASHAN STREET, ALONG RAS DASHAN STREET, LEFT INTO HILLVIEW DRIVE INTO CHILTERN DRIVE RIGHT INTO SHALLCROSS ROAD, ALONG SHALLCROSS ROAD.

HILDIVEW DRIVE INTO CHIETERIA DRIVE RIGHT INTO SHALLCROSS ROAD, ALONG SHALLCROSS ROAD. ALTERNATIVELY LINK ROAD, HIGGINSON HIGHWAY, KLAARWATER ROAD, LEFT GRANADA STREET, LEFT CROSSMOOR DRIVE, LEFT MOORCROSS DRIVE, LINK ROAD INTO HIGGINSON HIGHWAY, GRIMSBY ROAD LEFT INTO SOUTH COAST ROAD LEFT INTO EDWIN SWALES DRIVE, LINK ROAD TO JUNCTION WITH SARNIA ROAD, TO JUNC TION WITH UMBILO ROAD, ALONG UMBILO ROAD TO JUNCTION WITH BEREA ROAD, ALONG BEREA ROAD TO JUNCTION WITH WARWICK AVENUE, ALONG WARWICK AVENUE INTO VICTORIA BUS RANK. ALTERNATIVELY

WARWICK AVENUE, ALICE STREET, GREY STREET, COMMERCIAL ROAD, SOLDIERS WAY, GARDINER STREET, WEST STREET, STANGER STREET, PINE STREET, TO TERMINUS IN PINE STREET. ALTERNATIVELY

WARWICK AVENUE, ALICE STREET, OLD FORT ROAD, BRICKHILL ROAD, PINE STREET INTO PINE STREET TERMINUS.

PINE STREET, FIELD STREET, QUEEN STREET, RUSSEL STREET, LEOPOLD STREET, WARWICK AVENUE, INTO VICTORIA BUS RANK, WARWICK AVENUE SYDNEY ROAD, UMBILO ROAD, LINK ROAD INTO EDWIN SWALES DRIVE, SOUTH COAST ROAD, GRIMSBY ROAD, HIGGINSON HIGHWAY AND FOLLOW FORWARD JOURNEY IN REVERSE TO TERMINAL TO SAVANNA PARK. ROUTE 54

FROM KWA NDENGEZI SHOPPING CENTRE (MAGISTERIAL DISTRICT OF PINETOWN) ALONG UNNAMED ROAD IN THE TOWNSHIP OF KWA NDENGEZI RIGHT INTO MR518, 468, 85, 455 KLAARWATER ROAD, GRANADA STREET, CROSSMOOR DRIVE, MOORCROSS DRIVE, HIGGINSON HIGHWAY, GRIMSBY ROAD, SOUTH COAST ROAD, EDWIN SWALES DRIVE, SARNIA ROAD, UMBILO ROAD, BEREA ROAD, WEST STREET, STANGER STREET TO TERMINUS IN PINE STREET.

RETURN

PINE STREET TERMINUS ALONG PINE STREET, ALBERT STREET, QUEEN STREET, RUSSEL STREET, LEOPOLD STREET, MARKET ROAD, WARWICK PINE STREET TERMINUS ALONG PINE STREET, ALBERT, ALBERT, STREET, GUSSEL STREET, LEOPOLD STREET, MARKET HOAD, WARWICK AVENUE, VICTORIA BUS RANK, WARWICK AVENUE, SYDNEY ROAD, UMBILO ROAD, SARNIA ROAD, LINK ROAD INTO EDWIN SWALES DRIVE, SOUTH COAST ROAD, GRIMSBY ROAD, HIGGINSON HIGHWAY, LINK ROAD INTO MOORCROSS DRIVE, CROSSMOOR DRIVE, GRANADA STREET, KLAARWATER ROAD, MR 455, MR85 MR468, MR 518 INTO KWA NDENGEZI TOWNSHIP TO KWA NDENGEZI SHOPPING CENTRE, DRIVE, SOUTH COAST ROAD, GRIMSBY ROAD, HIGGINSON HIGHWAY, LINK ROAD INTO MOORCROSS DRIVE, CROSSMOOR DRIVE, GRANADA STREET, KLAARWATER ROAD, HIGGINSON HIGHWAY, LINK ROAD INTO MOORCROSS DRIVE, CROSSMOOR DRIVE, GRANADA STREET, KLAARWATER ROAD, MR55, MR 85, MR468, MR 518 INTO KWA-NDENGEZI TOWNSHIP TO KWA NDENGEZI SHOPPING CENTRE. ALTERNATIVELY

WEST STREET, BRICKHILL ROAD, SMITH STREET, WARWICK AVENUE TO VICTORIA BUS RANK.

KWA NDENGEZI TO DURBAN

FROM KWA NDCNGEZI SHOPPING CENTRE SITUATED WITHIN THE MAGISTERIAL DISTRICT OF PINETOWN ALONG UNNAMED ROAD-MB318, MR468, RNDM KWA NDENGEZI SHOPPING CENTRE SITUATED WITHIN THE MAGISTERIAL DISTRICT OF PINETOWN ALONG UNNAMED HOAD-MBT8, MH488, MR85, R455, KLAARWATER ROAD, GRANADA STREET, CROSSMOOR DRIVE, MOORCROSS DRIVE, ARENA PARK DRIVE, TRISULA AVENUE, CHATSWORTH CIRCLE, ROAD 337, HIGGINSON HIGHWAY, GRIMSBY ROAD, SOUTH COAST ROAD, EDWIN SWALES DRIVE (M) SARNIA ROAD, UMBILO ROAD, MOORE ROAD ALTERNATIVE GALE STREET, BEREA ROAD, WARWICK AVENUE, VICTORIA BUS RANK, WARWICK AVENUE, AL ICE STREET, OLD FORT ROAD, BRICKHILL ROAD, PINE STREET, FIELD STREET, QUEEN STREET, RUSSELL STREET, LEOPOLD STREET (M), MARKET ROAD, WARWICK AVENUE, VICTORIA BUD RANKE, MICH AVENUE, VICTORIA BUD ROAD, SOUTH COAST ROAD, BUD RANK, WARWICK AVENUE, AL ICE STREET, OLD AVENUE, VICTORIA BUS RANK

RETURN

HE I DHN FROM VICTORIA BUS RANK INTO WARWICK AVENUE, ACCESS ROAD, MARKET ROAD, WILLIAMS ROAD, ALTERNATIVE SYDNEY ROAD, UMBILO ROAD, SARNIA ROAD, (M7), EDWIN SWALES DRIVE, SOUTH COAST ROAD, GRIMSBY ROAD, HIGGINSON HIGHWAY, ROAD337, CHATSWORTH CIRCLE, TRISULA AVENUE, ARENA PARK DRIVE, MOORCROSS DRIVE, CROSSMOOR DRIVE, GRANADA STREET, KLAARWATER ROAD, M®55, MR85, MR468, MR518 INTO KWA NDENGEZI TOWNSHIP TO TERMINAL POINT AT KWA NDENGEZI SHOPPING CENTRE IN KWA NDENGEZI. ROUTE

TAFELKOP TO DUBBAN

TAFELKOP TO DURBAN FROM TERMINUS IN TAFELKOP ALONG UNNAMED ROAD PASS MOTALA STORE IN INTAKE ALONG INTAKE ROAD, DEMAT ROAD, (PILLAY ROAD), PEARL ROAD, THORNTREE AVENUE, SAVANNA ROAD, ACCESS ROAD, MR5, MR455, KLAARWATER ROAD, GRANADA STREET, CROSSMOOR DRIVE, MOORCROSS DRIVE, ARENA PARK DRIVE, TRISULA AVENUE, CHATSWORTH CIRCLE, ROAD837, HIGGINSON HIGHWAY, GRIMSBY ROAD, SOUTH COAST ROAD, EDWIN SWALES DRIVE (M7), SARNIA ROAD, UMBILO ROAD, MOORE ROAD ALTERNATIVE GALE STREET, BEREA ROAD, WARWICK AVENUE, VICTORIA BUS RANK, WARWICK AVENUE, ALICE STREET, OLD FORT ROAD, BRICKHILL ROAD, PINE STREET, FIELD STREET, OUEEN STREET, RUSSELL STREET, LEOPOLD STREET (M4), MARKET ROAD. WARWICK AVENUE, VICTORIA BUS RANK. RETURN

HE I DHN FROM VICTORIA BUS RANK INTO WARWICK AVENUE, ACCESS ROAD, MARKET ROAD, WILLIAMS ROAD, ALTERNATIVE SYDNEY ROAD, UMBILO ROAD. SARNIA ROAD, (M7), EDWIN SWALES DRIVE, SOUTH COAST ROAD, GRIMSBY ROAD, HIGGINSON HIGHWAY, ROAD337, CHATSWORTH CIRCLE, TRISULA AVENUE, ARENA PARK DRIVE, MOORCROSS DRIVE, CROSSMOOR DRIVE, GRANADA STREET, KLAARWATER ROAD, MR55, MR65, ACCESS ROAD, SAVANNA ROAD, THOMTREE AVENUE, PEARL ROAD (PILLAY ROAD), DEMAT ROAD, PASS MOTALA STORE IN INTAKE ALONG INTAKE ROAD, TO TAFELKOP TERMINUS.

FROM KWA NDENGEZI SHOPPING CENTRE IN KWA NDENGEZI ALONG UNNAMED ROAD MF518, MR468, MR85 RICHMOND ROAD, HIGGINSON HIGHWAY



Department: Transport Province of KwaZulu-Natal

GAZETTE LGKZNG22-2021-SEP

REGION: ALL

OFF RAMP INTO MOORCROSS DRIVE, MOORTON DRIVE, TRISULA AVENUE, CHATSWORTH CIRCLE, JOYHURST STREET, MAIN STREET, CHATSWORTH CIRCLE, ROAD 337 LINK ROAD INTO HIGGINSON HIGHWAY, GRIMSBY ROAD, SOUTH COAST ROAD, BLAYMEY ROAD, SOUTHERN FREE WAY OFF RAMP INTO MOORE ROAD, SYDNEY ROAD, WARWICK AVENUE, ALICE STREET, SOLDIERS WAY, INTO TERMINUS IN SOLDIERS WAY. RETURN

ERON SOLDIERS WAY BUS TERMINUS INTO QUEEN STREET, BUSSEL STREET, LEOPOLD STREET, MARKET BOAD, ON BAMP INTO SOUTHERN FROM SOLDIERS WAY BUS LEHMINUS INTO QUEEN STREET, RUSSEL STREET, LEOPOLD STREET, MARKET ROAD, ON RAMP INTO SOUTHERN FREEWAY, OFF RAMP INTO BLARNEY ROAD, SOUTH COAST ROAD, GRIMSBY ROAD, HIGGINSON HIGHWAY OFF RAMP INTO ROAD37, CHATSWORTH CIRCLE, JOYHURST STREET, MAI N STREET, CHATSWORTH CIRCLE, TRISULA AVENUE, MOORTON DRIVE, ALONG MOORTON DRIVE, MOORCROSS DRIVE ON RAMP INTO HIGGINSON HIGHWAY, HIGGINSON HIGHWAY, MB5, RICHMOND ROAD, MR468, MR518 INTO KWA NDENGEZI TOWNSHIP ALONG UNNAMED ROAD TO KWA NDENGEZI SHOPPING CENTRE. CHARTER SERVICE

CHARTER SERVICE IN TERMS OF SECTION 1 (VI) OF ACT 22 OF 2000. FROM PLACE OF BUSINESS AT 245 RICHMOND ROAD, MARIANNHILL, PINETOWN FROM WHERE THE VEHICLE WILL BE DISPATCHED TO A PRE-ARRANGED PICK UP POINT WITHIN THE PROVINCE OF KWA ZULU AND FROM SUCH POINT TO POINTS WITHIN THE REPUBLIC OF SOULH AFRICA AND RETURN TO PRE-ARRANGED PICK UP POINTS.

RETURN TO PRE-ARRANGED PICK UP POINTS. RENDER A "CHARTER SERVICE" AS CONTEMPLATED BY SECTION1 (VI) OF ACT 22 OF 2000, TO A GROUP OF PERSONS WHO HIRE THE VEHICLE AND DRIVER FOR A JOURNEY, AT A CHARGE ARRANGED BEFOREHAND, TO A COMMON DESTINATION ON A ROUTE, DATE AND TIME OF THEIR OWN CHOIC WITHIN THE SAID PROVINCE/S, AND RETURN TO THE STARTING POINT. SUBJECT TO THE CONDITIONS THAT: 1. NO "COMMUTER SERVICE" AS DEFINED BY SECTION 1 (IX), "LONG DISTANCE SERVICE" AS DEFINED BY SECTION 1 (XXXIII) OR "SCHEDULED SERVICE" AS DEFINED BY SECTION 1 (LXXII) OF ACT 22 OF 2000 WILL BE OPERATED WITHIN OR FROM PIETERMARITZBURG 2. ONCE THE VEHICLE HAS BEEN ALLOCATED TO A GROUP OF PERSONS AS SPECIFIED THE PERSONS SHALL BE PICKED UP AS A GROUP AND SET DOWN AS A GROUP NOTWITHSTANDING THE FACT THAT THE PICK-UP POINT AND THE SET DOWN POINTS NEED NOT BE THE SAME POINT. 3. THE DRIVER OF THE VEHICLE MUST BE IN POSSESSION OF A PROFESSIONAL DRIVERS PERMIT IN TERMS OF REGULATION1 15 OF THE ROAD

THE DIRUCTION THE VEHICLE MODIFIEST OF DESCRIPTION CONTRACTION AND ADDRESS OF ADDRESS

5. THE VEHICLE WILL BE AIR-CONDITIONED.
6. THE PERMIT MUST BE RENEWED BEFORE THE EXPIRY DATE.
7. THIS SERVICE MAY NOT ENCROACH ON ROUTES OR SERVICES PROVIDED BY DULY AUTHORIZED PUBLIC TRANSPORT OPERATORS.
8. THIS PERMIT SHALL BE REVIEWABLE ANNUALLY.
9. IN TERMS OF SECTION 41 (2)(A)(I) OF ACT 22 OF 2000, AND SUBJECT TO THE DEFINITION OF "APPROPRIATE REGISTRATION AUTHORITY" IN TERMS OF SECTION 41 (2)(A)(I) OF ACT 22 OF 2000, AND SUBJECT TO THE DEFINITION OF "APPROPRIATE REGISTRATION AUTHORITY" IN TERMS OF REGULATION 1 OF THE NATIONAL TRAFFIC REGULATIONS GN. P25 OF 1 7.3.2000, THE VEHICLE SHALL BE REGISTERED IN THE DISTRICT WHERE THE SERVICE COMMENCES. IF THE HOLDER IS A MEMBER OF A REGISTERED COMPANY OR CLOSE CORPORATION, HE/SHE SHALL AT ALL TIME COMPLY WITH THE STATUTES OR LEGAL PROVISIONS APPLICABLE TO THE RELEVANT BODY, WHICHEVER IS APPLICABLE.
10. THE PERMIT SHALL LAPSE UPON BREACH OF THE PROVISIONS OF SECTION 24 OF ACT 74 OF 1977.
11. NO LOUD MUSIC SHALL BE PLAYED IN THE VEHICLE.
12. THE HOLDER SHALL BE PLAYED IN THE VEHICLE.
12. THE HOLDER OF LITTER WHILE EN ROUTE SEC 20. (2)(B).
13. THE PERMIT MAY BE REVIEWED AT ANY TIME.
14. THE HOLDER OF THE PERMIT TOR OPERATING LICENCE SHALL NOT PERMIT ANY OTHER PERSON TO UNDERTAKE ROAD TRANSPORTATION UNDEI THA AUTHORITY. NOR SHALL HE/SHE ALLOW ANY PERSON TO HAVE CONTROL OVER THE PERMI T/OPERATING LICENCE IN ANY WHATSOEVER OTHER THAN WHILST IN THE EMPLOY OF THE HOLDER.
15. NO GOODS OR PERSONAL EFFECTS OF PASSENGERS MAY BE CONVEYED CONTRARY TO THE PROVISIONS OF REGULATION257 OF THE ROAD

15. NO GOODS OR PERSONAL EFFECTS OF PASSENGERS MAY BE CONVEYED CONTRARY TO THE PROVISIONS OF REGULATION257 OF THE ROAD TRAFFIC A. REGULATIONS, UNLESS SUCH GOODS ARE PLACED IN A SUITABLE GOODS COMPARTMENT, OR SO PLACED THAT IT DOES NOT OBSTRUCT ANY

ENTRANCE, EXIT OR PASSAGEWAY SO AS TO CONSTITUTE A DANGER TO PASSENGERS. 16. THE PERMIT OR OPERATING LICENCE SHALL LAPSE IMMEDIATELY UPON BREACH OF ANY OF THESE CONDITIONS AND MUST BE RETURNED TO

THE BOARD WITHIN 7 DAYS. 17. THE VEHICLE MUST BE CLEARLY MARKED "CHARTER SERVICE" THE MINIMUM DIMENSIONS OF ALL LETTERS USED SHALL BE AS FOLLOWS: HEIGHT 120MM WIDTH 60MM.

		transport Department: Transport Province of KwaZulu-Natal		GAZETTE LGKZNG22-2021-SEP REGION: ALL	
1)	Application Nun	1ber: APP0132561	2)	Gazette Number: LGKZNG22-2021-SEP	
- /	Applicant: NA M ID NO. 41072754 Association: ES		4)	Applicant Address: P O BOX 858 ESIKHAWINI 3887	
	Existing Licence ID NO. NOT APP	• Holder: NOT APPLICABLE ·LICABLE	6)	Existing Licence Holder Address: NOT APPLICABLE	
7)	Type of applicat	ion: NEW OPERATING LICENCE	8)	Operating Licence Number: LGKZN0703000419	
9)	Vehicle Type: M	NIBUS	10)	1 X 15 (SEATED) + 0 (STANDING)	
11)	Region: UTHUN	GULU			
12.1	2.1 2207YW2207W300050655 - ESIKHAWINI (MPEMBENI) TO RICHARDS BAY DEPART ESIKHAWINI TAXI RANK, TURN RIGHT INTO MTHOMBONI ROAD, CARRY STRAIGHT ACROSS MDLEBE MPUMA ROBOTS ALONG B87 TO MPEMBENI (LEXON TEA ROOM), TURN BACK ALONG D87, STRAIGHT DOWN THE B10 (P106), PAST MADLANKALA, TURN RIGHT INTO R34 (JOHN ROSS PARKWAY), TURN LEFT INTO WEST CENTRAL ARTERIAL, CARRY STRAIGHT TO BULLION BOULEVARD, THEN LEFT INTO TAXI CITY RANK RICHARDSBAY ALONG THE SAME ROUTE.				
12.2	2207YW2207W300050647 - ESIKHAWINI TO RICHARDSBAY				
	DEPART ESIKHAWINI TAXI RANK, TURN LEFT INTO MTHOMBONI ROAD, RIGHT INTO MDLEBE MPUMA (EAST), INTO MELONI (R06). CARRY STRAIGHT DOWN THE B10 (P106), PAST MADLANKALA, TURN RIGHT INTO R34 (JOHN ROSS PARKWAY), TURN LEFT WEST CENTRAL ARTERIAL CARRY STRAIGHT INTO BULLION BOULEVARD, THEN TURN LEFT INTO TAXI CITY RANK RICHARDSBAY, RETURN ALONG THE SAME ROUTE.				
12.3	2207YW2207XJ0	0050654 - ESIKHAWINI TO EMPANGENI LOT63			
	DEPART ESIKHAWINI RANK, TURN LEFT INTO MTHOMBONI ROAD, STRAIGHT INTO D1567, TURN RIGHT INTO N2, LEFT INTO R34 (JOHN ROSS PARKWAY), STRAIGHT INTO MAIN ROAD, OFF LOADING AT SPEEDY, TURN LEFT INTO PRESIDENT SWART AVENUE, OFF LOADING AT CENTRAL PARK, TOTAL GARAGE, TURN RIGHT INTO MAXWELL STREET, THEN LEFT INTO LOT63 TAXI RANK EMPANGENI AND RETURN ALONG THE SAME ROUTE.				
12.4	2207YW2207W30	00050648 - ESIKHAWINI TO RICHARDS BAY VIA ALTON			
	2. DEPART ESIKHAWINI RANK, LEFT INTO MTHOMBONI ROAD, RIGHT INTO MDLEBE MPUMA (EAST), INTO MELONI (P106), CARRY ON STRAIGHT DOWN THE B10 (P106), PAST MADLANKALA, TURN RIGHT INTO R34 (JOHN ROSS PARKWAY), TURN RIGHT INTO ALUMINA ALLEE,100 METRES AWAY FROM THE ROAD, OFF LOADING AT BUS STOP (MARINGINI), RETURN. STRAIGHT ACROSS ALUMINA ALLEE, OFF LOADING AT AMALGAMATED, ENGINE GARAGE, IKHWEZI DEPORT BELL, SHELL GARAGE, ZCBF, DOLLAR DRIVE, TURN RIGHT AND LEFT INTO BULLION BOULEVARD AND TURN LEFT INTO TAXI RANK RICHARDSBAY, AND RETURN ALONG THE SAME ROUTE.				
12.5	2207YW2207XJ00050650 - ESIKHAWINI TO EMPANGENI RAIL				
	DEPART ESIKHAWINI RANK, TURN LEFT INTO MTHOMBONI ROAD, CARRY STRAIGHT INTO DI567, TURN RIGHT INTO N2 (FREEWAY), TURN LEFT INTO R34 (JOHN ROSS PARKWAY), STRAIGHT INTO TANNER ROAD, OFF LOADING AT KENTUCKY, POST OFFICE, EMRICMOTORS AND TURN LEFT INTO B RANK, OFF LOADING THEN TURN INTO MAIN ROAD, TURN LEFT AND RIGHT GRANTHAM HIGHWAY, BACK INTO B4, TURN RIGHT INTO MAXWELL STREET, THEN LEFT INTO LOT63 TAXI RANK, TURN RIGHT INTO N2 (NGOYA X ROADS) STRAIGHT TO EMPANGNI CIRCLE, LEFT INTO TANNER ROAD, THEN RIGHT INTO B-RANK, TURN RIGHT INTO TANNER ROAD, TURN LEFT INTO MAXWELL STREET, LEFT INTO LOT63, TAXI RANK, EMPANGENI AND RETURN ALONG THE SAME ROUTE.				
12.6	2207YW2207XJ0	0050657 - ESIKHAWINI (PORT DUNFORD) TO EMPANGENI			
	DEPART ESIKHAWINI RANK TO PORT DUNFORD, ALONG 0537 TO KWAMOLI TEA ROOM AND TURN BACK ALONG 0537, TURN LEFT INTO D1597, STRAIGHT TO MASONGO X ROADS, TURN LEFT INTO MDLEBE MPUMA, RIGHT INTO MELONI (P106), CARRY STRAIGHT DOWNTHE B10 (P106), PAST MADLANKAL, TURN LEFT INTO B34 (JOHN ROSS PARKWAY), TURN LEFT INTO TANNER ROAD, OFFLOADING AT KENTUCKY, POST OFFICE, EMRIC MOTORS, LEFT INTO B-RANK, BACK INTO MAIN ROAD, LEFT AND RIGHT INTO GRANTAM HIGHWAY, TURN RIGHT INTO MAXWELL STREET, THEN LEFT INTO LOT 63 TAXI RANK EMPANGNI, AND RETURN ALONG THE SAME ROUTE.				
12.7	2207YW21004R1	0050659 - ESIKHAWINI TO DURBAN			
	DEPART ESIKHAWINI RANK, CARRY STRAIGHT INTO DI567, TURN LEFT INTO N2 FREEWAY, CARRY ON STRAIGHT AND TURN RIGHT INTO ARGYLE ROAD, TURN LEFT INTO UMGENI ROAD, TURN RIGHT INTO LEOPOLD STREET, OFF LOADING AT DURBAN STATION, CARRY STRAIGHT TO MARKET STREET, OFF LOADING AT BEREA NEW MARKET DURBAN, RETURN ALONG THE SAME ROUTE.				

		transport Department: Transport Province of KwaZulu-Natal		GAZETTE LGKZNG22-2021-SEP REGION: ALL
1)	Application Nun	nber: APP0132655	2)	Gazette Number: LGKZNG22-2021-SEP
3)	Applicant: NG ID NO. 2014/004 Association: NC		4)	Applicant Address: 9 PECKHAM ROAD FAIRMEADE PIETERMATIRZBURG 3201
5)	Existing Licence ID NO. NOT APF	e Holder: NOT APPLICABLE PLICABLE	6)	Existing Licence Holder Address: NOT APPLICABLE
7)	Type of applicat	ion: NEW OPERATING LICENCE	8)	Operating Licence Number: NOTAVAILABLE
9)	Vehicle Type: M	IDIBUS	10)	1 X 22 (SEATED) + 0 (STANDING)
11)	Region: UMGUN	IGUNDLOVU		
12.1	KZPRERC2843727 - CHARTER SEVICES AND THEIR PERSONAL EFFECTS: FROM 9 PECKHAM ROAD,FAIRMEAD PIETERMARITZBURG TO PRE ARRANGED PICK UP POINTS WITHIN THE PROVINCE OF KWAZULU NATAL AND SUCH POINTS TO POINTS WITHIN THE PROVINCE DIRECT AND RETURN.			

		transport		GAZETTE	
- 7		Department:		LGKZNG22-2021-SEP	
Ę		Transport Province of KwaZulu-Natal		REGION: ALL	
1)	Application Nur	nber: APP0132688	2)	Gazette Number: LGKZNG22-2021-SEP	
3)	Applicant: F KH ID NO. 77021454 Association: NE		4)	Applicant Address: 174 VICTORIA STREET DURBAN 4037	
5)	Existing Licenc ID NO. 9007175	e Holder: CD WYNNE 236088	6)	Existing Licence Holder Address: 49 FORESTCASTLE PLACE NEWLANDS WEST 4037	
7)	Type of application	tion: RENEWAL AND NORMAL TRANSFER	8)	Operating Licence Number: LGKZN1403000984	
9)	Vehicle Type: M	INIBUS	10)	1 X 15 (SEATED) + 0 (STANDING)	
11)	Region: GREAT	ER NORTH			
12.1	FROM NEWLAN	ONG INTO THE N3, ALONG THE N3 INTO BEREA NORTH, IN	E DRIVE, I TO OLD D	RIGHT INTO BRIARDALE DRIVE, RIGHT INTO INANDA ROAD, RIGHT UTCH ROAD, INTO ALICE STREET, AND PROCEED TO RANK NO69	
12.2	2 2206LA21004R00049135 - NEWLANDS WEST TO DURBAN FROM NEWLANDS WEST/NESTRIDGE(NEWLANDS WEST) TO DURBAN TO ALL THE ROUTES WITHIN THE NEWLANDS WEST AREA INTO NEWLANDS WEST DRIVE RIGHT INTO INANDA ROAD (M21)AND ALONG ANY OF THE FOLLOWING ROUTES: I. RIGHT INTO THE № LEFT INTO UMGENI ROAD, RIGHT INTO ALPINE ROAD INTO BRICKFIELD ROAD LEFT INTO RAMSAY AVENUE, INTO BEREA ROAD NORTH INTO OLD DUTCH ROAD INTO ALICE STREET A PROCEED TO RANK NO.69 ON ALICE STREET OR ALONG ALICE STREET RIGHT INTO SOLDIERS WAY, RIGHT INTO PINE STREET, RIGHT INTO FIELD STREET AND PROCEED TO THE TAXI STOP ON FIELD STREET.				
	(RESTRICTED FROM PICKING UP ON FORWARD LEG BETWEEN ALPINE ROAD AND BRICKFIELD ROAD) (RE RESTRICTED FROM SETTING DOV RETURN LEG BETWEEN ALPINE AND BRICKFIELD ROAD). II. RIGHT INTO THE N2 LEFT INTO UMGENI ROAD (M19) OR ALONG INANDA ROAD, INTO SEA COW ROAD, RIGHT INTO NORTH COAST ROAD, IN UMGENI ROAD, SOLDIERS WAY, RIGHT INTO PINE STREET, RIGHT INTO FIELD STREET, AND PROCEED TO THE TAXI STOP ON FIELD STREET PROCEED ALONG FIELD STREET, LEFT INTO QUEEN STREET, RIGHT INTO RUSSEL STREET, RIGHT INTO ALICE STREET AND PROCEED TO R ON ALICE STREET.				
	(RESTRICTED FROM PICKING UP ON FORWARD LEG ALONG UMGENI ROAD. RE RESTRICTED FROM SETTING DOWN ON RETURN LEG ALONG UMGE ROAD).				
12.3	ON THE RETURN TRIP TO NEWLANDS WEST, NO PASSENGERS MAY BE SET DOWN UNTIL REACHING NEWLANDS WEST DRIVE OR BRIARDALE DRIVE. 2206LA21004R00049136 - DURBAN TO NEWLANDS.				
12.5	FROM RANK NO.69 ALICE STREET, RIGHT INTO SOLDIERS WAY, RIGHT INTO LEOPOLD STREET, INTO CANONGATE ROAD, INTO THE MINTO THE N2,LEFT INTO THE M19 OFF RAMP, LEFT INTO INANDA ROAD, LEFT INTO NEWLANDS WEST DRIVE OR BRIARDALE DRIVE AND CONTINUE ALONG ANY OF THE NEWLANDS WEST ROUTE TO NEWLANDS/WESTRIDGE.				
	ALTERNATIVE				
	FROM THE TAXI STOP ON FIELD SREET, ALONG FIELD STREET, LEFT INTO LEOPOND STREET, INTO CANONGATE ROAD, INTO THE NINTO THE N2LEFT INTO THE M19 OFF RAMP LEFT INTO INANDA ROAD, LEFT INTO NEWLANDS WEST DRIVE OR BRIARDALE DRIVE AND CONTINUE ALONG ANY OF THE NEWLANDS WEST ROUTES TO NEWLANDS/WESTRIDGE.				
	ALTERNATIVEL	Υ.			
	THE M19 OFF -	I STOP ON FIELD STREET, ALONG FIELD STREET LEFT INT RAMP, LEFT INTO INANDA ROAD, LEFT INTO NEWLANDS V		LD STREET, INTO CANONGATE ROAD, INTO N, INTO N2, LEFT INTO //E.	
	OR BRIARDALE DRI	IVE AND CONTINUE ALONG ANY OF THE NEWLANDS WEST	ROUTES	TO NEWLANDS WEST /WESTRIDGE.	
	ALTERNATIVEL	Y			
	ROAD (M19), RIG	(I STOP ON FIELD STREET, ALONG FIELD STREET INTO ALI GHT INTO THE N2 OFF – RAMP	BERT STR	EET, INTO UMGENI ROAD INTO NORTH COAST ROAD [INTO UMGENI	
	OR INTO NORTH CO	DAST ROAD, RIGHT INTO SEA COW LAKE ROAD, INTO INAN		AND PROCEED AS IN (1.3).	
12.4	FROM NEWLAN PROJECT),INTO	0049137 - NEWLANDS WEST TO DURBAN METRO DS WEST (CASTLEHILL AREA/MILARINA DRIVE, VIA NEWLA 9 BRIARDALE DRIVE, ALONG BRIARDALE DRIVE, RIGHT INT 24 ROAD, INTO ALICE STREET AND PROCEED TO RANK NC	O INANDA	ROAD, RIGHT INTO THE N2, INTO N3, INTO BEREA ROAD NORTH,	

1) 3)	Application Nun Applicatix KW Z	transport Department: Transport Province of KwaZulu-Natal hber: APP0132705 tweZWE	2) 4)	GAZETTE LGKZNG22-2021-SEP REGION: ALL Gazette Number: LGKZNG22-2021-SEP Applicant Address:	
	ID NO. 69110758		.,	P O BOX 191 UMZIMKHULU 3297	
5)	Existing Licence ID NO. 46052101	e Holder: M N ZWEZWE 11086	6)	Existing Licence Holder Address: IBISI TOWNSHIP P.O. BOX 191 UMZIMKULU KWA-ZULU NATAL 3297	
7)	Type of applicat	ion: DECEASED TRANSFER AND NEW OPERATING	8)	Operating Licence Number: LKNKZN0128629	
9) 11)	Vehicle Type: MI Region: SISONK		10)	1 X 15 (SEATED) + 0 (STANDING)	
12.1	2.1 320AIL21007710047059 - DEPART FROM RIVERSIDE TO DESTINATION HARDING FROM UMZIMKULU (RIVERSIDE) TAXI RANK PROCEED AND PASS NYANISWENI LOCATION CROSS RAILWAY LINE PROCEED AND PASS SIDIKIDENI LOCATION, PROCEED AND PASS EGITON LOCATION, PROCEED AND PASS NYANISWENI LOCATION CROSS RAILWAY LINE PROCEED AND PASS SIDIKIDENI LOCATION, PROCEED AND PASS EGITON LOCATION, PROCEED AND PASS RAILWAY LINE PROCEED AND PASS BAWINILE STORE PROCEED AND PASS BHISHOBHI TRIBAL AUTHORITY PROCEED AND PASS AMA STORE AND CROSS MARHEWINI BRIDGE PROCEED AND PASS SOMARHANJANA LOCATION PROCEED AND PASS MAKANGALA LOCATION, DONTSU MLENZANA PROCEED TURN LEFT TO SINGISI FOREST PRODUCT PASS MPHURHU PLANTATION, NGUNJINI, NJUNGA, SEKELAN NCAMBELE KWAMADLATHU FARM, REDSDALE LOCATION, KWAFILE LOCATION LANGEWAGHT PLANTATION PROCEED TO NGQUMARHENI JUCTION TURN LEFT JOIN R56 PROCEED AND PASS MOLANTSIMBI FOREST AND THEN PASS ENGELE FOREST AND PASS MAGALEA SERVICE STATION TURN RIGHT JOIN N2 PROCEED AND PASS MOLANTSIMBI FOREST AND THEN PASS ENGELE FOREST AND PASS MEZA JUNCTION PROCEED TO NGQUMARHENI JUCTION RIGHT JOIN N2 PROCEED AND PASS MOLANTSIMBI FOREST AND THEN PASS ENGELE FOREST AND PASS MEZA JUNCTION TURN RIGHT JOIN N2 PROCEED AND CROSS STOP STREET, CROSS MUSGRAVE STREET PROCEED AND TURN LEFT JOIN FIELD STREET TO HARDING TAXI RANK AND RETURN ON THE SAME ROUTE.				
12.2	CREIGHTON AND PROCEED AND AND PROCEED JOIN WEST STR	D JOIN R612 TURN RIGHT PROCEED PASS R612 TURN RIGH TURN TO UMLAZI ROAD PROCEED AND JOIN N3 AND PASS (F PROCE	FROM UMZIMKULU RIVERSIDE TAXI RANK JOIN T& PROCEED PASS EED PASS IXOPO TURN LEFT JOIN F66 PROCEED PASS RICHMOND ROOWN PROCEED AND TURN LEFT TO RICHMOND ROAD DROP-OFF D JOIN N3 PROCEED TURN RIGHT TO BEREA ROAD AND TURN LEFT SAME ROUTE.	
12.3	3 320AIL12059J10047061 - RIVERSIDE TO JOHANNESBURG. FROM UMZIMKHULU RIVERSIDE TAXI RANK PASS CREIGHTON JOIN F612 TURN LEFT PROCEED DONNYBROOK TURN RIGHT JOIN R617 PASS BULWEFF PROCEED TURN LEFT JOIN N3 PASS MOOI RIVER PASS TUGELA TOLL PLAZA PROCEED PASS VAN RENEEN, MONTROSE HARRISMITH, WARDEN, VILLIERS PLAZA PROCEED AND PASS GROOTVLEI PROCEED AND PASS DE HOEK TOLL PLAZA HEIDELBERG TURN LEFT TO VOLSOORUS TAXI RANK. THERE ARE DROP-OFFS PROCEED AND JOIN N3 PROCEED AND TURN LEFT JOIN M2 TURN LEFT TO CITY DEEP. THERE ARE DROP-OFFS PROCEED JOIN HARROW ROAD THROUGH COMMISSIONER STREET PROCEED AND TURN RIGHT JOIN RISSIK STREET PROCEED AND TURN LEFT JOIN METMI PILLSO STREET TURN RIGHT TO (WEST GATE) SELBY, MARTIN STREET. THERE ARE DROP-OFFS PROCEED AND TURN LEFT JOIN METMI PILLSO STREET TURN LEFT JOIN WANDERES STREET. THERE ARE DROP-OFFS PROCEED AND TURN RIGHT JOIN DE VILLIERS STREET TURN LEFT JOIN WANDERES STREET PROCEED AND TURN LEFT TO JOHANNESBURG PARK CITY RANK.				
12.4	3100LL3100L110047063 - UMZIMKULU - UMTATA FROM UMZIMKULU TAXI RANK TURN RIGHT JOIN R56 PASS CLYDESDALE LOCATION PROCEED AND PASS IBISI LOCATION PROCEED AND PASS RIETVLEI LOCATION AND HOSPITAL PROCEED AND TURN LEFT JOIN 12 PASS MT. AYLIFF PASS MT. FRERE. THERE ARE DROP OFFS, PASS QUMBU, THERE ARE DROP OFFS PROCEED AND PASS TSOLO BRANCH PROCEED PASS NORTH CREST CROSS UMTATA BRIDGE PROCEED AND TURN RIGHT JOIN RAGLE STREET TO UMTATA MAIN TAXI RANK AND RETURN ON THE SAME ROUTE.				
12.5	RICHMOND PRO PROCEED JOIN RENEEN PROCE WARDEN PROCE ARE DROP-OFFS THROUGH COMI STREET TURN F PROCEED AND	ICEED AND JOIN ALEXANDER ROAD TURN LEFT AND JOIN (HOWICK ROAD JOIN N3 PROCEED AND PASS HOWICK, MOC SED AND PASS MENTROSE PROCEED JOIN N5 TURN RIGHT EED AND PASS VILLIERS TOLL PLAZA PROCEED AND PASS S AND JOIN N3 PROCEED AND TURN LEFT JOIN M2 TURN LE MISIONER STREET PROCEED AND TURN RIGHT JOIN RISSIK RIGHT TO (WEST GATE) SELBY, MARTIN STREET. THERE ARI JOIN BREE STREET THERE ARE DROP-OFFS PROCEED TUR	CHIEF AL DI RIVER TO HARI HILDELE FT TO C STREE E DROP- N LEFT S	J TAXI RANK TURN LEFT JOIN R56 PASS IXOPO PROCEED AND BERT LUTHULI STREET PROCEED JOIN HOWICK ROAD JOIN N3 PROCEED AND PASS TUGELA PLAZA PROCEED AND PASS VAN RISMITH TAXI RANK, THERE ARE DROP-OFFS PROCEED JOIN N3 TO JURG PROCEED AND TURN LEFT TO VOLSRORUS TAXI RANK THERI ITYDEEP. THERE ARE DROP-OFFS PROCEED JOIN HARROW ROAD T PROCEED TURN RIGHT JOIN DEVILLIERS STREET, TRUMPH OFFS PROCEED AND TURN LEFT JOIN MTEMI PILISO STREET JOIN RISSIK STREET PROCEED TURN RIGHT JOIN DEVILLIERS ANNESBURG PARK CITY TAXI RANK AND RETURN ON THE SAME	

		transport Department: Transport Province of KwaZulu-Natal		GAZETTE LGKZNG22-2021-SEP REGION: ALL
1)	Application Nun	nber: APP0132723	2)	Gazette Number: LGKZNG22-2021-SEP
3)	Applicant: SR M ID NO. 88012507 Association: NC	67087	4)	Applicant Address: HOUSE NO:200701 BLOCK D EMONDLO 3150
5)	Existing Licence ID NO. NOT APP	• Holder: NOT APPLICABLE LICABLE	6)	Existing Licence Holder Address: NOT APPLICABLE
7)	Type of applicat	ion: NEW OPERATING LICENCE	8)	Operating Licence Number: NOTAVAILABLE
9)	Vehicle Type: M	NIBUS	10)	1 X 15 (SEATED) + 0 (STANDING)
11)	Region: UTHUK	ELA		
12.1	NO:200701 EMO STARTING FROM CHILDREN THEN THE SAME ROAT THEN TURN LEF EDIPHINI AND TI TO HOUSE NO.1 A408 THEN PRO LEFT TO LAKESI AROUND THE PF AMAKHWATHA F	I TURN AROUND TO JOIN AVENUE DRIVE AND THEN LEF) AND TURN RIGHT ONTO MNGADI STREET AND PICK UP TO JOIN NGWANE STREET AND PICK UP3 CHILDREN A HEN PICK UP3 CHILDREN AND FROM D13044 AND THEN (504 AND PICK UP 4 CHILDREN AND THEN PROCEESD TO CEED ON THE MAIN ROAD LEAVING EMONDLO THEN TUI DE PARK PROCEED TO DROP OFF CHILDREN AT LAKESI	T JOIN SHA 2 CHILDRE T HOUSE N ON THE SA TURN RIGH RN LEFT JC DE PARK P HILDREN A	URN LEFT TO JOBE STREET HOUSE NO. 4925 AND PICK UP 4 NDU STREET 4909 AND PICK UP 3 CHILDREN THEN PROCEED ON N AT MASUKU HOME THEN PROCEED ON THE SAME ROAD AND O.A1120 THEN TURN AROUND AND THEN LEFT TO BLOCK D PASS ME ROAD TO HOUSE 18003 AND PICK UP CHILDREN AND PROCEED T JONING THE MAIN ROAD AND THEN PICK1 CHILD FROM HOUSE INING R34 MELMOTH ROAD TO VRYHEID THEN PROCEED TO TURN RIMARY SCHOOL THEN AT HARPO PRIMARY SCHOOL TURN T VRYHEID COMPEHENSIVE SECONDARY SCHOOL AND AT AT HOME.

		transport Department: Transport Province of KwaZulu-Natal		GAZETTE LGKZNG22-2021-SEP REGION: ALL
1)	Application Nur	nber: APP0132730	2)	Gazette Number: LGKZNG22-2021-SEP
3)	Applicant: LS ZI ID NO. 68121854 Association: UN		4)	Applicant Address: B 1173 UMLAZI TOWNSHIP UMLAZI DURBAN KWA-ZULU NATAL 4031
5)	Existing Licence ID NO. NOT APP	e Holder: NOT APPLICABLE PLICABLE	6)	Existing Licence Holder Address: NOT APPLICABLE
7)	Type of applicat	ion: NEW OPERATING LICENCE	8)	Operating Licence Number: NOTAVAILABLE
9)	Vehicle Type: M	INIBUS	10)	1 X 12 (SEATED) + 0 (STANDING)
11)	Region: NINGIZ	MU 2		
12.1	220BG52206LS0	0192231 - EMAWELENI – DURBAN		
	INTO VEN YENI, HIMALAYA ROAI ROAD, RIGHT IN STREET, RETUF ALBERT LUTHUI	RIGHT INTO SOLOM MAHLANGU, LEFT INTO MANGOSUTH) OFF RAMP, RIGHT INTO HIMALAYA ROAD, LEFT INTO CH TO BAY TERRISE, RIGHT INTO SHEPSTONE ROAD, LEFT IN AS FELLOW FROM TAXI RANK RUSSELL ALONG RUSSE	HU HIGHW HIEF ALBE INTO PINE ELL STREE AY, RIGHT	NG MABASO ROAD, RIGHT INTO ROAD 336, RIGHT INTO ROAD 304, AY ALONG MANGOSUTHU HIGH WAY INTO R02, LEFT INTO RT LUTHULI HIGHWAY (M), RIGHT INTO WEST STREET, RIGHT POINT STREET, INTO RUSSELL STREET AND PROCEED TO RUSSELL IT, LEFT INTO LEPORD STREET INTO MARKET ROAD, INTO CHIEF INTO SOLOMON MAHLANGU ROAD, INTO VEN YENI INTO ROAD304,
12.2	220BG5220BG60	0192232 - EMAWELENI – EZIMBUZINI		
	SOLOMON MAH	ALANGU, LEFT INTO MANGOSUTHU HIGHWAY ALONG MA	NGOSUTH	II ROAD, RIGHT INTO ROAD 403 AND RETURN, RIGHT INTO IU HIGHWAY, LEFT INTO PRINCE MSHIYENI HOSPITAL AND RETURN ROAD INTO PRINCE MCWAYIZENI ROAD, PROCEED TO EZIMBUZINI

		transport Department: Transport Province of KwaZulu-Natal		GAZETTE LGKZNG22-2021-SEP REGION: ALL
1)	Application Nur	nber: APP0132731	2)	Gazette Number: LGKZNG22-2021-SEP
3)	Applicant: DM N ID NO. 66022454 Association: RI		4)	Applicant Address: P O BOX 378 RICHMOND KWAZULU NATAL 3780
5)	Existing Licence ID NO. NOT APP	e Holder: NOT APPLICABLE PLICABLE	6)	Existing Licence Holder Address: NOT APPLICABLE
7)	Type of applicat	tion: NEW OPERATING LICENCE	8)	Operating Licence Number: LGKZN0403000733
9)	Vehicle Type: M	INIBUS	10)	1 X 15 (SEATED) + 0 (STANDING)
11)	Region: UMGUN	NGUNDLOVU		
12.1	2206A02206A000	0051083 - GENGESHE TO RICHMOND.		
	INBOUND			
	FROM: GENGES	HE ROUTE - PASSING: D684, P121, MR5, SHEPSTONE	STREET TO F	RICHMOND RANK NO.1 SHEPSTONE STREET (KPX0024).
	OUTBOUND			
	FROM: RICHMO	ND RANK NO.1 SHEPSTONE STREET (KPX0024) ROUT	E - PASSING: S	SHEPSTONE STREET, MP5, P121, D684 TO GENGESHE.
12.2	2206A02206A000	0051085 - NDALENI TO RICHMOND		
	INBOUND FROM	I: NDALENI ROUTE - PASSING: D1229, SHEPSTONE ST	REET TO RICH	IMOND RANK NO. 1-SHEPSTONE STREET (KPX0024).
	OUTBOUND			
	FROM: RICHMO TO NDALENI.	ND RANK NO. 1-SHEPSTONE STREET (KPX0024) ROUT	re - Passing:	SHEPSTONE STREET, DI229
12.3	2206A02206A00	0051080 - MASANGAZANE TO RICHMOND.		
		M MASANGAZANE – P121/D388 (KPX0025) ROUTE PAS RANK NO.1-OFF SHEPSTONE STREET (KPX0023).	SING, P121, SH	IEPSTONE
	OUTBOUND: FR (KPX0025).	OM RICHMOND RANK NO.1-OFF SHEPSTONE STREET	(KPX0023) RC	UTE PASSING SHEPSTONE, P121 TO MASANGAZANE – P121/D388
12.4	2206A02206A00	0051087 - SIMOZOMENI TO RICHMOND.		
	INBOUND: FROM	A SIMOZOMENI ROUTE - PASSING D1230, D1229, SHEF	STONE STRE	ET TO RICHMOND RANK NO.1-SHEPSTONE STREET (KPX0024).
	OUTBOUND: FR SIMOZOMENI.	OM RICHMOND RANK NO.1-SHEPSTONE STREET (KP)	K0024) ROUTE	- PASSING: SHEPSTONE STREET, DI229, D1231, D1230 TO

		transport Department: Transport Province of KwaZulu-Natal		GAZETTE LGKZNG22-2021-SEP REGION: ALL
1)	Application Nun	nber: APP0132738	2)	Gazette Number: LGKZNG22-2021-SEP
3)	Applicant: AB N ID NO. 85071456 Association: UN		4)	Applicant Address: NO 16 GILLATTS CRESCENT WESTRIDGE DURBAN 4001
5)	Existing Licence ID NO. 60110158	e Holder: MP NDLOVU 300080	6)	Existing Licence Holder Address: PO BOX 436 NQUTHU 3135
7)	Type of applicat	ion: NORMAL TRANSFER	8)	Operating Licence Number: LGKZN1303001615
9)	Vehicle Type: M	INIBUS	10)	1 X 15 (SEATED) + 0 (STANDING)
11)	Region: DURBA	N CENTRAL		
12.1	FROM UNIVERS	0053389 - DURBAN TO WASBANK. ITY PARK TAXI RANK, WARWICK AVENUE, JOIN N& TURN R1(RANK AND RETURN.)3, JOIN	PIETER ROAD, HELPMEKAAR, THROUGH UITVAL AND ENTER
12.2	2 21004R2207EP10053384 - DURBAN TO NKANDLA FROM UNIVERSITY PARK TAXI RANK NO. 233 IN DURBAN, TURN RIGHT TO WILLS ROAD, TURN LEFT TO WARWICK AVENUE, TURN LEFT TO CANNONGATE ROAD, RIGHT N3, RIGHT TO N2 STANGER, OFF RAMP TO DOKODWENI ON R66, TURN LEFT TO MELMOTH ON R34, TURN TO R68 AND PROCEED STRAIGHT TO NKANDLA ON R226, TURN LEFT TO P50/3 TO NKANDLA TAXI RANK OUTBOUND RETURN TO DURBAN, PASS MELMOTH, ESHOWE, PROCEED ON R66 TOWARDS DOKODWENI, TURN RIGHT TO R102, PASS MANDENI, STANGER, DROPPING OFF PASSENGERS, BACK TO R66,TURN RIGHT TO N2, TURN LEFT P445, RIGHT TO M4, PASS BALLITO TOWARDS DURBAN NORTH, GO THROUGH M4 TO STANGER STREET INTO PRINCE ALFRED STREET, TURN RIGHT TO ORDINANCE ROAD, PROCEE ROAD, RIGHT INTO A SERVICE ROAD BEHIND ENGLISH MARKET, RIGHT AGAIN INTO SERVICE ROAD, INTO UNIVERSITY AVENUE, TURN RIGH			
12.3	2206LS2207GY1 FROM UNIVERS CANNONGATE F	TY PARK TAXI RANK IN DURBAN 2053385 - DURBAN TO NQUTU ITY PARK TAXI RANK NO.233 IN DURBAN, TURN RIGHT TO V IOAD, RIGHT N3, RIGHT TO N2 STANGER, OFF RAMP TO DO ROCEED TO NQUTU, OFFLOAD AT NQUTU TAXI RANK AND F	KODWEN	II ON R66, TURN LEFT TO MELMOTH ON R34, TURN LEFT TO R68 TO
	OUTBOUND RETURN TO DURBAN, PASS MELMOTH AND ESHOWE, DROPPING OFF PASSENGERS, PROCEED ON F66 TOWARDS DOKODWENI, TURN RIGHT TO R102, PASS MANDENI, STANGER, MAY DROP OFF PASSENGERS, BACK TO F66, TURN RIGHT TO N2, PROCEED AND TURN LEFT P445, RIGHT M4, PASS BALLITO TOWARDS DURBAN NORTH, GO THROUGH M4 TO STANGER STREET INTO PRINCE ALFRED STREET, TURN RIGHT TO ORDINANCE ROAD, PROCEED TO LEOPOLD STREET, TURN LEFT TO MARKET ROAD, RIGHT INTO A SERVICE ROAD, BEHIND ENGLISH MARKET, RIGHT AGAIN INTO A SERVICE ROAD INTO UNIVERSITY AVENUE, TURN RIGHT INTO UNIVERSITY PARK TAXI RANK IN DURBAN			
12.4		0053386 - DURBAN TO ESTCOURT		AD, TURN LEFT TO WARWICK AVENUE, TURN LEFT TO CANNON
	GATE ROAD, PR ESTCOURT OFF	OCEED TO N3, TOWARDS PIETERMARITZBURG, PASS MOO	I RIVER RTI ON	FOLL PLAZA, PROCEED TO ESTCOURT ON N3, TURN LEFT ON RI03 TO LORNE STREET, HARDING STREET, TURN LEFT TO
	PASS ENGEN GA	ARAGE, OFFLOAD PASSENGERS AT MOOI-RIVER, PROCEED	ON OL	BATE, TURN LEFT AND TURN RIGHT TOWARDS MOOI RIVER 1803, MAIN ROAD TO ESTCOURT, PASS WILLOWGRANGE, PASS EET, TURN LEFT TO ALEXANDER STREET, TURN LEFT TO ESTCOUR
	LEFT INTO LORM		NB, TOW	NTO HARDING STREET, TURN LEFT INTO ALBERT STREET, TURN ARDS DURBAN, PASS HOWICK, DROPPING CAN BE DONE, LEFT TO CEED ON TO DURBAN

		transport Department: Transport Province of KwaZulu-Natal		GAZETTE LGKZNG22-2021-SEP REGION: ALL
1)	Application Nun	nber: APP0132748	2)	Gazette Number: LGKZNG22-2021-SEP
3)	Applicant: S MA ID NO. 87082060 Association: TU		4)	Applicant Address: P.O BOX 418 TUGELA FERRY 3010
5)	Existing Licence ID NO. 68070554	e Holder: Z MADONDO 162081	6)	Existing Licence Holder Address: PO BOX 380 TUGELA FERRY KWAZULU- NATAL 3010
7)	Type of applicat LICENCE	ion: DECEASED TRANSFER AND NEW OPERATING	8)	Operating Licence Number: LGKZN0203001036
9)	Vehicle Type: M	INIBUS	10)	1 X 15 (SEATED) + 0 (STANDING)
11)	Region: UMZINY	(ATHI		
12.1	FROM APPROVE	0052777 - TUGELA FERRY TO PIETERMARITZBURG ED TAXI RANK IN TUGELA FERRY INTO FB3 PASS GREYTOWI BURG TAXI RANK, RETURN ALONG FORWARD ROUTE IN REV		NEW HANOVER INTO OLD GREYTOWN ROAD INTO
12.2		0052780 - TUGELA FERRY TO GREYTOWN ED TAXI RANK IN TUGELA FERRY INTO F83 ROADS, PASS KE	ATES D	RIFT - INTO GREYTOWN TAXI RANK RETURN ALONG THE SAME
12.3	FROM APPROVE			NEW HANOVER INTO OLD GREYTOWN ROAD INTO N3 DROP OFF IND LOAD PASSENGERS, RETURN ALONG THE FORWARD ROUTE IN
12.4	FROM APPROVE	0052783 - TUGELA FERRY TO JOHANNESBURG: ED RANK IN TUGELA FERRY PASS POMEROY,DUNDEE PASS TO N3 PROCEED TO JOHANNESBURG TAXI RANK OFFLOAD		ASTLE PASS VOLKSRUST, STANDERTON PASS BALFOUR INTO AND RETURN ALONG THE FORWARD ROUTE IN RESERVE.
12.5	STATION, CARR		TURN L	V R33 PASS CWAKA, PASS POMEROY, PASS HELPMEKAAR POLICE LEFT INTO WILSON STREET, TURN WITH VICTORIA STREET, THEN /ITH PASSENGERS USING THE SAME ROUTE.
12.6				HOSPITAL, PASS NGIDI PICK UP AND DROP OFF PASS CWAKA THEN VENI AND RETURN WITH THE PASSENGERS USING THE SAME
12.7	OPHATE, OPHAT TURN LEFT WIT		WITH R7	A-KOPI, THEN KWAKOPI TURN RIGHT WITH P128 PASS MBANGWENI 14 STRAIGHT TO RETIEF STREET, THEN TURN LEFT WITH RETIEF, IENEN TAXI RANK DROP OFF AND RETURN BACK WITH
12.8				V R33, TURN RIGHT INTO P1272 PASS SIVIVANENI PICK AND DROP, NI DROP OFF AND PICK UP AND RETURN USING THE SAME ROUTE
12.9	KWANXAMALAL		P161 ST	V R33 TO KWAKOPI TILL D1267, THEN TURN RIGHT INTO D1267 PASS RAIGHT TO R74 THEN TURN WITH R74, THEN TURN RIGHT INTO USING THE SAME ROUTE.
12.10		ASS GUNJANA UP TO MLILWENI AREA OF MZWENI DROP O		HOSPITAL TO NGIDI, THEN TURN WITH D1363 PASS STHUBENI PICK PICK UP AND RETURN BACK USING THE SAME ROUTE UP TO

		transport Department: Transport Province of KwaZulu-Natal		GAZETTE LGKZNG22-2021-SEP REGION: ALL
1)	Application Nun	nber: APP0132759	2)	Gazette Number: LGKZNG22-2021-SEP
3)	Applicant: SE M ID NO. 58101756 Association: NC	602082	4)	Applicant Address: PO BOX 3644 SUNDUMBILI 4491
5)	Existing Licence ID NO. NOT APF	e Holder: NOT APPLICABLE PLICABLE	6)	Existing Licence Holder Address: NOT APPLICABLE
7)	Type of applicat	ion: NEW OPERATING LICENCE	8)	Operating Licence Number: NOTAVAILABLE
9)	Vehicle Type: O	THER	10)	1 X 9 (SEATED) + 0 (STANDING)
11)	Region: DURBA	N WEST		
12.1	A1136 DARK CIT FROM A1136 DA STRAIGHT TO M AND JOIN P459 HOPE STORE PI EMANDLENI SUU NAMED ROAD T PASS EMANDLE TURN RIGHT GF MAZITAPELE FR PROCEED TO TI AT BOSH OFF C MKHOMAZI ARE CHILD AND PRC EMAROMENI CH OFF LOAD ALL S	ANDENI RENCKEN'S SUPER SPAR. FROM 05H00AM MAN AND PROCEED TO ROBOT JOIN P258 TURN RIGHT TO P4 CK UP ON CHILD AND RETURNED TO P415 AND TURN RI PERMARKET STORE PICK UP 1 CHILD AND PROCEED TC O MATHABA STORE. FROM MTHABA STORE PICK UP1 C IN SUPERMARKET STORE PROCEED STRAIGHT TO P415 IAVEL UN-NAMED ROAD TO NOMINYAKA ZIKHALI PICK U OM MAZITAPELE TURN LEFT GRAVEL UN-NAMED ROAD I JGELA MOUTH BEACH. FROM TUGELA MOUTH BEACH F ARAVAN PARK TURN RIGHT GRAVEL UN-NAMED ROAD I A PICK UP1 CHILD AND TURN LEFT PROCEED STRAIGHT TO MHO DICEED STRAIGHT TO NTOMBELA DOUBLE STORY AND FURCH TURN RIGHT AND PROCEED PASS MANGETHE SI	NDENI RENK 15 PROCEE GHT TO BO' MSOBHO D HILD AND R 5 AND TURN P ONE CHIL TO T.K NSE PICK UP1 CH 3292 TO EZI MBENI NGC ASS MBOK/ PORTS GRO MARY SCHO	JSISIWE HALL JOIN THOKOZA ROAD AND TURN RIGHT PROCEED (EN'S SUPER SPAR PICK UP 1 CHILD AT THE ROBOT TURN RIGHT D TO GASSA, TURN RIGHT GRAVEL UN-NAMED ROAD TO GOOD Y-BOY NTULI. BOY-BOY NTULI LEFT GRAVEL UN-NAMED ROAD TO JUBE, MSOBHO DUBE PICK UP 1 CHILD TURN LEFT GRAVEL UN- NETURN TO UN-NAMED ROAD TURN LEFT GRAVEL UN-NAMED ROAD LEFT TO PHUNDLA DANGAZELA, FROM PHUNDLA DANGAZELA D AND RETURN TO R15 TURN RIGHT AND PROCEED TO ELE PICK UP 1 CHILD AND RETURN TO P415 TURN LEFT AND HILD AND RETURN SAME ROAD P415 TO BOSS OFF CARAVAN PARK, GWILINI PICK UP 1 CHILD AND PROCEED TO UMKHOMAZI AREA. OSDO (OKHALWENI), MKHOMBENI NGCOBO (OKHALWENI) PICK UP1 AZI BNB JOIN R15 AND TURN RIGHT TO EMAROMENI CHURCH. JUND AND TURN LEFT TO MANGETHE PRIMARY SCHOOL. OL CLOSE. RETURN THE SAME ROUTES USING TO CONVEY

	transport Department: Transport Province of KwaZulu-Natal		GAZETTE LGKZNG22-2021-SEP REGION: ALL
1)	Application Number: APP0132760	2)	Gazette Number: LGKZNG22-2021-SEP
3)	Applicant: SE MKWANAZI ID NO. 5810175602082 Association: NOT AVAILABLE	4)	Applicant Address: PO BOX 3644 SUNDUMBILI 4491
5)	Existing Licence Holder: NOT APPLICABLE ID NO. NOT APPLICABLE	6)	Existing Licence Holder Address: NOT APPLICABLE
7)	Type of application: NEW OPERATING LICENCE	8)	Operating Licence Number: NOTAVAILABLE
9)	Vehicle Type: OTHER	10)	1 X 16 (SEATED) + 0 (STANDING)
11)	Region: DURBAN WEST		
12.1	KZPRERC2843923 - SCHOLARS AND THEIR PERSONAL EFFECTS: A1136 DARK CITY TO LEE PRIMARY SCHOOL FROM A1136 DARK CITY JOIN 17 ILANDA ROAD AND TURN RIGHT PROCC LEFT PROCEED TO ZAVUTHA AND TURN LEFT TO BROWN STREET AND UNNAMED GRAVEL ROAD TO MSUNDUZE. FROM 06H00AM MSUNDUZE A TURN LEFT TO BROWN STREET TURN LEFT TO P459 TO ISITHEBE CLINI FROM DERRICK PROCEED TO OTHINI AND PICK UP 2 CHILDREN, FROM LINDAYIPHI PRIMARY SCHOOL IMMEDIATELY KWANCUBE TURN CHEP FIC SUPERMARKET PICK UP 2 CHILDREN AND PROCEED TO VUTHA AREA, F WHITE STREET AND TURN LEFT TO UNNAMED ROAD TO KHENANI LOCA PROCEED TO P258 TURN LEFT TO R102 TURN RIGHT TO DARNELL SUGA	PROCEED AREA TO SW C AND TURN OTHINI TUR CK UP2 CHIL FROM VUTH ATION, FROM	TO JOIN YELLOW STREET TURN RIGHT, PROCEED AND TURN RIGHT IDI AREA PICK UP1 CHILD, PROCEED TO YELLOW STREET AND I LEFT TO UNNAMED ROAD TO DERRICK PICK UP2 CHILDREN, EN BACK TO ISITHEBE CLINIC TUREN LEFT TO P459 PASS DREN, FROM KWANCUBE TURN OFF PROCEED TO NYONI A AREA PICK UP3 CHILDREN AND RETURN TO P459 I KHENANI LOCATION PICK UP3 CHILDREN AND RETURN TO P459

		transport		GAZETTE		
2		Department:				
		Transport				
	AND AND A DECEMBER OF A DECEMBER	Province of KwaZulu-Natal		REGION: ALL		
1)	Application Nur	nber: APP0132766	2)	Gazette Number: LGKZNG22-2021-SEP		
3)	Applicant: BS K ID NO. 56082508	344086	4)	Applicant Address: P.O BOX2334		
	Association: BA	MBANANI TAXI ASSOCIATION(KZN)		PORT SHEPSTONE 4240		
5)	Existing Licenc ID NO. 8209165	e Holder: AM NZAMA 529081	6)	Existing Licence Holder Address: P.O BOX 253 MARGATE 4275		
7)	Type of application	tion: NORMAL TRANSFER	8)	Operating Licence Number: LGKZN1003000665		
9)	Vehicle Type: M		10)	1 X 15 (SEATED) + 0 (STANDING)		
11)	Region: UGU-O					
12.1		00194259 - PORT EDWARD TO WOZA / NZIMAKWE ROUTE				
	FROM PORT EDWARD TAXI RANK TURN RIGHT INTO MAIN ROAD ROBOT, PROCEED 161 TOLL TOWARDS MARGATE, PROCEED 161 PALM BEACH, TURN LEFT TOWARDS IZINGOLWENI. NZIMAKWE ROADTARR ROAD, PROCEED TO MUNSTER ROAD ?MUNSTER SHOPPING CENTRE, TURN RIGHT INTO IZINGOLWENI GRAVEL ROAD PASS JERICHO STORE PICK UP AND DROP OFF AT GATE STORE, THONGASI ROAD 10097, TURN RIGHT D0861- WOZA ROAD, PROCEED STRAIGHT ALONG WOZA ROADD, TURN LEFT TO PORT EDWARD TAXI RANK.					
12.2	2206FG220BGG	00194260 - PORT EDWARD - XOLO/ GCILIMA ROUTE				
	FROM PORT EDWARD / XOLO/ GCILIMA ROUTEPORT EDWARD TAXI RANK TOWARDS XOLO ROUTE TRIBAL AREA, PORT EDWARD/ IZINGOLWENI TARR ROAD, TURN RIGHT PENDUKA TOWARDS GCILIMA AND MARGATE TAXI RANK, PROCEED WITH GRAVEL ROAD PENDUKA MANZAMHLOPHE GRAVEL ROAD, PROCEED PASS JABULANI STORE D1095 GRAVEL XOLO SERVICE GRAVEL ROAD, PROCEED ALONG TOWARDS GCILIMA, KWA MKHIZE STORE ? DROP OFF AND PICK UP, TURN LEFT TO D1092 NKOTHANENI, TURN AROUND AT NKOTHANENI/THUTHUKA TAXI RANK, TURN RIGHT OKHUSHWINI GRAVEL ROAD, THOKOTHE ROAD SERVICE DELIHLAZO TAXI RANK, TURN AROUND SAME BACK.					
12.3	2206FG22067A0	0194261 - PORT EDWARD TO PORT SHEPSTONE				
	UP AND DROP O MARINA BEACH AND TURN RIGH WITH MARINE D PROCEED TO S DROP OFF POR LEFT INTO COR	DFF AT MUNSTER, PROCEED TO TRAFALGAR PICK UP AI PROCEED TOWARDS SOUTHBROOM BUS STOP PICK UI IT WITH ALFORD TO R620, PROCEED WITH R620 MARINE RIVE UVONGO PICK UP AND DROP OFF UVONGO BUS HELLY BEACH STOP AT ABRI SPIES PICK UP AND DROP T SHEPSTONE TECHNIKON PROCEED WITH R61TURN RI NNER ROAD TURN RIGHT IN MC ARTHUR STREET TURN ELA INTO PORT SHEPSTONE TAXI RANK SAME ROUTE B.	ND DROP O P AND DROI E DRIVE TO STOP, PROC OFF, PROC IGHT AT QU I RIGHT IN D	IN LEFT TO BI AND PROCEED WITH R61 TOWARDS MUNSTER PICK FF AND PROCEED TOWARDS SAN LAMEER PICK UP AND DROP OFF . PROCEED STRAIGHT WITH R61, TURN LEFT TO ALFORD ROAD MANABA PICK UP AND DROP OFF AT MANABA BUS STOP, PROCEED EED TO ST MICHAELS PICK UP AND DROP OFF AT ST MICHAELS, EED WITH MARINE DRIVE TOWARDS MC DONALDS FARM STOP AND ARRY ROAD INTERSECTION TURN LEFT IN BAZLEY ROAD TURN ENNIS SHEPSTONE TURN LEFT IN RYDER STREET ACROSS AT EDWARD.(CHANGE OF STARTING POINT) AS PER THE DECISION		
12.4	2206EV2206EZ0	0194264 - MVUTSHINI TO MARGATE.				
	D1091 AT BANG RIGHT INTO FAS	UNI STORE PICK UP BANGUNI STORE, PROCEED THEN	TURN LEFT	INKUNTSHANE PICK UP AT MBHELE BUS STOP, TURN RIGHT TO NTO GRAVEL ROAD OATLANDS TOWARDS GAMALAKHE, TURN TURN LEFT WITH RE20 TO MARGATE-PROCEED WITH MARINE		
12.5	2206EO2206EZ0	0194265 - 8.GCILIMA ROUTE TO MARGATE.				
	STOPPING ZON PROCEED ALON	E TURN RIGHT D203 BHOKÓDISA, STOP AT MHLABULUN	GILE SCHO	INI MBAMBI HIGH SCHOOL PICK UP AND DROP OFF, MQADI DL, THANDOKUHLE / SHAKA STORE DROP OFF AND PICK UP, IMSGATE TURN OFF, TURN LEFT IN MARINE DRIVE, TURN RIGHT		
12.6	220BGY2206EZ0	0194266LAMONT ROUTE- MARGATE .				
	STOP PICK UP A	AND DROP OFF, MTHOMBOTHI SCHOOL STOPPING ZONE	E, PROCEED	IIGH SCHOOL, PROCEED ALONG D1091 GRAVEL ROAD, DLAMINI ALONG TO LUDIMALA CLINIC PICK UP AND DROP OFF ZONE, IOAD NGWEMABALA, TURN TOWARDS SUNDUZA TAXI RANK. USE		
12.7	220BGG2206EZ	00194262 - PORT EDWARD TO MARGATE.				
	UP AND DROP O MARINA BEACH ROAD AND TUR	DFF AT MUNSTER, PROCEED TO TRAFALGAR PICK UP AN PROCEED TOWARDS SOUTHBROOM BUS STOP PICK U N RIGHT WITH ALFORD TO R620, PROCEED WITH R620 T	ND DROP O JP AND DRO	AN LEFT TO B1 AND PROCEED WITH R61 TOWARDS MUNSTER PICK F AND PROCEED TOWARDS SAN LAMEER PICK UP AND DROP OFF P OFF, PROCEED STRAIGHT WITH R 61, TURN LEFT TO ALFORD TAXI RANK, SAME ROUTE BACK TO THE RANK.		
12.8	2206EO2206EZ0	0194263 - GCILIMA TO MARGATE GCILIMA TAXI RANK.				
	BHOKODISA, ST R61 TOWARDS	OP AT MHLABULUNGILE SCHOOL, THANDOKUHLE STOF	RE/SHAKA S	OL PICK UP DROP OFF MQADI STOPPING ZONE, TURN RIGHT 1203- TORE DROP OFF AND PICK UP, PROCEED ALONG 1203, TURN LEFT LFORD AVENUE, TURN LEFT IN MARINE DRIVE, TURN INTO EMOYEI		
12.9	220BGG2206FG	00194258 - PORT EDWARD / BRAEMAR/IZINGOLWENI/ MA	RGATE RO	ЛЕ		
	IZINGOLWENI, T ROAD – ENKON PROCEED TO B	URN RIGHT- GRAVEL ROAD BREAMER /NZIMAKWE ROA ENI TOWARDS NZIMAKWE, PROCEED ALONG, PASS EN	D, ENKONEI TABENI SCH T EDWARD,	O BREAMER ROAD. PROCEED ALONG BREAMER ROAD TOWARDS NI STORE- DROP OFF AND PICK UP, PROCEED ALONG GRAVEL IOOL, PROCEED SOMPISI STORE, TURN LEFT D861 TO WOZA, PROCEED PASS THONGASI SCHOOL, THONGASI TAXI RANK, BACK.		

	transport Department: Transport Province of KwaZulu-Natal		GAZETTE LGKZNG22-2021-SEP REGION: ALL
1)	Application Number: APP0132798	2)	Gazette Number: LGKZNG22-2021-SEP
3)	Applicant: BS SHEZI ID NO. 8508085329088 Association: NYANDEZULU TAXI ASSOCIATION	4)	Applicant Address: P.O BOX 42856 PORT SHEPSTONE
5)	Existing Licence Holder: MM LUBANYANE ID NO. 4503115347089	6)	4240 Existing Licence Holder Address: P O BOX 1103 PORT SHEPSTONE
			4240
7)	Type of application: NORMAL TRANSFER	8)	Operating Licence Number: LGKZN1003000879
9)	Vehicle Type: MINIBUS	10)	1 X 14 (SEATED) + 0 (STANDING)
11)	Region: UGU-OGWINI	,	
12.1	2206LS22067A10054998 - GUGULETHU TO PORT SHEPSTONE		
	1. GUGULETHU D916, OKHALWENI, MADLALA, RAILWAY TRACKING, T CHURCH, FAITH CHURCH, KWATATA, NQOKO BOTTLE STORE, MDLU SETTLEMENT STORE, TURN LEFT IZOTSHA ROBOTS, ZEST, APOSTC MANDELA DRIVE GATES, PORT NATAL, TAJ HOTEL, TURN LEFT ROB (THESE ARE PICKING AND DROPPINGS).	JNGWANA, SAN DEN, MEMEZI, I	GWENI RANK, BETENIA, SPORT GROUND, FLUSNER FARM NORWEGIAN CHURCH, KZT, JOIN 12 MARBURG AND TURN RIGHT
	ALTERNATIVE 1.		
	GUGULETHU D916 OKHALWENI, MADLALA, RAILWAY TRACKING, TUR MADLALA, MANSFIELD FARM, LAYNETTE ROAD, D178 MCHUNU STOF WITH PICKUPS AND DROPS ON PARAGRAPH01 TURN LEFT AT ROBO	RE, MBUMBAZI,	TURN OFF NORTON FARM, NYANDEZULU TAXI RANK, PROCEED
	ALTERNATIVE 2.		
	GUGULETHU D916 OKHALWENI SPORT GROUNDS, COMMUNITY HAL MZINDLE, KWA MAFU, NO. 1 THINGWANA BRIDGE, MADWALENI, KWA PARAGRAPH 02.		
	ALTERNATIVE 3.		
	GUGULETHU D916 OKHALWENI, MADLALA, NSANGWINI, MADLALA TU OF GOD, SANGWENI, BUYANI, CROSS IZOTSHA ROBOTS P55, FOSI, T OSLO BEACH 01, OLSO BEACH 02, DAWN VIEW, SHIP WRECK, HOSPI SHEPSTONE STREET, QUARRY ROAD CROSS ROBOT AT NELSON M. AND RETURN.	FURN LEFT MYC ITAL, CORNER S	NLA, DRIVE INN, MC DONALD FARM, NASH GARAGE, BOBOYI RIVER, STREET, MCARTHUR STREET REYNOLD STREET, DENNIS
12.2	22067A22067A00054999 - NYANDEZULU TO PORT SHEPSTONE		
	NYANDEZULU TAXI RANK, MBUTHWENI, SHABENI, THINGWANA RIVE NDUMENI FARM TURN OFF DIP TANK, WESELI, BHULUNGA, THAFENI PROCEED TO PORT SHEPSTONE USING PARAGRAPH01 DIRECT ANI KWAMAMTOLO STORE ROAD A2408, SHIBE TO MASELE, MBELE MKH RANK.	I KWAHLONGWA	A, BHEQU, BRIDGE, INSINGIZI SCHOOL DI055 BACK TO P55 NDEZULU P55 PROCEED TO PORT SHEPSTONE TURN RIGHT TO
12.3	2206F42206EZ00055000 - NYANDEZULU TO MARGATE		
	FROM OHLANGENI (BOUNDARIES), EZIMANGWENI, MAVUNDLA SCHO TAXI RANK, BETHANI SPORT GROUND, BUYANI, CROSS ROBOTS F55 MOTORS, ST MIKES DROP OFF R620, UVONGO BUS STOP, DOUGLAS LOMAN, MIDAS, INTO MARINE DRIVE, ROAD, INTO R620, TO MARGAT	5, FOSI, SHELLY 5 MITCHEL BIRD	BEACH BUS STOP, TURN RIGHT AND JOIN F620. PICK & PAY, UNION
12.4	2206EZ2206EZ00055001 - SANGWENI TO MARGATE		
10.5	FROM SANGWENI TAXI RANK TURN LEFT TO ROAD DI014, MZOTHO I BOUNDARY TURN AROUND TO P55 TOWARDS, MARGATE DIRECT AN		GUMBI, MTOLO PICK UP, NKOSI NDWALANE, IZOTSHA RIVER
12.5	22067A22067A00055002 - ESIGQONGWENI TO PORT SHEPSTONE ESIGQOKWENI CRÈCHE, MACHI, TURN RIGHT INTO P55 INYANDEZUI STORE, MDLUNGWANA, SANGWENI, RANK, BETINIA, SPORT GROUN APOSTOLIDEN, MEMEZI, NORWEGIAN CHURCH, KZT JOIN N2 MARBL RANK DIRECT AND RETURN.	D, KLUSNER FÅ	RM SETTLEMENT STORE, TURN LEFT IZOTSHA ROBOTS, ZEST,
12.6	22067A2206EZ00055003 - ESIGQONGWENI TO MARGATE		
	FROM ESIGQOKWENI CRÈCHE MACHU TURN RIGHT INTO P55 INYAN BOTTLE STORE, MDLUNGWANA, SANGWENI RANK, BETINA SPORT G KWAFOSI, SOUTH COAST MALL, JOIN R620. SHELLY BEACH BUS ST PARK DROP OFF, FEDERATED TIMBERS, MANABA, LUCKY LOMATI, M SANDS, TURN RIGHT INTO UPLAND ROAD AND TURN RIGHT INTO FF AND RETURN USING THE SAME ROUTE.	GROUND, KLUSI OP, UNION MOT MIDAS, TURN LE	IER FARM SETTLEMENT STORE, GO THROUGH IZOTSHA ROBOTS, ORS, ST MITCHEL, UVONGO BUS STOP, DOUGLAS MITCHEL, BIRD FT AT ROBOT INTO MARINE DRIVE, MARGATE HOTEL, MARGATE

	transport Department: Transport Province of KwaZulu-Natal		GAZETTE LGKZNG22-2021-SEP REGION: ALL
Application Nu	mber: APP0132555	2)	Gazette Number: LGKZNG22-2021-SEP
••	ARINPINE TRANSPORT(PTY) LTD 1849/07	4)	Applicant Address: PO BOX 386 PINETOWN 3600
Existing Licence ID NO. NOT AP	e Holder: NOT APPLICABLE PLICABLE	6)	Existing Licence Holder Address: NOT APPLICABLE
Type of applica Vehicle Type: B	tion: NEW OPERATING LICENCE US	8) 10)	Operating Licence Number: 1318361 1 X 36+ (SEATED) + 0 (STANDING)
Region: ETHEK	WENI AND ILEMBE	.,	
MARIANNHILL F MARIANNHILL F MAIN ROAD, CF STREET, MASO POINTS. ALTERNATIVEL FROM DESAI S' MARIANNHILL. GILLITTS ROAD ROUTE 2 FROM INTAKE STATION, MARI STREET, OLD M ROAD, OPPENF POINTS. ALTERNATIVEL FROM INTAKE STATION, MARI TRAFFORD RO. ROUTE 3 FROM MOTALA MARIANNHILL S MOODIE STREE ESCOM ROAD, TERMINAL POIR ALTERNATIVEL FROM MOTALA	IOSPITAL, MARIANNHILL ROAD, RICHMOND ROAD, C IOMPTON STREET, SHEPSTONE ROAD, CHELSEA AV N STREET, OLD MAIN ROAD, ANDERSON ROAD TO H Y TORE (UMLAAS) TO PINETOWN (HILL STREET BUS R HOSPITAL, MARIANNHILL ROAD, WESTMEAD ROAD, AND THE NORMAL ROUTE TO PINETOWN/ NEW GE ANNHILL HOSPITAL, MARIANNHILL ROAD, RICHMON IAIN ROAD, CROMPTON STREET, SHEPSTONE ROAD HEIMER STREET, MASON STREET, OLD MAIN ROAD, Y TO PINETOWN (HILL STREET BUS RANK) AND NEW GE ANNHILL HOSPITAL, MARIANNHILL ROAD, WESTMEAD AD, GILLITTS ROAD AND THE NORMAL ROUTE TO PI STORE TO PINETOWN AND NEW GERMANY LNDUST STATION, MARIANNHILL HOSPITAL, MARIANNHILL ROZ OPPENHEIMER STREET, MASON ROAD, OLD MAIN RO STORE TO PINETOWN AND NEW GERMANY LNDUST STATION, MARIANNHILL HOSPITAL, MARIANNHILL RO OPPENHEIMER STREET, MASON ROAD, OLD MAIN R JTS. Y STORE TO PINETOWN AND NEW GERMANY LNDUST STORE TO PINETOWN AND NEW GERMANY INDUST	LD MAIN ROAD, /ENUE, RICHMON IILL STREET BUS ANK) AND NEW G CIRCUIT ROAD, G RMANY AND RET ERMANY INDUSTI ERMANY INDUSTI O ROAD, OLD MA D, BLAZE ROAD. C ANDERSON ROAI GERMANY INDUSTI NETOWN/ NEW G IRIAL AREA VIA L DAD, RICHMOND I NE ROAD, BLAZE IOAD, ANDERSON RIAL AREA, VIA L	RMANY INDUSTRIAL AREA VIA MARIANNHILL STATION. ANDERSON ROAD, HILL STREET BUS RANK, MOODIE STREET, OL O AVENUE, PINESIDE ROAD, ESCOM ROAD, OPPENHEIMER SRANK AND RETURN VIA THE SAME ROUTE TO OUTER TERMINAI GERMANY INDUSTRIAL AREA VIA MARIANNHILL STATION CLARK ROAD, MOSS ROAD, ALEXANDER ROAD, TRAFFORD ROAD TURN TO OUTER TERMINAL POINTS. RIAL AREA VIA KLAARWATER ROAD, ROAD MB5, MARIANNHILL IN ROAD, ANDERSON ROAD, HILL STREET BUS RANK, MOODIE CHELSEA AVENUE, RICHMOND AVENUE. PINESIDE ROAD, ESCOM D TO HILL STREET BUS RANK AND RETURN TO OUTER TERMINAI TRIAL AREA, VIA KLAARWATER ROAD, ROAD MB5, MARIANNHILL TROAD, CLARK ROAD, MOSS ROAD, ALEXANDER ROAD, SCOM D TO HILL STREET BUS RANK AND RETURN TO OUTER TERMINAI SERMANY AND RETURN TO OUTER TERMINALS POINTS. JINNAMED ROADS INTAKE ROAD, KLAARWATER ROAD, ROAD MB5 E ROAD, CHELSEA AVENUE, RICHMOND ROAD. PINESIDE ROAD, N ROAD TO HILL STREET BUS RANK AND RETURN TO OUTER STREAT BUS RANK AND RETURN TO OUTER SERMANY AND RETURN TO OUTER TERMINALS POINTS. JINNAMED ROAD, ANDERSON ROAD, HILL STREET BUS RAN E ROAD, CHELSEA AVENUE, RICHMOND ROAD. PINESIDE ROAD, N ROAD TO HILL STREET BUS RANK AND RETURN TO OUTER JINNAMED ROAD, INTAKE ROAD, KLAARWATER ROAD. ROAD MB5 ROAD, CIRCUIT ROAD, CLARK ROAD, MOSS ROAD. ALEXANDER SOAD, CIRCUIT ROAD, CLARK ROAD, MOSS ROAD. ALEXANDER
ROUTE 4 FROM KLAARW MARIANNHILL F STREET, SHEP ROAD, OLD MA ROUTE 5 FROM MARIANI MARIANNHILL F SHEPSTONE R ROAD, ANDERS ALTERNATIVEL VIA MARIANNH ROAD, GILLITTS	ATER STATION TO PINETOWN (HILL STREET BUS RA AOAD, RICHMOND ROAD, OLD MAIN ROAD, ANDERS STONE ROAD, BLAZE ROAD, CHELSEA AVENUE, RIC IN ROAD, ANDERSON ROAD, HILL STREET BUS RAN IN ROAD, ANDERSON ROAD, HILL STREET BUS RA AOAD, RICHMOND ROAD, OLD MAIN ROAD, ANDERS DOAD, BLAZE ROAD, CHELSEA AVENUE, RICHMOND A SON ROAD TO HILL STREET BUS RANK, RETURN TO Y	ANK) AND NEW G ON ROAD, HILL S' HMOND AVENUE & AND RETURN T INK) AND NEW G IN ROAD, HILL S IVENUE, ROAD, E OUTER TERMINA AD, CIRCUIT ROA	ERMANY INDUSTRIAL AREA, VIA MARIANNHILL HOSPITAL, TREET BUS RANK, STREET, OLD MAIN ROAD, CROMPTON STREE SCOM ROAD, OPPENHEIMER STREET, MASON ROAD, OLD MAIN L POINTS. D, CLARK ROAD, MOSS ROAD, ALEXANDER ROAD, TRAFFORD
ROAD 917, HIG MOBENI TO PIN FROM CORNEF HIGHWAY OFF ROAD, INTO HA ANDERSON RO ROAD, OTTO VI RETURN HILL STREET, A	ÈINSON HIGHWAY, GRIMSBY ROAD, LÈICESTER RO/ IETOWN AND NEW GERMANY I OF SOUTH COAST ROAD AND GRIMSBY ROAD ALO RAMP INTO ARENA PARK DRIVE, RIGHT INTO MOOR NS DETTMAN HIGHWAY, RIGHT ONTO (M) HIGGINS(AD, STANFIELD LANE INTO HILL STREET BUS RANK, DLEK ROAD, OLD MAIN ROAD, ANDERSON ROAD, ST NDERSON ROAD, OLD MAIN ROAD, RICHMOND ROA	AD, AND RETURN NG GRIMSBY RO CROSS DRIVE, R DN HIGHWAY, (M HILL STREET, AN ANFIELD LANE IN D, MARIANNHILL	AD, HIGGINSON HIGHWAY VIA ALL SLIPWAYS ALONG HIGGINSON IGHT INTO CROSSMOOR ROAD, GRANADA STREET, KLAARWATE I) MARIANNHILL ROAD, RICHMOND ROAD, OLD MAIN ROAD, NDERSON ROAD, OLD MAIN ROAD, CROMPTON, SHEPSTONE VTO HILL STREET. ROAD, (MI) HIGGINSON HIGHWAY, (MI) HANS DETTMAN,
ROUTE 7 FROM ST, MAR		NK) VIA MARIANN	LINIC ROAD, HIGGINSON HIGHWAY, GRIMSBY ROAD. HILL ROAD, RICHMOND ROAD, OLD MAIN ROAD, ANDERSON ROA OINTS.
FROM MARIANI ROAD, SOUTH AND RETURN VICTC ROAD, GRIMSB ROUTE 9 PERSONS AND FROM MARIANI RICHMOND RO FREEWAY, ANI ROAD, SWANFI MARIANNRIDGI	COAST ROAD, SARNIA ROAD, UMBILO ROAD, SYDNE RIA STREET BUS RANK, WARWICK AVENUE, WILLIAI Y ROAD, HIGGINSON HIGHWAY, ROAD MR85, MARIA THEIR PERSONAL EFFECTS NRIDGE TOWNSHIP TO DURBAN (WINTERTON WALK AD , SWANFIELD ROAD, BIERS RANK, GILLITTS ROAI D RETURN VIA MANSFIELD ROAD , CENTENARY ROA ELD ROAD, BIERS RANK, GILLITTS ROAD, RICHMONE	Y ROAD, WARWI MS ROAD, CANBE NNRIDGE TOWN BUS RANK) VIA M D, RICHMOND RC ID, MARKET ROA	ERRA ROAD, SYDNEY ROAD, UMBILO ROAD, ROAD, SOUTH COAS
	THEIR PERSONAL EFFECTS .AAS (DESAI STORE) TO PINETOWN AND NEW GERM	IANY INDUSTRIA	L AREAS VIA MARIANNHILL STATION, MARIANNHILL HOSPITAL,



Department: Transport

Province of KwaZulu-Natal

GAZETTE

LGKZNG22-2021-SEP

REGION: ALL

MARIANNHILL ROAD, RICHMOND ROAD, OLD MAIN ROAD, GLENUGIE ROAD, LAUTH ROAD, CROMPTON STREET, SHEPSTONE ROAD, BLAZE ROAD, CHELSEA AVENUE, RICHMOND AVENUE, VALLEY VIEW ROAD, RICHMOND AVENUE, ESCOM ROAD, HENDERSON ROAD, OPPENHEIMER STREET, MASON ROAD, OLD MAIN ROAD AND RETURN TO OUTER TERMINAL POINTS.
1 (B) FROM UMLAAS STORE TO PINETOWN VIA MARIANNHILL STATION, MARIANNHILL HOSPITAL, MARIANNHILL ROAD, RICHMOND ROAD, OLD MAIN ROAD, AND RETURN TO OUTER TERMINAL POINTS.
2 (A) FROM INTAKE TO PINETOWN AND NEW GERMANY INDUSTRIAL AREAS VIA KLAARWATER ROAD, CROMPTON STREET, SHEPSTONE ROAD, BLAZE ROAD, CHAGNA, CHAGNA, MARIANNHILL ROAD, RICHMOND ROAD, OLD MAIN ROAD, OLD MAIN ROAD, AND RETURN TO OUTER TERMINAL POINTS.
2 (A) FROM INTAKE TO PINETOWN AND NEW GERMANY INDUSTRIAL AREAS VIA KLAARWATER ROAD, ROAD MRBS, MARIANNHILL STATION.
MARIANNHILL HOSPITAL, MARIANNHILL ROAD, OLD MAIN ROAD, GLENUGIE ROAD, LAUTH ROAD, CROMPTON STREET, SHEPSTONE ROAD, BLAZE ROAD, CHELSEA AVENUE, RICHMOND AVENUE, VALLEY VIEW ROAD, RICHMOND AVENUE, ESCOM ROAD, HENDERSON ROAD, OPPENHEIMER STREET, MASON ROAD, OLD MAIN ROAD AND RETURN TO OUTER TERMINAL POINTS.
2 (B) FROM INTAKE TO PINETOWN VIA KLAARWATER ROAD, ROAD MRBS, MARIANNHILL STATION, MARIANNHILH HOSPITAL, MARIANNHILL ROAD, RICHMOND ROAD, OLD MAIN ROAD, AND RETURN TO OUTER TERMINAL POINTS.
3 (A) FROM MOTALA STORE TO PINETOWN AND NEW GERMANY INDUSTRIA L AREAS VIA UNNAMED ROAD, INTAKE ROAD, KLAARWATER ROAD, KINGS ROAD, ANDERSON ROAD, OLD MAIN ROAD, GLENUGIE ROAD, LAUTH ROAD, RICHMOND ROAD, OLD MAIN ROAD, BLAZE ROAD, CHELSEA AVENUE, RICHMOND AVENUE, VALLEY VIEW ROAD, RICHMOND AVENUE, ESCOM ROAD, OLD MAIN ROAD, BLAZE ROAD, CHELSEA AVENUE, RICHMOND AVENUE, VALLEY VIEW ROAD, RICHMOND AVENUE, ESCOM ROAD, OLD MAIN ROAD, OLD MAIN ROAD, AND RETURN TO OUTER TERMINAL POINTS.
3 (A) FROM MOTALA STORE TO PINETOWN AND NEW GERMANY INDUSTRIA L AREAS VIA UNNAMED ROAD, INTAKE ROAD, KLAARWATER ROAD, LAUTH ROAD, RICHMOND AVENUE, VALLEY VIEW ROAD, RI

ROAD AND RETURN TO OUTER TERMINAL POINTS. ROUTE 11

PERSONS AND THEIR PERSONAL EFFECTS

MARIANNHILL TOWNSHIP TO PINETOWN (HILL STREET BUS RANK) AND NEW GERMANY INDUSTRIAL AREA VIA UNNAMED ROAD , MARIANNHILL HOSPITAL, MARIANNHILL ROAD, RICHMOND ROAD, MAIN ROAD, CROMPTON SHEPSTONE ROAD, BLAZE ROAD, CHELSEA AVENUE, RICHMOND AVENUE, PINESIDE ROAD, ESCOM ROAD, OPPENHEIMER STREET, MASON ROAD, OLD MAIN ROAD, ANDERSON ROAD TO HILL STREET BUS RANK AND RETURN

ROUTE 12 MARIANNRIDGE TOWNSHIP TO DURBAN

MARIANNRIDGE TOWNSHIP TO DURBAN (U) INWARDS FROM TERMINAL POINT IN NEPTUNE DRIVE AT MERCURY CRESCENT, THEN LEFT ALONG MERCURY CRESCENT, RIGHT INTO NEPTUNE DRIVE, LEFT INTO MILKY WAY, RIGHT INTO CENTRAL DRIVE, LEFT INTO CARINA ROAD, RIGHT INTO GEMINI WAY, LEFT INTO MILKY WAY, CROSS OVER RICHMOND ROAD, OLD RICHMOND ROAD, CROSS OVER 455, OLD RICHMOND ROAD, SARNIA ROAD, R610, N2, N3, WESTERN FREEWAY, RAMSEY AVENUE, BEREA ROAD NORTH, OLD DUTCH ROAD, ALICE STREET, CENTENARY ROAD, MANSFIELD ROAD TO WINTERTON WALK BUS RANK.

AS PER ROUTE (I) ABOVE TO GEMINI WAY, THEN MILKY WAY, CROSS OVER RICHMOND ROAD, OLD RICHMOND ROAD, MR55, R610, THENCE AS PER ROUTE (I) TO TERMINAL POINT AT WINTERTON WALK BUS RANK. (II) OUTWARDS

WINTERTON WALK BUS RANK, MANSFIELD ROAD, CENTENARY ROAD, MARKET ROAD, LEOPOLD STREET, CANONGATE ROAD, BEREA ROAD. BEREA ROAD SOUTH, WESTERN FREEWAY, NB, N2, R610, SARNIA ROAD, OLD RICHMOND ROAD, CROSS OVER RICHMOND ROAD, MILKY WAY, RIGHT INTO GEMINI WAY, LEFT INTO CARINA ROAD, RIGHT INTO CENTRAL DRIVE, LEFT INTO MILKY WAY, RIGHT INTO NEPTUNE DRIVE, RIGHT INTO MERCURY CRESCENT TO TERMINAL POINT IN NEPTUNE DRIVE AT MERCURY CRESCENT. (IV) ALTERNATIVELY AS PER ROUTE (III) ABOVE TO R610, THEN MR 455, OLD RICHMOND ROAD, CROSS OVER RICHMOND ROAD, MILKY WAY, THENCE AS PER ROUTE (III)

TO TERMINAL POINT IN NEPTUNE DRIVE AT MERCURY CRESCENT

PERSONS AND THEIR PERSONAL EFFECTS

FEMOLUTSHWAYO'S KRAAL ADJOINING JOE BHANA'S FARM TO NEW GERMANY FROM CUTSHWAYO'S KRAAL ADJOINING JOE BHANA'S FARM ALONG MR518, 468, 85 MARIANNHILL ROAD, TURN LEFT INTO MONASTERY/ ST. MARY'S JUNCTION AND TRAVEL ALONG OLD MR85 MARIANNHILL ROAD UNTIL WE REACH THE MONASTERY/ ST. MARY'S BUS STOP, MAKE U TURN AND TRAVE ALONG OLD MR 85, MARIANNHILL ROAD, AT THE T JUNCTION TURN LEFT INTO MARIANNHILL ROAD, WESTMEAD ROAD, CIRCUIT ROAD, CLARK ROAD, AL EXINDER ROAD, BUCHMOND ROAD, STANDED AD AN UNDER POAD. ALEXNNDER ROAD, RICHMOND ROAD, SWANFIELD ROAD, AUBREY ROAD. ROUTE 14

MARIANNRDGE TO PINETOWN AND NEW GERMANY

INWARDS FROM TERMINAL POINT IN NEPTUNE DRIVE AT MERCURY CRESCENT THEN LEFT ALONG MERCURY CRESCENT, RIGHT INTO NEPTUNE DRIVE, LEFT INTO MILKY WAY, RIGHT INTO CENTRAL DRIVE, LEFT INTO CARINA ROAD, RIGHT INTO GEMINI WAY, LEFT INTO MILKY WAY, LEFT INTO MARIANNHILL ROAD, RICHMOND ROAD, OLD MAIN ROAD, ANDERSON ROAD, STANFIELD LANE, INTO HILL BUS RANK, INTO HILL STREET, ANDERSON ROAD, OLD MAIN ROAD, GLENUGIE ROAD, LAUTH ROAD, CROMPTON STREET, SHEPSTONE ROAD, OTTO VOLEK ROAD, VALLEY VIEW ROAD, ESCOM CHELSEA AVENUE, BLASE ROAD, TO TERMINUS AT NOTEX FACTORY.

FROM NOTEX FACTORY IN BLASE ROAD, ALONG BLASE ROAD, CHELSEA AVENUE, ESCOM ROAD, VALLEY VIEW ROAD, OTTO VOLEK ROAD SHEPSTONE ROAD, CROMPTON STREET, LAUTH ROAD, GLENUGIE ROAD, CHELEX AVENUE, ESCUNI ROAD, VALLET VIEW ROAD, OTTO VOLER ROAD, BUS RANK, INTO HILL STREET, ANDERSON ROAD, OLD MAIN ROAD, RICHMOND ROAD, MARIANNHILL ROAD, MILKY WAY, LEFT INTO GEMINI WAY, LEFT INTO CARINA WAY, RIGHT INTO CENTRAL DRIVE, LEFT INTO MILKY WAY, RIGHT INTO NEPTUNE DRIVE, RIGHT INTO MERCURY CRESCENT TO TERMINA POINT IN NEPTUNE DRIVE IT MERCURY CRESCENT.

ROUTE 15 MARIANNRIDGE TOWNSHIP TO DURBAN (WINTERTON ROAD BUS RANK) FROM THE CORNER OF NEPTUNE DRIVE AND MERCURY CRESCENT ALONG MERCURY CRESCENT, NEPTUNE DRIVE, MILKY WAY, MARIANNHILL ROAD RICHMOND ROAD, SWANFIELD ROAD, AUBREY ROAD, GILLITTS ROAD INTO SURPRISE FARM BUS RANK (BIERS RANK) SWANFIELD, RICHMOND ROAD, OLD MAIN ROAD, ANDERSON ROAD, STANFIELD LANE INTO PINETOWN HILL STREET BUS RANK THEN ALONG HILL STREET, ANDERSON ROAD, OLD MAIN ROAD, ANDERSON ROAD, STANFIELD LANE INTO PINETOWN HILL STREET BUS RANK THEN ALONG HILL STREET, ANDERSON ROAD, OLD MAIN ROAD, STAPLETON ROAD, GLIDE ON N3, R 103, JAN SMUTS HIGHWAY, BRICKFIELD ROAD, TO WINTERTON ROAD BUS RANK, AND RETURN FREEWAY) RAMSEY AVENUE, BEREA ROAD, OLD DUTCH ROAD, CENTENAR Y ROAD, MANSFIELD ROAD, TO WINTERTON ROAD BUS RANK, AND RETURN FROM WINTERTON ROAD BUS RANK ALONG MANSFIELD ROAD, CENTENARY ROAD, MANSFIELD ROAD, LOPOLD STREET, CANONGATE ROAD, N3, (WESTERN FREEWAY), OFF RAMP INTO BRICKFIELD ROAD, JAN SMUTS HIGHWAY, R103, GLIDE OF INTO UNNAMED ROAD LEADING TO STAPLETON ROAD, DUD MAIN ROAD, ANDERSON ROAD, OLD MAIN ROAD, SWANFIELD LANE, INTO PINETOWN HILL STREET BUS RANK THEN ALONG HILL STREET, ANDERSON ROAD, SWANFIELD ROAD, AUBREY ROAD, GILLITTS ROAD, INTO SURPRISE FARM BUS RANK (BIERS RANK), SWANFIELD ROAD, RICHMOND ROAD, MARIANNHILL ROAD, MULKY WAY, NEPTUNE DRIVE, TO THE TERMINUS AT THE COMER OF NEPTUNE DRIVE AND MERCURY CRESCENT. ROUTE 16 BOUTE 16

ROUTE 16 PERSONS AND THEIR PERSONAL EFFECTS FROM TERMINAL POINT TO NEPTUNE DRIVE AT MERCURY CRESCENT THEN LEFT ALONG MERCURY CRESCENT, RIGHT INTO NEPTUNE DRIVE, LEFT INTO MILKY WAY, RIGHT INTO CENTRA L DRIVE, LEFT INTO CARINA ROAD, RIGHT INTO GEMINI WAY, LEFT INTO MIIKY WAY, LEFT INTO MARIANNHILL ROAD, RICHMOND ROAD, OLD MAIN ROAD, ANDERSON ROAD, STANFIELD LANE, INTO HILL STREET BUS RANK, INTO HILL STREET, ANDERSON ROAD, OLD MAIN ROAD, STAPLETON ROAD, LINK ROAD NS, R 103, JAN SMUTS HIGHWAY, GLIDE ONTO NS, WESTERN FREEWAY, OLD DUTCH ROAD, CENTENARY ROAD, MANSFIELD ROAD INTO WINTERTON WALK BUS RANK, FROM WINTERTON WALK BUS RANK INTO MANSFIELD ROAD, CENTENARY ROAD, MARKET ROAD, LEOPOLD STREET, CANONGATE ROAD, NG WESTERN FREEWAY, GLIDE ON INTO JAN SMUTS HIGHWAY, RID3, GLIDE OFT INTO UNNAMED ROAD LEADING TO STAPLETON ROAD, OLD MAIN ROAD, AND ROAD, ANDERSON ROAD, STANFIELD LANE, INTO HILL STREET, ANDERSON ROAD, OLD MAIN ROAD, ROAD, ROAD, AND ROAD, ANDERSON ROAD, STANFIELD LANE, INTO HILL STREET, ANDERSON ROAD, OLD MAIN ROAD, RICHMOND ROAD, MARIANNHILL ROAD, MILKY WAY, GEMINI WAY, CARINA ROAD, CENTRAL DRIVE, LEFT MILKY WAY, RIGHT NEPTUNE DRIVE, RIGHT MERCURY CRESCENT, TO TERMINAL POINT IN NEPTUNE DRIVE AT MERCURY CRESCENT. CRESCENT

FROM MARIANNHILL, RICHMOND, OLD MAIN, ANDERSON ROADS, HILL AND MOODIE STREETS, OLD MAIN, STAPLETON ROAD, NATIONAL Nº ROADS, JAN SMUTS HIGHWAY, RANDLES ROAD, BRICKFIELD ROADS, TILLS CRESCENT, GLIDE ON FREEWAY, BEREA, OLD DUTCH, LEATHERN, MANSFIELD ROADS TO BUS RANK AND RETURN.

FROM DEMAT (TERMINAL POINT AT E.M. MOTALA STORE) VIA DEMAT ROAD, INTAKE ROAD, KLAARWATER ROAD, MB5, MR 455, KLAARWATER ROAD,



Department: Transport

Province of KwaZulu-Natal

GAZETTE LGKZNG22-2021-SEP

REGION: ALL

SHALLCROSS ROAD, BLUNDELL ROAD, MAIN ROAD, SARNIA ROAD, UNNAMED ROAD, SARNIA ROAD, UMBILO ROAD, SYDNEY ROAD, WARWICK AVENUE, INTO VICTORIA BUS TERMINUS AND RETURN FROM VICTORIA BUS TERMINUS INTO WARWICK AVENUE, WILLIAMS ROAD, SYDNEY ROAD, UMBILO ROAD, SARNIA ROAD, MAIN ROAD, BLUNDELL ROAD, SHALLCROSS ROAD, KLAARWATER ROAD, MR455, MR 85, KLAARWATER ROAD, INTAKE ROAD, DRAAT ROAD, TO TERMINICA AT EXAMONAL A CROSS TO STATE ROAD, DEMAT ROAD, TO TERMINUS AT E.M MOTALA STORE AT DEMAT. ROUTE 18

DEMAT TO DURBAN PERSONS AND THEIR PERSONAL EFFECTS

DEMAT (TERMINAL POINT AT E.M. MOTALA STORE) ALONG DEMAT ROAD (PILLAY'S ROAD) RIGHT INTO PEARL ROAD, LEFT INTO THORNTREE AVENUE, INTO SAVANNA ROAD, LEFT INTO ACCESS ROAD, RIGHT INTO M®5, LEFT INTO MR 455, RIGHT INTO KLAARWATER ROAD, RIGHT INTO GRANADA STREET, LEFT INTO CROSSMONR DRIVE, LEFT INTO MOORCROSS DRIVE, LEFT INTO SLIPWAY INTO HIGGINSON HIGHWAY, GRIMSBY ROAD , LEFT INTO SOUTH COAST ROAD, LEFT INTO EDWIN SWALES DRIVE (P610) ACCESS ROAD INTO SARNIA ROAD, UMBILO ROAD, SYDNEY ROAD, WARWICK

INTO SOUTH COAST HOAD, LEFT INTO EDWIN SWALES DHIVE (HE10) ACCESS HOAD INTO SANNA HOAD, UMBILO HOAD, SYDNEY HOAD, WAHVICK AVENUE, INTO VICTORIA STREET BUS RANK. FROM VICTORIA STREET BUS RANK INTO WARWICK AVENUE, WILLIAMS ROAD, SYDNEY ROAD, UMBILO ROAD, SARNIA ROAD, ACCESS ROAD IN TO EDWIN SWALES DRIVE (R610) RIGHT INTO SOUTH COAST ROAD, RIGHT INTO GRIMSBY ROAD, HIGGINSON HIGHWAY, ACCESS ROAD INTO MOORCROSS DRIVE, RIGHT INTO CROSSMOOR DRIVE, RIGHT INTO GRANADA STREET, LEFT INTO KLAARWATER ROAD, LEFT INTO MEASS, RIGHT INTO MR 85, LEFT INTO ACCESS ROAD, INTO SAVANNA DRIVE, IN TO THORNTREE AVENUE INTO PEARL ROAD, LEFT INTO DEMAT ROAD (PILLAY ROAD TO TERMINUS AT E.M MOTALA STORE IN DEMAT.

TO TERMINUS AT E.M. MOTALA STORE IN DEIVIAL. ROUTE 19 FROM INTAKE (MOTALA STORE) TO DURBAN (VICTORIA STREET BUS RANK) VIA UNNAMED ROAD, INTAKE ROAD, KLAARWATER ROAD, ROAD MR85, UNNAMED ROAD, GRANADA STREET, ROAD 1101, ROAD 934, ROAD 917, INTO SLIPWAY AND THEN ALONG HIGGINSON HIGHWAY, GRIMSBY ROAD, SOUTH COAST ROAD, EDWIN SWALES V C DRIVE, SARNIA ROAD, UMBILO ROAD, CONGELLA ROAD, SYDNEY ROAD, WARWICK AVENUE, TO TERMINAL POINT AT VICTORIA STREET BUS RANK AND RETURN VIA WARWICK AVENUE, WILLIAMS ROAD, CANBERRA ROAD, SYDNEY ROAD, CONGELLA ROAD, UMBILO ROAD, SARNIA ROAD, EDWIN SWALES V C DRIVE, SOUTH COAST ROAD, GRIMSBY ROAD, HIGHWAY, INTO SLIPWAY AND THEN ALONG ROAD, SARNIA ROAD, EDWIN SWALES V C DRIVE, SOUTH COAST ROAD, GRIMSBY ROAD, HIGGINSON HIGHWAY, INTO SLIPWAY AND THEN ALONG ROAD, 917, ROAD 934, ROAD 1101, GRANADA STREET. UNNAMED ROAD, ROAD MR85, KLAARWATER ROAD, INTAKE ROAD, UNNAMED ROAD TO ALONG ROAD 917, ROAD 934, ROAD 1101, GRANADA STREET, UNNAMED ROAD, ROAD MR85, KLAARWATER ROAD, INTAKE ROAD, UNNAMED ROAD TO TERMINAL POINT AT MOLALA STORE. ROUTE 20

ROUTE 20 FROM MARINPINE'S BUS DEPOT IN MARIANNHILL TO POINT AND RETURN FROM MARINPINE'S BUS DEPOT IN MARIANNHILL, ALONG MR 468, RIGHT INTO MR 85, LEFT I NTO M R455, RIGHT INTO KL AARWATER ROAD, RIGHT INTO GRANADA STREET, LEFT INTO ROAD 1101 (CROSSMOOR,) LEFT INTO ROAD 917 (MOORCROSS DRIVE,) LINK ROAD INTO HIGGINSON HIGHWAY, ALONG HIGGINSON HIGHWAY INTO GRIMSBY ROAD, LEFT INTO SOUTH COAST ROAD, ALONG SOUTH COAST ROAD, LEFT INTO EDWIN SWALES VC DRIVE (R610) LINK ROAD INTO SARNIA ROAD, UMBILO ROAD, RIGHT INTO SYDNEY ROAD, WARWICK AVENUE, RIGHT INTO ALICE STREET, ALONG ALICE STREET, INTO OLD FORT ROAD, RIGHT INTO PRINCE ALFRED STREET, ALONG PRINCE ALFRED STREET, INTO CATO STREET, LEFT INTO WINDER STREET, ALONG WINDER STREET, RIGHT INTO POINT ROAD TO AUTHORIZED TERMINAL POINT AT THE END OF POINT ROAD IN VICINITY OF SIGNAL ROAD

AND RETURN FROM TERMINAL POINT AT END OF POINT ROAD IN THE VICINITY OF SIGNAL ROAD, ALONG POINT ROAD, LEFT INTO AND ALONG BAY AND RETURN FROM TERMINAL POINT AT END OF POINT ROAD IN THE VICINITY OF SIGNAL ROAD, ALONG POINT ROAD, LEFT INTO AND ALONG BAY TERRACE, LEFT INTO AND ALONG VICTORIA EMBANKMENT, RIGHT INTO AND ALONG STANGER STREET, LEFT INTO AND ALONG ORDNANCE ROAD, RIGHT INTO PRIOR ROAD, ALONG PRIOR ROAD, LEFT INTO AND ALONG OLD FORT ROAD, INTO AND ALONG LEOPOLD STREET, LEFT INTO AND ALONG MARKET ROAD, LEFT INTO WARWICK AVENUE, RIGHT INTO WILLIAMS ROAD, INTO SYDNEY ROAD, LEFT INTO UMBILO ROAD, INTO SARNIA ROAD, LINK ROAD INTO EDWIN SWALES DRIVE 8610), RIGHT INTO SOUTH COAST ROAD, ALONG SOUTH COAST ROAD, RIGHT INTO GRIMSBY ROAD, INTO HIGGINSON HIGHWAY, ALONG HIGGINSON HIGHWAY LINK ROAD INTO ROAD 601 (ARENA PARK) ROAD 917 (MOORCROSS DRIVE), RIGHT INTO ROAD 917 (MOORCROSS DRIVE), RIGHT INTO ROAD 1101 (CROSSRNOOR DRIVE), ALONG CROSSMOOR DRIVE, RIGHT INTO GRANADA STREET, LEFT INTO KLAARWATER ROAD, LEFT INTO MR455 RIGHT INTO MR 85, LEFT INTO MR 468 TO TERMINAL POINT AT MARINPINE'S BUS DEPOT. ROUTE 21 - CIRCULAR SERVICE FROM CUTSHWAYO'S KRAAL ADJOINING JOE BHANAS FARM TO MALVERN SHOPPING CENTRE PERSONS AND THEIR PERSONAL FEFECTS.

FROM CUTSHWAYO'S KRAAL ADJOINING JOE BHANAS FARM TO MALVERN SHOPPING CENTRE PERSONS AND THEIR PERSONAL EFFECTS FROM CUTSHWAYO'S KRAAL ADJOINING JOE BHANA'S FARM ALONG MR518, 468, 85, 455, RIGHT INTO KLAARWATER ROAD, RIGHT INTO GRANADA STREET, LEFT INTO ROAD 1101, LEFT INTO 917, LEFT INTO RAMP INTO HIGGINSON HIGHWAY, LEFT OFF RAMP INTO ASTRAL DRIVE, ALONG ASTRAL DRIVE, ERICA AVENUE, CROSS BRIDGE (UMHLATUZANA RIVER) INTO GARRICK ROAD, (CAVENDISH RAILWAY STATION) TURN LEFT OVER RAILWAY BRIDGE, PROCEED ALONG GARRICK ROAD, TURN LEFT INTO STELLA ROAD, ALONG STELLA ROAD, TURN RIGHT INTO RIDLEY PARK ROAD, RIGHT INTO MAIN ROAD (MALVERN RAILWAY STATION) ALONG MAIN ROAD, INTO SARNIA ROAD, TURN RIGHT INTO STELLA ROAD, TURN LEFT GARRICK ROAT OVER RAILWAY BRIDGE, TURN RIGHT (CAVENDISH RAILWAY STATION) GARRICK ROAD, ACROSS BRIDGE (UMHLATUZANA RIVER) INTO ERICA AVENUE ASTRAL DRIVE, UNDER WESTCLIFF RAILWAY STATION BRIDGE, TURN RIGHT ONTO RAMP INTO HIGGINSON HIGHWAY, INTO ROADD11, TURN LEFT GARRICK ROAT INTO RAIN ROAD 17, TURN RIGHT (CAVENDISH RAILWAY STATION) GARRICK ROAD, ACROSS BRIDGE (UMHLATUZANA RIVER) INTO ERICA AVENUE ASTRAL DRIVE, UNDER WESTCLIFF RAILWAY STATION BRIDGE, TURN RIGHT ONTO RAMP INTO HIGGINSON HIGHWAY, INTO ROADD11, TURN RIGHT INTO RAMP INTO HIGGINSON HIGHWAY, INTO ROADD11, TURN RIGHT INTO RANDA STREET, LEFT INTO KLAARWATER LEFT INTO MA455, 85, 468, 518, TO TERMINUS AT CUTSHWAYO'S KRAAL ADJOINING JOE BHANA'S FARM. SUBJECT TO THE CONDITION THAT ON THE FORWARD TRIP TO MALVERN SHOPPING CENTRE NO PASSENGERS BE PICKED UP AFTER THE JUNCTION OF ROAD 601 AND ROAD 917 IS REACHED AND ON THE RETURN TRIP FROM MALVERN SHOPPING CENTRE NO PASSENGERS BE SET DOWN UNTIL THE OF ROAD 601 AND ROAD 917 IS REACHED.

OF BOAD 601 AND BOAD 917 IS REACHED

SUBJECT TO THE FURTHER CONDITION THAT APPLICANT OBTAINS PERMISSION FROM THE MUNICIPALITY TO OPERATE THE SERVICE BOUTE 22

MARIANNHILL TO DURBAN (FREEWAY EXPRESS) FROM MARINPINE BUS DEPOT IN MARIANNHILL ALONG MR 468, MR 85, HIGGINSON HIGHWAY, GRIMSBY ROAD, SOUTH COAST ROAD, BLAMEY ROAD, LINK ROAD INTO SOUTHERN FREEWAY, LINK ROAD INTO MOORE ROAD, MOORE ROAD, SYDNEY ROAD, WARWICK AVENUE INTO VICTORIA STREET BUS BANK

AND RETURN

FROM VICTORIA STREET BUS RANK ALONG WARWICK AVENUE, WILLIAMS ROAD, LINK ROAD INTO SOUTHERN FREEWAY, LINK ROAD INTO BLAMEY ROAD, SOUTH COAST ROAD, GRIMSBY ROAD, HIGGINSON HIGHWAY, MR5, MR 468, TO TERMINUS AT MARINPINE BUS DEPOT IN MARIANNHILL. ROUTE 23 MARIANNRIDGE TO POINT ROAD

MARIANNRIDGE TO POINT ROAD FROM THE CORNER OF NEPTUNE DRIVE AND MERCURY CRESCENT ALONG MERCURY CRESCENT, NEPTUNE DRIVE, MILKY WAY, LEFT, RIGHT INTO CENTRAL DRIVE, LEFT IN TO CARINA ROAD, RIGHT INTO GEMINI WAY, LEFT INTO MILKY WAY, LEFT INTO MARIANNHILL ROAD, RICHMOND ROAD, OLD MAIN ROAD, STAPLETON ROAD, LINK ROAD N3, R 103, JAN SMUTS HIGHWAY, WESTRIDGE OVERPASS BRIDGE, RAMSEY AVENUE, BEREA ROAD NORTH, OLD DUTCH ROAD, ALICE STREET, OLD FORT ROAD, PRINCE ALFRED STREET, CATO STREET, WINDER STREET, POINT ROAD TO AUTHORISEI TERMINUS AT END OF POINT ROAD NEAR SIGNAL ROAD. FROM TERMINAL POINT AT END OF POINT ROAD NEAR SIGNAL ROAD, ALONG POINT ROAD TO AUTHORISEI BAY TERRACE, VICTORIA EMBANKMENT, STANGER STREET, ORDINANCE ROAD, PRIOR ROAD, OLD FORT ROAD, LEOPOLD STREET, CANONGATE ROAD, BEREA ROAD, BEREA ROAD SOUTH, JAN SMUTS HIGHWAY, R103, GLIDE OFF INTO UNNAMED ROAD LEADING TO STAPLETON ROAD, STAPLETON ROAD, LEFT INTO OLD MAIN ROAD, RICHMOND ROAD, MARIANNHILL ROAD, RIGHT IN TO MILKY WAY, RIGHT INTO GEMINI WAY, LEFT INTO CARINA ROAD, RIGHT INTO CENTRAL DRIVE, LEFT INTO MILKY WAY, RIGHT INTO NEPTUNE DRIVE, RIGHT INTO MERCURY CRESCENT TO TERMINAL POINT IN NEFTUNE DRIVE A MERCURY CRESCENT. POINT IN NEPTUNE DRIVE AT MERCURY CRESCENT.

BOUTE 24

ROUTE 24 CUTSHWAYO'S KRAA L TO DURBAN (VICTORIA STREET BUS RANK) FROM CUTSHWAYO'S KRAAL ALONG MR518, 468, 85, 455, RIGHT INTO KLAARWATER ROAD, RIGHT INTO GRANADA STREET, LEFT INTO ROADI 101, LEFT INTO ROAD 917, ON RAMP INTO HIGGINSON HIGHWAY, GRIMSBY ROAD, LEFT INTO SOUTH COAST ROAD, LEFT INTO EDWIN SWALES DRIVE (**16** 10), RIGHT INTO LINK ROAD INTO SARNIA ROAD, CONGELLA ROAD, UMBILO ROAD, RIGHT INTO SYDNEY ROAD, WARWICK AVENUE, OLD DUTCH ROAD, ALICE STREET, RIGHT INTO MARKET ROAD, INTO VICTORIA BUS RANK AND RETURN FROM VICTORIA STREET BUS RANK, WARWICK AVENUE, WILLIAMS ROAD, CANBERRA ROAD, LEFT INTO SYDNEY ROAD, LEFT INTO GRIMSBY ROAD, HIGHINSON HIGHWAY, OFF RAMP INTO ROAD601/917, RIGHT INTO GRANADA STREET, LEFT INTO GRANADA STREET, LEFT INTO GRANADA STREET, LEFT INTO GRANADA STREET, BUS RANK, WARWICK AVENUE, OLD DUTCH ROAD, CANBERRA ROAD, LEFT INTO SYDNEY ROAD, LEFT INTO GRIMSBY ROAD, HIGHWAY, OFF RAMP INTO ROAD601/917, RIGHT INTO GRANADA STREET, LEFT INTO KLAARWATER ROAD, LEFT INTO GRANADA STREET, LEFT INTO KLAARWATER ROAD, LEFT INTO MR455, MR 85, MR 468, MR 518 TO CUTSHWAYO'S KRAAL CUTSHWAYO'S KRAAL.

ROUTE 25 A PARTY OF PERSONS WHO HAVE ORGANISED THEMSELVES INTO A GROUP, AND THEIR PERSONAL EFFECTS, FROM POINTS WITHIN A RADIUS OF



GAZETTE

LGKZNG22-2021-SEP

REGION: ALL

25KM (TWENTY-FIVE KILOMETRES) FROM MARIANNHILL POST OFFICE TO POINTS WITHIN THE REPUBLIC OF SOUTH AFRICA AND RETURN TO POINTS WITHIN A RADIUS OF 25KM (TWENTY-FIVE KILOMETRES) FROM MARIANNHILL POST OFFICE. SUBJECT: TO THE EXPLICIT CONDITION THAT THE CONVEYANCE OF SUCH A GROUP OF PERSONS MAY ONLY BE UNDERTAKEN IF SAME GROUP OF PERSONS UNDERTAKE THE FORWARD JOURNEY AND THE RETURN JOURNEY AS A PARTY FOR THE EXCLUSIVE MUTUAL PURPOSE TO ATTEND ONE OB MORE OF THE FOLLOWING OCCASIONS (V) A PICNIC OF ANY OTHER SIMILAR FORM OF ORGANISED AMUSEMENT OR RECREATION (V) A PICNIC OF ANY OTHER SIMILAR FORM OF ORGANISED AMUSEMENT OR RECREATION PERSONS WHO ARE IN POSSESSION OF VAL ID RAIL OR S.A RAILWAY ROAD TRANSPORT SERVICE TICKET AND PARCELS ON A VEHICLE HIRE BASIS ON BEHALF OF THE S.A RAILWAYS, ON ROUTES OR WITHIN AREAS COVERED BY PERMITS ISSUED TO THE S.A RAIL WAYS BY LOCAL ROAD TRANSPORTATION BOARDS, WITHIN THE PROVINCE OF NATAL. TRANSPORTATION BUARDS, WITHIN THE PROVINCE OF NATAL. ROUTE 26A FROM ST. WENDOLIN TO DURBAN VIA ESCOMBE FROM ST. WENDOLIN ALONG ST. WENDOLIN ROAD MR85 (M 1) MR 455 (M34), KLAARWATER ROAD, SHALLCROSS ROAD, BLUNDELL ROAD, MAIN ROAD, SARNIA ROAD, UMBILO ROAD, SYDNEY ROAD, WARWICK AVENUE INTO VICTORIA STREET. AND RETURN FROM VICTORIA STREET BUS RANK INTO WARWICK AVENUE, WILLIAM ROAD, SYDNEY ROAD, UMBILO ROAD, SARNIA ROAD , MAIN ROAD ROUTEN FROM VICTORIA STREET BUS RANK INTO WARWICK AVENUE (M44) MR856 (M41) STONEY ROAD, UMBILO ROAD, SARNIA ROAD , MAIN ROAD, BLUNDELL ROAD, SHALLCROSS ROAD, KLAARWATER ROAD, MR455 (M34) MR85 (M 1) ST, WENDOLIN ROAD, ROUTE 26B BREDASFONTEIN TO DURBAN FROM BREDASFONTEIN ALONG D 72, D561, 2M 65, EASTERLY DIRECTION KNOWN AS MNTANONTENENGAYO, PASS CLIFTON HEIGHTS STORE, ALONG 2016 KNOWN AS ZWELIBONUU PASS MKHIZE STORE PASS AMADUNGE BOTTLE STORE WERE WE MEET UMLAAS BRIDGE RIGHT MR518, MR 468, M1, UNNAMED ROAD, KLAARWATER ROAD, GRANADA STREET, CROSSMOOR DRIVE, MOORCROSS DRIVE, LINK ROAD, HIGGINSON HIGHWAY, GRIMSBY ROAD, SOUTH COAST ROAD, EDWIN SWALES DRIVE, UMBILO ROAD, GALE STREET, WARWICK AVENUE TO VICTORIA BUS TERMINAL AND RETURN VIA THE SAME ROUTE. ROUTE 27 ROUTE 27 FROM ST. WENDOLIN TERMINUS ALONG ST. WENDOLIN ROAD, MR85, MARIANNHILL ROAD, WESTMEAD ROAD, CIRCUIT ROAD, CLARK ROAD, MOSS ROAD. ALEXANDRA ROAD, TRAFFORD ROAD, GILLITTS ROAD, RICHMOND ROAD, OLD MAIN ROAD, ANDERSON ROAD, STANFIELD LANE, HILL STREET BUS TERMINUS, HILL STREET, ANDERSON ROAD, OLD MAIN ROAD, CROMPTON ROAD, SHEPSTONE ROAD, OTTO VOLEK ROAD, VALLEY VIEW ROAD, ESCOM ROAD, CHELSEA ROAD, BLASE ROAD, TO AT NOTEX FACTORY IN BLASE ROAD. AND RETURN FROM NOTEX FACTORY IN BLASE ROAD, ALONG BLASE ROAD, CHELSEA AVENUE, ESCOM ROAD, VALLEY VIEW ROAD, OTTO VOLEK ROAD, SHEPSTONE ROAD, CROMPTON STREET, OLD MAIN ROAD, ANDERSON ROAD, STANFIELD ROAD, HILL STREET BUS RANK, HILL STREET, ANDERSON ROAD, OLD MAIN ROAD, RICHMOND ROAD, ALEXANDRA ROAD, MALCOLM ROAD, CIRCUIT ROAD, WESTMEAD ROAD, MARIANNHILL ROAD, MR 85, ST WENDOLIN ROAD TO TERMINUS AT ST WENDOLIN. ROUTE 28 ROUTÉ 28 KLAARWATER TOWNSH IP ALONG KLAARWATER ROAD, MR85, MARIANNHILL ROAD, WESTMEAD ROAD, CIRCUIT ROAD, CLARK ROAD, MOSS ROAD, ALEXANDRA ROAD, TRAFFORD ROAD, GILLITTS ROAD, RICHMOND ROAD, OLD MAIN ROAD, ANDERSON ROAD, STANFIELD ROAD, HILL STREET TERMINUS, HILL STREET, ANDERSON ROAD, OLD MAIN ROAD, CROMPTON ROAD, SHEPSTONE ROAD, OTTO VOLEK ROAD, VALLEY VIEW ROAD, ESCOM ROAD, CHELSEA AVENUE, BLASE ROAD, TO TERMINUS AT NOTEX FACTORY IN BLASE ROAD. AND RETURN FROM NOTEX FACTORY IN BLASE ROAD, ALONG BLASE ROAD, CHELSEA AVENUE, ESCOM ROAD, VALLEY VIEW ROAD, OTTO VOLEK ROAD, SHEPSTONE ROAD, CROMPTON STREET, OLD MAIN ROAD, ANDERSON ROAD, STANFIELD ROAD, HILL STREET TERMINUS, HILL STREET, ANDERSON ROAD, OLD MAIN ROAD, RICHMOND ROAD, ALEXANDRA ROAD, ALBERT ROAD, MALCOLM ROAD, CIRCUIT ROAD, WESTMEAD ROAD, MARDIANNIUL DOAD MR 35, KIA ADWATER ROAD, TERMINUS AT NI AARWATER ROAD IN KI AARWATER TOWNSHIP MABIANNHILL ROAD. MR 85. KLAARWATER ROAD TO TERMINUS AT KLAARWATER ROAD IN KLAARWATER TOWNSHIP KWA NDENGEZI TO PINETOWN AND NEW GERMANY KWA NDENGEZI TO PINETOWN AND NEW GERMANY FROM KWA NDENGEZI STARTING POINT OPPOSITE KWA NDENGEZI SHOPPING CENTRE ALONG UNNAMED ROAD FOR APPROXIMATEL%.0 KILOMETRES, TURN LEFT INTO ROAD 518 PROCEED ALONG ROAD 518, PASS LINDA STORE AT JUNCTION OF ROAD559 TURN RIGHT VIA ST. XAVIER SCHOOL ALONG ROAD 559, TURN LEFT INTO MI VIA ST MARY'S HOSPITAL, MARIANNHILL ROAD, WESTMEAD ROAD, RIGHT INTO CIRCUIT ROAD, RIGHT INTO CLARK ROAD, RIGHT INTO A LEXANDRA ROAD, LEFT INTO MI ROAD, OLD MAIN ROAD, ANDERSON ROAD, STANFIELD LANE, INTO HILL STREET BUS TERMINUS INTO HILL STREET, ANDERSON ROAD, RIGHT INTO OLD MAIN ROAD, LEFT GLENRIDGE ROAD, LAUTH ROAD, LEFT INTO CROMPTON LEFT SHEPSTONE ROAD, RIGHT BLASE AVENUE, RIGHT CHELSEA AVENUE, TO TERMINAL POINT IN CHELSEA AVENUE, (OPPOSITE NOTEX FACTORY). RETHRN FOM NOTEX FACTORY IN CHELSEA AVENUES LEFT INTO ESCOM ROAD, PINESIDE ROAD, RIGHT INTO ST JOHNS AVENUE, LEFT INTO CROMPTON STREET, RIGHT INTO LAUTH ROAD, LEFT INTO GLENRIDGE ROAD, RIGHT INTO OLD MAIN ROAD, LEFT INTO ANDERSON ROAD, LEFT INTO STANFIELD LANE, INTO HILL STREET BUS TERMINUS, INTO HILL STREET, ANDERSON ROAD, LEFT INTO OLD MAIN ROAD, M, RIGHT INTO ALEXANDRA ROAD, LEFT INTO ALBERT ROAD, RIGHT INTO MALCOLM ROAD, LEFT INTO CIRCUIT ROAD, LEFT INTO WESTMEAD ROAD, RIGHT INTO MLEXANDRA ROAD, STARY'S HOSPITAL, MARIANNHILL ROAD, RIGHT INTO ROAD 559 VIA ST XAVIER SCHOOL LEFT INTO ROAD518 PASS LINDA STORE RIGHT INTO KWA NDENGEZI TOWNSHIP, ALONG TOWNSHIP FOR APPROXIMATELY4.0 KILOMETRES TO TERMINUS AT KWA NDENGEZI SHOPPING CENTRE. ROUTE 30 PERSONS AND THEIR PERSONA L EFFECTS PERSONS AND THEIR PERSONA LEFECTS KWA NDENGEZI TO PINETOWN AND RETURN FORWARD JOURNEY FROM KWA NDENGEZI (STARTING POINT OPPOSITE KWA NDENGEZI SHOPPING CENTRE) (MAGISTERIAL DISTRICT OF PINETOWN) ALONG UNNAMEDA, 0 KILOMETRES, TURN RIGHT ONTO ROAD 518 PROCEED ALONG ROAD 518 TO ROAD 468, PROCEED ALONG ROAD 468 TO THE JUNCTION WITH ROAD 85, TURN LEFT ONTO ROAD 85 CONTINUE ALONG ROAD 85 PAST THE JUNCTION OF ROAD 559, PROCEEDING ALONG ROAD 85, MARIANNHLL ROAD, RICHMOND ROAD, WESTERN INTERCHANGE AND OLD MAIN ROAD, FROM OLD MAIN ROAD TURN RIGHT INTO ANDERSON STREET TURN LEFT INTO STANFIELD LANE TO THE HILL BUS RANK. FRUNN JOURNEY FROM HILL STREET BUS RANK TURN RIGHT INTO HILL STREET AND RIGHT INTO ANDERSON STREET, FROM ANDERSON STREET TURN LEFT INTO OLD FROM HILL STREET BUS RANK TURN RIGHT INTO HILL STREET AND RIGHT INTO ANDERSON STREET, FROM ANDERSON STREET TURN LEFT INTO OLE MAIN ROAD FOLLOW FORWARD JOURNEY IN REVERSE. ALTERNATE FORWARD JOURNEY IN REVERSE. ALTERNATE FORWARD JOURNEY FROM KWA NDENGEZI STARTING POINT OPPOSITE KWA NDENGEZI SHOPPING CENTRE (MAGISTERIAL DISTRICT OF PINETOWN) ALONG UNNAMED ROAD FOR APPROXIMATELY4.0 KILOMETRES AS DEPICTED ON ANNEXURE AA TURN RIGHT ONTO ROAD518, PROCEED ALONG ROAD 518 TO ROAD 468, PROCEED ALONG ROAD 468 TO THE JUNCTION WITH ROAD 85, TURN LEFT ONTO ROAD 85 CONTINUE ALONG ROAD 86, PAST THE JUNCTION OF ROAD 559, PROCEED ALONG ROAD 468 TO THE JUNCTION OF NOAD, TO WESTMEAD ROAD, TURN LEFT INTO WESTMEAD ROAD RIGHT INTO CIRCUIT ROAD, RIGHT INTO CLARK ROAD, TO JUNCTION OF ROAD AS, MARIANNHILL ROAD, TO WESTMEAD ROAD, TURN LEFT INTO WESTMEAD ROAD TO JUNCTION OF ALEXANDER ROAD AND RICHMOND ROAD, TURN LEFT INTO SWANSFIELD ROAD TO JUNCTION OF ALEXANDER ROAD AND RICHMOND ROAD, TURN LEFT INTO SWANSFIELD ROAD TO JUNCTION OF ALEXANDER ROAD, TURN RIGHT INTO SWANSFIELD ROAD, TURN LEFT INTO SUBPRISE FARM RANK FROM SUPPRISE FARM RANK TURN RIGHT INTO SWANSFIELD ROAD TO SWANSFIELD ROAD AND RICHMOND ROAD TO JUNCTION OF AUBREY ROAD AND GILLITTS ROAD, TURN LEFT INTO GILLITTS ROAD TURN LEFT INTO SUBPRISE FARM RANK TURN RIGHT INTO SWANSFIELD ROAD TO ANDERSON STREET, LEFT INTO STANFIELD LANE AND RIGHT INTO MUNCTION OF SWANSFIELD ROAD AND AND RICHMOND ROAD, TURN LEFT INTO RICHMOND ROAD AND PROCEED VIA WESTERN INTER-CHANGE AND OLD MAIN ROAD TO ANDERSON STREET, RIGHT INTO ANDERSON STREET, RIGHT INTO STANFIELD LANE AND RIGHT INTO HILL STREET. BUS RANK, RIGHT INTO ANDERSON STREET, RIGHT INTO ANDERSON STREET, RIGHT INTO OLD MAIN ROAD, LEFT GLENUGIE AVENUE, LAUTH ROAD, LEFT CROMPTON STREET LEFT SHEPSTONE ROAD, RIGHT BLASE AVENUE, RIGHT CHELSEA AVENUE, TO THE TERMINAL POINT IN CHELSEA AVENUE (OPPOSITE NOTEX FACTORY). FROM THE STANTING POINT IN CHELSEA AVENUE, LEFT CROMPTON STREET FROMT. FROM THE STARTING POINT IN CHELSEA AVENUE LEFT ESCOM BOAD PINESIDE AVENUE BIGHT ST. JOHN'S AVENUE LEFT CROMPTON STREFT FROM THE STARTING POINT IN CHELSEA AVENUE, LEFT ESCOM HOAD, PINESIDE AVENUE, RIGHT ST. JOHN'S AVENUE, LEFT CHOMPTON STREET, RIGHT LAUTH ROAD. LEFT GLENUGIE ROAD, LEFT GLENUGIE AVENUE, RIGHT OLD MAIN ROAD, LEFT ANDERSON STREET, LEFT STANSFIELD LANE, RIGHT INTO HILL STREET BUS RANK, FROM HILL STREET BUS RANK TURN RIGHT INTO HILL STREET, RIGHT INTO ANDERSON STREET, FROM ANDERSON STREET TURN LEFT INTO OLD MAIN ROAD, VIA WESTERN INTER-CHANGE AND RICHMOND ROAD TO SWANSFIELD ROAD, TURN RIGHT INTO SWANSFIELD ROAD, LEFT INTO OLD MAIN ROAD, VIA WESTERN INTER-CHANGE AND RICHMOND ROAD TO SWANSFIELD ROAD, TURN RIGHT INTO SWANSFIELD ROAD, LEFT INTO AUBREY ROAD TO JUNCTION OR AUBREY ROAD AND RICHMOND ROAD TURN LEFT INTO GLITTS ROAD AND AND LEFT INTO SWANSFIELD ROAD, LEFT INTO AUBREY ROAD TO JUNCTION OF SWANSFIELD ROAD AND RICHMOND FOAD TO SWANSFIELD ROAD AND AND LEFT



Department: Transport Province of KwaZulu-Natal

GAZETTE LGKZNG22-2021-SEP

REGION: ALL

RICHMOND ROAD, TURN RIGHT INTO RICHMOND ROAD AND PROCEED ALONG RICHMOND ROAD TO JUNCTION OF RICHMOND ROAD AND RIGHT INTO ALEXANDER ROAD, TURN RIGHT INTO ALEXANDER ROAD TURN LEFT INTO ALBERT ROAD, RIGHT INTO MALCOLM ROAD TO JUNCTION OF MALCOLM ROAD, TURN LEFT INTO CIRCUIT ROAD TO JUNCTION OF CIRCUIT ROAD AND WESTMEAD ROAD TURN LEFT INTO WESTMEAD ROAD AND

MARIANNHILL ROAD. TURN RIGHT INTO ROAD 468 AND PROCEED ALONG ROAD 468 WHICH BECOMES ROAD 518 PROCEED ALONG ROAD 518 TO KWA NDENGEZI TURN RIGHT INTO ROAD 468 AND PROCEED ALONG ROAD 468 WHICH BECOMES ROAD 518 PROCEED ALONG ROAD 518 TO KWA NDENGEZI TOWNSHIP TURN OFF, TURN LEFT INTO UNNAMED ROAD AND PROCEED ALONG APPROXIMATELY4.0 KILOMETRES OF UNNAMED ROAD TO STARTING POINT OPPOSITE KWA NDENGEZI SHOPPING CENTRE.

ROUTE 32

PERSONS AND THEIR PERSONAL EFFECTS FROM KWA NDENGEZI TOWNSHIP TO MPUMALANGA COURT HOUSE AND RETURN

ROUTE DESCRIPTION

HOUTE DESCHIPTION FROM KWA NDENGEZI TOWNSHIP ALONG MAIN KWA NDENGEZI ROAD VIA LINDA STORE TO INTERSECTION OF PROVINCIAL ROAD559 THEN LEFT IN PR 559, PROCEED WITH PR 559 UNTIL INTERSECTION OF PR 559 WITH PR 454 THEN RIGHT ALONG PR 454 UNTIL INTERSECTION WITH NATIONAL ROAD N3, TUBN LEFT INTO N3 AND PROCEED ALONG THIS ROAD UNTIL THE HAMMERSDALE TURN-OFF THEN LEFT INTO PR385 TO HAMMERSDALE, PROCEED ALONG THIS ROAD UNTIL KELLY ROAD TURN-OFF, THEN LEFT INTO KELLY ROAD BUS RANK, BACK ALONG KELLY ROAD AND THEN LEFT INTO PR385, PROCEED ALONG THIS ROAD UNTIL THE MPUMALANGA TURN-OFF, THEN LEFT UNTIL MPUMALANGA MAGISTRATES COURT AND RETURN ALONG THE SAME ROUTE. ROUTE 33

TEOM KRANSKLOO F FARM DURBAN (WINTERTON) VIA CLAIRMONT ROAD (WYEBANK) FIELDS HILL 1613 PINETOWN, OLD MAIN ROAD, ANDERSON ROAD, HILL STREET BUS RANK, ANDERSON ROAD, OLD MAIN ROAD, STAPLETON ROAD, JAN SMUTS HIGHWAY, WESTERN FREEWAY **18**, VICE VERSA. SUBJECT TO THE RESTRICTION THAT ON JOURNEYS FROM KRANSKLOOF NO PASSENGERS BE PICKED UP AT ANY POINT WITHIN HALF A MILE FROM WYEBANK RAIWAY STATION AND ON JOURNEYS TO KRANSKLOOF NO PASSENGERS BE SET DOWN AT ANY POINT WITH IN HALF A MILE FROM WYEBANK RAILWAY STATION .

ROUTE 35 MARIANNHILL -SOLDIERS WAY BUS RANK FROM CUTSHWAYO KRAAL ALONG MF518, MR 468, MR 85, MR455, KLAARWATER ROAD, GRANADA STREET, CROSSMOOR DRIVE, MOORCROSS DRIVE,

HIGGINSON HIGHWAYO KHAAL ALONG MHD18, MH 489, MH 489, MH 459, MH459, KLAAHWATEH ROAD, GHANADA STHEET, CHOSSMOOR DHIVE, MOORCHOSS DHIVE HIGGINSON HIGHWAYO KHAAL ALONG NOAST ROAD, EDWIN SWALES DRIVE (H610) LINK ROAD INTO SARNIA ROAD, UMBI LO ROAD, SYDNEY ROAD, WARWICK AVENUE, AL ICE STREET, SOLDIERS WAY BUS RANK. AND RETURN FROM SOLDIERS WAY BUS RANK ALONG QUEEN STREET, FIELD STREET, LEOPOLD STREET, MARKET ROAD, WARWICK AVENUE, WILLIAM ROAD, SYDNEY ROAD, UMBILO ROAD, SARNIA ROAD, EDWIN SWALES DRIVE (H610) SOUTH COAST ROAD, GRIMSBY ROAD, HIGGINSON HIGHWAY, LINK ROAD INTO MOORCROSS DRIVE, CROSSMOOR DRIVE, GRANADA STREET, KLAARWATER ROAD, MR455, MR 85, MR 468, MR 518 TO TERMINUS AT CUTSHWAYO KRAAL.

ALTERNATIVELY SOLDIERS WAY BUS RANK, QUEEN STREET, RUSSEL STREET, LEOPOLD STREET, MARKET ROAD, WARWICK AVENUE.

OR SOLDIERS WAY, QUEEN STREET, ALBERT STREET, LEOPOLD STREET, MARKET ROAD, WARWICK AVENUE

FOOLD SO FROM DURBAN (VICTORIA STREET BUS RANK) TO WELBEDACHT (BHANA'S STORE) AND RETURN VIA WARWICK AVENUE, GALE STREET ALTERNATIVELY SYDNEY, UMBILO, STELLA, CARRICK, WELBEDACHT ROAD TO OUTER TERMINAL.

FROM BHANA'S STORE (WELBEDACHT) AND ROAD 751 AND ROAD 918 AND ALTERNATIVELY ROAD901 AND ROAD 601, AND INTO HIGGINSON HIGHWAY AND INTO A PORTION OF ERICA AVENUE, ALTERNATIVELY, FALCON STREET, SYRINGA AVENUE, FINCH STREET, AND ERICA ROAD (STOR CARRICK ROAD, STELLA ROAD, UMBILO ROAD, CONGELLA ROAD, ALTERNATIVELY GALE STREET, WARWICK AVENUE AND INTO VICTORIA STREET BUS RANK EXTENSION AND RETURN VIA THE ABOVE MENTIONED ROUTES. BOUTE 38

FROM BHANA'S STORE (WELBEDACHT) TO DURBAN VIA ROAD 915, AND ROAD 918 AND 917 AND ALTERNATIVELY ROAD901 AND 601 INTO HIGGINSON HIGHWAY, GRIMSBY ROAD, SOUTH COAST ROAD, EDWIN SWALES DRIVE, SARNIA ROAD, UMBILO, CONGELLA ROAD ALTERNATIVELY, GALE STREET, SYDNEY ROAD, WARWICK AVENUE, AND VICTORIA STREET BUS RANK EXTENSION AND RETURN VIA THE ABOVE-MENTIONED ROUTES.

FROUTE 39 FROM VICTORIA BUS RANK INTO WARWICK AVENUE, WILLIAMS ROAD, SYDNEY ROAD, UMBILO ROAD, CONGELLA ROAD, SARNIA ROAD, ACCESS THOW VICTORIA BUS HANK INTO WARWIGK AVENUE, WILLIAMS HOAD, SYDNEY HOAD, UMBILD HOAD, CONGELLA HOAD, SAHNIA HOAD, ACCESS ROAD, INTO EDWIN SWALES BRIVE, SOUTH COAST ROAD, GRIMSBY ROAD, HIGGINSON HIGHWAY, ACCESS ROAD INTO MOORCROSS DRIVE, CROSSMOOR DRIVE, GRANADA STREET, KLAARWATER ROAD, MR455,MR85, MARIANNHILL ROAD, RICHMOND ROAD, OLD MAIN ROAD, ANDERSON ROAD, STANFIELD LANE INTO HILL STREET BUS RANK, AND RETURN FROM HILL STREET BUS RANK INTO HILL STREET, ANDERSON ROAD, OLD MAIN ROAD, STANFIELD LANE INTO HILL STREET BUS RANK, AND RETURN FROM HILL STREET BUS RANK INTO HILL STREET, ANDERSON ROAD, RICHMOND ROAD, MARIANNHILL ROAD, MR 85, MR 455, KLAARWATER ROAD, GRANADA STREET, CROSSMOOR DRIVE, LEFT INTO MOORCROSD DRIVE, ACCESS ROAD, INTO HIGGINSON HIGHWAY, GRIMSBY ROAD, SOUTH COAST ROAD, EDWIN SWALES DRIVE, ACCESS ROAD INTO SARNIA ROAD UMBILO ROAD, SYDNEY ROAD, WARWICK AVENUE INTO VICTORIA BUS RANK. BOUTE 40

ROUTE 40 FROM TERMINUS IN INTAKE (MOTALA STORE) ALONG INTAKE ROAD, DEMAT ROAD, (PIILAY ROAD), PEARL ROAD, THORNTREE AVENUE, SAVANNA ROAD, ACCESS ROAD, MR 85, HIGGINSON HIGHWAY, GRIMSBY ROAD, SOUTH COAST ROAD, EDWIN SWALES DRIVE (RE10), LINK ROAD INTO SARNIA ROAD, UMBILO ROAD, SYDNEY ROAD, WARWICK AVENUE, ALICE STREET, OLD FORT ROAD, PRINCE ALFRED STREET, CATO STREET, WINDER STREET POINT ROAD, TO AUTHORISED TERMINUS AT THE END OF POINT ROAD NEAR SIGNAL ROAD. FROM TERMINAL AT POINT AT THE END OF SIGNAL ROAD ALONG POINT ROAD, BAY TERRACE, VICTORIA EMBANKMENT, STANGER STREET, ORDINANCE ROAD, LEOPOLD STREET, WARWICK AVENUE, WILLIAMS ROAD, SYDNEY ROAD, UMBILO ROAD, SARNIA, LINK ROAD INTO EDWIN SWALES DRIVE. (R610), SOUTH COAST ROAD, GRIMSBY ROAD, HIGGINSON HIGHWAY, MR85, ACCESS ROAD, SAVANNA DRIVE, THORNTREE AVENUE, PEARL ROAD, DEMAT ROAD (PILLAY ROAD), INTAKE TO TERMINUS AT MOTAL A STORE INTAKE TERMINUS AT MOTALA STORE INTAKE. BOUTE 41

ST. MARY'S HOSPITAL TO POINT ROAD

ST. MARY'S HOSPITAL TO POINT HOAD FROM TERMINAL POINT AT ST. MARY'S HOSPITAL ALONG UNNAMED ROAD, MRB5, MARIANNHILL ROAD, RICHMOND ROAD, OLD MAIN ROAD, ANDERSON ROAD, STANFIELD LANE, HILL STREET BUS RANK, INTO HILL STREET BUS RANK, ANDERSON ROAD, OLD MAIN ROAD, STAPLETON ROAD, LINK ROAD INTO N3. R103, JAN SMUTS HIGHWAY, WESTRIDGE OVERPASS BRIDGE, RAMSEY AVENUE, BEREA ROAD NORTH, OLD DUTCH ROAD, CENTENARY ROAD, MANSFIELD ROAD, WINTERTON WALK BUS RANK, MANSFIELD ROAD, CENTENARY ROAD, ALICE STREET, OLD FORT ROAD, NMR

AVENUE, SOMTSEU ROAD, STANGER STREET, PRINCE ALFRED STREET, CATO STREET, WINDER STREET, POINT ROAD, ALCE STREET, OLD FORT ROAD, MWR AVENUE, SOMTSEU ROAD, STANGER STREET, PRINCE ALFRED STREET, CATO STREET, WINDER STREET, POINT ROAD TO TERMINAL POINT AT END C POINT ROAD IN THE VICINITY OF SIGNAL ROAD. AND RETURN FROM TERMINAL POINT ALONG POINT ROAD, BAY TERRACE, VICTORIA EMBANKMENT, STANGER STREET, SOMTSEU ROAD, NMR AVENUE. WALNUT ROAD, ORDINANCE ROAD, PRIOR ROAD, OLD FORT ROAD, LEOPOLD STREET, CANONGATE ROAD, BEREA ROAD, BEREA ROAD, SOUTH, JAN SMUTS HIGHWAY. R103, N3, GLIDE OFF INTO UNNAMED ROAD LEADING TO STAPLETON ROAD, OLD MAIN ROAD, ANDERSON ROAD, STANFIELD LANE, HILL STREET BUS RANK, HILL STREET, ANDERSON ROAD, OLD MAIN ROAD, RICHMOND ROAD, MARIANNHILL ROAD, MB5, TO TERMINUS AT ST. MARY'S HOSPITAL.

ROUTE 42 FROM CORNER OF NEPTUNE DRIVE AND MERCURY CRESCENT ALONG MERCURY CRESCENT, NEPTUNE DRIVE, MILKY WAY, RIGHT INTO CENTRAL DF FROM CORNER OF NEPTUNE DRIVE AND MERCURY CRESCENT ALONG MERCURY CRESCENT, NEPTUNE DRIVE, MILKY WAY, RIGHT INTO CENTRAL DF FROM CORNER OF NEPTUNE DRIVE AND MERCURY CRESCENT ALONG MERCURY CRESCENT, NEPTUNE DRIVE, MILKY WAY, RIGHT INTO CENTRAL DF VE, LEFT INTO CARINA ROAD, RIGHT INTO GEMINI WAY, LEFT INTO MILKY WAY, RIGHT INTO MARIANNHILL ROAD, MBS, HIGGINSON HIGHWAY, GRIMSBY ROAD, SOUTH COAST ROAD, EDWIN SWALES DRIVE (R610), ACCESS ROAD INTO SARNIA ROAD, UMBILO ROAD, SYDNEY ROAD, WARWICK AVENUE, ALICE STREET, OLD FORT ROAD, NMR AVENUE, SOMTSEU ROAD, STANGER STREET, PRINCE ALFRED STREET, CATO STREET, WINDER STREET, POINT ROAD, TO TERMINAL POINT AT THE END OF POINT ROAD IN THE VICINITY OF SIGNAL ROAD. RETURN FROM TERMINAL POINT IN POIN ROAD IN THE VICINITY OF SIGNAL ROAD, POINT ROAD, BAY TERRACE, VICTORIA EMBANKMENT, STANGER STREET, SOMTSEU ROAD, NMR AVENUE, WALNUT ROAD, ORDINANCE ROAD, LEOPOLD STREET, WARWICK AVENUE. WILLIAMS ROAD, SYDNEY ROAD, UMBILO ROAD, SARNIA ROAD, ACCESS ROAD INTO EDWIN SWALES DRIVE (R610) SOUTH COAST ROAD, GRIMSBY ROAD, HIGGINSON HIGHWAY, M R85, MARIANNHILL ROAD, MILKY WAY, RIGHT INTO GEMINI WAY, LEFT INTO CARINA ROAD, RIGHT INTO CENTRAL DRIVE, LEFT INTO MILKY WAY, RIGHT INTO NEPTUNE DRIVE, RIGHT INTO MERCURY CRESCENT TO TERMINAL POINT IN NEPTUNE DRI VE AT MERCURY CRESCENT.

CRESCENT.

ROUTE 43 HILLVIEW - SHALLCROSS - DURBAN





Department: Transport Province of KwaZulu-Natal

GAZETTE

LGKZNG22-2021-SEP

REGION: ALL

SHALLCROSS-DURBAN

SHALLCROSS-DUHBAN KLAARWATER ROAD, WINGEN WALK, RAS DASHAN STREET, HILLVIEW DRIVE, CHILTERN DRIVE, SHALLCROSS ROAD, BLUNDELL ROAD, MAIN ROAD, SARNIA ROAD, UMBILO ROAD, BEREA ROAD, WEST STREET, BRICKHILL ROAD, PINE STREET TO TERMINUS IN PINE STREET, PINE STREET ALONG PINE STREET, FIELD STREET, COMMERCIAL ROAD, PINE STREET, BRICKHILL ROAD, SMITH STREET, SYDNEY ROAD, UMBILO ROAD, SARNIA ROAD, MAIN ROAD, BLUNDELL ROAD, SHALLCROSS ROAD, CHILTERN ROAD, HILLVIEW ROAD, RAS DASHAN STREET, WINGEN WALK TO TERMINUS KLAARWATER ROAD. ROUTE 51

PINETOWN - DURBAN

FROM HILL STREET BUS TERMINUS ALONG HILL STREET ANDERSON ROAD, OLD MAIN ROAD, STAPLETON ROAD, 1813, N3, R103, JAN SMUTS HIGHWAY, BRICKFIELD ROAD, TILLS CRESCENT, 18, BEREA ROAD, OLD DUTCH ROAD, ALICE STREET , MARKET ROAD INTO VICTORIA BUS RANK. ALTERNATIVELY

NS, WESTERN FREEWAY, OFF RAMP RAMSEY AVENUE, BEREA ROAD NORTH, CLEAVER ROAD BRIDGE, BEREA ROAD, WEST STREET, POINT ROAD, ROCHESTER STREET, GILLESPIE STREET, PRINCE STREET TO TERMINUS IN BELL STREET. RETURN

BELL STREET, ERSKINE TERRACE, RUTHERFORD STREET, POINT ROAD, WEST STREET, FAREWELL STREET, SMITH STREET, BEREA ROAD, & GLIDE OFF RAMP INTO BRICKFIELD ROAD, JAN SMUTS HIGHWAY, R103, N3, R613, STAPLETON ROAD, OLD MAIN ROAD, ANDERSON ROAD, STANFIELD LANE INTO HILL STREET BUS RANK. RETURN

VICTORIA STREET RANK INTO WARWICK AVENUE, CANONGATE ROAD, WESTERN FREEWAY, 10, OFF RAMP INTO BRICKFIELD ROAD, JAN SMUTS HIGHWAY, R103, N3, R613, STANFIELD LANE INTO HILL STREET BUS RANK.

ROUTE 52

SHALLCROSS- DURBAN KLAARWATER ROAD, WINGEN WALK, RAS DASHAN STREET, HILLVIEW DRIVE, CHILTERN DRIVE, SHALLCROSS ROAD, BLUNDELL ROAD, MAIN ROAD, SARNIA ROAD UMBILO ROAD, BEREA ROAD, WEST STREET, BRICKHILL ROAD, PINE STREET, TO TERMINUS IN PINE STREET, FINE STREET, ALONG PINE STREET, FIELD STREET, COMMERCIAL ROAD, PINE STREET, BRICKHILL ROAD, SMITH STREET, SYDNEY ROAD, UMBILO ROAD, SARNIA ROAD, MAIN ROAD, BLUNDELL ROAD, SHALLCROSS ROAD, CHILTERN ROAD, HILLVIEW ROAD, RAS DASHAN STREET, WINGEN WALK TO TERMINUS KLAARWATER ROAD. ROUTE 53

OUTWARD

FROM TERMINAL POINT AT INTERSECTION OF PROGRESS PLACE AND DEMAT ROAD, ALONG DEMAT MUD, RIGHT INTO THORNTREE.

ALTERNATIVELY ALONG THORNTREE DRIVE INTO SAVANNAH DRIVE LEFT INTO MEADOW ROAD RIGHT INTO PEARL ROAD, ALONG PEARL ROAD RIGHT INTO ACONG THOM THEE DRIVE INTO SAVANIVALIDITIVE LEFT INTO MEADOW HOAD HIGHT INTO TEACHORD, ALONG TEACHORD, ALONG TEACHORD, ALONG MEADOW ROAD RIGHT INTO M, ALONG MI RIGHT INTO M34 ALONG M34 RIGHT INTO WINGEN WALK, ALONG WINGEN WALK RIGHT INTO RAS DASHAN STREET, ALONG RAS DASHAN STREET, LEFT INTO HILLVIEW DRIVE INTO CHILTERN DRIVE RIGHT INTO SHALLCROSS ROAD, ALONG SHALLCROSS ROAD.

HILDIVEW DRIVE INTO CHIETERIA DRIVE RIGHT INTO SHALLCROSS ADAD, ALONG SHALLCROSS ROAD. ALTERNATIVELY LINK ROAD, HIGGINSON HIGHWAY, KLAARWATER ROAD, LEFT GRANADA STREET, LEFT CROSSMOOR DRIVE, LEFT MOORCROSS DRIVE, LINK ROAD INTO HIGGINSON HIGHWAY, GRIMSBY ROAD LEFT INTO SOUTH COAST ROAD LEFT INTO EDWIN SWALES DRIVE, LINK ROAD TO JUNCTION WITH SARNIA ROAD, TO JUNC TION WITH UMBILO ROAD, ALONG UMBILO ROAD TO JUNCTION WITH BEREA ROAD, ALONG BEREA ROAD TO JUNCTION WITH WARWICK AVENUE, ALONG WARWICK AVENUE INTO VICTORIA BUS RANK. ALTERNATIVELY

WARWICK AVENUE, ALICE STREET, GREY STREET, COMMERCIAL ROAD, SOLDIERS WAY, GARDINER STREET, WEST STREET, STANGER STREET, PINE STREET, TO TERMINUS IN PINE STREET. ALTERNATIVELY

WARWICK AVENUE, ALICE STREET, OLD FORT ROAD, BRICKHILL ROAD, PINE STREET INTO PINE STREET TERMINUS.

PINE STREET, FIELD STREET, QUEEN STREET, RUSSEL STREET, LEOPOLD STREET, WARWICK AVENUE, INTO VICTORIA BUS RANK, WARWICK AVENUE SYDNEY ROAD, UMBILO ROAD, LINK ROAD INTO EDWIN SWALES DRIVE, SOUTH COAST ROAD, GRIMSBY ROAD, HIGGINSON HIGHWAY AND FOLLOW FORWARD JOURNEY IN REVERSE TO TERMINAL TO SAVANNA PARK.

ROUTE 54 FROM KWA NDENGEZI SHOPPING CENTRE (MAGISTERIAL DISTRICT OF PINETOWN) ALONG UNNAMED ROAD IN THE TOWNSHIP OF KWA NDENGEZI RIGHT INTO MR518, 468, 85, 455 KLAARWATER ROAD, GRANADA STREET, CROSSMOOR DRIVE, MOORCROSS DRIVE, HIGGINSON HIGHWAY, GRIMSBY ROAD, SOUTH COAST ROAD, EDWIN SWALES DRIVE, SARNIA ROAD, UMBILO ROAD, BEREA ROAD, WEST STREET, STANGER STREET TO TERMINUS IN PINE STREET.

RETURN

PINE STREET TERMINUS ALONG PINE STREET, ALBERT STREET, QUEEN STREET, RUSSEL STREET, LEOPOLD STREET, MARKET ROAD, WARWICK PINE STREET TERMINUS ALONG PINE STREET, ALBERT, ALBERT, STREET, GUSSEL STREET, LEOPOLD STREET, MARKET HOAD, WARWICK AVENUE, VICTORIA BUS RANK, WARWICK AVENUE, SYDNEY ROAD, UMBILO ROAD, SARNIA ROAD, LINK ROAD INTO EDWIN SWALES DRIVE, SOUTH COAST ROAD, GRIMSBY ROAD, HIGGINSON HIGHWAY, LINK ROAD INTO MOORCROSS DRIVE, CROSSMOOR DRIVE, GRANADA STREET, KLAARWATER ROAD, MR 455, MR85 MR468, MR 518 INTO KWA NDENGEZI TOWNSHIP TO KWA NDENGEZI SHOPPING CENTRE, DRIVE, SOUTH COAST ROAD, GRIMSBY ROAD, HIGGINSON HIGHWAY, LINK ROAD INTO MOORCROSS DRIVE, CROSSMOOR DRIVE, GRANADA STREET, KLAARWATER ROAD, HIGGINSON HIGHWAY, LINK ROAD INTO MOORCROSS DRIVE, CROSSMOOR DRIVE, GRANADA STREET, KLAARWATER ROAD, MR55, MR 85, MR468, MR 518 INTO KWA-NDENGEZI TOWNSHIP TO KWA NDENGEZI SHOPPING CENTRE. ALTERNATIVELY

WEST STREET, BRICKHILL ROAD, SMITH STREET, WARWICK AVENUE TO VICTORIA BUS RANK.

KWA NDENGEZI TO DURBAN

FROM KWA NDCNGEZI SHOPPING CENTRE SITUATED WITHIN THE MAGISTERIAL DISTRICT OF PINETOWN ALONG UNNAMED ROAD-MB318, MR468, RNOW KWA NDENGEZI SHOPPING CENTRE SITUATED WITHIN THE MAGISTERIAL DISTRICT OF PINETOWN ALONG UNNAMED HOAD-MB18, MH488, MR85, R455, KLAARWATER ROAD, GRANADA STREET, CROSSMOOR DRIVE, MOORCROSS DRIVE, ARENA PARK DRIVE, TRISULA AVENUE, CHATSWORTH CIRCLE, ROAD 337, HIGGINSON HIGHWAY, GRIMSBY ROAD, SOUTH COAST ROAD, EDWIN SWALES DRIVE (M) SARNIA ROAD, UMBILO ROAD, MOORE ROAD ALTERNATIVE GALE STREET, BEREA ROAD, WARWICK AVENUE, VICTORIA BUS RANK, WARWICK AVENUE, AL ICE STREET, OLD FORT ROAD, BRICKHILL ROAD, PINE STREET, FIELD STREET, QUEEN STREET, RUSSELL STREET, LEOPOLD STREET (M), MARKET ROAD, WARWICK AVENUE, VICTORIA BUD RANKE, MICH AVENUE, VICTORIA BUD ROAD, SOUTH COAST ROAD, BUD RANK, WARWICK AVENUE, AL ICE STREET, OLD AVENUE, VICTORIA BUS RANK

RETURN

HE I DHN FROM VICTORIA BUS RANK INTO WARWICK AVENUE, ACCESS ROAD, MARKET ROAD, WILLIAMS ROAD, ALTERNATIVE SYDNEY ROAD, UMBILO ROAD, SARNIA ROAD, (M7), EDWIN SWALES DRIVE, SOUTH COAST ROAD, GRIMSBY ROAD, HIGGINSON HIGHWAY, ROAD337, CHATSWORTH CIRCLE, TRISULA AVENUE, ARENA PARK DRIVE, MOORCROSS DRIVE, CROSSMOOR DRIVE, GRANADA STREET, KLAARWATER ROAD, M®55, MR85, MR468, MR518 INTO KWA NDENGEZI TOWNSHIP TO TERMINAL POINT AT KWA NDENGEZI SHOPPING CENTRE IN KWA NDENGEZI. ROUTE

TAFELKOP TO DUBBAN

TAFELKOP TO DURBAN FROM TERMINUS IN TAFELKOP ALONG UNNAMED ROAD PASS MOTALA STORE IN INTAKE ALONG INTAKE ROAD, DEMAT ROAD, (PILLAY ROAD), PEARL ROAD, THORNTREE AVENUE, SAVANNA ROAD, ACCESS ROAD, MR5, MR455, KLAARWATER ROAD, GRANADA STREET, CROSSMOOR DRIVE, MOORCROSS DRIVE, ARENA PARK DRIVE, TRISULA AVENUE, CHATSWORTH CIRCLE, ROAD837, HIGGINSON HIGHWAY, GRIMSBY ROAD, SOUTH COAST ROAD, EDWIN SWALES DRIVE (M7), SARNIA ROAD, UMBILO ROAD, MOORE ROAD ALTERNATIVE GALE STREET, BEREA ROAD, WARWICK AVENUE, VICTORIA BUS RANK, WARWICK AVENUE, ALICE STREET, OLD FORT ROAD, BRICKHILL ROAD, PINE STREET, FIELD STREET, OUEEN STREET, RUSSELL STREET, LEOPOLD STREET (M4), MARKET ROAD. WARWICK AVENUE, VICTORIA BUS RANK. RETURN

HE IOHN FROM VICTORIA BUS RANK INTO WARWICK AVENUE, ACCESS ROAD, MARKET ROAD, WILLIAMS ROAD, ALTERNATIVE SYDNEY ROAD, UMBILO ROAD. SARNIA ROAD, (M7), EDWIN SWALES DRIVE, SOUTH COAST ROAD, GRIMSBY ROAD, HIGGINSON HIGHWAY, ROAD337, CHATSWORTH CIRCLE, TRISULA AVENUE, ARENA PARK DRIVE, MOORCROSS DRIVE, CROSSMOOR DRIVE, GRANADA STREET, KLAARWATER ROAD, MR55, MR65, ACCESS ROAD, SAVANNA ROAD, THOMTREE AVENUE, PEARL ROAD (PILLAY ROAD), DEMAT ROAD, PASS MOTALA STORE IN INTAKE ALONG INTAKE ROAD, TO TAFELKOP TERMINUS.

FROM KWA NDENGEZI SHOPPING CENTRE IN KWA NDENGEZI ALONG UNNAMED ROAD MF518, MR468, MR85 RICHMOND ROAD, HIGGINSON HIGHWAY



Department: Transport

Province of KwaZulu-Natal

GAZETTE

I GK7NG22-2021-SEP

REGION: ALL

OFF RAMP INTO MOORCROSS DRIVE, MOORTON DRIVE, TRISULA AVENUE, CHATSWORTH CIRCLE, JOYHURST STREET, MAIN STREET, CHATSWORTH CIRCLE, ROAD 337 LINK ROAD INTO HIGGINSON HIGHWAY, GRIMSBY ROAD, SOUTH COAST ROAD, BLAYMEY ROAD, SOUTHERN FREE WAY OFF RAMP INTO MOORE ROAD, SYDNEY ROAD, WARWICK AVENUE, ALICE STREET, SOLDIERS WAY, INTO TERMINUS IN SOLDIERS WAY. RETURN

ERON SOLDIERS WAY BUS TERMINUS INTO QUEEN STREET, BUSSEL STREET, LEOPOLD STREET, MARKET BOAD, ON BAMP INTO SOUTHERN FROM SOLDIERS WAY BUS LEHMINUS INTO QUEEN STREET, RUSSEL STREET, LEOPOLD STREET, MARKET ROAD, ON RAMP INTO SOUTHERN FREEWAY, OFF RAMP INTO BLARNEY ROAD, SOUTH COAST ROAD, GRIMSBY ROAD, HIGGINSON HIGHWAY OFF RAMP INTO ROAD37, CHATSWORTH CIRCLE, JOYHURST STREET, MAI N STREET, CHATSWORTH CIRCLE, TRISULA AVENUE, MOORTON DRIVE, ALONG MOORTON DRIVE, MOORCROSS DRIVE ON RAMP INTO HIGGINSON HIGHWAY, HIGGINSON HIGHWAY, MB5, RICHMOND ROAD, MR468, MR518 INTO KWA NDENGEZI TOWNSHIP ALONG UNNAMED ROAD TO KWA NDENGEZI SHOPPING CENTRE. CHARTER SERVICE

CHARTER SERVICE IN TERMS OF SECTION 1 (VI) OF ACT 22 OF 2000. FROM PLACE OF BUSINESS AT 245 RICHMOND ROAD, MARIANNHILL, PINETOWN FROM WHERE THE VEHICLE WILL BE DISPATCHED TO A PRE-ARRANGED PICK UP POINT WITHIN THE PROVINCE OF KWA ZULU AND FROM SUCH POINT TO POINTS WITHIN THE REPUBLIC OF SOULH AFRICA AND RETURN TO PRE-ARRANGED PICK UP POINTS.

RETURN TO PRE-ARRANGED PICK UP POINTS. RENDER A "CHARTER SERVICE" AS CONTEMPLATED BY SECTION1 (VI) OF ACT 22 OF 2000, TO A GROUP OF PERSONS WHO HIRE THE VEHICLE AND DRIVER FOR A JOURNEY, AT A CHARGE ARRANGED BEFOREHAND, TO A COMMON DESTINATION ON A ROUTE, DATE AND TIME OF THEIR OWN CHOIC WITHIN THE SAID PROVINCE/S, AND RETURN TO THE STARTING POINT. SUBJECT TO THE CONDITIONS THAT: 1. NO "COMMUTER SERVICE" AS DEFINED BY SECTION 1 (IX), "LONG DISTANCE SERVICE" AS DEFINED BY SECTION 1 (XXXIII) OR "SCHEDULED SERVICE" AS DEFINED BY SECTION 1 (LXXII) OF ACT 22 OF 2000 WILL BE OPERATED WITHIN OR FROM PIETERMARITZBURG 2. ONCE THE VEHICLE HAS BEEN ALLOCATED TO A GROUP OF PERSONS AS SPECIFIED THE PERSONS SHALL BE PICKED UP AS A GROUP AND SET DOWN AS A GROUP NOTWITHSTANDING THE FACT THAT THE PICK-UP POINT AND THE SET DOWN POINTS NEED NOT BE THE SAME POINT. 3. THE DRIVER OF THE VEHICLE MUST BE IN POSSESSION OF A PROFESSIONAL DRIVERS PERMIT IN TERMS OF REGULATION1 15 OF THE ROAD

THE DIRUCTION THE VEHICLE MODIFIEST OF DESCRIPTION CONTRACTION AND ADDRESS OF ADDRESS

5. THE VEHICLE WILL BE AIR-CONDITIONED.
6. THE PERMIT MUST BE RENEWED BEFORE THE EXPIRY DATE.
7. THIS SERVICE MAY NOT ENCROACH ON ROUTES OR SERVICES PROVIDED BY DULY AUTHORIZED PUBLIC TRANSPORT OPERATORS.
8. THIS PERMIT SHALL BE REVIEWABLE ANNUALLY.
9. IN TERMS OF SECTION 41 (2)(A)(I) OF ACT 22 OF 2000, AND SUBJECT TO THE DEFINITION OF "APPROPRIATE REGISTRATION AUTHORITY" IN TERMS OF SECTION 41 (2)(A)(I) OF ACT 22 OF 2000, AND SUBJECT TO THE DEFINITION OF "APPROPRIATE REGISTRATION AUTHORITY" IN TERMS OF REGULATION 1 OF THE NATIONAL TRAFFIC REGULATIONS GN. P25 OF 1 7.3.2000, THE VEHICLE SHALL BE REGISTERED IN THE DISTRICT WHERE THE SERVICE COMMENCES. IF THE HOLDER IS A MEMBER OF A REGISTERED COMPANY OR CLOSE CORPORATION, HE/SHE SHALL AT ALL TIME COMPLY WITH THE STATUTES OR LEGAL PROVISIONS APPLICABLE TO THE RELEVANT BODY, WHICHEVER IS APPLICABLE.
10. THE PERMIT SHALL LAPSE UPON BREACH OF THE PROVISIONS OF SECTION 24 OF ACT 74 OF 1977.
11. NO LOUD MUSIC SHALL BE PLAYED IN THE VEHICLE.
12. THE HOLDER SHALL BE PLAYED IN THE VEHICLE.
12. THE HOLDER OF LITTER WHILE EN ROUTE SEC 20. (2)(B).
13. THE PERMIT MAY BE REVIEWED AT ANY TIME.
14. THE HOLDER OF THE PERMIT TOR OPERATING LICENCE SHALL NOT PERMIT ANY OTHER PERSON TO UNDERTAKE ROAD TRANSPORTATION UNDEI THA AUTHORITY. NOR SHALL HE/SHE ALLOW ANY PERSON TO HAVE CONTROL OVER THE PERMI T/OPERATING LICENCE IN ANY WHATSOEVER OTHER THAN WHILST IN THE EMPLOY OF THE HOLDER.
15. NO GOODS OR PERSONAL EFFECTS OF PASSENGERS MAY BE CONVEYED CONTRARY TO THE PROVISIONS OF REGULATION257 OF THE ROAD

15. NO GOODS OR PERSONAL EFFECTS OF PASSENGERS MAY BE CONVEYED CONTRARY TO THE PROVISIONS OF REGULATION257 OF THE ROAD TRAFFIC A. REGULATIONS, UNLESS SUCH GOODS ARE PLACED IN A SUITABLE GOODS COMPARTMENT, OR SO PLACED THAT IT DOES NOT OBSTRUCT ANY

ENTRANCE, EXIT OR PASSAGEWAY SO AS TO CONSTITUTE A DANGER TO PASSENGERS. 16. THE PERMIT OR OPERATING LICENCE SHALL LAPSE IMMEDIATELY UPON BREACH OF ANY OF THESE CONDITIONS AND MUST BE RETURNED TO

THE BOARD WITHIN 7 DAYS. 17. THE VEHICLE MUST BE CLEARLY MARKED "CHARTER SERVICE" THE MINIMUM DIMENSIONS OF ALL LETTERS USED SHALL BE AS FOLLOWS: HEIGHT 120MM WIDTH 60MM.

	transport Department: Transport Province of KwaZulu-Natal		GAZETTE LGKZNG22-2021-SEP REGION: ALL
Application Nu	mber: APP0132552	2)	Gazette Number: LGKZNG22-2021-SEP
••	ARINPINE TRANSPORT(PTY) LTD 4849/07	4)	Applicant Address: PO BOX 386 PINETOWN 3600
Existing Licence ID NO. NOT AP	E HOIDER: NOT APPLICABLE PLICABLE	6)	Existing Licence Holder Address: NOT APPLICABLE
Type of applica Vehicle Type: B	tion: NEW OPERATING LICENCE	8) 10)	Operating Licence Number: 1280847 1 X 36+ (SEATED) + 0 (STANDING)
	WENI AND ILEMBE	,	
MARIANNHILL F MARIANNHILL F MAIN ROAD, CF STREET, MASO POINTS. ALTERNATIVEL FROM DESAI S MARIANNHILL. GILLITTS ROAD ROUTE 2 FROM INTAKE S STATION, MARI STREET, OLD M ROAD, OPPENF POINTS. ALTERNATIVEL FROM INTAKE S STATION, MARI TRAFFORD RO. ROUTE 3 FROM MOTALA MARIANNHILL S MOODIE STREE ESCOM ROAD, TERMINAL POIR ALTERNATIVEL FROM MOTALA MARIANNHILL S ROAD, TRAFFO ROUTE 4 FROM MARIANNHILS STREET, SHEP. ROAD, OLD MA ROUTE 5	HOSPITAL, MARIANNHILL ROAD, RICHMOND ROAD, ROMPTON STREET, SHEPSTONE ROAD, CHELSEA / IN STREET, OLD MAIN ROAD, ANDERSON ROAD TO Y TORE (UMLAAS) TO PINETOWN (HILL STREET BUS HOSPITAL, MARIANNHILL ROAD, WESTMEAD ROAD O, AND THE NORMAL ROUTE TO PINETOWN/ NEW G IO PINETOWN HILL STREET BUS RANK AND NEW G IANNHILL HOSPITAL, MARIANNHILL ROAD, RICHMO MAIN ROAD, CROMPTON STREET, SHEPSTONE RO/ HEIMER STREET, MASON STREET, OLD MAIN ROAD Y TO PINETOWN (HILL STREET BUS RANK AND NEW G IANNHILL HOSPITAL, MARIANNHILL ROAD, RICHMO MAIN ROAD, CROMPTON STREET, OLD MAIN ROAD Y TO PINETOWN (HILL STREET BUS RANK) AND NEW ANNHILL HOSPITAL, MARIANNHILL ROAD, WESTME AD, GILLITTS ROAD AND THE NORMAL ROUTE TO F STORE TO PINETOWN AND NEW GERMANY LINDUS STATION, MARIANNHILL HOSPITAL, MARIANNHILL RO OPPENHEIMER STREET, MASON ROAD, OLD MAIN TS. Y STORE TO PINETOWN AND NEW GERMANY INDUS STATION, MARIANNHILL HOSPITAL, MARIANNHILL R STATION, MARIANNHILL HOSPITAL, MARIANNHILL R OPPENHEIMER STREET, MASON ROAD, OLD MAIN TS. Y STORE TO PINETOWN AND NEW GERMANY INDUS STATION, MARIANNHILL HOSPITAL, MARIANNHILL R OPPENHEIMER STREET, MASON ROAD, OLD MAIN TS. Y ATER STATION TO PINETOWN (HILL STREET BUS F ROAD, RICHMOND ROAD, OLD MAIN ROAD, ANDERS STONE ROAD, BLAZE ROAD, CHELSEA AVENUE, RI IN ROAD, ANDERSON ROAD, HILL STREET BUS RA	OLD MAIN ROAD, AVENUE, RICHMON HILL STREET BUS RANK) AND NEW G O, CIRCUIT ROAD, G ERMANY AND RET SERMANY INDUST MO ROAD, OLD MA AD, BLAZE ROAD, OLD MA AD, BLAZE ROAD, OLD MA AD, BLAZE ROAD, CIRCUI PINETOWN/ NEW G STRIAL AREA VIA L OONE ROAD, RICHMOND I ONE ROAD, ANDERSON STRIAL AREA, VIA L GOAD, WESTMEAD TE TO PINETOWN. STRIAL AREA, VIA L GOAD, WESTMEAD TE TO PINETOWN. SANK) AND NEW G SON ROAD, HILL S' CHMOND AVENUE WK AND RETURN T	RIAL AREA VIA KLAARWATER ROAD, ROAD MB5, MARIANNHILL IN ROAD, ANDERSON ROAD, HILL STREET BUS RANK, MOODIE CHELSEA AVENUE, RICHMOND AVENUE. PINESIDE ROAD, ESCOM D TO HILL STREET BUS RANK AND RETURN TO OUTER TERMINAL TRIAL AREA, VIA KLAARWATER ROAD, ROAD MB5, MARIANNHILL T ROAD, CLARK ROAD, MOSS ROAD, ALEXANDER ROAD, SERMANY AND RETURN TO OUTER TERMINALS POINTS. JINNAMED ROADS INTAKE ROAD, KLAARWATER ROAD, ROAD MB6 ROAD,014 MAIN ROAD, ANDERSON ROAD, HILL STREET BUS RAN E ROAD, CHELSEA AVENUE, RICHMOND ROAD. PINESIDE ROAD, N ROAD TO HILL STREET BUS RANK AND RETURN TO OUTER JINNAMED ROAD, INTAKE ROAD, KLAARWATER ROAD. ROAD MB6 ROAD, CHELSEA AVENUE, RICHMOND ROAD. PINESIDE ROAD, N ROAD TO HILL STREET BUS RANK AND RETURN TO OUTER JINNAMED ROAD, INTAKE ROAD, KLAARWATER ROAD. ROAD MB6 ROAD, CIRCUIT ROAD, CLARK ROAD, MOSS ROAD. ALEXANDER / NEW GERMANY AND RETURN TO OUTER TERMINAL POINTS. JERRMANY INDUSTRIAL AREA VIA MARIANNHILL HOSPITAL, TREET BUS RANK, MOODIE STREET, OLD MAIN ROAD, CROMPTO
MARIANNHILL F SHEPSTONE R ROAD, ANDERS ALTERNATIVEL VIA MARIANNH ROAD, GILLITTS	ROAD, RICHMOND ROAD, OLD MAIN ROAD, ANDERS OAD, BLAZE ROAD, CHELSEA AVENUE, RICHMOND SON ROAD TO HILL STREET BUS RANK, RETURN TO Y	SON ROAD, HILL S AVENUE, ROAD, E OOUTER TERMINA DAD, CIRCUIT ROA	TREET BUS RANK, STREET, OLD MAIN ROAD, CROMPTON STREE SCOM ROAD, OPPENHEIMER STREET, MASON ROAD, OLD MAIN L POINTS. .D, CLARK ROAD, MOSS ROAD, ALEXANDER ROAD, TRAFFORD
ROAD 917, HIG MOBENI TO PIN FROM CORNEF HIGHWAY OFF ROAD, INTO HA ANDERSON RO	GINSON HIGHWAY, GRIMSBY ROAD, LEICESTER RO IETOWN AND NEW GERMANY & OF SOUTH COAST ROAD AND GRIMSBY ROAD AL RAMP INTO ARENA PARK DRIVE, RIGHT INTO MOO NS DETTMAN HIGHWAY, RIGHT ONTO (MI) HIGGINS	DAD, AND RETURN ONG GRIMSBY RO RCROSS DRIVE, R SON HIGHWAY, (M K, HILL STREET, AI	AD, HIGGINSON HIGHWAY VIA ALL SLIPWAYS ALONG HIGGINSOI IIGHT INTO CROSSMOOR ROAD, GRANADA STREET, KLAARWATE 1) MARIANNHILL ROAD, RICHMOND ROAD, OLD MAIN ROAD, NDERSON ROAD, OLD MAIN ROAD, CROMPTON, SHEPSTONE
HILL STREET, A KLAARWATER I ROUTE 7 FROM ST, MAR	ROAD, GRANADA STREET, CROSSMOOR DRIVE, M Y'S HOSPITAL TO PINETOWN (HILL STREET BUS RA	OORTON DRIVE, C ANK) VIA MARIANN	. ROAD, (MI) HIGGINSON HIGHWAY, (MI) HANS DETTMAN, LINIC ROAD, HIGGINSON HIGHWAY, GRIMSBY ROAD. IHILL ROAD, RICHMOND ROAD, OLD MAIN ROAD, ANDERSON RO/
ROUTE 8 FROM MARIANI ROAD, SOUTH	US RANK AND RETURN VIA MOODIE STREET TO OU NRIDGE TOWNSHIP TO DURBAN (VICTORIA STREE' COAST ROAD, SARNIA ROAD, UMBILO ROAD, SYDN	T BUS RANK) VIA N	MARIANNHILL ROAD, ROAD MR85, HIGGINSON HIGHWAY, GRIMSE
ROAD, GRIMSB ROUTE 9	Y ROAD, HIGGINSON HIGHWAY, ROAD MR85, MARI		ERRA ROAD, SYDNEY ROAD, UMBILO ROAD, ROAD, SOUTH COAS SHIP.
PERSONS AND FROM MARIANI RICHMOND RO FREEWAY, ANI	AD , SWANFIELD ROAD, BIERS RÀNK, GILLITTS RO/ D RETURN VIA MANSFIELD ROAD , CENTENARY RC ELD ROAD, BIERS RANK,GILLITTS ROAD, RICHMON	AD, RICHMOŃD RC DAD, MARKET ROA	MARIANNHILL ROAD, ST. MARY'S HOSPITAL, MARIANNHILL ROAD JAD, OLD MAIN ROAD, KIRK ROAD, NATIONAL ROAD N3, WESTER D, LEOPOLD STREET, BEREA ROAD, OFF RAMP INTO RICHMOND NHILL ROAD, ST. MARY'S HOSPITAL , MARIANNHILL ROAD INTO
PERSONS AND	THEIR PERSONAL EFFECTS LAAS (DESAI STORE) TO PINETOWN AND NEW GEF	RMANY INDUSTRIA	L AREAS VIA MARIANNHILL STATION, MARIANNHILL HOSPITAL,



Department: Transport

Province of KwaZulu-Natal

GAZETTE

LGKZNG22-2021-SEP

REGION: ALL

MARIANNHILL ROAD, RICHMOND ROAD, OLD MAIN ROAD, GLENUGIE ROAD, LAUTH ROAD, CROMPTON STREET, SHEPSTONE ROAD, BLAZE ROAD, CHELSEA AVENUE, RICHMOND AVENUE, VALLEY VIEW ROAD, RICHMOND AVENUE, ESCOM ROAD, HENDERSON ROAD, OPPENHEIMER STREET, MASON ROAD, OLD MAIN ROAD AND RETURN TO OUTER TERMINAL POINTS.
1 (B) FROM UMLAAS STORE TO PINETOWN VIA MARIANNHILL STATION, MARIANNHILL HOSPITAL, MARIANNHILL ROAD, RICHMOND ROAD, OLD MAIN ROAD, AND RETURN TO OUTER TERMINAL POINTS.
2 (A) FROM INTAKE TO PINETOWN AND NEW GERMANY INDUSTRIAL AREAS VIA KLAARWATER ROAD, CROMPTON STREET, SHEPSTONE ROAD, BLAZE ROAD, CHAGNA, CHAGNA, MARIANNHILL ROAD, RICHMOND ROAD, OLD MAIN ROAD, OLD MAIN ROAD, AND RETURN TO OUTER TERMINAL POINTS.
2 (A) FROM INTAKE TO PINETOWN AND NEW GERMANY INDUSTRIAL AREAS VIA KLAARWATER ROAD, ROAD MRBS, MARIANNHILL STATION.
MARIANNHILL HOSPITAL, MARIANNHILL ROAD, OLD MAIN ROAD, GLENUGIE ROAD, LAUTH ROAD, CROMPTON STREET, SHEPSTONE ROAD, BLAZE ROAD, CHELSEA AVENUE, RICHMOND AVENUE, VALLEY VIEW ROAD, RICHMOND AVENUE, ESCOM ROAD, HENDERSON ROAD, OPPENHEIMER STREET, MASON ROAD, OLD MAIN ROAD AND RETURN TO OUTER TERMINAL POINTS.
2 (B) FROM INTAKE TO PINETOWN VIA KLAARWATER ROAD, ROAD MRBS, MARIANNHILL STATION, MARIANNHILH HOSPITAL, MARIANNHILL ROAD, RICHMOND ROAD, OLD MAIN ROAD, AND RETURN TO OUTER TERMINAL POINTS.
3 (A) FROM MOTALA STORE TO PINETOWN AND NEW GERMANY INDUSTRIA L AREAS VIA UNNAMED ROAD, INTAKE ROAD, KLAARWATER ROAD, KINGS ROAD, ANDERSON ROAD, OLD MAIN ROAD, GLENUGIE ROAD, LAUTH ROAD, RICHMOND ROAD, OLD MAIN ROAD, BLAZE ROAD, CHELSEA AVENUE, RICHMOND AVENUE, VALLEY VIEW ROAD, RICHMOND AVENUE, ESCOM ROAD, OLD MAIN ROAD, BLAZE ROAD, CHELSEA AVENUE, RICHMOND AVENUE, VALLEY VIEW ROAD, RICHMOND AVENUE, ESCOM ROAD, OLD MAIN ROAD, OLD MAIN ROAD, AND RETURN TO OUTER TERMINAL POINTS.
3 (A) FROM MOTALA STORE TO PINETOWN AND NEW GERMANY INDUSTRIA L AREAS VIA UNNAMED ROAD, INTAKE ROAD, KLAARWATER ROAD, LAUTH ROAD, RICHMOND AVENUE, VALLEY VIEW ROAD, RI

ROAD AND RETURN TO OUTER TERMINAL POINTS. ROUTE 11

PERSONS AND THEIR PERSONAL EFFECTS

MARIANNHILL TOWNSHIP TO PINETOWN (HILL STREET BUS RANK) AND NEW GERMANY INDUSTRIAL AREA VIA UNNAMED ROAD , MARIANNHILL HOSPITAL, MARIANNHILL ROAD, RICHMOND ROAD, MAIN ROAD, CROMPTON SHEPSTONE ROAD, BLAZE ROAD, CHELSEA AVENUE, RICHMOND AVENUE, PINESIDE ROAD, ESCOM ROAD, OPPENHEIMER STREET, MASON ROAD, OLD MAIN ROAD, ANDERSON ROAD TO HILL STREET BUS RANK AND RETURN

ROUTE 12 MARIANNRIDGE TOWNSHIP TO DURBAN

MARIANNRIDGE TOWNSHIP TO DURBAN (U) INWARDS FROM TERMINAL POINT IN NEPTUNE DRIVE AT MERCURY CRESCENT, THEN LEFT ALONG MERCURY CRESCENT, RIGHT INTO NEPTUNE DRIVE, LEFT INTO MILKY WAY, RIGHT INTO CENTRAL DRIVE, LEFT INTO CARINA ROAD, RIGHT INTO GEMINI WAY, LEFT INTO MILKY WAY, CROSS OVER RICHMOND ROAD, OLD RICHMOND ROAD, CROSS OVER 455, OLD RICHMOND ROAD, SARNIA ROAD, R610, N2, N3, WESTERN FREEWAY, RAMSEY AVENUE, BEREA ROAD NORTH, OLD DUTCH ROAD, ALICE STREET, CENTENARY ROAD, MANSFIELD ROAD TO WINTERTON WALK BUS RANK.

AS PER ROUTE (I) ABOVE TO GEMINI WAY, THEN MILKY WAY, CROSS OVER RICHMOND ROAD, OLD RICHMOND ROAD, MR55, R610, THENCE AS PER ROUTE (I) TO TERMINAL POINT AT WINTERTON WALK BUS RANK. (II) OUTWARDS

WINTERTON WALK BUS RANK, MANSFIELD ROAD, CENTENARY ROAD, MARKET ROAD, LEOPOLD STREET, CANONGATE ROAD , BEREA ROAD. BEREA ROAD SOUTH, WESTERN FREEWAY, N3, N2, R610, SARNIA ROAD, OLD RICHMOND ROAD, CROSS OVER RICHMOND ROAD, MILKY WAY, RIGHT INTO GEMINI WAY, LEFT INTO CARINA ROAD, RIGHT INTO CENTRAL DRIVE, LEFT INTO MILKY WAY, RIGHT INTO NEPTUNE DRIVE, RIGHT INTO MERCURY CRESCENT TO TERMINAL POINT IN NEPTUNE DRIVE AT MERCURY CRESCENT. (IV) ALTERNATIVELY AS PER ROUTE (III) ABOVE TO R610, THEN MR 455, OLD RICHMOND ROAD, CROSS OVER RICHMOND ROAD, MILKY WAY, THENCE AS PER ROUTE (III)

TO TERMINAL POINT IN NEPTUNE DRIVE AT MERCURY CRESCENT

PERSONS AND THEIR PERSONAL EFFECTS

FEMOLUTSHWAYO'S KRAAL ADJOINING JOE BHANA'S FARM TO NEW GERMANY FROM CUTSHWAYO'S KRAAL ADJOINING JOE BHANA'S FARM ALONG MR518, 468, 85 MARIANNHILL ROAD, TURN LEFT INTO MONASTERY/ ST. MARY'S JUNCTION AND TRAVEL ALONG OLD MR85 MARIANNHILL ROAD UNTIL WE REACH THE MONASTERY/ ST. MARY'S BUS STOP, MAKE U TURN AND TRAVE ALONG OLD MR 85, MARIANNHILL ROAD, AT THE T JUNCTION TURN LEFT INTO MARIANNHILL ROAD, WESTMEAD ROAD, CIRCUIT ROAD, CLARK ROAD, AL EXINDER ROAD, BUCHMOND ROAD, STANDED AD AN UNDER POAD. ALEXNNDER ROAD, RICHMOND ROAD, SWANFIELD ROAD, AUBREY ROAD. ROUTE 14

MARIANNRDGE TO PINETOWN AND NEW GERMANY

INWARDS FROM TERMINAL POINT IN NEPTUNE DRIVE AT MERCURY CRESCENT THEN LEFT ALONG MERCURY CRESCENT, RIGHT INTO NEPTUNE DRIVE, LEFT INTO MILKY WAY, RIGHT INTO CENTRAL DRIVE, LEFT INTO CARINA ROAD, RIGHT INTO GEMINI WAY, LEFT INTO MILKY WAY, LEFT INTO MARIANNHILL ROAD, RICHMOND ROAD, OLD MAIN ROAD, ANDERSON ROAD, STANFIELD LANE, INTO HILL BUS RANK, INTO HILL STREET, ANDERSON ROAD, OLD MAIN ROAD, GLENUGIE ROAD, LAUTH ROAD, CROMPTON STREET, SHEPSTONE ROAD, OTTO VOLEK ROAD, VALLEY VIEW ROAD, ESCOM CHELSEA AVENUE, BLASE ROAD, TO TERMINUS AT NOTEX FACTORY.

FROM NOTEX FACTORY IN BLASE ROAD, ALONG BLASE ROAD, CHELSEA AVENUE, ESCOM ROAD, VALLEY VIEW ROAD, OTTO VOLEK ROAD SHEPSTONE ROAD, CROMPTON STREET, LAUTH ROAD, GLENUGIE ROAD, CHELEX AVENUE, ESCUNI ROAD, VALLET VIEW ROAD, OTTO VOLER ROAD, BUS RANK, INTO HILL STREET, ANDERSON ROAD, OLD MAIN ROAD, RICHMOND ROAD, MARIANNHILL ROAD, MILKY WAY, LEFT INTO GEMINI WAY, LEFT INTO CARINA WAY, RIGHT INTO CENTRAL DRIVE, LEFT INTO MILKY WAY, RIGHT INTO NEPTUNE DRIVE, RIGHT INTO MERCURY CRESCENT TO TERMINA POINT IN NEPTUNE DRIVE IT MERCURY CRESCENT.

ROUTE 15 MARIANNRIDGE TOWNSHIP TO DURBAN (WINTERTON ROAD BUS RANK) FROM THE CORNER OF NEPTUNE DRIVE AND MERCURY CRESCENT ALONG MERCURY CRESCENT, NEPTUNE DRIVE, MILKY WAY, MARIANNHILL ROAD RICHMOND ROAD, SWANFIELD ROAD, AUBREY ROAD, GILLITTS ROAD INTO SURPRISE FARM BUS RANK (BIERS RANK) SWANFIELD, RICHMOND ROAD, OLD MAIN ROAD, ANDERSON ROAD, STANFIELD LANE INTO PINETOWN HILL STREET BUS RANK THEN ALONG HILL STREET, ANDERSON ROAD, OLD MAIN ROAD, ANDERSON ROAD, STANFIELD LANE INTO PINETOWN HILL STREET BUS RANK THEN ALONG HILL STREET, ANDERSON ROAD, OLD MAIN ROAD, STAPLETON ROAD, GLIDE ON N3, R 103, JAN SMUTS HIGHWAY, BRICKFIELD ROAD, TO WINTERTON ROAD BUS RANK, AND RETURN FREEWAY) RAMSEY AVENUE, BEREA ROAD, OLD DUTCH ROAD, CENTENAR Y ROAD, MANSFIELD ROAD, TO WINTERTON ROAD BUS RANK, AND RETURN FROM WINTERTON ROAD BUS RANK ALONG MANSFIELD ROAD, CENTENARY ROAD, MANSFIELD ROAD, LOPOLD STREET, CANONGATE ROAD, N3, (WESTERN FREEWAY), OFF RAMP INTO BRICKFIELD ROAD, JAN SMUTS HIGHWAY, R103, GLIDE OF INTO UNNAMED ROAD LEADING TO STAPLETON ROAD, DUD MAIN ROAD, ANDERSON ROAD, OLD MAIN ROAD, SWANFIELD LANE, INTO PINETOWN HILL STREET BUS RANK THEN ALONG HILL STREET, ANDERSON ROAD, SWANFIELD ROAD, AUBREY ROAD, GILLITTS ROAD, INTO SURPRISE FARM BUS RANK (BIERS RANK), SWANFIELD ROAD, RICHMOND ROAD, MARIANNHILL ROAD, MULKY WAY, NEPTUNE DRIVE, TO THE TERMINUS AT THE COMER OF NEPTUNE DRIVE AND MERCURY CRESCENT. ROUTE 16 BOUTE 16

ROUTE 16 PERSONS AND THEIR PERSONAL EFFECTS FROM TERMINAL POINT TO NEPTUNE DRIVE AT MERCURY CRESCENT THEN LEFT ALONG MERCURY CRESCENT, RIGHT INTO NEPTUNE DRIVE, LEFT INTO MILKY WAY, RIGHT INTO CENTRA L DRIVE, LEFT INTO CARINA ROAD, RIGHT INTO GEMINI WAY, LEFT INTO MIIKY WAY, LEFT INTO MARIANNHILL ROAD, RICHMOND ROAD, OLD MAIN ROAD, ANDERSON ROAD, STANFIELD LANE, INTO HILL STREET BUS RANK, INTO HILL STREET, ANDERSON ROAD, OLD MAIN ROAD, STAPLETON ROAD, LINK ROAD NS, R 103, JAN SMUTS HIGHWAY, GLIDE ONTO NS, WESTERN FREEWAY, OLD DUTCH ROAD, CENTENARY ROAD, MANSFIELD ROAD INTO WINTERTON WALK BUS RANK, FROM WINTERTON WALK BUS RANK INTO MANSFIELD ROAD, CENTENARY ROAD, MARKET ROAD, LEOPOLD STREET, CANONGATE ROAD, NS WESTERN FREEWAY, GLIDE ON INTO JAN SMUTS HIGHWAY, RID3, GLIDE OFT INTO UNNAMED ROAD LEADING TO STAPLETON ROAD, OLD MAIN ROAD, AND ROAD, ANDERSON ROAD, STANFIELD LANE, INTO HILL STREET, ANDERSON ROAD, OLD MAIN ROAD, RICHMOND ROAD, MARIANNHILL ROAD, MILKY WAY, GEMINI WAY, CARINA ROAD, CENTRAL DRIVE, LEFT MILKY WAY, RIGHT NEPTUNE DRIVE, RIGHT MERCURY CRESCENT, TO TERMINAL POINT IN NEPTUNE DRIVE AT MERCURY CRESCENT. CRESCENT

FROM MARIANNHILL, RICHMOND, OLD MAIN, ANDERSON ROADS, HILL AND MOODIE STREETS, OLD MAIN, STAPLETON ROAD, NATIONAL Nº ROADS, JAN SMUTS HIGHWAY, RANDLES ROAD, BRICKFIELD ROADS, TILLS CRESCENT, GLIDE ON FREEWAY, BEREA, OLD DUTCH, LEATHERN, MANSFIELD ROADS TO BUS RANK AND RETURN.

FROM DEMAT (TERMINAL POINT AT E.M. MOTALA STORE) VIA DEMAT ROAD, INTAKE ROAD, KLAARWATER ROAD, MB5, MR 455, KLAARWATER ROAD,



Department: Transport

Province of KwaZulu-Natal

GAZETTE LGKZNG22-2021-SEP

REGION: ALL

SHALLCROSS ROAD, BLUNDELL ROAD, MAIN ROAD, SARNIA ROAD, UNNAMED ROAD, SARNIA ROAD, UMBILO ROAD, SYDNEY ROAD, WARWICK AVENUE, INTO VICTORIA BUS TERMINUS AND RETURN FROM VICTORIA BUS TERMINUS INTO WARWICK AVENUE, WILLIAMS ROAD, SYDNEY ROAD, UMBILO ROAD, SARNIA ROAD, MAIN ROAD, BLUNDELL ROAD, SHALLCROSS ROAD, KLAARWATER ROAD, MR455, MR 85, KLAARWATER ROAD, INTAKE ROAD, DRAAT ROAD, TO TERMINICA AT EXAMONAL A CROSS TO STATE ROAD, DEMAT ROAD, TO TERMINUS AT E.M MOTALA STORE AT DEMAT. ROUTE 18

DEMAT TO DURBAN PERSONS AND THEIR PERSONAL EFFECTS

DEMAT (TERMINAL POINT AT E.M. MOTALA STORE) ALONG DEMAT ROAD (PILLAY'S ROAD) RIGHT INTO PEARL ROAD, LEFT INTO THORNTREE AVENUE, INTO SAVANNA ROAD, LEFT INTO ACCESS ROAD, RIGHT INTO M®5, LEFT INTO MR 455, RIGHT INTO KLAARWATER ROAD, RIGHT INTO GRANADA STREET, LEFT INTO CROSSMONR DRIVE, LEFT INTO MOORCROSS DRIVE, LEFT INTO SLIPWAY INTO HIGGINSON HIGHWAY, GRIMSBY ROAD , LEFT INTO SOUTH COAST ROAD, LEFT INTO EDWIN SWALES DRIVE (P610) ACCESS ROAD INTO SARNIA ROAD, UMBILO ROAD, SYDNEY ROAD, WARWICK

INTO SOUTH COAST HOAD, LEFT INTO EDWIN SWALES DHIVE (HE10) ACCESS HOAD INTO SANNA HOAD, UMBILO HOAD, SYDNEY HOAD, WAHVICK AVENUE, INTO VICTORIA STREET BUS RANK. FROM VICTORIA STREET BUS RANK INTO WARWICK AVENUE, WILLIAMS ROAD, SYDNEY ROAD, UMBILO ROAD, SARNIA ROAD, ACCESS ROAD IN TO EDWIN SWALES DRIVE (R610) RIGHT INTO SOUTH COAST ROAD, RIGHT INTO GRIMSBY ROAD, HIGGINSON HIGHWAY, ACCESS ROAD INTO MOORCROSS DRIVE, RIGHT INTO CROSSMOOR DRIVE, RIGHT INTO GRANADA STREET, LEFT INTO KLAARWATER ROAD, LEFT INTO MEASS, RIGHT INTO MR 85, LEFT INTO ACCESS ROAD, INTO SAVANNA DRIVE, IN TO THORNTREE AVENUE INTO PEARL ROAD, LEFT INTO DEMAT ROAD (PILLAY ROAD TO TERMINUS AT E.M MOTALA STORE IN DEMAT.

TO TERMINUS AT E.M. MOTALA STORE IN DEIVIAL. ROUTE 19 FROM INTAKE (MOTALA STORE) TO DURBAN (VICTORIA STREET BUS RANK) VIA UNNAMED ROAD, INTAKE ROAD, KLAARWATER ROAD, ROAD MR85, UNNAMED ROAD, GRANADA STREET, ROAD 1101, ROAD 934, ROAD 917, INTO SLIPWAY AND THEN ALONG HIGGINSON HIGHWAY, GRIMSBY ROAD, SOUTH COAST ROAD, EDWIN SWALES V C DRIVE, SARNIA ROAD, UMBILO ROAD, CONGELLA ROAD, SYDNEY ROAD, WARWICK AVENUE, TO TERMINAL POINT AT VICTORIA STREET BUS RANK AND RETURN VIA WARWICK AVENUE, WILLIAMS ROAD, CANBERRA ROAD, SYDNEY ROAD, CONGELLA ROAD, UMBILO ROAD, SARNIA ROAD, EDWIN SWALES V C DRIVE, SOUTH COAST ROAD, GRIMSBY ROAD, HIGHWAY, INTO SLIPWAY AND THEN ALONG ROAD, SARNIA ROAD, EDWIN SWALES V C DRIVE, SOUTH COAST ROAD, GRIMSBY ROAD, HIGGINSON HIGHWAY, INTO SLIPWAY AND THEN ALONG ROAD, 917, ROAD 934, ROAD 1101, GRANADA STREET. UNNAMED ROAD, ROAD MR85, KLAARWATER ROAD, INTAKE ROAD, UNNAMED ROAD TO ALONG ROAD 917, ROAD 934, ROAD 1101, GRANADA STREET, UNNAMED ROAD, ROAD MR85, KLAARWATER ROAD, INTAKE ROAD, UNNAMED ROAD TO TERMINAL POINT AT MOLALA STORE. ROUTE 20

ROUTE 20 FROM MARINPINE'S BUS DEPOT IN MARIANNHILL TO POINT AND RETURN FROM MARINPINE'S BUS DEPOT IN MARIANNHILL, ALONG MR 468, RIGHT INTO MR 85, LEFT I NTO M R455, RIGHT INTO KL AARWATER ROAD, RIGHT INTO GRANADA STREET, LEFT INTO ROAD 1101 (CROSSMOOR,) LEFT INTO ROAD 917 (MOORCROSS DRIVE,) LINK ROAD INTO HIGGINSON HIGHWAY, ALONG HIGGINSON HIGHWAY INTO GRIMSBY ROAD, LEFT INTO SOUTH COAST ROAD, ALONG SOUTH COAST ROAD, LEFT INTO EDWIN SWALES VC DRIVE (R610) LINK ROAD INTO SARNIA ROAD, UMBILO ROAD, RIGHT INTO SYDNEY ROAD, WARWICK AVENUE, RIGHT INTO ALICE STREET, ALONG ALICE STREET, INTO OLD FORT ROAD, RIGHT INTO PRINCE ALFRED STREET, ALONG PRINCE ALFRED STREET, INTO CATO STREET, LEFT INTO WINDER STREET, ALONG WINDER STREET, RIGHT INTO POINT ROAD TO AUTHORIZED TERMINAL POINT AT THE END OF POINT ROAD IN VICINITY OF SIGNAL ROAD

AND RETURN FROM TERMINAL POINT AT END OF POINT ROAD IN THE VICINITY OF SIGNAL ROAD, ALONG POINT ROAD, LEFT INTO AND ALONG BAY AND RETURN FROM TERMINAL POINT AT END OF POINT ROAD IN THE VICINITY OF SIGNAL ROAD, ALONG POINT ROAD, LEFT INTO AND ALONG BAY TERRACE, LEFT INTO AND ALONG VICTORIA EMBANKMENT, RIGHT INTO AND ALONG STANGER STREET, LEFT INTO AND ALONG ORDNANCE ROAD, RIGHT INTO PRIOR ROAD, ALONG PRIOR ROAD, LEFT INTO AND ALONG OLD FORT ROAD, INTO AND ALONG LEOPOLD STREET, LEFT INTO AND ALONG MARKET ROAD, LEFT INTO WARWICK AVENUE, RIGHT INTO WILLIAMS ROAD, INTO SYDNEY ROAD, LEFT INTO UMBILO ROAD, INTO SARNIA ROAD, LINK ROAD INTO EDWIN SWALES DRIVE 8610), RIGHT INTO SOUTH COAST ROAD, ALONG SOUTH COAST ROAD, RIGHT INTO GRIMSBY ROAD, INTO HIGGINSON HIGHWAY, ALONG HIGGINSON HIGHWAY LINK ROAD INTO ROAD 601 (ARENA PARK) ROAD 917 (MOORCROSS DRIVE), RIGHT INTO ROAD 917 (MOORCROSS DRIVE), RIGHT INTO ROAD 1101 (CROSSRNOOR DRIVE), ALONG CROSSMOOR DRIVE, RIGHT INTO GRANADA STREET, LEFT INTO KLAARWATER ROAD, LEFT INTO MR455 RIGHT INTO MR 85, LEFT INTO MR 468 TO TERMINAL POINT AT MARINPINE'S BUS DEPOT. ROUTE 21 - CIRCULAR SERVICE FROM CUTSHWAYO'S KRAAL ADJOINING JOE BHANAS FARM TO MALVERN SHOPPING CENTRE PERSONS AND THEIR PERSONAL FEFECTS.

FROM CUTSHWAYO'S KRAAL ADJOINING JOE BHANAS FARM TO MALVERN SHOPPING CENTRE PERSONS AND THEIR PERSONAL EFFECTS FROM CUTSHWAYO'S KRAAL ADJOINING JOE BHANA'S FARM ALONG MR518, 468, 85, 455, RIGHT INTO KLAARWATER ROAD, RIGHT INTO GRANADA STREET, LEFT INTO ROAD 1101, LEFT INTO 917, LEFT INTO RAMP INTO HIGGINSON HIGHWAY, LEFT OFF RAMP INTO ASTRAL DRIVE, ALONG ASTRAL DRIVE, ERICA AVENUE, CROSS BRIDGE (UMHLATUZANA RIVER) INTO GARRICK ROAD, (CAVENDISH RAILWAY STATION) TURN LEFT OVER RAILWAY BRIDGE, PROCEED ALONG GARRICK ROAD, TURN LEFT INTO STELLA ROAD, ALONG STELLA ROAD, TURN RIGHT INTO RIDLEY PARK ROAD, RIGHT INTO MAIN ROAD (MALVERN RAILWAY STATION) ALONG MAIN ROAD, INTO SARNIA ROAD, TURN RIGHT INTO STELLA ROAD, TURN LEFT GARRICK ROAT OVER RAILWAY BRIDGE, TURN RIGHT (CAVENDISH RAILWAY STATION) GARRICK ROAD, ACROSS BRIDGE (UMHLATUZANA RIVER) INTO ERICA AVENUE ASTRAL DRIVE, UNDER WESTCLIFF RAILWAY STATION BRIDGE, TURN RIGHT ONTO RAMP INTO HIGGINSON HIGHWAY, INTO ROADD11, TURN LEFT GARRICK ROAT INTO RAIN ROAD 17, TURN RIGHT (CAVENDISH RAILWAY STATION) GARRICK ROAD, ACROSS BRIDGE (UMHLATUZANA RIVER) INTO ERICA AVENUE ASTRAL DRIVE, UNDER WESTCLIFF RAILWAY STATION BRIDGE, TURN RIGHT ONTO RAMP INTO HIGGINSON HIGHWAY, INTO ROADD11, TURN RIGHT INTO RAMP INTO HIGGINSON HIGHWAY, INTO ROADD11, TURN RIGHT INTO RANDA STREET, LEFT INTO KLAARWATER LEFT INTO MA455, 85, 468, 518, TO TERMINUS AT CUTSHWAYO'S KRAAL ADJOINING JOE BHANA'S FARM. SUBJECT TO THE CONDITION THAT ON THE FORWARD TRIP TO MALVERN SHOPPING CENTRE NO PASSENGERS BE PICKED UP AFTER THE JUNCTION OF ROAD 601 AND ROAD 917 IS REACHED AND ON THE RETURN TRIP FROM MALVERN SHOPPING CENTRE NO PASSENGERS BE SET DOWN UNTIL THE OF ROAD 601 AND ROAD 917 IS REACHED.

OF BOAD 601 AND BOAD 917 IS REACHED

SUBJECT TO THE FURTHER CONDITION THAT APPLICANT OBTAINS PERMISSION FROM THE MUNICIPALITY TO OPERATE THE SERVICE BOUTE 22

MARIANNHILL TO DURBAN (FREEWAY EXPRESS) FROM MARINPINE BUS DEPOT IN MARIANNHILL ALONG MR 468, MR 85, HIGGINSON HIGHWAY, GRIMSBY ROAD, SOUTH COAST ROAD, BLAMEY ROAD, LINK ROAD INTO SOUTHERN FREEWAY, LINK ROAD INTO MOORE ROAD, MOORE ROAD, SYDNEY ROAD, WARWICK AVENUE INTO VICTORIA STREET BUS BANK

AND RETURN

FROM VICTORIA STREET BUS RANK ALONG WARWICK AVENUE, WILLIAMS ROAD, LINK ROAD INTO SOUTHERN FREEWAY, LINK ROAD INTO BLAMEY ROAD, SOUTH COAST ROAD, GRIMSBY ROAD, HIGGINSON HIGHWAY, MR5, MR 468, TO TERMINUS AT MARINPINE BUS DEPOT IN MARIANNHILL. ROUTE 23 MARIANNRIDGE TO POINT ROAD

MARIANNRIDGE TO POINT ROAD FROM THE CORNER OF NEPTUNE DRIVE AND MERCURY CRESCENT ALONG MERCURY CRESCENT, NEPTUNE DRIVE, MILKY WAY, LEFT, RIGHT INTO CENTRAL DRIVE, LEFT IN TO CARINA ROAD, RIGHT INTO GEMINI WAY, LEFT INTO MILKY WAY, LEFT INTO MARIANNHILL ROAD, RICHMOND ROAD, OLD MAIN ROAD, STAPLETON ROAD, LINK ROAD N3, R 103, JAN SMUTS HIGHWAY, WESTRIDGE OVERPASS BRIDGE, RAMSEY AVENUE, BEREA ROAD NORTH, OLD DUTCH ROAD, ALICE STREET, OLD FORT ROAD, PRINCE ALFRED STREET, CATO STREET, WINDER STREET, POINT ROAD TO AUTHORISEI TERMINUS AT END OF POINT ROAD NEAR SIGNAL ROAD. FROM TERMINAL POINT AT END OF POINT ROAD NEAR SIGNAL ROAD, ALONG POINT ROAD TO AUTHORISEI BAY TERRACE, VICTORIA EMBANKMENT, STANGER STREET, ORDINANCE ROAD, PRIOR ROAD, OLD FORT ROAD, LEOPOLD STREET, CANONGATE ROAD, BEREA ROAD, BEREA ROAD SOUTH, JAN SMUTS HIGHWAY, R103, GLIDE OFF INTO UNNAMED ROAD LEADING TO STAPLETON ROAD, STAPLETON ROAD, LEFT INTO OLD MAIN ROAD, RICHMOND ROAD, MARIANNHILL ROAD, RIGHT IN TO MILKY WAY, RIGHT INTO GEMINI WAY, LEFT INTO CARINA ROAD, RIGHT INTO CENTRAL DRIVE, LEFT INTO MILKY WAY, RIGHT INTO NEPTUNE DRIVE, RIGHT INTO MERCURY CRESCENT TO TERMINAL POINT IN NEFTUNE DRIVE A MERCURY CRESCENT. POINT IN NEPTUNE DRIVE AT MERCURY CRESCENT.

BOUTE 24

ROUTE 24 CUTSHWAYO'S KRAA L TO DURBAN (VICTORIA STREET BUS RANK) FROM CUTSHWAYO'S KRAAL ALONG MR518, 468, 85, 455, RIGHT INTO KLAARWATER ROAD, RIGHT INTO GRANADA STREET, LEFT INTO ROADI 101, LEFT INTO ROAD 917, ON RAMP INTO HIGGINSON HIGHWAY, GRIMSBY ROAD, LEFT INTO SOUTH COAST ROAD, LEFT INTO EDWIN SWALES DRIVE (**16** 10), RIGHT INTO LINK ROAD INTO SARNIA ROAD, CONGELLA ROAD, UMBILO ROAD, RIGHT INTO SYDNEY ROAD, WARWICK AVENUE, OLD DUTCH ROAD, ALICE STREET, RIGHT INTO MARKET ROAD, INTO VICTORIA BUS RANK AND RETURN FROM VICTORIA STREET BUS RANK, WARWICK AVENUE, WILLIAMS ROAD, CANBERRA ROAD, LEFT INTO SYDNEY ROAD, LEFT INTO GRIMSBY ROAD, HIGHINSON HIGHWAY, OFF RAMP INTO ROAD601/917, RIGHT INTO GRANADA STREET, LEFT INTO GRANADA STREET, LEFT INTO GRANADA STREET, LEFT INTO GRANADA STREET, BUS RANK, WARWICK AVENUE, OLD DUTCH ROAD, CANBERRA ROAD, LEFT INTO SYDNEY ROAD, LEFT INTO GRIMSBY ROAD, HIGHWAY, OFF RAMP INTO ROAD601/917, RIGHT INTO GRANADA STREET, LEFT INTO KLAARWATER ROAD, LEFT INTO GRANADA STREET, LEFT INTO KLAARWATER ROAD, LEFT INTO MR455, MR 85, MR 468, MR 518 TO CUTSHWAYO'S KRAAL CUTSHWAYO'S KRAAL.

ROUTE 25 A PARTY OF PERSONS WHO HAVE ORGANISED THEMSELVES INTO A GROUP, AND THEIR PERSONAL EFFECTS, FROM POINTS WITHIN A RADIUS OF



Department: Transport

GAZETTE

LGKZNG22-2021-SEP

REGION: ALL

Province of KwaZulu-Natal 25KM (TWENTY-FIVE KILOMETRES) FROM MARIANNHILL POST OFFICE TO POINTS WITHIN THE REPUBLIC OF SOUTH AFRICA AND RETURN TO POINTS WITHIN A RADIUS OF 25KM (TWENTY-FIVE KILOMETRES) FROM MARIANNHILL POST OFFICE. SUBJECT: TO THE EXPLICIT CONDITION THAT THE CONVEYANCE OF SUCH A GROUP OF PERSONS MAY ONLY BE UNDERTAKEN IF SAME GROUP OF PERSONS UNDERTAKE THE FORWARD JOURNEY AND THE RETURN JOURNEY AS A PARTY FOR THE EXCLUSIVE MUTUAL PURPOSE TO ATTEND ONE OB MORE OF THE FOLLOWING OCCASIONS (I) A WEDDING (II) A FUNERAL (III) A RELIGIOUS GATHERING (V) A PICNIC OF ANY OTHER SIMILAR FORM OF ORGANISED AMUSEMENT OR RECREATION (V) A PICNIC OF ANY OTHER SIMILAR FORM OF ORGANISED AMUSEMENT OR RECREATION RÓUTE 25 PERSONS WHO ARE IN POSSESSION OF VAL ID RAIL OR S.A RAILWAY ROAD TRANSPORT SERVICE TICKET AND PARCELS ON A VEHICLE HIRE BASIS ON BEHALF OF THE S.A RAILWAYS, ON ROUTES OR WITHIN AREAS COVERED BY PERMITS ISSUED TO THE S.A RAIL WAYS BY LOCAL ROAD TRANSPORTATION BOARDS, WITHIN THE PROVINCE OF NATAL. TRANSPORTATION BUARDS, WITHIN THE PROVINCE OF NATAL. ROUTE 26A FROM ST. WENDOLIN TO DURBAN VIA ESCOMBE FROM ST. WENDOLIN ALONG ST. WENDOLIN ROAD MR85 (M 1) MR 455 (M34), KLAARWATER ROAD, SHALLCROSS ROAD, BLUNDELL ROAD, MAIN ROAD, SARNIA ROAD, UMBILO ROAD, SYDNEY ROAD, WARWICK AVENUE INTO VICTORIA STREET. AND RETURN FROM VICTORIA STREET BUS RANK INTO WARWICK AVENUE, WILLIAM ROAD, SYDNEY ROAD, UMBILO ROAD, SARNIA ROAD , MAIN ROAD ROUTEN FROM VICTORIA STREET BUS RANK INTO WARWICK AVENUE (M44) MR856 (M41) STONEY ROAD, UMBILO ROAD, SARNIA ROAD , MAIN ROAD, BLUNDELL ROAD, SHALLCROSS ROAD, KLAARWATER ROAD, MR455 (M34) MR85 (M 1) ST, WENDOLIN ROAD, ROUTE 26B BREDASFONTEIN TO DURBAN FROM BREDASFONTEIN ALONG D 72, D561, 2M 65, EASTERLY DIRECTION KNOWN AS MNTANONTENENGAYO, PASS CLIFTON HEIGHTS STORE, ALONG 2016 KNOWN AS ZWELIBONUU PASS MKHIZE STORE PASS AMADUNGE BOTTLE STORE WERE WE MEET UMLAAS BRIDGE RIGHT MR518, MR 468, M1, UNNAMED ROAD, KLAARWATER ROAD, GRANADA STREET, CROSSMOOR DRIVE, MOORCROSS DRIVE, LINK ROAD, HIGGINSON HIGHWAY, GRIMSBY ROAD, SOUTH COAST ROAD, EDWIN SWALES DRIVE, UMBILO ROAD, GALE STREET, WARWICK AVENUE TO VICTORIA BUS TERMINAL AND RETURN VIA THE SAME ROUTE. ROUTE 27 ROUTE 27 FROM ST. WENDOLIN TERMINUS ALONG ST. WENDOLIN ROAD, MR85, MARIANNHILL ROAD, WESTMEAD ROAD, CIRCUIT ROAD, CLARK ROAD, MOSS ROAD. ALEXANDRA ROAD, TRAFFORD ROAD, GILLITTS ROAD, RICHMOND ROAD, OLD MAIN ROAD, ANDERSON ROAD, STANFIELD LANE, HILL STREET BUS TERMINUS, HILL STREET, ANDERSON ROAD, OLD MAIN ROAD, CROMPTON ROAD, SHEPSTONE ROAD, OTTO VOLEK ROAD, VALLEY VIEW ROAD, ESCOM ROAD, CHELSEA ROAD, BLASE ROAD, TO AT NOTEX FACTORY IN BLASE ROAD. AND RETURN FROM NOTEX FACTORY IN BLASE ROAD, ALONG BLASE ROAD, CHELSEA AVENUE, ESCOM ROAD, VALLEY VIEW ROAD, OTTO VOLEK ROAD, SHEPSTONE ROAD, CROMPTON STREET, OLD MAIN ROAD, ANDERSON ROAD, STANFIELD ROAD, HILL STREET BUS RANK, HILL STREET, ANDERSON ROAD, OLD MAIN ROAD, RICHMOND ROAD, ALEXANDRA ROAD, MALCOLM ROAD, CIRCUIT ROAD, WESTMEAD ROAD, MARIANNHILL ROAD, MR 85, ST WENDOLIN ROAD TO TERMINUS AT ST WENDOLIN. ROUTE 28 ROUTÉ 28 KLAARWATER TOWNSH IP ALONG KLAARWATER ROAD, MR85, MARIANNHILL ROAD, WESTMEAD ROAD, CIRCUIT ROAD, CLARK ROAD, MOSS ROAD, ALEXANDRA ROAD, TRAFFORD ROAD, GILLITTS ROAD, RICHMOND ROAD, OLD MAIN ROAD, ANDERSON ROAD, STANFIELD ROAD, HILL STREET TERMINUS, HILL STREET, ANDERSON ROAD, OLD MAIN ROAD, CROMPTON ROAD, SHEPSTONE ROAD, OTTO VOLEK ROAD, VALLEY VIEW ROAD, ESCOM ROAD, CHELSEA AVENUE, BLASE ROAD, TO TERMINUS AT NOTEX FACTORY IN BLASE ROAD. AND RETURN FROM NOTEX FACTORY IN BLASE ROAD, ALONG BLASE ROAD, CHELSEA AVENUE, ESCOM ROAD, VALLEY VIEW ROAD, OTTO VOLEK ROAD, SHEPSTONE ROAD, CROMPTON STREET, OLD MAIN ROAD, ANDERSON ROAD, STANFIELD ROAD, HILL STREET TERMINUS, HILL STREET, ANDERSON ROAD, OLD MAIN ROAD, RICHMOND ROAD, ALEXANDRA ROAD, ALBERT ROAD, MALCOLM ROAD, CIRCUIT ROAD, WESTMEAD ROAD, MARDIANNIUL DOAD MR 35, KIA ADWATER ROAD, TERMINUS AT NI AARWATER ROAD IN KI AARWATER TOWNSHIP MABIANNHILL ROAD. MR 85. KLAARWATER ROAD TO TERMINUS AT KLAARWATER ROAD IN KLAARWATER TOWNSHIP KWA NDENGEZI TO PINETOWN AND NEW GERMANY KWA NDENGEZI TO PINETOWN AND NEW GERMANY FROM KWA NDENGEZI STARTING POINT OPPOSITE KWA NDENGEZI SHOPPING CENTRE ALONG UNNAMED ROAD FOR APPROXIMATEL%.0 KILOMETRES, TURN LEFT INTO ROAD 518 PROCEED ALONG ROAD 518, PASS LINDA STORE AT JUNCTION OF ROAD559 TURN RIGHT VIA ST. XAVIER SCHOOL ALONG ROAD 559, TURN LEFT INTO MI VIA ST MARY'S HOSPITAL, MARIANNHILL ROAD, WESTMEAD ROAD, RIGHT INTO CIRCUIT ROAD, RIGHT INTO CLARK ROAD, RIGHT INTO A LEXANDRA ROAD, LEFT INTO MI ROAD, OLD MAIN ROAD, ANDERSON ROAD, STANFIELD LANE, INTO HILL STREET BUS TERMINUS INTO HILL STREET, ANDERSON ROAD, RIGHT INTO OLD MAIN ROAD, LEFT GLENRIDGE ROAD, LAUTH ROAD, LEFT INTO CROMPTON LEFT SHEPSTONE ROAD, RIGHT BLASE AVENUE, RIGHT CHELSEA AVENUE, TO TERMINAL POINT IN CHELSEA AVENUE, (OPPOSITE NOTEX FACTORY). RETHRN FOM NOTEX FACTORY IN CHELSEA AVENUES LEFT INTO ESCOM ROAD, PINESIDE ROAD, RIGHT INTO ST JOHNS AVENUE, LEFT INTO CROMPTON STREET, RIGHT INTO LAUTH ROAD, LEFT INTO GLENRIDGE ROAD, RIGHT INTO OLD MAIN ROAD, LEFT INTO ANDERSON ROAD, LEFT INTO STANFIELD LANE, INTO HILL STREET BUS TERMINUS, INTO HILL STREET, ANDERSON ROAD, LEFT INTO OLD MAIN ROAD, M, RIGHT INTO ALEXANDRA ROAD, LEFT INTO ALBERT ROAD, RIGHT INTO MALCOLM ROAD, LEFT INTO CIRCUIT ROAD, LEFT INTO WESTMEAD ROAD, RIGHT INTO MLEXANDRA ROAD, STARY'S HOSPITAL, MARIANNHILL ROAD, RIGHT INTO ROAD 559 VIA ST XAVIER SCHOOL LEFT INTO ROAD518 PASS LINDA STORE RIGHT INTO KWA NDENGEZI TOWNSHIP, ALONG TOWNSHIP FOR APPROXIMATELY4.0 KILOMETRES TO TERMINUS AT KWA NDENGEZI SHOPPING CENTRE. ROUTE 30 PERSONS AND THEIR PERSONA L EFFECTS PERSONS AND THEIR PERSONA LEFECTS KWA NDENGEZI TO PINETOWN AND RETURN FORWARD JOURNEY FROM KWA NDENGEZI (STARTING POINT OPPOSITE KWA NDENGEZI SHOPPING CENTRE) (MAGISTERIAL DISTRICT OF PINETOWN) ALONG UNNAMEDA, 0 KILOMETRES, TURN RIGHT ONTO ROAD 518 PROCEED ALONG ROAD 518 TO ROAD 468, PROCEED ALONG ROAD 468 TO THE JUNCTION WITH ROAD 85, TURN LEFT ONTO ROAD 85 CONTINUE ALONG ROAD 85 PAST THE JUNCTION OF ROAD 559, PROCEEDING ALONG ROAD 85, MARIANNHLL ROAD, RICHMOND ROAD, WESTERN INTERCHANGE AND OLD MAIN ROAD, FROM OLD MAIN ROAD TURN RIGHT INTO ANDERSON STREET TURN LEFT INTO STANFIELD LANE TO THE HILL BUS RANK. FRUNN JOURNEY FROM HILL STREET BUS RANK TURN RIGHT INTO HILL STREET AND RIGHT INTO ANDERSON STREET, FROM ANDERSON STREET TURN LEFT INTO OLD FROM HILL STREET BUS RANK TURN RIGHT INTO HILL STREET AND RIGHT INTO ANDERSON STREET, FROM ANDERSON STREET TURN LEFT INTO OLE MAIN ROAD FOLLOW FORWARD JOURNEY IN REVERSE. ALTERNATE FORWARD JOURNEY IN REVERSE. ALTERNATE FORWARD JOURNEY FROM KWA NDENGEZI STARTING POINT OPPOSITE KWA NDENGEZI SHOPPING CENTRE (MAGISTERIAL DISTRICT OF PINETOWN) ALONG UNNAMED ROAD FOR APPROXIMATELY4.0 KILOMETRES AS DEPICTED ON ANNEXURE AA TURN RIGHT ONTO ROAD518, PROCEED ALONG ROAD 518 TO ROAD 468, PROCEED ALONG ROAD 468 TO THE JUNCTION WITH ROAD 85, TURN LEFT ONTO ROAD 85 CONTINUE ALONG ROAD 86, PAST THE JUNCTION OF ROAD 559, PROCEED ALONG ROAD 468 TO THE JUNCTION OF NOAD, TO WESTMEAD ROAD, TURN LEFT INTO WESTMEAD ROAD RIGHT INTO CIRCUIT ROAD, RIGHT INTO CLARK ROAD, TO JUNCTION OF ROAD AS, MARIANNHILL ROAD, TO WESTMEAD ROAD, TURN LEFT INTO WESTMEAD ROAD TO JUNCTION OF ALEXANDER ROAD AND RICHMOND ROAD, TURN LEFT INTO SWANSFIELD ROAD TO JUNCTION OF ALEXANDER ROAD AND RICHMOND ROAD, TURN LEFT INTO SWANSFIELD ROAD TO JUNCTION OF ALEXANDER ROAD, TURN RIGHT INTO SWANSFIELD ROAD, TURN LEFT INTO SUBPRISE FARM RANK FROM SUPPRISE FARM RANK TURN RIGHT INTO SWANSFIELD ROAD TO SWANSFIELD ROAD AND RICHMOND ROAD TO JUNCTION OF AUBREY ROAD AND GILLITTS ROAD, TURN LEFT INTO GILLITTS ROAD TURN LEFT INTO SUBPRISE FARM RANK TURN RIGHT INTO SWANSFIELD ROAD TO ANDERSON STREET, LEFT INTO STANFIELD LANE AND RIGHT INTO MUNCTION OF SWANSFIELD ROAD AND AND RICHMOND ROAD, TURN LEFT INTO RICHMOND ROAD AND PROCEED VIA WESTERN INTER-CHANGE AND OLD MAIN ROAD TO ANDERSON STREET, RIGHT INTO ANDERSON STREET, RIGHT INTO STANFIELD LANE AND RIGHT INTO HILL STREET. BUS RANK, RIGHT INTO ANDERSON STREET, RIGHT INTO ANDERSON STREET, RIGHT INTO OLD MAIN ROAD, LEFT GLENUGIE AVENUE, LAUTH ROAD, LEFT CROMPTON STREET LEFT SHEPSTONE ROAD, RIGHT BLASE AVENUE, RIGHT CHELSEA AVENUE, TO THE TERMINAL POINT IN CHELSEA AVENUE (OPPOSITE NOTEX FACTORY). FROM THE STANTING POINT IN CHELSEA AVENUE, LEFT CROMPTON STREET FROMT. FROM THE STARTING POINT IN CHELSEA AVENUE LEFT ESCOM BOAD PINESIDE AVENUE BIGHT ST. JOHN'S AVENUE LEFT CROMPTON STREFT FROM THE STARTING POINT IN CHELSEA AVENUE, LEFT ESCOM HOAD, PINESIDE AVENUE, RIGHT ST. JOHN'S AVENUE, LEFT CHOMPTON STREET, RIGHT LAUTH ROAD. LEFT GLENUGIE ROAD, LEFT GLENUGIE AVENUE, RIGHT OLD MAIN ROAD, LEFT ANDERSON STREET, LEFT STANSFIELD LANE, RIGHT INTO HILL STREET BUS RANK, FROM HILL STREET BUS RANK TURN RIGHT INTO HILL STREET, RIGHT INTO ANDERSON STREET, FROM ANDERSON STREET TURN LEFT INTO OLD MAIN ROAD, VIA WESTERN INTER-CHANGE AND RICHMOND ROAD TO SWANSFIELD ROAD, TURN RIGHT INTO SWANSFIELD ROAD, LEFT INTO OLD MAIN ROAD, VIA WESTERN INTER-CHANGE AND RICHMOND ROAD TO SWANSFIELD ROAD, TURN RIGHT INTO SWANSFIELD ROAD, LEFT INTO AUBREY ROAD TO JUNCTION OR AUBREY ROAD AND RICHMOND ROAD TURN LEFT INTO GLITTS ROAD AND AND LEFT INTO SWANSFIELD ROAD, LEFT INTO AUBREY ROAD TO JUNCTION OF SWANSFIELD ROAD AND RICHMOND FOAD TO SWANSFIELD ROAD AND AND LEFT



Department: Transport

Province of KwaZulu-Natal

GAZETTE LGKZNG22-2021-SEP

REGION: ALL

RICHMOND ROAD, TURN RIGHT INTO RICHMOND ROAD AND PROCEED ALONG RICHMOND ROAD TO JUNCTION OF RICHMOND ROAD AND RIGHT INTO ALEXANDER ROAD, TURN RIGHT INTO ALEXANDER ROAD TURN LEFT INTO ALBERT ROAD, RIGHT INTO MALCOLM ROAD TO JUNCTION OF MALCOLM ROAD, TURN LEFT INTO CIRCUIT ROAD TO JUNCTION OF CIRCUIT ROAD AND WESTMEAD ROAD TURN LEFT INTO WESTMEAD ROAD AND

MARIANNHILL ROAD. TURN RIGHT INTO ROAD 468 AND PROCEED ALONG ROAD 468 WHICH BECOMES ROAD 518 PROCEED ALONG ROAD 518 TO KWA NDENGEZI TURN RIGHT INTO ROAD 468 AND PROCEED ALONG ROAD 468 WHICH BECOMES ROAD 518 PROCEED ALONG ROAD 518 TO KWA NDENGEZI TOWNSHIP TURN OFF, TURN LEFT INTO UNNAMED ROAD AND PROCEED ALONG APPROXIMATELY4.0 KILOMETRES OF UNNAMED ROAD TO STARTING POINT OPPOSITE KWA NDENGEZI SHOPPING CENTRE.

ROUTE 32

PERSONS AND THEIR PERSONAL EFFECTS FROM KWA NDENGEZI TOWNSHIP TO MPUMALANGA COURT HOUSE AND RETURN

ROUTE DESCRIPTION

HOUTE DESCHIPTION FROM KWA NDENGEZI TOWNSHIP ALONG MAIN KWA NDENGEZI ROAD VIA LINDA STORE TO INTERSECTION OF PROVINCIAL ROAD559 THEN LEFT IN PR 559, PROCEED WITH PR 559 UNTIL INTERSECTION OF PR 559 WITH PR 454 THEN RIGHT ALONG PR 454 UNTIL INTERSECTION WITH NATIONAL ROAD N3, TUBN LEFT INTO N3 AND PROCEED ALONG THIS ROAD UNTIL THE HAMMERSDALE TURN-OFF THEN LEFT INTO PR385 TO HAMMERSDALE, PROCEED ALONG THIS ROAD UNTIL KELLY ROAD TURN-OFF, THEN LEFT INTO KELLY ROAD BUS RANK, BACK ALONG KELLY ROAD AND THEN LEFT INTO PR385, PROCEED ALONG THIS ROAD UNTIL THE MPUMALANGA TURN-OFF, THEN LEFT UNTIL MPUMALANGA MAGISTRATES COURT AND RETURN ALONG THE SAME ROUTE. ROUTE 33

TEOM KRANSKLOO F FARM DURBAN (WINTERTON) VIA CLAIRMONT ROAD (WYEBANK) FIELDS HILL 1613 PINETOWN, OLD MAIN ROAD, ANDERSON ROAD, HILL STREET BUS RANK, ANDERSON ROAD, OLD MAIN ROAD, STAPLETON ROAD, JAN SMUTS HIGHWAY, WESTERN FREEWAY **18**, VICE VERSA. SUBJECT TO THE RESTRICTION THAT ON JOURNEYS FROM KRANSKLOOF NO PASSENGERS BE PICKED UP AT ANY POINT WITHIN HALF A MILE FROM WYEBANK RAIWAY STATION AND ON JOURNEYS TO KRANSKLOOF NO PASSENGERS BE SET DOWN AT ANY POINT WITH IN HALF A MILE FROM WYEBANK RAILWAY STATION .

ROUTE 35 MARIANNHILL -SOLDIERS WAY BUS RANK FROM CUTSHWAYO KRAAL ALONG MF518, MR 468, MR 85, MR455, KLAARWATER ROAD, GRANADA STREET, CROSSMOOR DRIVE, MOORCROSS DRIVE,

HIGGINSON HIGHWAYO KHAAL ALONG MIB 18, MH 468, MH 85, MH 459, KLAARWATEH HOAD, GHANADA STHEET, CHOSSMOOH DHIVE, MOOHCHOSS DHIVE HIGGINSON HIGHWAY, GRIMSBY ROAD, SOUTH COAST ROAD, EDWIN SWALES DRIVE (R610) LINK ROAD INTO SARNIA ROAD, UMBI LO ROAD, SYDNEY ROAD, WARWICK AVENUE, AL ICE STREET, SOLDIERS WAY BUS RANK. AND RETURN FROM SOLDIERS WAY BUS RANK ALONG QUEEN STREET, FIELD STREET, LEOPOLD STREET, MARKET ROAD, WARWICK AVENUE, WILLIAM ROAD, SYDNEY ROAD, UMBILO ROAD, SARNIA ROAD, EDWIN SWALES DRIVE (R610) SOUTH COAST ROAD, GRIMSBY ROAD, HIGGINSON HIGHWAY, LINK ROAD INTO MOORCROSS DRIVE, CROSSMOOR DRIVE, GRANADA STREET, KLAARWATER ROAD, MRI55, MR 85, MR 468, MR 518 TO TERMINUS AT CUTSHWAYO KRAAL.

ALTERNATIVELY SOLDIERS WAY BUS RANK, QUEEN STREET, RUSSEL STREET, LEOPOLD STREET, MARKET ROAD, WARWICK AVENUE.

OR SOLDIERS WAY, QUEEN STREET, ALBERT STREET, LEOPOLD STREET, MARKET ROAD, WARWICK AVENUE

FOOLD SO FROM DURBAN (VICTORIA STREET BUS RANK) TO WELBEDACHT (BHANA'S STORE) AND RETURN VIA WARWICK AVENUE, GALE STREET ALTERNATIVELY SYDNEY, UMBILO, STELLA, CARRICK, WELBEDACHT ROAD TO OUTER TERMINAL.

FROM BHANA'S STORE (WELBEDACHT) AND ROAD 751 AND ROAD 918 AND ALTERNATIVELY ROAD901 AND ROAD 601, AND INTO HIGGINSON HIGHWAY AND INTO A PORTION OF ERICA AVENUE, ALTERNATIVELY, FALCON STREET, SYRINGA AVENUE, FINCH STREET, AND ERICA ROAD (STOR CARRICK ROAD, STELLA ROAD, UMBILO ROAD, CONGELLA ROAD, ALTERNATIVELY GALE STREET, WARWICK AVENUE AND INTO VICTORIA STREET BUS RANK EXTENSION AND RETURN VIA THE ABOVE MENTIONED ROUTES.

BOUTE 38 FROM BHANA'S STORE (WELBEDACHT) TO DURBAN VIA ROAD 915, AND ROAD 918 AND 917 AND ALTERNATIVELY ROAD901 AND 601 INTO HIGGINSON HIGHWAY, GRIMSBY ROAD, SOUTH COAST ROAD, EDWIN SWALES DRIVE, SARNIA ROAD, UMBILO, CONGELLA ROAD ALTERNATIVELY, GALE STREET, SYDNEY ROAD, WARWICK AVENUE, AND VICTORIA STREET BUS RANK EXTENSION AND RETURN VIA THE ABOVE-MENTIONED ROUTES.

FROUTE 39 FROM VICTORIA BUS RANK INTO WARWICK AVENUE, WILLIAMS ROAD, SYDNEY ROAD, UMBILO ROAD, CONGELLA ROAD, SARNIA ROAD, ACCESS THOW VICTORIA BUS HANK INTO WARWIGK AVENUE, WILLIAMS HOAD, SYDNEY HOAD, UMBILD HOAD, CONGELLA HOAD, SAHNIA HOAD, ACCESS ROAD, INTO EDWIN SWALES BRIVE, SOUTH COAST ROAD, GRIMSBY ROAD, HIGGINSON HIGHWAY, ACCESS ROAD INTO MOORCROSS DRIVE, CROSSMOOR DRIVE, GRANADA STREET, KLAARWATER ROAD, MR455,MR85, MARIANNHILL ROAD, RICHMOND ROAD, OLD MAIN ROAD, ANDERSON ROAD, STANFIELD LANE INTO HILL STREET BUS RANK, AND RETURN FROM HILL STREET BUS RANK INTO HILL STREET, ANDERSON ROAD, OLD MAIN ROAD, STANFIELD LANE INTO HILL STREET BUS RANK, AND RETURN FROM HILL STREET BUS RANK INTO HILL STREET, ANDERSON ROAD, RICHMOND ROAD, MARIANNHILL ROAD, MR 85, MR 455, KLAARWATER ROAD, GRANADA STREET, CROSSMOOR DRIVE, LEFT INTO MOORCROSD DRIVE, ACCESS ROAD, INTO HIGGINSON HIGHWAY, GRIMSBY ROAD, SOUTH COAST ROAD, EDWIN SWALES DRIVE, ACCESS ROAD INTO SARNIA ROAD UMBILO ROAD, SYDNEY ROAD, WARWICK AVENUE INTO VICTORIA BUS RANK. BOUTE 40

ROUTE 40 FROM TERMINUS IN INTAKE (MOTALA STORE) ALONG INTAKE ROAD, DEMAT ROAD, (PIILAY ROAD), PEARL ROAD, THORNTREE AVENUE, SAVANNA ROAD, ACCESS ROAD, MR 85, HIGGINSON HIGHWAY, GRIMSBY ROAD, SOUTH COAST ROAD, EDWIN SWALES DRIVE (RE10), LINK ROAD INTO SARNIA ROAD, UMBILO ROAD, SYDNEY ROAD, WARWICK AVENUE, ALICE STREET, OLD FORT ROAD, PRINCE ALFRED STREET, CATO STREET, WINDER STREET POINT ROAD, TO AUTHORISED TERMINUS AT THE END OF POINT ROAD NEAR SIGNAL ROAD. FROM TERMINAL AT POINT AT THE END OF SIGNAL ROAD ALONG POINT ROAD, BAY TERRACE, VICTORIA EMBANKMENT, STANGER STREET, ORDINANCE ROAD, LEOPOLD STREET, WARWICK AVENUE, WILLIAMS ROAD, SYDNEY ROAD, UMBILO ROAD, SARNIA, LINK ROAD INTO EDWIN SWALES DRIVE. (R610), SOUTH COAST ROAD, GRIMSBY ROAD, HIGGINSON HIGHWAY, MR85, ACCESS ROAD, SAVANNA DRIVE, THORNTREE AVENUE, PEARL ROAD, DEMAT ROAD (PILLAY ROAD), INTAKE TO TERMINUS AT MOTAL A STORE INTAKE TERMINUS AT MOTALA STORE INTAKE. BOUTE 41

ST. MARY'S HOSPITAL TO POINT ROAD

ST. MARY'S HOSPITAL TO POINT HOAD FROM TERMINAL POINT AT ST. MARY'S HOSPITAL ALONG UNNAMED ROAD, MRB5, MARIANNHILL ROAD, RICHMOND ROAD, OLD MAIN ROAD, ANDERSON ROAD, STANFIELD LANE, HILL STREET BUS RANK, INTO HILL STREET BUS RANK, ANDERSON ROAD, OLD MAIN ROAD, STAPLETON ROAD, LINK ROAD INTO N3. R103, JAN SMUTS HIGHWAY, WESTRIDGE OVERPASS BRIDGE, RAMSEY AVENUE, BEREA ROAD NORTH, OLD DUTCH ROAD, CENTENARY ROAD, MANSFIELD ROAD, WINTERTON WALK BUS RANK, MANSFIELD ROAD, CENTENARY ROAD, ALICE STREET, OLD FORT ROAD, NMR

AVENUE, SOMTSEU ROAD, STANGER STREET, PRINCE ALFRED STREET, CATO STREET, WINDER STREET, POINT ROAD, ALCE STREET, OLD FORT ROAD, MWR AVENUE, SOMTSEU ROAD, STANGER STREET, PRINCE ALFRED STREET, CATO STREET, WINDER STREET, POINT ROAD TO TERMINAL POINT AT END C POINT ROAD IN THE VICINITY OF SIGNAL ROAD. AND RETURN FROM TERMINAL POINT ALONG POINT ROAD, BAY TERRACE, VICTORIA EMBANKMENT, STANGER STREET, SOMTSEU ROAD, NMR AVENUE. WALNUT ROAD, ORDINANCE ROAD, PRIOR ROAD, OLD FORT ROAD, LEOPOLD STREET, CANONGATE ROAD, BEREA ROAD, BEREA ROAD, SOUTH, JAN SMUTS HIGHWAY. R103, N3, GLIDE OFF INTO UNNAMED ROAD LEADING TO STAPLETON ROAD, OLD MAIN ROAD, ANDERSON ROAD, STANFIELD LANE, HILL STREET BUS RANK, HILL STREET, ANDERSON ROAD, OLD MAIN ROAD, RICHMOND ROAD, MARIANNHILL ROAD, MB5, TO TERMINUS AT ST. MARY'S HOSPITAL.

ROUTE 42 FROM CORNER OF NEPTUNE DRIVE AND MERCURY CRESCENT ALONG MERCURY CRESCENT, NEPTUNE DRIVE, MILKY WAY, RIGHT INTO CENTRAL DF FROM CORNER OF NEPTUNE DRIVE AND MERCURY CRESCENT ALONG MERCURY CRESCENT, NEPTUNE DRIVE, MILKY WAY, RIGHT INTO CENTRAL DF FROM CORNER OF NEPTUNE DRIVE AND MERCURY CRESCENT ALONG MERCURY CRESCENT, NEPTUNE DRIVE, MILKY WAY, RIGHT INTO CENTRAL DF VE, LEFT INTO CARINA ROAD, RIGHT INTO GEMINI WAY, LEFT INTO MILKY WAY, RIGHT INTO MARIANNHILL ROAD, MBS, HIGGINSON HIGHWAY, GRIMSBY ROAD, SOUTH COAST ROAD, EDWIN SWALES DRIVE (R610), ACCESS ROAD INTO SARNIA ROAD, UMBILO ROAD, SYDNEY ROAD, WARWICK AVENUE, ALICE STREET, OLD FORT ROAD, NMR AVENUE, SOMTSEU ROAD, STANGER STREET, PRINCE ALFRED STREET, CATO STREET, WINDER STREET, POINT ROAD, TO TERMINAL POINT AT THE END OF POINT ROAD IN THE VICINITY OF SIGNAL ROAD. RETURN FROM TERMINAL POINT IN POIN ROAD IN THE VICINITY OF SIGNAL ROAD, POINT ROAD, BAY TERRACE, VICTORIA EMBANKMENT, STANGER STREET, SOMTSEU ROAD, NMR AVENUE, WALNUT ROAD, ORDINANCE ROAD, LEOPOLD STREET, WARWICK AVENUE. WILLIAMS ROAD, SYDNEY ROAD, UMBILO ROAD, SARNIA ROAD, ACCESS ROAD INTO EDWIN SWALES DRIVE (R610) SOUTH COAST ROAD, GRIMSBY ROAD, HIGGINSON HIGHWAY, M R85, MARIANNHILL ROAD, MILKY WAY, RIGHT INTO GEMINI WAY, LEFT INTO CARINA ROAD, RIGHT INTO CENTRAL DRIVE, LEFT INTO MILKY WAY, RIGHT INTO NEPTUNE DRIVE, RIGHT INTO MERCURY CRESCENT TO TERMINAL POINT IN NEPTUNE DRI VE AT MERCURY CRESCENT.

CRESCENT.

ROUTE 43 HILLVIEW - SHALLCROSS - DURBAN





Department: Transport Province of KwaZulu-Natal

GAZETTE

LGKZNG22-2021-SEP

REGION: ALL

SHALLCROSS-DURBAN

SHALLCROSS-DUHBAN KLAARWATER ROAD, WINGEN WALK, RAS DASHAN STREET, HILLVIEW DRIVE, CHILTERN DRIVE, SHALLCROSS ROAD, BLUNDELL ROAD, MAIN ROAD, SARNIA ROAD, UMBILO ROAD, BEREA ROAD, WEST STREET, BRICKHILL ROAD, PINE STREET TO TERMINUS IN PINE STREET, PINE STREET ALONG PINE STREET, FIELD STREET, COMMERCIAL ROAD, PINE STREET, BRICKHILL ROAD, SMITH STREET, SYDNEY ROAD, UMBILO ROAD, SARNIA ROAD, MAIN ROAD, BLUNDELL ROAD, SHALLCROSS ROAD, CHILTERN ROAD, HILLVIEW ROAD, RAS DASHAN STREET, WINGEN WALK TO TERMINUS KLAARWATER ROAD. ROUTE 51

PINETOWN - DURBAN

FROM HILL STREET BUS TERMINUS ALONG HILL STREET ANDERSON ROAD, OLD MAIN ROAD, STAPLETON ROAD, 1813, N3, R103, JAN SMUTS HIGHWAY, BRICKFIELD ROAD, TILLS CRESCENT, 18, BEREA ROAD, OLD DUTCH ROAD, ALICE STREET , MARKET ROAD INTO VICTORIA BUS RANK. ALTERNATIVELY

NS, WESTERN FREEWAY, OFF RAMP RAMSEY AVENUE, BEREA ROAD NORTH, CLEAVER ROAD BRIDGE, BEREA ROAD, WEST STREET, POINT ROAD, ROCHESTER STREET, GILLESPIE STREET, PRINCE STREET TO TERMINUS IN BELL STREET. RETURN

BELL STREET, ERSKINE TERRACE, RUTHERFORD STREET, POINT ROAD, WEST STREET, FAREWELL STREET, SMITH STREET, BEREA ROAD, & GLIDE OFF RAMP INTO BRICKFIELD ROAD, JAN SMUTS HIGHWAY, R103, N3, R613, STAPLETON ROAD, OLD MAIN ROAD, ANDERSON ROAD, STANFIELD LANE INTO HILL STREET BUS RANK. RETURN

VICTORIA STREET RANK INTO WARWICK AVENUE, CANONGATE ROAD, WESTERN FREEWAY, 10, OFF RAMP INTO BRICKFIELD ROAD, JAN SMUTS HIGHWAY, R103, N3, R613, STANFIELD LANE INTO HILL STREET BUS RANK.

ROUTE 52

SHALLCROSS- DURBAN KLAARWATER ROAD, WINGEN WALK, RAS DASHAN STREET, HILLVIEW DRIVE, CHILTERN DRIVE, SHALLCROSS ROAD, BLUNDELL ROAD, MAIN ROAD, SARNIA ROAD UMBILO ROAD, BEREA ROAD, WEST STREET, BRICKHILL ROAD, PINE STREET, TO TERMINUS IN PINE STREET, FINE STREET, ALONG PINE STREET, FIELD STREET, COMMERCIAL ROAD, PINE STREET, BRICKHILL ROAD, SMITH STREET, SYDNEY ROAD, UMBILO ROAD, SARNIA ROAD, MAIN ROAD, BLUNDELL ROAD, SHALLCROSS ROAD, CHILTERN ROAD, HILLVIEW ROAD, RAS DASHAN STREET, WINGEN WALK TO TERMINUS KLAARWATER ROAD. ROUTE 53

OUTWARD FROM TERMINAL POINT AT INTERSECTION OF PROGRESS PLACE AND DEMAT ROAD, ALONG DEMAT MUD, RIGHT INTO THORNTREE.

ALTERNATIVELY ALONG THORNTREE DRIVE INTO SAVANNAH DRIVE LEFT INTO MEADOW ROAD RIGHT INTO PEARL ROAD, ALONG PEARL ROAD RIGHT INTO ACONG THOM THEE DRIVE INTO SAVANIVALIDITIVE LEFT INTO MEADOW HOAD HIGHT INTO TEACHORD, ALONG TEACHORD, ALONG TEACHORD, ALONG MEADOW ROAD RIGHT INTO M, ALONG MI RIGHT INTO M34 ALONG M34 RIGHT INTO WINGEN WALK, ALONG WINGEN WALK RIGHT INTO RAS DASHAN STREET, ALONG RAS DASHAN STREET, LEFT INTO HILLVIEW DRIVE INTO CHILTERN DRIVE RIGHT INTO SHALLCROSS ROAD, ALONG SHALLCROSS ROAD.

HILDIVEW DRIVE INTO CHIETERIA DRIVE RIGHT INTO SHALLCROSS ROAD, ALONG SHALLCROSS ROAD. ALTERNATIVELY LINK ROAD, HIGGINSON HIGHWAY, KLAARWATER ROAD, LEFT GRANADA STREET, LEFT CROSSMOOR DRIVE, LEFT MOORCROSS DRIVE, LINK ROAD INTO HIGGINSON HIGHWAY, GRIMSBY ROAD LEFT INTO SOUTH COAST ROAD LEFT INTO EDWIN SWALES DRIVE, LINK ROAD TO JUNCTION WITH SARNIA ROAD, TO JUNC TION WITH UMBILO ROAD, ALONG UMBILO ROAD TO JUNCTION WITH BEREA ROAD, ALONG BEREA ROAD TO JUNCTION WITH WARWICK AVENUE, ALONG WARWICK AVENUE INTO VICTORIA BUS RANK. ALTERNATIVELY

WARWICK AVENUE, ALICE STREET, GREY STREET, COMMERCIAL ROAD, SOLDIERS WAY, GARDINER STREET, WEST STREET, STANGER STREET, PINE STREET, TO TERMINUS IN PINE STREET. ALTERNATIVELY

WARWICK AVENUE, ALICE STREET, OLD FORT ROAD, BRICKHILL ROAD, PINE STREET INTO PINE STREET TERMINUS.

PINE STREET, FIELD STREET, QUEEN STREET, RUSSEL STREET, LEOPOLD STREET, WARWICK AVENUE, INTO VICTORIA BUS RANK, WARWICK AVENUE SYDNEY ROAD, UMBILO ROAD, LINK ROAD INTO EDWIN SWALES DRIVE, SOUTH COAST ROAD, GRIMSBY ROAD, HIGGINSON HIGHWAY AND FOLLOW FORWARD JOURNEY IN REVERSE TO TERMINAL TO SAVANNA PARK. ROUTE 54

FROM KWA NDENGEZI SHOPPING CENTRE (MAGISTERIAL DISTRICT OF PINETOWN) ALONG UNNAMED ROAD IN THE TOWNSHIP OF KWA NDENGEZI RIGHT INTO MR518, 468, 85, 455 KLAARWATER ROAD, GRANADA STREET, CROSSMOOR DRIVE, MOORCROSS DRIVE, HIGGINSON HIGHWAY, GRIMSBY ROAD, SOUTH COAST ROAD, EDWIN SWALES DRIVE, SARNIA ROAD, UMBILO ROAD, BEREA ROAD, WEST STREET, STANGER STREET TO TERMINUS IN PINE STREET.

RETURN

PINE STREET TERMINUS ALONG PINE STREET, ALBERT STREET, QUEEN STREET, RUSSEL STREET, LEOPOLD STREET, MARKET ROAD, WARWICK PINE STREET TERMINUS ALONG PINE STREET, ALBERT, ALBERT, STREET, GUSSEL STREET, LEOPOLD STREET, MARKET HOAD, WARWICK AVENUE, VICTORIA BUS RANK, WARWICK AVENUE, SYDNEY ROAD, UMBILO ROAD, SARNIA ROAD, LINK ROAD INTO EDWIN SWALES DRIVE, SOUTH COAST ROAD, GRIMSBY ROAD, HIGGINSON HIGHWAY, LINK ROAD INTO MOORCROSS DRIVE, CROSSMOOR DRIVE, GRANADA STREET, KLAARWATER ROAD, MR 455, MR85 MR468, MR 518 INTO KWA NDENGEZI TOWNSHIP TO KWA NDENGEZI SHOPPING CENTRE, DRIVE, SOUTH COAST ROAD, GRIMSBY ROAD, HIGGINSON HIGHWAY, LINK ROAD INTO MOORCROSS DRIVE, CROSSMOOR DRIVE, GRANADA STREET, KLAARWATER ROAD, GRIMSBY ROAD, HIGGINSON HIGHWAY, LINK ROAD INTO MOORCROSS DRIVE, CROSSMOOR DRIVE, GRANADA STREET, KLAARWATER ROAD, MR55, MR 85, MR468, MR 518 INTO KWA-NDENGEZI TOWNSHIP TO KWA NDENGEZI SHOPPING CENTRE. ALTERNATIVELY

WEST STREET, BRICKHILL ROAD, SMITH STREET, WARWICK AVENUE TO VICTORIA BUS RANK.

KWA NDENGEZI TO DURBAN

FROM KWA NDCNGEZI SHOPPING CENTRE SITUATED WITHIN THE MAGISTERIAL DISTRICT OF PINETOWN ALONG UNNAMED ROAD-MB318, MR468, RNOW KWA NDENGEZI SHOPPING CENTRE SITUATED WITHIN THE MAGISTERIAL DISTRICT OF PINETOWN ALONG UNNAMED HOAD-MB18, MH488, MR85, R455, KLAARWATER ROAD, GRANADA STREET, CROSSMOOR DRIVE, MOORCROSS DRIVE, ARENA PARK DRIVE, TRISULA AVENUE, CHATSWORTH CIRCLE, ROAD 337, HIGGINSON HIGHWAY, GRIMSBY ROAD, SOUTH COAST ROAD, EDWIN SWALES DRIVE (M) SARNIA ROAD, UMBILO ROAD, MOORE ROAD ALTERNATIVE GALE STREET, BEREA ROAD, WARWICK AVENUE, VICTORIA BUS RANK, WARWICK AVENUE, AL ICE STREET, OLD FORT ROAD, BRICKHILL ROAD, PINE STREET, FIELD STREET, QUEEN STREET, RUSSELL STREET, LEOPOLD STREET (M), MARKET ROAD, WARWICK AVENUE, VICTORIA BUD RANKE, MICH AVENUE, VICTORIA BUD ROAD, SOUTH COAST ROAD, BUD RANK, WARWICK AVENUE, AL ICE STREET, OLD AVENUE, VICTORIA BUS RANK

RETURN

HE I DHN FROM VICTORIA BUS RANK INTO WARWICK AVENUE, ACCESS ROAD, MARKET ROAD, WILLIAMS ROAD, ALTERNATIVE SYDNEY ROAD, UMBILO ROAD, SARNIA ROAD, (M7), EDWIN SWALES DRIVE, SOUTH COAST ROAD, GRIMSBY ROAD, HIGGINSON HIGHWAY, ROAD337, CHATSWORTH CIRCLE, TRISULA AVENUE, ARENA PARK DRIVE, MOORCROSS DRIVE, CROSSMOOR DRIVE, GRANADA STREET, KLAARWATER ROAD, M®55, MR85, MR468, MR518 INTO KWA NDENGEZI TOWNSHIP TO TERMINAL POINT AT KWA NDENGEZI SHOPPING CENTRE IN KWA NDENGEZI. ROUTE

TAFELKOP TO DUBBAN

TAFELKOP TO DURBAN FROM TERMINUS IN TAFELKOP ALONG UNNAMED ROAD PASS MOTALA STORE IN INTAKE ALONG INTAKE ROAD, DEMAT ROAD, (PILLAY ROAD), PEARL ROAD, THORNTREE AVENUE, SAVANNA ROAD, ACCESS ROAD, MR5, MR455, KLAARWATER ROAD, GRANADA STREET, CROSSMOOR DRIVE, MOORCROSS DRIVE, ARENA PARK DRIVE, TRISULA AVENUE, CHATSWORTH CIRCLE, ROAD837, HIGGINSON HIGHWAY, GRIMSBY ROAD, SOUTH COAST ROAD, EDWIN SWALES DRIVE (M7), SARNIA ROAD, UMBILO ROAD, MOORE ROAD ALTERNATIVE GALE STREET, BEREA ROAD, WARWICK AVENUE, VICTORIA BUS RANK, WARWICK AVENUE, ALICE STREET, OLD FORT ROAD, BRICKHILL ROAD, PINE STREET, FIELD STREET, OUEEN STREET, RUSSELL STREET, LEOPOLD STREET (M4), MARKET ROAD. WARWICK AVENUE, VICTORIA BUS RANK. RETURN

HE I DHN FROM VICTORIA BUS RANK INTO WARWICK AVENUE, ACCESS ROAD, MARKET ROAD, WILLIAMS ROAD, ALTERNATIVE SYDNEY ROAD, UMBILO ROAD. SARNIA ROAD, (M7), EDWIN SWALES DRIVE, SOUTH COAST ROAD, GRIMSBY ROAD, HIGGINSON HIGHWAY, ROAD337, CHATSWORTH CIRCLE, TRISULA AVENUE, ARENA PARK DRIVE, MOORCROSS DRIVE, CROSSMOOR DRIVE, GRANADA STREET, KLAARWATER ROAD, MR55, MR65, ACCESS ROAD, SAVANNA ROAD, THOMTREE AVENUE, PEARL ROAD (PILLAY ROAD), DEMAT ROAD, PASS MOTALA STORE IN INTAKE ALONG INTAKE ROAD, TO TAFELKOP TERMINUS.

FROM KWA NDENGEZI SHOPPING CENTRE IN KWA NDENGEZI ALONG UNNAMED ROAD MF518, MR468, MR85 RICHMOND ROAD, HIGGINSON HIGHWAY



Department: Transport

Province of KwaZulu-Natal

GAZETTE

I GK7NG22-2021-SEP

REGION: ALL

OFF RAMP INTO MOORCROSS DRIVE, MOORTON DRIVE, TRISULA AVENUE, CHATSWORTH CIRCLE, JOYHURST STREET, MAIN STREET, CHATSWORTH CIRCLE, ROAD 337 LINK ROAD INTO HIGGINSON HIGHWAY, GRIMSBY ROAD, SOUTH COAST ROAD, BLAYMEY ROAD, SOUTHERN FREE WAY OFF RAMP INTO MOORE ROAD, SYDNEY ROAD, WARWICK AVENUE, ALICE STREET, SOLDIERS WAY, INTO TERMINUS IN SOLDIERS WAY. RETURN

ERON SOLDIERS WAY BUS TERMINUS INTO QUEEN STREET, BUSSEL STREET, LEOPOLD STREET, MARKET BOAD, ON BAMP INTO SOUTHERN FROM SOLDIERS WAY BUS LEHMINUS INTO QUEEN STREET, RUSSEL STREET, LEOPOLD STREET, MARKET ROAD, ON RAMP INTO SOUTHERN FREEWAY, OFF RAMP INTO BLARNEY ROAD, SOUTH COAST ROAD, GRIMSBY ROAD, HIGGINSON HIGHWAY OFF RAMP INTO ROAD37, CHATSWORTH CIRCLE, JOYHURST STREET, MAI N STREET, CHATSWORTH CIRCLE, TRISULA AVENUE, MOORTON DRIVE, ALONG MOORTON DRIVE, MOORCROSS DRIVE ON RAMP INTO HIGGINSON HIGHWAY, HIGGINSON HIGHWAY, MB5, RICHMOND ROAD, MR468, MR518 INTO KWA NDENGEZI TOWNSHIP ALONG UNNAMED ROAD TO KWA NDENGEZI SHOPPING CENTRE. CHARTER SERVICE

CHARTER SERVICE IN TERMS OF SECTION 1 (VI) OF ACT 22 OF 2000. FROM PLACE OF BUSINESS AT 245 RICHMOND ROAD, MARIANNHILL, PINETOWN FROM WHERE THE VEHICLE WILL BE DISPATCHED TO A PRE-ARRANGED PICK UP POINT WITHIN THE PROVINCE OF KWA ZULU AND FROM SUCH POINT TO POINTS WITHIN THE REPUBLIC OF SOULH AFRICA AND RETURN TO PRE-ARRANGED PICK UP POINTS.

RETURN TO PRE-ARRANGED PICK UP POINTS. RENDER A "CHARTER SERVICE" AS CONTEMPLATED BY SECTION1 (VI) OF ACT 22 OF 2000, TO A GROUP OF PERSONS WHO HIRE THE VEHICLE AND DRIVER FOR A JOURNEY, AT A CHARGE ARRANGED BEFOREHAND, TO A COMMON DESTINATION ON A ROUTE, DATE AND TIME OF THEIR OWN CHOIC WITHIN THE SAID PROVINCE/S, AND RETURN TO THE STARTING POINT. SUBJECT TO THE CONDITIONS THAT: 1. NO "COMMUTER SERVICE" AS DEFINED BY SECTION 1 (IX), "LONG DISTANCE SERVICE" AS DEFINED BY SECTION 1 (XXXIII) OR "SCHEDULED SERVICE" AS DEFINED BY SECTION 1 (LXXII) OF ACT 22 OF 2000 WILL BE OPERATED WITHIN OR FROM PIETERMARITZBURG 2. ONCE THE VEHICLE HAS BEEN ALLOCATED TO A GROUP OF PERSONS AS SPECIFIED THE PERSONS SHALL BE PICKED UP AS A GROUP AND SET DOWN AS A GROUP NOTWITHSTANDING THE FACT THAT THE PICK-UP POINT AND THE SET DOWN POINTS NEED NOT BE THE SAME POINT. 3. THE DRIVER OF THE VEHICLE MUST BE IN POSSESSION OF A PROFESSIONAL DRIVERS PERMIT IN TERMS OF REGULATION1 15 OF THE ROAD

THE DIRUCTION THE VEHICLE MODIFIEST OF DESCRIPTION CONTRACTION AND ADDRESS OF ADDRESS

5. THE VEHICLE WILL BE AIR-CONDITIONED.
6. THE PERMIT MUST BE RENEWED BEFORE THE EXPIRY DATE.
7. THIS SERVICE MAY NOT ENCROACH ON ROUTES OR SERVICES PROVIDED BY DULY AUTHORIZED PUBLIC TRANSPORT OPERATORS.
8. THIS PERMIT SHALL BE REVIEWABLE ANNUALLY.
9. IN TERMS OF SECTION 41 (2)(A)(I) OF ACT 22 OF 2000, AND SUBJECT TO THE DEFINITION OF "APPROPRIATE REGISTRATION AUTHORITY" IN TERMS OF SECTION 41 (2)(A)(I) OF ACT 22 OF 2000, AND SUBJECT TO THE DEFINITION OF "APPROPRIATE REGISTRATION AUTHORITY" IN TERMS OF REGULATION 1 OF THE NATIONAL TRAFFIC REGULATIONS GN. P25 OF 1 7.3.2000, THE VEHICLE SHALL BE REGISTERED IN THE DISTRICT WHERE THE SERVICE COMMENCES. IF THE HOLDER IS A MEMBER OF A REGISTERED COMPANY OR CLOSE CORPORATION, HE/SHE SHALL AT ALL TIME COMPLY WITH THE STATUTES OR LEGAL PROVISIONS APPLICABLE TO THE RELEVANT BODY, WHICHEVER IS APPLICABLE.
10. THE PERMIT SHALL LAPSE UPON BREACH OF THE PROVISIONS OF SECTION 24 OF ACT 74 OF 1977.
11. NO LOUD MUSIC SHALL BE PLAYED IN THE VEHICLE.
12. THE HOLDER SHALL BE PLAYED IN THE VEHICLE.
12. THE HOLDER OF LITTER WHILE EN ROUTE SEC 20. (2)(B).
13. THE PERMIT MAY BE REVIEWED AT ANY TIME.
14. THE HOLDER OF THE PERMIT TOR OPERATING LICENCE SHALL NOT PERMIT ANY OTHER PERSON TO UNDERTAKE ROAD TRANSPORTATION UNDEI THA AUTHORITY. NOR SHALL HE/SHE ALLOW ANY PERSON TO HAVE CONTROL OVER THE PERMI T/OPERATING LICENCE IN ANY WHATSOEVER OTHER THAN WHILST IN THE EMPLOY OF THE HOLDER.
15. NO GOODS OR PERSONAL EFFECTS OF PASSENGERS MAY BE CONVEYED CONTRARY TO THE PROVISIONS OF REGULATION257 OF THE ROAD

15. NO GOODS OR PERSONAL EFFECTS OF PASSENGERS MAY BE CONVEYED CONTRARY TO THE PROVISIONS OF REGULATION257 OF THE ROAD TRAFFIC A. REGULATIONS, UNLESS SUCH GOODS ARE PLACED IN A SUITABLE GOODS COMPARTMENT, OR SO PLACED THAT IT DOES NOT OBSTRUCT ANY

ENTRANCE, EXIT OR PASSAGEWAY SO AS TO CONSTITUTE A DANGER TO PASSENGERS. 16. THE PERMIT OR OPERATING LICENCE SHALL LAPSE IMMEDIATELY UPON BREACH OF ANY OF THESE CONDITIONS AND MUST BE RETURNED TO

THE BOARD WITHIN 7 DAYS. 17. THE VEHICLE MUST BE CLEARLY MARKED "CHARTER SERVICE" THE MINIMUM DIMENSIONS OF ALL LETTERS USED SHALL BE AS FOLLOWS: HEIGHT 120MM WIDTH 60MM.

	transport Department: Transport Province of KwaZulu-Natal		GAZETTE LGKZNG22-2021-SEP REGION: ALL
1)	Application Number: APP0132799	2)	Gazette Number: LGKZNG22-2021-SEP
3)	Applicant: D SINGH ID NO. 4603235064083 Association: CLARE ESTATE TAXI ASSOCIATION	4)	Applicant Address: 36 VARSITY DRIVE RESERVIOR HILL DURBAN
5)	Existing Licence Holder: NOT APPLICABLE ID NO. NOT APPLICABLE	6)	4091 Existing Licence Holder Address: NOT APPLICABLE
7)	Type of application: NEW OPERATING LICENCE	8)	Operating Licence Number: NOTAVAILABLE
9)	Vehicle Type: MINIBUS	10)	1 X 15 (SEATED) + 0 (STANDING)
11)	Region: DURBAN CENTRAL		
12.1	21004R21004R00053496 - DURBAN TO CLARE ESTATE.		
	RETURN TRIP.		
	FROM APPROVED TAXI RANK ETNA LANE, TURN LEFT INTO WA TURN RIGHT INTO LEOPOLD STREET INTO CANNONGATE ROAD DETAILED IN THE FORWARD TRIP.		RN RIGHT INTO ALICE STREET, TURN RIGHT INTO SOLDIERS WAY, / WESTERN FREEWAY, FROM THE Nº DRIVE BACKWARDS AS
	RESTRICTIONS CLARE ESTATE TAXI ASSOCIATION.		
	NO PICKING UP OF PASSENGERS ON THE FORWARD JOURNEY NO PICKING UP OF PASSENGERS ON RETURN JOURNEY AT TH		
12.2	2206LS2206LS00053495 - CLARE ESTATE TO DURBAN.		
	NORTH AND INTO OLD DUTCH ROAD, TO ALICE STREET, SOLDI	ERS WAY, LEFT INTO	AD, LEFT INTO WESTERN FREEWAY, TURN LEFT INTO BEREA ROAC D PINE STREET, RIGHT INTO ALBERT STREET, RIGHT INTO PRINCE HT INTO WARWICK AVENUE, TURN LEFT INTO ETNA LANE AND INT(
	FOREMAN ROAD, CIRCLE AROUND FOREMAN ROAD AND TURN	ET, TURN RIGHT INTO I RIGHT INTO CLARE T ROAD , TURN RIGH	RN LEFT INTO QUARRY ROAD WEST, TURN AROUND AT THE O OFLAHERTY ROAD BECOMING CLARE ROAD, TURN RIGHT INTO ROAD, INTO RANDLES ROAD, LEFT INTO N/ WESTERN FREEWAY, IT INTO LEOPOLD STREET, TURN RIGHT INTO WARWICK AVENUE,

		transport		GAZETTE
Q		Department:		LGKZNG22-2021-SEP
4		Transport Province of KwaZulu-Natal		REGION: ALL
1)	Application Nun	nber: APP0132803	2)	Gazette Number: LGKZNG22-2021-SEP
3)	Applicant: LK TI	HWALA	4)	Applicant Address:
	ID NO. 81122255 Association: MA	502082 ADADENI TAXI OWNERS ASSOCIATION		P.O BOX 2356 MADADENI 2951
5)	Existing Licence ID NO. NOT APP	e Holder: NOT APPLICABLE PLICABLE	6)	Existing Licence Holder Address: NOT APPLICABLE
7)	Type of applicat	ion: NEW OPERATING LICENCE	8)	Operating Licence Number: LGKZN0103000152
9)	Vehicle Type: M	INIBUS	10)	1 X 13 (SEATED) + 0 (STANDING)
11)	Region: AMAJU	ВА		
12.1	FROM KWABES' AND 5), VIA WAL MAGISTRATES (RAILWAY STATI STATION/NEWC STREET ENTER (ISCOR PTY LTC RIGHT AT T-JUN PROCEED ON R RIGHT TO INGAI LEFT ENTER RC NEWCASTLE, TI	LI TO WALL SHOP, VIA SURGERY, VIA EZINCWADINI, VIA DFFICE, VIA POLICE STATION, TURN RIGHT AT INGAGAI ON, VIA KARBOCHEM, TURN LEFT OR ENTER N1 ROAD, ASTLE HIGH SCHOOL, TURN LEFT AT KIRKLAND STREE APPROVED NEWCASTLE TAXI RANK. RETURN WITH SA N, TURN OFF. TURN LEFT AT EMATSHENI AMHLOPHE PI ICTION, TURN LEFT AT ROBOT BEER WHOLESALE, ENTI OAD, VIA SECTION 5, AMAJUBA COLLEGE, MAGISTRATE GANE INTERSECTION. AT KEWWAY MOTORS (MATUKUS GAD 11 AND TURN RIGHT INTO ALLEN STREET TO NEWC	A MAZIBUYE NE INTERSEC TURN RIGHT TT, TURN RIG ME ROUTE T ROCEED STF ER ROAD BE ES OFFICE AI SA) ROBOT P CASTLE. VIA A RTREKKER S	AD INTERSECTION, RIGHT AT ZENZELE T-JUNCTION (BETWEEN TESTING STATION, LEFT OF RIGHT VIA AMAJUBA COLLEGE, VIA CTION AND ROBOT. AT KEYWAY MOORS PROCEED STRAIGHT VIA I AT ALLEN STREET, VIA ARBOR PARK, POLICE HT AT VOORTREKKER STREET PROCEED ACROSS TERMINUS O MADADENI TOWNSHIP OR FROM BESTER STOP T-DISJUNCTION RAIGHT VIA OLD KZT DEPOT, VIA WORLD OF PRAISE CHURCH, TURN TWEEN SECTIONE EAST AND SECTION 5 WEST, TURN RIGHT ND POLICE STATION PROCEED TO INGAGANE T-JUNCTION, TURN ROCEED STRAIGHT VIA RAILWAY STATION KARBOCHEM, TURN ARBOR PARK TOWN HOUSES, PROCEED ON ALLEN STREET ENTER TREET PROCEED ACROSS TERMINUS STREET ENTER APPROVED
12.2	LISTER FARM/SI RIVER/BUTHELE MKHULUKHULU TURN LEFT AT L ENTERPRISE, TI MATERIAL SUPP NEWCASTLE TO ALBERT WESSE RIGHT INTO ALL	ZI SHOP 1087, VIA HLONIPHANI REST ON THE RIGHT, E STORE, TURN RIGHT AT KUSAKUSA/SOMETHING XM SI OKOTHWAYO BRICK BLOCKS, TURN RIGHT AT EKHAML URN RIGHT AT MADADENI BREWERY VIA VIRGINIA SUP LY STORE, STRAIGHT MOYOMUHLE TAXI RANK VIA CO OSIZWENI UTRECHT- STRAIGHT ACROSS INGAGANE F LS DRIVE OR STRAIGHT, VIA RAILWAY STATION KARBC	ENTER P1 SEC ECTION, VIA DUZE LIQUOF ERMARKET, ' DMMUNITY CE RIVER ROBO DCHEM OFF-F	FAMILY PACK STORE, TURN RIGHT STRAIGHT, ACROSS THE THEKU CTION (MTN ARIAL) BUHLEBOMSHADO SHOP, TURN LEFT AT EYAKHO COMPLEX GO STRAIGHT VIA EKUPHAKAMENI STORE, R STORE L SECTION, VIA MADODA BUTCHERY AND CAFÉ VIA MADADENI LIGHT TEXTILE INDUSTRIES, VIA BINDA BUILDING SITRE. AT ROBOT TURN RIGHT ENTER MAIN ROAD FROM T TO THE NEXT ROBOT VIA KEYWAY MOTORS, RETURN RIGHT TO RAMP, TURN LEFT ENTER MI ABOUT 1 KILOMETER DRIVE TURN ET) TURN LEFT AT KIRKLAND STREET, TURN RIGHT AND DRIVE
12.3	FROM NEWCAS	N11, TURN LEFT TO HELPMEKKAR, TURN TO PETERS F	ROAD, TURN	LEFT TO KIRKLAND STREET, TURN RIGHT ENTER ALLEN STREET, RIGHT TO COLENSE ROAD, TURN LEFT TO R103, ENTER RT TAXI RANK. RETURN WITH THE SAME ROUTE TO NEWCASTLE.
12.4	FROM MADADEI COLLEGE, MAG KWASBALI TAVE STRAIGHT TO B INGAGANE ROA (MATUKUSA) RC NEWCASTLE IN VOORTREKKER MADADENI TOW	ISTRATE OFFICE. OR FROM MADADENI LIBRARY, TURN FRN (BETWEEN2 AND 3), TURN LEFT METHODIST CHUR P GARAGE, AMAJUBA DISTRICT MUNICIPALITY OFFICE D INTERSECTION. TURN RIGHT AT THE ROBOT CROSSI JBOT PROCEED STRAIGHT TO RAILWAY STATION KARB TO ARBOR PARK TOWN HOUSES, PROCEED ON ALLEN STREET PROCEED ACROSS TERMINUS STREET ENTEF (NSHIP	RIGHT TO RU CH, PROCEE , IKHWEZI SE ING INGAGAN 30CHEM. TUP STREET ENT	SALE, TURN RIGHT AT ROBOT, AND PROCEED TO AMAJUBA OAD INTERSECTION BETWEEN SECTION2 AND 3, TURN LEFT TO D TO SECTION 1 CLINIC, KHUZANI SHOPPING CENTRE, PROCEED CTION/POLICE STATION, TURN RIGHT AT ROBOT, TURN RIGHT TO VE RIVER TO MATUKUSA NEW TOWNSHIP AT KEYWAY MOTORS RN LEFT ENTER ROAD N1 AND RIGHT INTO ALLEN STREET TO TER NEWCASTLE. TURN LEFT AT KIRKLAND STREET, TURN RIGHT A N NEWCASTLE TAXI RANK. RETURN WITH THE SAME ROUTE TO
12.5	FROM MADADEI BHEKUKUPHIW/ KWASBALI TAVE MUNICIPALITY C ENTER ROAD 04 ENTER RIGHT A TURN RIGHT AT	A RESTAURANT, LEFT AT EHASHINI STOP TO ST JOHN O ERN, TURN LEFT AT METHODIST CHURCH, TO CLINIC NO PFICE, INTO IKHWEZI SECTION, TO MADADENI POLICE 183 FROM UTRECHT, OSIZWENI TO NEWCASTLE, TURN LLEN STREET AT KEYWAY MOTORS PROCEED STRAIGI ALLEN STREET TO NEWCASTLE, PROCEED ON ALLEN	CHURCH, TUI OI AT SECTIO STATION, TU RIGHT AT KE HT, INTO RAI STREET, TUI	DKENI SECTION3, TURN LEFT VODACOM CONTAINERS TO RN RIGHT TOWARDS SHOPRITE CENTRE, RIGHT AT CLINIC NØ, TO DN 1 TO SECTION1, TURN LEFT AT BP GARAGE, TO AMAJUBA JRN RIGHT AT ROBOT, RIGHT AT INGAGANE INTERSECTION ROBOT YWAY MOTORS TO EMABHODI, PROTECTION SERVICE TURN LWAY STATION, KARBOCHEM OFF-RAMP TURN LEFT ENTER 11, RN LEFT AT KIRKLAND STREET, TURN RIGHT AT VOORTREKKER AXI RANK. RETURN WITH SAME ROUTE TO MADADENI TOWNSHIP
	ENTER N11, TUP	T SAME AS ABOVE BUT AT KEYWAY MOTORS PROCEEI	D STRAIGHT	TO RAILWAY STATION, TO KARBOCHEM OFF-RAMP, TURN LEFT INTO ARBOR PARK SUBURBS PROCEED ALONG TERMINUS STREET FOWNSHIP.

		transport Department: Transport Province of KwaZulu-Natal		GAZETTE LGKZNG22-2021-SEP REGION: ALL
1)	Application Nur	nber: APP0132806	2)	Gazette Number: LGKZNG22-2021-SEP
3)	Applicant: PN D ID NO. 65112206	DLADLA	4)	Applicant Address: 460585 CALUZA MAZAMBANE ROAD PIETERMARITZBURG 3201
5)	Existing Licence ID NO. 57011756	e Holder: RAB DLADLA 612082	6)	Existing Licence Holder Address: 44 VALDA ROAD NORTHDALE, PMBURG KWAZULU-NATAL KWA-ZULU NATAL 3201
7)	Type of application	tion: DECEASED TRANSFER	8)	Operating Licence Number: LKNKZN018799
9) 11)	Vehicle Type: N Region: UMGUN		10)	1 X 15 (SEATED) + 0 (STANDING)
12.1	22069B22069B0	0050846 - HAREWOOD / DAMBULA	4	
	FROM: C19, C9,	SIN: HAREWOOD TERMINUS (KPE0050) TO PROFESSOF CALUZA, MR7, MOSES MABHIDA (EDENDALE), LANGAL	IBALELE (LON	IGMARKET STREET), BOSHOFF STREET.
		IGIN: PROFESSOR NYEMBEZI (SYMONS CENTRE) TAXI MARITZ STREET, PINE STREET, EDENDALE, MP7, CALUZ		P00093) TO HAREWOOD TERMINUS (KPE050).
	ALTERNATIVE F	ROUTINGS		
	INBOUND: C19,	C9, CALUZA, MR7, MOSES MABHIDA (EDENDALE), LAN	GALIBALELE (I	LONGMARKET STREET), RETIEF STREET, CHURCH STREET.
		CALUZA, MR7, MOSES MABHIDA (EDENDALE), LANGAL ET, CHURCH STREET.	IBALELE (LON	IGMARKET STREET), RETIEF STREET, PIETERMARITZ STREET,
		CALUZA, MR7, MOSES MABHIDA (EDENDALE), LANGAL RCH STREET, BOSHOFF STREET.	IBALELE (LON	IGMARKET STREET), RETIEF STREET, PIETERMARITZ STREET,
	OUTBOUND			
	FROM : PIETERI CALUZA, C9, C1		VEST STREET	, JABU NDLOVU STREET, MOSES MABHIDA (EDENDALE), M R ,
	FROM: PIETERN C19.	IARITZ STREET, WEST STREET BUS / TAXI STATION, W	/EST STREET,	BURGER STREET, MOSES MABHIDA (EDENDALE), MR, CALUZA, C9,
	(EDENDALE), MI	R7, CALUZA, C9, C19.	/EST STREET,	PRINCE ALFRED STREET, CAMPSDRIFT, MOSES MABHIDA
12.2	2100H322069B0	0050847 - 2. MBANJWA.		
		IWA TERMINUS (KPE0045) PROFESSOR NYEMBEZI (SYMONS CENTRE) TAXI TERM	1INAL (KPC009	3)
	ROUTE: MBANJ	WA, CALUZA, MR7, MOSES MABHIDA (EDENDALE), LAN	GALIBALELE (LONGMARKET STREET), BOSHOFF STREET.
		ESSOR NYEMBEZI (SYMONS CENTRE) TAXI TERMINAL I IMARITZ STREET, PINE STREET, EDENDALE, MP7, CALL		
	ALTERNATIVE F	ROUTINGS.		
	MBANJWA, CAL STREET, CHUR MBANJWA, CAL	UZA, MR7, MOSES MABHIDA (EDENDALĖ), LANGILABEL CH STREET. UZA, MR7, MOSES MABHIDA (EDENDALE), LANGALIBAL	ELE (LONGMA	E (LONGMARKET STREET), RETIEF STREET, CHURCH STREET. NRKET STREET), RETIEF STREET, PIETERMARITZ STREET, BOURKE NRKET STREET), RETIEF STREET, PIETERMARITZ STREET,
	OUTBOUND: PIE		ON, WEST STI	REET, JABU NDLOVU STREET, MOSES MABHIDA (EDENDALE), M R ,
			REET, BURGE	ER STREET, MOSES MABHIDA (EDENDALE), MR, CALUZA,
	MBANJWA. PIETERMARITZ MR7, CALUZA, N		REET, PRINC	E ALFRED STREET, CAMPSDRIFT, MOSES MABHIDA (EDENDALE),



Department: Transport **Province of KwaZulu-Natal**

GAZETTE LGKZNG22-2021-SEP REGION: ALL

12.3 2100H32100H300050897 - CALUZA / KWA-RISHO

INBOUND ORIGIN: CALUZA RESERVOIR TERMINUS (KPE0043) TO PROFESSOR NYEMBEZI (SYMONS CENTRE) TAXI TERMINAL (KP00093).
 FROM: C1, CALUZA, MR7, MOSES MABHIDA (EDENDALE), LANGALIBALELE (LONGMARKET STREET), BOSHOFF STREET.
 OUTBOUND'ORIGIN: PROFESSOR NYEMBEZI (SYMONS CENTRE) TAXI TERMINAL (KP00093) TO CALUZA RESERVOIR TERMINUS (KPE0043).
 FROM: PIETERMARITZ STREET, PINE STREET, MOSES MABHIDA (EDENDALE), MR7, CALUZA, C1.
 ALTERNATIVE ROUTINGS
 INBOUND FROM: C1, CALUZA, MR7, MOSES MABHIDA (EDENDALE), LANGALIBALELE (LONGMARKET STREET), RETIEF STREET, CHURCH STREET.
 FROM: C1, CALUZA, MR7, MOSES MABHIDA (EDENDALE), LANGALIBALELE (LONGMARKET STREET), RETIEF STREET, CHURCH STREET.
 FROM: C1, CALUZA, MR7, MOSES MABHIDA (EDENDALE), LANGALIBALELE (LONGMARKET STREET), RETIEF STREET, PIETERMARITZ STREET, BOURKE STREET, CHURCH STREET.
 FROM: C1, CALUZA, MR7, MOSES MABHIDA (EDENDALE), LANGALIBALELE (LONGMARKET STREET), RETIEF STREET, PIETERMARITZ STREET, BOURKE STREET, CHURCH STREET, CHURCH STREET.
 FROM: C1, CALUZA, MR7, MOSES MABHIDA (EDENDALE), LANGALIBALELE (LONGMARKET STREET), RETIEF STREET, PIETERMARITZ STREET, SYMONS, CHURCH STREET, BOSHOFF STREET.
 FROM: C1, CALUZA, MR7, MOSES MABHIDA (EDENDALE), LANGALIBALELE (LONGMARKET STREET), RETIEF STREET, PIETERMARITZ STREET, SYMONS, CHURCH STREET, BOSHOFF STREET.
 FROM: PIETERMARITZ STREET, WEST STREET BUS / TAXI STATION, WEST STREET, JABU NDLOVU STREET, MOSES MABHIDA (EDENDALE), MR, CALUZA, C1.
 FROM: PIETERMARITZ STREET, WEST STREET BUS / TAXI STATION, WEST STREET, BURGER STREET, MOSES MABHIDA (EDENDALE), MR, CALUZA, C1.
 FROM: PIETERMARITZ STREET, WEST STREET BUS / TAXI STATION, WEST STREET, PRINCE ALFRED STREET, CAMPSDRIFT, MOSES MABHIDA (EDENDALE), MR7, CALUZA, C1.

K					0 4 7FTTF
2		transport			GAZETTE
9		Department: Transport			LGKZNG22-2021-SEP
~	AND AND A DECISION OF A DECISIONO	Province of KwaZulu-Nata	d		REGION: ALL
1)	Application Nur	nber: APP0132807	2)	Gazett	te Number: LGKZNG22-2021-SEP
3)	Applicant: WI K		4)		ant Address:
	ID NO. 81050157 Association: Pll	NETOWN TAXI OWNERS ASSOC.(HILL STREET)	COWIE	INING PLACE ES HILL
5)	Existing Licence	e Holder: NOT APPLICABLE	6)	3610 Existir	ng Licence Holder Address:
	ID NO. NOT APP	PLICABLE	-,		PPLICABLE
7)	Type of applicat	tion: NEW OPERATING LICENCE	8)	Onerat	ting Licence Number: NOTAVAILABLE
9)	Vehicle Type: M		0) 10)	•	(SEATED) + 0 (STANDING)
11)	Region: DURBA	N WEST			
12.1	2206RK21004R0	0049630 - PINETOWN TO DURBAN			
	ROAD ALONG B BECOMES SARM STREET, RIGHT	ARTLETT ROAD, STAPPLETON ROAD, NIA ROAD INTO UMBILO (R102), RIGHT	ENTABENI ROAD AND CARVE INTO BEREA ROAD, INTO LA MMERCIAL ROAD. LEFT INTO	LL ROAD	RIGHT INTO CROMPTON STREET, LEFT INTO UNDERWO TO MAIN ROAD (MS) AND PROCEED ALONG MS WHICH IAD, LEFT INTO WARWICK AVENUE, RIGHT INTO ALICE REET, LEFT INTO ORDNANCE ROAD, INTO LEOPOLD
	RETURN.				
	SWALES DRIVE	, RIGHT INTO SARNIA ROAD (M5) TO F	ROSSBURGH TAXI RANK 95 ÁN	ID RETURN	N FREEWAY, TAKE OFF RAMP RIGHT INTO NT (EDWIN N ALONG SARNIA ROAD (M5) WHICH BECOMES MAIN " INTO HILL STREET, LEFT INTO LINK ROAD AND PROCES
	ALTERNATIVE.				
					RSECTION BETWEEN SARNIA AND STELLA ROAD THEN ND PROCEED TO LINK ROAD TAXI RANK AS INI.1.
12.2	2206RK21004R0	0049691 - PINETOWN TO DURBAN.			
	PROCEED TO JO TURN LEFT OFF AND PROCEED RETURN TO N3	DIN N3 TO DURBAN. UPON ENTERING THE N3 AT TOLLGATE TO DROP OFF TO RANK 122 TO DROP OFF AND PICK	DURBAN PROCEED LEFT TO ONLY. RETURN ONTO 13 AND UP PASSENGERS. SOUTH TO JAN SMUTS HIGH	BRICK FIEI PROCEED VAY AND F	DLD MAIN ROAD (181) AN PROCEED TO JOIN INTO M13 AN LD ROAD TO DROP OFF ONLY AND RETURN INTO 18 AND D TO OLD DUTCH ROAD, TURN RIGHT INTO MARKET ROA PROCEED ALONG M3 INTO OLD MAIN ROAD (M31)AND
	ALTERNATIVE 1				
	BECOMING JAN		ROAD NORTH AND PROCEEL		ND MAIN ROAD (M31) AND PROCEED ALONG (M31 TO M13 DUTCH ROAD, RIGHT INTO MARKET ROAD TO RANK122
12.3	2206RK22065P0	0049688 - PINETOWN TO HAMMERSDA	ALE		
	MAIN RD, RIGHT EMBERTON TAX CLIFFDALE TAX WALLERS GARA PASSENGERS-C TO UNIT 3 (C) TA	INTO M13 PROCEED TO KLOOF TAXI (I STOP DROPPING AND PICKING UP I I STOP DROPPING AND PICKING UP P. GE TAXI STOP DROPPING AND PICKING ROSS THE BRIDGE TOWARDS MPUM. XXI STOP DROPPING AND PICKING UP	I STOP-DROPPING-TO GILLIT PASSENGERS-TO POLO PON ASSENGERS-ON THE N3 AT NG UP PASSENGERS-HAMMA ALANGA T/SHIP TURN LEFT T PASSENGERS UNIT4(D) TAX	S TAXI STO Y TAXI STO THE HAMM RSDALE (V O UNIT6(H) STOP DRO	DERSON ROAD - TURN LEFT AT THE ROBOT INTO OLD OP DROPPING AND PICKING UP PASSENGERS- TO OP DROPPING AND PICKING UP PASSENGERS JOIN NS-TI IARSDALE INTERCHANGE TURN LEFT INTO P385 PASS WEBBER) TAXI STOP DROPPING AND PICKING UP) TAXI STOP DROPPING AND PICKING UP PASSENGERS- OPPING AND PICKING UP PASSENGERS-UNITI (A), BACK INETOWN TAXI RANK ALONG THE SAME ROUTE.
	NB : ROUTE TO DAY.	BE OPERATED STRICTLY IN ACCORD	ANCE WITH AGREEMENT WIT	H MPUMAL	LANGA TAXI ASSOCIATION- LIMITED TO 37 VEHICLES PEI
	1.2 PINETOWN	TAXI RANK TO HAMMARSDALE INDUS	TRIAL AREA.		
	RIGHT INTO M13 DROPPING AND PASSENGERS- INTERCHANGE, LEFT TOWARDS DROPPING AND	8 PASS KLOOF, DROOPING AND PICKIN PICKING UP PASSENGERS, TO EMBE JOINING N3 CLIFFDALE TAXI STOP DR LEFT INTO P385 DROPPING AND PICK HAMMARSDALE INDUSTRIAL AREA, I PICKING UP PASSENGERS, TURN RIC	NG UP PASSENGERS, TO MA RTON DROPPING AND PICKII OPPING AND PICKING UP PA (ING UP PASSENGERS, TO W. DROPPING AND PICKING UP F GHT TO UMLABA VILLAGE, DF	YTIME, DRO NG UP PAS SSENGERS ALLERS GA PASSENGE OPPING AI	ROAD TURN LEFT INTO OLD MAIN RD PROCEED AND TUR OPPING AND PICKING UP PASSENGERS, TO GILLITS ISENGERS, TO POLO PONY DROPPING AND PICKING UP S, AND RETURN TO Nº AND PROCEED TO HAMMARSDALE ARAGE, DROPPING AND PICKING UP PASSENGERS, TUR ERS, TURN RIGHT TO HAMMARSDALE SHOPPING CENTRI ND PICKING UP PASSENGERS, RETURN BACK TO RN ALONG THE SAME ROUTE IN REVERSE.
	NB : ROUTE TO DAY.	BE OPERATED STRICTLY IN ACCORD	ANCE WITH AGREEMENT WIT	H MPUMAL	LANGA TAXI ASSOCIATION- LIMITED TO 37 VEHICLES PE
12.4		0049690 - 4. PINETOWN TO SPRINGFIE	ELD PARK.		
	PROCEED ALON	IG M19 TO THE INTERSECTION WITH N	N2. TURNS LEFT SERVICE RO	AD, RIGHT	MAIN ROAD (1081) LEFT INTO ST. JOHNS AVENUE (1019), INANDA ROAD (1021) AND PROCEED TO SPRINGFIELD THE SAME ROUTE TO PINETOWN IN REVERSE.
10.5					JP AND OR SET AT DESIGNATED TAXI STOPS.
12.5	FROM PINETOW	ALONG THE ROUTE E.G. WESTVILLE	NDERSON ROAD RIGHT INTO	OLD MAIN	I ROAD, PROCEED TO COWIES HILL JOIN M13, PICK UP ERSITY ROAD / ESSEX TERRANCE INTO WESTWOOD MA



GAZETTE

REGION: ALL

12.6 2206RK2206RK00144122 - PINETOWN TO UNIVERSITY OF KWAZULU NATAL VIA WESTVILLE.
 FROM HILL STREET TAXI RANK, RIGHT INTO ANDERSON, RIGHT INTO OLD MAIN ROAD, PROCEED TO COWIES HILL AND JOIN M3, DROP AND PICK UP PASSENGERS AT WESTVILLE CENTRE AND PROCEED STRAIGHT TO UNIVERSITY WESTVILLE CAMPUS AND RETURN USING THE SAME ROUTE. CONDITIONS NO DROPPING OR PICKING UP OF PASSENGERS OUTSIDE WESTWOOD MALL (UNIVERSITY ROAD/ESSEX TERRACE) ON RETURN TRIP.
 12.7 2206RK2206SA00049693 - PINETOWN TO PHOENIX
 FROM PINETOWN HILL STREET TAXI RANK TURN RIGHT INTO HILL STREET, JOINING ANDERSON ROAD, RIGHT INTO OLD MAIN ROAD PICKING UP PASSENGERS, TURN LEFT AT ST. JOHNS AVENUE (M9), TURN LEFT INTO N2, INTO THE M41 OFF-RAMP INTO PHOENIX HIGHWAY AND PROCEED TO HILL STREET TAXI RANK IN REVERSE.
 12.8 2206RK2209WC00049689 - PINETOWN TO ISIPINGO
 FROM PINETOWN HILL STREET TAXI RANK SAME AS UMILAZI NMR UP TO N2, LEFT EXIT 154 LEFT INTO GRIMSBY ROAD, PASS CLAIRWOOD HOSPITAL TAXI STOP, DROPPING PASSENGERS. TAKE RIGHT INTO M0/SOUTH COAST ROAD, LEFT INTO PRINCE MCWAYIZENI DRIVE, LEFT INTO OLD MAIN ROAD AND RAND YARDS BECOMING JEFFELS ROAD, LEFT ALONG JEFFELS ROAD, TIGHT INTO OLD MAIN ROAD AND RAND AND PARDY ROAD. RETURN TRIP. RETURN TO M5/OLD MAIN ROAD, TURN RIGHT INTO N10, TAKE LEFT INTO M13, TAKE LEFT EDEN ROAD, RIGHT M5/ STAPLETON ROAD, LEFT M31/OLD MAIN ROAD AND RAND PARDY ROAD. RETURN TRIP. RETURN TO' STAPLETON ROAD, LEFT M31/OLD MAIN ROAD, TURN RIGHT INTO CROMPTION STREET DROPPING PASSENGERS AT FRAME TAXI STOP, TURN LEFT TAKE SHEPSTONE ROAD, DROPPING PASSENGERS AT FRAME TAXI STOP, TURN LEFT TAKE SHEPSTONE ROAD, LEFT M31/OLD MAIN ROAD, TURN RIGHT INTO CROMPTON STREET DROPPING PASSENGERS AT FRAME TAXI STOP, TURN LEFT TAKE SHEPSTONE ROAD, LEFT M31/OLD MAIN ROAD, TURN RIGHT INTO CROMPTON STREET DROPPING PASSENGERS AT FRAME TAXI STOP, TURN LEFT TAKE SHEPSTONE ROAD, LEFT M31/OLD MAIN ROAD, TURN RIGHT INTO CROMPTON STREET DROPPING PASSENGERS AT FRAME TAXI STOP, TURN LEFT

1		transport		GAZETTE
2		Department:		
2		Transport		REGION: ALL
	ANALY ANALY	Province of KwaZulu-Natal		REGION. ALL
1)	••	nber: APP0132809	2)	Gazette Number: LGKZNG22-2021-SEP
3)	Applicant: ED S ID NO. 7509256 Association: PN		4)	Applicant Address: 6 CHASEDENE CHASEVELLY PIETERMARITZBURG 3201
5)	Existing Licenc ID NO. NOT APP	e Holder: NOT APPLICABLE LICABLE	6)	Existing Licence Holder Address: NOT APPLICABLE
7) 9)	Type of applica Vehicle Type: M	tion: NEW OPERATING LICENCE	8) 10)	Operating Licence Number: LGKZN0403001424 1 X 1 (SEATED) + 1 (STANDING)
9) 11)	Region: UMGUN		10)	
12.1	2100GG2207XJ1	0049536 - PIETERMARITZBURG - EMPANGENI (ASSOC	CIATION RESTR	ICTION: MAXIMUM6 VEHICLES PER DAY)
				NRIETTA ST, RIGHT INTO JABU NDLOVU ST, LEFT INTO CHIEF MAIN RD (R84) EMPANGENI TO APPROVED TAXI RANK AT
	(OLD GREYTOW INTO OTTO ST,	IN RD), INTO CHURCH ST, RIGHT INTO EAST ST, LEFT	INTO PIETERN	AIN RD (B 4) ONTO N2 ONTO N3 TAKE OFF RAMP AT BHAMBATHA RE IARITZ ST LEFT INTO BOSHOFF ST RIGHT INTO CHURCH ST, RIGHT CH ST, RIGHT INTO WEST ST, LEFT INTO LANGALIBALELE ST, INTO
12.2	2100GG2100HE	10049538 - PIETERMARITZBURG - PORT SHEPSTONE	(ASSOCIATION	LIMIT: MAXIMUM8 VEHICLES PER DAY)
	ALAN PATON ST SHEPSTONE, N INBOUND ROUT N3, TAKE OFF R	ST RANK NO. 3 INTO OLD MARKET ST, INTO HENRIET CONTO NB, ONTO N2 SOUTH BOUND, TAKE OFF RAME D PICK UP AND RETURN TO PIETERMARITZBURG EMI E: FROM APPROVED TAXI RANK IN PORT SHEPSTON AMP AT BHAMBATHA RD (OLD GREYTOWN RD), INTO	P AT ORIBI TOLI PTY. E NO PICK UP (CHURCH ST, F	NTO JABU NDLOVU ST, LEFT INTO CHIEF ALBERT LUTHULI ST, INTC L PLAZA ONTO MAIN RD TO APPROVED TAXI RANK IN PORT ONTO MAIN RD TO N2 NORTH BOUND AT ORIBI TOLL PLAZA, ONTO RIGHT INTO EAST ST, LEFT INTO PIETERMARITZ ST LEFT INTO RITZ ST, LEFT INTO PINE ST, LEFT INTO CHURCH ST, RIGHT INTO
	WEST ST, LEFT	INTO LANGALIBALELE ST, INTO OLD MARKET TO CHU	JRCH ST RANK	NO3.
12.3	OUTBOUND RO FROM CHURCH ALAN PATON ST INBOUND ROUT BHAMBATHA RE INTO CHURCH S	ST RANK NO. 3 INTO OLD MARKET ST, INTO HENRIET ONTO NS, ONTO N2 SOUTH BOUND, TAKE OFF AMP / E: FROM APPROVED TAXI RANK AT ISIPINGO ONTO F (OLD GREYTOWN RD), INTO CHURCH ST, RIGHT INT	TA ST, RIGHT I AT RI02 PROSP PROSPECTON F O EAST ST, LE	NTO JABU NDLOVU ST, LEFT INTO CHIEF ALBERT LUTHULI ST, INTC
12.4		0049540 - PIETERMARITZBURG - KOKSTAD (ASSOCIA		,
	ALBERT LUTHU IN KOKSTAD. INBOUND ROUT INTO CAMPS DE	LI ST, INTO ALAN PATON ST, LEFT INTO ALEXANDRA I E: FROM APPROVED TAXI RANK IN KOKSTAD ONTO N	RD, ONTO RICH	NRIETTA ST, RIGHT INTO JABU NDLOVU ST, LEFT INTO CHIEF IMOND RD ONTO B 6, N2 SOUTH BOUND, TO APPROVED TAXI RANK ND, ONTO R 56 ONTO RICHMOND RD, INTO ALEXANDRA RD, LEFT IT INTO WEST ST, LEFT INTO LANGALIBALELE ST, LEFT INTO RETIEI
12.5	2100GG3100LL1	0049541 - PIETERMARITZBURG - UMZIMKHULU (ASSC	CIATION LIMIT	: MAXIMUM8 VEHICLES PER DAY)
	ALAN PATON ST INBOUND ROUT	ST RANK NO. 3 INTO OLD MARKET ST, INTO HENRIET , LEFT INTO ALEXANDRA RD, ONTO RICHMOND RD C E: FROM APPROVED TAXI RANK AT UMZIMKHULU ON SENDALE RD, RIGHT INTO CHURCH ST, RIGHT INTO W	NTO 156, TO AF	NTO JABU NDLOVU ST, LEFT INTO CHIEF ALBERT LUTHULI ST, INTC PROVED TAXI RANK AT UMZIMKHULU. RICHMOND RD, INTO ALEXANDRA RD, LEFT INTO CAMPS DRIFT RD, INTO LANGALIBALELE ST, LEFT INTO RETIEF ST LEFT INTO CHURCH
12.6	FROM CHURCH ONTO N3 NORT INBOUND ROUT	H BOUND ONTO N11 TO APPROVED TAXI RANK AT NE	T ST, RIGHT IN WCASTLE. FO NI 1, ONTO N	TO VICTORIA RD, LEFT INTO CHATTERTON RD, INTO TOWN BUSH RI 3 SOUTH BOUND INTO OFF RAMP AT BHAMBATHA RD (GREYTOWN
12.7	2100GG2100BF1	0049545 - PIETERMARITZBURG - LADYSMITH (ASSOC	IATION LIMIT: 1	5 VEHICLES PER DAY)
12.8	INTO TOWN BUS INBOUND ROUT RD), INTO CHUF	SH RD ONTO N3 NORTH BOUND ONTO N11 TO APPRO	VED TAXI RANI O NI 1 ONTO N3 RITZ ST, INTO P	SOUTH BOUND, ONTO OFF RAMP AT BHAMBATHA RD (GREYTOWN INE ST TO CHURCH ST RANK NOI.
	OUTBOUND RO	· · · · · · · · · · · · · · · · · · ·	ST, RIGHT INTO	WEST ST, RIGHT INTO VICTORIA RD, LEFT INTO CHATTERTON RD,
				3 SOUTH BOUND AT ESCOURT SOUTH ON RAMP, ONTO OFF RAMP T INTO PIETERMARITZ ST, INTO PINE ST TO CHURCH ST RANK NO.

		transport Department: Transport Province of KwaZulu-Natal		GAZETTE LGKZNG22-2021-SEP REGION: ALL
12.9	OUTBOUND RO	SH RD ONTO N3 NORTH BOUND, ONTO R74 T	` HURCH ST, RIGHT INTO WEST ST, RIGHT I	INTO VICTORIA RD, LEFT INTO CHATTERTON RD,
10.10	(GREYTOWN RE	FE: FROM APPROVED TAXI RANK AT BERGVIL D), INTO CHURCH ST, RIGHT INTO OTTO ST, L 10049550 - PIETERMARITZBURG - UNDERBER	EFT INTO PIETERMARITZ ST, INTO PINE S	
12.10	OUTBOUND RO	UTE: FROM CHURCH ST TERMINAL NO 1 ONT	O CHURCH ST, LEFT ONTO KEAT ST, INTO	DEDENDALE RD INTO MR7, LEFT INTO R 617
	INBOUND ROUT BULWER TAXI R	NPROVED TAXI RANK IN BULWER CONTINUE FE: FROM APPROVED TAXI RANK IN UNDERBI RANK, PROCEED ALONG R617, LEFT INTO MR ST, LEFT INTO PINE ST TO CHURCH ST TERM	URG ONTO R617 TO APPROVED TAXI RAN 17 INTO EDENDALE RD, RIGHT INTO CHUR(IK AT BULWER. NO DROP OFF, ONLY PICK UP AT
12.11	2100GG2100D51	10049551 - PIETERMARITZBURG - MATATIELE	(ASSOCIATION LIMIT: MAXIMUM20 VEHICL	LES PER DAY)
	INTO RICHMONI INBOUND ROUT CAMPS DRIFT R	I ST RANK NO. 2 ONTO CHURCH ST, LEFT INT D RD, INTO R 56 INTO N2 BACK ONTO R 56 TC FE: FROM APPROVED TAXI RANK AT MATATIE) APPROVED TAXI RANK AT MATATIELE. ELE ONTO F66 ONTO N2 ONTOR 56 INTO RI CHURCH ST, RIGHT INTO WEST ST, LEFT II	O CAMPS DRIFT RD, RIGHT INTO ALEXANDRA RD CHMOND RD, INTO ALEXANDRA RD, LEFT INTO NTO LANGILEBALELE LEFT INTO OLD MARKET CHURCH ST RANK NO2.
12.12	2100GG22068T0	00049557 - PIETERMARITZBURG - NEW HANO	VER (ASSOCIATION LIMIT: MAXIMUM10 VE	HICLES PER DAY)
			ONTO F83 TO APPROVED TAXI RANK AT N	EW HANOVER, NO PICK UP OF PASSENGERS
	INBOUND ROUT LEFT INTO WES TERMINAL.	TE: FROM APPROVED TAXI RANK IN NEW HAN ST ST LEFT INTO LANGALIBALELE ST LEFT IN	NOVER NO PICK UP PASSENGERS ONTO F TO EAST ST, RIGHT INTO CHURCH ST, INT	83 ONTO BHAMBATHA RD INTO CHURCH ST, O BHAMBATHA RD TO DORPSPRUIT TAXI
12.13		10049559 - PIETERMARITZBURG - MOOI RIVER	R (ASSOCIATION LIMIT: MAXIMUM 10 VEHIC	CLES PER DAY)
	OUTBOUND RO	UTE: FROM DORPSRUIT TAXI TERMINAL ONT	O BHAMBATHA RD ONTO NB NORTHBOUN	D TO APPROVED TAXI RANK AT MOOI RIVER.
	LEFT INTO PIET			HA RD INTO CHURCH ST, RIGHT INTO OTTO ST, T INTO LANGALIBALELE ST LEFT INTO EAST ST,
12.14	2100GG3100LI10	0049560 - PIETERMARITZBURG –UMTATA		
	OUTBOUND RO	UTE:		
		I ST RANK NO. 3 INTO OLD MARKET ST, INTO T, LEFT INTO ALEXANDRA RD, ONTO RICHMC		U ST, LEFT INTO CHIEF ALBERT LUTHULI ST, INTC APPROVED TAXI RANK AT UMTATA.
	INBOUND ROUT	Έ:		
	RD, RIGHT ONT	ED TAXI RANK AT UMTATA ONTO 🛛 NORTH B O EDENDALE RD, RIGHT INTO CHURCH ST, F 9 CHURCH ST RANK NO 3.	OUND, ONTO R56 ONTO RICHMOND RD, IN RIGHT INTO WEST ST, LEFT INTO LANGALII	NTO ALEXANDRA RD, LEFT INTO CAMPS DRIFT BALELE ST, LEFT INTO RETIEF ST LEFT INTO
12.15	2100GG2100GG	00049562 - PIETERMARITZBURG – HARRISMI	TH	
	ONTO N3 NORT		RISMITH,	EFT INTO CHATTERTON RD, INTO TOWN BUSH RI
		TE: ED TAXI RANK AT HARRISMITH (NO PICK UP (D), INTO CHURCH ST, RIGHT INTO OTTO ST, L		
12.16	2100GG11008Z1	0049563 - PIETERMARITZBURG- JOHANNESB	JURG	
	ONTO N3 NORT	I ST RANK NO 2 ONTO CHURCH ST, RIGHT IN		EFT INTO CHATTERTON RD, INTO TOWN BUSH RE T INTO BREE ST, LEFT INTO WANDERERS ST TO
			B INTO BHAMBATHA RD INTO CHURCH ST	, RIGHT INTO OTTO ST, LEFT INTO PIETERMARITZ
12.17		0049533 - PIETERMARITZBURG TO DURBAN		
	ALAN PATON ST ALTERNATIVE C INTO CHIEF ALE RANK ON OLD M INBOUND ROUT ST, RIGHT INTO	T ONTO NS, INTO OLD DUTCH RD, TO ALICE S DUTBOUND ROUTE: FROM CHURCH ST RANK SERT LUTHULI ST, INTO ALAN PATON ST ONT MAIN RD IN PINETOWN, NO PICKING UP, FOLL IFE: FROM ALICE STREET RANK DURBAN DIRE 6 AST ST, LEFT INTO PIETERMARITZ ST LEF	T RANK DBN. NO.3 INTO OLD MARKET ST, INTO HENRII O 18, ONTO M13, INTO OLD MAIN RD PINET OW OLD MAIN RD ONTO NS, INTO OLD DU ECTLY ONTO NB TAKE OFF RAMP AT BHAM I INTO BOSHOFF ST RIGHT INTO CHURCH	U ST, LEFT INTO CHIEF ALBERT LUTHULI ST, INTC ETTA ST, RIGHT INTO JABU NDLOVU ST, LEFT FOWN, DROP OFF PASSENGERS AT APPROVED ITCH RD INTO ALICE STREET RANK DURBAN. IBATHA RD (OLD GREVTOWN RD), INTO CHURCH I ST, RIGHT INTO OTTO ST, LEFT INTO GALIBALELE ST, INTO OLD MARKET TO CHURCH

		transport Department: Transport Province of KwaZulu-Natal	GAZETTE LGKZNG22-2021-SEP REGION: ALL	
12.18	12.18 2100GG21008Q10049542 - PIETERMARITZBURG - IXOPO (ASSOCIATION LIMIT: MAXIMUM20 VEHICLES PER DAY) OUTBOUND ROUTE. FROM CHURCH ST RANK NO. 3 INTO OLD MARKET ST, INTO HENRIETTA ST, RIGHT INTO JABU NDLOVU ST, LEFT INTO CHIEF ALBERT LUTHULI ST, IN ALAN PATON ST, LEFT INTO ALEXANDRA RD, ONTO RICHMOND RD ONTO B6, TO APPROVED TAXI RANK AT IXOPO. INBOUND ROUTE: FROM APPROVED TAXI RANK AT IXOPO ONTO R56 ONTO RICHMOND RD, INTO ALEXANDRA RD, LEFT INTO CAMPS DRIFT RD, RIGH ONTO EDENDALE RD, RIGHT INTO CHURCH ST, RIGHT INTO WEST ST, LEFT INTO LANGALIBALELE ST, LEFT INTO RETIEF ST LEFT INTO CHURCH ST CHURCH ST BANK NO. 3.			
12.19	OUTBOUND ROU FROM CHURCH ALAN PATON ST INBOUND ROUT	JTE: ST RANK NO. 3 INTO OLD MARKET ST, INTO H , LEFT INTO ALEXANDRA RD, ONTO RICHMON E: FROM APPROVED TAXI RANK AT RICHMON ENDALE RD, RIGHT INTO CHURCH ST, RIGHT	ISSOCIATION LIMIT: MAXIMUM 18 VEHICLES PER DAY) IENRIETTA ST, RIGHT INTO JABU NDLOVU ST, LEFT INTO CHIEF ALBERT LUTHULI ST, INTC ID RD ONTO 156, TO APPROVED TAXI RANK AT RICHMOND. D ONTO R56 ONTO RICHMOND RD, INTO ALEXANDRA RD, LEFT INTO CAMPS DRIFT RD, INTO WEST ST, LEFT INTO LANGALIBALELE ST, LEFT INTO RETIEF ST LEFT INTO CHURCH	
12.20	OUTBOUND ROU	E: FROM APPROVED TAXI RANK IN GREYTOW	(ASSOCIATION LIMIT:25 VEHICLES PER DAY) TO BHAMBATHA RD ONTO F83 TO APPROVED TAXI RANK IN GREYTOWN. IN ONTO F83 ONTO BHAMBATHA RD INTO CHURCH ST, LEFT INTO WEST ST LEFT INTO H ST, INTO BHAMBATHA RD TO DORPSPRUIT TAXI TERMINAL.	
12.21	OUTBOUND ROU	JTE: FROM DORPSPRUIT TAXI TERMINAL ONT E: FROM APPROVED TAXI RANK IN KRANSKO	ASSOCIATION LIMIT: MAXIMUM10 VEHICLES PER DAY) O BHAMBATHA RD ONTO F83 ONTO R74 TO APPROVED TAXI RANK IN KRANSKOP. P ONTO F74 ONTO R33 ONTO BHAMBATHA RD INTO CHURCH ST, LEFT INTO WEST ST TO CHURCH ST, INTO BHAMBATHA RD TO DORPSPRUIT TAXI TERMINAL.	

~		transport			GAZETTE
2		Department:			
2		Transport Province of KwaZulu-Natal			REGION: ALL
	Anniication New				Gazette Number: LGKZNG22-2021-SEP
1) 3)	Applicant: WI K ID NO. 8105015		2) 4)		Applicant Address: 6 MANNING PLACE COWIES HILL
5)		e Holder: NOT APPLICABLE	6)		3610 Existing Licence Holder Address: NOT APPLICABLE
7)	Type of applica	tion: NEW OPERATING LICENCE	8)		Operating Licence Number: NOTAVAILABLE
9)	Vehicle Type: M Region: DURBA		10)		1 X 15 (SEATED) + 0 (STANDING)
11)		00049630 - PINETOWN TO DURBAN			
	ROAD ALONG E BECOMES SAR STREET, RIGHT	ARTLETT ROAD, STAPPLETON ROAD, ENTABEN NIA ROAD INTO UMBILO (R102), RIGHT INTO BER	II ROAD AND CARVI REA ROAD, INTO LA ROAD. LEFT INTO	ELL NCE ALI	TREET, RIGHT INTO CROMPTON STREET, LEFT INTO UNDERWOO . ROAD TO MAIN ROAD (M3) AND PROCEED ALONG M5 WHICH ERS ROAD, LEFT INTO WARWICK AVENUE, RIGHT INTO ALICE IWAL STREET, LEFT INTO ORDNANCE ROAD, INTO LEOPOLD
	RETURN.				
	SWALES DRIVE ROAD, UNDERV), RIGHT INTO SARNIA ROAD (M5) TO ROSSBURG	GH TAXI RANK 95 ÁI	ND I	DUTHERN FREEWAY, TAKE OFF RAMP RIGHT INTO MY (EDWIN RETURN ALONG SARNIA ROAD (M5) WHICH BECOMES MAIN F, RIGHT INTO HILL STREET, LEFT INTO LINK ROAD AND PROCEEI
	ALTERNATIVE.				
12.2	PROCEED LEFT				IE INTERSECTION BETWEEN SARNIA AND STELLA ROAD THEN ROAD AND PROCEED TO LINK ROAD TAXI RANK AS INI.1.
	PROCEED TO J TURN LEFT OFF AND PROCEED RETURN TO N3	OIN N3 TO DURBAN. UPON ENTERING DURBAN F THE N3 AT TOLLGATE TO DROP OFF ONLY. RE TO RANK 122 TO DROP OFF AND PICK UP PASS	PROCEED LEFT TO TURN ONTO 18 AND ENGERS.) JAN SMUTS HIGH') BR) PR WA	T INTO OLD MAIN ROAD (181) AN PROCEED TO JOIN INTO M13 ANI RICK FIELD ROAD TO DROP OFF ONLY AND RETURN INTO 18 AND ROCEED TO OLD DUTCH ROAD, TURN RIGHT INTO MARKET ROAE AY AND PROCEED ALONG M3 INTO OLD MAIN ROAD (M31)AND REET.
	ALTERNATIVE 1				
	BECOMING JAN				INTO OLD MAIN ROAD (M31) AND PROCEED ALONG (M31 TO M13 O OLD DUTCH ROAD, RIGHT INTO MARKET ROAD TO RANK122
12.3	2206RK22065PC	0049688 - PINETOWN TO HAMMERSDALE			
	MAIN RD, RIGH EMBERTON TA CLIFFDALE TAX WALLERS GAR PASSENGERS-(TO UNIT 3 (C) T	T INTO M13 PROCEED TO KLOOF TAXI STOP-DR KI STOP DROPPING AND PICKING UP PASSENGE I STOP DROPPING AND PICKING UP PASSENGE AGE TAXI STOP DROPPING AND PICKING UP PAS CROSS THE BRIDGE TOWARDS MPUMALANGA T AXI STOP DROPPING AND PICKING UP PASSENC	ROPPING – TO GILLIT ERS – TO POLO PON RS – ON THE N3 AT SSENGERS-HAMMA / SHIP TURN LEFT T GERS UNIT4(D) TAX	TS T NY T THE ARS TO L (I ST	NING ANDERSON ROAD - TURN LEFT AT THE ROBOT INTO OLD TAXI STOP DROPPING AND PICKING UP PASSENGERS- TO TAXI STOP DROPPING AND PICKING UP PASSENGERS JOIN 18-TO E HAMMARSDALE INTERCHANGE TURN LEFT INTO P385 PASS SDALE (WEBBER) TAXI STOP DROPPING AND PICKING UP UNIT6(H) TAXI STOP DROPPING AND PICKING UP PASSENGERS- TOP DROPPING AND PICKING UP PASSENGERS-UNIT1 (A), BACK RN TO PINETOWN TAXI RANK ALONG THE SAME ROUTE.
	NB : ROUTE TO DAY.	BE OPERATED STRICTLY IN ACCORDANCE WIT	H AGREEMENT WIT	TH N	MPUMALANGA TAXI ASSOCIATION- LIMITED TO 37 VEHICLES PER
	-	TAXI RANK TO HAMMARSDALE INDUSTRIAL ARE			
	RIGHT INTO M1 DROPPING AND PASSENGERS- INTERCHANGE, LEFT TOWARDS DROPPING AND	3 PASS KLOOF, DROOPING AND PICKING UP PA:) PICKING UP PASSENGERS, TO EMBERTON DR JOINING N3 CLIFFDALE TAXI STOP DROPPING A LEFT INTO P385 DROPPING AND PICKING UP P, S HAMMARSDALE INDUSTRIAL AREA, DROPPING) PICKING UP PASSENGERS, TURN RIGHT TO UN	SSENGERS, TO MA OPPING AND PICKII ND PICKING UP PA ASSENGERS, TO W AND PICKING UP I MLABA VILLAGE, DF	NG NG SSE ALL PAS ROP	ERSON ROAD TURN LEFT INTO OLD MAIN RD PROCEED AND TURI IME, DROPPING AND PICKING UP PASSENGERS, TO GILLITS UP PASSENGERS, TO POLO PONY DROPPING AND PICKING UP ENGERS, AND RETURN TO Nº AND PROCEED TO HAMMARSDALE LERS GARAGE, DROPPING AND PICKING UP PASSENGERS, TURN SSENGERS, TURN RIGHT TO HAMMARSDALE SHOPPING CENTRE PING AND PICKING UP PASSENGERS, RETURN BACK TO D RETURN ALONG THE SAME ROUTE IN REVERSE.
	NB : ROUTE TO DAY.	BE OPERATED STRICTLY IN ACCORDANCE WIT	H AGREEMENT WIT	TH N	MPUMALANGA TAXI ASSOCIATION- LIMITED TO 37 VEHICLES PER
12.4		0049690 - 4. PINETOWN TO SPRINGFIELD PARK.			
	PROCEED ALO	NG M19 TO THE INTERSECTION WITH N2. TURNS	SLEFT SERVICE RC	DAD,	ITO OLD MAIN ROAD (181) LEFT INTO ST. JOHNS AVENUE (149), , RIGHT INANDA ROAD (1421) AND PROCEED TO SPRINGFIELD ALONG THE SAME ROUTE TO PINETOWN IN REVERSE.
	NB: NO RANKIN	G IS PERMITTED IN SPRINGFIELD AND PASSEN	GERS MAY ONLY B	E PI	ICKED UP AND OR SET AT DESIGNATED TAXI STOPS.
12.5	2206RK2206RK	00144121 - PINETOWN TO WESTWOOD MALL VIA	WESTVILLE NORT	Ή.	
		ALONG THE ROUTE E.G. WESTVILLE CENTRE A			LD MAIN ROAD, PROCEED TO COWIES HILL JOIN M13, PICK UP O UNIVERSITY ROAD / ESSEX TERRANCE INTO WESTWOOD MAL

and the

		transport Department: Transport Province of KwaZulu-Nat	al	GAZETTE LGKZNG22-2021-SEP REGION: ALL
12.6	FROM HILL STRE PASSENGERS AT	ET TAXI RANK, RIGHT INTO ANDER	Y OF KWAZULU NATAL VIA WESTVILLE. SON, RIGHT INTO OLD MAIN ROAD, PROCEED TC ED STRAIGHT TO UNIVERSITY WESTVILLE CAMPU SENGERS OUTSIDE WESTWOOD MALL (UNIVERSI	
12.7	FROM PINETOWI PASSENGERS, T		GHT INTO HILL STREET, JOINING ANDERSON RO. 199), TURN LEFT INTO N2, INTO THE M41 OFF-RAM	
12.8	FROM PINETOWI TAXI STOP, DROI COAST ROAD, LE RANK AT THE INT LEFT INTO N2 AN RIGHT INTO ESC	PPING PASSENGERS-TAKE RIGHT II FT INTO R102 DROPPING PASSENG FERSECTION OF OLD MAIN ROAD AI D TAKE LEFT TO № TAKE LEFT INTO OMBE ROAD, DROPPING PASSENG	SUMLAZI NMR UP TO N2, LEFT EXIT 154 LEFT INTO NTO M30/SOUTH COAST ROAD, LEFT INTO PRINCI SERS, BECOMING JEFFELS ROAD, LEFT ALONG ND PARDY ROAD, RETURN TRIP: RETURN TO MS O M13, TAKE LEFT EDEN ROAD, RIGHT M5/ STAPL ERS AT FRAME TAXI STOP, TURN LEFT TAKE SHI FO OLD MAIN ROAD, LEFT ANDERSON ROAD, LEF	E MCWAYIZENI DRIVE, LEFT INTO OLD SOUTH JEFFELS ROAD, RIGHT INTO OLD MAIN ROAD AND 5/OLD MAIN ROAD, TURN RIGHT INTO R102 AND LETON ROAD, LEFT M31/OLD MAIN ROAD, TURN EPSTONE ROAD, TURN RIGHT INTO CROMPTON
12.9	ROUTE 4: FROM AND SETTING DO DOWN PASSENG	WN PASSENGERS ON THE INDUST	K RIGHT TO ANDERSON ROAD LEFT TO OLD MAIN RIES PROCEED TO MOTALA FARM WHICH IS SITI TO EDGEWOOD COLLEGE RETURN TO OLD MAIN	UATED ALONG FACTORIES PICK UP AND SET

		transport Department: Transport		GAZETTE LGKZNG22-2021-SEP
	ANALY STATE	Province of KwaZulu-Natal		REGION: ALL
1)	Application Nun	nber: APP0132816	2)	Gazette Number: LGKZNG22-2021-SEP
3)	Applicant: SLV F ID NO. 74112753 Association: A F		4)	Applicant Address: P O BOX 797 ESIKHAWINI 3887
5)	Existing Licence ID NO. 50071953	e Holder: N MAJOLA 369087	6)	Existing Licence Holder Address: P.O. BOX 7495 EMPANGENI
				3880
7)	Type of applicat	ion: NORMAL TRANSFER	8)	Operating Licence Number: LGKZN0703001124
9)	Vehicle Type: M		10)	1 X 15 (SEATED) + 0 (STANDING)
11)	Region: UTHUN	GULU		
12.1	2207XJ22071T10	052057 - A-RANK TO ESHOWE		
	FROM APPROVE	ED A-RANK INTO R34, INTO R66 INTO OSBORN R	OAD TO ESHOWE F	ANK PICK AND DROP AND RETURN WITH PASSENGERS.
12.2	FROM APPROVE	ERS	ENHOLDM INTO VIO	CTORIA STREET TO MELMOTH RANK PICK AND DROP AND RETURN
12.3		052059 - A-RANK TO VRYHEID		
			STREET INTO VR	HEID PLAZA PICK AND DROP AND RETURN WITH PASSENGERS.
12.4		0052061 - A-RANK TO NEWCASTLE ED A-RANK INTO R34 INTO NII KERK HAND INTO V	OORTREKKER & PF	ROCEED TO NEWCASTLE TAXI RANK AND RETURN WITH
12.5	2207XJ2206LS10	052063 - A-RANK TO DURBAN		
	FROM APPROVE	D A-RANK R34, N2, M27, M4, R102, M17 TO DURB	AN STATION AND P	ASS BEREA AND RETURN WITH PASSENGERS.
12.6	2207XJ2206WA1	0052066 - A-RANK TO MANDINI		
		ED A-RANK R34, BRYN STREET INTO OK BAZAAR I RANK AND RETURN WITH PASSENGERS.	HANDSON ROAD, T	ANNER ROAD, Nº PASS GINGINDLOVU AND PROCEED TO
12.7	2207XJ2202EN10	0052067 - A-RANK TO ESTCOURT		
	PASS TUGELA, N			SON ROAD, TANNER ROAD, №, PASS GINGINDLOVU PASS MANDENI IG R622, R103, DIAMOND ROAD, HARDING STREET, ALEXANDER
12.8	2207XJ2207XJ00	052068 - A-RANK TO MKUZE		
		E A-RANK R34 BIYELA STREET, BRYN STREET, OK ONG P237 PASS HLUHLUWE AND PROCEED TO M		STREET, Z.S. M ROAD № PASS NSELENI INTO R102 PASS N WITH PASSENGERS.
12.9	2207XJ2207W30	0052056 - A-RANK TO RICHARDS BAY		
	FROM APPROVE	ED A-RANK INTO R34, INTO JOHN ROSS HIGHWAY	TO RICHARDSBAY	C.B.D. APPROVED TAXI RANK, RETURN WITH PASSENGERS.
12.10	2207XJ2207EP10	0052065 - A-RANK TO NKANDLA		
	FROM APPROVE	ED A-RANK R34, PIET RETIEF, R226, P503, TO NKA	NDLA AND RETURN	I WITH PASSENGERS.

	transport Department: Transport Province of KwaZulu-Natal		GAZETTE LGKZNG22-2021-SEP REGION: ALL
Application Nun	nber: APP0132830	2)	Gazette Number: LGKZNG22-2021-SEP
ID NO. 78092405	571080	4)	Applicant Address: P.O. BOX 56414 EMPANGENI 3880
		6)	Existing Licence Holder Address: P O BOX 56414 EMPANGENI 3880
Type of applicat	tion: DECEASED TRANSFER	8)	Operating Licence Number: LGKZN0703001402
Vehicle Type: M	INIBUS	10)	1 X 15 (SEATED) + 0 (STANDING)
Region: UTHUN	GULU		
FROM OLD ESH	OWE, PICK AND DROPS EMHLALINI, ENKWALINI, KW/	AQHAMUKA, MS	
22071T2207XJ10	0051588 - OLD ESHOWE (MEVAMHLOPHE) TO EMPANO	GENI	
BINGOMA, ESIPHETHWINI, ENQATHAYI,KWAMSWELI, KHELI,QHUBANDABA, MANKWANYANENI, DIPHINI, SUNDWINI, MEVAMHLOPHE DIRECT AND RETURN DOING PICK AND DROPS TO BOXER RANK EMPANGENI.			
22071T2207XJ10	051590 - OLD ESHOWE (NQOLENI) TO EMPANGENI		
			NI, NGODINI, MAKHEHLE, NTSHELUNTSHELU, MNGAMPONDO TO
ALTERNATIVE R	OUTE TO EMPANGENI.		
TURN LEFT WEI	GHTMON, STRAIGHT ALONG BIYELA STREET, TURN F	RIGHT BRYNE S	TREET, DROP OFF PASSENGERS, BACK TO THE RANK.
	Applicant: ML B ID NO. 78092405 Association: OL Existing Licence ID NO. 70050954 Type of applicat Vehicle Type: M Region: UTHUN 2207XJ2207XJ00 FROM OLD ESH MATSHAMNYAM 22071T2207XJ10 BINGOMA, ESIPI RETURN DOING 22071T2207XJ10 BINGOMA, ESIPI RETURN DOING 22071T2207XJ10 BHOFANISI, DLA BOXER RANK, E	Department: Transport Province of KwaZulu-Natal Application Number: APP0132830 Application Number: APP0132830 Applicant: ML BIYELA ID NO. 7809240571080 Association: OLD ESHOWE ROAD TAXI ASSOCIATION Existing Licence Holder: M BIYELA ID NO. 7005095499085 Type of application: DECEASED TRANSFER Vehicle Type: MINIBUS Region: UTHUNGULU 22077J2207XJ00051587 - OLD ESHOWE TO EMPANGENIE (EKUPHUMI FROM OLD ESHOWE, PICK AND DROPS EMHLALINI, ENKWALINI, KW/ MATSHAMMYAMA DROP PASSENGERS TO BOXER RANK RETURN DC 22071T2207XJ10051588 - OLD ESHOWE (MEVAMHLOPHE) TO EMPANCE BINGOMA, ESIPHETHWINI, ENQATHAYI,KWAMSWELI, KHELI,OHUBAN RETURN DOING PICK AND DROPS TO BOXER RANK REPANGENI. 22071T2207XJ10051590 - OLD ESHOWE (NQOLENI) TO EMPANGENI BHOFANISI, DLANGUBO, FASIMBA, KWAMTHEMBU, MNQADAYI, NOMI BOXER RANK, EMPANGENI DIRECT AND RETURN AND DROP DOING ALTERNATIVE ROUTE TO EMPANGENI.	Department: Transport Province of KwaZulu-Natal Application Number: APP0132830 2) Application Number: APP0132830 2) Application Number: APP0132830 2) Application Number: APP0132830 2) Applicant: ML BIYELA 4) ID NO. 7809240571080 Association: OLD ESHOWE ROAD TAXI ASSOCIATION Existing Licence Holder: M BIYELA 6) ID NO. 7005095499085 6) Vehicle Type: MINIBUS 10) Region: UTHUNGULU 10) Region: UTHUNGULU 2207XJ2207XJ00051587 - OLD ESHOWE TO EMPANGENIE (EKUPHUMULENI) PROMOLD ESHOWE, PICK AND DROPS EMHLALINI, ENKWALINI, KWAQHAMUKA, MS MATSHAMNYAMA DROP PASSENGERS TO BOXER RANK RETURN DOING THE SAME 22071172207XJ10051588 - OLD ESHOWE (MEVAMHLOPHE) TO EMPANGENI BINGOMA, ESIPHETHWINI, ENQATHAYI, KWAMSWELI, KHELI, QHUBANDABA, MANKWARETURN DOING PICK AND DROPS TO BOXER RANK EMPANGENI. 22071172207XJ10051590 - OLD ESHOWE (NQOLENI) TO EMPANGENI BHOFANISI, DLANGUBO, FASIMBA, KWAMTHEMBU, MNQADAYI, NOMNYAKA, OYEME BOXER RANK, EMPANGENI DIRECT AND RETURN AND DROP DOING THE SAME.

		transport		GAZETTE	
9		Department:		LGKZNG22-2021-SEP	
4		Transport Province of KwaZulu-Natal		REGION: ALL	
1)	Application Nur	nber: APP0132831	2)	Gazette Number: LGKZNG22-2021-SEP	
3)	Applicant: W MI ID NO. 65090252 Association: CL		4)	Applicant Address: 24 LOUIS WALTERS RD NEW GERMANY 3610	
5)	Existing Licence ID NO. NOT APP	e Holder: NOT APPLICABLE PLICABLE	6)	Existing Licence Holder Address: NOT APPLICABLE	
7)	Type of applicat	tion: NEW OPERATING LICENCE	8)	Operating Licence Number: LGKZN1503000493	
9)	Vehicle Type: M	INIBUS	10)	1 X 15 (SEATED) + 0 (STANDING)	
11)	Region: DURBA				
12.1		0048118 - CLERMONT TO DURBAN			
	FROM CLERMONT TAXI RANK TURN RIGHT INTO CLERMONT ROAD, JOIN POSSELT ROAD, TURN LEFT INTO OTTO VOLEK ROAD JOIN STAPLETON ROAD, TURN RIGHT INTO M13 JOIN N3, WESTERN FREE WAY, TURN RIGHT INTO GREY STREET, TURN LEFT INTO WEST STREET, TURN LEFT INTO ALIWAL STREET, TURN LEFT INTO PINE STREET, TURN RIGHT INTO RUSSELL STREET, TURN LEFT INTO LEOPOLD STREET, JOIN MARKET STREET, UNIVERSITY AVENUE TURN RIGHT INTO RANK NO231 WARWICK AVENUE AND RETURN WITH WARWICK AVENUE, TURN LEFT INTO CANNONGATE ROAD ONTO N3 OFF RAMP AND USE SAME ROUTE TO CLERMONT TAXI RANK.				
12.2	21004R2206P900048121 - CONDITIONS GENERAL CONDITIONS APPLICABLE TO ALL ROUTES: 1).PASSENGERS MAY BE PICKED UP AND/OR SET DOWN ONLY AT DESIGNATED TAXI RANKS OR TAXI STOPS, WHICH SHALL EXCLUDE BUS STOPS. 2) ON THE INBOUND TRIP TO DURBAN, NO PASSENGERS MAY BE PICKED UPEN ROUTE FROM ENTERING THE N8, UNTIL REACHING UNIVERSITY AVENUE TAXI RANK NO231				
	4) ENTRY OR RA MUST BE SUPPI	LIED TO THE BOARD.	OUT THE	TIL REACHING M3. WRITTEN PERMISSION OF THE LANDLORD, A COPY OF WHICH N A COMMON ROUTE, AS CONTEMPLATED BY SECTION88(2) OF ACT	
	2000, THE PICKI 6) AT RANKS, W RANK. EXCESS	NG UP OR SETTING OF PASSENGERS ON SUCH AGREEME HETHER ON-STREET OR OFF-STREET, ONLY THE TAXIS TH VEHICLES MUST HOLD ELSEWHERE.	NT MUST HAT CAN	BE SUPPLIED TO THE BOARD. BE ACCOMADATED IN THE DEMARCATED AREA MAY OCCUPY THE	
	7)RANK PERMITS OR LETTERS OF AUTHORITY MUST BE PRODUCED IN RESPECT OF ALL RANKS IN MUNICIPAL AREAS, IN PARTICULAR MAJOR TOWNS AND CITIES AND IN PARTICULAR INTER-PROVINCIAL DESTINATIONS. 8) THE ALLOCATION OF ANY ROUTE OR PORTION OF ROUTE IS SUBJECT TO THE CONDITION THAT IT HAS BEEN APPROVED AND ALLOCATED IN GOOI FAITH AND THAT SUCH ROUTE WILL BE INVALID SHOULD IT TRANSPIRE THAT THE ROUTE OR PORTION THERE OF WILL, OR HAS CAUSED CONFLICT DUE TO IT HAVING BEEN APPROVED BASED ON INCORRECT OR FALSE INFORMATION SUPPLIED TO THE BOARD OR AS RESULT OF AN ERROR.IN SUCH INSTANCE THE OPERATING LICENCE MUST BE RETURNED TO THE BOARD FOR CORRECTION. 9) THE VEHICLE MUST BE COVERED BY MOTOR VEHICLE INSURANCE AS WELL AS PERSONAL LIABILITY INSURANCE.				
12.3	2206PC2206LS0	0050241 - KWADABEKA D TO DURBAN			
	ROAD, JOIN OT LEFT INTO WES LEOPOLD STRE WARWICK AVEN	TO VOLEK ROAD, JOIN STAPLETON ROAD, TURN LEFT TO N T STREET, TURN LEFT INTO ALIWAL STREET, TURN LEFT II ET, TURN RIGHT INTO CITY MARKET, UNIVERSITY AVENUE	/13, JOIN NTO PINE 5, TURN R	NORTH ROAD, TURN RIGHT INTO&RD AVENUE, JOIN DINKLEMAN N3, WESTERN FREE WAY, TURN RIGHT INTO GREY STREET, TURN STREET, TURN RIGHT INTO RUSSEL STREET, TURN LEFT INTO RIGHT INTO RANK NO231 WARWICK AVENUE AND RETURN WITH ID USING THE SAME ROUTE IN THE OPPOSITE DIRECTION AND	
12.4	2206PC2206LS0	0050243 - KK HOSTEL TO DURBAN			
	STAPLETON RO STREET, TURN CITY MARKET, U CANNONGATE F	LEFT INTO AILWAL STREET, TURN LEFT INTO PINE STREET JNIVERSITY AVENUE, TURN RIGHT INTO RANK NO 231/ WAI ROAD ALONG N3 OFF RAMP AND USING THE SAME ROUTE	stern fi [, turn f rwick av	REEWAY, TURN RIGHT INTO GREY STREET, TURN LEFT INTO WEST RIGHT INTO RUSSEL STREET, TURN LEFT INTO LEOPOLD STREET, TI VENUE AND RETURN WITH WARWICK AVENUE TURNING LEFT INTO	
12.5		0050246 - KK HOSTEL TO PINETOWN			
	TURN RIGHT IN HILL STREET IN INTO LAUTH ST	TO CROMPTON STREET, TURN RIGHT INTO UNION LANE, T TO HILL STREET TAXI RANK AND RETURN WITH HILL STRE	URN LÉF ET, TURN NTO SHEI	OIN DINKELMAN ROAD, TURN RIGHT INTO SHEPSTONE ROAD, T INTO GLENUGIE ROAD, JOIN MOODIE STREET, TURN LEFT INTO N LEFT INTO MOODIE STREET, JOIN GLENUGIE ROAD, TURN RIGHT PSTONE ROAD, TURN RIGHT INTO DINKELMAN ROAD, TURN RIGHT K TAXI RANK.	
12.6	2206PC21004R0	0048109 - KWADABEKA A TO DURBAN			
	JOINING OTTO TURN LEFT INTO INTO LEOPOLD	/OLEK ROAD, JOIN STAPLETON ROAD, JOIN M13, JOIN N3 T O WEST STREET, TURN LEFT INTO ALIWAL STREET, TURN STREET, TO CITY MARKET, UNIVERSITY AVENUE TURN RIG LEFT INTO CANNONGATE ROAD ALONG N8 OFF RAMP AND	URN RIG LEFT INT GHT INTO	DAD, TURN RIGHT INTO RD AVENUE JOIN DINKELMAN ROAD, IHT INTO WESTERN FREEWAY, TURN RIGHT INTO GREY STREET O PINE STREET, TURN RIGHT INTO RUSSEL STREET, TURN LEFT PRANK NO231 WARWICK AVENUE AND RETURN WITH WARWICK HE SAME ROUTE IN THE OPPOSITE DIRECTION AND PROCEED TO	
12.7	21004R2206RK0	0048119 - CLERMONT TO PINETOWN			
				ROAD JOIN SHEPSTONE ROAD, TURN RIGHT INTO CROMPTON IOODIE STREET, TURN RIGHT INTO HILL STREET INTO HILL STREET	
	RETURN				
				N RIGHT INTO LAUTH STREET, TURN LEFT INTO CROMPTON IT ROAD TURN RIGHT INTO NORTH ROAD TO CLERMONT TAXI	

		transport Department: Transport Province of KwaZulu-Natal	GAZETTE LGKZNG22-2021-SEP REGION: ALL
12.8	21004R2206P900	048120 - CLERMONT TO WESTMEAD	
	TURN RIGHT INT TRAFFORD ROA	O LAUGHT STREET, TURN LEFT INTO G	OAD JOIN POSSELT ROAD JOIN SHEPSTONE ROAD, TURN RIGHT INTO CROMPTON STREET, LENUGIE ROAD, TURN LEFT INTO OLD MAIN ROAD, JOIN RICHMOND ROAD, TURN RIGHT INTO INTO MAHOGANY ROAD A TO A DESIGNATED TAXI STOP AND RETURN ALONG THE SAME
	STREET, TURN F	RIGHT INTO LAUTH STREET, TURN LEFT	IONT ROAD JOIN POSSELT ROAD JOIN SHEPSTONE ROAD, TURN RIGHT INTO CROMPTON INTO GLENUGIE ROAD, TURN RIGHT INTO OLD MAIN ROAD JOIN RICHMOND ROAD, TURN D MONZA TO A DESIGNATED TAXI STOP AND RETURN TO CLERMONT TAXI RANK ALONG THE
	TURN RIGHT INT	O LAUTH STREET, TURN LEFT INTO GL AD, TURN LEFT TO MALCOLM ROAD, TU	IONT ROAD JOIN POSSELT ROAD SHEPSTONE ROAD, TURN RIGHT INTO CROMPTON STREET, ENUGIE ROAD TURN RIGHT INTO OLD MAIN ROAD JOIN RICHMOND ROAD, TURN RIGHT INTO IRN RIGHT INTO CIRCUIT ROAD, TURN RIGHT INTO CLARK ROAD, TURN LEFT INTO ALEXANDER NG THE SAME ROUTE TO CLERMONT TAXI RANK.
12.9	2206PC2206RK0	0050236 - KWADABEKA A TO PINETOWN	
	TURN RIGHT INT JOINING MOODII STREET JOIN GL	O SHEPSTONE ROAD, TURN RIGHT INT E STREET, TURN LEFT INTO HILL STREI ENUGIE ROAD TURN RIGHT INTO LAUT	TURN LEFT INTO NORTH ROAD, TURN LEFT INTO/RD AVENUE JOINING DINKELMAN ROAD, O CROMPTON STREET, TURN RIGHT INTO UNION LANE, TURN LEFT INTO GLENUGIE ROAD ET, INTO HILL STREET TAXI RANK AND RETURN WITH HILL STREET, TURN LEFT INTO MOODIE H STREET, TURN LEFT INTO CROMPTON STREET, TURN LEFT INTO SHEPSTONE ROAD TURN I ROAD, AND PROCEED TO KWA-DABEKA A TAXI RANK.
12.10	2206PC2206RK0	0050247 - KK HOSTEL TO WESTMEAD	
	TURN LEFT INTO RICHMOND ROA	CROMPTON STREET, TURN RIGHT INT	JRN RIGHT INTO 12TH STREET, JOIN DINKELMAN ROAD, TURN RIGHT INTO SHEPSTONE ROAD, O LAUTH STREET, TURN LEFT INTO GLENUGIE ROAD, TURN RIGHT INTO OLD MAIN ROAD, ET, JOIN GOODWOOD ROAD, TURN LEFT INTO MAHOGANY ROAD TO A DESIGNATED TAXI STOP NK.
	ROAD, TURN RIC ROAD, TURN RIC	GHT INTO SHEPSTONE ROAD, TURN RIC	JRN RIGHT INTO12TH STREET JOIN DINKELMAN GHT INTO CROMPTON STREET, TURN RIGHT INTO LAUGHT STREET, TURN LEFT INTO GLENUGIE ROAD, TURN RIGHT INTO TRAFFORD STREET JOIN HILLCLIMB ROAD, TO MONZA ROAD TO A ME ROUTE TO KK TAXI RANK.
	ROAD, TURN RIC ROAD, TURN RIC	GHT INTO SHEPSTONE ROAD, TURN RIC GHT INTO OLD MAIN ROAD, RICHMOND OAD, TURN RIGHT INTO CLARK ROAD, 1	JRN RIGHT INTO3RD AVENUE JOIN DINKELMAN HT INTO CROMPTON STREET, TURN RIGHT INTO LAUGHT ROAD, TURN LEFT INTO GLENUGIE ROAD, TURN RIGHT INTO ALEXANDER ROAD, TURN LEFT INTO MALCOM ROAD, TURN RIGHT URN LEFT UNTO ALEXANDER ROAD TO A DESIGNATED TAXI STOP, AND RETURN ALONG THE

		transport Department: Transport Province of KwaZulu-Natal		GAZETTE LGKZNG22-2021-SEP REGION: ALL
1)	Application Nun	nber: APP0132832	2)	Gazette Number: LGKZNG22-2021-SEP
3)	Applicant: ML B ID NO. 78092405 Association: OL		4)	Applicant Address: PO BOX 56414 EMPANGENI 3880
5)	Existing Licence ID NO. 70050954	e Holder: M BIYELA 499085	6)	Existing Licence Holder Address: P O BOX 56414 EMPANGENI 3880
7)	Type of applicat	tion: DECEASED TRANSFER	8)	Operating Licence Number: LGKZN0703001110
9)	Vehicle Type: M	INIBUS	10)	1 X 15 (SEATED) + 0 (STANDING)
11)	Region: UTHUN	GULU		
12.1	FROM OLD ESH	051587 - OLD ESHOWE TO EMPANGENIE (EKUPHUMU OWE,PICK AND DROPS EMHLALINI, ENKWALINI, KWA IA DROP PASSENGERS TO BOXER RANK RETURN DO	AQHAMUKA, MS	
12.2	22071T2207XJ10	0051588 - OLD ESHOWE (MEVAMHLOPHE) TO EMPANG	3ENI	
	BINGOMA, ESIPHETHWINI, ENQATHAYI,KWAMSWELI, KHELI,QHUBANDABA, MANKWANYANENI, DIPHINI, SUNDWINI, MEVAMHLOPHE DIRECT AND RETURN DOING PICK AND DROPS TO BOXER RANK EMPANGENI.			
12.3	22071T2207XJ10	051590 - OLD ESHOWE (NQOLENI) TO EMPANGENI		
		NGUBO, FASIMBA, KWAMTHEMBU, MNQADAYI, NOMN MPANGENI DIRECT AND RETURN AND DROP DOING T		NI, NGODINI, MAKHEHLE, NTSHELUNTSHELU, MNGAMPONDO TO
	ALTERNATIVE R	OUTE TO EMPANGENI.		
	TURN LEFT WEI	GHTMON, STRAIGHT ALONG BIYELA STREET, TURN F	RIGHT BRYNE S	TREET, DROP OFF PASSENGERS, BACK TO THE RANK.

		transport		GAZETTE
Q		Department:		LGKZNG22-2021-SEP
4		Transport Province of KwaZulu-Natal		REGION: ALL
1)	Application Nun	nber: APP0132846	2)	Gazette Number: LGKZNG22-2021-SEP
3)	Applicant: WB M ID NO. 58110655 Association: MC		4)	Applicant Address: HOUSE NO 90442 INANDA ROAD MOLWENI 3652
5)	Existing Licence ID NO. NOT APF	e Holder: NOT APPLICABLE PLICABLE	6)	Existing Licence Holder Address: NOT APPLICABLE
7)	Type of applicat	tion: NEW OPERATING LICENCE	8)	Operating Licence Number: NOTAVAILABLE
9)	Vehicle Type: M	INIBUS	10)	1 X 15 (SEATED) + 0 (STANDING)
11)	Region: DURBA	N WEST		
12.1	2206NE2206RK0	0047577 - HILLCREST TO PINETOWN.		
	RIGHT TO ANDE	RSON ROAD AND INTO ANDERSON ROAD TAXI RANK		T TO M13 AND TURN LEFT TO OLD MAIN ROAD AND THEN TURN TO HILLCREST TAXI RANK.
12.2	2206O52206LS00	0047579 - MOLWENI TO DURBAN.		
	AND PROCEED		H, INTO OLD DI	THEN TURN LEFT INTO M3 AND LEFT INTO N3 AT PARADISE VALLEY JTCH ROAD, TURN RIGHT INTO MARKET ROAD, RIGHT INTO ED INTO THE ALLOCATED TAXI RANK.
	RETURN.			
				EFT INTO WEST STREET, LEFT INTO RUSSEL STREET AND AXI RANK ALONG THE SAME ROUTE IN THE OPPOSITE DIRECTION.
12.3	2206O52206OY0	0047572 - MOLWENI TO HILLCREST.		
		I TAXI RANK TURN RIGHT TO INANDA ROAD AND TUR N BACK AT ASHLEY DRIVE TO HILLCREST TAXI RANK		AIN ROAD (1903) PROCEED TO A TAXI STOP NEAR BUS TOYOTA TO MOLWENI BY THE SAME ROUTE.
12.4	2206O52206OY0	0047578 - MOLWENI TO KLOOF.		
	KRANSKLOOF N			K ROAD AND TURN RIGHT INTO BRIDLE ROAD AND PROCEED PAST ROAD TURN RIGHT INTO OLD MAIN ROAD INTO VILLAGE
12.5	2206O52206PE0	0047575 - MOLWENI TO WATERFALL.		
				K RD AND THEN TURN RIGHT TO ROCK ROAD AND THEN TURN IX TO MOLWENI TAXI RANK ALONG THE SAME ROUTE.
12.6	2206OZ21004R0	0049197 - WYEBANK TO DURBAN.		
	FROM MOLWENI TAXI RANK PROCEED BY WYBANK ROAD, TURN LEFT INTO GLAMIS ROAD, CROSS TO SANDER ROAD, TURN LEFT INTO CONVENTRY AVENUE, TURN RIGHT INTO SHEPSTONE ROAD, TURN LEFT INTO OLD MAIN ROAD, TURN RIGHT INTO STAPLETON ROAD, LEFT INTO MAJ JOIN N3 TOWARDS DURBAN, LEFT INTO BEREA ROAD NORTH, PROCEED TO JOIN OLD DUTCH ROAD, RIGHT INTO MARKET ROAD, RIGHT INTO UNIVERSITY AVENUE, RIGHT INTO LANCERS LANE, RIGHT INTO WILLS ROAD AND RANK AT WILLS ROAD TAXI RANK. RETURN ALONG WARWICK AVENUE/MARKET ROAD, LEFT INTO WEST STREET, LEFT INTO RUSSEL STREET AND PROCEED DIRECTLY INTO WESTERN FREEWAY (NB)AND RETURN TO MOLWENT TAXI RANKALONG THE SAME ROUTE IN THE OPPOSITE DIRECTION.			
12.7	2206OZ2206PA0	0047581 - WYEBANK TO NEW GERMANY - PINETOWN	AND RETURN.	
	INTO WYEBANK INTO SHEPSTOI ROAD, RIGHT IN OLD MAIN ROAE INTO DEVON RO TURN AROUND ROAD TO REJOI ROAD TO REJOI ROAD, THEN PR	ROAD, AND TURN LEFT INTO GLAMIS ROAD, THEN C VE ROAD, RIGHT INTO BLASE ROAD AND TURN RIGHT ITO LENNER ROAD, LEFT INTO FALCON ROAD, RIGHT D, RIGHT INTO ESCOM ROAD, LEFT INTO SUFFERT ST DAD RIGHT INTO OPPENHEIMER STREET, RIGHT INTO ON HENWOOD ROAD TO REJOIN CHERRY ROAD, LEF N CROMPTON STREET ALONG CROMPTON STREET,	ROSS INTO SA TINTO CHELSE TINTO OTTO VO REET, RIGHT II DEVISS ROAD TINTO CHERR RIGHT INTO SO	RESCENT THEN TURN RIGHT INTO HILLTOP ROAD, TURN RIGHT NDER ROAD AND TURN LEFT INTO CONVENTRY AVENUE AND LEFT A AVENUE AND LEFT INTO ESCOM ROAD, LEFT VALLEY VIEW JEK ROAD, THEN PROCEED ON STAPLETON ROAD, RIGHT INTO NTO MASON STREET, RIGHT INTO OPPENHEIMER STREET, LEFT , LEFT INTO CHERRY ROAD, LEFT INTO HENWOOD ROAD AND Y ROAD, LEFT INTO CROMPTON STREET, RIGHT INTO HALIFAX XOTT ROAD, LEFT INTO MANORS ROAD, LEFT INTO GLENUGIE ANDERSON ROAD AND RANK AT ANDERSON ROAD TAXI RANK AND
12.8	2206OZ2206R40	0049196 - WYEBANK AND WESTMEAD.		
	INTO WYEBANK HILLCLIMB ROAI TURN LEFT INTO RIGHT INTO ALE	ROAD, PROCEED TO PIONEER ROAD, TURN LEFT IN D INTO GOODWOOD ROAD, PROCEED TO P.M.C. GRO D SUKUZA ROAD, TURN RIGHT INTO KYLAMI ROAD, TU	TO M13 AND RIG DUP AND RETU URN LEFT INTO TURN LEFT IN	BABA ROAD AND TURN BACK BY THE SAME ROAD AND TURN RIGHT GHT INTO RICHMOND ROAD, TURN RIGHT TO TRAFFORD ROAD, RN BY THE SAME ROUTE AND TURN RIGHT INTO HILLCLIMB ROAD, ICIRCUIT ROAD AND TURN LEFT INTO MALCOLM ROAD, TURN TO RICHMOND ROAD, CROSS INTO OLD MAIN ROAD AND TURN WYEBANK ALONG THE SAME ROUTE.

		transport Department: Transport Province of KwaZulu-Natal	GAZETTE LGKZNG22-2021-SEP REGION: ALL
12.9	2206OZ2206RK0	0047582 - WYEBANK TO PINETOWN.	
	AND TÜRN RIGH RIGHT INTO WY ROAD RIGHT ME PIRRIE CRESCE STREET,TURN F ROAD INTO AND	ANK TAXI RANK TURN LEFT TO CIRCLE DRIVE, PROCEED AND TURN RIGHT TO ORCHID IT INTO ALMOND AVENUE AND RIGHT INTO ALOE AVENUE AND LEFT INTO CHERRY ROA EBANK ROAD AND TURN RIGHT INTO THUTHUKA DRIVE AND LEFT INTO WYEBANK ROA JONI CRESCENT, LEFT UMUNGA ROAD, RIGHT WYBANK ROAD THEN TURN LEFT INTO G NT AND RIGHT INTO GLAMIS ROAD THEN TURN RIGHT INTO BOSSE STREET AND RIGHT INTO CAMPBELL ROAD WHICH BECOMES GLENUGIE ROAD AND TURN RIGHT INTO SERSON ROAD TAXI RANK AND RETURN BY THE SAME ROUTE TO WYBANK TAXI RANK.	AD,AND TURN RIGHT INTO CIRCLE DRIVE AND D,RIGHT INTO UMUNGA ROAD,LEFT UMUNGA IZAMIS ROAD AND TURN RIGHT INTO GORDON F INTO BOHMER ROAD CROSS INTO HIGH D KINGS ROAD AND LEFT INTO ANDERSON
	AND LEFT INTO BOSSE STREET INTO BEARE DR AND LEFT INTO	INK TAXI RANK TURN LEFT INTO UMUNGA ROAD, THEN TURN RIGHT INTO UMDONI CRES WYBANK ROAD AND RIGHT INTO THUTHUKA DRIVE AND LEFT INTO WYBANK ROAD, THE RIGHT INTO BOHMER ROAD THEN CROSS INTO HIGH SREET AND RIGHT INTO MANORS IVE, CROSS TO JOIN FAIRVIEW CRESCENT AND RIGHT INTO FERNLEIGH ROAD LEFT INT MANORS ROAD, TURN RIGHT INTO GLENUGIE ROAD AND TURN RIGHT INTO KINGS ROA AD TAXI RANK AND RETURN BY THE SAME ROUTE TO WYBANK TAXI RANK.	EN LEFT INTO GLAMIS ROAD, TURN RIGHT INTO S ROAD AND RIGHT INTO DOONE ROAD, LEFT TO TYRONE SPY, RIGHT INTO PADFIELD ROAD
	WYBANK ROAD, PROCEED INTO ROAD,LEFT INTO RIGHT INTO CHU INTO VILLAGE R	NK TAXI RANK TURN RIGHT INTO DAHLIA DRIVE, RIGHT INTO ZAMOKUHLE ROAD AND TI RIGHT INTO MARIEVALE DRIVE AND TURN RIGHT INTO KRANTZVIEW ROAD AND TURN I KLOOFLANDS ROAD AND LEFT INTO BUCKINGHAM ROAD AND LEFT INTO EMOLWENI R D DOUGLAS ROAD AND TURN LEFT INTO KLOOF FALLS ROAD AND RIGHT INTO IMPANG JRCH ROAD, PROCEED TO WILLINGDON AVENUE TURN RIGHT INTO PIONEER ROAD, PRO OAD LEFT INTO M13 AND TURN LEFT INTO OLD MAIN ROAD AND RIGHT INTO ANDERSO SAME ROUTE TO WYBANK TAXI RANK.	LEFT INTO EDWIN SWALES ROAD AND OAD AND RIGHT INTO DAN PIENAAR ELE ROAD, TURN LEFT INTO ABELIA ROAD AND OCEED INTO OLD MAIN ROAD,AND TURN LEFT
12.10	2206RK2206R40	0047571 - MOLWENI TO WESTMEAD.	
		I TAXI RANK TURN RIGHT TO INANDA RD. TURN LEFT OLD MAIN ROAD AND TURN LEFT . ROAD LEFT TO ALEXANDER ROAD, LEFT ALEXANDER ROAD AND RETURN BY THE SAME	
12.11	2206RK2206RK0	0047568 - MOLWENI TO PINETOWN	
		I TAXI RANK TURN RIGHT TO INANDA ROAD AND PROCEED PASS WATERFALL TO HILLC ROCEED AND TURN LEFT INTO OLD MAIN ROAD AND TURN RIGHT TO ANDERSON RD. IN	
12.12	2206RK2206RK0	0047569 - MOLWENI TO NEW GERMANY	
	ROAD IN PINETO	I TAXI RANK TURN RIGHT TO INANDA ROAD PROCEED TURN LEFT OLD MAIN RD. AND T DWN AND TURN LEFT TO GLENUGIE RD. AND THEN TURN RIGHT TO LAUTH ROAD AND T TONE RD. TO NEW GERMANY AND TURN AROUND AND RETURN BY THE SAME ROUTE.	

		transport Department: Transport Province of KwaZulu-Natal		GAZETTE LGKZNG22-2021-SEP REGION: ALL
1)	Application Num	1ber: APP0132853	2)	Gazette Number: LGKZNG22-2021-SEP
3)	Applicant: WM T ID NO. 77041052 Association: HIC		4)	Applicant Address: PO BOX 70 HIGHFLATS
5)	Existing Licence ID NO. NOT APP	Holder: NOT APPLICABLE	6)	3306 Existing Licence Holder Address: NOT APPLICABLE
7)	Type of applicat	ion: NEW OPERATING LICENCE	8)	Operating Licence Number: LGKZN0503000309
9)	Vehicle Type: MI	NIBUS TAXI	10)	1 X 9-16 (SEATED) + 0 (STANDING)
11)	Region: SISONK	Æ		
12.1		0048952 - HIGHFLATS TO HLOKOZI IS TAXI RANK INTO R612, TURN INTO AND ALONG P7	3 TO HLOKOZI T	TAXI BANK AND RETURN ALONG THE SAME ROUTE.
12.2	2100HE21004R10 FROM HIGHFLAT ALONG THE (M4) TAXI RANK AS F	0048948 - HIGHFLATS TO DURBAN IS TAXI RANK, TURN LEFT INTO F612 AND PROCEED) SOUTHERN FREEWAY, TURN LEFT INTO MOORE R OLLOWS:) TO PARK RYNI OAD AND PROC	E, LEFT INTO N2 AND PROCEED TO DURBAN, ENTERING DURBAN EED TO RANK100A IN SYDNEY ROAD AND RETURN TO HIGHFLATS
	THE OPPOSITE I	DIRECTION TO HIGHFLATS TAXI RANK.	MC DONALD R	OAD, RIGHT INTO GALE STREET AND PROCEED AS PER ROUTE1 IN
				RE ROAD, RIGHT INTO WARWICK AVENUE, LEFT INTO ETNA LANE THE SAME ROUTES TO HIGHFLATS.
12.3	FROM HIGH FLA RICHMOND AND ROAD, LEFT INT STREET, RIGHT	RETURN TO R56 AND PROCEED TO PIETERMARITZ O COMMERCIAL ROAD, RIGHT INTO LONGMARKET \$	BURG, ENTERIN STREET, LEFT IN	6 AND PROCEED TO PORT SHEPSTONE ROAD TAXI RANK IN IG PIETERMARITZBURG ALONG RICHMOND ROAD, ALEXANDRA ITO OLD MARKET TAXI RANK AND RETURN ALONG LONGMARKET OMMERCIAL ROAD AND RETURN TO HIGHFLATS ALONG THE SAME
12.4	FROM HIGHFLAT	0048950 - HIGHFLATS TO IXOPO IS TAXI RANK INTO ALONG F612 TO IXOPO, LEFT INT I RANK ALONG THE SAME ROUTE.	TO MAIN STREE	T TO THE IXOPO TAXI RANK IN MAIN STREET AND RETURN TO
12.5	2100HE22066O1	0048951 - HIGHFLATS TO UMZINTO		
	FROM HIGHFLAT	IS TAXI RANK, TURNS LEFT INTO P612 AND PROCEE	D TO UMZINTO	TAXI RANK AND RETURN ALONG THE SAME ROUTE.
12.6	2100HE22066V10	0048953 - HIGHFLATS TO ST FAITHS.		
		IS TAXI RANK TO ST FAITHS TAXI RANK ALONG 1887		

		transport Department: Transport Province of KwaZulu-Natal		GAZETTE LGKZNG22-2021-SEP REGION: ALL
1)	Application Num	nber: APP0132856	2)	Gazette Number: LGKZNG22-2021-SEP
3)	Applicant: NM G ID NO. 50082703 Association: GF		4)	Applicant Address: 3 TATHAM ROAD PRESTBURY PIETERMARITZBURG
5)	Existing Licence ID NO. NOT APP	B Holder: NOT APPLICABLE LICABLE	6)	3201 Existing Licence Holder Address: NOT APPLICABLE
7)	Type of applicat	ion: NEW OPERATING LICENCE	8)	Operating Licence Number: LGKZN0403001146
9) 11)	Vehicle Type: MI Region: UMGUN		10)	1 X 14 (SEATED) + 0 (STANDING)
12.1	22069M22068T00	0049291 - GRANGE / WESTGATE TO CITY TERMINAL - PMB		
	FROM GRANGE TERMINUS OFF WHITE AND TURNBULL ROAD INTO WHITE ROAD, RIGHT INTO JORDAN ROAD, RIGHT INTO CORBETT, LEFT INTO JEFFRIES ROAD, LEFT INTO WHITE ROAD, RIGHT INTO TRELAWNEY ROAD, LEFT INTO RICHMOND ROAD, INTO ALEXANDRA ROAD, LEFT INTO COLLEGE ROAD, INTO WEST STREET, RIGHT INTO LONGMARKET STREET, LEFT INTO RETIEF STREET, LEFT INTO CHURCH STREET, LEFT INTO OLD MARKET STREET TO CITY TERMINUS.			
		MINUS INTO CEMMERICIAL ROAD, RIGHT INTO LOOP STRE HMOND ROAD, RIGHT INTO TRELAWNEY ROAD, RIGHT INT		INTO WEST STREET, INTO COLLEGE, RIGHT INTO ALEXANDRA ROAD TO GRANGE TERMINUS.

	De Tra	partment: ansport ovince of KwaZulu-Natal		GAZETTE LGKZNG22-2021-SEP REGION: ALL
1)	Application Number:	APP0132867	2)	Gazette Number: LGKZNG22-2021-SEP
3)	Applicant: SB MZOLO ID NO. 650805569208 Association: BERGV		4)	Applicant Address: P.O BOX 397 BERGVILLE
				3350
5)	Existing Licence Hol ID NO. NOT APPLICA	der: NOT APPLICABLE \BLE	6)	Existing Licence Holder Address: NOT APPLICABLE
7)	Type of application:	NEW OPERATING LICENCE	8)	Operating Licence Number: LGKZN0303000401
9)	Vehicle Type: MINIBL	JS	10)	1 X 15 (SEATED) + 0 (STANDING)
11)	Region: UTHUKELA			
12.1	EMMAUSE TO BERGV	11 - EMMAUSE- BERGVILLE /ILLE, STRAIGHT WITH P394, TURN LEFT TO P10-2, T JRN TO THE SAME ROUTE.	URN LEFT	TO P11-1, TURN RIGHT TO WEST STREET, TURN LEFT TO BERVILLE
12.2	FROM BERGVILLE TA 1, TURN RIGHT INTO I			RAT STREET, TURN LEFT INTO WEST STREET, TURN LEFT INTO PI- URN RIGHT INTO ALBERT STREET, TURN RIGHT INTO ESTCOURT

	transport Department: Transport Province of KwaZulu-Natal		GAZETTE LGKZNG22-2021-SEP REGION: ALL
1)	Application Number: APP0132872	2)	Gazette Number: LGKZNG22-2021-SEP
3)	Applicant: TL NENE ID NO. 7504135762080 Association: KWANDENGEZI TAXI OWNERS ASSOCIATION	4)	Applicant Address: P.O. BOX35036 ZWELIBOMVU 3610
5)	Existing Licence Holder: NOT APPLICABLE ID NO. NOT APPLICABLE	6)	Existing Licence Holder Address: NOT APPLICABLE
7)	Type of application: NEW OPERATING LICENCE	8)	Operating Licence Number: NOTAVAILABLE
9)	Vehicle Type: MINIBUS	10)	1 X 15 (SEATED) + 0 (STANDING)
11)	Region: DURBAN WEST		
12.1	2206RK21004R00048106 - KWANDENGEZI TO DURBAN METRO FROM KWANDENGEZI TAXI RANK IN TOM-TOM ROAD, RIGHT INTO AN HIGHWAY IN AN EASTERLY DIRECTION AND PROCEED INTO GRIMSE AVENUE, INTO ALICE STREET, LEFT INTO LEOPOLD STREET AND PR GENERALLY ALONG THE SAME ROOUTE IN THE OPPOSITE DIRECTION 2.2 FROM KWANDENGEZI TAXI RANK IN TOM-TOM ROAD, RIGHT INTO LEFT INTO M1, PROCEED INTO AND ALONG RICHMOND ROAD TO TH WESTERN FREEWAY (EAST) INTO OLD DUTCH ROAD, INTO ALICE ST RUSSEL STREET, LEFT INTO LEOPOLD STREET AND PROCEED TO C ALONG THE SAME ROUTE IN THE OPPOSITE DIRECTION.	By Road, Into Oceed to Cai DN. D AND Along E ON-RAMP to Reet, Into So	SOUTH COAST ROAD, INTO M, INTO UMBILO ROAD, INTO WARWICK NNONGATE TAXI RANK, AND RETURN TO KWANDE-NGEZI TAXI RANH OLD RICHMOND ROAD (MIB18 WHICH BECOMES MR468), TURN D THE N8, TURN RIGHT ONTO THE N3 AND PROCEED ALONG THE JUDIERS' WAY, RIGHT INTO QUEEN STREET, INTO PINE STREET, INT
12.2	2206RK2206RK00048105 - KWANDENGEZI TO PINETOWN FROM KWANDENGEZI TAXI RANK IN TOM-TOM ROAD, RIGHT INTO AN INTO THE M1, PROCEED INTO AND ALONG RICHMOND ROAD, INTO V TURN RIGHT INTO ANDERSON STREET TAXI RANK IN PINETOWN, AN KWANDENGEZI TO NEW GERMANY AND RETURN: FROM KWANDENG ROAD, TURN LEFT INTO THE M1, PROCEED INTO AND ALONG RICHM SHEPSTONE ROAD (M32), INTO ESTON ROAD AND PROCEED TO ANE ROAD, OLD MAIN ROAD INTO ANDERSON STREET AND RETURN TO H	VESTMEAD ANI ID RETURN TO GEZI TAXI RANK IOND ROAD, IN DERSON STREE	D BACK INTO RICHMOND ROAD, INTO AND ALONG ÓLD MAIN ROAD, KWANDENGEZI TAXI RANK AND RETURN USING THE SAME ROUTE. (IN TOM-TOM ROAD, RIGHT INTO AND ALONG OLD RICHMOND TO AND ALONG OLD MAIN ROAD, INTO CROMPTON STREET, INTO ET TAXI RANK ALONG CROMPTON STREET, LAUTH ROAD, GLENUGIE

		transport Department: Transport Province of KwaZulu-Natal		GAZETTE LGKZNG22-2021-SEP REGION: ALL
1)	Application Nur	nber: APP0132875	2)	Gazette Number: LGKZNG22-2021-SEP
3)	Applicant: DM N ID NO. 66022454 Association: KV		4)	Applicant Address: P.O. BOX378 RICHMOND 3780
5)	Existing Licence ID NO. NOT APP	e Holder: NOT APPLICABLE PLICABLE	6)	Existing Licence Holder Address: NOT APPLICABLE
7)	Type of applicat	tion: NEW OPERATING LICENCE	8)	Operating Licence Number: NOTAVAILABLE
9)	Vehicle Type: M	INIBUS	10)	1 X 15 (SEATED) + 0 (STANDING)
11)	Region: DURBA	N WEST		
12.1	1 2206RK21004R00048106 - KWANDENGEZI TO DURBAN METRO FROM KWANDENGEZI TAXI RANK IN TOM-TOM ROAD, RIGHT INTO AND ALONG OLD MAIN ROAD, INTO THE M WHICH BEBOMCES HIGGINSON HIGHWAY IN AN EASTERLY DIRECTION AND PROCEED INTO GRIMSBY ROAD, INTO SOUTH COAST ROAD, INTO MY, INTO UMBILO ROAD, INTO WARWICK AVENUE, INTO ALICE STREET, LEFT INTO LEOPOLD STREET AND PROCEED TO CANNONGATE TAXI RANK, AND RETURN TO KWANDE-NGEZI TAXI RANK GENERALLY ALONG THE SAME ROOUTE IN THE OPPOSITE DIRECTION. 2.2 FROM KWANDENGEZI TAXI RANK IN TOM-TOM ROAD, RIGHT INTO AND ALONG OLD RICHMOND ROAD (MB18 WHICH BECOMES MR468), TURN LEFT INTO MI, PROCEED INTO ALONG RICHMOND ROAD TO THE ON-RAMP TO THE NS, TURN RIGHT ONTO THE NS AND PROCEED ALONG THE WESTERN FREEWAY (EAST) INTO OLD DUTCH ROAD, INTO ALICE STREET, INTO SOLDIERS' WAY, RIGHT INTO QUEEN STREET, INTO PINE STREET, INTI RUSSEL STREET, LEFT INTO LEOPOLD STREET AND PROCEED TO CANNONGATE TAXI RANK, AND RETURN TO KWANDE-NGEZI TAXI RANK GENERALL' ALONG THE SAME ROUTE IN THE OPPOSITE DIRECTION.			
12.2	FROM KWANDE INTO THE M1, PI TURN RIGHT IN KWANDENGEZI ROAD, TURN LE SHEPSTONE RC	ROCEED INTO AND ALONG RICHMOND ROAD, INTO V TO ANDERSON STREET TAXI RANK IN PINETOWN, AN TO NEW GERMANY AND RETURN: FROM KWANDENG FT INTO THE M1, PROCEED INTO AND ALONG RICHM	WESTMEAD ANI ND RETURN TO GEZI TAXI RANK 10ND ROAD, IN DERSON STREE	D RICHMOND ROAD (MR518 WHICH BECOMES MR468), TURN LEFT D BACK INTO RICHMOND ROAD, INTO AND ALONG OLD MAIN ROAD, KWANDENGEZI TAXI RANK AND RETURN USING THE SAME ROUTE. (IN TOM-TOM ROAD, RIGHT INTO AND ALONG OLD RICHMOND TO AND ALONG OLD MAIN ROAD, INTO CROMPTON STREET, INTO ET TAXI RANK JUSING CROMPTON STREET, LAUTH ROAD, GLENUGIE ITAXI RANK JUSING THE SAME ROLITE

		transport Department: Transport Province of KwaZulu-Natal		GAZETTE LGKZNG22-2021-SEP REGION: ALL
1)	Application Num	ber: APP0132887	2)	Gazette Number: LGKZNG22-2021-SEP
3)	Applicant: NE NG ID NO. 71121756 Association: CA		4)	Applicant Address: 1649 NTUZUMA NTUZUMA 4360
5)	Existing Licence ID NO. NOT APP	Holder: NOT APPLICABLE LICABLE	6)	Existing Licence Holder Address: NOT APPLICABLE
7)	Type of applicat	ion: NEW OPERATING LICENCE	8)	Operating Licence Number: NOTAVAILABLE
9)	Vehicle Type: MI	NIBUS	10)	1 X 14 (SEATED) + 0 (STANDING)
11)	Region: DURBA	N CENTRAL		
12.1	INBOUND: FROM MANOR,INTO OV ROAD,RIGHT INT AVENUE / OLD D OUTBOUND: FRO CANONGATE RO ROAD,INTO OWE	VEN AVENUE,INTO BIDSTONE ROAD,RIGHT INTO JAN S O MARKET ROAD,RIGHT INTO LEOPOLD STREET,RIGH UTCH ROAD TAXI RANK AND RETURN AS FOLLOWS. DM WARWICK AVENUE / OLD DUTCH ROAD TAXI RANK AD,INTO THE WESTERN FREEWAY (NB) INTO BEREA R	RIGHT INTO ARY	NTO CROMPTON ROAD INTO MOLVER ROAD,LEFT INTO CATO VAY (M3),INTO BEREA ROAD NORTH,INTO OLD DUTCH WICK AVENUE AND PROCEED TURNING LEFT INTO WARWICK ALICE STREET RIGHT INTO MARKET ROAD,RIGHT INTO LEFT INTO JAN SMUTS HIGHWAY (M13) LEFT INTO BIDSTONE LEFT INTO CROMPTON ROAD,LEFT INTO GRAMMAR ROAD AND

		transport Department: Transport Province of KwaZulu-Natal		GAZETTE LGKZNG22-2021-SEP REGION: ALL
1)	Application Nun	nber: APP0132888	2)	Gazette Number: LGKZNG22-2021-SEP
3)	Applicant: BN N ID NO. 49041254 Association: BH		4)	Applicant Address: BB723 UMLAZI TOWNSHIP UMLAZI KWA-ZULU NATAL 4066
5)	Existing Licence ID NO. NOT APF	e Holder: NOT APPLICABLE LICABLE	6)	Existing Licence Holder Address: NOT APPLICABLE
7)	Type of applicat	ion: NEW OPERATING LICENCE	8)	Operating Licence Number: LGKZN1203000657
9)	Vehicle Type: M	INIBUS	10)	1 X 14 (SEATED) + 0 (STANDING)
11)	Region: NINGIZ	MU 2		
12.1	.1 2206PX2209WC00049169 - SECTION CC TO ISIPINGO / PROSPECTON FROM CC SECTION TAXI RANK INTO SOUTH SPINAL ROAD, LEFT INTO2104, LEFT INTO 2103 AND PROCEED TO M.R. 60 AND TURN LEFT INTO AND ALONG UMBUMBULU ROAD (M 35) AND PROCEED TO ISIPINGO OR PROSPECTON AS PER ROUTES 6.1 OR 6.2 AND RETURN ALONG THE SAME ROUTE IN REVERSE.			
12.2	2206PY238V1A00049170 - UMLAZI SECTIONAA TO ISIPINGO / PROSPECTON FROM AA SECTION TAXI RANK INTO DINIZULU GROOVE, RIGHT INTO BHUBESI LANE, RIGHT INTO DINGANE AVENUE, RIGHT INTO NGWENYA GROOVE, LEFT INTO BOYI SIMELANE AVENUE, LEFT INTO MPONGELE LANE AND PROCEED TO SIMELANE DRIVE. ENTER SOUTH SPINAL ROAD, LEFT INTO2104, LEFT INTO 2103 TO MR 60 AND LEFT INTO UMBUMBULU ROAD (M 35) AND PROCEED AS PER ROUTE NO 1.			
12.3	FROM M 35, LEF)0049171 - UMLAZI SECTIONAA TO ISIPINGO T INTO OLD MAIN ROAD, LEFT INTO ALEXANDRA AVENUE, F i THE SAME ROUTE IN REVERSE.	RIGHT IN	TO THOMAS AVENUE AND PROCEED TO ISIPINGO TAXI RANK C ANI
12.4	TO PROSPECTO PROSPECTON F	00049173 - UMLAZI SECTIONZ TO PROSPECTON N PROCEED FROM M 35, LEFT INTO OLD MAIN ROAD, RIGH IOAD RIGHT INTO AVENUE EAST, RETURN AND TURN RIGH AND PROCEED INTO OLD MAIN ROAD AND PROCEED TO UM	t into p	ROSPECTON ROAD AND PROCEED, LEFT INTO WILCOX ROAD, INTO
12.5	FROM M35, LEF	RETURN AND TURN RIGHT INTO PROSPECTON ROAD AND F	JOINER F PROCEE	ROAD AND PROCEED INTO PROSPECTON ROAD, RIGHT INTO D, INTO OLD MAIN ROAD AND PROCEED TO UMLAZI AS PER THE
12.6	2206QB2209WC	00049174 - UMLAZI SECTIONZ TO DURBAN.		
	ROAD CONTINU OF MOORE ROA	E TO WILCOX ROAD TURN RIGHT OF PROSPECTION ROAD	TURN LE AT CITY	ND M.R 60 TURN LEFT PF OLD MAIN ROAD ENTERED TO JEFFELS FT OF N2 CONTINUE TO M4 (INKOSI ALBERT LUTHULI), GOES LEFT MARKET ENTER WITH RIGHT OF WEST STREET ALIGHT ONLY, TUR QUEEN STREET AT THE RANK (RANK104).
	UMBILO ROAD / THE ABOVE ROU IN M4 (INKOSI AI RIGHT WITHQUE	SARMA ROAD, EDWIN SWALES, RIGHT OF SOUTH COAST R JTE WHICH GOES TO UMLAZI. LBERT LUTHULI) TURN RIGHT OF WEST STREET, TURN LEF	OAD, LE T OF RU TO QUE	REET, LEFT OF MARKET ROAD INTO WILLIAMS/ SYDNEY ROAD, FT OF HIMALAYAS ROARD, RIGHT OF M4 INTO N2 CONTINUE WITH SSELS STREET, TURN RIGHT TO VICTORIA STREET, AND TURN EN STREET AND TURN LEFT OF GREY STREET AND TURN RIGHT OI
	AND CONTINUE			DAD STREET TURN RIGHT OF SMITH STREET CONTINUED TO M4, RIGHT OF PROSPECTON ROAD, CONTINUE WITH LEFT OF WILCOX
		IT OF UMBUMBULULU ROAD (M35) AND GOES TO UMLAZI. IF T TURN RIGHT OF BROAD STREET AND WE RETURN BACK /		RT AT DEVIS LANE TAXI RANK WE TURN LEFT AND GOES TO ENTIONED ABOVE.

		transport Department: Transport Province of KwaZulu-Natal		GAZETTE LGKZNG22-2021-SEP REGION: ALL
	SAME SAME			
1)	Application Nun	nber: APP0132905	2)	Gazette Number: LGKZNG22-2021-SEP
3)	Applicant: ZF KI ID NO. 74011005 Association: MF		4)	Applicant Address: H911 MPUMALANGA T/SHIP HAMMARSDALE KZN KWA-ZULU NATAL 3700
5)	Existing Licence ID NO. NOT APF	e Holder: NOT APPLICABLE PLICABLE	6)	Existing Licence Holder Address: NOT APPLICABLE
7)	Type of applicat	ion: NEW OPERATING LICENCE	8)	Operating Licence Number: LGKZN1503000890
9)	Vehicle Type: M	INIBUS	10)	1 X 13 (SEATED) + 0 (STANDING)
11)	Region: DURBA	N WEST		
12.1	22065P22065Q00	0052034 - MPUMALANGA TAXI RANK TO CATO RIDGE AND A	BBATOI	3.
	FROM MPUMALANGA TAXI RANK – MEYIWA MAIN ROAD, TURN LEFT 2011 STREET, TURN RIGHT 74095 STREET, TURN LEFT P385 BECOMING R103/P1-3, TURN LEFT P423 / EDDY HAGAN, DRIVE INTO CATO RIDGE ABBATTOIR TAXI RANK AND RETURN BACK ON THE SAME ROUTE.			
12.2	22065P22065F10	0052033 - MPUMALANGA – CAMPERDOWN.		
	INBOUND: FROM MPUMALANGA. ROUTE: P385, N3, P418, CHURCH STREET, VR PLANK SQUARE TO CAMPERDOWN TAXI RANK- ADJACENT TO CAMPERDOWN STATION (KPC0021).			
	ROUTE: VR PLA	OM CAMPERDOWN TAXI RANK – ADJACENT TO CAMPERDO NK SQUARE, SHEPSTONE, BISHOP, P418, N3, P385 TO MPU!		
12.3	22065P22065P00	0052035 - MPUMALANGA TAXI RANK TO UMLAAS ROAD.		
	P385, TURN LEF			FURN LEFT2011 STREET, TURN RIGHT 74095 STREET, TURN LEFT
	MEYIWA MAIN R	IOAD.		DGE OFF-RAMP- JOIN R103, TURN RIGHT GEORGEDALE ROAD,
12.4		RDOWN, CATO RIDGE, GEORGEDALE DESTINATION MPUM 2052040 - MPUMALANGA TAXI RANK TO MATATIELE.	ALANGA	TOWNSHIP (ALL SECTIONS INCLUDING EMALANGENI).
12.4	INBOUND: FROM PIETERMARITZE	/I MPUMALANGA TAXI RANK, TURN RIGHT TO MEYIWA ROAI BURG, AND TURN OFF TO R56 UMLAAS ROAD.		LEFT TO GEORGEDALE ROAD, JOIN R 03, N3 TO KET STREET, STATION ROAD, INTO MATATIELE TAXI RANK.
		OM MATATIELE TAXI RANK, STATION ROAD, MARKET ROAD S ROAD, CAMPERDOWN, CATO RIDGE GEORGEDALE TO M		
12.5	22065K2206R400	0052047 - MPUMALANGA TO WESTMEAD.		
	PASS MARIANHI	LL TOLL PLAZA, LEFT RICHMOND ROAD, LEFT WESTMEAD	ROAD, L	TURN RIGHT 74095 STREET, TURN RIGHT P385, TURN RIGHT N3, EFT ALEXANDER ROAD, RIGHT TRAFFORD ROAD, LEFT RICHMOND AND RETURN BACK ON THE SAME ROUTE TO ALL UNITS WITHIN
12.6	22065K2206LS00	0052048 - MPUMALANGA TAXI RANK TO DURBAN.		
	FROM MPUMALANGA TAXI RANK ON MEYIWA MAIN ROAD, TURN LEFT2011 STREET, TURN RIGHT 74095 STREET, TURN RIGHT P385, TURN RIGHT N3, PASS MARRIANHILL TOLL PLAZA, OR N3, LEFT M13, LEFT OLD MAIN ROAD PINETOWN, RIGHT STAPLETON ROAD, LEFT M13, LEFT N3, TURN LEFT INTO BEREA ROAD NORTH, RIGHT INTO BEREA ROAD, INTO WEST STREET, LEFT TURN RUSSELL STREET AND RANK AT THE INTERSECTION OF RUSSELL STREET AND PINE STREET.			
	ALTERNATIVE R	OUTE.		
	SMITH STREET,	OAD NORTH, INTO OLD DUTCH ROAD, INTO ALICE STREET, RIGHT TURN RUSSELL STREET AND PROCEED TO RANK A 'URN INTO N3, FROM THE N3 DRIVE BACKWARDS ON THE S	S ABOVE	IGHT INTO GREY STREET, BECOMING BROAD STREET, RIGHT TURN 5, RETURN TRIP- FROM RANK AT THE INTERSECTION OF PINE JTE AS THE FORWARD TRIP.

			~ ·
M		transport	GAZETTE
Sh		Department: Transport	LGKZNG22-2021-SEP
	Markener Bannie	Province of KwaZulu-Natal	REGION: ALL
12.7	22065P22068T10	052032 - MPUMALANGA - PIETERMARITZBURG (VIA CHURCH STREET).	
	INBOUND: FROM CHURCH, MASU	1 MPUMALANGA, P385, N3, N3/P338 (UMLAAS ROAD) INTERCHANGE, N3, MARKET ROAD KWANA (EAST), BOOM STREET TO BOOM / RETIEF TAXI TERMINAL (KP@013).	INTERCHANGE, N3, BHAMBATHA (GREYTOWN),
		OM BOOM / TAXI TERMINAL (KPC0013), BOOM STREET, MASUKWANA STREET (EAST), EC HANGE, N3, P385.	CHO ROAD, ORTHMANN, NB, N3/P338 (UMLAAS
	ALTERNATIVE-	INBOUND	
		18, CHURCH STREET, VR PLANK SQUARE (CAMPERDOWN TAXI RANK KPX021, VR PLAN ROAD) INTERCHANGE, N3, MARKET ROAD INTERCHANGE, N3, BHAMBATHA (GREYTOWN	
	(B) P385, N3, P41 P338 (UMLAAS F	18, CHURCH STREET, VR PLANK SQUARE (CAMPERDOWN TAXI RANK KPX0021), VR PLA ROAD), INTERCHANGE, N3, MARKET ROAD INTERCHANGE, N3, ARMITAGE, CHATTERTON STREET, PINE STREET, BOOM STREET.	
	ALTERNATIVE-	OUTBOUND,	
		ET, MASUKWANA (EAST), ECHO, ORTHMANN, №, N3 / P338 (UMLAAS ROAD) INTERCHAN STONE, BISHOP, P418, N3, P385.	GE, P418, CHURCH STREET, VR PLANK
		ROAD, OFF-RAMP TO MARKET ROAD, ON-RAMP, ONLY OFFLOADING OF PASSENGERS	IS PERMITTED. THE LOADING OF PASSENGERS
12.8	22065P22065P00	0052043 - MPUMALANGA TO HAMMERSDALE	
	TURN KELY ROA	MPUMALANGA TAXI RANK ON MEYIWA MAIN ROAD, TURN LEFT2011 STREET, TURN RIG AD, TURN LEFT ANDERSON ROAD ELANGENI INDUSTRIES AND RETURN BACK ON THE S INCLUDING EMALANGENI)	GHT74095 STREET, TURN RIGHT P385, RIGHT SAME ROUTE TO ALL UNITS WITHIN
12.9	22065P2206RK00	0052046 - MPUMALANGA TAXI RANK TO PINETOWN.	
	LEFT M13, PASS	ALANGA TAXI RANK ON MEYIWA MAIN ROAD, TURN LEFT2011 STREET, TURN RIGHT7403 EVERTON, MAYTIME STORES, KLOOF, LEFT TURN OLD MAIN ROAD, RIGHT ANDERSON ET BUS RANK AND RETURN BACK ON THE SAME ROUTE TO ALL UNITS WITHIN MPUMAI	I ROAD, LEFT TURN STANFIELD LANE, RIGHT
12.10	MPUMALANGA T	AXI RANK TO EMALANGENI	
	SHEZI STREET, TO P385. PICK A	ANGA TAXI RANK (KWAMCOYI) TO3001 STREET PICK UP PASSENGERS, RIGHT TO MEYI PICK UP PASSENGERS, RIGHT TO MEYIWA STREET, LEFT TO SHEZI MAIN ROAD, PICK A N DROP, RIGHT TO BUCK MAN BOULEVARD, PICK AND DROP, RIGHT TO LUBEX ROAD, SI BECOMES MEYIWA ROAD, PICK AND DROP INTO MPUMALANGA TAXI RANK(KWAMCC	ND DROP PASSENGERS, RIGHT TØ4085IGHT PICK AND DROP, RIGHT TO SIBISI ROAD, PICK
12.11	MPUMALANGA T	TAXI RANK TO HILLCREST	
	RIGHT TO MEYIN AND DROP PASS P385, PICK UP P RIGHT TO OLD M HILLCREST TAX	ANGA TAXI RANK (KWAMCOYI), TO3001 STREET, PICK AND DROP, PASSENGERS, RIGHT WA ROAD, PICK AND DROP PASSENGERS, LEFT TO SHEZI STREET, PICK AND DROP PAS SENGERS, LEFT TO SHEZI STREET, PICK AND DROP PASSENGERS, RIGHT TO/4085 STR ASSENGERS, JOIN NG (NO PICKING UP OF PASSENGERS), LEFT TO MI3, OFF-RAMP AND MAIN ROAD, DROP OFF PASSENGERS ON OLD MAIN ROAD, LEFT TO INANDA ROAD, DRO I RANK AND RETURN ON THE SAME ROUTE.	SSENGERS, RIGHT TO MEYIWA STREET, PICK REET, PICK AND DROP PASSENGERS, RIGHT TO D TURN LEFT KASSIER ROAD ROAD(M46),
12.12	MPUMALANGA T	AXI RANK TO MPUMALANGA MALL	
	SHEZI MAIN ROA	ANGA TAXI RANK (KWAMCOYI), TO3001 STREET, PICK UP PASSENGERS, RIGHT TO MEY AD, PICK UP PASSENGERS, RIGHT TO 74095 STREET, PICK UP PASSENGERS, RIGHT TO MARSDALE MALL AND RETURN ON THE SAME ROUTE TO MPUMALANGA TAXI RANK (KW	KUNENE STREET, PICK UP PASSENGERS,
12.13	MPUMALANGA T	AXI RANK TO MLABA VILLAGE	
	PASSENGERS, F	ANGA TAXI RANK (KWAMCOYI), TO3001 STREET, PICK UP PASSENGERS, RIGHT TO MEY RIGHT TO 74095 STREET, PICK AND DROP PASSENGERS, CROSS R85 HEADING MLABA RETURN BACK AT SINENZUZO PRIMARY SCHOOL TO MPUMALANGA TAXI RANK ON THE	VILLAGE MAIN ROAD, PICK AND DROP

		transport Department: Transport Province of KwaZulu-Natal		GAZETTE LGKZNG22-2021-SEP REGION: ALL
1)	Application Nun	nber: APP0132912	2)	Gazette Number: LGKZNG22-2021-SEP
3)	Applicant: OT M ID NO. 70121007 Association: NC	702081	4)	Applicant Address: P.O BOX 436 NQUTHU 3135
5)	Existing Licence ID NO. NOT APF	e Holder: NOT APPLICABLE PLICABLE	6)	Existing Licence Holder Address: NOT APPLICABLE
7)	Type of applicat	ion: NEW OPERATING LICENCE	8)	Operating Licence Number: NOTAVAILABLE
9)	Vehicle Type: M	INIBUS	10)	1 X 15 (SEATED) + 0 (STANDING)
11)	Region: UTHUK	ELA		
12.1	I KZPRERC2843972 - SCHOLARS AND THEIR PERSONAL EFFECTS: MADULADULA AREA TO HLUBI HIGH SCHOOL FROM MADULADULA AREA NEXT TO MADULADULA PRIMARY SCHOOL WHERE THE VEHICLE PARKS6:30 AM DRIVING OUT AND TURN LEFT TO DI297 ROAD IN HALF A KILOMETRE TURN LEFT TO POTSOANA ROUTES DRIVING STRAIGHT TILL I TURN RIGHT TO MGUDLULU ROUTES AND DRIVING STRAIGHT, IN TWO KILOMETRES I START TO PICK LEARNERS TWELVE OF THEM STANDING TOGETHER AND I DRIVE BACK TO THE FORWARD ROUTE AT THE MGUDLU CORNER IN PATSOANA ROUTE, I PICK UP ONE LEARNER AND IN A KILOMETRE DRIVING STRAIGHT PICK UP TWO LEARNERS AND DRIVE STRAIGHT TO FORWARD ROUTE AND PASSING THROUGH TO MAIN ROAD TURN LEFT TO HLUBI HIGH SCHOOL DROP ALL LEARNERS IN THE PREMISES OF THE SCHOOL. PARK THE VEHICLE WAITING FOR SCHOOL OUT. AFTER SCHOOL PICK UP ALL LEARNERS TO DROP THEM IN THEIR RESIDINGS IN PATSOANA AREA.			

		transport Department: Transport Province of KwaZulu-Natal		GAZETTE LGKZNG22-2021-SEP REGION: ALL
1)	Application Nur	nber: APP0132913	2)	Gazette Number: LGKZNG22-2021-SEP
3)	Applicant: TS M ID NO. 66111953 Association: KV		4)	Applicant Address: Q64 UMDLEBE ROAD UMLAZI KWAZULU NATAL
5)	Existing Licence ID NO. NOT APP	e Holder: NOT APPLICABLE PLICABLE	6)	4066 Existing Licence Holder Address: NOT APPLICABLE
7)	Type of applicat	tion: NEW OPERATING LICENCE	8)	Operating Licence Number: NOTAVAILABLE
9)	Vehicle Type: M	INIBUS	10)	1 X 13 (SEATED) + 0 (STANDING)
11)	Region: NINGIZ	MU 2		
12.1	1 2206QB21004R00049765 - UMLAZI SECTION Z TO DURBAN METRO FROM Z RANK, JOIN SPINAL ROAD, TURN RIGHT INTO SIMELNANE ROAD, TURN RIGHT INTO DINIZULU GROVE, TURN RIGHT INTO BHUBESI PLACE AA, TURN RIGHT INTO NGWENYA GROVE, TURN RIGHT INTO BOYI SIMELANE AVENUE, LEFT INTO MUGABE ROAD, LEFT INTO SOUTH SPINAL ROAD AND PROCEED AS PER ROUTE 5.			
12.2	2206QB21004R0	0049766 - UMLAZI SECTION Z TO DURBAN METRO		
	SECTION, SOUT	Ή SPINAL ROAD, TURN INTO BHAMBATHA STREET, TURN I E LN, TURN RIGHT INTO MAFUKUZELA STREET, TURN LEFT	NTO SHA INTO MS	AA AND RETURN RIGHT INTO SOUTH SPINAL ROAD TO CC KA CIRCLE (BB). TURN RIGHT INTO BHAMBATHA STREET, TURN QHOBOZA CRESCENT, TURN LEFT INTO MNYANDU ROAD, TURN LEFT INTO SOUTH SPINAL ROAD AND PROCEED AND PROCEED AS
12.3	2206QB21004R0	0049767 - UMLAZI SECTION Z TO DURBAN METRO		
	RIGHT INTO 107 INTO MR60, RIG	159, RIGHT INTO SOUTH SPINAL ROAD, TURN INTO (MR60),	UMBUM	AD 2474 AND RETURN ALONG ROAD 2456, RIGHT INTO ROAD 2403, BULU ROAD TO Y SECTION PHILANI AREA AND RETURN, TURN LEFT T INTO MAYIBUYE DRIVE, TURN LEFT INTO GUM TREE CRESCENT,
12.4	2206QB21004R0	0049768 - UMLAZI SECTION Z TO DURBAN METRO		
	FROM Z RANK J BANANA ROAD, PROCEED AS P	LEFT JOIN UMDLEBE ROAD, RIGHT INTO ROAD 1603 INTO I	rn Right Road 170	INTO ROAD1603, TURN RIGHT INTO UMDLEBE ROAD, RIGHT INTO 33, 1702, UNIT 17, TURN RIGHT, JOIN MANGOSUTHU HIGHWAY AND
12.5	2206QB21004R0	0049769 - UMLAZI SECTION Z TO DURBAN METRO		
	ROAD, TURN RI TURN LEFT INT JOIN M4 FREEW	GHT INTO ROAD 2403, INTO MAYIBUYE STREET, TURN LEF O ROAD 421 AND JOIN MANGOSUTHU HIGHWAY, V ROBOT,	T INTO PH PASS EZ RN LEFT I	ENZANGAKHONA CLOSE AND RETURN RIGHT INTO SOUTH SPINAL HAMBILI ROAD, P SECTION, TURN RIGHT INTO MAYIBUYE DRIVE, IMBUZINI, PASS MSHIYENI HOSPITAL, PASS REUNION, JOIN 50 0, NTO FIELD STREET, TURN LEFT INTO PINE STREET, ALONG N REVERSE.
	ROAD, RIGHT IN INTO SARNIA RO	ITOMANGOSUTHU HIGHWAY TO SOUTH COAST ROAD PAS	S WEMA,	GHT INTO ROAD1603, INTOEPHRAIM MDALA INTO MAPHUMULO MOBENI, CLAIRWOOD, LEFT INTO EDWIN SWALES VCDRIVE RIGHT RWICK AVENUE, RIGHT INTO ALICE STREET, RIGHT INTO MARKET
				ING LEFT INTO EZIMBUZINI TAXI RANK OR PROCEED JOINING OLD OSI ALBERTLUTHULI FREEWAY AND PROCEED TO RANK101/50.
	HIGHWAY INTO		LBERT LL	SPITAL AND TURNING LEFT INTO AN ONRAMP TO MANGOSUTHU ITHULI FREEWAY). LEFT INTO MOORE ROAD OFF RAMP INTO ROCEED TO RANKI01/50 ON MARKET ROAD.
	ALTERNATIVE			
	ROAD, INTO LEO		CE STREE	RACE, RIGHT INTO STANGER STREET, LEFT INTO ORDNANCE ET, RIGHT INTO MARKET ROAD AND PROCEED TO RANK01/50 ON SE.
				I INTO ALICE STREET, RIGHT INTO GREYSTREET, RIGHT INTO ANK101 AND RETURN SUBSTANTIALLY ALONG THE SAME ROUTE IN

	t t	ransport		GAZETTE
0		epartment:		LGKZNG22-2021-SEP
	Tr	ansport		
	PI	rovince of KwaZulu-Natal		REGION: ALL
1)	Application Number	r: APP0132915	2)	Gazette Number: LGKZNG22-2021-SEP
3)	Applicant: TF MTHE ID NO. 57062753910 Association: ESIKH		4)	Applicant Address: P O BOX 9611 ESIKHAWINI
5)	Existing Licence Ho ID NO. 58121554770	older: BC NGQULUNGA 089	6)	3887 Existing Licence Holder Address: P O BOX 803 ESIKHAWINI 3887
7)	Type of application	NORMAL TRANSFER	8)	Operating Licence Number: LGKZN0703001510
9)	Vehicle Type: MINIB	BUS	10)	1 X 15 (SEATED) + 0 (STANDING)
11)	Region: UTHUNGUI	LU		
12.1	2207YW220B8L00179	9114 - ESIKHAWINI TO KWADLANGEZWA.		
	ACROSS P2 (NGOYE (POST OFFICE) PICK ROUTE DEPARTING ROAD R102 TO ESIK	E ROAD) AND STRAIGHT INTO D361 AND THERE AFTER T KING UP PASSENGERS AT KWADLANGEZWA TAXI RANK KWADLANGEZWA TAXI RANK TO POST OFFICE, MFUND HAWINI TAXI RANK SITUATED AT MTHOMBENI ROAD DF	URNING AND RE O STRE OP OFF	THE ROBOTS AND CARRYING STRAIGHT DI567 AND STRAIGHT & RIGHT TO UNGOYE UNIVERSITY, KWADLANGEZWA TAXI RANK TURN ALONG THE SAME ROUTE IN RESPECT OF ETA AND THE IET, PICK UP, AND DROP OFF PASSENGERS, STRAIGHT TO CROSS AND PICK UP, PASSENGERS AT ESIKHAWINI TAXI RANK AND KTA SHALL EXACTLY BE SIMILAR AS THAT OF ETA BY DEFINITION.
12.2	2207YW2207W30005	0655 - ESIKHAWINI (MPEMBENI) TO RICHARDS BAY		
	MPEMBENI (LEXON	TEA ROOM), TURN BACK ALONG D887, STRAIGHT DÓWN EFT INTO WEST CENTRAL ARTERIAL, CARRY STRAIGHT	THE B1	RAIGHT ACROSS MDLEBE MPUMA ROBOTS ALONG B 87 TO 10 (P106), PAST MADLANKALA, TURN RIGHT INTO R34 (JOHN ROSS LION BOULEVARD, THEN LEFT INTO TAXI CITY RANK RICHARDSBAY
12.3	2207YW2207W30005	0647 - ESIKHAWINI TO RICHARDSBAY		
	DOWN THE B10 (P10	II TAXI RANK, TURN LEFT INTO MTHOMBONI ROAD, RIGH 16), PAST MADLANKALA, TURN RIGHT INTO R34 (JOHN R0 LEVARD, THEN TURN LEFT INTO TAXI CITY RANK RICHAI	DSS PA	MDLEBE MPUMA (EAST), INTO MELONI (R06). CARRY STRAIGHT RKWAY), TURN LEFT WEST CENTRAL ARTERIAL CARRY STRAIGHT (, RETURN ALONG THE SAME ROUTE.
12.4	2207YW2207XJ00050	0654 - ESIKHAWINI TO EMPANGENI LOT 63		
	PARKWAY), STRAIG	HT INTO MAIN ROAD, OFF LOADING AT SPEEDY, TURN L	EFT INT	D1567, TURN RIGHT INTO N2, LEFT INTO R34 (JOHN ROSS TO PRESIDENT SWART AVENUE, OFF LOADING AT CENTRAL PARK, KI RANK EMPANGENI AND RETURN ALONG THE SAME ROUTE.
12.5	2207YW2207W30005	0648 - ESIKHAWINI TO RICHARDS BAY VIA ALTON		
	2. DEPART ESIKHAWINI RANK, LEFT INTO MTHOMBONI ROAD, RIGHT INTO MDLEBE MPUMA (EAST), INTO MELONI (P106), CARRY ON STRAIGHT DOWN THE BIO (P106), PAST MADLANKALA, TURN RIGHT INTO R34 (JOHN ROSS PARKWAY), TURN RIGHT INTO ALUMINA ALLEE,100 METRES AWAY FROM THE ROAD, OFF LOADING AT BUS STOP (MARINGINI), RETURN. STRAIGHT ACROSS ALUMINA ALLEE, OFF LOADING AT AMALGAMATED, ENGINE GARAGE, IKHWEZI DEPORT BELL, SHELL GARAGE, ZCBF, DOLLAR DRIVE, TURN RIGHT AND LEFT INTO BULLION BOULEVARD AND TURN LEFT INTO TAXI RANK RICHARDSBAY, AND RETURN ALONG THE SAME ROUTE.			
12.6	2207YW2207XJ00050	0650 - ESIKHAWINI TO EMPANGENI RAIL		
	R34 (JOHN ROSS PA RANK, OFF LOADING STREET, THEN LEFT TO EMPANGNI CIRC	\RKWAY), STRAIGHT INTO TANNER ROAD, OFF LOADING 3 THEN TURN INTO MAIN ROAD, TURN LEFT AND RIGHT 1 INTO LOT63 TAXI RANK, TURN RIGHT INTO № (NGOYA	AT KEN GRANT X ROAD K, TURN	N RIGHT INTO TANNER ROAD, TURN LEFT INTO 184, RIGHT INTO
12.7	2207YW2207XJ00050	0657 - ESIKHAWINI (PORT DUNFORD) TO EMPANGENI		
	STRAIGHT TO MASC MADLANKAL, TURN MOTORS, LEFT INTO	DNGO X ROADS, TURN LEFT INTO MDLEBE MPUMA, RIGH LEFT INTO R34 (JOHN ROSS PARKWAY), TURN LEFT INT	IT INTO O TANN O GRAN	OM AND TURN BACK ALONG D537, TURN LEFT INTO D1597, MELONI (P106), CARRY STRAIGHT DOWNTHE B10 (P106), PAST IER ROAD, OFFLOADING AT KENTUCKY, POST OFFICE, EMRIC ITAM HIGHWAY, TURN RIGHT INTO MAXWELL STREET, THEN LEFT

		transport Department: Transport Province of KwaZulu-Natal		GAZETTE LGKZNG22-2021-SEP REGION: ALL
1)	Application Nur	nber: APP0132921	2)	Gazette Number: LGKZNG22-2021-SEP
3)	Applicant: EPM ID NO. 77071405	MCHUNU-DLAMINI	4)	Applicant Address: 2880 SAMBENE RD PIETERMARTIZBURG IMBALI UNIT 2 3201
5)	Existing Licence ID NO. NOT APP	e Holder: NOT APPLICABLE PLICABLE	6)	Existing Licence Holder Address: NOT APPLICABLE
7)	Type of applicat	tion: NEW OPERATING LICENCE	8)	Operating Licence Number: LGKZN0403000843
9)	Vehicle Type: M	INIBUS	10)	1 X 15 (SEATED) + 0 (STANDING)
11)	Region: UMGUN	IGUNDLOVU		
12.1	22069C22068T0	0055648 - DAMBUZA TO PROFESSOR NYEMBEZI (S	SYMONS CENTRE)	TAXI TERMINAL
		M DAMBUZA – JOBE BUTCHERY (KPE0016) TO PRO JZA, MACHIBINI, MR7, MOSES MABHIDA (EDENDAL		
		OM PROFESSOR NYMBEZI (SYMONS CENTRE) TA RMARITZBURG, PINE, MOSES MABHIDA (EDENDAL		
	ALTERNATE RO	UTINGS.		
INBOUND: DAMBUZA, MACHIBINI, MR7, MOSES MABHIDA (EDENDALE), LANGALIBALELE (LONGAMARKET), RETIEF, CHURCH. B. DAMBUZA, MACHIBISA, MR7, MOSES MABHIDA (EDENDALE), LANGALIBALELE (LONGMARKET). C. PIETERMARITZ, GARFIELD, CHURCH DAMBUZA, MACHIBISA, MR7, MOSES MABHIDA, (EDENDALE), LANGALIBALELE(LONGMARKET), PIETEF SYMONS, CHURCH, BOSHOFF.				NGMARKET).
	OUTBOUND: PIE	ETERMARITZ, WEST STREET BUS/TAXI STATION, V	VEST JABU NDLOVI	U (LOOP), MOSES MABHIDA (EDENDALE), MF7, MACHIBISA,
		TZ, WEST STREET BUS/TAXI STATION, WEST, BUR TZ, WEST STREET BUS/TAXI STATION, WEST, PRIN		BHIDA (EDENDALE), MIT, MACHIBISA, DAMBUZA. SORIFT, MOSES MABHIDA (EDENDALE), MIT, MACHIBISA,
	ROUTE AND OU	TBOUND ROUTE). ON THIS SECTION OF THE ROU	JTE THE LOADING (
12.2	22068T22068T00	0055653 - DAMBUZA TO PROFESSOR NYEMBEZI (S	SYMONS CENTRE) T	FAXI TERMINAL
		M DAMBUZA-JOBE BUTCHERY KPE001 TO PROFES ZA, UNNAMED ROAD, H1, HH2, MACHIBISA, MR7, N		YMONS CENTRE) TAXI TERMINAL (KP@093). DENDALE), LANGALIBALELE (LONGAMARKET), BOSHOFF.
	OUTBOUND: FR	OM PIETERMARTZ, PINE, MOSES MABHIDA (EDEN	IDALE), MR7, MACH	IIBISA, HH2 H1, UNNAMED ROAD, DAMBUZA.
	ALTERNATE RO	UTING		
	inbound: A. Dambuza, ui	NNAMED ROAD, H1, HH2, MACHIBISA, MR7, MOSE	S MABHIDA (EDEND	DALE), LANGALIBALELE (LONGMARKET), RETIEF, CHURCH.
	B. DAMBUZA, UI BOURKE, CHUR		S MABHIDA (EDEND	ALE), LANGALIBALELE (LONGMARKET), RETIEF, PIETERMARITZ,
		NNAMED ROAD, H1, HH2, MACHIBISA, MR7, MOSES SYMONS, CHURCH, BOSHOFF.	S MABHIDA (EDEND	DALE), LANGALIBALELE (LONGMARKET), RETIEF, CHURCH,
	OUTBOUND: A. PIETERMARIT UNNAMED ROAI		U NDLOVU (LOOP),	MOSES MABHIDA (EDENDALE), MIT, MACHIBISA, HH2, H1,
	B. PIETERMARIT DAMBUZA.	Z, WEST STREET BUS/TAXI STATION, WEST, BUR	GER, MOSES MABH	HIDA (EDENDALE), MF7, MACHIBISA, HH2, H1, UNNAMED ROAD,
	C. PIETERMART		E ALFRED, CAMPS	DRIFT, MOSES MABHIDA (EDENDALE), MR, MACHIBISA, HH2, H1,
	RESTRICTIONS			

THE OFF-LOADING OF PASSENGERS ALONG MR7 ONLY PERMITTED BETWEEN THE CALUZA ROAD AND MACHIBISA ROAD INTERSECTIONS (INBOUNDING ROUTE AND OUTBOUND ROUTE). ON THIS SECTION OF THE ROUTE THE LOADING OF PASSENGERS IS NOT PERMITTED.

		transport		GAZETTE
R		Transport Province of KwaZulu-Natal		REGION: ALL
12.3	22068T22068T00	0055654 - DAMBUZA TO PROFESSOR NYI	EMBEZI (SYMONS CENTRE) TAXI TERMINAL	
	ESITEBISINI FROM: DAMBUZ	A-JOBE BUTCHERY (KPE0016) TO PROF	ESSOR NYEMBEZI (SYMONS CENTRE) TAXI TERI	/INAL (KP00093).
		. ,	DA (EDENDALE), LANGALIBALELE (LONGMARKET)	. ,
	TO (DESTINATIO	DM: PROFESSOR NYEMBEZI (SYMONS C DN): DAMBUZA-JOBE BUTCHERY (KPE00 MARITZ, PINE, MOSES MABHIDA (EDENL	16).	
	ALTERNATE RO	UTING		
	B. DAMBUZA, SI	TEBHISINI, MR7, MOSES MABHIDA (EDEI	NDALE), LANGALIBALELE (LONGAMARKET), RETII NDALE), LANGALIBALELE (LONGMARKET), RETIEI IDALE), LANGALIBALELE (LONGMARKET), RETIEF	F, PIETERMARITZ
	B. PIETERMARI	IZ, WEST STREET BUS/TAXI STATION, W	/EST, JABU NDLOVU (LOOP). MOSES MABHIDA (E /ET, BURGER, MOSES MABHIDA (EDENDALE), MR /EST, PRINCE ALFRED, CAMPSDRIFT,MOSES MAI	r, SITEBHIŚINI, DAMBUZA.
	RESTRICTIONS INTERSECTION	THE OFF-LOADING OF PASSENGERS ALC S (INBOUND ROUTE AND OUTBOUND RC	ONG MR7 ONLY PERMITTED BETWEEN THE CALU DUTE). ON THIS SECTION OF THE ROUTE THE LO.	JZA ROAD AND MACHIBISA ROAD ADING OF PASSENGERS IS NOT PERMITTED.
12.4	22069C22068T0	0055652 - DAMBUZA TO PROFESSOR NY	EMBEZI (SYMONS CENTRE) TAXI TERMINAL	
	ROUTE: DAMBU	/I DAMBUZA JOE BUTCHERY (KPE0016) T ZA, MACHIBISA, NANTSHI, UNNMAED RC ABHIDA (EDENDALE), LANGALIBALELE (L	O PROFESSOR NYEMBEZI (SYMONS CENTRE) T. JAD, HH6, HH5, V771, MACHIBISA, HADEBE, LEFT .ONGMARKET), BOSHOFF.	AXI TERMINAL (KPC0093). MOUNT PATRIDGE, RIGHT PATA, MACHABISA,
	OUTBOUND.			
	ROUTE: PITERN		TERMINAL (KPC0093) TO DAMBUZA-JOBE BUTCH DALE) MR7, MACHIBISA, NANTSHI, UNNAMED ROA IBUZA.	
	ALTERNATE RO	UTINGS		
	INBOUND			
		ACHIBISA, NANTSHI, UNNMAED ROAD, H A (EDENDALE), (LONGMARKET), RIETIEF	IH6, HH5, V771, MACHIBISA. HADEBE, LEFT MOUN F, CHURCH.	IT PATRIDGE, RIGHT PATA, MACHIBISA, MF7,
			IH6, HH5, V771, MACHIBISA, HADEBE, LEFT MOUN AMARKET), RETIEF, PIETERMARITZ, SYMONS, CH	
	C. DAMBUZA, M (LONGMARKET)	ACHIBISA, NATSHI, UNNAMED ROAD PA , RETIEF, PIETERMARITZ, STMONS, CHU	TRIDGE, RIGHT PATA, MACHIBISA, M R , MOSES M IRCH, BOSHOFF.	ABHIDA (EDENDALE), LANGALIBALELE
	OUTBOUND.			
			VEST, JABU NDLOVU (LOOP), MOSES MABHIDA (E , LEFT MOUNT PATRIDGE, RIGHT PATA, MACHIBI	
		TZ, WEST STREET BUS/TAXI STATION, W HIBISA, HADEBE, LEFT MOUNT PATRIDG	(ET,BURGER, MOSES MABHIDA (EDENDALE), MP) SE, RIGHT PATA, MACHIBISA, DAMBUZA.	, MACHIBISA, NANTSHI, UNNAMED ROAD, HH6,
			ET, PRINCE ALFRED, CAMPSDRIFT, MOSES MAB LEFT MOUNT PATRIDGE, RIGHT PATA, MACHIBI	
		NG OF PASSENGERS ALONG MR7 ONLY	PERMITTED BETWEEN THE CALUZA ROAD AND I	

		transport Department: Transport Province of KwaZulu-Natal		GAZETTE LGKZNG22-2021-SEP REGION: ALL
1)	Application Nur	nber: APP0132928	2)	Gazette Number: LGKZNG22-2021-SEP
-,	Applicant: LN M ID NO. 98103004 Association: MO		4)	Applicant Address: P.O BOX 449 EMONDLO 3105
	Existing Licence ID NO. 80112006	e Holder: TB MNTAMBO 678083	6)	Existing Licence Holder Address: P.O BOX 449 EMONDLO 3105
7)	Type of applicat	tion: DECEASED TRANSFER	8)	Operating Licence Number: LGKZN0803000345
9)	Vehicle Type: M	INIBUS	10)	1 X 15 (SEATED) + 0 (STANDING)
11)	Region: ZULUL/	AND		
12.1	220710220710000	52189 - CHARTER SERVICE		
	FROM MONDLO	TAXI RANK TO POINT WITHIN THE PROVINCE OF KZN ONLY	NO PIC	KING UP OR SETTING DOWN OF PASSENGERS EN ROUTE.
12.2	2207l02207BP10	052178 - MONDLO TO DUNDEE		
	RIGHT TURN TO			SENGERS, JOINING P411 ROAD, PASS POLICE STATION TO GRACE, PROCEED WITH P83 / R68 TO DUNDEE TAXI RANK AND BACK THE
12.3	2207102206LS10	052177 - MONDLO TO DURBAN		
	GLUCKSTADT T ULTRA CITY STO ARGYLE, LEFT 1	OP FOR REFRESHMENTS, START BACK TO №, PASS STANGE	ESHOWE ER, LEFT ATION, F	E, TO GINGINDLOVU, RIGHT TO DOKODWENI TO NE, MANDINI TO TO BALLITO, RIGHT TO M4, PASS UMHLANGA ROCKS, RIGHT TO PROCEED AND TURN RIGHT TO BEREA ROAD TO NE, RIGHT OLD
12.4	2207102207J500	052179 - MONDLO TO VRYHEID		
	TURN RIGHT TC PASSENGERS T STREET, PARK ROUTE ENTERII MARKET STREE	0 CRESCENT STREET, PASS MPOFINI SECONDARY SCHOOL, O MASONS STREET, EAST STREET, HIGH STREET, PRESIDE STREET, EDWARD STREET, BACK TO CHURCH STREET AND NG VRYHEID, FROM R34, PASS LAKE SIDE, PROCEEDED TO	PASS V NT STRE CROSS EAST CF EAST S	P463, PICK UP PASSENGERS ON ALL WARDS, TURN LEFT TO F84, (RYHEID STATION, PROCEED TO CHURCH STREET, DELIVERING EET, LANDROS STREET, DEPUTASIE STREET, WEST STREET, EMNE UTRECHT STREET, TURN RIGHT TO SHOPRITE TAXI RANK, SECONI ROSS SOUTH STREET, UITLANDER, HEREN, AFRIKANER, BOREN, TREET, TURN RIGHT TO HLOBANE STREET, SMALL STREET, (TO MONDLO ALONG THE SAME ROUTE.
12.5	2207102202BQ10	0052180 - MONDLO TO NEWCASTLE		
	RIVER STORE, 0		FT TO N	POLICE STATION, PROCEED TO 1911, RIGHT TO P54, PASS BLOOD 11, TURN TO ALLEN STREET AT THE LAST ROBOT, TURN LEFT AND IUTE.
12.6	220710220710000	52182 - MONDLO TO NCOME PRISON		
	P258, RIGHT P54 RIGHT TO R34, C		CK TO P5	RIGHT TO GOBINSIMBI STREET, PASS MONDLO POLICE STATION TO 54 TO BLOOD RIVER STORE, OFF LOAD AND LOAD PASSENGERS, 9RITE TAXI RANK, OFF LOAD PASSENGERS AND LOAD
12.7	2207102207J5000	052183 - MVUZINI TO VRYHEID		
	TO P463, PICKIN	IG UP PASSENGERS ON ALL MONDLO WARDS, LEFT TO F84, STATION, PROCEED TO CHURCH STREET, RIGHT TO LANDF	RIGHT T	NI, PASS KWA MCHINSWAQNE CEMETRY, PROCEED TORD AVENUE TO CRESCENT STREET, PASS MPOFINI SECONDARY SCHOOL, EET, RIGHT TO SHOPRITE TAXI RANK, BACK TO MVUZINI TAXI RANK
12.8	2207102207J500	052184 - MONDLO TO MHLONGO FARM		
		TAXI RANK, PICK UP PASSENGERS, TURN RIGHT TO3RD AV E TO MHLONGO FARM TAXI RANK, OFF LOAD AND LOAD PAS		EFT TO GOBINSIMBI STREET, JOIN 1258, LEFT D1360, LEFT TO RS, RETURN TO MONDLO THE SAME ROUTES.
12.9	220710220710000	52186 - MONDLO TO MVUNYANE		
				T TO GOBINSIMBI STREET, JOIN 1258, LEFT TO P199, LEFT TO SSENGERS, RETURN TO MONDLO TAXI RANK VIA THE SAME
12.10	2207102207GY10	052181 - MONDLO TO NQUTU		
	NTABABOMVU,	IT: MONDLO TAXI RANK, LEFT TO3RD AVENUE TO GOBINSIM TURN LEFT TO P54, PROCEED TO NQUTU, TURN LEFT TO TA		
12.11	2207102207J5000	052185 - MONDLO TO BLOODRIVER		
	INTO P258, PAS			, TURN LEFT INTO GOBINSIMBI STREET, PASS POLICE STATION ID AND PICK UP PASSENGERS, RETURN BACK TO MONDLO TAXI

		transport		GAZETTE
9		Department:		LGKZNG22-2021-SEP
4	ATTRACTOR AND A	Transport Province of KwaZulu-Natal		REGION: ALL
1)	Application Nur	nber: APP0132938	2)	Gazette Number: LGKZNG22-2021-SEP
3)	Applicant: M.B ID NO. 5104095		4)	Applicant Address: P.O BOX 1988
		ASIHAMBISANE BARA BUFFALO FLATS T.A		MADADENI KWAZULU-NATAL 2951
5)	Existing Licenc ID NO. NOT APP	e Holder: NOT APPLICABLE PLICABLE	6)	Existing Licence Holder Address: NOT APPLICABLE
7)	Type of applica	tion: NEW OPERATING LICENCE	8)	Operating Licence Number: LGKZN0103000327
9)	Vehicle Type: M		10)	1 X 15 (SEATED) + 0 (STANDING)
11)	Region: AMAJU			
12.1	FROM MDAKAN NTENDEKA, HA	20055680 - MDAKANE TO NEWCASTLE E TAXI RANK JOIN ROAD P272, ANNADALE MINE, ROOI F ALBOOM, JOIN P296 NINE MILES JOIN P283, CAVAN FAR EET, TURN RIGHT VOORTREKKER ST, TURN LEFT TERM	M, KWAMATH	UKUZA JOIN N1 VIA EMMASOTSHENI ENTER ALLEN ST, TURN LEFT
12.2	FROM NEWCAS AT ALLEN STRE BLAAUBOSCH (BLOODRIVER E BEFORE ENTEF	ET PROCEED STRAIGHT VIA ARBOR PARK SURBURB, T DSIZWENI TO UTRECHT, TURN RIGHT AT UTRECHT ROA NTER R33 ROAD AND CROSS ROADS STRAIGHT VIA STI	URN LEFT N D INTERSEC LWATER BP (ROCEED STR	REKKER STREET, TURN LEFT AT KIRKLAND STREET, TURN RIGHT I ROAD PROCEED STRAIGHT TURN RIGHT TO P483 ROAD, VIA TION ENTER F84 ROAD PROCEED STRAIGHT, TURN LEFT AT SARAGE ON ROAD TO VRYHEID, TURN RIGHT ACROSS ROADS AIGHT VIA ULUNDI, VIA MELMOTH, TURN LEFT AT ENKWALINI TURN SAME ROUTE TO NEWCASTLE.
12.3	FROM NEWCAS TURN RIGHT EN TURN RIGHT TO		D HELPMEKKA D TURN RIGH	
12.4	FROM NEWCST TURN RIGHT EN	ITER ALLEN STREET PROCEED STRAIGHT, TURN RIGHT	TO NI 1 PASS	ITO VOORTREKKER STREET, TURN LEFT TO KIRKLAND STREET, S LADYSMITH INTO N3 DROP OFF HARRISMITH AND STRAIGHT, ED TO QWAQWA TAXI RANK AND RETURN WITH PASSENGERS VIA
12.5	FROM NEWCAS			TURN LEFT KIRKLAND STREET INTO ALLEN STREET LEFT INTO & ROAD LEFT INTO UNION LEFT TO VEREENING TAXI RANK AN
12.6	FROM NEWCAS			EFT KIRKLAND STRET INTO ALLEN STREET LEFT INTO R84 TURN & GOLD STREET TO BETHLEHEM PROCEED TO WELKOM AND
12.7	2202BQ2202BQ	00055682 - MDAKANE TO NEWCASTLE.		
	FARM, KWARAN JOIN P483, CAV ALBERT STREE	ILAN, MAFAHLAWANE, UBUHLEBOMZINYATHI, TOP RAN AN FARM PICK AND DROP PROCEED TO KWAMATHUKU T, TURN LEFT KIRKLAND STREET, TURN RIGHT VOORTF	K 1296, 42 ĆO ZA TURN RIG REKKER ST, T	IFUNDWENI, FAIBREEZE JOIN P296 JOKIS, SPRINGBOK, NAAS MPLEX OFFLOADING AND LOADING AT ALL POINTS, NINE MILES HT ASIPHEPHE DRIVE. ENTER INDUSTRIAL AREA PASS NI JOIN URN LEFT TERMINUS ST ENTER TAXI RANK AND RETURN TO TREET. RESCTRICTIONS ? NO RESTRICTION TO AND FROM.
12.8	2202BQ2206LS1	0055685 - NEWCASTLE TO DURBAN.		
	STREET, TURN TURN RIGHT CO	RIGHT ENTER ALLEN STREET PROCEED STRAIGHT, TU DLENSO ROAD, TURN LEFT TO R103, TURN LEFT TO N3,	RN RIGHT TO PROCEED TO	I RIGHT AT VOORTREKKER STREET, TURN LEFT TO KIRKLAND N1, TURN LEFT TO HELPMEKKAR, TURN RIGHT TO PETERS ROAD, O MOOIRIVER TOLLGATE, MARIANHILL TOLLGATE, VIA PINETOWN. DSBORN ROAD. RETURN WITH THE SAME ROUTE TO NEWCASTLE.
12.9	2202BQ2207WL	10055701 - NEWCSATLE TO PONGOLA.		
	TURN RIGHT AT TURN RIGHT IN AT BLOODRIVE REACHING VRY	ALLEN STREET (MAIN STREET) PROCEED STRAIGHT V TO R483 VIA OSIZWENI TO UTRECH, TURN RIGHT UTRE R ROAD INTERSECTION ENTER R33 AND R34 PROCEED HEID PROCEED ON R34 VIA BHEKUZULU TOWNSHIP EN	IA ARBOR PA CHT ROAD IN STRAIGHT VI ITER R69 ROA	ITO VOORTREKKER STREET, TURN LEFT AT KIRKLAND STREET RK SURBURB, TURN LEFT ENTER N1 ROAD, PROCEED STRAIGHT TERSECTION ENTER R34 ROAD PROCEED STRAIGHT, TURN LEFT A STILWATER BP GARAGE, TURN RIGHT AT CROSS-ROAD BEFORE D, LOUWSBURG, TURN LEFT AT ROAD INTERSECTION ENTER R66 GOLA TAXI RANK, RETURN SAME ROUTE TO NEWCASTLE.
12.10	2202BQ2202DH	10055702 - NEWCASTLE TO LADYSMITH.		
	TURN RIGHT EN			ENTER VOORTREKKER STREET, TURN LEFT AT KIRKLAND STREET, TURN LEFT ENTERLADYSMITH APPROVED TAXI RANK RETURN
12.11	2202BQ1205GJ1	0055707 - NEWCASTLE TO JOHANNESBURG		
	NEWCASTLE T	O JOHANNESBURG / BARAGWANATH.		
	TURN LEFT TO JOHANNESBUR STREET, TURN STREET TURN F	ALLEN STREET, TURN LEFT TO MEMEL ROAD FROM ME G. PROCEED WITH N3 LEFT INTO M2 WEST AND THEN C RIGHT INTO END STREET INTO JEPPE STREET RIGHT IN	MEL ROAD JO DFF-RAMP LE NTO VONVEIL STREET LEF	NTO VOORTREKKER STREET, TURN LEFT TO KIRKLAND STREET, DIN 184 AND THEN PROCED UP TO N3 AND THEN RIGHT TO FT INTO HARROW ROAD AND THEN LEFT INTO MOSELEY ROAD, EGH THEN LEFT INTO PLEIN STREET AND THEN TURN RISSIK T INTO PARK CITY TAXI RANK. FROM N3 TURN LEFT INTO N12 TURN
	•			



transport

Department: Transport **Province of KwaZulu-Natal**

GAZETTE LGKZNG22-2021-SEP

REGION: ALL

12.12 2202BQ2207WL10055708 - NEWCASTLE TAXI RANK TO PIET RETIEF.

	FROM NEWCASTLE TAXI RANK ENTER TERMINUS STREET, TURN RIGHT AT VOORTREKKER STREET, PROCEED STRAIGHT TURN LEFT AT KIRKLAND STREET, TURN LEFT INTO ALLEN STREET PROCEED STRAIGHT, TURN LEFT NEAR R T L OFFICE INTO N1 ROAD PROCEED STRAIGHT, TURN RIGHT AT DE KOCK STREET INTO R543, PROCEED STRAIGHT VIA VUKUZAKHE TOWNSHIP PROCEED ALONG F643 ENTER VAN REBEEK STREET AT WAKKERSTROOM ENTER R543 PROCEED STRAIGHT VIA VUKUDEND STREET PROCEED STRAIGHT TURN LEFT INTO WESTEND STREET ENTER APPROVED PIET RETIEF TAXI RANK. RETURN WITH SAME ROUTE TO NEWCASTLE.			
12.13	3 2202BQ81005G10055709 - NEWCASTLE TO ERMELO.			
	FROM NEWCASTLE TAXI RANK LEFT KIRKLAND LEFT ALLEN INTO N11 ERMELO TAXI RANK AND RETURN. NO LOADING AND OFFLOADING ALONG N11 UNTIL ERMELO TAXI TANK AND RETURN.			
12.14	2202BQ8203DN10055710 - NEWCASTLE TO STANDERTON.			
	FROM NEWCASTLE TAXI RANK LEFT VOORTREKKER STREET TURN LEFT KIRKLAND STREET INTO ALLEN STREET LEFT N 1 INTO R23 LEFT TO STANDERTON TAXI RANK AND RETURN.			
12.15	2202BQ1203D510055711 - NEWCASTLE TO SPRINGS.			
	FROM NEWCASTLE TAXI RANK LEFT VOORTREKKER STREET TURN LEFT KIRKLAND STREET INTO ALLEN STREET LEFT N1 INTO R23 LEFT TO STANDERTON, PROCEED TO BULFOUR TURN LEFT NIGEL TO SPRINGS TAXI RANK AND RETURN.			
12.16	2202BS2202BQ00055826 - OSIZWENI TO KWA-MDAKANE.			
	FROM OSIZWENI (TOP - RANK) P296 ROAD PASS UBUHLEBOMZINYATHI,MAFAHLAWANE,KWARMLAN,NAAS FARM,SPRINGBOK,JKIS JOIN B8 ROAD FAIRBREEZE,MFUNDWENI,KILKEEL TO APPROVED MDAKANE TAXI RANK.DIRECT AND RETURN.			

		transport Department: Transport Province of KwaZulu-Natal		GAZETTE LGKZNG22-2021-SEP REGION: ALL
1)	Application Nun	nber: APP0132940	2)	Gazette Number: LGKZNG22-2021-SEP
3)	Applicant: PH M ID NO. 70041655 Association: KV		4)	Applicant Address: PO BOX 35540 NAGINA, PINETOWN KWA ZULU NATAL 3604
5)	Existing Licence ID NO. NOT APF	e Holder: NOT APPLICABLE PLICABLE	6)	Existing Licence Holder Address: NOT APPLICABLE
7)	Type of applicat	ion: NEW OPERATING LICENCE	8)	Operating Licence Number: NOTAVAILABLE
9)	Vehicle Type: M	INIBUS	10)	1 X 13 (SEATED) + 0 (STANDING)
11)	Region: DURBA	N WEST		
12.1	2206RK21004R00048106 - KWANDENGEZI TO DURBAN METRO FROM KWANDENGEZI TAXI RANK IN TOM-TOM ROAD, RIGHT INTO AND ALONG OLD MAIN ROAD, INTO THE M WHICH BEBOMCES HIGGINSON HIGHWAY IN AN EASTERLY DIRECTION AND PROCEED INTO GRIMSBY ROAD, INTO SOUTH COAST ROAD, INTO M, INTO UMBILO ROAD, INTO WARWICK AVENUE, INTO ALICE STREET, LEFT INTO LEOPOLD STREET AND PROCEED TO CANNONGATE TAXI RANK, AND RETURN TO KWANDE-NGEZI TAXI RANK GENERALLY ALONG THE SAME ROOUTE IN THE OPPOSITE DIRECTION. 2.2 FROM KWANDENGEZI TAXI RANK IN TOM-TOM ROAD, RIGHT INTO AND ALONG OLD RICHMOND ROAD (MIS18 WHICH BECOMES MR468), TURN LEFT INTO M1, PROCEED INTO AND ALONG RICHMOND ROAD TO THE ON-RAMP TO THE NS, TURN RIGHT ONTO THE NS AND PROCEED ALONG THE WESTERN FREEWAY (EAST) INTO OLD DUTCH ROAD, INTO ALICE STREET, INTO SOLDIERS' WAY, RIGHT INTO QUEEN STREET, INTO PINE STREET, INT RUSSEL STREET, LEFT INTO LEOPOLD STREET AND PROCEED TO CANNONGATE TAXI RANK, AND RETURN TO KWANDE-NGEZI TAXI RANK ALONG THE SAME ROUTE IN THE OPPOSITE DIRECTION.			
12.2	FROM KWANDE INTO THE M1, PI TURN RIGHT IN KWANDENGEZI ROAD, TURN LE SHEPSTONE RC	ROCEED INTO AND ALONG RICHMOND ROAD, INTO N TO ANDERSON STREET TAXI RANK IN PINETOWN, AN TO NEW GERMANY AND RETURN: FROM KWANDENK FT INTO THE M1, PROCEED INTO AND ALONG RICHM	WESTMEAD AND ND RETURN TO GEZI TAXI RANK MOND ROAD, INT DERSON STREE	RICHMOND ROAD (MIB18 WHICH BECOMES MR468), TURN LEFT D BACK INTO RICHMOND ROAD, INTO AND ALONG OLD MAIN ROAD, KWANDENGEZI TAXI RANK AND RETURN USING THE SAME ROUTE. IN TOM-TOM ROAD, RIGHT INTO AND ALONG OLD RICHMOND TO AND ALONG OLD MAIN ROAD, INTO CROMPTON STREET, INTO ET TAXI RANK ALONG CROMPTON STREET, LAUTH ROAD, GLENUGIE TAXI RANK USING THE SAME ROUTE.

N.	194					
3		transport		GAZETTE		
- 9		Department:		LGKZNG22-2021-SEP		
4		Transport Province of KwaZulu-Natal		REGION: ALL		
1)	Application Nun	nber: APP0132944	2)	Gazette Number: LGKZNG22-2021-SEP		
3)	Applicant: BM Z ID NO. 71050257 Association: MA	'ULU 725086 HILABATHINI-ULUNDI TRANS. ASSOCIATION	4)	Applicant Address: PO BOX 509 MAHLABATHINI 3865		
5)	Existing Licence ID NO. 68032955	e Holder: HB ZULU 576087	6)	Existing Licence Holder Address: PO BOX 211 MAHLABATHINI KWA ZULU NATAL		
				3865		
7)			8)	Operating Licence Number: LGKZN0803001575		
9) 11)	Vehicle Type: M Region: ZULULA		10)	1 X 15 (SEATED) + 0 (STANDING)		
11)		0051909 - ULUNDI TO DURBAN				
	FROM ULUNDI PLAZA TAXI RANK JOIN PRINCESS MAGOGO ROAD AND JOIN F66, PROCEED LEFT ALONG R66 UNTIL JOINING DOKODWENI RAM PLAZA STRAIGHT INTO N3. PROCEED ALONG N3 UNTIL DURBAN, TURN LEFT INTO ALICE STREET AND OFF-LOAD, TURN RIGHT UMNGENI ROAD (RIO2) AND TURN RIGHT INTO OSBORNE TAXI RANK (DURBAN STATION) OFF-LOAD AND LOAD, PROCEED WITH STAMFORT HILL ROAD AND TURN RIGHT INTO ARGYLE STREET (M4) NORTH COAST, TURN LEFT INTO UMHLANGA RIDGE INTO N2 NORTH OR PROCEED WITH M4 NORTH AND JOIN N2 NORTH AT BALLITO JUNCTION. RETURN TO ULUNDI PLAZA TAXI RANK USING THE SAME ROUTE.					
12.2	2206YH2207XJ10051905 - ULUNDI TO EMPANGENI FROM ULUNDI PLAZA TAXI RANK JOIN PRINCESS MAGOGO ROAD AND PROCEED TO KIND DINIZULU HIGHWAY (R6) AND JOIN R34 AND TURN INTO BIYELA STREET TO OK TAXI RANK, OFFLOADING AND LOADING, REJOIN R34 TO MAXWELL OLD TAXI RANK LOAD AND OFF-LOAD. RETURN TO ULUNDI PLAZA TAXI RANK USING THE SAME ROUTE.					
12.3	2206YH2206Y41	0051906 - ULUNDI TO MELMOTH				
	FROM ULUNDI PLAZA TAXI RANK JOIN PRINCESS MAGOGO ROAD AND PROCEED TO KIND DINIZULU HIGHWAY (166) AND JOIN R34, TURN LEFT TO MELMOTH, TURN LEFT INTO VICTORIA STREET INTO MELMOTH TAXI RANK. RETURN TO ULUNDI PLAZA TAXI RANK USING THE SAME ROUTE.					
12.4	2206YH2207J510051907 - ULUNDI TO VRYHEID FROM ULUNDI PLAZA TAXI RANK JOIN PRINCESS MAGOGO ROAD AND PROCEED TO KIND DINIZULU HIGHWAY (R66). TURN LEFT INTO R34 AND PROCEED ALONG THE ROAD INTO VRYHEID AND JOIN CHURCH STREET INTO VRYHEID PLAZA TAXI RANK, OFF-LOAD AND LOAD. PROCEED TO STRETCH CRESCENT STREET DIRECT TO THE RAILWAY STATION TAXI RANK. RETURN TO ULUNDI PLAZA TAXI RANK USING THE SAME ROUTE.					
12.5	2206YH22076I10051908 - ULUNDI TO NONGOMA					
	FROM ULUNDI PLAZA TAXI RANK JOIN PRINCESS MAGOGO ROAD AND PROCEED TO KIND DINIZULU HIGHWAY, TURN RIGHT INTO 166 AND PROCEED TO NONGOMA, OFF-LOAD AND LOAD. RETURN TO ULUNDI PLAZA TAXI RANK USING THE SAME ROUTE.					
12.6	2206YH2209QU1	2206YH2209QU10051910 - ULUNDI TO MANDINI				
	FROM ULUNDI F GINGINDLOVU, SAME ROUTE.	FROM ULUNDI PLAZA TAXI RANK JOIN PRINCESS MAGOGO ROAD AND JOIN 166, PROCEED UNTIL JOINING R102 AND TURN RIGHT PASSING GINGINDLOVU, TURN RIGHT INTO MANDINI ROAD AND PROCEED TO MANDINI PLAZA TAXI RANK. RETURN TO ULUNDI PLAZA TAXI RANK USING THE SAME ROUTE.				
12.7	2206YH11008Z10	0051912 - ULUNDI TO JOHANNESBURG				
	FROM ULUNDI PLAZA TAXI RANK JOIN PRINCESS MAGOGO ROAD AND JOIN R66 SOUTH, PROCEED AND JOIN R34 NORTH, JOIN N11 NORTH TO R23 PASSING VOLKRUST AND JOIN N5 NORTH AND TURN LEFT INTO VOSLOORUS TAXI RANK, OFFLOAD AND REJOIN N5 NORTH. JOIN M1 NORTH INTO M2 EAST TURNING INTO RISSIK STREET PROCEED AND TURN RIGHT INTO DEVILLIERS STREET AND TURN LEFT INTO WANDERERS STREET, PARK CITY TAXI RANK, OFF-LOAD AND LOAD. RETURN TO ULUNDI PLAZA TAXI RANK USING THE SAME ROUTE.					
12.8	2206YH2207EP1	0051913 - ULUNDI TO NKANDLA				
	PROCEED TO N	KANDLA TAXI RANK, OFF-LOAD AND LOAD. RETURN TO UL	N F66 SO UNDI PL	UTH AND JOIN R68 NORTH. TURN LEFT INTO NKANDLA ROAD AND AZA TAXI RANK USING THE SAME ROUTE.		
12.9		0051915 - ULUNDI TO NQUTHU VIA BABANANGO				
	FROM ULUNDI F TAXI RANK. PRO ROUTE.	PLAZA TAXI RANK JOIN PRINCESS MAGOGO ROAD AND JOIN OCEED ALONG R68 TO NQUTHU TAXI RANK, OFF-LOAD AND	N R66 SO LOAD.	UTH AND JOIN R68 TO BABANANGO, OFF-LOAD AT BABANANGO RETURN BACK TO ULUNDI PLAZA TAXI RANK USING THE SAME		

		transport Department: Transport Province of KwaZulu-Natal		GAZETTE LGKZNG22-2021-SEP REGION: ALL	
1)	Application Nur	nber: APP0132948	2)	Gazette Number: LGKZNG22-2021-SEP	
3)	Applicant: DJ S ID NO. 60120754 Association: MF		4)	Applicant Address: PO BOX 11690 HAMMERSDALE KWA-ZULU NATAL 3369	
5)	Existing Licence ID NO. NOT APP	e Holder: NOT APPLICABLE PLICABLE	6)	Existing Licence Holder Address: NOT APPLICABLE	
7)	Type of applicat	tion: NEW OPERATING LICENCE	8)	Operating Licence Number: LGKZN1503000963	
9)	Vehicle Type: M	INIBUS	10)	1 X 15 (SEATED) + 0 (STANDING)	
11)	Region: DURBA	N WEST			
12.1	22065P22065Q0	0052034 - MPUMALANGA TAXI RANK TO CATO RIDGE AND /	ABBATOI	R.	
		ANGA TAXI RANK – MEYIWA MAIN ROAD, TURN LEFT 2011 S 3 / EDDY HAGAN, DRIVE INTO CATO RIDGE ABBATTOIR TAX		TURN RIGHT 74095 STREET, TURN LEFT P385 BECOMING R103/P1-3, AND RETURN BACK ON THE SAME ROUTE.	
12.2	22065P22065F10	0052033 - MPUMALANGA – CAMPERDOWN.			
		/I MPUMALANGA. 3, P418, CHURCH STREET, VR PLANK SQUARE TO CAMPEF	RDOWN T	AXI RANK- ADJACENT TO CAMPERDOWN STATION (KPC0021).	
	OUTBOUND: FROM CAMPERDOWN TAXI RANK – ADJACENT TO CAMPERDOWN STATION (KPC0021) ROUTE: VR PLANK SQUARE, SHEPSTONE, BISHOP, P418, N3, P385 TO MPUMALANGA.				
12.3	22065P22065P00	0052035 - MPUMALANGA TAXI RANK TO UMLAAS ROAD.			
	INBOUND: FROM MPUMALANGA TAXI RANK, TURN RIGHT TO MEYIWA MAIN ROAD, TURN LEFT2011 STREET, TURN RIGHT 74095 STREET, TURN LEFT P385, TURN LEFT R603. ROUTE: GEORGEDALE, CATO RIDGE, CAMPERDOWN DESTINATION UMLAAS ROAD.				
	MEYIWA MAIN F	DUTBOUND: FROM UMLAAS ROAD, R603, N3, MPUMALANGA / INCHANGA / CATO RIDGE OFF-RAMP– JOIN R103, TURN RIGHT GEORGEDALE ROAD, MEYIWA MAIN ROAD. ROUTE: CAMPERDOWN, CATO RIDGE, GEORGEDALE DESTINATION MPUMALANGA TOWNSHIP (ALL SECTIONS INCLUDING EMALANGENI).			
12.4	22065P2202EN10052039 - MPUMALANGA TAXI RANK TO ESTCOURT.				
	INBOUND: FROM MPUMALANGA TAXI RANK, TURN RIGHT TO MEYIWA MAIN ROAD, GEORGEDALE ROAD, JOIN R03,N3, OFF RAMP ESTCOURT, HARDING STREET, ALEXANDRA STREET TO ESTCOURT TAXI RANK.				
	OUTBOUND: FR RIDGE, OFF RAI EMALANGENI).	OUTBOUND: FROM ESTCOURT TAXI RANK – ALEXANDRA STREET – HARDING STREET TO R103, JOIN N3 DURBAN, MPUMALANGA, INCHANGA, CATO RIDGE, OFF RANK JOIN R103, TURN RIGHT GEORGEDALE ROAD – MEYIWA MAIN ROAD TO MPUMALANGA TOWNSHIP (ALL SECTIONS AND EMALANGENI).			
12.5	22065P22019O10052040 - MPUMALANGA TAXI RANK TO MATATIELE.				
	INBOUND: FROM MPUMALANGA TAXI RANK, TURN RIGHT TO MEYIWA ROAD, TURN LEFT TO GEORGEDALE ROAD, JOIN R03, N3 TO PIETERMARITZBURG, AND TURN OFF TO R56 UMLAAS ROAD. ROUTE: RICHMOND, IXOPO, UMZIMKHULU, KOSTAD TO OFFLOAD MATATIELE, MARKET STREET, STATION ROAD, INTO MATATIELE TAXI RANK.				
		OUTBOUND: FROM MATATIELE TAXI RANK, STATION ROAD, MARKET ROAD56 TO UMLAAS ROAD ROUTE: UMLAAS ROAD, CAMPERDOWN, CATO RIDGE GEORGEDALE TO MPUMALANGA TOWNSHIP AND EMALANGENI.			
12.6	22065K2206R40	0052047 - MPUMALANGA TO WESTMEAD.			
	FROM MPUMALANGA TAXI RANK ON MEYIWA MAIN ROAD, TURN LEFT2011 STREET, TURN RIGHT74095 STREET, TURN RIGHT P385, TURN RIGHT N3, PASS MARIANHILL TOLL PLAZA, LEFT RICHMOND ROAD, LEFT WESTMEAD ROAD, LEFT ALEXANDER ROAD, RIGHT TRAFFORD ROAD, LEFT RICHMOND ROAD, LEFT SWANFIELD ROAD, LEFT INTO TAXI HOLDING ON COMMERCIAL ROAD AND RETURN BACK ON THE SAME ROUTE TO ALL UNITS WITHIN MPUMALANGA				
12.7	22065K2206LS00	0052048 - MPUMALANGA TAXI RANK TO DURBAN.			
	FROM MPUMALANGA TAXI RANK ON MEYIWA MAIN ROAD, TURN LEFT2011 STREET, TURN RIGHT 74095 STREET, TURN RIGHT P385, TURN RIGHT N3, PASS MARRIANHILL TOLL PLAZA, OR N8, LEFT M13, LEFT OLD MAIN ROAD PINETOWN, RIGHT STAPLETON ROAD, LEFT M13, LEFT N3, TURN LEFT INTO BEREA ROAD NORTH, RIGHT INTO BEREA ROAD, INTO WEST STREET, LEFT TURN RUSSELL STREET AND RANK AT THE INTERSECTION OF RUSSELL STREET AND PINE STREET.				
	ALTERNATIVE F	ROUTE.			
	SMITH STREET,		S ABOVE	IGHT INTO GREY STREET, BECOMING BROAD STREET, RIGHT TURN E, RETURN TRIP- FROM RANK AT THE INTERSECTION OF PINE UTE AS THE FORWARD TRIP.	

		transport Department: Transport Province of KwaZulu-Nata	al	GAZETTE LGKZNG22-2021-SEP REGION: ALL
12.8	22065P22068T10	0052032 - MPUMALANGA - PIETERMAF	RITZBURG (VIA CHURCH STREET).	
			JMLAAS ROAD) INTERCHANGE, N3, MARKET ROAD DOM / RETIEF TAXI TERMINAL (KP@013).	INTERCHANGE, N3, BHAMBATHA (GREYTOWN),
	OUTBOUND: FROM BOOM / TAXI TERMINAL (KP00013), BOOM STREET, MASUKWANA STREET (EAST), ECHO ROAD, ORTHMANN, N3, N3/P338 (UML ROAD), INTERCHANGE, N3, P385.			
	ALTERNATIVE-	INBOUND		
			ARE (CAMPERDOWN TAXI RANK KPX0021, VR PLAN OAD INTERCHANGE, N3, BHAMBATHA (GREYTOWN	
	(B) P385, N3, P4 P338 (UMLAAS F		ARE (CAMPERDOWN TAXI RANK KPX0021), VR PLA IOAD INTERCHANGE, N3, ARMITAGE, CHATTERTON T.	
	ALTERNATIVE – OUTBOUND,			
		ET, MASUKWANA (EAST), ECHO, ORT STONE, BISHOP, P418, N3, P385.	HMANN, NB, N3 / P338 (UMLAAS ROAD) INTERCHAN	IGE, P418, CHURCH STREET, VR PLANK
			D, ON-RAMP, ONLY OFFLOADING OF PASSENGERS	S IS PERMITTED. THE LOADING OF PASSENGERS
12.9	22065P22065P00	0052043 - MPUMALANGA TO HAMMER	SDALE	
	TURN KELY ROA		VA MAIN ROAD, TURN LEFT2011 STREET, TURN RIC ANGENI INDUSTRIES AND RETURN BACK ON THE S	

		transport		GAZETTE	
9		Department:		LGKZNG22-2021-SEP	
4		Transport Province of KwaZulu-Natal		REGION: ALL	
1)	Application Nur	nber: APP0132952	2)	Gazette Number: LGKZNG22-2021-SEP	
3)	Applicant: LN M ID NO. 98103004 Association: MC		4)	Applicant Address: P.O BOX 449 EMONDLO 3105	
5)	Existing Licence ID NO. 80112006	e Holder: TB MNTAMBO 578083	6)	Existing Licence Holder Address: P.O BOX 449 EMONDLO 3105	
7)	Type of applicat	tion: DECEASED TRANSFER	8)	Operating Licence Number: LGKZN0803000611	
9)	Vehicle Type: M		10)	1 X 15 (SEATED) + 0 (STANDING)	
11)	Region: ZULULA				
12.1		52189 - CHARTER SERVICE			
12.2		TAXI RANK TO POINT WITHIN THE PROVINCE OF KZN ONLY 052178 - MONDLO TO DUNDEE	7. NO PIC	KING UP OR SETTING DOWN OF PASSENGERS EN ROUTE.	
12.2	FROM MONDLO RIGHT TURN TO	TAXI RANK, LEFT TO 3RD AVENUE TO GOBINSIMBI, PICKING	g up pas Ayside,	SSENGERS, JOINING P411 ROAD, PASS POLICE STATION TO GRACE, PROCEED WITH P33 / R68 TO DUNDEE TAXI RANK AND BACK THE	
12.3		052177 - MONDLO TO DURBAN			
	GLUCKSTADT T ULTRA CITY STO ARGYLE, LEFT T MAIN ROAD TO	STARTING POINT: MONDLO TAXI RANK, RIGHT TO3RD AVENUE, PICKING UP FROM ALL WARDS, JOINING P463, TURN RIGHT TO R34, PASS GLUCKSTADT TO MELMOTH, JOINING P68 TO NDUNDULU TO NKWALINI TO ESHOWE, TO GINGINDLOVU, RIGHT TO DOKODWENI TO ½, MANDINI TO ULTRA CITY STOP FOR REFRESHMENTS, START BACK TO №, PASS STANGER, LEFT TO BALLITO, RIGHT TO №, PASS UMHLANGA ROCKS, RIGHT TO ARGYLE, LEFT TO UMNGENI ROAD, OFFLOAD PASSENGERS AT DURBAN STATION, PROCEED AND TURN RIGHT TO BEREA ROAD TO №, RIGHT OLD MAIN ROAD TO HILL STREET PINETOWN TAXI RANK, AND BACK TO EMONDLO TAXI RANK, THE SAME ROUTE.			
12.4		052179 - MONDLO TO VRYHEID			
	STARTING POINT: MONDLO TAXI RANK, TURN RIGHT TO3RD AVENUE, PROCEED TO P463, PICK UP PASSENGERS ON ALL WARDS, TURN LEFT TO FB4, TURN RIGHT TO CRESCENT STREET, PASS MPOFINI SECONDARY SCHOOL, PASS VRYHEID STATION, PROCEED TO CHURCH STREET, DELIVERING PASSENGERS TO MASONS STREET, EAST STREET, HIGH STREET, PRESIDENT STREET, LANDROS STREET, DEPUTASIE STREET, WEST STREET, EMNIS STREET, PARK STREET, EDWARD STREET, BACK TO CHURCH STREET AND CROSS UTRECHT STREET, TURN RIGHT TO SHOPRITE TAXI RANK, SECON ROUTE ENTERING VRYHEID, FROM R34, PASS LAKE SIDE, PROCEEDDE TO EAST CROSS SOUTH STREET, UITLANDER, HEREN, AFRIKANER, BOREN, MARKET STREET, UTRECHT TO VRYHEID HOSPITAL AND PRISON, BACK TO EAST STREET, TURN RIGHT TO HLOBANE STREET, SMALL STREET, LANDROS STREET, LEFT TO UTRECHT STREET, RIGHT SHOPRITE TAXI RANK, BACK TO MONDLO ALONG THE SAME ROUTE.				
12.5	2207102202BQ10	052180 - MONDLO TO NEWCASTLE			
	RIVER STORE, C	MONDLO TAXI RANK, LEFT TO 3RD AVENUE, RIGHT TO GOBINSIMBI STREET, PASS POLICE STATION, PROCEED TO 1411, RIGHT TO P54, PASS BLOOD RIVER STORE, CROSS R33 TO R34, TURN LEFT TO R37, PASS NINE MILE, LEFT TO N11, TURN TO ALLEN STREET AT THE LAST ROBOT, TURN LEFT AND RIGHT TO NEWCASTLE TAXI RANK AND RETURN WITH PASSENGERS THE SAME ROUTE.			
12.6	2207I02207I000052182 - MONDLO TO NCOME PRISON				
	P258, RIGHT P54 RIGHT TO R34, J	FROM MONDLO TAXI RANK, PICK UP PASSENGERS, TURN RIGHT TO3RD AVENUE, RIGHT TO GOBINSIMBI STREET, PASS MONDLO POLICE STATION TO P258, RIGHT P54, RIGHT TO D1311, OFF LOAD AND LOAD PASSENGERS, BACK TO F34 TO BLOOD RIVER STORE, OFF LOAD AND LOAD PASSENGERS, RIGHT TO R34, JOIN CHURCH STREET, LEFT TO LANDROS STREET, RIGHT TO SHOPRITE TAXI RANK, OFF LOAD PASSENGERS AND LOAD PASSENGERS, RETURN TO MONDLO TAXI RANK, THE SAME ROUTE.			
12.7	2207102207J5000	052183 - MVUZINI TO VRYHEID			
	TO P463, PICKIN PASS VRYHEID	FROM MVUZINI TAXI RANK, TURN LEFT TO UNNAMED DIRT ROAD, PASS EMADRESINI, PASS KWA MCHINSWAQNE CEMETRY, PROCEED TORD AVENUE TO P463, PICKING UP PASSENGERS ON ALL MONDLO WARDS, LEFT TO R4, RIGHT TO CRESCENT STREET, PASS MPOFINI SECONDARY SCHOOL, PASS VRYHEID STATION, PROCEED TO CHURCH STREET, RIGHT TO LANDROS STREET, RIGHT TO SHOPRITE TAXI RANK, BACK TO MVUZINI TAXI RANK THE SAME ROUTES.			
12.8	2207102207J5000	052184 - MONDLO TO MHLONGO FARM			
		FROM MONDLO TAXI RANK, PICK UP PASSENGERS, TURN RIGHT TO3RD AVENUE, LEFT TO GOBINSIMBI STREET, JOIN 17258, LEFT D1360, LEFT TO D238, CONTINUE TO MHLONGO FARM TAXI RANK, OFF LOAD AND LOAD PASSENGERS, RETURN TO MONDLO THE SAME ROUTES.			
12.9	-	2207/02207/000052186 - MONDLO TO MVUNYANE			
		FROM MONDLO TAXI RANK, LOAD PASSENGERS, RIGHT TO3RD AVENUE, TURN LEFT TO GOBINSIMBI STREET, JOIN 1258, LEFT TO P199, LEFT TO D1303, TURN RIGHT TO D1309, LEFT A3470 TO MVUNYANE, OFF LOAD AND LOAD PASSENGERS, RETURN TO MONDLO TAXI RANK VIA THE SAME ROUTES.			
12.10	2207102207GY10	052181 - MONDLO TO NQUTU			
10.11	NTABABOMVU,	TURN LEFT TO P54, PROCEED TO NQUTU, TURN LEFT TO TA		CEED TO P258, PASS KWAMANYATHI BOTTLE STORE, PASS K, RETURN BACK WITH PASSENGERS THE SAME ROUTE.	
12.11		052185 - MONDLO TO BLOODRIVER	• • • • • • • •		
	FROM MONDLO TAXI RANK, PICK UP PASSENGERS, TURN RIGHT INTO3RD AVENUE, TURN LEFT INTO GOBINSIMBI STREET, PASS POLICE STATION INTO P258, PASS GRACE, RIGHT P54, LEFT INTO BLOOD RIVER TAXI RANK, OFF LOAD AND PICK UP PASSENGERS, RETURN BACK TO MONDLO TAXI RANK ALONG THE SAME ROUTE				

Printed by and obtainable from the Government Printer, Bosman Street, Private Bag X85, Pretoria, 0001. Contact Centre Tel: 012-748 6200. eMail: info.egazette@gpw.gov.za Publications: Tel: (012) 748 6053, 748 6061, 748 6065

This gazette is also available free online at www.gpwonline.co.za