

KwaZulu-Natal Province KwaZulu-Natal Provinsie

ISIFUNDAZWE SAKWAZULU-NATALI

Provincial Gazette • Provinsiale Koerant • Igazethi Yesifundazwe


(Registered at the post office as a newspaper) • (As 'n nuusblad by die poskantoor geregistreer) (Irejistiwee njengephephandaba eposihhovisi)

Vol: 16

PIETERMARITZBURG 8 DECEMBER 2022 8 DESEMBER 2022

No: 2485

Part 1 of 2



a

IMPORTANT NOTICE:

THE GOVERNMENT PRINTING WORKS WILL NOT BE HELD RESPONSIBLE FOR ANY ERRORS THAT MIGHT OCCUR DUE TO THE SUBMISSION OF INCOMPLETE / INCORRECT / ILLEGIBLE COPY.

NO FUTURE QUERIES WILL BE HANDLED IN CONNECTION WITH THE ABOVE.

Contents

No.		Gazette No.	Page No.
	PROVINCIAL NOTICES • PROVINSIALE KENNISGEWINGS		
381 382	Division of Revenue Act, 2022: Transfer of Funds to Municipalities Road Carrier Permits: KwaZulu-Natal	2485 2485	3 35

PROVINCIAL NOTICES • PROVINSIALE KENNISGEWINGS

PROVINCIAL NOTICE 381 OF 2022

PROVINCIAL GAZETTE

Г

TRANSFER OF FUNDS TO MUNICIPALITIES

The Provincial Treasury hereby publishes transfers to municipalities in terms of Section 29(2)(i) of the Division of Revenue Act, 2022

			N	ame:	Highover Game Reserve	
	Information				Name of Municipality	2022/23 Adjusted Allocation R thousand
Purpose:	* Upgrade and refurbisment of the Lodge		Α	KZN2000	eThekwini	
			Total: U	lgu Municipa		
			В	KZN212	uMdoni	
			B B	KZN213 KZN214	uMzumbe uMuziwabantu	
			В	KZN214 KZN216	Ray Nkonyeni	
			С	DC21	Ugu District Municipality	
Measurable Outputs:	* Enhanced infrastructure,				vu Municipalities	3 000
	product diversification and job creation		в	KZN221	uMshwathi	
			в	KZN222	uMngeni	
			В	KZN223	Mpofana	
			в	KZN224	iMpendle	
			В	KZN225	Msunduzi	
			В	KZN226	Mkhambathini	
			В	KZN227	Richmond	3 000
Monitoring System:	* Monitor implementation through Project		С	DC22	uMgungundlovu District Municipality	
	Advisory Committee Meetings,			Thukela Mur		-
	site visits and reports		В	KZN235	Okhahlamba	
			В	KZN237	iNkosi Langalibalele	
			B C	KZN238 DC23	Alfred Duma	
				Mzinyathi M	uThukela District Municipality	
			B	KZN241	eNdumeni	-
			в	KZN242	Nguthu	
			В	KZN244	uMsinga	
			в	KZN245	uMvoti	
			c	DC24	uMzinyathi District Municipality	
Conditions:	* Funding will only be utilised for the upgrade			majuba Mun		-
	and refurbishment of the lodge and related		в	KZN252	Newcastle	
	infrastructure needs		в	KZN253	eMadlangeni	
			в	KZN254	Dannhauser	
			С	DC25	Amajuba District Municipality	
			Total: Z	ululand Mun	icipalities	
Allocation Criteria:	* Grant Funding; transfer to the municipality		в	KZN261	eDumbe	
	as the project implementer and support		в	KZN262	uPhongolo	
	for community products thus achieving		В	KZN263	AbaQulusi	
	transformation through ownership		В	KZN265	Nongoma	
			В	KZN266	Ulundi	
			С	DC26	Zululand District Municipality	
			Total: u B	Mkhanyakuo KZN271	le Municipalities	-
			В	KZN271	uMhlabuyalingana	
			в	KZN272 KZN275	Jozini Mtubatuba	
			В	KZN275 KZN276	Big Five Hlabisa	
			C	DC27	uMkhanyakude District Municipality	
					yo Municipalities	-
			В	KZN281	uMfolozi	
			в	KZN282	uMhlathuze	
Projected Life:	* Current Year		в	KZN284	uMlalazi	
			в	KZN285	Mthonjaneni	1
			в	KZN286	Nkandla	
			С	DC28	King Cetshwayo District Municipality	
			Total: il	Lembe Munic	ipalities	-
MTEF Allocation:		_	В	KZN291	Mandeni	
			в	KZN292	KwaDukuza	
2022/2		000	В	KZN293	Ndwedwe	1
2023/2			В	KZN294	Maphumulo	
2024/2	5		С	DC29	iLembe District Municipality	
					lunicipalities	-
			В	KZN433	Greater Kokstad	1
			В	KZN434	uBuhlebezwe	
Payment schedule:	* Single tranche		В	KZN435	uMzimkhulu	
			В	KZN436	Dr Nkosazana Dlamini Zuma	
			С	DC43	Harry Gwala District Municipality	
			Unallo	cated		
			Total			3 000

TRANSFER OF FUNDS TO MUNICIPALITIES

The Provincial Treasury hereby publishes transfers to municipalities in terms of Section 29(2)(i) of the Division of Revenue Act, 2022

		Name:	Beach Develo	pment
	Information		Name of Municipality	2022/23 Adjusted Allocation R thousand
Purpose:	* Upgrade and refurbisment of beach facilities	A KZN2000	eThekwini	
	to meet international standards as clearly	Total: Ugu Municip	palities	2 500
	outlined in the EDTEA Beach Tourism Policy	B KZN212	uMdoni	
		B KZN213 B KZN214	uMzumbe uMuziwabantu	
		B KZN216	Ray Nkonyeni	
		C DC21	Ugu District Municipality	2 500
Measurable Outputs:	 * Enhanced infrastructure and job creation 	Total: uMgungund	llovu Municipalities	
	coupled with suitable beaches able to	B KZN221	uMshwathi	
	attract both domestic and international standards	B KZN222	uMngeni	
	standards	B KZN223	Mpofana	
		B KZN224 B KZN225	iMpendle	
		B KZN225 B KZN226	Msunduzi Mkhambathini	
		B KZN220	Richmond	
Monitoring System:	 Monitor implementation through Project 	C DC22	uMgungundlovu District Municipality	
	Advisory Committee Meetings, site visits	Total: uThukela M	unicipalities	
	and reports	B KZN235	Okhahlamba	
		B KZN237	iNkosi Langalibalele	
		B KZN238	Alfred Duma	
		C DC23 Total: uMzinyathi I	uThukela District Municipality	
		B KZN241	eNdumeni	-
		B KZN242	Nguthu	
		B KZN244	uMsinga	
		B KZN245	uMvoti	
		C DC24	uMzinyathi District Municipality	
Conditions:	* Funding will only utilised for the upgrade	Total: Amajuba Mu	unicipalities	
	and refurbishment of beach facilities as per	B KZN252	Newcastle	
	EDTEA beach tourism policy that supports	B KZN253	eMadlangeni	
	the development of beaches.	B KZN254 C DC25	Dannhauser	
		Total: Zululand Mu	Amajuba District Municipality	
Allocation Criteria:	* Grant Funding; transfer to relevant	B KZN261	eDumbe	
	municipalities to implement their local	B KZN262	uPhongolo	
	tourism mandate and comply with	B KZN263	AbaQulusi	
	international beach standards.	B KZN265	Nongoma	
		B KZN266	Ulundi	
		C DC26	Zululand District Municipality	0.50
		Total: uMkhanyaki B KZN271	uMhlabuyalingana	2 50
		B KZN272	Jozini	2 00
		B KZN275	Mtubatuba	
		B KZN276	Big Five Hlabisa	
		C DC27	uMkhanyakude District Municipality	
		-	vayo Municipalities	
		B KZN281	uMfolozi	
Proiected Life:	* Current Year	B KZN282 B KZN284	uMhlathuze uMlalazi	
TAISOIGH LIGT		B KZN285	Mthonjaneni	
		B KZN286	Nkandla	
		C DC28	King Cetshwayo District Municipality	
		Total: iLembe Mun	icipalities	
MTEF Allocation:		B KZN291	Mandeni	
		B KZN292	KwaDukuza	
2022/2			Ndwedwe	
2023/2 2024/2		B KZN294 C DC29	Maphumulo iLembe District Municipality	
2024/2		Total: Harry Gwala		
		B KZN433	Greater Kokstad	
		B KZN433	uBuhlebezwe	
Payment schedule:	* Single tranche	B KZN435	uMzimkhulu	
-		B KZN436	Dr Nkosazana Dlamini Zuma	
		C DC43	Harry Gwala District Municipality	
		Unallocated		
		Total		5 00

The Provincial Treasury hereby publishes transfers to municipalities in terms of Section 29(2)(i) of the Division of Revenue Act, 2022

			Name:	Competitie	ons
	<u>Information</u>			Name of Municipality	2022/23 Adjusted Allocation R thousand
Purpose:	* Funding of infrastructure projects aimed at the	А	KZN2000	eThekwini	
	protection of the environment		Ugu Municip		2 500
		B	KZN212 KZN213	uMdoni uMzumbe	
		в	KZN214	uMuziwabantu	
		в	KZN216	Ray Nkonyeni	
		с	DC21	Ugu District Municipality	2 500
Measurable Outputs:	 Funding of infrastructure projects competition 	Total:	uMgungundl	ovu Municipalities	-
		в	KZN221	uMshwathi	
		в	KZN222	uMngeni	
		В	KZN223	Mpofana	
		В	KZN224	iMpendle	
		В	KZN225	Msunduzi	
		B	KZN226 KZN227	Mkhambathini Richmond	
Monitorina System:	* Monthly reports and site visits	c	DC22	uMgungundlovu District Municipality	
Strateming oystem.	 Project monitoring and evaluation report 		uThukela Mu		
	,	В	KZN235	Okhahlamba	
		в	KZN237	iNkosi Langalibalele	
		в	KZN238	Alfred Duma	
		с	DC23	uThukela District Municipality	
			uMzinyathi N		-
		в	KZN241	eNdumeni	
		В	KZN242	Nquthu	
		B	KZN244 KZN245	uMsinga uMvoti	
		C	DC24	uMvou uMzinyathi District Municipality	
Conditions:			Amajuba Mu		
		в	KZN252	Newcastle	
		в	KZN253	eMadlangeni	
		в	KZN254	Dannhauser	
		С	DC25	Amajuba District Municipality	
		Total:	Zululand Mu	nicipalities	-
Allocation Criteria:	* Greenest Municipality in KZN	в	KZN261	eDumbe	
		В	KZN262	uPhongolo	
		B	KZN263 KZN265	AbaQulusi Nongoma	
		в	KZN265 KZN266	Ulundi	
		c	DC26	Zululand District Municipality	
				de Municipalities	-
		в	KZN271	uMhlabuyalingana	
		в	KZN272	Jozini	
		в	KZN275	Mtubatuba	
		в	KZN276	Big Five Hlabisa	
		C	DC27	uMkhanyakude District Municipality	
		B	KING Cetsnw KZN281	ayo Municipalities uMfolozi	
		В	KZN281 KZN282	uMhlathuze	
Projected Life:	Current year	в	KZN282	uMlalazi	1
		в	KZN285	Mthonjaneni	1
		в	KZN286	Nkandla	
		с	DC28	King Cetshwayo District Municipality	
		Total:	iLembe Muni	cipalities	1 700
MTEF Allocation:		в	KZN291	Mandeni	
		В	KZN292	KwaDukuza	1 700
2022/2	3 4 200		KZN293	Ndwedwe	1
		В	KZN294	Maphumulo	1
		C	DC29	iLembe District Municipality	
				Municipalities Greater Keketed	· · · · ·
		B	KZN433 KZN434	Greater Kokstad uBuhlebezwe	1
Payment schedule:	* Single tranche	В	KZN434 KZN435	uBuniebezwe uMzimkhulu	1
a, none construite.	J	в	KZN435 KZN436	Dr Nkosazana Dlamini Zuma	1
		c	DC43	Harry Gwala District Municipality	
			located	,	
		Total			4 20

The Provincial Treasury hereby publishes transfers to municipalities in terms of Section 29(2)(i) of the Division of Revenue Act, 2022

Vote 4: Economic Development, Tourism and Environmental Affairs

			Name:	Infrastructure Economic Development		
	Information			Name of Municipality	2022/23 Adjusted Allocation R'000	
Purpose:	* For development of informal trader stalls,	А	KZN2000	eThekwini	1 800	
	ablution and other facilities for informal	Total	: Ugu Municip	alities	2 000	
	traders	в	KZN212	uMdoni	2 000	
		В	KZN213	uMzumbe		
		В	KZN214 KZN216	uMuziwabantu		
		В		Ray Nkonyeni		
Measurable Outputs:	* Number of PLED employment supporting	C.	DC21	Ugu District Municipality		
measurable Outputs.	 Number of RLED employment supporting interventions 			ovu Municipalities		
	Interventions	В	KZN221	uMshwathi		
		B	KZN222	uMngeni		
			KZN223	Mpofana		
		В	KZN224	iMpendle		
		В	KZN225	Msunduzi		
		B	KZN226 KZN227	Mkhambathini Richmond		
Manifasina Custanu	* Project Management Committees	Ċ				
Monitoring System:	* Project Steering Committees	Ŭ	DC22	uMgungundlovu District Municipality	2 000	
	Spot checks and site visits	Total B	: uThukela Mu KZN235		2 000	
	* Monthly reporting	В		Okhahlamba		
	* Transfer Contract		KZN237	iNkosi Langalibalele		
	Transfer Contract	В	KZN238	Alfred Duma	2 000	
		С	DC23	uThukela District Municipality		
			uMzinyathi N		1 000	
		В	KZN241	eNdumeni		
		В	KZN242	Nquthu	4 000	
		B	KZN244 KZN245	uMsinga	1 000	
		С	DC24	uMvoti		
Conditioner	* As per transfer contract	-		uMzinyathi District Municipality		
Conditions:	As per transfer contract		: Amajuba Mu			
		В	KZN252	Newcastle		
		В	KZN253	eMadlangeni		
		В	KZN254	Dannhauser		
		С	DC25	Amajuba District Municipality		
All	* Otall allocation as man Municipal Information		: Zululand Mu		2 000	
Allocation Criteria:	* Stall allocation as per Municipal Informal	В	KZN261	eDumbe		
	Economy Policy and related allocation and tariff criteria	B	KZN262 KZN263	uPhongolo AbaQulusi	2 000	
	tam citeria	в	KZN265	Nongoma	2 000	
		в	KZN265	Ulundi		
		c	DC26	Zululand District Municipality		
				de Municipalities	5 500	
		B	KZN271	uMhlabuyalingana	4 500	
		в	KZN272	Jozini	1000	
		В	KZN272	Mtubatuba		
		в	KZN276	Big Five Hlabisa		
		c	DC27	uMkhanyakude District Municipality	1 000	
				ayo Municipalities		
		в	KZN281	uMfolozi		
		в	KZN282	uMhlathuze		
Projected Life:	* Current Year	в	KZN284	uMlalazi		
		в	KZN285	Mthonjaneni		
		в	KZN286	Nkandla		
		С	DC28	King Cetshwayo District Municipality		
		Total	: iLembe Muni		-	
MTEF Allocation:		в	KZN291	Mandeni		
	R thousan	d B	KZN292	KwaDukuza		
2022/2	23 16 300	в	KZN293	Ndwedwe		
		в	KZN294	Maphumulo		
		С	DC29	iLembe District Municipality		
		Total	: Harry Gwala	Municipalities	2 000	
		в	KZN433	Greater Kokstad		
		в	KZN434	uBuhlebezwe	2 000	
Payment schedule:	* Once off transfers or tranches as per	В	KZN435	uMzimkhulu		
	transfer contract	в	KZN436	Dr Nkosazana Dlamini Zuma		
		с	DC43	Harry Gwala District Municipality		
		Unal	located			
		Tota			16 300	

This gazette is also available free online at www.gpwonline.co.za

The Provincial Treasury hereby publishes transfers to municipalities in terms of Section 29(2)(i) of the Division of Revenue Act, 2022

		Name:		Municipal Employm (Informal Trade	
	Information			Name of Municipality	2022/23 Adjusted Allocation R thousand
Purpose:	 To provide financial and non-financial support 	Α	KZN2000	eThekwini	1 000
	for municipal employment initiatives that	Total:	Ugu Municip	alities	1 000
	support small, informal and local enterprises	В	KZN212	uMdoni	
		В	KZN213	uMzumbe	
		B B	KZN214 KZN216	uMuziwabantu	1.000
		C	DC21	Ray Nkonyeni	1 000
Measurable Outputs:	* Number of municipalities supported with			Ugu District Municipality ovu Municipalities	2 000
nouverage outputor.	 funding for municipal employment schemes 	B	KZN221	uMshwathi	2 000
	·	В	KZN221 KZN222	uMngeni	
		в	KZN223	Mpofana	
		в	KZN224	iMpendle	
		в	KZN225	Msunduzi	2 000
		в	KZN226	Mkhambathini	2 000
		в	KZN227	Richmond	
Monitoring System:	* Transfer Contract	С	DC22	uMgungundlovu District Municipality	
	* Project Management Committees		uThukela Mu		
	 Monthly reporting 	в	KZN235	Okhahlamba	
	 Observation of selection and award processes 	в	KZN237	iNkosi Langalibalele	
	 * Spots check and site visits 	в	KZN238	Alfred Duma	
		С	DC23	uThukela District Municipality	
		Total:	uMzinyathi M	lunicipalities	1 500
		В	KZN241	eNdumeni	
		В	KZN242	Nquthu	
		в	KZN244	uMsinga	
		в	KZN245	uMvoti	
		С	DC24	uMzinyathi District Municipality	1 500
Conditions:	* As per transfer contract		Amajuba Mu		2 000
		В	KZN252	Newcastle	2 000
		В	KZN253	eMadlangeni	
		В	KZN254	Dannhauser	
		С	DC25	Amajuba District Municipality	
Allocation Criteria:	* Open local call for proposals as per municipal		Zululand Mu		
Anocation enteria.	guidelines and application processes, to select	B	KZN261 KZN262	eDumbe uPhongolo	
	local beneficiaries	В	KZN262 KZN263	AbaQulusi	
		в	KZN265	Nongoma	
		в	KZN266	Ulundi	
		С	DC26	Zululand District Municipality	
		Total:	uMkhanyaku	de Municipalities	
		в	KZN271	uMhlabuyalingana	
		в	KZN272	Jozini	
		в	KZN275	Mtubatuba	
		в	KZN276	Big Five Hlabisa	
		С	DC27	uMkhanyakude District Municipality	
				ayo Municipalities	2 000
		В	KZN281	uMfolozi	
	* 0	В	KZN282	uMhlathuze	2 000
Projected Life:	* Current Year	В	KZN284	uMlalazi	
		В	KZN285	Mthonjaneni	
		B C	KZN286	Nkandla	
			DC28	King Cetshwayo District Municipality	
MTEE Alle antique			iLembe Mun		4 000
MTEF Allocation:	D #	B	KZN291	Mandeni KwaDukuza	1 000
2022/23	R thousand 3 15 500	B	KZN292 KZN293	KwaDukuza	1 000 1 000
2022/23	5 15 500	в	KZN293 KZN294	Ndwedwe Maphumulo	1 000
		c	DC29	iLembe District Municipality	1000
				Municipalities	2 000
		B	KZN433	Greater Kokstad	1 000
		в	KZN433	uBuhlebezwe	
Payment schedule:	* Once off transfers as per transfer agreements.	в	KZN435	uMzimkhulu	
		в	KZN435	Dr Nkosazana Dlamini Zuma	1 000
		c	DC43	Harry Gwala District Municipality	
			located	,	-
					1

TRANSFER OF FUNDS TO MUNICIPALITIES

The Provincial Treasury hereby publishes transfers to municipalities in terms of Section 29(2)(i) of the Division of Revenue Act, 2022

		N	ame:	Margate airport		
	Information			Name of Municipality	2022/23 Adjusted Allocation R thousand	
Purpose:	 Infrastructure upgrade at Margate airport - 	А	KZN2000	eThekwini	-	
	 terminal building construction 	Total: U	gu Municip	alities	5 000	
		в	KZN212	uMdoni		
		B	KZN213 KZN214	uMzumbe		
		В	KZN214 KZN216	uMuziwabantu Ray Nkonyeni	5 000	
		C	DC21	Ugu District Municipality	5 000	
Measurable Outputs:	* Civil Aviation Authority (CAA) compliant			ovu Municipalities		
	security perimeter fence	B	KZN221	uMshwathi		
		в	KZN221	uMngeni		
		в	KZN223	Mpofana		
		в	KZN224	iMpendle		
		в	KZN225	Msunduzi		
		в	KZN226	Mkhambathini		
		в	KZN227	Richmond		
Monitoring System:	 Inspection visits and meetings with 	С	DC22	uMgungundlovu District Municipality		
	service provider and stakeholders		Thukela Mu			
		в	KZN235	Okhahlamba		
		в	KZN237	iNkosi Langalibalele		
		в	KZN238	Alfred Duma		
		с	DC23	uThukela District Municipality		
				lunicipalities		
		B	KZN241	eNdumeni		
		В	KZN242 KZN244	Nquthu uMsinga		
		в	KZN244 KZN245	uMvoti		
		c	DC24	uMzinyathi District Municipality		
Conditions:	* The grand shall sorely be used for infrastructure		majuba Mu			
<u>contaitionoi</u>	infrastructure upgrade	в	KZN252	Newcastle		
	10	в	KZN253	eMadlangeni		
		в	KZN254	Dannhauser		
		с	DC25	Amajuba District Municipality		
			ululand Mu			
Allocation Criteria:	 KZN Regional Aviation Strategy 	в	KZN261	eDumbe		
		в	KZN262	uPhongolo		
		в	KZN263	AbaQulusi		
		В	KZN265	Nongoma		
		В	KZN266	Ulundi		
		С	DC26	Zululand District Municipality		
				de Municipalities		
		В	KZN271 KZN272	uMhlabuyalingana		
		B	KZN272 KZN275	Jozini Mtubatuba		
		в	KZN275	Big Five Hlabisa		
		c	DC27	uMkhanyakude District Municipality		
				ayo Municipalities		
		в	KZN281	uMfolozi		
		в	KZN282	uMhlathuze		
Projected Life:	* Current year	в	KZN284	uMlalazi		
		в	KZN285	Mthonjaneni		
		в	KZN286	Nkandla		
		с	DC28	King Cetshwayo District Municipality		
		Total: iL	embe Muni.	cipalities		
MTEF Allocation:		в	KZN291	Mandeni		
	R thousan	зB	KZN292	KwaDukuza		
2022/2	3 5 000		KZN293	Ndwedwe		
		в	KZN294	Maphumulo		
		с	DC29	iLembe District Municipality		
				Municipalities	-	
		в	KZN433	Greater Kokstad		
		в	KZN434	uBuhlebezwe		
Payment schedule:	* Single tranche	В	KZN435	uMzimkhulu		
		В	KZN436	Dr Nkosazana Dlamini Zuma		
		C Unalloc	DC43	Harry Gwala District Municipality		

TRANSFER OF FUNDS TO MUNICIPALITIES

The Provincial Treasury hereby publishes transfers to municipalities in terms of Section 29(2)(i) of the Division of Revenue Act, 2022

¬ r

	la fa una dia n		Name:	<u>Newcastle A</u>	<u>irport</u>
	Information			Name of Municipality	2022/23 Adjusted Allocation R'000
Purpose:	* Infrastructure upgrade at Newcastle airport -	A	KZN2000	eThekwini	
	Runway resurfacing		Ugu Municipa		-
		B B	KZN212 KZN213	uMdoni uMzumbe	
		В	KZN213	uMuziwabantu	
		в	KZN216	Ray Nkonyeni	
		c	DC21	Ugu District Municipality	
Measurable Outputs:	* Resurfacing of runway	Total:	uMgungundlo	vu Municipalities	-
		в	KZN221	uMshwathi	
		В	KZN222	uMngeni	
		В	KZN223	Mpofana	
		В	KZN224	iMpendle	
		В	KZN225	Msunduzi	
		В	KZN226	Mkhambathini	
Manitarina Sustanu	* Inspection visits and meetings with	В	KZN227	Richmond	
Monitoring System:	service provider and stakeholders	С	DC22	uMgungundlovu District Municipality	
	contract and statisticities		uThukela Mun		-
		В	KZN235	Okhahlamba	
		В	KZN237	iNkosi Langalibalele	
		B C	KZN238 DC23	Alfred Duma uThukela District Municipality	
			uMzinyathi Mu		
		B	KZN241	eNdumeni	
		в	KZN241	Nguthu	
		в	KZN244	uMsinga	
		в	KZN245	uMvoti	
		С	DC24	uMzinyathi District Municipality	
Conditions:	 The grant shall solely be used for 	Total:	Amajuba Mun	icipalities	3 000
	infrastructure upgrade	В	KZN252	Newcastle	3 000
		В	KZN253	eMadlangeni	
		В	KZN254	Dannhauser	
		С	DC25	Amajuba District Municipality	
Allesstics Criteries	* KZN Designal Aviation Strategy		Zululand Mun		-
Allocation Criteria:	* KZN Regional Aviation Strategy	B B	KZN261 KZN262	eDumbe	
		В	KZN262 KZN263	uPhongolo AbaQulusi	
		в	KZN265	Nongoma	
		в	KZN266	Ulundi	
		С	DC26	Zululand District Municipality	
		Total:	uMkhanyakud	le Municipalities	-
		В	KZN271	uMhlabuyalingana	
		В	KZN272	Jozini	
		В	KZN275	Mtubatuba	
		B C	KZN276	Big Five Hlabisa	
			DC27 King Cetebwa	uMkhanyakude District Municipality yo Municipalities	-
		B	KING Cetsnwa KZN281	uMfolozi	
		в	KZN282	uMhlathuze	
Projected Life:	* Current year	В	KZN284	uMlalazi	
		в	KZN285	Mthonjaneni	
		в	KZN286	Nkandla	
		С	DC28	King Cetshwayo District Municipality	
			iLembe Munic		-
MTEF Allocation:		В	KZN291	Mandeni	
00000	R thousand		KZN292	KwaDukuza	
2022/2	3 000	B B	KZN293 KZN294	Ndwedwe Maphumulo	
		с	KZIN294 DC29	iLembe District Municipality	
			Harry Gwala N		<u> </u>
		B	KZN433	Greater Kokstad	
		в	KZN434	uBuhlebezwe	
Payment schedule:	* Single tranche	в	KZN435	uMzimkhulu	
		в	KZN436	Dr Nkosazana Dlamini Zuma	
		С	DC43	Harry Gwala District Municipality	
		Unal	ocated		-
		Tota			3 000

The Provincial Treasury hereby publishes transfers to municipalities in terms of Section 29(2)(i) of the Division of Revenue Act, 2022

		N	ame:	<u>Pietermaritzbu</u>	rg Airport
	Information			Name of Municipality	2022/23 Adjusted Allocation R thousand
Purpose:	* Infrastructure Upgrades at PMB Airport	A	KZN2000	eThekwini	
	Illumination of Fence & Runway CCTV		lgu Municip		-
		B	KZN212 KZN213	uMdoni uMzumbe	
		в	KZN214	uMuziwabantu	
		в	KZN216	Ray Nkonyeni	
		с	DC21	Ugu District Municipality	
Measurable Outputs:	* Illumination of Fence & Runway CCTV	Total: u	Mgungundl	ovu Municipalities	3 000
		В	KZN221	uMshwathi	
		B B	KZN222 KZN223	uMngeni Mpofana	
		в			
		В	KZN224 KZN225	iMpendle Msunduzi	3 000
		В	KZN225 KZN226	Msunduzi	3 000
		В	KZN220	Richmond	
Monitoring System:	* Inspection visits and meetings with	с	DC22	uMgungundlovu District Municipality	
	service provider and stakeholders	Total: •	Thukela Mu		-
		B	KZN235	Okhahlamba	
		в	KZN237	iNkosi Langalibalele	
		в	KZN238	Alfred Duma	
		с	DC23	uThukela District Municipality	
		Total: u	Mzinyathi N	lunicipalities	-
		в	KZN241	eNdumeni	
		В	KZN242	Nquthu	
		в	KZN244	uMsinga	
		В	KZN245	uMvoti	
0	* The grant shall solely be used for	с 	DC24	uMzinyathi District Municipality	
Conditions:	infrastructure upgrade at airport		KZN252	nicipalities Newcastle	
	initiasituciule upgrade at anport	B	KZN252 KZN253	eMadlangeni	
		В	KZN255 KZN254	Dannhauser	
		c	DC25	Amajuba District Municipality	
			ululand Mu		-
Allocation Criteria:	* KZN Regional Aviation Strategy	в	KZN261	eDumbe	
		в	KZN262	uPhongolo	
		В	KZN263	AbaQulusi	
		в	KZN265	Nongoma	
		в	KZN266	Ulundi	
		С	DC26	Zululand District Municipality	
		l otal: u B	KZN271	de Municipalities	
		В	KZN271 KZN272	uMhlabuyalingana Jozini	-
		В	KZN272 KZN275	Mtubatuba	
		в	KZN276	Big Five Hlabisa	
		с	DC27	uMkhanyakude District Municipality	
		Total: M	(ing Cetshw	ayo Municipalities	-
		в	KZN281	uMfolozi	
	0	в	KZN282	uMhlathuze	
Projected Life:	* Current year	в	KZN284	uMlalazi	
		В	KZN285	Mthonjaneni	
		B	KZN286 DC28	Nkandla King Cetebwayo District Municipality	
		Total: il	Lembe Muni	King Cetsnwayo District Municipality	
MTEF Allocation:		B	KZN291	Mandeni	
	R thousand		KZN292	KwaDukuza	
2022/2			KZN293	Ndwedwe	
		в	KZN294	Maphumulo	
		с	DC29	iLembe District Municipality	
				Municipalities	-
		в	KZN433	Greater Kokstad	
	 O's alla faces alla 	в	KZN434	uBuhlebezwe	
Payment schedule:	* Single tranche	в	KZN435	uMzimkhulu	
		В	KZN436	Dr Nkosazana Dlamini Zuma	
		C	DC43	Harry Gwala District Municipality	
		Unallo	cateo		

TRANSFER OF FUNDS TO MUNICIPALITIES

The Provincial Treasury hereby publishes transfers to municipalities in terms of Section 29(2)(i) of the Division of Revenue Act, 2022

	la forma di an		Name:	Richards Bay Airport		
	Information			Name of Municipality	2022/23 Adjusted Allocation R thousand	
Purpose:	 Feasibility study on relocation of 	А	KZN2000	eThekwini	-	
	Richards Bay Airport		Ugu Municip		-	
		B	KZN212 KZN213	uMdoni uMzumbe		
		в	KZN214	uMuziwabantu		
		в	KZN216	Ray Nkonyeni		
		С	DC21	Ugu District Municipality		
Measurable Outputs:	 Feasibility study on relocation of 	Total:	: uMgungundl	ovu Municipalities	-	
	Richards Bay Airport	в	KZN221	uMshwathi		
		В	KZN222	uMngeni		
		В	KZN223	Mpofana		
		В	KZN224	iMpendle		
		B	KZN225 KZN226	Msunduzi Mkhambathini		
		в	KZN226 KZN227	Richmond		
Monitoring System:	* Inspection visits and meetings with	c	DC22	uMgungundlovu District Municipality		
Monitoring System:	service provider and stakeholders					
			uThukela Mu			
		B	KZN235 KZN237	Okhahlamba iNkosi Langalibalele		
		в	KZN237 KZN238	Alfred Duma		
		C	DC23	uThukela District Municipality		
			: uMzinyathi M			
		В	KZN241	eNdumeni		
		в	KZN242	Nquthu		
		в	KZN244	uMsinga		
		в	KZN245	uMvoti		
		С	DC24	uMzinyathi District Municipality		
Conditions:	 The grant shall solely be used for formulation of feasibility study 		: Amajuba Mu		-	
		В	KZN252	Newcastle		
		В	KZN253	eMadlangeni		
		В	KZN254	Dannhauser		
		C	DC25 Zululand Mu	Amajuba District Municipality		
Allocation Criteria:	* KZN Regional Aviation Strategy	B	KZN261	eDumbe	-	
		В	KZN261	uPhongolo		
		в	KZN263	AbaQulusi		
		в	KZN265	Nongoma		
		в	KZN266	Ulundi		
		С	DC26	Zululand District Municipality		
				de Municipalities	-	
		В	KZN271	uMhlabuyalingana		
		B	KZN272 KZN275	Jozini Mtubatuba		
		в	KZN275 KZN276	Mtubatuba Big Five Hlabisa		
		С	DC27	Big Five Hiabisa uMkhanyakude District Municipality		
		-		ayo Municipalities	1 000	
		в	KZN281	uMfolozi		
		в	KZN282	uMhlathuze	1 000	
Projected Life:	* Current year	В	KZN284	uMlalazi		
		В	KZN285	Mthonjaneni		
		В	KZN286	Nkandla		
		С	DC28	King Cetshwayo District Municipality		
			: iLembe Muni		-	
MTEF Allocation:	B.4	B	KZN291	Mandeni		
2022	/23 R thous	and B 100 B	KZN292 KZN293	KwaDukuza Ndwedwe		
2022		В	KZN293 KZN294	Maphumulo		
		C	DC29	iLembe District Municipality		
			: Harry Gwala		-	
		В	KZN433	Greater Kokstad	-	
		в	KZN434	uBuhlebezwe		
Payment schedule:	 * Single tranche to municipality 	В	KZN435	uMzimkhulu		
		В	KZN436	Dr Nkosazana Dlamini Zuma		
		С	DC43	Harry Gwala District Municipality		
		Unal	located		-	
		Total			1 000	

TRANSFER OF FUNDS TO MUNICIPALITIES

The Provincial Treasury hereby publishes transfers to municipalities in terms of Section 29(2)(i) of the Division of Revenue Act, 2022

	Information		Name:	Prince Mangosuthu Buthelez <u>Airport</u>	
	mornation			Name of Municipality	2022/23 Adjusted Allocation R thousand
Purpose:	 Infrastructure Upgrades at Prince 	А	KZN2000	eThekwini	
	Mangosuthu Buthelezi Airport		l: Ugu Municip		-
	Terminal Repairs	В	KZN212 KZN213	uMdoni uMzumbe	
		B	KZN213 KZN214	uMzumbe uMuziwabantu	
		в	KZN214 KZN216	Ray Nkonyeni	
		c	DC21	Ugu District Municipality	
Measurable Outputs:	* Terminal Repaired			lovu Municipalities	-
	·	в	KZN221	uMshwathi	-
		в	KZN222	uMngeni	
		в	KZN223	Mpofana	
		в	KZN224	iMpendle	
		В	KZN225	Msunduzi	
		в	KZN226	Mkhambathini	
		В	KZN227	Richmond	
Monitoring System:	* Inspection visits and meetings with	С	DC22	uMgungundlovu District Municipality	
	service provider and stakeholders	Tota	l: uThukela Mu	inicipalities	
		в	KZN235	Okhahlamba	
		в	KZN237	iNkosi Langalibalele	
		в	KZN238	Alfred Duma	
		С	DC23	uThukela District Municipality	-
			l: uMzinyathi N		-
		в	KZN241	eNdumeni	
		B	KZN242 KZN244	Nquthu	
		в	KZN244 KZN245	uMsinga uMvoti	
		c	DC24	uMzinyathi District Municipality	
Conditions:	* The grant shall solely be used for		l: Amajuba Mu		
<u>onanionon</u>	refurbishment of the Balele Game Reserve			nopundo	
	and associated tourism infrastructure	в	KZN252	Newcastle	
		в	KZN253	eMadlangeni	-
		в	KZN254	Dannhauser	
		С	DC25	Amajuba District Municipality	
			I: Zululand Mu		500
Allocation Criteria:	* The allocation is part of ensuring that the	В	KZN261	eDumbe	
	game reserve meets and retains the requir standard of a game park	ed B B	KZN262 KZN263	uPhongolo AbaQulusi	
	* Procurement Process is to follow normal	В	KZN265	Nongoma	
	open tender processe in line with the	в	KZN265	Ulundi	
	PFMA and MFMA	c	DC26	Zululand District Municipality	500
		Tota	l: uMkhanyaku	ide Municipalities	
		в	KZN271	uMhlabuyalingana	
		в	KZN272	Jozini	
		в	KZN275	Mtubatuba	1
		в	KZN276	Big Five Hlabisa	
		С	DC27	uMkhanyakude District Municipality	
			•	vayo Municipalities	
		B	KZN281	uMfolozi	
Projected Life:	* Current year	В	KZN282 KZN284	uMhlathuze uMlalazi	1
TOTEGIEU LITE.	_ shore your	В	KZN284 KZN285	Mthonjaneni	
		в	KZN286	Nkandla	
		c	DC28	King Cetshwayo District Municipality	1
			l: iLembe Muni		-
MTEF Allocation:		В	KZN291	Mandeni	
	R thous		KZN292	KwaDukuza	1
2022/	23 5	00 в	KZN293	Ndwedwe	
		в	KZN294	Maphumulo	1
		С	DC29	iLembe District Municipality	
				Municipalities	-
		в	KZN433	Greater Kokstad	
		В	KZN434	uBuhlebezwe	
	* O'r de terre de terre d' 1 m				
Payment schedule:	* Single tranche to municipality	В	KZN435	uMzimkhulu	
Payment schedule:	* Single tranche to municipality	в	KZN436	Dr Nkosazana Dlamini Zuma	
Payment schedule:	* Single tranche to municipality	B C			

TRANSFER OF FUNDS TO MUNICIPALITIES

The Provincial Treasury hereby publishes transfers to municipalities in terms of Section 29(2)(i) of the Division of Revenue Act, 2022

	la fa uma tía u	,	Name:	<u>uTshwayelo Aq</u>	uaculture
	Information			Name of Municipality	2021/22 Adjusted Allocation R thousand
Purpose:	* Construction and operationalisation of	А	KZN2000	eThekwini	-
	Fish Processing Facility and Aquaculture	Total:	Ugu Municip	alities	-
	Farm near uTshwayelo (Kosi Bay)	В	KZN212	uMdoni	
		B	KZN213 KZN214	uMzumbe uMuziwabantu	
		В	KZN214 KZN216	Ray Nkonyeni	
		c	DC21	Ugu District Municipality	
Measurable Outputs:	* Fish Processing Facility			lovu Municipalities	
	* Aquaculture Farm	в	KZN221	uMshwathi	
	 Fish/Aquaculture Equipment 	в	KZN222	uMngeni	
		в	KZN223	Mpofana	
		в	KZN224	iMpendle	
		в	KZN225	Msunduzi	
		В	KZN226	Mkhambathini	
		В	KZN227	Richmond	
Monitoring System:	 Inspection visits and meetings with 	С	DC22	uMgungundlovu District Municipality	
	service provider and stakeholders	Total:	uThukela Mu	unicipalities	-
		в	KZN235	Okhahlamba	
		в	KZN237	iNkosi Langalibalele	
		В	KZN238	Alfred Duma	
		С	DC23	uThukela District Municipality	
				Aunicipalities	-
		В	KZN241	eNdumeni	
		В	KZN242	Nquthu	
		В	KZN244	uMsinga	
		В	KZN245	uMvoti	
Canditiana	* The grant shall solely be used for	C	DC24	uMzinyathi District Municipality	
Conditions:	Infrastructure and Operationalisation		Amajuba Mu		-
		В	KZN252	Newcastle	
	at uTshwayelo Project	В	KZN253	eMadlangeni	
		B C	KZN254 DC25	Dannhauser	
			Zululand Mu	Amajuba District Municipality	
Allocation Criteria:	* PSEDS, Kosi Bay Border Plan	B	KZN261	eDumbe	-
	and Maritime Strategy	в	KZN262	uPhongolo	
	0,	в	KZN263	AbaQulusi	
		в	KZN265	Nongoma	
		в	KZN266	Ulundi	
		С	DC26	Zululand District Municipality	
				ide Municipalities	1 000
		В	KZN271	uMhlabuyalingana	1 000
		В	KZN272	Jozini	
		В	KZN275	Mtubatuba	
		B C	KZN276 DC27	Big Five Hlabisa	
				uMkhanyakude District Municipality vayo Municipalities	-
		B	KZN281	uMfolozi	
		в	KZN282	uMhlathuze	
Projected Life:	* Current year	В	KZN284	uMlalazi	
		в	KZN285	Mthonjaneni	
		в	KZN286	Nkandla	
		с	DC28	King Cetshwayo District Municipality	
		Total:	iLembe Mun		-
MTEF Allocation:		в	KZN291	Mandeni	
	R thousan		KZN292	KwaDukuza	
2022/2	23 1 000		KZN293	Ndwedwe	
		в	KZN294	Maphumulo	
		C	DC29	iLembe District Municipality	
				Municipalities	-
		В	KZN433	Greater Kokstad	
Paymont echodulo:	* Single tranche	B	KZN434	uBuhlebezwe	
Payment schedule:	cgic adnone	В	KZN435 KZN436	uMzimkhulu Dr Nkosazana Dlamini Zuma	
		с	KZIN436 DC43	Harry Gwala District Municipality	
			ocated	папу биага різспої іминіаранцу	
		Undit			-

The Provincial Treasury hereby publishes transfers to municipalities in terms of Section 29(2)(i) of the Division of Revenue Act, 2022

	lu forma di an	Name:	Mtubatuba Visitor Information Centre		
	<u>Information</u>		Name of Municipality	2022/23 Adjusted Allocation R thousand	
Purpose:	* Establishment of Mtubatuba Visitor	A KZN2000	eThekwini		
	Information Centre and SMME Facility	Total: Ugu Municip		-	
		B KZN212 B KZN213	uMdoni uMzumbe		
		B KZN214	uMuziwabantu		
		B KZN216	Ray Nkonyeni		
		C DC21	Ugu District Municipality		
Measurable Outputs:	* Established Visitor Information Centre	Total: uMgungundl	ovu Municipalities	-	
	and SMME Facility and job creation	B KZN221	uMshwathi		
		B KZN222 B KZN223	uMngeni Mpofana		
		B KZN224	iMpendle		
		B KZN225	Msunduzi		
		B KZN226	Mkhambathini		
		B KZN227	Richmond		
Monitoring System:	* Monitor implementation through Project	C DC22	uMgungundlovu District Municipality		
	Advisory Committee Meetings, site visits	Total: uThukela Mu		·	
	and reports	B KZN235	Okhahlamba	1	
		B KZN237 B KZN238	iNkosi Langalibalele Alfred Duma		
		C DC23	uThukela District Municipality		
		Total: uMzinyathi N			
		B KZN241	eNdumeni	-	
		B KZN242	Nquthu		
		B KZN244	uMsinga		
		B KZN245	uMvoti		
	• Eventing will part the utilized for the development	C DC24	uMzinyathi District Municipality		
Conditions:	 Funding will only be utilised for the developmen of Mtubatuba Visitor Information Centre 				
	and SMME Facility	B KZN252 B KZN253	Newcastle		
	and Simile Facility	B KZN253 B KZN254	eMadlangeni Dannhauser		
		C DC25	Amajuba District Municipality		
		Total: Zululand Mu		-	
Allocation Criteria:	* Grant Funding to assist the municipality	B KZN261	eDumbe		
	to carry out its local tourism mandate;	B KZN262	uPhongolo		
	transfer to the municipality	B KZN263	AbaQulusi		
		B KZN265	Nongoma		
		B KZN266 C DC26	Ulundi Zululand District Municipality		
		Total: uMkhanyaku		6 500	
		B KZN271	uMhlabuyalingana		
		B KZN272	Jozini		
		B KZN275	Mtubatuba	6 500	
		B KZN276	Big Five Hlabisa		
		C DC27	uMkhanyakude District Municipality		
		Total: King Cetshw B KZN281	uMfolozi		
		B KZN281 B KZN282	uMfolozi		
Projected Life:	* Current Year	B KZN284	uMlalazi		
		B KZN285	Mthonjaneni		
		B KZN286	Nkandla		
		C DC28	King Cetshwayo District Municipality		
		Total: iLembe Muni			
MTEF Allocation:		B KZN291	Mandeni		
0000/0		B KZN292	KwaDukuza Ndwedwe		
2022/2	3 6 500	B KZN293 B KZN294	Ndwedwe Maphumulo		
		C DC29	Mapnumulo iLembe District Municipality		
		Total: Harry Gwala			
		B KZN433	Greater Kokstad		
		B KZN434	uBuhlebezwe		
Payment schedule:	* Single tranche	B KZN435	uMzimkhulu		
		B KZN436	Dr Nkosazana Dlamini Zuma		
		C DC43	Harry Gwala District Municipality		
		Unallocated			
		Total		6 50	

The Provincial Treasury hereby publishes transfers to municipalities in terms of Section 29(2)(i) of the Division of Revenue Act, 2022

			Name:	Long-term Development Strategy (Integrated Economic Development		
	Information			Plan)		
	momaton			Name of Municipality	2022/23 Adjusted Allocation R thousand	
Purpose:	* Formulate a developmental vision and	A	KZN2000	eThekwini		
	aspirations economic development plan	Total	: Ugu Municip	palities	-	
	for the local municipality to attain its	в	KZN212	uMdoni		
	long term goals	в	KZN213	uMzumbe		
		в	KZN214	uMuziwabantu		
		в	KZN216	Ray Nkonyeni		
		С	DC21	Ugu District Municipality		
Measurable Outputs:	* Inception Report	Total	uMgungund	lovu Municipalities	-	
	 Priority Spatial Interventions 	в	KZN221	uMshwathi		
	* Implementation Plan	в	KZN222	uMngeni		
	* M&E Framework	в	KZN223	Mpofana		
	* Close-out Report	в	KZN224	iMpendle		
		в	KZN225	Msunduzi		
		в	KZN226	Mkhambathini		
		В	KZN227	Richmond		
Monitoring System:	* Establish a Project Steering Committee	С	DC22	uMgungundlovu District Municipality		
	* Municipality to complete Grant Expenditure		uThukela Mu			
	template and submit copy of payment certificates	В	KZN235	Okhahlamba		
	certificates	В	KZN237	iNkosi Langalibalele		
		B	KZN238	Alfred Duma		
			DC23	uThukela District Municipality Municipalities	1 000	
		B	KZN241	eNdumeni	1 000	
		в	KZN241 KZN242	Nquthu		
		в	KZN244	uMsinga		
		в	KZN245	uMvoti		
		с	DC24	uMzinyathi District Municipality	1 000	
Conditions:	* The grant shall solely be used for infrastructu		: Amajuba Mu		-	
	the formulation of Developmental Plan	в	KZN252	Newcastle		
		в	KZN253	eMadlangeni		
		в	KZN254	Dannhauser		
		С	DC25	Amajuba District Municipality		
		Total	Zululand Mu	inicipalities	1 000	
Allocation Criteria:	* The allocation is part of support to Municipali		KZN261	eDumbe	1 000	
	to unpack in detail interventions in the	в	KZN262	uPhongolo		
	longer term and spatially prioritize projects	В	KZN263	AbaQulusi		
	 Procurement Process is to follow normal open tender processe in line with the 	В	KZN265	Nongoma		
	PFMA and MFMA	B	KZN266 DC26	Ulundi Zukanal District Musicipality		
				Zululand District Municipality ude Municipalities	-	
		B	KZN271	uMhlabuyalingana	-	
		в	KZN272	Jozini		
		в	KZN275	Mtubatuba	1	
		в	KZN276	Big Five Hlabisa		
		с	DC27	uMkhanyakude District Municipality		
		Total	King Cetshw	vayo Municipalities	-	
		в	KZN281	uMfolozi		
		в	KZN282	uMhlathuze		
Projected Life:	* Current year	в	KZN284	uMlalazi	1	
		в	KZN285	Mthonjaneni		
		в	KZN286	Nkandla		
		С	DC28	King Cetshwayo District Municipality		
			: iLembe Mun	•		
MTEF Allocation:		В	KZN291	Mandeni		
	R thous		KZN292	KwaDukuza		
2022/	23 2 0		KZN293	Ndwedwe		
		В	KZN294	Maphumulo		
		C	DC29	iLembe District Municipality		
				Municipalities		
		B	KZN433	Greater Kokstad		
Doumont ophodulou	* Single tranche to municipality	B	KZN434 KZN435	uBuhlebezwe uMzimkhulu		
	origie transite to municipality			differintiala		
ayment schedule.						
Payment schedule:		В	KZN436	Dr Nkosazana Dlamini Zuma		
<u>ayment schedule.</u>		с	KZN436 DC43 located	Ur Nikosazana Diamini Zuma Harry Gwala District Municipality		

TRANSFER OF FUNDS TO MUNICIPALITIES

The Provincial Treasury hereby publishes transfers to municipalities in terms of Section 29(2)(i) of the Division of Revenue Act, 2022

		,	Name:	Balele Game Reserve		
	Information			Name of Municipality	2022/23 Adjusted Allocation R thousand	
Purpose:	* Upgrade and refurbisment of existing chalets	Α	KZN2000	eThekwini	-	
	and related infrastructure		Ugu Municip	alities		
		В	KZN212	uMdoni		
		B	KZN213 KZN214	uMzumbe uMuziwabantu		
		в	KZN216	Ray Nkonyeni		
		c	DC21	Ugu District Municipality		
Measurable Outputs:	* Enhanced infrastructure and job creation			lovu Municipalities		
		в	KZN221	uMshwathi		
		в	KZN222	uMngeni		
		в	KZN223	Mpofana		
		в	KZN224	iMpendle		
		в	KZN225	Msunduzi		
		в	KZN226	Mkhambathini		
	* Monitor implementation through Draiget	В	KZN227	Richmond		
Monitoring System:	 Monitor implementation through Project Advisory Committee Meetings,site visits 	C Total:	DC22 uThukela Mu	uMgungundlovu District Municipality		
	and reports	B	KZN235	Okhahlamba		
		В	KZN235	iNkosi Langalibalele		
		в	KZN237	Alfred Duma		
		c	DC23	uThukela District Municipality		
			uMzinyathi N		-	
		в	KZN241	eNdumeni		
		в	KZN242	Nquthu		
		в	KZN244	uMsinga		
		в	KZN245	uMvoti		
		С	DC24	uMzinyathi District Municipality		
Conditions:	 Funding will only be utilised for the upgrade 	Total:	Amajuba Mu	nicipalities	6 500	
	and refurbishment of chalets and related	в	KZN252	Newcastle		
	infrastructure that supports the lodge	в	KZN253	eMadlangeni	6 500	
		в	KZN254	Dannhauser		
		С	DC25	Amajuba District Municipality		
			Zululand Mu		-	
Allocation Criteria:	* Grant Funding for the diversification	в	KZN261	eDumbe		
	of products; transfer to the municipality as an implementer	B	KZN262 KZN263	uPhongolo AbaQulusi		
	as an implementer	в	KZN265	Nongoma		
		в	KZN266	Ulundi		
		c	DC26	Zululand District Municipality		
				de Municipalities	-	
		в	KZN271	uMhlabuyalingana		
		в	KZN272	Jozini		
		в	KZN275	Mtubatuba		
		в	KZN276	Big Five Hlabisa		
		С	DC27	uMkhanyakude District Municipality		
				ayo Municipalities		
		в	KZN281	uMfolozi		
Decidented Lif-	* Current Year	В	KZN282	uMhlathuze		
Projected Life:	Gunelit redi	В	KZN284	uMlalazi		
		B	KZN285	Mthonjaneni		
		С	KZN286 DC28	Nkandla King Cetshwayo District Municipality		
			iLembe Mun			
MTEF Allocation:		B	KZN291	Mandeni		
		в	KZN292	KwaDukuza		
2022/23	3 6 50		KZN293	Ndwedwe		
		в	KZN294	Maphumulo		
		c	DC29	iLembe District Municipality		
				Municipalities		
		в	KZN433	Greater Kokstad		
		в	KZN434	uBuhlebezwe		
Payment schedule:	* Single tranche	в	KZN435	uMzimkhulu		
		в	KZN436	Dr Nkosazana Dlamini Zuma		
		с	DC43	Harry Gwala District Municipality		
		Unall	ocated			
		Total			6 500	

TRANSFER OF FUNDS TO MUNICIPALITIES

The Provincial Treasury hereby publishes transfers to municipalities in terms of Section 29(2)(i) of the Division of Revenue Act, 2022

Vote 8: Human Settlements

			Name:	<u>Operational Costs</u> - <u>Municipalit</u>	
	Information			Name of Municipality	2022/2023 Adjusted Allocation R thousand
Purpose:	* To provide compensation to accredited	Α	KZN2000	eThekwini	12 970
	municipalities for operation costs	Total:	Ugu Municipa	alities	6 814
		B B	KZN212	uMdoni uMzumbe	
		в	KZN213 KZN214	uMuziwabantu	
		В	KZN214	Ray Nkonyeni	6 814
		с	DC21	Ugu District Municipality	
Measurable Outputs:	* The measurable outputs are stipulated in the	Total:	uMgungundlo	ovu Municipalities	3 993
	protocol agreement between the department	в	KZN221	uMshwathi	
	and the municipalities	В	KZN222	uMngeni	
		В	KZN223	Mpofana	
		В	KZN224	iMpendle	
		В	KZN225	Msunduzi	3 993
		В	KZN226	Mkhambathini	
	* Quartarly performance reports and raview	В	KZN227	Richmond	
Monitoring System:	 Quarterly performance reports and review meetings with the municipalities 	С	DC22	uMgungundlovu District Municipality	
	meetings with the multicipalities		uThukela Mu		2 706
		В	KZN235	Okhahlamba	
		В	KZN237	iNkosi Langalibalele	
		В	KZN238	Alfred Duma	2 706
		C	DC23	uThukela District Municipality	
			uMzinyathi M		
		B B	KZN241 KZN242	eNdumeni	
		в	KZN242 KZN244	Nquthu uMsinga	
		В	KZN244 KZN245	uMvoti	
		c	DC24	uMzinyathi District Municipality	
	Department to enter into a bilateral agreement		5021	unengan bionic manapany	
Conditions:	* with the		Amajuba Mur	nicipalities	8 439
	municipality before transfer of funds	в	KZN252	Newcastle	8 439
	* Funds to be utilised for the purpose	в	KZN253	eMadlangeni	
	stipulated in the agreement	В	KZN254	Dannhauser	
		С	DC25	Amajuba District Municipality	
		Total:	Zululand Mur	nicipalities	-
Allocation Criteria:	* Municipalities must be accredited; and	В	KZN261	eDumbe	
	* Approval of business plans by the MEC for	В	KZN262	uPhongolo	
	Human Settlements	B B	KZN263	AbaQulusi	
		В	KZN265 KZN266	Nongoma Ulundi	
		C	DC26	Zululand District Municipality	
				de Municipalities	
		B	KZN271	uMhlabuyalingana	
		в	KZN272	Jozini	
		в	KZN275	Mtubatuba	
		в	KZN276	Big Five Hlabisa	
		С	DC27	uMkhanyakude District Municipality	
			-	ayo Municipalities	4 177
		В	KZN281	uMfolozi	
Desta sta d L M	* 3 Years then reviewed	В	KZN282	uMhlathuze	4 177
Projected Life:	S rears men reviewed	В	KZN284	uMlalazi	
		B	KZN285 KZN286	Mthonjaneni Nkandla	
		в С	KZN286 DC28		
			iLembe Muni	King Cetshwayo District Municipality	5 190
MTEF Allocation:		B	KZN291	Mandeni	5 190
	R thousand		KZN291	KwaDukuza	5 190
2022/		В	KZN293	Ndwedwe	2.100
		в	KZN294	Maphumulo	
		с	DC29	iLembe District Municipality	
		Total:	Harry Gwala I		-
		в	KZN433	Greater Kokstad	
		в	KZN434	uBuhlebezwe	
Payment schedule:	* Quarterly	в	KZN435	uMzimkhulu	
		в	KZN436	Dr Nkosazana Dlamini Zuma	
		С	DC43	Harry Gwala District Municipality	
		Unal	located		-
1		Tota			44 289

PUBLISHING OF PLANNED EXPENDITURE FOR ACCREDITED MUNICIPALITIES

The Provincial Treasury hereby publishes transfers to municipalities in terms of Section 29(2)(i) of the Division of Revenue Act, 2022 Vote 8: Human Settlements

				Name: Community Residential Units	
	<u>Information</u>			Name of Municipality	2022/2023 Adjusted Allocation R thousand
Purpose:	 To facilitate the provision of secure, stable 	A	A KZN2000	eThekwini	85 350
	rental tenure for the lowest income who are	т	Total: Ugu Municipa		-
	not able to be accommodated in a formal private	E		uMdoni	
	private rental and social housing market.	E		uMzumbe	
		E		uMuziwabantu	
		E	B KZN216	Ray Nkonyeni	
		c	C DC21	Ugu District Municipality	
Measurable Outputs:	 Number of the hostel units upgraded. 	Т	Total: uMgungundlo	ovu Municipalities	-
		E	B KZN221	uMshwathi	
		E	B KZN222	uMngeni	
		F	B KZN223	Mpofana	
		F		iMpendle	
		F		Msunduzi	
		E		Mkhambathini	
Manitarian O.	* Memorandum of Agreement between the	[B KZN227	Richmond	
Monitoring System:			C DC22	uMgungundlovu District Municipality	
	department and the Metro with clear deliverables timeframes;	T	Total: uThukela Mu		
			5 11211200	Okhahlamba	
	* Monthly performance reports by the	E	5 14214201	iNkosi Langalibalele	
	Metro and	E	5 11211200	Alfred Duma	
	 Monthly meetings with the Metro. 		C DC23	uThukela District Municipality	
		Т	Total: uMzinyathi M	•	-
		E	B KZN241	eNdumeni	
		E		Nguthu	
		E	B KZN244	uMsinga	
		E		uMvoti	
<u> </u>		C	5 5021	uMzinyathi District Municipality	
Conditions:	 Department to enter into a bilateral agreement 	Т	Total: Amajuba Mur	icipalities	-
	with the Metro before transfer of funds; and	E	B KZN252	Newcastle	
	* Funds to be utilised for the purposes stipulated	E	B KZN253	eMadlangeni	
	in the agreement.	E	B KZN254	Dannhauser	
		c	C DC25	Amajuba District Municipality	
		Т	Total: Zululand Mur	licipalities	-
Allocation Criteria:	* Metro must have an existing CRU	E	B KZN261	eDumbe	
	(Community Residential Unit)/Hostel that has	E	B KZN262	uPhongolo	
	not been currently converted into family units; and	E	B KZN263	AbaQulusi	
		E	B KZN265	Nongoma	
	* Approval of business plan by the MEC	E	B KZN266	Ulundi	
	for Human Settlements.	C	C DC26	Zululand District Municipality	
		Т	Total: uMkhanyaku	de Municipalities	-
		E	5 NENETI	uMhlabuyalingana	
		E	5 ILLILLI	Jozini	
		E	B KZN275	Mtubatuba	
		E	B KZN276	Big Five Hlabisa	
			C DC27	uMkhanyakude District Municipality	
			Total: King Cetshwa		
		E		uMfolozi	
		E	5 HEILEDE	uMhlathuze	
Projected Life:	* 20 Years	E		uMlalazi	
		E		Mthonjaneni	
		E		Nkandla	
		c	C DC28	King Cetshwayo District Municipality	
ļ		Т	Total: iLembe Muni		
MTEF Allocation:		E	B KZN291	Mandeni	
		busand	B KZN292	KwaDukuza	
2022/23	8	5 350 E	B KZN293	Ndwedwe	
		E	B KZN294	Maphumulo	
		c	C DC29	iLembe District Municipality	
		Т	Total: Harry Gwala I	Municipalities	
1		E	B KZN433	Greater Kokstad	
		E	B KZN434	uBuhlebezwe	
Decime and a share to take	* Per development programme.	E	B KZN435	uMzimkhulu	
Payment schedule:		F		Dr Nkosazana Dlamini Zuma	
rayment schedule:					
rayment schedule:					
<u>rayment schedule:</u>		c	C DC43	Harry Gwala District Municipality	

PUBLISHING OF PLANNED EXPENDITURE FOR ACCREDITED MUNICIPALITIES

The Provincial Treasury hereby publishes transfers to municipalities in terms of Section 29(2)(i) of the Division of Revenue Act, 2022 <u>Vote 8: Human Settlements</u>

Information		Name:	Planned expenditure from Human Settlements Development grant (HSDG) - level one or two Accredited Municipalities	
			Name of Municipality	2022/2023 Adjusted Allocation R thousand
Purpose:	 * To provide capital funding to accredited 	A KZN200	0 eThekwini	
	municipalities	Total: Ugu Muni		
		B KZN212 B KZN213		
		B KZN214		
		B KZN216	a Ray Nkonyeni	
		C DC21	Ugu District Municipality	
Measurable Outputs:	* No. of housing opportunities created		ndlovu Municipalities	
	 No. of individual households in informal settlements provided with access to services/upgraded services 	B KZN221		
	 No. of individual households in backyards provided 	B KZN222 B KZN223	*	
	with access to services/upgraded services	B KZN223 B KZN224		
	* No. of work opportunities created through related progs	B KZN22		
	* No. of informal settlements upgraded in site and/	B KZN226		
	relocated	B KZN22	Richmond	
Monitoring System:	* Quarterly performance reports and review	C DC22	uMgungundlovu District Municipality	
	meetings with the municipalities	Total: uThukela	Municipalities	(1 2
		B KZN235	Okhahlamba	
		B KZN237	•	
		B KZN238		(12
		C DC23 Total: uMzinyath	uThukela District Municipality	
		B KZN241		-
		B KZN242		
		B KZN244	uMsinga	
		B KZN245	i uMvoti	
	 Describe of the order late of hills to all success of 	C DC24	uMzinyathi District Municipality	
Conditions:	 Department to enter into a bilateral agreement with the municipality before transfer of funds; and 	Total: Amajuba I		
	* Funds to be utilised for the purpose stipulated	B KZN252 B KZN253		
	in the agreement	в кzin253 В KZN254	•	
		C DC25	Amajuba District Municipality	
		Total: Zululand I		
Allocation Criteria:	* Funds for this grant should be utilised for the priorities	B KZN261		
	as set out in the 2018/19 MTSF for Human Settlements * All projects in the approved business plan must be aligned	B KZN262	•	
	with the IDP and the spatial development gramework of	B KZN263 B KZN265		
	municipalities as well as the built environment	B KZN266	•	
	performance plan for metropolitan municipalities	C DC26	Zululand District Municipality	
	* The approved business plan must reflect relevant		kude Municipalities	
	allocations, targets and outputs as agreed and approved	B KZN271	uMhlabuyalingana	
	with the respective municipalities	B KZN272	uMhlabuyalingana Jozini	
	with the respective municipalities * The HSDG business plan may only be revised if approval	B KZN272 B KZN275	uMhlabuyalingana 9. Jozini 5. Mtubatuba	
	with the respective municipalities	B KZN272	uMhlabuyalingana 9. Jozini 5. Mtubatuba	
	with the respective municipalities The HSDG business plan may only be revised if approval to submit a revised business plan is granted by the 	B KZN272 B KZN275 B KZN276 C DC27 Total: King Cets	uMhlabuyalingana ! Jozini Mtubatuba Big Five Hlabisa uMhtanyakude District Municipality hwayo Municipalities	
	with the respective municipalities The HSDG business plan may only be revised if approval to submit a revised business plan is granted by the 	B KZN272 B KZN274 B KZN276 C DC27 Total: King Cets B KZN283	uMhlabuyalingana 9 Jozini 1 Mtubatuba 1 Big Five Hlabisa uMhtanyakude District Municipality twayo Municipalities uMfolozi	
	with the respective municipalities * The HSDG business plan may only be revised if approval to submit a revised business plan is granted by the accounting officer	B KZN27: B KZN276 C DC27 Total: King Cets B KZN28 B KZN28:	uMhlabuyalingana ! Jozini Mtubatuba Big Five Hlabisa uMkhanyakude District Municipality twayo Municipalities uMfolozi ! uMhlathuze	
Projected Life:	with the respective municipalities The HSDG business plan may only be revised if approval to submit a revised business plan is granted by the 	B KZN27; B KZN27; B KZN27; C DC27 Total: King Cets B KZN28; B KZN28; B KZN28;	uMhlabuyalingana ! Jozini Mtubatuba Big Five Hlabisa uMkhanyakude District Municipality wwayo Municipalities uMfolozi uMhlatuze uMlalazi	
Projected Life:	with the respective municipalities * The HSDG business plan may only be revised if approval to submit a revised business plan is granted by the accounting officer	B KZN27: B KZN27: B KZN27: C DC27 Total: King Cets B KZN28: B KZN28: B KZN28: B KZN28: B KZN28:	uMhlabuyalingana ! Jozini Mtubatuba Big Five Halbisa uMithanyakude District Municipality uMitoizi ! uMhlattuze i uMilattuze i uMilattuze i Mithonjaneni	
Projected Life:	with the respective municipalities * The HSDG business plan may only be revised if approval to submit a revised business plan is granted by the accounting officer	B KZN273 B KZN274 C DC27 Total: King Cets B KZN285 B KZN286 B KZN286 B KZN286 B KZN286 B KZN286 B KZN286	uMhlabuyalingana Jozini Mtubatuba Big Five Hlabisa uMkhanyakude District Municipality wwwwwwimicipalities uMholozi uMhlathuze uMhlathuze uMhlati	
Projected Life:	with the respective municipalities * The HSDG business plan may only be revised if approval to submit a revised business plan is granted by the accounting officer	B KZN277 B KZN276 C DC27 Total: King Cets B KZN286 B KZN286 B KZN286 B KZN288 B KZN286 B KZN286 B KZN286 C DC28	uMhlabuyalingana Jozni Mtubatuba Big Five Hlabisa uMhanyakude District Municipality wwayo Municipalities uMfolozi UMfolozi UMfalthuze i uMfalthuze i uMfalthuze Mtanjaneni Nkandjan	
	with the respective municipalities * The HSDG business plan may only be revised if approval to submit a revised business plan is granted by the accounting officer	B KZN273 B KZN274 C DC27 Total: King Cets B KZN285 B KZN286 B KZN286 B KZN286 B KZN286 B KZN286 B KZN286	uMhlabuyalingana Jozini Mtbatuba Big Five Hlabisa uMhanyakude District Municipality wwayo Municipalities uMholozi uMholozi uMhalauzi i UMhalauzi i Mthonjaneni i Nkanda King Cetshwayo District Municipality unicipalities	
	with the respective municipalities * The HSDG business plan may only be revised if approval to submit a revised business plan is granted by the accounting officer	B KZN272 B KZN274 C DC27 Total: King Ceta KZN286 B KZN286 B KZN286 B KZN286 C DC28 C DC286 C DC286 Total: ILembe M B	uMhlabuyalingana UMhlabuyalingana UMhlabuyalingana UMhanyakude District Municipality UMhanyakude District Municipality UMhloczi UMhlahuze UMhlalazi UMhlalazi UMhandla King Cetshwayo District Municipality Mandeni	(2)
	with the respective municipalities • The HSDC business plan may only be revised if approval to submit a revised business plan is granted by the accounting officer • 3 Years then reviewed R thousan	B KZN277 B KZN277 B KZN277 C DC27 Total: King Cets B KZN286 B KZN287 B KZN286 B KZN286 B KZN286 B KZN286 C DC281 Total: ILembe M B KZN286 B KZN286 B KZN286 B KZN286 B KZN286 B KZN287	uMhlabuyalingana UMhlabuyalingana UMhlabuyalingana UMhlabuyalingana UMhlabuyalingana UMhlabuaba UMhlabuaba UMhlabuahauba UMhlabuza UMhl	
MTEF Allocation:	with the respective municipalities • The HSDC business plan may only be revised if approval to submit a revised business plan is granted by the accounting officer • 3 Years then reviewed R thousan	B KZN277 B KZN277 B KZN277 C DC27 Total: King Cets B KZN286 B KZN287 B KZN286 B KZN286 B KZN286 B KZN286 C DC281 Total: ILembe M B KZN286 B KZN286 B KZN286 B KZN286 B KZN286 B KZN287	uMhlabuyalingana uMhlabuyalingana uMhlabuyalingana Big Five Hlabisa uMkhanyakude District Municipality uMhlozi uMhlozi uMhlathuze U	
MTEF Allocation:	with the respective municipalities • The HSDC business plan may only be revised if approval to submit a revised business plan is granted by the accounting officer • 3 Years then reviewed R thousan	B KZN272 B KZN274 B KZN274 C DC27 Total: King Cets B KZN286 B KZN287 B KZN287 B KZN293 B KZN293 B KZN293 B KZN294 C DC29 C DC29 C DC29	Mhlabuyalingana Jozini Jozini Mtubatuba Big Five Habisa uMithanyakude District Municipality uMitolanities uMitolanities uMitolanities uMitolanities uMitolanities uMitolanities uMitolanities uMitolanities King Cetsthwayo District Municipality unicipalities Mandeni KwaDukuza Macheni Mac	
MTEF Allocation:	with the respective municipalities • The HSDC business plan may only be revised if approval to submit a revised business plan is granted by the accounting officer • 3 Years then reviewed R thousan	B KZN272 B KZN274 B KZN276 C DC27 Total: King Cets B B KZN288 B KZN298 B KZN293 B KZN293 B KZN293 B KZN293 B KZN294 C DC29 Total: Lembe Mi KZN295 B KZN295 B KZN295 B KZN297 B KZN297 B KZN297 B KZN297 B KZN297 B KZN297 C DC29 Total: Harry Gwat KZN297	Mhlabuyalingana Jozini Jozini Mtubatuba Big Five Habisa uMichanyakude District Municipality uMichanyakude District Municipality uMichanyakude District Municipality uMichanyakude District Municipality uMialazi uMialazi uMialazi Mthonjaneni King Cetshwayo District Municipality King Cetshwayo District Municipality Mandeni KwaDukuza Mandeni Mendeni Mandeni Mandeni Mandeni Mandeni Mandeni Mandeni District Municipality Mandeni Mandeni Mandeni District Municipality	
MTEF Allocation:	with the respective municipalities • The HSDC business plan may only be revised if approval to submit a revised business plan is granted by the accounting officer • 3 Years then reviewed R thousan	B KZN277 B KZN277 B KZN277 C DC27 Total: King Cets B KZN28 B KZN29 C DC28 Total: KENPO WA B KZN29 C DC28 Total: Harry Gwi B KZN43	MMlabuyalingana Jozni Jozni Mtubatuba Big Five Habisa uMithanyakude District Municipality uMinolpalities uMinolpalities uMinolpalities uMinolpalities uMinolpalities uMinolpalities Mandeni KwaDukuza Mavedwe Mavedwe Mahomi Lembe District Municipality Lembe District Municipality	
MTEF Allocation: 2022/	with the respective municipalities	B KZN277 B KZN277 B KZN277 C DC27 Total: King Cets B B KZN28 B KZN29 C DC28 Total: Lembe MI B B KZN29 B KZN29 C DC28 Total: Harry Gwiz B B KZN43 B KZN43	Mhlabuyalingana Jozni Jozni Mtubatuba Big Five Habusa uMihanyakude District Municipality uMinolozi uMinolozi uMilatuze Manda Kng Cetshwayo District Municipality unicipalities Mandani KwaDukuza Maphumulo iLembe District Municipality Ist withource Greater Kokstad uBuhibebzwe	
MTEF Allocation:	with the respective municipalities • The HSDC business plan may only be revised if approval to submit a revised business plan is granted by the accounting officer • 3 Years then reviewed R thousan	B KZN272 B KZN274 B KZN274 B KZN274 C DC27 Total: King Cets B KZN286 B KZN286 B KZN286 B KZN287 B KZN284 B KZN284 B KZN433 B KZN433		
MTEF Allocation: 2022/	with the respective municipalities	B KZN273 B KZN274 B KZN274 C DC277 Total: King Cets B KZN284 B KZN294 B KZN294 B KZN294 B KZN294 C DC294 Total: Harry Gwig B KZN433 B KZN434	Mihabuyalingana Jozini Jozini Mitubatuba Big Five Habisa uMithanyakude District Municipality uMitolarities uMitolarities uMitolarities uMitolarities Mandeni King Cetshwayo District Municipality Interpalities Mandeni KwaDukuza Mandeni Mandeni Mandeni Greater Kokstad uMuhoipality Iumicipality Greater Kokstad uMuhobezwe uMicipalities uBubebezwe uMicipalities	
MTEF Allocation: 2022/	with the respective municipalities	B KZN272 B KZN274 B KZN274 B KZN274 C DC27 Total: King Cets B KZN286 B KZN286 B KZN286 B KZN287 B KZN284 B KZN284 B KZN433 B KZN433		

PUBLISHING OF PLANNED EXPENDITURE FOR ACCREDITED MUNICIPALITIES

The Provincial Treasury hereby publishes transfers to municipalities in terms of Section 29(2)(i) of the Division of Revenue Act, 2022 Vote 8: Human Settlements

			Name:	Planned expenditure from Inform Settlements Upgrading Partnersh grant (ISUPG)		
	Information			Name of Municipality	2022/2023 Adjusted Allocation R thousand	
Purpose:	 To provide funding to facilitate a programmatic and inclusion approach to up acading informatic 	A	KZN2000	eThekwini		
	inclusive approach to upgrading informal settlements	B	KZN212	uMdoni	-	
		в	KZN213	uMzumbe		
		в	KZN214	uMuziwabantu		
		В	KZN216	Ray Nkonyeni		
		С	DC21	Ugu District Municipality		
Measurable Outputs:	* Programmatic province-wide informal settlements upgrading			ovu Municipalities		
	upgrading strategy.	в	KZN221	uMshwathi		
	 Number of households provided with secure tenure. Number of informal settlements provided with interim and 	в	KZN222	uMngeni		
	permanent municipal engineering services.	В	KZN223	Mpofana		
	 * Hectares of land acquired for in situ upgrading for category B1 	B	KZN224	iMpendle		
	for category B1 settlements.	в	KZN225	Msunduzi		
	* Number of in situ individually serviced sites developed.		KZN226	Mkhambathini		
Monitoring System:	* Quarterly performance reports and review	B C	KZN227 DC22	Richmond	1	
monitoring System.	meetings with the municipalities		uThukela Mu	uMgungundlovu District Municipality	1 294	
		B	KZN235	Okhahlamba	1 294	
		в	KZN237	iNkosi Langalibalele	1 294	
		в	KZN238	Alfred Duma		
		с	DC23	uThukela District Municipality		
		Total	uMzinyathi N	lunicipalities	-	
		В	KZN241	eNdumeni		
		В	KZN242	Nquthu		
		В	KZN244	uMsinga		
		B C	KZN245 DC24	uMvoti uMzinyathi District Municipality		
Conditions:	* The payment schedule submitted by provinces should be		: Amajuba Mu			
conditions.	derived from the cash flows contained in the approved	B	KZN252	Newcastle		
	upgrading plans.	в	KZN253	eMadlangeni		
	* Draft and final informal settlements upgrading plans	в	KZN254	Dannhauser		
	must be aligned to provincial annual performance plans.	С	DC25	Amajuba District Municipality		
			Zululand Mu			
Allocation Criteria:	* The grant is allocated to all provinces.	В	KZN261	eDumbe		
	These funds are also allocated in line with the HSDG formula approved by Human Settlements MINMEC and	В	KZN262	uPhongolo		
	and National Treasury.	B B	KZN263 KZN265	AbaQulusi Nongoma		
	and Hadonal Heasaly.	в	KZN265	Ulundi		
		c	DC26	Zululand District Municipality		
		Total	uMkhanyaku	de Municipalities	-	
		в	KZN271	uMhlabuyalingana		
		в	KZN272	Jozini		
		В	KZN275	Mtubatuba		
		B C	KZN276 DC27	Big Five Hlabisa uMkhanyakude District Municipality	1	
				ayo Municipalities	-	
		B	KZN281	uMfolozi		
		в	KZN282	uMhlathuze	1	
Projected Life:	* This is a long term grant as government must assist the	в	KZN284	uMlalazi		
	poor with the provision of human settlements	в	KZN285	Mthonjaneni	1	
	in terms of the Constitution.	в	KZN286	Nkandla	1	
		С	DC28	King Cetshwayo District Municipality		
			iLembe Muni		2 694	
MTEF Allocation:	P shares and	B B	KZN291 KZN292	Mandeni KwaDukuza	2 694	
2022/2	R thousand 3 3 988	B	KZN292 KZN293	KwaDukuza Ndwedwe	2 694	
202212	5 300	в	KZN293	Maphumulo	1	
		C	DC29	iLembe District Municipality	1	
		-		Municipalities	-	
		в	KZN433	Greater Kokstad		
		в	KZN434	uBuhlebezwe		
Payment schedule:	* Monthly instalments as per the payment schedule	в	KZN435	uMzimkhulu		
	approved by National Treasury.	в	KZN436	Dr Nkosazana Dlamini Zuma		
		С	DC43	Harry Gwala District Municipality		
		Unal	located		-	
		Tota			3 988	

The Provincial Treasury hereby publishes transfers to municipalities in terms of Section 29(2)(i) of the Division of Revenue Act, 2022

Vote 10: Sport, Arts and Culture

		Name:	Operational costs of art centres	
	<u>Information</u>		Name of Municipality	2022/23 Adjusted Allocation R thousand
Purpose:	* To provide funding for the operational cost of Indonsa	A KZN2000	eThekwini	-
	Art Centre	Total: Ugu Municip	palities	-
		B KZN212	uMdoni	
		B KZN213 B KZN214	uMzumbe	
		B KZN214 B KZN216	uMuziwabantu Ray Nkonyeni	
		C DC21	Ugu District Municipality	
Measurable Outputs:	* Fully operational art centre	Total: uMgungund		-
		B KZN221	uMshwathi	
	* Processing and payment of subsidy finalised by end	B KZN222	uMngeni	
	of financial year	B KZN223	Mpofana	
		B KZN224	iMpendle	
		B KZN225	Msunduzi	
		B KZN226	Mkhambathini	
		B KZN227	Richmond	
Monitoring System:	 Monitoring in accordance with signed MOA 	C DC22	uMgungundlovu District Municipality	
		Total: uThukela Mu		-
		B KZN235	Okhahlamba	
		B KZN237	iNkosi Langalibalele	
		B KZN238	Alfred Duma	
		C DC23	uThukela District Municipality	
		Total: uMzinyathi I		-
		B KZN241 B KZN242	eNdumeni Nguthu	
		B KZN242	uMsinga	
		B KZN245	uMvoti	
		C DC24	uMzinyathi District Municipality	
Conditions:	* Subject to approved budget	Total: Amajuba Mu		
	* Subject to signed MOA with district	B KZN252	Newcastle	
	municipality	B KZN253	eMadlangeni	
		B KZN254	Dannhauser	
		C DC25	Amajuba District Municipality	
		Total: Zululand Mu	inicipalities	2 867
Allocation Criteria:		B KZN261	eDumbe	
		B KZN262	uPhongolo	
		B KZN263	AbaQulusi	
		B KZN265	Nongoma	
		B KZN266	Ulundi	
		C DC26	Zululand District Municipality	2 867
		Total: uMkhanyaku B KZN271		-
		B KZN271 B KZN272	uMhlabuyalingana Jozini	
		B KZN272 B KZN275	Mtubatuba	
		B KZN276	Big Five Hlabisa	
		C DC27	uMkhanyakude District Municipality	
		Total: King Cetshw		-
		B KZN281	uMfolozi	
		B KZN282	uMhlathuze	
Projected Life:	* Current year	B KZN284	uMlalazi	
		B KZN285	Mthonjaneni	
		B KZN286	Nkandla	
		C DC28	King Cetshwayo District Municipality	
		Total: iLembe Mun		-
MTEF Allocation:	B."	B KZN291	Mandeni	
	R thousand	B KZN292 B KZN293	KwaDukuza Ndwedwe	
2022/2	3 2 867	B KZN293 B KZN294	Ndwedwe Maphumulo	
2022/2	2 007	C DC29	Mapnumulo iLembe District Municipality	
		Total: Harry Gwala		
		B KZN433	Greater Kokstad	
		B KZN433	uBuhlebezwe	
Payment schedule:	* In terms of agreement	B KZN435	uMzimkhulu	
	-	B KZN436	Dr Nkosazana Dlamini Zuma	
		C DC43	Harry Gwala District Municipality	
		Unallocated		-

PROVINCIAL GAZETTE

TRANSFER OF FUNDS TO MUNICIPALITIES

The Provincial Treasury hereby publishes transfers to municipalities in terms of Section 29(2)(i) of the Division of Revenue Act, 2022

Vote 10: Sport, Arts and Culture

		Name:	Museum subsidies	
	Information		Name of Municipality	2022/23 Adjusted Allocation R thousand
Purpose:	* To provide financial support to municipalities	A KZN2000	eThekwini	6 241
	with focus on:	Total: Ugu Municipa	alities	449
	1. Development and maintenance of museums	B KZN212	uMdoni	
	2. Care and preservation of cultural	B KZN213	uMzumbe	
	heritage	B KZN214 B KZN216	uMuziwabantu Ray Nkonyeni	449
		C DC21	Ugu District Municipality	
Measurable Outputs:	* Processing and payment of subsidies	Total: uMgungundle		1 009
	finalised by the end of financial year	B KZN221	uMshwathi	
		B KZN222	uMngeni	235
		B KZN223	Mpofana	235
		B KZN224	iMpendle	
		B KZN225	Msunduzi	539
		B KZN226 B KZN227	Mkhambathini Richmond	
Monitoring System:	* Quarterly committee meetings	C DC22	uMgungundlovu District Municipality	
<u>inormorning o potorni</u>	* Reports submitted	Total: uThukela Mu		919
		B KZN235	Okhahlamba	235
		B KZN237	iNkosi Langalibalele	449
		B KZN238	Alfred Duma	235
		C DC23	uThukela District Municipality	
		Total: uMzinyathi M		774
		B KZN241	eNdumeni	539
		B KZN242 B KZN244	Nquthu uMsinga	
		B KZN244 B KZN245	uMvoti	235
		C DC24	uMzinyathi District Municipality	200
Conditions:	 * Subject to approved budget 	Total: Amajuba Mur		449
	* Subject to signed MOA with local	B KZN252	Newcastle	449
	municipality	B KZN253	eMadlangeni	
		B KZN254	Dannhauser	
		C DC25	Amajuba District Municipality	
	* Allocated by project peed and cost	Total: Zululand Mur		235
Allocation Criteria:	* Allocated by project need and cost	B KZN261 B KZN262	eDumbe	
		B KZN262 B KZN263	uPhongolo AbaQulusi	235
		B KZN265	Nongoma	200
		B KZN266	Ulundi	
		C DC26	Zululand District Municipality	
		Total: uMkhanyaku		-
		B KZN271	uMhlabuyalingana	
		B KZN272	Jozini	
		B KZN275 B KZN276	Mtubatuba Big Five Hlabisa	
		C DC27	uMkhanyakude District Municipality	
		Total: King Cetshwa		1 219
		B KZN281	uMfolozi	
		B KZN282	uMhlathuze	235
Projected Life:	* Current year	B KZN284	uMlalazi	984
		B KZN285	Mthonjaneni	
		B KZN286 C DC28	Nkandla King Cotchwovo District Municipality	
		Total: iLembe Muni	King Cetshwayo District Municipality	235
MTEF Allocation:		B KZN291	Mandeni	200
	R thousand	B KZN292	KwaDukuza	235
		B KZN293	Ndwedwe	
2022/2	23 11 530	B KZN294	Maphumulo	
		C DC29	iLembe District Municipality	
		Total: Harry Gwala		i
		B KZN433	Greater Kokstad	
Paymont schodulo:	* In terms of agreements	B KZN434 B KZN435	uBuhlebezwe uMzimkhulu	
Payment schedule:	tarino or agreemento	B KZN435 B KZN436	uMzimkhulu Dr Nkosazana Dlamini Zuma	
		B KZN436 C DC43	Harry Gwala District Municipality	
		Unallocated		-

TRANSFER OF FUNDS TO MUNICIPALITIES

The Provincial Treasury hereby publishes transfers to municipalities in terms of Section 29(2)(i) of the Division of Revenue Act, 2022

Vote 10: Sport, Arts and Culture

		Name:	Provincialisation	of libraries
	Information		Name of Municipality	2022/23 Adjusted Allocation R thousand
Purpose:	* To begin addressing the Constitutional mandate	A KZN2000	eThekwini	55 161
	whereby public libraries are an exclusive provincial	Total: Ugu Munici		21 054
	competency. The funding will be for the provision	B KZN212	uMdoni	7 655
	of library services within municipalities	B KZN213	uMzumbe	
		B KZN214	uMuziwabantu	981
		B KZN216	Ray Nkonyeni	12 418
Maggurable Outputer	* Number of municipalities provided with funding to	C DC21	Ugu District Municipality	
Measurable Outputs:	provide library services within community libraries		llovu Municipalities	29 298
		B KZN221 B KZN222	uMshwathi uMngeni	2 946 3 929
		B KZN223	Mpofana	1 964
		B KZN224	iMpendle	1 964
		B KZN225	Msunduzi	14 568
		B KZN226	Mkhambathini	981
		B KZN227	Richmond	2 946
Monitoring System:	 * Quarterly financial reporting by local municipalities 	C DC22	uMgungundlovu District Municipality	
	* Annual close out reports	Total: uThukela M	unicipalities	13 744
	 * On-site monitoring visits 	B KZN235	Okhahlamba	1 964
	 Monitoring in accordance with DORA 	B KZN237	iNkosi Langalibalele	5 890
	and signed MOAs	B KZN238	Alfred Duma	5 890
		C DC23	uThukela District Municipality	
		Total: uMzinyathi		8 838
		B KZN241	eNdumeni	3 929
		B KZN242	Nquthu	1 964
		B KZN244	uMsinga	981
		B KZN245	uMvoti	1 964
Conditions:	* Subject to approved budget	C DC24 Total: Amajuba Mu	uMzinyathi District Municipality	8 954
conditions.	* Subject to signed MOA with local municipality	B KZN252	Newcastle	6 992
	,,	B KZN253	eMadlangeni	981
		B KZN254	Dannhauser	981
		C DC25	Amajuba District Municipality	
		Total: Zululand Mu	unicipalities	9 430
Allocation Criteria:	 * Allocated by project need and cost 	B KZN261	eDumbe	1 964
		B KZN262	uPhongolo	1 964
		B KZN263	AbaQulusi	3 540
		B KZN265	Nongoma	981
		B KZN266	Ulundi	981
		C DC26	Zululand District Municipality	0.470
		B KZN271	ude Municipalities	8 479 1 964
		B KZN271	uMhlabuyalingana Jozini	981
		B KZN275	Mtubatuba	3 570
		B KZN276	Big Five Hlabisa	1 964
		C DC27	uMkhanyakude District Municipality	
		Total: King Cetshv	wayo Municipalities	18 428
		B KZN281	uMfolozi	1 964
		B KZN282	uMhlathuze	9 593
Projected Life:	* Current year	B KZN284	uMlalazi	4 909
		B KZN285	Mthonjaneni	981
		B KZN286	Nkandla	981
		C DC28	King Cetshwayo District Municipality	0.017
MTEF Allocation:		Total: iLembe Mur		9 817
WITEF Allocation:	R thousan	B KZN291 d B KZN292	Mandeni KwaDukuza	2 946 5 890
	K ulousan	B KZN293	Ndwedwe	981
2022/2	23 190 075		Maphumulo	901
LULLI		C DC29	iLembe District Municipality	
		Total: Harry Gwala		6 872
		B KZN433	Greater Kokstad	1 964
		B KZN434	uBuhlebezwe	981
Payment schedule:	* In terms of signed agreements	B KZN435	uMzimkhulu	981
		B KZN436	Dr Nkosazana Dlamini Zuma	2 946
		C DC43	Harry Gwala District Municipality	
		Unallocated		-
		Total		190 075

TRANSFER OF FUNDS TO MUNICIPALITIES

The Provincial Treasury hereby publishes transfers to municipalities in terms of Section 29(2)(i) of the Division of Revenue Act, 2022 <u>Vote 10: Sport, Arts and Culture</u>

Community Library Services grant Name: Information 2022/23 Adjuste Allocation R thousand Name of Municipality Purpose: * To provide access to modern day technology KZN2000 eThekwini 9 604 and information resources Total: Ugu Municipalities 6 3 9 9 * To secure library collections KZN212 uMdoni 2 6 1 3 * To provide relevant collections of material in libraries which meet the needs of communities KZN213 uMzumbe KZN214 uMuziwabantu 969 * To provide for staffing and operational cost of new KZN216 Ray Nkonyeni 2 817 new library facilities DC21 Ugu District Municipality Measurable Outputs: * Libraries providing access to internet and Mgungundlovu Municipalities 4 941 other ICT facilities for the public and staff to KZN221 uMshwath 254 provide training KZN222 uMngeni 762 Secured collections for public access KZN223 Mpofana 508 * Appropriately staffed libraries that provide professional KZN224 iMpendle 508 library services KZN225 Msunduzi 1 378 KZN226 Mkhambathini 1 0 2 3 KZN227 Richmond 508 * Monitoring in accordance with DORA Monitoring System: DC22 uMgungundlovu District Municipality and signed MOAs Thukela Municipalities 3 824 Total: * Quarterly financial reporting by local municipalities KZN235 Okhahlamba 1 023 * Annual close out reports KZN237 iNkosi Langalibalele 762 * On-site monitoring visits KZN238 Alfred Duma 2 0 3 9 * Meetings with municipalities DC23 uThukela District Municipality Total: uMzinyathi Municipalities 4 593 KZN241 eNdumeni 1 985 KZN242 Nguthu 2 046 KZN244 uMsinga 308 KZN245 uMvoti 254 uMzinyathi District Municipality DC24 Conditions: Subject to approved budget Total: Amaiuba Municipalities 5 190 * Subject to signed MOA with local municipality KZN252 Newcastle 2 849 KZN253 eMadlangeni 969 1 372 KZN254 Dannhause DC25 Amajuba District Municipality Total: Zululand Municipalities 5 864 * Allocated in terms of the approved business plan for the Allocation Criteria: KZN261 eDumbe 1 4 2 6 conditional grant KZN262 uPhongolo 508 KZN263 AbaQulusi 1 2 2 3 KZN265 Nongoma 1 684 KZN266 Ulundi 1 023 DC26 Zululand District Municipality Ikhanyaku de Municipalities 11 827 KZN271 uMhlabuyalingana 96 KZN272 Jozini 4 797 KZN275 Mtubatuba 3 408 KZN276 Big Five Hlabisa 2 6 5 3 uMkhanyakude District Municipality DC27 ina Cetsh vo Municipalities 5 7 5 5 KZN281 uMfolozi 1 223 KZN282 uMhlathuze 2 7 4 7 Projected Life: * Current year K7N284 uMlalazi 562 KZN285 Mthonjaneni 254 KZN286 Nkandla 969 DC28 King Cetshwayo District Municipality Lembe Municipalities 6 4 4 3 Total: MTEF Allocation: KZN291 Mandeni 1 47 R thousan K7N292 KwaDukuza 1 270 KZN293 Ndwedwe 1 0 2 3 2022/23 69 535 2 673 KZN294 Maphumulo DC29 il embe District Municipality Total: Harry Gwala Municipalities 5 0 9 5 KZN433 Greater Kokstad 2 341 K7N434 uBuhlehezw 254 In terms of the MOA for conditional grant Payment schedule: KZN435 uMzimkhulu 1 0 2 3 projects KZN436 Dr Nkosazana Dlamini Zuma 1 477 DC43 Harry Gwala District Municipality cated Unallo 69 535

KWAZULU-NATAL PROVINCIAL GAZETTE TRANSFER OF FUNDS TO MUNICIPALITIES

The Provincial Treasury hereby publishes transfers to municipalities in terms of Section 29(2)(i) of the Division of Revenue Act, 2022 Vote 10: Sport, Arts and Culture

		Name:	Maintenance Grant -	Sport Facilities
	<u>Information</u>		Name of Municipality	2022/23 Adjusted Allocation R thousand
Purpose:	* Utilisation and maintenance of sport and recreation	A KZN2000	eThekwini	
	facilities	Total: Ugu Municip	palities	
		B KZN212	uMdoni	
		B KZN213	uMzumbe	
		B KZN214	uMuziwabantu	
		B KZN216	Ray Nkonyeni	
		C DC21	Ugu District Municipality	
		Total: uMgungund	lovu Municipalities	
		B KZN221	uMshwathi	
		B KZN222	uMngeni	
	* Maintenance and ink anothing at some and anothing	B KZN223	Mpofana	
Measurable Outputs:	* Maintenance and job creation at sport and recreation	B KZN224	iMpendle	
	* Caretakers employed through Voted funds	B KZN225	Msunduzi	
		 B KZN226 B KZN227 	Mkhambathini Richmond	
		C DC22		
		Total: uThukela Mu	uMgungundlovu District Municipality	
		B KZN235	Okhahlamba	
		B KZN233	iNkosi Langalibalele	
		B KZN238	Alfred Duma	
		C DC23	uThukela District Municipality	
		Total: uMzinyathi M		415
		B KZN241	eNdumeni	
		B KZN242	Nquthu	
		B KZN244	uMsinga	
Monitoring System:	 Monthly monitoring reports provided by municipality 	B KZN245	uMvoti	415
	 Quarterly meeting held with municipality 	C DC24	uMzinyathi District Municipality	
	 * Constant checks performed by departmental 	Total: Amajuba Mu	inicipalities	-
	officials on progress	B KZN252	Newcastle	
	* Submission of sustainability plan by municipalities	B KZN253	eMadlangeni	
		B KZN254	Dannhauser	
		C DC25	Amajuba District Municipality	
		Total: Zululand Mu		
		B KZN261	eDumbe	
		B KZN262	uPhongolo	
		 B KZN263 B KZN265 	AbaQulusi Nongoma	
		B KZN265	Ulundi	
Conditions:	* Signing of the SLA which outlines all the milestones	C DC26	Zululand District Municipality	
<u>conditioner</u>	 Subject to the municipality agreeing to the facility 	Total: uMkhanyaku		998
	* Subject to the municipality providing the land for the	B KZN271	uMhlabuyalingana	
	construction of the facility	B KZN272	Jozini	
	* Subject to the municipality taking ownership of the	B KZN275	Mtubatuba	415
	facility, including maintenance	B KZN276	Big Five Hlabisa	583
Allocation Criteria:	 * Signing of the SLA which outlines all the milestone 	C DC27	uMkhanyakude District Municipality	
	that must be achieved	Total: King Cetshw	vayo Municipalities	898
	* Subject to the municipality agreeing to the facility	B KZN281	uMfolozi	898
	 Subject to the municipality providing the land for the 	B KZN282	uMhlathuze	
	current year	B KZN284	uMlalazi	
	 Subject to the municipality taking ownership of the 	B KZN285	Mthonjaneni	
	facility, including maintenance	B KZN286	Nkandla	
		C DC28	King Cetshwayo District Municipality	
Drojected Life:	* Current MTEF	Total: iLembe Mun	•	-
Projected Life:		B KZN291	Mandeni KwaDukuza	
		 B KZN292 B KZN293 	KwaDukuza Ndwedwe	
		B KZN293 B KZN294	Maphumulo	
MTEF Allocation:		C DC29	iLembe District Municipality	
	R Thousan			-
2022/2			Greater Kokstad	
		B KZN434	uBuhlebezwe	
Payment schedule:		B KZN435	uMzimkhulu	
	* Payments are made based on milestones achieved	B KZN436	Dr Nkosazana Dlamini Zuma	
		C DC43	Harry Gwala District Municipality	
		C DC43	riding official blochot manapality	
		Unallocated	hany onale bioloc menicipality	

KWAZULU-NATAL PROVINCIAL GAZETTE TRANSFER OF FUNDS TO MUNICIPALITIES

The Provincial Treasury hereby publishes transfers to municipalities in terms of Section 29(2)(i) of the Division of Revenue Act, 2022 Vote 10: Sport, Arts and Culture

		Name:	Infrastructure - Sp	ort Facilities
	<u>Information</u>		Name of Municipality	2022/23 Adjusted Allocation R thousand
<u>Purpose:</u>	 New/renovated/upgraded/resourced community/school and recreation facilities 	A KZN2000 Total: Ugu Munici B KZN212 B KZN213 B KZN213 B KZN214 B KZN216 C DC21 Total: uMgungun		
<u>Measurable Outputs:</u>	 * Sport and recreation facilities constructed (completed in communities) * Sport Development Centres/Programmes supported 	B KZN221 B KZN222 B KZN223 B KZN224 B KZN225 B KZN226 B KZN26 C DC22	uMshwathi uMngeni Mpofana iMpendle Msunduzi Mkhambathini Richmond uMgungundlovu District Municipality	
		Total: uThukela N B KZN235 B KZN237 B KZN238		10 943 10 943
<u>Monitoring System:</u>	 Monthly monitoring reports provided by municipalities Quarterly meeting held with municipalities Regular site inspections by departmental officials Submission of sustainability plan by municipalities on completion of the project 	C DC23 Total: uMzinyathi B KZN241 B KZN242 B KZN244 B KZN245	uThukela District Municipality Municipalities eNdumeni Nquthu uMsinga uMvoti	
		C DC24 Total: Amajuba M B KZN252 B KZN253 B KZN254	uMzinyathi District Municipality Iunicipalities Newcastle eMadlangeni Dannhauser	<u>11 000</u> 11 000
		C DC25 Total: Zululand M B KZN261	Amajuba District Municipality Iunicipalities eDumbe	10 944
<u>Conditions:</u>	 Signing SLA which outlines all milestones Subject to the municipality agreeing to the facility Subject to the municipality providing the land for the construction of the facility Subject to the municipality taking ownership of the facility, including maintenance 	B KZN262 B KZN263 B KZN265 B KZN266 C DC26	uPhongolo AbaCulusi Nongoma Ulundi Zululand District Municipality	10 944
Allocation Criteria:	Signing of SLA which outlines all milestones that must be achieved Subject to the municipality agreeing to the facility Subject to the municipality providing the land for the construction Subject to the municipality taking ownership of the facility, including maintenance	B KZN271 B KZN272 B KZN275 B KZN276 C DC27	kude Municipalities uMhlabuyalingana Jozini Mtubatuba Big Five Hlabisa uMkhanyakude District Municipality wayo Municipalities uMfolozi	
Projected Life	* Current year	B KZN282 B KZN284 B KZN285 B KZN286 C DC28	uMhlathuze uMlalazi Mthonjaneni Nkandla King Cetshwayo District Municipality	
MTEF Allocation: 2022	R Thousa /23 52 86		nicipalities Mandeni KwaDukuza Ndwedwe Maphumulo iLembe District Municipality	
Payment schedule:	* Payments are made, based on milestone achieved or progress delivered as per the programme	Total: Harry Gwal B KZN433 B KZN434 B KZN435 B KZN436 C DC43	la Municipalities Greater Kokstad uBuhlebezwe uMzimkhulu Dr Nkosazana Dlamini Zuma Harry Gwala District Municipality	20 000 20 000
		Unallocated Total		- 52 887

The Provincial Treasury hereby publishes transfers to municipalities in terms of Section 29(2)(i) of the Division of Revenue Act, 2022

			Name:	Corridor Develo	
	Information			programm	2022/23
				Name of Municipality	Adjusted Allocation R thousand
Purpose:	 Stimulate economic activities within identified corridors 	A	KZN2000		
	 Create environment for private sector 		Jgu Municipaliti		4 600
	investment	B B	KZN212 KZN213	uMdoni uMzumbe	
		в	KZN214	uMuziwabantu	4 600
		в	KZN216	Ray Nkonyeni	
		С	DC21	Ugu District Municipality	
Measurable Outputs:	Established local corridor structures		Mgungundlovu		6 600
	 * Schedule of projects in each corridor * Signing of agreements of transfers 	B B	KZN221	uMshwathi	
	 Implementation plan for each project 	в	KZN222 KZN223	uMngeni Mpofana	
	 Number of job opportunities created during 	В	KZN223 KZN224	iMpendle	
	implementation	в	KZN224	Msunduzi	6 600
		в	KZN226	Mkhambathini	
		в	KZN227	Richmond	
Monitoring System:	* Bi - Monthly Programme Steering Committee	С	DC22	uMgungundlovu District Municipality	
	meetings		Thukela Munici		
	* Implementation monitoring in terms of the	В	KZN235	Okhahlamba	
	business plans and the Urban Development M&E system	B B	KZN237 KZN238	iNkosi Langalibalele	
	Cabinet Economic Technical cluster reports	C	DC23	Alfred Duma uThukela District Municipality	
			Mzinyathi Muni		
	 Monthly progress reports per project 	в	KZN241	eNdumeni	
	* Project close out report endorsed by	в	KZN242	Nquthu	
	Accounting Officer upon satisfactory	в	KZN244	uMsinga	
	completion of the project	в	KZN245	uMvoti	
	 The factor for the constitution of a first first 	С	DC24	uMzinyathi District Municipality	
Conditions:	 * The transfer is conditional subject to: 1. A business plan 	l otal: A B	Amajuba Municij KZN252		
	2. A Council/Board Resolution	В	KZN252	Newcastle eMadlangeni	
	3. Signing of MOAs	в	KZN254	Dannhauser	
	4. Creating a separate vote for the funds and				
	indicate the water succession	С	DC25	Amajuba District Municipality	
Allocation Criteria:	indicate the vote number * Project packaging monitoring through	Total: Z B	ululand Munici KZN261	eDumbe	-
Anocation onteria.	observation and support to the municipal	в	KZN262	uPhongolo	
	tender process and management of service	в	KZN263	AbaQulusi	
	providers	в	KZN265	Nongoma	
		в	KZN266	Ulundi	
	 Municipalities in the priority corridors 	С	DC26	Zululand District Municipality	
	as outlined in the PSEDS		Mkhanyakude I		-
		B B	KZN271 KZN272	uMhlabuyalingana Jozini	
		в	KZN272 KZN275	Mtubatuba	
		в	KZN276	Big Five Hlabisa	
		С	DC27	uMkhanyakude District Municipality	_
			King Cetshwayo		-
		В	KZN281	uMfolozi	
Projected Life:	* Current MTEF	B B	KZN282 KZN284	uMhlathuze uMlalazi	
	Garonewiter	в	KZN284 KZN285	umarazi Mthonjaneni	
		в	KZN286	Nkandla	
		c	DC28	King Cetshwayo District Municipality	
		Total: i	Lembe Municipa		-
MTEF Allocation:		в	KZN291	Mandeni	
	R thousand	В	KZN292	KwaDukuza	
2022/2	23 11 200	В	KZN293	Ndwedwe	
		B C	KZN294 DC29	Maphumulo iLembe District Municipality	
			larry Gwala Mur		-
		B	KZN433	Greater Kokstad	
		в	KZN434	uBuhlebezwe	
Payment schedule:	 Progress payments by municipality 	в	KZN435	uMzimkhulu	
		в	KZN436	Dr Nkosazana Dlamini Zuma	
		с	DC43	Harry Gwala District Municipality	
		Unallo	cated		
		Total			11 200

TRANSFER OF FUNDS TO MUNICIPALITIES

The Provincial Treasury hereby publishes transfers to municipalities in terms of Section 29(2)(i) of the Division of Revenue Act, 2022

					r	
			Nam		Small Town Rehabi	litation
			Nan	le:	programme	
	Information				Name of Municipality	2022/23 Adjusted Allocation R thousand
Purpose:	 Support small and rural municipalities with 	A		KZN2000	eThekwini	-
	the rehabilitation of small towns as local		fotal: Ugu M			4 000
	centres of economic activity and nodes of concentrated and focused delivery of	E		KZN212 KZN213	uMdoni uMzumbe	4 000
	services	E		KZN214	uMuziwabantu	
		E	3	KZN216	Ray Nkonyeni	
		C	>	DC21	Ugu District Municipality	
Measurable Outputs:	 * Design/Operational Plan/BOQs 	Т	fotal: uMgur	-	Municipalities	27 200
	* Contractor appointment	E		KZN221	uMshwathi	5 000
	* Site establishment	E		KZN222	uMngeni	
	 * Work implementation * Work completion 	E		KZN223	Mpofana	3 000
	Work completion	E		KZN224	iMpendle	
		E		KZN225 KZN226	Msunduzi Mkhambathini	14 000
		E		KZN220	Richmond	5 200
Monitoring System:	 Monthly Project Steering Committee 			DC22	uMgungundlovu District Municipality	
	* Project Ghant Chart - Actual vs Planned		otal: uThuk			15 900
	 Monthly municipal expenditure/progress 	E	3	KZN235	Okhahlamba	15 900
	 MOA and business plan 	E	3	KZN237	iNkosi Langalibalele	
	 Monitor MOA compliance and project 	E	3	KZN238	Alfred Duma	
	management	C		DC23	uThukela District Municipality	
			otal: uMzing			-
		E		KZN241 KZN242	eNdumeni	
		E		KZN242 KZN244	Nquthu uMsinga	
		E		KZN245	uMvoti	
		c		DC24	uMzinyathi District Municipality	
Conditions:	* Council Resolution and signed MOA	т	otal: Amaju	ba Municip		-
	 Approved business plan prior to transfer 	E	3	KZN252	Newcastle	
	 Separate grant vote 	E	3	KZN253	eMadlangeni	
	 % project completion of previously allocated 	E		KZN254	Dannhauser	
	grants	C		DC25	Amajuba District Municipality	
Allocation Criteria:	Compliance to dept grant transfer manual Alignment to the NDP and PGDP (Spatial	T	otal: Zulula	nd Municip KZN261	eDumbe	10 600 10 600
Allocation Criteria:	Equity: Hierarchy of Nodes) through	E		KZN262	uPhongolo	10 000
	focused investment into strategic projects	E		KZN263	AbaQulusi	
	that contribute to boosting the socio	E	3	KZN265	Nongoma	
	economic viability of towns and cities	E	3	KZN266	Ulundi	
		C	>	DC26	Zululand District Municipality	
	 Prioritisation within the Municipal Spatial 			•	Municipalities	-
	Development Framework	E		KZN271	uMhlabuyalingana	
		E		KZN272 KZN275	Jozini Mtubatuba	
		E		KZN275 KZN276	Mtubatuba Big Five Hlabisa	
				DC27	uMkhanyakude District Municipality	
		т	otal: King C		Municipalities	-
		E		KZN281	uMfolozi	
		E	3	KZN282	uMhlathuze	
Projected Life:	 * As per the business plan 	E		KZN284	uMlalazi	
		E		KZN285	Mthonjaneni	
		E		KZN286	Nkandla	
				DC28 Municina	King Cetshwayo District Municipality	
MTEF Allocation:		E	otal: iLemb	e Municipa KZN291	Mandeni	-
	R thousand	E		KZN291 KZN292	KwaDukuza	
2022/2		E		KZN293	Ndwedwe	
		E		KZN294	Maphumulo	
		c	>	DC29	iLembe District Municipality	
		Т	otal: Harry	Gwala Mur	nicipalities	10 200
		E	3	KZN433	Greater Kokstad	
		E		KZN434	uBuhlebezwe	5 000
Payment schedule:	 Progress payments by municipality 	E		KZN435	uMzimkhulu	
	 Monthly payments as per value of work 	E		KZN436	Dr Nkosazana Dlamini Zuma	5 200
	done	C		DC43	Harry Gwala District Municipality	
		_	Unallocated			
L		i Ľ	Total			67 900

TRANSFER OF FUNDS TO MUNICIPALITIES

The Provincial Treasury hereby publishes transfers to municipalities in terms of Section 29(2)(i) of the Division of Revenue Act, 2022

			Name:	<u>Co-operative support for LE</u>	
	<u>Information</u>			Name of Municipality	2022/23 Adjusted Allocation R thousand
Purpose:	 Stimulate economic activities within identified corridors 	Α		eThekwini	-
			Ugu Municipalitie		-
	 Create environment for private sector investment 	B	KZN212 KZN213	uMdoni uMzumbe	
	investment	в	KZN213	uMuziwabantu	
		в	KZN216	Ray Nkonyeni	
		С	DC21	Ugu District Municipality	
Measurable Outputs:	 * Established local corridor structures 	Total:	uMgungundlovu	Municipalities	-
	 * Schedule of projects in each corridor 	в	KZN221	uMshwathi	
	* Signing of agreements of transfers	в	KZN222	uMngeni	
	* Implementation plan for each project	в	KZN223	Mpofana	
	 Number of job opportunities created during 	в	KZN224	iMpendle	
	implementation	В	KZN225	Msunduzi	
		В	KZN226	Mkhambathini	
Monitoring System:	* Bi - Monthly Programme Steering Committee	B C	KZN227 DC22	Richmond uMgungundlovu District Municipality	
Monitoring oystem.	meetings				
	 Implementation monitoring in terms of the 		uThukela Munici		-
	 Implementation monitoring in terms of the business plans and the Urban Development 	В	KZN235	Okhahlamba	
	M&E system	B B	KZN237	iNkosi Langalibalele	
	Cabinet Economic Technical cluster reports	C	KZN238 DC23	Alfred Duma uThukela District Municipality	
			uMzinyathi Munio		
	 Monthly progress reports per project 	B	KZN241	eNdumeni	
	 Project close out report endorsed by 	в	KZN242	Nguthu	
	Accounting Officer upon satisfactory	в	KZN244	uMsinga	
	completion of the project	в	KZN245	uMvoti	
		С	DC24	uMzinyathi District Municipality	
Conditions:	* The transfer is conditional subject to the:	Total:	Amajuba Municip	palities	-
	1. A business plan	в	KZN252	Newcastle	
	2. A Council/Board Resolution	в	KZN253	eMadlangeni	
	3. Signing of MOAs	в	KZN254	Dannhauser	
	 Create a separate Vote for the funds and indicate the vote number 	С	DC25	Amajuba District Municipality	
Allocation Criteria:	indicate the vote number * Project packaging monitoring through	Total: B	Zululand Municip KZN261	eDumbe	-
Anocation criteria.	observation and support to the municipal	в	KZN262	uPhongolo	
	tender process and management of service	в	KZN263	AbaQulusi	
	providers	в	KZN265	Nongoma	
		в	KZN266	Ulundi	
	* Municipalities in the priority corridors	С	DC26	Zululand District Municipality	
	as outlined in the PSEDS	Total:	uMkhanyakude N	lunicipalities	10 000
		в	KZN271	uMhlabuyalingana	
		в	KZN272	Jozini	
		в	KZN275	Mtubatuba	
		В	KZN276	Big Five Hlabisa	40.000
		C	DC27 King Cetshwayo	uMkhanyakude District Municipality	10 000
		B	KING Cetsilwayo KZN281	uMfolozi	
		в	KZN282	uMhlathuze	
Projected Life:	* Current MTEF	в	KZN284	uMlalazi	
		в	KZN285	Mthonjaneni	
		в	KZN286	Nkandla	
		С	DC28	King Cetshwayo District Municipality	
		Total:	iLembe Municipa	lities	-
MTEF Allocation:		в	KZN291	Mandeni	
	R thousand	в	KZN292	KwaDukuza	
2022/2	23 10 000	В	KZN293	Ndwedwe	
		В	KZN294	Maphumulo	
		C	DC29	iLembe District Municipality	
		B	Harry Gwala Mun KZN433	Greater Kokstad	-
		в	KZN433	uBuhlebezwe	
Payment schedule:	 Progress payments by municipality. 	В	KZN434	uMzimkhulu	
. aymont soneuule.		в	KZN435	Dr Nkosazana Dlamini Zuma	
		c	DC43	Harry Gwala District Municipality	
			located		-
		· · · · · · · · · · · · · · · · · · ·			10 000

The Provincial Treasury hereby publishes transfers to municipalities in terms of Section 29(2)(i) of the Division of Revenue Act, 2022

		^	Name:	Disaster Manage programme	
	Information			Name of Municipality	2022/23 Adjusted Allocation R thousand
Purpose:	* To enhance functionality for Disaster	A	KZN2000	eThekwini	
	Management and Fire & Rescue Services	Total: U	gu Municipaliti	es	-
		в	KZN212	uMdoni	
		в	KZN213	uMzumbe	
		в	KZN214	uMuziwabantu	
		в	KZN216	Ray Nkonyeni	
		С	DC21	Ugu District Municipality	
Measurable Outputs:	* Construction of Disaster Management & Fire	Total: u	Mgungundlovu	Municipalities	
	 and Rescue Services Centres 	в	KZN221	uMshwathi	
	 Signing of agreements of 	в	KZN222	uMngeni	
	transfers	в	KZN223	Mpofana	
	 Appointment of contractor 	в	KZN224	iMpendle	
	* Site establishment	в	KZN225	Msunduzi	
	* Works implementation	в	KZN226	Mkhambathini	
	* Works completion	в	KZN227	Richmond	
Monitoring Systems	* MOU, business plan and implementation	C			
Monitoring System:			DC22	uMgungundlovu District Municipality	
	plan		Thukela Munici		
	Implementing monitoring in terms of	В	KZN235	Okhahlamba	
	business plans and the Disaster	в	KZN237	iNkosi Langalibalele	
	Management Act 57 of 2002	в	KZN238	Alfred Duma	
	 Monthly progress reports for each project 	С	DC23	uThukela District Municipality	
	 Project close out report endorsed by Accounting Officer upon satisfactory 		Mzinyathi Muni		5 000
	completion of the project	В	KZN241	eNdumeni	
	 Monthly project steering committee meetings 	в	KZN242	Nquthu	
	until the projects are completed	в	KZN244	uMsinga	
	 Monthly site visits to track progress on 	в	KZN245	uMvoti	
	construction projects	c	DC24	uMzinyathi District Municipality	5 000
Conditions:	* Council Resolution in a municipal		majuba Munici		5 000
conditions.	letterhead		-		0000
		В	KZN252	Newcastle	
	* Signed MOA	в	KZN253	eMadlangeni	
	 Approved Business Plan prior to transfer 	в	KZN254	Dannhauser	
	 Create a separate vote for the funds and 	С	DC25	Amajuba District Municipality	5 000
	and indicate the vote number	Total: Z	ululand Munici	palities	-
Allocation Criteria:	 Prioritise municipalities according to their 	В	KZN261	eDumbe	
	needs	в	KZN262	uPhongolo	
		в	KZN263	AbaQulusi	
		в	KZN265	Nongoma	
		в	KZN266	Ulundi	
		c	DC26		
				Zululand District Municipality	
			Mkhanyakude I		
		В	KZN271	uMhlabuyalingana	
		В	KZN272	Jozini	
		в	KZN275	Mtubatuba	
		в	KZN276	Big Five Hlabisa	
		С	DC27	uMkhanyakude District Municipality	
		Total: K	ing Cetshwayo	Municipalities	
		в	KZN281	uMfolozi	-
		в	KZN282	uMhlathuze	
Projected Life:	* Current MTEF	в	KZN284	uMlalazi	1
		В	KZN285	Mthonjaneni	1
				•	
		В	KZN286	Nkandla	
		С	DC28	King Cetshwayo District Municipality	
			embe Municipa		· · ·
MTEF Allocation:		в	KZN291	Mandeni	
	R million	в	KZN292	KwaDukuza	
2022/2	23 10 000	в	KZN293	Ndwedwe	
		в	KZN294	Maphumulo	
		C	DC29	iLembe District Municipality	
			arry Gwala Mu		
			-		·
		В	KZN433	Greater Kokstad	1
		В	KZN434	uBuhlebezwe	1
Payment schedule:	 * As per agreement with the municipality 	в	KZN435	uMzimkhulu	
		в	KZN436	Dr Nkosazana Dlamini Zuma	
					1
		С	DC43	Harry Gwala District Municipality	
		C Unalloc		Harry Gwala District Municipality	

The Provincial Treasury hereby publishes transfers to municipalities in terms of Section 29(2)(i) of the Division of Revenue Act, 2022

			Name:	Massfication programmme (including electrification)	
	<u>Information</u>			Name of Municipality	2022/23 Adjusted Allocation R thousan
Purpose:	* To provide capital finance for the provision of	Α	KZN2000	eThekwini	
	provision of electricity services		gu Municipaliti		
		В	KZN212	uMdoni	
Measurable Outputs:	 Verified value of work done as a 	В	KZN213	uMzumbe	
	percentage of funds transferred	В	KZN214	uMuziwabantu	
		В	KZN216	Ray Nkonyeni	
		С	DC21	Ugu District Municipality	
Monitoring System:	 Regular progress and financial reports to 	Total: u	Mgungundlovu	Municipalities	10 0
	department, in accordance with the stipulated	в	KZN221	uMshwathi	
	reporting requirements	в	KZN222	uMngeni	
		в	KZN223	Mpofana	
	* Site inspections to monitor physical progress	в	KZN224	iMpendle	
					10.0
		в	KZN225	Msunduzi	10 0
		В	KZN226	Mkhambathini	
Conditions:	 The transfer is conditional 	в	KZN227	Richmond	
	subject to:	С	DC22	uMgungundlovu District Municipality	
	1. A business plan	Total: u	Thukela Munici	palities	
	2. A Council/Board Resolution	в	KZN235	Okhahlamba	
	3. Signing of MOAs	в	KZN237	Inkosi Langalibalele	
Mocation Critoria:	Grants provided to municipalities in terms of	В	KZN237	-	
Allocation Criteria:	criteria, which reflects provincial priorties			Alfred Duma	
	determined by the PGDS and Cabinet	С	DC23	uThukela District Municipality	
	Resolutions		Mzinyathi Muni		
		В	KZN241	Endumeni	
		В	KZN242	Nquthu	
		В	KZN244	uMsinga	
Projected Life:	* Current MTEF	в	KZN245	uMvoti	
		с	DC24	uMzinyathi District Municipality	
			majuba Munici		
		В	KZN252	Newcastle	
		В	KZN253	eMadlangeni	
		В	KZN254	Dannhauser	
		С	DC25	Amajuba District Municipality	
		Total: Z	ululand Munici	palities	
		в	KZN261	eDumbe	
		в	KZN262	uPhongolo	
		в		AbaQulusi	
			KZN263		
		В	KZN265	Nongoma	
		В	KZN266	Ulundi	
		С	DC26	Zululand District Municipality	
		Total: u	Mkhanyakude l	Municipalities	
		В	KZN271	uMhlabuyalingana	
		в	KZN272	Jozini	
		в	KZN275	Mtubatuba	
		в	KZN275	Big Five Hlabisa	
		С	DC27	uMkhanyakude District Municipality	
			ing Cetshwayo		
		В	KZN281	uMfolozi	
		В	KZN282	uMhlathuze	
		в	KZN284	uMlalazi	
		в	KZN285	Mthonjaneni	
		в	KZN286	Nkandla	
		c	DC28	King Cetshwayo District Municipality	
			embe Municipa		10 0
ITEF Allocation:		В	KZN291	Mandeni	5 0
	R thousand	В	KZN292	KwaDukuza	
2022/23	20 000	в	KZN293	Ndwedwe	5 0
		в	KZN294	Maphumulo	
		с	DC29	iLembe District Municipality	
			arry Gwala Mu		
			-		
		В	KZN433	Greater Kokstad	
		в	KZN434	uBuhlebezwe	
		В	KZN435	uMzimkhulu	
		в	KZN436	Dr Nkosazana Dlamini Zuma	
ayment schedule:	 As per agreement with 	С	DC43	Harry Gwala District Municipality	
		-			
	municipality	Unallo	cated		

PROVINCIAL GAZETTE TRANSFER OF FUNDS TO MUNICIPALITIES

The Provincial Treasury hereby publishes transfers to municipalities in terms of Section 29(2)(i) of the Division of Revenue Act, 2022

			N	lame:	Water Intervention p	<u>rogramme</u>
	Information				Name of Municipality	2022/23 Adjusted Allocation R thousand
Purpose:	 To provide capital finance for the pro- water and sanitation services 	vision of	A 	KZN2000	eThekwini	
			B	gu Municipaliti KZN212		6 600
Measurable Outputs:	* Verified value of work done as a percent	centage	в	KZN212	uMzumbe	
measurable outputs.	of funds transferred	Jonago	В	KZN213	uMuziwabantu	
			В	KZN214	Ray Nkonyeni	
			С	DC21	Ugu District Municipality	6 600
Monitoring System:	* Regular progress and financial report	ts to			Municipalities	20 000
	department, in accordance with the s	stipulated	В	KZN221	uMshwathi	
	reporting requirements		в	KZN222	uMngeni	
			в	KZN223	Mpofana	
	* Site inspections to monitor physical p	progress	В	KZN224	iMpendle	
			В	KZN225	Msunduzi	
			в	KZN226	Mkhambathini	
Conditions:	 Transfer is conditional subject to: 		В	KZN227	Richmond	
	1. A business plan		С	DC22	uMgungundlovu District Municipality	20 000
	2. A Council/Board Resolution			hukela Munic		
	3. Signing of MOAs		В	KZN235	Okhahlamba	
	Oreste annided to constate 200 - 1 - 1		B	KZN237	Inkosi Langalibalele	
Allocation Criteria:	 Grants provided to municipalities in te criteria, which reflects provincial prior 		В	KZN238	Alfred Duma	
	determined by the PGDS and Cabine		С	DC23	uThukela District Municipality	
	Resolutions	-		Azinyathi Muni		6 500
			B	KZN241	Endumeni	
			В	KZN242	Nquthu	
Burland all Mar	* Current MTEF		В	KZN244	uMsinga	
Projected Life:	* Current MTEF		В	KZN245	uMvoti	
			C	DC24	uMzinyathi District Municipality	6 500
				najuba Munici		4 900
			B	KZN252	Newcastle	
			B B	KZN253 KZN254	eMadlangeni Dannhauser	
			C	DC25	Amajuba District Municipality	4 900
			-	Iluland Munici		3 000
			B	KZN261	eDumbe	5 000
			в	KZN262	uPhongolo	
			в	KZN263	AbaQulusi	
			В	KZN265	Nongoma	
			в	KZN266	Ulundi	
			с	DC26	Zululand District Municipality	3 000
				Akhanyakude		
			В	KZN271	uMhlabuyalingana	
			в	KZN272	Jozini	
			в	KZN275	Mtubatuba	
			в	KZN276	Big Five Hlabisa	
			С	DC27	uMkhanyakude District Municipality	
			Total: Ki	ng Cetshwayo	Municipalities	
			В	KZN281	uMfolozi	
			В	KZN282	uMhlathuze	
MTEF Allocation:			В	KZN284	uMlalazi	
	R	thousand	В	KZN285	Mthonjaneni	
2022/23		57 000	В	KZN286	Nkandla	
			С	DC28	King Cetshwayo District Municipality	
				embe Municip		16 000
			В	KZN291	Mandeni	
			В	KZN292	KwaDukuza	
			В	KZN293	Ndwedwe	
			B	KZN294	Maphumulo	
			с 	DC29	iLembe District Municipality	16 000
				arry Gwala Mu		
			В	KZN433	Greater Kokstad	
Doumont opho-luit-	* As per agreement with municipality		B	KZN434	uBuhlebezwe	
Payment schedule:	 * As per agreement with municipality 		B	KZN435	uMzimkhulu Dr.Nkosozono Dlamini Zuma	
			B C	KZN436	Dr Nkosazana Dlamini Zuma	
			-	DC43	Harry Gwala District Municipality	
			Unalloc	aidu		

г

The Provincial Treasury hereby publishes transfers to municipalities in terms of Section 29(2)(i) of the Division of Revenue Act, 2022

			lame:	Municipal Excellence Award	
	Information			Name of Municipality	2022/23 Adjusted Allocation R thousand
Purpose:	* To support municipalities that have budgeted	A	KZN2000	eThekwini	
	more than the Treasury Norm of 8% on	Total: Ug	gu Municipaliti	es	
	repairs and maintenance based on Property, Plant and Equipment for 2021/22 and had	в	KZN212	uMdoni	
	spent the R&M budget, as well as the best	в	KZN213	uMzumbe	
	performing municipality	в	KZN214	uMuziwabantu	
		в	KZN216	Ray Nkonyeni	
		С	DC21	Ugu District Municipality	
Measurable Outputs:	* Expenditure on operations and maintenance			Municipalities	50
	budget	В	KZN221	uMshwathi	
		в	KZN222	uMngeni	
		в	KZN223	Mpofana	
		в	KZN224	iMpendle	
		в	KZN224	Msunduzi	
		В	KZN226	Mkhambathini	50
An alta alta a Oranta ana	* Monthly expenditure report	B C	KZN227 DC22	Richmond uMgungundlovu District Municipality	
Monitoring System:	Montility experiature report				
			Thukela Munici		
		В	KZN235	Okhahlamba	
		в	KZN237	iNkosi Langalibalele	
		В	KZN238	Alfred Duma	
		С	DC23	uThukela District Municipality	
			Mzinyathi Muni		
		в	KZN241	eNdumeni	
		В	KZN242	Nquthu	
		В	KZN244	uMsinga	
		в	KZN245	uMvoti	
		С	DC24	uMzinyathi District Municipality	
Conditions:	* The transfer is conditional subject to:	Total: Ar	majuba Munici	palities	
	1. A business plan	в	KZN252	Newcastle	
	2. A Council/Board Resolution	в	KZN253	eMadlangeni	
	3. Signing of the MOAs	в	KZN254	Dannhauser	
		С	DC25	Amajuba District Municipality	
		Total: Zu	ululand Munici		
Allocation Criteria:	 Repairs and maintenance based on 	в	KZN261	eDumbe	
	Property, Plant and Equipment	в	KZN262	uPhongolo	
		в	KZN263	AbaQulusi	
		в	KZN265	Nongoma	
		в	KZN266	Ulundi	
		c	DC26	Zululand District Municipality	
			Mkhanyakude I		
		B	KZN271	uMhlabuyalingana	
		B	KZN272	Jozini Mtubatuba	
		в	KZN275	Mtubatuba Pia Fiya Hlahiga	
			KZN276	Big Five Hlabisa	
		C Tatalı K	DC27	uMkhanyakude District Municipality	
				Municipalities	50
		В	KZN281	uMfolozi	
	* Ourset MTEE	В	KZN282	uMhlathuze	50
Projected Life:	* Current MTEF	в	KZN284	uMlalazi	
		в	KZN285	Mthonjaneni	
		в	KZN286	Nkandla	
		С	DC28	King Cetshwayo District Municipality	
			embe Municipa	alities	
MTEF Allocation:		в	KZN291	Mandeni	
	R thousand	в	KZN292	KwaDukuza	
2022/23	2 000	в	KZN293	Ndwedwe	
		в	KZN294	Maphumulo	
		С	DC29	iLembe District Municipality	L
			arry Gwala Mu		1 00
		в	KZN433	Greater Kokstad	1 00
		в	KZN434	uBuhlebezwe	
	* As per agreement with municipality	В	KZN434		
Pavment schedule:		1			
Payment schedule:		в	K2M436	Dr Nkosazana Dlamini Zuma	
ayment schedule:		в	KZN436	Dr Nkosazana Dlamini Zuma	
ayment schedule:		С	DC43	Dr Nkosazana Dlamini Zuma Harry Gwala District Municipality	
Payment schedule:			DC43		

TRANSFER OF FUNDS TO MUNICIPALITIES

The Provincial Treasury hereby publishes transfers to municipalities in terms of Section 29(2)(i) of the Division of Revenue Act, 2022

Vote 12: Transport

			Ray Nkonyeni - Integ	rated public
		Name:	transport intermo	
	<u>Information</u>		Name of Municipality	2022/23 Adjusted Allocation R thousand
Purpose:	* Support the development of the integrated public	A KZN2	000 eThekwini	-
	intermodal facility in Port Shepstone	Total: Ugu Mun	icipalities	30 000
	in the Ray Nkonyeni Municipality	B KZN	212 uMdoni	
		B KZN	213 uMzumbe	
		B KZN	214 uMuziwabantu	
		B KZN	216 Ray Nkonyeni	30 000
		C DC	21 Ugu District Municipality	
Measurable Outputs:	 * Design/Operational Plan 	Total: uMgungu	Indlovu Municipalities	
	* Contractor appointment	B KZN		
	* Site establishment	B KZN	•	
		B KZN		
Monitoring System:	* Monthly Project Steering Committee meetings	C DC	5.5	
	 Monthly municipal expenditure/progress report MOA and husiness plan 	Total: uThukela		
	 MOA and business plan Monitor MOA compliance and project manageme 	B KZN		
	 Monitor MOA compliance and project management 		•	
		B KZN		
		C DC		-
			hi Municipalities	
		B KZN		
		B KZN		
		B KZN	•	
		B KZN C DC		
Conditions:	* The transfer is conditional subject to:			
conduons:	1. A signed MOA	Total: Amajuba B KZN:		
	2. KZN DOT official to be appointed as a member			
	participates in the Steering Committee as set up	B KZN	-	
	for this programme and chaired by the Municipal	C DC		
	Manager	Total: Zululand	, , ,	
Allocation Criteria:	Monthly Project Steering Committee meetings	B KZN		
<u>intooution ontonui</u>	* Project monitoring through observation and	B KZN		
	support to the municipality	B KZN		
	* Municipal monthly progress reports	B KZN		
	* Project close-out report endorsed by	B KZN	-	
	the department upon satisfactory	C DC		
	completion of the project		akude Municipalities	
		B KZN		
		B KZN	, .	
		B KZN		
		B KZN		
		C DC	•	
		Total: King Cet	shwayo Municipalities	
		B KZN		
		B KZN		
Projected Life:	* Current MTEF	B KZN		
_		B KZN	285 Mthonjaneni	
		B KZN		
		C DC	28 King Cetshwayo District Municipality	
		Total: iLembe M	lunicipalities	
MTEF Allocation:		B KZN		
	R the	usand B KZN	292 KwaDukuza	
		B KZN	293 Ndwedwe	
2022/23	:	30 000 B KZN	294 Maphumulo	
		C DC	29 iLembe District Municipality	
		Total: Harry Gw	ala Municipalities	
		B KZN	433 Greater Kokstad	
		B KZN	434 uBuhlebezwe	
Payment schedule:	 As per agreement with municipality 	B KZN	435 uMzimkhulu	
		B KZN	436 Dr Nkosazana Dlamini Zuma	
		C DC	43 Harry Gwala District Municipality	
		Unallocated		-
				1

No. 2485 35

PROVINCIAL NOTICE 382 OF 2022

		transport Department: Transport Province of KwaZulu-Natal		GAZETTE LGKZNG32-2022-NOV REGION: ALL
1)	Application Nun	ber: APP0142976	2)	Gazette Number: LGKZNG32-2022-NOV
- /	Applicant: F T B ID NO. 62030904 Association: MA		4)	Applicant Address: P.O. BOX 522 ULUNDI
	Existing Licence ID NO. NOT APP	• Holder: NOT APPLICABLE LICABLE	6)	3838 Existing Licence Holder Address: NOT APPLICABLE
7)	Type of applicat	ion: ADD AUTHORISATIONS/ROUTES	8)	Operating Licence Number: LGKZN0803000383
	Vehicle Type: M Region: ZULULA		10)	1 X 15 (SEATED) + 0 (STANDING)
12.1	FROM ULUNDI P GUMEDE STREE LOADING AND C	30 - ULUNDI TO MABEDLANA (LOCAL) LAZA TAXI RANK TURN RIGHT TO JOIN PRINCESS MAGOI T WHICH BECOMES UMKHULUTSHANE STREET AND TUF FFLOADING ALONG THE ROAD, TURN RIGHT ON THE RE: ONG THE ROAD AND TURN BACK TO ULUNDI PLAZA TAX	RN TO JOIN SERVOIR T	KING DINIZULU GO STRAIGHT AND TURN LEFT WITH INKOSI 19734 ROAD TO NDLOVANE HIGH SCHOOL ROAD.GO STRAIGHT, ANKS TOWARDS MHLAHLANE RESERVE LOADING AND ING THE SAME ROUTE.
12.2	FROM ULUNDI P LOADING ALONG	G THE ROAD STRAIGHT AND PASS MAQHINGA HIGH SCHO	OOL TURN	KING DINIZULU STRAIGHT TO MKHAZANE LOADING AND OFF- RIGHT TOWARDS GODLUMKHONTO PRIMARY SCHOOL AND TURN TURN BACK TO ULUNDI PLAZA TAXI RANK USING THE SAME
12.3	FROM ULUNDI P	28 - ULUNDI TO UNIT A (LOCAL) LAZA TAXI RANK TURN RIGHT TO JOIN PRINCESS MAGO AD TURN LEFT TO JOIN MFOLOZI STREET AND TURN BAC		JRN LEFT TO JOIN KING DINIZULU STREET, TURN LEFT TO JOIN NDI PLAZA TAXI RANK USING THE SAME ROUTE.
12.4	FROM ULUNDI P PASS UNIT C LO SECTION D AND	ADING AND OFF LOADING ALONG THE ROAD PASS, PRIN TURN LEFT TO JOIN DR. DENNIS MADIDE STREET PROC I RIGHT TO JON F.T MDLALOSE STREET LOADING AND O	ICE DABUL EEDING TO	T AND TURN LEFT JOIN KING ZWELITHINI STREET PROCEED AND AMANZI SCHOOL TURN RIGHT TO JOIN KING SHAKA STREET TO D EMTHONJANENI STREET LOADING AND OFF LOADING ALONG G ALONG THE ROAD. TURN BACK TO ULUNDI PLAZA TAXI RANK
12.5	FROM ULUNDI P	26 - ULUNDI TO MASHONA (LOCAL) LAZA TAXI RANK TURN RIGHT TO JOIN PRINCESS MAGO(3 THE ROAD, PASS MAHLABATHINI PRIMARY SCHOOL TU 7. FRANCIS HOSPITAL AND TURN BACK TO ULUNDI PLAZY	IRN RIGHT	JRN RIGHT TO JOIN KING DINIZULU ROAD LOADING AND OFF TO JOIN P702 LOADING AND OFF LOADING ALONG THE ROAD K USING THE SAME ROUTE.
12.6	FROM ULUNDI P JOIN P244\MAYI PROCEED TO K	NANE-MASHONA JUNCTION TURN RIGHT WITH D1721 TO NAPHINDANGENE RESERVE LOADING AND OFF LOADING 3 THE ROAD, PROCEED WITH D1717 TO VEZUNYAWO AN	NKONJEN	ET AND TURN RIGHT TO JOIN KING DINIZULU AND TURN LEFT TO I HOSPITAL LOADING AND OFF LOADING ALONG THE ROAD HE ROAD, PROCEED TO KWANGILAZI STORE LOADING AND OFF A AND TURN RIGHT WITH P244 BACK TO ULUNDI PLAZA TAXI
12.7	FROM ULUNDI P LEFT WITH P244	PROCEED TO MHLAHLANE RESERVE LOADING AND OFF	LOADING	T AND TURN RIGHT TO JOIN KING DINIZULU STREET AND TURN ALONG THE ROAD, PASS THWASANE HIGH SCHOOL PROCEED TO BACK TO ULUNDI PLAZA TAXI RANK USING THE SAME ROUTES.
12.8	FROM ULUNDI P RIGHT TO JOIN I ROAD AND PRO ALONG THE RO/ LOMO RESERVE PROCEED WITH	7702 PROCEED AND PASS MASHONA, PASS ST FRANSIS, CEED TO XOLO LOADING AND OFF LOADING ALONG THE AD AND TURN LEFT TO XASANA RESERVE LOADING AND LOADING AND OFF LOADING ALONG THE ROAD ,PROCE	PASS KW/ E ROAD PF OFF LOAD ED TO ISIF NG ALONG	T AND TURN RIGHT TO JOIN KING DINIZULU HIGHWAY AND TURN AVUTHELA RESERVE, LOADING AND OFF LOADING ALONG THE OCCEED TO ISPHIVA RESERVELOMO LOADING AND OFF LOADING ING ALONG THE ROAD AND TURN BACK TO P702 PROCEED TO HIVA RESERVE LOADING AND OFF LOADING ALONG THE ROAD THE ROAD AND PASS MTHUNZIWOXOLO SCHOOL PROCEED JNDI PLAZA TAXI RANK USING THE SAME ROUTE.
12.9	FROM ULUNDI P RIGHT TO JOIN I RESERVE LOAD	P702 AND PROCEED TO NTANDAKUWELA RESERVE LOAD	DING AND (SANGOYA	T AND TURN RIGHT TO JOIN KING DINIZULU HIGHWAY, TURN DFF LOADING ALONG THE ROAD, PROCEED TO MANEKWANE NE RESERVE LOADING AND OFF LOADING AND OFF LOADING IE ROUTE.
12.10	FROM ULUNDI-P WITH P702 AND	'1 - ULUNDI TO WELA (LOCAL) LAZA TAXI RANK TURN RIGHT TO JOIN PRINCESS MAGO TURN RIGHT TO WELA RESERVE LOADING AND OFF LOA JTE TO ULUNDI-PLAZA TAXI RANK.	ogo stre Ding Aloi	ET AND TURN RIGHT TO JOIN KING DINIZULU AND TURN RIGHT NG THE ROAD, PASS WELA PRIMARY SCHOOL AND TURN BACK
12.11	FROM ULUNDI -	20 - ULUNDI TO ZONDELA (LOCAL) PLAZA TAXI RANK TURN LEFT TO JOIN PRINCESS MAGO IDE STREET, PASS KING MAGEBA PUBLIC SCHOOL AND I	GO AND TI BACK TO L	JRN LEFT TO JOIN KING ZWELITHINI ROAD, AND TURN RIGHT TO ILUNDI –PLAZA TAXI RANK WITH SAME ROUTE.
12.12	FROM ULUNDI – KING CETSHWA		AYE PRIM	ET, AND TURN LEFT TO JOIN KING DINIZULU, TURN LEFT TO JOIN RY SCHOOL AND PASS THOKOZA STORE LOADING AND OFF WITH SAME ROUTE TO ULUNDI-PLAZA TAXI RANK.
12.13	FROM ULUNDI-P JOIN KING CETS			T AND TURN LEFT TO JOIN KING DINIZULU AND TURN LEFT TO BACK TO JOIN P700 TOWARDS EZIHLABENI RESERVE AND BACK TO

		transport	GAZETTE
Q.		Department:	LGKZNG32-2022-NOV
4	State State	Transport Province of KwaZulu-Natal	REGION: ALL
12.14	FROM ULUNDI - NQUNQE PRIMA THE ROAD AND TURN BACK TO DINDI RESERVE LOADING ALON LOADING AND C LOADING ALON	RY SCHOOL, PASS MLABA TRIBAL AUTHORIT TURN BACK TO P700 TURN LEFT TO KWATHU P700, TURN LEFT TO NTABANKULU RESERVE WITH P700 LOADING AND OFF LOADING ALO G THE ROAD AND TURN BACK TO P700 PROCE OFF LOADING ALONG THE ROAD AND TURN BA	CESS MAGOGO AND TURN LEFT TO JOIN KING CETSHWAYO HIGHWAY \P700 PASS (SCHOOL, TURN LEFT TO NTILINGWE RESERVE LOADING AND OFF LOADING ALONG THU, PROCEED TO NKONJANE LOADING AND OFF LOADING ALONG THE ROAD, AND .OADING AND OFF LOADING ALONG THE ROAD, TURN BACK TO P700 PROCEED TO IG THE ROAD, TURN RIGHT WITH D1702 TO NJOMELWANE RESERVE LOADING AND OFF IED AND PASS NHLUNGWANE HIGH SCHOOL TURN LEFT TO ZILULWANE RESERVE .CK TO P700 TURN RIGHT WITH D1733 TO NQULWANE RESERVE LOADING AND OFF ID TURN LEFT WITH HLUSHWANA PRIMARY SCHOOL TO BHEKIMBAZO RESERVE AND
12.15	FROM ULUNDI F		ESS MAGOGO STREET, AND TURN LEFT TO JOIN KING DINIZULU HIGHWAY AND TURN .OADING AND OFF LOADING ALONG THE ROAD PROCEED TO OKHUKHO MINE AND TURN
12.16	FROM ULUNDI F	RESERVE LOADING AND OFF LOADING ALONG	ESS MAGOGO STREET AND TURN LEFT TO KING CETSHWAYO/P700 AND TURN RIGHT THE ROAD PASS TSHENILOLWAZI SCHOOL PROCEED TO DUMANENI AND PASS IND TURN BACK TO ULUNDI-PLAZA TAXI RANK USING THE SAME ROUTE.
12.17	FROM ULUNDI-F	YO AND TURN LEFT WITH D1700 PROCEED TO	MAGOGO STREET AND TURN LEFT TO KING DINIZULU HIGHWAY AND TURN LEFT TO HLOPHEKHULU TURN RIGHT TO D1715 PASS KWAGUJMA STORE AND TURN BACK AND ULUNDI-PLAZA TAXI RANK USING THE SAME ROUTE.
12.18	FROM ULUNDI F HIGHWAY PROC LOADING AND C P52/R66 AND TU TO EZIMFABENI ROAD, PROCEE LOADING ALON THULASIZWE RI HOSPITAL AND	SEED TO JOIN P522, PROCEED TO MADAKA RE OFF LOADING ALONG THE ROAD, PROCEED TO INN LEFT WITH P487 TO KWACEZA PROCEEL RESERVE LOADING AND OFF LOADING ALON D TO DAMBA RESERVE LOADING AND OFF LO G THE ROAD, PROCEED TO KWA BRUSH RESE ESERVE LOADING AND OFF LOADING ALONG	TO JOIN PRINCESS MAGOGO STREET AND TURN RIGHT TO JOIN KING DINUZULU SERVE LOADING AND OFF LOADING ALONG THE ROAD, PROCEED TO NDINDE RESERVE MAME RESERVE, LOADING AND OFF LOADING ALONG THE ROAD PROCEED WITH O TO PHANGODE RESERVE LOADING AND OFF LOADIND ALONG THE ROAD, PROCEED G THE ROAD, PROCEED TO DLABANE RESERVE LOADING AND OFF LOADING ALONG THE ADING ALONG THE ROAD, PROCEED TO NHLONGA RESERVE LOADING AND OFF RVE LOADING AND OFF LOADING ALONG THE ROAD, TOTP THE ROAD, PROCEED TO KWADUVELA RESERVE, AND TURN LEFT TO THULASIZWE O MPHONGOZINI SCHOOL LOADING AND OFF LOADING ALONG THE ROAD AND BACK TO
12.19	FROM ULUNDI-1 LEFT TO JOIN P KWAMAHLEZA F TO JOIN P704,F OGODWENI RES TURN BACK WIT	244 AND PROCEED PASS NKONJENI AREA, AF RESERVE AND TURN RIGHT TO JOIN 2292,PRO ROCEED AND PASS IDLEBE STORE AND TURF SERVE PROCEED TO D1718 AND TURN RIGHT	SS MAGOGO STREET AND TURN RIGHT TO JOIN KING DINIZULU HIGHWAY AND TURN ID PROCEED TO MHLAHLANE RESERVE AND TURN RIGHT TO JOIN P704 PROCEED TO CEED TO GOQO RESERVE, PROCEED TO KWANGENETSHENI RESERVE AND TURN BACK I RIGHT TO D1718, PASS IDLEBE SCHOOL AND TURN RIGHT WITH 2293 PROCEED TO WITH P704 PASS MWELASE PRIMARY SCHOOL PROCEED TO MLOVU RESERVE AND ETEMU RESERVE LOADING AND OFF LOADING ALONG THE ROAD AND TURN BACK TO
12.20	KZPRERC27979 FROM ULUNDI F TO P522 PASS N ROAD PROCEE LOADING AND C	61 - ULUNDI TO OSUTHU (LOCAL) PLAZA TAXI RANK TURN RIGHT TO JOIN PRINC JDINDE RESERVE PROCEED PASS KWAMAME D PASS SONKESHANA PRIMARY SCHOOL LOA DFF LOADING ALONG THE ROAD PROCEED AN	ESS MAGOGO STREET AND TURN RIGHT TO JOIN KING DINIZULU HIGHWAY PROCEED TURN LEFT WITH D1820 TO OSUTU RESERVE LOADING AND OFF LOADING ALONG THE DING AND OFF LOADING ALONG THE ROAD ,PROCEED AND PASS OSUTHU SCHOOL D PASS QUEEN KAMSWELI SCHOOL LOADING AND OFF LOADING ALONG THE ROAD ADING ALONG THE ROAD AND TURN BACK TO ULUNDI PLAZA TAXI RANK USING THE
12.21	FROM ULUNDI F TURN RIGHT TO LANDULWAZI PI) JOIN R34 LOADING AND OFF LOADING ALON RIMARY SCHOOL AND PROCEED TO ESIGODIF RIMARY SCHOOL LOADING AND OFF LOADING	RINCESS MAGOGO STREET AND TURN LEFT TO JOIN KING DINIZULU HIGHWAY AND 3 THE ROAD PROCEED AND PASS MAKHOSINI RESERVE AND TURN RIGHT TO HOLA RESERVE LOADING AND OFF LOADING ALONG THE ROAD, PROCEED AND PASS ALONG THE ROAD AND TURN BACK TO ULUNDI PLAZA TAXI RANK USING THE SAME
12.22	FROM ULUNDI F PROCEED TO U PROCEED AND STORE LOADING LOADING ALON PENTECOSTAL	LUNDI 19 WITH PS2 AND TURN RIGHT TO JOIN CROSS MAPHOMA BRIDGE PASS MPOFAZANA 3 AND OFF LOADING ALONG THE ROAD PROC G THE ROAD AND TURN LEFT PASS MPUNGAN CHURCH LOADING AND OFF LOADING ALONG	RINCESS MAGOGO STREET AND TURN LEFT TO JOIN KING DINIZULU HIGHWAY R34, PROCEED TO EMAKHOSINI RESERVE LOADING AND OFF LOADING ALONG THE CRÈCHE PROCEED TO P47 AND TURN RIGHT TO DENNY DALTON PASS MDUMEZWENI EED AND TURN RIGHT WITH PASS BUHLEBELANGA SCHOOL LOADING AND OFF IHLOPHE POLICE STATION LOADING AND OFF LOADING ALONG THE ROAD PASS THE ROAD PROCEED WITH D 3142 LOADING AND OFF LOADING ALONG THE ROAD AND IND TURN BACK TO ULUNDI-PLAZA TAXI RANK USING THE SAME ROUTE.
12.23	FROM ULUNDI – PROCEED TO U OFF LOADING A PROCEED TO P ALONG THE RO SAME ROUTE.	LUNDI 19 WITH R 66 TO JOIN R34 PASS EMAK LONG THE ROAD PROCEED WITH P432 TO BA 250,LOADING AND OFF LOADING ALONG THE I AD,PASS BABANANGO VILLAGE PROCEED TO	PRINCESS MAGOGO STREET AND TURN LEFT TO JOIN KING DINIZULU HIGHWAY, AND IOSINI RESERVE AND TURN LEFT TO BABANANGO RESERVE WITH P432 LOADING AND BANAGO PASS KONINGSDAL FARM PROCEED AND CROSS MPEMBENI BRIDGE GOAD TURN RIGHT TO JOIN P48 PROCEED TO BABANANGO LOADING AND OFF LOADING BABANANGO TAXI RANK AND TURN BACK TO ULUNDIPLAZA TAXI RANK USING THE
12.24	FROM ULUNDI-F TO JOIN P522,P LOADING ALON- LEFT TO KWA-C LOADING AND C DAMBA RESERV PROCEED TO K LOADING ALON	ROCEED TO MADAKA RESERVE LOADING AND G THE ROAD, PROCEED TO MAME RESERVE, J. EZA PROCEED TO PHANGODE RESERVE LOA DFF LOADING ALONG THE ROAD, PROCEED TO // LOADING AND OFF LOADING ALONG THE R WA-BRUSH RESERVE LOADING AND OFF LOAD	ESS MAGOGO STREET AND TURN RIGHT TO JOIN KING DINIZULU HIGHWAY PROCEED OFF LOADING ALONG THE ROAD, PROCEED TO NDINDE RESERVE LOADING AND OFF JOADING AND OFF LOADING ALONG THE ROAD PROCEED WITH P522' R66 AND TURN DING AND OFF LOADING ALONG THE ROAD, PROCEED TO EZIMFABENI RESERVE, D LDBANE RESERVE LOADING AND OFF LOADING ALONG THE ROAD, PROCEED TO DAD, PROCEED TO NHLONGA RESERVE LOADING AND OFF LOADING ALONG THE ROAD, DING ALONG THE ROAD, TURN WITH D172 TO THULASIZWE RESERVE LOADING AND OFF EVEP PROCEED TO 7487 TURN RIGHT TO JOIN R34, TURN RIGHT AND PROCEED TO

		transport Department: Transport Province of KwaZulu-Nat	al GAZETTE LGKZNG32-2022-NOV REGION: ALL	
12.25	12.25 KZPRERC2798206 - ULUNDI VIA KWADUVELA TO JOHANNESBURG (LONG DISTANCE) FROM ULUNDI TAXI RANK TURN RIGHT TO JOIN PRINCESS MAGGGO STREET AND TURN RIGHT TO JOIN KING DINIZULU HIGHWAY AND TURN LEFT TO JOIN P522 PROCEED TO MADAKA RESERVE, PROCEED TO MAME RESERVE, PROCEED TO LABANE RESERVE PROCEED, TO DAMBA RESERVE PROCEED TO PHANGODE RESERVE, PROCEED TO EZIMFABENI RESERVE, PROCEED TO DLABANE RESERVE PROCEED, TO DAMBA RESERVE PROCEED TO NHLONGA RESERVE, PROCEED TO KWABRUSH RESERVE, TURN WITH D1722 TO RESERVE, PROCEED TO KWADUVELA RESERVE PROCEED TO NHLONGA RESERVE, PROCEED TO MHONGOZINI SCHOOL PROCEED TO KWADUVELA LOADING PROCEED TO P487, TURN RIGHT TO JOIN R34, AND TURN RIGHT TOWARDS VRYHEID, AND TURN LEFT TO JOIN R33 TURN RIGHT PROCEED TO JOIN N11 PROCEED TO VOLKRUST PROCEED TO R32, PROCEED TO M3, PROCEED TO M2 PROCEED TO MICE SAME ROUTE.			
12.26	6 KZPRERC2798255 - ULUNDI TO DUMANENI (LOCAL) FROM ULUNDI PLAZA TAX RANK TURN RIGHT TO JOIN PRINCESS MAGOGO STREET AND TURN LEFT TO JOIN KING DINUZULU AND TURN LEFT TO JOIN KING CETSHWAYO P700 PASS ONDINI MUSEUM PROCEED TO DUMANENI RESERVE LOADING AND OFFLOADING AND BACK THROUGH THE SAME ROUTE.			
12.27	FROM ULUNDI T ULUNDI 19 AND	FURN RIGHT TO JOIN R34 PROCEED	TANCE) NCESS MAGOGO AND TURN LEFT TO JOIN KING DINIZULU HIGHWAY JOIN R66, PROCEED TO AND TURN LEFT TO JOIN R33, TURN LEFT AND PROCEED WITH R33 TO DUNDEE AND TURN RIGHT CK TO ULUNDI USING THE SAME ROUTE.	
12.28	FROM ULUNDI F JOIN R34 PROCI LEFT TO JOIN P	EED AND TURN LEFT TO JOIN R 33 A 483 TURN LEFT TO JOIN N11 TURN F	DISTANCE) DIN PRINCESS MAGOGO TURN LEFT TO JOIN KING DINUZULU HIGHWAY JOIN R66 TURN RIGHT TO IND TURN LEFT PROCEED AND TURN RIGHT AT BLOOD RIVER INTERSECTION, PROCEED TURN RIGHT TO JOIN ALLEN STREET JOIN MURCHISON STREET AND TURN TO NEWCASTLE TAXI RANK S, PICK UP PASSENGERS AND RETURN TO ULUNDI USING THE SAME ROUTE.	
12.29	FROM ULUNDI T 19 TURN RIGHT	TO JOIN R34, PROCEED TO R33, PR	DISTANCE) INCESS MAGOGO STREET, TURN LEFT TO JOIN KING DINUZULU HIGHWAY, PROCEED TO ULUNDI OCEED TO DUNDEE PROCEED TO R602, PROCEED TO N11 BECOMING NEWCASTLE ROAD, TREET OFF LOADING AND LOADING AND BACK TO ULUNDI USING THE SAME ROUTE.	

		transport		GAZETTE	
9		Department:		LGKZNG32-2022-NOV	
4		Transport Province of KwaZulu-Natal		REGION: ALL	
1)	Application Nun	nber: APP0142979	2)	Gazette Number: LGKZNG32-2022-NOV	
-,	Applicant: MJ B ID NO. 58111856 Association: MA		4)	Applicant Address: P O BOX 05 MAHLABATHINI 3865	
	Existing Licence ID NO. NOT APP	Holder: NOT APPLICABLE	6)	Existing Licence Holder Address: NOT APPLICABLE	
• •	,, ,,	ion: ADD AUTHORISATIONS/ROUTES	8)	Operating Licence Number: LGKZN0803001580	
-,	Vehicle Type: M		10)	1 X 15 (SEATED) + 0 (STANDING)	
11) 12.1	Region: ZULULA	30 - ULUNDI TO MABEDLANA (LOCAL)			
12.1	FROM ULUNDI P GUMEDE STREE LOADING AND C	LAZA TAXI RANK TURN RIGHT TO JÓIN PRINCESS T WHICH BECOMES UMKHULUTSHANE STREET AN	ND TURN TO JOIN HE RESERVOIR T	KING DINIZULU GO STRAIGHT AND TURN LEFT WITH INKOSI P734 ROAD TO NDLOVANE HIGH SCHOOL ROAD.GO STRAIGHT, ANKS TOWARDS MHLAHLANE RESERVE LOADING AND NG THE SAME ROUTE.	
12.2	FROM ULUNDI P	G THE ROAD STRAIGHT AND PASS MAQHINGA HIG	H SCHOOL TURN	KING DINIZULU STRAIGHT TO MKHAZANE LOADING AND OFF- RIGHT TOWARDS GODLUMKHONTO PRIMARY SCHOOL AND TURN TURN BACK TO ULUNDI PLAZA TAXI RANK USING THE SAME	
12.3	FROM ULUNDI P PASS UNIT C LO SECTION D AND	ADING AND OFF LOADING ALONG THE ROAD PASS TURN LEFT TO JOIN DR. DENNIS MADIDE STREET I RIGHT TO JON F.T MDLALOSE STREET LOADING	S, PRINCE DABUL PROCEEDING TO	T AND TURN LEFT JOIN KING ZWELITHINI STREET PROCEED AND AMANZI SCHOOL TURN RIGHT TO JOIN KING SHAKA STREET TO DEMTHONJANENI STREET LOADING AND OFF LOADING ALONG G ALONG THE ROAD. TURN BACK TO ULUNDI PLAZA TAXI RANK	
12.4	FROM ULUNDI P	28 - ULUNDI TO UNIT A (LOCAL) LAZA TAXI RANK TURN RIGHT TO JOIN PRINCESS AD TURN LEFT TO JOIN MFOLOZI STREET AND TUF		IRN LEFT TO JOIN KING DINIZULU STREET, TURN LEFT TO JOIN IDI PLAZA TAXI RANK USING THE SAME ROUTE.	
12.5	FROM ULUNDI P		OOL TURN RIGHT	IRN RIGHT TO JOIN KING DINIZULU ROAD LOADING AND OFF TO JOIN P702 LOADING AND OFF LOADING ALONG THE ROAD K USING THE SAME ROUTE.	
12.6	FROM ULUNDI P JOIN P244\MAYIV PROCEED TO KV	NANE-MASHONA JUNCTION TURN RIGHT WITH D1 NAPHINDANGENE RESERVE LOADING AND OFF LC 3 THE ROAD, PROCEED WITH D1717 TO VEZUNYA	721 TO NKONJEN DADING ALONG TI	ET AND TURN RIGHT TO JOIN KING DINIZULU AND TURN LEFT TO HOSPITAL LOADING AND OFF LOADING ALONG THE ROAD HE ROAD, PROCEED TO KWANGILAZI STORE LOADING AND OFF (A AND TURN RIGHT WITH P244 BACK TO ULUNDI PLAZA TAXI	
12.7	FROM ULUNDI P LEFT WITH P244	PROCEED TO MHLAHLANE RESERVE LOADING AM	ND OFF LOADING	T AND TURN RIGHT TO JOIN KING DINIZULU STREET AND TURN ALONG THE ROAD, PASS THWASANE HIGH SCHOOL PROCEED TO BACK TO ULUNDI PLAZA TAXI RANK USING THE SAME ROUTES.	
12.8	NHLAZATSHE RESERVE LOADING AND OFF LOADING ALONG THE ROAD AND TURN BACK TO ULUNDI PLAZA TAXI RANK USING THE SAME ROUTES. KZPRERCZ797373 - ULUNDI TO XOLO \LOMO (LOCAL) FROM ULUNDI PLAZA TAXI RANK TURN RIGHT TO JOIN PRINCESS MAGOGO STREET AND TURN RIGHT TO JOIN KING DINIZULU HIGHWAY AND TURN RIGHT TO JOIN P702 PROCEED AND PASS MASHONA, PASS ST FRANSIS, PASS KWAVUTHELA RESERVE, LOADING AND OFF LOADING ALONG THE ROAD AND PROCEED TO XOLO LOADING AND OFF LOADING ALONG THE ROAD PROCEED TO ISPHIVA RESERVE.LOMO LOADING AND OFF LOADING ALONG THE ROAD AND TURN LEFT TO XASANA RESERVE LOADING AND OFF LOADING ALONG THE ROAD AND TURN BACK TO P702 PROCEED TO LOMO RESERVE LOADING AND OFF LOADING ALONG THE ROAD, PROCEED TO ISIPHIVA RESERVE LOADING ALONG THE ROAD PROCEED WITH P702 AND OFS LOADING ALONG THE ROAD, PROCEED TO ISIPHIVA RESERVE LOADING ALONG OFF LOADING ALONG THE ROAD PROCEED WITH P702 AND PASS LONG CLINIC LOADING AND OFF LOADING ALONG THE ROAD PASS MAND PASS MAN FESERVE WITHP702 LOADING AND OFF LOADING ALONG THE ROAD AND TURN BACK TO ULUNDI PLAZA TAXI RANK USING THE SAME ROUTE.				
12.9	FROM ULUNDI P RIGHT TO JOIN I RESERVE LOAD	P702 AND PROCEED TO NTANDAKUWELA RESERV	E LOADING AND (ED TO SANGOYA	T AND TURN RIGHT TO JOIN KING DINIZULU HIGHWAY, TURN DFF LOADING ALONG THE ROAD, PROCEED TO MANEKWANE NE RESERVE LOADING AND OFF LOADING AND OFF LOADING E ROUTE.	
12.10	FROM ULUNDI-P WITH P702 AND			ET AND TURN RIGHT TO JOIN KING DINIZULU AND TURN RIGHT NG THE ROAD, PASS WELA PRIMARY SCHOOL AND TURN BACK	
2.11	FROM ULUNDI -			JRN LEFT TO JOIN KING ZWELITHINI ROAD, AND TURN RIGHT TO LUNDI –PLAZA TAXI RANK WITH SAME ROUTE.	
12.12	JOIN KING MPANDE STREET, PASS KING MAGEBA PUBLIC SCHOOL AND BACK TO ULUNDI –PLAZA TAXI RANK WITH SAME ROUTE. KZPRERC2797569 - ULUNDI TO THOKOZA (LOCAL) FROM ULUNDI – PLAZA TAXI RANK TURN RIGHT TO JOIN PRINCESS MAGOGO STREET, AND TURN LEFT TO JOIN KING DINIZULU, TURN LEFT TO JOIN KING CETSHWAYO HIGHWAYP700 TURN RIGHT TOWARDS THENGISANGAYE PRIMARY SCHOOL AND PASS THOKOZA STORE LOADING AND OFF LOADING ALONG THE ROAD PROCEED TO THOKOZA RESERVE AND RETURN BACK WITH SAME ROUTE TO ULUNDI-PLAZA TAXI RANK.				
12.13	FROM ULUNDI-P JOIN KING CETS			T AND TURN LEFT TO JOIN KING DINIZULU AND TURN LEFT TO JACK TO JOIN P700 TOWARDS EZIHLABENI RESERVE AND BACK TO	

×.		4	
		transport	GAZETTE
1		Department: Transport	LGKZNG32-2022-NOV
	AUTORIAL SALIS	Province of KwaZulu-Natal	REGION: ALL
12.14	FROM ULUNDI - NQUNQE PRIMA THE ROAD AND TURN BACK TO DINDI RESERVE LOADING ALON LOADING AND C LOADING ALON	IRY SCHOOL, PASS MLABA TRIBAL AUTHOI TURN BACK TO P700 TURN LEFT TO KWAT P700,TURN LEFT TO NTABANKULU RESER' WITH P700 LOADING AND OFF LOADING A 3 THE ROAD AND TURN BACK TO P700 PRO DFF LOADING ALONG THE ROAD AND TURN	RINCESS MAGOGO AND TURN LEFT TO JOIN KING CETSHWAYO HIGHWAY \P700 PASS NTY SCHOOL, TURN LEFT TO NTILINGWE RESERVE LOADING AND OFF LOADING ALONG HUTHU, PROCEED TO NKONJANE LOADING AND OFF LOADING AND OFF LOADING ALONG /E LOADING AND OFF LOADING ALONG THE ROAD, TURN BACK TO P700 PROCEED TO LONG THE ROAD, TURN RIGHT WITH D1702 TO NJOMELWANE RESERVE LOADING AND OFF DCEED AND PASS NHLUNGWANE HIGH SCHOOL TURN LEFT TO ZILULWANE RESERVE BACK TO P700 TURN RIGHT WITH D1733 TO NQULWANE RESERVE LOADING AND OFF AND TURN LEFT WITH HLUSHWANA PRIMARY SCHOOL TO BHEKIMBAZO RESERVE AND ITE.
12.15	FROM ULUNDI F		NCESS MAGOGO STREET, AND TURN LEFT TO JOIN KING DINIZULU HIGHWAY AND TURN TE LOADING AND OFF LOADING ALONG THE ROAD PROCEED TO OKHUKHO MINE AND TURN TE.
12.16	FROM ULUNDI F	RESERVE LOADING AND OFF LOADING ALC	NCESS MAGOGO STREET AND TURN LEFT TO KING CETSHWAYO\P700 AND TURN RIGHT NG THE ROAD PASS TSHENILOLWAZI SCHOOL PROCEED TO DUMANENI AND PASS JL AND TURN BACK TO ULUNDI-PLAZA TAXI RANK USING THE SAME ROUTE.
12.17	FROM ULUNDI-F	YO AND TURN LEFT WITH D1700 PROCEED	SS MAGOGO STREET AND TURN LEFT TO KING DINIZULU HIGHWAY AND TURN LEFT TO TO HLOPHEKHULU TURN RIGHT TO D1715 PASS KWAGIJIMA STORE AND TURN BACK AND TO ULUNDI-PLAZA TAXI RANK USING THE SAME ROUTE.
12.18	FROM ULUNDI F HIGHWAY PROC LOADING AND C P52/R66 AND TU TO EZIMFABENI ROAD, PROCEE LOADING ALON THULASIZWE RI HOSPITAL AND	EED TO JOIN P522, PROCEED TO MADAKA OFF LOADING ALONG THE ROAD, PROCEEL INI LEFT WITH P487 TO KWACEZA PROC RESERVE LOADING AND OFF LOADING ALD D TO DAMBA RESERVE LOADING AND OFF G THE ROAD, PROCEED TO KWA BRUSH RE SERVE LOADING AND OFF LOADING ALDN	HT TO JOIN PRINCESS MAGOGO STREET AND TURN RIGHT TO JOIN KING DINUZULU RESERVE LOADING AND OFF LOADING ALONG THE ROAD, PROCEED TO NDINDE RESERVE TO MAME RESERVE, LOADING AND OFF LOADING ALONG THE ROAD PROCEED WITH EED TO PHANGODE RESERVE LOADING AND OFF LOADIND ALONG THE ROAD, PROCEED ONG THE ROAD, PROCEED TO DLABANE RESERVE LOADING AND OFF LOADING ALONG THE LOADING ALONG THE ROAD, PROCEED TO NHLONGA RESERVE LOADING AND OFF SERVE LOADING AND OFF LOADING ALONG THE ROAD, PROCEED ING THE ROAD, PROCEED TO KILONGA ALONG THE ROAD, PROCEED OFF LOADING ALONG THE ROAD, PROCEED TO NHLONGA RESERVE LOADING AND OFF G THE ROAD, PROCEED TO KWADUVELA RESERVE, AND TURN WITH D1722 TO IG THE ROAD, PROCEED TO KWADUVELA RESERVE, AND TURN LEFT TO THULASIZWE D TO MPHONGOZINI SCHOOL LOADING AND OFF LOADING ALONG THE ROAD, AND BACK TO
12.19	FROM ULUNDI-1 LEFT TO JOIN P KWAMAHLEZA F TO JOIN P704,F OGODWENI RES TURN BACK WIT	244 AND PROCEED PASS NKONJENI AREA RESERVE AND TURN RIGHT TO JOIN 2292,P ROCEED AND PASS IDLEBE STORE AND T SERVE PROCEED TO D1718 AND TURN RIG	CESS MAGOGO STREET AND TURN RIGHT TO JOIN KING DINIZULU HIGHWAY AND TURN AND PROCEED TO MHLAHLANE RESERVE AND TURN RIGHT TO JOIN P704 PROCEED TO ROCEED TO GOOO RESERVE, PROCEED TO KWANGENETSHENI RESERVE AND TURN BACK JIAN RIGHT TO D1718, PASS IDLEBE SCHOOL AND TURN RIGHT WITH 2293 PROCEED TO GHT WITH P704 PASS MWELASE PRIMARY SCHOOL PROCEED TO MLOVU RESERVE AND SITETEMU RESERVE LOADING AND OFF LOADING ALONG THE ROAD AND TURN BACK TO
12.20	FROM ULUNDI F TO P522 PASS N ROAD PROCEE LOADING AND C	IDINDE RESERVE PROCEED PASS KWAMA D PASS SONKESHANA PRIMARY SCHOOL I DFF LOADING ALONG THE ROAD PROCEED	NCESS MAGOGO STREET AND TURN RIGHT TO JOIN KING DINIZULU HIGHWAY PROCEED WE TURN LEFT WITH D1820 TO OSUTU RESERVE LOADING AND OFF LOADING ALONG THE OADING AND OFF LOADING ALONG THE ROAD ,PROCEED AND PASS OSUTHU SCHOOL AND PASS QUEEN KAMSWELI SCHOOL LOADING AND OFF LOADING ALONG THE ROAD LOADING ALONG THE ROAD AND TURN BACK TO ULUNDI PLAZA TAXI RANK USING THE
12.21	FROM ULUNDI F TURN RIGHT TO LANDULWAZI PI) JOIN R34 LOADING AND OFF LOADING AL RIMARY SCHOOL AND PROCEED TO ESIGO RIMARY SCHOOL LOADING AND OFF LOADI	N PRINCESS MAGOGO STREET AND TURN LEFT TO JOIN KING DINIZULU HIGHWAY AND DNG THE ROAD PROCEED AND PASS MAKHOSINI RESERVE AND TURN RIGHT TO DIPHOLA RESERVE LOADING AND OFF LOADING ALONG THE ROAD, PROCEED AND PASS NG ALONG THE ROAD AND TURN BACK TO ULUNDI PLAZA TAXI RANK USING THE SAME
12.22	FROM ULUNDI F PROCEED TO U PROCEED AND STORE LOADING LOADING ALON PENTECOSTAL	LUNDI 19 WITH P52 AND TURN RIGHT TO J(CROSS MAPHOMA BRIDGE PASS MPOFAZ/ 3 AND OFF LOADING ALONG THE ROAD PF 3 THE ROAD AND TURN LEFT PASS MPUNC CHURCH LOADING AND OFF LOADING ALO	N PRINCESS MAGOGO STREET AND TURN LEFT TO JOIN KING DINIZULU HIGHWAY DIN R34, PROCEED TO EMAKHOSINI RESERVE LOADING AND OFF LOADING ALONG THE INA CRÈCHE PROCEED TO P47 AND TURN RIGHT TO DENNY DALTON PASS MDUMEZWENI OCEED AND TURN RIGHT WITH PASS BUHLEBELANGA SCHOOL LOADING AND OFF BAMHLOPHE POLICE STATION LOADING AND OFF LOADING ALONG THE ROAD PASS NG THE ROAD PROCEED WITH D 3142 LOADING AND OFF LOADING ALONG THE ROAD AND E AND TURN BACK TO ULUNDI-PLAZA TAXI RANK USING THE SAME ROUTE.
12.23	FROM ULUNDI – PROCEED TO U OFF LOADING A PROCEED TO P	LUNDI 19 WITH R 66 TO JOIN R34 PASS EM. LONG THE ROAD PROCEED WITH P432 TO 250,LOADING AND OFF LOADING ALONG TH	NCE) IN PRINCESS MAGOGO STREET AND TURN LEFT TO JOIN KING DINIZULU HIGHWAY, AND XHOSINI RESERVE AND TURN LEFT TO BABANANGO RESERVE WITH P432 LOADING AND BABANAGO PASS KONINGSDAL FARM PROCEED AND CROSS MPEMBENI BRIDGE IE ROAD TURN RIGHT TO JOIN P48 PROCEED TO BABANANGO LOADING AND OFF LOADING TO BABANANGO TAXI RANK AND TURN BACK TO ULUNDI -PLAZA TAXI RANK USING THE
12.24	FROM ULUNDI-F TO JOIN P522,P LOADING ALON- LEFT TO KWA-C LOADING AND C DAMBA RESERV PROCEED TO K LOADING ALON-	ROCEED TO MADAKA RESERVE LOADING A 3 THE ROAD, PROCEED TO MAME RESERV EZA PROCEED TO PHANGODE RESERVE L DFF LOADING ALONG THE ROAD, PROCEED (E LOADING AND OFF LOADING ALONG THI WA-BRUSH RESERVE LOADING AND OFF L	NCESS MAGOGO STREET AND TURN RIGHT TO JOIN KING DINIZULU HIGHWAY PROCEED ND OFF LOADING ALONG THE ROAD, PROCEED TO NDINDE RESERVE LOADING AND OFF E, LOADING AND OFF LOADING ALONG THE ROAD PROCEED WITH P522; R66 AND TURN OADING AND OFF LOADING ALONG THE ROAD, PROCEED TO EZIMFABENI RESERVE, TO DLABANE RESERVE LOADING AND OFF LOADING ALONG THE ROAD, PROCEED TO E ROAD, PROCEED TO NHLONGA RESERVE LOADING AND OFF LOADING ALONG THE ROAD, PADING ALONG THE ROAD, TURN WITH D172 TO TULLASIZWE RESERVE LOADING AND OFF SERVE PROCEED TO 4487 TURN WITH D172 TO TULLASIZWE RESERVE LOADING AND PROCEED TO SERVE PROCEED TO 9487 TURN RIGHT TO JOIN R34, TURN RIGHT AND PROCEED TO

		transport Department: Transport Province of KwaZulu-Nat	A REGION: ALL
12.25	FROM ULUNDI T JOIN P522 PROC PROCEED TO F PROCEED TO N PROCEED TO TI RIGHT TO JOIN VOLKRUST PRC	EED TO MADAKA RESERVE, PROCE HANGODE RESERVE, PROCEED TO HUONGA RESERVE, PROCEED TO KV HULASIZWE\CEZA HOSPITAL, PROCE R34, AND TURN RIGHT TOWARDS VF CEED TO R23, PROCEED TO N3, PRO	ANNESBURG (LONG DISTANCE) ICESS MAGOGO STREET AND TURN RIGHT TO JOIN KING DINIZULU HIGHWAY AND TURN LEFT TO ED TO MAME RESERVE, PROCEED WITH P522/R66 AND TURN LEFT TO P487 TO KWACCZA EZIMFABENI RESERVE, PROCEED TO DLABANE RESERVE PROCEED, TO DAMBA RESERVE VABRUSH RESERVE, TURN WITH D1722 TO RESERVE, PROCEED TO KWADUVELA RESERVE ED TO MHONGOZINI SCHOOL PROCEED TO KWADUVELA LOADING PROCEED TO F487, TURN YHEID, AND TURN LEFT TO JOIN R33 TURN RIGHT PROCEED TO JOIN N11 PROCEED TO VIDED TO JOIN PROCEED TO JOIN RISK STREET PROCEED TO PARK CITY RANK, LOADING AND TO ULUNDI USING THE SAME ROUTE.
12.26	FROM ULUNDI F		N PRINCESS MAGOGO STREET AND TURN LEFT TO JOIN KING DINUZULU AND TURN LEFT TO I PROCEED TO DUMANENI RESERVE LOADING AND OFFLOADING AND BACK THROUGH THE SAME
12.27	FROM ULUNDI T ULUNDI 19 AND	TURN RIGHT TO JOIN R34 PROCEED	ANCE) ICESS MAGOGO AND TURN LEFT TO JOIN KING DINIZULU HIGHWAY JOIN R66, PROCEED TO AND TURN LEFT TO JOIN R33, TURN LEFT AND PROCEED WITH R33 TO DUNDEE AND TURN RIGHT K TO ULUNDI USING THE SAME ROUTE.
12.28	FROM ULUNDI F JOIN R34 PROC LEFT TO JOIN P	EED AND TURN LEFT TO JOIN R 33 A 483 TURN LEFT TO JOIN N11 TURN R	DISTANCE) IN PRINCESS MAGOGO TURN LEFT TO JOIN KING DINUZULU HIGHWAY JOIN R66 TURN RIGHT TO ND TURN LEFT PROCEED AND TURN RIGHT AT BLOOD RIVER INTERSECTION, PROCEED TURN IGHT TO JOIN ALLEN STREET JOIN MURCHISON STREET AND TURN TO NEWCASTLE TAXI RANK I, PICK UP PASSENGERS AND RETURN TO ULUNDI USING THE SAME ROUTE.
12.29	FROM ULUNDI T 19 TURN RIGHT	TO JOIN R34, PROCEED TO R33, PRO	ISTANCE) NCESS MAGOGO STREET, TURN LEFT TO JOIN KING DINUZULU HIGHWAY, PROCEED TO ULUNDI CCEED TO DUNDEE PROCEED TO R602, PROCEED TO N11 BECOMING NEWCASTLE ROAD, REET OFF LOADING AND LOADING AND BACK TO ULUNDI USING THE SAME ROUTE.

		transport		GAZETTE
2		Department:		
2		Transport Province of KwaZulu-Natal		LGKZNG32-2022-NOV REGION: ALL
1)	Application Nu	mber: APP0142971	2)	Gazette Number: LGKZNG32-2022-NOV
3)	Applicant: BT K ID NO. 6201195 Association: M		4)	Applicant Address: P.O BOX 814 ULUNDI 3838
5)	Existing Licence ID NO. NOT API	e Holder: NOT APPLICABLE PLICABLE	6)	Existing Licence Holder Address: NOT APPLICABLE
7)		tion: ADD AUTHORISATIONS/ROUTES	8)	Operating Licence Number: LGKZN0803001249
9) 11)	Vehicle Type: M Region: ZULUL		10)	1 X 15 (SEATED) + 0 (STANDING)
12.1	FROM ULUNDI I GUMEDE STRE LOADING AND (OFFLOADING A	ET WHICH BECOMES UMKHULUTSHANE STREE	T AND TURN TO JOIN IN THE RESERVOIR T	KING DINIZULU GO STRAIGHT AND TURN LEFT WITH INKOSI P734 ROAD TO NDLOVANE HIGH SCHOOL ROAD.GO STRAIGHT, ANKS TOWARDS MHLAHLANE RESERVE LOADING AND ING THE SAME ROUTE.
12.2	FROM ULUNDI I LOADING ALON	PLAZA TAXI RANK TURN RIGHT TO JOIN PRINCE G THE ROAD STRAIGHT AND PASS MAQHINGA	HIGH SCHOOL TURN	KING DINIZULU STRAIGHT TO MKHAZANE LOADING AND OFF- RIGHT TOWARDS GODLUMKHONTO PRIMARY SCHOOL AND TURN TURN BACK TO ULUNDI PLAZA TAXI RANK USING THE SAME
12.3	FROM ULUNDI I			IRN LEFT TO JOIN KING DINIZULU STREET, TURN LEFT TO JOIN IDI PLAZA TAXI RANK USING THE SAME ROUTE.
12.4	FROM ULUNDI I PASS UNIT C LO SECTION D AND	DADING AND OFF LOADING ALONG THE ROAD F D TURN LEFT TO JOIN DR. DENNIS MADIDE STRI N RIGHT TO JON F.T MDLALOSE STREET LOADI	ASS, PRINCE DABUL	T AND TURN LEFT JOIN KING ZWELITHINI STREET PROCEED AND AMANZI SCHOOL TURN RIGHT TO JOIN KING SHAKA STREET TO DEMTHONJANENI STREET LOADING AND OFF LOADING ALONG G ALONG THE ROAD. TURN BACK TO ULUNDI PLAZA TAXI RANK
12.5	FROM ULUNDI I LOADING ALON		CHOOL TURN RIGHT	IRN RIGHT TO JOIN KING DINIZULU ROAD LOADING AND OFF O JOIN P702 LOADING AND OFF LOADING ALONG THE ROAD K USING THE SAME ROUTE.
12.6	FROM ULUNDI I JOIN P244\MAY PROCEED TO K LOADING ALON	WANE-MASHONA JUNCTION TURN RIGHT WITH WAPHINDANGENE RESERVE LOADING AND OF	D1721 TO NKONJEN F LOADING ALONG T	ET AND TURN RIGHT TO JOIN KING DINIZULU AND TURN LEFT TO HOSPITAL LOADING AND OFF LOADING ALONG THE ROAD HE ROAD, PROCEED TO KWANGILAZI STORE LOADING AND OFF (A AND TURN RIGHT WITH P244 BACK TO ULUNDI PLAZA TAXI
12.7	FROM ULUNDI I LEFT WITH P24	4 PROCEED TO MHLAHLANE RESERVE LOADING	G AND OFF LOADING	T AND TURN RIGHT TO JOIN KING DINIZULU STREET AND TURN ALONG THE ROAD,PASS THWASANE HIGH SCHOOL PROCEED TO BACK TO ULUNDI PLAZA TAXI RANK USING THE SAME ROUTES.
12.8	FROM ULUNDI I RIGHT TO JOIN ROAD AND PRO ALONG THE RO LOMO RESERV PROCEED WITH	P702 PROCEED AND PASS MASHONA, PASS ST OCEED TO XOLO LOADING AND OFF LOADING A AD AND TURN LEFT TO XASANA RESERVE LOA E LOADING AND OFF LOADING ALONG THE ROA P702 AND PASS LOMO CLINIC LOADING AND C	FRANSIS, PASS KW/ LONG THE ROAD PF DING AND OFF LOAD D, PROCEED TO ISIF DFF LOADING ALONG	T AND TURN RIGHT TO JOIN KING DINIZULU HIGHWAY AND TURN AVUTHELA RESERVE, LOADING AND OFF LOADING ALONG THE ROCEED TO ISPHIVA RESERVELOMO LOADING AND OFF LOADING ING ALONG THE ROAD AND TURN BACK TO P702 PROCEED TO HIVA RESERVE LOADING AND OFF LOADING ALONG THE ROAD THE ROAD AND PASS MTHUNZIWOXOLO SCHOOL PROCEED JNDI PLAZA TAXI RANK USING THE SAME ROUTE.
12.9	FROM ULUNDI I RIGHT TO JOIN RESERVE LOAD	P702 AND PROCEED TO NTANDAKUWELA RESE	ERVE LOADING AND O DCEED TO SANGOYA	T AND TURN RIGHT TO JOIN KING DINIZULU HIGHWAY, TURN DFF LOADING ALONG THE ROAD, PROCEED TO MANEKWANE NE RESERVE LOADING AND OFF LOADING AND OFF LOADING IE ROUTE.
12.10	FROM ULUNDI- WITH P702 AND			ET AND TURN RIGHT TO JOIN KING DINIZULU AND TURN RIGHT NG THE ROAD, PASS WELA PRIMARY SCHOOL AND TURN BACK
12.11	FROM ULUNDI -	20 - ULUNDI TO ZONDELA (LOCAL) - PLAZA TAXI RANK TURN LEFT TO JOIN PRINCE NDE STREET, PASS KING MAGEBA PUBLIC SCH		JRN LEFT TO JOIN KING ZWELITHINI ROAD, AND TURN RIGHT TO LUNDI –PLAZA TAXI RANK WITH SAME ROUTE.
12.12	FROM ULUNDI - KING CETSHWA	YO HIGHWAY\P700 TURN RIGHT TOWARDS THI	ENGISANGAYE PRIM/	ET, AND TURN LEFT TO JOIN KING DINIZULU, TURN LEFT TO JOIN RRY SCHOOL AND PASS THOKOZA STORE LOADING AND OFF WITH SAME ROUTE TO ULUNDI-PLAZA TAXI RANK.
12.13	FROM ULUNDI- JOIN KING CET			T AND TURN LEFT TO JOIN KING DINIZULU AND TURN LEFT TO SACK TO JOIN P700 TOWARDS EZIHLABENI RESERVE AND BACK TO

	24	transport	0 A 7 F T F
1		transport	GAZETTE
1		Department: Transport	LGKZNG32-2022-NOV
	Autoritation - State	Province of KwaZulu-Natal	REGION: ALL
12.14	FROM ULUNDI - NQUNQE PRIMA THE ROAD AND TURN BACK TO DINDI RESERVE LOADING ALON LOADING AND C LOADING ALON	IRY SCHOOL, PASS MLABA TRIBAL AUTH TURN BACK TO P700 TURN LEFT TO KWA P700, TURN LEFT TO NTABANKULU RESE WITH P700 LOADING AND OFF LOADING 3 THE ROAD AND TURN BACK TO P700 PI OFF LOADING ALONG THE ROAD AND TUP	PRINCESS MAGOGO AND TURN LEFT TO JOIN KING CETSHWAYO HIGHWAY VP700 PASS DRITY SCHOOL, TURN LEFT TO NTILINGWE RESERVE LOADING AND OFF LOADING ALONG ITHUTHU, PROCEED TO NKONJANE LOADING AND OFF LOADING ALONG THE ROAD, AND RVE LOADING AND OFF LOADING ALONG THE ROAD. TURN BACK TO P700 PROCEED TO ALONG THE ROAD, TURN RIGHT WITH D1702 TO NJOMELWANE RESERVE LOADING AND OFF ROCEED AND PASS NHLUNGWANE HIGH SCHOOL TURN LEFT TO ZILULWANE RESERVE IN BACK TO P700 TURN RIGHT WITH D1733 TO NQULWANE RESERVE LOADING AND OFF 20 AND TURN LEFT WITH HLUSHWANA PRIMARY SCHOOL TO BHEKIMBAZO RESERVE AND DUTE.
12.15	FROM ULUNDI F		RINCESS MAGOGO STREET, AND TURN LEFT TO JOIN KING DINIZULU HIGHWAY AND TURN AVE LOADING AND OFF LOADING ALONG THE ROAD PROCEED TO OKHUKHO MINE AND TURN DUTE.
12.16	FROM ULUNDI F	RESERVE LOADING AND OFF LOADING AL	RINCESS MAGOGO STREET AND TURN LEFT TO KING CETSHWAYO/P700 AND TURN RIGHT ONG THE ROAD PASS TSHENILOLWAZI SCHOOL PROCEED TO DUMANENI AND PASS JOL AND TURN BACK TO ULUNDI-PLAZA TAXI RANK USING THE SAME ROUTE.
12.17	FROM ULUNDI-F	YO AND TURN LEFT WITH D1700 PROCEE	ESS MAGOGO STREET AND TURN LEFT TO KING DINIZULU HIGHWAY AND TURN LEFT TO ED TO HLOPHEKHULU TURN RIGHT TO D1715 PASS KWAGIJIMA STORE AND TURN BACK AND X TO ULUNDI-PLAZA TAXI RANK USING THE SAME ROUTE.
12.18	FROM ULUNDI F HIGHWAY PROC LOADING AND C P52/R66 AND TU TO EZIMFABENI ROAD, PROCEE LOADING ALON THULASIZWE RI HOSPITAL AND	EED TO JOIN P522, PROCEED TO MADAK IFF LOADING ALONG THE ROAD, PROCEE IRN LEFT WITH P487 TO KWACEZA PRO RESERVE LOADING AND OFF LOADING A D TO DAMBA RESERVE LOADING AND OF G THE ROAD, PROCEED TO KWA BRUSH F SERVE LOADING AND OFF LOADING ALC	GHT TO JOIN PRINCESS MAGOGO STREET AND TURN RIGHT TO JOIN KING DINUZULU A RESERVE LOADING AND OFF LOADING ALONG THE ROAD, PROCEED TO NDINDE RESERVE ED TO MAME RESERVE, LOADING AND OFF LOADING ALONG THE ROAD PROCEED WITH CEED TO PHANGODE RESERVE LOADING AND OFF LOADIND ALONG THE ROAD, PROCEED NLONG THE ROAD, PROCEED TO DLABANE RESERVE LOADING AND OFF LOADING ALONG THE FLOADING ALONG THE ROAD, PROCEED TO NHLONGA RESERVE LOADING AND OFF SESERVE LOADING AND OFF LOADING ALONG THE ROAD, TURN WITH D1722 TO NG THE ROAD, PROCEED TO KWADUVELA RESERVE, AND TURN LEFT TO THULASIZWE SED TO MPHONGOZINI SCHOOL LOADING AND OFF LOADING ALONG THE ROAD AND BACK TO
12.19	FROM ULUNDI-1 LEFT TO JOIN P KWAMAHLEZA F TO JOIN P704,F OGODWENI RES TURN BACK WIT	244 AND PROCEED PASS NKONJENI ARE RESERVE AND TURN RIGHT TO JOIN 2292 ROCEED AND PASS IDLEBE STORE AND SERVE PROCEED TO D1718 AND TURN F	AL) INCESS MAGOGO STREET AND TURN RIGHT TO JOIN KING DINIZULU HIGHWAY AND TURN A, AND PROCEED TO MHLAHLANE RESERVE AND TURN RIGHT TO JOIN P704 PROCEED TO ,PROCEED TO GOQO RESERVE, PROCEED TO KWANGENETSHENI RESERVE AND TURN BACK TURN RIGHT TO D1718, PASS IDLEBE SCHOOL AND TURN RIGHT WITH 2293 PROCEED TO IGHT WITH P704 PASS MWELASE PRIMARY SCHOOL PROCEED TO MLOVU RESERVE AND ISITETEMU RESERVE LOADING AND OFF LOADING ALONG THE ROAD AND TURN BACK TO
12.20	FROM ULUNDI F TO P522 PASS N ROAD PROCEE LOADING AND C	IDINDE RESERVE PROCEED PASS KWAM D PASS SONKESHANA PRIMARY SCHOOL DFF LOADING ALONG THE ROAD PROCEE	RINCESS MAGOGO STREET AND TURN RIGHT TO JOIN KING DINIZULU HIGHWAY PROCEED AME TURN LEFT WITH D1820 TO OSUTU RESERVE LOADING AND OFF LOADING ALONG THE LOADING AND OFF LOADING ALONG THE ROAD ,PROCEED AND PASS OSUTHU SCHOOL D AND PASS QUEEN KAMSWELI SCHOOL LOADING AND OFF LOADING ALONG THE ROAD F LOADING ALONG THE ROAD AND TURN BACK TO ULUNDI PLAZA TAXI RANK USING THE
12.21	FROM ULUNDI F TURN RIGHT TO LANDULWAZI PI) JOIN R34 LOADING AND OFF LOADING A RIMARY SCHOOL AND PROCEED TO ESIG RIMARY SCHOOL LOADING AND OFF LOAI	DIN PRINCESS MAGOGO STREET AND TURN LEFT TO JOIN KING DINIZULU HIGHWAY AND LONG THE ROAD PROCEED AND PASS MAKHOSINI RESERVE AND TURN RIGHT TO ODIPHOLA RESERVE LOADING AND OFF LOADING ALONG THE ROAD, PROCEED AND PASS DING ALONG THE ROAD AND TURN BACK TO ULUNDI PLAZA TAXI RANK USING THE SAME
12.22	FROM ULUNDI F PROCEED TO U PROCEED AND STORE LOADING LOADING ALON PENTECOSTAL	LUNDI 19 WITH P52 AND TURN RIGHT TO CROSS MAPHOMA BRIDGE PASS MPOFA 3 AND OFF LOADING ALONG THE ROAD F 3 THE ROAD AND TURN LEFT PASS MPUI CHURCH LOADING AND OFF LOADING AL	DIN PRINCESS MAGOGO STREET AND TURN LEFT TO JOIN KING DINIZULU HIGHWAY JOIN R34, PROCEED TO EMAKHOSINI RESERVE LOADING AND OFF LOADING ALONG THE ZANA CRECHE PROCEED TO P47 AND TURN RIGHT TO DENNY DALTON PASS MDUMEZWENI 'ROCEED AND TURN RIGHT WITH PASS BUHLEBELANGA SCHOOL LOADING AND OFF GAMHLOPHE POLICE STATION LOADING AND OFF LOADING ALONG THE ROAD PASS ONG THE ROAD PROCEED WITH D3142 LOADING AND OFF LOADING ALONG THE ROAD AND RVE AND TURN BACK TO ULUNDI-PLAZA TAXI RANK USING THE SAME ROUTE.
12.23	FROM ULUNDI – PROCEED TO U OFF LOADING A PROCEED TO P	LUNDI 19 WITH R 66 TO JOIN R34 PASS EI LONG THE ROAD PROCEED WITH P432 T 250,LOADING AND OFF LOADING ALONG	TANCE) JOIN PRINCESS MAGOGO STREET AND TURN LEFT TO JOIN KING DINIZULU HIGHWAY, AND WAKHOSINI RESERVE AND TURN LEFT TO BABANANGO RESERVE WITH P432 LOADING AND O BABANAGO PASS KONINGSDAL FARM PROCEED AND CROSS MPEMBENI BRIDGE THE ROAD TURN RIGHT TO JOIN P48 PROCEED TO BABANANGO LOADING AND OFF LOADING D TO BABANANGO TAXI RANK AND TURN BACK TO ULUNDI –PLAZA TAXI RANK USING THE
12.24	FROM ULUNDI-F TO JOIN P522,P LOADING ALON- LEFT TO KWA-C LOADING AND C DAMBA RESERV PROCEED TO K LOADING ALON-	ROCEED TO MADAKA RESERVE LOADING G THE ROAD, PROCEED TO MAME RESEF EZA PROCEED TO PHANGODE RESERVE DFF LOADING ALONG THE ROAD, PROCEE VE LOADING AND OFF LOADING ALONG TI WA-BRUSH RESERVE LOADING AND OFF	RINCESS MAGOGO STREET AND TURN RIGHT TO JOIN KING DINIZULU HIGHWAY PROCEED AND OFF LOADING ALONG THE ROAD, PROCEED TO NDINDE RESERVE LOADING AND OFF IVE, LOADING AND OFF LOADING ALONG THE ROAD PROCEED WITH PS22, R66 AND TURN LOADING AND OFF LOADING ALONG THE ROAD, PROCEED TO EZIMFABENI RESERVE, 50 TO LDABANE RESERVE LOADING AND OFF LOADING ALONG THE ROAD, PROCEED TO HE ROAD, PROCEED TO NHLONGA RESERVE LOADING AND OFF LOADING ALONG THE ROAD, LOADING ALONG THE ROAD, TURN WITH D172 TO TUHLASIZWE RESERVE LOADING AND OFF RESERVE PROCEED TO P487 TURN RIGHT TO JOIN R34, TURN RIGHT AND PROCEED TO

		transport Department: Transport Province of KwaZulu-Na	tal GAZETTE LGKZNG32-2022-NOV REGION: ALL
12.25	FROM ULUNDI T JOIN P522 PROC PROCEED TO F PROCEED TO N PROCEED TO TI RIGHT TO JOIN VOLKRUST PRO	CEED TO MADAKA RESERVE, PROC HANGODE RESERVE, PROCEED TO HUONGA RESERVE, PROCEED TO K HULASIZWEVCEZA HOSPITAL, PROC R34, AND TURN RIGHT TOWARDS V CEED TO R23, PROCEED TO N3, PR	HANNESBURG (LONG DISTANCE) INCESS MAGOGO STREET AND TURN RIGHT TO JOIN KING DINIZULU HIGHWAY AND TURN LEFT TO EED TO MAME RESERVE, PROCEED WITH P522/R66 AND TURN LEFT TO P487 TO KWACEZA DEZIMFABENI RESERVE, PROCEED TO DLABANE RESERVE PROCEED, TO DAMBA RESERVE WABRUSH RESERVE, PROCEED TO DLABANE RESERVE PROCEED TO KWADUVELA RESERVE "EED TO MHONGOZINI SCHOOL PROCEED TO KWADUVELA LOADING PROCEED TO P487, TURN RYHEID, AND TURN LEFT TO JOIN R33 TURN RIGHT PROCEED TO JOIN N11 PROCEED TO OCCEED TO M2 PROCEED TO JOIN RISSIK STREET PROCEED TO PARK CITY RANK, LOADING AND TO ULUNDI USING THE SAME ROUTE.
12.26	FROM ULUNDI F		DIN PRINCESS MAGOGO STREET AND TURN LEFT TO JOIN KING DINUZULU AND TURN LEFT TO IM PROCEED TO DUMANENI RESERVE LOADING AND OFFLOADING AND BACK THROUGH THE SAME
12.27	FROM ULUNDI T ULUNDI 19 AND	TURN RIGHT TO JOIN R34 PROCEED	TANCE) INCESS MAGOGO AND TURN LEFT TO JOIN KING DINIZULU HIGHWAY JOIN R66, PROCEED TO) AND TURN LEFT TO JOIN R33, TURN LEFT AND PROCEED WITH R33 TO DUNDEE AND TURN RIGHT CK TO ULUNDI USING THE SAME ROUTE.
12.28	FROM ULUNDI F JOIN R34 PROCI LEFT TO JOIN P	EED AND TURN LEFT TO JOIN R 33 A 483 TURN LEFT TO JOIN N11 TURN	DISTANCE) OIN PRINCESS MAGOGO TURN LEFT TO JOIN KING DINUZULU HIGHWAY JOIN R66 TURN RIGHT TO AND TURN LEFT PROCEED AND TURN RIGHT AT BLOOD RIVER INTERSECTION, PROCEED TURN RIGHT TO JOIN ALLEN STREET JOIN MURCHISON STREET AND TURN TO NEWCASTLE TAXI RANK IS, PICK UP PASSENGERS AND RETURN TO ULUNDI USING THE SAME ROUTE.
12.29	FROM ULUNDI T 19 TURN RIGHT	TO JOIN R34, PROCEED TO R33, PF	DISTANCE) RINCESS MAGOGO STREET, TURN LEFT TO JOIN KING DINUZULU HIGHWAY, PROCEED TO ULUNDI JOCEED TO DUNDEE PROCEED TO R602, PROCEED TO N11 BECOMING NEWCASTLE ROAD, TREET OFF LOADING AND LOADING AND BACK TO ULUNDI USING THE SAME ROUTE.

K		transport		0 A 7 F T F
2		transport Department:		GAZETTE
2		Transport		LGKZNG32-2022-NOV
		Province of KwaZulu-Natal		REGION: ALL
1)	Application Nun	1ber: APP0142981	2)	Gazette Number: LGKZNG32-2022-NOV
3)	Applicant: MW 2 ID NO. 74100454 Association: MA		4)	Applicant Address: P O BOX 20 CEZA
5)	Existing Licence ID NO. NOT APF	• Holder: NOT APPLICABLE ILICABLE	6)	3866 Existing Licence Holder Address: NOT APPLICABLE
7)	Type of applicat	ion: ADD AUTHORISATIONS/ROUTES	8)	Operating Licence Number: LGKZN0803000745
9)	Vehicle Type: M	INIBUS	10)	1 X 15 (SEATED) + 0 (STANDING)
11)	Region: ZULULA	ND	-	
12.1	FROM ULUNDI P GUMEDE STREE LOADING AND C	30 - ULUNDI TO MABEDLANA (LOCAL) LAZA TAXI RANK TURN RIGHT TO JOIN PRINCESS MAGO IT WHICH BECOMES UMKHULUTSHANE STREET AND TUP FFLOADING ALONG THE ROAD, TURN RIGHT ON THE RE ONG THE ROAD AND TURN BACK TO ULUNDI PLAZA TAX	RN TO JOIN SERVOIR 1	
12.2	FROM ULUNDI P	G THE ROAD STRAIGHT AND PASS MAQHINGA HIGH SCH	OOL TURN	S KING DINIZULU STRAIGHT TO MKHAZANE LOADING AND OFF- I RIGHT TOWARDS GODLUMKHONTO PRIMARY SCHOOL AND TURN TURN BACK TO ULUNDI PLAZA TAXI RANK USING THE SAME
12.3	FROM ULUNDI P	28 - ULUNDI TO UNIT A (LOCAL) LAZA TAXI RANK TURN RIGHT TO JOIN PRINCESS MAGO AD TURN LEFT TO JOIN MFOLOZI STREET AND TURN BAC		URN LEFT TO JOIN KING DINIZULU STREET, TURN LEFT TO JOIN NDI PLAZA TAXI RANK USING THE SAME ROUTE.
12.4	FROM ULUNDI P PASS UNIT C LC SECTION D AND	ADING AND OFF LOADING ALONG THE ROAD PASS, PRIN TURN LEFT TO JOIN DR. DENNIS MADIDE STREET PROC N RIGHT TO JON F.T MDLALOSE STREET LOADING AND O	ICE DABUL	ET AND TURN LEFT JOIN KING ZWELITHINI STREET PROCEED AND LAMANZI SCHOOL TURN RIGHT TO JOIN KING SHAKA STREET TO O EMTHONJANENI STREET LOADING AND OFF LOADING ALONG NG ALONG THE ROAD. TURN BACK TO ULUNDI PLAZA TAXI RANK
12.5	FROM ULUNDI P		IRN RIGHT	URN RIGHT TO JOIN KING DINIZULU ROAD LOADING AND OFF TO JOIN P702 LOADING AND OFF LOADING ALONG THE ROAD IK USING THE SAME ROUTE.
12.6	FROM ULUNDI P JOIN P244\MAYI PROCEED TO K	WANE-MASHONA JUNCTION TURN RIGHT WITH D1721 TO WAPHINDANGENE RESERVE LOADING AND OFF LOADING 3 THE ROAD, PROCEED WITH D1717 TO VEZUNYAWO AN	NKONJEN GALONG T	ET AND TURN RIGHT TO JOIN KING DINIZULU AND TURN LEFT TO II HOSPITAL LOADING AND OFF LOADING ALONG THE ROAD 'HE ROAD, PROCEED TO KWANGILAZI STORE LOADING AND OFF YA AND TURN RIGHT WITH P244 BACK TO ULUNDI PLAZA TAXI
12.7	FROM ULUNDI P LEFT WITH P244	PROCEED TO MHLAHLANE RESERVE LOADING AND OFF	LOADING	T AND TURN RIGHT TO JOIN KING DINIZULU STREET AND TURN ALONG THE ROAD,PASS THWASANE HIGH SCHOOL PROCEED TO I BACK TO ULUNDI PLAZA TAXI RANK USING THE SAME ROUTES.
12.8	FROM ULUNDI P RIGHT TO JOIN ROAD AND PRO ALONG THE RO LOMO RESERVE PROCEED WITH	P702 PROCEED AND PASS MASHONA, PASS ST FRANSIS, CEED TO XOLO LOADING AND OFF LOADING ALONG THE AD AND TURN LEFT TO XASANA RESERVE LOADING AND E LOADING AND OFF LOADING ALONG THE ROAD ,PROCE	, Pass KW E Road Pi Off Load Ed to Isif Ng Along	ET AND TURN RIGHT TO JOIN KING DINIZULU HIGHWAY AND TURN AVUTHELA RESERVE, LOADING AND OFF LOADING ALONG THE ROCEED TO ISPHIVA RESERVELOMO LOADING AND OFF LOADING DING ALONG THE ROAD AND TURN BACK TO P702 PROCEED TO PHIVA RESERVE LOADING AND OFF LOADING ALONG THE ROAD 3 THE ROAD AND PASS MTHUNZWOXOLO SCHOOL PROCEED UNDI PLAZA TAXI RANK USING THE SAME ROUTE.
12.9	KZPRERC279742 FROM ULUNDI F RIGHT TO JOIN RESERVE LOAD	22 - ULUNDI TO NTANDAKUWELA (LOCAL). LAZA TAXI RANK TURN RIGHT TO JOIN PRINCESS MAGO P702 AND PROCEED TO NTANDAKUWELA RESERVE LOAI	GO STREE DING AND SANGOYA	T AND TURN RIGHT TO JOIN KING DINIZULU HIGHWAY, TURN OFF LOADING ALONG THE ROAD, PROCEED TO MANEKWANE NRE RESERVE LOADING AND OFF LOADING AND OFF LOADING
12.10	FROM ULUNDI-F WITH P702 AND			EET AND TURN RIGHT TO JOIN KING DINIZULU AND TURN RIGHT NG THE ROAD, PASS WELA PRIMARY SCHOOL AND TURN BACK
12.11	FROM ULUNDI -	20 - ULUNDI TO ZONDELA (LOCAL) PLAZA TAXI RANK TURN LEFT TO JOIN PRINCESS MAGO IDE STREET, PASS KING MAGEBA PUBLIC SCHOOL AND	GO AND T BACK TO L	URN LEFT TO JOIN KING ZWELITHINI ROAD, AND TURN RIGHT TO JLUNDI –PLAZA TAXI RANK WITH SAME ROUTE.
12.12	FROM ULUNDI – KING CETSHWA	59 - ULUNDI TO THOKOZA (LOCAL) PLAZA TAXI RANK TURN RIGHT TO JOIN PRINCESS MAG YO HIGHWAYP700 UTNN RIGHT TOWARDS THENGISANG 3 THE ROAD PROCEED TO THOKOZA RESERVE AND RET	AYE PRIM	EET, AND TURN LEFT TO JOIN KING DINIZULU, TURN LEFT TO JOIN ARY SCHOOL AND PASS THOKOZA STORE LOADING AND OFF K WITH SAME ROUTE TO ULUNDI-PLAZA TAXI RANK.
12.13	FROM ULUNDI-F			ET AND TURN LEFT TO JOIN KING DINIZULU AND TURN LEFT TO BACK TO JOIN P700 TOWARDS EZIHLABENI RESERVE AND BACK TO

×.	24	4	
		transport	GAZETTE
1		Department: Transport	LGKZNG32-2022-NOV
	AUTORIAL SAUTE	Province of KwaZulu-Natal	REGION: ALL
12.14	FROM ULUNDI - NQUNQE PRIMA THE ROAD AND TURN BACK TO DINDI RESERVE LOADING ALONI LOADING AND C LOADING ALONI	IRY SCHOOL, PASS MLABA TRIBAL AUTHOI TURN BACK TO P700 TURN LEFT TO KWAT P700,TURN LEFT TO NTABANKULU RESER' WITH P700 LOADING AND OFF LOADING A 3 THE ROAD AND TURN BACK TO P700 PRO DFF LOADING ALONG THE ROAD AND TURN	RINCESS MAGOGO AND TURN LEFT TO JOIN KING CETSHWAYO HIGHWAY \P700 PASS NITY SCHOOL, TURN LEFT TO NTILINGWE RESERVE LOADING AND OFF LOADING ALONG HUTHU, PROCEED TO NKONJANE LOADING AND OFF LOADING ANDONG THE ROAD, AND YE LOADING AND OFF LOADING ALONG THE ROAD. TURN BACK TO P700 PROCEED TO ONG THE ROAD, TURN RIGHT WITH D1702 TO NJOMELWANE RESERVE LOADING AND OFF CEED AND PASS NHLUNGWANE HIGH SCHOOL TURN LEFT TO ZILULWANE RESERVE BACK TO P700 TURN RIGHT WITH D1733 TO NOULWANE RESERVE LOADING AND OFF AND TURN LEFT WITH HLUSHWANA PRIMARY SCHOOL TO BHEKIMBAZO RESERVE AND TE.
12.15	FROM ULUNDI F		NCESS MAGOGO STREET, AND TURN LEFT TO JOIN KING DINIZULU HIGHWAY AND TURN E LOADING AND OFF LOADING ALONG THE ROAD PROCEED TO OKHUKHO MINE AND TURN TE.
12.16	FROM ULUNDI F	RESERVE LOADING AND OFF LOADING ALC	NCESS MAGOGO STREET AND TURN LEFT TO KING CETSHWAYO\P700 AND TURN RIGHT NG THE ROAD PASS TSHENILOLWAZI SCHOOL PROCEED TO DUMANENI AND PASS L AND TURN BACK TO ULUNDI-PLAZA TAXI RANK USING THE SAME ROUTE.
12.17	FROM ULUNDI-F KING CETSHWA	YO AND TURN LEFT WITH D1700 PROCEED	S MAGOGO STREET AND TURN LEFT TO KING DINIZULU HIGHWAY AND TURN LEFT TO TO HLOPHEKHULU TURN RIGHT TO D1715 PASS KWAGIJIMA STORE AND TURN BACK AND TO ULUNDI-PLAZA TAXI RANK USING THE SAME ROUTE.
12.18	FROM ULUNDI F HIGHWAY PROC LOADING AND C P52/R66 AND TU TO EZIMFABENI ROAD, PROCEE LOADING ALONI THULASIZWE RI HOSPITAL AND	EED TO JOIN P522, PROCEED TO MADAKA OFF LOADING ALONG THE ROAD, PROCEEL INI LEFT WITH P487 TO KWACEZA PROC RESERVE LOADING AND OFF LOADING ALD D TO DAMBA RESERVE LOADING AND OFF G THE ROAD, PROCEED TO KWA BRUSH RE SERVE LOADING AND OFF LOADING ALDN	HT TO JOIN PRINCESS MAGOGO STREET AND TURN RIGHT TO JOIN KING DINUZULU RESERVE LOADING AND OFF LOADING ALONG THE ROAD, PROCEED TO NDINDE RESERVE TO MAME RESERVE, LOADING AND OFF LOADING ALONG THE ROAD PROCEED WITH EED TO PHANGODE RESERVE LOADING AND OFF LOADIND ALONG THE ROAD, PROCEED ONG THE ROAD, PROCEED TO DLABANE RESERVE LOADING AND OFF LOADING ALONG THE LOADING ALONG THE ROAD, PROCEED TO NHLONGA RESERVE LOADING AND OFF SERVE LOADING AND OFF LOADING ALONG THE ROAD, PROCEED G THE ROAD, PROCEED TO KWADUVELA RESERVE, AND TURN WITH D1722 TO G THE ROAD, PROCEED TO KWADUVELA RESERVE, AND TURN LEFT TO THULASIZWE D TO MPHONGOZINI SCHOOL LOADING AND OFF LOADING AND GFF
12.19	FROM ULUNDI-T LEFT TO JOIN P. KWAMAHLEZA F TO JOIN P704,P OGODWENI RES TURN BACK WIT	244 AND PROCEED PASS NKONJENI AREA RESERVE AND TURN RIGHT TO JOIN 2292,P ROCEED AND PASS IDLEBE STORE AND T SERVE PROCEED TO D1718 AND TURN RIG	CESS MAGOGO STREET AND TURN RIGHT TO JOIN KING DINIZULU HIGHWAY AND TURN AND PROCEED TO MHLAHLANE RESERVE AND TURN RIGHT TO JOIN P704 PROCEED TO ROCEED TO GOQO RESERVE, PROCEED TO KWANGENETSHENI RESERVE AND TURN BACK INN RIGHT TO D1718, PASS IDLEBE SCHOOL AND TURN RIGHT WITH 2293 PROCEED TO GHT WITH P704 PASS MWELASE PRIMARY SCHOOL PROCEED TO MLOVU RESERVE AND SITETEMU RESERVE LOADING AND OFF LOADING ALONG THE ROAD AND TURN BACK TO
12.20	FROM ULUNDI F TO P522 PASS N ROAD PROCEE LOADING AND C	IDINDE RESERVE PROCEED PASS KWAMA D PASS SONKESHANA PRIMARY SCHOOL I DFF LOADING ALONG THE ROAD PROCEED	NCESS MAGOGO STREET AND TURN RIGHT TO JOIN KING DINIZULU HIGHWAY PROCEED ME TURN LEFT WITH D1820 TO OSUTU RESERVE LOADING AND OFF LOADING ALONG THE OADING AND OFF LOADING ALONG THE ROAD, PROCEED AND PASS OSUTHU SCHOOL AND PASS QUEEN KAMSWELI SCHOOL LOADING AND OFF LOADING ALONG THE ROAD LOADING ALONG THE ROAD AND TURN BACK TO ULUNDI PLAZA TAXI RANK USING THE
12.21	FROM ULUNDI F TURN RIGHT TO LANDULWAZI PF) JOIN R34 LOADING AND OFF LOADING AL RIMARY SCHOOL AND PROCEED TO ESIGO RIMARY SCHOOL LOADING AND OFF LOADI	N PRINCESS MAGOGO STREET AND TURN LEFT TO JOIN KING DINIZULU HIGHWAY AND NG THE ROAD PROCEED AND PASS MAKHOSINI RESERVE AND TURN RIGHT TO DIPHOLA RESERVE LOADING AND OFF LOADING ALONG THE ROAD, PROCEED AND PASS NG ALONG THE ROAD AND TURN BACK TO ULUNDI PLAZA TAXI RANK USING THE SAME
12.22	FROM ULUNDI F PROCEED TO U PROCEED AND STORE LOADING LOADING ALONG PENTECOSTAL	LUNDI 19 WITH P52 AND TURN RIGHT TO J(CROSS MAPHOMA BRIDGE PASS MPOFAZ/ 3 AND OFF LOADING ALONG THE ROAD PF 3 THE ROAD AND TURN LEFT PASS MPUNC CHURCH LOADING AND OFF LOADING ALO	N PRINCESS MAGOGO STREET AND TURN LEFT TO JOIN KING DINIZULU HIGHWAY NIN R34, PROCEED TO EMAKHOSINI RESERVE LOADING AND OFF LOADING ALONG THE NA CRÈCHE PROCEED TO P47 AND TURN RIGHT TO DENNY DALTON PASS MDUMEZWENI OCEED AND TURN RIGHT WITH PASS BUHLEBELANGA SCHOOL LOADING AND OFF IAMHLOPHE POLICE STATION LOADING AND OFF LOADING ALONG THE ROAD PASS NG THE ROAD PROCEED WITH D 3142 LOADING AND OFF LOADING ALONG THE ROAD AND E AND TURN BACK TO ULUNDI-PLAZA TAXI RANK USING THE SAME ROUTE.
12.23	FROM ULUNDI – PROCEED TO U OFF LOADING A PROCEED TO P	LUNDI 19 WITH R 66 TO JOIN R34 PASS EM. LONG THE ROAD PROCEED WITH P432 TO 250,LOADING AND OFF LOADING ALONG TH	NCE) IN PRINCESS MAGOGO STREET AND TURN LEFT TO JOIN KING DINIZULU HIGHWAY, AND IXHOSINI RESERVE AND TURN LEFT TO BABANANGO RESERVE WITH P432 LOADING AND BABANAGO PASS KONINGSDAL FARM PROCEED AND CROSS MPEMBENI BRIDGE IE ROAD TURN RIGHT TO JOIN P48 PROCEED TO BABANANGO LOADING AND OFF LOADING TO BABANANGO TAXI RANK AND TURN BACK TO ULUNDI –PLAZA TAXI RANK USING THE
12.24	FROM ULUNDI-F TO JOIN P522,PI LOADING ALONI LEFT TO KWA-C LOADING AND C DAMBA RESERV PROCEED TO K' LOADING ALONI	ROCEED TO MADAKA RESERVE LOADING A 3 THE ROAD, PROCEED TO MAME RESERV EZA PROCEED TO PHANGODE RESERVE L DFF LOADING ALONG THE ROAD, PROCEED (E LOADING AND OFF LOADING ALONG THI WA-BRUSH RESERVE LOADING AND OFF L	NCESS MAGOGO STREET AND TURN RIGHT TO JOIN KING DINIZULU HIGHWAY PROCEED ND OFF LOADING ALONG THE ROAD, PROCEED TO NDINDE RESERVE LOADING AND OFF E, LOADING AND OFF LOADING ALONG THE ROAD PROCEED WITH P522\ R66 AND TURN DADING AND OFF LOADING ALONG THE ROAD, PROCEED TO ZIMFABENI RESERVE, TO DLABANE RESERVE LOADING AND OFF LOADING ALONG THE ROAD, PROCEED TO E ROAD, PROCEED TO NHLONGA RESERVE LOADING AND OFF LOADING ALONG THE ROAD, DADING ALONG THE ROAD, TURN WITH D172 TO TULLASIZWE RESERVE LOADING AND OFF SERVE PROCEED TO PROFILE THE ROAD, TURN WITH D172 TO TULLASIZWE RESERVE LOADING AND OFF SERVE PROCEED TO NHE NG HAT TO JOIN R34, TURN RIGHT TO JOIN R34, TURN RIGHT AND PROCEED TO

		transport Department: Transport Province of KwaZulu-Nata	A REGION: ALL
12.25	FROM ULUNDI T JOIN P522 PROO PROCEED TO F PROCEED TO N PROCEED TO TI RIGHT TO JOIN VOLKRUST PRO	EED TO MADAKA RESERVE, PROCE HANGODE RESERVE, PROCEED TO I HUNGA RESERVE, PROCEED TO KV HULASIZWE\CEZA HOSPITAL, PROCE R34, AND TURN RIGHT TOWARDS VR CEED TO R32, PROCEED TO N3, PRO	ANNESBURG (LONG DISTANCE) ICESS MAGOGO STREET AND TURN RIGHT TO JOIN KING DINIZULU HIGHWAY AND TURN LEFT TO ED TO MAME RESERVE, PROCEED WITH P522/R66 AND TURN LEFT TO P487 TO KWACCEZA EZIMFABENI RESERVE, PROCEED TO DLABANE RESERVE PROCEED, TO DAMBA RESERVE VABRUSH RESERVE, TURN WITH D1722 TO RESERVE, PROCEED TO KWADUVELA ED TO MHONGOZINI SCHOOL PROCEED TO KWADUVELA LOADING PROCEED TO P487, TURN YHEID, AND TURN LEFT TO JOIN R33 TURN RIGHT PROCEED TO JOIN N11 PROCEED TO VIEED TO MY PROCEED TO JOIN R33 TURN RIGHT PROCEED TO PARK CITY RANK, LOADING AND TO ULUNDI USING THE SAME ROUTE.
12.26	FROM ULUNDI F		N PRINCESS MAGOGO STREET AND TURN LEFT TO JOIN KING DINUZULU AND TURN LEFT TO I PROCEED TO DUMANENI RESERVE LOADING AND OFFLOADING AND BACK THROUGH THE SAME
12.27	FROM ULUNDI T ULUNDI19 AND	TURN RIGHT TO JOIN R34 PROCEED	ANCE) ICESS MAGOGO AND TURN LEFT TO JOIN KING DINIZULU HIGHWAY JOIN R66, PROCEED TO AND TURN LEFT TO JOIN R33, TURN LEFT AND PROCEED WITH R33 TO DUNDEE AND TURN RIGHT K TO ULUNDI USING THE SAME ROUTE.
12.28	FROM ULUNDI F JOIN R34 PROC LEFT TO JOIN P	EED AND TURN LEFT TO JOIN R 33 AI 483 TURN LEFT TO JOIN N11 TURN R	DISTANCE) IN PRINCESS MAGOGO TURN LEFT TO JOIN KING DINUZULU HIGHWAY JOIN R66 TURN RIGHT TO ND TURN LEFT PROCEED AND TURN RIGHT AT BLOOD RIVER INTERSECTION, PROCEED TURN IGHT TO JOIN ALLEN STREET JOIN MURCHISON STREET AND TURN TO NEWCASTLE TAXI RANK I, PICK UP PASSENGERS AND RETURN TO ULUNDI USING THE SAME ROUTE.
12.29	FROM ULUNDI T 19 TURN RIGHT	TO JOIN R34, PROCEED TO R33, PRO	ISTANCE) NCESS MAGOGO STREET, TURN LEFT TO JOIN KING DINUZULU HIGHWAY, PROCEED TO ULUNDI DCEED TO DUNDEE PROCEED TO R602, PROCEED TO N11 BECOMING NEWCASTLE ROAD, REET OFF LOADING AND LOADING AND BACK TO ULUNDI USING THE SAME ROUTE.

		transport		GAZETTE		
4		Department:		LGKZNG32-2022-NOV		
- 5		Transport		REGION: ALL		
	Ministang SAME	Province of KwaZulu-Natal		MEGION: ALL		
1)	Application Nun	nber: APP0139231	2)	Gazette Number: LGKZNG32-2022-NOV		
3)	Applicant: KM M ID NO. 52070152 Association: MA		4)	Applicant Address: P.O. BOX 508 MAHLABATHINI		
5)	Existing Licence ID NO. NOT APF	e Holder: NOT APPLICABLE 'LICABLE	6)	3865 Existing Licence Holder Address: NOT APPLICABLE		
7)	Type of applicat	ion: ADD AUTHORISATIONS/ROUTES	8)	Operating Licence Number: LGKZN0803000068		
9)	Vehicle Type: M	INIBUS	10)	1 X 15 (SEATED) + 0 (STANDING)		
11)	Region: ZULULA	AND				
12.1	2206YH21004R1	0051909 - ULUNDI TO DURBAN				
	STRAIGHT INTO TURN RIGHT INT ARGYLE STREE BALLITO JUNCT	N3. PROCEED ALONG N3 UNTIL DURBAN, TURN LEP FO OSBORNE TAXI RANK (DURBAN STATION) OFF-LC T (M4) NORTH COAST, TURN LEFT INTO UMHLANGA ION. RETURN TO ULUNDI PLAZA TAXI RANK USING T	T INTO ALICE S DAD AND LOAD, RIDGE INTO N2	INCEED LEFT ALONG R66 UNTIL JOINING DOKODWENI RAM PLAZA TREET AND OFF-LOAD, TURN RIGHT UMNGENI ROAD (R102) AND PROCEED WITH STAMFORT HILL ROAD AND TURN RIGHT INTO NORTH OR PROCEED WITH M4 NORTH AND JOIN N2 NORTH AT E.		
12.2	FROM ULUNDI P BIYELA STREET	2051905 - ULUNDI TO EMPANGENI "LAZA TAXI RANK JOIN PRINCESS MAGOGO ROAD AI TO OK TAXI RANK, OFFLOADING AND LOADING , RE IK USING THE SAME ROUTE.	ND PROCEED TO JOIN R34 TO MA	D KIND DINIZULU HIGHWAY (R66) AND JOIN R34 AND TURN INTO XWELL OLD TAXI RANK LOAD AND OFF-LOAD. RETURN TO ULUNDI		
12.3		0051906 - ULUNDI TO MELMOTH				
				D KIND DINIZULU HIGHWAY (R66) AND JOIN R34, TURN LEFT TO N TO ULUNDI PLAZA TAXI RANK USING THE SAME ROUTE.		
12.4	2206YH2207J510	0051907 - ULUNDI TO VRYHEID				
	PROCEED ALON	IG THE ROAD INTO VRYHEID AND JOIN CHURCH STR	REET INTO VRYH	D KIND DINIZULU HIGHWAY (R66). TURN LEFT INTO R34 AND HEID PLAZA TAXI RANK, OFF-LOAD AND LOAD. PROCEED TO JRN TO ULUNDI PLAZA TAXI RANK USING THE SAME ROUTE.		
12.5	2206YH22076I10	051908 - ULUNDI TO NONGOMA				
		LAZA TAXI RANK JOIN PRINCESS MAGOGO ROAD AI DFF-LOAD AND LOAD. RETURN TO ULUNDI PLAZA T.		D KIND DINIZULU HIGHWAY, TURN RIGHT INTO R66 AND PROCEED		
12.6	2206YH2206YH0	0051915 - ULUNDI TO NQUTHU VIA BABANANGO				
	FROM ULUNDI PLAZA TAXI RANK JOIN PRINCESS MAGOGO ROAD AND JOIN R66 SOUTH AND JOIN R68 TO BABANANGO, OFF-LOAD AT BABANANGO TAXI RANK. PROCEED ALONG R68 TO NQUTHU TAXI RANK, OFF-LOAD AND LOAD. RETURN BACK TO ULUNDI PLAZA TAXI RANK USING THE SAME ROUTE.					
12.7	2206YH2209QU1	0051910 - ULUNDI TO MANDINI				
				ROCEED UNTIL JOINING R102 AND TURN RIGHT PASSING A TAXI RANK. RETURN TO ULUNDI PLAZA TAXI RANK USING THE		
12.8	2206YH2207EP1	0051913 - ULUNDI TO NKANDLA				
		LAZA TAXI RANK JOIN PRINCESS MAGOGO ROAD A KANDLA TAXI RANK, OFF-LOAD AND LOAD. RETURN		UTH AND JOIN R68 NORTH. TURN LEFT INTO NKANDLA ROAD AND IZA TAXI RANK USING THE SAME ROUTE.		

		transport Department: Transport Province of KwaZulu-Natal		GAZETTE LGKZNG32-2022-NOV REGION: ALL
1)	Application Nur	nber: APP0140344	2)	Gazette Number: LGKZNG32-2022-NOV
3)	Applicant: MM F ID NO. 5909075 Association: Mo		4)	Applicant Address: PO BOX 960 EMONDLO KWAZULU-NATAL 3105
5)	Existing Licenc ID NO. NOT APP	e Holder: NOT APPLICABLE PLICABLE	6)	Existing Licence Holder Address: NOT APPLICABLE
7)	Type of applica	tion: ADD AUTHORISATIONS/ROUTES	8)	Operating Licence Number: LGKZN0803000509
9)	Vehicle Type: N	IINIBUS	10)	1 X 15 (SEATED) + 0 (STANDING)
11)	Region: ZULUL	AND		
12.1	FROM MONDLO MONDLO POLIC RIGHT TO N11, PASS STANDER HEIDELBERG, P	E STATION, PROCEED TO P411 AND PROCEED TO GRACE PROCEED TO AMAJUBA PASS, PASS CHARLESTOWN, PAS ITON, PROCEED WITH R23 TO GREYLINGSTAD, PROCEED	AND TUR S VOLKRU AND PASS	EET, JEPPÉ STREET, RISSIK STREET, ELOFF STREET, DE VILLIERS

1		transport		GAZETTE
2		Department:		
4	ALCONTRACT SALES	Transport Province of KwaZulu-Natal		REGION: ALL
1)	Application Nu	nber: APP0142967	2)	Gazette Number: LGKZNG32-2022-NOV
3)	Applicant: WP I ID NO. 6403225 Association: M		4)	Applicant Address: P O BOX 16641 ULUNDI
5)	Existing Licenc ID NO. NOT API	e Holder: NOT APPLICABLE PLICABLE	6)	3838 Existing Licence Holder Address: NOT APPLICABLE
7)	Type of applica	tion: ADD AUTHORISATIONS/ROUTES	8)	Operating Licence Number: LGKZN0803000739
9) 11)	Vehicle Type: M Region: ZULUL		10)	1 X 12 (SEATED) + 0 (STANDING)
12.1	FROM ULUNDI F GUMEDE STREI LOADING AND (ET WHICH BECOMES UMKHULUTSHANE STREET AND 1	TURN TO JOIN RESERVOIR T	KING DINIZULU GO STRAIGHT AND TURN LEFT WITH INKOSI P734 ROAD TO NDLOVANE HIGH SCHOOL ROAD.GO STRAIGHT, ANKS TOWARDS MHLAHLANE RESERVE LOADING AND NG THE SAME ROUTE.
12.2	FROM ULUNDI F	G THE ROAD STRAIGHT AND PASS MAQHINGA HIGH SO	CHOOL TURN	KING DINIZULU STRAIGHT TO MKHAZANE LOADING AND OFF- RIGHT TOWARDS GODLUMKHONTO PRIMARY SCHOOL AND TURN FURN BACK TO ULUNDI PLAZA TAXI RANK USING THE SAME
12.3	FROM ULUNDI F	28 - ULUNDI TO UNIT A (LOCAL) 2LAZA TAXI RANK TURN RIGHT TO JOIN PRINCESS MAC AD TURN LEFT TO JOIN MFOLOZI STREET AND TURN E	GOGO AND TU BACK TO ULUN	IRN LEFT TO JOIN KING DINIZULU STREET, TURN LEFT TO JOIN IDI PLAZA TAXI RANK USING THE SAME ROUTE.
12.4	FROM ULUNDI F PASS UNIT C LO SECTION D AND	DADING AND OFF LOADING ALONG THE ROAD PASS, PI D TURN LEFT TO JOIN DR. DENNIS MADIDE STREET PR N RIGHT TO JON F.T MDLALOSE STREET LOADING AND	RINCE DABUL	T AND TURN LEFT JOIN KING ZWELITHINI STREET PROCEED AND AMANZI SCHOOL TURN RIGHT TO JOIN KING SHAKA STREET TO DEMTHONJANENI STREET LOADING AND OFF LOADING ALONG G ALONG THE ROAD. TURN BACK TO ULUNDI PLAZA TAXI RANK
12.5	FROM ULUNDI F		TURN RIGHT	IRN RIGHT TO JOIN KING DINIZULU ROAD LOADING AND OFF TO JOIN P702 LOADING AND OFF LOADING ALONG THE ROAD K USING THE SAME ROUTE.
12.6	FROM ULUNDI F JOIN P244\MAY PROCEED TO K LOADING ALON	WANE-MASHONA JUNCTION TURN RIGHT WITH D1721 WAPHINDANGENE RESERVE LOADING AND OFF LOAD	TO NKONJENI	ET AND TURN RIGHT TO JOIN KING DINIZULU AND TURN LEFT TO HOSPITAL LOADING AND OFF LOADING ALONG THE ROAD HE ROAD, PROCEED TO KWANGILAZI STORE LOADING AND OFF A AND TURN RIGHT WITH P244 BACK TO ULUNDI PLAZA TAXI
12.7	FROM ULUNDI F	PROCEED TO MHLAHLANE RESERVE LOADING AND C	OFF LOADING	T AND TURN RIGHT TO JOIN KING DINIZULU STREET AND TURN ALONG THE ROAD,PASS THWASANE HIGH SCHOOL PROCEED TO BACK TO ULUNDI PLAZA TAXI RANK USING THE SAME ROUTES.
12.8	FROM ULUNDI F RIGHT TO JOIN ROAD AND PRO ALONG THE RO LOMO RESERVE PROCEED WITH	P702 PROCEED AND PASS MASHONA, PASS ST FRANS CEED TO XOLO LOADING AND OFF LOADING ALONG 1 AD AND TURN LEFT TO XASANA RESERVE LOADING AI E LOADING AND OFF LOADING ALONG THE ROAD ,PRO	SIS, PASS KWA THE ROAD PR ND OFF LOADI CEED TO ISIP DING ALONG	T AND TURN RIGHT TO JOIN KING DINIZULU HIGHWAY AND TURN VUTHELA RESERVE, LOADING AND OFF LOADING ALONG THE IOCEED TO ISPHIVA RESERVELOMO LOADING AND OFF LOADING ING ALONG THE ROAD AND TURN BACK TO P702 PROCEED TO HIVA RESERVE LOADING AND OFF LOADING ALONG THE ROAD THE ROAD AND PASS MTHUNZIWOXOLO SCHOOL PROCEED INDI PLAZA TAXI RANK USING THE SAME ROUTE.
12.9	FROM ULUNDI F RIGHT TO JOIN RESERVE LOAD	P702 AND PROCEED TO NTANDAKUWELA RESERVE LO	DADING AND C TO SANGOYAI	F AND TURN RIGHT TO JOIN KING DINIZULU HIGHWAY, TURN OFF LOADING ALONG THE ROAD, PROCEED TO MANEKWANE NE RESERVE LOADING AND OFF LOADING AND OFF LOADING E ROUTE.
12.10	FROM ULUNDI-I WITH P702 AND			ET AND TURN RIGHT TO JOIN KING DINIZULU AND TURN RIGHT NG THE ROAD, PASS WELA PRIMARY SCHOOL AND TURN BACK
12.11	FROM ULUNDI -	20 - ULUNDI TO ZONDELA (LOCAL) - PLAZA TAXI RANK TURN LEFT TO JOIN PRINCESS MAI NDE STREET, PASS KING MAGEBA PUBLIC SCHOOL AN		JRN LEFT TO JOIN KING ZWELITHINI ROAD, AND TURN RIGHT TO LUNDI –PLAZA TAXI RANK WITH SAME ROUTE.
12.12	KZPRERC27975 FROM ULUNDI - KING CETSHWA	69 - ULUNDI TO THOKOZA (LOCAL) - PLAZA TAXI RANK TURN RIGHT TO JOIN PRINCESS M/	AGOGO STRE	ET, AND TURN LEFT TO JOIN KING DINIZULU, TURN LEFT TO JOIN NRY SCHOOL AND PASS THOKOZA STORE LOADING AND OFF
12.13	FROM ULUNDI-I			T AND TURN LEFT TO JOIN KING DINIZULU AND TURN LEFT TO ACK TO JOIN P700 TOWARDS EZIHLABENI RESERVE AND BACK TO

		transport	GAZETTE
Q		Department:	LGKZNG32-2022-NOV
ę	AUTORIAL SUIT	Transport Province of KwaZulu-Natal	REGION: ALL
12.14	FROM ULUNDI - NQUNQE PRIMA THE ROAD AND TURN BACK TO DINDI RESERVE LOADING ALON LOADING AND C LOADING ALON	RY SCHOOL, PASS MLABA TRIBAL AUTHORIT TURN BACK TO P700 TURN LEFT TO KWATHU P700, TURN LEFT TO NTABANKULU RESERVE WITH P700 LOADING AND OFF LOADING ALO G THE ROAD AND TURN BACK TO P700 PROCE OFF LOADING ALONG THE ROAD AND TURN BA	CESS MAGOGO AND TURN LEFT TO JOIN KING CETSHWAYO HIGHWAY \P700 PASS (SCHOOL, TURN LEFT TO NTILINGWE RESERVE LOADING AND OFF LOADING ALONG THU, PROCEED TO NKONJANE LOADING AND OFF LOADING ALONG THE ROAD, AND .OADING AND OFF LOADING ALONG THE ROAD, TURN BACK TO P700 PROCEED TO IG THE ROAD, TURN RIGHT WITH D1702 TO NJOMELWANE RESERVE LOADING AND OFF IED AND PASS NHLUNGWANE HIGH SCHOOL TURN LEFT TO ZILULWANE RESERVE .CK TO P700 TURN RIGHT WITH D1733 TO NQULWANE RESERVE LOADING AND OFF ID TURN LEFT WITH HLUSHWANA PRIMARY SCHOOL TO BHEKIMBAZO RESERVE AND
12.15	FROM ULUNDI F		ESS MAGOGO STREET, AND TURN LEFT TO JOIN KING DINIZULU HIGHWAY AND TURN .OADING AND OFF LOADING ALONG THE ROAD PROCEED TO OKHUKHO MINE AND TURN
12.16	FROM ULUNDI F	RESERVE LOADING AND OFF LOADING ALONG	ESS MAGOGO STREET AND TURN LEFT TO KING CETSHWAYO/P700 AND TURN RIGHT THE ROAD PASS TSHENILOLWAZI SCHOOL PROCEED TO DUMANENI AND PASS IND TURN BACK TO ULUNDI-PLAZA TAXI RANK USING THE SAME ROUTE.
12.17	FROM ULUNDI-F	YO AND TURN LEFT WITH D1700 PROCEED TO	MAGOGO STREET AND TURN LEFT TO KING DINIZULU HIGHWAY AND TURN LEFT TO HLOPHEKHULU TURN RIGHT TO D1715 PASS KWAGUJMA STORE AND TURN BACK AND ULUNDI-PLAZA TAXI RANK USING THE SAME ROUTE.
12.18	FROM ULUNDI F HIGHWAY PROC LOADING AND C P52/R66 AND TU TO EZIMFABENI ROAD, PROCEE LOADING ALON THULASIZWE RI HOSPITAL AND	SEED TO JOIN P522, PROCEED TO MADAKA RE OFF LOADING ALONG THE ROAD, PROCEED TO INN LEFT WITH P487 TO KWACEZA PROCEEL RESERVE LOADING AND OFF LOADING ALON D TO DAMBA RESERVE LOADING AND OFF LO G THE ROAD, PROCEED TO KWA BRUSH RESE ESERVE LOADING AND OFF LOADING ALONG	TO JOIN PRINCESS MAGOGO STREET AND TURN RIGHT TO JOIN KING DINUZULU SERVE LOADING AND OFF LOADING ALONG THE ROAD, PROCEED TO NDINDE RESERVE MAME RESERVE, LOADING AND OFF LOADING ALONG THE ROAD PROCEED WITH O TO PHANGODE RESERVE LOADING AND OFF LOADIND ALONG THE ROAD, PROCEED G THE ROAD, PROCEED TO DLABANE RESERVE LOADING AND OFF LOADING ALONG THE ADING ALONG THE ROAD, PROCEED TO NHLONGA RESERVE LOADING AND OFF RVE LOADING AND OFF LOADING ALONG THE ROAD, TOTP THE ROAD, PROCEED TO KWADUVELA RESERVE, AND TURN LEFT TO THULASIZWE O MPHONGOZINI SCHOOL LOADING AND OFF LOADING ALONG THE ROAD AND BACK TO
12.19	FROM ULUNDI-1 LEFT TO JOIN P KWAMAHLEZA F TO JOIN P704,F OGODWENI RES TURN BACK WIT	244 AND PROCEED PASS NKONJENI AREA, AF RESERVE AND TURN RIGHT TO JOIN 2292,PRO ROCEED AND PASS IDLEBE STORE AND TURF SERVE PROCEED TO D1718 AND TURN RIGHT	SS MAGOGO STREET AND TURN RIGHT TO JOIN KING DINIZULU HIGHWAY AND TURN ID PROCEED TO MHLAHLANE RESERVE AND TURN RIGHT TO JOIN P704 PROCEED TO CEED TO GOQO RESERVE, PROCEED TO KWANGENETSHENI RESERVE AND TURN BACK I RIGHT TO D1718, PASS IDLEBE SCHOOL AND TURN RIGHT WITH 2293 PROCEED TO WITH P704 PASS MWELASE PRIMARY SCHOOL PROCEED TO MLOVU RESERVE AND ETEMU RESERVE LOADING AND OFF LOADING ALONG THE ROAD AND TURN BACK TO
12.20	KZPRERC27979 FROM ULUNDI F TO P522 PASS N ROAD PROCEE LOADING AND C	61 - ULUNDI TO OSUTHU (LOCAL) PLAZA TAXI RANK TURN RIGHT TO JOIN PRINC JDINDE RESERVE PROCEED PASS KWAMAME D PASS SONKESHANA PRIMARY SCHOOL LOA DFF LOADING ALONG THE ROAD PROCEED AN	ESS MAGOGO STREET AND TURN RIGHT TO JOIN KING DINIZULU HIGHWAY PROCEED TURN LEFT WITH D1820 TO OSUTU RESERVE LOADING AND OFF LOADING ALONG THE DING AND OFF LOADING ALONG THE ROAD ,PROCEED AND PASS OSUTHU SCHOOL D PASS QUEEN KAMSWELI SCHOOL LOADING AND OFF LOADING ALONG THE ROAD ADING ALONG THE ROAD AND TURN BACK TO ULUNDI PLAZA TAXI RANK USING THE
12.21	FROM ULUNDI F TURN RIGHT TO LANDULWAZI PI) JOIN R34 LOADING AND OFF LOADING ALON RIMARY SCHOOL AND PROCEED TO ESIGODIF RIMARY SCHOOL LOADING AND OFF LOADING	RINCESS MAGOGO STREET AND TURN LEFT TO JOIN KING DINIZULU HIGHWAY AND 3 THE ROAD PROCEED AND PASS MAKHOSINI RESERVE AND TURN RIGHT TO HOLA RESERVE LOADING AND OFF LOADING ALONG THE ROAD, PROCEED AND PASS ALONG THE ROAD AND TURN BACK TO ULUNDI PLAZA TAXI RANK USING THE SAME
12.22	FROM ULUNDI F PROCEED TO U PROCEED AND STORE LOADING LOADING ALON PENTECOSTAL	LUNDI 19 WITH PS2 AND TURN RIGHT TO JOIN CROSS MAPHOMA BRIDGE PASS MPOFAZANA 3 AND OFF LOADING ALONG THE ROAD PROC G THE ROAD AND TURN LEFT PASS MPUNGAN CHURCH LOADING AND OFF LOADING ALONG	RINCESS MAGOGO STREET AND TURN LEFT TO JOIN KING DINIZULU HIGHWAY R34, PROCEED TO EMAKHOSINI RESERVE LOADING AND OFF LOADING ALONG THE CRÈCHE PROCEED TO P47 AND TURN RIGHT TO DENNY DALTON PASS MDUMEZWENI EED AND TURN RIGHT WITH PASS BUHLEBELANGA SCHOOL LOADING AND OFF IHLOPHE POLICE STATION LOADING AND OFF LOADING ALONG THE ROAD PASS THE ROAD PROCEED WITH D 3142 LOADING AND OFF LOADING ALONG THE ROAD AND ND TURN BACK TO ULUNDI-PLAZA TAXI RANK USING THE SAME ROUTE.
12.23	FROM ULUNDI – PROCEED TO U OFF LOADING A PROCEED TO P ALONG THE RO SAME ROUTE.	LUNDI 19 WITH R 66 TO JOIN R34 PASS EMAK LONG THE ROAD PROCEED WITH P432 TO BA 250,LOADING AND OFF LOADING ALONG THE I AD,PASS BABANANGO VILLAGE PROCEED TO	PRINCESS MAGOGO STREET AND TURN LEFT TO JOIN KING DINIZULU HIGHWAY, AND IOSINI RESERVE AND TURN LEFT TO BABANANGO RESERVE WITH P432 LOADING AND BANAGO PASS KONINGSDAL FARM PROCEED AND CROSS MPEMBENI BRIDGE GOAD TURN RIGHT TO JOIN P48 PROCEED TO BABANANGO LOADING AND OFF LOADING BABANANGO TAXI RANK AND TURN BACK TO ULUNDIPLAZA TAXI RANK USING THE
12.24	FROM ULUNDI-F TO JOIN P522,P LOADING ALON- LEFT TO KWA-C LOADING AND C DAMBA RESERV PROCEED TO K LOADING ALON	ROCEED TO MADAKA RESERVE LOADING AND G THE ROAD, PROCEED TO MAME RESERVE, J. EZA PROCEED TO PHANGODE RESERVE LOA DFF LOADING ALONG THE ROAD, PROCEED TO // LOADING AND OFF LOADING ALONG THE R WA-BRUSH RESERVE LOADING AND OFF LOAD	ESS MAGOGO STREET AND TURN RIGHT TO JOIN KING DINIZULU HIGHWAY PROCEED OFF LOADING ALONG THE ROAD, PROCEED TO NDINDE RESERVE LOADING AND OFF JOADING AND OFF LOADING ALONG THE ROAD PROCEED WITH P522' R66 AND TURN DING AND OFF LOADING ALONG THE ROAD, PROCEED TO EZIMFABENI RESERVE, D LDBANE RESERVE LOADING AND OFF LOADING ALONG THE ROAD, PROCEED TO DAD, PROCEED TO NHLONGA RESERVE LOADING AND OFF LOADING ALONG THE ROAD, DING ALONG THE ROAD, TURN WITH D172 TO THULASIZWE RESERVE LOADING AND OFF EVEP PROCEED TO 7487 TURN RIGHT TO JOIN R34, TURN RIGHT AND PROCEED TO

		transport Department: Transport Province of KwaZulu-Na	LGKZNG32-2022-NOV REGION: ALL
12.25	FROM ULUNDI T JOIN P522 PROC PROCEED TO P PROCEED TO N PROCEED TO TH RIGHT TO JOIN I VOLKRUST PRO	EED TO MADAKA RESERVE, PROC HANGODE RESERVE, PROCEED TO I HULONGA RESERVE, PROCEED TO I HULASIZWEVCEZA HOSPITAL, PROC R34, AND TURN RIGHT TOWARDS V CEED TO R23, PROCEED TO N3, PI	DHANNESBURG (LONG DISTANCE) RINCESS MAGOGO STREET AND TURN RIGHT TO JOIN KING DINIZULU HIGHWAY AND TURN LEFT TO SED TO MAME RESERVE, PROCEED WITH P522/R66 AND TURN LEFT TO P487 TO KWACEZA O EZIMFABENI RESERVE, PROCEED TO DLABANE RESERVE PROCEED, TO DAMBA RESERVE KWABRUSH RESERVE, TROCEED TO DLABANE RESERVE, PROCEED TO KWADUVELA RESERVE SEED TO MHONGOZINI SCHOOL PROCEED TO KWADUVELA LOADING PROCEED TO P487, TURN /RYHEID, AND TURN LEFT TO JOIN R33 TURN RIGHT PROCEED TO JOIN N11 PROCEED TO ROCEED TO M2 PROCEED TO JOIN RISSIK STREET PROCEED TO PARK CITY RANK, LOADING AND K TO ULUNDI USING THE SAME ROUTE.
12.26	FROM ULUNDI P) OIN PRINCESS MAGOGO STREET AND TURN LEFT TO JOIN KING DINUZULU AND TURN LEFT TO JM PROCEED TO DUMANENI RESERVE LOADING AND OFFLOADING AND BACK THROUGH THE SAME
12.27	FROM ULUNDI T ULUNDI19 AND 1	FURN RIGHT TO JOIN R34 PROCEE	STANCE) RINCESS MAGOGO AND TURN LEFT TO JOIN KING DINIZULU HIGHWAY JOIN R66, PROCEED TO D AND TURN LEFT TO JOIN R33, TURN LEFT AND PROCEED WITH R33 TO DUNDEE AND TURN RIGHT NCK TO ULUNDI USING THE SAME ROUTE.
12.28	FROM ULUNDI P JOIN R34 PROCE LEFT TO JOIN P4	EED AND TURN LEFT TO JOIN R 33 483 TURN LEFT TO JOIN N11 TURN	B DISTANCE) JOIN PRINCESS MAGOGO TURN LEFT TO JOIN KING DINUZULU HIGHWAY JOIN R66 TURN RIGHT TO AND TURN LEFT PROCEED AND TURN RIGHT AT BLOOD RIVER INTERSECTION, PROCEED TURN RIGHT TO JOIN ALLEN STREET JOIN MURCHISON STREET AND TURN TO NEWCASTLE TAXI RANK RS, PICK UP PASSENGERS AND RETURN TO ULUNDI USING THE SAME ROUTE.
12.29	FROM ULUNDI T 19 TURN RIGHT	TO JOIN R34, PROCEED TO R33, PI	DISTANCE) IRINCESS MAGOGO STREET, TURN LEFT TO JOIN KING DINUZULU HIGHWAY, PROCEED TO ULUNDI ROCEED TO DUNDEE PROCEED TO R602, PROCEED TO N11 BECOMING NEWCASTLE ROAD, STREET OFF LOADING AND LOADING AND BACK TO ULUNDI USING THE SAME ROUTE.

		transport		GAZETTE
5		Department: Transport		LGKZNG32-2022-NOV
4		Province of KwaZulu-Natal		REGION: ALL
1)	Application Nun	iber: APP0142968	2)	Gazette Number: LGKZNG32-2022-NOV
3)	Applicant: E MA ID NO. 57030753 Association: MA		4)	Applicant Address: P O BOX 13 MAHLABATHINI 3865
5)	Existing Licence ID NO. NOT APP	Bit Holder: NOT APPLICABLE	6)	Existing Licence Holder Address: NOT APPLICABLE
7)	Type of applicat	ion: ADD AUTHORISATIONS/ROUTES	8)	Operating Licence Number: LGKZN0803001507
))	Vehicle Type: M		10)	1 X 15 (SEATED) + 0 (STANDING)
11) 12.1		30 - ULUNDI TO MABEDLANA (LOCAL)		KING DINIZULU GO STRAIGHT AND TURN LEFT WITH INKOSI
	GUMEDE STREE	T WHICH BECOMES UMKHULUTSHANE STREET AND	TURN TO JOIN RESERVOIR T	P734 ROAD TO NDLOVANE HIGH SCHOOL ROAD.GO STRAIGHT, ANKS TOWARDS MHLAHLANE RESERVE LOADING AND
12.2	FROM ULUNDI P	G THE ROAD STRAIGHT AND PASS MAQHINGA HIGH S	SCHOOL TURN	KING DINIZULU STRAIGHT TO MKHAZANE LOADING AND OFF- RIGHT TOWARDS GODLUMKHONTO PRIMARY SCHOOL AND TURN FURN BACK TO ULUNDI PLAZA TAXI RANK USING THE SAME
12.3	FROM ULUNDI P	28 - ULUNDI TO UNIT A (LOCAL) LAZA TAXI RANK TURN RIGHT TO JOIN PRINCESS MA AD TURN LEFT TO JOIN MFOLOZI STREET AND TURN	AGOGO AND TU BACK TO ULUN	IRN LEFT TO JOIN KING DINIZULU STREET, TURN LEFT TO JOIN IDI PLAZA TAXI RANK USING THE SAME ROUTE.
12.4	KZPRERC279717 FROM ULUNDI P PASS UNIT C LO SECTION D AND	77 - ULUNDI TO UNIT C & D (LOCAL) LAZA TAXI RANK TURN RIGHT TO JOIN PRINCESS M/ ADING AND OFF LOADING ALONG THE ROAD PASS, I TURN LEFT TO JOIN DR. DENNIS MADIDE STREET PI A IGHT TO JON F.T MDLALOSE STREET LOADING AN	Agogo Stree Prince Dabul Roceeding To	T AND TURN LEFT JOIN KING ZWELITHINI STREET PROCEED AND AMANZI SCHOOL TURN RIGHT TO JOIN KING SHAKA STREET TO EMTHONJANENI STREET LOADING AND OFF LOADING ALONG G ALONG THE ROAD. TURN BACK TO ULUNDI PLAZA TAXI RANK
12.5	FROM ULUNDI P		L TURN RIGHT	IRN RIGHT TO JOIN KING DINIZULU ROAD LOADING AND OFF TO JOIN P702 LOADING AND OFF LOADING ALONG THE ROAD K USING THE SAME ROUTE.
12.6	FROM ULUNDI P JOIN P244\MAYIV PROCEED TO KV	NANE-MASHONA JUNCTION TURN RIGHT WITH D172 WAPHINDANGENE RESERVE LOADING AND OFF LOAI 3 THE ROAD, PROCEED WITH D1717 TO VEZUNYAWO	1 TO NKONJEN DING ALONG TI	ET AND TURN RIGHT TO JOIN KING DINIZULU AND TURN LEFT TO HOSPITAL LOADING AND OFF LOADING ALONG THE ROAD HE ROAD, PROCEED TO KWANGILAZI STORE LOADING AND OFF A AND TURN RIGHT WITH P244 BACK TO ULUNDI PLAZA TAXI
12.7	FROM ULUNDI P LEFT WITH P244	PROCEED TO MHLAHLANE RESERVE LOADING AND	OFF LOADING	T AND TURN RIGHT TO JOIN KING DINIZULU STREET AND TURN ALONG THE ROAD, PASS THWASANE HIGH SCHOOL PROCEED TO BACK TO ULUNDI PLAZA TAXI RANK USING THE SAME ROUTES.
12.8	FROM ULUNDI P RIGHT TO JOIN I ROAD AND PRO ALONG THE RO/ LOMO RESERVE PROCEED WITH	2702 PROCEED AND PASS MASHONA, PASS ST FRAN CEED TO XOLO LOADING AND OFF LOADING ALONG AD AND TURN LEFT TO XASANA RESERVE LOADING / LOADING AND OFF LOADING ALONG THE ROAD ,PR	ISIS, PASS KW/ THE ROAD PF AND OFF LOAD OCEED TO ISIF ADING ALONG	T AND TURN RIGHT TO JOIN KING DINIZULU HIGHWAY AND TURN NUTHELA RESERVE, LOADING AND OFF LOADING ALONG THE IOCEED TO ISPHIVA RESERVELOMO LOADING AND OFF LOADING ING ALONG THE ROAD.AND TURN BACK TO P702 PROCEED TO HIVA RESERVE LOADING AND OFF LOADING ALONG THE ROAD THE ROAD AND PASS MTHUNZIWOXOLO SCHOOL PROCEED INDI PLAZA TAXI RANK USING THE SAME ROUTE.
12.9	FROM ULUNDI P RIGHT TO JOIN I RESERVE LOAD	P702 AND PROCEED TO NTANDAKUWELA RESERVE I	OADING AND (TO SANGOYA	TAND TURN RIGHT TO JOIN KING DINIZULU HIGHWAY, TURN DFF LOADING ALONG THE ROAD, PROCEED TO MANEKWANE NE RESERVE LOADING AND OFF LOADING AND OFF LOADING E ROUTE.
12.10	FROM ULUNDI-P WITH P702 AND	'1 - ULUNDI TO WELA (LOCAL) LAZA TAXI RANK TURN RIGHT TO JOIN PRINCESS M/ TURN RIGHT TO WELA RESERVE LOADING AND OFF JTE TO ULUNDI-PLAZA TAXI RANK.	AGOOGO STRE LOADING ALOI	ET AND TURN RIGHT TO JOIN KING DINIZULU AND TURN RIGHT IG THE ROAD, PASS WELA PRIMARY SCHOOL AND TURN BACK
2.11	FROM ULUNDI -	20 - ULUNDI TO ZONDELA (LOCAL) PLAZA TAXI RANK TURN LEFT TO JOIN PRINCESS M. IDE STREET, PASS KING MAGEBA PUBLIC SCHOOL A		JRN LEFT TO JOIN KING ZWELITHINI ROAD, AND TURN RIGHT TO LUNDI –PLAZA TAXI RANK WITH SAME ROUTE.
12.12	KZPRERC279756 FROM ULUNDI – KING CETSHWA	9 - ULUNDI TO THOKOZA (LOCAL) PLAZA TAXI RANK TURN RIGHT TO JOIN PRINCESS N	MAGOGO STRE ANGAYE PRIM/	ET, AND TURN LEFT TO JOIN KING DINIZULU, TURN LEFT TO JOIN NY SCHOOL AND PASS THOKOZA STORE LOADING AND OFF
12.13	FROM ULUNDI-P JOIN KING CETS	8 - ULUNDI TO EZIHLABENI (LOCAL) LAZA TAXI RANK TURN RIGHT TO JOIN PRINCESS M HWAYONP700 PASS ONDINI MUSEUM TURN LEFT TO AXI RANK WITH SAME ROUTE.	AGOGO STREE NDAYINI AND E	T AND TURN LEFT TO JOIN KING DINIZULU AND TURN LEFT TO ACK TO JOIN P700 TOWARDS EZIHLABENI RESERVE AND BACK TO

		transport	0 A 7 F T F
1		transport	GAZETTE
1		Department: Transport	LGKZNG32-2022-NOV
	State State	Province of KwaZulu-Natal	REGION: ALL
12.14	FROM ULUNDI - NQUNQE PRIMA THE ROAD AND TURN BACK TO DINDI RESERVE LOADING ALON LOADING AND C LOADING ALON	RY SCHOOL, PASS MLABA TRIBAL AUTHOR TURN BACK TO P700 TURN LEFT TO KWAT P700, TURN LEFT TO NTABANKULU RESER' WITH P700 LOADING AND OFF LOADING AI G THE ROAD AND TURN BACK TO P700 PRO JFF LOADING ALONG THE ROAD AND TURN	RINCESS MAGOGO AND TURN LEFT TO JOIN KING CETSHWAYO HIGHWAY \P700 PASS RITY SCHOOL, TURN LEFT TO NTILINGWE RESERVE LOADING AND OFF LOADING ALONG HUTHU, PROCEED TO NKONJANE LOADING AND OFF LOADING ALONG THE ROAD, AND /E LOADING AND OFF LOADING ALONG THE ROAD. TURN BACK TO P700 PROCEED TO .ONG THE ROAD, TURN RIGHT WITH D1702 TO NJOMELWANE RESERVE LOADING AND OFF DCEED AND PASS NHLUNGWANE HIGH SCHOOL TURN LEFT TO ZILUWANE RESERVE BACK TO P700 TURN RIGHT WITH D1733 TO NOULWANE RESERVE LOADING AND OFF AND TURN LEFT WITH HLUSHWANA PRIMARY SCHOOL TO BHEKIMBAZO RESERVE AND ITE.
12.15	FROM ULUNDI F	16 - ULUNDI TO OKHUKHO (LOCAL) LAZA TAXI RANK TURN RIGHT TO JOIN PRI ETSHWAYO\P700 PASS MGABABA RESER\ DI PLAZA TAXI RANK USING THE SAME ROL	NCESS MAGOGO STREET, AND TURN LEFT TO JOIN KING DINIZULU HIGHWAY AND TURN TE LOADING AND OFF LOADING ALONG THE ROAD PROCEED TO OKHUKHO MINE AND TURN TE.
12.16	FROM ULUNDI F	RESERVE LOADING AND OFF LOADING ALO	NCESS MAGOGO STREET AND TURN LEFT TO KING CETSHWAYO/P700 AND TURN RIGHT NG THE ROAD PASS TSHENILOLWAZI SCHOOL PROCEED TO DUMANENI AND PASS JL AND TURN BACK TO ULUNDI-PLAZA TAXI RANK USING THE SAME ROUTE.
12.17	FROM ULUNDI-F	YO AND TURN LEFT WITH D1700 PROCEED	SS MAGOGO STREET AND TURN LEFT TO KING DINIZULU HIGHWAY AND TURN LEFT TO TO HLOPHEKHULU TURN RIGHT TO D1715 PASS KWAGIJIMA STORE AND TURN BACK AND TO ULUNDI-PLAZA TAXI RANK USING THE SAME ROUTE.
12.18	FROM ULUNDI F HIGHWAY PROC LOADING AND C P52/R66 AND TU TO EZIMFABENI ROAD, PROCEE LOADING ALON THULASIZWE RI HOSPITAL AND	EED TO JOIN P522, PROCEED TO MADAKA OFF LOADING ALONG THE ROAD, PROCEED IRN LEFT WITH P487 TO KWACEZA PROCI RESERVE LOADING AND OFF LOADING ALD D TO DAMBA RESERVE LOADING AND OFF G THE ROAD, PROCEED TO KWA BRUSH RE ESERVE LOADING AND OFF LOADING ALON	HT TO JOIN PRINCESS MAGOGO STREET AND TURN RIGHT TO JOIN KING DINUZULU RESERVE LOADING AND OFF LOADING ALONG THE ROAD, PROCEED TO NDINDE RESERVE TO MAME RESERVE, LOADING AND OFF LOADING ALONG THE ROAD PROCEED WITH EED TO PHANGODE RESERVE LOADING AND OFF LOADIND ALONG THE ROAD, PROCEED ONG THE ROAD, PROCEED TO DLABANE RESERVE LOADING AND OFF LOADING ALONG THE LOADING ALONG THE ROAD, PROCEED TO NHLONGA RESERVE LOADING AND OFF SERVE LOADING AND OFF LOADING ALONG THE ROAD, PROCEED G THE ROAD, PROCEED TO KWADUVELA RESERVE, AND TURN LEFT TO THULASIZWE D TO MPHONGOZINI SCHOOL LOADING AND OFF LOADING ALONG THE ROAD, PROCEED TO KWADUVELA RESERVE, AND TURN LEFT TO THULASIZWE
12.19	FROM ULUNDI-1 LEFT TO JOIN P KWAMAHLEZA F TO JOIN P704,F OGODWENI RES TURN BACK WIT	244 AND PROCEED PASS NKONJENI AREA RESERVE AND TURN RIGHT TO JOIN 2292, P ROCEED AND PASS IDLEBE STORE AND TU SERVE PROCEED TO D1718 AND TURN RIC) CESS MAGOGO STREET AND TURN RIGHT TO JOIN KING DINIZULU HIGHWAY AND TURN AND PROCEED TO MHLAHLANE RESERVE AND TURN RIGHT TO JOIN P704 PROCEED TO ROCEED TO GOQO RESERVE, PROCEED TO KWANGENETSHENI RESERVE AND TURN BACK JRN RIGHT TO D1718, PASS IDLEBE SCHOOL AND TURN RIGHT WITH 2293 PROCEED TO GHT WITH P704 PASS IMVELASE PRIMARY SCHOOL PROCEED TO MLOVU RESERVE AND SITETEMU RESERVE LOADING AND OFF LOADING ALONG THE ROAD AND TURN BACK TO
12.20	FROM ULUNDI F TO P522 PASS N ROAD PROCEE LOADING AND C	IDINDE RESERVE PROCEED PASS KWAMAI D PASS SONKESHANA PRIMARY SCHOOL L DFF LOADING ALONG THE ROAD PROCEED	NCESS MAGOGO STREET AND TURN RIGHT TO JOIN KING DINIZULU HIGHWAY PROCEED WE TURN LEFT WITH D1820 TO OSUTU RESERVE LOADING AND OFF LOADING ALONG THE OADING AND OFF LOADING ALONG THE ROAD, PROCEED AND PASS OSUTHU SCHOOL AND PASS QUEEN KAMSWELI SCHOOL LOADING AND OFF LOADING ALONG THE ROAD LOADING ALONG THE ROAD AND TURN BACK TO ULUNDI PLAZA TAXI RANK USING THE
12.21	FROM ULUNDI F TURN RIGHT TO LANDULWAZI PI) JOIN R34 LOADING AND OFF LOADING ALC RIMARY SCHOOL AND PROCEED TO ESIGO RIMARY SCHOOL LOADING AND OFF LOADI	N PRINCESS MAGOGO STREET AND TURN LEFT TO JOIN KING DINIZULU HIGHWAY AND DNG THE ROAD PROCEED AND PASS MAKHOSINI RESERVE AND TURN RIGHT TO DIPHOLA RESERVE LOADING AND OFF LOADING ALONG THE ROAD, PROCEED AND PASS NG ALONG THE ROAD AND TURN BACK TO ULUNDI PLAZA TAXI RANK USING THE SAME
12.22	FROM ULUNDI F PROCEED TO U PROCEED AND STORE LOADING LOADING ALON PENTECOSTAL	LUNDI 19 WITH P52 AND TURN RIGHT TO JC CROSS MAPHOMA BRIDGE PASS MPOFAZZ G AND OFF LOADING ALONG THE ROAD PR G THE ROAD AND TURN LEFT PASS MPUNC CHURCH LOADING AND OFF LOADING ALO	N PRINCESS MAGOGO STREET AND TURN LEFT TO JOIN KING DINIZULU HIGHWAY DIN R34, PROCEED TO EMAKHOSINI RESERVE LOADING AND OFF LOADING ALONG THE INA CRÈCHE PROCEED TO P47 AND TURN RIGHT TO DENNY DALTON PASS MDUMEZWENI OCEED AND TURN RIGHT WITH PASS BUHLEBELANGA SCHOOL LOADING AND OFF BAMHLOPHE POLICE STATION LOADING AND OFF LOADING ALONG THE ROAD PASS NG THE ROAD PROCEED WITH D 3142 LOADING AND OFF LOADING ALONG THE ROAD AND E AND TURN BACK TO ULUNDI-PLAZA TAXI RANK USING THE SAME ROUTE.
12.23	FROM ULUNDI – PROCEED TO U OFF LOADING A PROCEED TO P	LUNDI 19 WITH R 66 TO JOIN R34 PASS EM/ LONG THE ROAD PROCEED WITH P432 TO 250,LOADING AND OFF LOADING ALONG TH	NCE) IN PRINCESS MAGOGO STREET AND TURN LEFT TO JOIN KING DINIZULU HIGHWAY, AND XHOSINI RESERVE AND TURN LEFT TO BABANANGO RESERVE WITH P432 LOADING AND BABANAGO PASS KONINGSDAL FARM PROCEED AND CROSS MPEMBENI BRIDGE IE ROAD TURN RIGHT TO JOIN P48 PROCEED TO BABANANGO LOADING AND OFF LOADING TO BABANANGO TAXI RANK AND TURN BACK TO ULUNDI –PLAZA TAXI RANK USING THE
12.24	FROM ULUNDI-F TO JOIN P522,P LOADING ALON- LEFT TO KWA-C LOADING AND C DAMBA RESERV PROCEED TO K LOADING ALON-	ROCEED TO MADAKA RESERVE LOADING A G THE ROAD, PROCEED TO MAME RESERV IEZA PROCEED TO PHANGODE RESERVE L DFF LOADING ALONG THE ROAD, PROCEED VE LOADING AND OFF LOADING ALONG THE WA-BRUSH RESERVE LOADING AND OFF L	NCESS MAGOGO STREET AND TURN RIGHT TO JOIN KING DINIZULU HIGHWAY PROCEED ND OFF LOADING ALONG THE ROAD, PROCEED TO NDINDE RESERVE LOADING AND OFF E, LOADING AND OFF LOADING ALONG THE ROAD PROCEED WITH P522\ R66 AND TURN DADING AND OFF LOADING ALONG THE ROAD, PROCEED TO EZIMFABENI RESERVE, TO DLABANE RESERVE LOADING AND OFF LOADING ALONG THE ROAD, PROCEED TO E ROAD, PROCEED TO NHLONGA RESERVE LOADING AND OFF LOADING ALONG THE ROAD, DADING ALONG THE ROAD, TURN WITH D172 TO TULLASIZWE RESERVE ADDING AND OFF ESERVE PROCEED TO V487 TURN RIGHT TO JOIN R34, TURN RIGHT AND PROCEED TO

		transport Department: Transport Province of KwaZulu-Nat	GAZETTE LGKZNG32-2022-NOV REGION: ALL
12.25	FROM ULUNDI T JOIN P522 PROO PROCEED TO F PROCEED TO T PROCEED TO T RIGHT TO JOIN VOLKRUST PRO	CEED TO MADAKA RESERVE, PROCE PHANGODE RESERVE, PROCEED TO HULONGA RESERVE, PROCEED TO KV HULASIZWEVCEZA HOSPITAL, PROCE R34, AND TURN RIGHT TOWARDS VF OCEED TO R23, PROCEED TO N3, PRO	IANNESBURG (LONG DISTANCE) ICESS MAGOGO STREET AND TURN RIGHT TO JOIN KING DINIZULU HIGHWAY AND TURN LEFT TO ED TO MAME RESERVE, PROCEED WITH P522'R66 AND TURN LEFT TO P487 TO KWACEZA EZIMFABENI RESERVE, PROCEED TO DLABANE RESERVE PROCEED, TO DAMBA RESERVE VABRUSH RESERVE, TURN WITH D1722 TO RESERVE, PROCEED TO KWADUVELA RESERVE ED TO MHONGOZINI SCHOOL PROCEED TO KWADUVELA LOADING PROCEED TO P487, TURN IYHEID, AND TURN LEFT TO JOIN R33 TURN RIGHT PROCEED TO JOIN N11 PROCEED TO OZEED TO MAD TURN LEFT TO JOIN RISSIK STREET PROCEED TO PARK CITY RANK, LOADING AND TO ULUNDI USING THE SAME ROUTE.
12.26	FROM ULUNDI F		IN PRINCESS MAGOGO STREET AND TURN LEFT TO JOIN KING DINUZULU AND TURN LEFT TO I PROCEED TO DUMANENI RESERVE LOADING AND OFFLOADING AND BACK THROUGH THE SAME
12.27	FROM ULUNDI 1 ULUNDI 19 AND	TURN RIGHT TO JOIN R34 PROCEED	ANCE) ICESS MAGOGO AND TURN LEFT TO JOIN KING DINIZULU HIGHWAY JOIN R66, PROCEED TO AND TURN LEFT TO JOIN R33, TURN LEFT AND PROCEED WITH R33 TO DUNDEE AND TURN RIGHT K TO ULUNDI USING THE SAME ROUTE.
12.28	FROM ULUNDI F JOIN R34 PROC LEFT TO JOIN P	EED AND TURN LEFT TO JOIN R 33 A 483 TURN LEFT TO JOIN N11 TURN R	DISTANCE) IN PRINCESS MAGOGO TURN LEFT TO JOIN KING DINUZULU HIGHWAY JOIN R66 TURN RIGHT TO ND TURN LEFT PROCEED AND TURN RIGHT AT BLOOD RIVER INTERSECTION, PROCEED TURN IGHT TO JOIN ALLEN STREET JOIN MURCHISON STREET AND TURN TO NEWCASTLE TAXI RANK 6, PICK UP PASSENGERS AND RETURN TO ULUNDI USING THE SAME ROUTE.
12.29	FROM ULUNDI 1 19 TURN RIGHT	TO JOIN R34, PROCEED TO R33, PRO	ISTANCE) INCESS MAGOGO STREET, TURN LEFT TO JOIN KING DINUZULU HIGHWAY, PROCEED TO ULUNDI OCEED TO DUNDEE PROCEED TO R602, PROCEED TO N11 BECOMING NEWCASTLE ROAD, REET OFF LOADING AND LOADING AND BACK TO ULUNDI USING THE SAME ROUTE.

		transport Department: Transport Province of KwaZulu-Natal		GAZETTE LGKZNG32-2022-NOV REGION: ALL		
	Appliestion Num	Nhow ADD0140001		Gazette Number: LGKZNG32-2022-NOV		
1) 3)	Applicant: M MH ID NO. 76082952		2) 4)	Applicant Address: 51 SEVEN DRIVE BEREA WEST WESTVILLE KWA-ZULU NATAL 3630		
5)	Existing Licence ID NO. NOT APP	e Holder: NOT APPLICABLE PLICABLE	6)	Existing Licence Holder Address: NOT APPLICABLE		
7)	Type of applicat	tion: NEW OPERATING LICENCE	8)	Operating Licence Number: NOTAVAILABLE		
9)	Vehicle Type: M		0) 10)	1 X 14 (SEATED) + 0 (STANDING)		
11)	Region: DURBA		,			
12.1	21004R21004R0	0047433 - CHESTERVILLE TO DURBAN				
	FROM CHESTER	RVILLE TOWNSHIP, CHESTERVILLE EXTENSION 1&2 TO D	URBAN (TC	MATOHALL TAXI RANK).		
	INWARD ROUTE					
	1, RETURN ALO ROAD, TURN LE SOLDIERS' WAY RIGHT INTO RU	NG DENI SHEPTONE ROAD, TURN RIGHT INTO BOOTH R(FT INTO UMBILO ROAD, TURN RIGHT INTO BEREA ROAD ', RIGHT INTO PINE STREET) OR{ LEFT INTO WEST STREE	OAD, LEFT (LEFT INTC ET, TURN LI	, INTO DENIS SHEPSTONE ROAD, INTO CHESTERVILLE EXTENSION TO BELLAIR ROAD RIGHT INTO UMBILO RIGHT INTO FRANCOIS) WARWICK AVENUE, RIGHT INTO ALICE STREET, RIGHT INTO EFT INTO ALIWAL STREET, TURN LEFT INTO PINE STREET) TURN RKET ROAD RIGHT INTO SERVICE ROAD BEHIND THE ENGLISH		
	RETURN.					
	FRANCOIS ROA RETURN ALONG	D, LEFT INTO BELLAIR ROAD RIGHT INTO BOOTH ROAD,	TURN LEFT	ET, TURN RIGHT INTO SYDNEY ROAD, TURN RIGHT INTO INTO DENIS SHEPSTONE INTO CHESTERVILLE EXTENSION AND O A ROAD LEADING TO CHESTERVILLE EXTENSION 2 AND		
		IGERS TO BE PICKED ALONG WEST STREET.				
12.2	2 2206L52206P900047456 - CHESTERVILLE TO DURBAN ROUTE 18 FROM CHERSTERVILLE EXTENSION 2,TURN INTO NGWENYA ROAD, INTO DENIS SHEPSTONE ROAD, INTO CHESTERVILLE EXTENSION1,RETURN ALONG DENNIS SHEPSTONE ROAD, TURN RIGHT INTO BOOTH ROAD, LEFT INTO BELLAIR ROAD RIGHT INTO UMBILO ROAD RIGHT INTO FRANCOIS ROAD, TURN LEFT INTO UMBILO ROAD, TURN RIGHT INTO BEORDA (LEFT INTO BELLAIR ROAD RIGHT INTO ALICE STREET,RETH, TINTO SOLDIER WAY, RIGHT INTO PINE STREET. OR (LEFT INTO WEST STREET, TURN LEFT INTO ALIVAL STREET, TURN LEFT INTO PINE STREET),TURN RIGHT INTO RUSSELL STREET, TURN LEFT INTO LEOPOLD, LEFT INTO MARKET ROAD, RIGHT INTO SERVICE ROAD BEHIND THE ENGLISH MARKET TO TOMATO HALL TAXI AND RETURN.					
	FROM WARWICK AVENUE (TOMATO HALL TAXI RANK) TURN LEFT INTO WEST STREET, TURN RIGHT INTO SYDNEY ROAD, TURN RIGHT INTO FRANCOIS ROAD, LEFT INTO BELLAIR ROAD, RIGHT INTO BOOTH ROAD, TURN LEFT INTO DENNIS SHEPSTONE, INTO CHESTERVILLE EXTENSION AN RETURN ALONG DENNIS SHEPSTONE, INTO NGWENYA ROAD, TURN LEFT INTO A ROAD LEADING TO CHESTERVILLE EXTENSION 2 AND PROCEED T CHESTERVILLE TOWNSHIP.					
		IGERS TO BE PICKED ALONG WEST STREET				
12.3	 2206LS2206P900161070 - DURBAN TO DURBAN WESTVILLE UNIVERSITY INWARD JOURNEY: FROM WILLS ROAD TAXI RANK, TURN LEFT INTO WARWICK AVENUE, TURN LEFT INTO CANONGATE ROAD, PROCEED INTO N3 WESTBOUND HIGHWAY, TURN LEFT INTO JAN SMUTS HIGHWAY OFF RAMP, TURN RIGHT INTO JAN SMUTS HIGHWAY TURN LEFT INTO FORTY FIFTH ROAD VIA ETHEMBENI RESIDENTIAL AREA, RETURN ALONG FORTY FIFTH ROAD, TURN LEFT INTO JAN SMUTS HIGHWAY, TURN LEFT INTO LEFT INTO LEFT INTO UNIVERSITY ROAD OFF RAMP, TURN RIGHT INTO UNIVERSITY ROAD AND PROCEED TO THE UNIVERSITY OF DURBAN WESTVILLE CAMPUS. FROM DURBAN WESTVILLE UNIVERSITY CAMPUS TO DURBAN: OUTWARD JOURNEY: FROM UNIVERSITY OF DURBAN WESTVILLE CAMPUS ALONG UNIVERSITY ROAD, TURN LEFT AND ON RAMP INTO JAN SMUTS HIGHWAY, TURN RIGHT INTO FORTY FIFTH ROAD VIA ETHEMBENI RESIDENTIAL AREA, AND RETURN ALONGFORTY FIFTH ROAD, TURN RIGHT INTO JAN SMUTS HIGHWAY, TURN RIGHT INTO FORTY FIFTH ROAD VIA ETHEMBENI RESIDENTIAL AREA, AND RETURN ALONGFORTY FIFTH ROAD, TURN RIGHT INTO JAN SMUTS HIGHWAY, TURN LEFT INTO NA HIGHWAY ON RAMP, JOIN N3 EASTBOUND HIGHWAY, OLD TUCH ROAD, INTO ALOUT SOLDIERS WAY INTO GARDINER STREET, TURN LEFT INTO COMMERCIAL ROAD, TURN RIGHT INTO WALNUT ROAD, TURN RIGHT INTO PINE STREET VIA PINE STREET TAXI RANK, PROCEED ALONG PINE STREET TURN RIGHT INTO RUSSELL STREET, TURN RIGHT INTO PINE STREET VIA PINE STREET ROAD LEADING TO WARWICK AVENUE (TOMARTO HALL TAXI RANK). 					
12.4		k				
	2206P92206P900047454 - CHESTERVILLE TO DURBAN INWARD JOURNEY FROM CHERVILLE EXTENSION 3 TO CHESTERVILLE TOWNSHIP ALONG MAHLATHI ROAD INTO NETLLETON ROAD, INTO WIGGINS ROPAD, TURN RIGHT INTO WIGGINS ROAD, LEFT INTO BELLAIR ROAD, INTO JAN SMUTS HIGHWAY, TURN LEFT INTO BRICKFIELD ROAD, TURN LEFT INTO N3 TURN LEFT INTO BEREA ROAD NORTH, PROCEED TO OLD DUTCH ROAD, INTO ALICE STREET (RIGHT INTO MARKET ROAD OR RIGHT INTO SRVICE ROAD BEHIND ENGLISH MARKET) INTO TOMATO HALL TAXI RANK AND RETURN AS FOLLOWS: FROM TOMATO HALL TAXI RANK INTO WARWICK AVENUE, TURN LEFT INTO CANONGATE ROAD, PROCEED THE WESTERN FREEWAY (N3), WESTBOUND, TURN LEFT INTO BRICKFIELD RO OFF-RAMP, TURN LEFT INTO BRICKFIELD, TURN RIGHT INTO JAN SMUTS HIGHWAY, TURN LEFT INTO BRICKFIELD RO OFF-RAMP, TURN LEFT INTO BRICKFIELD, TURN RIGHT INTO JAN SMUTS HIGHWAY, TURN LEFT INTO BRICKFIELD RO OFF-RAMP, TURN LEFT INTO BRICKFIELD, ROAD, NORTH INTO JAN SMUTS HIGHWAY, TURN LEFT INTO BRICKFIELD RO OFF-RAMP, TURN LEFT INTO BRICKFIELD, ROAD, NORTH ROAD, TURN RIGHT INTO WIGGINS ROAD, INTOMAHLATHI ROAD AND PROCEED ALONG MAHLATHI TO CHESTERVILLE TOWNSHIP AND TO CHESERVILLE EXTENSION 3 TAXI RANK.					

		transport	GAZETTE
27		Department:	_
		Transport	LGKZNG32-2022-NOV
	States State	Province of KwaZulu-Natal	REGION: ALL
12.5	1. ON THE INWA PASSENGERS M ALIWAL STREET ROUTE IS SUBJ FORWARD JOUI (EGGUMENI) UM 4. PASSENGERS USED. 5. ENTRY MUST BE SUPPI ATE SUPPI PERMITTED. A (TAXIS THAT CAI DESIGNATED H AREAS, IN PART PORTION OF A I BE INVALID SHO BASED ON INCO F	AAY BE SET DOWN IN THE CBD (TAKE CBD BEING BE , RUSSEL STREET, LEOPOLD STREET, SYDNEY ROA ECT TO AGREEMENT WITH AFFECTED TAXI ASSOCIA SNEY NO PASSENGERS MAY BE PICKED UP ALONG I TIL REACHING BELLAIR ROAD AND ON THE RETURN S MAY ONLY BE PICKED OR SET DOWN AT DESIGNA OR RANKING ON PRIVATE PROPERTY IS NOT PERM LED TO THE BOARD. 6. WITHOUT HAVING ENTERED D BY SECTION 88(2) (8) OF ACT 22 OF 2000, THE PICK COPY OF SUCH AGREEMENT MUST BE SUPPLIED TO N BE ACCOMODATED IN THE DEMARCATED AREA MA DLDING AREAS. 8. RANK PERMITS OR LETTERS OF A ICULAR MAJORTOWNS AND CITIES AND IN PARTICU ROUTE IS SUBJECT TO THE CONDITION THAT IT HAS JULD IT TRANSPIRE THAT THE ROUTE OR PORTION TO TREECT OR FALSE INFORMATION SUPPLIED TO THE	SENGERS MAY BE PICKED UP IN THE CBD AND ON THE RETURN JOURNEY NO REA STREET, ALICE STREET, SOLDIERS WAY, PINE STREET, WEST STREET, U, UMBILO ROAD, PRAUCOIS AND LIKE) 2. PICKING UP OF PASSENGERS EN TION AS CONTEMPLATED BY SECTION 88(2) (6) OF ACT 22 OF 2000.3. ON WIGGINS ROAD FROM THE CORNER OF WIGGINS AND NEW DUNBAR ROADS JOURNEY NO PASSENGERS MAY BE SET DOWN ON THE SAME STRECH OFROAD. TED TAXI STOPS OR TAXI RANK AND BUS RANK OR BUS STOPS MAY NOT BE ITTED WITHOUT WRITTEN PERMISSION OF THE LANDLORD, A COPY OF WHICH INTO AN AGREEMENT WITH OTHER OPERATORS ON A COMMON ROUTE, AS (ING UP OR SETTING DOWN OF PASSENGERS ON SUCH ROUTE IS NOT THE BOARD. 7. AT RANKS, WHETHER ON STREET OR OFF STREET, ONLY THE VY OCCUPY THE RANK, EXCESS VEHICLES MUST HOLD ELSEWHERE AT UTHORITY WIST BE PRODUCED INRESPECT OF ALL RANKS IN MUNICIPAL LAR INTER-PROVINCIAL DESTINATIONS. 9. THE ALLOCATION OF ANY ROUTE OR BEEN APPROVED AND ALLOCATED IN GOOD FAITH AND THAT SUCH ROUTE WILL THERE OF WILL, OR HAS CAUSED CONFLICT DUE TO IT HAVING BEEN APPROVED BOARD OR AS ARESULT OF AN ERROR. IN SUCH INSTANCE THE OPERATING 0. THE VEHICLE MUST BE COVERED BY MOTOR VEHICLE INSURANCE ASWELL AS
12.6	KZPRERC27186	79 - CHESTERVILLE TO PINETOWN.	
		RVILLE RANK RIGHT INTO SPINE ROAD LEFT INTO N3 FT TO MOODIE STREET, RIGHT TO HILL STREET TAXI	, LEFT INTO M13, RIGHT EDEN ROAD, RIGHT STAPLETON ROAD, LEFT TO OLD RANK AND RETURN.
12.7			OLLEGE. TE ROAD TO N3 TURN TO ST JAMES AVENUE, TURN LEFT TO LINK ROAD TO
	RETURN ROUTE	i:	
	FROM LINK ROA RANK.	D TURN RIGHT TO ST JAMES AVENUE TO N3 TO OLD	DUTCH ROAD, RIGHT TO MARKET ROAD TO SERVICES ROAD TO CHESTERVILLE
12.8	KZPRERC27187	77 - DURBAN TO DURBAN WESTVILLE UNIVERSITY	
	INWARD JOURN	EY.	
	TURN LEFT TO RESIDENTIAL A	JAN SMUTS HIGHWAY OFF-RAMP, TURN RIGHT INTO	URN LEFT TO CANNONGATE ROAD PROCEED TO N3 WESTBOUND HIGHWAY, JAN SMUTS HIGHWAY, TURN LEFT TO FORT FIFTH ROAD VIA ETHEMBENI TINTO JAN SMUTS HIGHWAY, TURN LEFT INTO UNIVERSITY ROAD OFF-RAMP, RSITY OF DURBAN WESTVILLE CAMPUS.
	OUTARD JOURN	IEY:	
	RIGHT INTO FOR HIGHWAY, TURI SOLDIERS WAY VIA PINE STREE	RTY FIFTH ROAD VIA ETHEMBENI RESIDENTIAL AREA N LEFT INTO N3 HIGHWAY ON RAMP, JOIN N3 EASTB(INTO GARDINER STREET, TURN LEFT INTO COMMER	VERISTY ROAD, TURN LEFT AND ON RAMP INTO JAN SMUTS HIGHWAY, TURN AND RETURN ALONG FORTY FIFTH ROAD, TURN RIGHT INTO JAN SMUTS DUND HIGHWAY, OLD DUTCH ROAD, INTO ALICE STREET, TURN RIGHT INTO OLD RCIAL ROAD, TURN RIGHT INTO WALNUT ROAD, TURN RIGHT INTO PINE STREET RIGHT INTO RUSSEL STREET, TURN LEFT INTO LEOPOLD STREET, TURN RIGHT LI TAXI RANK).
12.9	KZPRERC27188	26 - PAVILION TO PINETOWN.	
		I RANK INTO SPINE ROAD TURN LEFT INTO N3, LEFT MOODIE STREET, RIGHT TO HILL STREETND LEFT IN	M13 RIGHT TO EDEN ROAD, RIGHT TO STAPLETON ROAD, LEFT TO OLD MAIN ITO HILL STREET TAXI RANK AND RETURN.
12.10	KZPRERC27188	75 - DURBAN TO WESTVILLE WESTWOOD CENTRE.	
	TURN LEFT TO	JAN SMUTS HIGHWAY OFF-RAMP, TURN RIGHT INTO	NTO WARWICK AVENUE, TURN LEFT INTO CANNONGATE ROAD, PROCEED TO N3, JAN SMUTS HIGHWAY PROCEED TO M13 AND TURN LEFT INTO ESSEX TERRACE, ALE ROAD AND PROCEED ITO NEW WESTWOOD SHOPPING CENTRE AND

1		transport		GAZETTE
2		Department:		
Z		Transport Province of KwaZulu-Natal		REGION: ALL
4	Application Num	nber: APP0100517	•	Gazette Number: LGKZNG32-2022-NOV
1) 3)	Applicant: MM [2) 4)	Applicant Address:
,	ID NO. 62112909		-,	64 COLLEGE ROAD
	Association: PN	IDUNG LUNG DISTAINCE TAATASSOCIATION		7 ASSERTON PLACE, PMBURG KWA ZULU NATAL KWA-ZULU NATAL 3201
5)	Existing Licence ID NO. 57070760	e Holder: DONGWE DONGWE 024087	6)	Existing Licence Holder Address: 64 COLLEGE ROAD 7 ASSERTON NEW SCOTLANDPIETERMARITZBURG 3201
7)	Type of applicat	ion: DECEASED TRANSFER AND NEW OPERATING CONVERSION	8)	Operating Licence Number: 259434
9)	Vehicle Type: M		10)	1 X 15 (SEATED) + 0 (STANDING)
11)	Region: UMGUN			
12.1	2100GG11008Z1	0049563 - PIETERMARITZBURG- JOHANNESBURG		
	RD ONTO N3 NC	ST RANK NO 2 ONTO CHURCH ST, RIGHT INTO WEST ST, RI	ght in [.] Right	TO VICTORIA RD, LEFT INTO CHATTERTON RD, INTO TOWN BUSH INTO SAUER ST, RIGHT INTO BREE ST, LEFT INTO WANDERERS ST
		E: ERS TAXI RANK IN JOHANNESBURG ONTO N3 INTO BHAMBA ST, LEFT INTO PINE ST, TO CHURCH ST RANK NO 2	THA RI	D INTO CHURCH ST, RIGHT INTO OTTO ST, LEFT INTO
12.2	2100GG2100191	0049547 - PIETERMARITZBURG - BERGVILLE (ASSOCIATION	LIMIT: N	/AXIMUM 6 VEHICLES PER DAY)
	OUTBOUND ROU INTO TOWN BUS PIETERMARITZE	SH RD ONTO N3 NORTH BOUND, ONTO R74 TO APPROVED T	HT INTO AXI RAI	O WEST ST, RIGHT INTO VICTORIA RD, LEFT INTO CHATTERTON RD, NK AT BERGVILLE, NO PICK UP AND RETURN TO
	(GREYTOWN RD), INTO CHURCH ST, RIGHT INTO OTTO ST, LEFT INTO PIETE	RMAR	
12.3	2100GG21006S1	0049552 - PIETERMARITZBURG - GREYTOWN (ASSOCIATION	LIMIT:	25 VEHICLES PER DAY)
	OUTBOUND ROU	JTE: FROM DORPSPRUIT TAXI TERMINAL ONTO BHAMBATH.	A RD OI	NTO R33 TO APPROVED TAXI RANK IN GREYTOWN.
		E: FROM APPROVED TAXI RANK IN GREYTOWN ONTO R33 C ST LEFT INTO EAST ST, RIGHT INTO CHURCH ST, INTO BHA		HAMBATHA RD INTO CHURCH ST, LEFT INTO WEST ST LEFT INTO
12.4		0049542 - PIETERMARITZBURG - IXOPO (ASSOCIATION LIMI		
	INTO ALAN PATO INBOUND ROUT RIGHT ONTO ED	ST RANK NO. 3 INTO OLD MARKET ST, INTO HENRIETTA ST, DN ST, LEFT INTO ALEXANDRA RD, ONTO RICHMOND RD ON E: FROM APPROVED TAXI RANK AT IXOPO ONTO R 56 ONTO	ITO R56 RICHN	INTO JABU NDLOVU ST, LEFT INTO CHIEF ALBERT LUTHULI ST, , TO APPROVED TAXI RANK AT IXOPO. IOND RD, INTO ALEXANDRA RD, LEFT INTO CAMPS DRIFT RD, INTO LANGALIBALELE ST, LEFT INTO RETIEF ST LEFT INTO
12.5	2100GG21009Z1	0049540 - PIETERMARITZBURG - KOKSTAD (ASSOCIATION L	IMIT: MA	AXIMUM 15 VEHICLES PER DAY)
		LI ST, INTO ALAN PATON ST, LEFT INTO ALEXANDRA RD, ON		ENRIETTA ST, RIGHT INTO JABU NDLOVU ST, LEFT INTO CHIEF HMOND RD ONTO R56, N2 SOUTH BOUND, TO APPROVED TAXI
	INBOUND ROUT INTO CAMPS DF	E: FROM APPROVED TAXI RANK IN KOKSTAD ONTO N2 NOR		IND, ONTO R 56 ONTO RICHMOND RD, INTO ALEXANDRA RD, LEFT HT INTO WEST ST, LEFT INTO LANGALIBALELE ST, LEFT INTO
12.6	2100GG2100BF1	0049545 - PIETERMARITZBURG - LADYSMITH (ASSOCIATION	LIMIT:	15 VEHICLES PER DAY)
	INTO TOWN BUS	JTE: FROM CHURCH ST RANK NO 1. ONTO CHURCH ST, RIG 5H RD ONTO N3 NORTH BOUND ONTO N11 TO APPROVED T. 5: FROM APPROVED TAXI RANK AT LADYSMITH ONTO N11 (C), INTO CHURCH ST, RIGHT INTO OTTO ST, LEFT INTO PIETT	AXI RAN ONTO N	3 SOUTH BOUND, ONTO OFF RAMP AT BHAMBATHA RD
12.7	2100GG2100BF1	0049546 - PIETERMARITZBURG - ESTCOURT (ASSOCIATION	LIMIT: 1	11 VEHICLES PER DAY)
		JTE: FROM CHURCH ST RANK NO 1. ONTO CHURCH ST, RIG SH RD ONTO N3 NORTH BOUND, OFF RAMP AT ESTCOURT S		O WEST ST, RIGHT INTO VICTORIA RD, LEFT INTO CHATTERTON RD, ONTO R103 TO APPROVED TAXI RANK AT ESTCOURT.
				N3 SOUTH BOUND AT ESCOURT SOUTH ON RAMP, ONTO OFF RAMP T INTO PIETERMARITZ ST, INTO PINE ST TO CHURCH ST RANK NO
12.8	2100GG2100D51	0049551 - PIETERMARITZBURG - MATATIELE (ASSOCIATION	LIMIT: I	MAXIMUM 20 VEHICLES PER DAY)
	RD, INTO RICHM INBOUND ROUT CAMPS DRIFT R	ST RANK NO. 2 ONTO CHURCH ST, LEFT INTO KEAT ST, INT IOND RD, INTO R 56 INTO N2 BACK ONTO R 56 TO APPROVE E: FROM APPROVED TAXI RANK AT MATATIELE ONTO R 56 0	D TAXI ONTO N GHT INT	2 ONTOR 56 INTO RICHMOND RD, INTO ALEXANDRA RD, LEFT INTO O WEST ST, LEFT INTO LANGILEBALELE LEFT INTO OLD MARKET

		transport Department: Transport		GAZETTE LGKZNG32-2022-NOV
	SUM SUM	Province of KwaZulu-Nata	l	REGION: ALL
12.9	2100GG2100E71	0049559 - PIETERMARITZBURG - MOO	NI RIVER (ASSOCIATION LIMIT: MAXIMUN	/ 10 VEHICLES PER DAY)
				RTHBOUND TO APPROVED TAXI RANK AT MOOI RIVER.
	LEFT INTO PIET		FT INTO CHURCH ST, RIGHT INTO WES	BHAMBATHA RD INTO CHURCH ST, RIGHT INTO OTTO ST, T ST, LEFT INTO LANGALIBALELE ST LEFT INTO EAST ST,
12.10	FROM CHURCH RD ONTO N3 NC INBOUND ROUT (GREYTOWN RE	ST RANK NO 1. ONTO CHURCH ST, RI DRTH BOUND ONTO N11 TO APPROVE E: FROM APPROVED TAXI RANK AT N)), INTO CHURCH ST, RIGHT INTO OTT	D TAXI RANK AT NEWCASTLE. EWCASTLE ONTO N11, ONTO N3 SOUTH O ST, LEFT INTO PIETERMARITZ ST, IN	CLES PER DAY) OUTBOUND ROUTE: RIA RD, LEFT INTO CHATTERTON RD, INTO TOWN BUSH H BOUND INTO OFF RAMP AT BHAMBATHA RD TO PINE ST TO CHURCH ST RANK NO 1.
12.11	2100GG2100GG	00049562 - PIETERMARITZBURG – HAF	RRISMITH	
	RD ONTO N3 NO		NK AT HARRISMITH,	RIA RD, LEFT INTO CHATTERTON RD, INTO TOWN BUSH
	(GREYTOWN RE	ED TAXI RANK AT HARRISMITH (NO PIO), INTO CHURCH ST, RIGHT INTO OTT		UTH BOUND ONTO OFF RAMP AT BHAMBATHA RD TO PINE ST TO CHURCH ST RANK NO 1.
12.12		00049564 - CHARTER SERVICE		
		ED TAXI RANK IN PIETERMARITZBURG ENGERS EN ROUTE.	TO POINTS WITHIN THE PROVINCE OF	F KWAZULU-NATAL ONLY. NO PICKING UP OR SETTING
12.13	2100GG2100GG	00049565 - APPLICABLE TO ALL ROUT	ES - NO DROPPING OFF EN ROUTE UNL	LESS SCONDITIONS/RESTRICTIONS
	PASSENGERS N	AAY BE PICKED UP AND/OR SET DOW	N ONLY AT DESIGNATED TAXI RANK OR	TAXI STOP, WHICH SHALL EXCLUDE BUS STOPS.
	ENTRY OR RAN TO THE BOARD	KING ON PRIVATE PROPERTY IS NOT BEFORE ISSUE OPERATING LICENSE	PERMITTED WITHOUT PERMISSION OF	THE LANDLORD, A COPY OF WHICH MUST BE SUPPLIED
		, THE PICKING UP OR SETTING DOWN		N ROUTE, AS CONTEMPLATED BY SECTION 88 (2) (B) OF NOT PERMITTED. A COPY OF SUCH AGREEMENT MUST
		ETHER ON -STREET OR OFF-STREET, VEHICLES MUST HOLD ELSEWHERE A		MODATED IN THE DEMARCATED AREA MAY OCCUPY THE
	TOWNS AND CI	TIES.		KS IN MUNICIPAL ARREARS, IN PARTICULAR MAJOR
	GOOD FAITH AN CONFLICT DUE	ND THAT SUCH ROUTE WILL BE INVALI TO IT HAVING BEEN APPROVED BASE	ID SHOULD IT TRANSPIRE THAT THE RO	N THAT IT HAS BEEN APPROVED AND ALLOCATED IN DUTE OR PORTION THEREOF WILL, OR HAS CAUSED TION SUPPLIED TO THE BOARD OR AS A RESULT OF AN FOR CORRECTION.
	THE VEHICLE M	UST BE COVERED BY MOTOR VEHICL	E INSURANCE AS WELL AS PERSONAL	LIABILITY INSURANCE.
12.14	-	10049538 - PIETERMARITZBURG - POR	T SHEPSTONE (ASSOCIATION LIMIT: M/	AXIMUM 8 VEHICLES PER DAY)
	INTO ALAN PAT SHEPSTONE, N	ST RANK NO. 3 INTO OLD MARKET ST ON ST ONTO N3, ONTO N2 SOUTH BO O PICK UP AND RETURN TO PIETERM	UND, TAKE OFF RAMP AT ORIBI TOLL P ARITZBURG EMPTY.	U NDLOVU ST, LEFT INTO CHIEF ALBERT LUTHULI ST, LAZA ONTO MAIN RD TO APPROVED TAXI RANK IN PORT NN RD TO N2 NORTH BOUND AT ORIBI TOLL PLAZA, ONTO
	N3, TAKE OFF R BOSHOFF ST RI	AMP AT BHAMBATHA RD (OLD GREYT	OWN RD), INTO CHURCH ST, RIGHT INT ITTO ST, LEFT INTO PIETERMARITZ ST,	TO EAST ST, LEFT INTO PIETERMARITZ ST LEFT INTO LEFT INTO PINE ST, LEFT INTO CHURCH ST, RIGHT INTO
12.15	2100GG2100I910	0049543 - PIETERMARITZBURG - RICHI	MOND (ASSOCIATION LIMIT: MAXIMUM	18 VEHICLES PER DAY)
	INTO ALAN PAT INBOUND ROUT RIGHT ONTO EL CHURCH ST TO	ST RANK NO. 3 INTO OLD MARKET ST ON ST, LEFT INTO ALEXANDRA RD, OD E: FROM APPROVED TAXI RANK AT R DENDALE RD, RIGHT INTO CHURCH ST CHURCH ST RANK NO 3.	VTO RICHMOND RD ONTO R56, TO APPI ICHMOND ONTO R 56 ONTO RICHMOND T, RIGHT INTO WEST ST, LEFT INTO LAN) RD, INTO ALEXANDRA RD, LEFT INTO CAMPS DRIFT RD, IGALIBALELE ST, LEFT INTO RETIEF ST LEFT INTO
12.16	2100GG2100LP1	0049550 - PIETERMARITZBURG - UND	ERBERG VIA BULWER (ASSOCIATION LI	IMIT: MAXIMUM 12 VEHICLES PER DAY)
			D 1 ONTO CHURCH ST, LEFT ONTO KEA NTINUE ON R617 TO APPROVED TAXI R	T ST, INTO EDENDALE RD INTO MR 7, LEFT INTO R 617 ANK IN UNDERBURG.
	BULWER TAXI F	E: FROM APPROVED TAXI RANK IN UN RANK, PROCEED ALONG R 617, LEFT IN ST, LEFT INTO PINE ST TO CHURCH S	NTO MR7 INTO EDENDALE RD, RIGHT IN	TAXI RANK AT BULWER. NO DROP OFF, ONLY PICK UP AT ITO CHURCH ST, LEFT INTO EAST ST, LEFT INTO
12.17	2100GG22065P1	0049537 - PIETERMARITZBURG - HAM	MERSDALE (ASSOCIATION LIMIT: MAXIN	MUM 15 VEHICLES PER DAY)
	INTO ALAN PAT INBOUND ROUT GREYTOWN RD OTTO ST, LEFT	ST RANK NO. 3 INTO OLD MARKET ST ON ST ONTO N3, TAKE OFF RAMP AT (E: FROM APPROVED TAXI RANK AT H.), INTO CHURCH ST, RIGHT INTO EAST	CATO RIDGE RIGHT ONTO P385 TO APP AMMERSDALE DIRECTLY ONTO P 385 C T ST, LEFT INTO PIETERMARITZ ST LEF	U NDLOVU ST, LEFT INTO CHIEF ALBERT LUTHULI ST, PROVED TAXI RANK AT HAMMERSDALE. INTO NS TAKE OFF RAMP AT BHAMBATHA RD (OLD T INTO BOSHOFF ST RIGHT INTO CHURCH ST, RIGHT INTO INTO WEST ST, LEFT INTO LANGALIBALELE ST, INTO OLD

		transport		GAZETTE
22		Department:		
		Transport		REGION: ALL
	Salah Salah	Province of KwaZulu-Natal		REGION: ALL
12.18	2100GG22068T0	0049557 - PIETERMARITZBURG - NEW H	HANOVER (ASSOCIATION LIMIT: MAXIMUM 10 VEH	HICLES PER DAY)
			IA RD ONTO R33 TO APPROVED TAXI RANK AT NI	EW HANOVER, NO PICK UP OF PASSENGERS
			W HANOVER NO PICK UP PASSENGERS ONTO R3 FT INTO EAST ST, RIGHT INTO CHURCH ST, INTO	
12.19	2100GG2207KA1	0049555 - PIETERMARITZBURG - KRAN	ISKOP (ASSOCIATION LIMIT: MAXIMUM 10 VEHICL	LES PER DAY)
	OUTBOUND ROU	UTE: FROM DORPSPRUIT TAXI TERMIN	AL ONTO BHAMBATHA RD ONTO R33 ONTO R74	TO APPROVED TAXI RANK IN KRANSKOP.
			ANSKOP ONTO R74 ONTO R33 ONTO BHAMBATH. GHT INTO CHURCH ST, INTO BHAMBATHA RD TO	
12.20	2100GG2207XJ1	0049536 - PIETERMARITZBURG - EMPA	NGENI (ASSOCIATION RESTRICTION: MAXIMUM 6	S VEHICLES PER DAY)
			TO OLD MARKET ST, INTO HENRIETTA ST, RIGHT ONTO N2 TAKE OFF RAMP AT MAIN RD (R34) EMF	
	RD (OLD GREYT RIGHT INTO OT	OWN RD), INTO CHURCH ST, RIGHT IN	IPANGENI DIRECTLY ONTO MAIN RD (R34) ONTO TO EAST ST, LEFT INTO PIETERMARITZ ST LEFT EFT INTO PINE ST LEFT INTO CHURCH ST, RIGHT	INTO BOSHOFF ST RIGHT INTO CHURCH ST,
12.21	2100GG2209WC	10049539 - PIETERMARITZBURG - ISIPII	NGO (ASSOCIATION LIMIT: MAXIMUM 10 VEHICLE	PER DAY)
	INTO ALAN PATO INBOUND ROUT BHAMBATHA RE INTO CHURCH S LANGALIBALELE	ST RANK NO. 3 INTO OLD MARKET ST, ON ST ONTO N3, ONTO N2 SOUTH BOU E: FROM APPROVED TAXI RANK AT ISII (OLD GREYTOWN RD), INTO CHURCH ST, RIGHT INTO OTTO ST, LEFT INTO PI E ST, INTO OLD MARKET TO CHURCH S		O APPROVED TAXI RANK AT ISIPINGO. RTH BOUND, ONTO N3, TAKE OFF RAMP AT RITZ ST INTO LEFT INTO BOSHOFF ST RIGHT
12.22		0049560 - PIETERMARITZBURG –UMTAT	ΓA	
	OUTBOUND ROU			
			INTO HENRIETTA ST, RIGHT INTO JABU NDLOVU TO RICHMOND RD ONTO R56, N2 SOUTH BOUND	
	INBOUND ROUT	E:		
	RD, RIGHT ONTO		ORTH BOUND, ONTO R56 ONTO RICHMOND RD, IN I ST, RIGHT INTO WEST ST, LEFT INTO LANGALIB	
12.23	2100GG3100LL1	0049541 - PIETERMARITZBURG - UMZIN	MKHULU (ASSOCIATION LIMIT: MAXIMUM 8 VEHIC	LES PER DAY)
	INTO ALAN PATO INBOUND ROUT RD, RIGHT ONTO	ST RANK NO. 3 INTO OLD MARKET ST, ON ST, LEFT INTO ALEXANDRA RD, ON E: FROM APPROVED TAXI RANK AT UN	INTO HENRIETTA ST, RIGHT INTO JABU NDLOVU TO RICHMOND RD ONTO R56, TO APPROVED TAX IZIMKHULU ONTO R 56 ONTO RICHMOND RD, INT I ST, RIGHT INTO WEST ST, LEFT INTO LANGALIB	XI RANK AT UMZIMKHULU. O ALEXANDRA RD, LEFT INTO CAMPS DRIFT
12.24	22068T22068T00	0049533 - PIETERMARITZBURG TO DUR	BAN	
	INTO ALAN PATO ALTERNATIVE C INTO CHIEF ALB RANK ON OLD M INBOUND ROUT ST, RIGHT INTO	ON ST ONTO N3, INTO OLD DUTCH RD, DUTBOUND ROUTE: FROM CHURCH ST IERT LUTHULI ST, INTO ALAN PATON S' MAIN RD IN PINETOWN, NO PICKING UP E: FROM ALICE STREET RANK DURBAN EAST ST, LEFT INTO PIETERMARITZ S'	INTO HENRIETTA ST, RIGHT INTO JABU NDLOVU TO ALICE ST RANK DBN. RANK NO. 3 INTO OLD MARKET ST, INTO HENRIE T ONTO N3, ONTO M13, INTO OLD MAIN RD PINET , FOLLOW OLD MAIN RD ONTO N3, INTO OLD DUJ N DIRECTLY ONTO N3 TAKE OFF RAMP AT BHAME T LEFT INTO BOSHOFF ST RIGHT INTO CHURCH 3 JRCH ST, RIGHT INTO WEST ST, LEFT INTO LANG	ETTA ST, RIGHT INTO JABU NDLOVU ST, LEFT TOWN, DROP OFF PASSENGERS AT APPROVED TCH RD INTO ALICE STREET RANK DURBAN. 3ATHA RD (OLD GREYTOWN RD), INTO CHURCH ST, RIGHT INTO OTTO ST, LEFT INTO
12.25	K2NPR32000882	OL98873 - FROM PIETERMARITZBURG	TO HOWICK:	
	THEN LEFT INTO AND TURN LEFT LEFT INTO MOR UNDERBERG AN TOWARDS THE	D CHURCH STREET, THEN LEFT BEFOF INTO R617 UNDERBERG THEN RIGHT LING STREET THEN RIGHT INTO THE H UD PROCEED ALONG TOWARDS MIDMA LEFT IN ORDER TO JOIN MAIN ROAD TI	MBEZI BASEMENT TURN LEFT INTO PIETERMARI RE CHOTA MOTALA BRIDGE TO JOIN N3 FREEWA' INTO ZEEDERBERG ROAD BECOMING MAIN ROA IOWICK TAXI RANK. ALTERNATIVE ROUTE: ALO RA DAM. TURN LEFT INTO R103 MIDMAR THEN RI HEN LEFT INTO MORLING STREET AND RIGHT IN TE. NO LOADING OF PASSENGERS ON THE RETI	Y HARRISMITH DIRECTION. PROCEED ALONG D IN HOWICK. PROCEED AND THEN TURN NG N3 FREEWAY PASS THE TURN R617 GHT INTO R03 HOWICK AND PROCEED TO THE HOWICK TAXI RANK. THERE SHALL BE

	transport Department: Transport Province of KwaZulu-Natal		GAZETTE LGKZNG32-2022-NOV REGION: ALL
1)	Application Number: APP0131501	2)	Gazette Number: LGKZNG32-2022-NOV
3)	Applicant: BS ZWANE ID NO. 6312175588089 Association: MAHLABATHINI-ULUNDI TRANS. ASSOCIATION	4)	Applicant Address: P O BOX 430 MAHLABATHINI 3865
5)	Existing Licence Holder: NOT APPLICABLE ID NO. NOT APPLICABLE	6)	Existing Licence Holder Address: NOT APPLICABLE
7)	Type of application: ADD AUTHORISATIONS/ROUTES	8)	Operating Licence Number: LGKZN0803001252
9)	Vehicle Type: MINIBUS	10)	1 X 15 (SEATED) + 0 (STANDING)
11)	Region: ZULULAND		
12.1	2206YH11008Z10051912 - ULUNDI TO JOHANNESBURG FROM ULUNDI PLAZA TAXI RANK JOIN PRINCESS MAGOGO ROAD AND		
	PASSING VOLKRUST AND JOIN N3 NORTH ADD TURN LEFT INTO VOSL EAST TURNING INTO RISSIK STREET PROCEED AND TURN RIGHT INT TAXI RANK, OFF-LOAD AND LOAD. RETURN TO ULUNDI PLAZA TAXI R	OORUS TAXI	RANK, OFFLOAD AND REJOIN N3 NORTH. JOIN M1 NORTH INTO M2 STREET AND TURN LEFT INTO WANDERERS STREET, PARK CITY

	transport Department: Transport Province of KwaZulu-Natal		GAZETTE LGKZNG32-2022-NOV REGION: ALL
1)	Application Number: APP0131707	2)	Gazette Number: LGKZNG32-2022-NOV
3)	Applicant: KJ NGCOBO ID NO. 6102055807083 Association: MAHLABATHINI-ULUNDI TRANS. ASSOCIATION	4)	Applicant Address: P O BOX 513 MAHLABATHINI 3865
5)	Existing Licence Holder: NOT APPLICABLE ID NO. NOT APPLICABLE	6)	Existing Licence Holder Address: NOT APPLICABLE
7)	Type of application: ADD AUTHORISATIONS/ROUTES	8)	Operating Licence Number: LGKZN0803000939
9)	Vehicle Type: MINIBUS	10)	1 X 15 (SEATED) + 0 (STANDING)
11)	Region: ZULULAND		
12.1	2206YH21004R10051909 - ULUNDI TO DURBAN FROM ULUNDI PLAZA TAXI RANK JOIN PRINCESS MAGOGO ROAD AND STRAIGHT INTO N3. PROCEED ALONG N3 UNTIL DURBAN, TURN LEFT II TURN RIGHT INTO OSBORNE TAXI RANK (DURBAN STATION) OFF-LOAL ARGYLE STREET (M4) NORTH COAST, TURN LEFT INTO UMHLANGA RIL BALLITO JUNCTION. RETURN TO ULUNDI PLAZA TAXI RANK USING THE	NTO ALICE S AND LOAD, DGE INTO N2	TREET AND OFF-LOAD, TURN RIGHT UMNGENI ROAD (P102) AND PROCEED WITH STAMFORT HILL ROAD AND TURN RIGHT INTO NORTH OR PROCEED WITH MA NORTH AND JOIN N2 NORTH AT
12.2	2206YH22076110051908 - ULUNDI TO NONGOMA FROM ULUNDI PLAZA TAXI RANK JOIN PRINCESS MAGOGO ROAD AND TO NONGOMA, OFF-LOAD AND LOAD. RETURN TO ULUNDI PLAZA TAXI		
12.3	2206YH2207J510051907 - ULUNDI TO VRYHEID FROM ULUNDI PLAZA TAXI RANK JOIN PRINCESS MAGOGO ROAD AND PROCEED ALONG THE ROAD INTO VRYHEID AND JOIN CHURCH STREE STRETCH CRESCENT STREET DIRECT TO THE RAILWAY STATION TAXI	T INTO VRYI	HEID PLAZA TAXI RANK, OFF-LOAD AND LOAD. PROCEED TO

		transport Department: Transport Province of KwaZulu-Natal		GAZETTE LGKZNG32-2022-NOV REGION: ALL
1)	Application Nun	iber: APP0136658	2)	Gazette Number: LGKZNG32-2022-NOV
3)	Applicant: IBM 2 ID NO. 76082860 Association: NC	36085	4)	Applicant Address: P O BOX 2498 TUGELA FERRY 3010
5)	Existing Licence ID NO. NOT APP	e Holder: NOT APPLICABLE LICABLE	6)	Existing Licence Holder Address: NOT APPLICABLE
7)	Type of applicat	ion: NEW OPERATING LICENCE	8)	Operating Licence Number: NOTAVAILABLE
9)	Vehicle Type: M	INIBUS	10)	1 X 15 (SEATED) + 0 (STANDING)
11)	Region: UMGUN	IGUNDLOVU		
12.1	NGOME TRIBAL BY 06:00 IN THE PICK UP OF 12 C STRAIGHT WHIC TAKE RIGHT TO SERGEANT AND PASS THE ROBC PRIMARY SCHO STOP SIGN AT D GREYTOWN PRI	HILDREN AT THE ZONDI GATE AND GO PASS THE UMHL H LEADS ME TO A T-JUNCTION AND TURN RIGHT TO JO JOIN DURBAN STREET THEN AT THE FIRST ROBOT I TU DROP OFF 7 CHILDREN THEN FROM INDLOVANNAPRIM DT AND DRIVE STRAIGHT AND THEN TURN LEFT TO MOC DL AND DROP OFF 3 CHILDREN FROM THERE I DRIVE TO URBAN STREET AND TAKE RIGHT OF DURBAN STREET	ABUTHENI IN R33 KEA ^T RN LEFT WH ARY I DRIVE DI RIVER RC D THE STOF AND FIRST	RITY AND TAKE LEFT TO JOIN THE ROAD NAMED L2044, MAKE A RIVER AT MCHUNU GATE, I PICK UP 3 CHILDREN, I DRIVE TES DRIFT TO GREYTOWN, WHEN I REACH GREYTOWN FROM R33 I HICH LEADS ME TO A STOP SIGN AND TURN RIGHT TO JOIN E TO THE CIRCLE AND TURN LEFT TO JOIN DURBAN STREET AND MAD, AT MOOI RIVER ROAD TURN LEFT TO JOIN G752 CORD WALL SIGN AND TURN RIGHT TO MOOI RIVER ROAD AND GO BACK TO LEFT AND TURN LEFT TO JOIN YORK STREET AND GO STRAIGH TO JRR AND THAT IS THE LAST LOAD, GO BACK THE SAME ROUTE

	transport Department: Transport Province of KwaZulu-Natal		GAZETTE LGKZNG32-2022-NOV REGION: ALL
1)	Application Number: APP0140014	2)	Gazette Number: LGKZNG32-2022-NOV
3)	Applicant: SA ZWANE ID NO. 6604045561084 Association: MONDLO & DISTRICT TAXI OWNERS ASSOCIATION	4)	Applicant Address: PO BOX 512 EMONDLO
5)	Existing Licence Holder: NOT APPLICABLE ID NO. NOT APPLICABLE	6)	3105 Existing Licence Holder Address: NOT APPLICABLE
7)	Type of application: ADD AUTHORISATIONS/ROUTES	8)	Operating Licence Number: LGKZN0803000961
9) 11)	Vehicle Type: MINIBUS Region: ZULULAND	10)	1 X 15 (SEATED) + 0 (STANDING)
12.1	KZPRERC2836573 - MONDLO TO JOHANNESBURG – (AMENDED ROUTE) FROM MONDLO TAXI RANK SITUATED AT STAND 969 MGOZI STREET, TI MONDLO POLICE STATION, PROCEED TO P411 AND PROCEED TO GRAC RIGHT TO N11, PROCEED TO AMAJUBA PASS, PASS CHARLESTOWN, PA PASS STANDERTON, PROCEED WITH R23 TO GREYLINGSTAD, PROCEEI HEIDELBERG, PASS VOSLOORUS, PROCEED TO M2, TURN TO COMMISS STREET AND PROCEED TO PARK CITY TAXI RANK. (OFFLOAD PASSENG	E AND TUR SS VOLKRU D AND PASS NONER STR	N RIGHT TO P54 TO BLOOD RIVER, JOIN R34 PASS UTRECHT, TURN IST, TURN RIGHT TO R23, TO PERDEKOP, PASS PLATRAND AND BALFOUR, PROCEED AND TURN RIGHT TO JOIN N3 IN EET, JEPPE STREET, RISSIK STREET, ELOFF STREET, DE VILLIERS

		transport Department: Transport Province of KwaZulu-Natal		GAZETTE LGKZNG32-2022-NOV REGION: ALL
1)	Application Nun	nber: APP0144421	2)	Gazette Number: LGKZNG32-2022-NOV
3)	Applicant: DN N ID NO. 74111061 Association: LIN		4)	Applicant Address: 72 GUAVARICH CLOSE,WESTRICH NEWLANDS WEST KWA-ZULU NATAL 4037
5)	Existing Licence ID NO. NOT APF	e Holder: NOT APPLICABLE PLICABLE	6)	Existing Licence Holder Address: NOT APPLICABLE
7)	Type of applicat	tion: NEW OPERATING LICENCE	8)	Operating Licence Number: LGKZN1403001268
9)	Vehicle Type: M	INIBUS	10)	1 X 15 (SEATED) + 0 (STANDING)
11)	Region: GREAT	ER NORTH		
12.1	N.B. ALL THE RC FORWARD ROU INANDA ROAD (I UMGENI ROAD,	M21), INTO INANDA HIGHWAY, BACK INTO INAND INTO SOLDIERS WAY, RIGHT INTO FIELD STREE	A ROAD (M21) INTO T AND PROCEED TO	S. A, B OR C. SEA COW LAKE ROAD, RIGHT INTO NORTH COAST ROAD, INTO D SOLDIERS WAY TAXI RANK, OR ALONG FIELD STREET, LEFT INTO EDING TO WARWICK AVENUE/CANONGATE ROAD TAXI RANK.
12.2	ALTERNATIVELY FROM SOLDIER INTO THE N3, W	S WAY TAXI RANK, RIGHT INTO FIELD STREET, L	P TO THE N2, ALON	9 STREET, ALONG LEOPOLD STREET, INTO CANNONGATE ROAD, G THE N2, LEFT INTO INANDA ROAD OFF RAMP, LEFT INTO INANDA IOUTES.
12.3	INANDA ROAD (I UMGENI ROAD(I INTO STANGER PROCEED TO SO	R102), LEFT INTO ARGYLE ROAD, RIGHT INTO BR STREET, LEFT INTO ORDNANCE ROAD, LEFT INT	RICKHILL ROAD, INT) SEA COW LAKE ROAD, RIGHT INTO NORTH COAST ROAD, INTO O POINT, INTO POINT ROAD, RIGHT INTO BAY TERRACE, RIGHT RIGHT INTO QUEEN STREET, RIGHT INTO FIELD STREET, AND INTO WARWICK AVENUE, LEFT INTO ETNA LANE AND PROCEED TO

		transport Department:		GAZETTE
		Transport Province of KwaZulu-Natal		REGION: ALL
12.4	FORWARD ROU FROM AN INFOR INTO STREET N NO.106583, RIG	0049182 - LINDELANI TO DURBAN ITE A RMAL RANK (KWANDLANZI) ON NEW ROA O.106604), RIGHT INTO STREET NO.1064 HT INTO INGCEBO DRIVE, LEFT INTO NEV	87, ALONG STREET NO.106487, TURN RIGHT IN	ELA STREET, ALONG KHANGELA STREET, RIGHT
	INTO AN UNNAM RETURN ALONO TURN RIGHT IN	MED ROAD TO THE QUARRY, ALONG THIS G THE SAME ROUTE TO NEWLANDS EXPI TO NEWLANDS EXPRESS WAY, LEFT INT	S ROAD PASSING THE ROAD TO EMOLWENI C RESS WAY, TURN RIGHT INTO NEWLANDS EX	ITO NEWLANDS EXPRESS WAY, TURN RIGHT EMETERY, CONTINUE UNTIL THE QUARRY AND PRESS WAY, TURN RIGHT INTO DUKUZA ROAD, REET, RIGHT INTO NEWLANDS EXPRESS WAY, D INANDA ROAD (M21).
	STREET, INTO \ 106583, RIGHT I INTO NEWLAND ROAD (21).	/XAMU AVENUE, RIGHT INTO STREET NO NTO INGCEBO DRIVE, LEFT INTO NEWLA	0 106487, ALONG STREET NO 106487, TURN RI NDS EXPRESS WAY, RIGHT INTO KHANGELA L DRIVE, LEFT INTO HILLDALE DRIVE, RIGHT	
	ALTERNATE RO		JVE STANTING POINTS.	
	1.4. FORWARD INANDA ROAD (UMGENI ROAD	ROUTE M21), INTO INANDA HIGHWAY, BACK INT(OR FIELD STREET, LEFT INTO LEOPOLD STRE	ROAD, RIGHT INTO NORTH COAST ROAD, INTO SET, RIGHT INTO WARWICK AVENUE, LEFT INTO
	(M19), ALONG N EASTBOUND, A	M21), INTO INANDA HIGHWAY, BACK INT(119, RIGHT INTO ALPINE ROAD (M10), INT LONG THE N3, INTO COMMERCIAL RAO, I	O BRICKFIELD ROAD, RIGHT INTO RANDLES F LEFT INTO FIELD STREET, AND PROCEED TO	MP TO THE N2, LEFT INTO NEW UMGENI ROAD NOAD, LEFT INTO AN ON RAMP TO THE N3, SOLDIERS WAY TAXI RANK, OR ALONG FIELD EED TO WARWICK AVENUE/CANONGATE ROAD
	OFF-RAMP, ALC INTO LEOPOLD RANK.	21), INTO INANDA HIGHWAY, BACK INTO DNG THE N3, INTO COMMERCIAL ROAD, L	E, LEFT INTO ETNA LANE AND PROCEED TO W	OLDIERS WAY, OR ALONG FIELD STREET, LEFT
	FORWARD ROU INANDA ROAD (UMGENI ROAD,	ITE 1A M21), INTO INANDA HIGHWAY, BACK INT(INTO SOLDIERS WAY, RIGHT INTO FIELD	D INANDA ROAD (M21) INTO SEA COW LAKE R STREET AND PROCEED TO SOLDIERS WAY T	OAD, RIGHT INTO NORTH COAST ROAD, INTO TAXI RANK, OR ALONG FIELD STREET, LEFT INTO K AVENUE/CANONGATE ROAD TAXI RANK. A, B
	(M19), ALONG N EASTBOUND, A	M21) INTO INANDA HIGHWAY, BACK INTO 119, RIGHT INTO ALPINE ROAD (M10), INT LONG THE N5, INTO COMMERCIAL ROAD NTO LEOPOLD STREET, RIGHT INTO WA IK.	O BRICKFIELAD ROAD, RIGHT INTO RANDLES , LEFT INTO FIELD STREET AND PROCEED TO	MP TO THE N2, LEFT INTO NEW UMGENI ROAD S ROAD, LEFT INTO AN ON-RAMPT O THE N3, SOLDIERS WAY TAXI RANK, OR ALONG FIELD SEEDING TO WARWICK AVENUE/CANONGATE
	N3 OFF-RAMP,	ALONG THE N3, INTO COMMERCIAL ROA	D, LEFT INTO FIELD STREET AND PROCEED TO	MP TO THE N2, ALONG THE N2, LEFT INTO THE O SOLDIERS WAY, OR. ALONG FIELD STREET, TO WARWICK AVENUE/ CANONGATE ROAD TAXI
12.5		00049193 - LINDELANI TO UMHLANGA RO		
	MPANGELE RO/ INTO R102, LEF	AD, LEFT INTO MALANDELA ROAD, ALON T INTO RINALDO ROAD, LEFT INTO UMHL	ANGA ROCKS DRIVE, ALONG UMHLANGA ROC	S WAY, LEFT INTO MPANGELE ROAD, ALONG MP TO KWAMASHU HIGHWAY (M2S), ALONG M25 CKS DRIVE (M12), INTO LIGHTHOUSE ROAD, LEFT ETURN ALONG THE SAME ROUTE IN REVERSE
	INTO M41, ALON DRIVE, TURN RI AND RETURN A	NG M41, LEFT INTO UMHLANGA ROCKS D IGHT INTO LIGHTHOUSE ROAD, LEFT INT LONG THE SAME ROUTE IN REVERSE.		
12.6		00049172 - LINDELANI TO KWAMASHU ST		
	MPANGELE RO			NEWLANDS EXPRESS WAY, LEFT INTO MASHU MAIN / MALANDELA ROAD TAXI RANK AT
12.7		00049180 - LINDELANI TO PINETOWN.		
	ROAD (M19), AL ESCOM ROAD,	ONG M19,, TURN RIGHT INTO BLAIR ATH	OLL ROAD (M32), INTO SHEPSTONE ROAD (M3	IE ON-RAMP TO THE N2, RIGHT INTO UMGENI 32), OR LEFT INTO CHELSEA AVENUE. LEFT INTO 1 ROAD, RIGHT INTO HILL STREET AND PROCEED
	INTO MALCOLM		KYALAMI ROAD, RIGHT INTO HILLCLIMB ROA	DER ROAD, LEFT INTO ALBERT STREET, RIGHT D, LEFT INTO TRAFFORD ROAD, RIGHT INTO
12.8		00049195 - DURBAN CBD TO LINDELANI		
		LAKE ROAD, INTO INANDA ROAD (21), AL		OAD (R102), INTO NORTH COAST ROAD, LEFT AND CONTINUE AS PER THE RETURN ROUTES IN

*	1		
M	A CANN	transport	GAZETTE
- Sh		Department: Transport	LGKZNG32-2022-NOV
	State - State	Province of KwaZulu-Nata	REGION: ALL
12.9	2206MK21004B0	0049178 - LINDELANI TO DURBAN.	
-	1.1 FROM AN IN	FORMAL RANK (KWANDLANZI), LINDEI	ANI ON NEW ROAD, ALONG NEW ROAD, LEFT INTO VXAMU AVENUE, OR, (RIGHT INTO DUKUZA
	STREET NO.106	583, RIGHT INTO INGCEBO DRIVE, LEF INTO NEWLANDS EXPRESS WAY, LEF	STREET NO.106487, ALONG STREET NO.106487, TURN RIGHT INTO STREET NO.106585, INTO T INTO NEWLANDS EXPRESS WAY, RIGHT INTO KHANGELA STREET, ALONG KHANGELA T INTO CASTLEHILL DRIVE, LEFT INTO HILLDALE DRIVE, RIGHT INTO BRIARDALE DRIVE, RIGHT
	INTO AN UNNAM RETURN ALONG TURN RIGHT IN	IED ROAD TO THE QUARRY, ALONG T THE SAME ROUTE TO NEWLANDS EX TO NEWLANDS EXPRESS WAY, LEFT I	LANI ON NEW ROAD, ALONG NEW ROAD, LEFT INTO NEWLANDS EXPRESS WAY, TURN RIGHT HIS ROAD PASSING THE ROAD TO EMOLWENI CEMETRY, CONTINUE UNTIL THE QUARRY AND PRESS WAY, TURN RIGHT INTO NEWLANDS EXPRESS WAY, TURN RIGHT INTO DUKUZA ROAD, VTO KHANGELA STREET, ALONG KHANGELA STREET, RIGHT INTO NEWLANDS EXPRESS WAY, PRIVE, RIGHT INTO BRIARDALE DRIVE, RIGHT INTO INANDA ROAD (M21).
	VXAMU AVENUE INTO INGCEBO	E, RIGHT INTO STREET NO.106487. ALC DRIVE, LEFT INTO NEWLANDS EXPRE	EET LINDELANI NEAR NEWLANDS EXPRESS WAY (DIRT ROAD), ALONG DUKUZA STREET, INTO ING STREET NO. 106487, TURN RIGHT INTO STREET NO. 106588, INTO STREET NO. 106588, RIGHT SS WAY, RIGHT INTO KHANGELA STREET, ALONG KHANGELA STREET, RIGHT INTO NEWLANDS NTO HILLDALE DRIVE, RIGHT INTO BRIARDALE DRIVE, RIGHT INTO INANDA ROAD (M21).
	N.B. ALL THE R	OUTES BELOW ORIGINATE FROM THE	ABOVE STARTING POINTS.
	RIGHT INTO NO TO SOLDIERS W	RTH COAST ROAD, INTO UMGENI ROA	DAD (M21), INTO INANDA HIGHWAY, BACK INTO INANDA ROAD (M21), INTO SEA COW LAKE ROAD, D (R102), INTO SOLDIERS WAY, RIGHT INTO PINE STREET INTO FIELD STREET AND PROCEED FT INTO LEOPOLD STREET, RIGHT INTO WARWICK AVENUE, LEFT INTO ETNA LANE IAD TAXI RANK.
			Y, BACK INTO INANDA ROAD (M21), RIGHT INTO AN ON-RAMP TO THE N2, LEFT INTO NEW E ROAD (M10), INTO BRICKFIELD ROAD, RIGHT INTO RANDLES ROAD, LEFT INTO AN ON-RAMP.
12.10	2206MK2206M10	00049179 - LINDELANI TO POINT	
	INTO UMGENI R STREET, LEFT II SOLDIERS WAY	OAD, LEFT INTO ARGYLE ROAD, RIGH NTO ORDINANCE ROAD, LEFT INTO SC	ACK INTO INANDA ROAD (M21), INTO SEA COW LAKE ROAD, RIGHT ITNO NORTH COAST ROAD, T INTO BRICKHILL ROAD, INTO POINT ROAD, RIGHT INTO BAY TERRACE, RIGHT INTO STANGER OLDIERS WAY, RIGHT INTO QUEEN STREET, RIGHT INTO FIELD STREET, AND PROCEED TO STREET, RIGHT INTO WARWICK AVENUE, LEFT INTO ETNA LANE AND PROCEED TO WARWICK
12.11	2206MK2206S90	0049181 - LINDELANI TO KWAMASHU	STATION -TOWN CENTRE.
	INTO MALANDE	DUTES DETAILED ABOVE WITHIN LIND LA ROAD AND PROCEED ALONG MALA TURN ALONG THE SAME ROUTE IN RI	ELANI AREA (A, B OR C), INTO NEWLANDS EXPRESS WAY, LEFT INTO MPANGELE ROAD, LEFT NDELA ROAD TO KWAMASHU MAIN / MALANDELA ROAD TAXI RANK AT THE TOWN CENTRE EVERSE.
12.12	2206MK2206U80	0049183 - LINDELANI TO UMHLANGA F	IOCKS
	LEFT INTO MAL/	ANDELA ROAD, ALONG MALANDELA R	'E, INTO NEWLANDE EXPRESS WAY, LEFT INTO MPANGELE ROAD, ALONG MPANGELE ROAD, OAD, RIGHT INTO THE ON-RAMP TO KWAMASHU HIGHWAY (M25), ALONG M25 INTO R102, LEFT DRIVE (M12), INTO LIGHTHOUSE ROAD TO AN APPROVED TAXI RANK ON TANAGER WAY.
	ALTERNATIVE F	OUTE.	
	RIGHT ITNO M4 ⁻ ROCKS DRIVE,	1, ALONG M41, LEFT INTO UMHLANGA	N-RAMP TO THE NATIONAL ROUTE (N2), ALONG THE N2, LEFT INTO THE OFF-RAMP TO M41, ROCKS DRIVE OFF-RAMP, TURN LEFT INTO UMHLANGA ROCKS DRIVE, ALONG UMHLANGA , LEFT INTO TANAGER WAY AND PROCEED TO THE END POINT ON TANAGER WAY DIRECT AND
12.13	3. LINDELANI TO FROM LINDELAN ITHENDELE DRI	VE, LEFT INTO NTUZUMA ACCESS RO	ONG DUKUZA STREET, INTO VXAMU DRIVE, RIGHT INTO IHOLBHE DRIVE, RIGHT INTO AD, INTO INDUSTRIAL PARK ROAD, LEFT ONTO PHOENIX HIGHWAY, RIGHT INTO PARTHENON K DIRECT AND RETURN ALONG THE SAME ROUTE IN REVERSE.
12.14	21004R2206MK0	0049186 - DURBAN METRO TO LINDEL	ANI
		LINDELANI FROM CANONGATE ROAD	
	UMGENI ROAD, NEWLANDS WE	INTO NORTH COAST ROAD, LEFT INTO	JE, RIGHT INTO ALICE STREET, LEFT INTO ALBERT STREET, INTO UMGENI ROAD, ALONG O SEA COW LAKE ROAD, INTO INANDA ROAD (M21), INTO INANDA HIGHWAY, LEFT INTO IRIVE, RIGHT INTO CASTLEHILL DRIVE, LEFT INTO NEWLANDS EXPRESS WAY AND PROCEED TO E IN REVERSE DIRECTION.
	7.2 ALTERNATIV	/ELY.	
	INANDA ROAD	(M21), LEFT INTO BRIADALE DRIVE, LE ED TO LINDELANI USING ANY OF ROL	FT INTO HILLDALE DRIVE, RIGHT INTO CASTLEHILL DRIVE, RIGHT INTO NEWLANDS EXPRESS TES 1.1, 1.2 OR 1.3 IN REVERSE.
12.15	239J992206MK0	0049187 - WARWICK AVENUE TO LIND	ELANI
	7.3 FROM CANO	NGATE ROAD / WARWICK AVENUE TA	XI RANK.
	INTO LEOPOLD THE OFF-RAMP	STREET, INTO CANONGATE ROAD, IN	E, RIGHT INTO ALICE STREET, RIGHT INTO ALICE STREET, RIGHT INTO MARKET ROAD, RIGHT TO THE WESTERN FREEWAY (N3), INTO THE ON- RAMP TO THE N2, ALONG THE N2, LEFT INTO ROAD (M21, INTO INANDA HIGHWAY, AND PROCEED AS PER THE RETURN ROUTE 7.1 AND

		transport Department: Transport Province of KwaZulu-Natal	GAZETTE LGKZNG32-2022-NOV REGION: ALL
12.16	239J2Q2206MK0	0049188 - SOLDIERS WAY (DURBAN CBD) TO LIND	ELANI
		LAKE ROAD, INTO INANDA ROAD (M21), ALONG INA	TO ALBERT STREET, INTO UMGENI ROAD (R102), INTO NORTH COAST ROAD, LEFT INDA ROAD, INTO INANDA HIGHWAY AND CONTINUE AS PER THE RETURN ROUTES
	ALTERNATIVEL	Υ.	
	INTO THE N3, W		T INTO LEOPOLD STREET, ALONG LEOPOLD STREET, INTO CANONGATE ROAD, O THE N2, ALONG THE N2, LEFT INTO INANDA ROAD OFF-RAMP, LEFT INTO INANDA OF THE ABOVE ROUTES.
12.17	2206MK2209WC	00049194 - LINDELANI TO ISIPINGO	
	HIGHWAY, INTO RAMP, TURN RIG	INANDA ROAD, TURN RIGHT INTO THE N2 ON-RAM GHT INTO PROSPECTON ROAD (R102), ALONG PRO	ANI AS PER 3,4 AND 5 DESCRIBED ABOVE, INTO INANDA ROAD (M21), INTO INANDA IP, INTO THE N2, ALONG THE N2, TURN LEFT INTO PROSPECTON/ISIPINGO OFF- ISPECTON ROAD, TURN LEFT INTO OLD SOUTH COAST ROAD AND PROCEED TO RICT DIRECT AND RETURN ALONG THE SAME ROUTE IN REVERSE.

		transport Department: Transport Province of KwaZulu-Natal		GAZETTE LGKZNG32-2022-NOV REGION: ALL
1)	Application Nur	mber: APP0144938	2)	Gazette Number: LGKZNG32-2022-NOV
3)	Applicant: MH M ID NO. 7203295 Association: KV	NCHUNU 407087 VAMNYANDU TAXI OWNERS ASSOCIATION	4)	Applicant Address: 39 LINSCOTT ROAD ATHLONE AMANZIMTOTI 4126
5)	Existing Licenc ID NO. NOT APP	e Holder: NOT APPLICABLE PLICABLE	6)	Existing Licence Holder Address: NOT APPLICABLE
7)	Type of applica	tion: NEW OPERATING LICENCE	8)	Operating Licence Number: LGKZN1203000126
9)	Vehicle Type: N	IINIBUS TAXI	10)	1 X 9-16 (SEATED) + 0 (STANDING)
11)	Region: NINGIZ	MU 2		
12.1	FROM Z RANK J RIGHT INTO 107 LEFT INTO MR6 CRESCENT, JOI	7159, RIGHT INTO SOUTH SPINAL ROAD, TURN INTO (MR 0, RIGHT INTO ROAD 2103 U SECTION, TURN LEFT INTO N MAYIBUYE DRIVE AND PROCEED AS PER ROUTE 5.	60). UMBUM	AD 2474 AND RETURN ALONG ROAD 2456, RIGHT INTO ROAD 2403, BULU ROAD TO Y SECTION PHILANI AREA AND RETURN, TURN RIGHT INTO MAYIBUYE DRIVE, TURN LEFT INTO GUM TREE
12.2	FROM Z RANK J	LEFT JOIN UMDLEBE ROAD, RIGHT INTO ROAD 1603 INT	furn Right To Road 17(INTO ROAD 1603, TURN RIGHT INTO UMDLEBE ROAD, RIGHT INTO 33, 1702, UNIT 17, TURN RIGHT, JOIN MANGOSUTHU HIGHWAY AND
12.3	FROM Z RANK,	TO NGWENYA GROVE, TURN RIGHT INTO BOYI SIMELAN		IHT INTO DINIZULU GROVE, TURN RIGHT INTO BHUBESI PLACE AA, LEFT INTO MUGABE ROAD, LEFT INTO SOUTH SPINAL ROAD AND
12.4	FROM Z RANK, SECTION, SOUT LEFT INTO JEQI	IH SPINAL ROAD, TURN INTO BHAMBATHA STREET, TUR E LN, TURN RIGHT INTO MAFUKUZELA STREET, TURN LE	N INTO SHA	AA AND RETURN RIGHT INTO SOUTH SPINAL ROAD TO CC KA CIRCLE (BB). TURN RIGHT INTO BHAMBATHA STREET, TURN QHOBOZA CRESCENT, TURN LEFT INTO MNYANDU ROAD, TURN LEFT INTO SOUTH SPINAL ROAD AND PROCEED AND PROCEED AS
12.5		00049769 - UMLAZI SECTION Z TO DURBAN METRO		
	5.1. FROM Z RA ROAD, TURN RI TURN LEFT INT JOIN M4 FREEW KINGSGATE TO	NK, JOIN SOUTH SPINAL ROAD, LEFT INTO ROAD 2631 IN GHT INTO ROAD 2403, INTO MAYIBUYE STREET, TURN L O ROAD 421 AND JOIN MANGOSUTHU HIGHWAY, V ROB(IAY TO DURBAN INTO WEST STREET TO POINT ROAD, T MARKET, TO RANK 101/50 AND RETURN ALONG THE SA	EFT INTO PH DT, PASS EZ TURN LEFT I ME ROUTE I	
	ROAD, RIGHT IN INTO SARNIA RU ROAD AND PRC	ITOMANGOSUTHU HIGHWAY TO SOUTH COAST ROAD P OAD, INTO UMBILO ROAD, RIGHTINTO BEREA ROAD, LEI ICEED TO MARKET RANK 101/50, AND RETURN.	ASS WEMA, T INTO WAF	SHT INTO ROAD 1603, INTOEPHRAIM MDALA INTO MAPHUMULO MOBENI, CLAIRWOOD, LEFT INTO EDWIN SWALES VODRIVE RIGHT SWICK AVENUE, RIGHT INTO ALICE STREET, RIGHT INTO MARKET
	5.3. FROM MAN SOUTH COAST	GOSUTHU HIGHWAY, RIGHT INTO ROAD NO.12 AND PRC ROAD, RIGHT INTO SOUTH COAST ROAD, PROCEED TO	OCEED TURN JOIN M4 INK	IING LEFT INTO EZIMBUZINI TAXI RANK OR PROCEED JOINING OLD OSI ALBERTLUTHULI FREEWAY AND PROCEED TO RANK 101/50.
	HIGHWAY INTO		SI ALBERT LI	SPITAL AND TURNING LEFT INTO AN ONRAMP TO MANGOSUTHU JTHULI FREEWAY). LEFT INTO MOORE ROAD OFF RAMP INTO ROCEED TO RANK 101/50 ON MARKET ROAD.
	ALTERNATIVE			
	ROAD, INTO LEG	IGHT INTO WEST STREET INTO POINT ROAD, RIGHT "IN" OPARD STREET, INTO WARWICK AVENUE, RIGHT INTO A AND RETURN SUBSTANTIALLY ALONG THE SAME ROUT	LICE STREE	RACE, RIGHT INTO STANGER STREET, LEFT INTO ORDNANCE T, RIGHT INTO MARKET ROAD AND PROCEED TO RANK 101/50 ON SE.
	5.6. FROM M4 LI QUEEN STREET IN REVERSE.	EFT INTO MOORE ROAD OFF RAMP INTO WARWICK "AVI I AND PROCEED TO RANK ON QUEEN OUTSIDE THE CAT	ENUE, RIGH ⁻ THEDRAL, R/	I INTO ALICE STREET, RIGHT INTO GREYSTREET, RIGHT INTO ANK 101 AND RETURN SUBSTANTIALLY ALONG THE SAME ROUTE

		transport Department: Transport Province of KwaZulu-Natal		GAZETTE LGKZNG32-2022-NOV REGION: ALL				
1)	Application Nur	nber: APP0145115	2)	Gazette Number: LGKZNG32-2022-NOV				
3)	Applicant: M M ID NO. 3712235 Association: M		4)	Applicant Address: P O BOX 357 MTUBATUBA				
5)	Existing Licenc ID NO. NOT APF	e Holder: NOT APPLICABLE 'LICABLE	6)	3935 Existing Licence Holder Address: NOT APPLICABLE				
7)	Type of applicat	tion: NEW OPERATING LICENCE	8)	Operating Licence Number: LGKZN0603000047				
9)	Vehicle Type: M		0) 10)	1 X 15 (SEATED) + 0 (STANDING)				
11)	Region: UMKHA		,					
12.1		053409 - FROM MTUBATUBA TAXI RANK TO POINTS WITI ENGERS EN ROUTE.	HIN THE PR	OVINCE OF KWAZULU-NATAL ONLY. NO PICKING UP OR SETTING				
12.2	2207442207XJ10	0053397 - MTUBATUBA TO EMPANGENI.						
	N2, TURN LEFT		R102, PROC	RN LEFT ON RIVERVIEW ROAD, TURN RIGHT ON P237 ROAD, JOIN EED STRAIGHT TO EMPANGENI, TAKE TURNER ROAD, STRAIGHT) A-RANK AND RETURN.				
12.3		0053396 - MTUBATUBA TO MANDENI						
	FROM APPROVI BEFORE EMPAN TAXI RANK AND	IGENI, TURN RIGHT, JOIN ROAD R102, PASS EMPANGEN	IOAD, TURN I, PASS GIN	I LEFT ON RIVERVIEW ROAD, TURN RIGHT ON P237 ROAD, JOIN N2, IGINDLOVU, TURN RIGHT ON ROAD P459, STRAIGHT TO MANDENI				
	RESTRICTION: 0	ONLY DROPPING OF PASSENGERS IS ALLOWED.						
12.4	22074420018410	053408 - MTUBATUBATO DURBAN.						
	ROAD, TURN LE PASSENGERS C STREET, TURN	FT, STRAIGHT EMPANGENI, TURN RIGHT TO ROAD R102 CAN ONLY BE DONE) THAN JOIN M41 ROAD, PASS GATEV	, PASS EMP VAY AND JO), TURN RIO	FT ON RIVERVIEW ROAD, TURN RIGHT ON P237 ROAD, JOIN N2 PANGENI, STANGER, TONGAAT, VERULAM (DROPPING OFF DIN M4, PROCEED STRAIGHT TO UURBAN, TURN RIGHT ON ARGYLE SHT TO ALICE STREET STRAIGHT TO UMNGENI, TURN LEFT, MMEDIATE PASSENGERS BETWEEN THE TWO POINTS.				
	RESTRICTIONS	RESTRICTIONS: NO PICKING UP ALONG THE ROUTE.						
	ALTERNATIVE F	ALTERNATIVE ROUTE.						
	PROCEED STRA STRAIGHT TO D	NGHT ON FREEWAY, PASS MTHUNZINI TOLLGATE, MVOT URBAN, JOIN ARGYLE STREET, TURN LEFT UMNGENI RO	TI PLAZA, TI DAD, PROC	LEFT ON RIVERVIEW ROAD, TURN RIGHT ON P237 ROAD, JOIN N2, JRN LEFT ON M4 ROAD, PASS BALLITO, MHLANGA, LALUCIA, EED LEOPARD ROAD, TURN RIGHT PROCEED TO WARWICK PROCEED ON UMNGENI ROAD, STRAIGHT TO DURBAN STATION				
	ALTERNATIVE F	OUTE.						
	LEFT, PROCEED	STRAIGHT PASS MTHUNZINI TOLLGATE, UMVOTI PLAZ	A, TONGATI	I LEFT ON RIVERVIEW, TURN RIGHT ON P237 ROAD, JOIN N2, TURN HI TOLLGATE PROCEED STRAIGHT, TURN LEFT ON ROAD R102, ENI ROAD, STRAIGHT TO DURBAN STATION AND RETURN.				
	ONLY DROPPIN	G OF PASSENGERS IS ALLOWED.						
12.5	FROM APPROVI			RIVERVIEW ROAD, TURN RIGHT ON P237 ROAD, JOIN N2, TURN				
) STRAIGHT, TURN RIGHT ON D249, STRAIGHT TO ENSEI AY AND RETURN.		AND PROCEED ON ROAD P517, CROSS N2, JOIN P231, STRAIGHT				
12.6	22074422076110	053400 - MTUBATUBA TO NONGOMA.						
	RIGHT ON RIVE	ED TAXI RANK IN MTUBATUBA TO APPROVED TAXI RANK RVIEW ROAD, STRAIGHT TO JOIN ROAD P235/1, PASS HL OAD P235/1, PROCEED STRAIGHT TO NONGOMA TAXI R	ABISA, NO	MA, FROM MTUBATUBA TAXI RANK, JOIN INYATHI ROAD, TURN PICKING UP ANDDROPPING OFF OF PASSENGERS, PROCEED ETURN.				
12.7	22074422074400	053418 - NTONDWENI TAXI RANK TO MTUBATUBA TAXI F	RANK.					
	BUTHELEZI, HL/ KHULEKANI STO SEBENZANATHI EMKHUHLWINI,	AZANE, SIKOTHINI STORE, NDIMANDE HIGH SCHOOL, WO DRE, NDIMANDE BRIDGE, SEBENZANATHI TEA ROOM, M/ TEA ROOM, MANZAMNANDI SCHOOL, MBONGWENI SCH	DZA STORE ANZAMNAN IOOL, BHEK ID TURN RIG	A PASS ZAMANI STORE ON ROAD D495, DUMA SCHOOL, MEYIWA, , EMBONGOLWENI AND KOIN RAOD D1913 TURN RIGHT PASS D1 SCHOOL, KHULEKANI STORE, NDIMANDE BRIDGE, ,UMUSA CHURCH, QEDUMONA STORE, EZAGILENI, EMGANWINI GHT AT KWASQUMBE INTERSECTION THEN LEFT AT NKODIBE				
12.8	22074422074400	053407 - KWAMSANE TAXI RANK TO MTUBATUBA TAXI F	RANK					
	INYATHI ROAD,	TURN LEFT ON RIVERVIEW ROAD, THEN TURN RIGHT OF	N ROAD P23	ANE TOWNSHIP FROM MTUBATUBA TAXI RANK, TURN LEFT ON 37, TURN LEFT ON N2 ROAD PASS FOUR OF US, MKHONZA, JRN NO RESTRICTION ON PICK UP AND DROP PASSENGERS.				
12.9	FROM APPROVI			JUBENI, BHEKANI EZINGQAWENI, KWANSISANDE JOIN ROAD P235,				
	STRAIGHT TO N	ITUBATUBA TAXI RANK AND RETURN.		· · · · · · · · · · · · · · · · · · ·				



		transport Department: Transport Province of KwaZulu-Natal		GAZETTE LGKZNG32-2022-NOV REGION: ALL
1)	Application Nun	nber: APP0145214	2)	Gazette Number: LGKZNG32-2022-NOV
3)	Applicant: BM N ID NO. 65102856 Association: NC		4)	Applicant Address: P O BOX 1851 NONGOMA 3950
5)	Existing Licence ID NO. 35012002	e Holder : BA NGCOBO 297087	6)	Existing Licence Holder Address: P.O. BOX 1851 NONGOMA
				3950
7)	LICENCE	tion: DECEASED TRANSFER AND NEW OPERATING	8)	Operating Licence Number: LKNKZN018044
9)	Vehicle Type: M	INIBUS	10)	1 X 15 (SEATED) + 0 (STANDING)
11)	Region: ZULULA	AND		
12.1	FROM NONGOM TO R33 ALONG CAN BE MADE C		CTION 1 DADENI	
12.2	FROM NONGOM	050360 - NONGOMA TO VRYHEID IA TAXI RANK, TURN LEFT INTO R618, PROCEED ALONG R61 D R69, PROCEED ALONG TO VRYHEID TAXI RANK. OFFLOAD		GOME (DROP CAN BE MADE ONLY), PROCEED ALONG R618 AND AND RETURN ALONG FORWARD ROUTE IN REVERSE.
12.3	FROM NONGOM AND PASS VRYH PICK UP OR DRC PICK), TURN LEF INTO N3 SUBWA AND TURN LEFT	HEID AND CROSS OVER INTO R33; AT BLOOD RIVIER T JUNC DP WILL BE MADE). AT NEWCASTLE TURN RIGHT INTO N11. FT INTO R23 AND PROCEED TO STANDERTON, HEIDELBERC Y AND TURN RIGHT INTO N3. PROCEED ALONG N3 TO JOH/	CTION T PROCE AND B ANNESE IK STRE	NTO R618, PROCEED ALONG R618 INTO R69. PROCEED ALONG R69 URN RIGHT INTO R34, AND PASS UTRECHT AND NEWCASTLE (NO ED ALONG N11 TO VOLKRUST (REFRESHMENT POINT) (NO PICK UP ALFOUR (DROP CAN BE MADE, NO PICKS UPS), AND PROCEED JURG, AND PASS BOKSBURG, VOSLOORUS (NO PICK OR DROP) EET, INTO WOLMARANS STREET, TURN RIGHT INTO WANDERERS D RETURN ALONG THE FORWARD ROUTE IN REVERSE.

Ŷ	transport Department: Transport Province of KwaZulu-Natal		GAZETTE LGKZNG32-2022-NOV REGION: ALL
	Application Number: APP0145265	2)	Gazette Number: LGKZNG32-2022-NOV
	Applicant: A MZIMELA ID NO. 9111275718084 Association: MANDINI-SUNDUMBILI AND TUGELA TAXI O.A	4)	Applicant Address: POBOX51 NYONI 3802
	Existing Licence Holder: NOT APPLICABLE ID NO. NOT APPLICABLE	6)	Existing Licence Holder Address: NOT APPLICABLE
	Type of application: NEW OPERATING LICENCE	8)	Operating Licence Number: LGKZN0903000109
	Vehicle Type: MINIBUS	10)	1 X 15 (SEATED) + 0 (STANDING)
)	Region: ILEMBE		
.1	2206WA2202H110047518 - MANDINI TO EMPANGENI		
	FROM MANDINI TAXI RANK EITHER DRIVE ALONG ROAD NO.P459 THE NO.P459 BECOMING WHITE STREET AT ISITHEBE AND PROCEED ALC BECOMES GRANTHAM HIGHWAY THEN TURN RIGHT TOWARDS FOUL INTO A DRIVE-WAY WHICH LEADS TO EMPANGENI TAXI RANK A AND REVERSE ROUTE.	ONG AS DETAIL	LED ABOVE IN ROUTE 2 TOWARDS R102,AT EMPANGENI R102 CIRCLE THEN LEFT AND DRIVE ALONG TANNER ROAD THEN RIGH
	FROM EMPANGENI TAXI RANK JOIN TANNER ROAD THEN TURN LEFT THE SAME FORWARD ROUTE TO DRIVE BACK TO THE STARTING POL	' AND DRIVE IN	ITO FOURTH AVENUE CIRCLE AND PROCEED ALONG R102, USE
2	2206WA1205GJ10047523 - MANDINI TO STANGER		
	FROM MANDINI TAXI RANK MAKE USE OF OUTWARD ROUTES AS DE BLYTHEDALE BEACH IN STANGER TURN RIGHT INTO LINK STREET A RANK. RETURN USING THE SAME ROUTE	TAILED IN ROU	TE 1 ABOVE THEN AT AN INTERSECTION OF R102 AND AIN JOINING BALCOMB STREET THEN LEFT INTO STANGER TAXI
.3	2206WA2206L510047529 - MANDINI TAXI RANK TO DURBAN TAXI RAN FROM MANDINI TAXI RANK PROCEED ALONG AN OUTWARD ROAD FF TURN LEFT INTO ROAD NO.258 THEN PROCEED ONTO AN ON RAMP BLYTHEDALE BEACH DRIVE ALONG R74 AND THEN JOIN INTO N2 FR LEFT INTO M4, THEN PROCEED TOWARDS THE CITY CENTRE ALONG ROAD. PROCEED ALONG AND TURN RIGHT INTO LEOPOLD STREET SMITH STREET THEN RIGHT INTO WARWICK AVENUE. RIGHT INTO AL INTO THE TEACHER'S CENTRE TAXI RANK.	ROM THE RANK TO R102, TURN EEWAY. PROCI M4 AND TURN THEN LEFT MA	I LEFT SOUTHWARDS ALONG R102.AT STANGER TURN LEFT INT EED ALONG N2 FREEWAY AND TURN LEFT AT UMHLANGA INTO I N RIGHT INTO M17W ARGYLE ROAD THEN LEFT INTO R102 UMGE RKET ROAD AND THEN JOIN WILLIAMS ROAD. TURN RIGHT INTO
	ALTERNATIVE ROUTE FROM MANDINI TAXI RANK PROCEED AS STATED ABOVE IN ROUTE 1 CLOETE JUNCTION TURN LEFT INTO N3 TOWARDS EAST THEN JOIN PROCEED ALONG AND DROP OFF PASSENGERS AT BEREA STATION AND PROCEED AS STATED ABOVE TO THE FINAL DESTINATION.	OLD DUTCH R	DAD BECOMING ALICE STREET THEN RIGHT INTO MARKET ROA
	RETURN ROUTE FROM TEACHER'S CENTRE TAXI RANK EITHER RIGHT INTO UMGENI PROCEED STRAIGHT INTO N3 FREEWAY AND DRIVE BACKWARDS US ROAD THEN PROCEED AS STATED IN THE FORWARD ROUTE ABOVE	SING THE SAM	IGHT INTO LEOPOLD STREET AND JOIN CANONGATE ROAD THEI E FORWARD ROUTE AS STATED ABOVE OR DRIVE ALONG UMGE
2.4	2206WA2100DX10047487 - MANDINI TAXI RANK TO MELMOTH TAXI RA FROM MANDINI TAXI RANK USE THE OUTWARD ROUTES AS STATED STREET TURN RIGHT INTO VICTORIA STREET AND THEN TURN LEFT	IN ROUTE 2 AE	
	FROM MELMOTH TAXI RANK TURN RIGHT INTO VICTORIA STREET AN BACKWARDS TO THE STARTING POINT USING THE SAME FORWARD		PIET RETIEF STREET BECOMING R66 PROCEED ALONG
.5	2206WA22076I10047489 - MANDINI TAXI RANK TO ULUNDI TAXI RANK FROM MANDINI TAXI RANK USE THE OUTWARD ROUTES AS STATED INTO KING DINIZULU HIGHWAY IN ULUNDI TURN RIGHT INTO PRINCE	IN ROUTE 2 AE SS MAGOGO S	BOVE THEN ALONG R66/ R34 BECOMING R66 WHICH CHANGES TREET THEN LEFT INTO ULUNDI TAXI RANK.
	REVERSE ROUTE. FROM ULUNDI TAXI RANK TURN RIGHT INTO PRINCESS MAGOGO ST BACKWARDS ALONG THE SAME FORWARD ROUTE.	REET THEN LE	FT INTO KING DINIZULU HIGHWAY BECOMING R66 THEN DRIVE
.6	2206WA22071T10047514 - MANDINI TO ESHOWE		
	FROM MANDINI TAXI RANK TURN LEFT INTO ROAD NO.P459 BECOMI ALSO CHANGES INTO ROAD NO.P265, PROCEED ALONG AND TURN L PROCEED ALONG R66, TURN LEFT INTO ROAD NO.P323 BECOMING OSBORNE ROAD AND INTO A ROAD WHICH LEADS TO ESHOWE TAXI	EFT AND JOIN	R102.TURN LEFT AND
	ALTERNATIVE ROUTE: FROM MANDINI TAXI RANK TURN RIGHT INTO ROAD NO.459 TURN LE STRAIGHT AND TURN LEFT INTO R102 THEN DRIVE ALONG AS STATE		
	ALTERNATIVELY: DRIVE ALONG ROAD NO.258 AND TURN LEFT INTO N2 FREE WAY THE AND PROCEED ALONG R66 THEN LEFT TURN INTO KANGELA ROAD A BUTHELEZI DRIVE AND LEFT INTO OSBORNE ROAD THEN RIGHT INTO TAXI RANK.	ND LEFT TURI	N IN TO MANGOSUTHU
	REVERSE ROUTE: FROM ESHOWE TAXI RANK TURN LEFT INTO MAIN ROAD THEN RIGH BACKWARDS USING THE SAME FORWARD ROUTE OR FROM JOHN R MANGOSUTHU BUTHELEZI DRIVE AND RIGHT INTO KANGELA ROAD T ROUTE.	OSS HIGHWAY	PROCEED INTO OSBORNE ROAD, THEN RIGHT INTO



transport Department: Transport Province of KwaZulu-Natal GAZETTE

LGKZNG32-2022-NOV

REGION: ALL

12.7	2206WA2206W900047516 - MANDINI TAXI RANK TO MTUBATUBA TAXI RANK FROM MANDINI TAXI RANK USE THE OUTWARD ROUTES MENTIONED IN ROUTE 2 ABOVE THEN ALONG ROAD NO. 258 TURN LEFT AND PROCEED ALONG N2 FREE WAY. DRIVE ALONG N2 AND AFTER PASSING KWAMSANE TOWNSHIP TURN RIGHT INTO ROAD NO. 258 TURN LEFT AND PROCEED ALONG THEN TURN LEFT INTO RIVERVIEW ROAD AND THEN RIGHT INTO INVATHI ROAD RIGHT AGAIN INTO INKOSI MTUBATUBA ROAD THEN PROCEED STRAIGHT TO THE TAXI RANK. RETURN ROUTE FROM MTUBATUBA TAXI RANK DRIVE ALONG INKOSI MTUBATUBA ROAD THE TURN LEFT INTO INVATHI ROAD AND THEN DRIVE BACKWARDS USING THE SAME FORWARD ROUTE.
12.8	2206WA2207XJ10047520 - MANDINI TAXI RANK TO EMPANGENI TAXI RANK FROM MANDINI TAXI RANK TO EMPANGENI TAXI RANK, TURN RIGHT FROM MANDINI ROBOT, TURN LEFT INTO R102 (N2), TURN RIGHT USING TANNER ROAD TO EMPANGENI TAXI RANK DROP OFF AND PICK UP AT THE RANK, BACK TO MANDINI USING THE SAME ROUTE
12.9	2206WA22074410047527 - MANDINI TAXI RANK TO MKUZE TAXI RANK FROM MANDINI TAXI RANK MAKE USE OF OUTWARDS ROUTES AS DETAILED IN ROUTES 8 & 9 ABOVE, THEN ALONG R102 PROCEED ALONG AS STATED IN ROUTE 14 ABOVE AND ARRIVE AT MKUZE TAXI RANK.

		transport Department: Transport Province of KwaZulu-Natal		GAZETTE LGKZNG32-2022-NOV REGION: ALL	
1)	Application Nun	nber: APP0145354	2)	Gazette Number: LGKZNG32-2022-NOV	
3)	Applicant: ZBB : ID NO. 83121800 Association: TR		4)	Applicant Address: P.O. BOX513 VERULAM 4340	
5)	Existing Licence ID NO. 82101952	e Holder: S NAIDOO 263089	6)	Existing Licence Holder Address: PO BOX 513	
				VERULAM KWA ZULU NATAL 4340	
7)	Type of applicat	ion: DECEASED TRANSFER	8)	Operating Licence Number: LGKZN1403000200	
9)	Vehicle Type: M	INIBUS	10)	1 X 15 (SEATED) + 0 (STANDING)	
11)	Region: GREAT	ERNORTH			
	2206U22206TX00142101 - VERULAM TO TRENANCE PARK. FROM RANK NO 126 MOSS STREET TURN RIGHT INTO WICK STREET PROCEED STRAIGHT INTO INANDA ROAD, PICK AND DROP TURN LEFT INTO COTTONWOOD DRIVE PICK AND DROP AT CIRCLE TURN LEFT ONTO MADRONA DRIVE, PICK AND DROP TURN LEFT INTO SOFTWOOD DRIVE, PICK AND DROP TURN RIGHT INTO TEAKWOOD DRIVE, PICK AND DROP TURN RIGHT INTO TANGERINE STREET, PICK AND DROP TURN LEFT INTO MADRONA DRIVE, PICK AND DROP LEFT INTO COTTONWOOD DRIVE, PICK AND DROP TURN RIGHT INTO CEDAR STREET, PICK UP AND DROP, TURN RIGHT INTO TASMAN STREET, PICK AND DROP, TURN LEFT INTO COTTONWOOD DRIVE PICK AND DROP, TURN RIGHT INTO INANDA ROAD PICK AND DROP, TURN RIGHT INTO TRENANCE DRIVE, PICK AND DROP ADADIVE PICK AND DROP, TURN RIGHT INTO INANDA ROAD PICK AND DROP, TURN RIGHT INTO TRENANCE DRIVE, PICK AND DROP CROSS INANDA ROAD(PICK AND DROP) TURN LEFT INTO OCEANWAVE (PICK AND DROP) TURN LEFT INTO SUNLARK DRIVE (PICK AND DROP) TURN RIGHT INTO OAKLANDS DRIVE (PICK AND DROP) TURN RIGHT INTO TRENANCE DRIVE, PICK AND DROP) TURN AROUND THE OCEAN OYSTER ROAD (PICK AND DROP) TURN LEFT INTO OCEANWAVE (PICK AND DROP) TURN LEFT INTO SUNLARK DRIVE (PICK AND DROP) TURN RIGHT INTO OAKLANDS DRIVE (PICK AND DROP) TURN LEFT INTO INANDA ROAD (PICK AND DROP) INANDA ROAD BECK AND DROP) TURN RIGHT INTO OAKLANDS DRIVE (PICK AND DROP) TURN RIGHT AND AROAD ROAD PICK AND DROP) TURN ROAD BECOMING WICK STREET TURN LEFT INTO OCEANWAVE (PICK AND DROP) TURN LEFT INTO SUNLARK DRIVE (PICK AND DROP) TURN LEFT INTO TURN RIGHT INTO AKLANDS DRIVE (PICK AND DROP) TURN LEFT INTO INANDA ROAD PICK AND DROP) INANDA ROAD BECOMING WICK STREET TURN LEFT INTO MOSS STREET TAXI RANK.				
12.2	2206U22206U300142103 - VERULAM TO MOUNTVIEW TOWNSHIPS VIA GLENHAVEN SCHOOL, MOUNTVIEW SECONDARY & VERULAM INDUSTRIAL SITES AND RETURN. FROM TAXI RANK NO.126 MOSS STREET TURN RIGHT INTO WICK STREET PROCEED STRAIGHT INTO INANDA ROAD (PICK AND DROP) LEFT INTO AMORA DRIVE (PICK AND DROP) TURN LEFT INTO BRIDGEFORD DRIVE (PICK AND DRIVE) TURN AROUND ON BRIDGEFORD DRIVE (PICK AND DROP) TURN AROUND BRIDGEFORD DRIVE (PICK AND DROP) CIRCLE INTO JACARANDA AVENUE (PICK AND DROP) TURN LEFT INTO MOUNTVIEW DRIVE (PICK AND DROP) TURN LEFT INTO JACARANDA AVENUE, ACROSS INTO INANDA ROAD (PICK AND DROP) TURN LEFT INTO MOUNTVIEW DRIVE (PICK AND DROP) TURN LEFT INTO JACARANDA AVENUE, ACROSS INTO INANDA ROAD (PICK AND DROP) TURN LEFT INTO ADARSPUR DRIVE (PICK AND DROP) TURN RIGHT INTO GLENHAVEN DRIVE (PICK AND DROP) TURN RIGHT INTO ROSEMARY DRIVE (PICK AND DROP) TURN RIGHT INTO GLENHAVEN DRIVE (PICK AND DROP) TURN LEFT INTO LARKSPUR DRIVE (PICK AND DROP) TURN RIGHT INTO GLENHAVEN DRIVE (PICK AND DROP) TURN RIGHT INTO BLATTUS (PICK AND DROP) TURN LEFT INTO GLENAIR AVENUE (PICK AND DROP) TURN RIGHT INTO BLUEBERRY ROAD (PICK AND DROP) TURN RIGHT INTO TOD DSTREET (PICK AND DROP) TURN RIGHT INTO ROSEMARY DRIVE (PICK AND DROP) TURN RIGHT INTO TOD DSTREET (PICK AND DROP) TURN LEFT INTO RUSSOM STREET TO INDUSTRIAL SITES (PICK AND DROP) TURN RIGHT INTO TOD DSTREET (PICK AND DROP) TURN LEFT INTO RUSSOM STREET TO INDUSTRIAL SITES (PICK AND DROP) TURN RIGHT INTO ADOLO STREET (PICK AND DROP) TURN LEFT INTO EAGLE ROAD (PICK AND DROP) TURN LEFT INTO MISSION ROAD (PICK AND DROP) TURN LEFT INTO MOSS STREET (PICK AND DROP) TURN LEFT INTO MUSS ON STREET TO INDUSTRIAL SITES (PICK AND DROP) TURN RIGHT INTO ADOLO STREET (PICK AND DROP) TURN LEFT INTO EAGLE ROAD (PICK AND DROP) TURN RIGHT INTO MISSION ROAD (PICK AND DROP) TURN LEFT INTO MOSS STREET AND AROUND ON COLONBUS ROAD TURN RIGHT INTO MUSSOM STREET (PICK AND DROP) TURN LEFT INTO MOSS STREET AND FORP) TURN AROUND ON COLONBUS ROAD TURN RIGHT INTO MUSSOM STREET (PICK AND DROP) TURN LEFT INTO MOSS STRE				
12.3	FROM MOSS ST TURN LEFT INTO DROP), TURN LE TURN LEFT INTO AND DROP), TUR) OAKLANDS DRIVE (PICK AND DROP), TURN LEFT INTO WE EFT SPORTWAY (PICK AND DROP), TURN RIGHT INTO OAKD) VALLEYVIEW (PICK AND DROP), TURN LEFT INTO REDCLII	ESTBROC DRIVE (PI FF DRIVE P) BECO	NND DROP) TURN RIGHT INTO TODD STREET (PICK AND DROP), DK DRIVE (PICK AND DROP) BECOMING FIRWOOD ROAD (PICK AND CK AND DROP), TURN LEFT INTO ORCHID DRIVE (PICK AND DROP), E (PICK AND DROP), TURN RIGHT INTO BUFFELSDRAAI ROAD (PICK MING TODD STREET (PICK AND DROP), TURN LEFT INTO IRELAND	
12.4	FROM MOSS ST TURN RIGHT INT (PICK AND DROP	TO HIMALAYA DRIVE (PICK AND DROP) CROSS THE FOUR W	VAD INTO	ND DROP), TURN RIGHT INTO TODD STREET (PICK AND DROP), DINZA DRIVE (PICK AND DROP), TURN AROUND ON INCA DRIVE TO INFORMAL SETTLEMENTS ON HIMALAYA DRIVE (PICK AND STREET TO RANK NO.126.	

		transport		GAZETTE	
4		Department:		LGKZNG32-2022-NOV	
- 4		Transport Province of KwaZulu-Natal		REGION: ALL	
	SLUE SLUE	Province of Kwazulu-Natal			
1)	Application Nur	nber: APP0145399	2)	Gazette Number: LGKZNG32-2022-NOV	
3)	Applicant: RV M ID NO. 48050903 Association: ME		4)	Applicant Address: PO BOX 228 MELMOTH 3835	
5)	Existing Licenc ID NO. 4508195	e Holder: THV MHLONGO 192081	6)	Existing Licence Holder Address: P O BOX 761 MELMOTH KWAZULU-NATAL KWA-ZULU NATAL 3835	
7)	Type of applicat	tion: DECEASED TRANSFER AND NEW OPERATING	8)	Operating Licence Number: LKNKZN0119124	
9)	Vehicle Type: N	IINIBUS	10)	1 X 15 (SEATED) + 0 (STANDING)	
11)	Region: KING C	ETSHWAYO			
12.1	2100DG2100DG00049025 - MELMOTH TO EMPANGENI FROM MELMOTH TAXI RANK TURN RIGHT TO VICTORIA STREET TURN LEFT INTO R34 INTO MAIN ROAD, TURN LEFT IN BIYELA STREET DROP OFF AND TURN BACK ALONG BIYELA STREET, THEN TURN RIGHT TO R34 THEN LEFT ALONG KNUTLEN STREET TO EMPANGENI A RANK AND RETURN TO MELMOTH TAXI RANK, RETURN ON THE SAME ROUTE.				
12.2	FROM MELMOT	2100DG21005H10049026 - MELMOTH TO ESHOWE FROM MELMOTH TAXI RANK TURN RIGHT TO VICTORIA STREET, TURN LEFT TO R66 AND PROCEED RIGHT TO OSBORNE ROAD TO ESHOWE TAXI RANK RETURN ON THE SAME ROUTE.			
12.3	FROM MELMOT TURN LEFT UDL	2100DG2100LA10049027 - MELMOTH TO ULUNDI /MAHLABATHINI: FROM MELMOTH TAXI RANK TURN TO VICTORIA STREET, AND TURN RIGHT TO R66 TURN RIGHT TO MNYAMANA ROAD, TURN RIGHT TO UMFOLOZI, TURN LEFT UDLOKO ROAD FOR DROP OFF AND BACK R66 AND PROCEED AND TURN RIGHT TO PRINCE MAGOGO STREET, TO ULUNDI PLAZA TAXI RANK AND RETURN TO MELMOTH TAXI RANK RETURN ON THE SAME ROUTE.			
12.4	2100DG21005H1	0049028 - MELMOTH TO DENNY DALTON.			
	FROM MELMOT DROP AND RET	H TAXI RANK TO VICTORIA STREET, AND TURN RIGHT TO R URN TO MELMOTH RANK, RETURN ON THE SAME ROUTE	66 PROC	EED TO R34 TURN RIGHT TO P514 DENNY DALTON RANK PICK AND	
12.5	FROM MELMOT	10049029 - MELMOTH TO NQUTHU H TAXI RANK AND RIGHT TO VICTORIA STREET PROCEED A IRN TO MELMOTH TAXI RANK, RETURN ON THE SAME ROUT		N LEFT TO R68 AND PROCEED TO NQUTHU TAXI RANK PICK AND	
12.6	2100DG21004R10049030 - MELMOTH TO DURBAN FROM MELMOTH TAXI RANK AND TURN RIGHT TO VICTORIA STREET AND TURN LEFT TO R66, N2, TURN LEFT TO M41, PROCEED TO M4 AND TURN TO ARGYLE ROAD AND LEFT TO UMNGENI ROAD TO LEOPOLD STREET AND TURN RIGHT TO WARWICK AVENUE AND TURN RIGHT TO ALICE STREET AND TO ALBERT STREET, AND RIGHT TO UMNGENI ROAD INTO CRABBE STREET LEFT INTO OSBORNE STREET TAXI RANK DURBAN RETURN ALONG THE SAME ROUTE. RESTRICTION ROUTE NO 7 "NO PICKING UP OF PASSENGERS ON LEOPOLD STREET, WARWICK AVENUE AND ALICE STREET				
	FROM MELMOT TO M74 AND TU TURN RIGHT TO	H TAXI RANK TURN RIGHT TO VICTORIA STREET AND TURN RN LEFT TO KING SHAKA AND TURN LEFT TO GLEDHOW MII	LEFT TO LLING RO TURN C	0 0 R66 PROCEED AND TURN TO R102 PROCEED AND TURN RIGHT DAD FOR DROP OFF.CONTINUE AND TUREN LEFT TO R102AND FF TO M4 TO AGYRLE ROAD AND PROCEED AND TURN LEFT TO	
	RIGHT TO M74		JABULA	R66 & R34 PROCEED N2 DOKODWENI PROCEED AND TURN ROAD TO KWAMASHU MENS HOSTEL DROP AND TURN AND TURN AND TURN RIGHT TO DURBAN STATION TAXI RANK.	
12.7	FROM MELMOT	10049032 - MELMOTH TO MANDENI H TAXI RANK TURN RIGHT TO VICTORIA STREET AND TURN CEED TO ROAD NO 459 TO MANDENI TAXI RANK AND RETUR		9 R66/R34 PROCEED AND TURN RIGHT TO R102 THEN RIGHT TO LMOTH TAXI RANK RETURN ALONG THE SAME ROAD.	
12.8		0053016 - CHARTER:FROM MELMOTH TAXI ASSOCIATION TO OR SETTING DOWN OF PASSENGERS EN ROUTE	POINTS	WITHIN THE PROVINCE OF KWAZULU-NATAL ONLY.	
12.9	FROM MELMOT	054630 - MELMOTH TO NONGOMA H TAXI RANK TURN RIGHT TO VICTORIA STREET TURN RIGH MA TAXI RANK DIRECT AND RETURN.	HT AGAIN	I TO R66/R34 PROCEED AND PROCEED TO ULUNDI 19 TURN TO	

2	Department: Transport Province of KwaZulu-Natal		LGKZNG32-2022-NOV REGION: ALL		
)	Application Number: APP0145412	2)	Gazette Number: LGKZNG32-2022-NOV		
3)	Applicant: DB MHLONGO ID NO. 7109265671083 Association: KWAMNYANDU TAXI OWNERS ASSOCIATION	4)	Applicant Address: Z 1858 UMLAZI T/SHIP P O UMLAZI DURBAN KWA-ZULU NATAL 4066		
5)	Existing Licence Holder: NOT APPLICABLE ID NO. NOT APPLICABLE	6)	Existing Licence Holder Address: NOT APPLICABLE		
7)	Type of application: NEW OPERATING LICENCE	8)	Operating Licence Number: LGKZN1203000995		
9)	Vehicle Type: MINIBUS	10)	1 X 15 (SEATED) + 0 (STANDING)		
11)	Region: NINGIZMU 2				
12.1	2206QB21004R00049767 - UMLAZI SECTION Z TO DURBAN METRO)			
	FROM Z RANK JOIN ROAD 2403 TO PHASE 4.5.6.7.8, LEFT INTO RC RIGHT INTO 107159, RIGHT INTO SOUTH SPINAL ROAD, TURN INT LEFT INTO MR60, RIGHT INTO ROAD 2103 U SECTION, TURN LEFT CRESCENT, JOIN MAYIBUYE DRIVE AND PROCEED AS PER ROUT	O (MR60), UMBUM INTO ROAD 2108,			
12.2 2206QB21004R00049768 - UMLAZI SECTION Z TO DURBAN METRO					
	FROM Z RANK JOIN MKHIWANE STREET, LEFT INTO MAYIBUYE DI BANANA ROAD, LEFT JOIN UMDLEBE ROAD, RIGHT INTO ROAD 16 PROCEED AS PER ROUTE 5.	RIVE, TURN RIGHT 603 INTO ROAD 17	- INTO ROAD 1603, TURN RIGHT INTO UMDLEBE ROAD, RIGHT INTO 03, 1702, UNIT 17, TURN RIGHT, JOIN MANGOSUTHU HIGHWAY AND		
12.3	FROM Z RANK, JOIN SPINAL ROAD, TURN RIGHT INTO SIMELNANE	2206QB21004R00049765 - UMLAZI SECTION Z TO DURBAN METRO FROM Z RANK, JOIN SPINAL ROAD, TURN RIGHT INTO SIMELNANE ROAD, TURN RIGHT INTO DINIZULU GROVE, TURN RIGHT INTO BHUBESI PLACE AA TURN RIGHT INTO NGWENYA GROVE, TURN RIGHT INTO BOYI SIMELANE AVENUE, LEFT INTO MUGABE ROAD, LEFT INTO SOUTH SPINAL ROAD AND PROCEED AS PER ROUTE 5.			
2.4	2206QB21004R00049766 - UMLAZI SECTION Z TO DURBAN METRO)			
	FROM Z RANK, JOIN SOUTH SPINAL ROAD, TURN RIGHT INTO CHI SECTION, SOUTH SPINAL ROAD, TURN INTO BHAMBATHA STREE LEFT INTO JEQE LN, TURN RIGHT INTO MAFUKUZELA STREET, TU RIGHT INTO NANDI ROAD, LEFT INTO MAFUKUZELA STREET, RIGI PER ROUTE 5.	T, TURN INTO SHA JRN LEFT INTO MS	KA CIRCLE (BB). TURN RIGHT INTO BHAMBATHA STREET, TURN		
12.5	2206QB21004R00049769 - UMLAZI SECTION Z TO DURBAN METRO)			
	5.1. FROM Z RANK, JOIN SOUTH SPINAL ROAD, LEFT INTO ROAD (ROAD, TURN RIGHT INTO ROAD 2403, INTO MAYIBUYE STREET, T TURN LEFT INTO ROAD 421 AND JOIN MANGOSUTHU HIGHWAY, V JOIN M4 FREEWAY TO DURBAN INTO WEST STREET TO POINT R KINGSGATE TO MARKET, TO RANK 101/50 AND RETURN ALONG T	URN LEFT INTO PI / ROBOT, PASS EZ OAD, TURN LEFT I	IMBUZINI, PASS MSHIYENI HOSPITAL, PASS REUNION, JOIN M30, NTO FIELD STREET, TURN LEFT INTO PINE STREET, ALONG		
	5.2. FROM Z RANK JOIN MKHIWANE STREET, LEFT INTOMAYIBUYI ROAD, RIGHT INTOMANGOSUTHU HIGHWAY TO SOUTH COAST R INTO SARNIA ROAD, INTO UMBILO ROAD, RIGHTINTO BEREA ROA ROAD AND PROCEED TO MARKET RANK 101/50, AND RETURN.	OAD PASS WEMA,	3HT INTO ROAD 1603, INTOEPHRAIM MDALA INTO MAPHUMULO MOBENI, CLAIRWOOD, LEFT INTO EDWIN SWALES VCDRIVE RIGH RWICK AVENUE, RIGHT INTO ALICE STREET, RIGHT INTO MARKET		
	5.3. FROM MANGOSUTHU HIGHWAY, RIGHT INTO ROAD NO.12 AN SOUTH COAST ROAD, RIGHT INTO SOUTH COAST ROAD, PROCE		NING LEFT INTO EZIMBUZINI TAXI RANK OR PROCEED JOINING OLI (OSI ALBERTLUTHULI FREEWAY AND PROCEED TO RANK 101/50.		
	5.4. FROM MANGOSUTHU HIGHWAY TURN LEFT INTO OFF RAMP HIGHWAY INTO SOUTH COAST ROAD AND PROCEED TO THE M4 WARWICK AVENUE, RIGHT INTO ALICE STREET, RIGHT INTO MAR	(INKOSI ALBERT L	UTHULI FREEWAY). LEFT INTO MOORE ROAD OFF RAMP INTO		
	ALTERNATIVE				
	5.5. FROM M4 RIGHT INTO WEST STREET INTO POINT ROAD, RIGH ROAD, INTO LEOPARD STREET, INTO WARWICK AVENUE, RIGHT MARKET ROAD AND RETURN SUBSTANTIALLY ALONG THE SAME	INTO ALICE STREE	ET, RIGHT INTO MARKET ROAD AND PROCEED TO RANK 101/50 ON		
	5.6. FROM M4 LEFT INTO MOORE ROAD OFF RAMP INTO WARWIC QUEEN STREET AND PROCEED TO RANK ON QUEEN OUTSIDE TH IN REVERSE.		T INTO ALICE STREET, RIGHT INTO GREYSTREET, RIGHT INTO ANK 101 AND RETURN SUBSTANTIALLY ALONG THE SAME ROUTE		

2		transport Department: Transport Province of KwaZulu-Natal		GAZETTE LGKZNG32-2022-NOV REGION: ALL		
1)	Application Nur	nber: APP0145518	2)	Gazette Number: LGKZNG32-2022-NOV		
3)	Applicant: SM N ID NO. 83010663	IALA	4)	Applicant Address: 32 UMNGENI ROAD 273 UMNGENI DURBAN KWA-ZULU NATAL 4001		
5)	Existing Licence ID NO. NOT APP	e Holder: NOT APPLICABLE PLICABLE	6)	Existing Licence Holder Address: NOT APPLICABLE		
7)	Type of applicat	ion: NEW OPERATING LICENCE	8)	Operating Licence Number: LGKZN1303000304		
, Э)	Vehicle Type: M	INIBUS	10)	1 X 15 (SEATED) + 0 (STANDING)		
11)	Region: DURBA					
2.1	21004R22071P10	0049740 - DURBAN TO GINGINDLOVU				
	FROM APPROVE	ED TAXI RANK IN DURBAN TO APPROVED TAXI RA	NK IN GINGINDLOV	/U DIRECT AND RETURN		
	ROAD JOIN M4 F	ROUTE: FROM CRABBE STREET TAXI RANK, INTC ROCEED TO N2 AT BALLITO, PROCEED ALONG TI IDLOVU, CONTINUE ALONG MAIN STREET TO GIN	HE N2 TO R258, IN	ET, INTO FIRST AVENUE / STAMFORDHILL ROAD INTO ARGYLE TO AND ALONG R258, INTO AND ALONG ROAD R102 TO MAIN ANK AND RETURN.		
	BALLITO, PROC WARWICK AVEN	EED ALONG M4 TO DURBAN, RIGHT INTO ARGYLE IUE, RIGHT INTO ALICE STREET, LEFT INTO ALBEF	ROAD, LEFT INTO	ND ALONG R102, INTO AND ALONG R258, INTO N2, JOIN M4 AT UMGENI ROAD, RIGHT INTO LEOPOLD STREET, RIGHT INTO JMGENI ROAD TO CRABBE STREET TAXI RANK.		
2.2		0049745 - DURBAN TO BABANANGO ED TAXI RANK IN DURBAN TO APPROVED TAXI RA	NK IN BABANANGO	DIRECT AND RETURN.		
		GHT FLATS TAXI RANK INTO UMGENI ROAD TURN INTO AND ALONG R66, LEFT INTO AND ALONG R6		IAD AND JOIN M4 PROCEED TO N2 AT BALLITO, INTO AND ALONG T BABANANGO AND RETURN.		
	RETURN TRIP					
	INTO ARGYLE R			N2, JOIN M4 AT BALLITO; PROCEED ALONG M4 TO DURBAN, RIGH HT INTO WARWICK AVENUE, RIGHT INTO ALICE STREET, LEFT		
2.3	21004R21004R00049746 - DURBAN TO MANGUZA FROM APPROVED TAXI RANKS IN DURBAN TO APPROVED TAXI RANKS IN MANGUZA DIRECT AND RETURN.					
	N2, INTO AND A			AD AND JOIN M4 PROCEED TO N2 AT BALLITO, INTO AND ALONG ING R22 TO KWANGWANASE, INTO MAIN ROAD KWANGWANASE		
	RETURN					
	BALLITO, PROC		STREET, LEFT IN	ND ALONG R38 PASSING JOZINI, INTO AND ALONG N2, JOIN M4 A` IO UMGENI ROAD, RIGHT INTO LEOPOLD STREET, RIGHT INTO RTWRIGHT FLATS TAXI RANK.		
2.4		1049748 - DURBAN TO ESHOWE ED TAXI RANK IN DURBAN TO APPROVED TAXI RAI	NK IN ESHOWE DI	RECT AND RETURN.		
	PROCEED TO N			NUE / STAMFORDHILL ROAD INTO ARGYLE ROAD JOIN M4 TO ESHOWE, INTO AND ALONG JOHN ROSS HIGHWAY, INTO		
	RETURN					
	BALLITO, PROC		ROAD, LEFT INTO	IGHWAY, INTO AND ALONG R66, INTO AND ALONG N2, JOIN M4 AT UMGENI ROAD, RIGHT INTO LEOPOLD STREET, RIGHT INTO NI ROAD TO CRABBE STREET TAXI RANK.		
2.5)049749 - DURBAN TO MKUZE ED TAXI RANK IN DURBAN TO APPROVED TAXI RA		ECT AND RETURN.		
	FROM CARTWR		I INTO ARGYLE RO	AD AND JOIN M4 PROCEED TO N2 AT BALLITO, INTO AND ALONG		
	RETURN					
	RIGHT INTO ARC			3 N2, JOIN M4 AT BALLITO, PROCEED ALONG M4 TO DURBAN, ET, RIGHT INTO WARWICK AVENUE, RIGHT INTO ALICE STREET,		
2.6		0049751 - DURBAN TO PONGOLA I RANKS IN DURBAN TO APPROVED TAXI RANKS I	N PONGOLA DIRE	CT AND RETURN.		
	FROM CARTWR			OIN M4 PROCEED TO N2 AT BALLITO, INTO AND ALONG N2 TO		
	RETURN					
	UMGENI ROAD,	A TAXI RANK, INTO AND ALONG N2, JOIN M4 AT BA RIGHT INTO LEOPOLD STREET, RIGHT INTO WARV LATS TAXI RANK.	LLITO, PROCEED WICK AVENUE, RIC	ALONG M4 TO DURBAN, RIGHT INTO ARGYLE ROAD, LEFT INTO AHT INTO ALICE STREET LEFT INTO ALBERT STREET, INTO		

		transport Department: Transport	GAZETTE LGKZNG32-2022-NOV
	And a state	Province of KwaZulu-Natal	REGION: ALL
12.7	FROM CRABBE		EET, INTO FIRST AVENUE / STAMFORDHILL ROAD INTO ARGYLE ROAD JOIN M4 MTUBATUBA, INTO AND ALONG R618 TO TAXI RANK AT HLABISA AND RETURN.
	ROAD, LEFT INT	TAXI RANK INTO AND ALONG R618, INTO AND A O UMGENI ROAD, RIGHT INTO LEOPOLD STREI NI ROAD TO CRABBE STREET TAXI RANK.	ALONG N2, JOIN M4 AT BALLITO, PROCEED ALONG M4 TO DURBAN, RIGHT INTO ARGYLE ET, RIGHT INTO WARWICK AVENUE, RIGHT INTO ALICE STREET, LEFT INTO ALBERT
12.8	FROM CRABBE		NTO FIRST AVENUE / STAMFORDHILL ROAD INTO ARGYLE ROAD AND JOIN M4 TO AND ALONG R66 BY PASSING ESHOWE, INTO AND ALONG R34, RIGHT INTO AND ULUNDI TAXI RANK AND RETURN.
	ESHOWE, INTO	AND ALONG N2, JOIN M4 AT BALLITO, PROCEE STREET, RIGHT INTO WARWICK AVENUE, RIGH	ITO AND ALONG R66, INTO AND ALONG R34, INTO AND ALONG R66 BY PASSING D ALONG M4 TO DURBAN, RIGHT INTO ARGYLE ROAD, LEFT INTO UMGENI ROAD, RIGHT IT INTO ALICE STREET, LEFT INTO ALBERT STREET, INTO UMGENI ROAD TO CRABBE
12.9	FROM CARTWR	0049732 - DURBAN TO KRANSKOP IGHT FLATS TAXI RANK, INTO UMGENI ROAD T ONG R74 BY PASSING STANGER TO KRANSKO	URN INTO ARGYLE ROAD AND JOIN M4 PROCEED TO N2 AT BALLITO, PROCEED ALONG P, RIGHT INTO MAIN ROAD KRANSKOP TO KRANSKOP TAXI RANK AND RETURN.
	ALONG M4 TO D		ONG R74 BY PASSING STANGER, INTO AND ALONG N2, JOIN M4 AT BALLITO, PROCEED) UMGENI ROAD, RIGHT INTO LEOPOLD STREET, RIGHT INTO WARWICK AVENUE, RIGHT GHT FLATS TAXI RANK.
12.10	21004R2207BP10	0049733 - DURBAN TO DUNDEE	
	N3 AND PROCEE		NTO FIRST AVENUE JOIN EPSOME ROAD, UMGENI ROAD INTO LEOPOLD STREET JOIN 103, JOIN N11 PROCEED TO R692 TO DUNDEE INTO AND ALONG R68, INTO DUNDEE RETURN.
			TO AND ALONG R692, INTO AND ALONG N11, INTO AND ALONG R103, JOIN N3 AT D, ALICE STREET, LEFT INTO ALBERT STREET, UMGENI ROAD TO CRABBE STREET
12.11	21004R2207W31	0049734 - DURBAN TO RICHARDS BAY	
	N2 AT BALLITO,		NTO FIRST AVENUE / STAMFORDHILL ROAD INTO ARGYLE ROAD JOIN M4 PROCEED TO B R34 (JOHN ROSS HIGHWAY), INTO AND ALONG BULLION ROAD, INTO KRUGER RAND
	ALONG N2, JOIN	M4 AT BALLITO, PROCEED ALONG M4 TO DUR	INTO AND ALONG BULLION ROAD, ALONG R34 (JOHN ROSS HIGHWAY), INTO AND IBAN, RIGHT INTO ARGYLE ROAD, LEFT INTO UMGENI ROAD, RIGHT INTO LEOPOLD TREET, LEFT INTO ALBERT STREET, INTO UMGENI ROAD INTO CRABBE STREET TAXI
12.12	21004R2207TM1	0049736 - DURBAN TO HLUHLUWE	
			NTO FIRST AVENUE / STAMFORDHILL ROAD INTO ARGYLE ROAD JOIN M4 PROCEED TO TO MAIN ROAD HLULUWE, INTO HLULUWE TAXI RANK AND RETURN.
	RIGHT INTO ARC	E TAXI RANK, INTO MAIN ROAD, INTO AND ALOI GYLE ROAD, LEFT INTO UMGENI ROAD, RIGHT RT STREET, INTO UMGENI ROAD TO CRABBE :	NG R22, INTO AND ALONG N2, JOIN M4 AT BALLITO; PROCEED ALONG M4 TO DURBAN, INTO LEOPOLD STREET, RIGHT INTO WARWICK AVENUE, RIGHT INTO ALICE STREET, STREET TAXI RANK
12.13	21004R2100F510	0049737 - DURBAN TO NEWCASTLE	
	ALONG N3 AND	STREET TAXI RANK, INTO OSBORNE STREET, I PROCEED TO R103 AT COLENSO INTO AND AL ET, VOORTREKKER STREET TO NEWCASTLE 1	NTO FIRST AVENUE INTO EPSOME ROAD AND TURN INTO LEOPOLD STREET, INTO AND ONG R103, INTO AND ALONG N11 TO NEWCASTLE, TURN INTO ALLEN STREET, INTO FAXI RANK AND RETURN.
		TLE TAXI RANK INTO VOORTREKKER STREET, T COLENSO, INTO AND ALONG N3 TO DURBAN	INTO KIRKLAND STREET, INTO ALLEN STREET, INTO AND ALONG N11, INTO AND ALONG , INTO OLD DUTCH ROAD, ALICE STREET
12.14	21004R2100BF10	0049739 - DURBAN TO LADYSMITH/ EMNAMBITH	11
			NTO FIRST AVENUE, JOIN EPSOME ROAD, UMGENI ROAD INTO LEOPOLD STREET, JOIN SO JOIN N11 INTO LADYSMITH AND TURN AT QUEEN STREET TO LADYSMITH TAXI RANK
			, INTO AND ALONG R103, JOIN N3 AT COLENSO, INTO AND ALONG N3 TO DURBAN, INTO F, UMGENI ROAD TO CRABBE STREET TAXI RANK.

		transport		GAZETTE
2		Department:		
		Transport		REGION: ALL
	State	Province of KwaZulu-Natal		
12.15		0049741 - DURBAN TO EMPANGENI ED TAXI RANK IN DURBAN TO APPROVE	D TAXI RANKS IN EMPANGENI DIRECT AND RE	TURN.
	N2 AT BALLITO,		ALONG R66 BY PASSING GINGINDLOVU, INTO	AOAD INTO ARGYLE ROAD JOIN M4 PROCEED TO ALONG R102 TO EMPANGENI, LEFT INTO AND
	RETURN			
	AND ALONG N2	, JOIN M4 AT BALLITO, PROCEED ALONG		ND ALONG R66 BY PASSING GINGINDLOVU, INTO LEFT INTO UMGENI ROAD, RIGHT INTO LEOPOLD TO UMGENI ROAD TO CRABBE STREET TAXI
	N2 AT BALLITO,		ALONG R66 BY PASSING GINGINDLOVU INTO	ROAD INTO ARGYLE ROAD JOIN M4 PROCEED TO AND ALONG R102, INTO AND ALONG TANNER
	RETURN			
12.16	N2, JOIN M4 AT INTO WARWICK	BALLITO, PROCEED ALONG M4 TO DUR		D ALONG R66 BY PASSING GINGINDLOVU, INTO II ROAD, RIGHT INTO LEOPOLD STREET, RIGHT D TO CRABBE STREET TAXI RANK.
12.16			ED TAXI RANK IN MELMOTH DIRECT AND RETU	JRN.
				D INTO ARGYLE ROAD JOIN M4 PROCEED TO N2 TREET TO MELMOTH TAXI RANK AND RETURN.
	RETURN			
	DURBAN, RIGH	H TAXI RANK INTO VICTORIA STREET, II T INTO ARGYLE ROAD, LEFT INTO UMGE NTO ALBERT STREET, INTO UMGENI RC		IN M4 AT BALLITO; PROCEED ALONG M4 TO HT IN TO WARWICK AVENUE, RIGHT INTO ALICE
12.17			D TAXI RANK IN MANDINI DIRECT AND RETURN	N
	ALONG N2 UNT		NALL TO R102, INTO AND ALONG R102 TO R25	IOIN M4 PROCEED TO N2 AT BALLITO, INTO AND 8 INTO MANDINI, INTO AND ALONG MAIN ROAD
	RETURN TRIP.			
	ALONG R245, IN	TO N2, JOIN M4 AT BALLITO, PROCEED	IAIN ROAD FROM AMATIKULU, INTO R258, INTO ALONG M4 TO DURBAN, RIGHT INTO ARGYLE F GHT INTO ALICE STREET, LEFT INTO ALBERT S	ROAD, LEFT INTO UMGENI ROAD, RIGHT INTO
12.18			D TAXI RANK IN MTUBATUBA DIRECT AND RET	URN
	PROCEED TO N	2 AT BALLITO, INTO AND ALONG N2 TO	OSBORNE STREET INTO FIRST AVENUE / STAI BHOBOZA ROAD (MTUBATUBA) INTO AND ALO!), INTO AND ALONG NYATHI ROAD TO MTUBAT	
	RETURN TRIP.			
	INTO AND ALON INTO UMGENI F	NG BHOBOZA ROAD, INTO AND ALONG N	NG NYATHI ROAD, INTO AND ALONG JOHN ROS 12, JOIN M4 AT BALLITO, PROCEED ALONG M4 T IGHT INTO WARWICK AVENUE, RIGHT INTO ALI	TO DURBAN, RIGHT INTO ARGYLE ROAD, LEFT
12.19	21004R22027Q1 FROM APPROV FORWARD TRIF		D TAXI RANK IN STANGER DIRECT AND RE TUP	RN
	ROUTE: FROM	CARTWRIGHT FLATS TAXI RANK INTO UI	MGENI ROAD TURN INTO ARGYLE ROAD AND J IEF ALBERT LUTHULI STREET INTO BALCOMBE	IOIN M4, INTO AND ALONG M4, INTO R214 VIA E ROAD TO KWA DUKUZA/STANGER TAXI RANK
	RETURN TRIP.			
	INTO R214 VIA U	UMHLALI, INTO AND ALONG M4 TO DUR	O BALCOMBE ROAD, INTO CHIEF ALBERT LUTH BAN, INTO ARGYLE ROAD, LEFT INTO UMGENI EFT INTO ALBERT STREET, INTO CARTWRIGHT	HULI STREET, JOIN THE R102 VIA SHAKASKRAAL, ROAD, RIGHT INTO LEOPOLD STREET, RIGHT FLATS TAXI RANK.
12.20		049752 - DURBAN TO NONGOMA ED TAXI RANK IN DURBAN TO APPROVE	D TAXI RANK IN NONGOMA .	
	FORWARD TRIF	>		
	M4 PROCEED T		TO R66, INTO AND ALONG R66 BY PASSING ES	MFORDHILL ROAD INTO ARGYLE ROAD AND JOIN HOWE, INTO AND ALONG R34, TURN TO R66 TO
	RETURN TRIP.			
	AND ALONG N2	, JOIN M4 AT BALLITO, PROCEED ALONG		TO AND ALONG R66 BY PASSING ESHOWE, INTO LEFT INTO UMGENI ROAD, RIGHT INTO LEOPOLD /GENI ROAD, TO CRABBE STREET TAXI RANK.

12.21



GAZETTE

LGKZNG32-2022-NOV **REGION: ALL**

21004R2207J510049756 - DURBAN TO VRYHEID FROM APPROVED TAXI RANK IN DURBAN TO APPROVED TAXI RANK IN VRYHEID DIRECT AND RETURN FORWARD TRIP.

ROUTE: FROM CRABBE STREET TAXI RANK LEFT INTO OSBORNE STREET, INTO FIRST AVENUE, STAMFORDHILL ROAD JOIN M4 PROCEED TO N2 AT BALLITO INTO AND ALONG N2, TO R66 VIA GINGINDLOVU INTO AND ALONG R34 VIA MELMOTH AND CONTINUE TO VRYHEID EAST ON R34 JOIN STRETCH STREET AND TURN AT BOCRET STREET TO VRYHEID TAXI RANK AND RETURN.

RETURN TRIP.

ROUTE: FROM VRYHEID TAXI RANK INTO BOCRET STREET, INTO STRETCH STREET, INTO R34 WEST, INTO AND ALONG R34 VIA MELMOTH, INTO AND ALONG R66 VIA GINGINDLOVU, INTO AND ALONG N2, JOIN M4 AT BALLITO, PROCEED ALONG M4 TO DURBAN, RIGHT INTO ARGYLE ROAD, LEFT INTO UMGENI ROAD, RIGHT INTO LEOPOLD STREET, RIGHT INTO WARWICK AVENUE, RIGHT INTO ALICE STREET, LEFT INTO ALBERT STREET, UMGENI ROAD TO CRABBE STREET TAXI RANK.

NB: RETURN JOURNEY THE RETURN TRIP IS THE FORWARD TRIP IN REVERSE SAVE AND EXCEPT WHERE ONE WAY STREETS IN CITY AREAS DO NOT ALLOW THIS WHEREUPON THE ROUTE SHALL BE AS CLOSE AS POSSIBLE TO THAT OF THE FORWARD TRIP AND AS PRESCRIBED BY THE RELEVANT LOCAL AUTHORITY.

2		transport Department: Transport Province of KwaZulu-Natal		GAZETTE LGKZNG32-2022-NOV REGION: ALL
1)	Application Nun	nber: APP0145527	2)	Gazette Number: LGKZNG32-2022-NOV
3)	ID NO. 2022/393	ONGOMA TAXIS 504/07 KHONDENI TAXI OWNERS ASSOCIATION	4)	Applicant Address: 26 DHERADUN ROAD NORTHDALE PIETERMARITZBURG 3201
5)	Existing Licence ID NO. 46032654	e Holder : KC NGCOBO 183088	6)	Existing Licence Holder Address: 8713 B ORLANDO WEST SOWETO GAUTENG 1804
7)	Type of applicat	ion: NORMAL TRANSFER	8)	Operating Licence Number: LKNKZN015987
9)	Vehicle Type: N	OT AVAILABLE	10)	1 X 15 (SEATED) + 0 (STANDING)
11)	Region: UMGUN	IGUNDLOVU		
	INBOUND: FROM ORIGIN AT LINCOLN MEADE TERMINUS AT CORNER GRIMTHORP AND STAMFORD ROADS ALONG STAMFORD ROAD INTO MCPHRSON ROAD INTO DUNSBY ROAD INTO GRIMTHORPE ROAD LEFT INTO MURRAY ROAD INTO HESKETH DRIVE LEFT INTO NEW ENGLAND ROAD RIGHT INTO SURREY ROAD, INTO BOSCHOFF STREET INTO LONGMARKET STREET LEFT INTO RETIEF STREET LEFT INTO CHURCH STREET LEFT INTO OLD MARKET ROAD TO MARKET ROAD TO FREEDOM SQUARE TERMINUS. OUTBOUND: FROM FREEDOM SQUARE TERMINUS RIGHT INTO LONGMARKET STREET, LEFT INTO BOSCHOFF STREET AND FOLLOW SAME ROUTE AS INBOUND ROUTE TO POINT OF ORIGIN AT LINCOLN MEADE TERMINUS.			
12.2	22068T22068T00049165 - MKHONDENI TO FREEDOM SQUARE PIETERMARITZBURG INBOUND: FROM ORIGIN AT MKHONDENI TERMINUS AT CORNER OF SHORTS RETREAT AND LESTER BROWN ROADS INTO SHORTS RETREATS ROAD LEFT INTO PORTLAND ROAD, LEFT INTO CB DOWNS ROAD RIGHT INTO MARKET ROAD INTO N3 LEFT INTO DURBAN ROAD, INTO COMMERCIAL ROAD, RIGHTINTO LONGMARKET STREET, LEFT INTO RETEIF STREET, LEFT INTO CHURCH STREET, LEFT INTO OLD MARKET STREET TO FREEDOM SQUARE TERMINUS. ALTERNATIVE INBOUND: SAME AS ABOVE TO N3, TO CHURCH STREET GREYTOWN ROAD OFF RAMPLEFT INTO CHURCH STREET LEFT INTO OLD MARKET STREET TO FREEDOM SQUARE TERMINUS. OUTBOUND: FROM FREEDOM SQUARE TERMINUS. INTO ARCHBELL STREET, LEFT INTOLOOP STREET, RIGHT INTO COMMERCIAL STREET, INTO DURBAN ROAD, LEFT INTO CB DOWNES ROAD RIGHT INTO HESKETH DRIVE, RIGHT INTO FOXON ROAD, LEFT INTO CADLEY ROAD, RIGHT INTO MURRAY ROAD, LEFT INTO BLACKBURROW ROAD RIGHT INTO PORTLAND ROAD, RIGHT INTO SHORTS RETREATS ROAD TO MKHONDENI TERMINUS AT CORNER SHORTS RETREAT AND LESTER BROWN ROADS.			
12.3	INBOUND: FROM LYNFIELD COMMERCIAL R TERMINUS AT FI FREEDOM SQUA	OAD LEFT INTO LONGMARKET STREET, LEFT INTO REEDOM SQUARE.	DOWNES ROAD L RETIEF STREET	EFT INTO MARKET STREET LEFT INTO N3 DURBAN ROAD INTO LEFT INTO CHURCH STREET LEFT INTO OLD MARKET STREET TO OUTBOUND: FROM TERMINUS AT O COMMERCIAL ROAD, INTO DURBAN ROAD, INTO N3, LEFT INTO
12.4			HE PROVINCE O	F KWAZULU-NATAL ONLY. NO PICKING UP OR SETTING DOWN OF

		transport Department: Transport Province of KwaZulu-Natal		GAZETTE LGKZNG32-2022-NOV REGION: ALL
1)	Application Num	nber: APP0145546	2)	Gazette Number: LGKZNG32-2022-NOV
3)	Applicant: AN N ID NO. 65011456 Association: GL		4)	Applicant Address: A25 VIRGO STREET PARKWOOD GLENHILLS STANGER 4450
5)	Existing Licence ID NO. NOT APP	e Holder: NOT APPLICABLE LICABLE	6)	Existing Licence Holder Address: NOT APPLICABLE
7)	Type of applicat	ion: NEW OPERATING LICENCE	8)	Operating Licence Number: NOTAVAILABLE
9)	Vehicle Type: M	INIBUS	10)	1 X 15 (SEATED) + 0 (STANDING)
11)	Region: ILEMBE			
	RIGHT INTO MAH TURN AROUND, INTO MERCURY PROCEED THEN	HATMA GANDHI STREET PROCEED AND TURN LEFT INTO TURN RIGHT TOWARDS THE TRAINING CENTRE BACK TO ROAD RIGHT INTO NEPTUNE RIGHT INTO URANUS DRIV	O CHIEF ALI O GLENHILI /E,LEFT INT	EET, TURN LEFT INTO HOSPITAL ROAD PASS THE HOSPITAL TURN BERT LUTHULI STREETPASSING TOP SHOP BALCOMB BARRICKS S DRIVE PROCEEDING ALONG PALM HAVEN DRIVE TURNING LEFT O PLUTO LEFT INTO ARIES CRESCENT LEFT INTO VENUS DRIVE N AND RETURN BACK TO STANGER TAXI RANK.ALL ALONG THESE
12.2	22027Q22Q2QQ0146405 - STANGER TO HIGH RIDGE. FROM STANGER TAXI RANK PICK AND DROP TURN RIGHT INTO BALCOMB STREET LEFT INTO CHIEF ALBERT LUTHULI STREET LEFT INTO INDUSTRIAL CRESCENT PASSING BUSY BAGS RIGHT INTO ENTERPRISE ROAD LEFT INTO CHIEF ALBERT LUTHULI STREET LEFT INTO HAYSOM ROAD LEFT THE R102 MAIN ROAD LEFT AT CAXTON ROAD HESTO HARNESS, LEFT INTO MILL ROAD PASSING BENS DIESEL TURN RIGHT INTO KING SHAKA STREET PROCEED AHEADAT THE ROBOTS INTO FLAMBOYANT DRIVE, AT THE CEMETERY VURN RIGHT INTO YOLD PARK DRIVE PARK, LEFT INTO BAUHINIA ROAD, THEN LEFT INTO HIBISCUS ROAD, TURN RIGHT INTO SUNNY PARK, TURN RIGHT INTO NORTH STREET, RIGHT INTO NORTHLANDS PARK, RIGHT ZALEA ROAD, TURN RIGHT INTO CENTENARY ROAD, LEFT INTO BERTHWELL DRIVE, LEFT AT HIGH STREET, RIGHT INTO SEAVIEW ROAD, RIGHT INTO HILL CRESCENT, RIGHT INTO CENTENARY ROAD, LEFT INTO BERTHWELL DRIVE, LEFT AT HIGH STREET, RIGHT INTO SEAVIEW ROAD, PROCEED LEFT INTO GOODWILL RISE AND THEN RIGHT INTO GBRON ROAD WARRENTON, TURN LEFT INTO SOLLY STREET, RIGHT INTO FARID STREET AND LEFT INTO GOODWILL RISE AND THEN RIGHT INTO GBRON ROAD WARRENTON, TURN LEFT INTO SOLLY STREET, RIGHT INTO FARID STREET AND LEFT INTO DERAMIN DRIVE, TURN LEFT INTO GERANIUM STREET, THEN RIGHT INTO TENDER, TURN RIGHT INTO FARID STREET AND LEFT INTO FOR AND ROAD, RIGHT INTO LILY ROAD, THEN LEFT INTO ANNA ROAD WINDY HEIGHTS, PROCEED TURNING LEFT INTO LOTUS ROAD, RIGHT INTO LILY ROAD, RIGHT INTO LILY ROAD, THEN LEFT INTO AND ROAD WINDY HEIGHTS, PROCEED TURNING LEFT INTO LOTUS ROAD, RIGHT INTO LILY ROAD, TURN LEFT INTO MANOR DRIVE, TURN LEFT INTO DOESBURG ROAD, DOESBURG AND AT THE BRIDGE TURN AROUND PROCEEDING TINTO MANOR DRIVE, FURN LEFT INTO DOESBURG ROAD, DOESBURG AND AT THE BRIDGE TURN AROUND PROCEEDING TINTO MANOR DRIVE, LEFT RINCE AND LEFT. INTO DAD, DOAD, DOESBURG AND AT THE BRIDGE			
12.3	FROM STANGER TO MAHATMA G. STREET, TURN L OCEANVIEW, TU RUGHT TO RAJO TO MANOR DRIV	ANDHI STRËET STANGER MALL CAR PARK, TURN RIGHT EFT TO SUNNY PARK, TURN RIGHT TO NORTH STREET, RN RIGHT TO CENTENARY ROAD, TURN LEFT BILKIS STF JO STREET, HIGH RIDGE, TURN RIGHT TO LAHER STREET (E, TURN LEFT TO LILY ROAD, TURN RIGHT TO ESSENWC	TO CHIEF / IURN LEFT REET TURN T,TURNLEF OD,TURN L ROAD,TUR	HULLETT STREET, TURN LEFT TO LINDLEY STREET, AND TURN LEFT ALBERT LUTHULI STREET, TURN LEFT TO HIBISCUS STREET TURN RIGHT TO NORTHLANDS PARK, TURN LEFT TO AZALEA ROAD RIGHT EBRAHIM DRIVE, TURN RIGHT TO ANISHA STREET TURN T TO SUGRA STEET, TURN RIGHT TO JOELAH DRIVE, TURN RIGHT LEFT TO MIMOSA PLACE WINDY HEIGHTS TURN LEFT TO N RIGHT TO MARIGOLD ROAD, TURN LEFT TO ORCHARD

	transport Department: Transport Province of KwaZulu-Natal		GAZETTE LGKZNG32-2022-NOV REGION: ALL	
1)	Application Number: APP0145560	2)	Gazette Number: LGKZNG32-2022-NOV	
3)	Applicant: Organ NGONGOMA TAXIS ID NO. 2022/393504/07 Association: MKHONDENI TAXI OWNERS ASSOCIATION	4) DN	Applicant Address: 26 DHERADUN ROAD NORTHDALE PIETERMARITZBURG	
5)	Existing Licence Holder: KC NGCOBO ID NO. 4603265483088	6)	3201 Existing Licence Holder Address: P O BOX 41 LUXMI PIETERMARITZBURG	
-	Type of application: NORMAL TRANSFER	8)	3201 Operating Licence Number: LGKZN0403001347	
7) 9)	Vehicle Type: MINIBUS	8) 10)	1 X 15 (SEATED) + 0 (STANDING)	
9) 11)	Region: UMGUNGUNDLOVU	10)		
12.1	INTO DUNSBY ROAD INTO GRIMTHORPE ROAD LEFT INTO SURREY ROAD, INTO BOSCHOFF STREET INTO LONGMARI MARKET ROAD TO MARKET ROAD TO FREEDOM SQUARE	GRIMTHORP AND STAMI MURRAY ROAD INTO HE KET STREET LEFT INTO F TERMINUS. OUTBOUND:	JRG FORD ROADS ALONG STAMFORD ROAD INTO MCPHRSON ROAD SKETH DRIVE LEFT INTO NEW ENGLAND ROAD RIGHT INTO RETIEF STREET LEFT INTO CHURCH STREET LEFT INTO OLD FROM FREEDOM SQUARE TERMINUS RIGHT INTO LONGMARKET ROUTE TO POINT OF ORIGIN AT LINCOLN MEADE TERMINUS.	
12.2	2 22068T22068T00049165 - MKHONDENI TO FREEDOM SQUARE PIETERMARITZBURG INBOUND: FROM ORIGIN AT MKHONDENI TERMINUS AT CORNER OF SHORTS RETREAT AND LESTER BROWN ROADS INTO SHORTS RETREATS ROAD LEFT INTO PORTLAND ROAD, LEFT INTO CB DOWNS ROAD RIGHT INTO MARKET ROAD INTO N3 LEFT INTO DURBAN ROAD, INTO COMMERCIAL ROAD, RIGHTINTO LONGMARKET STREET, LEFT INTO RETEIF STREET, LEFT INTO CHURCH STREET, LEFT INTO OLD MARKET STREET TO FREEDOM SQUARE TERMINUS ALTERNATIVE INBOUND: SAME AS ABOVE TO N3, TO CHURCH STREET GREYTOWN ROAD OFF RAMPLEFT INTO CHURCH STREET LEFT INTO OLD MARKET STREET TO FREEDOM SQUARE TERMINUS. OUTBOUND: FROM FREEDOM SQUARE TERMINUS OUTBOUND: FROM FREEDOM SQUARE TERMINUS INTO ARCHBELL STREET, LEFT INTOLOOP STREET, RIGHT INTO COMMERCIAL STREET, INTO DURBAN ROAD, LEFT INTO BLACKBURROW ROAD RIGHT INTO HESKETH DRIVE, RIGHT INTO FOXON ROAD, LEFT INTO VARLEY ROAD, RIGHT INTO MURRAY ROAD, LEFT INTO CB DOWNES ROAD, RIGHT INTO PORTLAND ROAD, RIGHT INTO SHORTS RETREATS ROAD TO MKHONDENI TERMINUS AT CORNER SHORTS RETREAT AND LESTER BROWN ROADS.			
12.3	22068T20018300049166 - LYNFIELD PARK TO FREEDOM SQ INBOUND: FROM LYNFIELD PARK TERMINUS INTO OLD MAIN ROAD, II COMMERCIAL ROAD LEFT INTO LONGMARKET STREET, LE TERMINUS AT FREEDOM SQUARE.	UARE PIETERMARITZBUI NTO CB DOWNES ROAD I :FT INTO RETIEF STREET LOOP STREET, LEFT INT	LEFT INTO MARKET STREET LEFT INTO N3 DURBAN ROAD INTO LEFT INTO CHURCH STREET LEFT INTO OLD MARKET STREET TO OUTBOUND: FROM TERMINUS AT O COMMERCIAL ROAD, INTO DURBAN ROAD, INTO N3, LEFT INTO	

ð	transport				
2	Transport				
	Province of KwaZulu-	Natal	REGION: ALL		
1)	Application Number: APP0145679	2)	Gazette Number: LGKZNG32-2022-NOV		
3)	Applicant: ZM MKHWANAZI ID NO. 8707205438080 Association: NGWELEZANE TAXI ASSOCIAT	4) FION	Applicant Address: P O BOX 79354 EMPANGENI 3880		
5)	Existing Licence Holder: NOT APPLICABLE ID NO. NOT APPLICABLE	6)	Existing Licence Holder Address: NOT APPLICABLE		
7)	Type of application: INCREASE IN CARRYIN	G CAPACITY AND COV 8)	Operating Licence Number: LGKZN0703000061		
9)	Vehicle Type: MIDIBUS	10)	1 X 21 (SEATED) + 0 (STANDING)		
11)	Region: KING CETSHWAYO				
12.1	2207XF2207W300052136 - NGWELEZANE TO RICHARDSBAY FROM NGWELEZANE INTO NGWELEZANE ROAD LEFT INTO TANNER AND RIGHT INTO MAIN ROAD R34 (JOHN ROSS HIGHWAY) TURN LEFT INTO GELEIRGANG AND TURN INTO ALLUMINA ALLE TO CHACKLINE TURN RIGHT INTO GUIDEN GRACHT TURN LEFT INTO BULLION BOULAVARD TURN LEFT OR RIGHT INTO CBD AND RETURN PROCEED TO JOHN ROSS HIGHWAY BY KRUGER RAND AND TURN RIGHT INTO R34 (MTUBA ROAD) TURN RIGHT ALKAN STRAND (BEACHES) AND RETURN.				
12.2	2207XF2207XJ00181460 - NGWELEZANE TO EMF	PANGENI AND EMPANGENI RAIL.			
	VILLAGE PICK AND DROP LEFT INTO INQE AVE	NUE PICK AND DROP LEFT INTO INK AD TURN LEFT INTO MAXWELL STR	ND DROP OF LEFT INTO INKANYAMBA DRIVE AT UMHLATHUZE ANYAMBA DRIVE TURN RIGHT INTO MR166 WESTERN BYPASS PICK EET DROP OFF TURN RIGHT INTO R34 ESHOWE ROAD TURN LEFT D DROP TO PRESIDENT SWART AND RETURN.		
12.3	2207XF2207XJ00181463 - ALTERNATIVE.				
		ID DRIVE TURN LEFT INTO NGWELE	INTO INQE AVENUE AT UMHLATHUZE VILLAGE PICK AND DROP ZANE ROAD PICK AND DROP TURN LEFT INTO TANNER ROAD TURN		
12.4	2207XF2207XJ00181464 - NGWELEZANE TO EMP ALTERNATIVE	PANGENI AND EMPANGENI RAIL			
			JRN LEFT INTO PRESIDENT SWART PICK UP AND DROP TURN /ELL STREET PICK AND DROP TURN LEFT INTO LOT 63 DROP OFF		
12.5	2207XF2207XJ00181465 - NGWELEZANE TO EMP ALTERNATIVE.	PANGENI AND EMPANGENI RAIL			
		NTO UNION STREET PICK AND DROP	URN LEFT INTO PAUL AVENUE PICK AND DROP TURN LEFT INTO P TURN RIGHT INTO COMMERCIAL ROAD PICK AND DROP TURN		
12.6	2207XF220BBU00181466 - NGWELEZANE TO ISIC	GISI.			
	INKANYEZI ROAD PICK AND DROP TURN LEFT I	NTO MADLEBE ROAD PICK AND DRO	TURN LEFT MAKHOSONKE ROAD PICK AND DROP TURN RIGHT DP TO ISIGISI AND RETURN.		
12.7	TANNER ROAD AND TURN RIGHT THEN TURN L TURN RIGHT OXLAND ROAD TO MAXWELL ROA INTO UNION STREET TO NPA (WAR MEMORIAL MAXWELL STREET AND TURN LEFT INTO SMITH BYPASS MR 166 (MELMOTH ROAD) AND PROCE MAXWELL STREET AND RETURN OR FROM NGI	D TURN LEFT INTO TANNER ROAD A EFT INTO MAIN ROAD(ESHOWE RO) D AND TURN LEFT INTO LOT 63 OR HOSPITAL) AND LEFT INTO UKHULA I STREET AND RIGHT TO COMMERG ED TO UKHULA STREET OR TURN F WELEZANE ROAD TURN LEFT INTO I OAD TURN LEFT TO DUNFORD ROA	ND TURN RIGHT INTO RANK B AND RETURN OR PROCEED TO AD) AND LEFT INTO FRANK BULL AND RIGHT INTO OLD MAIN ROAD, PROCEED TO COMMERCIAL ROAD AND TURN RIGHT THEN LEFT STREET TURN RIGHT INTO BIYELA STREET AND LEFT INTO IAL ROAD OR TURN LEFT FROM NGWELEZANE INTO WESTERN RIGHT INTO MAIN ROAD R34 (ESHOWE ROAD) AND TURN LEFT INTO DUNFORD ROAD AND TURN LEFT INTO GEMIN ROAD AND LEFT DUNFORD ROAD AND TURN LEFT INTO GEMIN ROAD AND LEFT D. AND TURN RIGHT INTO PRESIDENT SWART AND LEFT INTO MAIN D LEFT OR RIGHT TO FRANK BULL.		
12.8	2207XF2207XJ00052135 - NGWELEZANE TO KW/ FROM NGWELEZANE INTO NGWELEZANE ROAD		TURN RIGHT INTO UNIVERSITY PARK AND RETURN.		

No.		transport Department: Transport Province of KwaZulu-Natal		GAZETTE LGKZNG32-2022-NOV REGION: ALL
1)	Application Nun	1ber: APP0145701	2)	Gazette Number: LGKZNG32-2022-NOV
3)	Applicant: R NU ID NO. 65020351 Association: NC	87086	4)	Applicant Address: 8 CALENDULA CRESCENT BUFFELSDALE TONGAAT 4399
5)	Existing Licence ID NO. NOT APP	e Holder: NOT APPLICABLE LICABLE	6)	Existing Licence Holder Address: NOT APPLICABLE
7)	Type of applicat	ion: NEW OPERATING LICENCE	8)	Operating Licence Number: NOTAVAILABLE
9)	Vehicle Type: O	THER	10)	1 X 0 (SEATED)
11)	Region: ETHEK	WENI AND ILEMBE		
12.1	HOUSE NO.8 CA THE VEHICLE ST STREET ROAD F STRAIGHT TURN NO.55 PROCEEL PRIMARY SCHO STRAIGHT TURN	PROCEED STRAIGHT PICK UP 4 LEARNERS AT HOUSE I LEFT CHURCH STREET PROCEED STRAIGHT PICK UP O AND JOIN WATSON HIGHWAY PROCEED STRAIGHT P OL PROCEED STRAIGHT TURN RIGHT TO GENAZZANO I LEFT AND REACH SEATIDES COMBINED SCHOOL AN	TURN LEFT T NO.32 PROCE 4 LEARNERS PROCEED TUR ROAD PROCE D DROP OFF A	O DU ROAD PROCEED STRAIGHT TURN RIGHT TO HENRIETTA ED STRAIGHT PICK UP 4 LEARNERS AT HOUSE NO.39 PROCEED 3 AT HOUSE NO.46 PROCEED AND PICK UP 3 LEARNERS AT HOUSE IN LEFT TO HIGH STREET PROCEED STRAIGHT PASS TONGAAT EED STRAIGHT TURN LEFT TO LOCUS STREET PROCEED ALL LEARNERS. ROUTE TO DROP OFF ALL LEARNERS AT THEIR RESPECTIVE

	transport Department: Transport Province of KwaZulu-Natal		GAZETTE LGKZNG32-2022-NOV REGION: ALL
1)	Application Number: APP0145703	2)	Gazette Number: LGKZNG32-2022-NOV
3)	Applicant: SD ZUKE ID NO. 6711265219085 Association: NOT AVAILABLE	4)	Applicant Address: H 484 SOLUDLA GROOVE NTUZUMA DURBAN
			4359
5)	Existing Licence Holder: NOT APPLICABLE ID NO. NOT APPLICABLE	6)	Existing Licence Holder Address: NOT APPLICABLE
7)	Type of application: NEW OPERATING LICENCE	8)	Operating Licence Number: NOTAVAILABLE
9)	Vehicle Type: OTHER	10)	1 X 0 (SEATED)
11)	Region: ETHEKWENI AND ILEMBE		
12.1	KZPRERC2890914 - SCHOLARS AND THEIR PERSONAL EFFECTS: H484 SDUDLA GROOVE TO REDFERN PRIMARY SCHOOL THE VEHICLE STARTS AT HOME HOUSE H484 SDUDLA GROOVE WITH : LANE AND PICK UP 5 LEARNERS AT HOUSE NO.571 PROCEED AND TUI PROCEED AND TURN LEFT TO UNTHAKATHI GROOVE AND PICK UP 3 I LANE THEN LEFT TO OUBUQUBU ROAD PROCEED AND TURN RIGHT TI RIGHT TO BUNGEZI ROAD THEN RIGHT TO NTUZUMA ACCESS ROAD P LEFT TO FERNHAM DRIVE PROCEED STRAIGHT AND REACH REDFERN I THEN GO BACK HOME WAITING FOR SCHOOL DEPARTURE AND I USE HOMES.	RN LEFT TO ID LEARNERS AT O UMHLABELO PROCEED AND N PRIMARY SC	DAMBISO AVENUE AND PICK UP 3 LEARNERS AT HOUSE NO.109 HOUSE NO.899, PROCEED AND TURN RIGHT TO BUHLEBESIZWE O GROVE PROCEED AND TURN RIGHT TO NYALA ROAD THEN JOIN INDUSTRIAL PARK ROAD PROCEED STRAIGHT AND TURN HOOL AND DROP OFF ALL LEARNERS.

		transport Department: Transport Province of KwaZulu-Natal		GAZETTE LGKZNG32-2022-NOV REGION: ALL
1)	Application Nun	nber: APP0145702	2)	Gazette Number: LGKZNG32-2022-NOV
3)	Applicant: GT M ID NO. 76031654 Association: NC	71081	4)	Applicant Address: W386 IBUYA CIRCLE UMLAZI TOWNSHIP DURBAN 4309
5)	Existing Licence ID NO. NOT APF	e Holder: NOT APPLICABLE 'LICABLE	6)	Existing Licence Holder Address: NOT APPLICABLE
7)	Type of applicat	ion: NEW OPERATING LICENCE	8)	Operating Licence Number: NOTAVAILABLE
9)	Vehicle Type: O	THER	10)	1 X 0 (SEATED)
11)	Region: ETHEK	WENI AND ILEMBE		
12.1	HOUSE W386 IB THE VEHICLE S' STRAIGHT AND PASS CALTEX N NO.C1551, PROC MENZIBOUY AU HIGHWAY PROC STRAIGHT AND PROCEED STRA PARSEE RUSTO	TURN RIGHT TO ZWE MADLALA DRIVE PROCEED STRA ELA, CONTINUE STRAIGHT AND PICK UP 3 LEARNERS . SEED STRAIGHT AND PICK UP 1 LEARNER AT HOUSE N TOMOTIVE REPAIRS PROCEED STRAIGHT AND TURN R EED STRAIGHT AND PASS UMGIJIMI PRIMARY SCHOOL PASS THE PERFUM GARDEN JOIN SOUTH COAST ROAL IGHT AND PASS THE CHURCH AND STRAIGHT AND TUI MJEE PRIMARY SCHOOL AND DROP OFF ALL LEARNEF C HOME AND PARK THE VEHICLE WAITING FOR SCHOOL	IT TO LBUYA (IGHT AND PIC AT HOUSE NC IO.C.1368, U-TI IGHT TO GUN L CONTINUE S D CONTINUE S RN RIGHT TO RS.	CIRCLE CONTINUE STRAIGHT AND TURN RIGHT CONTINUE CK UP 3 LEARNERS AT HOUSE NO.C34, CONTINUE STRAIGHT AND 0.C89 PROCEED STRAIGHT AND PICK UP 4 LEARNERS AT HOUSE URN TO ZWE MADLALA DRIVE, CONTINUE STRAIGHT AND PASS MEDE DRIVE PROCEED STRAIGHT AND JOIN MANGOSUTHU STRAIGHT AND JOIN GRIFFITHS MXENGE HIGHWAY, PROCEED STRAIGHT TURN LEFT TO INKOSI ALBERT LUTHULI FREEWAY KRISHNA RABILA ROAD CONTINUE STRAIGHT AND REACH E AND I USE THE SAME ROUTE AFTERNOON TO DROP OFF ALL

		transport Department: Transport Province of KwaZulu-Natal		GAZETTE LGKZNG32-2022-NOV REGION: ALL
1)	Application Nur	nber: APP0145700	2)	Gazette Number: LGKZNG32-2022-NOV
3)	Applicant: MW I ID NO. 74061454 Association: NC	141087	4)	Applicant Address: G85 COTTONLANDS AREA VERULAM 4339
5)	Existing Licence ID NO. NOT APP	e Holder: NOT APPLICABLE °LICABLE	6)	Existing Licence Holder Address: NOT APPLICABLE
7)	Type of applicat	ion: NEW OPERATING LICENCE	8)	Operating Licence Number: NOTAVAILABLE
9)	Vehicle Type: O	THER	10)	1 X 0 (SEATED)
11)	Region: ETHEK	WENI AND ILEMBE		
12.1	NO.G85 COTTO THE VEHICLE S LEARNERS PROC NO.G115 AND P PROCEED TO H TURN RIGHT TO TURN RIGHT TO STRAIGHT AT T ROADS PROCEI STRAIGHT TILL PRIMARY SCHO	CEED THEN TURN LEFT TO JOIN 83599 TRACK PROCE CK UP 3 LEARNERS MAKE A U-TURN PROCEED STRA OUSE NO. G201 AND PICK UP 4 LEARNERS PROCEED ' JOIN 83699 TRACK PROCEED STRAIGHT AT T-JUNCT JOIN VINCENT DICKENSON ROAD PROCEED STRAIG JUNCTION TURN RIGHT TO JOIN ESTUARY DRIVE PR ED STRAIGHT AT T-JUNCTION TURN RIGHT TO JOIN G. JOIN BUXON STREET PROCEED STRAIGHT AT T-JUN OL AND DROP OFF ALL LEARNERS.	A WITH 1 LEAR EED TO HOUSE IGHT THEN TUI TO HOUSE NO. ION TURN RIGI HT AT THE CRO OCEED THEN T ARDEN STREE ICTION TURN R	NER TURN LEFT PROCEED TO HOUSE NO.G88 AND PICK UP 5 NO.G199 AND PICK UP 3 LEARNERS PROCEED TO HOUSE RN RIGHT PROCEED STRAIGHT PASS THE CROSS ROADS G206 AND PICK UP 1 LEARNER MAKE A U-TURN PROCEED THEN HT TO JOIN UNNAMED ROAD PROCEED STRAIGHT AT T-JUNCTION DSS ROADS TURN RIGHT TO JOIN SHALIMAR ROAD PROCEED TURN LEFT TO JOIN DORE STREET PROCEED PASS THE CROSS T PROCEED THEN TURN LEFT TO JOIN KOLWA ROAD PROCEED RIGHT TO JOIN AUSTIN ROAD PROCEED TO EVEREST HEIGHTS SE THE SAME ROUTE TO DROP THEM OFF THEIR HOMES.

		transport Department: Transport Province of KwaZulu-Natal		GAZETTE LGKZNG32-2022-NOV REGION: ALL
1)	Application Nun	nber: APP0145775	2)	Gazette Number: LGKZNG32-2022-NOV
3)	Applicant: DN S ID NO. 65012155 Association: NC	549081	4)	Applicant Address: A 585 MNYAMATHI ROAD NTUZUMA
5)	I D NO. ÑOT APP		6)	4001 Existing Licence Holder Address: NOT APPLICABLE
7)			8)	Operating Licence Number: NOTAVAILABLE
9)	Vehicle Type: O		10)	1 X 0 (SEATED)
11)		WENI AND ILEMBE		
12.1	HOUSE NO. 1003 THE VEHICLE ST PROCEED AND T TURN RIGHT TO HOUSE NO. 1003 STRAIGHT UNTIL PROCEED STRA UNTIL TURNING ALL LEARNERS. THEN GO BACK	TURN LEFT THEN PICK UP 2 LEARNERS AT HOUSE NO.1003 PICK UP 4 LEARNERS AT HOUSE NO.100374 PROCEED TH 91 THEN PROCEED STRAIGHT TURN LEFT TO JOIN CHIBIN L REACHING BHAMSHELA, PROCEED THEN TURN LEFT TO JGHT KRUISTONTEIN PRIMARY SCHOOL, PROCEED THEN T LEFT TO JOIN P100 NDWEDWE MAIN ROAD PROCEED STR	849, PRO En Turn I Road P Join R61 Turn Ric Aight U	NAMED ROAD PROCEED TO PICK UP 3 LEARNERS AT NO.100341, CEED STRAIGHT AND PICK UP 3 LEARNERS AT HOUSE NO.100360, LEFT TO UNNAMED MAIN ROAD THEN PICK UP 3 LEARNERS AT ROCEED STRAIGHT PASS DEDA PRIMARY SCHOOL, PROCEED 4 PROCEED STRAIGHT PASS SAPS NSUZE POLICE STATION, BHT TO P714 PROEEED TURN RIGHT ON P714 THEN PROCEED NTIL REACHING EZINDLOVINI PRIMARY SCHOOL AND DROP OFF JSE THE SAME ROUTE IN THE AFTERNOON WHEN PICKING THEM

		transport Department: Transport Province of KwaZulu-Natal		GAZETTE LGKZNG32-2022-NOV REGION: ALL
1)	Application Nur	nber: APP0145783	2)	Gazette Number: LGKZNG32-2022-NOV
3)	Applicant: FI KH ID NO. 63050460 Association: NC	009087	4)	Applicant Address: MONA AREA NDWEDWE NDWEDWE 4342
5)	Existing Licence ID NO. NOT APP	e Holder: NOT APPLICABLE PLICABLE	6)	Existing Licence Holder Address: NOT APPLICABLE
7)	Type of applicat	ion: NEW OPERATING LICENCE	8)	Operating Licence Number: NOTAVAILABLE
9)	Vehicle Type: O	THER	10)	1 X 0 (SEATED)
11)	Region: ETHEK	WENI AND ILEMBE		
12.1	KWA KHUZWAYA THE VEHICLE S' STRAIGHT TURI SIBALUKHULU F P100 NDWEDWE PROCEED STRA TURN LEFT TO 1 AND DROP OFF DROP OFF 4 LEJ	N LEFT TO UNNAMED ROAD PROCEED PICK UP 4 LEAP IESIDENCE PROCEED TURN LEFT TO UNNAMED ROAT ROAD PROCEED TURN RIGHT TO VINCE PICKENSON JIGHT PASS GHANDI HILL SUPERMARKET PROCEED T WATSON HIGHWAY PROCEED PASS LANCET LABORA' LEARNERS PROCEED STRAIGHT PASS OTHONGATHI ARNERS.	A AREA WITH 3 RNERS AT NZU D PROCEED ST N ROAD TURN F O JOIN GOPAL TORIES TURN I ELECTICAL MO	LEARNERS TURN RIGHT TO P100 NDWEDWE ROAD PROCEED ZA RESIDENCE PROCEED TO PICK UP 3 LEARNERS AT RAIGHT PICK UP 3 LEARNERS AT LUTHULI RESIDENCE U-TURN TO RIGHT TO R102 PASS SHREE VEERABONG EMPERUMALTEMPAL ALL HURBAN PROCEED PASS STADIUM AUTO CENTRE PROCEED LEFT HIGHWAY STREET AND REACH VICTORIA PRIMARY SCHOOL DTORS PROCEED AND REACH TONGAAT PRIMARY SCHOOL AND ROUTE TO DROP OFF ALL LEARNERS AT THEIR RESPECTIVE

		transport Department: Transport Province of KwaZulu-Natal		GAZETTE LGKZNG32-2022-NOV REGION: ALL
1)	Application Nun	nber: APP0145789	2)	Gazette Number: LGKZNG32-2022-NOV
3)	Applicant: T NG ID NO. 77060956 Association: NC	643081	4)	Applicant Address: 56 COLCHESTER AVENUE VERULAM 4339
5)	Existing Licence ID NO. NOT APF	e Holder: NOT APPLICABLE LICABLE	6)	Existing Licence Holder Address: NOT APPLICABLE
7)	Type of applicat	ion: NEW OPERATING LICENCE	8)	Operating Licence Number: NOTAVAILABLE
9)	Vehicle Type: O	THER	10)	1 X 0 (SEATED)
11)	Region: ETHEK	WENI AND ILEMBE		
12.1	NO.56 COLCHES THE VEHICLE S LEARNERS PRO HOUSE NO.75 A TURN RIGHT TO AND PICK UP 3 I GREENWOOD C JOIN PRIMROSE STRAIGHT TILL	CEED THEN TURN RIGHT TO JOIN QUEENS PARK AVE ND PICK UP 1 LEARNER MAKE A U-TURN PROCEED T JOIN GREENWOOD CLOSE PROCEED STRAIGHT AT LEARNERS PROCEED TO HOUSE NO.506 AND PICK UF LOSE PROCEED STRAIGHT AT T-JUNCTION TURN RIG	ENUE PROCEED O COLCHESTED T-JUNCTION TL P 2 LEARNERS GHT TO JOIN OL OSE DRIVE PRO OFF ALL LEARNE	

		transport Department: Transport Province of KwaZulu-Natal		GAZETTE LGKZNG32-2022-NOV REGION: ALL
1)	Application Nun	nber: APP0145793	2)	Gazette Number: LGKZNG32-2022-NOV
3)	Applicant: C KA ID NO. 59021252 Association: NC	201089	4)	Applicant Address: 126 ARKWEST PLACE NEWLANDS WEST 4037
5)	Existing Licence ID NO. NOT APP	e Holder: NOT APPLICABLE LICABLE	6)	Existing Licence Holder Address: NOT APPLICABLE
7)	Type of applicat	ion: NEW OPERATING LICENCE	8)	Operating Licence Number: NOTAVAILABLE
9)	Vehicle Type: O	THER	10)	1 X 0 (SEATED)
11)	Region: ETHEK	WENI AND ILEMBE		
12.1	NO.126 ARKWES THE VEHICLE ST TO PICK 2 LEAR HOUSE NO.134 TURN ON CLAM PLACE ROAD TH THEN PROCEED HOUSE NO.16 TI STRAIGHT AND ROAD THEN PRO LEFT TO JOIN SI PALMDALE ROA	NERS AT HOUSE NO. 122 THEN PROCEED STRAIGHT AND THEN PROCEED AND TURN LEFT TO JOIN CLANWEST CL WEST CL THEN PROCEED AND TURN RIGHT BACK TO BEI IEN PROCEED AND TURN RIGHT TO JOIN NEWCENTRE DI 9 STRAIGHT AND TURN LEFT SOOKLAN DRIVET TO PICK UP HEN PROCEED STRAIGHT AND TURN RIGHT TO JOIN SKIF TURN LEFT TO JOIN INANDA ROAD TO PICK UP 1 LEARNE OCEED TO PICK UP 1 LEARNER AT HOUSE NO.51 THEN M KIPDALE ROAD THEN PROCEED STRAIGHT AND TURN LE D THEN PROCEED STRAIGHT AND REACH BRIARDALE PF TO PARK THE VEHICLE AND WAIT FOR SCHOOL DEPARTI	TURN LEF THEN PRO FHOWEST I RIVE THEN PLALE ROA RAT HOUS AKE A U-TI FT TO JOIN RIMARY SC	ND TURN LEFT TO JOIN ARKWEST PLACE ROAD THEN PROCEED T TO JOIN BETHOWEST PLACE ROAD TO PICK UP 3 LEARNERS AT CEED TO PICK UP 3 LEARNERS AT HOUSE NO.167 THEN MAKE A U- PLACE ROAD THEN PROCEED AND TURN LEFT TO ARKWEST PROCEED AND TURN LEFT TO JOIN NEWLANDS WEST DRIVE IR AT HOUSE NO.13 THEN PROCEED TO PICK UP 3 LEARNERS AT D TO PICK UP 1 LEARNER AT HOUSE NO.27 THET PROCEED SE NO.33 THEN PROCEED AND TURN LEFT TO JOIN AMBERDALE JRN BACK TO INANDA ROAD THE PROCEED STRAIGHT AND TURN I FOUNDALE GROVE THEN PROCEED AND TURN LEFT TO JOIN HOOL TO DROP OFF ALL LEARNERS. USE THE SAME ROUTE TO DROP OFF ALL LEARNERS AT THEIR

		transport Department: Transport Province of KwaZulu-Natal		GAZETTE LGKZNG32-2022-NOV REGION: ALL
1)	Application Nun	nber: APP0145794	2)	Gazette Number: LGKZNG32-2022-NOV
3)	Applicant: SD Z ID NO. 67112652 Association: NC	219085	4)	Applicant Address: H 484 SOLUDLA GROOVE NTUZUMA DURBAN KWA-ZULU NATAL 4359
5)	Existing Licence ID NO. NOT APF	e Holder: NOT APPLICABLE PLICABLE	6)	Existing Licence Holder Address: NOT APPLICABLE
7)	Type of applicat	tion: NEW OPERATING LICENCE	8)	Operating Licence Number: NOTAVAILABLE
9)	Vehicle Type: O	THER	10)	1 X 0 (SEATED)
11)	Region: ETHEK	WENI AND ILEMBE		
12.1	HOUSE NO.H484 THE VEHICLE S NO.H604 AND PI UMTHAKATHI GI STRAIGHT AND PROCEED AND PRIMARY SCHO	CK UP 3 LEARNERS THEN RIGHT TO ITHAMBO WALK ROOVE AND PICK UP 2 LEARNERS AT HOUSE NO.422 TURN RIGHT TO NYALA ROAD THEN LEFT TO BUNGE TURN LEFT TO INDUSTRIAL PARK ROAD PROCEED S' OL AND DROP OFF ALL LEARNERS.	AND PICK UP 3 PROCEED STF ZI ROAD PROC TRAIGHT AND 1	D PICK UP 2 LEARNERS AT HOUSE NO.H1322 PROCEED TO HOUSE LEARNERS AT HOUSE NO.852 PROCEED AND TURN LEFT TO AIGHT AND JOIN OUBUQUBU ROAD AND PICK UP 3 PROCEED EED STRAIGHT AND TURN RIGHT TO NTUZUMA ACCESS ROAD TURN LEFT TO RUSTFERN SQUARE AND REACH REDFERN ROUTE TO DROP OFF ALL LEARNERS TO THEIR RESPECTIVE

No.	transport Department: Transport Province of KwaZulu-Natal		GAZETTE LGKZNG32-2022-NOV REGION: ALL
1)	Application Number: APP0145798	2)	Gazette Number: LGKZNG32-2022-NOV
3)	Applicant: TB BIYELA ID NO. 9301225587081 Association: NOT AVAILABLE	4)	Applicant Address: 8291 SIYABONGA ROAD MAGWAVENI TONGAAT 4399
5)	Existing Licence Holder: NOT APPLICABLE ID NO. NOT APPLICABLE	6)	Existing Licence Holder Address: NOT APPLICABLE
7)	Type of application: NEW OPERATING LICENCE	8)	Operating Licence Number: NOTAVAILABLE
9)	Vehicle Type: OTHER	10)	1 X 0 (SEATED)
11)	Region: ETHEKWENI AND ILEMBE		
12.1	KZPRERC2888954 - SCHOLARS AND THEIR PERSONAL EFFECTS: HOUSE NO.8291 SIVABONGA ROAD TO MBONISWENI PRIMARY SCHOOL THE VEHICLE STARTS AT HOME HOUSE NO.8291 SIYABONGA ROAD TU TURN LEFT TO GOPALALL HURBANS ROAD PROCEED STRAIGHT TURN NO.8231 PROCEED STRAIGHT PICK UP 4 LEARNERS AT HOUSE NO.8239 HOUSE NO.8239 PROCEED AND PICK UP 3 LEARNERS AT HOUSE NO.8230 MKHWANAZI ROAD PROCEED PASS CHURCH OF THE HOLY GHOST TOI MBONISWENI PRIMARY SCHOOL AND DROV OF ALL LEARNERS. I THEN RETURN HOME AND WAIT FOR SCHOOL DEPARTURE AND I USE HOMES.	IRN LEFT TO RIGHT TO S 4 PROCEED 246 U-TURN 1 NGAAT PROC	UNDIAL AVENUE PROCEED PICK UP 4 LEARNERS AT HOUSE TURN LEFT TO LILY AVENUE PROCEED PICK UP 4 LEARNERS AT O GOPALALL HURBAN ROAD PROCEED TURN RIGHT TO CEED STRAIGHT TURN LEFT TO CHILI ROAD AND REACH

		transport Department: Transport Province of KwaZulu-Natal		GAZETTE LGKZNG32-2022-NOV REGION: ALL
1)	Application Nun	nber: APP0145811	2)	Gazette Number: LGKZNG32-2022-NOV
3)	Applicant: SS M ID NO. 91021656 Association: NC	607081	4)	Applicant Address: 7 THEMBELIHLE CRESCENT NEWTOWN TONGAAT 4399
5)	Existing Licence ID NO. NOT APP	e Holder: NOT APPLICABLE PLICABLE	6)	Existing Licence Holder Address: NOT APPLICABLE
7)	Type of applicat	ion: NEW OPERATING LICENCE	8)	Operating Licence Number: NOTAVAILABLE
9)	Vehicle Type: O	THER	10)	1 X 0 (SEATED)
11)	Region: ETHEK	WENI AND ILEMBE		
12.1	HOUSE NO.7 TH THE VEHICLE ST TO ZONDI STRE CIRCLE PROCEE PROCEED PASS PROCEED STRA PROCEED STRA	ET PICK UP 4 LEARNERS AT HOUSE NO.32 PROCEED S ED AND PICK UP 4 LEARNERS AT HOUSE NO.48 U-TURN MAIDSTONE PRIMARY SCHOOL TURN RIGHT TO GOPA JGHT TURN RIGHT TO MKHWANAZI ROAD PASS CHURC JGHT TURN LEFT TO CHILI ROAD AND REACH MBONISY	TRAIGHT PIC N TO SANDFIE ALALL HURBA CH OF THE GI WENI PRIMAF	IN LEFT TO SANDFIELDS ROAD PROCEED STRAIGHT TURN LEFT IX UP 3 LEARNERS AT HOUSE NO.39 PROCEED TO JOIN THUSI ELDS ROAD PROCEED TURN LEFT TO NOODESBERG ROAD INS ROAD PROCEED STRAIGHT TURN RIGHT TO VANROVA ROAD HOST TONGAAT PROCEED STRAIGHT TURN LEFT TO CHILI ROAD IY SCHOOL AND DROP OFF ALL LEARNERS. ROUTE TO DROP OFF ALL LEARNERS AT THEIR RESPECTIVE

	transport Department: Transport Province of KwaZulu-Natal		GAZETTE LGKZNG32-2022-NOV REGION: ALL
1)	Application Number: APP0145814	2)	Gazette Number: LGKZNG32-2022-NOV
3)	Applicant: TB BIYELA ID NO. 9301225587081 Association: NOT AVAILABLE	4)	Applicant Address: 8291 SIYABONGA ROAD MAGWAVENI TONGAAT 4399
5)	Existing Licence Holder: NOT APPLICABLE ID NO. NOT APPLICABLE	6)	Existing Licence Holder Address: NOT APPLICABLE
7)	Type of application: NEW OPERATING LICENCE	8)	Operating Licence Number: NOTAVAILABLE
9)	Vehicle Type: OTHER	10)	1 X 0 (SEATED)
11)	Region: ETHEKWENI AND ILEMBE		
12.1	KZPRERC2889101 - SCHOLARS AND THEIR PERSONAL EFFECTS: HOUSE NO.8291 SIYABONGA ROAD TO VICTORIA PRIMARY SCHOOL THE VEHICLE STARTS AT HOME HOUSE NO.8291 SIYABONGA ROAD WITI HEAT FAST FOOD TURN LEFT TO GREYLANDS ROAD PROCEED STRAIGH PROCEED STRAIGHT PICK UP SLEARNERS AT HOUSE NO.8258 PROCEEI TURN TO GREYLANDS ROAD PROCEED TURN LEFT TO GOPALALL HURB STRAIGHT TURN LEFT TO HIGH STREET PROCEED AND REACH VICTORI. I THEN RETURN HOME AND WAIT FOR SCHOOL DEPARTURE AND I USE T HOMES.	HT TURN RI D TURN RIC ANS ROAD A PRIMARY	GHT TO SAIB PLACE PICK UP 4 LEARNERS AT HOUSE NO.8252 SHT TO SAIB PLACE PICK UP 3 LEARNERS AT HOUSE NO.8264 U- PROCEED STRAIGHT PASS TONGAAT SPORTS CENTRE PROCEED SCHOOL AND DROP OFF ALL LEARNERS.

	transport Department: Transport Province of KwaZulu-Natal		GAZETTE LGKZNG32-2022-NOV REGION: ALL
1)	Application Number: APP0145820	2)	Gazette Number: LGKZNG32-2022-NOV
3)	Applicant: Z KHAN ID NO. 7907300131082 Association: NOT AVAILABLE	4)	Applicant Address: STREET 610298HOUSE 4 SAHITI COASTAL ESTATE DESAINAGAAR TONGAAT 4399
5)	Existing Licence Holder: NOT APPLICABLE ID NO. NOT APPLICABLE	6)	Existing Licence Holder Address: NOT APPLICABLE
7)	Type of application: NEW OPERATING LICENCE	8)	Operating Licence Number: NOTAVAILABLE
9) 11)	Vehicle Type: OTHER Region: ETHEKWENI AND ILEMBE	10)	1 X 0 (SEATED)
12.1	KZPRERC2889150 - SCHOLARS AND THEIR PERSONAL EFFECTS: STREET 610298, HOUSE 4 SAHITI COASTAL ESTATE TO SEATIDES COM THE VEHICLE STARTS AT HOME STREET 610298 HOUSE 4 SAHITI COAS JOIN NO.610299 STREET PROCEED TO HOUSE NO.10 AND PICK UP 2 LE AND JOIN 610300 STREET PROCEED TO HOUSE NO.55 AND PICK UP 2 L THE FIRST EXIT AND RE-JOIN 610299 STREET PROCEED PASS THE CR SEATIDES COMBINED SCHOOL AND DROP OFF ALL LEARNERS. I RETURN HOME PARK THE VEHICLE AND WAIT FOR SCHOOL DEPART	STAL ESTATE EARNERS PR LEARNERS M OSS ROADS	WITH 2 LEARNERS PROCEED AT T-JUNCTION TURN RIGHT TO OCEED STRAIGHT AT THE ROUND ABOUT TAKE THE SECOND EXIT AKE A U-TURN PROCEED STRAIGHT AT THE ROUND ABOUT TAKE AND JOIN DOLPHIN AVENUE PROCEED STRAIGHT TILL I REACH

		transport Department: Transport Province of KwaZulu-Natal		GAZETTE LGKZNG32-2022-NOV REGION: ALL
1)	Application Nun	ber: APP0145822	2)	Gazette Number: LGKZNG32-2022-NOV
3)	Applicant: ZA M ID NO. 90051150 Association: NC	79089	4)	Applicant Address: 61 SUNDIAL AVENUE CHETTYS HILL TONGAAT 4399
5)	Existing Licence ID NO. NOT APP	e Holder: NOT APPLICABLE LICABLE	6)	Existing Licence Holder Address: NOT APPLICABLE
7)	Type of applicat	ion: NEW OPERATING LICENCE	8)	Operating Licence Number: NOTAVAILABLE
9)	Vehicle Type: O	THER	10)	1 X 0 (SEATED)
11)	Region: ETHEK	VENI AND ILEMBE		
12.1	HOUSE NO.61 SI THE VEHICLE ST ROAD PROCEEL ROVA ROAD PR PROEED STRAIG JUNCTION TURN PICK UP 3 LEAR ROAD PROCEEL THE CROSS RO, PROCEED TO M STRAIGHT AT T) AT T-JUNCTION TURN RIGHT TO JOIN GOPALALL HURB DCEED AT THE CROSS ROADS TURN RIGHT TO JOIN MKI SHIT TILL I JOIN MAKAWUSE ROAD PROCEED TO HOUSE I RIGHT TO JOIN EMBELEBELENI ROAD PROCEED TO HO VERS PROCEED AT T-JUNCTION TURN LEFT TO JOIN HA D STRAIGHT AT T-JUNCTION TURN LIGHT TO JOIN GOPAL ADS TURN RIGHT TO JOIN CORONATION ROAD PROCEEL TCHFORD PRIMARY SCHOOL AND DROP OFF 9 LEARNE!	AN ROAD P HWANAZI F NO.4765 AN DUSE NO.31 MBANATHI LALL HURB O STRAIGH RS MAKE A ED TO SILV	CEED STRAIGHT AT T-JUNCTION TURN LEFT TO JOIN UNNAMED ROCEED STRAIGHT AT T-JUNCTION TURN RIGHT TO JOIN VAN OAD PROCEED TO HOUSE NO.4385 AND PICK UP 5 LEARNERS ID PICK UP 4 LEARNERS MAKE A U-TURN PROCEED AT T- 54 AND PICK UP 2 LEARNERS PROCEED TO HOUSE NO.3175 AND ROAD PROCEED AT CROSS ROADS TURN LEFT TO JOIN VAN ROVA AN ROAD PROCEED PASS THE ROBOTS PROCEED STRAIGHT AT T AT THE CROSS ROADS TURN LEFT TO JOIN DAFFODIL DRIVE U-TURN PROCEED TO CORONATION ROAD TURN LEFT PROCEED STRAIGHT SCHOOL AND DROP OFF 5 LEARNERS. SE THE SAME ROUTE TO DROP THE OFF THEIR HOMES.

		transport Department: Transport Province of KwaZulu-Natal		GAZETTE LGKZNG32-2022-NOV REGION: ALL
1)	Application Nun	nber: APP0145631	2)	Gazette Number: LGKZNG32-2022-NOV
3)	Applicant: BT N ID NO. 80021003 Association: NC	365087	4)	Applicant Address: H1039 LEZIDONI ROAD NTUZUMA 4359
5)	Existing Licence ID NO. NOT APF	e Holder: NOT APPLICABLE °LICABLE	6)	Existing Licence Holder Address: NOT APPLICABLE
7)	Type of applicat	ion: NEW OPERATING LICENCE	8)	Operating Licence Number: NOTAVAILABLE
9)	Vehicle Type: O	THER	10)	1 X 0 (SEATED)
11)	Region: ETHEK	WENI AND ILEMBE		
12.1	HOUSE NO.H103 THE VEHICLE S LEANERS AT HO TO JOIN AMAVIN LEARNERS AT HO NO.H1064 THEN LEFT TO JOIN U VALLEY SECON CL THEN PROCE THEN GO BACK	DUSE NO.H1043 THEN PROCEED STRAIGHT TOWARD (O LANE THEN PROCEED STRAIGHT TO PICK UP 4 LE LOUSE NO.H1061 THEN PROCEED STRAIGHT PASS DI PROCEED AND TUFLI LEFT TO JOIN UMLAHLENI WAI MHOHLO AVENUE THEN PROCEED STRAIGHT TILL JO DARY ROAD THEN PROCEED STRAIGHT AND TURN R EED AND REACH EKUTHULENI PRIMARY SCHOOL TO	NE, NTUZUMA T S AMAVIYO LAN ARNERS AT HC INANGWE TUCK LK THEN PROCI DIN BHUNGANE LIGHT TO JOIN C DROP OFF AT 1	OWNSHIP AND TURN RIGHT TO LEZINDONI LANE TO PICK UP 2 LE TO PICK UP 3 LEARNERS AT HOUSE NO.H1053 AND TURN LEFT JUSE NO.H1058 THEN PROCEED STRAIGHT TO PICK UP 2 (SHOP THEN PROCEED TO PICK UP 1 LEARNER AT HOUSE EED TO PICK UP 3 LEARNERS AT HOUSE NO.H1067 AND TURN ROAD THEN PROCEED STRAIGHT AND TURN LEFT TO JOIN CHAKIDE CIRCLE THEN PROCEED AND TURN RIGHT TO CHAKIJANE

		transport Department: Transport Province of KwaZulu-Natal		GAZETTE LGKZNG32-2022-NOV REGION: ALL
1)	Application Nur	nber: APP0145845	2)	Gazette Number: LGKZNG32-2022-NOV
3)	Applicant: TV D ID NO. 64031504 Association: NC	140089	4)	Applicant Address: 88 HERRING CIRCLE NEWLANDS EAST 4037
5)	Existing Licence ID NO. NOT APP	e Holder: NOT APPLICABLE PLICABLE	6)	Existing Licence Holder Address: NOT APPLICABLE
7)	Type of applicat	tion: NEW OPERATING LICENCE	8)	Operating Licence Number: NOTAVAILABLE
9)	Vehicle Type: O	THER	10)	1 X 0 (SEATED)
11)	Region: ETHEK	WENI AND ILEMBE		
12.1	HOUSE NO.88 H THE VEHICLE S' ROAD PROCEEL DRIVE PROCEEL DRIVE PROCEEL PROCEED PASS STRAIGHT STILL JABU NGCOBO ROAD PROCEEL NO.109 AND PIC THOMPSON AVY T-JUNCTION TU WITH JABU NGC ENGEN GARAGI STREET PROCE OFF ALL LEARN	D STRAIGHT THEN TURN LEFT TO JOIN NEW LANDS D STRAIGHT PASS THE FIRST ROBOTS PROCEED A ISULABASHA PLAYGROUND PROCEED STRAIGHT ON CHRIS HANI ROAD PROCEED STRAIGHT TILL DRIVE PROCEED STRAIGHT AT THE CROSS ROADS D TO HOUSE NO.23 AND PICK UP 3 LEARNERS PRO NUP 2 LEARNERS MAKE A U-TURN PROCEED THE SNUE PROCEED TO HOUSE NO.544 AND PICK UP 5 RN RIGHT TO JOIN ADAMS ROAD PROCEED STRAIG 2000 ROAD TILL I JOIN IRELAND STREET PROCEEL E PROCEED STRAIGHT TILL JOIN OAKFIELD PRIOR ED STRAIGHT AT THE CROSS ROAD TURN RIGHT T ERS.	S DRIVE E PROCEL AT THE SECOND R TILL JOIN CHRIS I JOIN OLD MAIN RG S TURN RIGHT TO ICEED AT T-JUNCT N TURN LEFT TO. LEARNERS PROC GHT AT THE CROS O STRAIGHT AT TH Y STREET PROCE TO JOIN UNNAME	CEED STRAIGHT AT T-JUNCTION TURN LEFT TO JOIN BARRACUDA ED STRAIGHT AT THE ROBOTS TURN LEFT TO JOIN QUEEN NANDI ROBOTS TURN RIGHT TO JOIN DUMISANI MAKHAYE DRIVE HANI ROAD PROCEED STRAIGHT PASS THE ROBOTS PROCEED DAD PROCEED STRAIGHT AT T-JUNCTION TURN LEFT TO JOIN JOIN ADAMS ROAD PROCEED THEN TURN LEFT TO JOIN CASSIA TION TURN LEFT TO JOIN MIMOSA ROAD PROCEED TO HOUSE JOIN CASSIA ROAD PROCEED AT T-JUNCTION TURN LEFT TO JOIN SEED TO HOUSE NO.568 AND PICK UP 4 LEARNERS STRAIGHT AT SS ROADS TURN RIGHT TO JOIN JABU NGCOBO DRIVE PROCEED DAD PROCEED THRIGHT TO JOIN JABU NGCOBO DRIVE PROCEED ED AT T-JUNCTION TURN RIGHT STILL ON OAKFIELD PRIORY D ROAD PROCEED TO OAKFORD PRIMARY SCHOOL AND DROP USE THE SAME ROUTE TO DROP THEM OFF THEIR HOMES.

	transport Department: Transport Province of KwaZulu-Natal		GAZETTE LGKZNG32-2022-NOV REGION: ALL
1)	Application Number: APP0145853	2)	Gazette Number: LGKZNG32-2022-NOV
3)	Applicant: V NAIDOO ID NO. 7610120137087 Association: NOT AVAILABLE	4)	Applicant Address: FLAT 989 DOOR 14 SKYVIEW BUFFELSDAY TONGAAT 4399
5)	Existing Licence Holder: NOT APPLICABLE ID NO. NOT APPLICABLE	6)	Existing Licence Holder Address: NOT APPLICABLE
7)	Type of application: NEW OPERATING LICENCE	8)	Operating Licence Number: NOTAVAILABLE
9)	Vehicle Type: OTHER	10)	1 X 0 (SEATED)
11)	Region: ETHEKWENI AND ILEMBE		
12.1	KZPRERC2889248 - SCHOLARS AND THEIR PERSONAL EFFECTS: FLAT 989 SKYVIEW TO SILVERDALE PRIMARY SCHOOL THE VEHICLE STARTS AT HOME FLAT 989 SKYVIEW TURN RIGHT PRO PROCEED STRAIGHT AT HOUSE NO.3355 PICK UP 3 LEARNERS PROC JUNCTION TURN LEFT TO JOIN DAHLIA DRIVE PROCEED THEN TURN 1 LEARNER PROCEED TO HOUSE NO.5519 AND PICK UP 1 LEARNER N CORONATION ROAD PROCEED STRAIGHT AT T-JUNCTION TURN LEFT PRIMARY SCHOOL AND DROP OFF ALL LEARNERS. I RETURN HOME PARK THE VEHICLE AND WAIT FOR SCHOOL DEPART	EED TO HOUS LEFT STILL ON MAKE A U-TURI T TO JOIN ARU	E NO.3359 AND PICK UP 2 LEARNERS PROCEED STRAIGHT AT T- N DAHLIA DRIVE PROCEED STRAIGHT AT HOUSE NO.6510 PICK UP N PROCEED STRAIGHT AT T-JUNCTION TURN LEFT TO JOIN M AVENUE PROCEED STRAIGHT AND REACH SILVERDALE

		transport Department: Transport Province of KwaZulu-Natal		GAZETTE LGKZNG32-2022-NOV REGION: ALL
1)	Application Nun	1ber: APP0145858	2)	Gazette Number: LGKZNG32-2022-NOV
3)	Applicant: S RA ID NO. 83021501 Association: NC	78087	4)	Applicant Address: FLAT C DOOR 10 FICUS ROAD CHELMSFORD HEIGHTS TONGAAT 4400
5)	Existing Licence ID NO. NOT APP	e Holder: NOT APPLICABLE LICABLE	6)	Existing Licence Holder Address: NOT APPLICABLE
7)	Type of applicat	ion: NEW OPERATING LICENCE	8)	Operating Licence Number: NOTAVAILABLE
9)	Vehicle Type: O	THER	10)	1 X 0 (SEATED)
11)	Region: ETHEK	WENI AND ILEMBE		
12.1	FLAT C, DOOR 1 THE VEHICLE ST AVENUE PICK U PICK UP 3 LEAR TO JOIN GOPAL IMPILO PATHOL TURN RIGHT TO PROCEED PASS LEARNERS.	P 4 LEARNERS AT HOUSE NO.52 PROCEED STRAIGHT PIC NERS AT HOUSE NO.65 PROCEED STRAIGHT AND PICK U ALL HURNBANS PROCEED PASS CANE CUTTER BAR RES OGY LABORATORIES PROCEED STRAIGHT TURN LEFT TC WATSON HIGHWAY PROCEED STARIGHT TURN RIGHT T SEATIDES QUICKSAVE PROCEED TURN LEFT TO DOLPH	CK UP 3 LE IP 4 LEARN TAURANT O HIGH STF O GENAZZ IIN AVENUE	LVEDERE DRIVE PROCEED STRAIGHT TURN LEFT TO AZAD ARNERS AT HOUSE NO.58 PROCEED TURN LEFT TO NADERI ROAD ERS AT HOUSE NO.72 U-TURN TO BELVEDERE DRIVE PROCEED PROCEED STRAIGHT TURN RIGHT TO CHURCH STREET PASS AEET PASS MED CLINIC VICTORIA HOSPITAL PROCEED STRAIGHT ANO ROAD PROCEED PASS GLOBEL DSTV INSTALLATION E AND REACH SEATIDES COMBINED SCHOOL AND DROP OFF ALL ROUTE TO DROP OFF ALL LEARNERS AT THEIR RESPECTIVE

		transport Department: Transport Province of KwaZulu-Natal		GAZETTE LGKZNG32-2022-NOV REGION: ALL
1)	Application Nun	nber: APP0145859	2)	Gazette Number: LGKZNG32-2022-NOV
3)	Applicant: S RA ID NO. 83021501 Association: NC	78087	4)	Applicant Address: FLAT C DOOR 10 FICUS ROAD CHELMSFORD HEIGHTS TONGAAT 4400
5)	Existing Licence ID NO. NOT APP	• Holder: NOT APPLICABLE LICABLE	6)	Existing Licence Holder Address: NOT APPLICABLE
7)	Type of applicat	ion: NEW OPERATING LICENCE	8)	Operating Licence Number: NOTAVAILABLE
9)	Vehicle Type: O	THER	10)	1 X 0 (SEATED)
11)	Region: ETHEK	VENI AND ILEMBE		
12.1	FLAT C, DOOR 1 THE VEHICLE ST PROCEED TO HI NO.26 AND PICK ROAD PROCEEL STRAIGHT AT TH JUNCTION TURN PROCEED STRA GANIE STREET TO JOIN USHUK PROCEED STRA LEARNERS.	DUSE NO.13 AND PICK UP 2 LEARNERS PROCEED AT TH UP 1 LEARNER PROCEED TO HOUSE NO.31 AND PICK U TO HOUSE NO.52 AND PICK UP 1 LEARNER MAKE A U- E CROSS ROADS TURN RIGHT TO JOIN DAFFODIL DRIV I LEFT TO JOIN CORONATION ROAD PROCEED THEN TU I RIGHT TO JOIN EDMUND MOREWOOD STREET PROCE IGHT AT THE CROSS ROADS TURN LEFT TO JOIN PLANS PROCEED AT THE CROSS ROADS TURN LEFT TO JOIN PLANS GELA DRIVE PROCEED STRAIGHT PASS THE ROBOTS PR IGHT AT T-JUNCTION TURN LEFT TO JOIN DOLPHIN AVE	HE CROSS RH JP 1 LEARNE TURN PROCI JE PROCEED JRN RIGHT T EED STRAIGH E STREET PH GOPALALL HI OCEED STR ENUE PROCE	JRN RIGHT PROCEED TO HOUSE NO. 10 AND PICK UP 1 LEARNER OADS TURN RIGHT TO JOIN MARAYA ROAD PROCEED TO HOUSE ER PROCEED AT T-JUNCTION TURN RIGHT TO JOIN UNNAMED EED THEN TURN RIGHT TO REJOIN MARAYA ROAD PROCEED PASS MITCHFORD PRIMARY SCHOOL PROCEED STRAIGHT AT T- O JOIN CANE GROWERS ROAD PROCEED STRAIGHT AT T- IT PASS THE CROSS ROADS AND JOIN CATHERINE STREET ROCEED STRAIGHT AT THE CROSS ROADS TURN RIGHT TO JOIN URBAN ROAD PROCEED STRAIGHT AT T-JUNCTION TURN RIGHT AIGHT AT T-JUNCTION TURN RIGHT TO JOIN GENAZZANO ROAD EED TO SEATIDES COMBINED SCHOOL AND DROP OFF ALL SE THE SAME ROUTE TO DROP THEM OFF THEIR HOMES.

	transport Department: Transport Province of KwaZulu-Natal		GAZETTE LGKZNG32-2022-NOV REGION: ALL
1)	Application Number: APP0145867	2)	Gazette Number: LGKZNG32-2022-NOV
3)	Applicant: JE ZUNGU ID NO. 6109120752087 Association: NOT AVAILABLE	4)	Applicant Address: HOUSE NUMBER G258 WARD 60 VERULAM 4339
5)	Existing Licence Holder: NOT APPLICABLE ID NO. NOT APPLICABLE	6)	Existing Licence Holder Address: NOT APPLICABLE
7)	Type of application: NEW OPERATING LICENCE	8)	Operating Licence Number: NOTAVAILABLE
9)	Vehicle Type: OTHER	10)	1 X 0 (SEATED)
11)	Region: ETHEKWENI AND ILEMBE		
12.1	KZPRERC2889738 - SCHOLARS AND THEIR PERSONAL EFFECTS: HOUSE NO.G258 COTTONLANDS TO VERULAM PRIMARY SCHOOL THE VEHICLE STARTS AT HOME HOUSE NO.G258 COTTONLANDS WITH 3 L LEFT TO UNNAMED ROAD PICK UP 3 LEARNERS AT HOUSE NO.D102 PROC LEFT PROCEED PICK UP 4 LEARNERS AT HOUSE NO.D118 U-TURN TO VIN PRIMARY SCHOOL PROCEED STRAIGHT TO JOIN OLD MAIN ROAD PASS S RUSSOM STREET AND REACH VERULAM PRIMARY SCHOOL AND DROP OI T THEN RETURN HOME AND WAIT FOR SCHOOL DEPARTURE AND I USE TH HOMES.	CEED STF CENT DIC HOPRITE FF ALL LE	AIGHT PICK UP 4 LEARNERS AT HOUSE NO.D109 PROCEED TURN XENSON ROAD PROCEED STRAIGHT PASS COTTONLANDS VERULAM HIGHWAY PROCEED STRAIGHT TURN RIGHT TO ARNERS.

		transport Department: Transport Province of KwaZulu-Natal		GAZETTE LGKZNG32-2022-NOV REGION: ALL
1)	Application Nur	nber: APP0145877	2)	Gazette Number: LGKZNG32-2022-NOV
3)	Applicant: ZA M ID NO. 90051150 Association: NC	079089	4)	Applicant Address: 61 SUNDIAL AVENUE CHETTYS HILL TONGAAT 4399
5)	Existing Licence ID NO. NOT APP	e Holder: NOT APPLICABLE [•] LICABLE	6)	Existing Licence Holder Address: NOT APPLICABLE
7)	Type of applicat	ion: NEW OPERATING LICENCE	8)	Operating Licence Number: NOTAVAILABLE
9)	Vehicle Type: O	THER	10)	1 X 0 (SEATED)
11)	Region: ETHEK	WENI AND ILEMBE		
12.1	HOUSE NO.61 S THE VEHICLE S' LEARNERS PRO STRAIGHT AT T TURN LEFT TO LEARNERS MAK CROSS ROADS GANAZZANO RO	CEED AT T-JUNCTION TURN RIGHT TO JOIN LILY PON JUNCTION TURN RIGHT TO JOIN GOPALALL HURBAM IOIN MAHARAJ STREET PROCEED TO HOUSE NO.1015 E A U-TURN PROCEED TO GOPALALL HURBAN STREE TURN LEFT TO JOIN USHUKELA DRIVE PROCEED PAS	D AVENUE PR ROAD PROCE AND PICK UP T TURN RIGHT S THE ROBOT TO JOIN DOLP	TURN RIGHT PROCEED TO HOUSE NO.66 AND PICK UP 4 OCEED TO HOUSE NO.184 AND PICK UP 3 LEARNERS PROCEED ED THEN TURN RIGHT TO JOIN VAN ROVA ROAD PROCEED THEN 2 LEARNERS PROCEED TO HOUSE NO.1022 AND PICK UP 3 PROCEED STRAIGHT PASS THE ROBOTS PROCEED AT THE S PROCEED STRAIGHT TAT T-JUNCTION TURN RIGHT TO JOIN HIN AVENUE PROCEED STRAIGHT AT T-JUNCTION TURN LEFT TO FF ALL LEARNERS.

		transport Department: Transport Province of KwaZulu-Natal		GAZETTE LGKZNG32-2022-NOV REGION: ALL
1)	Application Nun	iber: APP0145881	2)	Gazette Number: LGKZNG32-2022-NOV
3)	Applicant: S RA ID NO. 83021501 Association: NC	78087	4)	Applicant Address: FLAT C DOOR 10 FICUS ROAD CHELMSFORD HEIGHTS TONGAAT 4400
5)	Existing Licence ID NO. NOT APP	e Holder: NOT APPLICABLE LICABLE	6)	Existing Licence Holder Address: NOT APPLICABLE
7)	Type of applicat	ion: NEW OPERATING LICENCE	8)	Operating Licence Number: NOTAVAILABLE
9)	Vehicle Type: O	THER	10)	1 X 0 (SEATED)
11)	Region: ETHEK	VENI AND ILEMBE		
12.1	FLAT C, DOOR 1 THE VEHICLE ST CRESCENT PICH ROAD PICK UP 2 PROCEED TO JC PASS IMPILO PA STRAIGHT TURN INSTALLATION F DROP OFF ALL 1	CUP 2 LEARNERS AT HOUSE NO.19 PROCEED STRAIGHT LEARNERS AT HOUSE NO.36 PROCEED STRAIGHT AND DIN GOPALALL HURNBANS PROCEED PASS CANE CUTTE THOLOGY LABORATORIES PROCEED STRAIGHT TURN LI RIGHT TO WATSON HIGHWAY PROCEED STARIGHT TU ROCEED PASS SEATIDES QUICKSAVE PROCEED TURN LEARNERS.	PICK UP 1 PICK UP 2 I R BAR RES EFT TO HIG RN RIGHT T LEFT TO DO	VEDERE DRIVE PROCEED STRAIGHT TURN LEFT TO HILLVIEW LEARNER AT HOUSE NO.26 PROCEED TURN LEFT TO MITCHELL LEARNERS AT HOUSE NO.48 U-TURN TO BELVEDERE DRIVE TAURANT PROCEED STRAIGHT TURN RIGHT TO CHURCH STREET HI STREET PASS MED CLINIC VICTORIA HOSPITAL PROCEED O GENAZZANO ROAD PROCEED PASS GLOBEL DSTV JUPHIN AVENUE AND REACH SEATIDES COMBINED SCHOOL AND ROUTE TO DROP OFF ALL LEARNERS AT THEIR RESPECTIVE

	transport Department: Transport Province of KwaZulu-Natal		GAZETTE LGKZNG32-2022-NOV REGION: ALL
1)	Application Number: APP0145898	2)	Gazette Number: LGKZNG32-2022-NOV
3)	Applicant: C DICKENS ID NO. 7904210181083 Association: NOT AVAILABLE	4)	Applicant Address: 22 BONITA PLACE NEWLANDS EAST 4037
5)	Existing Licence Holder: NOT APPLICABLE ID NO. NOT APPLICABLE	6)	Existing Licence Holder Address: NOT APPLICABLE
7)	Type of application: NEW OPERATING LICENCE	8)	Operating Licence Number: NOTAVAILABLE
9)	Vehicle Type: OTHER	10)	1 X 0 (SEATED)
11)	Region: ETHEKWENI AND ILEMBE		
12.1	KZPRERC2889934 - SCHOLARS AND THEIR PERSONAL EFFECTS: HOUSE NO.22 BONITA PLACE TO WESTRIDGE HIGH SCHOOL THE VEHICLE STARTS AT HOME HOUSE NO.22 BONITA PLACE WITH NO.63 PROCEED STRAIGHT AND TURN RIGHT TO CHUB PLACE AND MACKEREL AVENUE THEN LEFT TO JOHN DORY DRIVE AND PICK UF NEWLANDS DRIVE EAST PROCEED STRAIGHT AND TURN RIGHT TO STRAIGHT AND TURN LEFT TO WESTERN FREEWAY AND TURN RIGH AND DROP OFF ALL LEARNERS. I THEN PARK THE VEHICLE NEXT TO SCHOOL WAITING FOR SCHOO THEIR HOMES.	PICK UP 1 LEAF 9 3 LEARNERS A OUTER RING RO HT TO FELIX DLA	INER AT HOUSE NO.99 U-TURN TO CONGER PLACE AND JOIN T HOUSE NO.541 PROCEED STRAIGHT AND TURN RIGHT TO DAD PROCEED STRAIGHT AND PASS THE BRIDGES PROCEED AMINI ROAD PROCEED AND REACH WESTRIDGE HIGH SCHOOL

		transport Department: Transport Province of KwaZulu-Natal		GAZETTE LGKZNG32-2022-NOV REGION: ALL
1)	Application Nur	nber: APP0145909	2)	Gazette Number: LGKZNG32-2022-NOV
3)	Applicant: ND F ID NO. 74011650 Association: NC	088082	4)	Applicant Address: UNIT 3 THE NEST PLEIN STREET TONGAAT
				4399
5)	Existing Licence ID NO. NOT APP	e Holder: NOT APPLICABLE PLICABLE	6)	Existing Licence Holder Address: NOT APPLICABLE
7)	Type of applicat	ion: NEW OPERATING LICENCE	8)	Operating Licence Number: NOTAVAILABLE
9)	Vehicle Type: O	THER	10)	1 X 0 (SEATED)
11)	Region: ETHEK	WENI AND ILEMBE		
12.1	HOUSE NO. UNIT THE VEHICLE S' LEFT TO JOIN C EDMOND MORE U-TURN PROCE PROCEED AT T- CROSS ROADS JUNCTION TURI PASS THE ROBO TO JOIN DOLPH	ATHERINE STREET PROCEED TO HOUSE NO.153 AND PIC WOOD STREET PROCEED TO HOUSE NO.292 AND PICK UI ED STRAIGHT AT CROSS ROADS TURN LEFT TO JOIN HLA JUNCTION TURN RIGHT TO JOIN WADD STREET PROCEEL TURN RIGHT TO JOIN GANIE STREET PROCEED STRAIGHT AT CR U LEFT TO JOIN HIGH STREET PROCEED STRAIGHT AT CR	ET WITH K UP 2 LEA P 1 LEARN WE STREE D AT CROS T PASS TH OSS ROAL D JOIN GEN AND DROF	

		transport Department: Transport Province of KwaZulu-Natal		GAZETTE LGKZNG32-2022-NOV REGION: ALL
1)	Application Nur	nber: APP0145912	2)	Gazette Number: LGKZNG32-2022-NOV
3)	Applicant: KR N ID NO. 7403315 Association: NO	177088	4)	Applicant Address: FLAT 989 DOOR 14 SKYVIEW TONGAAT
5)	Existing Licenc ID NO. NOT APF	e Holder: NOT APPLICABLE PLICABLE	6)	4399 Existing Licence Holder Address: NOT APPLICABLE
7)	Type of applicat	tion: NEW OPERATING LICENCE	8)	Operating Licence Number: NOTAVAILABLE
9)	Vehicle Type: O	THER	10)	1 X 0 (SEATED)
11)	Region: ETHEK	WENI AND ILEMBE		
12.1	FLAT 989 SKYVI THE VEHICLE S JOIN TULIP TER STRAIGHT AT T AND PICK UP 3 CROSS ROADS LEARNER MAKE JOIN DAFFODIL OFF ALL LEARN	RACE PROCEED TO HOUSE NO.1012 AND PICK UP 2 LEARN JUNCTION TURN LEFT TO JOIN TULIP AVENUE PROCEED LEARNERS MAKE A U-TURN PROCEED STRAIGHT AT TJUI AND JOIN ASTER TERRANCE PROCEED TO HOUSE NO 220 E A U-TURN PROCEED AT CROSS ROADS TURN RIGHT TO J DRIVE PROCEED STRAIGHT PASS THE CROSS ROADS PR	NERS PRO TO HOUS NCTION T 00 AND PIO IOIN DAH OCEED S	TURN LEFT PROCEED STRAIGHT AT T-JUNCTION TURN RIGHT TO COEED TO HOUSE NO.1015 AND PICK UP 1 LEARNER PROCEED E NO.1123 AND PICK UP 3 LEARNERS PROCEED TO HOUSE NO.1129 URN LEFT TO RE-JOIN TULIP TERRANCE PROCEED PASS THE CK UP 2 LEARNERS PROCEED TO HOUSE NO.209 AND PICK UP 1 LIA DRIVE PROCEED STRAIGHT AT T-JUNCTION TURN RIGHT TO TRAIGHT TILL I REACH MITCHFORD PRIMARY SCHOOL AND DROP SE THE SAME ROUTE TO DROP THEM OFF THEIR HOMES.

		transport Department: Transport Province of KwaZulu-Natal		GAZETTE LGKZNG32-2022-NOV REGION: ALL
1)	Application Nun	iber: APP0145915	2)	Gazette Number: LGKZNG32-2022-NOV
3)	Applicant: CM M ID NO. 71113056 Association: NC	36084	4)	Applicant Address: 35 ZONDI STREET SANDFIELDS TONGAAT 4380
5)	Existing Licence ID NO. NOT APP	• Holder: NOT APPLICABLE LICABLE	6)	Existing Licence Holder Address: NOT APPLICABLE
7)	Type of applicat	ion: NEW OPERATING LICENCE	8)	Operating Licence Number: NOTAVAILABLE
9)	Vehicle Type: O	THER	10)	1 X 0 (SEATED)
11)	Region: ETHEK	VENI AND ILEMBE		
12.1	HOUSE NO.35 Z THE VEHICLE ST NO.108 AND PIC PROCEED AT T- JUNCTION TURN PROCEED STRA VICTORIA AVEN SCHOOL AND DI CROSS ROADS HILLVIEW CRES PRIMARY SCHO	K UP 3 LEARNERS PROCEED TO HOUSE NO.121 AND PICK JUNCTION TURN LEFT TO JOIN RAMA DRIVE PROCEED TO I RIGHT TO RE-JOIN SANDFIELDS ROAD PROCEED STRAIG IGHT AT T-JUNCTION TURN RIGHT TO JOIN GOPALALL HU JE PROCEED STRAIGHT PASS THE CROSS ROADS AND JC ROP OFF 2 LEARNERS PROCEED AT THE CROSS ROADS T IURN LEFT TO JOIN GOPALALL HUBBAN ROAD PASS ENG	UP 2 LEA HOUSE I BHT AT TH RBAN RO DIN HIGH URN RIGH EN GARA ELVEDER	D STRAIGHT TILL I JOIN MTHEMBU AVENUE PROCEED TO HOUSE RNERS PROCEED THEN TURN LEFT TO JOIN SANDFIELDS ROAD 40.334 AND PICK UP 2 LEARNERS MAKE A U-TURN PROCEED AT T- IE CROSS ROADS TURN LEFT TO JOIN NOODSBERG ROAD AD PROCEED STRAIGHT AT THE ROBOTS TURN LEFT TO JOIN STREET PROCEED STRAIGHT AT THE ROBOTS TURN LEFT TO JOIN STREET PROCEED STRAIGHT AT THE ROBOTS STRAIGHT AT THE GE PROCEED STRAIGHT AT T-JUNCTION TURN RIGHT TO JOIN E DRIVE PROCEED STRAIGHT TILL I REACH BUFFELSDALE SE THE SAME ROUTE TO DROP THEM OFF THEIR HOMES.

		transport Department: Transport Province of KwaZulu-Natal		GAZETTE LGKZNG32-2022-NOV REGION: ALL
1)	Application Nur	nber: APP0145920	2)	Gazette Number: LGKZNG32-2022-NOV
3)	Applicant: P MC ID NO. 7308030 ⁻ Association: NC	78081	4)	Applicant Address: 50 SASTRI CIRCLE BELVEDERE 4399
5)	Existing Licence ID NO. NOT APP	e Holder: NOT APPLICABLE LICABLE	6)	Existing Licence Holder Address: NOT APPLICABLE
7)	Type of applicat	ion: NEW OPERATING LICENCE	8)	Operating Licence Number: NOTAVAILABLE
9)	Vehicle Type: O	THER	10)	1 X 0 (SEATED)
11)	Region: ETHEK	WENI AND ILEMBE		
12.1	HOUSE NO.50 S THE VEHICLE S DRIVE PROCEED PROCEED TO H JUNCTION TURI LEFT TO STILL (CARPORTS PRO STRAIGHT AT T- PRIMARY SCHO	D STRAIGHT AT THE CROSS ROADS TURN RIGHT TO OUSE NO.2102 AND PICK UP 2 LEARNERS PROCEED 5 ULEFT TO JOIN CANARY CRESCENT PROCEED TO HC N CANARY CRESCENT PROCEED STRAIGHT AT HOU ICEED AT T-JUNCTION TURN RIGHT PROCEED STRAID JUNCTION TURN LEFT TO JOIN SASTRI CIRCLE PROC OL AND DROP OFF ALL LEARNERS.	JOIN FLAMING(STRAIGHT AT H DUSE NO.2399 J JSE NO.2634 PIO GHT AT CROSS CEED THEN TU	D STRAIGHT AT T-JUNCTION TURN RIGHT TO JOIN BELVEDERE D ROAD PROCEED THEN TURN RIGHT TO JOIN EAGLE DRIVE IOUSE NO.2355 PICK UP 1 LEARNER PROCEED STRAIGHT AT T- AND PICK UP 1 LEARNER MAKE A U-UTURN PROCEED THEN TURN CK UP 3 LEARNERS PROCEED STRAIGHT PASS C K AWNINGS AND S ROADS TURN LEFT TO JOIN BELVEDERE DRIVE PROCEED RN LEFT STILL ON SASTRI CIRCLE PROCEED TO FLAMBEL SE THE SAME ROUTE TO DROP THEM OFF THEIR HOMES.

		transport Department: Transport Province of KwaZulu-Natal		GAZETTE LGKZNG32-2022-NOV REGION: ALL
1)	Application Nur	nber: APP0145928	2)	Gazette Number: LGKZNG32-2022-NOV
3)	Applicant: T NG ID NO. 77060956 Association: NC	643081	4)	Applicant Address: 56 COLCHESTER AVENUE VERULAM 4339
5)	Existing Licence ID NO. NOT APP	e Holder: NOT APPLICABLE 'LICABLE	6)	Existing Licence Holder Address: NOT APPLICABLE
7)	Type of applicat	ion: NEW OPERATING LICENCE	8)	Operating Licence Number: NOTAVAILABLE
9)	Vehicle Type: O	THER	10)	1 X 0 (SEATED)
11)	Region: ETHEK	WENI AND ILEMBE		
12.1	NO.56 COLCHES THE VEHICLE S' GREENWOOD C PROCEED THEN TURN RIGHT TO LEARNERS PRC PROCEED TO H NO.5003 AND PI PICK UP 3 LEAR TO HOUSE NO.4 PROCEED AT T- RIGHT TO JOIN. THE ROBOTS TI PASS CALTEX C VERULAM SECC STRAIGHT AT T. ROAD PROCES STRAIGHT AT T.	LOSE PROCEED STRAIGHT AT T-JUNCTION TURN LEFT TO TURN LEFT TO JOIN GAZZARD ROAD PROCEED TO HOUS JOIN OLD MAIN ROAD PROCEED THEN TURN RIGHT TO JOIN CEED STRAIGHT AT T-JUNCTION TURN LEFT TO JOIN PICA DUSE NO.4961 AND PICK UP 5 LEARNERS PROCEED AT T-, XC UP 3 LEARNERS PROCEED STRAIGHT AT T-JUNCTION T NERS PROCEED TO HOUSE NO.5200 AND PICK UP 2 LEARN 311 AND PICK UP 2 LEARNERS PROCEED THEN TURN RIG I PROCEED TO HOUSE NO.5860 AND PICK UP 5 LEARNERS JUNCTION TURN RIGHT TO JOIN OLD MAIN ROAD PROCEED JG CHAMPION DRIVE PROCEED STRAIGHT AT THE ROBOT JRN RIGHT TO JOIN WICKS STREET PROCEED STRAIGHT AT ARAGE PROCEED AT THE CROSS ROADS TURN LEFT TO _, INDARY SCHOOL AND DROP OFF 15 LEARNERS PROCEED JUNCTION TURN RIGHT TO JOIN VINCENT DICKENSON RO THEN TURN LEFT STILLON GOPALALL HURBAN ROAD PRO JUNCTION TURN RIGHT TO JOIN WARS FLAT ROAD PROC JUNCTION TURN RIGHT TO JOIN WARS FLAT ROAD PROC JUNCTION TURN RIGHT TO JOIN WARS FLAT ROAD PROC	JOIN OLI E NO.403 DIN PARK DILLY ST IUNCTION URN RIG VERS PRO T TO JO PROCEE D TILL I J S TURN F T TO JO PROCEE D TILL I J T THE R OIN GEO AT CROS AD PROC OCEED A IEED TO U	REET PROCEED TO HOUSE NO.4950 AND PICK UP 3 LEARNERS I TURN LEFT TO JOIN KISSOON ROAD PROCEED TO HOUSE HT TO JOIN SANKER ROAD PROCEED TO HOUSE NO.5198 AND OCEED THEN TURN LEFT TO JOIN JUNGBAKADUR ROAD PROCEED

2	transport Department: Transport Province of KwaZulu-Natal		GAZETTE LGKZNG32-2022-NOV REGION: ALL
1)	Application Number: APP0145950	2)	Gazette Number: LGKZNG32-2022-NOV
3)	Applicant: Z MKHIZE ID NO. 8802245890083 Association: NOT AVAILABLE	4)	Applicant Address: LOT 1694/4 CHAMELON ROAD WATERLOO 4319
5)	Existing Licence Holder: NOT APPLICABLE ID NO. NOT APPLICABLE	6)	Existing Licence Holder Address: NOT APPLICABLE
7)	Type of application: NEW OPERATING LICENCE	8)	Operating Licence Number: NOTAVAILABLE
9)	Vehicle Type: OTHER	10)	1 X 0 (SEATED)
11)	Region: ETHEKWENI AND ILEMBE		
12.1	KZPRERC2890375 - SCHOLARS AND THEIR PERSONAL EFFECTS: LOT 1694/4 CHAMELEON ROAD TO OAKFORD PRIMARY SCHOOL THE VEHICLE STARTS AT HOME LOT 1694/4 CHAMELEON ROAD WITH 4 L TO GIRAFFE PICK UP 4 LEARNERS AT HOUSE NO. 175 PROCEED PICK UP PROCEED AND PICK UP 3 LEARNERS AT HOUSE NO. 165 U-TURN TO PYTH 20261STREET PASS WELLZ G FIL AND PHOTO PRODUCTION TURN LEFT T TURN LEFT TO TODD STREET PROCEED TO JOIN OAKFORD ROAD PROCI OAKFORD PRIMARY SCHOOL AND DROP OFF ALL LEARNERS. I THEN RETURN HOME AND WAIT FOR SCHOOL DEPARTURE AND I USE T HOMES.	4 LEARNE ION PLACE IO MAIN RE EED STRA	RS AT HOUSE NO.179 PROCEED TURN LEFT TO FROG ROAD PROCEED TURN LEFT TO ALOE ROAD PROCEED TURN RIGHT TO DAD PROCEED STRAIGHT TO JOIN IRELAND STREET PROCEED IGHT PASS FOOD MAC PROCEED TURN RIGHT AND REACH

		transport Department: Transport Province of KwaZulu-Natal		GAZETTE LGKZNG32-2022-NOV REGION: ALL
1)	Application Nun	nber: APP0145953	2)	Gazette Number: LGKZNG32-2022-NOV
3)	Applicant: KR N ID NO. 74033151 Association: NC	77088	4)	Applicant Address: FLAT 989 DOOR 14 SKYVIEW BUFFELLSDALE TONGAAT
5)	Existing Licence ID NO. NOT APF	e Holder: NOT APPLICABLE LICABLE	6)	4399 Existing Licence Holder Address: NOT APPLICABLE
7)	Type of applicat	ion: NEW OPERATING LICENCE	8)	Operating Licence Number: NOTAVAILABLE
9)	Vehicle Type: O	THER	10)	1 X 0 (SEATED)
11)	Region: ETHEK	VENI AND ILEMBE		
12.1	FLAT 989 DOOR THE VEHICLE S PROCEED STRA FLAMINGO ROA TO HOUSE NO.3 LEFT TO JOIN D PROCEED STRA DRIVE PROCEEI SCHOOL AND D	IGHT AT THE CROSS ROADS TURN LEFT TO JOIN BELVEDE D PROCEED TO HOUSE NO.3326 AND PICK UP 3 LEARNERS 548 AND PICK UP 4 LEARNERS PROCEED TO HOUSE NO.35 OVE PLACE PROCEED TO HOUSE NO.4001 AND PICK UP 2 L IGHT AT T-JUNCTION TURN LEFT TO JOIN FLAMINGO ROAD	RE DRIV PROCE 52 AND I EARNER PROCE	D STRAIGHT AT T-JUNCTION TURN RIGHT TO JOIN UNNAMED ROAD (*P PROCEED STRAIGHT AT THE CROSS ROADS TURN LEFT TO JOIN ED AT T-JUNCTION TURN RIGHT TO JOIN EAGLE DRIVE PROCEED PICK UP 2 LEARNERS PROCEED STRAIGHT AT T-JUNCTION TURN IS PROCEED TO HOUSE NO-A010 AND PICK UP 3 LEARNERS ED AT THE CROSS ROADS TURN RIGHT TO RE-JOIN BELVEDERE DRIVE PROCEED STRAIGHT TILL I REACH MITCHFORD PRIMARY SE THE SAME ROUTE TO DROP THEM OFF THEIR HOMES.

		transport Department: Transport Province of KwaZulu-Natal		GAZETTE LGKZNG32-2022-NOV REGION: ALL
1)	Application Num	iber: APP0145959	2)	Gazette Number: LGKZNG32-2022-NOV
3)	Applicant: AS SI ID NO. 70072355 Association: NC	72086	4)	Applicant Address: D471 MAYEKENI AREA NDWEDWE 4342
5)	Existing Licence ID NO. NOT APP	e Holder: NOT APPLICABLE LICABLE	6)	Existing Licence Holder Address: NOT APPLICABLE
7)	Type of applicat	ion: NEW OPERATING LICENCE	8)	Operating Licence Number: NOTAVAILABLE
9)	Vehicle Type: O	THER	10)	1 X 0 (SEATED)
11)	Region: ETHEK	VENI AND ILEMBE		
12.1	NO.D471 MAYEK THE VEHICLE ST NO.D477 AND PI UNNAMED ROAE STRAIGHT AT T- CROSS ROADS TURN LEFT STIL D1514 TURN RIG OAKFIELD PRIOI PROCEED STRA	CK UP 3 LEARNERS PROCEED STRAIGHT TO HOUSE NO D PROCEED TO HOUSE NO.D601 AND PICK UP 4 LEARNE JUNCTION TURN LEFT TO JOIN P100 PROCEED STRAIGH TURN LEFT TO JOIN D1563 PROCEED STRAIGHT THEN T L ON THE SAME D1553 PROCEED TO NOWENDWE PRIM. HT PROCEED STRAIGHT AT T-JUNCTION TURN RIGHT T AY STREET PROCEED PASS THE CROSS ROADS PROCE IGHT AT T-JUNCTION TURN RIGHT TO JOIN OAKFORD PI	D493 PICK R PROCEEL T AT T-JUN URN LEFT S ARY SCHOC O JOIN P100 ED STRAIG RIMARY SCI	R TURN LEFT TO JOIN UNNAMED ROAD PROCEED TO HOUSE UP 4 LEARNERS PROCEED AT T-JUNCTION TURN LEFT TO JOIN D TO HOUSE NO.D612 AND PICK UP 3 LEARNERS PROCEED ICTION TURN RIGHT TO JOIN D1514 PROCEED STRAIGHT AT THE STILL ON THE SAME ROAD PROCEED STRAIGHT AT T-JUNCTION D AND DROP OFF 6 LEARNERS MAKE A U-TURN PROCEED TO D PROCEED STRAIGHT AT T-JUNCTION TURN RIGHT TO JOIN HT AT T-JUNCTION TURN LEFT TO JOIN UNNAMED ROAD HOOL AND DROP OFF 9 LEARNERS. SE THE SAME ROUTE TO DROP THEM OFF THEIR HOMES.

	transport Department: Transport Province of KwaZulu-Natal		GAZETTE LGKZNG32-2022-NOV REGION: ALL
1)	Application Number: APP0145990	2)	Gazette Number: LGKZNG32-2022-NOV
3)	Applicant: M JAINARAIN ID NO. 7308270204084 Association: PIESANG RIVER TRANSPORT SERVICES	4)	Applicant Address: 3 HIGH STREET VERULAM 4339
5)	Existing Licence Holder: NOT APPLICABLE ID NO. NOT APPLICABLE	6)	Existing Licence Holder Address: NOT APPLICABLE
7)	Type of application: NEW OPERATING LICENCE	8)	Operating Licence Number: NOTAVAILABLE
9)	Vehicle Type: MINIBUS	10)	1 X 15 (SEATED) + 0 (STANDING)
11)	Region: GREATER NORTH		
12.1	2206LS2206LS00054209 - UMDLOTI TO DURBAN		
	FROM APPROVED RANK ON M27 (PREVIOUSLY ROAD 96) AT CALTEX ON-RAMP M4 SOUTH, LEFT M4 SOUTH UMHLANGA ROCKS DRIVE, LI ON-RAMP M4 SOUTH TO DURBAN, RIGHT ORDINANCE ROAD, BECOM GREY STREET, PRINCE EDWARD STREET TAXI RANK AND RETURN, WAY IN THE REVERSE DIRECTION.	GHTHOUSE RO MING LEOPOLD	AD, LEFT TANNAGER WAY, LAGOON DRIVE, LIGHTHOUSE ROAD STREET, RIGHT WARWICK AVENUE, RIGHT ALICE STREET, RIGHT
12.2	2206LS2206LS00054210 - WATERLOO TO DURBAN		
	A) FROM AN APPROVED RANK IN CROCODILE ROAD, BAT ROAD, WO TO ROAD M27, M24 OFF RAMP SOUTH ALONG M4, INTO STANGER ST ALICE STREET, RIGHT INTO GREY STREET, LEFT INTO PRINCE EDW.	TREET, RIGHT I ARD STREET T	NTO ORDINANCE ROAD, INTO LEOPOLD STREET, RIGHT INTO AXI RANK.
	B) FROM APPROVED TAXI RANK MDENI ROAD, CROCODILE ROAD TO ROAD 20113; LEMON ROAD 2028, CROCODILE ROAD, PLUM STREET FIRST ALTERNATIVE.	20108, ON M27	LOVISA HOAD, HOAD 20214, STIFANOT HOAD, HOAD 20114, LILLY TO M4 OFF – RAMP SOUTH ALONG M4 TO -
	UMHLANGA ROCKS OFF-RAMP LEFT UMHLANGA ROCKS DRIVE, BEC ROAD M4 SOUTH.	Coming Lighth	HOUSE ROAD, TANNAGER WAY, LAGOON DRIVE, LIGHTHOUSE
	SECOND ALTERNATIVE.		
	M4 OFF-RAMP TO LA LUCIA MALL, LEFT INTO LINK ROAD, LEFT ARMS AVENUE, RIGHT LINK ROAD, RIGHT RODGE ROAD TO M4 ON-RAMP A STREET, RIGHT INTO WARWICK AVENUE, RIGHT ALICE STREET, RIG	ALONG M4 INTC	STANGER STREET, RIGHT ORDINANCE ROAD, INTO LEOPOLD
	RETURN ROUTE.		
	FROM PRINCE EDWARD STREET, LEFT INTO FIELD STREET, RIGHT I ALONG THE ALTERNATIVES SET OUT ABOVE IN REVERSE.	NTO OLD FORT	ROAD, LEFT INTO STANGER STREET INTO M4 AND PROCEED
12.3	2206LS2206LS00054211 - WATERLOO TO VERULAM		
	(A). FROM AN APPROVED TAXI RANK IN CROCODILE ROAD, BAT ROA ROAD TO M27 ALONG M27 TO THE TAXI RANK IN IRELAND STREET A (B). FROM APPROVED TAXI RANK IN MDENI ROAD, CROCODILE ROA STREET 20108, ON M27 ALONG M27 TO THE TAXI RANK IN IRELAND S	ND RETURN AL	LONG THE SAME ROUTE. 0250, ROAD 2026, LOVISA ROAD, 2028, CROCODILE ROAD, PLUM
	FIRST ALTERNATIVE		
	FROM ANY OF THE ROUTES AS SET OUT IN PARAGRAPHS (A) AND (I STREET, INTO IRELAND STREET TAXI RANK AND RETURN ALONG TH		
	SECOND ALTERNATIVE		
	IRELAND TAXI RANK PROCEED TO SOUTH RIDGE, WATERLOO MPA	WAYBRIDGE, M	27 TO WATERLOO.
12.4	2206LS2206LS00054212 - WATERLOO TO PHOENIX PLAZA		
	(A) FROM AN APPROVED TAXI RANK IN CROCODILE ROAD, BAT ROA ROAD TO M27 TO M4 ON RAMP SOUTH TO R79 OTTAWA R102 TO PH RANK AND RETURN ALONG THE SAME ROUTE.		
	(B) FROM APPROVED TAXI RANK IN MDENI ROAD, CROCODILE ROAD 20113, LEMON ROAD 2028, CROCODILE ROAD, PLUM STREET ON M2 PROCEED ALONG PHOENIX P1929 TAXI RANK AND RETURN ALONG	7 TO M4 ON RA	MP SOUTH TO R79, OTTAWA R102 TO PHOENIX HIGHWAY,
12.5	2206LS2206LS00054213 - PIESANG TO KWAMASHU STATION		
	FROM RANK ON ROAD 108466 (NEW ROAD) LEFT INTO ITHENDELE D MALANDELA ROAD TO RANK AND RETURN ALONG THE SAME ROUT	PRIVE INTO NYA E.	ALA ROAD, LEFT INTO SIBISI ROAD, RIGHT BHEJANE ROAD, RIGHT
12.6	2206LS2206LS00054214 - PIESANG TO DURBAN		
	FROM RANK ROAD 108466 (NEW ROAD) LEFT DALMENY ROAD, LEFT TO SOLDIERS WAY TAXI RANK, RIGHT INTO FIELD STREET, LEFT INT	TO LEOPOLD ST	REET TO CENTENARY ROAD RANK.
	FROM RANK ROAD 108466 (NEW ROAD), LEFT DALMENY ROAD, LEFT OFF RAMP WITH INANDA ROAD, LEFT M21 INANDA ROAD THROUGH RIGHT LEOPOLD STREET WARWICK AVENUE TO CENTENARY ROAD	SPRINGFIELD I	PARK, RIGHT NORTH COAST ROAD, BECOMING UMNGENI ROAD,
	FROM RANK ROAD 108466 (NEW ROAD), LEFT DALMENY ROAD LEFT OFF RAMPWITH M21 AND UMNGENI LEFT M19, INTO UMNGENI M19 C FIELD STREET, LEFT INTO LEOPOLD STREET, WARWICK AVENUE TO UMNGENI ROAD).	CONNAUGHT BF	RIDGE, UMNGENI ROAD SOLDIERS WAY TAXI RANK, RIGHT INTO

		transport Department: Transport Province of KwaZulu-Natal		GAZETTE LGKZNG32-2022-NOV REGION: ALL
1)	Application Nun	nber: APP0146039	2)	Gazette Number: LGKZNG32-2022-NOV
3)	Applicant: T PAI ID NO. 68091601 Association: NC	59081	4)	Applicant Address: 196 BANHEAD RD HILLARY MOUNT VERNON DURBAN 4001
5)	Existing Licence ID NO. 69051551	e Holder: L PADAYACHEE 27081	6)	Existing Licence Holder Address: 196 BANHEAD RD HILLARY MOUNT VERNON DURBAN 4001
7)	Type of applicat LICENCE AND C	ion: DECEASED TRANSFER AND NEW OPERATING ONVERSION	8)	Operating Licence Number: 1257828
9)	Vehicle Type: O	THER	10)	1 X 0 (SEATED)
11)	Region: ETHEK	VENI AND ILEMBE		
12.1		25 - FROM NO.8 HAVEN COURT, 15 SMITH STREET, DURBAN D NO.8 HAVEN COURT, 15 SMITH STREET, DURBAN.	N TO POI	NTS WITHIN A RADIUS OF 50 (FIFTY) KILOMETRES THEREFROM

		transport Department: Transport Province of KwaZulu-Natal		GAZETTE LGKZNG32-2022-NOV REGION: ALL
1)	Application Nur	nber: APP0146189	2)	Gazette Number: LGKZNG32-2022-NOV
3)	Applicant: M KU ID NO. 54061553 Association: BA		4)	Applicant Address: P O BOX 104 BABANANGO
5)	Existing Licence ID NO. NOT APF	e Holder: NOT APPLICABLE PLICABLE	6)	3850 Existing Licence Holder Address: NOT APPLICABLE
7)	Type of applicat	ion: NEW OPERATING LICENCE	8)	Operating Licence Number: LGKZN0803000428
9)	Vehicle Type: M	INIBUS	10)	1 X 15 (SEATED) + 0 (STANDING)
11)	Region: ZULUL	AND		
12.1	2207FP11008Z10047980 - BABANANGO TO JOHANNESBURG FROM BABANANGO TAXI RANK ,ALONG P573,R34 PAST VRYHEID, BLOODRIVER, UTRECHT JOINING THE N11 NORTH, VOLKRUST, STANDERTON, BALFOUR TO THE JUNCTION WITH N11 WITH THE N3 COMING IN PAST HEIDELBERG,M2 OFF-RAMP TO HARROW ROAD, ANDERSON STREET, VON WILLIGH STREET, TO PLEIN STREET RANK AND RETURN ALONG THE SAME ROUTE IN THE RESERVE DIRECTION.			
12.2	FROM BABANAN N11 TO VOLKSF			ALONG THE R34, BYPASS UTRECHT, NEWCASTLE, RIGHT INTO THE IARROW ROAD, TO BREE STREET, TO PLEIN STREET TAXI RANK

X		transport		~ A 7FTTF
Ż		transport Department:		GAZETTE LGKZNG32-2022-NOV
4	All	Transport Province of KwaZulu-Natal		REGION: ALL
1)	Application Nur	nber: APP0146196	2)	Gazette Number: LGKZNG32-2022-NOV
3)	Applicant: FJ M ID NO. 63020555 Association: M/		4)	Applicant Address: P O BOX 249 ULUNDI 3838
5)	Existing Licence ID NO. NOT APP	e Holder: NOT APPLICABLE PLICABLE	6)	Existing Licence Holder Address: NOT APPLICABLE
7)	Type of applicat	tion: NEW OPERATING LICENCE	8)	Operating Licence Number: LGKZN0803000749
9)	Vehicle Type: M		10)	1 X 15 (SEATED) + 0 (STANDING)
11)	Region: ZULUL/			
12.1	2206YH2206YH0	00051917 - CHARTER SERVICE		
	FROM MAHLABA	ATHINI ULUNDI TAXI RANK TO POINTS WITHIN KZN PR	OVINCE ONLY.	NO PICKING UP OR SETTING DOWN OF PASSENGERS.
12.2	2206YH21004R1	0051909 - ULUNDI TO DURBAN		
	STRAIGHT INTO TURN RIGHT IN ARGYLE STREE) N3. PROCEED ALONG N3 UNTIL DURBAN, TURN LEFT TO OSBORNE TAXI RANK (DURBAN STATION) OFF-LO	r into alice s' ad and load, Ridge into n2	NOCEED LEFT ALONG R66 UNTIL JOINING DOKODWENI RAM PLAZA TREET AND OFF-LOAD, TURN RIGHT UMNGENI ROAD (R102) AND PROCEED WITH STAMFORT HILL ROAD AND TURN RIGHT INTO NORTH OR PROCEED WITH M4 NORTH AND JOIN N2 NORTH AT E.
12.3	2206YH2207XJ1	0051905 - ULUNDI TO EMPANGENI		
	BIYELA STREET	PLAZA TAXI RANK JOIN PRINCESS MAGOGO ROAD AN TO OK TAXI RANK, OFFLOADING AND LOADING , REJ NK USING THE SAME ROUTE.	ID PROCEED TO OIN R34 TO MA	D KIND DINIZULU HIGHWAY (R66) AND JOIN R34 AND TURN INTO XWELL OLD TAXI RANK LOAD AND OFF-LOAD. RETURN TO ULUNDI
12.4	2206YH2206Y41	0051906 - ULUNDI TO MELMOTH		
				O KIND DINIZULU HIGHWAY (R66) AND JOIN R34, TURN LEFT TO N TO ULUNDI PLAZA TAXI RANK USING THE SAME ROUTE.
12.5	2206YH2207J510	0051907 - ULUNDI TO VRYHEID		
	PROCEED ALON	NG THE ROAD INTO VRYHEID AND JOIN CHURCH STRI	EET INTO VRYH	D KIND DINIZULU HIGHWAY (R66). TURN LEFT INTO R34 AND IEID PLAZA TAXI RANK, OFF-LOAD AND LOAD. PROCEED TO JRN TO ULUNDI PLAZA TAXI RANK USING THE SAME ROUTE.
12.6	2206YH22076I10	0051908 - ULUNDI TO NONGOMA		
	FROM ULUNDI F TO NONGOMA,	PLAZA TAXI RANK JOIN PRINCESS MAGOGO ROAD AN OFF-LOAD AND LOAD. RETURN TO ULUNDI PLAZA TA	D PROCEED TO XI RANK USING	D KIND DINIZULU HIGHWAY, TURN RIGHT INTO R66 AND PROCEED
12.7	2206YH2209QU1	10051910 - ULUNDI TO MANDINI		
				ROCEED UNTIL JOINING R102 AND TURN RIGHT PASSING A TAXI RANK. RETURN TO ULUNDI PLAZA TAXI RANK USING THE
12.8	2206YH11008Z1	0051912 - ULUNDI TO JOHANNESBURG		
	EAST TURNING TAXI RANK, OFF	I INTO RISSIK STREET PROCEED AND TURN RIGHT IN -LOAD AND LOAD. RETURN TO ULUNDI PLAZA TAXI F	TO DEVILLIERS	UTH, PROCEED AND JOIN R34 NORTH, JOIN N11 NORTH TO R23 RANK, OFFLOAD AND REJOIN N3 NORTH. JOIN M1 NORTH INTO M2 S STREET AND TURN LEFT INTO WANDERERS STREET, PARK CITY IE SAME ROUTE.
12.9	2206YH2207EP1	0051913 - ULUNDI TO NKANDLA		
	PROCEED TO N	KANDLA TAXI RANK, OFF-LOAD AND LOAD. RETURN		UTH AND JOIN R68 NORTH. TURN LEFT INTO NKANDLA ROAD AND IZA TAXI RANK USING THE SAME ROUTE.
12.10	2206YH2206YH0	00051915 - ULUNDI TO NQUTHU VIA BABANANGO		
				UTH AND JOIN R68 TO BABANANGO, OFF-LOAD AT BABANANGO RETURN BACK TO ULUNDI PLAZA TAXI RANK USING THE SAME

		transport Department: Transport Province of KwaZulu-Natal		GAZETTE LGKZNG32-2022-NOV REGION: ALL
1)	Application Nun	nber: APP0146199	2)	Gazette Number: LGKZNG32-2022-NOV
3)	Applicant: R BO ID NO. 64072402 Association: NC	205089	4)	Applicant Address: PO BOX 30277 MAYVILLE DURBAN 4091
5)	Existing Licence ID NO. NOT APF	e Holder: NOT APPLICABLE °LICABLE	6)	Existing Licence Holder Address: NOT APPLICABLE
7)	Type of applicat	ion: NEW OPERATING LICENCE	8)	Operating Licence Number: NOTAVAILABLE
9)	Vehicle Type: O	THER	10)	1 X 0 (SEATED)
11)	Region: ETHEK	WENI AND ILEMBE		
12.1	HOUSE NO.1 HA THE VEHICLE S ⁻ PICK UP 3 LEAR BARNSLEY GRO LEARNERS THE TO LOCKSLEY F TURN LEFT TO E STRAIGHT AND	NERS AT HOUSE NO.28 PROCEED STRAIGHT AND TURN L VE THEN LEFT TO BLINKBONNIE ROAD AND PICK UP 4 LE N RIGHT TO WIGGINS ROAD THEN RIGHT TO CANDELLA F IOAD THEN LEFT TO SUANDERS ROAD AND TURN RIGHT 3ARNES ROAD AND PROCEED THEN TURN RIGHT TO ST T REACH CHARLES HUGO PRIMARY SCHOOL AND DROP OF	TURN LEF LEFT TO C/ ARNERS A ROAD PRO TO SPEAR THRESAS F FF ALL LEA	CEED AND TURN LEFT TO JAN SMUT HIGHWAY THEN TURN RIGHT MEN ROAD PROCEED THEN RIGHT TO MOSES KOTENE ROAD IOAD PROCEED THEN TURN RIGHT TO HUGO ROAD PROCEED

	transport Department: Transport Province of KwaZulu-Natal		GAZETTE LGKZNG32-2022-NOV REGION: ALL
1)	Application Number: APP0146210	2)	Gazette Number: LGKZNG32-2022-NOV
3)	Applicant: EK MASUKU ID NO. 8502286340085 Association: NONGOMA TAXI ASSOCIATION	4)	Applicant Address: P O BOX 1851 NONGOMA 3950
5)	Existing Licence Holder: P MASUKU ID NO. 8106210639081	6)	Existing Licence Holder Address: P O BOX 1851 NONGOMA 3950
7)	Type of application: NORMAL TRANSFER	8)	Operating Licence Number: LGKZN0803000524
9)	Vehicle Type: MINIBUS	10)	1 X 15 (SEATED) + 0 (STANDING)
11)	Region: ZULULAND	,	
12.1	22076111008Z10050364 - NONGOMA TO JOHANNESBURG FROM NONGOMA APPROVED TAXI RANK, TURN LEFT AT JUNCTION, TU AND PASS VRYHEID AND CROSS OVER INTO R33; AT BLOOD RIVIER T J PICK UP OR DROP WILL BE MADE). AT NEWCASTLE TURN RIGHT INTO PICK), TURN LEFT INTO R23 AND PROCEED TO STANDERTON, HEIDELE INTO N3 SUBWAY AND TURN RIGHT INTO N3. PROCEED ALONG N3 TO . AND TURN LEFT INTO M2. PROCEED ALONG M2 AND TURN LEFT INTO STREET AND TURN LEFT INTO AN APPROVED TAXI RANK. OFFLOAD AN	IUNCTION TU N11. PROCEE BERG AND BA JOHANNESBI RISSIK STREE	IRN RIGHT INTO R34, AND PASS UTRECHT AND NEWCASTLE (NO ED ALONG N11 TO VOLKRUST (REFRESHMENT POINT) (NO PICK UP LFOUR (DROP CAN BE MADE, NO PICKS UPS), AND PROCEED JRG, AND PASS BOKSBURG, VOSLOORUS (NO PICK OR DROP) ET, INTO WOLMARANS STREET, TURN RIGHT INTO WANDERERS

		transport Department: Transport Province of KwaZulu-Natal		GAZETTE LGKZNG32-2022-NOV REGION: ALL
1)	Application Nun	nber: APP0146205	2)	Gazette Number: LGKZNG32-2022-NOV
3)	Applicant: SN M ID NO. 94081957 Association: NC	780081	4)	Applicant Address: 587 OHLANGE AREA INANDA 4309
5)	Existing Licence ID NO. NOT APF	B Holder: NOT APPLICABLE LICABLE	6)	Existing Licence Holder Address: NOT APPLICABLE
7)	Type of applicat	ion: NEW OPERATING LICENCE	8)	Operating Licence Number: NOTAVAILABLE
9)	Vehicle Type: O	THER	10)	1 X 0 (SEATED)
11)	Region: ETHEK	WENI AND ILEMBE		
12.1	NO.587 OHLANG THE VEHICLE S' LUNGISANI DUB LEARNERS AT H STREET THEN L STREET THEN L STREET AND PII 109514 STREET THE RIGHT TO E PROCEED STRA- U-TURN TO LEN HIGHSTONE PRI LEARNERS AT S	ULE PLACE AND PICK UP 2 LEARNERS AT HOUSE NO.1 IOUSE NO.498 U-TURN AND TURN RIGHT TO DOCTOR L EFT TO BABA HLENGWA PLACE AND PICK UP 4 LEARNI CX UP 1 LEARNER AT HOUSE NO. G40T THEN RIGHT TC PROCEED STRAIGHT AND JOIN WESTHAM DRIVE PRO IGHOKDALE PRIMARY SCHOOL AND DROP OFF 3 LEAR IGHT AND TURN RIGHT TO NORTHCROPT DRIVE THEN HAM DRIVE THEN RIGHT TO WHESTONE DRIVE AND TU MARY SCHOOL, U-TURN TO LENHAM DRIVE AND TURN WANVALE PRIMARY SCHOOL.	78 U-TURN AI ANGALIBALE ERS AT HOUS O SIPHO DUBE CEED AND TU INERS, U-TUR RIGHT TO ES JRN RIGHT TO I LEFT TO SO	AND TURN RIGHT ON UNNAMED ROAD THEN RIGHT TO ND TURN LEFT TO PROFESSOR MAZEKA CLOSE AND PICK UP 2 LE DUBE DRIVE PROCEED STRAIGHT AND TURN LEFT TO 108715 SE NO.872, U-TURN TO 108715 STREETAND TURN LEFT TO 109514 E PLACE AND PICK UP 4 LEARNERS AT HOUSE NO.647, U-TURN TO INN LEFT TO CARDHAM ROAD THEN LEFT TO SHELL BROOK ROAD IN TO CARDHAM ROAD AND TURN RIGHT TO LENHAM DRIVE SELEN HEIGHTS PRIMARY SCHOOL AND DROP OFF 6 LEARNERS, D STONEHAM AVENUE AND DROP OFF 4 LEARNERS AT UTHVALE AVENUE PROCEED STRAIGHT AND DROP OFF 2 N SAME ROUTE TO DROP OFF ALL LEARNERS AT THEIR

		transport Department: Transport Province of KwaZulu-Natal		GAZETTE LGKZNG32-2022-NOV REGION: ALL
1)	Application Nun	nber: APP0146226	2)	Gazette Number: LGKZNG32-2022-NOV
3)	Applicant: NE G ID NO. 77092653 Association: NC	376086	4)	Applicant Address: 307171 MONA AREA NDWEDWE 4342
5)	Existing Licence ID NO. NOT APF	e Holder: NOT APPLICABLE PLICABLE	6)	Existing Licence Holder Address: NOT APPLICABLE
7)	Type of applicat	ion: NEW OPERATING LICENCE	8)	Operating Licence Number: NOTAVAILABLE
9)	Vehicle Type: O	THER	10)	1 X 0 (SEATED)
11)	Region: ETHEK	WENI AND ILEMBE		
12.1	HOUSE NO.3071 THE VEHICLE S' GARDEN STREE TURN RIGHT TO TO SHALIMA RO RIGHT BUXON S TURN RIGHT TO LITTLE OCCUPA PROCEED STRA	T PICK UP 4 LEARNERS AT HOUSE NO.307179 PROCE APOLLO STREET PROCEED AND PICK UP 4 LEARNEI AD PROCEED STRAIGHT TO JOIN VINCENT DICKENS TREET PROCEED TURN LEFT PROCEED STRAIGHT A AUSTIN ROAD PROCEED TURN LEFT TO HIGH STREI TIONAL HEALTH SERVICE PROCEED TURN RIGHT RU IGHT AND REACH VERULAM PRIMARY SCHOOL AND IE VEHICLE NEXT TO SCHOOL AND WAIT FOR SCHOC	EED STRAIGHT RS AT HOUSE N ON ROAD PROC AND REACH EVE ET PROCEED T JSSOM STREET DROP OFF 7 LE	TURN RIGHT TO P100 STREET PROCEED STRAIGHT TURN LEFT TO PICK UP 4 LEARNERS AT HOUSE NO.307185 PROCEED STRAIGHT IO.307199 PROCEED TO JOIN DORE STREET PROCEED TURN LEFT SEED PASS GLOBAL QUALITY FEFINED PROCED STRAIGHT TURN REST HEIGHTS PRIMARY SCHOOL AND DROP OFF 8 LEARNERS O RIGHT TO GEORGE SEWPERSADH STREET PROCEED PASS PROCEED STRAIGHT PASS SAPS VERULAM POLICE STATION EARNERS. AND I USE THE SAME ROUTE TO DROP OFF ALL LEANERS AT

	transport Department: Transport Province of KwaZulu-Natal		GAZETTE LGKZNG32-2022-NOV REGION: ALL
1)	Application Number: APP0146230	2)	Gazette Number: LGKZNG32-2022-NOV
3)	Applicant: DS SHANGASE ID NO. 7010035410085 Association: NOT AVAILABLE	4)	Applicant Address: D1514 NEW VILLAGE NDWEDWE 4342
5)	Existing Licence Holder: NOT APPLICABLE ID NO. NOT APPLICABLE	6)	Existing Licence Holder Address: NOT APPLICABLE
7)	Type of application: NEW OPERATING LICENCE	8)	Operating Licence Number: NOTAVAILABLE
9)	Vehicle Type: OTHER	10)	1 X 0 (SEATED)
11)	Region: ETHEKWENI AND ILEMBE		
12.1	KZPRERC2890767 - SCHOLARS AND THEIR PERSONAL EFFECTS: HOUSE NO. D1514 NEW VILLAGE TO NDWEDWE JUNIOR PRIMARY SCH THE VEHICLE STARTS AT HOME HOUSE NO. D1514 NEW VILLAGE WITH RESIDENT AND PICK UP 3 LEARNERS PROCEED STRAIGHT AT T-JUNC PICK UP 4 LEARNERS PROCEED STRAIGHT AT HOUSE NO.20539 PICK UNNAMED ROAD PROCEED TO HOUSE NO.21002 AND PICK UP 3 LEAR STRAIGHT AT T-JUNCTION TURN LEFT TO JOIN D1 514 PROCEED STRA DEPARTMENT OF HOME AFFARS PROCEED STRAIGHT AT T-JUNCTION TO JOIN UNNAMED ROAD PROCEED TRAIGHT TILL I REACH NDWEDW I PARK THE VEHICLE NEXT TO SCHOOL AND WAIT FOR SCHOOL DEPA	H 1 LEARNER CTION TURN LI UP 2 LEARNE NERS PROCE AIGHT AT CRC N TURN LEFT WE JUNIOR PF	EFT TO JOIN UNNAMED ROAD PROCEED TO HOUSE NO.20515 AND RS PROCEED STRAIGHT AT T-JUNCTION TURN RIGHT TO JOIN ED STRAIGHT AT HOUSE NO.21056 PICK UP 2LEARNERS PROCEED SSS ROADS TURN RIGHT TO JOIN P100 PROCEED STRAIGHT PASS TO JOIN UNNAMED ROAD PROCEED STRAIGHT THEN TURN LEFT IMMARY SCHOOL AND DROP OFF ALL LEARNERS.

		transport Department: Transport Province of KwaZulu-Natal		GAZETTE LGKZNG32-2022-NOV REGION: ALL
1)	Application Num	ber: APP0146234	2)	Gazette Number: LGKZNG32-2022-NOV
3)	Applicant: DS SI ID NO. 70100354 Association: NO	10085	4)	Applicant Address: D1514 NEW VILLAGE NDWEDWE 4342
5)	Existing Licence ID NO. NOT APP	Holder: NOT APPLICABLE LICABLE	6)	Existing Licence Holder Address: NOT APPLICABLE
7)	Type of applicati	ion: NEW OPERATING LICENCE	8)	Operating Licence Number: NOTAVAILABLE
9)	Vehicle Type: O	THER	10)	1 X 0 (SEATED)
11)	Region: ETHEKV	VENI AND ILEMBE		
12.1	HOUSE NO.D151 THE VEHICLE ST T-JUNCTION TUF PROCEED STRAI PICK UP 3 LEARN LEARNERS PROU STRAIGHT AT CF TO JOIN UNNAM	IN LEFT TO JOIN UNNAMED ROAD PROCEED TO HOU IGHT AT T-JUNCTION TURN RIGHT PROCEED TO HOU VERS PROCEED STRAIGHT AT T-JUNCTION TURN LE CEED TO HOUSE NO.34051 AND PICK UP 1 LEARNER ROSS ROADS TURN RIGHT TO JOIN P100 PROCEED S	JSE NO.31098 A USE NO.33096 A FT TO JOIN UNI PROCEED STR STRAIGHT PASS	R TURN LEFT TO JOIN UNNAMED ROAD PROCEED STRAIGHT AT ND PICK UP 5 LEARNERS PROCEED PASS THOKOZA FAST FOOD ND PICK UP 4 LEARNERS PROCEED TO HOUSE NO.33099 AND VAMED ROAD PROCEED TO HOUSE NO.34022 AND PICK UP 2 AIGHT AT T-JUNCTION TURN RIGHT TO JOIN D1 514 PROCEED BOXER STORE PROCEED STRAIGHT AT T-JUNCTION TURN LEFT N UNNAMED ROAD PROCEED STRAIGHT TILL I REACH NOMBIKA

		transport Department: Transport Province of KwaZulu-Natal		GAZETTE LGKZNG32-2022-NOV REGION: ALL
1)	Application Nur	nber: APP0146249	2)	Gazette Number: LGKZNG32-2022-NOV
3)	Applicant: SS N ID NO. 85121256 Association: NC	601084	4)	Applicant Address: 621015 MTHEBENI AREA NDWEDWE 4342
5)	Existing Licence ID NO. NOT APP	e Holder: NOT APPLICABLE PLICABLE	6)	Existing Licence Holder Address: NOT APPLICABLE
7)	Type of applicat	tion: NEW OPERATING LICENCE	8)	Operating Licence Number: NOTAVAILABLE
9)	Vehicle Type: O	THER	10)	1 X 0 (SEATED)
11)	Region: ETHEK	WENI AND ILEMBE		
12.1	HOUSE NO.6210 THE VEHICLE S UP 4 LEARNERS STRAIGHT AT H JUNCTION TUR! AT T-JUNCTION UNNAMED ROAI	3 PROCEED STRAIGHT AT HOUSE NO.521059 PICK (OUSE NO.630054 AND PICK UP 3 LEARNERS PROCI N RIGHT TO JOIN UNNAMED ROAD PROCEED AT T- TURN OAKFIELD PRIORY STREET PROCEED PASS D PROCEED STRAIGHT THEN TURN RIGHT PROCEE	LEA TURN LEFT TO UP 5 LEARNERS P EED TO HOUSE N JUNCTION TURN I THE CROSS ROA ED TO OAKFORD I	D JOIN UNNAMED ROAD PROCEED TO HOUSE NO.621022 AND PICK ROCEED THEN TURN RIGHT TO JOIN UNNAMED ROAD PROCEED 0.630067 AND PICK UP 3 LEARNERS PROCEED STRAIGHT AT T- RIGHT TO JOIN VINCENT DICKENSON ROAD PROCEED STRAIGHT DS PROCEED STRAIGHT AT T-JUNCTION TURN LEFT TO JOIN PRIMARY SCHOOL AND DROP OFF ALL LEARNERS. WE THE SAME ROUTE TO DROP THEM OFF THEIR HOMES.

		transport Department: Transport Province of KwaZulu-Natal		GAZETTE LGKZNG32-2022-NOV REGION: ALL
1)	Application Nun	nber: APP0146263	2)	Gazette Number: LGKZNG32-2022-NOV
3)	Applicant: SG M ID NO. 74070853 Association: NC	393080	4)	Applicant Address: P O BOX 287 EDENDALE 3217
5)	Existing Licence ID NO. NOT APF	e Holder: NOT APPLICABLE PLICABLE	6)	Existing Licence Holder Address: NOT APPLICABLE
7)	Type of applicat	tion: NEW OPERATING LICENCE	8)	Operating Licence Number: NOTAVAILABLE
9)	Vehicle Type: M	INIBUS	10)	1 X 15 (SEATED) + 0 (STANDING)
11)	Region: UMGUN	IGUNDLOVU		
12.1	190622 HENLEY THE JOURNEY S J.90625, 1G0626 EDENDALE ROA CENTRE AND AT ON MY RIGHT H LANGALIBALELE AND EAST STRE THE AFTERNOO STREET TO GO	CONTINUE PICK UP AROUND HENLEY DAM AREA U D CONTINUE BY EDENDALE ROAD PASS FIRST ROB THE SECOND ROBOT CONTINUE BY EDENDALE RO AND SIDE, CONTINUE BY EDENDALE ROAD GO STRA 5 STREET, I THEN GO STRAIGHT PASS WEST STREE EET GO STRAIGHT UNTIL I TURN LEFT AT FOREST HI IN PICK UP TIME IS 14:00PM. FROM FOREST HILL PRI	2:00AM AT MY HC P TO THE MAIN F OT NEAR BP GA DAD PASS THIRD AIGHT UNTIL TUF T, PASS CHAPEL LL PRIMARY SCI IMARY SCHOOL MARY SCHOOL	DME, I THEN PICK UP CHILDREN AT MY NEIGHBOURS 190624, ROAD WHICH JOINS TO EDENDALE ROAD, I TURN LEFT TO RAGE CONTINUE BY EDENDALE HOSPITAL PASS BOHOPPING ROBOT AND PASS EDENDALE HOSPITAL PASS EDENDALE MALL AN RIGHT TO LONG MARKET STREET WHICH IS NOW STREET, PASS COMMERCIAL STREET, PASS BOSHOFF STREET HOOL AND DROP OFF CHILDREN AT THE MAIN GATE. TURN RIGHT TO THE MAIN ROAD AND TURN LEFT TO EAST IN EDENDALE ROAD GO STRAIGHT UNTIL TURN RIGHT TO HENLEY . FINISH TIME IN THE AFTERNOON IS 15:30PM.

CONTINUES ON PAGE 130 OF BOOK 2

Printed by and obtainable from the Government Printer, Bosman Street, Private Bag X85, Pretoria, 0001. Contact Centre Tel: 012-748 6200. eMail: info.egazette@gpw.gov.za Publications: Tel: (012) 748 6053, 748 6061, 748 6065

This gazette is also available free online at www.gpwonline.co.za



KwaZulu-Natal Province KwaZulu-Natal Provinsie

ISIFUNDAZWE SAKWAZULU-NATALI

Provincial Gazette • Provinsiale Koerant • Igazethi Yesifundazwe

(Registered at the post office as a newspaper) • (As 'n nuusblad by die poskantoor geregistreer) (Irejistiwee njengephephandaba eposihhovisi)

Vol: 16

PIETERMARITZBURG 8 DECEMBER 2022 8 DESEMBER 2022

No: 2485

We all have the power to prevent AIDS AIDS affects us all Aide for the power to prevent AIDS AIDS AIDS affects us all AIDS AIDS AIDS HELPUNE 0800 012 322 DEPARTMENT OF HEALTH

N.B. The Government Printing Works will not be held responsible for the quality of "Hard Copies" or "Electronic Files" submitted for publication purposes



	transport Department: Transport Province of KwaZulu-Natal		GAZETTE LGKZNG32-2022-NOV REGION: ALL
1)	Application Number: APP0146265	2)	Gazette Number: LGKZNG32-2022-NOV
3)	Applicant: B MKHABELA ID NO. 7108295722080 Association: NOT AVAILABLE	4)	Applicant Address: 310608 NEW VILLAGE NDWEDWE
			4342
5)	Existing Licence Holder: NOT APPLICABLE ID NO. NOT APPLICABLE	6)	Existing Licence Holder Address: NOT APPLICABLE
7)	Type of application: NEW OPERATING LICENCE	8)	Operating Licence Number: NOTAVAILABLE
9)	Vehicle Type: OTHER	10)	1 X 0 (SEATED)
11)	Region: ETHEKWENI AND ILEMBE		
12.1	KZPRERC2888807 - SCHOLARS AND THEIR PERSONAL EFFECTS: HOUSE NO.310608 NEW VILLAGE TO NDWEDWE JUNIOR PRIMARY SCH THE VEHICLE STARTS AT HOME HOUSE NO.310608 NEW VILLAGE WITH NO.310615 AND PICK UP 5 LEARNERS PROCEED TO HOUSE NO.310635 JOIN UNNAMED ROAD PROCEED STRAIGHT AT HOUSE NO.310637 PICK HOUSE NO.319643 PICK UP 2 LEARNERS PROCEED THEN TURN RIGHT LEFT TO JOIN D1514 PROCEED STRAIGHT PASS THE CROSS ROADS PF MAKE A U-TURN PROCEED AT THE CROSS ROADS TURN LEFT TO JOIN SCHOOL AND DROP OFF 10 LEARNERS. I PARK THE VEHICLE NEXT TO SCHOOL AND WAIT FOR SCHOOL DEPAR	1 LEARNER AND PICK UF UP 4 LEARN TO JOIN UNI ROCEED TO I D1563 PROC	23 LEARNERS PROCEED STRAIGHT AT T-JUNCTION TURN LEFT TO IERS PROCEED PASS SIBAHLE EDU-CARE PROCEED STRAIGHT AT VAMED ROAD PROCEED STRAIGHT AT THE CROSS ROADS TURN KWANOKUSHO PRIMARY SCHOOL AND DROP OFF 5 LEARNERS SEED STRAIGHT PASS TILL I REACH NDWEDWE JUNIOR PRIMARY

		transport Department: Transport Province of KwaZulu-Natal		GAZETTE LGKZNG32-2022-NOV REGION: ALL
1)	Application Nun	nber: APP0146289	2)	Gazette Number: LGKZNG32-2022-NOV
3)	Applicant: LS KI ID NO. 85082156 Association: NC	80087	4)	Applicant Address: 15 NKOSIBOMVU ROAD HAMBANATHI 4399
5)	Existing Licence ID NO. NOT APF	• Holder: NOT APPLICABLE 'LICABLE	6)	Existing Licence Holder Address: NOT APPLICABLE
7)	Type of applicat	ion: NEW OPERATING LICENCE	8)	Operating Licence Number: NOTAVAILABLE
9)	Vehicle Type: O	THER	10)	1 X 0 (SEATED)
11)	Region: ETHEK	WENI AND ILEMBE		
12.1	NO.15 NKOSIBO THE VEHICLE S TO JOIN TSEKIS T-JUNCTION TUI PICK UP 2 LEAR CHILI ROAD PRO T-JUNCTION TUI TURN LEFT TO J PROCEED STRA TILL I REACH TC	O ROAD PROCEED TO HOUSE NO.54 AND PICK UP 4 LE RN RIGHT TO JOIN EMBELEBELENI ROAD PROCEED TO NERS PROCEED STRAIGHT AT T-JUNCTION TURN RIGH DOEED STRAIGHT TILL I REACH MBONISWENI PRIMARY RN RIGHT HAMBANATHI ROAD PROCEED PASS CHURCI IOIN VAN ROVA ROAD PROCEED STRAIGHT AT T-JUNCT IGHT AT T-JUNCTION TURN LEFT TO JOIN VICTORIA AV NIGAAT PRIMARY SCHOOL AND DROP OFF 7 LEARNER?	ARNERS PRC HOUSE NO.1 IT TO JOIN HA SCHOOL ANI H OF THE HO TION TURN RI YENUE PROCE S.	R TURN RIGHT PROCEED STRAIGHT AT T-JUNCTION TURN LEFT DCEED TO HOUSE NO.59 AND PICK UP 2 LEARNERS PROCEED AT 00 AND PICK UP 3 LEARNERS PROCEED TO HOUSE NO.115 AND MBANATHI ROAD PROCEED STRAIGHT THEN TURN LEFT TO JOIN D DROP OFF 5 LEARNERS MAKE U-TURN PROCEED STRAIGHT AT LY GHOST TONGAAT PROCEED STRAIGHT AT THE CROSS ROADS IGHT TO JOIN GOPALALL HURBAN ROAD PROCEED PASS BUILD IT EED STRAIGHT PASS THE CROSS ROADS PROCEED STRAIGHT E THE SAME ROUTE TO DROP THEM OFF THEIR HOMES.

		transport Department: Transport Province of KwaZulu-Natal		GAZETTE LGKZNG32-2022-NOV REGION: ALL
1)	Application Nur	nber: APP0146308	2)	Gazette Number: LGKZNG32-2022-NOV
3)	Applicant: NP S ID NO. 86101404 Association: NC	123086	4)	Applicant Address: 965 WHITE CITY INANDA 4309
5)	Existing Licence ID NO. NOT APP	e Holder: NOT APPLICABLE ² LICABLE	6)	Existing Licence Holder Address: NOT APPLICABLE
7)	Type of applicat	ion: NEW OPERATING LICENCE	8)	Operating Licence Number: NOTAVAILABLE
9)	Vehicle Type: O	THER	10)	1 X 0 (SEATED)
11)	Region: ETHEK	WENI AND ILEMBE		
12.1	HOUSE NO.965 THE VEHICLE ST LEARNERS PROCEED STRA PROCEED STRA PROCEED STRA PROCEED TO H 109514 STREET DR LANGALIBAL PROCEED TO 10 MAMBA SUPER HEIGHTS PRIMA PROCEED STRA TURN RIGHT TC HEIGHTS PRIMA	CEED STRAIGHT AT T-JUNCTION TURN LEFT TO JO IGHT AT T-JUNCTION TURN RIGHT TO JOIN KHOLISI IGHT AT T-JUNCTION TURN LEFT TO JOIN 109514 S' DUSE NO.2478 AND PICK UP 1 LEARNER PROCEED PROCEED STRAIGHT AT T-JUNCTION TURN RIGHT ELE DUBE DRIVE PROCEED STRAIGHT TILL I REACH 19514 STREET TURN LEFT PROCEED STRAIGHT PAG MARKET PROCEED STRAIGHT AT T-JUNCTION TURN IGHT AT T-JUNCTION TURN LEFT TO JOIN LENHAM JOIN NORTHCROFT DRIVE PROCEED STRAIGHT AT JOIN NORTHCROFT DRIVE PROCEED STRAIGHT AT IN SCHOOL AND DROP OFF 4 LEARNER MAKE A U- JOIN NORTHCROFT DRIVE PROCEED STRAIGHT AT	JAN LEFT TO JOIN IN OSCAR HLONG WE NYEMBEZI CI TREET PROCEED STRAIGHT HEN TO JOIN 108715 S 4 NHLONIPHO PS 5 THE ROUND AI N LEFT TO JOIN H URN PROCEED DRIVE PROCEED DRIVE PROCEED T T-JUNCTION TUI	N UNNAMED ROAD PROCEED TO HOUSE NO.971 AND PICK UP 2 3WA WAY PROCEED TO HOUSE NO.7232 AND PICK UP 1 LEARNER IRCLE PROCEED TO HOUSE NO.1537 AND PICK UP 3 LEARNERS 0 AT T-JUNCTION TURN LEFT TO JOIN THEMBA JOBE CIRCLE TURN LEFT PROCEED AT T-JUNCTION TURN LEFT TO ARE- JOIN TIREET PROCEED AT T-JUNCTION TURN LEFT TO JOIN IMMARY SCHOOL AND DROP 2 LEARNERS MAKE A U-TURN BOUT PROCEED STRAIGHT AT JOIN WESTHAM DRIVE PASS IEXHAM ROAD PROCEED STRAIGHT TILL JOIN WESTHAM DRIVE PASS LENHAM DRIVE PROCEED STRAIGHT AT THE CROSS ROAD RN RIGHT TO JOIN ESSELEN CRESCENT PROCEED TO ESSELEN D I USE THE SAME ROUTE TO DROP THEM OFF THEIR HOMES.

2	transport		GAZETTE	
4	Transport Province of KwaZulu-Natal		REGION: ALL	
1)	Application Number: APP0146321	2)	Gazette Number: LGKZNG32-2022-NOV	
3)	Applicant: N MVELASE ID NO. 8309060663082 Association: IMPENDLE TAXI ASSOCIATION	4)	Applicant Address: PO BOX 10 IMPENDLE	
5)	Existing Licence Holder: BB MVELASE ID NO. 4708290365083	6)	3227 Existing Licence Holder Address: PO BOX 10 IMPENDLE	
			3227	
7)	Type of application: NORMAL TRANSFER	8)	Operating Licence Number: LGKZN0403002819	
9) 11)	Vehicle Type: MINIBUS Region: UMGUNGUNDLOVU	10)	1 X 15 (SEATED) + 0 (STANDING)	
12.1	22068T22068T00051052 - CHARTER SERVICE			
	FROM IMPENDLE TAXI RANK TO POINT WITHIN PROVINCE OF KZN ON	LY. NO PICKIN	IG UP OR SETTING DOWN OF PASSENGERS EN ROUTES.	
12.2	22068T2100H300051024 - 1. INGUGA TO PIETERMARITZBURG			
	FORWARD ROUTE.			
	FROM SAWONGO, INGUGA LOCATION, OPERATE ALONG (A1884) UP TO PRIMARY SCHOOL, OKHALWENI THEN PROCEED TO EBHALEKSI FROD PASE EQUTSHINI LOCATION CROSS KWA-NGIVI RIVER AND THEN PAS EQUTSHINI BRIDGE THEN PROCEED INTO INTERSECTION OF (D1226) THEN TURN LEFT INTO (D1228) LEADING TO NTSHIYABANTU AND SEN	M OKHALWEN S KWA-K.ZUL AND (D1227)	II TURN RIGHT INTO (A1881) CROSS EQUTSHINI RIVER AND THEN U THEN TURN LEFT INTO (D1226) THEN PROCEED TILL CROSS IT EBHALEKISI AND THEN PROCEED PASS KWAMHLAKUVANA	
	RETURN.			
	ALONG THE SAME ROAD TILL THE ITERSECTION OF (D1228) AND (D12: LEADING TO SHALLFISH TO PICK UP AND SETTING DOWN AND THEN F PROCEED UNTIL TURN LEFT INTO (P127) AT THE INTERSECTION OF (C LOCATIONS: EPAYIPINI AND (D1234),EMBALIYEZWE STORE, KWA-BHEI BRIDGE, ENTOKOZWENI, WILLOW AND THEN TURN LEFT INTO (P130) / RANK TO PICK UP AND SETTING DOWN.	RETURN ALOI 01226) AND (P NCE,KWAQWI	IG THE SAME ROAD TILL TURN LEFT TO REJOIN (D1226) THEN 127)THEN PROCEED TILL PASS THE FOLLOWING DISTRICTS OR 3EDE, BRINGTON, STHUNJWANA, MOABULAGUDU, KWA-KHETHA	
	ALTERNATIVE.			
	FROM IMPENDLE TAXI RANK, TURN RIGHT INTO MAFAHLENI STREET, THEN TURN RIGHT INTO (P130), PROCEED TILL THE INTERSECTION OF (P130) AND (P127), THEN PROCEED STRAIGHT INTO (P127), PASS KWA-GOMANE, (D14), PROCEED TILL THE INTERSECTION OF (P127) AND (R617) BULWER ROAD, TURN LEFT INTO (R617) BULWER ROAD, THEN PROCEED PASS THE FOLLOWING LOCATIONS: BOSTON CALTEX SERVICE STATION, KWA- GEBHASI STORE, BOSTON FARMERS EXCHANGE AND BOSTON POLICE STATION, TURN RIGHT INTO (P7), ELANDSKOP, ELANDSKOP ROAD, PASS TH FOLLOWING LOCATIONS: KWASANTI CLINIC, ELANDSKOP, TAYLORS HALL, KWA-GEZUBUSO, KWA-VULISAKA, HENLY DAM, PROCEED INTO (M70), EDENDALE ROAD, DAMBUZA, EDENDALE HOSPITAL, PLESSISLAER AND PLESSISLAER INDUSTRIAL, MASONS MILL, CAMPS DRIFT, TURN INTO HAVELOCK TAXI RANK TO DROP OFF AND THEN PROCEED INTO PINE STREET, TURN LEFT INTO HAVELOCK STREET, TURN LEFT INTO CHURCH STREET, TURN TAXI RANK TO DROP OFF AND THEN OPITE, TURN RIGHT INTO CHAPEL STREET, LEFT INTO (M70) LONGMARKET STREET, PROCEED TILL TURN LEFT INTO RETIEF STREET, TURN LEFT INTO PIETERMARITZ STREET, PROCEED INTO HAVELOCK STREET, TURN LEFT INTO HAVELOCK TAXI RANK PICK UP.			
	RETURN ROUTE.			
	FROM HAVELOCK TAXI RANK, PICK UP , TURN LEFT INTO HAVELOCK S STREET, TURN RIGHT INTO (M70), EDENDALE ROAD, THEN OPERATE A			
12.3	22068T21004R10051026 - INGUGA TO DURBAN.			
	FROM SAWONGO, INGUGA LOCATION OPERATE AS PER ROUTE (1) AL FROM (M70) EDENDALE ROAD, THE PROCEED INTO RING ROAD, PROC INTO MARKET ROAD, PROCEED INTO (N3) FREEWAY (EAST BOUND) A CAMPERDOWN, CATO-RIDGE, PEACE VALLEY, TURN LEFT INTO (M13) KLOOF, DROP OFF PASSENGERS ONLY, TURN LEFT INTO (M31) OLD M CROMPTON STREET, TURN LEFT TO REJOIN (M13) FREEWAY TOWARI PAVILLION, SHERWOOD, TURN LEFT INTO (M13) BREEWAY TOWARI ROAD, OFFLOAD PASSENGERS AT ENGEN SERVICE STATION, TURN F SYDNEY ROAD, TURN LEFT INTO MOORE ROAD, TURN LEFT INTO RAM	CEED TO MUF ND PASS THE FREEWAY, PI IAIN ROAD IN DS EAST THE TO OFF-LOAI RIGHT INTO M	IRAY ROAD, TURN LEFT INTO CB DOWNES ROAD, TURN RIGHT FOLLOWING LOCATIONS: ASHBURTON, UMLAAS ROAD, 30CEED TILL PASS POLO PONY, HILLCREST TURN OFF, GILLITS, PINETOWN, DROP OFF PASSENGERS ONLY, TURN RIGHT INTO N PROCEED LEFT INTO (N3) DURBAN, PROCEED, PASS WESTVILLE, 0 ONLY ALONG THE ROUTE, PROCEED INTO (M13), OLD DUTCH ARKET ROAD, TURN RIGHT INTO SMITH STREET, LEFT INTO	
	RETURN.			
	FROM RANK (59B) IN DURBAN, TURN LEFT INTO MOORE ROAD, TURN AND PROCEED INTO WARWICK AVENUE, PASS MARKET AND TURN LE PASS MARRIANHILL TOLL PLAZA, FOLLOW FORWARD ROUTE ALL THE	FT INTO CAN	NONGATE ROAD, PROCEED INTO (N3) FREEWAY (WEST BOUND),	

		transport Department: Transport Province of KwaZulu-Natal		GAZETTE LGKZNG32-2022-NOV REGION: ALL
1)	Application Nun	nber: APP0146322	2)	Gazette Number: LGKZNG32-2022-NOV
3)	Applicant: SS N ID NO. 85121256 Association: NC	601084	4)	Applicant Address: 621015 MTHEBENI AREA NDWEDWE 4342
5)	Existing Licence ID NO. NOT APF	e Holder: NOT APPLICABLE LICABLE	6)	Existing Licence Holder Address: NOT APPLICABLE
7)	Type of applicat	ion: NEW OPERATING LICENCE	8)	Operating Licence Number: NOTAVAILABLE
9)	Vehicle Type: O	THER	10)	1 X 0 (SEATED)
11)	Region: ETHEK	WENI AND ILEMBE		
12.1	NO.621015 MTH THE VEHICLE S TURN LEFT TO . LEARNERS PRO PROCEED STRA TO HOUSE NO.6 DICKENSON RO ROAD PROCEEL JUNCTION TURN RIGHT TO JOINJ	IOIN UNNAMED ROAD PROCEED TO HOUSE NO.610254 AN CEED STRAIGHT AT T-JUNCTION TURN RIGHT TO JOIN UN IGHT AT CROSS ROADS TURN LEFT TO JOIN UNNAMED R 09850 AND PICK UP 3 LEARNERS PROCEED STRAIGHT AT AD PROCEED STRAIGHT PASS THE CROSS ROADS PROCI J THEN TURN RIGHT TO JOIN ESTUARY DRIVE PROCEED	D PICK UP NAMED F OAD PROU PASS KIN EED STRA AT T-JUNC LEFT TO SCHOOL	JOIN KOLWA ROAD PROCEED STRAIGHT AT T-JUNCTION TURN AND DROP OFF ALL LEARNERS.

		transport Department: Transport Province of KwaZulu-Natal		GAZETTE LGKZNG32-2022-NOV REGION: ALL
1)	Application Nur	nber: APP0146338	2)	Gazette Number: LGKZNG32-2022-NOV
3)	Applicant: TB B ID NO. 9301225 Association: NC	587081	4)	Applicant Address: 8291 SIYABONGA ROAD MAGWAVENI TONGAAT DURBAN 4399
5)	Existing Licenc ID NO. NOT APP	e Holder : NOT APPLICABLE ² LICABLE	6)	Existing Licence Holder Address: NOT APPLICABLE
7)	Type of application	tion: NEW OPERATING LICENCE	8)	Operating Licence Number: NOTAVAILABLE
9)	Vehicle Type: O	THER	10)	1 X 0 (SEATED)
11)	Region: ETHEK	WENI AND ILEMBE		
12.1	KZPRERC2888219 - SCHOLARS AND THEIR PERSONAL EFFECTS: NO.8291 SIYABONGA ROAD TO TONGAAT PRIMARY SCHOOL THE VEHICLE STARTS AT HOME HOUSE NO.8291 SIYABONGA ROAD TURN LEFT TO NO.82091 PROCEED STRAIGHT PASS SECTION HEAT FAST FOOD TURN LEFT TO GREYLANDS ROAD PROCEED STRAIGHT TURN RIGHT TO NO.82062 STREET PICK UP 4 LEARNERS AT HOUSE NO.8241 PROCEED PICK UP 3 LEARNERS AT HOUSE NO.8248 TURN LEFT TO NO.82062 STREET PROCEED PICK UP 3 LEARNERS AT HOUSE NO.8244 PROCEED PAND PICK UP 3 LEARNERS AT HOUSE NO.8248 TURN LEFT TO NO.82062 STREET PROCEED PICK UP 3 LEARNERS AT HOUSE NO.8244 PROCEED PAND PICK UP 3 LEARNERS AT HOUSE NO.8248 PROCEED STRAIGHT TURN RIGHT TURN LEFT TO HIGH STREET EXCHOOL TURN LEFT TO GOPALALL HURBANS ROAD PROCEED PASS TONGAAT SPORT CENTRE PROCEED STRAIGHT TURN LEFT TO HIGH STREET AND REACH TONGAAT PRIMARY SCHOOL AND DROP OFF ALL LEARNERS. I THEN RETURN HOME AND WAIT FOR SCHOOL DEPARTURE AND I USE THE SAME ROUTE TO DROP OFF ALL LEARNERS AT THEIR RESPECTIVE HOMES.			

		transport Department: Transport Province of KwaZulu-Natal		GAZETTE LGKZNG32-2022-NOV REGION: ALL		
1)	Application Nur	nber: APP0146444	2)	Gazette Number: LGKZNG32-2022-NOV		
3)	Applicant: SV D ID NO. 88050407 Association: HI		4)	Applicant Address: AA900 BOYI SIMELANE ROAD UMLAZI 4031		
5)	Existing Licence ID NO. 63091458	e Holder: SM DLAMINI 300081	6)	Existing Licence Holder Address: JHB JHB GAUTENG 2001		
7)	LICENCE	tion: DECEASED TRANSFER AND NEW OPERATING	8)	Operating Licence Number: LKNKZN0130156		
9)	Vehicle Type: M		10)	1 X 14 (SEATED) + 0 (STANDING)		
11)	Region: HARRY	GWALA				
12.1	FROM HIGHFLA ALONG THE (M4 TAXI RANK AS F) SOUTHERN FREEWAY, TURN LEFT INTO MOORE ROAD AN OLLOWS:	D PROC	IE, LEFT INTO N2 AND PROCEED TO DURBAN, ENTERING DURBAN CEED TO RANK 100A IN SYDNEY ROAD AND RETURN TO HIGHFLATS		
	FROM SYDNEY ROAD TAXI RANK, RIGHT INTO CANBERRA ROAD OR MC DONALD ROAD, RIGHT INTO GALE STREET AND PROCEED AS PER ROUTE 1 IN THE OPPOSITE DIRECTION TO HIGHFLATS TAXI RANK.					
	AND PROCEED	E 1 UP TO M4 THEN: LEFT INTO SMITH STREET OR LEFT INT TO ETNA ROAD TAXI RANK, AND RETURN SUBSTANTIALLY A	O MOOI	RE ROAD, RIGHT INTO WARWICK AVENUE, LEFT INTO ETNA LANE THE SAME ROUTES TO HIGHFLATS.		
12.2	2100HE2100H310048949 - HIGHFLATS TO PIETERMARITZBURG FROM HIGH FLATS TAXI RANK, RIGHT INTO AND ALONG R612, TURN RIGHT INTO R56 AND PROCEED TO PORT SHEPSTONE ROAD TAXI RANK IN RICHMOND AND RETURN TO R56 AND PROCEED TO PIETERMARITZBURG, ENTERING PIETERMARITZBURG ALONG RICHMOND ROAD, ALEXANDRA ROAD, LEFT INTO COMMERCIAL ROAD, RIGHT INTO LONGMARKET STREET, LEFT INTO OLD MARKET TAXI RANK AND RETURN ALONG LONGMARKET STREET, RIGHT INTO BOSCHOFF STREET, RIGHT INTO LOOP STREET, LEFT INTO COMMERCIAL ROAD AND RETURN TO HIGHFLATS ALONG THE SAME ROUTE IN THE OPPOSITE DIRECTION.					
12.3	FROM HIGHFLA	0048950 - HIGHFLATS TO IXOPO TS TAXI RANK INTO ALONG R612 TO IXOPO, LEFT INTO MAIN II RANK ALONG THE SAME ROUTE.	I STREE	ET TO THE IXOPO TAXI RANK IN MAIN STREET AND RETURN TO		
12.4	2100HE22066O1	0048951 - HIGHFLATS TO UMZINTO				
	FROM HIGHFLA	TS TAXI RANK, TURNS LEFT INTO R612 AND PROCEED TO U	MZINTC	TAXI RANK AND RETURN ALONG THE SAME ROUTE.		
12.5		0048952 - HIGHFLATS TO HLOKOZI TS TAXI RANK INTO R612, TURN INTO AND ALONG P73 TO HI	LOKOZI	TAXI RANK AND RETURN ALONG THE SAME ROUTE.		
12.6	2100HE22066V10048953 - HIGHFLATS TO ST FAITHS.					
		TS TAXI RANK TO ST FAITHS TAXI RANK ALONG P68 AND RE				
12.7	EXCLUDE BUS S					
	ON INBOUND TRIP TO DURBAN, NO PASSENGERS MAYBE PICKED UP EN ROUTE FROM ENTERING N2, UNTIL REACHING 100A IN SYDNEY ROAD/ETNA LANE.					
	ON THE RETURN TRIP TO HIGHFLATS, NO PASSENGERS MAY BE SET DOWN UNTIL REACHING R612.					
	ENTRY OR RANKING ON PRIVATE PROPERTY IS NOT PERMITTED WITHOUT THE WRITTEN PERMISSION OF THE LANDLORD, A COPY OF WHICH MUST BE SUPPLIED TO THE BOARD.					
	WITHOUT HAVING ENTERED INTO AN AGREEMENT WITH OTHER OPERATORS ON A COMMON ROUTE AS CONTEMPLATED BY SECTION 88(2)(B)OF ACT 22 OF 2000, THE PICKING UP OR SETTING DOWN OF PASSENGERS ON SUCH ROUTE IS NOT PERMITTED. A COPY OF SUCH AGREEMENT MUST BE SUPPLIED TO THE BOARD.					
		ISSUED BY THE RESPECTIVE MUNICIPALITIES MUST BE OB SUCH AS DURBAN AND PIETERMARITZBURG.	TAINED	AND PRODUCED IN RESPECT OF ALL LONG DISTANCE		
	AT RANKS, WHE EXCESS VEHICL	THER ON STREET OR OFF STREET, ONLY TAXI THAT CAN B ES MUST HOLD ELSEWHERE.	E ACCO	DMODATED IN THE DERMACATED AREA MAY OCCUPY THE RANK.		

		transport Department: Transport Province of KwaZulu-Natal		GAZETTE LGKZNG32-2022-NOV REGION: ALL
1)	Application Nur	nber: APP0146445	2)	Gazette Number: LGKZNG32-2022-NOV
3)	ID NO. 2018/597	HLASENYUKA INVESTMENTS 062/07 MONTVILLE TAXI OWNERS ASSOCIATION	4)	Applicant Address: 20 PIGEON DRIVE YELLOWWOOD PARK 4004
5)	Existing Licence ID NO. NOT APP	e Holder: NOT APPLICABLE PLICABLE	6)	Existing Licence Holder Address: NOT APPLICABLE
7)	Type of applicat	tion: NEW OPERATING LICENCE	8)	Operating Licence Number: LGKZN1203000887
9)	Vehicle Type: M	INIBUS	, 10)	1 X 15 (SEATED) + 0 (STANDING)
11)	Region: NINGIZ	MU 2		
12.1	2202IW2206LS00	0053719 - LAMONTVILLE TO DURBAN		
	KULU STREET, (INKOSI ALBERT	GWALA STREET, RIGHT INTO HULL ROAD, INTO PENDLEBUI	RY ROAD	IGO ROAD, TURN LEFTHULL ROAD, RIGHT KAULA ROAD, LEFT TO D, INTO HIMALAYAS ROAD, TURN LEFT INTO THE ON-RAMP TO NG MOORE ROAD, RIGHT INTO WARWICK AVENUE AND PROCEED
	ALTERNATIVE (INTO PINE STRE LEFT INTO LEOP	I) (M4), RIGHT INTO WEST STREET, RIGHT INTO POINT ROA EET, RIGHT INTO FIELD STREET AND PROCEED TO SOLDIEF	D, RIGH RS WAY RVICE R	ILDIERS WAY AND PROCEED TO SOLDIERS WAY TAXI RANK. T INTO BAYTERRACE, RIGHT INTO SHEPSTONE STREET, LEFT TAXI RANK. ALONG PINE STREET, RIGHT INTO RUSSELL STREET, OAD BEHIND ENGLISH MARKET AND PROCEED TO TOMATO HALL ALONG WEST STREET.
	JOIN SOUTH CC RIGHT BEREA R WALNUT ROAD, USING ALTERN/ STREET, RIGHT	IAST ROAD, OR RIGHT PENDLEBURY ROAD, LEFT TO SOUT OAD, LEFT WARWICK AVENUE, RIGHT ALICE STREET, RIGH RIGHT INTO PINE STREET, RIGHT INTO FIELD STREET, ANI ATIVE ROUTE (1) ABOVE. RETURN JOURNEY, DURBAN TO L INTO WILLIAMS ROAD, LEFT INTO MOORE ROAD, INTO INK/	h Coast it Soldi o Proce Amontv osi Albe	EITHER ACROSS TO LEICESTER ROAD, RIGHT GRIMSBY ROAD TO FROAD, LEFT M7, RIGHT SARNIA ROAD, RIGHT UMBILO ROAD, ERS WAY, TURN LEFT TO COMMERCIAL ROAD, RIGHT INTO EED TO SOLDIERS WAY TAXI RANK NOR TOMATO HALL TAXI RANK ILLE TOMATO HALL TAXI RANK (WARWICK AVENUE) WEST ERT LUTHULU FREEWAY (M4), LEFT INTO HIMALAYAS ROAD, OFF- AND PROCEED TO LAMONTVILLE USING ROUTE (1) OR (4) IN
12.2	2202IW2202IU00	053720 - LAMONTVILLE TO MEREBANK		
	MHLONGO ROA AND INTO PEND PENDLEBURY R	D, LEFT INTO HULL ROAD OR RIGHT INTO KAULA ROAD, LEI DEBURY ROAD, TURN LEFT INTO LEICESTER ROAD, LEFT II	FT INTO NTO CRE Y ROAD,	T INTO HADEBE STREET, RIGHT INTO MBHELE STREET AND JOING KULU STREET, LEFT INTO GWALA STREET, RIGHT INTO HULL ROAD EWE ROAD, DROP OFF AND BACK TO LEICESTER ROAD, LEFT INTO LEFT INTO LEICESTER, RIGHT INTO GRIMSBY ROAD, RIGHT INTO IST ROAD.
	INTO MOORE RO		ТО НІМА	CK AVENUE) WEST STREET, RIGHT INTO WILLIAMS ROAD, LEFT ALAYAS ROAD, OFF RAMP, RIGHT INTO HIMALAYAS ROAD, INTO /ERSE
	SOLDIERS WAY	, RIGHT INTO PINE STREET, LEFT INTO BROAD STREET, RIC	GHT INTO) SMITH STREET INTO INKOSI ALBERT LUTHULI FREEWAY (M4)
				IAMS ROAD, LEFT INTO MOORE ROAD, INTO INKOSI ALBERT AD, PENDLEBURY ROAD, INTO HULL ROAD AND PROCEED TO
12.3	2206LS2202IW00	0053721 - SOLDIER'S WAY TAXI RANK TO LAMONTVILLE.		
	(M4) FIELD STRE LUTHULI (M4) LE	EET, LEFT INTO LEOPOLD STREET, LEFT INTO MARKET ROA	AD, INTO	HT INTO SMITH STREET INTO INKOSI ALBERT LUTHULI FREEWAY WILLIAMS ROAD, LEFT INTO MOORE ROAD INTO INKOSI ALBERT), PENDLEBURY ROAD INTO HULL ROAD AND PROCEED TO

		transport Department: Transport Province of KwaZulu-Natal		GAZETTE LGKZNG32-2022-NOV REGION: ALL	
1)	Application Nur	nber: APP0146449	2)	Gazette Number: LGKZNG32-2022-NOV	
3)	Applicant: D MS ID NO. 43011253 Association: ZA		4)	Applicant Address: P.O BOX 12155 PORT SHEPSTONE	
5)	Existing Licence ID NO. NOT APF	e Holder: NOT APPLICABLE LICABLE	6)	4240 Existing Licence Holder Address: NOT APPLICABLE	
7)	Type of applicat	ion: NEW OPERATING LICENCE	8)	Operating Licence Number: LGKZN1003000614	
9)	Vehicle Type: M	INIBUS	10)	1 X 15 (SEATED) + 0 (STANDING)	
11)	Region: UGU-O	GWINI			
12.1	2100HE3202US1	0054979 - PORT SHEPSTONE TO MTATA			
	PORT SHEPSTONE TAXI RANK TO MANDELA DRIVE ALONG N2 IZINGOLWENI- HARDING- KOKSTAD OFF LOAD MT AYLIFF, QUMBU, TSOLO, MT FREE UMTATA TO MADERIA STREET, AND RETURN TO PORT SHEPSTONE. OFF LOAD PADDOCK, MURCHISON, BOBOYI, MARBURG BATES DIRECT TO PO SHEPSTONE TAXI RANK.				
12.2	2100HE11008Z1	0054980 - 4. PORT SHEPSTONE TO JOHANNESBURG.			
				URN WINKELSPRUIT TO UMBUMBULU TO PIETERMARITZBURG TO TO WANDERERS STREET TAXI RANK JOHANNESBURG AND	

	transport Department: Transport Province of KwaZulu-Natal		GAZETTE LGKZNG32-2022-NOV REGION: ALL	
1)	Application Number: APP0146459	2)	Gazette Number: LGKZNG32-2022-NOV	
3)	Applicant: KJ MOLEFE ID NO. 4508010392080 Association: KLIPRIVER TAXI ASSOCIATION	4)	Applicant Address: P.O BOX 425 EZAKHENI 3381	
5)	Existing Licence Holder: NOT APPLICABLE ID NO. NOT APPLICABLE	6)	Existing Licence Holder Address: NOT APPLICABLE	
7)	Type of application: NEW OPERATING LICENCE	8)	Operating Licence Number: LGKZN0303001042	
9)	Vehicle Type: MINIBUS	10)	1 X 15 (SEATED) + 0 (STANDING)	
11)	Region: UTHUKELA			
12.1	2202DH2202DH00053442 - EZAKHENI TO LADYSMITH/LYELL STREET TAXI F A INBOUND: FROM EZAKHENI TAXI RANK AT SHAKA STREET, ALONG SHAK INTO HELPMEKAAR ROAD LOAD AND OFFLOAD INTO DANSKRAAL LOAD A ROAD, TURN LEFT INTO THOMPSON ROAD INTO ILLING ROAD LOAD AND C LEFT INTO CRAWSHAW ROAD INTO LYEEL STREET, TURNRIGHT INTO LYEI INTO MURCHISON STREET OFFLOAD ALONG MURCHISON TURN LEFT INTO LYELL STREET TAXI RANK. B. OUTBOUND: FROM LYELL STREET TAXI RANK TURN LEFT INTO QUEEN CRASHSHAW ROAD ALONG CRAWSHAW ROAD INTO NEWCASTLE ROAD A HELPMEKAAR ROAD TURN RIGHT INTO P323 ROAD ALONG P325 ROAD TU ROUTE TWO A. INBOUND : FROM EZAKHENI D SECTION BUS TERMINUS STIMELA ROAD INDUSTRIAL AREA(PIETERS). B. OUTBOUND:USE THE SAME ROUTE AS PER FORWARD ROUTE.	A STREE ND OFFLOAD LL STREE O KING S STREET LONG NE	T TURN INTO P325 LOAD AND OFFLOAD, ALONG P325 TURN LEFT OAD, ALONG HELPMEKAAR ROAD TURN LEFT INTO NEWCASTLE ALONG ILLING ROAD TURN RIGHT INTO ALFRED STREET TURN T TAXI RANK OR PROCEED ALONG ALFRED STREET, TURN LEFT TREET TURN LEFT INTO LYELL STREET AND TURN RIGHT INTO TURN RIGHT INTO LYELL STREET ALONG LYEEL STREET INTO WCASTLE ROAD TURN RIGHT INTO HELPMEKAAR ROAD ALONG T INTO SHAKA STREET IN EZAKHENI TAXI RANK	
12.2	2202DH2202DH00051141 - CONDITIONS/RESTRICTIONS			
	PASSENGERS MAY BE PICKED UP AND/OR SET DOWN ONLY AT DESIGNATED TAXI RANK OR TAXI STOP, WHICH SHALL EXCLUDE BUS STOPS. ON THE INBOUND TRIP TO DURBAN, NEWCASTLE, DUNDEE, COLENSO, GREYTOWN NO PASSENGERS MAY BE PICKED UP ENROUTE FROM LEAVING THE MAGISTERIAL OF KLIPRIVER UNTIL REACHING THE DESTINATION RANK.			
	ON THE RETURN TRIP TO KKLIPRIVER, NO PASSENGERS MAY BE SET DO	WN UNTII	REACHING THE MAGISTERIAL DISTRICT OF KLIPRIVER.	
	ENTRY OR RANKING ON PRIVATE PROPERTY IS NOT PERMITTED WITHOU TO THE BOARD BEFORE ISSUE OPERATING LICENCE.	T PERMIS	SSION OF THE LANDLORD, A COPY OF WHICH MUST BE SUPPLIED	
	WITHOUT HAVING ENTERED INTO AN AGREEMENT WITH OTHER OPERATO ACT 22 OF 2000, THE PICKING UP OR SETTING DOWN OF PASSENGERS OF BE SUPPLIED TO THE BOARD.			
	AT RANKS, WHETHER ON -STREET OR OFF-STREET, ONLY THE TAXIS THA RANK, EXCESS VEHICLES MUST HOLD ELSEWHERE AT DESIGNATED HOL	AT CAN BI DING ARI	E ACCOMMODATED IN THE DEMARCATED AREA MAY OCCUPY THE EAS.	
	RANK PERMITS OR LETTERS OF AUTHORITY MUST BE PRODUCED IN RES TOWNS AND CITIES.	PECT OF	ALL RANKS IN MUNICIPAL ARREARS, IN PARTICULAR MAJOR	
	THE ALLOCATION OF ANY ROUTE OR PORTION OF A ROUTE IS SUBJECT 1 GOOD FAITH AND THAT SUCH ROUTE WILL BE INVALID SHOULD IT TRANS CONFLICT DUE TO IT HAVING BEEN APPROVED BASED ON INCORRECT OI ERROR. IN SUCH INSTANCE THE OPERATING LICENCE MUST BE RETURN	PIRE THA R FALSE	AT THE ROUTE OR PORTION THEREOF WILL, OR HAS CAUSED INFORMATION SUPPLIED TO THE BOARD OR AS A RESULT OF AN	
	THE VEHICLE MUST BE COVERED BY MOTOR VEHICLE INSURANCE AS WE	ELL AS PE	RSONAL LIABILITY INSURANCE.	

	transport Department: Transport Province of KwaZulu-Natal		GAZETTE LGKZNG32-2022-NOV REGION: ALL
1)	Application Number: APP0146485	2)	Gazette Number: LGKZNG32-2022-NOV
3)	Applicant: S PILLAY ID NO. 9705080158087 Association: NOT AVAILABLE	4)	Applicant Address: 64 BELVERDERE DRIVE WATSONIA
5)	Existing Licence Holder: NOT APPLICABLE ID NO. NOT APPLICABLE	6)	4399 Existing Licence Holder Address: NOT APPLICABLE
7)	Type of application: NEW OPERATING LICENCE	8)	Operating Licence Number: NOTAVAILABLE
9) 11)	Vehicle Type: OTHER Region: ETHEKWENI AND ILEMBE	10)	1 X 0 (SEATED)
12.1	KZPRERC2888709 - SCHOLARS AND THEIR PERSONAL EFFECTS: HOUSE NO.64 BELVEDERE TO TONGAAT PRIMARY SCHOOL THE VEHICLE STARTS AT HOME HOUSE NO.64 BELVEDERE WITH 3 LEA TO BELVEDERE DRIVE PROCEED STRAIGHT PICK UP 4 LEARNERS AT H STRAIGHT TURN LEFT TO REGINA STREET PICK UP 4 LEARNERS AT HO TURN TO BELVEDERE DRIVE PROCEED STRAIGHT TURN LEFT TO R102 SCHOOL AND DROP OFF ALL LEARNERS. I THE RETURN HOME AND WAIT FOR SCHOOL DEPARTURE AND I USE 1 HOMES.	OUSE NO.72 DUSE NO.79 P PROCEED T	PROCEED PASS LINDA HAIR AND BEAUTY SALON PROCEED PROCEED STRAIGHT PICK UP 3 LEARNERS AT HOUSE NO.88 U- URN RIGHT TO CHURCH STREET AND REACH TONGAAT PRIMARY

		transport Department: Transport Province of KwaZulu-Natal		GAZETTE LGKZNG32-2022-NOV REGION: ALL
1)	Application Nur	nber: APP0146543	2)	Gazette Number: LGKZNG32-2022-NOV
3)	Applicant: DB Z ID NO. 65121210 Association: SC		4)	Applicant Address: P O BOX 20393 SOBANTU VILLAGE PIETERMARITZBURG 3210
5)	Existing Licenc ID NO. 62051154	e Holder: DD ZONDI 473083	6)	Existing Licence Holder Address: P.OBOX20393 SOBANTU
				3210
7)	Type of application	tion: DECEASED TRANSFER	8)	Operating Licence Number: LGKZN0403002532
9)	Vehicle Type: M	INIBUS	10)	1 X 12 (SEATED) + 0 (STANDING)
11)	Region: UMGUN	IGUNDLOVU		
12.1	22066822068T00	049021 - SOBANTU TO RETIEF STREET		
	RETIEF TO (DES TANK NO.4 CHU	SOBÁNTU TERMINUS - SIKHOSANA/MENDI (K STINATION): RETIEF STREET RANK NO.4-CHUF	CH TO LONGMARKET	NA, RETURN SIKHOSANA, PROMED, OHRTMANN, ECHO, BULWER, (KPC0049)OUTBOUND (RETURN) FROM (ORIGIN): RETIEF STREET IMANN, PROMED, SIKHOSANA TO (DESTINATION): SOBANTU
12.2	22066822068T00	049020 - SOBANTU TO FREEDOM SQUARE		
	RETIEF, CHURC (ORIGIN): FREE	SOBÁNTU TERMINUS - SIKHOSANA/MENDI (K H, OLD MARKETTO (DESTINATION): FREEDOM	I SQUARE RANK NO.1 (KPC0007) VIA LONGN	NA, RETURN, SIKHOSANA, PROMED, OHRTMANN, ECHO, BULWER OFF - LONGMARKET (KPC007) OUTBOUND (RETURN) FROM IARKET, RETIEF, BULWER, ECHO, OHRTMANN, PROMED, 5).

		transport Department: Transport Province of KwaZulu-Natal		GAZETTE LGKZNG32-2022-NOV REGION: ALL
1)	Application Nur	nber: APP0146544	2)	Gazette Number: LGKZNG32-2022-NOV
3)	Applicant: BO M ID NO. 62062303 Association: MF		4)	Applicant Address: B472 MATHENJWA ROAD MPUMALANGA TOWNSHIP HAMMARSDALE 3699
5)	Existing Licence ID NO. NOT APP	e Holder: NOT APPLICABLE ² LICABLE	6)	Existing Licence Holder Address: NOT APPLICABLE
7)	Type of applicat	ion: NEW OPERATING LICENCE	8)	Operating Licence Number: LGKZN1503000958
9)	Vehicle Type: M	INIBUS	10)	1 X 15 (SEATED) + 0 (STANDING)
11)	Region: DURBA	N WEST		
12.1	22065P22065F10	052033 - MPUMALANGA – CAMPERDOWN.		
	INBOUND: FROM MPUMALANGA. ROUTE: P385, N3, P418, CHURCH STREET, VR PLANK SQUARE TO CAMPERDOWN TAXI RANK – ADJACENT TO CAMPERDOWN STATION (KPC 0021). OUTBOUND: FROM CAMPERDOWN TAXI RANK – ADJACENT TO CAMPERDOWN STATION (KPC0021) ROUTE: VR PLANK SQUARE, SHEPSTONE, BISHOP, P418, N3, P385 TO MPUMALANGA.			
12.2				

		transport Department: Transport Province of KwaZulu-Natal		GAZETTE LGKZNG32-2022-NOV REGION: ALL
1)	Application Nun	nber: APP0146547	2)	Gazette Number: LGKZNG32-2022-NOV
3)	Applicant: IKH ID NO. 1957/001 Association: NC		4)	Applicant Address: 231 ROYSTON ROAD WILLOWTON PIETERMARITZBURG 3201
5)	Existing Licence ID NO. NOT APP	e Holder: NOT APPLICABLE LICABLE	6)	Existing Licence Holder Address: NOT APPLICABLE
7)	Type of applicat	ion: NEW OPERATING LICENCE	8)	Operating Licence Number: NOTAVAILABLE
9)	Vehicle Type: B	JS	10)	1 X 65 (SEATED) + 15 (STANDING)
11)	Region: UMGUN	IGUNDLOVU		
12.1	KZPRERC2891698 - CHARTER SERVICE AND THEIR PERSONAL EFFECTS: FROM 231 ROYSTON ROAD IN PIETERMARITZBURG TO PRE-ARRANGED PICK-UP POINTS WITHIN THE PROVINCE OF KWAZULU NATAL AND RETURN.			

2		transport Department: Transport Province of KwaZulu-Natal		GAZETTE LGKZNG32-2022-NOV REGION: ALL
1)	Application Nun	nber: APP0146549	2)	Gazette Number: LGKZNG32-2022-NOV
3)	Applicant: DB Z ID NO. 65121210 Association: SC		4)	Applicant Address: P O BOX 20393 SOBANTU VILLAGE PIETERMARITZBURG 3210
5)	Existing Licence ID NO. 62051154	e Holder: DD ZONDI 173083	6)	Existing Licence Holder Address: P.OBOX20393 SOBANTU
				3210
7)	Type of applicat	ion: DECEASED TRANSFER	8)	Operating Licence Number: LGKZN0403000252
9)	Vehicle Type: M	INIBUS	10)	1 X 15 (SEATED) + 0 (STANDING)
11)	Region: UMGUN	IGUNDLOVU		
12.1	22066822068T00	049021 - SOBANTU TO RETIEF STREET		
	RETIEF TO (DES TANK NO.4 CHU	SOBÁNTU TERMINUS - SIKHOSANA/MENDI (KP STINATION): RETIEF STREET RANK NO.4-CHURC	H TO LONGMARKET	NA, RETURN SIKHOSANA, PROMED, OHRTMANN, ECHO, BULWER, (KPC0049)OUTBOUND (RETURN) FROM (ORIGIN): RETIEF STREET TMANN, PROMED, SIKHOSANA TO (DESTINATION): SOBANTU
12.2	22066822068T00	049020 - SOBANTU TO FREEDOM SQUARE		
	RETIEF, CHURĆ (ORIGIN): FREEI	SOBÁNTU TERMINUS - SIKHOSANA/MENDI (KP H, OLD MARKETTO (DESTINATION): FREEDOM \$	SQUAŔE RANK NO.1 KPC0007) VIA LONGN	NA, RETURN, SIKHOSANA, PROMED, OHRTMANN, ECHO, BULWER OFF - LONGMARKET (KPC007) OUTBOUND (RETURN) FROM IARKET, RETIEF, BULWER, ECHO, OHRTMANN, PROMED, 5).

	transport Department: Transport Province of KwaZulu-Natal		GAZETTE LGKZNG32-2022-NOV REGION: ALL
1)	Application Number: APP0146316	2)	Gazette Number: LGKZNG32-2022-NOV
3)	Applicant: MM NGCOBO ID NO. 7401145483080 Association: NOT AVAILABLE	4)	Applicant Address: B19 MAYEKENI AREA NDWEDWE 4342
5)	Existing Licence Holder: NOT APPLICABLE ID NO. NOT APPLICABLE	6)	Existing Licence Holder Address: NOT APPLICABLE
7)	Type of application: NEW OPERATING LICENCE	8)	Operating Licence Number: NOTAVAILABLE
9)	Vehicle Type: OTHER	10)	1 X 0 (SEATED)
11)	Region: ETHEKWENI AND ILEMBE		
12.1	KZPRERC2888268 - SCHOLARS AND THEIR PERSONAL EFFECTS: NO.B19 MAYEKENI AREA TO OAKFORD PRIMARY SCHOOL THE VEHICLE START AT HOME HOUSE NO.B19 MAYEKENI AREA TURN LEF LEFT TO UNNAMED ROAD PROCEED AND PICK UP 4 LEARNERS AT HOUSE TURN LEFT TO UNNAMED ROAD PICK UP 3 LEARNERS AT HOUSE NO.C29 F TURN RIGHT TO KWAZI ROAD PASS SLLETHUKWAZI ECD PROCEED TURN OAKFORD ROAD PROCEED TURN RIGHT AND REACH OAKFORD PRIMARY 3 I THEN PARK THE VEHICLE NEXT TO SCHOOL AND WAIT FOR SCHOOL DEF THEIR RESPECTIVE HOMES.	NO.C12 PROCEEL LEFT TO SCHOOL	PROCEED PICK UP 4 LEARNERS AT HOUSE NO.C18 PROCEED) AND PICK UP 4 LEARNERS AT HOUSE NO.C36 U-TURN PROCEED KWAZI RD PROCEED PASS MDUNGE TUCKSHOP TURN LEFT TO AND DROP OFF ALL LEARNERS.

		transport Department: Transport		GAZETTE LGKZNG32-2022-NOV
	ALCONTANTS STOLE	Province of KwaZulu-Natal		REGION: ALL
1)	Application Nun	nber: APP0146333	2)	Gazette Number: LGKZNG32-2022-NOV
3)	Applicant: N MV ID NO. 83090606 Association: IMI		4)	Applicant Address: PO BOX 10 IMPENDLE 3227
5)	Existing Licence ID NO. 47082903	e Holder: BB MVELASE 365083	6)	Existing Licence Holder Address: PO BOX 10 IMPENDLE
				3227
7)		ion: NORMAL TRANSFER	8)	Operating Licence Number: LGKZN0403002914
9)	Vehicle Type: M		10)	1 X 15 (SEATED) + 0 (STANDING)
11) 12.1	Region: UMGUN	IGUNDLOVU 1051028 - IMPENDLE TO BULWER (VIA NEW FOUR CENT).		
	(R617) BULWER LEADING TO KW ROAD, THEN PR RETURN. FROM BULWER AND IMPENDLE (RESTRICTED FI RETURN ROUTE	ROAD AT NEW FOUR CENT, PASS NCWADI TURN OFF, KV (A-HLANGANANI CLINIC, DROP OFF ONLY PASSENGERS, I OCEED TURN LEFT INTO BULWER TAXI RANK. TAXI RANK, TURN RIGHT INTO (R617) BULWER ROAD ANE TAXI RANK. ROM PICKING UP BETWEEN (R617) BULWER ROAD, NCWA	VA-MBOKC RETURN A) THEN OP ADI TURN (1 TO IMPEN	INTO (P130), THEN OPERATE AS PER ROUTE (1), TURN RIGHT INTO DO, KWA-HLANGANANI, TURN LEFT INTO UNNAMED ROAD, LONG THE SAME ROUTE, TURN LEFT TO REJOIN (R617) BULWER ERATE AS PER FORWARD ROUTE, BACK TO IMPENDLE DISTRICTS DFF AND BULWER TAXI RANK, ON FORWARD ROUTE, BUT ON THE IDLE TAXI RANK AND IMPENDLE DISTRICTS. BUT PASSENGERS TO THE MUNICIPALITY.
12.2	22068T22068T00	051029 - IMPENDLE AND DISTRICTS TO UNDERBERG		
	ROUTE (29), TILL MKHOMAZANA,	 E TAXI RANK, TURN RIGHT INTO MAFAHLENI STREET, TUF L CROSS INZINGA BRIDGE, TURN RIGHT AND OPERATE A:	s per roi Roceed II	INTO (R130), TURN RIGHT INTO (P127), THE OPERATE AS PER JTE (31) TILL PASS (P247), BROTENI STORE, BUSHSIDE, NGQIYA, NTO (P126) SANI ROAD, PASS HIMEVILLE, TURN LEFT INTO (R617), I INTO OLD MAIN ROAD TAXI RANK IN UNDERBERG.
	ALTERNATIVE R	OUTE.		
				MBALIYEZWEIN), TURN LEFT INTO (D1234), LEADING TO SWAMP, P127), THEN OPERATE AS PER ROUTE (33) ALL THE WAY TO
	P126 SANI ROAD	ERG TAXI RANK SITUATED IN OLD MAIN ROAD, TURN LEFT D, PROCEED AS PER FORWARD ROUTE ALL THE WAY BAC	t into oli CK to impi	D MAIN ROAD, PROCEED STRAIGHT INTO (R617), TURN RIGHT INTO ENDLE DISTRICTS AND IMPENDLE TAXI RANK.
12.3	FROM SWAMP C RIGHT INTO (P12 ALL THE WAY TO	27), OR TURN RIGHT INTÔ (D1225), LEADINĠ TO (EMBALIY D IMPENDLE TAXI RANK	EZWE – IN) STRAIGHT ALONG THIS ROAD, TURN RIGHT INTO (P127), OR TURN I), TURN RIGHT INTO (P127), THEN OPERATE AS PER ROUTE (34)
		E TAXI RANK, TURN RIGHT INTO MAFAHLENI STREET, TU TE BACK TO SWAMP	RN RIGHT	INTO (P130), TURN RIGHT INTO (P127), THEN OPERATE AS PER

2		transport Department: Transport Province of KwaZulu-Natal		GAZETTE LGKZNG32-2022-NOV REGION: ALL
1)	Application Nur	nber: APP0146370	2)	Gazette Number: LGKZNG32-2022-NOV
3)	Applicant: AN S ID NO. 62082303 Association: NC	767082	4)	Applicant Address: E65 NTUZUMA NTUZUMA DURBAN
5)	Existing Licence ID NO. NOT APF	e Holder: NOT APPLICABLE PLICABLE	6)	4359 Existing Licence Holder Address: NOT APPLICABLE
7)	Type of applicat	ion: NEW OPERATING LICENCE	8)	Operating Licence Number: NOTAVAILABLE
9)	Vehicle Type: O	THER	10)	1 X 0 (SEATED)
11)	Region: ETHEK	WENI AND ILEMBE		
12.1	NO.E65 ITHENDI THE VEHICLE S' MASANGO AVET NO.783 U-TURN ROAD AND PICK TURN TO SANDI PHAPHAMA AVE PROCEED STRA- SCHOOL, U-TUF PRIMARY SCHO ROAD AND REA	IUE AND PICK UP 2 LEARNERS AT HOUSE NO.729 TO ITHENDELE DRIVE PROCEED AND TURN RIGH- UP 5 LEARNERS AT HOUSE NO.52 PROCEED AND WANA ROAD AND PROCEED STRAIGHT PROCEEL INUE AND JOIN CURNICK NDLOVU HIGHWAY PROC IGHT AND TURN LEFT TO VICTOR ROAD THEN RIG IN TO CHRIS HANI ROAD AND TURN LEFT TO BLAC OL AND DROP OFF 5 LEARNERS, U-TURN TO CHRI CH GREENWOOD PARK PRIMARY SCHOOL AND DF XT TO SCHOOL WAITING FOR SCHOOL DEPARTUI	E WITH 2 LEARNEF PROCEED AND JO T TO SANDLWANA D TURN RIGHT TO H AND TURN RIGHT EED STRAIGHT AI EED STRAIGHT AI ENT TO HYACINTH KBURN ROAD THE S HANI ROAD AND ROP OF 7 LEARNI	AS THEN TURN LEFT PROCEED STRAIGHT AND TURN LEFT TO IN TMANDELE AVENUE AND PICK UP 3 LEARNERS AT HOUSE DRIVE PROCEED STRAIGHT AND TURN RIGHT TO SONDELANI HLABELELA ROAD AND PICK UP 3 LEARNERS AT HOUSE NO.127, U- T TO KHUPHUKA GROOVE PROCEED AND TURN RIGHT TO ND PASS AIIOGE CITY MALL THEN JOIN CHRIS HANI ROAD ROAD AND DROP OFF 3 LEARNERS AT ST MICHAELS PRIMARY EN RIGHT TO MORNINGTON ROAD AND REACH NORTH CREST TURN RIGHT TO EFFINGHAM ROAD THEN LEFT TO ALLENBY ERS. SAME ROUTE TO DROP OFF ALL LEARNERS TO THEIR

		transport Department: Transport Province of KwaZulu-Natal		GAZETTE LGKZNG32-2022-NOV REGION: ALL
1)	Application Numb	per: APP0146385	2)	Gazette Number: LGKZNG32-2022-NOV
3)	Applicant: EB KH ID NO. 760211573 Association: NOT	1081	4)	Applicant Address: A82 COTTONLANDS AREA VERULAM 4339
5)	Existing Licence ID NO. NOT APPL	Holder: NOT APPLICABLE ICABLE	6)	Existing Licence Holder Address: NOT APPLICABLE
7)	Type of application	ON: NEW OPERATING LICENCE	8)	Operating Licence Number: NOTAVAILABLE
9)	Vehicle Type: OT	HER	10)	1 X 0 (SEATED)
11)	Region: ETHEKW	ENI AND ILEMBE		
12.1	NO. A82 COTTONL THE VEHICLE STA TURN RIGHT TO J LEARNERS PROC PROCEED TO HOU HOUSE NO.338 AF AT THE CROSS R JUNCTION TURN I STRAIGHT AT T-JJ PROCEED PASS I DROP OFF ALL LE	OIN 83699 TRACK PROCEED TO HOUSE NO.A109 ANI) EED STRAIGHT AND PASS THE CROSS ROADS TO JC USE NO.217 AND PICK UP 1 LEARNER PROCEED STR ND PICK UP 3 LEARNERS MAKE A U-TURN PROCEED DADS TURN RIGHT TO JOIN 83599 TRACK PROCEED RIGHT STILL ON 83699 TRACK PROCEED STRAIGHT / JNCTION TURN RIGHT TO JOIN UNNAMED ROAD PRO 'HE CROSS ROADS PROCEED STRAIGHT TILL I JOIN 'ARNERS.	D PICK UP 2 LI DIN 83704 TRA IAIGHT AT THE AT THE CROSS STRAIGHT AT AT THE CROSS DCEED STRAIG P100 PROCEE	O JOIN UNNAMED ROAD PROCEED STRAIGHT AT T-JUNCTION EARNERS PROCEED STRAIGHT AT HOUSE N0.154 PICK UP 2 CK PROCEED TO HOUSE NO.214 AND PICK UP 4 LEARNERS E CROSS ROADS TURN LEFT TO JOIN 83706 TRACK PROCEED STO S ROADS TURN RIGHT TO JOIN 83704 TRACK PROCEED STRAIGHT HOUSE NO.597 PICK UP 3 LEARNERS PROCEED STRAIGHT AT T- S ROADS TURN LEFT TO JOIN UNNAMED ROAD PROCEED SHT HIEN TURN LEFT TO JOIN UNNAMED ROAD PROCEED SHT HIEN TURN LEFT TO JOIN UNNAMED ROAD PROCEED STRAIGHT TILL I REACH EZINDLOVINI PRIMARY SCHOOL AND SE THE SAME ROUTE O DROP THEM OFF THEIR HOMES.

	transport Department: Transport Province of KwaZulu-Natal		GAZETTE LGKZNG32-2022-NOV REGION: ALL
1)	Application Number: APP0146417	2)	Gazette Number: LGKZNG32-2022-NOV
3)	Applicant: M JAINARAIN ID NO. 7308270204084 Association: PIESANG RIVER TRANSPORT SERVICES	4)	Applicant Address: 3 HIGH STREET VERULAM
5)	Existing Licence Holder: NOT APPLICABLE ID NO. NOT APPLICABLE	6)	4339 Existing Licence Holder Address: NOT APPLICABLE
7)	Type of application: NEW OPERATING LICENCE	8)	Operating Licence Number: NOTAVAILABLE
9)	Vehicle Type: MINIBUS	10)	1 X 15 (SEATED) + 0 (STANDING)
11)	Region: GREATER NORTH		
12.1	2206LS2206LS00054209 - UMDLOTI TO DURBAN FROM APPROVED RANK ON M27 (PREVIOUSLY ROAD 96) AT CALTEX ON-RAMP M4 SOUTH, LEFT M4 SOUTH UMHLANGA ROCKS DRIVE, LG ON-RAMP M4 SOUTH TO DURBAN, RIGHT ORDINANCE ROAD, BECOM GREY STREET, PRINCE EDWARD STREET TAXI RANK AND RETURN, L WAY IN THE REVERSE DIRECTION.	HTHOUSE RO	AD, LEFT TANNAGER WAY, LAGOON DRIVE, LIGHTHOUSE ROAD STREET, RIGHT WARWICK AVENUE, RIGHT ALICE STREET, RIGHT
12.2	2206LS2206LS00054210 - WATERLOO TO DURBAN A) FROM AN APPROVED RANK IN CROCODILE ROAD, BAT ROAD, WO TO ROAD M27, M24 OFF RAMP SOUTH ALONG M4, INTO STANGER ST ALICE STREET, RIGHT INTO GREY STREET, LEFT INTO PRINCE EDWA B) FROM APPROVED TAXI RANK MDENI ROAD, CROCODILE ROAD TO ROAD 20113; LEMON ROAD 2028, CROCODILE ROAD, PLUM STREET 2 FIRST ALTERNATIVE. UMHLANGA ROCKS OFF-RAMP LEFT UMHLANGA ROCKS DRIVE, BECC ROAD M4 SOUTH.	REET, RIGHT I ARD STREET TA ROAD 20250, 20108, ON M27	NTO ORDINANCE ROAD, INTO LEOPOLD STREET, RIGHT INTO AXI RANK. LOVISA ROAD, ROAD 20214, STIFANOT ROAD, ROAD 20114, LILLY TO M4 OFF – RAMP SOUTH ALONG M4 TO -
	SECOND ALTERNATIVE.		
	M4 OFF-RAMP TO LA LUCIA MALL, LEFT INTO LINK ROAD, LEFT ARMS AVENUE, RIGHT LINK ROAD, RIGHT RODGE ROAD TO M4 ON-RAMP AI STREET, RIGHT INTO WARWICK AVENUE, RIGHT ALICE STREET, RIGH	LONG M4 INTO	STANGER STREET, RIGHT ORDINANCE ROAD, INTO LEOPOLD
	RETURN ROUTE.		
12.3	FROM PRINCE EDWARD STREET, LEFT INTO FIELD STREET, RIGHT IN ALONG THE ALTERNATIVES SET OUT ABOVE IN REVERSE. 2206LS2206LS00054211 - WATERLOO TO VERULAM	ITO OLD FORT	ROAD, LEFT INTO STANGER STREET INTO M4 AND PROCEED
	(A). FROM AN APPROVED TAXI RANK IN CROCODILE ROAD, BAT ROAI ROAD TO M27 ALONG M27 TO THE TAXI RANK IN IRELAND STREET AN (B). FROM APPROVED TAXI RANK IN MDENI ROAD, CROCODILE ROAI STREET 20108, ON M27 ALONG M27 TO THE TAXI RANK IN IRELAND S	ND RETURN AL D, TO ROAD 20	ONG THE SAME ROUTE. 250, ROAD 2026, LOVISA ROAD, 2028, CROCODILE ROAD, PLUM
	FIRST ALTERNATIVE		
	FROM ANY OF THE ROUTES AS SET OUT IN PARAGRAPHS (A) AND (B STREET, INTO IRELAND STREET TAXI RANK AND RETURN ALONG THI		
12.4	IRELAND TAXI RANK PROCEED TO SOUTH RIDGE, WATERLOO MPA W 2206LS2206LS00054212 - WATERLOO TO PHOENIX PLAZA	VATORIDGE, M	27 TO WATERLOO.
	(A) FROM AN APPROVED TAXI RANK IN CROCODILE ROAD, BAT ROAE ROAD TO M27 TO M4 ON RAMP SOUTH TO R79 OTTAWA R102 TO PHC RANK AND RETURN ALONG THE SAME ROUTE.), WOODPECK DENIX HIGHWA	ER ROAD, STIFANAT ROAD 20214, PYTHON ROAD, WOODPECKER Y, PROCEED ALONG PHOENIX HIGHWAY TO PHOENIX PLAZA TAXI
	(B) FROM APPROVED TAXI RANK IN MDENI ROAD, CROCODILE ROAD, 20113, LEMON ROAD 2028, CROCODILE ROAD, PLUM STREET ON M27 PROCEED ALONG PHOENIX P1929 TAXI RANK AND RETURN ALONG T	TO M4 ON RA	MP SOUTH TO R79, OTTAWA R102 TO PHOENIX HIGHWAY,
12.5	2206LS2206LS00054213 - PIESANG TO KWAMASHU STATION		
	FROM RANK ON ROAD 108466 (NEW ROAD) LEFT INTO ITHENDELE DF MALANDELA ROAD TO RANK AND RETURN ALONG THE SAME ROUTE	RIVE INTO NYA	LA ROAD, LEFT INTO SIBISI ROAD, RIGHT BHEJANE ROAD, RIGHT
12.6	2206LS2206LS00054214 - PIESANG TO DURBAN		
	FROM RANK ROAD 108466 (NEW ROAD) LEFT DALMENY ROAD, LEFT I TO SOLDIERS WAY TAXI RANK, RIGHT INTO FIELD STREET, LEFT INTO	D LEOPOLD ST	REET TO CENTENARY ROAD RANK.
	FROM RANK ROAD 108466 (NEW ROAD), LEFT DALMENY ROAD, LEFT OFF RAMP WITH INANDA ROAD, LEFT M21 INANDA ROAD THROUGH S RIGHT LEOPOLD STREET WARWICK AVENUE TO CENTENARY ROAD	SPRINGFIELD F	PARK, RIGHT NORTH COAST ROAD, BECOMING UMNGENI ROAD,
	FROM RANK ROAD 108466 (NEW ROAD), LEFT DALMENY ROAD LEFT I OFF RAMPWITH M21 AND UMNGENI LEFT M19, INTO UMNGENI M19 CO FIELD STREET, LEFT INTO LEOPOLD STREET, WARWICK AVENUE TO UMNGENI ROAD).	ONNAUGHT BF	RIDGE, UMNGENI ROAD SOLDIERS WAY TAXI RANK, RIGHT INTO

	transport Department: Transport Province of KwaZulu-Natal		GAZETTE LGKZNG32-2022-NOV REGION: ALL
1)	Application Number: APP0146420	2)	Gazette Number: LGKZNG32-2022-NOV
3)	Applicant: M JAINARAIN ID NO. 7308270204084 Association: PIESANG RIVER TRANSPORT SERVICES	4)	Applicant Address: 3 HIGH STREET VERULAM 4339
5)	Existing Licence Holder: NOT APPLICABLE ID NO. NOT APPLICABLE	6)	Existing Licence Holder Address: NOT APPLICABLE
7)	Type of application: NEW OPERATING LICENCE	8)	Operating Licence Number: NOTAVAILABLE
9)	Vehicle Type: MINIBUS	10)	1 X 15 (SEATED) + 0 (STANDING)
11)	Region: GREATER NORTH		
12.1	2206LS2206LS00054209 - UMDLOTI TO DURBAN		
	FROM APPROVED RANK ON M27 (PREVIOUSLY ROAD 96) AT CALTE? ON-RAMP M4 SOUTH, LEFT M4 SOUTH UMHLANGA ROCKS DRIVE, LI ON-RAMP M4 SOUTH TO DURBAN, RIGHT ORDINANCE ROAD, BECO' GREY STREET, PRINCE EDWARD STREET TAXI RANK AND RETURN, WAY IN THE REVERSE DIRECTION.	GHTHOUSE RO WING LEOPOLD	AD, LEFT TANNAGER WAY, LAGOON DRIVE, LIGHTHOUSE ROAD STREET, RIGHT WARWICK AVENUE, RIGHT ALICE STREET, RIGHT
12.2	2206LS2206LS00054210 - WATERLOO TO DURBAN		
	A) FROM AN APPROVED RANK IN CROCODILE ROAD, BAT ROAD, W TO ROAD M27, M24 OFF RAMP SOUTH ALONG M4, INTO STANGER S' ALICE STREET, RIGHT INTO GREY STREET, LEFT INTO PRINCE EDW E) FROM APPROVED TAXI PANK MDDNI ROAD, CROCODILE FOAD TA	TREET, RIGHT I ARD STREET T	NTO ORDINANCE ROAD, INTO LEOPOLD STREET, RIGHT INTO AXI RANK.
	B) FROM APPROVED TAXI RANK MDENI ROAD, CROCODILE ROAD TO ROAD 20113; LEMON ROAD 2028, CROCODILE ROAD, PLUM STREET FIRST ALTERNATIVE.	20108, ON M27	LOVISA HOAD, HOAD 20214, STIFANOT HOAD, HOAD 20114, LILLY TO M4 OFF – RAMP SOUTH ALONG M4 TO -
	UMHLANGA ROCKS OFF-RAMP LEFT UMHLANGA ROCKS DRIVE, BEC ROAD M4 SOUTH.	Coming Lighth	OUSE ROAD, TANNAGER WAY, LAGOON DRIVE, LIGHTHOUSE
	SECOND ALTERNATIVE.		
	M4 OFF-RAMP TO LA LUCIA MALL, LEFT INTO LINK ROAD, LEFT ARM AVENUE, RIGHT LINK ROAD, RIGHT RODGE ROAD TO M4 ON-RAMP / STREET, RIGHT INTO WARWICK AVENUE, RIGHT ALICE STREET, RIG	ALONG M4 INTC	STANGER STREET, RIGHT ORDINANCE ROAD, INTO LEOPOLD
	RETURN ROUTE.		
	FROM PRINCE EDWARD STREET, LEFT INTO FIELD STREET, RIGHT I ALONG THE ALTERNATIVES SET OUT ABOVE IN REVERSE.	INTO OLD FORT	ROAD, LEFT INTO STANGER STREET INTO M4 AND PROCEED
12.3	2206LS2206LS00054211 - WATERLOO TO VERULAM		
	(A), FROM AN APPROVED TAXI RANK IN CROCODILE ROAD, BAT ROV, ROAD TO M27 ALONG M27 TO THE TAXI RANK IN IRELAND STREET A (B), FROM APPROVED TAXI RANK IN MDENI ROAD, CROCODILE RO/ STREET 20108, ON M27 ALONG M27 TO THE TAXI RANK IN IRELAND 3	AND RETURN AL AD, TO ROAD 20	ONG THE SAME ROUTE. 250, ROAD 2026, LOVISA ROAD, 2028, CROCODILE ROAD, PLUM
	FIRST ALTERNATIVE		
	FROM ANY OF THE ROUTES AS SET OUT IN PARAGRAPHS (A) AND (STREET, INTO IRELAND STREET TAXI RANK AND RETURN ALONG TH		
	SECOND ALTERNATIVE		
	IRELAND TAXI RANK PROCEED TO SOUTH RIDGE, WATERLOO MPA	WAYBRIDGE, M	27 TO WATERLOO.
12.4	2206LS2206LS00054212 - WATERLOO TO PHOENIX PLAZA		
	(A) FROM AN APPROVED TAXI RANK IN CROCODILE ROAD, BAT ROA ROAD TO M27 TO M4 ON RAMP SOUTH TO R79 OTTAWA R102 TO PH RANK AND RETURN ALONG THE SAME ROUTE.		
	(B) FROM APPROVED TAXI RANK IN MDENI ROAD, CROCODILE ROAD 20113, LEMON ROAD 2028, CROCODILE ROAD, PLUM STREET ON M2 PROCEED ALONG PHOENIX P1929 TAXI RANK AND RETURN ALONG	7 TO M4 ON RA	MP SOUTH TO R79, OTTAWA R102 TO PHOENIX HIGHWAY,
12.5	2206LS2206LS00054213 - PIESANG TO KWAMASHU STATION		
	FROM RANK ON ROAD 108466 (NEW ROAD) LEFT INTO ITHENDELE D MALANDELA ROAD TO RANK AND RETURN ALONG THE SAME ROUT		LA ROAD, LEFT INTO SIBISI ROAD, RIGHT BHEJANE ROAD, RIGHT
12.6	2206LS2206LS00054214 - PIESANG TO DURBAN		
	FROM RANK ROAD 108466 (NEW ROAD) LEFT DALMENY ROAD, LEFT TO SOLDIERS WAY TAXI RANK, RIGHT INTO FIELD STREET, LEFT INT	FO LEOPOLD ST	REET TO CENTENARY ROAD RANK.
	FROM RANK ROAD 108466 (NEW ROAD), LEFT DALMENY ROAD, LEF OFF RAMP WITH INANDA ROAD, LEFT M21 INANDA ROAD THROUGH RIGHT LEOPOLD STREET WARWICK AVENUE TO CENTENARY ROAD	SPRINGFIELD I	PARK, RIGHT NORTH COAST ROAD, BECOMING UMNGENI ROAD,
	FROM RANK ROAD 108466 (NEW ROAD), LEFT DALMENY ROAD LEFT OFF RAMPWITH M21 AND UMNGENI LEFT M19, INTO UMNGENI M19 (FIELD STREET, LEFT INTO LEOPOLD STREET, WARWICK AVENUE TO UMNGENI ROAD).	CONNAUGHT BF	RIDGE, UMNGENI ROAD SOLDIERS WAY TAXI RANK, RIGHT INTO

×		transport		
2		transport		GAZETTE
- S		Department: Transport		LGKZNG32-2022-NOV
-	Allowing Suns	Province of KwaZulu-Natal		REGION: ALL
1)	Application Nu	nber: APP0146421	2)	Gazette Number: LGKZNG32-2022-NOV
3)	Applicant: SD k		4)	Applicant Address:
	ID NO. 8503205 Association: KL	IPRIVER TAXI ASSOCIATION		P.O BOX 37 LADYSMITH 3370
5)	Existing Licenc ID NO. 5407100	e Holder: JM SHABALALA 509084	6)	Existing Licence Holder Address: P.O BOX 434 LADYSMITH 3370
7)	Type of applica	tion: RENEWAL AND NORMAL TRANSFER	8)	Operating Licence Number: LGKZN0303001045
9)	Vehicle Type: N		10)	1 X 15 (SEATED) + 0 (STANDING)
11)	Region: UTHUK			
12.1		0051108 - WATERSMEET TO LADYSMITH / LYELL STR	REET TAXI RANK	
	INBOUND.			
	WATERSMEET ROAD, ALONG H	ROAD, TO PEACE TOWN, OFF LOAD PASSENGERS AN HARRISMITH ROAD, TURN LEFT INTO PORT ROAD, AL	ND PROCEED W	THINI LOAD, GCABHANE LOAD, GCIZELA LOAD, PROCEED WITH ITH WATERSMEET ROAD, TURN LEFT INTO R103 HARRISMITH AD TURN LEFT INTO KEATE STREET, PROCEED INTO ALEXANDRA YELL STREET, TURN LEFT INTO LYELL STREET TAXI RANK.
	OR.			
	FROM HARRISI STREET TAXI R	MITH ROAD INTO KING STREET ALONG KING STREET ANK	, TURN LEFT LY	'ELL STREET, ALONG LYELL STREET, TURN RIGHT INTO LYELL
	OUTBOUND.			
	STREET, INTO F	PORT ROAD, INTO HARRISMITH ROAD, INTO R103, TU	IRN RIGHT INTO	LL STREET, ALONG LYELL STREET, TURN RIGHT INTO KING WATERSMEET ROAD, PROCEED TO PEACETOWN LOAD, ABHANE OFF LOAD AND LOAD, TO HLATHINI OFFLOAD AND LOAD.
	OR.			
	ROAD INTO HAP	RRISMITH ROAD, INTO R103, TURN RIGHT WATERSMI	EET ROAD, PRO	STREET, TURN LEFT INTO KEAT STREET, TURN RIGHT INTO PORT ICEED TO PEACE TOWN, LOAD PASSENGERS, PROCEED INTO ABHANE OFF LOAD AND LOAD PASSENGERS TO HLATHINI OFF
12.2	2202DH2202DH	00051141 - CONDITIONS/RESTRICTIONS		
	PASSENGERS N	MAY BE PICKED UP AND/OR SET DOWN ONLY AT DES	SIGNATED TAXI	RANK OR TAXI STOP, WHICH SHALL EXCLUDE BUS STOPS.
	ON THE INBOUNT THE MAGISTER	ND TRIP TO DURBAN, NEWCASTLE, DUNDEE, COLENS IAL OF KLIPRIVER UNTIL REACHING THE DESTINATION	SO, GREYTOWN ON RANK.	I NO PASSENGERS MAY BE PICKED UP ENROUTE FROM LEAVING
	ON THE RETUR	N TRIP TO KKLIPRIVER, NO PASSENGERS MAY BE SE	ET DOWN UNTIL	REACHING THE MAGISTERIAL DISTRICT OF KLIPRIVER.
		KING ON PRIVATE PROPERTY IS NOT PERMITTED W BEFORE ISSUE OPERATING LICENCE.	ITHOUT PERMIS	SION OF THE LANDLORD, A COPY OF WHICH MUST BE SUPPLIED
		, THE PICKING UP OR SETTING DOWN OF PASSENGE		COMMON ROUTE, AS CONTEMPLATED BY SECTION 88 (2) (B) OF OUTE IS NOT PERMITTED. A COPY OF SUCH AGREEMENT MUST
		ETHER ON -STREET OR OFF-STREET, ONLY THE TAX VEHICLES MUST HOLD ELSEWHERE AT DESIGNATED		ACCOMMODATED IN THE DEMARCATED AREA MAY OCCUPY THE AS.
	RANK PERMITS TOWNS AND CI	OR LETTERS OF AUTHORITY MUST BE PRODUCED I TIES.	N RESPECT OF	ALL RANKS IN MUNICIPAL ARREARS, IN PARTICULAR MAJOR
	GOOD FAITH AN CONFLICT DUE	ND THAT SUCH ROUTE WILL BE INVALID SHOULD IT T	RANSPIRE THA	ONDITION THAT IT HAS BEEN APPROVED AND ALLOCATED IN T THE ROUTE OR PORTION THEREOF WILL, OR HAS CAUSED NFORMATION SUPPLIED TO THE BOARD OR AS A RESULT OF AN E BOARD FOR CORRECTION.
	THE VEHICLE N	UST BE COVERED BY MOTOR VEHICLE INSURANCE	AS WELL AS PE	RSONAL LIABILITY INSURANCE.

		transport Department: Transport Province of KwaZulu-Natal		GAZETTE LGKZNG32-2022-NOV REGION: ALL
1)	Application Nur	nber: APP0146488	2)	Gazette Number: LGKZNG32-2022-NOV
3)	Applicant: N MA ID NO. 86061068 Association: ED		4)	Applicant Address: P.O. BOX 44041 ELANDSKOP 3226
5)	Existing Licence ID NO. NOT APP	e Holder: NOT APPLICABLE PLICABLE	6)	Existing Licence Holder Address: NOT APPLICABLE
7)	Type of applicat	ion: NEW OPERATING LICENCE	8)	Operating Licence Number: LGKZN0403001042
9)	Vehicle Type: M	INIBUS	10)	1 X 15 (SEATED) + 0 (STANDING)
11)	Region: UMGUN	IGUNDLOVU		
12.1	ESIGODINI ROU FROM ESIGODII LEFT INTO RETI FROM DESTINA	I TERMINUS THROUGH GEORGETOWN ROAD 6 TO M EF STREET TO DESTINATION AT RETEIF STREET TER	MINAL. I STREET RIGH	D 7 INTO EDENDALE ROAD RIGHT INTO LONGMARKET STREET IT INTO LOOP STREET LEFT INTO EDENDALE ROAD TO MUNICIPAL
12.2	EDENDALE ROU FROM GEORGE STREET LEFT A DESTINATION A	TOWN LIBRARY TERMINUS THROUGH GEORGETOWN T RETIEF STREET LEFT AT PIETERMARITZ STREET TO	DESTINATION ET. RIGHT INT	JNICIPAL ROAD 7 TO EDENDALE ROAD. RIGHT INTO LONGMARKET I AT ASMALLS CAR PARK SITE OFF PIETERMARITZ STREET. FROM D LOOP STREET LEFT INTO EDENDALE TO MUNICIPAL ROAD 7 S.
12.3	2206952100H300049117 - EDENDALE TO PIETERMARITZBURG ENHLAZATSHE ROUTE FROM TERMINUS AT ENHLAZATSHE THROUGH GEORGETOWN ROAD 5 TO MUNICIPAL ROAD 7 LEFT INTO EDENDALE ROAD RIGHT AT LONGMARKET STREET LEFT AT RETIEF STREET LEFT AT PIETERMARITZ STREET TO DESTINATION POINT AT ASMALLS CAR PARK OFF PIETERMARITZ STREET. FROM DESTINATION ALONG PIETERMARITZ STREET LEFT INTO WEST STREET RIGHT AT LOOP STREET LEFT AT EDENDALE ROAD TO MUNICIPAL ROAD 7 THROUGH GEORGETOWN ROAD 5 TO ENHLAZATSHE TERMINUS.			
12.4	SMERO ROUTE FROM SMERO T RIGHT AT LONG	MARKET STREET LEFT AT RETIEF STREET LEFT AT P	IETERMARITZ	6 TURN RIGHT TO MUNICIPAL ROAD 7 TO EDENDALE ROAD STREET TO DESTINATION AT ASMAL'S CAR PARK OFF YTO WEST STREET RIGHT AT LOOP STREET LEFT INTO EDENDALE
	PIETERMARITZ		STREET LEFT I	NTO WEST STREET RIGHT AT LOOP STREET LEFT INTO E

	transport Department: Transport Province of KwaZulu-Natal		GAZETTE LGKZNG32-2022-NOV REGION: ALL
1)	Application Number: APP0146487	2)	Gazette Number: LGKZNG32-2022-NOV
3)	Applicant: JS NOMBIKA ID NO. 8012215285088 Association: NOT AVAILABLE	4)	Applicant Address: P.O BOX 672 UMKOMAAS 4170
5)	Existing Licence Holder: NOT APPLICABLE ID NO. NOT APPLICABLE	6)	Existing Licence Holder Address: NOT APPLICABLE
7)	Type of application: NEW OPERATING LICENCE	8)	Operating Licence Number: NOTAVAILABLE
9)	Vehicle Type: OTHER	10)	1 X 0 (SEATED)
11)	Region: ETHEKWENI AND ILEMBE		
12.1	KZPRERC2890816 - SCHOLARS AND THEIR PERSONAL EFFECTS: HOUSE NO.20 NYONIKAYIPHUMULI TO UMDONI PRIMARY SCHOOL THE VEHICLE START AT HOME HOUSE NO.20 NYONIKAYIPHUMULI TUI ROAD PROCEED STRAIGHT AND PICK UP 3 LEARNERS AT HOUSE NO. STRAIGHT TURN RIGHT TO BOZA ROAD AND PICK UP 4 LEARNERS AT PROCEED STRAIGHT TO JOIN SIDIYA HIGHWAY, TURN LEFT AND PRO PROCEED STRAIGHT PASS UMDONI PLANNING DEPARTMENT MUNICI BEATERS CC AND TURN LEFT TO JOIN SLALEY ROAD AND PROCEED I THEN RETURN HOME AND WAIT FOR SCHOOL DEPARTURE AND I US HOMES.	40 PROCEED HOUSE NO.52 CEED STRAIG PALITY AND T STRAIGHT AN	STRAIGHT TO 3 LEARNERS AT HOUSE NO.48 AND PROCEED 2, PROCEED STRAIGHT TO PICK UP 5 LEARNERS AT HOUSE NO.59 HT TO JOIN R197 PROCEED STRAIGHT THEN TURN LEFT AND URN LEFT TO R162 PROCEED STRAIGHT PASS PARKHILL PANEL D THE UMDONI PRIMARY SCHOOL AND DROP OFF ALL LEARNERS.

	transport Department: Transport Province of KwaZulu-Natal		GAZETTE LGKZNG32-2022-NOV REGION: ALL
1)	Application Number: APP0146501	2)	Gazette Number: LGKZNG32-2022-NOV
3)	Applicant: TL BULOSE ID NO. 6103265152088 Association: THUTHUKANIMATHULI TAXI ASSOCIATION	4)	Applicant Address: P O BOX 1308 AMANZIMTOTI AMANZIMTOTI KWA-ZULU NATAL 4125
5)	Existing Licence Holder: NOT APPLICABLE ID NO. NOT APPLICABLE	6)	Existing Licence Holder Address: NOT APPLICABLE
7)	Type of application: NEW OPERATING LICENCE	8)	Operating Licence Number: LGKZN1103000622
9)	Vehicle Type: MINIBUS TAXI	10)	1 X 9-16 (SEATED) + 0 (STANDING)
11)	Region: NINGIZMU 1		
12.1	2206SV2206LS00055022 - MAGABHENI TO DURBAN FROM MAGABHENI TAXI RANK SIDIYA HIGHWAY TURN RIGHT PICK AND RIGHT P97 PICK AND DROP, TURN LEFT R102 AT EMAKETHE EBOMVU, I ALBERT LUTHULI FREEWAY STRAIGHT TO BROOK STREET. RANK 68. P N2 FREEWAY, TURN M4 INKOSI ALBERT LUTHULI TO BROOK STRRET R. TURN LEFT M4 INKOSI ALBERT LUTHULI FREEWAY STRAIGHT TO BROC ALTERNATIVE ROUTE. FROM MAGABHENI TAXI RANK RIGHT SIDIYA HIGHWAY PICK AND DROF STATION, TURN LEFT R102 DROP TURN, LEFT P97 DROP, TURN RIGHT TI RIGHT ADAMS ROAD AMANZIMTOTI, TURN RIGHT RICK KINGSWAYO, ROAD STRAIGHT TO PROSPECTON ROAD BECOMING RI ISIPHINGO RANK. BACK TO N2 NORTHBOUND, TURN LEFT TO M4/ INKOS SOUTH RIGHT SOUTH COAST ROAD, TURN LEFT BROOK STREET RAN	DROP ONLY. ROCEED WI ANK68. FROI K STREET R P, TURN RIGH P197 PICK AF D, TURN AR 02, TURN LE SI ALBERT LI ROAD BECC	TURN LEFT P578 DROP, TURN RIGHT N2 (128), LEFT M4 INKOSI TH R102 DROP TO WINKLESPRUIT, TURN LEFT R603, TURN RIGHT W P197, RIGHT TURN P578 DROP ONLY, TURN LEFT TO N2 (128), IANK 68. HT P197 PICK AND DROP, TURN LEFT D300 TO IFRACOM RAILWAY VD DROP, RIGHT P578 OR R603 DROP LEFT N2 FREEWAY, TURN OUND AT AMANZIMTOTII RAILWAY STATION, PROCEED WITH R102 IFT OLD MAIN ROAD, RIGHT INWABI ROAD, LEFT THOMAS LANE- UTHUL, LEFT HIMALAYAS ROAD DROP OUT ONLY, TURN RIGHT
12.2	2206SV2209WC00055023 - MAGABHENI TO ISIPINGO THE ROUTES ARE SAME AS TO DURBAN BUT ISIPHINGO IS THE DESTIN ROAD, LEFT JEFFELS ROAD, RIGHT OLD MAIN ROAD, LEFT INWABI ROA JOYNER ROAD, TURN LEFT PROSPECTION ROAD BECOMING R102, TUF THOMAS LANE TO THE RANK AND RETURN ALONG THE SAME ROUTE	D, LEFT THO	DMAS LANE TO THE RANK. OR N2 NORTHBOUND, RURN RIGHT
12.3	2206SV2206SW00055024 - MAGABHENI TO UMKOMAAS FROM MAGABHENI TAXI RANK, TURN LEFT SIDIYA HIGHWAY, TURN RIG MACLEAN ROAD, RANK AT UMKOMAAS RAILWAY STATION AND RETURI		

		transport Department: Transport Province of KwaZulu-Natal		GAZETTE LGKZNG32-2022-NOV REGION: ALL
1)	Application Nur	nber: APP0146503	2)	Gazette Number: LGKZNG32-2022-NOV
3)	Applicant: MN N ID NO. 63030453	IGUBANE	4)	Applicant Address: 621E MGEDE STREET EZAKHENI
5)	Existing Licenc ID NO. NOT APF	e Holder: NOT APPLICABLE PLICABLE	6)	3370 Existing Licence Holder Address: NOT APPLICABLE
7)	Type of applicat	tion: NEW OPERATING LICENCE	8)	Operating Licence Number: LGKZN0303000867
9)	Vehicle Type: M	INIBUS	10)	1 X 15 (SEATED) + 0 (STANDING)
11)	Region: UTHUK	ELA	/	
12.1	INBOUND. FROM APPROVI P333 ROAD, TUI ROAD, TURN LE STREET, TURN STREET TURN L TURN RIGHT IN OUTBOUND. FROM ILLING RI TURN LEFT INT NB: LOAD AND (TA RIGHT INTO PIETERS ROAD, TURN LEFT TO HELPH FT INTO NEWCASTLE ROAD AND TURN LEFT INTO TH LEFT INTO CRAWSHAW ROAD INTO LYELL STREET TI EFT INTO MURCHISON STREET OFF LOAD ALONG MU FO LYELL STREET TAXI RANK. DAD TAXI RANK, TURN RIGHT INTO ALFRED STREET, D D287 ROAD ALONG D287 OFFLOAD AND LOAD, TURI DFFLOAD AT APPROVED AREAS ONLY.	MEKAAR ROAD IOMPSON ROAI JRN LEFT INTO JRCHISON ANE TURN RIGHT IN	ET TURN RIGHT INTO MOSES MABIDA STREET, TURN LEFT INTO , DANSKRAAL LOAD AND OFFLOAD, PROCEED TO HELPMEKAAR D, ILLING ROAD LOAD AND OFF LOAD, TURN RIGHT INTO ALFRED I LYELL STREET, ALTERNATIVELY, PROCEED ALONG ALFRED I TURN LEFT INTO KING STEED AND LEFT INTO LYELL STREET AND ITO NEWCASTLE ROAD N11, TURN LEFT INTO DRIEFONTEIN ROAD, HT INTO ESIDAKENI BURFORD TAXI RANK.
12.2	2202DH2202DH0	00051141 - CONDITIONS/RESTRICTIONS		
	ON THE INBOUN	ID TRIP TO DURBAN, NEWCASTLE, DUNDEE, COLENS AL OF KLIPRIVER UNTIL REACHING THE DESTINATIO	O, GREYTOWN N RANK.	RANK OR TAXI STOP, WHICH SHALL EXCLUDE BUS STOPS. I NO PASSENGERS MAY BE PICKED UP ENROUTE FROM LEAVING
	ON THE RETUR	N TRIP TO KKLIPRIVER, NO PASSENGERS MAY BE SE	T DOWN UNTIL	REACHING THE MAGISTERIAL DISTRICT OF KLIPRIVER.
		KING ON PRIVATE PROPERTY IS NOT PERMITTED WIT BEFORE ISSUE OPERATING LICENCE.	THOUT PERMIS	SION OF THE LANDLORD, A COPY OF WHICH MUST BE SUPPLIED
		, THE PICKING UP OR SETTING DOWN OF PASSENGE		COMMON ROUTE, AS CONTEMPLATED BY SECTION 88 (2) (B) OF OUTE IS NOT PERMITTED. A COPY OF SUCH AGREEMENT MUST
		THER ON -STREET OR OFF-STREET, ONLY THE TAXIS VEHICLES MUST HOLD ELSEWHERE AT DESIGNATED		ACCOMMODATED IN THE DEMARCATED AREA MAY OCCUPY THE AS.
	RANK PERMITS TOWNS AND CI		I RESPECT OF	ALL RANKS IN MUNICIPAL ARREARS, IN PARTICULAR MAJOR
	GOOD FAITH AN CONFLICT DUE ERROR. IN SUC	ID THAT SUCH ROUTE WILL BE INVALID SHOULD IT TH TO IT HAVING BEEN APPROVED BASED ON INCORRE H INSTANCE THE OPERATING LICENCE MUST BE RET	RANSPIRE THA CT OR FALSE II URNED TO THE	
	THE VEHICLE M	UST BE COVERED BY MOTOR VEHICLE INSURANCE A	S WELL AS PE	RSONAL LIABILITY INSURANCE.

×		4			
2		transport		GAZETTE	
2		Department: Transport		LGKZNG32-2022-NOV	
	States State	Province of KwaZulu-Natal		REGION: ALL	
1)	Application Nur	nber: APP0146509	2)	Gazette Number: LGKZNG32-2022-NOV	
3)	Applicant: BT M ID NO. 8409175 Association: Bh		4)	Applicant Address: C912 PHONGOLO ROAD KWAMASHU 4360	
5)	Existing Licenc ID NO. 7103265	e Holder: BG DUBE 462080	6)	Existing Licence Holder Address: 41 AMBLEM PLACE LENHAM PHOENIX KWA-ZULU NATAL 4068	
7)	Type of applica	tion: NORMAL TRANSFER	8)	Operating Licence Number: LGKZN1403002267	
9)	Vehicle Type: M		10)	1 X 15 (SEATED) + 0 (STANDING)	
11)	Region: GREAT				
12.1		0055922 - BHOOLAS TAXI RANK TO PHOENIX PLAZA			
	INTO RYDALVAI INTO PHOENIX PHOENIX HIGH	LE DRIVE THEN LEFT INTO PARTHENON STREET PIC TAXI RANK OR ALTERNATIVELY, PROCEED ALONG F	K AND DROP. TU YDAVALE DRIVE O PANDORA STI	INTO PHOENIX HIGHWAY PROCEED ALONG AND TURN RIGHT JRN RIGHT INTO PANDORA STREET THEN TURN LEFT AND DRIVE AND TURN LEFT INTO LONGCROFT DRIVE AND LEFT INTO REET DROP OF PASSENGERS THEN TURN LEFT INTO THE RANK DOING THE SAMETHING.	
	REVERSE ROUT	ΓE.			
	FROM PHOENIX	TAXI RANK DRIVE BACKWARDS USING THE SAME F	ORWARD ROUT	Ε.	
	DRIVE ALONG I ROUTE 3 ABOV		I DRIVE AND LEF	T AGAIN INTO GILHAM AVENUE AND DRIVE ALONG AS STATED IN AM DRIVE AND RIGHT INTO NORTHEN DRIVE. THEN LEFT INTO	
12.2	2206LS2206TW0	00055924 - 3. BHOOLAS TAXI RANK TO WHITE HOUSE	E, PHOENIX.		
		S TAXI RANK TURN LEFT INTO PHOENIX INDUSTRIAL ALLY TURN RIGHT INTO PHOENIX HIGHWAY. RIGHT I		N RIGHT INTO ABERDARE DRIVE TURN LEFT ALONG ABERDARE IGE DRIVE AND THEN LEFT INTO R102.	
	ALTERNATIVEL	Υ,			
	MARSHALL DRI MILL WAY. PRO	VE, RIGHT INTO BURNSIDE ROAD AND THEN RIGHT CEED TO JOIN GOLF COURSE DRIVE RIGHT INTO FL	INTO FIELD ROA ANDERS DRIVE,	HT THEN FINALLY TURN LEFT INTO R102.TURN LEFT INTO D, RIGHT INTO SIPHOSETHU DRIVE AND THEN LEFT INTO SUGAR TURN AROUND AT MONTGOMERY DRIVE THEN TURN LEFT INTO D ROAD THEN TURN LEFT INTO R102 DRIVE ALONG AND PARK AT	
	ALTERNATIVE F	ROUTE:			
	DRIVE ALONG T REVERSE ROU FROM WHITEHO	O WHITEHOUSE. TE:	5 AND DRIVE STI	NTO M25 PROCEED STRAIGHT AND TURN LEFT INTO R102 THEN RAIGHT BACK TO THE STARTING POINT USING THE SAME OVE IN 4.	
	3. BHOOLAS TA FROM BHOOLAS	XI RANK TO WHITE HOUSE, PHOENIX. S TAXI RANK TURN LEFT INTO PHOENIX INDUSTRIAL ALLY TURN RIGHT INTO PHOENIX HIGHWAY. RIGHT I	ROAD AND THE	N RIGHT INTO ABERDARE DRIVE TURN LEFT ALONG ABERDARE IGE DRIVE AND THEN LEFT INTO R102 AND PROCEED TO WHITE	
	ALTERNATIVE F	ROUTE:			
		S TAXI RANK TURN RIGHT INTO INDUSTRIAL PARK R O WHITEHOUSE.	OAD AND LEFT I	NTO M25 PROCEED STRAIGHT AND TURN LEFT INTO R102 THEN	
	REVERSE ROU FROM WHITEHO	TE:		RAIGHT BACK TO THE STARTING POINT USING THE SAME ED IN 2 ABOVE.	
12.3		0055925 - 4.BHOOLAS STORE TO VERULAM VIA PHO			
	STRAIGHT AND AND LEFT INTO		R102 AND TURN	ONG THEN TURN LEFT INTO PHOENIX HIGHWAY AND PROCEED N LEFT INTO IT , TURN RIGHT INTO WICK STREET AND LEFT INTO	
	OR ALTERNATIVELY FROM BHOOLAS RANK, TURN LEFT INTO INDUSTRIAL PARK ROAD AND LEFT INTO FERNHAM DRIVE AND LEFT AGAIN INTO LEBNHAM DRIVE, THEN TURN LEFT INTO NORTHEN DRIVE AND LEFT AGAIN INTO R102 TOWARDS VERULAM, INTO WICKS STREET AND LEFT INTO IRELAND AND LEFT INTO VERULAM TAXI RANK.				



transport Department: Transport Province of KwaZulu-Natal GAZETTE

LGKZNG32-2022-NOV

REGION: ALL

12.4 2206LS2202H100055923 - BHOOLAS TAXI RANK TO TONGAAT VIA VERULAM.

2.1. FROM BHOOLAS TAXI RANK TURN LEFT INTO INDUSTRIAL PARK ROAD, PROCEED ALONG THEN DROP PASSENGERS TURN LEFT INTO PHOENIX IIGHWAY AND DRIVE STRAIGHT ALONG THIS ROAD UNTIL TURNING LEFT INTO NORTHEN DRIVE DROP OF PASSENGERS.

OR TURN LEFT INTO FERNHAM DRIVE PICK N' DROP AND LEFT AGAIN INTO LENHAM DRIVE. THEN TURN LEFT INTO NORTHEN DRIVE (PICK & DROP) AND LEFT AGAIN INTO R102 TOWARDS VERULAM DROP OFF ONLY. TURN RIGHT INTO WICK STREET AND LEFT INTO IRELAND STREET AND TURN LEFT INTO VERULAM TAXI RANK. FROM VERULAM (DROP OFF) TURN LEFT INTO IRELAND STREET AND LEFT INTO MOSS STREET. PROCEED RIGHT INTO SHALIMAR ROAD THEN RIGHT INTO VINCENT DICKENS ROAD THEN LEFT INTO R102 TOWARDS TONGAAT BECOMING MAIN ROAD. TURN LEFT INTO MARKET LANE THEN DRIVE STRAIGHT INTO TONGAAT TAXI RANK LOAD AND BACK TO BHOOLAS DOING THE SAME ROUTE.

2. ALTERNATIVE ROUTE TO TONGAAT VIA VERULAM.

. 2.2. FROM BHOOLAS TAXI RANK TURN RIGHT INTO INDUSTRIAL PARK ROAD THEN LEFT TURN INTO AN ON RAMP TO M25.TURN LEFT INTO N2 FREEWAY AND THEN LEFT INTO M41/ R102 TOWARDS VERULAM RIGHT NORTHEN DRIVE DROP OFF ONLY, LEFT OLD MAIN ROAD AND LEFT UMDLOTI LINK/ M27 THEN PROCEED ALONG USING THE FORWARD ROUTE AS STATED ABOVE, OR

PROCEED ALONG INDUSTRIAL PARK DRIVE THEN TURN LEFT INTO M25 AND LEFT INTO R102 PASS THROUGH TO WHITEHOUSE IN PHOENIX AND THEN PROCEED ALONG R102 TOWARDS VERULAM TAXI RANK DROP OFF AND PROCEED TO TONGAAT LEFT INTO IRELAND STREET, INTO MOSS STREET

STREET. FROM VERULAM (DROP OFF) TURN LEFT INTO IRELAND STREET AND LEFT INTO MOSS STREET. PROCEED RIGHT INTO SHALIMAR ROAD THEN RIGHT INTO VINCENT DICKENS ROAD THEN LEFT INTO R102 TOWARDS TONGAAT BECOMING MAIN ROAD. TURN LEFT INTO MARKET LANE THEN DRIVE STRAIGHT INTO TONGAAT TAXI RANK LOAD AND BACK TO BHOOLAS DOING THE SAME ROUTE.

FROM TONGAAT TAXI RANK TURN RIGHT INTO MARKET LANE THEN RIGHT INTO MAIN ROAD BECOMING R102 THEN DRIVE BACKWARDS USING THE SAME FORWARD ROUTE.

2.3 ALTERNATIVE REVERSE ROUTE.

FROM TONGAAT TAXI RANK TURN RIGHT INTO MARKET LANE THE LEFT INTO MAIN ROAD AND THEN RIGHT INTO WATSON HIGHWAY. TURN RIGHT INTO N2 FREEWAY ON RAMP. PROCEED ALONG N2 FREEWAY AND THEN TURN RIGHT AND JOIN M25 TOWARDS KWAMASHU THEN PROCEED ALONG UNTIL TURNING RIGHT INTO INDUSTRIAL PARK ROAD ON THE LEFT.

	transport Department: Transport Province of KwaZulu	-Natal	GAZETTE LGKZNG32-2022-NOV REGION: ALL
1)	Application Number: APP0146510	2)	Gazette Number: LGKZNG32-2022-NOV
3)	Applicant: NK BUGWANDAS ID NO. 6906095163087 Association: NOT AVAILABLE	4)	Applicant Address: 26 HURBANS DRIVE GANDI HILL TONGAAT
5)	Existing Licence Holder: NOT APPLICABLE ID NO. NOT APPLICABLE	6)	4400 Existing Licence Holder Address: NOT APPLICABLE
7)	Type of application: NEW OPERATING LICE	NCE 8)	Operating Licence Number: NOTAVAILABLE
9)	Vehicle Type: OTHER	10)	1 X 0 (SEATED)
11)	Region: ETHEKWENI AND ILEMBE		
12.1	AVENUE PROCEED PICK UP 2 LEARNERS AT H RIDGEVIEW LANE PROCEED PICK UP 2 LEARNI HURBAN ROAD PROCEED PASS MOONS TYRES PROCEED PASS ALL SAINTS CHURCH, MAIDST LEARNERS.	PRIMARY SCHOOL HURBAN DRIVE TURN LEFT TO GOP OUSE NO.42 PROCEED PICK UP 2 LE ERS AT HOUSE NO.52 PROCEED AND S AND AUTO PROCEED PASS USAVE ONE PROCEED TURN RIGHT AND RE	ALALL ROAD PROCEED STRAIGHT TURN LEFT TO SUNDIAL ARNERS AT HOUSE NO.46 PROCEED STRAIGHT TURN LEFT TO O PICK UP 1 LEARNER AT HOUSE NO.60 U-TURN TO GOPALALL MAIDSTONE PROCEED TURN LEFT TO CHARLES SLATER AVENUE EACH MAIDSTONE PRIMARY SCHOOL AND DROP OF ALL ROUTE TO DROP OFF ALL LEARNERS AT THEIR RESPECTIVE

		transport Department: Transport Province of KwaZulu-Natal		GAZETTE LGKZNG32-2022-NOV REGION: ALL
1)	Application Nur	nber: APP0146514	2)	Gazette Number: LGKZNG32-2022-NOV
3)	Applicant: ZBB ID NO. 83121800 Association: DC		4)	Applicant Address: P.O. BOX 513 VERULAM 4340
5)	Existing Licence ID NO. 82101952	e Holder : S NAIDOO 263089	6)	Existing Licence Holder Address: PO BOX 513
				VERULAM KWA ZULU NATAL 4340
7)	Type of applicat	tion: DECEASED TRANSFER	8)	Operating Licence Number: LGKZN0903000106
9)	Vehicle Type: M	IINIBUS	10)	1 X 15 (SEATED) + 0 (STANDING)
11)	Region: ILEMBE	E		
12.1	BALLITO VIA SH FROM BALLITO UMHLALI,SHAKA	0047557 - SHAKASKRAAL - TONGAAT IAKASKRAAL TO TONGAAT BUSINESS PARK TAXI RANK (PICK UP PASSENGERS) JOIN AHEAD, COMPENSATION AND FRASERS AND DROPPING O SERS, SHAKASHEAD, COMPENSATION , UMHLALI, SHAKASK	FF IN TOW	VN CENTRE AT TONGAAT TAXI RANK AND RETURN ALONG SAME
12.2	FROM BALLITO BALLITO DRIVE,			AN DRIVE, DOLPHIN CRESCENT, COMPENSATION BEACH ROAD, N HIGHWAY TO TONGAAT TOWN CENTRE FOR DROP OFF AND
12.3			ROAD,R3	34, TO "A" TAXI RANK DROPPING OFF ONLY AND RETURN EMPTY TO
12.4	2206LS2206LS00	0047564 - BALLITO TO DRIEFONTEIN		
		BUSINESS PARK TAXI RANK, PICK UP,SHAKASKRAAL TAX O BALLITO BUSINESS PARK TAXI RANK.	I RANK TC	D DRIEFONTEIN (DROP OFF AND PICK UP) AND RETURN ALONG
12.5	FROM BALLITO	0047565 - BALLITO TO GLENDALE BUSINESS PARK,PICKING UP AND DROPPING OFF ALONG & SAME ROUTE TO BALLITO BUSINESS PARK PICKING UP		(ASHEAD, UMHLALI, BHIDAKHONA PRIMARY, GLENDALE SAPS AND NG OFF ALONG THE ROAD.
12.6	FROM BALLITO OCEAN DRIVE, S TOWNSHIP, GLE	SHEFFIELD DRIVE,MR474,N2 TO SHAKA'S HEAD,R102,UMH	ILALI VILL	ALIITO DRIVE, COMPENSATION BEACH ROAD, DOLPHIN CRESCENT, AGE,R102 TO SHAKA KRAAL, NKOBONGO 22 TO STANGER TOWN CENTRE AND RETURN ALONG SAME ROUTE
12.7	FROM BALLITO	0047561 - BALLITO TO DURBAN BUSINESS PARK TAXI RANK,PICK UP,ALONG M4 SOUTH,Z O BALLITO BUSINESS PARK.	IMBALI (PI	ICK UP) TO DURBAN CITY CENTRE PICK UP AND RETURN ALONG

		transport Department: Transport Province of KwaZulu-Natal		GAZETTE LGKZNG32-2022-NOV REGION: ALL
1)	Application Nun	nber: APP0146516	2)	Gazette Number: LGKZNG32-2022-NOV
3)	Applicant: ZBB ID NO. 83121800 Association: DC		4)	Applicant Address: P.O. BOX513 VERULAM 4340
5)	Existing Licence ID NO. 82101952	e Holder: S NAIDOO 263089	6)	Existing Licence Holder Address: PO BOX 513
				VERULAM KWA ZULU NATAL 4340
7)	Type of applicat	ion: DECEASED TRANSFER	8)	Operating Licence Number: LGKZN0903000798
9)	Vehicle Type: M	INIBUS	10)	1 X 15 (SEATED) + 0 (STANDING)
11)	Region: ILEMBE			
12.1	BALLITO VIA SH FROM BALLITO UMHLALI,SHAKA	1047557 - SHAKASKRAAL - TONGAAT AKASKRAAL TO TONGAAT BUSINESS PARK TAXI RANK (PICK UP PASSENGERS) JO HEAD,COMPENSATION AND FRASERS AND DROPPING SERS,SHAKASHEAD,COMPENSATION ,UMHLALI, SHAKAS	OFF IN TOW	N CENTRE AT TONGAAT TAXI RANK AND RETURN ALONG SAME
12.2	FROM BALLITO BALLITO DRIVE,			AN DRIVE, DOLPHIN CRESCENT, COMPENSATION BEACH ROAD, N HIGHWAY TO TONGAAT TOWN CENTRE FOR DROP OFF AND
12.3	2206LS2206LS00047564 - BALLITO TO DRIEFONTEIN FROM BALLITO BUSINESS PARK TAXI RANK, PICK UP,SHAKASKRAAL TAXI RANK TO DRIEFONTEIN (DROP OFF AND PICK UP) AND RETURN ALONG SAME ROUTE TO BALLITO BUSINESS PARK TAXI RANK.			
12.4	FROM BALLITO)047565 - BALLITO TO GLENDALE BUSINESS PARK,PICKING UP AND DROPPING OFF ALON & SAME ROUTE TO BALLITO BUSINESS PARK PICKING UF		ASHEAD, UMHLALI, BHIDAKHONA PRIMARY, GLENDALE SAPS AND NG OFF ALONG THE ROAD.
12.5	FROM BALLITO OCEAN DRIVE, S TOWNSHIP,GLE	SHEFFIELD DRIVE, MR474, N2 TO SHAKA'S HEAD, R102, UM	IHLALI VILLA	LIITO DRIVE, COMPENSATION BEACH ROAD, DOLPHIN CRESCENT, GE,R102 TO SHAKA KRAAL, NKOBONGO 2 TO STANGER TOWN CENTRE AND RETURN ALONG SAME ROUTE

	transport Department: Transport Province of KwaZulu-Natal		GAZETTE LGKZNG32-2022-NOV REGION: ALL
1)	Application Number: APP0146529	2)	Gazette Number: LGKZNG32-2022-NOV
3)	Applicant: EM LIKOTSE ID NO. 3706125392083 Association: OSIZWENI TAXI ASSOCIATION	4)	Applicant Address: P O BOX 50130 OSIZWENI
			2952
5)	Existing Licence Holder: NOT APPLICABLE ID NO. NOT APPLICABLE	6)	Existing Licence Holder Address: NOT APPLICABLE
7)	Type of application: NEW OPERATING LICENCE	8)	Operating Licence Number: LGKZN0103000362
9)	Vehicle Type: MINIBUS	10)	1 X 15 (SEATED) + 0 (STANDING)
11)	Region: AMAJUBA		
12.1	2202BS2100F500050319 - OSIZWENI TO NEWCASTLE		
	FROM SECTION C OSIZWENI (BOB?S SHOPPING COMPLEX).		
	ROUTES		
	(A) TURN LEFT TO KHUZANI SHOPPING COMPLEX ON THE INTERSECT PROCEED TILL INTERSECTION AND TURN RIGHT TO FIVE STAR SHOP INTERSECTION AND TURN RIGHT TO EMPOMPINI CENTRE THEN TURI (B) TURN RIGHT TO LONG HOMES AREA, PROCEED AND TURN LEFT TO POLICE STATION ROAD AND ON THE INTERSECTION TURN LEFT TURN RIGHT, PROCEED AND TURN LEFT TO EMPOMPINI, TURN LEFT (C) PROCEED TO OSIZWENI HIGH SCHOOL TURN LEFT AND TURN RIG EGAGASINI GENERAL DEALER, PHUMLA MQASHI GENERAL DEALER, AREA AND TURN LEFT TO (R34) NEWCASTLE ROAD.	PPING CENTRE N LEFT TO (R3 TO TOP RANK, TO WARD SIX, TO (R34) NEW GHT TO TOP R/	E, TURN LEFT TO XOLANI HIGH SCHOOL ROAD, PROCEED TILL 4) NEWCASTLE ROAD. PROCEED UNTIL VALLEY CAFÉ INTERSECTION AND TURN RIGHT ZAMAZAMA, PROCEED TILL MAKHASANA INTERSECTION AND CASTLE ROAD. ANK, PROCEED TILL VALLEY CAFÉ INTERSECTION, PROCEED TILL
	TO NEWCASTLE.		
	A) PROCEED FROM MATHUKUSA INTERSECTION WITH (R34) NEWCAS TO LADYSMITH ROAD, ALLEN STREET AND TURN LEFT TO KIRKLAND AND RETURN. B) PROCEED FROM MATHUKUSA INTERSECTION WITH (R34) NEWCAS PROCEED TILL THE LEFT OFF-RAMP TO ALBERT WESSEL DRIVE AND ROAD, ALLEN STREET AND TURN LEFT TO EITHER MURCHISON OR K TERMINUS AND RETURN ALONG THE REVERSE ROUTE TO OSIZWENI CONDITIONS: NO PICKING UP OR DROPPING OFF ON THE R34 AND N	STREET TURN PROCEED TO IRKLAND STRI	N RIGHT TO VOORTREKKER ROAD AND TO NEWCASTLE TERMINUS LI INTERSECTION TURN RIGHT TO N11 (NATIONAL ROAD) AND THE THIRD INTERSECTION AND TURN RIGHT TO LADYSMITH

		transport		GAZETTE	
2		Department:		LGKZNG32-2022-NOV	
4	ALL	Transport Province of KwaZulu-Natal		REGION: ALL	
1)	Application Nur	nber: APP0146536	2)	Gazette Number: LGKZNG32-2022-NOV	
3)	Applicant: ME T	SHABALALA	_, 4)	Applicant Address:	
	ID NO. 98041160 Association: M/	ADADENI TAXI OWNERS ASSOCIATION		PO BOX 50700 OSIZWENI 2952	
5)	Existing Licenc ID NO. NOT APP	e Holder: NOT APPLICABLE PLICABLE	6)	Existing Licence Holder Address: NOT APPLICABLE	
7)	Type of application	tion: NEW OPERATING LICENCE	8)	Operating Licence Number: LGKZN0103000142	
9)	Vehicle Type: M		10)	1 X 15 (SEATED) + 0 (STANDING)	
11) 12.1	Region: AMAJU	BA 0057617 - MADADENI (KWANYEMBE) TO NEWC/			
	CLINIC OR RIGH MUZIKAYISE JU BREWERY VIA V CENTRE. AT RO INGAGANE ROB ROAD. VIA LIGH LEFT AT KIRKLA	IT, TURN RIGHT ENTER M SÉCTION. TURN RIG NIOR PRIMARY, TURN RIGHT ENTER L SECTIOI INGINIA SUPERMARKET, VIA MADADENI LIGHT BOT TURN RIGHT ENTER MAIN ROAD P483 FR OT CROSS-OVER INGAGANE RIVER TURN LEF T AND TEXTILE INDUSTRIES EMABHODINI TO N	HT AT ROAD INTERSE N STRAIGHT TURN LE I INDUSTRIES, VIA BII OM NEWCASTLE TO C T AT KEYWAY MOTOF NEWCASTLE VIA PRO STREET PROCEED AC	I ROAD FROM P1 STOP, VIA POST BOX, TURN LEFT AT STAFFORD ICTION VIA DEDANGIFUNDE HIGH SCHOOL, TURN LEFT IFT ON ROAD BETWEEN SECTION 7 AND SECTION 6 TO MADADENI IDA HARDWARE MOYOMUHLE TAXI RANK AND COMMUNITY IDS JUFFALO FLATS AND UTRECHT TO NEWCASTLE AT RS ROBOT INTO ASIPHEPHE ROAD ENTER ALBERT WESSELS TECTION SERVICE TURN RIGHT ALLEN STREET PROCEED TURN RROSS TERMINUS STREET, ENTER APPROVED NEWCASTLE TAXI	
12.2	2100F582026010	057648 - NEWCASTLE TO ERMELO			
	FROM NEWCASTLE TAXI RANK EXIT WITH VOLKTREKKER STREET AND TURN LEFT TO 34 KIRKLAND STREET AND TURN LEFT TO 31 ALLEN STREET AND TURN LEFT TO JOIN N11 ROAD TO VOLKRUST ENTER TO VOLKRUST WITH LAINGSNEK STREET AREMESFORT ENTER WITH N11 ROAD TO ERMELO WITH KIRK STREET AND TURN RIGHT TO JOUBERT STREET AND TURN LEFT TO ENNIS STREET AND TURN RIGHT TO NAUDE STREET TO APPROVED ERMELO TAXI RANK AND RETURN USING THE SAME ROUTE.				
12.3	2100F58201I410	057649 - NEWCASTLE TO PIET RETIET			
	AND TURN LEFT AMABOLA ENTE	VOLKRUST ROAD N11 ROAD TO VOLKRUST W R WITH R543 TO PIET RETIEF ENTER WITH KR	VITH LAINGSNEK STR UGER STREET AND T	TO R34 KIRKLAND STREET AND TURN LEFT TO 31 ALLEN STREET EET AND TURN RIGHT TO ROAD R543 TO WAKKERSTROOM TO URN WITH WEST END STREET AND TURN LEFT WITH BRAND N PIET RETIEF AND RETURN USING THE SAME ROUTE.	
12.4		0057656 - NEWCASTLE TO FRANKFORT	-		
	AND TURN LEFT		IN LEFT TO R34 ENTE	TO 34 KIRKLAND STREET AND TURN LEFT TO 31 ALLEN STREET R WITH BACK STREET FRANKFORT WITH RIGHT AND TURN RIGHT RN USING THE SAME ROUTE.	
12.5	2100F51205S210	0057657 - NEWCASTLE TO VEREENIGING			
	AND TURN LEFT ENTER THE GEI APPROVED VEF	TO ROAD R34 TURN RIGHT TO R103 AND TUR NGHERTZOG STREET TURN RIGHT WITH STAD REENIGING TAXI RANK AND RETURN USING TH	RN LEFT TO R51 AND ⁻ NCITY AND TURN LEF IE SAME ROUTE.	TO 34 KIRKLAND STREET AND TURN LEFT TO 31 ALLEN STREET TURN RIGHT TO ROAD N3 AND TURN LEFT R54 TO VEREENIGING I TO UNION STREET AND TURN LEFT TO BEACON FIELD ENTER TO	
12.6	FROM MADADE COLLEGE, MAG KWASBALI TAVI STRAIGHT TO B INGAGANE ROA (MATUKUSA) RO NEWCASTLE IN	ISTRATE OFFICE. OR FROM MADADENI LIBRAF ERN (BETWEEN 2 AND 3), TURN LEFT METHODI P GARAGE, AMAJUBA DISTRICT MUNICIPALIT D INTERSECTION. TURN RIGHT AT THE ROBOT DBOT PROCEED STRAIGHT TO RAILWAY STATI TO ARBOR PARK TOWN HOUSES, PROCEED OI LER STREET PROCEED ACROSS TERMINUS ST	T INTO BEER WHOLE RY, TURN RIGHT TO R IST CHURCH, PROCE Y OFFICE, IKHWEZI SI T CROSSING INGAGAI ON KARBOCHEM. TUI N ALLEN STREET EN	SALE, TURN RIGHT AT ROBOT, AND PROCEED TO AMAJUBA OAD INTERSECTION BETWEEN SECTION 2 AND 3, TURN LEFT TO ED TO SECTION 1 CLINIC, KHUZANI SHOPPING CENTRE, PROCEED ICTION/POLICE STATION, TURN RIGHT AT ROBOT, TURN RIGHT TO VE RIVER TO MATUKUSA NEW TOWNSHIP AT KEYWAY MOTORS RN LEFT ENTER ROAD N11 AND RIGHT INTO ALLEN STREET TO ER NEWCASTLE. TURN LEFT AT KIRKLAND STREET, TURN RIGHT /ED NEWCASTLE TAXI RANK. RETURN WITH THE SAME ROUTE TO	
12.7	2202BR2100F500057613 - MADADENI (HIGH SCHOOL) TO NEWCASTLE FROM MADADENI HIGH SCHOOL, TURN RIGHT AT EMATSHENI AMHLOPHE TO ENYOKENI SECTION 3, TURN LEFT VODACOM CONTAINERS TO BHEKUKUPHIWA RESTAURANT, LEFT AT EHASHINI STOP TO ST JOHN CHUNCH, TURN RIGHT TOWARDS SHOPRITE CENTRE, RIGHT AT CLINIC NO.7, TO KWASBALI TAVERN, TURN LEFT AT MEHADIST CHURCH, TO CLINIC NO.1 AT SECTION 1 TO SECTION1, TURN LEFT AT BE GARAGE, TO AMAJUBA MUNICIPALITY OFFICE, INTO IKHWEZI SECTION, TO MADADENI POLICE STATION, TURN RIGHT AT ROBOT, RIGHT AT INGAGANE INTERSECTION ROBOT, ENTER ROAD 0483 FROM UTRECHT, OSIZWENI TO NEWCASTLE, TURN RIGHT AT KEVWAY MOTORS TO EMABHODI, PROTECTION SERVICE TURN ENTER RIGHT ALLEN STREET AT NEWYAY MOTORS PROCEED STRAIGHT, INTO RAILWAY STATION, KARBOCHEM OFF-RAMP TURN LEFT ENTER N11, TURN RIGHT AT ALLEN STREET TO NEWCASTLE, PROCEED ON ALLEN STREET, TURN LEFT AT KIRKLAND STREET, TURN RIGHT AT VOORTREKKER STREET, PROCEED ACROSS TERMINUS STREET ENTER APPROVED NEWCASTLE TAXI RANK. RETURN WITH SAME ROUTE TO MADADADENI TOWNSHIP				
	ENTER N11, TU	T SAME AS ABOVE BUT AT KEYWAY MOTORS	PROCEED STRAIGHT	, TO RAILWAY STATION, TO KARBOCHEM OFF-RAMP, TURN LEFT INTO ARBOR PARK SUBURBS PROCEED ALONG TERMINUS DADENI TOWNSHIP.	
12.8	FROM ZENZELE FOR DEAF, TUR POLICE STATIO TOWNSHIP. AT AT ROBOT, PRC OFFICE, VIA KH MADADENI POL PROCEED STRA- TEXTILE INDUS PROCEED TURN KHUZANI SHOP	N LEFT CLINIC NO.5, SECTIONS, VIA NTOBEKO N, TURN RIGHT TO INGAGANE INTERSECTION, KEWAY MOTORS (MATUKUSA) ROBOT TURN R ICEED. TURN LEFT AT CLINIC 3 SECTION 3 VIA JZANI SHOPPING CENTER, LEFT AT BP GARAG ICE STATION ROBOT, PROCEED STRAIGHT TUI NGHT, TURN AT KEWAY MOTORS INTO ASIPHE IRIES OFFLOAD AND LOAD ALL AROUND TEXT I LEFT AT CLINIC 3 SECTION 3 VIA KWASBALI	ENI HOSPITÁL, TURN I L. P. SCHOOL, TURN TURN RIGHT AT THE IGHT AT INTERSECTI KWASIBALI TAVERN, BE, VIA MAGISTRATE RN RIGHT INTO P483 EPHE ROAD PROCEEE TILE INDUSTRIES OR I TAVERN, LEFT AT MET STRATES OFFICE VIA	LEFT AT THOKOZA SHOPPING CENTRE, TURN RIGHT AT SCHOOL LEFT OR RIGHT AMAJUBA COLLEGE, VIA MAGISTRATE OFFICE, VIA ROBOT CROSSING INGAGANE RIVER, VIA MATUKUSA NEW DN BETWEEN 5 AND 2 TOWARDS BEER WHOLESALE, TURN LEFT TURN LEFT AT METHODIST, VIA SECTION I, VIA AMAJUBA DISTRICT VIA AMAJUBA DISTRICT, VIA IKHWEZI SECTION, TURN RIGHT AT ROAD TO MATUKUSA NEW SETTLEMENT (PICK AND DROP) STRAIGHT ENTER ALBERT WESSELS DRIVE TO NEWCASTLE ETURN WITH SAME ROUTE TO MADADENI APPROVED TAXI RANK. HODIST, VIA SECTION, RIGHT AT MADADENI AMAJUBA DISTRICT VIA IKHWEZI SECTION, RIGHT AT MADADENI TE TO APPROVED CHECKERS TAXI RANK.	

		transport Department: Transport Province of KwaZulu-Natal		GAZETTE LGKZNG32-2022-NOV REGION: ALL
12.9	2202BR2100F500	0057624 - MADADENI TO NEWCASTLE		
	RIGHT ENGULU LEFT AT LOKOT INTERSECTION, AT EYETHU MO' CENTRE ENTER CRIPPLE CENTF MAGISTRATES O MATUKUSA NECENTR EMABHODINI PF VIA KADBRO VE PROCEED STRA TURN LEFT AT H RANK. RETURN	BENI ÖR KUSAKUSA ENTER M-SECTION HWAYO BRICK & TILE SUPPLY, TURN RI ENTER ROAD BETWEEN SECTION 7 (LO FORS SPARES, PROCEED STRAIGHT ON ROAD BETWEEN SECTION 5 MADADAD E, VIA CIRCUIT OFFICE, VIA AMAJUBA T DEFICE, VIA MADADENI POLICE STATION V SETTLEMENT, TURN RIGHT KEYWAY F ROCEED STRAIGHT VIA ENGINE GARAGI HICLE TESTING ENTER HARDWICK STR LIGHT, TURN LEFT KINGS HOTEL ENTER JIRKLAND STREET, TURN RIGHT AT VOC SAME ROUTE TO P1 SECTION7.	7, VIA EYAKHO SHOPPING COMPLEX PRO SHT AT EKHAMDUZELIGUOR STORE ENTE AND SECTION 6, TURN LEFT PROCEED ST ROAD BETWEEN MADADENI HOSPITAL AN HOSPITAL, PROCEED STRAIGHT TURN RI ECHNOLOGY CENTRE PROCEED STRAIGH I PROCEED STRAIGHT ACROSS ROBOT, TI I OBOT ENTER ASIPHEPHE ROAD PROCEE , PROCEED STRAIGHT ACROSS 4 WAY S' EET, TURN OR PROCEED STRAIGHT, VIA V HARDING STREET PROCEED STRAIGHT, I'RTREKKER STREET PROCEED STRAIGHT	T AT THE CORNER PROCEED STRAIGHT, TURN CEED STRAIGHT VIA EKHAMDUZE STORE, TURN IR. SECTION PROCEED, STRAIGHT TURN RIGHT, AT TRAIGHT, VIA AMAZULU HIGH SCHOOL, TURN LEFT DO SECTION 6, TURN LEFT AT ZENZELE SHOPPING GHT ENTER ROAD SECTION 5 AND OPEN VELD, VIA IT TURN LEFT, VIA AMAJUBA COLLEGE, VIA URN RIGHT ON P483 ROAD, TO NEWCASTLE, VIA D STRAIGHT ENTER ALBERT WESSELS DRIVE, VIA TOP TURN RIGHT AT ROBOT INTO FARADAY STREET, LAM CRESCENT TURN RIGHT AT HARDWICK STREET TURN LEFT. ALLEN STREET PROCEED STRAIGHT, TERMINUS ENTER APPROVED NEWCASTLE TAXI
12.10	FROM NEWCAS		ET TURN LEFT TO 34 KIRK STREET TURN	LEFT TO31 ALLEN STREET AND TURN LEFT TO ANK AND RETURN USING THE SAME ROUTE.
12.11	FROM NEWCAS	AD VOLKRUST ENTER TO VOLKRUST W	ITH LAINGNEK STREET, TURN LEFT TO SA	REET AND TURN LEFT TO 31 ALLEN STREET, TURN NREL CILLIERS STREET AND TURN RIGHT INTO D LAINGSNEK STREET RETURNING USING THE SAME
12.12	2202BQ8203FF1	0189337 - NEWCASTLE TO WITBANK		
	ENTER VOLKRU	ST WITH LAINGSNEK STREET TO AMES		D STREET AND TURN LEFT INTO 31 ALLENSTREET ET TURN LEFT TO SYBRAND VAN NIE KERK STREET WITH R545.
12.13	K2NPR32000882	OL98657 - MADADENI TO NEWCASTLE N	IALL.	
	STREET, RIGHT MM1 STREET, P PASSENGERS, F MANGOSUTHU F MDLALOSE STR MANDELA ROAD	TO MP 1, PICK AND DROP, RIGHT TO MI ICK UP PASSENGERS, RIGHT TO MAD 9 RIGHT TO UNNAMED STREET, PICK UP F SUTHELEZI ROAD, LEFT TO PRINCE SHII EET, LEFT TO AMAJUBA ROAD, PASS BF	²¹ STREET, PICK AND DROP, LEFT TO UNN (NKOSI MMJ NGUBANE), PICK UP PASSEN ASSENGERS, LEFT TO MR15 STREET, PIC UGANGE ROAD, PICK UP PASSENGERS, RI 'PETROL STATION, PASS AMAJUBA DISTF A, PICK AND DROP, LEFT TO N11, RIGHT T	TRADING STORE, AND RETURN ALONG BHUNGANE IAMED STREET, PICK UP PASSENGERS, RIGHT TO GERS, RIGHT TO UNNAMED STREET PICK UP K UP PASSENGERS, RIGHT TO APARINCE GHT TO NKOSI BHAMBATHA ROAD, LEFT TO DR. F IICT MUNICIPALITY OFFICES, RIGHT TO DR. O ALLEN STREET, LEFT TO OAK STREET, LEFT TO

2		transport Department: Transport Province of KwaZulu-Natal		GAZETTE LGKZNG32-2022-NOV REGION: ALL
1)	Application Nur	nber: APP0146556	2)	Gazette Number: LGKZNG32-2022-NOV
3)	Applicant: D SH ID NO. 68051650 Association: PH		4)	Applicant Address: 7 STIMELA DRIVE BREAKVILLAGE TONGAAT 4399
5)	Existing Licence ID NO. 5111085	e Holder: P RAMJEETH 151082	6)	Existing Licence Holder Address: P.O. BOX 60252 PHOENIX 4068
7)	Type of applicat	tion: NORMAL TRANSFER	8)	Operating Licence Number: LGKZN1403002636
))	Vehicle Type: M	INIBUS	10)	1 X 15 (SEATED) + 0 (STANDING)
1)	Region: GREAT	ERNORTH		
12.1	FROM PHOENIX PHOENIX HIGHV PASSENGERS, I UP PASSENGEF	VAY, PICK UP PASSENGERS, RIGHT TO LONG BU LEFT TO FERNHAM DRIE, PICK UP PASSENGERS	P PASSENGERS, LE RY, PICK UP PASSE INTO INDUSTRIAL F IGERS RIGHT TO P	EFT TO LONGCROFT ROAD, PICK UP PASSENGERS, RIGHT TO ENGERS, CROSS PHOENIX HIGHWAY TO LENHAM DRIVE PICK UP PARK DRIVE PICK UP PASSENGERS LEFT TO HUNSLET DRIVE PICK HOENIX HIGHWAY, PICK UP PASSENGERS TO HILLHEAD DRIVE
12.2	FROM PHOEMIX RIDGECRORT D PASSENGERS, I CENTRE INTO R RISEGATE DRIV STONEBRIDGE PLAZA TAXI RAN	RIVE PICK UP PASSENGERS, RIGHT TO LONGBU LEFT TO EASTBURY DRIVE PICK UP PASSENGER: 103 LEFT INTO PHOENIX HIGHWAY, LEFT TO GRE E, LEFT TO STONEBRIDGE DRIVE AGAIN, RIGHT T DRIVE, LEFT TO ACARA STREET, LEFT TO STONE UK NO.86.	RRY DRIVE PICK UI S, RIGHT TO WHITE EENBURY DRIVE, LI TO GREENBURY DF BRIDGE DRIVE, LE	GHT TO PHOENIX HIGHWAY PICK UP PASSENGERS, RIGHT TO PASSENGERS, LEFT TO CROFTBURY DRIVE PICK UP HOUSE SHOPPING CENTRE. FROM WHITE HOUSE SHOPPING FT TO DALEVIEW DRIVE, LEFT TO STONEBRIDGE DRIVE, LEFT TO RIVE, LEFT TO TOWER ROAD, LEFT TO CARDINAL ROAD, RIGHT TO TT O PHOENIX HIGHWAY, RIGHT TO PANDORA INTO PHOENIX
2.3	KZPRERC2759496 - INNER CIRCLE UNIT 1, 2, 3, 4, 5, 6, 7, 8, 9, 10, 11, 12 AND 13 FROM PHOENIX TAXI RANK NO. 86 TO PANDORA ROAD, RIGHT TO LONGCROFT PICK UP PASSENGERS, RIGHT TO LONGBURY DRIVE PICK UP PASSENGERS, INTO LENHAM DRIVE PICK UP PASSENGERS, LEFT TO WHETSTONE DRIVE, PICK UP PASSENGERS, LEFT TO BROOKSTONE DRIVE PICK UP PASSENGERS AND RETURN AT THE CLINIC, PICK UP PASSENGERS, LEFT TO FERNHAM DRIVE PICK UP PASSENGERS, LEFT TO PHOENIX INDUTRIAL PARK PICK UP PASSENGERS RIGHT TO PHOENIX HIGHWAY PICK UP PASSENGERS LEFT TO CLAYFIELD DRIVE PICK UP PASSENGERS, LEFT TO CRANBROOK DRIVE PICK UP PASSENGERS, RIGHT TO ROCKFORD DRIVE, LEFT TO REDBURY DRIVE, LEFT TO RUSTON PLACE PICK UP PASSENGERS, LEFT TO PHOENIX HIGHWAY PICK UP PASSENGERS, RIGHT TO RI03 INTO WHITE HOUSE AND RETURN ON THE SAME ROUTE.			
12.4	KZPRERC2759545 - INNER CIRCLE UNTI 13, 14, 15 AND 16 FROM PHOENIX PLAZA TAXI RANK NO.86, RIGHT TO PANDORA STREET PICK UP PASSENGERS, RIGHT TO PHATHEON STREET PICK UP PASSENGERS, RIGHT TO J G CHAMPION DRIVE PICK UP PASSENGERS, RIGHT TO BRAISFORD AVENUE PICK UP PASSENGERS INTO TATFORD AVENUE PICK UP PASSENGERS, LEFT TO RUEFORD AVENUE PICK UP PASSENGERS, LEFT TO SUNFORD AVENUE PIC UP PASSENGERS, RIGHT TO LENHAM DRIVE PICK UP PASSENGERS, LEFT TO NORTHCROFT AVENUE PICK UP PASSENGERS, LEFT TO AVELEN CRESCENT PICK UP PASSENGERS RIGHT TO LENHAM DRIVE PICK UP PASSENGERS, LEFT TO NORTHCROFT AVENUE PICK UP PASSENGERS LEFT TO AVELEN CRESCENT PICK UP PASSENGERS RIGHT TO NEDLEN ROAD PICK UP PASSENGERS, RIGHT TO SULEEN CRESCENT PICK UP PASSENGERS LEFT TO NORTHCROFT DRIVE PICK UP PASSENGERS, LEFT TO ESLEEN CRESCENT PICK UP PASSENGERS RIGHT TO RUFFLEEN ROAD PICK UP PASSENGERS RIGHT TO LENHAM DRIVE PICK UP PASSENGERS, LEFT TO WESTHAM DRIVE, PICK UP PASSENGERS RIGHT TO HEXHAM ROAD, PICK UP PASSENGERS, LEFT TO IVERHAM ROAD, PICK UP PASSENGERS RIGHT TO CHIPPENHAM ROAD PICK UP PASSENGERS RIGHT TO HEXHAM ROAD, PICK UP PASSENGERS, LEFT TO DRINGRES AND TUNEN BACK AT KWAMAMBA STORES ON WESTHAM ROAD, PICK UP PASSENGERS RIGHT TO HEXHAM ROAD, PICK UP PASSENGERS RIGHT TO BROCKSFERN ROAD, PICK UP PASSENGERS RIGH TO TOTTENHAM PLACE, PICK UP PASSENGERS LEFT TO HEXHAM ROAD, PICK UP PASSENGERS RIGHT TO BROCKSFERN ROAD, PICK UP PASSENGERS RIGHT TO TOTTENHAM PLACE, PICK UP PASSENGERS LEFT TO HEXHAM PLACE TI TO WICKENHAM PLACE PICK UP PASSENGERS LEFT TO HEXAM, LEFT TO WESTHAM ROAD PICK UP PASSENGERS, LEFT TO HEXHAM PASSENGERS RIGHT TO JAC CHAMPION DRIVE PICK UP PASSENGERS RIGHT TO HEXAM, LEFT TO WESTHAM ROAD PICK UP PASSENGERS, LEFT TO HEXHAM PLACE RICK UP PASSENGERS RIGHT TO JAC CHAMPION DRIVE PICK UP PASSENGERS RIGHT TO HEXHAM PLACE PICK UP PASSENGERS RIGHT TO JAC CHAMPION DRIVE PICK UP PASSENGERS RIGHT TO J			
12.5	FROM PHOENIX LEFT TO HANNA PASSENGERS, I DRIVE PICK UP CANEHAVEN DF	PASSENGERS LEFT TO PHOENIX HIGHWAY RIGHT TO PHATHEON INTO PHOENIX PLAZA TAXI RANK NO.86. KZPRERC2759594 - PALM VIEW ROUTE INNER CIRCLE UNIT 20, 21, 23 AND 25 FROM PHOENIX PLAZA TAXI RANK NO.86 LEFT TO PERGUSUS ROAD PICK UP PASSENGERS, RIGHT TO PHOENIX HIGHWAY PICK UP PASSENGERS, LEFT TO HANNAFORD DRIVE PICK UP PASSENGERS, RIGHT TO CANEHAVEN DRIVE PICK UP PASSENGERS, RIGHT TO JG CHAMPION DRIVE PICK UP PASSENGERS, LEFT TO PALMVIEW DRIVE PICK UP PASSENGERS, RIGHT TO TRENANCE PARK DRIVE PICK UP PASSENGERS, LEFT TO CENTRAL PARK DRIVE PICK UP PASSENGERS LEFT TO PALMVIEW DRIVE PICK UP PASSENGERS RIGHT TO JG CHAMPION DRIVE PICK UP PASSENGERS, LEFT TO CANEHAVEN DRIVE PICK UP PASSENGERS, LEFT TO PALMVIEW DRIVE PICK UP PASSENGERS RIGHT TO JG CHAMPION DRIVE PICK UP PASSENGERS, LEFT TO PALMVIEW DRIVE PICK UP PASSENGERS RIGHT TO JG CHAMPION DRIVE PICK UP PASSENGERS, LEFT TO CANEHAVEN DRIVE PICK UP PASSENGERS, LEFT TO HANNAFORD DRIVE PICK UP PASSENGERS RIGHT TO JG CHAMPION UP PASSENGERS, LEFT TO DALMVIEW DRIVE PICK UP PASSENGERS RIGHT TO JG CHAMPION DRIVE PICK UP PASSENGERS, LEFT TO DALMVIEW DRIVE PICK UP PASSENGERS RIGHT TO JG CHAMPION DRIVE PICK UP PASSENGERS, LEFT TO DALMVIEW DRIVE PICK UP PASSENGERS RIGHT TO JG CHAMPION DRIVE PICK UP PASSENGERS, LEFT TO DALMVIEW DRIVE PICK UP PASSENGERS RIGHT TO JG CHAMPION DRIVE PICK UP PASSENGERS, LEFT TO DALMVIEW DRIVE PICK UP PASSENGERS RIGHT TO JG CHAMPION DRIVE PICK UP PASSENGERS, LEFT TO LONGCROFT, RIGHT TO PANDORA ROAD TO PHOENIX TAXI RANK NO.86 IN PHOENIX PLAZA.		
2.6	KZPRERC2759643 - TERRANCE MANOR ROUTE UNTI 15, 19, 20, 23 AND 24 FROM PHOENIX PLAZA RANK NO.86 PICK UP PASSENGERS, RIGHT TO PANDORA ROAD PICK UP PASSENGERS RIGHT TO PHARTHENON STREET PICK UP PASSENGERS RIGHT TO CHARTFORD DRIVE PICK UP PASSENGERS, RIGHT TO CHARTFORD DRIVE PICK UP PASSENGERS, LEFT TO SUNFORD DRIVE PICK UP PASSENGERS, RIGHT TO ALLENFORD DRIVE PICK UP PASSENGERS, LEFT TO DIPSIDE ROAD PICK UP PASSENGERS, LEFT TO HANNAFORD DRIVE PICK UP PASSENGERS, LEFT TO CANEHAVEN DRIVE PICK UP PASSENGERS, INTO BROOKDALE DRIVE PICK UP PASSENGERS , LEFT TO CARDHAM DRIVE AND RETURN ON CARDHAM DRIVE TO JOIN CRESTBROOK DRIVE, LEFT TO PALMVIEW DRIVE PICK UP PASSENGERS , LEFT TO CRARDHAM DRIVE PICK UP PASSENGERS, RIGHT TO CENTRAL PARK DRIVE PICKUP PASSENGERS, RIGHT TOPALMVIEW DRIVE PICK UP PASSENGERS, RIGHT TO CRESTBROOK DRIVE PICK UP PASSENGERS, LEFT TO BROOKDALE DRIVE PICK UP PASSENGERS TO CANEHAVEN DRIVE PICK UP PASSENGERS, RIGHT TO CHARDHAM DRIVE TO VE PICK UP PASSENGERS, RIGHT TOPALMVIEW DRIVE PICK UP PASSENGERS, RIGHT TO CANEHAVEN DRIVE PICK UP PASSENGERS, LEFT TO BROOKDALE DRIVE PICK UP PASSENGERS, RIGHT TO CENTRAL PARK DRIVE PICK UP PASSENGERS, RIGHT TOPALMVIEW DRIVE PICK UP PASSENGERS, RIGHT TO CANEHAVEN DRIVE PICK UP PASSENGERS, LEFT TO BROOKDALE DRIVE PICK UP PASSENGERS, RIGHT TO CANEHAVEN DRIVE PICK UP PASSENGERS, RIGHT TO PANDAFORD DRIVE PICK UP PASSENGERS, RIGHT TO PHOENIX HIGHWAY, PICK UP PASSENGERS, LEFT TO LONGCROFT, RIGHT TO PANDORA STREET TO PHOENIX TAXI RANK NO.86 IN PHOENIX PLAZA.			
2.7	FROM PHOENIX HIGHWAY PICK RUDMORE DRIV PASSENGERS, I PICK UP PASSE HANNAFORD DF	UP PASSENGERS, LEFT TO STANMORE DRIVE PI 'E PICK UP PASSENGERS, LEFT TO FORESTHAVE LEFT TO JG CHAMPION PICK UP PASSENGERS, LI NGERS, LEFT TO CANEHAVEN DRIVE PICK UP PA	CK UP PASSENGEF N DRIVE PICK UP F EFT TO CANEHAVE SSENGERS, LEFT	TO PARTHENON PICK UP PASSENGERS, RIGHT TO PHOENIX RS, LEFT TO GROVE END DRIVE PICK UP PASSENGERS, LEFT TO PASSENGERS, RIGHT TO VIEWHAVEN DRIVE PICK UP N DRIVE PICK UP PASSENGERS, LEFT TO FOREST HAVEN DRIVE TO FOREST HAVEN DRIVE PICK UP PASSENGERS, RIGHT TO PASSENGERS, LEFT TO LONGCROFT, RIGHT TO PANDORA ROAD

		transport Department: Transport Province of KwaZulu-Natal	GAZETTE LGKZNG32-2022-NOV REGION: ALL
12.8	FROM PHOENIX WHITEHOUSE P LEFT TO M27 (J, PHOENIX TO VE FROM PHOENIX PASSENGERS F UP PASSENGERS STREET TAXI R, RETURN ROUTE	ICK UP POINT, PICK UP PASSENGERS (ABU NGCOBO DRIVE) INTO IRELAND ST RULAM (ALTERNATIVE ROUTE) TAXI RANK NO.86 PICK UP PASSENGEF RIGHT TO INDUSTRIAL PARK PICK UP PA IS, LEFT TO JG CHAMPION DRIVE PICK I ANK IN VERULAM. E STREET TAXI RANK IN VERULAM, INTO	GHWAY PCIK UP PASSENGER, TO RANK NO.103 PICK UP PASSENGERS, RIGHT TO ONTINUE TO MT EDGECOMBE PICK UP POINT PICK UP PASSENGERS CONTINUE ON R103, IEET VERULAM AND RETURN ON THE SAME ROUTE. S LEFT TO PEGASUS STREET PICK UP PASSENGERS LEFT TO PHOENIX HIGHWAY PCIK UP SSENGERS, RIGHT TO FERNHAM DRIVE PICK UP PASSENGERS, LEFT TO LENHAM DRIVE PICK IP PASSENGERS, LEFT TO R102 (GOPALAL HURBANS) RIGHT TO M27, LEFT RO IRELNAD
12.9	FROM PHOENIX PARTHENON PI	CK UP PASSENGERS RIGHT TO PHOENI	CK UP PASSENGERS LEFT TO PANDORA STREET PICK UP PASSENGERS LEFT TO K HIGHWAY PICK UP PASSENGERS RIGHT TO R102, LEFT TO SIPHOSETHU ROAD, LEFT TO IBE AND RETURN TO PHOENIX PLAZA TAXI RANK NO.86 IN PHOENIX PLAZA ON THE SAME
12.10	FROM PHOENIX PARTHENON PI FLANDERS DRIV STREET, LEFT 1 RANK 39 IN DUF FROM BRAMFIS RANK 57 IN DUF FROM JULIUS N RANK 250 IN DU	CK UP PASSENGERS, RIGHT TOPHOEN) /E, INTO M41, RIGHT INTO BRAMFISHEF O A B XUMA STREET INTO RANK NO.79 BAN HER ROAD LEFT TO GREY STREET LEF BAN YERERE AVENUE RIGHT TO MARKET RI IRBAN HER ROAD INTO DAVID WEBSTER STRE	CK UP PASSENGERS, LEFT TO PANDORA STREET PICK UP PASSENGERS, LEFT TO CHIGHWAY PICK UP PASSENGERS, RIGHT TO R102, LEFT TO SIPHOSETHU ROAD, LEFT TO ROAD, LEFT TO SOLDIERS WAY LEFT TO DENNIS HURLEY STREET, LEFT TO INGCUCE N DURBAN. TO PRINCE EDWARD STREET TO RANK NO.39 IN DURBAN AND RETURN TO PHOENIX. DAD RIGHT TO JOHANNES NKOSI STREET TO RANK 57 IN DURBAN AND RETURN TO PHOENIX. ET RIGHT TO JULIUS NYERERE AVENUE, RIGHT TO MARKET ROAD TAXI RANKNO.250 AND

		transport Department: Transport Province of KwaZulu-Natal		GAZETTE LGKZNG32-2022-NOV REGION: ALL
1)	Application Nun	nber: APP0146559	2)	Gazette Number: LGKZNG32-2022-NOV
3)	Applicant: D SH ID NO. 68051650 Association: PH		4)	Applicant Address: 7 STIMELA DRIVE BREAKVILLAGE TONGAAT 4400
5)	Existing Licence ID NO. 51110851	e Holder : P RAMJEETH 151082	6)	Existing Licence Holder Address: P.O. BOX 60252 PHOENIX 4068
7)	Type of applicat	ion: NORMAL TRANSFER	8)	Operating Licence Number: LGKZN1403002826
9)	Vehicle Type: M	INIBUS	10)	1 X 14 (SEATED) + 0 (STANDING)
11)	Region: GREAT	ER NORTH		
12.1	FROM PHOENIX PHOENIX HIGHV PASSENGERS, L UP PASSENGER RIGHT TO WHIT	VAY, PICK UP PASSENGERS, RIGHT TO LONG BUPR, P LEFT TO FERNHAM DRIE, PICK UP PASSENGERS INTO IS, RIGHT TO ABERDARE DRIVE PICK UP PASSENGER: E HOUSE AND RETURN TO PHOENIX ON THE SAME RC	ICK UP PASSE INDUSTRIAL F S RIGHT TO PH	EFT TO LONGCROFT ROAD, PICK UP PASSENGERS, RIGHT TO SNGERS, CROSS PHOENIX HIGHWAY TO LENHAM DRIVE PICK UP YARK DRIVE PICK UP PASSENGERS LEFT TO HUNSLET DRIVE PICK HOENIX HIGHWAY, PICK UP PASSENGERS TO HILLHEAD DRIVE
12.2	K2PRERC275947 - INNER CIRCLE UNIT 1, 2, 3, 4, 7 AND 8 FROM PHOEMIX TAXI RANK NO.86, LEFT TO LONGCROFT PICK UP PASSENGERS, RIGHT TO PHOENIX HIGHWAY PICK UP PASSENGERS, RIGHT TO RIDGECRORT DRIVE PICK UP PASSENGERS, RIGHT TO LONGBURRY DRIVE PICK UP PASSENGERS, LEFT TO CROFTBURY DRIVE PICK UP PASSENGERS, LEFT TO EASTBURY DRIVE PICK UP PASSENGERS, RIGHT TO WHITE HOUSE SHOPPING CENTRE. FROM WHITE HOUSE SHOPPING CENTRE INTO RIOX LEFT INTO PHOENIX HIGHWAY, LEFT TO GREENBURY DRIVE, LEFT TO DALEVIEW DRIVE, LEFT TO STONEBRIDGE DRIVE, LEFT TO ALEVIEW DRIVE, LEFT TO STONEBRIDGE DRIVE, LEFT TO ACARA STREET, LEFT TO STONEBRIDGE DRIVE, LEFT TO ACARA STREET, LEFT TO STONEBRIDGE DRIVE, LEFT TO ACARA STREET, LEFT TO STONEBRIDGE DRIVE, LEFT TO PHOENIX HIGHWAY, RIGHT TO PHOENIX PLAZA TAXI RANK NO.86.			
12.3	KZPRERC2759496 - INNER CIRCLE UNIT 1, 2, 3, 4, 5, 6, 7, 8, 9, 10, 11, 12 AND 13 FROM PHOENIX TAXI RANK NO. 86 TO PANDORA ROAD, RIGHT TO LONGCROFT PICK UP PASSENGERS, RIGHT TO LONGBURY DRIVE PICK UP PASSENGERS, INTO LENHAM DRIVE PICK UP PASSENGERS, LEFT TO WHETSTONE DRIVE, PICK UP PASSENGERS, LEFT TO BROOKSTONE DRIVE PICK UP PASSENGERS AND RETURN AT THE CLINIC, PICK UP PASSENGERS, LEFT TO FERNHAM DRIVE PICK UP PASSENGERS, LEFT TO PHOENIX INDUTRIAL PARK PICK UP PASSENGERS RIGHT TO PHOENIX HIGHWAY PICK UP PASSENGERS LEFT TO CLAYFIELD DRIVE PICK UP PASSENGERS, LEFT TO CRANBROOK DRIVE PICK UP PASSENGERS, RIGHT TO ROCKFORD DRIVE, LEFT TO REDBURY DRIVE, LEFT TO RUSTON PLACE PICK UP PASSENGERS, LEFT TO PHOENIX HIGHWAY PICK UP PASSENGERS, RIGHT TO RO10 DRIVE, LEFT TO REDBURY DRIVE, LEFT TO RUSTON PLACE PICK UP PASSENGERS, LEFT TO PHOENIX HIGHWAY PICK UP PASSENGERS, RIGHT TO R103 INTO WHITE HOUSE AND RETURN ON THE SAME ROUTE.			
12.4	KZPRERC2759545 - INNER CIRCLE UNTI 13, 14, 15 AND 16 FROM PHOENIX PLAZA TAXI RANK NO.86, RIGHT TO PANDORA STREET PICK UP PASSENGERS, RIGHT TO PHATHEON STREET PICK UP PASSENGERS, RIGHT TO J G CHAMPION DRIVE PICK UP PASSENGERS, RIGHT TO BRAISFORD AVENUE PICK UP PASSENGERS INTO TATFORD AVENUE PICK UP PASSENGERS, LEFT TO NORTHCROFT AVENUE PICK UP PASSENGERS, LEFT TO SUNFORD AVENUE PIC UP PASSENGERS, RIGHT TO LENHAM DRIVE PICK UP PASSENGERS, LEFT TO NORTHCROFT AVENUE PICK UP PASSENGERS LEFT TO AVELEN CRESCENT PICK UP PASSENGERS RIGHT TO LENHAM DRIVE PICK UP CASSENGERS, LEFT TO NORTHCROFT AVENUE PICK UP PASSENGERS LEFT TO AVELEN CRESCENT PICK UP PASSENGERS RIGHT TO NEDLEN ROAD PICK UP PASSENGERS, RIGHT TO ESLEEN CRESCENT PICK UP PASSENGERS LEFT TO NORTHCROFT DRIVE PICK UP PASSENGERS, LEFT TO ESLEEN CRESCENT PICK UP PASSENGERS RIGHT TO RUFFLEEN ROAD PICK UP PASSENGERS, RIGHT TO LENHAM DRIVE PICK UP PASSENGERS, LEFT TO WESTHAM ROAD PICK UP PASSENGERS RIGHT TO NORTHCROFT DRIVE PICK UP PASSENGERS, LEFT TO WESTHAM DRIVE, PICK UP PASSENGERS RIGHT TO HEXHAM ROAD, PICK UP PASSENGERS, LEFT TO IVERHAM ROAD, PICK UP PASSENGERS RIGHT TO CHIPPENHAM ROAD PICK UP PASSENGERS RIGHT TO HEXHAM ROAD, PICK UP PASSENGERS, LEFT TO IVERHAM ROAD, PICK UP PASSENGERS RIGHT TO CHIPPENHAM ROAD PICK UP PASSENGERS RIGHT TO HEXHAM ROAD, PICK UP PASSENGERS LEFT TO BROKSFERN ROAD, RVWAMAMBA STORES ON WESTHAM ROAD, PICK UP PASSENGERS RIGHT TO HEXHAM ROAD, PICK UP PASSENGERS LEFT TO BROKSFERN ROAD, PICK UP PASSENGERS RIGH TO TOTTENHAM PLACE, PICK UP PASSENGERS LEFT TO HEXHAM ROAD, PICK UP PASSENGERS LEFT TO BROKSFERN ROAD, PICK UP PASSENGERS RIGHT TO TOTTENHAM PLACE, PICK UP PASSENGERS LEFT TO HEXHAM ROAD, PICK UP PASSENGERS LEFT TO VESTHAM ROAD PICK UP PASSENGERS, LEFT TO LENHAM PICK UP PASSENGERS LEFT TO TO TWICKENHAM PLACE PICK UP PASSENGERS LEFT TO TO TOTTENHAM PLACE PICK UP PASSENGERS LEFT TO TOT NORTHCENDERS RIGHT TO JUSCHMAPIOND DICK UP PASSENGERS LEFT TO TOT NORTHCENDERS RIGHT TO JUSCHMAPIOND DICK UP PASSENGERS LEFT TO TOT NORTHCENDERS RIGHT TO			
12.5	PASSENGERS LEFT TO PHOENIX HIGHWAY RIGHT TO PHATHEON INTO PHOENIX PLAZA TAXI RANK NO.86. KZPRERC2759594 - PALM VIEW ROUTE INNER CIRCLE UNIT 20, 21, 23 AND 25 FROM PHOENIX PLAZA TAXI RANK NO.86 LEFT TO PERGUSUS ROAD PICK UP PASSENGERS, RIGHT TO PHOENIX HIGHWAY PICK UP PASSENGERS, LEFT TO HANNAFORD DRIVE PICK UP PASSENGERS, RIGHT TO CANEHAVEN DRIVE PICK UP PASSENGERS, RIGHT TO JG CHAMPION DRIVE PICK UP PASSENGERS, LEFT TO PALMVIEW DRIVE PICK UP PASSENGERS, RIGHT TO TRENANCE PARK DRIVE PICK UP PASSENGERS, LEFT TO CENTRAL PARK DRIVE PICK UP PASSENGERS LEFT TO PALMVIEW DRIVE PICK UP PASSENGERS RIGHT TO JG CHAMPION DRIVE PICK UP PASSENGERS, LEFT TO CANEHAVEN DRIVE PICK UP PASSENGERS, LEFT TO PALMVIEW DRIVE PICK UP PASSENGERS RIGHT TO JG CHAMPION DRIVE PICK UP PASSENGERS, LEFT TO DALMVIEW DRIVE PICK UP PASSENGERS RIGHT TO JG CHAMPION DRIVE PICK UP PASSENGERS, LEFT TO CANEHAVEN DRIVE PICK UP PASSENGERS, LEFT TO HANNAFORD DRIVE PICK UP PASSENGERS RIGHT TO PHOENIX HIGHWAY PICK UP PASSENGERS, LEFT TO LONGCROFT, RIGHT TO PANDORA ROAD TO PHOENIX TAXI RANK NO.86 IN PHOENIX PLAZA.			
12.6	KZPRERC2759643 - TERRANCE MANOR ROUTE UNTI 15, 19, 20, 23 AND 24 FROM PHOENIX PLAZA RANK NO.86 PICK UP PASSENGERS, RIGHT TO PANDORA ROAD PICK UP PASSENGERS RIGHT TO PHARTHENON STREET PICK UP PASSENGERS RIGHT TO CHARTFORD DRIVE PICK UP PASSENGERS, RIGHT TO CHARTFORD DRIVE PICK UP PASSENGERS, LEFT TO SUNFORD DRIVE PICK UP PASSENGERS, RIGHT TO ALLENFORD DRIVE PICK UP PASSENGERS, LEFT TO DIPSIDE ROAD PICK UP PASSENGERS, LEFT TO HANNAFORD DRIVE PICK UP PASSENGERS, LEFT TO CANEHAVEN DRIVE PICK UP PASSENGERS, INTO BROOKDALE DRIVE PICK UP PASSENGERS, LEFT TO CARDHAM DRIVE AND RETURN ON CARDHAM DRIVE TO JOIN CRESTBROOK DRIVE, LEFT TO PALMVIEW DRIVE PICK UP PASSENGERS, LEFT TO CARDHAM DRIVE AND RETURN ON CARDHAM DRIVE TO JOIN CRESTBROOK DRIVE, LEFT TO PALMVIEW DRIVE PICK UP PASSENGERS, TO TENANCE PARK DRIVE PICK UP PASSENGERS, RIGHT TO CENTRAL PARK DRIVE PICK UP PASSENGERS, RIGHT TO PALMVIEW DRIVE PICK UP PASSENGERS, RIGHT TO CRESTBROOK DRIVE PICK UP PASSENGERS, LEFT TO BROOKDALE DRIVE PICK UP PASSENGERS TO CANEHAVEN DRIVE PICK UP PASSENGERS, RIGHT TO HANNAFORD DRIVE PICK UP PASSENGERS, RIGHT TO PHOENIX PICK UP PASSENGERS, LEFT TO LONGCORET. RIGHT TO DANNAFORD DRIVE PICK UP PASSENGERS, RIGHT TO PHOENIX PICK UP PASSENGERS, LEFT TO LONGCORET. RIGHT TO DANNAFORD DRIVE PICK UP PASSENGERS, RIGHT TO PHOENIX PICK UP PASSENGERS, LEFT TO LONGCORET. RIGHT TO DANNAFORD DRIVE TA PICK NO 86 IN PHOENIX PICK UP PASSENGERS, LEFT TO LONGCORET. RIGHT TO DANNAFORD AS TREFT TO PHOCK TAX IN NO 86 IN PHOENIX PICK UP PASSENGERS, LEFT TO LONGCORET. RIGHT TO PADAS STREFT TO PHOENIX TAXI RANK NO 86 IN PHOENIX PICK UP PASSENGERS, RIGHT TO PHOSENIX PICK UP PASSENGERS, LEFT TO LONGCORET. RIGHT TO PADAS STREFT TO PHOENIX TAXI RANK NO 86 IN PHOENIX PICK UP PASSENGERS, LEFT TO			
12.7	FROM PHOENIX HIGHWAY PICK RUDMORE DRIV PASSENGERS, I PICK UP PASSEI HANNAFORD DF	PICK UP PASSENGERS, RIGHT TO HANNAFORD DHIVE PICK UP PASSENGERS, RIGHT TO PHOENIX HIGHWAY, PICK UP PASSENGERS, LEFT TO LONGCROFT, RIGHT TO PANDORA STREET TO PHOENIX TAXI RANK NO.86 IN PHOENIX PLAZA. KZPRERC2759692 - UNIT 17, 18, 19, 20, 21 AND 22 FROM PHOENIX TAXI RANK NO.86 IN PHOENIX PLAZA, PICK UP PASSENGERS, LEFT TO PARTHENON PICK UP PASSENGERS, RIGHT TO PHOENIX HIGHWAY PICK UP PASSENGERS, LEFT TO STANMORE DRIVE PICK UP PASSENGERS, LEFT TO GROVE END DRIVE PICK UP PASSENGERS, LEFT TO RUDMORE DRIVE PICK UP PASSENGERS, LEFT TO STANMORE DRIVE PICK UP PASSENGERS, RIGHT TO VIEWHAVEN DRIVE PICK UP PASSENGERS, LEFT TO JG CHAMPION PICK UP PASSENGERS, LEFT TO CANEHAVEN DRIVE PICK UP PASSENGERS, LEFT TO FOREST HAVEN DRIVE PICK UP PASSENGERS, LEFT TO CANEHAVEN DRIVE PICK UP PASSENGERS, LEFT TO FOREST HAVEN DRIVE PICK UP PASSENGERS, LEFT TO CANEHAVEN DRIVE PICK UP PASSENGERS, LEFT TO FOREST HAVEN DRIVE PICK UP PASSENGERS, LEFT TO CANEHAVEN DRIVE PICK UP PASSENGERS, LEFT TO FOREST HAVEN DRIVE PICK UP PASSENGERS, LEFT TO CANEHAVEN DRIVE PICK UP PASSENGERS, LEFT TO FOREST HAVEN DRIVE PICK UP PASSENGERS, LEFT TO CANEHAVEN DRIVE PICK UP PASSENGERS, LEFT TO FOREST HAVEN DRIVE PICK UP PASSENGERS, LEFT TO CANEHAVEN DRIVE PICK UP PASSENGERS, LEFT TO FOREST HAVEN DRIVE PICK UP PASSENGERS, LEFT TO CANEHAVEN DRIVE PICK UP PASSENGERS, LEFT TO DORGROFT, RIGHT TO HANNAFORD DRIVE PICK UP PASSENGERS, RIGHT TO PHOENIX HIGHWAY, PICK UP PASSENGERS, LEFT TO LONGCROFT, RIGHT TO PANDORA ROAD TO PHOENIX TAXI RANK IN PHOENIX PLAZA.		

		transport Department: Transport Province of KwaZulu-Natal	GAZETTE LGKZNG32-2022-NOV REGION: ALL
12.8	FROM PHOENIX WHITEHOUSE P LEFT TO M27 (J/ PHOENIX TO VE FROM PHOENIX PASSENGERS F UP PASSENGERS STREET TAXI R/ RETURN ROUTE	ICK UP POINT, PICK UP PASSENGERS CON ABU NGCOBO DRIVE) INTO IRELAND STREE RULAM (ALTERNATIVE ROUTE) TAXI RANK NO.86 PICK UP PASSENGERS L RIGHT TO INDUSTRIAL PARK PICK UP PASSE IS, LEFT TO JG CHAMPION DRIVE PICK UP F ANK IN VERULAM. E STREET TAXI RANK IN VERULAM, INTO M27	WAY PCIK UP PASSENGER, TO RANK NO.103 PICK UP PASSENGERS, RIGHT TO TINUE TO MT EDGECOMBE PICK UP POINT PICK UP PASSENGERS CONTINUE ON R103, T VERULAM AND RETURN ON THE SAME ROUTE. EFT TO PEGASUS STREET PICK UP PASSENGERS LEFT TO PHOENIX HIGHWAY PCIK UP KIGERS, RIGHT TO FERNHAM DRIVE PICK UP PASSENGERS, LEFT TO LENHAM DRIVE PICK ASSENGERS, LEFT TO R102 (GOPALAL HURBANS) RIGHT TO M27, LEFT RO IRELNAD
12.9	FROM PHOENIX PARTHENON PIO	CK UP PASSENGERS RIGHT TO PHOENIX HI	UP PASSENGERS LEFT TO PANDORA STREET PICK UP PASSENGERS LEFT TO GHWAY PICK UP PASSENGERS RIGHT TO R102, LEFT TO SIPHOSETHU ROAD, LEFT TO AND RETURN TO PHOENIX PLAZA TAXI RANK NO.86 IN PHOENIX PLAZA ON THE SAME
12.10	FROM PHOENIX PARTHENON PIC FLANDERS DRIV STREET, LEFT T RANK 39 IN DUR FROM BRAMFIS RANK 57 IN DUR FROM JULIUS N RANK 250 IN DU	CK UP PASSENGERS, RIGHT TOPHOENIX HI VE, INTO M41, RIGHT INTO BRAMFISHER RO O A B XUMA STREET INTO RANK NO.79 IN I BAN HER ROAD LEFT TO GREY STREET LEFT TO BAN YERERE AVENUE RIGHT TO MARKET ROAD IRBAN HER ROAD INTO DAVID WEBSTER STREET	UP PASSENGERS, LEFT TO PANDORA STREET PICK UP PASSENGERS, LEFT TO GHWAY PICK UP PASSENGERS, RIGHT TO R102, LEFT TO SIPHOSETHU ROAD, LEFT TO AD, LEFT TO SOLDIERS WAY LEFT TO DENNIS HURLEY STREET, LEFT TO INGCUCE URBAN. PRINCE EDWARD STREET TO RANK NO.39 IN DURBAN AND RETURN TO PHOENIX. RIGHT TO JOHANNES NKOSI STREET TO RANK 57 IN DURBAN AND RETURN TO PHOENIX. RIGHT TO JULIUS NYERERE AVENUE, RIGHT TO MARKET ROAD TAXI RANKNO.250 AND

		transport Department: Transport Province of KwaZulu-Natal		GAZETTE LGKZNG32-2022-NOV REGION: ALL
1)		nber: APP0146561	2)	Gazette Number: LGKZNG32-2022-NOV
3)	Applicant: BC N ID NO. 63060303 Association: NO		4)	Applicant Address: PO BOX 436 NQUTHU 3135
5)	Existing Licence ID NO. NOT APP	e Holder: NOT APPLICABLE PLICABLE	6)	Existing Licence Holder Address: NOT APPLICABLE
7)	Type of application	tion: NEW OPERATING LICENCE	8)	Operating Licence Number: LGKZN0203000609
9)	Vehicle Type: M	IINIBUS	10)	1 X 15 (SEATED) + 0 (STANDING)
11)	Region: UMZIN	YATHI		
12.1		00050412 - GRACE SUB TO NZIMANDE SUB RANK, INTO AND ALONG P54, INTO R34, RIGHT INTO) P251 AND P	ROCEED TO NZIMANDE MINE AND RETURN.
12.2	2207GY2207GY0 FROM GRACE S	0050413 - GRACE SUB TO NZIMANDE UB RANK, INTO AND ALONG P54, INTO R34, RIGHT INTO) P251 AND F	ROCEED TO NZIMANDE MINE AND RETURN.
12.3	2207GY2207GY00047664 - NQUTU TO QHUDENI FROM NQUTHU TAXI RANK INTO AND ALONG R68 AND AND TURN RIGHT INTO P16/3 TO P32 KWABALOYI QHUDENI AND RETURN TO NQUTHU WITH ALONG THE FOWARD ROUTE IN REVERSE.			
12.4		0047665 - SIBONGILE TO NQUTU LE ALONG L1993 INTO R68 AND PROCEED INTO NQUTH	U TAXI RANK	AND RETURN.
12.5		00047666 - MABULULWANE TO NQUTU LWANE SUB TAXI RANK INTO AND ALONG D1297 INTO F	R68 AND PRO	CEED TO NQUTHU TAXI RANK AND RETURN.
12.6	FROM KWAMBA	00047672 - ZICOLE TO NQUTU THA TRADING STORE INTO AND ALONG D1347,RIGHT II TE IN REVERSE.	NTO P54 AND	PROCEED TO NQUTHU TAXI RANK AND RETURN ALONG THE
12.7	2207GY2207GY0 FROM AUGUSTI ROUTE IN RESE		B AND PROCE	ED TO NQUTHU TAXI RANK AND RETURN ALONG THE FORWARD
12.8)0047674 - SILUTSHANA TO NQUTU ANA SUB RANK INTO AND ALONG R68 TO NQUTHU TAX	I RANK AND I	RETURN ALONG THE FORWARD ROUTE IN RESERVE
12.9	2207GY2207GY0 FROM HLATHI D	00047675 - HLATHI DAM TO NQUTU DAM SUB RANK INTO AND ALONG R68 TO NQUTHU TAXI	RANK AND F	ETURN ALONG THE FORWARD ROUTE IN RESERVE.
12.10	FROM ISANDLW	00047676 - ISANDLWANA TO NQUTHU IANA SUB RANK INTO AND ALONG P58,TURN LEFT INTC TE IN REVERSE.) R68 AND PF	OCEED TO NQUTHU TAXI RANK AND RETURN ALONG THE
12.11			88 AND PROC	EED TO NQUTHU TAXI RANK AND RETURN ALONG THE FORWARD
12.12				
12.13		0050409 - HLAZAKAZI TO NQUTHO IZI SUB TAXI RANK INTO AND ALONG D1362, INTO R68 A	AND PROCEE	D TO NQUTHU TAXI RANK AND RETURN.
12.14				
12.15		00050411 - GRACE SUB TO NQUTU UB RANK INTO AND ALONG P53 TO NQUTHU TAXI RANI	K AND RETU	RN.
12.16		0050414 - GRACE SUB TO MONDLO SUB RANK TO MONDLO ALONG P411 AND RETURN.		
12.17	FROM GRACE S	00050417 - GRACE SUB TO KINGSLEY IUB RANK TO KINGSLEY, INTO AND ALONG P54 TO BLO I RANK AND RETURN.	ODRIVER, LE	FT INTO P34-2, INTO P33, LEFT INTO KINGSLEY, INTO AN

	transport Department: Transport Province of KwaZulu-Natal		GAZETTE LGKZNG32-2022-NOV REGION: ALL	
1)	Application Number: APP0146587	2)	Gazette Number: LGKZNG32-2022-NOV	
3)	Applicant: A NAMULALLA ID NO. 7809175164083 Association: PHOENIX TAXI ASSOCIATION	4)	Applicant Address: P.O. BOX 1744 PINETOWN 3600	
5)	Existing Licence Holder: L NAIDOO ID NO. 8307065095086	6)	Existing Licence Holder Address: 04 DAVALLEN AVENUE GLENASHLEY DURBAN 4051	
7)	Type of application: NORMAL TRANSFER	8)	Operating Licence Number: LGKZN1403002706	
9)	Vehicle Type: MINIBUS	10)	1 X 15 (SEATED) + 0 (STANDING)	
11)	Region: GREATER NORTH			
12.1	KZPRERC2759398 - PHOENIX INNER CIRCLE ROUTE UNIT 1 – UNIT 13 FROM PHOENIX TAXI RANK NO.86 INTO PANDORA ROAD, PICK UP PA PHOENIX HIGHWAY, PICK UP PASSENGERS, RIGHT TO LONG BURY, F PASSENGERS, LEFT TO FERNHAM DRIE, PICK UP PASSENGERS INTO UP PASSENGERS, RIGHT TO ABERDARE DRIVE PICK UP PASSENGER RIGHT TO WHITE HOUSE AND RETURN TO PHOENIX ON THE SAME R	SSENGERS, LE PICK UP PASSE) INDUSTRIAL F RS RIGHT TO PI	ENGERS, CROSS PHOENIX HIGHWAY TO LENHAM DRIVE PICK UP PARK DRIVE PICK UP PASSENGERS LEFT TO HUNSLET DRIVE PICK	
12.2	KZPRERC2759447 - INNER CIRCLE UNIT 1, 2, 3, 4, 7 AND 8 FROM PHOEMIX TAXI RANK NO.86, LEFT TO LONGCROFT PICK UP PASSENGERS, RIGHT TO PHOENIX HIGHWAY PICK UP PASSENGERS, RIGHT TO RIDGECRORT DRIVE PICK UP PASSENGERS, RIGHT TO LONGBURRY DRIVE PICK UP PASSENGERS, LEFT TO CROFTBURY DRIVE PICK UP PASSENGERS, LEFT TO EASTBURY DRIVE PICK UP PASSENGERS, RIGHT TO WHITE HOUSE SHOPPING CENTRE. FROM WHITE HOUSE SHOPPING CENTRE INTO R103 LEFT INTO PHOENIX HIGHWAY, LEFT TO GREENBURY DRIVE, LEFT TO DALEVIEW DRIVE, LEFT TO STONEBRIDGE DRIVE, LEFT TO STONEBRIDGE DRIVE, LEFT TO CARDINAL ROAD, RIGHT TO STONEBRIDGE DRIVE, LEFT TO ACARA STREET, LEFT TO STONEBRIDGE DRIVE, LEFT TO PHOENIX HIGHWAY, RIGHT TO PHOENIX PLAZA TAXI RANK NO.86.			
12.3	KZPRERC2759496 - INNER CIRCLE UNIT 1, 2, 3, 4, 5, 6, 7, 8, 9, 10, 11, 12 AND 13 FROM PHOENIX TAXI RANK NO. 86 TO PANDORA ROAD, RIGHT TO LONGCROFT PICK UP PASSENGERS, RIGHT TO LONGBURY DRIVE PICK UP PASSENGERS, INTO LENHAM DRIVE PICK UP PASSENGERS, LEFT TO WHETSTONE DRIVE, PICK UP PASSENGERS, LEFT TO BROOKSTONE DRIVE PICK UP PASSENGERS AND RETURN AT THE CLINIC, PICK UP PASSENGERS, LEFT TO FERNHAM DRIVE PICK UP PASSENGERS, LEFT TO PHOENIX INDUTRIAL PARK PICK UP PASSENGERS RIGHT TO PHOENIX HIGHWAY PICK UP PASSENGERS LEFT TO CLAYFIELD DRIVE PICK UP PASSENGERS, LEFT TO CRANBROOK DRIVE PICK UP PASSENGERS, RIGHT TO ROCKFORD DRIVE, LEFT TO REDBURY DRIVE, LEFT TO RUSTON PLACE PICK UP PASSENGERS, LEFT TO PHOENIX HIGHWAY PICK UP PASSENGERS, RIGHT TO R103 INTO WHITE HOUSE AND RETURN ON THE SAME ROUTE.			
12.4	KZPRERC2759545 - INNER CIRCLE UNTI 13, 14, 15 AND 16 FROM PHOENIX PLAZA TAXI RANK NO.86, RIGHT TO PANDORA STREET PICK UP PASSENGERS, RIGHT TO PHATHEON STREET PICK UP PASSENGERS, RIGHT TO J G CHAMPION DRIVE PICK UP PASSENGERS, RIGHT TO BRAISFORD AVENUE PICK UP PASSENGERS, INTO TATFORD AVENUE PICK UP PASSENGERS, LEFT TO RUEFORD AVENUE PICK UP PASSENGERS, LEFT TO SUNFORD AVENUE PIC UP PASSENGERS, RIGHT TO LENHAM DRIVE PICK UP PASSENGERS, LEFT TO NORTHCROFT AVENUE PICK UP PASSENGERS LEFT TO AVELEN CRESCENT PICK UP PASSENGERS, RIGHT TO LENHAM DRIVE PICK UP PASSENGERS, LEFT TO NORTHCROFT AVENUE PICK UP PASSENGERS LEFT TO NORTHCROFT DRIVE PICK UP PASSENGERS, LEFT TO ESLEEN CRESCENT PICK UP PASSENGERS, RIGHT TO RUFFLEEN ROAD PICK UP PASSENGERS RIGHT TO LENHAM DRIVE PICK UP PASSENGERS, LEFT TO WESTHAM DRIVE, PICK UP PASSENGERS RIGHT TO HEXHAM ROAD, PICK UP PASSENGERS, LEFT TO IVERHAM ROAD, PICK UP PASSENGERS RIGHT TO CHIPPENHAM ROAD PICK UP PASSENGERS RIGHT TO HEXHAM ROAD PICK UP PASSENGERS AND TUN BACK AT KWAMAMBA STORES ON WESTHAM ROAD, PICK UP PASSENGERS LEFT TO HEXHAM ROAD PICK UP PASSENGERS AND TUN BACK AT KWAMAMBA STORES ON WESTHAM ROAD, PICK UP PASSENGERS LEFT TO HEXHAM ROAD, PICK UP PASSENGERS RIGHT TO BROKSFERN ROAD, PICK UP PASSENGERS RIGH TO TOTTENHAM PLACE, PICK UP PASSENGERS LEFT TO HEXHAM ROAD, PICK UP PASSENGERS RIGHT TO BROKSFERN ROAD, PICK UP PASSENGERS RIGHT TO TOTTENHAM PLACE, PICK UP PASSENGERS LEFT TO HEXHAM PLACE TIO TO WESTHAM ROAD, PICK UP PASSENGERS LEFT TO BROKSFERN ROAD, PICK UP PASSENGERS RIGH TO TOTTENHAM PLACE, PICK UP PASSENGERS LEFT TO HEXHAM PLACE TO TO DICKENHAM PLACE PICK UP PASSENGERS RIGHT TO HEXAM, LEFT TO WESTHAM ROAD, PICK UP PASSENGERS LEFT TO HEXHAM PLACE PICK UP PASSENGERS RIGHT TO JG CHAMPION DRIVE PICK UP PASSENGERS RIGHT TO ONTENHAM PLACE, PICK UP PASSENGERS LEFT TO HEXHAM PLACE PICK UP PASSENGERS RIGHT TO JG CHAMPION DRIVE PICK UP PASSENGERS RIGHT TO DRESTHAM PLACE, PICK UP PASSENGERS LEFT TO HEXHAM PLACE PICK UP PASSENGERS RIGHT TO DRESTHAM PLACE, PICK UP PASSENGERS LEFT T			
12.5	PASSENGERS LEFT TO PHOENIX HIGHWAY RIGHT TO PHATHEON INTO PHOENIX PLAZA TAXI RANK NO.86. KZPRERC2759594 - PALM VIEW ROUTE INNER CIRCLE UNIT 20, 21, 23 AND 25 FROM PHOENIX PLAZA TAXI RANK NO.86 LEFT TO PERGUSUS ROAD PICK UP PASSENGERS, RIGHT TO PHOENIX HIGHWAY PICK UP PASSENGERS, LEFT TO HANNAFORD DRIVE PICK UP PASSENGERS, RIGHT TO CANEHAVEN DRIVE PICK UP PASSENGERS, RIGHT TO JG CHAMPION DRIVE PICK UP PASSENGERS, LEFT TO PALMVIEW DRIVE PICK UP PASSENGERS, RIGHT TO TRENANCE PARK DRIVE PICK UP PASSENGERS, LEFT TO CENTRAL PARK DRIVE PICK UP PASSENGERS LEFT TO PALMVIEW DRIVE PICK UP PASSENGERS RIGHT TO JG CHAMPION DRIVE PICK UP PASSENGERS, LEFT TO CANEHAVEN DRIVE PICK UP PASSENGERS, LEFT TO HANNAFORD DRIVE PICK UP PASSENGERS RIGHT TO JG CHAMPION DRIVE PICK UP PASSENGERS, LEFT TO CANEHAVEN DRIVE PICK UP PASSENGERS, LEFT TO HANNAFORD DRIVE PICK UP PASSENGERS RIGHT TO PHOENIX HIGHWAY PICK UP PASSENGERS, LEFT TO DALMVIEW DRIVE PICK UP PASSENGERS RIGHT TO JG CHAMPION DRIVE PICK UP PASSENGERS, LEFT TO CANEHAVEN DRIVE PICK UP PASSENGERS, LEFT TO HANNAFORD DRIVE PICK UP PASSENGERS RIGHT TO PHOENIX HIGHWAY PICK UP PASSENGERS, LEFT TO DALMOVEM DRIVE PICK UP PASSENGERS RIGHT TO JG CHAMPION DRIVE PICK UP PASSENGERS, LEFT TO CANEHAVEN DRIVE PICK UP PASSENGERS, LEFT TO HANNAFORD DRIVE PICK UP PASSENGERS RIGHT TO PHOENIX HIGHWAY PICK UP PASSENGERS, LEFT TO DALMOVEM DRIVE PICK UP PASSENGERS RIGHT TO PHOENIX HIGHWAY PICK UP PASSENGERS, LEFT TO LONGCOFT, RIGHT TO PANDORA ROAD TO PHOENIX XIX RANK NO.86 IN PHOENIX PLAZA.			
12.6	KZPRERC2759643 - TERRANCE MANOR ROUTE UNTI 15, 19, 20, 23 AND 24 FROM PHOENIX PLAZA RANK NO.86 PICK UP PASSENGERS, RIGHT TO PANDORA ROAD PICK UP PASSENGERS RIGHT TO PHARTHENON STREET PICK UP PASSENGERS RIGHT TO CHARTFORD DRIVE PCICK UP PASSENGERS, RIGHT TO CHARTFORD DRIVE PICK UP PASSENGERS, LEFT TO SUNFORD DRIVE PICK UP PASSENGERS, RIGHT TO ALLENFORD DRIVE PICK UP PASSENGERS, LEFT TO DIPSIDE ROAD PICK UP PASSENGERS, LEFT TO HANNAFORD DRIVE PICK UP PASSENGERS, LEFT TO CANEHAVEN DRIVE PICK UP PASSENGERS, INTO BROOKDALE DRIVE PICK UP PASSENGERS, LEFT TO CARDHAM DRIVE AND RETURN ON CARDHAM DRIVE TO JOIN CRESTBROOK DRIVE, LEFT TO PALMVIEW DRIVE PICK UP PASSENGERS, S TO TENANCE PARK DRIVE PICK UP PASSENGERS, RIGHT TO CENTRAL PARK DRIVE PICKUP PASSENGERS, RIGHT TOPALMVIEW DRIVE PICKUP PASSENGERS, RIGHT TO CARSTBROOK DRIVE PICK UP PASSENGERS, LEFT TO BROOKDALE DRIVE PICK UP PASSENGERS, DRIVE PICK UP PASSENGERS, RIGHT TO CANEHAVEN DRIVE PICK UP PASSENGERS, RIGHT TOPALMVIEW DRIVE PICKUP PICK UP PASSENGERS, RIGHT TO CANEHAVEN DRIVE PICK UP PASSENGERS, RIGHT TOPALMVIEW DRIVE PICK UP PICK UP PASSENGERS, RIGHT TO CANEHAVEN DRIVE PICK UP PASSENGERS, LEFT TO STOR DASSENGERS, RIGHT TO PANDAFORD DRIVE PICK UP PASSENGERS, RIGHT TO PHOENIX HURAY, PICK UP PASSENGERS, LEFT TO LONGCROFT, RIGHT TO PANDORA STREET TO PHOENIX TAXI RANK NO.86 IN PHOENIX PLAZA.			
12.7				

		transport Department: Transport Province of KwaZulu-Natal	GAZETTE LGKZNG32-2022-NOV REGION: ALL
12.8	FROM PHOENIX WHITEHOUSE P LEFT TO M27 (J) PHOENIX TO VE FROM PHOENIX PASSENGERS F UP PASSENGERS STREET TAXI R/ RETURN ROUTE	PICK UP POINT, PICK UP PASSENGERS CONTIN ABU NGCOBO DRIVE) INTO INELAND STREET \ ERULAM (ALTERNATIVE ROUTE) (TAXI RANK NO.86 PICK UP PASSENGERS LEF RIGHT TO INDUSTRIAL PARK PICK UP PASSEN 35, LEFT TO JG CHAMPION DRIVE PICK UP PAS ANK IN VERULAM. E STREET TAXI RANK IN VERULAM, INTO M27 (J	Y PCIK UP PASSENGER, TO RANK NO.103 PICK UP PASSENGERS, RIGHT TO UE TO MT EDGECOMBE PICK UP POINT PICK UP PASSENGERS CONTINUE ON R103, ERULAM AND RETURN ON THE SAME ROUTE. TO PEGASUS STREET PICK UP PASSENGERS LEFT TO PHOENIX HIGHWAY PCIK UP SERS, RIGHT TO FERNHAM DRIVE PICK UP PASSENGERS, LEFT TO LENHAM DRIVE PICK SENGERS, LEFT TO R102 (GOPALAL HURBANS) RIGHT TO M27, LEFT RO IRELNAD ABU NGCOBO) RIGHT TO OLD MAIN ROAD, RIGHT TO PHOENIX PLAZA TAXI RANK IN
12.9	KZPRERC2759790 - PHOENIX TO MT EDGECOMBE FROM PHOENIX TAXI RANK NO.86 IN PHOENIX PLAZA PICK UP PASSENGERS LEFT TO PANDORA STREET PICK UP PASSENGERS LEFT TO PARTHENON PICK UP PASSENGERS RIGHT TO PHOENIX HIGHWAY PICK UP PASSENGERS RIGHT TO R102, LEFT TO SIPHOSETHU ROAD, LEFT TO FLANDERS DRIVE TO FLANDERS MALL IN MT. EDGECOMBE AND RETURN TO PHOENIX PLAZA TAXI RANK NO.86 IN PHOENIX PLAZA ON THE SAME ROUTE.		
12.10	FROM PHOENIX PARTHENON PII FLANDERS DRIV STREET, LEFT T RANK 39 IN DUF FROM BRAMFIS RANK 57 IN DUF FROM JULIUS N RANK 250 IN DU	CK UP PASSENGERS, RIGHT TOPHOENIX HIGH VE, INTO M41, RIGHT INTO BRAMFISHER ROAD TO A B XUMA STREET INTO RANK NO.79 IN DUI BBAN HER ROAD LEFT TO GREY STREET LEFT TO P BBAN IYERRER AVENUE RIGHT TO MARKET ROAD RI IRBAN HER ROAD INTO DAVID WEBSTER STREET RIG	PASSENGERS, LEFT TO PANDORA STREET PICK UP PASSENGERS, LEFT TO WAY PICK UP PASSENGERS, RIGHT TO R102, LEFT TO SIPHOSETHU ROAD, LEFT TO LEFT TO SOLDIERS WAY LEFT TO DENNIS HURLEY STREET, LEFT TO INGCUCE BAN. RINCE EDWARD STREET TO RANK NO.39 IN DURBAN AND RETURN TO PHOENIX. GHT TO JOHANNES NKOSI STREET TO RANK 57 IN DURBAN AND RETURN TO PHOENIX. HT TO JULIUS NYERERE AVENUE, RIGHT TO MARKET ROAD TAXI RANKNO.250 AND

		transport Department: Transport Province of KwaZulu-Natal		GAZETTE LGKZNG32-2022-NOV REGION: ALL
1)	Application Nun	nber: APP0146591	2)	Gazette Number: LGKZNG32-2022-NOV
3)	Applicant: HP M ID NO. 87061509 Association: NC	94089	4)	Applicant Address: N262 SECTION 7 MADADENI 2951
5)	Existing Licence ID NO. NOT APF	e Holder: NOT APPLICABLE LICABLE	6)	Existing Licence Holder Address: NOT APPLICABLE
7)	Type of applicat	ion: NEW OPERATING LICENCE	8)	Operating Licence Number: NOTAVAILABLE
9)	Vehicle Type: M	INIBUS	10)	1 X 6 (SEATED) + 0 (STANDING)
11)	Region: AMAJU	ЗА		
12.1	N 252 SECTION STARTING AT H MADADENI TO I LEARNER, DRIV DRIVE STRAIGH STRAIGHT LEFT TURN LEFT ONT STRAIGHT AND RIGHT TO DROF	PICK UP 1 LEARNER, DRIVE STRAIGHT TURN TEFT TO 5 STRAIGHT TURN RIGHT TO LOCAL STREET DRIVE S' T TURN RIGHT TO LOCAL STREET DRIVE STRAIGHT TO RIGHT TO LOCAL STREET DRIVE STRAIGHT TO HOUS O LOCAL STREET DRIVE STRAIGHT TO 4 WAY STOP A AGAIN TURN LEFT DRIVE STRAIGHT TURN LEFT TO JC PING ZONE AT VUMELANI PRLMARY SCHOOL TO DRO	LOCAL STREE FRAIGHT TO H D HOUSE N 10 E N 1024 SECT ND TURN LEF DIN MD 5 ROAD P OFF 7 LEAR	T TO LOCAL STREET DRIVE STRAIGHT TO HOUSE N270 SECTION 7 IT DRIVE TO HOUSE N281 SECTION 7 MADADENI TO PICK UP 1 OUSE N 1002 SECTION 7 MADADENI TO PICK UP 2 LEARNERS, 11 SECTION 7 MADADENI TO PICK UP 1 LEARNER, DRIVE TION 7 MADADENI TO PICK UP 2 LEARNERS, DRIVE STRAIGHT T, DRIVE STRAIGHT ON THE STOP SIGN TURN RIGHT DRIVE TO B SECTION 2 MADADENI TURN LEFT DRIVE STRAIGHT TURN NERS. SCHOOLS AND DROP THE LEARNERS AT THEIR HOMES.

	transport Department: Transport		GAZETTE LGKZNG32-2022-NOV	
	Province of KwaZulu-Natal		REGION: ALL	
1)	Application Number: APP0146593	2)	Gazette Number: LGKZNG32-2022-NOV	
3)	Applicant: A NAMULALLA ID NO. 7809175164083 Association: PHOENIX TAXI ASSOCIATION	4)	Applicant Address: 152 STONEBRIDGE DRIVE STONEBRIDGE PHOENIX 4068	
5)	Existing Licence Holder: Y ISMAIL ID NO. 8403295251084	6)	Existing Licence Holder Address: 50 SHAVERHAM GROVE WESTHAM PHOENIX 4068	
7)	Type of application: NORMAL TRANSFER	8)	Operating Licence Number: LGKZN1403002960	
9)	Vehicle Type: MINIBUS	10)	1 X 13 (SEATED) + 0 (STANDING)	
11)	Region: GREATER NORTH			
12.1	KZPRERC2759398 - PHOENIX INNER CIRCLE ROUTE UNIT 1 – UNIT 1 FROM PHOENIX TAXI RANK NO.86 INTO PANDORA ROAD, PICK UP P PHOENIX HIGHWAY, PICK UP PASSENGERS, RIGHT TO LONG BURY, PASSENGERS, LEFT TO FERNHAM DRIE, PICK UP PASSENGERS INT UP PASSENGERS, RIGHT TO ABERDARE DRIVE PICK UP PASSENGE RIGHT TO WHITE HOUSE AND RETURN TO PHOENIX ON THE SAME	ASSENGERS, LE PICK UP PASSE O INDUSTRIAL F RS RIGHT TO PI	NGERS, CROSS PHOENIX HIGHWAY TO LENHAM DRIVE PICK UP PARK DRIVE PICK UP PASSENGERS LEFT TO HUNSLET DRIVE PICK	
12.2	KZPRERC2759447 - INNER CIRCLE UNIT 1, 2, 3, 4, 7 AND 8 FROM PHOEMIX TAXI RANK NO.86, LEFT TO LONGCROFT PICK UP PASSENGERS, RIGHT TO PHOENIX HIGHWAY PICK UP PASSENGERS, RIGHT TO RIDGECRORT DRIVE PICK UP PASSENGERS, RIGHT TO LONGBURRY DRIVE PICK UP PASSENGERS, LEFT TO CROFTBURY DRIVE PICK UP PASSENGERS, LEFT TO EASTBURY DRIVE PICK UP PASSENGERS, RIGHT TO WHITE HOUSE SHOPPING CENTRE. FROM WHITE HOUSE SHOPPING CENTRE INTO R103 LEFT INTO PHOENIX HIGHWAY, LEFT TO GREENBURY DRIVE, LEFT TO DALEVIEW DRIVE, LEFT TO STONEBRIDGE DRIVE, LEFT TO RISEGATE DRIVE, LEFT TO STONEBRIDGE DRIVE AGAIN, RIGHT TO GREENBURY DRIVE, LEFT TO TOWER ROAD, LEFT TO CARDINAL ROAD, RIGHT TO STONEBRIDGE DRIVE, LEFT TO ACARA STREET, LEFT TO STONEBRIDGE DRIVE, LEFT TO PHOENIX HIGHWAY, RIGHT TO PHOENIX PLAZA TAXI RANK NO.86.			
12.3	KZPRERC2759496 - INNER CIRCLE UNIT 1, 2, 3, 4, 5, 6, 7, 8, 9, 10, 11, FROM PHOENIX TAXI RANK NO. 86 TO PANDORA ROAD, RIGHT TO L PASSENGERS, INTO LENHAM DRIVE PICK UP PASSENGERS, LEFT T UP PASSENGERS AND RETURN AT THE CLINIC, PICK UP PASSENGE INDUTRIAL PARK PICK UP PASSENGERS RIGHT TO PHOENIX HIGHW LEFT TO CRANBROCK DRIVE PICK UP PASSENGERS, RIGHT TO ROO PASSENGERS, LEFT TO PHOENIX HIGHWAY PICK UP PASSENGERS,	ONGCROFT PIC O WHETSTONE RS, LEFT TO FE IAY PICK UP PA CKFORD DRIVE,	DRIVE, PICK UP PASSENGERS, LEFT TO BROOKSTONE DRIVE PICK RNHAM DRIVE PICK UP PASSENGERS, LEFT TO PHOENIX SSENGERS LEFT TO CLAYFIELD DRIVE PICK UP PASSENGERS, LEFT TO REDBURY DRIVE, LEFT TO RUSTON PLACE PICK UP	
12.4	KZPRERC2759545 - INNER CIRCLE UNTI 13, 14, 15 AND 16 FROM PHOENIX PLAZA TAXI RANK NO.86, RIGHT TO PANDORA STRI RIGHT TO J G CHAMPION DRIVE PICK UP PASSENGERS, RIGHT TO E PASSENGERS, LEFT TO NORTHCROFT AVENUE PICK UP PASSENGERS, UP PASSENGERS, LEFT TO NORTHCROFT AVENUE PICK UP PASSE ROAD PICK UP PASSENGERS, RIGHT TO ESLEEN CRESCENT PICK U ESLEEN CRESCENT PICK UP PASSENGERS RIGHT TO NUFFLEEN RI LEFT TO WESTHAM DRIVE, PICK UP PASSENGERS RIGHT TO HEXH/ PASSENGERS RIGHT TO CHIPPENHAM ROAD PICK UP PASSENGERS IPICK UP PASSENGERS RIGH TO TOTTENHAM PLACE, PICK UP PASSENGERS LEFT TO HEXAM, LEFT TO WESTHAM ROAD PICK UP PASSENGERS LEFT TO HEXAM, LEFT TO PHOENIX HIGHWAY RIGHT TO PHATHEON IN	BRAISFORD AVE LEFT TO SUNF VGERS LEFT TO JP PASSENGERS DAD PICK UP PA AM ROAD, PICK I S RIGHT TO WES LEFT TO HEXHAI SENGERS LEFT T LEFT TO LENHA	INUE PICK UP PASSENGERS INTO TATFORD AVENUE PICK UP SRD AVENUE PIC UP PASSENGERS, RIGHT TO LENHAM DRIVE PICK AVELEN CRESCENT PICK UP PASSENGERS RIGHT TO NEDLEN S LEFT TO NORTHCROFT DRIVE PICK UP PASSENGERS, LEFT TO SSENGERS RIGHT TO LENHAM DRIVE PICK UP PASSENGERS, UP PASSENGERS, LEFT TO IVERHAM ROAD, PICK UP STHAM ROAD PICK UP PASSENGERS AND TURN BACK AT M ROAD, PICK UP PASSENGERS AND TURN BACK AT M ROAD, PICK UP PASSENGERS LEFT TO BROOKSFERN ROAD, TO HEXHAM, LEFT TO TWICKENHAM PLACE PICK UP PASSENGERS M PICK UP PASSENGERS RIGHT TO JG CHAMPION DRIVE PICK UP	
12.5	KZPRERC2759594 - PALM VIEW ROUTE INNER CIRCLE UNIT 20, 21, 2 FROM PHOENIX PLAZA TAXI RANK NO.86 LEFT TO PERGUSUS ROAL LEFT TO HANNAFORD DRIVE PICK UP PASSENGERS, RIGHT TO CAN PASSENGERS, LEFT TO PALMVIEW DRIVE PICK UP PASSENGERS, F DRIVE PICK UP PASSENGERS LEFT TO PALMVIEW DRIVE PICK UP P CANEHAVEN DRIVE PICK UP PASSENGERS, LEFT TO HANNAFORD L PASSENGERS, LEFT TO LONGCROFT, RIGHT TO PANDORA ROAD TO) PICK UP PASS IEHAVEN DRIVE NGHT TO TRENA ASSENGERS RIU DRIVE PICK UP F	PICK UP PASSENGERS, RIGHT TO JG CHAMPION DRIVE PICK UP INCE PARK DRIVE PICK UP PASSENGERS, LEFT TO CENTRAL PARK GHT TO JG CHAMPION DRIVE PICK UP PASSENGERS, LEFT TO ASSENGERS RIGHT TO PHOENIX HIGHWAY PICK UP	
12.6	KZPRERC2759643 - TERRANCE MANOR ROUTE UNTI 15, 19, 20, 23 AI FROM PHOENIX PLAZA RANK NO.86 PICK UP PASSENGERS, RIGHT UP PASSENGERS RIGHT TO CHARTFORD DRIVE PCICK UP PASSEN DRIVE PICK UP PASSENGERS, RIGHT TO ALLENFORD DRIVE PICK U HANNAFORD DRIVE PICK UP PASSENGERS, LEFT TO CANEHAVEN D LEFT TO CARDHAM DRIVE AND RETURN ON CARDHAM DRIVE TO JC TO TENANCE PARK DRIVE PICK UP PASSENGERS, RIGHT TO CENTF PASSENGERS, RIGHT TO CRESTBROOK DRIVE PICK UP PASSENGER LONGCROFT, RIGHT TO CRESTBROOK DRIVE PICK UP PASSENGER LONGCROFT, RIGHT TO PANDORA STREET TO PHOENIX TAXI RANK	TO PANDORA RO GERS, RIGHT TO P PASSENGERS DRIVE PICK UP F DIN CRESTBROO RAL PARK DRIVE RS, LEFT TO BR SENGERS, RIGH	0 CHARTFORD DRIVE PICK UP PASSENGERS, LEFT TO SUNFORD 6, LEFT TO DIPSIDE ROAD PICK UP PASSENGERS, LEFT TO ASSENGERS, INTO BROOKDALE DRIVE PICKUP PASSENGERS , K DRIVE, LEFT TO PALMVIEW DRIVE PICK UP PASSENGERS LEFT PICKUP PASSENGERS, RIGHT TOPALMVIEW DRIVE PICKUP OOKDALE DRIVE PICK UP PASSENGERS TO CANEHAVEN DRIVE IT TO PHOENIX HIGHWAY, PICK UP PASSENGERS, LEFT TO	
12.7	KZPRERC2759692 - UNIT 17, 18, 19, 20, 21 AND 22 FROM PHOENIX TAXI RANK NO.86 IN PHOENIX PLAZA, PICK UP PASS HIGHWAY PICK UP PASSENGERS, LEFT TO STANMORE DRIVE PICK RUDMORE DRIVE PICK UP PASSENGERS, LEFT TO FORESTHAVEN I PASSENGERS, LEFT TO JG CHAMPION PICK UP PASSENGERS, LEFT PICK UP PASSENGERS, LEFT TO CANEHAVEN DRIVE PICK UP PASS HANNAFORD DRIVE PICK UP PASSENGERS, RIGHT TO PHOENIX HIG TO PHOENIX TAXI RANK IN PHOENIX PLAZA.	UP PASSENGEF DRIVE PICK UP F TO CANEHAVE ENGERS, LEFT	IS, LEFT TO GROVE END DRIVE PICK UP PASSENGERS, LEFT TO ASSENGERS, RIGHT TO VIEWHAVEN DRIVE PICK UP N DRIVE PICK UP PASSENGERS, LEFT TO FOREST HAVEN DRIVE TO FOREST HAVEN DRIVE PICK UP PASSENGERS, RIGHT TO	

No.		transport Department: Transport Province of KwaZulu-Natal		GAZETTE LGKZNG32-2022-NOV REGION: ALL
12.8	FROM PHOENIX WHITEHOUSE F LEFT TO M27 (J PHOENIX TO VE FROM PHOENIX PASSENGERS F UP PASSENGERS STREET TAXI R RETURN ROUTE FROM IRELAND	PICK UP POINT, PICK UP PASSENGERS CON ABU NGCOBO DRIVE) INTO IRELAND STREE ERULAM (ALTERNATIVE ROUTE) (TAXI RANK NO.86 PICK UP PASSENGERS L RIGHT TO INDUSTRIAL PARK PICK UP PASSI 35, LEFT TO JG CHAMPION DRIVE PICK UP F ANK IN VERULAM. E 5 STREET TAXI RANK IN VERULAM, INTO M22	WAY PCIK UP PASSENGER, TO RANK NO.10: TINUE TO MT EDGECOMBE PICK UP POINT P T VERULAM AND RETURN ON THE SAME RO EFT TO PEGASUS STREET PICK UP PASSEN INGERS, RIGHT TO FERNHAM DRIVE PICK U PASSENGERS, LEFT TO R102 (GOPALAL HUR (JABU NGCOBO) RIGHT TO OLD MAIN ROAD	PICK UP PASSENGERS CONTINUE ON R103, UTE. GERS LEFT TO PHOENIX HIGHWAY PCIK UP P PASSENGERS, LEFT TO LENHAM DRIVE PICK BANS) RIGHT TO M27, LEFT RO IRELNAD
12.9	FROM PHOENIX PARTHENON PI	90 - PHOENIX TO MT EDGECOMBE (TAXI RANK NO.86 IN PHOENIX PLAZA PICK CK UP PASSENGERS RIGHT TO PHOENIX H	UP PASSENGERS LEFT TO PANDORA STREE GHWAY PICK UP PASSENGERS RIGHT TO R AND RETURN TO PHOENIX PLAZA TAXI RAN	102, LEFT TO SIPHOSETHU ROAD, LEFT TO
12.10	FROM PHOENIX PARTHENON PI FLANDERS DRI' STREET, LEFT 1 RANK 39 IN DUF FROM BRAMFIS RANK 57 IN DUF FROM JULIUS N RANK 250 IN DU	CK UP PASSENGERS, RIGHT TOPHOENIX H VE, INTO M41, RIGHT INTO BRAMFISHER RC TO A B XUMA STREET INTO RANK NO.79 IN I BRAN SHER ROAD LEFT TO GREY STREET LEFT TO BRAN IYERERE AVENUE RIGHT TO MARKET ROAL JRBAN HER ROAD INTO DAVID WEBSTER STREET	PRINCE EDWARD STREET TO RANK NO.39	1102, LEFT TO SIPHOSETHU ROAD, LEFT TO IS HURLEY STREET, LEFT TO INGCUCE IN DURBAN AND RETURN TO PHOENIX. ANK 57 IN DURBAN AND RETURN TO PHOENIX.

		transport Department: Transport Province of KwaZulu-Natal		GAZETTE LGKZNG32-2022-NOV REGION: ALL
1)	Application Nun	nber: APP0146596	2)	Gazette Number: LGKZNG32-2022-NOV
3)	Applicant: RT M ID NO. 70061456 Association: NC	04088	4)	Applicant Address: 5A VEZUNUHLE ROYPOINT NEWCASTLE
				2940
5)	Existing Licence ID NO. NOT APP	B HOIder: NOT APPLICABLE	6)	Existing Licence Holder Address: NOT APPLICABLE
7)	Type of applicat	ion: NEW OPERATING LICENCE	8)	Operating Licence Number: NOTAVAILABLE
9) 11)	Vehicle Type: M Region: AMAJUI		10)	1 X 15 (SEATED) + 0 (STANDING)
12.1	HOUSE NO.A5 V STARTING FROM HOUSE A179 VE 2 LEARNERS, DF LEFT TO LOCAL VEZUBUHLE TO STRAIGHT TOL STRAIGHT TURN RIGHT TURN AND ORIVE STR. ARBOR PARK T STREET DRIVE S ALL LEARNERS.	ZUBUHLE TO PICK UP 2 LEARNERS, DRIVE STRAIGH RIVE STRAIGHT TURN RIGHT TO LOCAL STREET TO STREET TO HOUSE NO.A3E VEZUBUHLE TO PICK U PICK UP 1 LEARNER, DRIVE STRAIGHT TURN RIGH CAL STREET AND TURN LEFT THEN DRIVE STRAIG I RIGHT TO LOCAL STREET TO HOUSE NO.B223 VEZ JOIN MA1 ROAD AND DRIVE STRAIGHT TURN RIGHT CROSS N11, DRIVE STRAIGHT AND TURN RIGHT OP AIGHT THAN TURN LEFT TO HOUSE NO.01 ARBORP D PICK UP 1 LEARNER DRIVE BACK STRAIGHT UNTI	E, DRIVE STRAIC TT AND TURN LEI HOUSE NO. A286 P 1 LEARNER, DI T TO LOCAL STR HT TO B SECTIO UBUHLE TO PICI T ON THE ROBO POSITE NEWCAS ARK TO PICK UP L YOU JOIN ALLE	SHT AND TURN RIGHT AND DRIVE STRAIGHT THAN TURN LEFT TO FT TO LOCA STREET TO HOUSE NO.A311 VEZUBUHLE TO PICK UP IVEZUBUHLE TO PICK UP 3 LEARNERS, DRIVE STRAIGHT TURN RIVE STRAIGHT TURN LEFT TO LOCAL STREET TO HOUSE NO.A395 IEET TO HOUSE NO.A395 VEZUBUHLE TO PICK 1 LEARNER, DRIVE IN TO HOUSE NO.B133 VEZUBUHLE TO PICK UP 1 LEARNER, DRIVE IN TO HOUSE NO.B133 VEZUBUHLE TO PICK UP 1 LEARNER, DRIVE IN TO HOUSE NO.B133 VEZUBUHLE TO PICK UP 1 LEARNER, DRIVE STALENRER DRIVE STRAIGHT TURN LEFT TO N.LOCAL STREET T TO JOIN ALBERT WESSELS ROAD TO NEWCASTLE TOWN, DRIVE STLE MALL TO ARBOR PARK DRIVE STRAIGHT AND TURN RIGHT 2 LEARNERS, DRIVE STRAIGHT AND TURN LEFT TO HOUSE NO.06 EN STREET DRIVE STRAIGHT AND TURN LEFT TO HOUSE NO.06 EN STREET DRIVE STRAIGHT AND TURN LEFT TO HOUSE NO.06 IN STREET DRIVE STRAIGHT AND TURN LEFT TO HOVE NO.06

		transport Department: Transport Province of KwaZulu-Natal		GAZETTE LGKZNG32-2022-NOV REGION: ALL
1)	Application Nun	nber: APP0146600	2)	Gazette Number: LGKZNG32-2022-NOV
3)	Applicant: KL M ID NO. 69122955 Association: NC	585087	4)	Applicant Address: M894 SECTION 7 MADADENI 2951
5)	Existing Licence ID NO. NOT APF	e Holder: NOT APPLICABLE LICABLE	6)	Existing Licence Holder Address: NOT APPLICABLE
7)	Type of applicat	ion: NEW OPERATING LICENCE	8)	Operating Licence Number: NOTAVAILABLE
9)	Vehicle Type: M	INIBUS	10)	1 X 7 (SEATED) + 0 (STANDING)
11)	Region: AMAJU	ВА		
12.1	KZPRERC2891061 - SCHOLARS AND THEIR PERSONAL EFFECTS: NO.M894 SEETION 7 MADADENI TO QAPHELANI PRIMARY SCHOOL STARTING AT HOUSE NO.M894 SEETION 7 MADADENI, DRIVE STRAIGHT AND TURN LEFT TO LOCAL STREET DRIVE STRAIGHT TO HOUSE M807 SECTION 7 MADADENI TO PICK UP 3 LEARNERS, DRIVE STRAIGHT TURN LEFT TO LOCAL STREET DRIVE TO HOUSE M1867 SECTION 7 MADADENI TO PICK UP 1 LEARNER, DRIVE STRAIGHT TURN RIGHT TO LOCAL STREET DRIVE STRAIGHT TO HOUSE M1764 SECTION 7 MADADENI TO PICK UP 1 LEARNER, DRIVE STRAIGHT TURN RIGHT TO LOCAL STREET DRIVE STRAIGHT TO HOUSE M764 SECTION 7 MADADENI TO PICK UP 1 LEARNER, DRIVE STRAIGHT TURN RIGHT TO LOCAL STREET DRIVE STRAIGHT TO HOUSE M775 SECTION 7 MADADENI TO PICK UP 1 LEARNER, DRIVE STRAIGHT TURN RIGHT TO LOCAL STREET DRIVE STRAIGHT TO HOUSE M775 SECTION 7 MADADENI TO PICK UP 1 LEARNER, DRIVE STRAIGHT TURN RIGHT TO LOCAL STREET DRIVE STRAIGHT TO HOUSE M775 SECTION 7 MADADENI TO PICK UP 1 LEARNER, DRIVE STRAIGHT TURN RIGHT TO LOCAL STREET DRIVE STRAIGHT TO HOUSE M920 SECTION 7 MADADENI TO PICK UP 1 LEARNER, DRIVE STRAIGHT LURN LEFT ONTO LOCAL STREET DRIVE STRAIGHT TO A WAY STOP AND TURN LEFT, DRIVE STRAIGHT ON THE STOP SIGN TURN RIGHT DRIVE STRAIGHT TURN LEFT ONTO LOCAL STREET DRIVE STRAIGHT TURN LEFT TO JOIN MD 5 ROAD TO B SECTION 2 MADADENI TURN LEFT DRIVE STRAIGHT TURN RIGHT TO DROPPING ZONE AT VUMELANI PRIMARY SCHOOL TO DROP OFF 4 LEARNERS DRIVE STRAIGHT AND TURN RIGHT TO M818 ST DRIVE STRAIGHT AND TURN LEFT TO M85 ST AND DRIVE STRAIGHT AND TURN LEFT TO MAD3 ST DRIVE STRAIGHT AND TURN LEFT TO MADA ST DRIVE STRAIGHT AND TURN RIGHT TO MAD2 ST AND TO QAPHELANI PRIMARY SCHOOL DROPPING ZONE TO DROP OFF ALL 3 THE LEARNERS. IN THE AFTERNOON USE THE SAME ROUTE IN REVERSE TO PICK UP LEARNERS AT SCHOOL AND DROP LEARNERS AT THEIR HOMES.			

		transport Department: Transport Province of KwaZulu-Natal		GAZETTE LGKZNG32-2022-NOV REGION: ALL
1)	Application Nun	nber: APP0146604	2)	Gazette Number: LGKZNG32-2022-NOV
3)	Applicant: MC E ID NO. 78031657 Association: NC	77087	4)	Applicant Address: P.O. BOX 1171 VOLKSKUST 2470
5)	Existing Licence ID NO. NOT APF	e Holder: NOT APPLICABLE LICABLE	6)	Existing Licence Holder Address: NOT APPLICABLE
7)	Type of applicat	ion: NEW OPERATING LICENCE	8)	Operating Licence Number: NOTAVAILABLE
9)	Vehicle Type: M	INIBUS	10)	1 X 15 (SEATED) + 0 (STANDING)
11)	Region: UTHUK	ELA		
12.1	NO.211 CARR S' STARTING AT HI JOIN LOCAL STR STREET TO HOU HOUSE NO.6511 UP 2 LEARNERS STRAIGHT ON L PICK-UP 1 LEAR CHARLESTOWN NO.291 VICTORI TO NO.350 OPPI TSOTETSI STRE DRIVE STRAIGH STRAIGHT AND DRIVE STRAIGH SAPS DRIVE ST	TURN LET ON LOGIN AND AND AND AND AND AND AND AND AND AN	EFT TO JOIN VI LESTOWN PICI ESTRAIGHT (IT TURN RIGHT PICK-UP 1 LE, AND DRIVE S' REET TURN LI E A U-TURN A S, DRIVE STF ARNERS AT TH OAD DRIVE ST ARNERS AT TH OAD DRIVE ST AIGHT WITH I TO ALLEN ST TO ALLEN ST TURN RIGHT	RAIGHT TURN RIGHT PASS CHARLESTOWN SAPS, DRIVE V11 ON ROBOTS AND RIGHT TO JOIN ALBERT WESSELS ROAD REET, DRIVE STRAIGHT WITH ALLEN STREET PASS NEWCASTLE TO JOIN HARRDING STREET DRIVE STRAIGHT TO NUMBER 33 SCHOOL DROPPING ZONE.

		transport Department: Transport Province of KwaZulu-Natal		GAZETTE LGKZNG32-2022-NOV REGION: ALL
1)	Application Nur	nber: APP0146611	2)	Gazette Number: LGKZNG32-2022-NOV
3)	Applicant: DLO ID NO. 2011/082 Association: NC		4)	Applicant Address: PO BOX 12134 DORPSPRUIT 3206
5)	Existing Licence ID NO. NOT APP	e Holder: NOT APPLICABLE PLICABLE	6)	Existing Licence Holder Address: NOT APPLICABLE
7)	Type of applicat	ion: NEW OPERATING LICENCE	8)	Operating Licence Number: LGKZN0405000260
9) 11)	Vehicle Type: M Region: UMGUN		10)	1 X 22 (SEATED) + 0 (STANDING)
12.1		IS124329 - FROM UNIT 411007 KHOKHWANE LOCA L AND FROM SUCH POINT TO POINTS WITHIN THE		P TO PRE ARRANGED PICK UP POINT WTHIN THE PROVINCE OF DUTH AFRICA AND RETURN

		transport Department: Transport Province of KwaZulu-Natal		GAZETTE LGKZNG32-2022-NOV REGION: ALL
1)	Application Nun	nber: APP0146615	2)	Gazette Number: LGKZNG32-2022-NOV
3)	Applicant: XE M ID NO. 70033055	ATHE	4)	Applicant Address: P.O. BOX 1997 NEWCASTLE 2940
5)	Existing Licence ID NO. NOT APF	• Holder: NOT APPLICABLE LICABLE	6)	Existing Licence Holder Address: NOT APPLICABLE
7)	Type of applicat	ion: NEW OPERATING LICENCE	8)	Operating Licence Number: LGKZN0103000389
9)	Vehicle Type: M		10)	1 X 15 (SEATED) + 0 (STANDING)
11) 12.1	Region: AMAJU	3A 0047653 - KWAHOFINA ECANAN SECTION TO MADAI		
	SECTION 1 RAN PROCEED STRA STATION MADAI NEW TOWNSHIE AND TURN RIGH LEFT AT KIRKLA SAME ROUTE TO TEXTILE INDUST RIGHT AT ROBC PROCEED STRA STREET, TURN F	K PROCEED STRAIGHT TURN LEFT AT KWAMAVUSC IGHT TURN RIGHT AT EMBONGOL WENI CHURCH, VI, JENI AT ROBOT TURN RIGHT TO INGAGANE INTERS AT KEYWAY MOTORS (MASTUKUSA) ROBOT PROC I NITO ALLEN STREET TO NEWCASTLE, VIA ARBOR ND STREET, TURN RIGHT AT VOORTHEKKER STREE MADADENI TOWNSHIP TURN RIGHT AT KEYWAY M RIES AND HEAVY ENGINEERING INDUSTRY), PROCE T VIA KARDBRO TESTING STATION, TURN RIGHT EN GHT, TURN RIGHT AT BP GARAGE AND BRADROWS	CORNER HOUS A BP GARAGE VI ECTION,TURN R EED STRAIGHT PARK TOWN HC T PROCEED STF IOTORS ROBOT EED STRAIGHT E TER HARDWICK FURTHERS,INT	IURCH VIA SECTION 1 CLINIC AND TAXI RANK, TURN RIGHT AT E PROCEED STRAIGHT TURN LEFT AT LUTHERAN CHURCH A AMAJUBA DISTRICT OFFICE IKHWEZI SECTION AND VIA SAPS IGHT AT THE ROBOT CROSSING INGAGANE RIVER VIA MATUKUSA VIA RAILWAY STATION KARBOCHEM, TURN LEFT ENTER ROAD N11 USES, PROCEED ON ALLEN STREET ENTER NEWCASTLE, TURN TAIGHT ACROSS TERMINUS STREET TAXI RANK RETURN WITH INTO ALBERT WESSWLS ROAD VIA EMABHODINI(NEWCASLE INGEN GARAGE VIA FOUR WAY STOP PROCEED STRAIGHT, TURN STREET, TURN LEFT AT KINGS HOTEL INTO HARDING STREET O ALLEN STREET PROCEED STRAIGHT, TURN LEFT AT KIRKLANDS ERMINUS STREET ENTER NEWCASTLE APPROVED TAXI RANK
12.2	FROM KWABES' AND 5), VIA WAL MAGISTRATES (RAILWAY STATI STATION/NEWC STREET ENTER (ISCOR PTY LTD TURN RIGHT AT RIGHT PROCEEI TURN RIGHT TO TURN LEFT ENT ENTER NEWCAS	L TO WALL SHOP, VIA SURGERY, VIA EZINCWADINI, DFFICE, VIA POLICE STATION, TURN RIGHT AT INGA DN, VIA KARBOCHEM, TURN LEFT OR ENTER N11 RC ASTLE HIGH SCHOOL, TURN LEFT AT KIRKLAND STF APPROVED NEWCASTLE TAXI RANK. RETURN WITH), TURN OFF. TURN LEFT AT EMATSHENI AMHLOPH T-JUNCTION, TURN LEFT AT ROBOT BEER WHOLES O ON ROAD, VIA SECTION 5, AMAJUBA COLLEGE, M/ INGAGANE INTERSECTION. AT KEWWAY MOTORS (ER ROAD 11 AND TURN RIGHT INTO ALLEN STREET	JI, RIGHT AT RO. VIA MAZIBUYE - GANE INTERSEC DAD, TURN RIGH SAME ROUTE T E PROCEED STF ALE, ENTER RO GGISTRATES OF MATUKUSA) RO TO NEWCASTLE I AT VOORTREF	HT AT VOORTREKKER STREET PROCEED ACROSS TERMINUS O MADADENI TOWNSHIP OR FROM BESTER STOP T-DISJUNCTION IAIGHT VIA OLD KZT DEPOT, VIA WORLD OP PRAISE CHURCH, AD BETWEEN SECTION 2 EAST AND SECTION 5 WEST, TURN FICE AND POLICE STATION PROCEED TO INGAGANE T-JUNCTION, BOT PROCEED STRAIGHT VIA RAILWAY STATION KARBOCHEM, A ARBOR PARK TOWN HOUSES, PROCEED ON ALLEN STREET KKER STREET PROCEED ACROSS TERMINUS STREET ENTER
12.3	FROM N SECTIC CLINIC OR RIGH MUZIKAYISE JUI BREWERY VIA V CENTRE. AT RO INGAGANE ROB ROAD. VIA LIGH LEFT AT KIRKLA	T. TURN RIGHT ENTER M SECTION, TURN RIGHT AT NIOR PRIMARY, TURN RIGHT ENTER L SECTION STR INGINIA SUPERMARKET, VIA MADADENI LIGHT INDU BOT TURN RIGHT ENTER MAIN ROAD P483 FROM NE OT CROSS-OVER INGAGANE RIVER TURN LEFT AT H T AND TEXTILE INDUSTRIES EMABHODINI TO NEWC	SECTION ENTER ROAD INTERSE IAIGHT TURN LE ISTRIES, VIA BIN EWCASTLE TO C KEYWAY MOTOF ASTLE VIA PROT	ROAD FROM P1 STOP, VIA POST BOX, TURN LEFT AT STAFFORD CTION VIA DEDANGIFUNDE HIGH SCHOOL, TURN LEFT FT ON ROAD BETWEEN SECTION 7 AND SECTION 6 TO MADADENI IDA HARDWARE MOYOMUHLE TAXI RANK AND COMMUNITY ISIZWENI, BUFFALO FLATS AND UTRECHT TO NEWCASTLE AT IS ROBOT INTO ASIPHEPHE ROAD ENTER ALBERT WESSELS TECTION SERVICE TURN RIGHT ALLEN STREET PROCEED TURN ROSS TERMINUS STREET, ENTER APPROVED NEWCASTLE TAXI
12.4	FROM R-SECTIC VIA ZENZELE SI AMAJUBA TECH SERVICE, TURN ASIPHEPHE RO, ALTERNATIVE R FROM EGESINI SCHOOL, TURN SUPERMARKET AMAJUBA TECH STRAIGHT, VIA I PROTECTION SI	IOPPING COMPLEX, VIA MADADENI HOSPITAL, TURI NOLOGY CENTRE, TURN LEFT ENTER SECTION 2, V LEFT AT INGAGANE INTERSECTION ROBOT ROAD 4 AD, PROCEED STRAIGHT ENTER ALBERT WESSELS OUTE SECTION 7 R VIA KHULAKAHLE CRÈCHE, VIA MCEBC LEFT AT L POST OFFICE BOX, TURN LEFT AT HOUSI VIA MADADENI HOSPITAL, TURN RIGHT AT ROAD IN NOLOGY, TURN LEFT, ENTER SECTION 2 ROAD, VIA KHWEZI STATION, TURN RIGHT AT ASIPHEPHE ROA FIVICES, TURN RIGHT, ENTER ALLEN STREET, PRO	N RIGHT AT INTE LA AMAJUBA CO 83, VIA MATUKU ROAD, VIA EMAE WOLWAZI PRIM E LS97, TURN RII ITERSECTION, V AMAJUBA COLL D, ENTER ALBEI CEED STRAIGHT	ARY SCHOOL, TURN RIGHT AT MCEBOWOLWAZI PRIMARY GHT AT MAZULU HIGH SCHOOL, TURN LEFT AT ZENZELE IIA CRIPPLE CENTRE, VIA EDUCATION CIRCUIT OFFICE, VIA EGE, VIA MAGISTRATES OFFICE AND SAPS STATION, PROCEED AT WESSELS ROAD, VIA AMABHODINI PROCEED STRAIGHT, VIA T, TURN LEFT AT KIRKLAND STREET, TURN RIGHT AT
	VOORTREKKER MADADENI SEC		NIER NEWCAST	LE APPROVED TAXI RANK AND RETURN WITH SAME ROUTE TO
12.5	LISTER FARM/SI THEKU RIVER/B AT MKHULUKHU TURN LEFT AT L ENTERPRISE, TI MATERIAL SUPP NEWCASTLE TO ALBERT WESSE RIGHT INTO ALL	JTHELEZI SHOP 1087, VIA HLONIPHANI REST ON TH LU STORE, TURN RIGHT AT KUSAKUSA/SOMETHING OKOTHWAYO BRICK BLOCKS, TURN RIGHT AT EKH, JRN RIGHT AT MADADENI BREWERY VIA VIRGINIA S LY STORE, STRAIGHT MOYOMUHLE TAXI RANK VIA OSIZWENI UTRECHT- STRAIGHT ACROSS INGAGAN LS DRIVE OR STRAIGHT, VIA RAILWAY STATION KAF	E PRIMARY, VIA F E RIGHT, ENTER M SECTION, V AMDUZE LIQUOF UPERMARKET, ' COMMUNITY CE IE RIVER ROBOT RBOCHEM OFF-F	FAMILY PACK STORE, TURN RIGHT STRAIGHT, ACROSS THE I P 1 SECTION (MTN ARIAL) BUHLEBOMSHADO SHOP, TURN LEFT I/A EYAKHO COMPLEX GO STRAIGHT VIA EKUPHAKAMENI STORE, S STORE L SECTION, VIA MADDAB BUTCHERY AND CAFÉ VIA MADADENI LIGHT TEXTILE INDUSTRIES, VIA BINDA BUILDING INTRE. AT ROBOT TURN RIGHT ENTER MAIN ROAD FROM T TO THE NEXT ROBOT VIA KEYWAY MOTORS, RETURN RIGHT TO TAMP, TURN LEFT ENTER N11 ABOUT 1 KILOMETER DRIVE TURN ET) TURN LEFT AT KIRKLAND STREET, TURN RIGHT AND DRIVE
12.6	FROM NEWCAS ACROSS TERMI PROCEED STRA TURN LEFT AT C	NUS STREET, INTO VOORTREKKER STREET, TURN L IGHT VIA ARBOR PARK SUBURBS, TURN LEFT ENTE	EFT AT KIRKLAI R N11 ROAD PR URN THE SAME	M NEWCASTLE TAXI RANK IN NEWCASTLE PROCEED STRAIGHT ND STREET, TURN RIGHT AT ALLAN STREET (MAIN STREET) OCEED STRAIGHT, TURN RIGHT INTO P483 PROCEED STRAIGHT ROAD TO CAVERN ROBOT, TURN LEFT AT ROBOT, ENTER P483 N ENTER R34 ROAD PROCEED.

X	1			
		transport	_	GAZETTE
- Gr		Department:		LGKZNG32-2022-NOV
4	Statement and	Transport Province of KwaZulu-Nat	tal	REGION: ALL
12.7	FROM NEWCAS	N11, TURN LEFT TO HELPMEKKAR,	RT IIGHT AT VOORTREKKER, TURN LEFT TO KIRKLAND TURN TO PETERS ROAD, TURN RIGHT TO COLENS EET ENTER APPROVED ESTCOURT TAXI RANK. RET	SE ROAD, TURN LEFT TO R103, ENTER
12.8	FROM NEWCAS	057627 - NEWCASTLE TO LADYSMI TLE APPROVED TAXI RANK PROCEE TER ALLEN STREET, TURN RIGHT T ROUTE TO NEWCASTLE.	TH. ED ACROSS TERMINUS STREET ENTER VOORTREK O N11 JOIN CRAWCHAW STREET, TURN LEFT ENTE	KER STREET TURN LEFT AT KIRKLAND STREET, ER LADYSMITH APPROVED TAXI RANK RETURN
12.9	FROM NEWCAS [®] STREET, TURN F INDUSTRIAL, TU	RIGHT ENTER ALLEN STREET, TURN RN RIGHT TO COLENSO ROAD, TUF	RITZBURG. ED ACROSS TERMINUS STREET, ENTER VOORTREH I LEFT TO N11, TURN LEFT TO HELPMEKKAR ROAD IN RIGHT TON3, TURN LEFT TO CHURCH STREET, 1 RN WITH THE SAME ROUTE TO NEWCASTLE.	, TURN RIGHT TO PETERS ROAD THROUGH
12.10	FROM NEWCAS KIRKLAND STRE PETERS ROAD,	ET, TURN RIGHT ENTER ALLEN STF TURN RIGHT TO COLENSO ROAD, T GHT TO MNGENI ROAD ENTER APPF	ED ACROSS TERMINUS STREET, TURN RIGHT AT V REET PROCEED STRAIGHT, TURN RIGHT TO N11, TI URN LEFT TO R103, TURN LEFT TO N3, TURN LEFT ROVED DURBAN TAXI RANK CORNER OF UMNGENI	URN LEFT TO HELPMEKKAR, TURN RIGHT TO TO ALICE STREET, TURN LEFT TO ALBERT
12.11	FROM MADADEN	0057631 - MADADENI TO ALL SECTION NI SHOPRITE SHOPPING CENTRE TO PRITE SHOPPING CENTRE.	ONS D ALL SECTIONS WITHIN MADADENI TOWNSHIP. PI	CK AND DROP TO AND FROM AND TURN TO
12.12	2202B02100F500057632 - NEWCASTLE TAXI RANK TO NEWCASTLE TOWNLANDS FROM TAXI RANK INTO TERMINUS STREET TURN LEFT AT VOORTREKKER STREET TURN LEFT INTO KIRKLAND STREET, TURN LEFT INTO ALLEN STREET, PROCEED STRAIGHT TURN RIGHT AT DRAKENSBURG DRIVE PROCEED STRAIGHT, VIA MONTE VISTA, TURN LEFT INTO AQUAMARINE DRIVE, TURN RIGHT INTO AMETHYST ROAD PROCEED STRAIGHT TURN RIGHT AT DRAKENSBURG DRIVE, TURN LEFT INTO VICTORIA ROAD PROCEED STRAIGHT VIA AMAJUBA LODGE, CHECKERS SHOPPING CENTRE, TURN RIGHT AT ROBOT INTO ALLEN STREET PICK AND DROP TO AND FROM. RETURN WITH SAME ROUTE TO NEWCASTLE TAXI RANK.			
12.13	2100F521005B10057640 - NEWCASTLE TO EMPANGENI. FROM MADADENI SECTION 6 AND NEWCASTLE TAXI RANK. FROM NEWCASTLE TAXI RANK PROCEED ACROSS TERMINUS STREET INTO VOORTREKKER STREET, TURN LEFT AT KIRKLAND STREET, TURN RIGHT AT ALLEN STREET PROCEED STRAIGHT VIA ARBOR PARK SUBURB, TURN LEFT INTO N11 ROAD PROCEED STRAIGHT TURN RIGHT TO P483 ROAD VIA BLAAUBOSCH OSIZWENI TO UTRECHT, TURN RIGHT AT UTRECHT ROAD INTERSECTION ENTER R34 ROAD PROCEED STRAIGHT TURN LEFT AT BLOODRIVER ENTER R33 ROAD AND R34 PROCEED STRAIGHT VIA STILWATER BP GARAGE ON ROAD TO VRYHEID, TURN RIGHT AT CROSS ROADS BEFORE ENTERING VRYHEID PROCEED ON R34 ROAD VIA VRYHEID PROCEED STRAIGHT VIA MELMOTH, TURN LEFT AT ENKWALINI NDUNDULU AREA PROCEED STRAIGHT ON R34 ENTER EMPANGENI MAIN ROAD TURN RIGHT AT BD GARAGE ON ROAD TO VRYHEID, TURN RIGHT AT ENCOSS ROADS BEFORE ENTERING VRYHEID PROCEED ON R34 ROAD VIA VRYHEID PROCEED STRAIGHT VIA MELMOTH, TURN LEFT AT ENKWALINI NDUNDULU AREA PROCEED STRAIGHT ON R34 ENTER EMPANGENI MAIN ROAD TURN RIGHT AT BD SCRE SHOPPING CENTER ENTER 7A? TAXI RANK EMPANGENI, RETURN SAME ROUTE TO MADADENI SECTION 6 NEWCASTLE.			
12.14	2100F571005R10	0057656 - NEWCASTLE TO FRANKFO	RT	
	AND TURN LEFT	TO ROAD R34 TURN RIGHT TO R10	EKKER STREET AND TURN LEFT TO 34 KIRKLAND S 3 AND TURN LEFT TO R34 ENTER WITH BACK STRE ANK IN FRANKFORT AND RETURN USING THE SAM	EET FRANKFORT WITH RIGHT AND TURN RIGHT
12.15	2100F52202BQ00	0057662 - NEWCASTLE TO NORMAN	DEEN	
			IS STREET TURN LEFT WITH SUTHERLAND STREET K AND DROP RETURNING USING SAME ROUTE.	TURN RIGHT WITH SCOTT STREET TO
12.16	2202BQ2207B50	0057663 - NEWCASTLE TO UTRECH	Г	
			R STREET TURN LEFT TO 34 KIRKLAND STREET AN ROAD AND TURN LEFT TO UTRECHT INTO APPRO	
12.17	FROM MADADEN COLLEGE, MAGI KWASBALI TAVE STRAIGHT TO BI INGAGANE ROA (MATUKUSA) RC NEWCASTLE INT	STRATE OFFICE. OR FROM MADADI IRN (BETWEEN 2 AND 3), TURN LEF P GARAGE, AMAJUBA DISTRICT MU D INTERSECTION. TURN RIGHT AT 1 BOT PROCEED STRAIGHT TO RAIL TO ARBOR PARK TOWN HOUSES, PH ER STREET PROCEED ACROSS TEF	NEWCASTLE TURN LEFT INTO BEER WHOLESALE, TURN RIGHT ENI LIBRARY, TURN RIGHT TO ROAD INTERSECTIO T METHODIST CHURCH, PROCEED TO SECTION 1 C INICIPALITY OFFICE, IKHWEZI SECTION/POLICE ST THE ROBOT CROSSING INGAGAME RIVER TO MATU WAY STATION KARBOCHEM. TURN LEFT ENTER RO ROCEED ON ALLEN STREET ENTER NEWCASTLE. T RMINUS STREET ENTER APPROVED NEWCASTLE T	N BETWEEN SECTION 2 AND 3, TURN LEFT TO CLINIC, KHUZANI SHOPPING CENTRE, PROCEED ATION, TURN RIGHT AT ROBOT, TURN RIGHT TO IKUSA NEW TOWNSHIP AT KEYWAY MOTORS DAD N11 AND RIGHT INTO ALLEN STREET TO URN LEFT AT KIRKLAND STREET, TURN RIGHT
12.18	FROM MADADEN BHEKUKUPHIWA TO KWASBALI T. MUNICIPALITY C ROBOT, ENTER TURN ENTER RI N11, TURN RIGH	A RESTAURANT, LEFT AT EHASHINI AVERN, TURN LEFT AT METHODIST DFFICE, INTO IKHWEZI SECTION, TO ROAD 0483 FROM UTRECHT, OSIZW GHT ALLEN STREET AT KEYWAY MC IT AT ALLEN STREET TO NEWCASTL STREET, PROCEED ACROSS TERM	.) TO NEWCASTLE MATSHENI AMHLOPHE TO ENYOKENI SECTION 3, T STOP TO ST JOHN CHURCH, TURN RIGHT TOWARD CHURCH, TO CLINIC NO.1 AT SECTION 1 TO SECTI MADADENI POLICE STATION, TURN RIGHT AT ROB JENI TO NEWCASTLE, TURN RIGHT AT KEYWAY MO DTORS PROCEED STRAIGHT, INTO RAILWAY STATI LE, PROCEED ON ALLEN STREET, TURN LEFT AT KI INUS STREET ENTER APPROVED NEWCASTLE TAX	DS SHOPRITE CENTRE, RIGHT AT CLINIC NO.7, ON1, TURN LEFT AT BP GARAGE, TO AMAJUBA NOT, RIGHT AT INGAGANE INTERSECTION TORS TO EMABHODI, PROTECTION SERVICE ON, KARBOCHEM OFF-RAMP TURN LEFT ENTER RKLAND STREET, TURN RIGHT AT
	ENTER N11, TUP	T SAME AS ABOVE BUT AT KEYWAY	YMOTORS PROCEED STRAIGHT, TO RAILWAY STAT WCASTLE, PROCEED STRAIGHT INTO ARBOR PARK K. RETURN SAME ROUTE TO MADADENI TOWNSHIF	SUBURBS PROCEED ALONG TERMINUS

×.		
1	transport	GAZETTE
1	Department: Transport	LGKZNG32-2022-NOV
	Province of KwaZulu-Nata	REGION: ALL
12.19	FOR DEAF, TURN LEFT CLINIC NO.5, SECTIONS, VIA N POLICE STATION, TURN RIGHT TO INGAGANE INTERS TOWNSHIP. AT KEWAY MOTORS (MATUKUSA) ROBOT AT ROBOT, PROCEED. TURN LEFT AT CLINIC 3 SECTIC OFFICE, VIA KHUZANI SHOPPING CENTER, LEFT AT B MADADENI POLICE STATION ROBOT, PROCEED STRA PROCEED STRAIGHT, TURN AT KEWAY MOTORS INTO TEXTILE INDUSTRIES OFFLOAD AND LOAD ALL AROUI PROCEED TURN LEFT AT BCTION 3 VIA KWW KHUZANI SHOPPING CENTER, LEFT AT BP GARAGE VI POLICE STATION ROBOT, PROCEED TO NEWCASTLE	MADADENI HOSPITAL, TURN LEFT AT THOKOZA SHOPPING CENTRE, TURN RIGHT AT SCHOOL TOBEKO L. P. SCHOOL, TURN LEFT OR RIGHT AMAJUBA COLLEGE, VIA MAGISTRATE OFFICE, VIA ECTION, TURN RIGHT AT THE ROBOT CROSSING INGAGANE RIVER, VIA MATUKUSA NEW TURN RIGHT AT INTERSECTION BETWEEN 5 AND 2 TOWARDS BEER WHOLESALE, TURN LEFT NJ VIA KWASIBALI TAVERN, TURN LEFT AT METHODISY, IVIA SECTION I, VIA AMAJUBA DISTRICT P GARAGE, VIA MAGISTRATE VIA AMAJUBA DISTRICT, VIA IKHWEZI SECTION, TURN RIGHT AT GHT TURN RIGHT INTO P483 ROAD TO MATUKUSA NEW SETTLEMENT (PICK AND DROP) ASIPHEPHE ROAD PROCEED STRAIGHT ENTER ALBERT WESSELS DRIVE TO NEWCASTLE ND TEXTILE INDUSTRIES OR RETURN WITH SAME ROUTE TO MADADENI APPROVED TAXI RANK. SBALI TAVERN, LEFT AT METHODIST, VIA SECTION 1, VIA AMAJUBA DISTRICT OFFICE, VIA A MAGISTRATES OFFICE VIA AMAJUBA DISTRICT VIA IKHWEZI SECTION, RIGHT AT MADADENI D TEXTILE INDUSTRIES OR RETURN WITH SAME ROUTE TO MADADENI APPROVED TAXI RANK. SBALI TAVERN, LEFT AT METHODIST, VIA SECTION 1, VIA AMAJUBA DISTRICT OFFICE, VIA PA MAGISTRATES OFFICE VIA AMAJUBA DISTRICT VIA IKHWEZI SECTION, RIGHT AT MADADENI D TEXTURN WITH SAME ROUTE TO APPROVED CHECKERS TAXI RANK.
12.20	TURN RIGHT ACROSS ROAD MOYOMUHLE TAXI RANK STRAIGHT, TURN LEFT ZENZELE SHOPPING CENTER A ROAD INTERSECTION SHORT HOMES. VIA CRIPPLE CI VIA AMAJUBA TECHNOLOGY CENTRE, LEFT ENTER RO OFFICE PROCEED STRAIGHT TO INGAGANE RIVER, VI VIA RAILWAY STATION, KARBOCHEM, TURN LEFT ENT TOWN HOUSES, PROCEED ON ALLEN STREET ENTER	TO NEWCASTLE ERN (KWAMSIMANGO), TURN LEFT AT BREWERY, VIA ITHALA INDUSTRIAL SITE AT SECTION 6, TURN RIGHT AT KWADLAMINI CORNER HOUSE BETWEEN HOSPITAL AND SECTION 6, PROCEED AT SECTION 5, PROCEED BETWEEN SECTION5 AND MADADENI HOSPITAL TURN RIGHT AT ENTRE VIA EDUCATION (OFFICE CIRCUIT OFFICE) ROAD BETWEEN SECTION 5 OPENING VELD, DAD FROM OLD KZT DEPOT, BEER WHOLESALER, VIA AMAJUBA COLLEGE, VIA MAGISTRATE A MATUKUSA NEW TOWNSHIP. AT KEWAY MOOTRS (MATUKUSA) ROBOT PROCEED STRAIGHT ER ROAD N11 AND RETURN RIGHT INTO ALLEN STREET TO NEWCASTLE, VIA ARBOR PARK NEWCASTLE, TURN LEFT AT KIRKLAND STREET, TURN RIGHT AT VOORTREKKER STREET, WCASTLE TAXI RANK. RETURN WITH SAME ROUTE TO MADADENI TOWNSHIP.
12.21	2202BR2202BR00057620 - MADADENI (JOBSTOWN / EM	MASONDEZA) TO MADADENI
	PRIMARY SCHOOL, PROCEED ACROSS THEKU RIVIA I VIA ISCOR HOSTEL (INGQAYI HOSTEL) PROCEED STR PROCEED STRAIGHT TURN LEFT SHOPRITE CHECKEF MASONDEZA. ALTERNAIVE ROUTE FROM KWAMDLALL CLINIC, TURN RIGHT AT ROAD INTERSECTION PROCE SECTION 1 TAXI RANK VIA EKHUZANI, VIA EMBONGOL	N ROAD D1335, VIA ZUKA TRUST FARM, TURN LEFT JOBSTOWN SCHOOL AND ISIKHALISEZWE S. MASKRAAL PROCEED STRAIGHT, ENTER SECTION MADADENI, TURN RIGHT AT ISCOR HOSTEL, AIGHT TURN LEFT AT EMATSHENI AMHLOPHE, TURN RIGHT AT CORNER HOUSE KWAMDLALOSE IS ENTER CHECKERS APPROVED TAXI RANK OFF-LOAD AND RETURN WITH SAME ROUTE TO DSE CORNER HOUSE PROCEED STRAIGHT VIA CHECKERS SHOPPING CENTER, VIA SECTION 3 ED STRAIGHT VIA KWASIBALI TURN LEFT AT METHODIST CHURCH PROCEED STRAIGHT VIA WENI, VIA BP GARAGE, VIA IKHWEZI SECTION, VIA MADADENI POLICE STATION AT THE ROBOT E AND WELFARE OFFICE PARKING AND LOAD / OFFLOAD. RETURN THE SAME ROUTE TO
12.22	2202BR2202BR00057621 - MADADENI TO MADADENI (S	IBHASHA KILBARCHAN)
	FROM NEWCASTLE TAXI RANK, TURN LEFT INTO TER AND TURN RIGHT AT ALLEN STREET.	MINUS STREET, TURN RIGHT AT VOORTREKKER STREET, TURN LEFT AT KIRKLAND STREET,
	ALTERNATIVE.	
	HOSPITAL NEWCASTLE PRISON TURN RIGHT INTO AL VILLAGE RETURN SAME ROUTE ACROSS N11, LEFT IN INGAGANE ROAD, TURN LEFT TO KILBARCHEN GOLF	IINUS STREET, TURN LEFT AT SUTHERLAND STREET, TURN LEFT AT HOSPITAL VIA PROVINCIAL LEN STREET, PROCEED TURN RIGHT INTON11 LADYSMITH ROAD, TURN RIGHT TO INDIAN ITO KILBARCHEN VILLAGE, TURN LEFT AT 4TH AVENUE RETURN SAME ROUTE TURN LEFT INTO CLUB RETURN SAME ROUTE TURN LEFT, AT BUTHELEZI STREET VIA OLD POWERSTATION. IN LEFT INTO INGAGANE CLUB INTO 3RD AVENUE AT INGAGANE TOWNSHIP OFFICE RETURN
	ALTERNATIVE.	
	STREET, PROCEED STRAIGHT TURN LEFT AT SUTHEF HOSPITAL STREET PROCEED STRAIGHT TURN RIGHT ROAD TO MADADENI, OSIZWENI AND UTRECHT, TURN PROCEED STRAIGHT ENTER VEZIBUHLE SETTLEMEN APPROVED TAXI RANK. ALTERNATIVE TO ROUTE 11TU	ROSS TERMINUS STREET, TURN LEFT AT VOORTREKKER STREET, TURN RIGHT AT KIRKLAND ILAND STREET VIA PICK N PAY SHOPPING CENTER VIA TECHNIKON SA. TURN LEFT AT ALLEN STREET VIA ARBOR PARK SUBURB, TURN LEFT ENTER N11 TURN RIGHT INTO P483 RIGHT KARBOCHEM VIA KARBOCHEM PROCEED STRAIGHT VIA ROY POINT CEMETTERY, IF (KNOWN AS EMPONGPONGWENI) RETURN WITH THE SAME ROUTE TO NEWCASTLE JRN RIGHT TO BALLANGEIGCH AND RETURN AND TURN LEFT TO VEZIBUHLE.
12.23	MUNICIPALITY OFFICES. TURN RIGHT AT BP GARAGE METHODIST CHURCH. SECTIONS 1 PROCEED STRAIG AT KWAMABOYA. VIA EHASHINI STOP. VIA ST HOHN C CLINIC, AND PROCEED VIA MADADENI LIBRARY, VIA B ZENZELE SHOPPING CENTER, TURN RIGHT AND TURN LEFT AT AMAZULU HIGH SCHOOL, TURN RIGHT ANT CON UTRECHT VIA NINE MILE STOP, VIA BLAAUBOSCH AR STRAIGHT VIA QHUBIMFUNDO S. P. SCHOOL AND VIA RESTAURANT AND HLANGANANI SHOPPING CENTRE, POST OFFICE (OSIZWENI) AND S.A.P.S. STATION, TUR VIA LONG HOMES HOUSING, TURN RIGHT AT MATSHE DEPOT. ON THE THIRD ROAD FROM KHUZANI SHOPPI VILAKAZI CORNER HOUSE, VIA S STAR CENTRE AND P	GISTRATE OFFICE, MADADENI TOWNSHIP, TURN LEFT ENTER ROAD BETWEEN SECTION 2 AND PROCEED STRAIGHT VIA IMBONGOLWENI CHURCH, VIA KHUZANI SHOPPING CENTRE VIA HT AT FOUR WAY STOP ON ROAD BETWEEN RIVERSIDE HOUSES AND SECTION 3 TURN RIGHT HURCH, TURN RIGHT AT CHECKERS SHOPPING CENTER VIA CLINIC SECTION 3, TURN LEFT AT EER WHOLESALE DEPORT, VIA MAZIBUYE TESTING STATION. PROCEED STRAIGHT, AT LEFT VIA MADADENI HOSPITAL ROAD BETWEEN SECTION 6 AND MADADENI HOSPITAL, TURN AD INTERSECTION (ROAD BETWEEN SECTION 6 AND SECTION?), VIA MADODA SHOPPING (IA MOYOMUHLE TAXI RANK, TURN LEFT AT THE ROBOT ENTER ROAD TO OSIZWENI AND AC JURN RIGHT AT EMPANGENI, TURN LEFT AT THE ROBOT ENTER ROAD TO OSIZWENI AND (SOLANI HIGH SCHOOL. TURN RIGHT AT ROAD INTERSECTION VIA OSIZWENI BUSINESS ARE, VIA N LEFT PROCEED STRAIGHT TO TOP TANK, TURN LEFT KWAMBHOKO (SAND SUPPLY DEPORT) KETSHENI SECTION, VIA KWA BOB SHOPPING CENTRE, AND MASKOPHASINI, TURN LEFT AT NG CENTRE, TURN RIGHT AT WAANAKHANYA SHOPPING CENTRET, TURN RIGHT AT KWA ASH STORE. EMPOMPINI RETURN SAME ROUTE TO MADADEN STRAIGHT VIA ASH STORE. EMPOMPINI RETURN SAME ROUTE TO MADADENI FORCED STRAIGHT VIA ASH STORE. EMPOMPINI RETURN SAME ROUTE TO MADADENI STRAIGHT VIA ASH STORE. EMPOMPINI RETURN SAME ROUTE TO MADADENI TOWNSHIP.
12.24	STREET, VIA PICK N PAY SHOPPING CENTRE, PROCE PROCEED VIA CALTEX GARAGE (PETROL), VIA RICHVI CHEMSFORD ROAD, VIA FARMERS ASSOCIATION AUC CHEMPSFORD ROAD, PROCEED STRAIGHT. AT CHEM	TH AT TERMINUS STREET, TURN LEFT AT GURTHERLAND STREET, TURN RIGHT AT SCOTTS ED STRAIGHT VIA CAPPICORNA HOTEL, ENTER BOUNDARY STREET AT LENOXTON TOWNSHIP, EW CIVIC HALL, VIA BABS SCRAP YARD, VIA NCANDU COMBINED SCHOOL, TURN LEFT AT TION SALE, TURN RIGHT TO ROAD D502 TO EKUSENI YOUTH DEVELOPMENT CENTRE, ENTER PSFORD DAM, TURN RIGHT INTO ROAD R621 TO BAHLOKAZI HIGH SCHOOL. RETURN WITH THE ORD WATER WORKS. RETURN WITH THE SAME ROUTE FROM GIJIMA SCHOOL R621, TURN

		transport Department: Transport Province of KwaZulu-Natal	GAZETTE LGKZNG32-2022-NOV REGION: ALL
12.25	2202BR2100F50	0057624 - MADADENI TO NEWCASTLE	
	RIGHT ENGULU LEFT AT LOKOT INTERSECTION, AT EYETHU MO' CENTRE ENTER CRIPPLE CENTE MAGISTRATES (MATUKUSA NEV EMABHODINI PF VIA KADBRO VE PROCEED STRA TURN LEFT AT & RANK. RETURN	SENIOR KUSAKUSA ENTER M-SECTION 7, VI HWAYO BRICK & TILE SUPPLY, TURN RIGHT ENTER ROAD BETWEEN SECTION 7 (LO AND TORS SPARES. PROCEED STRAIGHT ON RO/ ROAD BETWEEN SECTION 5 MADADENI HOO LE, VIA CIRCUIT OFFICE, VIA AMAJUBA TECH OFFICE, VIA MADADENI POLICE STATION PR V SETTLEMENT, TURN RIGHT KEYWAY ROBC IOCEED STRAIGHT VIA ENGINE GARAGE, PR HICLE TESTING ENTER HARDWICK STREET, IGHT, TURN LEFT KINGS HOTEL ENTER HAR SAME ROUTE TO P1 SECTION?.	JLUKHULU SUPERMARKET, TURN LEFT AT THE CORNER PROCEED STRAIGHT, TURN A EYAKHO SHOPPING COMPLEX PROCEED STRAIGHT VIA EKHAMDUZE STORE, TURN AT EKHAMDUZELIQUOR STORE ENTER L SECTION PROCEED, STRAIGHT TURN RIGHT, AT SECTION 6, TURN LEFT PROCEED STRAIGHT, VIA AMAZULU HIGH SCHOOL, TURN LEFT D BETWEEN MADADENI HOSPITAL AND SECTION 6, TURN LEFT AT ZENZELE SHOPPING SPITAL, PROCEED STRAIGHT TURN RIGHT ENTER ROAD SECTION 5 AND OPEN VELD, VIA NOLOGY CENTRE PROCEED STRAIGHT TURN LEFT, VIA AMAJUBA COLLEGE, VIA OCEED STRAIGHT ACROSS ROBOT, TURN RIGHT ENTER ALBERT WESSELS DRIVE, VIA OCEED STRAIGHT ACROSS AWAY STOP TURN RIGHT AT ROBOT INTO FARADAY STREET, TURN OR PROCEED STRAIGHT, VIA VLAM CRESCENT TURN RIGHT AT HARDWICK STREET DING STREET PROCEED STRAIGHT, TURN LEFT. ALLEN STREET PROCEED STRAIGHT, EKKER STREET PROCEED STRAIGHT TERMINUS ENTER APPROVED NEWCASTLE TAXI
12.26	FROM APPROVE KIRKLAND STRE INTO P483 ROAL BLOOD RIVER P	ET, TURN RIGHT AT ALLEN STREET PROCEE VIA OSIZWENI TO UTRECHT, TURN RIGHT A ROCEED STRAIGHT ACROSS R33 ROAD ENT	AIGHT ACROSS TERMINUS STREET INTO VOORTREKKER STREET, TURN LEFT AT ED STRAIGHT, VIA ARBOR PARK SUBURB. TURN LEFT ENTER N11 ROAD, TURN RIGHT IT UTRECHT ROAD INTERSECTION ENTER ROAD R34 ROAD. PROCEED STRAIGHT AT ER P54 ROAD TO NQUTHU, TURN LEFT AT KWAGRACE SHOPPING CENTRE PROCEED WONDLO TAXI RANK. RETURN SAME ROUTE TO NEWCASTLE.
12.27	FROM APPROVE KIRKLAND STRE RIGHT INTO P48	ET, TURN RIGHT AT ALLEN STREET PROCE 3 ROAD VIA OSIZWENI ROAD TO UTRECHT, R CROSSROAD PROCEED ACROSS R33 ROA	AIGHT ACROSS TERMINUS STREET INTO VOORTREKKER STREET, TURN LEFT AT ED STRAIGHT, VIA ARBOR PARK SUBURB, TURN LEFT ENTER N11 ROAD THEN TURN TURN RIGHT AT UTRECHT ROAD INTERSECTION ENTER R34 ROAD. PROCEED STRAIGHT D ENTER P54 ROAD TO NQUTHU APPROVED TAXI RANK DESTINATION, RETURN SAME
12.28	FROM NEWCAS KIRKLAND STRE STRAIGHT, TUR STRAIGHT, TUR PROCEED STRA	ET, TURN RIGHT AT ALLEN STREET PROCE N RIGHT INTO P483 VIA OSIZWENI TO UTREC N LEFT AT BLOOD RIVER ENTER R33 ROAD A	G S TERMINUS STREET INTO VOORTREKKER STREET PROCEED STRAIGHT, TURN LEFT AT D STRAIGHT VIA ARBOR PARK SUBURB, TURN LEFT ENTER N11 ROAD PROCEED HT, TURN RIGHT AT UTRECHT ROAD INTERSECTION ENTER R34 ROAD PROCEED ND R34 PROCEED STRAIGHT TO VRYHEID, TURN LEFT AT STILWATER BP GARAGE RG TURN RIGHT AT KRUGER STREET PROCEED STRAIGHT ENTER PAULPIETERSBURG
12.29	FROM NEWCAS (MAIN STREET) OSIZWENI, UTRI INTERSECTION PROCEED ON R	PROCEED STRAIGHT TO ARBOR PARK SUBL ECHT TURN RIGHT AT UTRECHT ROAD INTEF ENTER R33 AND R34 PROCEED STRAIGHT T 34 TO BHEKZULU TOWNSHIP ENTER R69 RO	S TERMINUS STREET TURN LEFT AT KIRKLAND STREET TURN RIGHT AT ALLEN STREET I'RB TURN LEFT ENTER N11 ROAD, PROCEED STRAIGHT TURN RIGHT INTO R483 TO ISECTION ENTER R34 ROAD PROCEED STRAIGHT TURN LEFT AT BLOODRIVER ROAD O STILWATER BP GARAGE TURN RIGHT AT CROSS ROAD BEFORE REACHING VRYHEID AD TO LOUWSBURG TURN LEFT AT ROAD INTERSECTION ENTER R66 ROAD TO MAGUDU, DNGOLA TAXI RANK RETURN SAME ROUTE TO NEWCASTLE.
12.30	FROM NEWCAS ALLEN STREET R621 ROAD TO S	PROCEED STRAIGHT TO ARBOR PARK SUBI	URN LEFT AT VOORTREKKER STREET TURN LEFT KIRKLAND STREET, TURN RIGHT INTO JRB, TURN RIGHT INTO N11 ROAD PROCEED STRAIGHT TO BALLENGICH TURN LEFT INTO IT TURN RIGHT ENTER DANNHAUSER TOWN TURN LEFT TO DANNHAUSER APPROVED
12.31	2202BR2100F50	0057611 - MADADENI TO NEWCASTLE	
	RIVERSIDE HOU SECTION 1 RAN PROCEED STRA STATION MADAI STATION MATUH LEFT ENTER RC ENTER NEWCAS	SING AT FOUR WAY STOP PROCEED STRAIG K PROCEED STRAIGHT, TURN LEFT AT KWAN IGHT, TURN RIGHT EMBONGOLWENI CHURG DENI AT ROBOT, TURN RIGHT TO INGAGANE (USA NEW TOWNSHIP AT KEYWAY MOTORS AD N11 AND TURN RIGHT INTO ALLEN STRE	DUSING AND THE RIVERSIDE PROCEED STRAIGHT ON ROAD BETWEEN SECTION 3 AND SHT VIA METHODIST CHURCH VIA SECTION 1 CLINIC AND TAXI RANK, TURN RIGHT AT AVUSO CONRER HOUSE PROCEED STRAIGHT, TURN LEFT AT LUTHERAN CHURCH H, VIA BP GARAGE, VIA AMAJUBA DISTRICT OFFICE IKHWEZI SECTION AND VIA SAPS INTERSECTION, TURN RIGHT AT THE ROBOT CROSSING INGAGANE RIVER VIA RAILWAY (MATUKUSA) ROBOT PROCEED STRAIGHT VIA RAILWAY STATION KARBOCHEM, TURN ET TO NEWCASTLE, VIA ARBOR PARK TOWN HOUSES, PROCEED ON ALLEN STREET IN RIGHT AT VOORTREKKER STREET PROCEED STRAIGHT ACROSS TERMINUS STREET TOWNSHIP.
	OR		
	ENGINEERING II KARDBRO TEST TURN RIGHT AT RIGHT INTO VOO	NDUSTRY. PROCEED STRAIGHT VIA ENGINE ING STATION, TURN RIGHT ENTER HARDWIC BP GARAGE AND BRAD LOWS FURNISHERS	SSELS ROAD VIA EMABHODINI NEWCASTLE TEXTILE INDUSTRIES AND HEAVY GARAGE. VIA FOUR WAY STOP PROCEED STRAIGHT, TURN RIGHT AT ROBOT VIA IX STREET. TORN LEFT AT KINGS HOTEL INTO HARDING STREET PROCEED STRAIGHT, INTO ALLEN STREET PROCEED STRAIGHT, TURN LEFT AT KIRKLAND STREET, TURN CROSS TERMINUS STREET ENTER NEWCASTLE APPROVED TAXI RANK. RETURN WITH

		transport		GAZETTE	
0		Department:		LGKZNG32-2022-NOV	
		Transport			
	SUM	Province of KwaZulu-Natal		REGION: ALL	
1)	Application Nu	mber: APP0146630	2)	Gazette Number: LGKZNG32-2022-NOV	
3)	Applicant: BHP ID NO. 5806225 Association: UN		4)	Applicant Address: 3172 SINKWAZI ROAD IMBALI TOWNSHIP PIETERMARITZBURG 3200	
5)	Existing Licenc ID NO. NOT API	e Holder: NOT APPLICABLE PLICABLE	6)	Existing Licence Holder Address: NOT APPLICABLE	
7)	Type of applica	tion: NEW OPERATING LICENCE	8)	Operating Licence Number: NOTAVAILABLE	
9)	Vehicle Type: N	IINIBUS	10)	1 X 14 (SEATED) + 0 (STANDING)	
11)	Region: UMGUI	NGUNDLOVU			
12.1	2202C721006S0	0047473 - CHARTER SERVICE			
			N ONLY. NO PICK	ING UP OR SETTING DOWN OF PASSENGERS EN ROUTE.	
12.2	2202C72100GG	10047470 - CONDITIONS/RESTRICTIONS			
	1.PASSENGERS	S MAY BE PICKED UP AND/OR SET DOWN ONLY AT D	ESIGNATED TAX	(I RANK OR TAXI STOP, WHICH SHALL EXCLUDE BUS STOPS.	
		NKING ON PRIVATE PROPERTY IS NOT PERMITTED BEFORE ISSUE OPERATING LICENSE.	WITHOUT PERM	ISSION OF THE LANDLORD, A COPY OF WHICH MUST BE SUPPLIED	
	3.WITHOUT HAVING ENTERED INTO AN AGREEMENT WITH OTHER OPERATORS ON A COMMON ROUTE, AS CONTEMPLATED BY SECTION 88 (2) (B) OF ACT 22 OF 2000, THE PICKING UP OR SETTING DOWN OF PASSENGERS ON SUCH ROUTE IS NOT PERMITTED. A COPY OF SUCH AGREEMENT MUST BE SUPPLIED TO THE BOARD.				
		HETHER ON -STREET OR OFF-STREET, ONLY THE TA SESS VEHICLES MUST HOLD ELSEWHERE AT DESIGN		BE ACCOMMODATED IN THE DEMARCATED AREA MAY OCCUPY AREAS.	
	5.RANK PERMIT TOWNS AND CI		D IN RESPECT O	F ALL RANKS IN MUNICIPAL ARREARS, IN PARTICULAR MAJOR	
	GOOD FAITH AN CONFLICT DUE	ND THAT SUCH ROUTE WILL BE INVALID SHOULD IT	TRANSPIRE THA RECT OR FALSE I	CONDITION THAT IT HAS BEEN APPROVED AND ALLOCATED IN T THE ROUTE OR PORTION THEREOF WILL, OR HAS CAUSED NFORMATION SUPPLIED TO THE BOARD OR AS A RESULT OF AN E BOARD FOR CORRECTION.	
		MUST BE COVERED BY MOTOR VEHICLE INSURANCE	CE AS WELL AS F	PERSONAL LIABILITY INSURANCE.	
12.3	2202KR2100H31	0047455 - CLAN SYNDICATE - PIETERMARITZBURG			
				XI TERMINAL (KPX0030)ROUTE: UNNAMED ROAD, P56, P9, RKET, LANGALIBALELE, (LONGMARKET), MSUKWANA (EAST),	
		OM (ORIGIN): QUEEN STREET TAXI TERMINAL (KP00 /IBATHA (GREYTOWN), D73MR6, P9, D239, UNNAMED		.TION): CLAN SYNDICATE - P526 (KPX0049)ROUTE: CHUTNEY, . UNNAMED ROAD.	
12.4	-	0047461 - CRAMMOND / CLARIDGE			
	(GREYTOWN) C		KET) MSUKWAN	RMINAL (KPX0030)ROUTE P9, OTTOS BLUFF, BHAMBATHA, A (EAST), CACUTTA OUTBOUND FROM QUEEN STREET TAXI)H, BHAMBATHA (GREYTOWN), P9	
12.5	2202KR2202L30	0047462 - 3.CRAMMOND / CLARIDGE INBOUND			
	(KPX0030)ROUT (EAST),CALCUT	:MPOLWENI - MATSHALINI (KP0091)TO (DESTINATIO) TE:A2477,2476,2475,D708,D73,MR6,BHAMBATHA (GRE TA.OUTBOUND:FROM (ORIGIN): QUEEN STREET TA) TE:CHUTNEY,CHURCH,BHAMBATHA (GREYTOWN),MI	EŸTOWN),CHURO XI TERMINAL (KP	CH,OLD MARKET,(LANGALIBALELE),(LONGMARKET,MSUKWANA X0091)TO(DESTINATION) MPOLWENI - MATHALININ	

	De Tra	partment: nsport ovince of KwaZulu-Natal		GAZETTE LGKZNG32-2022-NOV REGION: ALL
1)	Application Number:	APP0146635	2)	Gazette Number: LGKZNG32-2022-NOV
3)	Applicant: □ IKHWEZ ID NO. 1957/001045/0 Association: NOT AV		4)	Applicant Address: 231 ROYSTON ROAD. WILLOWTON PIETERMARITZBURG 3201
5)	Existing Licence Hol ID NO. NOT APPLICA	der: NOT APPLICABLE BLE	6)	Existing Licence Holder Address: NOT APPLICABLE
7)	Type of application:	NEW OPERATING LICENCE	8)	Operating Licence Number: NOTAVAILABLE
))	Vehicle Type: BUS		10)	1 X 65 (SEATED) + 15 (STANDING)
1)	Region: UMGUNGUN	DLOVU		

		transport Department: Transport Province of KwaZulu-Natal		GAZETTE LGKZNG32-2022-NOV REGION: ALL
	Application Num		<u></u>	Gazette Number: LGKZNG32-2022-NOV
1) 3)	Applicant: NN M ID NO. 81081006		2) 4)	Applicant Address: NO 12 CLODAGH RD FAIRMEADE PIETERMARITZBURG 3201
5)	Existing Licence ID NO. 63052353	e Holder: DN MNCWABE 317085	6)	Existing Licence Holder Address: B 1683 KUNENEROAD MPUMALANGA TOWNSHIP HAMMERSDALE KWA-ZULU NATAL 3699
7)	Type of applicat	ion: DECEASED TRANSFER AND NEW OPERATING	8)	Operating Licence Number: LKNKZN018106
9) 11)	Vehicle Type: M Region: UMGUN		10)	1 X 13 (SEATED) + 0 (STANDING)
12.1		0049291 - GRANGE / WESTGATE TO CITY TERMINAL - PMB		
	JEFFRIES ROAD	, LEFT INTO WHITE ROAD, RIGHT INTO TRELAWNEY ROAD,	LEFT IN	IGHT INTO JORDAN ROAD, RIGHT INTO CORBETT, LEFT INTO ITO RICHMOND ROAD, INTO ALEXANDRA ROAD, LEFT INTO TO RETIEF STREET, LEFT INTO CHURCH STREET, LEFT INTO OLD
		MINUS INTO CEMMERICIAL ROAD, RIGHT INTO LOOP STREE HMOND ROAD, RIGHT INTO TRELAWNEY ROAD, RIGHT INTO		INTO WEST STREET, INTO COLLEGE, RIGHT INTO ALEXANDRA ROAD TO GRANGE TERMINUS.
12.2	22069M22068T00	0049293 - GRANGE TERMINUS TO CITY TERMINUS (PMB) VIA	A CAMPS	S DRIFT
	INTO PENTRITC	H ROAD, LEFT INTO CAMPS DRIFT ROAD, LEFT INTO BARNS	SLEY RE	LEFT INTO HARTFORD ROAD, RIGHT INTO SLANGSPRUIT ROAD, TURN TO CAMPS DRIFT, RIGHT INTO EDENDALE ROAD, RIGHT INTO ET, LEFT INTO BOSHOFF STREET, RIGHT INTO CHURCH STREET,
	BARNSLEY ROA ROAD TO TERM TO WHITE ROAL BARNSLEY RET	D, RETURN TO CAMPS DRIFT ROAD, RIGHT INTO PENTRITC INUS AT WHITE / TURNBULL ROAD. D, LEFT INTO HARTFORD ROAD, RIGHT INTO SLANGSPRUIT	road, i Road, i It into i	INTO EDENDALE, LEFT INTO CAMPS DRIFT ROAD, RIGHT INTO INTO SLANGSPRUIT, LEFT INTO HARTFORD, RIGHT INTO WHITE NTO PENTRITCH ROAD, LEFT INTO CAMPS DRIFT ROAD, LEFT INTO LONGMARKET STREET, LEFT TO RITIEF STREET, LEFT INTO ET, LEFT INTO OLD MARKET ROAD TO CITY TERMINUS.
	BARNSLEY ROA			INTO EDENDALE, LEFT INTO CAMPS DRIFT ROAD, RIGHT INTO INTO SLANGSPRUIT, LEFT INTO HARTFORD, RIGHT INTO WHITE
12.3	22068O22068T00	0049294 - NAPIERVILLE TO CITY TERMINUS PMB (VIA EDEND	DALE RC	AD)
	ARUM ROAD, RI	GHT INTO ROY CAMPBELL DR, RIGHT INTO EUGENE MARAIS NDALE ROAD, RIGHT INTO LONGMARKET STREET, LEFT INT	S ROAD	OY CAMPBELL DR, LEFT INTO LANGENHOVEN ROAD, RIGHT INTO , RIGHT INTO SHERWOOD ROAD, RIGHT INTO DEVONSHIRE ROAD, :F STREET, LEFT INTO CHURCH STREET, LEFT INTO OLD MARKET
		MINUS INTO COMMERCIAL ROAD, RIGHT INTO LOOP STREE MINUS AT NEW PRISON PMB.	ET, LEFT	INTO EDENDALE ROAD, RIGHT INTO DEVONSHIRE, INTO EUGENE
12.4		0049772 - CHARTER SERVICE	_	
12.5		AND WESTGATE TO POINT WITHIN PROVINCE OF KZN ONL 0052173 - NAPIERVILLE TO CITY TERMINUS (VIA MAYOR'S W		ICKING UP OR SETTINH DOWN OF PASSENGERS EN ROUTE.
	INBOUND ROUT ROAD, RIGHT IN LEFT INTO GARI	E: FROM TERMINUS AT NEW PRISON PMB INTO EUGENE M TO ARUM ROAD LEFT INTO ROY CAMPBELL DR, LEFT INTO DENS ROAD, RIGHT INTO BEVERLEY ROAD, RIGHT INTO LAF RIGHT INTO RETIEF STREET, RIGHT INTO PIETERMARITZ SI	ARAIS R NEVILLI FFAN RO	OAD, LEFT INTO ROY CAMPBELL DR, LEFT INTO LANGENHOVEN E ROAD, RIGHT INTO NIENABER ROAD, LEFT INTO NEVILLE ROAD, JAD, LEFT INTO NEVILLE ROAD, RIGHT INTO MAYOR'S WALK, INTO LEFT INTO BOSHOFF, RIGHT INTO CHURCH STREET, LEFT INTO
	OUTBOUND ROU	JTE:		
		MINUS INTO COMMERCIAL ROAD, RIGHT INTO LOOP STREE S ROAD TO TERMINUS AT NEW PRISON PMB.	ET LEFT	INTO EDENDALE ROAD, RIGHT INTO DEVONSHIRE ROAD, INTO
12.6	22069M22069M0	0052174 - 5. SLANGSPRUIT TO CITY TERMINUS (PMB).		
	ROAD, INTO WH	ITE ROAD, TO GRANGE SCHOOL, RETURN TO TURNBULL R	OAD, RI	NGSPRUIT ROAD, INTO BAKEWELL ROAD, LEFT INTO TURNBULL GHT INTO BAKEWELL ROAD, RIGHT INTO SLANGSPRUIT ROAD, GHT INTO LONGMARKET STREET, LEFT INTO RETIEF STREET, LEFT
	DRIFT ROAD, RI	JTE: FROM CITY TERMINUS INTO COMMERCIAL ROAD, RIGH GHT INTO PENTRICH ROAD, INTO SLANGSPRUIT ROAD, LEF DL RETURN TO TURNBULL ROAD, INTO BAKEWELL INTO SL	T INTO	

		transport Department: Transport Province of KwaZulu-Natal		GAZETTE LGKZNG32-2022-NOV REGION: ALL
12.7	22069M22069M0	00052175 - 6. RICHMOND CREST TO CITY	ERMINUS (PMB).	
			E / RICHMOND ROAD, INTO ALEXANDRA ROAL TIEF STREET, LEFT INTO CHURCH STREET, L	
		EXANDRA ROAD, INTO RICHMOND ROAD	RCIAL ROAD, RIGHT INTO LOOP STREET LEF TO CORNER MURRAY ROAD AND RETURN TO	T INTO WEST STREET, INTO COLLEGE ROAD, SOUTHGATE SHOPPING CENTRE / RICHMOND
12.8	22068T22068T00	0136928 - 7. FRANCE/NANAZANE/MPUMEL	ELO.	
	ROUTE: WHITE, UNNAMED (MPU	TURNBULL, BAKEWELL, SIKHUMBUSO N JMELELO AREA), ROUTE 9CREGGIE HADE	ULL (KPR0160) TO CITY TERMINAL-TAXI SERV GWENYA (SLANGSPRUIT),UNNAMED ROAD (N/ BE(RICHMOND)FOXHILL, RETURN REGGIE HAI ARITZ, BOSHOFF, CHURCH, OLD MARKET.	ANAZANE AREA),CORBETT, JORDAAN,
	ROOUTE: CHIE RETURN REGGI	EF ALBERT LUTHULI(COMMERCIAL), JABU	(PC0003) TO GRANGE TERMINUS-OFF WHITE NDLOVU(LOOP),WEST, COLLEGE, ALEXANDR IED ROADS(FRANCE AREA)ROUTESC ROUTE UIT, BAKEWELL, TURNBULL WHITE.	A, REGGIE HADEBE(RICHMOND), FOXHILL,
	ALTERNATE RO	UTINGS.		
	JORDAAN, UNN HADEBE(RICHM	AMED ROADS(MPUMELELO AREA, ROUTE	9C,ROUTE 7 RETURN ROUTE 9C,UNNAMED F	INNAMED ROAD (NANAZANE AREA), CORBETT, ROADS(FRANCE AREA), ROUTE 9C REGGIE BAN), LANGALIBALELE(LONGMARKET) RETIEF,
	(RICHMOND), RC		DURBAN)ALEXANDRA, REGGIE HADEBE(RICHI A) ROUTE 9C,ROUTE 7,RETURNROUTE 9C, UN LL, TURNBULL, WHITE.	
	RESTRICTIONS NONE. SPECIAL CONDI NONE DISPUTES AGAI NONE.		ATION	

		transport Department: Transport Province of KwaZulu-Natal		GAZETTE LGKZNG32-2022-NOV REGION: ALL
1)	Application Num	iber: APP0146639	2)	Gazette Number: LGKZNG32-2022-NOV
3)	Applicant: TP M ID NO. 56071257 Association: NT		4)	Applicant Address: B 2272 MBALI ROAD RICHMOND FARM
5)	Existing Licence ID NO. NOT APP	e Holder: NOT APPLICABLE LICABLE	6)	4359 Existing Licence Holder Address: NOT APPLICABLE
7)	Type of applicat	ion: NEW OPERATING LICENCE	8)	Operating Licence Number: NOTAVAILABLE
9)	Vehicle Type: M	INIBUS	10)	1 X 15 (SEATED) + 0 (STANDING)
11)	Region: GREATE	ER NORTH		
12.2	2.1. FROM RANK SEACOW LAKE F 2.2. INTO ALBER INANDA ROAD (INTO INGCEBO I TO ANY OF THE 2.3. FROM RANK NB: ALL RESTRIC 2206MY21004R00 1.1. FROM NTINI ROAD, LEFT INT ROAD, LEFT INT ROAD, LEFT INT ROAD, LEFT INT ROAD, LEFT INT I.2. FROM NTINI STREET, RIGHT I.3. FROM NTINI STREET, RIGHT INTO ZAZ ROAD, RIGHT IN ALTERNATIVE R 1.4. FROM ANY C (M21), INTO UMG FIELD STREET. OR	ROAD, INTO INANDA ROAD (M21). T STREET, INTO UMGENI ROAD, INTO NEW UMGENI ROAD (M21) ALONG M21 INTO INANDA HIGHWAY, LEFT INTO NEWLA M21) ALONG M21 INTO INANDA HIGHWAY, LEFT INTO NEWLA DRIVE AND PROCEED TO KWANTINI AND RETURN ALONG IN ROUTES ON THE ABOVE ANNEXURE IN REVERSE. 251 IN WARWICK AVENUE, RIGHT INTO ALICE STREET, LEF CTION IMPOSED DURING PROVISIONAL REGISTRATION STIL 0050292 - NTUZUMA A&B TO DURBAN TAXI STOP ON INGCEBO DRIVE, ALONG INGCEBO DRIVE TO D EGUGWINI STREET, RIGHT INTO MPALA ROAD, LEFT INTO TO MALANDELA ROAD, INTO INANDA ROAD (M21). TAXI STOP ON INGCEBO DRIVE, ALONG INGCEBO DRIVE TO D EGUGWINI STREET, RIGHT INTO MPALA ROAD, LEFT INTO TO MALANDELA ROAD, INTO INANDA ROAD (M21). TAXI STOP ON INGCEBO DRIVE, RIGHT INTO INANDA ROAD GELE ROAD, RIGHT INTO BHEJANE ROAD, RIGHT MPISI RO , RIGHT INTO BRIARDALE DRIVE, RIGHT INTO INANDA ROAD TAXI STOP ON INGCEBO DRIVE TO NTUZUMA BUS DEPOT A INTO MPALA ROAD, RIGHT INTO MPANE ROAD, LEFT INTO TO PHINDAGEWE ROAD, LEFT INTO MPANGELE ROAD, RIGH INTO PHEPHENS ROAD, LEFT INTO SIGODI ROAD, RIGH OUTE. DF THE ABOVE ROUTES WITHIN NTUZUMA A & B, INTO INAN EN ROAD (R102), INTO SOLDIERS WAY, RIGHT INTO QUEEN	M19), TU NDS WI ANE RO. IGCEBO T INTO / LL APPL D INTUZIO D INTUZIO D MQHAA D NTUZIO O MQHAA D NTUZIO D NTUZIO D MQHAA D NTUZIO D N	JMA BUS DEPORT AND RETURN, TURNING LEFT INTO MQHAWE WE ROAD, RIGHT INTO MNCAKA ROAD, LEFT INTO MPANGELE IMA BUS DEPOT AND RETURN, TURNING LEFT INTO MPANGELE XWE ROAD, LEFT INTO INGCEBO DRIVE LEFT INTO NKASA ROAD, T INTO NTUZUMA MAIN, LEFT INTO CASTLEHILL DRIVE, LEFT INTO URN, TURNING LEFT INTO MQHAWE ROAD, LEFT INTO EGUGWINI BO DRIVE, LEFT INTO MAHAWE ROAD, RIGHT INTO KHWEZI ROAD, O ZAZI ROAD, LEFT INTO KHASA ROAD, RIGHT INTO NKASA MALANDELA ROAD, INTO INANDA ROAD (M21). D (M21) ALONG M21 INTO INANDA HIGHWAY, INTO INANDA ROAD ET, RIGHT INTO FIELD STREET AND PROCEED TO RANK 251 ON
	1.5. RIGHT INTO DUTCH ROAD TA		OCEED	TO RANK 251 IN WARWICK AVENUE {WARWICK AVENUE/OLD

		transport Department: Transport Province of KwaZulu-Natal	GAZETTE LGKZNG32-2022-NOV REGION: ALL
12.3	2206MY2206MY	00050294 - CONDITIONS / RESTRICTIONS:	
		MAY BE PICKED UP AND/OR SET DOWN ONLY AT DESIGNATED TAXI STOP, WHICH SHALL EXCLUDE BUS STOPS.	
		AND CONDITIONS IMPOSED BY THE TAXI APPEAL ON 04/02/2000 TO REMAIN IN FORCE.	
		IS RESTRICTED FROM PICKING UP OR SETTING DOWN THE SCHOOL, EITHER WAY.	
	PICKING UP P/	VARD LEG TO DURBAN THE HOLDER IS RESTRICTED FROM ASSENGERS FROM LEAVING MALANDELA ROAD - OR N ROAD UNTIL REACHING THE DURBAN TAXI RANK.	
	SETTING DOW	RN JOURNEY TO NTUZUMA THE HOLDER IS RESTRICTED FROM N PASSENGERS UNTIL REACHING MALANDELA ROAD OR N ROAD, REPECTIVELY.	
		NKING ON PRIVATE PROPERTY IS NOT PERMITTED WITHOUT MISSION OF THE LANDLORD, A COPY OF WHICH MUST BE THE BOARD.	
	ON A COMMON 22 OF 2000, TH	/ING ENTERED INTO AN AGREEMENT WITH OTHER OPERATORS N ROUTE, AS CONTEMPLATED BY SECTION 88(2)(8) OF ACT IE PICKING UP OR SETTING DOWN OF PASSENGERS ON IS NOT PERMITTED. A COPY OF SUCH AGREEMENT MUST BE THE BOARD.	
	THAT CAN BE	HETHER ON – STREET OR OFF – STREET, ONLY THE TAXIS ACCOMODATED IN THE DEMARCATED AREA MAY OCCUPY THE S VEHICLES MUST HOLD ELSEWHERE AT DESIGNATED AS.	
	RESPECT OF A	S OR LETTERS OF AUTHORITY MUST BE PRODUCED IN ALL RANKS IN MUNICIPAL AREAS, IN PARTICULAR MAJOR ITIES AND IN PARTICULAR INTER-PROVINCIAL S.	
	TO THE COND GOOD FAITH / TRANSPIRE T CAUSED CON INCORRECT O RESULT OF A	TION OF ANY ROUTE OR PORTION OF A ROUTE IS SUBJECT ITION THAT IT HAS BEEN APPROVED AND ALLOCATED IN AND THAT SUCH ROUTE WILL BE INVALID SHOULD IT HAT THE ROUTE OR PORTION THEREOF WILL, OR HAS FLICT DUE TO IT HAVING BEEN APPROVED BASED ON OR FALSE INFORMATION SUPPLIED TO THE BOARD OR AS A N ERROR. IN SUCH INSTANCE THE OPERATING LICENCE URNED TO THE BOARD FOR CORRECTION.	
		E MUST BE COVERED BY MOTOR VEHICLE INSURANCE AS SONAL LIABILITY INSURANCE.	
12.4	FROM NTUZUM	00201401 - NTUZUMA TO BRIDGE CITY A TAXI RANK THEN ITHENDELE DRIVE TAXI RANK NEAR ENGINE GARAC D DROP AND RETURN NTUZUMA ACCESS TO BRIDGE CITY BOULEYARD	E ALONG NTUZUMA INNER CIRCLE AND NTUZUMA ACCESS TURN RIGHT TO IQOLA ROAD STRAIGHT UP TO BRIDGE CITY
	RIGHT IMVUMI (IMBABALA LANE	OUTE TURN RIGHT ISIMBA AVENUE, TURN LEFT UFUDU,TURN RIGHT T CRESCENT TURN RIGHT AT THE ROBOT TO BHEJANE STREET , TURN R E TURN RIGHT UNOGWAJA STREET DOWN TO BRIDGE CITY PARKING TI IRN ALONG THE SAME ROUTE.	IGHT INGWE LANE, TURN RIGHT INGWE LANE, TURN RIGHT

K	1						
		transport	GAZETTE				
Q		Department:	LGKZNG32-2022-NOV				
		Transport					
	ALIGHTARIAN SALAR	Province of KwaZulu-Natal	REGION: ALL				
12.5	2206MY220B8S	00217196 - NTUZUMA A & B TO BRIDGE CITY: FORW	ARD ROUTE				
	106585 (LOADIN MQHAWE ROAD OFFLOADING),	IG AND OFFLOADING), LEFT INTO LNGCEBO DRIVE D (LOADING AND OFFLOADING), RIGHT TO MPUNGL TURN LEFT TO MPANGELA ROAD (LOADING AND O	TO ROAD 106487 (LOADING AND OFFLOADING OF PASSENGERS) LEFT INTO ROAD (LOADING AND OFFLOADING), ALONG INTO LNEBO DRIVE TURN RIGHT INTO ISHE ROAD (LOADING AND OFFLOADING). LEFT TO LNKASA ROAD (LOADING AND FFLOADING), LEFL TO MALANDELA ROAD, LEFT TO M25, LEFT INTO NTUZUMA OAD INTO BRIDGE CITY INTEMODAL RANK AND RETURN ALONG THE SAME ROUTE.				
	ALTERNATE.						
	DROP OFF PAS PASSENGERS), RIGHT TO ROAI 106341(PICK UF TO NTUZUMA M	SENGERS), TURN LEFT TO LMPANGELE ROAD (PIC LEFT INTO MPISI ROAD (PICK UP AND DROP OFF F 0 10691 (PICK UP AND DROP OFF PASSENGERS), R AND DROP OFF PASSENGERS), LEFT TO MPISI RO AIN(PICK UP AND DROP OFF PASSENGERS), LEFT	DT AND RETURN WITH LNGCEBO DRIVE, LEFT TO LNKASA ROAD (PICK UP AND K UP AND DROP OFF PASSENGERS), RIGHT TO MBHEJANE (PICK UP AND DROP ASSENGERS), RIGHT TO ROAD 106341 (PICK UP AND DROP OFF PASSENGERS), IGHT TO ROAD TURN'IO6429 (PICKUP DROP OFF PASSENGERS), LEFT TO ROAD DAD (PICK UP AND DROP OFF PASSENGERS), PROCEED ALONG MPISI ROAD ,LEFT TO DUMISANE MAKHAYE DRIVE, LEFT TO M25, LEFT INTO NTUZUMA MAIN ROAD, RIGHT TO IQOLA ROAD, INTO BRIDGE CITY INTERMODAL. AND RETURN ON THE				
	ALTERNATE.						
	AND DROP PAS PASSENGERS), PASSENGERS), PASSENGERS (TO M25, LEFT T	SENGERS), LEFT TO TURN 1065859 (PICK UP AND I RIGHT TO UMQHAWE ROAD (PICK UP AND DROP O LEFT TO NKASA ROAD (PICK UP AND DROP OFF P, INTIL OBHUQWINI), LEFT TO MALANDELA RAOD (N	BUS STOP AND RETURN WITH LNGCBO DRIVE, TUM RIGHT INTO 106487 (PICK UP DROP OFF PASSENGERS), LEFT INTO LNGEBO DRIVE (PICK UP AND DROP OFF DFF PASSENGERS). RIGHT TO MPUNGUSHE ROAD (PICK UP AND DROP OFF ASSENGERS). LEFT TO MPANGELA ROAD(LOADING AND OFFLOADING OF D LOADING AND OFFLOADING, LEFT TO M25(NO LOADING OF PASSENGERS) LEFT TO NTUZUMA ACCESS, LEFT TO BRIDGE CITY BOULEVARD, RIGHT TO IQOLA ROAD, SAME ROUTE.				
	ALTERNATE.						
	AND DROP OFF ROAD) PICK AN DROP OFF PAS NODWENGU BE PASSENGERS), KHANGELA RO, PASSENGERS),	PASSENGERS), RIGHT TO MPANGELE ROAD AND I D DROP OFF PASSENGERS, RIGHT TO BHEJANE RI SENGERS), NB RIGHT TO KHANGELA ROAD (PICK L FORE REACHING SCHOOL (PICK UP AND DROP OF LEFT TO 106453 (PICK UP AND DROP OFF PASSENI DO, RIGHT TO NTUZUMA MAIN ROAD (PICK UP AND	(PICK UP AND DROP OFF PASSENGERS) RIHT TO PHINDANGENE ROAD (PICK UP RETURN WITH MPANGELE ROAD WHILE REACHING ODAKENI STORE (MPANGELE DAD (PICK UP AND DROP OFF PASSENGERS), RIGHT TO IMPISI ROAD (PICK UP AND IP AND DROP OFF PASSENGERS), RIGHT TO NODWENGU AND RETURN WITH F PASENGERS), RIGHT TO MNYAMATHE ROAD (PICK UP AND DROP OFF BERS), LEFT TO 110004 (PICK UP AND DROP OFF PASSENGERS), RIGHT TO DROP OFF PASSENGERS), RIGHT TO 108296 (PICK UP AND DROP OFF DROP OFF PASSENGERS), RIGHT TO 108296 (PICK UP AND DROP OFF D NTUZUMA ACCESS, LEFT TO BRIDGE CITY BOULEVARD, RIGHT TO IQOLA ROAD ME ROUTE.				
12.6	_	66 - NTUZUMA TO PINETOWN					
	STREET, PICK U 106453, PICKIN STREET, PICK U STOP RETURN 108296 RETURN MAKHAYE DRIV	JP PASSENGERTS, PASS PHIKISWAYO SCHOL, PICI 3 UP PASSENGERS, LEFT TO ROAD110009, PICK JJ JP PASSENGERS, INTO NTUZUMA MAIN ROAD, RIGI BACK TO NODWENGU STREET PICK UP PASSENGE A LONG ROAD 108290, RIGHT TO NTUZUMA MAIN F	GERS, UNTIL ODAKENI STORE PICK UP PASSENGERS, RIGHT TO KHANGELA (UP PASSENGERS, INTO MNYAMATHI DRIVE, PICK UP PASSENGERS, INTO ROAD) PASSENGERS, LEFT TO ROAD 11004, PICK UP PASSENGERS, LEFT TO NODWENGU HT TO BEHARIES, PICK UP PASSENGERS INTO KHANGELA STREET AT PHOLANI IRS, LEFT TO KHANGELA STREET, RIGHT TO NTUZUMA MAIN ROAD, LEFT TO ROAD ROAD, RIGHT TO ADAUMISANE MAKHAYE DRIVE, (MR577)PROCEED DUMISANI T TO SHEPSTONE ROAD, RIGHT TO CROMPTON STREET, RIGHT TO OLD MAIN NK AND RETURN ON THE SAME ROUTE.				
12.7	KZPRERC27561	15 - NTUZUMA TO PHOENIX INDUSTRIAL PARK					
	LEFT TO ROAD RIGHT TO IMPU HUSLETT ROAD	106585 PICK UP PASSENGERS LEFT TO INGCEBO D NGUSHE ROAD, LEFT TO INKASA ROAD, PICK UP P	RETURN AT THE DEPORT TURN RIGHT TO ROAD 106487 PICK UP PASSENGERS, RIVE PICK UP PASSENGERS, RIGHT TO MQHAWE ROAD, PICK UP PASSENGERS, ASSENGERS, LEFT TO IMPANGELE ROAD, LEFT TO MALANDELA ROAD, INTO IIGHWAY, RIGHT TO PHATHERNON STREET, LEFT TO PANDORA STREET AND				
12.8	FROM NTINI TA STREET, PICK U 106453, PICKINI STREET, PICK U STOPRETURN E 108296 RETURN ROAD,RIGHT N	JP PASSENGERTS, PASS PHIKISWAYO SCHOL, PICI & UP PASSENGERS, LEFT TO ROAD110009, PICK UF JP PASSENGERS, INTO NTUZUMA MAIN ROAD, RIG SSCK TO NODWENGU STREET PICK UP PASSENGE I ALONG ROAD 108296, RIGHT TO NTUZUMA MAIN F TO RIGHT TO BLACKBURN ROAD, LEFT TO UMHLAN	GERS, UNTIL ODAKENI STORE PICK UP PASSENGERS, RIGHT TO KHANGELA (UP PASSENGERS, INTO MNYAMATHI DRIVE, PICK UP PASSENGERS, INTO ROAD PASSENGERS, LEFT TO ROAD 11004, PICK UP PASSENGERS, LEFT TO NODWENGU IT TO BEHARIES, PICK UP PASSENGERS INTO KHANGELA STREET AT PHOLANI RS, LEFT TO KHANGELA STREET, RIGHT TO NTUZUMA MAIN ROAD, LEFT TO ROAD ROAD, LEFT TO DUMISANI MAKHAYE DRIVE, RIGHT TO M21, INTO NORTH COAST IGA ROCKS DRIVE, PROCEED ALONG UMHLANGA ROCKS DRIVE INTO LIGHTHOUSE HILANGA TAXI RANK. AND RETURN ON THE SAME ROUTE.				
12.9	KZPRERC27562	13 - NTUZUMA TO KWAMASHU					
	TURN LEFT TOI PASSENGERS,I MPIS ROAD, PR	MPANGELE ROAD, RIGHT TO BHEJANE ROAD, RIGH RIGHT TO ROAD 1064291, PICK UP PASSENGERS,	RETURN AT THE DEPORT TURN LEFT TO INKASA ROAD, PICK UP PASSENGERS, IT TO MPISI ROAD, RIGHT TO ROAD 106341, RIGHT TO ROAD 106291, PICK UP RIGHT TO ROAD106429 PICK UP PASSENGERS LEFT INTO ROAD 106341, LEFT TO AIN, LEFT TO DUMISANI MAKHAYE DRIVE (MR577), LEFT TO INANDA ROAD, INTO D RETURN ON THE SAME ROUTE.				

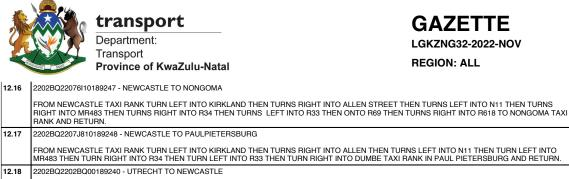
and the second

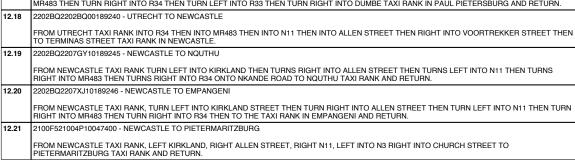
		transport		GAZETTE
2		Department:		LGKZNG32-2022-NOV
		Transport		
	ALL ALL ALL	Province of KwaZulu-Natal		REGION: ALL
1)	Application Nur	nber: APP0146640	2)	Gazette Number: LGKZNG32-2022-NOV
3)	Applicant: NH S ID NO. 7808075 Association: OS		4)	Applicant Address: 06 NGAGANE STREET NCANDU STREET NEWCASTLE 2940
5)	Existing Licenc ID NO. 4907190	e Holder: SM DLONGOLO 599086	6)	Existing Licence Holder Address: HOUSE NO 3340 OSIZWENI 2952
7)	Type of applica	tion: NORMAL TRANSFER	8)	Operating Licence Number: LGKZN0103001096
9)	Vehicle Type: N		10)	1 X 15 (SEATED) + 0 (STANDING)
11)	Region: AMAJU			
12.1	2100F52100F500	0047405 - NEWCASTLE (TERMINUS STREET) TO NEWC	CASTLE (ALLEN	STREET TAXI RANK)
	TUGELA STREE DRAKENSBERG	T (INCANDU PARK), RIGHT INTO HJ VAN ECK STREET STREET, LEFT INTO VICTORIA ROAD, RIGHT INTO AL	, LEFT INTO AG	LEFT INTO ALLEN STREET, RIGHT INTO DRAKENSBERG, LEFT INTO UAMARINE STREET, RIGHT AMETHYST STREET, RIGHT AXI RANK
12.2	2100F521004R1	0047398 - NEWCASTLE TO VRYHEID		
	FROM NEWCAS RETURN.	TLE TAXI RANK, LEFT INTO KIRKLAND RIGHT ALLEN S	STREET LEFT M	R483 RIGHT R34 LEFT R33 LEFT TO R33 VRYHEID TAXI RANK AND
12.3	2100F521003Q1	0047401 - NEWCASTLE TO DUNDEE		
			ET RIGHT N11 L	EFT R621 LEFT R68 TO DUNDEE TAXI RANK AND RETURN.
12.4	FROM UTRECH		ALLEN STREET,	RIGHT INTO VOORTREKKER STREET TO TERMINAS STREET TAXI
12.5	RANK IN NEWC	ASTLE.)047403 - NEWCASTLE (TERMINUS STREET TAXI RANI		
12.5	FROM NEWCAS	TLE TAXI RANK TERMINUS STREET, LEFT KIRKLAND	STREET, RIGHT	ALLEN STREET, LEFT OAK STREET (ARBOR PARK), LEFT ALBERT
12.6		HT HARDWICK, LEFT ALLEN, LEFT KIRKLAND TO TAXI 2047404 - NEWCASTLE TO NEWCASTLE (TERMINUS S		
12.0	FROM NEWCAS	TLE TAXI RANK, RIGHT INTO SUTHERLAND STREET, F	RIGHT INTO KIR	KLAND STREET, ONTO HATHORN STREET, LEFT PANORAMA ITAL STREET, LEFT INTO SUTHERLAND STREET, RIGHT INTO
12.7	2202BS2202BR0	00047409 - FROM OSIZWENI TOWNSHIP ALL UNITS TO	MADADENI TO	WNSHIP ALL SECTIONS AND RETURN.
12.8	2202BS2100F50	0047413 - OSIZWENI POST OFFICE TO NEWCASTLE (T	ERMINUS STRE	EET TAXI RANK)
	STREET, TURN		EFT INTO N11,	ET, TURN RIGHT INTO OB2 STREET, TURN LEFT INTO OSIZ1 TURN RIGHT INTO ALLEN STREET, LEFT INTO KIRKLAND STREET, E AND RETURN.
12.9	2100F62100F500	0047414 - DICKS FARM (MR483) TO NEWCASTLE (TERI	MINUS STREET	TAXI RANK)
	INTO HARDING			LS STREET, TURN RIGHT INTO HARDWICK STREET, TURN LEFT RIGHT INTO VOORTREKKER STREET, RIGHT INTO TERMINUS
12.10	2202BS2100F60	0047418 - OSIZWENI TOP RANK P209 TO KWA-MDAKA	NE TAXI RANK	
		II TOP RANK P209 ROAD TO KWA-MDAKANE TAXI RAN		
12.11	2202BS2100F50	0047420 - OSIZWENI TOP RANK P209 TO NEWCASTLE	(TERMINUS ST	REET TAXI RANK)
	STREET, RIGHT	INTO VOORTREKKER STREET, RIGHT TO TERMINUS	STREET TAXI F	
12.12	2202BS2202BQ0	00047423 - BOB SHOPPING CENTRE OSIZ8 TO NEWCA	STLE (TERMINU	JS STREET TAXI RANK)
	STREET, LEFT (OPPING CENTRE OSIZ8 STREET, TURN RIGHT OD17 S DSIZ7 STREET, TURN RIGHT OSIZ5 STREET, TURN LEI EET, RIGHT INTO VOORTREKKER STREET, TURN RIGH	FT INTO MR483	EFT OSIZ9 STREET, LEFT INTO OD38 STREET, RIGHT INTO OSIZ8 , LEFT INTO N11 ROAD, TURN RIGHT INTO ALLEN STREET, IS STREET TAXI RANK NEWCASTLE AND RETURN.
12.13	2100F62100F500	0047386 - BOB SHOPPING CENTRE TO NEWCASTLE (T	ERMINUS STRE	EET TAXI RANK)
	RIGHT OSIZ5 ST	REET, TURN LEFT INTO MR483, TURN RIGHT INTO N1	1 STREET, TUP	IREET, TURN LEFT OSIZ9 STREET, ONTO OSIZ7 STREET, TURN IN LEFT INTO ALBERT WESSELS STREET, RIGHT INTO ALLEN T INTO TERMINUS STREET TAXI RANK NEWCASTLE AND RETURN
12.14	2100F62100F500	0047388 - BOB SHOPPING CENTRE TO NEWCASTLE (T	ERMINUS STRE	EET TAXI RANK)
	INTO N11 ROAD	OPPING CENTRE IN OSIZWENI OSIZ 8 STREET, TURN L 9, TURN RIGHT INTO ALLEN STREET, TURN LEFT INTO ANK NEWCASTLE AND RETURN.	EFT OC1 STRE	ET, TURN RIGHT OSIZ 5 STREET, TURN LEFT INTO MR483, LEFT IEET, RIGHT INTO VOORTREKKER STREET, RIGHT INTO TERMINUS
12.15	-	0189243 - NEWCASTLE TO DURBAN		
	FROM NEWCAS	TLE TAXI RANK TURN LEFT INTO KIRKLAND THEN TU HEN TURNS LEFT INTO ALICE STREET THEN TURNS I		O ALLEN STREET THEN TURNS RIGHT INTO N11 THEN TURNS ERT STREET THEN TURNS RIGHT INTO UMGENI ROAD DURBAN

GAZETTE

REGION: ALL

LGKZNG32-2022-NOV





This gazette is also available free online at www.gpwonline.co.za

		transport Department: Transport Province of KwaZulu-Natal		GAZETTE LGKZNG32-2022-NOV REGION: ALL
1)	Application Nun	nber: APP0146641	2)	Gazette Number: LGKZNG32-2022-NOV
3)	Applicant: LP PI ID NO. 73110903 Association: MA		4)	Applicant Address: 32 SARGEAUNT STREET GREYTOWN 3250
5)	Existing Licence ID NO. 58121553	e Holder: BS PHUNGULA 304085	6)	Existing Licence Holder Address: P.O BOX 377 GREYTOWN KWAZULU-NATAL KWA-ZULU NATAL 3250
7)	Type of applicat LICENCE	ion: DECEASED TRANSFER AND NEW OPERATING	8)	Operating Licence Number: LKNKZN0118677
9)	Vehicle Type: M	INIBUS TAXI	10)	1 X 9-16 (SEATED) + 0 (STANDING)
11)	Region: UMGUN	IGUNDLOVU		
12.1		0054924 - ESHANE TO GREYTOWN	OWN TU	RN LEFT TO SURGENT STREET OFFLOAD AND LOAD PASSENGERS
	BACK TO SHANE	E VIA SAME ROUTÉ.		
12.2	2202C72100H310	0054925 - 2. MATIMATOLO TO PIETERMARITZBURG		
	PIETERMARITZE		REET T	THROUGH GREYTOWN AND JOIN R33, PASS NEW HANOVER TO O CHURCH STREET TO RANK (KWAMDAPHUNA), OFFLOAD AND SREYTOWN).
12.3	2202C72207KA0	0054926 - MATIMATOLO TO DURBAN		
				HROUGH GREYTOWN, JOIN R33, PASS NEW HANOVER, PASS REA STREET AND LOAD BACK TO MATIMATOLO USING THE SAME
12.4	2202C72207KA00	0054927 - ESHANE TO KRANSKOP		
		A D1627 PASS AHRENS TURN RIGHT TO R74, TURN LEFT TO ACK TO MATIMATOLO VIA SAME ROUTE.) KRAN	SKOP , TURN LEFT TO THE RANK OFFLOAD AND LOAD
12.5	2202C72100H310	0054928 - RIETVLEI TO PIETERMARITZBURG		
	FROM RIET VLE AND AGAIN TO C	I TAXI RANK VIA R74, PASS HOWICK TO N3 TO PIETERMARIT CHURCH STREET TO KWAMDAPHUNA RANK WHERE WE OF	FLOAD	A, BY CHURCH STREET AND TURN LEFT TO PIETERMARITZ STREET AND LOAD PASSENGERS BACK TO RIETVLEI.
12.6	2202C72202C700	0054929 - ENTEMBENI TO GREYTOWN		
		WENI VIA D1327 TO R74 PASS WELGEGUND GARAGE TO GF RANK OFF LOAD AND LOAD BACK TO MATIMATOLO VIA SA		/N TURN LEFT TO MATLAND STREET RIGHT INTO SURGENT JTE.
12.7	2202C72202C700	0054930 - MBALANE TO GREYTOWN		
		VIA D21 PASS GREYTOWN TURN TO R622 TO GREYTOWN REET LOAD BACK TO MBALANE VIA SAME ROUTE.	TURN R	IGHT TO DURBAN STREET RIGHT INTO BELL STREET LEFT INTO
12.8	2202C72202C700	0054933 - CHARTER SERVICE:		
	FROM MATIMAT	OLO TAXI RANK TO POINT WITHIN THE PROVINCE OF KZN C	ONLY. N	O PICKING UP OR SETTING DOWN OF PASSENGERS EN ROUTE.

		transport Department: Transport Province of KwaZulu-Natal		GAZETTE LGKZNG32-2022-NOV REGION: ALL
1)	Application Nur	nber: APP0146643	2)	Gazette Number: LGKZNG32-2022-NOV
3)	Applicant: LP Pl ID NO. 73110903 Association: MA		4)	Applicant Address: 32 SARGEAUNT STREET GREYTOWN 3250
5)	Existing Licence ID NO. 58121553	e Holder: BS PHUNGULA 304085	6)	Existing Licence Holder Address: P.O BOX 377 GREYTOWN KWAZULU-NATAL KWA-ZULU NATAL 3250
7)	Type of applicat	ion: DECEASED TRANSFER AND NEW OPERATING	8)	Operating Licence Number: LKNKZN0118678
9)	Vehicle Type: M	INIBUS TAXI	10)	1 X 9-16 (SEATED) + 0 (STANDING)
11)	Region: UMGUN	IGUNDLOVU		
12.1	FROM MATIMAT PIETERMARITZE		FREET T	HROUGH GREYTOWN AND JOIN R33, PASS NEW HANOVER TO O CHURCH STREET TO RANK (KWAMDAPHUNA), OFFLOAD AND REYTOWN).
12.2	FROM MATIMAT			HROUGH GREYTOWN, JOIN R33, PASS NEW HANOVER, PASS EA STREET AND LOAD BACK TO MATIMATOLO USING THE SAME

		transport Department: Transport Province of KwaZulu-Natal		GAZETTE LGKZNG32-2022-NOV REGION: ALL
1)	Application Nun	nber: APP0146646	2)	Gazette Number: LGKZNG32-2022-NOV
3)	Applicant: LP Pl ID NO. 73110903 Association: MA		4)	Applicant Address: 32 SARGEAUNT STREET GREYTOWN 3250
5)	Existing Licence ID NO. 58121553	e Holder: BS PHUNGULA 304085	6)	Existing Licence Holder Address: P.O BOX 377 GREYTOWN KWAZULU-NATAL KWA-ZULU NATAL 3250
7)	Type of applicat LICENCE	ion: DECEASED TRANSFER AND NEW OPERATING	8)	Operating Licence Number: LKNKZN0119590
9)	Vehicle Type: M	INIBUS TAXI	10)	1 X 9-16 (SEATED) + 0 (STANDING)
11)	Region: UMGUN	IGUNDLOVU		
12.1	FROM MATIMAT PIETERMARITZE		REET T	HROUGH GREYTOWN AND JOIN R33, PASS NEW HANOVER TO O CHURCH STREET TO RANK (KWAMDAPHUNA), OFFLOAD AND REYTOWN).
12.2	FROM MATIMAT			HROUGH GREYTOWN, JOIN R33, PASS NEW HANOVER, PASS EA STREET AND LOAD BACK TO MATIMATOLO USING THE SAME

		transport Department: Transport Province of KwaZulu-Natal		GAZETTE LGKZNG32-2022-NOV REGION: ALL
1)	Application Nun	nber: APP0146647	2)	Gazette Number: LGKZNG32-2022-NOV
3)	Applicant: IKI ID NO. 1957/001 Association: NC		4)	Applicant Address: 231 ROYSTON ROAD WILLOWTON PIETERMARITZBURG 3201
5)	Existing Licence ID NO. NOT APF	e Holder: NOT APPLICABLE PLICABLE	6)	Existing Licence Holder Address: NOT APPLICABLE
7)	Type of applicat	ion: NEW OPERATING LICENCE	8)	Operating Licence Number: NOTAVAILABLE
9) 11)	Vehicle Type: B Region: UMGUN		10)	1 X 66 (SEATED) + 18 (STANDING)
12.1		98 - CHARTER SERVICE AND THEIR PERSONAL E S WITHIN THE PROVINCE OF KWAZULU NATAL AI		ROYSTON ROAD IN PIETERMARITZBURG TO PRE-ARRANGED

	transport Department: Transport Province of KwaZulu-Natal		GAZETTE LGKZNG32-2022-NOV REGION: ALL
1)	Application Number: APP0146656	2)	Gazette Number: LGKZNG32-2022-NOV
3)	Applicant: NO NGCONGO ID NO. 7010200321083 Association: NOT AVAILABLE	4)	Applicant Address: P O BOX650 RICHMOND 3780
5)	Existing Licence Holder: NOT APPLICABLE ID NO. NOT APPLICABLE	6)	Existing Licence Holder Address: NOT APPLICABLE
7)	Type of application: NEW OPERATING LICENCE	8)	Operating Licence Number: NOTAVAILABLE
9)	Vehicle Type: MINIBUS	10)	1 X 15 (SEATED) + 0 (STANDING)
11)	Region: UMGUNGUNDLOVU		
12.1	KZPRERC2891306 - SCHOLARS AND THEIR PERSONAL EFFECTS: 130 SIYATHUTHUKA LOCATION TO RICHMOND COMBINED SCHOOL 130 SIYATHUTHUKA LOCATION I DRIVE UP TO HELLA HELLA ROAD / PICK UP 4 LEARNERS, FROM HOUSE 2440 I DRIVE DOWN TO HOUSE TO PICK UP 1 LEARNER I THEN MAKE A U TURN GOING BACK TO HI AGAIN TO HARDING STREET AND DROP THEM AT THE DROP OFF G	E 2620 TO PICK U	IP 3 LEARNERS, FROM HOUSE 2620 I DRIVE DOWN TO HOUSE 2800 AD AND TURN RIGHT TO SHEPSTONE STREET AND TURN LEFT

		transport Department: Transport Province of KwaZulu-Natal		GAZETTE LGKZNG32-2022-NOV REGION: ALL
1)	Application Nun	nber: APP0146661	2)	Gazette Number: LGKZNG32-2022-NOV
3)	Applicant: BM S ID NO. 91022556 Association: NC	31082	4)	Applicant Address: P O BOX 14 RICHMOND 3780
5)	Existing Licence ID NO. NOT APP	B HOIder: NOT APPLICABLE LICABLE	6)	Existing Licence Holder Address: NOT APPLICABLE
7)	Type of applicat	ion: NEW OPERATING LICENCE	8)	Operating Licence Number: NOTAVAILABLE
9)	Vehicle Type: M	INIBUS	10)	1 X 15 (SEATED) + 0 (STANDING)
11)	Region: UMGUN	IGUNDLOVU		
12.1	HOUSE NO.5051 SLAHLA LOCATI AND GO STRAIG KEEP ON GOING ROAD STRAIGH TURN LEFT AND CUBA SECTION SECTION I PICK DROPING AR RIU	HT TO HOUSE NO.50541 I KEEP ON GOING TO HOUSE N TO HOUSE NO.4980 AND AGAIN NO.2025 OVER THAT S T AND PICK UP AT HOUSE NO.7014 I KEEP ON GOING TO I GO STRAIGHT UP TO HOUSE NO.50542 I KEEP ON GO AND PICK UP AT HOUSE NO.3039, I MADE A U-TURN AN UP AT HOUSE NO.30 AND HOUSE NO.90 KEEP ON GOIN	HT TO HOUSE NO.7020 AND SPORT I MAK O HOUSE NO DING STRAIGE D TURN LEFT IG TO HOUSE	E NO.4040 I KEEP GOING TO HOUSE NO.50504 AND TURN RIGHT TURN LEFT TO MAIN ROAD, I GO STRAIGHT TO HOUSE NO.3039 I E A U-TURN AND I GO STRAIGHT UP AND TAKE LEFT OUT OF MAIN .8091 I TOOK RIGHT AND GO STRAIGHT TO THE MAIN ROAD, I HT UNTIL I REACH TRAFFIC CYCLE I TURN LEFT UP STRAIGHT TO I TO TRAFFIC CYCLE AND GO STRAIGHT TO SIYATHUTHUKA E NUMBER AND I GO STRAIGHT TO RICHMOND TOWN TO START D I DROP THE LAST CHILDREN KEEP ON GOING TO RICHMOND

	transpor Department: Transport Province of Kw			GAZETTE LGKZNG32-2022-NOV REGION: ALL
1)	Application Number: APP0146663		2)	Gazette Number: LGKZNG32-2022-NOV
3)	Applicant: MHLANDLA ONE CONSU ID NO. 2017/117998/07 Association: NOT AVAILABLE	LTING AND TRADING (PTY) LTD) 4)	Applicant Address: P.O. BOX 332 RICHMOND 3780
5)	Existing Licence Holder: NOT APPL ID NO. NOT APPLICABLE	ICABLE	6)	Existing Licence Holder Address: NOT APPLICABLE
7)	Type of application: NEW OPERATI	NG LICENCE	8)	Operating Licence Number: NOTAVAILABLE
9)	Vehicle Type: MINIBUS		10)	1 X 15 (SEATED) + 0 (STANDING)
11)	Region: UMGUNGUNDLOVU			
12.1	AT HOUSE NO. 1409, NO. 1627, NO. 1640 HIGH SCHOOL AND TURN RIGHT PAST TURN LEFT DRIVE STRAIGHT TO BAYN FARM GATE, PICK UP AT SUGER HILL AND PICK UP AT BLACKWOOD FARM (RICHMOND COMBINED SCHOOL AND I	IMARY SCHOOL. HATHENI LOCATION START PICK U STRAIGHT PAST PHATHENI CLINIC TRIBUNAL HOUSE AND PICK UP AT IESFIELD, TURN OFF AND BACK TO STABLES FARM, WOODLANDS FARI BATE TURN RIGHT TO DURBAN ROA BACK TO CHILLEY STREET TURN RI	AND PICK T HOUSE N START PI M GATE HI AD JOIN CH IGHT ON C	SE NO.1279 GO PAST PHATHENI PRIMARY SCHOOL AND PICK UP UP AT HOUSE NO.8939, NO.8943, NO.8971 GO PAST PHATHENI IO.7039, NO.7042, NO.7049 AND DRIVE TO D59 STRAIGHT ON R56 CX UP WINDOR PARK GATE FARM, PICK UP AT IMBALI GROWERS DDEN VALLEY FARM GATE, PICK UP AT DANEWOOD FARM GATE IILLEY STREET TURN TO HARDING SRTEET DROP OF AT HILLEY STREET TURN TO HARDING SRTEET AND DROP OFF AT I CHILLEY STREET TURN RIGHT TO CHURCH STREET AND DROP

		transport Department: Transport Province of KwaZulu-Natal		GAZETTE LGKZNG32-2022-NOV REGION: ALL
1)	Application Nun	nber: APP0146664	2)	Gazette Number: LGKZNG32-2022-NOV
3)	Applicant: A SH ID NO. 51082852 Association: EM		4)	Applicant Address: P.O. BOX 1933 HILLCREST KWAZULU-NATAL
				3650
5)	Existing Licence ID NO. NOT APP	e Holder: NOT APPLICABLE PLICABLE	6)	Existing Licence Holder Address: NOT APPLICABLE
7)	Type of applicat	ion: NEW OPERATING LICENCE	8)	Operating Licence Number: LGKZN1503001006
9)	Vehicle Type: M	INIBUS TAXI	10)	1 X 9-16 (SEATED) + 0 (STANDING)
11)	Region: DURBA	N WEST		
12.1	FROM GCWENS ROAD, TURN AR ROAD, PASS AB LEFT INTO OLD INTO OLD MAIN (ETHAFENI STOI INTO MARION R TURN LEFT INTO RIGHT INTO M13 ROUTE IN REVE TURN RIGHT INTO HILLCREST INTO	IOUND BACK TO TWINS ROAD, TURN LEFT INTO DEV AMBO SCHOOL ROAD, INHLANGO SCHOOL, TURN R MAIN ROAD (R103) TURN LEFT INTO M13 AND PROC ROAD, THEN RIGHT INTO ANDERSON ROAD INTO TA RE TAXI RANK) TO PINETOWN FROM ETHAFENI STC OAD, LEFT INTO ELIZABETH ROAD, RIGHT INTO HAY O OLD MAIN ROAD HILLCREST (R103) DROP OFF, TUI 3, TURN LEFT INTO OLD MAIN ROAD, PINETOWN, RIG RSE.1.3. FROM EMBO (PHOSHANE JUNIOR PRIMARY O PARTNER ROAD (ROAD A), INTO AND ALONG BEN	VLA RÖAD, TURN IGHT INTO INANI EED, JOIN M33 II AXI RANK AND RI PRE TAXI RANK E LETT ROAD, LEF RN LEFT INTO M BHT INTO ANDER () TO PINETOWN IARS ROAD TO E OCCED TO PINET	DUND BACK TO TWINS ROAD (D1665), TURN RIGHT INTO MALINGA 4 AROUND BACK TO TWINS ROAD, TURN RIGHT INTO FISCHER DA ROAD (M33) TO KLOOF TAXI RANK DROP AND PROCEED TURN VTO VILLAGE ROAD (KLOOF)(M39) TURN RIGHT INTO M13, LEFT ETURN ALONG THE SAME ROUTE IN REVERSE.1.2. FROM EMBO MBO, TURN RIGHT INTO ROAD F, JOIN ROAD E.D.E, TURN LEFT TI INTO WESTRIDING ROAD, RIGHT INTO INANDA ROAD (M33), 13 PROCEED, JOIN M33 INTO VILLAGE ROAD (KLOOF), M39 TURN ISON ROAD INTO TAXI RANK AND RETURN ALONG THE SAME 4 FROM PHOSHANE JUNIOR PRIMARY SCHOOL TAXI RANK EMBO, SOTHAS HILL. INTO AND ALONG GLO MAIN ROAD (R103) TO TOWN, LEFT INTO OLD MAIN ROAD (M31), RIGHT INTO ANDERSON 1 BEVERSE
12.2	2206RK2206PE0 FROM EMBO LC ROAD, RIGHT IN ROAD TURN AR	0050311 - EMBO TO WATERFALL CATION, SITUATED WITHIN THE MAGISTERIAL DIST TO BRACKENHILL ROAD, RIGHT INTO INANDA ROAD OUND AT FOREST VIEW PRIMARY SCHOOL BACK TO	RICT OF PINETO) (M33), LEFT INT) KING GEORGE	WN TO WATERFALL TAXI RANK, WATERFALL, LEFT INTO FISCHER O LINK ROAD, TAKE LEFT KING GEORGE AVENUE, RIGHT RIDGE AVENUE, LEFT INTO BRIDLE ROAD BECOMING KLOOF FALLS KLOOF JUNIOR SCHOOL AND RETURN ALONG THE SAME ROUTE

	transport Department: Transport Province of KwaZulu-Natal		GAZETTE LGKZNG32-2022-NOV REGION: ALL
1)	Application Number: APP0146666	2)	Gazette Number: LGKZNG32-2022-NOV
3)	Applicant: A NYACHUNGE ID NO. 7607155982080 Association: NOT AVAILABLE	4)	Applicant Address: P.O BOX 7555 SIZAKANCANE 2952
5)	Existing Licence Holder: NOT APPLICABLE ID NO. NOT APPLICABLE	6)	Existing Licence Holder Address: NOT APPLICABLE
7)	Type of application: NEW OPERATING LICENCE	8)	Operating Licence Number: NOTAVAILABLE
9)	Vehicle Type: MINIBUS	10)	1 X 9 (SEATED) + 0 (STANDING)
11)	Region: AMAJUBA		
12.1	KZPRERC2891600 - SCHOLARS AND THEIR PERSONAL EFFECTS: NO.D1877 OSIZWENI TOWNSHIP TO ENHLOKWENI PRIMARY SCHOOL STARTING POINT HOUSE NO.D1877 OSIZWENI TOWNSHIP, DRIVE STRAI DRIVE STRAIGHT TO HOUSE NO.D3066 OSIZWENI TOWNSHIP PICK UP O NO.D3024 OSIZWENI TOWNSHIP PICK UP ONE (1) CHILD, DRIVE STRAIGH DRIVE STRAIGHT TURN LEFT TO HOUSE NO.D334 OSIZWENI TOWNSHIP NO.D1818 OSIZWENI TOWNSHIP PICK UP TWO (2) CHILDREN, DRIVE STR DRIVE STRAIGHT TURN LEFT DRIVE STRAIGHT TURN LEFT TURN LEFT T THEN DRIVE BACK HOME, IN THE AFTERNOON I USE THE SAME ROUTE	NE (1) CHIL HT TO HOUS PICK UP TV RAIGHT TUR TO ENHLOK	D, DRIVE STRAIGHT TURN RIGHT DRIVE STRAIGHT TO HOUSE SE NO. D2964 OSIZWENI TOWNSHIP PICK UP TWO (2) CHILDREN VO (2)CHILDREN, DRIVE STRAIGHT TURN RIGHT TO HOUSE N LEFT DRIVE STRAIGHT TURN RIGHT JOIN MAKHANYA ROAD MENI PRIMARY SCHOOL GATE AND DROP OFF ALL LEARNERS.

		transport Department: Transport Province of KwaZulu-Natal		GAZETTE LGKZNG32-2022-NOV REGION: ALL
1)	Application Nun	nber: APP0146668	2)	Gazette Number: LGKZNG32-2022-NOV
3)	Applicant: A SH ID NO. 51082852 Association: EN		4)	Applicant Address: P.O. BOX 1933 HILLCREST KWAZULU-NATAL
				3650
5)	Existing Licence ID NO. NOT APP	• Holder: NOT APPLICABLE LICABLE	6)	Existing Licence Holder Address: NOT APPLICABLE
7)	Type of applicat	ion: NEW OPERATING LICENCE	8)	Operating Licence Number: LGKZN1503001021
9)	Vehicle Type: M	INIBUS	10)	1 X 15 (SEATED) + 0 (STANDING)
11)	Region: DURBA	N WEST		
12.1	FROM GCWENS ROAD, TURN AR ROAD, PASS AB LEFT INTO OLD INTO OLD MAIN (ETHAFENI STOI INTO MARION R TURN LEFT INTO RIGHT INTO M13 ROUTE IN REVE TURN RIGHT INTO HILLCREST INTO	OUND BACK TO TWINS ROAD, TURN LEFT INTO DEW AMBO SCHOOL ROAD, INHLANGO SCHOOL, TURN RI MAIN ROAD (R103) TURN LEFT INTO M13 AND PROCI ROAD, THEN RIGHT INTO ANDERSON ROAD INTO TA E TAXI RANK) TO PINETOWN FROM ETHAFENI STO OAD, LEFT INTO ELIZABETH ROAD, RIGHT INTO HAY 0 OLD MAIN ROAD HILLCREST (R103) DROP OFF, TUF 1, TURN LEFT INTO OLD MAIN ROAD, PINETOWN, RIG RSE 1.3. FROM EMBO (PHOSHANE JUNIOR PRIMARY O PARTNER ROAD (ROAD A), INTO AND ALONG BEN	VLA RÖAD, TURM GHT INTO INANIN EED, JOIN M33 II XXI RANK AND RI RE TAXI RANK E LETT ROAD, LEF RN LEFT INTO M IHT INTO ANDEF () TO PINETOWN IARS ROAD TO E OCEED TO PINE	OUND BACK TO TWINS ROAD (D1665), TURN RIGHT INTO MALINGA N AROUND BACK TO TWINS ROAD, TURN RIGHT INTO FISCHER DA ROAD (M33) TO KLOOF TAXI RANK DROP AND PROCEED TURN NTO VILLAGE ROAD (KLOOF)(M39) TURN RIGHT INTO M13, LEFT ETURN ALONG THE SAME ROUTE IN REVERSE 1.2, FROM EMBO EMBO, TURN RIGHT INTO ROAD F, JOIN ROAD E.D.E, TURN LEFT TINTO WESTRIDING ROAD, RIGHT INTO INANDA ROAD (M33), 13 PROCEED, JOIN M33 INTO VILLAGE ROAD (KLOOF), M39 TURN SON ROAD INTO TAXI RANK AND RETURN ALONG THE SAME N FROM PHOSHANE JUNIOR PRIMARY SCHOOL TAXI RANK EMBO, 30THAS HILL. INTO AND ALONG OLD MAIN ROAD (R103) TO TOWN, LEFT INTO OLD MAIN ROAD (M31), RIGHT INTO ANDERSON I REVERSE.
12.2	FROM EMBO LO ROAD, RIGHT IN ROAD TURN AR	TO BRACKENHILL ROAD, RIGHT INTO INANDA ROAD DUND AT FOREST VIEW PRIMARY SCHOOL BACK TO	(M33), LEFT INT KING GEORGE	WWN TO WATERFALL TAXI RANK, WATERFALL, LEFT INTO FISCHER O LINK ROAD, TAKE LEFT KING GEORGE AVENUE, RIGHT RIDGE AVENUE, LEFT INTO BRIDLE ROAD BECOMING KLOOF FALLS KLOOF JUNIOR SCHOOL AND RETURN ALONG THE SAME ROUTE

		transport Department: Transport Province of KwaZulu-Natal		GAZETTE LGKZNG32-2022-NOV REGION: ALL
1)	Application Nur	nber: APP0146669	2)	Gazette Number: LGKZNG32-2022-NOV
3)	Applicant: A SH ID NO. 51082852 Association: EN		4)	Applicant Address: P.O. BOX 1933 HILLCREST KWAZULU-NATAL
				3650
5)	Existing Licence ID NO. NOT APP	Holder: NOT APPLICABLE	6)	Existing Licence Holder Address: NOT APPLICABLE
7)	Type of applicat	ion: NEW OPERATING LICENCE	8)	Operating Licence Number: LGKZN1503000438
9)	Vehicle Type: M	INIBUS	10)	1 X 15 (SEATED) + 0 (STANDING)
11)	Region: DURBA	N WEST		
12.1	FROM GCWENS ROAD, TURN AR ROAD, PASS AB LEFT INTO OLD INTO OLD MAIN (ETHAFENI STO INTO MARION R TURN LEFT INTO RIGHT INTO M13 ROUTE IN REVE TURN RIGHT IN HILLCREST INTO	OUND BACK TO TWINS ROAD, TURN LEFT INTO DE AMBO SCHOOL ROAD, INHLANGO SCHOOL, TURN MAIN ROAD (R103) TURN LEFT INTO M13 AND PRO ROAD, THEN RIGHT INTO ANDERSON ROAD INTO TE TAXI RANK) TO PINETOWN FROM ETHAFENI ST JOAD, LEFT INTO ELIZABETH ROAD, RIGHT INTO HA O OLD MAIN ROAD HILLCREST (R103) DROP OFF, T 3, TURN LEFT INTO OLD MAIN ROAD, PINETOWN, R RSE.1.3. FROM EMBO (PHOSHANE JUNIOR PRIMAI O PARTNER ROAD (ROAD A), INTO AND ALONG BE	EWLA ROAD, TURN RIGHT INTO INANI CCEED, JOIN M33 IÌ TAXI RANK AND RI TORE TAXI RANK E VYLETT ROAD, LEF URN LEFT INTO M IGHT INTO ANDER RY) TO PINETOWN ENARS ROAD TO E ROCEED TO PINET	DUND BACK TO TWINS ROAD (D1665), TURN RIGHT INTO MALINGA A ROAD (M3) TO KLOOF TAXI RANK DROP AND PROCEED TURN VTO VILLAGE ROAD (KLOOF)(M39) TURN RIGHT INTO M13, LEFT ETURN ALONG THE SAME ROUTE IN REVERSE.1.2. FROM EMBO EMBO, TURN RIGHT INTO ROAD F, JOIN ROAD E.D.E, TURN LEFT TINTO WESTRIDING ROAD, RIGHT INTO INANDA ROAD (M33), 13 PROCEED, JOIN M33 INTO VILLAGE ROAD (KLOOF), M39 TURN SON ROAD INTO TAXI RANK AND RETURN ALONG THE SAME I FROM PHOSHANE JUNIOR PRIMARY SCHOOL TAXI RANK EMBO, SOTHAS HILL. INTO AND ALONG OLD MAIN ROAD (R103) TO TOWN, LEFT INTO OLD MAIN ROAD (M31), RIGHT INTO ANDERSON I REVERSE.
12.2	FROM EMBO LO ROAD, RIGHT IN ROAD TURN AR	TO BRACKENHILL ROAD, RIGHT INTO INANDA ROA DUND AT FOREST VIEW PRIMARY SCHOOL BACK	AD (M33), LEFT INT TO KING GEORGE	WN TO WATERFALL TAXI RANK, WATERFALL, LEFT INTO FISCHER O LINK ROAD, TAKE LEFT KING GEORGE AVENUE, RIGHT RIDGE AVENUE, LEFT INTO BRIDLE ROAD BECOMING KLOOF FALLS KLOOF JUNIOR SCHOOL AND RETURN ALONG THE SAME ROUTE

2		transport Department: Transport Province of KwaZulu-Natal		GAZETTE LGKZNG32-2022-NOV REGION: ALL
1)	Application Nun	nber: APP0146670	2)	Gazette Number: LGKZNG32-2022-NOV
3)	Applicant: N DL ID NO. 92060311 Association: NC	36082	4)	Applicant Address: HUBA HIGH 864 3780
5)	Existing Licence ID NO. NOT APF	e Holder: NOT APPLICABLE PLICABLE	6)	Existing Licence Holder Address: NOT APPLICABLE
7)	Type of applicat	ion: NEW OPERATING LICENCE	8)	Operating Licence Number: NOTAVAILABLE
9)	Vehicle Type: M	INIBUS	10)	1 X 15 (SEATED) + 0 (STANDING)
11)	Region: UMGUN	IGUNDLOVU		
12.1	483 SGCAKINI (N 483 SGCAKINI (N		L IYATHEMNYAMA S	TORE PICK UP AT HOUSE NO.483 DINENI ROAD HOUSE NO.455, AD TURN RIGHT NDABIKONA PRIMARY SCHOOL AND DROP OFF.

		transport Department: Transport Province of KwaZulu-Natal		GAZETTE LGKZNG32-2022-NOV REGION: ALL
1)	Application Nun	nber: APP0146671	2)	Gazette Number: LGKZNG32-2022-NOV
3)	Applicant: AJ NI ID NO. 64050853 Association: NC	328081	4)	Applicant Address: P.O.BOX 1723 NEWCASTLE 2940
5)	Existing Licence ID NO. NOT APP	e Holder: NOT APPLICABLE LICABLE	6)	Existing Licence Holder Address: NOT APPLICABLE
7)	Type of applicat	ion: NEW OPERATING LICENCE	8)	Operating Licence Number: NOTAVAILABLE
9)	Vehicle Type: M	INIBUS	10)	1 X 6 (SEATED) + 0 (STANDING)
11)	Region: AMAJUI	ЗА		
12.1	1 KZPRERC2891502 - SCHOLARS AND THEIR PERSONAL EFFECTS: NO.D77727 OSIZWENI TOWNSHIP TO LOLLY-POP CRECHE AND PRE-SCHOOL STARTING POINT HOUSE NO.D77727 OSIZWENI TOWNSHIP, PICK E STRAIGHT TURN LEFT DRIVE STRAIGHT REACH STOP SIGN TURN RIGHT DRIVE STRAIGHT TURN LEFT DRIVE STRAIGHT TO HOUSE NO.D2367 OSIZWENI TOWNSHIP PICK UP ONE (1) CHILD, DRIVE STRAIGHT TURN LEFT DRIVE STRAIGHT TO HOUSE NO.D2041 OSIZWENI TOWNSHIP PICK UP ONE (1) CHILD, DO A U-TURN DRIVE STRAIGHT TURN LEFT DRIVE STRAIGHT TURN RIGHT DRIVE STRAIGHT TO HOUSE NO.D2367 OSIZWENI TOWNSHIP PICK UP ONE (1) CHILD, DRIVE STRAIGHT TURN LEFT DRIVE STRAIGHT TURN STRAIGHT TURN LEFT DRIVE STRAIGHT TURN RIGHT DRIVE STRAIGHT TO HOUSE NO E24 OSIZWENI TOWNSHIP PICK UP TWO (2) CHILDREN, DRIVE STRAIGHT TURN RIGHT, DRIVE STRAIGHT TURN RIGHT DRIVE STRAIGHT TO HOUSE NO E24 OSIZWENI TOWNSHIP PICK UP TWO (2) CHILDREN, DRIVE STRAIGHT TURN RIGHT, DRIVE STRAIGHT TURN RIGHT DRIVE STRAIGHT TO HOUSE SO E24 OSIZWENI TOWNSHIP PICK UP TWO (2) CHILDREN, DRIVE STRAIGHT TURN RIGHT, DRIVE STRAIGHT TURN RIGHT DRIVE STRAIGHT TO HOUSE NO E24 OSIZWENI TOWNSHIP PICK UP TWO (2) CHILDREN, DRIVE STRAIGHT TURN RIGHT, DRIVE STRAIGHT TURN RIGHT DRIVE STRAIGHT TO HOUSE NO E3268 OSIZWENI TOWNSHIP PICK UP ONE (1) CHILD, DRIVE STRAIGHT TURN LEFT DRIVE STRAIGHT, TURN LEFT DRIVE STRAIGHT REACH STOP SIGN, DRIVE STRAIGHT REACH STOP SIGN DRIVE STRAIGHT REACH STOP SIGN, DRIVE STRAIGHT REACH STOP SIGN DRIVE STRAIGHT REACH STOP SIGN, DRIVE STRAIGHT REACH STOP SIGN DRIVE STRAIGHT TURN LEFT TO LOLLY-POP CRECHE AND PRE-SCHOOL DROP CHILDREN, THEN DRIVE BACK HOME. IN THE AFTERNOON I USE THE SAME ROUTE TO COLLECT ALL LEARNERS AT SCHOOL AND DROP THEM AT THEIR HOMES.			

		transport Department: Transport Province of KwaZulu-Natal		GAZETTE LGKZNG32-2022-NOV REGION: ALL
1)	Application Nun	nber: APP0146674	2)	Gazette Number: LGKZNG32-2022-NOV
3)	Applicant: TN N ID NO. 74011605 Association: NC	546084	4)	Applicant Address: P.O. BOX 17274 OSIZWENI 2952
5)	Existing Licence ID NO. NOT APF	e Holder: NOT APPLICABLE LICABLE	6)	Existing Licence Holder Address: NOT APPLICABLE
7)	Type of applicat	ion: NEW OPERATING LICENCE	8)	Operating Licence Number: NOTAVAILABLE
9)	Vehicle Type: M	INIBUS	10)	1 X 15 (SEATED) + 0 (STANDING)
11)	Region: UTHUK	ELA		
12.1	NO.7332 BLAAUJ STARTING POIN OSIZWENI TOWI DRIVE STRAIGH DRIVE STRAIGH STRAIGHT TUUF HOUSE NO.7345 BLAAUBOSCH C HOUSE NO.7360 TOWNSHIP PICH DROP ALL CHILI	NSHIP PICK UP ONE (1) CHILD, DRIVE STRAIGHT TO HOUS T TURN LEFT DRIVE LEFT DRIVE STRAIGHT TO HOUSE NO. T TO HOUSE NO.7328 BLAAUBOSCH OSIZWENI TOWNSHI INLEFT DRIVE STRAIGHT TO HOUSE NO.7340 BLAAUBOSC BLAAUBOSCH OSIZWENI TOWNSHIP PICK UP ONE (1) CH SIZWENI TOWNSHIP PICK UP TWO (2) CHILDREN, DRIVE S BLAAUBOSCH OSIZWENI TOWNSHIP PICK UP ONE (1) CH UP ONE (1) CHILD, DRIVE STRAIGHT PASS NTSHANGASE	VITHJ TWO SE NO.7334 D.7323 BLA P PICK UP CH OSIZWE IIILD, DRIVE STRAIGHT IIILD, DRIVE E ROAD DR	IVE STRAIGHT TURN LEFT TO SIZAKANCANE PRIMARY SCHOOL

		transport Department: Transport Province of KwaZulu-Natal		GAZETTE LGKZNG32-2022-NOV REGION: ALL
1)	Application Nun	nber: APP0146676	2)	Gazette Number: LGKZNG32-2022-NOV
3)	Applicant: JS NJ ID NO. 61060156 Association: IM		4)	Applicant Address: P O BOX 23 IMPENDLE 3227
5)	Existing Licence ID NO. 81062457	e Holder: SJ NZIMANDE '93085	6)	Existing Licence Holder Address: PO BOX 3 IMPENDLE KWA-ZULU NATAL 3227
7)	Type of applicat	ion: NORMAL TRANSFER	8)	Operating Licence Number: LGKZN0403000816
9)	Vehicle Type: M		10)	1 X 15 (SEATED) + 0 (STANDING)
11)	Region: UMGUN	IGUNDLOVU		
	AND IMPENDLE (RESTRICTED FI RETURN ROUTE	TAXI RANK. ROM PICKING UP BETWEEN (R617) BULWER ROAD), NCWADI TURN (IVEYED TO IMPEN	ERATE AS PER FORWARD ROUTE, BACK TO IMPENDLE DISTRICTS DFF AND BULWER TAXI RANK, ON FORWARD ROUTE, BUT ON THE IDLE TAXI RANK AND IMPENDLE DISTRICTS. BUT PASSENGERS TO THE MUNICIPALITY.
12.2		051027 - IMPENDLE AND DISTRICT TO BULWER (V		
	FROM IMPENDLE TAXI RANK, TURN RIGHT INTO MAFAHLENI STREET, TURN RIGHT INTO (P130), TURN RIGHT INTO (P127), PROCEED, THEN OPERATE AS PER ROUTE (29), CROSS IUXIGA BRIDGE, TURN LEFT AND PROCEED ALONG (P127), TILL PASS UMKHOMAZI LOCATION, CROSS UMKHOMAZI BRIDGE, TURN LEFT INTO (P128), LEADING TO INGWE MUNICIPALITY (BULWER), PICK UP AT LOWER MAKHUZENI, THEN RETURN ALONG THE SAME ROAD TILL TURN LEFT INTO (P127), PROCEED TO PICK UP AT HALFDEAL, UPPER – MAKHUZENI, BROTHENI, TURN LEFT INTO (P247) CROSS UMKHOMAZANE RIVER, PASS D1356, THEN TURN RIGHT TO REJOIN (P128), PROCEED TO PICK UP AT SOLOKOHLO LOCATION, ALONG THE ROUTE, TURN LEFT INTO (R617) BULWER ROAD AND PROCEED, TURN RIGHT INTO UNNAMED ROAD LEADING TO KWAHLANGANANI CLINIC, DROP OFF PASSENGERS ONLY, RETURN ALONG THE SAME ROAD, TURN LEFT INTO (R617) BULWER ROAD, PROCEED, TURN LEFT INTO BULWER TAXI RANK. RETURN ROUTE: FROM BULWER TAXI RANK, TURN RIGHT INTO (R617) BULWER ROAD, OPERATE AS PER FORWARD BACK TO IMPENDLE DISTRICT AND IMPENDLE TAXI			
12.3		TED FROM PICKING UP BETWEEN (P128) AND (R6 051038 - STOFFELTON TO IMPENDLE.	17) BULWER ROA	ען.
	FROM NKOTHW TURN LEFT INT(STRAIGHT TO H TURN LEFT INT(BRIDGE THEN C STREET, TURN I	IENI, THUNZI, STOFFELTON, OPERATE ALONG (D1) 9 9D3630, LEADING TO MHOTLOUNG, PICK UP AND ALFDEAL, 0 (P127), PROCEED TILL COSS UMKHOMAZI BRIDG	DROP OFF PASS E, PASS UMKHON RETURN ROUTE	DLLOWING LOCATIONS: CLARENCE, SIMINZA TRIBAL COURT THEN ENGERS, RETURN ALONG THE SAME ROUTE AND PROCEED IAZI LOCATION, NTHEBANE, TURN RIGHT AND CROSS INZINGA FROM IMPENDLE TAXI RANK, TURN RIGHT INTO MAFAHLENI R FORWARD ROUTE BACK TO STOFFELTON

 12.1 2009TE OF NORMAL PLANE ALL INVESTIGATION OF DETERMANITZEURG PORWARD ROUTE PROM SMOOND, RUGAL LOCATION, OPERATE ALONG (A1894) UP TO KWAXABA STORE FROM THERE PROCEED INTO (D1927) PASS INGUGA PRIMARY SOLO, ORALINE THEN PROCEED TO BEHALENS' FROM OKAALWENT TUNN REHT INTO (A191) CROSS EQUTEMINITEER AND THE PRIMARY SOLO. (D1924) HTEN THE PROCEED TO DE BHALENS' FROM OKAALWENT TUNN REHT INTO (A191) CROSS EQUTEMINITEER AND THE PRIMARY SOLO. (D1924) HTEN THE PROCEED TO DE BHALENS' FROM OKAALWENT TUNN REHT INTO (A191) CROSS EQUTEMINITEER AND THE PRIMARY SOLO. (D1924) HTEN THE PROCEED TO DE BHALENS' FROM OKAALWENT TUNN REHT INTO (A191) CROSS EQUTEMINITEER AND THE PRIMARY SOLO. (D1924) HEAD THE THE PROCEED TO DE BHALENS' FROM OKAALWENT TUNN REHT INTO (A191) CROSS EQUTEMINITEER AND THE PRIME BOAD THE THE THE PROCEED TO DE COM (D1928) THE THE THE SOLE ON (D1928) AND (D1921) THEN TUNN LET' TO REHOM (D1928) AND THE PRICE AND (D1928) THE THE THE PRIME PROCEED THE TO THE DATE PRIME PROCEED THE THE THE PRIME PROCEED THE PROCEED THE THE PROCEED THE			transport Department: Transport		GAZETTE LGKZNG32-2022-NOV REGION: ALL
FORWARD ROUTE. FROM SAVONDO, INGUGAL LOCATION, OPERATE ALONG (A1884) UP TO KWAXABA STORE FROM THERE PROCEED INTO (D127) PASS INGUGA PRAMARY SHOLD, CHAIL WENT THEN PROCEED TO EBHALENGI FROM OKALA WENT TUEN RIGHT INTO (A181) CROSS EQUITSINI RUFER AND THE CONTENIN BRIDGE THEN PROCEED INTO INTERPECTION OF ID 228 AND D1272 AT EBHALESIA AND THEN PROCEED INTO (A181) CROSS EQUITSINI RUFER AND THE CONTENIN BRIDGE THEN PROCEED INTO INTERVISAMOTI AND SEXES STORE TO PICK UP AND SETTING DOWN. HETURN ALONG THE SAME POAD TILL THE ITERSECTION OF (D128) AND D1280 THEN LEFT AND THEN PROCEED INTO (A188)) D200CED UNIT, D181 ELET INTO (D128) LADING TO INTERVISAMOTI AND SEXES STORE TO PICK UP AND SETTING DOWN. HETURN ALONG THE SAME POAD TILL THE ITERSECTION OF (D128) AND D1280 THEN LEFT AND HEND SETTING DOWN. HETURN ALONG THE SAME POAD TILL THE ITERSECTION OF (D128) AND D1280 THEN INDIVIDUEST. PROCEED TULT THE INTERSECTION OF (D128) AND D1280 THEN INDIVIDUEST. PROCEED TULT THE INTERSECTION OF (P130) AND D1291 THEN INTERVISOR COATIONS: EPAYININ AND D1283, EBHAUYEZWE STORE, KWA SHENCE XWAWEEDE, BRINGTON STHAUXWAW, MOABULAUDU, KWA ANTEL RUROW TO THE WITH AND THE INTERRECTION OF (P130) AND TUEN LEFT INTO MARAHEM STREET AND THEN INTERVISOR D000 THE CUP AND SETTING DOWN. ALTERNATIVE: PROM INSERVICE THAN AND THE INTERRECTION OF (P130) AND TUEN LEFT INTO MARAHEM STREET AND THEN LEFT INTO INTERVISOR TAND (P12). AND (P12), THEN PROCEED TAILS THE INTERVISOR TO INTO, P130, D1121 THE INTERRECTION OF (P130) AND D1211 THE INTERVISOR TO INTO, P130, D1121 THE INTO MARAHEM STREET, D121 THE I		AUR AUR	Province of KwaZulu-Natal		
PEOM SAVONDED INSUED LCC/TION, SPEDITE JLCMB, NU BELI PEO TO CAVADA STORE FOR THE PROCED TERM DUTY TO DITED FLAS REVIA DE TO DESALE BELI DO DESALE BELI DE DISALE BELI DO DESALE BELI DESIL DE DESALE BELI DO DESALE BELI DESIL DESI	12.4	22068T2100H300	0051024 - 1. INGUGA TO PIETERMARITZBURG		
 PHMARY SCHOL, OKHALWENT THEN PROCEED TO EBALLENSIFEROM ONHALWENT TURN RUHT INTO TO CARBO THEN PROCEED THLE CROSS DESCRIPTION LOCATION COSSIS WAVABLEN INTO TAND THEN AND THEN SK WAVABLEN THEN TO DO TO THE TO DO TO THE THE DASS WAVABLEN AND THE PASS EXCRIPTION COSSIS WAVABLEN INTO THE PASS WAVABLEN THEN TURN LIFT TO DO TO THE THE DASS WAVABLEN AND THE PASS EXCRIPTION TO SKILL THE TIRTING COSSIS WAVABLEN AND THEN SKILL THEN TURN LIFT TO DO TO THE DASS WAVABLEN AND THEN THEN TURN LEFT INTO (D1228) LEADING TO NTSHIVABANTU AND SENSO STORE TO PICK UP AND SETTING DOWN. RETURN. ALONG THE SAME ROAD TILL THE ITERSECTION OF (D1238) AND IDEX THEN TURN LEFT TO BEJON (D1238) AND THEN THE TURN AND THEN TERM ALONG THE SAME ROAD TILL THEN HET TO RECOMPOSE THE DOTOTION OF SKILLPENT TO PICK UP AND SETTING DOWN AND THEN REFURN ALONG THE SAME ROAD TILL THEN HET TO RECOMPOSE THE DOWN TO SKILLPENT TO PICK UP AND SETTING DOWN AND THEN REFURN ALONG THE SAME ROAD TILL THEN HET TO RECOMPOSE THE BINNORM AND THEN THE SECTING DOWN. ALTERNATURE RECOMPOSE THAN RANK, TURN BIGHT INTO MATINE BUS STREET. THEN TURN LEFT INTO INTELLIST AND THEN LEFT INTO INTO MATINE SAME TO ALONG THE SAME AND THEN THE DOWN. ALTERNATURE RECOMPOSE TANG RANK, TURN BIGHT INTO MATINE BUS STREET. THEN TURN RIGHT INTO (P120), PROCEED TILL THE INTERSECTION OF (P122 AND (P12) PICK PASS SKIPPICAL AND THE SAME TO ALONG THE SAME AND THE SAM		FORWARD ROU	ITE.		
ALONG THE SAME LOAD TILL THE TERRECTION OF 0228) AND (0229) THEN TURN LET TO THE CONTUNIZED AND THEN PROCEED INTO A 1980 THE DEPOSITION OF DISTORY THE AND THE		PRIMARY SCHO PASS EQUTSHIN EQUTSHINI BRID	IOL, OKHALWENI THEN PROCEED TO EBHÀLE NI LOCATION CROSS KWA-NGIVI RIVER AND 1 DGE THEN PROCEED INTO INTERSECTION OF	:KIŚI FROM OKHALWENI TURN RIGHT INT [HEN PASS KWA-K.ZULU THEN TURN LEF F (D1226) AND (D1227) AT EBHALEKISI AN	TO (A1881) CROSS EQUTSHINI RIVER AND THEN FT INTO (D1226) THEN PROCEED TILL CROSS ID THEN PROCEED PASS KWAMHLAKUVANA
 LEADING TO SHALLFISH TO PICK UP AND SETTING DOWN AND THEM RETURN ALONG THE SAME POAD THL TUNE LEFT TO REJUNK ALONG THE SAME POAD THL TUNE STATE FOLLOWING DESTRICTS ON DEDCEMANT, UNAL NEET TINTO (PT 201) AND TURN LEFT INTO (PT 201) AND TURN LEFT INTO (PT 201) AND TURN LEFT INTO MARAHEEN STREET AND THEN LEFT INTO (PT 20), PROCEED TILL THE INTERSECTION OF (PT 27) AND TURN LEFT INTO (PT 20), PROCEED TILL THE INTERSECTION OF (PT 27), AND TURN LEFT INTO (PT 20), PROCEED TILL THE INTERSECTION OF (PT 27), AND TURN TO (PT 27), FASS WAS GOMANE, (PT 4), PROCEED TILL THE INTERSECTION OF (PT 27), AND TURN TO (PT 27), FASS WAS GOMANE, (PT 4), PROCEED TILL THE INTERSECTION OF (PT 27), AND TRIN TO (PT 27), FASS WAS TO MARAHEEN STORE BOSTON FAILERS IN TOOL PARAHEEN STORE BOSTON FAILERS IN TOOL PARAHEEN STORE BOSTON FAILERS INTO (PT 20), PROCEED TILL THE INTERSECTION OF (PT 27), AND THEN NO (PT 20), PROCEED TILL THE INTERSECTION OF (PT 27), AND THEN NO (PT 20), PROCEED TILL THE INTERSECTION OF (PT 27), AND THEN NO (PT 20), AND THEN TO PT 21, LANDSKOP, ELANDSKOP, ELA		RETURN.			
 FROM IMPENDLE TAXI RANK, TURN RIGHT INTO MAPAHLENI STREET, THEN TURN RIGHT INTO (P130), PROCEED TILL THE INTERSECTION OF (P130) AND (P127), THEN PROCEED STRAIGHT INTO (P127), PASS KWA-GOMANE, (D14) PROCEED TILL THE INTERSECTION OF (P127) AND (P817) BULWER BEHARS STORE, BOSTON FARMERS EXCHANGE AND BOSTON POLICE STATION. TURN RIGHT INTO (P127), LANDKORP, ELANDSKOP, PLANDSKOP, PLAND		LEADING TO SH PROCEED UNTIL LOCATIONS: EP BRIDGE, ENTOK	IALLFISH TO PICK UP AND SETTING DOWN AN L TURN LEFT INTO (P127) AT THE INTERSECT A'YIPINI AND (D1234),EMBALIYEZWE STORE, I KOZWENI, WILLOW AND THEN TURN LEFT INT	ND THEN RETURN ALONG THE SAME ROA NON OF (D1226) AND (P127)THEN PROCE KWA-BHENCE,KWAQWEBEDE, BRINGTON	AD TILL TURN LEFT TO REJOIN (D1226) THEŃ ED TILL PASS THE FOLLOWING DISTRICTS OR N, STHUNJWANA, MQABULAGUDU, KWA-KHETHA
AND (P127). THEN PROCEED STRAIGHT INTO (P127). PASS KWA-GOMANE. (D14). PROCEED TILL THE INTO KETS SERVICE STATION, WAR- GEBIASI STORE, BOSTON FARMERS EXCHANGE AND BOSTON POLICE STATION, TURN RIGHT INTO (P127) AND BOSTON PALMOSKOP, FLANDSKOP,		ALTERNATIVE.			
 FROM HAVELOCK TAXI RANK, PICK UP, TURN LEFT INTO HAVELOCK STREET, TURN LEFT INTO BAVERSTOCK STREET, TURN ILEFT ITO RAILWAY STREET, TURN RIGHT INTO (M70), EDENDALE ROAD, THEN OPERATE AS PER FORWARD ROUTE ALL THE WAY BACK TO IMPENDLE TAXI RANK. 22068T22088T00051036 - 13. GOMANE TO IMPENDLE. FORWARD ROUTE. FROM NHLABAMKHOSI – GOMANE OPERATE ALONG (1351), TILL PROCEED INTO (A1852), THEN CROSS THE RIVER, TURN LEFT INTO (D1224), PROCEED TILL TURN RIGHT INTO (P127), PROCEED STRAIGHT INTO (P130), TURN LEFT INTO MAFAHLENI STREET, TURN LEFT INTO IMPENDLE TAX RANK TO PICK UP AND DROP OFF. RETURN ROUTE FROM IMPENDLE TAXI RANK, URN RIGHT INTO MAFAHLENI STREET, PROCEED STRAIGHT AND CROSS (P130) INTO (D1351) THEN OPERATE AS PER FORWARD ROUTE INO RESTRICTION ON FORWARD ROUTE). 22068T2100H300051025 - GOMANE TO PIETERMARITZBURG FORM NHLBAAMKHOSI – GOMANE OPERATE ALONG (D1351), TILL PROCEED INTO (A1852), THEN CROSS THE RIVER, TURN LEFT INTO (D1224), PROCEED TILL TURN RIGHT INTO (P127), THEN PROCEEDES STRAIGHT INTO (P130), TURN LEFT INTO MAFAHLENI STREET, TURN LEFT INTO (D1224), PROCEED TILL TURN RIGHT INTO (P127), THEN PROCEED STRAIGHT INTO (P130), TURN LEFT INTO MAFAHLENI STREET, TURN LEFT INTO (D1224), PROCEED TILL TURN RIGHT INTO (P127), THEN PROCEED STRAIGHT INTO (P130), TURN LEFT INTO MAFAHLENI STREET, TURN LEFT INTO (D1224), PROCEED TILL TURN RIGHT INTO (P127), THEN PROCEED STRAIGHT INTO (P130), TURN LEFT INTO MAFAHLENI STREET, TURN LEFT INTO (D127), THEN FOLL OW ROUTE (1) ALL THE WAY TO PIETERMARITZBURG. RETURN ROUTE. RETURN ROUTE. RETURN ROUTE. RETURN ROUTE (1) ALL THE WAY EACK TO IMPENDLE TAXI RANK AND FROM IMPENDLE TAXI RANK FOLLOV FORWARD ROUTE (1) ALL THE WAY TO PIETERMARITZBURG. RETURN ROUTE. RETURN ROUTE. RETURN ROUTE. RETURN ROUTE. RETURN ROUTE. RETURN ROUTE. 		AND (P127), THE ROAD, TURN LE GEBHASI STORI FOLLOWING LO EDENDALE ROA HAVELOCK TAX TAXI RANK TO E DROP OFF PASS LEFT INTO RETI	EN PROCEED STRAIGHT INTO (P127), PASS K IFF INTO (R617) BULWER ROAD, THEN PROCE E, BOSTON FARMERS EXCHANGE AND BOST CATIONS: KWASANTI CLINIC, ELANDSKOP, T/ JO, DAMBUZA, EDENDALE HOSPITAL, PLESSI I RANK TO DROP OFF AND THEN PROCEED II DROP OFF AND THEN TURN RIGHT INTO HAVI SENGERS ALONG THE ROUTE, TURN RIGHT	WA-GOMÁNE, (D14), PROCEED TILÌTHE EED PASS THE FOLLOWING LOCATIONS: DN POLICE STATION, TURN RIGHT INTO (YLORS HALL, KWA-GEZUBUSO, KWA-VU SLAER AND PLESSISLAER INDUSTRIAL, N VTO PINE STREET, TURN LEFT INTO HAV ELOCK STREET, TURN RIGHT INTO PINE ELOCK STREET, TURN RIGHT INTO PINE ELOCK STREET, TURN LEFT INTO (M70) L	INTERSECTION OF (P127) AND (R617) BULWER BOSTON CALTEX SERVICE STATION, KWA- (P7), ELANDSKOP, ELANDSKOP ROAD, PASS THE JLISAKA, HENLY DAM, PROCEEED INTO (M70), MASONS MILL, CAMPS DRIFT, TURN INTO 'ELOCK STREET, TURN LEFT INTO HAVELOCK STREET, TURN LEFT INTO CHURCH STREET, TO ONGMARKET STREET, PROCEED TILL TURN
STREET, TURN RIGHT INTO (M70), EDENDALE ROAD, THEN OPERATE AS PER FORWARD ROUTE ALL THE WAY BACK TO IMPENDLE TAXI RANK. 12.5 22068722068700051036 - 13. GOMANE TO IMPENDLE. FORWARD ROUTE. FORWARD ROUTE. FORWARD ROUTE. FORWARD ROUTE. PROCEED TILL TURN RIGHT INTO (P127), PROCEED STRAIGHT INTO (P130), TURN LEFT INTO MAFAHLENI STREET, TURN ELFT INTO IMPENDLE TAXI RANK, URN RIGHT INTO MAFAHLENI STREET, PROCEED STRAIGHT AND CROSS THE RIVER, TURN ELFT INTO IMPENDLE TAXI RANK, URN RIGHT INTO MAFAHLENI STREET, PROCEED STRAIGHT AND CROSS (P130) INTO (D1351) THEN OPERATE AS PER FORWARD ROUTE BACK TO NHLABAMKHOSI – GOMANE . (NO RESTRICTION ON FORWARD ROUTE). 12.6 2206872100H300051025 - GOMANE OPERATE ALONG (D1351), TILL PROCEED INTO (A1852), THEN CROSS THE RIVER, TURN LEFT INTO (D1224), PROCEED STRAIGHT INTO (P130), TURN LEFT INTO MAFAHLENI STREET, TURN LEFT INTO (D1224), PROCEED INTO MARD ROUTE. 12.6 2206872100H300051025 - GOMANE OPERATE ALONG (D1351), TILL PROCEED INTO (A1852), THEN CROSS THE RIVER, TURN LEFT INTO (D1224), PROCEED STRAIGHT INTO (P130), TURN LEFT INTO MAFAHLENI STREET, TURN LEFT INTO (D1224), PROCEED INTO (A1852), THEN ROUTE (D1 AUX TO PIETERMARITZBURG, TURN RIGHT INTO MAFAHLENI STREET, TURN RIGHT INTO MAFAHLENI STREET, TURN RIGHT INTO (P127), THEN PROCEED STRAIGHT INTO (P130), TURN LEFT INTO MAFAHLENI STREET, TURN RIGHT INTO (P127), THEN FOLLOW ROUTE (1) ALL THE WAY TO PIETERMARITZBURG, TURN RIGHT INTO (P127), THEN FORMARITZBURG, TURN RIGHT INTO (M20), NEWPORT DRI FORWARD ROUTE ACK TO NHLABAMKHOSI – GOMANE 12.7 22068721004R10051026 - INGUAR TO DURBAN. FROM MARO POLE LAXI RANK OPERATE AS PER ROUTE (1) ALL		RETURN ROUTE	Ξ.		
FORWARD ROUTE. FROM NHLABAMKHOSI – GOMANE OPERATE ALONG (1351), TILL PROCEED INTO (A1852), THEN CROSS THE RIVER, TURN LEFT INTO (D1224), PROCEED TILL TURN RIGHT INTO (P127), PROCEED STRAIGHT INTO (P130), TURN LEFT INTO MAFAHLENI STREET, TURN ELFT INTO IDPENDLE TAX RAINK TO PICK UP AND DROP OFF. RETURN ROUTE FROM IMPENDLE TAXI RANK, URN RIGHT INTO MAFAHLENI STREET, PROCEED STRAIGHT AND CROSS (P130) INTO (D1351) THEN OPERATE AS PER FORWARD ROUTE BACK TO NHLABAMKHOSI – GOMANE. (NO RESTRICTION ON FORWARD ROUTE). 12.6 2206872100H300051025 - GOMANE TO PIETERMARITZBURG FORWARD ROUTE. FROM NHLABAMKHOSI – GOMANE TO PIETERMARITZBURG FORWARD ROUTE. FROM NHLABAMKHOSI – GOMANE OPERATE ALONG (D1351), TILL PROCEED INTO (A1852), THEN CROSS THE RIVER, TURN LEFT INTO (D1224), PROCEED TILL TURN RIGHT INTO (P127), THEN PROCEED STRAIGHT INTO (P130), TURN LEFT INTO MAFAHLENI STREET, TURN LEFT INTO (D1224), PROCEED TILL TURN RIGHT INTO (P127), THEN PROCEED STRAIGHT INTO (P130), TURN LEFT INTO MAFAHLENI STREET, TURN LEFT INTO (D1224), PROCEED TILL TURN RIGHT INTO (P127), THEN PROCEED STRAIGHT INTO (P130), TURN LEFT INTO MAFAHLENI STREET, TURN LEFT INTO (P127), THEN FOLLOW ROUTE. FROM NHLABAMKHOSI – GOMANE OPERATE AS PER ROUTE (1) ALL THE WAY BACK TO IMPENDLE TAXI RANK AND FROM IMPENDLE TAXI RANK FOLLOV FORWARD ROUTE ALL THE WAY TO PIETERMARITZBURG. RETURN ROUTE. FROM HAVELOCK TAXI RANK OPERATE AS PER ROUTE (1) ALL THE WAY BACK TO IMPENDLE TAXI RANK AND FROM IMPENDLE TAXI RANK FOLLOV FORWARD ROUTE ALL THE WAY BACK TO NHLABAMKHOSI – GOMANE 12.7 22068T21004R10051026 - INGUGA TO DURBAN. FROM SAWONGO, INGUGA LOCATION OPERATE AS PER ROUTE (1) ALL THE WAY TO PIETERMARITZBURG, TURN RIGHT INTO (M50), NEWPORT DRI FROM SAWONGO, INGUGA LOCATION OPERATE AS PER ROUTE (1) ALL THE WAY TO PIETERMARITZBURG, TURN RIGHT INTO (M50), NEWPORT DRI FROM SAWONGO, INGUGA LOCATION OPERATE AS PER ROUTE (1) ALL THE WAY TO PIETERMARITZBURG, TURN RIGHT INTO (M50), REVEWAY ING MAD TO RAST THEN PROCEED FONY. HILLOFES TURN OFF GILLITS KLOO		FROM HAVELOO STREET, TURN	CK TAXI RANK, PICK UP , TURN LEFT INTO HA RIGHT INTO (M70), EDENDALE ROAD, THEN C	VELOCK STREET, TURN LEFT INTO BAVE PERATE AS PER FORWARD ROUTE ALL	RSTOCK STREET, TURN LEFT ITO RAILWAY THE WAY BACK TO IMPENDLE TAXI RANK.
 FROM NHLABAMKHOSI – GOMANE OPERATE ALONG (1351), TILL PROCEED INTO (A1852), THEN CROSS THE RIVER, TURN LEFT INTO (D1224), PROCEED TILL TURN RIGHT INTO (P127), PROCEED STRAIGHT INTO (P130), TURN LEFT INTO MAFAHLENI STREET, TURN ELFT INTO IMPENDLE TAX RANK TO PICK UP AND DROP OFF. RETURN ROUTE FROM IMPENDLE TAXI RANK, URN RIGHT INTO MAFAHLENI STREET, PROCEED STRAIGHT AND CROSS (P130) INTO (D1351) THEN OPERATE AS PER FORWARD ROUTE BACK TO NHLABAMKHOSI – GOMANE . (NO RESTRICTION ON FORWARD ROUTE). 22068T2100H300051025 - GOMANE OPERATE ALONG (D1351), TILL PROCEED INTO (A1852), THEN CROSS THE RIVER, TURN LEFT INTO (D1224), PROCEED TILT TURN RIGHT INTO (P127), THEN PROCEED STRAIGHT INTO (P130), TURN LEFT INTO MAFAHLENI STREET, TURN LEFT INTO (D1224), PROCEED TILT TURN RIGHT INTO (P127), THEN PROCEED STRAIGHT INTO (P130), TURN LEFT INTO MAFAHLENI STREET, TURN LEFT INTO (D1224), PROCEED INTO (CV UP AND DROP OFF, TURN RIGHT INTO MAFAHLENI STREET, TURN RIGHT INTO (P127), THEN FOLLOW ROUTE (1) ALL THE WAY TO PIETERMARITZBURG. FROM NHLABAMKHOSI – GOMANE OPERATE ALONG (D1351), TILL PROCEED INTO (A1852), THEN CROSS THE RIVER, TURN LEFT INTO (D1224), PROCEED TILT TURN RIGHT INTO (P127), THEN PROCEED INTO (P127), THEN FOLLOW ROUTE (1) ALL THE WAY DAPOCTED STRAIGHT INTO (P130), TURN LEFT INTO MAFAHLENI STREET, TURN LEFT INTO (P127), THEN FOLLOW ROUTE (1) ALL THE WAY DAPOCTED STRAIGHT INTO (P130), TURN RIGHT INTO (P127), THEN FOLLOW ROUTE (1) ALL THE WAY BACK TO IMPENDLE TAXI RANK AND FROM IMPENDLE TAXI RANK FOLLOV FORWARD ROUTE ALL THE WAY BACK TO NHLABAMKHOSI – GOMANE 22068T21004R10051026 - INGUGA LOCATION OPERATE AS PER ROUTE (1) ALL THE WAY TO PIETERMARITZBURG, TURN RIGHT INTO (M50), NEWPORT DRI RROM (M70) EDENDALE RADA TO DUBBAN. FROM SAWONGO, INGUGA LOCATION OPERATE AS PER ROUTE (1) ALL THE WAY TO PIETERMARITZBURG, TURN RIGHT INTO M50), NEWPORT DRI RROM RAVE ROAD, THE PROCEED INTO (IN3) FREEWAY PROCEED INTO (IN3) FREEWAY,	12.5	22068T22068T00	0051036 - 13. GOMANE TO IMPENDLE.		
PROCEED TILL TURN RIGHT INTO (P127), PROCEED STRAIGHT INTO (P130), TURN LEFT INTO MAFAHLENI STREET, TURN ELFT INTO IMPENDLE TAX RANK TO PICK UP AND DROP OFF. RETURN ROUTE FROM IMPENDLE TAXI RANK, URN RIGHT INTO MAFAHLENI STREET, PROCEED STRAIGHT AND CROSS (P130) INTO (D1351) THEN OPERATE AS PER FORWARD ROUTE BACK TO NHLABAMKHOSI – GOMANE . (NO RESTRICTION ON FORWARD ROUTE). 12.6 2208872100H300051025 - GOMANE TO PIETERMARITZBURG FORWARD ROUTE. FROM NHLABAMKHOSI – GOMANE OPERATE ALONG (D1351), TILL PROCEED INTO (A1852), THEN CROSS THE RIVER, TURN LEFT INTO (D1224), PROCEED TILL TURN RIGHT INTO (P127), THEN PROCEED STRAIGHT INTO (P130), TURN LEFT INTO MAFAHLENI STREET, TURN LEFT INTO (D1224), PROCEED TILL TURN RIGHT INTO (P127), THEN PROCEED STRAIGHT INTO (P130), TURN LEFT INTO MAFAHLENI STREET, TURN LEFT INTO (D1224), PROCEED TILL TURN RIGHT INTO (P127), THEN PROCEED STRAIGHT INTO (P130), TURN LEFT INTO MAFAHLENI STREET, TURN LEFT INTO (D1224), PROCEED TILL TURN RIGHT INTO (P127), THEN PROCEED STRAIGHT INTO (P130), TURN LEFT INTO MAFAHLENI STREET, TURN LEFT INTO (D1224), PROLOW ROUTE (1) ALL THE WAY TO PIETERMARITZBURG. RETURN ROUTE. FROM HAVELOCK TAXI RANK OPERATE AS PER ROUTE (1) ALL THE WAY BACK TO IMPENDLE TAXI RANK AND FROM IMPENDLE TAXI RANK FOLLOV FORWARD ROUTE ALL THE WAY BACK TO NHLABAMKHOSI – GOMANE 12.7 22068T21004R10051026 - INGUGA TO DURBAN. FROM SAWONGO, INGUGA LOCATION OPERATE AS PER ROUTE (1) ALL THE WAY TO PIETERMARITZBURG, TURN RIGHT INTO (M50), NEWPORT DRI FROM (M70) EDENDALE ROAD, THE PROCEED INTO RING ROAD, PROCEED TO MURRAY ROAD, TURN RIGHT INTO (M30), NEWPORT DRI FROM SAWONGO JURGUGA LOCATION OPERATE AS PER ROUTE (1) ALL THE WAY TO PIETERMARITZBURG, TURN RIGHT INTO (M50), NEWPORT DRI FROM SAWONGO LOCATION OPERATE AS PER ROUTE (1) ALL THE WAY TO PIETERMARITZBURG, TURN RIGHT INTO (M50), NEWPORT DRI FROM MANKET ROAD, THE PROCEED INTO RING ROAD, PROCEED TO MURRAY ROAD, TURN RIGHT INTO (M30, REEWAY (EAST BOUND) AND PASS THE PROCEED INTO (M30, REEWAY (EAST BOUND) AND PASS THE POLLOWING LOCATIONS.		FORWARD ROU	TE.		
 FROM IMPENDLE TAXI RANK, URN RIGHT INTO MAFAHLENI STREET, PROCEED STRAIGHT AND CROSS (P130) INTO (D1351) THEN OPERATE AS PER FORWARD ROUTE BACK TO NHLABAMKHOSI – GOMANE . (NO RESTRICTION ON FORWARD ROUTE). 2206872100H300051025 - GOMANE TO PIETERMARITZBURG FORWARD ROUTE. FROM NHLABAMKHOSI – GOMANE OPERATE ALONG (D1351), TILL PROCEED INTO (A1852), THEN CROSS THE RIVER, TURN LEFT INTO (D1224), PROCEED TILL TURN RIGHT INTO (P127), THEN PROCEED STRAIGHT INTO (P130), TURN LEFT INTO MAFAHLENI STREET, TURN LEFT INTO (D1224), TAXI RANK TO PICK UP AND DROP OFF, TURN RIGHT INTO MAFAHLENI STREET, TURN LEFT INTO (P127), THEN PROCEED STRAIGHT INTO (P130), TURN LEFT INTO MAFAHLENI STREET, TURN LEFT INTO (P127), THEN PROCEED STRAIGHT INTO (P130), TURN LEFT INTO MAFAHLENI STREET, TURN LEFT INTO (P127), THEN PROCEED STRAIGHT INTO (P130), TURN LEFT INTO MAFAHLENI STREET, TURN LEFT INTO (P127), THEN FOLLOW ROUTE (1) ALL THE WAY TO PIETERMARITZBURG. RETURN ROUTE. FROM HAVELOCK TAXI RANK OPERATE AS PER ROUTE (1) ALL THE WAY BACK TO IMPENDLE TAXI RANK AND FROM IMPENDLE TAXI RANK FOLLOV FORWARD ROUTE ALL THE WAY BACK TO NHLABAMKHOSI – GOMANE 12.7 22068721004710051026 - INGUGA TO DURBAN. FROM SAWONGO, INGUGA LOCATION OPERATE AS PER ROUTE (1) ALL THE WAY TO PIETERMARITZBURG, TURN RIGHT INTO (M50), NEWPORT DRI FROM (M70) EDENDALE ROAD, THE PROCEED INTO (NIS) REEWAY (CAST BOUND) AND PASS THE FOLOWING LOCATIONS: ASHBURTON, UNLASS ROAD, TURN RIGHT INTO MARKET ROAD, PROCEED INTO RING ROAD, PROCEED INTO RING ROAD, PROCEED ILL PASS POLO PONY, HILLCREST TURN OFF, GILLTIS KLOOF, DROP OFF PASSENGERS ONLY, TURN RIGHT INTO (M31) REEWAY, PROCEED LEFT INTO CATIONS: SHOREST TURN OFF, GILLTIS KLOOF, DROP OFF PASSENGERS ONLY, TURN RIGHT INTO MARKET ROAD, ONOTH PROCEED LEFT INTO (N3) DUBBAN, PROCEED INTO (N31) BREEX AND TOWARDS EAST THEN PROCEED LEFT INTO (N31) OUBLAN, PROCEED INTO (N31) SREEX ROAD NORTH TO OFF-LOAD ONCY PASSENGERS ONLY, T		PROCEED TILL	TURN RIGHT INTO (P127), PROCEED STRAIGH	FILL PROCEED INTO (A1852), THEN CROS IT INTO (P130), TURN LEFT INTO MAFAHL	SS THE RIVER, TURN LEFT INTO (D1224), ENI STREET, TURN ELFT INTO IMPENDLE TAXI
FORWARD ROUTE BACK TO NHLABAMKHOSI – GOMANE . (NO RESTRICTION ON FORWARD ROUTE). 12.6 22068T2100H300051025 - GOMANE TO PIETERMARITZBURG FORWARD ROUTE. FROM NHLABAMKHOSI – GOMANE OPERATE ALONG (D1351), TILL PROCEED INTO (A1852), THEN CROSS THE RIVER, TURN LEFT INTO (D1224), PROCEED TILL UTRIN RIGHT INTO (P127), THEN PROCEED STRAIGHT INTO (P130), TURN LEFT INTO MAFAHLENI STREET, TURN LEFT INTO (D1224), PROCEED TILL UTRIN RIGHT INTO (P127), THEN PROCEED STRAIGHT INTO (P130), TURN LEFT INTO MAFAHLENI STREET, TURN LEFT INTO (P127), THEN TAXI RANK TO PICK UP AND DROP OFF, TURN RIGHT INTO MAFAHLENI STREET, TURN RIGHT INTO (P130), THEN PROCEED INTO (P127), THEN FOLLOW ROUTE (1) ALL THE WAY TO PIETERMARITZBURG. RETURN ROUTE. FROM HAVELOCK TAXI RANK OPERATE AS PER ROUTE (1) ALL THE WAY BACK TO IMPENDLE TAXI RANK AND FROM IMPENDLE TAXI RANK FOLLOW FORWARD ROUTE ALL THE WAY BACK TO NHLABAMKHOSI – GOMANE 12.7 22068T21004R10051026 - INGUGA TO DURBAN. FROM SAWONGO, INGUGA LOCATION OPERATE AS PER ROUTE (1) ALL THE WAY TO PIETERMARITZBURG, TURN RIGHT INTO (M50), NEWPORT DRI FROM (M70) EDENDALE ROAD, THE PROCEED INTO RING ROAD, PROCEED TO MURRAY ROAD, TURN LEFT INTO (M50), NEWPORT DRI FROM SAWONGO, INGUGA LOCATION OPERATE AS PER ROUTE (1) ALL THE WAY TO PIETERMARITZBURG, TURN RIGHT INTO (M50), NEWPORT DRI FROM (M70) EDENDALE ROAD, TO DURBAN. FROM SAWONGO, INGUGA LOCATION OPERATE AS PER ROUTE (1) ALL THE WAY TO PIETERMARITZBURG, TURN RIGHT INTO (M50), NEWPORT DRI FROM (M70) EDENDALE ROAD, THE PROCEED INTO RING ROAD, PROCEED TO MURRAY ROAD, TURN LEFT INTO (M50), NEWPORT DRI FROM (M70) EDENDALE ROAD, THE PROCEED INTO (M13) FREEWAY (CAST BOUND) AND PASS THE FOLLOWING LOCATIONS: ASHBURTON, MULLAS ROAD, CAMPERDOWN, CATO-RIDGE, PEACE VALLEY, TURN LEFT INTO (M13) DEREWAY, PROCEED TUL PASS POLO PONY, HILLCREST TURN OFF, GILLITS KLOOF, DROP OFF PASSENGERS ONLY, TURN LEFT INTO (M13) FREEWAY (ONADES ASAT THEN PROCEED LEFT INTO (M3) DUBRAN, PROCEED INTO MARK SOAD, TURN RIGHT INTO GOMPTION STREET, TURN RIGHT INTO (M13) B		RETURN ROUTE	Ξ		
 12.6 22068T2100H300051025 - GOMANE TO PIETERMARITZBURG FORWARD ROUTE. FROM NHLABAMKHOSI - GOMANE OPERATE ALONG (D1351), TILL PROCEED INTO (A1852), THEN CROSS THE RIVER, TURN LEFT INTO (D1224), PROCEED TILL TURN RIGHT INTO (P127), THEN PROCEED STRAIGHT INTO (P130), TURN LEFT INTO MAFAHLENI STREET, TURN LEFT INTO MAFAHLENI STREET, TURN RIGHT INTO (P130), THEN PROCEED INTO (P127), THEN FOLLOW ROUTE (1) ALL THE WAY TO PIETERMARITZBURG. RETURN ROUTE. FROM HAVELOCK TAXI RANK OPERATE AS PER ROUTE (1) ALL THE WAY BACK TO IMPENDLE TAXI RANK AND FROM IMPENDLE TAXI RANK FOLLOV FORWARD ROUTE ALL THE WAY BACK TO NHLABAMKHOSI - GOMANE 12.7 22068T21004R10051026 - INGUGA LOCATION OPERATE AS PER ROUTE (1) ALL THE WAY BACK TO IMPENDLE TAXI RANK AND FROM IMPENDLE TAXI RANK FOLLOV FORWARD ROUTE ALL THE WAY BACK TO DURBAN. FROM SAWONGO, INGUGA LOCATION OPERATE AS PER ROUTE (1) ALL THE WAY TO PIETERMARITZBURG, TURN RIGHT INTO (M50), NEWPORT DRI FROM (M70) EDENDALE ROAD, THE PROCEED INTO RING ROAD, PROCEED TO MURRAY ROAD, TURN LEFT INTO CB DOWNES ROAD, TURN RIGHT INTO MARKET ROAD, PROCEED INTO (N3) FREEWAY (EAST BOUND) AND PASS THE FOLLOWING LOCATIONS: ASHBURTON, UMLAAS ROAD, CAMPENDUN, CATO-RIDGE, PEACE VALLEY, TURN LEFT INTO (M13) FREEWAY, PROCEED ILL PASS POLO PONY, HILLCREST TURN OFF, GILLITS KLOOF, DROP OFF PASSENGERS ONLY, TURN LEFT INTO (M31) OLD ANN ROAD IN PINETOWN, DROP OFF PASSENGERS ONLY, TURN RIGHT INTO CROMPTON STHET, TURN LEFT INTO (M33) SEREA AND NORTH TO OFF-LOAD ONLY ALONG THE ROUTE, PROCEED INTO (M13), OLD ANN ROAD NORTH TO OFF-LOAD ONLY ALONG THE ROUTE, PROCEED INTO (M13), OLD DUTCH ROAD, OFF-LOAD ONLY ALONG THE ROUTE, PROCEED INTO (M13), OLD MARN SENSTVIL PAVILLION, SHERWOOD, TURN LEFT INTO (M31) BEREA ROAD NORTH TO OFF-LOAD ONLY ALONG THE ROUTE, PROCEED INTO (M13), OLD DUTCH ROAD, OFF-LOAD ONLY ALONG THE ROUTE, PROCEED INTO (M13), OLD DUTCH ROAD, TURN RIGHT INTO MORE ROAD, TURN RIGHT INTO MARKET ROAD, TURN RIGHT INTO MORE		FORWARD ROU	ITE BACK TO NHLABAMKHOSI – GOMANE .	TREET, PROCEED STRAIGHT AND CROS	S (P130) INTO (D1351) THEN OPERATE AS PER
FORWARD ROUTE. FROM NHLABAMKHOSI – GOMANE OPERATE ALONG (D1351), TILL PROCEED INTO (A1852), THEN CROSS THE RIVER, TURN LEFT INTO (D1224), PROCEED TILL TURN RIGHT INTO (P127), THEN PROCEED STRAIGHT INTO (P130), TURN LEFT INTO MAFAHLENI STREET, TURN LEFT INTO IMPENDL TAXI RANK TO PICK UP AND DROP OFF, TURN RIGHT INTO MAFAHLENI STREET, TURN RIGHT INTO (P130), THEN PROCEED INTO (P127), THEN FOLLOW ROUTE (1) ALL THE WAY TO PIETERMARITZBURG. RETURN ROUTE. FROM HAVELOCK TAXI RANK OPERATE AS PER ROUTE (1) ALL THE WAY BACK TO IMPENDLE TAXI RANK AND FROM IMPENDLE TAXI RANK FOLLOV FORWARD ROUTE ALL THE WAY BACK TO NHLABAMKHOSI – GOMANE 12.7 22068721004R10051026 - INGUGA LOCATION OPERATE AS PER ROUTE (1) ALL THE WAY TO PIETERMARITZBURG, TURN RIGHT INTO (M50), NEWPORT DRI FROM SAWONGO, INGUGA LOCATION OPERATE AS PER ROUTE (1) ALL THE WAY TO PIETERMARITZBURG, TURN RIGHT INTO (M50), NEWPORT DRI FROM SAWONGO, INGUGA LOCATION OPERATE AS PER ROUTE (1) ALL THE WAY TO PIETERMARITZBURG, TURN RIGHT INTO (M50), NEWPORT DRI FROM MARKET ROAD, THE PROCEED INTO RING ROAD, PROCEED TO MURRAY ROAD, TURN LEFT INTO C B DOWNES ROAD, TURN RIGHT INTO MARKET ROAD, PROCEED INTO (N3) FREEWAY (EAST BOUND) AND PASS THE FOLLOWING LOCATIONS: ASHBURTON, UMLAAS ROAD, CAMPERDOWN, CATO-RIGGE, PEACE VALLEY, TURN LEFT INTO (M13) PREEWAY FROCEED TILL PASS POLO PONY, HILLCREST TURN OFF, GILLITS KLOOF, DROP OFF PASSENGERS ONLY, TURN LEFT INTO (M31) OLD MAIN ROAD IN PINETOWN, DROP OFF PASSENGERS ONLY, TURN RIGHT INTO CROMPTON STREET, TURN LEFT INTO (M13) BEREA ROAD NORTH TO OFF-LOAD ONLY ALONG THE ROUTE, PROCEED INTO (M13), OLD DUTCH PAVILLION, SHERWOOD, TURN LEFT INTO M3) BEREA ROAD NORTH TO OFF-LOAD ONLY ALONG THE ROUTE, PROCEED INTO (M13), OLD DUTCH ROAD, OFFLOAD PASSENGERS AT ENGEN SERVICE STATION, TURN RIGHT INTO MARKET ROAD, TURN RIGHT INTO SMITH STREET, LEFT INTO SYDNEY ROAD, TURN LEFT INTO MOORE ROAD, TURN RIGHT INTO MARKET ROAD, TURN RIGHT INTO SMITH STREET, LEFT INTO SYDNEY ROAD, TURN LEFT INTO MOORE ROAD, TURN RIGHT INTO MARKET RO	10.0	-			
 FROM NHLABAMKHOSI – GOMANE OPERATE ALONG (D1351), TILL PROCEED INTO (A1852), THEN CROSS THE RIVER, TURN LEFT INTO (D1224), PROCEED TILL TURN RIGHT INTO (P127), THEN PROCEED STRAIGHT INTO (P130), TURN LEFT INTO MAFAHLENI STREET, TURN LEFT INTO IMPENDL TAXI RANK TO PICK UP AND DROP OFF, TURN RIGHT INTO MAFAHLENI STREET, TURN RIGHT INTO (P130), THEN PROCEED INTO (P127), THEN FOLLOW ROUTE (1) ALL THE WAY TO PIETERMARITZBURG. RETURN ROUTE. FROM HAVELOCK TAXI RANK OPERATE AS PER ROUTE (1) ALL THE WAY BACK TO IMPENDLE TAXI RANK AND FROM IMPENDLE TAXI RANK FOLLOV FORWARD ROUTE ALL THE WAY BACK TO NHLABAMKHOSI – GOMANE 12.7 22068T21004R10051026 - INGUGA TO DURBAN. FROM SAWONGO, INGUGA LOCATION OPERATE AS PER ROUTE (1) ALL THE WAY TO PIETERMARITZBURG, TURN RIGHT INTO (M50), NEWPORT DRI FROM (M70) EDENDALE ROAD, THE PROCEED INTO RING ROAD, PROCEED TO MURRAY ROAD, TURN LEFT INTO CB DOWNES ROAD, TURN RIGHT INTO (M50), NEWPORT DRI FROM (M70) EDENDALE ROAD, THE PROCEED INTO RING ROAD, PROCEED TO MURRAY ROAD, TURN LEFT INTO CB DOWNES ROAD, TURN RIGHT INTO (M3) FREEWAY (EAST BOUND) AND PASS THE FOLLOWING LOCATIONS: ASHBURTON, UMLAAS ROAD, COMPTON STREET, TURN LEFT INTO (M3) FREEWAY (CAST BOUND) AND PASS THE FOLLOWING LOCATIONS: ASHBURTON, UMLAAS ROAD, CROMPTON STREET, TURN LEFT INTO (M3) FREEWAY TOWARDS EAST THEN PROCEED LEFT INTO (M3) DURBAN, PROCEED, PASS WESTVIL CREST TURN LEFT INTO (M13) FREEWAY TOWARDS EAST THE PROCEED FIT INTO, M3) DURBAN, PROCEED PASS WESTVIL PASS WESTVIL PASSENGERS ONLY, TURN LEFT INTO (M13) FREEWAY TOWARDS EAST THEN PROCEED FIT INTO (M3) DURBAN, PROCEED PASS WESTVIL PASS WESTVIL PASS NOAD, TURN LEFT INTO (M13) BREA ROAD NORTH TO OFF-LOAD ONLY ALONG THE ROAD, TURN RIGHT INTO MOORE ROAD, TURN RIGHT INTO MARKET ROAD, TURN RIGHT INTO MOORE ROAD, TURN RIGHT INTO MARKET ROAD, TURN RIGHT INTO MOORE ROAD, TURN RIGHT INTO MOORE ROAD, TURN RIGHT INTO MARKET ROAD, PR	12.0				
FROM HAVELOCK TAXI RANK OPERATE AS PER ROUTE (1) ALL THE WAY BACK TO IMPENDLE TAXI RANK AND FROM IMPENDLE TAXI RANK FOLLOV FORWARD ROUTE ALL THE WAY BACK TO NHLABAMKHOSI – GOMANE 12.7 22068T21004R10051026 - INGUGA TO DURBAN. FROM SAWONGO, INGUGA LOCATION OPERATE AS PER ROUTE (1) ALL THE WAY TO PIETERMARITZBURG, TURN RIGHT INTO (M50), NEWPORT DRI FROM (M70) EDENDALE ROAD, THE PROCEED INTO RING ROAD, PROCEED TO MURRAY ROAD, TURN RIGHT INTO COMPLEX SANDAR, TURN RIGHT INTO MAS), NEWPORT DRI INTO MARKET ROAD, PROCEED INTO (N3) FREEWAY (EAST BOUND) AND PASS THE FOLLOWING LOCATIONS: ASHBURTON, UMLAAS ROAD, CAMPERDOWN, CATO-RIDGE, PEACE VALLEY, TURN LEFT INTO (M13) RTEEWAY, PROCEED TILL PASS POLO PONY, HILLCREST TURN OFF, GILLITS KLOOF, DROP OFF PASSENGERS ONLY, TURN LEFT INTO (M13) FREEWAY TOWARDS EAST THEN PROCEED EFT INTO (N3) DURBAN, PROCEED PASS VIENTUR LEFT INTO (M13) BEREA ROAD NORTH TO OFF-LOAD ONLY ALONG THE ROUTE, PROCEED INTO (M13), OLD DUTCH ROAD, OFFLOAD PASSENGERS AT ENGEN SERVICE STATION, TURN RIGHT INTO MARKET ROAD, TURN RIGHT INTO SMITH STREET, LEFT INTO SYNEY ROAD, TURN LEFT INTO MOORE ROAD, TURN RIGHT INTO MARKET ROAD, TURN RIGHT INTO SMITH STREET, LEFT INTO SYNEY ROAD, TURN LEFT INTO MOORE ROAD, TURN RIGHT INTO MARKET ROAD, TURN RIGHT INTO MOORE ROAD, TURN RIGHT AND PROCEED INTO WARWICK AVENUE, PASS MARKET AND TURN RIGHT INTO WILLIAMS ROAD, TURN RIGHT INTO MOORE ROAD, TURN RIGHT AND PROCEED INTO WARWICK AVENUE, PASS MARKET AND TURN LEFT INTO CANNONGATE ROAD, PROCEED INTO (N3) FREEWAY (WEST BOUND		FROM NHLABAN PROCEED TILL TAXI RANK TO F	MKHOSI – GOMANE OPERATE ALONG (D1351) TURN RIGHT INTO (P127), THEN PROCEED ST PICK UP AND DROP OFF, TURN RIGHT INTO M	RAIGHT INTO (P130), TURN LEFT INTO M	AFAHLENI STREET, TURN LEFT INTO IMPENDLE
FORWARD ROUTE ALL THE WAY BACK TO NHLABAMKHOŚI – GOMANE 12.7 22068T21004R10051026 - INGUGA TO DURBAN. FROM SAWONGO, INGUGA LOCATION OPERATE AS PER ROUTE (1) ALL THE WAY TO PIETERMARITZBURG, TURN RIGHT INTO (M50), NEWPORT DRI FROM (M70) EDENDALE ROAD, THE PROCEED INTO RING ROAD, PROCEED TO MURRAY ROAD, TURN LEFT INTO CB DOWNES ROAD, TURN RIGHT INTO MARKET ROAD, PROCEED INTO (N3) FREEWAY (EAST BOUND) AND PASS THE FOLLOWING LOCATIONS: ASHBURTON, UMLAS ROAD, CAMPERDOWN, CATO-RIDGE, PEACE VALLEY, TURN LEFT INTO (M13) FREEWAY, PROCEED TILL PASS POLO PONY, HILLCREST TURN OFF, GILLITS KLOOF, DRO OFF PASSENGERS ONLY, TURN LEFT INTO (M13) FREEWAY TOWARDS EAST THEN PROCEED LEFT INTO (N3) DURBAN, PROCEED, PASS VAUNT (M13), PREEVAY TOWARDS EAST THEN PROCEED LEFT INTO (M13) DURBAN, PROCEED, PASS WESTVIL PAVILLION, SHERWOOD, TURN LEFT INTO (M13) BREEA ROAD NORTH TO OFF-LOAD ONLY ALONG THE ROUTE, PROCEED INTO (M13), OLD DUTCH ROAD, OFFLOAD PASSENGERS AT ENGEN SERVICE STATION, TURN RIGHT INTO MARKET ROAD, TURN RIGHT INTO SMITH STREET, LEFT INTO SYDNEY ROAD, TURN LEFT INTO MOORE ROAD, TURN LEFT INTO RANK (59B), IN DURBAN. RETURN. FROM RANK (59B) IN DURBAN, TURN LEFT INTO MOORE ROAD, TURN RIGHT INTO WILLIAMS ROAD, TURN RIGHT INTO MOORE ROAD, TURN LEFT INTO (M3) FREEWAY (WEST BOUND)		RETURN ROUTE	Ξ.		
FROM SAWONGO, INGUGA LOCATION OPERATE AS PER ROUTE (1) ALL THE WAY TO PIETERMARITZBURG, TURN RIGHT INTO (M50), NEWPORT DRI FROM (M70) EDENDALE ROAD, THE PROCEED INTO RING ROAD, PROCEED TO MURRAY ROAD, TURN LEFT INTO CB DOWNES ROAD, TURN RIGHT INTO MARKET ROAD, PROCEED INTO (N3) FREEWAY (EAST BOUND) AND PASS THE FOLLOWING LOCATIONS: ASHBURTON, UMLAAS ROAD, CAMPERDOWN, CATO-RIDGE, PEACE VALLEY, TURN LEFT INTO (M13) FREEWAY, PROCEED TIL PASS POLO PONY, HILLCREST TURN OFF, GILLITS KLOOF, DROP OFF PASSENGERS ONLY, TURN LEFT INTO (M13) FREEWAY, PROCEED LEFT INTO (N3) DURBAN, PROCEED, TURN RIGHT INTO CROMPTON STREET, TURN LEFT TO REJOIN (M13) FREEWAY TOWARDS EAST THEN PROCEED LEFT INTO (N3) DURBAN, PROCEED, PASS KLOOF, DROP OFF PASSENGERS ONLY, TURN LEFT INTO (M13) FREEWAY TOWARDS EAST THEN PROCEED LEFT INTO (N3) DURBAN, PROCEED, PASS KLOOF, DROP OFF PASSENGERS ONLY, TURN LEFT INTO (M13) BEREA ROAD NORTH TO OFF-LOAD ONLY ALONG THE ROUTE, PROCEED INTO (M13), OLD DUTCH ROAD, OFFLOAD PASSENGERS AT ENGEN SERVICE STATION, TURN RIGHT INTO MARKET ROAD, TURN RIGHT INTO SMITH STREET, LEFT INTO SYDNEY ROAD, TURN LEFT INTO MOORE ROAD, TURN LEFT INTO RANK (598), IN DURBAN, RETURN. RETURN. FROM RANK (598) IN DURBAN, TURN LEFT INTO MOORE ROAD, TURN RIGHT INTO WILLIAMS ROAD, TURN RIGHT INTO MOORE ROAD, TURN RIGHT AND PROCEED INTO WARWICK AVENUE, PASS MARKET AND TURN LEFT INTO CANNONGATE ROAD, PROCEED INTO (N3) FREEWAY (WEST BOUND		FORWARD ROU	ITE ALL THE WAY BACK TO NHLABAMKHOSI -		ANK AND FROM IMPENDLE TAXI RANK FOLLOW
FROM (M70) EDENDALE ROAD, THE PROCEED INTO RING ROAD, PROCEED TO MURRAY ROAD, TURN LEFT INTO CB DOWNES ROAD, TURN RIGHT INTO MARKET ROAD, PROCEED INTO (N3) FREEWAY (EAST BOUND) AND PASS THE FOLLOWING LOCATIONS: ASHBURTON, UMLAAS ROAD, CAMPERDOWN, CATO-RIDGE, PEACE VALLEY, TURN LEFT INTO (M13) FREEWAY, PROCEED TILL PASS POLO PONY, HILLCREST TURN OFF, GILLITS KLOOF, DROP OFF PASSENGERS ONLY, TURN LEFT INTO (M13) FREEWAY, PROCEED TILL PASS POLO PONY, HILLCREST TURN OFF, GILLITS KLOOF, DROP OFF PASSENGERS ONLY, TURN LEFT INTO (M13) FREEWAY, PROCEED TILL PASS POLO PONY, HILLCREST TURN OFF, GILLITS KLOOF, DROP OFF PASSENGERS ONLY, TURN LEFT INTO (M13) FREEWAY TOWARDS EAST THEN PROCEED LEFT INTO (N3) DURBAN, PROCEED, PASS VALUED VALUED VALUEY, TURN LEFT INTO (M13) BEREA ROAD NORTH TO OFF-LOAD ONLY ALONG THE ROUTE, PROCEED INTO (M13), OLD DUTCH ROAD, OFFLOAD PASSENGERS AT ENGEN SERVICE STATION, TURN RIGHT INTO MARKET ROAD, TURN RIGHT INTO SMITH STREET, LEFT INTO SYDNEY ROAD, TURN LEFT INTO MOORE ROAD, TURN LEFT INTO RANK (59B), IN DURBAN. RETURN. FROM RANK (59B) IN DURBAN, TURN LEFT INTO MOORE ROAD, TURN RIGHT INTO WILLIAMS ROAD, TURN RIGHT INTO MOORE ROAD, TURN RIGHT AND PROCEED INTO WARWICK AVENUE, PASS MARKET AND TURN LEFT INTO CANNONGATE ROAD, PROCED INTO (N3) FREEWAY (WEST BOUND	12.7				
FROM RANK (59B) IN DURBAN, TURN LEFT INTO MOORE ROAD, TURN RIGHT INTO WILLIAMS ROAD, TURN RIGHT INTO MOORE ROAD, TURN RIGHT AND PROCEED INTO WARWICK AVENUE, PASS MARKET AND TURN LEFT INTO CANNONGATE ROAD, PROCEED INTO (N3) FREEWAY (WEST BOUND		FROM (M70) EDI INTO MARKET R CAMPERDOWN, KLOOF, DROP C CROMPTON STI PAVILLION, SHE ROAD, OFFLOAI	ENDALE ROAD, THE PROCEED INTO RING RC (OAD, PROCEED INTO (N3) FREEWAY (EAST E CATO-RIDGE, PEACE VALLEY, TURN LEFT IN OFF PASSENGERS ONLY, TURN LEFT INTO (M REET, TURN LEFT TO REJOIN (M13) FREEWAY RWOOD, TURN LEFT INTO (M13) BREA ROA D PASSENGERS AT ENGEN SERVICE STATIO	IAD, PROCEED TO MURRAY ROAD, TURN KOUND) AND PASS THE FOLLOWING LOC TO (M13) FREEWAY, PROCEED TILL PAS 31) OLD MAIN ROAD IN PINETOWN, DROF Y TOWARDS EAST THEN PROCEED LEFT D NORTH TO OFF-LOAD ONLY ALONG TH 4, TURN RIGHT INTO MARKET ROAD, TUF	I LEFT INTO CB DOWNES ROAD, TURN RIGHT ATIONS: ASHBURTON, UMLAAS ROAD, S POLO PONY, HILLCREST TURN OFF, GILLITS, P OFF PASSENGERS ONLY, TURN RIGHT INTO INTO (N3) DURBAN, PROCEED, PASS WESTVILLE, IE ROUTE, PROCEED INTO (M13), OLD DUTCH
AND PROCEED INTO WARWICK AVENUE, PASS MARKET AND TURN LEFT INTO CANNONGATE ROAD, PROCEED INTO (N3) FREEWAY (WEST BOUND		RETURN.			
PASS MARRIANHILL TOLL PLAZA, FOLLOW FORWARD ROUTE ALL THE WAY BACK TO IMPENDLE TAXI RANK TO INGUGA LOCATION.		AND PROCEED	INTO WARWICK AVENUE, PASS MARKET AND	TURN LEFT INTO CANNONGATE ROAD,	PROCEED INTO (N3) FREEWAY (WEST BOUND),

		transport Department: Transport Province of KwaZulu-Natal		GAZETTE LGKZNG32-2022-NOV REGION: ALL
12.8	22068T22068T00	051029 - IMPENDLE AND DISTRICTS TO	UNDERBERG	
	FORWARD ROU	TE.		
	ROUTE (29), TILI MKHOMAZANA,	L CROSS INZÍNGA BRIDGE, TURN RIGHT TURN RIGHT INTO (P252), TURN LEFT IN	AND OPERATE AS PER ROUTE (31) TILL PAS	RN RIGHT INTO (P127), THE OPERATE AS PER SS (P247), BROTENI STORE, BUSHSIDE, NGQIYA, ROAD, PASS HIMEVILLE, TURN LEFT INTO (R617), I ROAD TAXI RANK IN UNDERBERG.
	ALTERNATIVE R	OUTE.		
				, TURN LEFT INTO (D1234), LEADING TO SWAMP, RATE AS PER ROUTE (33) ALL THE WAY TO
		ERG TAXI RANK SITUATED IN OLD MAIN	ROAD, TURN LEFT INTO OLD MAIN ROAD, PF ALL THE WAY BACK TO IMPENDLE DISTRICT	ROCEED STRAIGHT INTO (R617), TURN RIGHT INTO 'S AND IMPENDLE TAXI RANK.
12.9	22068T22068T00	051030 - INGUGA TO IMPENDLE		
	PRIMARY SCHO QUTSHINI LOCA BRIDGE, PROCE D1228, LEADING LEFT TO REJOIN LEFT TO REJOIN THE FOLLOWING S'THUNJWANA,	OL, OKHALWENI, PROCEED TO EBHALE TION, CROSS KWA-NGCIVI RIVER, PASS ED INTO INTERSECTION OF (D1226 AND TO NTSHIYABANTU (SENZO STORE), TH I D1226, PROCEED INTO A1880, LEADING I (D1226), THEN PROCEED, TURN LEFT I 3 DISTRICTS OR LOCATIONS: EPAYIPINI	KISI OR FROM OKHALWENI TURN RIGHT INT KWA K. ZUMA, THEN TURN LEFT INTO (D122 D 1227) AT EBHALEKISI (KWA-MHLAKUVANA IEN RETURN ALOOMG THE SAME ROAD TILL 3 TO SHALLFISH TO PICK UP AND DROP OFF NTO (P127), AT THE INTERSECTION OF (D122 AND D1234, EMBALIYEZWE STORE, KWA - E	
			LENI STREET, TURN RIGHT INTO (P130), TUR TE AS PER FORWARD ROUTE BACK TO INGU	RN RIGHT INTO (P127), THEN OPERATE AS PER
12.10		1051032 - SWAMP TO IMPENDLE	TE AS PER FORWARD ROUTE BACK TO ING	JGA LOCATION
	FROM SWAMP C RIGHT INTO (P12	OPERATE ALONG (A1869), TURN LEFT IN		NG THIS ROAD, TURN RIGHT INTO (P127), OR TURN NTO (P127), THEN OPERATE AS PER ROUTE (34)
	FROM IMPENDL	E TAXI RANK, TURN RIGHT INTO MAFAH TE BACK TO SWAMP	LENI STREET, TURN RIGHT INTO (P130), TUR	RN RIGHT INTO (P127), THEN OPERATE AS PER
12.11		051033 - EKUKHANYENI TO IMPENDLE		
	FROM EKUKHAN	YENI MISSION, OPERATE ALONG (D122	1), TURN RIGHT (P127), THEN OPERATE AS P	PER ROUTE (34) TO IMPENDLE TAXI RANK
			LENI STREET, TURN RIGHT INTO (P130), TUR	RN RIGHT INTO (P127), THEN OPERATE AS PER
12.12		TE BACK TO EKUKHANYENI 1051034 - COME & SEE TO IMPENDLE		
12.12				E AS PER ROUTE (34) TO IMPENDLE TAXI RANK.
	RETURN ROUTE		,,,,,,,,,,,,,,,,,,,,,,,,,,,,,,,,,,,,,,,	
			LENI STREET, TURN RIGHT INTO (P130), TUR	RN RIGHT INTO (P127), THEN OPERATE AS PER
10.15	FORWARD ROU	TE BACK TO COME AND SEE. (NO REST	RICTION ON FORWARD AND RETURN ROUTE	
12.13		051035 - SMILO-BAR TO IMPENDLE		
	FORWARD ROU			
	INTERSECTION	OF (D14) AND (A1886), TURN RIGHT INTO) (D14), LEADIÑG TO S'THUNJWANA, TURN R	GENE, RETURN ALONG THE SAME ROAD TILL THE RIGHT INTO (P127), OR AT THE INTERSECTION OF
	(A1866) AND (A1 RETURN ROUTE		/), AFTEN NWANNETHA BRIDGE, OPERATE /	AS PER ROUTE (34) TO IMPENDLE TAXI RANK.
			ENI STREET TURN RIGHT INTO (P130) TUR	RN RIGHT INTO (P127), THEN OPERATE AS PER
46.63	FORWARD ROU	TE BACK TO SMILO – BAR (NO RESTRIC	TION ON FORWARD AND RETURN ROUTE)	
12.14	FROM NOVUKA	1051037 - NOVUKA TO IMPENDLE LOCATION OPERATE ALONG (P131), TUP RANK TO PICK UP AND DROP OFF PASS		RIGHT INTO MAFAHLENI STREET, TURN LEFT INTO
	FROM IMPENDL NOVUKA LOCAT		ENI STREET, TURN LEFT INTO (P130), THEN	OPERATE AS PER FORWARD ROUTE BACK TO
12.15		1010. 1051031 - INZINGA TO IMPENDLE		
	TURN RIGHT INT PROCEED STRA THE FOLLOWING STRAIGHT ALON	TO (P129), AT THE INTERSECTION OF (A NGHT INTO (A1887), LEADING TO PANINI G LOCATIONS: EMAROMENI, NXAMALAL	i891) AND (P129), THEN PROCEED, TURN LEI (UKHU AND KWA-NZAMA STORE, PROCEED A TRIBAL COURT, NXAMALALA CLINIC AND L P129) AND (P127), PRIOR TO CROSS INZINGA	HT INTO (P129) AT THE INTERSECTION OF (A1897, FT INTO (A1890), LEADING THE ESKHALENI, TILL TURN RIGHT TO REJOIN (P129), THEN PASS AGAJU SECONDARY SCHOOL, THE PROCEED A BRIDGE, THEN PROCEED STRAIGHT INTO (P127)
		E TAXI RANK, TURN RIGHT INTO MAFAH TE BACK TO IZINGA LOCATION.	LENI STREET, TURN RIGHT INTO (P130), TUR	RN RIGHT INTO (P127), THEN OPERATE AS PER
L		TE DAON TO IZINGA LOCATION.		



transport Department: Transport

Province of KwaZulu-Natal

GAZETTE

LGKZNG32-2022-NOV REGION: ALL

		transport Department: Transport Province of KwaZulu-Natal		GAZETTE LGKZNG32-2022-NOV REGION: ALL		
1)	Application Nur	nber: APP0146690	2)	Gazette Number: LGKZNG32-2022-NOV		
3)	Applicant: T BU ID NO. 57062154 Association: PC		4)	Applicant Address: P.O.BOX 2011 POMEROY		
5)	Existing Licence ID NO. NOT APP	e Holder: NOT APPLICABLE PLICABLE	6)	3020 Existing Licence Holder Address: NOT APPLICABLE		
7)	Type of applicat	tion: NEW OPERATING LICENCE	8)	Operating Licence Number: LGKZN0203000620		
9)	Vehicle Type: M	IINIBUS	10)	1 X 15 (SEATED) + 0 (STANDING)		
11)	Region: UMZIN	YATHI				
12.1	FROM POMERO			TO TUGELA FERRY TAXI RANK OFF- LOAD & LOAD AND RETURN		
12.2	ALTERNATIVE 1 TO WILSON STF LANDMAN STRE HATTINGSPRUIT FROM NEWCAS R103 TO VILLER M2, FROM M2 O ANDERSON STF COMMISSIONEF	201BC11008210053076 - APPROVED ROUTES POMEROY TAXI ASSOCIATION POMEROY TO JOHANNESBURG: ALTERNATIVE 1 FROM: POMEROY TAXI RANK (SHEPSTONE STREET) TURN RIGHT INTO R33 POMEROY FOLLOW R33 TO HELPMEKAAR, FOLLOW R33 TO WILSON STREET, DUNDEE, FROM WILSON ST TURN LEFT INTO VICTORIA STREET (R68), FROM VICTORIA STREET TURN RIGHT INTO KARL LANDMAN STREET, (R68), FROM KARL LANDMAN STREET FOLLOW R68, FROM R68 TURN RIGHT INTO R21, FOLLOW R621 TO HATTINGSPRUIT, FROM HATTINGSPRUIT FOLLOW R621 TO DANNHAUSER, FROM DANNHAUSER FOLLOW R621 TO N11 TURN RIGHT ONTO N11 FOLLOW N11 TO NEWCASTLE, FROM NEWCASTLE TURN LEFT ONTO R34 (MEMEL), FOLLOW R34 TO MEMEL, FOLLOW R34 TO VREDE, FOLLOW R34 TO COMELIA (R103), FOLLOW R103 TO VILLERS, FROM VILLERS TURN RIGHT ONTO N3, FOLLOW N34 TO MEMEL, FOLLOW N3 TO JOHANNESBURG, FROM N3 TURN LEFT ONTO ANDERSON STREET, FROM ANDERSON STREET TO NUGGET STREET, FROM NUGGET STREET TURN LEFT INTO COMMISSIONER STREET OF RAMP ONTO COMMISSIONER STREET, TURN RIGHT INTO RISK STREET (M9), FROM NIGSK STREET (M9) TURN LEFT INTO WORD STREES UPRILERS STREET, FROM DEVILLERS STREET TURN LEFT INTO WANDERERS. FROM WANDERERS TURN LEFT INTO NOORD STREET JOHRANLWAY STATION TAXI RANK.				
	RETURN. POMEROY TO JOHANNESBURG. ALTERNATIVE 2 FROM POMEROY TAXI RANK (SHEPSTONE STREET) TURN RIGHT INTO R33 POMEROY, FOLLOW R33 TO HELPMEKAAR, FOLLOW R33 TO WILSON STREET, DUNDEE, FROM WILSON STREET TURN LEFT INTO VICTORIA STREET (R68), FROM VICTORIA STREET TURN RIGHT INTO KARL LANDMAN STREET (R68), FROM KARL LANDMAN STREET FOLLOW R68, FROM R68 TURN RIGHT INTO R621 FOLLOW R621 TO HATTINGSPRUIT, FROM HATTINGSPRUIT FOLLOW R621 TO DANNHAUSER, FROM DANNHAUSER FOLLOW R621 TO 111, TURN RIGHT N11, FOLLOW N11TO NEWCASTLE BYPASS, FROM NEWCASTLE BYPASS FOLLOW N11 TO VOLKSRUS (LAINGSNEK STREET), FROM LAINGSNEK STREET TURN LEFT INTO JOUBERT STREET, FROM JOUBERT STREET TURN RIGHT INTO DAN PIENAAR STREET (R643), FROM DAN PIENAAR STREET, FROM LOMBAARD STREET TURN LEFT INTO KORD STREET, FROM KOG STREET EXIT STANDERTON ON R23 FOLLOW R29 AS GREYLINGSTAD, FOLLOW R29 ASS BALFOUR, FOLLOW R29 TO HEILDELBURG, AT HEILDELBURG TURN RIGHT ONTO N3 JOHANNESBURG, FOLLOW N3 TO JOHANNESBURG, FROM N3 TURN LEFT ONTO M2, FROM M2 OFF RAMP ONTO SIEMERT ROAD (M31), FROM SIEMERT ROAD (M31) FOLLOW INTO END STREET					
12.3	FROM POMERO DUNDEE, FROM			/ R33 TO HELPMEKAAR, FOLLOW R33 TO WILSON STREET, FROM VICTORIA STREET (R68) TURN LEFT INTO TAXI RANK OFF		

		transport Department: Transport Province of KwaZulu-Natal		GAZETTE LGKZNG32-2022-NOV REGION: ALL		
1)	Application Nu	mber: APP0146691	2)	Gazette Number: LGKZNG32-2022-NOV		
3)	Applicant: RN N ID NO. 8312135 Association: G		4)	Applicant Address: PO BOX 2538 PORT SHEPSTONE 4240		
5)	Existing Licence ID NO. 3808105	e Holder: NTU JOSEPH NDOVELA 362084	6)	Existing Licence Holder Address: P O BOX 2538 PORTSHEPSTON 4240		
7)	Type of applica	tion: NORMAL TRANSFER	8)	Operating Licence Number: LGKZN1003000408		
9)	Vehicle Type: N	IINIBUS	10)	1 X 15 (SEATED) + 0 (STANDING)		
11)	Region: UGU-O	GWINI				
12.1	2206EX2206EZ0	0055111 - GAMALAKHE TO MARGATE.				
	TURN LEFT ON PASS SEASLOF MARINE DRIVE, SHEPSTONE ST ONTO MBANGC	TO LOUIS BOTHA AVENUE, TURN RIGHT INTO BOBBY L	OCK, TURN, F US ROAD, TUP STREET, TURN FURN RIGHT C RN LEFT ONT	TO BOBBY LOCK, TURN RIGHT INTO TEDDER ROAD AND BACK, NIGHT ONTO LINKS ROAD, TURN RIGHT ONTO ROOSEVELDT ROAD, IN RIGHT ONTO MARINE DRIVE, PROCEED TO R620 THROUGH TO LEFT ONTO REYNOLD STREET, TURN LEFT ONTO DENNIS INTO ESCOMBE STREET, TURN LEFT ONTO REVNOLD, TURN LEFT O UMZIMKHULU SUGAR MILL ROAD PROCEED TO MARBURG, TURN ID TO R102 AND BACK TO PORT SHEPSTONE.		
	STOPPING POIR	NTS.				
	FROM GAMALAKHE TOWNSHIP, INKULU, QINABOUT, ESIGEDLENI, EMQQLOMBENI, ESIKHALENI, THEMBALIHLE AND KWAXABA TO MARGATE, PIC UP AND DROPPING OFF PASSENGERS IN THE FOLLOWING AREA: MARGATE EXTENSION 38.7, EZINSIMBI/ LUSTRE PLATING, MARGATE PRIVATE HOSPITAL MARGATE SPORT SCHOOL, MARGATE PRE-PRIMARY SCHOOL, MARGATE PRIMARY SCHOOL, SOUTH COAST ACADEMY, MARGATE PRIVATE EXTION, VILLAGE OF HAPPINESS, CHECKERS, PICK N PAY, SHOPRITE CHECKERS, KWAMALANDELA, KWAGXAGXA, ENKONGWENI, MANABA, EZINYONINI, IVUNGU, IKOMITI ST MICHAEL'S SURF BAY, SHELLY BEACH, MYOLA BEACH TERMINUS, OLD MAC DONALD, DRIVE-IN, DAWN VIEW, N, SERVICE STATION, PORT SHEPSTONE I EGAVIDI TECHNICAL COLLEGE, OGWINI REGIONAL OFFICE, OSLO BEACH, ZEBRAMBANGO VALLEY, PICK PAY, PORT SHEPSTONE PROVINCIAL HOSPITAL, PORT SHEPSTONE FOST OFFICE, SHOPRITE CHECKERS IN PORT SHEPSTONE TOWN, PORT SHEPSTONE HIGH SCHOOL, PORT SHEPSTONE, JORT SHEPSTONE FONDE SENIOR PRIMARY, SUID-NATAL HOERSKOOL, POR SHEPSTONE FIGH SCHOOL, PORT SHEPSTONE JUNIOR PRIMARY SCHOOL, PORT SHEPSTONE SHOUR PRIMARY, SCHOOL, PORT SHEPSTONE SCHOOL, PORT SHEPSTONE FORMARY SCHOOL, PORT SHEPSTONE SCHOOL, AND BACK.					
12.2	2206EX2206EZ0	00056417 - GAMALAKHE VIA MARGATE VIA IVUNGU/ST N	MICHAEL/SHE	LLY BEACH/IZOTSHA ROUTE DESCRIPTION:		
	FROM GAMALAKHE TOWNSHIP OUR TAXIS PROCEED ONTO LAMALIA STRAIGHT TO ST MICHAEL'S, TURN LEFT ONTO MARINE DRIVE, PAST SURF B ESKOM, SHELLY BEACH AND BACK STILL USING MARINE DRIVE, TURN LEFT INTO MARGATE TOWN, TURN RIGHT ONTO ERASMUS ROAD, PROCEEL TO WARSTKI DRIVE ONTO ROOSEVELDT STREET PICKING UP AND DROPPING OF PASSENGERS, PROCEED ONTO TEDDER STREET, ACROSS BOBI LOCK AND BACK, USING THE SAME ROUTE AS MENTIONED - ABOVE BACK TO GAMALAKHE TOWNSHIP. STOPPING POINTS: MARGATE - GAMALKHE ASSOCIATION'S TAXIS PICK UP AND DROP OFF PASSENGERS FROM GAMALAKHE TOWNSHIP, INKULU, THEMBALIHLE, EMQOLOMBENI, ENSAMUWII QIMAABOUT, ESIGEDLENI, KWAXABA, ST MICHAELS, SHELLY BEACH, IVUNGU EZINYONINI, MANBAB, ENKONGWENI, MARGATE TENTO WIN, VILLAGE C HAPPINESS, MARGATE PRIVATE HOSPITAL, MARGATE SPORT SCHOOL, MARGATE PRE-PRIMARY, MARGATE PRIMARY, SOUTH COAST ACADEMY, AND EZINSIMBINI, LUSTRE PLATING OR VIA ZOTSHA USING BUSHYVALE ROAD ZOTSHA, TURN RIGHT ONTO R39, IE SHELLY BEACH, JOIN MARINE DRIVE TO MARGATE.					
12.3	2206EX22067A0	0056418 - GAMALAKHE VIA MARGATE TO PORT SHEPS	STONE ROUTE	DESCRIPTION		
	3 2206EX22067A00056418 - GAMALAKHE VIA MARGATE TO PORT SHEPSTONE ROUTE DESCRIPTION MARGATE - GAMALAKHE TAXI OWNERS ASSOCIATION TAXIS FROM THEIR PICK UP POINT IN MARGATE TOWN PICK UP PASSENGERS FROM MARGATE USING MARINE DRIVE, TURN RIGHT ONTO ERAMUS ROAD, PROCEED TO WARSTKI DRIVE, ROOSEVELDT STREET, TURN RIGHT ONTO ALEXANDER ROAD, TURN RIGHT ONTO TEDDER STREET, PROCEED TO LOUIS BOTHA AVENUE, LINKS ROAD, BOBY LOCK AND BACK TO PETER ROAD, PROCEED TO ROOSEVELDT STREET, WARSTKI DRIVE, TURN LEFT ONTO RE20, PROCEED TO MARINE DRIVE, TURN RIGHT ONTO R102, TUR LEFT ONTO BAZLEY STREET, TURN RIGHT ONTO CONNER STREET, TURN LEFT ONTO RE20, PROCEED TO MARINE DRIVE, TURN LEFT ONTO ROBINSON STREET, TURN LOTO DENNIS SHEPSTONE STREET, AND BACK TO RYDER STREET, TURN RIGHT ONTO CONNER STREET, TURN LEFT ONTO ROBINSON STREET, TURN LEFT ONTO BANUO VALLEY ROAD AND BACK, TURN LEFT ONTO ALBERSVILLE ROAD, TURN LEFT ONTO UMZIMKHULU/OLD DU/BL ROAD, TURN RIGHT ONTO NE AND BACK. TURN LEFT ONTO ALBERSVILLE ROAD, TURN LEFT ONTO UMZIMKHULU/OLD DU/BL ROAD, TURN RIGHT ONTO NE AND BACK. TURN LEFT ONTO ALBERSVILLE ROAD, TURN LEFT ONTO UMZIMKHULU/OLD DU/BL ROAD, TURN RIGHT ONTO NE AND BACK. TURN LEFT ONTO ALBERSVILLE ROAD, TURN LEFT ONTO UMZIMKHULU/OLD DU/BL ROAD, TURN RIGHT ONTO NE AND BACK. TURN LEFT ONTO ALBERSVILLE ROAD, TURN LEFT ONTO UMZIMKHULU/OLD DU/BL ROAD, TURN RIGHT ONTO NE AND BACK. TURN LEFT ONTO ALBERSVILLE ROAD, TURN LEFT ONTO UMZIMKHULU/OLD DU/BL ROAD, TURN RIGHT ONTO NE AND BACK. TURN LEFT ONTO ALBERSVILLE ROAD, TURN LEFT ONTO UMZIMKHULU/OLD DU/BL ROAD, TURN RIGHT ONTO NE AND BACK. TURN LEFT ONTO ALBERSVILLE ROAD, TURN LEFT ONTO UMZIMKHULU/OLD DU/BL ROAD, TURN RIGHT ONTO NE AND BACK. TURN LEFT ONTO ALBERSVILLE ROAD, TURN LEFT ONTO UMZIMKHULU/OLD DU/BL ROAD, TURN RIGHT ONTO NE AND BACK. TURN LEFT ONTO ALBERSVILLE ROAD, TURN LEFT ONTO UMZIMKHULU/OLD DU/BL ROAD, TURN RIGHT ONTO NE AND BACK.					

		transport Department: Transport Province of KwaZulu-Natal	GAZETTE LGKZNG32-2022-NOV REGION: ALL
12.4	2206EX22067A0	0055114 - GAMALAKHE TO PORT SHEPSTONE VIA SHE	LY BEACH ROUTE DESRIPTION:
	PROCEED TO RESHEPSTONE ST LEFT ONTO MBA ROAD, TURN RIG	520, TURN RIGHT ONTO R012, TURN LEFT ONTO BAZLE REET AND BACK, TURN LEFT ONTO RYDER STREET, T INGO VALLEY AND BACK, TURN LEFT ONTO ALBERVIL IHT ONTO N2 AND BACK TO R102, TURN LEFT ONTO M	T MICHAELS USING KNOX GORE ROAD, TURN LEFT ONTO MARINE DRIVE, EY STREET, TURN RIGHT ONTO REYNOLD STREET, TURN LEFT ONTO DENNIS URN LEFT ONTO BAZLEY STREET, TURN LEFT ONTO REYNOLD STREET, TURN LE ROAD, TURN LEFT ONTO UMZIMKHULU SUGAR MILL ROAD /OLD DURBAN AIN HARDING THROUGH ESCOMBE STREET, TURN RIGHT ONTO REYNOLD 2, TURN LEFT ONTO R620 BACK TO GAMALAKHE USING THE ROUTE MENTIONED
	STOPPING POIN	ITS.	
	PASSENGERS II DRIVE IN NASH SHEPSTONE PR SCHOOL, PORT SHEPSTONE PR	I THE FOLLOWING AREA:- ST MICHAELS, SÜRF BAY, M SERVICE STATION, ESAVIDI TECHNICAL COLLEGE, ZEI OVINCIAL HOSPITAL, PORT SHEPSTONE POST OFFICE SHEPSTONE JUNIOR PRIMARY, PORT SHEPSTONE SE IMARY, PORT SHEPSTONE SECONDARY SCHOOL, JAI	ESIGEDLENI, KWAXABA AND THEMBELIHLE PICKING AND DROPPING OFF YOLA, BEAXH TERMINUS, DAWN VIEW, OLD MAC DONALD, SHELLY BEACH, 3RA-MBANGO VALLEY, OGWINI REGIONAL OFFICE,PICKS PAY, PORT SHOPRITE CHECKERS, O.K. FURNITURE STORE, PORT SHEPSTONE HIGH NIOR PRIMARY, SUID-NATAL HOERSKOOL, SUID-NATAL PRIMERE SKOOL, PORT HINDU PRIMARY, R.A. ENGAR PRIMARY, MARBURG PRIMARY, MERLEWOOD EWOOD PRIMARY AND MERLEWOOD PRE-PRIMARY SCHOOL. DECISION:
12.5	2206EX22067A0	0056412 - GAMALAKHE TO PORT SHEPSTONE ROUTE I	DESCRIPTION:
	ROAD TO ESCO RIGHT ONTO N2 ROAD, PROCEE LOCK ROAD, TU BUSHVALE ROA LEFT ONTO BUS FOLLOWING AND ZEBRA / MBANG SHEPSTONE HO BEACH TERMINI GARAGE, ENGIN CHECKERS, CHI HOSPITAL, MAR PLATING, KWAM	WBE STREET, TÜRN RIGHT ONTO AIKEN STREET, TUR (R102, TURN LEFT ONTO R620, TURN LEFT ONTO MAR 3 ONTO WARTSKI DRIVE, PROCEED TO ROOSEVELDT RN ONTO LOUIS BOTH AVENUE, TURN LEFT ONTO LIN D OR FROM BOBBY LOCK ROAD TURN RIGHT TO LINK HVALE ROAD TO GAMALAKHE OR BACK TO PORT SHE EAS:- GAMALAKHE TOWNSHIP, INKULU, QINABOUT, SA O VALLEY, OGWINI REGIONAL OFFICE, NASH SERVICE SPITAL, PICK 'N PAY, PORT SHEPSTONE POST OFFICE JS, MYOLA, SURF BAY, ST MICHAEL'S SHELLY BEACH, E GARAGE, SPAR SUPERMARKET, MANABA, ENKONG CCKERS, MARGATE POLICE STATION, PICK 'N PAY, VIL GATE PRE-PRIMARY, MARGATE PRIMARY, MARGATE / ALANDELA, MARGATE EXTENSION 3&7.	BUSHVALE ROAD, TURN RIGHT ONTO R102, TURN LEFT ONTO MAIN HARDING N LEFT ONTO REYNOLD STREET, TURN LEFT ONTO BAZLEY STREET, TURN INE DRIVE, TURN LEFT TO MARGATE TOWN, TURN RIGHT ONTO ERASMUS ROAD, TURN LEFT ONTO TEDDER ROAD AND BACK, TURN LEFT ONTO BOBBY SOAD, TURN LEFT OT DEDDER ROAD, AND BACK, TURN LEFT ONTO BOBBY SOAD, TURN LEFT TO TEDDER ROAD, PROCEED TO ALEXANDER ROAD, TURN IGEDLENI, KWAXABA, EMOOLOMBENI, MARBURG, PORT SHEPSTONE TOWN, STATION, PORT SHEPSTONE / ESAVIDI TECHNICAL COLLEGE, PORT ; O.K. FURNITURE, SHOPRITE CHECKERS, OLD MAC DONALD, DAWN VIEW, ESKOM, IVUNGU, IKOMITI EZINYONINI, MANABA FEDERATED TIMBERS, BP WENI, MARGATE TOWN, CHECKERS, SHOPRITE TOWN, CHECKERS, SHOPRITE LAGE OF HAPPINESS, MARGATE SPORTS SCHOOL, MARGATE PROVINCIAL JRPORT, SOUTH COAST ACADEMY, KWAGXAGXA, EZINSIMBINI/ LUSTRE
12.6	2206EX22067A0	0056413 - GAMALAKHE TO PORT SHEPSTONE VIA IZOT	SHA
	HARDING ROAD MBANGO VALLE SHEPSTONE ST ONTO R102, TUF STOPPING POIN IMKULU, OINABK FOLLOWING AR MARBURG SECC PRIMARY, PORT SUID-NATAL HO	(N2 AND BACK, TURN LEFT ONTO UMZIMKHULU SUGA Y ROAD AND BACK, TURN RIGHT ONTO ALBERSVILLE REET, PROCEED TO MARINE DRIVE AND BACK, TURN IN LEFT ONTO R102, TURN LEFT ONTO AIKEN STREET TS: GAMALAKHE - MARGATE TAXI OWNERS ASSOCIAT JUT, ESIGEDLENI, EMQOLOMBENIAND THEMBALIHLE F EA:- IZOTSHA, EMNQAMULEZWENI, SKOGHEIM, MARBI DNDARY, MELERWOOD SECONDARY, MERLEYWOOD F SHEPSTONE PRIMARY, JAI HINDU PRIMARY, PORT SI	TO IZOTSHA/ BUSHVALE ROAD, PROCEED TO MARBURG, TURN LEFT ONTO R MILL ROAD, TURN RIGHT ONTO ALBERSVILLE ROAD, TURN RIGHT ONTO ROAD, PROCEED ONTO REYNOLD STREET, TURN RIGHT ONTO DENNIS PORT RIGHT ONTO REYNOLD STREET, TURN LEFT ONTO BAZLEY STREET, TURN LEFT AND TURN LEFT ONTO ESCOMBE STREET AND BACK TO GAMALAKHE. ION'S TAXIS TRANSPORT PASSENGERS FROM GAMALAKHE TOWNSHIP, 'ULL OF PASSENGERS PICKING AND DROPPING OF PASSENGERS IN THE BIG BATES AND PORT SHEPSTONE TOWN, PICK AND DROP OFF LEARNERS AT 'RIMARY, MERLEWOOD PRE-PRIMARY. MARBURG PRIMARY, R.A ENGAR IEPSTONE SECONDARY, PORT SHEPSTONE JUNIOR AND SENIOR PRIMARY, PORT SHEPSTONE HIGH SCHOOL, PICK 'N PAY, PORT SHEPSTONE POST LAKHE TOWNSHIP

		transport Department: Transport Province of KwaZulu-Natal		GAZETTE LGKZNG32-2022-NOV REGION: ALL	
1)	Application Nun	nber: APP0146692	2)	Gazette Number: LGKZNG32-2022-NOV	
3)	Applicant: RN N ID NO. 83121355 Association: ZA		4)	Applicant Address: PO BOX 2538 PORT SHEPSTONE 4240	
5)	Existing Licence ID NO. 38081053	e Holder: NTU JOSEPH NDOVELA 662084	6)	Existing Licence Holder Address: P O BOX 2538 PORTSHEPSTON 4240	
7)	Type of applicat	ion: NORMAL TRANSFER	8)	Operating Licence Number: LGKZN0303001635	
9)	Vehicle Type: M	INIBUS	10)	1 X 13 (SEATED) + 0 (STANDING)	
11)	Region: UGU-O	GWINI			
12.1	2100HE21004R1	0054976 - PORT SHEPSTONE TO DURBAN			
	ROAD TO OFF L			BBERDENE, FAFA, UMKOMAAS, AMANZIMTOTI JOINING JOURNEY JRN TO PORT SHEPSTONE OFFLOAD, UMTHWALUME, HIBBERDENE	
12.2	22067A22066O10	0054977 - 2. PORT SHEPSTONE TO UMZINTO			
		NE TAXI RANK ALONG RYDER STREET JOINING R102 TO NE TAXI RANK OFF LOAD FAFA, HIBBERDENE DIRECT TC		N JOINING SEZELA ROAD TO UMZINTO TAXI RANK RETURN TO EPSTONE TAXI RANK.	
12.3	2100HE3202US1	0054979 - PORT SHEPSTONE TO MTATA			
	PORT SHEPSTONE TAXI RANK TO MANDELA DRIVE ALONG N2 IZINGOLWENI- HARDING- KOKSTAD OFF LOAD MT AYLIFF, QUMBU, TSOLO, MT FREE TO UMTATA TO MADERIA STREET, AND RETURN TO PORT SHEPSTONE. OFF LOAD PADDOCK, MURCHISON, BOBOYI, MARBURG BATES DIRECT TO PORT SHEPSTONE TAXI RANK.				
12.4	2100HE11008Z10	0054980 - 4. PORT SHEPSTONE TO JOHANNESBURG.			
	PORT SHEPSTONE TAXI RANK TO RYDER STREET JOINING R102 TO HIBBERDENE TURN WINKELSPRUIT TO UMBUMBULU TO PIETERMARITZBURG TO N3 WEST JOHANNESBURG, INTO AND ALONG HARROW ROAD, ANDERSON STREET TO WANDERERS STREET TAXI RANK JOHANNESBURG AND RETURN.				

2		transport Department: Transport Province of KwaZulu-Natal		GAZETTE LGKZNG32-2022-NOV REGION: ALL
1)	Application Nun	nber: APP0146695	2)	Gazette Number: LGKZNG32-2022-NOV
3)	Applicant: XF BI ID NO. 55042407 Association: NC	47085	4)	Applicant Address: P.O BOX 207 GAMALAKHE 4249
5)	Existing Licence ID NO. NOT APP	e Holder: NOT APPLICABLE LICABLE	6)	Existing Licence Holder Address: NOT APPLICABLE
7)	Type of applicat	ion: NEW OPERATING LICENCE	8)	Operating Licence Number: NOTAVAILABLE
9)	Vehicle Type: O	THER	10)	1 X 6 (SEATED) + 0 (STANDING)
11)	Region: UGU-OG	GWINI		
12.1	START AT 5:45 A DOOR HOUSE N AYABONGA NDL PICK-UP ESETHI AT 6:03 AFTER F DROP-OFF 2 CH ESETHU SILANG 6:28. PROCEED PRIMARY SCHO LOAD BY USING PROCEED TO T/ NKONYENI ROAI ANELE LUHLE S MHLONGO, BIKC	O 66LAT 5:46. PROCEED TO LOT NO.3537 FAMBO ROA OVU AT LOT NO.260, BANDILE NG-CAKU AT LOT NO.22 USLANGWE AT SIPHO MAVUNDLA ROAD LOT NO.021 INISHING TO PICK-UP ABOUT CHILDREN I PROCEED T ILDREN ASIPHILE NYAWOSE AND AYABONGA NDLOVU WE AT 6:22. PROCEED TO PORT SHEPSTONE PRIMAF TO PORT SHEPSTONE TO SENIOR PRIMARY SCHOOL, OL DROP-OFF BANDILE NGCAKU AT 6:33 AFTER I HAV IZOTSHA ROAD. I START AT RAY NKONYENI ROAD TO ATANI KHUMALO ROAD TO PICK UP ANELE MSOMI, LUI D LOT NO.172L TO PICK-UP CEBO ZULU AT 6:45. AFTEI BAHLE AT MERLWOOD PRIMARY AT 7:04. PROCEED T	HE. FROM THE HD. PICK-UP AB 4, STHEMBELE 10 AT 5:59 PRO TO THEIR SCHC J AT MARBURG 3Y, DROP-OFF I E FINISHED DR 0 PICK UP ZENA R FINISHING PI R FINISHING PI HE MTHEMBU R FINISHING PI HE MTT 7:00. 4	IRE I PROCEED TO SARNE ROAD PICK-UP EMIHLE SHEZI NEXT IPHILE NYAWOSE AT 5:50. PROCEED TO GALI CWELE PICK UP ENCAYIYANA AT LOT NO.273 AT 5:55. FROM THERE PROCEED TO CEED TO NQUBO RD LOT NO.72322 PICK-UP ALONGILE CHILIZA DOLS IN TOWN PORT SHEPSTONE BY USING IZOTSHA ROAD. I PRIMARY SCHOOL BY 6:18. PROCEED TO MERLWOOD 1 CHILD, 2 CHILDREN STHEMUBELE NCAYIYANA AND ALUNGILE CHILIZA AT IIHLE SHEZI AT 6:32. PROCEED TO VONNE ROBINSON PRE - IOP-OFF I DRIVE BACK TO GAMALAKHE TO PICK-UP THE SECOND NNDE MHLONGO, LOT NO.691, BIKOKUHLE MALUNGA AT 6:41. SBAHLE MTHEMBLA TLOT NO.682. PROCEED TO RAY CK-UP I PROCEED TO TOWN BY USING IZOTSHA ROAD I DROP OF STONE PRIMARY SCHOOL AT 7:00 TO DROP OFF ZENANDE IT 13:30 I START TO PICK-UP FROM THEIR SCHOOLS AND DRIVE

		transport Department: Transport Province of KwaZulu-Natal		GAZETTE LGKZNG32-2022-NOV REGION: ALL	
1)	Application Num	ber: APP0146699	2)	Gazette Number: LGKZNG32-2022-NOV	
3)	Applicant: E ZUNGU ID NO. 6204050285081 Association: NOT AVAILABLE			Applicant Address: PO BOX 1723 EMONDLO 3105	
5)	Existing Licence ID NO. NOT APP	Holder: NOT APPLICABLE LICABLE	6)	Existing Licence Holder Address: NOT APPLICABLE	
7)	Type of applicati	on: NEW OPERATING LICENCE	8)	Operating Licence Number: NOTAVAILABLE	
9)	Vehicle Type: M	NIBUS	10)	1 X 15 (SEATED) + 0 (STANDING)	
11)	Region: UTHUKE	ELA			
12.1	KZPRERC2891649 - SCHOLARS AND THEIR PERSONAL EFFECTS: D240232 EMADRESINI TO NHLIZIYONHLE J.P SCHOOL FROM MY HOME D240232 EMADRESINI I TURN RIGHT AND GO STRAIGHT THEN TURN LEFT AT KWAMFABA, I TAKE 3 CHILDREN AND GO STRAIGHT KWAGUMEDE TO TAKE 3 MORE CHILDREN, I THEN GO STRAIGHT AND TURN RIGHT, CONTINUE STRAIGHT AT THE THIRD HOUSE I TURN RIGHT AND GO STRAIGHT KWANSIBANDE, TO TAKE 3 CHILDREN AND PROCEED TO KWAMHLUNGU TO TAKE 1 CHILD AND ANOTHER ONE KWANKOSI, THEN GC STRAIGHT AND TURN RIGHT TO GO STRAIGHT AND TURN LEFT AT KWAMBATHA TAKE 3 CHILDREN THERE, GO STRAIGHT AND TURN RIGHT GOBINSIMBI STREET GO STRAIGHT AND TURN LEFT GO STRAIGHT TO NHLIZIYONHLE J.P SCHOOL AND DROP OFF ALL CHILDREN. IN THE AFTERNOON I DRIVE THE SAME ROUTE TO DROP THEM OFF TO THEIR HOME.				

		transport Department: Transport Province of KwaZulu-Natal		GAZETTE LGKZNG32-2022-NOV REGION: ALL
1)	Application Num	iber: APP0146712	2)	Gazette Number: LGKZNG32-2022-NOV
3)	Applicant: MR M ID NO. 77011753 Association: ZA		4)	Applicant Address: P.O BOX 128 ANERLEY 4220
5)	Existing Licence ID NO. 49011852	e Holder: BA MADLALA 11088	6)	Existing Licence Holder Address: PO BOX 128 ANERLEY 4240
7)	Type of applicat LICENCE	ion: DECEASED TRANSFER AND NEW OPERATING	8)	Operating Licence Number: LGKZN1003000505
9)	Vehicle Type: M	INIBUS TAXI	10)	1 X 9-16 (SEATED) + 0 (STANDING)
11)	Region: UGU-O0	GWINI		
12.1	2100HE21004R10	0054976 - PORT SHEPSTONE TO DURBAN		
	ROAD TO OFF LO			IBBERDENE, FAFA, UMKOMAAS, AMANZIMTOTI JOINING JOURNEY JRN TO PORT SHEPSTONE OFFLOAD, UMTHWALUME, HIBBERDENE
12.2	22067A22066O10	0054977 - 2. PORT SHEPSTONE TO UMZINTO		
		NE TAXI RANK ALONG RYDER STREET JOINING R102 TO HII NE TAXI RANK OFF LOAD FAFA, HIBBERDENE DIRECT TO P		N JOINING SEZELA ROAD TO UMZINTO TAXI RANK RETURN TO EPSTONE TAXI RANK.
12.3	2100HE3202US1	0054979 - PORT SHEPSTONE TO MTATA		
		DERIA STREET, AND RETURN TO PORT SHEPSTONE. OFF LO		ING- KOKSTAD OFF LOAD MT AYLIFF, QUMBU, TSOLO, MT FREE TO DDOCK, MURCHISON, BOBOYI, MARBURG BATES DIRECT TO PORT
12.4	2100HE11008Z10	0054980 - 4. PORT SHEPSTONE TO JOHANNESBURG.		
				URN WINKELSPRUIT TO UMBUMBULU TO PIETERMARITZBURG TO TO WANDERERS STREET TAXI RANK JOHANNESBURG AND

		transport Department: Transport Province of KwaZulu-Natal		GAZETTE LGKZNG32-2022-NOV REGION: ALL	
1)	Application Nu	mber: APP0146714	2)	Gazette Number: LGKZNG32-2022-NOV	
	Applicant: JB G		,	Applicant Address:	
3)	ID NO. 5806067		4)	P O BOX 51654 OSIZWENI KWAZULU-NATAL 2952	
5)	Existing Licence ID NO. NOT APP	e Holder: NOT APPLICABLE PLICABLE	6)	Existing Licence Holder Address: NOT APPLICABLE	
7)	Type of applica	tion: NEW OPERATING LICENCE	8)	Operating Licence Number: LGKZN0103000238	
9)	Vehicle Type: M		0, 10)	1 X 15 (SEATED) + 0 (STANDING)	
11)	Region: AMAJU		,		
, 12.1	2100F521005B1	0047394 - NEWCASTLE TO NONGOMA			
		TLE TAXI RANK, LEFT KIRKLAND, RIGHT ALLEN STR I RANK AND RETURN.	EET, LEFT N11, F	RIGHT MR483, RIGHT R34 LEFT R33 ONTO R69 RIGHT INTO R618 TO	
12.2	2202BQ2207BP1	10189241 - NEWCASTLE TO DUNDEE			
	FROM NEWCAS	TLE TAXI RANK, LEFT KIRKLAND, RIGHT ALLEN STR	EET, RIGHT N11,	LEFT R621 LEFT R68 TO DUNDEE TAXI RANK AND RETURN	
12.3	2100F521003Q1	0047402 - UTRECHT TO NEWCASTLE			
	FROM UTRECH RANK IN NEWC		ALLEN STREET	RIGHT INTO VOORTREKKER STREET TO TERMINAS STREET TAXI	
12.4	2202BS2100F60	0047408 - OSIZWENI TAXI RANK TO UTRECHT TAXI F	ANK		
	FROM OSIZWEN	NI TAXI RANK, RIGHT INTO MR483, LEFT R34, RIGHT	TO UTRECHT TA	XI RANK AND RETURN.	
12.5	2100F62100F50	0047411 - MEMEZANI STORE TO NEWCASTLE (TERM	INUS STREET TA	AXI RANK)	
	STREET, LEFT I	NI STORE, JOHNSTONE FARM, TURN RIGHT INTO M NTO HARDING STREET, RIGHT INTO ALLEN STREET EET TAXI RANK NEWCASTLE AND RETURN.	R483, TURN RIGI , LEFT INTO KIRI	HT INTO ALBERT WESSELS STREET, RIGHT INTO HARDWICK KLAND STREET, RIGHT INTO VOORTREKKER STREET, RIGHT INTO	
12.6	2100F57100LX1	0047419 - OSIZWENI TO MADADENI			
	FROM OSIZWER	NI TOWNSHIP ALL UNITS TO MADADENI TOWNSHIP A	LL SECTIONS A	ND RETURN.	
12.7	2202BS2100F50	0047420 - OSIZWENI TOP RANK P209 TO NEWCASTL	E (TERMINUS ST	REET TAXI RANK)	
		NI TOP RANK P209, ONTO P296 STREET, TURN LEFT INTO VOORTREKKER STREET, RIGHT TO TERMINU		FT INTO N11 ROAD, RIGHT INTO ALLEN STREET, INTO KIRKLAND RANK NEWCASTLE AND RETURN.	
12.8	2202BQ2206LS1	0189243 - NEWCASTLE TO DURBAN			
	FROM NEWCAS LEFT INTO N3 T TAXI RANK AND	HEN TURNS LEFT INTO ALICE STREET THEN TURNS	URNS RIGHT INT LEFT INTO ALB	O ALLEN STREET THEN TURNS RIGHT INTO N11 THEN TURNS ERT STREET THEN TURNS RIGHT INTO UMGENI ROAD DURBAN	
12.9	2202BQ22076I10	0189247 - NEWCASTLE TO NONGOMA			
	FROM NEWCAS RIGHT INTO MR RANK AND RET	483 THEN TURNS RIGHT INTO R34 THEN TURNS LE	URNS RIGHT INT FT INTO R33 THE	O ALLEN STREET THEN TURNS LEFT INTO N11 THEN TURNS EN ONTO R69 THEN TURNS RIGHT INTO R618 TO NONGOMA TAXI	
12.10	2202BQ2207J81	0189248 - NEWCASTLE TO PAULPIETERSBURG			
				O ALLEN THEN TURNS LEFT INTO N11 THEN TURN LEFT INTO INTO DUMBE TAXI RANK IN PAUL PIETERSBURG AND RETURN.	
12.11	2202BQ2202BQ	00189240 - UTRECHT TO NEWCASTLE			
		T TAXI RANK INTO R34 THEN INTO MR483 THEN INTO STREET TAXI RANK IN NEWCASTLE.	0 N11 THEN INTO	ALLEN STREET THEN RIGHT INTO VOORTREKKER STREET THEN	
12.12	2202BQ2207GY	10189245 - NEWCASTLE TO NQUTHU			
	FROM NEWCASTLE TAXI RANK TURN LEFT INTO KIRKLAND THEN TURNS RIGHT INTO ALLEN STREET THEN TURNS LEFT INTO N11 THEN TURNS RIGHT INTO MR483 THEN TURNS RIGHT INTO R34 ONTO NKANDE ROAD TO NQUTHU TAXI RANK AND RETURN.				
12.13	2202BQ2207XJ1	0189246 - NEWCASTLE TO EMPANGENI			
	FROM NEWCAS RIGHT INTO MR	TLE TAXI RANK, TURN LEFT INTO KIRKLAND STREE 1483 THEN TURN RIGHT INTO R34 THEN TO THE TAX	T THEN TURN RI I RANK IN EMPA	GHT INTO ALLEN STREET THEN TURN LEFT INTO N11 THEN TURN NGENI AND RETURN.	

Department: Transport LGKZNG32-2022-NOV Province of KwaZulu-Natal REGION: ALL 1 Application Number: APP0146727 2) Gazette Number: LGKZNG32-2022-NOV 3) Applicant: BG DLAMINI ID N0. 5506020336088 4) Applicant Address: PO BOX 794 Association: VRYHEID TAXI ASSOCIATION 4) Applicant Address: PO BOX 794 BOX TAPPLICABLE 6) Existing Licence Holder: NOT APPLICABLE ID NO. NOT APPLICABLE 6) Existing Licence Holder Address: NOT APPLICABLE 7) Type of application: NEW OPERATING LICENCE 8) Operating Licence Number: LGKZN0803000 9) Vehicle Type: MINIBUS 10) 1 X 15 (SEATED) + 0 (STANDING) 11) Region: ZULULAND 10) 1 X 15 (SEATED) + 0 (STANDING) 12.1 2207J62207J500047989 - BHEKUZULU TO VRYHEID PLAZAFROM BHEKUZULU TAXI RANK INTO R69, TURN RIGHT INTO STRETCH CRESCENT, THE SAME ROAD AND JOIN CHURCH STREET, CONTINUE WITH SAME ROAD AND TURN RIGHT INTO STRETCH CRESCENT AND TURN LEFT INTO SOUTH STREET, CONTINUE WITH THE SAME ROAD AND TURN RIGHT INTO STRETCH CRESCENT AND TURN R	0977 , CONTINUE WITH HE SAME ROAD EFT INTO		
Transport Province of KwaZulu-Natal REGION: ALL 1) Application Number: APP0146727 2) Gazette Number: LGKZNG32-2022-NOV 3) Applicant: BG DLAMINI ID NO. 5506020336088 4) Applicant Address: PO BOX 794 VRYHEID 5) Existing Licence Holder: NOT APPLICABLE ID NO. NOT APPLICABLE 6) Existing Licence Holder Address: NOT APPLICABLE 7) Type of application: NEW OPERATING LICENCE 8) Operating Licence Number: LGKZN0803000 9) Vehicle Type: MINIBUS 10) 1 X 15 (SEATED) + 0 (STANDING) 11) Region: ZULULAND 10) 1 X 15 (SEATED) + 0 (STANDING) 12.1 2207J62207J500047989 - BHEKUZULU TO VRYHEID FROM BHEKUZULU TAXI RANK TO VRYHEID PLAZAFROM BHEKUZULU TAXI RANK INTO R69, TURN RIGHT INTO STRETCH CRESCENT, THE SAME ROAD AND JOIN CHURCH STREET, CONTINUE WITH SAME ROAD AND TURN RIGHT INTO STRETCH CRESCENT AND TURN LEFT INTO SOUTH STREET, CONTINUE WITH THE SAME ROAD AND TURN LEFT INTO SOUTH STREET, CONTINUE WITH THE SAME ROAD AND TURN RIGHT INTO STRETCH CRESCENT AND TURN LEFT INTO SOUTH STREET, CONTINUE WITH THE SAME ROAD AND TURN LEFT INTO SOUTH STREET, CONTINUE WITH THE SAME ROAD AND TURN LEFT INTO WEST STREET, CONTINUE WITH THE SAME ROAD AND TURN LEFT INTO SOUTH STREET, CONTINUE WITH THE SAME ROAD TURN LEFT INTO SOUTH STREET, CONTINUE WITH THE SAME ROAD TURN LEFT INTO WEST STREET, CONTINUE WITH THE SAME ROAD TURN LEFT INTO WEST STREET, CONTINUE WITH THE SAME ROAD TURN RIGHT INTO EAST STREET, CONTINUE WITH THE SAME ROAD TURN RIGHT INTO SOUTH STREET, CONTINUE WITH THE SA	0977 , CONTINUE WITH HE SAME ROAD EFT INTO		
1) Application Number: APP0146727 2) Gazette Number: LGKZNG32-2022-NOV 3) Applicant: BG DLAMINI ID NO. 5506020336088 4) Applicant Address: PO BOX 794 Association: VRYHEID TAXI ASSOCIATION 9) VRYHEID 3100 5) Existing Licence Holder: NOT APPLICABLE ID NO. NOT APPLICABLE 6) Existing Licence Holder Address: NOT APPLICABLE 7) Type of application: NEW OPERATING LICENCE 8) Operating Licence Number: LGKZN0803000 9) Vehicle Type: MINIBUS 10) 1 X 15 (SEATED) + 0 (STANDING) 11) Region: ZULULAND 10) 1 X 15 (SEATED) + 0 (STANDING) 12.1 2207J62207J500047989 - BHEKUZULU TO VRYHEID FROM BHEKUZULU TAXI RANK TO VRYHEID PLAZAFROM BHEKUZULU TAXI RANK INTO R69, TURN RIGHT INTO STRETCH CRESCENT, THE SAME ROAD AND JOIN CHURCH STREET, CONTINUE WITH THE SAME ROAD AND TURN LEFT INTO WEST STREET, CONTINUE WITH THE SAME ROAD AND TURN LEFT INTO SOUTH STREET, CONTINUE WITH THE SAME ROAD AND TURN RIGHT INTO STRETCH CRESCENT AND TURN LEFT BHEKUZULU TAXI RANK. 12.2 2209R32209R300047992 - CHARTER SERVICE FROM VRYHEID TAXI RANK TO POINTS WITHIN THE PROVINCE OF KWAZULU-NATAL AND RETURN. 12.3 2207J522071800191940 - VRYHEID PLAZA TAXI RANK TO LAKE SIDE. FROM VRYHEID PLAZA TAXI RANK TURN RIGHT INTO CHURCH STREET CONTINUE WITH THE SAME ROAD TURN LEFT INTO WEST STREET, CONTINUE WITH THE SAME ROAD AND TURN NTO SOUTH STREET, CONTINUE WITH THE SAME ROAD TURN LEFT INTO WEST STREET, CONT	, CONTINUE WITH HE SAME ROAD EFT INTO TREET, CONTINUE NUE AND JOIN R34		
 3) Applicant: BG DLAMINI 3) Applicant: BG DLAMINI 4) Applicant Address: PO BOX 794 4) Association: VRYHEID TAXI ASSOCIATION 5) Existing Licence Holder: NOT APPLICABLE 6) Existing Licence Holder: NOT APPLICABLE 6) Existing Licence Holder: Address: NOT APPLICABLE 7) Type of application: NEW OPERATING LICENCE 8) Operating Licence Number: LGKZN0803000 9) Vehicle Type: MINIBUS 10) 1 X 15 (SEATED) + 0 (STANDING) 11) Region: ZULULAND 12.1 2207J62207J500047989 - BHEKUZULU TO VRYHEID FROM BHEKUZULU TAXI RANK TO VRYHEID PLAZAFROM BHEKUZULU TAXI RANK INTO R69, TURN RIGHT INTO STRETCH CRESCENT, THE SAME ROAD AND JOIN CHURCH STREET, CONTINUE WITH SAME ROAD AND TURN LEFT INTO WEST STREET, CONTINUE WITH TH AND TURN LEFT INTO SOUTH STREET, CONTINUE WITH THE SAME ROAD AND TURN RIGHT INTO STRETCH CRESCENT AND TURN LEFT BHEKUZULU TAXI RANK. 12.2 2209R32209R300047992 - CHARTER SERVICE FROM VRYHEID TAXI RANK TO POINTS WITHIN THE PROVINCE OF KWAZULU-NATAL AND RETURN. 12.3 2207J52207I800191940 - VRYHEID PLAZA TAXI RANK TO LAKE SIDE. FROM VRYHEID PLAZA TAXI RANK TURN RIGHT INTO CHURCH STREET CONTINUE WITH THE SAME ROAD TURN RIGHT INTO EAST STREET, CONTINUE WITH THE SAME ROAD TURN RIGHT INTO EAST STREET, CONTINUE WITH THE SAME ROAD TURN RIGHT INTO EAST STREET, CONTINUE WITH THE SAME ROAD TURN RIGHT INTO EAST STREET, CONTINUE WITH THE SAME ROAD TURN RIGHT INTO EAST STREET, CONTINUE WITH THE SAME ROAD TURN RIGHT INTO EAST STREET, CONTINUE WITH THE SAME ROAD TURN RIGHT INTO EAST STREET, CONTINUE WITH THE SAME ROAD TURN RIGHT INTO EAST STREET, CONTINUE WITH THE SAME ROAD TURN RIGHT INTO EAST STREET, CONTINUE WITH THE SAME ROAD TURN RIGHT INTO EAST STREET, CONTINUE WITH THE SAME ROAD TURN RIGHT INTO EAST STREET, CONTINUE WITH THE SAME ROAD AND TURN RIGHT INTO STREET CONTINUE WITH THE SAME ROAD TURN RIGHT INTO EAST STREET, CONTINUE WITH THE SAME ROAD AND TURN RIGHT INTO STREET CREET	, CONTINUE WITH HE SAME ROAD EFT INTO TREET, CONTINUE NUE AND JOIN R34		
 ID NO. 5506020336088 PÖ BOX 794 Association: VRYHEID TAXI ASSOCIATION Stasting Licence Holder: NOT APPLICABLE Existing Licence Holder: NOT APPLICABLE BNO. NOT APPLICABLE Type of application: NEW OPERATING LICENCE BOPerating Licence Number: LGKZN0803000 Vehicle Type: MINIBUS 10) 1 X 15 (SEATED) + 0 (STANDING) Region: ZULULAND 207J62207J500047989 - BHEKUZULU TO VRYHEID FROM BHEKUZULU TAXI RANK TO VRYHEID PLAZAFROM BHEKUZULU TAXI RANK INTO R69, TURN RIGHT INTO STRETCH CRESCENT , AND TURN LEFT INTO SOUTH STREET, CONTINUE WITH SAME ROAD AND TURN RIGHT INTO STRETCH CRESCENT AND TURN LEFT INTO WEST STREET, CONTINUE WITH THE SAME ROAD AND TURN RIGHT INTO STRETCH CRESCENT AND TURN LEFT INTO SUTH STREET, CONTINUE WITH THE SAME ROAD AND TURN RIGHT INTO STRETCH CRESCENT AND TURN LEFT 2209R32209R300047992 - CHARTER SERVICE FROM VRYHEID TAXI RANK TO POINTS WITHIN THE PROVINCE OF KWAZULU-NATAL AND RETURN. 220 2207J52207I800191940 - VRYHEID PLAZA TAXI RANK TO LAKE SIDE. FROM VRYHEID PLAZA TAXI RANK TURN RIGHT INTO CHURCH STREET CONTINUE WITH THE SAME ROAD TURN LEFT INTO WEST STREET, CONTINUE WITH THE SAME ROAD TURN LEFT INTO EAST STREET, CONTINUE WITH THE SAME ROAD TURN RIGHT INTO EAST STREET, CONTINUE WITH THE SAME ROAD TURN RIGHT INTO EAST STREET, CONTINUE WITH THE SAME ROAD TURN RIGHT INTO EAST STREET, CONTINUE WITH THE SAME ROAD TURN RIGHT INTO EAST STREET, CONTINUE WITH THE SAME ROAD TURN RIGHT INTO STREET CONTINUE WITH THE SAME ROAD TURN RIGHT INTO EAST STREET, CONTINUE WITH THE SAME ROAD TURN RIGHT INTO STREET CONTINUE WITH THE SAME ROAD TURN RIGHT INTO EAST STREET, CONTINUE WITH THE SAME ROAD TURN RIGHT INTO STREET CONTINUE WITH THE SAME ROAD TURN RIGHT INTO STREET CONTINUE WITH THE SAME ROAD TURN RIGHT INTO STREET CONTINUE WITH THE SAME ROAD TURN RIGHT INTO STREET CONTINUE WI	, CONTINUE WITH HE SAME ROAD EFT INTO TREET, CONTINUE VUE AND JOIN R34		
Association: VRYHEID TAXI ASSOCIATION VRYHEID 3100 5) Existing Licence Holder: NOT APPLICABLE 6) Existing Licence Holder Address: NOT APPLICABLE 7) Type of application: NEW OPERATING LICENCE 8) Operating Licence Number: LGKZN0803000 9) Vehicle Type: MINIBUS 10) 1 X 15 (SEATED) + 0 (STANDING) 11) Region: ZULULAND 10) 1 X 15 (SEATED) + 0 (STANDING) 12.1 2207J62207J500047989 - BHEKUZULU TO VRYHEID FROM BHEKUZULU TAXI RANK TO VRYHEID PLAZAFROM BHEKUZULU TAXI RANK INTO R69, TURN RIGHT INTO STRETCH CRESCENT, THE SAME ROAD AND JOIN CHURCH STREET, CONTINUE WITH SAME ROAD AND TURN LEFT INTO SOUTH STREET, CONTINUE WITH SAME ROAD AND TURN RIGHT INTO STRETCH CRESCENT AND TURN LEFT INTO SOUTH STREET, CONTINUE WITH THE SAME ROAD AND TURN RIGHT INTO STRETCH CRESCENT AND TURN LEFT INTO SOUTH STREET, CONTINUE WITH THE SAME ROAD AND TURN RIGHT INTO STRETCH CRESCENT AND TURN LEFT INTO SUTH STREET, CONTINUE WITH THE SAME ROAD AND TURN RIGHT INTO STRETCH CRESCENT AND TURN LEFT INTO SUTH STREET, CONTINUE WITH THE SAME ROAD AND TURN RIGHT INTO STRETCH CRESCENT AND TURN LEFT INTO SUTH STREET, CONTINUE WITH THE SAME ROAD AND TURN LEFT INTO WEST STREET, CONTINUE WITH THE SAME ROAD AND TURN LEFT INTO SAUT STREET, CONTINUE WITH THE SAME ROAD TURN LEFT INTO WEST STREET, CONTINUE WITH THE SAME ROAD AND TURN LEFT INTO SAST STREET, CONTINUE WITH THE SAME ROAD TURN LEFT INTO WEST STREET, CONTINUE WITH THE SAME ROAD AND TURN LEFT INTO WEST STREET, CONTINUE WITH THE SAME ROAD AND TURN LEFT INTO SAST STREET, CONTINUE WITH THE SAME ROAD TURN RIGHT INTO SAST STREET, CONTINUE WITH THE SAME ROAD TURN RIGHT INTO STRECT CRE CONTINUE W	, CONTINUE WITH HE SAME ROAD EFT INTO TREET, CONTINUE VUE AND JOIN R34		
 5) Existing Licence Holder: NOT APPLICABLE 6) Existing Licence Holder Address: NOT APPLICABLE 7) Type of application: NEW OPERATING LICENCE 8) Operating Licence Number: LGKZN0803000 9) Vehicle Type: MINIBUS 10) 1 X 15 (SEATED) + 0 (STANDING) 11) Region: ZULULAND 12.1 2207J62207J500047989 - BHEKUZULU TO VRYHEID FROM BHEKUZULU TAXI RANK TO VRYHEID PLAZAFROM BHEKUZULU TAXI RANK INTO R69, TURN RIGHT INTO STRETCH CRESCENT, THE SAME ROAD AND JOIN CHURCH STREET, CONTINUE WITH SAME ROAD AND TURN RIGHT INTO STRETCH CRESCENT, AND TURN LEFT INTO SOUTH STREET, CONTINUE WITH THE SAME ROAD AND TURN RIGHT INTO STRETCH CRESCENT AND TURN LEFT BHEKUZULU TAXI RANK. 12.2 2209R32209R300047992 - CHARTER SERVICE FROM VRYHEID TAXI RANK TO POINTS WITHIN THE PROVINCE OF KWAZULU-NATAL AND RETURN. 12.3 2207J52207I800191940 - VRYHEID PLAZA TAXI RANK TO LAKE SIDE. FROM VRYHEID PLAZA TAXI RANK TURN RIGHT INTO CHURCH STREET CONTINUE WITH THE SAME ROAD AND TURN LEFT INTO WEST STREET, CONTINU WITH THE SAME ROAD AND JURN INTO SOUTH STREET, CONTINUE WITH THE SAME ROAD TURN LEFT INTO WEST STREET, CONTINUE WITH THE SAME ROAD AND TURN RIGHT INTO CHURCH STREET CONTINUE WITH THE SAME ROAD TURN LEFT INTO WEST STREET, CONTINUE WITH THE SAME ROAD AND TURN RIGHT INTO CHURCH STREET CONTINUE WITH THE SAME ROAD TURN LEFT INTO WEST STREET, CONTINUE WITH THE SAME ROAD AND TURN RIGHT INTO SUTH STREET, CONTINUE WITH THE SAME ROAD TURN RIGHT INTO EAST STREET, CONTINUE WITH THE SAME ROAD AND TURN RIGHT INTO STREET AND COME BACK TO R43 AND TURN RIGHT INTO STREET CRE CONTINUE WITH THE SAME ROAD AND TURN RIGHT INTO VRYHEID PLAZA. 	, CONTINUE WITH HE SAME ROAD EFT INTO TREET, CONTINUE VUE AND JOIN R34		
7 ID NO. NOT APPLICABLE 7 NOT APPLICABLE 7) Type of application: NEW OPERATING LICENCE 8) Operating Licence Number: LGKZN0803000 9) Vehicle Type: MINIBUS 10) 1 X 15 (SEATED) + 0 (STANDING) 11) Region: ZULULAND 10) 1 X 15 (SEATED) + 0 (STANDING) 12.1 2207J62207J500047989 - BHEKUZULU TO VRYHEID FROM BHEKUZULU TAXI RANK TO VRYHEID PLAZAFROM BHEKUZULU TAXI RANK INTO R69, TURN RIGHT INTO STRETCH CRESCENT , AND TURN LEFT INTO SOUTH STREET, CONTINUE WITH SAME ROAD AND TURN LEFT INTO WEST STREET, CONTINUE WITH THE SAME ROAD AND TURN RIGHT INTO STRETCH CRESCENT AND TURN LEFT INTO SOUTH STREET, CONTINUE WITH THE SAME ROAD AND TURN RIGHT INTO STRETCH CRESCENT AND TURN LEFT INTO STRETCH CRESCENT AND TURN LEFT INTO SUTH STREET, CONTINUE WITH THE SAME ROAD AND TURN RIGHT INTO STRETCH CRESCENT AND TURN LEFT INTO STRETCH CRESCENT AND TURN RIGHT INTO AST STREET, CONTINUE WITH THE SAME ROAD AND TURN LEFT INTO STRETCH CRESCENT STREET, CONTINUE WITH THE SAME ROAD TURN LEFT INTO EAST STREET, CONTINUE WITH THE SAME ROAD TURN LEFT INTO STRETCH CRESCENT STREET, CONTINUE WITH THE SAME ROAD AND TURN RIGHT INTO STREET CONTINUE WITH THE SAME ROAD TURN RIGHT INTO STRECT CRE CONTINUE WITH THE SAME ROAD AND TURN	, CONTINUE WITH HE SAME ROAD EFT INTO TREET, CONTINUE VUE AND JOIN R34		
9) Vehicle Type: MINIBUS 10) 1 X 15 (SEATED) + 0 (STANDING) 11) Region: ZULULAND 10) 1 X 15 (SEATED) + 0 (STANDING) 12.1 2207J62207J500047989 - BHEKUZULU TO VRYHEID FROM BHEKUZULU TAXI RANK TO VRYHEID PLAZAFROM BHEKUZULU TAXI RANK INTO R69, TURN RIGHT INTO STRETCH CRESCENT , THE SAME ROAD AND JOIN CHURCH STREET, CONTINUE WITH SAME ROAD AND TURN LEFT INTO WEST STREET, CONTINUE WITH THE AND TURN LEFT INTO SOUTH STREET, CONTINUE WITH THE SAME ROAD AND TURN RIGHT INTO STRETCH CRESCENT AND TURN LEI BHEKUZULU TAXI RANK. 12.2 2209R32009R300047992 - CHARTER SERVICE FROM VRYHEID TAXI RANK TO POINTS WITHIN THE PROVINCE OF KWAZULU-NATAL AND RETURN. 12.3 2207J52207I800191940 - VRYHEID PLAZA TAXI RANK TO LAKE SIDE. FROM VRYHEID PLAZA TAXI RANK TURN RIGHT INTO CHURCH STREET CONTINUE WITH THE SAME ROAD TURN LEFT INTO WEST STREET, CONTINUE WITH THE SAME ROAD AND TURN INTO SOUTH STREET, CONTINUE WITH THE SAME ROAD TURN RIGHT INTO EAST STREET, CONTINUE WITH THE SAME ROAD AND TURN LEFT INTO SCOND STREET AND COME BACK TO R43 AND TURN RIGHT INTO STRECT CRE CONTINUE WITH THE SAME ROAD AND TURN RIGHT INTO VRYHEID PLAZA.	, CONTINUE WITH HE SAME ROAD EFT INTO TREET, CONTINUE VUE AND JOIN R34		
 11) Region: ZULULAND 12.1 2207J62207J500047989 - BHEKUZULU TO VRYHEID FROM BHEKUZULU TAXI RANK TO VRYHEID PLAZAFROM BHEKUZULU TAXI RANK INTO R69, TURN RIGHT INTO STRETCH CRESCENT, THE SAME ROAD AND JOIN CHURCH STREET, CONTINUE WITH SAME ROAD AND TURN LEFT INTO WEST STREET, CONTINUE WITH THE SAME ROAD AND TURN LEFT INTO STRETCH CRESCENT AND TURN LEFT INTO SOUTH STREET, CONTINUE WITH THE SAME ROAD AND TURN RIGHT INTO STRETCH CRESCENT AND TURN LEFT INTO STRETCH CRESCENT AND TURN LEFT INTO SOUTH STREET, CONTINUE WITH THE SAME ROAD AND TURN RIGHT INTO STRETCH CRESCENT AND TURN LEFT 12.2 2209R32209R300047992 - CHARTER SERVICE FROM VRYHEID TAXI RANK TO POINTS WITHIN THE PROVINCE OF KWAZULU-NATAL AND RETURN. 12.3 2207J52207I800191940 - VRYHEID PLAZA TAXI RANK TO LAKE SIDE. FROM VRYHEID PLAZA TAXI RANK TURN RIGHT INTO CHURCH STREET CONTINUE WITH THE SAME ROAD TURN LEFT INTO WEST STRET, CONTINUE WITH THE SAME ROAD AND TURN LEFT INTO WEST STRET, CONTINUE TURN RIGHT INTO SADE AND TURN RIGHT INTO STREET, CONTINUE WITH THE SAME ROAD TURN LEFT INTO WEST STREET, CONTINUE WITH THE SAME ROAD TURN RIGHT INTO STREET, CONTINUE WITH THE SAME ROAD TURN RIGHT INTO STREET, CONTINUE WITH THE SAME ROAD TURN RIGHT INTO STREET, CONTINUE WITH THE SAME ROAD TURN RIGHT INTO STREET, CONTINUE WITH THE SAME ROAD TURN RIGHT INTO STREET, CONTINUE WITH THE SAME ROAD TURN RIGHT INTO STREET, CONTINUE WITH THE SAME ROAD TURN RIGHT INTO STREET, CONTINUE WITH THE SAME ROAD TURN RIGHT INTO STREET, CONTINUE WITH THE SAME ROAD TURN RIGHT INTO STREET, CONTINUE WITH THE SAME ROAD TURN RIGHT INTO STREET, CONTINUE WITH THE SAME ROAD TURN RIGHT INTO STREET, CONTINUE WITH THE SAME ROAD TURN RIGHT INTO STREET, CONTINUE WITH THE SAME ROAD TURN RIGHT INTO STREET, CONTINUE WITH THE SAME ROAD TURN RIGHT INTO STREET, CONTINUE WITH THE SAME ROAD TURN RIGHT INTO STREET, CONTINUE WITH THE SAME ROAD TURN RIGHT INTO STREET, CONTINUE WITH THE SAME ROAD TURN RIGHT INTO STREET, CONTINUE WITH THE SAME ROAD TURN RIG	HE SAME ROAD EFT INTO REET, CONTINUE VUE AND JOIN R34		
 12.1 2207J62207J500047989 - BHEKUZULU TO VRYHEID FROM BHEKUZULU TAXI RANK TO VRYHEID PLAZAFROM BHEKUZULU TAXI RANK INTO R69, TURN RIGHT INTO STRETCH CRESCENT, THE SAME ROAD AND JOIN CHURCH STREET, CONTINUE WITH SAME ROAD AND TURN LEFT INTO WEST STREET, CONTINUE WITH THE SAME ROAD AND TURN LEFT INTO STRETCH CRESCENT AND TURN LEI BHEKUZULU TAXI RANK. 12.2 2209R32209R300047992 - CHARTER SERVICE FROM VRYHEID TAXI RANK TO POINTS WITHIN THE PROVINCE OF KWAZULU-NATAL AND RETURN. 12.3 2207J52207I800191940 - VRYHEID PLAZA TAXI RANK TO LAKE SIDE. FROM VRYHEID PLAZA TAXI RANK TURN RIGHT INTO CHURCH STREET CONTINUE WITH THE SAME ROAD TURN LEFT INTO WEST STRET, CONTINUE WITH THE SAME ROAD AND TURN LEFT INTO WEST STRET, CONTINUE THAT INTO ASD TO STREET, CONTINUE WITH THE SAME ROAD TURN LEFT INTO WEST STRET, CONTINUE WITH THE SAME ROAD TURN RIGHT INTO EAST STREET, CONTINUE WITH THE SAME ROAD TURN RIGHT INTO STRECT CRE CONTINUE WITH THE SAME ROAD TURN RIGHT INTO STRECT CRE CONTINUE WITH THE SAME ROAD TURN RIGHT INTO STRECT, CONTINUE WITH THE SAME ROAD TURN RIGHT INTO STRECT, CONTINUE WITH THE SAME ROAD TURN RIGHT INTO STRECT, CONTINUE WITH THE SAME ROAD TURN RIGHT INTO STRECT, CONTINUE WITH THE SAME ROAD TURN RIGHT INTO STRECT, CONTINUE WITH THE SAME ROAD TURN RIGHT INTO STRECT, CONTINUE WITH THE SAME ROAD TURN RIGHT INTO STRECT, CONTINUE WITH THE SAME ROAD TURN RIGHT INTO STRECT, CONTINUE WITH THE SAME ROAD TURN RIGHT INTO STRECT, CONTINUE WITH THE SAME ROAD TURN RIGHT INTO STRECT, CONTINUE WITH THE SAME ROAD TURN RIGHT INTO STRECT CRE CONTINUE WITH THE SAME ROAD TURN RIGHT INTO STRECT CRE CONTINUE WITH THE SAME ROAD AND TURN RIGHT INTO STRECT CRE CONTINUE WITH THE SAME ROAD AND TURN RIGHT INTO STRECT CRE CONTINUE WITH THE SAME ROAD AND TURN RIGHT INTO STRECT CRE CONTINUE	HE SAME ROAD EFT INTO REET, CONTINUE VUE AND JOIN R34		
FROM BHEKUZULU TAXI RANK TO VRYHEID PLAZAFROM BHEKUZULU TAXI RANK INTO R69, TURN RIGHT INTO STRETCH CRESCENT, THE SAME ROAD AND JOIN CHURCH STREET, CONTINUE WITH SAME ROAD AND TURN LEFT INTO WEST STREET, CONTINUE WITH THE SAME ROAD AND TURN LEFT INTO STRETCH CRESCENT AND TURN LEFT INTO SOUTH STREET, CONTINUE WITH THE SAME ROAD AND TURN RIGHT INTO STRETCH CRESCENT AND TURN LEFT 12.2 2209R32209R300047992 - CHARTER SERVICE FROM VRYHEID TAXI RANK TO POINTS WITHIN THE PROVINCE OF KWAZULU-NATAL AND RETURN. 12.3 2207J52207I800191940 - VRYHEID PLAZA TAXI RANK TO LAKE SIDE. FROM VRYHEID PLAZA TAXI RANK TURN RIGHT INTO CHURCH STREET CONTINUE WITH THE SAME ROAD TURN LEFT INTO WEST STRWITH THE SAME ROAD AND TURN LEFT INTO WEST STRWITH THE SAME ROAD AND TURN NIGHT INTO SOUTH STREET, CONTINUE WITH THE SAME ROAD TURN LEFT INTO WEST STRWITH THE SAME ROAD AND TURN RIGHT INTO STREET, CONTINUE WITH THE SAME ROAD TURN LEFT INTO WEST STRWITH THE SAME ROAD AND TURN RIGHT INTO STREET, CONTINUE WITH THE SAME ROAD TURN RIGHT INTO STREET, CONTINUE WITH THE SAME ROAD TURN RIGHT INTO STREET, CONTINUE WITH THE SAME ROAD TURN RIGHT INTO STREET, CONTINUE WITH THE SAME ROAD TURN RIGHT INTO STREET, CONTINUE WITH THE SAME ROAD TURN RIGHT INTO STREET, CONTINUE WITH THE SAME ROAD TURN RIGHT INTO STREET, CONTINUE WITH THE SAME ROAD TURN RIGHT INTO STREET, CONTINUE WITH THE SAME ROAD TURN RIGHT INTO STREET, CONTINUE WITH THE SAME ROAD TURN RIGHT INTO STREET, CONTINUE WITH THE SAME ROAD TURN RIGHT INTO STREET, CONTINUE WITH THE SAME ROAD TURN RIGHT INTO STREET, CONTINUE WITH THE SAME ROAD TURN RIGHT INTO STREET, CONTINUE WITH THE SAME ROAD TURN RIGHT INTO STREET, CONTINUE WITH THE SAME ROAD TURN RIGHT INTO STREET, CONTINUE WITH THE SAME ROAD TURN RIGHT INTO STREET, CONTINUE WITH THE SAME ROAD TURN RIGHT INTO STREET, CONTINUE WITH THE SAME ROAD AND TURN RIG	HE SAME ROAD EFT INTO REET, CONTINUE VUE AND JOIN R34		
THE SAME ROAD AND JOIN CHURCH STREET, CONTINUE WITH SAME ROAD AND TURN LEFT INTO WEST STREET, CONTINUE WITH TH AND TURN LEFT INTO SOUTH STREET, CONTINUE WITH THE SAME ROAD AND TURN RIGHT INTO STRETCH CRESCENT AND TURN LEI BHEKUZULU TAXI RANK. 12.2 2209R32209R300047992 - CHARTER SERVICE FROM VRYHEID TAXI RANK TO POINTS WITHIN THE PROVINCE OF KWAZULU-NATAL AND RETURN. 12.3 2207J52207I800191940 - VRYHEID PLAZA TAXI RANK TO LAKE SIDE. FROM VRYHEID PLAZA TAXI RANK TURN RIGHT INTO CHURCH STREET CONTINUE WITH THE SAME ROAD TURN LEFT INTO WEST STF WITH THE SAME ROAD AND TURN INTO SOUTH STREET, CONTINUE WITH THE SAME ROAD TURN LEFT INTO WEST STF WITH THE SAME ROAD AND TURN INTO SOUTH STREET, CONTINUE WITH THE SAME ROAD TURN RIGHT INTO EAST STREET, CONTINU TURN RIGHT INTO LAKE SIDE PARK TURN LEFT INTO SECOND STREET AND COME BACK TO R43 AND TURN RIGHT INTO STRECT CRE CONTINUE WITH THE SAME ROAD AND TURN RIGHT INTO VRYHEID PLAZA.	HE SAME ROAD EFT INTO REET, CONTINUE VUE AND JOIN R34		
FROM VRYHEID TAXI RANK TO POINTS WITHIN THE PROVINCE OF KWAZULU-NATAL AND RETURN. 12.3 2207J52207I800191940 - VRYHEID PLAZA TAXI RANK TO LAKE SIDE. FROM VRYHEID PLAZA TAXI RANK TURN RIGHT INTO CHURCH STREET CONTINUE WITH THE SAME ROAD TURN LEFT INTO WEST STF WITH THE SAME ROAD AND TURN INTO SOUTH STREET, CONTINUE WITH THE SAME ROAD TURN RIGHT INTO EAST STREET, CONTINI TURN RIGHT INTO LAKE SIDE PARK TURN LEFT INTO SECOND STREET AND COME BACK TO R43 AND TURN RIGHT INTO STRECT CRE CONTINUE WITH THE SAME ROAD AND TURN RIGHT INTO VRYHEID PALZA.	NUE AND JOIN R34		
12.3 2207J52207I800191940 - VRYHEID PLAZA TAXI RANK TO LAKE SIDE. FROM VRYHEID PLAZA TAXI RANK TURN RIGHT INTO CHURCH STREET CONTINUE WITH THE SAME ROAD TURN LEFT INTO WEST STF WITH THE SAME ROAD NOT TURN INTO SOUTH STREET, CONTINUE WITH THE SAME ROAD TURN RIGHT INTO EAST STREET, CONTINI TURN RIGHT INTO LAKE SIDE PARK TURN LEFT INTO SECOND STREET AND COME BACK TO R43 AND TURN RIGHT INTO STRECT CRE CONTINUE WITH THE SAME ROAD AND TURN RIGHT INTO VRYHEID PALZA.	NUE AND JOIN R34		
FROM VRYHEID PLAZA TAXI RANK TURN RIGHT INTO CHURCH STREET CONTINUE WITH THE SAME ROAD TURN LEFT INTO WEST STF WITH THE SAME ROAD AND TURN INTO SOUTH STREET, CONTINUE WITH THE SAME ROAD TURN RIGHT INTO EAST STREET, CONTINU TURN RIGHT INTO LAKE SIDE PARK TURN LEFT INTO SECOND STREET AND COME BACK TO R43 AND TURN RIGHT INTO STRECT CRE CONTINUE WITH THE SAME ROAD AND TURN RIGHT INTO VRYHEID PALZA.	NUE AND JOIN R34		
WITH THE SAME ROAD AND TURN INTO SOUTH STREET, CONTINUE WITH THE SAME ROAD TURN RIGHT INTO EAST STREET, CONTINU TURN RIGHT INTO LAKE SIDE PARK TURN LEFT INTO SECOND STREET AND COME BACK TO R43 AND TURN RIGHT INTO STRECT CRE CONTINUE WITH THE SAME ROAD AND TURN RIGHT INTO VRYHEID PALZA.	NUE AND JOIN R34		
12.4 2207J52100FK10047693 - VRYHEID PLAZA TAXI RANK TO NONGOMA			
	FROM VRYHEID PLAZA TAXI RANK INTO STRETCH CRESCENT ROAD, TURN LEFT INTO R66, CONTINUE WITH THE SAME ROAD, TURN RIGHT INTO R618, PASS NGOME POLICE STATION THEN TURN RIGHT INTO R66, PROCEED ALONG R66 INTO NONGOMA TAXI RANK AND RETURN USING THE SAME ROUTE		
12.5 2100M12206YW10047695 - VRYHEID PLAZA TAXI RANK TO MAHLABATHINI			
FROM PLAZA TAXI RANK INTO CHURCH STREET, INTO R34 CONTINUE WITH THE SAME ROAD TURN LEFT INTO R66 AND CONTINUE W TURN RIGHT INTO MAHLABATHINI THEN PROCEED TO MASHONA TAXI RANK AND RETURN USING THE SAME ROUTE	VITH R66, THEN		
12.6 2100M121005B10047696 - VRYHEID PLAZA TAXI RANK TO EMPANGENI			
FROM VRYHEID PLAZA TAXI RANK IN VRYHEID INTO STRETCH CRESCENT, TURN LEFT INTO EAST STREET INTO R34 AND CONTINUE V ROAD, PASS MELMOTH TURN LEFT TO NKWALINI, CONTINUE THE SAME ROAD AND TURN RIGHT INTO EMPANGENI TAXI RANK AND RI RETURN JOURNEY: SAME AS FORWARD JOURNEY.			
12.7 2100M12206LS10047697 - VRYHEID PLAZA TAXI RANK TO DURBAN			
FROM VRYHEID PLAZA TAXI RANK LEFT INTO EAST STREET INTO R34 AND CONTINUE ALONG R34, PASS MELMOTH JOINING R66, PAS PASS GINGINDLOVU TILL JOIN N2 PROCEED ALONG N2, PASS BALLITO THEN CONTINUE ALONG THE COAST THEN TURN LEFT INTO U AND TURN RIGHT INTO LEOPARD STREET THEN JOIN BEREA ROAD, CONTINUE INTO NEW MARKET TURN INTO OLD FORT ROAD THEI INTO UMGENI ROAD AGAIN INTO NEW DURBAN STATION TAXI RANK AND RETURN. RETURN JOURNEY: SAME AS FORWARD JOURNEY	UMGENI ROAD		
12.8 2100M12100HB10047698 - VRYHEID PLAZA TO PONGOLA			
FROM VRYHEID PLAZA TAXI RANK INTO STRETCH CRESCENT, TURN LEFT INTO R69, CONTINUE ALONG R69, PASS LOUWSBURG, CON R69 THEN TURN LEFT INTO N2 AND PROCEED UNTIL REACHING PONGOLA TAXI RANK, AND RETURN.	NTINUE ALONG		
RETURN JOURNEY: SAME AS FORWARD.			
12.9 2100M12207J810047699 - VRYHEID PLAZA TO PAULPIETTERSBURG. FROM VRYHEID PLAZA TAXI RANK INTO STRETCH CRESCENT ROAD, TURN LEFT INTO R69, TURN LEFT INTO P34/4, CONTINUE WITH T AND TURN RIGHT INTO PAULPIETTERSBURG TAXI RANK.	THE SAME ROAD		
RETURN.			
FROM VRYHEID PLAZA TAXI RANK, INTO CHURCH STREET, TURN RIGHT INTO EMMET STREET, JOIN R33, CONTINUE WITH THE SAME TURN RIGHT INTO PAULPIETTERSBURG TAXI RANK AND RETURN. RETURN JOURNEY: SAME AS FORWARD JOURNEY.	E ROAD AND		
12.10 2100M121004P10047700 - VRYHEID PLAZA TAXI RANK TO DUNDEE.			
FROM VRYHEID PLAZA TAXI RANK, TURN RIGHT INTO CHURCH STREET, CONTINUE ALONG CHURCH STREET, JOIN R34 BECOMING R3 ALONG R33, TURN RIGHT INTO DUNDEE TAXI RANK AND RETURN.	33, INTO AND		
RETURN JOURNEY: SAME AS FORWARD JOURNEY.			
12.11 2207J52100M100047988 - VRYHEID PLAZA TO HLOBANE.			
FROM VRYHEID PLAZA TAXI RANK INTO STRETCH CRESCENT ROAD, TURN LEFT INTO R69 AND TURN RIGHT INTO P49 AND PROCEED TAXI RANK.	D TO HLOBANE		
12.12 2100M12100F510047694 - VRYHEID PLAZA TAXI RANK TO NEWCASTLE.			
FROM VRYHEID TAXI RANK INTO CHURCH STREET,INTO R33 TURN RIGHT AT BLOOD RIVER, PASS UTRCHT, THEN TURN LEFT INTO R RIGHT AND JOINING ALLEN STREET, PROCEED INTO NEWCASTLE TAXI RANK AND RETURN.	323 THEN TURN		
RETURN JOURNEY: SAME AS FORWARD JOURNEY.			



transport Department: Transport Province of KwaZulu-Natal GAZETTE

LGKZNG32-2022-NOV **REGION: ALL**

12.13

2207J52207J500048193 - CONDITIONS: 1. PASSENGERS MAY BE PICKED UP AND / OR SET DOWN ONLY AT DESIGNATED TAXI RANK OR TAXI STOP, WHICH SHALL EXCLUDE BUS STOPS. 2.ON THE IN BOUND TRIP DURBAN, NO PASSENGERS MAY BE PICKED UP EN ROUTE FROM LEAVING VRYHEID, UNTIL REACHING THE DURBAN

2:ON THE IN BOUND TRIP DURBAN, NO PASSENGERS MAY BE PICKED UP EN ROUTE FROM LEAVING VRYHEID, UNTIL REACHING THE DURBAN STATION TAXI RANK. 3:ON THE RETURN TRIP TO VRYHEID, NO PASSENGERS MAY BE SET DOWN UNTIL REACHING VRYHEID. 4:ENTRY OR RANKING ON PRIVATE PROPERTY IS NOT PERMITTED WITHOUT WRITTEN PERMISSION OF THE LANDLORD, A COPY OF WHICH MUST BE SUPPLIED TO THE BOARD. 5:WITHOUT HAVING ENTERED INTO AN AGREEMENT WITH OTHER OPERATOR ON A COMMON ROUTE, AS CONTEMPLATED BY SECTION 88 (2)(B) OF ACT 22 OF 2000, THE PICKING UP OR SETTING DOWN OF PASSENGERS ON SUCH ROUTE IS NOT PERMITTED. A COPY OF SUCH AGREEMENT MUST BE SUPPLIED TO THE BOARD. 6: RANK PERMITS ARE REQUIRED FOR ALL RANKS, IN PARTICULAR FOR: DURBAN, JOHANNESBURG, EMPANGENI, NEWCASTLE AND PONGOLA. 7.PICKING UP OR SETTING DOWN OF PASSENGERS ONLY PERMITTED AT RANKS AND AUTHORISED TAXI STOPS. 8: CHARTER SERVICE TO BE ALLOCATED ONLY TO INDEFINITE OPERATING LICENCES.

and the

		transport Department: Transport		GAZETTE LGKZNG32-2022-NOV
~		Province of KwaZulu-Natal		REGION: ALL
1)	Application Nur	nber: APP0146731	2)	Gazette Number: LGKZNG32-2022-NOV
3)	Applicant: LZ N ID NO. 57122408 Association: NO		4)	Applicant Address: PO BOX 436 NQUTHU
5)	Existing Licenc ID NO. NOT APP	e Holder: NOT APPLICABLE PLICABLE	6)	3135 Existing Licence Holder Address: NOT APPLICABLE
7)	Type of application	tion: NEW OPERATING LICENCE	8)	Operating Licence Number: LGKZN0203000612
9)	Vehicle Type: N		10)	1 X 15 (SEATED) + 0 (STANDING)
11)	Region: UMZIN			
12.1)0050412 - GRACE SUB TO NZIMANDE (UB RANK, INTO AND ALONG P54, INTO R34, RIGHT INTO	D P251 AND P	ROCEED TO NZIMANDE MINE AND RETURN.
12.2		0050413 - GRACE SUB TO NZIMANDE 3UB RANK, INTO AND ALONG P54, INTO R34, RIGHT INTO) P251 AND P	ROCEED TO NZIMANDE MINE AND RETURN.
12.3	2207GY2207GY00047664 - NQUTU TO QHUDENI FROM NQUTHU TAXI RANK INTO AND ALONG R68 AND AND TURN RIGHT INTO P16/3 TO P32 KWABALOYI QHUDENI AND RETURN TO NQUTHU WITH ALONG THE FOWARD ROUTE IN REVERSE.			
12.4	2207GY2207GY00047665 - SIBONGILE TO NQUTU FROM SIBONGILE ALONG L1993 INTO R68 AND PROCEED INTO NQUTHU TAXI RANK AND RETURN.			
12.5	2207GY2207GY00047666 - MABULULWANE TO NQUTU FROM MABULULWANE SUB TAXI RANK INTO AND ALONG D1297 INTO R68 AND PROCEED TO NQUTHU TAXI RANK AND RETURN.			
12.6	2207GY2207GY200047672 - ZICOLE TO NQUTU FROM KWAMBATHA TRADING STORE INTO AND ALONG D1347, RIGHT INTO P54 AND PROCEED TO NQUTHU TAXI RANK AND RETURN ALONG THE FORWARD ROUTE IN REVERSE.			
12.7	2207GY2207GY00047673 - ST. AUGUSTINE TO NQUTU FROM AUGUSTINE'S SCHOOL INTO AND ALONG D1361, RIGHT INTO R68 AND PROCEED TO NQUTHU TAXI RANK AND RETURN ALONG THE FORWARD ROUTE IN RESERVE.			
12.8	2207GY2207GY0 FROM SILUTSH)0047674 - SILUTSHANA TO NQUTU ANA SUB RANK INTO AND ALONG R68 TO NQUTHU TAX	I RANK AND F	RETURN ALONG THE FORWARD ROUTE IN RESERVE
12.9	2207GY2207GY00047675 - HLATHI DAM TO NQUTU FROM HLATHI DAM SUB RANK INTO AND ALONG R68 TO NQUTHU TAXI RANK AND RETURN ALONG THE FORWARD ROUTE IN RESERVE.			
12.10	2207GY2207GY00047676 - ISANDLWANA TO NQUTHU FROM ISANDLWANA SUB RANK INTO AND ALONG P58,TURN LEFT INTO R68 AND PROCEED TO NQUTHU TAXI RANK AND RETURN ALONG THE FORWARD ROUTE IN REVERSE.			
12.11	2207GY2207GY00047678 - NCEPHENI TO NQUTU FROM NCEPHENI SUB TAXI RANK INTO AND ALONG P58, TURN INTO R68 AND PROCEED TO NQUTHU TAXI RANK AND RETURN ALONG THE FORWARD ROUTE IN RESERVE.			
12.12	2207GY2207GY00050375 - MABULULWANE TO NQUTU FROM MABULULWANE SUB TAXI RANK INTO AND ALONG D1297 INTO R68 AND PROCEED TO NQUTHU TAXI RANK AND RETURN.			
12.13	2207GY2207GY00050409 - HLAZAKAZI TO NQUTHO FROM HLAZAKAZI SUB TAXI RANK INTO AND ALONG D1362, INTO R68 AND PROCEED TO NQUTHU TAXI RANK AND RETURN.			
12.14		0050410 - MBOKODWENI TO NQUTU WE TO NQUTHU INTO AND ALONG L1992, INTO R68 PR(OCEED TO N	QUTHU TAXI RANK AND RETURN.
12.15		00050411 - GRACE SUB TO NQUTU IUB RANK INTO AND ALONG P53 TO NQUTHU TAXI RANI	K AND RETU	RN.
12.16		00050414 - GRACE SUB TO MONDLO 3 BRANK TO MONDLO ALONG P411 AND RETURN.		
12.17				

		transport Department: Transport Province of KwaZulu-Natal		GAZETTE LGKZNG32-2022-NOV REGION: ALL
1)	Application Nur	nber: APP0146733	2)	Gazette Number: LGKZNG32-2022-NOV
3)	Applicant: MN E ID NO. 62052456 Association: NC		4)	Applicant Address: PO BOX 436 NQUTHU
5)	Existing Licence ID NO. NOT APP	e Holder: NOT APPLICABLE PLICABLE	6)	3135 Existing Licence Holder Address: NOT APPLICABLE
7)	Type of applicat	tion: NEW OPERATING LICENCE	8)	Operating Licence Number: LGKZN0203000518
9)	Vehicle Type: M		10)	1 X 15 (SEATED) + 0 (STANDING)
11)	Region: UMZIN	YATHI		
	2. ON THE INBO PASSENGERS M 3. ON THE RETU 4. ENTRY OR RA MUST BE SUPPI 5. WITHOUT HA' (B) OF ACT 22 O BE SUPPLED TI 6. AT RANKS, W THE RANK, EXC 7. RANK PERMIT PARTICULAR M. 8. THE VEHICLE 9. THE ALLOCAT GOOD FAITH AM DUE TO IT HAVI	UND TRIP TO DURBAN, PIETERMARITZBURG, EI MAY BE PICKED UP ON ROUTE FROM LEAVING T IRN TRIP TO NQUTHU, NO PASSENGERS MAY B NNKING ON PRIVATE PROPERTY IS NOT PERMIT LED TO THE BOARD BEFORE UPLIFTING THE O VING ENTERED INTO AN AGREEMENT WITH THE 6 2000, PICKING UP OR SETTING DOWN OF PAS O THE BOARD. THETHER ON-STREET OR OFF-STREET, ONLY TI ESS VEHICLES MUST HOLD ELSEWHERE AT DE ESS VEHICLES MUST HOLD ELSEWHERE AT DE SOR LETTERS OF AUTHORITY MUST BE PROD ALOR TOWNS AND CITES AND IN PARTICULAR MUST BE COVERED BY MOTOR VEHICLE INSUF TION OF ANY ROUTE OR PORTION OF HE ROUTT ID SUCH ROUTE WILL BE INVALID SHOULD IT TR	MPANGENI, NEWCAS "HE MAGISTERIAL OF E SET DOWN UNTIL TED WITHOUT THE I PERATING LICENCE OTHER OPERATOR SENGERS ON SUCH HE TAXIS THAT CAN SIGNATED HOLDING UCED WHEN UPLIFT N RESPECT OF INTE RANCE AS WELL AS I E IS SUBJECT TO TH RANSPIRE THAT THE R FALSE INFORMATI	ING, IN RESPECT OF ALL RANKS IN MUNICIPAL ARREARS, IN R-PROVINCIAL DESTINATIONS. PERSONAL LIABILITY INSURANCE. E CONDITION THAT HAS BEEN APPROVED AND ALLOCATED IN ROUTE OR PORTION THEREOF WILL, OR HAS CAUSED CONFLICT ON SUPPLIED TO THE BOARD, OR AS A RESULT OF AN ERROR. IN
12.2	FROM GRACE S	00050412 - GRACE SUB TO NZIMANDE SUB RANK, INTO AND ALONG P54, INTO R34, RIG	HT INTO P251 AND P	ROCEED TO NZIMANDE MINE AND RETURN.
12.3	2207GY2207GY00050413 - GRACE SUB TO NZIMANDE FROM GRACE SUB RANK, INTO AND ALONG P54, INTO R34, RIGHT INTO P251 AND PROCEED TO NZIMANDE MINE AND RETURN.			
12.4	2207GY2206KU10047656 - NQUTU TO DURBAN FROM NQUTHU TAXI RANK INTO AND ALONG R68 TO BABANANGO, RIGHT INTO R34,PASSING THROUGH MELMOTH, RIGHT INTO R66 PASSING THROUGH ESHOWE, PROCEED ALONG R66,RIGHT INTO R102 TO NGINGINDLOVU AND PROCEED TO STANGER ALONG R102,PASSING THROUGH STANGER AND TO N2,RIGHT INTO R1020/N2 AND PROCEED DIRECT TO DURBAN INTO R102 INTO UMNGENI ROAD (R102) SETTING DOWN AT DURBAN STATION AND PROCEED ALONG UMNGENI ROAD INTO SOLDIERS WAY, RIGHT INTO LOOPOLD STREET, LEFT INTO MARKET STREET,RIGHT INTO SUNTE STATION AND PROCEED ALONG WARWICK AVENUE, RIGHT INTO SOLDIERS WAY, RIGHT INTO LAUR AND RETURN ALONG WARWICK AVENUE, RIGHT INTO ALICE STREET, LEFT INTO ALBERT STREET,RIGHT INTO UMNGENI ROAD AND RETURN TO NQUTHU ALONG THE FORWARD ROUTE IN REVERSE.			
12.5	2207GY2202BQ10047668 - NQUTU TO NEWCASTLE FROM NQUTHU TAXI RANK INTO AND ALONG INTO AND ALONG P54 TO BLOOD RIVER, INTO R34(P41), INTO R37, LEFT INTO N11 AND PROCEED TO NEWCASTLE, INTO ALLEN STREET AT THE LAST ROBOT TURN LEFT AND RIGHT TO NEWCASTLE TAXI RANK RETURN TO NQUTHU ALONG THE FORWARD ROUTE IN REVERSE.			
12.6	2207GY2207J510047669 - NQUTHU TO EMONDLO FROM NQUTHU TO EMONDLO TAXI RANK ALONG P54, TURN OFF AT MASONDO CROSSING WHICH BECOMES R9 PICKING UP AND DROPPING OFF EN ROUTE AND RETURN ALONG THE FORWARD ROUTE IN REVERSE.			
12.7	2207GY2207J51	0047671 - NQUTHU TO VRYHEID		
	FROM NQUTHU INTO AND ALONG P54, TURN OFF AT MASONDO CROSSING WHICH BECOMES R9, PROCEED ALONG MONDLO/GOBINSIMBI WHICH BECOMES R14 AND PROCEED TO JUNCTION OF VRYHEID AND MELMOTH ROADS WHICH BECOMES R43 AND PROCEED TO UTRECHT STREET IN VRYHEID.AT THE FIRST ROBOT, TURN RIGHT AND SHORT LEFT VRYHEID TAXI RANK AND RETURN ALONG THE FORWARD ROUTE IN REVERSE.			
12.8		0047677 - NQUTHU TO NKANDLA		P50-3 STRAIGHT TO NKANDLA TAXI RANK AND RETURN ALONG
	THE FORWARD	ROUTE IN REVERSE.	AND ALONG	
12.9	2207GY1205GJ10047654 - NQUTU TO JOHANNESBURG FROM NQUTHU TAXI RANK R66 PROCEED TO MNYANDU CROSSING TURN LEFT TO R33/R68 BYPASS DUNDEE ALONG VICTORIA STREET, INTO KAREL LANDMAN, JOINING R68, RIGHT INTO AND LONG N11, BY PASS NEWCASTLE AND PROCEEDING THROUGH VOLKRUST ALONG JOUBERT STREET INTO DAN PIENAAR STREET (R543) INTO AND ALONG R23 TO STANDERTON, PASSING THROUGH STANDERTON, ALONG BOTHA STREET, LOMBARD STREET, KROG STREET INTO R23 BY PASSING GREYLINGSTAD AND BALFOUR TOWARDS HEIDELBERG, TURN RIGHT INTO N3, PROCEED DIRECT INTO VOSLOORUS TAXI RANK AND PROCEED INTO AND ALONG N17 TO GERMISTON TAXI RANK, OFF LOADING ONLY AND PROCEED DIRECT TO M2 INTO AND ALONG N12, PEASE ROAD INTO BARA CITY TAXI RANK AND RETURN INTO NOUTHU ALONG THE FORWARD ROUTE IN REVERSE.			
12.10	2207GY1205GJ10047655 - NQUTU TO JOHANNESBURG CBD FROM NQUTU TAXI RANK INTO R34 TO BLOODRIVER, BYPASSING UTRECHT, RIGHT INTO N11 AND PROCEED AS IN ROUTE (JOHANNESBURG)			
12.11	FROM NQUTHU			NI ALONG R66 AT KWALINI TURN LEFT INTO AND ALONG NK AND RETURN THE FORWARD ROUTE IN REVERSE.
12.12	FROM NQUTHU			REET, RIGHT INTO SMITH STREET INTO DUNDEE TAXI RANK AND
1	RETURN TO NQUTHU ALONG THE FORWARD ROUTE IN REVERSE.			

1		4	
1		transport	GAZETTE
- Sh		Department:	LGKZNG32-2022-NOV
K	AND	Transport Province of KwaZulu-Natal	REGION: ALL
12.14	FROM NONDWE R34 AND PROC	0047660 - NONDWENI TO VRYHEID ENI INTO ALONG P63-2,LEFT INTO R48(P59- EED INTO AND ALONG EAST STREET,LEFT JTE IN RESERVE.	I) AND PROCEED TO MONDLO - VRYHEID ROAD CROSSING WHICH IS R17, TURN LEFT INTO INTO CHURCH STREET AND TURN LEFT INTO VRYHEID TAXI RANK AND RETURN ALONG
12.15	2207GY2206YH	10047661 - NQUTHU TO ULUNDI	
	T-JUNCTION FF		ED ALONG R68 TO BABANANGO ALONG R68, TURN LEFT TO GRAVEL ROAD P432 DOWN TO A TO AND R34, LEFT INTO AND ALONG R66 INTO ULUNDI TAXI RANK AND RETURN WITH SOME
12.16	2207GY2202DH	10047662 - NQUTHU TO LADYSMITH	
	KAREL LANDMA	AN STREET, JOINING R68 AND PROCEED AL	LEFT INTO R33 TO DUNDEE, PASSING THROUGH DUNDEE ALONG VICTORIA STREET, INTO ONG R68, BYPASSING GLENCOE, LEFT INTO ALONG N11-2 TO LADYSMITH. AT THE FIRST O ILLING ROAD TAXI RANK AND RETURN ALONG THE FORWARDS ROUTE IN REVERSE
12.17	2207GY22068T1	10047663 - NQUTHU TO PIETERMARITZBURG	3
	BECOMES R33/ BYPASSING CC OFF-RAMP, RIG	/R68 VIA GLENCOE R1YSMITH TURN LEFT A DLENSO INTO N3 AND PROCEED DIRECT TO	D LADYSMITH. UPON ENTERING LAD TO PIETERMARITZBURG VIA DUNDEE VIA WHICH T THE FIRST TRAFFIC LIGHT INTO AND ALONG R44 INTO P325 BECOMING P544,INTO R103 PIETERMARITZBURG. ENTERING PIETERMARITZBURG LEFT INTO THE CHURCH STREET INTO THE APPROVED TAXI RANK OFF CHURCH STREET AND RETURN ALONG THE
12.18	FROM NOUTHU	100047664 - NQUTU TO QHUDENI J TAXI RANK INTO AND ALONG R68 AND AN WARD ROUTE IN REVERSE.	D TURN RIGHT INTO P16/3 TO P32 KWABALOYI QHUDENI AND RETURN TO NQUTHU WITH
12.19		00047665 - SIBONGILE TO NQUTU ILE ALONG L1993 INTO R68 AND PROCEED I	NTO NOUTHU TAXI RANK AND BETURN.
12.20	2207GY2207GY	00047666 - MABULULWANE TO NQUTU	1297 INTO R68 AND PROCEED TO NOUTHU TAXI RANK AND RETURN.
12.21	FROM KWAMBA	'00047672 - ZICOLE TO NQUTU ATHA TRADING STORE INTO AND ALONG D1 JTE IN REVERSE.	347, RIGHT INTO P54 AND PROCEED TO NQUTHU TAXI RANK AND RETURN ALONG THE
12.22		00047673 - ST. AUGUSTINE TO NQUTU 'INE'S SCHOOL INTO AND ALONG D1361,RIG ERVE.	HT INTO R68 AND PROCEED TO NQUTHU TAXI RANK AND RETURN ALONG THE FORWARD
12.23		'00047674 - SILUTSHANA TO NQUTU IANA SUB RANK INTO AND ALONG R68 TO N	QUTHU TAXI RANK AND RETURN ALONG THE FORWARD ROUTE IN RESERVE
12.24		00047675 - HLATHI DAM TO NQUTU DAM SUB RANK INTO AND ALONG R68 TO N	QUTHU TAXI RANK AND RETURN ALONG THE FORWARD ROUTE IN RESERVE.
12.25	FROM ISANDLV	00047676 - ISANDLWANA TO NQUTHU VANA SUB RANK INTO AND ALONG P58,TUR JTE IN REVERSE.	N LEFT INTO R68 AND PROCEED TO NQUTHU TAXI RANK AND RETURN ALONG THE
12.26			JRN INTO R68 AND PROCEED TO NQUTHU TAXI RANK AND RETURN ALONG THE FORWARD
12.27		00050375 - MABULULWANE TO NQUTU ILWANE SUB TAXI RANK INTO AND ALONG E	1297 INTO R68 AND PROCEED TO NQUTHU TAXI RANK AND RETURN.
12.28		00050409 - HLAZAKAZI TO NQUTHO AZI SUB TAXI RANK INTO AND ALONG D1362	2, INTO R68 AND PROCEED TO NQUTHU TAXI RANK AND RETURN.
12.29		00050410 - MBOKODWENI TO NQUTU DWE TO NQUTHU INTO AND ALONG L1992, II	NTO R68 PROCEED TO NQUTHU TAXI RANK AND RETURN.
12.30		00050411 - GRACE SUB TO NQUTU SUB RANK INTO AND ALONG P53 TO NQUTH	U TAXI RANK AND RETURN.
12.31		00050414 - GRACE SUB TO MONDLO SUB RANK TO MONDLO ALONG P411 AND R	ETURN.
12.32	FROM GRACE S	00050415 - GRACE SUB TO DUNDEE SUB RANK TO DUNDEE, INTO AND ALONG P THE DUNDEE TAXI RANK AND RETURN.	54, LEFT INTO AND ALONG P34-2, INTO P33 INTO VICTORIA STREET, RIGHT INTO SMITH
12.33			54, RIGHT INTO AND ALONG P34-2, INTO KERK -CHURCH STREET, TO THE VRYHEID TAXI
12.34	FROM GRACE S	00050417 - GRACE SUB TO KINGSLEY SUB RANK TO KINGSLEY, INTO AND ALONG XI RANK AND RETURN.	P54 TO BLOODRIVER, LEFT INTO P34-2, INTO P33, LEFT INTO KINGSLEY, INTO AN
12.35		00050418 - GRACE SUB TO UTRECHT SUB TAXI RANK, INTO AND ALONG P54, INTO) R34 (P41), AND PROCEED TO UTRECHT, LEFT INTO UTRECHT TAXI RANK AND RETURN.

		transport Department: Transport Province of KwaZulu-Natal		GAZETTE LGKZNG32-2022-NOV REGION: ALL
1)	Application Nun	nber: APP0146739	2)	Gazette Number: LGKZNG32-2022-NOV
3)	Applicant: GZ L ID NO. 81061907 Association: HIG		4)	Applicant Address: P O BOX 345 HIGHFLATS 3306
5)	Existing Licence ID NO. NOT APP	e Holder: NOT APPLICABLE LICABLE	6)	Existing Licence Holder Address: NOT APPLICABLE
7)	Type of applicat	ion: NEW OPERATING LICENCE	8)	Operating Licence Number: LGKZN0503000523
9)	Vehicle Type: MINIBUS			1 X 15 (SEATED) + 0 (STANDING)
11)	Region: HARRY	GWALA		
12.1	2100HE22066O10048952 - HIGHFLATS TO HLOKOZI FROM HIGHFLATS TAXI RANK INTO R612, TURN INTO AND ALONG P73 TO HLOKOZI TAXI RANK AND RETURN ALONG THE SAME ROUTE.			
12.2	2100HE22069U10048950 - HIGHFLATS TO IXOPO FROM HIGHFLATS TAXI RANK INTO ALONG R612 TO IXOPO, LEFT INTO MAIN STREET TO THE IXOPO TAXI RANK IN MAIN STREET AND RETURN TO HIGHFLATS TAXI RANK ALONG THE SAME ROUTE.			
12.3	2100HE22066V1	0048953 - HIGHFLATS TO ST FAITHS.		
	FROM HIGHFLA	TS TAXI RANK TO ST FAITHS TAXI RANK ALONG PE	68 AND RETURN.	

		transport Department: Transport Province of KwaZulu-Natal		GAZETTE LGKZNG32-2022-NOV REGION: ALL
1)	Application Nun	nber: APP0146741	2)	Gazette Number: LGKZNG32-2022-NOV
3)	Applicant: TG C ID NO. 69101604 Association: ZA		4)	Applicant Address: P.O BOX13491 PORT SHEPSTONE 4240
5)	Existing Licence ID NO. NOT APP	B Holder: NOT APPLICABLE LICABLE	6)	Existing Licence Holder Address: NOT APPLICABLE
7)	Type of applicat	ion: NEW OPERATING LICENCE	8)	Operating Licence Number: 1356253
9)	Vehicle Type: M	INIBUS TAXI	10)	1 X 9-16 (SEATED) + 0 (STANDING)
11)	Region: UGU-O	GWINI		
12.1	1 2100HE2100HE00142971 - ASSISI TO PORT SHEPSTONE FROM ASSISI TAXI RANK, TURN LEFT ONTO ST FAITHS ROAD PROCEED ALONG ST FAITHS ROAD TOWARDS PORT SHEPSTONE, TURN RIGHT ONTO BOSTON DRIFT ROAD CROSS UMZIMKHULU RIVER, TURN LEFT TO KOIN UMZIMKHULU SUGAR MILL ROAD TOWARDS PORT SHEPSTONE TAXI AN BACK.STOPPING POINTS:FROM ASSISI TAXI RANK MGOLOMI TURN LEFT ONTO ST FAITHS ROAD, PICKING UP AND DROPPING OF PASSENGERS IN THE FOLLOWING AREAS: ASSISI, MANGQUZUKA SCHOOL, KWAMAVUNGUZA, CHIEF ROAD, MPAKAMENI, KWA MCHUNU, VUSHABA, GREENSIDE ESILENGENI, MPONGWANE ZULU, STINI, SHESHISA, MAKHOWENI, TURN LEFT MASIDAWANE, LOUISIANA, THANELA, EBRIDGINI, ESIBHANANENI, ZIMBALINI, PORT SHEPSTONE, AN BACK ALTERNATIVE: ASSISI TAXI RANK TO PORT SHEPSTONE, TURN RIGHT ONTO BOSTON DRIFT ACROSS UMZIMKHULU RIVER TURN RIGHT TO JOIN UMZIMKHULU SUGAR MILL ROAD TOWARDS PORT SHEPSTONE, TURN LEFT ONTO NE MAN HARING ROAD, PROCEED TOWARDS PORT SHEPSTONE, TURN LEFT PASS BYTE GARAGE, TAJ HOTEL, TURN LEFT ONTO PORT SHEPSTONE TAXI RANK AND BACK.STOPPING POINTS:FROM ASSISI TAXI RANK MGOLOMI TURN LEFT ONTO ST FAITHS ROAD, PICKING UP AND DROPPING OF PASSENGERS IN THE FOLLOWING AREAS: ASSISI, MANGQUZUKA SCHOOL, KWAMAVUNGUZA, CHIEF ROAD, MPAKAMENI, KWA MCHUNU, VUSHABA, GREENSIDE ESILENGENI, MPONGWANE ZULU, STINI, SHESHISA, MAKHOWENI, TURN LEFT ONTO ST FAITHS ROAD TOWARDS PORT SHEPSTONE, TURN LEFT ONTO PORT SHEPSTONE, TURN LEFT ONTO PORT SHEPSTONE TAXI RANK AND BACK.STOPPING POINTS:FROM ASSISI TAXI RANK MGOLOMI TURN LEFT ONTO ST FAITHS ROAD, PICKING UP AND DROPPING OF PASSENGERS IN THE FOLLOWING AREAS: ASSISI, MANGQUZUKA SCHOOL, KWAMAVUNGUZA, CHIEF ROAD, MPAKAMENI, KWA MCHUNU, VUSHABA, GREENSIDE ESILENGENI, MPONGWANE ZULU, STINI, SHESHISA, MAKHOWENI, TURN LEFT MASIDAWANE, LOUISIANA, THANELA, EBRIDGINI, EMSHININI, EMTHINI, PROTEA PARK, MARBURG (TAXI RANK), BYTE GARAGE, MBANGO VALLEY, TAJ HOTEL, PORT SHEPSTONE TAXI RANK AND BACK.			

		transport Department: Transport Province of KwaZulu-Natal		GAZETTE LGKZNG32-2022-NOV REGION: ALL		
1)	Application Nur	nber: APP0146750	2)	Gazette Number: LGKZNG32-2022-NOV		
)	Applicant: NB M ID NO. 76010110 Association: M0		4)	Applicant Address: P 728 GULUBE AREA MID ILLIVO 3750		
5)	Existing Licence ID NO. 67060553	e Holder: FA MABHIDA 393082	6)	Existing Licence Holder Address: GULUBE ARAE MID-ILLOVO 3750		
7)	Type of applicat	ion: DECEASED TRANSFER	8)	Operating Licence Number: LGKZN1503002652		
9)	Vehicle Type: M	INIBUS	10)	1 X 15 (SEATED) + 0 (STANDING)		
11)	Region: DURBA	N WEST				
2.1	22068T2100H300	0050934 - MOPHELA TO RICHMOND				
	ROAD, TURN LE		RN RIGHT TO CHILLY STF	ICHMOND, TURN RIGHT TO R56 RICHMOND AND IXOPO MAIN IEET, RIGHT INTO NELSON STREET TO APPROVED TAXI RANK IN JRN.		
	INTO SHEPSTO DIRECT AND RE	NE STREET, RIGHT INTO R56 RICHMOND A TURN.	ND IXOPO MAIN ROAD, IN	N STREET), INTO NELSON STREET, INTO CHILLY STREET, LEFT TO P24, PROCEED TO APPROVED TAXI RANK IN ESTON (P21),		
12.2		0050936 - MOPHELA TO PIETERMARITZBUR				
	FROM MOPHEL	A TO APPROVED TAXI RANK IN BERG STRE	EET RANK NO. 2 – BELOW	RETIEF STREET.		
	FROM APPROVED TAXI RANK IN MOPHELA WHICH IS SITUATED AT THE CORNER OF MEYIWA ROAD AND SANKOTSHE AND MOPHELA ROAD, INTO P430, INTO P385, WHICH BECOMES UITKOMST STREET, CROSS OVER TO VAN DE PLANK SQUARE (PICK UP PASSENGERS ONLY, NO OFF LOADING PASSENGERS), BACK ONTO R103 TOWARDS UMLAAS ROAD, TURN RIGHT INTO R603, TOWARDS UMLAAS ROAD AND JOIN N3, TURN LEFT INTO CHURCH STREET / OLD GREYTOWN ROAD (R33), TURN RIGHT INTO EAST STREET, TURN LEFT INTO PIREMARITZ STREET, TURN RIGHT INTO PINE STREET, TURN RIGHT INTO BERG STREET, TO THE RANK AT THE CORNER OF RETIEF AND BERG STREET, DIRECT AND RETURN.					
	FROM APPROVED TAXI RANK IN BERG STREET (RANK NO.2) TO APPROVED TAXI RANK IN MOPHELA.					
	FROM BERG STREET RANK (NO. 2), RIGHT INTO EAST STREET, WHICH BECOMES ECHO ROAD, INTO AND ALONG ORTHMANN ROAD, INTO AND ALONG N3, INTO P385 AND INTO P430 AND PROCEED TO APPROVED TAXI RANK IN MOPHELA (AT THE CORNER OF MEYIWA ROAD AND SANKONTSHE AND MOPHELA ROAD), DIRECT AND RETURN.					
2.3	22068T22068T00	050938 - ESTON TO MID ILLOVO.				
		ED TAXI RANK IN ESTON (P21), TURN INTO I STORE, DIRECT AND RETURN	R603, MID ILLOVO, PROC	EED TO TAXI RANK AT SPAR, PASS ISMONT JABULA STORE AND		
				ROVED TAXI RANK IN ESTON (P21), DIRECT AND RETURN		
2.4		0050935 - ESTON TAXI RANK (P21) TO ISIP	INGO			
	FROM APPROVED TAXI RANK AT ESTON (P21) INTO UMBUMBULU ROAD (R603), TURN LEFT AT FOLWENI OFF-RAMP AND INTO ISIPINGO, AT INTERSECTION OF ISIPINGO MAIN ROAD, TURN LEFT INTO ISIPINGO TAXI RANK, OPPOSITE ISIPINGO RAILWAY STATION, DIRECT AND RETURN					
	OUTBOUND.					
12.5	TOWARDS UMB	ED TAXI RANK IN ISIPINGO (OPPOSITE ISIP UMBULU ROAD (R603) AND PROCEED TO A)165789 - ESTON TAXI RANK TO CAMPERD	APPROVED TAXI RANK AT	, TURN RIGHT INTO ISIPINGO INTERSECTION AND PROCEED ESTON (P21), DIRECT AND RETURN.		
2.5						
	INGOMANKULU, TO CAMPERDO	KILLARNEY AND THEN TURN RIGHT TO D1 WN TAXI RANK, DROP OFF AND PICK UP P/	103 OLD MAIN ROAD TO C	T R603, PICK UP PASSENGERS AT 1 THALA TREVERTON FARM, AMPERDOWN CROSS OVER TO VANDER PLAK SQUARE PROCEED AXI RANK.		
12.6	22065H2206LS00165791 - MOPHELA TO DURBAN FROM APPROVED TAXI RANK AT MOPHELA TURN LEFT TO MR430 MAIN ROAD, TURN RIGHT TO HAMMARSDALE MAIN ROAD (M50N) PASS HAMMARSDALE INDUSTRIAL AREA PROCEED AND TURN RIGHT TO N3 STRAIGHT TO DURBAN, DROP PASSENGERS AT BRICKFIELD, PROCEED TO TOLLGATE INTO TOLLGATE ROAD. AFTER TOLLGATE ROAD AT THE BUS STOP, DROP PASSENGERS THEN TURN RIGHT TO CENTENARY ROAD DROP PASSENGERS AT BEREA ROAD (STATION) THEN TURN TO SYDNEY ROAD, TURN LEFT TO WEST STRAAT TO THEATRE LANK (STAND NO 137) MOPHELA TAXI RANK OFF AND LOAD PASSENGERS.					
2.7	-	0165794 - MOPHELA TO PINETOWN				
	FROM APPROVED TAXI RANK AT MOPHELA TURN LEFT TO MR430 MAIN ROAD TURN RIGHT TO HAMMARSDALE MAIN ROAD (M50N) AND PASS GEORGEDALE RIGHT TO N3 TO DURBAN, TURN LEFT TO M13 OFF RAMP TO PINETOWN TURN LEFT TO OLD MAIN ROAD, CROSS THE ROBOT THEN DROP PASSENGERS AT THE BUS STOP OPPOSITE MIDAS (NORTHLANE BUILDING) THE TURN BACK TO MOPHELA TAXI RANK.			WN TURN LEFT TO OLD MAIN ROAD, CROSS THE ROBOT THEN		
12.8	220B582206RK00165797 - ESTON TO PINETOWN					
	HAMMERSDALE TO M13 OLD MA	MAIN ROAD (M50N) PASS GEORGEDALE, H	HAMMERDALE INDUSTRIA ON ROAD AFTER ROBOT	MR430 PASS MOPHELA, SANKONTSHE, TURN RIGHT TO NL AREA, STRAIGHT TO N3, TURN RIGHT TO DURBAN, TURN LEFT AT THE BUS STOP OPPOSITE MIDAS AT (NORTHLANE BUILDING)		
12.9	220B582206LS00	165804 - ESTON TO DURBAN				
	HAMMERSDALE CROSS TILL GA	(M50N) INDUSTRIAL AREA STRAIGHT TO N	N3 DRIVE TO OFF LOADIN IN TURN LEFT TO SYDNEY	IR430 PASS MOPHELA, SANKONTSHE, GEORGEDALE AND G AT BRICKFIELD BUS STOP, PROCEED TO TOLL GATE AND THEN ROAD, TURN LEFT TO WEST STREET, TURN LEFT TO BROOK		

		transport Department: Transport Province of KwaZulu-Natal	GAZETTE LGKZNG32-2022-NOV REGION: ALL
12.10	220B5822068T10	165806 - ESTON TO PIETERMARITZBUF	G
	VANDER PLANK ROAD AND JOIN (EMATSHENI) PIG	SQUARE PROCEED TO CAMPERDOWN N3 TURN LEFT INTO CHURCH STREET CK UP PASSENGERS AND RE-TURN.	RIGHT TO R603 TURN RIGHT TO D103 OLD MAIN ROAD CAMPERDOWN, CROSS OVER TO TAXI RANK PICK UP AND DROP OFF PASSENGERS, BACK ONTO R103 TOWARDS UMLAAS OLD GREYTOWN ROAD R33 TURN RIGHT INTO EAST STREET, RETIEF AND BERG STREET N02) TO APPROVED TAXI RANK IN MOPHELA.
12.11	2100H322068T00050937 - ESTON RANK (P21) TO MOPHELA.		
	OUTBOUND: FRO TAXI RANK (P430		21), TURN RIGHT INTO (D72) MOPHELA ROAD, VIA NJOBOKAZI DRIVE, PROCEED TO MOPHELA
	ALTERNATIVEL	Y, TURN RIGHT TO MEYIWA ROAD TO N	COYI AT MPUMALANGA TAXI RANK, DIRECT AND RETURN.
	INBOUND: FROM ESTON (P21).	I APPROVED TAXI RANK IN MOPHELA (430), INTO MOPHELA ROAD VIA NJOBOKAZI, INTO P489, PROCEED TOWARDS TAXI RANK AT

This gazette is also available free online at www.gpwonline.co.za

Printed by and obtainable from the Government Printer, Bosman Street, Private Bag X85, Pretoria, 0001. Contact Centre Tel: 012-748 6200. eMail: info.egazette@gpw.gov.za Publications: Tel: (012) 748 6053, 748 6061, 748 6065